

IMPORTANT NOTICE

The Government Printing Works will not be held responsible for faxed documents not received due to errors on the fax machine or faxes received which are unclear or incomplete. Please be advised that an "OK" slip, received from a fax machine, will not be accepted as proof that documents were received by the GPW for printing. If documents are faxed to the GPW it will be the sender's responsibility to phone and confirm that the documents were received in good order.

Furthermore the Government Printing Works will also not be held responsible for cancellations and amendments which have not been done on original documents received from clients.

CONTENTS				INHOUD		
No.		Page No.	Gazette No.	No.	Bladsy No.	v Koerant No.
Transport, Department of				Vervoer, Departement	van	
	Cross Border Road Transport Agency Applications for permits:	:		Oorgrenspad ^e permitte:	vervoeragentskap aansoek-	
	Menlyn	. 3	36489	Menlyn		3 36489
	Applications concerning Operating Licences:			Aansoeke aa	ngaande Bedryfslisensies:	
	Goodwood		00.00			4 36489
	Johannesburg Limpopo				g	2 36489 9 36489

CROSS-BORDER ROAD TRANSPORT AGENCY

APPLICATIONS FOR PERMITS

Particulars in respect of applications for permits as submitted to the Cross-Border Road Transport Agency, indicating, firstly, the reference number, and then-

- (i) the name of the applicant and the name of the applicant's representative, if applicable;
- (ii) the country of departure, destination and, where applicable, transit;
- (iii) the applicant's postal address or, in the case of a representative applying on behalf of the applicant, the representative's postal address;
- (iv) the number and type of vehicles, including the carrying capacity of each vehicle; and
- (v) a full route description

Particulars concerning any existing authorization of the applicant must be available for scrutiny at the offices of the Agency.

In terms of the regulation 3 of the Cross-Border Road Transport Regulations, 1998, if any interested party wants to object to an application being granted, he or she has to do so by putting the reasons therefor in writing and handing over five copies thereof personally, or by posting them by registered post, to the Regulatory Committee, and so handing over or posting one copy thereof to the applicant or his or her representative, within 21 days of the publication in the Gazette.

MENLYN

Address to which representations must be submitted:

The Chief Executive Officer, PO Box 560, Menlyn, 0063 and the respective applicant.

Full particulars in respect of each applicant are open to inspection at the Regulatory Committee, Glen Manor Office Block, Building No 3, Frikkie de Beer Street, Menlyn, Pretoria, 0063.

O.P. 623725(2) FT MATIAS T/A MAHLEWETHU TRANSPORT & PROJECTS I.N. 7905245819084 (3) Regions: Republic of South Africa/Namibia (4) NO.3 CHARLES CLOSE SIRROCCO VILLAGE BELLVILLE 7530(5) New **Permit** (6) 1 x 23 passenger Midi-Bus (7) Taxi Passengers and their personal effects from Nyanga Terminus Cape Town turn left to join N2, from N2 turn left to join N7 straight to Malmesbury, from Malmesbury to Moreesburg, Moreesburg to Piketberg, Piketberg to Clanwilliam, Clanwilliam to Klawer, Klawer to Van Rhynsdorp, Van Rhynsdorp to Garies, Garies to Hondeklipbaai, Hondeklipbaai to Kamienskroon, Kamienskroon to Springbok, Springbok the RSA/Namibia Border at Vioolsdrift/Noordoewer border post pass Grunau, Grunau to Keetmanshoop, Keetmanshoop to Mariental, Mariental to Rehoboth, from Rehoboth to Auas Road straight down to Hoseta Kutako Drive, into Giraffe Street and turn into Rhino Park Taxi Rank in Windhoek. Return via the same route in reverse. Subject to the condition that on the forward journey passengers will be picked up from Nyanga Terminus, Cape Town and set down at Rhino Park Taxi Rank in Windhoek and that on the return journey passengers will be picked up from Rhino Park Taxi Rank in Windhoek and set down at Nyanga Terminus, Cape Town. No intermediate passengers may be conveyed on the route.

O.P. 625402 Re-Advertisement(2) CUMBANE D F I.N. 4013077600003(3) Regions: Republic of South Africa/Mozambique (4) C/O CARLETONVILLE UNITED TAXI ASSOCIATION PO BOX 794 CARLETONVILLE 2500(5) **New Permit** (6) 2 x 16 passenger Micro bus(7) Taxi Passengers and their personal effects from Carletonville Main Taxi Rank, turn left into Annan Road, left onto R501, left onto the N12 pass Alberton, Boksburg, Benoni, Springs, Delmas, onto the N4 at Witbank pass Belfast, Machadodorp, Waterval-Boven, Nelspruit, Malelane, Hectorspruit and Komatiport through the RSA/Mozambique border at Lebombo/Ressano Garcia border post pass Moamba, Matola, Marracuene, Maluana, Manhica, Palmeira, Macia and Chissano to Xai-Xai in Mozambique. Return via the same route in reverse. Subject to the condition that on the forward journey passengers will only be picked up at Carletonville Main Taxi Rank and set down at Xai-Xai Taxi Rank in Mozambique and that on the return journey passengers will only be picked up from Xai-Xai Taxi Rank in Mozambique and set down at Carletonville Main Taxi Rank. No intermediate passengers may be conveyed on the route.

O.P. 630810(2) QCK LEZMIN 4811 CC T/A REDS MEAS SUPPLY I.N. 201013024123 (3) Regions: Republic of South Africa/Mozambique (4) PO BOX 2858 BEDFORDVIEW 2198(5) **New Permit** (6) 1 x 15 passenger Micro bus(7) Organised group of staff members of Reds Meat and their personal effects from No 12 Jupitar Street, Kensington, Bedfordview through the RSA/Mozambique border at Lebombo/Ressano Garcia border post, transit Mozambique, through the Mozambique/Malawi border at Ulongwe/Dedza, to points situated within Malawi. No Passengers may be picked up or set down within Mozambique.

O.P. 630908(2) GREYSTONE TRADING 760 CC I.N. 200206225223(3) Regions: Republic of South Africa - Tourism (4) PO BOX 2600 SOMERSET WEST 7129(5) New Permit (6) 1 x 25 passenger Bus (Single Deck) (7) Tourists and their personal effects from: SOUTH AFRICA-SWAZILAND: Tourists and their personal effects from points within South Africa to points within Swaziland through the RSA/Swaziland border at: (see list below); and/or tourists from points within Swaziland to points within South Africa through the Swaziland/RSA border at: (see border post list below): South Africa/Swaziland: Mananga Border Gate/Mananga Border Gate, Jeppe's Reef/Matsamo, Josefsdal/Bulembu, Oshoek/Ngwenya, Waverley/Lunatsi, Nerston/Sandlane, Houtkop, Bothashoop/Gege, Onverwacht/Salitje, Mahamba/Mahamba, Emahlathini/Sicunusa and Golela/Lavumisa. **SWAZILAND - MOZAMBIQUE:** Tourists and their personal effects from points and within Swaziland to points within Mozambique through the Swaziland/Mozambique border at border post (see list below); and/or tourists and their personal effects from points within Mozambique to points within Swaziland through the Mozambique/Swaziland border at (see border post list below): Swaziland/Mozambique: Lomahasha/Namaacha, Mhlumeni/Goba Fronteira. MOZAMBIQUE-MALAWI: Tourists and their personal effects from points within Mozambique to points within Malawi through the Mozambique/Malawi border at (see border post list below); and/or tourists and their personal effects from points within Malawi to points within Mozambique through the Malawi/Mozambique border at (see border post list below); Mozambique/Malawi: Ulongwe/Dedza Zobue/Mwanza Milange/Mulanje Mandimba/Chiponde. MOZAMBIQUE-ZIMBABWE: Tourists and their personal effects from points within Mozambique to points within Zimbabwe through the Mozambique/Zimbabwe border at (see border post list below); and/or tourists and their personal effects from points within Zimbabwe to points within Mozambique through the Mozambique/Zimbabwe border at:(see border post list below): Mozambique/Zimbabwe: Chicualacuala/Sango, Espungabera/Mount Selinda, Machipanda/Forbes-Mutare, Rotanda/Cashel, Cochemane/Nyamapanda, Mukumbura/Mukumbura and Zomba/Kanyemba. SOUTH AFRICA-MOZAMBIQUE: Tourists and their personal effects from points within South Africa to points within Mozambique through the RSA/Mozambique border at: (see border post list below); and/or tourists and their personal effects from points within Mozambique to points within South Africa through the Mozambique/RSA border at: (see border post list below): South Africa/Mozambique, Lebombo/Ressano Garcia, Kosi Bay (Tourist use only), Giriyondo (Tourist use only), Pafuri (Tourist use only). SOUTH AFRICA-ZIMBABWE: Tourists and their personal effects from points within South Africa to points within Zimbabwe through the RSA/Zimbabwe border at (see border post list below); and/or tourists and their personal effects from points within Zimbabwe to points within South Africa through the Zimbabwe/RSA border at (see border post list below): South Africa/Zimbabwe at Beit Bridge/Beit Bridge. ZIMBABWE-ZAMBIA: Tourists and their personal effects from points within Zimbabwe to points within Zambia through the Zimbabwe/Zambia border at: (see border post list below); and/or tourists and their personal effects from points within Zambia to points within Zimbabwe through the Zambia/Zimbabwe border at: (see border post list below): Zimbabwe/Zambia, Victoria Falls/Livingstone, Kariba/Kariba, and

Chirundu/Chirundu. ZAMBIA-MALAWI: Tourists and their personal effects from points within Zambia to points within Malawi through the Zambia/Malawi border at: (see border post list below); and/or tourists and their personal effects from points within Malawi to points within Zambia through the Malawi/Zambia border at: (see border post list below): Zambia/Malawi at Chipata/Mchinga, Chitipa/Nyika, and Plateau. ZIMBABWE-BOTSWANA: Tourists and their personal effects from points within Zimbabwe to points within Botswana through the Zimbabwe/Botswana border at: (see border post list below); and/or tourists and their personal effects from points within Botswana to points within Zimbabwe through the Botswana/Zimbabwe border at: (see list below): Zimbabwe/Botswana: Kazungula/Kazungula border post Road. Pandamatenga/Pandamatenga, Plumtree/Ramokgwebana. SOUTH AFRICA-BOTSWANA: Tourists and their personal effects from points within South Africa to points within Botswana through the RSA/Botswana border at: (see border post list below); and/or tourists and their personal effects from points within Botswana to points within South Africa through the Botswana/RSA border at: (see border post list below): South Africa/Botswana: Boshoek, Bray, Derdepoort/Sikwane, Gemsbok, Groblersbrug/Martin's Drift, Kopfontein/Tlokweng, Makgobistad, Middelputs, Makopong, Platjan/Baine's McCarthysrust, Drift, Pontdrift/Mashatu, Skilpadshek/Pioneer Halt, Ramatlabama/Ramatlabama, Gate, Stockpoort/Parr's Swartkoppiesfontein/Ramotswa, Zanzibar. BOTSWANA-ZAMBIA: Tourists and their personal effects from points within Botswana to points within Zambia through the Botswana/Zambia border at: (see border post list below); and/or tourists and their personal effects from points within Zambia to points within Botswana through the Mozambique/RSA border at: (see border post list below): Botswana/Zambia: Kazungula Ferry/Kazungula Ferry. BOTSWANA-NAMIBIA: Tourists and their personal effects from points within Botswana to points within Namibia through the Botswana/Namibia border at: (see border post list below); and/or tourists and their personal effects from points within Namibia to points within Botswana through the Namibia/Botswana border at (see border post list below): Botswana/Namibia: Ngoma Bridge/Ngoma Shakawe/Muhembo Buitepos/Mamuno. NAMIBIA-ZAMBIA: Tourists and their personal effects from points within Namibia to points within Zambia through the Namibia/Zambia border at: (see border post list below); and/or tourists and their personal effects from points within Zambia to points within Namibia through the Zambia/Namibia border at: (see border post list below): Namibia/Zambia: Katima Mulilo/Sesheke. SOUTH AFRICA-NAMIBIA: Tourists and their personal effects from points within South Africa to points within Namibia through the RSA/Namibia border at: (see border post list below); and/or tourists and their personal effects from points within Namibia to points within South Africa through the Namibia/RSA border at: (see border post list below): Africa/Namibia, Klein Menasse/Rietfontein, Nakop/Ariamsvlei, South Noenieput, Onseepkans/Velloorsdrift, Vioolsdrift/Noordoewer, Mata-Mata (Tourist use only), Welverdiend, Sendelingsdrif (Tourist use only). SOUTH AFRICA-LESOTHO: Tourists and their personal effects from points within South Africa to points within Lesotho through the RSA/Lesotho border at: (see border post list below); and/or tourists and their personal effects from points within Lesotho to points within South Africa through the Lesotho/RSA border at: (see border post list below): South Africa/Lesotho: Caledonspoort/Caledonspoort, Ficksburg Bridge/Maputsoe, Makhaleen Bridge/Makhaleen Bridge, Maseru Bridge/Maseru Bridge, Monantsa's Pass/Monantsa's Pass, Ongeluksnek/Ongeluksnek, Peka Bridge/Peka Bridge, Qacha's Nek/Qacha's Nek, Ramatseliso's Gate/Ramatseliso's Gate, Sani Pass, Sepapu's Gate/Sepapu's Gate, Bushman's Nek/Nkonkoana, Tele Bridge/Tele Bridge, Van Rooyen's Gate/Mafeteng. General Conditions: Any tour conducted in terms of this permit and route description must start and/or end within the Republic of South Africa.

O.P. 630934(2) TAWANE AK I.N. 5011105330080 (3) Regions: Republic of South Africa/Botswana (4) C/O MAFIKENG GABORONE TAXI ASSOCIATION PO BOX 6116 MMABATHO 2735(5) New Permit (6) 1 x 16 passenger Micro bus(7) Taxi passengers and their personal effects from Mafikeng Taxi Rank, join Victoria Road, turn left into Mandela Road (N18), continue with the N18 pass Mmabatho Sun Hotel and the Defence Force Base through the RSA/Botswana border at Ramatlabama border post to Gateway Filling Station and pass Rakhuna and Pitsane to Gaborone Taxi Rank in Botswana. Return via the same route in reverse. Subject to the condition that on the forward journey passengers may only be picked up from Mafikeng Taxi Rank and set down at the Gaborone Taxi Rank in Botswana and on the return journey passengers may be picked up only from Gaborone Taxi Rank in Botswana and set down at Mafikeng Taxi Rank. No intermediate passengers may be conveyed on the route.

O.P. 630941(2) MKHABELA'S NCABANE TOURS CC T/A MKHABELA'S NCABANE TOURS I.N. 201010080723 (3) Regions: Republic of South Africa/Mozambique (4) C/O JOHANNESBURG MAPUTO LONG DISTANCE TAXI ASS PO BOX 5099 JOHANNESBURG 2000(5) New Permit (6) 3 x 25 passenger Midi-Bus(7) Тахі Passengers and their personal effects from Park City Taxi Rank, into De Villiers Street, turn right, into Rissik Street, turn right into Smith Street, Saratoga Avenue, Kitchener Avenue, Broadway Street, into N12 East, into N4 East pass Witbank, Middelburg, Belfast, Machadodorp, Waterval-Boven, Ngodwana, Nelspruit, Kaapmuiden and Hectorspruit, Malelane and Komatipoort through the RSA/Mozambique border at Lebombo/Ressano Garcia border post, pass Moamba, into N4 pass Matola, to Maputo Taxi Rank, join EN1, pass Marraquene, Mavedja, Maluane, Esperance, Manhica, Palmeira, Taninga, Xinavane, to Macia Taxi Rank, pass Chissano, onto EN2 pass Xai-Xai, Chibuto, Chokwe Taxi Rank proceed to Nhamavilla, Madendere, Zandamela, Sebhuka, Mavhila, Zavala, Inharrime, Nhaokovonko, Inhambane, Maxixe, Morumbene, to Massinga Taxi Rank proceed into Machaze, Vilanculos, Mabote into Mashungu Taxi Rank. Return via the same route reverse. Subject to the condition that on the forward journey passengers will only be picked up at Park City Taxi Rank and set down at Mashungu Taxi Rank on the return journey passengers may be picked up from Mashungu Taxi Rank and set down at Park City Taxi Rank. No intermediate passengers to be conveyed.

O.P. 631024(2) MKHABELA ME I.N. 6402250603083(3) Regions: Republic of South Africa/Mozambique (4) C/O EKURHULENI CROSS BORDER TAXI ASSOCIATION 159 MEYER STREET MELODY CENTER ROOM 505 GERMISTON 1401(5) **New Permit** (6) 1 x 16 passenger Micro bus(7) Taxi Passengers and their personal effects from Simmer Street Taxi Rank, Germiston, right into Meyer Street and into Man Road, turn right into Pretoria Road, onto N4 pass Boksburg and Benoni, onto N12 pass Delmas, Ogies, Witbank, onto N4 Highway pass Middelburg, Wonderfontein, Belfast, Machadodorp, Watervalboven, Ngodwana, Nelspruit, Kaapmuiden, Malelane and Komatipoort to the RSA/Mozambique Border at Lebombo/Ressano Garcia border post onto N4 pass Maputo, Palmeira, Xinavane, Macia and Xai-Xai to Chokwe Taxi Rank. Return via the same route in reverse. Subject to the condition that on the forward journey passengers may be picked up from Simmer Street Taxi Rank, Germiston and set down at Chokwe Taxi Rank in Mozambique and that on the return journey passengers may be picked up from Chokwe Taxi Rank in Mozambique and set down at the Simmer Street Taxi Rank in Germiston. No intermediate passengers may be conveyed on the route.

O.P. 631025(2) MANUEL MA I.N. 4006023ZF0005(3) Regions: Republic of South Africa/Mozambique (4) C/O EKURHULENI CROSS BORDER TAXI ASSOCIATION 159 MEYER STREET MELODY CENTER ROOM 505 GERMISTON 1401(5) **New Permit** (6) 1 x 14 passenger Micro bus(7) Taxi Passengers and their personal effects from Simmer Street Taxi Rank, Germiston, right into Meyer Street and into Man Road, turn right into Pretoria Road, onto N4 pass Boksburg and Benoni, onto N12 pass Delmas, Ogies, Witbank, onto N4 Highway pass Middelburg, Wonderfontein, Belfast, Machadodorp, Watervalboven, Ngodwana, Nelspruit, Kaapmuiden, Malelane and Komatipoort to the RSA/Mozambique Border at Lebombo/Ressano Garcia border post onto N4 pass Maputo, Palmeira, Xinavane, Macia and Xai-Xai to Chokwe Taxi Rank. Return via the same route in reverse. Subject to the condition that on the forward journey passengers may be picked up from Simmer Street Taxi Rank in Mozambique and that on the return journey passengers may be picked up from Chokwe Taxi Rank in Mozambique and set down at the Simmer Street Taxi Rank in Germiston. No intermediate passengers may be conveyed on the route.

O.P. 631028(2) SIBIYA S I.N. 7303195872081(3) Regions: Republic of South Africa/Mozambique (4) C/O EKURHULENI CROSS BORDER TAXI ASSOCIATION 159 MEYER STREET MELODY CENTER ROOM 505 GERMISTON 1401(5) **New Permit** (6) 1 x 22 passenger Midi-Bus(7) Taxi Passengers and their personal effects from Simmer Street Taxi Rank, Germiston, right into Meyer Street and into Man Road, turn right into Pretoria Road, onto N4 pass Boksburg and Benoni, onto N12 pass Delmas, Ogies, Witbank, onto N4 Highway pass Middelburg, Wonderfontein, Belfast, Machadodorp, Watervalboven, Ngodwana, Nelspruit, Kaapmuiden, Malelane and Komatipoort to the RSA/Mozambique Border at Lebombo/Ressano Garcia border post onto N4 pass Maputo, Palmeira, Xinavane, Macia and Xai-Xai to Chokwe Taxi Rank. Return via the same route in reverse. Subject to the condition that on the forward journey passengers may be picked up from Simmer Street Taxi Rank, Germiston and set down at Chokwe Taxi Rank in Mozambique and that on the return journey passengers may be conveyed on the route.

O.P. 631031(2) SHABANGU J I.N. 9010066178088(3) Regions: Republic of South Africa/Mozambique (4) C/O EKURHULENI CROSS BORDER TAXI ASSOCIATION 159 MEYER STREET MELODY CENTER ROOM 505 GERMISTON 1401(5) **New Permit** (6) 1 x 14 passenger Micro bus(7) Taxi Passengers and their personal effects from Simmer Street Taxi Rank, Germiston, right into Meyer Street and into Man Road, turn right into Pretoria Road, onto N4 pass Boksburg and Benoni, onto N12 pass Delmas, Ogies, Witbank, onto N4 Highway pass Middelburg, Wonderfontein, Belfast, Machadodorp, Watervalboven, Ngodwana, Nelspruit, Kaapmuiden, Malelane and Komatipoort to the RSA/Mozambique Border at Lebombo/Ressano Garcia border post onto N4 pass Maputo, Palmeira, Xinavane, Macia and Xai-Xai to Chokwe Taxi Rank. Return via the same route in reverse. Subject to the condition that on the forward journey passengers may be picked up from Simmer Street Taxi Rank in Mozambique and that on the return journey passengers may be picked up from Simmer Street Taxi Rank in Mozambique and set down at the Simmer Street Taxi Rank in Mozambique and set down at the Simmer Street Taxi Rank in Mozambique and set down at the Simmer Street Taxi Rank in Germiston. No intermediate passengers may be conveyed on the route.

O.P. 631032(2) ZITHA H S I.N. 7007035798089(3) Regions: Republic of South Africa/Mozambique (4) C/O EKURHULENI CROSS BORDER TAXI ASSOCIATION 159 MEYER STREET MELODY CENTER ROOM 505 GERMISTON 1401(5) **New Permit** (6) 1 x 14 passenger Micro bus(7) Taxi Passengers and their personal effects from Simmer Street Taxi Rank, Germiston, right into Meyer Street and into Man Road, turn right into Pretoria Road, onto N4 pass Boksburg and Benoni, onto N12 pass Delmas, Ogies, Witbank, onto N4 Highway pass Middelburg, Wonderfontein, Belfast, Machadodorp, Watervalboven, Ngodwana, Nelspruit, Kaapmuiden, Malelane and Komatipoort to the RSA/Mozambique Border at Lebombo/Ressano Garcia border post onto N4 pass Maputo, Palmeira, Xinavane, Macia and Xai-Xai to Chokwe Taxi Rank. Return via the same route in reverse. Subject to the Condition that on the forward journey passengers may be picked up from Simmer Street Taxi Rank in Mozambique and that on the return journey passengers may be picked up from simmer Street Taxi Rank in Mozambique and set down at the Simmer Street Taxi Rank in Mozambique and set down at the Simmer Street Taxi Rank in Mozambique and set down at the Simmer Street Taxi Rank in Germiston. No intermediate passengers may be conveyed on the route.

O.P. 631034(2) TIMANA CJ I.N. 7904235514185(3) Regions: Republic of South Africa/Mozambique (4) C/O EKURHULENI CROSS BORDER TAXI ASSOCIATION 159 MEYER STREET MELODY CENTER ROOM 505 GERMISTON 1401(5) **New Permit** (6) 1 x 14 passenger Micro bus(7) Taxi Passengers and their personal effects from Simmer Street Taxi Rank, Germiston, right into Meyer Street and into Man Road, turn right into Pretoria Road, onto N4 pass Boksburg and Benoni, onto N12 pass Delmas, Ogies, Witbank, onto N4 Highway pass Middelburg, Wonderfontein, Belfast, Machadodorp, Watervalboven, Ngodwana, Nelspruit, Kaapmuiden, Malelane and Komatipoort to the RSA/Mozambique Border at Lebombo/Ressano Garcia border post onto N4 pass Maputo, Palmeira, Xinavane, Macia and Xai-Xai to Chokwe Taxi Rank. Return via the same route in reverse. Subject to the condition that on the forward journey passengers may be picked up from Simmer Street Taxi Rank, Germiston and set down at Chokwe Taxi Rank in Mozambique and that on the return journey passengers may be picked up from Chokwe Taxi Rank in Mozambique and set down at the Simmer Street Taxi Rank in Germiston. No intermediate passengers may be conveyed on the route.

O.P. 631039(2) MAGUL A B I.N. 6609235121086(3) Regions: Republic of South Africa/Mozambique (4) C/O GREATER KRUGERSDORP CROSS BORDER TAXI ASSOCIATION 20109 1 EXT 13 KAGISO 1754(5) New **Permit** (6) 1 x 16 passenger, Micro bus(7) Taxi Passengers and their personal effects from Mogale City, Leratong Taxi Rank Adcock Street, left into R41 onto the M2 onto the N12 pass Benoni, Boksburg at Witbank joins the N4 pass Middelburg, Machadodorp, into Louis Trichardt Street Nelspruit onto the N4 pass Kaapmuiden, Malelane, Hectorspruit, Komatipoort to the RSA/Mozambique Border at Lebombo Border Post onto the EN4 pass Maputo onto the EN1 pass Macia, Chokwe and Chibuto to Xai-Xai Taxi Rank and return via the same route in reverse. Subject to the condition that on the forward journey passengers may be picked up only from Leratong Taxi Rank in Mogale City and set down at Xai-Xai Taxi Rank in Mozambique and that on the return journey passengers may be picked up only from Ai-Xai Taxi Rank in Mozambique and set down at Leratong Taxi Rank in Mogale City. No intermediate passengers may be conveyed on the route.

O.P. 631179(2) CHRIS LE ROUX TOERE BK T/A CHRIS LE ROUX TOERE I.N. 973195123 (3) Regions: Republic of South Africa - Tourism (4) PO BOX 83516 DOORNPOORT 0017(5) New Permit (6) 1 x 70 passenger BUS-SEMI-LUXURY(Above 30 Passengers)(7) Tourists and their personal effects from: SOUTH AFRICA-SWAZILAND: Tourists and their personal effects from points within South Africa to points within Swaziland through the RSA/Swaziland border at: (see list below); and/or tourists from points within Swaziland to points within South Africa through the Swaziland/RSA border at: (see border post list below): South Africa/Swaziland: Mananga Border Gate/Mananga Border Jeppe's Reef/Matsamo, Josefsdal/Bulembu, Oshoek/Ngwenya, Waverley/Lunatsi, Gate, Bothashoop/Gege, Onverwacht/Salitje, Nerston/Sandlane, Houtkop, Mahamba/Mahamba, Emahlathini/Sicunusa and Golela/Lavumisa. SWAZILAND - MOZAMBIQUE: Tourists and their personal effects from points within Swaziland to points within Mozambique through the Swaziland/Mozambique border at border post (see list below); and/or tourists and their personal effects from points within Mozambique to points within Swaziland through the Mozambique/Swaziland border at (see border post list below): Swaziland/Mozambique: Lomahasha/Namaacha, Mhlumeni/Goba Fronteira. MOZAMBIQUE-MALAWI: Tourists and their personal effects from points within Mozambique to points within Malawi through the Mozambique/Malawi border at (see border post list below); and/or tourists and their personal effects from points within Malawi to points within Mozambique through the Malawi/Mozambique border at (see border list below); Mozambique/Malawi: Ulongwe/Dedza Zobue/Mwanza Milange/Mulanje post Mandimba/Chiponde. MOZAMBIQUE-ZIMBABWE: Tourists and their personal effects from points within Mozambique to points within Zimbabwe through the Mozambique/Zimbabwe border at (see border post list below); and/or tourists and their personal effects from points within Zimbabwe to points within Mozambique through the Mozambique/Zimbabwe border at:(see border post list Mozambique/Zimbabwe: Chicualacuala/Sango, Espungabera/Mount below): Selinda, Machipanda/Forbes-Mutare, Rotanda/Cashel, Cochemane/Nyamapanda, Mukumbura/Mukumbura and Zomba/Kanyemba. SOUTH AFRICA-MOZAMBIQUE: Tourists and their personal effects from points within South Africa to points within Mozambique through the RSA/Mozambique border at: (see border post list below); and/or tourists and their personal effects from points within Mozambique to points within South Africa through the Mozambique/RSA border at: (see border post list below): South Africa/Mozambique, Lebombo/Ressano Garcia, Kosi Bay (Tourist use only), Giriyondo (Tourist use only), Pafuri (Tourist use only). SOUTH AFRICA-ZIMBABWE: Tourists and their personal effects from points within South Africa to points within Zimbabwe through the RSA/Zimbabwe border at (see border post list below); and/or tourists and their personal effects from points within Zimbabwe to points within South Africa through the Zimbabwe/RSA border at (see border post list below): South Africa/Zimbabwe at Beit Bridge/Beit Bridge. ZIMBABWE-ZAMBIA: Tourists and their personal effects from points within Zimbabwe to points within Zambia through the Zimbabwe/Zambia border at: (see border post list below); and/or tourists and their personal effects from points within Zambia to points within Zimbabwe through the Zambia/Zimbabwe border at: (see border post list below): Zimbabwe/Zambia, Victoria Falls/Livingstone, Kariba/Kariba, and Chirundu/Chirundu. ZAMBIA-MALAWI: Tourists and their personal effects from points within Zambia to points within Malawi through the Zambia/Malawi border at: (see border post list below); and/or tourists and their personal effects from points within Malawi to points within Zambia through the Malawi/Zambia border at: (see border post list below): Zambia/Malawi at Chipata/Mchinga, Chitipa/Nyika, and Plateau. ZIMBABWE-BOTSWANA: Tourists and their personal effects from points within Zimbabwe to points within Botswana through the Zimbabwe/Botswana border at: (see border post list below); and/or tourists and their personal effects from points within Botswana to points within Zimbabwe through the Botswana/Zimbabwe border at: (see border post list below): Zimbabwe/Botswana: Kazungula/Kazungula Road, Pandamatenga/Pandamatenga, Plumtree/Ramokgwebana. SOUTH AFRICA-BOTSWANA: Tourists and their personal effects from points within South Africa to points within Botswana through the RSA/Botswana border at: (see border post list below); and/or tourists and their personal effects from points within Botswana to points within South Africa through the Botswana/RSA border at: (see border post list below): South Africa/Botswana: Boshoek, Bray, Derdepoort/Sikwane, Gemsbok, Groblersbrug/Martin's Drift, Kopfontein/Tlokweng, Makgobistad, McCarthysrust, Middelputs, Makopong, Platjan/Baine's Drift, Pontdrift/Mashatu, Skilpadshek/Pioneer Ramatlabama/Ramatlabama, Gate, Stockpoort/Parr's Halt.

Swartkoppiesfontein/Ramotswa, Zanzibar. BOTSWANA-ZAMBIA: Tourists and their personal effects from points within Botswana to points within Zambia through the Botswana/Zambia border at: (see border post list below); and/or tourists and their personal effects from points within Zambia to points within Botswana through the Mozambigue/RSA border at: (see border post list below): Botswana/Zambia: Kazungula Ferry/Kazungula Ferry. BOTSWANA-NAMIBIA: Tourists and their personal effects from points within Botswana to points within Namibia through the Botswana/Namibia border at: (see border post list below); and/or tourists and their personal effects from points within Namibia to points within Botswana through the Namibia/Botswana border at (see border post list below): Botswana/Namibia: Ngoma Bridge/Ngoma Shakawe/Muhembo Buitepos/Mamuno. NAMIBIA-ZAMBIA: Tourists and their personal effects from points within Namibia to points within Zambia through the Namibia/Zambia border at: (see border post list below); and/or tourists and their personal effects from points within Zambia to points within Namibia through the Zambia/Namibia border at: (see border post list below): Namibia/Zambia: Katima Mulilo/Sesheke. SOUTH AFRICA-NAMIBIA: Tourists and their personal effects from points within South Africa to points within Namibia through the RSA/Namibia border at: (see border post list below); and/or tourists and their personal effects from points within Namibia to points within South Africa through the Namibia/RSA border at: (see border post list below): South Africa/Namibia, Klein Menasse/Rietfontein, Nakop/Ariamsvlei, Noenieput, Onseepkans/Velloorsdrift, Vioolsdrift/Noordoewer, Mata-Mata (Tourist use only), Welverdiend, Sendelingsdrif (Tourist use only). SOUTH AFRICA-LESOTHO: Tourists and their personal effects from points within South Africa to points within Lesotho through the RSA/Lesotho border at: (see border post list below); and/or tourists and their personal effects from points within Lesotho to points within South Africa through the Lesotho/RSA border at: (see border post list below): South Africa/Lesotho: Caledonspoort/Caledonspoort, Ficksburg Bridge/Maputsoe, Makhaleen Bridge/Makhaleen Bridge, Maseru Bridge/Maseru Bridge, Monantsa's Pass/Monantsa's Pass, Ongeluksnek/Ongeluksnek, Peka Bridge/Peka Bridge, Qacha's Nek/Qacha's Nek, Ramatseliso's Gate/Ramatseliso's Gate, Sani Pass, Sepapu's Gate/Sepapu's Gate, Bushman's Nek/Nkonkoana, Tele Bridge/Tele Bridge, Van Rooyen's Gate/Mafeteng. General Conditions: Any tour conducted in terms of this permit and route description must start and/or end within the Republic of South Africa.

O.P. 631254(2) MKWANAZI A G I.N. 5808125774084(3) Regions: Republic of South Africa/Mozambique (4) C/O BOKSBURG CROSS BORDER TAXI ASSOCIATION KIMAX BUILDING 69 MARKET STREET 1ST FLOOR 2 BOKSBURG 1460(5) **New Permit** (6) 1 x 27 passenger Midi-Bus(7) Taxi Passengers and their personal effects from the Market Street Taxi Rank in Boksburg onto the R21 pass Benoni, Springs Delmas, Ogies, onto N4 at Witbank, pass Middelburg, Hectorspruit, Komatipoort through the RSA/Mozambique border at Lebombo/Ressano Garcia border post onto the EN4 pass Ressano Garcia and Matola onto Brigada Montada onto EN1 pass Macia and ,Xai-Xai to Massinga Taxi Rank and return via the same route in reverse. Subject to the condition that on the forward journey passengers will be picked up from Market Street Taxi Rank in Boksburg and set down at Massinga Taxi Rank in Mozambique and that on the return journey passengers will be picked up from Market Street Taxi Rank in Boksburg. No intermediate passengers may be conveyed on the route.

O.P. 631336(2) MANDLAZI GM I.N. 7207225081086(3) Regions: Republic of South Africa/Mozambique (4) C/O GREATER KRUGERSDORP TAXI ASSOCIATION P O BOX 157 KAGISO 2 1754(5) **New Permit** (6) 1 x 14 passenger Micro bus(7) Taxi Passengers and their personal effects from Mogale City, Leratong Taxi Rank Adcock Street, left into R41 onto the M2 onto the N12 pass Benoni, Boksburg at Witbank joins the N4 pass Middelburg, Machadodorp, into Louis Trichardt Street Nelspruit onto the N4 pass Kaapmuiden, Malelane, Hectorspruit, Komatipoort to the RSA/Mozambique Border at Lebombo Border Post onto the EN4 pass Maputo onto the EN1 pass Macia, Chokwe and Chibuto to Xai-Xai Taxi Rank and return via the same route in reverse. Subject to the condition that on the forward journey passengers may be picked up only from Leratong Taxi Rank in Mogale City and set down at Xai-Xai Taxi Rank in Mozambique and that on the return journey passengers may be picked up only from Xai-Xai Rank in Mozambique and set down at Leratong Taxi Rank in Mozambique and set down at Leratong Taxi Rank in Mogale City.

O.P. 631350(2) NGOENHA R A I.N. 6203305906087(3) Regions: Republic of South Africa/Mozambique (4) C/O RUSTENBURG-SWAZILAND-MOZAMBIQUE TAXI ASSOCIATION PO BOX 979 RUSTENBURG 0300(5) **New Permit** (6) 1 x 16 passenger Micro bus(7) Taxi passengers and their personal effects from Rustenburg Taxi Rank, left into Bethlehem Drive, turn right into Oliver Tambo Drive, turn right into Bosch Street and left onto R104 pass Kroondal, Marikana, Mooinooi, Brits and Pretoria, onto N1 onto N4 pass Bronkhorstspruit, Witbank, Middelburg, Belfast, Machadodorp, Waterval Boven, Ngodwana, Nelspruit, Malelane, Komatipoort to the RSA/Mozambique border at the Lebombo Border Post pass Ressano Garcia onto EN4 pass Moamba, Maputo, Matola onto EN1 pass Marraquene, Manhica, Palmeira, Masipa, Chokwe, Chibuto, Xai-Xai, Nhamavilla, Madendere, Zandamela, Sebhuka, Mavhila, Zavala, Inharrime, Nhaokovonko, Inhambane, Maxixe and Morumbene to Massinga Taxi Rank in Mozambique. Return via the same route in reverse. Subject to the condition that on the forward journey passengers will be picked up from Rustenburg Taxi Rank and set down at Massinga Taxi Rank in Mozambique and that on the return journey passengers will be picked up from Massinga Taxi Rank in Mozambique and set down at Rustenburg Taxi Rank. No intermediate passengers may be conveyed on the route.

O.P. 631439(2) NGWENYA M I.N. 7305031035088(3) Regions: Republic of South Africa/Zimbabwe (4) C/O MOGALE CITY CROSS BORDER TRANSPORT P O BOX 9481 TOEKOMRUS 1739(5) **New Permit** (6) 1 x 22 passenger Midi-Bus(7) **Route 1:** Taxi Passengers and their personal effects from Mogale City Krugersdorp Station Taxi Rank into Market Street, turn right into Luipaard Street, turn left

onto R28, onto N14, pass Muldersdrift, onto N1, pass Pretoria, Naboomspruit, Potgietersrus, Pietersburg, Louis Trichardt and Musina to RSA/ZIMBABWE Border at Beit Bridge border post, onto A4 pass Bubi, Rutenga, Ngundu and Masvingo, turn right onto A9 pass Nyika, Birchenough Bridge to Mutare at Muzviti Taxi Rank. Return via the same route in reverse. Subject to the condition that on the forward journey passengers may be picked up from Mogale City Krugersdorp Station Taxi Rank and set down at Muzviti Taxi Rank, Mutare in Zimbabwe and that on the return journey passengers may be picked up from Muzviti Taxi Rank, Mutare in Zimbabwe and set down at Mogale City Krugersdorp Station Taxi Rank No intermediate passengers may be conveyed on the route. Route 2: Taxi Passengers and their personal effects from Mogale City Krugersdorp Station Taxi Rank into Market Street, turn right into Luipaard Street, turn left onto R28, onto N14, pass Muldersdrift, onto N1, pass Pretoria, Naboomspruit, Potgietersrus, Pietersburg, Louis Trichardt and Musina to RSA/ZIMBABWE Border at Beit Bridge border post, onto A4 pass Bubi, Rutenga, Ngundu, Masvingo, Mvuma, Chivhu and Beatrice to Harare Taxi Rank. Return via the same route in reverse. Subject to the condition that on the forward journey passengers may be picked up from Mogale City Krugersdorp Station Taxi Rank and set down at Harare Taxi Rank, in Zimbabwe and that on the return journey passengers may be picked up from Harare Taxi Rank in Zimbabwe and set down at Mogale City Krugersdorp Station Taxi Rank. No intermediate passengers may be conveyed on the route.

O.P. 631518(2) AMONCIO S I.N. 6803245074084(3) Regions: Republic of South Africa/Mozambique (4) C/O RUSTENBURG-SWAZILAND-MOZAMBIQUE TAXI ASSOCIATION PO BOX 979 RUSTENBURG 0300(5) **New Permit** (6) 3 x 16 passenger Micro bus (7) Taxi passengers and their personal effects from Rustenburg Taxi Rank, left into Bethlehem Drive, turn right into Oliver Tambo Drive, turn right into Bosch Street and left onto RIO4 through Kroondal and proceed to N4, via Marikana, Mooinooi, Brits through to Pretoria, at Pretoria off ramp onto N1 and proceed to N14/N4. Along N4 through and via Bronkhorstspruit, Witbank, Middelburg, Belfast, Machadodorp, Waterval Boven, Ngodwana, Nelspruit, Malelane, Komatipoort to the RSA/Mozambique border at the Lebombo Border Post, Ressano Garcia along N4 via Moamba, at Maputo proceed left at Matola along N4, onto EN1 via Marraquene, Manhica, Palmeira, Masipa, Chokwe, Chibuto, Xai-Xai, Nhamavilla, Madendere, Zandamela, Sebhuka, Mavhila, Zavala, Inharrime, Nhaokovonko, Inhambane, Maxixe, Morrumbene through to Massinga Taxi Rank. Return via the same route in reverse. Subject to the condition that on the forward journey passengers will be picked up from Rustenburg Taxi Rank and set down at Massinga Taxi Rank in Mozambique and that on the return journey passengers will be picked up from Austenburg Taxi Rank. No intermediate passengers be conveyed on the route.

O.P. 631590(2) MHR TOURS CC T/A MHR TOURS I.N. 200906649623 (3) Regions: Republic of South Africa - Tourism (4) 87 HORNBILL AVENUE ROOIHUISKRAAL PRETORIA 0154(5) New Permit(6) 1 x 30 passenger Bus (Single Deck)(7) Tourists and their personal effects from: SOUTH AFRICA-SWAZILAND: Tourists and their personal effects from points within South Africa to points within Swaziland through the RSA/Swaziland border at: (see list below); and/or tourists from points within Swaziland to points within South Africa through the Swaziland/RSA border at: (see border post list below): South Africa/Swaziland: Mananga Border Gate/Mananga Border Gate, Jeppe's Reef/Matsamo, Josefsdal/Bulembu, Oshoek/Ngwenya, Waverley/Lunatsi, Nerston/Sandlane, Houtkop, Bothashoop/Gege, Onverwacht/Salitje, Mahamba/Mahamba, Emahlathini/Sicunusa and Golela/Lavumisa. **SWAZILAND - MOZAMBIQUE:** Tourists and their personal effects from points within Swaziland to points within Mozambique through the Swaziland/Mozambique border at border post (see list below); and/or tourists and their personal effects from points within Mozambique to points within Swaziland through the Mozambique/Swaziland border at (see border post list below): Swaziland/Mozambique: Lomahasha/Namaacha, Mhlumeni/Goba Fronteira. MOZAMBIQUE-MALAWI: Tourists and their personal effects from points within Mozambique to points within Malawi through the Mozambique/Malawi border at (see border post list below); and/or tourists and their personal effects from points within Malawi to points within Mozambique through the Malawi/Mozambique border at (see border post list below); Mozambique/Malawi: Ulongwe/Dedza Zobue/Mwanza Milange/Mulanje Mandimba/Chiponde. MOZAMBIQUE-ZIMBABWE: Tourists and their personal effects from points within Mozambique to points within Zimbabwe through the Mozambique/Zimbabwe border at (see border post list below); and/or tourists and their personal effects from points within Zimbabwe to points within Mozambique through the Mozambique/Zimbabwe border at:(see border post list below): Mozambique/Zimbabwe: Chicualacuala/Sango, Espungabera/Mount Selinda, Machipanda/Forbes-Mutare, Rotanda/Cashel, Cochemane/Nyamapanda, Mukumbura/Mukumbura and Zomba/Kanyemba. SOUTH AFRICA-MOZAMBIQUE: Tourists and their personal effects from points within South Africa to points within Mozambique through the RSA/Mozambique border at: (see border post list below); and/or tourists and their personal effects from points within Mozambique to points within South Africa through the Mozambique/RSA border at: (see border post list below): South Africa/Mozambique, Lebombo/Ressano Garcia, Kosi Bay (Tourist use only), Giriyondo (Tourist use only), Pafuri (Tourist use only). SOUTH AFRICA-ZIMBABWE: Tourists and their personal effects from points within South Africa to points within Zimbabwe through the RSA/Zimbabwe border at (see border post list below); and/or tourists and their personal effects from points within Zimbabwe to points within South Africa through the Zimbabwe/RSA border at (see border post list below): South Africa/Zimbabwe at Beit Bridge/Beit Bridge. ZIMBABWE-ZAMBIA: Tourists and their personal effects from points within Zimbabwe to points within Zambia through the Zimbabwe/Zambia border at: (see border post list below); and/or tourists and their personal effects from points within Zambia to points within Zimbabwe through the Zambia/Zimbabwe border at: (see border post list below): Zimbabwe/Zambia, Victoria Falls/Livingstone, Kariba/Kariba, and Chirundu/Chirundu. ZAMBIA-MALAWI: Tourists and their personal effects from points within Zambia to points within Malawi through the Zambia/Malawi border at: (see border post list

below); and/or tourists and their personal effects from points within Malawi to points within Zambia through the Malawi/Zambia border at: (see border post list below): Zambia/Malawi at Chipata/Mchinga, Chitipa/Nyika, and Plateau. ZIMBABWE-BOTSWANA: Tourists and their personal effects from points within Zimbabwe to points within Botswana through the Zimbabwe/Botswana border at: (see border post list below); and/or tourists and their personal effects from points within Botswana to points within Zimbabwe through the Botswana/Zimbabwe border at: (see border post list below): Zimbabwe/Botswana: Kazungula/Kazungula Road, Pandamatenga/Pandamatenga, Plumtree/Ramokgwebana. SOUTH AFRICA-BOTSWANA: Tourists and their personal effects from points within South Africa to points within Botswana through the RSA/Botswana border at: (see border post list below); and/or tourists and their personal effects from points within Botswana to points within South Africa through the Botswana/RSA border at: (see border post list below): South Africa/Botswana: Boshoek, Bray, Derdepoort/Sikwane, Gemsbok, Groblersbrug/Martin's Drift, Kopfontein/Tlokweng, Makgobistad, Drift, McCarthysrust, Middelputs, Makopong, Plat Ramatlabama/Ramatlabama, Skilpadshek/Pioneer Platjan/Baine's Pontdrift/Mashatu, Gate, Stockpoort/Parr's Halt. Swartkoppiesfontein/Ramotswa, Zanzibar. BOTSWANA-ZAMBIA: Tourists and their personal effects from points within Botswana to points within Zambia through the Botswana/Zambia border at: (see border post list below); and/or tourists and their personal effects from points within Zambia to points within Botswana through the Mozambique/RSA border at: (see border post list below): Botswana/Zambia: Kazungula Ferry/Kazungula Ferry. BOTSWANA-NAMIBIA: Tourists and their personal effects from points within Botswana to points within Namibia through the Botswana/Namibia border at: (see border post list below); and/or tourists and their personal effects from points within Namibia to points within Botswana through the Namibia/Botswana border at (see border post list below): Botswana/Namibia: Ngoma Bridge/Ngoma Shakawe/Muhembo Buitepos/Mamuno. NAMIBIA-ZAMBIA: Tourists and their personal effects from points within Namibia to points within Zambia through the Namibia/Zambia border at: (see border post list below); and/or tourists and their personal effects from points within Zambia to points within Namibia through the Zambia/Namibia border at: (see border post list below): Namibia/Zambia: Katima Mulilo/Sesheke. SOUTH AFRICA-NAMIBIA: Tourists and their personal effects from points within South Africa to points within Namibia through the RSA/Namibia border at: (see border post list below); and/or tourists and their personal effects from points within Namibia to points within South Africa through the Namibia/RSA border at: (see border post list below): South Africa/Namibia, Klein Menasse/Rietfontein, Nakop/Ariamsvlei, Noenieput, Onseepkans/Velloorsdrift, Vioolsdrift/Noordoewer, Mata-Mata (Tourist use only), Welverdiend, Sendelingsdrif (Tourist use only). SOUTH AFRICA-LESOTHO: Tourists and their personal effects from points within South Africa to points within Lesotho through the RSA/Lesotho border at: (see border post list below); and/or tourists and their personal effects from points within Lesotho to points within South Africa through the Lesotho/RSA border at: (see border post list below): South Africa/Lesotho: Caledonspoort/Caledonspoort, Ficksburg Bridge/Maputsoe, Makhaleen Bridge/Makhaleen Bridge, Maseru Bridge/Maseru Bridge, Monantsa's Pass/Monantsa's Pass, Ongeluksnek/Ongeluksnek, Peka Bridge/Peka Bridge, Qacha's Nek/Qacha's Nek, Ramatseliso's Gate/Ramatseliso's Gate, Sani Pass, Sepapu's Gate/Sepapu's Gate, Bushman's Nek/Nkonkoana, Tele Bridge/Tele Bridge, Van Rooyen's Gate/Mafeteng. General Conditions: Any tour conducted in terms of this permit and route description must start and/or end within the Republic of South Africa.

O.P. 631665(2) DOZ AIRLINE CC T/A DOZ AIRLINE I.N. 200823628623 (3) Regions: Republic of South Africa/Transit Zimbabwe/Zambia (4) NO 3 THE CRESCENT STREET MORNINGSIDE JOHANNESBURG 2017(5) **New Permit** (6) 2 x 52 passenger BUS LUXURY (Above 30 Passengers)(7) Bus passengers and their personal effects from Fleet Africa Cross Border Bus Park, Newtown, Johannesburg onto the Nl North, pass Polokwane through (Makhado) Louis Trichardt, pass Musina to the RSA/Zimbabwe border at Beit Bridge border post, proceed onto the A6 pass Gwanda, Bulawayo onto the A8 pass Hwange to the Zimbabwe/Zambia border at Livingstone/Queen Victoria Falls border post, proceed onto the Tl pass, Zimba, Mazabuka to Lusaka InterCity Bus Terminal. Return via the same route in reverse. Forward Time Table Details Category Time Dist (km) Place Description

D	08:00	0	Johannesburg	Fleet Africa (Cross Border Bus Rank
А	11:30	300	Zebediela	Sasol Garage	- Refreshment
D	12:00	300	Zebediela	Sasol Garage	- Refreshment
A	15:30	530	Musina	Refuelling	– Baobab
D	16:00	530	Musina	Refuelling	- Baobab
A	17:00	540	Beitbridge	Border Post	Immigration
D	19:00	540	Beitbridge	Border Post	Immigration
A	06:00	1410	Victoria Falls	5	Immigration
D	12:00	1410	Victoria Falls	5	Immigration

А	18:00	2010	Lusaka	InterCity Bus Terminal
	n Time Tab Dry Ti		ails Dist (km) Place	Description
D	11:00	0	Lusaka	InterCity Bus Terminal
A	16:00	610	Victoria Falls	Immigration
D	21:00	610	Victoria Falls	Immigration
A	02:00	1480	Beitbridge	Border Post Immigration
D	04:00	1480	Beitbridge	Border Post Immigration
A	05:00	1490	Musina	Refuelling
D	05:30	1490	Musina	Refuelling
А	08:30	1790	Zebediela	Sasol Garage - Refreshment
D	09:00	1790	Zebediela	Sasol Garage - Refreshment
A	12:00	2010	Johannesburg	Fleet Africa Cross Border Bus Rank

APPLICATIONS CONCERNING OPERATING LICENCES

Particulars in respect of applications concerning operating licences and permits (as submitted to the respective Provincial Regulatory Entities/Operating Licensing Boards or the National Public Transport Regulator) indicating, firstly, the reference number, and then—

- (a) the name of the applicant;
- (b) the place where the applicant conducts his/her/its business or wishes to conduct such business, as well as his/her/its postal address;
- (c) the nature of the application, that is whether it is an application for-
 - (i) the granting of an operating licence;
 - (ii) the granting of additional authority;
 - (iii) the amendment of a route;
 - (iv) the amendment of a time-table;
 - (v) the amendment of tariffs;
 - (vi) the transfer of an operating licence or permit;
 - (vii) the change of the name of the undertaking concerned;
 - (viii) an additional vehicle with existing authorisation; or,
 - (ix) the conversion of a permit to an operating licence (conversion from radius/area based permit to route specific operating licence in case of a minibus taxi-type or scheduled service);

as well as, in the case of an application contemplated in (ii) to (ix)-

- (x) the number of the operating licence or permit concerned.
- (d) the number and type of the vehicle or vehicles, including the passenger carrying capacity of the vehicle or vehicles involved in the application;
- (e) the nature of the public transport or proposed public transport; and
- (f) the points between or the route or routes along or the area or areas within which the public transport is conducted or the proposed public transport is to be conducted,

where any of (a) to (f) above are applicable, are published below in terms of section 59 of the National Land Transport Act, 2009 (Act No. 5 of 2009).

In terms of regulation 17 (4) of the National Land Transport Regulations, 2009, written representations supporting or opposing these applications must be lodged by hand with, or sent by registered post, electronic mail (e-mail) or fax to, the Provincial Regulatory Entity/Operating Licensing Board concerned/Public Transport Regulatory Entity, in quadruplicate and lodged by hand with, or sent by registered post, e-mail or fax to, the applicant at his/her/its advertised address [see (b) above], in single copy, within 21 (twenty-one) days from the date of this publication.

AANSOEKE AANGAANDE BEDRYFSLISENSIES

Besonderhede ten opsigte van aansoeke om bedryfslisensies en permitte (soos by die onderskeie Provinsiale Reguleringsentiteite/Bedryfslisensierade of die Nasionale Openbare Vervoerreguleerder), met aanduiding van, eerstens die verwysingsnommer, en dan-

- (a) die naam van die aansoeker;
- (b) die plek waar die aansoeker sy/haar besigheid dryf of wil dryf, asook sy/haar posadres;
- (c) die aard van die aansoek, dit wil sê of dit 'n aansoek is om-
 - (i) die toestaan van 'n bedryfslisensie;
 - (ii) die toestaan van bykomende magtiging;
 - (iii) die wysiging van 'n roete;

- (iv) die wysiging van 'n tydtafel;
- (v) die wysiging van tariewe;
- (vi) die oordrag van 'n bedryfslisensie of permit;
- (vii) die verandering van die naam van die betrokke onderneming;
- (viii) 'n bykomende voertuig met bestaande magtiging; of
- (ix) die omskakeling van 'n permit in 'n bedryfslisensie (omskakeling van radius/gebiedgebaseerde permit na roetespesifieke bedryfslisensie in die geval van 'n minibus taxitipe of geskeduleerde diens);

asook in die geval van 'n aansoek in (ii) tot (ix) bedoel-

- (x) die nommer van die betrokke bedryfslisensie of permit;
- (d) die getal en tipe voertuig of voertuie, met inbegrip van die passasierdravermo

 voertuie wat by die aansoek betrokke is;
- (e) die aard van die openbare vervoer of voorgenome openbare vervoer; en,
- (f) die punte waartussen, die roete of roetes waaroor, of die gebied of geiede waarbinne die openbare vervoer of voorgestelde openbare vervoer onderneem word of staan te word,

waar enige van (a) tot (f) hierbo van toepassing is, word ingevolge artikel 59 van die Wet op Nasionale Landvervoer, 2009 (Wet No. 5 van 2009), hieronder gepubliseer.

Ingevolge regulasie 17 (4) van die Nasionale Landvervoerregulasies, 2009, moet skriftelike vertoë ter ondersteuning of bestryding van hierdie aansoeke, binne 21 (een-en-twintig) dae vanaf die datum van hierdie publikasie, in viervoud, óf per hand ingedien word by, óf per geregistreerde pos gestuur word aan, die betrokke Provinsiale Reguleringsentiteit/Bedryfslisensieraad of die Nasionale Openbare Vervoerreguleerder en in enkelvoud óf per hand ingedien word óf per geregistreerde pos gestuur word aan die aansoeker by sy gepubliseerde adres [kyk (b) hierbo].

GOODWOOD

Address to which representations must be submitted: The Secretary, Local Road Transportation Board, Private Bag X8, Goodwood, 7460, and the respective applicant.

Adres waarheen vertoë gerig moet word: Die Sekretaris, Plaaslike Padvervoerraad, Privaat Sak X8, Goodwood, 7460, en die betrokke applikant.

Full particulars in respect of each application are open to inspection at the Local Road Transportation Board's Office, 5 Magnolia, Valencia Park, 1201.

Volle besonderhede ten opsigte van elke aansoek lê ter insae by die Plaaslike Padvervoerraad se Kantoor, Magnolia 5, Valencia Park, 1201.

FROM/VAN: 2013/05/31 FROM/VAN: 2013/05/31 TO/TOT: 2013/05/31 TO/TOT: 2013/05/31 OP.8264232. (2) MAGODA JAFTA MNCEDISI JM ID NO 2706215110081. (3) DISTRICT: WYNBERG. POSTAL ADDRESS: NO.43 MTHAWELANGA STREET, ILITHA PARK, KHAYELITSHA, 7784. (4) ADDITIONAL AUTHORITY, PERMIT NO. 1625976/2 FROM MAGODA JAFTA MNCEDISI JM (13 X PASSENGERS, DISTRICT: WYNBERG). (5) 1 X 13 PASSENGERS. (6) THE CONVEYANCE OF TAXI PASSENGERS. (7) AUTHORITY:

Permit No. 1625976/2 EXISTING AUTHORITY

473 - KHAYELITSHA - SEA POINT

FROM TAXI RANK AT SITE C KHAYELITSHA, LEFT INTO LANSDOWNE ROAD TOWARDS MEW WAY, LEFT AT TRAFFIC SIGNAL AT MEW WAY, LEFT ONTO N2, PROCEED ALONG N2 WHICH BECOMES SETTLERS WAY, ALONG SETTLERS WAY, EASTERN BOULEVARD, INTO TABLE BAY BOULEVARD, RIGHT INTO WESTERN BOULEVARD, ALONG WESTERN BOULEVARD, LEFT INTO ASHTON ROAD, RIGHT INTO MAIN ROAD TO REGENT STREET, RIGHT INTO QUEENS ROAD SEA POINT AND RETURN AS FOLLOWS: INTO REGENT STREET, INTO MAIN ROAD, ALONG MAIN ROAD WHICH BECOMES SOMERSET ROAD, LEFT INTO BUITENGRACHT STREET, RIGHT INTO HANS STRIJDOM AVENUE, LEFT INTO HEERENGRACHT, RIGHT INTO HERTZOG BOULEVARD RIGHT INTO OSWALD PIROW STREET, RIGHT INTO TOP DECK, CAPE TOWN RAILWAY STATION, LEFT INTO OSWALD PIROW STREET, RIGHT INTO EASTERN BOULEVARD, SETTLERS WAY, N2, MEW WAY, LANSDOWNE ROAD TO SITE C, KHAYELITSHA SUBJECT TO THE FOLLOWING CONDITION: 1) THAT PASSENGERS ARE NOT PICKED UP IN SEA POINT, 2) SUBJECT TO THE CONDITION THAT PASSENGERS ARE ONLY PICKED UP AT TOP DECK CAPE TOWN RAILWAY STATION ON THE RETURN JOURNEY AND 3) SUBJECT TO THE CONDITION THAT NO PASSENGERS ARE SET DOWN OR PICKED-UP ON WESTERN BOULEVARD. 607 - KHAYELITSHA - CAPE TOWN

FROM TAXI RANK AT SITE C, KHAYELITSHA, RIGHT INTO HOZA STREET, LEFT INTO LANSDOWNE ROAD TOWARDS MEW WAY, LEFT AT TRAFFIC SIGNAL AT MEW WAY, LEFT ONTO N2, PROCEED ALONG N2 WHICH BECOMES SETTLERS WAY, ALONG SETTLERS WAY INTO EASTERN BOULEVARD, LEFT INTO OSWALD PIROW STREET, RIGHT INTO TOP DECK, CAPE TOWN RAILWAY STATION, CAPE TOWN AND RETURN ALONG THE SAME ROUTE. SUBJECT TO THE CONDITION THAT ON THE FORWARD JOURNEY NO PASSENGERS ARE PICKED-UP OR SET DOWN AFTER THE VEHICLE HAS LEFT KHAYELITSHA AND ONLY DROPPED-OFF AT TOP DECK CAPE TOWN RAILWAY STATION AND ON THE RETURN JOURNEY NO PASSENGERS BE PICKED UP AFTER LEAVING TOP DECK CAPE TOWN RAILWAY STATION AND ONLY DROPPED-OFF AFTER REACHING KHAYELITSHA. D27 KHAYELITSHA - SEA POINT

FROM TAXI RANK AT SITE C, KHAYELITSHA, LEFT INTO LANSDOWNE ROAD, LEFT INTO MEW WAY, LEFT ONTO N2, PROCEED ALONG N2 WHICH BECOMES SETTLERS WAY, ALONG SETTLERS WAY, INTO EASTERN BOULEVARD INTO TABLE BAY BOULEVARD, INTO BUITENGRACHT STREET, RIGHT INTO SOMERSTE ROAD, ALONG MAIN ROAD, INTO REGENT STREET, SEA POINT AND RETURN AS FOLLOWS: INTO REGENT STREET, INTO MAIN ROAD INTO SOMERSET ROAD, LEFT INTO BUITENGRACHT STREET, RIGHT INTO HANS STRIJDOM AVENUE, LEFT INTO HEERENGRACHT ROAD, RIGHT INTO HERTZOG BOULEVARD AVENUE RIGHT INTO OSWALD PIROW STREET, RIGHT INTO TOP DECK, CAPE TOWN RAILWAY STATION, CAPE TOWN, LEFT INTO OSWALD PIROW STREET, RIGHT INTO EASTERN BOULEVARD, INTO SETTLERS WAY, INTO MEW WAY, INTO LANSDOWNE ROAD TO TAXI RANK AT SITE C, KHAYELITSHA SUBJECT TO THE FOLLOWING CONDITIONS: (1) THAT PASSENGERS ARE NOT PICKED UP IN SEA POINT; (2) SUBJECT TO THE CONDITION THAT PASSENGERS ARE ONLY PICKED UP AT TOP DECK, CAPE TOWN RAILWAY STATION ON THE RETURN JOURNEY AND (3) SUBJECT TO THE CONDITION THAT NO PASSENGERS ARE SET DOWN OR PICKED UP ON WESTERN BOULEVARD.

E79 KUWAIT - HARARE

FROM TAXI RANK IN SITE C KUWAIT, LEFT INTO SOLOMAN TSHUKU STREET, LEFT INTO MAPHONGWANA AVENUE, RIGHT INTO LANSDOWNE ROAD, INTO LUZUKO AND DRIFTSAND INTO OLD FAURE ROAD, BACK INTO LANSDOWNE ROAD, RIGHT INTO MEW WAY, LEFT INTO PAMA ROAD, RIGHT INTO KUSASA ROAD, RIGHT INTO MAKABENI ROAD LEFT INTO SPINE ROAD, LEFT INTO NTLAZANE ROAD, RIGHT INTO STEVE BIKO ROAD, LEFT INTO BUKWAYO ROAD, RIGHT INTO NCUMO ROAD, RIGHT INTO FUNZA STREET,INTO KUYASA INTO WALTER SISULU ROAD, INTO MAKAYA OSCAR MPETHA INTO TAMBO ROAD INTO BATANDWA NDONDO ROAD TO HARARE AND RETURN ALONG THE SAME ROUTE.

E80 KUWAIT - MAKAZA

FROM TAXI RANK IN SITE C KUWAIT, LEFT INTO SOLOMAN TSHUKU STREET, LEFT INTO MAPHONGWANA AVENUE, RIGHT INTO LANSDOWNE ROAD, INTO LUZUKO AND DRIFTSAND, INTO OLD FAURE ROAD, BACK INTO LANSDOWNE ROAD, RIGHT INTO MEW WAY, LEFT INTO PAMA ROAD, RIGHT INTO KUSANA ROAD, RIGHT INTO MAKABENI ROAD, LEFT INTO SPINE ROAD, INTO LWANDLE DRIVE, INTO ALBERTINA SISULU, INTO MONGEZI ROAD, INTO LAWULO, RIGHT INTO LANSDOWNE ROAD, INTO TUTU AVE RIGHT INTO LINDELA ROAD TO MAKAZA AND RETURN ALONG THE SAME ROUTE. E81 KUWAIT - MACASSAR

FROM TAXI RANK IN SITE C KUWAIT, RIGHT INTO SOLOMAN TSHUKU STREET, LEFT INTO LANSDOWNE ROAD, RIGHT INTO MEW WAY, LEFT INTO PAMA ROAD, LEFT INTO BONGA DRIVE (M45), INTO SULANI DRIVE, INTO NYATHI AVE, INTO LANSDOWNE ROAD, RIGHT INTO FUKUTHA ROAD, INTO CEKECHA ROAD TO MACASSAR AND RETURN ALONG THE SAME ROUTE.

ADDITIONAL AUTHORITY

E98 KHAYELITSHA - UMTATA

FROM THE TAXI RANK AT THE TREK GARAGE IN LANSDOWNE ROAD KHAYELITSHA, LEFT INTO MEW WAY, LEFT ONTO R300, ONTO N1, ALONG N1 TO BEAUFORT WEST, INTO DONKIN STREET, RIGHT INTO VOORTREKKER STREET, INTO R61, ALONG R61 TO ABERDEEN, LEFT ONTO R57 TO GRAAFF REINET, THEN ALONG THE R61 TO QUEENSTOWN, RIGHT INTO ROBERTSON ROAD, RIGHT INTO CALDERWOOD STREET TO TAXI RANK IN CALDERWOOD STREET QUEENSTOWN, INTO R61 TO TAXI RANK IN UMTATA AND RETURN ALONG THE SAME ROUTE.

060 KHAYELITSHA - MDANTSANE

FROM KHAYELITSHA LEFT INTO MEW WAY, LEFT ONTO R300, RIGHT ONTO N1 ALONG N1 TO BEAUFORT WEST RIGHT ONTO R61 TO ABERDEEN, RIGHT ONTO R63 TO KEISKAMMAHOEK, PROCEED ALONG R352 TO TANDALA, LEFT ONTO N2 TO KING WILLIAMS TOWN, RIGHT INTO WELLINGTON STREET TO TAXI RANK IN KING WILLIAMS TOWN, MDANTSANE AND RETURN THE SAME ROUTE. E97 KHAYELITSHA - MDANTSANE

FROM TAXI RANK AT THE TREK GARAGE IN KHAYELITSHA, INTO LANSDOWNE ROAD, LEFT INTO MEW WAY, RIGHT ONTO N2, ALONG N2 TO PORT ELIZABETH, INTO R72, ALONG R72 TO TAXI RANK IN MDANTSANE AND RETURN ALONG THE SAME ROUTE SUBJECT TO THE CONDITION THAT ON THE FORWARD JOURNEY NO PASSENGERS ARE PICKED -UP AFTER LEAVING KHAYELITSHA AND ON THE RETURN JOURNEY NO PASSENGERS ARE DROPPED-OFF BEFORE REACHING KHAYELITSHA.

E99 KHAYELITSHA - MDANTSANE

FROM THE TREK GARAGE IN LANSDOWNE ROAD KHAYELITSHA, LEFT INTO MEW WAY, LEFT ONTO N2, LEFT ONTO R300, ONTO N1, ALONG N1 TO BEAUFORT WEST, RIGHT INTO R61, ALONG R61 TOWARDS GRAAFF REINETTE, TURN RIGHT TO PORT

ELIZABETH, THROUGH JANSENVILLE, SOMERSET EAST, ADELAIDE, FORT BEAUFORT, MADALA, ALICE, KING WILLIAMS TOWN TO MDANTSANE AND RETURN ALONG THE SAME ROUTE SUBJECT TO THE CONDITION THAT ON THE FORWARD JOURNEY NO PASSENGERS ARE PICKED -UP AFTER LEAVING KHAYELITSHA AND ON THE RETURN JOURNEY NO PASSENGERS ARE DROPPED-OFF BEFORE REACHING KHAYELITSHA. M51 KHAYELITSHA - MATATIELE

FROM TAXI RANK AT THE TREK GARAGE IN LANSDOWNE ROAD KHAYELITSHA, LEFT INTO MEW-WAY, LEFT ONTO R300, ONTO N1 ALONG N1 TO BEAUFORT WEST, INTO DONKIN STREET, RIGHT INTO VOORTREKKER STREET, INTO R61 TO ABERDEEN, LEFT ONTO R57 TO GRAAF REINET, LEFT ONTO N10 TO MIDDELBURG, LEFT ONTO R58 TO STEYNSBURG, MOLTENO, DORDRECHT, ELLIOT, INDWE, MACLAER, MOUNT FLETCHER STRAIGHT TO MATATIELE AND RETURN THE SAME ROUTE. E20 KHAYELITSHA - TSOLO

FROM TAXI RANK AT THE TREK GARAGE KHAYELITSHA, INTO LANSDOWNE ROAD, LEFT INTO MEW WAY, LEFT ONTO N2, ALONG N2, LEFT ONTO R300 TOWARDS N1, ONTO N1, ALONG N1 TO RICHMOND, RIGHT ONTO R398, ALONG R398 TO MIDDELBURG, ONTO R56, ALONG R56 TO INDWE, RIGHT ONTO R396, ALONG R396 TO TAXI RANK AT TSOLO AND RETURN ALONG THE SAME ROUTE.

F61 KHAYELITSHA - TELLE BRIDGE

FROM TAXI RANK AT TREK GARAGE IN LANSDOWNE ROAD KHAYELITSHA, LEFT INTO MEW WAY, LEFT ONTO N2, ALONG N2 TO R300, ONTO R300 TO N1, ONTO N1 TO COLESBERG, RIGHT ONTO R58 TO LADY GREY, RIGHT ONTO R393 TO STERKSPRUIT ONTO PALMIET AT TELLE BRIDGE AND RETURN ALONG THE SAME ROUTE. L80 KHAYELITSHA - WILLOWVALE

FROM TAXI RANK AT THE TREK GARAGE IN LANSDOWNE ROAD KHAYELITSHA, LEFT INTO MEW WAY, LEFT ONTO R300, ONTO N1 ALONG N1 TO BEAUFORT WEST, INTO DONKIN STREET, RIGHT INTO VOORTREKKER STREET, INTO R61, ALONG R61 TO ABERDEEN, LEFT ONTO R57 TO GRAAFF REINET, THEN ALONG THE R61 TO QUEENSTOWN, COFIMVABA, TSOMO, NGQAMAKHWE, BUTTERWORTH, IDUTYWA STRAIGHT TO WILLOWVALE AND RETURN.

537 KHAYELITSHA - EAST LONDON

FROM THE TREK GARAGE IN LANSDOWNE ROAD KHAYELITSHA, LEFT INTO MEW WAY, LEFT ONTO N2, LEFT ONTO R300, ONTO N1, ALONG N1 UNTIL BEAUFORT WEST, RIGHT INTO R61, ALONG R61 TOWARDS GRAAFF REINETTE, TURN RIGHT TO PORT ELIZABETH, THROUGH JANSENVILLE, SOMERSET EAST, ADELAIDE, FORT BEAUFORT, MADALA, ALICE, KING WILLIAMS TOWN TO EAST LONDON AND RETURN ALONG THE SAME ROUTE.

C38 KHAYELITSHA - QUEENSTOWN

FROM THE TAXI RANK AT THE TREK GARAGE IN LANSDOWNE ROAD KHAYELITSHA, LEFT INTO MEW WAY, LEFT ONTO R300, ONTO N1, ALONG N1 TO BEAUFORT WEST, INTO DONKIN STREET, RIGHT INTO VOORTREKKER STREET, INTO R61, ALONG R61 TO ABERDEEN, LEFT ONTO R57 TO GRAAFF REINET, THEN ALONG THE R61 TO QUEENSTOWN, RIGHT INTO ROBERTSON ROAD, RIGHT INTO CALDERWOOD STREET TO TAXI RANK IN CALDERWOOD STREET QUEENSTOWN AND RETURN ALONG THE SAME ROUTE.

M39 KHAYELITSHA - EAST LONDON

FROM KHAYELITSHA VIA SOMERSET WEST, SWELLENDAM, RIVERSDALE, GEORGE, KNYSNA, HUMANSDORP, PORT ELIZABETH, GRAHAMSTOWN, PEDDIE, KING WILLIAM'S TOWN TO EAST LONDON AND RETURN SUBJECT TO THE CONDITION THAT NO PERSONS MAY BE PICKED UP ON THE FORWARD JOURNEY AFTER LEAVING KHAYELITSHA AND ON THE RETURN JOURNEY NO PERSONS TO BE PICKED UP AFTER LEAVING EAST LONDON AND NOT SET DOWN BEFORE REACHING KHAYELITSHA. F55 KHAYELITSHA - KING WILLIAMSTOWN _____ FROM TAXI RANK AT THE TREK GARAGE IN KHAYELITSHA, INTO LANSDOWNE ROAD, LEFT INTO MEW WAY, RIGHT ONTO N2, ALONG N2 TO KING WILLIAMSTOWN AND RETURN ALONG THE SAME ROUTE. L79 KHAYELITSHA - LADY FRERE _____ FROM TAXI RANK AT THE TREK GARAGE IN LANSDOWNE ROAD KHAYELITSHA, LEFT INTO MEW WAY, LEFT ONTO R300, ONTO N1 ALONG N1 TO BEAUFORT WEST INTO DONKIN STREET, RIGHT INTO VOORTREKKER STREET, INTO R61, ALONG R61 TO ABERDEEN, LEFT ONTO R57 TO GRAAF REINET, THEN ALONG THE R61 TO QUEENSTOWN, STRAIGHT TO LADY FRERE AND RETURN THE SAME ROUTE. E9 KHAYELITSHA - EAST LONDON _____ FROM TAXI RANK AT THE TREK GARAGE IN KHAYELITSHA, INTO LANSDOWNE ROAD, LEFT INTO MEW WAY, RIGHT ONTO N2, ALONG N2 TO KING WILLIAMS TOWN, ALONG N2 TO THE AMALINDA OFF-RAMP IN EAST LONDON, PROCEED ALONG THE OFF-RAMP TO THE STOP STREET, TURN RIGHT INTO VOORTREKKER ROAD AND PROCEED ALONG VOORTREKKER ROAD WHICH BECOMES AMALINDA MAIN ROAD TO THE FRERE HOSPITAL, TURN RIGHT INTO LENNOX ROAD AND PROCEED TO THE 4 WAY STOP AT THE ORIENTAL PLAZA, PROCEED ALONG MILNER ROAD TO THE STOP STREET, TURN RIGHT INTO ST. JOHN'S ROAD TO THE ROBOT, THEN TURN LEFT INTO NORTH WEST EXPRESS WAY, PROCEED ALONG NORTH WEST EXPRESS WAY WHICH BECOMES BUFFALO STREET, TURN INTO EAST LONDON TAXI CITY RANK AND RETURN. OP.8264286. (2) OKORIE CHUKWUEMEKA NDUDIRIM ID NO A01604376. (3) DISTRICT: CAPE TOWN. POSTAL ADDRESS: 23 SPENCER ON ROYAL, ROYAL ROAD, MAITLAND, 7405. (4) NEW APPLICATION. (5) 1 X 7 PASSENGERS. (6) THE CONVEYANCE OF OTHER. (7) AUTHORITY: METERED TAXI -----PICK UP RADIUS OF 35 KILOMETERS FROM PLACE OF BUSINESS SITUATED IN KWANTU GUEST HOUSE 67 AT MILNERTON RIDGE TO POINTS WITHIN THE WESTERN CAPE AND EASTERN CAPE AND RETURN. OP.8264636. (2) GUERRILLA INTERGRATED MARKETING COMM ID NO 200701660723. (3) DISTRICT: CAPE TOWN. POSTAL ADDRESS: 10 GLENEAGLES DRIVE, GREENSIDE, JOHANNESBURG, 2193. (4) NEW APPLICATION. (5) 1 X 3 PASSENGERS. (6) THE CONVEYANCE OF OTHER. (7) AUTHORITY: TOURIST SERVICES (TUK-TUK) _____ FROM PICK UP POINTS WITHIN A RADIUS OF 5 KM FROM PLACE OF BUSINESS SITUATED AT ADELPHI SHOPPING CENTRE, SEA POINT TO POINTS WITHIN THIS 5KM RADIUS AND RETURN. OP.8264637. (2) GUERRILLA INTERGRATED MARKETING COMM ID NO 200701660723. (3) DISTRICT: CAPE TOWN. POSTAL ADDRESS: 10 GLENEAGLES DRIVE, GREENSIDE, JOHANNESBURG, 2193. (4) NEW APPLICATION. (5) 1 X 3 PASSENGERS. (6) THE CONVEYANCE OF OTHER. (7) AUTHORITY: TOURIST SERVICES (TUK-TUK) _____ FROM PICK UP POINTS WITHIN A RADIUS OF 5 KM FROM PLACE OF BUSINESS SITUATED AT ADELPHI SHOPPING CENTRE, SEA POINT TO POINTS WITHIN THIS 5KM

RADIUS AND RETURN.

No. 36489 19

OP.8264639. (2) GUERRILLA INTERGRATED MARKETING COMM ID NO 200701660723. (3) DISTRICT: CAPE TOWN. POSTAL ADDRESS: 10 GLENEAGLES DRIVE, GREENSIDE, JOHANNESBURG, 2193. (4) NEW APPLICATION. (5) 1 X 2 PASSENGERS. (6) THE CONVEYANCE OF OTHER. (7) AUTHORITY: TOURIST SERVICES (TUK-TUK) _____ FROM PICK UP POINTS WITHIN A RADIUS OF 5 KM FROM PLACE OF BUSINESS SITUATED AT ADELPHI SHOPPING CENTRE, SEA POINT TO POINTS WITHIN THIS 5KM RADIUS AND RETURN. OP.8264640. (2) GUERRILLA INTERGRATED MARKETING COMM ID NO 200701660723. (3) DISTRICT: CAPE TOWN. POSTAL ADDRESS: 10 GLENEAGLES DRIVE, GREENSIDE, JOHANNESBURG, 2193. (4) NEW APPLICATION. (5) 1 X 3 PASSENGERS. (6) THE CONVEYANCE OF OTHER. (7) AUTHORITY: TOURIST SERVICES (TUK-TUK) _____ FROM PICK UP POINTS WITHIN A RADIUS OF 5 KM FROM PLACE OF BUSINESS SITUATED AT ADELPHI SHOPPING CENTRE, SEA POINT TO POINTS WITHIN THIS 5KM RADIUS AND RETURN. OP.8264642. (2) GUERRILLA INTERGRATED MARKETING COMM ID NO 200701660723. (3) DISTRICT: CAPE TOWN. POSTAL ADDRESS: 10 GLENEAGLES DRIVE, GREENSIDE, JOHANNESBURG, 2193. (4) NEW APPLICATION. (5) 1 X 3 PASSENGERS. (6) THE CONVEYANCE OF OTHER. (7) AUTHORITY: TOURIST SERVICES (TUK-TUK) _____ FROM PICK UP POINTS WITHIN A RADIUS OF 5 KM FROM PLACE OF BUSINESS SITUATED AT ADELPHI SHOPPING CENTRE, SEA POINT TO POINTS WITHIN THIS 5KM RADIUS AND RETURN. OP.8264643. (2) GUERRILLA INTERGRATED MARKETING COMM ID NO 200701660723. (3) DISTRICT: CAPE TOWN. POSTAL ADDRESS: 10 GLENEAGLES DRIVE, GREENSIDE, JOHANNESBURG, 2193. (4) NEW APPLICATION. (5) 1 X 2 PASSENGERS. (6) THE CONVEYANCE OF OTHER. (7) AUTHORITY: TOURIST SERVICES (TUK-TUK) _____ FROM PICK UP POINTS WITHIN A RADIUS OF 5 KM FROM PLACE OF BUSINESS SITUATED AT ADELPHI SHOPPING CENTRE, SEA POINT TO POINTS WITHIN THIS 5KM RADIUS AND RETURN. OP.8264645. (2) GUERRILLA INTERGRATED MARKETING COMM ID NO 200701660723. (3) DISTRICT: CAPE TOWN. POSTAL ADDRESS: 10 GLENEAGLES DRIVE, GREENSIDE, JOHANNESBURG, 2193. (4) NEW APPLICATION. (5) 1 X 3 PASSENGERS. (6) THE CONVEYANCE OF OTHER. (7) AUTHORITY: TOURIST SERVICES (TUK-TUK) _____ FROM PICK UP POINTS WITHIN A RADIUS OF 5 KM FROM PLACE OF BUSINESS SITUATED AT ADELPHI SHOPPING CENTRE, SEA POINT TO POINTS WITHIN THIS 5KM RADIUS AND RETURN. OP.8264646. (2) GUERRILLA INTERGRATED MARKETING COMM ID NO 200701660723. (3) DISTRICT: CAPE TOWN. POSTAL ADDRESS: 10 GLENEAGLES DRIVE, GREENSIDE, JOHANNESBURG, 2193. (4) NEW APPLICATION. (5) 1 X 2 PASSENGERS. (6) THE

CONVEYANCE OF OTHER. (7) AUTHORITY:

TOURIST SERVICES (TUK-TUK)

FROM PICK UP POINTS WITHIN A RADIUS OF 5 KM FROM PLACE OF BUSINESS SITUATED AT ADELPHI SHOPPING CENTRE, SEA POINT TO POINTS WITHIN THIS 5KM

RADIUS AND RETURN.

OP.8264647. (2) GUERRILLA INTERGRATED MARKETING COMM ID NO 200701660723. (3) DISTRICT: CAPE TOWN. POSTAL ADDRESS: 10 GLENEAGLES DRIVE, GREENSIDE, JOHANNESBURG, 2193. (4) NEW APPLICATION. (5) 1 X 3 PASSENGERS. (6) THE CONVEYANCE OF OTHER. (7) AUTHORITY: TOURIST SERVICES (TUK-TUK) -------

FROM PICK UP POINTS WITHIN A RADIUS OF 5 KM FROM PLACE OF BUSINESS SITUATED AT ADELPHI SHOPPING CENTRE, SEA POINT TO POINTS WITHIN THIS 5KM RADIUS AND RETURN.

OP.8264649. (2) GUERRILLA INTERGRATED MARKETING COMM ID NO 200701660723. (3) DISTRICT: CAPE TOWN. POSTAL ADDRESS: 10 GLENEAGLES DRIVE, GREENSIDE, JOHANNESBURG, 2193. (4) NEW APPLICATION. (5) 1 X 3 PASSENGERS. (6) THE CONVEYANCE OF OTHER. (7) AUTHORITY: TOURIST SERVICES (TUK-TUK) _____

FROM PICK UP POINTS WITHIN A RADIUS OF 5 KM FROM PLACE OF BUSINESS SITUATED AT ADELPHI SHOPPING CENTRE, SEA POINT TO POINTS WITHIN THIS 5KM RADIUS AND RETURN.

OP.8264655. (2) GUERRILLA INTERGRATED MARKETING COMM ID NO 200701660723. (3) DISTRICT: CAPE TOWN. POSTAL ADDRESS: 10 GLENEAGLES DRIVE, GREENSIDE, JOHANNESBURG, 2193. (4) NEW APPLICATION. (5) 1 X 3 PASSENGERS. (6) THE CONVEYANCE OF OTHER. (7) AUTHORITY: TOURIST SERVICES (TUK-TUK)

FROM PICK UP POINTS WITHIN A RADIUS OF 5 KM FROM PLACE OF BUSINESS SITUATED AT ADELPHI SHOPPING CENTRE, SEA POINT TO POINTS WITHIN THIS 5KM RADIUS AND RETURN.

OP.8264657. (2) GUERRILLA INTERGRATED MARKETING COMM ID NO 200701660723. (3) DISTRICT: CAPE TOWN. POSTAL ADDRESS: 10 GLENEAGLES DRIVE, GREENSIDE, JOHANNESBURG, 2193. (4) NEW APPLICATION. (5) 1 X 2 PASSENGERS. (6) THE CONVEYANCE OF OTHER. (7) AUTHORITY: TOURIST SERVICES (TUK-TUK)

FROM PICK UP POINTS WITHIN A RADIUS OF 5 KM FROM PLACE OF BUSINESS SITUATED AT ADELPHI SHOPPING CENTRE, SEA POINT TO POINTS WITHIN THIS 5KM RADIUS AND RETURN.

OP.8264658. (2) GUERRILLA INTERGRATED MARKETING COMM ID NO 200701660723. (3) DISTRICT: CAPE TOWN. POSTAL ADDRESS: 10 GLENEAGLES DRIVE, GREENSIDE, JOHANNESBURG, 2193. (4) NEW APPLICATION. (5) 1 X 3 PASSENGERS. (6) THE CONVEYANCE OF OTHER. (7) AUTHORITY: TOURIST SERVICES (TUK-TUK)

FROM PICK UP POINTS WITHIN A RADIUS OF 5 KM FROM PLACE OF BUSINESS SITUATED AT ADELPHI SHOPPING CENTRE, SEA POINT TO POINTS WITHIN THIS 5KM RADIUS AND RETURN.

OP.8264659. (2) GUERRILLA INTERGRATED MARKETING COMM ID NO 200701660723. (3) DISTRICT: CAPE TOWN. POSTAL ADDRESS: 10 GLENEAGLES DRIVE, GREENSIDE, JOHANNESBURG, 2193. (4) NEW APPLICATION. (5) 1 X 2 PASSENGERS. (6) THE CONVEYANCE OF OTHER. (7) AUTHORITY: TOURIST SERVICES (TUK-TUK)

FROM PICK UP POINTS WITHIN A RADIUS OF 5 KM FROM PLACE OF BUSINESS SITUATED AT ADELPHI SHOPPING CENTRE, SEA POINT TO POINTS WITHIN THIS 5KM RADIUS AND RETURN.

OP.8264660. (2) GUERRILLA INTERGRATED MARKETING COMM ID NO 200701660723. (3) DISTRICT: CAPE TOWN. POSTAL ADDRESS: 10 GLENEAGLES DRIVE, GREENSIDE, JOHANNESBURG, 2193. (4) NEW APPLICATION. (5) 1 X 3 PASSENGERS. (6) THE CONVEYANCE OF OTHER. (7) AUTHORITY: TOURIST SERVICES (TUK-TUK)

FROM PICK UP POINTS WITHIN A RADIUS OF 5 KM FROM PLACE OF BUSINESS SITUATED AT ADELPHI SHOPPING CENTRE, SEA POINT TO POINTS WITHIN THIS 5KM RADIUS AND RETURN.

OP.8264661. (2) GUERRILLA INTERGRATED MARKETING COMM ID NO 200701660723. (3) DISTRICT: CAPE TOWN. POSTAL ADDRESS: 10 GLENEAGLES DRIVE, GREENSIDE, JOHANNESBURG, 2193. (4) NEW APPLICATION. (5) 1 X 3 PASSENGERS. (6) THE CONVEYANCE OF OTHER. (7) AUTHORITY: TOURIST SERVICES (TUK-TUK)

FROM PICK UP POINTS WITHIN A RADIUS OF 5 KM FROM PLACE OF BUSINESS SITUATED AT ADELPHI SHOPPING CENTRE, SEA POINT TO POINTS WITHIN THIS 5KM RADIUS AND RETURN.

OP.8264662. (2) GUERRILLA INTERGRATED MARKETING COMM ID NO 200701660723. (3) DISTRICT: CAPE TOWN. POSTAL ADDRESS: 10 GLENEAGLES DRIVE, GREENSIDE, JOHANNESBURG, 2193. (4) NEW APPLICATION. (5) 1 X 3 PASSENGERS. (6) THE CONVEYANCE OF OTHER. (7) AUTHORITY: TOURIST SERVICES (TUK-TUK)

FROM PICK UP POINTS WITHIN A RADIUS OF 5 KM FROM PLACE OF BUSINESS SITUATED AT ADELPHI SHOPPING CENTRE, SEA POINT TO POINTS WITHIN THIS 5KM RADIUS AND RETURN.

OP.8264663. (2) GUERRILLA INTERGRATED MARKETING COMM ID NO 200701660723. (3) DISTRICT: CAPE TOWN. POSTAL ADDRESS: 10 GLENEAGLES DRIVE, GREENSIDE, JOHANNESBURG, 2193. (4) NEW APPLICATION. (5) 1 X 3 PASSENGERS. (6) THE CONVEYANCE OF OTHER. (7) AUTHORITY: TOURIST SERVICES (TUK-TUK)

FROM PICK UP POINTS WITHIN A RADIUS OF 5 KM FROM PLACE OF BUSINESS SITUATED AT ADELPHI SHOPPING CENTRE, SEA POINT TO POINTS WITHIN THIS 5KM RADIUS AND RETURN.

OP.8264664. (2) GUERRILLA INTERGRATED MARKETING COMM ID NO 200701660723. (3) DISTRICT: CAPE TOWN. POSTAL ADDRESS: 10 GLENEAGLES DRIVE, GREENSIDE, JOHANNESBURG, 2193. (4) NEW APPLICATION. (5) 1 X 2 PASSENGERS. (6) THE CONVEYANCE OF OTHER. (7) AUTHORITY: TOURIST SERVICES (TUK-TUK)

FROM PICK UP POINTS WITHIN A RADIUS OF 5 KM FROM PLACE OF BUSINESS SITUATED AT ADELPHI SHOPPING CENTRE, SEA POINT TO POINTS WITHIN THIS 5KM RADIUS AND RETURN.

OP.8265089. (2) MBEDLASHE PATRICIA NONZIWAMAJALI PN ID NO 6006170914080. (3) DISTRICT: WYNBERG. POSTAL ADDRESS: B520 A, SITE C, KHAYELITSHA, 7784 C/O CODETA - KHAYELITSHA CODETA KUWAIT RANK; SOLOMON, TSHUKU AVE; TRUST FUND OFFICE, SITE C; KHAYELITSHA, 7784. (4) ADDITIONAL AUTHORITY, PERMIT NO. 1783774/1 FROM MBEDLASHE PATRICIA NONZIWAMAJALI PN (15 X PASSENGERS, DISTRICT: WYNBERG). (5) 1 X 15 PASSENGERS. (6) THE CONVEYANCE OF TAXI PASSENGERS. (7) AUTHORITY:

Permit No. 1783774/1

7 KHAYELITSHA - WYNBERG

FROM SITE C KHAYELITSHA VIA LANSDOWNE ROAD, INTO WETTON ROAD, LEFT INTO MORON ROAD TO TAXI RANK AT WYNBERG RAILWAY STATION AND RETURN AS FOLLOWS: INTO CHURCH STREET, RIGHT INTO EGHAM ROAD, RIGHT INTO WETTON ROAD, INTO LANSDOWNE ROAD TO SITE C KHAYELITSHA.

131 KHAYELITSHA - CLAREMONT

FROM TAXI RANK AT KHAYELITSHA, LEFT INTO LANSDOWNE ROAD, ALONG LANSDOWNE ROAD, RIGHT INTO JAN SMUTS DRIVE, LEFT INTO TURFHALL ROAD, RIGHT INTO PRINCE ALBERT ROAD, LEFT INTO LANSDOWNE ROAD WHICH BECOMES STANHOPE ROAD, RIGHT INTO STATION ROAD TO TAXI RANK AT CLAREMONT RAILWAY STATION AND RETURN ALONG THE SAME ROUTE. J06 KHAYELITSHA - FISH HOEK

FROM SITE C TAXI RANK, TURN LEFT INTO LANSDOWNE ROAD, RIGHT INTO STEVE BIKO RD, LEFT TO SWARTKLIP RD, RIGHT INTO BADEN POWELL DRIVE AROUND TRAFFIC CIRCLE AT PRINCE GEORGE DRIVE, INTO ROYAL RD, INTO BEACH RD INTO ATLANTIC RD, MUIZENBERG, LEFT INTO MAIN RD TO FISH HOEK MAIN RD, LEFT INTO SURRY, INTO BEACH RD LEFT INTO TAXI RANK AT FISHHOEK STATION AND RETURN FROM TAXI RANK FISH HOEK SATTION, RIGHT INTO SATTION RD AND RIGHT INTO MAIN RD TO KHAYELITSHA TRAVERSING THE SAME ROUTE ON THE RETURN JOURNEY SUBJECT TO THE FOLLOWING CONDITION: NO PICKING UP OF PASSENGERS AFTER LEAVING THE TAXI RANK ON THE FORWARD AND RETURN JOURNEY AND NO RANKING.

E79 KUWAIT - HARARE

FROM TAXI RANK IN SITE C KUWAIT, LEFT INTO SOLOMAN TSHUKU STREET, LEFT INTO MAPHONGWANA AVE, RIGHT INTO LANSDOWNE ROAD, INTO LUZUKO AND DRIFTSAND, INTO OLD FAURE ROAD, BACK INTO LANSDOWNE ROAD, RIGHT INTO MEW WAY, LEFT INTO PAMA ROAD, RIGHT INTO KUSANA ROAD, RIGHT INTO MAKABENI ROAD, LEFT INTO SPINE ROAD, LEFT INTO NTLAZANE ROAD, RIGHT INTO STEVE BIKO ROAD, LEFT INTO BUKWAYO ROAD, RIGHT INTO NCUMO ROAD, RIGHT INTO FUNZA STREET, INTO KUYASA, INTO WALTER SISULU ROAD, INTO MAKBENI OSCAR MPETHA, INTO TAMBO ROAD, INTO BATANDWA NDONDO ROAD TO HARARE AND RETURN ALONG THE SAME ROUTE.

E80 KUWAIT - MAKAZA

FROM TAXI RANK IN SITE C KUWAIT, LEFT INTO SOLOMAN TSHUKU STREET, LEFT INTO MAPHONGWANA AVE, RIGHT INTO LANSDWONE ROAD, INTO LUZUKO AND DRIFTSAND, INTO OLD FAURE ROAD, BACK INTO LANSDOWNE ROAD, RIGHT INTO MEW WAY, LEFT INTO PAMA ROAD, RIGHT INTO KUSANA ROAD, RIGHT INTO MAKABENI ROAD, LEFT INTO SPINE ROAD, INTO LWANDLE DRIVE, INTO ALBERTINA SISULU, INTO MONGEZI ROAD, INTO LAWULO, RIGHT INTO LANSDWONE ROAD, INTO TUTUAVE, RIGHT INTO LINDELA ROAD TO MAKAZA AND RETURN ALONG THE SAME ROUTE. E81 KUWAIT - MACASSAR

FROM TAXI RANK IN SITE C KUWAIT, RIGHT INTO SOLOMAN TSHUKU STREET, LEFT INTO LANSDOWNE ROAD, RIGHT INTO MEW WAY, LEFT INTO PAMA ROAD, LEFT INTO BONGA DRIVE (M45), INTO SULANI DRIVE, INTO NYATHI AVE, INTO LANSDOWNE ROAD, RIGHT INTO FUKUTHA ROAD, INTO CEKECHA ROAD TO MACASSAR AND RETURN ALONG THE SAME ROUTE. ADDITIONAL AUTHORITY EASTERN CAPE LONG DISTANCE

E98 KHAYELITSHA - UMTATA

FROM THE TAXI RANK AT THE TREK GARAGE IN LANSDOWNE ROAD KHAYELITSHA, LEFT INTO MEW WAY, LEFT ONTO R300, ONTO N1, ALONG N1 TO BEAUFORT WEST, INTO DONKIN STREET, RIGHT INTO VOORTREKKER STREET, INTO R61, ALONG R61 TO ABERDEEN, LEFT ONTO R57 TO GRAAFF REINET, THEN ALONG THE R61 TO QUEENSTOWN, RIGHT INTO ROBERTSON ROAD, RIGHT INTO CALDERWOOD STREET TO TAXI RANK IN CALDERWOOD STREET QUEENSTOWN, INTO R61 TO TAXI RANK IN UMTATA AND RETURN ALONG THE SAME ROUTE. O60 KHAYELITSHA - MDANTSANE

FROM KHAYELITSHA LEFT INTO MEW WAY, LEFT ONTO R300, RIGHT ONTO N1 ALONG N1 TO BEAUFORT WEST RIGHT ONTO R61 TO ABERDEEN, RIGHT ONTO R63 TO KEISKAMMAHOEK, PROCEED ALONG R352 TO TANDALA, LEFT ONTO N2 TO KING WILLIAMS TOWN, RIGHT INTO WELLINGTON STREET TO TAXI RANK IN KING WILLIAMS TOWN, MDANTSANE AND RETURN THE SAME ROUTE. E97 KHAYELITSHA - MDANTSANE

FROM TAXI RANK AT THE TREK GARAGE IN KHAYELITSHA, INTO LANSDOWNE ROAD, LEFT INTO MEW WAY, RIGHT ONTO N2, ALONG N2 TO PORT ELIZABETH, INTO R72, ALONG R72 TO TAXI RANK IN MDANTSANE AND RETURN ALONG THE SAME ROUTE SUBJECT TO THE CONDITION THAT ON THE FORWARD JOURNEY NO PASSENGERS ARE PICKED -UP AFTER LEAVING KHAYELITSHA AND ON THE RETURN JOURNEY NO PASSENGERS ARE DROPPED-OFF BEFORE REACHING KHAYELITSHA. E99 KHAYELITSHA - MDANTSANE

FROM THE TREK GARAGE IN LANSDOWNE ROAD KHAYELITSHA, LEFT INTO MEW WAY, LEFT ONTO N2, LEFT ONTO R300, ONTO N1, ALONG N1 TO BEAUFORT WEST, RIGHT INTO R61, ALONG R61 TOWARDS GRAAFF REINETTE, TURN RIGHT TO PORT ELIZABETH, THROUGH JANSENVILLE, SOMERSET EAST, ADELAIDE, FORT BEAUFORT, MADALA, ALICE, KING WILLIAMS TOWN TO MDANTSANE AND RETURN ALONG THE SAME ROUTE SUBJECT TO THE CONDITION THAT ON THE FORWARD JOURNEY NO PASSENGERS ARE PICKED -UP AFTER LEAVING KHAYELITSHA AND ON THE RETURN JOURNEY NO PASSENGERS ARE DROPPED-OFF BEFORE REACHING KHAYELITSHA. M51 KHAYELITSHA - MATATIELE

FROM TAXI RANK AT THE TREK GARAGE IN LANSDOWNE ROAD KHAYELITSHA, LEFT INTO MEW-WAY, LEFT ONTO R300, ONTO N1 ALONG N1 TO BEAUFORT WEST, INTO DONKIN STREET, RIGHT INTO VOORTREKKER STREET, INTO R61 TO ABERDEEN, LEFT ONTO R57 TO GRAAF REINET, LEFT ONTO N10 TO MIDDELBURG, LEFT ONTO R58 TO STEYNSBURG, MOLTENO, DORDRECHT, ELLIOT, INDWE, MACLAER, MOUNT FLETCHER STRAIGHT TO MATATIELE AND RETURN THE SAME ROUTE.

E20 KHAYELITSHA - TSOLO

FROM TAXI RANK AT THE TREK GARAGE KHAYELITSHA, INTO LANSDOWNE ROAD, LEFT INTO MEW WAY, LEFT ONTO N2, ALONG N2, LEFT ONTO R300 TOWARDS N1, ONTO N1, ALONG N1 TO RICHMOND, RIGHT ONTO R398, ALONG R398 TO MIDDELBURG, ONTO R56,ALONG R56 TO INDWE, RIGHT ONTO R396, ALONG R396 TO TAXI RANK AT TSOLO ANDRETURN ALONG THE SAME ROUTE.

F61 KHAYELITSHA - TELLE BRIDGE

FROM TAXI RANK AT TREK GARAGE IN LANSDOWNE ROAD KHAYELITSHA, LEFT INTO MEW WAY, LEFT ONTO N2, ALONG N2 TO R300, ONTO R300 TO N1, ONTO N1 TO COLESBERG, RIGHT ONTO R58 TO LADY GREY, RIGHT ONTO R393 TO STERKSPRUIT ONTO PALMIET AT TELLE BRIDGE AND RETURN ALONG THE SAME ROUTE.

FROM TAXI RANK AT THE TREK GARAGE IN LANSDOWNE ROAD KHAYELITSHA, LEFT

L80 KHAYELITSHA - WILLOWVALE

INTO MEW WAY, LEFT ONTO R300, ONTO N1 ALONG N1 TO BEAUFORT WEST, INTO DONKIN STREET, RIGHT INTO VOORTREKKER STREET, INTO R61, ALONG R61 TO ABERDEEN, LEFT ONTO R57 TO GRAAFF REINET, THEN ALONG THE R61 TO QUEENSTOWN, COFIMVABA, TSOMO, NGQAMAKHWE, BUTTERWORTH, IDUTYWA STRAIGHT TO WILLOWVALE AND RETURN. 537 KHAYELITSHA - EAST LONDON _____ FROM THE TREK GARAGE IN LANSDOWNE ROAD KHAYELITSHA, LEFT INTO MEW WAY, LEFT ONTO N2, LEFT ONTO R300, ONTO N1, ALONG N1 UNTIL BEAUFORT WEST, RIGHT INTO R61, ALONG R61 TOWARDS GRAAFF REINETTE, TURN RIGHT TO PORT ELIZABETH, THROUGH JANSENVILLE, SOMERSET EAST, ADELAIDE, FORT BEAUFORT, MADALA, ALICE, KING WILLIAMS TOWN TO EAST LONDON AND RETURN ALONG THE SAME ROUTE. C38 KHAYELITSHA - QUEENSTOWN _____ FROM THE TAXI RANK AT THE TREK GARAGE IN LANSDOWNE ROAD KHAYELITSHA, LEFT INTO MEW WAY, LEFT ONTO R300, ONTO N1, ALONG N1 TO BEAUFORT WEST, INTO DONKIN STREET, RIGHT INTO VOORTREKKER STREET, INTO R61, ALONG R61 TO ABERDEEN, LEFT ONTO R57 TO GRAAFF REINET, THEN ALONG THE R61 TO QUEENSTOWN, RIGHT INTO ROBERTSON ROAD, RIGHT INTO CALDERWOOD STREET TO TAXI RANK IN CALDERWOOD STREET QUEENSTOWN AND RETURN ALONG THE SAME ROUTE. M39 KHAYELITSHA - EAST LONDON -----FROM KHAYELITSHA VIA SOMERSET WEST, SWELLENDAM, RIVERSDALE, GEORGE, KNYSNA, HUMANSDORP, PORT ELIZABETH, GRAHAMSTOWN, PEDDIE, KING WILLIAM'S TOWN TO EAST LONDON AND RETURN SUBJECT TO THE CONDITION THAT NO PERSONS MAY BE PICKED UP ON THE FORWARD JOURNEY AFTER LEAVING KHAYELITSHA AND ON THE RETURN JOURNEY NO PERSONS TO BE PICKED UP AFTER LEAVING EAST LONDON AND NOT SET DOWN BEFORE REACHING KHAYELITSHA. F55 KHAYELITSHA - KING WILLIAMSTOWN FROM TAXI RANK AT THE TREK GARAGE IN KHAYELITSHA, INTO LANSDOWNE ROAD, LEFT INTO MEW WAY, RIGHT ONTO N2, ALONG N2 TO KING WILLIAMSTOWN AND RETURN ALONG THE SAME ROUTE. L79 KHAYELITSHA - LADY FRERE _____ FROM TAXI RANK AT THE TREK GARAGE IN LANSDOWNE ROAD KHAYELITSHA, LEFT INTO MEW WAY, LEFT ONTO R300, ONTO N1 ALONG N1 TO BEAUFORT WEST INTO DONKIN STREET, RIGHT INTO VOORTREKKER STREET, INTO R61, ALONG R61 TO ABERDEEN, LEFT ONTO R57 TO GRAAF REINET, THEN ALONG THE R61 TO QUEENSTOWN, STRAIGHT TO LADY FRERE AND RETURN THE SAME ROUTE. E9 KHAYELITSHA - EAST LONDON _____ FROM TAXI RANK AT THE TREK GARAGE IN KHAYELITSHA, INTO LANSDOWNE ROAD, LEFT INTO MEW WAY, RIGHT ONTO N2, ALONG N2 TO KING WILLIAMS TOWN, ALONG N2 TO THE AMALINDA OFF-RAMP IN EAST LONDON, PROCEED ALONG THE OFF-RAMP TO THE STOP STREET, TURN RIGHT INTO VOORTREKKER ROAD AND PROCEED ALONG VOORTREKKER ROAD WHICH BECOMES AMALINDA MAIN ROAD TO THE FRERE HOSPITAL, TURN RIGHT INTO LENNOX ROAD AND PROCEED TO THE 4 WAY STOP AT THE ORIENTAL PLAZA, PROCEED ALONG MILNER ROAD TO THE STOP STREET, TURN RIGHT INTO ST. JOHN'S ROAD TO THE ROBOT, THEN TURN LEFT INTO NORTH WEST EXPRESS WAY, PROCEED ALONG NORTH WEST EXPRESS WAY WHICH BECOMES BUFFALO STREET, TURN INTO EAST LONDON TAXI CITY RANK AND RETURN.

KHAYELITSHA - PRETORIA

FROM KHAYELITSHA INTO MEW WAY, RIGHT INTO N2 LEFT TO R300 ONTO N1 ALONG N1 TO LAINGSBURG, BEAUFORT WEST STRAIGHT INTO N1 THREE SISTERS, TURN LEFT N12 VICTORIA WEST BRITSTOWN, HOPE TOWN, BLOEMHOF, KIMBERLY, WARENTON, HOPSTAD, VENTERSDORP, POTCHEFSTROOM, JOHANNESBURG STRAIGHT TO PRETORIA AND RETURN. OP.8265090. (2) MBEDLASHE PATRICIA NONZIWAMAJALI PN ID NO 6006170914080. (3) DISTRICT: WYNBERG. POSTAL ADDRESS: B520 A, SITE C, KHAYELITSHA, 7784 C/O CODETA - KHAYELITSHA CODETA KUWAIT RANK; SOLOMON, TSHUKU AVE; TRUST FUND OFFICE, SITE C; KHAYELITSHA, 7784. (4) ADDITIONAL AUTHORITY, PERMIT NO. 1616189/4 FROM MBEDLASHE PATRICIA NONZIWAMAJALI PN (14 X PASSENGERS, DISTRICT: WYNBERG). (5) 1 X 14 PASSENGERS. (6) THE CONVEYANCE OF TAXI PASSENGERS. (7) AUTHORITY: Permit No. 1616189/4 EXISTING AUTHORITY _____ 7 KHAYELITSHA - WYNBERG _____ FROM SITE C KHAYELITSHA VIA LANSDOWNE ROAD, INTO WETTON ROAD, LEFT INTO MORON ROAD TO TAXI RANK AT WYNBERG RAILWAY STATION AND RETURN AS FOLLOWS: INTO CHURCH STREET, RIGHT INTO EGHAM ROAD, RIGHT INTO WETTON ROAD, INTO LANSDOWNE ROAD TO SITE C KHAYELITSHA. 131 KHAYELITSHA - CLAREMONT _____ FROM TAXI RANK AT KHAYELITSHA, LEFT INTO LANSDOWNE ROAD, ALONG LANSDOWNE ROAD, RIGHT INTO JAN SMUTS DRIVE, LEFT INTO TURFHALL ROAD, RIGHT INTO PRINCE ARTHUR ROAD, LEFT INTO LANSDOWNE ROAD WHICH BECOMES STANHOPE ROAD, RIGHT INTO STATION ROAD TO TAXI RANK AT CLAREMONT RAILWAY STATION AND RETURN ALONG THE SAME ROUTE. E79 KUWAIT - HARARE FROM TAXI RANK IN SITE C KUWAIT, LEFT INTO SOLOMON TSHUKU STREET, LEFT INTO MAPHONGWANA AVE, RIGHT INTO LANSDOWNE ROAD, INTO LUZUKO AND DRIFTSAND, INTO OLD FAURE ROAD, BACK INTO LANSDOWNE ROAD, RIGHT INTO MEW WAY, LEFT INTO PAMA ROAD, RIGHT INTO KUSANA ROAD, RIGHT INTO MAKABENI ROAD, LEFT INTO SPINE ROAD, LEFT INTO NTLAZANE ROAD, RIGHT INTO STEVE BIKO ROAD, LEFT INTO BUKWAYO ROAD, RIGHT INTO NCUMO ROAD, RIGHT INTO FUNZA STREET, INTO KUYASA, INTO WALTER SISULU ROAD, INTO MAKAYA OSCAR MPETHA, INTO TAMBO ROAD, INTO BATANDWA NDONDO ROAD TO HARARE AND RETURN ALONG THE SAME ROUTE. E80 KUWAIT - MAKAZA ------FROM TAXI RANK IN SITE C KUWAIT, LEFT INTO SOLOMON TSHUKU STREET, LEFT INTO MAPHONGWANA AVE, RIGHT INTO LANSDOWNE ROAD, INTO LUZUKO AND DRIFTSAND, INTO OLD FAURE ROAD, BACK INTO LANSDOWNE ROAD, RIGHT INTO MEW WAY, LEFT INTO PAMA ROAD, RIGHT INTO KUSANA ROAD, RIGHT INTO MAKABENI ROAD, LEFT INTO SPINE ROAD, INTO LWANDLE DRIVE, INTO ALBERTINA SISULU, INTO MONGEZI ROAD, INTO LAWULO, RIGHT INTO LANSDOWNE ROAD, INTO TUTUAVE, RIGHT INTO LINDELA ROAD TO MAKAZA AND RETURN ALONG THE SAME ROUTE. E81 KUWAIT - MACASSAR _____ FROM TAXI RANK IN SITE C KUWAIT, RIGHT INTO SOLOMON TSHUKU STREET, LEFT INTO LANSDOWNE ROAD, RIGHT INTO MEW WAY, LEFT INTO PAMA ROAD, LEFT INTO

INTO LANSDOWNE ROAD, RIGHT INTO MEW WAY, LEFT INTO PAMA ROAD, LEFT INTO BONGA DRIVE (M45), INTO SULANI DRIVE, INTO NYATHI AVE, INTO LANSDOWNE ROAD, RIGHT INTO FUKUTHA ROAD, INTO CEKECHA ROAD TO MACASSAR AND RETURN ALONG THE SAME ROUTE. THE CONVEYANCE OF LONG DISTANCE MINIBUS TAXI PASSENGERS:

E08 KHAYELITSHA - EAST LONDON

FROM TAXI RANK AT THE TREK GARAGE IN KHAYELITSHA, INTO LANSDOWNE ROAD, LEFT INTO MEW WAY, RIGHT ONTO N2, ALONG TO PORT ELIZABETH, INTO R72, ALONG R72 TO TAXI RANK IN EAST LONDON AND RETURN ALONG THE SAME ROUTE. C38 KHAYELITSHA - UMTATA

FROM THE TAXI RANK AT THE TREK GARAGE IN LASNDOWNE ROAD KHAYELITSHA, LEFT INTO MEW WAY, LEFT ONTO R300, ONTO N1, ALONG N1 TO BEAUFORT WEST, INTO DONKIN STREET, RIGHT INTO VOORTREKKER STREET, INTO R61 TO ABERDEEN, LEFT ONTO R57 TO GRAAF REINET, THEN ALONG THE R61 TO QUEENSTOWN, RIGHT INTO ROBERTSON ROAD, RIGHT INTO CALDERWOOD STREET TO TAXI RANK IN CALDERWOOD STREET UMTATA AND RETURN ALONG THE SAME ROUTE. E20 KHAYELITSHA - TSOLO

FROM TAXI RANK AT THE TREK GARAGE KHAYELITSHA, INTO LANSDOWNE ROAD, LEFT INTO MEW WAY, LEFT ONTO N2, ALONG, LEFT ONTO R300 TOWARDS N1, ALONG N1 TO RICHMOND, RIGHT ONTO R398, ALONG R398 TO MIDDELBURG, ONTO R56, ALONG R56 TO INDWE, RIGHT ONTO R396, ALONG R396 TO TAXI RANK TSOLO AND RETURN ALONG THE SAME ROUTE.

F44 KHAYELITSHA - IDUTYWA

FROM TAXI RANK AT TREK GARAGE IN LANSDOWNE ROAD KHAYELITSHA LEFT INTO MEW WAY, LEFT ONTO N2, ALONG N2 TO R300, ONTO N1, ONTO N1 TO WORCESTER, RIGHT ONTO R60 THROUGH ROBERTSON AND ASHTON, RIGHT TO SWELLENDAM, LEFT ONTO N2, ALONG N2 TO COLCHESTER RIGHT INTO R72 TO EAST LONDON, ONTO N2 TO IDUTYWA AND RETURN ALONG THE SAME ROUTE.

F61 KHAYELITSHA - TELLE BRIDGE

FROM TAXI RANK AT TREK GARAGE IN LANSDOWNE ROAD KHAYELITSHA LEFT INTO MEW WAY, LEFT ONTO N2, TO R300, ONTO N1 TO COLESBERG, RIGHT ONTO R58 TO LADY GREY, RIGHT ONTO R393 TO STERKSPRUIT ONTO PALMIET AT TELLE BRIDGE AND RETURN ALONG THE SAME ROUTE.

E99 KHAYELITSHA - MDANTSANE

FROM TAXI RANK SITE C IN KHAYELITSHA LEFT INTO MEW WAY, LEFT ONTO N2, LEFT ONTO R300, ONTO N1, ALONG N1 TO BEAUFORT WEST, RIGHT INTO R61 ALONG R61 TOWARDS GRAAFF REINET, TURN RIGHT INTO PORT ELIZABETH THROUGH JANSENVILLE SOMERSET EAST, ADELAIDE, FORT BEAUFORT, MADALA, ALICE, KING WILLIAM'S TOWN TO MDANTSANE AND RETURN THE SAME ROUTE. 537 KHAYELITSHA - EAST LONDON

FROM THE TAXI GARAGE IN LANSDOWNE ROAD KHAYELITSHA, LEFT INTO MEW WAY, LEFT ONTO R300, ONTO N1, ALONG N1 UNTIL BEAUFORT WEST, RIGHT INTO R61, ALONG R61 TOWARDS GRAAF REINET, TURN RIGHT TO PORT ELIZABETH, THROUGH JANSENVILLE, SOMERSET EAST, ADELAIDE, FORT BEAUFORT, MADALA, ALICE, KING WILLIAM'S TOWN TO EAST LONDON AND RETURN ALONG THE SAME ROUTE. E97 KHAYELITSHA - MDANTSANE

FROM TAXI RANK AT ENGEN GARAGE IN KHAYELITSHA, INTO LANSDOWNE ROAD, LEFT INTO MEW WAY, RIGHT ONTO N2, ALONG N2 TO PORT ELIZABETH, INTO R72, ALONG R72 TO TAXI RANK IN LANSDOWNE AND RETURN ALONG THE SAME ROUTE SUBJECT TO THE CONDITION THAT ON THE FORWARD JOURNEY NO PASSENGERS ARE PICKED UP AFTER LEAVING KHAYELITSHA AND ON THE RETURN JOURNEY NO PASSENGERS ARE DROPPED-OFF BEFORE REACHING KHAYELITSHA. E98 KHAYELITSHA - UMTATA

FROM THE TAXI RANK AT THE ENGEN GARAGE IN LANSDOWNE ROAD KHAYELITSHA, LEFT INTO MEW WAY, LEFT ONTO R300, ONTO N1, ALONG N1 TO BEAUFORT WEST, INTO DONKIN STREET, RIGHT INTO VOORTREKKER STREET, INTO R61, ALONG R61 TO ABERDEEN, LEFT ONTO R57 TO GRAAFF REINET, THEN ALONG THE R61 TO QUEENSTOWN, RIGHT INTO ROBERTSON ROAD, RIGHT INTO CALDERWOOD STREET TO TAXI RANK IN CALDERWOOD STREET QUEENSTOWN, INTO R61 TO TAXI RANK IN UMTATA AND RETURN ALONG THE SAME ROUTE. ADDITIONAL AUTHORITY

KHAYELITSHA - PRETORIA

FROM KHAYELITSHA INTO MEW-WAY, RIGHT INTO N2 LEFT TO R30 ONTO N1 ALONG THE N1 LAINGSBURG, BEAUFORT WEST STRIAGHT INTO N1, THREE SISTERS, TURN LEFT INTO N12 VICTORIA WEST, BRITS TOWN, HOPE TOWN, BLOEMHOF, KIMBERLEY , WARENTON, HOPSTAD, VENTERSDORP, POTCHEFSTROOM, JOHANNESBURG STRAIGHT TO PRETORIA AND RETURN.

KHAYELITSHA - MDANTSHANE

FROM KHAYELITSHA LEFT INTO MEW WAY ONTO R300 ONTO N1 ALONG N1 TO BEAUFORT WET, INTO DONKIN STREET RIGHT INTO VOORTREKKER STREET, INTO R61 ALONG R61 TO ABERDEEN LEFT ONTO R57 TO GRAAF REINET THEN ALONG THE R61 QEEUNSTOWN, COFIMVABA, ENGOCOBO, STRAIGHT TO UMTATA AND RETURN ALONG THE SAME ROUTE. 060 KHAYELITSHA - MDANTSANE

FROM KHAYELITSHA LEFT INTO MEW WAY, LEFT ONTO R300, RIGHT ONTO N1 ALONG N1 TO BEAUFORT WEST RIGHT ONTO R61 TO ABERDEEN, RIGHT ONTO R63 TO KEISKAMMAHOEK, PROCEED ALONG R352 TO TANDALA, LEFT ONTO N2 TO KING WILLIAMS TOWN, RIGHT INTO WELLINGTON STREET TO TAXI RANK IN KING WILLIAMS TOWN, MDANTSANE AND RETURN THE SAME ROUTE. KHAYELITSHA - MDANTSANE

FROM KHAYELITSHA LEFT INTO MEW WAY, RIGHT ONTO N2, PAST SOMERSET WEST, GRABOUW, CALEDON, SWELLENDAM, RIVERSDALE, GEORGE, KNYSNA, HUMANSDORP, PORT ELIZABETH, GRAHAMSTOWN, TO FISH RIVER NEAR PEDDIE AND RAY, TO KING WILLIAMS TOWN, MDANTSANE AND RETURN ALONG THE SAME ROUTE. M51 KHAYELITSHA - MATATIELE

FROM TAXI RANK AT THE TREK GARAGE IN LANSDOWNE ROAD KHAYELITSHA, LEFT INTO MEW-WAY, LEFT ONTO R300, ONTO N1 ALONG N1 TO BEAUFORT WEST, INTO DONKIN STREET, RIGHT INTO VOORTREKKER STREET, INTO R61 TO ABERDEEN, LEFT ONTO R57 TO GRAAF REINET, LEFT ONTO N10 TO MIDDELBURG, LEFT ONTO R58 TO STEYNSBURG, MOLTENO, DORDRECHT, ELLIOT, INDWE, MACLAER, MOUNT FLETCHER STRAIGHT TO MATATIELE AND RETURN THE SAME ROUTE. S61 KHAYELITSHA - TSOLO

FROM KHAYELITSHA, LEFT INTO LANSDOWNE ROAD, LEFT INTO MEW WAY, LEFT ONTO N2 OFF-RAMP TO THE R300, ONTO N1 TO BEAUFORT WEST INTO DONKIN STREET, RIGHT INTO VOORTREKKER ROAD INTO R61 TO ABERDEEN, LEFT ONTO R57 TO GRAAFF REINET LEFT ONTO N10 TO MIDDELBURG, LEFT ONOT R58 TO STEYNBURG, MOLTENO, DORDRECHT, ELLIOT, INDWE, MACLEAR, TSOLO AND RETURN ALONG THE SAME ROUTE. KHAYELITSHA - TELLE BRIDGE

FROM KHAYELITSHA, LEFT INTO MEW WAY, LEFT ONTO R300, ONTO N1 ALONG N1 TO BEAUFORT WEST, THREE SISTERS, RICHMOND, HANOVER COLESBURG, VENTERSTAD, BURGERSDORP, ALIWAL NORTH, LADY GREY, RIGHT ONTO R393 TO STERKSPRUIT, PALMIET, AT TELLE BRIDGE AND RETURN ALONG THE SAME ROUTE. L80 KHAYELITSHA - WILLOWVALE

FROM TAXI RANK AT THE TREK GARAGE IN LANSDOWNE ROAD KHAYELITSHA, LEFT INTO MEW WAY, LEFT ONTO R300, ONTO N1 ALONG N1 TO BEAUFORT WEST, INTO DONKIN STREET, RIGHT INTO VOORTREKKER STREET, INTO R61, ALONG R61 TO ABERDEEN, LEFT ONTO R57 TO GRAAFF REINET, THEN ALONG THE R61 TO QUEENSTOWN, COFIMVABA, TSOMO, NGQAMAKHWE, BUTTERWORTH, IDUTYWA STRAIGHT TO WILLOWVALE AND RETURN.

S37 KHAYELITSHA - EAST LONDON

FROM KHAYELITSHA, LEFT INTO LANSDOWNE ROAD, LEFT INTO MEW WAY, LEFT ONTO N2 OFF-RAMP TO THE R300, ONTO THE N1 PROCEED ALONG THE N1 TO BEAUFORT WEST, RIGHT INTO R61 TOWARDS GRAAF REINET, PEARSON THROUGH JANSENVILLE, SOMERSET EAST, ADELAIDE, ALICE, FORT BEAUFORT, MADALA, KING WILLIAMS TOWN, BISHO, MDANTSANE, EAST LONDON AND RETURN ALONG THE SAME ROUTE. M39 KHAYELITSHA - EAST LONDON

FROM KHAYELITSHA VIA SOMERSET WEST, SWELLENDAM, RIVERSDALE, GEORGE, KNYSNA, HUMANSDORP, PORT ELIZABETH, GRAHAMSTOWN, PEDDIE, KING WILLIAM'S TOWN TO EAST LONDON AND RETURN SUBJECT TO THE CONDITION THAT NO PERSONS MAY BE PICKED UP ON THE FORWARD JOURNEY AFTER LEAVING KHAYELITSHA AND ON THE RETURN JOURNEY NO PERSONS TO BE PICKED UP AFTER LEAVING EAST LONDON AND NOT SET DOWN BEFORE REACHING KHAYELITSHA. F55 KHAYELITSHA - KING WILLIAMSTOWN

FROM TAXI RANK AT THE TREK GARAGE IN KHAYELITSHA, INTO LANSDOWNE ROAD, LEFT INTO MEW WAY, RIGHT ONTO N2, ALONG N2 TO KING WILLIAMSTOWN AND RETURN ALONG THE SAME ROUTE. L79 KHAYELITSHA - LADY FRERE

FROM TAXI RANK AT THE TREK GARAGE IN LANSDOWNE ROAD KHAYELITSHA, LEFT INTO MEW WAY, LEFT ONTO R300, ONTO N1 ALONG N1 TO BEAUFORT WEST INTO DONKIN STREET, RIGHT INTO VOORTREKKER STREET, INTO R61, ALONG R61 TO ABERDEEN, LEFT ONTO R57 TO GRAAF REINET, THEN ALONG THE R61 TO QUEENSTOWN, STRAIGHT TO LADY FRERE AND RETURN THE SAME ROUTE. E9 KHAYELITSHA - EAST LONDON

FROM TAXI RANK AT THE TREK GARAGE IN KHAYELITSHA, INTO LANSDOWNE ROAD, LEFT INTO MEW WAY, RIGHT ONTO N2, ALONG N2 TO KING WILLIAMS TOWN, ALONG N2 TO THE AMALINDA OFF-RAMP IN EAST LONDON, PROCEED ALONG THE OFF-RAMP TO THE STOP STREET, TURN RIGHT INTO VOORTREKKER ROAD AND PROCEED ALONG VOORTREKKER ROAD WHICH BECOMES AMALINDA MAIN ROAD TO THE FRERE HOSPITAL, TURN RIGHT INTO LENNOX ROAD AND PROCEED TO THE 4 WAY STOP AT THE ORIENTAL PLAZA, PROCEED ALONG MILNER ROAD TO THE STOP STREET, TURN RIGHT INTO ST. JOHN'S ROAD TO THE ROBOT, THEN TURN LEFT INTO NORTH WEST EXPRESS WAY, PROCEED ALONG NORTH WEST EXPRESS WAY WHICH BECOMES BUFFALO STREET, TURN INTO EAST LONDON TAXI CITY RANK AND RETURN.

FROM TAXI RANK AT NELSON STREET KNYSNA RIGHT INTO ST GEORGE STREET LEFT INTO MARKET STREET RIGHT INTO MAIN STREET TO INTERSECTION WITH N2 RIGHT

WITH TURN OFF TO HORNLEE LEFT INTO SUNRIDGE STREET LEFT INTO DAVIDSON STREET HORNLEE AND RETURN ALONG THE SAME ROUTE 997 KNYSNA - NEKKIES _____ FROM TAXI RANK AT NELSON STREET KNYSNA RIGHT INTO ST GEORGE STREET LEFT INTO MARKET STREET RIGHT INTO MAIN STREET TO INTERSECTION WITH N2 ALONG THE N2 LEFT WITH TURN OFF TO NEKKIES LEFT INTO UNION ROAD TILL DROP OFF POINT INTO NEKKIES AND RETURN ALONG THE SAME ROUTE. 998 KNYSNA - CONCORDIA (KNYSNA) _____ FROM TAXI RANK AT NELSON STREET KNYSNA RIGHT INTO ST GEORGE STREET RIGHT INTO GREY STREET STRAIGHT PASS WHITE INFORMAL SETTLEMENT TO CONCARDIA (KNYSNA) AND RETURN ALONG THE SAME ROUTE. 999 KNYSNA - KEURHOEK _____ FROM TAXI RANK AT NELSON STREET KNYSNA RIGHT INTO ST GEORGE STREET RIGHT INTO GREY STREET LEFT INTO INTERSECTION WITH N2 ALONG N2 FOR 8KM TILL TURN OFF TO KEURHOEK SUBURB AND RETURN ALONG THE SAME ROUTE. OP.8265402. (2) LIE GHAAJ GASANT LG ID NO 7008195102088. (3) DISTRICT: GANYESA. POSTAL ADDRESS: 6 PAARL STREET, GOODWOOD, GOODWOOD, 7460. (4) NEW APPLICATION. (5) 1 X 22 PASSENGERS. (6) THE CONVEYANCE OF OTHER. (7) AUTHORITY: CHARTER _____ FROM PICK UP POINTS SITUATED WITHIN A RADIUS OF 40 KILOMETRES FROM PLACE OF BUSINESS WHICH IS SITUATED AT NO 6 PAARL STREET GOODWOOD TO POINTS WITHIN THE REPUBLIC OF SOUTH AFRICA AND RETURN. OP.8265420. (2) MORRIS MOOS M ID NO 5207075153086. (3) DISTRICT: WELLINGTON. POSTAL ADDRESS: PATRYSSTRAAT 44, WELLINGTON, 7655. (4) NEW APPLICATION. (5) 1 X 10 PASSENGERS. (6) THE CONVEYANCE OF OTHER. (7) AUTHORITY: SCHOLARS _____ THE CONVEYANCE OF LEARNERS FROM THEIR PLACE OF RESIDENCE, HEXBERG, LELIFONTEIN, ANTONIESVLEI TO SCHOOLS, HUGORUST, PAUW GEDENK PRIMARY, WELLINGTON PRIMARY, ST. ALBANS PRIMARY, BERGRIVIER HIGH SCHOOL, WELTEVREDE SECONDARY SCHOOL, WELLINGTON HIGH SCHOOL AND RETURN. TIMETABLE _____ MORNING: 06H00 - 08H00 AFTERNOON: 13H00 - 14H00 OP.8265427. (2) THIDO CARRIERS TRUST ID NO IT39482004. (3) DISTRICT: CAPE TOWN. POSTAL ADDRESS: PO BOX 353, ALBERTINIA, TYGERFONTEIN, 6695. (4) NEW APPLICATION. (5) 1 X 18 PASSENGERS. (6) THE CONVEYANCE OF OTHER. (7) AUTHORITY: SCHOLAR SERVICE: _____ SCHOLARS TO BE PICKED UP AT ENGEN GARAGE, STATION STREET ALBERTINIA PROCEED ON N2 TO RIVERSDALE TO SCHOOLS SITUATED IN RIVERSDALE NAMELY VOLSCHENK PRIMARY SCHOOL AND LANGENHOVEN HIGH SCHOOL AND RETURN. TIMETABLE: _____ MORNING PICK- UP 06H00 - 10H00 AFTERNOON PICK - UP

13н00 - 16н00

OP.8265428. (2) VAN DEN BERG JJ ID NO 5407095057081. (3) DISTRICT: RADIUS. POSTAL ADDRESS: 1 GEORGE PLACE, GEORGE STREET, STRAND, 7140. (4) NEW APPLICATION. (5) 1 X 3 PASSENGERS. (6) THE CONVEYANCE OF OTHER. (7) AUTHORITY: CHARTER SERVICE.

FROM PICK UP POINTS WITH IN A RADIUS OF 140 KILOMETERS FROM PLACE OF BUSINESS SITUATED AT 1 GEORGE PLACE, STRAND TO POINTS WITH IN THE WESTERN CAPE AND RETURN.

OP.8265430. (2) MAGQAZA RICHARD GCINA RG ID NO 6408225749083. (3) DISTRICT: WYNBERG. POSTAL ADDRESS: 22402 MACASSAR, KHAYELITSHA, 7784. (4) NEW APPLICATION. (5) 1 X 15 PASSENGERS. (6) THE CONVEYANCE OF TAXI PASSENGERS. (7) AUTHORITY: MINIBUS-TAXI SERVICE.

132. KHAYELITSHA - BELLVILLE.

FROM TAXI RANK AT KHAYELITSHA, LEFT AT TRAFFIC SIGNAL, LEFT ONTO N2, PROCEED ALONG N2, LEFT AT R300 OFF-RAMP, ALONG R300 TOWARDS BELLVILLE, LEFT AT KUILSRIVER / BELLVILLE OFF-RAMP, LEFT INTO STRAND STREET, WHICH BECOMES VOORTREKKER ROAD BELLVILLE, LEFT INTO MODDERDAM ROAD, RIGHT INTO BELRAIL ROAD TO BELLVILLE TAXI RANK BELLVILLE AND RETURN ALONG THE SAME ROUTE.

OP.8265431. (2) MAGQAZA RICHARD GCINA RG ID NO 6408225749083. (3) DISTRICT: WYNBERG. POSTAL ADDRESS: 22402 MACASSAR, KHAYELITSHA, 7784. (4) NEW APPLICATION. (5) 1 X 15 PASSENGERS. (6) THE CONVEYANCE OF TAXI PASSENGERS. (7) AUTHORITY: MINIBUS-TAXI SERVICE

132. KHAYELITSHA - BELLVILLE.

FROM TAXI RANK AT KHAYELITSHA, LEFT AT TRAFFIC SIGNAL, LEFT ONTO N2, PROCEED ALONG N2, LEFT AT R300 OFF-RAMP, ALONG R300 TOWARDS BELLVILLE, LEFT AT KUILSRIVER / BELLVILLE OFF-RAMP, LEFT INTO STRAND STREET, WHICH BECOMES VOORTREKKER ROAD BELLVILLE, LEFT INTO MODDERDAM ROAD, RIGHT INTO BELRAIL ROAD TO BELLVILLE TAXI RANK BELLVILLE AND RETURN ALONG THE SAME ROUTE.

AFTERNOON 14H00 - 16H00

OP.8265435. (2) LAMBATHA ZWELINZIMA JOHN ID NO 4709125569089. (3) DISTRICT: WYNBERG. POSTAL ADDRESS: C1280 NTYATYAMBO STREET, SITE C, KHAYELITSHA, 7784. (4) NEW APPLICATION. (5) 1 X 16 PASSENGERS. (6) THE CONVEYANCE OF TAXI PASSENGERS. (7) AUTHORITY: 132.KHAYELITSHA - BELLVILLE

FROM TAXI RANK AT KHAYELITSHA, LEFT AT TRAFFIC SIGNAL, LEFT ONTO N2, PROCEED ALONG N2, LEFT AT R300 OFF-RAMP, ALONG R300 TOWARDS BELLVILLE, LEFT AT KUILSRIVER / BELLVILLE OFF-RAMP, LEFT INTO STRAND STREET, WHICH BECOMES VOORTREKKER ROAD BELLVILLE, LEFT INTO MODDERDAM ROAD, RIGHT INTO BELRAIL ROAD TO BELLVILLE TAXI RANK BELLVILLE AND RETURN ALONG THE SAME ROUTE.

E78.KHAYELITSHA - MBEKWENI

FROM TAXI RANK IN KHAYELITSHA, RIGHT INTO HOZA ROAD, LEFT INTO LANSDOWNE ROAD, LEFT INTO MEW WAY, RIGHT ONTO N2, LEFT INTO R310 (BADEN POWELL DRIVE), RIGHT INTO M12, LEFT INTO ADAM TAS ROAD, LEFT INTO BIRD ROAD (R304), LEFT INTO MASITHANDANE ROAD, BACK LEFT INTO BIRD ROAD (R304), ALONG R304, LEFT ONTO N1, ALONG N1, LEFT INTO JAN VAN RIEBEECK DRIVE (R301), LEFT INTO OOSBOSCH STREET, RIGHT INTO DROMMEDARIS STREET, INTO MADIKANE STREET, LEFT INTO SUN STREET TO TAXI RANK IN MBEKWENI AND RETURN ALONG THE SAME.

E79.KUWAIT - HARARE

FROM TAXI RANK IN SITE C KUWAIT, LEFT INTO SOLOMON TSHUKU STREET, LEFT INTO MAPHONGWANA AVE, RIGHT INTO LANSDOWNE ROAD, INTO LUZUKO AND DRIFTSAND, INTO OLD FAURE ROAD, BACK INTO LANSDOWNE ROAD, RIGHT INTO MEW WAY, LEFT INTO PAMA ROAD, RIGHT INTO KUSANA ROAD, RIGHT INTO MAKABENI ROAD, LEFT INTO SPINE ROAD, LEFT INTO NTLAZANE ROAD, RIGHT INTO STEVE BIKO ROAD, LEFT INTO BUKWAYO ROAD, RIGHT INTO NCUMO ROAD, RIGHT INTO FUNZA STREET, INTO KUYASA, INTO WALTER SISULU ROAD, INTO MAKAYA OSCAR MPETHA, INTO TAMBO ROAD, INTO BATANDWA NDONDO ROAD TO HARARE AND RETURN ALONG THE SAME ROUTE.

E80.KUWAIT - MAKAZA

FROM TAXI RANK IN SITE C KUWAIT, LEFT INTO SOLOMON TSHUKU STREET, LEFT INTO MAPHONGWANA AVE, RIGHT INTO LANSDOWNE ROAD, INTO LUZUKO AND DRIFTSAND, INTO OLD FAURE ROAD, BACK INTO LANSDOWNE ROAD, RIGHT INTO MEW WAY, LEFT INTO PAMA ROAD, RIGHT INTO KUSANA ROAD, RIGHT INTO MAKABENI ROAD, LEFT INTO SPINE ROAD, INTO LWANDLE DRIVE, INTO ALBERTINA SISULU, INTO MONGEZI ROAD, INTO LAWULO, RIGHT INTO LANSDOWNE ROAD, INTO TUTUAVE, RIGHT INTO LINDELA ROAD TO MAKAZA AND RETURN ALONG THE SAME ROUTE. E81.KUWAIT - MACASSAR

FROM TAXI RANK IN SITE C KUWAIT, RIGHT INTO SOLOMON TSHUKU STREET, LEFT INTO LANSDOWNE ROAD, RIGHT INTO MEW WAY, LEFT INTO PAMA ROAD, LEFT INTO BONGA DRIVE (M45), INTO SULANI DRIVE, INTO NYATHI AVE, INTO LANSDOWNE ROAD, RIGHT INTO FUKUTHA ROAD, INTO CEKECHA ROAD TO MACASSAR AND RETURN ALONG THE SAME ROUTE.

KHAYELITSHA - DURBANVILLE

FROM TAXI RANK AT KHAYELITSHA LEFT AT TRAFFIC SIGNED LEFT ONTO N2 PROCEED ALONG N2 LEFT TO R300 OFF RAMP PROCEED WITH R300 LEFT TO OLD PAARL ROAD RIGHT TO OLD OAK ROAD PROCEED WITH OLD OAK ROAD TURN LRIGHT TO DIRBANVILLE ROAD AND THEN BECOMES TO MAIN ROAD RIGHT TO WELLINGTON ROAD TURN LEFT TO TAXI RANK IN DURBANVILLE AND RETURN VIA THE SAME ROUTE.FROM KAHYELITSHA TAXI RANK LEFT AT TARFFIC SIGNAL, LEFT ONTO N2, PROCEED ALONG N2, LEFT AT R300 TOWARDS BELLVILLE, LEFT AT KUILSRIVER, BELLVILLE OFF RAMP, LEFT IN STRAN STREET, CORNER OF VOORTREKKER ROAD TURN INTO DURBAN ROAD TURN STRAIGHT DURBANVILLE AND RETURN VIA THE SAME ROUTE. LONG DISTANCE

E98.KHAYELITSHA - UMTATA

FROM THE TAXI RANK AT THE TREK GARAGE IN LANSDOWNE ROAD KHAYELITSHA, LEFT INTO MEW WAY, LEFT ONTO R300, ONTO N1, ALONG N1 TO BEAUFORT WEST, INTO DONKIN STREET, RIGHT INTO VOORTREKKER STREET, INTO R61, ALONG R61 TO ABERDEEN, LEFT ONTO R57 TO GRAAFF REINET, THEN ALONG THE R61 TO QUEENSTOWN, RIGHT INTO ROBERTSON ROAD, RIGHT INTO CALDERWOOD STREET TO TAXI RANK IN CALDERWOOD STREET QUEENSTOWN, INTO R61 TO TAXI RANK IN UMTATA AND RETURN ALONG THE SAME ROUTE. O60.KHAYELITSHA - MDANTSANE

FROM KHAYELITSHA LEFT INTO MEW WAY, LEFT ONTO R300, RIGHT ONTO N1 ALONG N1 TO BEAUFORT WEST RIGHT ONTO R61 TO ABERDEEN, RIGHT ONTO R63 TO KEISKAMMAHOEK, PROCEED ALONG R352 TO TANDALA, LEFT ONTO N2 TO KING WILLIAMS TOWN, RIGHT INTO WELLINGTON STREET TO TAXI RANK IN KING WILLIAMS TOWN, MDANTSANE AND RETURN THE SAME ROUTE.

E97.KHAYELITSHA - MDANTSANE

FROM TAXI RANK AT THE TREK GARAGE IN KHAYELITSHA, INTO LANSDOWNE ROAD, LEFT INTO MEW WAY, RIGHT ONTO N2, ALONG N2 TO PORT ELIZABETH, INTO R72, ALONG R72 TO TAXI RANK IN MDANTSANE AND RETURN ALONG THE SAME ROUTE SUBJECT TO THE CONDITION THAT ON THE FORWARD JOURNEY NO PASSENGERS ARE PICKED -UP AFTER LEAVING KHAYELITSHA AND ON THE RETURN JOURNEY NO PASSENGERS ARE DROPPED-OFF BEFORE REACHING KHAYELITSHA. E99.KHAYELITSHA - MDANTSANE

FROM THE TREK GARAGE IN LANSDOWNE ROAD KHAYELITSHA, LEFT INTO MEW WAY, LEFT ONTO N2, LEFT ONTO R300, ONTO N1, ALONG N1 TO BEAUFORT WEST, RIGHT INTO R61, ALONG R61 TOWARDS GRAAFF REINETTE, TURN RIGHT TO PORT ELIZABETH, THROUGH JANSENVILLE, SOMERSET EAST, ADELAIDE, FORT BEAUFORT, MADALA, ALICE, KING WILLIAMS TOWN TO MDANTSANE AND RETURN ALONG THE SAME ROUTE SUBJECT TO THE CONDITION THAT ON THE FORWARD JOURNEY NO PASSENGERS ARE PICKED -UP AFTER LEAVING KHAYELITSHA AND ON THE RETURN JOURNEY NO PASSENGERS ARE DROPPED-OFF BEFORE REACHING KHAYELITSHA. M51.KHAYELITSHA - MATATIELE

FROM TAXI RANK AT THE TREK GARAGE IN LANSDOWNE ROAD KHAYELITSHA, LEFT INTO MEW-WAY, LEFT ONTO R300, ONTO N1 ALONG N1 TO BEAUFORT WEST, INTO DONKIN STREET, RIGHT INTO VOORTREKKER STREET, INTO R61 TO ABERDEEN, LEFT ONTO R57 TO GRAAF REINET, LEFT ONTO N10 TO MIDDELBURG, LEFT ONTO R58 TO STEYNSBURG, MOLTENO, DORDRECHT, ELLIOT, INDWE, MACLAER, MOUNT FLETCHER STRAIGHT TO MATATIELE AND RETURN THE SAME ROUTE. E20.KHAYELITSHA - TSOLO

FROM TAXI RANK AT THE TREK GARAGE KHAYELITSHA, INTO LANSDOWNE ROAD, LEFT INTO MEW WAY, LEFT ONTO N2, ALONG N2, LEFT ONTO R300 TOWARDS N1, ONTO N1, ALONG N1 TO RICHMOND, RIGHT ONTO R398, ALONG R398 TO MIDDELBURG, ONTO R56, ALONG R56 TO INDWE, RIGHT ONTO R396, ALONG R396 TO TAXI RANK AT TSOLO AND RETURN ALONG THE SAME ROUTE. F61.KHAYELITSHA - TELLE BRIDGE

No. 36489 33

FROM TAXI RANK AT TREK GARAGE IN LANSDOWNE ROAD KHAYELITSHA, LEFT INTO MEW WAY, LEFT ONTO N2, ALONG N2 TO R300, ONTO R300 TO N1, ONTO N1 TO COLESBERG, RIGHT ONTO R58 TO LADY GREY, RIGHT ONTO R393 TO STERKSPRUIT ONTO PALMIET AT TELLE BRIDGE AND RETURN ALONG THE SAME ROUTE. L80.KHAYELITSHA - WILLOWVALE

FROM TAXI RANK AT THE TREK GARAGE IN LANSDOWNE ROAD KHAYELITSHA, LEFT INTO MEW WAY, LEFT ONTO R300, ONTO N1 ALONG N1 TO BEAUFORT WEST, INTO DONKIN STREET, RIGHT INTO VOORTREKKER STREET, INTO R61, ALONG R61 TO ABERDEEN, LEFT ONTO R57 TO GRAAFF REINET, THEN ALONG THE R61 TO QUEENSTOWN, COFIMVABA, TSOMO, NGQAMAKHWE, BUTTERWORTH, IDUTYWA STRAIGHT TO WILLOWVALE AND RETURN.

C38.KHAYELITSHA - QUEENSTOWN

FROM THE TAXI RANK AT THE TREK GARAGE IN LANSDOWNE ROAD KHAYELITSHA, LEFT INTO MEW WAY, LEFT ONTO R300, ONTO N1, ALONG N1 TO BEAUFORT WEST, INTO DONKIN STREET, RIGHT INTO VOORTREKKER STREET, INTO R61, ALONG R61 TO ABERDEEN, LEFT ONTO R57 TO GRAAFF REINET, THEN ALONG THE R61 TO QUEENSTOWN, RIGHT INTO ROBERTSON ROAD, RIGHT INTO CALDERWOOD STREET TO TAXI RANK IN CALDERWOOD STREET QUEENSTOWN AND RETURN ALONG THE SAME ROUTE.

M39.KHAYELITSHA - EAST LONDON

FROM KHAYELITSHA VIA SOMERSET WEST, SWELLENDAM, RIVERSDALE, GEORGE, KNYSNA, HUMANSDORP, PORT ELIZABETH, GRAHAMSTOWN, PEDDIE, KING WILLIAM'S TOWN TO EAST LONDON AND RETURN SUBJECT TO THE CONDITION THAT NO PERSONS MAY BE PICKED UP ON THE FORWARD JOURNEY AFTER LEAVING KHAYELITSHA AND ON THE RETURN JOURNEY NO PERSONS TO BE PICKED UP AFTER LEAVING EAST LONDON AND NOT SET DOWN BEFORE REACHING KHAYELITSHA. F55.KHAYELITSHA - KING WILLIAMSTOWN

FROM TAXI RANK AT THE TREK GARAGE IN KHAYELITSHA, INTO LANSDOWNE ROAD, LEFT INTO MEW WAY, RIGHT ONTO N2, ALONG N2 TO KING WILLIAMSTOWN AND RETURN ALONG THE SAME ROUTE.

L79.KHAYELITSHA - LADY FRERE

FROM TAXI RANK AT THE TREK GARAGE IN LANSDOWNE ROAD KHAYELITSHA, LEFT INTO MEW WAY, LEFT ONTO R300, ONTO N1 ALONG N1 TO BEAUFORT WEST INTO DONKIN STREET, RIGHT INTO VOORTREKKER STREET, INTO R61, ALONG R61 TO ABERDEEN, LEFT ONTO R57 TO GRAAF REINET, THEN ALONG THE R61 TO QUEENSTOWN, STRAIGHT TO LADY FRERE AND RETURN THE SAME ROUTE. E9.KHAYELITSHA - EAST LONDON

FROM TAXI RANK AT THE TREK GARAGE IN KHAYELITSHA, INTO LANSDOWNE ROAD, LEFT INTO MEW WAY, RIGHT ONTO N2, ALONG N2 TO KING WILLIAMS TOWN, ALONG N2 TO THE AMALINDA OFF-RAMP IN EAST LONDON, PROCEED ALONG THE OFF-RAMP TO THE STOP STREET, TURN RIGHT INTO VOORTREKKER ROAD AND PROCEED ALONG VOORTREKKER ROAD WHICH BECOMES AMALINDA MAIN ROAD TO THE FRERE HOSPITAL, TURN RIGHT INTO LENNOX ROAD AND PROCEED TO THE 4 WAY STOP AT THE ORIENTAL PLAZA, PROCEED ALONG MILNER ROAD TO THE STOP STREET, TURN RIGHT INTO ST. JOHN'S ROAD TO THE ROBOT, THEN TURN LEFT INTO NORTH WEST EXPRESS WAY, PROCEED ALONG NORTH WEST EXPRESS WAY WHICH BECOMES BUFFALO STREET, TURN INTO EAST LONDON TAXI CITY RANK AND RETURN.

KHAYELITSHA - EAST LONDON

FROM KHAYELITSHA, LEFT ONTO R300, ONTO N1, ALONG N1, TO BEAUFORT WEST, RIGHT INTO R61 TOWARDS GRAAF REINET, PEASTON, THROUGH JANSENVILLE,

SOMERSET EAST, ADELAIDE, ALICE, FORT BEAUFORT, MADALA, ALICE, KING WILLIAM'S TOWN BISHO, MDANTSANE, EAST LONDON AND RETURN THE SAME ROUTE. OP.8265436. (2) NDABENI NOLOYISO N ID NO 7703240589087. (3) DISTRICT: STRAND. POSTAL ADDRESS: 27442 SOLOMON DRIVE, ASANDA VILLAGE, STRAND, 7140. (4) NEW APPLICATION. (5) 1 X 15 PASSENGERS. (6) THE CONVEYANCE OF TAXI PASSENGERS. (7) AUTHORITY: 41 LWANDLE - SOMERSET WEST _____ FROM LWANDLE LEFT INTO N2, ALONG N2, RIGHT INTO VICTORIA ROAD, RIGHT INTO ANDRIES PRETORIUS STREET, LEFT INTO CHURCH STREET TO TAXI RANK AT OK BAZAARS SOMERSET WEST AND RETURN ALONG THE SAME ROUTE. OP.8265437. (2) MPELA CALEDON ID NO 7208085887083. (3) DISTRICT: KUILSRIVIER. POSTAL ADDRESS: 8738 ITUKELA STREET, MFULENI, 7100. (4) NEW APPLICATION. (5) 1 X 15 PASSENGERS. (6) THE CONVEYANCE OF OTHER. (7) AUTHORITY: CHARTER _____ FROM PICK UP POINTS WITHIN A RADIUS OF 50 KILOMETRES FROM PLACE OF BUSINESS WHICH IS SITUATED AT NO 8738 ITUKELA STREET, MFULENI TO POINTS WITHIN THE REPUBLIC OF SOUTH AFRICA AND RETURN. OP.8265438. (2) SOPOTELA NOKAYA ID NO 6008280395085. (3) DISTRICT: WYNBERG. POSTAL ADDRESS: C856 A, SITE C, KHAYELITSHA, 7784. (4) NEW APPLICATION. (5) 1 X 15 PASSENGERS. (6) THE CONVEYANCE OF OTHER. (7) AUTHORITY: CHARTER _____ FROM PICK UP POINTS WITHIN A RADIUS OF 40 KILOMETRES FROM PLACE OF BUSINESS WHICH IS SITUATED AT NO C856 A, SITE C, KHAYELITSHA TO POINTS WITHIN THE REPUBLIC OF SOUTH AFRICA AND RETURN. OP.8265443. (2) NYILA THOZAMILE NELSON TN ID NO 7001155937080. (3) DISTRICT: MOSSELBAAI. POSTAL ADDRESS: 08 MAPETE STREET, KWANONQABA, MOSSELBAY, 6500. (4) CHANGE OF PARTICULARS, PERMIT NO. 1736064/4 FROM NYILA THOZAMILE NELSON TN (15 X PASSENGERS, DISTRICT: MOSSELBAAI). (5) 1 X 15 PASSENGERS. (6) THE CONVEYANCE OF TAXI PASSENGERS. (7) AUTHORITY: Permit No. 1736064/4 EXISTING AUTHORITY: _____ 858 MOSSEL BAY - MOSSEL BAY: _____ FROM THE TAXI RANK IN MOSSEL BAY TO POINTS WITHIN THE MUNICIPAL AREA OF MOSSEL BAY AND RETURN. J09 MOSSEL BAY - OUDTSHOORN: _____ FROM MOSSEL BAY TAXI RANK TURN RIGHT INTO MARSH STREET TURN RIGHT LOUIS FOURIE ROAD CROSS ROBINSEN PASS TURN RIGHT INTO VOORTREKKER STREET LEFT INTO ADDERLEY STREET LEFT INTO BOND STREET PROCEED UNTIL UNIE PLEIN TAXI RANK OUDTSHOORN AND RETURN ALONG THE SAME ROUTE. R19 MOSSEL BAY - LUSIKISIKI: _____ FROM MOSSEL BAY TO GEORGE, UNIONDALE, WILLOWMORE, GRAAF-REINET, CRADOCK, QUEENSTOWN, COFIMVABA, NGCOBO, UMTATA TO LUSIKISIKI AND RETURN. ADDITIONAL AUTHORITY: _____ 075 MOSSEL BAY - LUSIKISIKI:

No. 36489 35

FROM MOSSEL BAY TAXI RANK VIA N2 VIA GEORGE VIA KNYSNA VIA PLETTENBERG BAY VIA HUMANSDORP VIA PORT ELIZABETH VIA KING WILLIAMS TOWN VIA UMTATA TO LUSIKISIKI LONG DISTANCE RANK AND RETURN ALONG THE SAME ROUTE. MOSSEL BAY - KHAYELITSHA: _____ FROM MOSSEL BAY TAXI RANK VIA N2, VIA RIVERSDALE, VIA SWELLENDAM, VIA HEIDELBERG, VIA RIVIERSONDEREND, VIA CALEDON, VIA GRABOUW, VIA SOMERSET WEST TO KHAYELITSHA LONG DISTANCE TAXI RANK AND RETURN. OP.8265445. (2) SPINE ROAD HIGH SCHOOL S ID NO 10012710003. (3) DISTRICT: WYNBERG. POSTAL ADDRESS: CORNER SPINE ROAD\MERRDALE SCH, ROCKLANDS, MITCHELL'S PLAIN, 7785. (4) NEW APPLICATION. (5) 1 X 13 PASSENGERS. (6) THE CONVEYANCE OF OTHER. (7) AUTHORITY: CHARTER _____ FROM PICK UP POINTS WITHIN A RADIUS OF 15 KILOMETRES FROM PLACE OF BUSINESS SITUATED AT NO CORNER OF SPINE AND MERRYDALE ROAD, ROCKLANDS, MITCHELL'S PLAIN TO POINTS WITHIN THE REPUBLIC OF SOUTH AFRICA AND RETURN. OP.8265446. (2) DUE SOUTH TOURS ID NO 201209670207. (3) DISTRICT: BELLVILLE. POSTAL ADDRESS: 1 COBBLE STONES, CHURCH STREET, DURBANVILLE, 7550. (4) NEW APPLICATION. (5) 1 X 8 PASSENGERS. (6) THE CONVEYANCE OF TOURISTS. (7) AUTHORITY: TOURIST SERVICE. _____ FROM PLACE OF BUSINESS SITUATED AT 1 COBBELSTONES, CHURCH STREET, DURBANVILLE WITH A PICK UP RADIUS OF 75 KILOMETERS TO POINTS WITH IN THE REPUBLIC OF SOUTH AFRICA AND RETURN. CHARTER FROM PICK UP POINTS WITHIN A RADIUS OF 75 KILOMETRES FROM PLACE OF BUSINESS SITUATED AT 1 COBBLESTONES , CHURCH STREET, DURBANVILLE TO POINTS WITHIN THE REPUBLIC OF SOUTH AFRICA AND RETURN. OP.8265447. (2) SPINE ROAD HIGH SCHOOL S ID NO 10012710003. (3) DISTRICT: WYNBERG. POSTAL ADDRESS: CORNER SPINE ROAD\MERRDALE SCH, ROCKLANDS, MITCHELL'S PLAIN, 7785. (4) NEW APPLICATION. (5) 1 X 13 PASSENGERS. (6) THE CONVEYANCE OF OTHER. (7) AUTHORITY: CHARTER _____ FROM PICK UP POINTS WITHIN A RADIUS OF 15 KILOMETRES FROM PLACE OF BUSINESS SITUATED AT CORNER OF SPINE AND MERRYDALE ROAD, ROCKLANDS, MITCHELL'S PLAIN WITHIN THE REPUBLIC OF SOUTH AFRICA AND RETURN. OP.8265450. (2) MDLOYI MAXWELL MAPHELO MM ID NO 7607165833083. (3) DISTRICT: BELLVILLE. POSTAL ADDRESS: 28420 CALATA STREET, KRAAIFONTEIN, 7950. (4) NEW APPLICATION. (5) 1 X 16 PASSENGERS. (6) THE CONVEYANCE OF OTHER. (7) AUTHORITY: CHARTER _____ FROM PICK UP POINTS WITHIN A RADIUS OF 40 KILOMETRES FROM PLACE OF BUSINESS SITUATED AT 28420 HANI STREET, WALLACEDENE, KRAAIFONTEIN TO POINTS WITHIN THE REPUBLIC OF SOUTH AFRICA AND RETURN.

OP.8265457. (2) BEUKES DELIA ROSINA ID NO 7509170174083. (3) DISTRICT: GEORGE. POSTAL ADDRESS: TRUTERSTRAAT 3, URBANSVILLE, ROSEMOORE, GEORGE, 6530. (4) CHANGE OF PARTICULARS, PERMIT NO. 1800547/2 FROM BEUKES DELIA ROSINA (15 X PASSENGERS, DISTRICT: GEORGE). (5) 1 X 15 PASSENGERS. (6) THE CONVEYANCE OF TAXI PASSENGERS. (7) AUTHORITY:

Permit No. 1800547/2

EXISTING AUTHORITY

882 ROSEMORE - GEORGE

FROM POINTS WITHIN THE SUBURB OF ROSEMORE ALONG BEER STREET LEFT INTO INDUSTRIAL AVENUE RIGHT INTO ALBERT STREET RIGHT INTO CRADOCK STREET RIGHT INTO TAXI RANK AT CRADOCK STREET GEORGE AND RETURN ALONG THE SAME ROUTE.

883 ROSEMORE - GEORGE

FROM POINTS WITHIN THE SUBURB OF ROSEMORE ALONG BEER STREET RIGHT INTO CANARI STREET LEFT INTO MILLER STREET RIGHT INTO MISSION STREET LEFT INTO KNYSNA ROAD INTO COURTNEY STREET LEFT INTO YORK STREET LEFT INTO HIBERNIA STREET RIGHT INTO CRADOCK STREET RIGHT INTO TAXI RANK AT CRADOCK STREET GEORGE AND RETURN AS FOLLOW LEFT INTO CRADOCK STREET RIGHT INTO HIBERNIA STREET LEFT INTO MITCHELL STREET RIGHT INTO COURTNEY STREET INTO KNYSNA ROAD RIGHT INTO WOLHUTER STREET LEFT INTO STUURMAN STREET INTO ST MARY STREET LEFT INTO BEER STREET. 884 ROSEMORE - GEORGE

FROM POINTS WITHIN THE SUBURB OF ROSEMORE ALONG BEER STREET RIGHT INTO CANARI STREET LEFT INTO MILLER STREET RIGHT INTO MISSION STREET LEFT INTO KNYSNA ROAD INTO COURTNEY STREET LEFT INTO YORK STREET LEFT INTO HIBERNIA STREET RIGHT INTO CRADOCK STREET RIGHT INTO TAXI RANK AT CRADOCK STREET GEORGE AND RETURN AS FOLLOW LEFT INTO CRADOCK STREET RIGHT INTO HIBERNIA STREET LEFT INTO MITCHELL STREET RIGHT INTO COURTNEY STREET INTO KNYSNA ROAD LEFT INTO MISSION STREET RIGHT INTO CANARI STREET LEFT INTO BEER STREET.

ADDITIONAL AUTHORITY:

188 GEORGE - OUDTSHOORN:

FROM CRADOCK STREET TAXI RANK, LEFT INTO CRADOCK STREET, RIGHT INTO MARKET STREET, RIGHT INTO YORK STREET, LEFT INTO LANGENHOVEN ROAD MOVE PASS OUTENIKWA PASS, LEFT TO OUDTSHOORN FROM LANGENHOVEN ROAD, RIGHT INTO HOOG STREET, RIGHT INTO VOORTREKKER ROAD, LEFT INTO ADDERLEY STREET TILL TAXI RANK AND RETURN.

189 GEORGE - MOSSEL BAY:

FROM TAXI RANK IN CRADOCK STREET, LEFT INTO CRADOCK STREET, RIGHT IN MARK STREET, LEFT INTO YORK STREET, RIGHT INTO N2, LEFT INTO LINKS ROAD, RIGHT INTO LOUIS FOURIE ROAD, LEFT INTO GEORGE ROAD, RIGHT INTO KERK STREET, LEFT INTO MARSH STREET, RIGHT INTO ZIETSMAN STEER TO TAXI RANK AND RETURN.

I90 GEORGE - BEAUFORT WEST:

FROM CRADOCK TAXI RANK, LEFT INTO CRADOCK STREET, RIGHT INTO MARK STREET, RIGHT INTO YORK STREET, LEFT INTO LANGENHOVEN ROAD MOVE PASS OUTENIKWA PASS, LEFT TO OUDTSHOORN FROM LANGENHOVEN ROAD, RIGHT INTO BARON VAN RHEEDE STREET TO ROBOT STRAIGHT TO R62, RIGHT INTO N1 MOVE INTO DONKIN STREET TO TAXI RANK IN DONKIN STREET AND RETURN. J19 GEORGE - WABOOMSKRAAL: _____ FROM TAXI RANK, CRADOCK STREET GEORGE, LEFT IN HIBERNIA STREET, STRAIGHT INTO CJ LANGENHOVEN STREET, STRAIGHT INTO N12, LEFT INTO WABOOMSKRAAL AND RETURN. J20 GEORGE - HEROLD: _____ FROM TAXI RANK, CRADOCK STREET GEORGE, LEFT INTO HIBERNIA STREET, STRAIGHT INTO CJ LANGENHOVEN STREET , STRAIGHT INTO N9, PROCEED TO HEROLD AND RETURN. P47 ROSEMOOR - GARDEN ROUTE MALL: -----FROM POINTS SITUATED WITHIN ROSEMOORE, INTO BEER STREET, LEFT IN ST MARY'S STEET, LEFT IN WOLHUTER STREET, RIGHT IN KNYSNA ROAD, LEFT TO GARDEN ROUTE MALL TAXI RANK AND RETURN. R48 GEORGE - GARDEN ROUTE MALL: FROM TAXI RANK, LEFT IN CRADOCK STREET, LEFT IN CATHEDRAL STREET, LEFT INTO MITCHELL STREET, RIGHT INTO COURTENAY STREET, LEFT INTO DERDE STREET, RIGHT INTO AKASIA STREET, LEFT IN VYFDE STREET, RIGHT INTO STANDER STREET, TURN RIGHT INTO VAN KERWEL STREET, RIGHT INTO SAASVELD ROAD, LEFT INTO KNYSNA ROAD, TURN RIGHT TO GARDEN ROUTE MALL AND RETURN. CHARTER SERVICE: -----FROM PICK UP POINTS IN GEORGE TO POINTS WITHIN THE R.S.A AND RETURN. OP.8265460. (2) AFRICA DEODATH JOHN DJ ID NO 6704215431082. (3) DISTRICT: GEORGE. POSTAL ADDRESS: POSBUS 3566, GEORGE INDUSTRIA, GEORGE, 6536. (4) CHANGE OF PARTICULARS, PERMIT NO. 1797896/3 FROM AFRICA DEODATH JOHN DJ (13 X PASSENGERS, DISTRICT: GEORGE). (5) 1 X 13 PASSENGERS. (6) THE CONVEYANCE OF TAXI PASSENGERS. (7) AUTHORITY: Permit No. 1797896/3 EXISTING AUTHORITY: ------882 ROSEMORE - GEORGE: FROM POINTS WITHIN THE SUBURB OF ROSEMORE ALONG BEER STREET LEFT INTO INDUSTRIAL AVENUE RIGHT INTO ALBERT STREET RIGHT INTO RIGHT INTO CRADOCK STREET RIGHT INTO TAXI RANK AT CRADOCK STREET GEORGE AND RETURN ALONG THE SAME ROUTE. 883 ROSEMORE - GEORGE: _____ FROM POINTS WITHIN THE SUBURB OF ROSEMORE ALONG BEER STREET RIGHT CANARI STREET LEFT INTO MILLER STREET RIGHT INTO MISSION STREET LEFT INTO KNYSNA ROAD INTO COURTNEY STREET LEFT INTO YORK STREET LEFT INTO HIBERNIA STREET RIGHT INTO CRADOCK STREET RIGHT INTO TAXI RANK AT CRADOCK STREET GEORGE AND RETURN AS FOLLOW LEFT INTO CRADOCK STREET RIGHT INTO HIBERNIA STREET LEFT INTO MITCHELL STREET RIGHT INTO COURTNEY STREET INTO KNYSNA ROAD RIGHT INTO WOLHUTER STREET LEFT INTO STUURMAN STREET INTO ST MARY STREET LEFT INTO BEER STREET 884 ROSEMORE - GEORGE: _____ FROM POINTS WITHIN THE SUBURB OF ROSEMORE ALONG BEER STREET RIGHT INTO CANARI STREET LEFT INTO MILLER STREET RIGHT INTO MISSION STREET LEFT INTO KNYSNA ROAD INTO COURTNEY STREET LEFT INTO YORK STREET LEFT INTO HIBERNIA STREET RIGHT INTO CRADOCK STREET RIGHT INTO TAXI RANK AT CRADOCK STREET GEORGE AND RETURN AS FOLLOW LEFT INTO CRADOCK STREET RIGHT INTO HIBERNIA STREET LEFT INTO MITCHELL STREET RIGHT INTO COURTNEY STREET INTO KNYSNA

ROAD LEFT INTO MISSION STREET RIGHT INTO CANARI STREET LEFT INTO BEER STREET.

P47 ROSEMORE - GARDEN ROUTE MALL:

FROM POINTS SITUATED WITHIN ROSEMOORE, INTO BEER STREET, LEFT IN ST MARY'S STEET, LEFT IN WOLHUTER STREET, RIGHT IN KNYSNA ROAD, LEFT TO GARDEN ROUTE MALL TAXI RANK AND RETURN. R48 GEORGE - GARDEN ROUTE MALL:

FROM TAXI RANK, LEFT IN CRADOCK STREET, LEFT IN CATHEDRAL STREET, LEFT INTO MITCHELL STREET, RIGHT INTO COURTENAY STREET, LEFT INTO DERDE

STREET, RIGHT INTO AKASIA STREET, LEFT IN VYFDE STREET, RIGHT INTO STANDER STREET, TURN RIGHT INTO VAN KERWEL STREET, RIGHT INTO SAASVELD ROAD, LEFT INTO KNYSNA ROAD, TURN RIGHT TO GARDEN ROUTE MALL AND RETURN. ADDITIONAL AUTHORITY:

I88 GEORGE - OUDTSHOORN

FROM CRADOCK STREET TAXI RANK, LEFT INTO CRADOCK STREET, RIGHT INTO MARKET STREET, RIGHT INTO YORK STREET, LEFT INTO LANGENHOVEN ROAD MOVE PASS OUTENIKWA PASS, LEFT TO OUDTSHOORN FROM LANGENHOVEN ROAD, RIGHT INTO HOOG STREET, RIGHT INTO VOORTREKKER ROAD, LEFT INTO ADDERLEY STREET TILL TAXI RANK AND RETURN. 189 GEORGE - MOSSEL BAY

FROM TAXI RANK IN CRADOCK STREET, LEFT INTO CRADOCK STREET, RIGHT IN MARK STREET, LEFT INTO YORK STREET, RIGHT INTO N2, LEFT INTO LINKS ROAD, RIGHT INTO LOUIS FOURIE ROAD, LEFT INTO GEORGE ROAD, RIGHT INTO KERK STREET, LEFT INTO MARSH STREET, RIGHT INTO ZIETSMAN STEER TO TAXI RANK AND RETURN.

190 GEORGE - BEAUFORT WEST

FROM CRADOCK TAXI RANK, LEFT INTO CRADOCK STREET, RIGHT INTO MARK STREET, RIGHT INTO YORK STREET, LEFT INTO LANGENHOVEN ROAD MOVE PASS OUTENIKWA PASS, LEFT TO OUDTSHOORN FROM LANGENHOVEN ROAD, RIGHT INTO BARON VAN RHEEDE STREET TO ROBOT STRAIGHT TO R62, RIGHT INTO N1 MOVE INTO DONKIN STREET TO TAXI RANK IN DONKIN STREET AND RETURN. J19 GEORGE - WABOOMSKRAAL

FROM TAXI RANK, CRADOCK STREET GEORGE, LEFT IN HIBERNIA STREET, STRAIGHT INTO CJ LANGENHOVEN STREET, STRAIGHT INTO N12, LEFT INTO WABOOMSKRAAL AND RETURN. J20 GEORGE - HEROLD

FROM TAXI RANK, CRADOCK STREET GEORGE, LEFT INTO HIBERNIA STREET, STRAIGHT INTO CJ LANGENHOVEN STREET, STRAIGHT INTO N9, PROCEED TO HEROLD AND RETURN.

CHARTER SERVICE:

FROM PICK UP POINTS IN GEORGE TO POINTS WITHIN THE REPUBLIC OF SOUTH AFRICA AND RETURN.

OP.8265468. (2) TYESI MZOLI COMFORT MC ID NO 7202065962081. (3) DISTRICT: MALMESBURY. POSTAL ADDRESS: 8921 TSHWETE STREET, LINGELETHU, MALMESBURY, 7300. (4) NEW APPLICATION. (5) 1 X 15 PASSENGERS. (6) THE CONVEYANCE OF OTHER. (7) AUTHORITY:

No. 36489 39

CHARTER SERVICE.

FROM PLACE OF BUSINESS SITUATED AT 8921 TSHWEBE STREET, ILINYELETHU, MALMESBURY WITH A PICK UP RADIUS OF 50 KILOMETERS TO POINTS WITHIN THE REPUBLIC OF SOUTH AFRICA AND RETURN.

OP.8265472. (2) ARENDS MARK THOMAS ASHLEY MTA ID NO 7703065070080. (3) DISTRICT: WYNBERG. POSTAL ADDRESS: 2 SEARLE ROAD, RONDEBOSCH EAST, RONDEBOSCH EAST, 7780. (4) NEW APPLICATION. (5) 1 X 15 PASSENGERS. (6) THE CONVEYANCE OF OTHER. (7) AUTHORITY: CHARTER SERVICE _____ PICK-UP POINTS WITHIN A RADIUS OF 350 KILOMETERS FROM PLACE OF BUSINESS SITUATED AT 2 SEARLE ROAD RONDEBOSCH EAST TO POINTS IN THE REPUBLIC OF SOUTH AFRICA AND RETURN. TOURIST _____ PICK-UP POINTS WITHIN A RADIUS OF 350 KILOMETERS FROM PLACE OF BUSINESS SITUATED AT 2 SEARLE ROAD RONDEBOSCH EAST TO POINTS IN THE REPUBLIC OF SOUTH AFRICA AND RETURN. OP.8265473. (2) TUK TUK TOURS CC ID NO 200718917923. (3) DISTRICT: STELLENBOSCH. POSTAL ADDRESS: PO BOX 2550, KNYSNA, KNYSNA, 6570. (4) NEW APPLICATION. (5) 1 X 3 PASSENGERS. (6) THE CONVEYANCE OF OTHER. (7) AUTHORITY: TOURIST SERVICE _____ PICK UP POINTS WITHIN A RADIUS OF 45 KILOMETERS FROM PLACE OF BUSINESS SITUATED AT GREEN OAKS FARM R44 ROAD STELLENBOSCH TO MAGISTERIAL DISTRICT OF STELLENBOSCH, HERMANUS AND GANSBAAI AND RETURN POINTS WITHIN THE REPUBLIC OF SOUTH AFRICA AND RETURN. CHARTER SERVICE PICK UP POINTS WITHIN A RADIUS OF 45 KILOMETERS FROM PLACE OF BUSINESS SITUATED AT GREEN OAKS FARM R44 ROAD STELLENBOSCH TO MAGISTERIAL DISTRICT OF STELLENBOSCH, HERMANUS AND GANSBAAI AND RETURN POINTS WITHIN THE REPUBLIC OF SOUTH AFRICA AND RETURN. OP.8265474. (2) TUK TUK TOURS CC ID NO 200718917923. (3) DISTRICT: STELLENBOSCH. POSTAL ADDRESS: PO BOX 2550, KNYSNA, KNYSNA, 6570. (4) NEW APPLICATION. (5) 1 X 3 PASSENGERS. (6) THE CONVEYANCE OF OTHER. (7) AUTHORITY: TOURIST SERVICE _____ PICK UP POINTS WITHIN A RADIUS OF 45 KILOMETERS FROM PLACE OF BUSINESS SITUATED AT GREEN OAKS FARM R44 ROAD STELLENBOSCH TO MAGISTERIAL DISTRICT OF STELLENBOSCH, HERMANUS AND GANSBAAI AND RETURN POINTS WITHIN THE REPUBLIC OF SOUTH AFRICA AND RETURN. CHARTER SERVICE _____

PICK UP POINTS WITHIN A RADIUS OF 45 KILOMETERS FROM PLACE OF BUSINESS SITUATED AT GREEN OAKS FARM R44 ROAD STELLENBOSCH TO MAGISTERIAL DISTRICT OF STELLENBOSCH, HERMANUS AND GANSBAAI AND RETURN POINTS WITHIN THE REPUBLIC OF SOUTH AFRICA AND RETURN.

OP.8265475. (2) TUK TUK TOURS CC ID NO 200718917923. (3) DISTRICT: STELLENBOSCH. POSTAL ADDRESS: PO BOX 2550, KNYSNA, KNYSNA, 6570. (4) NEW APPLICATION. (5) 1 X 3 PASSENGERS. (6) THE CONVEYANCE OF OTHER. (7) AUTHORITY: TOURIST SERVICE _____ PICK UP POINTS WITHIN A RADIUS OF 45 KILOMETERS FROM PLACE OF BUSINESS SITUATED AT GREEN OAKS FARM R44 ROAD STELLENBOSCH TO MAGISTERIAL DISTRICT OF STELLENBOSCH, HERMANUS AND GANSBAAI AND RETURN POINTS WITHIN THE REPUBLIC OF SOUTH AFRICA AND RETURN. CHARTER SERVICE _____ PICK UP POINTS WITHIN A RADIUS OF 45 KILOMETERS FROM PLACE OF BUSINESS SITUATED AT GREEN OAKS FARM R44 ROAD STELLENBOSCH TO MAGISTERIAL DISTRICT OF STELLENBOSCH, HERMANUS AND GANSBAAI AND RETURN POINTS WITHIN THE REPUBLIC OF SOUTH AFRICA AND RETURN. OP.8265477. (2) GLOBE TROTTERS TOURS ID NO 200800722123. (3) DISTRICT: STRAND. POSTAL ADDRESS: 30 SPRINGBOK STREET, KLEINVLEI, EERSTE RIVER`, 7100. (4) NEW APPLICATION. (5) 1 X 9 PASSENGERS. (6) THE CONVEYANCE OF OTHER. (7) AUTHORITY: CHARTER _____ FROM PICK UP POINTS SITUATED WITHIN A RADIUS OF 25 KILOMETERS FROM OFF KRAMAT ROAD, MACASSAR TO POINTS WITHIN THE WESTERN CAPE AND RETURN. TOURIST _____ FROM PICK UP POINTS SITUATED WITHIN A RADIUS OF 25 KILOMETERS FROM OFF KRAMAT ROAD, MACASSAR TO POINTS WITHIN THE WESTERN CAPE AND RETURN. OP.8265504. (2) ZONELENI PAKAMILE AMOS PA ID NO 5510085659087. (3) DISTRICT: WYNBERG. POSTAL ADDRESS: 11 MENDELSON WAY, MANDALAY, 7785. (4) NEW APPLICATION. (5) 1 X 16 PASSENGERS. (6) THE CONVEYANCE OF TAXI PASSENGERS. (7) AUTHORITY: 14 NYANGA - KILLARNEY FROM TAXI RANK AT NYANGA, RIGHT INTO EMMS DRIVE, RIGHT INTO SITHANDATU STREET, LEFT INTO NTLANGANO STREET, INTO BORCHARDS QUARRY ROAD, LEFT ONTO N2, RIGHT INTO VANQUARD DRIVE, LEFT AT OFF-RAMP TO BOSMANSDAM ROAD, PROCEED ALONG BOSMANSDAM ROAD, RIGHT INTO MONTAGU DRIVE, RIGHT AT KOEBERG ROAD, LEFT INTO BLAAUWBERG ROAD, RIGHT INTO MARINE DRIVE TO BLUE PETER HOTEL BLAAUWBERG, PROCEED ALONG MARINE DRIVE TO MELKBOSSTRAND, PROCEED OVER THE R27, WEST COAST ROAD TO N7, RIGHT ONTO N7, ALONG N7 TO POTSDAM ROAD, RIGHT ONTO POTSDAM ROAD, ALONG POTSDAM ROAD TO TAXI RANK AT KILLARNEY AND RETURN ALONG THE SAME ROUTE. 15 NYANGA - ATHLONE _____ FROM TAXI RANK AT NYANGA, RIGHT INTO EMMS DRIVE, LEFT INTO TERMINUS ROAD, RIGHT INTO NY78, LEFT INTO NY5, RIGHT INTO NY6, LEFT INTO NY108, INTO KLIPFONTEIN ROAD, LEFT INTO OLD KLIPFONTEIN ROAD TO TAXI RANK AT ATHLONE RAILWAY STATION ATHLONE AND RETURN ALONG THE SAME ROUTE. 171 NYANGA - SEA POINT _____ FROM TAXI RANK AT NYANGA, RIGHT INTO EMMS DRIVE, RIGHT INTO SITHANDATU STREET, LEFT INTO NTLANGANO STREET, LEFT INTO TERMINUS ROAD, INTO BORCHARDS QUARRY ROAD, LEFT ONTO N2, ALONG N2 WHICH BECOMES SETTLERS WAY, EASTERN BOULEVARD, LEFT INTO OSWALD PIROW ROAD, RIGHT INTO TOP DECK CAPE TOWN RAILWAY STATION OFF-LOADING ONLY, LEFT INTO OSWALD PIROW ROAD, LEFT

INTO HERTZOG BOULEVARD, LEFT INTO HEERENGRACHT, RIGHT INTO HANS STRYDOM STREET, LEFT INTO BUITENKANT STREET, RIGHT INTO STRAND STREET, RIGHT INTO CHIAPPINI STREET, LEFT INTO SOMERSET ROAD, ALONG SOMERSET ROAD WHICH BECOMES MAIN ROAD SEA POINT TO REGENT STREET SEA POINT AROUND CIRCLE IN QUEENS ROAD SEA POINT AND RETURN ALONG THE SAME ROUTE.

OP.8265514. (2) SANGQU MAQAKAMBA M ID NO 5111115600082. (3) DISTRICT: WYNBERG. POSTAL ADDRESS: 35446 HARARI STREET, KHAYELITSHA, 7784. (4) NEW APPLICATION. (5) 1 X 13 PASSENGERS. (6) THE CONVEYANCE OF TAXI PASSENGERS. (7) AUTHORITY:

```
D29 KHAYELITSHA - MOWBRAY
```

FROM TAXI RANK IN SITE C KHAYELITSHA, RIGHT INTO HOZA STREET, LEFT INTO LANSDOWNE EXTENSION, LEFT ONTO N2, LEFT INTO RAPENBERG/FOREST DRIVE, RIGHT INTO KLIPFONTEIN ROAD, KLIPFONTEIN ROAD BECOMES DURBAN ROAD, ALONG DURBAN ROAD INTO TAXI RANK AT MOWBRAY AND RETURN ALONG THE SAME ROUTE. 977 KHAYELITSHA - GATESVILLE

FROM TAXI RANK AT SITE C KHAYELITSHA, RIGHT INTO HOZA STREET, LEFT INTO LANSDOWNE EXT, LEFT INTO MEW WAY, LEFT ONTO N2, LEFT INTO VANGUARD DRIVE, RIGHT INTO KLIPFONTEIN ROAD, LEFT INTO OLD KLIPFONTEIN ROAD, LEFT INTO TAXI RANK AT GATESVILLE AND RETURN ALONG THE SAME ROUTE. 979 KHAYELITSHA - ATHLONE

FROM TAXI RANK AT SITE C KHAYELITSHA, RIGHT INTO HOZA STREET, LEFT INTO LANSDOWNE EXT, LEFT INTO MEW WAY, LEFT ONTO N2, LEFT INTO VANGUARD DRIVE, RIGHT INTO KLIPFONTEIN ROAD, LEFT INTO OLD KLIPFONTEIN ROAD, RIGHT INTO DOBSON STREET TO TAXI RANK AT ATHLONE AND RETURN ALONG THE SAME ROUTE. E79 KUWAIT - HARARE

FROM TAXI RANK IN SITE C KUWAIT, LEFT INTO SOLOMON TSHUKU STREET, LEFT INTO MAPHONGWANA AVENUE, RIGHT INTO LANSDOWNE ROAD, INTO LUZUKO AND DRIFTSAND, INTO OLD FAURE ROAD, BACK INTO LANSDOWNE ROAD, RIGHT INTO MEW WAY, LEFT INTO PAMA ROAD, RIGHT INTO KUSANA ROAD, RIGHT INTO MAKABENI ROAD, LEFT INTO SPINE ROAD, LEFT INTO NTLAZANE ROAD, RIGHT INTO STEVE BIKO ROAD, LEFT INTO BUKWAYO ROAD, RIGHT INTO NCUMO ROAD, RIGHT INTO FUNZA STREET, INTO KUYASA, INTO WALTER SISULU ROAD, INTO MAKAYA OSCAR MPETHA, INTO TAMBO ROAD, INTO BATANDWA NDONDO ROAD TO HARARE AND RETURN ALONG THE SAME ROUTE.

E80 KUWAIT - MAKAZA

FROM TAXI RANK IN SITE C KUWAIT, LEFT INTO SOLOMON TSHUKU STREET, LEFT INTO MAPHONGWANA AVENUE, RIGHT INTO LANSDOWNE ROAD, INTO LUZUKO AND DRIFTSAND, INTO OLD FAURE ROAD, BACK INTO LANSDOWNE ROAD, RIGHT INTO MEW WAY, LEFT INTO PAMA ROAD, RIGHT INTO KUSANA ROAD, RIGHT INTO MAKABENI ROAD, LEFT INTO SPINE ROAD, INTO LWANDLE DRIVE, INTO ALBERTINA SISULU, INTO MONGEZI ROAD, INTO LAWULO, RIGHT INTO LANSDOWNE ROAD, INTO TUTU AVENUE, RIGHT INTO LINDELA ROAD TO MAKAZA AND RETURN ALONG THE SAME ROUTE.

E81 KUWAIT - MACASSAR

FROM TAXI RANK IN SITE C KUWAIT, RIGHT INTO SOLOMON TSHUKU STREET, LEFT INTO LANSDOWNE ROAD, RIGHT INTO MEW WAY, LEFT INTO PAMA ROAD, LEFT INTO BONGA DRIVE (M45), INTO SULANI DRIVE, INTO NYATHI AVENUE, INTO LANSDOWNE ROAD, RIGHT INTO FUKUTHA ROAD, INTO CEKECHA ROAD TO MACASSAR AND RETURN ALONG THE SAME ROUTE. OP.8265521. (2) NTSENDWANA SGEBENTSHU DAVID SD ID NO 5705165803080. (3) DISTRICT: SIMONSTAD. POSTAL ADDRESS: P O BOX 43756, FISHHOEK, 7975. (4) NEW APPLICATION/LATE RENEWAL. (5) 1 X 13 PASSENGERS. (6) THE CONVEYANCE OF TAXI PASSENGERS. (7) AUTHORITY: L4 MASIPHUMELELE - NOORDHOEK

FROM TAXI RANK IN MASIPHUMELELE INTO POKELA ROAD, LEFT INTO KOMMETJIE ROAD, LEFT AT OU KAAPSE WAY, LEFT INTO DULIER ROAD AT TAXI RANK LONG BEACH MALL VIA NOORDHOEK ALONG NOORDHOEK MAIN ROAD TO INTERSECTION OF MAIN ROAD AND OU KAAPSE WAY, NOORDHOEK AND RETURN.

E14 MASIPHUMELELE - FISH HOEK

FROM TAXI RANK IN MASIPHUMELELE, INTO POKELA ROAD, LEFT INTO KOMMETJIE ROAD, LEFT INTO MAIN ROAD FISH HOEK, RIGHT INTO DE WAAL ROAD, INTO TAXI RANK AT FISH HOEK AND RETURN AS FOLLOWS: INTO STATION ROAD, LEFT INTO MAIN ROAD, RIGHT INTO KOMMETJIE ROAD, RIGHT INTO POKELA ROAD TO TAXI RANK IN MASIPHUMELELE.

J99 MASIPHUMELELE - SIMON'S TOWN

FROM MASIPHUMELELE TAXI RANK, TURN LEFT KOMMETJIE ROAD ROBOT RIGHT INTO SIMON'S TOWN MAIN ROAD, RIGHT INTO GLEN ROAD JOIN DAGAMA PARK ROAD TO DAGAMA PARK, FIRST AVENUE STRAIGHT TO 14TH AVENUE, RETURN TO DAGAMA PARK ROAD, GLEN ROAD, RIGHT INTO SIMON'S TOWN MAIN ROAD THROUGH TO SIMON'S TOWN STRAIGHT TO SEAFORTH ALONG MAIN ROAD INTO IXIA CRESCENT MURDOCK VALLEY, STRAIGHT TO MILLERSPOINT SMITH WINKELS BAY AND RETURN VIA RED HILL BACK TO MASIPHUMELELE.

L56 MASIPHUMELELE - KOMMETJIE

FROM TAXI RANK MASIPHUMELELE, RIGHT INTO KOMMETJIE ROAD TO KOMMETJIE MAIN ROAD, LEFT INTO KIRSTEN LAAN, RIGHT INTO TEUBES ROAD JOIN KOMMETJIE MAIN ROAD AND RETURN VIA SCHABROUGH TO MASIPHUMELELE.

OP.8265530. (2) DANIELS JOHANNA JANE JJ ID NO 4804060167088. (3) DISTRICT: WYNBERG. POSTAL ADDRESS: 32 MULLER RD, WETTON, 7780. (4) NEW APPLICATION. (5) 1 X 16 PASSENGERS. (6) THE CONVEYANCE OF TAXI PASSENGERS. (7) AUTHORITY: S2 MITCHELL'S PLAIN VIA DUINEFONTEIN TO GOODWOOD STATION/MONTAGUE GARDENS-

CENTURY CITY

FROM MITCHELL'S PLAIN STATION TRANSPORT INTERCHANGE (NORTHERN TERMINAL) CNR OF 3RD AND 7TH AVENUE, PROCEED DOWN 7TH AVENUE, TURN LEFT INTO 10TH AVENUE, TURN RIGHT INTO CHARLIE STREET, TURN LEFT INTO AZ BERMAN DRIVE, TURN LEFT INTO R300 AND TURN RIGHT INTO VANGUARD DRIVE, TURN LEFT INTO WELTEVREDEN DRIVE, PROCEED INTO DUINEFONTEIN ROAD WHICH BECOMES MODDERDAM ROAD, TURN LEFT ONTO N2 FREEWAY, TURN LEFT ONTO VANGUARD DRIVE, TURN RIGHT INTO VOORTREKKER ROAD, RIGHT INTO FITZROY STREET, LEFT INTO STATION STREET, LEFT INTO GOULBURN STREET AND PROCEED TO GOODWOOD STATION, LEFT INTO GOULBURN STREET, TURN LEFT INTO VOORTREKKER ROAD, TURN RIGHT INTO N7, TURN LEFT INTO N1, TURN LEFT INTO RATANGA ROAD, TURN RIGHT INTO CENTURY CITY TERMINUS AND RETURN ALONG THE FOLLOWING ROUTE: LEFT INTO RATANGA ROAD WHICH BECOMES SABLE ROAD, LEFT ONTO N1, LEFT ONTO VANGUARD DRIVE/N7 AND PROCEED ALONG THE SAME ROUTE USED FOR THE FORWARD JOURNEY TO MITCHELL'S PLAIN STATION TRANSPORT INTERCHANGE (NORTHERN TERMINAL). SUBJECT TO THE FOLLOWING CONDITIONS: ON THE FORWARD JOURNEY NO PASSENGERS MAY BE LOADED ON DUINEFONTEIN ROAD EN ROUTE TO CENTURY CITY; ON THE RETURN JOURNEY NO PASSENGERS MAY BE LOADED AT THE CENTURY CITY PUBLIC TRANSPORT INTERCHANGE

OR MONTAGUE GARDENS AREA THAT WILL DISEMBARK ANYWHERE ALONG DUINEFONTEIN ROAD. S3 MITCHELL'S PLAIN VIA DUINEFONTEIN TO GOODWOOD STATION/MONTAGUE GARDENS CENTURY CITY _____ FROM MITCHELL'S PLAIN STATION TRANSPORT INTERCHANGE (NORTHERN TERMINAL) CNR 3RD AND 7TH AVENUE, PROCEED DOWN 7TH, TURN LEFT INTO 10TH AVENUE, TURN RIGHT INTO CHARLIE STREET, TURN LEFT INTO AZ BERMAN DRIVE, TURN LEFT INTO R300 AND TURN RIGHT INTO VANGUARD DRIVE, TURN LEFT INTO WELTEVREDEN DRIVE, PROCEED INTO DUINEFONTEIN RIEBEECK ROAD AND RETURN ALONG STRATFORD AVENUE, RIGHT INTO BEVERLEY STREET PROCEED ALONG BEVERLEY STREET, RIGHT INTO PLEIN STREET PROCEED STRAIGHT OVER THE R102 INTO BOSMAN STREET TO EESRTSE RIVER STATION TRANSPORT INTERCHANGE RETURN RIGHT INTO BOSMAN ROAD, LEFT INTO R102 (VAN RIEBEECK ROAD, PROCEED STRAIGHT ALONG THE R102 VAN RIEBEECK ROAD TURN LEFT ONTO THE R44 BROADWAY ROAD) OFF - RAMP RIGHT INTO BROADWAY ROAD, LEFT INTO SOMERSET MALL 9DROP OFF ONLY) PROCEED INTO DE BEERS AVENUE, OVER DE BEERS AVENUE STRAIGHT INTO LINK ROAD, RIGHT INTO VICTORIA ROAD, RIGHT INTO REITZ STREET, LEFT INTO CHURCH STREET TO SOMERSET WEST PUBLIC TRANSPORT INTERCHANGE (DROP OFF ONLY AND RETURN ALONG THE SAME ROUTE. S13 MITCHELL'S PLAIN VIA GOODWOOD STATION - CENTURY CITY ______ FROM MITCHELL'S PLAIN STATION TRANSPORT INTERCHANGE (NORTHERN TERMINAL), CNR 3RD AND 7 TH AVENUE, PROCEED DOWN 7TH AVENUE, TURN LEFT INTO 10TH AVENUE, TURN RIGHT INTO CHARLIE STREET, TURN LEFT INTO A Z BERMAN DRIVE, TURN LEFT INTO R300, AND TURN RIGHT INTO VANGUARD DRIVE, TURN RIGHT INTO VOORTREKKER ROAD, TURN RIGHT INTO FITZROY STREET, LEFT INTO STASIE STREET, LEFT INTO GOULBURN STREET AND PROCEED TO GOODWOOD STATION LEFT INTO GOULBURN STREET, TURN LEFT INTO VOORTREKKER ROAD, TURN RIGHT INTO N7 TURN LEFT INTO N1 TURN LEFT INTO VOORTREKKER ROAD, TURN RIGHT INTO N7, TURN LEFT INTO N1, TURN LEFT INTO RATANGA ROAD, TURN RIGHT INTO CENTURY CITY TERMINUS AND RETURN ALONG THE FOLLOWING ROUTE: LEFT INTO RATANGA ROAD WHICH BECOMES SABLE ROAD, LEFT ONTO N1, LEFT ONTO VANGUARD DRIVE, N7 AND PROCEED ALONG THE SAME ROUTE USED FOR THE FORWARD JOURNEY TO MITCHELL'S PLAIN STATION TRANSPORT INTERCHANGE (NORTHERN TERMINAL). S14 MITCHELL'S PLAIN VIA GOODWOOD/MONTAGUE GARDENS - CENTURY CITY _____ FROM MITCHELL'S PLAIN STATION TRANSPORT INTERCHANGE (NORTHERN TERMINAL) CNR 3RD AND 7TH AVENUE, PROCEED DOWN 7TH AVENUE, TURN LEFT INTO 10TH AVENUE, TURN RIGHT INTO CHARLIE STREET, TURN LEFT INTO A Z BERMAN DRIVE, TURN LEFT INTO R300 AND TURN RIGHT INTO VANGUARD DRIVE, TURN RIGHT INTO VOORTREKKER ROAD, TURN RIGHT INTO FITZROY STREET, LEFT INTO STATION

STREET AND PROCEED TO GOODWOOD STATION, LEFT INTO GOULBURN STREET, TURN LEFT INTO VOORTREKKER ROAD, TURN RIGHT INTO N7, TURN LEFT INTO BOSMANSDAM ROAD, TURN RIGHT INTO MONTAGUE DRIVE, TURN LEFT INTO EITHER FREEDOM WAY OR RACE COURSE ROAD, TURN LEFT INTO OMURAMBA STREET, PROCEED OVER TO RATANGA ROAD, TURN LEFT INTO CENTURY CITY TERMINUS RANK AND RETURN ALONG THE FOLLOWING ROUTE: RIGHT INTO RATANGA ROAD, RIGHT INTO BOSMANSDAM ROAD, LEFT ONTO VANGUARD DRIVE, N7 AND PROCEED ALONG THE SAME ROUTE USED FOR THE FORWARD JOURNEY TO MITCHELL'S PLAIN STATION TRANSPORT INTERCHANGE (NORTHERN TERMINAL).

S15 MITCHELL'S PLAIN VIA GOODWOOD STATION/ MONTAGUE GARDENS - CENTURY CITY

FROM MITCHELL'S PLAIN STATION TRANSPORT INTERCHANGE (NORTHERN TERMINAL) CNR 3RD AND 7TH AVENUE, PROCEED DOWN 7TH AVENUE, TURN LEFT INTO 10TH AVENUE,

TURN RIGHT INTO CHARLIE STREET, TURN LEFT INTO A Z BERMAN DRIVE, TURN LEFT INTO R300 AND TURN RIGHT INTO VANGUARD DRIVE, TURN RIGHT INTO VOORTREKKER ROAD, TURN RIGHT INTO FITZROY STREET, LEFT INTO STATION STREET, LEFT INTO GOULBURN STREET, AND PROCEED TO GOODWOOD STATION, LEFT INTO GOULBURN STREET, TURN RIGHT INTO VOORTREKKER ROAD, TURN LEFT INTO VASCO BOULEVARD, TURN LEFT INTO N1, TURN RIGHT INTO N7, TURN LEFT INTO BOSMANSDAM ROAD, TURN RIGHT INTO MONTAGUE DRIVE, TURN LEFT INTO EITHER INTO SABLE ROAD WHICH BECOMES RATANGA ROAD, RIGHT INTO CENTURY CITY PUBLIC TRANSPORT INTERCHANGE. FROM CENTURY CITY PUBLIC TRANSPORT INTERCHANGE LEFT INTO RATANGA ROAD WHICH BECOMES SABLE ROAD, RIGHT INTO SABLE ROAD OFF - RAMP ONTO THE N1, PROCEED ALONG THE N1, LEFT INTO KOEBERG ROAD, LEFT INTO VOORTREKKER ROAD, RIGHT INTO FERNDALE ROAD TO MAITLAND STATION TRANSPORT INTERCHANGE.

OP.8265535. (2) PRESENT MAGDELENA M ID NO 7406030210084. (3) DISTRICT: WORCESTER. POSTAL ADDRESS: 3 PARK STREET, TOUWSRIVER, TOUWSRIVER, 6880. (4) NEW APPLICATION. (5) 1 X 15 PASSENGERS. (6) THE CONVEYANCE OF OTHER. (7) AUTHORITY: CHARTER

FROM PICK UP POINTS SITUATED WITHIN A RADIUS OF 35 KILOMETRES FROM PLACE OF BUSINESS WHICH IS SITUATED AT NO 3 PARTIC STREET, TOUWSRIVER TO POINTS WITHIN THE REPUBLIC OF SOUTH AFRICA AND RETURN.

OP.8265541. (2) NTOMBIZANELE RUTH SIDLAYI MLANJANA HR ID NO 6512260651086. (3) DISTRICT: EERSTE RIVER. POSTAL ADDRESS: G7 THEMBALETHU STREET, MFULENI, BLACKHEATH, 7100. (4) NEW APPLICATION. (5) 1 X 10 PASSENGERS. (6) THE CONVEYANCE OF OTHER. (7) AUTHORITY: SCHOLAR ------CONVEYANCE OF LEARNERS FROM THEIR RESIDENCES TO THEIR RESPECTIVE SCHOOLS TOSCANY GLEN PRIMARY SCHOOL, MALIBU HIGH SCHOOL, MA AFRIKA TIKKUN ECD AND RETURN. TIME TABLE MORNING:6H15-7H45 AFTERNOON:14H45-16H30

OP.8265579. (2) QAMETSI MPHAFI DOMINIC MD ID NO 7403255951088. (3) DISTRICT: VREDENBURG. POSTAL ADDRESS: 10742 GEORGE STREET, CARRIDGE ONGEGUND, VREDENBURG, 7380. (4) NEW APPLICATION. (5) 1 X 15 PASSENGERS. (6) THE CONVEYANCE OF OTHER. (7) AUTHORITY: CHARTER ------FROM PICK UP POINTS WITH A RADIUS OF 50 KILOMETRES FROM PLACE OF BUSINESS SITAUTED AT NO 10742 GEORGE STREET, CARRIDGE ONGEGUND, SALDANHA TO POINTS WITHIN THE REPUBLIC OF SOUTH AFRICA AND RETURN. OP.8265581. (2) GANA MHLAWAKHE M ID NO 6603225670087. (3) DISTRICT:

CALEDON. POSTAL ADDRESS: 4482 KULA STREET, SITE VIEW, GRABOUW, 0000. (4) NEW APPLICATION. (5) 1 X 15 PASSENGERS. (6) THE CONVEYANCE OF OTHER. (7) AUTHORITY: CHARTER -----FROM PICK UP POINTS WITHIN A RADIUS OF 40 KILOMETRES FROM PLACE OF BUSINESS WHICH IS SITUATED AT NO 4482 KULA STREET, SITE VIEW, GRABOUW TO

POINTS WITHIN THE REPUBLIC OF SOUTH AFRICA AND RETURN.

OP.8265582. (2) MPOFU NIMROD KHAYA NK ID NO 6601026196088. (3) DISTRICT: SIMONSTAD. POSTAL ADDRESS: 2521 MASEMULA, MASIPHUMELE, FISH HOEK, 7975. (4) NEW APPLICATION. (5) 1 X 15 PASSENGERS. (6) THE CONVEYANCE OF OTHER. (7) AUTHORITY: CHARTER SERVICE. _____ FROM THE PICK UP POINTS WITHIN A RADIUS OF 50 KILOMETERS FROM PLACE OF BUSINESS SITUATED AT 756 PHILIMON ROAD, CAPRICORN PARK, MUIZENBERG TO POINTS WITHIN THE REPUBLIC OF SOUTH AFRICA AND RETURN. OP.8265585. (2) ESCAPE SOUTH AFRICA PTY ID NO 200300100707. (3) DISTRICT: CAPE TOWN. POSTAL ADDRESS: MILLPARK GROUND FLOOR, 21X1A STREET, MILNERTON, 7441. (4) NEW APPLICATION. (5) 1 X 6 PASSENGERS. (6) THE CONVEYANCE OF OTHER. (7) AUTHORITY: CHARTER SERVICES _____ FROM PICK UP POINTS SITUATED WITHIN A RADIUS OF 50 KILOMETRES FROM PLACE OF BUSINESS SITUATED AT MILLPARK, 2 1X1A STREET, MILNERTON, 7441 TO PLACES WITHIN THE WESTERN CAPE AND RETURN. TOURIST SERVICES _____ FROM PICK UP POINTS SITUATED WITHIN A RADIUS OF 50 KILOMETRES FROM PLACE OF BUSINESS SITUATED AT MILLPARK, 2 1X1A STREET, MILNERTON, 7441 TO PLACES WITHIN THE WESTERN CAPE AND RETURN. OP.8265586. (2) NTUBULA ZUKILE Z ID NO 7601125624088. (3) DISTRICT: WYNBERG. POSTAL ADDRESS: 17 LUNAR CRESCENT, KWEZI PARK, KHAYELITSHA, 7784. (4) NEW APPLICATION. (5) 1 X 15 PASSENGERS. (6) THE CONVEYANCE OF OTHER. (7) AUTHORITY: CHARTER SERVICE. _____ FROM PICK UP POINTS WITHIN A RADIUS OF 30 KILOMETERS FROM PLACE OF BUSINESS SITUATED AT 17 LUNAR CRESCENT, KHWEZI PARK, KHAYELITSHA TO POINTS WITH IN THE REPUBLIC OF SOUTH AFRICA AND RETURN. OP.8265587. (2) ESCAPE SOUTH AFRICA PTY ID NO 200300100707. (3) DISTRICT: CAPE TOWN. POSTAL ADDRESS: MILLPARK GROUND FLOOR, 21X1A STREET, MILNERTON, 7441. (4) NEW APPLICATION. (5) 1 X 6 PASSENGERS. (6) THE CONVEYANCE OF OTHER. (7) AUTHORITY: CHARTER SERVICES ------FROM PICK UP POINTS SITUATED WITHIN A RADIUS OF 50 KILOMETRES FROM PLACE OF BUSINESS SITUATED AT MILLPARK, 2 1X1A STREET, MILNERTON, 7441 TO PLACES WITHIN THE WESTERN CAPE AND RETURN. TOURIST SERVICES _____ FROM PICK UP POINTS SITUATED WITHIN A RADIUS OF 50 KILOMETRES FROM PLACE OF BUSINESS SITUATED AT MILLPARK, 2 1X1A STREET, MILNERTON, 7441 TO PLACES WITHIN THE WESTERN CAPE AND RETURN. OP.8265591. (2) ESCAPE SOUTH AFRICA PTY ID NO 200300100707. (3) DISTRICT: CAPE TOWN. POSTAL ADDRESS: MILLPARK GROUND FLOOR, 21X1A STREET, MILNERTON, 7441. (4) NEW APPLICATION. (5) 1 X 6 PASSENGERS. (6) THE CONVEYANCE OF OTHER. (7) AUTHORITY: CHARTER _____

FROM PICK UP POINTS SITUATED WITHIN A RADIUS OF 50 KILOMETRES FROM PLACE OF BUSINESS SITUATED AT 2 IXIA STREET, MILLPARK, MILNERTON TO PLACES WITHIN THE WESTERN CAPE AND RETURN. TOURIST _____ FROM PICK UP POINTS SITUATED WITHIN A RADIUS OF 50 KILOMETRES FROM PLACE OF BUSINESS SITUATED AT 2 IXIA STREET, MILLPARK, MILNERTON TO PLACES WITHIN THE WESTERN CAPE AND RETURN. OP.8265594. (2) ESCAPE SOUTH AFRICA PTY ID NO 200300100707. (3) DISTRICT: CAPE TOWN. POSTAL ADDRESS: MILLPARK GROUND FLOOR, 21X1A STREET, MILNERTON, 7441. (4) NEW APPLICATION. (5) 1 X 6 PASSENGERS. (6) THE CONVEYANCE OF OTHER. (7) AUTHORITY: CHARTER _____ FROM PICK UP POINTS SITUATED WITHIN A RADIUS OF 50 KILOMETRES FROM PLACE OF BUSINESS SITUATED AT 2 IXIA STREET, MILLPARK, MILNERTON TO PLACES WITHIN THE WESTERN CAPE AND RETURN. TOURIST _____ FROM PICK UP POINTS SITUATED WITHIN A RADIUS OF 50 KILOMETRES FROM PLACE OF BUSINESS SITUATED AT 2 IXIA STREET, MILLPARK, MILNERTON TO PLACES WITHIN THE WESTERN CAPE AND RETURN. OP.8265595. (2) ESCAPE SOUTH AFRICA PTY ID NO 200300100707. (3) DISTRICT: CAPE TOWN. POSTAL ADDRESS: MILLPARK GROUND FLOOR, 21X1A STREET, MILNERTON, 7441. (4) NEW APPLICATION. (5) 1 X 6 PASSENGERS. (6) THE CONVEYANCE OF OTHER. (7) AUTHORITY: CHARTER SERVICES _____ FROM PICK UP POINTS SITUATED WITHIN A RADIUS OF 50 KILOMETRES FROM PLACE OF BUSINESS SITUATED AT MILLPARK, 2 1X1A STREET, MILNERTON, 7441 TO PLACES WITHIN THE WESTERN CAPE AND RETURN. TOURIST SERVICES _____ FROM PICK UP POINTS SITUATED WITHIN A RADIUS OF 50 KILOMETRES FROM PLACE OF BUSINESS SITUATED AT MILLPARK, 2 1X1A STREET, MILNERTON, 7441 TO PLACES WITHIN THE WESTERN CAPE AND RETURN. OP.8265596. (2) ESCAPE SOUTH AFRICA PTY ID NO 200300100707. (3) DISTRICT: CAPE TOWN. POSTAL ADDRESS: MILLPARK GROUND FLOOR, 21X1A STREET, MILNERTON, 7441. (4) NEW APPLICATION. (5) 1 X 6 PASSENGERS. (6) THE CONVEYANCE OF OTHER. (7) AUTHORITY: CHARTER _____ FROM PICK UP POINTS WITHIN A RADIUS OF 50 KILOMETRES FROM PLACE OF BUSINESS SITUATED AT MILLPARK, 21X1A STREET, MILNERTON TO PLACES WITHIN THE WESTERN CAPE AND RETURN. TOURIST _____ FROM PICK UP POINTS WITHIN A RADIUS OF 50 KILOMETRES FROM PLACE OF BUSINESS SITUATED AT MILLPARK, 2 1X1A STREET, MILNERTON TO PLACE WITHIN THE WESTERN CAPE AND RETURN. OP.8265599. (2) ESCAPE SOUTH AFRICA PTY ID NO 200300100707. (3) DISTRICT: CAPE TOWN. POSTAL ADDRESS: MILLPARK GROUND FLOOR, 21X1A STREET, MILNERTON, 7441. (4) NEW APPLICATION. (5) 1 X 6 PASSENGERS. (6) THE CONVEYANCE OF OTHER. (7) AUTHORITY:

CHARTER _____ FROM PICK UP POINTS WITHIN A RADIUS OF 50 KILOMETRES FROM PLACE OF BUSINESS SITUATED AT MILLPARK, 21X1A STREET, MILNERTON TO PLACES WITHIN THE WESTERN CAPE AND RETURN. TOURIST ____ FROM PICK UP POINTS WITHIN A RADIUS OF 50 KILOMETRES FROM PLACE OF BUSINESS SITUATED AT MILLPARK, 2 1X1A STREET, MILNERTON TO PLACE WITHIN THE WESTERN CAPE AND RETURN. OP.8265600. (2) ESCAPE SOUTH AFRICA PTY ID NO 200300100707. (3) DISTRICT: CAPE TOWN. POSTAL ADDRESS: MILLPARK GROUND FLOOR, 21X1A STREET, MILNERTON, 7441. (4) NEW APPLICATION. (5) 1 X 6 PASSENGERS. (6) THE CONVEYANCE OF OTHER. (7) AUTHORITY: CHARTER _____ FROM PICK UP POINTS WITHIN A RADIUS OF 50 KILOMETRES FROM PLACE OF BUSINESS SITUATED AT MILLPARK, 21X1A STREET, MILNERTON TO PLACES WITHIN THE WESTERN CAPE AND RETURN. TOURIST ____ FROM PICK UP POINTS WITHIN A RADIUS OF 50 KILOMETRES FROM PLACE OF BUSINESS SITUATED AT MILLPARK, 2 1X1A STREET, MILNERTON TO PLACE WITHIN THE WESTERN CAPE AND RETURN. OP.8265602. (2) ESCAPE SOUTH AFRICA PTY ID NO 200300100707. (3) DISTRICT: CAPE TOWN. POSTAL ADDRESS: MILLPARK GROUND FLOOR, 21X1A STREET, MILNERTON, 7441. (4) NEW APPLICATION. (5) 1 X 6 PASSENGERS. (6) THE CONVEYANCE OF TOURISTS. (7) AUTHORITY: TOURIST _____ PICK UP POINTS SITUATED WITHIN A RADIUS OF 50 KILOMETERS FROM PLACE OF BUSINESS SITUATED AT MILLPARK, 2 IXIA STREET, MILNERTON TO PLACES WITHIN THE WESTERN CAPE AND RETURN. OP.8265604. (2) ESCAPE SOUTH AFRICA PTY ID NO 200300100707. (3) DISTRICT: CAPE TOWN. POSTAL ADDRESS: MILLPARK GROUND FLOOR, 21X1A STREET, MILNERTON, 7441. (4) NEW APPLICATION. (5) 1 X 6 PASSENGERS. (6) THE CONVEYANCE OF TOURISTS. (7) AUTHORITY: TOURIST _____ PICK UP POINTS SITUATED WITHIN A RADIUS OF 50 KILOMETERS FROM PLACE OF BUSINESS SITUATED AT MILLPARK, 2 IXIA STREET, MILNERTON TO PLACES WITHIN THE WESTERN CAPE AND RETURN. OP.8265612. (2) CLINTS CHAUFFEUR DRIVE CC ID NO 201203307207. (3) DISTRICT: STELLENBOSCH. POSTAL ADDRESS: 38 KAHLER STREET, IDAS VALLEY, STELLENBOSCH, 7600. (4) NEW APPLICATION. (5) 1 X 7 PASSENGERS. (6) THE CONVEYANCE OF OTHER. (7) AUTHORITY: CHARTER SERVICE. _____ FROM PICK UP POINTS WITHIN A RADIUS OF 60 KILOMETERS FROM PLACE OF BUSINESS WHICH IS SITUATED AT 38 KAHLER STREET, IDASVALLEY, STELLENBOSCH

TO POINTS WITHIN THE REPUBLIC OF SOUTH AFRICA AND RETURN.

OP.8265619. (2) LOYITI MAKHINI ID NO 6908185652086. (3) DISTRICT: CAPE TOWN. POSTAL ADDRESS: ZONE 20, ROOM 21, LANGA, 7455. (4) ADDITIONAL AUTHORITY, PERMIT NO. 500285/5 FROM LOYITI MAKHINI (15 X PASSENGERS, DISTRICT: CAPE TOWN). (5) 1 X 15 PASSENGERS. (6) THE CONVEYANCE OF TAXI PASSENGERS. (7) AUTHORITY:

Permit No. 500285/5 EXISITING AUTHORITY

393 MOWBRAY - LANGA

FROM TAXI RANK AT THE EASTERN SIDE OF MOWBRAY RAILWAY STATION MOWBRAY, LEFT INTO DURBAN ROAD, LEFT INTO LIESBEEK PARKWAY, RIGHT ONTO N2, ALONG N2, LEFT AT LANGA TURN-OFF, INTO BHUNGA STREET, RIGHT INTO WASHINGTON STREET TO TAXI RANK IN WASHINGTON STREET IN ZONE 16 LANGA AND RETURN ALONG THE SAME ROUTE. ADDITIONAL AUTHORITY

H4 LANGA - KING WILLIAMSTOWN

FROM TAXI RANK LANGA, ALONG WASHINGTON STREET, TURN LEFT ONTO VANGAURD DRIVE, GOODWOOD, N7, TURN LEFT ONTO N1, ALONG N1 TO BEAUFORT WEST, RIGHT ONTO R61, ALONG R61 TO ABERDEEN, LEFT ONTO R57 TO GRAAFF-REINET, RIGHT ONTO R63 TO KEISKAMMAHOEK, PROCEED ALONG R352 TO TANDALA, LEFT ONTO N2 TO KING

WILLIAMSTOWN, RIGHT INTO WELLINGTON STREET TO TAXI RANK IN KING WILLIAMSTOWN AND RETURN ALONG THE SAME ROUTE. C49 LANGA - UMTATA

FROM TAXI RANK IN LANGA, RIGHT INTO WASHINGTON STREET, LEFT INTO VANGUARD DRIVE, LEFT ONTO OFF-RAMP ONTO N1 TOWARD PAARL, ALONG N1 TO BEAUFORT WEST, IN DONKIN STREET, RIGHT INTO VOORTEKKER STREET, INTO R61, ALONG R61 TO ABERDEEN, LEFT ONTO R57 TO GRAAFF REINET, THEN ALONG THE R61 TO CRADOCK, ALONG R61 TO QUEENSTOWN, ALONG R61 THROUGH ST MARKS, LEFT INTO MAHALA ROAD, INTO COFIMVABA STREET, INTO R61 TO UMTATA, LEFT INTO MADELA STREET TO TAXI RANK IN UMTATA AND RETURN ALONG THE SAME ROUTE. C50 LANGA - EAST LONDON

FROM TAXI RANK IN LANGA, RIGHT INTO WASHINGTON STREET, RIGHT INTO VANGUARD DRIVE, LEFT ONTO N2, ALONG N2 TO PORT ELIZABETH, LEFT INTO COMMERCIAL STREET, INTO MATI STREET, RIGHT INTO NTSHENGISA STREET, LEFT INTO NJOLI STREET, INTO TAXI RANK IN NJOLI STREET, BACK INTO N2, ALONG N2 UNTIL M4 TURN-OFF PAST BERLIN, LEFT ONTO M4, INTO MDANTSANE ACCESS, LEFT INTO WOOLWASH STREET, RIGHT ONTO M4 MAIN ROAD WHICH BECOMES AMALINDA STREET, RIGHT INTO M1 WHICH BECOMES OXFORD STREET, ALONG OXFORD STREET TO TAXI RANK IN EAST LONDON AND RETURN ALONG THE SAME ROUTE. L64 LANGA - UMTATA

FROM TAXI RANK IN LANGA ALONG WASHINGTON STREET, LEFT INTO VANGUARD DRIVE, LEFT ONTO OFF - RAMP ONTO N1 TOWARDS PAARL, ALONG N1 TO BEAUFORT WEST IN DONKIN STREET, RIGHT INTO VOORTEKKER ROAD INTO R61 ALONG R61 TO ABERDEEN, LEFT ONTO R57 TO GRAAFF REINET, THEN ALONG R61 TO CRADOCK ALONG R61 TO QUEENSTOWN ALONG R61 THROUGH ST MARKS LEFT INTO MAHALA ROAD INTO COFIMVABA STREET, RIGHT TURN TO TSOMO, NQAMAKWE RIGHT INTO N2, BUTTERWORTH THROUGH ITDUTYWA TO UMTATA TAXI RANK AND RETURN. OP.8265624. (2) TOUREG TOURS T ID NO 201001193923. (3) DISTRICT: WYNBERG. POSTAL ADDRESS: 148 DABCHICK ROAD, ZEEKOVLEI, ZEEKOVLEI, 7941. (4) NEW APPLICATION. (5) 1 X 76 PASSENGERS. (6) THE CONVEYANCE OF OTHER. (7) AUTHORITY: CHARTER _____ FROM PLACE OF BUSINESS SITUATED AT 148 DABCHICK ROAD, ZEEKOEVLEI WITHIN A RADIUS OF 35 KILOMETERS WITHIN THE REPUBLIC OF SOUTH AFRICA AND RETURN. OP.8265627. (2) PHAKADE NTOMBIZANELE N ID NO 6306060713083. (3) DISTRICT: WYNBERG. POSTAL ADDRESS: 44176 GOGAZA STREET, MAKHAZA, KHAYELITSHA, 7784. (4) NEW APPLICATION. (5) 1 X 23 PASSENGERS. (6) THE CONVEYANCE OF OTHER. (7) AUTHORITY: CHARTER SERVICE. -----FROM PLACE OF BUSINESS SITUATED AT 44176 GOGAZA STREET, MAKHAZA, KHAYELITSHA TO POINTS WITHIN THE REPUBLIC OF SOUTH AFRICA AND RETURN. SCHOLAR SERVICE. CONVEYANCE OF LEARNERS OF MEADOWRIDGE PRIMARY SCHOOL, SEAVIEW PRIMARY SCHOOL, CARAVELLE PRIMARY SCHOOL, AND HAZELDENE PRIMARY SCHOOL FROM THEIR HOMES TO MENTIONED SCHOOLS. TIMETABLE. _____ MORNING:06:00 -08:00 AFTERNOON: 14:30 - 15:30 OP.8265628. (2) TSHOLODI ZAMILE PETRUS ZP ID NO 6212015745081. (3) DISTRICT: CALEDON. POSTAL ADDRESS: P O BOX 1230, GRABOUW, 7160. (4) ADDITIONAL AUTHORITY, PERMIT NO. 516584/8 FROM TSHOLODI ZAMILE PETRUS ZP (13 X PASSENGERS, DISTRICT: CALEDON). (5) 1 X 13 PASSENGERS. (6) THE CONVEYANCE OF TAXI PASSENGERS. (7) AUTHORITY: Permit No. 516584/8 847 ROOIDAKKE CAMP GRABOUW - GRABOUW -----FROM PARK STREET ROOIDAKKE CAMP GRABOUW INTO OU KAAPSE ROAD INTO MAIN STREET INTO WORCESTER TO THE PLAIN IN GRABOUW AND RETURN ALONG THE SAME ROUTE. 698 GRABOUW - HERMANUS _____ FROM TAXI RANK AT SHOPRITE GRABOUW LEFT INTO MAIN ROAD RIGHT ONTO N2 RIGHT TO HELDERFONTEIN RIGHT TO GLEM FRUIN FARM LEFT TO KROMCO FACTORY AND DE RUST FARM RETURN TO N2 LEFT INTO LEBANON RETURN TO N2 LEFT TO HOUWHOEK RETRUN TO N2 LEFT TO BOTRIVER RETURN TO N2 LEFT TO HERMANUS ROAD ALONG HERMANUS ROAD TILL HERMANUS AND RETURN ALONG THE SAME ROUTE. 949 GRABOUW - VILLIERSDORP _____ FROM TAXI RANK AT SHOPRITE GRABOUW, LEFT INTO MAIN ROAD, LEFT AT ELGIN STATION, INTO VYEBOOM ROAD, ALONG VYEBOOM ROAD TO TAXI RANK IN VILLIERSDORP AND RETURN ALONG THE SAME ROUTE. 964 GRABOUW - KHAYELITSHA _____ FROM TAXI RANK AT THE PLAIN GRABOUW, INTO MAIN ROAD GRABOUW, ALONG MAIN ROAD UNTIL THE N2, RIGHT INTO THE N2 TO THE KHAYELITSHA OFF-RAMP, LEFT AT THE KHAYELITSHA OFF-RAMP TO TAXI RANK AT KHAYELITSHA AND RETURN ALONG THE

SAME ROUTE.

F8 GRABOUW - SOMERSET WEST

FROM TAXI RANK IN GRABOUW, LEFT INTO WORCESTER STREET, INTO MAIN ROAD, RIGHT INTO OLD CAPE ROAD, LEFT INTO GAFFLEY ROAD, RIGHT INTO BOS STREET, LEFT INTO OLD CAPE ROAD, RIGHT ONTO N2, ALONG N2 TOWARDS SOMERSET WEST, RIGHT INTO VICTORIA STREET, LEFT INTO SARGEANT STREET, RIGHT INTO OAK STREET, LEFT INTO SPYKER STREET, RIGHT INTO DE BEERS LANE TO SOMERSET WEST RAILWAY STATION, INTO VICTORIA STREET, RIGHT INTO MAIN ROAD TO SHOPRITE SOMERSET WEST AND RETURN ALONG THE SAME ROUTE SUBJECT TO THE CONDITION THAT PASSENGERS ARE ONLY DROPPED-OFF IN SOMERSET WEST AND NOT PICKED-UP.

700 GRABOUW - VILJOENSHOOP ROAD

FROM TAXI RANK AT SHOPRITE GRABOUW LEFT INTO MAIN STREET RIGHT INTO PALMIETRIVIER FARM LEFT INTO N2 RIGHT INTO VILJOENSHOOP ROAD RIGHT INTO LORRAINE FARM LEFT INTO SHERWOOD FARM RIGHT INTO MARDALE FARM LEFT INTO WENKEM FARM LEFT INTO FRUIT DESPATCH LEFT INTO NORHAM FARM LEFT INTO VALLEY GREEN FARM RIGHT INTO MORESON FARM LEFT INTO MERRYELS FARM LEFT INTO ERICA FARM RIGHT INTO SONOP FARM LEFT INTO HELPMEKAAR FARM LEFT INTO FINE FARM LEFT INTO REST-ON-WOLD FARM RIGHT INTO BEA BURN FARM AUKDEARN FARM LEFT INTO WATERBLOM FARM LEFT INTO ROSENHOF FARM, CULEMBORG AND BERG EN DAL FARMS RETURN TO ROSENHOF LEFT INTO SPIOENKOP FARM LEFT INTO CANNINGCROFT FARM LEFT INTO SUNRIDGE FARM LEFT INTO WITERSET FARM RIGHT INTO BREEVLEI FARM RIGHT INTO TEXEL FARM RETURN TO BREEVLEI FARM RIGHT INTO BOERANG FARM RETURN TO SPIOENKOP FARM LEFT INTO LORRAINE FARM AND WAPADSKLOOF FARM RETURN TO SPIOENKOP FARM LEFT TO NIEMANSDRIVIER FARM AND PROTEA FARM RETURN TO SPIOENKOP FARM LEFT TO MATSI MAJURI FARM LEFT TO KRABBEFONTEIN FARM LEFT TO MONTEITH FARM RIGHT TO GEELBEKSVLEI FARM AND RETURN TO MORESON FARM LEFT TO PENTLANDS AND ARIESKRAAL FARMS RIGHT TO JUTLAND FARM LEFT TO ARUMDALE FARM LEFT TO KENTUCKY FARM RETURN TO LORRAINE FARM (HUXTER) LEFT TO DENNEGEUR FARM LEFT TO FLIGHT FARM LEFT TO DENNEGEURSKOOL RIGHT TO APPLEHWAITE FARM LEFT TO REMHOOGTE FARM LEFT TO EBENNAESER FARM RIGHT TO ELDORADO FARM RIGHT TO ONDER MISPAH FARM LEFT TO MON DESIR FARM LEFT TO OCEANIC FARM AND PANORAMA LEFT TO BO-MISPAH FARM LEFT TO GELUKSWAARTS FARM VILJOENSHOOP ROAD AND RETURN ALONG THE SAME ROUTE.

H71 GRABOUW - MQANDULI

CALEDON BOLAND COLLEGE AND RETURN.

TIME TABLE MORNING 06H30 - 08H00 AFTERNOON 15H30 - 17H00 ADDITIONAL AUTHORITY

G32 GRABOUW - MATATIELE

FROM TAXI RANK IN GRABOUW, INTO MAIN ROAD, ALONG MAIN ROAD, LEFT ONTO N2, ALONG N2 TO KOKSTAD, LEFT INTO R56 TO TAXI RANK IN MATATIELE AND RETURN ALONG THE SAME ROUTE.

N57 GRABOUW - UMTATA

_____ FROM GRABOUW TAXI RANK TO WORCESTER STREET, LEFT TO MAIN ROAD, LEFT TO R321 TO VILLIERSDORP TO WORCESTER AND RIGHT ON N1 TO BEAUFORT WEST TURN RIGHT ON R61 TO ABEDEEN LEFT ON N10 TO GRAAFF-REINET, THROUGH TO CRADOCK TO TARKASTAD TO QUEENSTOWN TO COFIMVABA TO NGCOBO TO UMTATA AND RETURN ON THE SAME ROUTE. D92 GRABOUW - CALEDON _____ FROM TAXI RANK ON THE PLAIN GRABOUW, LEFT INTO WORCESTER STREET, LEFT INTO MAIN ROAD, ALONG MAIN ROAD, LEFT ONTO N2, ALONG N2 TO CALEDON, RIGHT INTO HOOP STREET TURN-OFF, ALONG HOOP STREET TO POST OFFICE IN HOOP STREET CALEDON AND RETURN ALONG THE SAME ROUTE. 981 GRABOUW - KLEINMOND _____ FROM TAXI RANK IN GRABOUW, LEFT INTO WORCESTER STREET, LEFT INTO MAIN ROAD, ONTO N2, LEFT AT GRAVEL ROAD AT BOTRIVER (R43), RIGHT INTO R44, ALONG R44 TO MAIN ROAD KLEINMOND, RIGHT INTO FYNBOS STREET TO SQUATTER CAMP AT KLEINMOND AND RETURN ALONG THE SAME ROUTE. F31 GRABOUW - GRABOUW _____ FROM MBEKI STREET GRABOUW RIGHT INTO DZUVHUHO STREET RIGHT INTO JAN VAN ECK STREET RIGHT INTO OU KAAPSE ROAD LEFT INTO MAIN ROAD LEFT INTO WORCESTER STREET RIGHT TILL THE SQUARE GRABOUW AND RETURN ALONG THE SAME ROUTE. 697 GRABOUW - PINEVIEW _____ FROM TAXI RANK AT SHOPRITE GRABOUW RIGHT INTO MAIN ROAD LEFT INTO OU KAAPSE ROAD LEFT INTO GAFFLEY STREET RIGHT INTO BOS STREET LEFT INTO OU KAAPSE ROAD RIGHT INTO STEENBRAS ROAD RIGHT INTO GRANNY SMITH STREET RIGHT INTO PARK STREET LEFT INTO OU KAAPSE ROAD PINEVIEW AND RETURN ALONG THE SAME ROUTE. N20 LWANDLE - ALICE _____ FROM LWANDLE VIA R44 TO N1 PASSED WORCESTER, LAINGSBURG, BEAUFORT WEST, GRAAF REINET, PEARSTON, SOMERSET EAST, COOKHOUSE, ADELAIDE, FORT BEAUFORT TO ALICE AND RETURN ALONG THE SAME ROUTE. R20 GRABOUW - ROOIDAKKE _____ FROM GRAVEL ROAD ROOIDAKKE SQUATTER CAMP GRABOUW, INTO STEINBRAS ROAD, RIGHT INTO OLD CAPE ROAD, INTO HILLSIDE MAIN ROAD, INTO MELROSE PLACE, RIGHT INTO BOS STREET, LEFT INTO GAFLEY STREET, RIGHT INTO OLD CAPE ROAD, LEFT INTO WORCESTER STREET TO TAXI RANK IN THE PLAIN GRABOUW AND RETURN ALONG THE SAME ROUTE. R58 MALMESBURY - MOORREESBURG FROM TAXI RANK STAND AT TUIN STREET, MALMESBURY, RIGHT INTO ST. THOMAS STREET, LEFT INTO VOORTREKKER STREET, INTO PIKETBERG WAY, TO N7, RIGHT ONTO N7 TO MOORREESBURG, INTO LANG STREET, RIGHT INTO MAIN ROAD OVER RAILWAY LINE, LEFT INTO CENTER STREET, SERVE ALL POINTS AND RETURN TO PIKETBERG WAY, LEFT TO N7, RIGHT ONTO N7 TO BOKOMO WAY, MALMESBURY, LEFT INTO BOKOMO WAY TO TAXI RANK STAND AT TUIN STREET, MALMESBURY.

OP.8265635. (2) PRINSNLOO CECIL FREDRICK CF ID NO 6011085750082. (3) DISTRICT: SIMONSTAD. POSTAL ADDRESS: 9 KILLARNEY ROAD, MUIZENBERG, MUIZENBERG, 7945. (4) NEW APPLICATION. (5) 1 X 4 PASSENGERS. (6) THE CONVEYANCE OF TOURISTS. (7) AUTHORITY:

TOURIST

FROM PICK UP POINTS WITHIN A RADIUS OF 35 KILOMETERS FROM PLACE OF BUSINESS SITUATED AT 9 KILLARNEY ROAD, MUIZENBERG TO POINTS WITHIN THE WESTERN CAPE AND RETURN ALONG THE SAME ROUTE.

OP.8265643. (2) MANTYI MSOKOLO WILLIAM MW ID NO 5311125328084. (3) DISTRICT: WYNBERG. POSTAL ADDRESS: 64 HLANKOMO STREET, ELITHA PARK, KHAYELITSHA, 7784. (4) ADDITIONAL AUTHORITY, PERMIT NO. 1625983/4 FROM MANTYI MSOKOLO WILLIAM MW (15 X PASSENGERS, DISTRICT: WYNBERG). (5) 1 X 15 PASSENGERS. (6) THE CONVEYANCE OF TAXI PASSENGERS. (7) AUTHORITY: Permit No. 1625983/4

EXISTING AUTHORITY

607 KHAYELITSHA - CAPE TOWN

FROM TAXI RANK AT SITE C, KHAYELITSHA, RIGHT INTO HOZA STREET, LEFT INTO LANSDOWNE ROAD TOWARDS MEW WAY, LEFT AT TRAFFIC SIGNAL AT MEW WAY, LEFT ONTO N2, PROCEED ALONG N2 WHICH BECOMES SETTLERS WAY, ALONG SETTLERS WAY, INTO EASTERN BOULEVARD, LEFT INTO OSWALD PIROW STREET, RIGHT INTO TOP DECK CAPE TOWN RAILWAY STATION CAPE TOWN AND RETURN ALONG THE SAME ROUTE SUBJECT TO THE CONDITION THAT ON THE FORWARD JOURNEY NO PASSENGERS ARE PICKED-UP OR SET DOWN AFTER THE VEHICLE HAS LEFT KHAYELITSHA AND ONLY DROPPED-OFF AT TOP DECK CAPE TOWN RAILWAY STATION AND ON THE RETURN JOURNEY NO PASSENGERS BE PICKED-UP AFTER LEAVING TOP DECK CAPE TOWN RAILWAY STATION AND ONLY DROPPED-OFF AFTER REACHING KHAYELITSHA. E79 KUWAIT - HARARE

FROM TAXI RANK IN SITE C KUWAIT, LEFT INTO SOLOMON TSHUKU STREET, LEFT INTO MAPHONGWANA AVE, RIGHT INTO LANSDOWNE ROAD, INTO LUZUKO AND DRIFTSAND, INTO OLD FAURE ROAD, BACK INTO LANSDOWNE ROAD, RIGHT INTO MEW WAY, LEFT INTO PAMA ROAD, RIGHT INTO KUSANA ROAD, RIGHT INTO MAKABENI ROAD, LEFT INTO SPINE ROAD, LEFT INTO NTLAZANE ROAD, RIGHT INTO STEVE BIKO ROAD, LEFT INTO BUKWAYO ROAD, RIGHT INTO NCUMO ROAD, RIGHT INTO FUNZA STREET, INTO KUYASA, INTO WALTER SISULU ROAD, INTO MAKAYA OSCAR MPETHA, INTO TAMBO ROAD, INTO BATANDWA NDONDO ROAD TO HARARE AND RETURN ALONG THE SAME ROUTE.

E80 KUWAIT - MAKAZA

FROM TAXI RANK IN SITE C KUWAIT, LEFT INTO SOLOMON TSHUKU STREET, LEFT INTO MAPHONGWANA AVE, RIGHT INTO LANSDOWNE ROAD, INTO LUZUKO AND DRIFTSAND, INTO OLD FAURE ROAD, BACK INTO LANSDOWNE ROAD, RIGHT INTO MEW WAY, LEFT INTO PAMA ROAD, RIGHT INTO KUSANA ROAD, RIGHT INTO MAKABENI ROAD, LEFT INTO SPINE ROAD, INTO LWANDLE DRIVE, INTO ALBERTINA SISULU, INTO MONGEZI ROAD, INTO LAWULO, RIGHT INTO LANSDOWNE ROAD, INTO TUTUAVE, RIGHT INTO LINDELA ROAD TO MAKAZA AND RETURN ALONG THE SAME ROUTE. E81 KUWAIT - MACASSAR

FROM TAXI RANK IN SITE C KUWAIT, RIGHT INTO SOLOMON TSHUKU STREET, LEFT INTO LANSDOWNE ROAD, RIGHT INTO MEW WAY, LEFT INTO PAMA ROAD, LEFT INTO BONGA DRIVE (M45), INTO SULANI DRIVE, INTO NYATHI AVE, INTO LANSDOWNE ROAD, RIGHT INTO FUKUTHA ROAD, INTO CEKECHA ROAD TO MACASSAR AND RETURN ALONG THE SAME ROUTE. ADDITIONAL AUTHORITY

E98 KHAYELITSHA - UMTATA

FROM THE TAXI RANK AT THE TREK GARAGE IN LANSDOWNE ROAD KHAYELITSHA, LEFT

INTO MEW WAY, LEFT ONTO R300, ONTO N1, ALONG N1 TO BEAUFORT WEST, INTO DONKIN STREET, RIGHT INTO VOORTREKKER STREET, INTO R61, ALONG R61 TO ABERDEEN, LEFT ONTO R57 TO GRAAFF REINET, THEN ALONG THE R61 TO QUEENSTOWN, RIGHT INTO ROBERTSON ROAD, RIGHT INTO CALDERWOOD STREET TO TAXI RANK IN CALDERWOOD STREET QUEENSTOWN, INTO R61 TO TAXI RANK IN UMTATA AND RETURN ALONG THE SAME ROUTE.

E97 KHAYELITSHA - MDANTSANE

FROM TAXI RANK AT THE TREK GARAGE IN KHAYELITSHA, INTO LANSDOWNE ROAD, LEFT INTO MEW WAY, RIGHT ONTO N2, ALONG N2 TO PORT ELIZABETH, INTO R72, ALONG R72 TO TAXI RANK IN MDANTSANE AND RETURN ALONG THE SAME ROUTE SUBJECT TO THE CONDITION THAT ON THE FORWARD JOURNEY NO PASSENGERS ARE PICKED -UP AFTER LEAVING KHAYELITSHA AND ON THE RETURN JOURNEY NO PASSENGERS ARE DROPPED-OFF BEFORE REACHING KHAYELITSHA. E99 KHAYELITSHA - MDANTSANE

FROM THE TREK GARAGE IN LANSDOWNE ROAD KHAYELITSHA, LEFT INTO MEW WAY, LEFT ONTO N2, LEFT ONTO R300, ONTO N1, ALONG N1 TO BEAUFORT WEST, RIGHT INTO R61, ALONG R61 TOWARDS GRAAFF REINETTE, TURN RIGHT TO PORT ELIZABETH, THROUGH JANSENVILLE, SOMERSET EAST, ADELAIDE, FORT BEAUFORT, MADALA, ALICE, KING WILLIAMS TOWN TO MDANTSANE AND RETURN ALONG THE SAME ROUTE SUBJECT TO THE CONDITION THAT ON THE FORWARD JOURNEY NO PASSENGERS ARE PICKED -UP AFTER LEAVING KHAYELITSHA AND ON THE RETURN JOURNEY NO PASSENGERS ARE DROPPED-OFF BEFORE REACHING KHAYELITSHA. M51 KHAYELITSHA - MATATIELE

FROM TAXI RANK AT THE TREK GARAGE IN LANSDOWNE ROAD KHAYELITSHA, LEFT INTO MEW-WAY, LEFT ONTO R300, ONTO N1 ALONG N1 TO BEAUFORT WEST, INTO DONKIN STREET, RIGHT INTO VOORTREKKER STREET, INTO R61 TO ABERDEEN, LEFT ONTO R57 TO GRAAF REINET, LEFT ONTO N10 TO MIDDELBURG, LEFT ONTO R58 TO STEYNSBURG, MOLTENO, DORDRECHT, ELLIOT, INDWE, MACLAER, MOUNT FLETCHER STRAIGHT TO MATATIELE AND RETURN THE SAME ROUTE.

E20 KHAYELITSHA - TSOLO

FROM TAXI RANK AT THE TREK GARAGE KHAYELITSHA, INTO LANSDOWNE ROAD, LEFT INTO MEW WAY, LEFT ONTO N2, ALONG N2, LEFT ONTO R300 TOWARDS N1, ONTO N1, ALONG N1 TO RICHMOND, RIGHT ONTO R398, ALONG R398 TO MIDDELBURG, ONTO R56, ALONG R56 TO INDWE, RIGHT ONTO R396, ALONG R396 TO TAXI RANK AT TSOLO AND RETURN ALONG THE SAME ROUTE.

F61 KHAYELITSHA - TELLE BRIDGE

FROM TAXI RANK AT TREK GARAGE IN LANSDOWNE ROAD KHAYELITSHA, LEFT INTO MEW WAY, LEFT ONTO N2, ALONG N2 TO R300, ONTO R300 TO N1, ONTO N1 TO COLESBERG, RIGHT ONTO R58 TO LADY GREY, RIGHT ONTO R393 TO STERKSPRUIT ONTO PALMIET AT TELLE BRIDGE AND RETURN ALONG THE SAME ROUTE. L80 KHAYELITSHA - WILLOWVALE

FROM TAXI RANK AT THE TREK GARAGE IN LANSDOWNE ROAD KHAYELITSHA, LEFT INTO MEW WAY, LEFT ONTO R300, ONTO N1 ALONG N1 TO BEAUFORT WEST, INTO DONKIN STREET, RIGHT INTO VOORTREKKER STREET, INTO R61, ALONG R61 TO ABERDEEN, LEFT ONTO R57 TO GRAAFF REINET, THEN ALONG THE R61 TO QUEENSTOWN, COFIMVABA, TSOMO, NGQAMAKHWE, BUTTERWORTH, IDUTYWA STRAIGHT TO WILLOWVALE AND RETURN.

062 KHAYELITSHA - UMTATA

FROM KHAYELITSHA ,LEFT ONTO R300 ,ONTO N1 ALONG N1 TO BEAUFORT WEST ,RIGHT INTO R61 TOWARDS GRAAF REINET ,PEARSTON ,THROUGH JANSENVILLE,SOMERSET EAST, ADELAIDE ,FORT BEAUFORT, MADALA ,ALICE ,KING

WILLIAMS TOWN ,BISHO ,KOMGA BUTTERWORTH ,IDUTYWA ,UMTATA AND RETURN THE SAME ROUTE. C38 KHAYELITSHA - QUEENSTOWN

______QOLENSIONN

FROM THE TAXI RANK AT THE TREK GARAGE IN LANSDOWNE ROAD KHAYELITSHA, LEFT INTO MEW WAY, LEFT ONTO R300, ONTO N1, ALONG N1 TO BEAUFORT WEST, INTO DONKIN STREET, RIGHT INTO VOORTREKKER STREET, INTO R61, ALONG R61 TO ABERDEEN, LEFT ONTO R57 TO GRAAFF REINET, THEN ALONG THE R61 TO QUEENSTOWN, RIGHT INTO ROBERTSON ROAD, RIGHT INTO CALDERWOOD STREET TO TAXI RANK IN CALDERWOOD STREET QUEENSTOWN AND RETURN ALONG THE SAME ROUTE.

M39 KHAYELITSHA - EAST LONDON

FROM KHAYELITSHA VIA SOMERSET WEST, SWELLENDAM, RIVERSDALE, GEORGE, KNYSNA, HUMANSDORP, PORT ELIZABETH, GRAHAMSTOWN, PEDDIE, KING WILLIAM'S TOWN TO EAST LONDON AND RETURN SUBJECT TO THE CONDITION THAT NO PERSONS MAY BE PICKED UP ON THE FORWARD JOURNEY AFTER LEAVING KHAYELITSHA AND ON THE RETURN JOURNEY NO PERSONS TO BE PICKED UP AFTER LEAVING EAST LONDON AND NOT SET DOWN BEFORE REACHING KHAYELITSHA.

L79 KHAYELITSHA - LADY FRERE

FROM TAXI RANK AT THE TREK GARAGE IN LANSDOWNE ROAD KHAYELITSHA, LEFT INTO MEW WAY, LEFT ONTO R300, ONTO N1 ALONG N1 TO BEAUFORT WEST INTO DONKIN STREET, RIGHT INTO VOORTREKKER STREET, INTO R61, ALONG R61 TO ABERDEEN, LEFT ONTO R57 TO GRAAF REINET, THEN ALONG THE R61 TO QUEENSTOWN, STRAIGHT TO LADY FRERE AND RETURN THE SAME ROUTE. E9 KHAYELITSHA - EAST LONDON

FROM TAXI RANK AT THE TREK GARAGE IN KHAYELITSHA, INTO LANSDOWNE ROAD, LEFT INTO MEW WAY, RIGHT ONTO N2, ALONG N2 TO KING WILLIAMS TOWN, ALONG N2 TO THE AMALINDA OFF-RAMP IN EAST LONDON, PROCEED ALONG THE OFF-RAMP TO THE STOP STREET, TURN RIGHT INTO VOORTREKKER ROAD AND PROCEED ALONG VOORTREKKER ROAD WHICH BECOMES AMALINDA MAIN ROAD TO THE FRERE HOSPITAL, TURN RIGHT INTO LENNOX ROAD AND PROCEED TO THE 4 WAY STOP AT THE ORIENTAL PLAZA, PROCEED ALONG MILNER ROAD TO THE STOP STREET, TURN RIGHT INTO ST. JOHN'S ROAD TO THE ROBOT, THEN TURN LEFT INTO NORTH WEST EXPRESS WAY, PROCEED ALONG NORTH WEST EXPRESS WAY WHICH BECOMES BUFFALO STREET, TURN INTO EAST LONDON TAXI CITY RANK AND RETURN.

060 KHAYELITSHA - MDANTSANE

FROM KHAYELITSHA LEFT INTO MEW WAY, LEFT ONTO R300, RIGHT ONTO N1 ALONG N1 TO BEAUFORT WEST RIGHT ONTO R61 TO ABERDEEN, RIGHT ONTO R63 TO KEISKAMMAHOEK, PROCEED ALONG R352 TO TANDALA, LEFT ONTO N2 TO KING WILLIAMS TOWN, RIGHT INTO WELLINGTON STREET TO TAXI RANK IN KING WILLIAMS TOWN, MDANTSANE AND RETURN THE SAME ROUTE.

OP.8265646. (2) DU PLESSIS MORNE WILLIE JOHN MWJ ID NO 7508195239087. (3) DISTRICT: SWELLENDAM. POSTAL ADDRESS: DU TOIT STRAAT 75, BUFFELJAGSRIVER, SWELLENDAM, 6742. (4) NEW APPLICATION. (5) 1 X 26 PASSENGERS. (6) THE CONVEYANCE OF OTHER. (7) AUTHORITY: CHARTER SERVICE.

FROM PLACE OF BUSINESS SITUATED AT 75 JANSEN STREET, BUFFELSJAG RIVIER WITH A PICK UP RADIUS OF 35 KILOMETERS TO POINTS WITHIN THE REPUBLIC OF SOUTH AFRICA AND RETURN.

STAFF SERVICE. _____ FROM PLACE OF RESIDENTS SITUATED IN SWELLENDAM AND SUURBRAK TO SWELLENFRUIT PACKERS AND RETURN. TIMETABLE. _____ PICK-UP:06:00 - DROP OFF:08:00 PICK-UP: 15:00 - DROP OFF: 22:00 OP.8265647. (2) DU PLESSIS MORNE WILLIE JOHN MWJ ID NO 7508195239087. (3) DISTRICT: SWELLENDAM. POSTAL ADDRESS: DU TOIT STRAAT 75, BUFFELJAGSRIVER, SWELLENDAM, 6742. (4) NEW APPLICATION. (5) 1 X 24 PASSENGERS. (6) THE CONVEYANCE OF OTHER. (7) AUTHORITY: CHARTER SERVICE. _____ FROM PLACE OF RESIDENCE SITUATED AT 75 JANSEN STREET, BUFFELSJAGRIVIER WITH A PICK UP RADIUS OF 35 KILOMETRES WITHIN THE REPUBLIC OF SOUTH AFRICA AND RETURN. STAFF SERVICE. _____ FROM PLACES OF RESIDENCE BEING SUURBRAAK AND SWELLENDAM TO SWELLENFRUIT PACKERS AND RETURN. TIMETABLE. -----PICK UP:06:00AM - DROP OFF:08:00AM PICK UP: 15:00PM - DROP OFF: 22:00PM OP.8265648. (2) DU PLESSIS MORNE WILLIE JOHN MWJ ID NO 7508195239087. (3) DISTRICT: SWELLENDAM. POSTAL ADDRESS: DU TOIT STRAAT 75, BUFFELJAGSRIVER, SWELLENDAM, 6742. (4) ADDITIONAL AUTHORITY, PERMIT NO. 1803123/0 FROM DU PLESSIS MORNE WILLIE JOHN MWJ (14 X PASSENGERS, DISTRICT: SWELLENDAM). (5) 1 X 14 PASSENGERS. (6) THE CONVEYANCE OF OTHER. (7) AUTHORITY: Permit No. 1803123/0 EXISTING AUTHORITY. _____ CHARTER SERVICE _____ FROM PICK UP POINTS WITHIN A RADIUS OF 30KM FROM PLACE OF BUSINESS SITUATED AT 75 DU TOIT STREET, BUFFELSJAGS-RIVIER, SWELLENDAM TO POINTS WITHIN THE RSA AND RETURN. ADDITIONAL AUTHORITY. _____ STAFF SERVICE. _____ FROM PLACE OF RESIDENCE SITUATED AT SWELLENDAM AND SUURBRAK TO SWELLENFRUIT PACKERS AND RETURN. TIMETABLE. _____ PICK UP:06:00AM - DROP OFF:08:00AM PICK UP: 15:00PM - DROP OFF: 22:00PM OP.8265649. (2) HANS MELVIN FRANK MF ID NO 6312105098084. (3) DISTRICT: BELLVILLE. POSTAL ADDRESS: 3 EPSTEIN STREET, LABIANCE, BELLVILLE, 7530. (4) NEW APPLICATION. (5) 1 X 15 PASSENGERS. (6) THE CONVEYANCE OF OTHER. (7) AUTHORITY: CHARTER _____

No. 36489 55

FROM PICK UP POINTS WITHIN A RADIUS OF 70 KILOMETRES FROM PLACE OF BUINESS SITUATED AT NO 3 EPSTEIN STREET, LABIANCE, BELLVILLE TO POINTS WITHIN THE REPUBLIC OF SOUTH AFRICA AND RETURN ALONG THE ROUTE. SCHOLAR _____ THE CONVEYANCE OF LEARNERS FROM THEIR RESIDENCE SITUATED IN LABIANCE, HIGHBERY, BELLVILLE SOUTH TO THEIR RESPECTIVE SCHOOLS NAMELY DE HEIDE PRIMARY, SAREPTA SECONDARY, LABIANCE PRIMARY, PAROW HIGH, THE SETTLERS HIGH SCHOOL AND RETURN. TIME TABLE _____ MORNINGS 06н30 - 08н00 AFTERNOONS 13H00 - 16H00 OP.8265650. (2) DEVONVALLEI PRIMER SKOOL ID NO 1149017BR0009. (3) DISTRICT: STELLENBOSCH. POSTAL ADDRESS: DEVONVALLEI PAD, DEVONVALLEI, STELLENBOSCH, 7599. (4) NEW APPLICATION. (5) 1 X 13 PASSENGERS. (6) THE CONVEYANCE OF OTHER. (7) AUTHORITY: SCHOLAR _____ CONVEYANCE OF LEARNERS OF DEVON VALLEY PRIMARY SCHOOL IN STELLENBOSCH FROM THEIR RESIDENCES IN STELLENBOSCH TO THE SCHOOL IN STELLENBOSCH AND RETURN. TIMETABLE _____ MORNING 06H30 - 08H15 AFTERNOON 12H30 - 16H00 OP.8265652. (2) CARELSE WAYNE THOMAS WT ID NO 6610105311088. (3) DISTRICT: CAPE TOWN. POSTAL ADDRESS: 9 ALBION CRESCENT, RONDEVLEI PARK, WESTGATE, 7785. (4) NEW APPLICATION. (5) 1 X 16 PASSENGERS. (6) THE CONVEYANCE OF TAXI PASSENGERS. (7) AUTHORITY: MINIBUS _____ R78.CAPE TOWN - CENTURY CITY FROM CAPE TOWN STATION TRANSPORT INTERCHANGE OFF OSWALD PIROW ROAD, LEFT INTO OSWALD PIROW ROAD, RIGHT ONTO N1, ALONG THE N1, LEFT ONTO SABLE ROAD OFF-RAMP TURN LEFT INTO SABLE WHICH BECOMES RATANGA ROAD, RIGHT INTO CENTURY CITY PUBLIC TRANSPORT INTERCHANGE OFF RATANGA ROAD AND RETURN ALONG THE SAME ROUTE. CAPE TOWN - CENTURY CITY _____ FROM TAXI RANK ON STATION DECK CAPE TOWN, LEFT ONTO OSWALD PIROW ROAD, RIGHT ONTO N1, ALONG THE N1, LEFT AT SABLE ROAD TURN - OFF, LEFT INTO SABLE ROAD , RIGHT INTO RATANGA ROAD, RIGHT INTO CENTURY CITY AND RETURN AS FOLLOWS: LEFT INTO RATANGA ROAD, LEFT INTO SABLE ROQAD, RIGHT ONTO THE N1, LEFT ONTO M5 TURN -OFF, LEFT INTO KOEBERG ROAD, RIGHT INTO VOORTREKKER ROAD, AROUND THE TRAFFICE CIRCLE, LEFT INTO ALBERT ROAD, INTO NEW MARKET STREET, LEFT INTO RUSSEL STREET, TIGHT INTO SIR LOWRY ROAD, RIGHT INTO OSWALD PIROW STREET, AND LEFT ONTO TAXI RANK ON STATION DECK CAPE TOWN. OP.8265655. (2) LEEMAN RAAFIQ R ID NO 8106085113089. (3) DISTRICT: CAPE TOWN. POSTAL ADDRESS: 36 STEPHENS ROAD, GRASSY PARK, 7941. (4) NEW APPLICATION. (5) 1 X 16 PASSENGERS. (6) THE CONVEYANCE OF TAXI PASSENGERS. (7) AUTHORITY:

R78 CAPE TOWN - CENTURY CITY

FROM CAPE TOWN STATION TRANSPORT INTERCHANGE OFF OSWALD PIROW ROAD, LEFT INTO OSWALD PIROW ROAD, RIGHT ONTO N1, ALONG THE N1, LEFT ONTO SABLE ROAD OFF-RAMP TURN LEFT INTO SABLE WHICH BECOMES RATANGA ROAD, RIGHT INTO CENTURY CITY PUBLIC TRANSPORT INTERCHANGE OFF RATANGA ROAD AND RETURN ALONG THE SAME ROUTE. CAPE TOWN - CENTURY CITY

FROM TAXI RANK ON STATION DECK CAPE TOWN, LEFT ONTO OSWALD PIROW STREET, RIGHT INTO N1, ALONG N1, LEFT AT SABLE ROAD TURN-OFF, LEFT INTO SABLE ROAD, RIGHT INTO RATANGA ROAD, RIGHT INTO CENTURY CITY AND RETURN AS FOLLOWS: LEFT INTO RATANGA ROAD, LEFT INTO SABLE ROAD, RIGHT ONTO NI, LEFT ONTO M5 TURN-OFF, LEFT INTO KOEBERG ROAD, RIGHT INTO VOORTREKKER ROAD, AROUND THE TRAFFIC CIRCLE, LEFT INTO ALBERT ROAD, INTO NEW MARKET STREET, LEFT INTO RUSSEL STREET, RIGHT INTO SIR LOWRY ROAD, RIGHT INTO OSWALD PIROW STREET, AND LEFT ONTO TAXI RANK ON STATION DECK CAPE TOWN.

OP.8265656. (2) DAWSON DESMOND D ID NO 6305145003080. (3) DISTRICT: CAPE TOWN. POSTAL ADDRESS: 45 CHIAPPINI STREET, CAPE TOWN, 8001. (4) NEW APPLICATION. (5) 1 X 16 PASSENGERS. (6) THE CONVEYANCE OF TAXI PASSENGERS. (7) AUTHORITY: MINIBUS

36.CAPE TOWN - HEIDEVELD

FROM TAXI RANK AT TOP DECK CAPE TOWN RAILWAY STATION, LEFT INTO OSWALD PIROW ROAD, RIGHT INTO EASTERN BOULEVARD, INTO SETTLERS WAY, ALONG SETTLERS WAY TO HEIDEVELD TURN-OFF, RIGHT INTO MODDERDAM ROAD, ALONG MODDERDAM ROAD, RIGHT INTO ASCENTION ROAD, RIGHT INTO HEIDEVELD ROAD TO TAXI RANK AT HEIDEVELD AND RETURN ALONG THE SAME ROUTE SUBJECT TO THE CONDITION THAT NO PASSENGERS ARE PICKED-UP WITHIN A 400M RADIUS OF ANY TAXI RANK IN HEIDEVELD.

211.CAPE TOWN - HEIDEVELD

FROM TAXI RANK AT TOP DECK CAPE TOWN RAILWAY STATION CAPE TOWN, RIGHT INTO OSWALD PIROW ROAD, LEFT INTO EASTERN BOULEVARD, ALONG EASTERN BOULEVARD TO SETTLERS WAY, ALONG SETTLERS WAY TO THE MODDERDAM ROAD OFF-RAMP, PROCEED ALONG MODDERDAM ROAD WHICH BECOMES DUINEFONTEIN ROAD, RIGHT INTO ASCENSION ROAD, RIGHT INTO HEIDEVELD ROAD HEIDEVELD AND RETURN AS FOLLOWS: LEFT INTO VANGUARD DRIVE, RIGHT INTO KLIPFONTEIN ROAD WHICH BECOMES DURBAN ROAD, RIGHT INTO MAIN ROAD MOWBRAY, ALONG MAIN ROAD WHICH BECOMES VICTORIA ROAD, BECOMING SIR LOWRY ROAD, RIGHT INTO OSWALD PIROW ROAD, LEFT INTO TOP DECK CAPE TOWN RAILWAY STATION CAPE TOWN SUBJECT TO THE CONDITION THAT PASSENGERS MAY ONLY BE DROPPED-OFF WITHIN A 400M RADIUS OF ANY TAXI RANK IN HEIDEVELD. 448.CAPE TOWN STATION DECK - MANENBERG

FROM TOP DECK CAPE TOWN RAILWAY STATION CAPE TOWN, LEFT INTO OSWALD PIROW, RIGHT INTO EASTERN BOULEVARD, INTO SETTELERS WAY, LEFT INTO MODDERDAM ROAD, RIGHT INTO DUINEFONTEIN ROAD, RIGHT INTO JORDAAN STREET, LEFT INTO RUIMTE ROAD, RIGHT INTO MANENBERG AVENUE, INTO GEORGE STREET MANENBERG AND RETURN AS FOLLOWS: GEORGE STREET, INTO MANENBERG AVENUE, LEFT INTO RUIMTE ROAD, RIGHT INTO JORDAAN STREET, LEFT INTO DUINEFONTEIN ROAD, LEFT INTO KLIPFONTEIN ROAD WHICH BECOMES DURBAN ROAD MOWBRAY, RIGHT INTO MAIN ROAD M4, ALONG MAIN ROAD THROUGH OBSERVATORY, SALT RIVER, WOODSTOCK, INTO SIR LOWRY ROAD, RIGHT INTO OSWALD PIROW, LEFT INTO TOP DECK CAPE TOWN RAILWAY STATION CAPE TOWN SUBJECT TO THE CONDITION THAT NO PASSENGERS ARE PICKED-UP WITHIN A RADIUS OF 400M OF ANY TAXI RANK IN MANENBERG.

449.CAPE TOWN STATION DECK - MANENBERG

FROM TOP DECK CAPE TOWN RAILWAY STATION CAPE TOWN, LEFT INTO OSWALD PIROW, RIGHT INTO EASTERN BOULEVARD, INTO SETTELERS WAY, LEFT INTO M5 FREEWAY, LEFT INTO RONDEBOSCH / RED CROSS TURN OFF WHICH BECOMES KLIPFONTEIN ROAD, ALONG KLIPFONTEIN ROAD THROUGH ATHLONE, GATESVILLE, RIGHT INTO DUINEFONTIEN ROAD, RIGHT INTO JORDAAN STREET, LEFT INTO RUIMTE ROAD, RIGHT INTO MANENBERG AVENUE, INTO GEORGE STREET, MANENBERG AND RETURN AS FOLLOWS: GEORGE STREET, INTO MANENBERG AVENUE, LEFT INTO DUINEFONTEIN ROAD, LEFT INTO KLIPFONTEIN ROAD, ALONG KLIPFONTEIN ROAD WHICH BECOMES DURBAN ROAD MOWBRAY, RIGHT INTO MAIN ROAD M4, ALONG MAIN ROAD THROUGH OBSERVATORY, SALT RIVER, WOODSTOCK , INTO SIR LOWRY ROAD, RIGHT INTO OSWALD PIROW, LEFT INTO TOP DECK CAPE TOWN RAILWAY STATION CAPE TOWN SUBJECT TO THE CONDITION THAT PASSENGERS ARE PICKED-UP WITHIN A RADIUS OF 400M OF ANY TAXI RANK IN MANENBERG. 603.CAPE TOWN - BONTEHEUWEL

FROM TAXI RANK AT TOP DECK CAPE TOWN RAILWAY STATION CAPE TOWN, LEFT INTO OSWALD PIROW ROAD, RIGHT INTO HERTZOG BOULEVARD WHICH BECOMES EASTERN BOULEVARD, INTO N2, ALONG N2, LEFT INTO VANGUARD DRIVE, RIGHT INTO BLUEGUM STREET, RIGHT INTO BONTEHEUWEL AVE, ALONG BONTEHEUWEL AVE, RIGHT INTO JAKKELSVLEI AVE BONTEHEUWEL AND RETURN ALONG THE SAME ROUTE SUBJECT TO THE CONDITION THAT NO PASSENGERS ARE PICKED UP IN BONTEHEUWEL. A1.CAPE TOWN - BONTEHEUWEL

FROM TAXI RANK AT TOP DECK CAPE TOWN RAILWAY STATION CAPE TOWN, LEFT INTO OSWALD PIROW STREET, RIGHT INTO EASTERN BOULEVARD, INTO SETTLERS WAY WHICH BECOMES N2, ALONG N2, LEFT AT VANGUARD DRIVE, RIGHT INTO BLUEGUM STREET, RIGHT INTO KIAAT ROAD, LEFT INTO BONTEHEUWEL AVE, LEFT INTO JAKKALSVLEI ROAD BONTEHEUWEL AND RETURN AS FOLLOWS: RIGHT INTO HONEYSUCKLE ROAD, RIGHT INTO BLUEGUM STREET, LEFT INTO VANGUARD DRIVE, RIGHT INTO KLIPFONTEIN ROAD, ALONG KLIPFONTEIN ROAD WHICH BECOMES DURBAN ROAD, RIGHT INTO MAIN ROAD MOWBRAY, ALONG MAIN ROAD WHICH BECOMES VICTORIA ROAD, INTO SIR LOWRY ROAD, RIGHT INTO OSWALD PIROW STREET, LEFT INTO TOP DECK CAPE TOWN RAILWAY STATION CAPE TOWN SUBJECT TO THE CONDITION THAT NO PASSENGERS ARE PICKED-UP IN BONTEHEUWEL.

A2.CAPE TOWN - BONTEHEUWEL

FROM TAXI RANK AT TOP DECK CAPE TOWN RAILWAY STATION CAPE TOWN, RIGHT INTO OSWALD PIROW STREET, LEFT INTO SIR LOWRY ROAD, INTO VICTORIA ROAD WHICH BECOMES MAIN ROAD, LEFT ONTO SETTLERS WAY, LEFT ONTO BLACK RIVER PARK WAY, LEFT INTO KLIPFONTEIN ROAD, ALONG KLIPFONTEIN ROAD, LEFT INTO VANGUARD DRIVE, RIGHT INTO BLUEGUM STREET, RIGHT INTO BONTEHEUWEL AVE, RIGHT INTO JAKKALSVLEI ROAD BONTEHEUWEL AND RETURN AS FOLLOWS: LEFT INTO VANGUARD DRIVE, RIGHT INTO KLIPFONTEIN, RIGHT INTO BLACK RIVER PARK WAY, ONTO M5, LEFT ONTO N2, LEFT ONTO MOWBRAY OFF-RAMP, RIGHT INTO MAIN ROAD WHICH BECOMES VICTORIA ROAD, INTO SIR LOWRY ROAD, RIGHT INTO OSWALD PIROW STREET, LEFT INTO TOP DECK CAPE TOWN RAILWAY STATION CAPE TOWN SUBJECT TO THE CONDITION THAT NO PASSENGERS ARE PICKED-UP IN BONTEHEUWEL. C63.CAPE TOWN - HEIDEVELD

FROM TAXI RANK AT TOP DECK CAPE TOWN RAILWAY STATION CAPE TOWN, LEFT INTO OSWALD PIROW STREET, RIGHT INTO EASTERN BOULEVARD, INTO SETTLERS WAY, LEFT AT ATHLONE POWER STATION OFF-RAMP, INTO JAN SMUTS DRIVE, LEFT INTO KLIPFONTEIN ROAD, LEFT INTO CALENDULA STREET, RIGHT INTO DR ABDURAGHMAN AVE, INTO CORNFLOWER STREET, INTO BLOSSOM STREET, LEFT INTO KLIPFONTEIN ROAD, ALONG KLIPFONTEIN ROAD, LEFT INTO 5TH AVE, RIGHT INTO HEIDEVELD ROAD, RIGHT INTO ASCENSION ROAD, ACROSS DUINEFONTEIN ROAD, INTO BAMBOES STREET, RIGHT INTO LAINGSBURG ROAD, LEFT INTO JONKERSHOEK ROAD HEIDEVELD AND RETURN ALONG THE SAME ROUTE SUBJECT TO THE CONDITION THAT NO PASSENGERS ARE PICKED UP WITHIN A 400M RADIUS OF ANY RANK IN HEIDEVELD. C64.CAPE TOWN - BRIDGETOWN

FROM TAXI RANK AT TOP DECK CAPE TOWN RAILWAY STATION CAPE TOWN, LEFT INTO OSWALD PIROW STREET, RIGHT INTO EASTERN BOULEVARD, INTO SETTLERS WAY, LEFT AT ATHLONE POWER STATION OFF-RAMP, INTO JAN SMUTS DRIVE, LEFT INTO ELAND STREET, RIGHT INTO PROTEA STREET, LEFT INTO DR ABDURAGHMAN AVE, RIGHT INTO CROSS STREET, LEFT INTO SPRINGBOK STREET, LEFT INTO HICKORY STREET, RIGHT INTO DR ABDURAGHMAN AVE, INTO CORNFLOWER STREET, INTO BLOSSOM STREET, INTO KLIFONTEIN STREET TO BRIDGETOWN AND RETURN ALONG THE SAME ROUTE SUBJECT TO THE CONDITION THAT NO PASSENGERS ARE PICKED UP WITHIN A RADIUS OF 400M AT ANY TAXI RANK IN BRIDGETOWN. C65.CAPE TOWN - BRIDGETOWN

FROM TAXI RANK AT TOP DECK CAPE TOWN RAILWAY STATION CAPE TOWN, LEFT INTO OSWALD PIROW STREET, RIGHT INTO EASTERN BOULEVARD, INTO SETTLERS WAY, LEFT AT ATHLONE POWER STATION OFF-RAMP, INTO JAN SMUTS DRIVE, LEFT INTO ELAND STREET, RIGHT INTO PROTEA STREET, LEFT INTO DR ABDURAGHMAN AVE, RIGHT INTO CROSS STREET, LEFT INTO SPRINGBOK STREET, LEFT INTO HICKORY STREET, RIGHT INTO DR ABDURAGHMAN AVE, INTO CORNFLOWER STREET, INTO BLOSSOM STREET, INTO KLIFONTEIN STREET TO BRIDGETOWN AND RETURN AS FOLLOWS: LEFT INTO KLIFONTEIN ROAD, LEFT INTO VANGUARD DRIVE, LEFT ONTO N2, INTO DE WALL DRIVE, INTO EASTERN BOULEVARD, LEFT INTO OSWALD PIROW STREET, RIGHT INTO TOP DECK CAPE TOWN RAILWAY STATION CAPE TOWN SUBJECT TO THE CONDITION THAT NO PASSENGERS ARE PICKED UP WITHIN A RADIUS OF 400M AT ANY TAXI RANK IN BRIDGETOWN.

OP.8265658. (2) LUCAS IGSHAAN I ID NO 6708245425089. (3) DISTRICT: CAPE TOWN. POSTAL ADDRESS: 28 HELY ROAD, MAITLANDS, 7405. (4) NEW APPLICATION. (5) 1 X 16 PASSENGERS. (6) THE CONVEYANCE OF TAXI PASSENGERS. (7) AUTHORITY:

MINIBUS

36.CAPE TOWN - HEIDEVELD

FROM TAXI RANK AT TOP DECK CAPE TOWN RAILWAY STATION, LEFT INTO OSWALD PIROW ROAD, RIGHT INTO EASTERN BOULEVARD, INTO SETTLERS WAY, ALONG SETTLERS WAY TO HEIDEVELD TURN-OFF, RIGHT INTO MODDERDAM ROAD, ALONG MODDERDAM ROAD, RIGHT INTO ASCENTION ROAD, RIGHT INTO HEIDEVELD ROAD TO TAXI RANK AT HEIDEVELD AND RETURN ALONG THE SAME ROUTE SUBJECT TO THE CONDITION THAT NO PASSENGERS ARE PICKED-UP WITHIN A 400M RADIUS OF ANY TAXI RANK IN HEIDEVELD.

211.CAPE TOWN - HEIDEVELD

FROM TAXI RANK AT TOP DECK CAPE TOWN RAILWAY STATION CAPE TOWN, RIGHT INTO OSWALD PIROW ROAD, LEFT INTO EASTERN BOULEVARD, ALONG EASTERN

INTO OSWALD PIROW ROAD, LEFT INTO EASTERN BOULEVARD, ALONG EASTERN BOULEVARD TO SETTLERS WAY, ALONG SETTLERS WAY TO THE MODDERDAM ROAD OFF-RAMP, PROCEED ALONG MODDERDAM ROAD WHICH BECOMES DUINEFONTEIN ROAD, RIGHT INTO ASCENSION ROAD, RIGHT INTO HEIDEVELD ROAD HEIDEVELD AND RETURN AS FOLLOWS: LEFT INTO VANGUARD DRIVE, RIGHT INTO KLIPFONTEIN ROAD WHICH BECOMES DURBAN ROAD, RIGHT INTO MAIN ROAD MOWBRAY, ALONG MAIN ROAD WHICH BECOMES VICTORIA ROAD, BECOMING SIR LOWRY ROAD, RIGHT INTO OSWALD PIROW ROAD, LEFT INTO TOP DECK CAPE TOWN RAILWAY STATION CAPE TOWN SUBJECT TO THE CONDITION THAT PASSENGERS MAY ONLY BE DROPPED-OFF WITHIN A 400M RADIUS OF ANY TAXI RANK IN HEIDEVELD. 448.CAPE TOWN STATION DECK - MANENBERG

FROM TOP DECK CAPE TOWN RAILWAY STATION CAPE TOWN, LEFT INTO OSWALD PIROW, RIGHT INTO EASTERN BOULEVARD, INTO SETTELERS WAY, LEFT INTO MODDERDAM ROAD, RIGHT INTO DUINEFONTEIN ROAD, RIGHT INTO JORDAAN STREET, LEFT INTO RUIMTE ROAD, RIGHT INTO MANENBERG AVENUE, INTO GEORGE STREET MANENBERG AND RETURN AS FOLLOWS: GEORGE STREET, INTO MANENBERG AVENUE, LEFT INTO RUIMTE ROAD, RIGHT INTO JORDAAN STREET, LEFT INTO DUINEFONTEIN ROAD, LEFT INTO KLIPFONTEIN ROAD WHICH BECOMES DURBAN ROAD MOWBRAY, RIGHT INTO MAIN ROAD M4, ALONG MAIN ROAD THROUGH OBSERVATORY, SALT RIVER, WOODSTOCK, INTO SIR LOWRY ROAD, RIGHT INTO OSWALD PIROW, LEFT INTO TOP DECK CAPE TOWN RAILWAY STATION CAPE TOWN SUBJECT TO THE CONDITION THAT NO PASSENGERS ARE PICKED-UP WITHIN A RADIUS OF 400M OF ANY TAXI RANK IN MANENBERG.

449.CAPE TOWN STATION DECK - MANENBERG

FROM TOP DECK CAPE TOWN RAILWAY STATION CAPE TOWN, LEFT INTO OSWALD PIROW, RIGHT INTO EASTERN BOULEVARD, INTO SETTELERS WAY, LEFT INTO M5 FREEWAY, LEFT INTO RONDEBOSCH / RED CROSS TURN OFF WHICH BECOMES KLIPFONTEIN ROAD, ALONG KLIPFONTEIN ROAD THROUGH ATHLONE, GATESVILLE, RIGHT INTO DUINEFONTIEN ROAD, RIGHT INTO JORDAAN STREET, LEFT INTO RUIMTE ROAD, RIGHT INTO MANENBERG AVENUE, INTO GEORGE STREET, MANENBERG AND RETURN AS FOLLOWS: GEORGE STREET, INTO MANENBERG AVENUE, LEFT INTO DUINEFONTEIN ROAD, LEFT INTO KLIPFONTEIN ROAD, ALONG KLIPFONTEIN ROAD WHICH BECOMES DURBAN ROAD MOWBRAY, RIGHT INTO MAIN ROAD M4, ALONG MAIN ROAD THROUGH OBSERVATORY, SALT RIVER, WOODSTOCK , INTO SIR LOWRY ROAD, RIGHT INTO OSWALD PIROW, LEFT INTO TOP DECK CAPE TOWN RAILWAY STATION CAPE TOWN SUBJECT TO THE CONDITION THAT PASSENGERS ARE PICKED-UP WITHIN A RADIUS OF 400M OF ANY TAXI RANK IN MANENBERG. 603.CAPE TOWN - BONTEHEUWEL

FROM TAXI RANK AT TOP DECK CAPE TOWN RAILWAY STATION CAPE TOWN, LEFT INTO OSWALD PIROW ROAD, RIGHT INTO HERTZOG BOULEVARD WHICH BECOMES EASTERN BOULEVARD, INTO N2, ALONG N2, LEFT INTO VANGUARD DRIVE, RIGHT INTO BLUEGUM STREET, RIGHT INTO BONTEHEUWEL AVE, ALONG BONTEHEUWEL AVE, RIGHT INTO JAKKELSVLEI AVE BONTEHEUWEL AND RETURN ALONG THE SAME ROUTE SUBJECT TO THE CONDITION THAT NO PASSENGERS ARE PICKED UP IN BONTEHEUWEL. A1.CAPE TOWN - BONTEHEUWEL

FROM TAXI RANK AT TOP DECK CAPE TOWN RAILWAY STATION CAPE TOWN, LEFT INTO OSWALD PIROW STREET, RIGHT INTO EASTERN BOULEVARD, INTO SETTLERS WAY WHICH BECOMES N2, ALONG N2, LEFT AT VANGUARD DRIVE, RIGHT INTO BLUEGUM STREET, RIGHT INTO KIAAT ROAD, LEFT INTO BONTEHEUWEL AVE, LEFT INTO JAKKALSVLEI ROAD BONTEHEUWEL AND RETURN AS FOLLOWS: RIGHT INTO HONEYSUCKLE ROAD, RIGHT INTO BLUEGUM STREET, LEFT INTO VANGUARD DRIVE, RIGHT INTO KLIPFONTEIN ROAD, ALONG KLIPFONTEIN ROAD WHICH BECOMES DURBAN ROAD, RIGHT INTO MAIN ROAD MOWBRAY, ALONG MAIN ROAD WHICH BECOMES VICTORIA ROAD, INTO SIR LOWRY ROAD, RIGHT INTO OSWALD PIROW STREET, LEFT INTO TOP DECK CAPE TOWN RAILWAY STATION CAPE TOWN SUBJECT TO THE CONDITION THAT NO PASSENGERS ARE PICKED-UP IN BONTEHEUWEL. A2.CAPE TOWN - BONTEHEUWEL

FROM TAXI RANK AT TOP DECK CAPE TOWN RAILWAY STATION CAPE TOWN, RIGHT INTO OSWALD PIROW STREET, LEFT INTO SIR LOWRY ROAD, INTO VICTORIA ROAD WHICH

BECOMES MAIN ROAD, LEFT ONTO SETTLERS WAY, LEFT ONTO BLACK RIVER PARK WAY, LEFT INTO KLIPFONTEIN ROAD, ALONG KLIPFONTEIN ROAD, LEFT INTO VANGUARD DRIVE, RIGHT INTO BLUEGUM STREET, RIGHT INTO BONTEHEUWEL AVE, RIGHT INTO JAKKALSVLEI ROAD BONTEHEUWEL AND RETURN AS FOLLOWS: LEFT INTO VANGUARD DRIVE, RIGHT INTO KLIPFONTEIN, RIGHT INTO BLACK RIVER PARK WAY, ONTO M5, LEFT ONTO N2, LEFT ONTO MOWBRAY OFF-RAMP, RIGHT INTO MAIN ROAD WHICH BECOMES VICTORIA ROAD, INTO SIR LOWRY ROAD, RIGHT INTO OSWALD PIROW STREET, LEFT INTO TOP DECK CAPE TOWN RAILWAY STATION CAPE TOWN SUBJECT TO THE CONDITION THAT NO PASSENGERS ARE PICKED-UP IN BONTEHEUWEL. C63.CAPE TOWN - HEIDEVELD

FROM TAXI RANK AT TOP DECK CAPE TOWN RAILWAY STATION CAPE TOWN, LEFT INTO OSWALD PIROW STREET, RIGHT INTO EASTERN BOULEVARD, INTO SETTLERS WAY, LEFT AT ATHLONE POWER STATION OFF-RAMP, INTO JAN SMUTS DRIVE, LEFT INTO KLIPFONTEIN ROAD, LEFT INTO CALENDULA STREET, RIGHT INTO DR ABDURAGHMAN AVE, INTO CORNFLOWER STREET, INTO BLOSSOM STREET, LEFT INTO KLIPFONTEIN ROAD, ALONG KLIPFONTEIN ROAD, LEFT INTO 5TH AVE, RIGHT INTO HEIDEVELD ROAD, RIGHT INTO ASCENSION ROAD, ACROSS DUINEFONTEIN ROAD, INTO BAMBOES STREET, RIGHT INTO LAINGSBURG ROAD, LEFT INTO JONKERSHOEK ROAD HEIDEVELD AND RETURN ALONG THE SAME ROUTE SUBJECT TO THE CONDITION THAT NO PASSENGERS ARE PICKED UP WITHIN A 400M RADIUS OF ANY RANK IN HEIDEVELD. C64.CAPE TOWN - BRIDGETOWN

FROM TAXI RANK AT TOP DECK CAPE TOWN RAILWAY STATION CAPE TOWN, LEFT INTO OSWALD PIROW STREET, RIGHT INTO EASTERN BOULEVARD, INTO SETTLERS WAY, LEFT AT ATHLONE POWER STATION OFF-RAMP, INTO JAN SMUTS DRIVE, LEFT INTO ELAND STREET, RIGHT INTO PROTEA STREET, LEFT INTO DR ABDURAGHMAN AVE, RIGHT INTO CROSS STREET, LEFT INTO SPRINGBOK STREET, LEFT INTO HICKORY STREET, RIGHT INTO DR ABDURAGHMAN AVE, INTO CORNFLOWER STREET, INTO BLOSSOM STREET, INTO KLIFONTEIN STREET TO BRIDGETOWN AND RETURN ALONG THE SAME ROUTE SUBJECT TO THE CONDITION THAT NO PASSENGERS ARE PICKED UP WITHIN A RADIUS OF 400M AT ANY TAXI RANK IN BRIDGETOWN. C65.CAPE TOWN - BRIDGETOWN

FROM TAXI RANK AT TOP DECK CAPE TOWN RAILWAY STATION CAPE TOWN, LEFT INTO OSWALD PIROW STREET, RIGHT INTO EASTERN BOULEVARD, INTO SETTLERS WAY, LEFT AT ATHLONE POWER STATION OFF-RAMP, INTO JAN SMUTS DRIVE, LEFT INTO ELAND STREET, RIGHT INTO PROTEA STREET, LEFT INTO DR ABDURAGHMAN AVE, RIGHT INTO CROSS STREET, LEFT INTO SPRINGBOK STREET, LEFT INTO HICKORY STREET, RIGHT INTO DR ABDURAGHMAN AVE, INTO CORNFLOWER STREET, INTO BLOSSOM STREET, INTO KLIFONTEIN STREET TO BRIDGETOWN AND RETURN AS FOLLOWS: LEFT INTO KLIPFONTEIN ROAD, LEFT INTO VANGUARD DRIVE, LEFT ONTO N2, INTO DE WALL DRIVE, INTO EASTERN BOULEVARD, LEFT INTO OSWALD PIROW STREET, RIGHT INTO TOP DECK CAPE TOWN RAILWAY STATION CAPE TOWN SUBJECT TO THE CONDITION THAT NO PASSENGERS ARE PICKED UP WITHIN A RADIUS OF 400M AT ANY TAXI RANK IN BRIDGETOWN.

OP.8265660. (2) MFAZWE MILLION M ID NO 6604135202086. (3) DISTRICT: CAPE TOWN. POSTAL ADDRESS: 43697 KHUMZA STREET, MACASSAR, 7784. (4) NEW APPLICATION. (5) 1 X 16 PASSENGERS. (6) THE CONVEYANCE OF TAXI PASSENGERS. (7) AUTHORITY: CAPE TOWN - CENTURY CITY

FROM TAXI RANK ON STATION DECK CAPE TOWN, LEFT INTO OSWALD PIROW STREET RIGHT ONTO N1, ALONG N1, LEFT AT SABLE ROAD TURN-OFF, LEFT INTO SABLE ROAD RIGHT INTO RATANGA ROAD, RIGHT INTO CENTURY CITY AND RETURN ALONG THE SAME ROUTE.

CAPE TOWN - CENTURY CITY

FROM TAXI RANK ON STATION DECK CAPE TOWN, LEFT ONTO OSWALD PIROW STREET, RIGHT INTO N1, ALONG N1, LEFT AT SABLE ROAD TURN-OFF, LEFT INTO SABLE ROAD, RIGHT INTO RATANGA ROAD, RIGHT INTO CENTURY CITY AND RETURN AS FOLLOWS: LEFT INTO RATANGA ROAD, LEFT INTO SABLE ROAD, RIGHT ONTO N1, LEFT ONTO M5 TURN-OFF, LEFT INTO KOEBERG ROAD, RIGHT INTO VOORTREKKER ROAD, AROUND THE TRAFFIC CIRCLE, LEFT INTO ALBERT ROAD, INTO NEW MARKET STREET, LEFT INTO RUSSEL STREET, RIGHT INTO SIR LOWRY ROAD, RIGHT INTO OSWALD PIROW STREET AND LEFT ONTO TAXI RANK ON STATION DECK CAPE TOWN.

OP.8265663. (2) MABENGU MXOLISI REGINALD MR ID NO 4409235434080. (3) DISTRICT: KUILSRIVIER. POSTAL ADDRESS: 57 SIKELELA STREET, KALKFONTEIN, KUILSRIVIER, 7580. (4) NEW APPLICATION. (5) 1 X 13 PASSENGERS. (6) THE CONVEYANCE OF TAXI PASSENGERS. (7) AUTHORITY: MINIBUS

G04.KALKFONTEIN-BELLVILLE

FROM THE TAXI RANK AT MOUNT FLETCHER STREET, KALKFONTEIN, LEFT INTO REUTERS STREET, RIGHT INTO BELHAR DRIVE, LEFT INTO NOOIENSFONTEIN ROAD, LEFT INTO STRAND ROAD/VOORTREKKER ROAD, LEFT INTO CHARL MALAN STREET TO THE TAXI RANK AT BELLRAIL, BELLVILLE AND RETURN TO KALKFONTEIN ALONG THE SAME ROUTE WITH THE RESTRICTION THAT NO PERSONS ARE PICKED UP AFTER THE BOUNDARY OF KALKFONTEIN IS LEFT ON THE FORWARD JOURNEY AND NO PERSONS ARE SET DOWN BEFORE THE BOUNDARY OF KALKFONTEIN IS REACHED ON THE RETURN JOURNEY. L66.KALKFONTEIN-KUILSRIVER

FROM TAXI RANK AT MOUNT FLETCHER STREET, KALKFONTEIN, LEFT INTO REUTERS STREET, RIGHT INTO BELHAR DRIVE, LEFT INTO NOOIENSFONTEIN ROAD, RIGHT ALONG STATION ROAD INTO TAXI RANK AT KUILSRIVER RAILWAY STATION.RETURN ALONG STATION ROAD IN THE REVERSE DIRECTION, RIGHT INTO NOOIENSFONTEIN ROAD, RIGHT INTO CARINUS STREET, LEFT INTO TAXI RANK AT SHOPRITE, KUILSRIVER.RETURN ALONG THE SAME ROUTE IN THE REVERSE DIRECTION. M99.KALKFONTEIN-SHOPRITE KUILSRIVER

FROM THE TAXI RANK AT MOUNT FLETCHER STREET KALKFONTEIN, LEFT INTO REUTERS STREET, RIGHT INTO BELHAR ROAD, RIGHT INTO NOOIENSFONTEIN ROAD, LEFT INTO MOISEL ROAD, RIGHT INTO EXCELSIOR ROAD, RIGHT INTO HIGHBURY ROAD, RIGHT INTO NOOIENSFONTEIN ROAD, TO TAXI RANK AT SHOPRITE KUILSRIVER AND RETURN ALONG THE SAME ROUTE.

578.SAREPTA- BELLVILLE

FROM TAXI RANK AT MIMOSA ROAD SAREPTA,RIGHT INTO IRIS ROAD,LEFT INTO MISSION ROAD,LEFT INTO SAREPTA ROAD,LEFT INTO STRAND ROAD,INTO VOORTREKKER ROAD LEFT INTO MODDERDAM ROAD, RIGHT INTO BELLRAIL ROAD TO THE LOADING OFFLOADING FACILITY BELLVILLE AND RETURN ALONG THE SAME. 579.KUILSRIVER-INDUSTRIAL AREA KUILSRIVER

FROM TAXI RANK AT SHOPRITE, KUILS RIVIER, RIGHT INTO LANG STREET, RIGHT INTO STATION ROAD, RIGHT INTO MURRAY STREET, CROSS STATION ROAD, INTO FABRIEK STREET INDUSTRIAL AREA KUILSRIVER AND RETURN AS FOLLOWS:LEFT INTO COMPANGE STREET, LEFT INTO STRAND STREET, LEFT INTO NOOIENSFONTEIN ROAD, LEFT INTO CARINUS STREET LEFT TO THE TAXI RANK AT SHOPRITE KUILS

580.KUILSRIVER-KALKFONTEIN

RIVIER.

FROM TAXI RANK AT SHOPRITE KUILS RIVER, RIGHT INTO CARINUS, LEFT INTO

NOOIENSFONTEIN, LEFT INTO HIGHBURY ROAD, RIGHT INTO EXCELSIOR ROAD, LEFT INTO MAISEL ROAD, RIGHT INTO NOOIENSFONTEIN ROAD, LEFT INTO BELHAR DRIVE, LEFT INTO ISABEL ROAD, RIGHT INTO VERENIGDE STREET, INTO MOUNT FLETCHER STREET, INTO SIKELELA CIRCLE INTO MOUNT FLETCHER STREET, KALKFONTEIN AND RETURN ALONG THE SAME ROUTE. 581.KUILSRIVER-KALKFONTEIN

FROM TAXI RANK AT SHOPRITE KUILS RIVER, RIGHT INTO CARINUS STREET, INTO GROVE STREET, RIGHT INTO RIETVLEI STREET, INTO MISSION ROAD, LEFT INTO IRIS STREET TO THE TAXI RANK AT MIMOSA STREET, SAREPTA, PROCEED ALONG ISABEL ROAD ACROSS BELHAR DRIVE, INTO VERENIGDE STREET, MOUNT FLETCHER STREET INTO SIKELELA CIRCLE, INTO MOUNT FLETCHER STREET KALKFONTEIN AND RETURN ALONG THE SAME ROUTE.

582.KUILSRIVER-BOTTELARY ROAD KUILSRIVER

FROM TAXI RANK AT SHOPRITE KUILS RIVER, RIGHT INTO CARINUS, RIGHT INTO NOOIENSFONTEIN ROAD, INTO CHURCH STREET, INTO AMANDEL ROAD, RIGHT INTO BOTTELARY ROAD TOWARDS BOTTELARY WINE CELLAR, BOTTELARY ROAD KUILS RIVER AND RETURN ALONG THE SAME ROUTE.

604.SAREPTA-KUILS RIVER STATION KUILS RIVER

FROM TAXI RANK AT MIMOSA STREET SAREPTA, INTO IRIS STREET, RIGHT INTO MISSION ROAD, INTO RIETVLEI STREET, LEFT INTO GROVE STREET TO TAXI RANK AT KUILS RIVER STATION KUILS RIVER AND RETURN ALONG THE SAME ROUTE. Q33.SHOPRITE KUILS RIVER-ZEVENWACHT MALL

FROM THE TAXI RANK AT SHOPRITE KUILSRIVER RIGHT, INTO CARINUS STREET, LEFT INTO NOOINSFONTEIN ROAD, LEFT INTO STELLENBOSCH ARTERIAL ROAD OVER THE INTERSECTION WITH VAN RIEBEECK ROAD WHERE THIS BECOMES POLKA DRAAI INTO THE ZEVENWACHT MALL AND BACK ALONG THE SAME ROUTE. 577.SEREPTA-KUILS RIVER

FROM TAXI RANK AT MIMOSA STREET SAREPTA, RIGHT INTO IRIS STREET, RIGHT INTO MISSION ROAD, LEFT INTO RIETVLEI ROAD, LEFT INTO GROVE STREET, LEFT INTO NOOIENSFONTEIN ROAD, RIGHT INTO CARINUS LEFT TO THE TAXI RANK AT SHOPRITE KUILSRIVER AND RETURN ALONG THE SAME ROUTE. 434.KALKFONTEIN KUILSRIVER - KUILSRIVER

FROM MIMOSA STREET KALKFONTEIN KUILSRIVER RIGHT, INTO REUTER STREET TILL KALKFONTEIN SCHEME RETURN INTO REUTER STREET LEFT, INTO MIMOSA STREET RIGHT, INTO IRIS STREET RIGHT, INTO MISSION STREET LEFT INTO NOOIENSFONTEIN ROAD LEFT, INTO CARINUS STREET TILL SHOPRITE CENTRE KUILSRIVER AND RETURN ALONG THE SAME ROUTE.

OP.8265666. (2) SAGELA BUYISILE JOHN BJ ID NO 6802045861088. (3) DISTRICT: WYNBERG. POSTAL ADDRESS: 2489 NUKA NUKA STREET, PHILLIPI, 7785. (4) ADDITIONAL AUTHORITY, PERMIT NO. 1810221/0 FROM SAGELA BUYISILE JOHN BJ (15 X PASSENGERS, DISTRICT: WYNBERG). (5) 1 X 15 PASSENGERS. (6) THE CONVEYANCE OF TAXI PASSENGERS. (7) AUTHORITY:

Permit No. 1810221/0

E43 SAMORA MACHEL - CAPE TOWN

FROM SAMORA MACHEL, INTO CHRIS HANI CRESCENT, RIGHT INTO OLIVER THAMBO DRIVE, RIGHT INTO VANGUARD DRIVE, LEFT ONTO N2, ALONG N2 WHICH BECOMES SETTLERS WAY, WHICH BECOMES EASTERN BOULEVARD, LEFT INTO OSWALD PIROW STREET, RIGHT ONTO TOP DECK CAPE TOWN RAILWAY STATION CAPE TOWN AND RETURN ALONG THE SAME ROUTE SUBJECT TO THE CONDITION THAT ON THE FORWARD JOURNEY NO PASSENGERS ARE PICKED -UP AFTER LEAVING SAMORA MACHEL AND ON THE RETURN JOURNEY NO PASSENGERS ARE DROPPED -OFF BEFORE REACHING SAMORA MACHEL.

ADDITIONAL AUTHORITY

I25 SAMORA MACHEL - MELKBOSSTRAND - KILLARNEY

FROM SAMORA MACHEL TAXI RANK INITO CHRIS HANI CRESCENT, RIGHT INTO OLIVER DRIVE, RIGHT INTO VANGUARD DRIVE, LEFT ONTO N2, RIGHT INTO VANGUARD DRIVE, LEFT AT OFF-RAMP TO BOSMANSDAM ROAD, PROCEED ALONG BOSMANSDAM ROAD, RIGHT INTO MONTAGU DRIVE, RIGHT AT KOEBERG ROAD, LEFT INTO BLAAUWBERG ROAD, RIGHT INTO MARINE DRIVE TO BLUE PETER HOTEL, PROCEED ALONG OTTO DU PLESSIS DRIVE TO MELKBOSSTRAND AND PROCEED OVER THE R27, WEST COAST ROAD TO N7, RIGHT INTO N7 ALONG N7 TO POTSDAM ROAD, RIGHT INTO POTSDAM ROAD ALONG POTSDAM ROAD TO TAXI RANK AT KILLARNEY AND RETURN ALONG THE SAME ROUTE SUBJECT TO THE CONDITION ONCE THE VEHICLE LEAVES SAMORA MACHEL NO PASSENGERS ARE PICKED UP AND ON RETURN JOURNEY NO PASSENGERS SET DOWN BEFORE SAMORA MACHEL IS REACHED.

OP.8265667. (2) MAHIR ABRAHAMS M ID NO 7508235226086. (3) DISTRICT: WYNBERG. POSTAL ADDRESS: 81 CONET ROAD, SURREY ESTATE, ATHLONE, 7766. (4) NEW APPLICATION. (5) 1 X 16 PASSENGERS. (6) THE CONVEYANCE OF OTHER. (7) AUTHORITY:

CHARTER

FROM PICK UP POINTS WITHIN A RADIUS OF 50 KILOMETRES FROM PLACE OF BUSINESS SITUATED AT NO 81 COMET ROAD, SURREY ESTATE, ATHLONE TO POINTS WITHIN THE REPUBLIC OF SOUTH AFRICA AND RETURN. TOURIST

FROM PICK UP POINTS WITHIN A RADIUS OF 50 KILOMETRES FROM PLACE OF BUSINESS SITUATED AT NO 81 COMET ROAD, SURREY ESTATE, ATHLONE TO POINTS WITHIN THE REPUBLIC OF SOUTH AFRICA AND RETURN.

OP.8265668. (2) ABRAHAMS AHMAD ALLIE AA ID NO 8205165125086. (3) DISTRICT: CAPE TOWN. POSTAL ADDRESS: 9 WALRUS CLOSE, ROCKLANDS, MITCHELLS PLAIN, 7785. (4) NEW APPLICATION. (5) 1 X 16 PASSENGERS. (6) THE CONVEYANCE OF TAXI PASSENGERS. (7) AUTHORITY: MINIBUS

-----36.CAPE TOWN - HEIDEVELD

FROM TAXI RANK AT TOP DECK CAPE TOWN RAILWAY STATION, LEFT INTO OSWALD PIROW ROAD, RIGHT INTO EASTERN BOULEVARD, INTO SETTLERS WAY, ALONG SETTLERS WAY TO HEIDEVELD TURN-OFF, RIGHT INTO MODDERDAM ROAD, ALONG MODDERDAM ROAD, RIGHT INTO ASCENTION ROAD, RIGHT INTO HEIDEVELD ROAD TO TAXI RANK AT HEIDEVELD AND RETURN ALONG THE SAME ROUTE SUBJECT TO THE CONDITION THAT NO PASSENGERS ARE PICKED-UP WITHIN A 400M RADIUS OF ANY TAXI RANK IN HEIDEVELD. 211.CAPE TOWN - HEIDEVELD

FROM TAXI RANK AT TOP DECK CAPE TOWN RAILWAY STATION CAPE TOWN, RIGHT INTO OSWALD PIROW ROAD, LEFT INTO EASTERN BOULEVARD, ALONG EASTERN BOULEVARD TO SETTLERS WAY, ALONG SETTLERS WAY TO THE MODDERDAM ROAD OFF-RAMP, PROCEED ALONG MODDERDAM ROAD WHICH BECOMES DUINEFONTEIN ROAD, RIGHT INTO ASCENSION ROAD, RIGHT INTO HEIDEVELD ROAD HEIDEVELD AND RETURN AS FOLLOWS: LEFT INTO VANGUARD DRIVE, RIGHT INTO KLIPFONTEIN ROAD WHICH BECOMES DURBAN ROAD, RIGHT INTO MAIN ROAD MOWBRAY, ALONG MAIN ROAD WHICH BECOMES VICTORIA ROAD, BECOMING SIR LOWRY ROAD, RIGHT INTO OSWALD PIROW ROAD, LEFT INTO TOP DECK CAPE TOWN RAILWAY STATION CAPE TOWN SUBJECT TO THE CONDITION THAT PASSENGERS MAY ONLY BE DROPPED-OFF WITHIN A 400M RADIUS OF ANY TAXI RANK IN HEIDEVELD. 448.CAPE TOWN STATION DECK - MANENBERG

FROM TOP DECK CAPE TOWN RAILWAY STATION CAPE TOWN, LEFT INTO OSWALD PIROW, RIGHT INTO EASTERN BOULEVARD, INTO SETTELERS WAY, LEFT INTO MODDERDAM ROAD, RIGHT INTO DUINEFONTEIN ROAD, RIGHT INTO JORDAAN STREET, LEFT INTO RUIMTE ROAD, RIGHT INTO MANENBERG AVENUE, INTO GEORGE STREET MANENBERG AND RETURN AS FOLLOWS: GEORGE STREET, INTO MANENBERG AVENUE, LEFT INTO RUIMTE ROAD, RIGHT INTO JORDAAN STREET, LEFT INTO DUINEFONTEIN ROAD, LEFT INTO KLIPFONTEIN ROAD WHICH BECOMES DURBAN ROAD MOWBRAY, RIGHT INTO MAIN ROAD M4, ALONG MAIN ROAD THROUGH OBSERVATORY, SALT RIVER, WOODSTOCK, INTO SIR LOWRY ROAD, RIGHT INTO OSWALD PIROW, LEFT INTO TOP DECK CAPE TOWN RAILWAY STATION CAPE TOWN SUBJECT TO THE CONDITION THAT NO PASSENGERS ARE PICKED-UP WITHIN A RADIUS OF 400M OF ANY TAXI RANK IN MANENBERG.

449.CAPE TOWN STATION DECK - MANENBERG

FROM TOP DECK CAPE TOWN RAILWAY STATION CAPE TOWN, LEFT INTO OSWALD PIROW, RIGHT INTO EASTERN BOULEVARD, INTO SETTELERS WAY, LEFT INTO M5 FREEWAY, LEFT INTO RONDEBOSCH / RED CROSS TURN OFF WHICH BECOMES KLIPFONTEIN ROAD, ALONG KLIPFONTEIN ROAD THROUGH ATHLONE, GATESVILLE, RIGHT INTO DUINEFONTIEN ROAD, RIGHT INTO JORDAAN STREET, LEFT INTO RUIMTE ROAD, RIGHT INTO MANENBERG AVENUE, INTO GEORGE STREET, MANENBERG AND RETURN AS FOLLOWS: GEORGE STREET, INTO MANENBERG AVENUE, LEFT INTO DUINEFONTEIN ROAD, LEFT INTO KLIPFONTEIN ROAD, ALONG KLIPFONTEIN ROAD WHICH BECOMES DURBAN ROAD MOWBRAY, RIGHT INTO MAIN ROAD M4, ALONG MAIN ROAD THROUGH OBSERVATORY, SALT RIVER, WOODSTOCK , INTO SIR LOWRY ROAD, RIGHT INTO OSWALD PIROW, LEFT INTO TOP DECK CAPE TOWN RAILWAY STATION CAPE TOWN SUBJECT TO THE CONDITION THAT PASSENGERS ARE PICKED-UP WITHIN A RADIUS OF 400M OF ANY TAXI RANK IN MANENBERG.

603.CAPE TOWN - BONTEHEUWEL

FROM TAXI RANK AT TOP DECK CAPE TOWN RAILWAY STATION CAPE TOWN, LEFT INTO OSWALD PIROW ROAD, RIGHT INTO HERTZOG BOULEVARD WHICH BECOMES EASTERN BOULEVARD, INTO N2, ALONG N2, LEFT INTO VANGUARD DRIVE, RIGHT INTO BLUEGUM STREET, RIGHT INTO BONTEHEUWEL AVE, ALONG BONTEHEUWEL AVE, RIGHT INTO JAKKELSVLEI AVE BONTEHEUWEL AND RETURN ALONG THE SAME ROUTE SUBJECT TO THE CONDITION THAT NO PASSENGERS ARE PICKED UP IN BONTEHEUWEL. A1.CAPE TOWN - BONTEHEUWEL

FROM TAXI RANK AT TOP DECK CAPE TOWN RAILWAY STATION CAPE TOWN, LEFT INTO OSWALD PIROW STREET, RIGHT INTO EASTERN BOULEVARD, INTO SETTLERS WAY WHICH BECOMES N2, ALONG N2, LEFT AT VANGUARD DRIVE, RIGHT INTO BLUEGUM STREET, RIGHT INTO KIAAT ROAD, LEFT INTO BONTEHEUWEL AVE, LEFT INTO JAKKALSVLEI ROAD BONTEHEUWEL AND RETURN AS FOLLOWS: RIGHT INTO HONEYSUCKLE ROAD, RIGHT INTO BLUEGUM STREET, LEFT INTO VANGUARD DRIVE, RIGHT INTO KLIPFONTEIN ROAD, ALONG KLIPFONTEIN ROAD WHICH BECOMES DURBAN ROAD, RIGHT INTO MAIN ROAD MOWBRAY, ALONG MAIN ROAD WHICH BECOMES VICTORIA ROAD, INTO SIR LOWRY ROAD, RIGHT INTO OSWALD PIROW STREET, LEFT INTO TOP DECK CAPE TOWN RAILWAY STATION CAPE TOWN SUBJECT TO THE CONDITION THAT NO PASSENGERS ARE PICKED-UP IN BONTEHEUWEL. A2.CAPE TOWN - BONTEHEUWEL

FROM TAXI RANK AT TOP DECK CAPE TOWN RAILWAY STATION CAPE TOWN, RIGHT INTO OSWALD PIROW STREET, LEFT INTO SIR LOWRY ROAD, INTO VICTORIA ROAD WHICH BECOMES MAIN ROAD, LEFT ONTO SETTLERS WAY, LEFT ONTO BLACK RIVER PARK WAY, LEFT INTO KLIPFONTEIN ROAD, ALONG KLIPFONTEIN ROAD, LEFT INTO VANGUARD DRIVE, RIGHT INTO BLUEGUM STREET, RIGHT INTO BONTEHEUWEL AVE, RIGHT INTO JAKKALSVLEI ROAD BONTEHEUWEL AND RETURN AS FOLLOWS: LEFT INTO VANGUARD DRIVE, RIGHT INTO KLIPFONTEIN, RIGHT INTO BLACK RIVER PARK WAY, ONTO M5, LEFT ONTO N2, LEFT ONTO MOWBRAY OFF-RAMP, RIGHT INTO MAIN ROAD WHICH BECOMES VICTORIA ROAD, INTO SIR LOWRY ROAD, RIGHT INTO OSWALD PIROW STREET, LEFT INTO TOP DECK CAPE TOWN RAILWAY STATION CAPE TOWN SUBJECT TO THE CONDITION THAT NO PASSENGERS ARE PICKED-UP IN BONTEHEUWEL. C63.CAPE TOWN - HEIDEVELD

FROM TAXI RANK AT TOP DECK CAPE TOWN RAILWAY STATION CAPE TOWN, LEFT INTO OSWALD PIROW STREET, RIGHT INTO EASTERN BOULEVARD, INTO SETTLERS WAY, LEFT AT ATHLONE POWER STATION OFF-RAMP, INTO JAN SMUTS DRIVE, LEFT INTO KLIPFONTEIN ROAD, LEFT INTO CALENDULA STREET, RIGHT INTO DR ABDURAGHMAN AVE, INTO CORNFLOWER STREET, INTO BLOSSOM STREET, LEFT INTO KLIPFONTEIN ROAD, ALONG KLIPFONTEIN ROAD, LEFT INTO 5TH AVE, RIGHT INTO HEIDEVELD ROAD, RIGHT INTO ASCENSION ROAD, ACROSS DUINEFONTEIN ROAD, INTO BAMBOES STREET, RIGHT INTO LAINGSBURG ROAD, LEFT INTO JONKERSHOEK ROAD HEIDEVELD AND RETURN ALONG THE SAME ROUTE SUBJECT TO THE CONDITION THAT NO PASSENGERS ARE PICKED UP WITHIN A 400M RADIUS OF ANY RANK IN HEIDEVELD. C64.CAPE TOWN - BRIDGETOWN

FROM TAXI RANK AT TOP DECK CAPE TOWN RAILWAY STATION CAPE TOWN, LEFT INTO OSWALD PIROW STREET, RIGHT INTO EASTERN BOULEVARD, INTO SETTLERS WAY, LEFT AT ATHLONE POWER STATION OFF-RAMP, INTO JAN SMUTS DRIVE, LEFT INTO ELAND STREET, RIGHT INTO PROTEA STREET, LEFT INTO DR ABDURAGHMAN AVE, RIGHT INTO CROSS STREET, LEFT INTO SPRINGBOK STREET, LEFT INTO HICKORY STREET, RIGHT INTO DR ABDURAGHMAN AVE, INTO CORNFLOWER STREET, INTO BLOSSOM STREET, INTO KLIFONTEIN STREET TO BRIDGETOWN AND RETURN ALONG THE SAME ROUTE SUBJECT TO THE CONDITION THAT NO PASSENGERS ARE PICKED UP WITHIN A RADIUS OF 400M AT ANY TAXI RANK IN BRIDGETOWN. C65.CAPE TOWN - BRIDGETOWN

FROM TAXI RANK AT TOP DECK CAPE TOWN RAILWAY STATION CAPE TOWN, LEFT INTO OSWALD PIROW STREET, RIGHT INTO EASTERN BOULEVARD, INTO SETTLERS WAY, LEFT AT ATHLONE POWER STATION OFF-RAMP, INTO JAN SMUTS DRIVE, LEFT INTO ELAND STREET, RIGHT INTO PROTEA STREET, LEFT INTO DR ABDURAGHMAN AVE, RIGHT INTO CROSS STREET, LEFT INTO SPRINGBOK STREET, LEFT INTO HICKORY STREET, RIGHT INTO DR ABDURAGHMAN AVE, INTO CORNFLOWER STREET, INTO BLOSSOM STREET, INTO KLIFONTEIN STREET TO BRIDGETOWN AND RETURN AS FOLLOWS: LEFT INTO KLIFONTEIN ROAD, LEFT INTO VANGUARD DRIVE, LEFT ONTO N2, INTO DE WALL DRIVE, INTO EASTERN BOULEVARD, LEFT INTO OSWALD PIROW STREET, RIGHT INTO TOP DECK CAPE TOWN RAILWAY STATION CAPE TOWN SUBJECT TO THE CONDITION THAT NO PASSENGERS ARE PICKED UP WITHIN A RADIUS OF 400M AT ANY TAXI RANK IN BRIDGETOWN.

AFTERNOON: 17H00 - 08H30PM CHARTER SERVICE FROM EERSTERIVER WITHIN A RADIUS OF 30 KILOMETERS FROM PLACE OF BUSINESS SITAUTED AT NO 82 BEGONIA STREET HILLCREST, EERSTERIVER TO POINTS WITHIN THE WESTERN CAPE AND RETURN. OP.8265673. (2) AFRICAN DULA TRANSPORT SERVICES ID NO 200812593823. (3) DISTRICT: WYNBERG. POSTAL ADDRESS: D 104 CENTERVILLE, CONSTITUTION STREET, CAPE TOWN, 8000. (4) NEW APPLICATION. (5) 1 X 15 PASSENGERS. (6) THE CONVEYANCE OF OTHER. (7) AUTHORITY: STAFF SERVICES _____ CONVEYANCE OF EMPLOYEES FROM THEIR PLACES OF RESIDENCE SITUATED IN , KHAYELISTHA, GUGULETHU, LANGA, CLAREMONT, WOODSTOCK TO THEIR WORK PLACE LURATIVE CLEANING SERVICES, NO.3 FRITZ SONNERBERG ROAD, SEA POINT AND RETURN IN THE SAME ROUTE. TIME TABLE _____ MORINING: 6: 30-8:00 AFTERNOON:13:00-16:00 EVENING:20:00-02:00 CHARTER _____ FROM PLACE OF BUSINESS SITUATED WITHIN A RADIUS OF 35 KILOMETRES FROM PLACE OF BUSINESS SITUATED AT NO D104, CONSTITUTION STREET, CENTERVILLE TO POINTS WITHIN THE REPUBLIC OF SOUTH AFRICA AND RETURN. OP.8265674. (2) AFRICAN DULA TRANSPORT SERVICES ID NO 200812593823. (3) DISTRICT: CAPE TOWN. POSTAL ADDRESS: D 104 CENTERVILLE, CONSTITUTION STREET, CAPE TOWN, 8000. (4) NEW APPLICATION. (5) 1 X 7 PASSENGERS. (6) THE CONVEYANCE OF OTHER. (7) AUTHORITY: SCHOLAR _____ CONVEYANCE OF LEARNERS FROM THEIR RESIDENCE SITUATED IN AREAS, CAPE TOWN, WOODSTOCK, SEA POINT, CAMPS BAY TO THEIR RESPECTIVE SCHOOLS , GOOD HOPE JUNIOR SERMINARY SCHOOL AND REDDAM SCHOOL AND RETURN. TIME TABLE ---------MORNING:06H30-08H00 AFTERNOON:13H00-16H00 CHARTER _____ FROM PICK UP POINTS WITHIN A RADIUS OF 35 KILOMETRES FROM PLACE OF BUSINESS WICH IS SITUATED AT NO D104, CENTREVILLE, CAPE TOWN TO POINTS SITUATED WITHIN THE REPUBLIC OF SOUTH AFRICA AND RETURN. OP.8265688. (2) ALEXANDER N N ID NO 7602145089088. (3) DISTRICT: CAPE TOWN. POSTAL ADDRESS: P O BOX 545, MAITLAND, CAPE TOWN, 7405. (4) NEW APPLICATION. (5) 1 X 15 PASSENGERS. (6) THE CONVEYANCE OF TAXI PASSENGERS. (7) AUTHORITY: MINIBUS _____ 423.TABLEVIEW-DU NOON _____ FROM TAXI RANK IN TABLEVIEW, INTO BLAAUWBERG ROAD, LEFT INTO POTSDAM ROAD,

RIGHT INTO KILLARNEY AVE INTO KILLARNEY GARDENS, RIGHT INTO POTSDAM ROAD,

RIGHT INTO MAIN ROAD DE NOON AND RETURN ALONG THE SAME ROUTE. 424.TABLEVIEW-MONININGSTAR

FROM TAXI RANK IN TABLEVIEW, INTO BLAAUWBERG ROAD, LEFT INTO POTSDAM ROAD, LEFT ONTO N7, INTO MAIN ROAD AT FRANKDALE, LEFT ONTO N7, LEFT INTO MORNINGSTAR AND RETURN ALONG THE SAME ROUTE. 571.TABLVIEW-KOEBERG

FROM TAXI RANK IN TABLE VIEW ONTO BLAAUBERG ROAD VIA KILLARNEY INTERCHANGE, RIGHT INTO KOEBERG ROAD VIA JOE SLOVO, PHOENIX, MILNERTON, CENTRE POINT CAMBRIDGE TAXI RANK, RUGBY AND BROOKLYN, LEFT AT CORONATION ROAD, ROYAL ROAD, OR VOORTREKKER ROAD, RIGHT STATION ROAD, LEFT VOORTREKKER ROAD, LEFT ONTO CAMP ROAD TO KOEBERG STATION TAXI RANK AND RETURN ALONG THE SAME ROUTE SUBJECT TO THE CONDITION THAT VEHICLE MAY NOT RANK FOR MORE THAN 20 MINUTES AT TABLE VIEW TAXI RANK TABLE VIEW.

572.TABLEVIEW-MELKBOSSTRAND

FROM TAXI RANK IN TABLE VIEW ONTO BLAAUBERG ROAD,RIGHT WEST COAST ROAD, LEFT SANDOWN ROAD,LEFT BEACH BOULEVARD,LEFT BLAAUBERG ROAD,RIGHT WEST COAST ROAD,RIGHT MARINE DRIVE,LEFT SIR DAVID BAIRD DRIVE,LEFT MARINE DRIVE TO MELKBOSSTRAND AND RETURN ALONG THE SAME ROUTE SUBJECT TO THE CONDITION THAT VEHICLE MAY NOT RANK FOR MORE THAN 20 MINUTES AT TABLE VIEW TAXI RANK TABLE VIEW.

573.TABLEVIEW-YSTERPLAAT STATION

FROM TAXI RANK IN TABLE VIEW,LEFT AT OTTO DU PLESSIS DRIVE INTO MARINE DRIVE,LEFT SERVICE ROAD PAARDEN EILAND,LEFT AT PAARDEN EILAND ROAD TO YSTERPLAAT STATION DROP-OFF ONLY AND RETURN AS FOLLOWS:RIGHT TO SECTION STREET,LEFT KOEBERG ROAD,LEFT BLAAUBERG ROAD TO TABLE VIEW TAXI RANK SUBJECT TO THE CONDITION THAT VEHICLE MAY NOT RANK FOR MORE THAN 20 MINUTES AT TABLE VIEW TAXI RANK TABLE VIEW.

574.TABLEVIEW-KOEBERG

FROM TAXI RANK IN TABLE VIEW ONTO BLAAUBERG ROAD, RIGHT AT KOEBERG ROAD, LEFT AT MONTAGUE DRIVE TO MONTAGUE GARDENS, LEFT AT BOSMANSDAM ROAD, RIGHT AT N7 AND THEN LEFT ONTO N1, LEFT KOEBERG ROAD, RIGHT CORONATION ROAD, LEFT GREEN OR BEACH ROAD INTO CAMP ROAD TO KOEBERG STATION TAXI RANK AND RETURN ALONG THE SAME ROUTE SUBJECT TO THE CONDITION THAT VEHICLE MAY NOT RANK FOR MORE THAN 20 MINUTES AT TABLE VIEW TAXI RANK TABLE VIEW. 576.TABLEVIEW-MELKBOSSTRAND

FROM TAXI RANK IN TABLE VIEW ONTO BLAAUBERG ROAD, RIGHT MARINE DRIVE, LEFT OTTO DU PLESSIS DRIVE, RIGHT ATLANTIC AVENUE, RIGHT NAPOLEON AVENUE MELKBOSSTRAND AND RETURN ON THE SAME ROUTE SUBJECT TO THE CONDITION THAT VEHICLE MAY NOT RANK FOR MORE THAN 20 MINUTES AT TABLE VIEW TAXI RANK TABLE VIEW.

614.TABLEVIEW-KOEBERG RAILWAY STATION KOEBERG

FROM TABLE VIEW TAXI RANK IN TABLE VIEW,LEFT INTO WEST COAST ROAD VIA SUNSET BEACH,LEFT INTO RACECOURSE ROAD,RIGHT INTO KOEBERG ROAD,RIGHT INTO CORONATION ROAD,RIGHT INTO VOORTREKKER ROAD,LEFT INTO CAMP ROAD TO KOEBERG

RAILWAY STATION TAXI RANK KOEBERG AND RETURN ALONG THE SAME ROUTE. A13.TABLE VIEW-KOEBERG RAILWAY STATION

FROM TAXI RANK IN TABLE VIEW, LEFT INTO WEST COAST ROAD, LEFT INTO LOXTON ROAD, RIGHT INTO KOEBERG ROAD, RIGHT INTO CORONATION ROAD, RIGHT INTO

VOORTREKKER ROAD, LEFT INTO CAMP ROAD TO TAXI RANK AT KOEBERG RAILWAY STATION AND RETURN ALONG THE SAME ROUTE. A14.TABLEVIEW-KOEBERG RAILWAY STATION _____ FROM TAXI RANK IN TABLE VIEW, LEFT INTO WEST COAST ROAD, LEFT INTO BOUNDARY ROAD, RIGHT INTO KOEBERG ROAD, RIGHT INTO CORONATION ROAD, RIGHT INTO VOORTREKKER ROAD, LEFT INTO CAMP ROAD TO TAXI RANK AT KOEBERG RAILWAY STATION AND RETURN ALONG THE SAME ROUTE. OP.8265694. (2) MBELWANA MAWANDA M ID NO 7603046178087. (3) DISTRICT: WYNBERG. POSTAL ADDRESS: BUSH ROAD, NYANGA EAST, NYANGA EAST, 7455. (4) NEW APPLICATION. (5) 1 X 14 PASSENGERS. (6) THE CONVEYANCE OF TAXI PASSENGERS. (7) AUTHORITY: CHARTER SERVICE -----FROM PICK-UP POINTS WITHIN A RADIUS OF 35 KILOMETERS FROM PLACE OF BUSINESS SITAUTED AT B1790 WHITE CITY, NYANGA TO POINTS WITHIN THE REPUBLIC OF SOUTH AFRICA AND RETURN. STAFF SERVICES _____ THE CONVEYANCE OF EMPLOYEES OR STAFF FROM THEIR RESIDENCES IN NYANGA, PHILLIPI, LOWER, HARARE, MAKHAZA AND KHAYELITSHA TO THEIR WORK PLACE OCEAN BASKET IN WATERFRONT AND RETURN ALONG THE SAME ROUTE. TIME-TABLE _____ EVENINGS: 23H00 - 02H00 AM OP.8265695. (2) VERLAAT BRADLEY GEORGE BG ID NO 8711235224080. (3) DISTRICT: CAPE TOWN. POSTAL ADDRESS: 121 POPLAR STREET, BRIDGTON, OUDTSHOORN, 6625. (4) NEW APPLICATION. (5) 1 X 8 PASSENGERS. (6) THE CONVEYANCE OF OTHER. (7) AUTHORITY: CHARTER SERVICE: -----FROM PICK UP POINTS IN OUDTSHOORN TO POINTS WITHIN THE RSA AND RETURN. OP.8265700. (2) CABANE MANDLAKAYISE PATRICK ID NO 6506205696081. (3) DISTRICT: KUILSRIVIER. POSTAL ADDRESS: 16 SCHOONER STREET, DEVON PARK, EERSTERRIVER, 7100. (4) NEW APPLICATION. (5) 1 X 15 PASSENGERS. (6) THE CONVEYANCE OF TAXI PASSENGERS. (7) AUTHORITY: MINBUS _____ K29.MFULENI- MOWBRAY _____ FROM MFULENI TAXI RANK, RIGHT INTO MAIN ROAD, RIGHT INTO LUYOLO STREET, LEFT INTO SCHOOL STREET, RIGHT INTO INCINIBA DRIVE, RIGHT INTO OLD FAURE ROAD, DELFT INTO MEW WAY, RIGHT ONTO N2, PROCEED ALONG N2, LEFT INTO RAPENBERG/FOREST DRIVE, RIGHT INTO KLIPFONTEIN ROAD WHICH BECOMES DURBAN ROAD, ALONG DURBAN ROAD INTO TAXI RANK AT MOWBRAY AND RETURN ALONG THE SAME ROUTE. M24.MFULENI - CLAREMONT ------FROM TAXI RANK MFULENI, RIGHT INTO MAIN ROAD, RIGHT INTO LUYOLO STREET, LEFT INTO SCHOOL STREET, RIGHT INTO INCINIBA STREET DRIVE, LEFT INTO INQILO STREET, RIGHT INTO OLD FAURE ROAD, RIGHT INTO LANSDOWNE ROAD,

INQILO STREET, RIGHT INTO OLD FAURE ROAD, RIGHT INTO LANSDOWNE ROAD, ALONG LANSDOWNE ROAD RIGHT INTO JAN SMUTS DRIVE, LEFT INTO TURFHALL ROAD, RIGHT INTO PRINCE ARTHUR ROAD, LEFT INTO LANSDOWNE ROAD WHICH BECOMES STANHOPE ROAD, RIGHT INTO STATION ROAD TO TAXI RANK AT CLAREMONT RAILWAY STATION AND RETURN THE SAME ROUTE.

K32.MFULENI - WYNBERG

FROM MFULENI TAXI RANK, RIGHT INTO MAIN ROAD, RIGHT INTO LUYOLO STREET, LEFT INTO SCHOOL STREET, RIGHT INTO INCINIBA DRIVE, LEFT INTO INQILO STREET, RIGHT INTO OLD FAURE ROAD, RIGHT INTO LANSDOWNE ROAD INTO WETTON ROAD, LEFT INTO MORON ROAD TO TAXI AT WYNBERG RAILWAY STATION AND RETURN AS FOLLOWS: INTO CHURCH STREET, RIGHT INTO EGHAM ROAD, RIGHT INTO WETTON ROAD, INTO LANSDOWNE ROAD, LEFT INTO OLD FAURE/SWARTKLIP ROAD, LEFT INTO INQILO STREET, RIGHTINTO INCINIBA DRIVE, LEFT INTO SCHOOL STREET, RIGHT INTO LUYOLO STREET, LEFT INTO MAIN ROAD INTO MFULENI TAXI RANK. K28.MFULENI - ATHLONE

FROM MFULENI TAXI RANK, RIGHT INTO MAIN ROAD, RIGHT INTO LUYOLO STREET, LEFTINTO SCHOOL STREET, RIGHTINTO INCINIBA STREET, LEFTINTO INQILO STREET, RIGHT INTO OLD FAURE ROAD, LEFT INTO MEW WAY, RIGHT INTO N2, LEFT INTO VANGUARD DRIVE, RIGHT INTO KLIPFONTEIN ROAD, LEFTINTO OLD KLIPFONTEIN ROAD, RIGHT INTO DOBSON STREET TO TAXI RANK ATHLONE AND RETURN ALONG THE SAME ROUTE.

OP.8265701. (2) NDLAZI KHOLEKA K ID NO 7701031228089. (3) DISTRICT: WYNBERG. POSTAL ADDRESS: 866 NEW FLAT, LANGA, CAPE TOWN, 7455. (4) NEW APPLICATION. (5) 1 X 15 PASSENGERS. (6) THE CONVEYANCE OF OTHER. (7) AUTHORITY: CHARTER

FROM PICK UP POINTS WITHIN A RADIUS OF 50 KILOMETRES FROM PLACE OF BUSINESS WHICH IS SITUATED AT NO 866 NEW FLATS, LANGA TO POINTS WITHIN THE REPUBLIC OF SOUTH AFRICA AND RETURN.

OP.8265702. (2) XOLANI SODLADLA X ID NO 7412126149087. (3) DISTRICT: WYNBERG. POSTAL ADDRESS: NO 47, ZONE 20, LANGA, 7455. (4) NEW APPLICATION. (5) 1 X 15 PASSENGERS. (6) THE CONVEYANCE OF OTHER. (7) AUTHORITY:

CHARTER

FROM PICK UP POINTS WITHIN A RADIUS OF 50 KILOMETRES FROM THE PLACE OF BUSINESS WHICH IS SITUATED AT NO 47 ZONE 20, LANGA TO POINTS WITHIN THE REPUBLIC OF SOUTH AFRICA AND RETURN.

OP.8265704. (2) LAMLA GOSO L ID NO 7809225648085. (3) DISTRICT: WYNBERG. POSTAL ADDRESS: L42 BLOCK ZONE 24, LANGA, LANGA, 7745. (4) NEW APPLICATION. (5) 1 X 15 PASSENGERS. (6) THE CONVEYANCE OF OTHER. (7) AUTHORITY: CHARTER SERVICE

FROM THE PICK-UP POINTS WITHIN THE RADIUS OF 50 KILOMETERS FROM THE PLACE OF BUSINESS WHICH IS SITUATED AT NO.L42 BLOCK C ZONE 24 LANGA TO POINTS WITHIN THE REPUBLIC OF SOUTH AFRICA AND RETURN.

OP.8265713. (2) PLATINUM ESCAPE TOURS PTY P ID NO 201201420207. (3) DISTRICT: CAPE TOWN. POSTAL ADDRESS: 5 CARLISLE CLOSE, BLOUWBERG RISE, WEST BEACH, 7449. (4) NEW APPLICATION. (5) 1 X 8 PASSENGERS. (6) THE CONVEYANCE OF TOURISTS. (7) AUTHORITY: TOURISTS FROM PICK UP POINTS WITHIN A RADIUS OF 60 KILOMETRES FROM PLACE OF BUSINESS SITAUTED AT 5 CARLISLE CLOSE, BLOUWBERG RISE, WEST BEACH TO POINTS IN THE REPUBLIC OF SOUTH AFRICA AND RETURN. OP.8265714. (2) PLATINUM ESCAPE TOURS PTY P ID NO 201201420207. (3) DISTRICT: CAPE TOWN. POSTAL ADDRESS: 5 CARLISLE CLOSE, BLOUWBERG RISE, WEST BEACH, 7449. (4) NEW APPLICATION. (5) 1 X 8 PASSENGERS. (6) THE CONVEYANCE OF TOURISTS. (7) AUTHORITY: TOURISTS _____ FROM PICK UP POINTS WITHIN A RADIUS OF 60 KILOMETRES FROM PLACE OF BUSINESS SITAUTED AT 5 CARLISLE CLOSE, BLOUWBERG RISE, WEST BEACH TO POINTS IN THE REPUBLIC OF SOUTH AFRICA AND RETURN. OP.8265715. (2) PLATINUM ESCAPE TOURS PTY P ID NO 201201420207. (3) DISTRICT: CAPE TOWN. POSTAL ADDRESS: 5 CARLISLE CLOSE, BLOUWBERG RISE, WEST BEACH, 7449. (4) NEW APPLICATION. (5) 1 X 8 PASSENGERS. (6) THE CONVEYANCE OF TOURISTS. (7) AUTHORITY: TOURISTS _____ FROM PICK UP POINTS WITHIN A RADIUS OF 60 KILOMETRES FROM PLACE OF BUSINESS SITAUTED AT 5 CARLISLE CLOSE, BLOUWBERG RISE, WEST BEACH TO POINTS IN THE REPUBLIC OF SOUTH AFRICA AND RETURN. OP.8265744. (2) LIEBENBERG EDWARD FRANCOIS EF ID NO 5003315084086. (3) DISTRICT: MALMESBURY. POSTAL ADDRESS: 6 STRAAT GENADENDAL, MAMRE, MAMRE, 7347. (4) ADDITIONAL AUTHORITY. (5) 1 X 13 PASSENGERS. (6) THE CONVEYANCE OF OTHER. (7) AUTHORITY: EXISTING AUTHORITY _____ CHARTER FROM PICK UP POINTS WITHIN A RADIUS OF 10 KILOMETRES FROM PLACE OF BUSINESS SITUATED AT GENADENDAL STREET 6, MAMRE TO POINTS WITHIN THE REPUBLIC OF SOUTH AFRICA AND RETURN. ADDITIONAL AUTHORITY _____ STAFF ____ STAFF FROM MAMRE TO DARLING AND ATLANTIS AND RETURN. TIMETABLE _____ PICK UP AT 06H00AM - MORNING RETURN AT 17H00 - EVENING SCHOLARS _____ CONVEYANCE OF LEARNERS FROM MAMRE TO PROTEUS TECHNICAL HIGH SCHOOL REYGERSDAL ATLANTIS AND RETURN. TIME TABLE _____ PICK UP AT 07H00 - MORNING PICK UP AT 14H30 - AFTERNOON

JOHANNESBURG

Address to which representations must be submitted: The Secretary, Local Road Transportation Board, Private Bag X12, Johannesburg, 2000, and the respective applicant.

Adres waarheen vertoë gerig moet word: Die Sekretaris, Plaaslike Padvervoerraad, Privaat Sak X12, Johannesburg, 2000, en die betrokke applikant.

Full particulars in respect of each application are open to inspection at the Local Road Transportation Board's office.

Volle besonderhede ten opsigte van elke aansoek lê ter insae by die Plaaslike Padvervoerraad se kantoor.

from/van	2013/05/07	to/tot	•	2013/05/07
from/van		to/tot		

OP.8393875. (2) MOHLOLO PN ID NO 5412155573084. (3) DISTRICT: PRETORIA. POSTAL ADDRESS: 9055 NYATHI STREET, MAMELODI EAST EXT 2, PRETORIA, 0122. (4) NEW APPLICATION. (5) 1 X 10 PASSENGERS. (6) THE CONVEYANCE OF OTHER. (7) AUTHORITY: THE CONVEYANCE OF: EDUCATION AND CHARTER SERVICE: NATIONAL ROUTE CODE: BOARD ROUTE CODE: 8953595 DESTINATION:TO NORRIDGE PARK PRIMARY SCHOOL AT PRETORIA UNDER TSHWANE METRO ORIGIN: FROM MAMELODI. DESCRIPTION: EDUCATION SERVICES IS SPECIFICALLY FOR THE CONVEYANCE OF LEADNERS STUDENTS DEFESCIOOL CHILDREN AND SUBFRUISORS BETWEEN PLACES OF ORIGIN: FROM MAMELODI. DESCRIPTION: EDUCATION SERVICES IS SPECIFICALLY FOR THE CONVEYANCE OF LEARNERS, STUDENTS, PRE-SCHOOL CHILDREN, AND SUPERVISORS BETWEEN PLACES OF RESIDENCE (THEIR) AND EDUCATION, INSTITUTIONS. TIME-TABLES: THE SCHEDULES FOR THIS SERVICE IS AS FOLLOWS: DEPARTURE TIMES: 05H45 AM AND 07H15 AM. RETURN TIMES: 13H30 PM AND 15H00 PM. DETAILED ROUTE DESCRIPTION: STARTING POINT FROM NXUTHI STREET PROCEED UNTIL BUTHELEZI STREET TURN RIGHT AND RIGHT INTO HINTERLAND STREET AND LEFT INTO NGOBENI STREET PICKUP ANATHI SIMBINI AT HOUSE NO: 16901 AT 06H00 PROCEED AND TURN LEFT INTO MOTIMA LENYORA STREET PICK ANDILE SHISANE AT HOUSE NO: 16925 AT 06H05 PROCEED AND PICK UPZWIARALO AND MASINDI NDOU AT HOUSE NO: 17418 AT 06H10 PROCEED AND PICK UP THAPELO AND AMSINDI NDOU AT HOUSE NO: 17460 AT 06H15 AND TURN RIGHT INTO NTHABI STREET AND PICK UP KOPANO MATHIDI AT HOUSE NO: 21155 AT 06H20 PROCEED AND PICK UP MASECHABA MOYO AT HOUSE NO: 20904 AT 06H25 AND DRIVE TO MOLOKOLOKO STREET AND PICK UP THATO MAILE AT HOUSE NO: 21458 AT 06H30 AND TURN RIGHT AND LEFT INTO MOLOKO STREET AND PICK UP LEBO CHEWE AT HOUSE NO:22378 AT 06H35 AND TURN LEFT INTO HINTERLAND STREET UNTIL JOIN TSAMAYA AND STORMVOEL TURN RIGHT INTO RIGHT AND LEFT INTO MANSCOVERDALE LEFT INTO KAWIE STREET AND DROP OFF LEARNERS AT JACARANDA PRIMARY SCHOOL. IN THE AFTERNOON USE SAME ROUTES BACK TO LEARNERS DESTINATION. SERVICE CONDITIONS IMPOSED BY THE GAUTENG PROVINCIAL REGULATORY ENTITY: 1. DULT ADDEDUCE DESTING INTOR AND AND THE DESTINATION. USE SAME ROUTES BACK TO LEARNERS MIT DIGMINIANT FORMATION. SERVICE CONDITIONS IMPOSED BY THE GAUTENG PROVINCIAL REGULATORY ENTITY: 1. THIS OPERATING LICENCE IS SUBJECT TO ALL THE RELEVANT PROVISIONS OF THE GAUTENG PUBLIC PASSENGER ROAD TRANSPORT ACT 7 OF 2001, THE GAUTENG PUBLIC PASSENGER ROAD TRANSPORT REGULATIONS OF 2002, THE NATIONAL LAND TRANSPORT TRANSITION ACT 22 OF 2000, NATIONAL ROAD TRAFFIC ACT 93 OF 1996, REGULATIONS IN TERMS OF NATIONAL ROAD TRAFFIC ACT, 1996 AND ALL BY-LAWS RELEVANT TO THE LOCAL AUTHORITIES WHERE THE OPERATOR OPERATES. 2. A VALID CERTIFICATE OF FITNESS (COF) MUST BE SUBMITTED TO THE BOARD SUCH A CERTITICATE SHALL BE RE-EVALUATED ANNUALLY. 3. THE PERMIT HOLDER SHALL HAVE PUBLIC PASSENGER LIABILITY INSURANCE IN SUCH AMOUNTS AS DETERMINED BY THE BOARD, WHICH SHALL BE VALID FOR THE DURATION OF THE PERIOD OF THE OPERATING LICENCE AND WHICH SHALL BE AVAILABLE IN THE VEHICLE FOR INSPECTION AT ALL TIMES. 4. THE DISTINGUISHING MARK ISSUED WITH THE OPERATING LICENCE MUST BE DISPLAYED ON THE VEHICLE AT ALL TIMES IN THE MANNER PRESCRIBED. 5. THE DRIVER OF THE VEHICLE MUST BE IN POSSESSION OF A VALID PROFESSIONAL DRIVING PERMIT (PRDP). 5. THE DRIVER OF THE VEHICLE MUST BE IN POSSESSION OF A VALID PROFESSIONAL DRIVING PERMIT (PRDP).
6. THE OPERATOR IS ALSO ALLOWED TO TRANSPORT INDIVIDUALS OR GROUPS OF PASSENGERS (LEARNERS AND EDUCATORS) ON UNSCHEDULED TRIPS TO AND FROM THEIR EDUCATIONAL INSTITUTION, THAT ARE CONCERNED EXCLUSIVELY WITH EDUCATION-RELATED ACTIVITIES.
7. AT ALL TIMES THE HOLDER OF THIS OPERATING LICENCE MUST KEEP IN THE VEHICLE AND COMPLETE A PASSENGER LIST AS PRESCRIBED. (NAME OF PASSENGER, CONTACT PERSON, CONTACT NUMBER AND ADDRESS).
8. THE VEHICLE THAT WAS APPROVED FOR THE OPERATIONS MAY NOT BE ALTERED WITHOUT BOARDÆS APPROVAL.
9. THE AUTHORITY AND CONDITIONS CONTAINED HEREIN MAY BE REVIEWED AT ANY TIME. TIME.

NOTE: THESE CONDITIONS MUST BE DISPLAYED WITHIN THE VEHICLE THE CONVEYANCE OF CHARTER TYPE SERVICE: NATIONAL ROUTE CODE: BOARD ROUTE CODE: 8953595 DESTINATION: TO POINTS WITH A COMMON DESTINATION WITHIN THE BOUNDARIES OF THE REPUBLIC OF SOUTH AFRICA AND BACK TO POINTS WITHIN THE PROVINCE OF GAUTENG. ORIGIN: FROM POINTS SITUATED WITHIN THE PROVINCE OF GAUTENG DESCRIPTION: TRIPS MUST BE BETWEEN POINTS SITUATED WITHIN THE PROVINCE OF GAUTENG TO POINTS WITH A COMMON DESTINATION WITHIN THE BOUNDARIES OF THE REPUBLIC OF SOUTH AFRICA AND THE SAME GROUP BACK TO THE STARTING POINTS WITHIN THE PROVINCE OF GAUTENG. TIME TABLES: PRE-ARRANGED TRIPS SERVICE CONDITION IMPOSED BY THE GAUTENG PROVINCIAL REGULATORY ENTITY:

WITHIN THE PROVINCE OF GAUTENG. TIME TABLES: PRE-ARRANGED TRIPS SERVICE CONDITION IMPOSED BY THE GAUTENG PROVINCIAL REGULATORY ENTITY: 1. THIS OPERATING LICENSE IS SUBJECT TO ALL RELEVANT PROVISIONS OF THE NATIONAL LAND TRANSPORT ACT 05 OF 2009, THE NATIONAL LAND TRANSPORT REGULATIONS OF 2009, THE REGULATIONS OF GAUTENG PUBLIC TRANSPORT REGULATORY ENTITY OF 2011, NATIONAL ROAD TRAFFIC ACT 93 OF 1996, REGULATIONS IN TERMS

OF THE NATIONAL ROAD TRAFFIC ACT, 1996 AND ALL THE BY-LAWS RELEVANT TO THE LOCAL WITHIN THE APPLICANTES AREA OF OPERATION. 2. A VALID CERTIFICATE OF FITNESS (COF) MUST BE SUBMITTED TO THE GAUTENG PROVINCIAL REGULATORY ENTITY ON AN ANNUAL BASIS, THAT IS, ONE YEAR FROM THE DATE OF ISSUE. 3. THE VEHICLE THAT WAS APPROVED FOR THE OPERATIONS SHALL NOT BE ALTERED WITHOUT THE APPROVAL OF THE GAUTENG PROVINCIAL REGULATORY ENTITY. 4. THE DISTINGUISHING MARK ISSUED WITH THE OPERATING LICENCE MUST BE DISPLAYED ON THE VEHICLE AT ALL TIMES IN THE MANNER PRESCRIBED. 5. THIS SERVICE IS FOR THE CONVEYANCE OF GROUPS OF PASSENGERS ON PRE-ARRANGED TRIPS INCLUDING SPECIAL EVENTS WITH A CHAUFFER DRIVEN VEHICLE. 6. A æmmer despecial eventær means a cultural, Marriage, funerals, religious, SPORTING (SUPPORTERS OR PARTICIPANTS), RECREATIONAL EVENT, OR ANY ENTERTAINMENT, CONFERENCE, EXHIBITION OR SHOW, WHICH IS TO OCCUR OR BE HELD ON A SPECIFIC DAY OR A NUMBER OF SPECIFIC CONSECUTIVE DAYS AT A PREDETERMINED VENUE OR VENUES. 7. THE VEHICLE MUST BE MARKED IN THE PRESCRIBED MANNER. 8. IN THE CASE OF A LONG DISTANCE SERVICE THE HOLDER MUST KEEP IN THE VEHICLE A COMPLETE PASSENGER LIST AS PRESCRIBED, NAMELY, NAME OF PASSENGER, CONTACT PERSON, CONTACT NUMBER AND ADDRESS. 9. THE AUTHORITY AND CONDITIONS CONTAINED HEREIN MAY BE REVIEWED AT ANY TIME. DATE OF ISSUE. TIME. THESE CONDITIONS MUST BE DISPLAYED WITHIN THE VEHICLE AT ALL TIMES. NOTE: OP.8393949. (2) MAREDI BT ID NO 5608015761088. (3) DISTRICT: ODI I. POSTAL ADDRESS: 19319 BLOCK L, MAMELODI WEST, TSHWANE, 0122. (4) CHANGE OF PARTICULARS, PERMIT NO. 118462/0 FROM MAREDI BT (22 X PASSENGERS, DISTRICT: ODI I). (5) 1 X 22 PASSENGERS. (6) THE CONVEYANCE OF TAXI PASSENGERS. (7) AUTHORITY: Permit No. 118462/0 FROM MAMELODI TO PRETORIA FROM MAMELODI TO PRETORIA AND RETURN OP.8393954. (2) CATCH A RIDE PTY LTD ID NO 201220813507. (3) DISTRI PRETORIA. POSTAL ADDRESS: 41 LEOPARD WALK, GARSGONTEIN ROARD, PRETORIA, 0042. (4) NEW APPLICATION. (5) 3 X 14 PASSENGERS. (6) THE CONVEYANCE OF OTHER. (7) AUTHORITY: (3) DISTRICT: PRETORIA, THE CONVEYANCE OF: TOURIST SERVICE AND CHARTER TYPE SERVICE: NATIONAL ROUTE CODE: BOARD ROUTE CODE: 8953419 DESTINATION: TO ALL TOURIST ATTRACTIONS WITHIN THE REPUBLIC OF SOUTH AFRICA. ORIGIN: FROM POINTS WITHIN GAUTENG DESCRIPTION: TOURISTS AND THEIR PERSONAL EFFECTS FROM POINTS WITHIN GAUTENG TO TOURIST ATTRACTIONS WITHIN THE REPUBLIC OF SOUTH AFRICA AND RETURN. TABLES: ON PRE-ARRANGED TRIPS SERVICE CONDITIONS IMPOSED BY THE GAUTENG PROVINCIAL REGULATORY ENTITY: 1. THIS OPERATING LICENSE IS SUBJECT TO ALL RELEVANT PROVISIONS OF THE NATIONAL LAND TRANSPORT ACT 05 OF 2009, THE NATIONAL LAND TRANSPORT TRANSPORT REGULATIONS OF 2009, THE REGULATIONS OF GAUTENG PUBLIC TRANSPORT ENTITY OF 2011, NATIONAL ROAD TRAFFIC ACT 93 OF 1996, REGULATIONS IN TERMS OF THE NATIONAL ROAD TRAFFIC ACT, 1996 AND ALL THE BY-LAWS RELEVANT TO THE LOCAL AUTHORITIES WHERE THE OPERATOR OPERATES. 2. A VALID CERTIFICATE OF FITNESS (COF) MUST BE SUBMITTED TO THE GAUTENG PROVINCIAL REGULATORY ENTITY ON AN ANNUAL BASIS, THAT IS, ONE YEAR FROM THE DATE OF ISSUE. AFRICA. DATE OF ISSUE. 3. THE DISTINGUISHING MARK ISSUED WITH THE OPERATING LICENCE MUST BE DISPLAYED ON THE VEHICLE AT ALL TIMES IN THE MANNER PRESCRIBED. 4. NO DAILY SCHEDULED SERVICES OPERATING IN ACCORDANCE WITH A TIMETABLE WILL BE UNDERTAKEN BY THE HOLDER OF THIS OPERATING LICENSE IN TERMS OF THIS

AUTHORITY FROM ANY POINT REFERRED TO IN THE SAID AUTHORITY TO ANY OTHER POINT REFERRED TO HEREIN. 5. THE SAME TOURIST SHALL EMBARK AND DISEMBARK AT THE SAME POINT OF EMBARKING NOT WITHSTANDING THAT THE POINT OF EMBARKING MAY DIFFER FROM THE

FOINT OF DISEMBARKING. 6. TOURISTS TRAVEL AS A GROUP AND THE TOURISTS. THE COMPRISING SUCH A GROUP SHALL EMBARK AND DISEMBARK AS A GROUP AT THE SAME POINT OF EMBARKING NOT WITHSTANDING THAT THE POINT OF EMBARKING MAY DIFFER FROM THE POINT OF DISEMBARKING

DISEMBARKING. 7. WHEN TOURISTS ARE CONVEYED THE DRIVER OF THE VEHICLE TO WHICH THIS OPERATING LICENSE RELATES OR ANY OTHER PERSON ACCOMPANYING THE TOURISTS, FURNISHES SUCH TOURISTS WITH INFORMATION OR COMMENTS WITH REGARD TO ANY MATTER, SUCH A DRIVER OR ANY OTHER PERSON MUST BE REGISTERED AS A TOURIST GUIDE FOR THE RELEVANT GEOGRAPHICAL AREA IN WHICH THE CONVEYANCE TAKES PLACE OR BE REGISTERED AS A SPECIALIST TOUR GUIDE (SECTION 21 OF THE TOURISM ACT) TOUR GUIDE APPROPRIATE TO THAT AREA OR RELEVANT MATTER. 8. IN THE CASE OF A VEHICLE TRANSPORTING LESS THAN NINE PASSENGERS THE DRIVER CAN ALSO ACT AS THE TOUR GUIDE PROVIDED THAT HE/SHE IS QUALIFIED TO

DO SO. 9. THE VEHICLE THAT WAS APPROVED FOR THE OPERATIONS SHALL NOT BE ALTERED WITHOUT THE THE GAUTENG PROVINCIAL REGULATORY ENTITY APPROVAL 10. THE AUTHORITY AND CONDITIONS CONTAINED HEREIN MAY BE REVIEWED AT ANY NOTE: THESE CONDITIONS MUST BE DISPLAYED WITHIN THE VEHICLE AT ALL TIMES. THE CONVEYANCE : CH NATIONAL ROUTE CODE: CHARTER TYPE SERVICE. NATIONAL ROUTE CODE:
NATIONAL ROUTE CODE:
BOARD BOARD ROUTE CODE: TIME. NOTE: THESE CONDITIONS MUST BE DISPLAYED WITHIN THE VEHICLE AT ALL TIMES. OP.8393958. (2) PP MOTAUNG TRANSPORT CC PP ID NO 200107782123. POSTAL ADDRESS: P.O.BOX 910401, PYRAMID, PRETORIA, 0120. (4) TRANSFER OF PERMIT , PERMIT NO. 7007129/2 FROM MOTAUNG PP (40 X PASSENGERS, DISTRICT: PRETORIA) , PERMIT NO. 193916/3 FROM MOTAUNG PP (22 X PASSENGERS, DISTRICT: PRETORIA) , PERMIT NO. 7007034/2 FROM MOTAUNG PP (69 X PASSENGERS, DISTRICT: PRETORIA) , PERMIT NO. 7074185/1 FROM MOTAUNG PP (22 X PASSENGERS, DISTRICT: PRETORIA). (7) AUTHORITY AS IN LAST MENTIONED PERMIT(S). OP.8394011. (2) MADTWINKY SHUTTLE AND TOURS CC ID NO 200820154523. (3) DISTRICT: PRETORIA. POSTAL ADDRESS: 711 PARK VILLE FLATS, TROYE AND ESSELEN STR, SUNNYSIDE, 0002. (4) NEW APPLICATION. (5) 3 X 16 PASSENGERS. (6) THE CONVEYANCE OF OTHER. (7) AUTHORITY: THE CONVEYANCE OF: TOURIST SERVICE AND CHARTER TYPE SERVICE: NATIONAL ROUTE CODE: BOARD ROUTE CODE:

BOARD ROUTE CODE:8953406

DESTINATION: TO ALL TOURIST ATTRACTIONS WITHIN THE REPUBLIC OF SOUTH AFRICA.

AFRICA. ORIGIN: FROM POINTS WITHIN GAUTENG DESCRIPTION: TOURISTS AND THEIR PERSONAL EFFECTS FROM POINTS WITHIN GAUTENG TO TOURIST ATTRACTIONS WITHIN THE REPUBLIC OF SOUTH AFRICA AND RETURN. TABLES: ON PRE-ARRANGED TRIPS SERVICE CONDITIONS IMPOSED BY THE GAUTENG PROVINCIAL REGULATORY ENTITY: 1. THIS OPERATING LICENSE IS SUBJECT TO ALL RELEVANT PROVISIONS OF THE NATIONAL LAND TRANSPORT ACT 05 OF 2009, THE NATIONAL LAND TRANSPORT TRANSPORT REGULATIONS OF 2009, THE REGULATIONS OF GAUTENG PUBLIC TRANSPORT ENTITY OF 2011, NATIONAL ROAD TRAFFIC ACT 93 OF 1996, REGULATIONS IN TERMS OF THE NATIONAL ROAD TRAFFIC ACT, 1996 AND ALL THE BY-LAWS RELEVANT TO THE LOCAL AUTHORITIES WHERE THE OPERATOR OPERATES. 2. A VALID CERTIFICATE OF FITNESS (COF) MUST BE SUBMITTED TO THE GAUTENG PROVINCIAL REGULATORY ENTITY ON AN ANNUAL BASIS, THAT IS, ONE YEAR FROM THE DATE OF ISSUE.

ISSUE. DATE OF

3. THE DISTINGUISHING MARK ISSUED WITH THE OPERATING LICENCE MUST BE DISPLAYED ON THE VEHICLE AT ALL TIMES IN THE MANNER PRESCRIBED.

4. NO DAILY SCHEDULED SERVICES OPERATING IN ACCORDANCE WITH A TIMETABLE WILL BE UNDERTAKEN BY THE HOLDER OF THIS OPERATING LICENSE IN TERMS OF THIS AUTHORITY FROM ANY POINT REFERRED TO IN THE SAID AUTHORITY TO ANY OTHER POINT REFERRED TO HEREIN. 5. THE SAME TOURIST SHALL EMBARK AND DISEMBARK AT THE SAME POINT OF EMBARKING NOT WITHSTANDING THAT THE POINT OF EMBARKING MAY DIFFER FROM THE DISEMBARKING. POINT OF 6. TOURISTS TRAVEL AS A GROUP AND THE TOURISTS. THE COMPRISING SUCH A GROUP SHALL EMBARK AND DISEMBARK AS A GROUP AT THE SAME POINT OF EMBARKING NOT WITHSTANDING THAT THE POINT OF EMBARKING MAY DIFFER FROM THE POINT OF DISEMBARKING. 7. WHEN TOURISTS ARE CONVEYED THE DRIVER OF THE VEHICLE TO WHICH THIS OPERATING LICENSE RELATES OR ANY OTHER PERSON ACCOMPANYING THE TOURISTS, FURNISHES SUCH TOURISTS WITH INFORMATION OR COMMENTS WITH REGARD TO ANY MATTER, SUCH A DRIVER OR ANY OTHER PERSON MUST BE REGISTERED AS A TOURIST GUIDE FOR THE RELEVANT GEOGRAPHICAL AREA IN WHICH THE CONVEYANCE TAKES PLACE OR BE REGISTERED AS A SPECIALIST TOUR GUIDE (SECTION 21 OF THE TOURISM ACT) TOUR GUIDE APPROPRIATE TO THAT AREA OR RELEVANT MATTER. 8. IN THE CASE OF A VEHICLE TRANSPORTING LESS THAN NINE PASSENGERS THE DRIVER CAN ALSO ACT AS THE TOUR GUIDE PROVIDED THAT HE/SHE IS QUALIFIED TO DO SO DISEMBARKING DO SO. 9. THE 9. THE VEHICLE THAT WAS APPROVED FOR THE OPERATIONS SHALL NOT BE ALTERED WITHOUT THE THE GAUTENG PROVINCIAL REGULATORY ENTITY APPROVAL 10. THE AUTHORITY AND CONDITIONS CONTAINED HEREIN MAY BE REVIEWED AT ANY TIME. THESE CONDITIONS MUST BE DISPLAYED WITHIN THE VEHICLE AT ALL TIMES. IVEYANCE : CHARTER TYPE SERVICE. NOTE : THE CONVEYANCE : CH NATIONAL ROUTE CODE: BOARD ROUTE CODE: ORIGIN: FROM POINTS SITUATED WITHIN THE PROVINCE OF GAUTENG. DESCRIPTION: TRIPS MUST BE BETWEEN POINTS SITUATED WITHIN THE PROVINCE OF GAUTENG TO POINTS WITH A COMMON DESTINATION WITHIN THE BOUNDARIES OF THE REPUBLIC OF SOUTH AFRICA AND TRANSPORTING THE SAME GROUP BACK TO THE STARTING POINTS WITHIN THE PROVINCE OF GAUTENG. TIME TABLES: PRE-ARRANGED TRIPS. TIME TABLES: PRE-ARRANGED TRIPS. SERVICE CONDITIONS IMPOSED BY THE GAUTENG PROVINCILA REGULATORY ENTITY: 1. THIS OPERATING LICENSE IS SUBJECT TO ALL RELEVANT PROVISIONS OF THE NATIONAL LAND TRANSPORT ACT 05 OF 2009, THE NATIONAL LAND TRANSPORT REGULATIONS OF 2009, THE REGULATIONS OF GAUTENG PUBLIC TRANSPORT REGULATORY ENTITY OF 2011, NATIONAL ROAD TRAFFIC ACT 93 OF 1996, REGULATIONS IN TERMS OF THE NATIONAL ROAD TRAFFIC ACT, 1996 AND ALL THE BY-LAWS RELEVANT TO THE LOCAL WITHIN THE APPLICANTÆS AREA OF OPERATION. 2. A VALID CERTIFICATE OF FITNESS (COF) MUST BE SUBMITTED TO THE GAUTENG PROVINCIAL REGULATORY ENTITY ON AN ANNUAL BASIS, THAT IS, ONE YEAR FROM THE THE DATE OF JESUE PROVINCIAL REGULATORY ENTITY ON AN ANNUAL BASIS, THAT IS, ONE YEAR FROM THE THE DATE OF ISSUE. 3.THE VEHICLE THAT WAS APPROVED FOR THE OPERATIONS SHALL NOT BE ALTERED WITHOUT THE APPROVAL OF THE GAUTENG PROVINCIAL REGULATORY ENTITY. 4. THE DISTINGUISHING MARK ISSUED WITH THE OPERATING LICENCE MUST BE DISPLAYED ON THE VEHICLE AT ALL TIMES IN THE MANNER PRESCRIBED. 5. THIS SERVICE IS FOR THE CONVEYANCE OF GROUPS OF PASSENGERS ON PRE-ARRANGED TRIPS INCLUDING SPECIAL EVENTS WITH A CHAUFFER DRIVEN VEHICLE. 6. A & SPECIAL EVENT& MEANS A CULTURAL, MARRIAGE, FUNERALS, RELIGIOUS, SPORTING (SUPPORTERS OR PARTICIPANTS), RECREATIONAL EVENT, OR ANY ENTERTAINMENT, CONFERENCE, EXHIBITION OR SHOW, WHICH IS TO OCCUR OR BE HELD ON A SPECIFIC DAY OR A NUMBER OF SPECIFIC CONSECUTIVE DAYS AT A PREDETERMINED VENUE OR VENUES 7. THE VEHICLE MUST BE MARKED IN THE PRESCRIBED MANNER. 8. IN THE CASE OF A LONG DISTANCE SERVICE THE HOLDER MUST KEEP IN THE VEHICLE A COMPLETE PASSENGER LIST AS PRESCRIBED, NAMELY, NAME OF PASSENGER, CONTACT PERSON, CONTACT NUMBER AND ADDRESS. 9. THE AUTHORITY AND CONDITIONS CONTAINED HEREIN MAY BE REVIEWED AT ANY TIME. NOTE: THESE CONDITIONS MUST BE DISPLAYED WITHIN THE VEHICLE AT ALL TIMES.

OP.8394012. (2) MOGOTSI LD ID NO 5909165927085. (3) DISTRICT: PRETORIA. POSTAL ADDRESS: 55 TOLEDO FLATS, 150 TROYE STR, SUNNYSIDE, 0001. (4) NEW APPLICATION. (5) 1 X 5 PASSENGERS. (6) THE CONVEYANCE OF OTHER. (7) AUTHORITY:

THE CONVEYANCE: METERED TAXI SERVICE. NATIONAL ROUTE CODE:

NATIONAL ROUTE CODE: BOARD ROUTE CODE: 8953407 AREA OF OPERATION: MUNICIPAL BOUNDARY OF THE CITY OF TSHWANE. DESTINATION: TO ANY WHERE IN THE REPUBLIC OF SOUTH AFRICA. ORIGIN: THE OPERATOR SHALL BE ENTITLED TO COMMENCE HIS/HER JOURNEY FROM THE HOLDING AREA AT SUNNYPARK IN SUNNYSIDE (CNR.JEPPE AND ESSELEN STREETS). DESCRIPTION: MAY STAND FOR HIRE AT A RANK AS DEFINED ABOVE AND IS AVAILABLE FOR HIRE BY HAILING, BY TELEPHONE OR BY ANY OTHER COMMUNICATION IN THE TSHWANE AREA.

TIME-TABLE: NOT APPLICABLE

TIME-TABLE: NOT APPLICABLE SERVICE CONDITIONS IMPOSED BY THE GAUTENG PROVINCIAL REGULATORY ENTITY: 1. THIS OPERATING LICENSE IS SUBJECT TO ALL RELEVANT PROVISIONS OF THE NATIONAL LAND TRANSPORT ACT 05 OF 2009, THE NATIONAL LAND TRANSPORT REGULATIONS OF 2009, THE REGULATIONS OF GAUTENG PUBLIC TRANSPORT REGULATORY ENTITY OF 2011, NATIONAL ROAD TRAFFIC ACT 93 OF 1996, REGULATIONS IN TERMS OF THE NATIONAL ROAD TRAFFIC ACT, 1996 AND ALL THE BY-LAWS RELEVANT TO THE LOCAL AUTHORITIES WHERE THE OPERATOR OPERATES. 2. A VALID CERTIFICATE OF FITNESS (COF) MUST BE SUBMITTED TO THE GAUTENG PROVINCIAL REGULATORY ENTITY, ON AN ANNUAL BASIS, THAT IS, ONE YEAR FROM THE DATE OF ISSUE. THE DATE OF ISSUE. 3. THE DISTINGUISHING MARK ISSUED WITH THE OPERATING LICENCE MUST BE DISPLAYED ON THE VEHICLE AT ALL TIMES IN THE MANNER PRESCRIBED. 4. THE OPERATOR IS ALLOWED TO OPERATE A PUBLIC TRANSPORT SERVICE BY MEANS OF A MOTOR VEHICLE WHICH IS DESIGNED, OR LAWFULLY ADAPTED, IN COMPLIANCE WITH THE NATIONAL ROAD TRAFFIC ACT, (ACT NO. 93 OF 1996), TO CARRY FEWER THAN * SEATED PERSONS, INCLUDING THE DRIVER, WHERE THAT VEHICLE: (A) IS AVAILABLE FOR HIRE BY HAILING, BY TELEPHONE OR OTHERWISE; (B) MAY STAND FOR HIRE AT A RANK AS DEFINED ABOVE; AND (C) IS EQUIPPED WITH A SEALED METER CALIBRATED TO THE SPECIFIC VEHICLE IN USE, IN GOOD WORKING ORDER, FOR THE PURPOSE OF DETERMINING THE FARE PAYABLE. 5. METERED TAXIS MAY LEAVE THEIR DEFINED AREAS OF OPERATION IF:VEHICLE: . THEY CARRY THE SAME PASSENGERS TO AND FROM THEIR DESTINATIONS OR IF . THE TAXI RETURNS EMPTY PAYABLE . THE TAXI RETURNS EMPTY 6. THE VEHICLE MUST BE MARKED IN THE PRESCRIBED MANNER. 7. THE VEHICLE THAT WAS APPROVED FOR THE OPERATIONS SHALL NOT BE ALTERED WITHOUT THE GAUTENG PROVINCIAL REGULATORY ENTITYES APPROVAL. 8. A METERED TAXI MAY BE OPERATED AT A FARE NOT DETERMINED BY THE METER IF THE FARE FOR THE PARTICULAR JOURNEY IS AGREED BEFORE THE JOURNEY BEGINS. 9. THE AUTHORITY AND CONDITIONS CONTAINED HEREIN MAY BE REVIEWED AT ANY TIME. THESE CONDITIONS MUST BE DISPLAYED WITHIN THE VEHICLE AT ALL TIMES. NOTE: OP.8394013. (2) IKAGENG CONSTRUCTION (PTY) LTD ID NO 200603308607. (3) DISTRICT: PRETORIA. POSTAL ADDRESS: POSBUS 16290, PRETORIA NORTH, PRETORIA NORTH, 0116. (4) NEW APPLICATION. (5) 1 X 107 PASSENGERS. (6) THE CONVEYANCE OF ORGANISED PARTIES. (7) AUTHORITY: THE CONVEYANCE OF: CHARTER TYPE SERVICE: NATIONAL ROUTE CODE: BOARD ROUTE CODE: 8953419 BOARD ROUTE CODE: 8953418 DESTINATION:TO POINTS WITH A COMMON DESTINATION WITHIN THE BOUNDARIES OF THE REPUBLIC OF SOUTH AFRICA AND BACK TO POINTS WITHIN THE PROVINCE OF GAUTENG.UTENG ORIGIN: FROM POINTS SITUATED WITHIN THE PROVINCE OF GAUTENG DESCRIPTION: TRIPS MUST BE BETWEEN POINTS SITUATED WITHIN THE PROVINCE OF GAUTENG TO POINTS WITH A COMMON DESTINATION WITHIN THE BOUNDARIES OF THE REPUBLIC OF SOUTH AFRICA AND THE SAME GROUP BACK TO THE STARTING POINTS REPUBLIC OF SOUTH AFRICA AND THE SAME GROUP BACK TO THE STARTING POINTS WITHIN THE PROVINCE OF GAUTENG TIME-TABLES: PRE-ARRANGED TRIPS SERVICE CONDITIONS IMPOSED BY THE GAUTENG PROVINCIAL REGULATORY ENTITY: 1. THIS OPERATING LICENSE IS SUBJECT TO ALL RELEVANT PROVISIONS OF THE NATIONAL LAND TRANSPORT ACT 05 OF 2009, THE NATIONAL LAND TRANSPORT REGULATIONS OF 2009, THE REGULATIONS OF GAUTENG PUBLIC TRANSPORT REGULATORY ENTITY OF 2011, NATIONAL ROAD TRAFFIC ACT 93 OF 1996, REGULATIONS IN TERMS OF THE NATIONAL ROAD TRAFFIC ACT, 1996 AND ALL THE BY-LAWS RELEVANT TO THE LOCAL WITHIN THE APPLICANTES AREA OF OPERATION. 2. A VALID CERTIFICATE OF FITNESS (COF) MUST BE SUBMITTED TO THE GAUTENG PROVINCIAL REGULATORY ENTITY ON AN ANNUAL BASIS, THAT IS, ONE YEAR FROM THE DATE OF ISSUE.

DATE OF ISSUE.

THE VEHICLE THAT WAS APPROVED FOR THE OPERATIONS SHALL NOT BE ALTERED WITHOUT THE APPROVAL OF THE GAUTENG PROVINCIAL REGULATORY ENTITY.
 THE DISTINGUISHING MARK ISSUED WITH THE OPERATING LICENCE MUST BE DISPLAYED ON THE VEHICLE AT ALL TIMES IN THE MANNER PRESCRIBED.
 THIS SERVICE IS FOR THE CONVEYANCE OF GROUPS OF PASSENGERS ON PRE-ARRANGED TRIPS INCLUDING SPECIAL EVENTS WITH A CHAUFFER DRIVEN VEHICLE.
 A ææSPECIAL EVENTÆÆ MEANS A CULTURAL, MARRIAGE, FUNERALS, RELIGIOUS, SPORTING (SUPPORTERS OR PARTICIPANTS), RECREATIONAL EVENT, OR ANY ENTERTAINMENT, CONFERENCE, EXHIBITION OR SHOW, WHICH IS TO OCCUR OR BE HELD ON A SPECIFIC DAY OR A NUMBER OF SPECIFIC CONSECUTIVE DAYS AT A PREDETERMINED VENUE OR VENUES.
 THE VEHICLE MUST BE MARKED IN THE PRESCRIBED MANNER.
 IN THE CASE OF A LONG DISTANCE SERVICE THE HOLDER MUST KEEP IN THE VEHICLE A COMPLETE PASSENGER LIST AS PRESCRIBED, NAMELY, NAME OF PASSENGER, CONTACT PERSON, CONTACT NUMBER AND ADDRESS.
 THE AUTHORITY AND CONDITIONS CONTAINED HEREIN MAY BE REVIEWED AT ANY TIME.

TIME.

THESE CONDITIONS MUST BE DISPLAYED WITHIN THE VEHICLE AT ALL TIMES. NOTE:

OP.8394029. (2) MABUNDA MM ID NO 7212036002081. (3) DISTRICT: PRETORIA. POSTAL ADDRESS: UNIT 17689 EXT 8, SOSHANGUVE, TSHWANE, 0152. (4) NEW APPLICATION. (5) 1 X 5 PASSENGERS. (6) THE CONVEYANCE OF OTHER. (7) AUTHORITY: THE CONVEYANCE: METERED TAXI SERVICE. THE CONVEYANCE: METERED TAXI SERVICE. NATIONAL ROUTE CODE: BOARD ROUTE CODE: 8953405 AREA OF OPERATION: MUNICIPAL BOUNDARY OF THE CITY OF TSHWANE. DESTINATION: TO ANY WHERE IN THE REPUBLIC OF SOUTH AFRICA. ORIGIN: THE OPERATOR SHALL BE ENTITLED TO COMMENCE HIS/HER JOURNEY FROM THE HOLDING AREA AT SUNNYPARK IN SUNNYSIDE (CNR.JEPPE AND ESSELEN STREETS). DESCRIPTION: MAY STAND FOR HIRE AT A RANK AS DEFINED ABOVE AND IS AVAILABLE FOR HIRE BY HAILING, BY TELEPHONE OR BY ANY OTHER COMMUNICATION IN THE FOR HIRE BY HAILLING, BY TELEPHONE OR BY ANY OTHER COMMUNICATION IN THE TSHWANE AREA. TIME-TABLE: NOT APPLICABLE SERVICE CONDITIONS IMPOSED BY THE GAUTENG PROVINCIAL REGULATORY ENTITY: 1. THIS OPERATING LICENSE IS SUBJECT TO ALL RELEVANT PROVISIONS OF THE NATIONAL LAND TRANSPORT ACT 05 OF 2009, THE NATIONAL LAND TRANSPORT REGULATIONS OF 2009, THE REGULATIONS OF GAUTENG PUBLIC TRANSPORT REGULATORY ENTITY OF 2011, NATIONAL ROAD TRAFFIC ACT 93 OF 1996, REGULATIONS IN TERMS OF THE NATIONAL ROAD TRAFFIC ACT, 1996 AND ALL THE BY-LAWS RELEVANT TO THE LOCAL AUTHORITIES WHERE THE OPERATOR OPERATES. 2. A VALID CERTIFICATE OF FITNESS (COF) MUST BE SUBMITTED TO THE GAUTENG PROVINCIAL REGULATORY ENTITY, ON AN ANNUAL BASIS, THAT IS, ONE YEAR FROM THE DATE OF ISSUE. 3. THE DISTINGUISHING MARK ISSUED WITH THE OPERATING LICENCE MUST BE DISPLAYED ON THE VEHICLE AT ALL TIMES IN THE MANNER PRESCRIBED. 4. THE OPERATOR IS ALLOWED TO OPERATE A PUBLIC TRANSPORT SERVICE BY MEANS OF A MOTOR VEHICLE WHICH IS DESIGNED, OR LAWFULLY ADAPTED, IN COMPLIANCE WITH THE NATIONAL ROAD TRAFFIC ACT, (ACT NO. 93 OF 1996), TO CARRY FEWER THAN * SEATED PERSONS, INCLUDING THE DRIVER, WHERE THAT VEHICLE: (A) IS AVAILABLE FOR HIRE BY HAILING, BY TELEPHONE OR OTHERWISE; (B) MAY STAND FOR HIRE AT A RANK AS DEFINED ABOVE; AND (C) IS EQUIPPED WITH A SEALED METER CALIBRATED TO THE SPECIFIC VEHICLE IN USE, IN GOOD WORKING ORDER, FOR THE PURPOSE OF DETERMINING THE FARE PAYABLE. TSHWANE AREA. PAYABLE PAYABLE.
5. METERED TAXIS MAY LEAVE THEIR DEFINED AREAS OF OPERATION IF:VEHICLE:
THEY CARRY THE SAME PASSENGERS TO AND FROM THEIR DESTINATIONS OR IF
THE TAXI RETURNS EMPTY
6. THE VEHICLE MUST BE MARKED IN THE PRESCRIBED MANNER.
7. THE VEHICLE THAT WAS APPROVED FOR THE OPERATIONS SHALL NOT BE ALTERED
WITHOUT THE GAUTENG PROVINCIAL REGULATORY ENTITYÆS APPROVAL.
8. A METERED TAXI MAY BE OPERATED AT A FARE NOT DETERMINED BY THE METER IF
THE FARE FOR THE PARTICULAR JOURNEY IS AGREED BEFORE THE JOURNEY BEGINS.
9. THE AUTHORITY AND CONDITIONS CONTAINED HEREIN MAY BE REVIEWED AT ANY TIME. NOTE: THESE CONDITIONS MUST BE DISPLAYED WITHIN THE VEHICLE AT ALL TIMES. OP.8394033. (2) SELEKA MI ID NO 5406185366089. (3) DISTRICT: PRETORIA. POSTAL ADDRESS: 4901 SECTION O, MAMELODI WEST, PRETORIA, 0122. (4) NEW APPLICATION. (5) 1 X 15 PASSENGERS. (6) THE CONVEYANCE OF OTHER. (7) AUTHORITY: THE CONVEYANCE OF: EDUCATION AND CHARTER SERVICE: NATIONAL ROUTE CODE: BOARD ROUTE CODE: 8953425 DESTINATION: TO LAERSKOOL SIVERTON PRIMARY SCHOOL UNDER TSHWANE METRO. ORIGIN: FROM MAMELODI. DESCRIPTION: EDUCATION SERVICES IS SPECIFICALLY FOR THE CONVEYANCE OF LEARNERS, STUDENTS, PRE-SCHOOL CHILDREN, AND SUPERVISORS BETWEEN PLACES OF RESIDENCE (THEIR) AND EDUCATION, INSTITUTIONS.

TIME-TABLES: THE SCHEDULES FOR THIS SERVICE IS AS FOLLOWS: DEPARTURE TIMES: 05H30 AM AND 07H15 AM. RETURN TIMES: 13H30 PM AND 15H00 PM.

RETURN TIMES: 13H30 PM AND 15H00 PM. DETAILED ROUTE DESCRIPTION: STARTING POINT FROM HOUSE NO 44901 BLOCK O MAMELODI WEST AT 05H30, TURN RIGHT, LEFT TO MORUDU STREET TO COLLECT LEARNER NO1 AT 05H35 AT HOUSE NO 3648 THEN COLLECT LAERNER NO 2 AT 05H40 SAME STREET TO COLLECT LEARNER NO 3 HOUSE NO 3495, U-TURN TO COLLECT NO 4 AT MSHIDI STREET HOUSE 3498 TURN RIGHT TO COLLECT LEARNER NO 5 AT THAMANE STREET COLLECT LEARNER NO 6 NOUSE NO 11009, TURN LEFT TO COLLECT LEARNER NO 7 AT 06H30, MAKE A U-TURN TO COLLECT LEARNER 8 & 9 AT HOUSE NO 6023, PROCEED STRAIGHT AND TURN LEFT TO COLLECT LEARNER NO 10 AT 06H45, TURN RIGHT TO COLLECT LEARNER NO 11 & 12 SIBANDE STREET HOUSE NO 1862 AT 06H58, MAKE A U-TURN TO JOIN TSAMAYA ROAD AND TURN LEFT TO WATLOO ROAD TURN RIGHT TO PRETORIA ROAD, THEN TURN RIGHT TO BOULAVERD STREET AT SILVERTON PRIMARY SCHOOL AND DROP OFF LEARNERS AT 07H15. AFTER SCHOOL PICK UP LAERNERS AT SILVERTON PRIMARY AT 13H30 THEN USE SAME ROUTES BACK TO LEARNERS DESTINATION. SERVICE CONDITIONS IMPOSED BY THE GAUTENG PROVINCIAL REGULATORY ENTITY:

1. THIS OPERATING LICENSE IS SUBJECT TO ALL RELEVANT PROVISIONS OF THE NATIONAL LAND TRANSPORT ACT 05 OF 2009, THE NATIONAL LAND TRANSPORT REGULATIONS OF 2009, THE REGULATIONS OF GAUTENG PUBLIC TRANSPORT REGULATORY ENTITY OF 2011, NATIONAL ROAD TRAFFIC ACT 93 OF 1996, REGULATIONS IN TERMS OF THE NATIONAL ROAD TRAFFIC ACT, 1996 AND ALL THE BY-LAWS RELEVANT TO THE LOCAL AUTHORITIES WHERE THE OPERATOR OPERATES. 2. A VALID CERTIFICATE OF FITNESS (COF) MUST BE SUBMITTED TO THE BOARD ON AN ANNUAL BASIS, THAT IS, ONE YEAR FROM THE DATE OF ISSUE. 3. THE DISTINGUISHING MARK ISSUED WITH THE OPERATING LICENCE MUST BE DISPLAYED ON THE VEHICLE AT ALL TIMES IN THE MANNER PRESCRIBED. 4. THE OPERATOR IS ALSO ALLOWED TO TRANSPORT INDIVIDUALS OR GROUPS OF PASSENGERS (LEARNERS AND EDUCATORS) TO AND FROM THEIR EDUCATIONAL INSTITUTION ON UNSCHEDULED TRIPS THAT ARE CONCERNED EXCLUSIVELY WITH EDUCATION-RELATED ACTIVITIES. EDUCATION-RELATED ACTIVITIES. EDUCATION-RELATED ACTIVITIES. 5. THE HOLDER OF THIS OPERATING LICENCE MUST HAVE IN THEIR VEHICLE, AT AN TIMES, A COMPLETED PASSENGER LIST REFLECTING THE NAME, CONTACT PERSON, CONTACT NUMBER AND ADDRESS OF EACH PASSENGER. 6. THE VEHICLE THAT WAS APPROVED FOR THE OPERATIONS SHALL NOT BE ALTERED WITHOUT THE THE GAUTENG PROVINCIAL REGULATORY ENTITY APPROVAL. 7. THE AUTHORITY AND CONDITIONS CONTAINED HEREIN MAY BE REVIEWED AT ANY AT ALL TIME. THESE CONDITIONS MUST BE DISPLAYED WITHIN THE VEHICLE AT ALL TIMES. NOTE: THE CONVEYANCE OF CHARTER TYPE SERVICE: NATIONAL ROUTE CODE: BOARD ROUTE CODE: 8953425 DESTINATION: TO POINTS WITH A COMMON DESTINATION WITHIN THE BOUNDARIES OF THE REPUBLIC OF SOUTH AFRICA AND BACK TO POINTS WITHIN THE PROVINCE OF GAUTENG. ORIGIN: FROM POINTS SITUATED WITHIN THE PROVINCE OF GAUTENG DESCRIPTION: TRIPS MUST BE BETWEEN POINTS SITUATED WITHIN THE PROVINCE OF GAUTENG TO POINTS WITH A COMMON DESTINATION WITHIN THE BOUNDARIES OF THE REPUBLIC OF SOUTH AFRICA AND THE SAME GROUP BACK TO THE STARTING POINTS WITHIN THE PROVINCE OF GAUTENG. TIME TABLES: PRE-ARRANGED TRIPS SERVICE CONDITION IMPOSED BY THE GAUTENG PROVINCIAL REGULATORY ENTITY: 1. THIS OPERATING LICENSE IS SUBJECT TO ALL RELEVANT PROVISIONS OF THE NATIONAL LAND TRANSPORT ACT 05 OF 2009, THE NATIONAL LAND TRANSPORT REGULATIONS OF 2009, THE REGULATIONS OF GAUTENG PUBLIC TRANSPORT REGULATIONS OF 2011, NATIONAL ROAD TRAFFIC ACT 93 OF 1996, REGULATIONS IN TERMS OF THE NATIONAL ROAD TRAFFIC ACT, 1996 AND ALL THE BY-LAWS RELEVANT TO THE LOCAL WITHIN THE APPLICANTES AREA OF OPERATION. 2. A VALID CERTIFICATE OF FITNESS (COF) MUST BE SUBMITTED TO THE GAUTENG PROVINCIAL REGULATORY ENTITY ON AN ANNUAL BASIS, THAT IS, ONE YEAR FROM THE DATE OF ISSUE. GAUTENG. DATE OF ISSUE. 3. THE VEHICLE THAT WAS APPROVED FOR THE OPERATIONS SHALL NOT BE ALTERED WITHOUT THE APPROVAL OF THE GAUTENG PROVINCIAL REGULATORY ENTITY. 4. THE DISTINGUISHING MARK ISSUED WITH THE OPERATING LICENCE MUST BE DISPLAYED ON THE VEHICLE AT ALL TIMES IN THE MANNER PRESCRIBED. 5. THIS SERVICE IS FOR THE CONVEYANCE OF GROUPS OF PASSENGERS ON PRE-ARRANGED TRIPS INCLUDING SPECIAL EVENTS WITH A CHAUFFER DRIVEN VEHICLE. 6. A ææSPECIAL EVENTÆÆ MEANS A CULTURAL, MARRIAGE, FUNERALS, RELIGIOUS, SPORTING (SUPPORTERS OR PARTICIPANTS), RECREATIONAL EVENT, OR ANY ENTERTAINMENT, CONFERENCE, EXHIBITION OR SHOW, WHICH IS TO OCCUR OR BE HELD ON A SPECIFIC DAY OR A NUMBER OF SPECIFIC CONSECUTIVE DAYS AT A PREDETERMINED VENUE OR VENUES. 7. THE VEHICLE MUST BE MARKED IN THE PRESCRIBED MANNER. 8. IN THE CASE OF A LONG DISTANCE SERVICE THE HOLDER MUST KEEP IN THE VEHICLE A COMPLETE PASSENGER LIST AS PRESCRIBED, NAMELY, NAME OF PASSENGER, CONTACT PERSON, CONTACT NUMBER AND ADDRESS. 9. THE AUTHORITY AND CONDITIONS CONTAINED HEREIN MAY BE REVIEWED AT ANY DATE OF ISSUE.

TIME.

NOTE: THESE CONDITIONS MUST BE DISPLAYED WITHIN THE VEHICLE AT ALL TIMES.

OP.8394059. (2) MOTHEO WA MODIMOLLE WOODWORK ID NO 200606257423. POSTAL ADDRESS: PO BOX 92657, BOORDFONTEIN, BOORDFONTEIN, 0201. (4) TRANSFER OF PERMIT, PERMIT NO. 7052244/0 FROM RAKHOHO SM (23 X PASSENGERS, DISTRICT: PRETORIA). (7) AUTHORITY AS IN LAST MENTIONED PERMIT(S).

OP.8394062. (2) TJALE MT ID NO 5509085728082. (3) DISTRICT: PRETORIA. POSTAL ADDRESS: P.O. BOX 638, HAMMANSKRAAL, 0400. (4) NEW APPLICATION. (5) 1 X 22 PASSENGERS. (6) THE CONVEYANCE OF ORGANISED PARTIES. (7) AUTHORITY: THE CONVEYANCE OF: CHARTER TYPE SERVICE: NATIONAL ROUTE CODE: BOARD ROUTE CODE: BOARD ROUTE CODE: 8953465 DESTINATION:TO POINTS WITH A COMMON DESTINATION WITHIN THE BOUNDARIES OF THE REPUBLIC OF SOUTH AFRICA AND BACK TO POINTS WITHIN THE PROVINCE OF GAUTENG.UTENG

No. 36489 87

ORIGIN: FROM POINTS SITUATED WITHIN THE PROVINCE OF GAUTENG DESCRIPTION: TRIPS MUST BE BETWEEN POINTS SITUATED WITHIN THE PROVINCE OF GAUTENG TO POINTS WITH A COMMON DESTINATION WITHIN THE BOUNDARIES OF THE REPUBLIC OF SOUTH AFRICA AND THE SAME GROUP BACK TO THE STARTING POINTS WITHIN THE PROVINCE OF GAUTENG TIME-TABLES: PRE-ARRANGED TRIPS TIME-TABLES: PRE-ARRANGED TRIPS SERVICE CONDITIONS IMPOSED BY THE GAUTENG PROVINCIAL REGULATORY ENTITY: 1. THIS OPERATING LICENSE IS SUBJECT TO ALL RELEVANT PROVISIONS OF THE NATIONAL LAND TRANSPORT ACT 05 OF 2009, THE NATIONAL LAND TRANSPORT REGULATIONS OF 2009, THE REGULATIONS OF GAUTENG PUBLIC TRANSPORT REGULATORY ENTITY OF 2011, NATIONAL ROAD TRAFFIC ACT 93 OF 1996, REGULATIONS IN TERMS OF THE NATIONAL ROAD TRAFFIC ACT, 1996 AND ALL THE BY-LAWS RELEVANT TO THE LOCAL WITHIN THE APPLICANTES AREA OF OPERATION. 2. A VALID CERTIFICATE OF FITNESS (COF) MUST BE SUBMITTED TO THE GAUTENG PROVINCIAL REGULATORY ENTITY ON AN ANNUAL BASIS, THAT IS, ONE YEAR FROM THE DATE OF ISSUE. DATE OF ISSUE. 3. THE VEHICLE THAT WAS APPROVED FOR THE OPERATIONS SHALL NOT BE ALTERED WITHOUT THE APPROVAL OF THE GAUTENG PROVINCIAL REGULATORY ENTITY. 4. THE DISTINGUISHING MARK ISSUED WITH THE OPERATING LICENCE MUST BE DISPLAYED ON THE VEHICLE AT ALL TIMES IN THE MANNER PRESCRIBED. 5. THIS SERVICE IS FOR THE CONVEYANCE OF GROUPS OF PASSENGERS ON PRE-ARRANGED TRIPS INCLUDING SPECIAL EVENTS WITH A CHAUFFER DRIVEN VEHICLE. 6. A ææSPECIAL EVENTÆÆ MEANS A CULTURAL, MARRIAGE, FUNERALS, RELIGIOUS, SPORTING (SUPPORTERS OR PARTICIPANTS), RECREATIONAL EVENT, OR ANY ENTERTAINMENT, CONFERENCE, EXHIBITION OR SHOW, WHICH IS TO OCCUR OR BE HELD ON A SPECIFIC DAY OR A NUMBER OF SPECIFIC CONSECUTIVE DAYS AT A PREDETERMINED VENUE OR VENUES. 7. THE VEHICLE MUST BE MARKED IN THE PRESCRIBED MANNER. 8. IN THE CASE OF A LONG DISTANCE SERVICE THE HOLDER MUST KEEP IN THE VEHICLE A COMPLETE PASSENGER LIST AS PRESCRIBED, NAMELY, NAME OF PASSENGER, CONTACT PERSON, CONTACT NUMBER AND ADDRESS. 9. THE AUTHORITY AND CONDITIONS CONTAINED HEREIN MAY BE REVIEWED AT ANY ISSUE. DATE OF 9. THE AUTHORITY AND CONDITIONS CONTAINED HEREIN MAY BE REVIEWED AT ANY TIME. THESE CONDITIONS MUST BE DISPLAYED WITHIN THE VEHICLE AT ALL TIMES. NOTE OP.8394063. (2) MAPITLE LM ID NO 4807195407089. (3) DISTRICT: PRETORIA. POSTAL ADDRESS: STAND NO. 3609, TEMBA, 0401. (4) NEW APPLICATION. (5) 1 X 22 PASSENGERS. (6) THE CONVEYANCE OF ORGANISED PARTIES. (7) AUTHORITY: THE CONVEYANCE OF: CHARTER TYPE SERVICE: NATIONAL ROUTE CODE: PONDE DOUTER CODE: NATIONAL ROUTE CODE: BOARD ROUTE CODE: 8953466 DESTINATION:TO POINTS WITH A COMMON DESTINATION WITHIN THE BOUNDARIES OF THE REPUBLIC OF SOUTH AFRICA AND BACK TO POINTS WITHIN THE PROVINCE OF THE REPUBLIC OF SOUTH AFRICA AND BACK TO POINTS WITHIN THE DOONDARTED OF GAUTENG.UTENG ORIGIN: FROM POINTS SITUATED WITHIN THE PROVINCE OF GAUTENG DESCRIPTION: TRIPS MUST BE BETWEEN POINTS SITUATED WITHIN THE PROVINCE OF GAUTENG TO POINTS WITH A COMMON DESTINATION WITHIN THE BOUNDARIES OF THE REPUBLIC OF SOUTH AFRICA AND THE SAME GROUP BACK TO THE STARTING POINTS WITHIN THE PROVINCE OF GAUTENG TIME-TABLES: PRE-ARRANGED TRIPS SERVICE CONDITIONS IMPOSED BY THE GAUTENG PROVINCIAL REGULATORY ENTITY: 1. THIS OPERATING LICENSE IS SUBJECT TO ALL RELEVANT PROVISIONS OF THE NATIONAL LAND TRANSPORT ACT 05 OF 2009, THE NATIONAL LAND TRANSPORT REGULATIONS OF 2009, THE REGULATIONS OF GAUTENG PUBLIC TRANSPORT REGULATORY ENTITY OF 2011, NATIONAL ROAD TRAFFIC ACT 93 OF 1996, REGULATIONS IN TERMS OF THE NATIONAL ROAD TRAFFIC ACT, 1996 AND ALL THE BY-LAWS RELEVANT TO THE LOCAL WITHIN THE APPLICANTES AREA OF OPERATION. 2. A VALID CERTIFICATE OF FITNESS (COF) MUST BE SUBMITTED TO THE GAUTENG PROVINCIAL REGULATORY ENTITY ON AN ANNUAL BASIS, THAT IS, ONE YEAR FROM THE DATE OF ISSUE. THE VEHICLE THAT WAS APPROVED FOR THE OPERATIONS SHALL NOT BE ALTERED WITHOUT THE APPROVAL OF THE GAUTENG PROVINCIAL REGULATORY ENTITY.
 THE DISTINGUISHING MARK ISSUED WITH THE OPERATING LICENCE MUST BE DISPLAYED ON THE VEHICLE AT ALL TIMES IN THE MANNER PRESCRIBED.
 THIS SERVICE IS FOR THE CONVEYANCE OF GROUPS OF PASSENGERS ON PRE-ARRANGED TRIPS INCLUDING SPECIAL EVENTS WITH A CHAUFFER DRIVEN VEHICLE.
 A ææSPECIAL EVENTÆÆ MEANS A CULTURAL, MARRIAGE, FUNERALS, RELIGIOUS, SPORTING (SUPPORTERS OR PARTICIPANTS), RECREATIONAL EVENT, OR ANY ENTERTAINMENT, CONFERENCE, EXHIBITION OR SHOW, WHICH IS TO OCCUR OR BE HELD ON A SPECIFIC DAY OR A NUMBER OF SPECIFIC CONSECUTIVE DAYS AT A PREDETERMINED VENUE OR VENUES.
 THE VEHICLE MUST BE MARKED IN THE PRESCRIBED MANNER.
 IN THE CASE OF A LONG DISTANCE SERVICE THE HOLDER MUST KEEP IN THE VEHICLE A COMPLETE PASSENGER LIST AS PRESCRIBED, NAMELY, NAME OF PASSENGER, CONTACT PERSON, CONTACT NUMBER AND ADDRESS.
 THE AUTHORITY AND CONDITIONS CONTAINED HEREIN MAY BE REVIEWED AT ANY TIME.

9. TH TIME.

THESE CONDITIONS MUST BE DISPLAYED WITHIN THE VEHICLE AT ALL TIMES. NOTE:

OP.8394074. (2) MOTHEO WA MODIMOLLE WOODWORK ID NO 200606257423. (3) DISTRICT: PRETORIA. POSTAL ADDRESS: PO BOX 92657, BOORDFONTEIN, BOORDFONTEIN, 0201. (4) NEW APPLICATION. (5) 1 X 23 PASSENGERS. (6) THE CONVEYANCE OF ORGANISED PARTIES. (7) AUTHORITY: THE CONVEYANCE OF: CHARTER TYPE SERVICE: NATIONAL ROUTE CODE: PONED ROUTE CODE: BOARD ROUTE CODE: 8953499 DESTINATION: TO POINTS WITH A COMMON DESTINATION WITHIN THE BOUNDARIES OF THE REPUBLIC OF SOUTH AFRICA AND BACK TO POINTS WITHIN THE PROVINCE OF GAUTENG. UTENG GAUTENG. UTENG ORIGIN: FROM POINTS SITUATED WITHIN THE PROVINCE OF GAUTENG DESCRIPTION: TRIPS MUST BE BETWEEN POINTS SITUATED WITHIN THE PROVINCE OF GAUTENG TO POINTS WITH A COMMON DESTINATION WITHIN THE BOUNDARIES OF THE REPUBLIC OF SOUTH AFRICA AND THE SAME GROUP BACK TO THE STARTING POINTS WITHIN THE PROVINCE OF GAUTENG TIME-TABLES: PRE-ARRANGED TRIPS CERVICE CONDITIONS IMPOSED BY THE CAUTENC PROVINCIAL RECHARGON ENTITY. TIME-TABLES: PRE-ARRANGED TRIPS SERVICE CONDITIONS IMPOSED BY THE GAUTENG PROVINCIAL REGULATORY ENTITY: 1. THIS OPERATING LICENSE IS SUBJECT TO ALL RELEVANT PROVISIONS OF THE NATIONAL LAND TRANSPORT ACT 05 OF 2009, THE NATIONAL LAND TRANSPORT REGULATIONS OF 2009, THE REGULATIONS OF GAUTENG PUBLIC TRANSPORT REGULATORY ENTITY OF 2011, NATIONAL ROAD TRAFFIC ACT 93 OF 1996, REGULATIONS IN TERMS OF THE NATIONAL ROAD TRAFFIC ACT, 1996 AND ALL THE BY-LAWS RELEVANT TO THE LOCAL WITHIN THE APPLICANTES AREA OF OPERATION. 2. A VALID CERTIFICATE OF FITNESS (COF) MUST BE SUBMITTED TO THE GAUTENG PROVINCIAL REGULATORY ENTITY ON AN ANNUAL BASIS, THAT IS, ONE YEAR FROM THE DATE OF ISSUE. 3. THE VEHICLE THAT WAS ADDROVED FOR TWO CONCULATIONS. DATE OF ISSUE. 3. THE VEHICLE THAT WAS APPROVED FOR THE OPERATIONS SHALL NOT BE ALTERED WITHOUT THE APPROVAL OF THE GAUTENG PROVINCIAL REGULATORY ENTITY. 4. THE DISTINGUISHING MARK ISSUED WITH THE OPERATING LICENCE MUST BE DISPLAYED ON THE VEHICLE AT ALL TIMES IN THE MANNER PRESCRIBED. 5. THIS SERVICE IS FOR THE CONVEYANCE OF GROUPS OF PASSENGERS ON PRE-ARRANGED TRIPS INCLUDING SPECIAL EVENTS WITH A CHAUFFER DRIVEN VEHICLE. 6. A ææSPECIAL EVENTÆÆ MEANS A CULTURAL, MARRIAGE, FUNERALS, RELIGIOUS, SPORTING (SUPPORTERS OR PARTICIPANTS), RECREATIONAL EVENT, OR ANY ENTERTAINMENT, CONFERENCE, EXHIBITION OR SHOW, WHICH IS TO OCCUR OR BE HELD ON A SPECIFIC DAY OR A NUMBER OF SPECIFIC CONSECUTIVE DAYS AT A PREDETERMINED VENUE OR VENUES. 7. THE VEHICLE MUST BE MARKED IN THE PRESCRIBED MANNER. 8. IN THE CASE OF A LONG DISTANCE SERVICE THE HOLDER MUST KEEP IN THE VEHICLE A COMPLETE PASSENGER LIST AS PRESCRIBED, NAMELY, NAME OF PASSENGER, CONTACT PERSON, CONTACT NUMBER AND ADDRESS. 9. THE AUTHORITY AND CONDITIONS CONTAINED HEREIN MAY BE REVIEWED AT ANY TIME. TIME. THESE CONDITIONS MUST BE DISPLAYED WITHIN THE VEHICLE AT ALL TIMES. NOTE: OP.8394075. (2) MABELANE EP ID NO 6207135520083. (3) DISTRICT: PRETORIA. POSTAL ADDRESS: STAND NO 2, PLOT 249, KLIPGAT, 0000. (4) APPLICATION. (5) 1 X 16 PASSENGERS. (6) THE CONVEYANCE OF ORGANISED PARTIES. (7) AUTHORITY: (4) NEW THE CONVEYANCE OF: CHARTER TYPE SERVICE: NATIONAL ROUTE CODE: BOARD ROUTE CODE: 8953506 DESTINATION: TO POINTS WITH A COMMON DESTINATION WITHIN THE BOUNDARIES OF THE REPUBLIC OF SOUTH AFRICA AND BACK TO POINTS WITHIN THE PROVINCE OF GAUTENG. UTENG ORIGIN: FROM POINTS SITUATED WITHIN THE PROVINCE OF GAUTENG DESCRIPTION: TRIPS MUST BE BETWEEN POINTS SITUATED WITHIN THE PROVINCE OF GAUTENG TO POINTS WITH A COMMON DESTINATION WITHIN THE BOUNDARIES OF THE REPUBLIC OF SOUTH AFRICA AND THE SAME GROUP BACK TO THE STARTING POINTS WITHIN THE PROVINCE OF GAUTENG

TIME-TABLES: PRE-ARRANGED TRIPS SERVICE CONDITIONS IMPOSED BY THE GAUTENG PROVINCIAL REGULATORY ENTITY: 1. THIS OPERATING LICENSE IS SUBJECT TO ALL RELEVANT PROVISIONS OF THE NATIONAL LAND TRANSPORT ACT 05 OF 2009, THE NATIONAL LAND TRANSPORT REGULATIONS OF 2009, THE REGULATIONS OF GAUTENG PUBLIC TRANSPORT REGULATORY ENTITY OF 2011, NATIONAL ROAD TRAFFIC ACT 93 OF 1996, REGULATIONS IN TERMS OF THE NATIONAL ROAD TRAFFIC ACT, 1996 AND ALL THE BY-LAWS RELEVANT TO THE LOCAL WITHIN THE APPLICANTES AREA OF OPERATION. 2. A VALID CERTIFICATE OF FITNESS (COF) MUST BE SUBMITTED TO THE GAUTENG PROVINCIAL REGULATORY ENTITY ON AN ANNUAL BASIS, THAT IS, ONE YEAR FROM THE DATE OF ISSUE.

DATE OF ISSUE.

DATE OF ISSUE. 3. THE VEHICLE THAT WAS APPROVED FOR THE OPERATIONS SHALL NOT BE ALTERED WITHOUT THE APPROVAL OF THE GAUTENG PROVINCIAL REGULATORY ENTITY. 4. THE DISTINGUISHING MARK ISSUED WITH THE OPERATING LICENCE MUST BE DISPLAYED ON THE VEHICLE AT ALL TIMES IN THE MANNER PRESCRIBED. 5. THIS SERVICE IS FOR THE CONVEYANCE OF GROUPS OF PASSENGERS ON PRE-ARRANGED TRIPS INCLUDING SPECIAL EVENTS WITH A CHAUFFER DRIVEN VEHICLE. 6. A & SPECIAL EVENT& MEANS A CULTURAL, MARRIAGE, FUNERALS, RELIGIOUS,

SPORTING (SUPPORTERS OR PARTICIPANTS), RECREATIONAL EVENT, OR ANY ENTERTAINMENT, CONFERENCE, EXHIBITION OR SHOW, WHICH IS TO OCCUR OR BE HELD ON A SPECIFIC DAY OR A NUMBER OF SPECIFIC CONSECUTIVE DAYS AT A PREDETERMINED VENUE OR VENUES. 7. THE VEHICLE MUST BE MARKED IN THE PRESCRIBED MANNER. 8. IN THE CASE OF A LONG DISTANCE SERVICE THE HOLDER MUST KEEP IN THE VEHICLE A COMPLETE PASSENGER LIST AS PRESCRIBED, NAMELY, NAME OF PASSENGER, CONTACT PERSON, CONTACT NUMBER AND ADDRESS. 9. THE AUTHORITY AND CONDITIONS CONTAINED HEREIN MAY BE REVIEWED AT ANY TIME. THESE CONDITIONS MUST BE DISPLAYED WITHIN THE VEHICLE AT ALL TIMES. NOTE: OP.8394076. (2) VILAKAZI NJ ID NO 4904285604087. (3) DISTRICT: ODI I. POSTAL ADDRESS: P O BOX 1869, MONTANA PARK, PRETORIA, 0001. (4) CHANGE OF PARTICULARS, PERMIT NO. 16055/0 FROM VILAKAZI NJ (22 X PASSENGERS, DISTRICT: ODI I). (5) 1 X 22 PASSENGERS. (6) THE CONVEYANCE OF TAXI PASSENGERS. (7) AUTHORITY: Permit No. 16055/0 FROM VARIOUS PARTS OF WINTERVELDT AND MABOPANE TO PRETORIA THROUGH SUN VALLEY, M17, RUTH FIRST UP TO MABOPANE HIGH WAY JOIN BREMMER STREET INTO WELLEM STREET CONNECTING CLAREMONT STREET JOIN D F MALAN, BOOM STREET, SCHUBART STREET, VERMUELEN STREET, JOIN DU TOIT STREET INTO BLOED STREET TO BLOED STREET TAXI RANK. ALTERNATIVELY 1 ALTERNATIVELY 1 ALTERNATIVELY 1 FROM VARIOUS PARTS OF WINTERVELDT AND MABOPANE TO PRETORIA THROUGH SUN VALLEY, M17, RUTH FIRST UP TO MABOPANE HIGH WAY JOIN BREMMER STREET INTO WELLEM STREET CONNECTING CLAREMONT STREET TO MOOT STREET JOIN D.F MALAN, BOOM STREET INTO SCHUBART STREET, VERMUELEN STREET, JOIN DU TOIT STREET INTO BLOED STREET TO BLOED STREET TAXI RANK. FROM VARIOUS PARTS OF MABOPANE TO PRETORIA VIA ONDERSTEPOORT INTO PAUL KRUGER STREET, BOOM STREET, ANDRIES STREET, VERMUELEN STREET JOIN DU TOIT STREET INTO BLOED STREET TO BLOED STREET TAXI RANK. ALTERNATIVELY ALLERNATIVELI'S ARTS OF MABOPANE TO PRETORIA THROUGH ONDERSTEPOORT INTO D.F MALAN, BOOM STREET, PAUL KRUGET STREET, ANDRIES STREET, VERMUELEN STREET JOIN DU TOIT STREET INTO BLOED STREET TO BLOED STREET TAXI RANK. ON CONDITION THAT THE DRIVER SHALL IN HIS/HER POSSESSION CARRY A VALID PASSENGER LIABILITY INSURANCE. OP.8394077. (2) MOKONYANE TR ID NO 8707135652081. (3) DISTRICT: PRETORIA. POSTAL ADDRESS: 8079 PHASE 1, MORULA VIEW, MABOPANE, 0190. NEW APPLICATION. (5) 1 X 10 PASSENGERS. (6) THE CONVEYANCE OF OTHER. AUTHORITY: THE CONVEYANCE OF: EDUCATION AND CHARTER SERVICE: NATIONAL ROUTE CODE: NATIONAL ROUTE CODE: BOARD ROUTE CODE: 8953501 DESTINATION:TO LAERSKOOL AKASIA AND THE ORCHADS PRIMARY UNDER TSHWANE METRO ORIGIN: FROM MORULA VIEW MABOPANE DESCRIPTION: EDUCATION SERVICES IS SPECIFICALLY FOR THE CONVEYANCE OF LEARNERS, STUDENTS, PRE-SCHOOL CHILDREN, AND SUPERVISORS BETWEEN PLACES OF RESIDENCE (THEIR) AND EDUCATION, INSTITUTIONS. TIME-TABLES: THE SCHEDULES FOR THIS SERVICE IS AS FOLLOWS: DEPARTURE TIMES: 05H05 AM AND 07H10 AM. RETURN TIMES: 14H30 PM AND 15H35 PM. DETAILED ROUTE DESCRIPTION: FROM HOUSE NO 8079 PHASE 1 MORULA VIEW AT 05H05 PICK UP POINT A, DRIVE DO ACROSS THE BRIDGE BETWEEN PHASE 4 AND PHASE 5, TURN RIGHT TO PHASE 5 AND COLLECT RETHABILE LEFIFI AT 8378 PHASE 5 MORULA VIEW AT 05H15 ON THE SAME PHASE CROSS FOUR BLOCKS OF HOUSE UP THE STRAEET TILL AT HOUSE NO: 8707 PHASE 5 MORULA VIEW AND COLLECT KOKETSO MAKORO AT 05H25, DRIVE BACK TURN DRIVE DOWN

LEFT TO PHASE 4 AND COLLECT ONTSHIAMETSE MOLEKOA AT NO 35 MORULA VIEW ESTATE AT 05H35, THEN DRIVE BACK TURN INTO THE ROAD TOWARDS MORULA SUN HOTEL PASS LEGAE PRIVATE CLINIC AND ODI STADIUM, AT THE 4 WAY STOP MORULA SUN TURN RIGHT INTO MOLEFE MAKINTA HIGH WAY DRIVE UNTIL BLOCK C TURN RIGHT STRAIGHT UNTIL AT NO: 231 BLOCK C MABOPANE AND COLLECT AMOGELANG AT 06H00, DRIVE BACK TO MOLEFE MAKINTA HIGH WAY TURN RIGHT AND DRIVE STRAIGHT TOWARDS TRAFFIC CIRCLE, THEN TURN LEFT FROM THE TRAFFIC CIRCLE DRIVE PASSING CALTEX FILLING STATION AT BLOCK X THEN AGAIN PASS ALLYS BOARD AT 4 WAY STOP, DOCTOR YAGO'S FOUR WAY STOP THEN TURN LEFT TOWARDS TERMINALS AND AT THE TRAFFIC CIRCLE TURN RIGHT IN BLOCK B2 DRIVE AND COLLECT LETHABO THIPE AT HOUSE NO:4354 BLOCK B MABOPANEAT 06H25, DRIVE TO THE MAIN ROAD TOWARDS LOVEDAY STREET AND TURN RIGHT DOWN TRAFFIC CIRCLE THEN TURN LEFT INTO PETER MAGANO ROAD OF BLOCK B1 DRIVE TILL HOUSE NO: 3476 BLOCK B1 THEN COLLECT KOKETSO AND AMOGELANG NTSOKO AT 06H35, TURN BACK USING THE SAME ROAD UNTIL AT THE TRAFFIC CIRCLE, THEN TURN LEFT AND COLLECT BASETSANA KUBU AT NO: 926 BLOCK X MABOPANE AT 06H40, TURN BACK USING THE SAME ROAD UNTIL AT THE TRAFFIC CIRCLE, THEN TURN LEFT AND COLLECT BASETSANA KUBU AT NO: 926 BLOCK X MABOPANE AT 06H40, TURN BACK USING THE SAME ROAD COLLECT RORISENG RAMAFOKO AT HOUSE NO: 5301 BLOCK M MABOPANE AT 06H45, DRIVE THROUGH BLOCK D AND BLOCK M TOWARDS M17, TURN RIGHT DOWN UNTIL STOP SIGN AT ITSOSENG, DRIVE STRAIGHT DOWN PASSING BLOCK TT UNTIL AT THE ROBOTS, PROCEED IN M17 UNTIL R566 ROSSLYN ROAD CROSS THE FIRST ROBOTS AT THE SECOND ROBOTS TURN RIGHT INTO M20 ANADASIG DOREEN ROAD DRIVE STRAIGHT PASS THE FIRST ROBOT AT ORCHARDS SHOPPING COMPLEX DRIVE STRAIGHT DOWN PASS SECOND ROBOT UNTIL AT THE THIRD ROBOT THEN TURN RIGHT INTO BRITS ROAD, DRIVE 500METERS TURN LEFT INTO MAIN ENTRANCE OF AMANDASIG HIGH SCHOOL AND DROP OFF LEARNERS AT 07H10. AFTER SCHOOL PICK UP LEARNERS AT 14H30 AT AMANDASIG HIGH SCHOOL AND USE SAME ROUTES BACK TO LEARNERS DESTINATION, THE LAST LEARNER IS DROPPED OFF AT 15H35. SERVICE CONDITIONS IMPOSED BY THE GAUTENG PROVINCIAL REGULATORY ENTITY: 1. THIS OPERATING LICENCE IS SUBJECT TO ALL THE RELEVANT FROVISIONS OF THE GAUTENG PUBLIC PASSENGER ROAD TRANSPORT ACT 7 OF 2001, THE GAUTENG PUBLIC PASSENGER ROAD TRANSPORT REGULATIONS OF 2002, THE NATIONAL LAND TRANSPORT TRANSITION ACT 22 OF 2000, NATIONAL ROAD TRAFFIC ACT 93 OF 1996, REGULATIONS IN TERMS OF NATIONAL ROAD TRAFFIC ACT, 1996 AND ALL BY-LAWS RELEVANT TO THE LOCAL AUTHORITIES WHERE THE OPERATOR OPERATES. 2. A VALID CERTIFICATE OF FITNESS (COF) MUST BE SUBMITTED TO THE BOARD SUCH A CERTIFICATE SHALL BE RE-EVALUATED ANNUALLY. 3. THE PERMIT HOLDER SHALL HAVE PUBLIC PASSENGER LIABILITY INSURANCE IN SUCH AMOUNTS AS DETERMINED BY THE BOARD, WHICH SHALL BE AVAILABLE IN THE VEHICLE FOR INSPECTION AT ALL TIMES. 4. THE DISTINGUISHING MARK ISSUED WITH THE OPERATING LICENCE MUST BE DISPLAYED ON THE VEHICLE FOR INSPECTION AT ALL TIMES. 5. THE DRIVER OF THE VEHICLE MUST BE IN POSSESSION OF A VALID PROFESSIONAL DRIVING PERMIT (PRDP). 6. THE OPERATOR IS ALSO ALLOWED TO TRANSPORT INDIVIDUALS OR GROUPS OF 5. THE DRIVER OF THE VEHICLE MOST BE IN FOODEDDION OF A VALLE FACT DEPEND DRIVING PERMIT (PRDP). 6. THE OPERATOR IS ALSO ALLOWED TO TRANSPORT INDIVIDUALS OR GROUPS OF PASSENGERS (LEARNERS AND EDUCATORS) ON UNSCHEDULED TRIPS TO AND FROM THEIR EDUCATIONAL INSTITUTION, THAT ARE CONCERNED EXCLUSIVELY WITH EDUCATION-RELATED ACTIVITIES RELATED ACTIVITIES. 7. AT ALL TIMES THE HOLDER OF THIS OPERATING LICENCE MUST KEEP IN THE VEHICLE AND COMPLETE A PASSENGER LIST AS PRESCRIBED. (NAME OF PASSENGER, CONTACT PERSON, CONTACT NUMBER AND ADDRESS). 8. THE VEHICLE THAT WAS APPROVED FOR THE OPERATIONS MAY NOT BE ALTERED WITHOUT BOARDÆS APPROVAL. 9. THE AUTHORITY AND CONDITIONS CONTAINED HEREIN MAY BE REVIEWED AT ANY TIME. NOTE: THESE CONDITIONS MUST BE DISPLAYED WITHIN THE VEHICLE AT ALL TIMES. THE CONVEYANCE OF CHARTER TYPE SERVICE: NATIONAL ROUTE CODE: BOARD ROUTE CODE: 8953501 DESTINATION: TO POINTS WITH A COMMON DESTINATION WITHIN THE BOUNDARIES OF THE REPUBLIC OF SOUTH AFRICA AND BACK TO POINTS WITHIN THE PROVINCE OF GAUTENG. ORIGIN: FROM POINTS SITUATED WITHIN THE PROVINCE OF GAUTENG DESCRIPTION: TRIPS MUST BE BETWEEN POINTS SITUATED WITHIN THE PROVINCE OF GAUTENG TO POINTS WITH A COMMON DESTINATION WITHIN THE BOUNDARIES OF THE REPUBLIC OF SOUTH AFRICA AND THE SAME GROUP BACK TO THE STARTING POINTS WITHIN THE PROVINCE OF GAUTENG. TIME TABLES: PRE-ARRANGED TRIPS SERVICE CONDITION IMPOSED BY THE GAUTENG PROVINCIAL REGULATORY ENTITY: 1. THIS OPERATING LICENSE IS SUBJECT TO ALL RELEVANT PROVISIONS OF THE NATIONAL LAND TRANSPORT ACT 05 OF 2009, THE NATIONAL LAND TRANSPORT REGULATIONS OF 2009, THE REGULATIONS OF GAUTENG PUBLIC TRANSPORT REGULATORY ENTITY OF 2011, NATIONAL ROAD TRAFFIC ACT 93 OF 1996, REGULATIONS IN TERMS OF THE NATIONAL ROAD TRAFFIC ACT, 1996 AND ALL THE BY-LAWS RELEVANT TO THE LOCAL WITHIN THE APPLICANTES AREA OF OPERATION. 2. A VALID CERTIFICATE OF FITNESS (COF) MUST BE SUBMITTED TO THE GAUTENG PROVINCIAL REGULATORY ENTITY ON AN ANNUAL BASIS, THAT IS, ONE YEAR FROM THE GAUTENG.

DATE OF ISSUE.

DATE OF ISSUE. 3. THE VEHICLE THAT WAS APPROVED FOR THE OPERATIONS SHALL NOT BE ALTERED WITHOUT THE APPROVAL OF THE GAUTENG PROVINCIAL REGULATORY ENTITY. 4. THE DISTINGUISHING MARK ISSUED WITH THE OPERATING LICENCE MUST BE DISPLAYED ON THE VEHICLE AT ALL TIMES IN THE MANNER PRESCRIBED. 5. THIS SERVICE IS FOR THE CONVEYANCE OF GROUPS OF PASSENGERS ON PRE-ARRANGED TRIPS INCLUDING SPECIAL EVENTS WITH A CHAUFFER DRIVEN VEHICLE. 6. A ææSPECIAL EVENTÆÆ MEANS A CULTURAL, MARRIAGE, FUNERALS, RELIGIOUS, SPORTING (SUPPORTERS OR PARTICIPANTS), RECREATIONAL EVENT, OR ANY ENTERTAINMENT, CONFERENCE, EXHIBITION OR SHOW, WHICH IS TO OCCUR OR BE HELD ON A SPECIFIC DAY OR A NUMBER OF SPECIFIC CONSECUTIVE DAYS AT A PREDETERMINED VENUE OR VENUES. 7. THE VEHICLE MUST BE MARKED IN THE PRESCRIBED MANNER. 8. IN THE CASE OF A LONG DISTANCE SERVICE THE HOLDER MUST KEEP IN THE VEHICLE A COMPLETE PASSENGER LIST AS PRESCRIBED, NAMELY, NAME OF PASSENGER, CONTACT PERSON, CONTACT NUMBER AND ADDRESS. 9. THE AUTHORITY AND CONDITIONS CONTAINED HEREIN MAY BE REVIEWED AT ANY TIME. TIME.

OP.8394079. (2) KANDA-WIRE MM ID NO 7702095275081. (3) DISTRICT: PRETORIA. POSTAL ADDRESS: 18 EDWARD JENNIGNS STREET, MONTANA GARDENS MONTANA GARDENS, 0182. (4) NEW APPLICATION. (5) 1 X 12 PASSENGERS. (6) THE CONVEYANCE OF OTHER. (7) AUTHORITY: THE CONVEYANCE OF: TOURIST SERVICE AND CHARTER TYPE SERVICE: NATIONAL ROUTE CODE: BOARD ROUTE CODE: NOTE: THESE CONDITIONS MUST BE DISPLAYED WITHIN THE VEHICLE AT ALL TIMES. (6) BOARD ROUTE CODE:8953500 DESTINATION: TO ALL TOURIST ATTRACTIONS WITHIN THE REPUBLIC OF SOUTH AFRICA. ORIGIN: FROM POINTS WITHIN GAUTENG DESCRIPTION: TOURISTS AND THEIR PERSONAL EFFECTS FROM POINTS WITHIN GAUTENG TO TOURIST ATTRACTIONS WITHIN THE REPUBLIC OF SOUTH AFRICA AND RETURN. TABLES: ON PRE-ARRANGED TRIPS SERVICE CONDITIONS IMPOSED BY THE GAUTENG PROVINCIAL REGULATORY ENTITY: 1. THIS OPERATING LICENSE IS SUBJECT TO ALL RELEVANT PROVISIONS OF THE NATIONAL LAND TRANSPORT ACT 05 OF 2009, THE NATIONAL LAND TRANSPORT TRANSPORT REGULATIONS OF 2009, THE REGULATIONS OF GAUTENG PUBLIC TRANSPORT ENTITY OF 2011, NATIONAL ROAD TRAFFIC ACT 93 OF 1996, REGULATIONS IN TERMS OF THE NATIONAL ROAD TRAFFIC ACT, 1996 AND ALL THE BY-LAWS RELEVANT TO THE LOCAL AUTHORITIES WHERE THE OPERATOR OPERATES. 2. A VALID CERTIFICATE OF FITNESS (COF) MUST BE SUBMITTED TO THE GAUTENG PROVINCIAL REGULATORY ENTITY ON AN ANNUAL BASIS, THAT IS, ONE YEAR FROM THE DATE OF ISSUE. AFRICA. DATE OF ISSUE. DATE OF ISSUE. 3. THE DISTINGUISHING MARK ISSUED WITH THE OPERATING LICENCE MUST BE DISPLAYED ON THE VEHICLE AT ALL TIMES IN THE MANNER PRESCRIBED. 4. NO DAILY SCHEDULED SERVICES OPERATING IN ACCORDANCE WITH A TIMETABLE WILL BE UNDERTAKEN BY THE HOLDER OF THIS OPERATING LICENSE IN TERMS OF THIS AUTHORITY FROM ANY POINT REFERRED TO IN THE SAID AUTHORITY TO ANY OTHER POINT REFERRED TO HEREIN. 5. THE SAME TOURIST SHALL EMBARK AND DISEMBARK AT THE SAME POINT OF EMBARKING NOT WITHSTANDING THAT THE POINT OF EMBARKING MAY DIFFER FROM THE POINT OF DISEMBARKING. 6. TOURISTS TRAVEL AS A GROUP AND THE TOURISTS. THE COMPRISING SUCH A GROUP SHALL EMBARK AND DISEMBARK AS A GROUP AT THE SAME POINT OF EMBARKING NOT WITHSTANDING THAT THE POINT OF EMBARKING MAY DIFFER FROM THE POINT OF DISEMBARKING WHEN TOURISTS ARE CONVEYED THE DRIVER OF THE VEHICLE TO WHICH THIS 7. WHEN TOURISTS ARE CONVEYED THE DRIVER OF THE VEHICLE TO WHICH THIS OPERATING LICENSE RELATES OR ANY OTHER PERSON ACCOMPANYING THE TOURISTS, FURNISHES SUCH TOURISTS WITH INFORMATION OR COMMENTS WITH REGARD TO ANY MATTER, SUCH A DRIVER OR ANY OTHER PERSON MUST BE REGISTERED AS A TOURIST GUIDE FOR THE RELEVANT GEOGRAPHICAL AREA IN WHICH THE CONVEYANCE TAKES PLACE OR BE REGISTERED AS A SPECIALIST TOUR GUIDE (SECTION 21 OF THE TOURISM ACT) TOUR GUIDE APPROPRIATE TO THAT AREA OR RELEVANT MATTER. 8. IN THE CASE OF A VEHICLE TRANSPORTING LESS THAN NINE PASSENGERS THE DRIVER CAN ALSO ACT AS THE TOUR GUIDE PROVIDED THAT HE/SHE IS QUALIFIED TO DO SO DO SO. 9. THE VEHICLE THAT WAS APPROVED FOR THE OPERATIONS SHALL NOT BE ALTERED WITHOUT THE THE GAUTENG PROVINCIAL REGULATORY ENTITY APPROVAL 10. THE AUTHORITY AND CONDITIONS CONTAINED HEREIN MAY BE REVIEWED AT ANY TIME. THESE CONDITIONS MUST BE DISPLAYED WITHIN THE VEHICLE AT ALL TIMES. IVEYANCE : CHARTER TYPE SERVICE. NOTE: THE CONVEYANCE : CH NATIONAL ROUTE CODE: BOARD ROUTE CODE: ORIGIN: FROM POINTS SITUATED WITHIN THE PROVINCE OF GAUTENG. DESCRIPTION: TRIPS MUST BE BETWEEN POINTS SITUATED WITHIN THE PROVINCE OF GAUTENG TO POINTS WITH A COMMON DESTINATION WITHIN THE BOUNDARIES OF THE REPUBLIC OF SOUTH AFRICA AND TRANSPORTING THE SAME GROUP BACK TO THE

STARTING POINTS WITHIN THE PROVINCE OF GAUTENG.

STARTING POINTS WITHIN THE PROVINCE OF GAUTENG. TIME TABLES: PRE-ARRANGED TRIPS. SERVICE CONDITIONS IMPOSED BY THE GAUTENG PROVINCILA REGULATORY ENTITY: 1. THIS OPERATING LICENSE IS SUBJECT TO ALL RELEVANT PROVISIONS OF THE NATIONAL LAND TRANSPORT ACT 05 OF 2009, THE NATIONAL LAND TRANSPORT REGULATIONS OF 2009, THE REGULATIONS OF GAUTENG PUBLIC TRANSPORT REGULATORY ENTITY OF 2011, NATIONAL ROAD TRAFFIC ACT 93 OF 1996, REGULATIONS IN TERMS OF THE NATIONAL ROAD TRAFFIC ACT, 1996 AND ALL THE BY-LAWS RELEVANT TO THE LOCAL WITHIN THE APPLICANTES AREA OF OPERATION. 2. A VALID CERTIFICATE OF FITNESS (COF) MUST BE SUBMITTED TO THE GAUTENG PROVINCIAL REGULATORY ENTITY ON AN ANNUAL BASIS, THAT IS, ONE YEAR FROM THE THE DATE OF ISSUE. 3.THE VEHICLE THAT WAS APPROVED FOR THE OPERATIONS SHALL NOT BE ALTERED WITHOUT THE APPROVAL OF THE GAUTENG PROVINCIAL REGULATORY ENTITY. 4. THE DISTINGUISHING MARK ISSUED WITH THE OPERATING LICENCE MUST BE DISPLAYED ON THE VEHICLE AT ALL TIMES IN THE MANNER PRESCRIBED. 5. THIS SERVICE IS FOR THE CONVEYANCE OF GROUPS OF PASSENGERS ON PRE-ARRANGED TRIPS INCLUDING SPECIAL EVENTS WITH A CHAUFFER DRIVEN VEHICLE.

6. A ææSPECIAL EVENTÆÆ MEANS A CULTURAL, MARRIAGE, FUNERALS, RELIGIOUS, SPORTING (SUPPORTERS OR PARTICIPANTS), RECREATIONAL EVENT, OR ANY ENTERTAINMENT, CONFERENCE, EXHIBITION OR SHOW, WHICH IS TO OCCUR OR BE HELD ON A SPECIFIC DAY OR A NUMBER OF SPECIFIC CONSECUTIVE DAYS AT A PREDETERMINED VENUE OR VENUES
7. THE VEHICLE MUST BE MARKED IN THE PRESCRIBED MANNER.
8. IN THE CASE OF A LONG DISTANCE SERVICE THE HOLDER MUST KEEP IN THE VEHICLE A COMPLETE PASSENGER LIST AS PRESCRIBED, NAMELY, NAME OF PASSENGER, CONTACT PERSON, CONTACT NUMBER AND ADDRESS.
9. THE AUTHORITY AND CONDITIONS CONTAINED HEREIN MAY BE DEVICED TO THE TAKEN. THE AUTHORITY AND CONDITIONS CONTAINED HEREIN MAY BE REVIEWED AT ANY TIME. THESE CONDITIONS MUST BE DISPLAYED WITHIN THE VEHICLE AT ALL TIMES. NOTE: OP.8394093. (2) NTSWANEMAKHUBO SHUTTLE & TOURISM PTY LTD ID NO 201301962607. (3) DISTRICT: PRETORIA. POSTAL ADDRESS: 1976 BE SHIKWAMBANE STREET, MAHUBE VALLEY EXT1, MAMELODI EAST, 0122. (4) NEW APPLICATION. (5) 1 X 16 PASSENGERS. (6) THE CONVEYANCE OF OTHER. (7) AUTHORITY: THE CONVEYANCE OF: TOURIST SERVICE AND CHARTER TYPE SERVICE: NATIONAL ROUTE CODE: BOARD ROUTE CODE: BOARD ROUTE CODE: ATTRACTIONS WITHIN THE REPUBLIC OF SOUTH DESTINATION: TO ALL TOURIST ATTRACTIONS WITHIN THE REPUBLIC OF SOUTH AFRICA. ORIGIN: FROM POINTS WITHIN GAUTENG DESCRIPTION: TOURISTS AND THEIR PERSONAL EFFECTS FROM POINTS WITHIN GAUTENG TO TOURIST ATTRACTIONS WITHIN THE REPUBLIC OF SOUTH AFRICA AND RETURN. TABLES: ON PRE-ARRANGED TRIPS TABLES: ON PRE-ARRANGED TRIPS SERVICE CONDITIONS IMPOSED BY THE GAUTENG PROVINCIAL REGULATORY ENTITY: 1. THIS OPERATING LICENSE IS SUBJECT TO ALL RELEVANT PROVISIONS OF THE NATIONAL LAND TRANSPORT ACT 05 OF 2009, THE NATIONAL LAND TRANSPORT TRANSPORT REGULATIONS OF 2009, THE REGULATIONS OF GAUTENG PUBLIC TRANSPORT ENTITY OF 2011, NATIONAL ROAD TRAFFIC ACT 93 OF 1996, REGULATIONS IN TERMS OF THE NATIONAL ROAD TRAFFIC ACT, 1996 AND ALL THE BY-LAWS RELEVANT TO THE LOCAL AUTHORITIES WHERE THE OPERATOR OPERATES. 2. A VALID CERTIFICATE OF FITNESS (COF) MUST BE SUBMITTED TO THE GAUTENG PROVINCIAL REGULATORY ENTITY ON AN ANNUAL BASIS, THAT IS, ONE YEAR FROM THE DATE OF JSSUE PROVINCIAL REGULATORY ENTITY ON AN ANNUAL BASIS, THAT IS, ONE YEAR FROM THE DATE OF ISSUE. 3. THE DISTINGUISHING MARK ISSUED WITH THE OPERATING LICENCE MUST BE DISPLAYED ON THE VEHICLE AT ALL TIMES IN THE MANNER PRESCRIBED. 4. NO DAILY SCHEDULED SERVICES OPERATING IN ACCORDANCE WITH A TIMETABLE WILL BE UNDERTAKEN BY THE HOLDER OF THIS OPERATING LICENSE IN TERMS OF THIS AUTHORITY FROM ANY POINT REFERRED TO IN THE SAID AUTHORITY TO ANY OTHER POINT REFERRED TO HEREIN. 5. THE SAME TOURIST SHALL EMBARK AND DISEMBARK AT THE SAME POINT OF EMBARKING NOT WITHSTANDING THAT THE POINT OF EMBARKING MAY DIFFER FROM THE POINT OF DISEMBARKING POINT OF DISEMBARKING. 6. TOURISTS TRAVEL AS A GROUP AND THE TOURISTS. THE COMPRISING SUCH A GR SHALL EMBARK AND DISEMBARK AS A GROUP AT THE SAME POINT OF EMBARKING NOT WITHSTANDING THAT THE POINT OF EMBARKING MAY DIFFER FROM THE POINT OF THE COMPRISING SUCH A GROUP DISEMBARKING DISEMBARKING. 7. WHEN TOURISTS ARE CONVEYED THE DRIVER OF THE VEHICLE TO WHICH THIS OPERATING LICENSE RELATES OR ANY OTHER PERSON ACCOMPANYING THE TOURISTS, FURNISHES SUCH TOURISTS WITH INFORMATION OR COMMENTS WITH REGARD TO ANY MATTER, SUCH A DRIVER OR ANY OTHER PERSON MUST BE REGISTERED AS A TOURIST GUIDE FOR THE RELEVANT GEOGRAPHICAL AREA IN WHICH THE CONVEYANCE TAKES PLACE OR BE REGISTERED AS A SPECIALIST TOUR GUIDE (SECTION 21 OF THE TOURISM ACT) TOUR GUIDE APPROPRIATE TO THAT AREA OR RELEVANT MATTER. 8. IN THE CASE OF A VEHICLE TRANSPORTING LESS THAN NINE PASSENGERS THE DRIVER CAN ALSO ACT AS THE TOUR GUIDE PROVIDED THAT HE/SHE IS QUALIFIED TO DO SO. DO SO. 9. THE VEHICLE THAT WAS APPROVED FOR THE OPERATIONS SHALL NOT BE ALTERED

WITHOUT THE THE GAUTENG PROVINCIAL REGULATORY ENTITY APPROVAL 10. THE AUTHORITY AND CONDITIONS CONTAINED HEREIN MAY BE REVIEWED AT ANY TIME.

NOTE: THESE CONDITIONS MUST BE DISPLAYED WITHIN THE VEHICLE AT ALL TIMES. THE CONVEYANCE : CHARTER TYPE SERVICE. NATIONAL ROUTE CODE:

BOARD ROUTE CODE:

ORIGIN: FROM POINTS SITUATED WITHIN THE PROVINCE OF GAUTENG. DESCRIPTION: TRIPS MUST BE BETWEEN POINTS SITUATED WITHIN THE PROVINCE OF GAUTENG TO POINTS WITH A COMMON DESTINATION WITHIN THE BOUNDARIES OF THE REPUBLIC OF SOUTH AFRICA AND TRANSPORTING THE SAME GROUP BACK TO THE STARTING POINTS WITHIN THE PROVINCE OF GAUTENG. TIME TABLES: PRE-ARRANGED TRIPS.

TIME TABLES: PRE-ARRANGED TRIPS. SERVICE CONDITIONS IMPOSED BY THE GAUTENG PROVINCILA REGULATORY ENTITY: 1. THIS OPERATING LICENSE IS SUBJECT TO ALL RELEVANT PROVISIONS OF THE NATIONAL LAND TRANSPORT ACT 05 OF 2009, THE NATIONAL LAND TRANSPORT REGULATIONS OF 2009, THE REGULATIONS OF GAUTENG PUBLIC TRANSPORT REGULATORY ENTITY OF 2011, NATIONAL ROAD TRAFFIC ACT 93 OF 1996, REGULATIONS IN TERMS

OF THE NATIONAL ROAD TRAFFIC ACT, 1996 AND ALL THE BY-LAWS RELEVANT TO THE LOCAL WITHIN THE APPLICANTÆS AREA OF OPERATION. 2. A VALID CERTIFICATE OF FITNESS (COF) MUST BE SUBMITTED TO THE GAUTENG PROVINCIAL REGULATORY ENTITY ON AN ANNUAL BASIS, THAT IS, ONE YEAR FROM THE THE DATE OF ISSUE. 3.THE VEHICLE THAT WAS APPROVED FOR THE OPERATIONS SHALL NOT BE ALTERED WITHOUT THE APPROVAL OF THE GAUTENG PROVINCIAL REGULATORY ENTITY. 4. THE DISTINGUISHING MARK ISSUED WITH THE OPERATING LICENCE MUST BE DISPLAYED ON THE VEHICLE AT ALL TIMES IN THE MANNER PRESCRIBED. 5. THIS SERVICE IS FOR THE CONVEYANCE OF GROUPS OF PASSENGERS ON PRE-ARRANGED TRIPS INCLUDING SPECIAL EVENTS WITH A CHAUFFER DRIVEN VEHICLE. 6. A ææSPECIAL EVENTÆÆ MEANS A CULTURAL, MARRIAGE, FUNERALS, RELIGIOUS, SPORTING (SUPPORTERS OR PARTICIPANTS), RECREATIONAL EVENT, OR ANY 6. A ###SPECIAL EVENTAL MEANS A COLTURAL, MARRIAGE, FUNERALS, RELIGIOUS, SPORTING (SUPPORTERS OR PARTICIPANTS), RECREATIONAL EVENT, OR ANY ENTERTAINMENT, CONFERENCE, EXHIBITION OR SHOW, WHICH IS TO OCCUR OR BE HELD ON A SPECIFIC DAY OR A NUMBER OF SPECIFIC CONSECUTIVE DAYS AT A PREDETERMINED VENUE OR VENUES
7. THE VEHICLE MUST BE MARKED IN THE PRESCRIBED MANNER.
8. IN THE CASE OF A LONG DISTANCE SERVICE THE HOLDER MUST KEEP IN THE VEHICLE A COMPLETE PASSENGER LIST AS PRESCRIBED, NAMELY, NAME OF PASSENGER, CONTACT PERSON, CONTACT NUMBER AND ADDRESS.
9. THE NUMBER AND ADDRESS. THE AUTHORITY AND CONDITIONS CONTAINED HEREIN MAY BE REVIEWED AT ANY 9. TIME. NOTE: THESE CONDITIONS MUST BE DISPLAYED WITHIN THE VEHICLE AT ALL TIMES. OP.8394100. (2) LODI T ID NO 5008135720082. (3) DISTRICT: 7 POSTAL ADDRESS: 249 BLOCK X, MABOPANE, MABOPANE, 0190. (4) NEW APPLICATION. (5) 1 X 15 PASSENGERS. (6) THE CONVEYANCE OF OTHER PRETORIA. OTHER. AUTHORITY: THE CONVEYANCE OF: EDUCATION AND CHARTER SERVICE: NATIONAL ROUTE CODE: BOARD ROUTE CODE: 8953603 DESTINATION:TO MERIDIAN PRETORIA, VIA NOVA, LEARSKOOL NELLIE SWART AND EDUPLEX PRIMARY SCHOOL IN PRETORIA UNDER TSHWANE METRO. ORIGIN: MABOPANE. ORIGIN: MABOPANE. DESCRIPTION: EDUCATION SERVICES IS SPECIFICALLY FOR THE CONVEYANCE OF LEARNERS, STUDENTS, PRE-SCHOOL CHILDREN, AND SUPERVISORS BETWEEN PLACES OF RESIDENCE (THEIR) AND EDUCATION, INSTITUTIONS. TIME TABLES: THE SCHEDULES FOR THIS SERVICE IS AS FOLLOWS: DEPARTURE TIMES: 04H30 AM AND 07H30 AM. RETURN ROUTES: 14H00 PM AND 17H00 PM DETAILED POUTE DESCRIPTION. DEPARTURE TIMES: 04H30 AM AND 07H30 AM. RETURN ROUTES: 14H00 PM AND 17H00 PM DETAILED ROUTE DESCRIPTION: STARTING POINT AT 249 BLOCK X MABOPANE AT 04H30, DRIVE TO EXTENSION X MABOPANE TO COLLCET KGOMOTSO SERUMULA AT 11728 EXT X MABOPANE AT 04H40, TURN RIGHT AND PROCEED TO BLOCK X COLLECT TSHEPISO MATSHEKA AT 416 BLOCK X MABOPANE AT 04H50, TURN LEFT AND DRIVE PASS THE TELKOM BUILDING TOWARDS SUNVELLEY COLLECT BONGI SETHOSA AT 622 SUNVALLEY AT 04H55, DRIVE PAST WALTERS GARAGE AND PAST THE LE POLICE STATION AND COLLECT KABELO NTULI AT 1636 KGOMO STAND WINTERVELD AT 05H00, MAKE A U-TURN AND DRIVE TOWARDS MASHAMAITE GARAGE COLLECT NEO RAMOGANA NEAR LESOLANG HIGH SCHOOL AT 05H10, PROCEED PAST MASHAMAITE GARAGE, TURN LEFT AT THE 4 WAY STOP, DRIVE TO BLOCK FF SOSHANGUVE AND COLLECT MURENDENE AND OFHANI RAMUHASHI AT T 250 BLOCK FF AT 05H15, DRIVE ON TO BLOCK GG AND COLLECT PHEMELO SELEMATSELA AT 1497 BLOCK GG AT 05H20, DRIVE TO BLOCK BB SOSHANGUVE COLLECT LOLLY MOTLHALA AT 903 BLOCK BB AT 05H25 TURN RIGHT DIVE PAST MABOPANE STATION AND NAFCOC CENTRE, TURN RIGHT TO BLOCK K EXT COLLECT TEFELO LEDWABA AT 1325 BLOCK EXT K AT 05H30, PROCEED TO BLOCK K COLLECT TMLUNGISI MAHLANGU AT 198 BLOCK K AT 05H33, DRIVE TO BLOCK M COLLECT LALAMANI MATSHIVHA AT 688/4 AT 05H35 MAKE A U-TURN AND DRIVE TO BLOCK L SOSHANGUVE COLLECT TEMOSO MOJAPELO AT 806 BLOCK L AT 05H40 DRIVE TO BLOCK K STOP, DRIVE TO EXT 6 TO COLLECT SIMAMKELE AND TURN LEFT AT FOLLOWING 4WAY STOP, DRIVE TO EXT 6 TO COLLECT SIMAMKELE DZINGWEB AT 7233/135 EXT 6 AT 05H50, DRIVE TO BLOCK VV COLLECT MPUMI MNISIS OF 229 BLOCK VV AT 06H00 DRIVE TO BLOCK XX TO COLLECT WENDY TELE OF 1110 BLOCK XX AT 06H10, TURN LEFT PROCEED AND COLLECT NKATEKOMAJOKANE AT NO:222 BLOCK XX AT 06H15, TURN RIGHT AND PROCEED TOWARDS THE RAILWAY LINE AND COLLECT THE LAST CHILD HLENGIWE MALAZA AT 444 VV AT 06H20, FROM BLOCK XX SOSHANGUVE DRIVE AND JOIN THE R80 FROM SOSHANGUVE TO PRETORIA, PROCEED AND OFF RAMP AT THE PRETORIA EAST, WTBANK OFF RAMP DRIVE ON THE PLATINUM FREE WAY PASS THE DOORNPOORT TOLL GATE JOIN N1 FROM PIETERSBURG, PROCEED AND OFF RAMP AT THE STORMVOEL AND DRIVE ON THE BAVIAANSPOORT ROAD AND TURN TO VIA NOVA SCHOOL AND DROP OFF 6 LEARNERS, THEN DRIVE TO MERIDIAN COLLEGE AND DROP OFF 2 LEARNERS PROCEED TO DRIVE TO NELLI SWART SCHOOL TO DROP OFF 8 LEARNERS THEN DRIVE TO EDUPLEX AND DROP OFF 2 LEARNERS. IN THE AFTERNOON STARTINGH AT VIA NOVA SCHOOL AT 13H30 PM, DRIVE TO MERIDIAN COLLEGE AT 14H00 TO COLLECT, THEN DRIVE TO NELLI SWART SCHOOL AT 14H15 TO COLLECT LEARNERS THEN TO EDUPLEX AT 14H30 TO COLLECT, DRIVE TO SOSHANGUVE FROM 14H35 FIRST CHILD IS DROPPED OFF AT 15H35 AND THE LAST CHILD IS DROPPED OFF AT 16H45. SERVICE CONDITIONS IMPOSED BY THE GAUTE PROVINCIAL REGULATORY ENTITY: THIS OPERATING LICENCE IS SUBJECT TO ALL THE RELEVANT PROVISIONS OF THE GAUTENG PUBLIC PASSENGER ROAD TRANSPORT ACT 7 OF 2001, THE GAUTENG PUBLIC PASSENGER ROAD TRANSPORT REGULATIONS OF 2002, THE NATIONAL LAND TRANSPORT TRANSITION ACT 22 OF 2000,NATIONAL ROAD TRAFFIC ACT 93 OF 1996, REGULATIONS IN TERMS OF NATIONAL ROAD TRAFFIC ACT, 1996 AND ALL BY-LAWS RELEVANT TO THE LOCAL AUTHORITIES WHERE THE OPERATOR OPERATES.
 A VALID CERTIFICATE OF FITNESS (COF) MUST BE SUBMITTED TO THE BOARD SUCH A CERTITICATE SHALL BE RE-EVALUATED ANNUALLY.
 THE PERMIT HOLDER SHALL HAVE PUBLIC PASSENGER LIABILITY INSURANCE IN SUCH AMOUNTS AS DETERMINED BY THE BOARD, WHICH SHALL BE VALID FOR THE DURATION OF THE PERIOD OF THE OPERATING LICENCE AND WHICH SHALL BE AVAILABLE IN THE VEHICLE FOR INSPECTION AT ALL TIMES.
 THE DISTINGUISHING MARK ISSUED WITH THE OPERATING LICENCE MUST BE DISPLAYED ON THE VEHICLE AT ALL TIMES IN THE MANNER PRESCRIBED.
 THE OPERATOR IS ALSO ALLOWED TO TRANSPORT INDIVIDUALS OR GROUPS OF PASSENGERS (LEARNERS AND EDUCATORS) ON UNSCHEDULED TRIPS TO AND FROM THEIR EDUCATION-RELATED ACTIVITIES.
 AT ALL TIMES THE HOLDER OF THIS OPERATING LICENCE MUST KEEP IN THE WENTOR DETEND AND EDUCATORS) OF DESCRIPTION OF A DALL FROM THE EDUCATION-RELATED ACTIVITIES. 7. AT ALL TIMES THE HOLDER OF THIS OPERATING LICENCE MUST KEEP IN THE VEHICLE AND COMPLETE A PASSENGER LIST AS PRESCRIBED. (NAME OF PASSENGER, CONTACT PERSON, CONTACT NUMBER AND ADDRESS). 8. THE VEHICLE THAT WAS APPROVED FOR THE OPERATIONS MAY NOT BE ALTERED WITHOUT BOARDÆS APPROVAL 9. THE AUTHORITY AND CONDITIONS CONTAINED HEREIN MAY BE REVIEWED AT ANY TIME. NOTE: THESE CONDITIONS MUST BE DISPLAYED WITHIN THE VEHICLE THE CONVEYANCE OF CHARTER TYPE SERVICE: NATIONAL ROUTE CODE: BOARD ROUTE CODE: 8953603 DESTINATION: TO POINTS WITH A COMMON DESTINATION WITHIN THE BOUNDARIES OF THE REPUBLIC OF SOUTH AFRICA AND BACK TO POINTS WITHIN THE PROVINCE OF GAUTENG. ORIGIN: FROM POINTS SITUATED WITHIN THE PROVINCE OF GAUTENG DESCRIPTION: TRIPS MUST BE BETWEEN POINTS SITUATED WITHIN THE PROVINCE OF GAUTENG TO POINTS WITH A COMMON DESTINATION WITHIN THE BOUNDARIES OF THE REPUBLIC OF SOUTH AFRICA AND THE SAME GROUP BACK TO THE STARTING POINTS WITHIN THE PROVINCE OF GAUTENG. TIME TABLES: PRE-ARRANGED TRIPS SERVICE CONDITION IMPOSED BY THE GAUTENG PROVINCIAL REGULATORY ENTITY: 1. THIS OPERATING LICENSE IS SUBJECT TO ALL RELEVANT PROVISIONS OF THE NATIONAL LAND TRANSPORT ACT 05 OF 2009, THE NATIONAL LAND TRANSPORT REGULATIONS OF 2009, THE REGULATIONS OF GAUTENG PUBLIC TRANSPORT REGULATORY ENTITY OF 2011, NATIONAL ROAD TRAFFIC ACT 93 OF 1996, REGULATIONS IN TERMS OF THE NATIONAL ROAD TRAFFIC ACT, 1996 AND ALL THE BY-LAWS RELEVANT TO THE LOCAL WITHIN THE APPLICANTES AREA OF OPERATION. 2. A VALID CERTIFICATE OF FITNESS (COF) MUST BE SUBMITTED TO THE GAUTENG PROVINCIAL REGULATORY ENTITY ON AN ANNUAL BASIS, THAT IS, ONE YEAR FROM THE DATE OF ISSUE. GAUTENG. DATE OF ISSUE. 3. THE VEHICLE THAT WAS APPROVED FOR THE OPERATIONS SHALL NOT BE ALTERED WITHOUT THE APPROVAL OF THE GAUTENG PROVINCIAL REGULATORY ENTITY. 4. THE DISTINGUISHING MARK ISSUED WITH THE OPERATING LICENCE MUST BE DISPLAYED ON THE VEHICLE AT ALL TIMES IN THE MANNER PRESCRIBED. 5. THIS SERVICE IS FOR THE CONVEYANCE OF GROUPS OF PASSENGERS ON PRE-ARRANGED TRIPS INCLUDING SPECIAL EVENTS WITH A CHAUFFER DRIVEN VEHICLE. 6. A & SPECIAL EVENT& MEANS A CULTURAL, MARRIAGE, FUNERALS, RELIGIOUS, SPORTING (SUDDOFTERS OF PARTICIPANTS). RECREATIONAL EVENT, OR ANY DATE OF ISSUE. SPORTING (SUPPORTERS OR PARTICIPANTS), RECREATIONAL EVENT, OR ANY ENTERTAINMENT, CONFERENCE, EXHIBITION OR SHOW, WHICH IS TO OCCUR OR BE HELD ON A SPECIFIC DAY OR A NUMBER OF SPECIFIC CONSECUTIVE DAYS AT A

PREDETERMINED VENUE OR VENUES. 7. THE VEHICLE MUST BE MARKED IN THE PRESCRIBED MANNER. 8. IN THE CASE OF A LONG DISTANCE SERVICE THE HOLDER MUST KEEP IN THE VEHICLE A COMPLETE PASSENGER LIST AS PRESCRIBED, NAMELY, NAME OF PASSENGER, CONTACT PERSON, CONTACT NUMBER AND ADDRESS. 9. THE AUTHORITY AND CONDITIONS CONTAINED HEREIN MAY BE REVIEWED AT ANY TIME. THESE CONDITIONS MUST BE DISPLAYED WITHIN THE VEHICLE AT ALL TIMES. NOTE: OP.8394101. (2) BAMB'SISA EXPRESS ID NO 200503770823. (3) DISTRICT PRETORIA. POSTAL ADDRESS: 301 SARON STREET, GRASFONTEIN, GRASFONTEIN, 0042. (4) NEW APPLICATION. (5) 3 X 8 PASSENGERS. (6) THE CONVEYANCE OF TOURISTS. (7) AUTHORITY: THE CONVEYANCE OF: TOURIST SERVICE: NATIONAL ROUTE CODE: BOARD ROUTE CODE: 8953591 DESTINATION: TO ALL TOURIST ATTRACTIONS WITHIN THE REPUBLIC OF SOUTH AFRICA. DISTRICT:

AFRICA.

ORIGIN: FROM POINTS WITHIN GAUTENG DESCRIPTION: TOURIST AND THEIR PERSONAL EFFECTS FROM POINTS WITHIN GAUTENG TO TOURIST ATTRACTIONS WITHIN THE REPUBLIC OF SOUTH AFRICA AND RETURN. TIME TABLES: ON PRE-ARRANGED TRIPS SERVICE CONDITIONS IMPOSED BY THE GAUTENG PROVINCIAL REGULATORY ENTITY: 1. THIS OPERATING LICENSE IS SUBJECT TO ALL RELEVANT PROVISIONS OF THE NATIONAL LAND TRANSPORT ACT 05 OF 2009, THE NATIONAL LAND TRANSPORT REGULATIONS OF 2009, THE REGULATIONS OF GAUTENG PUBLIC TRANSPORT REGULATORY ENTITY OF 2011, NATIONAL ROAD TRAFFIC ACT 93 OF 1996, REGULATIONS IN TERMS OF THE NATIONAL ROAD TRAFFIC ACT, 1996 AND ALL THE BY-LAWS RELEVANT TO THE LOCAL AUTHORITIES WHERE THE OPERATOR OPERATES. 2. A VALID CERTIFICATE OF FITNESS (COF) MUST BE SUBMITTED TO THE GAUTENG PROVINCIAL REGULATORY ENTITY ON AN ANNUAL BASIS, THAT IS, ONE YEAR FROM THE DATE OF ISSUE. FROM POINTS WITHIN GAUTENG DATE OF ISSUE. 3. THE DISTINGUISHING MARK ISSUED WITH THE OPERATING LICENCE MUST BE DISPLAYED ON THE VEHICLE AT ALL TIMES IN THE MANNER PRESCRIBED. 4. NO DAILY SCHEDULED SERVICES OPERATING IN ACCORDANCE WITH A TIMETABLE WILL BE UNDERTAKEN BY THE HOLDER OF THIS OPERATING LICENSE IN TERMS OF T AUTHORITY FROM ANY POINT REFERRED TO IN THE SAID AUTHORITY TO ANY OTHER POINT REFERRED TO HEREIN. THIS 5. THE SAME TOURIST SHALL EMBARK AND DISEMBARK AT THE SAME POINT OF EMBARKING MAY DIFFER FROM THE POINT OF DISEMBARKING. 6. TOURISTS TRAVEL AS A GROUP AND THE TOURISTS. THE COMPRISING SUCH A GROUP SHALL EMBARK AND DISEMBARK AS A GROUP AT THE SAME POINT OF EMBARKING NOT WITHSTANDING THAT THE POINT OF EMBARKING MAY DIFFER FROM THE POINT OF DISEMBARKING DISEMBARKING. 7. WHEN TOURISTS ARE CONVEYED THE DRIVER OF THE VEHICLE TO WHICH THIS OPERATING LICENSE RELATES OR ANY OTHER PERSON ACCOMPANYING THE TOURISTS, FURNISHES SUCH TOURISTS WITH INFORMATION OR COMMENTS WITH REGARD TO ANY MATTER, SUCH A DRIVER OR ANY OTHER PERSON MUST BE REGISTERED AS A TOURIST GUIDE FOR THE RELEVANT GEOGRAPHICAL AREA IN WHICH THE CONVEYANCE TAKES PLACE OR BE REGISTERED AS A SPECIALIST TOUR GUIDE (SECTION 21 OF THE TOURISM ACT) TOUR GUIDE APPROPRIATE TO THAT AREA OR RELEVANT MATTER. 8. IN THE CASE OF A VEHICLE TRANSPORTING LESS THAN NINE PASSENGERS THE DRIVER CAN ALSO ACT AS THE TOUR GUIDE PROVIDED THAT HE/SHE IS QUALIFIED TO DO SO. DISEMBARKING DO SO. 9. THE VEHICLE THAT WAS APPROVED FOR THE OPERATIONS SHALL NOT BE ALTERED WITHOUT THE THE GAUTENG PROVINCIAL REGULATORY ENTITY APPROVAL 10. THE AUTHORITY AND CONDITIONS CONTAINED HEREIN MAY BE REVIEWED AT ANY TIME. THESE CONDITIONS MUST BE DISPLAYED WITHIN THE VEHICLE AT ALL TIMES. NOTE: OP.8394102. (2) MAILA JM ID NO 6004305439081. (3) DISTRICT: PRETORIA. POSTAL ADDRESS: 37828 MAHLARENG STR, MAMELODI EAST, MAMELODI EAST, 0122. (4) NEW APPLICATION. (5) 1 X 4 PASSENGERS. (6) THE CONVEYANCE OF OTHER. (7) AUTHORITY: THE CONVEYANCE: METERED TAXI SERVICE. NATIONAL ROUTE CODE: NATIONAL ROUTE CODE: BOARD ROUTE CODE: 8953588 AREA OF OPERATION: MUNICIPAL BOUNDARY OF THE CITY OF TSHWANE. DESTINATION: TO ANY WHERE IN THE REPUBLIC OF SOUTH AFRICA. ORIGIN: THE OPERATOR SHALL BE ENTITLED TO COMMENCE HIS/HER JOURNEY FROM THE HOLDING AREA AT PAUL KRUGER MUSEUM; CNR.CHURCH AND POTGIETER STREETS. DESCRIPTION: MAY STAND FOR HIRE AT A RANK AS DEFINED ABOVE AND IS AVAILABLE FOR HIRE BY HAILING, BY TELEPHONE OR BY ANY OTHER COMMUNICATION IN THE TSHWANE APERA TSHWANE AREA. TIME-TABLE: NOT APPLICABLE SERVICE CONDITIONS IMPOSED BY THE GAUTENG PROVINCILA REGULATORY ENTITY: 1. THIS OPERATING LICENSE IS SUBJECT TO ALL RELEVANT PROVISIONS OF THE NATIONAL LAND TRANSPORT ACT 05 OF 2009, THE NATIONAL LAND TRANSPORT

REGULATIONS OF 2009, THE REGULATIONS OF GAUTENG PUBLIC TRANSPORT REGULATORY ENTITY OF 2011, NATIONAL ROAD TRAFFIC ACT 93 OF 1996, REGULATIONS IN TERMS OF THE NATIONAL ROAD TRAFFIC ACT, 1996 AND ALL THE BY-LAWS RELEVANT TO THE LOCAL AUTHORITIES WHERE THE OPERATOR OPERATES. 2. A VALID CERTIFICATE OF FITNESS (COF) MUST BE SUBMITTED TO THE GAUTENG PROVINCIAL REGULATORY ENTITY, ON AN ANNUAL BASIS, THAT IS, ONE YEAR FROM THE DATE OF ISSUE. 3. THE DISTINGUISHING MARK ISSUED WITH THE OPERATING LICENCE MUST BE DISPLAYED ON THE VEHICLE AT ALL TIMES IN THE MANNER PRESCRIBED. 4. THE OPERATOR IS ALLOWED TO OPERATE A PUBLIC TRANSPORT SERVICE BY MEANS OF A MOTOR VEHICLE WHICH IS DESIGNED, OR LAWFULLY ADAPTED, IN COMPLIANCE WITH THE NATIONAL ROAD TRAFFIC ACT, (ACT NO. 93 OF 1996), TO CARRY FEWER THAN * SEATED PERSONS, INCLUDING THE DRIVER, WHERE THAT VEHICLE: (A) IS AVATLABLE FOR HIRE BY HAILING, BY TELEPHONE OR OTHERWISE; (B) MAY STAND FOR HIRE AT A RANK AS DEFINED ABOVE; AND (C) IS EQUIPPED WITH A SEALED METER CALIBRATED TO THE SPECIFIC VEHICLE IN USE, IN GOOD WORKING ORDER, FOR THE PURPOSE OF DETERMINING THE FARE PAYABLE. PAYABLE.

6. METERED TAXIS MAY LEAVE THEIR DEFINED AREAS OF OPERATION IF: . THEY CARRY THE SAME PASSENGERS TO AND FROM THEIR DESTINATIONS OR IF . THEY CARRY THE SAME PASSENGERS TO AND FROM THEIR DESTINATIONS OR IF . THE TAXI RETURNS EMPTY. 7. THE VEHICLE MUST BE MARKED IN THE PRESCRIBED MANNER. 8. THE VEHICLE THAT WAS APPROVED FOR THE OPERATIONS SHALL NOT BE ALTERED WITHOUT THE GAUTENG PROVINCIAL REGULATORY ENTITY AS APPROVAL. 9.A METERED TAXI MAY BE OPERATED AT A FARE NOT DETERMINED BY THE METER IF THE FARE FOR THE PARTICULAR JOURNEY IS AGREED BEFORE THE JOURNEY BEGINS. 10. THE AUTHORITY AND CONDITIONS CONTAINED HEREIN MAY BE REVIEWED AT ANY TIME. NOTE: THESE CONDITIONS MUST BE DISPLAYED WITHIN THE VEHICLE AT ALL TIMES. OP.8394104. (2) HLOPE'S BUSINESS ENTERPRISE CC ID NO 200105155123. (3) DISTRICT: PRETORIA. POSTAL ADDRESS: PO BOX 92670, BOORDFONTEIN, BOORDFONTEIN, 0201. (4) ADDITIONAL VEHICLE. (5) 4 X 23 PASSENGERS. (6) THE CONVEYANCE OF OTHER. (7) AUTHORITY: THE CONVEYANCE OF: TOURIST SERVICE AND CHARTER TYPE SERVICE: NATIONAL ROUTE CODE: BOARD ROUTE CODE: BOARD ROUTE CODE: 8953585 DESTINATION: TO ALL TOURIST ATTRACTIONS WITHIN THE REPUBLIC OF SOUTH AFRICA. ORIGIN: FROM POINTS WITHIN GAUTENG DESCRIPTION: TOURISTS AND THEIR PERSONAL EFFECTS FROM POINTS WITHIN GAUTENG TO TOURIST ATTRACTIONS WITHIN THE REPUBLIC OF SOUTH AFRICA AND RETURN. TABLES: ON PRE-ARRANGED TRIPS TABLES: ON PRE-ARRANGED TRIPS SERVICE CONDITIONS IMPOSED BY THE GAUTENG PROVINCIAL REGULATORY ENTITY: 1. THIS OPERATING LICENSE IS SUBJECT TO ALL RELEVANT PROVISIONS OF THE NATIONAL LAND TRANSPORT ACT 05 OF 2009, THE NATIONAL LAND TRANSPORT TRANSPORT REGULATIONS OF 2009, THE REGULATIONS OF GAUTENG PUBLIC TRANSPORT ENTITY OF 2011, NATIONAL ROAD TRAFFIC ACT 93 OF 1996, REGULATIONS IN TERMS OF THE NATIONAL ROAD TRAFFIC ACT, 1996 AND ALL THE BY-LAWS RELEVANT TO THE LOCAL AUTHORITIES WHERE THE OPERATOR OPERATES. 2. A VALID CERTIFICATE OF FITNESS (COF) MUST BE SUBMITTED TO THE GAUTENG PROVINCIAL REGULATORY ENTITY ON AN ANNUAL BASIS, THAT IS, ONE YEAR FROM THE DATE OF JESUE DATE OF ISSUE. DATE OF ISSUE. 3. THE DISTINGUISHING MARK ISSUED WITH THE OPERATING LICENCE MUST BE DISPLAYED ON THE VEHICLE AT ALL TIMES IN THE MANNER PRESCRIBED. 4. NO DAILY SCHEDULED SERVICES OPERATING IN ACCORDANCE WITH A TIMETABLE WILL BE UNDERTAKEN BY THE HOLDER OF THIS OPERATING LICENSE IN TERMS OF THIS AUTHORITY FROM ANY POINT REFERRED TO IN THE SAID AUTHORITY TO ANY OTHER POINT REFERRED TO HEREIN. 5. THE SAME TOURIST SHALL EMBARK AND DISEMBARK AT THE SAME POINT OF EMBARKING NOT WITHSTANDING THAT THE POINT OF EMBARKING MAY DIFFER FROM THE POINT OF DISEMBARKING POINT OF DISEMBARKING. 6. TOURISTS TRAVEL AS A GROUP AND THE TOURISTS. THE COMPRISING SUCH A GROUP SHALL EMBARK AND DISEMBARK AS A GROUP AT THE SAME POINT OF EMBARKING NOT WITHSTANDING THAT THE POINT OF EMBARKING MAY DIFFER FROM THE POINT OF DISEMBARKING. 7. WHEN TOURISTS ARE CONVEYED THE DRIVER OF THE VEHICLE TO WHICH THIS OPERATING LICENSE RELATES OR ANY OTHER PERSON ACCOMPANYING THE TOURISTS, FURNISHES SUCH TOURISTS WITH INFORMATION OR COMMENTS WITH REGARD TO ANY MATTER, SUCH A DRIVER OR ANY OTHER PERSON MUST BE REGISTERED AS A TOURIST GUIDE FOR THE RELEVANT GEOGRAPHICAL AREA IN WHICH THE CONVEYANCE TAKES PLACE OR BE REGISTERED AS A SPECIALIST TOUR GUIDE (SECTION 21 OF THE TOURISM ACT) TOUR GUIDE APPROPRIATE TO THAT AREA OR RELEVANT MATTER. 8. IN THE CASE OF A VEHICLE TRANSPORTING LESS THAN NINE PASSENGERS THE DRIVER CAN ALSO ACT AS THE TOUR GUIDE PROVIDED THAT HE/SHE IS QUALIFIED TO DO SO DISEMBARKING DO SO. 9. THE VEHICLE THAT WAS APPROVED FOR THE OPERATIONS SHALL NOT BE ALTERED WITHOUT THE THE GAUTENG PROVINCIAL REGULATORY ENTITY APPROVAL

THE AUTHORITY AND CONDITIONS CONTAINED HEREIN MAY BE REVIEWED AT ANY 10. TIME.

NOTE: THESE CONDITIONS MUST BE DISPLAYED WITHIN THE VEHICLE AT ALL TIMES. THE CONVEYANCE : CHARTER TYPE SERVICE. NATIONAL ROUTE CODE:

BOARD ROUTE CODE:

BOARD ROUTE CODE: ORIGIN: FROM POINTS SITUATED WITHIN THE PROVINCE OF GAUTENG. DESCRIPTION: TRIPS MUST BE BETWEEN POINTS SITUATED WITHIN THE PROVINCE OF GAUTENG TO POINTS WITH A COMMON DESTINATION WITHIN THE BOUNDARIES OF THE REPUBLIC OF SOUTH AFRICA AND TRANSPORTING THE SAME GROUP BACK TO THE STARTING POINTS WITHIN THE PROVINCE OF GAUTENG. TIME TABLES: PRE-ARRANGED TRIPS.

TIME TABLES: PRE-ARRANGED TRIPS. SERVICE CONDITIONS IMPOSED BY THE GAUTENG PROVINCILA REGULATORY ENTITY: 1. THIS OPERATING LICENSE IS SUBJECT TO ALL RELEVANT PROVISIONS OF THE NATIONAL LAND TRANSPORT ACT 05 OF 2009, THE NATIONAL LAND TRANSPORT REGULATIONS OF 2009, THE REGULATIONS OF GAUTENG PUBLIC TRANSPORT REGULATORY ENTITY OF 2011, NATIONAL ROAD TRAFFIC ACT 93 OF 1996, REGULATIONS IN TERMS OF THE NATIONAL ROAD TRAFFIC ACT, 1996 AND ALL THE BY-LAWS RELEVANT TO THE

LOCAL WITHIN THE APPLICANTES AREA OF OPERATION. 2. A VALID CERTIFICATE OF FITNESS (COF) MUST BE SUBMITTED TO THE GAUTENG PROVINCIAL REGULATORY ENTITY ON AN ANNUAL BASIS, THAT IS, ONE YEAR FROM THE 2. A VALLD CERTIFICATE OF FILLES (COF MOST BE SDBMITED TO THE GAUTENG PROVINCIAL REGULATORY ENTITY ON AN ANNUAL BASIS, THAT IS, ONE YEAR FROM THE THE DATE OF ISSUE.
3. THE VEHICLE THAT WAS APPROVED FOR THE OPERATIONS SHALL NOT BE ALTERED WITHOUT THE APPROVAL OF THE GAUTENG PROVINCIAL REGULATORY ENTITY.
4. THE DISTINGUISHING MARK ISSUED WITH THE OPERATING LICENCE MUST BE DISPLAYED ON THE VEHICLE AT ALL TIMES IN THE MANNER PRESCRIBED.
5. THIS SERVICE IS FOR THE CONVEYANCE OF GROUPS OF PASSENGERS ON PRE-ARRANGED TRIPS INCLUDING SPECIAL EVENTS WITH A CHAUFFER DRIVEN VEHICLE.
6. A æSSPECIAL EVENTÆ MEANS A CULTURAL, MARRIAGE, FUNERALS, RELIGIOUS, SPORTING (SUPPORTERS OR PARTICIPANTS), RECREATIONAL EVENT, OR ANY ENTERTAINMENT, CONFERENCE, EXHIBITION OR SHOW, WHICH IS TO OCCUR OR BE HELD ON A SPECIFIC DAY OR A NUMBER OF SPECIFIC CONSECUTIVE DAYS AT A PREDETERMINED VENUE OR VENUES
7. THE VEHICLE MUST BE MARKED IN THE PRESCRIBED MANNER.
8. IN THE CASE OF A LONG DISTANCE SERVICE THE HOLDER MUST KEEP IN THE VEHICLE A COMPLETE PASSENGER LIST AS PRESCRIBED, NAMELY, NAME OF PASSENGER, CONTACT PERSON, CONTACT NUMBER AND ADDRESS.
9. THE AUTHORITY AND CONDITIONS CONTAINED HEREIN MAY BE REVIEWED AT ANY TIME. TIME. THESE CONDITIONS MUST BE DISPLAYED WITHIN THE VEHICLE AT ALL TIMES. NOTE: OP.8394105. (2) SHIBURI METER TAXIS M.S ID NO 5609255634084. (3) DISTRICT: PRETORIA. POSTAL ADDRESS: 1828 BLOCK GG, SOSHANGUVE, PRETORIA, 0152. (4) NEW APPLICATION. (5) 1 X 5 PASSENGERS. (6) THE CONVEYANCE OF OTHER. (7) AUTHORITY: THE CONVEYANCE: METERED TAXI SERVICE. NATIONAL ROUTE CODE: NATIONAL ROUTE CODE: BOARD ROUTE CODE: 8953593 AREA OF OPERATION: MUNICIPAL BOUNDARY OF THE CITY OF TSHWANE. DESTINATION: TO ANY WHERE IN THE REPUBLIC OF SOUTH AFRICA. ORIGIN: THE OPERATOR SHALL BE ENTITLED TO COMMENCE HIS/HER JOURNEY FROM THE HOLDING AREA AT SUNNYPARK IN SUNNYSIDE (CNR.JEPPE AND ESSELEN STREETS). DESCRIPTION: MAY STAND FOR HIRE AT A RANK AS DEFINED ABOVE AND IS AVAILABLE FOR HIRE BY HAILING, BY TELEPHONE OR BY ANY OTHER COMMUNICATION IN THE TSHWANE AFEA FOR HIRE BY HAILING, BY TELEPHONE OR BY ANY OTHER COMMON/CATTOR IN THE TSHWANE AREA. TIME-TABLE: NOT APPLICABLE SERVICE CONDITIONS IMPOSED BY THE GAUTENG PROVINCIAL REGULATORY ENTITY: 1. THIS OPERATING LICENSE IS SUBJECT TO ALL RELEVANT PROVISIONS OF THE NATIONAL LAND TRANSPORT ACT 05 OF 2009, THE NATIONAL LAND TRANSPORT REGULATIONS OF 2009, THE REGULATIONS OF GAUTENG PUBLIC TRANSPORT REGULATORY ENTITY OF 2011, NATIONAL ROAD TRAFFIC ACT 93 OF 1996, REGULATIONS IN TERMS OF THE NATIONAL ROAD TRAFFIC ACT, 1996 AND ALL THE BY-LAWS RELEVANT TO THE LOCAL AUTHORITIES WHERE THE OPERATOR OPERATES. 2. A VALID CERTIFICATE OF FITNESS (COF) MUST BE SUBMITTED TO THE GAUTENG PROVINCIAL REGULATORY ENTITY, ON AN ANNUAL BASIS, THAT IS, ONE YEAR FROM THE DATE OF ISSUE. 3. THE DISTINGUISHING MARK ISSUED WITH THE OPERATING LICENCE MUST BE DISPLAYED ON THE VEHICLE AT ALL TIMES IN THE MANNER PRESCRIBED. 4. THE OPERATOR IS ALLOWED TO OPERATE A PUBLIC TRANSPORT SERVICE BY MEANS OF A MOTOR VEHICLE WHICH IS DESIGNED, OR LAWFULLY ADAPTED, IN COMPLIANCE WITH THE NATIONAL ROAD TRAFFIC ACT, (ACT NO. 93 OF 1996), TO CARRY FEWER THAN * SEATED PERSONS, INCLUDING THE DRIVER, WHERE THAT VEHICLE: (A) IS AVAILABLE FOR HIRE BY HALLING, BY TELEPHONE OR OTHERWISE; (B) MAY STAND FOR HIRE AT A RANK AS DEFINED ABOVE; AND (C) IS EQUIPPED WITH A SEALED METER CALIBRATED TO THE SPECIFIC VEHICLE IN USE, IN GOOD WORKING ORDER, FOR THE PURPOSE OF DETERMINING THE FARE PAYABLE. TSHWANE AREA. PAYABLE 5. METERED TAXIS MAY LEAVE THEIR DEFINED AREAS OF OPERATION IF: VEHICLE:

. THEY CARRY THE SAME PASSENGERS TO AND FROM THEIR DESTINATIONS OR IF

. THEY CARRY THE SAME PASSENGERS TO AND FROM THEIR DESTINATIONS OR IF . THE TAXI RETURNS EMPTY 6. THE VEHICLE MUST BE MARKED IN THE PRESCRIBED MANNER. 7. THE VEHICLE THAT WAS APPROVED FOR THE OPERATIONS SHALL NOT BE ALTERED WITHOUT THE GAUTENG PROVINCIAL REGULATORY ENTITY AS APPROVAL. 8. A METERED TAXI MAY BE OPERATED AT A FARE NOT DETERMINED BY THE METER IF THE FARE FOR THE PARTICULAR JOURNEY IS AGREED BEFORE THE JOURNEY BEGINS. 9. THE AUTHORITY AND CONDITIONS CONTAINED HEREIN MAY BE REVIEWED AT ANY TIME.

NOTE: THESE CONDITIONS MUST BE DISPLAYED WITHIN THE VEHICLE AT ALL TIMES.

OP.8394121. (2) GOLOLO FN ID NO 7207165366083. (3) DISTRICT: PRETORIA. POSTAL ADDRESS: 308 ON THE PARK, 110 BELLY STREET, SUNNYSIDE, 0002. (4) NEW APPLICATION. (5) 2 X 4 PASSENGERS. (6) THE CONVEYANCE OF OTHER. (7) AUTHORITY: THE CONVEYANCE: METERED TAXI SERVICE. NATIONAL ROUTE CODE: BOARD ROUTE CODE: 8953602

AREA OF OPERATION: MUNICIPAL BOUNDARY OF THE CITY OF TSHWANE. DESTINATION: TO ANY WHERE IN THE REPUBLIC OF SOUTH AFRICA. ORIGIN: THE OPERATOR SHALL BE ENTITLED TO COMMENCE HIS/HER JOURNEY FROM THE HOLDING AREA AT SUNNYPARK IN SUNNYSIDE (CNR.JEPPE AND ESSELEN STREETS). DESCRIPTION: MAY STAND FOR HIRE AT A RANK AS DEFINED ABOVE AND IS AVAILABLE FOR HIRE BY HAILING, BY TELEPHONE OR BY ANY OTHER COMMUNICATION IN THE FOR HIRE BY HAILING, BY TELEPHONE OR BY ANY OTHER COMMUNICATION IN THE TSHWANE AREA. TIME-TABLE: NOT APPLICABLE SERVICE CONDITIONS IMPOSED BY THE GAUTENG PROVINCIAL REGULATORY ENTITY: 1. THIS OPERATING LICENSE IS SUBJECT TO ALL RELEVANT PROVISIONS OF THE NATIONAL LAND TRANSPORT ACT 05 OF 2009, THE NATIONAL LAND TRANSPORT REGULATIONS OF 2009, THE REGULATIONS OF GAUTENG PUBLIC TRANSPORT REGULATORY ENTITY OF 2011, NATIONAL ROAD TRAFFIC ACT 93 OF 1996, REGULATIONS IN TERMS OF THE NATIONAL ROAD TRAFFIC ACT, 1996 AND ALL THE BY-LAWS RELEVANT TO THE LOCAL AUTHORITIES WHERE THE OPERATOR OPERATES. 2. A VALID CERTIFICATE OF FITNESS (COF) MUST BE SUBMITTED TO THE GAUTENG PROVINCIAL REGULATORY ENTITY, ON AN ANNUAL BASIS, THAT IS, ONE YEAR FROM THE DATE OF ISSUE. 3. THE DISTINGUISHING MARK ISSUED WITH THE OPERATING LICENCE MUST BE DISPLAYED ON THE VEHICLE AT ALL TIMES IN THE MANNER PRESCRIBED. 4. THE OPERATOR IS ALLOWED TO OPERATE A PUBLIC TRANSPORT SERVICE BY MEANS OF A MOTOR VEHICLE WHICH IS DESIGNED, OR LAWFULLY ADAPTED, IN COMPLIANCE WITH THE NATIONAL ROAD TRAFFIC ACT, (ACT NO. 93 OF 1996), TO CARRY FEWER THAN * SEATED PERSONS, INCLUDING THE DRIVER, WHERE THAT VEHICLE: (A) IS AVAILABLE FOR HIRE BY HAILING, BY TELEPHONE OR OTHERWISE; (B) MAY STAND FOR HIRE AT A RANK AS DEFINED ABOVE; AND (C) IS EQUIPPED WITH A SEALED METER CALIBRATED TO THE SPECIFIC VEHICLE IN USE, IN GOOD WORKING ORDER, FOR THE PURPOSE OF DETERMINING THE FARE PAYABLE. TSHWANE AREA PAYABLE METERED TAXIS MAY LEAVE THEIR DEFINED AREAS OF OPERATION IF:VEHICLE: THEY CARRY THE SAME PASSENGERS TO AND FROM THEIR DESTINATIONS OR IF 5. • . THE CARRY THE SAME PASSENGERS TO AND FROM THEIR DESTINATIONS OR THE THE TAXI RETURNS EMPTY 6. THE VEHICLE MUST BE MARKED IN THE PRESCRIBED MANNER. 7. THE VEHICLE THAT WAS APPROVED FOR THE OPERATIONS SHALL NOT BE ALTERED WITHOUT THE GAUTENG PROVINCIAL REGULATORY ENTITYES APPROVAL. 8. A METERED TAXI MAY BE OPERATED AT A FARE NOT DETERMINED BY THE METER IF THE FARE FOR THE PARTICULAR JOURNEY IS AGREED BEFORE THE JOURNEY BEGINS. 9. THE AUTHORITY AND CONDITIONS CONTAINED HEREIN MAY BE REVIEWED AT ANY TIME. THESE CONDITIONS MUST BE DISPLAYED WITHIN THE VEHICLE AT ALL TIMES. NOTE: OP.8394123. (2) SHUTTLEDIRECT SHUTTLE SERVICES CC ID NO 200815431123. DISTRICT: PRETORIA. POSTAL ADDRESS: P.O. BOX 39581, HORELETA PARK, TORIA, 0044. (4) NEW APPLICATION. (5) 2 X 14 PASSENGERS. (6) THE (3)PRETORIA, 0044. (4) NEW APPLICATION. (5) 2 X 14 PASSENGERS. (6) CONVEYANCE OF PERSONS ON A PARTICULAR BUS ROUTE. (7) AUTHORITY: THE CONVEYANCE OF A BUS-TYPE SERVICE: NATIONAL ROUTE CODE: BOARD ROUTE CODE: 8953615 DESTINATION: BLOEMFONTEIN WINBURG. ORIGIN: PRETORIA BP GARAGE TWIN PALMS. TIME TABLES: THE SCHEDULES FOR THIS SERVICE IS AS FOLLOWS: DEPARTURE TIMES: 07H00 AND 12H30 RETURN TIMES: 14H00 AND 19H30 RETURN TIMES: 14H00 AND 19H30 DETAILED ROUTE DESCRIPTION: POINT A: PRETORIA BP GARAGE TO OR TAMBO INTERNATIONAL FROM PRETORIA BP-GARAGE TWIN PALMS 611 SCHOEMAN STREET HATFIELD AT 07H00 BETWEEN LEYDS AND WESSELS STREET HEAD EAST ON SCHOEMAN STREET TOWARD WESSELS STREET, TAKE EXIT 145 TO MERGE ONTO N1 TOWARD JOHANNESBURG, TAKE EXIT 134 TO MERGE ONTO R21 TOWARD KEMPTON PARK, TAKE THE EXIT TOWARD O R TAMBO INTERNATIONAL AIRPORT/JONES ROAD, KEEP LEFT AT THE FORK TO CONTINUE

TOWARD O R TAMBO AIRPORT ROAD, SHARP LEFT ONTO O R TAMBO AIRPORT ROAD SLIGHT RIGHT TO STAY ON O R TAMBO AIRPORT ROAD, KEEP LEFT TO STAY ON O R TAMBO ROAD DESTINATION WILL BE ON THE LEFT O R TAMBO INTERNATIONAL AIRPORT, GO TO THE BUS TERMINALS FOR COLLECTION. POINT B: OR TAMBO TO WIMPY ENGEN 1 STOP KROONVAAL FROM OR TAMBO INTERNATIONAL AIRPORT-BUS TERMINALS AT 07H45 OR TAMBO AIRPORT ROAD KEMPTON PARK HEAD SOUTHWEST ON OR TAMBO AIRPORT ROAD, TURN LEFT TOWARD EXIT 46 TAKE EXIT 46 ON THE RIGHT TO MERGE ONTO R24 TOWARD JOHANNESBURG, TAKE EXIT TO STAY ON R24 TAKE EXIT 113 FOR N3 S/N12 TOWARD M2/KIMBERLEY/ GERMISTON, DURBAN, MERGE ONTO N12/N3 CONTINUE TO FOLLOW N12 TAKE EXIT 64 FOR M68 TOWARD SOWETO, KEEP RIGHT AT THE FORK FOLLOW SIGNS FOR N12/ BLOEMFONTEIN, KIMBERLEY AND MERGE ONTO N1/N12, KEEP RIGHT TO CONTINUE ON N1 TAKE EXIT 402 FOR R34 TOWARD KROONSTAD/ R721/ NORTH ROAD/HEILBRON, TURN RIGHT ONTO R34/R721, WIMPY-KROONVAAL FOR COLLECTION AT 09H15 THEN NORTH 1 STOP N1 HIGHWAY KROONSTAAD. POINT C: WIMPY ENGEN 1 STOP KROONVAAL TO SHELL ULTRA CITY 1 STOP KROONSTAD FROM WIMPY- KROONVAAL NORTH 1 STOP N1 HIGHWAY NORTH KROONSTAD HEAD NORTHEAST TOWARD N1 MARGE ONTO N1 TAKE EXIT 426 FOR FRAAIUITZICHT TOWARDS

HEUNINGSPRUIT, TURN RIGHT THEN RIGHT ONTO THE RAMP TO N1 TURN LEFT ONTO N1 TAKE EXIT 398 TOWARDS KROONSTAAD/REITZ STREET/ DOORNKLOOF/ KROONSTAD AIRPORT, SLIGHT LEFT ONTO THE N1 RAMP TO BLOEMFONTEIN DESTINATION WILL BE ON THE LEFT SHELL-KROONSTAD-OFF THE N1 FOR COLLECTION AT 10H00. POINT D: SHELL ULTRA CITY KROONSTAD TO CALTEX VENTERSBURG (STAR STOP SULLA VTA) VIA) FROM SHELL ULTRA CITY-KROONSTAD N1 AT 10H45 TO JOHANNESBURG KROONSTAD, HEAD SOUTH TOWARD N1/R34 MERGE ONTO N1 DESTINATION WILL BE ON THE LEFT STAR STOP SULLA VIA N1 NATIONAL ROAD VENTERSBURG. POINT E: CALTEX (STAR STOP SULLA VIA) VENTERSBURG TO 1ST TURN OFF (N1/N5/R708) WINBURG (OFF RAMP TO WINBURG) FROM STAR STOP SULLA VIA N1 NATIONAL ROAD AT 11H30 VENTERSBURG, HEAD SOUTHWEST ON N1 TOWARD VOORTREKKER STREET, TAKE THE TURN OFF (N1/N5/R708) TO WINBURG TO WINBURG. POINT F: 1ST TURN OFF FROM BLOEMFONTEIN, WINBURG TO ENGEN BLOEMFONTEIN OFF RAMP N1/N5/R708 AT 12H30 WINBURG HEAD NORTH TOWARD N5/R708 TURN RIGHT ONTO N5/R708, TURN RIGHT TO MERGE ONTO N1 TAKE EXIT 198 FOR R700 TOWARD BLOEMFONTEIN/BULTFONTEIN/EEUFUEES ROAD, TURN LEFT ONTO R700 AT THE ROUNDABOUT TAKE THE 3RD EXIT ONTO WILCOCKS ROAD, CONTINUE STRAIGHT ONTO DEALE ROAD GO THROUGH 1 ROUNDABOUT AT THE ROUNDABOUT TAKE 2ND EXIT ONTO GENERAL DAN PIENAAR DRIVE, TURN RIGHT ONTO LUCAS STEYN ROAD TURN LEFT ONTO REYNECKE AVENEU DESTINATION WILL BE ON THE RIGHT ENGEN-BLOEMFONTEIN 1 STOP FREEWAY. RETURN ROUTE: RETURN ROUTE: POINT A: ENGEN BLOEMFONTEIN TO 1ST TURN OFF RAMP FROM BLOEMFONTEIN WINBURG FROM ENGEN NELSON MANDELA DRIVE TOURISM CENTER AT 14400 BLOEMFONTEIN 1 STOP N1 FREEWAY HEAD NORTHEAST ON REYNECKE AVENUE TOWARDS LUCAS STYNE ROAD, TURN RIGHT ONTO LUCAS STYNE ROAD TURN LEFT ONTO SURREY STREET, TAKE THE 2ND LEFT ONTO GENERAL DAN PIENAAR DRIVE AT THE ROUNDABOUT, TAKE THE 2ND EXIT ONTO DEALE ROAD, GO THROUGH 1 ROUNDABOUT KEEP RIGHT TO STAY ON DEALE ROAD CONTINUE ONTO WILCOCKS ROAD AT THE ROUNDABOUT, TAKE THE 1ST EXIT ONTO EEUFEES ROAD CONTINUE ONTO R700 TURN RIGHT TO MERGE ONTO N1 TOWARD KROONSTAD TAKE THE RAMP TO N5/R708 DESTINATION ON YOUR LEFT OFF RAMP TO WINBURG WINBURG. POINT B: 1ST TURN OFF FROM BLOEMFONTEIN (N1/N5/R708) WINBURG (OFF RAMP TO WINBURG) TO CALTEX (STAR STOP SULLA VIA) VENTERSBURG 1ST TURN OFF FROM BLOEMFONTEIN AT 15H00 (N1/N5/R708) WINBURG HEAD SOUTH TOWARD N5/R708, TURN RIGHT ONTO N5/R708 TURN RIGHT TO MERGE ONTO N1 MAKE U-TURN DESTINATION WILL BE ON THE LEFT STAR STOP SULLA VIA N1 NATIONAL ROAD VENTERSBURG POINT C: CALTEX VENTERSBURG (STAR STOP SULLA VIA) TO SHELL ULTRA CITY FOUNT C: CALIEA VENTERSBORG (STAR STOF SOLLA VIA) TO SHELL ULTRA CITT KROONSTAD FROM CALTEX STAR STOP SULLA VIA AT 15H45 N1 NATIONAL ROAD VENTERSBURG HEAD SOUTHWEST ON N1 TOWARD VOORTREKKER STREET, TAKE THE 1ST RIGHT ONTO VOORTREKKER STREET TAKE THE 1ST RIGHT ONTO PIENAAR STREET CONTINUE ONTO D J P SCHILTZ STREET, TURN LEFT ONTO N1 TAKE EXIT 398 FOR REITZ STREET TOWARD KROONSTAD/DOORNKLOOF/KROONSTAD AIRPORT, TURN RIGHT ONTO REITZ STREET TURN RIGHT ONTO THE N1 RAMP TO BLOEMFONTEIN DESTINATION WILL BE ON THE LEFT SHELL ULTRA CITY-KROONSTAD OFF N1 TO JOHANNESBURG COLLECTION. POINT D: SHELL ULTRA CITY 1 STOP KROONSTAD TO WIMPY ENGEN 1 STOP KROONVAAL FROM SHELL ULTRA CITY KROONSTAD N1 AT 16H30 TO JOHANNESBURG HEAD SOUTH TOWARD N1/R34 MERGE ONTO N1/R34 TAKE EXIT 394 FOR R76 TOWARD SOUTH ROAD TURN RIGHT ONTO R76 TURN RIGHT TO MERGE ONTO N1/R34 TOWARD JOHANNESBURG, TAKE EXIT 402 FOR R721/R34 TOWARD KROONSTAD/NORTH ROAD/VREDEFORT/HEILBRON CONTINUE ON THE RAMP DESTINATION WILL BE ON THE LEFT WIMPY KROONVAAL NORTH 1 STOP OFF THE N1 HIGHWAY. POINT E: WIMPY ENGEN 1 STOP KROONVAAL TO OR TAMBO INTERNATIONAL FROM KROONVAAL NORTH 1 STOP AT 17H15 NI HIGHWAY NORTH KROONSTAD HEAD NORTHEAST TOWARD N1 MERGE ONTO N1, TAKE EXIT 67 MERGE ONTO N12 TOWARD M1/JOHANNESBURG/OR TAMBO INTERNATIONAL AIRPORT/EMALAHLENI, THE INTERCHANGE KROONSTAD

113 GILLOOLY"S KEEP LEFT AND FOLLOW SIGNS FOR N2/R24 E TOWARD OR TAMBO INTERNATIONAL AIRPORT MERGE ONTO N12/R24 TAKE EXIT 40 FOR R24 TOWARD OR TAMBO INTERNATIONAL AIRPORT/KEMPTON PARK/R21 PRETORIA, KEEP RIGHT TO CONTINUE ON R24 EXIT ONTO DROP OFF ZONE ROAD, SLIGHT LEFT TO STAY ON DROP OFF ZONE ROAD CONTINUE ONTO OR TAMBO AIRPORT ROAD SLIGHT RIGHT TO STAY ON OR TAMBO AIRPORT ROAD KEEP LEFT TO STAY ON OR TAMBO AIRPORT ROAD, OR TAMBO INTERNATIONAL AIRPORT BUS TERMINALS KEMPTON PARK. POINT F: OR TAMBO INTERNATIONAL TO PRETORIA BP GARAGE FROM OR TAMBO INTERNATIONAL AIRPORT BUS TERMINALS AT 18H45 IN KEMPTON PARK HEAD SOUTHWEST ON OR TAMBO AIRPORT ROAD, TURN LEFT TOWARD EXIT 46, SLIGHT LEFT ONTO R21 AT THE ROUNDABOUT TAKE THE 1ST EXIT ONTO NELSON MANDELA DRIVE/M3 TAKE THE RAMP ONTO ELANDSPOORT STREET, CONTINUE ONTO MEARS STREET CONTINUE ONTO JEPPE STREET TURN RIGHT ONTO SCHOEMAN STREET DESTINATION WILI

DRIVE/M3 TAKE THE RAMP ONTO ELANDSPOORT STREET, CONTINUE ONTO MEARS STREET CONTINUE ONTO JEPPE STREET TURN RIGHT ONTO SCHOEMAN STREET DESTINATION WILL BE ON THE RIGHT 611 SCHOEMAN STREET-BP GARAGE AT 19H30. SERVICE CONDITIONS IMPOSED BY THE GAUTENG PROVINCIAL REGULATORY ENTITY: 1. THIS OPERATING LICENSE IS SUBJECT TO ALL RELEVANT PROVISIONS OF THE NATIONAL LAND TRANSPORT ACT 05 OF 2009, THE NATIONAL LAND TRANSPORT REGULATIONS OF 2009, THE REGULATIONS OF GAUTENG PUBLIC TRANSPORT REGULATORY

ENTITY OF 2011, NATIONAL ROAD TRAFFIC ACT 93 OF 1996, REGULATIONS IN TERMS OF THE NATIONAL ROAD TRAFFIC ACT, 1996 AND ALL THE BY-LAWS RELEVANT TO THE LOCAL AUTHORITIES WHERE THE OPERATOR OPERATES. 2. A VALID CERTIFICATE OF FITNESS (COF) MUST BE SUBMITTED TO THE GAUTENG PROVINCIAL REGULATORY ENTITY ON AN ANNUAL BASIS, THAT IS, ONE YEAR FROM THE DATE OF ISSUE. DATE OF ISSUE. 3. THE DISTINGUISHING MARK ISSUED WITH THE OPERATING LICENCE MUST BE DISPLAYED ON THE VEHICLE AT ALL TIMES IN THE MANNER PRESCRIBED. 4. THE VEHICLE THAT WAS APPROVED FOR THE OPERATIONS SHALL NOT BE ALTERED WITHOUT THE GAUTENG PROVINCIAL REGULATORY ENTITY AS APPROVAL. 5. IN THE CASE OF CONTRACTED SERVICES CONDITIONS OF THE CONTRACT WILL APPLY 6. THE OPERATOR SHALL NOT BE ENTITLED TO ENTER INTO ANY AGREEMENT IN TERMS WHEREOF THE OPERATOR AGREES TO ALLOW ANOTHER OPERATOR TO OPERATE ON THE OPERATOR SHOUTE OPERATORAS ROUTE. THE AUTHORITY AND CONDITIONS CONTAINED HEREIN MAY BE REVIEWED AT ANY 7. TIME. NOTE: THESE CONDITIONS MUST BE DISPLAYED WITHIN THE VEHICLE AT ALL TIMES. OP.8394126. (2) MATLOU KT ID NO 7902245376082. (3) DISTRICT: POSTAL ADDRESS: 3051 RAMOLAPONG, MMAKAU, PRETORIA, 0251. (4) NEW APPLICATION. (5) 1 X 15 PASSENGERS. (6) THE CONVEYANCE OF OTHER. DISTRICT: PRETORIA. (7) AUTHORITY THE CONVEYANCE OF: TOURIST SERVICE AND CHARTER TYPE SERVICE: NATIONAL ROUTE CODE: BOARD ROUTE CODE: 8953600 DESTINATION: TO ALL TOURIST ATTRACTIONS WITHIN THE REPUBLIC OF SOUTH AFRICA. ORIGIN: FROM POINTS WITHIN GAUTENG DESCRIPTION: TOURISTS AND THEIR PERSONAL EFFECTS FROM POINTS WITHIN GAUTENG TO TOURIST ATTRACTIONS WITHIN THE REPUBLIC OF SOUTH AFRICA AND RETURN. TABLES: ON PRE-ARRANGED TRIPS TABLES: ON PRE-ARRANGED TRIPS SERVICE CONDITIONS IMPOSED BY THE GAUTENG PROVINCIAL REGULATORY ENTITY: 1. THIS OPERATING LICENSE IS SUBJECT TO ALL RELEVANT PROVISIONS OF THE NATIONAL LAND TRANSPORT ACT 05 OF 2009, THE NATIONAL LAND TRANSPORT TRANSPORT REGULATIONS OF 2009, THE REGULATIONS OF GAUTENG PUBLIC TRANSPORT ENTITY OF 2011, NATIONAL ROAD TRAFFIC ACT 93 OF 1996, REGULATIONS IN TERMS OF THE NATIONAL ROAD TRAFFIC ACT, 1996 AND ALL THE BY-LAWS RELEVANT TO THE LOCAL AUTHORITIES WHERE THE OPERATOR OPERATES. 2. A VALID CERTIFICATE OF FITNESS (COF) MUST BE SUBMITTED TO THE GAUTENG PROVINCIAL REGULATORY ENTITY ON AN ANNUAL BASIS, THAT IS, ONE YEAR FROM THE DATE OF ISSUE. DATE OF ISSUE. 3. THE DISTINGUISHING MARK ISSUED WITH THE OPERATING LICENCE MUST BE DISPLAYED ON THE VEHICLE AT ALL TIMES IN THE MANNER PRESCRIBED. 4. NO DAILY SCHEDULED SERVICES OPERATING IN ACCORDANCE WITH A TIMETABLE WILL BE UNDERTAKEN BY THE HOLDER OF THIS OPERATING LICENSE IN TERMS OF THIS AUTHORITY FROM ANY POINT REFERRED TO IN THE SAID AUTHORITY TO ANY OTHER POINT REFERRED TO HEREIN. 5. THE SAME TOURIST SHALL EMBARK AND DISEMBARK AT THE SAME POINT OF EMBARKING NOT WITHSTANDING THAT THE POINT OF EMBARKING MAY DIFFER FROM THE POINT OF DISEMBARKING. 6. TOURISTS TRAVEL AS A GROUP AND THE TOURISTS. THE COMPRISING SUCH A GROUP SHALL EMBARK AND DISEMBARK AS A GROUP AT THE SAME POINT OF EMBARKING NOT WITHSTANDING THAT THE POINT OF EMBARKING MAY DIFFER FROM THE POINT OF DISEMBARKING 7. WHEN TOURISTS ARE CONVEYED THE DRIVER OF THE VEHICLE TO WHICH THIS 7. WHEN TOURISTS ARE CONVEYED THE DRIVER OF THE VEHICLE TO WHICH THIS OPERATING LICENSE RELATES OR ANY OTHER PERSON ACCOMPANYING THE TOURISTS, FURNISHES SUCH TOURISTS WITH INFORMATION OR COMMENTS WITH REGARD TO ANY MATTER, SUCH A DRIVER OR ANY OTHER PERSON MUST BE REGISTERED AS A TOURIST GUIDE FOR THE RELEVANT GEOGRAPHICAL AREA IN WHICH THE CONVEYANCE TAKES PLACE OR BE REGISTERED AS A SPECIALIST TOUR GUIDE (SECTION 21 OF THE

TOURISM ACT) TOUR GUIDE APPROPRIATE TO THAT AREA OR RELEVANT MATTER. 8. IN THE CASE OF A VEHICLE TRANSPORTING LESS THAN NINE PASSENGERS THE DRIVER CAN ALSO ACT AS THE TOUR GUIDE PROVIDED THAT HE/SHE IS QUALIFIED TO DO SO.

DO SO. 9. THE VEHICLE THAT WAS APPROVED FOR THE OPERATIONS SHALL NOT BE ALTERED WITHOUT THE THE GAUTENG PROVINCIAL REGULATORY ENTITY APPROVAL 10. THE AUTHORITY AND CONDITIONS CONTAINED HEREIN MAY BE REVIEWED AT ANY TIME.

NOTE: THESE CONDITIONS MUST BE DISPLAYED WITHIN THE VEHICLE AT ALL TIMES. THE CONVEYANCE : CHARTER TYPE SERVICE. NATIONAL ROUTE CODE:

BOARD ROUTE CODE:

ORIGIN: FROM POINTS SITUATED WITHIN THE PROVINCE OF GAUTENG. DESCRIPTION: TRIPS MUST BE BETWEEN POINTS SITUATED WITHIN THE PROVINCE OF GAUTENG TO POINTS WITH A COMMON DESTINATION WITHIN THE BOUNDARIES OF THE REPUBLIC OF SOUTH AFRICA AND TRANSPORTING THE SAME GROUP BACK TO THE STARTING POINTS WITHIN THE PROVINCE OF GAUTENG. TIME TABLES: PRE-ARRANGED TRIPS. SERVICE CONDITIONS IMPOSED BY THE GAUTENG PROVINCILA REGULATORY ENTITY: 1. THIS OPERATING LICENSE IS SUBJECT TO ALL RELEVANT PROVISIONS OF THE NATIONAL LAND TRANSPORT ACT 05 OF 2009, THE NATIONAL LAND TRANSPORT REGULATIONS OF 2009, THE REGULATIONS OF GAUTENG PUBLIC TRANSPORT REGULATORY ENTITY OF 2011, NATIONAL ROAD TRAFFIC ACT 93 OF 1996, REGULATIONS IN TERMS OF THE NATIONAL ROAD TRAFFIC ACT, 1996 AND ALL THE BY-LAWS RELEVANT TO THE LOCAL WITHIN THE APPLICANTES AREA OF OPERATION. 2. A VALID CERTIFICATE OF FITNESS (COF) MUST BE SUBMITTED TO THE GAUTENG PROVINCIAL REGULATORY ENTITY ON AN ANNUAL BASIS, THAT IS, ONE YEAR FROM THE THE DATE OF ISSUE. THE DATE OF ISSUE. 3.THE VEHICLE THAT WAS APPROVED FOR THE OPERATIONS SHALL NOT BE ALTERED WITHOUT THE APPROVAL OF THE GAUTENG PROVINCIAL REGULATORY ENTITY. 4. THE DISTINGUISHING MARK ISSUED WITH THE OPERATING LICENCE MUST BE DISPLAYED ON THE VEHICLE AT ALL TIMES IN THE MANNER PRESCRIBED. 5. THIS SERVICE IS FOR THE CONVEYANCE OF GROUPS OF PASSENGERS ON PRE-ARRANGED TRIPS INCLUDING SPECIAL EVENTS WITH A CHAUFFER DRIVEN VEHICLE. 6. A æ\$SPECIAL EVENT& MEANS A CULTURAL, MARRIAGE, FUNERALS, RELIGIOUS, SPORTING (SUPPORTERS OR PARTICIPANTS), RECREATIONAL EVENT, OR ANY ENTERTAINMENT, CONFERENCE, EXHIBITION OR SHOW, WHICH IS TO OCCUR OR BE HELD ON A SPECIFIC DAY OR A NUMBER OF SPECIFIC CONSECUTIVE DAYS AT A PREDETERMINED VENUE OR VENUES 7. THE VEHICLE MUST BE MARKED IN THE PRESCRIBED MANNER. 8. IN THE CASE OF A LONG DISTANCE SERVICE THE HOLDER MUST KEEP IN THE VEHICLE A COMPLETE PASSENGER LIST AS PRESCRIBED, NAMELY, NAME OF PASSENGER, CONTACT PERSON, CONTACT NUMBER AND ADDRESS. 9. THE AUTHORITY AND CONDITIONS CONTAINED HEREIN MAY BE REVIEWED AT ANY TIME. THE DATE OF ISSUE.

TIME. THESE CONDITIONS MUST BE DISPLAYED WITHIN THE VEHICLE AT ALL TIMES. NOTE:

16 MAY 2013 GPG 96

1) AOGPGP0113416 2) TM MLANGENI 6001150787085

8

- 4) LGPGP0125379 Transfer of OL
- 6)
- 7.1.) Proposed List of Routes
- 7.1.1.) Minibus taxi-type service

3) 411 XUBENI SECTION, TEMBISA, EKURHULENI, 1632 LETHABONG TAXI ASSOCIATION
5) 1 x 15 (Seating)

Gazette Number: GPG 96 (16 May 2013)

- 7.1.1.1. EDENVALE BETSCHANA TAXI RANK (Origin), IVORY PARK EXTENSION 2 (EMTHONJENI TAXI RANK) EXTENSION 3 KOPANONG TAXI RANK (Destination) GPEMM(LETA)1529(10009Y1000JJ10051719)FROM BETSCHANA TAXI RANK LOAD, PROCEED AND JOIN VOORTREKKER AVENUE PROCEED AND TURN RIGHT INTO HEDRICK POTGIETER STREET, PROCEED AND JOIN ENDENDALE ROAD, PROCEED AND TURN LEFT INTO PALLISER ROAD, PROCEED AND TURN RIGHT INTO TERRECE ROAD PROCEED TURN LEFT INTO BETSHCHANA PROCEED AND JOIN LAURIE ROAD DROP AND LOAD, TURN RIGHT INTO R25 PROCEED AND TURN LEFT INTO ZUURFONTEIN ROAD DROP OFF AND LOAD, TURN LEFT INTO ALLENDALE ROAD DROP OFF AND LOAD, PROCEED AND TURN RIGHT INTO REPUBLIC ROAD DROP OFF AND LOAD, PROCEED STRAIGHT AND JOIN MODDERFONTEIN ROAD DROP OFF AND LOAD, PROCEED AND JOIN FALCONPATREL ROAD DROP OFF AND LOAD, RETURN BACK THE SAME ROUTE UNTIL MODDERFONTEIN ROAD, TURN LEFT INTO ANGEL FISH DRIVE DROP OFF AND LOAD, RETURN BACK THE SAME ROUTE TO EDENVALE BETSCHANA TAXI RANK.
- 7.1.1.2. EDENVALE JABULA TAXI RANK (Origin), IVORY PARK EXTENSION 2 (EMTHONJENI TAXI RANK) EXTENSION 3 KOPANONG TAXI RANK (Destination) GPEMMLETA1530(10009Y1000JJ10051720)FROM EDENVALE JABULA TAXI RANK LOAD, PROCEED AND JOIN VAN RIEBEECK AVENUE PROCEED AND TURN RIGHT INTO TERRECE ROAD PROCEED AND TURN LEFT INTO BETSCHANA ROAD PROCEED AND JOIN LAURIE ROAD, DROP AND LOAD, TURN RIGHT INTO R25 PROCEED AND TURN LEFT INTO ZUURFONTEIN ROAD DROP OFF AND LOAD, TURN LEFT INTO ALLENDALE ROAD DROP OFF AND LOAD, PROCEED AND TURN RIGHT INTO REPUBLIC ROAD DROP OFF AND LOAD, PROCEED STRAIGHT AND JOIN MODDERFONTEIN ROAD DROP OFF AND LOAD, PROCEED AND JOIN FALCONPATREL ROAD DROP OFF AND LOAD PROCEED STRAIGHT INTO IVORY PARK EXTENSION 3 KOPANONG TAXI RANK DROP OFF AND LOAD, AND RETURN BACK THE SAME ROUTE UNTIL MODDERFONTEIN ROAD, TURN LEFT INTO ANGEL FISH DRIVE DROP OFF AND LOAD, PROCEED STRAIGHT INTO IVORY PARK EXTENSION 2 EMTHONJENI TAXI RANK DROP OFF AND LOAD, RETURN BACK THE SAME ROUTE TO EDENVALE JABULA TAXI RANK.
- 7.1.1.3. BETSCHANA TAXI RANK (Origin), GERMISTON MAIN TAXI RANK (Destination) -GPEMMLETA1516(1001MO1001MM00051721)FROM BETSCHANA TAXI RANK LOAD, PROCEED STRAIGHT INTO TERRACE ROAD, TURN LEFT INTO PALLISER ROAD PROCEED AND JOIN HORWOOD ROAD TURN LEFT INTO VAN RIEBEECK AVENUE, PROCEED AND JOIN SHAMROCK ROAD, ALONG THE ROUTE DROP OFF AND LOAD, PROCEED AND TURN RIGHT INTO JOHAN ROAD DROP OFF AND LOAD, PROCEED AND JOIN VICTORIA ROAD DROP OFF, TURN LEFT INTO KNOX STREET DROP OFF, TURN RIGHT INTO RAILWAY STREET ALONG THE ROUTE DROP OFF, AND TURN RIGHT INTO GERMISTON TAXI RANK DROP OFF AND LOAD, RETURN BACK THE SAME ROUTE TO BETSCHANA TAXI RANK.
- 7.1.1.4. TSAKA TAXI RANK (Origin), GERMISTON MAIN TAXI RANK (Destination) -GPEMMLETA1517(1001MP1001MM00051722)FROM TSAKA TAXI RANK LOAD, PROCEED STRAIGHT INTO TERRACE ROAD, TURN LEFT INTO PALLISER ROAD PROCEED AND JOIN HORWOOD ROAD TURN LEFT INTO VAN RIEBEECK AVENUE, PROCEED AND JOIN SHAMROCK ROAD, ALONG THE ROUTE DROP OFF, PROCEED AND TURN RIGHT INTO JOHAN ROAD DROP OFF, PROCEED AND JOIN VICTORIA ROAD DROP OFF, TURN LEFT INTO KNOX STREET DROP OFF, TURN RIGHT INTO RAILWAY STREET ALONG THE ROUTE DROP OFF AND LOAD, AND TURN RIGHT INTO GERMISTON TAXI RANK DROP OFF AND LOAD, RETURN BACK THE SAME ROUTE TO TSAKA TAXI RANK.
- 7.1.1.5. (SEBENZA INDUSTRIAL AREA) BETSCHANA TAXI RANK (Origin), JOHANNESBURG KRUIS STREET TEMPORARY ALLOCATED TAXI RANK (Destination) - GPEMM(LETA)1518(1001MQ1001ME10051723)FROM (SEBENZA INDUSTRIAL AREA) BETSCHANA LOAD, TURN RIGHT INTO TERRACE ROAD AND TURN LEFT INTO PALLISER STREET, PROCEED AND TURN RIGHT HOMESTIS ROAD, TURN LEFT INTO VAN RIEBEECK AVENUE, TURN RIGHT INTO R25 PROCEED AND JOIN KITCHNER AVENUE, PASS BEZUIDENHOUT STREET, PASS JEPPE POLICE STATION, PROCEED AND JOIN COMMISSIONER STREET DROP OFF, TURN RIGHT INTO TROYE STREET, TURN LEFT INTO PRITCHARD STREET, ALONG THE ROUTE DROP OFF, PROCEED STRAIGHT AND TURN LEFT INTO KRUIS STREET TEMPORARY ALLOCATED TAXI RANK DROP OFF AND LOAD. IN RETURN: FROM KRUIS STREET TEMPORARY ALLOCATED TAXI RANK, TURN LEFT INTO MARKET STREET PROCEED STRAIGHT AND PASS JEPPE POLICE STATION, PROCEED AND JOIN KITCHNER AVENUE PROCEED AND JOIN R25 PROCEED STRAIGHT TURN LEFT INTO VAN RIEBEECK AVENUE PROCEED AND JOIN R25 PROCEED AND TURN LEFT INTO VAN RIEBEECK AVENUE PROCEED AND TURN RIGHT INTO HOMESTEAD PROCEED AND TURN LEFT INTO VAN RIEBEECK AVENUE PROCEED AND TURN RIGHT INTO HOMESTEAD PROCEED AND TURN LEFT INTO HARRIS ROAD, PROCEED STRAIGHT INTO BETSCHANA TAXI RANK.
- 7.1.1.6. (SEBENZA INDUSTRIAL AREA) TSAKA TAXI RANK (Origin), JOHANNESBURG KRUIS STREET TEMPORARY

ALLOCATED TAXI RANK (Destination) - GPEMMLETA1519(1001MR1001ME10051724)FROM (SEBENZA INDUSTRIAL AREA) TSAKA TAXI RANK LOAD, TURN RIGHT INTO TERRACE ROAD AND TURN LEFT INTO PALLISER STREET, PROCEED AND TURN RIGHT HOMESTIS ROAD, TURN LEFT INTO VAN RIEBEECK AVENUE, TURN RIGHT INTO R25 PROCEED AND JOIN KITCHNER AVENUE, PASS BEZUIDENHOUT STREET, PASS JEPPE POLICE STATION, PROCEED AND JOIN COMMISSIONER STREET DROP OFF, TURN RIGHT INTO TROYE STREET, TURN LEFT INTO PRITCHARD STREET, ALONG THE ROUTE DROP OFF PROCEED STRAIGHT AND TURN LEFT INTO KRUIS STREET TEMPORARY ALLOCATED TAXI RANK DROP OFF AND LOAD. IN RETURN: FROM KRUIS STREET TEMPORARY ALLOCATED TAXI RANK, TURN LEFT INTO MARKET STREET PROCEED STRAIGHT AND PASS JEPPE POLICE STATION, PROCEED AND JOIN KITCHNER AVENUE PROCEED AND JOIN R25 PROCEED STRAIGHT TURN LEFT INTO VAN RIEBEECK AVENUE PROCEED AND TURN RIGHT INTO HOMESTEAD PROCEED AND TURN LEFT INTO HARRIS ROAD, PROCEED STRAIGHT INTO BETSHANA TAXI RANK.

- 7.1.1.7. (LETHABONG) EDENVALE EASTLEIGH COMMUTERS TAXI RANK (Origin), IVORY PARK EXTENSION 2 (EMTHONJENI TAXI RANK) EXTENSION 3 KOPANONG TAXI RANK (Destination) -GPEMMLETA1527(10009Y1205LX10051717)FROM EDENVALE EASTLEIGH COMMUTERS TAXI RANK LOAD, PROCEED AND JOIN EDENDALE ROAD PROCEED AND TURN LEFT INTO PALLISER STREET, PROCEED TURN RIGHT INTO TERRACE ROAD, PROCEED AND TURN LEFT INTO BETSHANA ROAD PROCEED AND JOIN LAURIE ROAD DROP OFF AND LOAD, TURN RIGHT INTO R25 PROCEED AND TURN LEFT INTO ZUURFONTEIN ROAD DROP OFF AND LOAD, TURN LEFT INTO ALLENDALE ROAD DROP OFF AND LOAD, PROCEED AND TURN RIGHT INTO REPUBLIC ROAD DROP OFF AND LOAD, PROCEED STRAIGHT AND JOIN MODDERFONTEIN ROAD DROP OFF AND LOAD, PROCEED AND JOIN FALCONPATREL ROAD DROP OFF AND LOAD PROCEED STRAIGHT INTO IVORY PARK EXTENISON 3 KOPANONG TAXI RANK DROP OFF AND LOAD, RETURN BACK THE SAME ROUTE UNTIL MODDERFONTEIN ROAD, TURN LEFT INTO ANGEL FISH DRIVE DROP OFF AND LOAD, PROCEED STRAIGHT INTO IVORY PARK EXTENSION 2 EMTHONJENI TAXI RANK DROP OFF AND LOAD, RETURN BACK THE SAME ROUTE TO ALL THESE DEPARTURE POINTS.
- 7.1.1.8. PHOMOLONG TAXI RANK (Origin), MODDERFONTEIN TAXI RANK (Destination) -GPEMMLETA1526A1(1000J61203EF00051716)FROM PHOMOLONG TAXI RANK LOAD, TURN LEFT INTO ANDREW MAPHETHU STREET PROCEED AND JOIN ZUURFONTEIN ROAD DROP OFF AND LOAD, TURN LEFT INTO R25, TURN RIGHT INTO VALLEY ROAD DROP OFF AND LOAD, PROCEED AND JOIN ANZWERY ROAD DROP OFF AND LOAD, PROCEED AND JOIN CENTENARY ROAD DROP OFF AND LOAD, PROCEED AND JOIN JOHANNESBURG ROAD DROP OFF AND LOAD, TURN RIGHT INTO HEREFORD ROAD DROP OFF AND LOAD, TURN LEFT INTO LONG MEADOW BLVD, PROCEED TURN LEFT INTO MODDERFONTEIN ROAD R25, PROCEED AND TURN LEFT INTO JOHANNESBURG ROAD, PROCEED AND JOIN CENTENARY ROAD TURN LEFT INTO HIGH STREET PROCEED AND TURN LEFT INTO, AND JOIN VELD STREET PROCEED STRAIGHT INTO MODDERFONTEIN TAXI RANK DROP OFF AND LOAD, RETURN BACK THE SAME ROUTE TO PHOMOLONG TAXI RANK.
- 7.1.1.9. TEMBISA THITENG TAXI RANK (Origin), MODDERFONTEIN TAXI RANK (Destination) -GPEMMLETA1526(1000J61203EF00051715)FROM TEMBISA THITENG TAXI RANK LOAD, TURN LEFT INTO ANDREW MAPHETHU STREET PROCEED AND JOIN ZUURFONTEIN ROAD DROP OFF AND LOAD, TURN LEFT INTO R25, TURN RIGHT INTO VALLEY ROAD DROP OFF AND LOAD, PROCEED AND JOIN ANZWERY ROAD DROP OFF AND LOAD, PROCEED AND JOIN CENTENARY ROAD DROP OFF AND LOAD, PROCEED AND JOIN JOHANNESBURG ROAD DROP OFF AND LOAD, TURN RIGHT INTO HEREFORD ROAD DROP OFF AND LOAD, TURN LEFT INTO LONG MEADOW BLVD, PROCEED TURN LEFT INTO MODDERFONTEIN ROAD R25, PROCEED AND TURN LEFT INTO JOHANNESBURG ROAD, PROCEED AND JOIN CENTENARY ROAD TURN LEFT INTO HIGH STREET PROCEED AND TURN LEFT INTO, AND JOIN VELD STREET PROCEED STRAIGHT INTO MODDERFONTEIN TAXI RANK DROP OFF AND LOAD, RETURN BACK THE SAME ROUTE TO TEMBISA THITENG TAXI RANK.
- 7.1.1.1 TEMBISA THITENG TAXI RANK (Origin), MEADOWDALE HYPERAMA SHOPPING CENTRE TAXI RANK (Destination) - GPEMMLETA1525(1205LZ1000HW00051714)FROM TEMBISA THITENG TAXI RANK LOAD, TURN LEFT INTO ANDREW MAPHETHU STREET, PROCEED AND JOIN ZUURFONTEIN ROAD DROP OFF AND LOAD, PROCEED AND JOIN ISANDO ROAD TURN RIGHT INTO ELECTRON ROAD, PROCEED INTO HERMAN STREET DROP OFF PROCEED STRAIGHT INTO MEADOWDALE HYPERAMA SHOPPING CENTRE TAXI RANK DROP OFF AND LOAD RETURN BACK THE SAME ROUTE TO TEMBISA THITENG TAXI RANK.
- 7.1.1.1 TEMBISA THITENG TAXI RANK (Origin), GERMISTON MAIN TAXI RANK (Destination) -GPEMMLETA1524(1205LZ1000HW00051713)FROM TEMBISA THITENG TAXI RANK LOAD, PROCEED STRAIGHT AND JOIN ANDREW MAPHETHU DRIVE, PROCEED STRAIGHT AND JOIN ZUURFONTEIN ROAD ALONG THE ROUTE DROP OFF AND LOAD, PROCEED STRAIGHT AND JOIN ISANDO ROAD, TURN RIGHT INTO BRABAZON ROAD AND TURN LEFT INTO SHELTON ROAD AND TURN RIGHT INTO HERMAN ROAD ALONG THE ROUTE DROP OFF AND LOAD, PROCEED AND TURN LEFT INTO VAN RIEBEECK AVENUE PROCEED AND JOIN SHAMROCK STREET DROP OFF AND LOAD, TURN RIGHT INTO JOHAN RISSIK STREET DROP OFF, TURN LEFT INTO VICTORIA STREET DROP OFF, TURN LEFT INTO KNOX STREET DROP OFF, TURN RIGHT INTO RAILWAY STREET DROP OFF, TURN LEFT INTO GERMISTON TAXI RANK DROP OFF AND LOAD. RETURN BACK THE SAME ROUTE TO TEMBISA THITENG TAXI RANK.

7.1.1.1 EDENVALE JABULA TAXI RANK (Origin), PHOMOLONG TAXI RANK (Destination) -

GPEMMLETA1523(10009Y1000J600051712)FROM EDENVALE JABULA TAXI RANK LOAD, PROCEED AND JOIN VAN RIEBEECK AVENUE PROCEED AND TURN RIGHT INTO TERRECE ROAD PROCEED AND TURN LEFT INTO BETSCHANA ROAD PROCEED AND JOIN LAURIE ROAD, DROP AND LOAD, TURN RIGHT INTO R25, PROCEED AND TURN LEFT INTO ZUURFONTEIN ROAD, PROCEED STRAIGHT, TURN LEFT INTO ALLENDALE ROAD DROP OFF, TURN RIGHT INTO MADUNA STREET DROP OFF PROCEED AND TURN RIGHT INTO PHOMOLONG TAXI RANK DROP OFF AND LOAD.

IN RETURN: FROM PHOMOLONG TAXI RANK TURN RIGHT INTO SONGO ROAD, TURN RIGHT INTO ZUURFONTEIN ROAD, TURN LEFT INTO R25 PROCEED AND TURN LEFT INTO LEONDALE ROAD DROP OFF PROCEED AND JOIN BESTCHANA ROAD DROP OFF, TURN RIGHT INTO TERRACE ROAD DROP OFF, TURN LEFT INTO PALLISER ROAD DROP OFF, TURN RIGHT INTO EDENDALE ROAD DROP OFF PROCEED AND JOIN HENDRICK POTGIETER STREET DROP OFF, TURN LEFT INTO VOORTREKKER AVENUE ALONG THE ROUTE DROP OFF AND TURN RIGHT INTO EDENVALE JABULA TAXI RANK.

7.1.1.1 EDENVALE BETSCHANA TAXI RANK (Origin), PHOMOLONG TAXI RANK (Destination) -GPEMMLETA1522(10009Y1000J600051711)FROM BETSCHANA TAXI RANK LOAD, PROCEED AND JOIN VOORTREKKER AVENUE PROCEED AND TURN RIGHT INTO HEDRICK POTGIETER STREET, PROCEED AND JOIN ENDENDALE ROAD, PROCEED AND TURN LEFT INTO PALLISER ROAD, PROCEED AND TURN RIGHT INTO TERRECE ROAD PROCEED TURN LEFT INTO BETSHCHANA PROCEED AND JOIN LAURIE ROAD DROP AND LOAD, TURN RIGHT INTO R25, PROCEED AND TURN LEFT INTO ZUURFONTEIN ROAD, PROCEED STRAIGHT, TURN LEFT INTO ALLENDALE ROAD DROP OFF, TURN RIGHT INTO MADUNA STREET DROP OFF PROCEED

AND TURN RIGHT INTO PHOMOLONG TAXI RANK DROP OFF AND LOAD. IN RETURN: FROM PHOLOMOLONG TAXI RANK TURN RIGHT INTO SONGO ROAD, TURN RIGHT INTO ZUURFONTEIN ROAD, TURN LEFT INTO R25 PROCEED AND TURN LEFT INTO LEONDALE ROAD DROP OFF PROCEED AND JOIN BESTCHANA ROAD DROP OFF, TURN RIGHT INTO TERRACE ROAD DROP OFF, TURN LEFT INTO PALLISER ROAD DROP OFF, TURN RIGHT INTO EDENDALE ROAD DROP OFF PROCEED AND JOIN HENDRICK POTGIETER STREET DROP OFF, TURN LEFT INTO VOORTREKKER AVENUE ALONG THE ROUTE DROP OFF AND TURN RIGHT INTO EDENVALE BETSCHANA TAXI RANK.

- 7.1.1.1 EDENVALE EDENMALL TAXI RANK (Origin), PHOMOLONG TAXI RANK (Destination) -GPEMMLETA1521(10009Y1000J600051710)FROM EDENVALE EDENMALL TAXI RANK LOAD, PROCEED AND JOIN EDENDALE ROAD PROCEED AND TURN LEFT INTO PALLISER STREET, PROCEED TURN RIGHT INTO TERRACE ROAD, PROCEED AND TURN LEFT INTO BETSHANA ROAD PROCEED AND JOIN LAURIE ROAD DROP AND LOAD, TURN RIGHT INTO R25, PROCEED AND TURN LEFT INTO ZUURFONTEIN ROAD, PROCEED STRAIGHT, TURN LEFT INTO ALLENDALE ROAD DROP OFF, TURN RIGHT INTO MADUNA STREET DROP OFF PROCEED AND TURN RIGHT INTO PHOMOLONG TAXI RANK DROP OFF AND LOAD. IN RETURN: FROM PHOLOMOLONG TAXI RANK TURN RIGHT INTO SONGO ROAD, TURN RIGHT INTO ZUURFONTEIN ROAD, TURN LEFT INTO R25 PROCEED AND TURN LEFT INTO LEONDALE ROAD DROP OFF PROCEED AND JOIN BESTCHANA ROAD DROP OFF, TURN RIGHT INTO TERRACE ROAD DROP OFF, TURN LEFT INTO PALLISER ROAD DROP OFF, TURN RIGHT INTO EDENDALE ROAD DROP OFF, TURN LEFT INTO PALLISER ROAD DROP OFF, TURN RIGHT INTO EDENDALE ROAD DROP OFF, TURN LEFT INTO PALLISER ROAD DROP OFF, TURN RIGHT INTO EDENDALE ROAD DROP OFF PROCEED AND JOIN HENDRICK POTGIETER STREET DROP OFF, TURN LEFT INTO VOORTREKKER AVENUE ALONG THE ROUTE DROP OFF AND TURN RIGHT INTO EDENVALE EDENDALE MALL TAXI RANK.
- 7.1.1.1 EDENVALE EASTLEIGH COMMUTERS TAXI RANK (Origin), PHOMOLONG TAXI RANK (Destination) -GPEMMLETA1520(10009Y1000J600051709)FROM EDENVALE EASTLEIGH COMMUTERS TAXI RANK LOAD, PROCEED AND JOIN EDENDALE ROAD PROCEED AND TURN LEFT INTO PALLISER STREET, PROCEED TURN RIGHT INTO TERRACE ROAD, PROCEED AND TURN LEFT INTO BETSHANA ROAD PROCEED AND JOIN LAURIE ROAD DROP OFF AND LOAD, TURN RIGHT INTO R25, PROCEED AND TURN LEFT INTO ZUURFONTEIN ROAD, PROCEED STRAIGHT, TURN LEFT INTO ALLENDALE ROAD DROP OFF, TURN RIGHT INTO MADUNA STREET DROP OFF PROCEED AND TURN RIGHT INTO PHOMOLONG TAXI RANK DROP OFF AND LOAD.

IN RETURN: FROM PHOLOMOLONG TAXI RANK TURN RIGHT INTO SONGO ROAD, TURN RIGHT INTO ZUURFONTEIN ROAD, TURN LEFT INTO R25 PROCEED AND TURN LEFT INTO LEONDALE ROAD DROP OFF PROCEED AND JOIN BESTCHANA ROAD DROP OFF, TURN RIGHT INTO TERRACE ROAD DROP OFF, TURN LEFT INTO PALLISER ROAD DROP OFF, TURN RIGHT INTO EDENDALE ROAD DROP OFF PROCEED AND JOIN HENDRICK POTGIETER STREET DROP OFF, TURN LEFT INTO VOORTREKKER AVENUE ALONG THE ROUTE DROP OFF AND TURN RIGHT INTO EDENVALE EASTLEIGH COMMUTERS TAXI RANK.

- 7.1.1.1 EDENVALE EDENMALL TAXI RANK (Origin), GERMISTON MAIN TAXI RANK (Destination) -GPEMMLETA1515(10009Y1000HU00051707)FROM EDENMALL TAXI RANK LOAD, PROCEED STRAIGHT INTO, VAN RIEBEECK AVENUE, PROCEED AND JOIN SHAMROCK ROAD, DROP OFF LOAD PROCEED AND TURN RIGHT INTO JOHAN ROAD DROP OFF LOAD, PROCEED AND JOIN VICTORIA ROAD DROP OFF, TURN LEFT INTO KNOX STREET DROP OFF, TURN RIGHT INTO RAILWAY STREET DROP OFF AND LOAD, AND TURN RIGHT INTO GERMISTON TAXI RANK DROP OFF AND LOAD, RETURN BACK THE SAME ROUTE TO EDENMALL TAXI RANK.
- 7.1.1.1 (LETHABONG) EDENVALE EASTLEIGH COMMUTERS TAXI RANK (Origin), GERMISTON MAIN TAXI RANK

(Destination) - GPEMMLETA1514(10009Y1000HU00051705)FROM (LETHABONG) EDENVALE EASTLEIGH COMMUTERS TAXI RANK LOAD, TURN LEFT INTO MAIN ROAD, PROCEED AND JOIN HORWOOD ROAD TURN LEFT INTO VAN RIEBEECK AVENUE, PROCEED AND JOIN SHAMROCK ROAD DROP OFF AND LOAD, PROCEED AND TURN RIGHT INTO JOHAN ROAD DROP OFF, PROCEED AND JOIN VICTORIA ROAD DROP OFF, TURN LEFT INTO KNOX STREET DROP OFF, TURN RIGHT INTO RAILWAY STREET ALONG THE ROUTE DROP OFF AND LOAD, AND TURN RIGHT INTO GERMISTON TAXI RANK DROP OFF AND LOAD, RETURN BACK THE SAME ROUTE TO (LETHABONG) EASTLEIGH COMMUTERS TAXI RANK.

- 7.1.1.1 EDENVALE JABULA TAXI RANK (Origin), TEMBISA THITENG TAXI RANK (Destination) -GPEMMLETA1513(10009Y1205LZ00051703)FROM EDENVALE JABULA TAXI RANK LOAD, PROCEED AND JOIN VAN RIEBEECK AVENUE PROCEED AND TURN RIGHT INTO TERRECE ROAD PROCEED AND TURN LEFT INTO BETSCHANA ROAD PROCEED AND JOIN LAURIE ROAD, DROP AND LOAD, TURN RIGHT INTO R25, PROCEED AND TURN LEFT INTO ZUURFONTEIN ROAD, PROCEED STRAIGHT AND JOIN ANDREW MAPHETHU ROAD AND DROP OFF, TURN RIGHT INTO TEMBISA THITENG TAXI RANK, DROP OFF AND LOAD RETURN BACK THE SAME ROUTE TO EDENVALE JABULA TAXI RANK.
- 7.1.1.1 EDENVALE BETSCHANA TAXI RANK (Origin), TEMBISA THITENG TAXI RANK (Destination) -GPEMMLETA1512(10009Y1205LZ00051701)FROM EDENVALE BETSCHANA TAXI RANK LOAD, PROCEED AND JOIN BETSCHANA ROAD, PROCEED AND JOIN LAURIE ROAD, DROP AND LOAD, TURN RIGHT INTO R25, PROCEED AND TURN LEFT INTO ZUURFONTEIN ROAD, PROCEED STRAIGHT AND JOIN ANDREW MAPHETHU ROAD AND DROP OFF, TURN RIGHT INTO TEMBISA THITENG TAXI RANK, DROP OFF AND LOAD RETURN BACK THE SAME ROUTE TO EDENVALE BETSCHANA TAXI RANK.
- 7.1.1.2 EDENVALE EDENMALL TAXI RANK (Origin), TEMBISA THITENG TAXI RANK (Destination) -GPEMMLETA1511(10009Y1205LZ00051699)FROM EDENMALL TAXI RANK LOAD, PROCEED AND JOIN VOORTREKKER AVENUE PROCEED AND TURN RIGHT INTO HEDRICK POTGIETER STREET, PROCEED AND JOIN ENDENDALE ROAD, PROCEED AND TURN LEFT INTO PALLISER ROAD, PROCEED AND TURN RIGHT INTO TERRECE ROAD PROCEED TURN LEFT INTO BETSHCHANA PROCEED AND JOIN LAURIE ROAD DROP AND LOAD TURN RIGHT INTO R25, PROCEED AND TURN LEFT INTO ZUURFONTEIN ROAD, PROCEED STRAIGHT AND JOIN ANDREW MAPHETHU ROAD AND DROP OFF, TURN RIGHT INTO TEMBISA THITENG TAXI RANK, DROP OFF AND LOAD RETURN BACK THE SAME ROUTE TO EDENVALE EDENMALL TAXI RANK.
- 7.1.1.2 EDENVALE EDENMALL TAXI RANK (Origin), TEMBISA THITENG TAXI RANK (Destination) -GPEMMLETA1510(10009Y1205LZ00051697)FROM EDENVALE EASTLEIGH COMMUTERS TAXI RANK LOAD, PROCEED AND JOIN EDENDALE ROAD PROCEED AND TURN LEFT INTO PALLISER STREET, PROCEED TURN RIGHT INTO TERRACE ROAD, PROCEED AND TURN LEFT INTO BETSHANA ROAD PROCEED AND JOIN LAURIE ROAD DROP AND LOAD, TURN RIGHT INTO R25, PROCEED AND TURN LEFT INTO ZUURFONTEIN ROAD, PROCEED STRAIGHT AND JOIN ANDREW MAPHETHU ROAD AND DROP OFF, TURN RIGHT INTO TEMBISA THITENG TAXI RANK, DROP OFF AND LOAD RETURN BACK THE SAME ROUTE TO EDENVALE EASTLEIGH COMMUTERS TAXI RANK.
- 7.1.1.2 EDENVALE JABULA TAXI RANK (Origin), TEMBISA SWAZI INN TAXI RANK (Destination) -GPEMMLETA1509(10009Y1205LZ00051694)FROM EDENVALE JABULA TAXI RANK LOAD, PROCEED AND JOIN VAN RIEBEECK AVENUE PROCEED AND TURN RIGHT INTO TERRECE ROAD PROCEED AND TURN LEFT INTO BETSCHANA ROAD PROCEED AND JOIN LAURIE ROAD, DROP AND LOAD, TURN RIGHT INTO R25, PROCEED AND TURN LEFT INTO ZUURFONTEIN ROAD, PROCEED STRAIGHT AND JOIN ANDREW MAPHETHU ROAD AND DROP OFF, TURN LEFT INTO JOHN NKADIMENG DROP OFF, TURN RIGHT INTO MAMASHIANOKE DRIVE DROP OFF, TURN LEFT INTO JOHN NYANGA DRIVE DROP OFF, PROCEED STRAIGHT INTO TEMBISA SWAZI INN TAXI RANK DROP OFF AND LOAD, RETURN BACK THE SAME ROUTE TO EDENVALE JABULA TAXI RANK.
- 7.1.1.2 EDENVALE BETSCHANA TAXI RANK (Origin), TEMBISA SWAZI INN TAXI RANK (Destination) -GPEMMLETA1508(10009Y1205LZ00051689)FROM EDENVALE BETSHCHANA TAXI RANK LOAD, PROCEED AND JOIN BETSCHANA ROAD, PROCEED AND JOIN LAURIE ROAD, DROP AND LOAD, TURN RIGHT INTO R25, PROCEED AND TURN LEFT INTO ZUURFONTEIN ROAD, PROCEED STRAIGHT AND JOIN ANDREW MAPHETHU ROAD AND DROP OFF, TURN LEFT INTO JOHN NKADIMENG DROP OFF, TURN RIGHT INTO MAMASHIANOKE DRIVE DROP OFF, TURN LEFT INTO JOHN NYANGA DRIVE DROP OFF, PROCEED STRAIGHT INTO TEMBISA SWAZI INN TAXI RANK DROP OFF AND LOAD, RETURN BACK THE SAME ROUTE TO EDENVALE BETSCHANA TAXI RANK.
- 7.1.1.2 EDENVALE EDENMALL TAXI RANK (Origin), TEMBISA SWAZI INN TAXI RANK (Destination) -GPEMMLETA1507(10009Y1205LZ00051686)FROM EDENVAL EDENMALL TAXI RANK LOAD, PROCEED AND JOIN VOORTREKKER AVENUE PROCEED AND TURN RIGHT INTO HEDRICK POTGIETER STREET, PROCEED AND JOIN ENDENDALE ROAD, PROCEED AND TURN LEFT INTO PALLISER ROAD, PROCEED AND TURN RIGHT INTO TERRECE ROAD PROCEED TURN LEFT INTO BETSHCHANA PROCEED AND JOIN LAURIE ROAD DROP AND LOAD, TURN RIGHT INTO R25, PROCEED AND TURN LEFT INTO ZUURFONTEIN ROAD, PROCEED STRAIGHT

AND JOIN ANDREW MAPHETHU ROAD AND DROP OFF, TURN LEFT INTO JOHN NKADIMENG DROP OFF, TURN RIGHT INTO MAMASHIANOKE DRIVE DROP OFF, TURN LEFT INTO JOHN NYANGA DRIVE DROP OFF, PROCEED STRAIGHT INTO TEMBISA SWAZI INN TAXI RANK DROP OFF AND LOAD, RETURN BACK THE SAME ROUTE TO EDENVALE EDENMALL TAXI RANK.

- 7.1.1.2 EDENVALE EASTLEIGH COMMUTERS TAXI RANK (Origin), TEMBISA SWAZI INN TAXI RANK (Destination) -GPEMMLETA1506(10009Y1205LZ00051683)FROM EDENVALE EASTLEIGH COMMUTERS TAXI RANK LOAD, PROCEED AND JOIN EDENDALE ROAD PROCEED AND TURN LEFT INTO PALLISER STREET, PROCEED TURN RIGHT INTO TERRACE ROAD, PROCEED AND TURN LEFT INTO BETSHANA ROAD PROCEED AND JOIN LAURIE ROAD DROP AND LOAD, TURN RIGHT INTO R25, PROCEED AND TURN LEFT INTO ZUURFONTEIN ROAD, PROCEED STRAIGHT AND JOIN ANDREW MAPHETHU ROAD AND DROP OFF, TURN LEFT INTO JOHN NKADIMENG DROP OFF, TURN RIGHT INTO MAMASHIANOKE DRIVE DROP OFF, TURN LEFT INTO JOHN NYANGA DRIVE DROP OFF, PROCEED STRAIGHT INTO TEMBISA SWAZI INN TAXI RANK DROP OFF AND LOAD, RETURN BACK THE SAME ROUTE TO EDENVALE EASTLEIGH COMMUTERS TAXI RANK.
- 7.1.1.2 EDENVALE JABULA TAXI RANK (Origin), TEMBISA ESIVANABAQCA BUS STOP TEMPORARY ALLOCATED TAXI RANK (Destination) - GPEMMLETA1505(10009Y1205LZ00051680)FROM EDENVALE JABULA TAXI RANK LOAD, PROCEED AND JOIN VAN RIEBEECK AVENUE PROCEED AND TURN RIGHT INTO TERRECE ROAD PROCEED AND TURN LEFT INTO BETSCHANA ROAD PROCEED AND JOIN LAURIE ROAD, DROP AND LOAD, TURN RIGHT INTO R25, PROCEED AND TURN LEFT INTO ZUURFONTEIN ROAD, PROCEED STRAIGHT AND JOIN ANDREW MAPHETHU ROAD AND DROP OFF, TURN RIGHT AND PASS TEMBISA THITENG TAXI RANK DROP OFF, TURN RIGHT INTO BENJAMEN NTLHANE DRIVE DROP OFF, TURN LEFT INTO SEPHANIA MATHEBULA DRIVE DROP OFF, PROCEED STRIAGHT INTO ESIVANABAQCA BUS STOP TEMPORARY ALLOCATED TAXI RANK, DROP OFF AND LOAD RETURN BACK THE SAME ROUTE TO EDENVALE JABULA TAXI RANK.
- 7.1.1.2 EDENVALE BETSCHANA TAXI RANK (Origin), TEMBISA ESIVANABAQCA BUS STOP TEMPORARY ALLOCATED TAXI RANK (Destination) - GPEMMLETA1504(10009Y1205LZ00051678)FROM EDENVALE BETSCHANA TAXI RANK LOAD, PROCEED AND JOIN BETSCHANA ROAD, PROCEED AND JOIN LAURIE ROAD, DROP AND LOAD, TURN RIGHT INTO R25, PROCEED AND TURN LEFT INTO ZUURFONTEIN ROAD, PROCEED STRAIGHT AND JOIN ANDREW MAPHETHU ROAD AND DROP OFF, TURN RIGHT AND PASS TEMBISA THITENG TAXI RANK DROP OFF, TURN RIGHT INTO BENJAMEN NTLHANE DRIVE DROP OFF, TURN LEFT INTO SEPHANIA MATHEBULA DRIVE DROP OFF, PROCEED STRIAGHT INTO ESIVANABAQCA BUS STOP TEMPORARY ALLOCATED TAXI RANK, DROP OFF AND LOAD RETURN BACK THE SAME ROUTE TO EDENVALE BETSCHANA TAXI RANK.
- 7.1.1.2 EDENVALE EDENMALL TAXI RANK (Origin), IVORY PARK EXTENSION 2 (EMTHONJENI TAXI RANK) EXTENSION 3 KOPANONG TAXI RANK (Destination) GPEMMLETA1528(10009Y1000JK10051718)FROM EDENVALE EDENMALL TAXI RANK LOAD, PROCEED AND JOIN EDENDALE ROAD PROCEED AND TURN LEFT INTO PALLISER STREET, PROCEED TURN RIGHT INTO TERRACE ROAD, PROCEED AND TURN LEFT INTO BETSHANA ROAD PROCEED AND JOIN LAURIE ROAD DROP AND LOAD, TURN RIGHT INTO R25 PROCEED AND TURN LEFT INTO ZUURFONTEIN ROAD DROP OFF AND LOAD, TURN LEFT INTO ALLENDALE ROAD DROP OFF AND LOAD, PROCEED AND TURN RIGHT INTO REPUBLIC ROAD DROP OFF AND LOAD, PROCEED STRAIGHT AND JOIN MODDERFONTEIN ROAD DROP OFF AND LOAD, PROCEED AND JOIN FALCONPATREL ROAD DROP OFF AND LOAD, RETURN BACK THE SAME ROUTE UNTIL MODDERFONTEIN ROAD, TURN LEFT INTO ANGEL FISH DRIVE DROP OFF AND LOAD, RETURN BACK THE SAME ROUTE UNTIL MODDERFONTEIN ROAD, TURN LEFT INTO ANGEL FISH DRIVE DROP OFF AND LOAD, RETURN BACK THE SAME ROUTE UNTIL MODDERFONTEIN ROAD, TURN LEFT INTO ANGEL FISH DRIVE DROP OFF AND LOAD, RETURN BACK THE SAME ROUTE UNTIL MODDERFONTEIN ROAD, TURN LEFT INTO ANGEL FISH DRIVE DROP OFF AND LOAD, RETURN BACK THE SAME ROUTE UNTIL MODDERFONTEIN ROAD, TURN LEFT INTO ANGEL FISH DRIVE DROP OFF AND LOAD, RETURN BACK THE SAME ROUTE TO EDENVALE EDENMALL TAXI RANK.
- 7.1.1.2 EDENVALE EDENMALL TAXI RANK (Origin), TEMBISA ESIVANABAQCA BUS STOP TEMPORARY ALLOCATED TAXI RANK (Destination) - GPEMMLETA1503(10009Y1205LZ00051677)FROM EDENVALE EDENMALL TAXI RANK LOAD, PROCEED AND JOIN VOORTREKKER AVENUE PROCEED AND TURN RIGHT INTO HEDRICK POTGIETER STREET, PROCEED AND JOIN ENDENDALE ROAD, PROCEED AND TURN LEFT INTO PALLISER ROAD, PROCEED AND TURN RIGHT INTO TERRECE ROAD PROCEED TURN LEFT INTO BETSHCHANA PROCEED AND JOIN LAURIE ROAD DROP AND LOAD, TURN RIGHT INTO R25, PROCEED AND TURN LEFT INTO ZUURFONTEIN ROAD, PROCEED STRAIGHT AND JOIN ANDREW MAPHETHU ROAD AND DROP OFF, TURN RIGHT AND PASS TEMBISA THITENG TAXI RANK DROP OFF, TURN RIGHT INTO BENJAMEN NTLHANE DRIVE DROP OFF, TURN LEFT INTO SEPHANIA MATHEBULA DRIVE DROP OFF, PROCEED STRIAGHT INTO ESIVANABAQCA BUS STOP TEMPORARY ALLOCATED TAXI RANK, DROP OFF AND LOAD RETURN BACK THE SAME ROUTE TO EDENDALE MALL TAXI RANK.
- 7.1.1.3 EDENVALE EASTLEIGH COMMUTERS TAXI RANK (Origin), TEMBISA ESIVANABAQCA BUS STOP TEMPORARY ALLOCATED TAXI RANK (Destination) - GPEMMLETA1502(10009Y1205LZ00051675)FROM EDENVALE EASTLEIGH COMMUTERS TAXI RANK LOAD, PROCEED AND JOIN EDENDALE ROAD PROCEED AND TURN LEFT INTO PALLISER STREET, PROCEED TURN RIGHT INTO TERRACE ROAD, PROCEED AND TURN LEFT INTO BETSHANA ROAD PROCEED AND JOIN LAURIE ROAD DROP AND LOAD, TURN RIGHT INTO R25, PROCEED AND TURN LEFT INTO ZUURFONTEIN ROAD, PROCEED STRAIGHT AND JOIN ANDREW MAPHETHU ROAD AND

DROP OFF, TURN RIGHT AND PASS TEMBISA THITENG TAXI RANK DROP OFF, TURN RIGHT INTO BENJAMEN NTLHANE DRIVE DROP OFF, TURN LEFT INTO SEPHANIA MATHEBULA DRIVE DROP OFF, PROCEED STRIAGHT INTO ESIVANABAQCA BUS STOP TEMPORARY ALLOCATED TAXI RANK, DROP OFF AND LOAD RETURN BACK THE SAME ROUTE TO EDENVALE EASTLEIGH COMMUTERS TAXI RANK.

7.1.1.3 EDENVALE EASTLEIGH COMMUTERS TAXI RANK (Origin), JOHANNESBURG KRUIS STREET TEMPORARY ALLOCATED TAXI RANK (Destination) - GPEMMLETA1501(10009Y1001KS10051674)FROM EDENVALE EASTLEIGH COMMUTERS TAXI RANK LOAD, TURN RIGHT INTO HENDRICK POTGIETER STREET PROCEED INTO VAN RIEBEECK AVENUE, TURN RIGHT INTO R25 PROCEED STRAIGHT, PROCEED AND JOIN KITCHENER AVENUE AND DROP OFF, PROCEED AND PASS JEPPE POLICE STATION DROP OFF, PROCEED STRAIGHT INTO COMMISSIONER STREET DROP OFF, TURN RIGHT INTO TROYE STREET DROP OFF, PROCEED AND TURN LEFT INTO PRITCHARD STREET PROCEED AND TURN LEFT INTO KRUIS STREET TEMPORARY ALLOCATED TAXI RANK DROP OFF AND LOAD.
IN RETURN: FROM KRUIS STREET TEMPORARY ALLOCATED TAXI RANK, TURN LEFT INTO MARKET STREET PROCEED AND PASS JEPPE POLICE STATION PROCEED AND JOIN KITCHNER AVENU PROCEED AND JOIN R25, PROCEED STRAIGHT AND TURN LEFT INTO VAN RIEBEECK AVENUE PROCEED AND TURN RIGHT INTO HOMESTEAD ROAD PROCEED AND TURN LEFT INTO MAIN ROAD PROCEED STRAIGHT INTO EASTGHLEIGH TAXI RANK.

> 3) 443 TSOLO SECTION, KATLEHONG, EKURHULENI, 1431 KATLEHONG PEOPLES TAXI ASSOCIATION

> > GPG 96 (16 May 2013)

- 1) AOGPGP0113421 2) MD SIGASA 4211240210087 0
- 4) LGPGP0139234 Transfer of OL
- 6)

7.1.) Proposed List of Routes

- 7.1.1.) Minibus taxi-type service
- 7.1.1.1. MOLELEKI EXTENTION 2 TEMPORARY ALLOCATED TAXI RANK (Origin), GERMISTON STATION MAIN TAXI RANK (Destination) GPEMM(KAPTA)1304(1359QL1001N300137461)FROM MOLELEKI EXTENTION 2 TAXI RANK LOAD,TURN LEFT INTO KGOTSO STREET,TURN LEFT INTO MERCURY AND VERNUS STREET DROP OFF AND LOAD,PROCEED STRAIGHT INTO BIERMAN STREET,PROCEED STRAIGHT AND JOIN BRICKFIELD STREET DROP OFF AND LOAD,PROCEED STRAIGHT AND JOIN LEONDALE ROAD DROP OFF AND LOAD,TURN LEFT INTO HEIDELBURG ROAD,TURN LEFT INTO NEDERVEEN ROAD,TURN RIGHT IN TO BLACK REEF ROAD DROP OFF LOAD,TURN RIGHT INTO DEKEMA ROAD DROP OFF AND LOAD,TURN LEFT INTO STREET DROP OFF AND LOAD,TURN LEFT INTO GUTHRIE STREET,TURN RIGHT INTO BLACK REEF ROAD DROP OFF LOAD,TURN RIGHT INTO DEKEMA ROAD DROP OFF AND LOAD,TURN LEFT INTO STREET DROP OFF AND LOAD,TURN LEFT INTO GUTHRIE STREET,TURN RIGHT INTO DRUG STREET DROP OFF AND LOAD,TURN LEFT INTO VOORTREKKER STREET,TURN RIGHT INTO ELSBURG ROAD,PROCEED STRAIGHT INTO SIMON BEKKER STREET DROP OFF AND LOAD,TURN LEFT INTO SIMON BEKKER STREET DROP OFF AND LOAD,TURN LEFT INTO COLINWADE STREET DROP OFF AND LOAD ALONG THE ROUTE,TURN LEFT INTO LINTON JONES ROAD DROP OFF AND LOAD,TURN LEFT INTO RAILWAY STREET INTO GERMISTON STATION TAXI RANK DROP OFF AND LOAD.

5) 1 x 14 (Seating) Gazette Number:

RETURN ROUTE: FROM THE TAXI RANK, TURN LEFT INTO RAILWAY STREET, TURN RIGHT INTO LINTON JONES, TURN RIGHT INTO COLLINWADE STREET, AND RETURN BACK SAME ROUTE TO MOLELEKI EXTENSION 2 TEMPORARY ALLOCATED TAXI RANK.

7.1.1.2. KATLEHONG KAPTA TAXI RANK (Origin), EDENVALE EASTLEIGH COMMUTERS TAXI RANK (Destination) -GPEMM(KAPTA)1314(10010F1001MD00137463)FROM NATALSPRUIT HOSPITAL TAXI RANK LOAD, TURN LEFT INTO HOSPITAL STREET, TURN LEFT INTO KGOTSO STREET, PROCEED STRAIGHT INTO MASAKHANE STREET, PROCEED STRAIGHT INTO BLACK REEF ROAD, TURN LEFT INTO OLD HEIDELBURG ROAD, TURN RIGHT INTO N3 NORTH, PROCEED STRAIGHT AND OFF RAMP INTO VAN BUREN STREET, PROCEED STRAIGHT AND TURN LEFT INTO NORTH REEF ROAD DROP OFF AND LOAD, PROCEED STRAIGHT AND TURN LEFT INTO A.G.DE WITT STREET, PROCEED STRAIGHT INTO VAN RIEBEECK STREET DRO P OFF AND LOAD, TURN RIGHT INTO 9TH STREET, TURN RIGHT INTO ANDRIES POT GIETER STREET DROP OFF AND LOAD, PROCEED STRAIGHT AND TURN LEFT INTO EDENVALE ROAD, INTO EDENVALE EATLEIGH COMMUTERS TAXI RANK DROP OFF AND LOAD.

RETURN ROUTE:FROM TAXI RANK,TURN LEFT INTO MAIN ROAD,TURN RIGHT INTO HORWOOD STREET,TURN LEFT INTO 9TH STREET,TURN RIGHT INTO R24,PROCEED STRAIGHT INTO N3,OFF RAMP INTO OLD HEIDELBURG ROAD,TURN RIGHT INTO BLACK REEF ROAD,PROCEED STRAIGHT AND JOIN MASAKHANE STREET,PROCEED STRAIGHT INTO KGOTSO STREET,INTO NATALSPRUIT HOSPITAL TAXI RANK.

7.1.1.3. Sunriseview (Germiston) (Origin), JOHANNESBURG METRO MALL TAXI RANK (Destination) -GPEMM(KAPTA)1313A2(1205CM1001RX10137471)FROM MOLELEKI EXTENSION 2 TEMPORARY ALLOCATED TAXI RANK(KATLEHONG SOUTH)LOAD, TURN LEFT INTO KGOTSO STREET,TURN LEFT INTO MERCURY STREET,DROP OFF AND LOAD AT CORNER VERNUS STREET, PROCEED STRAIGHT AND JOIN BRICKFIELD STREET, PROCEED STRAIGHT INTO LEONDALE ROAD, PROCEED STRAIGHT INTO M2 EAST, OFF RAMP INTO RISSIK STREET DROP OFF, TURN LEFT INTO JEPPE STREET, PROCEED STRAIGHT INTO SAUER STREET DROP OFF, TURN LEFT INTO PIM STREET, INTO BREE TAXI RANK DROP OFF AND LOAD.

RETURN ROUTE: FROM BREE TAXI RANK, PROCEED STRAIGHT INTO PIM STREET, TURN LEFT INTO WEST STREET, TURN LEFT INTO BREE STREET, PROCEED STRAIGHT AND TURN LEFT INTO END, TURN RIGHT INTO ROCKEY STREET, TURN RIGHT INTO SIVE WRIGHT STREET, PROCEED STRAIGHT INTO M2 EAST AND RETURN BACK SAME ROUTE TO SONTONGA MALL TAXI RANK. (Once operated)

- 7.1.1.4. NATALSPRUIT HOSPITAL TAXI RANK IN KATLEHONG (Origin), DUDUZA BLUEGUM VIEW TEMPORARY ALLOCATED TAXI RANK (Destination) - GPEMM(KAPTA)1317(10010F10010800137829)FROM NATALSPRUIT HOSPITAL TAXI RANK LOAD, TURN LEFT INTO HOSPITAL ROAD, AND TURN RIGHT INTO SONTONGA ROAD, TURN LEFT INTO THUTONG STREET,TURN LEFT INTO BIERMAN ROAD, PROCEED STRAIGHT AND JOIN SEFOLO STREET, AND PROCEED STRAIGHT AND RIGHT INTO MOKGAKO STREET, TURN LEFT INTO M.C. BOTHA STREET DROP OFF AND LOAD AT LESEDI SHOPPING CENTRE AND TURN RIGHT INTO BARRY MARAIS ROAD, TURN RIGHT INTO GOLD SPOT TEMPORARY ALLOCATED TAXI RANK DROP OFF AND LOAD,TURN LEFT INTO BARRY MARAIS ROAD, TURN RIGHT INTO R103 PROCEED STRAIGHT AND TURN RIGHT INTO DIANA ROAD, PROCEED AND TURN RIGHT INTO R550 ALBERTON ROAD,TURN LEFT INTO SONNERSTRAAL STREET,INTO DUDUZA BLUE GUM VIEW TEMPORARY ALLOCATED TAXI RANK DROP OFF AND LOAD AND RETURN BACK SAME ROUTE TO NATALSPRUIT HOSPITAL TAXI RANK.
- 7.1.1.5. KATLEHONG KAPTA TAXI RANK (Origin), SPRINGS MAIN TAXI RANK (Destination) -GPEMM(KAPTA)1312(1001OF1001OG00137832)FROM NATALSPRUIT HOSPITAL TAXI RANK LOAD, TURN INTO KGOTSO STREET PROCEED STRAIGHT INTO MASAKHANE STREET, PROCEED STRAIGHT INTO BLACK REEF ROAD, TURN LEFT INTO NEDERVEEN ROAD, TURN LEFT INTO HEIDELBERG ROAD, TURN LEFT INTO VAN DYK ROAD DROP OFF AND LOAD, PROCEED STRAIGHT INTO NORTH BOUNDARY ROAD DROP OFF AND LOAD, PROCEED STRAIGHT INTO BRAKPAN ROAD DROP OFF AND LOAD, PROCEED STRAIGHT INTO CARNIVAL CITY TAXI RANK DROP OFF AND LOAD, PROCEED STRAIGHT AND JOIN SPRINGS ROAD, TURN LEFT INTO INDUSTRIA STREET, TURN RIGHT INTO SOUTH MAIN REEF ROAD, TURN LEFT INTO 1ST STREET, INTO SPRINGS MAIN TAXI RANK DROP OFF AND LOAD AND RETURN BACK SAME ROUTE TO NATALSPRUIT HOSPITAL TAXI RANK.
- 7.1.1.6. KATLEHONG KAPTA TAXI RANK (Origin), MAJOLA TAXI RANK(KWA THEMA) (Destination) -GPEMM(KAPTA)1312A1(1001OF1000OL00137837)FROM NATALSPRUIT HOSPITAL TAXI RANK LOAD, TURN INTO KGOTSO STREET PROCEED STRAIGHT INTO MASAKHANE STREET, PROCEED STRAIGHT INTO BLACK REEF ROAD,TURN LEFT INTO NEDERVEEN ROAD,TURN LEFT INTO HEIDELBERG ROAD,TURN LEFT INTO VAN DYK ROAD DROP OFF AND LOAD,PROCEED STRAIGHT INTO NORTH BOUNDARY ROAD DROP OFF AND LOAD,PROCEED STRAIGHT INTO BRAKPAN ROAD DROP OFF AND LOAD,PROCEED STRAIGHT AND JOIN SPRINGS ROAD,TURN RIGHT INTO KWA THEMA ROAD,PROCEED STRAIGHT INTO MAJOLA TAXI RANK DROP OFF AND LOAD AND RETURN BACK SAME ROUTE TO NATALSPRUIT HOSPITAL TAXI RANK.
- 7.1.1.7. NATALSPRUIT HOSPITAL TAXI RANK IN KATLEHONG (Origin), MAIN REEF (Primrose) (Destination) -GPEMM(KAPTA)1311(10010F136FX700137842)FROM NATALSPRUIT HOSPITAL TAXI RANK LOAD, TURN LEFT INTO KGOTSO STREET, PROCEED STRAIGHT INTO MASAKHANE STREET PROCEED STRAIGHT INTO BLACK REEF ROAD,PROCEED STRAIGHT INTO WITS RIFLES DRIVE,PROCEED STRAIGHT INTO RUSSEL ROAD,TURN LEFT INTO RAND AIRPORT ROAD DROP OFF AND LOAD,TURN RIGHT INTO POWER STREET DROP OFF AND LOAD,TURN LEFT INTO LAKE ROAD DROP OFF AND LOAD,PROCEED STRAIGHT INTO REFINERY ROAD,TURN LEFT INTO BARLOW STREET,DROP OFF AND LOAD,PROCEED STRAIGHT INTO REFINERY ROAD,TURN LEFT INTO BARLOW STREET,DROP OFF AND LOAD,PROCEED STRAIGHT INTO NASMITH AVENUE DROP OFF AND LOAD,PROCEED STRAIGHT INTO JUPITER STREET, TURN RIGHT INTO LOWER GERMISTON ROAD DROP OFF AND LOAD,TURN LEFT INTO MAIN REEF ROAD DROP OFF AND LOAD,TURN RIGHT INTO CLEVELAND ROAD DRO OFF ADN LOAD,TURN RIGHT INTO JULES STREET,PROCEED STRAIGHT INTO GELDENHUIS ROAD,PROCEED STRAIGHT INTO CYDONIA ROAD DROP OFF AND LOAD,RETURN BACK SAME ROUTE UNTIL MAIN REEF ROAD TEMPORARY ALLOCATED TAXI RANK DROP OFF AND LOAD AND RETURN BACK SAME ROUTE TO NATALSPSRUIT HOSPITAL TAXI RANK.
- 7.1.1.8. NATALSPRUIT HOSPITAL TAXI RANK IN KATLEHONG (Origin), ZONE 4 KATLEHONG GARDENS (Destination) -GPEMM(KAPTA)1328A5(10010F134ZYQ00137848)FROM NATALSPRUIT HOSPITAL TAXI RANK LOAD TURN LEFT INTO HOSPITAL STREET, TURN RIGHT INTO MPHIKE STREET THROUGH THE FOLLOWING SECTIONS; HLAHATSI, PHAKE, TSOLO, AROUND KATLEHONG HIGH SCHOOL CIRCLE, DROP AND LOAD, HLONGWANE, MOSELIKI,NDLANZI, MOKOENA. MONISI, RAMOKONOPI WEST, POLICE STATION DROP LOAD, DIKOLE, SILUMAVIEW AND KATLEHONG GARDENS INTO A TEMPORALY ALLOCATED RANK AND RETURN THE SAME ROUTE.

- 7.1.1.9. NATALSPRUIT HOSPITAL TAXI RANK IN KATLEHONG (Origin), ELANDSFONTEIN STATION TAXI RANK (Destination) - GPEMM(KAPTA)1316(10010F1000IP00137856)FROM NATALSPRUIT HOSPITAL TAXI RANK LOAD, IO KGOTSO STREET, BLACK REEF ROAD, PROCEED THROUGH DINWIDDLE INTO WITS RIFLES DRIVE INTO RUSSEL ROAD INTO LAKE ROAD, PROCEED INTO JOUBERT STREET, TURN LEFT AT PRESIDENT STREET, TURN LEFT INTO JOHAN RISSIK ROAD DROP AND LOAD, JOIN MAY DEE STREET, JOIN SHAMROCK TURN RIGHT INTO PRETORIA ROAD JOIN KRAFT STREET AND TURN LEFRT INTO ELANDSFONTEIN TAXI RANK DROP AND LOAD RETURN THE SAME ROUTE.
- 7.1.1.1 KATLEHONG KAPTA TAXI RANK (Origin), EAST RAND STATION TAXI RANK (Destination) -GPEMM(KAPTA)1319(10010F10010100137858)FROM NATALSPRUIT HOSPITAL TAXI RANK LOAD, JOIN KGOTSO STREET, JOIN MASAKHANE STREET, PROCEED WITH BLACK REEF ROAD, TURN RIGHT INTO DEKEMA ROAD, JOIN SAREL HATTING DROP AND LOAD, TURN LEFT INTO HIEDELBERG ROAD, TURN LEFT INTO BOKSBURG ROAD, TURN RIGHT INRO BUTCH JANTJIES STREET DROP AND LOAD, TURN LEFT INTO ELSBURG STREET, TURN LEFT INTO LEON FERREIRA STREET AND TURN LEFT INTO EAST RAND TAXI RANK AND RETURN THE SAME ROUTE.
- 7.1.1.1 NATALSPRUIT HOSPITAL TAXI RANK IN KATLEHONG (Origin), PALMRIDGE TEMPORARY ALLOCATED TAXI RANK (Destination) - GPEMM(KAPTA)1328A4(1001OF10009X00137862)FROM NATALSPRUIT HOSPITAL TAXI RANK LOAD, TURN LEFT INTO HOSPITAL STREET, TURN RIGHT INTO KGOTSO STREET DROP AND LOAD THROUGH THE FOLLOWING SECTIONS THWALA, NCALA, MAVIMBELA, RADEBE, MNGADI AND BUYAFUTHI HOSTEL, TURN LEFT INTO VENUS STREET, TURN RIGHT INTO MASAKHANE ROAD, JOIN PALMRIDGE ROAD, TURN RIGHT INTO CELTIS STREET AND TURN RIGHT INTO PALMRIDGE TAXI RANK DROP AND LOAD AND RETURN THE SAME ROUTE.
- 7.1.1.1 NATALSPRUIT HOSPITAL TAXI RANK IN KATLEHONG (Origin), GERMISTON STATION MAIN TAXI RANK (Destination) - GPEMM(KAPTA)1301(1001OF1001N300137880)FROM NATALSPRUIT HOSPITAL TAXI RANK LOAD, TURN LEFT INTO HOSPITAL STREET,TURN LEFT INTO KGOTSO STREET DROP OFF AND LOAD,PROCEED STRAIGHT INTO MASAKHANE STREET DROP OFF AND LOAD,PROCEED STRAIGHT INTO BLACK REEF ROAD, PROCEED STRAIGHT INTO WITS RIFLES DRIVE DROP OFF AND LOAD,PROCEED STRAIGHT INTO RUSSEL ROAD DROP OFF AND LOAD,PROCEED STRAIGHT INTO RUSSEL STRAIGHT INTO JOUBERT STREET DROP OFF AND LOAD,TURN LEFT INTO MEYER STREET DROP OFF AND LOAD,TURN RIGHT INTO JACK STREET DROP OFF AND LOAD,TURN RIGHT INTO RAILWAY STREET DROP OFF AND LOAD,TURN LEFT INTO PLANTATION ROAD DROP OFF INTO GERMISTON STATION TAXI RANK DROP OFF AND LOAD.

RETURN ROUTE: FROM THE TAXI RANK TURN RIGHT INTO PLANTATION ROAD, TURN RIGHT INTO RAND ROAD, TURN LEFT INTO PARK ROAD, TURN LEFT INTO VICTORIA STREET, TURN RIGHT INTO GEORGE STREET, TURN LEFT INTO JOUBERT STREET AND RETURN BACK SAME ROUTE TO NATALSPRUIT HOSPITAL TAXI RANK.

ALTERNATIVE RETURN ROUTE: FROM THE TAXI RANK TURN RIGHT INTO PLANTATION ROAD, TURN LEFT INTO RAILWAY STREET, TURN RIGHT INTO OOSTHUIZEN STREET OR LINTON JONES STREET, PROCEED STRAIGHT AND JOIN POWER STREET, TURN LEFT INTO JOUBERT STREET AND RETURN BACK SAME ROUTE TO NATALSPRUIT HOSPITAL TAXI RANK.

- 7.1.1.1 KATLEHONG KAPTA TAXI RANK (Origin), MASAKHANE (Katlehong & Tokoza) (Destination) -GPEMM(KAPTA)1328(1001OF1352C100137887)FROM NATALSPRUIT HOSPITAL TAXI RANK LOAD, TURN LEFT INTO HOSPITAL STREET, TURN RIGHT INTO MASAKHANE ROAD DROP AND LOAD THROUGH THE FOLLOWING SECTIONS; THWALA, NGEMA, GOBA, NCALA, MAVIMBELA, ZUMA, RADEBE, SALI AND MNGADI AND PROCEED TO KWESINE TEMPORALY ALLOCATED RANK AND RETURN SAME ROUTE
- 7.1.1.1 NATALSPRUIT HOSPITAL TAXI RANK IN KATLEHONG (Origin), ZONE 7 / SILUMA TEMP. ALLOCATED TAXI RANK (Destination) - GPEMM(KAPTA)1328A6(1001OF134ZRN00137889)FROM NATALSPRUIT HOSPITAL TAXI RANK LOAD, TURN LEFT INTO HOSPITAL STREET, TURN RIGHT INTO SONTONGA ROAD DROP LOAD THROUGH THE FOLLOWING SECTIONS; MOTSAMAI, MOPEDI, PHAKE, PHOKO, PHADIMA, MOSELIKI, MOFOKENG, MOKOENA, MONISE, RAMOKOPI EAST, RAMOKONOPI WEST, DIKOLE, MOLELEKI, AP KHUMALO, SILUMA, KATLEHONG GARDENS, DROP AND LOAD INTO A TEMPORARY ALLOCATED TAXI RANK AND RETURN SAME ROUTE.
- 7.1.1.1 ZONKIZIZWE EXTENTION 2 (SUNRISE) TEMPORARY ALLOCATED TAXI RANK (Origin), GERMISTON STATION MAIN TAXI RANK (Destination) - GPEMM(KAPTA)1304A1(1000B31001N300138073)FROM ZONKIZIZWE EXTENSION 2(SUNRISE) TEMPORARY ALLOCATED TAXI RANK LOAD,PROCEED STRAIGHT INTO KHOTSO STREET,TURN RIGHT INTO MERCURY STREET AND VERNUS STREET DROP OFF AND LOAD,PROCEED STRAIGHT INTO BIERMAN STREET,PROCEED STRAIGHT AND JOIN BRICKFIELD STREET DROP OFF AND LOAD,PROCEED STRAIGHT AND JOIN LEONDALE ROAD DROP OFF AND LOAD,TURN LEFT INTO HEIDELBURG ROAD,TURN LEFT INTO NEDERVEEN ROAD,TURN RIGHT IN TO BLACK REEF ROAD DROP OFF LOAD,TURN RIGHT INTO DEKEMA ROAD DROP OFF AND LOAD,TURN LEFT INTO SHEFFIELD STREET DROP OFF AND LOAD,TURN LEFT INTO GUTHRIE STREET,TURN RIGHT INTO DRUG STREET DROP OFF AND LOAD,TURN LEFT INTO STREET,TURN RIGHT INTO ELSBURG ROAD,PROCEED STRAIGHT INTO SIMON BEKKER STREET DROP OFF

AND LOAD, TURN LEFT INTO COLINWADE STREET DROP OFF AND LOAD ALONG THE ROUTE, TURN LEFT INTO LINTON JONES ROAD DROP OFF AND LOAD, TURN LEFT INTO RAILWAY STREET INTO GERMISTON STATION TAXI RANK DROP OFF AND LOAD.

RETURN ROUTE: FROM THE TAXI RANK, TURN LEFT INTO RAILWAY STREET, TURN RIGHT INTO LINTON JONES, TURN RIGHT INTO COLLINWADE STREET, AND RETURN BACK SAME ROUTE TO MOLELEKI EXTENSION 2 TEMPORARY ALLOCATED TAXI RANK.

7.1.1.1 ZONKIZIZWE EXTENTION 2 (SUNRISE) TEMPORARY ALLOCATED TAXI RANK (Origin), GERMISTON STATION MAIN TAXI RANK (Destination) - GPEMM*KAPTA)1303A1(1000B31001N300138079)FROM ZONKIZIZWE EXTENSION 2(SUNRISE) TEMPORARY ALLOCATED TAXI RANK LOAD,PROCEED STRAIGHT INTO KHOTSO STREET,TURN LEFT INTO MERCURY STREET AND VERNUS STREET DROP OFF AND LOAD,PROCEED STRAIGHT INTO BIERMAN STREET,PROCEED STRAIGHT AND JOIN BRICKFIELD ROAD,PROCEED STRAIGHT AND JOIN LEONDALE ROAD DROP OFF AND LOAD,PROCEED STRAIGHT AND JOIN OSBORN ROAD DROP OFF AND LOAD,TURN RIGHT INTO OLIVIER ROAD,PROCEED STRAIGHT INTO WOORTREKKER STREET,TURN LEFT INTO ELSBURG ROAD DROP OFF AND LOAD,PROCEED STRAIGHT INTO MEYER STREET DROP OFF AND LOAD,TURN RIGHT INTO JACK STREET DROP OFF AND LOAD,PROCEED STRAIGHT AND JOIN PARK,TURN RIGHT INTO RAILWAY STREET TURN LEFT INTO GERMISTON STATION TAXI RANK DROP OFF AND LOAD.

RETURN ROUTE: FROM THE TAXI RANK TURN RIGHT INTO PLANTATION ROAD, TURN LEFT INTO RAILWAY STREET, TURN RIGHT INTO LINTON JONES, TURN LEFT INTO VICTORIA STREET, TURN LEFT INTO ELSBURG AND RETURN BACK THE SAME ROUTE TO KATLEHONG HOSPITAL TAXI RANK.

7.1.1.1 ZONKIZIZWE EXTENTION 2 (SUNRISE) TEMPORARY ALLOCATED TAXI RANK (Origin), GERMISTON STATION MAIN TAXI RANK (Destination) - GPEMM(KAPTA)1307(1000B31001N300138081)FROM ZONKIZIZWE EXTENSION 2 (SUNRISE) KATLEHONG SOUTH LOAD, TURN RIGHT INTO MERCURY STREET DROP OFF AND LOAD CORNER OF VERNUS STREET AND MERCURY STREET, PROCEED STRAIGHT INTO BRICKFIELD STREET, TURN LEFT INTO N3, OFF RAMP INTO M2 EAST, TURN LEFT INTO REFINERY STREET, TURN LEFT INTO SHALAND STREET DROP OFF AND LOAD, RETURN BACK TO REFINERY STREET, TURN LEFT INTO JACK STREET, PROCEED STRAIGHT INTO PARK STREET, TURN RIGHT INTO RAILWAY STREET, TURN RIGHT INTO PLANTATION STREET INTO GERMISTON STATION TAXI RANK DROP OFF AND LOAD.

RETURN ROUTE: FROM THE TAXI RANK TURN RIGHT INTO PLANTATION ROAD, TURN RIGHT INTO RAND ROAD, TURN LEFT INTO PARK ROAD, PROCEED STRAIGHT INTO JACK STREET, PROCEED STRAIGHT INTO M2 WEST, PROCED STRAIGHT INTO N3 SOUTH AND RETURN BACK SAME ROUTE TO ZONKIZIZWE EXTENSION 2 (SUNRISE)KATLEHONG SOUTH.

- 7.1.1.1 Zonkesizwe (Zonkesizwe) (Origin), Natalspruit Station (Natalspruit Station) (Destination) -GPEMM(KAPTA)1332(1000A21000AL00138085)FROM ZONKIZIZWE EXTENSION 1, 2 AND 3 TAXI RANKS INTO FIRST AVENUE, JOIN CHAT STREET, TURRN RIGHT INTO MERCURY STREET, TURN LEFT INTO VENUS STREET, TURN RIGHT INTO SONTONGA ROAD, TURN RIGHT INTO HOSPITAL STREET TO NATALSPRUIT TAXI RANK DROP AND/ OR PROCEED WITH KGOTSO STREET, TURN LEFT INTO TSHABALALA STREET THROUGH MANDELA SECTION TO A TEMPORALY ALLOCATED TAXI RANK AT NATALSPRUIT STATION WITH INTERMEDIATE PICK UPS AND DROP OFFS AND RETURN SAME ROUTE.
- 7.1.1.1 Sunrise(Katlehong) (Sunrise(Katlehong)) (Origin), JOHANNESBURG METRO MALL TAXI RANK (Destination) -GPEMM(KAPTA)1313A1(1000B31001RW10138093)FROM ZONKIZIZWE EXT.2 TEMPORARY ALLOCATED TAXI RANK(SUNRISE) LOAD, PROCEED STRAIGHT AND JOIN KGOTSO STREET,TURN RIGHT INTO MERCURY STREET DROP OFF AND LOAD CORNER MERCURY AND VERNUS STREET,PROCEED STRAIGHT AND JOIN BRICKFIELD STREET,PROCEED STRAIGHT INTO LEONDALE ROAD,PROCEED STRAIGHT INTO M2 EAST,OFF RAMP INTO RISSIK STREET DROP OFF,TURN LEFT INTO JEPPE STREET,PROCEED STRAIGHT INTO SAUER STREET DROP OFF,TURN LEFT INTO PIM STREET,INTO BREE TAXI RANK DROP OFF AND LOAD.

RETURN ROUTE:FROM BREE TAXI RANK,PROCEED STRAIGHT INTO PIM STREET,TURN LEFT INTO WEST STREET,TURN LEFT INTO BREE STREET,PROCEED STRAIGHT AND TURN LEFT INTO END ,TURN RIGHT INTO ROCKEY STREET,TURN RIGHT INTO SIVE WRIGHT STREET,PROCEED STRAIGHT INTO M2 EAST AND RETURN BACK SAME ROUTE TO SONTONGA MALL TAXI RANK.

7.1.1.2 ZONKIZIZWE TAXI RANK (Origin), GERMISTON STATION MAIN TAXI RANK (Destination) -GPEMM(KAPTA)1336(1001OT1001N300138101)FROM ZONKEZIZWE EXTENSION 1,2,3 TAXI RANKS THROUGH THE FOLLOWING STREETS:CHAT STREET, FIRST AVENUE STREET INTO M7(K146), TURN RIGHT INTO MERCURY STREET. PROCEED STRAIGHT TO BRICKFIELD ROAD, LEONDALE ROAD, INTO MEYER STREET AND TURN RIGHT INTO PARK ROAD, TURN RIGHT INTO RAILWAY STREET INTO GERMISTON STATION TAXI RANK DROP OFF AND LOAD AND RETURN BACK SAME ROUTE.

- 7.1.1.2 SPRUITVIEW SHOPPING CENTRE (Origin), Eastgate Mall Rank (Bradford Weg) (Destination) -GPEMM(KAPTA)1315A1(1001US1000HQ00138104)FROM SPRUITVIEW SHOPPING MALL TAXI RANK LOAD,TURN RIGHT INTO MOAGI STREET,TURN RIGHT INTO BRICKFIELD ROAD,PROCEED STRAIGHT INTO LEONDALE ROAD,TURN RIGHT INTO N3 NORTH,PROCEED STRAIGHT AND OFF RAMP INTO VAN BUREN STREET,PROCEED STRAIGHT INTO VAN DE LINDEN ROAD,TURN LEFT INTO SMITH ROAD DROP OFF AND LOAD,TURN RIGHT INTO ANGUS STREET OR TURN LEFT INTO BRADFORD STREET,PROCEED STRAIGHT INTO EAST GATE MALL SHOPPING TAXI RANK DROP OFF AND LOAD RETURN SAME ROUTE UNTIL N3,OFF RAMP INTO LEONDALE ROAD,PROCEED STRAIGHT INTO BRICKFIELD, TURN RIGHT INTO O.J. SILUMA STREET,TURN RIGHT INTO O..A.D MAGAGULA CRESCENT,U-TURN AND PROCEED TO MAGAGULA,TURN LEFT INTO BRICKFIELD STREET,TURN RIGHT INTO MOAGI STREET INTO SPRUITVIEW SHOPPING MALL TAXI RANK DROP OFF AND LOAD.
- 7.1.1.2 SONTONGA TEMPORARY TAXI RANK (KATLEHONG) CNR. M7 & SONTONGA STR. (Origin), ELS PARK TEMP. ALLOCATEDTAXI RANK (Destination) - GPEMM(KAPTA)1309A1(13502710022U00138108)FROM SONTONGA STREET TEMPORARY ALLOCATED TAXI RANK CORNER M7 AND SONTONGA STREET LOAD, TURN LEFT INTO HOSPITAL STREET, TURN LEFT INTO KGOTSO STREET, PROCEED STRAIGHT INTO MASAKHANE STREET WITH DROP OFFS AND PICK UPS , PROCEED STRAIGHT AND JOIN BLACK REEF ROADTURN LEFT AT NEDERVEEN ROAD DROP OFF AND PICK UP , PROCEED STRAIGHT INTO VAN DYK ROAD , DROP OFF AND PICK UP, TURN LEFT INTO HIEDELBURG ROAD, TURN RIGHT INTO KING FISHER ROAD, TURN RIGHT INTO SUNWARD PARK PICK N' PAY DROP OFF AND LOAD AND RETURN THE SAME ROUTETO NATAL SPRUIT HOSPITAL TAXI RANK.
- 7.1.1.2 KATLEHONG KAPTA TAXI RANK (Origin), R543 (Piet Retief) (Destination) -GPEMM(KAPTA)1324(10010F1001N300137283)FROM NATALSPRUIT TAXI RANK INTO KGOTSO STREET JOIN BLACK REEF ROAD, TURN RIGHT INTO DEKEMA ROAD, TURN LEFT INTO OSBORN ROAD, TURN RIGHT INTO SOUTH RAND FREEWAY N17 EAST PROCEED STRAIGHT TO LEANDRA, KINROSS, TRICHARD, BETHAL, ERMELO, TURN RIGHT INTO N2, SHEEPMOOR, PUANBULT, DRIEFONTEIN, ISWEPE DROP AND LOAD, TO PIET RETIEF DROP AND LOAD, TURN LEFT INTO R543 TO MAHAMBA BOARDER INTO A TEMPORALY ALLOCATED RANK AND RETURN THE SAME ROUE COME BACK SAME ROUTE.
- 7.1.1.2 Katlehong & Tokoza (Germiston) (Origin), ALBERTON DU PLESSIS TAXI RANK (Destination) -GPEMM(KAPTA)1306(1205B010010Q00137288)FROM CORNER VERNUS AND MERCURY STREET TEMPORARY ALLOCATED TAXI RANK(KATLEHONG SOUTH) LOAD,TURN LEFT INTO MERCURY STREET,PROCEED STRAIGHT INTO BRICKFIELD STREET DROP OFF AND LOAD,PROCEED STRAIGHT INTO LEONDALE ROAD,TURN LEFT INTO N3 NORTH,OFF RAMP INTO GRAY AVENUE,TURN LEFT INTO KRITZINGER ROAD,TURN LEFT INTO PIETER UYS STREET,TURN RIGHT INTO DU PLESSIS STREET,INTO ALBERTON DU PLESSIS TAXI RANK DROP OFF AND LOAD AND RETURN BACK SAME ROUTE TO CORNER VERNUS AND MERCURY STREET TEMPORARY ALLOCATED TAXI RANK(KATLEHONG SOUTH)
- 7.1.1.2 GERMISTON STATION MAIN TAXI RANK (Origin), Spruitview (Germiston) (Destination) -GPEMM(KAPTA)1305(1001N31205C300137292)FROM GERMISTON PARK RANK LOAD AND PROCEED TO JACK STREET, KAHAN ROAD INTO M2, TURN LEFT INTO N3 SOUTH, TURN LEFT INTO LEONDALE ROAD TO PHUMULA DROP AND LOAD AT A TEMPORALY ALLOCATED RANK AND COME BACK WITH SAME ROAD TO SPRUITVIEW JOIN BRIECKFIELD ROAD, TURN RIGHT INTO O.P.J.SILUMA STREET, RIGHT INTO O.A.D. MAGAGULA CRESENT, U-TURNAND PROCEED WITH MAGAGULA, TURN LEFT INTO MOAGI STREET INTO SPRUITVIEW RETURN TO SPRUITVIEW SHOPPING CENTRE TAXI RANK DROP AND LOAD AND RETURN BACK SAME ROUTE TO GEMISTON PARK TAXI RANK.
- 7.1.1.2 NATALSPRUIT HOSPITAL TAXI RANK IN KATLEHONG (Origin), LEONDALE (Spruitview) (Destination) -GPEMM(KAPTA)1328A7(1001L51350ZG00138830)FROM NATALSPRUIT HOSPITAL TAXI RANK LOAD, TURN LEFT INTO HOSPITAL STREET, TURN RIGHT INTO SONTONGA ROAD DROP LOAD THROUGH THE FOLLOWING SECTIONS; MOTSAMAI, MOPEDI, PHAKE, PHOKO, PHADIMA, TURN LEFT INTO VLAKPLAAS ROAD, TURN LEFT INTO BRICKFIELD ROAD, TURN LEFT INTO TSAKA STREET, TURN RIGHT INTO O.A.D. MAGAGULA STREET, PROCEED STRAIGHT WITH MAGAGULA DROP OFF AND LOAD TO SPRUITVIEW GARDENS U-TURN AND TURN LEFT INTO O.P.J. SILUMA DRIVE PROCEED AND JOIN MOAGI STREET, PROCEED STRAIGHT INTO LEONDALE SHOPPING COMPLEX DROP OFF AND LOAD,TURN RIGHT NTO BRICKFIELD ROAD, JOIN LEONDALE ROAD,DROP OFF AND LOAD, TURN RIGHT INTO NOLUTANDO STREET, DROP AND LOAD, PROCEED TO MARBLETON INTO A TEMPORARY ALLOCATED TAXI RANK DROP OFF AND LOAD AND RETURN BACK SAME ROUTE TO KATLEHONG HOSPITAL TAXI RANK.
- 7.1.1.2 NATALSPRUIT HOSPITAL TAXI RANK IN KATLEHONG (Origin), NGUZA (Vosloorus) (Destination) -GPEMM(KAPTA)1328A1(1001L51351CF00138831)FROM NATALSPRUIT HOSPITAL TAXI RANK LOAD, TURN LEFT INTO HOSPITAL STREET, TURN RIGHT INTO SONTONGA STREET, TURN LEFT INTO VLAKPLAAS ROAD DROP

OFF AND LOAD, PROCEED STRAIGHT AND JOIN BARRY MARAIS ROAD, TURN LEFT INTO MOKGAKO STREET, TURN LEFT INTO HATTINGH DRIVE, TURN LEFT INTO M.C. BOTHA DRIVE DROP OFF AND LOAD, TURN LEFT INTO SAM SEKOATI STREET DROP OFF AND LOAD, PROCEED STRAIGHT AND TURN LEFT INTO SITHOHIMELA STREET DEROP OFF AND LOAD, TURN RIGHT INTO NGUZA STREET TEMPORARY ALLOCATED TAXI RANK DROP OFF AND LOAD AND RETURN BACK SAME ROUTE TO KATHLEHONG HOSPITAL TAXI RANK.

- 7.1.1.2 Natalspruit hospital (Kgotso Street) (Origin), OAKMORE STATION TAXI RANK (Destination) -GPEMM(KAPTA)1327(1000AH1001K400138832)FROM NATALSPRUIT TAXI RANK INTO KGOTSO STREET JOIN BLACK REEF ROAD, TURN LEFT HEIDELBERG ROAD, TUN RIGHT INTO N3 NORTH FREEWAY, TURN RIGHT INTO N12 FREEWAY, AND TURN LEFT INTO R24 FREEWAY. TURN LEFT INTO BARBARA ROAD, TURN RIGHT INTO BARBAZON ROAD JOIN ANDRE GREYVENSTEIN ROAD, TURN LEFT INTO PREATORIA ROAD PROCEED THROUGH KEMPTON PARK ALONG PRETORIA ROAD M57, TURN LEFT INTO SAM MOLELE DRIVE SOUTH, TURN RIGHT INTO SAM MOLELE DRIVE EAST, TURN RIGHT INTO BRIAN MAZIBUKO DRIVE EAST AND TURN RIGHT INTO OAKMOOR STATION AND RETURN.
- 7.1.1.2 Zonkesizwe (Zonkesizwe) (Origin), Natalspruit Station (Natalspruit Station) (Destination) -GPEMM(KAPTA)1332A1(1000A21000AL00138833)FROM ZONKIZIZWE EXTENSION 1, 2 AND 3 TAXI RANKS INTO FIRST AVENUE, JOIN CHAT STREET, TURRN RIGHT INTO MERCURY STREET, TURN LEFT INTO VENUS STREET, TURN RIGHT INTO SONTONGA ROAD, TURN RIGHT INTO HOSPITAL STREET TO NATALSPRUIT TAXI RANK DROP AND/ OR PROCEED WITH KGOTSO STREET, TURN LEFT INTO TSHABALALA STREET THROUGH MANDELA SECTION TO A TEMPORALY ALLOCATED TAXI RANK AT NATALSPRUIT STATION WITH INTERMEDIATE PICK UPS AND DROP OFFS AND RETURN SAME ROUTE.

7.1.1.3 Palmridge (Celtis Street & Palmridge Road) (Origin), JOHANNESBURG METRO MALL TAXI RANK (Destination) -GPEMM(KAPTA)1338(10009X1001RX10138836)FROM PALMRIDGE EXTENTION 6/7 (EMABHODINI) AT CORNER ESONTWENI STREETAND NAMHLANJE STREET, JOIN NAMHLANJE STREET, JOIN CELTIS STREET, TURN RIGHT INTO SONTONGA ROAD, TURN RIGHT INTO M7(K146) TO JOIN N12 NORTH TO STEELDALE. JOIN OLD HEIDELBURG ROAD VIA MARKET INTO M2 WEST. OFF INTO RISSIK ROAD, TURN LEFT INTO JEPPE STREET, TURN RIGHT AT WEST STREET INTO METRO MALL TAXI RANK DROP OFF AND LOAD. (JOINT VENTURE BETWEEN K.A.P.T.A. AND FARADAY TAXI ASSOCIATION). Operated by gata

- 7.1.1.3 PALMRIDGE TEMPORARY ALLOCATED TAXI RANK (Origin), NATALSPRUIT HOSPITAL TAXI RANK IN KATLEHONG (Destination) - GPEMM(KAPTA)1331(10009X1000AH00138837)FROM PALMRIDGE EXTENTION 6/7 (EMABHODINI) AT CORNER ESONTWENI STREETAND NAMHLANJE STREET, JOIN NAMHLANJE STREET, JOIN CELTIS STREET, TURN RIGHT INTO SONTONGA ROAD, TURN LEFT INTO M7 ROAD, TURN RIGHT INTO MPHIKE STREET DROP AND LOAD, VIA RAMOKONOPI WEST POLICE STATION THROUGH THE FOLLOWING SECTIONS: MONISE, MOKOENA, NDLANZI, HLONGWANE, TSOLO AND HLAHATSI DROP AND LOAD, TURN RIGHT INTO KGOTSO STREET, TURN LEFT INTO NATALSPRUIT HOSPITAL TAXI RANK DROP OFFF AND LOAD AND RETURN BACK SAME ROUTE.
- 7.1.1.3 PALMRIDGE TEMPORARY ALLOCATED TAXI RANK (Origin), NATALSPRUIT HOSPITAL TAXI RANK IN KATLEHONG (Destination) - GPEMM(KAPTA)1331A1(1001P21001L500138838)FROM PALMRIDGE EXTENTION 6 AT CORNER UMQANDANE AND SONTONGA TAXI RANK TURN LEFT INTO UMQANDANE STREET, TURN LEFT INTO UDENGE STREET, TURN LEFT INTO UMBULUZI STREET, TURN RIGHT INTO SEFOKOBELEA STREET, TURN LEFT INTO CELTIS STREET, TURN RIGHT INTO COMPRETUM DRIVE, TURN RIGHT INTO CELTIS STREET, TURN LEFT INTO PALMRIDGE ROAD, JOIN MASAKHANE ROAD, TURN LEFT INTO VENUS STREET, TURN RIGHT INTO KGOTSO STREET DROP/LOAD, TURN LEFT INTO NATALSPRUIT HOSPITAL TAXI RANK DROP AND LOAD RETURN SAME ROUTE.
- 7.1.1.3 KATLEHONG KAPTA TAXI RANK (Origin), NGUZA (Vosloorus) (Stopping Point 1), NGUZA (Vosloorus) (Destination) -GPEMM(KAPTA)1328A2(10010F1351CF00137297)FROM ENOCH SONTONGA TAXI RANK LOAD, TURN LEFT INTO SONTONGA ROAD, TURN LEFT INTO M7, TURN LEFT INTO KAUNDA ROAD, PROCEED STRAIGHT INTO MERCURY STREET, TURN RIGHT INTO MAHOADISA STREET DROP OFF AND LOAD, PROCEED TO NGANU ROAD DROP OFF AND LOAD, TURN LEFT INTO MAGODISA STREET, PROCEED TO NGUZA STREET TEMP0RARY ALLOCATED TAXI RANK DROP OFF AND LOAD AND RETURN BACK SAME ROUTE TO KATHLEHONG HOSPITAL T AXI RANK.
- 7.1.1.3 MOLELEKI EXTENTION 2 TEMPORARY ALLOCATED TAXI RANK (Origin), GERMISTON STATION MAIN TAXI RANK (Destination) - GPEMM(KAPTA)1303(1359QL1001N300137458)FROM MOLELEKI EXTENSION 2 TAXI RANK LOAD,TURN LEFT INTO KGOTSO STREET,TURN LEFT INTO MERCURY AND VERNUS STREET DROP OFF AND LOAD,PROCEED STRAIGHT INTO BIERMAN STREET,PROCEED STRAIGHT AND JOIN BRICKFIELD STREET DROP OFF AND LOAD,PROCEED STRAIGHT AND JOIN LEONDALE ROAD DROP OFF AND LOAD,PROCEED STRAIGHT AND JOIN OSBORN ROAD,PROCEED STRAIGHT ANDN JOIN WERBER ROAD DROP OFF AND LOAD,

PROCEED STRAIGHT IN TO PRESIDENT STREET DROP OFF AND LOAD, TURN RIGHT INTO JACK STREET DROP OFF AND LOAD, PROCEED STRAIGHT AND JOIN PARK ROAD DROP OFF AND LOAD, TURN RIGHT INTO RAILWAY STREET, TURN LEFT INTO GERMISTON STATION TAXI RANK DROP OFF AND LOAD.

RETURN ROUTE: FROM THE TAXI RANK TURN RIGHT INTO PLANTATION ROAD, TURN LEFT INTO RAILWAY STREET, TURN RIGHT INTO LINTON JONES, TURN LEFT INTO WERBER STREET, TURN RIGHT INTO OSBORN STREET, PROCEED STRAIGHT AND JOIN LEONDALE ROAD, PROCEED STRAIGHT AND JOIN BRICKFIELD STREET, STREET, TURN RIGHT INTO VERNUS STREET, TURN LEFT INTO MAMPAI STREET INTO MOLELEKI EXTENSION 2 TEMPORARY ALLOCATED TAXI RANK.

- 7.1.1.3 Katlehong & Tokoza (Germiston) (Origin), KATLEHONG KAPTA TAXI RANK (Destination) -GPEMM(KAPTA)1333(1205B01001OF00137453)FROM MAGAGULA HEIGHTS TAXI RANK INTO S. RINGANE STREET, TURN LEFT INTO M7(K146), TURN RIGHT INTO PALMRIDGE AVENUE THROUGH KWANELE TOWNSHIP, TURN LEFT INTO VENUS STREET, TURN RIGHT INTO KGOTSO STREET DROP/LOAD, TURN LEFT INTO NATALSPRUIT TAXI RANK DROP OFF AND LOAD AND RETURN BACK SAME ROUTE.
- 7.1.1.3 GERMISTON STATION MAIN TAXI RANK (Origin), Rondebult (Germiston) (Destination) -GPEMM(KAPTA)1310A1(1001N31205CT00137320)FROM GERMISTON STATION TAXI RANK LOAD, TURN LEFT INTO RAILWAY STREET, TURN RIGHT INTO LINTON JONES STREET, TURN LEFT INTO VICTORIA ROAD ,PROCEED STRAIGHT INTO ELSBURG ROAD DROP OFF AND LOAD, TURN LEFT INTO VOORTREKKER ROAD DROP OFF AND LOAD, TURN LEFT INTO DRUG STREET DROP OFF AND LOAD, TURN RIGHT INTO HEIDELBURG ROAD DROP OFF AND LOAD, TURN RIGHT INTO VAN DYK ROAD DROP OFF AND LOAD, TURN LEFT INTO LEONDALE ROAD DROP OFF AND LOAD, OR TURN LEFT INTO HEIDELBURG ROAD DROP OFF AND LOAD ,PROCEED STRAIGHT INTO RONDEBULT, TURN LET INTO HEIDELBURG ROAD DROP OFF AND LOAD ,PROCEED STRAIGHT INTO RONDEBULT, TURN LET INTO GRAPEFRUIT STREET, PROCEED STRAIGHT INTO PHELINDABA STREET, TURN RIGHT INTO HIBISCUS STREET INTO RONDEBULT TEMPORARY ALLOCATED TAXI RANK DROP OFF AND LOAD, AND RETURN BACK SAME ROUTE TO GERMISTON STATION TAXI RANK.
- 7.1.1.3 GERMISTON STATION MAIN TAXI RANK (Origin), Rondebult (Germiston) (Destination) -GPEMM(KAPTA)1310(1001N31205CT00137316)FROM GERMISTON STATION TAXI RANK LOAD, TURN LEFT INTO RAILWAY STREET, TURN RIGHT IMNO LINTON JONES STREET, TURN LEFT INTO VICTORIA ROAD ,PROCEED STRAIGHT INTO ELSBURG ROAD DROP OFF AND LOAD, TURN LEFT INTO VOORTREKKER ROAD DROP OFF AND LOAD, TURN LEFT INTO DRUG STREET DROP OFF AND LOAD, TURN RIGHT INTO HEIDELBURG ROAD DROP OFF AND LOAD,PROCEED STRAIGHT INTO VEGIELAND DROP OFF AND LOAD,TURN RIGHT INTO SOUTH BOUNDARY, TURN LEFT INTO KAOKAO STREET,PROCEED STRAIGHT AND CROSS A LEVEL CROSSING INTO RONDEBULT TEMPORARY ALLOCATED TAXI RANK DROP OFF AND LOAD AND RETURN BACK SAME ROUTE TO GERMISTON STATION TAXI RANK.
- 7.1.1.3 GERMISTON STATION MAIN TAXI RANK (Origin), THITENG TAXI RANK (Destination) -GPEMM(KAPTA)1323(1001N31001SD00137312)FROM GERMISTON STATION TAXI RANK INTO PLANTATION STREET,TURN RIGHT INTO RAND ROAD, TURN LEFT INTO PARK ROAD JOIN JACK STREET,TURN RIGHT INTO MEYER STREET PROCEED STRAIGHT JOIN JOHAN RISSIK ROAD, TURN LEFT INTO SHAMROCK ROAD, TURN LEFT INTO CHURCHILL STREET JOIN MAIN STREET, TURN RIGHT INTO MAIN STREET JOIN GERMISTON/ EDENVALE STREET, TURN RIGHT INTO HERMAN STREET, TURN LEFT INTO SHALTON STREET, TURN RIGHT INTO SANDVALE JOIN BRABAZON ROAD, TURN LEFT TO ISANDO ROAD INTO ZUURFONTEIN ROAD PROCEED STRAIHGT TO TEMBISA SANGWENI TAXI AND RETURN.
- 7.1.1.3 JOUBERT (Germiston) (Origin), Eastrand Station (Commissioner Street) (Destination) -GPEMM(Kapta)1308(134ZOK1000BU00137305)FROM GERMISTON JOUBERT STREET TEMPORARY ALLOCATED TAXI RANK LOAD, TURN RIGHT INTO PARK ROAD, TURN LEFT INTO VICTORIA STREET AND PROCEED TO ELSBURG ROAD, TURN LEFT INTO VOORTREKKER ROAD, TURN LEFT INTO BRUG STREET PROCEED TO BOKSBURG ROAD, ENTER RAMAPHOSA STREET DROP OFF, TURN LEFT INTO ST. ANTHONY'S STREET, TURN LEFT INTO LEON FERREIRA TO EAST RAND STATION DROP OFF AND LOAD AND RETURN BACK SAME ROUTE TO GERMISTON JOUBERT STREET TEMPORARY ALLOCATED TAXI RANK.
- 7.1.1.4 KGOTSO TEMPORARY ALLOCATED TAXI RANK (KATLEHONG) (Origin), GERMISTON STATION MAIN TAXI RANK (Destination) GPEMM(KAPTA)1301A2(1352C11001N300137447)FROM KWESINI TEMPORARY ALLOCATED TAXI RANK LOAD,PROCEED STRAIGHT INTO MASAKHANE STREET DROP OFF AND LOAD,PROCEED STRAIGHT INTO BLACK REEF ROAD,PROCEED STRAIGHT INTO WITS RIFLES DRIVE DROP OFF AND LOAD,PROCEED STRAGHT INTO RUSSEL ROAD DROP OFF AND LOAD,PROCEED STRAIGHT INTO JOUBERT STREET DROP OFF AND LOAD,TURN LEFT INTO MEYER STREET DROP OFF AND LOAD,TURN RIGHT INTO PARK STREET DROP OFF AND LOAD,TURN RIGHT INTO RAILWAY STREET DROP OFF AND LOAD,TURN LEFT INTO PLANTATION ROAD DROP OFF INTO GERMISTON STATION TAXI RANK DROP OFF AND LOAD.

RETURN ROUTE: FROM THE TAXI RANK TURN RIGHT INTO PLANTATION ROAD, TURN RIGHT INTO RAND ROAD, TURN LEFT INTO PARK ROAD, TURN LEFT INTO VICTORIA STREET, TURN RIGHT INTO GEORGE

STREET, TURN LEFT INTO JOUBERT STREET AND RETURN BACK SAME ROUTE TO NATALSPRUIT HOSPITAL TAXI RANK.

ALTERNATIVE RETURN ROUTE: FROM THE TAXI RANK TURN RIGHT INTO PLANTATION ROAD, TURN LEFT INTO RAILWAY STREET, TURN RIGHT INTO OOSTHUIZEN STREET OR LINTON JONES STREET, PROCEED STRAIGHT AND JOIN POWER STREET, TURN LEFT INTO JOUBERT STREET AND RETURN BACK SAME ROUTE TO NATALSPRUIT HOSPITAL TAXI RANK.

7.1.1.4 KGOTSO TEMPORARY ALLOCATED TAXI RANK (KATLEHONG) (Origin), GERMISTON STATION MAIN TAXI RANK (Destination) - GPEMM(KAPTA)1301A3(1351SE1001N300137441)FROM KGOTSO TEMPORARY ALLOCATED TAXI RANK LOAD, PROCEED STRAIGHT INTO MASAKHANE STREET DROP OFF AND LOAD, PROCEED STRAIGHT INTO BLACK REEF ROAD, PROCEED STRAIGHT INTO WITS RIFLES DRIVE DROP OFF AND LOAD, PROCEED STRAGHT INTO RUSSEL ROAD DROP OFF AND LOAD, PROCEED STRAIGHT INTO JOUBERT STREET DROP OFF AND LOAD, TURN LEFT INTO MEYER STREET DROP OFF AND LOAD, TURN RIGHT INTO PARK STREET DROP OFF AND LOAD, TURN RIGHT INTO RAILWAY STREET DROP OFF AND LOAD, TURN LEFT INTO PLANTATION ROAD DROP OFF INTO GERMISTON STATION TAXI RANK DROP OFF AND LOAD.

RETURN ROUTE: FROM THE TAXI RANK TURN RIGHT INTO PLANTATION ROAD, TURN RIGHT INTO RAND ROAD, TURN LEFT INTO PARK ROAD, TURN LEFT INTO VICTORIA STREET, TURN RIGHT INTO GEORGE STREET, TURN LEFT INTO JOUBERT STREET AND RETURN BACK SAME ROUTE TO NATALSPRUIT HOSPITAL TAXI RANK.

ALTERNATIVE RETURN ROUTE: FROM THE TAXI RANK TURN RIGHT INTO PLANTATION ROAD, TURN LEFT INTO RAILWAY STREET, TURN RIGHT INTO OOSTHUIZEN STREET OR LINTON JONES STREET, PROCEED STRAIGHT AND JOIN POWER STREET, TURN LEFT INTO JOUBERT STREET AND RETURN BACK SAME ROUTE TO NATALSPRUIT HOSPITAL TAXI RANK.

- 7.1.1.4 KATLEHONG KAPTA TAXI RANK (Origin), Nqutu Taxi Rank (Destination) -GPEMM(KAPTA)1325(10010F2001A010137432)FROM KATLEHONG HOSPITAL TAXI RANK LOAD, INTO KGOTSO STREET JOIN BLACK REEF ROAD, TURN LEFT INTO HEIDELBERG ROAD PICK UP POINTS AT MORENA BRIDGE RETURN WITH SAME ROAD (HEIDELBERG ROAD) ONTO N3 SOUTH FREEWAY ROAD, TURN LEFT INTO R23 BALFOUR ROAD, GREYLINGSTAD, STANDERTON, VOLKSRUST, TURN RIGHT INTO N11, TURN LEFT R34 UTRECHT ROAD PROCEED TO BLOOD RIVER, THROUGH NTABEBOMVU DROP AT KWA-GRACE PROCEED TO NQUTU TAXI RANK RETURN LOADING.
- 7.1.1.4 GERMISTON STATION MAIN TAXI RANK (Origin), TSAKA TAXI RANK (Destination) -GPEMM(KAPTA)1321(1001N31001MP00137429)FROM GERMISTON TAXI RANK INTO PLANTATION ROAD, TURN RIGHT INTO RAND STREET, TURN LEFT INTO PARK ROAD JOIN JACK STREET, TURN RIGHT INTO MEYER STREET JOIN JOHAN RISSIK ROAD, TURN LEFT INTO SHAMROCK ROAD,TURN RIGHT INTO CHURCHILL ROAD JOIN MAIN ROAD, TURN RIGHT INTO GERMISTON ROAD, TURN RIGHT INTO HERMAN STREET R24 INDUSTRIAL AREA IN MEADOWDALE DROP AND LOAD, TURN LEFT INTO SHELTON AVENUE JOIN HARRIS ROAD, TURN RIGHT INTO VENDA ROAD, DROP OFF ALONG THE ROAD IN SEBENZA INDUSTRIES, TURN LEFT BUWBES STREET, TURN LEFT INTO TERRACE ROAD AND RIGHT INTO TSAKA TAXI RANK AND RETURN SAME ROUTE.
- 7.1.1.4 GERMISTON STATION MAIN TAXI RANK (Origin), Palmridge (Germiston) (Destination) -GPEMM(KAPTA)1318A1(1001N31205AW00137421)FROM GERMISTON STATION TAXI RANK, INTO PLANTATION STREET TURN RIGHT INTO RAND ROAD TURN LEFT INTO PARK ROAD JOIN JACK STREET, PROCEED STRAIGHT INTO KAHAN ROAD INTO M2 FREEWAY, TURN LEFT INTO N3 SOUTH JOIN N12 WEST, TURN LEFT INTO R26 TO VEREENIGING.TURN LEFT INTO M7 ROAD, TURN RIGHT INTO SONTONGA ROAD, TURN LEFT INTO CELTIS STREET, PROCEED STRAIGHT AND JOIN NAMHLANJE STREET, INTO SONWABO TEMPORARY ALLOCATED TAXI RANK.
- 7.1.1.4 GERMISTON STATION MAIN TAXI RANK (Origin), Palmridge (Germiston) (Destination) -GPEMM(KAPTA)1318(1001N31205AW00137326)FROM GERMISTON STATION TAXI RANK, INTO PLANTATION STREET TURN RIGHT INTO RAND ROAD TURN LEFT INTO PARK ROAD JOIN JACK STREET, PROCEED STRAIGHT INTO KAHAN ROAD INTO M2 FREEWAY, TURN LEFT INTO N3 SOUTH JOIN N12 WEST, TURN LEFT INTO R26 TO VEREENIGING.TURN LEFT INTO M7 ROAD.PROVINCIAL ROAD, TURN RIGHT INTO OLD RIETFONTEIN ROAD TURN RIGHT INTO PALMRIDGE ROAD TURN LEFT INTO CELTIS ROAD,TURN RIGHT INTO MQANDANE STREET AND TURN LEFT INTO A TEMPORALY ALLOCATED TAXI RANK AT EMAGANDAGANDENI.RETURN SAME ROUTE WITH PICK UP AND DROP OFFS BACK TO GERMISTON STATION TAXI RANK.
- 7.1.1.4 PALMRIDGE TEMPORARY ALLOCATED TAXI RANK (Origin), HENNIE ALBERTS (Meyersdal) (Destination) -GPEMM(KAPTA)1335(1001P21355GH00138839)FROM PALMRIDGE EXTENSION 1, 2,3,4,5,6,7,8. AND TAXI RANK

INTO UMQANDANE STREET, NAMHLANJE STREET, UMBULUZI STREET, CELTIS STREET, COBRETOM STREET, PALMRIDGE ROAD, TURN LEFT INTO M7. JOIN KLIPRIVIER ROAD, TURN RIGHT INTO ANDRIES ROAD, TURN LEFT INTO DEVAAL STREET, JOIN MATHILDA STREET, PROCEED TO HENNIE ALBERTS STREET, CONTINUE TO MEYERSDAL TEMPORARY ALLOCATED TAXI RANK DROP OFF AND LOAD AND RETURN BACK SAME ROUTE .

7.1.1.4 PALMRIDGE TEMPORARY ALLOCATED TAXI RANK (Origin), ALBERTON DU PLESSIS TAXI RANK (Destination) -GPEMM(KAPTA)1334(1001P210010Q00138840)FROM PALMRIDGE EXTENSION 1, 2, 3, 4, 5, 6, 7, AND 8 ANY OTHER NEW DEVELOPMENTS INTO THE FOLLOWING STREETS: UMQANDANE STREET, NAMHLANJE STREET, UMBULUZI STREET, CELTIS STREET, COMBRETUM STREET, PALMRIDGE ROAD, SONTONGA ROAD, TURN LEFT INTO M7 JOIN OLD VEREENIGING ROAD INTO OLD HEIDELBURG ROAD TURN RIGHT INTO RING ROAD WEST, PROCEED AND JOIN RING ROAD EAST, TURN RIGHT INTO DU PLESSIS STREET, TURN LEFT INTO DU PLESSIS TAXI RANK DROP OFF AND LOAD AND RETURN.

(THE OPERATION IS A JOINT VENTURE BETWEEN G.A.T.A. AND KAPTA).

7.1.1.4 SONTONGA TEMPORARY TAXI RANK (KATLEHONG) CNR. M7 & SONTONGA STR. (Origin), GERMISTON STATION MAIN TAXI RANK (Destination) - GPEMM(KAPTA)1301A1(134ZRN1001N300138881)FROM SONTONGA TEMPORARY ALLOCATED TAXI RANK CORNER M7 AND SONTONGA STREET,LOAD,PROCEED STRAIGHT INTO SONTONGA SHOPPING MALL LOAD,PROCEED STRAIGHT INTO KATLEHONG RECREATION CENTRE LOAD ALONG THE ROUTE,PROCEED STRAIGHT INTO MASAKHANE STREET,DROP OFF AND LOAD,PROCEED STRAIGHT INTO BLACK REEF ROAD,PROCEED STRAIGHT INTO WITS RIFLES DRIVE DROP OFF AND LOAD,PROCEED STRAIGHT INTO RUSSEL ROAD DROP OFF AND LOAD,PROCEED STRAIGHT INTO LOAKE ROAD DROP OFF AND LOAD,PROCEED STRAIGHT INTO JOUBERT STREET DROP OFF AND LOAD,TURN LEFT INTO MEYER STREET DROP OFF AND LOAD,TURN RIGHT INTO PARK STREET DROP OFF AND LOAD,TURN RIGHT INTO RAILWAY STREET DROP OFF AND LOAD,TURN LEFT INTO PARK STREET DROP OFF INTO GERMISTON STATION TAXI RANK DROP OFF AND LOAD.

RETURN ROUTE: FROM THE TAXI RANK TURN RIGHT INTO PLANTATION ROAD, TURN RIGHT INTO RAND ROAD, TURN LEFT INTO PARK ROAD, TURN LEFT INTO VICTORIA STREET, TURN RIGHT INTO GEORGE STREET, TURN LEFT INTO JOUBERT STREET AND RETURN BACK SAME ROUTE TO NATALSPRUIT HOSPITAL TAXI RANK.

ALTERNATIVE RETURN ROUTE: FROM THE TAXI RANK TURN RIGHT INTO PLANTATION ROAD, TURN LEFT INTO RAILWAY STREET, TURN RIGHT INTO OOSTHUIZEN STREET OR LINTON JONES STREET, PROCEED STRAIGHT AND JOIN POWER STREET, TURN LEFT INTO JOUBERT STREET AND RETURN BACK SAME ROUTE TO NATALSPRUIT HOSPITAL TAXI RANK.

7.1.1.4 PALMRIDGE TEMPORARY ALLOCATED TAXI RANK (Origin), VEREENIGING MAIN TAXI RANK (Destination) -GPEMM(KAPTA)1337(1001P21001GD10138882)FROM PALMRIDGE EXTENSION 1,2,3,4,5,6,7, AND 8 TAXI RANKS INTO MQANDANE STREET, JOIN NAMHLANJE STREET, JOIN CELTIS STREET, TURN RIGHT INTO SONTONGA ROAD,TURN LEFT INTO M7,TURN RIGHT INTO OLD VEREENIGING ROAD,TURN RIGHT INTO N12 FREEWAY, TURN LEF INTO MEYERTON OFF RAMP, DROP OFF,RETURN BACK TO N12 FREEWAY,OFF RAMP INTO VOORTREKKER ROAD, INTO VEREENIGING MAIN TAXI RANK DROP OFF AND LOAD AND RETURN BACK SAME ROUTE.

(THE OPERATION IS A JOINT VENTURE WITH MEYERTON AFRICAN TAXI ASSOCIATION).

- 7.1.1.5 Natalspruit hospital (Kgotso Street) (Origin), ALEXANDRA PAN AFRICA TAXI RANK (Destination) -GPEMM(KAPTA)1330(1000AH1001NM10138883)FROM NATALSPRUIT TAXI RANK LOAD, INTO KGOTSO STREET, JOIN MASAKHANE STREET, JOIN BLACK REEF ROAD, TURN LEFT INTO HEIDELBERG ROAD, TURN RIGHT INTO N3 FREEWAY, TURN LEFT INTO MOODERFONTEIN OFF RAMP, TURN RIGHT INTO WORDS ROAD DROP LOAD NEAR EDENVALE HOSPITAL TURN LEFT INTO MAIN ROAD INTO CANNING ROAD JOIN NINTH AVENUE, TURN RIGHT INTO LOUIS BOTHA DRIVE DROP LOAD, TURN RIGHT INTO SECOND AVENUE INTO PAN AFRICAN TAXI RANK AND RETURN SAME ROUTE. (JOINT VENTURE - ATA)
- 7.1.1.5 Natalspruit hospital (Kgotso Street) (Origin), GERMISTON STATION MAIN TAXI RANK (Destination) -GPEMM(KAPTA)1302(1000AH1001N300138893)FROM NATALSPRUIT HOSPITAL TAXI RANK LOAD, TURN LEFT INTO HOSPITAL STREET, TURN LEFT INTO KGOTSO STREET DROP OFF AND LOAD, PROCEED STRAIGHT INTO MASAKHANE STREET DROP OFF AND LOAD, PROCEED STRAIGHT INTO BLACK REEF ROAD, PROCEED STRAIGHT INTO WITS RIFLES DRIVE DROP OFF AND LOAD, PROCEED STRAGHT INTO RUSSEL ROAD DROP OFF AND LOAD, PROCEED STRAIGHT INTO LAKE ROAD DROP OFF AND LOAD, PROCEED STRAIGHT INTO JOUBERT STREET DROP OFF AND LOAD, TURN LEFT INTO MEYER STREET DROP OFF AND LOAD, TURN RIGHT INTO JACK STREET DROP OFF AND LOAD, TURN RIGHT INTO RAILWAY STREET DROP OFF AND LOAD, TURN LEFT INTO PLANTATION ROAD DROP OFF INTO GERMISTON STATION TAXI RANK DROP OFF AND LOAD.

RETURN ROUTE: FROM THE TAXI RANK TURN RIGHT INTO PLANTATION ROAD, TURN RIGHT INTO RAND ROAD, TURN LEFT INTO PARK ROAD, TURN LEFT INTO VICTORIA STREET, TURN RIGHT INTO GEORGE STREET, TURN LEFT INTO JOUBERT STREET AND RETURN BACK SAME ROUTE TO NATALSPRUIT HOSPITAL

TAXI RANK.

- 7.1.1.5 DONDONALD TAXI RANK (Origin), Wadeville North (Osborn Road) (Destination) -GPEMM(KAPTA)1308A1(1000HU1000B200139158)FROM GERMISTON JOURBET STREET TEMPORALY ALLOCATED TAXI RANK LOAD, TURN RIGHT INTO PARK ROAD, TURN LEFT INTO VICTORIA ROAD AND PROCEED TO ELSBURG ROAD, TURN LEFT INTO VOORTREKKER ROAD, TURN LEFT INTO BRUG STREET, TURN RIGHT INTO GERMISTON HEIDELBERG ROAD, TURN RIGHT INTO GRACELAND VILLAGE AND WADEVILLE INDUSTRIAL SITE INT A TEMPORALY ALLOCATED RANK
- 7.1.1.5 NATALSPRUIT HOSPITAL TAXI RANK IN KATLEHONG (Origin), SUNWARD PARK PICK' PAY TEMPORARY ALLOCATED TAXI RANK (Destination) - GPEMM(KAPTA)1309(1001L510022U00139166)FROM NATALSPRUIT HOSPITAL TAXI RANK LOAD, TURN LEFT INTO HOSPITAL STREET, TURN LEFT INTO KGOTSO STREET, PROCEED STRAIGHT INTO MASAKHANE STREET DROP OFF AND LOAD, PROCEED STRAIGHT AND JOIN BLACK REEF ROAD DROP OFF AND LOAD, TURN LEFT INTO NEDERVEEN ROAD DROP OFF AND LOAD, PROCEED STRAIGHT INTO VAN DYK ROAD, DROP OFF AND LOAD, TURN LEFT INTO HEIDELBURG ROAD, TURN RIGHT INTO KINGFISHER ROAD, TURN RIGHT INTO SUNWARD PARK PICK N' PAY DROP OFF AND LOAD AND RETRUN BACK SAME ROUTE TO NATALSPRUIT HOSPITAL TAXI RANK.
- 7.1.1.5 Natalspruit hospital (Kgotso Street) (Origin), Piet Retief (Piet Retief) (Destination) -GPEMM(KAPTA)1324A1(1000AH8201I410139170)FROM NATALSPRUIT TAXI RANK INTO KGOTSO STREET JOIN BLACK REEF ROAD, TURN RIGHT INTO DEKEMA ROAD, TURN LEFT INTO OSBORN ROAD, TURN RIGHT INTO SOUTH RAND FREEWAY N17 EAST PROCEED STRAIGHT TO LEANDRA, KINROSS, TRICHARD, BETHAL, ERMELO, TURN RIGHT INTO R65 TO AMSTERDAM DROP AND LOAD, TURN RIGHT INTO R33 TURN LEFT INTO N2 TO PIET RETIEF DROP AND LOAD, AND RETURN SAME ROUTE TO KATHLEHONG HOSPITAL TAXI RANK.
- 7.1.1.5 NATALSPRUIT HOSPITAL TAXI RANK IN KATLEHONG (Origin), ROETS (Vosloorus) (Destination) -GPEMM(KAPTA)1328A3(1001L51350X100139172)FROM NATALSPRUIT HOSPITAL TAXI RANK LOAD, TURN LEFT INTO HOSPITAL STREET, TURN RIGHT INTO SONTONGA STREET, TURN LEFT INTO VLAKPLAAS ROAD DROP OFF AND LOAD, PROCEED STRAIGHT INTO BARRY MARAIS DRIVE DROP OFF AND LOAD, TURN LEFT INTO MOKGAKWE STREET, TURN RIGHT INTO M.C BOTHA DRIVE, TURN LEFT INTO ROETS DRIVE DROP OFF AND LOAD, TURN LEFT TINTO NGUZA STREET TEMPORARY ALLOCATED TAXI RANK DROP OFF AND LOAD AND RETURN BACK SAME ROUTE TO KATHLEHONG HOSPITAL TAXI RANK.
- 7.1.1.5 MPHIKE STREET TEMPORARY TAXI RANK (KATLEHONG) (Origin), GERMISTON STATION MAIN TAXI RANK (Destination) - GPEMM(KAPTA)1301.A4(1352C11001N300139601)FROM MPHIKE TEMPORARY ALLOCATED TAXI RANK LOAD,TURN LEFT INTO SONTONGA STREET LOAD,TURN RIGHT INTO MASAKHANE STREET,DROP OFF AND LOAD,PROCEED STRAIGHT INTO BLACK REEF ROAD,PROCEED STRAIGHT INTO WITS RIFLES DRIVE DROP OFF AND LOAD,PROCEED STRAIGHT INTO RUSSEL ROAD DROP OFF AND LOAD,PROCEED STRAIGHT INTO LAKE ROAD DROP OFF AND LOAD DROP OFF AND LOAD,PROCEED STRAIGHT INTO JOUBERT STREET DROP OFF AND LOAD,TURN LEFT INTO MEYER STREET DROP OFF AND LOAD,TURN RIGHT INTO PARK STREET DROP OFF AND LOAD,TURN RIGHT INTO RAILWAY STREET DROP OFF AND LOAD,TURN LEFT INTO PLANTATION ROAD DROP OFF INTO GERMISTON STATION TAXI RANK DROP OFF AND LOAD.

RETURN ROUTE: FROM THE TAXI RANK TURN RIGHT INTO PLANTATION ROAD, TURN RIGHT INTO RAND ROAD, TURN LEFT INTO PARK ROAD, TURN LEFT INTO VICTORIA STREET, TURN RIGHT INTO GEORGE STREET, TURN LEFT INTO JOUBERT STREET AND RETURN BACK SAME ROUTE TO NATALSPRUIT HOSPITAL TAXI RANK.

ALTERNATIVE RETURN ROUTE: FROM THE TAXI RANK TURN RIGHT INTO PLANTATION ROAD, TURN LEFT INTO RAILWAY STREET, TURN RIGHT INTO OOSTHUIZEN STREET OR LINTON JONES STREET, PROCEED STRAIGHT AND JOIN POWER STREET, TURN LEFT INTO JOUBERT STREET AND RETURN BACK SAME ROUTE TO NATALSPRUIT HOSPITAL TAXI RANK.

1) AOGPGP0113421 2) MD SIGASA 4211240210087

1

4) LGPGP0139235 Transfer of OL

6)

7.1.) Proposed List of Routes

7.1.1.) Minibus taxi-type service

- 3) 443 TSOLO SECTION, KATLEHONG, EKURHULENI, 1431 KATLEHONG PEOPLES TAXI ASSOCIATION
 5) 1 x 13 (Seating)
 Gazette Number: GPG 96 (16 May 2013)
- 7.1.1.1. MOLELEKI EXTENTION 2 TEMPORARY ALLOCATED TAXI RANK (Origin), GERMISTON STATION MAIN TAXI RANK (Destination) GPEMM(KAPTA)1303(1359QL1001N300137458)FROM MOLELEKI EXTENSION 2 TAXI RANK

15

LOAD, TURN LEFT INTO KGOTSO STREET, TURN LEFT INTO MERCURY AND VERNUS STREET DROP OFF AND LOAD, PROCEED STRAIGHT INTO BIERMAN STREET, PROCEED STRAIGHT AND JOIN BRICKFIELD STREET DROP OFF AND LOAD, PROCEED STRAIGHT AND JOIN LEONDALE ROAD DROP OFF AND LOAD, PROCEED STRAIGHT AND JOIN OSBORN ROAD, PROCEED STRAIGHT ANDN JOIN WERBER ROAD DROP OFF AND LOAD, PROCEED STRAIGHT IN TO PRESIDENT STREET DROP OFF AND LOAD, TURN RIGHT INTO JACK STREET DROP OFF AND LOAD, PROCEED STRAIGHT AND JOIN PARK ROAD DROP OFF AND LOAD, TURN RIGHT INTO RAILWAY STREET, TURN LEFT INTO GERMISTON STATION TAXI RANK DROP OFF AND LOAD.

RETURN ROUTE: FROM THE TAXI RANK TURN RIGHT INTO PLANTATION ROAD, TURN LEFT INTO RAILWAY STREET, TURN RIGHT INTO LINTON JONES, TURN LEFT INTO WERBER STREET, TURN RIGHT INTO OSBORN STREET, PROCEED STRAIGHT AND JOIN LEONDALE ROAD, PROCEED STRAIGHT AND JOIN BRICKFIELD STREET, STREET, TURN RIGHT INTO VERNUS STREET, TURN LEFT INTO MAMPAI STREET INTO MOLELEKI EXTENSION 2 TEMPORARY ALLOCATED TAXI RANK.

- 7.1.1.2. Natalspruit hospital (Kgotso Street) (Origin), Piet Retief (Piet Retief) (Destination) -GPEMM(KAPTA)1324A1(1000AH8201I410139170)FROM NATALSPRUIT TAXI RANK INTO KGOTSO STREET JOIN BLACK REEF ROAD, TURN RIGHT INTO DEKEMA ROAD, TURN LEFT INTO OSBORN ROAD, TURN RIGHT INTO SOUTH RAND FREEWAY N17 EAST PROCEED STRAIGHT TO LEANDRA, KINROSS, TRICHARD, BETHAL, ERMELO, TURN RIGHT INTO R65 TO AMSTERDAM DROP AND LOAD, TURN RIGHT INTO R33 TURN LEFT INTO N2 TO PIET RETIEF DROP AND LOAD, AND RETURN SAME ROUTE TO KATHLEHONG HOSPITAL TAXI RANK.
- 7.1.1.3. NATALSPRUIT HOSPITAL TAXI RANK IN KATLEHONG (Origin), ROETS (Vosloorus) (Destination) -GPEMM(KAPTA)1328A3(1001L51350X100139172)FROM NATALSPRUIT HOSPITAL TAXI RANK LOAD, TURN LEFT INTO HOSPITAL STREET, TURN RIGHT INTO SONTONGA STREET, TURN LEFT INTO VLAKPLAAS ROAD DROP OFF AND LOAD, PROCEED STRAIGHT INTO BARRY MARAIS DRIVE DROP OFF AND LOAD, TURN LEFT INTO MOKGAKWE STREET, TURN RIGHT INTO M.C BOTHA DRIVE, TURN LEFT INTO ROETS DRIVE DROP OFF AND LOAD, TURN LEFT TINTO MIGHT INTO M.C BOTHA DRIVE, TURN LEFT INTO ROETS DRIVE DROP OFF AND LOAD, TURN LEFT TINTO NGUZA STREET TEMPORARY ALLOCATED TAXI RANK DROP OFF AND LOAD AND RETURN BACK SAME ROUTE TO KATHLEHONG HOSPITAL TAXI RANK.
- 7.1.1.4. KATLEHONG KAPTA TAXI RANK (Origin), NGUZA (Vosloorus) (Stopping Point 1), NGUZA (Vosloorus) (Destination) -GPEMM(KAPTA)1328A2(10010F1351CF00137297)FROM ENOCH SONTONGA TAXI RANK LOAD, TURN LEFT INTO SONTONGA ROAD, TURN LEFT INTO M7, TURN LEFT INTO KAUNDA ROAD, PROCEED STRAIGHT INTO MERCURY STREET, TURN RIGHT INTO MAHOADISA STREET DROP OFF AND LOAD, PROCEED TO NGANU ROAD DROP OFF AND LOAD, TURN LEFT INTO MAGODISA STREET, PROCEED TO NGUZA STREET TEMP0RARY ALLOCATED TAXI RANK DROP OFF AND LOAD AND RETURN BACK SAME ROUTE TO KATHLEHONG HOSPITAL T AXI RANK.
- 7.1.1.5. JOUBERT (Germiston) (Origin), Eastrand Station (Commissioner Street) (Destination) -GPEMM(Kapta)1308(134ZOK1000BU00137305)FROM GERMISTON JOUBERT STREET TEMPORARY ALLOCATED TAXI RANK LOAD, TURN RIGHT INTO PARK ROAD, TURN LEFT INTO VICTORIA STREET AND PROCEED TO ELSBURG ROAD, TURN LEFT INTO VOORTREKKER ROAD, TURN LEFT INTO BRUG STREET PROCEED TO BOKSBURG ROAD, ENTER RAMAPHOSA STREET DROP OFF, TURN LEFT INTO ST. ANTHONY'S STREET, TURN LEFT INTO LEON FERREIRA TO EAST RAND STATION DROP OFF AND LOAD AND RETURN BACK SAME ROUTE TO GERMISTON JOUBERT STREET TEMPORARY ALLOCATED TAXI RANK.
- 7.1.1.6. GERMISTON STATION MAIN TAXI RANK (Origin), THITENG TAXI RANK (Destination) -GPEMM(KAPTA)1323(1001N31001SD00137312)FROM GERMISTON STATION TAXI RANK INTO PLANTATION STREET,TURN RIGHT INTO RAND ROAD, TURN LEFT INTO PARK ROAD JOIN JACK STREET,TURN RIGHT INTO MEYER STREET PROCEED STRAIGHT JOIN JOHAN RISSIK ROAD, TURN LEFT INTO SHAMROCK ROAD, TURN LEFT INTO CHURCHILL STREET JOIN MAIN STREET, TURN RIGHT INTO MAIN STREET JOIN GERMISTON/ EDENVALE STREET, TURN RIGHT INTO HERMAN STREET, TURN LEFT INTO SHALTON STREET, TURN RIGHT INTO SANDVALE JOIN BRABAZON ROAD, TURN LEFT TO ISANDO ROAD INTO ZUURFONTEIN ROAD PROCEED STRAIHGT TO TEMBISA SANGWENI TAXI AND RETURN.
- 7.1.1.7. GERMISTON STATION MAIN TAXI RANK (Origin), Rondebult (Germiston) (Destination) -GPEMM(KAPTA)1310(1001N31205CT00137316)FROM GERMISTON STATION TAXI RANK LOAD, TURN LEFT INTO RAILWAY STREET, TURN RIGHT IMNO LINTON JONES STREET, TURN LEFT INTO VICTORIA ROAD, PROCEED STRAIGHT INTO ELSBURG ROAD DROP OFF AND LOAD, TURN LEFT INTO VOORTREKKER ROAD DROP OFF AND LOAD, TURN LEFT INTO DRUG STREET DROP OFF AND LOAD, TURN RIGHT INTO HEIDELBURG ROAD DROP OFF AND LOAD, PROCEED STRAIGHT INTO VEGIELAND DROP OFF AND LOAD, TURN RIGHT INTO SOUTH BOUNDARY, TURN LEFT INTO KAOKAO STREET, PROCEED STRAIGHT AND CROSS A LEVEL CROSSING INTO RONDEBULT TEMPORARY ALLOCATED TAXI RANK DROP OFF AND LOAD AND RETURN BACK SAME ROUTE TO GERMISTON STATION TAXI RANK.
- 7.1.1.8. GERMISTON STATION MAIN TAXI RANK (Origin), Rondebult (Germiston) (Destination) -GPEMM(KAPTA)1310A1(1001N31205CT00137320)FROM GERMISTON STATION TAXI RANK LOAD, TURN LEFT

INTO RAILWAY STREET, TURN RIGHT INTO LINTON JONES STREET, TURN LEFT INTO VICTORIA ROAD ,PROCEED STRAIGHT INTO ELSBURG ROAD DROP OFF AND LOAD, TURN LEFT INTO VOORTREKKER ROAD DROP OFF AND LOAD, TURN LEFT INTO DRUG STREET DROP OFF AND LOAD, TURN RIGHT INTO HEIDELBURG ROAD DROP OFF AND LOAD, TURN RIGHT INTO VAN DYK ROAD DROP OFF AND LOAD, TURN LEFT INTO LEONDALE ROAD DROP OFF AND LOAD, OR TURN LEFT INTO HEIDELBURG ROAD DROP OFF AND LOAD ,PROCEED STRAIGHT INTO RONDEBULT, TURN LET INTO GRAPEFRUIT STREET, PROCEED STRAIGHT INTO PHELINDABA STREET, TURN RIGHT INTO HIBISCUS STREET INTO RONDEBULT TEMPORARY ALLOCATED TAXI RANK DROP OFF AND LOAD, AND RETURN BACK SAME ROUTE TO GERMISTON STATION TAXI RANK.

- 7.1.1.9. GERMISTON STATION MAIN TAXI RANK (Origin), Palmridge (Germiston) (Destination) -GPEMM(KAPTA)1318(1001N31205AW00137326)FROM GERMISTON STATION TAXI RANK, INTO PLANTATION STREET TURN RIGHT INTO RAND ROAD TURN LEFT INTO PARK ROAD JOIN JACK STREET, PROCEED STRAIGHT INTO KAHAN ROAD INTO M2 FREEWAY, TURN LEFT INTO N3 SOUTH JOIN N12 WEST, TURN LEFT INTO R26 TO VEREENIGING.TURN LEFT INTO M7 ROAD.PROVINCIAL ROAD, TURN RIGHT INTO OLD RIETFONTEIN ROAD TURN RIGHT INTO PALMRIDGE ROAD TURN LEFT INTO CELTIS ROAD,TURN RIGHT INTO MQANDANE STREET AND TURN LEFT INTO A TEMPORALY ALLOCATED TAXI RANK AT EMAGANDAGANDENI.RETURN SAME ROUTE WITH PICK UP AND DROP OFFS BACK TO GERMISTON STATION TAXI RANK.
- 7.1.1.1 GERMISTON STATION MAIN TAXI RANK (Origin), Palmridge (Germiston) (Destination) -GPEMM(KAPTA)1318A1(1001N31205AW00137421)FROM GERMISTON STATION TAXI RANK, INTO PLANTATION STREET TURN RIGHT INTO RAND ROAD TURN LEFT INTO PARK ROAD JOIN JACK STREET, PROCEED STRAIGHT INTO KAHAN ROAD INTO M2 FREEWAY, TURN LEFT INTO N3 SOUTH JOIN N12 WEST, TURN LEFT INTO R26 TO VEREENIGING.TURN LEFT INTO M7 ROAD, TURN RIGHT INTO SONTONGA ROAD, TURN LEFT INTO CELTIS STREET, PROCEED STRAIGHT AND JOIN NAMHLANJE STREET, INTO SONWABO TEMPORARY ALLOCATED TAXI RANK.
- 7.1.1.1 GERMISTON STATION MAIN TAXI RANK (Origin), TSAKA TAXI RANK (Destination) -GPEMM(KAPTA)1321(1001N31001MP00137429)FROM GERMISTON TAXI RANK INTO PLANTATION ROAD, TURN RIGHT INTO RAND STREET, TURN LEFT INTO PARK ROAD JOIN JACK STREET, TURN RIGHT INTO MEYER STREET JOIN JOHAN RISSIK ROAD, TURN LEFT INTO SHAMROCK ROAD, TURN RIGHT INTO CHURCHILL ROAD JOIN MAIN ROAD, TURN RIGHT INTO GERMISTON ROAD, TURN RIGHT INTO HERMAN STREET R24 INDUSTRIAL AREA IN MEADOWDALE DROP AND LOAD, TURN LEFT INTO SHELTON AVENUE JOIN HARRIS ROAD, TURN RIGHT INTO VENDA ROAD, DROP OFF ALONG THE ROAD IN SEBENZA INDUSTRIES, TURN LEFT BUWBES STREET, TURN LEFT INTO TERRACE ROAD AND RIGHT INTO TSAKA TAXI RANK AND RETURN SAME ROUTE.
- 7.1.1.1 KATLEHONG KAPTA TAXI RANK (Origin), Nqutu Taxi Rank (Destination) -GPEMM(KAPTA)1325(10010F2001A010137432)FROM KATLEHONG HOSPITAL TAXI RANK LOAD, INTO KGOTSO STREET JOIN BLACK REEF ROAD, TURN LEFT INTO HEIDELBERG ROAD PICK UP POINTS AT MORENA BRIDGE RETURN WITH SAME ROAD (HEIDELBERG ROAD) ONTO N3 SOUTH FREEWAY ROAD, TURN LEFT INTO R23 BALFOUR ROAD, GREYLINGSTAD, STANDERTON, VOLKSRUST, TURN RIGHT INTO N11, TURN LEFT R34 UTRECHT ROAD PROCEED TO BLOOD RIVER, THROUGH NTABEBOMVU DROP AT KWA-GRACE PROCEED TO NQUTU TAXI RANK RETURN LOADING.
- 7.1.1.1 KGOTSO TEMPORARY ALLOCATED TAXI RANK (KATLEHONG) (Origin), GERMISTON STATION MAIN TAXI RANK (Destination) GPEMM(KAPTA)1301A3(1351SE1001N300137441)FROM KGOTSO TEMPORARY ALLOCATED TAXI RANK LOAD,PROCEED STRAIGHT INTO MASAKHANE STREET DROP OFF AND LOAD,PROCEED STRAIGHT INTO BLACK REEF ROAD,PROCEED STRAIGHT INTO WITS RIFLES DRIVE DROP OFF AND LOAD,PROCEED STRAGHT INTO RUSSEL ROAD DROP OFF AND LOAD,PROCEED STRAIGHT INTO JOUBERT STREET DROP OFF AND LOAD,TURN LEFT INTO MEYER STREET DROP OFF AND LOAD,TURN RIGHT INTO PARK STREET DROP OFF AND LOAD,TURN RIGHT INTO RAILWAY STREET DROP OFF AND LOAD,TURN LEFT INTO RAILWAY STREET DROP OFF AND LOAD.

RETURN ROUTE: FROM THE TAXI RANK TURN RIGHT INTO PLANTATION ROAD, TURN RIGHT INTO RAND ROAD, TURN LEFT INTO PARK ROAD, TURN LEFT INTO VICTORIA STREET, TURN RIGHT INTO GEORGE STREET, TURN LEFT INTO JOUBERT STREET AND RETURN BACK SAME ROUTE TO NATALSPRUIT HOSPITAL TAXI RANK.

ALTERNATIVE RETURN ROUTE: FROM THE TAXI RANK TURN RIGHT INTO PLANTATION ROAD, TURN LEFT INTO RAILWAY STREET, TURN RIGHT INTO OOSTHUIZEN STREET OR LINTON JONES STREET, PROCEED STRAIGHT AND JOIN POWER STREET, TURN LEFT INTO JOUBERT STREET AND RETURN BACK SAME ROUTE TO NATALSPRUIT HOSPITAL TAXI RANK.

7.1.1.1 KGOTSO TEMPORARY ALLOCATED TAXI RANK (KATLEHONG) (Origin), GERMISTON STATION MAIN TAXI RANK (Destination) - GPEMM(KAPTA)1301A2(1352C11001N300137447)FROM KWESINI TEMPORARY ALLOCATED TAXI RANK LOAD,PROCEED STRAIGHT INTO MASAKHANE STREET DROP OFF AND LOAD,PROCEED STRAIGHT INTO BLACK REEF ROAD,PROCEED STRAIGHT INTO WITS RIFLES DRIVE DROP OFF AND LOAD,PROCEED STRAGHT INTO RUSSEL ROAD DROP OFF AND LOAD,PROCEED STRAIGHT INTO JOUBERT STREET DROP OFF AND LOAD,TURN LEFT INTO MEYER STREET DROP OFF AND LOAD,TURN RIGHT INTO PARK STREET DROP OFF AND LOAD,TURN RIGHT INTO RAILWAY STREET DROP OFF AND LOAD,TURN LEFT INTO PLANTATION ROAD DROP OFF INTO GERMISTON STATION TAXI RANK DROP OFF AND LOAD.

RETURN ROUTE: FROM THE TAXI RANK TURN RIGHT INTO PLANTATION ROAD, TURN RIGHT INTO RAND ROAD, TURN LEFT INTO PARK ROAD, TURN LEFT INTO VICTORIA STREET, TURN RIGHT INTO GEORGE STREET, TURN LEFT INTO JOUBERT STREET AND RETURN BACK SAME ROUTE TO NATALSPRUIT HOSPITAL TAXI RANK.

ALTERNATIVE RETURN ROUTE: FROM THE TAXI RANK TURN RIGHT INTO PLANTATION ROAD, TURN LEFT INTO RAILWAY STREET, TURN RIGHT INTO OOSTHUIZEN STREET OR LINTON JONES STREET, PROCEED STRAIGHT AND JOIN POWER STREET, TURN LEFT INTO JOUBERT STREET AND RETURN BACK SAME ROUTE TO NATALSPRUIT HOSPITAL TAXI RANK.

- 7.1.1.1 Katlehong & Tokoza (Germiston) (Origin), KATLEHONG KAPTA TAXI RANK (Destination) -GPEMM(KAPTA)1333(1205B01001OF00137453)FROM MAGAGULA HEIGHTS TAXI RANK INTO S. RINGANE STREET, TURN LEFT INTO M7(K146), TURN RIGHT INTO PALMRIDGE AVENUE THROUGH KWANELE TOWNSHIP, TURN LEFT INTO VENUS STREET, TURN RIGHT INTO KGOTSO STREET DROP/LOAD, TURN LEFT INTO NATALSPRUIT TAXI RANK DROP OFF AND LOAD AND RETURN BACK SAME ROUTE.
- 7.1.1.1 PALMRIDGE TEMPORARY ALLOCATED TAXI RANK (Origin), NATALSPRUIT HOSPITAL TAXI RANK IN KATLEHONG (Destination) - GPEMM(KAPTA)1331A1(1001P21001L500138838)FROM PALMRIDGE EXTENTION 6 AT CORNER UMQANDANE AND SONTONGA TAXI RANK TURN LEFT INTO UMQANDANE STREET, TURN LEFT INTO UDENGE STREET, TURN LEFT INTO UMBULUZI STREET, TURN RIGHT INTO SEFOKOBELEA STREET, TURN LEFT INTO CELTIS STREET, TURN RIGHT INTO COMPRETUM DRIVE, TURN RIGHT INTO CELTIS STREET, TURN LEFT INTO PALMRIDGE ROAD, JOIN MASAKHANE ROAD, TURN LEFT INTO VENUS STREET, TURN RIGHT INTO KGOTSO STREET DROP/LOAD, TURN LEFT INTO NATALSPRUIT HOSPITAL TAXI RANK DROP AND LOAD RETURN SAME ROUTE.
- 7.1.1.1 PALMRIDGE TEMPORARY ALLOCATED TAXI RANK (Origin), HENNIE ALBERTS (Meyersdal) (Destination) -GPEMM(KAPTA)1335(1001P21355GH00138839)FROM PALMRIDGE EXTENSION 1, 2,3,4,5,6,7,8. AND TAXI RANK INTO UMQANDANE STREET, NAMHLANJE STREET, UMBULUZI STREET, CELTIS STREET, COBRETOM STREET, PALMRIDGE ROAD, TURN LEFT INTO M7. JOIN KLIPRIVIER ROAD, TURN RIGHT INTO ANDRIES ROAD, TURN LEFT INTO DEVAAL STREET, JOIN MATHILDA STREET, PROCEED TO HENNIE ALBERTS STREET, CONTINUE TO MEYERSDAL TEMPORARY ALLOCATED TAXI RANK DROP OFF AND LOAD AND RETURN BACK SAME ROUTE.
- 7.1.1.1 PALMRIDGE TEMPORARY ALLOCATED TAXI RANK (Origin), ALBERTON DU PLESSIS TAXI RANK (Destination) -GPEMM(KAPTA)1334(1001P210010Q00138840)FROM PALMRIDGE EXTENSION 1, 2, 3, 4, 5, 6, 7, AND 8 ANY OTHER NEW DEVELOPMENTS INTO THE FOLLOWING STREETS: UMQANDANE STREET, NAMHLANJE STREET, UMBULUZI STREET, CELTIS STREET, COMBRETUM STREET, PALMRIDGE ROAD, SONTONGA ROAD, TURN LEFT INTO M7 JOIN OLD VEREENIGING ROAD INTO OLD HEIDELBURG ROAD TURN RIGHT INTO RING ROAD WEST, PROCEED AND JOIN RING ROAD EAST, TURN RIGHT INTO DU PLESSIS STREET, TURN LEFT INTO DU PLESSIS TAXI RANK DROP OFF AND LOAD AND RETURN.

(THE OPERATION IS A JOINT VENTURE BETWEEN G.A.T.A. AND KAPTA).

7.1.1.1 MOLELEKI EXTENTION 2 TEMPORARY ALLOCATED TAXI RANK (Origin), GERMISTON STATION MAIN TAXI RANK (Destination) - GPEMM(KAPTA)1304(1359QL1001N300137461)FROM MOLELEKI EXTENTION 2 TAXI RANK LOAD, TURN LEFT INTO KGOTSO STREET, TURN LEFT INTO MERCURY AND VERNUS STREET DROP OFF AND LOAD, PROCEED STRAIGHT INTO BIERMAN STREET, PROCEED STRAIGHT AND JOIN BRICKFIELD STREET DROP OFF AND LOAD, PROCEED STRAIGHT AND JOIN LEONDALE ROAD DROP OFF AND LOAD, TURN LEFT INTO HEIDELBURG ROAD, TURN LEFT INTO NEDERVEEN ROAD, TURN RIGHT IN TO BLACK REEF ROAD DROP OFF LOAD, TURN RIGHT INTO DEKEMA ROAD DROP OFF AND LOAD, TURN RIGHT INTO BLACK REEF ROAD DROP OFF LOAD, TURN RIGHT INTO DEKEMA ROAD DROP OFF AND LOAD, TURN LEFT INTO GUTHRIE STREET, TURN RIGHT INTO DRUG STREET DROP OFF AND LOAD, TURN LEFT INTO GUTHRIE STREET, TURN RIGHT INTO DRUG STREET DROP OFF AND LOAD, TURN LEFT INTO VOORTREKKER STREET, TURN RIGHT INTO ELSBURG ROAD, PROCEED STRAIGHT INTO SIMON BEKKER STREET DROP OFF AND LOAD, TURN LEFT INTO VOORTREKKER STREET, TURN RIGHT INTO COLINWADE STREET DROP OFF AND LOAD, TURN LEFT INTO VOORTREKKER STREET, TURN RIGHT INTO COLINWADE STREET DROP OFF AND LOAD, TURN LEFT INTO VOORTREKKER STREET, TURN RIGHT INTO COLINWADE STREET DROP OFF AND LOAD, TURN LEFT INTO SIMON BEKKER STREET DROP OFF AND LOAD, TURN LEFT INTO KINTO SIMON BEKKER STREET DROP OFF AND LOAD, TURN LEFT INTO COLINWADE STREET DROP OFF AND LOAD, TURN LEFT INTO KINTO SIMON STREET DROP OFF AND LOAD, TURN LEFT INTO KINTO SIMON STREET DROP OFF AND LOAD, TURN LEFT INTO KINTO SIMON STREET DROP OFF AND LOAD, TURN LEFT INTO KINTO SIMON STREET DROP OFF AND LOAD, TURN LEFT INTO KINTO SIMON STREET DROP OFF AND LOAD, TURN LEFT INTO KINTO SIMON STREET DROP OFF AND LOAD.

RETURN ROUTE: FROM THE TAXI RANK, TURN LEFT INTO RAILWAY STREET, TURN RIGHT INTO LINTON JONES, TURN RIGHT INTO COLLINWADE STREET, AND RETURN BACK SAME ROUTE TO MOLELEKI EXTENSION 2 TEMPORARY ALLOCATED TAXI RANK.

7.1.1.2 Sunriseview (Germiston) (Origin), JOHANNESBURG METRO MALL TAXI RANK (Destination) -GPEMM(KAPTA)1313A2(1205CM1001RX10137471)FROM MOLELEKI EXTENSION 2 TEMPORARY ALLOCATED TAXI RANK(KATLEHONG SOUTH)LOAD, TURN LEFT INTO KGOTSO STREET,TURN LEFT INTO MERCURY STREET,DROP OFF AND LOAD AT CORNER VERNUS STREET, PROCEED STRAIGHT AND JOIN BRICKFIELD STREET,PROCEED STRAIGHT INTO LEONDALE ROAD,PROCEED STRAIGHT INTO M2 EAST,OFF RAMP INTO RISSIK STREET DROP OFF,TURN LEFT INTO JEPPE STREET,PROCEED STRAIGHT INTO SAUER STREET DROP OFF,TURN LEFT INTO PIM STREET,INTO BREE TAXI RANK DROP OFF AND LOAD.

RETURN ROUTE: FROM BREE TAXI RANK, PROCEED STRAIGHT INTO PIM STREET, TURN LEFT INTO WEST STREET, TURN LEFT INTO BREE STREET, PROCEED STRAIGHT AND TURN LEFT INTO END , TURN RIGHT INTO ROCKEY STREET, TURN RIGHT INTO SIVE WRIGHT STREET, PROCEED STRAIGHT INTO M2 EAST AND RETURN BACK SAME ROUTE TO SONTONGA MALL TAXI RANK. (Once operated)

- 7.1.1.2 NATALSPRUIT HOSPITAL TAXI RANK IN KATLEHONG (Origin), DUDUZA BLUEGUM VIEW TEMPORARY ALLOCATED TAXI RANK (Destination) - GPEMM(KAPTA)1317(10010F10010800137829)FROM NATALSPRUIT HOSPITAL TAXI RANK LOAD, TURN LEFT INTO HOSPITAL ROAD, AND TURN RIGHT INTO SONTONGA ROAD, TURN LEFT INTO THUTONG STREET, TURN LEFT INTO BIERMAN ROAD, PROCEED STRAIGHT AND JOIN SEFOLO STREET, AND PROCEED STRAIGHT AND RIGHT INTO MOKGAKO STREET, TURN LEFT INTO M.C. BOTHA STREET DROP OFF AND LOAD AT LESEDI SHOPPING CENTRE AND TURN RIGHT INTO BARRY MARAIS ROAD, TURN RIGHT INTO GOLD SPOT TEMPORARY ALLOCATED TAXI RANK DROP OFF AND LOAD, TURN LEFT INTO BARRY MARAIS ROAD, TURN RIGHT INTO R103 PROCEED STRAIGHT AND TURN RIGHT INTO DIANA ROAD, PROCEED AND TURN RIGHT INTO R550 ALBERTON ROAD,TURN LEFT INTO SONNERSTRAAL STREET,INTO DUDUZA BLUE GUM VIEW TEMPORARY ALLOCATED TAXI RANK DROP OFF AND LOAD AND RETURN BACK SAME ROUTE TO NATALSPRUIT HOSPITAL TAXI RANK.
- 7.1.1.2 KATLEHONG KAPTA TAXI RANK (Origin), SPRINGS MAIN TAXI RANK (Destination) -GPEMM(KAPTA)1312(1001OF1001OG00137832)FROM NATALSPRUIT HOSPITAL TAXI RANK LOAD, TURN INTO KGOTSO STREET PROCEED STRAIGHT INTO MASAKHANE STREET,,PROCEED STRAIGHT INTO BLACK REEF ROAD,TURN LEFT INTO NEDERVEEN ROAD,TURN LEFT INTO HEIDELBERG ROAD,TURN LEFT INTO VAN DYK ROAD DROP OFF AND LOAD,PROCEED STRAIGHT INTO NORTH BOUNDARY ROAD DROP OFF AND LOAD,PROCEED STRAIGHT INTO BRAKPAN ROAD DROP OFF AND LOAD,PROCEED STRAIGHT INTO CARNIVAL CITY TAXI RANK DROP OFF AND LOAD,PROCEED STRAIGHT AND JOIN SPRINGS ROAD,TURN LEFT INTO INDUSTRIA STREET,TURN RIGHT INTO SOUTH MAIN REEF ROAD,TURN LEFT INTO 1ST STREET,INTO SPRINGS MAIN TAXI RANK DROP OFF AND LOAD AND RETURN BACK SAME ROUTE TO NATALSPRUIT HOSPITAL TAXI RANK.
- 7.1.1.2 KATLEHONG KAPTA TAXI RANK (Origin), MAJOLA TAXI RANK(KWA THEMA) (Destination) -GPEMM(KAPTA)1312A1(1001OF1000OL00137837)FROM NATALSPRUIT HOSPITAL TAXI RANK LOAD, TURN INTO KGOTSO STREET PROCEED STRAIGHT INTO MASAKHANE STREET, PROCEED STRAIGHT INTO BLACK REEF ROAD,TURN LEFT INTO NEDERVEEN ROAD,TURN LEFT INTO HEIDELBERG ROAD,TURN LEFT INTO VAN DYK ROAD DROP OFF AND LOAD,PROCEED STRAIGHT INTO NORTH BOUNDARY ROAD DROP OFF AND LOAD,PROCEED STRAIGHT INTO BRAKPAN ROAD DROP OFF AND LOAD,PROCEED STRAIGHT AND JOIN SPRINGS ROAD,TURN RIGHT INTO KWA THEMA ROAD,PROCEED STRAIGHT INTO MAJOLA TAXI RANK DROP OFF AND LOAD AND RETURN BACK SAME ROUTE TO NATALSPRUIT HOSPITAL TAXI RANK.
- 7.1.1.2 NATALSPRUIT HOSPITAL TAXI RANK IN KATLEHONG (Origin), MAIN REEF (Primrose) (Destination) -GPEMM(KAPTA)1311(10010F136FX700137842)FROM NATALSPRUIT HOSPITAL TAXI RANK LOAD, TURN LEFT INTO KGOTSO STREET, PROCEED STRAIGHT INTO MASAKHANE STREET PROCEED STRAIGHT INTO BLACK REEF ROAD,PROCEED STRAIGHT INTO WITS RIFLES DRIVE,PROCEED STRAIGHT INTO RUSSEL ROAD,TURN LEFT INTO RAND AIRPORT ROAD DROP OFF AND LOAD,TURN RIGHT INTO POWER STREET DROP OFF AND LOAD,TURN LEFT INTO LAKE ROAD DROP OFF AND LOAD,PROCEED STRAIGHT INTO REFINERY ROAD,TURN LEFT INTO BARLOW STREET,DROP OFF AND LOAD,PROCEED STRAIGHT INTO REFINERY ROAD,TURN LEFT INTO BARLOW STREET,DROP OFF AND LOAD,PROCEED STRAIGHT INTO NASMITH AVENUE DROP OFF AND LOAD,PROCEED STRAIGHT INTO JUPITER STREET, TURN RIGHT INTO LOWER GERMISTON ROAD DROP OFF AND LOAD,TURN LEFT INTO MAIN REEF ROAD DROP OFF AND LOAD,TURN RIGHT INTO CLEVELAND ROAD DRO OFF ADN LOAD,TURN RIGHT INTO JULES STREET,PROCEED STRAIGHT INTO GELDENHUIS ROAD,PROCEED STRAIGHT INTO CYDONIA ROAD DROP OFF AND LOAD,RETURN BACK SAME ROUTE UNTIL MAIN REEF ROAD TEMPORARY ALLOCATED TAXI RANK DROP OFF AND LOAD AND RETURN BACK SAME ROUTE TO NATALSPSRUIT HOSPITAL TAXI RANK.
- 7.1.1.2 NATALSPRUIT HOSPITAL TAXI RANK IN KATLEHONG (Origin), ZONE 4 KATLEHONG GARDENS (Destination) -GPEMM(KAPTA)1328A5(10010F134ZYQ00137848)FROM NATALSPRUIT HOSPITAL TAXI RANK LOAD TURN LEFT INTO HOSPITAL STREET, TURN RIGHT INTO MPHIKE STREET THROUGH THE FOLLOWING SECTIONS;

HLAHATSI, PHAKE, TSOLO, AROUND KATLEHONG HIGH SCHOOL CIRCLE, DROP AND LOAD, HLONGWANE, MOSELIKI,NDLANZI, MOKOENA. MONISI, RAMOKONOPI WEST, POLICE STATION DROP LOAD, DIKOLE, SILUMAVIEW AND KATLEHONG GARDENS INTO A TEMPORALY ALLOCATED RANK AND RETURN THE SAME ROUTE.

- 7.1.1.2 NATALSPRUIT HOSPITAL TAXI RANK IN KATLEHONG (Origin), ELANDSFONTEIN STATION TAXI RANK (Destination) - GPEMM(KAPTA)1316(10010F1000IP00137856)FROM NATALSPRUIT HOSPITAL TAXI RANK LOAD, IO KGOTSO STREET, BLACK REEF ROAD, PROCEED THROUGH DINWIDDLE INTO WITS RIFLES DRIVE INTO RUSSEL ROAD INTO LAKE ROAD, PROCEED INTO JOUBERT STREET, TURN LEFT AT PRESIDENT STREET, TURN LEFT INTO JOHAN RISSIK ROAD DROP AND LOAD, JOIN MAY DEE STREET, JOIN SHAMROCK TURN RIGHT INTO PRETORIA ROAD JOIN KRAFT STREET AND TURN LEFRT INTO ELANDSFONTEIN TAXI RANK DROP AND LOAD RETURN THE SAME ROUTE.
- 7.1.1.2 KATLEHONG KAPTA TAXI RANK (Origin), EAST RAND STATION TAXI RANK (Destination) -GPEMM(KAPTA)1319(1001OF10010100137858)FROM NATALSPRUIT HOSPITAL TAXI RANK LOAD, JOIN KGOTSO STREET, JOIN MASAKHANE STREET, PROCEED WITH BLACK REEF ROAD, TURN RIGHT INTO DEKEMA ROAD, JOIN SAREL HATTING DROP AND LOAD, TURN LEFT INTO HIEDELBERG ROAD, TURN LEFT INTO BOKSBURG ROAD, TURN RIGHT INRO BUTCH JANTJIES STREET DROP AND LOAD, TURN LEFT INTO ELSBURG STREET, TURN LEFT INTO LEON FERREIRA STREET AND TURN LEFT INTO EAST RAND TAXI RANK AND RETURN THE SAME ROUTE.
- 7.1.1.2 NATALSPRUIT HOSPITAL TAXI RANK IN KATLEHONG (Origin), PALMRIDGE TEMPORARY ALLOCATED TAXI RANK (Destination) - GPEMM(KAPTA)1328A4(1001OF10009X00137862)FROM NATALSPRUIT HOSPITAL TAXI RANK LOAD, TURN LEFT INTO HOSPITAL STREET, TURN RIGHT INTO KGOTSO STREET DROP AND LOAD THROUGH THE FOLLOWING SECTIONS THWALA, NCALA, MAVIMBELA, RADEBE, MNGADI AND BUYAFUTHI HOSTEL, TURN LEFT INTO VENUS STREET, TURN RIGHT INTO MASAKHANE ROAD, JOIN PALMRIDGE ROAD, TURN RIGHT INTO CELTIS STREET AND TURN RIGHT INTO PALMRIDGE TAXI RANK DROP AND LOAD AND RETURN THE SAME ROUTE.
- 7.1.1.2 NATALSPRUIT HOSPITAL TAXI RANK IN KATLEHONG (Origin), GERMISTON STATION MAIN TAXI RANK (Destination) - GPEMM(KAPTA)1301(1001OF1001N300137880)FROM NATALSPRUIT HOSPITAL TAXI RANK LOAD, TURN LEFT INTO HOSPITAL STREET,TURN LEFT INTO KGOTSO STREET DROP OFF AND LOAD,PROCEED STRAIGHT INTO MASAKHANE STREET DROP OFF AND LOAD,PROCEED STRAIGHT INTO BLACK REEF ROAD, PROCEED STRAIGHT INTO WITS RIFLES DRIVE DROP OFF AND LOAD,PROCEED STRAGHT INTO RUSSEL ROAD DROP OFF AND LOAD,PROCEED STRAIGHT INTO RUSSEL STRAIGHT INTO JOUBERT STREET DROP OFF AND LOAD,TURN LEFT INTO MEYER STREET DROP OFF AND LOAD,TURN RIGHT INTO JACK STREET DROP OFF AND LOAD,TURN RIGHT INTO RAILWAY STREET DROP OFF AND LOAD,TURN LEFT INTO PLANTATION ROAD DROP OFF INTO GERMISTON STATION TAXI RANK DROP OFF AND LOAD.

RETURN ROUTE: FROM THE TAXI RANK TURN RIGHT INTO PLANTATION ROAD, TURN RIGHT INTO RAND ROAD, TURN LEFT INTO PARK ROAD, TURN LEFT INTO VICTORIA STREET, TURN RIGHT INTO GEORGE STREET, TURN LEFT INTO JOUBERT STREET AND RETURN BACK SAME ROUTE TO NATALSPRUIT HOSPITAL TAXI RANK.

ALTERNATIVE RETURN ROUTE: FROM THE TAXI RANK TURN RIGHT INTO PLANTATION ROAD, TURN LEFT INTO RAILWAY STREET, TURN RIGHT INTO OOSTHUIZEN STREET OR LINTON JONES STREET, PROCEED STRAIGHT AND JOIN POWER STREET, TURN LEFT INTO JOUBERT STREET AND RETURN BACK SAME ROUTE TO NATALSPRUIT HOSPITAL TAXI RANK.

- 7.1.1.3 KATLEHONG KAPTA TAXI RANK (Origin), MASAKHANE (Katlehong & Tokoza) (Destination) -GPEMM(KAPTA)1328(10010F1352C100137887)FROM NATALSPRUIT HOSPITAL TAXI RANK LOAD, TURN LEFT INTO HOSPITAL STREET, TURN RIGHT INTO MASAKHANE ROAD DROP AND LOAD THROUGH THE FOLLOWING SECTIONS; THWALA, NGEMA, GOBA, NCALA, MAVIMBELA, ZUMA, RADEBE, SALI AND MNGADI AND PROCEED TO KWESINE TEMPORALY ALLOCATED RANK AND RETURN SAME ROUTE
- 7.1.1.3 NATALSPRUIT HOSPITAL TAXI RANK IN KATLEHONG (Origin), ZONE 7 / SILUMA TEMP. ALLOCATED TAXI RANK (Destination) - GPEMM(KAPTA)1328A6(1001OF134ZRN00137889)FROM NATALSPRUIT HOSPITAL TAXI RANK LOAD, TURN LEFT INTO HOSPITAL STREET, TURN RIGHT INTO SONTONGA ROAD DROP LOAD THROUGH THE FOLLOWING SECTIONS; MOTSAMAI, MOPEDI, PHAKE, PHOKO, PHADIMA, MOSELIKI, MOFOKENG, MOKOENA, MONISE, RAMOKOPI EAST, RAMOKONOPI WEST, DIKOLE, MOLELEKI, AP KHUMALO, SILUMA, KATLEHONG GARDENS, DROP AND LOAD INTO A TEMPORARY ALLOCATED TAXI RANK AND RETURN SAME ROUTE.
- 7.1.1.3 ZONKIZIZWE EXTENTION 2 (SUNRISE) TEMPORARY ALLOCATED TAXI RANK (Origin), GERMISTON STATION MAIN TAXI RANK (Destination) - GPEMM(KAPTA)1304A1(1000B31001N300138073)FROM ZONKIZIZWE EXTENSION 2(SUNRISE) TEMPORARY ALLOCATED TAXI RANK LOAD,PROCEED STRAIGHT INTO KHOTSO STREET,TURN RIGHT INTO MERCURY STREET AND VERNUS STREET DROP OFF AND LOAD,PROCEED STRAIGHT INTO 20

BIERMAN STREET, PROCEED STRAIGHT AND JOIN BRICKFIELD STREET DROP OFF AND LOAD, PROCEED STRAIGHT AND JOIN LEONDALE ROAD DROP OFF AND LOAD, TURN LEFT INTO HEIDELBURG ROAD, TURN LEFT INTO NEDERVEEN ROAD, TURN RIGHT IN TO BLACK REEF ROAD DROP OFF LOAD, TURN RIGHT INTO DEKEMA ROAD DROP OFF AND LOAD, TURN LEFT INTO SHEFFIELD STREET DROP OFF AND LOAD, TURN LEFT INTO GUTHRIE STREET, TURN RIGHT INTO DRUG STREET DROP OFF AND LOAD, TURN LEFT INTO VOORTREKKER STREET, TURN RIGHT INTO ELSBURG ROAD, PROCEED STRAIGHT INTO SIMON BEKKER STREET DROP OFF AND LOAD, TURN LEFT INTO COLINWADE STREET DROP OFF AND LOAD ALONG THE ROUTE, TURN LEFT INTO LINTON JONES ROAD DROP OFF AND LOAD, TURN LEFT INTO TAXI RANK DROP OFF AND LOAD.

RETURN ROUTE: FROM THE TAXI RANK, TURN LEFT INTO RAILWAY STREET, TURN RIGHT INTO LINTON JONES, TURN RIGHT INTO COLLINWADE STREET, AND RETURN BACK SAME ROUTE TO MOLELEKI EXTENSION 2 TEMPORARY ALLOCATED TAXI RANK.

7.1.1.3 ZONKIZIZWE EXTENTION 2 (SUNRISE) TEMPORARY ALLOCATED TAXI RANK (Origin), GERMISTON STATION MAIN TAXI RANK (Destination) - GPEMM*KAPTA)1303A1(1000B31001N300138079)FROM ZONKIZIZWE EXTENSION 2(SUNRISE) TEMPORARY ALLOCATED TAXI RANK LOAD,PROCEED STRAIGHT INTO KHOTSO STREET,TURN LEFT INTO MERCURY STREET AND VERNUS STREET DROP OFF AND LOAD,PROCEED STRAIGHT INTO BIERMAN STREET,PROCEED STRAIGHT AND JOIN BRICKFIELD ROAD,PROCEED STRAIGHT AND JOIN LEONDALE ROAD DROP OFF AND LOAD,PROCEED STRAIGHT AND JOIN OSBORN ROAD DROP OFF AND LOAD,TURN RIGHT INTO OLIVIER ROAD,PROCEED STRAIGHT INTO VOORTREKKER STREET,TURN LEFT INTO ELSBURG ROAD DROP OFF AND LOAD,PROCEED STRAIGHT INTO MEYER STREET DROP OFF AND LOAD,TURN RIGHT INTO JACK STREET DROP OFF AND LOAD,PROCEED STRAIGHT AND JOIN PARK,TURN RIGHT INTO RAILWAY STREET TURN LEFT INTO GERMISTON STATION TAXI RANK DROP OFF AND LOAD.

RETURN ROUTE: FROM THE TAXI RANK TURN RIGHT INTO PLANTATION ROAD, TURN LEFT INTO RAILWAY STREET, TURN RIGHT INTO LINTON JONES, TURN LEFT INTO VICTORIA STREET, TURN LEFT INTO ELSBURG AND RETURN BACK THE SAME ROUTE TO KATLEHONG HOSPITAL TAXI RANK.

7.1.1.3 ZONKIZIZWE EXTENTION 2 (SUNRISE) TEMPORARY ALLOCATED TAXI RANK (Origin), GERMISTON STATION MAIN TAXI RANK (Destination) - GPEMM(KAPTA)1307(1000B31001N300138081)FROM ZONKIZIZWE EXTENSION 2 (SUNRISE) KATLEHONG SOUTH LOAD, TURN RIGHT INTO MERCURY STREET DROP OFF AND LOAD CORNER OF VERNUS STREET AND MERCURY STREET, PROCEED STRAIGHT INTO BRICKFIELD STREET, TURN LEFT INTO N3, OFF RAMP INTO M2 EAST, TURN LEFT INTO REFINERY STREET, TURN LEFT INTO SHALAND STREET DROP OFF AND LOAD, RETURN BACK TO REFINERY STREET, TURN LEFT INTO JACK STREET, PROCEED STRAIGHT INTO PARK STREET, TURN RIGHT INTO RAILWAY STREET, TURN RIGHT INTO PLANTATION STREET INTO GERMISTON STATION TAXI RANK DROP OFF AND LOAD.

RETURN ROUTE: FROM THE TAXI RANK TURN RIGHT INTO PLANTATION ROAD, TURN RIGHT INTO RAND ROAD, TURN LEFT INTO PARK ROAD, PROCEED STRAIGHT INTO JACK STREET, PROCEED STRAIGHT INTO M2 WEST, PROCED STRAIGHT INTO N3 SOUTH AND RETURN BACK SAME ROUTE TO ZONKIZIZWE EXTENSION 2 (SUNRISE)KATLEHONG SOUTH.

- 7.1.1.3 Zonkesizwe (Zonkesizwe) (Origin), Natalspruit Station (Natalspruit Station) (Destination) -GPEMM(KAPTA)1332(1000A21000AL00138085)FROM ZONKIZIZWE EXTENSION 1, 2 AND 3 TAXI RANKS INTO FIRST AVENUE, JOIN CHAT STREET, TURRN RIGHT INTO MERCURY STREET, TURN LEFT INTO VENUS STREET, TURN RIGHT INTO SONTONGA ROAD, TURN RIGHT INTO HOSPITAL STREET TO NATALSPRUIT TAXI RANK DROP AND/ OR PROCEED WITH KGOTSO STREET, TURN LEFT INTO TSHABALALA STREET THROUGH MANDELA SECTION TO A TEMPORALY ALLOCATED TAXI RANK AT NATALSPRUIT STATION WITH INTERMEDIATE PICK UPS AND DROP OFFS AND RETURN SAME ROUTE.
- 7.1.1.3 Sunrise(Katlehong) (Sunrise(Katlehong)) (Origin), JOHANNESBURG METRO MALL TAXI RANK (Destination) -GPEMM(KAPTA)1313A1(1000B31001RW10138093)FROM ZONKIZIZWE EXT.2 TEMPORARY ALLOCATED TAXI RANK(SUNRISE) LOAD, PROCEED STRAIGHT AND JOIN KGOTSO STREET,TURN RIGHT INTO MERCURY STREET DROP OFF AND LOAD CORNER MERCURY AND VERNUS STREET,PROCEED STRAIGHT AND JOIN BRICKFIELD STREET,PROCEED STRAIGHT INTO LEONDALE ROAD,PROCEED STRAIGHT INTO M2 EAST,OFF RAMP INTO RISSIK STREET DROP OFF,TURN LEFT INTO JEPPE STREET,PROCEED STRAIGHT INTO SAUER STREET DROP OFF,TURN LEFT INTO PIM STREET,INTO BREE TAXI RANK DROP OFF AND LOAD.

RETURN ROUTE:FROM BREE TAXI RANK,PROCEED STRAIGHT INTO PIM STREET,TURN LEFT INTO WEST STREET,TURN LEFT INTO BREE STREET,PROCEED STRAIGHT AND TURN LEFT INTO END ,TURN RIGHT INTO ROCKEY STREET,TURN RIGHT INTO SIVE WRIGHT STREET,PROCEED STRAIGHT INTO M2 EAST AND RETURN BACK SAME ROUTE TO SONTONGA MALL TAXI RANK.

7.1.1.3 ZONKIZIZWE TAXI RANK (Origin), GERMISTON STATION MAIN TAXI RANK (Destination) -

GPEMM(KAPTA)1336(10010T1001N300138101)FROM ZONKEZIZWE EXTENSION 1,2,3 TAXI RANKS THROUGH THE FOLLOWING STREETS:CHAT STREET, FIRST AVENUE STREET INTO M7(K146), TURN RIGHT INTO MERCURY STREET. PROCEED STRAIGHT TO BRICKFIELD ROAD, LEONDALE ROAD, INTO MEYER STREET AND TURN RIGHT INTO PARK ROAD, TURN RIGHT INTO RAILWAY STREET INTO GERMISTON STATION TAXI RANK DROP OFF AND LOAD AND RETURN BACK SAME ROUTE.

- 7.1.1.3 SPRUITVIEW SHOPPING CENTRE (Origin), Eastgate Mall Rank (Bradford Weg) (Destination) -GPEMM(KAPTA)1315A1(1001US1000HQ00138104)FROM SPRUITVIEW SHOPPING MALL TAXI RANK LOAD,TURN RIGHT INTO MOAGI STREET,TURN RIGHT INTO BRICKFIELD ROAD,PROCEED STRAIGHT INTO LEONDALE ROAD,TURN RIGHT INTO N3 NORTH,PROCEED STRAIGHT AND OFF RAMP INTO VAN BUREN STREET,PROCEED STRAIGHT INTO VAN DE LINDEN ROAD,TURN LEFT INTO SMITH ROAD DROP OFF AND LOAD,TURN RIGHT INTO ANGUS STREET OR TURN LEFT INTO BRADFORD STREET,PROCEED STRAIGHT INTO EAST GATE MALL SHOPPING TAXI RANK DROP OFF AND LOAD RETURN SAME ROUTE UNTIL N3,OFF RAMP INTO LEONDALE ROAD,PROCEED STRAIGHT INTO BRICKFIELD ,TURN RIGHT INTO O.J. SILUMA STREET,TURN RIGHT INTO O..A.D MAGAGULA CRESCENT,U-TURN AND PROCEED TO MAGAGULA,TURN LEFT INTO BRICKFIELD STREET,TURN RIGHT INTO MOAGI STREET INTO SPRUITVIEW SHOPPING MALL TAXI RANK DROP OFF AND LOAD.
- 7.1.1.3 SONTONGA TEMPORARY TAXI RANK (KATLEHONG) CNR. M7 & SONTONGA STR. (Origin), ELS PARK TEMP. ALLOCATEDTAXI RANK (Destination) - GPEMM(KAPTA)1309A1(13502710022U00138108)FROM SONTONGA STREET TEMPORARY ALLOCATED TAXI RANK CORNER M7 AND SONTONGA STREET LOAD, TURN LEFT INTO HOSPITAL STREET, TURN LEFT INTO KGOTSO STREET, PROCEED STRAIGHT INTO MASAKHANE STREET WITH DROP OFFS AND PICK UPS, PROCEED STRAIGHT AND JOIN BLACK REEF ROADTURN LEFT AT NEDERVEEN ROAD DROP OFF AND PICK UP, PROCEED STRAIGHT INTO VAN DYK ROAD, DROP OFF AND PICK UP, TURN LEFT INTO HIEDELBURG ROAD, TURN RIGHT INTO KING FISHER ROAD, TURN RIGHT INTO SUNWARD PARK PICK N' PAY DROP OFF AND LOAD AND RETURN THE SAME ROUTETO NATAL SPRUIT HOSPITAL TAXI RANK.
- 7.1.1.4 NATALSPRUIT HOSPITAL TAXI RANK IN KATLEHONG (Origin), LEONDALE (Spruitview) (Destination) -GPEMM(KAPTA)1328A7(1001L51350ZG00138830)FROM NATALSPRUIT HOSPITAL TAXI RANK LOAD, TURN LEFT INTO HOSPITAL STREET, TURN RIGHT INTO SONTONGA ROAD DROP LOAD THROUGH THE FOLLOWING SECTIONS; MOTSAMAI, MOPEDI, PHAKE, PHOKO, PHADIMA, TURN LEFT INTO VLAKPLAAS ROAD, TURN LEFT INTO BRICKFIELD ROAD, TURN LEFT INTO TSAKA STREET, TURN RIGHT INTO O.A.D. MAGAGULA STREET, PROCEED STRAIGHT WITH MAGAGULA DROP OFF AND LOAD TO SPRUITVIEW GARDENS U-TURN AND TURN LEFT INTO O.P.J. SILUMA DRIVE PROCEED AND JOIN MOAGI STREET, PROCEED STRAIGHT INTO LEONDALE SHOPPING COMPLEX DROP OFF AND LOAD, TURN RIGHT NTO BRICKFIELD ROAD, JOIN LEONDALE ROAD,DROP OFF AND LOAD, TURN RIGHT INTO NOLUTANDO STREET, DROP AND LOAD, PROCEED TO MARBLETON INTO A TEMPORARY ALLOCATED TAXI RANK DROP OFF AND LOAD AND RETURN BACK SAME ROUTE TO KATLEHONG HOSPITAL TAXI RANK.
- 7.1.1.4 NATALSPRUIT HOSPITAL TAXI RANK IN KATLEHONG (Origin), NGUZA (Vosloorus) (Destination) -GPEMM(KAPTA)1328A1(1001L51351CF00138831)FROM NATALSPRUIT HOSPITAL TAXI RANK LOAD, TURN LEFT INTO HOSPITAL STREET, TURN RIGHT INTO SONTONGA STREET, TURN LEFT INTO VLAKPLAAS ROAD DROP OFF AND LOAD, PROCEED STRAIGHT AND JOIN BARRY MARAIS ROAD, TURN LEFT INTO MOKGAKO STREET, TURN LEFT INTO HATTINGH DRIVE, TURN LEFT INTO M.C. BOTHA DRIVE DROP OFF AND LOAD, TURN LEFT INTO SAM SEKOATI STREET DROP OFF AND LOAD, PROCEED STRAIGHT AND TURN LEFT INTO SITHOHIMELA STREET DEROP OFF AND LOAD, TURN RIGHT INTO NGUZA STREET TEMPORARY ALLOCATED TAXI RANK DROP OFF AND LOAD AND RETURN BACK SAME ROUTE TO KATHLEHONG HOSPITAL TAXI RANK.
- 7.1.1.4 Natalspruit hospital (Kgotso Street) (Origin), OAKMORE STATION TAXI RANK (Destination) -GPEMM(KAPTA)1327(1000AH1001K400138832)FROM NATALSPRUIT TAXI RANK INTO KGOTSO STREET JOIN BLACK REEF ROAD, TURN LEFT HEIDELBERG ROAD, TUN RIGHT INTO N3 NORTH FREEWAY, TURN RIGHT INTO N12 FREEWAY, AND TURN LEFT INTO R24 FREEWAY. TURN LEFT INTO BARBARA ROAD, TURN RIGHT INTO BARBAZON ROAD JOIN ANDRE GREYVENSTEIN ROAD, TURN LEFT INTO PREATORIA ROAD PROCEED THROUGH KEMPTON PARK ALONG PRETORIA ROAD M57, TURN LEFT INTO SAM MOLELE DRIVE SOUTH, TURN RIGHT INTO SAM MOLELE DRIVE EAST, TURN RIGHT INTO BRIAN MAZIBUKO DRIVE EAST AND TURN RIGHT INTO OAKMOOR STATION AND RETURN.
- 7.1.1.4 Zonkesizwe (Zonkesizwe) (Origin), Natalspruit Station (Natalspruit Station) (Destination) -GPEMM(KAPTA)1332A1(1000A21000AL00138833)FROM ZONKIZIZWE EXTENSION 1, 2 AND 3 TAXI RANKS INTO FIRST AVENUE, JOIN CHAT STREET, TURRN RIGHT INTO MERCURY STREET, TURN LEFT INTO VENUS STREET, TURN RIGHT INTO SONTONGA ROAD, TURN RIGHT INTO HOSPITAL STREET TO NATALSPRUIT TAXI RANK DROP AND/ OR PROCEED WITH KGOTSO STREET, TURN LEFT INTO TSHABALALA STREET THROUGH MANDELA SECTION TO A TEMPORALY ALLOCATED TAXI RANK AT NATALSPRUIT STATION WITH INTERMEDIATE PICK UPS AND DROP OFFS AND RETURN SAME ROUTE.

- 7.1.1.4 Palmridge (Celtis Street & Palmridge Road) (Origin), JOHANNESBURG METRO MALL TAXI RANK (Destination) -GPEMM(KAPTA)1338(10009X1001RX10138836)FROM PALMRIDGE EXTENTION 6/7 (EMABHODINI) AT CORNER ESONTWENI STREETAND NAMHLANJE STREET, JOIN NAMHLANJE STREET, JOIN CELTIS STREET, TURN RIGHT INTO SONTONGA ROAD, TURN RIGHT INTO M7(K146) TO JOIN N12 NORTH TO STEELDALE. JOIN OLD HEIDELBURG ROAD VIA MARKET INTO M2 WEST. OFF INTO RISSIK ROAD, TURN LEFT INTO JEPPE STREET, TURN RIGHT AT WEST STREET INTO METRO MALL TAXI RANK DROP OFF AND LOAD. (JOINT VENTURE BETWEEN K.A.P.T.A. AND FARADAY TAXI ASSOCIATION). Operated by gata
- 7.1.1.4 PALMRIDGE TEMPORARY ALLOCATED TAXI RANK (Origin), NATALSPRUIT HOSPITAL TAXI RANK IN KATLEHONG (Destination) - GPEMM(KAPTA)1331(10009X1000AH00138837)FROM PALMRIDGE EXTENTION 6/7 (EMABHODINI) AT CORNER ESONTWENI STREETAND NAMHLANJE STREET, JOIN NAMHLANJE STREET, JOIN CELTIS STREET, TURN RIGHT INTO SONTONGA ROAD, TURN LEFT INTO M7 ROAD, TURN RIGHT INTO MPHIKE STREET DROP AND LOAD, VIA RAMOKONOPI WEST POLICE STATION THROUGH THE FOLLOWING SECTIONS: MONISE, MOKOENA, NDLANZI, HLONGWANE, TSOLO AND HLAHATSI DROP AND LOAD, TURN RIGHT INTO KGOTSO STREET, TURN LEFT INTO NATALSPRUIT HOSPITAL TAXI RANK DROP OFFF AND LOAD AND RETURN BACK SAME ROUTE.
- 7.1.1.4 SONTONGA TEMPORARY TAXI RANK (KATLEHONG) CNR. M7 & SONTONGA STR. (Origin), GERMISTON STATION MAIN TAXI RANK (Destination) - GPEMM(KAPTA)1301A1(134ZRN1001N300138881)FROM SONTONGA TEMPORARY ALLOCATED TAXI RANK CORNER M7 AND SONTONGA STREET,LOAD,PROCEED STRAIGHT INTO SONTONGA SHOPPING MALL LOAD,PROCEED STRAIGHT INTO KATLEHONG RECREATION CENTRE LOAD ALONG THE ROUTE,PROCEED STRAIGHT INTO MASAKHANE STREET,DROP OFF AND LOAD,PROCEED STRAIGHT INTO BLACK REEF ROAD,PROCEED STRAIGHT INTO WITS RIFLES DRIVE DROP OFF AND LOAD,PROCEED STRAGHT INTO RUSSEL ROAD DROP OFF AND LOAD,PROCEED STRAIGHT INTO LAKE ROAD DROP OFF AND LOAD,PROCEED STRAIGHT INTO JOUBERT STREET DROP OFF AND LOAD,TURN LEFT INTO MEYER STREET DROP OFF AND LOAD,TURN RIGHT INTO PARK STREET DROP OFF AND LOAD,TURN RIGHT INTO RAILWAY STREET DROP OFF AND LOAD,TURN LEFT INTO PLANTATION ROAD DROP OFF INTO GERMISTON STATION TAXI RANK DROP OFF AND LOAD.

RETURN ROUTE: FROM THE TAXI RANK TURN RIGHT INTO PLANTATION ROAD, TURN RIGHT INTO RAND ROAD, TURN LEFT INTO PARK ROAD, TURN LEFT INTO VICTORIA STREET, TURN RIGHT INTO GEORGE STREET, TURN LEFT INTO JOUBERT STREET AND RETURN BACK SAME ROUTE TO NATALSPRUIT HOSPITAL TAXI RANK.

ALTERNATIVE RETURN ROUTE: FROM THE TAXI RANK TURN RIGHT INTO PLANTATION ROAD, TURN LEFT INTO RAILWAY STREET, TURN RIGHT INTO OOSTHUIZEN STREET OR LINTON JONES STREET, PROCEED STRAIGHT AND JOIN POWER STREET, TURN LEFT INTO JOUBERT STREET AND RETURN BACK SAME ROUTE TO NATALSPRUIT HOSPITAL TAXI RANK.

7.1.1.4 PALMRIDGE TEMPORARY ALLOCATED TAXI RANK (Origin), VEREENIGING MAIN TAXI RANK (Destination) -GPEMM(KAPTA)1337(1001P21001GD10138882)FROM PALMRIDGE EXTENSION 1,2,3,4,5,6,7, AND 8 TAXI RANKS INTO MQANDANE STREET, JOIN NAMHLANJE STREET, JOIN CELTIS STREET, TURN RIGHT INTO SONTONGA ROAD,TURN LEFT INTO M7,TURN RIGHT INTO OLD VEREENIGING ROAD,TURN RIGHT INTO N12 FREEWAY, TURN LEF INTO MEYERTON OFF RAMP, DROP OFF,RETURN BACK TO N12 FREEWAY,OFF RAMP INTO VOORTREKKER ROAD, INTO VEREENIGING MAIN TAXI RANK DROP OFF AND LOAD AND RETURN BACK SAME ROUTE.

(THE OPERATION IS A JOINT VENTURE WITH MEYERTON AFRICAN TAXI ASSOCIATION).

- 7.1.1.4 Natalspruit hospital (Kgotso Street) (Origin), ALEXANDRA PAN AFRICA TAXI RANK (Destination) -GPEMM(KAPTA)1330(1000AH1001NM10138883)FROM NATALSPRUIT TAXI RANK LOAD, INTO KGOTSO STREET, JOIN MASAKHANE STREET, JOIN BLACK REEF ROAD, TURN LEFT INTO HEIDELBERG ROAD, TURN RIGHT INTO N3 FREEWAY, TURN LEFT INTO MOODERFONTEIN OFF RAMP, TURN RIGHT INTO WORDS ROAD DROP LOAD NEAR EDENVALE HOSPITAL TURN LEFT INTO MAIN ROAD INTO CANNING ROAD JOIN NINTH AVENUE, TURN RIGHT INTO LOUIS BOTHA DRIVE DROP LOAD, TURN RIGHT INTO SECOND AVENUE INTO PAN AFRICAN TAXI RANK AND RETURN SAME ROUTE. (JOINT VENTURE - ATA)
- 7.1.1.4 Natalspruit hospital (Kgotso Street) (Origin), GERMISTON STATION MAIN TAXI RANK (Destination) -GPEMM(KAPTA)1302(1000AH1001N300138893)FROM NATALSPRUIT HOSPITAL TAXI RANK LOAD, TURN LEFT INTO HOSPITAL STREET, TURN LEFT INTO KGOTSO STREET DROP OFF AND LOAD, PROCEED STRAIGHT INTO MASAKHANE STREET DROP OFF AND LOAD, PROCEED STRAIGHT INTO BLACK REEF ROAD, PROCEED STRAIGHT INTO WITS RIFLES DRIVE DROP OFF AND LOAD, PROCEED STRAGHT INTO RUSSEL ROAD DROP OFF AND LOAD, PROCEED STRAIGHT INTO LAKE ROAD DROP OFF AND LOAD, PROCEED STRAIGHT INTO 23

JOUBERT STREET DROP OFF AND LOAD, TURN LEFT INTO MEYER STREET DROP OFF AND LOAD, TURN RIGHT INTO JACK STREET DROP OFF AND LOAD, TURN RIGHT INTO RAILWAY STREET DROP OFF AND LOAD, TURN LEFT INTO PLANTATION ROAD DROP OFF INTO GERMISTON STATION TAXI RANK DROP OFF AND LOAD.

RETURN ROUTE: FROM THE TAXI RANK TURN RIGHT INTO PLANTATION ROAD, TURN RIGHT INTO RAND ROAD, TURN LEFT INTO PARK ROAD, TURN LEFT INTO VICTORIA STREET, TURN RIGHT INTO GEORGE STREET, TURN LEFT INTO JOUBERT STREET AND RETURN BACK SAME ROUTE TO NATALSPRUIT HOSPITAL TAXI RANK.

- 7.1.1.5 DONDONALD TAXI RANK (Origin), Wadeville North (Osborn Road) (Destination) -GPEMM(KAPTA)1308A1(1000HU1000B200139158)FROM GERMISTON JOURBET STREET TEMPORALY ALLOCATED TAXI RANK LOAD, TURN RIGHT INTO PARK ROAD, TURN LEFT INTO VICTORIA ROAD AND PROCEED TO ELSBURG ROAD, TURN LEFT INTO VOORTREKKER ROAD, TURN LEFT INTO BRUG STREET, TURN RIGHT INTO GERMISTON HEIDELBERG ROAD, TURN RIGHT INTO GRACELAND VILLAGE AND WADEVILLE INDUSTRIAL SITE INT A TEMPORALY ALLOCATED RANK
- 7.1.1.5 NATALSPRUIT HOSPITAL TAXI RANK IN KATLEHONG (Origin), SUNWARD PARK PICK' PAY TEMPORARY ALLOCATED TAXI RANK (Destination) - GPEMM(KAPTA)1309(1001L510022U00139166)FROM NATALSPRUIT HOSPITAL TAXI RANK LOAD, TURN LEFT INTO HOSPITAL STREET, TURN LEFT INTO KGOTSO STREET, PROCEED STRAIGHT INTO MASAKHANE STREET DROP OFF AND LOAD, PROCEED STRAIGHT AND JOIN BLACK REEF ROAD DROP OFF AND LOAD, TURN LEFT INTO NEDERVEEN ROAD DROP OFF AND LOAD, PROCEED STRAIGHT INTO VAN DYK ROAD, DROP OFF AND LOAD, TURN LEFT INTO HEIDELBURG ROAD, TURN RIGHT INTO KINGFISHER ROAD, TURN RIGHT INTO SUNWARD PARK PICK N' PAY DROP OFF AND LOAD AND RETRUN BACK SAME ROUTE TO NATALSPRUIT HOSPITAL TAXI RANK.
- 7.1.1.5 MPHIKE STREET TEMPORARY TAXI RANK (KATLEHONG) (Origin), GERMISTON STATION MAIN TAXI RANK (Destination) - GPEMM(KAPTA)1301.A4(1352C11001N300139601)FROM MPHIKE TEMPORARY ALLOCATED TAXI RANK LOAD,TURN LEFT INTO SONTONGA STREET LOAD,TURN RIGHT INTO MASAKHANE STREET,DROP OFF AND LOAD,PROCEED STRAIGHT INTO BLACK REEF ROAD,PROCEED STRAIGHT INTO WITS RIFLES DRIVE DROP OFF AND LOAD,PROCEED STRAIGHT INTO RUSSEL ROAD DROP OFF AND LOAD,PROCEED STRAIGHT INTO LAKE ROAD DROP OFF AND LOAD DROP OFF AND LOAD,PROCEED STRAIGHT INTO JOUBERT STREET DROP OFF AND LOAD,TURN LEFT INTO MEYER STREET DROP OFF AND LOAD,TURN RIGHT INTO PARK STREET DROP OFF AND LOAD,TURN RIGHT INTO RAILWAY STREET DROP OFF AND LOAD,TURN LEFT INTO PLANTATION ROAD DROP OFF INTO GERMISTON STATION TAXI RANK DROP OFF AND LOAD.

RETURN ROUTE: FROM THE TAXI RANK TURN RIGHT INTO PLANTATION ROAD, TURN RIGHT INTO RAND ROAD, TURN LEFT INTO PARK ROAD, TURN LEFT INTO VICTORIA STREET, TURN RIGHT INTO GEORGE STREET, TURN LEFT INTO JOUBERT STREET AND RETURN BACK SAME ROUTE TO NATALSPRUIT HOSPITAL TAXI RANK.

ALTERNATIVE RETURN ROUTE: FROM THE TAXI RANK TURN RIGHT INTO PLANTATION ROAD, TURN LEFT INTO RAILWAY STREET, TURN RIGHT INTO OOSTHUIZEN STREET OR LINTON JONES STREET, PROCEED STRAIGHT AND JOIN POWER STREET, TURN LEFT INTO JOUBERT STREET AND RETURN BACK SAME ROUTE TO NATALSPRUIT HOSPITAL TAXI RANK.

- 7.1.1.5 KATLEHONG KAPTA TAXI RANK (Origin), R543 (Piet Retief) (Destination) -GPEMM(KAPTA)1324(1001OF1001N300137283)FROM NATALSPRUIT TAXI RANK INTO KGOTSO STREET JOIN BLACK REEF ROAD, TURN RIGHT INTO DEKEMA ROAD, TURN LEFT INTO OSBORN ROAD, TURN RIGHT INTO SOUTH RAND FREEWAY N17 EAST PROCEED STRAIGHT TO LEANDRA, KINROSS, TRICHARD, BETHAL, ERMELO, TURN RIGHT INTO N2, SHEEPMOOR, PUANBULT, DRIEFONTEIN, ISWEPE DROP AND LOAD, TO PIET RETIEF DROP AND LOAD, TURN LEFT INTO R543 TO MAHAMBA BOARDER INTO A TEMPORALY ALLOCATED RANK AND RETURN THE SAME ROUE COME BACK SAME ROUTE.
- 7.1.1.5 Katlehong & Tokoza (Germiston) (Origin), ALBERTON DU PLESSIS TAXI RANK (Destination) -GPEMM(KAPTA)1306(1205B010010Q00137288)FROM CORNER VERNUS AND MERCURY STREET TEMPORARY ALLOCATED TAXI RANK(KATLEHONG SOUTH) LOAD,TURN LEFT INTO MERCURY STREET,PROCEED STRAIGHT INTO BRICKFIELD STREET DROP OFF AND LOAD,PROCEED STRAIGHT INTO LEONDALE ROAD,TURN LEFT INTO N3 NORTH,OFF RAMP INTO GRAY AVENUE,TURN LEFT INTO KRITZINGER ROAD,TURN LEFT INTO PIETER UYS STREET,TURN RIGHT INTO DU PLESSIS STREET,INTO ALBERTON DU PLESSIS TAXI RANK DROP OFF AND LOAD AND RETURN BACK SAME ROUTE TO CORNER VERNUS AND MERCURY STREET TEMPORARY ALLOCATED TAXI RANK(KATLEHONG SOUTH)
- 7.1.1.5 GERMISTON STATION MAIN TAXI RANK (Origin), Spruitview (Germiston) (Destination) -GPEMM(KAPTA)1305(1001N31205C300137292)FROM GERMISTON PARK RANK LOAD AND PROCEED TO JACK STREET, KAHAN ROAD INTO M2, TURN LEFT INTO N3 SOUTH, TURN LEFT INTO LEONDALE ROAD TO

PHUMULA DROP AND LOAD AT A TEMPORALY ALLOCATED RANK AND COME BACK WITH SAME ROAD TO SPRUITVIEW JOIN BRIECKFIELD ROAD, TURN RIGHT INTO O.P.J.SILUMA STREET, RIGHT INTO O.A.D. MAGAGULA CRESENT, U-TURNAND PROCEED WITH MAGAGULA, TURN LEFT INTO MOAGI STREET INTO SPRUITVIEW RETURN TO SPRUITVIEW SHOPPING CENTRE TAXI RANK DROP AND LOAD AND RETURN BACK SAME ROUTE TO GEMISTON PARK TAXI RANK.

7.1.1.5 KATLEHONG KAPTA TAXI RANK (Origin), EDENVALE EASTLEIGH COMMUTERS TAXI RANK (Destination) -GPEMM(KAPTA)1314(1001OF1001MD00137463)FROM NATALSPRUIT HOSPITAL TAXI RANK LOAD, TURN LEFT INTO HOSPITAL STREET, TURN LEFT INTO KGOTSO STREET, PROCEED STRAIGHT INTO MASAKHANE STREET, PROCEED STRAIGHT INTO BLACK REEF ROAD, TURN LEFT INTO OLD HEIDELBURG ROAD, TURN RIGHT INTO N3 NORTH, PROCEED STRAIGHT AND OFF RAMP INTO VAN BUREN STREET, PROCEED STRAIGHT AND TURN LEFT INTO NORTH REEF ROAD DROP OFF AND LOAD, PROCEED STRAIGHT AND TURN LEFT INTO A.G.DE WITT STREET, PROCEED STRAIGHT INTO VAN RIEBEECK STREET DROP OFF AND LOAD, TURN RIGHT INTO 9TH STREET, TURN RIGHT INTO ANDRIES POT GIETER STREET DROP OFF AND LOAD, PROCEED STRAIGHT AND TURN LEFT INTO EDENVALE ROAD, INTO EDENVALE EATLEIGH COMMUTERS TAXI RANK DROP OFF AND LOAD.

RETURN ROUTE:FROM TAXI RANK,TURN LEFT INTO MAIN ROAD,TURN RIGHT INTO HORWOOD STREET,TURN LEFT INTO 9TH STREET,TURN RIGHT INTO R24,PROCEED STRAIGHT INTO N3,OFF RAMP INTO OLD HEIDELBURG ROAD,TURN RIGHT INTO BLACK REEF ROAD,PROCEED STRAIGHT AND JOIN MASAKHANE STREET,PROCEED STRAIGHT INTO KGOTSO STREET,INTO NATALSPRUIT HOSPITAL TAXI RANK.

3) 16 BRAAMFISCHER DRIVE, RANDBURG,

Gazette Number: GPG 96 (16 May 2013)

& LONG DISTANCE

5) 1 x 10 (Seating)

JOHANNESBURG, 2000 RANDBURG UNITED LOCAL

1) AOGPGP0113421 2)	DB RADEBE 6008245652083
8	

- 4) LGPGP0133197 Transfer of OL
- 6)
- 7.1.) Proposed List of Routes
- 7.1.1.) Minibus taxi-type service
- 7.1.1.1. Randburg (Sandton / Rosebank) (Origin), JOHANNESBURG METRO MALL TAXI RANK (Destination) -GPCOJ(RULLDTA)7244(1205HG1001RW00126923)FROM COSMO CITY TAXI RANK TURN LEFT ON SOUTH AFRICA RD AND TURN RIGHT ON HANS STRYDOM DR AND TURN RIGHT BOUNDARY RD PROCEED STRAIGHT AND TURN RIGHT JUICE STR AND TURN LEFT ON BEYER NAUDE AND CARRY ON STRAIGHT AND TURN LEFT ON JUDITH RD AND TURN RIGHT ON BARRY HERTZOG AVE PROCEED AND TURN LEFT ON EMPIRE RD AND TURN RIGHT ON JAN SMUTS AVE PROCEED OVER MANDELA BRIDGE INTO BREE STREET TAXI RANK. SAME WAY BACK.
- 7.1.1.2. Kya sand (Bennie & Precision) (Origin), JOHANNESBURG METRO MALL TAXI RANK (Destination) -GPCOJ(RULLDTA)7245(1000G81001RW00126937)FROM KYASAND TAXI RANK PROCEED ON RIVER RD AND TURN LEFT ON MALIBONGWE DRIVE, PROCEED STRAIGHT AND TURN LEFT ON EPSOM AVENUE AND TURN RIGHT ON MEW MARKET ROAD PROCEED TO HYPERION DRIVE CARRY ON STRAIGHT AND TURN RIGHT ON BELLAIRS DRIVE AND TURN LEFT ON BLANDFORD ROAD, CARRY ON STRAIGHT AND TURN RIGHT ON JIM FOUCHE DRIVE TURN LEFT ON MALIBONGWE DRIVE PROCEED STRAIGHT AND PASS STRYDOM PARK AND TURN LEFT ON SOUTH RD AND TURN RIGHT ON 1ST AVE AND TURN LEFT ON 1ST AVE LINDEN PROCEED TO RUSTENBURG RD PROCEED TO BARRY HERTZOG AVE AND JOINT ANNET RD AND TURN LEFT ON ENOCH SONTONGA DR PROCEED TO JORISSEN STR AND TURN ON BERTHA STR OVER MANDELA BRIDGE INTO BREE STREET TAXI RANK. SAME WAY BACK.
- 7.1.1.3. Kya sand (Bennie & Precision) (Origin), JOHANNESBURG METRO MALL TAXI RANK (Destination) -GPCOJ(RULLDTA)7245.A1(1000G81001RW00127022)FROM KYASAND TAXI RANK PROCEED ON RIVER RD AND TURN LEFT ON HANS STRYDOM DR AND RIGHT ON NORTH THUMBERLAND RD PROCEED AND TURN LEFT ON BEYERS NAUDE DR PROCEED TO MAIN RD, UNIVERSITY RD AND TURN LEFT ON ANNET RD PROCEED AND TURN LEFT ON ENOCH SONTONGA DR PROCEED TO JORISSEN STR AND TURN ON BERTHA STR OVER MANDELA BRIDGE INTO BREE STREET TAXI RANK. SAME WAY BACK.
- 7.1.1.4. Randburg (Sandton / Rosebank) (Origin), PRETORIA DAIRY MALL MAIN TAXI RANK (Destination) -GPCOJ(RULLDTA)7246(1205HG1001YH10127023)FROM COSMO CITY TAXI RANK TURN LEFT ON UNITED STATES OF AMERICA DRIVE, TURN LEFT ON SOUTH AFRICA DRIVE, TURN RIGHT ON R512 HANS STRIJDOM DRIVE,PROCEED STRAIGHT TURN RIGHT ON N14 CARRY ON STRAIGHT INTO N1 NORTH PROCEED STRAIGHT TURN LEFT ON BENSCHOEMAN HIGH WAY PROCEED STRAIGHT TO PORGIETER STREET CARRY ON STRAIGHT TURN RIGHT ON JACOB MARE STREET PROCEED STRAIGHT TURN RIGHT INTO DAIRY MALL TAXI

RANK. SAME WAY BACK.

- 7.1.1.5. Randburg (Sandton / Rosebank) (Origin), PRETORIA MARABASTAD STATION MAIN TAXI RANK (Destination) -GPCOJ(RULLDTA)7247(1205HG1001QC10127033)FROM SANDSPRUIT TAXI RANK TURN RIGHT ON M67 PETER RD PROCEED AND TURN RIGHT ON R114 CARRY ON STRAIGHT PASS KOELDOE CAFÉ TURN LEFT ON R511 PROCEED STRAIGHT ON M34 PASS ERASMIA AND TURN LEFT ON R55 AND TURN RIGHT ON CHURCH STR AND TURN LEFT ON BOSMAN STR AND TURN RIGHT VERMIULEN STR AND TURN LEFT ON VANDERVALT STR AND TURN LEFT ON BLOOD STR STRAIGHT AND TURN RIGHT ON COWIE STR PROCEED TO MARABASTAD TAXI RANK. SAME WAY BACK.
- 7.1.1.6. DIEPSLOOT MAIN TAXI RANK (Origin), CENTURION TAXI RANK (Destination) -GPCOJ(RULLDTA)7248(1001RE1001KT10127035)FROM DIEPSLOOT TAXI RANK TURN LEFT ON MAIN RD AND TURN LEFT R511 AND TURN RIGHT ON R114 AND TURN LEFT ON GARDEN ROSS WEST STR AND PROCEED STRAIGHT AND JOINT R114 PROCEED INTO KNOPPIESLAAGTE SECTION PROCEED IN AND OUT WIERDPARK TAXI RANK. SAME WAY BACK.
- 7.1.1.7. DIEPSLOOT MAIN TAXI RANK (Origin), Sunnghill (Midrand / Ivory Park) (Destination) -GPCOJ(RULLDTA)7249(1001RE1205J700127036)FROM DIEPSLOOT TAXI RANK TURN RIGHT ON R511 PROCEED AND TURN LEFT ON ERLING ROAD, TURN LEFT ON LYNX ROAD, TURN RIGHT ON CARACAL ROAD AND TURN LEFT ON M71, CARRY ON STRAIGHT AND TURN RIGHT ON M55, PROCEED PASS KYALAMI AND TURN RIGHT ON SHAKESPEAR ROAD, TURN LEFT ON MAIN ROAD PROCEED TO MALINDI ROAD AND PROCEED INTO LEEUWKOP ROAD TURN LEFT ON TANA ROAD PROCEED TO NAIVASHA ROAD AT SUNNINGHILL SHOPPING COMPLEX SAME WAY BACK.
- 7.1.1.8. DIEPSLOOT MAIN TAXI RANK (Origin), Sunnnghill (Midrand / Ivory Park) (Destination) -GPCOJ(RULLDTA)7249.A1(1001RE1205J700127037)FROM DIEPSLOOT TAXI RANK TURN RIGHT ON R511, PROCEED AND TURN LEFT ON ERLING ROAD, TURN LET ON LYNX ROAD, TURN RIGHT ON CARACAL ROAD AND TURN LEFT ON M71, CARRY ON STRAIGHT AND TURN RIGHT ON M55, PASS KYALAMI PROCEED INTO WOODMEAD DRIVE, CARRY ON STRAIGHT TO WOODMEAD MALL TAXI RANK SAME WAY BACK
- 7.1.1.9. Randburg (Sandton / Rosebank) (Origin), Johannesburg CBD (Central Region) (Destination) -GPCOJ(RULLDTA)7250(1205HG1205GJ00127038)FROM COSMO CITY TAXI RANK TURN LEFT ON UNITED STATES OF AMERICA DRIVE, TURN LEFT ON SOUTH AFRICA DRIVE, TURN RIGHT ON R512 HANS STRIJDOM DRIVE, PROCEED STRAIGHT AND TURN LEFT ON N1 NORTH, CARRY ON STRAIGHT AND TURN LEFT ON M1 SOUTH, PROCEED STRAIGHT AND TURN LEFT ON JOE SLOVO DRIVE, AND TURN RIGHT ON LOUIS BOTHA AVENUE, TURN LEFT ON CLAIM STREET AND TURN RIGHT ON PLEIN STREET, STRAIGHT INTO QUARTZ STREET TAXI RANK. SAME WAY BACK VIA TWIST STREET.
- 7.1.1.1 DIEPSLOOT MAIN TAXI RANK (Origin), ALEXANDRA PAN AFRICA TAXI RANK (Destination) -GPCOJ(RULLDTA)7251(1001RE1001NM00127039)FROM COSMO CITY TAXI RANK TURN LEFT ON UNITED STATES OF AMERICA DRIVE, TURN LEFT ON SOUTH AFRICA DRIVE, TURN RIGHT ON R512 HANS STRIJDOM DRIVE, PROCEED AND TURN LEFT ON N1 NORTH TURN RIGHT ON N3 FREEWAY AND TURN RIGHT LONDON RD
- 7.1.1.1 Randburg (Sandton / Rosebank) (Origin), ALEXANDRA MAIN TAXI RANK @ 15TH AVENUE (Destination) -GPCOJ(RULLDTA)7252(1205HG1001KI00127040)FROM COSMO CITY TAXI RANK, TURN LEFT ON U.S.A DRIVE AND TURN LEFT .S.A.DRIVE TURN RIGHT ON R512 MALIBONGWE DRIVE, PROCEED STRAIGHT AND TURN LEFT ON N1 NORTH, CARRY ON AND TURN LEFT ON M1 SOUTH, PROCEED AND TURN OF MARLBORO DRIVE THEN TURN RIGHT TO OLD PRETORIA ROAD, TURN LEFT ON WATT STREET TO PAN AFRICA RANK AND SAME WAY BACK
- 7.1.1.1 Randburg (Sandton / Rosebank) (Origin), MIDRAND MAIN TAXI RANK (Destination) -GPCOJ(RULLDTA)7253(1205HG1001KO00127072)FROM COSMO CITY TAXI RANK TURN LEFT ON UNITED STATES OF AMERICA DRIVE, TURN LEFT ON SOUTH AFRICA DRIVE, TURN RIGHT ON R512 HANS STRIJDOM DRIVE, PROCEED AND TURN LEFT ON R564 WITKOPPEN RD PROCEED AND TURN RIGHT ON RIVONIA RD AND TURN LEFT ON N1 NORTH PROCEED STRAIGHT AND TURN OFF ON M71 AND TURN RIGHT ON NEW RD PROCEED AND TURN RIGHT ON OLD PRETORIA MAIN RD CARRY ON STRAIGHT AND TURN LEFT ON CHURCH STR AND TURN RIGHT ON MARKET STR PROCEED TO MIDRAND TAXI RANK. SAME WAY BACK.
- 7.1.1.1 RANDBURG MALL TAXI RANK @ JAN SMUTS & HENDRICK VERWOERD DRIVE (Origin), Boskruin (Roodepoort) (Destination) - GPCOJ(RULLDTA)7229(1001L81000F100057265)FROM RANDBURG MALL TAXI RANK TURN LEFT

ON JAN SMUTS AVE AND TURN LEFT HENDRICK VERWOERD DR AND TURN RIGHT HARLEY ROAD AND TURN RIGHT ON SURREY STREET AND TURN LEFT ON HILL STREET PROCEED TO HANS SCHOEMAN, YSTERHOUT DR, AND TURN RIGHT ON KELLY STREET INTO BOSKRUIN. SAME WAY BACK.

7.1.1.1 RANDBURG MALL TAXI RANK @ JAN SMUTS & HENDRICK VERWOERD DRIVE (Origin), Johannesburg Other (Johannesburg South) (Destination) - GPCOJ(RULLDTA)7230(1001L81000F100057266)FROM RANDBURG MALL TAXI RANK TURN LEFT ON JAN SMUTS AVE AND TURN RIGHT ON HENDRICK VERWOERD DR AND TURN LEFT ON DOVE STREET AND TURN LEFT ON KENT STREET AND TURN RIGHT HILL STREET AND TURN RIGHT ON HANS STRYDOM DR PROCEED TO R512 CARRY ON STRAIGHT AND PASS LANSERIA AIRPORT. DROP OFF AND LOAD.

RETURN USING SAME ROUTE

- 7.1.1.1 RANDBURG MALL TAXI RANK @ JAN SMUTS & HENDRICK VERWOERD DRIVE (Origin), Johannesburg Other (Johannesburg South) (Destination) - GPCOJ(RULLDTA)7231(1001L81000F100057267)FROM RANDBURG TAXI MALL TURN LEFT ON JAN SMUTS AVENUE AND TURN RIGHT ON HENDRICK VERWOERD DRIVE PROCEED STRAIGHT TO MAIN ROAD, CARRY ON STRAIGHT TURN LEFT ON WILLIAM NICOL DRIVE PROCEED STRAIGHT TO R511 UP TO PELINDABA TURN LEFT ON CHURCH STREET PROCEED STRAIGHT TO SANGIRO CHICKEN FARM SAME WAY BACK.
- 7.1.1.1 RANDBURG MALL TAXI RANK @ JAN SMUTS & HENDRICK VERWOERD DRIVE (Origin), North Riding Shopping Centre (Hanstrijdom RLYN) (Destination) - GPCOJ(RULLDTA)7232(1001L81000G900057268)Start JAN SMUTS AVENUE (c/o JAN SMUTS Av and SELKIRK St), Continue HENDRIK VERWOERD DRIVE, Turn Left STREET, Continue BOND STREET, Turn Right MAIN AVENUE, Turn Left OXFORD STREET, Turn Right HANS STRIJDOM DRIVE, Turn Left C.R. SWART DRIVE, Continue PUTTICK AVENUE, Turn Right DENNE STREET, Turn Left HARDEKOOL STREET, Continue KEURBOOM STREET, Turn Right TAURUS ROAD, Turn Left DRYSDALE ROAD, Continue OLIEVENHOUT AVENUE, Continue NORTHGATE STREET, End (c/o NORTHGATE St and NORTHGATE St)

RETURN ROUTE

Start NORTHGATE STREET (c/o NORTHGATE St and NORTHGATE St), Continue OLIEVENHOUT AVENUE, Continue DRYSDALE ROAD, Turn Right TAURUS ROAD, Turn Left KEURBOOM STREET, Continue HARDEKOOL STREET, Turn Right DENNE STREET, Turn Left PUTTICK AVENUE, Continue C.R. SWART DRIVE, Turn Right HANS STRIJDOM DRIVE, Turn Left OXFORD STREET, Turn Right MAIN AVENUE, Turn Left BOND STREET, Continue STREET, Turn Right HENDRIK VERWOERD DRIVE, Continue JAN SMUTS AVENUE, End (c/o JAN SMUTS Av and SELKIRK St)

- 7.1.1.1 RANDBURG MALL TAXI RANK @ JAN SMUTS & HENDRICK VERWOERD DRIVE (Origin), North Riding Shopping Centre (Hanstrijdom RLYN) (Destination) - GPCOJ(RULLDTA)7232.A1(1001L81000G900057269)Start OLIEVENHOUT AVENUE (c/o OLIEVENHOUT Av and STREET), Turn Right HANS STRIJDOM DRIVE, Turn Left OXFORD STREET, Turn Right MAIN AVENUE, Turn Left BOND STREET, Continue STREET, Turn Right HENDRIK VERWOERD DRIVE, Continue JAN SMUTS AVENUE, End (c/o JAN SMUTS Av and SELKIRK Av)
- 7.1.1.1 RANDBURG MALL TAXI RANK @ JAN SMUTS & HENDRICK VERWOERD DRIVE (Origin), Vuras (Rock Cottage) (Hans Road) (Destination) - GPCOJ(RULLDTA)7233(1001L81000DN00057270)FROM RANDBURG MALL TAXI RANK TURN LEFT ON JAN SMUTS AND TURN LEFT ON HENDRICK VERWOERD DR AND TURN RIGHT ON HARLEY STREET AND TURN RIGHT SURREY STREET AND TURN LEFT ON HILL STREET PROCEED TO HANS SCHOEMAN DR AND JOINT YSTERHOUT DR, JOHN VORSTER ROAD, TAYLOR AVE AND TURN LEFT ON PAUL KRUGER ROAD INTO HONEYDEW RIDGE SHOPPING CENTRE. SAME WAY BACK.
- 7.1.1.1 DIEPSLOOT MAIN TAXI RANK (Origin), POLOKWANE CENTRE TAXI RANK* (Destination) -GPCOJ(RULLDTA)7242(1001RE1001XX00056300)FROM DIEPSLOOT TAXI RANK LOAD, TURN LEFT INTO R511, PROCEED STRAIGHT AND TURN RIGHT INTO N14, PROCEED STRAIGHT AND JOIN N1 NORTH, PROCEED STRAIGHT AND PASS PRETORIA, PHUMLANI, CAROUSEL, KRANSKOP TOLL GATE, OFF RAMP INTO R101, PROCEED STRAIGHT INTO NABOOMSPRUIT, PASS POTGIETERSUS DROP OFF AT THABO MBEKI DRIVE, PROCEED STRAIGHT INTO POLOKWANE ON R101, TURN LEFT INTO NELSON MANDELA DRIVE, PROCEED STRAIGHT AND JOIN R521, TURN RIGHT INTO FLUOORSPAR STREET, TURN RIGHT IN TO BLAUBERG STREET, PROCEED STRAIGHT INTO POLOKWANE CENTRE DROP OFF AND LOAD AND RETURN BACK SAME ROUTE TO DIEPSLOOT TAXI RANK.
- 7.1.1.2 Post Office(Lanseria Airport) (Next to Lanseria Airport) (Origin), RANDBURG MALL TAXI RANK @ JAN SMUTS & HENDRICK VERWOERD DRIVE (Destination) GPCOJ(RULLDTA)7225(1000GQ1001L800058504)FROM LANSERIA AIRPORT TAXI RANK TURN LEFT ON R512 PROCEED TO HANS STRYDOM DR AND TURN LEFT ON HILL STREET AND TURN LEFT ON KENT STREET AND TURN RIGHT ON DOVER STREET AND TURN RIGHT ON HENDRICK VERWOERD DR AND TURN LEFT ON JANS SMUTS AND TURN RIGHT INTO RANDBURG MALL TAXI RANK. SAME WAY BACK.
- 7.1.1.2 DIEPSLOOT MAIN TAXI RANK (Origin), ALEXANDRA PAN AFRICA TAXI RANK (Destination) -

GPCOJ(RULLDTA)7236(1001RE1001NM00058505)7236 FROM DIEPSLOOT TAXI RANK TURN LEFT ON MAIN ROAD AND TURN RIGHT ON R511 PROCEED TO WILLIAM NICOL DR AND TURN LEFT ON WITKOPPEN ROAD AND PROCEED AND TURN ON WOODMEAD DR AND TURN RIGHT ON M1 SOUTH AND TURN LEFT ON MALBORO DR AND TURN ON OLD PRETORIA ROAD AND TURN STRINGO STREET AND TURN RIGHT ON 1ST AVE AND TURN RIGHT ON 3RD STREET INTO ALEXANDRA TAXI RANK. SAME WAY BACK

- 7.1.1.2 DIEPSLOOT MAIN TAXI RANK (Origin), POLOKWANE CENTRE TAXI RANK* (Destination) -GPCOJ(RULLDTA)7242.A1(1001RE1001XX00056301)FROM DIEPSLOOT TAXI RANK LOAD, TURN LEFT INTO R511, PROCEED STRAIGHT AND TURN RIGHT INTO N14, PROCEED STRAIGHT AND JOIN N1 NORTH, PROCEED STRAIGHT AND PASS PRETORIA, PHUMLANI, CAROUSEL, KRANSKOP TOLL GATE, PROCEED STRAIGHT AND PASS ZEBEDIELA PLAZA, PROCEED STRAIGHT INTO POLOKWANE, TURN LEFT INTO NELSON MANDELA DRIVE, PROCEED STRAIGHT AND JOIN R521, TURN RIGHT INTO FLUOORSPAR STREET, TURN RIGHT INTO BLAWBERG STREET, PROCEED STRAIGHT INTO POLOKWANE CENTRE TAXI RANK DROP OFF AND LOAD AND RETURN BACK SAME ROUTE TO, DIEPSLOOT TAXI RANK.
- 7.1.1.2 DIEPSLOOT MAIN TAXI RANK (Origin), INDIAN CENTRE TAXI RANK (LOUIS TRICHARD)* (Destination) -GPCOJ(RULLDTA)7243(1001RE1001XY00056302)FROM DIEPSLOOT TAXI RANK LOAD, TURN LEFT INTO R511,PROCEED STRAIGHT AND TURN RIGHT INTO N14,PROCEED STRAIGHT AND JOIN N1 NORTH,PROCEED STRAIGHT AND PASS PRETORIA,PHUMLANI,CAROUSEL ,KRANSKOP TOLL GATE,PROCEED STRAIGHT AND PASS ZEBEDIELA PLAZA,PROCEED STRAIGHT INTO POLOKWANE ANDN JOIN GROBLERS STREET,TURN LEFT INTO MARKET STREET DROP OFF,PROCEED STRAIGHT AND JOIN LANDROS MAREE,PROCEED STRAIGHT AND JOIN N1 NORTH,PASS BOTLOKWA AND CAPRICON TOLL GATE,PROCEED STRAIGHT INTO LOUIS TRICHARD,TURN RIGHT INTO SIBASA ROAD,TURN RIGHT INTO ORANGE STREET,TURN LEFT INTO INDIAN CENTRE TAXI RANK DROP OFF AND LOAD AND RETURN BACK SAME ROUTE TO DIEPSLOOT TAXI RANK.
- 7.1.1.2 RANDBURG MALL TAXI RANK @ JAN SMUTS & HENDRICK VERWOERD DRIVE (Origin), Strijdompark A (Hans Strijdom Dr) (Destination) - GPCOJ(RULLDTA)7201(1001L81000GA00057252)Start JAN SMUTS AVENUE (c/o JAN SMUTS Av and SELKIRK St), Continue HENDRIK VERWOERD DRIVE, Turn Left DOVER STREET, Turn Right YORK AVENUE, Turn Left BOND STREET, Continue ETON AVENUE, Turn Left OXFORD STREET, End (c/o C.R SWART Dr and HANS STRIJDOM Dr)
- 7.1.1.2 Cresta Mall (Beyers Naude Street) (Origin), RANDBURG MALL TAXI RANK @ JAN SMUTS & HENDRICK VERWOERD DRIVE (Destination) - GPCOJ(RULLDTA)7226.A1(1000EL1001L800057260)Start ARBOR ROAD, Turn Right WELTEVREDEN ROAD, Turn Right BEYERS NAUDE DRIVE, Turn Right PENDORING ROAD, Turn Left REPUBLIC ROAD, Turn Left HENDRIK VERWOERD DRIVE, Turn Right SELKIRK AVENUE, Turn Left JAN SMUTS AVENUE, End (c/o JAN SMUTS Av and HENDRIK VERWOERD Dr)

RETURN ROUTE

Start JAN SMUTS AVENUE (c/o JAN SMUTS Av and HENDRIK VERWOERD Dr), Turn Right SELKIRK AVENUE, Turn Left HENDRIK VERWOERD DRIVE, Turn Right REPUBLIC ROAD, Turn Right PENDORING ROAD, Turn Left BEYERS NAUDE DRIVE, Turn Left WELTEVREDEN ROAD, Turn Left ARBOR ROAD, End (ARBOR Rd)

7.1.1.2 RANDBURG MALL TAXI RANK @ JAN SMUTS & HENDRICK VERWOERD DRIVE (Origin), SPAR (HONEYDEW TAXI RANK) (Destination) - GPCOJ(RULLDTA)7227(1001L81001ZG00057261)Start JAN SMUTS AVENUE (c/o JAN SMUTS Av and HENDRIK VERWOERD Dr), Turn Right SELKIRK AVENUE, Continue HARLEY STREET, Turn Right SURREY AVENUE, Turn Left HILL STREET, Continue HANS SCHOEMAN STREET, Turn Right PRES FOUCHE STREET, Turn Left KELLY AVENUE, Turn Right YSTERHOUT DRIVE, Turn Right BEYERS NAUDE DRIVE, Continue MAIN (M5) ROAD, End (c/o MAIN Rd and BLUEBERRY Rd)

RETURN ROUTE

Start MAIN (M5) ROAD (c/o MAIN Rd and BLUEBERRY Rd), Continue BEYERS NAUDE DRIVE, Turn Left YSTERHOUT DRIVE, Turn Left KELLY AVENUE, Turn Right PRES FOUCHE STREET, Turn Left HANS SCHOEMAN STREET, Continue HILL STREET, Turn Right SURREY AVENUE, Turn Left HARLEY STREET, Continue SELKIRK AVENUE, Turn Left JAN SMUTS AVENUE, End (c/o JAN SMUTS Av and HENDRIK VERWOERD Dr)

- 7.1.1.2 RANDBURG MALL TAXI RANK @ JAN SMUTS & HENDRICK VERWOERD DRIVE (Origin), Hillfox Rank (Hendrick Potgieter Road) (Destination) - GPCOJ(RULLDTA)7228(1001L81000EB00057262)Start JAN SMUTS AVENUE (c/o JAN SMUTS Av and SELKIRK St), Continue HENDRIK VERWOERD DRIVE, Turn Left DOVER STREET, Turn Right MAIN AVENUE, Turn Left OXFORD STREET, Turn Left HANS STRIJDOM DRIVE, Turn Right HANS SCHOEMAN STREET, Continue YSTERHOUT DRIVE, Turn Left BEYERS NAUDE DRIVE, Turn Right JIM FOUCHE ROAD, Turn Left HENDRIK POTGIETER ROAD, Turn Left ALBERT STREET, End (c/o ALBERT St and GANSIEBOS St)
- 7.1.1.2 RANDBURG MALL TAXI RANK @ JAN SMUTS & HENDRICK VERWOERD DRIVE (Origin), Hillfox Rank (Hendrick Potgieter Road) (Destination) GPCOJ(RULLDTA)7228.A1(1001L81000EB00057263)Start HENDRIK VERWOERD DRIVE (c/o JAN SMUTS Av and HENDRIK VERWOERD Dr), Turn Right REPUBLIC ROAD, Turn Right HANS

STRIJDOM DRIVE, Turn Left HANS SCHOEMAN STREET, Continue YSTERHOUT DRIVE, Turn Left BEYERS NAUDE DRIVE, Turn Right JIM FOUCHE ROAD, Turn Left HENDRIK POTGIETER ROAD, Turn Left ALBERT STREET, Turn Right GANSIEBOS STREET, Turn Right OUPITJIE AVENUE, End (c/o OUPITJIE AV)

7.1.1.2 RANDBURG MALL TAXI RANK @ JAN SMUTS & HENDRICK VERWOERD DRIVE (Origin), Trade Centre (Trade Centre(Constatia Kloof)) (Destination) - GPCOJ(RULLDTA)7228.A2(1001L81000EC00057264)Start JAN SMUTS AVENUE (c/o JAN SMUTS Av and HENDRIK VERWOERD Dr), Turn Right SELKIRK AVENUE, Continue HARLEY STREET, Turn Right SURREY AVENUE, Turn Left HILL STREET, Continue HANS SCHOEMAN STRE, Continue YSTERHOUT DRIVE, Turn Left MOLOPE ROAD, Turn Left BEYERS NAUDE DRIVE, Turn Right JIM FOUCHE ROAD, Turn Left J G STRIJDOM ROAD, Turn Left CORNELIUS STREET, Backtrack CORNELIUS STREET, Turn Left J G STRIJDOM ROAD, Turn Right SPRINGHAAS ROAD, Turn Left RHINOCEROS ROAD, End (c/o RHINOCEROS Rd and HENDRIK POTGIETER Rd)

RETURN ROUTE

Start RHINOCEROS ROAD (c/o RHINOCEROS Rd and HENDRIK POTGIETER Rd), Turn Right SPRINGHAAS ROAD, Turn Left J G STRIJDOM ROAD, Turn Right CORNELIUS STREET, Backtrack CORNELIUS STREET, Turn Right J G STRIJDOM ROAD, Turn Right JIM FOUCHE ROAD, Turn Left BEYERS NAUDE DRIVE, Turn Right MOLOPE ROAD, Turn Right YSTERHOUT DRIVE, Continue HANS SCHOEMAN STREET, Continue HILL STREET, Turn Right SURREY AVENUE, Turn Left HARLEY STREET, Continue SELKIRK AVENUE, Turn Left JAN SMUTS AVENUE, End (c/o JAN SMUTS Av and HENDRIK VERWOERD Dr)

- 7.1.1.3 RANDBURG MALL TAXI RANK @ JAN SMUTS & HENDRICK VERWOERD DRIVE (Origin), FOURWAYS TEMPORARY ALLOCATED TAXI RANK (Destination) - GPCOJ(RULLDTA)7202(1001L81001NS00057253)Start JAN SMUTS AVENUE (c/o JAN SMUTS Av and SELIKIRK St), Continue HENDRIK VERVOERD DRIVE, Continue MAIN ROAD, Continue WILLIAM NICOL DRIVE, Turn Left FOURWAYS BOULEVARD, Turn Right CEDAR AVENUE, Turn Right URANIUM STREET, Turn Left BUSHWILLOW AVENUE, End (c/o BUSHWILLOW Av and RICHARD Rd)
- 7.1.1.3 RANDBURG MALL TAXI RANK @ JAN SMUTS & HENDRICK VERWOERD DRIVE (Origin), Lonehill (Midrand / Ivory Park) (Destination) GPCOJ(RULLDTA)7203(1001L81000GA00057254)FROM RANDURG MALL TAXI RANK TURN RIGHT ON JAN SMUTS AVE AND TURN RIGHT ON SELKIRK STREET AND TURN RIGHT ON HENDRICK VERWOERD DR PROCEED STRAIGHT AND TURN LEFT WILLIAM NICOL DR CARRY ON STRAIGHT AND TURN RIGHT WITKOPPEN ROAD TURN LEFT ON LESLIE AVE TURN RIGHT TURLEY ROAD AND TURN LEFT ON CHEYNEY ROAD PROCEED TO CONCOURSE CR AND TURN LEFT BOULEVARD UP TO LONEHILL SHOPPING COMPLEX SAME WAY BACK.
- 7.1.1.3 HONEYDEW (Origin), FOURWAYS TEMPORARY ALLOCATED TAXI RANK (Destination) -GPCOJ(RULLDTA)7204(1001ZF1001NS00057255)Start EUREKA STREET (c/o EUREKA St and MARINA St), Turn Left ALEXANDER STREET, Turn Right CONSTANTIA STREET, Turn Right BOUNDARY ROAD, Turn Right HONEYDEW WEST ROAD, Turn Left MAIN (M5) ROAD, Turn Left NORTHUMBERLAND AVENUE, Continue WITKOPPEN ROAD, Turn Left CEDAR AVENUE, Turn Right FOURWAYS BOULEVARD, End (c/o FOURWAYS BIVd and WILLIAM NICOL Dr)
- 7.1.1.3 DIEPSLOOT MAIN TAXI RANK (Origin), Bree A (Bree Street) (Destination) -GPCOJ(RULLDTA)7210(1001RE1000F100057256)Start WEST STREET (c/o WEST St and BREE St), Continue QUEEN ELIZABETH, Continue BERTHA STREET, Continue JAN SMUTS AVENUE, Turn Right WILLIAM NICOL DRIVE, Continue WILLIAM NICOL DRIVE, Continue WILLIAM NICOL DRIVE, End (c/o WILLIAM NICOL Dr and SLOANE St)
- 7.1.1.3 DIEPSLOOT MAIN TAXI RANK (Origin), Bree A (Bree Street) (Destination) -GPCOJ(RULLDTA)7210.A1(1001RE1000F100057257)Start WEST STREET (c/o WEST ST and BREE St), Continue QUEEN ELIZABETH, Continue BERTHA STREET, Continue JAN SMUTS AVENUE, Continue WILLIAM NICOL DRIVE, Continue MAIN ROAD, Turn Left WITKOPPEN ROAD, Turn Left WILLIAM NICOL DRIVE (and Continue Right), End (c/o WILLIAM NICOL Dr and FOURWAYS Blvd) RETURN ROUTE Start WILLIAM NICOL DRIVE (c/o WILLIAM NICOL Dr and FOURWAYS Blvd), Turn Left WITKOPPEN ROAD, Turn Right MAIN ROAD, Continue WILLIAM NICOL DRIVE, Continue JAN SMUTS AVENUE, Continue BERTHA STREET, Continue QUEEN ELIZABETH, Continue WEST STREET, End (c/o WEST ST and BREE St
- 7.1.1.3 DIEPSLOOT MAIN TAXI RANK (Origin), Lonehill (Midrand / Ivory Park) (Destination) -GPCOJ(RULLDTA)7217(1001RE1000GA00057258)FROM DIEPSLOOT TAXI RANK TURN LEFT ON MAIN ROAD AND TURN RIGHT ON R511 PROCEED TO WILLIAM NICOL DR TURN LEFT ON MULBURTON DR PROCEED TO LONEHILL BOULAVARD AND TURN RIGHT INTO LONEHILL SHOPPING CENTRE. SAME WAY BACK.

7.1.1.3 Cresta Rank(Pendoring-North) (Pendoring Road) (Origin), RANDBURG MALL TAXI RANK @ JAN SMUTS & HENDRICK VERWOERD DRIVE (Destination) - GPCOJ(RULLDTA)7226(1000EK1001L800057259)Start BEYERS NAUDE DRIVE (c/o BEYERS NAUDE and PASTEUR Rd), Turn Right PENDORING ROAD, Turn Left REPUBLIC ROAD, Turn Left HENDRIK VERWOERD DRIVE, Turn Right JAN SMUTS AVENUE, End JAN SMUTS AVENUE (c/o JAN SMUTS Av and SELKIRK St)

RETURN ROUTE Start JAN SMUTS AVENUE (c/o JAN SMUTS Av and SELKIRK Av), Turn Left HENDRIK VERWOERD DRIVE, Turn Right REPUBLIC ROAD, Continue REPUBLIC ROAD, Turn Right PENDORING ROAD, Turn Left BEYERS NAUDE DRIVE, End (c/o BEYERS NAUDE Dr and PASTEUR Rd)

- 7.1.1.3 PETER (Rand Park Ridge) (Origin), Kya sand (Bennie & Precision) (Destination) -GPCOJ(RULLDTA)7239(1350MJ1000G800058506)FROM SANDSPRUIT TAXI RANK TURN LEFT ON BEYERS NAUDE AND TURN LEFT ON JUICE STREET AND TURN LEFT ON BOUNDARY AVE AND TURN LEFT ON HANS STRYDOM DR AND TURN RIGHT ON RIVER BAND INTO KYASAND TAXI RANK. SAME WAY BACK.
- 7.1.1.3 Post Office(Lanseria Airport) (Next to Lanseria Airport) (Origin), PLEIN QUARTZ (Destination) -GPCOJ(RULLDTA)7241(1000GQ1A43VI00058507)FROM LANSERIA TAXI RANK TURN LEFT ON R512 PROCEED TO HANS STRYDOM DR CARRY ON N1 NORTH AND TURN LEFT ON M1 SOUTH PROCEED ON BEN SCHOEMAN FREEWAY AND TURN LEFT ON JOE SLOVO DR, HOUGHTON DR TURN RIGHT LOUIS BOTHA AVE TURN LEFT ON CLAIM STREET TURN RIGHT PLEIN STREET AND TURN RIGHT TO QUARTZ TAXI RANK. SAME WAY BACK VIA TWIST STREET
- 7.1.1.3 Randburg (Sandton / Rosebank) (Origin), HAMMANSKRAAL/KOPANONG SHOPPING COMPLEX MAIN TAXI RANK (Destination) - GPCOJ(RULLDTA)7255(1205HG1001O410127139)FROM COSMO CITY TAXI RANK TURN LEFT ON UNITED STATES OF AMERICA DRIVE, TURN LEFT ON SOUTH AFRICA DRIVE, TURN LEFT ON R512 HANS STRIJDOM DRIVE, AND TURN AND RIGHT N14 PROCEED STRAIGHT AND PASS BENS SCHOEMAN FREEWAY CARRY ON STRAIGHT AND TURN OFF TO HAMMANSKRAAL AND PROCEED TO HAMMANSKRAAL TAXI RANK. SAME WAY BACK.
- 7.1.1.4 Randburg (Sandton / Rosebank) (Origin), CENTURION TAXI RANK (Destination) -GPCOJ(RULLDTA)7256(1205HG1001KT10127141)FROM COSMO CITY TAXI RANK TURN LEFT ON UNITED STATES OF AMERICA DRIVE, TURN LEFT ON SOUTH AFRICA DRIVE, TURN LEFT ON R512 HANS STRIJDOM DRIVE AND TURN AND RIGHT N14 PROCEED STRAIGHT AND PASS BENS SCHOEMAN FREEWAY CARRY ON STRAIGHT AND TURN LEFT ON M19 JOHN VORSTER AND TURN RIGHT HEUWEL STR AND TURN LEFT ON SOUTH STR PROCEED TO THE TAXI RANK. SAME WAY BACK.
- 7.1.1.4 Randburg (Sandton / Rosebank) (Origin), Pretoria West (Pretoria) (Destination) -GPCOJ(RULLDTA)7257(1205HG1205UD10127144)FROM COSMO CITY TAXI RANK TURN LEFT ON UNITED STATES OF AMERICA DRIVE, TURN LEFT ON SOUTH AFRICA DRIVE, TURN LEFT ON R512 HANS STRIJDOM DRIVE PROCEED STRAIGHT AND TURN RIGHT ON R104 CHURCH STR AND TURN RIGHT ON SOCISO STR AND TURN LEFT ON KHOZA STR AND TURN LEFT ON KALAFONG RD PROCEED TO KALAFONG HOSPITAL. SAME WAY BACK.
- 7.1.1.4 DIEPSLOOT MAIN TAXI RANK (Origin), Atteridgeville (Pretoria) (Destination) -GPCOJ(RULLDTA)7258(1001RE1205TT10127147)FROM DIEPSLOOT TAXI RANK TURN LEFT ON MAIN RD AND TURN LEFT ON R511 AND TURN LEFT ON HARTEBEESPORT RD, PROCEED STRAIGHT AND TURN RIGHT ON SCHURVEBERG RD CARRY ON STRAIGHT INTO INFORMAL SETTLEMENT. SAME WAY BACK
- 7.1.1.4 Randburg (Sandton / Rosebank) (Origin), RANDBURG MAIN TAXI RANK (Destination) -GPCOJ(RULLDTA)7259(1205HG1001RB00127149)FROM COSMO CITY TAXI RANK TURN LEFT ON UNITED STATES OF AMERICA DRIVE, TURN LEFT ON SOUTH AFRICA DRIVE, TURN RIGHT ON R512 HANS STRIJDOM DRIVE PROCEED STRAIGHT AND TURN LEFT ON HILL STR AND TURN RIGHT ON KENT STR AND TURN LEFT ON HARLEY STR AND TURN LEFT ON HENDRICK VERWOERD DR PROCEED AND TURN LEFT ON JAN SMUTS AVE AND TURN RIGHT INTO RANDURG MALL TAXI RANK. SAME WAY BACK.
- 7.1.1.4 Randburg (Sandton / Rosebank) (Origin), Strijdompark A (Hans Strijdom Dr) (Destination) -GPCOJ(RULLDTA)7260(1205HG1000GA00127150)FROM COSMO CITY TAXI RANK TURN LEFT ON UNITED STATES OF AMERICA DRIVE, TURN LEFT ON SOUTH AFRICA DRIVE, TURN RIGHT ON R512 HANS STRIJDOM DRIVE PROCEED STRAIGHT OVER THE FREE WAY AND TURN RIGHT ON CR. SWART DR AND LEFT ON GERHARDUS STR INTO STRIJDOM PARK TAXI RANK. SAME WAY BACK.
- 7.1.1.4 Randburg (Sandton / Rosebank) (Origin), SANDTON TAXI RANK (Destination) -GPCOJ(RULLDTA)7261(1205HG1001NO00127151)FROM COSMO CITY TAXI RANK TURN LEFT ON UNITED

STATES OF AMERICA DRIVE, TURN LEFT ON SOUTH AFRICA DRIVE, TURN RIGHT ON R512 HANS STRIJDOM DRIVE AND TURN LEFT ON R564 WITKOPPEN RD AND TURN RIGHT ON WILLIAM NICOL DR PROCEED STRAIGHT AND TURN LEFT ON SANDTON DR PROCEED TO SANDTON CITY SHOPPING CENTRE. SAME WAY BACK.

- 7.1.1.4 DIEPSLOOT MAIN TAXI RANK (Origin), Bromhof (Roodepoort) (Destination) -GPCOJ(RULLDTA)7276(1001RE12061N00127304)FROM DIEPSLOOT TAXI RANK TURN RIGHT ON MAIN ROAD PROCEED TO EXT 4 TURN RIGHT TO EXT 9 TURN LEFT ON R114 PROCEED AND TURN LEFT ON R512 HANS STRIJDOM DRIVE TURN RIGHT ON PRESIDENT FOUCHE DRIVE PROCEED TO BROMHOF SHOPPING COMPLEX SAME WAY BACK
- 7.1.1.4 Diepsloot Informal (Diepsloot) (Origin), Diepsloot Informal (Diepsloot) (Destination) -GPCOJ(RULLDTA)7277(1205I11205I100127306)FROM DIEPSLOOT EXTENSION 1 UP TO EXTENSION 12
- 7.1.1.4 Randburg (Sandton / Rosebank) (Origin), Randburg (Sandton / Rosebank) (Destination) -GPCOJ(RULLDTA)7278(1205HG1205HG00127308)FROM COSMO CITY TAXI RANK – EXTENSION 1 TO EXTENSION 10
- 7.1.1.4 Zewefontein (Zewefontein) (Origin), Johannesburg South (Via Point 1), Johannesburg South (Stopping Point 1), Lonehill (Midrand / Ivory Park) (Destination) - GPCOJ(RULLDTA)7211(12060P11008Z00057984)FROM ZEVENFONTIEN TAXI RANK TURN LEFT ON CEDAR ROAD PROCEED STRAIGHT AND TURN LEFT ON URANIUM STREET PROCEED TO MURLBARTON DR PROCEED TO LONEHILL BOULEVARD TURN RIGHT INTO LONEHILL COMPLEX SAME WAY BACK. RETURN USING SAME ROUTE
- 7.1.1.5 Zewefontein (Zewefontein) (Origin), MIDRAND MAIN TAXI RANK (Via Point 1), MIDRAND MAIN TAXI RANK (Destination) GPCOJ(RULLDTA)7237(11008Z1001KO00057985)FROM ZEVENFONTEN TAXI RANK TURN LEFT ON CEDAR ROAD AND TURN LEFT ON URANIUM STREET AND PROCEED TO MULBARTON DR STRAIGHT INTO LONEHILL BOULEVARD AND TURN LEFT ON M71 PROCEED STRAIGHT AND TURN LEFT ON R55 AND AGAIN TURN RIGHT ON AUTHER AVE PROCEED INTO WALTON STREET PROCEED INTO NEW ROAD AND TURN RIGHT ON OLD PRETORIA ROAD AND TURN LEFT ON CHURCH STREET AND TURN RIGHT ON MARKET STREET INTO MIDRAND TAXI RANK. SAME WAY BACK.

RETURN USING SAME ROUTE

7.1.1.5 Zewefontein (Zewefontein) (Origin), HONEYDEW (Via Point 1), HONEYDEW (Via Point 2), HONEYDEW (Stopping Point 1), HONEYDEW (Destination) - GPCOJ(RULLDTA)7221(12060P1001ZF00057986)FROM ZEVENFONTEIN TURN LEFT ON CEDAR ROAD PROCEED AND TURN RIGHT ON WITKOPPEN ROAD CARRY ON STRAIGHT AND TURN RIGHT ON HANS STRYDOM DR TURN RIGHT ON RIVER BAND STREET INTO KYASAND AND OUT AGAIN ON RIVER BAND STREET TURN LEFT ON HANS STRYDOM DR AND TURN RIGHT ON WITKOPPEN ROAD PROCEED AND TURN RIGHT ON PETER ROAD INTO SANDSPRUIT. SAME WAY BACK.

RETURN USING SAME ROUTE

- 7.1.1.5 Zewefontein (Diepsloot) (Origin), Johannesburg Industrial (Northcliff) (Via Point 1), Johannesburg Industrial (Northcliff) (Stopping Point 1), Inanda (Sandton / Rosebank) (Destination) GPCOJ(RULLDTA)7208(12060P1205FI00057989)FROM ZEVENFONTEIN TAXI RANK TURN RIGHT ON CEDAR ROAD AND TURN LEFT ON R114 PROCEED AND TURN LEFT ON R512 AND TURN LEFT ON RIVER BEND ROAD INTO KYASAND INDUSTRIAL AREA SAME WAY BACK.
 RETURN USING SAME ROUTE
- 7.1.1.5 DIEPSLOOT MAIN TAXI RANK (Origin), Johannesburg Other (Johannesburg South) (Via Point 1), Johannesburg Other (Johannesburg South) (Stopping Point 1), Lonehill (Midrand / Ivory Park) (Destination) -GPCOJ(RULLDTA)7217.A1(1001RE12059J00058064)FROM DIEPSLOOT TAXI RANK TURN LEFT ON R511 PROCEED AND TURN LEFT ON ERLING ROAD, TURN LEFT ON LYNX ROAD, TURN RIGHT ON CARACAL ROAD AND TURN RIGHT ON M71(MAIN ROAD) CARRY ON STRAIGHT AND TURN RIGHT ON LONEHILL BOULEVARD, AND PROCEED STRAIGHT AND TURN LEFT INTO LONEHILL SHOPPING CENTRE.

RETURN USING SAME ROUTE

7.1.1.5 DIEPSLOOT MAIN TAXI RANK (Origin), Johannesburg South (Stopping Point 1), HONEYDEW (Destination) -GPCOJ(RULLDTA)7212(1001RE11008Z00058070)FROM DIEPSLOOT TAXI RANK TURN LEFT ON MAIN AND TURN RIGHT ON R511 PROCEED STRAIGHT AND TURN RIGHT ON R564 WITKOPPEN ROAD CARRY ON STRAIGHT PROCEED TO NORTHTHUMBERLAND AVE AND TURN RIGHT ON BEYERSNAUDE DR AND TURN RIGHT ON PETER ROAD INTO SANDSPRUIT TAXI RANK. SAME WAY BACK

RETURN USING SAME ROUTE

- 7.1.1.5 DIEPSLOOT MAIN TAXI RANK (Origin), Randburg Other (Diepsloot) (Via Point 1), Randburg Other (Diepsloot) (Stopping Point 1), Strijdompark B (Gerhard Street) (Destination) - GPCOJ(RULLDTA)7219(1001RE12060000058072)FROM DIEPSLOOT TAXI RANK TURN LEFT ON MAIN ROAD AND RIGHT ON R511 PROCEED AND TURN RIGHT ON WILLIAM NICOL FREEWAY CARRY ON AND TURN OFF AT HANSTRYDOM OFF RAMP AND TURN LEFT ON HANSTRYDOM DR AND TURN LEFT ON CR SWART DR PROCEED AND TURN LEFT GERHARDUS STREET INTO TAXI RANK. SAME WAY BACK. RETURN USING SAME ROUTE
- 7.1.1.5 DIEPSLOOT MAIN TAXI RANK (Origin), MIDRAND MAIN TAXI RANK @ HALFWAY HOUSE (Destination) -GPCOJ(RULLDTA)7215(1001RE1001KN00058075)FROM DIEPSLOOT TAXI RANK TURN LEFT ON MAIN ROAD AND TURN LEFT ON R511 PROCEED TURN RIGHT ON R562 CARRY ON STRAIGHT TURN RIGHT ON M55 PROCEED STRAIGHT AND TURN LEFT ON ARTHUR AVE PROCEED TO WALTON STREET TO NEW ROAD PROCEED STRAIGHT TURN RIGHT ON OLD PRETORIA MAIN ROAD CARRY ON STRAIGHT TURN LEFT ON CHURCH STREET TURN RIGHT ON MARKET STREET STRAIGHT INTO MIDRAND TAXI RANK. SAME WAY BACK.

RETURN USING SAME ROUTE

- 7.1.1.5 RANDBURG MAIN TAXI RANK (Origin), Inanda (Kya Sand Road) (Destination) -GPCOJRULLDTA7205(1001RB1000GF00058488)FROM RANDURG TAXI MALL LEFT ON JAN SMUTS AVE RIGHT ON HENDRICK VERWOERD DR TURN LEFT ON DOVER STREET RIGHT ON MAIN AVE AND LEFT ON OXFORD ROAD PROCEED STRAIGHT TO HANS STRYDOM DR AND TURN ON WITKOPPEN ROAD AND LEFT ON RIVER BAND ROAD AND LEFT ON VLOOT AND LEFT ON AQULHAS STREET TO BRIDGE TOWN GATE WESTERN SIDE AND TURN BACK AGAIN ON RIVER BAND RIGHT AGAIN TO INANDA AND KYASAND INDUSTRIAL AND SAME WAY BACK
- 7.1.1.5 RANDBURG MAIN TAXI RANK (Origin), DIEPSLOOT MAIN TAXI RANK (Destination) -GPCOJRULLDTA7206(1001RB1001RE00058489)FROM DIEPSLOOT TAXI RANK TURN LEFT ON MAIN ROAD AND TURN RIGHT R511 PROCEED STRAIGHT INTO WILLIAM NICOL DR AND TURN RIGHT ON MAIN ROAD PROCEED TO HENDRICK VERWOERD DR AND TURN LEFT ON JAN SMUTS AVE TURN RIGHT INTO RANDBURG MALL TAXI RANK SAME WAY BACK.
- 7.1.1.5 DIEPSLOOT MAIN TAXI RANK (Origin), RANDBURG MAIN TAXI RANK (Destination) -GPCOJRULLDTA)7206.A1(1001RE1001RB00058490)FROM DIEPSLOOT TAXI RANK TURN LEFT ON MAIN ROAD TURN LEFT ON R511 TURN LEFT ON R114 PASS KOELDOE CAFÉ PROCEED STRAIGHT UP TO LION PARK PRODUCE AND TURN LEFT ON CEDAR ROAD CARRY ON STRAIGHT PASS CHARTWELL AND TURN LEFT ON WITKOPPEN ROAD AND TURN RIGHT ON WILLIAM NICOL PROCEED AND TURN RIGHT ON MAIN ROAD PROCEED TO HENDRICK VERWOERD DR AND TURN LEFT ON JAN SMUTS AVE AND RIGHT INTO RANDBURG MALL TAXI RANK SAME WAY BACK.
- 7.1.1.6 DIEPSLOOT MAIN TAXI RANK (Origin), RANDBURG MAIN TAXI RANK (Destination) -GPCOJ(RULLDTA7206.A2(1001RE1001RB00058491)FROM DIEPSLOOT TAXI RANK TURN LEFT ON MAIN ROAD TURN LEFT ON R511 TURN LEFT ON R114 PASS KOELDOE CAFÉ PROCEED STRAIGHT UP TO LION PARK SUPER MARKET AND TURN LEFT ON R512 PROCEED STRAIGHT TO HANSTRYDOM DR AND TURN LEFT OXFORD AND TURN RIGHT ON MAIN AVE AND TURN LEFT BOND STREET AND TURN RIGHT HENDRICK VERWOERD AND TURN LEFT JAN SMUTH AVE AND TURN RIGHT INTO RANDBURG MALL TAXI RANK SAME WAY BACK.
- 7.1.1.6 DIEPSLOOT MAIN TAXI RANK (Origin), Inanda (Kya Sand Road) (Destination) -GPCOJRULLDTA)7207(1001RE1000GF00058492)7207 FROM DIEPSLOOT TAXI RANK TURN LEFT ON MAIN ROAD TURN RIGHT ON R511 PROCEED TO WILLIAM NICOL DR TURN RIGHT ON R564 WITKOPPEN ROAD PROCEED AND TURN RIGHT ON R512 HANSTRYDOM DR AND TURN RIGHT ON RIVER BEND AND TURN LEFT ON HOME STEAD ROAD AND TURN LEFT SPESBONA ROAD PROCEED TO NORTH ROAD AND RIGHT ON MAIN ROAD AND RIGHT KYASAND ROAD INTO INANDA SAME WAY BACK.
- 7.1.1.6 DIEPSLOOT MAIN TAXI RANK (Origin), Inanda (Kya Sand Road) (Destination) -GPCOJ(RULLDTA)7207.A1(1001RE1000GF00058493)7207.A1 FROM DIEPSLOOT TAXI RANK TURN RIGHT ON MAIN ROAD AND TURN RIGHT AT EXT 4 AND PROCEED TO EXT 9 TURN LEFT ON R114 CARRY ON STRAIGHT AND TURN LEFT ON R512 HANS STRYDOM DR PROCEED STRAIGHT AND TURN LEFT RIVER ROAD IN AND OUT KYASAND INDUSTRIAL AND TURN LEFT ON HOME STEAD ROAD AND TURN RIGHT SPESBONA ROAD PROCEED TO NORTH ROAD AND RIGHT ON MAIN ROAD AND RIGHT KYASAND ROAD INTO INANDA SAME WAY BACK.
- 7.1.1.6 DIEPSLOOT MAIN TAXI RANK (Origin), PLEIN QUARTZ (Destination) -GPCOJ(RULLDTA)7209(1001RE1A43VI00058494)FROM DIEPSLOOT TAXI RANK TURN LEFT ON MAIN ROAD AND TURN RIGHT ON R511 WILLIAM NICOL DR TURN LEFT ON WITKOPPEN ROAD TURN RIGHT ON RIVONIA ROAD AND TURN LEFT N1 NORTH AND TURN RIGHT ON M1 SOUTH PROCEED AND TURN OFF ON JOSLOVO DR AND RIGHT INTO LOUIS BOTHA ROAD AND LEFT ON CLAIM STRAIGHT AND RIGHT ON PLEIN STREET TO QUARDTZ AND BACK VIA TWIST STREET AND TURN LEFT TO M1 NORTH PROCEED AND TURN LEFT ON CONCRETE

FREE WAY TO ROODEPORT AND TURN OF ON RIVONIA OFF RAMP TURN RIGHT ON RIVONIA ROAD AND TURN LEFT ON WITKOPPEN ROAD PROCEED STRAIGHT AND TURN RIGHT ON MAIN ROAD AND TURN LEFT ON LONEHILL BOULEVARD PROCEED TO MURLBARTON DR TURN RIGHT ON R511 TO DIEPSLOOT.

- 7.1.1.6 DIEPSLOOT MAIN TAXI RANK (Origin), JUSKEI PARK (Destination) -GPCOJ(RULLDTA)7213(1001RE1001TW00058495)FROM DIEPSLOOT TAXI RANK TURN LEFT ON MAIN ROAD AND TURN RIGHT ON R511 PROCEED TO WILLIAM NICOL DR TURN RIGHT ON R564 WITKOPPEN ROAD PROCEED STRAIGHT AND TURN LEFT ON PRITCHARD STREET CARRY ON STRAIGHT AND TURN RIGHT ON HYPERON STREET AND TURN LEFT ON BELLARIS DR AND DRIVE UP TO BELL AIR SHOPPING MALL SAME WAY BACK.
- 7.1.1.6 DIEPSLOOT MAIN TAXI RANK (Origin), JUSKEI PARK (Destination) -GPCOJ(RULLDTA)7213.A1(1001RE1001TW00058496)FROM DIEPSLOOT TAXI RANK TURN RIGHT ON MAIN ROAD AND TURN RIGHT ON EXT 4 PROCEED TO EXT 9 AND TURN LEFT ON R114 PROCEED TO LION PARK PRODUCE AND TURN LEFT ON CEDAR CARRY ON STRAIGHT AND TURN RIGHT ON R564 WITKOPPEN ROAD AND TURN LEFT ON PRITCHARD STREET CARRY ON STRAIGHT AND TURN RIGHT ON HYPERON STREET AND TURN LEFT ON BELLARIS DR AND DRIVE UP TO BELL AIR SHOPPING MALL SAME WAY BACK.
- 7.1.1.6 DIEPSLOOT MAIN TAXI RANK (Origin), FOURWAYS SHOPPING CENTRE MAIN TAXI RANK (Destination) -GPCOJ(RULLDTA)7214(1001RE1001LE00058497)7214 FROM DIEPSLOOT TAXI RANK TURN LEFT ON MAIN ROAD AND TURN RIGHT ON R511 PROCEED TO WILLIAM NICOL AND TURN LEFT ON LESLIE STREET IN DESIGN QUARTER SHOPPING MALL. SAME WAY BACK.
- 7.1.1.6 Zewefontein (Zewefontein) (Origin), RANDBURG MALL TAXI RANK @ JAN SMUTS & HENDRICK VERWOERD DRIVE (Destination) - GPCOJ(RULLDTA)7216(1000GG1001L800058498)7216 FROM ZEVENFONTEIN TAXI RANK TURN LEFT ON CEDAR ROAD CARRY ON STRAIGHT AND TURN LEFT ON WILLIAM NICOL DR PROCEED AND TURN RIGHT TO MAIN ROAD PROCEED STRAIGHT INTO HENDRICK VERWOERD DR CARRY ON AND TURN LEFT ON JAN SMUTS AVE TURN RIGHT INTO RANDBURG MALL TAXI RANK SAME WAY BACK.
- 7.1.1.6 DIEPSLOOT MAIN TAXI RANK (Origin), RIVONIA (Destination) -GPCOJ(RULLDTA)7218(1001RE1001TX00058499)FROM DIEPSLOOT TAXI RANK TURN LEFT ON MAIN ROAD AND TURN RIGHT ON R511 PROCEED TO WILLIAM NICOL DR AND TURN LEFT ON WITKOPPEN ROAD TURN RIGHT ON RIVONIA ROAD TURN LEFT ON MUTUAL STREET AND TURN LEFT ON RIVONIA BOULEVARD INTO RIVONIA MEWS SAME WAY BACK.
- 7.1.1.6 Zewefontein (Zewefontein) (Origin), JOHANNESBURG METRO MALL TAXI RANK (Destination) -GPCOJ(RULLDTA)7220(1000GG1001RW00058500)FROM ZEVENFONTEIN TAXI RANK TURN LEFT ON CEDAR ROAD PROCEED STRAIGHT AND LEFT ON WITKOPPEN ROAD AND PROCEED TO RIVONIA ROAD TURN LEFT ON N1 NORTH AND TURN RIGHT ON M1 SOUTH ON BEN SCHOEMAN FREEWAY PROCEED AND TURN LEFT ON HOUGHTON DR TURN RIGHT LOUIS BOTHA AVE TURN LEFT ON CLAIM STREET TURN RIGHT PLEIN STREET AND TURN RIGHT TO QUARTZ TAXI RANK. SAME WAY BACK.
- 7.1.1.7 RANDBURG MAIN TAXI RANK (Origin), Olievenhoutbosch (Olievenhoutbosch) (Destination) -GPCOJ(RULLDTA)7222(1001RB135MO400058501)FROM RANDBURG MALL TAXI RANK TURN RIGHT ON JAN SMUTS AVE AND TURN RIGHT ON HENDRICK VERWOERD DR PROCEED TO M71 MAIN ROAD TURN LEFT ON R55 PROCEED STRAIGHT TO OLIEVENHOUTBOSCH TAXI RANK. SAME WAY BACK
- 7.1.1.7 Olievenhoutbosch (Olievenhoutbosch) (Origin), RANDBURG MAIN TAXI RANK (Destination) -GPCOJ(RULLDTA)7223(1000JQ1001RB10058502)FROM OLIEVENHOUTBOSCH TAXI RANK TURN LEFT ON R55 PROCEED STRAIGHT AND RIGHT ON M71 PROCEED TO MAIN ROAD CARRY ON AND JOIN HENDRICK VERWOERD DR AND TURN LEFT ON JAN SMUTS AVE AND TURN RIGHT INTO RANDBURG MALL TAXI RANK. SAME WAY BACK.
- 7.1.1.7 Olievenhoutbosch (Olievenhoutbosch) (Origin), RANDBURG MALL TAXI RANK @ JAN SMUTS & HENDRICK VERWOERD DRIVE (Destination) - GPCOJ(RULLDTA)7224(1000JQ1001L810058503)FROM RANDBURG MALL TAXI RANK TURN LEFT JAN SMUTS AVE AND TURN RIGHT ON HENDRICK VERWOERD DR PROCEED TO MAIN ROAD AND TURN LEFT WILLIAM NICOL DR PROCEED TO R511 AND TURN RIGHT TO MNANDI AND TURN RIGHT ON R562 AND TURN LEFT ON R55 TO OLIEVENHOUTBOSCH TAXI RANK. SAME WAY BACK.
- 7.1.1.7 RANDBURG MALL TAXI RANK @ JAN SMUTS & HENDRICK VERWOERD DRIVE (Origin), Lion park(Lanseria) (Next to Lanseria Airport) (Destination) GPCOJ(RULLDTA)7234(1001L81000GE00057271)Start JAN SMUTS AVENUE (c/o JAN SMUTS Av and SELKIRK Av), Continue HENDRIK VERWOERD DRIVE, Continue HENDRIK VERVOERD DRIVE, Continue MAIN ROAD, Continue WILLIAM NICOL DRIVE, Turn Left URANIUM STREET, Turn Right CEDAR AVENUE, Continue RIETVALLEI ROAD, Continue SIXTH ROAD, Turn Left M34 ROAD, Turn Right SIXTH ROAD, Turn Left MIDDEL (R512) STREET, Continue R512, Continue R512 ROAD, End (c/o R512 Rd and M34 Rd)

RETURN ROUTE

Start R512 ROAD (c/o R512 Rd and M34 Rd), Continue R512, Continue MIDDEL (R512) STREET, Turn Right SIXTH ROAD, Turn Left M34 ROAD, Turn Right SIXTH ROAD, Continue SIXTH ROAD, Continue RIETVALLEI ROAD, Continue CEDAR AVENUE, Turn Left URANIUM STREET, Continue WILLIAM NICOL DRIVE, Turn Right MAIN ROAD, Continue

HENDRIK VERVOERD DRIVE, Continue HENDRIK VERWOERD DRIVE, Continue JAN SMUTS AVENUE, End (c/o JAN SMUTS Av and SELKIRK Av)

- 7.1.1.7 RANDBURG MALL TAXI RANK @ JAN SMUTS & HENDRICK VERWOERD DRIVE (Origin), BRYANSTON TEMPORARY ALLOCATED TAXI RANK (Destination) - GPCOJ(RULLDTA)7235(1001L81001L000057276)Start HENDRIK VERWOERD DRIVE (c/o HENDRIK VERWOERD Dr and JAN SMUTS Av), Turn Left REPUBLIC ROAD, Turn Left WILLIAM NICOL DRIVE, End (c/o WILLIAM NICOL Dr and GROSVENOR Rd)
- 7.1.1.7 RANDBURG MALL TAXI RANK @ JAN SMUTS & HENDRICK VERWOERD DRIVE (Origin), MARINA (Rand Park Ridge) (Destination) - GPCOJ(RULLDTA)7238(1001L81000EB00057277)Start JAN SMUTS AVENUE (c/o JAN SMUTS Av and HENDRIK VERWOERD Dr), Turn Right SELKIRK AVENUE, Continue HARLEY STREET, Turn Right SURREY AVENUE, Turn Left HILL STREET, Continue HANS SCHOEMAN STREET, Continue YSTERHOUT DRIVE, Turn Right BEYERS NAUDE DRIVE, Continue MAIN (M5) ROAD, Turn Right MARINA STREET, Backtrack MARINA STREET, End (c/o MARINA St and ROAD)

RETURN ROUTE

Start MARINA STREET (c/o MARINA St and ROAD), Turn Left MAIN (M5) ROAD, Continue BEYERS NAUDE DRIVE, Turn Left YSTERHOUT DRIVE, Continue HANS SCHOEMAN STREET, Continue HILL STREET, Turn Right SURREY AVENUE, Turn Left HARLEY STREET, Continue SELKIRK AVENUE, Turn Left JAN SMUTS AVENUE, End (c/o JAN SMUTS Av and HENDRIK VERWOERD Dr)

7.1.1.7 SANDRINGHAM MAIN TAXI RANK (Origin), Strydom Park Taxi Rank (Randburg) (Destination) -GPCOJ(RULLDTA)7240(1001KV10017P00057278)Start MAIN (M5) ROAD (MAIN Rd and PETER Rd), Continue BEYERS NAUDE DRIVE, Turn Left C.R. SWART DRIVE, Continue ROCKY STREET, End (c/o ROCKY St and HANS STRIJDOM Dr)

RETURN ROUTE Start ROCKY STREET (c/o ROCKY St and HANS STRIJDOM Dr), Continue C.R. SWART DRIVE, Turn Right BEYERS NAUDE DRIVE, Continue MAIN (M5) ROAD, End (c/o MAIN Rd and PETER Rd)

1) AOGPGP0113423 2) LL MAYISELA 4812250525080 4	3) 4096 MONDI STREET, DOBSONVILLE, JOHANNESBURG, 1863 DOBSONVILLE ROODERPOORT LERATONG JOHANNESBURG TAXI
	ASSOCIATION
4) LGPGP0121322 Transfer of OL	5) 1 x 14 (Seating)
6)	Gazette Number: GPG 96 (16 May 2013)

7.1.) Proposed List of Routes

7.1.1.) Minibus taxi-type service

7.1.1.1. SWANEVILLE (LUSAKA) TEMPORARY ALLOCATED TAXI RANK AT THE BEGINNING OF SAN PIPER STREET (Origin), JOHANNESBURG METRO MALL TAXI RANK (Destination) -

GPCOJ(DRLJTA)1115(1001S21001RW10058615)STARTING POINT: RIETVALLIE EXT 1,2,3 (SWANEVILLE) RIGHT SAN PIPER, TURN LEFT INTO RANFONTEIN ROAD, TURN RIGHT INTO PAARDEKRAAL, RIGHT HENDRIK POTGIETER ROAD, LEFT NIC DIEDERICHS STREET, INTO PAUL KRUGER, RIGHT JOHN VORSTER STREET, RIGHT J.G STRIJOOM STREET, RIGHT COMELIUS STREET, LEFT ALBERT STREET, LEFT HENDRICK POTGIETER ROAD, LEFT ONDEKKERS ROAD, RIGHT INTO NEW CLARE STREET INTO DEVILLE STREET INTO PAARLSHOOP STREET, INTO CENTRAL STREET, INTO MAIN STREET, INTO MARKET STREET, LEFT INTO WEST STREET, OR LEFT INTO SAUER STREET, RIGHT INTO BREE STREET, LEFT INTO KING GEORGE STREET, OR LEFT INTO KLEIN STREET, OR LEFT INTO TWIST STREET, LEFT INTO WOLMARANS STREET, LEFT INTO KING GEORGE TAXI RANK, LEFT INTO WOLMARANS STREET, LEFT INTO HORIZON STREET, RIGHT INTO JEPPE STREET, RIGHT INTO SAUER, LEFT INTO PIM STREET, LEFT INTO MALL TAXI RANK. GOING BACK FROM, LEFT INTO PIM STREET, RIGHT INTO MARGARET MCINGANA, LEFT INTO CARR STREET, LEFT INTO MARLHEBE STREET, RIGHT INTO BREE STREET, INTO METRO MALL TAXI RANK. GUING BACK STREET, RIGHT INTO BREE STREET, RIGHT INTO BARET MCINGANA, LEFT INTO CARR STREET, LEFT INTO MARLHEBE STREET, RIGHT INTO BREE STREET, INTO QUEENS STREET, LEFT INTO BATTERY STREET, RIGHT INTO CORRIDOR STREET, RIGHT INTO BREE STREET, INTO QUEENS STREET, LEFT INTO BATTERY STREET, RIGHT INTO CORRIDOR STREET, RIGHT INTO BREE STREET, INTO DEVILLE STREET AND GOING ALL THE WAY BACK SAME TO TOWN.

RETURN USING SAME ROUTE

WITHIN THIS RUOTE THE ARE PICK-UP & DROP-OFF POINTG WHICH ARE ALSO USED AS STARTING POINTS DURING PICK HOURS THAT ARE THE FOLLOWING POINTS: PRINCESS SHOPPING CENTRE; WESTGATE SHOPPING CENTRE; HORISON VIEW SHOPPING CENTRE; WITPOORTJIE STATION; WITPOORTJIE ENGEN FILLING STATION; WITPOORTJIE PICK `N PAY; AZAADVILLE; WITPOORTJIE SHOPPING CENTRE; LERATONG TAXI RANK; VLAKFONTEIN TAXI RANK; KAGISO EXT 12; COR GEBA & SUNPIPER STREET; EBUMNANDINI 7.1.1.2. SWANEVILLE (LUSAKA) TEMPORARY ALLOCATED TAXI RANK AT THE BEGINNING OF SAN PIPER STREET (Origin), WESTGATE SHOPPING MALL MAIN TAXI RANK (Destination) -GPCOJ(DRLJTA)1113.A1(1001S21001GC10058613)FROM SWANNEVILLE 1, 2, 3 TEMPORARY ALLOCATED TAXI RANK, LOAD, TURN RIGHT INTO SAND PIPER ROAD, PROCEED INTO KAGISO AVENUE, PROCEED AND PASS KAGISO EXTENSION 12, TURN RIGHT INTO GEBA STREET, TURN RIGHT TO RANDFONTEIN ROAD, TURN LEFT INTO CORLET DRIVE, TURN RIGHT INTO PROGRESS ROAD, TURN LEFT INTO MAIN REEF ROAD, TURN RIGHT INTO WILGESPRUIT ROAD, TURN RIGHT INTO WESTGATE SHOPPING COMPLEX

RETURN ROUTE: SAME ROUTE BACK TO SWANNEVILLE TEMPORARY ALLOCATED TAXI RANK

7.1.1.3. SWANEVILLE (LUSAKA) TEMPORARY ALLOCATED TAXI RANK AT THE BEGINNING OF SAN PIPER STREET (Origin), WESTGATE SHOPPING MALL MAIN TAXI RANK (Destination) -GPCOJ(DRLJTA)1113(1001S21001GC10058612)FROM SWANNEVILLE 1, 2, 3 TEMPORARY ALLOCATED TAXI RANK TAXI RANK, LOAD, TURN RIGHT INTO SAND PIPER ROAD, PROCEED INTO KAGISO AVENUE, PROCEED AND PASS KAGISO EXTENSION 12, TURN RIGHT INTO GEBA STREET, TURN RIGHT TO RANDFONTEIN ROAD, TURN LEFT INTO ADCOCK STREET, TURN LEFT INTO LERATONG HOSPITAL TAXI RANK, TURN RIGHT INTO ADCOCK ROAD, TURN LEFT INTO RANDFONTEIN ROAD, TURN LEFT INTO NICK TOOMEY ROAD, TURN RIGHT INTO TROY STREET, TURN RIGHT INTO MANUEL STREET, TURN LEFT INTO CAMPBELL STREET, TURN RIGHT INTO HEBEL STREET, TURN RIGHT INTO ETHEL STREET, TURN LEFT INTO VAN WYK STREET, PROCEED INTO STATION STREET, TURN LEFT INTO MAIN REEF ROAD, TURN LEFT INTO VAN WYK STREET, PROCEED INTO ADDERLEY STREET, TURN LEFT INTO SONOP ROAD, TURN LEFT INTO VAN SANTEN DRIVE, TURN RIGHT INTO WEBBER AVENUE, TURN LEFT INTO DOUGLAS STREET, PROCEED INTO WESTGATE SHOPPING COMPLEX TAXI RANK.

RETURN ROUTE: SAME ROUTE BACK TO SWANNEVILLE TEMPORARY ALLOCATED TAXI RANK

7.1.1.4. SWANEVILLE (LUSAKA) TEMPORARY ALLOCATED TAXI RANK AT THE BEGINNING OF SAN PIPER STREET (Origin), JOHANNESBURG METRO MALL TAXI RANK (Destination) -GPCOJ(DRLJTA)1115.A2(1001S21001RW10119206)STARTING POINT: RIETVALLIE EXT 1,2,3 (SWANEVILLE) RIGHT SANDPIPER, PROCEED INTO KAGISO AVENUE, TURN RIGHT INTO GEBA STREET, TURN RIGHT INTO RANFONTEIN ROAD, TURN LEFT INTO NICK TOOMY ROAD, TURN RIGHT INTO TROY STREET, TURN RIGHT INTO MANUEL STREET, TURN LEFT INTO CAMPBELL STREET, TURN RIGHT INTO HEBEL STREET, TURN RIGHT INTO ETHEL STREET, TURN LEFT INTO STATION STREET, TURN LEFT INTO MAIN REEF ROAD, TURN RIGHT INTO DUMAT STREET, PROCEED INTO MILESTOCK ROAD, TURN LEFT INTO RANDFONTEIN ROAD, PROCEED INTO MANI REEF ROAD, CONTINUE MARKET TURN OFF, CONTINUE MARKET STREET, TURN RIGHT ALBRECHT STREET, TURN LEFT COMMISSIONER STREET, TURN RIGHT JOHN PAGE DRIVE, TURN RIGHT MAIN STREET, TURN RIGHT KRUGER STREET, TURN LEFT COMMISSIONER STREET, TURN LEFT BEREA ROAD, TURN RIGHT MAIN STREET, TURN RIGHT NUGGET STREET, TURN RIGHT MARKET STREET, TURN LEFT END STREET, TURN LEFT JEPPE STREET, END (C/O JEPPE ST AND POLLY ST)

RETURN USING SAME ROUTE

WITHIN THIS RUOTE THE ARE PICK-UP & DROP-OFF POINTG WHICH ARE ALSO USED AS STARTING POINTS DURING PICK HOURS THAT ARE THE FOLLOWING POINTS: PRINCESS SHOPPING CENTRE; WESTGATE SHOPPING CENTRE; HORISON VIEW SHOPPING CENTRE; WITPOORTJIE STATION; WITPOORTJIE ENGEN FILLING STATION; WITPOORTJIE PICK 'N PAY; AZAADVILLE; WITPOORTJIE SHOPPING CENTRE; LERATONG TAXI RANK; VLAKFONTEIN TAXI RANK; KAGISO EXT 12; COR GEBA & SUNPIPER STREET; EBUMNANDINI

7.1.1.5. SWANEVILLE (LUSAKA) TEMPORARY ALLOCATED TAXI RANK AT THE BEGINNING OF SAN PIPER STREET (Origin), JOHANNESBURG METRO MALL TAXI RANK (Destination) -GPCOJ(DRLJTA)1115.A1(1001S21001RW10058616)STARTING POINT: RIETVALLIE EXT 1,2,3 (SWANEVILLE) RIGHT SUNPIPER, LEFT RANFONTEIN ROAD, RIGHT PAARDEKRAAL, TURN RIGHT INTO VOORTREKKER ROAD,

RIGHT SUNPIPER, LEFT RANFONTEIN ROAD, RIGHT PAARDEKRAAL, TURN RIGHT INTO VOORTREKKER ROAD, PROCEED INTO ONDEKKERS ROAD, RIGHT INTO NEW CLARE STREET INTO DEVILLE STREET INTO PAARLSHOOP STREET, INTO CENTRAL STREET, INTO MAIN STREET, INTO MARKET STREET, LEFT INTO WEST STREET, OR LEFT INTO SAUER STREET, RIGHT INTO BREE STREET, LEFT INTO KING GEORGE STREET, OR LEFT INTO KLEIN STREET, OR LEFT INTO TWIST STREET, LEFT INTO WOLMARANS STREET, LEFT INTO KING GEORGE TAXI RANK, LEFT INTO WOLMARANS STREET, LEFT INTO HORIZON STREET, RIGHT INTO JEPPE STREET, RIGHT INTO SAUER, LEFT INTO PIM STREET, LEFT INTO METRO MALL TAXI RANK. GOING BACK FROM, LEFT INTO PIM STREET, RIGHT INTO MARGARET MCINGANA, LEFT INTO CARR STREET, LEFT INTO MARLHEBE STREET, RIGHT INTO BREE STREET, INTO QUEENS STREET, LEFT INTO BATTERY STREET, RIGHT INTO CORRIDOR STREET, INTO BELLONA, RIGHT INTO DEVILLE STREET AND GOING ALL THE WAY BACK SAME TO TOWN.

RETURN USING SAME ROUTE

WITHIN THIS RUOTE THE ARE PICK-UP & DROP-OFF POINTG WHICH ARE ALSO USED AS STARTING POINTS DURING PICK HOURS THAT ARE THE FOLLOWING POINTS: PRINCESS SHOPPING CENTRE; WESTGATE SHOPPING CENTRE; HORISON VIEW SHOPPING CENTRE; WITPOORTJIE STATION; WITPOORTJIE ENGEN

FILLING STATION; WITPOORTJIE PICK `N PAY; AZAADVILLE; WITPOORTJIE SHOPPING CENTRE; LERATONG TAXI RANK; VLAKFONTEIN TAXI RANK; KAGISO EXT 12; COR GEBA & SUNPIPER STREET; EBUMNANDINI

- 7.1.1.6. RANDFONTEIN STATION MAIN TAXI RANK (Origin), WESTGATE SHOPPING MALL MAIN TAXI RANK (Destination) -GPCOJ(DRLJTA)1114(1001G11001GC10058614)STARTING POINT: RANDFONTEIN STATIOON LEFT FEDLER STREER, RIGHT SIXTH AVE, LEFT MAIN REEF ROAD, RIGHT RANFONTEIN ROAD, LEFT INTO AZAADVILLE OR RIGHT RIETVALLIE EXT 1,2,3 (SWANEVILLE) RIGHT SAND PIPER STREET, RIGHT GEBA STREET, RIGHT RANFONTEIN ROAD, LEFT ADCOCK ROAD, LEFT LERATONT TAXI RANK, RIGHT ADCOCK ROAD, LEFT RANDFONTEIN ROAD, LEFT NICK TOOMEY, RIGHT TROY STREET, RIGHT MANNUEL STREET, LEFT CAMBELL STREET, RIGHT HEBEL STREET, RIGHT ETHEL STREET, LEFT VAN WYK STREET, STATION STREET, LEFT MAIN REEF ROAD, RIGHT & LEFT INTO SONOP STREET, LEFT INTO VAN SANLEN STREET, RIGHT INTO WEBER STREET, LEFT INTO DOUGLAS STREET, INTO WESTGATE TAXI RANK, RIGHT INTO LEWIS DRIVE, LEFT INTO WESTGATE TAXI RANK, RIGHT INTO LEWIS DRIVE, RIGHT INTO PRINCESS CROSSING TAXI RANK, RIGHT INTO LEWIS DRIVE, RIGHT INTO C.R SWART STREET, RIGHT INTO WILROGATE SHOPPING CENTRE. GOING BACK THE SAME WAY.
- 7.1.1.7. Dobsonville Shopping Centre (Roodepoort Rd) (Origin), TSHEPISONG TEMPORARY ALLOCATED TAXI RANK (Destination) GPCOJ(DRLJTA)1112.A1(1000D21001GN10058610)FROM DOBSONVILLE SHOPPING COMPLEX TAXI RANK, LOAD, TURN RIGHT INTO ROODEPOORT ROAD, TURN RIGHT INTO LUTHULI STREET, TURN RIGHT INTO TAU STREET, TURN LEFT INTO MOEPENG STREET, TURN RIGHT INTO MOKONYANE STREET, TURN RIGHT INTO MAKHOBA STREET, TURN RIGHT INTO DOCTOR MATSIKE STREET, TURN RIGHT INTO SEKOBOTSANE STREET, TURN RIGHT INTO MOHAJANE STREET, LEFT INTO 56TH STREET, ALTERNATIVELY TURN LEFT INTO 72ND STREET, LEFT INTO 56TH STREET, RIGHT AT MAYIBUYE SCHOOL, RIGHT TOWARDS (DOORNKOOP EXT 4)BAMBAYI, LEFT INTO AZALEA STREET, PROCEED INTO NICE STREET, LEFT INTO BLEPHANT STREET, PROCEED INTO RATANANG STREET, LEFT INTO SUNRISE STREET, RIGHT INTO LINK ROAD, RIGHT INTO ADCOCK ROAD, LEFT INTO HOPEWELL ROAD, TURN RIGHT INTO JOE SLOVO BOULEVARD, ALTERNATIVELY RIGHT INTO ADCOCK ROAD, LEFT INTO SOUTH ROODEPOORT MINE, LEFT INTO ADCOCK ROAD, LEFT INTO SHEPISONG WEST (EBU MNANDINI), RIGHT INTO ALBERT LUTHULI, RIGHT INTO HARRY GWALA, PROCEED INTO PHASE SIX, PROCEED INTO TSHEPISONG PHASE SEVEN.

RETURN USING THE SAME ROUTE.

7.1.1.8. Dobsonville Shopping Centre (Roodepoort Rd) (Origin), TSHEPISONG TEMPORARY ALLOCATED TAXI RANK (Destination) - GPCOJ(DRLJTA)1112(1000D21001GN10058609)FROM DOBSONVILLE SHOPPING COMPLEX TAXI RANK, LOAD, TURN RIGHT INTO ROODEPOORT ROAD, TURN LEFT INTO LUTHULI STREET, TURN RIGHT VUZANE STREET, TURN RIGHT INTO MATLALA STREET, TURN RIGHT INTO MAIN ROAD, TURN RIGHT INTO KWEZI DRIVE, OFFLOAD AND LOAD AT KWEZI STATION, TURN RIGHT INTO KOMA ROAD, TURN RIGHT INTO ROODEPOORT ROAD, TURN LEFT INTO ZIKALI STREET, TURN RIGHT INTO NENE STREET, TURN LEFT INTO SIFUBA STREET, PROCEED STRAIGHT INTO MKHONTLANA STREET, TURN RIGHT INTO MOHAJANE STREET, TURN LEFT INTO JACA STREET, TURN RIGHT INTO MAIMANE STREET, TURN RIGHT INTO MBALO STREET, TURN RIGHT INTO ZEMBE STREET, TURN LEFT INTO MAIN STREET, TURN RIGHT INTO ADCOCK STREET, TURN LEFT INTO TSHEPISONG PHASE 1 (EBUMNANDINI), TURN RIGHT INTO ALBERT LUTHULI STREET, TURN RIGHT INTO HERRY GWALA STREET, PROCEED TO TSHEPISONG PHASE SEVEN, OFFLOAD AND LOAD.

RETURN USING SAME ROUTE

7.1.1.9. Tshepo Themba (Braamfisher) (Origin), DOBSONVILLE LOCAL (GREENVILLAGE CLINIC TAXI RANK) (Destination) -GPCOJ(DRLJTA)1111.A2(1000D41001ZO00058607)1111.A2 FROM TSHEPO TEMBA CORNER ROODEPOORT ROAD AND FREEDOM DRIVE TEMPORARY ALLOCATED TAXI RANK, TURN RIGHT INTO FREEDOM DRIVE, PROCEED INTO UBUNYE DRIVE, TURN RIGHT INTO MARUPING BOULEVARD, DROP OFF AND LOAD, TURN LEFT INTO EXTENSION 8, DROP OFF AND LOAD, TURN BACK INTO MARUPING BOULEVARD, TURN RIGHT INTO MARUPING BOULEVARD, TURN LEFT INTO UBUNYE DRIVE, PROCEED INTO UBUNYE DRIVE, PROCEED INTO FREEDOM DRIVE, TURN RIGHT INTO ROODEPOORT ROAD, TURN RIGHT JONAS MOABI STREET, TURN LEFT INTO MPEPHETHO STREET, TURN RIGHT INTO LEKGETHO STREET, PROCEED INTO DOCTOR MATSIKE STREET, TURN RIGHT INTO SEKOBOTSANE STREET, TURN RIGHT INTO MOHAJANE STREET, LEFT INTO 56TH STREET, ALTERNATIVELY TURN LEFT INTO 72ND STREET, LEFT INTO 56TH STREET, RIGHT AT MAYIBUYE SCHOOL, RIGHT TOWARDS (DOORNKOOP EXT 4) BAMBAYI, LEFT INTO AZALEA STREET, PROCEED INTO NICE STREET, LEFT INTO ELEPHANT STREET, PROCEED INTO RATANANG STREET, LEFT INTO SUNRISE STREET, RIGHT INTO LINK ROAD. RIGHT INTO ADCOCK ROAD. LEFT INTO HOPEWELL ROAD. TURN RIGHT INTO JOE SLOVO BOULEVARD, ALTERNATIVELY RIGHT INT CHRIS HANI AVENUE, PROCEED INTO SOUTH ROODEPOORT MINE, LEFT INTO ADCOCK ROAD, LEFT INTO TSHEPISONG WEST (EBUMNANDINI), RIGHT INTO ALBERT LUTHULI, RIGHT INTO HARRY GWALA, PROCEED INTO PHASE SIX, PROCEED INTO TSHEPISONG PHASE SEVEN.

RETURN USING THE SAME ROUTE.

7.1.1.1 Tshepo Themba (Braamfisher) (Origin), JOHANNESBURG METRO MALL TAXI RANK (Destination) -GPCOJ(DRLJTA)1111.A1(1000D41001RW00058605)FROM TSHEPO TEMBA CORNER ROODEPOORT ROAD AND BRAAMFISCHER EXTENSION ROAD TEMPORARY ALLOCATED TAXI RANK, TURN RIGHT INTO ROODEPOORT ROAD, RIGHT INTO MAIN ROAD, PROCEED INTO KGAME ROAD, RIGHT INTO MOHAJANE STREET, LEFT INTO 56TH STREET, ALTERNATIVELY TURN LEFT INTO 72ND STREET, LEFT INTO 56TH STREET, RIGHT AT MAYIBUYE SCHOOL, RIGHT TOWARDS (DOORNKOOP EXT 4) BAMBAYI, LEFT INTO AZALEA STREET, PROCEED INTO NICE STREET, LEFT INTO ELEPHANT STREET, PROCEED INTO RATANANG STREET, LEFT INTO SUNRISE STREET, RIGHT INTO LINK ROAD, RIGHT INTO ADCOCK ROAD,LEFT INTO HOPEWELL ROAD, TURN RIGHT INTO JOE SLOVO BOULEVARD, ALTERNATIVELY RIGHT INT CHRIS HANI AVENUE, PROCEED INTO SOUTH ROODEPOORT MINE, LEFT INTO ADCOCK ROAD, LEFT INTO TSHEPISONG WEST (EBU MNANDINI), RIGHT INTO ALBERT LUTHULI, RIGHT INTO HARRY GWALA, PROCEED INTO PHASE SIX, PROCEED INTO TSHEPISONG PHASE SEVEN.

RETURN USING THE SAME ROUTE

7.1.1.1 Tshepo Themba (Braamfisher) (Origin), DOBSONVILLE LOCAL (GREENVILLAGE CLINIC TAXI RANK) (Destination) -GPCOJ(DRLJTA)1111(1000D41001ZO00058604)FROM TSHEPO TEMBA CORNER ROODEPOORT ROAD AND FREEDOM DRIVE, TURN RIGHT INTO FREEDOM DRIVE, TURN LEFT INTO AMANDLA BOULEVARD, PROCEED INTO JUPITER ROAD, PROCEED INTO UBUNYE DRIVE WEST, PROCEED INTO UBUNYE DRIVE, PROCEED BACK INTO FREEDOM DRIVE, TURN RIGHT INTO ROODEPOORT ROAD, TURN LEFT MASERU, TURN RIGHT INTO FORBES STREET, TURN RIGHT INTO VAN ONSELEN ROAD, TURN LEFT INTO ROODEPOORT ROAD, TURN LEFT INTO KWEZI DRIVE, OFFLOAD AND LOAD AT KWEZI STATION, TURN RIGHT INTO NENE STREET, TURN RIGHT INTO ROODEPOORT ROAD, TURN LEFT INTO ZIKALI STREET, TURN RIGHT INTO NENE STREET, TURN LEFT INTO SIFUBA STREET, PROCEED STRAIGHT INTO MKHONTLANA STREET, TURN RIGHT INTO MOHAJANE STREET, TURN LEFT INTO ZEMBE STREET, TURN RIGHT INTO MAIMANE STREET, TURN RIGHT INTO ADCOCK STREET, TURN LEFT INTO ZEMBE STREET, TURN LEFT INTO MAIN STREET, TURN RIGHT INTO ADCOCK STREET, TURN LEFT INTO TSHEPISONG PHASE 1 (EBUMNANDINI), TURN RIGHT INTO ALBERT LUTHULI STREET, TURN RIGHT INTO HERRY GWALA STREET, PROCEED TO TSHEPISONG PHASE SEVEN, OFFLOAD AND LOAD.

RETURN USING SAME ROUTE

7.1.1.1 WESTGATE SHOPPING MALL MAIN TAXI RANK (Origin), LERATONG TAXI RANK (Destination) -GPCOJ(DRLJTA)1118.A1(1001GC1001ZN00119212)FROM WESTGATE SHOPPING CENTRE TAXI RANK, TURN LEFT INTO WILGE SPRUIT ROAD, TURN RIGHT INTO MAIN REEF ROAD, LEFT GENERAL PIENAAR AVENUE, TURN RIGHT INTO MCGRATH AVENUE, PROCEED AND TURN LEFT INTO PICK N PAY, OFFLOAD AND LOAD, RETURN TO MCGRATH AVENUE AND TURN LEFT, TURN RIGHT INTO VAN LILL STREET, TURN LEFT INTO SEEDHOFF AVENUE, TURN RIGHT INTO THORNTON STREET, TURN LEFT CHAMDOR ROAD, PROCEED INTO ADCOCK ROAD, TURN LEFT INTO LERATONG HOSPITAL TAXI RANK.

RETURN USING SAME ROUTE

7.1.1.1 WESTGATE SHOPPING MALL MAIN TAXI RANK (Origin), LERATONG TAXI RANK (Destination) -GPCOJ(DRLJTA)1118.A2(1001GC1001ZN00119213)ROM WESTGATE SHOPPING CENTRE TAXI RANK, TURN RIGHT INTO BONNY DOONE STREET, PROCEED INTO PRESIDENT STREET, TURN RIGHT INTO C.R. SWART, TURN RIGHT INTO WILROPARK SHOPPING CENTER, TURN LEFT INTO C.R.SWART ROAD, TURN RIGHT INTO ONDEKKERS STREET, TURN LEFT INTO CORLET ROAD, TURN RIGHT INTO MAIN REEF ROAD, TURN LEFT INTO TREZONA STREET, TURN RIGHT INTO RANDFONTEIN ROAD, TURN RIGHT INTO ADCOCK ROAD, TURN LEFT INTO LERATONG HOSPITAL TAXI RANK.

RETURN USING SAME ROUTE

7.1.1.1 Doornkop (Doornkop / Soweto) (Origin), MARAISBURG STATION TAXI RANK (Destination) -GPCOJ(DRLJTA)1119(1205821001RZ00119214)FROM DOORNKOP EXTENSION 1, BLUE CORNER SHOPPING CENTER (DOORNKOP MINE COOKE SHAFT 3), TURN LEFT INTO R559 MAIN ROAD, TURN LEFT INTO FLOWER ROAD, TURN LEFT INTO ADCOCK ROAD, TURN LEFT INTO HOPEWELL ROAD, TURN RIGHT INTO JOE SLOVO BOULEVARD, DROP OFF AND LOAD, ALTERNATIVELY RIGHT INT CHRIS HANI AVENUE, PROCEED INTO SOUTH ROODEPOORT MINE, LEFT INTO ADCOCK ROAD, LEFT INTO TSHEPISONG WEST (EBUMNANDINI), DROP OFF AND LOAD, RIGHT INTO ALBERT LUTHULI, DROP OFF AND LOAD, RIGHT INTO HARRY GWALA, DROP OFF AND LOAD, PROCEED INTO TSHEPISONG PHASE SIX, DROP OFF AND LOAD, TURN RIGHT INTO ADCOCK ROAD, TURN RIGHT INTO RANDFONTEIN ROAD, TURN LEFT INTO CORLET ROAD, TURN RIGHT INTO MAIN REEF ROAD, PROCEED INTO HOOFD STREET, TURN LEFT INTO 4TH STREET, TURN RIGHT INTO STH STREET, PROCEED INTO GOLDMAN STREET, PROCEED UNIFIED, DROP OFF AND LOAD, PROCEED INTO FLORIDA, DROP OFF AND LOAD, PROCEED INTO SHAMROCK ROAD, PROCEED INTO MARAISBURG, DROP OFF AND LOAD, TURN LEFT INTO 9TH STREET, TURN LEFT INTO 8TH AVENUE, PROCEED INTO MARAISBURG STATION, DROP OFF AND LOAD.

RETURN USING SAME ROUTE

7.1.1.1 Doornkop (Doornkop / Soweto) (Origin), MARAISBURG STATION TAXI RANK (Destination) -GPCOJ(DRLJTA)1119.A1(1205821001RZ00119215)FROM DOORNKOP EXTENSION 1, BLUE CORNER SHOPPING CENTER (DOORNKOP MINE COOKE SHAFT 3), TURN LEFT INTO R559 MAIN ROAD, TURN LEFT INTO FLOWER ROAD, TURN RIGHT INTO ADCOCK ROAD, TURN LEFT INTO MILKPLUM ROAD, PROCEED INTO DOORNKOP EXTENSION 2, DROP OFF AND LOAD, TURN LEFT INTO SUNRISE STREET, PROCEED INTO SUNRISE, DROP OFF AND LOAD, TURN LEFT INTO ELEPHANT ROAD, PROCEED INTO GREEN VILLAGE, DROP OFF AND LOAD RIGHT INTO AZALEA ROAD, LEFT INTO MAIN ROAD, RIGHT INTO IMPALA ROAD, RIGHT INTO RANDFONTEIN ROAD, PROCEED INTO VLAKFONTEIN, DROP OFF AND LOAD, PROCEED STRAIGHT INTO MAIN REEF ROAD, TURN LEFT INTO HEBBARD ROAD, TURN RIGHT INTO KATROL AVENUE, TURN RIGHT INTO SIFON STREET, PROCEED INTO ROBERTSVILLE, PROCEED INTO ANVIL ROAD, TURN LEFT INTO NADINE STREET, TURN RIGHT INTO MAUD STREET, TURN LEFT INTO 10TH STREET, TURN LEFT INTO 8TH STREET, PROCEED STRAIGHT INTO MARAISBURG STATION TAXI RANK DROP OFF AND LOAD

RETURN USING SAME ROUTE

7.1.1.1 Doornkop (Doornkop / Soweto) (Origin), Johannesburg Taxi Rank (Destination) -GPCOJ(DRLJTA)1120(1205821000/2300119216)FROM DOORNKOP EXTENSION 1, BLUE CORNER SHOPPING CENTER (DOORNKOP MINE COOKE SHAFT 3), TURN LEFT INTO R559 MAIN ROAD, TURN LEFT INTO FLOWER ROAD, TURN LEFT INTO ADCOCK ROAD, TURN LEFT INTO HOPEWELL ROAD, TURN RIGHT INTO JOE SLOVO BOULEVARD, DROP OFF AND LOAD, ALTERNATIVELY RIGHT INT CHRIS HANI AVENUE, PROCEED INTO SOUTH ROODEPOORT MINE, LEFT INTO ADCOCK ROAD, LEFT INTO TSHEPISONG WEST (EBUMNANDINI), DROP OFF AND LOAD, RIGHT INTO ALBERT LUTHULI, DROP OFF AND LOAD, RIGHT INTO HARRY GWALA, DROP OFF AND LOAD, PROCEED INTO TSHEPISONG PHASE SIX, DROP OFF AND LOAD, TURN LEFT INTO ADCOCK ROAD, TURN RIGHT INTO RANDFONTEIN ROAD, PROCEED INTO MAIN REEF ROAD, PROCEED INTO MARKET STREET, LEFT INTO NTEMI PILISO STREET, ALTERNATIVELY PROCEED AND TURN LEFT INTO SAUER STREET, PROCEED AND TURN LEFT INTO BREE STREET, TURN LEFT INTO KLEIN STREET, PROCEED INTO KING GEORGE, ALTERNATIVELY TURN LEFT INTO TWIST, TURN LEFT INTO WOLMARANS STREET, OFFLOAD AND LOAD, TURN LEFT IN HARRISON STREET, TURN RIGHT INTO JEPPE STREET, TURN RIGHT INTO SAUER, TURN LEFT INTO PIM STREET, PROCEED INTO METRO MALL TAXI RANK, OFFLOAD AND LOAD.

RETURN ROUTE:

FROM JOHANNESBURG METRO MALL TAXI RANK, TURN LEFT INTO PIM STREET, TURN RIGHT INTO MARGARET MCINGANA STREET, TURN LEFT INTO CARR STREET, TURN LEFT INTO MARLHEBE STREET, TURN RIGHT INTO BREE STREET, PROCEED INTO QUEEN STREET, TURN LEFT INTO BATTERY STREET, CONTINUE BACK ON SAME ROUTE AS USED ON FORWARD JOURNEY

7.1.1.1 Strubensvalley (Roodepoort) (Origin), JOHANNESBURG METRO MALL TAXI RANK (Destination) -GPCOJ(DRLJTA)1117(1205ES1001RW00119209)START (C/O HENDRIK POTGIETER ROAD AND PETER RD), TURN LEFT HENDRIEK POTGIETER ROAD, TURN LEFT JIM FOUCHE ROAD, TURN RIGHT J G STRIJDOM ROAD, TURN RIGHT BRAKDORING AVENUE, TURN RIGHT ROOISERING STREET, TURN LEFT ALBERT STREET, CONTINUE STAMPERBOOM STREET, TURN LEFT CONSTANTIA BOULEVARD, TURN LEFT WILLIAM NICOL ROAD, CONTINUE FOURTEENTH AVENUE, SHARP RIGHT SENTINAL AVENUE, TURN LEFT HOGSBACK ROAD, CONTINUE LANGE STREET, TURN RIGHT GORDON ROAD, TURN LEFT HENDRIK POTGIETER ROAD, TURN LEFT ONTDEKKERS ROAD, CONTINUE MAIN ROAD, CONTINUE PORTLAND AVENUE, CONTINUE HIGH STREET, CONTINUE BARTLETT ROAD, CONTINUE SEVENTEENTH STREET, CONTINUE SMIT STREET, TURN RIGHT KING GEORGE STREET, CONTINUE KLEIN STREET, CONTINUE VON WEILLIGH STREET, TURN RIGHT JEPPE STREET, TURN RIGHT SAUER STREET, END (PIM ST AND SAUER ST)

RETURN ROUTE

START (C/O PIM STREET AND SAUER ST), TURN RIGHT SIMMONDS STREET, TURN LEFT BREE STREET, TURN LEFT KING GEORGE STREET, TURN LEFT WOLMARANS STREET, CONTINUE VILJOEN STREET, CONTINUE SMIT STREET, CONTINUE SEVENTEENTH STREET, CONTINUE BARTLETT ROAD, CONTINUE HIGH STREET, CONTINUE PORTLAND AVENUE, CONTINUE MAIN ROAD, CONTINUE ONTDEKKERS ROAD, TURN RIGHT HENDRIK POTGIETER ROAD, TURN RIGHT GORDON ROAD, TURN LEFT LANGE STREET, CONTINUE HOGSBACK ROAD, TURN RIGHT SENTINAL AVENUE, SHARP LEFT FOURTEENTH AVENUE, CONTINUE WILLIAM NICOL ROAD, BACKTRACK WILLIAM NICOL ROAD, TURN LEFT CONSTANTIA BOULEVARD, TURN RIGHT STAMPERBOOM STREET, CONTINUE ALBERT STREET, TURN RIGHT ROOISERING STREET, TURN LEFT BRAKDORING AVENUE, TURN LEFT J G STRIJDOM ROAD, TURN LEFT JIM FOUCHE ROAD, TURN RIGHT HENDRIK POTGIETER ROAD, END (C/O HENDRIK POTGIETER RD AND PETER RD)

7.1.1.1 Dobsonville (Doornkop / Soweto) (Origin), WESTGATE SHOPPING MALL MAIN TAXI RANK (Destination) -GPCOJ(DRLJTA)1121(1205851001GC00119219)FROM SUNRISE CORNER SUNRISE STREET AND NEWLINK ROAD TEMPORARY ALLOCATED TAXI RANK, TURN LEFT INTO SUNRISE STREET, TURN LEFT INTO ELEPHANT STREET, TURN RIGHT INTO AZALEA ROAD, LEFT INTO MAIN ROAD, PROCEED INTO HOPEWELL STREET, RIGHT INTO ADCOCK ROAD, TURN RIGHT INTO JOE SLOVO BOULEVARD, DROP OFF AND LOAD, ALTERNATIVELY RIGHT INTO CHRIS HANI AVENUE, PROCEED INTO SOUTH ROODEPOORT MINE, LEFT INTO ADCOCK ROAD, LEFT INTO TSHEPISONG WEST (EBUMNANDINI), DROP OFF AND LOAD, TURN RIGHT INTO ALBERT LUTHULI, DROP OFF AND LOAD, RIGHT INTO HARRY GWALA, DROP OFF AND LOAD, PROCEED INTO TSHEPISONG PHASE SIX, DROP OFF AND LOAD, TURN LEFT INTO ADCOCK ROAD, TURN RIGHT INTO MAIN REEF ROAD, TURN RIGHT INTO CORLET DRIVE, TURN RIGHT INTO PRORESS ROAD, TURN LEFT INTO MAIN REEF ROAD, TURN RIGHT INTO WILGESPRUIT ROAD, TURN RIGHT INTO BONNY DOONE STREET, PROCEED INTO WESTGATE SHOPPING CENTER.

RETURN USING SAME ROUTE

7.1.1.1 Dobsonville (Doornkop / Soweto) (Origin), WESTGATE SHOPPING MALL MAIN TAXI RANK (Destination) -GPCOJ(DRLJTA)1121.A1(1205851001GC00119220)FROM SUNRISE CORNER SURISE STREET AND NEWLINK ROAD TEMPORARY ALLOCATED TAXI RANK, TURN LEFT INTO SUNRISE STREET, TURN LEFT INTO ELEPHANT STREET, TURN RIGHT INTO AZALEA ROAD, LEFT INTO MAIN ROAD, PROCEED INTO HOPEWELL STREET, RIGHT INTO ADCOCK ROAD, TURN RIGHT INTO JOE SLOVO BOULEVARD, DROP OFF AND LOAD, ALTERNATIVELY RIGHT INTO CHRIS HANI AVENUE, PROCEED INTO SOUTH ROODEPOORT MINE, OFFLOAD AND LOAD, LEFT INTO ADCOCK ROAD, LEFT INTO TSHEPISONG WEST (EBUMNANDINI), DROP OFF AND LOAD, RIGHT INTO ALBERT LUTHULI, DROP OFF AND LOAD, RIGHT INTO HARRY GWALA ROAD, DROP OFF AND LOAD, PROCEED INTO TSHEPISONG PHASE SIX, DROP OFF AND LOAD, TURN LEFT INTO ADCOCK ROAD, PROCEED STRAIGHT INTO CHAMDOR ROAD, TURN RIGHT INTO THORNTON STREET, TURN LEFT INTO SEEHOFF AVENUE, TURN RIGHT INTO VAN LILLE STREET, TURN LEFT INTO TREZONA AVENUE, TURN RIGHT INTO PAYNE STREET, TURN LEFT MAGRAAF AVENUE, TURN LEFT GENERAL PIENAAR AVENUE, TURN RIGHT INTO MAIN REEF ROAD, TURN LEFT INTO WELGESPRUIT ROAD, TURN RIGHT INTO BONNY DOONE STREET, PROCEED INTO WESTGATE SHOPPING CENTER.

RETURN USING SAME ROUTE

7.1.1.2 Roodekrans (Roodepoort) (Origin), JOHANNESBURG METRO MALL TAXI RANK (Destination) -GPCOJ(DRLJTA)1116.A1(1205VQ1001RW00119208)FROM ROODEKRANS NOORDHEUWER SHOPPING CENTER, TURN RIGHT INTO ROBERT BROOM STREET, PROCEED INTO WILGEROOD ROAD, TURN LEFT INTO C.R. SWARTS, TURN LEFT INTO DORIN ROAD, TURN RIGHT INTO HENDRIEK POTGIETER ROAD, LEFT NIC DIEDERICHS STREET, INTO PAUL KRUGER, RIGHT JOHN VORSTER STREET, RIGHT J.G STRIJOOM STREET, RIGHT COMELIUS STREET, LEFT ALBERT STREET, LEFT HENDRICK POTGIETER ROAD, LEFT ONDEKKERS ROAD, RIGHT INTO NEW CLARE STREET INTO DEVILLE STREET INTO PAARLSHOOP STREET, INTO CENTRAL STREET, INTO MAIN STREET, INTO MARKET STREET, LEFT INTO WEST STREET, OR LEFT INTO SAUER STREET, RIGHT INTO BREE STREET, LEFT INTO KING GEORGE STREET, OR LEFT INTO KLEIN STREET, OR LEFT INTO TWIST STREET, LEFT INTO WOLMARANS STREET, LEFT INTO KING GEORGE TAXI RANK, LEFT INTO WOLMARANS STREET, LEFT INTO HORIZON STREET, RIGHT INTO JEPPE STREET, RIGHT INTO SAUER, LEFT INTO PIM STREET, LEFT INTO METRO MALL TAXI RANK. GOING BACK FROM, LEFT INTO PIM STREET, RIGHT INTO MARGARET MCINGANA, LEFT INTO CARR STREET, LEFT INTO MARLHEBE STREET, RIGHT INTO BREE STREET, INTO QUEENS STREET, LEFT INTO BATTERY STREET, RIGHT INTO CORRIDOR STREET, INTO BELLONA, RIGHT INTO DEVILLE STREET AND GOING ALL THE WAY BACK SAME TO TOWN.

RETURN:

FROM METRO MALL TAXI RANK, LOAD, TURN LEFT INTO PIM STREET, TURN RIGHT INTO MARGERET SINGANA, LEFT INTO CARR STREET, TURN LEFT INTO MARLHEBE STREET, RIGHT INTO BREE STREET, PRIOCEED INTO QUEEN STREET, TURN LEFT INTO BATTERY STREET, TURN RIGH INTO CORRINDOR STREET, PROCEED INTO BELONA STREET, TURN RIGHT INTO DEVILLE STREET, CONTINUE THE SAME WAY BACK

WITHIN THIS RUOTE THERE ARE PICK-UP & DROP-OFF POINTS WHICH ARE ALSO USED AS STARTING POINTS DURING PICK HOURS. THOSE ARE THE FOLLOWING POINTS: PRINCESS SHOPPING CENTRE; WESTGATE SHOPPING CENTRE; HORISON VIEW SHOPPING CENTRE; WITPOORTJIE STATION; WITPOORTJIE ENGEN FILLING STATION; WITPOORTJIE PICK `N PAY; AZAADVILLE; WITPOORTJIE SHOPPING CENTRE; LERATONG TAXI RANK; VLAKFONTEIN TAXI RANK; KAGISO EXT 12; COR GEBA & SUNPIPER STREET; EBUMNANDINI

7.1.1.2 Roodekrans (Roodepoort) (Origin), JOHANNESBURG METRO MALL TAXI RANK (Destination) -

GPCOJ(DRLJTA)1116(1205VQ1001RW00119207)FROM ROODEKRANS NOORDHEUWER SHOPPING CENTER, TURN RIGHT INTO ROBERT BROOM STREET, PROCEED INTO WILGEROOD ROAD, TURN RIGHT INTO C.R. SWARTS, TURN LEFT INTO ONTDEKKERS ROAD, PROCEED INTO NEWCLERE STREET, PROCEED INTO DE VILLE STREET, PROCEED PAARLSHOOP ROAD, PROCEED INTO CENTRAL ROAD, PROCEED INTO MAIN ROAD, PROCEED INTO MARKET STREET, LEFT INTO NTEMI PILISO STREET, ALTERNATIVELY PROCEED AND TURN LEFT INTO SAUER STREET, PROCEED AND TURN LEFT INTO BREE STREET, TURN LEFT INTO KLEIN STREET, PROCEED INTO KING GEORGE, ALTERNATIVELY TURN LEFT INTO TWIST, TURN LEFT INTO WOLMARANS STREET, OFFLOAD AND LOAD, TURN LEFT IN HARRISON STREET, TURN RIGHT INTO JEPPE STREET, TURN RIGHT INTO SAUER, TURN LEFT INTO PIM STREET, PROCEED INTO MALL TAXI RANK, OFFLOAD AND LOAD.

RETURN:

FROM METRO MALL TAXI RANK, LOAD, TURN LEFT INTO PIM STREET, TURN RIGHT INTO MARGERET SINGANA, LEFT INTO CARR STREET, TURN LEFT INTO MARLHEBE STREET, RIGHT INTO BREE STREET, PRIOCEED INTO QUEEN STREET, TURN LEFT INTO BATTERY STREET, TURN RIGH INTO CORRINDOR STREET, PROCEED INTO BELONA STREET, TURN RIGHT INTO DEVILLE STREET, CONTINUE THE SAME WAY BACK.

7.1.1.2 FLORIDA (CHECKERS TAXI RANK) (Origin), JOHANNESBURG METRO MALL TAXI RANK (Destination) -GPCOJ(DRLJTA)1110.A1(1001ZS1001RW00058600)START WILLIAM NICOL ROAD AND JOSEPH LISTER ST)LOAD, TURN LEFT ONTDEKKERS ROAD, TURN RIGHT BARRY HERTZOG DRIVE, TURN RIGHT LOUIS BOTHA DRIVE, TURN LEFT GOLF CLUB TERRACE, TURN LEFT HULL STREET WEEST, PROCEED INTO RUTH STREET, TURN RIGH INTO NATALIE STREET, TURN LEFT INTO MAUD STREET, PROCEED INTO NINTH STREET, TURN LEFT TENTH STREET, CONTINUE MARAISBURG ROAD, TURN RIGHT NEWCLARE ROAD, CONTINUE DEVILLE STREET, CONTINUE PAARLSHOOP ROAD, CONTINUE CENTRAL AVENUE, CONTINUE MAIN ROAD, CONTINUE MARKET STREET, TURN LEFT WEST STREET, TURN RIGHT BREE STREET, TURN LEFT KING GEORGE STREET, TURN LEFT WOLMARANS STREET, TURN LEFT HARRISON STREET, TURN RIGHT JEPPE STREET, TURN RIGHT SAUER STREET, END (C/O SAUER ST AND PIM ST) JOHANNESBURG METRO MALL TAXI RANK.

RETURN ROUTE

START PIM STREET (C/O SAUER ST AND PIM ST)LOAD, TURN RIGHT BEZUIDENHOUT STREET, TURN LEFT CARR STREET, TURN LEFT MALHERBE STREET, TURN RIGHT BREE STREET, CONTINUE QUEENS ROAD, PROCEED ON SAME ROUTE AS USED ON FORWARD TRIP BACK TO FLORIDA.

7.1.1.2 FLORIDA (CHECKERS TAXI RANK) (Origin), JOHANNESBURG METRO MALL TAXI RANK (Destination) -GPCOJ(DRLJTA)1110(1001ZS1001RW00058599)START WILLIAM NICOL ROAD AND JOSEPH LISTER ST)LOAD, TURN LEFT ONTDEKKERS ROAD, TURN RIGHT BARRY HERTZOG DRIVE, TURN RIGHT LOUIS BOTHA DRIVE, TURN LEFT GOLF CLUB TERRACE, TURN LEFT GOLDMAN STREET, TURN RIGHT THIRD AVENUE, TURN LEFT DAN STREET, TURN RIGHT SIXTH AVENUE, TURN LEFT RAIL STREET, CONTINUE SHAMROCK STREET, TURN RIGHT DU PLESSIS STREET, TURN LEFT NINTH STREET, TURN LEFT TENTH STREET, CONTINUE MARAISBURG ROAD, TURN RIGHT NEWCLARE ROAD, CONTINUE DEVILLE STREET, CONTINUE PAARLSHOOP ROAD, CONTINUE CENTRAL AVENUE, CONTINUE MAIN ROAD, CONTINUE MARKET STREET, TURN LEFT WEST STREET, TURN RIGHT BREE STREET, TURN LEFT KING GEORGE STREET, TURN LEFT WOLMARANS STREET, TURN LEFT HARRISON STREET, TURN RIGHT JEPPE STREET, TURN RIGHT SAUER STREET, END (C/O SAUER ST AND PIM ST) JOHANNESBURG METRO MALL TAXI RANK.

RETURN ROUTE

START PIM STREET (C/O SAUER ST AND PIM ST)LOAD, TURN RIGHT BEZUIDENHOUT STREET, TURN LEFT CARR STREET, TURN LEFT MALHERBE STREET, TURN RIGHT BREE STREET, CONTINUE QUEENS ROAD, TURN LEFT BATTERY STREET, TURN RIGHT THIRD AVENUE, CONTINUE THE CORRIDOR, TURN LEFT BELLONA ROAD, TURN LEFT ST JEROME AVENUE, TURN LEFT PAARLSHOOP, SHARP RIGHT PAARLSHOOP ROAD, CONTINUE DEVILLE STREET, CONTINUE NEWCLARE ROAD, TURN LEFT MARAISBURG ROAD, CONTINUE TENTH STREET, TURN RIGHT DU PLESSIS STREET, TURN LEFT SHAMROCK STREET, CONTINUE GOLDMAN STREET, TURN LEFT FOURTH AVENUE, TURN LEFT DAN STREET, BACKTRACK DAN STREET, TURN RIGHT THIRD AVENUE, CONTINUE BARRY HERTZOG DRIVE, TURN LEFT ONTDEKKERS ROAD, TURN RIGHT WILLIAM NICOL ROAD, END (C/O WILLIAM NICOL RD AND JOSEPH LISTER ST)OFFLOAD

7.1.1.2 DOBSONVILLE (ISLAND) TAXI RANK) (Origin), LERATONG TAXI RANK (Destination) -

GPCOJ(DRLJTA)1109.A2(1001ZD1001ZN00058598)START MAIN (C/O ZEMBE ST AND MAIN)LOAD, TURN LEFT INTO MAIN ROAD, TURN RIGHT AZALEA STREET, PROCEED STRAIGHT INTO BAMBAYI DOORNKOP EXT 4, TURN LEFT AT MAYIBUYE SCHOOL, PROCEED INTO THULANI SETTLEMENT, TURN LEFT OR RIGHT INTO 56TH STREET, PROCEED AND TURN RIGHT INTO MOHAJANE DRIVE, ALTERNATIVELY TURN LEFT INTO 56TH STREET, TURN RIGHT INTO 72ND STREET, PROCEED AND TURN RIGHT INTO MOHAJANE DRIVE, TURN LEFT INTO STREE SEKOBOTSANE STREET, STRAIGHT INTO DOCTOR MATSEKE DRIVE, CONTINUE INTO LEKGETHO STREET, TURN LEFT INTO MPHEPHETHO DRIVE, TURN RIGHT INTO TAU STREET, TURN LEFT INTO LUTHULI STREET, TURN LEFT INTO RODEPOORT ROAD, TURN LEFT RANDFONTEIN (R41) ROAD, CONTINUE MILES STOKER, TURN RIGHT DUMAT STREET, TURN RIGHT INTO MAIN REEF, TURN RIGHT INTO MOI STREET, TURN LEFT INTO STATE, PROCEED INTO LEFT INTO BURGER STREET, TURN RIGHT INTO VAN WYK STREET, TURN RIGHT INTO ETHEL STREET, TURN RIGHT INTO BURGER STREET, TURN RIGHT INTO MANUEL STREETTINTO RIGHT INTO ETHEL STREET, TURN LEFT INTO HEBEL ROAD, TURN LEFT INTO MANUEL STREETTINTO ROY STREET TURN RIGHT INTO NICK TOOMY BOULEVARD, TURN LEFT INTO MANUEL STREETTINTO TROY STREET TURN RIGHT INTO NICK TOOMY BOULEVARD, TURN LEFT INTO MANUEL STREETTINTO ROAD, TURN RIGHT INTO CORLET AVENUE, TURN LEFT INTO RANDFONTEIN ROAD, TURN RIGHT INTO ADCOCK ROAD, PROCEED AND TURN RIGHT INTO LERATONG HOSPITAL TAXI RANK

RETURN USING SAME ROUTE

7.1.1.2 DOBSONVILLE (ISLAND) TAXI RANK) (Origin), LERATONG TAXI RANK (Destination) -GPCOJ(DRLJTA)1109.A1(1001ZD1001ZN00058597)1109.A1 START MAIN (C/O ZEMBE ST AND MAIN)LOAD, TURN LEFT INTO MAIN ROAD, TURN RIGHT INTO ADCOCK ROAD, TURN LEFT TOWARDS TSHEPISONG PHASE 1 (EBUMNANDINI), TURN RIGHT INTO LUTHULI ROAD, TURN RIGHT INTO HENRY GWALA STREET, TURN LEFT INTO ADCOCK PROCEED AND TURN LEFT INTO LERATONG HOSPITAL TAXI RANK.

RETURN USING SAME ROUTE

7.1.1.2 DOBSONVILLE (ISLAND) TAXI RANK) (Origin), LERATONG TAXI RANK (Destination) -GPCOJ(DRLJTA)1109(1001ZD1001ZN00058596)START ZEMBE STREET (C/O ZEMBE ST AND MAIN)LOAD, TURN LEFT MBALO STREET, TURN RIGHT MAIMANE STREET, TURN LEFT JACA STREET, TURN LEFT MOHAJANE STREET, TURN RIGHT KGAME STREET, CONTINUE STEVE KGANE STREET, CONTINUE MAIN STREET, TURN LEFT ROODEPOORT ROAD, TURN LEFT INTO FREEDOM DRIVE, TURN LEFT INTO AMANDLA BOULEVARD, PROCEED INTO JUPITER ROAD, PROCEED INTO UBUNYE WEST DRIVE, TURN LEFT INTO MARUPING BOULEVARD, TURN RIGHT AT MATJEKE HARDWARE, TURN LEFT INTO UNITY BOULEVARD, TURN LEFT INTO MATHEWS GONIWE ROAD, TURN RIGHT INTO DURBAN DEEP ROAD, TURN LEFT AT MINE HOSPITAL, PASS DURBAN DEEP PRIMARY SCHOOL, PROCEED INTO ENOCH SONTONGA, TURN RIGHT INTO MATHEWS GONIWE ROAD, LEFT RANDFONTEIN (R41) ROAD, CONTINUE MILES STOKER, CONTINUE DUMAT STREET, TURN LEFT HOOFD STREET, TURN LEFT STATION STREET, CONTINUE BERLANDINA STREET, TURN RIGHT LIEBENBERG STREET, TURN LEFT HERBERT STREET, CONTINUE MINNAAR STREET, TURN LEFT MANUEL STREET, TURN LEFT FEARICK STREET, TURN RIGHT IRIDIUM STREET, TURN RIGHT RANDFONTEIN (R41) ROAD, TURN RIGHT INTO ADCOCK ROAD, TURN LEFT INTO LERATON HOSPITAL TAXI RANK

RETURN USING SAME ROUTE

7.1.1.2 Doornkop (Doornkop / Soweto) (Origin), WESTGATE SHOPPING MALL MAIN TAXI RANK (Destination) -GPCOJ(DRLJTA)1108.A2(1205821001GC00058595)FROM DOORNKOP EXTENSION 1, BLUE CORNER SHOPPING CENTER (DOORNKOP MINE), TURN LEFT INTO R559 MAIN ROAD, TURN LEFT INTO FLOWER ROAD, TURN LEFT INTO ADCOCK, TURN LEFT INTO LERATONG HOSPITAL, OFFLOAD AND LOAD, RETURN BACK AND TURN LEFT INTO ADCOCK ROAD, TURN RIGHT INTO THORNTON ROAD, TURN LEFT INTO SEEHOFF AVENUE, TURN LEFT INTO MCGRATH AVENUE, OFFLOAD AND LOAD AT PICK N PAY, PROCEED INTO GENERAL PIENAAR AVENUE, TURN RIGHT INTO MAIN REEF ROAD, TURN LEFT INTO CORLET AVENUE, TURN RIGHT INTO ONDEKKERS ROAD, TURN RIGHT INTO C.R. SWART, TURN LEFT INTO BONNIE DOONE STREET, TURN LEFT INTO VAN SANTEN, TURN LEFT INTO WEBBER STREET, TURN LEFT INTO DOUGLAS STREET, PROCEED INTO WESTGATE SHOPPING CENTER.

RETURN USING SAME ROUTE

7.1.1.2 Doornkop (Doornkop / Soweto) (Origin), WESTGATE SHOPPING MALL MAIN TAXI RANK (Destination) -GPCOJ(DRLJTA)1108.A1(1205821001GC00058594)FROM DOORNKOP EXTENSION 1, BLUE CORNER SHOPPING CENTER (DOORNKOP MINE COOKE SHAFT 3), TURN LEFT INTO R559 MAIN ROAD, TURN LEFT INTO FLOWER ROAD, TURN LEFT INTO ADCOCK ROAD, TURN RIGHT INTO MAIN ROAD, TURN LEFT AZALEA ROAD, PROCEED STRAIGHT INTO BAMBAYI DOORNKOP EXT 4, TURN LEFT AT MAYIBUYE SCHOOL, PROCEED INTO THULANI SETTLEMENT, TURN LEFT OR RIGHT INTO 56TH STREET, PROCEED AND TURN RIGHT INTO MOHAJANE DRIVE, ALTERNATIVELY TURN LEFT INTO 56TH STREET, TURN RIGHT INTO 72ND STREET, PROCEED AND TURN RIGHT INTO MOHAJANE DRIVE, TURN LEFT INTO STREE SEKOBOTSANE STREET, STRAIGHT INTO DOCTOR MATSEKE DRIVE, CONTINUE INTO LEKGETHO STREET, TURN LEFT INTO MPHEPHETHO DRIVE, TURN RIGHT INTO TAU STREET, TURN LEFT INTO LUTHULI STREET, TURN LEFT INTO ROODEPOORT ROAD, TURN RIGHT INTO TAU STREET, TURN LEFT INTO LUTHULI STREET, TURN LEFT INTO ROODEPOORT ROAD, TURN RIGHT INTO TAU STREET, TURN LEFT INTO LUTHULI STREET, TURN RIGHT DUMAT STREET TURN RIGHT INTO MAIN REEF, TURN RIGHT INTO MOI STREET, TURN LEFT INTO STATION STREET, OFFLOAD AT ROODEPOORT STATION, TURN RIGHT INTO MAIN REEF ROAD, TURN RIGHT INTO NYWERHEID, TURN LEFT INTO AMSTERDAM STREET, PROCEED INTO SONOP STREET, TURN LEFT INTO ONDEKKER STREET, TURN LEFT INTO AMSTERDAM STREET, PROCEED INTO SONOP STREET, TURN LEFT INTO VAN SANTEN, TURN LEFT INTO C.R. SWART, TURN LEFT INTO BONNIE DOONE STREET, TURN LEFT INTO VAN SANTEN, TURN LEFT INTO WEBBER STREET, TURN LEFT INTO DOUGLAS STREET, PROCEED INTO WESTGATE SHOPPING CENTER.

RETURN USING SAME ROUTE

7.1.1.2 Doornkop (Doornkop / Soweto) (Origin), WESTGATE SHOPPING MALL MAIN TAXI RANK (Destination) -GPCOJ(DRLJTA)1108(1205821001GC00058593)FROM DOORNKOP EXTENSION 1, DOORNKOP MINE), TURN LEFT INTO R559 MAIN ROAD, TURN LEFT INTO FLOWER ROAD, TURN LEFT INTO ADCOCK ROAD, TURN RIGHT INTO MAIN ROAD, TURN LEFT MBALO STREET, TURN RIGHT MAIMANE STREET, TURN LEFT JACA STREET, TURN LEFT MOHAJANE STREET, TURN RIGHT KGAME STREET, CONTINUE STEVE KGAME STREET, CONTINUE MAIN ROAD, TURN LEFT ROODEPOORT ROAD, TURN LEFT INTO FREEDOM DRIVE, TURN LEFT INTO AMANDLA BOULEVARD PROCEED INTO JUPITER ROAD, TURN RIGHT INTO MARUPING BOULEVARD, DROP OFF AND LOAD, PROCEED AND TURN RIGHT INTO MATHEWS GONIWE ROAD, DROP OFF AND LOAD, TURN LEFT INTO DURBAN DEEP ROAD, TURN RIGHT RANDFONTEIN (R41) ROAD, TURN LEFT INTO MILES STOKER, TURN RIGHT DUMAT STREET, TURN RIGHT INTO MAIN REEF, TURN RIGHT INTO MOOI STREET, TURN LEFT INTO STREET, OFFLOAD AT ROODEPOORT STATION, TURN RIGHT INTO MAIN REEF ROAD, TURN RIGHT INTO NYWERHEID, TURN LEFT INTO AMSTERDAM STREET, PROCEED INTO SONOP STREET, TURN LEFT INTO VAN SANTEN STREETN TURN RIGHT INTO WEBBER STREET, TURN LEFT INTO WESTGATE SHOPPING CENTER.

RETURN USING SAME ROUTE

- 7.1.1.3 DOBSONVILLE (T-JUNCTION RANK) (Origin), JOHANNESBURG (JEPPE & POLLY TAXI RANK) (Destination) -GPCOJ(DRLJTA)1107.A1(1001ZQ1001ZL00058592)START VUZANE STREET C/O MATLALA ST AND VUZANE ST)LOAD, TURN RIGHT LUTHULI STREET, TURN RIGHT ROODEPOORT ROAD, CONTINUE DOBSONVILLE ROAD, TURN RIGHT MAIN REEF ROAD, CONTINUE MARKET TURN OFF, CONTINUE MARKET STREET, TURN RIGHT ALBRECHT STREET, TURN LEFT COMMISSIONER STREET, TURN RIGHT JOHN PAGE DRIVE, TURN RIGHT MAIN STREET, TURN RIGHT KRUGER STREET, TURN LEFT COMMISSIONER STREET, TURN LEFT BEREA ROAD, TURN RIGHT MAIN STREET, TURN RIGHT NUGGET STREET, TURN RIGHT MARKET STREET, TURN LEFT END STREET, TURN LEFT JEPPE STREET, END (C/O JEPPE ST AND POLLY ST)
- 7.1.1.3 DOBSONVILLE (T-JUNCTION RANK) (Origin), JOHANNESBURG (JEPPE & POLLY TAXI RANK) (Destination) -GPCOJ(DRLJTA)1107(1001ZQ1001ZL00058591)START MATLALA STREET (C/O MATLALA ST AND VUZANE

ST)LOAD, TURN LEFT MEKGWE STREET, TURN RIGHT VUZANE STREET, TURN LEFT LUTHULI STREET, TURN RIGHT ROODEPOORT ROAD, TURN LEFT INTO FREEDOM ROAD, PROCEED INTO UBUNYE DRIVE, TURN LEFT INTO ZAMALEK APULA AVENUE, DROP OFF AND LOAD, PROCEED INTO UBUNYE DRIVE SOUTH, PROCEED INTO UBUNYE DRIVE WEST, PROCEED INTO UBUNYE DRIVE, TURN LEFT INTO UNITY BOULEVARD, DROP OFF AND LOAD, TURN RIGHT NEW WEST, PROCEED INTO UBUNYE DRIVE, TURN LEFT INTO UNITY BOULEVARD, DROP OFF AND LOAD, TURN RIGHT NEWCLARE ROAD, CONTINUE DEVILLE STREET, CONTINUE PAARLSHOOP ROAD, CONTINUE PAARLSHOOP, TURN LEFT ST JEROME AVENUE, TURN RIGHT BELLONA ROAD, TURN RIGHT HIGH STREET, CONTINUE BARTLETT ROAD, CONTINUE SEVENTEENTH STREET, CONTINUE SMIT STREET, TURN LEFT STATION STREET, TURN RIGHT SMIT SERVICE ROAD, TURN LEFT BERTHA ROAD, TURN RIGHT JUTA STREET, TURN RIGHT QUEEN ELIZABETH, CONTINUE SIMMONDS STREET, TURN LEFT BREE STREET, TURN RIGHT ROCKEY STREET, CONTINUE ERROR STREET, TURN RIGHT SIVEWRIGHT AVENUE, TURN RIGHT CHARLES STREET, CONTINUE MOSELEY STREET, TURN RIGHT END STREET, TURN RIGHT CHARLES STREET, CONTINUE MOSELEY STREET, TURN RIGHT END STREET, TURN RIGHT CHARLES STREET, CONTINUE MOSELEY STREET, TURN RIGHT END STREET, TURN RIGHT CHARLES STREET, CONTINUE STREET, TURN RIGHT END STREET, TURN RIGHT END STREET, TURN RIGHT CHARLES STREET, CONTINUE MOSELEY STREET, TURN RIGHT END STREET, TURN RIGHT E

7.1.1.3 Doornkop (Doornkop / Soweto) (Origin), Johannesburg Taxi Rank (Destination) -

GPCOJ(DRLJTA)1106.A2(1205821000Z300058590)FROM DOORNKOP EXTENSION 1, CORNER SUNRISE STREET AND NEWLINK ROAD, LEFT INTO SUNRISE STREET, TURN LEFT INTO ELEPHANT ROAD, RIGHT INTO AZALEA ROAD, LEFT INTO MAIN ROAD, RIGHT INTO IMPALA ROAD, RIGHT INTO RANDFONTEIN ROAD, PROCEED STRAIGHT INTO MAIN REEF ROAD, TURN RIGHT GRANVILLE AVENUE, TURN LEFT MINERVA AVENUE, TURN RIGHT WINZE DRIVE, TURN RIGHT SMELT AVENUE, BACKTRACK SMELT AVENUE, TURN RIGHT SINKLIENE AVENUE, TURN LEFT WINZE DRIVE, TURN RIGHT MALACITE AVENUE, TURN LEFT KLINKER AVENUE, TURN LEFT PROSPECT DRIVE, TURN RIGHT WINZE DRIVE, CONTINUE NADINE STREET, TURN RIGHT ANVIL ROAD, TURN LEFT DOMKRAG STREET, TURN RIGHT BEITEL ROAD, TURN RIGHT ROAD, TURN LEFT MAIN REEF ROAD, TURN LEFT COMMANDO ROAD, TURN RIGHT MARAISBURG ROAD, TURN LEFT KELVIN STREET, TURN RIGHT NEWCLARE ROAD, CONTINUE DEVILLE STREET, CONTINUE PAARLSHOOP ROAD, CONTINUE CENTRAL AVENUE, CONTINUE MAIN ROAD, CONTINUE MARKET STREET, TURN LEFT END STREET, TURN LEFT JEPPE STREET, END (C/O JEPPE ST AND JOUBERT ST)OFFLOAD.

RETURN ROUTE

START JEPPE STREET (C/O JEPPE ST AND JOUBERT ST)LOAD, TURN LEFT SIMMONDS STREET, TURN RIGHT COMMISSIONER STREET, CONTINUE MAIN REEF ROAD, TURN LEFT DOBSONVILLE ROAD, CONTINUE ROODEPOORT ROAD, TURN RIGHT LUTHULI STREET, TURN RIGHT TAU STREET, TURN LEFT STREET, TURN RIGHT STEVE KGANE STREET, CONTINUE KGAME STREET, END (C/O KGAME ST AND MOHAJANE ST)

7.1.1.3 Doornkop (Doornkop / Soweto) (Origin), Johannesburg Taxi Rank (Destination) -

GPCOJ(DRLJTA)1106.A1(12058210002300058589)FROM DOORNKOP EXTENSION 1, CORNER SUNRISE STREET AND NEWLINK ROAD, LEFT INTO SUNRISE STREET, TURN LEFT INTO ELEPHANT ROAD, RIGHT INTO AZALEA ROAD, PROCEED STRAIGHT INTO BAMBAYI DOORNKOP EXT 4, TURN LEFT AT MAYIBUYE SCHOOL, PROCEED INTO THULANI SETTLEMENT, TURN LEFT OR RIGHT INTO 56TH STREET, PROCEED AND TURN RIGHT INTO MOHAJANE DRIVE, ALTERNATIVELY TURN LEFT INTO 56TH STREET, TURN RIGHT INTO 72ND STREET, PROCEED AND TURN RIGHT INTO MOHAJANE DRIVE TURN LEFT INTO KGAME STREET, TURN LEFT STREET, TURN RIGHT TAU STREET, TURN LEFT LUTHULI STREET, TURN LEFT ROODEPOORT ROAD, CONTINUE DOBSONVILLE ROAD, TURN RIGHT MAIN REEF ROAD, TURN RIGHT GRANVILLE AVENUE, TURN LEFT MINERVA AVENUE, TURN RIGHT WINZE DRIVE, TURN RIGHT SMELT AVENUE, BACKTRACK SMELT AVENUE, TURN RIGHT SINKLIENE AVENUE, TURN LEFT WINZE DRIVE, TURN RIGHT MALACITE AVENUE, TURN LEFT KLINKER AVENUE, TURN LEFT PROSPECT DRIVE, TURN RIGHT WINZE DRIVE, CONTINUE NADINE STREET, TURN RIGHT ANVIL ROAD, TURN LEFT DOMKRAG STREET, TURN RIGHT BEITEL ROAD, TURN RIGHT ROBERT ROAD, TURN SINKLIENE AVENUE, TURN LEFT COMMANDO ROAD, TURN RIGHT MARAISBURG ROAD, TURN LEFT KELVIN STREET, TURN RIGHT NEWCLARE ROAD, CONTINUE DEVILLE STREET, CONTINUE PAARLSHOOP ROAD, CONTINUE CENTRAL AVENUE, CONTINUE MAIN ROAD, CONTINUE MARKET STREET, TURN LEFT END STREET, TURN RIGHT NEWCLARE ROAD, CONTINUE MAIN ROAD, CONTINUE MARKET STREET, TURN LEFT END STREET, TURN LEFT JEPPE STREET, END (C/O JEPPE ST AND JOUBERT ST)OFFLOAD.

RETURN ROUTE

START JEPPE STREET (C/O JEPPE ST AND JOUBERT ST)LOAD, TURN LEFT SIMMONDS STREET, TURN RIGHT COMMISSIONER STREET, CONTINUE MAIN REEF ROAD, TURN LEFT DOBSONVILLE ROAD, CONTINUE ROODEPOORT ROAD, TURN RIGHT LUTHULI STREET, TURN RIGHT TAU STREET, TURN LEFT STREET, TURN RIGHT STEVE KGANE STREET, CONTINUE KGAME STREET, END (C/O KGAME ST AND MOHAJANE

7.1.1.3 Doornkop (Doornkop / Soweto) (Origin), Johannesburg Taxi Rank (Destination) -

GPCOJ(DRLJTA)1106(1205821000Z300058588)FROM DOORNKOP EXTENSION 1,CORNER SUNRISE STREET AND NEWLINK ROAD, LEFT INTO SUNRISE STREET, TURN LEFT INTO ELEPHANT ROAD, RIGHT INTO AZALEA ROAD, RIGHT INTO MAIN ROAD, TURN RIGHT INTO MAIMANE ROAD, TURN LEFT INTO JACA ROAD, TURN LEFT INTO MOHAJANE ROAD, TURN RIGHT INTO KGAME STREET, TURN LEFT STREET, TURN RIGHT TAU STREET, TURN LEFT LUTHULI STREET, TURN LEFT ROODEPOORT ROAD, CONTINUE DOBSONVILLE ROAD, TURN RIGHT MAIN REEF ROAD, TURN RIGHT GRANVILLE AVENUE, TURN LEFT MINERVA AVENUE, TURN RIGHT WINZE DRIVE, TURN RIGHT SMELT AVENUE, BACKTRACK SMELT AVENUE, TURN RIGHT SINKLIENE AVENUE, TURN LEFT WINZE DRIVE, TURN RIGHT MALACITE AVENUE, TURN LEFT KLINKER AVENUE, TURN LEFT PROSPECT DRIVE, TURN RIGHT WINZE DRIVE, CONTINUE NADINE STREET, TURN RIGHT ANVIL ROAD, TURN LEFT DOMKRAG STREET, TURN RIGHT BEITEL ROAD, TURN RIGHT ROBERT ROAD, TURN LEFT MAIN REEF ROAD, TURN LEFT COMMANDO ROAD, TURN RIGHT MARAISBURG ROAD, TURN LEFT KELVIN STREET, TURN RIGHT NEWCLARE ROAD, CONTINUE DEVILLE STREET, CONTINUE PAARLSHOOP ROAD, CONTINUE CENTRAL AVENUE, CONTINUE MAIN ROAD, CONTINUE MARKET STREET, TURN LEFT END STREET, TURN LEFT JEPPE STREET, END (C/O JEPPE ST AND JOUBERT ST)OFFLOAD.

RETURN ROUTE

START JEPPE STREET (C/O JEPPE ST AND JOUBERT ST)LOAD, TURN LEFT SIMMONDS STREET, TURN RIGHT COMMISSIONER STREET, CONTINUE MAIN REEF ROAD, TURN LEFT DOBSONVILLE ROAD, CONTINUE ROODEPOORT ROAD, TURN RIGHT LUTHULI STREET, TURN RIGHT TAU STREET, TURN LEFT STREET, TURN RIGHT STEVE KGANE STREET, CONTINUE KGAME STREET, END (C/O KGAME ST AND MOHAJANE ST)

7.1.1.3 DOBSONVILLE (NDINGILIZI TAXI RANK) (Origin), MARAISBURG STATION TAXI RANK (Destination) -GPCOJ(DRLJTA)1105(1001ZR1001RZ00058587)START ROODEPOORT ROAD (C/O ROODEPOORT RD AND MAIN)LOAD, CONTINUE ROODEPOORT ROAD, TURN LEFT RANDFONTEIN (R41) ROAD, TURN RIGHT ROODE ROAD, TURN LEFT INTO LYON ROAD, TURN RIGHT HAMBERG ROAD, TURN LEFT GOWING STREET, TURN LEFT HAMMAN STREET, TURN RIGHT ELOFF STREET, TURN RIGHT BREE STREET, TURN RIGHT WANDEL STREET, TURN LEFT SKINNER STREET, TURN LEFT POTGIETER ROAD, TURN RIGHT EIDER ROAD, TURN LEFT EGRET STREET, TURN LEFT DUIKER STREET, TURN LEFT TEAL STREET, TURN RIGHT EIDER ROAD, TURN RIGHT CYGNET STREET, TURN LEFT WESTLAKE ROAD, TURN RIGHT HULL STREET, TURN LEFT FIRST AVENUE, TURN RIGHT HULL STREET, CONTINUE RUTH STREET, TURN RIGHT NATALIE STREET, TURN LEFT MAUD STREET, CONTINUE NINTH STREET, TURN LEFT EIGHTH AVENUE, END (C/O EIGHTH AV AND SEVENTH ST)OFFLOAD.

RETURN USING SAME ROUTE

7.1.1.3 DOBSONVILLE (ISLAND) TAXI RANK) (Origin), FLORIDA GLEN THE BERG CENTRE (Destination) -GPCOJ(DRLJTA)1104.A2(1001ZD1001ZI00058586)START JACA STREET (C/O MOHAJANE ST AND JACA ST)LOAD, TURN RIGHT KAIMANE STREET, TURN LEFT MAIN, TURN RIGHT R558 ROAD, CONTINUE ADCOCK (R558) STREET, CONTINUE ADCOCK STREET, CONTINUE CHAMDOR ROAD, TURN RIGHT THORNTON STREET, TURN LEFT SEEHOFF AVENUE, TURN RIGHT IMPALA ROAD, TURN RIGHT VAN LILL STREET, TURN LEFT TREZONA AVENUE, TURN RIGHT MAIN REEF ROAD, CONTINUE HOOFD STREET, CONTINUE HAMBERG ROAD, CONTINUE KATHLEEN STREET, TURN LEFT NINTH AVENUE, TURN RIGHT DIE OU PAD ROAD, CONTINUE ONTDEKKERS ROAD, TURN LEFT HENDRIK POTGIETER ROAD, TURN RIGHT GORDON ROAD, TURN LEFT INTO BERGBRON ROAD, PROCEED INTO FLORIDA GLEN SPAR SHOPPING COMPLEX TAXI RANK.

RETURN USING SAME ROUTE

7.1.1.3 DOBSONVILLE (ISLAND) TAXI RANK) (Origin), FLORIDA GLEN THE BERG CENTRE (Destination) -GPCOJ(DRLJTA)1104.A1(1001ZD1001Zl00058585)FROM DOBSONVILLE ISLAND TAXI RANK (C/O ZEMBE ST AND MAIN RD)LOAD, TURN LEFT MBALO STREET, TURN RIGHT MAIMANE STREET, TURN LEFT JACA STREET, TURN LEFT MOHAJANE STREET, TURN RIGHT KGAME STREET, CONTINUE STEVE KGAME STREET, CONTINUE MAIN ROAD, TURN LEFT ROODEPOORT ROAD,, TURN RIGHT INTO MAIN REEF ROAD, TURN LEFT INTO WESTLAKE ROAD, PROCEED INTO GOLF CLUB TERRACES ROAD, TURN RIGHT INTO ONDERKKERS ROAD, TURN LEFT INTO WILLIAM NICOL DRIVE, PROCEED STRAIGHT INTO 14TH AVENUE, TURN RIGHT INTO SENTINEL AVENUE, PROCEED INTO HOGBRUG ROAD, PROCEED INTO LANGE AVENUE, TURN LEFT INTO GORDON ROAD, BERGBRON ROAD, PROCEED INTO FLORIDA GLEN SPAR SHOPPING CENTER

RETURN USING SAME ROUTE

7.1.1.3 DOBSONVILLE (ISLAND) TAXI RANK) (Origin), FLORIDA GLEN THE BERG CENTRE (Destination) -GPCOJ(DRLJTA)1104(1001ZD1001ZI00058584)FROM DOBSONVILLE ISLAND TAXI RANK (C/O ZEMBE ST AND MAIN RD)LOAD, TURN LEFT MBALO STREET, TURN RIGHT MAIMANE STREET, TURN LEFT JACA STREET, TURN LEFT MOHAJANE STREET, TURN RIGHT KGAME STREET, CONTINUE STEVE KGAME STREET, CONTINUE MAIN ROAD, TURN LEFT ROODEPOORT ROAD, TURN LEFT RANDFONTEIN (R41) ROAD, TURN RIGHT INTO ROODE ROAD, TURN LEFT LYONE ROAD, TURN RIGHT INTO HAMBERG ROAD, TURN LEFT INTO WESTLAKE ROAD, TURN RIGHT INTO GOLDMAN ROAD, TURN LEFT INTO NINETH AVENUE, TURN RIGHT INTO EENDRACH ROAD, PROCEED INTO BACON ROAD, PROCEED INTO GORDON ROAD, TURN LEFT INTO BERGBRON ROAD, PROCEED INTO FLORIDA GLEN SPAR SHOPPING COMPLEX TAXI RANK.

RETURN USING SAME ROUTE

7.1.1.3 DOBSONVILLE (ISLAND) TAXI RANK) (Origin), SPAR (HONEYDEW TAXI RANK) (Destination) -GPCOJ(DRLJTA)1103.A1(1001ZD1001ZG00058583)FROM DOBSONVILLE ISLAND TAXI RANK, (C/O MAIN AND ZEMBE ST), TURN RIGHT R558 ROAD, CONTINUE ADCOCK (R558) STREET, CONTINUE ADCOCK STREET, CONTINUE CHAMDOR ROAD, CONTINUE FREDERICK COOPER ROAD, TURN RIGHT BARRATT ROAD, TURN RIGHT ONTDEKKERS ROAD, TURN LEFT INTO CORLET ROAD, TURN LEFT INTO PLUTO, TURN RIGHT INTO DE FRIES ROAD, TURN RIGHT INTO AFFINIS,TURN LEFT INTO NBOOM STREET, TURN RIGHT INTO STOKROOS AVENUE, PROCEED INTO SERRIESA STREET, TURN RIGHT INTO ANALIES ROAD, TURN RIGHT INTO WILGEROOD ROAD, TURN LEFT CHRISTIAAN DE WET ROAD, TURN LEFT MAIN (M5) ROAD, TURN LEFT PETER ROAD, TURN LEFT HENDRIK POTGIETER ROAD, TURN LEFT NIC DIEDERICHS ROAD, CONTINUE PAUL KRUGER AVENUE, TURN LEFT CHRISTIAAN DE WET ROAD, END (CLO BLUEBERRY RD AND MAIN RD)OFFLOAD.

RETURN USING SAME ROUTE

7.1.1.4 DOBSONVILLE (ISLAND) TAXI RANK) (Origin), SPAR (HONEYDEW TAXI RANK) (Destination) -GPCOJ(DRLJTA)1103(1001ZD1001ZG00058582)1103 START ZEMBE STREET (C/O ZEMBE ST AND MAIN), TURN LEFT MBALO STREET, TURN RIGHT MAIMANE STREET, TURN LEFT JACA STREET, TURN LEFT MOHAJANE STREET, TURN RIGHT KGAME STREET, CONTINUE STEVE KGAME STREET, CONTINUE MAIN STREET, TURN LEFT ROODEPOORT ROAD, CONTINUE DOBSONVILLE ROAD, TURN RIGHT MAIN REEF ROAD, TURN LEFT WESTLAKE ROAD, CONTINUE GOLF CLUB TERRACE, TURN RIGHT DAVID STREET, TURN LEFT REINETTE DRIVE, TURN RIGHT GOLF CLUB TERRACE, CONTINUE J G STRIJDOM ROAD, TURN RIGHT JIM FOUCHE ROAD, TURN LEFT BEYERS NAUDE DRIVE, TURN LEFT JOHN VORSTER ROAD, TURN RIGHT PAUL KRUGER AVENUE, TURN LEFT CHRISTIAAN DE WET ROAD, TURN LEFT MAIN (M5) ROAD, END (CLO BLUEBERRY RD AND MAIN RD)OFFLOAD.

RETURN USING SAME ROUTE

7.1.1.4 DOBSONVILLE (ISLAND) TAXI RANK) (Origin), HONEYDEW (Destination) -

GPCOJ(DRLJTA)1102.A1(1001ZD1001ŻF00058581)FROM DÒBSONVILLE ISLAND TAXI RANK, (C/O MAIN AND ZEMBE ST), TURN RIGHT R558 ROAD, CONTINUE ADCOCK (R558) STREET, CONTINUE ADCOCK STREET, CONTINUE CHAMDOR ROAD, CONTINUE FREDERICK COOPER ROAD, TURN RIGHT BARRATT ROAD, TURN RIGHT ONTDEKKERS ROAD, TURN LEFT INTO CORLET ROAD, TURN LEFT INTO PLUTO, TURN RIGHT INTO DE FRIES ROAD, TURN RIGHT INTO AFFINIS, TURN LEFT INTO NBOOM STREET, TURN RIGHT INTO STOKROOS AVENUE, PROCEED INTO SERRIESA STREET, TURN RIGHT INTO ANALIES ROAD, TURN RIGHT INTO WILGEROOD ROAD, TURN LEFT CHRISTIAAN DE WET ROAD, TURN LEFT MAIN (M5) ROAD, TURN LEFT PETER ROAD, TURN LEFT HENDRIK POTGIETER ROAD, TURN LEFT NIC DIEDERICHS ROAD, CONTINUE PAUL KRUGER AVENUE, TURN LEFT CHRISTIAAN DE WET ROAD, TURN LEFT BLUEBERRY ROAD, TURN LEFT BRAAM STREET, CONTINUE YACHT STREET, TURN RIGHT INTO VLAGSKIP ROAD, TURN RIGHT RIDGE ROAD, TURN LEFT BRAAM STREET, CONTINUE JUICE STREET, END (C/O JUICE ST AND BOUNDARY RD)OFFLOAD.

RETURN USING SAME ROUTE

7.1.1.4 DOBSONVILLE (ISLAND) TAXI RANK) (Origin), HONEYDEW (Destination) -

GPCOJ(DRLJTA)1102(1001ZD1001ZD0058579)FROM DOBSONVILLE ISLAND TAXI RANK (C/O MAIN AND ZEMBE ST) LOAD, TURN RIGHT MAIMANE STREET, TURN LEFT JACA STREET, TURN LEFT MOHAJANE STREET, TURN RIGHT KGAME STREET, TURN RIGHT MOKOKO STREET, CONTINUE MOKOKO STREET, CONTINUE SIFUBA STREET, TURN RIGHT NENE STREET, TURN LEFT SHOMAYELI STREET, TURN LEFT ROODEPOORT ROAD, CONTINUE DOBSONVILLE ROAD, TURN LEFT RANDFONTEIN (R41) ROAD, CONTINUE MILES STOKER, TURN RIGHT DUMAT STREET, CONTINUE FOURTH STREET, TURN LEFT FIFTH AVENUE, TURN RIGHT SIXTH STREET, CONTINUE KONIG AVENUE, TURN RIGHT JUDD STREET, TURN LEFT MOUTON ROAD, TURN RIGHT ONTDEKKERS ROAD, TURN LEFT CHRISTIAAN DE WET ROAD, CONTINUE CHRISTIAAN DE WET ROAD, CONTINUE CHRISTIAAN DE WET ROAD, TURN LEFT MAIN (M5) ROAD, TURN LEFT PETER ROAD, TURN LEFT HENDRIK POTGIETER ROAD, TURN LEFT NIC DIEDERICHS ROAD, CONTINUE PAUL KRUGER AVENUE, TURN LEFT CHRISTIAAN DE WET ROAD, TURN LEFT BLUEBERRY ROAD, CONTINUE BLUEBERRY ROAD, TURN LEFT BRAAM STREET, TURN LEFT YACHT STREET, TURN RIGHT INTO VLAGSKIP ROAD, TURN RIGHT RIDGE ROAD, TURN LEFT BRAAM STREET, CONTINUE JUICE STREET, END (C/O JUICE ST AND BOUNDARY ST) OFFLOAD.

RETURN USING SAME ROUTE

7.1.1.4 DOBSONVILLE (ISLAND) TAXI RANK) (Origin), ROODEKRANS (HELDERKRUIN SHOPPING CENTRE) (Destination) -GPCOJ(DRLJTA)1101.A2(1001ZD1001ZE00058570)FROM DOBSONVILLE ISLAND TAXI RANK (C/O ZEMBE ST AND MAIN RD)LOAD, TURN LEFT MBALO STREET, TURN RIGHT MAIMANE STREET, TURN LEFT JACA STREET, TURN RIGHT INTO MOHAJANE STREET, TURN LEFT INTO MKHONTLANA ROAD, PROCEED INTO SIFUBA ROAD, RIGHT INTO NENE ROAD, LEFT INTO ZIKALI ROAD, TURN LEFT INTO ROODEPOORT ROAD, RIGHT INTO MAIN ROAD, LEFT INTO MATLALA DRIVE, TURN LEFT INTO MASERU ROAD, TURN RIGHT INTO ROODEPOORT ROAD, TURN LEFT RANDFONTEIN (R41) ROAD, CONTINUE MILES STOKER, TURN RIGHT DUMAT STREET, CONTINUE FOURTH STREET, TURN LEFT FIFTH AVENUE, TURN RIGHT INTO SIXTH STREET, PROCEED INTO KONING ROAD, TURN RIGHT INTO ANDIES BRUYN AVENUE, LEFT INTO MOUTON ROAD, TURN RIGHT INTO SWIFT ROAD, TURN RIGHT INTO BARNARD ROAD, TURN LEFT INTO TOPAZ ROAD, PROCEED INTO GALENA ROAD, TURN RIGHT INTO OUKLIP, PROCEED AND TURN LEFT INTO HELDEKRUIN (WESTWAY) SHOPPING CENTER. OFFLOAD AND LOAD.

RETURN USING SAME ROUTE

7.1.1.4 DOBSONVILLE (ISLAND) TAXI RANK) (Origin), ROODEKRANS (HELDERKRUIN SHOPPING CENTRE) (Destination) -GPCOJ(DRLJTA)1101.A1(1001ZD1001ZE00058569)FROM DOBSONVILLE ISLAND TAXI RANK (C/O ZEMBE STREET AND MAIN RD) LOAD, TURN LEFT MAIN ROAD, TURN RIGHT AZALEA ROAD, PROCEED STRAIGHT INTO BAMBAYI DOORNKOP EXT 4, TURN LEFT AT MAYIBUYE SCHOOL, PROCEED INTO THULANI SETTLEMENT, TURN LEFT OR RIGHT INTO 56TH STREET, PROCEED AND TURN RIGHT INTO MOHAJANE DRIVE, ALTERNATIVELY TURN LEFT INTO 56TH STREET, TURN RIGHT INTO 72ND STREET, PROCEED AND TURN RIGHT INTO MOHAJANE DRIVE, TURN LEFT INTO SEKOBOTSANE STREET, STRAIGHT INTO DOCTOR MATSEKE DRIVE, CONTINUE INTO LEKGETHO STREET, TURN LEFT INTO MPHEPHETHO DRIVE, TURN RIGHT INTO TAU STREET, TURN LEFT INTO LUTHULI STREET, TURN LEFT INTO ROODEPOORT ROAD, TURN LEFT RANDFONTEIN (R41) ROAD, CONTINUE MILES STOKER, TURN RIGHT DUMAT STREET, CONTINUE FOURTH STREET, TURN LEFT FIFTH AVENUE, CONTINUE AMSTERDAM STREET, CONTINUE SONOP STREET, TURN RIGHT CRANE AVENUE, TURN LEFT ONTDEKKERS ROAD, TURN RIGHT RUHAMAH DRIVE, TURN LEFT MIMOSA STREET, TURN RIGHT C.R. SWART ROAD, TURN LEFT WILGEROOD ROAD, PROCEED INTO ROBERTBROOM ROAD, LEFT INTO NOORDHEUWEL SHOPPING CENTER, OFFLOAD AND LOAD, RETURN BACK AND TURN LEFT INTO ROBERTBROOM ROAD, TURN LEFT INTO NORDEN ROAD, TURN RIGHT INTO BELL ROAD, TURN LEFT INTO ROBERTBROOM ROAD, PROCEED INTO WILGEROOD ROAD, LEFT INTO SWART, RIGHT INTO OUKLIP ROAD, PROCEED INTO HELDEKRUIN (WESTWAY) SHOPPING CENTER, OFFLOAD AND LOAD.

RETURN BACK USING SAME ROUTE

7.1.1.4 DOBSONVILLE (ISLAND) TAXI RANK) (Origin), ROODEKRANS (HELDERKRUIN SHOPPING CENTRE) (Destination) -GPCOJ(DRLJTA)1101(1001ZD1001ZE00058568)FROM DOBSONVILLE ISLAND TAXI RANK (C/O ZEMBE ST AND MAIN RD) LOAD, TURN LEFT MBALO STREET, TURN RIGHT MAIMANE STREET, TURN LEFT JACA STREET, TURN LEFT MOHAJANE STREET, TURN RIGHT KGAME STREET, CONTINUE STEVE KGAME STREET, CONTINUE MAIN ROAD, TURN LEFT ROODEPOORT ROAD, TURN LEFT RANDFONTEIN (R41) ROAD, CONTINUE MILES STOKER, TURN RIGHT DUMAT STREET, CONTINUE FOURTH STREET, TURN LEFT FIFTH AVENUE, CONTINUE AMSTERDAM STREET, CONTINUE SONOP STREET, TURN RIGHT CRANE AVENUE, TURN LEFT ONTDEKKERS ROAD, TURN RIGHT RUHAMAH DRIVE, TURN LEFT MIMOSA STREET, TURN RIGHT C.R. SWART ROAD, TURN LEFT AZALEA AVENUE, CONTINUE MOEPEL AVENUE, TURN RIGHT AMARYLLIS DRIVE, TURN RIGHT OUKLIP ROAD, END (C/O OUKLIP RD AND BONANZA ROAD RD)HELDEKRUIN (WESTWAY) SHOPPING COMPLEX.

RETURN USING SAME ROUTE

7.1.1.4 Doornkop (Doornkop / Soweto) (Origin), Johannesburg Taxi Rank (Destination) -

GPCOJ(DRLJTA)1120.A1(1205821000Z300119217)FROM DOORNKOP EXTENSION 1, BLUE CORNER SHOPPING CENTER (DOORNKOP MINE COOKE SHAFT 3), TURN LEFT INTO R559 MAIN ROAD, TURN LEFT INTO FLOWER ROAD, TURN RIGHT INTO ADCOCK ROAD, TURN LEFT INTO MILKPLUM ROAD, PROCEED INTO DOORNKOP EXTENSION 2, DROP OFF AND LOAD, TURN LEFT INTO SUNRISE STREET, PROCEED INTO SUNRISE, DROP OFF AND LOAD, TURN LEFT INTO ELEPHANT ROAD, PROCEED INTO GREEN VILLAGE, DROP OFF AND LOAD, TURN RIGHT INTO AZALEA ROAD, PROCEED INTO BAMBAYI DOORNKOP EXTENSTION 4, DROP OFF AND LOAD, TURN LEFT AT MAYIBUYE SCHOOL, PROCEED INTO THULANI SETTLEMENT, TURN LEFT OR RIGHT INTO 56TH STREET, PROCEED AND TURN RIGHT INTO MOHAJANE DRIVE, ALTERNATIVELY TURN LEFT INTO 56TH STREET, TURN RIGHT INTO 72ND STREET, PROCEED AND TURN RIGHT INTO MOHAJANE DRIVE, TURN LEFT INTO SEKOBOTSANE STREET, STRAIGHT INTO DOCTOR MATSEKE DRIVE, CONTINUE INTO LEKGETHO STREET, TURN LEFT INTO MPHEPHETHO DRIVE, TURN RIGHT INTO TAU STREET, TURN LEFT INTO LUTHULI STREET, TURN LEFT INTO ROODEPOORT ROAD, RIGHT INTO MAIN REEF ROAD, PROCEED INTO MARKET STREET, LEFT INTO NTEMI PILISO STREET, ALTERNATIVELY PROCEED AND TURN LEFT INTO SAUER STREET, PROCEED AND TURN LEFT INTO BREE STREET, TURN LEFT INTO KLEIN STREET, PROCEED INTO KING GEORGE. ALTERNATIVELY TURN LEFT INTO TWIST, TURN LEFT INTO WOLMARANS STREET, OFFLOAD AND LOAD, TURN LEFT IN HARRISON STREET, TURN RIGHT INTO JEPPE STREET, TURN RIGHT INTO SAUER, TURN LEFT INTO PIM STREET, PROCEED INTO METRO MALL TAXI RANK, OFFLOAD AND LOAD.

RETURN ROUTE

FROM JOHANNESBURG METRO MALL TAXI RANK, TURN LEFT INTO PIM STREET, TURN RIGHT INTO MARGARET MCINGANA STREET, TURN LEFT INTO CARR STREET, TURN LEFT INTO MARLHEBE STREET, TURN RIGHT INTO BREE STREET, PROCEED INTO QUEEN STREET, TURN LEFT INTO BATTERY STREET, CONTINUE BACK ON SAME ROUTE AS USED ON FORWARD JOURNEY.


7.1.1.4 FLORIDA (CHECKERS TAXI RANK) (Origin), JOHANNESBURG METRO MALL TAXI RANK (Destination) -GPCOJ(DRLJTA)1110.A2(1001ZS1001RW00058601)START WILLIAM NICOL ROAD AND JOSEPH LISTER ST)LOAD, TURN LEFT ONTDEKKERS ROAD, TURN RIGHT BARRY HERTZOG DRIVE, TURN RIGHT LOUIS BOTHA DRIVE, TURN LEFT GOLF CLUB TERRACE, PROCEED INTO WESTLAKE STREET, TURN LEFT INTO HAMBURG STREET, PROCEED INTO KATHLEEN STREET, PROCEED INTO LOLA STREET, PROCEED INTO MAUD STREET, PROCEED INTO NINTH STREET, TURN LEFT TENTH STREET, CONTINUE MARAISBURG ROAD, TURN RIGHT NEWCLARE ROAD, CONTINUE DEVILLE STREET, CONTINUE PAARLSHOOP ROAD, CONTINUE CENTRAL AVENUE, CONTINUE MAIN ROAD, CONTINUE MARKET STREET, TURN LEFT WEST STREET, TURN RIGHT BREE STREET, TURN LEFT KING GEORGE STREET, TURN LEFT WOLMARANS STREET, TURN LEFT HARRISON STREET, TURN RIGHT JEPPE STREET, TURN RIGHT SAUER STREET, END (C/O SAUER ST AND PIM ST) JOHANNESBURG METRO MALL TAXI RANK.

RETURN ROUTE

START PIM STREET (C/O SAUER ST AND PIM ST)LOAD, TURN RIGHT BEZUIDENHOUT STREET, TURN LEFT CARR STREET, TURN LEFT MALHERBE STREET, TURN RIGHT BREE STREET, CONTINUE QUEENS ROAD, PROCEED ON SAME ROUTE AS USED ON FORWARD TRIP BACK TO FLORIDA.

45

CONTINUES ON PAGE 162-PART 2



7.1.1.4 Strubensvalley (Roodepoort) (Origin), JOHANNESBURG METRO MALL TAXI RANK (Destination) -GPCOJ(DRLJTA)1117.A1(1205ES1001RW00119210)START (C/O HENDRIK POTGIETER ROAD AND PETER RD), TURN LEFT INTO HENDRIEK POTGIETER ROAD, TURN LEFT INTO NICK DIEDERIK STREET, PROCEED INTO PAUL KRUGER ROAD, TURN RIGHT INTO JOHN VOSTER ROAD, TURN RIGHT INTO J.G. STRIJDOM STREET, TURN RIGHT CONELIUS ROAD, TURN LEFT ALBERT STREET, CONTINUE STAMPERBOOM STREET, TURN LEFT CONSTANTIA BOULEVARD, TURN LEFT WILLIAM NICOL ROAD, CONTINUE FOURTEENTH AVENUE, SHARP RIGHT SENTINAL AVENUE, TURN LEFT HOGSBACK ROAD, CONTINUE LANGE STREET, TURN RIGHT GORDON ROAD, TURN LEFT HENDRIK POTGIETER ROAD, TURN LEFT ONTDEKKERS ROAD, CONTINUE MAIN ROAD, CONTINUE PORTLAND AVENUE, CONTINUE HIGH STREET, CONTINUE BARTLETT ROAD, CONTINUE SEVENTEENTH STREET, CONTINUE SMIT STREET, TURN RIGHT KING GEORGE STREET, CONTINUE KLEIN STREET, CONTINUE VON WEILLIGH STREET, TURN RIGHT JEPPE STREET, TURN RIGHT SAUER STREET, END (PIM ST AND SAUER ST)

RETURN ROUTE

START (C/O PIM STREET AND SAUER ST), TURN RIGHT SIMMONDS STREET, TURN LEFT BREE STREET, TURN LEFT KING GEORGE STREET, TURN LEFT WOLMARANS STREET, CONTINUE VILJOEN STREET, CONTINUE SMIT STREET, CONTINUE SEVENTEENTH STREET, CONTINUE ON SAME ROUTE AS USED ON FORWARD JOURNEY BACK TO STRUBENS VALLEY

7.1.1.4 WESTGATE SHOPPING MALL MAIN TAXI RANK (Origin), LERATONG TAXI RANK (Destination) -GPCOJ(DRLJTA)1118(1001GC1001ZN00119211)FROM WESTGATE SHOPPING CENTRE TAXI RANK, TURN LEFT INTO WILGESPRUIT ROAD, LEFT MAIN REEF ROAD, TURN RIGHT INTO PROGRESS ROAD, LEFT INTO CORLET AVENUE, TURN RIGHT INTO RANDFONTEIN ROAD, TURN RIGHT INTO ADCOCK ROAD, TURN LEFT INTO LERATONG HOSPITAL TAXI RANK.

RETURN USING SAME ROUTE.

1) AOGPGP0113426 2) Keletsamaile Jeanette Ntsimane	 67 Rammutlla Section, Tlaseng, RUSTENBURG, 0300
2 5012260798087	Johannesburg Rustenburg Taxi Association
4) LGPGP0142256 Replacement of Vehicle6)	5) 1 x 21 (Seating) Gazette Number: GPG 96 (16 May 2013)

7.1.) Proposed List of Routes

- 7.1.1.) Minibus taxi-type service
- 7.1.1.1. JOHANNESBURG PARK CITY MAIN TAXI RANK (Origin), RUSTENBURG TAXI RANK* (Destination) -GPCOJ(JRTA)3901(1001S01001WU00056186)FROM PARK CITY TAXI RANK LOAD INTO WANDERERS STREET TURN RIGHT INTO DE VILLIERS STREET RIGHT INTO RISSIK STREET LEFT INTO WOLMARANS STREET INTO HIGH STREET, TO PORTLANDS AVENUE, INTO MAIN ROAD JOIN ONTDEKKERS ROAD TURN LEFT INTO BARRET ROAD UP TO KRUGERSDORP WEST JOIN R24 TO TARLTON LOAD AND OFF LOAD IN MAGALIESBURG PROCEED ON R24 TO RUSTENBURG DROP OFF AT REX TURN LEFT INTO NELSON MANDELA DRIVE PROCEED STRAIGHT AND TURN RIGHT INTO BETHLEHEM STREET AND SHORT LEFT INTO RUSTENBURG TAXI RANK (PLATFORM 9) LOAD AND RETURN, TURN LEFT INTO BETHLHEM STREET, TURN RIGHT INTO OLIVER TAMBO DRIVE TURN RIGHT INTO BOSCH STREET LEFT INTO FATIMA BHAYAT AND BACK THE SAME ROUTE TO JOHANNESBURG PARK CITY TAXI RANK.
- 7.1.1.2. JOHANNESBURG PARK CITY MAIN TAXI RANK (Origin), PHOKENG SHOPPING CENTRE TAXI RANK* (Destination) - GPCOJ(JRTA)3902(1001S01001X500056187)FROM PARK CITY TAXI RANK LOAD INTO WANDERERS STREET TURN RIGHT INTO DE VILLIERS STREET RIGHT INTO RISSIK STREET LEFT INTO WOLMARANS STREET INTO HIGH STREET, TO PORTLANDS AVENUE, INTO MAIN ROAD JOIN ONTDEKKERS ROAD TURN LEFT INTO BARRET ROAD UP TO KRUGERSDORP WEST JOIN R24 TO TARLTON LOAD AND OFF LOAD IN MAGALIESBURG PROCEED ON R24 TO RUSTENBURG DROP OFF AT REX TURN LEFT INTO NELSON MANDELA DRIVE PROCEED STRAIGHT AND JOIN SWARTRUGGENS ROAD PROCEED STRAIGHT TO SUN CITY ROAD TURN RIGHT INTO PHOKENG SHOPPING CENTRE TAXI RANK LOAD AND RETURN THE SAME ROUTE TO JOHANNESBURG PARK CITY TAXI RANK.
- 7.1.1.3. JOHANNESBURG PARK CITY MAIN TAXI RANK (Origin), MOGWASE TAXI RANK* (Destination) -GPCOJ(JRTA)3903(1001S01001X600056188)FROM PARK CITY TAXI RANK LOAD INTO WANDERERS STREET TURN RIGHT INTO DE VILLIERS STREET RIGHT INTO RISSIK STREET LEFT INTO WOLMARANS STREET INTO HIGH STREET, TO PORTLANDS AVENUE, INTO MAIN ROAD JOIN ONTDEKKERS ROAD TURN LEFT INTO BARRET ROAD UP TO KRUGERSDORP WEST JOIN R24 TO TARLTON LOAD AND OFF LOAD IN MAGALIESBURG PROCEED ON R24 TO RUSTENBURG DROP OFF AT REX TURN LEFT INTO NELSON MANDELA DRIVE PROCEED STRAIGHT AND JOIN SWARTRUGGENS ROAD PROCEED AND TURN RIGHT INTO SUN CITY ROAD VIA PHOKENG SHOPPING CENTRE AND OFF LOAD PROCEED STRAIGHT PASS THROUGH BOSHOEK SHOPPING CENTRE OFF LOAD AND LOAD PROCEED STRAIGHT UP TO LEDIG VILLAGE OFF LOAD PROCEED AND TURN

RIGHT INTO MOGWASE ROAD OFF LOAD AT SUN CITY PROCEED STRAIGHT INTO MOGWASE SHOPPING CENTRE TAXI RANK LOAD AND RETURN THE SAME ROUTE TO JOHANNESBURG PARK CITY TAXI RANK.

7.1.1.4. JOHANNESBURG PARK CITY MAIN TAXI RANK (Origin), MARIKANA TAXI RANK* (Destination) -GPCOJ(JRTA)3904(1001S01001X700056189)FROM PARK CITY TAXI RANK LOAD INTO WANDERERS STREET TURN RIGHT INTO DE VILLIERS STREET RIGHT INTO RISSIK STREET LEFT INTO WOLMARANS STREET INTO HIGH STREET, TO PORTLANDS AVENUE, INTO MAIN ROAD, TO ONTDEKKERS ROAD TURN RIGHT INTO HENDRICK POTGIETER ROAD TO MULDESDRIFT FOURWAYS STOP TURN RIGHT INTO R55 PROCEED STRAIGHT AND TURN LEFT INTO LANSERIA ROAD PROCEED STRAIGHT TO HARTEBEESPOORT DAM OFF LOAD AND LOAD, AT THE T-JUNCTION - TURN RIGHT TO DANDEREYN THEN TURN LEFT INTO OLD PRETORIA ROAD AND TURN RIGHT INTO MOOINOOI TAXI RANK OFF LOAD AND LOAD PROCEED TO MARIKANA WONDERKOP TAXI RANK OFF LOAD, LOAD AND RETURN THE SAME ROUTE TO JOHANNESBURG PARK CITY TAXI RANK.

1) AOGPGP0113428 2) G JANSEN 5304045068088 4	3) 46 ARCHILLES CRESCENT, ODIN PARK, ENNERDALE, 1830 ENNERDALE TAXI
	ASSOCIATION
4) LGPGP0161139 Replacement of Vehicle	5) 1 x 21 (Seating)
6)	Gazette Number: GPG 96 (16 May 2013)

- 7.1.) Proposed List of Routes
- 7.1.1.) Minibus taxi-type service
- 7.1.1.1. ENNERDALE MAIN TAXI RANK (Main Road & James str) (Origin), Baragwanath B (Potchefstroom Road) (Destination) -GPCOJ(ETA)1401(10002T10008100119583)FROM ENNERDALE MAIN TAXI RANK, LOAD, PROCEED INTO R557, TURN LEFT INTO GOLDEN HIGHWAY, TURN LEFT INTO EAST STREET, PROCEED INTO DYNAMO STREET, TURN RIGHT INTO OLD POTCHEFSTROOM ROAD, PROCEED AND TURN LEFT INTO BARAGWANATH TAXI RANK, DROP OFF AND LOAD,

RETURN USING THE SAME ROUTE

7.1.1.2. Ennerdale Ext 14 (Percy str & Skeleton) (Origin), SOUTHGATE MALL TAXI RANK (Destination) -GPCOJ(ETA)1402(10002R1001YK00119584)FROM ENNERDALE EXT 14 TAXI RANK, LOAD, PROCEED INTO PERCY STREET, TURN RIGHT INTO ALABASTER STREET, PROCEED INTO DOLOMITE STREET, TURN LEFT INTO ALABASTER STREET, PROCEED INTO DYKE STREET, TURN RIGHT INTO PERCY STREET, TURN LEFT INTO LOAM STREET, TURN LEFT INTO SPINEL STREET, TURN LEFT SYLVINE STREET, TURN RIGHT INTO ORMSON STREET, TURN LEFT INTO NICKEL STREET, PROCEED INTO SKELETON STREET, TURN RIGHT INTO CHARLES STREET, TURN RIGHT INTO SEVENTH STREET, TURN LEFT INTO PERCY STREET, TURN RIGHT INTO R557 ROAD, TURN LEFT INTO GOLDEN HIGHWAY, TURN RIGHT INTO N12 EAST, TURN LEFT INTO N1 NORTH, PROCEED AND TURN RIGHT INTO GOLDEN HIGHWAY, TURN RIGHT INTO COLUMBINE AVENUE, PROCEED AND TURN LEFT INTO SOUTHGATE MALL TAXI RANK, DROP OFF AND LOAD.

RETURN BACK USING SAME ROUTE

7.1.1.3. ENNERDALE MAIN TAXI RANK (Main Road & James str) (Origin), CORONATION (Destination) -GPCOJ(ETA)1403(10002T1001VV00119585)FROM ENNERDALE TAXI RANK, LOAD, PROCEED INTO R557, TURN LEFT INTO N1, PROCEED AND TURN RIGHT INTO MARAISBURG ROAD, TURN LEFT INTO COMMANDO ROAD, PROCEED INTO FUEL ROAD, TURN RIGHT INTO OUDTSHOORN STREET, PROCEED AND ENTER CORONATION HOSPITAL TAXI RANK, DROP OFF AND LOAD.

RETURN BACK USIN SAME ROUTE

7.1.1.4. ENNERDALE MAIN TAXI RANK (Main Road & James str) (Origin), ELDORADO PARK SHOPPING CENTER TAXI RANK (Destination) - GPCOJ(ETA)1404(10002T1001ZU00119586)FROM ENNERDALE MAIN TAXI RANK, LOAD, PROCEED INTO R557, TURN LEFT INTO R558, PROCEED INTO KLIPSPRUIT VALLEY ROAD, PROCEED INTO MAIN ROAD, PROCEED INTO TURF ROAD, PROCEED AND ENTER ELDORADO PARK SHOPPING CENTER TAXI RANK, DROP OFF AND LOAD,

RETURN USING SAME ROUTE

7.1.1.5. ENNERDALE MAIN TAXI RANK (Main Road & James str) (Origin), ELDORADO PARK SHOPPING CENTER TAXI RANK (Destination) - GPCOJ(ETA)1404.A1(10002T1001ZU00119587)FROM ENNERDALE MAIN TAXI RANK, LOAD, PROCEED INTO R557, TURN LEFT INTO GOLDEN HIGHWAY, TURNLEFT INTO STOCKWELL AVENUE, TURN RIGHT INTO CONCORDE ROAD, TURN LEFT INTO TURF AVENUE, PROCEED AND ENTER ELDORADO PARK SHOPPING CENTER TAXI RANK, DROP OFF AND LOAD,

RETURN USING SAME ROUTE

7.1.1.6. ENNERDALE MAIN TAXI RANK (Main Road & James str) (Origin), ELDORADO PARK SHOPPING CENTER TAXI RANK (Destination) - GPCOJ(ETA)1404.A2(10002T1001ZU00119588)FROM ENNERDALE MAIN TAXI RANK, LOAD, PROCEED INTO AGAAT ROAD, TURN RIGHT INTO R557, TURN LEFT INTO R558, PROCEED INTO KLIPSPRUIT VALLEY ROAD, PROCEED INTO MAIN ROAD, TURN LEFT INTO TURF ROAD, PROCEED AND ENTER ELDORADO PARK SHOPPING CENTER TAXI RANK, DROP OFF AND LOAD,

RETURN USING SAME ROUTE

7.1.1.7. ENNERDALE MAIN TAXI RANK (Main Road & James str) (Origin), ELDORADO PARK SHOPPING CENTER TAXI RANK (Destination) - GPCOJ(ETA)1403.A3(10002T1001ZU00119589)FROM ENNERDALE MAIN TAXI RANK, LOAD, PROCEED INTO PERCY STREET, TURN RIGHT INTO ALABASTER STREET, PROCEED INTO DOLOMITE STREET, TURN RIGHT INTO PERCY STREET, TURN LEFT INTO LOAM STREET, TURN LEFT INTO, SPINEL ROAD, TURN LEFT INTO ORMSON STREET, TURN LEFT INTO NICKEL STREET, PROCEED INTO SKELETON STREET, TURN RIGHT INTO CHARLES STREET, TURN RIGHT INTO SEVENTH AVENUE, TURN LEFT INTO PERCY STREET, TURN RIGHT INTO R557, TURN LEFT INTO R558, PROCEED INTO KLIPSPRUIT VALLEY ROAD, PROCEED INTO MAIN ROAD, PROCEED INTO TURF AVENUE, PROCEED AND ENTER ELDORADO PARK SHOPPING CENTER TAXI RANK, DROP OFF AND LOAD.

RETURN USING SAME ROUTE

7.1.1.8. ENNERDALE MAIN TAXI RANK (Main Road & James str) (Origin), JOHANNESBURG METRO MALL TAXI RANK (Destination) - GPCOJ(ETA)1405(10002T1001RW00119590)FROM ENNERDALE MAIN TAXI RANK, LOAD, PROCEED INTO R557, TURN LEFT INTO N1, PROCEED AND JOIN N12 EAST, PROCEED AND JOIN M1 NORTH, TURN RIGHT INTO M2 EAST, PROCEED AND TURN LEFT INTO WEST STREET, PROCEED INTO VILLAGE ROAD, TURN LEFT INTO SAUER STREET, TURN RIGHT INTO BREE STREET, TURN RIGHT INTO END STREET, TURN RIGHT INTO ROCK STREET, TURN RIGHT INTO SHERWELL STREET, TURN RIGHT INTO MOSELEY STREET, TURN RIGHT INTO END STREET, TURN LEFT INTO SAUER STREET, PROCEED AND TURN RIGHT AND ENTER JOHANNESBURG METRO MALL TAXI RANK, DROP OFF AND LOAD

RETURN ROUTE

FROM JOHANNESBURG METRO MALL TAXI RANK, LOAD, TURN RIGHT INTO PIM STREET, TURN RIGHT INTO SIMMONDS STREET, TURN RIGHT INTO TRUMP STREET, TURN LEFT INTO BOOYSENS ROAD, PROCEED AND JOIN M1 SOUTH, PROCEED AND JOIN N12 WEST, PROCEED AND JOIN N1 SOUTH, TURN RIGHT INTO R557, PROCEED AND ENTER ENNERDALE MAIN TAXI RANK, DROP OFF AND LOAD.

7.1.1.9. ENNERDALE MAIN TAXI RANK (Main Road & James str) (Origin), JOHANNESBURG METRO MALL TAXI RANK (Destination) - GPCOJ(ETA)1405.A1(10002T1001RW00119591)FROM ENNERDALE MAIN TAXI RANK, LOADPROCEED INTO PERCY STREET, TURN RIGHT INTO ALABASTER STREET, PROCEED INTO DOLOMITE STREET, TURN RIGHT INTO PERCY STREET, TURN LEFT INTO LOAM STREET, TURN LEFT INTO, SPINEL ROAD, TURN LEFT SYLVINE STREET, TURN RIGHT INTO ORMSON STREET, TURN LEFT INTO NICKEL STREET, PROCEED INTO SKELETON STREET, TURN RIGHT INTO CHARLES STREET, TURN RIGHT INTO SEVENTH STREET, TURN LEFT INTO PERCY STREET, TURN RIGHT INTO CHARLES STREET, TURN RIGHT INTO SEVENTH STREET, TURN RIGHT INTO RIGHT, TURN RIGHT INTO RIGHT INTO REST ROAD, TURN LEFT INTO N12 EAST, TURN LEFT INTO N1 NORTH, PROCEED AND TURN RIGHT INTO COLUMBINE AVENUE, TURN LEFT INTO M1 NORTH, PROCEED AND TURN LEFT INTO BOOYSENS ROAD, PROCEED INTO SAUER STREET, PROCEED AND TURN LEFT INTO BOOYSENS ROAD, PROCEED INTO SAUER STREET, PROCEED AND TURN LEFT INTO BOOYSENS ROAD, PROCEED INTO SAUER STREET, PROCEED AND TURN LEFT INTO JOHANNESBURG METRO MALL TAXI RANK. DROP OFF AND LOAD.

RETURN BACK USING SAME ROUTE

7.1.1.1 Ennerdale (Ennerdale / Orange Farm) (Origin), JOHANNESBURG METRO MALL TAXI RANK (Destination) -GPCOJ(ETA)1406(1205TL1001RW00119592)FROM ENNERDALE MINERTIC AND AGAAT ROAD TAXI RANK, LOAD, PROCEED INTO AGGAT ROAD, TURN LEFT INTO WULFENITE STREET, PROCEED INTO ZIRCON ROAD, PROCEED INTO OLIVEN STREET, PROCEED AND TURN LEFT INTO SEVENTH AVENUE, TURN RIGHT INTO GEORGE STREET, TURN LEFT INTO MIMITIET STREET, TURN RIGHT INTO AGAAT ROAD, TURN RIGHT INTO R557 ROAD, TURN LEFT INTO GOLDEN HIGHWAY, TURN RIGHT INTO N12 EAST, PROCEED AND TURN LEFT INTO N1 NORTH, PROCEED AND TURN RIGHT INTO SOWETO HIGHWAY, PROCEED INTO PAT MBATHA BUS & TAXIWAY, PROCEED INTO BEZUIDENHOUT STREET, TURN RIGHT INTO PIM STREET, PROCEED AND TURN RIGHT INTO JOHANNESBURG METRO MALL TAXI RANK, DROP OFF AND LOAD.

RETURN ROUTE

FROM JOHANNESBURG METRO MALL TAXI RANK, LOAD, TURN RIGHT INTO PIM STREET, TURN RIGHT INTO SIMMONDS STREET, TURN RIGHT INTO ANDERSON STREET, TURN LEFT INTO PAT MBATHA BUSWAY, PROCEED AND INTO SOWETO HIGHWAY, TURN LEFT INTO N1 SOUTH, TURN RIGHT INTO N12 WEST, PROCEED AND JOIN GOLDEN HIGHWAY, TURN RIGHT INTO R557, TURN LEFT INTO AGAAT ROAD, TURN LEFT INTO MIMETIET STREET, TURN RIGHT INTO GEORGE STREET, TURN LEFT INTO SEVENTH AVENUE, TURN RIGHT INTO UNKNOWN STREET, PROCEED INTO OLIVEN STREET, PROCEED INTO ZIRCON ROAD, PROCEED INTO WULFENITE STREET, TURN RIGHT INTO AGAAT ROAD, PROCEED AND ENTER ENNERDALE MINERTIC & AGAAT STREET TAXI RANK, DROP OFF AND LOAD.

- 7.1.1.1 Ennerdale Ext 14 (Percy str & Skeleton) (Origin), SOUTHGATE MALL TAXI RANK (Destination) -GPCOJ(ETA)1402.A1(10002R1001YK00119593)START PERCY STREET (C/O PERCY STR AND SKELETON STR), TURN RIGHT ALABASTER STREET, CONTINUE DOLOMITE STREET, TURN LEFT ALABASTER STREET, CONTINUE DYKE CLOSE, CONTINUE ALABASTER STREET, CONTINUE ALABASTER STREET, TURN RIGHT PERCY STREET, TURN LEFT LOAM STREET, TURN LEFT SPINEL ROAD, TURN LEFT SYLVINE STREET, TURN RIGHT SPINEL ROAD, TURN RIGHT ORMSON STREET, TURN LEFT NICKEL STREET, CONTINUE SKELTON STREET, TURN RIGHT CHARLES STREET, TURN RIGHT SEVENTH AVENUE, TURN LEFT PERCY STREET, TURN RIGHT R557 ROAD, TURN LEFT GOLDEN (R553) HIGHWAY, SHARP RIGHT N12 ON RAMP, TURN LEFT N12 MOROKA BYPASS MAIN ROUTE, TURN LEFT N1 NATIONAL FREEWAY, CONTINUE GOLDEN HIGHWAY OFF RAMP, TURN RIGHT GOLDEN (R553) HIGHWAY, TURN RIGHT MAIN ROAD, TURN RIGHT COLUMBINE AVENUE (COLUMBINE AV AND RIFLE RANGE)
- 7.1.1.1 Lawley (Mackerel & Main Road) (Origin), JOHANNESBURG METRO MALL TAXI RANK (Destination) -GPCOJ(ETA)1407(10002U1001RW00119594)START AT CORNER MACKEREL STREET AND P162/1, TURN LEFT INTO P162/1, TURN LEFT INTO BARACUDA ROAD, PROCEED STRAIGHT TO ANGIE STREET, RETURN TO MACKEREL STREET, AND TURN RIGHT INTO P162/1, PROCEED STRAIGHT TO GRASMERE TOLL PLAZA AND TO NI NORTH, OR R553, TURN LEFT INTO SELBY OFF RAMP, INTO VILLAGE STREET, TURN LEFT INTO SAUER STREET, PROCEED STRAIGHT INTO GWIGWI MRWIBI STREET, TURN RIGHT INTO BREE TAX RANK.

RETURN ON SAME ROUTE

7.1.1.1 Lawley (Mackerel & Main Road) (Origin), JOHANNESBURG METRO MALL TAXI RANK (Destination) -GPCOJ(ETA)1407.A1(10002U1001RW00119595)START AT CORNER MACKEREL STREET AND P162/1, TURN LEFT INTO P162/1, TURN LEFT INTO BARACUDA ROAD, PROCEED STRAIGHT TO ANGIE STREET, RETURN TO MACKEREL STREET, AND TURN RIGHT INTO P162/1,PROCEED STRAIGHT TO GRASMERE TOLL PLAZA AND TO NI NORTH, OR R553, PROCEED STRAIGHT INTO K43,PROCEED STRAIGHT INTO N12 NORTH, PROCEED STRAIGHT AND TURN LEFT INTO SELBY OFF RAMP, INTO VILLAGE STREET, TURN LEFT INTO SAUER STREET, PROCEED STRAIGHT INTO GWIGWI MRWIBI STREET, TURN RIGHT INTO BREE TAX RANK.

RETURN ON SAME ROUTE

7.1.1.1 LAWLEY EXT 2 TAXI RANK (Origin), JOHANNESBURG METRO MALL TAXI RANK (Destination) -GPCOJ(ETA)1408(10002V1001RW00119596)FROM THE WALTER AND FIRST AVENUE, PROCEED STRAIGHT TO LOUIS ROAD, TURN LEFT INTO 9TH AVENUE, PROCEED STRAIGHT TO WALTER ROAD, TURN LEFT INTO WALTER ROAD, PROCEED AND TURN RIGHT INTO LENASIA DRIVE (RSSP), PROCEED UNTIL K43, PROCEED INTO N12 NORTH PROCEED INTO N1 NORTH, INTO M1 NORTH, PROCEED STRAIGHT INTO SELBY OFF RAMP, INTO VILLAGE STREET, TURN LEFT INTO SAUER STREET, PROCEED STRAIGHT INTO GWIGWI MRWIBI STREET, TURN RIGHT INTO BREE TAXI RANK.

RETURN ON SAME ROUTE

7.1.1.1 ENNERDALE MAIN TAXI RANK (Main Road & James str) (Origin), DOORNFONTEIN INFORMAL TAXI RANK (Destination) - GPCOJ(ETA)1409(10002T10022600119718)FROM ENNERDALE MAIN TAXI RANK, LOAD, PROCEED INTO R557, TURN LEFT INTO N1 NORTH, PROCEED AND JOIN N12 EAST, PROCEED AND TURN LEFT INTO WEST STREET, PROCEED INTO VILLAGE ROAD, TURN LEFT INTO SAUER STREET, TURN RIGHT INTO BREE STREET, TURN RIGHT INTO END STREET, PROCEED AND TURN RIGHT INTO SHERWELL STREET, PROCEED TO THE TEMPORARY ALLOCATED TAXI RANK ON SHERWELL STREET, OFFLOAD AND LOAD.

RETURN USING SAME ROUTE

7.1.1.1 ENNERDALE MAIN TAXI RANK (Main Road & James str) (Origin), BRAAMFONTEIN INFORMAL TAXI RANK (Destination) - GPCOJ(ETA)1410(10002T10022500119719)FROM ENNERDALE MAIN TAXI RANK, LOAD, PROCEED INTO R557, TURN LEFT INTO N1, PROCEED AND JOIN N12 EAST, PROCEED AND TURN LEFT INTO WEST STREET, PROCEED INTO VILLAGE STREET, TURN LEFT INTO SAUER STREET, PROCEED STRAIGHT TO BRAAMFONTEIN, TURN RIGHT INTO BICCARD STREET, OFFLOAD AND LOAD.

RETURN USING SAME ROUTE

7.1.1.1 VLAKFONTEIN TAXI RANK (Origin), Johannesburg Taxi Rank (Destination) -

GPCOJ(ETA)1411(10020R1000Z300119720)FROM VLAKFONTEIN MAIN TAXI RANK, LOAD, TURN RIGHT INTO R553, PROCEED ON GOLDEN HIGHWAY, TURN LEFT INTO N1 NORTH, PROCEED INTO M1 NORTH, PROCEED UNTIL SELBY OFFRAMP, TURN LEFT AND PROCEED STRAIGHT INTO BOOYSENS ROAD, PROCEED INTO SAUER STREET, TURN RIGHT INTO BREE STREET, PROCEED INTO END STREET, TURN RIGHT INTO SIVEWRIGHT STREET, TURN RIGHT INTO JEPPE STREET, TURN LEFT INTO JOHANNESBURG HARRISON STREET TEMPORARY ALLOCATED TAXI RANK RETURN USING SAME ROUTE

7.1.1.1 VLAKFONTEIN LEHAE (Origin), JOHANNESBURG METRO MALL TAXI RANK (Destination) -GPCOJ(ETA)1412(10024E1001RW00182005)FROM POINTS WITHIN RESIDENTIAL AREA IN LEHAE VLAKFONTEIN, TURN LEFFT INTO TULIP STREET, TURN LEFT INTO AZALIA STREET, TURN LEFT INTO PRIMROSE STREET, TURN RIGHT INTO GOAT STREET, TURN LEFT INTO IRIS STREET, TURN LEFT INTO TULIP STREET, TURN LEFT INTO GOLDEN HIGHWAY, PROCEED AND PAST ELODORADO PARK, PROCEED AND TURN LEFT INTO N1 NORTH, PROCEED AND OFFRAMP INTO BOOYSENS ROAD, PROCEED AND TURN RIGHT INTO VILLAGE ROAD, TURN LEFT INTO SAUER STREET, PROCEED AND TURN RIGHT INTO BREE STREET AND OR ONTO METRO MALL JOHANNESBURG. RETURN BACK THE SAME ROUTE

- 1) AOGPGP0113305 2) SJ THUGE 5909230538081
- 4) LGPGP016644 Transfer of OL
- 6)

- 3) 7194 ZONE 12 EXT, SEBOKENG, VEREENIGING, 1983 INTERNAL TAXI ASSOCIATION
 5) 1 x 13 (Seating)
- Gazette Number: GPG 96 (16 May 2013)

- 7.1.) Proposed List of Routes
- 7.1.1.) Minibus taxi-type service
- 7.1.1.1. SEBOKENG (MOTLALEPULA TAXI RANK) (Origin), RESIDENSIA TEMPORARY ALLOCATED TAXI RANK (Destination) - GPSDMITA0701A2(1001JC1001HT00051175)FROM SEBOKENG MOTLALEPULA TAXI RANK LOAD TURN RIGHT INTO MOSHOESHOE STREET DROP OFF AND LOAD PROCEED AND TURN RIGHT AT SEFATSA GARAGE JOINING (11) SEBE STREET AT THE T-JUNCTION TURN LEFT PROCEED AND TURN RIGHT INTO ZONE 10 DROP OFF AND LOAD PROCEED AND TURN RIGHT AND JOIN WISSELS MMOTA STREET JOIN VILAKAZI STREET ALONG THE ROUTE DROP OFF AND LOAD JOIN SEBE STREET BETWEEN ZONE 8 & 7 DROP OFF AND LOAD TURN LEFT INTO JOHAN VAN DER MERWE STREET JOIN SELBOURNE STREET DROP OFF AND LOAD JOIN RAILWAY STATION STREET AT RESIDENSIA STATION TAXI RANK DROP OFF AND LOAD BACK THE SAME ROUTE TURN RIGHT INTO EASTERN BY-PASS ROAD DROP OFF AND LOAD AT RESIDENSIA TEMPORARY ALLOCATED TAXI RANK DROP OFF AND LOAD AND RETURN BACK THE SAME ROUTE, PASSING MOTLALEPULA TAXI RANK DROP OFF AND LOAD AT THE FOLLOWING POINT: SEBOKENG HOSPITAL, SEBOKENG POLICE STATION AND ADMINISTRATION OFFICES, PROVINCIAL ADMINITRATION OFFICES, VAAL UNIVERSITY OF TECHNOLOGY(SEBOKENG) AND BACK THE SAME ROUTE TO SEBOKENG MOTLALEPULA TAXI RANK.
- 7.1.1.2. SEBOKENG (MOTLALEPULA TAXI RANK) (Origin), RESIDENSIA TEMPORARY ALLOCATED TAXI RANK (Destination) - GPSDMITA0701A6(1001JC1001HT00051174)FROM MOTLALEPULA TEMPORARY ALLOCATED TAXI RANK LOAD, TURN RIGHT INTO MOSHOESHOE STREET , PROCEED STRAGHT AND TURN RIGHT INTO SEFATSA GARAGE , PROCEED STRAIGHT AND JOIN 11 SEBE STREET, DROP OFF AND LOAD, PROCEED STRAIGHT AND TURN LEFT INTO AT T-JUNCTION DROP OFF AND LOAD BETWEEN ZONE 10 AND 11 EXTENSION TURN RIGHT INTO AT T -JUNCTON DROP OFF AND LOAD PROCEED STRAIGHT AND JOIN WESSELS MMOTA STREET PROCEED STRAIGHT AND PASS MOLOANTOA GARAGE DROP OFF AND LOAD, TURN LEFT INTO JOUBERT STREET, DROP OFF AND LOAD PROCEED STRAIGHT AND CROSS SELBOURNE ROAD DROP OFF AND LOAD, PROCEED STRAIGHT AND JOIN FREDERICK ROAD DROP OFF AND LOAD, PROCEED STRAIGHT AND CROSS UNION ROAD DROP OFF AND LOAD, PROCEED STRAIGHT AND JOIN FIRST AVENUE, DROP OFF AND LOAD, PROCEED STRAIGHT AND TURN RIGHT INTO ADAMS STREET DROP OFF AND LOAD, TURN LEFT INTO STERLING ROAD DROP OFF AND LOAD, TURN RIGHT INTO EASTON ROAD DROP OFF AND LOAD, PROCEED STRAIGHT AND JOIN ADAMS STREET DROP OFF AND LOAD, PROCEED STRAIGHT AND JOIN UNION ROAD, DROP OFF AND LOAD, PROCEED STRAIGHT AND PASS RESIDENSIA GARAGE DROP OFF AND LOAD, PROCEED STRAIGHT AND CROSS RAILWAY STREET, DROP OFF AND LOAD, PROCEED STRAIGHT INTO RESIDENSIA TEMPORARY ALLOCATED TAXI RANK DROP OFF AND LOAD AND RETURN BACK SAME ROUTE TO SEBOKENG MOTLALEPULA TEMPORARY ALLOCATED TAXI RANK.
- 7.1.1.3. SEBOKENG (MOTLALEPULA TAXI RANK) (Origin), RESIDENSIA TEMPORARY ALLOCATED TAXI RANK (Destination) - GPSDMITA0701(1001JC1001HT00051169)FROM MOTLALEPULA TAXI RANK LOAD TURN RIGHT INTO MOSHOESHOE STREET PROCEED TURN LEFT AT TEKANA EGEN GARAGE PROCEED ALONG THE ROUTE DROP OFF AND LOAD PASS SOUL TSOTETSI COMMUNITY HALL TURN RIGHT AT ZONE 14 STOP STREET PASS ZONE 14 AND TURN LEFT INTO MONNAFELA STREET TURN RIGHT INTO LEROTHODI STREET AT THE CLINIC TURN LEFT INTO MOSHOESHOE STREET DROP OFF AND LOAD AT SEBOKENG POST OFFICE TURN RIGHT INTO WISSELS MMOTA STREET PASS ZONE 11 & 12 PROCEED AND JOIN VILAKAZI STREET ALONG THE ROUTE DROP OFF AND LOAD JOIN SEBE STREET BETWEEN ZONE 8 & 7 DROP OFF AND LOAD TURN LEFT INTO JOHAN VAN DER MERWE STREET JOIN SELBOURNE STREET DROP OFF AND LOAD JOIN RAILWAY STATION STREET AT RESIDENSIA STATION TAXI RANK DROP OFF AND LOAD BACK THE SAME ROUTE TURN RIGHT INTO EASTERN BY-PASS ROAD DROP OFF AND LOAD AT RESIDENSIA TEMPORARY ALLOCATED TAXI RANK DROP OFF AND LOAD AND RETURN BACK THE SAME ROUTE, PASSING MOTLALEPULA TAXI RANK DROP OFF AND LOAD AT THE FOLLOWING POINT: SEBOKENG HOSPITAL, SEBOKENG POLICE STATION AND ADMINISTRATION OFFICES, PROVINCIAL ADMINITRATION OFFICES, VAAL UNIVERSITY OF TECHNOLOGY(SEBOKENG) AND BACK THE SAME ROUTE TO SEBOKENG MOTLALEPULA TAXI RANK.
- 7.1.1.4. SEBOKENG (MOTLALEPULA TAXI RANK) (Origin), RESIDENSIA TEMPORARY ALLOCATED TAXI RANK (Destination) - GPSDMITA0701A1(1001JC1001HT00051228)FROM SEBOKENG MOTLALEPULA TAXI RANK LOAD TURN RIGHT INTO MOSHOESHOE STREET PROCEED AT MASOHENG POST OFFICE DROP OFF AND LOAD TURN LEFT PASS COMMUNITY HALL DROP OFF AND LOAD PROCEED TO GOBI'S TWALA TURN RIGHT AND PROCEED TURN RIGHT AND PROCEED PASS BOTEBOTSEBO HIGH SCHOOL TURN LEFT AND TURN RIGHT PROCEED STRAIGHT DROP OFF AND LOAD BETWEEN ZONE 13 & 14 TURN LEFT INTO MOSHOESHOE ROAD ALONG THE ROUTE DROP OFF AND LOAD TURN RIGHT INTO BOUNDRY ROAD DROP OFF AND LOAD PROCEED AND TURN RIGHT INTO SELBOURNE STREET DROP OFF AND LOAD JOIN RAILWAY STATION STREET AT RESIDENSIA STATION TAXI RANK DROP OFF AND LOAD BACK THE SAME ROUTE TURN RIGHT INTO EASTERN BY-PASS ROAD DROP OFF AND LOAD AT RESIDENSIA TEMPORARY ALLOCATED TAXI RANK DROP OFF AND LOAD AND RETURN BACK THE SAME ROUTE, PASSING MOTLALEPULA TAXI RANK DROP OFF

AND LOAD AT THE FOLLOWING POINT: SEBOKENG HOSPITAL, SEBOKENG POLICE STATION AND ADMINISTRATION OFFICES, PROVINCIAL ADMINITRATION OFFICES, VAAL UNIVERSITY OF TECHNOLOGY(SEBOKENG) AND BACK THE SAME ROUTE TO SEBOKENG MOTLALEPULA TAXI RANK.

- 7.1.1.5. RESIDENSIA STATION TEMPORARY ALLOCATED TAXI RANK (Origin), BEVERLEY HILLS TEMPORARY ALOOCATED TAXI RANK (Destination) - GPSDMITA0702(1001JK1001JJ00051227)FROM RESIDENSIA TEMPORARY ALLOCATED TAXI RANK LOAD, TURN RIGHT INTO LEBOHANG MAHATA, PROCEED STRAIGHT INTO RESIDENSIA ALLOCATION RANK DROP OFF AND LOAD, PROCEED STRAIGHT AND TURN LEFT INTO UNION ROAD DROP OFF AND LOAD, PROCEED STRAIGHT INTO EASTON ROAD DROP OFF AND LOAD, PROCEED STRAIGHT INTO ZONE 3 DROP OFF AND LOAD, PROCEED STRAIGHT INTO BODEA ROAD DROP OFF AND LOAD, PROCEED STRAIGHT INTO MOSHOESHOE STREET DROP OFF AND LOAD, PROCEED STRAIGHT AND CROSS GOLDEN HIGHWAY DROP OFF AND LOAD, PROCEED STRAIGHT INTO BEVERLEY HIILLS DROP OFF AND LOAD, AND RETURN BACK SAME ROUTE TO RESIDENSIA TEMPORARY ALLOCATED TAXI RANK.
- 7.1.1.6. SEBOKENG (MOTLALEPULA TAXI RANK) (Origin), RESIDENSIA TEMPORARY ALLOCATED TAXI RANK (Destination) - GPSDMITA0701A5(1001JC1001HT00051184)FROM SEBOKENG MOTLALEPULA TAXI RANK TURN RIGHT INTO MOSHOESHOE ROAD, TURN RIGHT INTO HOUTKOP WEG LEFT INTO LEBOHANG MAHATA STREET ALONG LEBOHANG MAHATA STREET DROP OFF AND LOAD PROCEED STRAIGHT UP TO KWAGGASTROOM STATION DROP OFF AND LOAD PROCEED STRAIGHT UP TO EARTONSIDE STATION DROP OFF AND LOAD PROCEED STRAIGHT UP TO RESIDENSIA STATION DROP OFF AND LOAD PROCEED UP TO RESIDENSIA TEMPORARY ALLOCATED TAXI RANK DROP OFF AND LOAD AND RETURN BACK THE SAME ROUTE, PASSING MOTLALEPULA TAXI RANK DROP OFF AND LOAD AT THE FOLLOWING POINT: SEBOKENG HOSPITAL, SEBOKENG POLICE STATION AND ADMINISTRATION OFFICES, PROVINCIAL ADMINITRATION OFFICES, VAAL UNIVERSITY OF TECHNOLOGY(SEBOKENG) AND BACK THE SAME ROUTE TO SEBOKENG MOTLALEPULA TAXI RANK.
- 7.1.1.7. SEBOKENG (MOTLALEPULA TAXI RANK) (Origin), RESIDENSIA TEMPORARY ALLOCATED TAXI RANK (Destination) - GPSDMITA0701A3(1001JC1001HT00051182)FROM SEBOKENG MOTLALEPULA TAXI RANK LOAD TURN RIGHT INTO MOSHOESHOE STREET PROCEED STRAIGHT ALONG THE ROUTE DROP OFF AND LOAD PASS MACHAENENG TURN RIGHT INTO ADAMS ROAD DROP OFF AND LOAD,PROCEED STRAIGHT INTO ESTER MAZIBUKO STREET DROP OFF AND LOAD,TURN LEFT INTO UNION ROAD DROP OFF AND LOAD AT RESIDENSIA TEMPORARY ALLOCATED TAXI RANK TURN RIGHT INTO EASTERN BY-PASS TURN LEFT INTO RAILWAY STATION STREET AT RESIDENSIA STATION TAXI RANK DROP OFF AND LOAD BACK THE SAME ROUTE TURN RIGHT INTO EASTERN BY-PASS ROAD DROP OFF AND LOAD AT RESIDENSIA TEMPORARY ALLOCATED TAXI RANK DROP OFF AND LOAD AND RETURN BACK THE SAME ROUTE, PASSING MOTLALEPULA TAXI RANK DROP OFF AND LOAD AT THE FOLLOWING POINT: SEBOKENG HOSPITAL, SEBOKENG POLICE STATION AND ADMINISTRATION OFFICES, PROVINCIAL ADMINITRATION OFFICES, VAAL UNIVERSITY OF TECHNOLOGY(SEBOKENG) AND BACK THE SAME ROUTE TO SEBOKENG MOTLALEPULA TAXI RANK.
- 7.1.1.8. SEBOKENG (MOTLALEPULA TAXI RANK) (Origin), RESIDENSIA TEMPORARY ALLOCATED TAXI RANK (Destination) - GPSDMITA0701A4(1001JC1001HT00051180)FROM SEBOKENG MOTLALEPULA TAXI RANK LOAD TURN RIGHT INTO MOSHOESHOE STREET PROCEED AT MASOHENG POST OFFICE DROP OFF AND LOAD TURN LEFT PASS COMMUNITY HALL DROP OFF AND LOAD PROCEED TO GOBI'S TWALA TURN RIGHT INTO R553 GOLDEN HIGHWAY DROP OFF AND LOAD ALONG THE ROUTE TURN LEFT INTO BOITUMELO TOWNSHIP DROP OFF AND LOAD DRIVE BACK TO R553 GOLDEN HIGHWAY TURN LEFT INTO R28 RANDFONTEIN ROAD TURN RIGHT INTO BEVELY HILLS DROP OFF AND LOAD CROSS R553 GOLDEN HIGHWAY AND JOIN EASTERN ROAD DROP OFF AND LOAD JOIN UNION ROAD TURN LEFT INTO UNION ROAD DROP OFF AND LOAD AT RESIDENSIA TEMPORARY ALLOCATED TAXI RANK TURN RIGHT INTO EASTERN BY-PASS TURN LEFT INTO RAILWAY STATION STREET AT RESIDENSIA STATION TAXI RANK DROP OFF AND LOAD BACK THE SAME ROUTE TURN RIGHT INTO EASTERN BY-PASS ROAD DROP OFF AND LOAD AT RESIDENSIA TEMPORARY ALLOCATED TAXI RANK DROP OFF AND LOAD AND RETURN BACK THE SAME ROUTE, PASSING MOTLALEPULA TAXI RANK DROP OFF AND LOAD AT THE FOLLOWING POINT: SEBOKENG HOSPITAL SEBOKENG POLICE STATION AND ADMINISTRATION OFFICES, PROVINCIAL ADMINITRATION OFFICES, VAAL UNIVERSITY OF TECHNOLOGY (SEBOKENG) AND BACK THE SAME ROUTE TO SEBOKENG MOTLALEPULA TAXI RANK.
- 1) AOGPGP0113324 2) WB NDABA 5608205769081
83) 5014 TSHEPISONG, PHASE 7, ROODEPOORT, 1868
DOBSONVILLE ROODERPOORT LERATONG
JOHANNESBURG TAXI ASSOCIATION4) LGPGP0129916Transfer of OL5) 1 x 15 (Seating)
Gazette Number: GPG 96 (16 May 2013)7.1.) Proposed List of Routes7.1.) Proposed List of Routes

7.1.1.) Minibus taxi-type service

- 7.1.1.1. DOBSONVILLE (T-JUNCTION RANK) (Origin), JOHANNESBURG (JEPPE & POLLY TAXI RANK) (Destination) -GPCOJ(DRLJTA)1107.A1(1001ZQ1001ZL00058592)START VUZANE STREET C/O MATLALA ST AND VUZANE ST)LOAD, TURN RIGHT LUTHULI STREET, TURN RIGHT ROODEPOORT ROAD, CONTINUE DOBSONVILLE ROAD, TURN RIGHT MAIN REEF ROAD, CONTINUE MARKET TURN OFF, CONTINUE MARKET STREET, TURN RIGHT ALBRECHT STREET, TURN LEFT COMMISSIONER STREET, TURN RIGHT JOHN PAGE DRIVE, TURN RIGHT MAIN STREET, TURN RIGHT KRUGER STREET, TURN LEFT COMMISSIONER STREET, TURN LEFT BEREA ROAD, TURN RIGHT MAIN STREET, TURN RIGHT NUGGET STREET, TURN RIGHT MARKET STREET, TURN LEFT END STREET, TURN LEFT JEPPE STREET, END (C/O JEPPE ST AND POLLY ST)
- 7.1.1.2. Doornkop (Doornkop / Soweto) (Origin), WESTGATE SHOPPING MALL MAIN TAXI RANK (Destination) -GPCOJ(DRLJTA)1108(1205821001GC00058593)FROM DOORNKOP EXTENSION 1, DOORNKOP MINE), TURN LEFT INTO R559 MAIN ROAD, TURN LEFT INTO FLOWER ROAD, TURN LEFT INTO ADCOCK ROAD, TURN RIGHT INTO MAIN ROAD, TURN LEFT MBALO STREET, TURN RIGHT MAIMANE STREET, TURN LEFT JACA STREET, TURN LEFT MOHAJANE STREET, TURN RIGHT KGAME STREET, CONTINUE STEVE KGAME STREET, CONTINUE MAIN ROAD, TURN LEFT ROODEPOORT ROAD, TURN LEFT INTO FREEDOM DRIVE, TURN LEFT INTO AMANDLA BOULEVARD PROCEED INTO JUPITER ROAD, TURN RIGHT INTO MARUPING BOULEVARD, DROP OFF AND LOAD, PROCEED AND TURN RIGHT INTO MATHEWS GONIWE ROAD, DROP OFF AND LOAD, TURN LEFT INTO DURBAN DEEP ROAD, TURN RIGHT RANDFONTEIN (R41) ROAD, TURN LEFT INTO MILES STOKER, TURN RIGHT DUMAT STREET, TURN RIGHT RANDFONTEIN (R41) NTO MOI STREET, TURN LEFT INTO STATION STREET, OFFLOAD AT ROODEPOORT STATION, TURN RIGHT INTO MAIN REEF ROAD, TURN RIGHT INTO NYWERHEID, TURN LEFT INTO AMSTREEDAM STREET, PROCEED INTO SONOP STREET, TURN RIGHT INTO VAN SANTEN STREETN TURN RIGHT INTO WEBBER STREET, TURN LEFT INTO WESTGATE SHOPPING CENTER.

RETURN USING SAME ROUTE

7.1.1.3. Doornkop (Doornkop / Soweto) (Origin), WESTGATE SHOPPING MALL MAIN TAXI RANK (Destination) -GPCOJ(DRLJTA)1108.A1(1205821001GC00058594)FROM DOORNKOP EXTENSION 1, BLUE CORNER SHOPPING CENTER (DOORNKOP MINE COOKE SHAFT 3), TURN LEFT INTO R559 MAIN ROAD, TURN LEFT INTO FLOWER ROAD, TURN LEFT INTO ADCOCK ROAD, TURN RIGHT INTO MAIN ROAD, TURN LEFT AZALEA ROAD, PROCEED STRAIGHT INTO BAMBAYI DOORNKOP EXT 4, TURN LEFT AT MAYIBUYE SCHOOL, PROCEED INTO THULANI SETTLEMENT, TURN LEFT OR RIGHT INTO 56TH STREET, PROCEED AND TURN RIGHT INTO MOHAJANE DRIVE, ALTERNATIVELY TURN LEFT INTO 56TH STREET, TURN RIGHT INTO 72ND STREET, PROCEED AND TURN RIGHT INTO MOHAJANE DRIVE, TURN LEFT INTO STREE SEKOBOTSANE STREET, STRAIGHT INTO DOCTOR MATSEKE DRIVE, CONTINUE INTO LEKGETHO STREET, TURN LEFT INTO MPHEPHETHO DRIVE, TURN RIGHT INTO TAU STREET, TURN LEFT INTO LUTHULI STREET, TURN LEFT INTO ROODEPOORT ROAD, TURN LEFT RANDFONTEIN (R41) ROAD, CONTINUE MILES STOKER, TURN RIGHT DUMAT STREET TURN RIGHT INTO MAIN REEF, TURN RIGHT INTO MOI STREET, TURN LEFT INTO STATION STREET, OFFLOAD AT ROODEPOORT STATION, TURN RIGHT INTO MAIN REEF ROAD, TURN RIGHT INTO NYWERHEID, TURN RIGHT INTO AMSTREDAM STREET, PROCEED INTO SONOP STREET, TURN LEFT INTO ONDEKKER STREET, TURN LEFT INTO C.R. SWART, TURN LEFT INTO BONNIE DOONE STREET, TURN LEFT INTO VAN SANTEN, TURN LEFT INTO WEBBER STREET, TURN LEFT INTO DOUGLAS STREET, PROCEED INTO WESTGATE SHOPPING CENTER.

RETURN USING SAME ROUTE

7.1.1.4. Doornkop (Doornkop / Soweto) (Origin), WESTGATE SHOPPING MALL MAIN TAXI RANK (Destination) -GPCOJ(DRLJTA)1108.A2(1205821001GC00058595)FROM DOORNKOP EXTENSION 1, BLUE CORNER SHOPPING CENTER (DOORNKOP MINE), TURN LEFT INTO R559 MAIN ROAD, TURN LEFT INTO FLOWER ROAD, TURN LEFT INTO ADCOCK, TURN LEFT INTO LERATONG HOSPITAL, OFFLOAD AND LOAD, RETURN BACK AND TURN LEFT INTO ADCOCK ROAD, TURN RIGHT INTO THORNTON ROAD, TURN LEFT INTO SEEHOFF AVENUE, TURN LEFT INTO MCGRATH AVENUE, OFFLOAD AND LOAD AT PICK N PAY, PROCEED INTO GENERAL PIENAAR AVENUE, TURN RIGHT INTO MAIN REEF ROAD, TURN LEFT INTO CORLET AVENUE, TURN RIGHT INTO ONDEKKERS ROAD, TURN RIGHT INTO C.R. SWART, TURN LEFT INTO BONNIE DOONE STREET, TURN LEFT INTO VAN SANTEN, TURN LEFT INTO WEBBER STREET, TURN LEFT INTO DOUGLAS STREET, PROCEED INTO WESTGATE SHOPPING CENTER.

RETURN USING SAME ROUTE

7.1.1.5. DOBSONVILLE (ISLAND) TAXI RANK) (Origin), LERATONG TAXI RANK (Destination) -GPCOJ(DRLJTA)1109(1001ZD1001ZN00058596)START ZEMBE STREET (C/O ZEMBE ST AND MAIN)LOAD, TURN LEFT MBALO STREET, TURN RIGHT MAIMANE STREET, TURN LEFT JACA STREET, TURN LEFT MOHAJANE STREET, TURN RIGHT KGAME STREET, CONTINUE STEVE KGANE STREET, CONTINUE MAIN STREET, TURN LEFT ROODEPOORT ROAD, TURN LEFT INTO FREEDOM DRIVE, TURN LEFT INTO AMANDLA BOULEVARD, PROCEED INTO JUPITER ROAD, PROCEED INTO UBUNYE WEST DRIVE, TURN LEFT INTO MARUPING BOULEVARD, TURN RIGHT AT MATJEKE HARDWARE, TURN LEFT INTO UNITY BOULEVARD, TURN LEFT INTO MATHEWS GONIWE ROAD, TURN RIGHT INTO DURBAN DEEP ROAD, TURN LEFT AT MINE HOSPITAL, PASS DURBAN DEEP PRIMARY SCHOOL, PROCEED INTO ENOCH SONTONGA, TURN RIGHT INTO MATHEWS GONIWE ROAD, LEFT RANDFONTEIN (R41) ROAD, CONTINUE MILES STOKER, CONTINUE DUMAT STREET, TURN LEFT HOOFD STREET, TURN LEFT STATION STREET, CONTINUE BERLANDINA STREET, TURN RIGHT LIEBENBERG STREET, TURN LEFT HERBERT STREET, CONTINUE MINNAAR STREET, TURN LEFT MANUEL STREET, TURN LEFT FEARICK STREET, TURN RIGHT IRIDIUM STREET, TURN RIGHT RANDFONTEIN (R41) ROAD, TURN RIGHT INTO ADCOCK ROAD, TURN LEFT INTO LERATON HOSPITAL TAXI RANK

RETURN USING SAME ROUTE

7.1.1.6. DOBSONVILLE (ISLAND) TAXI RANK) (Origin), LERATONG TAXI RANK (Destination) -GPCOJ(DRLJTA)1109.A1(1001ZD1001ZN00058597)1109.A1 START MAIN (C/O ZEMBE ST AND MAIN)LOAD, TURN LEFT INTO MAIN ROAD, TURN RIGHT INTO ADCOCK ROAD, TURN LEFT TOWARDS TSHEPISONG PHASE 1 (EBUMNANDINI), TURN RIGHT INTO LUTHULI ROAD, TURN RIGHT INTO HENRY GWALA STREET, TURN LEFT INTO ADCOCK PROCEED AND TURN LEFT INTO LERATONG HOSPITAL TAXI RANK.

RETURN USING SAME ROUTE

7.1.1.7. DOBSONVILLE (ISLAND) TAXI RANK) (Origin), LERATONG TAXI RANK (Destination) -

GPCOJ(DRLJTA)1109.A2(1001ZD1001ZN00058598)START MAIN (C/O ZEMBE ST AND MAIN)LOAD, TURN LEFT INTO MAIN ROAD, TURN RIGHT AZALEA STREET, PROCEED STRAIGHT INTO BAMBAYI DOORNKOP EXT 4, TURN LEFT AT MAYIBUYE SCHOOL, PROCEED INTO THULANI SETTLEMENT, TURN LEFT OR RIGHT INTO 56TH STREET, PROCEED AND TURN RIGHT INTO MOHAJANE DRIVE, ALTERNATIVELY TURN LEFT INTO 56TH STREET, TURN RIGHT INTO 72ND STREET, PROCEED AND TURN RIGHT INTO MOHAJANE DRIVE, TURN LEFT INTO STREE SEKOBOTSANE STREET, STRAIGHT INTO DOCTOR MATSEKE DRIVE, CONTINUE INTO LEKGETHO STREET, TURN LEFT INTO MPHEPHETHO DRIVE, TURN RIGHT INTO TAU STREET, TURN LEFT INTO LUTHULI STREET, TURN LEFT INTO MPHEPHETHO DRIVE, TURN RIGHT INTO TAU STREET, TURN LEFT INTO LUTHULI STREET, TURN LEFT INTO ROODEPOORT ROAD, TURN LEFT RANDFONTEIN (R41) ROAD, CONTINUE MILES STOKER, TURN RIGHT DUMAT STREET, TURN RIGHT INTO MAIN REEF, TURN RIGHT INTO MOOI STREET, TURN LEFT INTO STATION STREET, PROCEED INTO LEFT INTO BURGER STREET, TURN RIGHT INTO VAN WYK STREET, TURN RIGHT INTO ETHEL STREET, TURN LEFT INTO BURGER STREET, TURN RIGHT INTO VAN WYK STREET, TURN RIGHT INTO ETHEL STREET, TURN LEFT INTO HEBEL ROAD, TURN LEFT INTO MANUEL STREETTURN LEFT INTO TROY STREET TURN RIGHT INTO NICK TOOMY BOULEVARD, TURN LEFT INTO PROGRESS ROAD, TURN LEFT INTO CORLET AVENUE, TURN LEFT INTO RANDFONTEIN ROAD, TURN RIGHT INTO ADCOCK ROAD, PROCEED AND TURN RIGHT INTO LERATONG HOSPITAL TAXI RANK

RETURN USING SAME ROUTE

7.1.1.8. FLORIDA (CHECKERS TAXI RANK) (Origin), JOHANNESBURG METRO MALL TAXI RANK (Destination) -GPCOJ(DRLJTA)1110(1001ZS1001RW00058599)START WILLIAM NICOL ROAD AND JOSEPH LISTER ST)LOAD, TURN LEFT ONTDEKKERS ROAD, TURN RIGHT BARRY HERTZOG DRIVE, TURN RIGHT LOUIS BOTHA DRIVE, TURN LEFT GOLF CLUB TERRACE, TURN LEFT GOLDMAN STREET, TURN RIGHT THIRD AVENUE, TURN LEFT DAN STREET, TURN RIGHT SIXTH AVENUE, TURN LEFT RAIL STREET, CONTINUE SHAMROCK STREET, TURN RIGHT DU PLESSIS STREET, TURN LEFT NINTH STREET, TURN LEFT TENTH STREET, CONTINUE MARAISBURG ROAD, TURN RIGHT NEWCLARE ROAD, CONTINUE DEVILLE STREET, CONTINUE PAARLSHOOP ROAD, CONTINUE CENTRAL AVENUE, CONTINUE MAIN ROAD, CONTINUE MARKET STREET, TURN LEFT WEST STREET, TURN RIGHT BREE STREET, TURN LEFT KING GEORGE STREET, TURN LEFT WOLMARANS STREET, TURN LEFT HARRISON STREET, TURN RIGHT JEPPE STREET, TURN RIGHT SAUER STREET, END (C/O SAUER ST AND PIM ST) JOHANNESBURG METRO MALL TAXI RANK.

RETURN ROUTE

START PIM STREET (C/O SAUER ST AND PIM ST)LOAD, TURN RIGHT BEZUIDENHOUT STREET, TURN LEFT CARR STREET, TURN LEFT MALHERBE STREET, TURN RIGHT BREE STREET, CONTINUE QUEENS ROAD, TURN LEFT BATTERY STREET, TURN RIGHT THIRD AVENUE, CONTINUE THE CORRIDOR, TURN LEFT BELLONA ROAD, TURN LEFT ST JEROME AVENUE, TURN LEFT PAARLSHOOP, SHARP RIGHT PAARLSHOOP ROAD, CONTINUE DEVILLE STREET, CONTINUE NEWCLARE ROAD, TURN LEFT MARAISBURG ROAD, CONTINUE TENTH STREET, TURN RIGHT DU PLESSIS STREET, TURN LEFT SHAMROCK STREET, CONTINUE GOLDMAN STREET, TURN LEFT FOURTH AVENUE, TURN LEFT DAN STREET, BACKTRACK DAN STREET, TURN RIGHT THIRD AVENUE, CONTINUE BARRY HERTZOG DRIVE, TURN LEFT ONTDEKKERS ROAD, TURN RIGHT WILLIAM NICOL ROAD, END (C/O WILLIAM NICOL RD AND JOSEPH LISTER ST)OFFLOAD

7.1.1.9. FLORIDA (CHECKERS TAXI RANK) (Origin), JOHANNESBURG METRO MALL TAXI RANK (Destination) -GPCOJ(DRLJTA)1110.A1(1001ZS1001RW00058600)START WILLIAM NICOL ROAD AND JOSEPH LISTER ST)LOAD, TURN LEFT ONTDEKKERS ROAD, TURN RIGHT BARRY HERTZOG DRIVE, TURN RIGHT LOUIS BOTHA DRIVE, TURN LEFT GOLF CLUB TERRACE, TURN LEFT HULL STREET WEEST, PROCEED INTO RUTH STREET, TURN RIGH INTO NATALIE STREET, TURN LEFT INTO MAUD STREET, PROCEED INTO NINTH STREET, TURN LEFT TENTH STREET, CONTINUE MARAISBURG ROAD, TURN RIGHT NEWCLARE ROAD, CONTINUE DEVILLE STREET, CONTINUE PAARLSHOOP ROAD, CONTINUE CENTRAL AVENUE, CONTINUE MAIN ROAD, CONTINUE MARKET STREET, TURN LEFT WEST STREET, TURN RIGHT BREE STREET, TURN LEFT KING GEORGE STREET, TURN LEFT WOLMARANS STREET, TURN LEFT HARRISON STREET, TURN RIGHT JEPPE STREET, TURN RIGHT SAUER STREET, END (C/O SAUER ST AND PIM ST) JOHANNESBURG METRO MALL TAXI RANK.

RETURN ROUTE

START PIM STREET (C/O SAUER ST AND PIM ST)LOAD, TURN RIGHT BEZUIDENHOUT STREET, TURN LEFT CARR STREET, TURN LEFT MALHERBE STREET, TURN RIGHT BREE STREET, CONTINUE QUEENS ROAD, PROCEED ON SAME ROUTE AS USED ON FORWARD TRIP BACK TO FLORIDA.

7.1.1.1 FLORIDA (CHECKERS TAXI RANK) (Origin), JOHANNESBURG METRO MALL TAXI RANK (Destination) -GPCOJ(DRLJTA)1110.A2(1001ZS1001RW00058601)START WILLIAM NICOL ROAD AND JOSEPH LISTER ST)LOAD, TURN LEFT ONTDEKKERS ROAD, TURN RIGHT BARRY HERTZOG DRIVE, TURN RIGHT LOUIS BOTHA DRIVE, TURN LEFT GOLF CLUB TERRACE, PROCEED INTO WESTLAKE STREET, TURN LEFT INTO HAMBURG STREET, PROCEED INTO KATHLEEN STREET, PROCEED INTO LOLA STREET, PROCEED INTO MAUD STREET, PROCEED INTO NINTH STREET, TURN LEFT TENTH STREET, CONTINUE MARAISBURG ROAD, TURN RIGHT NEWCLARE ROAD, CONTINUE DEVILLE STREET, CONTINUE PAARLSHOOP ROAD, CONTINUE CENTRAL AVENUE, CONTINUE MAIN ROAD, CONTINUE MARKET STREET, TURN LEFT WEST STREET, TURN RIGHT BREE STREET, TURN LEFT KING GEORGE STREET, TURN LEFT WOLMARANS STREET, TURN LEFT HARRISON STREET, TURN RIGHT JEPPE STREET, TURN RIGHT SAUER STREET, END (C/O SAUER ST AND PIM ST) JOHANNESBURG METRO MALL TAXI RANK.

RETURN ROUTE

START PIM STREET (C/O SAUER ST AND PIM ST)LOAD, TURN RIGHT BEZUIDENHOUT STREET, TURN LEFT CARR STREET, TURN LEFT MALHERBE STREET, TURN RIGHT BREE STREET, CONTINUE QUEENS ROAD, PROCEED ON SAME ROUTE AS USED ON FORWARD TRIP BACK TO FLORIDA.

7.1.1.1 Tshepo Themba (Braamfisher) (Origin), DOBSONVILLE LOCAL (GREENVILLAGE CLINIC TAXI RANK) (Destination) -GPCOJ(DRLJTA)1111(1000D41001ZO00058604)FROM TSHEPO TEMBA CORNER ROODEPOORT ROAD AND FREEDOM DRIVE, TURN RIGHT INTO FREEDOM DRIVE, TURN LEFT INTO AMANDLA BOULEVARD, PROCEED INTO JUPITER ROAD, PROCEED INTO UBUNYE DRIVE WEST, PROCEED INTO UBUNYE DRIVE, PROCEED BACK INTO FREEDOM DRIVE, TURN RIGHT INTO ROODEPOORT ROAD, TURN LEFT MASERU, TURN RIGHT INTO FORBES STREET, TURN RIGHT INTO VAN ONSELEN ROAD, TURN LEFT INTO ROODEPOORT ROAD, TURN LEFT INTO KWEZI DRIVE, OFFLOAD AND LOAD AT KWEZI STATION, TURN RIGHT INTO KOMA ROAD, TURN RIGHT INTO ROODEPOORT ROAD, TURN LEFT INTO ZIKALI STREET, TURN RIGHT INTO NENE STREET, TURN RIGHT INTO SIFUBA STREET, PROCEED STRAIGHT INTO ZIKALI STREET, TURN RIGHT INTO MOHAJANE STREET, TURN LEFT INTO JACA STREET, TURN RIGHT INTO MAIMANE STREET, TURN LEFT INTO MALO STREET, TURN LEFT INTO ZEMBE STREET, TURN RIGHT INTO MAIMANE STREET, TURN LEFT INTO MALO STREET, TURN RIGHT INTO ZEMBE STREET, TURN RIGHT INTO MAIM STREET, TURN RIGHT INTO ADCOCK STREET, TURN RIGHT INTO ZEMBE STREET, TURN LEFT INTO MAIN STREET, TURN RIGHT INTO ADCOCK STREET, TURN RIGHT INTO THEPISONG PHASE 1 (EBUMNANDINI), TURN RIGHT INTO ALBERT LUTHULI STREET, TURN RIGHT INTO HERRY GWALA STREET, PROCEED TO TSHEPISONG PHASE SEVEN, OFFLOAD AND LOAD.

RETURN USING SAME ROUTE

7.1.1.1 Tshepo Themba (Braamfisher) (Origin), JOHANNESBURG METRO MALL TAXI RANK (Destination) -GPCOJ(DRLJTA)1111.A1(1000D41001RW00058605)FROM TSHEPO TEMBA CORNER ROODEPOORT ROAD AND BRAAMFISCHER EXTENSION ROAD TEMPORARY ALLOCATED TAXI RANK, TURN RIGHT INTO ROODEPOORT ROAD, RIGHT INTO MAIN ROAD, PROCEED INTO KGAME ROAD, RIGHT INTO MOHAJANE STREET, LEFT INTO 56TH STREET, ALTERNATIVELY TURN LEFT INTO 72ND STREET, LEFT INTO 56TH STREET, RIGHT AT MAYIBUYE SCHOOL, RIGHT TOWARDS (DOORNKOOP EXT 4) BAMBAYI, LEFT INTO AZALEA STREET, PROCEED INTO NICE STREET, LEFT INTO ELEPHANT STREET, PROCEED INTO RATANANG STREET, LEFT INTO SUNRISE STREET, RIGHT INTO LINK ROAD, RIGHT INTO ADCOCK ROAD, LEFT INTO HOPEWELL ROAD, TURN RIGHT INTO JOE SLOVO BOULEVARD, ALTERNATIVELY RIGHT INT CHRIS HANI AVENUE, PROCEED INTO SOUTH ROODEPOORT MINE, LEFT INTO ADCOCK ROAD, LEFT INTO TSHEPISONG WEST (EBU MNANDINI), RIGHT INTO ALBERT LUTHULI, RIGHT INTO HARRY GWALA, PROCEED INTO PHASE SIX, PROCEED INTO TSHEPISONG PHASE SEVEN.

RETURN USING THE SAME ROUTE

Tshepo Themba (Braamfisher) (Origin), DOBSONVILLE LOCAL (GREENVILLAGE CLINIC TAXI RANK) (Destination) -7.1.1.1 GPCOJ(DRLJTA)1111.A2(1000D41001Z000058607)1111.A2 FROM TSHEPO TEMBA CORNER ROODEPOORT ROAD AND FREEDOM DRIVE TEMPORARY ALLOCATED TAXI RANK, TURN RIGHT INTO FREEDOM DRIVE, PROCEED INTO UBUNYE DRIVE, TURN RIGHT INTO MARUPING BOULEVARD, DROP OFF AND LOAD, TURN LEFT INTO EXTENSION 8, DROP OFF AND LOAD, TURN BACK INTO MARUPING BOULEVARD, TURN RIGHT INTO MARUPING BOULEVARD, TURN LEFT INTO UBUNYE DRIVE, PROCEED INTO UBUNYE DRIVE, PROCEED INTO FREEDOM DRIVE, TURN RIGHT INTO ROODEPOORT ROAD, TURN RIGHT JONAS MOABI STREET, TURN LEFT INTO MPEPHETHO STREET, TURN RIGHT INTO LEKGETHO STREET, PROCEED INTO DOCTOR MATSIKE STREET, TURN RIGHT INTO SEKOBOTSANE STREET, TURN RIGHT INTO MOHAJANE STREET, LEFT INTO 56TH STREET, ALTERNATIVELY TURN LEFT INTO 72ND STREET, LEFT INTO 56TH STREET, RIGHT AT MAYIBUYE SCHOOL, RIGHT TOWARDS (DOORNKOOP EXT 4) BAMBAYI, LEFT INTO AZALEA STREET, PROCEED INTO NICE STREET, LEFT INTO ELEPHANT STREET, PROCEED INTO RATANANG STREET, LEFT INTO SUNRISE STREET, RIGHT INTO LINK ROAD, RIGHT INTO ADCOCK ROAD, LEFT INTO HOPEWELL ROAD, TURN RIGHT INTO JOE SLOVO BOULEVARD, ALTERNATIVELY RIGHT INT CHRIS HANI AVENUE, PROCEED INTO SOUTH ROODEPOORT MINE, LEFT INTO ADCOCK ROAD, LEFT INTO TSHEPISONG WEST (EBUMNANDINI), RIGHT INTO ALBERT LUTHULI, RIGHT INTO HARRY GWALA, PROCEED INTO PHASE SIX, PROCEED INTO TSHEPISONG PHASE SEVEN.

RETURN USING THE SAME ROUTE.

7.1.1.1 Dobsonville Shopping Centre (Roodepoort Rd) (Origin), TSHEPISONG TEMPORARY ALLOCATED TAXI RANK (Destination) - GPCOJ(DRLJTA)1112(1000D21001GN10058609)FROM DOBSONVILLE SHOPPING COMPLEX TAXI RANK, LOAD, TURN RIGHT INTO ROODEPOORT ROAD, TURN LEFT INTO LUTHULI STREET, TURN RIGHT VUZANE STREET, TURN RIGHT INTO MATLALA STREET, TURN RIGHT INTO MAIN ROAD, TURN LEFT INTO KWEZI DRIVE, OFFLOAD AND LOAD AT KWEZI STATION, TURN RIGHT INTO NONA ROAD, TURN RIGHT INTO ROODEPOORT ROAD, TURN RIGHT INTO NONA ROAD, TURN RIGHT INTO ROODEPOORT ROAD, TURN RIGHT INTO KWEZI DRIVE, OFFLOAD AND LOAD AT KWEZI STATION, TURN RIGHT INTO NENE STREET, TURN RIGHT INTO ROODEPOORT ROAD, TURN LEFT INTO ZIKALI STREET, TURN RIGHT INTO NENE STREET, TURN LEFT INTO SIFUBA STREET, PROCEED STRAIGHT INTO MKHONTLANA STREET, TURN RIGHT INTO MOHAJANE STREET, TURN LEFT INTO JACA STREET, TURN RIGHT INTO MAINA STREET, TURN RIGHT INTO MBALO STREET, TURN RIGHT INTO ZIKALE, TURN LEFT INTO MAINA STREET, TURN RIGHT INTO MALA STREET, TURN LEFT INTO MALAS STREET, TURN RIGHT INTO ADCOCK STREET, TURN RIGHT INTO TSHEPISONG PHASE 1 (EBUMNANDINI), TURN RIGHT INTO ALBERT LUTHULI STREET, TURN RIGHT INTO HERRY GWALA STREET, PROCEED TO TSHEPISONG PHASE SEVEN, OFFLOAD AND LOAD.

RETURN USING SAME ROUTE

7.1.1.1 Dobsonville Shopping Centre (Roodepoort Rd) (Origin), TSHEPISONG TEMPORARY ALLOCATED TAXI RANK (Destination) - GPCOJ(DRLJTA)1112.A1(1000D21001GN10058610)FROM DOBSONVILLE SHOPPING COMPLEX TAXI RANK, LOAD, TURN RIGHT INTO ROODEPOORT ROAD, TURN RIGHT INTO LUTHULI STREET, TURN RIGHT INTO TAU STREET, TURN LEFT INTO MOEPENG STREET, TURN RIGHT INTO MOKONYANE STREET, TURN RIGHT INTO MAKHOBA STREET, TURN RIGHT INTO DOCTOR MATSIKE STREET, TURN RIGHT INTO SEKOBOTSANE STREET, TURN RIGHT INTO MOHAJANE STREET, LEFT INTO 56TH STREET, ALTERNATIVELY TURN LEFT INTO 72ND STREET, LEFT INTO 56TH STREET, RIGHT AT MAYIBUYE SCHOOL, RIGHT TOWARDS (DOORNKOOP EXT 4)BAMBAYI, LEFT INTO AZALEA STREET, PROCEED INTO NICE STREET, LEFT INTO LINK ROAD, RIGHT INTO AZALEA STREET, LEFT INTO SUNRISE STREET, RIGHT INTO LINK ROAD, RIGHT INTO ADCOCK ROAD, LEFT INTO HOPEWELL ROAD, TURN RIGHT INTO JOE SLOVO BOULEVARD, ALTERNATIVELY RIGHT INTO HOPEWELL ROAD, TURN RIGHT INTO ALBERT LUTHULI, RIGHT INTO HARRY GWALA, PROCEED INTO PHASE SIX, PROCEED INTO TSHEPISONG PHASE SEVEN.

RETURN USING THE SAME ROUTE.

7.1.1.1 SWANEVILLE (LUSAKA) TEMPORARY ALLOCATED TAXI RANK AT THE BEGINNING OF SAN PIPER STREET (Origin), WESTGATE SHOPPING MALL MAIN TAXI RANK (Destination) -GPCOJ(DRLJTA)1113(1001S21001GC10058612)FROM SWANNEVILLE 1, 2, 3 TEMPORARY ALLOCATED TAXI RANK TAXI RANK, LOAD, TURN RIGHT INTO SAND PIPER ROAD, PROCEED INTO KAGISO AVENUE, PROCEED AND PASS KAGISO EXTENSION 12, TURN RIGHT INTO GEBA STREET, TURN RIGHT TO RANDFONTEIN ROAD, TURN LEFT INTO ADCOCK STREET, TURN LEFT INTO LERATONG HOSPITAL TAXI RANK, TURN RIGHT INTO ADCOCK ROAD, TURN LEFT INTO RANDFONTEIN ROAD, TURN LEFT INTO NICK TOOMEY ROAD, TURN RIGHT INTO TROY STREET, TURN RIGHT INTO MANUEL STREET, TURN LEFT INTO CAMPBELL STREET, TURN RIGHT INTO HEBEL STREET, TURN RIGHT INTO ETHEL STREET, TURN LEFT INTO VAN WYK STREET, PROCEED INTO STATION STREET, TURN LEFT INTO MAIN REEF ROAD, TURN RIGHT INTO NYWERHEID ROAD, PROCEED INTO ADDERLEY STREET, TURN LEFT INTO SONOP ROAD, TURN RIGHT INTO VAN SANTEN DRIVE, TURN RIGHT INTO WEBBER AVENUE, TURN LEFT INTO DOUGLAS STREET, PROCEED INTO WESTGATE SHOPPING COMPLEX TAXI RANK.

RETURN ROUTE: SAME ROUTE BACK TO SWANNEVILLE TEMPORARY ALLOCATED TAXI RANK

7.1.1.1 SWANEVILLE (LUSAKA) TEMPORARY ALLOCATED TAXI RANK AT THE BEGINNING OF SAN PIPER STREET (Origin), WESTGATE SHOPPING MALL MAIN TAXI RANK (Destination) -GPCOJ(DRLJTA)1113.A1(1001S21001GC10058613)FROM SWANNEVILLE 1, 2, 3 TEMPORARY ALLOCATED TAXI RANK, LOAD, TURN RIGHT INTO SAND PIPER ROAD, PROCEED INTO KAGISO AVENUE, PROCEED AND PASS KAGISO EXTENSION 12, TURN RIGHT INTO GEBA STREET, TURN RIGHT TO RANDFONTEIN ROAD, TURN LEFT INTO CORLET DRIVE, TURN RIGHT INTO PROGRESS ROAD, TURN LEFT INTO MAIN REEF ROAD, TURN RIGHT INTO WILGESPRUIT ROAD, TURN RIGHT INTO WESTGATE SHOPPING COMPLEX

RETURN ROUTE: SAME ROUTE BACK TO SWANNEVILLE TEMPORARY ALLOCATED TAXI RANK

7.1.1.1 SWANEVILLE (LUSAKA) TEMPORARY ALLOCATED TAXI RANK AT THE BEGINNING OF SAN PIPER STREET (Origin), JOHANNESBURG METRO MALL TAXI RANK (Destination) -GPCOJ(DRLJTA)1115(1001S21001RW10058615)STARTING POINT: RIETVALLIE EXT 1,2,3 (SWANEVILLE) RIGHT SAN PIPER, TURN LEFT INTO RANFONTEIN ROAD, TURN RIGHT INTO PAARDEKRAAL, RIGHT HENDRIK POTGIETER ROAD, LEFT NIC DIEDERICHS STREET, INTO PAUL KRUGER, RIGHT JOHN VORSTER STREET, RIGHT J.G STRIJOOM STREET, RIGHT COMELIUS STREET, LEFT ALBERT STREET, LEFT HENDRICK POTGIETER ROAD, LEFT ONDEKKERS ROAD, RIGHT INTO NEW CLARE STREET INTO DEVILLE STREET INTO PAARLSHOOP STREET, INTO CENTRAL STREET, INTO MAIN STREET, INTO MARKET STREET, LEFT INTO WEST STREET, OR LEFT INTO SAUER STREET, RIGHT INTO BREE STREET, LEFT INTO KING GEORGE STREET, OR LEFT INTO KLEIN STREET, OR LEFT INTO TWIST STREET, LEFT INTO WOLMARANS STREET, LEFT INTO KING GEORGE TAXI RANK, LEFT INTO WOLMARANS STREET, LEFT INTO HORIZON STREET, RIGHT INTO JEPPE STREET, RIGHT INTO SAUER, LEFT INTO PIM STREET, LEFT INTO METRO MALL TAXI RANK. GOING BACK FROM, LEFT INTO PIM STREET, RIGHT INTO MARGARET MCINGANA, LEFT INTO CARR STREET, LEFT INTO MARLHEBE STREET, RIGHT INTO BREE STREET, INTO QUEENS STREET, LEFT INTO BATTERY STREET, RIGHT INTO CORRIDOR STREET, INTO BELLONA, RIGHT INTO DEVILLE STREET AND GOING ALL THE WAY BACK SAME TO TOWN.

RETURN USING SAME ROUTE

WITHIN THIS RUOTE THE ARE PICK-UP & DROP-OFF POINTG WHICH ARE ALSO USED AS STARTING POINTS DURING PICK HOURS THAT ARE THE FOLLOWING POINTS: PRINCESS SHOPPING CENTRE; WESTGATE SHOPPING CENTRE; HORISON VIEW SHOPPING CENTRE; WITPOORTJIE STATION; WITPOORTJIE ENGEN FILLING STATION; WITPOORTJIE PICK 'N PAY; AZAADVILLE; WITPOORTJIE SHOPPING CENTRE; LERATONG TAXI RANK; VLAKFONTEIN TAXI RANK; KAGISO EXT 12; COR GEBA & SUNPIPER STREET; EBUMNANDINI

7.1.1.1 SWANEVILLE (LUSAKA) TEMPORARY ALLOCATED TAXI RANK AT THE BEGINNING OF SAN PIPER STREET (Origin), JOHANNESBURG METRO MALL TAXI RANK (Destination) -GPCOJ(DRLJTA)1115.A1(1001S21001RW10058616)STARTING POINT: RIETVALLIE EXT 1,2,3 (SWANEVILLE) RIGHT SUNPIPER, LEFT RANFONTEIN ROAD, RIGHT PAARDEKRAAL, TURN RIGHT INTO VOORTREKKER ROAD, PROCEED INTO ONDEKKERS ROAD, RIGHT INTO NEW CLARE STREET INTO DEVILLE STREET INTO PAARLSHOOP STREET, INTO CENTRAL STREET, INTO MAIN STREET, INTO MARKET STREET, LEFT INTO WEST STREET, OR LEFT INTO SAUER STREET, RIGHT INTO BREE STREET, LEFT INTO KING GEORGE STREET, OR LEFT INTO KLEIN STREET, OR LEFT INTO TWIST STREET, LEFT INTO WOLMARANS STREET, LEFT INTO KING GEORGE TAXI RANK, LEFT INTO WOLMARANS STREET, LEFT INTO HORIZON STREET, RIGHT INTO JEPPE STREET, RIGHT INTO SAUER, LEFT INTO PIM STREET, LEFT INTO METRO MALL TAXI RANK. GOING BACK FROM, LEFT INTO SAUER, LEFT INTO MARGARET MCINGANA, LEFT INTO CARR STREET, LEFT INTO MARLHEBE STREET, RIGHT INTO BREE STREET, INTO QUEENS STREET, LEFT INTO BATTERY STREET, RIGHT INTO CORRIDOR STREET, RIGHT INTO BREE STREET, INTO QUEENS STREET, LEFT INTO BATTERY STREET, RIGHT INTO CORRIDOR STREET, INTO BELLONA, RIGHT INTO DEVILLE STREET AND GOING ALL THE WAY BACK SAME TO TOWN.

RETURN USING SAME ROUTE

WITHIN THIS RUOTE THE ARE PICK-UP & DROP-OFF POINTG WHICH ARE ALSO USED AS STARTING POINTS DURING PICK HOURS THAT ARE THE FOLLOWING POINTS: PRINCESS SHOPPING CENTRE; WESTGATE SHOPPING CENTRE; HORISON VIEW SHOPPING CENTRE; WITPOORTJIE STATION; WITPOORTJIE ENGEN FILLING STATION; WITPOORTJIE PICK `N PAY; AZAADVILLE; WITPOORTJIE SHOPPING CENTRE; LERATONG TAXI RANK; VLAKFONTEIN TAXI RANK; KAGISO EXT 12; COR GEBA & SUNPIPER STREET; EBUMNANDINI

7.1.1.2 SWANEVILLE (LUSAKA) TEMPORARY ALLOCATED TAXI RANK AT THE BEGINNING OF SAN PIPER STREET (Origin), JOHANNESBURG METRO MALL TAXI RANK (Destination) -GPCOJ(DRLJTA)1115.A2(1001S21001RW10119206)STARTING POINT: RIETVALLIE EXT 1,2,3 (SWANEVILLE) RIGHT SANDPIPER, PROCEED INTO KAGISO AVENUE, TURN RIGHT INTO GEBA STREET, TURN RIGHT INTO RANFONTEIN ROAD, TURN LEFT INTO NICK TOOMY ROAD, TURN RIGHT INTO TROY STREET, TURN RIGHT INTO MANUEL STREET, TURN LEFT INTO CAMPBELL STREET, TURN RIGHT INTO HEBEL STREET, TURN RIGHT INTO ETHEL STREET, TURN LEFT INTO STATION STREET, TURN RIGHT INTO MAIN REEF ROAD, TURN RIGHT INTO DUMAT STREET, PROCEED INTO MILESTOCK ROAD, TURN LEFT INTO RANDFONTEIN ROAD, PROCEED INTO MANI REEF ROAD, CONTINUE MARKET TURN OFF, CONTINUE MARKET STREET, TURN RIGHT ALBRECHT STREET, TURN LEFT COMMISSIONER STREET, TURN RIGHT JOHN PAGE DRIVE, TURN RIGHT MAIN STREET, TURN RIGHT KRUGER STREET, TURN LEFT COMMISSIONER STREET, TURN RIGHT MAIN STREET, TURN RIGHT MAIN STREET, TURN RIGHT NUGGET STREET, TURN RIGHT MARKET STREET, TURN LEFT END STREET, TURN LEFT JEPPE STREET, END (C/O JEPPE ST AND POLLY ST)

RETURN USING SAME ROUTE

WITHIN THIS RUOTE THE ARE PICK-UP & DROP-OFF POINTG WHICH ARE ALSO USED AS STARTING POINTS DURING PICK HOURS THAT ARE THE FOLLOWING POINTS: PRINCESS SHOPPING CENTRE; WESTGATE SHOPPING CENTRE; HORISON VIEW SHOPPING CENTRE; WITPOORTJIE STATION; WITPOORTJIE ENGEN FILLING STATION; WITPOORTJIE PICK `N PAY; AZAADVILLE; WITPOORTJIE SHOPPING CENTRE; LERATONG TAXI RANK; VLAKFONTEIN TAXI RANK; KAGISO EXT 12; COR GEBA & SUNPIPER STREET; EBUMNANDINI

7.1.1.2 RANDFONTEIN STATION MAIN TAXI RANK (Origin), WESTGATE SHOPPING MALL MAIN TAXI RANK (Destination) -GPCOJ(DRLJTA)1114(1001G11001GC10058614)STARTING POINT: RANDFONTEIN STATIOON LEFT FEDLER STREER, RIGHT SIXTH AVE, LEFT MAIN REEF ROAD, RIGHT RANFONTEIN ROAD, LEFT INTO AZAADVILLE OR RIGHT RIETVALLIE EXT 1,2,3 (SWANEVILLE) RIGHT SAND PIPER STREET, RIGHT GEBA STREET, RIGHT RANFONTEIN ROAD, LEFT ADCOCK ROAD, LEFT LERATONT TAXI RANK, RIGHT ADCOCK ROAD, LEFT RANDFONTEIN ROAD, LEFT NICK TOOMEY, RIGHT TROY STREET, RIGHT MANNUEL STREET, LEFT CAMBELL STREET, RIGHT HEBEL STREET, RIGHT ETHEL STREET, LEFT VAN WYK STREET, STATION STREET, LEFT MAIN REEF ROAD, RIGHT & LEFT INTO SONOP STREET, LEFT INTO VAN SANLEN STREET, RIGHT INTO WEBER STREET, LEFT INTO DOUGLAS STREET, INTO WESTGATE TAXI RANK, RIGHT INTO LEWIS DRIVE, LEFT INTO WESTGATE TAXI RANK, RIGHT INTO LEWIS DRIVE, RIGHT INTO PRINCESS CROSSING TAXI RANK, RIGHT INTO LEWIS DRIVE, RIGHT INTO C.R SWART STREET, RIGHT INTO WILROGATE SHOPPING CENTRE. GOING BACK THE SAME WAY.

7.1.1.2 Dobsonville (Doornkop / Soweto) (Origin), WESTGATE SHOPPING MALL MAIN TAXI RANK (Destination) -GPCOJ(DRLJTA)1121(1205851001GC00119219)FROM SUNRISE CORNER SUNRISE STREET AND NEWLINK ROAD TEMPORARY ALLOCATED TAXI RANK, TURN LEFT INTO SUNRISE STREET, TURN LEFT INTO ELEPHANT STREET, TURN RIGHT INTO AZALEA ROAD, LEFT INTO MAIN ROAD, PROCEED INTO HOPEWELL STREET, RIGHT INTO ADCOCK ROAD, TURN RIGHT INTO JOE SLOVO BOULEVARD, DROP OFF AND LOAD, ALTERNATIVELY RIGHT INTO CHRIS HANI AVENUE, PROCEED INTO SOUTH ROODEPOORT MINE, LEFT INTO ADCOCK ROAD, LEFT INTO TSHEPISONG WEST (EBUMNANDINI), DROP OFF AND LOAD, TURN RIGHT INTO ALBERT LUTHULI, DROP OFF AND LOAD, RIGHT INTO HARRY GWALA, DROP OFF AND LOAD, PROCEED INTO TSHEPISONG PHASE SIX, DROP OFF AND LOAD, TURN LEFT INTO ADCOCK ROAD, TURN RIGHT INTO RANDFONTEIN ROAD, TURN LEFT INT CORLET DRIVE, TURN RIGHT INTO PRORESS ROAD, TURN LEFT INTO MAIN REEF ROAD, TURN RIGHT INTO WILGESPRUIT ROAD, TURN RIGHT INTO BONNY DOONE STREET, PROCEED INTO WESTGATE SHOPPING CENTER.

RETURN USING SAME ROUTE

7.1.1.2 Dobsonville (Doornkop / Soweto) (Origin), WESTGATE SHOPPING MALL MAIN TAXI RANK (Destination) -GPCOJ(DRLJTA)1121.A1(1205851001GC00119220)FROM SUNRISE CORNER SURISE STREET AND NEWLINK ROAD TEMPORARY ALLOCATED TAXI RANK, TURN LEFT INTO SUNRISE STREET, TURN LEFT INTO ELEPHANT STREET, TURN RIGHT INTO AZALEA ROAD, LEFT INTO MAIN ROAD, PROCEED INTO HOPEWELL STREET, RIGHT INTO ADCOCK ROAD, TURN RIGHT INTO JOE SLOVO BOULEVARD, DROP OFF AND LOAD, ALTERNATIVELY RIGHT INTO CHRIS HANI AVENUE, PROCEED INTO SOUTH ROODEPOORT MINE, OFFLOAD AND LOAD, LEFT INTO ADCOCK ROAD, LEFT INTO TSHEPISONG WEST (EBUMNANDINI), DROP OFF AND LOAD, RIGHT INTO ALBERT LUTHULI, DROP OFF AND LOAD, RIGHT INTO HARRY GWALA ROAD, DROP OFF AND LOAD, PROCEED INTO TSHEPISONG PHASE SIX, DROP OFF AND LOAD, TURN LEFT INTO ADCOCK ROAD, PROCEED STRAIGHT INTO CHAMDOR ROAD, TURN RIGHT INTO THORNTON STREET, TURN LEFT INTO SEEHOFF AVENUE, TURN RIGHT INTO VAN LILLE STREET, TURN LEFT INTO TRZONA AVENUE, TURN RIGHT INTO PAYNE STREET, TURN LEFT MAGRAAF AVENUE, TURN LEFT GENERAL PIENAAR AVENUE, TURN RIGHT INTO MAIN REEF ROAD, TURN LEFT INTO WELGESPRUIT ROAD, TURN RIGHT INTO BONNY DOONE STREET, PROCEED INTO WESTGATE SHOPPING CENTER.

RETURN USING SAME ROUTE

7.1.1.2 DOBSONVILLE (ISLAND) TAXI RANK) (Origin), ROODEKRANS (HELDERKRUIN SHOPPING CENTRE) (Destination) -GPCOJ(DRLJTA)1101(1001ZD1001ZE00058568)FROM DOBSONVILLE ISLAND TAXI RANK (C/O ZEMBE ST AND MAIN RD) LOAD, TURN LEFT MBALO STREET, TURN RIGHT MAIMANE STREET, TURN LEFT JACA STREET, TURN LEFT MOHAJANE STREET, TURN RIGHT KGAME STREET, CONTINUE STEVE KGAME STREET, CONTINUE MAIN ROAD, TURN LEFT ROODEPOORT ROAD, TURN LEFT RANDFONTEIN (R41) ROAD, CONTINUE MILES STOKER, TURN RIGHT DUMAT STREET, CONTINUE FOURTH STREET, TURN LEFT FIFTH AVENUE, CONTINUE AMSTERDAM STREET, CONTINUE SONOP STREET, TURN RIGHT CRANE AVENUE, TURN LEFT ONTDEKKERS ROAD, TURN RIGHT RUHAMAH DRIVE, TURN LEFT MIMOSA STREET, TURN RIGHT C.R. SWART ROAD, TURN LEFT AZALEA AVENUE, CONTINUE MOEPEL AVENUE, TURN RIGHT AMARYLLIS DRIVE, TURN RIGHT OUKLIP ROAD, END (C/O OUKLIP RD AND BONANZA ROAD RD)HELDEKRUIN (WESTWAY) SHOPPING COMPLEX.

RETURN USING SAME ROUTE

7.1.1.2 DOBSONVILLE (ISLAND) TAXI RANK) (Origin), ROODEKRANS (HELDERKRUIN SHOPPING CENTRE) (Destination) -GPCOJ(DRLJTA)1101.A1(1001ZD1001ZE00058569)FROM DOBSONVILLE ISLAND TAXI RANK (C/O ZEMBE STREET AND MAIN RD) LOAD, TURN LEFT MAIN ROAD, TURN RIGHT AZALEA ROAD, PROCEED STRAIGHT INTO BAMBAYI DOORNKOP EXT 4, TURN LEFT AMAYIBUYE SCHOOL, PROCEED INTO THULANI SETTLEMENT, TURN LEFT OR RIGHT INTO 56TH STREET, PROCEED AND TURN RIGHT INTO MOHAJANE DRIVE, ALTERNATIVELY TURN LEFT INTO 56TH STREET, TURN RIGHT INTO 72ND STREET, PROCEED AND TURN RIGHT INTO MOHAJANE DRIVE, TURN LEFT INTO SEKOBOTSANE STREET, STRAIGHT INTO DOCTOR MATSEKE DRIVE, CONTINUE INTO LEKGETHO STREET, TURN LEFT INTO MPHEPHETHO DRIVE, TURN RIGHT INTO TAU STREET, TURN LEFT INTO LUTHULI STREET, TURN LEFT INTO ROODEPOORT ROAD, TURN RIGHT STREET, TURN LEFT FIFTH AVENUE, CONTINUE MILES STOKER, TURN RIGHT DUMAT STREET, CONTINUE FOURTH STREET, TURN LEFT FIFTH AVENUE, CONTINUE AMSTERDAM STREET, CONTINUE SONOP STREET, TURN RIGHT CRANE AVENUE, TURN LEFT ONTDEKKERS ROAD, TURN RIGHT RUHAMAH DRIVE, TURN LEFT MIMOSA STREET, TURN RIGHT C.R. SWART ROAD, TURN LEFT WILGEROOD ROAD, PROCEED INTO ROBERTBROOM ROAD, LEFT INTO NOORDHEUWEL SHOPPING CENTER, OFFLOAD AND LOAD, RETURN BACK AND TURN RIGHT INTO ROBERTBROOM ROAD, TURN LEFT INTO NORDEN ROAD, LEFT INTO BELL ROAD, TURN LEFT INTO ROBERTBROOM ROAD, TURN LEFT INTO WILGEROOD ROAD, LEFT INTO C.R. SWART, RIGHT INTO OUKLIP ROAD, PROCEED INTO HELDEKRUIN (WESTWAY) SHOPPING CENTER, OFFLOAD AND LOAD.

RETURN BACK USING SAME ROUTE

7.1.1.2 DOBSONVILLE (ISLAND) TAXI RANK) (Origin), ROODEKRANS (HELDERKRUIN SHOPPING CENTRE) (Destination) -GPCOJ(DRLJTA)1101.A2(1001ZD1001ZE00058570)FROM DOBSONVILLE ISLAND TAXI RANK (C/O ZEMBE ST AND MAIN RD)LOAD, TURN LEFT MBALO STREET, TURN RIGHT MAIMANE STREET, TURN LEFT JACA STREET, TURN RIGHT INTO MOHAJANE STREET, TURN LEFT INTO MKHONTLANA ROAD, PROCEED INTO SIFUBA ROAD, RIGHT INTO NENE ROAD, LEFT INTO ZIKALI ROAD, TURN LEFT INTO ROODEPOORT ROAD, RIGHT INTO MAIN ROAD, LEFT INTO MATLALA DRIVE, TURN LEFT INTO MASERU ROAD, TURN RIGHT INTO ROODEPOORT ROAD, TURN LEFT RANDFONTEIN (R41) ROAD, CONTINUE MILES STOKER, TURN RIGHT DUMAT STREET, CONTINUE FOURTH STREET, TURN LEFT FIFTH AVENUE, LURN RIGHT INTO SIXTH STREET, PROCEED INTO KONING ROAD, TURN RIGHT INTO ANDIES BRUYN AVENUE, LEFT INTO MOUTON ROAD, TURN RIGHT INTO SWIFT ROAD, TURN RIGHT INTO BARNARD ROAD, TURN LEFT INTO TOPAZ ROAD, PROCEED INTO GALENA ROAD, TURN RIGHT INTO OUKLIP, PROCEED AND TURN LEFT INTO HELDEKRUIN (WESTWAY) SHOPPING CENTER. OFFLOAD AND LOAD.

RETURN USING SAME ROUTE

7.1.1.2 DOBSONVILLE (ISLAND) TAXI RANK) (Origin), HONEYDEW (Destination) -

GPCOJ(DRLJTA)1102(1001ZD1001ZF00058579)FROM DOBSONVILLE ISLAND TAXI RANK (C/O MAIN AND ZEMBE ST) LOAD, TURN RIGHT MAIMANE STREET, TURN LEFT JACA STREET, TURN LEFT MOHAJANE STREET, TURN RIGHT KGAME STREET, TURN RIGHT MOKOKO STREET, CONTINUE MOKOKO STREET, CONTINUE SIFUBA STREET, TURN RIGHT NENE STREET, TURN LEFT SHOMAYELI STREET, TURN LEFT ROODEPOORT ROAD, CONTINUE DOBSONVILLE ROAD, TURN LEFT RANDFONTEIN (R41) ROAD, CONTINUE MILES STOKER, TURN RIGHT DUMAT STREET, CONTINUE FOURTH STREET, TURN LEFT FIFTH AVENUE, TURN RIGHT SIXTH STREET, CONTINUE KONIG AVENUE, TURN RIGHT JUDD STREET, TURN LEFT MOUTON ROAD, TURN RIGHT ONTDEKKERS ROAD, TURN LEFT CHRISTIAAN DE WET ROAD, CONTINUE CHRISTIAAN DE WET ROAD, CONTINUE CHRISTIAAN DE WET ROAD, TURN LEFT MAIN (M5) ROAD, TURN LEFT PETER ROAD, TURN LEFT HENDRIK POTGIETER ROAD, TURN LEFT NIC DIEDERICHS ROAD, CONTINUE PAUL KRUGER AVENUE, TURN LEFT CHRISTIAAN DE WET ROAD, TURN LEFT BLUEBERRY ROAD, CONTINUE BLUEBERRY ROAD, TURN LEFT BRAAM STREET, TURN LEFT YACHT STREET, TURN RIGHT INTO VLAGSKIP ROAD, TURN RIGHT RIDGE ROAD, TURN LEFT BRAAM STREET, CONTINUE STREET, END (C/O JUICE ST AND BOUNDARY ST) OFFLOAD.

RETURN USING SAME ROUTE

- 7.1.1.2 DOBSONVILLE (ISLAND) TAXI RANK) (Origin), HONEYDEW (Destination) -
 - GPCOJ(DRLJTA)1102.A1(1001ZD1001ŻF00058581)FROM DOBSONVILLE ISLAND TAXI RANK, (C/O MAIN AND ZEMBE ST), TURN RIGHT R558 ROAD, CONTINUE ADCOCK (R558) STREET, CONTINUE ADCOCK STREET, CONTINUE CHAMDOR ROAD, CONTINUE FREDERICK COOPER ROAD, TURN RIGHT BARRATT ROAD, TURN RIGHT ONTDEKKERS ROAD, TURN LEFT INTO CORLET ROAD, TURN LEFT INTO PLUTO, TURN RIGHT INTO DE FRIES ROAD, TURN RIGHT INTO AFFINIS,TURN LEFT INTO NBOOM STREET, TURN RIGHT INTO STOKROOS AVENUE, PROCEED INTO SERRIESA STREET, TURN RIGHT INTO ANALIES ROAD, TURN RIGHT INTO WILGEROOD ROAD, TURN LEFT CHRISTIAAN DE WET ROAD, TURN LEFT MAIN (M5) ROAD, TURN LEFT PETER ROAD, TURN LEFT HENDRIK POTGIETER ROAD, TURN LEFT NIC DIEDERICHS ROAD, CONTINUE PAUL KRUGER AVENUE, TURN LEFT CHRISTIAAN DE WET ROAD, TURN LEFT BLUEBERRY ROAD, TURN LEFT BRAAM STREET, CONTINUE YACHT STREET, TURN RIGHT INTO VLAGSKIP ROAD, TURN RIGHT RIDGE ROAD, TURN LEFT BRAAM STREET, CONTINUE JUICE STREET, END (C/O JUICE ST AND BOUNDARY RD)OFFLOAD.

RETURN USING SAME ROUTE

7.1.1.2 DOBSONVILLE (ISLAND) TAXI RANK) (Origin), SPAR (HONEYDEW TAXI RANK) (Destination) -GPCOJ(DRLJTA)1103(1001ZD1001ZG00058582)1103 START ZEMBE STREET (C/O ZEMBE ST AND MAIN), TURN LEFT MBALO STREET, TURN RIGHT MAIMANE STREET, TURN LEFT JACA STREET, TURN LEFT MOHAJANE STREET, TURN RIGHT KGAME STREET, CONTINUE STEVE KGAME STREET, CONTINUE MAIN STREET, TURN LEFT ROODEPOORT ROAD, CONTINUE DOBSONVILLE ROAD, TURN RIGHT MAIN REEF ROAD, TURN LEFT WESTLAKE ROAD, CONTINUE GOLF CLUB TERRACE, TURN RIGHT DAVID STREET, TURN LEFT REINETTE DRIVE, TURN RIGHT GOLF CLUB TERRACE, CONTINUE J G STRIJDOM ROAD, TURN RIGHT JIM FOUCHE ROAD, TURN LEFT BEYERS NAUDE DRIVE, TURN LEFT JOHN VORSTER ROAD, TURN RIGHT PAUL KRUGER AVENUE, TURN LEFT CHRISTIAAN DE WET ROAD, TURN LEFT MAIN (M5) ROAD, END (CLO BLUEBERRY RD AND MAIN RD)OFFLOAD.

RETURN USING SAME ROUTE

7.1.1.3 DOBSONVILLE (ISLAND) TAXI RANK) (Origin), SPAR (HONEYDEW TAXI RANK) (Destination) -GPCOJ(DRLJTA)1103.A1(1001ZD1001ZG00058583)FROM DOBSONVILLE ISLAND TAXI RANK, (C/O MAIN AND ZEMBE ST), TURN RIGHT R558 ROAD, CONTINUE ADCOCK (R558) STREET, CONTINUE ADCOCK STREET, CONTINUE CHAMDOR ROAD, CONTINUE FREDERICK COOPER ROAD, TURN RIGHT BARRATT ROAD, TURN RIGHT ONTDEKKERS ROAD, TURN LEFT INTO CORLET ROAD, TURN LEFT INTO PLUTO, TURN RIGHT INTO DE FRIES ROAD, TURN RIGHT INTO AFFINIS, TURN LEFT INTO NBOOM STREET, TURN RIGHT INTO STOKROOS AVENUE, PROCEED INTO SERRIESA STREET, TURN RIGHT INTO ANALIES ROAD, TURN RIGHT INTO WILGEROOD ROAD, TURN LEFT CHRISTIAAN DE WET ROAD, TURN LEFT MAIN (M5) ROAD, TURN LEFT PETER ROAD, TURN LEFT HENDRIK POTGIETER ROAD, TURN LEFT NIC DIEDERICHS ROAD, CONTINUE PAUL KRUGER AVENUE, TURN LEFT CHRISTIAAN DE WET ROAD, END (CLO BLUEBERRY RD AND MAIN RD)OFFLOAD.

RETURN USING SAME ROUTE

7.1.1.3 DOBSONVILLE (ISLAND) TAXI RANK) (Origin), FLORIDA GLEN THE BERG CENTRE (Destination) -GPCOJ(DRLJTA)1104(1001ZD1001ZI00058584)FROM DOBSONVILLE ISLAND TAXI RANK (C/O ZEMBE ST AND MAIN RD)LOAD, TURN LEFT MBALO STREET, TURN RIGHT MAIMANE STREET, TURN LEFT JACA STREET, TURN LEFT MOHAJANE STREET, TURN RIGHT KGAME STREET, CONTINUE STEVE KGAME STREET, CONTINUE MAIN ROAD, TURN LEFT ROODEPOORT ROAD, TURN LEFT RANDFONTEIN (R41) ROAD, TURN RIGHT INTO ROODE ROAD, TURN LEFT LYONE ROAD, TURN RIGHT INTO HAMBERG ROAD, TURN LEFT INTO WESTLAKE ROAD, TURN RIGHT INTO GOLDMAN ROAD, TURN LEFT INTO NINETH AVENUE, TURN RIGHT INTO EENDRACH ROAD, PROCEED INTO BACON ROAD, PROCEED INTO GORDON ROAD, TURN LEFT INTO BERGBRON ROAD, PROCEED INTO FLORIDA GLEN SPAR SHOPPING COMPLEX TAXI RANK.

RETURN USING SAME ROUTE

7.1.1.3 DOBSONVILLE (ISLAND) TAXI RANK) (Origin), FLORIDA GLEN THE BERG CENTRE (Destination) -GPCOJ(DRLJTA)1104.A1(1001ZD1001ZI00058585)FROM DOBSONVILLE ISLAND TAXI RANK (C/O ZEMBE ST AND MAIN RD)LOAD, TURN LEFT MBALO STREET, TURN RIGHT MAIMANE STREET, TURN LEFT JACA STREET, TURN LEFT MOHAJANE STREET, TURN RIGHT KGAME STREET, CONTINUE STEVE KGAME STREET, CONTINUE MAIN ROAD, TURN LEFT ROODEPOORT ROAD,, TURN RIGHT INTO MAIN REEF ROAD, TURN LEFT INTO WESTLAKE ROAD, PROCEED INTO GOLF CLUB TERRACES ROAD, TURN RIGHT INTO ONDERKKERS ROAD, TURN LEFT INTO WILLIAM NICOL DRIVE, PROCEED STRAIGHT INTO 14TH AVENUE, TURN RIGHT INTO SENTINEL AVENUE, PROCEED INTO HOGBRUG ROAD, PROCEED INTO LANGE AVENUE, TURN LEFT INTO GORDON ROAD, BERGBRON ROAD, PROCEED INTO FLORIDA GLEN SPAR SHOPPING CENTER

RETURN USING SAME ROUTE

7.1.1.3 DOBSONVILLE (ISLAND) TAXI RANK) (Origin), FLORIDA GLEN THE BERG CENTRE (Destination) -GPCOJ(DRLJTA)1104.A2(1001ZD1001ZI00058586)START JACA STREET (C/O MOHAJANE ST AND JACA ST)LOAD, TURN RIGHT KAIMANE STREET, TURN LEFT MAIN, TURN RIGHT R558 ROAD, CONTINUE ADCOCK (R558) STREET, CONTINUE ADCOCK STREET, CONTINUE CHAMDOR ROAD, TURN RIGHT THORNTON STREET, TURN LEFT SEEHOFF AVENUE, TURN RIGHT IMPALA ROAD, TURN RIGHT VAN LILL STREET, TURN LEFT TREZONA AVENUE, TURN RIGHT MAIN REEF ROAD, CONTINUE HOOFD STREET, CONTINUE HAMBERG ROAD, CONTINUE KATHLEEN STREET, TURN LEFT NINTH AVENUE, TURN RIGHT DIE OU PAD ROAD, CONTINUE ONTDEKKERS ROAD, TURN LEFT HENDRIK POTGIETER ROAD, TURN RIGHT GORDON ROAD, TURN LEFT INTO BERGBRON ROAD, PROCEED INTO FLORIDA GLEN SPAR SHOPPING COMPLEX TAXI RANK.

RETURN USING SAME ROUTE

7.1.1.3 DOBSONVILLE (NDINGILIZI TAXI RANK) (Origin), MARAISBURG STATION TAXI RANK (Destination) -GPCOJ(DRLJTA)1105(1001ZR1001RZ00058587)START ROODEPOORT ROAD (C/O ROODEPOORT RD AND MAIN)LOAD, CONTINUE ROODEPOORT ROAD, TURN LEFT RANDFONTEIN (R41) ROAD, TURN RIGHT ROODE ROAD, TURN LEFT INTO LYON ROAD, TURN RIGHT HAMBERG ROAD, TURN LEFT GOWING STREET, TURN LEFT HAMMAN STREET, TURN RIGHT ELOFF STREET, TURN RIGHT BREE STREET, TURN RIGHT WANDEL STREET, TURN LEFT SKINNER STREET, TURN LEFT POTGIETER ROAD, TURN RIGHT EIDER ROAD, TURN LEFT EGRET STREET, TURN LEFT DUIKER STREET, TURN LEFT TEAL STREET, TURN RIGHT EIDER ROAD, TURN RIGHT CYGNET STREET, TURN LEFT WESTLAKE ROAD, TURN RIGHT HULL STREET, TURN LEFT FIRST AVENUE, TURN RIGHT HULL STREET, CONTINUE RUTH STREET, TURN RIGHT NATALIE STREET, TURN LEFT MAUD STREET, CONTINUE NINTH STREET, TURN LEFT EIGHTH AVENUE, END (C/O EIGHTH AV AND SEVENTH ST)OFFLOAD.

RETURN USING SAME ROUTE

- 7.1.1.3 Doornkop (Doornkop / Soweto) (Origin), Johannesburg Taxi Rank (Destination) -
- GPCOJ(DRLJTA)1106(1205821000Z300058588)FROM DOORNKOP EXTENSION 1, CORNER SUNRISE STREET AND NEWLINK ROAD, LEFT INTO SUNRISE STREET, TURN LEFT INTO ELEPHANT ROAD, RIGHT INTO AZALEA ROAD, RIGHT INTO MAIN ROAD, TURN RIGHT INTO MAIMANE ROAD, TURN LEFT INTO JACA ROAD, TURN LEFT INTO MOHAJANE ROAD, TURN RIGHT INTO KGAME STREET, TURN LEFT STREET, TURN RIGHT TAU STREET, TURN LEFT LUTHULI STREET, TURN LEFT ROODEPOORT ROAD, CONTINUE DOBSONVILLE ROAD, TURN RIGHT MAIN REEF ROAD, TURN RIGHT GRANVILLE AVENUE, TURN LEFT MINERVA AVENUE, TURN RIGHT WINZE DRIVE, TURN RIGHT SMELT AVENUE, BACKTRACK SMELT AVENUE, TURN RIGHT SINKLIENE AVENUE, TURN LEFT WINZE DRIVE, TURN RIGHT MALACITE AVENUE, TURN LEFT KLINKER AVENUE, TURN LEFT PROSPECT DRIVE, TURN RIGHT WINZE DRIVE, CONTINUE NADINE STREET, TURN RIGHT ANVIL ROAD, TURN LEFT DOMKRAG STREET, TURN RIGHT BEITEL ROAD, TURN RIGHT ROBERT ROAD, TURN LEFT MAIN REEF ROAD, TURN LEFT COMMANDO ROAD, TURN RIGHT MARAISBURG ROAD, TURN LEFT KELVIN STREET, TURN RIGHT NEWCLARE ROAD, CONTINUE DEVILLE STREET, CONTINUE PAARLSHOOP ROAD, CONTINUE CENTRAL AVENUE, CONTINUE MAIN ROAD, CONTINUE MARKET STREET, TURN LEFT END STREET, TURN LEFT JEPPE

STREET, END (C/O JEPPE ST AND JOUBERT ST)OFFLOAD.

RETURN ROUTE

START JEPPE STREET (C/O JEPPE ST AND JOUBERT ST)LOAD, TURN LEFT SIMMONDS STREET, TURN RIGHT COMMISSIONER STREET, CONTINUE MAIN REEF ROAD, TURN LEFT DOBSONVILLE ROAD, CONTINUE ROODEPOORT ROAD, TURN RIGHT LUTHULI STREET, TURN RIGHT TAU STREET, TURN LEFT STREET, TURN RIGHT STEVE KGANE STREET, CONTINUE KGAME STREET, END (C/O KGAME ST AND MOHAJANE ST)

7.1.1.3 Doornkop (Doornkop / Soweto) (Origin), Johannesburg Taxi Rank (Destination) -

GPCOJ(DRLJTA)1106.A1(12058210002300058589)FROM DOORNKOP EXTENSION 1,CORNER SUNRISE STREET AND NEWLINK ROAD, LEFT INTO SUNRISE STREET, TURN LEFT INTO ELEPHANT ROAD, RIGHT INTO AZALEA ROAD, PROCEED STRAIGHT INTO BAMBAYI DOORNKOP EXT 4, TURN LEFT AT MAYIBUYE SCHOOL, PROCEED INTO THULANI SETTLEMENT, TURN LEFT OR RIGHT INTO 56TH STREET, PROCEED AND TURN RIGHT INTO MOHAJANE DRIVE, ALTERNATIVELY TURN LEFT INTO 56TH STREET, TURN RIGHT INTO 72ND STREET, PROCEED AND TURN RIGHT INTO MOHAJANE DRIVE TURN LEFT INTO KGAME STREET, TURN LEFT STREET, TURN RIGHT TAU STREET, TURN LEFT LUTHULI STREET, TURN LEFT ROODEPOORT ROAD, CONTINUE DOBSONVILLE ROAD, TURN RIGHT MAIN REEF ROAD, TURN RIGHT GRANVILLE AVENUE, TURN LEFT MINERVA AVENUE, TURN RIGHT WINZE DRIVE, TURN RIGHT SMELT AVENUE, BACKTRACK SMELT AVENUE, TURN RIGHT SINKLIENE AVENUE, TURN LEFT WINZE DRIVE, TURN RIGHT MALACITE AVENUE, TURN LEFT KLINKER AVENUE, TURN LEFT PROSPECT DRIVE, TURN RIGHT WINZE DRIVE, CONTINUE NADINE STREET, TURN RIGHT ANVIL ROAD, TURN LEFT DOMKRAG STREET, TURN RIGHT MALACITE AVENUE, TURN RIGHT ROAD, TURN LEFT MAIN REEF ROAD, TURN LEFT COMMANDO ROAD, TURN RIGHT MARAISBURG ROAD, TURN LEFT KELVIN STREET, TURN RIGHT NEWCLARE ROAD, CONTINUE DEVILLE STREET, CONTINUE PAARLSHOOP ROAD, CONTINUE CENTRAL AVENUE, CONTINUE MAIN ROAD, CONTINUE MARKET STREET, TURN LEFT END STREET, TURN LEFT END (C/O JEPPE ST AND JOUBERT ST)OFFLOAD.

RETURN ROUTE

START JEPPE STREET (C/O JEPPE ST AND JOUBERT ST)LOAD, TURN LEFT SIMMONDS STREET, TURN RIGHT COMMISSIONER STREET, CONTINUE MAIN REEF ROAD, TURN LEFT DOBSONVILLE ROAD, CONTINUE ROODEPOORT ROAD, TURN RIGHT LUTHULI STREET, TURN RIGHT TAU STREET, TURN LEFT STREET, TURN RIGHT STEVE KGANE STREET, CONTINUE KGAME STREET, END (C/O KGAME ST AND MOHAJANE

7.1.1.3 Doornkop (Doornkop / Soweto) (Origin), Johannesburg Taxi Rank (Destination) -

GPCOJ(DRLJTA)1106.A2(12058210002300058590)FROM DOORNKOP EXTENSION 1, CORNER SUNRISE STREET AND NEWLINK ROAD, LEFT INTO SUNRISE STREET, TURN LEFT INTO ELEPHANT ROAD, RIGHT INTO AZALEA ROAD, LEFT INTO MAIN ROAD, RIGHT INTO IMPALA ROAD, RIGHT INTO RANDFONTEIN ROAD, PROCEED STRAIGHT INTO MAIN REEF ROAD, TURN RIGHT GRANVILLE AVENUE, TURN LEFT MINERVA AVENUE, TURN RIGHT WINZE DRIVE, TURN RIGHT SMELT AVENUE, BACKTRACK SMELT AVENUE, TURN RIGHT SINKLIENE AVENUE, TURN LEFT WINZE DRIVE, TURN RIGHT MALACITE AVENUE, TURN LEFT KLINKER AVENUE, TURN LEFT PROSPECT DRIVE, TURN RIGHT WINZE DRIVE, CONTINUE NADINE STREET, TURN RIGHT ANVIL ROAD, TURN LEFT DOMKRAG STREET, TURN RIGHT BEITEL ROAD, TURN RIGHT ROBERT ROAD, TURN LEFT MAIN REEF ROAD, TURN LEFT COMMANDO ROAD, TURN RIGHT MARAISBURG ROAD, TURN LEFT KELVIN STREET, TURN RIGHT NEWCLARE ROAD, CONTINUE DEVILLE STREET, CONTINUE PAARLSHOOP ROAD, CONTINUE CENTRAL AVENUE, CONTINUE MAIN ROAD, CONTINUE MARKET STREET, TURN LEFT END STREET, TURN LEFT JEPPE STREET, END (C/O JEPPE ST AND JOUBERT ST)OFFLOAD.

RETURN ROUTE

START JEPPE STREET (C/O JEPPE ST AND JOUBERT ST)LOAD, TURN LEFT SIMMONDS STREET, TURN RIGHT COMMISSIONER STREET, CONTINUE MAIN REEF ROAD, TURN LEFT DOBSONVILLE ROAD, CONTINUE ROODEPOORT ROAD, TURN RIGHT LUTHULI STREET, TURN RIGHT TAU STREET, TURN LEFT STREET, TURN RIGHT STEVE KGANE STREET, CONTINUE KGAME STREET, END (C/O KGAME ST AND MOHAJANE ST)

- 7.1.1.3 DOBSONVILLE (T-JUNCTION RANK) (Origin), JOHANNESBURG (JEPPE & POLLY TAXI RANK) (Destination) -GPCOJ(DRLJTA)1107(1001ZQ1001ZL00058591)START MATLALA STREET (C/O MATLALA ST AND VUZANE ST)LOAD, TURN LEFT MEKGWE STREET, TURN RIGHT VUZANE STREET, TURN LEFT LUTHULI STREET, TURN RIGHT ROODEPOORT ROAD, TURN LEFT INTO FREEDOM ROAD, PROCEED INTO UBUNYE DRIVE, TURN LEFT INTO ZAMALEK APULA AVENUE, DROP OFF AND LOAD, PROCEED INTO UBUNYE DRIVE SOUTH, PROCEED INTO UBUNYE DRIVE WEST, PROCEED INTO UBUNYE DRIVE, TURN LEFT INTO UNITY BOULEVARD, DROP OFF AND LOAD, TURN RIGHT INTO RANDFONTEIN ROAD, PROCEED INTO MAIN REEF ROAD, TURN LEFT LINK ROAD, TURN RIGHT NEWCLARE ROAD, CONTINUE DEVILLE STREET, CONTINUE PAARLSHOOP ROAD, CONTINUE PAARLSHOOP, TURN LEFT ST JEROME AVENUE, TURN RIGHT BELLONA ROAD, TURN RIGHT HIGH STREET, CONTINUE BARTLETT ROAD, CONTINUE SEVENTEENTH STREET, CONTINUE SMIT STREET, TURN LEFT STATION STREET, TURN RIGHT SMIT SERVICE ROAD, TURN LEFT BREE STREET, TURN LEFT STATION STREET, TURN RIGHT ROCKEY STREET, CONTINUE ERROR STREET, TURN RIGHT JUTA STREET, TURN RIGHT QUEEN ELIZABETH, CONTINUE SIMMONDS STREET, TURN LEFT BREE STREET, TURN LEFT END STREET, TURN RIGHT ROCKEY STREET, CONTINUE ERROR STREET, TURN RIGHT SIVEWRIGHT AVENUE, TURN RIGHT CHARLES STREET, CONTINUE MOSELEY STREET, TURN RIGHT END STREET, TURN LEFT END STREET, END (C/O JEPPE ST AND POLLY ST)OFFLOAD
- 7.1.1.3 Roodekrans (Roodepoort) (Origin), JOHANNESBURG METRO MALL TAXI RANK (Destination) -GPCOJ(DRLJTA)1116(1205VQ1001RW00119207)FROM ROODEKRANS NOORDHEUWER SHOPPING CENTER,

TURN RIGHT INTO ROBERT BROOM STREET, PROCEED INTO WILGEROOD ROAD, TURN RIGHT INTO C.R. SWARTS, TURN LEFT INTO ONTDEKKERS ROAD, PROCEED INTO NEWCLERE STREET, PROCEED INTO DE VILLE STREET, PROCEED PAARLSHOOP ROAD, PROCEED INTO CENTRAL ROAD, PROCEED INTO MAIN ROAD, PROCEED INTO MARKET STREET, LEFT INTO NTEMI PILISO STREET, ALTERNATIVELY PROCEED AND TURN LEFT INTO SAUER STREET, PROCEED AND TURN LEFT INTO BREE STREET, TURN LEFT INTO KLEIN STREET, PROCEED INTO KING GEORGE, ALTERNATIVELY TURN LEFT INTO TWIST, TURN LEFT INTO WOLMARANS STREET, OFFLOAD AND LOAD, TURN LEFT IN HARRISON STREET, TURN RIGHT INTO JEPPE STREET, TURN RIGHT INTO SAUER, TURN LEFT INTO PIM STREET, PROCEED INTO METRO MALL TAXI RANK, OFFLOAD AND LOAD.

RETURN:

FROM METRO MALL TAXI RANK, LOAD, TURN LEFT INTO PIM STREET, TURN RIGHT INTO MARGERET SINGANA, LEFT INTO CARR STREET, TURN LEFT INTO MARLHEBE STREET, RIGHT INTO BREE STREET, PRIOCEED INTO QUEEN STREET, TURN LEFT INTO BATTERY STREET, TURN RIGH INTO CORRINDOR STREET, PROCEED INTO BELONA STREET, TURN RIGHT INTO DEVILLE STREET, CONTINUE THE SAME WAY BACK.

7.1.1.4 Roodekrans (Roodepoort) (Origin), JOHANNESBURG METRO MALL TAXI RANK (Destination) -GPCOJ(DRLJTA)1116.A1(1205VQ1001RW00119208)FROM ROODEKRANS NOORDHEUWER SHOPPING CENTER, TURN RIGHT INTO ROBERT BROOM STREET, PROCEED INTO WILGEROOD ROAD, TURN LEFT INTO C.R. SWARTS, TURN LEFT INTO DORIN ROAD, TURN RIGHT INTO HENDRIEK POTGIETER ROAD, LEFT NIC DIEDERICHS STREET, INTO PAUL KRUGER, RIGHT JOHN VORSTER STREET, RIGHT J.G STRIJOOM STREET, RIGHT COMELIUS STREET, LEFT ALBERT STREET, LEFT HENDRICK POTGIETER ROAD, LEFT ONDEKKERS ROAD, RIGHT INTO NEW CLARE STREET INTO DEVILLE STREET INTO PAARLSHOOP STREET, INTO CENTRAL STREET, INTO MAIN STREET, INTO MARKET STREET, LEFT INTO WEST STREET, OR LEFT INTO SAUER STREET, RIGHT INTO BREE STREET, LEFT INTO KING GEORGE STREET, OR LEFT INTO KLEIN STREET, OR LEFT INTO TWIST STREET, LEFT INTO WOLMARANS STREET, LEFT INTO KING GEORGE TAXI RANK, LEFT INTO WOLMARANS STREET, LEFT INTO HORIZON STREET, RIGHT INTO SAUER, LEFT INTO PIM STREET, LEFT INTO HORIZON STREET, RIGHT INTO JEPPE STREET, RIGHT INTO SAUER, LEFT INTO PIM STREET, LEFT INTO METRO MALL TAXI RANK. GOING BACK FROM, LEFT INTO PIM STREET, RIGHT INTO MARGARET MCINGANA, LEFT INTO CARR STREET, LEFT INTO MARLHEBE STREET, RIGHT INTO BREE STREET, INTO QUEENS STREET, LEFT INTO BATTERY STREET, RIGHT INTO CORRIDOR STREET, INTO BREE STREET, INTO QUEENS STREET, LEFT INTO BATTERY STREET, RIGHT INTO CORRIDOR STREET, INTO BELLONA, RIGHT INTO DEVILLE STREET AND GOING ALL THE WAY BACK SAME TO TOWN.

RETURN:

FROM METRO MALL TAXI RANK, LOAD, TURN LEFT INTO PIM STREET, TURN RIGHT INTO MARGERET SINGANA, LEFT INTO CARR STREET, TURN LEFT INTO MARLHEBE STREET, RIGHT INTO BREE STREET, PRIOCEED INTO QUEEN STREET, TURN LEFT INTO BATTERY STREET, TURN RIGH INTO CORRINDOR STREET, PROCEED INTO BELONA STREET, TURN RIGHT INTO DEVILLE STREET, CONTINUE THE SAME WAY BACK

WITHIN THIS RUOTE THERE ARE PICK-UP & DROP-OFF POINTS WHICH ARE ALSO USED AS STARTING POINTS DURING PICK HOURS. THOSE ARE THE FOLLOWING POINTS: PRINCESS SHOPPING CENTRE; WESTGATE SHOPPING CENTRE; HORISON VIEW SHOPPING CENTRE; WITPOORTJIE STATION; WITPOORTJIE ENGEN FILLING STATION; WITPOORTJIE PICK `N PAY; AZAADVILLE; WITPOORTJIE SHOPPING CENTRE; LERATONG TAXI RANK; VLAKFONTEIN TAXI RANK; KAGISO EXT 12; COR GEBA & SUNPIPER STREET; EBUMNANDINI

7.1.1.4 Strubensvalley (Roodepoort) (Origin), JOHANNESBURG METRO MALL TAXI RANK (Destination) -GPCOJ(DRLJTA)1117(1205ES1001RW00119209)START (C/O HENDRIK POTGIETER ROAD AND PETER RD), TURN LEFT HENDRIEK POTGIETER ROAD, TURN LEFT JIM FOUCHE ROAD, TURN RIGHT J G STRIJDOM ROAD, TURN RIGHT BRAKDORING AVENUE, TURN RIGHT ROOISERING STREET, TURN LEFT ALBERT STREET, CONTINUE STAMPERBOOM STREET, TURN LEFT CONSTANTIA BOULEVARD, TURN LEFT WILLIAM NICOL ROAD, CONTINUE FOURTEENTH AVENUE, SHARP RIGHT SENTINAL AVENUE, TURN LEFT HOGSBACK ROAD, CONTINUE LANGE STREET, TURN RIGHT GORDON ROAD, TURN LEFT HENDRIK POTGIETER ROAD, TURN LEFT ONTDEKKERS ROAD, CONTINUE MAIN ROAD, CONTINUE PORTLAND AVENUE, CONTINUE HIGH STREET, CONTINUE BARTLETT ROAD, CONTINUE SEVENTEENTH STREET, CONTINUE SMIT STREET, TURN RIGHT KING GEORGE STREET, CONTINUE KLEIN STREET, CONTINUE VON WEILLIGH STREET, TURN RIGHT JEPPE STREET, TURN RIGHT SAUER STREET, END (PIM ST AND SAUER ST)

RETURN ROUTE

START (C/O PIM STREET AND SAUER ST), TURN RIGHT SIMMONDS STREET, TURN LEFT BREE STREET, TURN LEFT KING GEORGE STREET, TURN LEFT WOLMARANS STREET, CONTINUE VILJOEN STREET, CONTINUE SMIT STREET, CONTINUE SEVENTEENTH STREET, CONTINUE BARTLETT ROAD, CONTINUE HIGH STREET, CONTINUE PORTLAND AVENUE, CONTINUE MAIN ROAD, CONTINUE ONTDEKKERS ROAD, TURN RIGHT HENDRIK POTGIETER ROAD, TURN RIGHT GORDON ROAD, TURN LEFT LANGE STREET, CONTINUE HOGSBACK ROAD, TURN RIGHT SENTINAL AVENUE, SHARP LEFT FOURTEENTH AVENUE, CONTINUE WILLIAM NICOL ROAD, BACKTRACK WILLIAM NICOL ROAD, TURN LEFT CONSTANTIA BOULEVARD, TURN RIGHT STAMPERBOOM STREET, CONTINUE ALBERT STREET, TURN RIGHT ROOISERING STREET, TURN LEFT BRAKDORING AVENUE, TURN LEFT J G STRIJDOM ROAD, TURN LEFT JIM FOUCHE ROAD, TURN RIGHT HENDRIK POTGIETER ROAD, END (C/O HENDRIK POTGIETER RD AND PETER RD)

7.1.1.4 Strubensvalley (Roodepoort) (Origin), JOHANNESBURG METRO MALL TAXI RANK (Destination) -GPCOJ(DRLJTA)1117.A1(1205ES1001RW00119210)START (C/O HENDRIK POTGIETER ROAD AND PETER RD), TURN LEFT INTO HENDRIEK POTGIETER ROAD, TURN LEFT INTO NICK DIEDERIK STREET, PROCEED INTO PAUL KRUGER ROAD, TURN RIGHT INTO JOHN VOSTER ROAD, TURN RIGHT INTO J.G. STRIJDOM STREET, TURN RIGHT CONELIUS ROAD, TURN LEFT ALBERT STREET, CONTINUE STAMPERBOOM STREET, TURN LEFT CONSTANTIA BOULEVARD, TURN LEFT WILLIAM NICOL ROAD, CONTINUE FOURTEENTH AVENUE, SHARP RIGHT SENTINAL AVENUE, TURN LEFT HOGSBACK ROAD, CONTINUE LANGE STREET, TURN RIGHT GORDON ROAD, TURN LEFT HENDRIK POTGIETER ROAD, TURN LEFT ONTDEKKERS ROAD, CONTINUE MAIN ROAD, CONTINUE PORTLAND AVENUE, CONTINUE HIGH STREET, CONTINUE BARTLETT ROAD, CONTINUE SEVENTEENTH STREET, CONTINUE SMIT STREET, TURN RIGHT SIREET, CONTINUE KLEIN STREET, CONTINUE VON WEILLIGH STREET, TURN RIGHT JEPPE STREET, TURN RIGHT SAUER STREET, END (PIM ST AND SAUER ST)

RETURN ROUTE

START (C/O PIM STREET AND SAUER ST), TURN RIGHT SIMMONDS STREET, TURN LEFT BREE STREET, TURN LEFT KING GEORGE STREET, TURN LEFT WOLMARANS STREET, CONTINUE VILJOEN STREET, CONTINUE SMIT STREET, CONTINUE SEVENTEENTH STREET, CONTINUE ON SAME ROUTE AS USED ON FORWARD JOURNEY BACK TO STRUBENS VALLEY

7.1.1.4 WESTGATE SHOPPING MALL MAIN TAXI RANK (Origin), LERATONG TAXI RANK (Destination) -GPCOJ(DRLJTA)1118(1001GC1001ZN00119211)FROM WESTGATE SHOPPING CENTRE TAXI RANK, TURN LEFT INTO WILGESPRUIT ROAD, LEFT MAIN REEF ROAD, TURN RIGHT INTO PROGRESS ROAD, LEFT INTO CORLET AVENUE, TURN RIGHT INTO RANDFONTEIN ROAD, TURN RIGHT INTO ADCOCK ROAD, TURN LEFT INTO LERATONG HOSPITAL TAXI RANK.

RETURN USING SAME ROUTE.

7.1.1.4 WESTGATE SHOPPING MALL MAIN TAXI RANK (Origin), LERATONG TAXI RANK (Destination) -GPCOJ(DRLJTA)1118.A1(1001GC1001ZN00119212)FROM WESTGATE SHOPPING CENTRE TAXI RANK, TURN LEFT INTO WILGE SPRUIT ROAD, TURN RIGHT INTO MAIN REEF ROAD, LEFT GENERAL PIENAAR AVENUE, TURN RIGHT INTO MCGRATH AVENUE, PROCEED AND TURN LEFT INTO PICK N PAY, OFFLOAD AND LOAD, RETURN TO MCGRATH AVENUE AND TURN LEFT, TURN RIGHT INTO VAN LILL STREET, TURN LEFT INTO SEEDHOFF AVENUE, TURN RIGHT INTO THORNTON STREET, TURN LEFT CHAMDOR ROAD, PROCEED INTO ADCOCK ROAD, TURN LEFT INTO LERATONG HOSPITAL TAXI RANK.

RETURN USING SAME ROUTE

7.1.1.4 WESTGATE SHOPPING MALL MAIN TAXI RANK (Origin), LERATONG TAXI RANK (Destination) -GPCOJ(DRLJTA)1118.A2(1001GC1001ZN00119213)ROM WESTGATE SHOPPING CENTRE TAXI RANK, TURN RIGHT INTO BONNY DOONE STREET, PROCEED INTO PRESIDENT STREET, TURN RIGHT INTO C.R. SWART, TURN RIGHT INTO WILROPARK SHOPPING CENTER, TURN LEFT INTO C.R.SWART ROAD, TURN RIGHT INTO ONDEKKERS STREET, TURN LEFT INTO CORLET ROAD, TURN RIGHT INTO MAIN REEF ROAD, TURN LEFT INTO TREZONA STREET, TURN RIGHT INTO RANDFONTEIN ROAD, TURN RIGHT INTO ADCOCK ROAD, TURN LEFT INTO LERATONG HOSPITAL TAXI RANK.

RETURN USING SAME ROUTE

7.1.1.4 Doornkop (Doornkop / Soweto) (Origin), MARAISBURG STATION TAXI RANK (Destination) -

GPCOJ(DŘLJTA)1119(1205821001Ř200119214)FROM DOORNKOP EXTENSION 1, BLÚE CORNER SHOPPING CENTER (DOORNKOP MINE COOKE SHAFT 3), TURN LEFT INTO R559 MAIN ROAD, TURN LEFT INTO FLOWER ROAD, TURN LEFT INTO ADCOCK ROAD, TURN LEFT INTO HOPEWELL ROAD, TURN RIGHT INTO JOE SLOVO BOULEVARD, DROP OFF AND LOAD, ALTERNATIVELY RIGHT INT CHRIS HANI AVENUE, PROCEED INTO SOUTH ROODEPOORT MINE, LEFT INTO ADCOCK ROAD, LEFT INTO TSHEPISONG WEST (EBUMNANDINI), DROP OFF AND LOAD, RIGHT INTO ALBERT LUTHULI, DROP OFF AND LOAD, RIGHT INTO HARRY GWALA, DROP OFF AND LOAD, PROCEED INTO TSHEPISONG PHASE SIX, DROP OFF AND LOAD, TURN LEFT INTO ADCOCK ROAD, TURN RIGHT INTO RANDFONTEIN ROAD, TURN LEFT INTO CORLET ROAD, TURN RIGHT INTO MAIN REEF ROAD, PROCEED INTO TSHEPIST, TURN LEFT INTO 4TH STREET, TURN RIGHT INTO 5TH STREET, PROCEED INTO GOLDMAN STREET, PROCEED UNIFIED, DROP OFF AND LOAD, PROCEED INTO FLORIDA, DROP OFF AND LOAD, PROCEED INTO SHAMROCK ROAD, PROCEED INTO MARAISBURG, DROP OFF AND LOAD, TURN LEFT INTO 9TH STREET, TURN LEFT INTO 8TH AVENUE, PROCEED INTO MARAISBURG STATION, DROP OFF AND LOAD.

RETURN USING SAME ROUTE

7.1.1.4 Doornkop (Doornkop / Soweto) (Origin), MARAISBURG STATION TAXI RANK (Destination) -GPCOJ(DRLJTA)1119.A1(1205821001RZ00119215)FROM DOORNKOP EXTENSION 1, BLUE CORNER SHOPPING CENTER (DOORNKOP MINE COOKE SHAFT 3), TURN LEFT INTO R559 MAIN ROAD, TURN LEFT INTO FLOWER ROAD, TURN RIGHT INTO ADCOCK ROAD, TURN LEFT INTO MILKPLUM ROAD, PROCEED INTO DOORNKOP EXTENSION 2, DROP OFF AND LOAD, TURN LEFT INTO SUNRISE STREET, PROCEED INTO SUNRISE, DROP OFF AND LOAD, TURN LEFT INTO ELEPHANT ROAD, PROCEED INTO GREEN VILLAGE, DROP OFF AND LOAD RIGHT INTO AZALEA ROAD, LEFT INTO MAIN ROAD, RIGHT INTO IMPALA ROAD, RIGHT INTO RANDFONTEIN ROAD, PROCEED INTO VLAKFONTEIN, DROP OFF AND LOAD, PROCEED STRAIGHT INTO MAIN REEF ROAD, TURN LEFT INTO HEBBARD ROAD, TURN RIGHT INTO KATROL AVENUE, TURN RIGHT INTO SIFON STREET, PROCEED INTO ROBERTSVILLE, PROCEED INTO ANVIL ROAD, TURN LEFT INTO NADINE STREET, TURN RIGHT INTO MAUD STREET, TURN LEFT INTO 10TH STREET, TURN LEFT INTO 8TH STREET, PROCEED STRAIGHT INTO MARAISBURG STATION TAXI RANK DROP OFF AND LOAD

RETURN USING SAME ROUTE

- 7.1.1.4 Doornkop (Doornkop / Soweto) (Origin), Johannesburg Taxi Rank (Destination) -
 - GPCOJ(DRLJTA)1120(1205821000Z300119216)FROM DOORNKOP EXTENSION 1, BLUE CORNER SHOPPING CENTER (DOORNKOP MINE COOKE SHAFT 3), TURN LEFT INTO R559 MAIN ROAD, TURN LEFT INTO FLOWER ROAD, TURN LEFT INTO ADCOCK ROAD, TURN LEFT INTO HOPEWELL ROAD, TURN RIGHT INTO JOE SLOVO BOULEVARD, DROP OFF AND LOAD, ALTERNATIVELY RIGHT INT CHRIS HANI AVENUE, PROCEED INTO SOUTH ROODEPOORT MINE, LEFT INTO ADCOCK ROAD, LEFT INTO TSHEPISONG WEST (EBUMNANDINI), DROP OFF AND LOAD, RIGHT INTO ADEOCK ROAD, LEFT INTO TSHEPISONG WEST (EBUMNANDINI), DROP OFF AND LOAD, RIGHT INTO ALBERT LUTHULI, DROP OFF AND LOAD, RIGHT INTO HARRY GWALA, DROP OFF AND LOAD, PROCEED INTO TSHEPISONG PHASE SIX, DROP OFF AND LOAD, TURN LEFT INTO ADCOCK ROAD, TURN RIGHT INTO RANDFONTEIN ROAD, PROCEED INTO MAIN REEF ROAD, PROCEED INTO MARKET STREET, LEFT INTO NTEMI PILISO STREET, ALTERNATIVELY PROCEED AND TURN LEFT INTO SAUER STREET, PROCEED AND TURN LEFT INTO BREE STREET, TURN LEFT INTO KLEIN STREET, PROCEED INTO KING GEORGE, ALTERNATIVELY TURN LEFT INTO TWIST, TURN LEFT INTO WOLMARANS STREET, OFFLOAD AND LOAD, TURN LEFT IN HARRISON STREET, TURN RIGHT INTO JEPPE STREET, TURN RIGHT INTO SAUER, TURN LEFT INTO PIM STREET, PROCEED INTO METRO MALL TAXI RANK, OFFLOAD AND LOAD.

RETURN ROUTE:

FROM JOHANNESBURG METRO MALL TAXI RANK, TURN LEFT INTO PIM STREET, TURN RIGHT INTO MARGARET MCINGANA STREET, TURN LEFT INTO CARR STREET, TURN LEFT INTO MARLHEBE STREET, TURN RIGHT INTO BREE STREET, PROCEED INTO QUEEN STREET, TURN LEFT INTO BATTERY STREET, CONTINUE BACK ON SAME ROUTE AS USED ON FORWARD JOURNEY

7.1.1.4 Doornkop (Doornkop / Soweto) (Origin), Johannesburg Taxi Rank (Destination) -

GPCOJ(DRLJTA)1120.A1(1205821000Z300119217)FROM DOORNKOP EXTENSION 1, BLUE CORNER SHOPPING CENTER (DOORNKOP MINE COOKE SHAFT 3), TURN LEFT INTO R559 MAIN ROAD, TURN LEFT INTO FLOWER ROAD, TURN RIGHT INTO ADCOCK ROAD, TURN LEFT INTO MILKPLUM ROAD, PROCEED INTO DOORNKOP EXTENSION 2, DROP OFF AND LOAD, TURN LEFT INTO SUNRISE STREET, PROCEED INTO SUNRISE, DROP OFF AND LOAD, TURN LEFT INTO ELEPHANT ROAD, PROCEED INTO GREEN VILLAGE, DROP OFF AND LOAD, TURN RIGHT INTO AZALEA ROAD, PROCEED INTO BAMBAYI DOORNKOP EXTENSION 4, DROP OFF AND LOAD, TURN LEFT AT MAYIBUYE SCHOOL, PROCEED INTO THULANI SETTLEMENT, TURN LEFT OR RIGHT INTO 56TH STREET, PROCEED AND TURN RIGHT INTO MOHAJANE DRIVE, ALTERNATIVELY TURN LEFT INTO 56TH STREET, TURN RIGHT INTO 72ND STREET, PROCEED AND TURN RIGHT INTO MOHAJANE DRIVE, CONTINUE INTO LEKGETHO STREET, TURN LEFT INTO MPHEPHETHO DRIVE, TURN RIGHT INTO MOHAJANE DRIVE, TURN LEFT INTO SEKOBOTSANE STREET, STRAIGHT INTO DOCTOR MATSEKE DRIVE, CONTINUE INTO LEKGETHO STREET, TURN LEFT INTO MPHEPHETHO DRIVE, TURN RIGHT INTO TAU STREET, TURN LEFT INTO MARKET STREET, TURN LEFT INTO ROODEPOORT ROAD, RIGHT INTO MAIN REEF ROAD, PROCEED INTO MARKET STREET, LEFT INTO NTEMI PILISO STREET, ALTERNATIVELY PROCEED AND TURN LEFT INTO SAUER STREET, PROCEED AND TURN LEFT INTO BREE STREET, TURN LEFT INTO KLEIN STREET, OFFLOAD AND LOAD, TURN LEFT INTO BREE STREET, TURN LEFT INTO WOLMARANS STREET, OFFLOAD AND LOAD, TURN LEFT IN HARRISON STREET, TURN RIGHT INTO JEPPE STREET, TURN RIGHT INTO SAUER, TURN LEFT INTO PIM STREET, PROCEED INTO METRO MALL TAXI RANK, OFFLOAD AND LOAD.

RETURN ROUTE

FROM JOHANNESBURG METRO MALL TAXI RANK, TURN LEFT INTO PIM STREET, TURN RIGHT INTO MARGARET MCINGANA STREET, TURN LEFT INTO CARR STREET, TURN LEFT INTO MARLHEBE STREET, TURN RIGHT INTO BREE STREET, PROCEED INTO QUEEN STREET, TURN LEFT INTO BATTERY STREET, CONTINUE BACK ON SAME ROUTE AS USED ON FORWARD JOURNEY.

 1) AOGPGP0113347 2) NF ABDULLAH 7110085208080 7	3) 12 GEORGIA AVENUE, EXTENSION 7, ELDORADO PARK, 1812 JOHANNESBURG SOUTHERN SUBURBS TRANSPORT SERVICES
4) LGPGP0165228 Transfer of OL 6)	5) 1 x 14 (Seating) Gazette Number: GPG 96 (16 May 2013)

7.1.) Proposed List of Routes

- 7.1.1.) Minibus taxi-type service
- 7.1.1.1. KLIPTOWN STATION TAXI RANK (Origin), KLIPTOWN INDUSTRY TAXI RANK (Destination) -GPOCJ(JSSTA)4006(10021K10021L00056762)FROM KLIPTOWN STATION TAXI RANK, LOAD, PROCEED INTO STOCKWELL AVENUE, TURN LEFT INTO EAST ROAD, TURN LEFT INTO KIMBERLEY AVENUE, TURN LEFT INTO CAVENDISH ROAD, TURN RIGHT INTO STOCKWELL AVENUE, DROP OFF AND LOAD,

RETURN BACK USING SAME ROUTE

7.1.1.2. KLIPSPRUIT WEST SHOPPING CENTER TAXI RANK (Origin), JOHANNESBURG/ NATURENA / DOORNFONTEIN/ SOUTHGATE (Destination) - GPOCJ(JSSTA)4007(10021M10021N00056763)FROM KLIPSPRUIT WEST SHOPPING CENTER TAXI RANK, LOAD, PROCEED INTO ST. ETIENNE STREET, TURN LEFT INTO KLIPSPRUIT VALLEY ROAD, PROCEED INTO MAIN ROAD, PROCEED INTO HOOF ROAD, PROCEED INTO JAN DE NECKER DRIVE, TURN RIGHT INTO ROAD FROM VEREENIGING, TURN RIGHT INTO UNKNOWN STREET, PROCEED INTO HEFER STREET, TURN LEFT INTO NICOL AVENUE, TURN RIGHT INTO HEFER STREET, TURN LEFT INTO MALTER STREET, TURN RIGHT INTO JAN DE NECKER AVENUE, TURN LEFT INTO FLORA STREET, TURN RIGHT INTO MAIN ROAD, PROCEED INTO RIFLE RANGE ROAD, TURN LEFT INTO SHAKESPEARE AVENUE, TURN RIGHT INTO ALWEN WEST ROAD, PROCEED INTO DORADO ROAD, TURN RIGHT INTO NORTHERN PARKWAY ROAD, PROCEED INTO ALAMEIN ROAD, TURN LEFT INTO LANDSBOROUGH STREET, TURN RIGHT INTO BOOYSENS ROAD, PROCEED INTO STREET, PROCEED AND ENTER JOHANNESBURG METRO MALL TAXI RANK, DROP OFF AND LOAD.

RETURN USING SAME ROUTE

7.1.1.3. KLIPSPRUIT WEST SHOPPING CENTER TAXI RANK (Origin), JOHANNESBURG METRO MALL TAXI RANK (Destination) - GPOCJ(JSSTA)4007.A1(10021M1001RW00056764)FROM KLIPSPRUIT WEST SHOPPING CENTER TAXI RANK, LOAD, PROCEED INTO ST. ETIENNE STREET, TURN LEFT INTO KLIPSPRUIT VALLEY ROAD, TURN LEFT INTO FUSCIA ROAD, TURN RIGHT INTO BRIDGE ROAD, TURN LEFT INTO MAIN ROAD, TURN RIGHT INTO UNION AVENUE, PROCEED AND TURN LEFT INTO GOLDEN HIGHWAY, PROCEED AND JOIN N1 NORTH, PROCEED AND JOIN N12 EAST, PROCEED AND JOIN M1 NORTH, PROCEED AND TURN LEFT INTO BOOYSENS ROAD, PROCEED INTO SAUER STREET, PROCEED AND ENTER JOHANNESBURG METRO MALL TAXI RANK, DROP OFF AND LOAD.

RETURN USING SAME ROUTE

7.1.1.4. FREEDOM PARK (SHOPRITE) TAXI RANK (Origin), LENASIA TAXI RANK (Destination) -

GPOCJ(JSSTA)4008(10021010021P00056765)FREEDOM PARK SHOPRITE TAXI RANK, LOAD, PROCEED INTO JAN DE NECKER DRIVE, PROCEED INTO HOOF ROAD, TURN LEFT INTO CONCORDE ROAD, PROCEED INTO CAVENDISH ROAD, TURN RIGHT INTO KIMBERLEY AVENUE, TURN RIGHT INTO EAST ROAD, TURN LEFT INTO MAIN ROAD, PROCEED INTO KLIPSPRUIT VALLEY ROAD, TIRN RIGHT INTO NIRVANA DRIVE, TURN LEFT INTO LENASIA DRIVE, TURN LEFT INTO ROSE AVENUE, TURN RIGHT INTO ELAND STREET, TURN LEFT INTO ANEMONE AVENUE, PROCEED AND ENTER LENASIA TAXI RANK. (CNR ANEMONE AVENUE AND GEMSBOK STREET)

RETURN USING SAME ROUTE

7.1.1.5. SOUTHGATE MALL TAXI RANK (Origin), JOHANNESBURG DOORNFONTEIN TAXI RANK/ BRAAMFONTEIN/ COMMISSIONER STREET TAXI RANK (Destination) - GPOCJ(JSSTA)4009(1001YK10021T00056766)FROM SOUTHGATE MALL TAXI RANK, LOAD, TURN RIGHT INTO RIFLE RANGE ROAD, TURN LEFT INTO SHAKESPEARE AV EVENUE, TURN RIGHT INTO ALWEN WEST ROAD, PROCEED INTO DORADO AVENUE, TURN RIGHT INTO NORTHERN PARK WAY, PROCEED INTO ALAMEIN ROAD, TURN LEFT INTO LANDSBOROUGH STREET, TURN RIGHT INTO BOOYSENS ROAD, PROCEED INTO SAUER STREET, TURN RIGHT INTO BOOYSENS ROAD, PROCEED INTO SAUER STREET, TURN RIGHT INTO BOOYSENS ROAD, PROCEED INTO SAUER STREET, TURN RIGHT INTO BOOYSENS ROAD, PROCEED INTO ROCKY STREET, PROCEED INTO ERROR STREET, TURN RIGHT INTO STAIB STREET, PROCEED AND ENTER DOORNFONTEIN TAXI RANK, (CNR STAIB STREET AND ANGLE STREET), DROP OFF AND LOAD.

RETURN USING SAME ROUTE

7.1.1.6. ZAKARIA PARK TAXI RANK (Origin), JOHANNESBURG METRO MALL TAXI RANK (Destination) -GPOCJ(JSSTA)4010(10021U1001RW00056767)FROM ZAKARIA PARK TAXI RANK, LOAD, PROCEED INTO TUMERIC AVENUE, PROCEED INTO CHILLE STREET, TURN RIGHT INTO GOLDEN HIGHWAY, TURN RIGHT INTO JAN DE NECKER DRIVE, PROCEED INTO OLD VEREENIGING ROAD, TURN RIGHT INTO GOLDEN HIGHWAY, TURN RIGHT INTO COLUMBINE AVENUE, TURN LEFT INTO M1 NORTH, PROCEED AND TURN LEFT INTO BOOYSENS ROAD, PROCEED INTO SAUER STREET, PROCEED AND ENTER JOHANNESBURG METRO MALL TAXI RANK, DROP OFF AND LOAD

RETURN USING SAME ROUTE

7.1.1.7. FREEDOM PARK TAXI RANK (Origin), ORANGE FARM BLUE TAXI RANK (Destination) -GPOCJ(JSSTA)4011(10021V10021H00056768)FREEDOM PARK SHOPRITE TAXI RANK, LOAD, PROCEED INTO JAN DE NECKER DRIVE, PROCEED INTO HOOF ROAD, TURN LEFT INTO CONCORDE ROAD, PROCEED INTO CAVENDISH ROAD, PROCEED AND TURN RIGHT INTO GOLDEN HIGHWAY, TURN LEFT INTO UNKNOWN STREET, PROCEED AND ENTER ORANGE FARM BLUE TAXI RANK. DROP OFF AND LOAD

RETURN ROUTE

FROM ORANGE FARM BLUE TAXI RANK, LOAD, TURN RIGHT INTO UNKNOWN STREET, TURN RIGHT INTO GOLDEN HIGHWAY, TURN LEFT INTO UNKNOWN ROAD, PROCEED INTO CAVENDISH ROAD, PROCEED AND TURN RIGHT INTO HOOF ROAD, PROCEED INTO JAN DE NECKER DRIVE, PROCEED AND ENTER FREEDOM PARK TAXI RANK, DROP OFF AND LOAD.

7.1.1.8. KLIPTOWN POST OFFICE WALTER SISULU SQUARE TAXI RANK / ELDORADO PARK (Origin), FREEDOM PARK KLIPTOWN TAXI RANK / NATURENA (Destination) - GPOCJ(JSSTA)4012(10021W10021X00056769)FROM KLIPTOWN WALTER SISULU SQUARE TAXI RANK, LOAD, PROCEED INTO UNION AVENUE, TURN RIGHT INTO MILNERTON STREET, TURN LEFT INTO MAPELABERG ROAD, TURN LEFT INTO WITTERBERG AVENUE, TURN RIGHT INTO UNION AVENUE, TURN LEFT INTO GOLDEN HIGHWAY, TURN LEFT INTO JAN DE NECKER DRIVE, TURN LEFT INTO PARKWAY DRIVE, PROCEED INTO CONVENYOR ROAD, TURN RIGHT INTO FURNACE STREET, TURN RIGHT INTO FOUNDRY STREET, TURN RIGHT INTO FURNACE STREET, TURN RIGHT INTO FOUNDRY STREET, TURN RIGHT INTO PARKWAY DRIVE, TURN RIGHT INTO FUSIE STREET, TURN RIGHT INTO CONVERYOR ROAD, PROCEED INTO PARKWAY DRIVE, TURN RIGHT INTO JAN DE NECKER DRIVE, PROCEED INTO HOOF ROAD, TURN LEFT INTO CONCORDE ROAD, PROCEED INTO CAVENDISH ROAD, TURN RIGHT INTO KIMBERLEY AVENUE, TURN RIGHT INTO EAST ROAD, PROCEED INTO BOUNDARY ROAD, PROCEED AND ENTER FREEDOM PARK KLIPTOWN TAXI RANK, DROP OFF AND LOAD.

RETURN USING SAME ROUTE

7.1.1.9. SLOVO PARK TAXI RANK / ELDORADO PARK (Origin), JOHANNESBURG METRO MALL TAXI RANK / BRAAMFONTEIN (Destination) - GPCOJ(JSSTA)4013(10021Y10021Z00056770)FROM SLOVO PARK TAXI RANK, LOAD, PROCEED INTO STOCKWELL AVENUE, TURN LEFT INTO CONCORDE TURN RIGHT INTO HOOF ROAD, GOLDEN HIGHWAY, PROCEED AND JOIN M1 NORTH, PROCEED AND TURN LEFT INTO BOOYSENS ROAD, PROCEED STRAIGHT INTO SAUER STREET, PROCEED AND ENTER JOHANNESBURG METRO MALL TAXI RANK, DROP OFF AND LOAD

RETURN ROUTE

FROM JOHANNESBURG METRO MALL TAXI RANK, LOAD, PROCEED AND TURN RIGHT INTO PIM STREET, TURN RIGHT INTO SIMMONDS STREET, TURN RIGHT INTO ANDERSON STREET, TURN LEFT INTO SAUER STREET, PROCEED INTO BOOYSENS ROAD, PROCEED INTO KIMBERLEY ROAD, PROCEED INTO M1 NORTH, PROCEED INTO GOLDEN HIGHWAY, TURN RIGHT INTO HOOF ROAD, TURN LEFT INTO CONCORDE ROAD, TURN RIGHT INTO STOCKWELL AVENUE, PROCEED AND ENTER SLOVO PARK TAXI RANK, DROP OFF AND LOAD.

7.1.1.1 KLIPTOWN TAXI RANK / ELDORADO PARK (Origin), TO NASREC FNB SOCCER STADIUM/ ORMONDE VIEW / AEROTON (Destination) - GPCOJ(JSSTA)4014(10022010022100056771)FROM KLIPTOWN/ ELDORADO PARK TAXI RANK, LOAD, PROCEED ON TO UNION ROAD. TURN LEFT INTO THE GOLDEN HIGHWAY AND PROCEED ON THE R553 JOINING ADCOCK INGHAM AND TURN RIGHT JOINING NASREC ROAD. PROCEED LEFT DOWN NASREC ROAD PASSING THE EXIBITION CENTRE AND TURN LEFT INTO NASREC.

RETURN ON SAME ROUTE

7.1.1.1 KLIPTOWN TAXI RANK / ELDORADO PARK (Origin), TO EDGARDALE TAXI RANK (Destination) -GPCOJ(JSSTA)4015(10022010022200056772)PROCEED ON THE N1 NORTH TAKE ROODEPOORT TURN OFF LEFT AND JOINS IN TO MAIN REEF ROAD TURN INTO PRESS STREET JOIN UP WITH LOKOMOTIVE STREET TURN LEFT FROM LOKOMOTIVE STREET TURN LEFT INTO HOOP STREET LEADING UP TO EDGARDALE.

RETURN ON SAME ROUTE.

7.1.1.1 SOUTHGATE SHOPPING CENTER TAXI RANK (Origin), CORRONATIONVILLE TAXI RANK (Destination) -GPCOJ(JSSTA)4022(10022710022A00056780)EXIT SOUTHGATE ONTO RIFLE RANGE ROAD TURNING RIGHT, PROCEED TURNING LEFT ONTO NASREC ROAD, PROCEED PAST FNB STADIUM, PROCEED STRIGHT UP TO MAIN REEF ROAD, TURN LEFT ON MAIN REEF ROAD, TURN RIGHT AT LINK ROAD, PROCEED TO NEWCLARE ROAD, PROCEEDING ON PRICE STREET, TURN RIGHT INTO FUEL ROAD, TURN RIGHT INTO OUDSHORING STREET AT THE TAXI RANK.

RETURN TRIP THE SAME.

7.1.1.1 BUSHKOPPIES ELDORADO PARK (Origin), JOHANNESBURG BRAAMFONTEIN (Destination) -GPCOJ(JSSTA)4023(10022B10022C00056782)FROM BUSHKOPPIES TAXI RANK ON THE CORNER OF STOCKWELL AND PALMERSTON STREET, PROCEED ON STEVE WEG, THROUGH BUSHKOPPIES ESTATES, TURNING LEFT INTO MALBOROUGH STREET, JOINING CONCORDE ROAD, TURNING RIGHT ONTO CONCORDE ROAD, JOINING MAIN ROAD, TURN RIGHT, PROCEED UP TO GOLDEN HIGHWAY PROCEED AND JOIN N1 NORTH, PROCEED AND JOIN N12 EAST, PROCEED AND JOIN M1 NORTH, PROCEED AND TURN LEFT INTO BOOYSENS ROAD, PROCEED INTO SAUER STREET, PROCEED AND ENTER JOHANNESBURG METRO MALL TAXI RANK, DROP OFF AND LOAD.

7.1.1.1 NATURENA TAXI RANK/ SUNCITY (Origin), DOORNFONTEIN INFORMAL TAXI RANK (Destination) -GPCOJ(JSSTA)4024(10022D10022600056784)FROM NATURENA TAXI RANK, LOAD, TURN RIGHT INTO JAN DE NECKER STREET, RIGHT INTO MAIN RAOD, PROCEED ONTO RIFLE RANGE ROAD, TURN LEFT ONTO SHAKEPEARE ROAD, PROCEED ONTO NORTHERN PARKWAY ROAD PROCEED PASS GOLD REEF CITY , PROCEED ONTO ALEMEIN STREET, TURN LEFT ONTO LANDSBROUGH ROAD, TURN RIGHT ONTO BOOYSENS ROAD, PROCEED ONTO SAUER STREET, TURN RIGHT ONTO BREE STREET UNTIL DOORNFONTEIN TAXI RANK

RETURN TRIP THE SAME

7.1.1.1 VLAKFONTEIN TAXI RANK (Origin), SOUTHGATE MALL TAXI RANK (Destination) -GPCOJ(JSSTA)4025(10020R1001YK00058553)FROM VLAKFONTEIN TAXI RANK, LOAD, TURN RIGHT INTO GOLDEN HIGHWAY, PROCEED AND PASS ELDORADO PARK, DEVLAND, VIKING AND TURN RIGHT INTO COLUMBINE AVENUE, TURN LEFT INTO SOUTHGATE MALL TAXI RANK, DROP OFF AND LOAD.

RETURN USING SAME ROUTE

FROM VLAKFONTEIN TURN RIGHT INTO GOLDEN HIGHWAY, PROCEED INTO JAN DE NECKER, TURN RIGHT INTO HEFER ROAD, PROCEED INTO NATURENA, TURN LEFT INTO MALTA ROAD, TURN RIGHT INTO JAN DE NECKER ROAD, TURN LEFT INTO FLORA STREET, TURN RIGHT INTO MAIN ROAD, TURN RIGHT INTO COLUMBINE ROAD, TURN LEFT INTO SOUTHGATE.

7.1.1.1 ELDORADO PARK EXT 9 TAXI RANK / KLIPTOWN TAXI RANK (Origin), JOHANNESBURG DOORNFONTEIN TAXI RANK (Destination) - GPCOJ(JSSTA)4001(10021E10021F00056752)FROM ELDORADO PARK EXTENSION 9 TAXI RANK, LOAD, PROCEED INTO ST.VINCENT STREET, TURN LET INTO EAST ROAD, PROCEED INTO BOUNDARY ROAD, TURN RIGHT INTO UNION AVENUE, TURN RIGHT INTO BUCKINGHAM AVENUE, TURN LEFT INTO ANYESBURY AVENUE, TURN RIGHT INTO SYD MOLENA STREET, TURN LEFT INTO GEORGE ELLIOT AVENUE, PROCEED AND TURN LEFT INTO CAVENDISH STREET, TURN RIGHT INTO UNION AVENUE, TURN RIGHT INTO MILNERTON STREET, TURN LEFT INTO MAPELABERG ROAD, TUN LEFT INTO WITTEBERG AVENUE, TURN RIGHT INTO UNION AVENUE, TURN LEFT INTO GOLDEN HIGHWAY, TURN RIGHT INTO MAIN ROAD, TURN RIGHT INTO COLUMBINE AVENUE, TURN LEFT INTO MI NORTH, PROCEED AND RETURN LEFT INTO CROWNWOOD ROAD, TURN RIGHT INTO NORTHERN PARKWAY ROAD, PROCEED INTO ALEMEIN ROAD, TURN LEFT INTO LANDBROUGH STREET, TURN RIGHT INTO BOOYSENS ROAD, PROCEED INTO SAUER STREET, TURN RIGHT INTO BREE STREET, TURN LEFT INTO END STREET, TURN RIGHT INTO ROCKY STREET, PROCEED INTO BREE STREET, TURN RIGHT INTO STAIB STREET, PROCEED AND ENTER DOORNFONTEIN TAXI RANK, (CNR. STAIB AND ANGLE STREET)

RETURN ROUTE:

FROM DOORNFONTEIN TAXI RANK, LOAD PROCEED INTO ANGLE STREET, TURN RIGHT INTO VAN BEEK STREET, TURN LEFT INTO ERROR STREET, TURN LEFT INTO HEIDELBERG STREET, PROCEED AND JOIN M2 WEST, PROCEED AND JOIN GOLDEN HIHGWAY, TURN RIGHT INTO UNION AVENUE, TURN LEFT INTO WITTEBERG AVENUE, TURN RIGHT INTO MAPELBERG ROAD, TURN RIGHT INTO MILNERTON STREET, TURN LEFT INTO UNION AVENUE, TURN LEFT INTO BOUNDARY ROAD, PROCEED INTO EAST ROAD, TURN RIGHT INTO ST. VINCENT STREET, PROCEED AND ENTER ELDORADO PARK EXT 9 TAXI RANK, DROP OFF AND LOAD.

7.1.1.1 KLIPTOWN (WALTER SISULU SQUARE TAXI RANK) / ELDORADO PARK (Origin), ORANGE FARM BLUE TAXI RANK (Destination) - GPCOJ(JSSTA)4002(10021G10021H00056753)FROM KLPTOWN WALTER SISULU SQUARE TAXI RANK, LOAD, PROCEED INTO MAIN ROAD, TURN RIGHT INTO BRIDGE ROAD, TURN LEFT INTO FUSCHIA ROAD, TURN RIGHT INTO KLIPSPRUIT VALLEY ROAD, PROCEED INTO R558, TURN LEFT INTO R557, TURN RIGHT INTO GOLDEN HIGHWAY, TURN LEFT INTO UNKNOWN STREET, PROCEED AND ENTER ORANGE FARM BLUE TAXI RANK, DROP OFF AND LOAD.

RETURNING USING SAME ROUTE:

7.1.1.1 KLIPTOWN (WALTER SISULU SQUARE TAXI RANK) / ELDORADO PARK (Origin), LENASIA TAXI RANK (Destination) - GPCOJ(JSSTA)4003(10021G10021P00056754)FROM KLIPTON WALTER SISULU SQUARE TAXI RANK, LOAD, PROCEED INTO MAIN ROAD, TURN RIGHT INTO BRIDGE ROAD, TURN LEFT INTO FUSCIA ROAD, TURN RIGHT INTO KLIPSPRUIT VALLEY ROAD, TURN RIGHT INTO NIRVANA DRIVE, TURN LEFT INTO LENASIA DRIVE, TURN LEFT INTO ROSE AVENUE, TURN RIGHT INTO ELAND STREET, TURN RIGHT INTO ANEMONE AVENUE, PROCEED AND ENTER LENASIA TAXI RANK, (CNR ANEMONE AVENUE AND GEMSBOK STREET), DROP OFF AND LOAD.

RETURN USING SAME ROUTE

7.1.1.1 SOUTHGATE MALL TAXI RANK (Origin), ELDORADO PARK EXTENSION 5 TAXI RANK / KLIPTOWN TAXI RANK / NATURENA (Destination) - GPCOJ(JSSTA)4004(1001YK10021I00056756)FROM SOUTHGATE MALL TAXI RANK, LOAD, PROCEED AND TURN RIGHT INTO COLUMBINE AVENUE, TURN LEFT INTO MAIN ROAD, TURN LEFT INTO FLORA STREET, TURN RIGHT INTO JAN DE NECKER AVENUE, TURN LEFT INTO MALTA ROAD, TURN RIGHT INTO HEFER STREET, TURN RIGHT INTO NICOL AVENUE, TURN RIGHT INTO HEFER STREET, PROCEED AND TURN LEFT INTO MALTA ROAD, TURN RIGHT INTO HEFER STREET, TURN LEFT INTO NICOL AVENUE, TURN RIGHT INTO HEFER STREET, PROCEED AND TURN LEFT INTO ROAD FROM VEREENIGING, TURN LEFT INTO JAN DE NECKER AVENUE, PROCEED INTO HOOF ROAD, PROCEED AND ENTER ELDORADO PARK EXT. 5 TAXI RANK, DROP OFF AND LOAD.

RETURN USING SAME ROUTE

7.1.1.2 SOUTHGATE MALL TAXI RANK (Origin), ELDORADO PARK EXTENSION 5 TAXI RANK / KLIPTOWN TAXI RANK / NATURENA (Destination) - GPOCJ(JSSTA)4004.A1(1001YK10021I00056757)FROM SOUTHGATE MALL TAXI RANK, LOAD, PROCEED AND TURN RIGHT INTO COLUMBINE AVENUE, PROCEED AND LEFT INTO GOLDEN HIGHWAY, TURN RIGHT INTO HOOF ROAD, PROCEED AND ENTER ELDORADO PARK EXT. 5 TAXI RANK, DROP OFF AND LOAD.

RETURN BACK USING SAME ROUTE

7.1.1.2 SOUTHGATE MALL TAXI RANK (Origin), ENNERDALE 1ST AGAAT TAXI RANK (Destination) -GPOCJ(JSSTA)4005(1001YK10021J00056760)FROM SOUTHGATE MALL TAXI RANK, LOAD, TURN LEFT INTO RIFLE RANGE ROAD, PROCEED AND TURN RIGHT INTO COLUMBINE AVENUE, TURN LEFT INTO GOLDEN HIGHWAY, TURN RIGHT INTO R557, TURN RIGHT INTO JAMES STREET, TURN LEFT INTO CARINA ROAD, TURN LEFT INTO POSEIDON STREET, PROCEED AND TURN LEFT INTO PERCY STREET, TURN RIGHT INTO SEVENTH AVENUE, TURN LEFT INTO UNKNOWN STREET, PROCEED INTO OLIVEN STREET, PROCEED INTO GEORGE STREET, TURN LEFT INTO MIMETIET STREET, PROCEED AND ENTER AGAAT ROAD ENNERDALE TAXI RANK, DROP OFF AND LOAD.

RETURN USING SAME ROUTE

7.1.1.2 KLIPTOWN TAXI RANK / ELDORADO PARK (Origin), TO VLAKFONTEIN TAXI RANK (Destination) -GPCOJ(JSSTA)4016(10022010022300056773)FROM KLIPTOWN TAXI RANK PROCEED TO UNION ROAD AT KLIPTOWN POST OFFICE. AT POST OFFICE TURN RIGHT INTO BOUNDRY ROAD PROCEED DOWN TO NANCEFIELD INDUSTRIAL AREA JOINING THE GOLDEN HIGHWAY. AT GOLDEN HIGHWAY TURN RIGHT AND PROCEED TO EIKENHOF FOURWAY STOP. AT FOURWAY STOP AT EIKENHOF PROCEED ON THE GOLDEN HIGHWAY UP TO ZACHARIA PARK. AT ZACHARIA PARK FILLING STATION (CALTEX) TURN LEFT OFF THE GOLDEN HIGHWAY ONTO TUMARIC DRIVE. DRIVE STRAIGHT AND TURN RIGHT ONTO CLOVE DRIVE PROCEED STRAIGHT AND TURN RIGHT IN BORAGE STREET. DRIVES ALONG THE ROAD UNTIL BY THE T-JUNCTION TURN LEFT INTO VLAKFONTEIN. NEXT TO JUNCTION TURN LEFT INTO THE NEXT INTERSECTION AT THE TERMINAL.

RETURN TRIP THE SAME

- 7.1.1.2 KLIPSPRUIT WEST TAXI RANK (Origin), BRAAMFONTEIN INFORMAL TAXI RANK (Destination) -GPCOJ(JSSTA)4017(10022410022500056774)FROM KLIPSPRUIT WEST SHOPPING CENTER TAXI RANK, LOAD, PROCEED INTO ST.ETTIENNE STREET, TURN LEFT INTO KLIPSPRUIT VALLEY ROAD, PROCEED INTO MAIN ROAD, PROCEED INTO HOOF ROAD, PROCEED INTO JAN DE NECKER DRIVE, TURN RIGHT INTO ROAD FROM VEREENIGING, TURN RIGHT INTO UNKNOWN STREET, PROCEED INTO HEFER STREET, TURN LEFT INTO NICOL AVENUE, TURN RIGHT INTO HEFER STREET, TURN LEFT INOT MALTA STREET, TURN RIGHT INTO JAN DER NECKER AVENUE, TURN LEFT INTO FLORA STREET, TURN RIGHT INTO MAIN ROAD, PROCEED INTO RIFLE RANGE ROAD, TURN LEFT INTO FLORA STREET, TURN RIGHT INTO ALWEN WEST STREET, PROCEED INTO DORADO ROAD, TURN RIGHT INTO NORTHERN PARKWAY ROAD, PROCEED INTO ALEMIEN ROAD, TURN RIGHT INTO LANDSBROUGH STREET, TURN RIGHT INTO BOOYSENS ROAD, PROCEED INTO SAUER STREET RIGHT INTO BREE STREET- IN BREE STREET TURN RIGHT INTO BE RISSIK STREET, LEFT TO BRAAMFONTEIN AND LEFT INTO DE KORTE UNTIL STATION ROAD, TURNING LEFT AT STATION ROAD AND RIGHT INTO WOLMARANS AND RIGHT ONTO THE M1 SOUTH ON RAMP RETURN TRIP.
- 7.1.1.2 FREEDOM PARK TAXI RANK (Origin), DOORNFONTEIN INFORMAL TAXI RANK (Destination) -GPCOJ(JSSTA)4018(10021V10022600056775)FROM FREEDOM PARK OLD VEREENIN\GING ROAD INTO GOLDEN HIGHWAY PASS (SUNCITY) DIEPLKOOF PRISON VIA MEREDALE MAIN ROAD INTO SOUTHGATE VIA RIFLE RANGE, LEFT INTO SHAKESPEARE, INTO ALWEN WEST PASS WITPOS AND GOLD REEF CITY, SOUTHDALE SHOPPING CENTRE, BOOYSENS ROAD VIA SELBY INTO SAUER STREET, RIGHT INTO BREE STREET, PROCEED TO DOORNFONTEIN.

ALTERNATIVELY FROM BREE STREET, TURN LEFT INTO RISSIK STREET, TURN LEFT INTO DE KORTE STREET, PROCEED TO BRAAMFONTEIN, DROP OFF AND LOAD.

- 7.1.1.2 SOUTHGATE SHOPPING CENTER TAXI RANK (Origin), ELDORADO PARK/ KLIPTOWN TAXI RANK (Destination) -GPCOJ(JSSTA)4019(10022710022800056776)FROM SOUTHGATE VIA NATURENA ONTO MAIN ROAD TO 2 ALTERNATIVE TURNS. STRAIGHT WITH MAIN ROAD OR RIGHT INTO COLUMBINE, LEFT ONTO GOLDEN HIGHWAY, DOWN MAIN ROAD, LEFT AT FLORA STREET, INTO NATURENA, THROUGH TO OLD VEREENIGING ROAD, TO FREEDOM PARK ACROSS GOLDEN HIGHWAY, INTO MAIN ROAD, INTO EXTENSION AND KLIPSPRUIT WEST, GOLDEN HIGHWAY, PAS DEVLAND, TURN RIGHT AT UNION ROAD TO ELDORADO EXTENSION 2, 6, 7, PROCEED TO KLIPTOWN AND KLIPSPRUIT WEST, DROP OFF AND LOAD.
- 7.1.1.2 KLIPSPRUIT WEST TAXI RANK (Origin), SOUTHGATE SHOPPING CENTER TAXI RANK (Destination) -GPCOJ(JSSTA)4020(10022410022700056778)FROM KLIPSPRUIT WEST SHOPPING CENTRE VIA UNION ROAD, ST. ETTIENE STREET VIA FUSCHIA ROAD, INTO BRIDGE STREET VIA KLIPTOWN POST OFFICE, UNION ROAD ONTO GOLDEN HIGHWAY TURN LEFT INTO GOLDEN HIGHWAY, PASS DEVELAND, DIEPKLOOF PRISON, PROCEED TO SOUTHGATE MALL, DROP OFF AND LOAD.
- 7.1.1.2 ELDORADO PARK/ KLIPTOWN TAXI RANK (Origin), JOHANNESBURG / DOORNFONTEIN/ BRAAMFONTEIN (Destination) - GPCOJ(JSSTA)4021(10022810022900056779)FROM EXTENSION 9 KLIPSPRUIT WEST, EXECTRA INTO MAIN ROAD, CROSSING GOLDEN HIGHWAY INTO FREEDOM PARK ALONG OLD VEREENIGING ROAD. RIGHT INTO NATURENA EXTENSION VIA FLORA STREET, STRIAGHT INTO SUNCITY DIEPKLOOF PRISON, INTO MAIN ROAD TO SOUTHGATE SHOPPING CENTRE, INTO RIFLE RANGE ROAD, LEFT INTO SHAKSPEARE VIA WITSPOS, GOLD REEF CITY INTO SOUTHDALE SHOPPING CENTRE, LEFT INTO LANDSBOROUGH STREET, INTO BOOYSENS ROAD, TO SELBY INTO SAUER STREET, RIGHT INTO BREE STREET, PROCEED TO DOORNFONTEIN.

ALTERNATIVELY FROM BREE STREET, TURN LEFT INTO RISSIK STREET, TURN LEFT INTO DE KORTE STREET, PROCEED TO BRAAMFONTEIN, DROP OFF AND LOAD.

 AOGPGP0113361 2) M SIGEDLE 7504215775085
 3) 364 HLABANE SECTION, KATLEHONG, GERMISTON, 1431 KATLEHONG PEOPLES TAXI ASSOCIATION
 LGPGP0140084 Transfer of OL
 1 x 15 (Seating)
 Gazette Number: GPG 96 (16 May 2013)
 7.1.) Proposed List of Routes

7.1.) Proposed List of Roules

7.1.1.) Minibus taxi-type service

- 7.1.1.1. NATALSPRUIT HOSPITAL TAXI RANK IN KATLEHONG (Origin), SUNWARD PARK PICK' PAY TEMPORARY ALLOCATED TAXI RANK (Destination) - GPEMM(KAPTA)1309(1001L510022U00139166)FROM NATALSPRUIT HOSPITAL TAXI RANK LOAD, TURN LEFT INTO HOSPITAL STREET, TURN LEFT INTO KGOTSO STREET, PROCEED STRAIGHT INTO MASAKHANE STREET DROP OFF AND LOAD, PROCEED STRAIGHT AND JOIN BLACK REEF ROAD DROP OFF AND LOAD, TURN LEFT INTO NEDERVEEN ROAD DROP OFF AND LOAD, PROCEED STRAIGHT INTO VAN DYK ROAD, DROP OFF AND LOAD, TURN LEFT INTO HEIDELBURG ROAD, TURN RIGHT INTO KINGFISHER ROAD, TURN RIGHT INTO SUNWARD PARK PICK N' PAY DROP OFF AND LOAD AND RETRUN BACK SAME ROUTE TO NATALSPRUIT HOSPITAL TAXI RANK.
- 7.1.1.2. DONDONALD TAXI RANK (Origin), Wadeville North (Osborn Road) (Destination) -GPEMM(KAPTA)1308A1(1000HU1000B200139158)FROM GERMISTON JOURBET STREET TEMPORALY ALLOCATED TAXI RANK LOAD, TURN RIGHT INTO PARK ROAD, TURN LEFT INTO VICTORIA ROAD AND PROCEED TO ELSBURG ROAD, TURN LEFT INTO VOORTREKKER ROAD, TURN LEFT INTO BRUG STREET, TURN RIGHT INTO GERMISTON HEIDELBERG ROAD, TURN RIGHT INTO GRACELAND VILLAGE AND WADEVILLE INDUSTRIAL SITE INT A TEMPORALY ALLOCATED RANK
- 7.1.1.3. Natalspruit hospital (Kgotso Street) (Origin), GERMISTON STATION MAIN TAXI RANK (Destination) -GPEMM(KAPTA)1302(1000AH1001N300138893)FROM NATALSPRUIT HOSPITAL TAXI RANK LOAD, TURN LEFT INTO HOSPITAL STREET, TURN LEFT INTO KGOTSO STREET DROP OFF AND LOAD, PROCEED STRAIGHT INTO MASAKHANE STREET DROP OFF AND LOAD, PROCEED STRAIGHT INTO BLACK REEF ROAD, PROCEED STRAIGHT INTO WITS RIFLES DRIVE DROP OFF AND LOAD, PROCEED STRAGHT INTO RUSSEL ROAD DROP OFF AND LOAD, PROCEED STRAIGHT INTO LAKE ROAD DROP OFF AND LOAD, PROCEED STRAIGHT INTO JOUBERT STREET DROP OFF AND LOAD, TURN LEFT INTO MEYER STREET DROP OFF AND LOAD, TURN RIGHT INTO JACK STREET DROP OFF AND LOAD, TURN RIGHT INTO RAILWAY STREET DROP OFF AND LOAD, TURN

LEFT INTO PLANTATION ROAD DROP OFF INTO GERMISTON STATION TAXI RANK DROP OFF AND LOAD.

RETURN ROUTE: FROM THE TAXI RANK TURN RIGHT INTO PLANTATION ROAD, TURN RIGHT INTO RAND ROAD, TURN LEFT INTO PARK ROAD, TURN LEFT INTO VICTORIA STREET, TURN RIGHT INTO GEORGE STREET, TURN LEFT INTO JOUBERT STREET AND RETURN BACK SAME ROUTE TO NATAL SPRUIT HOSPITAL TAXI RANK.

- 7.1.1.4. Natalspruit hospital (Kgotso Street) (Origin), ALEXANDRA PAN AFRICA TAXI RANK (Destination) -GPEMM(KAPTA)1330(1000AH1001NM10138883)FROM NATALSPRUIT TAXI RANK LOAD, INTO KGOTSO STREET, JOIN MASAKHANE STREET, JOIN BLACK REEF ROAD, TURN LEFT INTO HEIDELBERG ROAD, TURN RIGHT INTO N3 FREEWAY, TURN LEFT INTO MOODERFONTEIN OFF RAMP, TURN RIGHT INTO WORDS ROAD DROP LOAD NEAR EDENVALE HOSPITAL TURN LEFT INTO MAIN ROAD INTO CANNING ROAD JOIN NINTH AVENUE, TURN RIGHT INTO LOUIS BOTHA DRIVE DROP LOAD, TURN RIGHT INTO SECOND AVENUE INTO PAN AFRICAN TAXI RANK AND RETURN SAME ROUTE. (JOINT VENTURE - ATA)
- 7.1.1.5. PALMRIDGE TEMPORARY ALLOCATED TAXI RANK (Origin), VEREENIGING MAIN TAXI RANK (Destination) -GPEMM(KAPTA)1337(1001P21001GD10138882)FROM PALMRIDGE EXTENSION 1,2,3,4,5,6,7, AND 8 TAXI RANKS INTO MQANDANE STREET, JOIN NAMHLANJE STREET, JOIN CELTIS STREET, TURN RIGHT INTO SONTONGA ROAD,TURN LEFT INTO M7,TURN RIGHT INTO OLD VEREENIGING ROAD,TURN RIGHT INTO N12 FREEWAY, TURN LEF INTO MEYERTON OFF RAMP, DROP OFF,RETURN BACK TO N12 FREWAY,OFF RAMP INTO VOORTREKKER ROAD, INTO VEREENIGING MAIN TAXI RANK DROP OFF AND LOAD AND RETURN BACK SAME ROUTE.

(THE OPERATION IS A JOINT VENTURE WITH MEYERTON AFRICAN TAXI ASSOCIATION).

7.1.1.6. SONTONGA TEMPORARY TAXI RANK (KATLEHONG) CNR. M7 & SONTONGA STR. (Origin), GERMISTON STATION MAIN TAXI RANK (Destination) - GPEMM(KAPTA)1301A1(134ZRN1001N300138881)FROM SONTONGA TEMPORARY ALLOCATED TAXI RANK CORNER M7 AND SONTONGA STREET,LOAD,PROCEED STRAIGHT INTO SONTONGA SHOPPING MALL LOAD,PROCEED STRAIGHT INTO KATLEHONG RECREATION CENTRE LOAD ALONG THE ROUTE,PROCEED STRAIGHT INTO MASAKHANE STREET,DROP OFF AND LOAD,PROCEED STRAIGHT INTO BLACK REEF ROAD,PROCEED STRAIGHT INTO WITS RIFLES DRIVE DROP OFF AND LOAD,PROCEED STRAIGHT INTO RUSSEL ROAD DROP OFF AND LOAD,PROCEED STRAIGHT INTO LOAD,PROCEED STRAIGHT INTO JOUBERT STREET DROP OFF AND LOAD,TURN LEFT INTO MEYER STREET DROP OFF AND LOAD,TURN RIGHT INTO PARK STREET DROP OFF AND LOAD,TURN RIGHT INTO RAILWAY STREET DROP OFF AND LOAD,TURN LEFT INTO DROP OFF AND LOAD, STATION TAXI RANK DROP OFF AND LOAD.

RETURN ROUTE: FROM THE TAXI RANK TURN RIGHT INTO PLANTATION ROAD, TURN RIGHT INTO RAND ROAD, TURN LEFT INTO PARK ROAD, TURN LEFT INTO VICTORIA STREET, TURN RIGHT INTO GEORGE STREET, TURN LEFT INTO JOUBERT STREET AND RETURN BACK SAME ROUTE TO NATALSPRUIT HOSPITAL TAXI RANK.

ALTERNATIVE RETURN ROUTE: FROM THE TAXI RANK TURN RIGHT INTO PLANTATION ROAD, TURN LEFT INTO RAILWAY STREET, TURN RIGHT INTO OOSTHUIZEN STREET OR LINTON JONES STREET, PROCEED STRAIGHT AND JOIN POWER STREET, TURN LEFT INTO JOUBERT STREET AND RETURN BACK SAME ROUTE TO NATALSPRUIT HOSPITAL TAXI RANK.

7.1.1.7. PALMRIDGE TEMPORARY ALLOCATED TAXI RANK (Origin), ALBERTON DU PLESSIS TAXI RANK (Destination) -GPEMM(KAPTA)1334(1001P210010Q00138840)FROM PALMRIDGE EXTENSION 1, 2, 3, 4, 5, 6, 7, AND 8 ANY OTHER NEW DEVELOPMENTS INTO THE FOLLOWING STREETS: UMQANDANE STREET, NAMHLANJE STREET, UMBULUZI STREET, CELTIS STREET, COMBRETUM STREET, PALMRIDGE ROAD, SONTONGA ROAD, TURN LEFT INTO M7 JOIN OLD VEREENIGING ROAD INTO OLD HEIDELBURG ROAD TURN RIGHT INTO RING ROAD WEST, PROCEED AND JOIN RING ROAD EAST, TURN RIGHT INTO DU PLESSIS STREET, TURN LEFT INTO DU PLESSIS TAXI RANK DROP OFF AND LOAD AND RETURN.

(THE OPERATION IS A JOINT VENTURE BETWEEN G.A.T.A. AND KAPTA).

- 7.1.1.8. PALMRIDGE TEMPORARY ALLOCATED TAXI RANK (Origin), HENNIE ALBERTS (Meyersdal) (Destination) -GPEMM(KAPTA)1335(1001P21355GH00138839)FROM PALMRIDGE EXTENSION 1, 2,3,4,5,6,7,8. AND TAXI RANK INTO UMQANDANE STREET, NAMHLANJE STREET, UMBULUZI STREET, CELTIS STREET, COBRETOM STREET, PALMRIDGE ROAD, TURN LEFT INTO M7. JOIN KLIPRIVIER ROAD, TURN RIGHT INTO ANDRIES ROAD, TURN LEFT INTO DEVAAL STREET, JOIN MATHILDA STREET, PROCEED TO HENNIE ALBERTS STREET, CONTINUE TO MEYERSDAL TEMPORARY ALLOCATED TAXI RANK DROP OFF AND LOAD AND RETURN BACK SAME ROUTE.
- 7.1.1.9. PALMRIDGE TEMPORARY ALLOCATED TAXI RANK (Origin), NATALSPRUIT HOSPITAL TAXI RANK IN KATLEHONG (Destination) - GPEMM(KAPTA)1331A1(1001P21001L500138838)FROM PALMRIDGE EXTENTION 6 AT CORNER UMQANDANE AND SONTONGA TAXI RANK TURN LEFT INTO UMQANDANE STREET, TURN LEFT INTO

UDENGE STREET, TURN LEFT INTO UMBULUZI STREET, TURN RIGHT INTO SEFOKOBELEA STREET, TURN LEFT INTO CELTIS STREET, TURN RIGHT INTO COMPRETUM DRIVE, TURN RIGHT INTO CELTIS STREET, TURN LEFT INTO PALMRIDGE ROAD, JOIN MASAKHANE ROAD, TURN LEFT INTO VENUS STREET, TURN RIGHT INTO KGOTSO STREET DROP/LOAD, TURN LEFT INTO NATALSPRUIT HOSPITAL TAXI RANK DROP AND LOAD RETURN SAME ROUTE.

- 7.1.1.1 PALMRIDGE TEMPORARY ALLOCATED TAXI RANK (Origin), NATALSPRUIT HOSPITAL TAXI RANK IN KATLEHONG (Destination) - GPEMM(KAPTA)1331(10009X1000AH00138837)FROM PALMRIDGE EXTENTION 6/7 (EMABHODINI) AT CORNER ESONTWENI STREETAND NAMHLANJE STREET, JOIN NAMHLANJE STREET, JOIN CELTIS STREET, TURN RIGHT INTO SONTONGA ROAD, TURN LEFT INTO M7 ROAD, TURN RIGHT INTO MPHIKE STREET DROP AND LOAD, VIA RAMOKONOPI WEST POLICE STATION THROUGH THE FOLLOWING SECTIONS: MONISE, MOKOENA, NDLANZI, HLONGWANE, TSOLO AND HLAHATSI DROP AND LOAD, TURN RIGHT INTO KGOTSO STREET, TURN LEFT INTO NATALSPRUIT HOSPITAL TAXI RANK DROP OFFF AND LOAD AND RETURN BACK SAME ROUTE.
- 7.1.1.1 Palmridge (Celtis Street & Palmridge Road) (Origin), JOHANNESBURG METRO MALL TAXI RANK (Destination) -GPEMM(KAPTA)1338(10009X1001RX10138836)FROM PALMRIDGE EXTENTION 6/7 (EMABHODINI) AT CORNER ESONTWENI STREETAND NAMHLANJE STREET, JOIN NAMHLANJE STREET, JOIN CELTIS STREET, TURN RIGHT INTO SONTONGA ROAD, TURN RIGHT INTO M7(K146) TO JOIN N12 NORTH TO STEELDALE. JOIN OLD HEIDELBURG ROAD VIA MARKET INTO M2 WEST. OFF INTO RISSIK ROAD, TURN LEFT INTO JEPPE STREET, TURN RIGHT AT WEST STREET INTO METRO MALL TAXI RANK DROP OFF AND LOAD. (JOINT VENTURE BETWEEN K.A.P.T.A. AND FARADAY TAXI ASSOCIATION). Operated by gata
- 7.1.1.1 Zonkesizwe (Zonkesizwe) (Origin), Natalspruit Station (Natalspruit Station) (Destination) -GPEMM(KAPTA)1332A1(1000A21000AL00138833)FROM ZONKIZIZWE EXTENSION 1, 2 AND 3 TAXI RANKS INTO FIRST AVENUE, JOIN CHAT STREET, TURRN RIGHT INTO MERCURY STREET, TURN LEFT INTO VENUS STREET, TURN RIGHT INTO SONTONGA ROAD, TURN RIGHT INTO HOSPITAL STREET TO NATALSPRUIT TAXI RANK DROP AND/ OR PROCEED WITH KGOTSO STREET, TURN LEFT INTO TSHABALALA STREET THROUGH MANDELA SECTION TO A TEMPORALY ALLOCATED TAXI RANK AT NATALSPRUIT STATION WITH INTERMEDIATE PICK UPS AND DROP OFFS AND RETURN SAME ROUTE.
- 7.1.1.1 Natalspruit hospital (Kgotso Street) (Origin), OAKMORE STATION TAXI RANK (Destination) -GPEMM(KAPTA)1327(1000AH1001K400138832)FROM NATALSPRUIT TAXI RANK INTO KGOTSO STREET JOIN BLACK REEF ROAD, TURN LEFT HEIDELBERG ROAD, TUN RIGHT INTO N3 NORTH FREEWAY, TURN RIGHT INTO N12 FREEWAY, AND TURN LEFT INTO R24 FREEWAY. TURN LEFT INTO BARBARA ROAD, TURN RIGHT INTO BARBAZON ROAD JOIN ANDRE GREYVENSTEIN ROAD, TURN LEFT INTO PREATORIA ROAD PROCEED THROUGH KEMPTON PARK ALONG PRETORIA ROAD M57, TURN LEFT INTO SAM MOLELE DRIVE SOUTH, TURN RIGHT INTO SAM MOLELE DRIVE EAST, TURN RIGHT INTO BRIAN MAZIBUKO DRIVE EAST AND TURN RIGHT INTO OAKMOOR STATION AND RETURN.
- 7.1.1.1 NATALSPRUIT HOSPITAL TAXI RANK IN KATLEHONG (Origin), NGUZA (Vosloorus) (Destination) -GPEMM(KAPTA)1328A1(1001L51351CF00138831)FROM NATALSPRUIT HOSPITAL TAXI RANK LOAD, TURN LEFT INTO HOSPITAL STREET, TURN RIGHT INTO SONTONGA STREET, TURN LEFT INTO VLAKPLAAS ROAD DROP OFF AND LOAD, PROCEED STRAIGHT AND JOIN BARRY MARAIS ROAD, TURN LEFT INTO MOKGAKO STREET, TURN LEFT INTO HATTINGH DRIVE, TURN LEFT INTO M.C. BOTHA DRIVE DROP OFF AND LOAD, TURN LEFT INTO SAM SEKOATI STREET DROP OFF AND LOAD, PROCEED STRAIGHT AND TURN LEFT INTO SITHOHIMELA STREET DEROP OFF AND LOAD, TURN RIGHT INTO NGUZA STREET TEMPORARY ALLOCATED TAXI RANK DROP OFF AND LOAD AND RETURN BACK SAME ROUTE TO KATHLEHONG HOSPITAL TAXI RANK.
- 7.1.1.1 NATALSPRUIT HOSPITAL TAXI RANK IN KATLEHONG (Origin), LEONDALE (Spruitview) (Destination) -GPEMM(KAPTA)1328A7(1001L51350ZG00138830)FROM NATALSPRUIT HOSPITAL TAXI RANK LOAD, TURN LEFT INTO HOSPITAL STREET, TURN RIGHT INTO SONTONGA ROAD DROP LOAD THROUGH THE FOLLOWING SECTIONS; MOTSAMAI, MOPEDI, PHAKE, PHOKO, PHADIMA, TURN LEFT INTO VLAKPLAAS ROAD, TURN LEFT INTO BRICKFIELD ROAD, TURN LEFT INTO TSAKA STREET, TURN RIGHT INTO O.A.D. MAGAGULA STREET, PROCEED STRAIGHT WITH MAGAGULA DROP OFF AND LOAD TO SPRUITVIEW GARDENS U-TURN AND TURN LEFT INTO O.P.J. SILUMA DRIVE PROCEED AND JOIN MOAGI STREET, PROCEED STRAIGHT INTO LEONDALE SHOPPING COMPLEX DROP OFF AND LOAD, TURN RIGHT NTO BRICKFIELD ROAD, JOIN LEONDALE ROAD,DROP OFF AND LOAD, TURN RIGHT INTO NOLUTANDO STREET, DROP AND LOAD, PROCEED TO MARBLETON INTO A TEMPORARY ALLOCATED TAXI RANK DROP OFF AND LOAD AND RETURN BACK SAME ROUTE TO KATLEHONG HOSPITAL TAXI RANK.

7.1.1.1 SONTONGA TEMPORARY TAXI RANK (KATLEHONG) CNR. M7 & SONTONGA STR. (Origin), ELS PARK TEMP.

ALLOCATEDTAXI RANK (Destination) - GPEMM(KAPTA)1309A1(13502710022U00138108)FROM SONTONGA STREET TEMPORARY ALLOCATED TAXI RANK CORNER M7 AND SONTONGA STREET LOAD, TURN LEFT INTO HOSPITAL STREET, TURN LEFT INTO KGOTSO STREET, PROCEED STRAIGHT INTO MASAKHANE STREET WITH DROP OFFS AND PICK UPS, PROCEED STRAIGHT AND JOIN BLACK REEF ROADTURN LEFT AT NEDERVEEN ROAD DROP OFF AND PICK UP, PROCEED STRAIGHT INTO VAN DYK ROAD, DROP OFF AND PICK UP, TURN LEFT INTO HIEDELBURG ROAD, TURN RIGHT INTO KING FISHER ROAD, TURN RIGHT INTO SUNWARD PARK PICK N' PAY DROP OFF AND LOAD AND RETURN THE SAME ROUTETO NATAL SPRUIT HOSPITAL TAXI RANK.

- 7.1.1.1 SPRUITVIEW SHOPPING CENTRE (Origin), Eastgate Mall Rank (Bradford Weg) (Destination) -GPEMM(KAPTA)1315A1(1001US1000HQ00138104)FROM SPRUITVIEW SHOPPING MALL TAXI RANK LOAD,TURN RIGHT INTO MOAGI STREET,TURN RIGHT INTO BRICKFIELD ROAD,PROCEED STRAIGHT INTO LEONDALE ROAD,TURN RIGHT INTO N3 NORTH,PROCEED STRAIGHT AND OFF RAMP INTO VAN BUREN STREET,PROCEED STRAIGHT INTO VAN DE LINDEN ROAD,TURN LEFT INTO SMITH ROAD DROP OFF AND LOAD,TURN RIGHT INTO ANGUS STREET OR TURN LEFT INTO BRADFORD STREET,PROCEED STRAIGHT INTO EAST GATE MALL SHOPPING TAXI RANK DROP OFF AND LOAD RETURN SAME ROUTE UNTIL N3,OFF RAMP INTO LEONDALE ROAD,PROCEED STRAIGHT INTO BRICKFIELD,TURN RIGHT INTO O.J. SILUMA STREET,TURN RIGHT INTO O.A.D MAGAGULA CRESCENT,U-TURN AND PROCEED TO MAGAGULA,TURN LEFT INTO BRICKFIELD STREET,TURN RIGHT INTO MOAGI STREET INTO SPRUITVIEW SHOPPING MALL TAXI RANK DROP OFF AND LOAD.
- 7.1.1.1 ZONKIZIZWE TAXI RANK (Origin), GERMISTON STATION MAIN TAXI RANK (Destination) -GPEMM(KAPTA)1336(10010T1001N300138101)FROM ZONKEZIZWE EXTENSION 1,2,3 TAXI RANKS THROUGH THE FOLLOWING STREETS:CHAT STREET, FIRST AVENUE STREET INTO M7(K146), TURN RIGHT INTO MERCURY STREET. PROCEED STRAIGHT TO BRICKFIELD ROAD, LEONDALE ROAD, INTO MEYER STREET AND TURN RIGHT INTO PARK ROAD, TURN RIGHT INTO RAILWAY STREET INTO GERMISTON STATION TAXI RANK DROP OFF AND LOAD AND RETURN BACK SAME ROUTE.
- 7.1.1.1 Sunrise(Katlehong) (Sunrise(Katlehong)) (Origin), JOHANNESBURG METRO MALL TAXI RANK (Destination) -GPEMM(KAPTA)1313A1(1000B31001RW10138093)FROM ZONKIZIZWE EXT.2 TEMPORARY ALLOCATED TAXI RANK(SUNRISE) LOAD, PROCEED STRAIGHT AND JOIN KGOTSO STREET, TURN RIGHT INTO MERCURY STREET DROP OFF AND LOAD CORNER MERCURY AND VERNUS STREET,PROCEED STRAIGHT AND JOIN BRICKFIELD STREET,PROCEED STRAIGHT INTO LEONDALE ROAD,PROCEED STRAIGHT INTO M2 EAST,OFF RAMP INTO RISSIK STREET DROP OFF,TURN LEFT INTO JEPPE STREET,PROCEED STRAIGHT INTO SAUER STREET DROP OFF,TURN LEFT INTO PIM STREET,INTO BREE TAXI RANK DROP OFF AND LOAD.

RETURN ROUTE:FROM BREE TAXI RANK,PROCEED STRAIGHT INTO PIM STREET,TURN LEFT INTO WEST STREET,TURN LEFT INTO BREE STREET,PROCEED STRAIGHT AND TURN LEFT INTO END ,TURN RIGHT INTO ROCKEY STREET,TURN RIGHT INTO SIVE WRIGHT STREET,PROCEED STRAIGHT INTO M2 EAST AND RETURN BACK SAME ROUTE TO SONTONGA MALL TAXI RANK.

- 7.1.1.2 Zonkesizwe (Zonkesizwe) (Origin), Natalspruit Station (Natalspruit Station) (Destination) -GPEMM(KAPTA)1332(1000A21000AL00138085)FROM ZONKIZIZWE EXTENSION 1, 2 AND 3 TAXI RANKS INTO FIRST AVENUE, JOIN CHAT STREET, TURRN RIGHT INTO MERCURY STREET, TURN LEFT INTO VENUS STREET, TURN RIGHT INTO SONTONGA ROAD, TURN RIGHT INTO HOSPITAL STREET TO NATALSPRUIT TAXI RANK DROP AND/ OR PROCEED WITH KGOTSO STREET, TURN LEFT INTO TSHABALALA STREET THROUGH MANDELA SECTION TO A TEMPORALY ALLOCATED TAXI RANK AT NATALSPRUIT STATION WITH INTERMEDIATE PICK UPS AND DROP OFFS AND RETURN SAME ROUTE.
- 7.1.1.2 ZONKIZIZWE EXTENTION 2 (SUNRISE) TEMPORARY ALLOCATED TAXI RANK (Origin), GERMISTON STATION MAIN TAXI RANK (Destination) - GPEMM(KAPTA)1307(1000B31001N300138081)FROM ZONKIZIZWE EXTENSION 2 (SUNRISE) KATLEHONG SOUTH LOAD,TURN RIGHT INTO MERCURY STREET DROP OFF AND LOAD CORNER OF VERNUS STREET AND MERCURY STREET,PROCEED STRAIGHT INTO BRICKFIELD STREET,TURN LEFT INTO N3,OFF RAMP INTO M2 EAST,TURN LEFT INTO REFINERY STREET,TURN LEFT INTO SHALAND STREET DROP OFF AND LOAD,RETURN BACK TO REFINERY STREET,TURN LEFT INTO JACK STREET,PROCEED STRAIGHT INTO PARK STREET,TURN RIGHT INTO RAILWAY STREET,TURN RIGHT INTO PLANTATION STREET INTO GERMISTON STATION TAXI RANK DROP OFF AND LOAD.

RETURN ROUTE: FROM THE TAXI RANK TURN RIGHT INTO PLANTATION ROAD, TURN RIGHT INTO RAND ROAD, TURN LEFT INTO PARK ROAD, PROCEED STRAIGHT INTO JACK STREET, PROCEED STRAIGHT INTO M2 WEST, PROCED STRAIGHT INTO N3 SOUTH AND RETURN BACK SAME ROUTE TO ZONKIZIZWE EXTENSION 2 (SUNRISE)KATLEHONG SOUTH.

7.1.1.2 ZONKIZIZWE EXTENTION 2 (SUNRISE) TEMPORARY ALLOCATED TAXI RANK (Origin), GERMISTON STATION MAIN TAXI RANK (Destination) - GPEMM*KAPTA)1303A1(1000B31001N300138079)FROM ZONKIZIZWE EXTENSION 2(SUNRISE) TEMPORARY ALLOCATED TAXI RANK LOAD, PROCEED STRAIGHT INTO KHOTSO STREET, TURN LEFT INTO MERCURY STREET AND VERNUS STREET DROP OFF AND LOAD, PROCEED STRAIGHT INTO BIERMAN STREET, PROCEED STRAIGHT AND JOIN BRICKFIELD ROAD, PROCEED STRAIGHT AND JOIN LEONDALE ROAD DROP OFF AND LOAD, PROCEED STRAIGHT AND JOIN OSBORN ROAD DROP OFF AND LOAD, TURN RIGHT INTO OLIVIER ROAD, PROCEED STRAIGHT INTO VOORTREKKER STREET, TURN LEFT INTO ELSBURG ROAD DROP OFF AND LOAD, PROCEED STRAIGHT INTO MEYER STREET DROP OFF AND LOAD, TURN RIGHT INTO JACK STREET DROP OFF AND LOAD, PROCEED STRAIGHT AND JOIN PARK, TURN RIGHT INTO RAILWAY STREET TURN LEFT INTO GERMISTON STATION TAXI RANK DROP OFF AND LOAD.

RETURN ROUTE: FROM THE TAXI RANK TURN RIGHT INTO PLANTATION ROAD, TURN LEFT INTO RAILWAY STREET, TURN RIGHT INTO LINTON JONES, TURN LEFT INTO VICTORIA STREET, TURN LEFT INTO ELSBURG AND RETURN BACK THE SAME ROUTE TO KATLEHONG HOSPITAL TAXI RANK.

7.1.1.2 ZONKIZIZWE EXTENTION 2 (SUNRISE) TEMPORARY ALLOCATED TAXI RANK (Origin), GERMISTON STATION MAIN TAXI RANK (Destination) - GPEMM(KAPTA)1304A1(1000B31001N300138073)FROM ZONKIZIZWE EXTENSION 2(SUNRISE) TEMPORARY ALLOCATED TAXI RANK LOAD,PROCEED STRAIGHT INTO KHOTSO STREET,TURN RIGHT INTO MERCURY STREET AND VERNUS STREET DROP OFF AND LOAD,PROCEED STRAIGHT INTO BIERMAN STREET,PROCEED STRAIGHT AND JOIN BRICKFIELD STREET DROP OFF AND LOAD,PROCEED STRAIGHT AND JOIN LEONDALE ROAD DROP OFF AND LOAD,TURN LEFT INTO HEIDELBURG ROAD,TURN LEFT INTO NEDERVEEN ROAD,TURN RIGHT IN TO BLACK REEF ROAD DROP OFF LOAD,TURN RIGHT INTO DEKEMA ROAD DROP OFF AND LOAD,TURN LEFT INTO SHEFFIELD STREET DROP OFF AND LOAD,TURN LEFT INTO GUTHRIE STREET,TURN RIGHT INTO DRUG STREET DROP OFF AND LOAD,TURN LEFT INTO STREET,TURN RIGHT INTO ELSBURG ROAD,PROCEED STRAIGHT INTO SIMON BEKKER STREET DROP OFF AND LOAD,TURN LEFT INTO COLINWADE STREET DROP OFF AND LOAD ALONG THE ROUTE,TURN LEFT INTO LINTON JONES ROAD DROP OFF AND LOAD,TURN LEFT INTO MON STATION TAXI RANK DROP OFF AND LOAD.

RETURN ROUTE: FROM THE TAXI RANK, TURN LEFT INTO RAILWAY STREET, TURN RIGHT INTO LINTON JONES, TURN RIGHT INTO COLLINWADE STREET, AND RETURN BACK SAME ROUTE TO MOLELEKI EXTENSION 2 TEMPORARY ALLOCATED TAXI RANK.

- 7.1.1.2 NATALSPRUIT HOSPITAL TAXI RANK IN KATLEHONG (Origin), ZONE 7 / SILUMA TEMP. ALLOCATED TAXI RANK (Destination) - GPEMM(KAPTA)1328A6(1001OF134ZRN00137889)FROM NATALSPRUIT HOSPITAL TAXI RANK LOAD, TURN LEFT INTO HOSPITAL STREET, TURN RIGHT INTO SONTONGA ROAD DROP LOAD THROUGH THE FOLLOWING SECTIONS; MOTSAMAI, MOPEDI, PHAKE, PHOKO, PHADIMA, MOSELIKI, MOFOKENG, MOKOENA, MONISE, RAMOKOPI EAST, RAMOKONOPI WEST, DIKOLE, MOLELEKI, AP KHUMALO, SILUMA, KATLEHONG GARDENS, DROP AND LOAD INTO A TEMPORARY ALLOCATED TAXI RANK AND RETURN SAME ROUTE.
- 7.1.1.2 KATLEHONG KAPTA TAXI RANK (Origin), MASAKHANE (Katlehong & Tokoza) (Destination) -GPEMM(KAPTA)1328(1001OF1352C100137887)FROM NATALSPRUIT HOSPITAL TAXI RANK LOAD, TURN LEFT INTO HOSPITAL STREET, TURN RIGHT INTO MASAKHANE ROAD DROP AND LOAD THROUGH THE FOLLOWING SECTIONS; THWALA, NGEMA, GOBA, NCALA, MAVIMBELA, ZUMA, RADEBE, SALI AND MNGADI AND PROCEED TO KWESINE TEMPORALY ALLOCATED RANK AND RETURN SAME ROUTE
- 7.1.1.2 NATALSPRUIT HOSPITAL TAXI RANK IN KATLEHONG (Origin), GERMISTON STATION MAIN TAXI RANK (Destination) - GPEMM(KAPTA)1301(1001OF1001N300137880)FROM NATALSPRUIT HOSPITAL TAXI RANK LOAD, TURN LEFT INTO HOSPITAL STREET, TURN LEFT INTO KGOTSO STREET DROP OFF AND LOAD,PROCEED STRAIGHT INTO MASAKHANE STREET DROP OFF AND LOAD,PROCEED STRAIGHT INTO BLACK REEF ROAD, PROCEED STRAIGHT INTO WITS RIFLES DRIVE DROP OFF AND LOAD,PROCEED STRAGHT INTO RUSSEL ROAD DROP OFF AND LOAD,PROCEED STRAIGHT INTO RUSSEL STRAIGHT INTO JOUBERT STREET DROP OFF AND LOAD,TURN LEFT INTO MEYER STREET DROP OFF AND LOAD,TURN RIGHT INTO JACK STREET DROP OFF AND LOAD,TURN RIGHT INTO RAILWAY STREET DROP OFF AND LOAD,TURN LEFT INTO PLANTATION ROAD DROP OFF INTO GERMISTON STATION TAXI RANK DROP OFF AND LOAD.

RETURN ROUTE: FROM THE TAXI RANK TURN RIGHT INTO PLANTATION ROAD, TURN RIGHT INTO RAND ROAD, TURN LEFT INTO PARK ROAD, TURN LEFT INTO VICTORIA STREET, TURN RIGHT INTO GEORGE STREET, TURN LEFT INTO JOUBERT STREET AND RETURN BACK SAME ROUTE TO NATALSPRUIT HOSPITAL TAXI RANK.

ALTERNATIVE RETURN ROUTE: FROM THE TAXI RANK TURN RIGHT INTO PLANTATION ROAD, TURN LEFT INTO RAILWAY STREET, TURN RIGHT INTO OOSTHUIZEN STREET OR LINTON JONES STREET, PROCEED STRAIGHT AND JOIN POWER STREET, TURN LEFT INTO JOUBERT STREET AND RETURN BACK SAME ROUTE TO NATALSPRUIT HOSPITAL TAXI RANK.

7.1.1.2 NATALSPRUIT HOSPITAL TAXI RANK IN KATLEHONG (Origin), PALMRIDGE TEMPORARY ALLOCATED TAXI RANK (Destination) - GPEMM(KAPTA)1328A4(1001OF10009X00137862)FROM NATALSPRUIT HOSPITAL TAXI RANK LOAD, TURN LEFT INTO HOSPITAL STREET, TURN RIGHT INTO KGOTSO STREET DROP AND LOAD THROUGH THE FOLLOWING SECTIONS THWALA, NCALA, MAVIMBELA, RADEBE, MNGADI AND BUYAFUTHI HOSTEL, TURN LEFT INTO VENUS STREET, TURN RIGHT INTO MASAKHANE ROAD, JOIN PALMRIDGE ROAD, TURN RIGHT INTO CELTIS STREET AND TURN RIGHT INTO PALMRIDGE TAXI RANK DROP AND LOAD AND RETURN THE SAME ROUTE.

- 7.1.1.2 KATLEHONG KAPTA TAXI RANK (Origin), EAST RAND STATION TAXI RANK (Destination) -GPEMM(KAPTA)1319(1001OF1001O100137858)FROM NATALSPRUIT HOSPITAL TAXI RANK LOAD, JOIN KGOTSO STREET, JOIN MASAKHANE STREET, PROCEED WITH BLACK REEF ROAD, TURN RIGHT INTO DEKEMA ROAD, JOIN SAREL HATTING DROP AND LOAD, TURN LEFT INTO HIEDELBERG ROAD, TURN LEFT INTO BOKSBURG ROAD, TURN RIGHT INRO BUTCH JANTJIES STREET DROP AND LOAD, TURN LEFT INTO ELSBURG STREET, TURN LEFT INTO LEON FERREIRA STREET AND TURN LEFT INTO EAST RAND TAXI RANK AND RETURN THE SAME ROUTE.
- 7.1.1.2 NATALSPRUIT HOSPITAL TAXI RANK IN KATLEHONG (Origin), ELANDSFONTEIN STATION TAXI RANK (Destination) - GPEMM(KAPTA)1316(10010F1000IP00137856)FROM NATALSPRUIT HOSPITAL TAXI RANK LOAD, IO KGOTSO STREET, BLACK REEF ROAD, PROCEED THROUGH DINWIDDLE INTO WITS RIFLES DRIVE INTO RUSSEL ROAD INTO LAKE ROAD, PROCEED INTO JOUBERT STREET, TURN LEFT AT PRESIDENT STREET, TURN LEFT INTO JOHAN RISSIK ROAD DROP AND LOAD, JOIN MAY DEE STREET, JOIN SHAMROCK TURN RIGHT INTO PRETORIA ROAD JOIN KRAFT STREET AND TURN LEFRT INTO ELANDSFONTEIN TAXI RANK DROP AND LOAD RETURN THE SAME ROUTE.
- 7.1.1.3 NATALSPRUIT HOSPITAL TAXI RANK IN KATLEHONG (Origin), ZONE 4 KATLEHONG GARDENS (Destination) -GPEMM(KAPTA)1328A5(10010F134ZYQ00137848)FROM NATALSPRUIT HOSPITAL TAXI RANK LOAD TURN LEFT INTO HOSPITAL STREET, TURN RIGHT INTO MPHIKE STREET THROUGH THE FOLLOWING SECTIONS; HLAHATSI, PHAKE, TSOLO, AROUND KATLEHONG HIGH SCHOOL CIRCLE, DROP AND LOAD, HLONGWANE, MOSELIKI,NDLANZI, MOKOENA. MONISI, RAMOKONOPI WEST, POLICE STATION DROP LOAD, DIKOLE, SILUMAVIEW AND KATLEHONG GARDENS INTO A TEMPORALY ALLOCATED RANK AND RETURN THE SAME ROUTE.
- 7.1.1.3 NATALSPRUIT HOSPITAL TAXI RANK IN KATLEHONG (Origin), MAIN REEF (Primrose) (Destination) -GPEMM(KAPTA)1311(10010F136FX700137842)FROM NATALSPRUIT HOSPITAL TAXI RANK LOAD, TURN LEFT INTO KGOTSO STREET, PROCEED STRAIGHT INTO MASAKHANE STREET PROCEED STRAIGHT INTO BLACK REEF ROAD,PROCEED STRAIGHT INTO WITS RIFLES DRIVE,PROCEED STRAIGHT INTO RUSSEL ROAD,TURN LEFT INTO RAND AIRPORT ROAD DROP OFF AND LOAD,TURN RIGHT INTO POWER STREET DROP OFF AND LOAD,TURN LEFT INTO LAKE ROAD DROP OFF AND LOAD,PROCEED STRAIGHT INTO REFINERY ROAD,TURN LEFT INTO BARLOW STREET,DROP OFF AND LOAD,PROCEED STRAIGHT INTO REFINERY ROAD,TURN LEFT INTO BARLOW STREET,DROP OFF AND LOAD,PROCEED STRAIGHT INTO NASMITH AVENUE DROP OFF AND LOAD,PROCEED STRAIGHT INTO JUPITER STREET, TURN RIGHT INTO LOWER GERMISTON ROAD DROP OFF AND LOAD,TURN LEFT INTO MAIN REEF ROAD DROP OFF AND LOAD,TURN RIGHT INTO CLEVELAND ROAD DRO OFF ADN LOAD,TURN RIGHT INTO JULES STREET,PROCEED STRAIGHT INTO GELDENHUIS ROAD,PROCEED STRAIGHT INTO CYDONIA ROAD DROP OFF AND LOAD,RETURN BACK SAME ROUTE UNTIL MAIN REEF ROAD TEMPORARY ALLOCATED TAXI RANK DROP OFF AND LOAD AND RETURN BACK SAME ROUTE TO NATALSPSRUIT HOSPITAL TAXI RANK.
- 7.1.1.3 KATLEHONG KAPTA TAXI RANK (Origin), MAJOLA TAXI RANK(KWA THEMA) (Destination) -GPEMM(KAPTA)1312A1(1001OF1000OL00137837)FROM NATALSPRUIT HOSPITAL TAXI RANK LOAD, TURN INTO KGOTSO STREET PROCEED STRAIGHT INTO MASAKHANE STREET, PROCEED STRAIGHT INTO BLACK REEF ROAD,TURN LEFT INTO NEDERVEEN ROAD,TURN LEFT INTO HEIDELBERG ROAD,TURN LEFT INTO VAN DYK ROAD DROP OFF AND LOAD,PROCEED STRAIGHT INTO NORTH BOUNDARY ROAD DROP OFF AND LOAD,PROCEED STRAIGHT INTO BRAKPAN ROAD DROP OFF AND LOAD,PROCEED STRAIGHT AND JOIN SPRINGS ROAD,TURN RIGHT INTO KWA THEMA ROAD,PROCEED STRAIGHT INTO MAJOLA TAXI RANK DROP OFF AND LOAD AND RETURN BACK SAME ROUTE TO NATALSPRUIT HOSPITAL TAXI RANK.
- 7.1.1.3 KATLEHONG KAPTA TAXI RANK (Origin), SPRINGS MAIN TAXI RANK (Destination) -GPEMM(KAPTA)1312(10010F10010G00137832)FROM NATALSPRUIT HOSPITAL TAXI RANK LOAD, TURN INTO KGOTSO STREET PROCEED STRAIGHT INTO MASAKHANE STREET, PROCEED STRAIGHT INTO BLACK REEF ROAD,TURN LEFT INTO NEDERVEEN ROAD,TURN LEFT INTO HEIDELBERG ROAD,TURN LEFT INTO VAN DYK ROAD DROP OFF AND LOAD,PROCEED STRAIGHT INTO NORTH BOUNDARY ROAD DROP OFF AND LOAD,PROCEED STRAIGHT INTO BRAKPAN ROAD DROP OFF AND LOAD,PROCEED STRAIGHT INTO CARNIVAL CITY TAXI RANK DROP OFF AND LOAD,PROCEED STRAIGHT AND JOIN SPRINGS ROAD,TURN LEFT INTO INDUSTRIA STREET,TURN RIGHT INTO SOUTH MAIN REEF ROAD,TURN LEFT INTO 1ST STREET,INTO SPRINGS MAIN TAXI RANK DROP OFF AND LOAD AND RETURN BACK SAME ROUTE TO NATALSPRUIT HOSPITAL TAXI RANK.
- 7.1.1.3 NATALSPRUIT HOSPITAL TAXI RANK IN KATLEHONG (Origin), DUDUZA BLUEGUM VIEW TEMPORARY

ALLOCATED TAXI RANK (Destination) - GPEMM(KAPTA)1317(1001OF1001O800137829)FROM NATALSPRUIT HOSPITAL TAXI RANK LOAD, TURN LEFT INTO HOSPITAL ROAD, AND TURN RIGHT INTO SONTONGA ROAD, TURN LEFT INTO THUTONG STREET,TURN LEFT INTO BIERMAN ROAD, PROCEED STRAIGHT AND JOIN SEFOLO STREET, AND PROCEED STRAIGHT AND RIGHT INTO MOKGAKO STREET, TURN LEFT INTO M.C. BOTHA STREET DROP OFF AND LOAD AT LESEDI SHOPPING CENTRE AND TURN RIGHT INTO BARRY MARAIS ROAD, TURN RIGHT INTO GOLD SPOT TEMPORARY ALLOCATED TAXI RANK DROP OFF AND LOAD,TURN LEFT INTO BARRY MARAIS ROAD, TURN RIGHT INTO R103 PROCEED STRAIGHT AND TURN RIGHT INTO DIANA ROAD, PROCEED AND TURN RIGHT INTO R550 ALBERTON ROAD,TURN LEFT INTO SONNERSTRAAL STREET,INTO DUDUZA BLUE GUM VIEW TEMPORARY ALLOCATED TAXI RANK DROP OFF AND LOAD AND RETURN BACK SAME ROUTE TO NATALSPRUIT HOSPITAL TAXI RANK.

7.1.1.3 Sunriseview (Germiston) (Origin), JOHANNESBURG METRO MALL TAXI RANK (Destination) -GPEMM(KAPTA)1313A2(1205CM1001RX10137471)FROM MOLELEKI EXTENSION 2 TEMPORARY ALLOCATED TAXI RANK(KATLEHONG SOUTH)LOAD, TURN LEFT INTO KGOTSO STREET,TURN LEFT INTO MERCURY STREET,DROP OFF AND LOAD AT CORNER VERNUS STREET, PROCEED STRAIGHT AND JOIN BRICKFIELD STREET,PROCEED STRAIGHT INTO LEONDALE ROAD,PROCEED STRAIGHT INTO M2 EAST,OFF RAMP INTO RISSIK STREET DROP OFF,TURN LEFT INTO JEPPE STREET,PROCEED STRAIGHT INTO SAUER STREET DROP OFF,TURN LEFT INTO PIM STREET,INTO BREE TAXI RANK DROP OFF AND LOAD.

RETURN ROUTE: FROM BREE TAXI RANK, PROCEED STRAIGHT INTO PIM STREET, TURN LEFT INTO WEST STREET, TURN LEFT INTO BREE STREET, PROCEED STRAIGHT AND TURN LEFT INTO END, TURN RIGHT INTO ROCKEY STREET, TURN RIGHT INTO SIVE WRIGHT STREET, PROCEED STRAIGHT INTO M2 EAST AND RETURN BACK SAME ROUTE TO SONTONGA MALL TAXI RANK. (Once operated)

7.1.1.3 KATLEHONG KAPTA TAXI RANK (Origin), EDENVALE EASTLEIGH COMMUTERS TAXI RANK (Destination) -GPEMM(KAPTA)1314(10010F1001MD00137463)FROM NATALSPRUIT HOSPITAL TAXI RANK LOAD, TURN LEFT INTO HOSPITAL STREET,TURN LEFT INTO KGOTSO STREET,PROCEED STRAIGHT INTO MASAKHANE STREET,PROCEED STRAIGHT INTO BLACK REEF ROAD,TURN LEFT INTO OLD HEIDELBURG ROAD,TURN RIGHT INTO N3 NORTH,PROCEED STRAIGHT AND OFF RAMP INTO VAN BUREN STREET,PROCEED STRAIGHT AND TURN LEFT INTO NORTH REEF ROAD DROP OFF AND LOAD,PROCEED STRAIGHT AND TURN LEFT INTO A.G.DE WITT STREET,PROCEED STRAIGHT INTO VAN RIEBEECK STREET DRO P OFF AND LOAD,TURN RIGHT INTO 9TH STREET,TURN RIGHT INTO ANDRIES POT GIETER STREET DROP OFF AND LOAD,PROCEED STRAIGHT AND TURN LEFT INTO EDENVALE ROAD,INTO EDENVALE EATLEIGH COMMUTERS TAXI RANK DROP OFF AND LOAD.

RETURN ROUTE:FROM TAXI RANK,TURN LEFT INTO MAIN ROAD,TURN RIGHT INTO HORWOOD STREET,TURN LEFT INTO 9TH STREET,TURN RIGHT INTO R24,PROCEED STRAIGHT INTO N3,OFF RAMP INTO OLD HEIDELBURG ROAD,TURN RIGHT INTO BLACK REEF ROAD,PROCEED STRAIGHT AND JOIN MASAKHANE STREET,PROCEED STRAIGHT INTO KGOTSO STREET,INTO NATALSPRUIT HOSPITAL TAXI RANK.

7.1.1.3 MOLELEKI EXTENTION 2 TEMPORARY ALLOCATED TAXI RANK (Origin), GERMISTON STATION MAIN TAXI RANK (Destination) - GPEMM(KAPTA)1304(1359QL1001N300137461)FROM MOLELEKI EXTENTION 2 TAXI RANK LOAD,TURN LEFT INTO KGOTSO STREET,TURN LEFT INTO MERCURY AND VERNUS STREET DROP OFF AND LOAD,PROCEED STRAIGHT INTO BIERMAN STREET,PROCEED STRAIGHT AND JOIN BRICKFIELD STREET DROP OFF AND LOAD,PROCEED STRAIGHT AND JOIN LEONDALE ROAD DROP OFF AND LOAD,TURN LEFT INTO HEIDELBURG ROAD,TURN LEFT INTO NEDERVEEN ROAD,TURN RIGHT IN TO BLACK REEF ROAD DROP OFF LOAD,TURN RIGHT INTO DEKEMA ROAD DROP OFF AND LOAD,TURN LEFT DROP OFF AND LOAD,TURN LEFT INTO GUTHRIE STREET,TURN RIGHT INTO DRUG STREET DROP OFF AND LOAD,TURN LEFT INTO VOORTREKKER STREET,TURN RIGHT INTO DRUG STREET DROP OFF AND LOAD,TURN LEFT INTO VOORTREKKER STREET,TURN RIGHT INTO COLINWADE STREET DROP OFF AND LOAD,TURN BEKKER STREET DROP OFF AND LOAD,TURN LEFT INTO COLINWADE STREET DROP OFF AND LOAD,TURN STREET DROP OFF AND LOAD,TURN LEFT INTO COLINWADE STREET DROP OFF AND LOAD,TURN STREET DROP OFF AND LOAD,TURN LEFT INTO COLINWADE STREET DROP OFF AND LOAD ALONG THE ROUTE,TURN LEFT INTO LINTON JONES ROAD DROP OFF AND LOAD,TURN LEFT INTO RAILWAY STREET INTO GERMISTON STATION TAXI RANK DROP OFF AND LOAD.

RETURN ROUTE: FROM THE TAXI RANK, TURN LEFT INTO RAILWAY STREET, TURN RIGHT INTO LINTON JONES, TURN RIGHT INTO COLLINWADE STREET, AND RETURN BACK SAME ROUTE TO MOLELEKI EXTENSION 2 TEMPORARY ALLOCATED TAXI RANK.

7.1.1.3 MOLELEKI EXTENTION 2 TEMPORARY ALLOCATED TAXI RANK (Origin), GERMISTON STATION MAIN TAXI RANK (Destination) - GPEMM(KAPTA)1303(1359QL1001N300137458)FROM MOLELEKI EXTENSION 2 TAXI RANK LOAD,TURN LEFT INTO KGOTSO STREET,TURN LEFT INTO MERCURY AND VERNUS STREET DROP OFF AND LOAD,PROCEED STRAIGHT INTO BIERMAN STREET,PROCEED STRAIGHT AND JOIN BRICKFIELD STREET DROP OFF AND LOAD,PROCEED STRAIGHT AND JOIN LEONDALE ROAD DROP OFF AND LOAD,PROCEED STRAIGHT AND JOIN OSBORN ROAD,PROCEED STRAIGHT ANDN JOIN WERBER ROAD DROP OFF AND LOAD, PROCEED STRAIGHT IN TO PRESIDENT STREET DROP OFF AND LOAD,TURN RIGHT INTO JACK STREET DROP OFF AND LOAD,PROCEED STRAIGHT AND JOIN PARK ROAD DROP OFF AND LOAD, TURN RIGHT INTO RAILWAY STREET, TURN LEFT INTO GERMISTON STATION TAXI RANK DROP OFF AND LOAD.

RETURN ROUTE: FROM THE TAXI RANK TURN RIGHT INTO PLANTATION ROAD, TURN LEFT INTO RAILWAY STREET, TURN RIGHT INTO LINTON JONES, TURN LEFT INTO WERBER STREET, TURN RIGHT INTO OSBORN STREET, PROCEED STRAIGHT AND JOIN LEONDALE ROAD, PROCEED STRAIGHT AND JOIN BRICKFIELD STREET, STREET, TURN RIGHT INTO VERNUS STREET, TURN LEFT INTO MAMPAI STREET INTO MOLELEKI EXTENSION 2 TEMPORARY ALLOCATED TAXI RANK.

- 7.1.1.3 Katlehong & Tokoza (Germiston) (Origin), KATLEHONG KAPTA TAXI RANK (Destination) -GPEMM(KAPTA)1333(1205B01001OF00137453)FROM MAGAGULA HEIGHTS TAXI RANK INTO S. RINGANE STREET, TURN LEFT INTO M7(K146), TURN RIGHT INTO PALMRIDGE AVENUE THROUGH KWANELE TOWNSHIP, TURN LEFT INTO VENUS STREET, TURN RIGHT INTO KGOTSO STREET DROP/LOAD, TURN LEFT INTO NATALSPRUIT TAXI RANK DROP, OFF AND LOAD AND RETURN BACK SAME ROUTE.
- 7.1.1.4 KGOTSO TEMPORARY ALLOCATED TAXI RANK (KATLEHONG) (Origin), GERMISTON STATION MAIN TAXI RANK (Destination) GPEMM(KAPTA)1301A2(1352C11001N300137447)FROM KWESINI TEMPORARY ALLOCATED TAXI RANK LOAD,PROCEED STRAIGHT INTO MASAKHANE STREET DROP OFF AND LOAD,PROCEED STRAIGHT INTO BLACK REEF ROAD,PROCEED STRAIGHT INTO WITS RIFLES DRIVE DROP OFF AND LOAD,PROCEED STRAIGHT INTO RUSSEL ROAD DROP OFF AND LOAD,PROCEED STRAIGHT INTO JOUBERT STREET DROP OFF AND LOAD,TURN LEFT INTO MEYER STREET DROP OFF AND LOAD,TURN RIGHT INTO PARK STREET DROP OFF AND LOAD,TURN RIGHT INTO RAILWAY STREET DROP OFF AND LOAD,TURN LEFT INTO PLANTATION ROAD DROP OFF INTO GERMISTON STATION TAXI RANK DROP OFF AND LOAD.

RETURN ROUTE: FROM THE TAXI RANK TURN RIGHT INTO PLANTATION ROAD, TURN RIGHT INTO RAND ROAD, TURN LEFT INTO PARK ROAD, TURN LEFT INTO VICTORIA STREET, TURN RIGHT INTO GEORGE STREET, TURN LEFT INTO JOUBERT STREET AND RETURN BACK SAME ROUTE TO NATAL SPRUIT HOSPITAL TAXI RANK.

ALTERNATIVE RETURN ROUTE: FROM THE TAXI RANK TURN RIGHT INTO PLANTATION ROAD, TURN LEFT INTO RAILWAY STREET, TURN RIGHT INTO OOSTHUIZEN STREET OR LINTON JONES STREET, PROCEED STRAIGHT AND JOIN POWER STREET, TURN LEFT INTO JOUBERT STREET AND RETURN BACK SAME ROUTE TO NATALSPRUIT HOSPITAL TAXI RANK.

7.1.1.4 KGOTSO TEMPORARY ALLOCATED TAXI RANK (KATLEHONG) (Origin), GERMISTON STATION MAIN TAXI RANK (Destination) - GPEMM(KAPTA)1301A3(1351SE1001N300137441)FROM KGOTSO TEMPORARY ALLOCATED TAXI RANK LOAD,PROCEED STRAIGHT INTO MASAKHANE STREET DROP OFF AND LOAD,PROCEED STRAIGHT INTO BLACK REEF ROAD,PROCEED STRAIGHT INTO WITS RIFLES DRIVE DROP OFF AND LOAD,PROCEED STRAGHT INTO RUSSEL ROAD DROP OFF AND LOAD,PROCEED STRAIGHT INTO JOUBERT STREET DROP OFF AND LOAD,TURN LEFT INTO MEYER STREET DROP OFF AND LOAD,TURN RIGHT INTO PARK STREET DROP OFF AND LOAD,TURN RIGHT INTO RAILWAY STREET DROP OFF AND LOAD,TURN LEFT INTO PLANTATION ROAD DROP OFF INTO GERMISTON STATION TAXI RANK DROP OFF AND LOAD.

RETURN ROUTE: FROM THE TAXI RANK TURN RIGHT INTO PLANTATION ROAD, TURN RIGHT INTO RAND ROAD, TURN LEFT INTO PARK ROAD, TURN LEFT INTO VICTORIA STREET, TURN RIGHT INTO GEORGE STREET, TURN LEFT INTO JOUBERT STREET AND RETURN BACK SAME ROUTE TO NATALSPRUIT HOSPITAL TAXI RANK.

ALTERNATIVE RETURN ROUTE: FROM THE TAXI RANK TURN RIGHT INTO PLANTATION ROAD, TURN LEFT INTO RAILWAY STREET, TURN RIGHT INTO OOSTHUIZEN STREET OR LINTON JONES STREET, PROCEED STRAIGHT AND JOIN POWER STREET, TURN LEFT INTO JOUBERT STREET AND RETURN BACK SAME ROUTE TO NATALSPRUIT HOSPITAL TAXI RANK.

- 7.1.1.4 KATLEHONG KAPTA TAXI RANK (Origin), Nqutu Taxi Rank (Destination) -GPEMM(KAPTA)1325(10010F2001A010137432)FROM KATLEHONG HOSPITAL TAXI RANK LOAD, INTO KGOTSO STREET JOIN BLACK REEF ROAD, TURN LEFT INTO HEIDELBERG ROAD PICK UP POINTS AT MORENA BRIDGE RETURN WITH SAME ROAD (HEIDELBERG ROAD) ONTO N3 SOUTH FREEWAY ROAD, TURN LEFT INTO R23 BALFOUR ROAD, GREYLINGSTAD, STANDERTON, VOLKSRUST, TURN RIGHT INTO N11, TURN LEFT R34 UTRECHT ROAD PROCEED TO BLOOD RIVER, THROUGH NTABEBOMVU DROP AT KWA-GRACE PROCEED TO NQUTU TAXI RANK RETURN LOADING.
- 7.1.1.4 GERMISTON STATION MAIN TAXI RANK (Origin), TSAKA TAXI RANK (Destination) -GPEMM(KAPTA)1321(1001N31001MP00137429)FROM GERMISTON TAXI RANK INTO PLANTATION ROAD, TURN RIGHT INTO RAND STREET, TURN LEFT INTO PARK ROAD JOIN JACK STREET, TURN RIGHT INTO MEYER STREET JOIN JOHAN RISSIK ROAD, TURN LEFT INTO SHAMROCK ROAD, TURN RIGHT INTO CHURCHILL ROAD JOIN MAIN ROAD, TURN RIGHT INTO GERMISTON ROAD, TURN RIGHT INTO HERMAN STREET R24

INDUSTRIAL AREA IN MEADOWDALE DROP AND LOAD, TURN LEFT INTO SHELTON AVENUE JOIN HARRIS ROAD, TURN RIGHT INTO VENDA ROAD, DROP OFF ALONG THE ROAD IN SEBENZA INDUSTRIES, TURN LEFT BUWBES STREET, TURN LEFT INTO TERRACE ROAD AND RIGHT INTO TSAKA TAXI RANK AND RETURN SAME ROUTE.

- 7.1.1.4 GERMISTON STATION MAIN TAXI RANK (Origin), Palmridge (Germiston) (Destination) -GPEMM(KAPTA)1318A1(1001N31205AW00137421)FROM GERMISTON STATION TAXI RANK, INTO PLANTATION STREET TURN RIGHT INTO RAND ROAD TURN LEFT INTO PARK ROAD JOIN JACK STREET, PROCEED STRAIGHT INTO KAHAN ROAD INTO M2 FREEWAY, TURN LEFT INTO N3 SOUTH JOIN N12 WEST, TURN LEFT INTO R26 TO VEREENIGING.TURN LEFT INTO M7 ROAD, TURN RIGHT INTO SONTONGA ROAD, TURN LEFT INTO CELTIS STREET, PROCEED STRAIGHT AND JOIN NAMHLANJE STREET, INTO SONWABO TEMPORARY ALLOCATED TAXI RANK.
- 7.1.1.4 GERMISTON STATION MAIN TAXI RANK (Origin), Palmridge (Germiston) (Destination) -GPEMM(KAPTA)1318(1001N31205AW00137326)FROM GERMISTON STATION TAXI RANK, INTO PLANTATION STREET TURN RIGHT INTO RAND ROAD TURN LEFT INTO PARK ROAD JOIN JACK STREET, PROCEED STRAIGHT INTO KAHAN ROAD INTO M2 FREEWAY, TURN LEFT INTO N3 SOUTH JOIN N12 WEST, TURN LEFT INTO R26 TO VEREENIGING.TURN LEFT INTO M7 ROAD.PROVINCIAL ROAD, TURN RIGHT INTO OLD RIETFONTEIN ROAD TURN RIGHT INTO PALMRIDGE ROAD TURN LEFT INTO CELTIS ROAD,TURN RIGHT INTO MQANDANE STREET AND TURN LEFT INTO A TEMPORALY ALLOCATED TAXI RANK AT EMAGANDAGANDENI.RETURN SAME ROUTE WITH PICK UP AND DROP OFFS BACK TO GERMISTON STATION TAXI RANK.
- 7.1.1.4 GERMISTON STATION MAIN TAXI RANK (Origin), Rondebult (Germiston) (Destination) -GPEMM(KAPTA)1310A1(1001N31205CT00137320)FROM GERMISTON STATION TAXI RANK LOAD, TURN LEFT INTO RAILWAY STREET, TURN RIGHT INTO LINTON JONES STREET, TURN LEFT INTO VICTORIA ROAD ,PROCEED STRAIGHT INTO ELSBURG ROAD DROP OFF AND LOAD, TURN LEFT INTO VOORTREKKER ROAD DROP OFF AND LOAD, TURN LEFT INTO DRUG STREET DROP OFF AND LOAD, TURN RIGHT INTO HEIDELBURG ROAD DROP OFF AND LOAD, TURN RIGHT INTO VAN DYK ROAD DROP OFF AND LOAD, TURN LEFT INTO LEONDALE ROAD DROP OFF AND LOAD, OR TURN LEFT INTO HEIDELBURG ROAD DROP OFF AND LOAD ,PROCEED STRAIGHT INTO RONDEBULT, TURN LET INTO HEIDELBURG ROAD DROP OFF AND LOAD ,PROCEED STRAIGHT INTO RONDEBULT, TURN LET INTO GRAPEFRUIT STREET, PROCEED STRAIGHT INTO PHELINDABA STREET, TURN RIGHT INTO HIBISCUS STREET INTO RONDEBULT TEMPORARY ALLOCATED TAXI RANK DROP OFF AND LOAD, AND RETURN BACK SAME ROUTE TO GERMISTON STATION TAXI RANK.
- 7.1.1.4 GERMISTON STATION MAIN TAXI RANK (Origin), Rondebult (Germiston) (Destination) -GPEMM(KAPTA)1310(1001N31205CT00137316)FROM GERMISTON STATION TAXI RANK LOAD, TURN LEFT INTO RAILWAY STREET, TURN RIGHT IMNO LINTON JONES STREET, TURN LEFT INTO VICTORIA ROAD ,PROCEED STRAIGHT INTO ELSBURG ROAD DROP OFF AND LOAD, TURN LEFT INTO VOORTREKKER ROAD DROP OFF AND LOAD, TURN LEFT INTO DRUG STREET DROP OFF AND LOAD, TURN RIGHT INTO HEIDELBURG ROAD DROP OFF AND LOAD,PROCEED STRAIGHT INTO VEGIELAND DROP OFF AND LOAD, TURN RIGHT INTO SOUTH BOUNDARY, TURN LEFT INTO KAOKAO STREET,PROCEED STRAIGHT AND CROSS A LEVEL CROSSING INTO RONDEBULT TEMPORARY ALLOCATED TAXI RANK DROP OFF AND LOAD AND RETURN BACK SAME ROUTE TO GERMISTON STATION TAXI RANK.
- 7.1.1.4 GERMISTON STATION MAIN TAXI RANK (Origin), THITENG TAXI RANK (Destination) -GPEMM(KAPTA)1323(1001N31001SD00137312)FROM GERMISTON STATION TAXI RANK INTO PLANTATION STREET,TURN RIGHT INTO RAND ROAD, TURN LEFT INTO PARK ROAD JOIN JACK STREET,TURN RIGHT INTO MEYER STREET PROCEED STRAIGHT JOIN JOHAN RISSIK ROAD, TURN LEFT INTO SHAMROCK ROAD, TURN LEFT INTO CHURCHILL STREET JOIN MAIN STREET, TURN RIGHT INTO MAIN STREET JOIN GERMISTON/ EDENVALE STREET, TURN RIGHT INTO HERMAN STREET, TURN LEFT INTO SHALTON STREET, TURN RIGHT INTO SANDVALE JOIN BRABAZON ROAD, TURN LEFT TO ISANDO ROAD INTO ZUURFONTEIN ROAD PROCEED STRAIHGT TO TEMBISA SANGWENI TAXI AND RETURN.
- 7.1.1.4 JOUBERT (Germiston) (Origin), Eastrand Station (Commissioner Street) (Destination) -GPEMM(Kapta)1308(134ZOK1000BU00137305)FROM GERMISTON JOUBERT STREET TEMPORARY ALLOCATED TAXI RANK LOAD, TURN RIGHT INTO PARK ROAD, TURN LEFT INTO VICTORIA STREET AND PROCEED TO ELSBURG ROAD, TURN LEFT INTO VOORTREKKER ROAD, TURN LEFT INTO BRUG STREET PROCEED TO BOKSBURG ROAD, ENTER RAMAPHOSA STREET DROP OFF, TURN LEFT INTO ST. ANTHONY'S STREET, TURN LEFT INTO LEON FERREIRA TO EAST RAND STATION DROP OFF AND LOAD AND RETURN BACK SAME ROUTE TO GERMISTON JOUBERT STREET TEMPORARY ALLOCATED TAXI RANK.
- 7.1.1.5 KATLEHONG KAPTA TAXI RANK (Origin), NGUZA (Vosloorus) (Stopping Point 1), NGUZA (Vosloorus) (Destination) -GPEMM(KAPTA)1328A2(10010F1351CF00137297)FROM ENOCH SONTONGA TAXI RANK LOAD, TURN LEFT INTO SONTONGA ROAD, TURN LEFT INTO M7, TURN LEFT INTO KAUNDA ROAD, PROCEED STRAIGHT INTO MERCURY STREET, TURN RIGHT INTO MAHOADISA STREET DROP OFF AND LOAD, PROCEED TO NGANU 27

ROAD DROP OFF AND LOAD, TURN LEFT INTO MAGODISA STREET, PROCEED TO NGUZA STREET TEMP0RARY ALLOCATED TAXI RANK DROP OFF AND LOAD AND RETURN BACK SAME ROUTE TO KATHLEHONG HOSPITAL T AXI RANK.

- 7.1.1.5 GERMISTON STATION MAIN TAXI RANK (Origin), Spruitview (Germiston) (Destination) -GPEMM(KAPTA)1305(1001N31205C300137292)FROM GERMISTON PARK RANK LOAD AND PROCEED TO JACK STREET, KAHAN ROAD INTO M2, TURN LEFT INTO N3 SOUTH, TURN LEFT INTO LEONDALE ROAD TO PHUMULA DROP AND LOAD AT A TEMPORALY ALLOCATED RANK AND COME BACK WITH SAME ROAD TO SPRUITVIEW JOIN BRIECKFIELD ROAD, TURN RIGHT INTO O.P.J.SILUMA STREET, RIGHT INTO O.A.D. MAGAGULA CRESENT, U-TURNAND PROCEED WITH MAGAGULA, TURN LEFT INTO MOAGI STREET INTO SPRUITVIEW RETURN TO SPRUITVIEW SHOPPING CENTRE TAXI RANK DROP AND LOAD AND RETURN BACK SAME ROUTE TO GEMISTON PARK TAXI RANK.
- 7.1.1.5 Katlehong & Tokoza (Germiston) (Origin), ALBERTON DU PLESSIS TAXI RANK (Destination) -GPEMM(KAPTA)1306(1205B010010Q00137288)FROM CORNER VERNUS AND MERCURY STREET TEMPORARY ALLOCATED TAXI RANK (KATLEHONG SOUTH) LOAD,TURN LEFT INTO MERCURY STREET,PROCEED STRAIGHT INTO BRICKFIELD STREET DROP OFF AND LOAD,PROCEED STRAIGHT INTO LEONDALE ROAD,TURN LEFT INTO N3 NORTH,OFF RAMP INTO GRAY AVENUE,TURN LEFT INTO KRITZINGER ROAD,TURN LEFT INTO PIETER UYS STREET,TURN RIGHT INTO DU PLESSIS STREET,INTO ALBERTON DU PLESSIS TAXI RANK DROP OFF AND LOAD AND RETURN BACK SAME ROUTE TO CORNER VERNUS AND MERCURY STREET TEMPORARY ALLOCATED TAXI RANK(KATLEHONG SOUTH)
- 7.1.1.5 KATLEHONG KAPTA TAXI RANK (Origin), R543 (Piet Retief) (Destination) -GPEMM(KAPTA)1324(1001OF1001N300137283)FROM NATALSPRUIT TAXI RANK INTO KGOTSO STREET JOIN BLACK REEF ROAD, TURN RIGHT INTO DEKEMA ROAD, TURN LEFT INTO OSBORN ROAD, TURN RIGHT INTO SOUTH RAND FREEWAY N17 EAST PROCEED STRAIGHT TO LEANDRA, KINROSS, TRICHARD, BETHAL, ERMELO, TURN RIGHT INTO N2, SHEEPMOOR, PUANBULT, DRIEFONTEIN, ISWEPE DROP AND LOAD, TO PIET RETIEF DROP AND LOAD, TURN LEFT INTO R543 TO MAHAMBA BOARDER INTO A TEMPORALY ALLOCATED RANK AND RETURN THE SAME ROUE COME BACK SAME ROUTE.
- 7.1.1.5 NATALSPRUIT HOSPITAL TAXI RANK IN KATLEHONG (Origin), ROETS (Vosloorus) (Destination) -GPEMM(KAPTA)1328A3(1001L51350X100139172)FROM NATALSPRUIT HOSPITAL TAXI RANK LOAD, TURN LEFT INTO HOSPITAL STREET, TURN RIGHT INTO SONTONGA STREET, TURN LEFT INTO VLAKPLAAS ROAD DROP OFF AND LOAD, PROCEED STRAIGHT INTO BARRY MARAIS DRIVE DROP OFF AND LOAD, TURN LEFT INTO MOKGAKWE STREET, TURN RIGHT INTO M.C BOTHA DRIVE, TURN LEFT INTO ROETS DRIVE DROP OFF AND LOAD, TURN LEFT TINTO NGUZA STREET TEMPORARY ALLOCATED TAXI RANK DROP OFF AND LOAD AND RETURN BACK SAME ROUTE TO KATHLEHONG HOSPITAL TAXI RANK.
- 7.1.1.5 Natalspruit hospital (Kgotso Street) (Origin), Piet Retief (Piet Retief) (Destination) -GPEMM(KAPTA)1324A1(1000AH8201I410139170)FROM NATALSPRUIT TAXI RANK INTO KGOTSO STREET JOIN BLACK REEF ROAD, TURN RIGHT INTO DEKEMA ROAD, TURN LEFT INTO OSBORN ROAD, TURN RIGHT INTO SOUTH RAND FREEWAY N17 EAST PROCEED STRAIGHT TO LEANDRA, KINROSS, TRICHARD, BETHAL, ERMELO, TURN RIGHT INTO R65 TO AMSTERDAM DROP AND LOAD, TURN RIGHT INTO R33 TURN LEFT INTO N2 TO PIET RETIEF DROP AND LOAD, AND RETURN SAME ROUTE TO KATHLEHONG HOSPITAL TAXI RANK.
- 7.1.1.5 MPHIKE STREET TEMPORARY TAXI RANK (KATLEHONG) (Origin), GERMISTON STATION MAIN TAXI RANK (Destination) - GPEMM(KAPTA)1301.A4(1352C11001N300139601)FROM MPHIKE TEMPORARY ALLOCATED TAXI RANK LOAD,TURN LEFT INTO SONTONGA STREET LOAD,TURN RIGHT INTO MASAKHANE STREET,DROP OFF AND LOAD,PROCEED STRAIGHT INTO BLACK REEF ROAD,PROCEED STRAIGHT INTO WITS RIFLES DRIVE DROP OFF AND LOAD,PROCEED STRAIGHT INTO RUSSEL ROAD DROP OFF AND LOAD,PROCEED STRAIGHT INTO LAKE ROAD DROP OFF AND LOAD DROP OFF AND LOAD,PROCEED STRAIGHT INTO JOUBERT STREET DROP OFF AND LOAD,TURN LEFT INTO MEYER STREET DROP OFF AND LOAD,TURN RIGHT INTO PARK STREET DROP OFF AND LOAD,TURN RIGHT INTO RAILWAY STREET DROP OFF AND LOAD,TURN LEFT INTO PLANTATION ROAD DROP OFF INTO GERMISTON STATION TAXI RANK DROP OFF AND LOAD.

RETURN ROUTE: FROM THE TAXI RANK TURN RIGHT INTO PLANTATION ROAD, TURN RIGHT INTO RAND ROAD, TURN LEFT INTO PARK ROAD, TURN LEFT INTO VICTORIA STREET, TURN RIGHT INTO GEORGE STREET, TURN LEFT INTO JOUBERT STREET AND RETURN BACK SAME ROUTE TO NATALSPRUIT HOSPITAL TAXI RANK.

ALTERNATIVE RETURN ROUTE: FROM THE TAXI RANK TURN RIGHT INTO PLANTATION ROAD, TURN LEFT INTO RAILWAY STREET, TURN RIGHT INTO OOSTHUIZEN STREET OR LINTON JONES STREET, PROCEED STRAIGHT AND JOIN POWER STREET, TURN LEFT INTO JOUBERT STREET AND RETURN BACK SAME ROUTE TO NATAL SPRUIT HOSPITAL TAXI RANK.

- 1) AOGPGP0113366 2) ME Motswenyane 7007045628086
- 1699 POOLO STREET, RATANDA, HEIDELBERG, 1441 HEIDELBERG AND DISTRICT TAXI ASSOCIATION
 1 x 13 (Seating)
 Gazette Number: GPG 96 (16 May 2013)

- 4) LGPGP0129994 Transfer of OL
- 6)
- 7.1.) Proposed List of Routes
- 7.1.1.) Minibus taxi-type service
- 7.1.1.1. Heidelberg Taxi Rank (Voortrekker and Bekkerman) (Origin), JOHANNESBURG PARK CENTRAL TAXI RANK/JACK MINCER (Destination) - GPSDMHDTA0502(1000O31001KS10051633)FROM HEIDELBERG SHALIMAR RIDGE TEMPORARY ALLOCATED TAXI RANK LOAD, TURN LEFT INTO OLD DURBAN ROAD PROCEED STRAIGHT INTO N3 NORTH, PROCEED STRAIGHT AND TURN LEFT INTO M2 WEST, PROCEED STRAIGHT AND OFF RAMP INTO JOE SLOVO DRIVE, PROCEED STRAIGHT AND OFF RAAMP INTO ANDERSON STREET DROP OFF, TURN RIGHT INTO TROY STREET DROP OFF, PROCEED STRAIGHT AND TURN LEFT INTO JOHANNNESBURG JACK MINCER TAXI RANK DROP OFF AND LOAD.

RETURN ROUTE: FROM TAXI RANK PROCEED STRAIGHT INTO PLEIN STREET, TURN RIGHT INTO CLAIM STREET,TURN LEFT INTO BREE STREET,PROCEED STRAIGHT AND TURN RIGHT INTO SIVEWRIGHT STREET,PROCEED STRAIGHT AND JOIN M2 EAST,ON RAMP INTO N3 SOUTH, PROCEED STRAIGHT AND OFF RAMP INTO HEIDELBERG NORTH(R23),TURN LEFT INTO OLD DURBAN ROAD,PROCEED STRAIGHT AND TURN RIGHT INTO HEIDELBERG SHALIMAR RIDGE TEMPORARY ALLOCATED TAXI RANK.

- 7.1.1.2. Heidelberg Taxi Rank (Voortrekker and Bekkerman) (Origin), VEREENIGING TAXIDO JUCTION TAXI RANK (PLATFORM 30, 31 & 33) (Destination) - GPSDMHDTA0505A(1000O31001HW10051632)FROM HEIDELBERG TAXI RANK LOAD, TURN RIGHT INTO EUKERMAN STREET,PROCEED STRAIGHT INTO H.F. VERWOED STREET, TURN LEFT INTO R42 VEREENIGING ROAD,PROCEED STRAIGHT INTO BLACKWOOD STREET, TURN RIGHT INTO HOUTKOP ROAD ,PROCEED STRAIGHT AND TURN LEFT INTO VOORTREKKER STREET, TURN LEFT INTO UNION STREET,PROCEED STRAIGHT AND TURN LEFT INTO VEREENIGING TAXIDO JUCTION PLATFORM 33 DROP OFF AND LOAD AND RETURN BACK SAME ROUTE TO HEIDELBERG TAXI RANK.
- 7.1.1.3. Heidelberg Taxi Rank (Voortrekker and Bekkerman) (Origin), SPRINGS STATION MAIN TAXI RANK (Destination) -GPSDMHDTA0510(1000O31001K910051631)FROM HEIDELBERG TAXI RANK LOAD, TURN RIGHT INTO EUKERMAN, TURN RIGHT INTO MERZ STREET, TURN LEFT INTO VAN DER WEST HUIZEN, TURN RIGHT INTO JACOB STREET, PROCEED STRAIGHT AND JOIN R42, TURN LEFT INTO ERMELO ROAD DROP OFF, PROCEED STRAIGHT AND TURN RIGHT INTO 1ST AVENUE, TURN LEFT INTO SPRINGS TAXI RANK DROP AND LOAD AND RETRTUN BACK SAME ROUTE TO HEIDELBERG TAXI RANK.
- 7.1.1.4. Heidelberg Extension 7 Taxi Rank (Heidelberg) (Origin), BRAKPAN SECTION 1 (BRAKPAN{STATION ROAD}) (Destination) - GPSDMHDTA0511(1000NZ1000O710051630)FROM HEIDELBERG TAXI RANK LOAD, TURN RIGHT INTO SCHOEMAN STREET, TURN LEFT INTO OLD DURBAN ROAD, TURN RIGHT INTO R42, TURN RIGHT INTO R23, PROCEED STRAIGHT AND TURN RIGHT INTO CARNIVAL ROAD DROP OFF, TURN RIGHT INTO GOODS STREET, TURN LEFT INTO BRAKPAN TAXI RANK DROP OFF AND LOAD AND RETURN BACK SAME ROUTE TO HEIDELBERG SHALIMAR RIDGE TEMPORARY ALLOCATED TAXI RANK.
- 7.1.1.5. Heidelberg Taxi Rank (Voortrekker and Bekkerman) (Origin), VEREENIGING TAXIDO JUCTION TAXI RANK (PLATFORM 30, 31 & 33) (Destination) - GPSDMHDTA0505(1000031001HW10051629)FROM HEIDELBERG TAXI RANK LOAD,TURN RIGHT INTO EUKERMAN STREET,PROCEED STRAIGHT INTO H.F.VERWOED STREET, TURN LEFT INTO R42 VEREENIGING ROAD,PROCEED STRAIGHT AND TURN LEFT INTO R54,TURN RIGHT INTO GENERAL HERTZOG STREET, ALONG THE STREET DROP OFF, TURN RIGHT INTO RHODES AVENUE TURN LEFT INTO UNION STREET,PROCEED STRAIGHT AND TURN LEFT INTO RHODES AVENUE TURN LEFT INTO UNION STREET,PROCEED STRAIGHT AND TURN LEFT INTO VEREENIGING TAXIDO JUCTION PLATFORM 33 DROP OFF AND LOAD AND RETURN BACK SAME ROUTE TO HEIDELBERG TAXI RANK.
- 7.1.1.6. Heidelberg Taxi Rank (Voortrekker and Bekkerman) (Origin), Nigel (Nigel) (Destination) -GPSDMHDTA0503(1000O31000OU10051628)FROM HEIDELBURG TAXI RANK LOAD,TURN RIGHT INRO EUCKERMAN STREET,TURN RIGHT INTO MERZ STREET, TURN LEFT INTO VANDER WEST HUIZEN STREET, TURN RIGHT INTO JACOB STREET, PROCEED STRAIGHT INTO NIGEL AND TURN RIGHT INTO SPRINGS ROAD,PROCEED STRAIGHT AND TURN RIGHT INTO NIGEL TAXI RANK DROP AND LOAD AND RETURN BACK SAME ROUTE TO HEIDELBERG TAXI RANK.
- 7.1.1.7. Heidelberg Taxi Rank (Voortrekker and Bekkerman) (Origin), MEYERTON (MAIN TAXI RANK) (Destination) -GPSDMHDTA0513(1000031000XP10051627)FROM HEIDELBURG TAXI RANK LOAD, TURN RIGHT INTO

EUKERMAN STEET, TURN LEFT INTO MERZ STREET, TURN RIGHT INTO MARE STREET, TURN LEFT INTO H.F. VERWORD PROCEED STRAIGHT AND JOIN R42,PROCEED STRAIGHT INTO R551,TURN RIGHT INTO MEYER STREET,TURN RIGHT INTO FENTON STREET,PROCEED STRAIGHT AND TURN LEFT INTO MEYERTON TAXI RANK DROP OFF AND LOAD AND RETURN BACK SAME ROUTE TO HEIDELBERG TAXI RANK.

- 7.1.1.8. Ratanda Taxi Rank (Ratanda) (Origin), Heidelberg Extension 7 Taxi Rank (Heidelberg) (Destination) -GPSDMHDTA0504A(1000001000NZ00051626)FROM RATANDA TAXI RANK LOAD, TURN RIGHT INTO HEIDELBERG ROAD, PROCCEED STRAIGHT INTO THABO MBEKI DRIVE, TURN RIGHT INTO TOKYO SEXWALE DRIVE, PROCEED STRAIGHT AND TURN LEFT INTO R549, TURN RIGHT INTO DENNE AVENUE, PROCEED STRAIGHT AND TURN RIGHT INTO BLACKWOOD STREET ,TURN LEFT INTO DENNE AVENUE DROP OFF AND LOAD,FOURWAY STOP TURN RIGHT INTO R549,TURN LEFT INTO KISMENT STREET,PROCEED INTO SHALIMAR RIDGE TAXI RANK DROP OFF AND LOAD TURN RIGHT INTO SCHOEMAN STREET. TURN LEFT INTO OLD DURBAN ROAD, OFF RAMP AND TURN RIGHT AT H.F. VERWOED STREET DROP OFF AND LOAD, TURN RIGHT INTO HOSPITAL STREET, TURN LEFT INTO MERZ STREET, TURN RIGHT INTO EUKERMAN STREET, TURN LEFT INTO HEIDEIBERG TAXI RANK DROP AND LOAD. RETURN ROUTE: FROM TAXI RANK TURN RIGHT INTO VOORTREKKER STREET, TURN RIGHT INTO SCHOEMAN STREET TURN LEFT INTO RISSIK STREET DROP OFF AND LOAD, TURN LEFT INTO STATION STREET, TURN RIGHT INTO PRINSLOO STREET MINI RANK DROP OFF AND LOAD , TURN LEFT INTO STATION STREET , TURN LEFT INTO RISSIK STREET DROP OFF AND LOAD, TURN RIGHT INTO ROETS STREET DROP OFF AND LOAD, TURN LEFT INTO DENNE AVENUE DROP AND LOAD, TURN RIGHT INTO BLACKWOOD ROAD DROP OFF AND LOAD, TURN LEFT DENNE STREET, FOURWAY STOP TURN LEFT INTO R549, TURN RIGHT INTO TOKYO SEXWALE STREET DROP OFF AND LOAD, TURN LEFT INTO CHRIS HANI DRIVE DROP OFF AND LOAD PROCEED STRAIGHT INTO HEIDELBERG ROAD DROP OFF AND LOAD, TURN LEFT INTO RATANDA TAXI RANK.
- 7.1.1.9. Ratanda Taxi Rank (Ratanda) (Origin), Heidelberg Taxi Rank (Voortrekker and Bekkerman) (Destination) -GPSDMHDTA0504(10000010000300051625)FROM RATANDA TAXI RANK LOAD, TURN RIGHT INTO PROTEA ROAD, TURN LEFT INTO R549, PROCEED STRAIGHT INTO HEIDELBERG TURN LEFT INTO KISMENT STREET, PROCEED STRAIGHT INTO HEIDELBERG SHALIMAR RIDGE TEMPORARY ALLOCATED TAXI RANK DROP AND LOAD, TURN RIGHT INTO SCHOEMAN STREET, TURN LEFT INTO VOORTREKKER STREET, TURN LEFT INTO EUKERMAN STREET, TURN RIGHT INTO HEIDELBERG TAXI RANK DROP OFF AND LOAD RETURN ROUTE: FROM THE RANK TURN RIGHT VOORTREKKER STREET, TURN RIGHT INTO SCHOEMAN STREET, TURN LEFT INTO KISMENT STREET, TURN LEFT INTO SHALIMAR RIDGE TAXI RANK DROP AND LOAD, BACK TO KISMENT STREET, TURN RIGHT INTO R549 (VAAL DAM ROAD), TURN RIGHT INTO PROTEA ROAD, TURN LEFT INTO HEIDELBERG ROAD DROP OFF ALONG THE ROAD, TURN RIGHT INTO RATANDA TAXI RANK.
- 7.1.1.1 Heidelberg Taxi Rank (Voortrekker and Bekkerman) (Origin), Durban Taxi Rank (Destination) -GPSDMHDTA0518(1000O320018410051624)FROM HEIDELBURG SHALIMAR RIDGE TEMPORARY ALLOCATED TAXI RANK, LOAD TURN RIGHT INTO SCHOEMAN STREET, TURN RIGHT INTO OLD DURBAN ROAD R23, TURN RIGHT AND OFF RAMP INTO N3 SOUTH, PROCEED STRAIGHT AND OFF RAMP IN WESTVILLE AND TURN RIGHT INTO QUEENS STREET, PROCEED STRAIGHT INTO DURBAN WESTVILLE PAVILLION SHOPPING COMPLEX TAXI RANK DROP OFF AND LOAD AND RETURN BACK SAME ROUTE TO HEIDELBURG SHALIMAR RIDGE TEMPORARAY ALLOCATEDTAXI RANK.
- 7.1.1.1 Heidelberg Taxi Rank (Voortrekker and Bekkerman) (Origin), Estcourt Taxi Rank (Destination) -GPSDMHDTA0517(1000O320019010051620)FROM HEIDELBURG SHALIMAR RIDGE TEMPORARY ALLOCATED TAXI RANK, LOAD TURN RIGHT INTO SCHOEMAN STREET, TURN RIGHT INTO OLD DURBAN ROAD R23, TURN RIGHT AND OFF RAMP INTO N3 SOUTH, PROCEED STRAIGHT AND OFF RAMP INTO ESCOURT TURN LEFT INTO TUGELA FERRY ROAD, TURN LEFT INTO ESCOURT WEMBEZI TAXI RANK DROP OFF AND LOAD AND RTURN BACK SAME ROUTE TO HEIDELBURG SHALIMAR RIDGE TEMPORARY ALLOCATED TAXI RANK.
- 7.1.1.1 Heidelberg Taxi Rank (Voortrekker and Bekkerman) (Origin), Newcastle Taxi Rank (Destination) -GPSDMHDTA0516(1000O320018Z10051619)FROM HEIDELBURG SHALIMAR RIDGE TEMPORARY ALLOCATED TAXI RANK, LOAD TURN RIGHT INTO SCHOEMAN STREET, TURN RIGHT INTO OLD DURBAN ROAD R23, PASS BALFOUR, PROCEED STRAIGHT INTO STANDERTON, TURN RIGHT INTO LOMBAARD ROAD, TURN LEFT INTO VOLKRUST ROAD, PROCEED STRAIGHT INTO PLAATRAND DROP OFF, PROCEED STRAIGHT INTO PERDEKOP DROP OFF, PROCEED STRAIGHT INTO VOLKRUST DROP OFF, PROCEED STRAIGHT INTO NEW CASTLE, TURN RIGHT INTO FITCHER STREET, TURN RIGHT INTO NEW CASTLE TAXI RANK DROP OFF AND LOAD AND RETURN BACK SAME ROUTE TO HEIDELBURG SHALIMAR RIDGE TEMPORARY ALLOCATED TAXI RANK.
- 7.1.1.1 HEIDELBERG MAIN TAXI RANK (Origin), Balfour (Balfour) (Destination) -GPSDM(HDTA)0506(10010l8203DA10119297)FROM HEIDELBURG TAXI RANK LOAD, TURN RIGHT INTO VOORTREKKER STREET, TURN RIGHT INTO SCHOEMAN STREET, PROCEED STRAIGHT AND TURN LEFT INTO KISMENT STREET DROP OFF AND LOAD AT SHALIMAR RIDGE TEMPORARY ALLOCATED TAXI RANK, TURN RIGHT INTO SCHOEMAN STREET, TURN RIGHT INTO OLD DURBAN ROAD DROP OFF AND LOAD, PROCEED STRAIGHT AND TURN LEFT INTO BALFOUR ROAD, TURN RIGHT INTO STEWART STREET PROCEED STRAIGHT INTO BALFOUR TAXI RANK DROP OFF AND LOAD AND RETURN BACK THE SAME ROUTE TA HEIDELBURG TAXI RANK.
- 7.1.1.1 HEIDELBERG MAIN TAXI RANK (Origin), Deneysville (Metsimaholo Rural) (Destination) -

GPSDM(HDTA)0514(10010I72057310119298)FROM HEIDELBURG TAXI RANK, LOAD TURN RIGHT INTO VOORTREKKER STREET, PROCEED STRAIGHT INTO SCHOEMAN STREET, TURN LEFT INTO KISMENT STREET, PROCEED STRAIGHT INTO SHALIMAR RIDGE TEMPORARY ALLOCATED TAXI RANK, DROP OFF AND LOAD, BACK TO KISMENT STREET, TURN RIGHT INTO R549, (VAAL DAM) PROCEDD STRAIGHT ON R549, DROP OFF AND LOAD, PROCEED STRAIGHT INTO DENNYSVILLE DROP OFF AND LOAD, TURN LEFT INTO HEILBRON ROAD, TURN RIGHT INTO REFENG KGOTSO TEMPORARY ALLOCATED TAXI RANK DROP AND LOAD AND RETURN BACK SAME ROUTE TO HEIDELBURG TAXI RANK.

- 7.1.1.1 Heidelberg Taxi Rank (Voortrekker and Bekkerman) (Origin), DONDONALD TAXI RANK (Destination) -GPSDMHDTA0501 (1000O31000HU10051634)FROM HEIDELBERG SHALIMAR RIDGE TEMPORARY ALLOCATED TAXI RANK LOAD, TURN LEFT INTO OLD DURBAN ROAD, PROCEED STRAIGHT AND JOIN N3 NORTH, PROCEED STRAIGHT AND TURN LEFT INTO BARRY MARAIS DRIVE VOSLOORUS TAXI RANK DROP OFF, BACK TO N3 NORTH, PROCEED STRAIGHT AND OFF RAMP INTO SPRUITVIEW OFF RAMP, TURN RIGHT INTO LEONDALE ROAD, PROCEED STRAIGHT AND TURN RIGHT INTO BLACK REEF ROAD, TURN RIGHT INTO JACK STREET, PROCEED STRAIGHT AND TURN LEFT INTO RAILWAY STREET, TURN LEFT INTO GERMISTON TAXI RANK DROP AND LOAD. RETURN ROUTE: TURN LEFT INTO PLANTATION ROAD, TURN RIGHT INTO PARK STREET, TURN LEFT INTO JACK STREET, PROCEED STRAIGHT AND JOIN N3 SOUTH, PROCEED STRAIGHT AND OFF RAMP INTO HEIDELBERG NORTH, TURN LEFT INTO OLD DURBAN ROAD, PROCEED STRAIGHT AND TURN RIGHT INTO HEIDELBERG SHALIMAR RIDGE TEMPORARY ALLOCATED TAXI RANK.
- 7.1.1.1 Heidelberg Taxi Rank (Voortrekker and Bekkerman) (Origin), Villiers (Villiers) (Destination) -GPSDMHDTA0508(1000037205PD10051635)FROM HEIDELBURG SHALIMAR RIDGE TEMPORARY ALLOCATE DTAXI RANK, LOAD TURN RIGHT INTO SCHOEMAN STREET, TURN RIGHT INTO OLD DURBAN ROAD, TURN RIGHT INTO N3 SOUTH, PROCEED STRAIGHT AND OFF-RAMP INTO DASVILLE DROP-OFF AND LOAD, RETURN BACK INTO N3, PROCEED STRAIGHT AND OFF-RAMP INTO GROOTVLEI STATION ROAD DROP OFF AND LOAD, RETURN BACK TO N3, PROCEED STRAIGHT AND OFF-RAMP INTO FRANKFORT MAIN ROAD, PROCEED STRAIGHT AND TURN RIGHT INTO PERSENS ROAD, TURN RIGHT INTO VILLIERS TAXI RANK DROP OFF AND LOAD AND RETURN BACK THE SAME ROUTE TO HEIDELBURG SHALIMAR RIDGE TEMPORARY ALLOCATED TAXI RANK.
- 7.1.1.1 Heidelberg Taxi Rank (Voortrekker and Bekkerman) (Origin), Standerton (Destination) -GPSDMHDTA0507(1000O38100JS10051618)FROM HEIDELBURG SHALIMAR RIDGE TEMPORARY ALLOCATED TAXI RANK LOAD,TURN RIGHT INTO SCHOEMAN STREET,TURN RIGHT INTO OLD DURBAN ROAD DROP OFF AND LOAD,PROCEED STRAIGHT TO GREYLINGSYAD DROP OFF AND LOAD,PROCEED STRAIGHT INTO TEAKOORTH DROP OFF AND LOAD,PROCEED STRAIGHT INTO VAAL DROP OFF AND LOAD, PROCEED STRAIGHT INTO HOLMDALE DROP OFF AND LOAD, PROCEED STRAIGHT INTO ELMEREE DROP OFF AND LOAD, PROCEED STRAIGHT AND TURN RIGHT INTO LOMBAARD STREET, TURN LEFT INTO MAYISELA DRIVE, TURN LEFT INTO STANDERTON TAXI RANK DROP AND LOAD AND RETURN BACK SAME ROUTE TO HEIDELBERG SHALIMAR RIDGE TEMPORARY ALLOOCATED TAXI RANK.
- 7.1.1.1 Heidelberg Taxi Rank (Voortrekker and Bekkerman) (Origin), Harrismith (Harrismith) (Destination) -GPSDM(HDTA)0509(1000037203CE10119296)FROM HEIDELBURG SHALIMAR RIDGE TEMPORARY ALLOCATED TAXI RANK, LOAD TURN RIGHT INTO SCHOEMAN STREET, TURN RIGHT INTO OLD DURBAN ROAD, TURN RIGHT INTO N3 SOUTH, PROCEED STRAIGHT AND OFF-RAMP INTO HARRYSMITH, PROCEED STRAIGHT AND JOIN CHARLES DRIVE, TURN LEFT INTO HARRYSMITH TAXI RANK, DROP-OFF AND LOAD AND RETURN BACK THE SAME ROUTE TO HEIDELBURG SHALIMAR RIDGE TEMPORARY ALLOCATED TAXI RANK
- 7.1.1.1 HEIDELBERG MAIN TAXI RANK (Origin), Benoni Taxi Rank (Destination) -GPSDM(HDTA)0512(10010I1000XP10119326)FROM HEIDELBURG TAXI RANK LOAD, TURN RIGHT INTO SCHOEMAN STREET, TURN LEFT INTO OLD DURBAN ROAD, TURN RIGHT INTO R42, TURN RIGHT INTO R23 DROP OFF, PROCEED STRAIGHT AND TURN LEFT INTO VOORTREKKER STREET, TURN LEFT INTO BENONI TAXI RANK DROP OFF AND LOAD AND RETURN BACK SAME ROUTE TO HEIDELBERG SHALIMAR RIDGE TEMPORARY ALLOCATED TAXI RANK
- 7.1.1.2 Heidelberg Taxi Rank (Voortrekker and Bekkerman) (Origin), Vereeniging Farms (Meyerton Rural) (Destination) -GPSDM(HDTA)0515(1000031205AM10119328)FROM HEIDELBURG TAXI RANK LOAD, TURN RIGHT INTO VOORTREKKER STRET,PROCEED STRAIGHT AND TURN RIGHT INTO SCHOEMAN STREET,TURN LEFT INTO KISMENT STREET,PROCEED STRAIGHT INTO SHALIMAR RIDGE TEMPORARY ALLOCATED TAXI RANK DROP AND LOAD,RETURN BACK TO KISMENT STREET, TURN RIGHT INTO R549,PROCEED STRAIGHT AND TURN LEFT INTO BOSKOP ROAD,PROCEED STRAIGHT AND TURN LEFT INTO VEREENIGING BALFOUR ROAD PROCEED STRAIGHT INTO BLOEKOMSPRUIT STATION DROP OFF AND LOAD RETRUN BACK TO BOSKOP ROAD,PROCEED STRAIGHT INTO VEREENIGING ROAD R42, PROCEED STRAIGHT INTO BLOEKOMSPRUIT MAMELLO TEMPORARY ALLOCATED TAXI RANK DROP AND LOAD AND RETURN BACK SAME ROUTE TO HEIDELBERG TAXI RANK.

ALTERNATIVE RETURN ROUTE: FROM R42 TURN RIGHT INTO R549, PROCEED STRAIGHT AND TURN LEFT INTO KISMENT STREET, PROCEED STRAIGHT INTO SHALIMAR RIDGE TEMPORARY ALLOOCATED TAXI RANK

DROP OFF AND LOAD,RETURN BACK TO KISMENT STREET, TURN RIGHT INTO SCHOEMAN STREET, TURN LEFT INTO VOORTREKKR STREET, TURN LEFT INTO EUKERMAN STREET AND TURN RIGHT INTO BLOEKOMSPRUIT MAMELLO TEMPORARY ALLOCATED TAXI RANK.

Gazette Number:

- 1) AOGPGP0113291 2) JM LUGEBU 5201315676089
- 3) 576 RAMOKONOPI WEST, KATLEHONG, GERMISTON, 1431 KATLEHONG PEOPLES TAXI ASSOCIATION
 5) 1 x 15 (Seating)

GPG 96 (16 May 2013)

- 4) LGPGP0139362 Replacement of Vehicle
- 6)
- 7.1.) Proposed List of Routes
- 7.1.1.) Minibus taxi-type service
- 7.1.1.1. KATLEHONG KAPTA TAXI RANK (Origin), R543 (Piet Retief) (Destination) -GPEMM(KAPTA)1324(1001OF1001N300137283)FROM NATALSPRUIT TAXI RANK INTO KGOTSO STREET JOIN BLACK REEF ROAD, TURN RIGHT INTO DEKEMA ROAD, TURN LEFT INTO OSBORN ROAD, TURN RIGHT INTO SOUTH RAND FREEWAY N17 EAST PROCEED STRAIGHT TO LEANDRA, KINROSS, TRICHARD, BETHAL, ERMELO, TURN RIGHT INTO N2, SHEEPMOOR, PUANBULT, DRIEFONTEIN, ISWEPE DROP AND LOAD, TO PIET RETIEF DROP AND LOAD, TURN LEFT INTO R543 TO MAHAMBA BOARDER INTO A TEMPORALY ALLOCATED RANK AND RETURN THE SAME ROUE COME BACK SAME ROUTE.
- 7.1.1.2. Katlehong & Tokoza (Germiston) (Origin), ALBERTON DU PLESSIS TAXI RANK (Destination) -GPEMM(KAPTA)1306(1205B010010Q00137288)FROM CORNER VERNUS AND MERCURY STREET TEMPORARY ALLOCATED TAXI RANK(KATLEHONG SOUTH) LOAD,TURN LEFT INTO MERCURY STREET,PROCEED STRAIGHT INTO BRICKFIELD STREET DROP OFF AND LOAD,PROCEED STRAIGHT INTO LEONDALE ROAD,TURN LEFT INTO N3 NORTH,OFF RAMP INTO GRAY AVENUE,TURN LEFT INTO KRITZINGER ROAD,TURN LEFT INTO PIETER UYS STREET,TURN RIGHT INTO DU PLESSIS STREET,INTO ALBERTON DU PLESSIS TAXI RANK DROP OFF AND LOAD AND RETURN BACK SAME ROUTE TO CORNER VERNUS AND MERCURY STREET TEMPORARY ALLOCATED TAXI RANK(KATLEHONG SOUTH)
- 7.1.1.3. GERMISTON STATION MAIN TAXI RANK (Origin), Spruitview (Germiston) (Destination) -GPEMM(KAPTA)1305(1001N31205C300137292)FROM GERMISTON PARK RANK LOAD AND PROCEED TO JACK STREET, KAHAN ROAD INTO M2, TURN LEFT INTO N3 SOUTH, TURN LEFT INTO LEONDALE ROAD TO PHUMULA DROP AND LOAD AT A TEMPORALY ALLOCATED RANK AND COME BACK WITH SAME ROAD TO SPRUITVIEW JOIN BRIECKFIELD ROAD, TURN RIGHT INTO O.P.J.SILUMA STREET, RIGHT INTO O.A.D. MAGAGULA CRESENT, U-TURNAND PROCEED WITH MAGAGULA, TURN LEFT INTO MOAGI STREET INTO SPRUITVIEW RETURN TO SPRUITVIEW SHOPPING CENTRE TAXI RANK DROP AND LOAD AND RETURN BACK SAME ROUTE TO GEMISTON PARK TAXI RANK.
- 7.1.1.4. KATLEHONG KAPTA TAXI RANK (Origin), NGUZA (Vosloorus) (Stopping Point 1), NGUZA (Vosloorus) (Destination) -GPEMM(KAPTA)1328A2(10010F1351CF00137297)FROM ENOCH SONTONGA TAXI RANK LOAD, TURN LEFT INTO SONTONGA ROAD, TURN LEFT INTO M7, TURN LEFT INTO KAUNDA ROAD, PROCEED STRAIGHT INTO MERCURY STREET, TURN RIGHT INTO MAHOADISA STREET DROP OFF AND LOAD, PROCEED TO NGANU ROAD DROP OFF AND LOAD, TURN LEFT INTO MAGODISA STREET, PROCEED TO NGUZA STREET TEMP0RARY ALLOCATED TAXI RANK DROP OFF AND LOAD AND RETURN BACK SAME ROUTE TO KATHLEHONG HOSPITAL T AXI RANK.
- 7.1.1.5. JOUBERT (Germiston) (Origin), Eastrand Station (Commissioner Street) (Destination) -GPEMM(Kapta)1308(134ZOK1000BU00137305)FROM GERMISTON JOUBERT STREET TEMPORARY ALLOCATED TAXI RANK LOAD, TURN RIGHT INTO PARK ROAD, TURN LEFT INTO VICTORIA STREET AND PROCEED TO ELSBURG ROAD, TURN LEFT INTO VOORTREKKER ROAD, TURN LEFT INTO BRUG STREET PROCEED TO BOKSBURG ROAD, ENTER RAMAPHOSA STREET DROP OFF, TURN LEFT INTO ST. ANTHONY'S STREET, TURN LEFT INTO LEON FERREIRA TO EAST RAND STATION DROP OFF AND LOAD AND RETURN BACK SAME ROUTE TO GERMISTON JOUBERT STREET TEMPORARY ALLOCATED TAXI RANK.
- 7.1.1.6. GERMISTON STATION MAIN TAXI RANK (Origin), THITENG TAXI RANK (Destination) -GPEMM(KAPTA)1323(1001N31001SD00137312)FROM GERMISTON STATION TAXI RANK INTO PLANTATION STREET,TURN RIGHT INTO RAND ROAD, TURN LEFT INTO PARK ROAD JOIN JACK STREET,TURN RIGHT INTO MEYER STREET PROCEED STRAIGHT JOIN JOHAN RISSIK ROAD, TURN LEFT INTO SHAMROCK ROAD, TURN LEFT INTO CHURCHILL STREET JOIN MAIN STREET, TURN RIGHT INTO MAIN STREET JOIN GERMISTON/ EDENVALE STREET, TURN RIGHT INTO HERMAN STREET, TURN LEFT INTO SHALTON STREET, TURN RIGHT INTO SANDVALE JOIN BRABAZON ROAD, TURN LEFT TO ISANDO ROAD INTO ZUURFONTEIN ROAD PROCEED STRAIHGT TO TEMBISA SANGWENI TAXI AND RETURN.
- 7.1.1.7. GERMISTON STATION MAIN TAXI RANK (Origin), Rondebult (Germiston) (Destination) -GPEMM(KAPTA)1310(1001N31205CT00137316)FROM GERMISTON STATION TAXI RANK LOAD,TURN LEFT INTO RAILWAY STREET,TURN RIGHT IMNO LINTON JONES STREET,TURN LEFT INTO VICTORIA ROAD ,PROCEED STRAIGHT INTO ELSBURG ROAD DROP OFF AND LOAD,TURN LEFT INTO VOORTREKKER ROAD DROP OFF AND LOAD,TURN LEFT INTO DRUG STREET DROP OFF AND LOAD,TURN RIGHT INTO HEIDELBURG ROAD

DROP OFF AND LOAD, PROCEED STRAIGHT INTO VEGIELAND DROP OFF AND LOAD, TURN RIGHT INTO SOUTH BOUNDARY, TURN LEFT INTO KAOKAO STREET, PROCEED STRAIGHT AND CROSS A LEVEL CROSSING INTO RONDEBULT TEMPORARY ALLOCATED TAXI RANK DROP OFF AND LOAD AND RETURN BACK SAME ROUTE TO GERMISTON STATION TAXI RANK.

- 7.1.1.8. GERMISTON STATION MAIN TAXI RANK (Origin), Rondebult (Germiston) (Destination) -GPEMM(KAPTA)1310A1(1001N31205CT00137320)FROM GERMISTON STATION TAXI RANK LOAD, TURN LEFT INTO RAILWAY STREET, TURN RIGHT INTO LINTON JONES STREET, TURN LEFT INTO VICTORIA ROAD ,PROCEED STRAIGHT INTO ELSBURG ROAD DROP OFF AND LOAD, TURN LEFT INTO VOORTREKKER ROAD DROP OFF AND LOAD, TURN LEFT INTO DRUG STREET DROP OFF AND LOAD, TURN RIGHT INTO HEIDELBURG ROAD DROP OFF AND LOAD, TURN RIGHT INTO VAN DYK ROAD DROP OFF AND LOAD, TURN LEFT INTO LEONDALE ROAD DROP OFF AND LOAD, OR TURN LEFT INTO HEIDELBURG ROAD DROP OFF AND LOAD ,PROCEED STRAIGHT INTO RONDEBULT, TURN LET INTO HEIDELBURG ROAD DROP OFF AND LOAD ,PROCEED STRAIGHT INTO RONDEBULT, TURN LET INTO GRAPEFRUIT STREET, PROCEED STRAIGHT INTO PHELINDABA STREET, TURN RIGHT INTO HIBISCUS STREET INTO RONDEBULT TEMPORARY ALLOCATED TAXI RANK DROP OFF AND LOAD, AND RETURN BACK SAME ROUTE TO GERMISTON STATION TAXI RANK.
- 7.1.1.9. GERMISTON STATION MAIN TAXI RANK (Origin), Palmridge (Germiston) (Destination) -GPEMM(KAPTA)1318(1001N31205AW00137326)FROM GERMISTON STATION TAXI RANK, INTO PLANTATION STREET TURN RIGHT INTO RAND ROAD TURN LEFT INTO PARK ROAD JOIN JACK STREET, PROCEED STRAIGHT INTO KAHAN ROAD INTO M2 FREEWAY, TURN LEFT INTO N3 SOUTH JOIN N12 WEST, TURN LEFT INTO R26 TO VEREENIGING.TURN LEFT INTO M7 ROAD.PROVINCIAL ROAD, TURN RIGHT INTO OLD RIETFONTEIN ROAD TURN RIGHT INTO PALMRIDGE ROAD TURN LEFT INTO CELTIS ROAD,TURN RIGHT INTO MQANDANE STREET AND TURN LEFT INTO A TEMPORALY ALLOCATED TAXI RANK AT EMAGANDAGANDENI.RETURN SAME ROUTE WITH PICK UP AND DROP OFFS BACK TO GERMISTON STATION TAXI RANK.
- 7.1.1.1 GERMISTON STATION MAIN TAXI RANK (Origin), Palmridge (Germiston) (Destination) -GPEMM(KAPTA)1318A1(1001N31205AW00137421)FROM GERMISTON STATION TAXI RANK, INTO PLANTATION STREET TURN RIGHT INTO RAND ROAD TURN LEFT INTO PARK ROAD JOIN JACK STREET, PROCEED STRAIGHT INTO KAHAN ROAD INTO M2 FREEWAY, TURN LEFT INTO N3 SOUTH JOIN N12 WEST, TURN LEFT INTO R26 TO VEREENIGING.TURN LEFT INTO M7 ROAD, TURN RIGHT INTO SONTONGA ROAD, TURN LEFT INTO CELTIS STREET, PROCEED STRAIGHT AND JOIN NAMHLANJE STREET, INTO SONWABO TEMPORARY ALLOCATED TAXI RANK.
- 7.1.1.1 GERMISTON STATION MAIN TAXI RANK (Origin), TSAKA TAXI RANK (Destination) -GPEMM(KAPTA)1321(1001N31001MP00137429)FROM GERMISTON TAXI RANK INTO PLANTATION ROAD, TURN RIGHT INTO RAND STREET, TURN LEFT INTO PARK ROAD JOIN JACK STREET, TURN RIGHT INTO MEYER STREET JOIN JOHAN RISSIK ROAD, TURN LEFT INTO SHAMROCK ROAD, TURN RIGHT INTO CHURCHILL ROAD JOIN MAIN ROAD, TURN RIGHT INTO GERMISTON ROAD, TURN RIGHT INTO HERMAN STREET R24 INDUSTRIAL AREA IN MEADOWDALE DROP AND LOAD, TURN LEFT INTO SHELTON AVENUE JOIN HARRIS ROAD, TURN RIGHT INTO VENDA ROAD, DROP OFF ALONG THE ROAD IN SEBENZA INDUSTRIES, TURN LEFT BUWBES STREET, TURN LEFT INTO TERRACE ROAD AND RIGHT INTO TSAKA TAXI RANK AND RETURN SAME ROUTE.
- 7.1.1.1 KATLEHONG KAPTA TAXI RANK (Origin), Nqutu Taxi Rank (Destination) -GPEMM(KAPTA)1325(10010F2001A010137432)FROM KATLEHONG HOSPITAL TAXI RANK LOAD, INTO KGOTSO STREET JOIN BLACK REEF ROAD, TURN LEFT INTO HEIDELBERG ROAD PICK UP POINTS AT MORENA BRIDGE RETURN WITH SAME ROAD (HEIDELBERG ROAD) ONTO N3 SOUTH FREEWAY ROAD, TURN LEFT INTO R23 BALFOUR ROAD, GREYLINGSTAD, STANDERTON, VOLKSRUST, TURN RIGHT INTO N11, TURN LEFT R34 UTRECHT ROAD PROCEED TO BLOOD RIVER, THROUGH NTABEBOMVU DROP AT KWA-GRACE PROCEED TO NQUTU TAXI RANK RETURN LOADING.
- 7.1.1.1 KGOTSO TEMPORARY ALLOCATED TAXI RANK (KATLEHONG) (Origin), GERMISTON STATION MAIN TAXI RANK (Destination) GPEMM(KAPTA)1301A3(1351SE1001N300137441)FROM KGOTSO TEMPORARY ALLOCATED TAXI RANK LOAD,PROCEED STRAIGHT INTO MASAKHANE STREET DROP OFF AND LOAD,PROCEED STRAIGHT INTO BLACK REEF ROAD,PROCEED STRAIGHT INTO WITS RIFLES DRIVE DROP OFF AND LOAD,PROCEED STRAGHT INTO RUSSEL ROAD DROP OFF AND LOAD,PROCEED STRAIGHT INTO JOUBERT STREET DROP OFF AND LOAD,TURN LEFT INTO MEYER STREET DROP OFF AND LOAD,TURN RIGHT INTO PARK STREET DROP OFF AND LOAD,TURN RIGHT INTO RAILWAY STREET DROP OFF AND LOAD,TURN LEFT INTO PLANTATION ROAD DROP OFF INTO GERMISTON STATION TAXI RANK DROP OFF AND LOAD.

RETURN ROUTE: FROM THE TAXI RANK TURN RIGHT INTO PLANTATION ROAD, TURN RIGHT INTO RAND ROAD, TURN LEFT INTO PARK ROAD, TURN LEFT INTO VICTORIA STREET, TURN RIGHT INTO GEORGE STREET, TURN LEFT INTO JOUBERT STREET AND RETURN BACK SAME ROUTE TO NATALSPRUIT HOSPITAL TAXI RANK.

ALTERNATIVE RETURN ROUTE: FROM THE TAXI RANK TURN RIGHT INTO PLANTATION ROAD, TURN LEFT INTO RAILWAY STREET, TURN RIGHT INTO OOSTHUIZEN STREET OR LINTON JONES STREET, PROCEED STRAIGHT AND JOIN POWER STREET, TURN LEFT INTO JOUBERT STREET AND RETURN BACK SAME ROUTE TO NATALSPRUIT HOSPITAL TAXI RANK.

7.1.1.1 KGOTSO TEMPORARY ALLOCATED TAXI RANK (KATLEHONG) (Origin), GERMISTON STATION MAIN TAXI RANK (Destination) - GPEMM(KAPTA)1301A2(1352C11001N300137447)FROM KWESINI TEMPORARY ALLOCATED TAXI RANK LOAD,PROCEED STRAIGHT INTO MASAKHANE STREET DROP OFF AND LOAD,PROCEED STRAIGHT INTO BLACK REEF ROAD,PROCEED STRAIGHT INTO WITS RIFLES DRIVE DROP OFF AND LOAD,PROCEED STRAIGHT INTO RUSSEL ROAD DROP OFF AND LOAD,PROCEED STRAIGHT INTO JOUBERT STREET DROP OFF AND LOAD,TURN LEFT INTO MEYER STREET DROP OFF AND LOAD,TURN RIGHT INTO PARK STREET DROP OFF AND LOAD,TURN RIGHT INTO RAILWAY STREET DROP OFF AND LOAD,TURN LEFT INTO PLANTATION ROAD DROP OFF INTO GERMISTON STATION TAXI RANK DROP OFF AND LOAD.

RETURN ROUTE: FROM THE TAXI RANK TURN RIGHT INTO PLANTATION ROAD, TURN RIGHT INTO RAND ROAD, TURN LEFT INTO PARK ROAD, TURN LEFT INTO VICTORIA STREET, TURN RIGHT INTO GEORGE STREET, TURN LEFT INTO JOUBERT STREET AND RETURN BACK SAME ROUTE TO NATALSPRUIT HOSPITAL TAXI RANK.

ALTERNATIVE RETURN ROUTE: FROM THE TAXI RANK TURN RIGHT INTO PLANTATION ROAD, TURN LEFT INTO RAILWAY STREET, TURN RIGHT INTO OOSTHUIZEN STREET OR LINTON JONES STREET, PROCEED STRAIGHT AND JOIN POWER STREET, TURN LEFT INTO JOUBERT STREET AND RETURN BACK SAME ROUTE TO NATALSPRUIT HOSPITAL TAXI RANK.

- 7.1.1.1 Katlehong & Tokoza (Germiston) (Origin), KATLEHONG KAPTA TAXI RANK (Destination) -GPEMM(KAPTA)1333(1205B01001OF00137453)FROM MAGAGULA HEIGHTS TAXI RANK INTO S. RINGANE STREET, TURN LEFT INTO M7(K146), TURN RIGHT INTO PALMRIDGE AVENUE THROUGH KWANELE TOWNSHIP, TURN LEFT INTO VENUS STREET, TURN RIGHT INTO KGOTSO STREET DROP/LOAD, TURN LEFT INTO NATALSPRUIT TAXI RANK DROP OFF AND LOAD AND RETURN BACK SAME ROUTE.
- 7.1.1.1 MOLELEKI EXTENTION 2 TEMPORARY ALLOCATED TAXI RANK (Origin), GERMISTON STATION MAIN TAXI RANK (Destination) GPEMM(KAPTA)1303(1359QL1001N300137458)FROM MOLELEKI EXTENSION 2 TAXI RANK LOAD,TURN LEFT INTO KGOTSO STREET,TURN LEFT INTO MERCURY AND VERNUS STREET DROP OFF AND LOAD,PROCEED STRAIGHT INTO BIERMAN STREET,PROCEED STRAIGHT AND JOIN BRICKFIELD STREET DROP OFF AND LOAD, PROCEED STRAIGHT AND JOIN LEONDALE ROAD DROP OFF AND LOAD,PROCEED STRAIGHT AND JOIN OSBORN ROAD,PROCEED STRAIGHT ANDN JOIN WERBER ROAD DROP OFF AND LOAD, PROCEED STRAIGHT IN TO PRESIDENT STREET DROP OFF AND LOAD,TURN RIGHT INTO JACK STREET DROP OFF AND LOAD,PROCEED STRAIGHT AND JOIN PARK ROAD DROP OFF AND LOAD, TURN RIGHT INTO JACK STREET DROP OFF AND LOAD, STREET, TURN LEFT INTO GERMISTON STATION TAXI RANK DROP OFF AND LOAD.

RETURN ROUTE: FROM THE TAXI RANK TURN RIGHT INTO PLANTATION ROAD, TURN LEFT INTO RAILWAY STREET, TURN RIGHT INTO LINTON JONES, TURN LEFT INTO WERBER STREET, TURN RIGHT INTO OSBORN STREET, PROCEED STRAIGHT AND JOIN LEONDALE ROAD, PROCEED STRAIGHT AND JOIN BRICKFIELD STREET, STREET, TURN RIGHT INTO VERNUS STREET, TURN LEFT INTO MAMPAI STREET INTO MOLELEKI EXTENSION 2 TEMPORARY ALLOCATED TAXI RANK.

7.1.1.1 MOLELEKI EXTENTION 2 TEMPORARY ALLOCATED TAXI RANK (Origin), GERMISTON STATION MAIN TAXI RANK (Destination) - GPEMM(KAPTA)1304(1359QL1001N300137461)FROM MOLELEKI EXTENTION 2 TAXI RANK LOAD,TURN LEFT INTO KGOTSO STREET,TURN LEFT INTO MERCURY AND VERNUS STREET DROP OFF AND LOAD,PROCEED STRAIGHT INTO BIERMAN STREET,PROCEED STRAIGHT AND JOIN BRICKFIELD STREET DROP OFF AND LOAD,PROCEED STRAIGHT INTO BIERMAN STREET,PROCEED STRAIGHT AND JOIN BRICKFIELD STREET DROP OFF AND LOAD,TURN LEFT INTO HEIDELBURG ROAD,TURN LEFT INTO NEDERVEEN ROAD,TURN RIGHT IN TO BLACK REEF ROAD DROP OFF LOAD,TURN RIGHT INTO DEKEMA ROAD DROP OFF AND LOAD,TURN LEFT INTO STREET DROP OFF AND LOAD,TURN LEFT INTO GUTHRIE STREET,TURN RIGHT INTO DRUG STREET DROP OFF AND LOAD,TURN LEFT INTO VOORTREKKER STREET,TURN RIGHT INTO ELSBURG ROAD,PROCEED STRAIGHT INTO SIMON BEKKER STREET DROP OFF AND LOAD,TURN LEFT INTO VOORTREKKER STREET,TURN RIGHT INTO COLINWADE STREET DROP OFF AND LOAD,TURN LEFT INTO SIMON BEKKER STREET DROP OFF AND LOAD,TURN LEFT INTO KEFT INTO SIMON BEKKER STREET DROP OFF AND LOAD,TURN LEFT INTO KEFT INTO SIMON BEKKER STREET DROP OFF AND LOAD,TURN LEFT INTO COLINWADE STREET DROP OFF AND LOAD,TURN LEFT INTO KEFT INTO KEFT INTO COLINWADE STREET DROP OFF AND LOAD,TURN LEFT INTO SIMON BEKKER STREET DROP OFF AND LOAD,TURN LEFT INTO COLINWADE STREET DROP OFF AND LOAD,TURN LEFT INTO SIMON STREET DROP OFF AND LOAD,TURN LEFT INTO COLINWADE STREET DROP OFF AND LOAD,TURN LEFT INTO SIMON STREET DROP OFF AND LOAD,TURN LEFT INTO KERT DROP OFF AND LOAD,TURN LEFT INTO KERT DROP OFF AND LOAD,TURN LEFT INTO SIMON STREET DROP OFF AND LOAD,TURN LEFT INTO COLINWADE STREET DROP OFF AND LOAD,TURN LEFT INTO SIMON STREET DROP OFF AND LOAD,TURN LEFT INTO KERT STREET DROP OFF AND LOAD,TURN LEFT INTO COLINWADE STREET DROP OFF AND LOAD,TURN LEFT INTO KERT STREET DROP OFF AND LOAD,TURN LEFT INTO KERT STREET DROP OFF AND LOAD,TURN LEFT INTO SIMON STATION STATION TAXI RANK DROP OFF AND LOAD.

RETURN ROUTE: FROM THE TAXI RANK, TURN LEFT INTO RAILWAY STREET, TURN RIGHT INTO LINTON JONES, TURN RIGHT INTO COLLINWADE STREET, AND RETURN BACK SAME ROUTE TO MOLELEKI EXTENSION 2 TEMPORARY ALLOCATED TAXI RANK.

7.1.1.1 KATLEHONG KAPTA TAXI RANK (Origin), EDENVALE EASTLEIGH COMMUTERS TAXI RANK (Destination) -

GPEMM(KAPTA)1314(10010F1001MD00137463)FROM NATALSPRUIT HOSPITAL TAXI RANK LOAD, TURN LEFT INTO HOSPITAL STREET,TURN LEFT INTO KGOTSO STREET,PROCEED STRAIGHT INTO MASAKHANE STREET,PROCEED STRAIGHT INTO BLACK REEF ROAD,TURN LEFT INTO OLD HEIDELBURG ROAD,TURN RIGHT INTO N3 NORTH,PROCEED STRAIGHT AND OFF RAMP INTO VAN BUREN STREET,PROCEED STRAIGHT AND TURN LEFT INTO NORTH REEF ROAD DROP OFF AND LOAD,PROCEED STRAIGHT AND TURN LEFT INTO A.G.DE WITT STREET,PROCEED STRAIGHT INTO VAN RIEBEECK STREET DRO P OFF AND LOAD,TURN RIGHT INTO 9TH STREET,TURN RIGHT INTO ANDRIES POT GIETER STREET DROP OFF AND LOAD,PROCEED STRAIGHT AND TURN LEFT INTO EDENVALE ROAD,INTO EDENVALE EATLEIGH COMMUTERS TAXI RANK DROP OFF AND LOAD.

RETURN ROUTE:FROM TAXI RANK,TURN LEFT INTO MAIN ROAD,TURN RIGHT INTO HORWOOD STREET,TURN LEFT INTO 9TH STREET,TURN RIGHT INTO R24,PROCEED STRAIGHT INTO N3,OFF RAMP INTO OLD HEIDELBURG ROAD,TURN RIGHT INTO BLACK REEF ROAD,PROCEED STRAIGHT AND JOIN MASAKHANE STREET,PROCEED STRAIGHT INTO KGOTSO STREET,INTO NATALSPRUIT HOSPITAL TAXI RANK.

7.1.1.1 Sunriseview (Germiston) (Origin), JOHANNESBURG METRO MALL TAXI RANK (Destination) -GPEMM(KAPTA)1313A2(1205CM1001RX10137471)FROM MOLELEKI EXTENSION 2 TEMPORARY ALLOCATED TAXI RANK(KATLEHONG SOUTH)LOAD, TURN LEFT INTO KGOTSO STREET,TURN LEFT INTO MERCURY STREET,DROP OFF AND LOAD AT CORNER VERNUS STREET, PROCEED STRAIGHT AND JOIN BRICKFIELD STREET,PROCEED STRAIGHT INTO LEONDALE ROAD,PROCEED STRAIGHT INTO M2 EAST,OFF RAMP INTO RISSIK STREET DROP OFF,TURN LEFT INTO JEPPE STREET,PROCEED STRAIGHT INTO SAUER STREET DROP OFF,TURN LEFT INTO PIM STREET,INTO BREE TAXI RANK DROP OFF AND LOAD.

RETURN ROUTE:FROM BREE TAXI RANK,PROCEED STRAIGHT INTO PIM STREET,TURN LEFT INTO WEST STREET,TURN LEFT INTO BREE STREET,PROCEED STRAIGHT AND TURN LEFT INTO END ,TURN RIGHT INTO ROCKEY STREET,TURN RIGHT INTO SIVE WRIGHT STREET,PROCEED STRAIGHT INTO M2 EAST AND RETURN BACK SAME ROUTE TO SONTONGA MALL TAXI RANK. (Once operated)

- 7.1.1.2 NATALSPRUIT HOSPITAL TAXI RANK IN KATLEHONG (Origin), DUDUZA BLUEGUM VIEW TEMPORARY ALLOCATED TAXI RANK (Destination) - GPEMM(KAPTA)1317(10010F10010800137829)FROM NATALSPRUIT HOSPITAL TAXI RANK LOAD, TURN LEFT INTO HOSPITAL ROAD, AND TURN RIGHT INTO SONTONGA ROAD, TURN LEFT INTO THUTONG STREET, TURN LEFT INTO BIERMAN ROAD, PROCEED STRAIGHT AND JOIN SEFOLO STREET, AND PROCEED STRAIGHT AND RIGHT INTO MOKGAKO STREET, TURN LEFT INTO M.C. BOTHA STREET DROP OFF AND LOAD AT LESEDI SHOPPING CENTRE AND TURN RIGHT INTO BARRY MARAIS ROAD, TURN RIGHT INTO GOLD SPOT TEMPORARY ALLOCATED TAXI RANK DROP OFF AND LOAD, TURN LEFT INTO BARRY MARAIS ROAD, TURN RIGHT INTO R103 PROCEED STRAIGHT AND TURN RIGHT INTO DIANA ROAD, PROCEED AND TURN RIGHT INTO R550 ALBERTON ROAD,TURN LEFT INTO SONNERSTRAAL STREET,INTO DUDUZA BLUE GUM VIEW TEMPORARY ALLOCATED TAXI RANK DROP OFF AND LOAD AND RETURN BACK SAME ROUTE TO NATALSPRUIT HOSPITAL TAXI RANK.
- 7.1.1.2 KATLEHONG KAPTA TAXI RANK (Origin), SPRINGS MAIN TAXI RANK (Destination) -GPEMM(KAPTA)1312(1001OF1001OG00137832)FROM NATALSPRUIT HOSPITAL TAXI RANK LOAD, TURN INTO KGOTSO STREET PROCEED STRAIGHT INTO MASAKHANE STREET, PROCEED STRAIGHT INTO BLACK REEF ROAD, TURN LEFT INTO NEDERVEEN ROAD, TURN LEFT INTO HEIDELBERG ROAD, TURN LEFT INTO VAN DYK ROAD DROP OFF AND LOAD, PROCEED STRAIGHT INTO NORTH BOUNDARY ROAD DROP OFF AND LOAD, PROCEED STRAIGHT INTO BRAKPAN ROAD DROP OFF AND LOAD, PROCEED STRAIGHT INTO CARNIVAL CITY TAXI RANK DROP OFF AND LOAD, PROCEED STRAIGHT AND JOIN SPRINGS ROAD, TURN LEFT INTO INDUSTRIA STREET, TURN RIGHT INTO SOUTH MAIN REEF ROAD, TURN LEFT INTO 1ST STREET, INTO SPRINGS MAIN TAXI RANK DROP OFF AND LOAD AND RETURN BACK SAME ROUTE TO NATALSPRUIT HOSPITAL TAXI RANK.
- 7.1.1.2 KATLEHONG KAPTA TAXI RANK (Origin), MAJOLA TAXI RANK(KWA THEMA) (Destination) -GPEMM(KAPTA)1312A1(10010F10000L00137837)FROM NATALSPRUIT HOSPITAL TAXI RANK LOAD, TURN INTO KGOTSO STREET PROCEED STRAIGHT INTO MASAKHANE STREET,,PROCEED STRAIGHT INTO BLACK REEF ROAD,TURN LEFT INTO NEDERVEEN ROAD,TURN LEFT INTO HEIDELBERG ROAD,TURN LEFT INTO VAN DYK ROAD DROP OFF AND LOAD,PROCEED STRAIGHT INTO NORTH BOUNDARY ROAD DROP OFF AND LOAD,PROCEED STRAIGHT INTO BRAKPAN ROAD DROP OFF AND LOAD,PROCEED STRAIGHT AND JOIN SPRINGS ROAD,TURN RIGHT INTO KWA THEMA ROAD,PROCEED STRAIGHT INTO MAJOLA TAXI RANK DROP OFF AND LOAD AND RETURN BACK SAME ROUTE TO NATALSPRUIT HOSPITAL TAXI RANK.
- 7.1.1.2 NATALSPRUIT HOSPITAL TAXI RANK IN KATLEHONG (Origin), MAIN REEF (Primrose) (Destination) -GPEMM(KAPTA)1311(10010F136FX700137842)FROM NATALSPRUIT HOSPITAL TAXI RANK LOAD, TURN LEFT INTO KGOTSO STREET, PROCEED STRAIGHT INTO MASAKHANE STREET PROCEED STRAIGHT INTO BLACK REEF ROAD,PROCEED STRAIGHT INTO WITS RIFLES DRIVE,PROCEED STRAIGHT INTO RUSSEL ROAD,TURN

LEFT INTO RAND AIRPORT ROAD DROP OFF AND LOAD, TURN RIGHT INTO POWER STREET DROP OFF AND LOAD, TURN LEFT INTO LAKE ROAD DROP OFF AND LOAD, PROCEED STRAIGHT INTO REFINERY ROAD, TURN LEFT INTO BARLOW STREET, DROP OFF AND LOAD, PROCEED STRAIGHT INTO NASMITH AVENUE DROP OFF AND LOAD, PROCEED STRAIGHT INTO JUPITER STREET, TURN RIGHT INTO LOWER GERMISTON ROAD DROP OFF AND LOAD, TURN LEFT INTO MAIN REEF ROAD DROP OFF AND LOAD, TURN RIGHT INTO CLEVELAND ROAD DRO OFF ADN LOAD, TURN RIGHT INTO JULES STREET, PROCEED STRAIGHT INTO GELDENHUIS ROAD, PROCEED STRAIGHT INTO CYDONIA ROAD DROP OFF AND LOAD, RETURN BACK SAME ROUTE UNTIL MAIN REEF ROAD TEMPORARY ALLOCATED TAXI RANK DROP OFF AND LOAD AND RETURN BACK SAME ROUTE TO NATALSPSRUIT HOSPITAL TAXI RANK.

- 7.1.1.2 NATALSPRUIT HOSPITAL TAXI RANK IN KATLEHONG (Origin), ZONE 4 KATLEHONG GARDENS (Destination) -GPEMM(KAPTA)1328A5(10010F134ZYQ00137848)FROM NATALSPRUIT HOSPITAL TAXI RANK LOAD TURN LEFT INTO HOSPITAL STREET, TURN RIGHT INTO MPHIKE STREET THROUGH THE FOLLOWING SECTIONS; HLAHATSI, PHAKE, TSOLO, AROUND KATLEHONG HIGH SCHOOL CIRCLE, DROP AND LOAD, HLONGWANE, MOSELIKI,NDLANZI, MOKOENA. MONISI, RAMOKONOPI WEST, POLICE STATION DROP LOAD, DIKOLE, SILUMAVIEW AND KATLEHONG GARDENS INTO A TEMPORALY ALLOCATED RANK AND RETURN THE SAME ROUTE.
- 7.1.1.2 NATALSPRUIT HOSPITAL TAXI RANK IN KATLEHONG (Origin), ELANDSFONTEIN STATION TAXI RANK (Destination) - GPEMM(KAPTA)1316(1001OF1000IP00137856)FROM NATALSPRUIT HOSPITAL TAXI RANK LOAD, IO KGOTSO STREET, BLACK REEF ROAD, PROCEED THROUGH DINWIDDLE INTO WITS RIFLES DRIVE INTO RUSSEL ROAD INTO LAKE ROAD, PROCEED INTO JOUBERT STREET, TURN LEFT AT PRESIDENT STREET, TURN LEFT INTO JOHAN RISSIK ROAD DROP AND LOAD, JOIN MAY DEE STREET, JOIN SHAMROCK TURN RIGHT INTO PRETORIA ROAD JOIN KRAFT STREET AND TURN LEFRT INTO ELANDSFONTEIN TAXI RANK DROP AND LOAD RETURN THE SAME ROUTE.
- 7.1.1.2 KATLEHONG KAPTA TAXI RANK (Origin), EAST RAND STATION TAXI RANK (Destination) -GPEMM(KAPTA)1319(1001OF10010100137858)FROM NATALSPRUIT HOSPITAL TAXI RANK LOAD, JOIN KGOTSO STREET, JOIN MASAKHANE STREET, PROCEED WITH BLACK REEF ROAD, TURN RIGHT INTO DEKEMA ROAD, JOIN SAREL HATTING DROP AND LOAD, TURN LEFT INTO HIEDELBERG ROAD, TURN LEFT INTO BOKSBURG ROAD, TURN RIGHT INRO BUTCH JANTJIES STREET DROP AND LOAD, TURN LEFT INTO ELSBURG STREET, TURN LEFT INTO LEON FERREIRA STREET AND TURN LEFT INTO EAST RAND TAXI RANK AND RETURN THE SAME ROUTE.
- 7.1.1.2 NATALSPRUIT HOSPITAL TAXI RANK IN KATLEHONG (Origin), PALMRIDGE TEMPORARY ALLOCATED TAXI RANK (Destination) - GPEMM(KAPTA)1328A4(1001OF10009X00137862)FROM NATALSPRUIT HOSPITAL TAXI RANK LOAD, TURN LEFT INTO HOSPITAL STREET, TURN RIGHT INTO KGOTSO STREET DROP AND LOAD THROUGH THE FOLLOWING SECTIONS THWALA, NCALA, MAVIMBELA, RADEBE, MNGADI AND BUYAFUTHI HOSTEL, TURN LEFT INTO VENUS STREET, TURN RIGHT INTO MASAKHANE ROAD, JOIN PALMRIDGE ROAD, TURN RIGHT INTO CELTIS STREET AND TURN RIGHT INTO PALMRIDGE TAXI RANK DROP AND LOAD AND RETURN THE SAME ROUTE.
- 7.1.1.2 NATALSPRUIT HOSPITAL TAXI RANK IN KATLEHONG (Origin), GERMISTON STATION MAIN TAXI RANK (Destination) - GPEMM(KAPTA)1301(1001OF1001N300137880)FROM NATALSPRUIT HOSPITAL TAXI RANK LOAD, TURN LEFT INTO HOSPITAL STREET,TURN LEFT INTO KGOTSO STREET DROP OFF AND LOAD,PROCEED STRAIGHT INTO MASAKHANE STREET DROP OFF AND LOAD,PROCEED STRAIGHT INTO BLACK REEF ROAD, PROCEED STRAIGHT INTO WITS RIFLES DRIVE DROP OFF AND LOAD,PROCEED STRAGHT INTO RUSSEL ROAD DROP OFF AND LOAD,PROCEED STRAIGHT INTO RUSSEL STRAIGHT INTO JOUBERT STREET DROP OFF AND LOAD,TURN LEFT INTO MEYER STREET DROP OFF AND LOAD,TURN RIGHT INTO JACK STREET DROP OFF AND LOAD,TURN RIGHT INTO RAILWAY STREET DROP OFF AND LOAD,TURN LEFT INTO PLANTATION ROAD DROP OFF INTO GERMISTON STATION TAXI RANK DROP OFF AND LOAD.

RETURN ROUTE: FROM THE TAXI RANK TURN RIGHT INTO PLANTATION ROAD, TURN RIGHT INTO RAND ROAD, TURN LEFT INTO PARK ROAD, TURN LEFT INTO VICTORIA STREET, TURN RIGHT INTO GEORGE STREET, TURN LEFT INTO JOUBERT STREET AND RETURN BACK SAME ROUTE TO NATALSPRUIT HOSPITAL TAXI RANK.

ALTERNATIVE RETURN ROUTE: FROM THE TAXI RANK TURN RIGHT INTO PLANTATION ROAD, TURN LEFT INTO RAILWAY STREET, TURN RIGHT INTO OOSTHUIZEN STREET OR LINTON JONES STREET, PROCEED STRAIGHT AND JOIN POWER STREET, TURN LEFT INTO JOUBERT STREET AND RETURN BACK SAME ROUTE TO NATALSPRUIT HOSPITAL TAXI RANK.

7.1.1.2 NATALSPRUIT HOSPITAL TAXI RANK IN KATLEHONG (Origin), ZONE 7 / SILUMA TEMP. ALLOCATED TAXI RANK (Destination) - GPEMM(KAPTA)1328A6(1001OF134ZRN00137889)FROM NATALSPRUIT HOSPITAL TAXI RANK LOAD, TURN LEFT INTO HOSPITAL STREET, TURN RIGHT INTO SONTONGA ROAD DROP LOAD THROUGH THE FOLLOWING SECTIONS; MOTSAMAI, MOPEDI, PHAKE, PHOKO, PHADIMA, MOSELIKI, MOFOKENG, MOKOENA, MONISE, RAMOKOPI EAST, RAMOKONOPI WEST, DIKOLE, MOLELEKI, AP KHUMALO, SILUMA, KATLEHONG GARDENS, DROP AND LOAD INTO A TEMPORARY ALLOCATED TAXI RANK AND RETURN SAME ROUTE.

7.1.1.3 ZONKIZIZWE EXTENTION 2 (SUNRISE) TEMPORARY ALLOCATED TAXI RANK (Origin), GERMISTON STATION MAIN TAXI RANK (Destination) - GPEMM(KAPTA)1304A1(1000B31001N300138073)FROM ZONKIZIZWE EXTENSION 2(SUNRISE) TEMPORARY ALLOCATED TAXI RANK LOAD,PROCEED STRAIGHT INTO KHOTSO STREET,TURN RIGHT INTO MERCURY STREET AND VERNUS STREET DROP OFF AND LOAD,PROCEED STRAIGHT INTO BIERMAN STREET,PROCEED STRAIGHT AND JOIN BRICKFIELD STREET DROP OFF AND LOAD,PROCEED STRAIGHT AND JOIN LEONDALE ROAD DROP OFF AND LOAD,TURN LEFT INTO HEIDELBURG ROAD,TURN LEFT INTO NEDERVEEN ROAD,TURN RIGHT IN TO BLACK REEF ROAD DROP OFF LOAD,TURN RIGHT INTO DEKEMA ROAD DROP OFF AND LOAD,TURN LEFT INTO SHEFFIELD STREET DROP OFF AND LOAD,TURN LEFT INTO GUTHRIE STREET,TURN RIGHT INTO DRUG STREET DROP OFF AND LOAD,TURN LEFT INTO STREET,TURN RIGHT INTO DRUG STREET DROP OFF AND LOAD,TURN LEFT INTO UNORTREKKER STREET,TURN RIGHT INTO ELSBURG ROAD,PROCEED STRAIGHT INTO SIMON BEKKER STREET DROP OFF AND LOAD,TURN LEFT INTO COLINWADE STREET DROP OFF AND LOAD ALONG THE ROUTE,TURN LEFT INTO LOAD,TURN LEFT INTO COLINWADE STREET DROP OFF AND LOAD ALONG THE ROUTE,TURN LEFT INTO LINTON JONES ROAD DROP OFF AND LOAD,TURN LEFT INTO STREET DROP OFF AND LOAD,TURN LEFT INTO COLINWADE STREET DROP OFF AND LOAD ALONG THE ROUTE,TURN LEFT INTO LINTON JONES ROAD DROP OFF AND LOAD,TURN LEFT INTO GERMISTON STATION TAXI RANK DROP OFF AND LOAD.

RETURN ROUTE: FROM THE TAXI RANK, TURN LEFT INTO RAILWAY STREET, TURN RIGHT INTO LINTON JONES, TURN RIGHT INTO COLLINWADE STREET, AND RETURN BACK SAME ROUTE TO MOLELEKI EXTENSION 2 TEMPORARY ALLOCATED TAXI RANK.

7.1.1.3 ZONKIZIZWE EXTENTION 2 (SUNRISE) TEMPORARY ALLOCATED TAXI RANK (Origin), GERMISTON STATION MAIN TAXI RANK (Destination) - GPEMM*KAPTA)1303A1(1000B31001N300138079)FROM ZONKIZIZWE EXTENSION 2(SUNRISE) TEMPORARY ALLOCATED TAXI RANK LOAD,PROCEED STRAIGHT INTO KHOTSO STREET,TURN LEFT INTO MERCURY STREET AND VERNUS STREET DROP OFF AND LOAD,PROCEED STRAIGHT INTO BIERMAN STREET,PROCEED STRAIGHT AND JOIN BRICKFIELD ROAD,PROCEED STRAIGHT AND JOIN LEONDALE ROAD DROP OFF AND LOAD,PROCEED STRAIGHT AND JOIN OSBORN ROAD DROP OFF AND LOAD,TURN RIGHT INTO OLIVIER ROAD,PROCEED STRAIGHT INTO VOORTREKKER STREET,TURN LEFT INTO ELSBURG ROAD DROP OFF AND LOAD,PROCEED STRAIGHT INTO MEYER STREET DROP OFF AND LOAD,TURN RIGHT INTO JACK STREET DROP OFF AND LOAD,PROCEED STRAIGHT AND JOIN PARK,TURN RIGHT INTO RAILWAY STREET TURN LEFT INTO GERMISTON STATION TAXI RANK DROP OFF AND LOAD.

RETURN ROUTE: FROM THE TAXI RANK TURN RIGHT INTO PLANTATION ROAD, TURN LEFT INTO RAILWAY STREET, TURN RIGHT INTO LINTON JONES, TURN LEFT INTO VICTORIA STREET, TURN LEFT INTO ELSBURG AND RETURN BACK THE SAME ROUTE TO KATLEHONG HOSPITAL TAXI RANK.

7.1.1.3 ZONKIZIZWE EXTENTION 2 (SUNRISE) TEMPORARY ALLOCATED TAXI RANK (Origin), GERMISTON STATION MAIN TAXI RANK (Destination) - GPEMM(KAPTA)1307(1000B31001N300138081)FROM ZONKIZIZWE EXTENSION 2 (SUNRISE) KATLEHONG SOUTH LOAD,TURN RIGHT INTO MERCURY STREET DROP OFF AND LOAD CORNER OF VERNUS STREET AND MERCURY STREET,PROCEED STRAIGHT INTO BRICKFIELD STREET,TURN LEFT INTO N3,OFF RAMP INTO M2 EAST,TURN LEFT INTO REFINERY STREET,TURN LEFT INTO SHALAND STREET DROP OFF AND LOAD,RETURN BACK TO REFINERY STREET,TURN LEFT INTO JACK STREET,PROCEED STRAIGHT INTO PARK STREET,TURN RIGHT INTO RAILWAY STREET,TURN RIGHT INTO PLANTATION STREET INTO GERMISTON STATION TAXI RANK DROP OFF AND LOAD.

RETURN ROUTE: FROM THE TAXI RANK TURN RIGHT INTO PLANTATION ROAD, TURN RIGHT INTO RAND ROAD, TURN LEFT INTO PARK ROAD, PROCEED STRAIGHT INTO JACK STREET, PROCEED STRAIGHT INTO M2 WEST, PROCED STRAIGHT INTO N3 SOUTH AND RETURN BACK SAME ROUTE TO ZONKIZIZWE EXTENSION 2 (SUNRISE)KATLEHONG SOUTH.

- 7.1.1.3 Zonkesizwe (Zonkesizwe) (Origin), Natalspruit Station (Natalspruit Station) (Destination) -GPEMM(KAPTA)1332(1000A21000AL00138085)FROM ZONKIZIZWE EXTENSION 1, 2 AND 3 TAXI RANKS INTO FIRST AVENUE, JOIN CHAT STREET, TURRN RIGHT INTO MERCURY STREET, TURN LEFT INTO VENUS STREET, TURN RIGHT INTO SONTONGA ROAD, TURN RIGHT INTO HOSPITAL STREET TO NATALSPRUIT TAXI RANK DROP AND/ OR PROCEED WITH KGOTSO STREET, TURN LEFT INTO TSHABALALA STREET THROUGH MANDELA SECTION TO A TEMPORALY ALLOCATED TAXI RANK AT NATALSPRUIT STATION WITH INTERMEDIATE PICK UPS AND DROP OFFS AND RETURN SAME ROUTE.
- 7.1.1.3 Sunrise(Katlehong) (Sunrise(Katlehong)) (Origin), JOHANNESBURG METRO MALL TAXI RANK (Destination) -GPEMM(KAPTA)1313A1(1000B31001RW10138093)FROM ZONKIZIZWE EXT.2 TEMPORARY ALLOCATED TAXI RANK(SUNRISE) LOAD, PROCEED STRAIGHT AND JOIN KGOTSO STREET,TURN RIGHT INTO MERCURY STREET DROP OFF AND LOAD CORNER MERCURY AND VERNUS STREET,PROCEED STRAIGHT AND JOIN BRICKFIELD STREET,PROCEED STRAIGHT INTO LEONDALE ROAD,PROCEED STRAIGHT INTO M2 EAST,OFF RAMP INTO RISSIK STREET DROP OFF,TURN LEFT INTO JEPPE STREET,PROCEED STRAIGHT INTO SAUER STREET DROP OFF,TURN LEFT INTO PIM STREET,INTO BREE TAXI RANK DROP OFF AND LOAD.

RETURN ROUTE:FROM BREE TAXI RANK,PROCEED STRAIGHT INTO PIM STREET,TURN LEFT INTO WEST STREET,TURN LEFT INTO BREE STREET,PROCEED STRAIGHT AND TURN LEFT INTO END ,TURN RIGHT INTO ROCKEY STREET,TURN RIGHT INTO SIVE WRIGHT STREET,PROCEED STRAIGHT INTO M2 EAST AND RETURN BACK SAME ROUTE TO SONTONGA MALL TAXI RANK.

- 7.1.1.3 ZONKIZIZWE TAXI RANK (Origin), GERMISTON STATION MAIN TAXI RANK (Destination) -GPEMM(KAPTA)1336(1001OT1001N300138101)FROM ZONKEZIZWE EXTENSION 1,2,3 TAXI RANKS THROUGH THE FOLLOWING STREETS:CHAT STREET, FIRST AVENUE STREET INTO M7(K146), TURN RIGHT INTO MERCURY STREET. PROCEED STRAIGHT TO BRICKFIELD ROAD, LEONDALE ROAD, INTO MEYER STREET AND TURN RIGHT INTO PARK ROAD, TURN RIGHT INTO RAILWAY STREET INTO GERMISTON STATION TAXI RANK DROP OFF AND LOAD AND RETURN BACK SAME ROUTE.
- 7.1.1.3 SPRUITVIEW SHOPPING CENTRE (Origin), Eastgate Mall Rank (Bradford Weg) (Destination) -GPEMM(KAPTA)1315A1(1001US1000HQ00138104)FROM SPRUITVIEW SHOPPING MALL TAXI RANK LOAD,TURN RIGHT INTO MOAGI STREET,TURN RIGHT INTO BRICKFIELD ROAD,PROCEED STRAIGHT INTO LEONDALE ROAD,TURN RIGHT INTO N3 NORTH,PROCEED STRAIGHT AND OFF RAMP INTO VAN BUREN STREET,PROCEED STRAIGHT INTO VAN DE LINDEN ROAD,TURN LEFT INTO SMITH ROAD DROP OFF AND LOAD,TURN RIGHT INTO ANGUS STREET OR TURN LEFT INTO BRADFORD STREET,PROCEED STRAIGHT INTO EAST GATE MALL SHOPPING TAXI RANK DROP OFF AND LOAD RETURN SAME ROUTE UNTIL N3,OFF RAMP INTO LEONDALE ROAD,PROCEED STRAIGHT INTO BRICKFIELD ,TURN RIGHT INTO O.J. SILUMA STREET,TURN RIGHT INTO O..A.D MAGAGULA CRESCENT,U-TURN AND PROCEED TO MAGAGULA,TURN LEFT INTO BRICKFIELD STREET,TURN RIGHT INTO MOAGI STREET INTO SPRUITVIEW SHOPPING MALL TAXI RANK DROP OFF AND LOAD.
- 7.1.1.3 SONTONGA TEMPORARY TAXI RANK (KATLEHONG) CNR. M7 & SONTONGA STR. (Origin), ELS PARK TEMP. ALLOCATEDTAXI RANK (Destination) - GPEMM(KAPTA)1309A1(13502710022U00138108)FROM SONTONGA STREET TEMPORARY ALLOCATED TAXI RANK CORNER M7 AND SONTONGA STREET LOAD, TURN LEFT INTO HOSPITAL STREET, TURN LEFT INTO KGOTSO STREET, PROCEED STRAIGHT INTO MASAKHANE STREET WITH DROP OFFS AND PICK UPS, PROCEED STRAIGHT AND JOIN BLACK REEF ROADTURN LEFT AT NEDERVEEN ROAD DROP OFF AND PICK UP, PROCEED STRAIGHT INTO VAN DYK ROAD, DROP OFF AND PICK UP, TURN LEFT INTO HIEDELBURG ROAD, TURN RIGHT INTO KING FISHER ROAD, TURN RIGHT INTO SUNWARD PARK PICK N' PAY DROP OFF AND LOAD AND RETURN THE SAME ROUTETO NATAL SPRUIT HOSPITAL TAXI RANK.
- 7.1.1.3 NATALSPRUIT HOSPITAL TAXI RANK IN KATLEHONG (Origin), LEONDALE (Spruitview) (Destination) -GPEMM(KAPTA)1328A7(1001L51350ZG00138830)FROM NATALSPRUIT HOSPITAL TAXI RANK LOAD, TURN LEFT INTO HOSPITAL STREET, TURN RIGHT INTO SONTONGA ROAD DROP LOAD THROUGH THE FOLLOWING SECTIONS; MOTSAMAI, MOPEDI, PHAKE, PHOKO, PHADIMA, TURN LEFT INTO VLAKPLAAS ROAD, TURN LEFT INTO BRICKFIELD ROAD, TURN LEFT INTO TSAKA STREET, TURN RIGHT INTO O.A.D. MAGAGULA STREET, PROCEED STRAIGHT WITH MAGAGULA DROP OFF AND LOAD TO SPRUITVIEW GARDENS U-TURN AND TURN LEFT INTO O.P.J. SILUMA DRIVE PROCEED AND JOIN MOAGI STREET, PROCEED STRAIGHT INTO LEONDALE SHOPPING COMPLEX DROP OFF AND LOAD, TURN RIGHT INTO BRICKFIELD ROAD, JOIN LEONDALE ROAD,DROP OFF AND LOAD, TURN RIGHT INTO NOLUTANDO STREET, DROP AND LOAD, PROCEED TO MARBLETON INTO A TEMPORARY ALLOCATED TAXI RANK DROP OFF AND LOAD AND RETURN BACK SAME ROUTE TO KATLEHONG HOSPITAL TAXI RANK.
- 7.1.1.3 NATALSPRUIT HOSPITAL TAXI RANK IN KATLEHONG (Origin), NGUZA (Vosloorus) (Destination) -GPEMM(KAPTA)1328A1(1001L51351CF00138831)FROM NATALSPRUIT HOSPITAL TAXI RANK LOAD, TURN LEFT INTO HOSPITAL STREET, TURN RIGHT INTO SONTONGA STREET, TURN LEFT INTO VLAKPLAAS ROAD DROP OFF AND LOAD, PROCEED STRAIGHT AND JOIN BARRY MARAIS ROAD, TURN LEFT INTO MOKGAKO STREET, TURN LEFT INTO HATTINGH DRIVE, TURN LEFT INTO M.C. BOTHA DRIVE DROP OFF AND LOAD, TURN LEFT INTO SAM SEKOATI STREET DROP OFF AND LOAD, PROCEED STRAIGHT AND TURN LEFT INTO SITHOHIMELA STREET DEROP OFF AND LOAD, TURN RIGHT INTO NGUZA STREET TEMPORARY ALLOCATED TAXI RANK DROP OFF AND LOAD AND RETURN BACK SAME ROUTE TO KATHLEHONG HOSPITAL TAXI RANK.
- 7.1.1.4 Natalspruit hospital (Kgotso Street) (Origin), OAKMORE STATION TAXI RANK (Destination) -GPEMM(KAPTA)1327(1000AH1001K400138832)FROM NATALSPRUIT TAXI RANK INTO KGOTSO STREET JOIN BLACK REEF ROAD, TURN LEFT HEIDELBERG ROAD, TUN RIGHT INTO N3 NORTH FREEWAY, TURN RIGHT INTO N12 FREEWAY, AND TURN LEFT INTO R24 FREEWAY. TURN LEFT INTO BARBARA ROAD, TURN RIGHT INTO BARBAZON ROAD JOIN ANDRE GREYVENSTEIN ROAD, TURN LEFT INTO PREATORIA ROAD PROCEED THROUGH KEMPTON PARK ALONG PRETORIA ROAD M57, TURN LEFT INTO SAM MOLELE DRIVE SOUTH, TURN RIGHT INTO SAM MOLELE DRIVE EAST, TURN RIGHT INTO BRIAN MAZIBUKO DRIVE EAST AND TURN RIGHT INTO OAKMOOR STATION AND RETURN.

- 7.1.1.4 Zonkesizwe (Zonkesizwe) (Origin), Natalspruit Station (Natalspruit Station) (Destination) -GPEMM(KAPTA)1332A1(1000A21000AL00138833)FROM ZONKIZIZWE EXTENSION 1, 2 AND 3 TAXI RANKS INTO FIRST AVENUE, JOIN CHAT STREET, TURRN RIGHT INTO MERCURY STREET, TURN LEFT INTO VENUS STREET, TURN RIGHT INTO SONTONGA ROAD, TURN RIGHT INTO HOSPITAL STREET TO NATALSPRUIT TAXI RANK DROP AND/ OR PROCEED WITH KGOTSO STREET, TURN LEFT INTO TSHABALALA STREET THROUGH MANDELA SECTION TO A TEMPORALY ALLOCATED TAXI RANK AT NATALSPRUIT STATION WITH INTERMEDIATE PICK UPS AND DROP OFFS AND RETURN SAME ROUTE.
- 7.1.1.4 Palmridge (Celtis Street & Palmridge Road) (Origin), JOHANNESBURG METRO MALL TAXI RANK (Destination) -GPEMM(KAPTA)1338(10009X1001RX10138836)FROM PALMRIDGE EXTENTION 6/7 (EMABHODINI) AT CORNER ESONTWENI STREETAND NAMHLANJE STREET, JOIN NAMHLANJE STREET, JOIN CELTIS STREET, TURN RIGHT INTO SONTONGA ROAD, TURN RIGHT INTO M7(K146) TO JOIN N12 NORTH TO STEELDALE. JOIN OLD HEIDELBURG ROAD VIA MARKET INTO M2 WEST. OFF INTO RISSIK ROAD, TURN LEFT INTO JEPPE STREET, TURN RIGHT AT WEST STREET INTO METRO MALL TAXI RANK DROP OFF AND LOAD. (JOINT VENTURE BETWEEN K.A.P.T.A. AND FARADAY TAXI ASSOCIATION). Operated by gata
- 7.1.1.4 PALMRIDGE TEMPORARY ALLOCATED TAXI RANK (Origin), NATALSPRUIT HOSPITAL TAXI RANK IN KATLEHONG (Destination) - GPEMM(KAPTA)1331(10009X1000AH00138837)FROM PALMRIDGE EXTENTION 6/7 (EMABHODINI) AT CORNER ESONTWENI STREETAND NAMHLANJE STREET, JOIN NAMHLANJE STREET, JOIN CELTIS STREET, TURN RIGHT INTO SONTONGA ROAD, TURN LEFT INTO M7 ROAD, TURN RIGHT INTO MPHIKE STREET DROP AND LOAD, VIA RAMOKONOPI WEST POLICE STATION THROUGH THE FOLLOWING SECTIONS: MONISE, MOKOENA, NDLANZI, HLONGWANE, TSOLO AND HLAHATSI DROP AND LOAD, TURN RIGHT INTO KGOTSO STREET, TURN LEFT INTO NATALSPRUIT HOSPITAL TAXI RANK DROP OFFF AND LOAD AND RETURN BACK SAME ROUTE.
- 7.1.1.4 PALMRIDGE TEMPORARY ALLOCATED TAXI RANK (Origin), NATALSPRUIT HOSPITAL TAXI RANK IN KATLEHONG (Destination) - GPEMM(KAPTA)1331A1(1001P21001L500138838)FROM PALMRIDGE EXTENTION 6 AT CORNER UMQANDANE AND SONTONGA TAXI RANK TURN LEFT INTO UMQANDANE STREET, TURN LEFT INTO UDENGE STREET, TURN LEFT INTO UMBULUZI STREET, TURN RIGHT INTO SEFOKOBELEA STREET, TURN LEFT INTO CELTIS STREET, TURN RIGHT INTO COMPRETUM DRIVE, TURN RIGHT INTO CELTIS STREET, TURN LEFT INTO PALMRIDGE ROAD, JOIN MASAKHANE ROAD, TURN LEFT INTO VENUS STREET, TURN RIGHT INTO KGOTSO STREET DROP/LOAD, TURN LEFT INTO NATALSPRUIT HOSPITAL TAXI RANK DROP AND LOAD RETURN SAME ROUTE.
- 7.1.1.4 PALMRIDGE TEMPORARY ALLOCATED TAXI RANK (Origin), HENNIE ALBERTS (Meyersdal) (Destination) -GPEMM(KAPTA)1335(1001P21355GH00138839)FROM PALMRIDGE EXTENSION 1, 2,3,4,5,6,7,8. AND TAXI RANK INTO UMQANDANE STREET, NAMHLANJE STREET, UMBULUZI STREET, CELTIS STREET, COBRETOM STREET, PALMRIDGE ROAD, TURN LEFT INTO M7. JOIN KLIPRIVIER ROAD, TURN RIGHT INTO ANDRIES ROAD, TURN LEFT INTO DEVAAL STREET, JOIN MATHILDA STREET, PROCEED TO HENNIE ALBERTS STREET, CONTINUE TO MEYERSDAL TEMPORARY ALLOCATED TAXI RANK DROP OFF AND LOAD AND RETURN BACK SAME ROUTE.
- 7.1.1.4 PALMRIDGE TEMPORARY ALLOCATED TAXI RANK (Origin), ALBERTON DU PLESSIS TAXI RANK (Destination) -GPEMM(KAPTA)1334(1001P210010Q00138840)FROM PALMRIDGE EXTENSION 1, 2, 3, 4, 5, 6, 7, AND 8 ANY OTHER NEW DEVELOPMENTS INTO THE FOLLOWING STREETS: UMQANDANE STREET, NAMHLANJE STREET, UMBULUZI STREET, CELTIS STREET, COMBRETUM STREET, PALMRIDGE ROAD, SONTONGA ROAD, TURN LEFT INTO M7 JOIN OLD VEREENIGING ROAD INTO OLD HEIDELBURG ROAD TURN RIGHT INTO RING ROAD WEST, PROCEED AND JOIN RING ROAD EAST, TURN RIGHT INTO DU PLESSIS STREET, TURN LEFT INTO DU PLESSIS TAXI RANK DROP OFF AND LOAD AND RETURN.

(THE OPERATION IS A JOINT VENTURE BETWEEN G.A.T.A. AND KAPTA).

7.1.1.4 SONTONGA TEMPORARY TAXI RANK (KATLEHONG) CNR. M7 & SONTONGA STR. (Origin), GERMISTON STATION MAIN TAXI RANK (Destination) - GPEMM(KAPTA)1301A1(134ZRN1001N300138881)FROM SONTONGA TEMPORARY ALLOCATED TAXI RANK CORNER M7 AND SONTONGA STREET, LOAD, PROCEED STRAIGHT INTO SONTONGA SHOPPING MALL LOAD, PROCEED STRAIGHT INTO KATLEHONG RECREATION CENTRE LOAD ALONG THE ROUTE, PROCEED STRAIGHT INTO MASAKHANE STREET, DROP OFF AND LOAD, PROCEED STRAIGHT INTO BLACK REEF ROAD, PROCEED STRAIGHT INTO WITS RIFLES DRIVE DROP OFF AND LOAD, PROCEED STRAIGHT INTO RUSSEL ROAD DROP OFF AND LOAD, PROCEED STRAIGHT INTO LAKE ROAD DROP OFF AND LOAD, PROCEED STRAIGHT INTO JOUBERT STREET DROP OFF AND LOAD, TURN LEFT INTO MEYER STREET DROP OFF AND LOAD, TURN RIGHT INTO PARK STREET DROP OFF AND LOAD, TURN RIGHT INTO RAILWAY STREET DROP OFF AND LOAD, TURN LEFT INTO GERMISTON STATION TAXI RANK DROP OFF AND LOAD.

RETURN ROUTE: FROM THE TAXI RANK TURN RIGHT INTO PLANTATION ROAD, TURN RIGHT INTO RAND

ROAD, TURN LEFT INTO PARK ROAD, TURN LEFT INTO VICTORIA STREET, TURN RIGHT INTO GEORGE STREET, TURN LEFT INTO JOUBERT STREET AND RETURN BACK SAME ROUTE TO NATALSPRUIT HOSPITAL TAXI RANK.

ALTERNATIVE RETURN ROUTE: FROM THE TAXI RANK TURN RIGHT INTO PLANTATION ROAD, TURN LEFT INTO RAILWAY STREET, TURN RIGHT INTO OOSTHUIZEN STREET OR LINTON JONES STREET, PROCEED STRAIGHT AND JOIN POWER STREET, TURN LEFT INTO JOUBERT STREET AND RETURN BACK SAME ROUTE TO NATALSPRUIT HOSPITAL TAXI RANK.

7.1.1.4 PALMRIDGE TEMPORARY ALLOCATED TAXI RANK (Origin), VEREENIGING MAIN TAXI RANK (Destination) -GPEMM(KAPTA)1337(1001P21001GD10138882)FROM PALMRIDGE EXTENSION 1,2,3,4,5,6,7, AND 8 TAXI RANKS INTO MQANDANE STREET, JOIN NAMHLANJE STREET, JOIN CELTIS STREET, TURN RIGHT INTO SONTONGA ROAD,TURN LEFT INTO M7,TURN RIGHT INTO OLD VEREENIGING ROAD,TURN RIGHT INTO N12 FREEWAY, TURN LEF INTO MEYERTON OFF RAMP, DROP OFF,RETURN BACK TO N12 FREWAY,OFF RAMP INTO VOORTREKKER ROAD, INTO VEREENIGING MAIN TAXI RANK DROP OFF AND LOAD AND RETURN BACK SAME ROUTE.

(THE OPERATION IS A JOINT VENTURE WITH MEYERTON AFRICAN TAXI ASSOCIATION).

- 7.1.1.4 Natalspruit hospital (Kgotso Street) (Origin), ALEXANDRA PAN AFRICA TAXI RANK (Destination) -GPEMM(KAPTA)1330(1000AH1001NM10138883)FROM NATALSPRUIT TAXI RANK LOAD, INTO KGOTSO STREET, JOIN MASAKHANE STREET, JOIN BLACK REEF ROAD, TURN LEFT INTO HEIDELBERG ROAD, TURN RIGHT INTO N3 FREEWAY, TURN LEFT INTO MOODERFONTEIN OFF RAMP, TURN RIGHT INTO WORDS ROAD DROP LOAD NEAR EDENVALE HOSPITAL TURN LEFT INTO MAIN ROAD INTO CANNING ROAD JOIN NINTH AVENUE, TURN RIGHT INTO LOUIS BOTHA DRIVE DROP LOAD, TURN RIGHT INTO SECOND AVENUE INTO PAN AFRICAN TAXI RANK AND RETURN SAME ROUTE. (JOINT VENTURE - ATA)
- 7.1.1.5 Natalspruit hospital (Kgotso Street) (Origin), GERMISTON STATION MAIN TAXI RANK (Destination) -GPEMM(KAPTA)1302(1000AH1001N300138893)FROM NATALSPRUIT HOSPITAL TAXI RANK LOAD, TURN LEFT INTO HOSPITAL STREET, TURN LEFT INTO KGOTSO STREET DROP OFF AND LOAD, PROCEED STRAIGHT INTO MASAKHANE STREET DROP OFF AND LOAD, PROCEED STRAIGHT INTO BLACK REEF ROAD, PROCEED STRAIGHT INTO WITS RIFLES DRIVE DROP OFF AND LOAD, PROCEED STRAGHT INTO RUSSEL ROAD DROP OFF AND LOAD, PROCEED STRAIGHT INTO LAKE ROAD DROP OFF AND LOAD, PROCEED STRAIGHT INTO JOUBERT STREET DROP OFF AND LOAD, TURN LEFT INTO MEYER STREET DROP OFF AND LOAD, TURN RIGHT INTO JACK STREET DROP OFF AND LOAD, TURN RIGHT INTO RAILWAY STREET DROP OFF AND LOAD, TURN LEFT INTO PLANTATION ROAD DROP OFF INTO GERMISTON STATION TAXI RANK DROP OFF AND LOAD.

RETURN ROUTE: FROM THE TAXI RANK TURN RIGHT INTO PLANTATION ROAD, TURN RIGHT INTO RAND ROAD, TURN LEFT INTO PARK ROAD, TURN LEFT INTO VICTORIA STREET, TURN RIGHT INTO GEORGE STREET, TURN LEFT INTO JOUBERT STREET AND RETURN BACK SAME ROUTE TO NATALSPRUIT HOSPITAL TAXI RANK.

- 7.1.1.5 DONDONALD TAXI RANK (Origin), Wadeville North (Osborn Road) (Destination) -GPEMM(KAPTA)1308A1(1000HU1000B200139158)FROM GERMISTON JOURBET STREET TEMPORALY ALLOCATED TAXI RANK LOAD, TURN RIGHT INTO PARK ROAD, TURN LEFT INTO VICTORIA ROAD AND PROCEED TO ELSBURG ROAD, TURN LEFT INTO VOORTREKKER ROAD, TURN LEFT INTO BRUG STREET, TURN RIGHT INTO GERMISTON HEIDELBERG ROAD, TURN RIGHT INTO GRACELAND VILLAGE AND WADEVILLE INDUSTRIAL SITE INT A TEMPORALY ALLOCATED RANK
- 7.1.1.5 NATALSPRUIT HOSPITAL TAXI RANK IN KATLEHONG (Origin), SUNWARD PARK PICK' PAY TEMPORARY ALLOCATED TAXI RANK (Destination) - GPEMM(KAPTA)1309(1001L510022U00139166)FROM NATALSPRUIT HOSPITAL TAXI RANK LOAD, TURN LEFT INTO HOSPITAL STREET, TURN LEFT INTO KGOTSO STREET, PROCEED STRAIGHT INTO MASAKHANE STREET DROP OFF AND LOAD, PROCEED STRAIGHT AND JOIN BLACK REEF ROAD DROP OFF AND LOAD, TURN LEFT INTO NEDERVEEN ROAD DROP OFF AND LOAD, PROCEED STRAIGHT INTO VAN DYK ROAD, DROP OFF AND LOAD, TURN LEFT INTO HEIDELBURG ROAD, TURN RIGHT INTO KINGFISHER ROAD, TURN RIGHT INTO SUNWARD PARK PICK N' PAY DROP OFF AND LOAD AND RETRUN BACK SAME ROUTE TO NATALSPRUIT HOSPITAL TAXI RANK.
- 7.1.1.5 Natalspruit hospital (Kgotso Street) (Origin), Piet Retief (Piet Retief) (Destination) -GPEMM(KAPTA)1324A1(1000AH8201I410139170)FROM NATALSPRUIT TAXI RANK INTO KGOTSO STREET JOIN BLACK REEF ROAD, TURN RIGHT INTO DEKEMA ROAD, TURN LEFT INTO OSBORN ROAD, TURN RIGHT INTO SOUTH RAND FREEWAY N17 EAST PROCEED STRAIGHT TO LEANDRA, KINROSS, TRICHARD, BETHAL, ERMELO, TURN RIGHT INTO R65 TO AMSTERDAM DROP AND LOAD, TURN RIGHT INTO R33 TURN LEFT INTO N2 TO PIET RETIEF DROP AND LOAD, AND RETURN SAME ROUTE TO KATHLEHONG HOSPITAL TAXI RANK.

- 7.1.1.5 NATALSPRUIT HOSPITAL TAXI RANK IN KATLEHONG (Origin), ROETS (Vosloorus) (Destination) -GPEMM(KAPTA)1328A3(1001L51350X100139172)FROM NATALSPRUIT HOSPITAL TAXI RANK LOAD, TURN LEFT INTO HOSPITAL STREET, TURN RIGHT INTO SONTONGA STREET, TURN LEFT INTO VLAKPLAAS ROAD DROP OFF AND LOAD, PROCEED STRAIGHT INTO BARRY MARAIS DRIVE DROP OFF AND LOAD, TURN LEFT INTO MOKGAKWE STREET, TURN RIGHT INTO M.C BOTHA DRIVE, TURN LEFT INTO ROETS DRIVE DROP OFF AND LOAD, TURN LEFT TINTO MGUZA STREET TEMPORARY ALLOCATED TAXI RANK DROP OFF AND LOAD AND RETURN BACK SAME ROUTE TO KATHLEHONG HOSPITAL TAXI RANK.
- 7.1.1.5 MPHIKE STREET TEMPORARY TAXI RANK (KATLEHONG) (Origin), GERMISTON STATION MAIN TAXI RANK (Destination) - GPEMM(KAPTA)1301.A4(1352C11001N300139601)FROM MPHIKE TEMPORARY ALLOCATED TAXI RANK LOAD, TURN LEFT INTO SONTONGA STREET LOAD, TURN RIGHT INTO MASAKHANE STREET, DROP OFF AND LOAD, PROCEED STRAIGHT INTO BLACK REEF ROAD, PROCEED STRAIGHT INTO WITS RIFLES DRIVE DROP OFF AND LOAD, PROCEED STRAIGHT INTO RUSSEL ROAD DROP OFF AND LOAD, PROCEED STRAIGHT INTO LAKE ROAD DROP OFF AND LOAD DROP OFF AND LOAD, PROCEED STRAIGHT INTO JOUBERT STREET DROP OFF AND LOAD, TURN LEFT INTO MEYER STREET DROP OFF AND LOAD, TURN RIGHT INTO PARK STREET DROP OFF AND LOAD, TURN RIGHT INTO RAILWAY STREET DROP OFF AND LOAD, TURN LEFT INTO PLANTATION ROAD DROP OFF INTO GERMISTON STATION TAXI RANK DROP OFF AND LOAD.

RETURN ROUTE: FROM THE TAXI RANK TURN RIGHT INTO PLANTATION ROAD, TURN RIGHT INTO RAND ROAD, TURN LEFT INTO PARK ROAD, TURN LEFT INTO VICTORIA STREET, TURN RIGHT INTO GEORGE STREET, TURN LEFT INTO JOUBERT STREET AND RETURN BACK SAME ROUTE TO NATALSPRUIT HOSPITAL TAXI RANK.

ALTERNATIVE RETURN ROUTE: FROM THE TAXI RANK TURN RIGHT INTO PLANTATION ROAD, TURN LEFT INTO RAILWAY STREET, TURN RIGHT INTO OOSTHUIZEN STREET OR LINTON JONES STREET, PROCEED STRAIGHT AND JOIN POWER STREET, TURN LEFT INTO JOUBERT STREET AND RETURN BACK SAME ROUTE TO NATALSPRUIT HOSPITAL TAXI RANK.

7.1.1.5 NATALSPRUIT HOSPITAL TAXI RANK (Origin), GERMISTON STATION MAIN TAXI RANK (Destination) -GPEMM(KAPTA)1302A(1002451001N300147804) FROM NATALSPRUIT HOSPITAL TAXI RANK LOAD, TURN LEFT INTO HOSPITAL STREET, TURN LEFT INTO KGOTSO STREET DROP OFF AND LOAD, PROCEED STRAIGHT INTO MASAKHANE STREET DROP OFF AND LOAD, PROCEED STRAIGHT INTO BLACK REEF ROAD, TURN RIGHT INTO JUNCTION HILL INTO DEKEMA ROAD DROP OFF AND LOAD, TURN LEFT INTO OSBORN ROAD, DROP OFF AND LOAD, PROCEED STRAIGHT INTO WERBER ROAD, PROCEED STRAIGHT IN TO PRESIDENT STREET DROP OFF AND LOAD, TURN RIGHT INTO JACK STREET DROP OFF AND LOAD, PROCEED STRAIGHT AND JOIN PARK ROAD DROP OFF AND LOAD, TURN RIGHT INTO RAILWAY STREET, TURN LEFT INTO GERMISTON STATION TAXI RANK DROP OFF AND LOAD. RETURN ROUTE: FROM THE TAXI RANK TURN RIGHT INTO PLANTATION ROAD, TURN LEFT INTO RAILWAY STREET, TURN RIGHT INTO LINTON JONES, TURN LEFT INTO WERBER STREET AND RETURN BACK SAME ROUTE TO KATLEHONG HOSPITAL TAXI RANK.

- 1) AOGPGP0113294 2) MD MOFOKENG 5307025415088 2
- 4) LGPGP0137915 Transfer of OL
- 6)

1930 VAAL WEST TAXI ASSOCIATION 5) 1 x 15 (Seating)

Gazette Number: GPG 96 (16 May 2013)

3) 1501 SHARPEVILLE, SHARPEVILLE, VEREENIGING,

- 7.1.) Proposed List of Routes
- 7.1.1.) Minibus taxi-type service
- 7.1.1.1. RESIDENSIA TEMPORARY ALLOCATED TAXI RANK (Origin), VEREENIGING TAXIDO JUCTION PLATFORM 16, 17 & 18 (Destination) - GPSDMVWTA1701A3(1001HT1001J500050999)FROM RESIDENSIA TEMPORARY ALLOCATED TAXI RANK LOAD JOIN SEBE STREET PROCEED STRAIGHT TURN RIGHT AND JOIN JOHAN VAN DER MERWE STREET JOIN SELBORN ROAD ALONG THE ROUTE DROP OFF AND LOAD PASS ZONE 7 CLINIC INTO SMALL FARM EVATON (ZONE 8) PROCEED STRAIGHT AND TURN LEFT INTO BOUNDARY ROAD PASS MAKGALEMELE SHOPPING CENTRE TILL JOIN MOSHOESHOE ROAD TURN LEFT INTO MOSHOESHOE ROAD DROP OFF AND LOAD PROCEEDING ALONG THIS ROUTE DROP OFF AND LOAD AT FOLLOWING POINTS: ZONE 12, 11, 10, MASOHENG POST OFFICE, SEBOKENG HOSTEL, SEBOKENG HOSPITAL, HOUTKOPHEUWEL SOCIAL WELFARE DEPARTMENT AND AT CLINIX PROCEED STRAIGHT ON FRIKKIE MEYER EXTENSION TURN LEFT INTO R28 JOIN BOY LOUW ROAD JOIN BEACONSFIELD AVENUE AT CORNER VAN RIEBECK AND BEACONSFIELD AVENUE DROP OFF PROCEED CORNER JOUBERT STREET AND BEACONSFIELD DROP OFF PROCEED CORNER LESLIE AND BEACONSDFIELD DROP OFF IN VEREENIGING DROP OFF AT CORNER BEACONSFIELD AND VOORTREKKER PROCEED STRAIGHT UP TO VEREENIGING TAXIDO JUNCTION PLATFORM 16, 17 & 18 TAXI RANK DROP OFF AND LOAD TURN LEFT INTO UNION ROAD TURN RIGHT INTO SENATOR MARKS AVENUE TURN RIGHT INTO BOTHA AVENUE TURN LEFT INTO BEACONSFIELD AVENUE RETURN BACK THE SAME ROUTE TO RESIDENSIA TEMPORARY ALLOCATED TAXI RANK.
- 7.1.1.2. RESIDENSIA TEMPORARY ALLOCATED TAXI RANK (Origin), VEREENIGING TAXIDO JUCTION TAXI RANK (PLATFORM 19, 20 & 21) (Destination) GPSDMVWTA1701A1(1001HT1001HU00051001)FROM RESIDENSIA TEMPORARY ALLOCATED TAXI RANK LOAD JOIN SEBE STREET PROCEED STRIAGHT INTO EASTERN BY-PASS LOADING ALONG THE ROUTE, JOIN LEBOHANG MAHATA STREET DROP OFF AND LOAD AT EATONSIDE STATION, PROCEED TO KWAGGASTROOM STATION DROP OFF AND LOAD, PROCEED TO CORNER LEBOHANG MAHATA AND HOUTKOP WEG TURN LEFT DROP OFF AND LOAD PROCEED INTO HOUTKOP WEG ALONG THE ROUTE DROP OFF AND LOAD PROCEED, TURN LEFT INTO HOUTKOP WEG ALONG THE ROUTE DROP OFF AND LOAD TURN RIGHT INTO VAN RIEBECK STREET ALONG THE ROUTE DROP OFF AND LOAD AND TURN LEFT INTO DE VILLIERS AVENUE DROP OFF AND LOAD AND TURN RIGHT INTO LOAD TURN LEFT INTO BEACONSFIELD AVENUE DROP OFF AND LOAD CORNER BEACONSFIELD AND VOORTREKKER DROP OFF AND LOAD PROCEED STRAIGHT TO VEREENIGING TAXIDO JUNCTION TAXI RANK PLATFORM 19, 20 & 21 DROP OFF AND LOAD TURN RIGHT INTO UNION ROAD LEFT INTO DE VILLIERS RIGHT INTO JAN SMUTS AVENUE RIGHT INTO VAN RIEBECK AVENUE RIGHT INTO HOUTKOP WEG AND RETURN BACK THE SAME ROUTE TO RESIDENSIA TEMPORARY ALLOCATED TAXI RANK.
- 7.1.1.3. RESIDENSIA TEMPORARY ALLOCATED TAXI RANK (Origin), VEREENIGING TAXIDO JUCTION TAXI RANK (PLATFORM 19, 20 & 21) (Destination) - GPSDMVWTA1701A2(1001HT1001HU00051003)FROM RESIDENSIA TEMPORARY ALLOCATED TAXI RAŃK LOAD JOIN SEBE STREET TURN RIGHT INTO JOHAN VAN DER MERWE STREET TURN LEFT INTO VILAKAZI STREET AND LOADING ALONG THE FOLLOWING ZONES: ZONE 6, 7, 8, 10,11 AND 12 DROP OFF AND LOAD PROCEED ALONG JOIN WESSELS MOTA PROCEED AND TURN LEFT INTO MOSHOESHOE ROAD TURN RIGHT INTO LEROTHODI STREET, AT THE CLINIC TURN LEFT INTO ZONE 13, PROCEED STRAIGHT AND TURN RIGHT AND LEFT INTO ZONE 14 TURN LEFT AT ZONE 14 SHOPPING COMPLEX ALONG THE ROUTE DROP OFF AND LOAD TURN RIGHT INTO MOSHOESHOE ROAD, LOADING AT MASOHENG POST OFFICE, SEBOKENG HOSTEL, SEBOKENG HOSPITAL, HOUTHEUWEL SOCIAL WELFARE DEPARTMENT AND AT CLINIX PROCEED STRAIGHT ON FRIKKIE MEYER EXTENSION PROCEED STRAIGHT AND TURN LEFT INTO R28 JOIN BOY LOUW ROAD JOIN BEACONSFIELD AVENUE AT CORNER VAN RIEBECK AND BEACONSFIELD AVENUE DROP OFF PROCEED CORNER JOUBERT STREET AND BEACONSFIELD DROP OFF PROCEED CORNER LESLIE AND BEACONSDFIELD DROP OFF IN VEREENIGING DROP OFF AT CORNER BEACONSFIELD AND VOORTREKKER PROCEED STRAIGHT UP TO VEREENIGING TAXIDO JUNCTION TAXI RANK PLATFORM 19, 20 & 21 DROP OFF AND LOAD TURN LEFT INTO UNION ROAD TURN RIGHT INTO SENATOR MARKS AVENUE TURN RIGHT INTO BOTHA AVENUE TURN LEFT INTO BEACONSFIELD AVENUE RETURN BACK THE SAME ROUTE TO RESIDENSIA TEMPORARY ALLOCATED TAXI RANK.
- 7.1.1.4. RESIDENSIA TEMPORARY ALLOCATED TAXI RANK (Origin), VEREENIGING TAXIDO JUCTION TAXI RANK (PLATFORM 19, 20 & 21) (Destination) - GPSDMVWTA1701(1001HT1001HU00051008)FROM RESIDENSIA TEMPORARY ALLOCATED TAXI RANK LOAD TURN RIGHT INTO UNION ROAD PROCEED AND TURN RIGHT INTO UNION ROAD DROP OFF AND LOAD TURN LEFT INTO ADAMS ROAD DROP OFF AND LOAD ALONG THE ROUTE DROP OFF AND LOAD TURN LEFT INTO MOSHOESHOE ROAD DROP OFF AND LOAD AT KANANA PROCEEDING ALONG THIS ROUTE DROP OFF AND LOAD AT FOLLOWING POINTS: ZONE 12, 11, 10, MASOHENG POST OFFICE, SEBOKENG HOSTEL, SEBOKENG HOSPITAL, HOUTHEUWEL SOCIAL WELFARE DEPARTMENT AND AT CLINIX PROCEED STRAIGHT ON FRIKKIE MEYER EXTENSION PROCEED STRAIGHT AND TURN LEFT INTO R28 JOIN BOY LOUW ROAD TURN RIGHT INTO GAVENDISH ROAD TURN LEFT INTO GORVEN MBEKI DROP OFF

AND LOAD JOIN RAMOKGOASE STREET TURN LEFT INTO SEISO STREET DROP OFF JOIN DUBULA DRIVE DROP OFF PROCEED STRAIGHT TO SHARPVILLE VUKA TAXI RANK DROP OFF AND LOAD RETURN BACK THE SAME ROUTE TO RESIDENSIA TEMPORARY ALLOCATED TAXI RANK.

- 7.1.1.5. SEBOKENG ZONE 14 TEMPORARY ALLOCATED TAXI RANK (Origin), VEREENIGING TAXIDO JUCTION TAXI RANK (PLATFORM 30, 31 & 33) (Destination) - GPSDMVWTA1702(1001HV1001HW00051010)FROM SEBOKENG ZONE 14 TEMPORARY ALLOCATED TAXI RANK LOAD TURN LEFT AND PASS BOTEBO TSEBO HIGH SCHOOL TURN LEFT AND PROCEED STRAIGHT ALONG THE ROUTE DROP OFF AND LOAD TURN LEFT TOWARDS GOBIZ TWALA PROCEED STRAIGHT DROP OFF AND LOAD PASS ZONE 14 COMMUNITY HALL, TURN RIGHT INTO MOSHOESHOE ROAD LOAD AT MASOHENG POST OFFICE, SEBOKENG HOSTEL, SEBOKENG HOSPITAL, HOUTHEUWEL SOCIAL WELFARE DEPARTMENT AND AT CLINIX PROCEED STRAIGHT ON FRIKKIE MEYER EXTENSION PROCEED STRAIGHT AND TURN LEFT INTO R28 JOIN BOY LOUW ROAD JOIN BEACONSFIELD AVENUE AT CORNER VAN RIEBECK AND BEACONSFIELD AVENUE DROP OFF PROCEED CORNER JOUBERT STREET AND BEACONSFIELD DROP OFF PROCEED CORNER LESLIE AND BEACONSDFIELD DROP OFF IN VEREENIGING DROP OFF AT CORNER BEACONSFIELD AND VOORTREKKER PROCEED STRAIGHT UP TO VEREENIGING TAXIDO JUNCTION TAXI RANK PLATFORM 30, 31 & 33 DROP OFF AND LOAD TURN LEFT INTO UNION ROAD TURN RIGHT INTO SENATOR MARKS AVENUE TURN RIGHT INTO BOTHA AVENUE TURN LEFT INTO BEACONSFIELD AVENUE RETURN BACK THE SAME ROUTE TO SEBOKENG ZONE 14 TEMPORARY ALLOCATED TAXI RANK.
- 7.1.1.6. RESIDENSIA TEMPORARY ALLOCATED TAXI RANK (Origin), SHARPVILLE (VUKA TAXI RANK) (Destination) -GPSDMVWTA1706A(1001HT1001I000051519)FROM RESIDENSIA TEMPORARY ALLOCATED TAXI RANK TURN RIGHT INTO UNION ROAD PROCEED AND TURN RIGHT INTO UNION ROAD DROP OFF AND LOAD TURN LEFT INTO ADAMS ROAD DROP OFF AND LOAD ALONG THE ROUTE DROP OFF AND LOAD TURN LEFT INTO MOSHOESHOE ROAD DROP OFF AND LOAD AT KANANA PROCEEDING ALONG THIS ROUTE DROP OFF AND LOAD AT FOLLOWING POINTS: ZONE 12, 11, 10, MASOHENG POST OFFICE, SEBOKENG HOSTEL, SEBOKENG HOSPITAL, HOUTHEUWEL SOCIAL WELFARE DEPARTMENT AND AT CLINIX PROCEED STRAIGHT ON FRIKKIE MEYER EXTENSION PROCEED STRAIGHT AND TURN LEFT INTO R28 JOIN BOY LOUW ROAD TURN RIGHT INTO GAVENDISH ROAD TURN LEFT INTO GORVEN MBEKI DROP OFF AND LOAD JOIN RAMOKGOASE STREET TURN LEFT INTO SEISO STREET DROP OFF JOIN DUBULA DRIVE DROP OFF PROCEED STRAIGHT TO SHARPVILLE VUKA TAXI RANK DROP OFF AND LOAD RETURN BACK THE SAME ROUTE TO RESIDENSIA TEMPORARY ALLOCATED TAXI RANK.
- 7.1.1.7. EVATON WEST EXT 11 (TEMPORARY ALLOCATED TAXI RANK) (Origin), THREE RIVERS SQUARE TAXI RANK (Destination) - GPSDM(VWTA)1707(1001IM1001IQ00120463)FROM EVATON WEST EXTENSION 11 TEMPORARY ALLOCATED TAXI RANK LOAD TURN LEFT INTO KING MOSHOESHOE ROAD TURN RIGHT INTO GOLDEN HIGHWAY R553 PROCEED THROUGH POLOKONG TURN LEFT INTO SABELO PHAMA STREET PROCEED AND TURN RIGHT INTO MOSHOESHOE ROAD TURN LEFT INTO HOUTKOP WEG TURN LEFT INTO HOUTKOP WEG ALONG THE ROUTE DROP OFF AND LOAD TURN RIGHT INTO KLIP RIVER DRIVE WEST TURN LEFT INTO UMTATA STREET RIGHT INTO ASSEGAAI STREET TURN LEFT INTO GENERAL HERTZOG DROP OFF AND LOAD ALONG THE ROUTE, TURN RIGHT INTO NILE STREET TURN LEFT INTO THREE RIVERS SQUARE TAXI RANK DROP OFF AND LOAD AND RETURN THE SAME ROUTE TO EVATON WEST EXT 11 TEMPORARY TAXI RANK.
- 7.1.1.8. SEBOKENG ZONE 21 TEMPORARY ALLOCATED TAXI RANK (Origin), VEREENIGING TAXIDO JUCTION TAXI RANK (PLATFORM 30, 31 & 33) (Destination) GPSDMVWTA1705(1001HX1001HW00051011)FROM SEBOKENG ZONE 21 TEMPORARY ALLOCATED TAXI RANK LOAD PROCEED STRAIGHT AND TURN RIGHT INTO K176 DROP OFF AND LOAD AT WESTSIDE PARK RETURN AND TURN RIGHT INTO R553 PROCEED STRAIGHT DROP OFF AND LOAD AT POLOKONG PROCEED AND TURN LEFT INTO R28 JOIN BOY LOUW ROAD, JOIN BEACONSFIELD AVENUE AT CORNER VAN RIEBECK AND BEACONSFIELD AVENUE DROP OFF PROCEED CORNER JOUBERT STREET AND BEACONSFIELD DROP OFF PROCEED CORNER LESLIE AND BEACONSFIELD DROP OFF IN VEREENIGING DROP OFF AT CORNER BEACONSFIELD AND VOORTREKKER PROCEED STRAIGHT UP TO VEREENIGING TAXIDO JUNCTION TAXI RANK PLATFORM 30, 31 & 33 DROP OFF AND LOAD TURN LEFT INTO UNION ROAD TURN RIGHT INTO SENATOR MARKS AVENUE TURN RIGHT INTO BOTHA AVENUE TURN LEFT INTO BEACONSFIELD AVENUE RETURN BACK THE SAME ROUTE TO SEBOKENG ZONE 21 TEMPORARY ALLOCATED TAXI RANK
- 7.1.1.9. VEREENIGING TAXIDO JUCTION TAXI RANK (PLATFORM 30, 31 & 33) (Origin), SONLAND PARK BUS/ TAXIRANK (Destination) GPSDMVWTA1704(1001HW1001HZ00051012)FROM VEREENIGING TAXIDO JUNCTION TAXI RANK PLATFORM 30, 31 & 33 LOAD TURN RIGHT INTO UNION ROAD PROCEED AND TURN LEFT INTO DE VILLIERS STREET TURN RIGHT INTO VOORTREKKER ROAD PROCEED STRAIGHT PROCEED ON R82 TURN LEFT INTO JIMMY SENCLAIR JOIN LANGRAND STREET TURN RIGHT INTO REYNOLDS STREET ALONG THE ROUTE DROP OFF AND LOAD PROCEED STRAIGHT AND U-TURN INTO REYNOLDS STREET AT FALCORNERIDGE BUS/TAXI RANK DROP OFF AND LOAD PROCEED STRAIGHT AND TURN RIGHT INTO LANGRAND STREET TURN LEFT INTO SKIPPIE BOTHA U-TURN AT WATERBERG ALONG THE ROUTE DROP OFF AND LOAD BACK TO SONLAND PARK BUS/TAXI RANK DROP OFF AND LOAD RETURN BACK THE SAME ROUTE TO VEREENIGING TAXIDO JUNCTION TAXI RANK PLATFORM 30, 31 & 33.

7.1.1.1 VEREENIGING TAXIDO JUCTION TAXI RANK (PLATFORM 30, 31 & 33) (Origin), STEELPARK TEMPORARY ALLOCATED TAXI RANK (Destination) - GPSDMVWTA1703(1001HW12057K00051013)FROM VEREENIGING TAXIDO JUNCTION TAXI RANK PLATFORM 30, 31 & 33, LOAD TURN LEFT INTO UNION ROAD TURN RIGHT INTO SENATOR MARKS AVENUE TURN RIGHT INTO BOTHA AVENUE TURN LEFT INTO BEACONSFIELD AVENUE JOIN BOY LOUW ROAD TURN RIGHT INTO ANTON STEGMAN STREET TURN LEFT INTO PIERRE DE VILLIERS STREET TURN LEFT INTO BUCHAN AVENUE RIGHT INTO JOCK-OOSTERLAK STREET, JOIN FERRUM ROAD TURN RIGHT INTO IRIDIUM STREET TURN RIGHT INTO PHOSPHORUS STREET TURN LEFT INTO TUNGSTEN ROAD TURN LEFT INTO LITHIUM ROAD JOIN URANIUM STREET TURN RIGHT INTO NICKEL STREET TURN LEFT INTO CARBON ROAD TO STEELPARK TEMPORARY ALLOCATED TAXI RANK DROP OFF AND LOAD, RETURN BACK THE SAME ROUTE TO VEREENIGING TAXIDO JUNCTION TAXI RANK PLATFORM 30, 31 & 33.

1) AOGPGP0113318 2) P DUBE 4010105959089 9	3) 24732 INKUNZI STREET, DIEPKLOOF EXT PHASE 3, SOWETO, 1862 WITWATERSRAND AFRICAN TAXI OWNERS ASSOCIATION
4) LGPGP0159268 Replacement of Vehicle6)	5) 1 x 14 (Seating) Gazette Number: GPG 96 (16 May 2013)

7.1.) Proposed List of Routes

- 7.1.1.) Minibus taxi-type service
- 7.1.1.1. Green Village (Shenza St) (Origin), JEPPE STATION TAXI RANK @ c/o John Page Drive and Main Street) (Destination) - GPCOJ(WATA)7903.A4(10003Z1001Y500119750)FROM GREEN VILLAGE TEMPORARY ALLOCATED TAXI RANK, LOAD, TURN LEFT INTO PARIS AVENUE PROCEED IN PITSE STREET IN EMNDENI TURNING RIGHT INTO ZAMUKULUNGISA STREET, TURN LEFT INTO MATSHAYA ROAD, INTO BOLANI ROAD, AT JABULANI FIRE STATION, INTO MPHUTHI STREET IN C.W.J PROCEED OVER ROODEPOORT ROAD TURN RIGHT INTO KHUMALO STREET AT ORLANDO WEST STRAIGHT AND TURN LEFT INTO MOOKI STREET LOADING AT ORLANDO BRIDGE ORLANDO SAPS ORLANDO COURT, ORLANDO STADIUM THEN ACROSS SOWETO HIGHWAY INTO MAIN ROAD, TURNING RIGHT INTO MAIN REEF ROAD, OFF LOADING AND LOADING PROCEEDING IN MAIN REEF ROAD, LOADING AND AT CROESUS STATION, PROCEED, OFF LOADING AND LOADING UNTIL TURNING RIGHT INTO JOHN PAGE STREET IN JEPPE OFF LOADING AT JEPPE STATION TAXI RANK.

ON RETURN USE COMMISSIONER STREET UNTIL FORDSBURG AND PROCEED ON SAME ROUTE BACK TO GREEN VILLAGE.

7.1.1.2. Orlando Station (Orlando Station) (Origin), JEPPE STATION TAXI RANK @ c/o John Page Drive and Main Street) (Destination) - GPCOJ(WATA)7906(1000891001Y500119862)7906 FROM ORLANDO POLICE STATION TEMPORARY ALLOCATED TAXI RANK, LOAD, PROCEED INTO MOOKI STREET LOADING AT ORLANDO COURT AT ORLANDO STADIUM STRAIGHT IN MOOKI STREET ACROSS SOWETO HIGHWAY INTERSECTION, INTO MAIN ROAD IN NOORDGESIG, STRAIGHT TO NEW CANADA ROAD TURN RIGHT INTO MAIN REEF ROAD LOADING AND OFFLOADING PROCEED STRAIGHT LOADING AND OFFLOADING AT CROESUS STATION. PROCEED IN MAIN REEF ROAD INTO LEFT AT TREU STREET IN FORDSBURG PROCEED IN BACK PARK STREET TURNING RIGHT INTO MAIN ROAD LOADING AND OFFLOADING AT ORIENTAL PLAZA THEN PROCED TO MARKET STREET LOADING AND OFFLOADING TURN RIGHT INTO JOHN PAGE STREET IN JEPPE STATION TAXI RANK. OFFLOAD AND LOAD.

ON RETURN USE COMMISSIONER STREET UNTIL FORDSBURG AND PROCEED ON SAME ROUTE BACK TO DOBSONVILLE ISLAND TAXI RANK.

7.1.1.3. Orlando Station (Orlando Station) (Origin), JEPPE STATION TAXI RANK @ c/o John Page Drive and Main Street) (Destination) - GPCOJ(WATA)7906.A1(1000891001Y500119863)FROM ORLANDO POLICE STATION TEMPORAY ALLOCATED TAXI RANK, LOAD, PROCEED INTO MOOKI STREET PASS ORLANDO COURT LOADING AT ORLANDO STADIUM STRAIGHT ON MOOKI STREET, TURN RIGHT TO SOWETO HIGHWAY, TURNING LEFT INTO OPHIR STREET, TURN PROCEED TO WESTGATE STATION, PROCEED INTO NTEMI PILISO, TURN RIGHT INTO MARKET STREET, PROCEED TO JOHN PAGE STREET, PCOEED AND ENTER JEPPE STATION TAXI RANK, OFFLOAD AND LOAD.

ON RETURN USE COMMISSIONER STREET TURN LEFT INTO NTEMI PILISO STREET AND PROCEED ON SAME ROUTE BACK TO ORLANDO POLICE STATION TAXI RANK.

7.1.1.4. Orlando Station (Orlando Station) (Origin), JEPPE STATION TAXI RANK @ c/o John Page Drive and Main Street) (Destination) - GPCO(WATA)7906.A2(1000891001Y500119865)FROM ORLANDO TAXI RANK, LOAD, TURN RIGHT INTO RATHEBE STREET, PROCEED AND JOIN MOOKI STREET, TURN RIGHT INTO SOWETO HIGH WAY, PROCEED INTO BOOYSENS OPHIRTON ROAD, TURN LEFT INTO OPHIR ROAD, PROCEED INTO KIMBERLEY – BOOYSENS ROAD, PROCEED AND JOIN EARP STREET, PROCEED INTO WEBBER STREET, PROCEED INTO WESTEX STREET, TURN RIGHT INTO TRUMP STREET, TURN LEFT INTO WEST STREET, TURN RIGHT INTO MARKET STREET, TURN RIGHT INTO COMMISSIONER STREET TAXI RANK,OFF – LOAD, LOAD,

RETURN BACK THE SAME ROUTE.

- 7.1.1.5. Green Village (Shenza St) (Origin), BARAGWANATH HOSPITAL MAIN TAXI RANK (Destination) -GPCOJ(WATA)7916(10003Z1001S300120139)FROM GREEN VILLAGE TEMPORARY ALLOCATED TAXI RANK, LOAD, TURN RIGHT INTO PARIS AVENUE, TO PITSE STREET, INTO EMNDENI TURNING RIGHT INTO ZMUKULUNGISA STREET, AT FIRST-GATE TAXI RANK, EMNDENI, TURNING LEFT INTO MASHAYA STREET, TURN LEFT INTO BOLANI ROAD, LOADING ALONG BOLANI ROAD PROCEED TO INHLANZANE HOSTEL RANK, PROCEED INTO MPHUTHI STREET IN CJW, PROCEED TO MAKHETHA SHOPS RANK, LOAD AND OFFLOAD, PROCEED AND CROSS ROODEPOORT ROAD, TO TURN RIGHT INTO MZILIKAZI ROAD, PROCEED AND PASS FIVE-ROSE PARK (MOFOLO PARK), TURN LEFT INTO MNCUBE DRIVE, TURN RIGHT INTO MPITA DRIVE, THEN LEFT AT ORLANDO WEST INTO KHUMALO STREET, PROCEED WITH SOFASONKE STREET, TURN RIGHT INTO MASOPHA STREET, IN ORLANDO EAST, PROCEED STRAIGHT TO JACK KLIPPEN ROAD, IN DIEPKLOOF, PROCEED UNTIL TURN RIGHT INTO IMMINK DRIVE PROCEED AND TURN LEFT INTO BARAGWANATH TAXI RANK OFFLOAD AND LOAD. RETURN USING SAME ROUTE
- 7.1.1.6. Green Village (Shenza St) (Origin), BARAGWANATH HOSPITAL MAIN TAXI RANK (Destination) -GPCOJ(WATA)7916.A2(10003Z1001S300120140)FROM GREEN VILLAGE TEMPORARY ALLOCATED TAXI RANK, LOAD, PROCEED INTO PARIS STREET, PROCEED OVER THE BRIDGE INTO PITSE STREET, TURN LEFT INTO ZAMULUKUNGISA STREET, AT FIRST-GATE RANK AT EMNDENI, LOADING PROCEED TO OBED STREET, TURN LEFT INTO BENDILE STREET, TO IKHWEZI STATION RANK LOAD AND THEN TURN LEFT INTO ZULU STREET, PROCEED INTO MAHALEFELE STREET, LOAD AND OFF LOAD AT MAPONYA SHOPPING COMPLEX RANK PROCEED DOWN PELA STREET, STRAIGHT TO KHUMALO STREET, IN ORLANDO WEST INTO SOFASONKE STREET IN ORLANDO EAST, TURN LEFT INTO MOOKI STREET, THEN TURN RIGHT INTO MASOPHA STREET AT ORLANDO STATION, PROCEED THROUGH REITZ CIRCLE TURNING INTO NICHOLAS STREET, DOWN TO POWER STATION TURN LEFT ITNO POTCHESTROOM ROAD AND TURN LEFT INTO BARAGWANATH TAXI RANK. OFFLOAD AND LOAD.

RETURN USING SAME ROUTE.

- 7.1.1.7. DOBSONVILLE (ISLAND) TAXI RANK) (Origin), Mofolo-North (Diepkloof / Meadowlands) (Destination) -GPCOJ(WATA)7915(1001ZD12058U00120141)FROM DOBSONVILLE ISLAND TEMPORARY ALLOCATED TAXI RANK, LOAD, PROCEED INTO MAPHAELA STREET, TURN RIGHT INTO MZIMBA STREET, LOADING OVER THE BRIDGE PROCEED INTO MBALO STREET TURNING RIGHT INTO TSHABALALA STREET TO EMDENI BAZAAR TURNING LEFT INTO ZAMUKULUNGISA STREET PROCEED WITH OBED STREET INTO BENDILE STREET INTO KOMA ROAD INTO IKHWEZI STATION OFFLOAD AND LOAD U-TURN BACK TO ISLAND.
- 7.1.1.8. Green Village (Shenza St) (Origin), Mofolo-North (Diepkloof / Meadowlands) (Destination) -GPCOJ(WATA)7908(10003Z12058U00119868)FROM GREEN VILLAGE TEMPORARY ALLOCATED TAXI RANK, LOAD TURN RIGHT INTO PARIS AVENUE, PROCEED TO PITSE STREET EMNDENI, TURNING LEFT INTO ZAMUKULUNGISA STREET, IN FIRST GATE TAXI RANK EMNDENI, PROCEED TO ZOLA CLINIC AND PASS OBED STREET, TURN LEFT TO BENDILE STREET, LOADING TO KOMA STREET, INTO IKHWEZI STATION TAXI RANK OFFLOADING AND LOADING.

BACK SAME WAY TO GREENVILLAGE TAXI RANK.

7.1.1.9. Zola (Doornkop / Soweto) (Origin), Mofolo-North (Diepkloof / Meadowlands) (Destination) -GPCOJ(WATA)7909(12058312058U00119869)FROM ZOLA NORTH TAXI RANK (MORNING RANK) LOAD PROCEED BOKAZI STREET IN ZOLA NORTH, TURN LEFT INTO BENDILE STREET, THROUGH TO JABULANI, TURN LEFT INTO KOMA ROAD, STRAIGHT TO IKHWEZI STATION TAXI RANK OFFLOADING AND LOADING.

BACK THE SAME WAY TO ZOLA NORTH MORNING RANK.

7.1.1.1 Naledi Station (Nkadimeng st) (Origin), Emdeni (Doornkop / Soweto) (Destination) -GPCOJ(WATA)7910(10004612057U00119870)FROM NALEDI STATION TAXI RANK, TURN RIGHT INTO MELATO STREET, PROCEED TO KGAREBE STREET, TURN LEFT INTO ZAMOKULUNGISA STREET, TURN RIGHT INTO SONDELA STREET, TURN LEFT INTO BOTANI STREET, TURN LEFT INTO BIYELA STREET, PROCEED TO EMNDENI EXTENSION TEMPORARY ALLOCATED TAXI RANK, OFF LOAD AND LOAD ON RETURN TURN LEFT INTO TSUKUDU STREET TURN RIGHT INTO PHINDWA STREET, TURN LEFT INTO VILIKAZI STREET, TURN RIGHT INTO LENGKOROANE STREET, TURN LEFT INTO MAMASILANOKA STREET, PROCEED STRAIGHT INTO TSEPE STREET, TURN RIGHT INTO VILAKAZI STREET, TURN RIGHT INTO TONKI STREET, TURN LEFT INTO PITSE STREET, TURN RIGHT INTO BENDILE STREET, PROCEED STRAIGHT INTO LEGWALE, TURN RIGHT INTO KGAREBE AND PROCEED TO NALEDI STATION. OFF LOAD AND LOAD EMNDENI EXTENSION.

RETURN ON THE SAME ROUTE.

7.1.1.1 Jabulani (Doornkop / Soweto) (Origin), Zola (Doornkop / Soweto) (Destination) -GPCOJ(WATA)7911(12058M12058300119871)FROM JABULANI INHLANZANE STATION, TURN LEFT INTO BOLANI ROAD, TURN RIGHT INTO MAPHUMULO STREET, PROCEED TO ZOLA 1 TEMPORARY ALLOCATED TAXI RANK OFF LOAD AND LOAD.

ON RETURN TURN LEFT INTO MALUNGA STREET, TURN LEFT INTO MAPHANGO STREET, TURN LEFT INTO BOLANI STREET PROCEED BACK TO JABULANI NHLANZANE STATION.

7.1.1.1 Mofolo-South (Doornkop / Soweto) (Origin), DOBSONVILLE (ISLAND) TAXI RANK) (Destination) -GPCOJ(WATA)7912(12058P1001ZD00119872)FROM THE TAXI RANK PROCEED WITH THE KOMA STREET, TURN RIGHT INTO ROODEPOORT, TURN LEFT INTO ZULU DRIVE, PROCEED STRAIGHT INTO MAHALEFELE, PROCEED STRAIGHT INTO PELA ROAD, PROCEED STRAIGHT INTO KUMALO STREET, TURN LEFT INTO KLIPSPRUIT VALLEY MAIN ROAD, TURN RIGHT INTO SOWETO HIGHWAY, PROCEED STRAIGHT INTO BOOYSENS – OPHIRTON ROAD, TURN LEFT INTO OPHIR ROAD, PROCEED STRAIGHT INTO KIMBERLEY – BOOYSENS ROAD, PROCEED STRAIGHT INTO EARP STREET, PROCEED AND JOIN WEBBER STREET, PROCEED INTO THE TAXI RANK, OFF – LOAD, LOAD

RETURN BACK THE SAME ROUTE.

- 7.1.1.1 Mofolo-North (Diepkloof / Meadowlands) (Origin), Meadowlands Taxi Rank(Zone 10) (Destination) -GPCOJ(WATA)7913(12058U10017U00119873)FROM IKHWEZI STATION TAXI RANK, LOAD, PROCEED TRHOUGH MMILA STREET TO MEADOWLANDS ZONE TEN (10) OFFLOAD AND LOAD BACK THE SAME WAY TO IKHWEZI STATION RANK.
- 7.1.1.1 Green Village (Shenza St) (Origin), JEPPE STATION TAXI RANK @ c/o John Page Drive and Main Street) (Destination) - GPCOJ(WATA)7903.A5(10003Z1001Y500119846)FROM GREEN VILLAGE TEMPORARY ALLOCATED TAXI RANK, LOAD, TURN LEFT INTO PARIS AVENUE, PROCEED TO EMNDENI IN PITSE STREET, TURN LEFT ITNO MATSHAYA ROAD, INTO BOLANI ROAD, AT JABULANI FIRE STATION, INTO MPHUTHI STREET IN C.W.J PROCED OVER ROODEPOORT ROAD TURN RIGHT INTO KHUMALO STREET IN ORLANDO WEST, TURN LEFT INTO KLIPRIVIER VALLEY ROAD PROCEED AND TURN RIGHT INTO SOWETO HIGHWAY TURN LEFT AT SOWETO HIGHWAY AND MOOKI STREET INTO MAIN ROAD IN NOORDGESIG, STRAIGHT INTO NEW CANADA ROAD, UPTO MAIN REEF ROAD TURNING RIGHT, LOADING AND OFF LOADING, PROCEED STRAIGHT LOADING AND OFF LOADING AT CROESUS STATION PROCEED IN MAIN REEF ROAD TURN LEFT INTO PARK STREET TURNING RIGHT INTO MAIN ROAD IN MAYFAIR OFF LOADING AND LOADING AT ORIENTAL PLAZA THEN PROCEED TO MARKET STREET LOADING AND OFF LOADING TURNING RIGHT INTO JOHN PAGE STREET AT JEPPE STATION RANK OFF-LOAD AND LOAD.

ON RETURN USE COMMISSIONER STREET UNTIL FORDSBURG AND PROCEED ON SAME ROUTE BACK TO GREEN VILLAGE.

- 7.1.1.1 Cross Rd A (Roodepoort) (Origin), DOBSONVILLE (ISLAND) TAXI RANK) (Destination) -GPCOJ(WATA)7912.A1(10005X1001ZD00120142)FROM MOFOLO SOUTH CROSS-ROAD TAXI RANK, LOAD, PROCEED INTO ROODEPOORT ROAD, TURN RIGHT TO KOMA ROAD, TURN LEFT INTO IKHWEZI DRIVE, PROCEED DOWN INDINGILIZI RANK, TURN LEFT INTO MNISI STREET, PROCEED INTO MAIN ROAD LOADING AND OFFLOADING AND LOADING, TURN LEFT AT B.P. GARAGE INTO JAGA DRIVE, PROCEED DOWN TO TSHABALALA STREET, TURN RIGHT AND LEFT TO MBALO STREET, TO HECTOR PETERSON SCHOOL, TURN RIGHT TO MAPHAILA PROCEED TO DOBSONVILLE ISLAND TEMPORARY ALLOCATED TAXI RANK AND BACK THE SAME ROUTE.
- 7.1.1.1 Naledi Station (Nkadimeng st) (Origin), Merafe Station (Next to Mapetla Bottle Store) (Destination) -GPCOJ(WATA)7914(10004610004D00120143)FROM NALEDI STATION TAXI RANK, LOAD, PROCEED TO NKADIMENT STREET, TURN RIGHT INTO WITH MPHATLALATSANE STREET IN NALEDI, TURN RIGHT MODUTLWA STREET, TURN RIGHT INTO MOETI STREET, TURN RIGHT INTO MPHATLALATSANE STREET, TURN RIGHT INTO MERAFE ROAD, PROCEED TO MERAFE STATION TAXI RANK OFFLOAD AND LOAD AND BACK THE SAME WAY TO NALEDI STATION.

7.1.1.1 DOBSONVILLE (ISLAND) TAXI RANK) (Origin), BARAGWANATH HOSPITAL MAIN TAXI RANK (Destination) -

GPCOJ(WATA)7917(1001ZD1001S300120173)FROM DOBSONVILLE ISLAND TEMPORARY ALLOCATED TAXI RANK, LOAD, PROCEED INTO MAPHAELA STREET, TURN RIGHT INTO MZIMBE STREET, LOADING OVER THE BRIDGE MBALO STREET, TURNING RIGHT INTO TSHABALALA STREET, TO EMNDENI BAZAAR, TURN LEFT INTO ZAMUKULUNGISA STREET, PROCEED INTO BENDILE STREET INTO KOMA ROAD INTO IKHWEZI STATION, TURN LEFT INTO ROODEPOORT ROAD AT CROSS-ROAD, TURN LEFT INTO NANCEFIELD ROAD TURN LEFT ITNO KLIPVALLEY ROAD TURN RIGHT INTO SOFASONKE STREET, TURN LEFT INTO MOOKI TURN RIGHT INTO MASOPHA STREET, TURN LEFT AT CIRCLE INTO NICHOLAS STREET TURN LEFT INTO OLD POTCHEFSTROOM ROAD TURN LEFT ITNO BARAGWANATH TAXI RANK.

BACK THE SAME WAY

7.1.1.1 DOBSONVILLE (ISLAND) TAXI RANK) (Origin), BARAGWANATH HOSPITAL MAIN TAXI RANK (Destination) -GPCOJ(WATA)7917.A1(1001ZD1001S300120174)FROM DOBSONVILLE ISLAND TEMPORARY ALLOCATED TAXI RANK, LOAD, PROCEED INTO MAPHAELA STREET TURN RIGHT INTO MZIMBE STREET, TURN LEFT INTO MBALO STREET, PASS HECTOR PETERSON SCHOOL, TURN RIGHT INTO TSHABALALA STREET, LEFT INTO JACO STREET AT T-JUNCTION DOBSONVILLE TURN RIGHT MNTANGANYI STREET AT B.P. GARAGE PROCEED TO MAIN ROAD DOWN TO NDINGILIZI TURN RIGHT INTO IKHWEZI DRIVE JOINING ROODEPOORT ROAD AT IKHWEZI STATION TURN LEFT TO NXUMALO STREET LOADING AT MTHETHWA STORES PROCEED TO MNCUBE DRIVE TO DUBE STATION AND TURN LEFT TO MAHALEFELE STREET TO MAPONYA SUPER MAKRET JOIN PELA STREET TO KHUMALO STREET, PROCEED AND CROSS KLIPSPRUIT ROAD, JOIN SOFASONKE STREET TURN LEFT TO MOOKI STREET TURN RIGHT TO MASOPHA AT SAPS JOIN JACK KLIPPIN STREET STRAIGHT TO DIEPKLOOF BAR TURN RIGHT TO IMMINK STREET TO BARAGWANATH TAXI RANK OFFLOAD AND LOAD.

RETURN BACK THE SAME ROUTE.

7.1.1.1 DOBSONVILLE (ISLAND) TAXI RANK) (Origin), BARAGWANATH HOSPITAL MAIN TAXI RANK (Destination) -GPCOJ(WATA)7917.A3(1001ZD1001S300120176)FROM DOBSONVILLE ISLAND TEMPORARY ALLOCATED TAXI RANK, LOAD, PROCEED INTO MAPHAELA STREET, TURN RIGHT INTO MZIMBE STREET, LOADING OVER THE BRIDGE MBALO STREET, TURNING RIGHT INTO TSHABALALA STREET, TO EMNDENI BAZAAR, TURN LEFT INTO ZAMUKULUNGISA STREET, PROCEED INTO OBED ROAD, TURN LEFT INTO BENDILE ROAD, TURN RIGHT INTO MTSHAYA, TURN LEFT INTO BOLANI ROAD, LOAD AND OFFLOAD ALONG BOLANI ROAD, PROCEED INTO MPHUTHI STREET, TURN RIGHT INTO ROODEPOORT ROAD, TURN LEFT NANCEFIELD ROAD, PROCEED STRAIGHT INTO MOKOENA STREET, TURN LEFT INTO OLD POTCHEFSTROOM ROAD, PROCEED STRAIGHT TO BARAGWANATH TAXI RANK OFFLOAD AND LOAD.

RETURN USING SAME ROUTE.

7.1.1.2 DOBSONVILLE (ISLAND) TAXI RANK) (Origin), BARAGWANATH HOSPITAL MAIN TAXI RANK (Destination) -GPCOJ(WATA)7917.A4(1001ZD1001S300120177)FROM DOBSONVILLE ISLAND TEMPORARY ALLOCATED TAXI RANK, LOAD, PROCEED INTO MAPHAELA STREET, TURN RIGHT INTO MZEMBE STREET, TURN LEFT INTO MBALO STREET, PASS HECTOR PETERSON SCHOOL, TURN RIGHT INTO TSHABALALA STREET, LEFT INTO JACO STREET, AT T-JUNCTION IN DOBSONVILLE, TURN RIGHT INTO MNTANGANI STREET AT B.P. GARAGE, PROCEED TO MAIN ROAD DOWN TO INDINGILIZI TURN RIGHT INTO IKHWEZI DRIVE JOINING ROODEPOORT ROAD AT IKHWEZI STATION, TURN LEFT INTO MNCUBE DRIVE, PROCEED AND PASS MTHETHWA STORES, PROCEED AND TURN LEFT INTO MAHALEFELE ROAD, PROCEED AND PASS MAPONYA SUPER MARKET, PROCEED STRAIGHT INTO KHUMALO STREET, PROCEED AND CROSS KLIPVALLEY ROAD, PROCEED INTO SOFASONKE STREET, TURN LEFT INTO MOOKI STREET, TURN RIGHT INTO MSOPHA STREET, PROCEED INTO JACK KLIPPEN STREET DIEPKLOOF, TURN RIGHT INTO IMMINK DRIVE, PROCEED STRAIGHT TO BARAGWANATH TAXI RANK OFFLOAD AND LOAD.

RETURN USING SAME ROUTE.

7.1.1.2 Orlando Station (Orlando Station) (Origin), BARAGWANATH HOSPITAL MAIN TAXI RANK (Destination) -GPCOJ(WATA)7918(1000891001S300120178)FROM ORLANDO STATION TAXI RANK, LOAD, PROCEED MOOKI STREET, PROCEED LOADING AND OFF LOADING INTO MASOPHA STREET, PROCEED TO JACK KLIPPEN STREET, IN DIEPKLOOF, UP TO ZONE 5 DIEPKLOOF TURN RIGHT TO IMMINK DRIVE LOADING AND OFFLOADING RIGHT DOWN TO DIEPKLOOF ZONE 6, TURN LEFT INTO BARAGWANATH RANK OFF LOAD AND LOAD.

RETURN USING THE SAME ROUTE.

7.1.1.2 Jabulani (Doornkop / Soweto) (Origin), Moletsane (Doornkop / Soweto) (Destination) -GPCOJ(WATA)7919(12058M12058100120179)FROM JABULANI INHLANZANE STATION TAXI RANK, LOAD, TURN LEFT INTO BOLANI ROAD, TURN LEFT KOMA ROAD, TURN RIGHT INTO LEGWALE STREET, TURN RIGHT INTO MOLIWA STREET,

ON RETURN TURN RIGHT INTO BOLANI STREET AND RETURN BACK TO INHLANZANE STATION TAXI RANK.

7.1.1.2 DOBSONVILLE (ISLAND) TAXI RANK) (Origin), JEPPE STATION TAXI RANK @ c/o John Page Drive and Main Street) (Destination) - GPCOJ(WATA)7904(1001ZD1001Y500119848)FROM DOBSONVILLE ISLAND TEMPORARY ALLOCATED TAXI RANK, LOAD, AT MAPHAELA STREET, TURN RIGHT INTO MZIMBE STREET, LOADING OVER THE BRIDGE AT MBALO STREET, TURNING RIGHT INTO TSHABALALA STREET, STRAIGHT TO EMNDENI BAZAAR, LEFT INTO OBED STREET, RIGHT INTO MASHAYA ROAD, TO BOLANI ROAD, OFFLOAD AND LOAD ALONG BOLANI ROAD, PROCEED INTO MPHUTHI STREET, TO MAKHETHA STORES, LOAD AND OFFLOAD, TURN RIGHT THROUGH RIVE ROSES OR MOFOLO PARK THEN TURN LEFT INTO MNCUBE STREET, TURN RIGHT INTO MTIPA STREET, TURN INTO KHUMALO STREET, TURN LEFT INTO KLIPVALLEY ROAD TURN RIGHT AT SOWETO HIGHWAY TURN LEFT INTO MAIN STREET NOORDGESIG STRAIGHT WITH NEW CANDA ROAD TURN RIGHT INTO MAIN REEF ROAD OFF LOAD AND OAD PROCEED STRAIGHT TO CROESUS STATION OFF LOAD AND LOAD AND PROCEED WITH MAIN REEF ROAD TURN LEFT INTO PARK STREET IN FORDSBURG TURN RIGHT INTO MAIN REEF ROAD OFFLOAD AND LOAD AT ORIENTAL PLAZA RANK THEN PROCEED TO MARKET STREET, OFF LOAD AND LOAD TURN RIGT INTO JOHN PAGE STREET OFFLOAD AND LOAD AT JEPPE STATION TAXI RANK. OFF LOAD AND LOAD.

ALTERNATIVELY: FROM KHUMALO, PROCEED STRAIGHT AND TURN LEFT INTO MOOKI STREET, PROCEED AND TURN RIGHT INTO SOWETO HIGHWAY.

ON RETURN USE COMMISSIONER STREET UNTIL FORDSBURG AND PROCEED ON SAME ROUTE BACK TO DOBSONVILLE ISLAND TAXI RANK.

7.1.1.2 DOBSONVILLE (ISLAND) TAXI RANK) (Origin), JEPPE STATION TAXI RANK @ c/o John Page Drive and Main Street) (Destination) - GPCOJ(WATA)7904.A1(1001ZD1001Y500119850)FROM DOBSONVILLE ISLAND TEMPORARY ALLOCATED TAXI RANK, LOAD, TURNING RIGHT INTO TSHABALALA STREET, STRAIGHT TO EMNDENI BAZAAR LEFT INTO OBED STREET, RIGHT INTO MASHAYA ROAD, TO BOLANI ROAD, OFFLOAD AND LOANG ALONG BOLANI ROAD, PROCEED INTO MPHUTHI STREET, TO MAKHETHA STORES, LOAD AND OFFLOAD, TURN RIGHT INTO MZILIKAZI ROAD FIVE ROSES OR MOFOLO PARK THEN TURN LEFT INTO MLIPVALLEY ROAD, TURN RIGHT INTO KIIPVALLEY ROAD FIVE ROSES OR MOFOLO PARK THEN TURN LEFT INTO KLIPVALLEY ROAD, TURN RIGHT INTO MTIPA STREET, TURN RIGHT INTO KHUMALO STREET, TURN LEFT INTO KLIPVALLEY ROAD, TURN RIGHT AT SOWETO HIGHWAY TURN LEFT INTO MAIN STREET NOORDGESIG STRAIGHT WITH NEW CANADA ROAD TURN RIGHT INTO MAIN REEF ROAD OFFLOAD AND LOAD PROCEED STRAIGHT TO CROESUS STATION OFFLOAD AND LOAD AND PROCEED WITH MAIN REEF ROAD TURN LEFT INTO PARK STREET IN FORDSBURG TURN RIGHT INTO MAIN REEF ROAD OFFLOAD AND LOAD ARK STREET IN FORDSBURG TURN RIGHT INTO MAIN REEF ROAD OFFLOAD AND LOAD ATA PLAZA RANK THEN RPCOEED TO MARKET STREET, OFF LOAD AND LOAD TURN RIGHT INTO JOHN PAGE STREET OFF LOAD AND LOAD AT JEPPE STATION TAXI RANK, OFF LOAD AND LOAD.

ALTERNATIVELY: FROM MPHUTHI STREET, TURN RIGHT INTO ROODEPOORT ROAD, PROCEED TO CROSS ROADS, TURN LEFT INTO NANCEFIELD ROAD, TURN LEFT INTO KLIPVALLEY..AND PROCEED TO TOWN AS ABOVE.

ON RETURN USE COMMISSIONER STREET UNTIL FORDSBURG AND PROCEED ON SAME ROUTE BACK TO DOBSONVILLE ISLAND TAXI RANK.

7.1.1.2 DOBSONVILLE (ISLAND) TAXI RANK) (Origin), JEPPE STATION TAXI RANK @ c/o John Page Drive and Main Street) (Destination) - GPCOJ(WATA)7904.A2(1001ZD1001Y500119851)FROM DOBSONVILLE ISLAND TEMPORARY ALLOCATED TAXI RANK, LOAD, TURN RIGHT INTO MAPHAELA STREET, TURN RIGHT INTO MZIMBE STREET, LOADING OVER THE BRIDGE, MBALO STREET, TURNING RIGHT INTO TSHABALALA STREET STRAIGHT TO EMNDENI BAZAAR LEFT TO OBED STREET, RIGHT INTO MASHAYA ROAD, BOLANI ROAD JOINING MPHUTHI STREET TURN RIGHT MZILIKAZI ROAD, FIVE ROSES PARK, TURNING LEFT INTO MNCUBE DRIVE, TURNING RIGHT MTIPA STREET, RIGHT TO KHUMALO STREET LEFT INTO KLIPVALLEY ROAD, TURN RIGHT INTO SOWETO HIGHWAY JOINING OPHIR ROAD TURNING LEFT PROCEED INTO EARP STRAAT AT WESTGATE STATION, STRAIGHT WITH NTEMI PILISO STREET TURN RIGHT INTO MARKET STREET TURN RIGHT AT JOHN PAGE STREET AT JEPPE STREET TAXI RANK OFFLOAD AND LOAD.

ON RETURN USE COMMISSIONER STREET UNTIL FORDSBURG AND PROCEED ON SAME KROUTE BACK TO DOBSONVILLE ISLAND TAXI RANK.

7.1.1.2 DOBSONVILLE (ISLAND) TAXI RANK) (Origin), JEPPE STATION TAXI RANK @ c/o John Page Drive and Main Street) (Destination) - GPCOJ(WATA)7904.A3(1001ZD1001Y500119852)FROM DOBSONVILLE ISLAND TEMPORARY ALLOCATED TAXI RANK, LOAD, TURN RIGHT INTO MAPHAELA STREET, TURNING RIGHT INTO MZIMBE STREET, LOADING OVER THE BRIDGE TURNING RIGHT INTO TSHABALALA STREET STRAIGHT INTO EMNDENI BAZAAR LEFT OBED STRAIGHT INTO MASHAYA ROAD, TO BOLANI ROAD JOINING MPHUTHI STREET, TURNING RIGHT INTO ROODEPOORT ROAD, PASS CROSSROAD, TURNING LEFT INTO NANCEFIELD ROAD, TURN LEFT INTO KLIPVALLEY ROAD TRUNING RIGHT INTO SOFASONKE STREET, TURN LEFT INTO MOOKI STREET TURN RIGHT INTO SOWETO HIGHWAY THEN TURN LEFT FROM OPHIR ROAD INTO WENDEEL STREET JOINING TREU STREET TURNING RIGHT INTO MAIN REEF ROAD AT FORDSBURG LOADING AND OFF LOADING, PROCEED STRAIGHT JOINING MARKET STREET TURN INTO JOHNPAGE AT JEPPE STATION TAXI RANK. OFFLOAD AND LOAD.

ON RETURN USE COMMISSIONER STREET UNTIL FORDSBURG AND PROCCED ON SAME ROUTE BACK TO DOBSONVILLE ISLAND TAXI RANK.

7.1.1.2 DOBSONVILLE (ISLAND) TAXI RANK) (Origin), JEPPE STATION TAXI RANK @ c/o John Page Drive and Main Street) (Destination) - GPCOJ(WATA)7904.A4(1001ZD1001Y500119854)FROM DOBSONVILLE ISLAND ALLOCATION TEMPORARY TAXI RANK, LOAD, TURN RIGHT INTO MAPHAELA STREET, TURN RIGHT INTO MZIMBE STREET TURN LEFT INTO MBALO STREET PASS HECTOR PETERSON SCHOOL TURN RIGHT INTO TSHABALALA STREET TURN LEFT AT T-JUNCTION INTO JACO DRIVE TO B.P. GARAGE IN EXTENTION THREE DOBSONVILLE TURN RIGHT INTO MNTANGANYI STREET, JOINING MAIN ROAD DOWN TO NDLINGILIZI JOINING MNISI STREET, MEADOWLANDS INTO FOBBS STREET AT SIBONISILE GARAGE, TURN HALF AT INTERSECTION ONTO SUNDERS STREET THROUGH MEADOWLANDS SAPS DOWN TO VINCENT ROAD TO SPUTNIK GARAGE JOINING SOWETO HIGHWAY, TURNING LEFT INTO MAIN ROAD IN NOORDGESIG THROUGH NEW CANADA STREET, TURN RIGHT INTO MAIN REEF ROAD, LOADING AND OFF LOADING PASSING CROESUS STATION OFFLOADING AND LOADING, PASSING FORDSBURG JOINING MARKET STREET OFF LOADING RIGHT THORUGH MARKET STREET AND TURN RIGHT JOHN PAGE STREET AT JEPPE STATION RANK AND U-TURN BACK TO COMMISSIONER STREET.

ON RETURN USE COMMISSIONER STREET UNTIL FORDSBURG AND PROCEED ON SAME ROUTE BACK TO DOBSONVILLE ISLAND TAXI RANK.

7.1.1.2 DOBSONVILLE (ISLAND) TAXI RANK) (Origin), JEPPE STATION TAXI RANK @ c/o John Page Drive and Main Street) (Destination) - GPCOJ(WATA)7904.A5(1001ZD1001Y500119855)FROM DOBSONVILLE ISLAND TEMPORARY ALLOCATED TAXI RANK, LOAD, TURN RIGHT INTO MAPHAELA STREET, TURN RIGHT INTO ZEMBE STREET, TURN LEFT INTO MBALO STREET, PASS HECTOR PETERSON SCHOOL, TURN RIGHT INTO TSHABALALA STREET AND TURN LEFT AT THE T-JUNCTION INTO JACO DRIVE TO B.P. GARAGE IN EXTENSION 3 IN DOBSONVILLE TURN RIGHT INTO MNTANGANYI STREET, JOINING MAIN ROAD DOWN TO NDINGILIZI JOINING MNISI STREET UP TO MEADWOLANDS INTO FOBBS STREET AT SEBENZILE GARAGE. TURN LEFT AT INTO SAUNDERS STREET RIGHT THROUGH MEADOWLANDS SAPS DOWN TO VINCENT ROAD TO SPUNK GARAGE JOIN SOWETO HIGHWAY STRAIGHT TO BOOYSENS. JOIN OPHIR ROAD TURN LEFT AT LUBNERS PROCEED INTO OPHIR STREET JOIN NTEMI PILISO AT WESTGATE DOWN TO MARKET STREET OFF LOADING AND LOADING AND U-TURN, TURN RIGHT INTO JOHN PAGE STREET AND ENTER JEPPER STATION TAXI RANK. OFFLOAD AND LOAD.

ON RETURN USE COMMISSIONER STREET TURN LEFT INTO NTEMI PILISO STREET AND PROCEED ON SAME ROUTE BACK TO GREEN VILLAGE.

7.1.1.2 DOBSONVILLE (ISLAND) TAXI RANK) (Origin), JEPPE STATION TAXI RANK @ c/o John Page Drive and Main Street) (Destination) - GPCOJ(WATA)7904.A6(1001ZD1001Y500119856)FROM DOBSONVILLE ISLAND TEMPORARY ALLOCATED TAXI RANK, LOAD, TURN RIGT INTO MAPHAELA STREET, TURN RIGHT INTO ZEMBE STREET, TURN LEFT INTO MBALO STREET PASS HECTOR PETERSON SCHOOL, TURN RIGHT INTO TSHABALALA STREET TURN LEFT AT T-JUNCTION INTO JACO DRIVE TO BP GARAGE IN EXTENSION 3 DOBSONVILLE, TURN RIGHT INTO MNTANGANYI STREET JOINING MAIN ROAD DOWN TO NDINGILIZI, JOINING MNISI STREET INTO MEADOWLANDS, INTO FOBBS STREET AT SEBENZILE GARAGE TURN LEFT AT INTERSECTION INTO SAUNDERS STREET THROUGH MEADOWLANDS SAPS. DOWN TO VINCENT ROAD TO SPUNIK GARAGE JOINING SOWETO HIGHWAY, TURN LEFT INTO MAIN ROAD AT NOORDGESIG STRAIGHT WITH NEW CANADA ROAD UP TO MAIN REEF ROAD TURNING RIGHT OFF LOADING AND LOADING. PROCEED STRAIGHT WITH MAIN REEF ROAD AND TURN LEFT INTO PARK AVENUE TURNING RIGHT INTO MAIN ROAD OFFLOADING AND LOADING AT ORIENTAL PLAZA THEN PROCEED TO MARKET STREET LOADING AND OFFLOADING TURNING RIGHT INTO JOHN PAGE STREET TO JEPPE STATION TAXI RANK OFFLOAD AND LOAD.

ON RETURN USE COMMISSIONER STREET UNTIL FORDSBURG AND PROCEED ON SAME ROUTE BACK TO DOBSONVILLE ISLAND TAXI RANK.

7.1.1.3 DOBSONVILLE (ISLAND) TAXI RANK) (Origin), JEPPE STATION TAXI RANK @ c/o John Page Drive and Main Street) (Destination) - GPCOJ(WATA)7904.A7(1001ZD1001Y500119858)FROM DOBSONVILLE ISLAND TEMPORARY ALLOCATED TAXI RANK, LOAD, TURN RIGHT INTO MAPHAELA STREET, TURN RIGHT MZIMBA STREET LOADING OVER THE BRIDGE MBALO STREET TURNING RIGHT INTO TSHABALALA STREET TO EMNDENI BAZAAR LEFT INTO OBED STREET RIGHT INTO MASHAYA ROAD TO BOLANI ROAD STRAIGHT JOINING MPHUTHI STREET, TURN RIGHT INTO MZILIKAZI STREET, FIVE ROASES, TURNING LEFT INTO MNCUBE DRIVE TURNING RIGHT INTO MTIPA STREET TURNING RIGHT INTO KHUMALO STREET TURN LEFT INTO KLIPVALLEY ROAD TURN RIGHT INTO SOWETO HIGHWAY, TURN LEFT INTO MAIN ROAD AT NOORDGESIG JOINING NEW CANADA ROAD TURN RIGHT INTO MAIN REEF ROAD, PASS CROESUS STATION PROCEED INTO MAIN REEF ROAD TURN LEFT INTO PARK STREET TURN RIGHT INTO MAIN ROAD TO PLAZA TAXI RANK PROCEED TO MARKET STREET TURN RIGHT INTO JOHN PAGE STREET AT JEPPE STATION RANK LOADING AND OFFLOADING AND LOAD,

ON RETURN USE COMMISSIONER STREET UNTIL FORDSBURG AND PROCEED ON SAME ROUTE BACK TO DOBSONVILLE ISLAND TAXI RANK.

7.1.1.3 DOBSONVILLE (ISLAND) TAXI RANK) (Origin), JEPPE STATION TAXI RANK @ c/o John Page Drive and Main Street) (Destination) - GPCOJ(WATA)7904.A8(1001ZD1001Y500119859)FROM DOBSONVILLE ISLAND TEMPORARY ALLOCATED TAXI RANK, LOAD, TURN RIGHT INTO MAPHAELA STREET TURN RIGHT INTO ZEMBE STREET PASS HECTOR PETERSON SCHOOL INTO MBALI STREET TURN RIGHT INTO TSHABALALA STREET STRAIGHT INTO BAZAAR TURN LEFT INTO OBED STREET TURN RIGHT INTO MASHAYA STREET ROAD TO BOLANI ROAD, LOAD AND OFFLOAD ALONG BOLANI, PROCEED INTO MPHUTHI STREET, TURN RIGHT INTO ROODEPOORT ROAD, TURN PROCEED TO CROSSROADS, TURN LEFT INTO NANCEFIELD ROAD TURN LEFT AT KLIPVALLEY ROAD AND TURN RIGHT AT SOFASONKE INTO MOOKI STREET JOIN MAIN ROADAT NOORDGESIG THROUGH NEW CANADA ROAD JTURNING RIGHT INTO MAIN REEF ROAD TO FORDSBURG STRAIGHT TO MARKET STREET TURNING TO RIGHT AT JOHN PAGE STREET, TO JEPPE TAXI RANK.

ON RETURN USE COMMISSIONER STREET UNTIL FORDSBURG AND PROCEED ON SAME ROUTE BACK TO DOBSONVILLE ISLAND TAXI RANK.

- 7.1.1.3 DOBSONVILLE (ISLAND) TAXI RANK) (Origin), HIGHGATE SHOPPING CENTRE TAXI RANK (Destination) -GPCOJ(WATA)7905(1001ZD1001XC00119860)FROM DOBSONVILLE ISLAND TEMPORARY ALLOCATED TAXI RANK, LOAD, TURN RIGHT INTO MAPHAELA STREET, TURN RIGHT INTO ZEMBE TURN LEFT INTO MBALO STREET PASS HECTOR PETERSON SCHOOL TURN RIGHT INTO TSHABLALA STREET TURN LEFT AT T-JUNCTION INTO JACO STREET TO B.P. GARAGE IN DOBSONVILLE EXTENSION THREE TURN RIGHT INTO MNTANGANYI STREET JOINING MAIN REEF ROAD DOWN TO NDINGILIZI JOINING AT SEBENZILE GARAGE TURN LEFT AT INTERSECTION INTO SAUNDERS STREET THROUGH MEADOWLANDS SAPS DOWN TO VINCENT ROAD TO SPUTNIK GARAGE JOINING SOWETO HIGHWAY TURN LEFT INTO MAIN RAOD NOORDGESIG STRAIGHT TO NEW CANADA ROAD, PASS MAIN REEF ROAD INTERSECTION THROUGH COMMANDO ROAD TURNING LEFT INTO HIGHGATE SHOOPING CENTRE INTO HIGH GATE TAXI RANK, OFFLOAD AND LOAD AND RETURN BACK THE SAME ROUTE.
- 7.1.1.3 Green Village (Shenza St) (Origin), JEPPE STATION TAXI RANK @ c/o John Page Drive and Main Street) (Destination) - GPCOJ(WATA)7901(10003Z1001Y500119741)FROM GREEN VILLAGE TEMPORARY ALLOCATED TAXI RANK LOAD, TURN LEFT INTO PARIS AVENUE, PROCEED TO EMNDENI IN PITSE STREET TURNING LEFT INTO BENDILE STREET, THROUGH TO IKWEZI TAXI RANK, INTO ROODEPOORT ROAD, PROCEED UNTIL TURN LEFT INTO MNCUBE DRIVE IN DUBE-MOFOLO. LOADING AT MTHETHWA STORES IN MOFOLO PROCEED TO TAKE LEFT INTO MAHALEFELE STREET IN DUBE, INTO KHUMALO STREET IN ORLANDO WEST PROCEEDING, STRAIGHT OVER RAILWAY BRIDGE TURNING LEFT INTO MOOKI STREET, LOADING AT ORLANDO S.A.P.S, AND TURNING RIGHT INTO SOWETO HIGHWAY PROCEEDING TO ORPHITON STREET IN BOOYSENS TURNING LEFT INTO WENDELL ROAD TURNING LEFT AGAIN INTO TREU STREET PROCEEDING STRAIGHT THROUGH MAIN REEF INTERSECTION INTO PARK STREET, TURNING RIGHT INTO MAIN ROAD IN MAYFAIR OFF-LOADING AND LOADING AT FORDSBURG PLAZA. THEN PROCEED IN MARKET STREET LAODING AND OFF-LOADING UNTIL TURNING RIGHT INTO JOHN PAGE STREET AT JEPPE STATION TAXI RANK, OFFLOAD AND LOAD.

ON RETURN USE COMMISSIONER STREET UNTIL FORDSBURG AND PROCEED ON SAME ROUTE BACK TO GREEN VILLAGE.

7.1.1.3 Green Village (Shenza St) (Origin), HIGHGATE SHOPPING CENTRE TAXI RANK (Destination) -GPCOJ(WATA)7902(10003Z1001XC00119742)FROM GREEN VILLAGE TEMPORARY ALLOCATED TAXI RANK, LOAD, TURN LEFT INTO PARIS AVENUE. PROCEED TO EMNDENI IN PITSE STREET TURNING LEFT INTO BENDILE STREET THROUGH IKHWEZI TAXI INTO ROODEPOORT ROAD, PROCEED UNTIL TURN LEFT INTO MNCUBE DRIVE IN DUBE, MOFOLO LOADING AT MTHETHWA STORES IN MOFOLO PROCEED TO TAKE LEFT INTO MAHALEFELE STREET IN DUBE, INTO KHUMALO STREET IN ORLANDO WEST, PROCEED STRAIGHT OVER RAILWAY BRIDGE TURNING LEFT INTO MOOKI STREET PASS ORLANDO S.A.P.S AND PROCEED STRAIGHT THROUGH SOWETO HIGHWAY INTERSECTION INTO MAIN ROAD IN NOORDGESIG PROCEEDING TO NEW CANADA PASS MAIN REEF INTERSECTION INTO COMMANDO ROAD TURNING LEFT HIGHTGATE TAXI RANK/OFF-LOAD AND LOAD.

RETURN USING SAME ROUTE

7.1.1.3 Green Village (Shenza St) (Origin), HIGHGATE SHOPPING CENTRE TAXI RANK (Destination) -GPCOJ(WATA)7902.A1(10003Z1001XC00119744)FROM GREEN VILLAGE TEMPORARY ALLOCATED TAXI RANK, LOAD, TURN LEFT INTO PARIS, PROCEED INTO PITSE STREET IN EMNDENI PROCEED TO MATSHAYA STREET, INTO BOANI ROAD, PROCEED INTO MPHUTHI STREET IN CWJ. PROCEEDING STRAIGHT OVER ROODEPOORT ROAD INTERSECTIOJ, TURN RIGHT INTO MZILIKAZI ROAD, MOFOLO PARK/FIVE ROSES, INTO MTIPA STREET, TURN RIGHT INTO KHUMALO STREET INTO ORLANDO WEST AND PROCEED INTO MOOKI STREET, PROCEED THROUGH SOWETO HIGHWAY INTERSECTION INTO MAIN ROAD NOORDEGESIG JOINING NEW-CANADA STREET PASSING THROUGH MAIN REEF INTERSECTION INTO COMMANDO ROAD TURNING LEFT INTO HIGHGATE TAXI RANK OFF-LOAD AND LOAD

RETURN USING SAME ROUTE.

7.1.1.3 Green Village (Shenza St) (Origin), JEPPE STATION TAXI RANK @ c/o John Page Drive and Main Street) (Destination) - GPCOJ(WATA)7903(10003Z1001Y500119745)FROM GREEN VILLAGE TEMPORARY ALLOCATED TAXI RANK, LOAD, TURN LEFT INTO PARIS AVENUE, PROCEED INTO PARK STREET, PROCEEDING STRAIGHT TO EMNDENI THROUGH PITSE STREET TURNING LEFT INTO BENDILE STREET, THROUGH TO IKHWEZI TAXI RANK, INTO ROODEPOORT ROAD, PROCEED UNTIL TURN LEFT INTO MNCUBE DRIVE LOADING AT MTHETHWA STORES IN MOFOLO PROCEED TO TAKE LEFT TO MAHALEFELE STREET, INTO KHUMALO STREET IN ORLANDO WEST, PROCEEDING AND TURNING LEFT INTO MOKI STREET PASS ORLANDO SAPS, THROUGH SOWETO HIGHWAY INTERSECTION INTO MAIN ROAD, NOORDEGESIG, PROCEED INTO NEW-CANADA ROAD, TURNING RIGHT INTO MAIN REEF ROAD. LOADING AND OFF- LOADING PROCEED IN MAIN REEF ROAD LOADING AND OFF-LOADING AT CROESUS STATION TAXI RANK PROCEEDING THROUGH OFF LOADING AND LOADING AND AT FORDSBURG TAXI RANK IN MAIN REEF ROAD, PROCEEDING JOINING MARKET STREET, OFF LOADING AND LOADING, PROCEEDING UNTIL TURNING RIGHT INTO JOHN PAGE STREET AT JEPPE STATION TAXI RANK. OFF-LOADING AND LOAD.

ON RETURN USE COMMISSIONER STREET UNTIL FORDSBURG AND PROCEED ON THE SAME ROUTE BACK TO GREEN VILLAGE.

7.1.1.3 Green Village (Shenza St) (Origin), JEPPE STATION TAXI RANK @ c/o John Page Drive and Main Street) (Destination) - GPCOJ(WATA)7903.A1(10003Z1001Y500119747)FROM GREEN VILLAGE TEMPORARY ALLOCATED TAXI RANK, LOAD, TURN LEFT INTO PARIS AVENUE, PROCEED IN PITSE STREET TO EMNDENI TURNING RIGHT INTO ZAMUKULUNGISA STREET THEN, LEFT INTO MATSHAYA STREET, INTO BOLANI ROAD PASS JABULANI FIRE STATION INTO MPHUTHI STREET IN C.W.J. LOADING AT MAKHETHA STORES TURNING RIGHT INTO ROODEPOORT ROAD, TURNING LEFT INTO NANCEFIELD ROAD, THEN TURN LEFT AT VALLEY ROAD THEN TURN RIGHT INTO SOFASONSKE STREET, IN ORLANDO EAST TURN LEFT INTO MOOKI STREET LOADING AT ORLANDO STATION, ORLANDO COURT, ORLANDO STADIUM, TURN RIGHT INTO SOWETO HIGHWAY, PROCEED STRAIGHT TURN OPHIR STREET, PROCEED TO ERP STREET, INTO NTEMI PILISO STREET AT WESTGATE, DOWN TO TURN RIGHT INTO MARKET STREET OFF LOADING AND LOADING PROCEED THROUGH MARKET STREET TURNING RIGHT INTO JOHN PAGE STREET AT JEPPE, LAODING OFF AND LOADING AT JEPPE STATION TAXI RANK

ON RETURN USE COMMISSIONER STREET TURN LEFT INTO NTEMI PILISO STREET AND PROCEED ON SAME ROUTE BACK TO GREEN VILLAGE.

7.1.1.3 Green Village (Shenza St) (Origin), JEPPE STATION TAXI RANK @ c/o John Page Drive and Main Street) (Destination) - GPCOJ(WATA)7903.A2(10003Z1001Y500119748)FROM GREEN VILLAGE TEMPORARY ALLOCATED TAXI RANK, LOAD, TURN LEFT INTO PARIS AVENUE, PROCEED TO EMNDENI IN PITSE STREET, TURN LEFT INTO MATSHAYA STREET, PROCEED TO BOLANI STREET, IN JABULANI FIRE STATION TO MPHUTHI STREET, IN CWJ PROCEED OVER ROODEPOORT ROAD, TURN RIGHT TO MZILIKAZI ROAD, PROCEED AND PASS FIVE ROASES PARK, TURN LEFT INTO MNCUBE DRIVE AND RIGHT INTO MTIPA STREET, TURN RIGHT INTO KHUMALO STREET, IN ORLANDO WEST PROCEED OVER RAILWAY LINE IN ORLANDO EAST TURN LEFT INTO MOOKI STREET, LOADING AT ORLANDO BRIDGE, ORLANDO STATION, ORLANDO COURT, ORLANDO STADIUM PROCEEDING AND TURNING RIGHT INTO SOWETO HIGHWAY, TO BOOYSENS LEFT INTO OPHIR STREET, ERP STREET, WEBBERS STREET, INTO NTEMI PILISO STREET AT WESTGATE, DOWN TO MARKET STREET, OFF LOADING AND LOADING, PROCEED THROUGH MARKET STREET, TURNING RIGHT INTO JOHN PAGE STREET OFF LOADING AT JEPPE STATION TAXI RANK.

ON RETURN USE COMMISSIONER STREET TURN LEFT INTO NTEMI PILISO STREET AND PROCEED ON SAME ROUTE BACK TO GREEN VILLAGE.

7.1.1.3 Green Village (Shenza St) (Origin), JEPPE STATION TAXI RANK @ c/o John Page Drive and Main Street) (Destination) - GPCOJ(WATA)7903.A3(10003Z1001Y500119749)FROM GREEN VILLAGE TEMPORARY ALLOCATED TAXI RANK, TURN LEFT INTO PARIS AVENUE, PROCEED TO PITSE STREET, TO EMNDENI TURNING LEFT INTO ZAMUKULUNGISA STREET, LOADING AT EMNDENI THROUGH IKHWEZI IN BENDILE STREET, PROCEEDING INTO IKHWEZI STATION TURNING LEFT INTO ROODEPOORT ROAD, UNTIL TURN LEFT INTO MNCUBE DRIVE, LOADING AT MTHETHWA STORES IN MOFOLO PROCEED TO TAKE LEFT INTO MAHALEFELE STREET, IN DUBE, TO KHUMALO STREET, IN ORLANDO WEST, LOADING AT MAKHETHA GARAGE PROCEED IN KHUMALO STREET, TO ORLANDO WEST, UNONGKI STREET, LOADING AT ORLANDO BRIDGE, ORLANDO SAPS, ORLANDO COURT, ORLANDO STADIUM, PROCEE IN MOOKI STREET, TURN RIGHT INTO SOWETO HIGHWAY PROCEEDING TO BOOYSENS INTO OPHIR STREET TURNING LEFT INTO ERP STREET, AT LUBNERS TO WEBBER STREET, INTO NTEMI PILISO, AT WESTGATE DOWN TO TURN RIGHT INTO MARKET STREET, OFF LOADING AND LOADING PROCEEDING THROUGH MARKET, TURNING INTO JOHN PAGE STREET OFF LOADING AND LOADING AT JEPPE STATION TAXI RANK.

ON RETURN USE COMMISSIONER STREET TURN LEFT INTO NTEMI PILISO STREET AND PROCEED ON SAME ROUTE BACK TO GREEN VILLAGE.

7.1.1.4 Green Village (Shenza St) (Origin), BARAGWANATH HOSPITAL MAIN TAXI RANK (Destination) -GPCOJ(WATA)7916.A1(10003Z1001S300120138)FROM GREEN VILLAGE TEMPORARY ALLOCATED TAXI RANK, LOAD, TURN RIGHT INTO PARIS AVENUE, TO PITSE STREET, INTO EMDENI TURNING RIGHT INTO ZAMUKULUNGISA STREET, AT FIRST-GATE TAXI RANK, EMDENI, TURNING LEFT INTO MASHAYA STREET, TURN LEFT INTO BOLANI ROAD, LOADING ALONG BOLANI ROAD PROCEED TO INHLANZANE HOSTEL RANK, PROCEED INTO MPHUTHI STREET IN CJW, PROCEED TO MAKHETHA SHOPS RANK, LOAD AND OFFLOAD, PROCEED AND CROSS ROODEPOORT ROAD, TURN LEFT INTO NANCEFIELD ROAD AT CROSS-ROAD, PROCEED TO MOKOENA STREET AND PASS THE NANCEFIELD HOSTEL, TURNING LEFT INTO POTCHEFSTROOM ROAD, PROCEED INTO BARAGWANATH RANK OFFLOADING AND LOADING.

RETURN USING THE SAME WAY BACK.

- 7.1.1.4 DOBSONVILLE (ISLAND) TAXI RANK) (Origin), BARAGWANATH HOSPITAL MAIN TAXI RANK (Destination) -GPCOJ(WATA)7917.A2(1001ZD1001S300120175)FROM DOBSONVILLE ISLAND TEMPORARY ALLOCATED TAXI RANK, LOAD, PROCEED INTO MAPHAELA STREET, TURN RIGHT INTO MZEMBE STREET, TURN LEFT INTO MBALO STREET, PASS HECTOR PETERSON SCHOOL, TURN RIGHT INTO TSHABALALA STREET, LEFT INTO JACO STREET, AT T-JUNCTION IN DOBSONVILLE, TURN RIGHT INTO MNTANGANYI STREET AT B.P. GARAGE, PROCEED TO MAIN ROAD DOWIN TO INDINGILIZI TURN RIGHT INTO IKHWEZI DRIVE JOINING ROODEPOORT ROAD AT IKHWEZI STATION PROCEED IN ROODEPOORT ROAD, TURNING LEFT TO ZULU STREET, JOINING MAHALEFELE STREET TO MAPONYA SUPER MARKET TO PELA STREET DOWN TO KHUMALO STREET, CROSS KLIPSPRUIT VALLEY ROAD TO SOFASONKE STREET OVER THE RAILWAY LINE TURN LEFT TO MASOPHA, PROCEED TO JACK KLIPPIN TO DIEPKLOOF BAR, TURN RIGHT TO IMMINK STREET, TO BARAGWANATH RANK AND BACK SAME ROUTE.
- 7.1.1.4 Jabulani (Doornkop / Soweto) (Origin), Zola (Doornkop / Soweto) (Destination) -GPCOJ(WATA)7920(12058M12058300120180)FROM JABULANI INHLANZANE STATION TAXI RANK, LOAD, TURN LEFT INTO BOLANI ROAD, TURN RIGHT INTO MAPHUMULO ROAD, TURN LEFT INTO MALUNGA ROAD, TURN LEFT INTO MAPHANGO ROAD,

ON RETURN TURN LEFT INTO BOLANI STREET AND RETURN BACK TO INHLANZANE STATION TAXI RANK.

7.1.1.4 Jabulani (Doornkop / Soweto) (Origin), Jabulani (Doornkop / Soweto) (Destination) -GPCOJ(WATA)7921(12058M12058M00120181)FROM JABULANI INHLANZANE STATION TAXI RANK, LOAD, TURN LEFT INTO BOLANI ROAD, TURN RIGHT INTO KOMA ROAD, TURN RIGHT INTO MAJOLA STREET, TURN LEFT INTO DLAMINI AVENUE, TURN LEFT INTO MASINGAFI ROAD, TURN LEFT INTO KOMA ROAD AND RETURN BACK TO JABULANI INHLANZANE STATION TAXI RANK. OFF LOAD AND LOAD.

RETURN BACK THE SAME ROUTE.

7.1.1.4 Orlando Station (Orlando Station) (Origin), BARAGWANATH HOSPITAL MAIN TAXI RANK (Destination) -GPCOJ(WATA)7918.A1(1000891001S300120182)FROM ORLANDO STATION TAXI RANK, LAOD, PROCEED ON MOOKI STREET, PROCEED INTO MASOPHA STREET. TURNING RIGHT AT REITZ CIRCLE INTO NICHOLAS STREET, PROCEED DOWN TO POWER STATION, LOADING AND OFFLOAD ALONG NICHOLAS STREET, UP TO ORLANDO GARAGE AND TURN LEFT INTO POTCHEFSTROOM ROAD STRAIGHT AND TURNING LEFT ITNO BARAGWANATH TAXI RANK.

RETURN USING SAME ROUTE.

7.1.1.4 Orlando Station (Orlando Station) (Origin), PRITCHARD - VON WEILLIGH (Destination) -GPCOJ(WATA)7907(1000891A443X00119866)FROM THE ORLANDO STATION TEMPORARY ALLOCATED TAXI RANK IN MOORKI STREET, LOADING AT ORLANDO COURT, LOADING AT ORLANDO STADIUM PROCEEDING IN MOOKI STREET UP TO SOWETO HIGHWAY INTERSECTION TURNING RIGHT INTO SOWETO HIGHWAY PROCEEING TO BOOYSENS TURNING LEFT INTO OPHIR ROAD PROCEED INTO EARP STREET, WEBBER STREET INTO NTEMI PILISO AT WESTGATE DOWN TURN RIGHT INTO MARKET STREET TURNING LEFT INTO VON WEILLIGH STREET THEN RIGHT INTO PRITCHARD AND VON WEILLIGH STREET TEMPORARY ALLOCATED TAXI RANK OFF LOAD AND LOAD.

RETURN ROUTE:

U-TURNING BACK TO VON WELLIGH TURNING RIGHT INTO COMMISSIONER STREET TURNING LEFT AT SIMMONDS STREET JOINING BOOYSENS ROAD RIGHT INTO MENTZ STREET PROCEEDING TO OPHIR ROAD, BOOYSENS JOINING SOWETO HIGHWAY OR COMMISSIONR STREET TURNING LEFT INTO WEST STREET TURNING RIGHT INTO TRIUMPH STREET JOINING PAT MBATHA MOTOWAY TO SOWETO HIGHWAY.

ALTERNATIVE RETURN:

COMMISSIONER STREET PROCEEDING STRAIGHT THROUGH FORDSBURG TURNING LEFT INTO TREU STREET; TURNING RIGHT INTO WENDELL STREET, TURN RIGHT INTO OPHIR ROAD IN BOOYSENS. PROCEEDING INTO SOWETO HIGHWAY.

ALTERNATIVE RETURN:

COMMISSIONER PROCEEDING STRAIGHT THROUGH FORDSBURG TURNING LEFT INTO TREU STREET; TURNING RIGHT INTO WENDELL STREET, TURN RIGHT INTO OPHIR BOOYSENS ROAD IN BOOYSENS PROCEEDING IN SOWETO HIGHWAY.

ALTERNATIVE RETURN:

COMMISSIONER STREET TURNING LEFT INTO WEST STREET TURNING RIGHT INTO TRIUMPH STREET TURNING LEFT INTO WESTEX, EARP STREET, OPHIR STREET LEFT INTO OPHIR BOOYSENS ROAD STRAIGHT INTO SOWETO HIGHWAY TURNING LEFT INTO MPANZA STREET, TURNING LEFT AT CIRCLE THROUGH TO PLANTATION JOINING NICHOLAS STREET LEFT AT CHAKANE TAXI RANK TO MASOPHA STREET DOWN TO ORLANDO STATION TAXI RANK.

ALTERNATIVE RETURN:

SOWETO HIGHWAY TURNING LEFT AT MOOKI STREET, STRAIGHT TO ORLANDO TAXI TURNING LEFT INTO MASOPHA STREET, TURNING RIGHT INTO NICHOLAS STREET OFFLOADING AT CHAKANE RANDK AND BACK TO ORLADNO STATION TAXI RANK.

1) AOGPGP0113342	2 2) BENEDICT NQABAYETHU BUT	HELEZI3) 25 ST MAARTENS, KLEINSTE ST, SUNNINGHILL,
5	7901085405084	2191 Vosloorus & Boksburg District Taxi Association
4) LGPGP0131379	Transfer of OL	5) 1 x 15 (Seating)
6)		Gazette Number: GPG 96 (16 May 2013)

7.1.) Proposed List of Routes

7.1.1.) Minibus taxi-type service

7.1.1.1. VOSLOORUS TRANSFER TAXI RANK (Origin), Vryheid Taxi Rank (Destination) -

GPEMM(VBDTA)3124.INP(10010V2001A410119231)FROM VOSLOORUS TRANSFER TAXI RANK LOAD, TURN RIGHT INTO BARRY MARAIS, TURN LEFT INTO N3, TURN LEFT INTO R23 BALFOUR ROAD, PROCEED STRAIGHT INTO MPUMALANGA, PROCEED STRAIGHT INTO R23, PROCEED STRAIGHT INTO STANDERTON TAXI RANK DROP OFF RETURN BACK TO R23, TURN RIGHT INTO ROMBARD STREET, TURN LEFT INTO HANDEL STREET, PROCEED STRAIGHT INTO VOLKRUST TAXI RANK DROP OFF, TURN LEFT INTO N11, TURN LEFT INTO R34 UTRECHT, PROCEED STRAIGHT AND TURN LEFT INTO VRYHEID TOWN INTO VRYHEID TAXI RANK DROP OFF, PROCEED STRAIGHT INTO MONDLO TAXI RANK DROP OFF AND LOAD AND RETURN BACK SAME ROUTE TO VOSLOORUS TRANSFER TAXI RANK.

7.1.1.2. VOSLOORUS TRANSFER TAXI RANK (Origin), Ngutu Taxi Rank (Destination) -

GPEMM(VBDTA)3126.INP(10010V2001A010119233)FROM VOSLOORUS TRANSFER TAXI RANK LOAD, TURN RIGHT INTO BARRY MARAIS ROAD, TURN LEFT INTO N3 FREEWAY, PASS HEIDELBURG AND TURN LEFT INTO R23, PASS THE FOLLOWING TOWNS :BALFOUR, GREYLINGSTAD, STANDERTON, VOLKSRAST, PROCEED STRAIGHT AND JOIN N11, PASS NEWCASTLE, TURN LEFT INTO DUNNOUSER, TURN LEFT INTO R621, DUNDEE ROAD, TURN LEFT INTO DUNDEE TAXI RANK DROP OFF, RETURN BACK TO R621, TURN LEFT INTO R68, PROCEED STRAIGHT INTO NQUTU TAXI RANK DROP OFF AND LOAD AND RETURN BACK SAME ROUTE TO VOSLOORUS TRANSFER TAXI RANK. ALTERNATIVE RETURN ROUTE: FROM NQUTHU TAXI RANK TURN RIGHT INTO R34, PROCEED STRAIGHT INTO PLOEDED DURDES FROM NOUTHUT AND POPERATE DEPENDENT AND LOWN WITH DAYL OME.

BLOOD RIVER, PROCEEED STRAIGHT INTO UTRECHT, PROCEED STRAIGHT AND JOIN N11, BACK SAME ROUTE TO VOSLOORUS TRANSFER TAXI RANK.

1)	AOGPGP0113348 2) DECEMBER ABSOLOM PHUNGWAY(3)	12727 CRESCENT, VOLSLOORUS EXT 23,
,	9 6712085253080	BOKSBURG, 1475 KATLEHONG PEOPLES TAXI
		ASSOCIATION
4)	LGPGP0153209 Transfer of OL 5)	1 x 13 (Seating)
6)	G	azette Number: GPG 96 (16 May 2013)
7.	1.) Proposed List of Routes	

7.1.1.) Minibus taxi-type service

7.1.1.1. MPHIKE STREET TEMPORARY TAXI RANK (KATLEHONG) (Origin), GERMISTON STATION MAIN TAXI RANK

(Destination) - GPEMM(KAPTA)1301.A4(1352C11001N300139601)FROM MPHIKE TEMPORARY ALLOCATED TAXI RANK LOAD,TURN LEFT INTO SONTONGA STREET LOAD,TURN RIGHT INTO MASAKHANE STREET,DROP OFF AND LOAD,PROCEED STRAIGHT INTO BLACK REEF ROAD,PROCEED STRAIGHT INTO WITS RIFLES DRIVE DROP OFF AND LOAD,PROCEED STRAIGHT INTO RUSSEL ROAD DROP OFF AND LOAD,PROCEED STRAIGHT INTO LAKE ROAD DROP OFF AND LOAD DROP OFF AND LOAD,PROCEED STRAIGHT INTO JOUBERT STREET DROP OFF AND LOAD,TURN LEFT INTO MEYER STREET DROP OFF AND LOAD,TURN RIGHT INTO PARK STREET DROP OFF AND LOAD,TURN RIGHT INTO RAILWAY STREET DROP OFF AND LOAD,TURN LEFT INTO PLANTATION ROAD DROP OFF INTO GERMISTON STATION TAXI RANK DROP OFF AND LOAD.

RETURN ROUTE: FROM THE TAXI RANK TURN RIGHT INTO PLANTATION ROAD, TURN RIGHT INTO RAND ROAD, TURN LEFT INTO PARK ROAD, TURN LEFT INTO VICTORIA STREET, TURN RIGHT INTO GEORGE STREET, TURN LEFT INTO JOUBERT STREET AND RETURN BACK SAME ROUTE TO NATALSPRUIT HOSPITAL TAXI RANK.

ALTERNATIVE RETURN ROUTE: FROM THE TAXI RANK TURN RIGHT INTO PLANTATION ROAD, TURN LEFT INTO RAILWAY STREET, TURN RIGHT INTO OOSTHUIZEN STREET OR LINTON JONES STREET, PROCEED STRAIGHT AND JOIN POWER STREET, TURN LEFT INTO JOUBERT STREET AND RETURN BACK SAME ROUTE TO NATALSPRUIT HOSPITAL TAXI RANK.

- 7.1.1.2. KATLEHONG KAPTA TAXI RANK (Origin), SPRINGS MAIN TAXI RANK (Destination) -GPEMM(KAPTA)1312(10010F10010G00137832)FROM NATALSPRUIT HOSPITAL TAXI RANK LOAD, TURN INTO KGOTSO STREET PROCEED STRAIGHT INTO MASAKHANE STREET, PROCEED STRAIGHT INTO BLACK REEF ROAD,TURN LEFT INTO NEDERVEEN ROAD,TURN LEFT INTO HEIDELBERG ROAD,TURN LEFT INTO VAN DYK ROAD DROP OFF AND LOAD,PROCEED STRAIGHT INTO NORTH BOUNDARY ROAD DROP OFF AND LOAD,PROCEED STRAIGHT INTO BRAKPAN ROAD DROP OFF AND LOAD,PROCEED STRAIGHT INTO CARNIVAL CITY TAXI RANK DROP OFF AND LOAD,PROCEED STRAIGHT AND JOIN SPRINGS ROAD,TURN LEFT INTO INDUSTRIA STREET,TURN RIGHT INTO SOUTH MAIN REEF ROAD,TURN LEFT INTO 1ST STREET,INTO SPRINGS MAIN TAXI RANK DROP OFF AND LOAD AND RETURN BACK SAME ROUTE TO NATALSPRUIT HOSPITAL TAXI RANK.
- 7.1.1.3. NATALSPRUIT HOSPITAL TAXI RANK IN KATLEHONG (Origin), DUDUZA BLUEGUM VIEW TEMPORARY ALLOCATED TAXI RANK (Destination) - GPEMM(KAPTA)1317(10010F10010800137829)FROM NATALSPRUIT HOSPITAL TAXI RANK LOAD, TURN LEFT INTO HOSPITAL ROAD, AND TURN RIGHT INTO SONTONGA ROAD, TURN LEFT INTO THUTONG STREET, TURN LEFT INTO BIERMAN ROAD, PROCEED STRAIGHT AND JOIN SEFOLO STREET, AND PROCEED STRAIGHT AND RIGHT INTO MOKGAKO STREET, TURN LEFT INTO M.C. BOTHA STREET DROP OFF AND LOAD AT LESEDI SHOPPING CENTRE AND TURN RIGHT INTO BARRY MARAIS ROAD, TURN RIGHT INTO GOLD SPOT TEMPORARY ALLOCATED TAXI RANK DROP OFF AND LOAD, TURN LEFT INTO BARRY MARAIS ROAD, TURN RIGHT INTO R103 PROCEED STRAIGHT AND TURN RIGHT INTO DIANA ROAD, PROCEED AND TURN RIGHT INTO R550 ALBERTON ROAD, TURN LEFT INTO SONNERSTRAAL STREET,INTO DUDUZA BLUE GUM VIEW TEMPORARY ALLOCATED TAXI RANK DROP OFF AND LOAD AND RETURN BACK SAME ROUTE TO NATALSPRUIT HOSPITAL TAXI RANK.
- 7.1.1.4. Katlehong & Tokoza (Germiston) (Origin), KATLEHONG KAPTA TAXI RANK (Destination) -GPEMM(KAPTA)1333(1205B01001OF00137453)FROM MAGAGULA HEIGHTS TAXI RANK INTO S. RINGANE STREET, TURN LEFT INTO M7(K146), TURN RIGHT INTO PALMRIDGE AVENUE THROUGH KWANELE TOWNSHIP, TURN LEFT INTO VENUS STREET, TURN RIGHT INTO KGOTSO STREET DROP/LOAD, TURN LEFT INTO NATALSPRUIT TAXI RANK DROP OFF AND LOAD AND RETURN BACK SAME ROUTE.
- 7.1.1.5. KGOTSO TEMPORARY ALLOCATED TAXI RANK (KATLEHONG) (Origin), GERMISTON STATION MAIN TAXI RANK (Destination) GPEMM(KAPTA)1301A2(1352C11001N300137447)FROM KWESINI TEMPORARY ALLOCATED TAXI RANK LOAD,PROCEED STRAIGHT INTO MASAKHANE STREET DROP OFF AND LOAD,PROCEED STRAIGHT INTO BLACK REEF ROAD,PROCEED STRAIGHT INTO WITS RIFLES DRIVE DROP OFF AND LOAD,PROCEED STRAIGHT INTO RUSSEL ROAD DROP OFF AND LOAD,PROCEED STRAIGHT INTO JOUBERT STREET DROP OFF AND LOAD,TURN LEFT INTO MEYER STREET DROP OFF AND LOAD,TURN RIGHT INTO PARK STREET DROP OFF AND LOAD,TURN RIGHT INTO RAILWAY STREET DROP OFF AND LOAD,TURN LEFT INTO PLANTATION ROAD DROP OFF INTO GERMISTON STATION TAXI RANK DROP OFF AND LOAD.

RETURN ROUTE: FROM THE TAXI RANK TURN RIGHT INTO PLANTATION ROAD, TURN RIGHT INTO RAND ROAD, TURN LEFT INTO PARK ROAD, TURN LEFT INTO VICTORIA STREET, TURN RIGHT INTO GEORGE STREET, TURN LEFT INTO JOUBERT STREET AND RETURN BACK SAME ROUTE TO NATALSPRUIT HOSPITAL TAXI RANK.

ALTERNATIVE RETURN ROUTE: FROM THE TAXI RANK TURN RIGHT INTO PLANTATION ROAD, TURN LEFT INTO RAILWAY STREET, TURN RIGHT INTO OOSTHUIZEN STREET OR LINTON JONES STREET, PROCEED STRAIGHT AND JOIN POWER STREET, TURN LEFT INTO JOUBERT STREET AND RETURN BACK SAME ROUTE TO NATALSPRUIT HOSPITAL TAXI RANK.

7.1.1.6. KGOTSO TEMPORARY ALLOCATED TAXI RANK (KATLEHONG) (Origin), GERMISTON STATION MAIN TAXI RANK (Destination) - GPEMM(KAPTA)1301A3(1351SE1001N300137441)FROM KGOTSO TEMPORARY ALLOCATED TAXI RANK LOAD,PROCEED STRAIGHT INTO MASAKHANE STREET DROP OFF AND LOAD,PROCEED STRAIGHT INTO BLACK REEF ROAD,PROCEED STRAIGHT INTO WITS RIFLES DRIVE DROP OFF AND LOAD,PROCEED STRAGHT INTO RUSSEL ROAD DROP OFF AND LOAD,PROCEED STRAIGHT INTO JOUBERT STREET DROP OFF AND LOAD,TURN LEFT INTO MEYER STREET DROP OFF AND LOAD,TURN RIGHT INTO PARK STREET DROP OFF AND LOAD,TURN RIGHT INTO RAILWAY STREET DROP OFF AND LOAD,TURN LEFT INTO PLANTATION ROAD DROP OFF INTO GERMISTON STATION TAXI RANK DROP OFF AND LOAD.

RETURN ROUTE: FROM THE TAXI RANK TURN RIGHT INTO PLANTATION ROAD, TURN RIGHT INTO RAND ROAD, TURN LEFT INTO PARK ROAD, TURN LEFT INTO VICTORIA STREET, TURN RIGHT INTO GEORGE STREET, TURN LEFT INTO JOUBERT STREET AND RETURN BACK SAME ROUTE TO NATALSPRUIT HOSPITAL TAXI RANK.

ALTERNATIVE RETURN ROUTE: FROM THE TAXI RANK TURN RIGHT INTO PLANTATION ROAD, TURN LEFT INTO RAILWAY STREET, TURN RIGHT INTO OOSTHUIZEN STREET OR LINTON JONES STREET, PROCEED STRAIGHT AND JOIN POWER STREET, TURN LEFT INTO JOUBERT STREET AND RETURN BACK SAME ROUTE TO NATALSPRUIT HOSPITAL TAXI RANK.

- 7.1.1.7. KATLEHONG KAPTA TAXI RANK (Origin), Nqutu Taxi Rank (Destination) -GPEMM(KAPTA)1325(10010F2001A010137432)FROM KATLEHONG HOSPITAL TAXI RANK LOAD, INTO KGOTSO STREET JOIN BLACK REEF ROAD, TURN LEFT INTO HEIDELBERG ROAD PICK UP POINTS AT MORENA BRIDGE RETURN WITH SAME ROAD (HEIDELBERG ROAD) ONTO N3 SOUTH FREEWAY ROAD, TURN LEFT INTO R23 BALFOUR ROAD, GREYLINGSTAD, STANDERTON, VOLKSRUST, TURN RIGHT INTO N11, TURN LEFT R34 UTRECHT ROAD PROCEED TO BLOOD RIVER, THROUGH NTABEBOMVU DROP AT KWA-GRACE PROCEED TO NQUTU TAXI RANK RETURN LOADING.
- 7.1.1.8. GERMISTON STATION MAIN TAXI RANK (Origin), TSAKA TAXI RANK (Destination) -GPEMM(KAPTA)1321(1001N31001MP00137429)FROM GERMISTON TAXI RANK INTO PLANTATION ROAD, TURN RIGHT INTO RAND STREET,TURN LEFT INTO PARK ROAD JOIN JACK STREET, TURN RIGHT INTO MEYER STREET JOIN JOHAN RISSIK ROAD, TURN LEFT INTO SHAMROCK ROAD,TURN RIGHT INTO CHURCHILL ROAD JOIN MAIN ROAD, TURN RIGHT INTO GERMISTON ROAD, TURN RIGHT INTO HERMAN STREET R24 INDUSTRIAL AREA IN MEADOWDALE DROP AND LOAD, TURN LEFT INTO SHELTON AVENUE JOIN HARRIS ROAD, TURN RIGHT INTO VENDA ROAD, DROP OFF ALONG THE ROAD IN SEBENZA INDUSTRIES, TURN LEFT BUWBES STREET, TURN LEFT INTO TERRACE ROAD AND RIGHT INTO TSAKA TAXI RANK AND RETURN SAME ROUTE.
- 7.1.1.9. GERMISTON STATION MAIN TAXI RANK (Origin), Palmridge (Germiston) (Destination) -GPEMM(KAPTA)1318A1(1001N31205AW00137421)FROM GERMISTON STATION TAXI RANK, INTO PLANTATION STREET TURN RIGHT INTO RAND ROAD TURN LEFT INTO PARK ROAD JOIN JACK STREET, PROCEED STRAIGHT INTO KAHAN ROAD INTO M2 FREEWAY, TURN LEFT INTO N3 SOUTH JOIN N12 WEST, TURN LEFT INTO R26 TO VEREENIGING.TURN LEFT INTO M7 ROAD, TURN RIGHT INTO SONTONGA ROAD, TURN LEFT INTO CELTIS STREET, PROCEED STRAIGHT AND JOIN NAMHLANJE STREET, INTO SONWABO TEMPORARY ALLOCATED TAXI RANK.
- 7.1.1.1 GERMISTON STATION MAIN TAXI RANK (Origin), Palmridge (Germiston) (Destination) -GPEMM(KAPTA)1318(1001N31205AW00137326)FROM GERMISTON STATION TAXI RANK, INTO PLANTATION STREET TURN RIGHT INTO RAND ROAD TURN LEFT INTO PARK ROAD JOIN JACK STREET, PROCEED STRAIGHT INTO KAHAN ROAD INTO M2 FREEWAY, TURN LEFT INTO N3 SOUTH JOIN N12 WEST, TURN LEFT INTO R26 TO VEREENIGING.TURN LEFT INTO M7 ROAD.PROVINCIAL ROAD, TURN RIGHT INTO OLD RIETFONTEIN ROAD TURN RIGHT INTO PALMRIDGE ROAD TURN LEFT INTO CELTIS ROAD,TURN RIGHT INTO MQANDANE STREET AND TURN LEFT INTO A TEMPORALY ALLOCATED TAXI RANK AT EMAGANDAGANDENI.RETURN SAME ROUTE WITH PICK UP AND DROP OFFS BACK TO GERMISTON STATION TAXI RANK.
- 7.1.1.1 Sunriseview (Germiston) (Origin), JOHANNESBURG METRO MALL TAXI RANK (Destination) -GPEMM(KAPTA)1313A2(1205CM1001RX10137471)FROM MOLELEKI EXTENSION 2 TEMPORARY ALLOCATED TAXI RANK(KATLEHONG SOUTH)LOAD, TURN LEFT INTO KGOTSO STREET,TURN LEFT INTO MERCURY STREET,DROP OFF AND LOAD AT CORNER VERNUS STREET, PROCEED STRAIGHT AND JOIN BRICKFIELD STREET,PROCEED STRAIGHT INTO LEONDALE ROAD,PROCEED STRAIGHT INTO M2 EAST,OFF RAMP INTO RISSIK STREET DROP OFF,TURN LEFT INTO JEPPE STREET,PROCEED STRAIGHT INTO SAUER STREET DROP OFF,TURN LEFT INTO PIM STREET,INTO BREE TAXI RANK DROP OFF AND LOAD.

RETURN ROUTE: FROM BREE TAXI RANK, PROCEED STRAIGHT INTO PIM STREET, TURN LEFT INTO WEST

STREET, TURN LEFT INTO BREE STREET, PROCEED STRAIGHT AND TURN LEFT INTO END, TURN RIGHT INTO ROCKEY STREET, TURN RIGHT INTO SIVE WRIGHT STREET, PROCEED STRAIGHT INTO M2 EAST AND RETURN BACK SAME ROUTE TO SONTONGA MALL TAXI RANK. (Once operated)

7.1.1.1 KATLEHONG KAPTA TAXI RANK (Origin), EDENVALE EASTLEIGH COMMUTERS TAXI RANK (Destination) -GPEMM(KAPTA)1314(10010F1001MD00137463)FROM NATALSPRUIT HOSPITAL TAXI RANK LOAD, TURN LEFT INTO HOSPITAL STREET,TURN LEFT INTO KGOTSO STREET,PROCEED STRAIGHT INTO MASAKHANE STREET,PROCEED STRAIGHT INTO BLACK REEF ROAD,TURN LEFT INTO OLD HEIDELBURG ROAD,TURN RIGHT INTO N3 NORTH,PROCEED STRAIGHT AND OFF RAMP INTO VAN BUREN STREET,PROCEED STRAIGHT AND TURN LEFT INTO NORTH REEF ROAD DROP OFF AND LOAD,PROCEED STRAIGHT AND TURN LEFT INTO A.G.DE WITT STREET,PROCEED STRAIGHT INTO VAN RIEBEECK STREET DROP OFF AND LOAD,TURN RIGHT INTO 9TH STREET,TURN RIGHT.INTO ANDRIES POT GIETER STREET DROP OFF AND LOAD,PROCEED STRAIGHT AND TURN LEFT INTO EDENVALE ROAD,INTO EDENVALE EATLEIGH COMMUTERS TAXI RANK DROP OFF AND LOAD.

RETURN ROUTE:FROM TAXI RANK,TURN LEFT INTO MAIN ROAD,TURN RIGHT INTO HORWOOD STREET,TURN LEFT INTO 9TH STREET,TURN RIGHT INTO R24,PROCEED STRAIGHT INTO N3,OFF RAMP INTO OLD HEIDELBURG ROAD,TURN RIGHT INTO BLACK REEF ROAD,PROCEED STRAIGHT AND JOIN MASAKHANE STREET,PROCEED STRAIGHT INTO KGOTSO STREET,INTO NATALSPRUIT HOSPITAL TAXI RANK.

7.1.1.1 MOLELEKI EXTENTION 2 TEMPORARY ALLOCATED TAXI RANK (Origin), GERMISTON STATION MAIN TAXI RANK (Destination) - GPEMM(KAPTA)1304(1359QL1001N300137461)FROM MOLELEKI EXTENTION 2 TAXI RANK LOAD,TURN LEFT INTO KGOTSO STREET,TURN LEFT INTO MERCURY AND VERNUS STREET DROP OFF AND LOAD,PROCEED STRAIGHT INTO BIERMAN STREET,PROCEED STRAIGHT AND JOIN BRICKFIELD STREET DROP OFF AND LOAD,PROCEED STRAIGHT INTO BIERMAN STREET,PROCEED STRAIGHT AND JOIN BRICKFIELD STREET DROP OFF AND LOAD,TURN LEFT INTO HEIDELBURG ROAD,TURN LEFT INTO NEDERVEEN ROAD,TURN RIGHT IN TO BLACK REEF ROAD DROP OFF LOAD,TURN RIGHT INTO DEKEMA ROAD DROP OFF AND LOAD,TURN LEFT INTO SHEFFIELD STREET DROP OFF AND LOAD,TURN LEFT INTO GUTHRIE STREET,TURN RIGHT INTO DRUG STREET DROP OFF AND LOAD,TURN LEFT INTO VOORTREKKER STREET,TURN RIGHT INTO ELSBURG ROAD,PROCEED STRAIGHT INTO SIMON BEKKER STREET DROP OFF AND LOAD,TURN LEFT INTO COLINWADE STREET DROP OFF AND LOAD,TURN LEFT INTO LINTON JONES ROAD DROP OFF AND LOAD,TURN LEFT INTO RAILWAY STREET INTO GERMISTON STATION TAXI RANK DROP OFF AND LOAD.

RETURN ROUTE: FROM THE TAXI RANK, TURN LEFT INTO RAILWAY STREET, TURN RIGHT INTO LINTON JONES, TURN RIGHT INTO COLLINWADE STREET, AND RETURN BACK SAME ROUTE TO MOLELEKI EXTENSION 2 TEMPORARY ALLOCATED TAXI RANK.

7.1.1.1 MOLELEKI EXTENTION 2 TEMPORARY ALLOCATED TAXI RANK (Origin), GERMISTON STATION MAIN TAXI RANK (Destination) - GPEMM(KAPTA)1303(1359QL1001N300137458)FROM MOLELEKI EXTENSION 2 TAXI RANK LOAD,TURN LEFT INTO KGOTSO STREET,TURN LEFT INTO MERCURY AND VERNUS STREET DROP OFF AND LOAD,PROCEED STRAIGHT INTO BIERMAN STREET,PROCEED STRAIGHT AND JOIN BRICKFIELD STREET DROP OFF AND LOAD, PROCEED STRAIGHT AND JOIN LEONDALE ROAD DROP OFF AND LOAD,PROCEED STRAIGHT AND JOIN OSBORN ROAD,PROCEED STRAIGHT ANDN JOIN WERBER ROAD DROP OFF AND LOAD, PROCEED STRAIGHT IN TO PRESIDENT STREET DROP OFF AND LOAD,TURN RIGHT INTO JACK STREET DROP OFF AND LOAD,PROCEED STRAIGHT AND JOIN PARK ROAD DROP OFF AND LOAD, TURN RIGHT INTO ACK STREET DROP OFF AND LOAD, TURN RIGHT INTO BIERMISTON STATION TAXI RANK DROP OFF AND LOAD.

RETURN ROUTE: FROM THE TAXI RANK TURN RIGHT INTO PLANTATION ROAD, TURN LEFT INTO RAILWAY STREET, TURN RIGHT INTO LINTON JONES, TURN LEFT INTO WERBER STREET, TURN RIGHT INTO OSBORN STREET, PROCEED STRAIGHT AND JOIN LEONDALE ROAD, PROCEED STRAIGHT AND JOIN BRICKFIELD STREET, STREET, TURN RIGHT INTO VERNUS STREET, TURN LEFT INTO MAMPAI STREET INTO MOLELEKI EXTENSION 2 TEMPORARY ALLOCATED TAXI RANK.

7.1.1.1 GERMISTON STATION MAIN TAXI RANK (Origin), Rondebult (Germiston) (Destination) -GPEMM(KAPTA)1310A1(1001N31205CT00137320)FROM GERMISTON STATION TAXI RANK LOAD, TURN LEFT INTO RAILWAY STREET, TURN RIGHT INTO LINTON JONES STREET, TURN LEFT INTO VICTORIA ROAD PROCEED STRAIGHT INTO ELSBURG ROAD DROP OFF AND LOAD, TURN LEFT INTO VOORTREKKER ROAD DROP OFF AND LOAD, TURN LEFT INTO DRUG STREET DROP OFF AND LOAD, TURN RIGHT INTO HEIDELBURG ROAD DROP OFF AND LOAD, TURN RIGHT INTO VAN DYK ROAD DROP OFF AND LOAD, TURN LEFT INTO LEONDALE ROAD DROP OFF AND LOAD, OR TURN LEFT INTO HEIDELBURG ROAD DROP OFF AND LOAD ,PROCEED STRAIGHT INTO RONDEBULT, TURN LET INTO GRAPEFRUIT STREET, PROCEED STRAIGHT INTO PHELINDABA STREET, TURN RIGHT INTO HIBISCUS STREET INTO RONDEBULT TEMPORARY ALLOCATED TAXI RANK DROP OFF AND LOAD, AND RETURN BACK SAME ROUTE TO GERMISTON STATION TAXI RANK.

- 7.1.1.1 GERMISTON STATION MAIN TAXI RANK (Origin), Rondebult (Germiston) (Destination) -GPEMM(KAPTA)1310(1001N31205CT00137316)FROM GERMISTON STATION TAXI RANK LOAD, TURN LEFT INTO RAILWAY STREET, TURN RIGHT IMNO LINTON JONES STREET, TURN LEFT INTO VICTORIA ROAD , PROCEED STRAIGHT INTO ELSBURG ROAD DROP OFF AND LOAD, TURN LEFT INTO VOORTREKKER ROAD DROP OFF AND LOAD, TURN LEFT INTO DRUG STREET DROP OFF AND LOAD, TURN RIGHT INTO HEIDELBURG ROAD DROP OFF AND LOAD, PROCEED STRAIGHT INTO VEGIELAND DROP OFF AND LOAD, TURN RIGHT INTO SOUTH BOUNDARY, TURN LEFT INTO KAOKAO STREET, PROCEED STRAIGHT AND CROSS A LEVEL CROSSING INTO RONDEBULT TEMPORARY ALLOCATED TAXI RANK DROP OFF AND LOAD AND RETURN BACK SAME ROUTE TO GERMISTON STATION TAXI RANK.
- 7.1.1.1 GERMISTON STATION MAIN TAXI RANK (Origin), THITENG TAXI RANK (Destination) -GPEMM(KAPTA)1323(1001N31001SD00137312)FROM GERMISTON STATION TAXI RANK INTO PLANTATION STREET,TURN RIGHT INTO RAND ROAD, TURN LEFT INTO PARK ROAD JOIN JACK STREET,TURN RIGHT INTO MEYER STREET PROCEED STRAIGHT JOIN JOHAN RISSIK ROAD, TURN LEFT INTO SHAMROCK ROAD, TURN LEFT INTO CHURCHILL STREET JOIN MAIN STREET, TURN RIGHT INTO MAIN STREET JOIN GERMISTON/ EDENVALE STREET, TURN RIGHT INTO HERMAN STREET, TURN LEFT INTO SHALTON STREET, TURN RIGHT INTO SANDVALE JOIN BRABAZON ROAD, TURN LEFT TO ISANDO ROAD INTO ZUURFONTEIN ROAD PROCEED STRAIHGT TO TEMBISA SANGWENI TAXI AND RETURN.
- 7.1.1.1 JOUBERT (Germiston) (Origin), Eastrand Station (Commissioner Street) (Destination) -GPEMM(Kapta)1308(134ZOK1000BU00137305)FROM GERMISTON JOUBERT STREET TEMPORARY ALLOCATED TAXI RANK LOAD, TURN RIGHT INTO PARK ROAD, TURN LEFT INTO VICTORIA STREET AND PROCEED TO ELSBURG ROAD, TURN LEFT INTO VOORTREKKER ROAD, TURN LEFT INTO BRUG STREET PROCEED TO BOKSBURG ROAD, ENTER RAMAPHOSA STREET DROP OFF, TURN LEFT INTO ST. ANTHONY'S STREET, TURN LEFT INTO LEON FERREIRA TO EAST RAND STATION DROP OFF AND LOAD AND RETURN BACK SAME ROUTE TO GERMISTON JOUBERT STREET TEMPORARY ALLOCATED TAXI RANK.
- 7.1.1.1 KATLEHONG KAPTA TAXI RANK (Origin), NGUZA (Vosloorus) (Stopping Point 1), NGUZA (Vosloorus) (Destination) -GPEMM(KAPTA)1328A2(10010F1351CF00137297)FROM ENOCH SONTONGA TAXI RANK LOAD, TURN LEFT INTO SONTONGA ROAD, TURN LEFT INTO M7, TURN LEFT INTO KAUNDA ROAD, PROCEED STRAIGHT INTO MERCURY STREET, TURN RIGHT INTO MAHOADISA STREET DROP OFF AND LOAD, PROCEED TO NGANU ROAD DROP OFF AND LOAD, TURN LEFT INTO MAGODISA STREET, PROCEED TO NGUZA STREET TEMP0RARY ALLOCATED TAXI RANK DROP OFF AND LOAD AND RETURN BACK SAME ROUTE TO KATHLEHONG HOSPITAL T AXI RANK.
- 7.1.1.2 GERMISTON STATION MAIN TAXI RANK (Origin), Spruitview (Germiston) (Destination) -GPEMM(KAPTA)1305(1001N31205C300137292)FROM GERMISTON PARK RANK LOAD AND PROCEED TO JACK STREET, KAHAN ROAD INTO M2, TURN LEFT INTO N3 SOUTH, TURN LEFT INTO LEONDALE ROAD TO PHUMULA DROP AND LOAD AT A TEMPORALY ALLOCATED RANK AND COME BACK WITH SAME ROAD TO SPRUITVIEW JOIN BRIECKFIELD ROAD, TURN RIGHT INTO 0.P.J.SILUMA STREET, RIGHT INTO 0.A.D. MAGAGULA CRESENT, U-TURNAND PROCEED WITH MAGAGULA, TURN LEFT INTO MOAGI STREET INTO SPRUITVIEW RETURN TO SPRUITVIEW SHOPPING CENTRE TAXI RANK DROP AND LOAD AND RETURN BACK SAME ROUTE TO GEMISTON PARK TAXI RANK.
- 7.1.1.2 Katlehong & Tokoza (Germiston) (Origin), ALBERTON DU PLESSIS TAXI RANK (Destination) -GPEMM(KAPTA)1306(1205B010010Q00137288)FROM CORNER VERNUS AND MERCURY STREET TEMPORARY ALLOCATED TAXI RANK(KATLEHONG SOUTH) LOAD,TURN LEFT INTO MERCURY STREET,PROCEED STRAIGHT INTO BRICKFIELD STREET DROP OFF AND LOAD,PROCEED STRAIGHT INTO LEONDALE ROAD,TURN LEFT INTO N3 NORTH,OFF RAMP INTO GRAY AVENUE,TURN LEFT INTO KRITZINGER ROAD,TURN LEFT INTO PIETER UYS STREET,TURN RIGHT INTO DU PLESSIS STREET,INTO ALBERTON DU PLESSIS TAXI RANK DROP OFF AND LOAD AND RETURN BACK SAME ROUTE TO CORNER VERNUS AND MERCURY STREET TEMPORARY ALLOCATED TAXI RANK(KATLEHONG SOUTH)
- 7.1.1.2 KATLEHONG KAPTA TAXI RANK (Origin), R543 (Piet Retief) (Destination) -GPEMM(KAPTA)1324(1001OF1001N300137283)FROM NATALSPRUIT TAXI RANK INTO KGOTSO STREET JOIN BLACK REEF ROAD, TURN RIGHT INTO DEKEMA ROAD, TURN LEFT INTO OSBORN ROAD, TURN RIGHT INTO SOUTH RAND FREEWAY N17 EAST PROCEED STRAIGHT TO LEANDRA, KINROSS, TRICHARD, BETHAL, ERMELO, TURN RIGHT INTO N2, SHEEPMOOR, PUANBULT, DRIEFONTEIN, ISWEPE DROP AND LOAD, TO PIET RETIEF DROP AND LOAD, TURN LEFT INTO R543 TO MAHAMBA BOARDER INTO A TEMPORALY ALLOCATED RANK AND RETURN THE SAME ROUE COME BACK SAME ROUTE.
- 7.1.1.2 NATALSPRUIT HOSPITAL TAXI RANK (Origin), GERMISTON STATION MAIN TAXI RANK (Destination) -GPEMM(KAPTA)1302A(1002451001N300147804) FROM NATALSPRUIT HOSPITAL TAXI RANK LOAD, TURN LEFT INTO HOSPITAL STREET, TURN LEFT INTO KGOTSO STREET DROP OFF AND LOAD, PROCEED STRAIGHT INTO MASAKHANE STREET DROP OFF AND

LOAD, PROCEED STRAIGHT INTO BLACK REEF ROAD, TURN RIGHT INTO JUNCTION HILL INTO DEKEMA ROAD DROP OFF AND LOAD, TURN LEFT INTO OSBORN ROAD, DROP OFF AND LOAD, PROCEED STRAIGHT INTO WERBER ROAD, PROCEED STRAIGHT IN TO PRESIDENT STREET DROP OFF AND LOAD, TURN RIGHT INTO JACK STREET DROP OFF AND LOAD, PROCEED STRAIGHT AND JOIN PARK ROAD DROP OFF AND LOAD, TURN RIGHT INTO RAILWAY STREET, TURN LEFT INTO GERMISTON STATION TAXI RANK DROP OFF AND LOAD. RETURN ROUTE: FROM THE TAXI RANK TURN RIGHT INTO PLANTATION ROAD, TURN LEFT INTO RAILWAY STREET, TURN RIGHT INTO LINTON JONES, TURN LEFT INTO WERBER STREET AND RETURN BACK SAME ROUTE TO KATLEHONG HOSPITAL TAXI RANK.

- 7.1.1.2 GERMISTON MAIN TAXI RANK (Origin), SPRUITVIEW SHOPPING CENTRE (Destination) GPEMM(KAPTA)1320 (1001MM1001US00147797)FROM GERMISTON PARK RANK LOAD, PROCEED TO JACK STREET, KAHAN ROAD INTO M2, TURN LEFT INTO N3 SOUTH, TURN LEFT INTO LEONDALE ROAD TO PHUMULA DROP AND LOAD AT A TEMPORALY ALLOCATED RANK AND COME BACK WITH SAME ROAD TO SPRUITVIEW JOIN BRIECKFIELD ROAD, TURN RIGHT INTO O.P.J.SILUMA STREET, RIGHT INTO O.A.D. MAGAGULA CRESENT, U-TURNAND PROCEED WITH MAGAGULA, TURN LEFT INTO MOAGI STREET INTO SPRUITVIEW RETURN TO SPRUITVIEW SHOPPING CENTRE TAXI RANK DROP AND LOAD AND RETURN BACK SAME ROUTE TO GEMISTON PARK TAXI RANK.
- 7.1.1.2 KATLEHONG KAPTA TAXI RANK (Origin), KEMPTON PARK MAIN TAXI RANK (Destination) GPEMM(KAPTA)1326 (10010F1001N700147790)KATLEHONG HOSPITAL TAXI RANK KEMPTON PARK TAXI RANK FROM NATALSPRUIT TAXI RANK LOAD, TO KGOTSO STREET JOIN BLACKREEF ROAD, TURN LEFT INTO HEIDELBERG ROAD AND RIGHT INTO N3 FREE WAY NORTH. TURN RIGHT INTO N12,TAKE R24 FREE WAY, TURN LEFT INTO BARBARA, TURN RIGHT INTO BARBAZON ROAD JOIN ANDRE GREYVENSTEIN ROAD THROUGH SPARTAN DROP, TURN LEFT INTO PRETORIA ROAD AND TURN LEFT INTO KEMPTON PARK TAXI RANK DROP AND LOAD AND RETURN SAME ROUTE.
- 7.1.1.2 NATALSPRUIT HOSPITAL TAXI RANK IN KATLEHONG (Origin), Natalspruit Station (Natalspruit Station) (Destination) -GPEMM(KAPTA)1328A8(1001L51000AL00147788)KATLEHONG/ NATALSPRUIT HOSPITAL TAXI RANK (LOCAL OPERATIONS) FROM NATALSPRUIT TAXI RANK LOAD, TURN LEFT INTO HOSPITAL STREET, TURN LEFT INTO KGOTSO STREET DROP AND LOAD THROUGH THE FOLLOWING SECTIONS; SKHOSANA, MAPHANGA, CREDI,AND NHLAPHO, TURN LEFT INTO TSHABALALA STREET THROUGH MANDELA SECTION TO A TEMPORALY ALLOCATED TAXI RANK AT NATALSPRUIT STATION
- 7.1.1.2 SONTONGA TEMPORARY TAXI RANK (KATLEHONG) CNR. M7 & SONTONGA STR. (Origin), JOHANNESBURG METRO MALL TAXI RANK (Destination) - GPEMM(KAPTA)1313(1002331001RW10147703)FROM SONTONGA MALL TAXI RANK LOAD,TURN RIGHT INTO SONTONGA ROAD, TURN RIGHT INTO VENUS STREET,PROCEED STRAIGHT AND TURN LEFT INTO MERCURY STREET,PROCEED STRAIGHT INTO BRICKFIELD ROAD,PROCEED STRAIGHT INTO LEONDALE ROAD,TURN LEFT INTO N3 NORTH,TURN LEFT INTO M2 WEST,TURN LEFT INTO JOE SLOVO DRIVE,TURN LEFT INTO MOSELEY STREET DROP OFF,TURN RIGHT INTO END STREET DROP OFF,TURN LEFT INTO JEPPE STREET DROP OFF,PROCEED STRAIGHT INTO SAUER STREET DROP OFF,TURN LEFT INTO PIM STREET,INTO BREE TAXI RANK DROP OFF AND LOAD.

RETURN ROUTE:FROM BREE TAXI RANK,PROCEED STRAIGHT INTO PIM STREET,TURN LEFT INTO WEST STREET,TURN LEFT INTO BREE STREET,PROCEED STRAIGHT AND TURN LEFT INTO END ,TURN RIGHT INTO ROCKEY STREET,TURN RIGHT INTO SIVE WRIGHT STREET,PROCEED STRAIGHT INTO M2 EAST ANDN RETURN BACK SAME ROUTE TO SONTONGA MALL TAXI RANK.

- 7.1.1.2 NATALSPRUIT HOSPITAL TAXI RANK IN KATLEHONG (Origin), ROETS (Vosloorus) (Destination) -GPEMM(KAPTA)1328A3(1001L51350X100139172)FROM NATALSPRUIT HOSPITAL TAXI RANK LOAD, TURN LEFT INTO HOSPITAL STREET, TURN RIGHT INTO SONTONGA STREET, TURN LEFT INTO VLAKPLAAS ROAD DROP OFF AND LOAD, PROCEED STRAIGHT INTO BARRY MARAIS DRIVE DROP OFF AND LOAD, TURN LEFT INTO MOKGAKWE STREET, TURN RIGHT INTO M.C BOTHA DRIVE, TURN LEFT INTO ROETS DRIVE DROP OFF AND LOAD, TURN LEFT TINTO MGUZA STREET TEMPORARY ALLOCATED TAXI RANK DROP OFF AND LOAD AND RETURN BACK SAME ROUTE TO KATHLEHONG HOSPITAL TAXI RANK.
- 7.1.1.2 Natalspruit hospital (Kgotso Street) (Origin), Piet Retief (Piet Retief) (Destination) -GPEMM(KAPTA)1324A1(1000AH8201I410139170)FROM NATALSPRUIT TAXI RANK INTO KGOTSO STREET JOIN BLACK REEF ROAD, TURN RIGHT INTO DEKEMA ROAD, TURN LEFT INTO OSBORN ROAD, TURN RIGHT INTO SOUTH RAND FREEWAY N17 EAST PROCEED STRAIGHT TO LEANDRA, KINROSS, TRICHARD, BETHAL, ERMELO, TURN RIGHT INTO R65 TO AMSTERDAM DROP AND LOAD, TURN RIGHT INTO R33 TURN LEFT INTO N2 TO PIET RETIEF DROP AND LOAD, AND RETURN SAME ROUTE TO KATHLEHONG HOSPITAL TAXI RANK.

- 7.1.1.3 NATALSPRUIT HOSPITAL TAXI RANK IN KATLEHONG (Origin), SUNWARD PARK PICK' PAY TEMPORARY ALLOCATED TAXI RANK (Destination) - GPEMM(KAPTA)1309(1001L510022U00139166)FROM NATALSPRUIT HOSPITAL TAXI RANK LOAD, TURN LEFT INTO HOSPITAL STREET, TURN LEFT INTO KGOTSO STREET, PROCEED STRAIGHT INTO MASAKHANE STREET DROP OFF AND LOAD, PROCEED STRAIGHT AND JOIN BLACK REEF ROAD DROP OFF AND LOAD, TURN LEFT INTO NEDERVEEN ROAD DROP OFF AND LOAD, PROCEED STRAIGHT INTO VAN DYK ROAD, DROP OFF AND LOAD, TURN LEFT INTO HEIDELBURG ROAD, TURN RIGHT INTO KINGFISHER ROAD, TURN RIGHT INTO SUNWARD PARK PICK N' PAY DROP OFF AND LOAD AND RETRUN BACK SAME ROUTE TO NATALSPRUIT HOSPITAL TAXI RANK.
- 7.1.1.3 DONDONALD TAXI RANK (Origin), Wadeville North (Osborn Road) (Destination) -GPEMM(KAPTA)1308A1(1000HU1000B200139158)FROM GERMISTON JOURBET STREET TEMPORALY ALLOCATED TAXI RANK LOAD, TURN RIGHT INTO PARK ROAD, TURN LEFT INTO VICTORIA ROAD AND PROCEED TO ELSBURG ROAD, TURN LEFT INTO VOORTREKKER ROAD, TURN LEFT INTO BRUG STREET, TURN RIGHT INTO GERMISTON HEIDELBERG ROAD, TURN RIGHT INTO GRACELAND VILLAGE AND WADEVILLE INDUSTRIAL SITE INT A TEMPORALY ALLOCATED RANK
- 7.1.1.3 Natalspruit hospital (Kgotso Street) (Origin), GERMISTON STATION MAIN TAXI RANK (Destination) -GPEMM(KAPTA)1302(1000AH1001N300138893)FROM NATALSPRUIT HOSPITAL TAXI RANK LOAD, TURN LEFT INTO HOSPITAL STREET, TURN LEFT INTO KGOTSO STREET DROP OFF AND LOAD, PROCEED STRAIGHT INTO MASAKHANE STREET DROP OFF AND LOAD, PROCEED STRAIGHT INTO BLACK REEF ROAD, PROCEED STRAIGHT INTO WITS RIFLES DRIVE DROP OFF AND LOAD, PROCEED STRAGHT INTO RUSSEL ROAD DROP OFF AND LOAD, PROCEED STRAIGHT INTO LAKE ROAD DROP OFF AND LOAD, PROCEED STRAIGHT INTO JOUBERT STREET DROP OFF AND LOAD, TURN LEFT INTO MEYER STREET DROP OFF AND LOAD, TURN RIGHT INTO JACK STREET DROP OFF AND LOAD, TURN RIGHT INTO RAILWAY STREET DROP OFF AND LOAD, TURN LEFT INTO PLANTATION ROAD DROP OFF INTO GERMISTON STATION TAXI RANK DROP OFF AND LOAD.

RETURN ROUTE: FROM THE TAXI RANK TURN RIGHT INTO PLANTATION ROAD, TURN RIGHT INTO RAND ROAD, TURN LEFT INTO PARK ROAD, TURN LEFT INTO VICTORIA STREET, TURN RIGHT INTO GEORGE STREET, TURN LEFT INTO JOUBERT STREET AND RETURN BACK SAME ROUTE TO NATALSPRUIT HOSPITAL TAXI RANK.

- 7.1.1.3 Natalspruit hospital (Kgotso Street) (Origin), ALEXANDRA PAN AFRICA TAXI RANK (Destination) -GPEMM(KAPTA)1330(1000AH1001NM10138883)FROM NATALSPRUIT TAXI RANK LOAD, INTO KGOTSO STREET, JOIN MASAKHANE STREET, JOIN BLACK REEF ROAD, TURN LEFT INTO HEIDELBERG ROAD, TURN RIGHT INTO N3 FREEWAY, TURN LEFT INTO MOODERFONTEIN OFF RAMP, TURN RIGHT INTO WORDS ROAD DROP LOAD NEAR EDENVALE HOSPITAL TURN LEFT INTO MAIN ROAD INTO CANNING ROAD JOIN NINTH AVENUE, TURN RIGHT INTO LOUIS BOTHA DRIVE DROP LOAD, TURN RIGHT INTO SECOND AVENUE INTO PAN AFRICAN TAXI RANK AND RETURN SAME ROUTE. (JOINT VENTURE - ATA)
- 7.1.1.3 PALMRIDGE TEMPORARY ALLOCATED TAXI RANK (Origin), VEREENIGING MAIN TAXI RANK (Destination) -GPEMM(KAPTA)1337(1001P21001GD10138882)FROM PALMRIDGE EXTENSION 1,2,3,4,5,6,7, AND 8 TAXI RANKS INTO MQANDANE STREET, JOIN NAMHLANJE STREET, JOIN CELTIS STREET, TURN RIGHT INTO SONTONGA ROAD,TURN LEFT INTO M7,TURN RIGHT INTO OLD VEREENIGING ROAD,TURN RIGHT INTO N12 FREEWAY, TURN LEF INTO MEYERTON OFF RAMP, DROP OFF,RETURN BACK TO N12 FREWAY,OFF RAMP INTO VOORTREKKER ROAD, INTO VEREENIGING MAIN TAXI RANK DROP OFF AND LOAD AND RETURN BACK SAME ROUTE.

(THE OPERATION IS A JOINT VENTURE WITH MEYERTON AFRICAN TAXI ASSOCIATION).

7.1.1.3 SONTONGA TEMPORARY TAXI RANK (KATLEHONG) CNR. M7 & SONTONGA STR. (Origin), GERMISTON STATION MAIN TAXI RANK (Destination) - GPEMM(KAPTA)1301A1(134ZRN1001N300138881)FROM SONTONGA TEMPORARY ALLOCATED TAXI RANK CORNER M7 AND SONTONGA STREET,LOAD,PROCEED STRAIGHT INTO SONTONGA SHOPPING MALL LOAD,PROCEED STRAIGHT INTO KATLEHONG RECREATION CENTRE LOAD ALONG THE ROUTE,PROCEED STRAIGHT INTO MASAKHANE STREET,DROP OFF AND LOAD,PROCEED STRAIGHT INTO BLACK REEF ROAD,PROCEED STRAIGHT INTO WITS RIFLES DRIVE DROP OFF AND LOAD,PROCEED STRAIGHT INTO JOUBERT STREET DROP OFF AND LOAD,TURN LEFT INTO MEYER STREET DROP OFF AND LOAD,TURN RIGHT INTO PARK STREET DROP OFF AND LOAD,TURN RIGHT INTO RAILWAY STREET DROP OFF AND LOAD,TURN LEFT INTO PARK STREET DROP OFF INTO GERMISTON STATION TAXI RANK DROP OFF AND LOAD.

RETURN ROUTE: FROM THE TAXI RANK TURN RIGHT INTO PLANTATION ROAD, TURN RIGHT INTO RAND ROAD, TURN LEFT INTO PARK ROAD, TURN LEFT INTO VICTORIA STREET, TURN RIGHT INTO GEORGE STREET, TURN LEFT INTO JOUBERT STREET AND RETURN BACK SAME ROUTE TO NATALSPRUIT HOSPITAL TAXI RANK. ALTERNATIVE RETURN ROUTE: FROM THE TAXI RANK TURN RIGHT INTO PLANTATION ROAD, TURN LEFT INTO RAILWAY STREET, TURN RIGHT INTO OOSTHUIZEN STREET OR LINTON JONES STREET, PROCEED STRAIGHT AND JOIN POWER STREET, TURN LEFT INTO JOUBERT STREET AND RETURN BACK SAME ROUTE TO NATALSPRUIT HOSPITAL TAXI RANK.

7.1.1.3 PALMRIDGE TEMPORARY ALLOCATED TAXI RANK (Origin), ALBERTON DU PLESSIS TAXI RANK (Destination) -GPEMM(KAPTA)1334(1001P21001OQ00138840)FROM PALMRIDGE EXTENSION 1, 2, 3, 4, 5, 6, 7, AND 8 ANY OTHER NEW DEVELOPMENTS INTO THE FOLLOWING STREETS: UMQANDANE STREET, NAMHLANJE STREET, UMBULUZI STREET, CELTIS STREET, COMBRETUM STREET, PALMRIDGE ROAD, SONTONGA ROAD, TURN LEFT INTO M7 JOIN OLD VEREENIGING ROAD INTO OLD HEIDELBURG ROAD TURN RIGHT INTO RING ROAD WEST, PROCEED AND JOIN RING ROAD EAST, TURN RIGHT INTO DU PLESSIS STREET, TURN LEFT INTO DU PLESSIS TAXI RANK DROP OFF AND LOAD AND RETURN.

(THE OPERATION IS A JOINT VENTURE BETWEEN G.A.T.A. AND KAPTA).

- 7.1.1.3 PALMRIDGE TEMPORARY ALLOCATED TAXI RANK (Origin), HENNIE ALBERTS (Meyersdal) (Destination) -GPEMM(KAPTA)1335(1001P21355GH00138839)FROM PALMRIDGE EXTENSION 1, 2,3,4,5,6,7,8. AND TAXI RANK INTO UMQANDANE STREET, NAMHLANJE STREET, UMBULUZI STREET, CELTIS STREET, COBRETOM STREET, PALMRIDGE ROAD, TURN LEFT INTO M7. JOIN KLIPRIVIER ROAD, TURN RIGHT INTO ANDRIES ROAD, TURN LEFT INTO DEVAAL STREET, JOIN MATHILDA STREET, PROCEED TO HENNIE ALBERTS STREET, CONTINUE TO MEYERSDAL TEMPORARY ALLOCATED TAXI RANK DROP OFF AND LOAD AND RETURN BACK SAME ROUTE.
- 7.1.1.3 PALMRIDGE TEMPORARY ALLOCATED TAXI RANK (Origin), NATALSPRUIT HOSPITAL TAXI RANK IN KATLEHONG (Destination) - GPEMM(KAPTA)1331A1(1001P21001L500138838)FROM PALMRIDGE EXTENTION 6 AT CORNER UMQANDANE AND SONTONGA TAXI RANK TURN LEFT INTO UMQANDANE STREET, TURN LEFT INTO UDENGE STREET, TURN LEFT INTO UMBULUZI STREET, TURN RIGHT INTO SEFOKOBELEA STREET, TURN LEFT INTO CELTIS STREET, TURN RIGHT INTO COMPRETUM DRIVE, TURN RIGHT INTO CELTIS STREET, TURN LEFT INTO PALMRIDGE ROAD, JOIN MASAKHANE ROAD, TURN LEFT INTO VENUS STREET, TURN RIGHT INTO KGOTSO STREET DROP/LOAD, TURN LEFT INTO NATALSPRUIT HOSPITAL TAXI RANK DROP AND LOAD RETURN SAME ROUTE.
- 7.1.1.3 PALMRIDGE TEMPORARY ALLOCATED TAXI RANK (Origin), NATALSPRUIT HOSPITAL TAXI RANK IN KATLEHONG (Destination) - GPEMM(KAPTA)1331(10009X1000AH00138837)FROM PALMRIDGE EXTENTION 6/7 (EMABHODINI) AT CORNER ESONTWENI STREETAND NAMHLANJE STREET, JOIN NAMHLANJE STREET, JOIN CELTIS STREET, TURN RIGHT INTO SONTONGA ROAD, TURN LEFT INTO M7 ROAD, TURN RIGHT INTO MPHIKE STREET DROP AND LOAD, VIA RAMOKONOPI WEST POLICE STATION THROUGH THE FOLLOWING SECTIONS: MONISE, MOKOENA, NDLANZI, HLONGWANE, TSOLO AND HLAHATSI DROP AND LOAD, TURN RIGHT INTO KGOTSO STREET, TURN LEFT INTO NATALSPRUIT HOSPITAL TAXI RANK DROP OFFF AND LOAD AND RETURN BACK SAME ROUTE.
- 7.1.1.4 Palmridge (Celtis Street & Palmridge Road) (Origin), JOHANNESBURG METRO MALL TAXI RANK (Destination) -GPEMM(KAPTA)1338(10009X1001RX10138836)FROM PALMRIDGE EXTENTION 6/7 (EMABHODINI) AT CORNER ESONTWENI STREETAND NAMHLANJE STREET, JOIN NAMHLANJE STREET, JOIN CELTIS STREET, TURN RIGHT INTO SONTONGA ROAD, TURN RIGHT INTO M7(K146) TO JOIN N12 NORTH TO STEELDALE. JOIN OLD HEIDELBURG ROAD VIA MARKET INTO M2 WEST. OFF INTO RISSIK ROAD, TURN LEFT INTO JEPPE STREET, TURN RIGHT AT WEST STREET INTO METRO MALL TAXI RANK DROP OFF AND LOAD. (JOINT VENTURE BETWEEN K.A.P.T.A. AND FARADAY TAXI ASSOCIATION). Operated by gata
- 7.1.1.4 Zonkesizwe (Zonkesizwe) (Origin), Natalspruit Station (Natalspruit Station) (Destination) -GPEMM(KAPTA)1332A1(1000A21000AL00138833)FROM ZONKIZIZWE EXTENSION 1, 2 AND 3 TAXI RANKS INTO FIRST AVENUE, JOIN CHAT STREET, TURRN RIGHT INTO MERCURY STREET, TURN LEFT INTO VENUS STREET, TURN RIGHT INTO SONTONGA ROAD, TURN RIGHT INTO HOSPITAL STREET TO NATALSPRUIT TAXI RANK DROP AND/ OR PROCEED WITH KGOTSO STREET, TURN LEFT INTO TSHABALALA STREET THROUGH MANDELA SECTION TO A TEMPORALY ALLOCATED TAXI RANK AT NATALSPRUIT STATION WITH INTERMEDIATE PICK UPS AND DROP OFFS AND RETURN SAME ROUTE.
- 7.1.1.4 Natalspruit hospital (Kgotso Street) (Origin), OAKMORE STATION TAXI RANK (Destination) -GPEMM(KAPTA)1327(1000AH1001K400138832)FROM NATALSPRUIT TAXI RANK INTO KGOTSO STREET JOIN BLACK REEF ROAD, TURN LEFT HEIDELBERG ROAD, TUN RIGHT INTO N3 NORTH FREEWAY, TURN RIGHT INTO N12 FREEWAY, AND TURN LEFT INTO R24 FREEWAY. TURN LEFT INTO BARBARA ROAD, TURN RIGHT INTO BARBAZON ROAD JOIN ANDRE GREYVENSTEIN ROAD, TURN LEFT INTO PREATORIA ROAD PROCEED THROUGH KEMPTON PARK ALONG PRETORIA ROAD M57, TURN LEFT INTO SAM MOLELE DRIVE SOUTH, TURN RIGHT INTO SAM MOLELE DRIVE EAST, TURN RIGHT INTO BRIAN MAZIBUKO DRIVE EAST AND TURN RIGHT INTO OAKMOOR STATION AND RETURN.

- 7.1.1.4 NATALSPRUIT HOSPITAL TAXI RANK IN KATLEHONG (Origin), NGUZA (Vosloorus) (Destination) -GPEMM(KAPTA)1328A1(1001L51351CF00138831)FROM NATALSPRUIT HOSPITAL TAXI RANK LOAD, TURN LEFT INTO HOSPITAL STREET, TURN RIGHT INTO SONTONGA STREET, TURN LEFT INTO VLAKPLAAS ROAD DROP OFF AND LOAD, PROCEED STRAIGHT AND JOIN BARRY MARAIS ROAD, TURN LEFT INTO MOKGAKO STREET, TURN LEFT INTO HATTINGH DRIVE, TURN LEFT INTO M.C. BOTHA DRIVE DROP OFF AND LOAD, TURN LEFT INTO SAM SEKOATI STREET DROP OFF AND LOAD, PROCEED STRAIGHT AND TURN LEFT INTO SITHOHIMELA STREET DEROP OFF AND LOAD, TURN RIGHT INTO NGUZA STREET TEMPORARY ALLOCATED TAXI RANK DROP OFF AND LOAD AND RETURN BACK SAME ROUTE TO KATHLEHONG HOSPITAL TAXI RANK.
- 7.1.1.4 NATALSPRUIT HOSPITAL TAXI RANK IN KATLEHONG (Origin), LEONDALE (Spruitview) (Destination) -GPEMM(KAPTA)1328A7(1001L51350ZG00138830)FROM NATALSPRUIT HOSPITAL TAXI RANK LOAD, TURN LEFT INTO HOSPITAL STREET, TURN RIGHT INTO SONTONGA ROAD DROP LOAD THROUGH THE FOLLOWING SECTIONS; MOTSAMAI, MOPEDI, PHAKE, PHOKO, PHADIMA, TURN LEFT INTO VLAKPLAAS ROAD, TURN LEFT INTO BRICKFIELD ROAD, TURN LEFT INTO TSAKA STREET, TURN RIGHT INTO O.A.D. MAGAGULA STREET, PROCEED STRAIGHT WITH MAGAGULA DROP OFF AND LOAD TO SPRUITVIEW GARDENS U-TURN AND TURN LEFT INTO O.P.J. SILUMA DRIVE PROCEED AND JOIN MOAGI STREET, PROCEED STRAIGHT INTO LEONDALE SHOPPING COMPLEX DROP OFF AND LOAD, TURN RIGHT INTO BRICKFIELD ROAD, JOIN LEONDALE ROAD,DROP OFF AND LOAD, TURN RIGHT INTO NOLUTANDO STREET, DROP AND LOAD, PROCEED TO MARBLETON INTO A TEMPORARY ALLOCATED TAXI RANK DROP OFF AND LOAD AND RETURN BACK SAME ROUTE TO KATLEHONG HOSPITAL TAXI RANK.
- 7.1.1.4 SONTONGA TEMPORARY TAXI RANK (KATLEHONG) CNR. M7 & SONTONGA STR. (Origin), ELS PARK TEMP. ALLOCATEDTAXI RANK (Destination) - GPEMM(KAPTA)1309A1(13502710022U00138108)FROM SONTONGA STREET TEMPORARY ALLOCATED TAXI RANK CORNER M7 AND SONTONGA STREET LOAD, TURN LEFT INTO HOSPITAL STREET, TURN LEFT INTO KGOTSO STREET, PROCEED STRAIGHT INTO MASAKHANE STREET WITH DROP OFFS AND PICK UPS, PROCEED STRAIGHT AND JOIN BLACK REEF ROADTURN LEFT AT NEDERVEEN ROAD DROP OFF AND PICK UP, PROCEED STRAIGHT INTO VAN DYK ROAD, DROP OFF AND PICK UP, TURN LEFT INTO HIEDELBURG ROAD, TURN RIGHT INTO KING FISHER ROAD, TURN RIGHT INTO SUNWARD PARK PICK N' PAY DROP OFF AND LOAD AND RETURN THE SAME ROUTETO NATAL SPRUIT HOSPITAL TAXI RANK.
- 7.1.1.4 SPRUITVIEW SHOPPING CENTRE (Origin), Eastgate Mall Rank (Bradford Weg) (Destination) -GPEMM(KAPTA)1315A1(1001US1000HQ00138104)FROM SPRUITVIEW SHOPPING MALL TAXI RANK LOAD,TURN RIGHT INTO MOAGI STREET,TURN RIGHT INTO BRICKFIELD ROAD,PROCEED STRAIGHT INTO LEONDALE ROAD,TURN RIGHT INTO N3 NORTH,PROCEED STRAIGHT AND OFF RAMP INTO VAN BUREN STREET,PROCEED STRAIGHT INTO VAN DE LINDEN ROAD,TURN LEFT INTO SMITH ROAD DROP OFF AND LOAD,TURN RIGHT INTO ANGUS STREET OR TURN LEFT INTO BRADFORD STREET,PROCEED STRAIGHT INTO EAST GATE MALL SHOPPING TAXI RANK DROP OFF AND LOAD RETURN SAME ROUTE UNTIL N3,OFF RAMP INTO LEONDALE ROAD,PROCEED STRAIGHT INTO BRICKFIELD, TURN RIGHT INTO O.J. SILUMA STREET,TURN RIGHT INTO O..A.D MAGAGULA CRESCENT,U-TURN AND PROCEED TO MAGAGULA,TURN LEFT INTO BRICKFIELD STREET,TURN RIGHT INTO MOAGI STREET INTO SPRUITVIEW SHOPPING MALL TAXI RANK DROP OFF AND LOAD.
- 7.1.1.4 ZONKIZIZWE TAXI RANK (Origin), GERMISTON STATION MAIN TAXI RANK (Destination) -GPEMM(KAPTA)1336(1001OT1001N300138101)FROM ZONKEZIZWE EXTENSION 1,2,3 TAXI RANKS THROUGH THE FOLLOWING STREETS:CHAT STREET, FIRST AVENUE STREET INTO M7(K146), TURN RIGHT INTO MERCURY STREET. PROCEED STRAIGHT TO BRICKFIELD ROAD, LEONDALE ROAD, INTO MEYER STREET AND TURN RIGHT INTO PARK ROAD, TURN RIGHT INTO RAILWAY STREET INTO GERMISTON STATION TAXI RANK DROP OFF AND LOAD AND RETURN BACK SAME ROUTE.
- 7.1.1.4 Sunrise(Katlehong) (Sunrise(Katlehong)) (Origin), JOHANNESBURG METRO MALL TAXI RANK (Destination) -GPEMM(KAPTA)1313A1(1000B31001RW10138093)FROM ZONKIZIZWE EXT.2 TEMPORARY ALLOCATED TAXI RANK(SUNRISE) LOAD, PROCEED STRAIGHT AND JOIN KGOTSO STREET,TURN RIGHT INTO MERCURY STREET DROP OFF AND LOAD CORNER MERCURY AND VERNUS STREET,PROCEED STRAIGHT AND JOIN BRICKFIELD STREET,PROCEED STRAIGHT INTO LEONDALE ROAD,PROCEED STRAIGHT INTO M2 EAST,OFF RAMP INTO RISSIK STREET DROP OFF,TURN LEFT INTO JEPPE STREET,PROCEED STRAIGHT INTO SAUER STREET DROP OFF,TURN LEFT INTO PIM STREET,INTO BREE TAXI RANK DROP OFF AND LOAD.

RETURN ROUTE:FROM BREE TAXI RANK,PROCEED STRAIGHT INTO PIM STREET,TURN LEFT INTO WEST STREET,TURN LEFT INTO BREE STREET,PROCEED STRAIGHT AND TURN LEFT INTO END ,TURN RIGHT INTO ROCKEY STREET,TURN RIGHT INTO SIVE WRIGHT STREET,PROCEED STRAIGHT INTO M2 EAST AND RETURN BACK SAME ROUTE TO SONTONGA MALL TAXI RANK.

- 7.1.1.4 Zonkesizwe (Zonkesizwe) (Origin), Natalspruit Station (Natalspruit Station) (Destination) -GPEMM(KAPTA)1332(1000A21000AL00138085)FROM ZONKIZIZWE EXTENSION 1, 2 AND 3 TAXI RANKS INTO FIRST AVENUE, JOIN CHAT STREET, TURRN RIGHT INTO MERCURY STREET, TURN LEFT INTO VENUS STREET, TURN RIGHT INTO SONTONGA ROAD, TURN RIGHT INTO HOSPITAL STREET TO NATALSPRUIT TAXI RANK DROP AND/ OR PROCEED WITH KGOTSO STREET, TURN LEFT INTO TSHABALALA STREET THROUGH MANDELA SECTION TO A TEMPORALY ALLOCATED TAXI RANK AT NATALSPRUIT STATION WITH INTERMEDIATE PICK UPS AND DROP OFFS AND RETURN SAME ROUTE.
- 7.1.1.5 ZONKIZIZWE EXTENTION 2 (SUNRISE) TEMPORARY ALLOCATED TAXI RANK (Origin), GERMISTON STATION MAIN TAXI RANK (Destination) - GPEMM(KAPTA)1307(1000B31001N300138081)FROM ZONKIZIZWE EXTENSION 2 (SUNRISE) KATLEHONG SOUTH LOAD,TURN RIGHT INTO MERCURY STREET DROP OFF AND LOAD CORNER OF VERNUS STREET AND MERCURY STREET,PROCEED STRAIGHT INTO BRICKFIELD STREET,TURN LEFT INTO N3,OFF RAMP INTO M2 EAST,TURN LEFT INTO REFINERY STREET,TURN LEFT INTO SHALAND STREET DROP OFF AND LOAD,RETURN BACK TO REFINERY STREET,TURN LEFT INTO JACK STREET,PROCEED STRAIGHT INTO PARK STREET,TURN RIGHT INTO RAILWAY STREET,TURN RIGHT INTO PLANTATION STREET INTO GERMISTON STATION TAXI RANK DROP OFF AND LOAD.

RETURN ROUTE: FROM THE TAXI RANK TURN RIGHT INTO PLANTATION ROAD, TURN RIGHT INTO RAND ROAD, TURN LEFT INTO PARK ROAD, PROCEED STRAIGHT INTO JACK STREET, PROCEED STRAIGHT INTO M2 WEST, PROCED STRAIGHT INTO N3 SOUTH AND RETURN BACK SAME ROUTE TO ZONKIZIZWE EXTENSION 2 (SUNRISE)KATLEHONG SOUTH.

7.1.1.5 ZONKIZIZWE EXTENTION 2 (SUNRISE) TEMPORARY ALLOCATED TAXI RANK (Origin), GERMISTON STATION MAIN TAXI RANK (Destination) - GPEMM*KAPTA)1303A1(1000B31001N300138079)FROM ZONKIZIZWE EXTENSION 2(SUNRISE) TEMPORARY ALLOCATED TAXI RANK LOAD,PROCEED STRAIGHT INTO KHOTSO STREET,TURN LEFT INTO MERCURY STREET AND VERNUS STREET DROP OFF AND LOAD,PROCEED STRAIGHT INTO BIERMAN STREET,PROCEED STRAIGHT AND JOIN BRICKFIELD ROAD,PROCEED STRAIGHT AND JOIN LEONDALE ROAD DROP OFF AND LOAD,PROCEED STRAIGHT AND JOIN OSBORN ROAD DROP OFF AND LOAD,TURN RIGHT INTO OLIVIER ROAD,PROCEED STRAIGHT INTO VOORTREKKER STREET,TURN LEFT INTO ELSBURG ROAD DROP OFF AND LOAD,PROCEED STRAIGHT INTO MEYER STREET DROP OFF AND LOAD,TURN RIGHT INTO JACK STREET DROP OFF AND LOAD,PROCEED STRAIGHT AND JOIN PARK,TURN RIGHT INTO RAILWAY STREET TURN LEFT INTO GERMISTON STATION TAXI RANK DROP OFF AND LOAD.

RETURN ROUTE: FROM THE TAXI RANK TURN RIGHT INTO PLANTATION ROAD, TURN LEFT INTO RAILWAY STREET, TURN RIGHT INTO LINTON JONES, TURN LEFT INTO VICTORIA STREET, TURN LEFT INTO ELSBURG AND RETURN BACK THE SAME ROUTE TO KATLEHONG HOSPITAL TAXI RANK.

7.1.1.5 ZONKIZIZWE EXTENTION 2 (SUNRISE) TEMPORARY ALLOCATED TAXI RANK (Origin), GERMISTON STATION MAIN TAXI RANK (Destination) - GPEMM(KAPTA)1304A1(1000B31001N300138073)FROM ZONKIZIZWE EXTENSION 2(SUNRISE) TEMPORARY ALLOCATED TAXI RANK LOAD,PROCEED STRAIGHT INTO KHOTSO STREET,TURN RIGHT INTO MERCURY STREET AND VERNUS STREET DROP OFF AND LOAD,PROCEED STRAIGHT INTO BIERMAN STREET,PROCEED STRAIGHT AND JOIN BRICKFIELD STREET DROP OFF AND LOAD,PROCEED STRAIGHT AND JOIN LEONDALE ROAD DROP OFF AND LOAD,TURN LEFT INTO HEIDELBURG ROAD,TURN LEFT INTO NEDERVEEN ROAD,TURN RIGHT IN TO BLACK REEF ROAD DROP OFF LOAD,TURN RIGHT INTO DEKEMA ROAD DROP OFF AND LOAD,TURN LEFT INTO SHEFFIELD STREET DROP OFF AND LOAD,TURN LEFT INTO GUTHRIE STREET,TURN RIGHT INTO DRUG STREET DROP OFF AND LOAD,TURN LEFT INTO STREET,TURN RIGHT INTO ELSBURG ROAD,PROCEED STRAIGHT INTO SIMON BEKKER STREET DROP OFF AND LOAD,TURN LEFT INTO COLINWADE STREET DROP OFF AND LOAD ALONG THE ROUTE,TURN LEFT INTO LINTON JONES ROAD DROP OFF AND LOAD,TURN LEFT INTO COLINWADE STREET DROP OFF AND LOAD ALONG THE ROUTE,TURN LEFT INTO LINTON JONES ROAD DROP OFF AND LOAD,TURN LEFT INTO GERMISTON STATION TAXI RANK DROP OFF AND LOAD.

RETURN ROUTE: FROM THE TAXI RANK, TURN LEFT INTO RAILWAY STREET, TURN RIGHT INTO LINTON JONES, TURN RIGHT INTO COLLINWADE STREET, AND RETURN BACK SAME ROUTE TO MOLELEKI EXTENSION 2 TEMPORARY ALLOCATED TAXI RANK.

- 7.1.1.5 NATALSPRUIT HOSPITAL TAXI RANK IN KATLEHONG (Origin), ZONE 7 / SILUMA TEMP. ALLOCATED TAXI RANK (Destination) - GPEMM(KAPTA)1328A6(1001OF134ZRN00137889)FROM NATALSPRUIT HOSPITAL TAXI RANK LOAD, TURN LEFT INTO HOSPITAL STREET, TURN RIGHT INTO SONTONGA ROAD DROP LOAD THROUGH THE FOLLOWING SECTIONS; MOTSAMAI, MOPEDI, PHAKE, PHOKO, PHADIMA, MOSELIKI, MOFOKENG, MOKOENA, MONISE, RAMOKOPI EAST, RAMOKONOPI WEST, DIKOLE, MOLELEKI, AP KHUMALO, SILUMA, KATLEHONG GARDENS, DROP AND LOAD INTO A TEMPORARY ALLOCATED TAXI RANK AND RETURN SAME ROUTE.
- 7.1.1.5 KATLEHONG KAPTA TAXI RANK (Origin), MASAKHANE (Katlehong & Tokoza) (Destination) -GPEMM(KAPTA)1328(10010F1352C100137887)FROM NATALSPRUIT HOSPITAL TAXI RANK LOAD, TURN LEFT INTO HOSPITAL STREET, TURN RIGHT INTO MASAKHANE ROAD DROP AND LOAD THROUGH THE FOLLOWING

SECTIONS; THWALA, NGEMA, GOBA, NCALA, MAVIMBELA, ZUMA, RADEBE, SALI AND MNGADI AND PROCEED TO KWESINE TEMPORALY ALLOCATED RANK AND RETURN SAME ROUTE

7.1.1.5 NATALSPRUIT HOSPITAL TAXI RANK IN KATLEHONG (Origin), GERMISTON STATION MAIN TAXI RANK (Destination) - GPEMM(KAPTA)1301(10010F1001N300137880)FROM NATALSPRUIT HOSPITAL TAXI RANK LOAD, TURN LEFT INTO HOSPITAL STREET,TURN LEFT INTO KGOTSO STREET DROP OFF AND LOAD,PROCEED STRAIGHT INTO MASAKHANE STREET DROP OFF AND LOAD,PROCEED STRAIGHT INTO BLACK REEF ROAD, PROCEED STRAIGHT INTO WITS RIFLES DRIVE DROP OFF AND LOAD,PROCEED STRAGHT INTO RUSSEL ROAD DROP OFF AND LOAD,PROCEED STRAIGHT INTO RUSSEL STRAIGHT INTO JOUBERT STREET DROP OFF AND LOAD,TURN LEFT INTO MEYER STREET DROP OFF AND LOAD,TURN RIGHT INTO JACK STREET DROP OFF AND LOAD,TURN RIGHT INTO RAILWAY STREET DROP OFF AND LOAD,TURN LEFT INTO PLANTATION ROAD DROP OFF INTO GERMISTON STATION TAXI RANK DROP OFF AND LOAD.

RETURN ROUTE: FROM THE TAXI RANK TURN RIGHT INTO PLANTATION ROAD, TURN RIGHT INTO RAND ROAD, TURN LEFT INTO PARK ROAD, TURN LEFT INTO VICTORIA STREET, TURN RIGHT INTO GEORGE STREET, TURN LEFT INTO JOUBERT STREET AND RETURN BACK SAME ROUTE TO NATALSPRUIT HOSPITAL TAXI RANK.

ALTERNATIVE RETURN ROUTE: FROM THE TAXI RANK TURN RIGHT INTO PLANTATION ROAD, TURN LEFT INTO RAILWAY STREET, TURN RIGHT INTO OOSTHUIZEN STREET OR LINTON JONES STREET, PROCEED STRAIGHT AND JOIN POWER STREET, TURN LEFT INTO JOUBERT STREET AND RETURN BACK SAME ROUTE TO NATALSPRUIT HOSPITAL TAXI RANK.

- 7.1.1.5 NATALSPRUIT HOSPITAL TAXI RANK IN KATLEHONG (Origin), PALMRIDGE TEMPORARY ALLOCATED TAXI RANK (Destination) - GPEMM(KAPTA)1328A4(1001OF10009X00137862)FROM NATALSPRUIT HOSPITAL TAXI RANK LOAD, TURN LEFT INTO HOSPITAL STREET, TURN RIGHT INTO KGOTSO STREET DROP AND LOAD THROUGH THE FOLLOWING SECTIONS THWALA, NCALA, MAVIMBELA, RADEBE, MNGADI AND BUYAFUTHI HOSTEL, TURN LEFT INTO VENUS STREET, TURN RIGHT INTO MASAKHANE ROAD, JOIN PALMRIDGE ROAD, TURN RIGHT INTO CELTIS STREET AND TURN RIGHT INTO PALMRIDGE TAXI RANK DROP AND LOAD AND RETURN THE SAME ROUTE.
- 7.1.1.5 KATLEHONG KAPTA TAXI RANK (Origin), EAST RAND STATION TAXI RANK (Destination) -GPEMM(KAPTA)1319(10010F10010100137858)FROM NATALSPRUIT HOSPITAL TAXI RANK LOAD, JOIN KGOTSO STREET, JOIN MASAKHANE STREET, PROCEED WITH BLACK REEF ROAD, TURN RIGHT INTO DEKEMA ROAD, JOIN SAREL HATTING DROP AND LOAD, TURN LEFT INTO HIEDELBERG ROAD, TURN LEFT INTO BOKSBURG ROAD, TURN RIGHT INRO BUTCH JANTJIES STREET DROP AND LOAD, TURN LEFT INTO ELSBURG STREET, TURN LEFT INTO LEON FERREIRA STREET AND TURN LEFT INTO EAST RAND TAXI RANK AND RETURN THE SAME ROUTE.
- 7.1.1.5 NATALSPRUIT HOSPITAL TAXI RANK IN KATLEHONG (Origin), ELANDSFONTEIN STATION TAXI RANK (Destination) - GPEMM(KAPTA)1316(1001OF1000IP00137856)FROM NATALSPRUIT HOSPITAL TAXI RANK LOAD, IO KGOTSO STREET, BLACK REEF ROAD, PROCEED THROUGH DINWIDDLE INTO WITS RIFLES DRIVE INTO RUSSEL ROAD INTO LAKE ROAD, PROCEED INTO JOUBERT STREET, TURN LEFT AT PRESIDENT STREET, TURN LEFT INTO JOHAN RISSIK ROAD DROP AND LOAD, JOIN MAY DEE STREET, JOIN SHAMROCK TURN RIGHT INTO PRETORIA ROAD JOIN KRAFT STREET AND TURN LEFRT INTO ELANDSFONTEIN TAXI RANK DROP AND LOAD RETURN THE SAME ROUTE.
- 7.1.1.5 NATALSPRUIT HOSPITAL TAXI RANK IN KATLEHONG (Origin), ZONE 4 KATLEHONG GARDENS (Destination) -GPEMM(KAPTA)1328A5(10010F134ZYQ00137848)FROM NATALSPRUIT HOSPITAL TAXI RANK LOAD TURN LEFT INTO HOSPITAL STREET, TURN RIGHT INTO MPHIKE STREET THROUGH THE FOLLOWING SECTIONS; HLAHATSI, PHAKE, TSOLO, AROUND KATLEHONG HIGH SCHOOL CIRCLE, DROP AND LOAD, HLONGWANE, MOSELIKI,NDLANZI, MOKOENA. MONISI, RAMOKONOPI WEST, POLICE STATION DROP LOAD, DIKOLE, SILUMAVIEW AND KATLEHONG GARDENS INTO A TEMPORALY ALLOCATED RANK AND RETURN THE SAME ROUTE.
- 7.1.1.6 NATALSPRUIT HOSPITAL TAXI RANK IN KATLEHONG (Origin), MAIN REEF (Primrose) (Destination) -GPEMM(KAPTA)1311(10010F136FX700137842)FROM NATALSPRUIT HOSPITAL TAXI RANK LOAD, TURN LEFT INTO KGOTSO STREET, PROCEED STRAIGHT INTO MASAKHANE STREET PROCEED STRAIGHT INTO BLACK REEF ROAD,PROCEED STRAIGHT INTO WITS RIFLES DRIVE,PROCEED STRAIGHT INTO RUSSEL ROAD,TURN LEFT INTO RAND AIRPORT ROAD DROP OFF AND LOAD,TURN RIGHT INTO POWER STREET DROP OFF AND LOAD,TURN LEFT INTO LAKE ROAD DROP OFF AND LOAD,PROCEED STRAIGHT INTO REFINERY ROAD,TURN LEFT INTO BARLOW STREET,DROP OFF AND LOAD,PROCEED STRAIGHT INTO NASMITH AVENUE DROP OFF AND LOAD,PROCEED STRAIGHT INTO JUPITER STREET, TURN RIGHT INTO LOWER GERMISTON ROAD DROP OFF AND LOAD,TURN LEFT INTO MAIN REEF ROAD DROP OFF AND LOAD,TURN RIGHT INTO CLEVELAND ROAD DRO OFF ADN LOAD,TURN RIGHT INTO JULES STREET,PROCEED STRAIGHT INTO GELDENHUIS ROAD,PROCEED STRAIGHT INTO CYDONIA ROAD DROP OFF AND LOAD,RETURN BACK SAME ROUTE UNTIL MAIN REEF ROAD TEMPORARY ALLOCATED TAXI RANK DROP OFF AND LOAD AND RETURN BACK SAME

ROUTE TO NATALSPSRUIT HOSPITAL TAXI RANK.

7.1.1.6 KATLEHONG KAPTA TAXI RANK (Origin), MAJOLA TAXI RANK(KWA THEMA) (Destination) -GPEMM(KAPTA)1312A1(1001OF1000OL00137837)FROM NATALSPRUIT HOSPITAL TAXI RANK LOAD, TURN INTO KGOTSO STREET PROCEED STRAIGHT INTO MASAKHANE STREET, PROCEED STRAIGHT INTO BLACK REEF ROAD,TURN LEFT INTO NEDERVEEN ROAD,TURN LEFT INTO HEIDELBERG ROAD,TURN LEFT INTO VAN DYK ROAD DROP OFF AND LOAD,PROCEED STRAIGHT INTO NORTH BOUNDARY ROAD DROP OFF AND LOAD,PROCEED STRAIGHT INTO BRAKPAN ROAD DROP OFF AND LOAD,PROCEED STRAIGHT AND JOIN SPRINGS ROAD,TURN RIGHT INTO KWA THEMA ROAD,PROCEED STRAIGHT INTO MAJOLA TAXI RANK DROP OFF AND LOAD AND RETURN BACK SAME ROUTE TO NATALSPRUIT HOSPITAL TAXI RANK.

1) AOGPGP0113359 2) E NTSAI 8012296023085 0	 1150 MARENG STREET, DAVEYTON, EKURHULENI, 1520 Benoni Taxi Association
4) LGPGP0137770 Transfer of OL	5) 1 x 14 (Seating)
6)	Gazette Number: GPG 96 (16 May 2013)

- 7.1.) Proposed List of Routes
- 7.1.1.) Minibus taxi-type service
- 7.1.1.1. ETWATWA EAST LASVEGAS TAXI RANK (Origin), BENONI TRAFFIC CIRCLE CORNER OF LIVERPOOL, BIRNMINGHAM & READING STREET (Destination) - GPEMMBTA0116(1000P81000XP00050977)FROM ETWATWA EAST LASVEGAS TAXI RANK LOAD,INTO EISELEN STREET,PROCEED STRAIGHT AND TURN RIGHT INTO MADIKIZELA STREET,TURN RIGHT INTO HOLLFONTEIN PROCEED STRAIGHT AND JOIN N12, OFF RAMP INTO SNAKE ROAD TURN RIGHT INTO NEW MODDER ROAD,PROCEED STRAIGHT AND JOIN AMPHILL ROAD DROP OFF AND LOAD, TURN LEFT INTO TOM JONES STREET DROP OFF AND LOAD,TURN RIGHT INTO HAPUR AVENUE DROP OFF AND LOAD, TURN LEFT INTO LIVERPOOL ROAD,TURN RIGHT INTO LURTON ROAD DROP OFF AND LOAD,TURN LEFT INTO BIRMINGHAM ROAD DROP OFF AND LOAD,PROCEED STRAIGHT INTO TRAFFIC CIRCLE AT BIRMINGHAM,LIVERPOOL AND READING DROP OFF AND LOAD AND RETURN BACK SAME ROUTE TO ETWATWA EAST LASVEGAS TAXI RANK.
- 7.1.1.2. BENONI STATION TAXI RANK (Origin), DAVEYTON MAIN TAXI RANK (Destination) -GPEMMBTA0113(1000XP1001FJ10050974)FROM BENONI STATION TAXI RANK LOAD,TURN LEFT INTO LIVERPOOL ROAD,TURN RIGHT INTO HARPER AVENUE,TURN RIGHT INTO VOORTREKKER STREET,TURN LEFT INTO SNAKE ROAD,TURN RIGHT INTO MAIN REEF ROAD,TURN LEFT INTO DAVEYTON ROAD,PROCEED STRAIGHT AND JOIN HEALD STREET,PROCEED STRAIGHT INTO PHASWANE STREET DROP OFF AND LOAD,PROCEED STRAIGHT INTO NGOMANE STREET DROP OFF AND LOAD,PROCEED STRAIGHT INTO DUNGENI STREET DROP OFF AND LOAD, PROCEED STRAIGHT INTO SEHOKO STREET DROP OFF AND LOAD,PROCEED STRAIGHT INTO MOCKE STREET DROP OFF AND LOAD, PROCEED STRAIGHT INTO RAMZA STREET DROP OFF AND LOAD,PROCEED STRAIGHT INTO ITHONGA STREET DROP OFF AND LOAD, PROCEED STRAIGHT INTO ISIGALO STREET DROP OFF AND LOAD, PROCEED STRAIGHT INTO RAMZA STREET DROP OFF AND LOAD,PROCEED STRAIGHT INTO ITHONGA STREET DROP OFF AND LOAD, PROCEED STRAIGHT INTO ISIGALO STREET DROP OFF AND LOAD, PROCEED STRAIGHT INTO GUMEDE STREET DROP OFF AND LOAD ,PROCEED STRAIGHT INTO TURTON STREET DROP OFF AND LOAD,PROCEED STRAIGHT INTO MOLOKO STREET DROP OFF AND LOAD,PROCEED STRAIGHT INTO EISELEN STREET DROP OFF AND LOAD,TURN LEFT INTO SEYISO STREET,TURN RIGHT INTO MOLOKO STREET DROP OFF AND LOAD,TURN LEFT INTO SEYISO STREET,TURN RIGHT INTO MOLOKO STREET ,TURN RIGHT INTO INAMA STREET,TURN LEFT INTO EISELEN STREET,PROCEED STRAIGHT INTO DAVEYTON MAIN TAXI RANK DROP OFF AND LOAD AND RETURN BACK SAME ROUTE TO BENONI STATION TAXI RANK.
- 7.1.1.3. BENONI MARKET TAXI RANK (Origin), MAMKELI STREET TEMPORARY ALLOCATED TAXI RANK (WATTVILLE) (Destination) - GPEMMBTA0115(1000XP1000P100050973)FROM BENONI MARKET TAXI RANK LOAD, TURN RIGHT INTO LURTON ROAD, TURN LEFT INTO BIRMINGHAM ROAD, TURN RIGHT INTO READING ROAD, PROCEED STRAIGHT AND JOIN MABUYA STREET DROP OFF AND LOAD, TURN LEFT INTO DUBE STREET DROP OFF AND LOAD, PROCEED STRAIGHT AND TURN RIGHT INTO XABA STREET DROP OFF AND LOAD, PROCEED STRAIGHT INTO MAMKELI STREET DROP OFF AND LOAD AND RETURN BACK SAME ROUTE TO BENONI MARKET TAXI RANK.
- 7.1.1.4. DAVEYTON CENTRAL TAXI RANK (Origin), ETWATWA EAST LASVEGAS TAXI RANK (Destination) -GPEMMBTA0158(1000P61001JI00051307)FROM DAVEYTON MAIN TAXI RANK LOAD, TURN LEFT INTO EISELEN STREET, TURN RIGHT INTO EISELEN STREET, TURN LEFT INTO KOPPIE MOTIBANG STREET DROP OFF AND LOAD, PROCEED STRAIGHT INTO LONDON CITY STREET DROP OFF AND LOAD, TURN LEFT INTO NGUNGUNYANE STREET DROP OFF AND LOD, TURN RIGHT ITO EMPILWENI STREET DROP OFF AND LOAD, PROCEED STRAIGHT INTO STATION STREET DROP OFF AND LOAD, TURN LEFT INTO EISELEN STREET DROP OFF AND LOAD, TURN LEFT INTO CHRIS HANI DRIVE DROP OFF AND LOAD, TURN RIGHT INTO MADIKIZELA ROAD DROP OFF AND LOAD, TURN RIGHT INTO GUINEA FOUL STREET DROP OFF AND LOAD, PROCEED STRAIGHT INTO MAIN STREET DROP OFF AND LOAD, TURN RIGHT INTO MADIKIZELA ROAD DROP OFF AND LOAD, TURN RIGHT INTO GUINEA FOUL STREET DROP OFF AND LOAD, PROCEED STRAIGHT INTO MAIN STREET DROP OFF AND LOAD, TURN LEFT INTO EISELEN STREET DROP OFF AND LOAD TURN RIGHT INTO ETWATWA EAST (LASVEGAS) TAXI RANK DROP OFF AND LOAD AND RETURN BACK SAME ROUTE TO DAVEYTON MAIN TAXI RANK.

- 7.1.1.5. BARCELONA TAXI RANK (Origin), RYNFIELD TEMPORARY ALLOCATED TAXI RANK (Destination) -GPEMMBTA0155(1000PD1203E900051305)FROM BARCELONA TAXI RANK LOAD, PROCEED STRAIGHT INTO MORGAN MTEBATEBA ROAD, PROCEED STRAIGHT INTO DURANT ROAD, PROCEED STRAIGHT INTO SPRINGS ROAD DROP OFF AND LOAD, TURN LEFT INTO PRETORIA ROAD DROP OFF AND LOAD, PROCEED STRAIGHT INTO HASSIE PARK IN RYNFIELD DROP OFF AND LOAD AND RETURN BACK SAME ROUTE TO BARCELONA TAXI RANK.
- 7.1.1.6. ETWATWA WEST TAXI RANK (Origin), BENONI TRAFFIC CIRCLE CORNER OF LIVERPOOL, BIRNMINGHAM & READING STREET (Destination) GPEMMBTA0116A2(1001JI1000XP00051289)FROM BARCELONA TAXI RANK LOAD,PROCEED STRAIGHT INTO ETWATWA WEST TAXI RANK LOAD,PROCEED STRAIGHT INTO KOPIE MOTEBANG AVENUE,TURN RIGHT INTO HOLLFONTEIN ROAD,TURN RIGHT INTO N12,OFF RAMP INTO SNAKE ROAD,TURN RIGHT INTO NEW MODDER ROAD,PROCEED STRAIGHT AND JOIN AMPHILL ROAD DROP OFF AND LOAD, TURN LEFT INTO KIMBOLTON ROAD DROP OFF AND LOAD,PROCEED STRAIGHT AND JOIN LIVERPOOL ROAD,TURN RIGHT INTO LURTON ROAD DROP OFF AND LOAD,TURN LEFT INTO BIRMINGHAM ROAD DROP OFF AND LOAD,PROCEED STRAIGHT INTO BIRMINGHAM ROAD DROP OFF AND LOAD,PROCEED STRAIGHT INTO TRAFFIC CIRCLE AT BIRMINGHAM,LIVERPOOL AND READING STREET DROP OFF AND LOAD AND RETURN BACK SAME ROUTE TO ETWATWA WEST TAXI RANK.
- 7.1.1.7. ETWATWA WEST TAXI RANK (Origin), BENONI TRAFFIC CIRCLE CORNER OF LIVERPOOL, BIRNMINGHAM & READING STREET (Destination) GPEMMBTA0116A1(1001JI1000XP00051288)FROM BARCELONA TAXI RANK LOAD,PROCEED STRAIGHT INTO ETWATWA WEST TAXI RANK LOAD,PROCEED STRAIGHT INTO KOPIE MOTEBANG AVENUE,TURN RIGHT INTO HOLLFONTEIN ROAD,TURN RIGHT INTO N12,OFF RAMP INTO TOM JONES,TURN RIGHT INTO HARPUR STREET DROP OFF AND LOAD,TURN LEFT INTO LIVERPOOL STREET DROP OFF AND LOAD ,TURN LEFT INTO BIRMINGHAM ROAD DROP OFF AND LOAD,PROCEED STRAIGHT INTO BIRMINGHAM ROAD DROP OFF AND LOAD,PROCEED STRAIGHT INTO BIRMINGHAM ROAD DROP OFF AND LOAD,PROCEED STRAIGHT INTO BIRMINGHAM.
- 7.1.1.8. SEYISO & EISELEN STREET TEMPORARY ALLOCATED TAXI RANK (DAVEYTON) (Origin), BENONI TRAFFIC CIRCLE CORNER OF LIVERPOOL, BIRNMINGHAM & READING STREET (Destination) GPEMMBTA0104(1000P81000XP00051273)FROM SEYISO & EISELEN TEMPORARY ALLOCATED TAXI RANK LOAD, TURN RIGHT INTO MOCKE STREET, TURN RIGHT5 INTO EISELEN STREET, PROCEED STRAIGHT INTO HEALD STREET, PROCEED STRAIGHT INTO DAVEYTON ROAD, TURN RIGHT INTO NEW MODDER ROAD, TURN RIGHT INTO AMPHILL AVENUE DROP OFF AND LOAD ALONG THE ROUTE, PROCEED STRAIGHT INTO KIMBOLTON ROAD DROP OFF ANHD LOAD ALONG THE ROUTE, PROCEED STRAIGHT INTO KIMBOLTON RIGHT INTO LUTON ROAD DROP OFF AND LOAD ALONG THE ROUTE, PROCEED STRAIGHT INTO LIVERPOOL ROAD, TURN RIGHT INTO LUTON ROAD DROP OFF AND LOAD ALONG THE ROUTE, PROCEED STRAIGHT INTO LIVERPOOL ROAD, TURN RIGHT INTO DIRMINGHAM ROAD DROP OFF AND LOAD ALONG THE ROUTE, PROCEED STRAIGHT INTO LUTON ROAD DROP OFF AND LOAD ALONG THE ROUTE, PROCEED STRAIGHT INTO LIVERPOOL ROAD, TURN RIGHT INTO BIRMINGHAM ROAD DROP OFF AND LOAD ALONG THE ROUTE, PROCEED STRAIGHT INTO TURN LEFT INTO BIRMINGHSAM AND READING STREET DROP OFF AND LOAD AND RETRUN BACK SAME ROUTE TO SEYISO & EISELEN TEMPORARY ALLOCATED TAXI RANK. ORIGIN & DESTINATION VISA VERSA???????
- 1) AOGPGP0113359 2) E NTSAI 8012296023085 5
- 4) LGPGP0132492 Transfer of OL
- 6)

 3) 1150 MARENG STREET, DAVEYTON, EKURHULENI, 1520 Benoni Taxi Association
 5) 1 x 15 (Seating)
 Gazette Number: GPG 96 (16 May 2013)

- 7.1.) Proposed List of Routes
- 7.1.1.) Minibus taxi-type service
- 7.1.1.1. BENONI MARKET TAXI RANK (Origin), MAMKELI STREET TEMPORARY ALLOCATED TAXI RANK (WATTVILLE) (Destination) - GPEMMBTA0115(1000XP1000P100050973)FROM BENONI MARKET TAXI RANK LOAD,TURN RIGHT INTO LURTON ROAD,TURN LEFT INTO BIRMINGHAM ROAD, TURN RIGHT INTO READING ROAD,PROCEED STRAIGHT AND JOIN MABUYA STREET DROP OFF AND LOAD,TURN LEFT INTO DUBE STREET DROP OFF AND LOAD,PROCEED STRAIGHT AND TURN RIGHT INTO XABA STREET DROP OFF AND LOAD,PROCEED STRAIGHT INTO MAMKELI STREET DROP OFF AND LOAD AND RETURN BACK SAME ROUTE TO BENONI MARKET TAXI RANK.
- 7.1.1.2. DAVEYTON CENTRAL TAXI RANK (Origin), ETWATWA EAST LASVEGAS TAXI RANK (Destination) -GPEMMBTA0158(1000P61001JI00051307)FROM DAVEYTON MAIN TAXI RANK LOAD, TURN LEFT INTO EISELEN STREET, TURN RIGHT INTO EISELEN STREET, TURN LEFT INTO KOPPIE MOTIBANG STREET DROP OFF AND LOAD, PROCEED STRAIGHT INTO LONDON CITY STREET DROP OFF AND LOAD, TURN LEFT INTO NGUNGUNYANE STREET DROP OFF AND LOD, TURN RIGHT ITO EMPILWENI STREET DROP OFF AND LOAD, PROCEED STRAIGHT INTO STATION STREET DROP OFF AND LOAD, TURN LEFT INTO EISELEN STREET DROP OFF AND LOAD, TURN LEFT INTO CHRIS HANI DRIVE DROP OFF AND LOAD, TURN RIGHT INTO MADIKIZELA ROAD DROP OFF AND LOAD, TURN RIGHT INTO GUINEA FOUL STREET DROP OFF AND LOAD, PROCEED STRAIGHT INTO MAIN STREET DROP OFF AND LOAD, TURN RIGHT INTO

DROP OFF AND LOAD TURN RIGHT INTO ETWATWA EAST (LASVEGAS) TAXI RANK DROP OFF AND LOAD AND RETURN BACK SAME ROUTE TO DAVEYTON MAIN TAXI RANK.

- 7.1.1.3. DAVEYTON MAIN TAXI RANK (Origin), PRETORIA LONG DISTANCE TAX RANK (Destination) -GPEMMBTA0156(1000P81001FJ10051306)FROM DAVEYTON TAXI RANK LOAD, PROCEED STRAIGHT INTO EISELEN STREET, TURN LEFT INTO TURTON STREET, PROCEED STRAIGHT INTO LURRIE ROAD, TURN RIGHT INTO KERK STREET, TURN LEFT INTO GELDENHUIS STREET R32, PROCEED STRAIGHT INTO BIRCH ROAD, PROCEED STRAIGHT AND JOIN ELMA ROAD, PROCEED STRAIGHT AND JOIN THIRD STREET, TURN RIGHT INTO R23, TURN RIGHT INTO R21, PROCEED STRAIGHT INTO MANDELA DRIVE, TURN LEFT INTO BOSMAN STREET, PROCEED STRAIGHT INTO PRETORIA LONG DISTANCE TAXI RANK DROP OFF AND LOAD, AND RETURN BACK SAME ROUTE TO DAVEYTON TAXI RANK.
- 7.1.1.4. ETWATWA WEST TAXI RANK (Origin), BENONI TRAFFIC CIRCLE CORNER OF LIVERPOOL, BIRNMINGHAM & READING STREET (Destination) GPEMMBTA0116A2(1001JI1000XP00051289)FROM BARCELONA TAXI RANK LOAD,PROCEED STRAIGHT INTO ETWATWA WEST TAXI RANK LOAD,PROCEED STRAIGHT INTO KOPIE MOTEBANG AVENUE,TURN RIGHT INTO HOLLFONTEIN ROAD,TURN RIGHT INTO N12,OFF RAMP INTO SNAKE ROAD,TURN RIGHT INTO NEW MODDER ROAD,PROCEED STRAIGHT AND JOIN AMPHILL ROAD DROP OFF AND LOAD, TURN LEFT INTO KIMBOLTON ROAD DROP OFF AND LOAD,PROCEED STRAIGHT AND JOIN LIVERPOOL ROAD,TURN RIGHT INTO LURTON ROAD DROP OFF AND LOAD,TURN LEFT INTO BIRMINGHAM ROAD DROP OFF AND LOAD,PROCEED STRAIGHT INTO BIRMINGHAM ROAD DROP OFF AND LOAD,PROCEED STRAIGHT INTO TRAFFIC CIRCLE AT BIRMINGHAM,LIVERPOOL AND READING STREET DROP OFF AND LOAD AND RETURN BACK SAME ROUTE TO ETWATWA WEST TAXI RANK.
- 7.1.1.5. ETWATWA WEST TAXI RANK (Origin), BENONI TRAFFIC CIRCLE CORNER OF LIVERPOOL, BIRNMINGHAM & READING STREET (Destination) GPEMMBTA0116A1(1001JI1000XP00051288)FROM BARCELONA TAXI RANK LOAD,PROCEED STRAIGHT INTO ETWATWA WEST TAXI RANK LOAD,PROCEED STRAIGHT INTO KOPIE MOTEBANG AVENUE,TURN RIGHT INTO HOLLFONTEIN ROAD,TURN RIGHT INTO N12,OFF RAMP INTO TOM JONES,TURN RIGHT INTO HARPUR STREET DROP OFF AND LOAD,TURN LEFT INTO LIVERPOOL STREET DROP OFF AND LOAD ,TURN LEFT INTO BIRMINGHAM ROAD DROP OFF AND LOAD,PROCEED STRAIGHT INTO BIRMINGHAM ROAD DROP OFF AND LOAD,PROCEED STRAIGHT INTO TRAFFIC CIRCLE AT BIRMINGHAM,LIVERPOOL AND READING STREET DROP OFF AND LOAD AND RETURN BACK SAME ROUTE TO ETWATWA WEST TAXI RANK.
- 7.1.1.6. SEYISO & EISELEN STREET TEMPORARY ALLOCATED TAXI RANK (DAVEYTON) (Origin), BENONI TRAFFIC CIRCLE CORNER OF LIVERPOOL, BIRNMINGHAM & READING STREET (Destination) GPEMMBTA0104(1000P81000XP00051273)FROM SEYISO & EISELEN TEMPORARY ALLOCATED TAXI RANK LOAD, TURN RIGHT INTO MOCKE STREET, TURN RIGHT5 INTO EISELEN STREET, PROCEED STRAIGHT INTO HEALD STREET, PROCEED STRAIGHT INTO DAVEYTON ROAD, TURN RIGHT INTO NEW MODDER ROAD, TURN RIGHT INTO AMPHILL AVENUE DROP OFF AND LOAD ALONG THE ROUTE, PROCEED STRAIGHT INTO KIMBOLTON ROAD DROP OFF AND LOAD ALONG THE ROUTE, PROCEED STRAIGHT INTO KIMBOLTON ROAD DROP OFF AND LOAD ALONG THE ROUTE, PROCEED STRAIGHT AND TURN LEFT INTO LUTON ROAD DROP OFF AND LOAD ALONG THE ROUTE PROCEED STRAIGHT AND TURN LEFT INTO BIRMINGHAM ROAD DROP OFF AND LOAD ALONG THE ROUTE DROP OFF AND LOAD ALONG THE ROUTE PROCEED STRAIGHT AND TURN LEFT INTO BIRMINGHAM ROAD DROP OFF AND LOAD ALONG THE ROUTE DROP OFF AND LOAD ALONG THE ROUTE PROCEED STRAIGHT AND TURN LEFT INTO BIRMINGHAM ROAD DROP OFF AND LOAD ALONG THE ROUTE PROCEED STRAIGHT INTO STRAIGHT AND TURN LEFT INTO BIRMINGHAM ROAD DROP OFF AND LOAD ALONG THE ROUTE PROCEED STRAIGHT INTO STRAIGHT AND TURN LEFT INTO BIRMINGHAM ROAD DROP OFF AND LOAD ALONG THE ROUTE PROCEED STRAIGHT INTO TAFRIC CIRCLE CORNER OF LIVERPOOL, BIRMINGHSAM AND READING STREET DROP OFF AND LOAD AND RETRUN BACK SAME ROUTE TO SEYISO & EISELEN TEMPORARY ALLOCATED TAXI RANK. ORIGIN & DESTINATION VISA VERSA???????
- 7.1.1.7. ETWATWA EAST LASVEGAS TAXI RANK (Origin), BENONI TRAFFIC CIRCLE CORNER OF LIVERPOOL, BIRNMINGHAM & READING STREET (Destination) - GPEMMBTA0116(1000P81000XP00050977)FROM ETWATWA EAST LASVEGAS TAXI RANK LOAD,INTO EISELEN STREET,PROCEED STRAIGHT AND TURN RIGHT INTO MADIKIZELA STREET,TURN RIGHT INTO HOLLFONTEIN PROCEED STRAIGHT AND JOIN N12, OFF RAMP INTO SNAKE ROAD TURN RIGHT INTO NEW MODDER ROAD,PROCEED STRAIGHT AND JOIN AMPHILL ROAD DROP OFF AND LOAD, TURN LEFT INTO TOM JONES STREET DROP OFF AND LOAD,TURN RIGHT INTO HAPUR AVENUE DROP OFF AND LOAD, TURN LEFT INTO LIVERPOOL ROAD,TURN RIGHT INTO LURTON ROAD DROP OFF AND LOAD,TURN LEFT INTO BIRMINGHAM ROAD DROP OFF AND LOAD,PROCEED STRAIGHT INTO TRAFFIC CIRCLE AT BIRMINGHAM,LIVERPOOL AND READING DROP OFF AND LOAD AND RETURN BACK SAME ROUTE TO ETWATWA EAST LASVEGAS TAXI RANK.
- 7.1.1.8. BENONI STATION TAXI RANK (Origin), DAVEYTON MAIN TAXI RANK (Destination) -GPEMMBTA0113(1000XP1001FJ10050974)FROM BENONI STATION TAXI RANK LOAD, TURN LEFT INTO LIVERPOOL ROAD, TURN RIGHT INTO HARPER AVENUE, TURN RIGHT INTO VOORTREKKER STREET, TURN LEFT INTO SNAKE ROAD, TURN RIGHT INTO MAIN REEF ROAD, TURN LEFT INTO DAVEYTON ROAD, PROCEED STRAIGHT AND JOIN HEALD STREET, PROCEED STRAIGHT INTO PHASWANE STREET DROP OFF AND LOAD, PROCEED STRAIGHT INTO NGOMANE STREET DROP OFF AND LOAD, PROCEED STRAIGHT INTO DUNGENI STREET DROP OFF AND LOAD, PROCEED STRAIGHT INTO SEHOKO STREET DROP OFF AND LOAD, PROCEED STRAIGHT INTO MOCKE STREET DROP OFF AND LOAD, PROCEED STRAIGHT INTO RAMZA STREET DROP OFF AND LOAD, PROCEED STRAIGHT INTO ITHONGA STREET DROP OFF AND LOAD, PROCEED STRAIGHT INTO ISIGALO STREET DROP OFF AND LOAD, PROCEED STRAIGHT INTO GUMEDE STREET DROP OFF AND LOAD, PROCEED STRAIGHT INTO TURTON STREET DROP OFF AND LOAD, PROCEED STRAIGHT INTO

MOLOKO STREET DROP OFF AND LOAD, PROCEED STRAIGHT INTO EISELEN STREET DROP OFF AND LOAD, TURN LEFT INTO SEYISO STREET, TURN RIGHT INTO MOLOKO STREET, TURN RIGHT INTO INAMA STREET, TURN LEFT INTO EISELEN STREET, PROCEED STRAIGHT INTO DAVEYTON MAIN TAXI RANK DROP OFF AND LOAD AND RETURN BACK SAME ROUTE TO BENONI STATION TAXI RANK.

1) AOGPGP0113366 2) CLIFFORD JOHANNES LINDEN 7 6409155099085	3) 391/3 - 3RD AVENUE, MID-ENNERDALE, ENNERDALE, 1830 ENNERDALE TAXI ASSOCIATION
4) LGPGP0137478 Transfer of OL	5) 1 x 13 (Seating)
6)	Gazette Number: GPG 96 (16 May 2013)

7.1.) Proposed List of Routes

7.1.1.) Minibus taxi-type service

7.1.1.1. LAWLEY EXT 2 TAXI RANK (Origin), JOHANNESBURG METRO MALL TAXI RANK (Destination) -GPCOJ(ETA)1408(10002V1001RW00119596)FROM THE WALTER AND FIRST AVENUE, PROCEED STRAIGHT TO LOUIS ROAD, TURN LEFT INTO 9TH AVENUE, PROCEED STRAIGHT TO WALTER ROAD, TURN LEFT INTO WALTER ROAD, PROCEED AND TURN RIGHT INTO LENASIA DRIVE (RSSP), PROCEED UNTIL K43, PROCEED INTO N12 NORTH PROCEED INTO N1 NORTH, INTO M1 NORTH, PROCEED STRAIGHT INTO SELBY OFF RAMP, INTO VILLAGE STREET, TURN LEFT INTO SAUER STREET, PROCEED STRAIGHT INTO GWIGWI MRWIBI STREET, TURN RIGHT INTO BREE TAXI RANK.

RETURN ON SAME ROUTE

7.1.1.2. ENNERDALE MAIN TAXI RANK (Main Road & James str) (Origin), DOORNFONTEIN INFORMAL TAXI RANK (Destination) - GPCOJ(ETA)1409(10002T10022600119718)FROM ENNERDALE MAIN TAXI RANK, LOAD, PROCEED INTO R557, TURN LEFT INTO N1 NORTH, PROCEED AND JOIN N12 EAST, PROCEED AND TURN LEFT INTO WEST STREET, PROCEED INTO VILLAGE ROAD, TURN LEFT INTO SAUER STREET, TURN RIGHT INTO BREE STREET, TURN RIGHT INTO END STREET, PROCEED AND TURN RIGHT INTO SHERWELL STREET, PROCEED TO THE TEMPORARY ALLOCATED TAXI RANK ON SHERWELL STREET, OFFLOAD AND LOAD.

RETURN USING SAME ROUTE

7.1.1.3. ENNERDALE MAIN TAXI RANK (Main Road & James str) (Origin), BRAAMFONTEIN INFORMAL TAXI RANK (Destination) - GPCOJ(ETA)1410(10002T10022500119719)FROM ENNERDALE MAIN TAXI RANK, LOAD, PROCEED INTO R557, TURN LEFT INTO N1, PROCEED AND JOIN N12 EAST, PROCEED AND TURN LEFT INTO WEST STREET, PROCEED INTO VILLAGE STREET, TURN LEFT INTO SAUER STREET, PROCEED STRAIGHT TO BRAAMFONTEIN, TURN RIGHT INTO BICCARD STREET, OFFLOAD AND LOAD.

RETURN USING SAME ROUTE

7.1.1.4. VLAKFONTEIN TAXI RANK (Origin), Johannesburg Taxi Rank (Destination) -GPCOJ(ETA)1411(10020R1000Z300119720)FROM VLAKFONTEIN MAIN TAXI RANK, LOAD, TURN RIGHT INTO R553, PROCEED ON GOLDEN HIGHWAY, TURN LEFT INTO N1 NORTH, PROCEED INTO M1 NORTH, PROCEED UNTIL SELBY OFFRAMP, TURN LEFT AND PROCEED STRAIGHT INTO BOOYSENS ROAD, PROCEED INTO SAUER STREET, TURN RIGHT INTO BREE STREET, PROCEED INTO END STREET, TURN RIGHT INTO SIVEWRIGHT STREET, TURN RIGHT INTO JEPPE STREET, TURN LEFT INTO JOHANNESBURG HARRISON STREET TEMPORARY ALLOCATED TAXI RANK

RETURN USING SAME ROUTE

7.1.1.5. ENNERDALE MAIN TAXI RANK (Main Road & James str) (Origin), Baragwanath B (Potchefstroom Road) (Destination) -GPCOJ(ETA)1401(10002T10008100119583)FROM ENNERDALE MAIN TAXI RANK, LOAD, PROCEED INTO R557, TURN LEFT INTO GOLDEN HIGHWAY, TURN LEFT INTO EAST STREET, PROCEED INTO DYNAMO STREET, TURN RIGHT INTO OLD POTCHEFSTROOM ROAD, PROCEED AND TURN LEFT INTO BARAGWANATH TAXI RANK, DROP OFF AND LOAD,

RETURN USING THE SAME ROUTE

7.1.1.6. Ennerdale Ext 14 (Percy str & Skeleton) (Origin), SOUTHGATE MALL TAXI RANK (Destination) -GPCOJ(ETA)1402(10002R1001YK00119584)FROM ENNERDALE EXT 14 TAXI RANK, LOAD, PROCEED INTO PERCY STREET, TURN RIGHT INTO ALABASTER STREET, PROCEED INTO DOLOMITE STREET, TURN LEFT INTO ALABASTER STREET, PROCEED INTO DYKE STREET, TURN RIGHT INTO PERCY STREET, TURN LEFT INTO LOAM STREET, TURN LEFT INTO SPINEL STREET, TURN LEFT SYLVINE STREET, TURN RIGHT INTO ORMSON STREET, TURN LEFT INTO NICKEL STREET, PROCEED INTO SKELETON STREET, TURN RIGHT INTO CHARLES STREET, TURN RIGHT INTO SEVENTH STREET, TURN LEFT INTO PERCY STREET, TURN RIGHT INTO R557 ROAD, TURN LEFT INTO GOLDEN HIGHWAY, TURN RIGHT INTO N12 EAST, TURN LEFT INTO N1 NORTH, PROCEED AND TURN RIGHT INTO GOLDEN HIGHWAY, TURN RIGHT INTO COLUMBINE AVENUE, PROCEED AND TURN LEFT INTO SOUTHGATE MALL TAXI RANK, DROP OFF AND LOAD.

RETURN BACK USING SAME ROUTE

7.1.1.7. ENNERDALE MAIN TAXI RANK (Main Road & James str) (Origin), CORONATION (Destination) -GPCOJ(ETA)1403(10002T1001VV00119585)FROM ENNERDALE TAXI RANK, LOAD, PROCEED INTO R557, TURN LEFT INTO N1, PROCEED AND TURN RIGHT INTO MARAISBURG ROAD, TURN LEFT INTO COMMANDO ROAD, PROCEED INTO FUEL ROAD, TURN RIGHT INTO OUDTSHOORN STREET, PROCEED AND ENTER CORONATION HOSPITAL TAXI RANK, DROP OFF AND LOAD.

RETURN BACK USIN SAME ROUTE

7.1.1.8. ENNERDALE MAIN TAXI RANK (Main Road & James str) (Origin), ELDORADO PARK SHOPPING CENTER TAXI RANK (Destination) - GPCOJ(ETA)1404(10002T1001ZU00119586)FROM ENNERDALE MAIN TAXI RANK, LOAD, PROCEED INTO R557, TURN LEFT INTO R558, PROCEED INTO KLIPSPRUIT VALLEY ROAD, PROCEED INTO MAIN ROAD, PROCEED INTO TURF ROAD, PROCEED AND ENTER ELDORADO PARK SHOPPING CENTER TAXI RANK, DROP OFF AND LOAD,

RETURN USING SAME ROUTE

7.1.1.9. ENNERDALE MAIN TAXI RANK (Main Road & James str) (Origin), ELDORADO PARK SHOPPING CENTER TAXI RANK (Destination) - GPCOJ(ETA)1404.A1(10002T1001ZU00119587)FROM ENNERDALE MAIN TAXI RANK, LOAD, PROCEED INTO R557, TURN LEFT INTO GOLDEN HIGHWAY, TURNLEFT INTO STOCKWELL AVENUE, TURN RIGHT INTO CONCORDE ROAD, TURN LEFT INTO TURF AVENUE, PROCEED AND ENTER ELDORADO PARK SHOPPING CENTER TAXI RANK, DROP OFF AND LOAD,

RETURN USING SAME ROUTE

7.1.1.1 ENNERDALE MAIN TAXI RANK (Main Road & James str) (Origin), ELDORADO PARK SHOPPING CENTER TAXI RANK (Destination) - GPCOJ(ETA)1404.A2(10002T1001ZU00119588)FROM ENNERDALE MAIN TAXI RANK, LOAD, PROCEED INTO AGAAT ROAD, TURN RIGHT INTO R557, TURN LEFT INTO R558, PROCEED INTO KLIPSPRUIT VALLEY ROAD, PROCEED INTO MAIN ROAD, TURN LEFT INTO TURF ROAD, PROCEED AND ENTER ELDORADO PARK SHOPPING CENTER TAXI RANK, DROP OFF AND LOAD,

RETURN USING SAME ROUTE

7.1.1.1 ENNERDALE MAIN TAXI RANK (Main Road & James str) (Origin), ELDORADO PARK SHOPPING CENTER TAXI RANK (Destination) - GPCOJ(ETA)1403.A3(10002T1001ZU00119589)FROM ENNERDALE MAIN TAXI RANK, LOAD, PROCEED INTO PERCY STREET, TURN RIGHT INTO ALABASTER STREET, PROCEED INTO DOLOMITE STREET, TURN RIGHT INTO PERCY STREET, TURN LEFT INTO LOAM STREET, TURN LEFT INTO, SPINEL ROAD, TURN LEFT INTO ORMSON STREET, TURN LEFT INTO NICKEL STREET, PROCEED INTO SKELETON STREET, TURN RIGHT INTO CHARLES STREET, TURN RIGHT INTO SEVENTH AVENUE, TURN LEFT INTO PERCY STREET, TURN RIGHT INTO CHARLES STREET, TURN RIGHT INTO SEVENTH AVENUE, TURN LEFT INTO PERCY STREET, TURN RIGHT INTO R557, TURN LEFT INTO R558, PROCEED INTO KLIPSPRUIT VALLEY ROAD, PROCEED INTO MAIN ROAD, PROCEED INTO TURF AVENUE, PROCEED AND ENTER ELDORADO PARK SHOPPING CENTER TAXI RANK, DROP OFF AND LOAD.

RETURN USING SAME ROUTE

7.1.1.1 ENNERDALE MAIN TAXI RANK (Main Road & James str) (Origin), JOHANNESBURG METRO MALL TAXI RANK (Destination) - GPCOJ(ETA)1405(10002T1001RW00119590)FROM ENNERDALE MAIN TAXI RANK, LOAD, PROCEED INTO R557, TURN LEFT INTO N1, PROCEED AND JOIN N12 EAST, PROCEED AND JOIN M1 NORTH, TURN RIGHT INTO M2 EAST, PROCEED AND TURN LEFT INTO WEST STREET, PROCEED INTO VILLAGE ROAD, TURN LEFT INTO SAUER STREET, TURN RIGHT INTO BREE STREET, TURN RIGHT INTO END STREET, TURN RIGHT INTO ROCK STREET, TURN RIGHT INTO SHERWELL STREET, TURN RIGHT INTO MOSELEY STREET, TURN RIGHT INTO END STREET, TURN LEFT INTO SAUER STREET, PROCEED AND TURN RIGHT AND ENTER JOHANNESBURG METRO MALL TAXI RANK, DROP OFF AND LOAD

RETURN ROUTE

FROM JOHANNESBURG METRO MALL TAXI RANK, LOAD, TURN RIGHT INTO PIM STREET, TURN RIGHT INTO SIMMONDS STREET, TURN RIGHT INTO TRUMP STREET, TURN LEFT INTO BOOYSENS ROAD, PROCEED AND JOIN M1 SOUTH, PROCEED AND JOIN N12 WEST, PROCEED AND JOIN N1 SOUTH, TURN RIGHT INTO R557, PROCEED AND ENTER ENNERDALE MAIN TAXI RANK, DROP OFF AND LOAD.

7.1.1.1 ENNERDALE MAIN TAXI RANK (Main Road & James str) (Origin), JOHANNESBURG METRO MALL TAXI RANK (Destination) - GPCOJ(ETA)1405.A1(10002T1001RW00119591)FROM ENNERDALE MAIN TAXI RANK, LOADPROCEED INTO PERCY STREET, TURN RIGHT INTO ALABASTER STREET, PROCEED INTO DOLOMITE

STREET, TURN RIGHT INTO PERCY STREET, TURN LEFT INTO LOAM STREET, TURN LEFT INTO, SPINEL ROAD, TURN LEFT SYLVINE STREET, TURN RIGHT INTO ORMSON STREET, TURN LEFT INTO NICKEL STREET, PROCEED INTO SKELETON STREET, TURN RIGHT INTO CHARLES STREET, TURN RIGHT INTO SEVENTH STREET, TURN LEFT INTO PERCY STREET, TURN RIGHT INTO R557 ROAD, TURN LEFT INTO GOLDEN HIGHWAY, TURN RIGHT INTO N12 EAST, TURN LEFT INTO N1 NORTH, PROCEED AND TURN RIGHT INTO GOLDEN HIGHWAY, TURN RIGHT INTO COLUMBINE AVENUE, TURN LEFT INTO M1 NORTH, PROCEED AND TURN LEFT INTO BOOYSENS ROAD, PROCEED INTO SAUER STREET, PROCEED AND TURN LEFT INTO JOHANNESBURG METRO MALL TAXI RANK. DROP OFF AND LOAD.

RETURN BACK USING SAME ROUTE

7.1.1.1 Ennerdale (Ennerdale / Orange Farm) (Origin), JOHANNESBURG METRO MALL TAXI RANK (Destination) -GPCOJ(ETA)1406(1205TL1001RW00119592)FROM ENNERDALE MINERTIC AND AGAAT ROAD TAXI RANK, LOAD, PROCEED INTO AGGAT ROAD, TÜRN LEFT INTO WULFENITE STREET, PROCEED INTO ZIRCON ROAD, PROCEED INTO OLIVEN STREET, PROCEED AND TURN LEFT INTO SEVENTH AVENUE, TURN RIGHT INTO GEORGE STREET, TURN LEFT INTO MIMITIET STREET, TURN RIGHT INTO AGAAT ROAD, TURN RIGHT INTO R557 ROAD, TURN LEFT INTO GOLDEN HIGHWAY, TURN RIGHT INTO N12 EAST, PROCEED AND TURN LEFT INTO N1 NORTH, PROCEED AND TURN RIGHT INTO SOWETO HIGHWAY, PROCEED INTO PAT MBATHA BUS & TAXIWAY, PROCEED INTO BEZUIDENHOUT STREET, TURN RIGHT INTO PIM STREET, PROCEED AND TURN RIGHT INTO JOHANNESBURG METRO MALL TAXI RANK, DROP OFF AND LOAD.

RETURN ROUTE

FROM JOHANNESBURG METRO MALL TAXI RANK, LOAD, TURN RIGHT INTO PIM STREET, TURN RIGHT INTO SIMMONDS STREET, TURN RIGHT INTO ANDERSON STREET, TURN LEFT INTO PAT MBATHA BUSWAY, PROCEED AND INTO SOWETO HIGHWAY, TURN LEFT INTO N1 SOUTH, TURN RIGHT INTO N12 WEST, PROCEED AND JOIN GOLDEN HIGHWAY, TURN RIGHT INTO R557, TURN LEFT INTO AGAAT ROAD, TURN LEFT INTO MIMETIET STREET, TURN RIGHT INTO GEORGE STREET, TURN LEFT INTO SEVENTH AVENUE, TURN RIGHT INTO UNKNOWN STREET, PROCEED INTO OLIVEN STREET, PROCEED INTO ZIRCON ROAD, PROCEED INTO WULFENITE STREET, TURN RIGHT INTO AGAAT ROAD, PROCEED AND ENTER ENNERDALE MINERTIC & AGAAT STREET TAXI RANK, DROP OFF AND LOAD.

- 7.1.1.1 Ennerdale Ext 14 (Percy str & Skeleton) (Origin), SOUTHGATE MALL TAXI RANK (Destination) -GPCOJ(ETA)1402.A1(10002R1001YK00119593)START PERCY STREET (C/O PERCY STR AND SKELETON STR), TURN RIGHT ALABASTER STREET, CONTINUE DOLOMITE STREET, TURN LEFT ALABASTER STREET, CONTINUE DYKE CLOSE, CONTINUE ALABASTER STREET, CONTINUE ALABASTER STREET, TURN RIGHT PERCY STREET, TURN LEFT LOAM STREET, TURN LEFT SPINEL ROAD, TURN LEFT SYLVINE STREET, TURN RIGHT SPINEL ROAD, TURN RIGHT ORMSON STREET, TURN LEFT NICKEL STREET, CONTINUE SKELTON STREET, TURN RIGHT CHARLES STREET, TURN RIGHT SEVENTH AVENUE, TURN LEFT PERCY STREET, TURN RIGHT R557 ROAD, TURN LEFT GOLDEN (R553) HIGHWAY, SHARP RIGHT N12 ON RAMP, TURN LEFT N12 MOROKA BYPASS MAIN ROUTE, TURN LEFT N1 NATIONAL FREEWAY, CONTINUE GOLDEN HIGHWAY OFF RAMP, TURN RIGHT GOLDEN (R553) HIGHWAY, TURN RIGHT MAIN ROAD, TURN RIGHT COLUMBINE AVENUE (COLUMBINE AV AND RIFLE RANGE)
- 7.1.1.1 Lawley (Mackerel & Main Road) (Origin), JOHANNESBURG METRO MALL TAXI RANK (Destination) -GPCOJ(ETA)1407(10002U1001RW00119594)START AT CORNER MACKEREL STREET AND P162/1, TURN LEFT INTO P162/1, TURN LEFT INTO BARACUDA ROAD, PROCEED STRAIGHT TO ANGIE STREET, RETURN TO MACKEREL STREET, AND TURN RIGHT INTO P162/1, PROCEED STRAIGHT TO GRASMERE TOLL PLAZA AND TO NI NORTH, OR R553, TURN LEFT INTO SELBY OFF RAMP, INTO VILLAGE STREET, TURN LEFT INTO SAUER STREET, PROCEED STRAIGHT INTO GWIGWI MRWIBI STREET, TURN RIGHT INTO BREE TAX RANK.

RETURN ON SAME ROUTE

7.1.1.1 Lawley (Mackerel & Main Road) (Origin), JOHANNESBURG METRO MALL TAXI RANK (Destination) -GPCOJ(ETA)1407.A1(10002U1001RW00119595)START AT CORNER MACKEREL STREET AND P162/1, TURN LEFT INTO P162/1, TURN LEFT INTO BARACUDA ROAD, PROCEED STRAIGHT TO ANGIE STREET, RETURN TO MACKEREL STREET, AND TURN RIGHT INTO P162/1,PROCEED STRAIGHT TO GRASMERE TOLL PLAZA AND TO NI NORTH, OR R553, PROCEED STRAIGHT INTO K43,PROCEED STRAIGHT INTO N12 NORTH, PROCEED STRAIGHT AND TURN LEFT INTO SELBY OFF RAMP, INTO VILLAGE STREET, TURN LEFT INTO SAUER STREET, PROCEED STRAIGHT INTO GWIGWI MRWIBI STREET, TURN RIGHT INTO BREE TAX RANK.

RETURN ON SAME ROUTE

Gazette Number:

- 1) AOGPGP0112540 2) MS NTSHANGASE 6307275263088 2
- 3) 584 MAVIMBELA SECTION, KATLEHONG, KATLEHONG, 1431 KATLEHONG PEOPLES TAXI ASSOCIATION
 5) 1 x 15 (Seating)

GPG 96 (16 May 2013)

- 4) LGPGP0140054 Transfer of OL
- 6)

7.1.) Proposed List of Routes

- 7.1.1.) Minibus taxi-type service
- 7.1.1.1. KATLEHONG KAPTA TAXI RANK (Origin), MASAKHANE (Katlehong & Tokoza) (Destination) -GPEMM(KAPTA)1328(10010F1352C100137887)FROM NATALSPRUIT HOSPITAL TAXI RANK LOAD, TURN LEFT INTO HOSPITAL STREET, TURN RIGHT INTO MASAKHANE ROAD DROP AND LOAD THROUGH THE FOLLOWING SECTIONS; THWALA, NGEMA, GOBA, NCALA, MAVIMBELA, ZUMA, RADEBE, SALI AND MNGADI AND PROCEED TO KWESINE TEMPORALY ALLOCATED RANK AND RETURN SAME ROUTE
- 7.1.1.2. NATALSPRUIT HOSPITAL TAXI RANK IN KATLEHONG (Origin), ZONE 7 / SILUMA TEMP. ALLOCATED TAXI RANK (Destination) - GPEMM(KAPTA)1328A6(1001OF134ZRN00137889)FROM NATALSPRUIT HOSPITAL TAXI RANK LOAD, TURN LEFT INTO HOSPITAL STREET,TURN RIGHT INTO SONTONGA ROAD DROP LOAD THROUGH THE FOLLOWING SECTIONS; MOTSAMAI, MOPEDI, PHAKE, PHOKO, PHADIMA, MOSELIKI, MOFOKENG, MOKOENA, MONISE, RAMOKOPI EAST,RAMOKONOPI WEST, DIKOLE, MOLELEKI, AP KHUMALO, SILUMA, KATLEHONG GARDENS,DROP AND LOAD INTO A TEMPORARY ALLOCATED TAXI RANK AND RETURN SAME ROUTE.
- 7.1.1.3. ZONKIZIZWE EXTENTION 2 (SUNRISE) TEMPORARY ALLOCATED TAXI RANK (Origin), GERMISTON STATION MAIN TAXI RANK (Destination) - GPEMM(KAPTA)1304A1(1000B31001N300138073)FROM ZONKIZIZWE EXTENSION 2(SUNRISE) TEMPORARY ALLOCATED TAXI RANK LOAD,PROCEED STRAIGHT INTO KHOTSO STREET,TURN RIGHT INTO MERCURY STREET AND VERNUS STREET DROP OFF AND LOAD,PROCEED STRAIGHT INTO BIERMAN STREET,PROCEED STRAIGHT AND JOIN BRICKFIELD STREET DROP OFF AND LOAD,PROCEED STRAIGHT AND JOIN LEONDALE ROAD DROP OFF AND LOAD,TURN LEFT INTO HEIDELBURG ROAD,TURN LEFT INTO NEDERVEEN ROAD,TURN RIGHT IN TO BLACK REEF ROAD DROP OFF LOAD,TURN RIGHT INTO DEKEMA ROAD DROP OFF AND LOAD,TURN LEFT INTO SHEFFIELD STREET DROP OFF AND LOAD,TURN LEFT INTO GUTHRIE STREET,TURN RIGHT INTO DRUG STREET DROP OFF AND LOAD,TURN LEFT INTO VOORTREKKER STREET,TURN RIGHT INTO ELSBURG ROAD,PROCEED STRAIGHT INTO SIMON BEKKER STREET DROP OFF AND LOAD,TURN LEFT INTO COLINWADE STREET DROP OFF AND LOAD ALONG THE ROUTE,TURN LEFT INTO LINTON JONES ROAD DROP OFF AND LOAD,TURN LEFT INTO KAND LOAD,TURN LEFT INTO COLINWADE STREET DROP OFF AND LOAD ALONG THE ROUTE,TURN LEFT INTO LINTON JONES ROAD DROP OFF AND LOAD,TURN LEFT INTO RAND LOAD,TURN LEFT INTO COLINWADE STREET DROP OFF AND LOAD ALONG THE ROUTE,TURN LEFT INTO LINTON JONES ROAD DROP OFF AND LOAD,TURN LEFT INTO RAILWAY STREET INTO GERMISTON STATION TAXI RANK DROP OFF AND LOAD.

RETURN ROUTE: FROM THE TAXI RANK, TURN LEFT INTO RAILWAY STREET, TURN RIGHT INTO LINTON JONES, TURN RIGHT INTO COLLINWADE STREET, AND RETURN BACK SAME ROUTE TO MOLELEKI EXTENSION 2 TEMPORARY ALLOCATED TAXI RANK.

7.1.1.4. ZONKIZIZWE EXTENTION 2 (SUNRISE) TEMPORARY ALLOCATED TAXI RANK (Origin), GERMISTON STATION MAIN TAXI RANK (Destination) - GPEMM*KAPTA)1303A1(1000B31001N300138079)FROM ZONKIZIZWE EXTENSION 2(SUNRISE) TEMPORARY ALLOCATED TAXI RANK LOAD,PROCEED STRAIGHT INTO KHOTSO STREET,TURN LEFT INTO MERCURY STREET AND VERNUS STREET DROP OFF AND LOAD,PROCEED STRAIGHT INTO BIERMAN STREET,PROCEED STRAIGHT AND JOIN BRICKFIELD ROAD,PROCEED STRAIGHT AND JOIN LEONDALE ROAD DROP OFF AND LOAD,PROCEED STRAIGHT AND JOIN LEONDALE ROAD DROP OFF AND LOAD,PROCEED STRAIGHT INTO VOORTREKKER STREET,TURN LEFT INTO ELSBURG ROAD DROP OFF AND LOAD,PROCEED STRAIGHT INTO MEYER STREET DROP OFF AND LOAD,TURN RIGHT INTO JACK STREET DROP OFF AND LOAD,PROCEED STRAIGHT AND JOIN PARK,TURN RIGHT INTO RAILWAY STREET TURN LEFT INTO GERMISTON STATION TAXI RANK DROP OFF AND LOAD.

RETURN ROUTE: FROM THE TAXI RANK TURN RIGHT INTO PLANTATION ROAD, TURN LEFT INTO RAILWAY STREET, TURN RIGHT INTO LINTON JONES, TURN LEFT INTO VICTORIA STREET, TURN LEFT INTO ELSBURG AND RETURN BACK THE SAME ROUTE TO KATLEHONG HOSPITAL TAXI RANK.

7.1.1.5. ZONKIZIZWE EXTENTION 2 (SUNRISE) TEMPORARY ALLOCATED TAXI RANK (Origin), GERMISTON STATION MAIN TAXI RANK (Destination) - GPEMM(KAPTA)1307(1000B31001N300138081)FROM ZONKIZIZWE EXTENSION 2 (SUNRISE) KATLEHONG SOUTH LOAD, TURN RIGHT INTO MERCURY STREET DROP OFF AND LOAD CORNER OF VERNUS STREET AND MERCURY STREET, PROCEED STRAIGHT INTO BRICKFIELD STREET, TURN LEFT INTO N3, OFF RAMP INTO M2 EAST, TURN LEFT INTO REFINERY STREET, TURN LEFT INTO SHALAND STREET DROP OFF AND LOAD, RETURN BACK TO REFINERY STREET, TURN LEFT INTO JACK STREET, PROCEED STRAIGHT INTO PARK STREET, TURN RIGHT INTO RAILWAY STREET, TURN RIGHT INTO PLANTATION STREET INTO GERMISTON STATION TAXI RANK DROP OFF AND LOAD.

RETURN ROUTE: FROM THE TAXI RANK TURN RIGHT INTO PLANTATION ROAD, TURN RIGHT INTO RAND ROAD, TURN LEFT INTO PARK ROAD, PROCEED STRAIGHT INTO JACK STREET, PROCEED STRAIGHT INTO M2 WEST, PROCED STRAIGHT INTO N3 SOUTH AND RETURN BACK SAME ROUTE TO ZONKIZIZWE EXTENSION 2

(SUNRISE)KATLEHONG SOUTH.

- 7.1.1.6. Zonkesizwe (Zonkesizwe) (Origin), Natalspruit Station (Natalspruit Station) (Destination) -GPEMM(KAPTA)1332(1000A21000AL00138085)FROM ZONKIZIZWE EXTENSION 1, 2 AND 3 TAXI RANKS INTO FIRST AVENUE, JOIN CHAT STREET, TURRN RIGHT INTO MERCURY STREET, TURN LEFT INTO VENUS STREET, TURN RIGHT INTO SONTONGA ROAD, TURN RIGHT INTO HOSPITAL STREET TO NATALSPRUIT TAXI RANK DROP AND/ OR PROCEED WITH KGOTSO STREET, TURN LEFT INTO TSHABALALA STREET THROUGH MANDELA SECTION TO A TEMPORALY ALLOCATED TAXI RANK AT NATALSPRUIT STATION WITH INTERMEDIATE PICK UPS AND DROP OFFS AND RETURN SAME ROUTE.
- 7.1.1.7. Sunrise(Katlehong) (Sunrise(Katlehong)) (Origin), JOHANNESBURG METRO MALL TAXI RANK (Destination) -GPEMM(KAPTA)1313A1(1000B31001RW10138093)FROM ZONKIZIZWE EXT.2 TEMPORARY ALLOCATED TAXI RANK(SUNRISE) LOAD, PROCEED STRAIGHT AND JOIN KGOTSO STREET,TURN RIGHT INTO MERCURY STREET DROP OFF AND LOAD CORNER MERCURY AND VERNUS STREET,PROCEED STRAIGHT AND JOIN BRICKFIELD STREET,PROCEED STRAIGHT INTO LEONDALE ROAD,PROCEED STRAIGHT INTO M2 EAST,OFF RAMP INTO RISSIK STREET DROP OFF,TURN LEFT INTO JEPPE STREET,PROCEED STRAIGHT INTO SAUER STREET DROP OFF,TURN LEFT INTO PIM STREET,INTO BREE TAXI RANK DROP OFF AND LOAD.

RETURN ROUTE:FROM BREE TAXI RANK,PROCEED STRAIGHT INTO PIM STREET,TURN LEFT INTO WEST STREET,TURN LEFT INTO BREE STREET,PROCEED STRAIGHT AND TURN LEFT INTO END ,TURN RIGHT INTO ROCKEY STREET,TURN RIGHT INTO SIVE WRIGHT STREET,PROCEED STRAIGHT INTO M2 EAST AND RETURN BACK SAME ROUTE TO SONTONGA MALL TAXI RANK.

- 7.1.1.8. ZONKIZIZWE TAXI RANK (Origin), GERMISTON STATION MAIN TAXI RANK (Destination) -GPEMM(KAPTA)1336(1001OT1001N300138101)FROM ZONKEZIZWE EXTENSION 1,2,3 TAXI RANKS THROUGH THE FOLLOWING STREETS:CHAT STREET, FIRST AVENUE STREET INTO M7(K146), TURN RIGHT INTO MERCURY STREET. PROCEED STRAIGHT TO BRICKFIELD ROAD, LEONDALE ROAD, INTO MEYER STREET AND TURN RIGHT INTO PARK ROAD, TURN RIGHT INTO RAILWAY STREET INTO GERMISTON STATION TAXI RANK DROP OFF AND LOAD AND RETURN BACK SAME ROUTE.
- 7.1.19. SPRUITVIEW SHOPPING CENTRE (Origin), Eastgate Mall Rank (Bradford Weg) (Destination) -GPEMM(KAPTA)1315A1(1001US1000HQ00138104)FROM SPRUITVIEW SHOPPING MALL TAXI RANK LOAD,TURN RIGHT INTO MOAGI STREET,TURN RIGHT INTO BRICKFIELD ROAD,PROCEED STRAIGHT INTO LEONDALE ROAD,TURN RIGHT INTO N3 NORTH,PROCEED STRAIGHT AND OFF RAMP INTO VAN BUREN STREET,PROCEED STRAIGHT INTO VAN DE LINDEN ROAD,TURN LEFT INTO SMITH ROAD DROP OFF AND LOAD,TURN RIGHT INTO ANGUS STREET OR TURN LEFT INTO BRADFORD STREET,PROCEED STRAIGHT INTO EAST GATE MALL SHOPPING TAXI RANK DROP OFF AND LOAD RETURN SAME ROUTE UNTIL N3,OFF RAMP INTO LEONDALE ROAD,PROCEED STRAIGHT INTO BRICKFIELD,TURN RIGHT INTO O.J. SILUMA STREET,TURN RIGHT INTO O.A.D MAGAGULA CRESCENT,U-TURN AND PROCEED TO MAGAGULA,TURN LEFT INTO BRICKFIELD STREET,TURN RIGHT INTO MOAGI STREET INTO SPRUITVIEW SHOPPING MALL TAXI RANK DROP OFF AND LOAD.
- 7.1.1.1 SONTONGA TEMPORARY TAXI RANK (KATLEHONG) CNR. M7 & SONTONGA STR. (Origin), ELS PARK TEMP. ALLOCATEDTAXI RANK (Destination) - GPEMM(KAPTA)1309A1(13502710022U00138108)FROM SONTONGA STREET TEMPORARY ALLOCATED TAXI RANK CORNER M7 AND SONTONGA STREET LOAD, TURN LEFT INTO HOSPITAL STREET, TURN LEFT INTO KGOTSO STREET, PROCEED STRAIGHT INTO MASAKHANE STREET WITH DROP OFFS AND PICK UPS , PROCEED STRAIGHT AND JOIN BLACK REEF ROADTURN LEFT AT NEDERVEEN ROAD DROP OFF AND PICK UP , PROCEED STRAIGHT INTO VAN DYK ROAD , DROP OFF AND PICK UP, TURN LEFT INTO HIEDELBURG ROAD, TURN RIGHT INTO KING FISHER ROAD, TURN RIGHT INTO SUNWARD PARK PICK N' PAY DROP OFF AND LOAD AND RETURN THE SAME ROUTETO NATAL SPRUIT HOSPITAL TAXI RANK.
- 7.1.1.1 NATALSPRUIT HOSPITAL TAXI RANK IN KATLEHONG (Origin), LEONDALE (Spruitview) (Destination) -GPEMM(KAPTA)1328A7(1001L51350ZG00138830)FROM NATALSPRUIT HOSPITAL TAXI RANK LOAD, TURN LEFT INTO HOSPITAL STREET, TURN RIGHT INTO SONTONGA ROAD DROP LOAD THROUGH THE FOLLOWING SECTIONS; MOTSAMAI, MOPEDI, PHAKE, PHOKO, PHADIMA, TURN LEFT INTO VLAKPLAAS ROAD, TURN LEFT INTO BRICKFIELD ROAD, TURN LEFT INTO TSAKA STREET, TURN RIGHT INTO O.A.D. MAGAGULA STREET, PROCEED STRAIGHT WITH MAGAGULA DROP OFF AND LOAD TO SPRUITVIEW GARDENS U-TURN AND TURN LEFT INTO O.P.J. SILUMA DRIVE PROCEED AND JOIN MOAGI STREET, PROCEED STRAIGHT INTO LEONDALE SHOPPING COMPLEX DROP OFF AND LOAD, TURN RIGHT INTO BRICKFIELD ROAD, JOIN LEONDALE ROAD,DROP OFF AND LOAD, TURN RIGHT INTO NOLUTANDO STREET, DROP AND LOAD, PROCEED TO MARBLETON INTO A TEMPORARY ALLOCATED TAXI RANK DROP OFF AND LOAD AND RETURN BACK SAME ROUTE TO KATLEHONG HOSPITAL TAXI RANK.

- 7.1.1.1 NATALSPRUIT HOSPITAL TAXI RANK IN KATLEHONG (Origin), NGUZA (Vosloorus) (Destination) -GPEMM(KAPTA)1328A1(1001L51351CF00138831)FROM NATALSPRUIT HOSPITAL TAXI RANK LOAD, TURN LEFT INTO HOSPITAL STREET, TURN RIGHT INTO SONTONGA STREET, TURN LEFT INTO VLAKPLAAS ROAD DROP OFF AND LOAD, PROCEED STRAIGHT AND JOIN BARRY MARAIS ROAD, TURN LEFT INTO MOKGAKO STREET, TURN LEFT INTO HATTINGH DRIVE, TURN LEFT INTO M.C. BOTHA DRIVE DROP OFF AND LOAD, TURN LEFT INTO SAM SEKOATI STREET DROP OFF AND LOAD, PROCEED STRAIGHT AND TURN LEFT INTO SITHOHIMELA STREET DEROP OFF AND LOAD, TURN RIGHT INTO NGUZA STREET TEMPORARY ALLOCATED TAXI RANK DROP OFF AND LOAD AND RETURN BACK SAME ROUTE TO KATHLEHONG HOSPITAL TAXI RANK.
- 7.1.1.1 Natalspruit hospital (Kgotso Street) (Origin), OAKMORE STATION TAXI RANK (Destination) -GPEMM(KAPTA)1327(1000AH1001K400138832)FROM NATALSPRUIT TAXI RANK INTO KGOTSO STREET JOIN BLACK REEF ROAD, TURN LEFT HEIDELBERG ROAD, TUN RIGHT INTO N3 NORTH FREEWAY, TURN RIGHT INTO N12 FREEWAY, AND TURN LEFT INTO R24 FREEWAY. TURN LEFT INTO BARBARA ROAD, TURN RIGHT INTO BARBAZON ROAD JOIN ANDRE GREYVENSTEIN ROAD, TURN LEFT INTO PREATORIA ROAD PROCEED THROUGH KEMPTON PARK ALONG PRETORIA ROAD M57, TURN LEFT INTO SAM MOLELE DRIVE SOUTH, TURN RIGHT INTO SAM MOLELE DRIVE EAST, TURN RIGHT INTO BRIAN MAZIBUKO DRIVE EAST AND TURN RIGHT INTO OAKMOOR STATION AND RETURN.
- 7.1.1.1 Zonkesizwe (Zonkesizwe) (Origin), Natalspruit Station (Natalspruit Station) (Destination) -GPEMM(KAPTA)1332A1(1000A21000AL00138833)FROM ZONKIZIZWE EXTENSION 1, 2 AND 3 TAXI RANKS INTO FIRST AVENUE, JOIN CHAT STREET, TURRN RIGHT INTO MERCURY STREET, TURN LEFT INTO VENUS STREET, TURN RIGHT INTO SONTONGA ROAD, TURN RIGHT INTO HOSPITAL STREET TO NATALSPRUIT TAXI RANK DROP AND/ OR PROCEED WITH KGOTSO STREET, TURN LEFT INTO TSHABALALA STREET THROUGH MANDELA SECTION TO A TEMPORALY ALLOCATED TAXI RANK AT NATALSPRUIT STATION WITH INTERMEDIATE PICK UPS AND DROP OFFS AND RETURN SAME ROUTE.
- 7.1.1.1 Palmridge (Celtis Street & Palmridge Road) (Origin), JOHANNESBURG METRO MALL TAXI RANK (Destination) -GPEMM(KAPTA)1338(10009X1001RX10138836)FROM PALMRIDGE EXTENTION 6/7 (EMABHODINI) AT CORNER ESONTWENI STREETAND NAMHLANJE STREET, JOIN NAMHLANJE STREET, JOIN CELTIS STREET, TURN RIGHT INTO SONTONGA ROAD, TURN RIGHT INTO M7(K146) TO JOIN N12 NORTH TO STEELDALE. JOIN OLD HEIDELBURG ROAD VIA MARKET INTO M2 WEST. OFF INTO RISSIK ROAD, TURN LEFT INTO JEPPE STREET, TURN RIGHT AT WEST STREET INTO METRO MALL TAXI RANK DROP OFF AND LOAD. (JOINT VENTURE BETWEEN K.A.P.T.A. AND FARADAY TAXI ASSOCIATION). Operated by gata
- 7.1.1.1 PALMRIDGE TEMPORARY ALLOCATED TAXI RANK (Origin), NATALSPRUIT HOSPITAL TAXI RANK IN KATLEHONG (Destination) - GPEMM(KAPTA)1331(10009X1000AH00138837)FROM PALMRIDGE EXTENTION 6/7 (EMABHODINI) AT CORNER ESONTWENI STREETAND NAMHLANJE STREET, JOIN NAMHLANJE STREET, JOIN CELTIS STREET, TURN RIGHT INTO SONTONGA ROAD, TURN LEFT INTO M7 ROAD, TURN RIGHT INTO MPHIKE STREET DROP AND LOAD, VIA RAMOKONOPI WEST POLICE STATION THROUGH THE FOLLOWING SECTIONS: MONISE, MOKOENA, NDLANZI, HLONGWANE, TSOLO AND HLAHATSI DROP AND LOAD, TURN RIGHT INTO KGOTSO STREET, TURN LEFT INTO NATALSPRUIT HOSPITAL TAXI RANK DROP OFFF AND LOAD AND RETURN BACK SAME ROUTE.
- 7.1.1.1 PALMRIDGE TEMPORARY ALLOCATED TAXI RANK (Origin), NATALSPRUIT HOSPITAL TAXI RANK IN KATLEHONG (Destination) - GPEMM(KAPTA)1331A1(1001P21001L500138838)FROM PALMRIDGE EXTENTION 6 AT CORNER UMQANDANE AND SONTONGA TAXI RANK TURN LEFT INTO UMQANDANE STREET, TURN LEFT INTO UDENGE STREET, TURN LEFT INTO UMBULUZI STREET, TURN RIGHT INTO SEFOKOBELEA STREET, TURN LEFT INTO CELTIS STREET, TURN RIGHT INTO COMPRETUM DRIVE, TURN RIGHT INTO CELTIS STREET, TURN LEFT INTO PALMRIDGE ROAD, JOIN MASAKHANE ROAD, TURN LEFT INTO VENUS STREET, TURN RIGHT INTO KGOTSO STREET DROP/LOAD, TURN LEFT INTO NATALSPRUIT HOSPITAL TAXI RANK DROP AND LOAD RETURN SAME ROUTE.
- 7.1.1.1 PALMRIDGE TEMPORARY ALLOCATED TAXI RANK (Origin), HENNIE ALBERTS (Meyersdai) (Destination) -GPEMM(KAPTA)1335(1001P21355GH00138839)FROM PALMRIDGE EXTENSION 1, 2,3,4,5,6,7,8. AND TAXI RANK INTO UMQANDANE STREET, NAMHLANJE STREET, UMBULUZI STREET, CELTIS STREET, COBRETOM STREET, PALMRIDGE ROAD, TURN LEFT INTO M7. JOIN KLIPRIVIER ROAD, TURN RIGHT INTO ANDRIES ROAD, TURN LEFT INTO DEVAAL STREET, JOIN MATHILDA STREET, PROCEED TO HENNIE ALBERTS STREET, CONTINUE TO MEYERSDAL TEMPORARY ALLOCATED TAXI RANK DROP OFF AND LOAD AND RETURN BACK SAME ROUTE.
- 7.1.1.1 PALMRIDGE TEMPORARY ALLOCATED TAXI RANK (Origin), ALBERTON DU PLESSIS TAXI RANK (Destination) -GPEMM(KAPTA)1334(1001P210010Q00138840)FROM PALMRIDGE EXTENSION 1, 2, 3, 4, 5, 6, 7, AND 8 ANY OTHER NEW DEVELOPMENTS INTO THE FOLLOWING STREETS: UMQANDANE STREET, NAMHLANJE STREET, UMBULUZI STREET, CELTIS STREET, COMBRETUM STREET, PALMRIDGE ROAD, SONTONGA ROAD, TURN

LEFT INTO M7 JOIN OLD VEREENIGING ROAD INTO OLD HEIDELBURG ROAD TURN RIGHT INTO RING ROAD WEST, PROCEED AND JOIN RING ROAD EAST, TURN RIGHT INTO DU PLESSIS STREET, TURN LEFT INTO DU PLESSIS TAXI RANK DROP OFF AND LOAD AND RETURN.

(THE OPERATION IS A JOINT VENTURE BETWEEN G.A.T.A. AND KAPTA).

7.1.1.2 SONTONGA TEMPORARY TAXI RANK (KATLEHONG) CNR. M7 & SONTONGA STR. (Origin), GERMISTON STATION MAIN TAXI RANK (Destination) - GPEMM(KAPTA)1301A1(134ZRN1001N300138881)FROM SONTONGA TEMPORARY ALLOCATED TAXI RANK CORNER M7 AND SONTONGA STREET,LOAD,PROCEED STRAIGHT INTO SONTONGA SHOPPING MALL LOAD,PROCEED STRAIGHT INTO KATLEHONG RECREATION CENTRE LOAD ALONG THE ROUTE,PROCEED STRAIGHT INTO MASAKHANE STREET,DROP OFF AND LOAD,PROCEED STRAIGHT INTO BLACK REEF ROAD,PROCEED STRAIGHT INTO WITS RIFLES DRIVE DROP OFF AND LOAD,PROCEED STRAGHT INTO RUSSEL ROAD DROP OFF AND LOAD,PROCEED STRAIGHT INTO LAKE ROAD DROP OFF AND LOAD,PROCEED STRAIGHT INTO JOUBERT STREET DROP OFF AND LOAD,TURN LEFT INTO MEYER STREET DROP OFF AND LOAD,TURN RIGHT INTO PARK STREET DROP OFF AND LOAD,TURN RIGHT INTO RAILWAY STREET DROP OFF AND LOAD,TURN LEFT INTO PLANTATION ROAD DROP OFF INTO GERMISTON STATION TAXI RANK DROP OFF AND LOAD.

RETURN ROUTE: FROM THE TAXI RANK TURN RIGHT INTO PLANTATION ROAD, TURN RIGHT INTO RAND ROAD, TURN LEFT INTO PARK ROAD, TURN LEFT INTO VICTORIA STREET, TURN RIGHT INTO GEORGE STREET, TURN LEFT INTO JOUBERT STREET AND RETURN BACK SAME ROUTE TO NATALSPRUIT HOSPITAL TAXI RANK.

ALTERNATIVE RETURN ROUTE: FROM THE TAXI RANK TURN RIGHT INTO PLANTATION ROAD, TURN LEFT INTO RAILWAY STREET, TURN RIGHT INTO OOSTHUIZEN STREET OR LINTON JONES STREET, PROCEED STRAIGHT AND JOIN POWER STREET, TURN LEFT INTO JOUBERT STREET AND RETURN BACK SAME ROUTE TO NATALSPRUIT HOSPITAL TAXI RANK.

7.1.1.2 PALMRIDGE TEMPORARY ALLOCATED TAXI RANK (Origin), VEREENIGING MAIN TAXI RANK (Destination) -GPEMM(KAPTA)1337(1001P21001GD10138882)FROM PALMRIDGE EXTENSION 1,2,3,4,5,6,7, AND 8 TAXI RANKS INTO MQANDANE STREET, JOIN NAMHLANJE STREET, JOIN CELTIS STREET, TURN RIGHT INTO SONTONGA ROAD,TURN LEFT INTO M7,TURN RIGHT INTO OLD VEREENIGING ROAD,TURN RIGHT INTO N12 FREEWAY, TURN LEF INTO MEYERTON OFF RAMP, DROP OFF,RETURN BACK TO N12 FREWAY,OFF RAMP INTO VOORTREKKER ROAD, INTO VEREENIGING MAIN TAXI RANK DROP OFF AND LOAD AND RETURN BACK SAME ROUTE.

(THE OPERATION IS A JOINT VENTURE WITH MEYERTON AFRICAN TAXI ASSOCIATION).

- 7.1.1.2 Natalspruit hospital (Kgotso Street) (Origin), ALEXANDRA PAN AFRICA TAXI RANK (Destination) -GPEMM(KAPTA)1330(1000AH1001NM10138883)FROM NATALSPRUIT TAXI RANK LOAD, INTO KGOTSO STREET, JOIN MASAKHANE STREET, JOIN BLACK REEF ROAD, TURN LEFT INTO HEIDELBERG ROAD, TURN RIGHT INTO N3 FREEWAY, TURN LEFT INTO MOODERFONTEIN OFF RAMP, TURN RIGHT INTO WORDS ROAD DROP LOAD NEAR EDENVALE HOSPITAL TURN LEFT INTO MAIN ROAD INTO CANNING ROAD JOIN NINTH AVENUE, TURN RIGHT INTO LOUIS BOTHA DRIVE DROP LOAD, TURN RIGHT INTO SECOND AVENUE INTO PAN AFRICAN TAXI RANK AND RETURN SAME ROUTE. (JOINT VENTURE - ATA)
- 7.1.1.2 Natalspruit hospital (Kgotso Street) (Origin), GERMISTON STATION MAIN TAXI RANK (Destination) -GPEMM(KAPTA)1302(1000AH1001N300138893)FROM NATALSPRUIT HOSPITAL TAXI RANK LOAD, TURN LEFT INTO HOSPITAL STREET, TURN LEFT INTO KGOTSO STREET DROP OFF AND LOAD, PROCEED STRAIGHT INTO MASAKHANE STREET DROP OFF AND LOAD, PROCEED STRAIGHT INTO BLACK REEF ROAD, PROCEED STRAIGHT INTO WITS RIFLES DRIVE DROP OFF AND LOAD, PROCEED STRAGHT INTO RUSSEL ROAD DROP OFF AND LOAD, PROCEED STRAIGHT INTO LAKE ROAD DROP OFF AND LOAD, PROCEED STRAIGHT INTO JOUBERT STREET DROP OFF AND LOAD, TURN LEFT INTO MEYER STREET DROP OFF AND LOAD, TURN RIGHT INTO JACK STREET DROP OFF AND LOAD, TURN RIGHT INTO RAILWAY STREET DROP OFF AND LOAD, TURN LEFT INTO PLANTATION ROAD DROP OFF INTO GERMISTON STATION TAXI RANK DROP OFF AND LOAD.

RETURN ROUTE: FROM THE TAXI RANK TURN RIGHT INTO PLANTATION ROAD, TURN RIGHT INTO RAND ROAD, TURN LEFT INTO PARK ROAD, TURN LEFT INTO VICTORIA STREET, TURN RIGHT INTO GEORGE STREET, TURN LEFT INTO JOUBERT STREET AND RETURN BACK SAME ROUTE TO NATALSPRUIT HOSPITAL TAXI RANK.

7.1.1.2 DONDONALD TAXI RANK (Origin), Wadeville North (Osborn Road) (Destination) -GPEMM(KAPTA)1308A1(1000HU1000B200139158)FROM GERMISTON JOURBET STREET TEMPORALY ALLOCATED TAXI RANK LOAD, TURN RIGHT INTO PARK ROAD, TURN LEFT INTO VICTORIA ROAD AND PROCEED TO ELSBURG ROAD, TURN LEFT INTO VOORTREKKER ROAD, TURN LEFT INTO BRUG STREET, TURN RIGHT INTO GERMISTON HEIDELBERG ROAD, TURN RIGHT INTO GRACELAND VILLAGE AND WADEVILLE INDUSTRIAL SITE INT A TEMPORALY ALLOCATED RANK

- 7.1.1.2 NATALSPRUIT HOSPITAL TAXI RANK IN KATLEHONG (Origin), SUNWARD PARK PICK' PAY TEMPORARY ALLOCATED TAXI RANK (Destination) - GPEMM(KAPTA)1309(1001L510022U00139166)FROM NATALSPRUIT HOSPITAL TAXI RANK LOAD, TURN LEFT INTO HOSPITAL STREET, TURN LEFT INTO KGOTSO STREET, PROCEED STRAIGHT INTO MASAKHANE STREET DROP OFF AND LOAD, PROCEED STRAIGHT AND JOIN BLACK REEF ROAD DROP OFF AND LOAD, TURN LEFT INTO NEDERVEEN ROAD DROP OFF AND LOAD, PROCEED STRAIGHT INTO VAN DYK ROAD, DROP OFF AND LOAD, TURN LEFT INTO HEIDELBURG ROAD, TURN RIGHT INTO KINGFISHER ROAD, TURN RIGHT INTO SUNWARD PARK PICK N' PAY DROP OFF AND LOAD AND RETRUN BACK SAME ROUTE TO NATALSPRUIT HOSPITAL TAXI RANK.
- 7.1.1.2 Natalspruit hospital (Kgotso Street) (Origin), Piet Retief (Piet Retief) (Destination) -GPEMM(KAPTA)1324A1(1000AH8201I410139170)FROM NATALSPRUIT TAXI RANK INTO KGOTSO STREET JOIN BLACK REEF ROAD, TURN RIGHT INTO DEKEMA ROAD, TURN LEFT INTO OSBORN ROAD, TURN RIGHT INTO SOUTH RAND FREEWAY N17 EAST PROCEED STRAIGHT TO LEANDRA, KINROSS, TRICHARD, BETHAL, ERMELO, TURN RIGHT INTO R65 TO AMSTERDAM DROP AND LOAD, TURN RIGHT INTO R33 TURN LEFT INTO N2 TO PIET RETIEF DROP AND LOAD, AND RETURN SAME ROUTE TO KATHLEHONG HOSPITAL TAXI RANK.
- 7.1.1.2 NATALSPRUIT HOSPITAL TAXI RANK IN KATLEHONG (Origin), ROETS (Vosloorus) (Destination) -GPEMM(KAPTA)1328A3(1001L51350X100139172)FROM NATALSPRUIT HOSPITAL TAXI RANK LOAD, TURN LEFT INTO HOSPITAL STREET, TURN RIGHT INTO SONTONGA STREET, TURN LEFT INTO VLAKPLAAS ROAD DROP OFF AND LOAD, PROCEED STRAIGHT INTO BARRY MARAIS DRIVE DROP OFF AND LOAD, TURN LEFT INTO MOKGAKWE STREET, TURN RIGHT INTO M.C BOTHA DRIVE, TURN LEFT INTO ROETS DRIVE DROP OFF AND LOAD, TURN LEFT TINTO M.C BOTHA DRIVE, TURN LEFT INTO ROETS DRIVE DROP OFF AND LOAD, TURN LEFT TINTO NGUZA STREET TEMPORARY ALLOCATED TAXI RANK DROP OFF AND LOAD AND RETURN BACK SAME ROUTE TO KATHLEHONG HOSPITAL TAXI RANK.
- 7.1.1.2 MPHIKE STREET TEMPORARY TAXI RANK (KATLEHONG) (Origin), GERMISTON STATION MAIN TAXI RANK (Destination) - GPEMM(KAPTA)1301.A4(1352C11001N300139601)FROM MPHIKE TEMPORARY ALLOCATED TAXI RANK LOAD,TURN LEFT INTO SONTONGA STREET LOAD,TURN RIGHT INTO MASAKHANE STREET,DROP OFF AND LOAD,PROCEED STRAIGHT INTO BLACK REEF ROAD,PROCEED STRAIGHT INTO WITS RIFLES DRIVE DROP OFF AND LOAD,PROCEED STRAIGHT INTO RUSSEL ROAD DROP OFF AND LOAD,PROCEED STRAIGHT INTO LAKE ROAD DROP OFF AND LOAD DROP OFF AND LOAD,PROCEED STRAIGHT INTO JOUBERT STREET DROP OFF AND LOAD,TURN LEFT INTO MEYER STREET DROP OFF AND LOAD,TURN RIGHT INTO PARK STREET DROP OFF AND LOAD,TURN RIGHT INTO RAILWAY STREET DROP OFF AND LOAD,TURN LEFT INTO PLANTATION ROAD DROP OFF INTO GERMISTON STATION TAXI RANK DROP OFF AND LOAD.

RETURN ROUTE: FROM THE TAXI RANK TURN RIGHT INTO PLANTATION ROAD, TURN RIGHT INTO RAND ROAD, TURN LEFT INTO PARK ROAD, TURN LEFT INTO VICTORIA STREET, TURN RIGHT INTO GEORGE STREET, TURN LEFT INTO JOUBERT STREET AND RETURN BACK SAME ROUTE TO NATALSPRUIT HOSPITAL TAXI RANK.

ALTERNATIVE RETURN ROUTE: FROM THE TAXI RANK TURN RIGHT INTO PLANTATION ROAD, TURN LEFT INTO RAILWAY STREET, TURN RIGHT INTO OOSTHUIZEN STREET OR LINTON JONES STREET, PROCEED STRAIGHT AND JOIN POWER STREET, TURN LEFT INTO JOUBERT STREET AND RETURN BACK SAME ROUTE TO NATALSPRUIT HOSPITAL TAXI RANK.

- 7.1.1.2 KATLEHONG KAPTA TAXI RANK (Origin), R543 (Piet Retief) (Destination) -GPEMM(KAPTA)1324(1001OF1001N300137283)FROM NATALSPRUIT TAXI RANK INTO KGOTSO STREET JOIN BLACK REEF ROAD, TURN RIGHT INTO DEKEMA ROAD, TURN LEFT INTO OSBORN ROAD, TURN RIGHT INTO SOUTH RAND FREEWAY N17 EAST PROCEED STRAIGHT TO LEANDRA, KINROSS, TRICHARD, BETHAL, ERMELO, TURN RIGHT INTO N2, SHEEPMOOR, PUANBULT, DRIEFONTEIN, ISWEPE DROP AND LOAD, TO PIET RETIEF DROP AND LOAD, TURN LEFT INTO R543 TO MAHAMBA BOARDER INTO A TEMPORALY ALLOCATED RANK AND RETURN THE SAME ROUE COME BACK SAME ROUTE.
- 7.1.1.3 Katlehong & Tokoza (Germiston) (Origin), ALBERTON DU PLESSIS TAXI RANK (Destination) -GPEMM(KAPTA)1306(1205B010010Q00137288)FROM CORNER VERNUS AND MERCURY STREET TEMPORARY ALLOCATED TAXI RANK(KATLEHONG SOUTH) LOAD,TURN LEFT INTO MERCURY STREET,PROCEED STRAIGHT INTO BRICKFIELD STREET DROP OFF AND LOAD,PROCEED STRAIGHT INTO LEONDALE ROAD,TURN LEFT INTO N3 NORTH,OFF RAMP INTO GRAY AVENUE,TURN LEFT INTO KRITZINGER ROAD,TURN LEFT INTO PIETER UYS STREET,TURN RIGHT INTO DU PLESSIS STREET,INTO ALBERTON DU PLESSIS TAXI RANK DROP OFF AND LOAD AND RETURN BACK SAME ROUTE TO CORNER VERNUS AND MERCURY STREET TEMPORARY ALLOCATED TAXI RANK(KATLEHONG SOUTH)
- 7.1.1.3 GERMISTON STATION MAIN TAXI RANK (Origin), Spruitview (Germiston) (Destination) -GPEMM(KAPTA)1305(1001N31205C300137292)FROM GERMISTON PARK RANK LOAD AND PROCEED TO JACK

STREET, KAHAN ROAD INTO M2, TURN LEFT INTO N3 SOUTH, TURN LEFT INTO LEONDALE ROAD TO PHUMULA DROP AND LOAD AT A TEMPORALY ALLOCATED RANK AND COME BACK WITH SAME ROAD TO SPRUITVIEW JOIN BRIECKFIELD ROAD, TURN RIGHT INTO O.P.J.SILUMA STREET, RIGHT INTO O.A.D. MAGAGULA CRESENT, U-TURNAND PROCEED WITH MAGAGULA, TURN LEFT INTO MOAGI STREET INTO SPRUITVIEW RETURN TO SPRUITVIEW SHOPPING CENTRE TAXI RANK DROP AND LOAD AND RETURN BACK SAME ROUTE TO GEMISTON PARK TAXI RANK.

- 7.1.1.3 KATLEHONG KAPTA TAXI RANK (Origin), NGUZA (Vosloorus) (Stopping Point 1), NGUZA (Vosloorus) (Destination) -GPEMM(KAPTA)1328A2(10010F1351CF00137297)FROM ENOCH SONTONGA TAXI RANK LOAD, TURN LEFT INTO SONTONGA ROAD, TURN LEFT INTO M7, TURN LEFT INTO KAUNDA ROAD, PROCEED STRAIGHT INTO MERCURY STREET, TURN RIGHT INTO MAHOADISA STREET DROP OFF AND LOAD, PROCEED TO NGANU ROAD DROP OFF AND LOAD, TURN LEFT INTO MAGODISA STREET, PROCEED TO NGUZA STREET TEMP0RARY ALLOCATED TAXI RANK DROP OFF AND LOAD AND RETURN BACK SAME ROUTE TO KATHLEHONG HOSPITAL T AXI RANK.
- 7.1.1.3 JOUBERT (Germiston) (Origin), Eastrand Station (Commissioner Street) (Destination) -GPEMM(Kapta)1308(134ZOK1000BU00137305)FROM GERMISTON JOUBERT STREET TEMPORARY ALLOCATED TAXI RANK LOAD, TURN RIGHT INTO PARK ROAD, TURN LEFT INTO VICTORIA STREET AND PROCEED TO ELSBURG ROAD, TURN LEFT INTO VOORTREKKER ROAD, TURN LEFT INTO BRUG STREET PROCEED TO BOKSBURG ROAD, ENTER RAMAPHOSA STREET DROP OFF, TURN LEFT INTO ST. ANTHONY'S STREET, TURN LEFT INTO LEON FERREIRA TO EAST RAND STATION DROP OFF AND LOAD AND RETURN BACK SAME ROUTE TO GERMISTON JOUBERT STREET TEMPORARY ALLOCATED TAXI RANK.
- 7.1.1.3 GERMISTON STATION MAIN TAXI RANK (Origin), THITENG TAXI RANK (Destination) -GPEMM(KAPTA)1323(1001N31001SD00137312)FROM GERMISTON STATION TAXI RANK INTO PLANTATION STREET,TURN RIGHT INTO RAND ROAD, TURN LEFT INTO PARK ROAD JOIN JACK STREET,TURN RIGHT INTO MEYER STREET PROCEED STRAIGHT JOIN JOHAN RISSIK ROAD, TURN LEFT INTO SHAMROCK ROAD, TURN LEFT INTO CHURCHILL STREET JOIN MAIN STREET, TURN RIGHT INTO MAIN STREET JOIN GERMISTON/ EDENVALE STREET, TURN RIGHT INTO HERMAN STREET, TURN LEFT INTO SHALTON STREET, TURN RIGHT INTO SANDVALE JOIN BRABAZON ROAD, TURN LEFT TO ISANDO ROAD INTO ZUURFONTEIN ROAD PROCEED STRAIHGT TO TEMBISA SANGWENI TAXI AND RETURN.
- 7.1.1.3 GERMISTON STATION MAIN TAXI RANK (Origin), Rondebult (Germiston) (Destination) -GPEMM(KAPTA)1310(1001N31205CT00137316)FROM GERMISTON STATION TAXI RANK LOAD, TURN LEFT INTO RAILWAY STREET, TURN RIGHT IMNO LINTON JONES STREET, TURN LEFT INTO VICTORIA ROAD, PROCEED STRAIGHT INTO ELSBURG ROAD DROP OFF AND LOAD, TURN LEFT INTO VOORTREKKER ROAD DROP OFF AND LOAD, TURN LEFT INTO DRUG STREET DROP OFF AND LOAD, TURN RIGHT INTO HEIDELBURG ROAD DROP OFF AND LOAD, PROCEED STRAIGHT INTO VEGIELAND DROP OFF AND LOAD, TURN RIGHT INTO SOUTH BOUNDARY, TURN LEFT INTO KAOKAO STREET, PROCEED STRAIGHT AND CROSS A LEVEL CROSSING INTO RONDEBULT TEMPORARY ALLOCATED TAXI RANK DROP OFF AND LOAD AND RETURN BACK SAME ROUTE TO GERMISTON STATION TAXI RANK.
- 7.1.1.3 GERMISTON STATION MAIN TAXI RANK (Origin), Rondebult (Germiston) (Destination) -GPEMM(KAPTA)1310A1(1001N31205CT00137320)FROM GERMISTON STATION TAXI RANK LOAD,TURN LEFT INTO RAILWAY STREET,TURN RIGHT INTO LINTON JONES STREET,TURN LEFT INTO VICTORIA ROAD PROCEED STRAIGHT INTO ELSBURG ROAD DROP OFF AND LOAD,TURN LEFT INTO VOORTREKKER ROAD DROP OFF AND LOAD,TURN LEFT INTO DRUG STREET DROP OFF AND LOAD,TURN RIGHT INTO HEIDELBURG ROAD DROP OFF AND LOAD,TURN RIGHT INTO VAN DYK ROAD DROP OFF AND LOAD,TURN LEFT INTO LEONDALE ROAD DROP OFF AND LOAD,OR TURN LEFT INTO HEIDELBURG ROAD DROP OFF AND LOAD PROCEED STRAIGHT INTO RONDEBULT,TURN LET INTO GRAPEFRUIT STREET,PROCEED STRAIGHT INTO PHELINDABA STREET,TURN RIGHT INTO HIBISCUS STREET INTO RONDEBULT TEMPORARY ALLOCATED TAXI RANK DROP OFF AND LOAD,AND RETURN BACK SAME ROUTE TO GERMISTON STATION TAXI RANK.
- 7.1.1.3 GERMISTON STATION MAIN TAXI RANK (Origin), Palmridge (Germiston) (Destination) -GPEMM(KAPTA)1318(1001N31205AW00137326)FROM GERMISTON STATION TAXI RANK, INTO PLANTATION STREET TURN RIGHT INTO RAND ROAD TURN LEFT INTO PARK ROAD JOIN JACK STREET, PROCEED STRAIGHT INTO KAHAN ROAD INTO M2 FREEWAY, TURN LEFT INTO N3 SOUTH JOIN N12 WEST, TURN LEFT INTO R26 TO VEREENIGING.TURN LEFT INTO M7 ROAD.PROVINCIAL ROAD, TURN RIGHT INTO OLD RIETFONTEIN ROAD TURN RIGHT INTO PALMRIDGE ROAD TURN LEFT INTO CELTIS ROAD,TURN RIGHT INTO MQANDANE STREET AND TURN LEFT INTO A TEMPORALY ALLOCATED TAXI RANK AT EMAGANDAGANDENI.RETURN SAME ROUTE WITH PICK UP AND DROP OFFS BACK TO GERMISTON STATION TAXI RANK.
- 7.1.1.3 GERMISTON STATION MAIN TAXI RANK (Origin), Palmridge (Germiston) (Destination) -GPEMM(KAPTA)1318A1(1001N31205AW00137421)FROM GERMISTON STATION TAXI RANK, INTO PLANTATION

STREET TURN RIGHT INTO RAND ROAD TURN LEFT INTO PARK ROAD JOIN JACK STREET, PROCEED STRAIGHT INTO KAHAN ROAD INTO M2 FREEWAY, TURN LEFT INTO N3 SOUTH JOIN N12 WEST, TURN LEFT INTO R26 TO VEREENIGING.TURN LEFT INTO M7 ROAD, TURN RIGHT INTO SONTONGA ROAD, TURN LEFT INTO CELTIS STREET, PROCEED STRAIGHT AND JOIN NAMHLANJE STREET, INTO SONWABO TEMPORARY ALLOCATED TAXI RANK.

- 7.1.1.3 GERMISTON STATION MAIN TAXI RANK (Origin), TSAKA TAXI RANK (Destination) -GPEMM(KAPTA)1321(1001N31001MP00137429)FROM GERMISTON TAXI RANK INTO PLANTATION ROAD, TURN RIGHT INTO RAND STREET, TURN LEFT INTO PARK ROAD JOIN JACK STREET, TURN RIGHT INTO MEYER STREET JOIN JOHAN RISSIK ROAD, TURN LEFT INTO SHAMROCK ROAD, TURN RIGHT INTO CHURCHILL ROAD JOIN MAIN ROAD, TURN RIGHT INTO GERMISTON ROAD, TURN RIGHT INTO HERMAN STREET R24 INDUSTRIAL AREA IN MEADOWDALE DROP AND LOAD, TURN LEFT INTO SHELTON AVENUE JOIN HARRIS ROAD, TURN RIGHT INTO VENDA ROAD, DROP OFF ALONG THE ROAD IN SEBENZA INDUSTRIES, TURN LEFT BUWBES STREET, TURN LEFT INTO TERRACE ROAD AND RIGHT INTO TSAKA TAXI RANK AND RETURN SAME ROUTE.
- 7.1.1.4 KATLEHONG KAPTA TAXI RANK (Origin), Nqutu Taxi Rank (Destination) -GPEMM(KAPTA)1325(10010F2001A010137432)FROM KATLEHONG HOSPITAL TAXI RANK LOAD, INTO KGOTSO STREET JOIN BLACK REEF ROAD, TURN LEFT INTO HEIDELBERG ROAD PICK UP POINTS AT MORENA BRIDGE RETURN WITH SAME ROAD (HEIDELBERG ROAD) ONTO N3 SOUTH FREEWAY ROAD, TURN LEFT INTO R23 BALFOUR ROAD, GREYLINGSTAD, STANDERTON, VOLKSRUST, TURN RIGHT INTO N11, TURN LEFT R34 UTRECHT ROAD PROCEED TO BLOOD RIVER, THROUGH NTABEBOMVU DROP AT KWA-GRACE PROCEED TO NQUTU TAXI RANK RETURN LOADING.
- 7.1.1.4 KGOTSO TEMPORARY ALLOCATED TAXI RANK (KATLEHONG) (Origin), GERMISTON STATION MAIN TAXI RANK (Destination) GPEMM(KAPTA)1301A3(1351SE1001N300137441)FROM KGOTSO TEMPORARY ALLOCATED TAXI RANK LOAD,PROCEED STRAIGHT INTO MASAKHANE STREET DROP OFF AND LOAD,PROCEED STRAIGHT INTO BLACK REEF ROAD,PROCEED STRAIGHT INTO WITS RIFLES DRIVE DROP OFF AND LOAD,PROCEED STRAGHT INTO RUSSEL ROAD DROP OFF AND LOAD,PROCEED STRAIGHT INTO JOUBERT STREET DROP OFF AND LOAD,TURN LEFT INTO MEYER STREET DROP OFF AND LOAD,TURN RIGHT INTO PARK STREET DROP OFF AND LOAD,TURN RIGHT INTO RAILWAY STREET DROP OFF AND LOAD,TURN LEFT INTO PLANTATION ROAD DROP OFF INTO GERMISTON STATION TAXI RANK DROP OFF AND LOAD.

RETURN ROUTE: FROM THE TAXI RANK TURN RIGHT INTO PLANTATION ROAD, TURN RIGHT INTO RAND ROAD, TURN LEFT INTO PARK ROAD, TURN LEFT INTO VICTORIA STREET, TURN RIGHT INTO GEORGE STREET, TURN LEFT INTO JOUBERT STREET AND RETURN BACK SAME ROUTE TO NATALSPRUIT HOSPITAL TAXI RANK.

ALTERNATIVE RETURN ROUTE: FROM THE TAXI RANK TURN RIGHT INTO PLANTATION ROAD, TURN LEFT INTO RAILWAY STREET, TURN RIGHT INTO OOSTHUIZEN STREET OR LINTON JONES STREET, PROCEED STRAIGHT AND JOIN POWER STREET, TURN LEFT INTO JOUBERT STREET AND RETURN BACK SAME ROUTE TO NATALSPRUIT HOSPITAL TAXI RANK.

7.1.1.4 KGOTSO TEMPORARY ALLOCATED TAXI RANK (KATLEHONG) (Origin), GERMISTON STATION MAIN TAXI RANK (Destination) - GPEMM(KAPTA)1301A2(1352C11001N300137447)FROM KWESINI TEMPORARY ALLOCATED TAXI RANK LOAD,PROCEED STRAIGHT INTO MASAKHANE STREET DROP OFF AND LOAD,PROCEED STRAIGHT INTO BLACK REEF ROAD,PROCEED STRAIGHT INTO WITS RIFLES DRIVE DROP OFF AND LOAD,PROCEED STRAGHT INTO RUSSEL ROAD DROP OFF AND LOAD,PROCEED STRAIGHT INTO JOUBERT STREET DROP OFF AND LOAD,TURN LEFT INTO MEYER STREET DROP OFF AND LOAD,TURN RIGHT INTO PARK STREET DROP OFF AND LOAD,TURN RIGHT INTO RAILWAY STREET DROP OFF AND LOAD,TURN LEFT INTO RAILWAY STREET DROP OFF AND LOAD,TURN LEFT INTO RAILWAY STREET DROP OFF AND LOAD.

RETURN ROUTE: FROM THE TAXI RANK TURN RIGHT INTO PLANTATION ROAD, TURN RIGHT INTO RAND ROAD, TURN LEFT INTO PARK ROAD, TURN LEFT INTO VICTORIA STREET, TURN RIGHT INTO GEORGE STREET, TURN LEFT INTO JOUBERT STREET AND RETURN BACK SAME ROUTE TO NATALSPRUIT HOSPITAL TAXI RANK.

ALTERNATIVE RETURN ROUTE: FROM THE TAXI RANK TURN RIGHT INTO PLANTATION ROAD, TURN LEFT INTO RAILWAY STREET, TURN RIGHT INTO OOSTHUIZEN STREET OR LINTON JONES STREET, PROCEED STRAIGHT AND JOIN POWER STREET, TURN LEFT INTO JOUBERT STREET AND RETURN BACK SAME ROUTE TO NATALSPRUIT HOSPITAL TAXI RANK.

7.1.1.4 Katlehong & Tokoza (Germiston) (Origin), KATLEHONG KAPTA TAXI RANK (Destination) -GPEMM(KAPTA)1333(1205B01001OF00137453)FROM MAGAGULA HEIGHTS TAXI RANK INTO S. RINGANE STREET, TURN LEFT INTO M7(K146), TURN RIGHT INTO PALMRIDGE AVENUE THROUGH KWANELE TOWNSHIP, TURN LEFT INTO VENUS STREET, TURN RIGHT INTO KGOTSO STREET DROP/LOAD, TURN LEFT INTO NATALSPRUIT TAXI RANK DROP OFF AND LOAD AND RETURN BACK SAME ROUTE.

7.1.1.4 MOLELEKI EXTENTION 2 TEMPORARY ALLOCATED TAXI RANK (Origin), GERMISTON STATION MAIN TAXI RANK (Destination) - GPEMM(KAPTA)1303(1359QL1001N300137458)FROM MOLELEKI EXTENSION 2 TAXI RANK LOAD,TURN LEFT INTO KGOTSO STREET,TURN LEFT INTO MERCURY AND VERNUS STREET DROP OFF AND LOAD,PROCEED STRAIGHT INTO BIERMAN STREET,PROCEED STRAIGHT AND JOIN BRICKFIELD STREET DROP OFF AND LOAD,PROCEED STRAIGHT AND JOIN LEONDALE ROAD DROP OFF AND LOAD,PROCEED STRAIGHT AND JOIN OSBORN ROAD,PROCEED STRAIGHT ANDN JOIN WERBER ROAD DROP OFF AND LOAD, PROCEED STRAIGHT IN TO PRESIDENT STREET DROP OFF AND LOAD,TURN RIGHT INTO JACK STREET DROP OFF AND LOAD,PROCEED STRAIGHT AND JOIN PARK ROAD DROP OFF AND LOAD, TURN RIGHT INTO RAILWAY STREET,TURN LEFT INTO GERMISTON STATION TAXI RANK DROP OFF AND LOAD.

RETURN ROUTE: FROM THE TAXI RANK TURN RIGHT INTO PLANTATION ROAD, TURN LEFT INTO RAILWAY STREET, TURN RIGHT INTO LINTON JONES, TURN LEFT INTO WERBER STREET, TURN RIGHT INTO OSBORN STREET, PROCEED STRAIGHT AND JOIN LEONDALE ROAD, PROCEED STRAIGHT AND JOIN BRICKFIELD STREET, STREET, TURN RIGHT INTO VERNUS STREET, TURN LEFT INTO MAMPAI STREET INTO MOLELEKI EXTENSION 2 TEMPORARY ALLOCATED TAXI RANK.

7.1.1.4 MOLELEKI EXTENTION 2 TEMPORARY ALLOCATED TAXI RANK (Origin), GERMISTON STATION MAIN TAXI RANK (Destination) - GPEMM(KAPTA)1304(1359QL1001N300137461)FROM MOLELEKI EXTENTION 2 TAXI RANK LOAD, TURN LEFT INTO KGOTSO STREET, TURN LEFT INTO MERCURY AND VERNUS STREET DROP OFF AND LOAD, PROCEED STRAIGHT INTO BIERMAN STREET, PROCEED STRAIGHT AND JOIN BRICKFIELD STREET DROP OFF AND LOAD, PROCEED STRAIGHT AND JOIN LEONDALE ROAD DROP OFF AND LOAD, TURN LEFT INTO HEIDELBURG ROAD, TURN LEFT INTO NEDERVEEN ROAD, TURN RIGHT IN TO BLACK REEF ROAD DROP OFF LOAD, TURN RIGHT INTO DEKEMA ROAD DROP OFF AND LOAD, TURN RIGHT INTO DEKEMA ROAD DROP OFF AND LOAD, TURN RIGHT INTO BLACK REEF ROAD DROP OFF LOAD, TURN RIGHT INTO DEKEMA ROAD DROP OFF AND LOAD, TURN LEFT INTO GUTHRIE STREET, TURN RIGHT INTO DRUG STREET DROP OFF AND LOAD, TURN LEFT INTO VOORTREKKER STREET, TURN RIGHT INTO ELSBURG ROAD, PROCEED STRAIGHT INTO SIMON BEKKER STREET DROP OFF AND LOAD, TURN LEFT INTO VOORTREKKER STREET, TURN LEFT INTO COLINWADE STREET DROP OFF AND LOAD, TURN LEFT INTO VOORTREKKER STREET, TURN RIGHT INTO COLINWADE STREET DROP OFF AND LOAD, TURN LEFT INTO KINTO SIMON BEKKER STREET DROP OFF AND LOAD, TURN LEFT INTO COLINWADE STREET DROP OFF AND LOAD, TURN LEFT INTO KINTO SIMON BEKKER STREET DROP OFF AND LOAD, TURN LEFT INTO COLINWADE STREET DROP OFF AND LOAD, TURN LEFT INTO SIMON STREET DROP OFF AND LOAD, TURN LEFT INTO COLINWADE STREET DROP OFF AND LOAD, TURN LEFT INTO KINTO SIMON STREET DROP OFF AND LOAD, TURN LEFT INTO KINTO SIMON STREET DROP OFF AND LOAD, TURN LEFT INTO KINTO STREET DROP OFF AND LOAD, TURN LEFT INTO KINTO STREET DROP OFF AND LOAD, TURN LEFT INTO COLINWADE STREET DROP OFF AND LOAD, TURN LEFT INTO KINTO STREET DROP OFF AND LOAD, TURN LEFT INTO KAN DROP OFF AND LOAD.

RETURN ROUTE: FROM THE TAXI RANK, TURN LEFT INTO RAILWAY STREET, TURN RIGHT INTO LINTON JONES, TURN RIGHT INTO COLLINWADE STREET, AND RETURN BACK SAME ROUTE TO MOLELEKI EXTENSION 2 TEMPORARY ALLOCATED TAXI RANK.

7.1.1.4 KATLEHONG KAPTA TAXI RANK (Origin), EDENVALE EASTLEIGH COMMUTERS TAXI RANK (Destination) -GPEMM(KAPTA)1314(10010F1001MD00137463)FROM NATALSPRUIT HOSPITAL TAXI RANK LOAD, TURN LEFT INTO HOSPITAL STREET,TURN LEFT INTO KGOTSO STREET,PROCEED STRAIGHT INTO MASAKHANE STREET,PROCEED STRAIGHT INTO BLACK REEF ROAD,TURN LEFT INTO OLD HEIDELBURG ROAD,TURN RIGHT INTO N3 NORTH,PROCEED STRAIGHT AND OFF RAMP INTO VAN BUREN STREET,PROCEED STRAIGHT AND TURN LEFT INTO NORTH REEF ROAD DROP OFF AND LOAD,PROCEED STRAIGHT AND TURN LEFT INTO A.G.DE WITT STREET,PROCEED STRAIGHT INTO VAN RIEBEECK STREET DRO P OFF AND LOAD,TURN RIGHT INTO 9TH STREET,TURN RIGHT INTO ANDRIES POT GIETER STREET DROP OFF AND LOAD,PROCEED STRAIGHT AND TURN LEFT INTO EDENVALE ROAD,INTO EDENVALE EATLEIGH COMMUTERS TAXI RANK DROP OFF AND LOAD.

RETURN ROUTE:FROM TAXI RANK,TURN LEFT INTO MAIN ROAD,TURN RIGHT INTO HORWOOD STREET,TURN LEFT INTO 9TH STREET,TURN RIGHT INTO R24,PROCEED STRAIGHT INTO N3,OFF RAMP INTO OLD HEIDELBURG ROAD,TURN RIGHT INTO BLACK REEF ROAD,PROCEED STRAIGHT AND JOIN MASAKHANE STREET,PROCEED STRAIGHT INTO KGOTSO STREET,INTO NATALSPRUIT HOSPITAL TAXI RANK.

7.1.1.4 Sunriseview (Germiston) (Origin), JOHANNESBURG METRO MALL TAXI RANK (Destination) -GPEMM(KAPTA)1313A2(1205CM1001RX10137471)FROM MOLELEKI EXTENSION 2 TEMPORARY ALLOCATED TAXI RANK(KATLEHONG SOUTH)LOAD, TURN LEFT INTO KGOTSO STREET,TURN LEFT INTO MERCURY STREET,DROP OFF AND LOAD AT CORNER VERNUS STREET, PROCEED STRAIGHT AND JOIN BRICKFIELD STREET,PROCEED STRAIGHT INTO LEONDALE ROAD,PROCEED STRAIGHT INTO M2 EAST,OFF RAMP INTO RISSIK STREET DROP OFF,TURN LEFT INTO JEPPE STREET,PROCEED STRAIGHT INTO SAUER STREET DROP OFF,TURN LEFT INTO PIM STREET,INTO BREE TAXI RANK DROP OFF AND LOAD.

RETURN ROUTE:FROM BREE TAXI RANK,PROCEED STRAIGHT INTO PIM STREET,TURN LEFT INTO WEST STREET,TURN LEFT INTO BREE STREET,PROCEED STRAIGHT AND TURN LEFT INTO END ,TURN RIGHT INTO ROCKEY STREET,TURN RIGHT INTO SIVE WRIGHT STREET,PROCEED STRAIGHT INTO M2 EAST AND RETURN BACK SAME ROUTE TO SONTONGA MALL TAXI RANK. (Once operated)

- 7.1.1.4 NATALSPRUIT HOSPITAL TAXI RANK IN KATLEHONG (Origin), DUDUZA BLUEGUM VIEW TEMPORARY ALLOCATED TAXI RANK (Destination) - GPEMM(KAPTA)1317(1001OF1001O800137829)FROM NATALSPRUIT HOSPITAL TAXI RANK LOAD, TURN LEFT INTO HOSPITAL ROAD, AND TURN RIGHT INTO SONTONGA ROAD, TURN LEFT INTO THUTONG STREET,TURN LEFT INTO BIERMAN ROAD, PROCEED STRAIGHT AND JOIN SEFOLO STREET, AND PROCEED STRAIGHT AND RIGHT INTO MOKGAKO STREET, TURN LEFT INTO M.C. BOTHA STREET DROP OFF AND LOAD AT LESEDI SHOPPING CENTRE AND TURN RIGHT INTO BARRY MARAIS ROAD, TURN RIGHT INTO GOLD SPOT TEMPORARY ALLOCATED TAXI RANK DROP OFF AND LOAD,TURN LEFT INTO BARRY MARAIS ROAD, TURN RIGHT INTO R103 PROCEED STRAIGHT AND TURN RIGHT INTO DIANA ROAD, PROCEED AND TURN RIGHT INTO R550 ALBERTON ROAD,TURN LEFT INTO SONNERSTRAAL STREET,INTO DUDUZA BLUE GUM VIEW TEMPORARY ALLOCATED TAXI RANK DROP OFF AND LOAD AND RETURN BACK SAME ROUTE TO NATALSPRUIT HOSPITAL TAXI RANK.
- 7.1.1.4 KATLEHONG KAPTA TAXI RANK (Origin), SPRINGS MAIN TAXI RANK (Destination) -GPEMM(KAPTA)1312(10010F10010G00137832)FROM NATALSPRUIT HOSPITAL TAXI RANK LOAD, TURN INTO KGOTSO STREET PROCEED STRAIGHT INTO MASAKHANE STREET,,PROCEED STRAIGHT INTO BLACK REEF ROAD,TURN LEFT INTO NEDERVEEN ROAD,TURN LEFT INTO HEIDELBERG ROAD,TURN LEFT INTO VAN DYK ROAD DROP OFF AND LOAD,PROCEED STRAIGHT INTO NORTH BOUNDARY ROAD DROP OFF AND LOAD,PROCEED STRAIGHT INTO BRAKPAN ROAD DROP OFF AND LOAD,PROCEED STRAIGHT INTO CARNIVAL CITY TAXI RANK DROP OFF AND LOAD,PROCEED STRAIGHT AND JOIN SPRINGS ROAD,TURN LEFT INTO INDUSTRIA STREET,TURN RIGHT INTO SOUTH MAIN REEF ROAD,TURN LEFT INTO 1ST STREET,INTO SPRINGS MAIN TAXI RANK DROP OFF AND LOAD AND RETURN BACK SAME ROUTE TO NATALSPRUIT HOSPITAL TAXI RANK.
- 7.1.1.5 KATLEHONG KAPTA TAXI RANK (Origin), MAJOLA TAXI RANK(KWA THEMA) (Destination) -GPEMM(KAPTA)1312A1(1001OF1000OL00137837)FROM NATALSPRUIT HOSPITAL TAXI RANK LOAD, TURN INTO KGOTSO STREET PROCEED STRAIGHT INTO MASAKHANE STREET, PROCEED STRAIGHT INTO BLACK REEF ROAD,TURN LEFT INTO NEDERVEEN ROAD,TURN LEFT INTO HEIDELBERG ROAD,TURN LEFT INTO VAN DYK ROAD DROP OFF AND LOAD,PROCEED STRAIGHT INTO NORTH BOUNDARY ROAD DROP OFF AND LOAD,PROCEED STRAIGHT INTO BRAKPAN ROAD DROP OFF AND LOAD,PROCEED STRAIGHT AND JOIN SPRINGS ROAD,TURN RIGHT INTO KWA THEMA ROAD,PROCEED STRAIGHT INTO MAJOLA TAXI RANK DROP OFF AND LOAD AND RETURN BACK SAME ROUTE TO NATALSPRUIT HOSPITAL TAXI RANK.
- 7.1.1.5 NATALSPRUIT HOSPITAL TAXI RANK IN KATLEHONG (Origin), MAIN REEF (Primrose) (Destination) -GPEMM(KAPTA)1311(10010F136FX700137842)FROM NATALSPRUIT HOSPITAL TAXI RANK LOAD, TURN LEFT INTO KGOTSO STREET, PROCEED STRAIGHT INTO MASAKHANE STREET PROCEED STRAIGHT INTO BLACK REEF ROAD,PROCEED STRAIGHT INTO WITS RIFLES DRIVE,PROCEED STRAIGHT INTO RUSSEL ROAD,TURN LEFT INTO RAND AIRPORT ROAD DROP OFF AND LOAD,TURN RIGHT INTO POWER STREET DROP OFF AND LOAD,TURN LEFT INTO LAKE ROAD DROP OFF AND LOAD,PROCEED STRAIGHT INTO REFINERY ROAD,TURN LEFT INTO BARLOW STREET,DROP OFF AND LOAD,PROCEED STRAIGHT INTO REFINERY ROAD,TURN LEFT INTO BARLOW STREET,DROP OFF AND LOAD,PROCEED STRAIGHT INTO NASMITH AVENUE DROP OFF AND LOAD,PROCEED STRAIGHT INTO JUPITER STREET, TURN RIGHT INTO LOWER GERMISTON ROAD DROP OFF AND LOAD,TURN LEFT INTO MAIN REEF ROAD DROP OFF AND LOAD,TURN RIGHT INTO CLEVELAND ROAD DRO OFF ADN LOAD,TURN RIGHT INTO JULES STREET,PROCEED STRAIGHT INTO GELDENHUIS ROAD,PROCEED STRAIGHT INTO CYDONIA ROAD DROP OFF AND LOAD,RETURN BACK SAME ROUTE UNTIL MAIN REEF ROAD TEMPORARY ALLOCATED TAXI RANK DROP OFF AND LOAD AND RETURN BACK SAME ROUTE TO NATALSPSRUIT HOSPITAL TAXI RANK.
- 7.1.1.5 NATALSPRUIT HOSPITAL TAXI RANK IN KATLEHONG (Origin), ZONE 4 KATLEHONG GARDENS (Destination) -GPEMM(KAPTA)1328A5(10010F134ZYQ00137848)FROM NATALSPRUIT HOSPITAL TAXI RANK LOAD TURN LEFT INTO HOSPITAL STREET, TURN RIGHT INTO MPHIKE STREET THROUGH THE FOLLOWING SECTIONS; HLAHATSI, PHAKE, TSOLO, AROUND KATLEHONG HIGH SCHOOL CIRCLE, DROP AND LOAD, HLONGWANE, MOSELIKI,NDLANZI, MOKOENA. MONISI, RAMOKONOPI WEST, POLICE STATION DROP LOAD, DIKOLE, SILUMAVIEW AND KATLEHONG GARDENS INTO A TEMPORALY ALLOCATED RANK AND RETURN THE SAME ROUTE.
- 7.1.1.5 NATALSPRUIT HOSPITAL TAXI RANK IN KATLEHONG (Origin), ELANDSFONTEIN STATION TAXI RANK (Destination) - GPEMM(KAPTA)1316(10010F1000IP00137856)FROM NATALSPRUIT HOSPITAL TAXI RANK LOAD, IO KGOTSO STREET, BLACK REEF ROAD, PROCEED THROUGH DINWIDDLE INTO WITS RIFLES DRIVE INTO RUSSEL ROAD INTO LAKE ROAD, PROCEED INTO JOUBERT STREET, TURN LEFT AT PRESIDENT STREET, TURN LEFT INTO JOHAN RISSIK ROAD DROP AND LOAD, JOIN MAY DEE STREET, JOIN SHAMROCK TURN RIGHT INTO PRETORIA ROAD JOIN KRAFT STREET AND TURN LEFRT INTO ELANDSFONTEIN TAXI RANK DROP AND LOAD RETURN THE SAME ROUTE.
- 7.1.1.5 KATLEHONG KAPTA TAXI RANK (Origin), EAST RAND STATION TAXI RANK (Destination) -GPEMM(KAPTA)1319(1001OF1001O100137858)FROM NATALSPRUIT HOSPITAL TAXI RANK LOAD, JOIN KGOTSO

STREET, JOIN MASAKHANE STREET, PROCEED WITH BLACK REEF ROAD, TURN RIGHT INTO DEKEMA ROAD, JOIN SAREL HATTING DROP AND LOAD, TURN LEFT INTO HIEDELBERG ROAD, TURN LEFT INTO BOKSBURG ROAD, TURN RIGHT INRO BUTCH JANTJIES STREET DROP AND LOAD, TURN LEFT INTO ELSBURG STREET, TURN LEFT INTO LEON FERREIRA STREET AND TURN LEFT INTO EAST RAND TAXI RANK AND RETURN THE SAME ROUTE.

- 7.1.1.5 NATALSPRUIT HOSPITAL TAXI RANK IN KATLEHONG (Origin), PALMRIDGE TEMPORARY ALLOCATED TAXI RANK (Destination) - GPEMM(KAPTA)1328A4(1001OF10009X00137862)FROM NATALSPRUIT HOSPITAL TAXI RANK LOAD, TURN LEFT INTO HOSPITAL STREET, TURN RIGHT INTO KGOTSO STREET DROP AND LOAD THROUGH THE FOLLOWING SECTIONS THWALA, NCALA, MAVIMBELA, RADEBE, MNGADI AND BUYAFUTHI HOSTEL, TURN LEFT INTO VENUS STREET, TURN RIGHT INTO MASAKHANE ROAD, JOIN PALMRIDGE ROAD, TURN RIGHT INTO CELTIS STREET AND TURN RIGHT INTO PALMRIDGE TAXI RANK DROP AND LOAD AND RETURN THE SAME ROUTE.
- 7.1.1.5 NATALSPRUIT HOSPITAL TAXI RANK IN KATLEHONG (Origin), GERMISTON STATION MAIN TAXI RANK (Destination) - GPEMM(KAPTA)1301(1001OF1001N300137880)FROM NATALSPRUIT HOSPITAL TAXI RANK LOAD, TURN LEFT INTO HOSPITAL STREET,TURN LEFT INTO KGOTSO STREET DROP OFF AND LOAD,PROCEED STRAIGHT INTO MASAKHANE STREET DROP OFF AND LOAD,PROCEED STRAIGHT INTO BLACK REEF ROAD, PROCEED STRAIGHT INTO WITS RIFLES DRIVE DROP OFF AND LOAD,PROCEED STRAGHT INTO RUSSEL ROAD DROP OFF AND LOAD,PROCEED STRAIGHT INTO RUSSEL STRAIGHT INTO JOUBERT STREET DROP OFF AND LOAD,TURN LEFT INTO MEYER STREET DROP OFF AND LOAD,TURN RIGHT INTO JACK STREET DROP OFF AND LOAD,TURN RIGHT INTO RAILWAY STREET DROP OFF AND LOAD,TURN LEFT INTO PLANTATION ROAD DROP OFF INTO GERMISTON STATION TAXI RANK DROP OFF AND LOAD.

RETURN ROUTE: FROM THE TAXI RANK TURN RIGHT INTO PLANTATION ROAD, TURN RIGHT INTO RAND ROAD, TURN LEFT INTO PARK ROAD, TURN LEFT INTO VICTORIA STREET, TURN RIGHT INTO GEORGE STREET, TURN LEFT INTO JOUBERT STREET AND RETURN BACK SAME ROUTE TO NATALSPRUIT HOSPITAL TAXI RANK.

ALTERNATIVE RETURN ROUTE: FROM THE TAXI RANK TURN RIGHT INTO PLANTATION ROAD, TURN LEFT INTO RAILWAY STREET, TURN RIGHT INTO OOSTHUIZEN STREET OR LINTON JONES STREET, PROCEED STRAIGHT AND JOIN POWER STREET, TURN LEFT INTO JOUBERT STREET AND RETURN BACK SAME ROUTE TO NATALSPRUIT HOSPITAL TAXI RANK.

1) AOGPGP0113368	2) ABSALOM WILLIE SITHOLE
3	7411305320089
4) LGPGP0118936	Transfer of OL
6)	

 80 IKHWEZI STREET, IMPUMELELO, SPRINGS, 2260 SPRINGS TAXI ASSOCIATION
 1 x 14 (Seating)
 Gazette Number: GPG 96 (16 May 2013)

7.1.) Proposed List of Routes

7.1.1.) Minibus taxi-type service

- 7.1.1.1. SPRINGS MAIN TAXI RANK (Origin), BENONI STATION TAXI RANK (Destination) -GPEMM(STA)2207(1001OG1000P100056013)FROM SPRINGS MAIN TAXI RANK LOAD, TURN LEFT INTO FIRST STREET, TURN RIGHT INTO FIRST AVENUE, TURN LEFT INTO FOURTH AVENUE, TURN RIGHT INTO PAUL KRUGER ROAD, TURN LEFT INTO MAIN REEF ROAD R29, TURN LEFT INTO RANGE VIEW ROAD, TURN RIGHT INTO VOORTREKKEER ROAD, TURN LEFT INTO UPPER AVENUE, TURN LEFT INTO LIVERPOOL ROAD, TURN RIGHT INTO LUTON ROAD, PROCEED STRAIGHT INTO BENONI STATION TAXI RANK DROP OFF AND LOAD AND RETURN BACK SAME ROUTE TO SPRINGS MAIN TAXI RANK.
- 7.1.1.2. SPRINGS MAIN TAXI RANK (Origin), BENONI STATION TAXI RANK (Destination) -

GPEMM(STA)2207.A1(1001OG1000P100056014)FROM SPRINGS MAIN TAXI RANK LOAD, TURN LEFT INTO FIRST STREET, TURN RIGHT INTO FIRST AVENUE, TURN LEFT INTO FOURTH AVENUE, TURN RIGHT INTO PAUL KRUGER ROAD, TURN LEFT INTO MAIN REEF ROAD R29, TURN LEFT INTO RANGE VIEW ROAD, TURN RIGHT INTO VOORTREKKER ROAD, TURN RIGHT INTO LAKESIDE MALL TAXI RANK DROP OFF, TURN LEFT INTO VOORTREKKER STREET, PROCEED STRAIGHT INTO AMPTHILL STREET, TURN RIGHT INTO HARPUR STREET, TURN LEFT INTO LIVERPOOL STREET, TURN RIGHT INTO LUTON STREET, INTO BENONI STATION TAXI RANK DROP OFF.

RETURN ROUTE: FROM TAXI RANK TURN LEFT INTO LUTON STREET, TURNLEFT INTO LIVERPOOL STREET, TURN RIGHT INTO HARPUR STREET, TURN RIGHT INTO RANGE VIEW ROAD, TURN LEFT INTO RANGE VIEW ROAD, TURN RIGHT INTO MAIN REEF ROAD AND RETURN BACK SAME ROUTE TO SPRINGS MAIN TAXI RANK.

7.1.1.3. SPRINGS MAIN TAXI RANK (Origin), LAS VEGAS TAXI RANK (ETWATWA) (Destination) -GPEMM(STA)2215(1001OG1001K800056016)FROM SPRINGS MAIN TAXI RANK LOAD, TURN LEFT INTO FIRST STREET, TURN RIGHT TO FIRST AVENUE, TURN LEFT INTO SECOND STREET, TURN RIGHT WELGEDAGT ROAD (R555,) TURN RIGHT INTO N12 WITBANK ROAD, PROCEED STRAIGHT AND JOIN HOLLFONTEIN ROAD, TURN LEFT INTO EISELEN STREET, PROCEED STRAIGHT UNTIL LASVEGAS TEMPORARY ALLOCATED TAXI RANK DROP OFF AND LOAD AND RETURN BACK SAME ROUTE TO SPRINGS MAIN TAXI RANK.

- 7.1.1.4. MAJOLA TAXI RANK(KWA THEMA) (Origin), NATALSPRUIT HOSPITAL TAXI RANK IN KATLEHONG (Destination) -GPEMM(STA)2218(1000OL1001L500056018)FROM MAJOLA TAXI RANK LOAD, TURN LEFT INTO MAJOLA STREET, TURN LEFT INTO THEMA ROAD, TURN LEFT INTO WEST ROAD, PROCEED STRAIGHT AND JOIN ALBERTON ROAD, TURN LEFT INTO TSWELOPELE, TURN RIGHT INTO KGOTSO PROCEED STRAIGHT AND TURN LEFT INTO NATALSPRUIT HOSPITAL TAXI RANK DROP OFF AND LOAD AND RETURN BACK SAME ROUTE TO SPRINGS MAIN TAXI RANK.
- 7.1.1.5. SPRINGS MAIN TAXI RANK (Origin), DAVEYTON MAIN TAXI RANK (Destination) -GPEMM(STA)2219(1001OG1001K000056019)FROM SPRINGS MAIN TAXI RANK LOAD, TURN LEFT INTO FIRST STREET, TURN RIGHT TO FIRST AVENUE, TURN LEFT INTO FOURTH AVENUE, TURN RIGHT INTO PAUL KRUGER ROAD, TURN RIGHT INTO HEILD STREET, TURN LEFT INTO EISELEN STREET, DROP OFF, PROCEED STRAIGHT INTO DAVEYTON TAXI RANK DROP OFF AND LOAD AND RETURN BACK SAME ROUTE TO SPRINGS MAIN TAXI RANK.
- 7.1.1.6. SPRINGS MAIN TAXI RANK (Origin), DUDUZA NALA TAXI RANK (Destination) -GPEMM(STA)2225(1001OG1001O600056031)FROM SPRINGS MAIN TAXI RANK LOAD, TURN RIGHT INTO FIRST STREET, TURN LEFT INTO FIFTH AVENUE, TURN RIGHT INTO THIRD STREET PROCEED THEN JOIN NIGEL ROAD PROCEED, PASS DUNNOTAR TAXI RANK, DROP OFF, TURN RIGHT TO VLAKFONTEIN ROAD DROP OFF, TURN LEFT INTO SONNERKRAAL ROAD, TURN LEFT INTO NDUDULA STREET,TURN LEFT INTO NALA STREET, TURN LEFT INTO DUDUZA NALA TAXI RANK DROP OFF AND LOAD AND RETURN BACK SAME ROUTE TO SPRINGS MAIN TAXI RANK.

1) AOGPGP0113371 2)	MW MAZIBUKO 8002265378081
^	

4) LGPGP0133161 Transfer of OL

NANCEFIELD DUBE WEST TAXI ASSOCIATION 5) 1 x 14 (Seating) Gazette Number: GPG 96 (16 May 2013)

3) 1106 ZULU DRIVE, MOFOLO, SOWETO, 1801

6)

7.1.) Proposed List of Routes

- 7.1.1.) Minibus taxi-type service
- 7.1.1.1. MOFOLO SIZWE STORE TAXI RANK (Origin), JEPPE STATION TAXI RANK @ c/o John Page Drive and Main Street) (Destination) - GPCOJ(NANDUWE)6101(1001Y41001Y500056378)Start ROODEPOORT ROAD (c/o ROODEPOORT Rd and MACHABA Dr), Turn Left MOROKA NANCEFIELD ROAD, Turn Left KLIPSPRUIT VALLEY MAIN ROAD, Turn Right SOWETO HIGHWAY, Continue PAT MBATHA BUS & TAXI WAY, Continue PAT MBATHA BUS WAY, Continue BUSWAY, Continue BEZUIDENHOUT STREET, Turn Right MARKET STREET, Continue INTERCHANGE, Continue COMMISSIONER STREET, Turn Right JOHN PAGE DRIVE, End (c/o JOHN PAGE Dr and MAIN St)

RETURN ROUTE

Start JOHN PAGE DRIVE (c/o JOHN PAGE Dr and MAIN St), Turn Left COMMISSIONER STREET, Turn Left SIMMONDS STREET, Turn Right ANDERSON STREET, Turn Left BUSWAY, Continue PAT MBATHA BUS WAY, Continue PAT MBATHA BUS & TAXI WAY, Continue SOWETO HIGHWAY, Turn Left KLIPSPRUIT VALLEY MAIN ROAD, Turn Right MOROKA NANCEFIELD ROAD, Turn Right ROODEPOORT ROAD, End (c/o ROODEPOORT Rd and MPUTHI St)

7.1.1.2. MOFOLO SIZWE STORE TAXI RANK (Origin), JEPPE STATION TAXI RANK @ c/o John Page Drive and Main Street) (Destination) - GPCOJ(NANDUWE)6101.A1(1001Y41001Y500056379)Start ROODEPOORT ROAD (c/o ROODEPOORT Rd and MACHABA Dr), Turn Left MOROKA NANCEFIELD ROAD, Turn Left KLIPSPRUIT VALLEY MAIN ROAD, Turn Right SOFASONKE STREET, Turn Left MOOKI STREET, Turn Right SOWETO HIGHWAY, Continue PAT MBATHA BUS & TAXI WAY, Continue PAT MBATHA BUS WAY, Continue BUSWAY, Continue BEZUIDENHOUT STREET, Turn Right MARKET STREET, Continue INTERCHANGE, Continue COMMISSIONER STREET, Turn Right JOHN PAGE DRIVE, End (c/o JOHN PAGE Dr and MAIN St)

RETURN ROUTE

Start JOHN PAGE DRIVE (c/o JOHN PAGE Dr and MAIN St), Turn Left COMMISSIONER STREET, Turn Left SIMMONDS STREET, Turn Right ANDERSON STREET, Turn Left BUSWAY, Continue PAT MBATHA BUS WAY, Continue PAT MBATHA BUS & TAXI WAY, Continue SOWETO HIGHWAY, Turn Left MOOKI STREET, Turn Right SOFASONKE STREET, Turn Left KLIPSPRUIT VALLEY MAIN ROAD, Turn Right MOROKA NANCEFIELD ROAD, Turn Right ROODEPOORT ROAD, End (c/o ROODEPOORT Rd and MACHABA Rd) 7.1.1.3. MOFOLO SIZWE STORE TAXI RANK (Origin), JEPPE STATION TAXI RANK @ c/o John Page Drive and Main Street) (Destination) - GPCOJ(NANDUWE)6101.A2(1001Y41001Y500056380)Start MPUTHI STREET (c/o MPUTHI STREET and BANDA St), Continue MACHABA DRIVE, Continue MWASI STREET, Turn Right MZILIKATSE STREET, Turn Left MNCUBE DRIVE, Turn Right MTIPA STREET, Continue SOBUZA STREET, Turn Right BUTSHINGI STREET, Turn Left MTIPA STREET, Turn Right KUMALO MAIN ROAD, Continue SOFASONKE STREET, Turn Left MOOKI STREET, Turn Right SOWETO HIGHWAY, Continue PAT MBATHA BUS & TAXI WAY, Continue PAT MBATHA BUS WAY, Continue BUSWAY, Continue BEZUIDENHOUT STREET, Turn Right MARKET STREET, Continue INTERCHANGE, Continue COMMISSIONER STREET, Turn Right JOHN PAGE DRIVE, End (c/o JOHN PAGE Dr and MAIN St)

RETURN ROUTE

Start JOHN PAGE DRIVE (c/o JOHN PAGE Dr and MAIN St), Turn Left COMMISSIONER STREET, Turn Left SIMMONDS STREET, Turn Right ANDERSON STREET, Turn Left BUSWAY, Continue PAT MBATHA BUS WAY, Continue PAT MBATHA BUS & TAXI WAY, Continue SOWETO HIGHWAY, Turn Left MOOKI STREET, Turn Right SOFASONKE STREET, Continue KUMALO MAIN ROAD, Turn Left MTIPA STREET, Turn Right BUTSHINGI STREET, Turn Left SOBUZA STREET, Continue MTIPA STREET, Turn Left MNCUBE DRIVE, Turn Right MZILIKATSE STREET, Turn Left MWASI STREET, Continue MACHABA DRIVE, Continue MPUTHI STREET, End (c/o MPUTHI St and BANDA St)

7.1.1.4. MOFOLO SIZWE STORE TAXI RANK (Origin), JEPPE STATION TAXI RANK @ c/o John Page Drive and Main Street) (Destination) - GPCOJ(NANDUWE)6101.A3(1001Y41001Y500056381)Start MPUTHI STREET (c/o MPUTHI St and BANDA St), Continue MACHABA DRIVE, Turn Right KININI STREET, Continue LESELINYANA STREET, Turn Right MNCUBE DRIVE, Turn Left MAHALEFELE ROAD, Continue PELA MAIN ROAD, Continue KUMALO MAIN ROAD, Continue SOFASONKE STREET, Turn Left MOOKI STREET, Turn Right SOWETO HIGHWAY, Continue PAT MBATHA BUS & TAXI WAY, Continue PAT MBATHA BUS WAY, Continue BUSWAY, Continue BEZUIDENHOUT STREET, Turn Right MARKET STREET, Continue INTERCHANGE, Continue COMMISSIONER STREET, Turn Right JOHN PAGE DRIVE, End (c/o JOHN PAGE Dr and MAIN St)

RETURN ROUTE

Start JOHN PAGE DRIVE (c/o JOHN PAGE Dr and MAIN St), Turn Left COMMISSIONER STREET, Turn Left SIMMONDS STREET, Turn Right ANDERSON STREET, Turn Left BUSWAY, Continue PAT MBATHA BUS WAY, Continue PAT MBATHA BUS & TAXI WAY, Continue SOWETO HIGHWAY, Turn Left MOOKI STREET, Turn Right SOFASONKE STREET, Continue KUMALO MAIN ROAD, Continue PELA MAIN ROAD, Continue MAHALEFELE ROAD, Turn Right MNCUBE DRIVE, Turn Left LESELINYANA STREET, Continue KININI STREET, Turn Left MACHABA DRIVE, Continue MPUTHI STREET, End (c/o MPUTHI St and BANDA St)

7.1.1.5. MOLAPO/ ROCKVILLE Temporary allocated Taxi Rank @ c/o Masiane Street. and Koma Street. (Origin), HIGHGATE SHOPPING CENTRE TAXI RANK (Destination) - GPCOJ(NANDUWE)6102(1001Y61001XC00056382)Start MASIANE STREET (c/o MASIANE St and KOMA St), Turn Right VUNDLA STREET, Continue MLANGENI STREET, Turn Right PHERA STREET, Continue MOROKA NANCEFIELD ROAD, Turn Left KLIPSPRUIT VALLEY MAIN ROAD, Turn Right SOFASONKE STREET, Turn Left MOOKI STREET, Continue MAIN ROAD, Continue NEW CANADA ROAD, Continue COMMANDO ROAD, End (c/o COMMANDO Rd and SPRINGBOK Rd)

RETURN ROUTE

Start COMMANDO ROAD (c/o COMMANDO Rd and SPRINGBOK Rd), Continue NEW CANADA ROAD, Continue MAIN ROAD, Continue MOOKI STREET, Turn Right SOFASONKE STREET, Turn Left KLIPSPRUIT VALLEY MAIN ROAD, Turn Right MOROKA NANCEFIELD ROAD, Continue PHERA STREET, Turn Left MLANGENI STREET, Continue VUNDLA STREET, Turn Right NTULI STREET, Continue GUMEDE STREET, Turn Right VUNDLA STREET, Turn Left MASIANE STREET, End (c/o MASIANE St and KOMA St)

7.1.1.6. MOLAPO / ROCKVILLE (Temporary allocated Taxi Rank @ c/o Mputhi Street and Limakatso Street) (Origin), HIGHGATE SHOPPING CENTRE TAXI RANK (Destination) -

GPCOJ(NANDUWE)6102.A1(1001Y71001XC00056384)Start MPUTHI STREET (c/o MPUTHI St and LIMAKATSO St), Continue MACHABA DRIVE, Turn Right KININI STREET, Continue LESELINYANA STREET, Turn Right MNCUBE DRIVE, Turn Left MAHALEFELE ROAD, Continue PELA MAIN ROAD, Continue KUMALO MAIN ROAD, Continue SOFASONKE STREET, Turn Left MOOKI STREET, Continue MAIN ROAD, Continue NEW CANADA ROAD, Continue COMMANDO ROAD, End (c/o COMMANDO Rd and SPRINGBOK Rd)

RETURN ROUTE

Start COMMANDO ROAD (c/o COMMANDO Rd and SPRINGBOK Rd), Continue NEW CANADA ROAD, Continue MAIN ROAD, Continue MOOKI STREET, Turn Right SOFASONKE STREET, Continue KUMALO MAIN ROAD, Continue PELA MAIN ROAD, Continue MAHALEFELE ROAD, Turn Right MNCUBE DRIVE, Turn Left LESELINYANA STREET, Continue KININI STREET, Turn Left MACHABA DRIVE, Continue MPUTHI STREET, End (c/o MPUTHI St and LIMAKATSO St)

7.1.1.7. MOLAPO / ROCKVILLE (Temporary allocated Taxi Rank @ c/o Roodepoort Road and Potchefstroom Main Road),

HIGHGATE SHOPPING CENTRE TAXI RANK (Destination) -

GPCOJ(NANDUWE)6102.A2(1001Y81001XC00056385)Start ROODEPOORT ROAD (c/o ROODEPOORT Rd and POTCH MAIN Rd), Turn Right MOROKA NANCEFIELD ROAD, Turn Left KLIPSPRUIT VALLEY MAIN ROAD, Turn Right SOFASONKE STREET, Turn Left MOOKI STREET, Continue MAIN ROAD, Continue NEW CANADA ROAD, Continue COMMANDO ROAD, End (c/o COMMANDO Rd and SPRINGBOK Rd)

RETURN ROUTE

Start COMMANDO ROAD (c/o COMMANDO Rd and SPRINGBOK Rd), Continue NEW CANADA ROAD, Continue MAIN ROAD, Continue MOOKI STREET, Turn Right SOFASONKE STREET, Turn Left KLIPSPRUIT VALLEY MAIN ROAD, Turn Right MOROKA NANCEFIELD ROAD, Turn Left ROODEPOORT ROAD, End (c/o ROODEPOORT Rd and POTCHEFSTROOM MAIN Rd)

7.1.1.8. CENTRAL WESTERN JABAVU MAKAPANE STREET TAXI RANK (Origin), HIGHGATE SHOPPING CENTRE TAXI RANK (Destination) - GPCOJ(NANDUWE)6103(1001Y91001YA00056386)Start MPUTHI STREET (c/o MPUTHI St and LIMAKATSO St), Continue MACHABA DRIVE, Turn Right KININI STREET, Continue LESELINYANA STREET, Turn Right MNCUBE DRIVE, Turn Left MAHALEFELE ROAD, Continue PELA MAIN ROAD, Continue KUMALO MAIN ROAD, Continue SOFASONKE STREET, Turn Left MOOKI STREET, Continue MAIN ROAD, Continue NEW CANADA ROAD, Continue COMMANDO ROAD, End (c/o COMMANDO Rd and SPRINGBOK Rd)

RETURN ROUTE

Start COMMANDO ROAD (c/o COMMANDO Rd and SPRINGBOK Rd), Continue NEW CANADA ROAD, Continue MAIN ROAD, Continue MOOKI STREET, Turn Right SOFASONKE STREET, Continue KUMALO MAIN ROAD, Continue PELA MAIN ROAD, Continue MAHALEFELE ROAD, Turn Right MNCUBE DRIVE, Turn Left LESELINYANA STREET, Continue KININI STREET, Turn Left MACHABA DRIVE, Continue MPUTHI STREET, End (c/o MPUTHI St and LIMAKATSO St)

7.1.1.9. Regina moond(Rockville) (Old Potch & Roodepoort) (Origin), HIGHGATE SHOPPING CENTRE TAXI RANK (Destination) - GPCOJ(NANDUWE)6104(1001Y61001XC00056388)Start ROODEPOORT ROAD (c/o ROODEPOORT Rd and POTCH MAIN Rd), Turn Right MOROKA NANCEFIELD ROAD, Turn Left KLIPSPRUIT VALLEY MAIN ROAD, Turn Right SOFASONKE STREET, Turn Left MOOKI STREET, Continue MAIN ROAD, Continue NEW CANADA ROAD, Continue COMMANDO ROAD, Turn right into main reef rd, turn right into Doarado Ave, end c/n Dorado and planet in Malgum)

RETURN ROUTE

Start c/n Dorado ave & Main Reef Rd, continue into Main Reef Rd. turn left NEW CANADA ROAD, Continue MAIN ROAD, Continue MOOKI STREET, Turn Right SOFASONKE STREET, Turn Left KLIPSPRUIT VALLEY MAIN ROAD, Turn Right MOROKA NANCEFIELD ROAD, Turn Left ROODEPOORT ROAD, End (c/o ROODEPOORT Rd and POTCHEFSTROOM MAIN Rd)

7.1.1.1 MOLAPO / ROCKVILLE (Temporary allocated Taxi Rank @ c/o Mputhi Street and Limakatso Street) (Origin), HIGHGATE SHOPPING CENTRE TAXI RANK (Destination) -GPCOJ(NANDUWE)6104.A1(1001Y71001XC00056389)Start MPUTHI STREET (c/o MPUTHI St and LIMAKATSO St), Continue MACHABA DRIVE, Turn Right KININI STREET, Continue LESELINYANA STREET, Turn Right MNCUBE DRIVE, Turn Left MAHALEFELE ROAD, Continue PELA MAIN ROAD, Continue KUMALO MAIN ROAD, Continue SOFASONKE STREET, Turn Left MOOKI STREET, Continue MAIN ROAD, Continue NEW CANADA ROAD, Continue COMMANDO ROAD, End (Highgate Shopping Centre)

RETURN ROUTE

Start COMMANDO ROAD (Highgate Shopping Centre), Continue NEW CANADA ROAD, Continue MAIN ROAD, Continue MOOKI STREET, Turn Right SOFASONKE STREET, Continue KUMALO MAIN ROAD, Continue PELA MAIN ROAD, Continue MAHALEFELE ROAD, Turn Right MNCUBE DRIVE, Turn Left LESELINYANA STREET, Continue KININI STREET, Turn Left MACHABA DRIVE, Continue MPUTHI STREET, End (c/o MPUTHI St and LIMAKATSO St)

7.1.1.1 MOLAPO / ROCKVILLE (Temporary allocated Taxi Rank @ c/o Roodepoort Road and Potchefstroom Main Road), HIGHGATE SHOPPING CENTRE TAXI RANK (Destination) -GPCOJ(NANDUWE)6104.A2(1001Y81001XC00056390)Start ROODEPOORT ROAD (c/o ROODEPOORT Rd and POTCH MAIN Rd), Turn Right MOROKA NANCEFIELD ROAD, Turn Left KLIPSPRUIT VALLEY MAIN ROAD, Turn Right SOFASONKE STREET, Turn Left MOOKI STREET, Continue MAIN ROAD, Continue NEW CANADA ROAD, Continue COMMANDO ROAD, End (Highgate Shopping Centre)

RETURN ROUTE

Start COMMANDO ROAD (Highgate Shopping Centre), Continue NEW CANADA ROAD, Continue MAIN ROAD, Continue MOOKI STREET, Turn Right SOFASONKE STREET, Turn Left KLIPSPRUIT VALLEY MAIN ROAD, Turn Right MOROKA NANCEFIELD ROAD, Turn Left ROODEPOORT ROAD, End (c/o ROODEPOORT Rd and POTCHEFSTROOM MAIN Rd)

7.1.1.1 KWA-METHA temporary allocated Taxi Rank @ c/o Nxumalo Street(Kwa-Metha Taxi Rank) (Origin), HIGHGATE SHOPPING CENTRE TAXI RANK (Destination) - GPCOJ(NANDUWE)6104.A3(1001YB1001XC00056391)Start

NXUMALO STREET (c/o NXUMALO St and MACHABA Dr), Continue MNCUBE DRIVE, Turn Left MAHALEFELE ROAD, Continue PELA MAIN ROAD, Continue KUMALO MAIN ROAD, Continue SOFASONKE STREET, Turn Left MOOKI STREET, Continue MAIN ROAD, Continue NEW CANADA ROAD, Continue COMMANDO ROAD, End (Highgate Shopping Centre)

RETURN ROUTE

Start COMMANDO ROAD (Highgate Shopping Centre), Continue NEW CANADA ROAD, Continue MAIN ROAD, Continue MOOKI STREET, Turn Right SOFASONKE STREET, Continue KUMALO MAIN ROAD, Continue PELA MAIN ROAD, Continue MAHALEFELE ROAD, Turn Right MNCUBE DRIVE, Continue NXUMALO STREET, (c/o NXUMALO St and MACHABA Dr)

7.1.1.1 ORLANDO WEST RIVERSIDE TAXI RANK (Origin), CHIAWELO FANANANI (ESO RANK) (Destination) -GPCOJ(NANDUWE)6105(1001YC1001YD00056392)Start KUMALO MAIN ROAD (c/o KUMALO MAIN Rd and VILAKAZI St), Continue PELA MAIN ROAD, Continue MAHALEFELE ROAD, Turn Right MNCUBE DRIVE, Turn Left LESELINYANA STREET, Continue KININI STREET, Turn Left MACHABA DRIVE, Turn Left ROODEPOORT ROAD, Turn Right PHERA STREET, Turn Left MLANGENI STREET, Continue VUNDLA STREET, Continue NTULI STREET, Turn Right POTCHEFSTROOM MAIN ROAD, End (c/o POTCHEFSTROOM MAIN Rd and SEBASA St)

RETURN ROUTE

Start POTCHEFSTROOM MAIN ROAD and SEBASA St, Turn Left NTULI STREET, Continue VUNDLA STREET, Continue MLANGENI STREET, Turn Right PHERA STREET, Turn Left ROODEPOORT ROAD, Turn Right MACHABA DRIVE, Turn Right KININI STREET, Continue LESELINYANA STREET, Continue MNCUBE DRIVE, Turn Left MAHALEFELE ROAD, Continue PELA MAIN ROAD, Continue KUMALO MAIN ROAD, End (c/o KUMALO MAIN Rd and VILAKAZI St)

7.1.1.1 (Pietersburg Store Temporary allocated Taxi Rank @ c/o Vundla Str. and Makapan Street) (Origin), DUBE STATION TAXI RANK @ c/o Kumalo Main Rd. and Xorile Street) (Destination) -GPCOJ(NANDUWE)6105.A1(1001YC1001YD00056393)Start VUNDLA STREET (c/o VUNDLA St and MAKAPAN St), Turn Left MAPHETE STREET, Continue LETABE STREET, Turn Right LETABE STREET, Continue PHERA STREET, Turn Left ROODEPOORT ROAD, Turn Right MACHABA DRIVE, Turn Right KININI STREET, Continue LESELINYANA STREET, Turn Right MNCUBE DRIVE, Turn Left MAHALEFELE ROAD, Continue PELA MAIN ROAD, Continue KUMALO MAIN ROAD, End (c/o KUMALO MAIN Rd and XORILE St)

RETURN ROUTE

Start KUMALO MAIN ROAD (c/o KUMALO MAIN Rd and XORILE St), Continue PELA MAIN ROAD, Continue MAHALEFELE ROAD, Turn Right MNCUBE DRIVE, Turn Left LESELINYANA STREET, Continue KININI STREET, Turn Left MACHABA DRIVE, Turn Left ROODEPOORT ROAD, Turn Right PHERA STREET, Continue LETABE STREET, Turn Left LETABE STREET, Continue NTULI STREET, Continue MAPHETE STREET, Turn Right VUNDLA STREET, End (c/o VUNDLA St and MAKAPAN St)

7.1.1.1 (Pietersburg Store Temporary allocated Taxi Rank @ c/o Vundla Str. and Makapan Street) (Origin), DUBE STATION TAXI RANK @ c/o Kumalo Main Rd. and Xorile Street) (Destination) -GPCOJ(NANDUWE)6105.A2(1001YC1001YD00056394)Start MAKAPAN STREET, Turn Left MAJOE STREET, Turn Right LEFATOLA STREET, Turn Left GUMEDE STREET, Turn Right VUNDLA STREET, Continue MLANGENI STREET, Turn Right PHERA STREET, Turn Left ROODEPOORT ROAD, Turn Right MACHABA DRIVE, Turn Right KININI STREET, Continue LESELINYANA STREET, Turn Right MNCUBE DRIVE, Turn Left MAHALEFELE ROAD, Continue PELA MAIN ROAD, Continue KUMALO MAIN ROAD, End (c/o KUMALO MAIN Rd and XORILE St)

RETURN ROUTE

Start KUMALO MAIN ROAD (c/o KUMALO MAIN Rd and XORILE St), Continue PELA MAIN ROAD, Continue MAHALEFELE ROAD, Turn Right MNCUBE DRIVE, Turn Left LESELINYANA STREET, Continue KININI STREET, Turn Left MACHABA DRIVE, Turn Left ROODEPOORT ROAD, Turn Right PHERA STREET, Turn Left MLANGENI STREET, Continue VUNDLA STREET, Turn Left GUMEDE STREET, Turn Right LEFATOLA STREET, End (c/o VUNDLA St and MAKAPAN St)

7.1.1.1 (Pietersburg Store Temporary allocated Taxi Rank @ c/o Vundla Str. and Makapan Street) (Origin), DUBE STATION TAXI RANK @ c/o Kumalo Main Rd. and Xorile Street) (Destination) -

GPCOJ(NANDUWE)6105.A3(1001YC1001YD00056395)Start VUNDLA STREET (c/o VUNDLA St and MAKAPAN St), Turn Right LEFATOLA STREET, Continue LEFATOLA STREET, Turn Left GUMEDE STREET, Turn Right PHERA STREET, Turn Left ROODEPOORT ROAD, Turn Right MACHABA DRIVE, Continue MWASI STREET, Turn Right MZILIKATSE STREET, Turn Left MNCUBE DRIVE, Turn Right MTIPA STREET, Continue SOBUZA STREET, Turn Right BUTSHINGI STREET, Turn Left MTIPA STREET, Turn Left KUMALO MAIN ROAD, End (c/o KUMALO MAIN Rd and XORILE St)

RETURN ROUTE

Start (c/o KUMALO MAIN Rd and XORILE St), Continue KUMALO MAIN ROAD, Turn Right MTIPA STREET, Turn Right

BUTSHINGI STREET, Turn Left SOBUZA STREET, Continue MTIPA STREET, Turn Left MNCUBE DRIVE, Turn Right MZILIKATSE STREET, Turn Left MWASI STREET, Continue MACHABA DRIVE, Turn Left ROODEPOORT ROAD, Turn Right PHERA STREET, Turn Left MLANGENI STREET, Continue VUNDLA STREET, End (c/o VUNDLA St and MAKAPAN St)

7.1.1.1 MOLAPO GROUNDS INFORMAL TAXI RANK (Origin), JOHANNESBURG NOORD STREET TEMPORARY ALLOCATED TAXI RANK (Destination) - GPCOJ(NANDUWE)6106(1001YC1001YF00056396)Start MASIANE STREET (c/o MASIANE St and KOMA St), Turn Right VUNDLA STREET, Continue MLANGENI STREET, Turn Right PHERA STREET, Continue MOROKA NANCEFIELD ROAD, Turn Left KLIPSPRUIT VALLEY MAIN ROAD, Turn Right SOFASONKE STREET, Turn Left MOOKI STREET, Continue MAIN ROAD, Continue NEW CANADA ROAD, TURN RIGHT INTO MAIN REEF ROAD, TURN LEFT INTO MARKET STREET, TURN LEFT INTO NTEMI PILISO STREET, TURN RIGHT INTO BREE STREET, PROCEED AND OFFLOAD ONLY AT JACK MINCER TAXI RANK.

PROCEED TO PLEIN AND NOORD STREET TO LOAD.

RETURN ROUTE

Start Plein and Smal Street, turn left into simmonds, turn right into commissioner street, continue Main Reef Rd, left NEW CANADA ROAD, Continue MAIN ROAD, Continue MOOKI STREET, Turn Right SOFASONKE STREET, Turn Left KLIPSPRUIT VALLEY MAIN ROAD, Turn Right MOROKA NANCEFIELD ROAD, Continue PHERA STREET, Turn Left MLANGENI STREET, Continue VUNDLA STREET, Turn Right NTULI STREET, Continue GUMEDE STREET, Turn Right VUNDLA STREET, Turn Left MASIANE STREET, End (c/o MASIANE St and KOMA St)

7.1.1.1 CENTRAL WESTERN JABAVU MAKAPANE STREET TAXI RANK (Origin), JOHANNESBURG METRO MALL TAXI RANK (Destination) - GPCOJ(NANDUWE)6107(1001YE1001YA00056397)Start MPUTHI STREET (c/o MPUTHI St and LIMAKATSO St), Continue MACHABA DRIVE, Turn Right KININI STREET, Continue LESELINYANA STREET, Turn Right MNCUBE DRIVE, Turn Left MAHALEFELE ROAD, Continue PELA MAIN ROAD, Continue KUMALO MAIN ROAD, Continue SOFASONKE STREET, Turn Left MOOKI STREET, Continue MAIN ROAD, Continue NEW CANADA ROAD, TURN RIGHT INTO MAIN REEF ROAD, CONTINUE INTO MARKET STREET, LEFT INTO NTEMI PILISO STREET, TURN RIGHT INTO BREE STREET, ENTER BREE TAXI RANK.

RETURN ROUTE

Start BREE TAXI RANK, TURN LEFT INTO PIM STREET, TURN LEFT INTO NTEMI PILISO STREET, TURN RIGHT INTO COMMISSIONER STREET, CONTINUE INTO MAIN REEF ROAD, TURN LEFT INTO NEW CANADA ROAD, Continue MAIN ROAD, Continue MOOKI STREET, Turn Right SOFASONKE STREET, Continue KUMALO MAIN ROAD, Continue PELA MAIN ROAD, Continue MAHALEFELE ROAD, Turn Right MNCUBE DRIVE, Turn Left LESELINYANA STREET, Continue KININI STREET, Turn Left MACHABA DRIVE, Continue MPUTHI STREET, End (c/o MPUTHI St and LIMAKATSO St)

NB: BINDING AT MAKHETHA STORES ONLY FROM 05H00 TO 08H00.

7.1.1.1 MOFOLO SIZWE STORE TAXI RANK (Origin), JEPPE STATION TAXI RANK @ c/o John Page Drive and Main Street) (Destination) - GPCOJ(NANDUWE)6108(1001Y71000HA00056399)Start NXUMALO STREET (c/o NXUMALO St and MACHABA Dr), Continue MNCUBE DRIVE, Turn Left MAHALEFELE ROAD, Continue PELA MAIN ROAD, Continue KUMALO MAIN ROAD, Continue SOFASONKE STREET, Turn Left MOOKI STREET, Continue MAIN ROAD, Continue NEW CANADA ROAD, TURN RIGHT INTO MAIN REEF ROAD, CONTINUE INTO MARKET STREET, PROCEED INTO COMMISSIONER, TURN RIGHT INTO JOHN PAGE STREET, (end at Main And John Page Drive)

RETURN ROUTE

Start JOHN PAGE AND MAIN DRIVE, Continue INTO COMMISSIONER STREET, CONTINUE INTO MAIN REEF ROAD, TURN LEFT INTO NEW CANADA ROAD, Continue MAIN ROAD, Continue MOOKI STREET, Turn Right SOFASONKE STREET, Continue KUMALO MAIN ROAD, Continue PELA MAIN ROAD, Continue MAHALEFELE ROAD, Turn Right MNCUBE DRIVE, Continue NXUMALO STREET, (c/o NXUMALO St and MACHABA Dr)

7.1.1.2 MOLAPO / ROCKVILLE (Temporary allocated Taxi Rank @ c/o Mputhi Street and Limakatso Street) (Origin), Jeppe Station (John Page & Main str) (Destination) - GPCOJ(NANDUWE)6108.A1(1001Y71000HA00056400)Start MPUTHI STREET (c/o MPUTHI St and PITSO St), Continue MACHABA DRIVE, Continue MWASI STREET, Turn Right MZILIKATSE STREET, Turn Left MNCUBE DRIVE, Turn Right MTIPA STREET, Continue SOBUZA STREET, Turn Right BUTSHINGI STREET, Turn Left MTIPA STREET, Turn Right KUMALO MAIN ROAD, Continue SOFASONKE STREET, Turn Left MOOKI STREET, Continue MAIN ROAD, Continue NEW CANADA ROAD, Turn Right MAIN REEF ROAD, Continue MARKET TURN OFF, Continue MARKET STREET, Continue INTERCHANGE, Continue COMMISSIONER STREET, Turn Right JOHN PAGE DRIVE, End (c/o JOHN PAGE Dr and MAIN St)

RETURN ROUTE

Start JOHN PAGE DRIVE (c/o JOHN PAGE Dr and MAIN St), Turn Left COMMISSIONER STREET, Continue MAIN REEF ROAD, Turn Left NEW CANADA ROAD, Continue MAIN ROAD, Continue MOOKI STREET, Turn Right SOFASONKE STREET, Continue KUMALO MAIN ROAD, Turn Left MTIPA STREET, Turn Right BUTSHINGI STREET, Turn Left SOBUZA STREET, Continue MTIPA STREET, Turn Left MNCUBE DRIVE, Turn Right MZILIKATSE STREET, Turn Left MWASI STREET, Continue MACHABA DRIVE, Continue MPUTHI STREET, End (c/o MPUTHI St and PITSO St) 7.1.1.2 MOLAPO GROUNDS INFORMAL TAXI RANK (Origin), ORLANDO WEST RIVERSIDE TAXI RANK (Destination) -GPCOJ(NANDUWE)6109(1001Y71000HA00056401)Start MASIANE STREET (c/o MASIANE St and KOMA St), Turn Right VUNDLA STREET, Continue MLANGENI STREET, Turn Right PHERA STREET, Turn Left ROODEPOORT ROAD, Turn Right MACHABA DRIVE, Turn Right KININI STREET, Continue LESELINYANA STREET, Turn Right MNCUBE DRIVE, Turn Left MAHALEFELE ROAD, Continue PELA MAIN ROAD, Continue KUMALO MAIN ROAD, End (c/o KUMALO MAIN Rd and XORILE St)

RETURN ROUTE

Start KUMALO MAIN ROAD (c/o KUMALO MAIN Rd and XORILE St), Continue PELA MAIN ROAD, Continue MAHALEFELE ROAD, Turn Right MNCUBE DRIVE, Turn Left LESELINYANA STREET, Continue KININI STREET, Turn Left MACHABA DRIVE, Turn Left ROODEPOORT ROAD, Turn Right PHERA STREET, Turn Left MLANGENI STREET, Continue VUNDLA STREET, TURN LEFT INTO MASIANE, (end Masiane and Koma Road)

7.1.1.2 MOLAPO / ROCKVILLE (Temporary allocated Taxi Rank @ c/o Mputhi Street and Limakatso Street) (Origin), Jeppe Station (John Page & Main str) (Destination) - GPCOJ(NANDUWE)6109.A1(1001Y71000HA00056402)Start MASIANE STREET (c/o MASIANE St and KOMA St), Turn Right MOLELE STREET, Turn Left PILANE STREET, Turn Right MAKAPAN STREET, Turn Left MAJOE STREET, Continue EFATOLA STREET, Continue GUMEDE STREET, Continue NTULI STREET, Turn Left VUNDLA STREET, Continue MLANGENI STREET, Turn Right SOFASONKE STREET, Continue MOROKA NANCEFIELD ROAD, Turn Left KLIPSPRUIT VALLEY MAIN ROAD, Turn Right SOFASONKE STREET, Turn Left MOOKI STREET, Turn Right SOWETO HIGHWAY, Continue PAT MBATHA BUS & TAXI WAY, Continue BUSWAY, Continue BEZUIDENHOUT STREET, Turn Right MARKET STREET, Continue INTERCHANGE, Continue COMMISSIONER STREET, Turn Right JOHN PAGE DRIVE, End (c/o JOHN PAGE Dr and MAIN St)

RETURN ROUTE

Start JOHN PAGE DRIVE (c/o JOHN PAGE Dr and MAIN St), Turn Left COMMISSIONER STREET, Turn Left SIMMONDS STREET, Turn Right ANDERSON STREET, Turn Left BUSWAY, Continue PAT MBATHA BUS WAY, Continue PAT MBATHA BUS & TAXI WAY, Continue SOWETO HIGHWAY, Turn Left MOOKI STREET, Turn Right SOFASONKE STREET, Turn Left KLIPSPRUIT VALLEY MAIN ROAD, Turn Right MOROKA NANCEFIELD ROAD, Continue PHERA STREET, Turn Left MLANGENI STREET, Continue VUNDLA STREET, Turn Right NTULI STREET, Continue GUMEDE STREET, Continue LEFATOLA STREET, Continue MAJOE STREET, Turn Right MAKAPAN STREET, Turn Left PILANE STREET, Turn Right MOLELE STREET, Turn Left MASIANE STREET, End (c/o MASIANE St and KOMA St)

7.1.1.2 MOLAPO / ROCKVILLE (Temporary allocated Taxi Rank @ c/o Mputhi Street and Limakatso Street) (Origin), Jeppe Station (John Page & Main str) (Destination) - GPCOJ(NANDUWE)6109.A2(1001Y71000HA00056403)Start MASIANE STREET (c/o MASIANE St and KOMA St), Turn Right VUNDLA STREET, Turn Left MAKAPAN STREET, Continue MOFOKENG STREET, Turn Right MAVI STREET, Continue MAKHWETLA STREET, Turn Right MLANGENI STREET, Turn Left PHERA STREET, Continue MOROKA NANCEFIELD ROAD, Turn Left KLIPSPRUIT VALLEY MAIN ROAD, Turn Right SOFASONKE STREET, Turn Left MOOKI STREET, Turn Right SOWETO HIGHWAY, Continue PAT MBATHA BUS & TAXI WAY, Continue PAT MBATHA BUS WAY, Continue BUSWAY, Continue BEZUIDENHOUT STREET, Turn Right MARKET STREET, Continue INTERCHANGE, Continue COMMISSIONER STREET, Turn Right JOHN PAGE DRIVE, End (c/o JOHN PAGE Dr and MIAN St)

RETURN ROUTE

Start JOHN PAGE DRIVE (c/o JOHN PAGE Dr and MAIN St), Turn Left COMMISSIONER STREET, Turn Left SIMMONDS STREET, Turn Right ANDERSON STREET, Turn Left BUSWAY, Continue PAT MBATHA BUS WAY, Continue PAT MBATHA BUS & TAXI WAY, Continue SOWETO HIGHWAY, Turn Left MOOKI STREET, Turn Right SOFASONKE STREET, Turn Left KLIPSPRUIT VALLEY MAIN ROAD, Turn Right MOROKA NANCEFIELD ROAD, Continue PHERA STREET, Turn Right MLANGENI STREET, Turn Left MAKHWETLA STREET, Continue MAVI STREET, Turn Left MOFOKENG STREET, Continue MAKAPAN STREET, Turn Right VUNDLA STREET, Turn Left MASIANE STREET, End (c/o MASIANE Sr and KOMA St)

7.1.1.2 CENTRAL WESTERN JABAVU MAKAPANE STREET TAXI RANK (Origin), ORLANDO WEST RIVERSIDE TAXI RANK (Destination) - GPCOJ(NANDUWE)6110(1001YF1001YC00056404)Start MAKAPANE AND MAVI STREET), CONTINUE INTO MAKAPANE, TURN LEFT AT VUNDLA STREET, Turn Left MAPHETE STREET, Continue LETABE STREET, Turn Right LETABE STREET, Continue PHERA STREET, Turn Left ROODEPOORT ROAD, Turn Right MACHABA DRIVE, Turn Right KININI STREET, Continue LESELINYANA STREET, Turn Right MNCUBE DRIVE, Turn Left MAHALEFELE ROAD, Continue PELA MAIN ROAD, Continue KUMALO MAIN ROAD, End (c/o KUMALO MAIN Rd and XORILE St)

RETURN ROUTE

Start KUMALO MAIN ROAD (c/o KUMALO MAIN Rd and XORILE St), Continue PELA MAIN ROAD, Continue MAHALEFELE ROAD, Turn Right MNCUBE DRIVE, Turn Left LESELINYANA STREET, Continue KININI STREET, Turn Left MACHABA DRIVE, Turn Left ROODEPOORT ROAD, Turn Right PHERA STREET, Continue LETABE STREET, Turn Left LETABE STREET, Continue NTULI STREET, Continue MAPHETE STREET, Turn Right VUNDLA STREET, TURN RIGHT INTO MAKAPANE STREET, END MAKAPANE MAVI STREET) 7.1.1.2 ROCKVILLE (PIETERSBURG TAXI RANK) (Origin), ORLANDO WEST RIVERSIDE TAXI RANK (Destination) -GPCOJ(NANDUWE)6111(10022E10022F00057160)Start MAKAPAN STREET, Turn Left MAJOE STREET, Turn Right LEFATÒLA STREET, Turn Left GUMEDE STREET, Turn Right VUNDLA STREET, Continue MLANGENI STREET, Turn Right PHERA STREET, Turn Left ROODEPOORT ROAD, Turn Right MACHABA DRIVE, Turn Right KININI STREET, Continue LESELINYANA STREET, Turn Right MNCUBE DRIVE, Turn Left MAHALEFELE ROAD, Continue PELA MAIN ROAD, Continue KUMALO MAIN ROAD, End (c/o KUMALO MAIN Rd and XORILE St)

RETURN ROUTE

Start KUMALO MAIN ROAD (c/o KUMALO MAIN Rd and XORILE St), Continue PELA MAIN ROAD, Continue MAHALEFELE ROAD, Turn Right MNCUBE DRIVE, Turn Left LESELINYANA STREET, Continue KININI STREET, Turn Left MACHABA DRIVE, Turn Left ROODEPOORT ROAD, Turn Right PHERA STREET, Turn Left MLANGENI STREET, Continue VUNDLA STREET, Turn Left GUMEDE STREET, Turn Right LEFATOLA STREET, End (c/o VUNDLA St and MAKAPAN St)

7.1.1.2 ROCKVILLE (PIETERSBURG TAXI RANK) (Origin), ORLANDO WEST RIVERSIDE TAXI RANK (Destination) -GPCOJ(NANDUWE)6111 A1(10022E10022F00057161)Start VUNDLA STREET (c/o VUNDLA St and MAKAPAN St), Turn Right LEFATOLA STREET, Continue LEFATOLA STREET, Turn Left GUMEDE STREET, Turn Right PHERA STREET, Turn Left ROODEPOORT ROAD, Turn Right MACHABA DRIVE, Continue MWASI STREET, Turn Right MZILIKATSE STREET, Turn Left MNCUBE DRIVE, Turn Right MTIPA STREET, Continue SOBUZA STREET, Turn Right BUTSHINGI STREET, Turn Left MTIPA STREET, Turn Left KUMALO MAIN ROAD, End (c/o KUMALO MAIN Rd and XORILE St)

RETURN ROUTE

Start (c/o KUMALO MAIN Rd and XORILE St), Continue KUMALO MAIN ROAD, Turn Right MTIPA STREET, Turn Right BUTSHINGI STREET, Turn Left SOBUZA STREET, Continue MTIPA STREET, Turn Left MNCUBE DRIVE, Turn Right MZILIKATSE STREET, Turn Left MWASI STREET, Continue MACHABA DRIVE, Turn Left ROODEPOORT ROAD, Turn Right PHERA STREET, Turn Left MLANGENI STREET, Continue VUNDLA STREET, End (c/o VUNDLA St and MAKAPAN St)

7.1.1.2 CENTRAL WESTERN JABAVU MAKAPANE STREET TAXI RANK (Origin), NANCEFIELD STATION TAXI RANK (Destination) - GPCOJ(NANDUWE)6112(10022G10022H00057162)Start MAKAPANE AND MAVI STREET), CONTINUE INTO MAKAPANE, TURN LEFT AT VUNDLA STREET, Continue MLANGENI STREET, Turn Right PHERA STREET, Continue MOROKA NANCEFIELD ROAD, TURN RIGHT INTO MKHIZE STREET, INTO NANCEFIELD STATION TAXI RANK

RETURN ON SAME ROUTE

7.1.1.2 DUBE STATION TAXI RANK @ c/o Kumalo Main Rd. and Xorile Street) (Origin), CHIAWELO FANANANI (ESO RANK) (Destination) - GPCOJ(NANDUWE)6113(1001YD10022/00057163)Start MNCUBE DRIVE AND LESINYANE, CONTINUE INTO LESINYANE, CONTINUE INTO KININI ROAD, TURN LEFT INTO MACHABA DRIVE, Turn Left ROODEPOORT ROAD, Turn Right PHERA STREET, Turn Left MLANGENI STREET, TURN LEFT NTULI STREET, Turn Right POTCHEFSTROOM MAIN ROAD, End (c/o POTCH MAIN Rd and SIBASA St)

RETURN ROUTE

Start POTCHEFSTROOM MAIN ROAD (c/o POTCH MAIN Rd and SIBASA St), Turn Left NTULI STREET, Continue VUNDLA STREET, Continue MLANGENI STREET, Turn Right PHERA STREET, Turn Left ROODEPOORT ROAD, Turn Right MACHABA DRIVE, Turn Left KININI STREET, CONTINUE INTO LESINYANE STREET, End (c/o LESINYANE ST and MNCUBE ROAD)

7.1.1.2 CENTRAL WESTERN JABAVU MAKAPANE STREET TAXI RANK (Origin), JEPPE STATION TAXI RANK @ c/o John Page Drive and Main Street) (Destination) - GPCOJ(NANDUWE)6114(10022G1001Y500057164)Start MPUTHI STREET (c/o MPUTHI St and LIMAKOTSO St), Turn Right ROODEPOORT ROAD, Turn Left MOROKA NANCEFIELD ROAD, Turn Left KLIPSPRUIT VALLEY MAIN ROAD, Turn Right SOFASONKE STREET, Turn Left MOOKI STREET, Turn Right SOWETO HIGHWAY, Continue PAT MBATHA BUS & TAXI WAY, Continue PAT MBATHA BUS WAY, Continue BUSWAY, Continue BEZUIDENHOUT STREET, Turn Right MARKET STREET, Continue INTERCHANGE, Continue COMMISSIONER STREET, Turn Right JOHN PAGE DRIVE, End (c/o JOHN PAGE Dr and MAIN St)

RETURN ROUTE

Start JOHN PAGE DRIVE (c/o JOHN PAGE Dr and MAIN St), Turn Left COMMISSIONER STREET, Turn Left SIMMONDS STREET, Turn Right ANDERSON STREET, Turn Left BUSWAY, Continue PAT MBATHA BUS WAY, Continue PAT MBATHA BUS & TAXI WAY, Continue SOWETO HIGHWAY, Turn Left MOOKI STREET, Turn Right SOFASONKE STREET, Turn Left KLIPSPRUIT VALLEY MAIN ROAD, Turn Right MOROKA NANCEFIELD ROAD, Turn Right ROODEPOORT ROAD, Turn Left MPUTHI STREET, End (c/o MPUTHI St and LIMAKOTSO St)

NB: BINDING AT MAKHETHA STORES ONLY FROM 05H00 TO 08H00.

7.1.1.3 CENTRAL WESTERN JABAVU MAKAPANE STREET TAXI RANK (Origin), JEPPE STATION TAXI RANK @ c/o John Page Drive and Main Street) (Destination) - GPCOJ(NANDUWE)6115(10022G1001Y500057165)Start MPUTHI STREET (c/o MPUTHI St and PITSO St), Continue MACHABA DRIVE, Continue MWASI STREET, Turn Right MZILIKATSE STREET, Turn Left MNCUBE DRIVE, Turn Right MTIPA STREET, Continue SOBUZA STREET, Turn Right BUTSHINGI STREET, Turn Left MTIPA STREET, Turn Right KUMALO MAIN ROAD, Continue SOFASONKE STREET, Turn Left MOOKI STREET, Continue MAIN ROAD, Continue NEW CANADA ROAD, Turn Right MAIN REEF ROAD, Continue MARKET TURN OFF, Continue MARKET STREET, Continue INTERCHANGE, Continue COMMISSIONER STREET, Turn Right JOHN PAGE DRIVE, End (c/o JOHN PAGE Dr and MAIN St)

RETURN ROUTE

Start JOHN PAGE DRIVE (c/o JOHN PAGE Dr and MAIN St), Turn Left COMMISSIONER STREET, Continue MAIN REEF ROAD, Turn Left NEW CANADA ROAD, Continue MAIN ROAD, Continue MOOKI STREET, Turn Right SOFASONKE STREET, Continue KUMALO MAIN ROAD, Turn Left MTIPA STREET, Turn Right BUTSHINGI STREET, Turn Left SOBUZA STREET, Continue MTIPA STREET, Turn Left MNCUBE DRIVE, Turn Right MZILIKATSE STREET, Turn Left MWASI STREET, Continue MACHABA DRIVE, Continue MPUTHI STREET, End (c/o MPUTHI St and PITSO St)

- NB: BINDING AT MAKHETHA STORES ONLY FROM 05H00 TO 08H00.
- 7.1.1.3 MOLAPO GROUNDS INFORMAL TAXI RANK (Origin), JEPPE STATION TAXI RANK @ c/o John Page Drive and Main Street) (Destination) - GPCOJ(NANDUWE)6116(10022J1001Y500057166)Start MASIANE STREET (cnr MASIANE and KOMA Str), Turn Right VUNDLA STREET, Continue MLANGENI STREET, Turn Right PHERA STREET, Continue MOROKA NANCEFIELD ROAD, Turn Left KLIPSPRUIT VALLEY MAIN ROAD, Turn Right SOFASONKE STREET, Turn Left MOOKI STREET, Turn Right SOWETO HIGHWAY, Continue PAT MBATHA BUS & TAXI WAY, Continue PAT MBATHA BUS WAY, Continue BUSWAY, Continue BEZUIDENHOUT STREET, Turn Right MARKET STREET, Continue INTERCHANGE, Continue COMMISSIONER STREET, Turn Right JOHN PAGE DRIVE, End (cnr MAIN and JOHN PAGE Str)

RETURN ROUTE

Start JOHN PAGE DRIVE (c/o JOHN PAGE Dr and MAIN St), Turn Left COMMISSIONER STREET, Turn Left SIMMONDS STREET, Turn Right ANDERSON STREET, Turn Left BUSWAY, Continue PAT MBATHA BUS WAY, Continue PAT MBATHA BUS & TAXI WAY, Continue SOWETO HIGHWAY, Turn Left MOOKI STREET, Turn Right SOFASONKE STREET, Turn Left KLIPSPRUIT VALLEY MAIN ROAD, Turn Right MOROKA NANCEFIELD ROAD, Continue PHERA STREET, Turn Left MLANGENI STREET, Continue VUNDLA STREET, Turn Left MASIANE STREET, End (c/o MASIANE St and KOMA St)

7.1.1.3 MOLAPO GROUNDS INFORMAL TAXI RANK (Origin), JEPPE STATION TAXI RANK @ c/o John Page Drive and Main Street) (Destination) - GPCOJ(NANDUWE)6116.A1(10022J1001Y500057167)Start MASIANE STREET (c/o MASIANE St and KOMA St), Turn Right MOLELE STREET, Turn Left PILANE STREET, Turn Right MAKAPAN STREET, Turn Left MAJOE STREET, Continue LEFATOLA STREET, Continue GUMEDE STREET, Continue NTULI STREET, Turn Left VUNDLA STREET, Continue MLANGENI STREET, Turn Right PHERA STREET, Continue MOROKA NANCEFIELD ROAD, Turn Left KLIPSPRUIT VALLEY MAIN ROAD, Turn Right SOFASONKE STREET, Turn Left MOOKI STREET, Turn Right SOWETO HIGHWAY, Continue PAT MBATHA BUS & TAXI WAY, Continue PAT MBATHA BUS WAY, Continue BUSWAY, Continue BEZUIDENHOUT STREET, Turn Right MARKET STREET, Continue INTERCHANGE, Continue COMMISSIONER STREET, Turn Right JOHN PAGE DRIVE, End (c/o JOHN PAGE Dr and MAIN St)

RETURN ROUTE

Start JOHN PAGE DRIVE (c/o JOHN PAGE Dr and MAIN St), Turn Left COMMISSIONER STREET, Turn Left SIMMONDS STREET, Turn Right ANDERSON STREET, Turn Left BUSWAY, Continue PAT MBATHA BUS WAY, Continue PAT MBATHA BUS & TAXI WAY, Continue SOWETO HIGHWAY, Turn Left MOOKI STREET, Turn Right SOFASONKE STREET, Turn Left KLIPSPRUIT VALLEY MAIN ROAD, Turn Right MOROKA NANCEFIELD ROAD, Continue PHERA STREET, Turn Left MLANGENI STREET, Continue VUNDLA STREET, Turn Right NTULI STREET, Continue GUMEDE STREET, Continue LEFATOLA STREET, Continue MAJOE STREET, Turn Right MAKAPAN STREET, Turn Left PILANE STREET, Turn Right MOLELE STREET, Turn Left MASIANE STREET, End (c/o MASIANE St and KOMA St)

7.1.1.3 MOLAPO GROUNDS INFORMAL TAXI RANK (Origin), JEPPE STATION TAXI RANK @ c/o John Page Drive and Main Street) (Destination) - GPCOJ(NANDUWE)6116.A2(10022J1001Y500057168)Start MASIANE STREET (c/o MASIANE St and KOMA St), Turn Right VUNDLA STREET, Turn Left MAKAPAN STREET, Continue MOFOKENG STREET, Turn Right MAVI STREET, Continue MAKHWETLA STREET, Turn Right MLANGENI STREET, Turn Left PHERA STREET, Continue MOROKA NANCEFIELD ROAD, Turn Left KLIPSPRUIT VALLEY MAIN ROAD, Turn Right SOFASONKE STREET, Turn Left MOOKI STREET, Turn Right SOWETO HIGHWAY, Continue PAT MBATHA BUS & TAXI WAY, Continue PAT MBATHA BUS WAY, Continue BUSWAY, Continue BEZUIDENHOUT STREET, Turn Right MARKET STREET, Continue INTERCHANGE, Continue COMMISSIONER STREET, Turn Right JOHN PAGE DRIVE, End (c/o JOHN PAGE Dr and MIAN St) **RETURN ROUTE**

Start JOHN PAGE DRIVE (c/o JOHN PAGE Dr and MAIN St), Turn Left COMMISSIONER STREET, Turn Left SIMMONDS STREET, Turn Right ANDERSON STREET, Turn Left BUSWAY, Continue PAT MBATHA BUS & TAXI WAY, Continue SOWETO HIGHWAY, Turn Left MOOKI STREET, Turn Right SOFASONKE STREET, Turn Left KLIPSPRUIT VALLEY MAIN ROAD, Turn Right MOROKA NANCEFIELD ROAD, Continue PHERA STREET, Turn Right MLANGENI STREET, Turn Left MAKHWETLA STREET, Continue MAVI STREET, Turn Left MOFOKENG STREET, Continue MAKAPAN STREET, Turn Right VUNDLA STREET, Turn Left MASIANE STREET, End (c/o MASIANE Str and KOMA St)

- 7.1.1.3 NANCEFIELD STATION TAXI RANK (Origin), DUBE STATION TAXI RANK @ c/o Kumalo Main Rd. and Xorile Street) (Destination) - GPCOJ(NANDUWE)6117(10022H1001YD00057169)Start NANCEFIELD STATION, CONTINUE INTO MKHIZE STRET, TURN LEFT MOROKA NANCEFIELD ROAD, TURN RIGHT INTO ROODEPOORT ROAD, TURN RIGHT INTO MACHABA, TURN RIGHT INTO KININI ROAD, CONTINUE LESINYANE ROAD, (end Lesinyane Mncube Street)
- 7.1.1.3 NANCEFIELD KLIPSPRUIT EXTENSION 2 INFORMAL TAXI RANK (Origin), JEPPE STATION TAXI RANK @ c/o John Page Drive and Main Street) (Destination) - GPCOJ(NANDUWE)6118(10022K1001Y500057170)Start NIGHTINGALE STREET, TURN RIGHT INTO KLIPSPRUIT VALEY ROAD, TURN RIGHT INTO SOFASONKE STREET, Turn Left MOOKI STREET, Turn Right SOWETO HIGHWAY, Continue PAT MBATHA BUS & TAXI WAY, Continue PAT MBATHA BUS WAY, Continue BUSWAY, Continue BEZUIDENHOUT STREET, Turn Right MARKET STREET, Continue INTERCHANGE, Continue COMMISSIONER STREET, Turn Right JOHN PAGE DRIVE, End (c/o JOHN PAGE Dr and MAIN St)

RETURN ROUTE

Start JOHN PAGE DRIVE (c/o JOHN PAGE Dr and MAIN St), Turn Left COMMISSIONER STREET, Turn Left SIMMONDS STREET, Turn Right ANDERSON STREET, Turn Left BUSWAY, Continue PAT MBATHA BUS & TAXI WAY, Continue SOWETO HIGHWAY, Turn Left MOOKI STREET, Turn Right SOFASONKE STREET, TURN LEFT INTO KLIPSPRUIT VALEY ROAD, TURN LEFT INTO NIGHTINGALE ROAD, TAXI RANK

- 7.1.1.3 DUBE STATION TAXI RANK @ c/o Kumalo Main Rd. and Xorile Street) (Origin), JEPPE STATION TAXI RANK @ c/o John Page Drive and Main Street) (Destination) - GPCOJ(NANDUWE)6119(1001YD1001Y500057171)Start LESINYANE and NCUBE street, Turn Left MAHALEFELE, Continue PELA MAIN ROAD, Continue KUMALO MAIN ROAD, Continue SOFASONKE STREET, Turn Left MOOKI STREET, Turn Right SOWETO HIGHWAY, Continue PAT MBATHA BUS & TAXI WAY, Continue PAT MBATHA BUS WAY, Continue BUSWAY, Continue BEZUIDENHOUT STREET, Turn Right MARKET STREET, Continue INTERCHANGE, Continue COMMISSIONER STREET, Turn Right JOHN PAGE DRIVE, End (c/o JOHN PAGE Dr and MAIN St)
- 7.1.1.3 MAKHETHA GARAGE (PHEFENI) TAXI RANK (Origin), JEPPE STATION TAXI RANK @ c/o John Page Drive and Main Street) (Destination) - GPCOJ(NANDUWE)6120(10022L1001Y500057172)Start PELA MAIN ROAD, Continue KUMALO MAIN ROAD, Continue SOFASONKE STREET, Turn Left MOOKI STREET, Turn Right SOWETO HIGHWAY, Continue PAT MBATHA BUS & TAXI WAY, Continue PAT MBATHA BUS WAY, Continue BUSWAY, Continue BEZUIDENHOUT STREET, Turn Right MARKET STREET, Continue INTERCHANGE, Continue COMMISSIONER STREET, Turn Right JOHN PAGE DRIVE, End (c/o JOHN PAGE Dr and MAIN St)
- 7.1.1.3 UNCLE TOMS HALL TAXI RANK (Origin), JEPPE STATION TAXI RANK @ c/o John Page Drive and Main Street) (Destination) - GPCOJ(NANDUWE)6121(10022M1001Y500057173)start KUMALO MAIN ROAD, Continue SOFASONKE STREET, Turn Left MOOKI STREET, Turn Right SOWETO HIGHWAY, Continue PAT MBATHA BUS & TAXI WAY, Continue PAT MBATHA BUS WAY, Continue BUSWAY, Continue BEZUIDENHOUT STREET, Turn Right MARKET STREET, Continue INTERCHANGE, Continue COMMISSIONER STREET, Turn Right JOHN PAGE DRIVE, End (c/o JOHN PAGE Dr and MAIN St)

- 4) LGPGP0140910 Replacement of Vehicle
- 6)

7.1.) Proposed List of Routes

7.1.1.) Minibus taxi-type service

7.1.1.1. Emdeni (Doornkop / Soweto) (Origin), JOHANNESBURG METRO MALL TAXI RANK (Destination) -

3) 2145 MOFOLO STREET, SOWETO, SOWETO, 2140

SOWETO TAXI SERVICES

Gazette Number: GPG 96 (16 May 2013)

5) 1 x 21 (Seating)

¹⁾ AOGPGP0113380 2) ME RASIKHINYA 5008215440080

GPCOJ(STS)7401(12057U1001RW00119494)FROM EMDENI BUS TERMINUS INTO LEGWALE STREET PASS NALEDI DRIE HOEK PASS NALEDI SAPS ZENEX GARAGE TO TLADI LOCATION PASS TLADI CLINIC TO MOLETSANE PASS ENTOKOZWENI TO JABULANI FLATS TURN RIGHT INTO KOMA ROAD PASS BP GARAGE AND RAILWAY BRIDGE PASS MOLAPO AND MAPETLA LOCATION PASS ROCKVILLE AND CALTEX GARAGE PASS MOROKA SAPS TURN LEFT INTO POTCH ROAD PROCEED STRAIGHT TO CHIRIS HANI BARAGWANATH HOSPITAL TO N12 EAST HIGHWAY TO M1 NORTH HIGHWAY PASS SELBY INTO VILLAGE MAIN INTO SAURER STREET. ALTERNATIVELY BOOYSEN OFF RAMP INTO BOOYSEN ROAD AND JOIN SAURER STREET.TURN RIGHT INTO PRESIDENT STREET TO END STREET.

RETURN ROUTE

FROM SAUER STREET TURN RIGHT INTO BREE STREET AND PROCEED TO END STREET TURN RIGHT TO ROKECY STREET CROSS SIEMENT ROAD TO ERROR STREET TURN RIGHT TO STAIB STREET TURN RIGHT INTO VAN BEEK STREET PROCEED TO ERROR STREET TURN LEFT TO SIVERWRIGHT AVE INTO MOSELEY STREET TURN RIGHT INTO JEEPE STREET PROCEED TO SAURER STREET TURN LEFT INTO BREE STREET TAXI MALL. RETURN JOURNEY TURN LEFT INTO GWIGWI MRWEBI STREET TURN RIGHT INTO NTEMI PILISO STREET TURN LEFT INTO CARR STREET TURN RIGHT INTO M1 SOUTH ON RAMP STRAIGHT TO M2 SOUTH AND BACK TO NALEDI BUS TURMINUS.

7.1.1.2. JOHANNESBURG (JEPPE & POLLY TAXI RANK) (Origin), Emdeni (Doornkop / Soweto) (Destination) -GPCOJ(STS)7402(1001ZL12057U00119503)FROM POLLY STREET TURN LEFT INTO ANDERSON STREET TURN LEFT INTO VON WEILLIGH STREET RIGHT INTO TURN WEMMER JUBILES RD TO ELOF EXT TURN RIGHT INTO STOTT STREET TO M2 SOUTH TO N12 HIGHWAY OFF RAMP INTO OLD POTCH RD AND PROCEED TO EMDENI BUS TERMINUS

RETURN USING SAME ROUTE

7.1.1.3. JOHANNESBURG VON BRANDIS TEMPORARY ALLOCATED TAXI RANK (Origin), Emdeni (Doornkop / Soweto) (Destination) - GPCOJ(STS)7403(1001LH12057U00119504)FROM JOHANNESBURG VON BRANDIS TEMPORARY ALLOCATED TAXI RANK, LOAD, TURN RIGHT INTO ANDERSON STREET TURN LEFT INTO ELOFF STREET PROCEED TO ELOFF EXT TURN RIGHT INTO STOTT STREET TURN RIGHT INTO M1 WEST ON RAMP TO M2 SOUTH TO N12 HIGHWAY OFF RAMP INTO OLD POTCH TURN RIGHT AND PROCEED TO NALEDI BUS TERMINUS. DROP OFF AND LOAD.

RETURN USING SAME ROUTE

7.1.1.4. Merafe Station (Next to Mapetla Bottle Store) (Origin), JOHANNESBURG METRO MALL TAXI RANK (Destination) -GPCOJ(STS)7404(10004D1001RW00119505)FROM MERAFE STATION SOUTH INTO MABALANE STREET TURN LEFT INTO OLD POTCH RD TO CHRISHANI BARANGWANATH TO N12 EAST HIGHWAY TO M1 NORTH HIGHWAY PASS SELBY INTO VILLAGE MAIN INTO SAURER. ALTERNATIVELY BOOYSEN OFF RAMP INTO BOOYSEN RD AND JOIN SAUER STREET TURN RIGHT INTO PRESIDENT STREET INTO END STREET. DROP OFF AND LOAD.

RETURN ROUTE

FROM SAUER STREET TURN RIGHT BREE STREET AND PROCEED TO END STREET CROSS SIEMENT RD TO ERROR STREET TURN INTO STIAB STREET TURN RIGHT INTO VAN BEECK STREET PROCEED TO ERROR STREET TURN LEFT TO SIVERWRIGHT AVE INTO MOSELEY STREET TURN RIGHT INTO JEPPE STREET AND TURN SAUER AND TURN LEFT INTO GWIGWI MRWEBI STREET ,TURN LEFT INTO BREE STREET TAXI MALL RETURN BACK:TURN LEFT INTO GWIGWI MRWEBI STREET TURN RIGHT INTO NTEMI PILISO STREET TURN LEFT INTO CARR STREET TURN RIGHT INTO M1 SOUTH AND INTO N12 OFF RAMP INTO OLD POTCH RD STRAIGHT MERAFI STATION TAXI RANK.

7.1.1.5. JOHANNESBURG (JEPPE & POLLY TAXI RANK) (Origin), Merafe Station (Next to Mapetla Bottle Store) (Destination) -GPCOJ(STS)7405(1001ZL10004D00119508)FROM JOHANNESBURG POLLY STREET TAXI RANK, LOAD TURN LEFT INTO ANDERSON STREET TURN LEFT INTO VON WELIGH STREETTURN RIGHT INTO WEMMER JUBILEE STREET TO ELLOFF STREET EXT TURN RIGHT INTO STOTT STREET TO M1 WEST ON RAMP TO M2 SOUTH TO N12 HIGHWAY OFF RAMP INTO OLD POTCH TURN RIGHT AND PROCEED TO MERAFI STATION TAXI RANK. DROP OFF AND LOAD

RETURN USING SAME ROUTE

- 7.1.1.6. JOHANNESBURG VON BRANDIS TEMPORARY ALLOCATED TAXI RANK (Origin), Merafe Station (Next to Mapetla Bottle Store) (Destination) - GPCOJ(STS)7406(1001LH10004D00119519)TURN RIGHT INTO ANDERSON STREET.TURN LEFT INTO ELLOF STREET PROCEED TO ELOFF EXT TURN RIGHT INTO STOTT STREET TURN RIGHT INTO M1 WEST ON RAMP TO M2 SOUTH TO N12 HIGHWAY OFF RAMP INTO OLD POTCH RD TURN RIGHT AND PROCEED TO MERAFI STATION TAXI RANK.
- 7.1.1.7. Naledi Ext 2 (Naledi Ext 2) (Origin), JOHANNESBURG METRO MALL TAXI RANK (Destination) -GPCOJ(STS)7407(10003V1001RW00119520)FROM NALEDI EXT 2 INTO LETSATSI STREET RADEBE DR TURN RIGHT INTO MDLALOSE STREET TURN LEFT INTO NDABA STREET TURN LEFT INTO KUNENE STREET

PROCEED TO TSHITHUTHUNE AVE JOIN TSHIANDA STREET TURN LEFT INTO OLD POTCH RD PROCEED TO CHRIS HANI BARA HOSPITAL INTO N12 HIGHWAY TO M1 NORTH HIGHWAY PASS SELBY INTO VILLAGE MAIN TO SAUER STREET .ALTERNATIVELY OFF RAMP INTO BOOYSEN RD AND JOIN SAUER STREET TURN RIGHT INTO PRESIDENT STREET TO END STREET.

RETURN ROUTE

FROM SAUER STREET TURN RIGHT INTO BREE STREET TO END STREET TURN RIGHT INTO ROCKEY STREET CROSS SEIMENT ROAD TO ERROR STREET TURN RIGHT INTO STAIB STREET TURN RIGHT INTO VAN BEECK STREET PROCEED TO ERROR STREET TURN LEFT INTO RIVERWRIGHT AVE INTO MOSELEY STREET TURN RIGHT INTO JEPPE STREET PROCEED TO SAURER STREET AND TURN RIGHT THEN TURN LEFT INTO GWIGWI MRWEBI STREET, TURN LEFT INTO GWIGWI MRWEBI STREET TURN RIGHT INTO NTEMI PILISO STREET TURN LEFT INTO CARR STREET TURN RIGHT INTO M1 SOUTH ON RAMP STRAIGHT TO M2 SOUTH JOIN N12 WEST OFF RAMP TO OLD POTCH RD TURN RIGHT AND PROCEED TO NALEDI EXT 2 TAXI RANK.

7.1.1.8. BARAGWANATH HOSPITAL MAIN TAXI RANK (Origin), Protea Glen (Doornkop / Soweto) (Destination) -GPCOJ(STS)7408(1001S312057R00119521)Start LENASIA DRIVE (c/o LENASIA St and GEMSBOK St), Turn Left R558 ROAD, Continue ADCOCK (R558) STREET, Continue ADCOCK STREET, End (c/o ADCOCK St and R41 MAIN Rd)

RETURN ROUTE

Start ADCOCK STREET (c/o ADCOCK St and R41 MAIN Rd), Continue ADCOCK (R558) STREET, Continue R558 ROAD, Turn Right LENASIA DRIVE, End (c/o LENASIA St and GEMSBOK St)

- 7.1.1.9. KLIPTOWN TAXI RANK (Origin), Merafe Station (Next to Mapetla Bottle Store) (Destination) -GPCOJ(STS)7409(10020S10004D00119522)FROM KLIPTOWN TAXI RANK TURN RIGHT INTO KLIPVALLEY RD TURN LEFT AND CROSS RAILWAY LINE THEN CROSS KLIPRIVER INTO MTAMBO STREET TURN RIGHT NGOASE STREET TURN RIGHT INTO MBOLEKWA STREET TO POTCH RD TURN RIGHT INTO MABALANE STREET PROCEED UP TO MERAFE STATION. DROP OFF AND LOAD.
- 7.1.1.1 KLIPTOWN TAXI RANK (Origin), Zola Office (Bendile) (Destination) -GPCOJ(STS)7410(10020S10004P00119523)FROM KLIPTOWN TAXI RANK TURN RIGHT INTO KLIPVALLEY RD TURN LEFT AND CROSS RAILWAY LINE THEN CROSS KLIPRIVER INTO MTAMBO STREET TURN RIGHT NGOASE STREET TURN RIGHT INTO MBOLEKWA STREET TO POTCH RD TURN RIGHT INTO MABALANE STREET PROCEED UP TO MERAFE STATION. PROCEED INTO KHAMA STREET TURN LEFT INTO KOMA STREET PROCEED AND TURN LEFT INTO BOLANI RD TURN RIGHT INTO NTSUNYAMA STREET INTO JABAVU RD UP TO MAHOLWANE RD AT ZOLA OFFICE TAXI RANK. DROP OFF AND LOAD.
- 7.1.1.1 KLIPTOWN TAXI RANK (Origin), LENASIA TAXI RANK (Destination) -GPCOJ(STS)7411(10020S10021P00119525)FROM KLIPTOWN TAXI RANK TURN RIGHT INTO KLIPVALLEY RD TURN LEFT AND CROSS RAILWAY BRIDGE CROSS KLIPRIVER TURN LEFT INTO MNTAMBO STREET .PROCEED TO MHLABA TURN LEFT INTO MBOLEKWA TURN LEFT INTO NEMATSWERAME INTO TSHARITSE STREET, TURN LEFT MAVISAUKELA STREET INTO VIKE STREET TURN RIGHT MHLABA TURN LEFT INTO WISANI STREET PROCEED TO KALINDE STREET AND TURN LEFT INTO OLD POTCH RD PROCEED AND TURN LEFT INTO LENASIA LINK TURN RIGHT INTO NIVARNA DR TURN LEFT INTO GEMSBOK STREET TURN RIGHT STATION PLAZA INTO THE TAXI RANK. ALTERNATIVELY FROM NIVARNA INTERSESSION INTO FLAMINGO RD TURN RIGHT INTO ROSE AVE CROSS GEMSBOK TURN RIGHT INTO STATION PLAZA STREET INTO LENASIA TAXI RANK. DROP OFF AND LOAD
- 7.1.1.1 Zola Office (Bendile) (Origin), LENASIA TAXI RANK (Destination) GPCOJ(STS)7412(10004P10021P00119526)FROM ZOLA OFFICE TAXI RANK, LOAD, TURN RIGHT INTO JABAVU RD JOIN MAPHANGO STREET TURN LEFT INTO BOLANI RD TURN RIGHT INTO KOMA RD .TURN RIGHT INTO KHAMA STREET TURN LEFT INTO MABALANE STREET TURN RIGHT INTO KOMATI STREET TURN RIGHT INTO OLD POTCH RD PROCEED TO LENASIA LINK CROSS N12 HIGH WAY TURN RIGHT INTO NIVARNA RD TURN LEFT INTO ROSE AVE TURN RIGHT INTO STATION PLAZA INTO THE TAXI RANK. DROP OFF AND LOAD
- 7.1.1.1 Naledi Ext 2 (Naledi Ext 2) (Origin), LENASIA TAXI RANK (Destination) -GPCOJ(STS)7413(10003V10021P00119527)FROM NALEDI EXTENSION 2 TAXI RANK, PROCEED INTO LETSATSI STREET, PROCEED INTO RADEBE DRIVE, TURN RIGHT INTO MDLALOSE TURN LEFT INTO NDABA DR INTO ALKHINE STREET .TURN RIGHT INTO OLD POTCH RD TURN LEFT INTO LENASIA LINK TURN RIGHT INTO NIVARNA STREET TURN LEFT INTO ROSE AVE TURN RIGHT STATION PLAZA STREET INTO THE TAXI RANK .ALTERNATIVELY ROUTE FROM NIVARNA DR TO FLAMINGO STREET TURN RIGHT INTO ROSE AVE TURN RIGHT INTO STATION PLAZA STREET INTO THE TAXI RANK. DROP OFF AND LOAD
- 7.1.1.1 BARAGWANATH HOSPITAL MAIN TAXI RANK (Origin), CARLETONVILLE MAIN TAXI RANK (Destination) -GPCOJ(STS)7414(1001S310000M10119528)FROM BARAGWANATH HOSPITAL TAXI RANK, LOAD, TURN RIGHT INTO POTCH AND PROCEED STRAIGHT INTO LENASIA LINK TURN LEFT INTO N12 WEST PROCEED STRAIGHT TOWARDS CARLTONVILLE DIRECTION TURN RIGHT INTO CARLTONVILLE RD PROCEED STRAIGHT INTO CARTONVILLE TAXI RANK. DROP OFF AND LOAD

RETURN USING SAME ROUTE

- 7.1.1.1 BARAGWANATH HOSPITAL MAIN TAXI RANK (Origin), Zuurbekom (Westonaria) (Destination) -GPCOJ(STS)7415(1001S310001410121843)TURN RIGHT INTO POTCH RD AND PROCEED STRAIGHT INTO LENASIA LINK TURN LEFT INTO N12 WEST TURN RIGHT ON N12 WEST PROCEED STRAIGHT TURN RIGHT INTO CALTEX GARAGE AT ZUURBERKOM AT 2ND AVE TO MODISE CHURCH, FROM MODISE CHURCH CROSS N12 INTO 5TH STREET TO SHEMBHE CHURCH.
- 7.1.1.1 BARAGWANATH HOSPITAL MAIN TAXI RANK (Origin), BEKKERSDAL MAIN TAXI RANK (WESTONARIA) (Destination) - GPCOJ(STS)7516(1001S310001410121844)TURN RIGHT INTO POTCH RD AND PROCEED STRAIGHT INTO LENASIA LINK TURN RIGHT INTO N12 WEST PROCEED STRAIGHT PASS CALTEX GARAGE MOROKA BY PASS TURN RIGHT INTO BEKKERSDAL ONR28 WEST RAND A.H. INTO BEKKERSDAL TAXI RANK.
- 7.1.1.1 BARAGWANATH HOSPITAL MAIN TAXI RANK (Origin), RANDFONTEIN MAIN TAXI RANK (Destination) -GPCOJ(STS)7417(1001S312057Q00121847)FROM BARA TAXI RANK TURN RIGHT INTO POTCH RD PROCEED STRAIGHT INTO LENASIA LINK TURN RIGHT INTO N12 WEST TURN RIGHT INTO R558 AND LEFT ONTO R559 PROCEED STRAIGHT INTO TOEKOMSRUS AND MOHLAKENG INTO MAIN REEF RD TOWARDS RANDFONTEIN TAXI RANK.
- 7.1.1.1 LENASIA TAXI RANK (Origin), Zuurbekom (Westonaria) (Destination) -GPCOJ(STS)7419(10021P12056V10121850)FROM STATION PLAZA STREET TURN RIGHT INTO GEMSBOK STREET TURN RIGHT INTO NIRVANA RD TURN LEFT INTO LENASIA LINK TURN LEFT INTO N12 ON RAMP PROCEED STRAIGHT AT 2ND AVE AND TURN 2ND AVE .TO MODISE CHURCH FROM MODISE CHURCH CROSS N12 TO5TH AVE SHEMBHE CHURCH
- 7.1.1.1 LENASIA MAIN TAXI RANK (Origin), Westonaria Mines taxi rank(Westonaria) (Destination) -GPCOJ(STS)7420(1001SA1000WN10121851)FROM STATION PLAZA STREET TURN RIGHT INTO GERMSBOK STREET .TURN RIGHT INTO NIRVANA RD TURN LEFT INTO LENASIA LINK AND TURN LEFT INTO N12 WEST ON RAMP PROCEED STRAIGHT TURN RIGHT INTO 17 SHAFT PROCEED STRAIGHT WESTONARIA / BEKKERSDAL
- 7.1.1.2 LENASIA MAIN TAXI RANK (Origin), RANDFONTEIN STATION MAIN TAXI RANK (Destination) -GPCOJ(STS)7421(1001SA1001G110121852)FROM STATION PLAZA STREET TURN LEFT INTO GERMSBOK STREET TURN RIGHT INTO NIRVANA PROCEED TO LENASIA LINK TURN LEFT TO N12 ON RAMP PROCEED STRAIGHT TURN RIGHT ON R558 AND TURN LEFT INTO R559 PROCEED STRAIGHT TOWARDS TOEKOMRUS AND MOHLAKENG AND RANDFONTEIN STATION TAXI RANK.
- 7.1.1.2 LENASIA MAIN TAXI RANK (Origin), Protea Gien (Doornkop / Soweto) (Destination) -GPCOJ(STS)7422(1001SA12057R00121853)FROM STATION PLAZA STREET TURN LEFT INTO GERMSBOK STREET TURN RIGHT INTO NIRVANA DR AND TURN LEFT INTO LANASIA LINK TURN LEFT INTO N12 WEST ON RAMP PROCEED STRAIGHT TURN RIGHT INTO R558 PROCEED STRAIGHT AND TURN RIGHT INTO EXT 8 PROTEA GLEN THROUGH ALL EXT 7,6,5,4,3,2 AND 1.CROSS IMPALA RD R558 TO EXT 11,12,13,14,16, PROTEA GLEN. RETURN BACK.
- 7.1.1.2 FANANI temporary allocated Taxi Rank @ c/o/ Potchefstroom Main Rd. and Sibasa Street in Chiawelo) (O, UNCLE TOMS HALL TAXI RANK (Destination) - GPCOJ(STS)7423(1001YA10022M00121956)FROM FANANANI GREEN CHURCH TAXI RANK TURN LEFT INTO POTCH RD TURN LEFT INTO NTULI STREET TURN RIGHT INTO VUNDLA DR TURN RIGHT INTO PHERA STREET PROCEED TO CROSS RD TURN LEFT INTO ROODPOORT RD TURN LEFT INTO MACHABA STREET TURN RIGHT INTO MAHALEFELA RD PROCEED TO PELA STREET PASS HECTOR PERTERSON MUSEUM PARK TO HOME AFFAIRS DEPARTMENT. RETURN
- 7.1.1.2 KLIPTOWN TAXI RANK (Origin), JOHANNESBURG METRO MALL TAXI RANK (Destination) -GPCOJ(STS)7424(10020S1001RW00121958)FROM KLIPTOWN TAXI MALL INTO KLIPVALLEY RD TO TRAFFIC CIRCLE INTO MODJADJI RD AND JOIN MOOKA RD TO OLD POCTH .ALTERNATIVELY TURN RIGHT INTO MAROBADIPELE STREET PASS DR KHOZA PASS ST PETERS CHURCH INTO MODJADJI STREET TO OLD POTCH RD TO CHIRS HANI BARAGWANATH TO N12 HIGHWAY JOIN NALEDI, MERAFE, PROTEA NORTH AND SOUTH AND PROTEA GLEN ALL EXT TO VON BRANDIS POLLY STREET AND BREE STREET TAXI MALL AND RETURN BACK JOURNEY.
- 7.1.1.2 Chiawelo (Doornkop / Soweto) (Origin), BARAGWANATH HOSPITAL MAIN TAXI RANK (Destination) -GPCOJ(STS)7425(1205871001S300121968)FROM ALKHINE STREET TO CHIAWELO EXT 4/5 VIA CHIAWELO POST OFFICE INTO MBOLEKWA STREET TURN RIGHT INTO MASHONGOLORO STREET TO KLIPTOWN STATION WEST VIA PIMVILLE CIRCLE TO MODJADJI STREET PIMVILLE AND JOIN MOROLA STREET TO OLD POTCH RD INTO BARA TAXI RANK.
- 7.1.1.2 BARAGWANATH HOSPITAL MAIN TAXI RANK (Origin), Emdeni (Doornkop / Soweto) (Destination) -

GPCOJ(STS)7426(1001S312057U00121970)BARA TAXI RANK TURN RIGHT INTO OLD POTCH PROCEED AND TURN RIGHT INTO ROODEPOORT RD AND TURN LEFT INTO PHERA STREET JOIN SIBIS STREET .MALIZA DR TURN LEFT INTO MOFOKENG STREET TURN RIGHT MPHAHLELE STREET TURN LEFT INTO MAISANE STREET TURN RIGHT INTO KOMA RD TURN LEFT INTO LEGWALE STREET PROCEED STRAIGHT INTO EMDENI BUS TERMINUS .ALTERNATIVELY FROM OLD POTCH TURN INTO SAFA SIMBA STADIUM PROCEED MOROKA NANCEFIELD RD JOIN PHERA STREET AT CROSS RD TO EMDENI TERMINUS.

- 7.1.1.2 BARAGWANATH HOSPITAL MAIN TAXI RANK (Origin), Merafe Station (Next to Mapetla Bottle Store) (Destination) -GPCOJ(STS)7427(1001S310004D00121971)FROM BARA TURN RIGHT INTO OLD POTCH RD PROCEED STRAIGHT TO ZENEX (ESSO) GARAGE TURN RIGHT INTO MABALANE STREET TO MERAFE STATION.RETURN BACK.
- 7.1.1.2 BARAGWANATH HOSPITAL MAIN TAXI RANK (Origin), KLIPTOWN TAXI RANK (Destination) -GPCOJ(STS)7428(1001S310020S00121972)TURN RIGHT INTO OLD POTCH RD TURN LEFT INTO MOROLA STREET PROCEED INTO MODJADJI STREET INTO KLIPTOWN RD INTO KLIPTOWN TAXI MALL .ALTERNATIVELY TURN LEFT INTO MAROSADILEPE STREET PASS ROMA CHURCH PASS DR KHOA AND BACK TO MDJADJI STREET TO KLIPTOWN TAXI MALL.
- 7.1.1.2 BARAGWANATH HOSPITAL MAIN TAXI RANK (Origin), LENASIA MAIN TAXI RANK (Destination) -GPCOJ(STS)7429(1001S31001SA00121973)7429 FROM BARA TURN RIGHT INTO OLD POTCH PRCEED STRAIGHT INTO PROTEA GARDENS MALL TURN LEFT INTO LENASIA LINK TURN RIGHT NIVARNA DR PROCEED GERMSBOK STREET TURN RIGHT INTO STATION PLAZA STREET .ALTERNATIVELY FROM LENASIA LINK PROCEED INTO ROSE AVE TURN RIGHT INTO STATION PLAZA STREET TO THE TAXI RANK.RETURN BACK
- 7.1.1.2 BARAGWANATH HOSPITAL MAIN TAXI RANK (Origin), Chiawelo (Doornkop / Soweto) (Destination) -GPCOJ(STS)7430(1001S312058700121994)FROM BARA TURN RIGHT INTO OLD POTCH RD PROCEED STRAIGHT TO CHIAWELO TURN RIGHT INTO TSIANDA STREET TSITHUTHUNI STREET INTO KUNENE TO TURN RIGHT INTO NDABA DR TURN INTO MDLALOSE DR TURN LEFT INTO RADEBE DR PROCEED STRAIGHT INTO LETSATSI STREET PROCEED STRAIGHT TO NALEDI EXT 2.
- 7.1.1.3 Baragwanath Hospital Main Taxi Rank (old Potchefstroom Road) (Origin), Green Village (Shenza St) (Destination) -GPCOJ(STS)7431(10008210003Z00122075)FROM BARA TURN RIGHT INTO OLD POTCH STRAIGHT TO CHIAWELO AND TURN INTO TSIAND STREET TO TSITHUTHUNE STREET INTO KUNENE STREET AND TURN RIGHT NDABA DRIVE TURN RIGHT INTO MDLALOSE DR TURN LEFT INTO RADEBE DR PROCEED STRAIGHT INTO LETSATSI STREET PROCEED STRAIGHT INTO PROTEA STRAIGHT TO NALEDI EXT 2 CROSS THE BRIGE INTO PROTEA GLEN AND TURN RIGHT AT TOKOLOGO DAY CARE CENTER.
- 7.1.1.3 LENASIA TAXI RANK (Origin), Mofolo-Central (Diepkloof / Meadowlands) (Destination) -GPCOJ(STS)7432(10021P12058O00122078)STATION PLAA TURN LEFT GERMSBOK TURN RIGHT INTO NIRVANA TURN LEFT INTO LENASIA LINK CROSS N12 INTO OLD POTCH RD TURN RIGHT POTCH RD PROCEED STRAIGHT INTO ROODEPOORT RD TURN LEFT AND PROCEED STRAIGHT TO PHERA ROADD AT CROSS ROAD C.W.J.
- 7.1.1.3 KLIPTOWN TAXI RANK (Origin), Emdeni (Doornkop / Soweto) (Destination) -GPCOJ(STS)7433(10020S12057U00122081)FROM KLIPTOWN TAXI RANK TURN RIGHT TO KLIPVALLEY RD TURN RIGHT INTO MODJADJI STREET PROCEED TO PIMVILLE CLINIK AND TURN LEFT CONTINUE TO KENNY"S BRICKS (BLUE FLAME) TURN LEFT INTO OLD POTCH RD PROCEED TO ROODEPORT RD AND TURN RIGHT PROCEED TO CROSS RD AND TURN LEFT INTO PHELA STREET JOIN BARAGWANATH TO EMDENI TERMINUS.ALTINATIVE ROUTE FROM KLIPTOWN TAXI RANK TURN RIGHT INTO KLIPVALLEY RD PROCEED STRAIGHT TO OLD POTCH RD AND TURN LEFT JOIN THE MAIN ROUTE.
- 7.1.1.3 Mofolo-Central (Diepkloof / Meadowlands) (Origin), Merafe Station (Next to Mapetla Bottle Store) (Destination) -GPCOJ(STS)7434(12058O10004D00122082)FROM CROSS RD TURN RIGHT INTO RODEPOORT RD TURN RIGHT INTO OLD POTCH RD PROCEED TO ZENEX GARAGE AND TURN RIGHT INTO MABALANE STREET AND CONTINUE TO MERAFE STATION TAXI RANK.
- 7.1.1.3 HIGHGATE SHOPPING CENTRE TAXI RANK (Origin), Emdeni (Doornkop / Soweto) (Destination) -GPCOJ(STS)7435(1001XC12057U00122083)FROM HIGHGATE TURN RIGHT INTO COMANDO RD CROSS MAIN REEF RD INTO NEW CANANDA RD TURN RIGHT INTO SOWETO HIGHWAY TURN LEFT INTO KLIPVALLEY RD PASS NANCEFIELD HOSTEL TURN RIGHT INTO OLD POTCH RD TURN RIGHT RODEPOORT RD TURN LEFT INTOPHELA STREET JOIN THE BARA --NALEDI --EMDENI TERMINUS ROUTE. ALTERNATIVE ROUTE TURN RIGHT AT NANCEFIELD HOSTEL INTO MOROKA NANCEFIELD RD JOIN THE MAIN ROUTE IN PHELA STREET AND PROCEED TO EMDENI TERMINUS.

- 7.1.1.3 HIGHGATE SHOPPING CENTRE TAXI RANK (Origin), Merafe Station (Next to Mapetla Bottle Store) (Destination) -GPCOJ(STS)7436(1001XC10004D00122084)FROM HIGHGATE TURN RIGHT INTO COMMANDO DR CROSS MAIN REEF RD INTO NEW CANANDA RD PROCEED TO SOWETO HIGHWAY AND TURN RIGHT TURN LEFT INTO KLIPSPRUIT VALLEY RD PROCEED AND TURN RIGHT INTO OLD POTCH RD PASS MOROKA SAPS TURN RIGHT INTO MABALANE STREET AND PROCEED TO MERAFE STATION TAXI RANK.
- 7.1.1.3 HIGHGATE SHOPPING CENTRE TAXI RANK (Origin), KLIPTOWN TAXI RANK (Destination) -GPCOJ(STS)7437(1001XC10020S00122085)FROM HIGHGATE TURN RIGHT INTO COMMANDORD CROSS MAIN REEF RD INTO NEW CANANDA RD TURN RIGHT INTO SOWETO HIGHWAY TURN LEFT INTO KLIPSPRUIT VALLEY RD PROCEED AND TURN LEFT INTO MOROKA NANCEFIELD TURN LEFT INTO OLD POTCH RD TURN RIGHT INTOMOROLA STREET PROCEED TO MODJADJI STREET, TURN LEFT INTO KLIPSPRUIT VALLEY RD TURN AT SISULU SQUARE TURN LEFT INTO KLIPTOWN TAXI RANK.
- 7.1.1.3 HIGHGATE SHOPPING CENTRE TAXI RANK (Origin), Protea Glen (Doornkop / Soweto) (Destination) -GPCOJ(STS)7438(1001XC12057R00122087)FROM HIGHGATE TURN RIGHT INTO COMMANDO RD CROSS MAIN REEF RD ,PROCEED TO NEW CANANDA RD AND TURN RIGHT INTO SOWETO HIGHWAY TURN LEFT INTO KLIPSPRUIT VALLEY RD TURN RIGHT INTO OLD POTCH RD PROCEED TO MOROKA (SAPS) AND CHIAWELO AND BP MANGALANI GARAGE TURN RIGHT INTO TSHIANDA STREET PROCEED TO TSHITHUTHUNI STREET JOIN KUNENE STREET TURN RIGHT INTO NDABA STREET TURN RIGHT INTO MDLALOSE STREET TURN LEFT INTO RADEBE DR PROCEED TO LETSATSI STREET TURN LEFT AND PROCEED TO TOKOLOGO CENTER AND TURN RIGHT EXT 11,12,13AND PROCEED TO PROTEA GLEN EXT 1,2,3.4,5,6,7 AND 8.
- 7.1.1.3 BARAGWANATH HOSPITAL MAIN TAXI RANK (Origin), Protea Glen (Doornkop / Soweto) (Destination) -GPCOJ(STS)7439(1001S312057R00122129)FROM BARA TURN RIGHT INTO OLD POTCH RD PROCEED TO CHIAWELO AND PROTEA NORTH PASS PROTEA GLEN INTO IMPALA RD TURN RIGHT INTO R 559 PASS WATER WORKS INTO GLEN RIGDE AND EXT 9.RETURN BACK
- 7.1.1.3 BARAGWANATH HOSPITAL MAIN TAXI RANK (Origin), Klipspruit Ext 2 (Francis & Adams Ave) (Destination) -GPCOJ(STS)7440(1001S310005000122133)FROM BREE STREET MALL TURN LEFT INTO GWIGWI MRWEBI STREET TURN RIGHT NTEMI PILISO STREET TURN LEFT INTO CARR STREET PROCEED TO M1 WEST ON RAMP TURN INTO M2 SOUTH PROCEED TO N12 HIGHWAY OFF RAMP AT OLD POTCH RD ANG TURN RIGHT AND PROCEED TO BARA TAXI RANK PAS ORLAND GARAGE TO KLIPSPRUIT TURN RIGHT INTO MOKOENA STRJOIN MOROKA NANCEFIELD RD PASS NANCEFIELD HOSTEL TURN LEFT INTO KLIPSPRUIT VALLEY RD AND TURN LEFT INTO KLIPSPRUIT EXT 2 (FRED CLARK).
- 7.1.1.4 LENASIA TAXI RANK (Origin), LERATONG TAXI RANK (Destination) -GPCOJ(STS)7441(10021P1001ZN00122134)FROM LENASIA TAXI RANK INTO STATION PLAZA STREET TURN LEFT INTO GEMSOBOK STREET TURN RIGHT INTO NIVANA RD PROCEED TO BP GARAGE AND TURN LEFT INTO LENASIA LINK TURN LEFT AND N12 HIGHWAY TURN RIGHT AT WATER WORK AND JOIN IMPALA RD R558 PASS PROTEA GLEN EXT 11 PASS GREEN VILLAGE PROCEED AND CROSSMAIN REEF RD TURN LEFT INTO LERATONG TAXI RANK RETURN JOURNEY SAME ROUTE.
- 7.1.1.4 Mofolo-Central (Diepkloof / Meadowlands) (Origin), ORANGE FARM TAXI RANK (Destination) -GPCOJ(STS)74442(12058O1001YY00122135)FROM CROSS RD INTO RODEPOORT RD TURN RIGHT INTO OLD POTCH PROCEED TO MOROKA SAPS PASS BP MANGALANI GARAGE TO PROTEA GARDENS MALL TURN LEFT INTO LENASIA LINK TURN LEFT INTO NIVANA RD PROCEED TO FRUIT EN VAGE TURN RIGHT INTO KLIPSPRUIT VALLEY PASS LENMED CLINIC TO LENASIA SOUTH TURN ITO R553 GOLDEN HIGHWAY TURN RIGHT AND PROCEED STRAIGHT TO ORANGE FARM TAXI RANK. RETURN BACK
- 7.1.1.4 Protea (Doornkop / Soweto) (Origin), Protea (Doornkop / Soweto) (Destination) -GPCOJ(STS)7443(12057X12057X00122136)FROM THE TAXI RANK INTO OLD POTCH RD TURN LEFT INTO ALKHINE STREET INTO NDABA DR TURN RIGHT INTO MDLALOSE STREET TURN LEFT INTO RADEBE DR JOIN LETSATSI STREET PROCEED TO NALEDI EXT 2RETURN JOURNEY SAME ROUTE .ALTERNATIVELY ROUTE FROM MDLALOSE STREET TURN LEFT AND PROCEED TO CASBAN TURN LEFT INTO PROTEA GLEN EXT 1-8 OR TURN RIGHT TO WILD CHESTNUT CROSS IMPALA RD TO PRETEA GLEN EXT 11, 12, 13 AND GREEN VILLAGE VIA IMPALA RD.RETURN BACK.

- 7.1.1.4 Naledi Station (Nkadimeng st) (Origin), Protea Glen (Doornkop / Soweto) (Destination) -GPCOJ(STS)7444(10004612057R00122137)FROM NALEDI STATION TURN RIGHT INTO LETSATSI STREET TURN LEFT TO PROTE GLEN AT TOKOLOGO TURN RIGHT TO GREEN VILLAGE .ALTERNATIVELY TURN LEFT TO PROTEA GLEN EXT 1-2, 3, 4
- 7.1.1.4 KLIPTOWN TAXI RANK (Origin), Protea Glen (Doornkop / Soweto) (Destination) -GPCOJ(STS)7445(10020S12057R00122143)TURN RIGHT AT KLIPTOWN AND TURN LEFT TO MDJADJI STREET TO MNITAMBO STREET TURN LEFT INTO MBOLEKWA STREET TURN LEFT INTO MAVISAUKELA INTO VIKE STREET TURN LEFT INTO MHLABA STREET TURN RIGHT INTO WISANI PROCEED TO KALINDE CROSS POTCH RD INTO ALKHINE PROCEED STRAIGHT PASSSAPS PROTEA MDLALOSE STREET TURN RIGHT AND TURN LEFT RADEBE STREET PROCEED INTO LETSATSI STREET STRAIGHT INTO NALEDI EXT PASS NALEDI STATION SOUTH CROSS THE BRIDGE INTO PROTEA GLEN EXT 1 TURN RIGHT INTO TOKTLOGO DAY CARE PASS THUBELISHA INTO MINI CLINIC AT GREEN VILLEGE AND RETURN BACK THE SAME ROUTE TO KLIPTOWN.
- 7.1.1.4 KLIPTOWN TAXI RANK (Origin), Nancefield (Ennerdale / Orange Farm) (Destination) -GPCOJ(STS)7446(10020S12058C00122146)FROM KLIPTOWN TURN RIGHT INTO KLIPTOWN RD AND TURN RIGHT INTO MDJADJI STREET PROCEED STRAIGHT INTO SOWETO COLLEGE CROSS OLD POTCH RD INTO MBAMRISA RD INTO LOEMBE STREET TURN RIGHT INTO TSOLO STREET PROCEED STRAIGHT AND CROSS RIVER INTO RAILWAY CROSS AND RETURN BACK TO KLIPTOWN
- 7.1.1.4 BARAGWANATH HOSPITAL MAIN TAXI RANK (Origin), LERATONG TAXI RANK (Destination) -GPCOJ(STS)7447(1001S31001ZN00122150)FROM BARA TURN RIGHT INTO OLD POTCH RD PROCEED STRAIGHT TO INTO PROTEA GARDENS AND TURN RIGHT INTO ALKHINE STREET PROCEED STRAIGHT INTO MDLALOSE STREET AND TURN LEFT INTO PROTEA GLEN EXT 2 ON PROTEA BLVD STREET INTO R558 KRUGERSDORP PROCEED STRAIGHT CROSS MAIN REEF RD INTO LERATONG HOSPITAL TAXI RANK AND RETURN BACK
- 7.1.1.4 LENASIA TAXI RANK (Origin), Protea Glen (Doornkop / Soweto) (Destination) -GPCOJ(STS)7448(10021P12057R0012226)FROM STATION PLAZA STREET TURN LEFT INTO GERMSBOK STREET TURN RIGHT INTO NIRVANA DR TURN LEFT INTO LENASIA LINK AND TURN LEFT INTO N12 WEST PROCEED STRAIGHT AND TURN RIGHT INTO R558 KRUGERSDORP RD TURN RIGHT INTO UBAMBO GLEN EXT 1-8TURN LEFT INTO WILD CHESTNUT STREET INTO PROTEA BLVD STREET CROSS R558 INTO PROTEA GLEN EXT 11, 12, 13 AND 16.RETURN BACK.
- 7.1.1.4 Klipspruit Ext 2 (Francis & Adams Ave) (Origin), JOHANNESBURG METRO MALL TAXI RANK (Destination) -GPCOJ(STS)7449(1000501001RW00122228)FROM KLIPSRUIT TURN RIGHT INTO KLIP VALLELY RD TURN LEFT INTO MOROKA NANCEFIELD RD CROO THE RAILWAY LINE INTO PIMVOLLE TURN LEFT INTO MBABISA DR PROCEED STRAIGHT INTO OLD POTCH RD TURN LEFT INTO POTCH RD PASS BARAGWANATH HOSPITAL INTO N12 EAST PASS BOOYSEN OFF RAMP PROCEED STRAIGHT INTO SELBY OFF RAMP INTO VILLAGE MAIN STREET TURN LEFT INTO SAURE STREET AND TURN RIGHT PRESIDENT STREET UP TO END STREET AND TURN LEFT INTO JEPPE STREET PROCEED STRAIGHT INTO SAUER STREET TURN RIGHT INTO SAURE TURN LEFT INTO GWIGWI MRWEBI STREET INTO METRO MALL TAXI RANK AND RETURN BACK TO (FRED CLARK) KLIPSRUIT EXT 2.
- 7.1.1.4 Protea Glen (Doornkop / Soweto) (Origin), ORANGE FARM TAXI RANK (Destination) -GPCOJ(STS)7450(12057R1001YY00122229)FROM THUBELISHA TO MINI CLINIC INTO R558 KRUGERSDORP TURN LEFT PROCEED STRAIGHT INTO N12 EAST OFF RAMP ON KLIPSPRUIT VALLEY CROSS NIRVANA DR EAST R554 PASS LENMED CLINIC INTO GRASMERE INTERSECTION FINE TOWN TURN LEFT AND TURN RIGHT INTO GOLDEN HIGHWAY R553 PASS MAGSON MANOR PASS MNTANI MINI MARKET TURN LEFT INTO ORANGE FARM EXT2 PASS SKHUMBUZO HIGH SCHOOL AND TURN LEFT INTO THE TAXI RANK.
- 7.1.1.5 BARAGWANATH HOSPITAL MAIN TAXI RANK (Origin), FOCHVILLE MAIN TAXI RANK (Destination) -GPCOJ(STS)7451(1001S36001HD10122237)FROM BARA TURN RIGHT INTO OLD POTCH ROAD PROCEED STRAIGHT INTO LENASIA LINK TURN LEFT INTO N12 WEST PASS ZUURBEKOM PASS LEBANON MINES TURN LEFT INTO CROSS ROAD FOCHVILLE AND CARLTONVILLE ROAD TURN RIGHT TO PRESIDENT STREET INTO CIRCLE OPPOSITE ZENNEX GARAGE AND SHELL GARAGE INTO KOKOSI TAXI RANK. RETURN BACK
- 7.1.1.5 LENASIA TAXI RANK (Origin), FOCHVILLE MAIN TAXI RANK (Destination) -GPCOJ(STS)7452(10021P1001FX10122256)FROM LENZ TO STATION PLAZA STREET INTO GERMSBOK STREET TURN RIGHT TO NIRVANA DRIVE TO LENASIA LINK TURN LEFT INTO N12 WEST PROCEED STRAIGHT INTO FOCHVILLE CROSS TURN LEFT PROCEED TO PRESIDENT STREET INTO CIRCLE OPPOSITE ZENEX GARAGE AND SHELL GARAGE INTO KOKOSI TAXI RANK AND RETURN BACK TO LENASIA STATION

- 7.1.1.5 LENASIA TAXI RANK (Origin), Protea (Doornkop / Soweto) (Destination) -GPCOJ(STS)7454(10021P12057X00122258)FROM LENASIA TAXI RANK TURN LEFT INTO STATION PLAZA STREET TURN LEFT INTO GERMSBOK TURN RIGHT INTO NIRVANA DR PROCEED STRAIGHT TURN LEFT INTO LENASIA LINK N12 WEST INTO TURN RIGHT INTO R558 KRUGERSDORP TURN LEFT INTO R558 RANDFONTEIN PROCEED STRAIGHT PASS PROTEA GLEN EXT GLEN 12 &13 TURN RIGHT INTO MAIN ENTRANCE .
- 7.1.1.5 Bree A (Bree Street) (Origin), Chiawelo (Doornkop / Soweto) (Destination) -GPCOJ(STS)7455(1000F112058700122259)FROM BREE STREET TAXI RANK TURN LEFT INTO GWIGWI MRWEBI STREET TURN RIGHT INTO NTEMI PILISO STREET TURN LEFT INTO CARR STREET TURN RIGHT INTO MIRRAM MAKEBA STREET JOIN M2 SOUTH FREEWAY JOIN N12 WEST OFF RAMP INTO DOORNKOP MILITARY CAMP TURN RIGHT INTO OLD POTCH RD PROCEED STRAIGHT TURN LEFT INTO KLIPSPRUIT VALLEY TURN RIGHT INTO MOROLA STREET JOIN MNTAMBO STREET TURN LEFT PROCEED TO MHLABA TURN LEFT INTO MBOLEKWE TURN LEFT INTO NEMATSWERANE INTO TSHARITSE STREET LEFT MAVISAUKELA STREET INTO VIKE STREET TURN RIGHT WISANI JOIN KALINDE STREET INTO OLD POTCH RD RETURN BACK TO JOHANNESBURG C.B.D AREA.
- 7.1.1.5 POLLY (Johannesburg CBD) (Origin), Chiawelo (Doornkop / Soweto) (Destination) -GPCOJ(STS)7456(135KE512058700122260)FROM POLLY STREET TAXI RANK -FARADAY TURN LEFT INTO ANDERSON STREET TURN LEFT INTO VON WELLIGHT STREET TURN RIGHT INTO WEMMER JUBILEE RD TO ELOFF STREET TURN RIGHT INTO STOTT STREET TO M2 WEST HIGHWAY OFF RAMP INTO OLD POTCH RD PROCEED STRAIGHT TURN RIGHT INTO KLIPSPRUIT VALLY TURN LEFT INTO MOROLA STREET JOIN MNTAMBO STREET PROCEED TO MHLABA TURN LEFT INTO MBOLEKWA TURN LEFT INTO NEMATSWERANE INTO TSHARITSE STREET TURN LEFT INTO MAVISAUKELA STREET INTO VIKE STREET TURN RIGHT INTO WISANI JOIN KALINDE STREET INTO OLD POTCH RD RETURN BACK TO J.H.B. C.BA.D AREA
- 7.1.1.5 LENASIA TAXI RANK (Origin), CARLETONVILLE MAIN TAXI RANK (Destination) -GPCOJ(STS)7453(10021P60000M10122261)FROM LENASIA TAXI RANK TURN RIGHT INTO STATION PLAZA STREET TURN LEFT INTO GERMBOK STREET TURN RIGHT INTO NIRVANA DR PROCEED STRAIGHT TURN LEFT LENASIA LINK INTO N12WEST PASS ZUURBEKOM PASS LEBANON TURN RIGHT TURN RIGHT INTO CARLTONVILLE TURN RIGHT INTO WEST DREIFONTEIN MINES CROSS RAILWAY LINE CROSS MAIN STREET TURN LEFT INTO TAXI RANK.
- 7.1.1.5 VON BRANDIS STREET TEMPORARY ALLOCATED TAXI RANK (JOHANNESBURG) (Origin), CHIAWELO FANANANI (ESO RANK) (Destination) GPCOJ(STS)7457(1001FU10022I00122262)FROM VON BRANDIS STREET TURN RIGHT ITO ANDRERSON STREET TURN LEFT INTO ELOFF STREET PROCEEDSTRAIGHT TO ELOFF EXT TURN RIGHT INTO STOTT STREET TURN RIGHT INTO M1 WEST ON RAMP TO M2 SOUTH TO N12 HIGHWAY OFF RAMP INTO OLD POTCH PROCEED STRAIGHT TURN RIGHT INTO KLIPSPRUIT VALLEY TURN LEFT INTO MOROLA STREET JOIN MNTAMBO STREET PROCEED TO MHLABA TURN LEFT INTO MBOLEKWA TURN LEFT INTO VIKE STREET TURN RIGHT INTO STREET INTO TSHARITSE STREET TURN LEFT INTO MVISAUKELA STREET INTO VIKE STREET TURN RIGHT INTO WISANI JOIN KALINDE STREET INTO OLD POTCH RD RETURN BACK TO JOHANNESBURG CBD.
- 1) AOGPGP0113381 2) MJ MALINDI 5508115333087
 3) 552001, ZONE 3, SEBOKENG, 1983 Civic Centre Taxi

 6
 Association

 4) LGPGP0124259
 Replacement of Vehicle

 6)
 5) 1 x 15 (Seating)

 6)
 Gazette Number:
- 7.1.) Proposed List of Routes
- 7.1.1.) Minibus taxi-type service
- 7.1.1.1. RESIDENSIA TEMPORARY ALLOCATED TAXI RANK (Origin), VANDERBIJLPARK BOIPATONG TJHABATSATSI TAXI RANK (Destination) - GPSDMCCTA0101A6(1001HT1001IT00051593)FROM RESIDENSIA TEMPORARY ALLOCATED TAXI RANK LOAD TURN RIGHT INTO UNION ROAD PROCEED AND TURN RIGHT INTO UNION ROAD DROP OFF AND LOAD TURN LEFT INTO ADAMS ROAD DROP OFF AND LOAD ALONG THE ROUTE DROP OFF AND LOAD TURN LEFT INTO MOSHOESHOE ROAD DROP OFF AND LOAD AT KENANA PROCEEDING ALONG THIS ROUTE DROP OFF AND LOAD AT FOLLOWING POINTS: ZONE 12, 11, 10, MASOHENG POST OFFICE, SEBOKENG HOSTEL, SEBOKENG HOSPITAL, HOUTHEUWEL SOCIAL WELFARE DEPARTMENT AND AT CLINIX PROCEED STRAIGHT ON FRIKKIE MEYER EXTENSION JOIN FRIKKIE MEYER BLVD ALONG THE ROUTE DROP OFF AND LOAD UNTIL BOIPATONG FACTORIES DROP OFF AND LOAD AT LICENCE DEPARTMENT DROP OFF AND LOAD TURN LEFT INTO KLASSIE HAVENGA/LIVING STONE STREET AT LIBRARY BUS STOP DROP OFF AND LOAD TURN RIGHT INTO HANS STRYDOM AND TURN RIGHT INTO ERIC LOUW TURN RIGHT INTO

VANDERBIJLPARK PARK SQUARE CIVIC CENTRE TAXI RANK DROP OFF AND LOAD RETURN BACK THE SAME ROUTE TO RESIDENSIA TEMPORARY ALLOCATED TAXI RANK.

- 7.1.1.2. RESIDENSIA TEMPORARY ALLOCATED TAXI RANK (Origin), VANDERBIJLPARK BOIPATONG TJHABATSATSI TAXI RANK (Destination) - GPSDMCCTA0101(1001HT1001IT00051594)FROM RESIDENSIA TEMPORARY ALLOCATED TAXI RANK LOAD TURN RIGHT INTO UNION ROAD PROCEED AND TURN RIGHT INTO UNION ROAD DROP OFF AND LOAD TURN LEFT INTO ADAMS ROAD DROP OFF AND LOAD ALONG THE ROUTE DROP OFF AND LOAD TURN LEFT INTO MOSHOESHOE ROAD DROP OFF AND LOAD AT KANANA PROCEEDING ALONG THIS ROUTE DROP OFF AND LOAD AT FOLLOWING POINTS: ZONE 12, 11, 10, MASOHENG POST OFFICE, SEBOKENG HOSTEL, SEBOKENG HOSPITAL, HOUTHEUWEL SOCIAL WELFARE DEPARTMENT AND AT CLINIX PROCEED STRAIGHT ON FRIKKIE MEYER EXTENSION JOIN FRIKKIE MEYER BLVD ALONG THE ROUTE DROP OFF AND LOAD UNTIL BOIPATONG FACTORIES DROP OFF AND LOAD TURN LEFT INTO NOBLE BLVD DROP OFF AND LOAD AND PROCEED STRAIGHT TO BOIPATONG TJHABATSATSI TAXI RANK AND RETURN BACK THE SAME ROUTE TO RESIDESIA TEMPORARY ALLOCATED TAXI RANK.
- 7.1.1.3. RESIDENSIA TEMPORARY ALLOCATED TAXI RANK (Origin), VANDERBIJLPARK PARK SQUARE CIVIC CENTRE TAXI RANK (Destination) - GPSDMCCTA0103A4(1001HT1001IT00051595)FROM RESIDENSIA TEMPORARY ALLOCATED TAXI RANK LOAD JOIN SEBE STREET TURN RIGHT INTO JOHAN VAN DER MERWE STREET TURN LEFT INTO VILAKAZI STREET AND LOADING ALONG THE FOLLOWING ZONES: 6, 7, 8 JOIN WESSILS MMOTA STREET AND LOAD ALONG ZONE 10,11 AND 12 DROP OFF AND LOAD TURN LEFT INTO MOSHOESHOE ROAD DROP OFF AND LOAD TURN RIGHT INTO LEROTHODI STREET AT THE CLINIC TURN LEFT INTO ZONE 13 AND JOIN MONNAFELA STREET PROCEED STRAIGHT AND TURN RIGHT AND LEFT INTO ZONE 14 TURN RIGHT PASS BOTEBOTSEBO HIGH SCHOOL ALONG THE ROUTE DROP OFF AND LOAD AT THE FOURWAYS STOP TURN LEFT AND PROCEED TURN LEFT AND PROCEED STRAIGHT DROP OFF AND LOAD AT ZONE 16 AND 17 PROCEED PASS COMMUNITY HALL UNTIL MOSHOESHOE ROAD FOURWAYS STOP AT MASOHENG POST OFFICE TURN RIGHT, SEBOKENG HOSTEL, SEBOKENG HOSPITAL, HOUTHEUWEL SOCIAL WELFARE DEPARTMENT AND AT CLINIX PROCEED STRAIGHT ON FRIKKIE MEYER EXTENSION JOIN FRIKKIE MEYER BLVD ALONG THE ROUTE DROP OFF AND LOAD UNTIL BOIPATONG FACTORIES DROP OFF AND LOAD PROCEED PASS TRAFFIC TESTING GROUND CORNER DELFOS & FRIKKIE MEYER DROP OFF AND LOAD AT LICENCE DEPARTMENT DROP OFF AND LOAD TURN LEFT INTO KLASSIE HAVENGA/LIVING STONE STREET AT LIBRARY BUS STOP DROP OFF AND LOAD TURN RIGHT INTO HANS STRYDOM AND TURN RIGHT INTO ERIC LOUW TURN RIGHT INTO VANDERBIJLPARK PARK SQUARE CIVIC CENTRE TAXI RANK DROP OFF AND LOAD RETURN BACK THE SAME ROUTE TO RESIDENSIA TEMPORARY ALLOCATED TAXI RANK.
- 7.1.1.4. RESIDENSIA TEMPORARY ALLOCATED TAXI RANK (Origin), VANDERBIJLPARK PARK SQUARE CIVIC CENTRE TAXI RANK (Destination) GPSDMCCTA0103A2(1001HT1001IT00051596)FROM RESIDENSIA TEMPORARY ALLOCATED TAXI RANK LOAD JOIN SEBE STREET TURN RIGHT INTO JOHAN VAN DER MERWE STREET TURN LEFT INTO VILAKAZI STREET AND LOADING ALONG THE FOLLOWING ZONES: 6, 7, 8 JOIN WESSILS MMOTA STREET AND LOAD ALONG ZONE 10,11 AND 12 DROP OFF AND LOAD TURN LEFT INTO MOSHOESHOE ROAD DROP OFF AND LOAD TURN RIGHT INTO LEROTHODI STREET AT THE CLINIC TURN LEFT INTO ZONE 13 PROCEED STRAIGHT AND TURN RIGHT AND LEFT INTO ZONE 14 TURN LEFT AT ZONE 14 SHOPPING COMPLEX ALONG THE ROUTE DROP OFF AND LOAD TURN RIGHT INTO MOSHOESHOE ROAD DROP OFF AND LOAD AT MASOHENG POST OFFICE, SEBOKENG HOSTEL, SEBOKENG HOSPITAL, HOUTHEUWEL SOCIAL WELFARE DEPARTMENT AND AT CLINIX PROCEED STRAIGHT ON FRIKKIE MEYER EXTENSION JOIN FRIKKIE MEYER BLVD ALONG THE ROUTE DROP OFF AND LOAD UNTIL BOIPATONG FACTORIES DROP OFF AND LOAD AT MASOHENG THE ROUTE DROP OFF AND LOAD UNTIL BOIPATONG FACTORIES DROP OFF AND LOAD AT LICENCE DEPARTMENT AND AT CLINIX PROCEED STRAIGHT ON FRIKKIE MEYER DROP OFF AND LOAD AT LICENCE DEPARTMENT AND AT CLINIX PROCEED STRAIGHT ON FRIKKIE MEYER DROP OFF AND LOAD AT LICENCE DEPARTMENT DROP OFF AND LOAD TURN LEFT INTO KLASSIE HAVENGA/LIVING STONE STREET AT LIBRARY BUS STOP DROP OFF AND LOAD TURN RIGHT INTO HANS STRYDOM AND TURN RIGHT INTO ERIC LOUW TURN RIGHT INTO VANDERBIJLPARK PARK SQUARE CIVIC CENTRE TAXI RANK DROP OFF AND LOAD RETURN BACK THE SAME ROUTE TO RESIDENSIA TEMPORARY ALLOCATED TAXI RANK.
- 7.1.1.5. RESIDENSIA TEMPORARY ALLOCATED TAXI RANK (Origin), VANDERBIJLPARK PARK SQUARE CIVIC CENTRE TAXI RANK (Destination) - GPSDMCCTA0103(1001HT1001IT00051597)FROM RESIDENSIA TEMPORARY ALLOCATED TAXI RANK LOAD JOIN SEBE STREET TURN RIGHT INTO JOHAN VAN DER MERWE STREET TURN LEFT INTO VILAKAZI STREET AND LOADING ALONG THE FOLLOWING ZONES: 6, 7, 8 JOIN WESSILS MMOTA STREET AND LOAD ALONG ZONE 10,11 AND 12 DROP OFF AND LOAD TURN LEFT INTO MOSHOESHOE ROAD DROP OFF AND LOAD PROCEEDING ALONG THIS ROUTE DROP OFF AND LOAD AT FOLLOWING POINTS: ZONE 11, 10, MASOHENG POST OFFICE, SEBOKENG HOSTEL, SEBOKENG HOSPITAL, HOUTHEUWEL SOCIAL WELFARE DEPARTMENT AND AT CLINIX PROCEED STRAIGHT ON FRIKKIE MEYER EXTENSION JOIN FRIKKIE MEYER BLVD ALONG THE ROUTE DROP OFF AND LOAD UNTIL BOIPATONG FACTORIES DROP OFF AND LOAD AT LICENCE DEPARTMENT DROP OFF AND LOAD TURN LEFT INTO KLASSIE HAVENGA/LIVING STONE STREET AT LIBRARY BUS STOP DROP OFF AND LOAD TURN RIGHT INTO KLASSIE HAVENGA/LIVING STONE STREET AT LOW TURN RIGHT INTO VANDERBIJLPARK PARK SQUARE CIVIC CENTRE TAXI RANK DROP OFF AND LOAD RETURN BACK THE SAME ROUTE TO RESIDENSIA TEMPORARY ALLOCATED TAXI RANK.

- 7.1.1.6. RESIDENSIA TEMPORARY ALLOCATED TAXI RANK (Origin), VANDERBIJLPARK BOIPATONG TJHABATSATSI TAXI RANK (Destination) - GPSDMCCTA0101A5(1001HT1001IT00051598)FROM RESIDENSIA TEMPORARY ALLOCATED TAXI RANK LOAD JOIN SEBE STREET TURN RIGHT INTO JOHAN VAN DER MERWE STREET TURN LEFT INTO VILAKAZI STREET AND LOADING ALONG THE FOLLOWING ZONES: 6, 7, 8 JOIN WESSILS MMOTA STREET AND LOAD ALONG ZONE 10,11 AND 12 DROP OFF AND LOAD TURN LEFT INTO MOSHOESHOE ROAD DROP OFF AND LOAD TURN RIGHT INTO LEROTHODI STREET AT THE CLINIC TURN LEFT INTO ZONE 13 AND JOIN MONNAFELA STREET PROCEED STRAIGHT AND TURN RIGHT AND LEFT INTO ZONE 14 TURN RIGHT PASS BOTEBOTSEBO HIGH SCHOOL ALONG THE ROUTE DROP OFF AND LOAD AT THE FOURWAYS STOP TURN LEFT AND PROCEED TURN LEFT AND PROCEED STRAIGHT DROP OFF AND LOAD AT ZONE 16 AND 17 PROCEED PASS COMMUNITY HALL UNTIL MOSHOESHOE ROAD FOURWAYS STOP AT MASOHENG POST OFFICE TURN RIGHT, SEBOKENG HOSTEL, SEBOKENG HOSPITAL, HOUTHEUWEL SOCIAL WELFARE DEPARTMENT AND AT CLINIX PROCEED STRAIGHT ON FRIKKIE MEYER EXTENSION JOIN FRIKKIE MEYER BLVD ALONG THE ROUTE DROP OFF AND LOAD UNTIL BOIPATONG FACTORIES DROP OFF AND LOAD TURN LEFT INTO NOBLE BLVD DROP OFF AND LOAD AND PROCEED STRAIGHT TO VANDERBIJLPARK BOIPATONG TJHABATSATSI TAXI RANK DROP OFF AND LOAD PICKING UP AT ZONE 4 PICKING UP AND FEEDING TJHABATSATSI TAXI RANK AND RETURN BACK THE SAME ROUTE TO RESIDESIA TEMPORARY ALLOCATED TAXI RANK.
- 7.1.1.7. RESIDENSIA TEMPORARY ALLOCATED TAXI RANK (Origin), VANDERBIJLPARK PARK SQUARE CIVIC CENTRE TAXI RANK (Destination) - GPSDMCCTA0103A3(1001HT1001IT00051599)FROM RESIDENSIA TEMPORARY ALLOCATED TAXI RANK LOAD JOIN SEBE STREET PROCEED STRAIGHT SELBOURNE ROAD ALONG THE ROUTE DROP OFF AND LOAD PASS ZONE 7 CLINIC INTO SMALL FARM EVATON (ZONE 8) PROCEED STRAIGHT AND TURN LEFT INTO BOUNDARY ROAD PASS MAKGALEMELE SHOPPING CENTRE TILL JOIN MOSHOESHOE ROAD TURN LEFT INTO MOSHOESHOE ROAD DROP OFF AND LOAD PROCEEDING ALONG THIS ROUTE DROP OFF AND LOAD AT FOLLOWING POINTS: ZONE 12, 11, 10, MASOHENG POST OFFICE, SEBOKENG HOSTEL, SEBOKENG HOSPITAL, HOUTHEUWEL SOCIAL WELFARE DEPARTMENT AND AT CLINIX PROCEED STRAIGHT ON FRIKKIE MEYER EXTENSION JOIN FRIKKIE MEYER BLVD ALONG THE ROUTE DROP OFF AND LOAD UNTIL BOIPATONG FACTORIES DROP OFF AND LOAD PROCEED PASS TRAFFIC TESTING GROUND CORNER DELFOS & FRIKKIE MEYER DROP OFF AND LOAD AT LICENCE DEPARTMENT DROP OFF AND LOAD TURN LEFT INTO KLASSIE HAVENGA/LIVING STONE STREET AT LIBRARY BUS STOP DROP OFF AND LOAD TURN LEFT INTO HANS STRYDOM AND TURN RIGHT INTO ERIC LOUW TURN RIGHT INTO VANDERBIJLPARK PARK SQUARE CIVIC CENTRE TAXI RANK DROP OFF AND LOAD RETURN BACK THE SAME ROUTE TO RESIDENSIA TEMPORARY ALLOCATED TAXI RANK.
- 7.1.1.8. RESIDENSIA TEMPORARY ALLOCATED TAXI RANK (Origin), VANDERBIJLPARK BOIPATONG TJHABATSATSI TAXI RANK (Destination) GPSDMCCTA0101A1(1001HT1001IT00051600)FROM RESIDENSIA TEMPORARY ALLOCATED TAXI RANK LOAD JOIN SEBE STREET TURN RIGHT INTO JOHAN VAN DER MERWE STREET TURN LEFT INTO VILAKAZI STREET AND LOADING ALONG THE FOLLOWING ZONES: 6, 7, 8 JOIN WESSILS MMOTA STREET AND LOAD ALONG ZONE 10,11 AND 12 DROP OFF AND LOAD TURN LEFT INTO MOSHOESHOE ROAD DROP OFF AND LOAD PROCEEDING ALONG THIS ROUTE DROP OFF AND LOAD AT FOLLOWING POINTS: ZONE 11, 10, MASOHENG POST OFFICE, SEBOKENG HOSTEL, SEBOKENG HOSPITAL, HOUTHEUWEL SOCIAL WELFARE DEPARTMENT AND AT CLINIX PROCEED STRAIGHT ON FRIKKIE MEYER EXTENSION JOIN FRIKKIE MEYER BLVD ALONG THE ROUTE DROP OFF AND LOAD UNTIL BOIPATONG FACTORIES DROP OFF AND LOAD TURN LEFT INTO NOBLE BLVD DROP OFF AND LOAD AND PROCEED STRAIGHT TO BOIPATONG TJHABATSATSI TAXI RANK DROP OFF AND LOAD PICKING UP AT ZONE 4 PICKING UP AND FEEDING TJHABATSATSI TAXI RANK AND RETURN BACK THE SAME ROUTE TO RESIDESIA TEMPORARY ALLOCATED TAXI RANK.
- 7.1.1.9. RESIDENSIA TEMPORARY ALLOCATED TAXI RANK (Origin), VANDERBIJLPARK BOIPATONG TJHABATSATSI TAXI RANK (Destination) - GPSDMCCTA0101A4(1001HT1001IT00051601)FROM RESIDENSIA TEMPORARY ALLOCATED TAXI RANK LOAD JOIN SEBE STREET PROCEED STRAIGHT SELBOURNE ROAD ALONG THE ROUTE DROP OFF AND LOAD PASS ZONE 7 CLINIC INTO SMALL FARM EVATON (ZONE 8) PROCEED STRAIGHT AND TURN LEFT INTO BOUNDARY ROAD PASS MAKGALEMELE SHOPPING CENTRE TILL JOIN MOSHOESHOE ROAD TURN LEFT INTO MOSHOESHOE ROAD DROP OFF AND LOAD PROCEEDING ALONG THIS ROUTE DROP OFF AND LOAD AT FOLLOWING POINTS: ZONE 12, 11, 10, MASOHENG POST OFFICE, SEBOKENG HOSTEL, SEBOKENG HOSPITAL, HOUTHEUWEL SOCIAL WELFARE DEPARTMENT AND AT CLINIX PROCEED STRAIGHT ON FRIKKIE MEYER EXTENSION JOIN FRIKKIE MEYER BLVD ALONG THE ROUTE DROP OFF AND LOAD UNTIL BOIPATONG FACTORIES DROP OFF AND LOAD TURN LEFT INTO NOBLE BLVD DROP OFF AND LOAD AND PROCEED STRAIGHT TO BOIPATONG TJHABATSATSI TAXI RANK AND RETURN BACK THE SAME ROUTE TO RESIDESIA TEMPORARY ALLOCATED TAXI RANK.
- 7.1.1.1 RESIDENSIA TEMPORARY ALLOCATED TAXI RANK (Origin), VANDERBIJLPARK PARK SQUARE CIVIC CENTRE TAXI RANK (Destination) - GPSDMCCTA0103A1(1001HT1001IT00051602)FROM RESIDENSIA TEMPORARY ALLOCATED TAXI LOAD RANK JOIN SEBE STREET PROCEED STRIAGHT INTO EASTERN BY-PASS LOADING

ALONG THE ROUTE JOIN LEBOHANG MAHATA STREET PASS EARTONSIDE STATION PROCEED TO KWAGASTROOM STATION PROCEED TO CORNER LEBOHANG MAHATA AND HOUTKOP WEG TURN LEFT INTO HOUTKOP WEG TURN RIGHT INTO HOUTKOP WEG AND TURN LEFT INTO MOSHOESHOE ROAD ALONG THE ROUTE DROP OFF AND LOAD AT MASOHENG POST OFFICE, SEBOKENG HOSTEL, SEBOKENG HOSPITAL, HOUTHEUWEL SOCIAL WELFARE DEPARTMENT AND AT CLINIX PROCEED STRAIGHT ON FRIKKIE MEYER EXTENSION JOIN FRIKKIE MEYER BLVD ALONG THE ROUTE DROP OFF AND LOAD UNTIL BOIPATONG FACTORIES DROP OFF AND LOAD PROCEED PASS TRAFFIC TESTING GROUND CORNER DELFOS & FRIKKIE MEYER DROP OFF AND LOAD AT LICENCE DEPARTMENT DROP OFF AND LOAD TURN LEFT INTO KLASSIE HAVENGA/LIVING STONE STREET AT LIBRARY BUS STOP DROP OFF AND LOAD TURN RIGHT INTO HANS STRYDOM AND TURN RIGHT INTO ERIC LOUW TURN RIGHT INTO VANDERBIJLPARK PARK SQUARE CIVIC CENTRE TAXI RANK DROP OFF AND LOAD RETURN BACK THE SAME ROUTE TO RESIDENSIA TEMPORARY ALLOCATED TAXI RANK.

- 7.1.1.1 RESIDENSIA TEMPORARY ALLOCATED TAXI RANK (Origin), VANDERBIJLPARK CIVIC CENTRE TAXI RANK (Destination) GPSDMCCTA0101A2(1001HT1001IT00051603)FROM RESIDENSIA TEMPORARY ALLOCATED TAXI LOAD RANK JOIN SEBE STREET PROCEED STRIAGHT INTO EASTERN BY-PASS LOADING ALONG THE ROUTE JOIN LEBOHANG MAHATA STREET PASS EARTONSIDE STATION PROCEED TO KWAGASTROOM STATION PROCEED TO CORNER LEBOHANG MAHATA AND HOUTKOP WEG TURN LEFT INTO HOUTKOP WEG AND TURN LEFT INTO HOUTKOP WEG AND TURN LEFT INTO HOUTKOP WEG AND TURN LEFT INTO MOSHOESHOE ROAD ALONG THE ROUTE DROP OFF AND LOAD AT MASOHENG POST OFFICE, SEBOKENG HOSTEL, SEBOKENG HOSPITAL, HOUTHEUWEL SOCIAL WELFARE DEPARTMENT AND AT CLINIX PROCEED STRAIGHT ON FRIKKIE MEYER EXTENSION JOIN FRIKKIE MEYER BLVD ALONG THE ROUTE DROP OFF AND LOAD AND PROCEED STRAIGHT TO BOIPATONG TJHABATSATSI TAXI RANK DROP OFF AND LOAD PICKING UP AT ZONE 4 PICKING UP AND FEEDING TAXI RANK.
- 7.1.1.1 PALM SPRINGS TEMPORARY ALLOCATED TAXI RANK (Origin), VANDERBIJLPARK BOIPATONG TJHABATSATSI TAXI RANK (Destination) - GPSDMCCTA0102(1001J81001IT00051604)FROM PALM SPRINGS TEMPORARY ALLOCATED TAXI RANK LOAD TURN RIGHT INTO WELGEVONDEN ROAD DROP OFF AND LOAD AT LAKESIDE ESTATE DROP OFF AND LOAD TURN RIGHT INTO 53RD ROAD DROP OFF AND LOAD JOIN SEBE STREET PROCEED STRIAGHT INTO EASTERN BY-PASS LOADING ALONG THE ROUTE JOIN LEBOHANG MAHATA STREET PASS EARTONSIDE STATION PROCEED TO KWAGASTROOM STATION PROCEED TO CORNER LEBOHANG MAHATA AND HOUTKOP WEG TURN LEFT INTO HOUTKOP WEG TURN RIGHT INTO HOUTKOP WEG AND TURN LEFT INTO MOSHOESHOE ROAD ALONG THE ROUTE DROP OFF AND LOAD AT MASOHENG POST OFFICE, SEBOKENG HOSTEL, SEBOKENG HOSPITAL, HOUTHEUWEL SOCIAL WELFARE DEPARTMENT AND AT CLINIX PROCEED STRAIGHT ON FRIKKIE MEYER EXTENSION JOIN FRIKKIE MEYER BLVD ALONG THE ROUTE DROP OFF AND LOAD UNTIL BOIPATONG FACTORIES DROP OFF AND LOAD TURN LEFT INTO NOBLE BLVD DROP OFF AND LOAD AND PROCEED STRAIGHT TO BOIPATONG TJHABATSATSI TAXI RANK AND RETURN BACK THE SAME ROUTE TO PALM SPRINGS TEMPORARY ALLOCATED TAXI RANK.
- 7.1.1.1 PALM SPRINGS TEMPORARY ALLOCATED TAXI RANK (Origin), VANDERBIJLPARK BOIPATONG TJHABATSATSI TAXI RANK (Destination) - GPSDMCCTA0102A1(1001J81001IT00051605)FROM PALM SPRINGS TEMPORARY ALLOCATED TAXI RANK LOAD TURN LEFT INTO WOLGEVONDEN STREET TURN LEFT INTO R553 GOLDEN HIGHWAY ALONG THE ROUTE DROP OFF AND LOAD CORNER R553 & EASTERN ROAD DROP OFF AND LOAD CORNER SABELO PHAMA & R553 DROP OFF AND LOAD CORNER FOCHVILLE ROAD & R553 DROP OFF AND LOAD PROCEED STRAIGHT TO CORNER MAKHULUNG & R553 DROP OFF AND LOAD PROCEED CORNER R28 & R553 TURN LEFT PROCEED AND TURN RIGHT INTO FRIKKIE MEYER BLVD ALONG THE ROUTE DROP OFF AND LOAD UNTIL BOIPATONG FACTORIES DROP OFF AND LOAD TURN LEFT INTO NOBLE BLVD DROP OFF AND LOAD AND PROCEED STRAIGHT TO BOIPATONG TJHABATSATSI TAXI RANK DROP OFF AND LOAD PICKING UP AT ZONE 4 PICKING UP AND FEEDING TJHABATSATSI TAXI RANK AND RETURN BACK THE SAME ROUTE TO PALM SPRINGS TEMPORARY ALLOCATED TAXI RANK.
- 7.1.1.1 EXTENSION 11 TEMPORARY ALLOCATED TAXI RANK (Origin), BOIPATONG TEMPORARY ALLOCATED TAXI RANK (Destination) - GPSDMCCTA0104(10001V1001IU00051606)FROM EXTENSION 11 TEMPORARY ALLOCATED TAXI RANK LOAD, TURN RIGHT INTO GOLDEN HIGHWAY(R553),PROCEED STRAIGHT AND PASS BEVERLEY HILLS DROP OFF AND LOAD,PROCEED STRAIGHT INTO BOITUMELO FOURWAY STOP DROP OFF AND LOAD,PROCEED STRAIGHT INTO WESTSIDE PARK DROP OFF AND LOAD ,PROCEED STREAIGHT INTO POLOKONG DROP OFF AND LOAD,PROCEED STRAIGHT INTO POTCHEFSTROOM ROAD,R26,TURN RIGHT INTO FRIKKIE MEYER BOULEVARD DROP OFF AND LOAD, PASSING THE FIRST ROBOT DROP OFF AND LOAD,TURN RIGHT INTO YSCOR DROP OFF AND LOAD,RETURN BACK TO FRIKKIE MEYER,TURN LEFT ON THE SECOND ROBOT TO NOBLE BOULEVARD DROP OFF AND LOAD,ROCEED STRAIGHT INTO THABATSATSI TAXI RANK DROP OFF AND LOAD,PROCEED STREAIGHT INTO BOIPATONG TEMPORARY ALLOCATED TAXI RANK DROP OFF AND LOAD,RETURN BACK SAME ROUTE TO EXTENSION 11 TEMPORARY ALLOCATED TAXI RANK.

- 7.1.1.1 EXTENSION 15 TEMPORARY ALLOCATED TAXI RANK (Origin), BOPHELONG TEMPORARY ALLOCATED TAXI RANK (Destination) - GPSDMCCTA0109(10001V1001IZ00051607)FROM EXTENSION 15 TEMPORARY ALLOCATED TAXI RANK LOAD, TURN RIGHT INTO R28, PROCEED STRAIGHT AND TURN RIGHT INTO GOLDEN HIGHWAY DROP OFF AND LOAD, PROCEED STRAIGHT INTO BOITUMELO FOURWAY STOP DROP OFF AND LOAD, PROCEED STRAIGHT INTO WESTSIDE PARK DROP OFF AND LOAD, PROCEED STRAIGHT INTO POLOKONG DROP OFF AND LOAD, PROCEED STRAIGHT INTO BOPHELONG FACTORIES DROP OFF AND LOAD, PROCEED STRAIGHT INTO BOPHELONG EXTENSION TEMPORARY ALLOCATED TAXI RANK DROP OFF AND LOAD AND RETURN BACK SAME ROUTE TO EXTENSION 15 TEMPORARY ALLOCATED TAXI RANK.
- 7.1.1.1 EXTENSION 11 TEMPORARY ALLOCATED TAXI RANK (Origin), BOPHELONG EXTENSION TEMPORARY ALLOCATED TAXI RANK (Destination) - GPSDMCCTA0108(10001V1001IZ00051608)FROM EXTENSION 11 TEMPORARY ALLOCATED TAXI RANK LOAD, TURN RIGHT INTO GOLDEN HIGHWAY(R553),PROCEED STRAIGHT AND PASS BEVERLEY HILLS DROP OFF AND LOAD,PROCEED STRAIGHT INTO BOITUMELO FOURWAY STOP DROP OFF AND LOAD,PROCEED STRAIGHT INTO WESTSIDE PARK DROP OFF AND LOAD ,PROCEED STRAIGHT INTO POLOKONG DROP OFF AND LOAD,PROCEED STRAIGHT INTO R26,PROCEED STRAIGHT INTO BOPHELONG FACTORIES DROP OFF AND LOAD,PROCEED STRAIGHT INTO BOPHELONG EXTENSION TEMPORARY ALLOCATE DTAXI RANK DROP OFF AND LOAD AND RETURN BACK SAME ROUTE TO EXTENSION 11 TEMPORARY ALLOCATED TAXI RANK.
- 7.1.1.1 PALM SPRINGS TEMPORARY ALLOCATED TAXI RANK (Origin), PARK SQUARE TEMPORARY ALLOCATED TAXI RANK (Destination) - GPSDMCCTA0106(1001J81001IJ00051609)FROM PALM SPRINGS TEMPORARY ALLOCATED TAXI RANK LOAD, TURN RIGHT INTO WELGEVONDEN ROAD, PROCEED STRAIGHT AND TURN RIGHT INTO LEBOHANG MAHATA DRIVE, PROCEED STRAIGHT INTO RESIDENSIA TEMPORARY ALLOCATED TAXI RANK DROP OFF AND LOAD, PROCEED STRAIGHT AND PASS EATONSIDE RAILWAY STATION DROP OFF AND LOAD, PROCEED STRAIGHT INTO KWAGGASTROOM DROP OFF AND LOAD, PROCEED STRAIGHT AND TURN RIGHT INTO FOURWAY STOP, TURN LEFT INTO MOSHOESHOE STREET, DROP OFF AND LOAD, PROCEED STRAIGHT INTO PARK SQUARE TEMPORARY ALLOCATED TAXI RANK DROP OFF AND LOAD AND RETURN BACK SAME ROUTE TO PALM SPRINGS TEMPORARY ALLOCATED TAXI RANK.
- 7.1.1.1 EXTENSION 15 TEMPORARY ALLOCATED TAXI RANK (Origin), BOIPATONG TEMPORARY ALLOCATED TAXI RANK (Destination) - GPSDMCCTA0105(10001V1001IU00051610)FROM EXTENSION 15 TEMPORARY ALLOCATED TAXI RANK LOAD,TURN RIGHT INTO R28,PROCEED STRAIGHT AND TURN RIGHT INTO GOLDEN HIGHWAY DROP OFF AND LOAD, PROCEED STRAIGHT INTO BOITUMELO FOURWAY STOP DROP OFF AND LOAD,PROCEED STRAIGHT INTO WESTSIDE PARK DROP OFF AND LOAD, PROCEED STRAIGHT INTO POLOKONG DROP OFF AND LOAD,PROCEED STRAIGHT INTO POTCHEFSTROOM ROAD,R26,TURN RIGHT INTO FRIKKIE MEYER BOULEVARD DROP OFF AND LOAD, PASSING THE FIRST ROBOT DROP OFF AND LOAD,TURN RIGHT INTO YSCOR DROP OFF AND LOAD,RETURN BACK TO FRIKKIE MEYER,TURN LEFT ON THE SECOND ROBOT TO NOBLE BOULEVARD DROP OFF AND LOAD,PROCEED STRAIGHT INTO TJHABATSATSI TAXI RANK DROP OFF AND LOAD,PROCEED STREAIGHT INTO BOIPATONG TEMPORARY ALLOCATED TAXI RANK DROP OFF AND LOAD AND RETURN BACK SAME ROUTE TO EXTENSION 15 TEMPORARY ALLOCATED TAXI RANK.
- 7.1.1.1 EXTENSION 15 TEMPORARY ALLOCATED TAXI RANK (Origin), PARK SQUARE TEMPORARY ALLOCATED TAXI RANK (Destination) - GPSDMCCTA0107(10001V1001IJ00051611)FROM EXTENSION 15 TEMPORARY ALLOCATED TAXI RANK LOAD, TURN RIGHT INTO R28, PROCEED STRAIGHT AND TURN RIGHT INTO GOLDEN HIGHWAY DROP OFF AND LOAD, PROCEED STRAIGHT INTO BOITUMELO FOURWAY STOP DROP OFF AND LOAD, PROCEED STRAIGHT INTO WESTSIDE PARK DROP OFF AND LOAD , PROCEED STRAIGHT INTO POLOKONG DROP OFF AND LOAD, TURN LEFT INTO POTCHEFSTROOM ROAD, R26, TURN RIGHT INTO FRIKKIE MEYER BOULEVARD DROP OFF AND LOAD, PASS THE FIRST ROBOT DROP OFF AND LOAD, PROCEED STRAIGHT AND PASS TRAFFIC TESTING GROUND CORNER DELFOS & FRIKKIE MEYER DROP OFF AND LOAD AT LICENCE DEPARTMENT DROP OFF AND LOAD TURN RIGHT INTO HANS STRYDOM, TURN RIGHT INTO ERIC LOUW, TURN RIGHT INTO PARK SQUARE TEMPORARY ALLOCATED TAXI RANK DROP OFF AND LOAD AND RETURN BACK THE SAME ROUTE TO EXTENSION 11 TEMPORARY ALLOCATED TAXI RANK.
- 7.1.1.2 RESIDENSIA TEMPORARY ALLOCATED TAXI RANK (Origin), VANDERBIJLPARK BOIPATONG TJHABATSATSI TAXI RANK (Destination) - GPSDMCCTA0101A3(1001HT1001IT00051612)FROM RESIDENSIA TEMPORARY ALLOCATED TAXI RANK LOAD JOIN SEBE STREET TURN RIGHT INTO JOHAN VAN DER MERWE STREET TURN LEFT INTO VILAKAZI STREET AND LOADING ALONG THE FOLLOWING ZONES: 6, 7, 8 JOIN WESSILS MMOTA STREET AND LOAD ALONG ZONE 10,11 AND 12 DROP OFF AND LOAD TURN LEFT INTO MOSHOESHOE ROAD DROP OFF AND LOAD TURN RIGHT INTO LEROTHODI STREET AT THE CLINIC TURN LEFT INTO ZONE 13 PROCEED STRAIGHT AND TURN RIGHT AND LEFT INTO ZONE 14 TURN LEFT AT ZONE 14 SHOPPING COMPLEX ALONG THE ROUTE DROP OFF AND LOAD TURN RIGHT INTO MOSHOESHOE ROAD DROP OFF AND LOAD AT MASOHENG POST OFFICE, SEBOKENG HOSTEL, SEBOKENG HOSPITAL, HOUTHEUWEL SOCIAL WELFARE DEPARTMENT AND AT CLINIX PROCEED STRAIGHT ON FRIKKIE MEYER EXTENSION JOIN FRIKKIE

MEYER BLVD ALONG THE ROUTE DROP OFF AND LOAD UNTIL BOIPATONG FACTORIES DROP OFF AND LOAD TURN LEFT INTO NOBLE BLVD DROP OFF AND LOAD AND PROCEED STRAIGHT TO BOIPATONG TJHABATSATSI TAXI RANK DROP OFF AND LOAD PICKING UP AT ZONE 4 PICKING UP AND FEEDING TJHABATSATSI TAXI RANK AND RETURN BACK THE SAME ROUTE TO RESIDESIA TEMPORARY ALLOCATED TAXI RANK.

- AOGPGP0113384 2) SL MAZIBUKO 8612195862085
 1
 4) LGPGP0142532 Transfer of OL
- 3) 536 ITHAPENI SECTION, TEMBISA, KEMPTON PARK, 1632 Johannesburg Tembisa Taxi Association
 5) 1 x 15 (Seating)
 Gazette Number: GPG 96 (16 May 2013)

7.1.) Proposed List of Routes

6)

- 7.1.1.) Minibus taxi-type service
- 7.1.1.1. SWAZI INN TEMPORARY ALLOCATED TAXI RANK (Origin), JOHANNESBURG NOORD STREET TEMPORARY ALLOCATED TAXI RANK (Destination) - GPEMMJTTA1201(1001MJ1001M410051804)FROM SWAZI INN TEMPORARY ALLOCATED TAXI RANK LOAD TURN LEFT INTO GEORGE NYANGA STREET TURN RIGHT INTO D.M MAROKANE STREET AND JOIN REV. RTJ NAMANE TURN RIGHT INTO ANDREW MAPHETHU ROAD AND JOIN ZUURFONTEIN ROAD OFF RAMP, LEFT JOIN MODERFONTEIN ROAD R25 TURN LEFT INTO N3 PROCEED STRAIGHT INTO M2 WEST OFF RAMP INTO CLEVELAND DROP OFF AND LOAD BACK TO M2 WEST AND OFF RAMP AT DENVER DROP OFF AND LOAD BACK TO M2 WEST OFF RAMP AT GEORGECOCH DROP OFF AND LOAD BACK TO M2 WEST INTO HARROW ROAD OFF RAMP, TURN LEFT INTO ANDERSON STREET URN RIGHT INTO TROYE STREET AND JOIN TWIST STREET ALONG THIS ROUTE FROM ANDERSON STREET UP UNTIL JOHANNESBURG NOORD STREET TEMPORARY ALLOCATED TAXI RANK DROP OFF AND LOAD. TURN RIGHT INTO JOHANNESBURG NOORD STREET TEMPORARY ALLOCATED TAXI RANK DROP OFF AND LOAD RETURN THROUGH NOORD STREET TURN RIGHT INTO CLAIM STREET TURN LEFT INTO BREE STREET TURN RIGHT INTO END STREET TURN RIGHT INTO CLAIM STREET TURN LEFT INTO BREE STREET TURN LEFT INTO END STREET TURN RIGHT INTO ROCKEY STREET TURN RIGHT INTO HARROW ROAD ON RAMP INTO M2 EAST BACK THE SAME ROUTE TO SWAZI INN TEMPORARY ALLOCATED TAXI RANK.
- 7.1.1.2. SWAZI INN TEMPORARY ALLOCATED TAXI RANK (Origin), JOHANNESBURG NOORD STREET TEMPORARY ALLOCATED TAXI RANK (Destination) - GPEMMJTTA1201A1(1001MJ1001M410051805)FROM SWAZI INN TEMPORARY ALLOCATED TAXI RANK LOAD TURN LEFT INTO GEORGE NYANGA STREET TURN RIGHT INTO D.M MAROKANE STREET AND JOIN REV. RTJ NAMANE TURN RIGHT INTO ANDREW MAPHETHU ROAD AND JOIN ZUURFONTEIN ROAD PROCEED STRAIGHT AND JOIN S.M SONGO ROAD TURN RIGHT BARBARA ROAD TURN LEFT INTO ISANDO VALLEY ROAD TURN RIGHT INTO R24 OFF RAMP INTO EDENVALE DROP OFF AND LOAD PROCEEDON RAMP INTO R24 JOIN BROADWAY DROP OFF ALONG BROADWAY ROAD TURN RIGHT INTO KITCHNER ROAD PROCEED STRAIGHT INTO BEZEIDENHOUT ROAD DROP OFF AND JOIN COMMISSIONER STREET DROP OFF TURN RIGHT INTO VON WIELIGH STREET DROP OFF PROCEED STRAIGHT AND TURN IGHT INTO BREE STREET DROP OFF PROCEED STRAIGHT AND TURN LEFT INTO TWIST STREET DROP OFF PROCEED STRAIGHT AND TURN RIGHT INTO JOHANNESBURG NOORD STREET TEMPORARY ALLOCATED TAXI RANK LOAD. IN RETURN TRIP TURN RIGHT INTO CLAIM STREET PROCEED AND JOIN MOOI STREET TURN LEFT INTO MARKET STREET RETURN BACK THE SAME ROUTE TO SWAZI INN TEMPORARY ALLOCATED TAXI RANK
- 7.1.1.3. PHOMOLONG TAXI RANK (Origin), JOHANNESBURG NOORD STREET TEMPORARY ALLOCATED TAXI RANK (Destination) - GPEMMJTTA1202(1001MS1001M410051806)FROM PHOMOLONG TAXI RANK LOAD TURN LEFT INTO FREEDOM ROAD TURN LEFT INTO MODDERFONTEIN M39 STREET TURN RIGHT INTO ANDREW MAPHETHU STREET AND JOIN ZUURFONTEIN ROAD OFF RAMP, LEFT JOIN MODERFONTEIN ROAD R25 TURN LEFT INTO N3 PROCEED STRAIGHT INTO M2 WEST OFF RAMP INTO CLEVELAND DROP OFF AND LOAD BACK TO M2 WEST AND OFF RAMP AT DENVER DROP OFF AND LOAD BACK TO M2 WEST OFF RAMP AT GEORGECOCH DROP OFF AND LOAD BACK TO M2 WEST INTO HARROW ROAD OFF RAMP, TURN LEFT INTO ANDERSON STREET TURN RIGHT INTO TROYE STREET AND JOIN TWIST STREET ALONG THIS ROUTE FROM ANDERSON STREET UP UNTIL JOHANNESBURG NOORD STREET TEMPORARY ALLOCATED TAXI RANK DROP OFF AND LOAD. TURN RIGHT INTO JOHANNESBURG NOORD STREET TEMPORARY ALLOCATED TAXI RANK DROP OFF AND LOAD RETURN THROUGH NOORD STREET TURN RIGHT INTO CLAIM STREET TURN LEFT INTO BREE STREET TURN LEFT INTO END STREET TURN RIGHT INTO CLAIM STREET TURN LEFT INTO BREE STREET TURN LEFT INTO END STREET TURN RIGHT INTO ROCKY STREET TURN RIGHT INTO HARROW ROAD ON RAMP INTO M2 EAST BACK THE SAME ROUTE TO PHOMOLONG TAXI RANK.
- 7.1.1.4. PHOMOLONG TAXI RANK (Origin), JOHANNESBURG NOORD STREET TEMPORARY ALLOCATED TAXI RANK (Destination) - GPEMMJTTA1202A1(1001MS1001M410051807)FROM PHOMOLONG TAXI RANK LOAD TURN LEFT INTO TURN LEFT INT FREEDOM ROAD AND TURN LEFT INTO MODDERFONTEIN M39 TURN RIGHT INTO ANDREW MAPHETHU STREET AND JOIN ZUURFONTEIN ROAD PROCEED STRAIGHT AND JOIN S.M SONGO ROAD TURN RIGHT BARBARA ROAD TURN LEFT INTO ISANDO VALLEY ROAD TURN RIGHT INTO R24 OFF RAMP INTO EDENVALE DROP OFF AND LOAD PROCEEDON RAMP INTO R24 JOIN BROADWAY DROP OFF -ALONG BROADWAY ROAD TURN RIGHT INTO KITCHNER ROAD PROCEED STRAIGHT INTO BEZEIDENHOUT

ROAD DROP OFF AND JOIN COMMISSIONER STREET DROP OFF TURN RIGHT INTO VON WIELIGH STREET DROP OFF PROCEED STRAIGHT AND TURN IGHT INTO BREE STREET DROP OFF PROCEED STRAIGHT AND TURN LEFT INTO TWIST STREET DROP OFF PROCEED STRAIGHT AND TURN RIGHT INTO JOHANNESBURG NOORD STREET TEMPORARY ALLOCATED TAXI RANK LOAD. IN RETURN TRIP TURN RIGHT INTO CLAIM STREET PROCEED AND JOIN MOOI STREET TURN LEFT INTO MARKET STREET RETURN BACK THE SAME ROUTE PHOMOLONG TAXI RANK.

- 7.1.1.5. MODDERFONTEIN/LONG MEADOW/FOUNDER'S VIEW TEMPORARY ALLOCATED TAXI RANK (Origin), JOHANNESBURG NOORD STREET TEMPORARY ALLOCATED TAXI RANK (Destination) -GPEMMJTTA1203(1001MU1001M410051808)FROM MODDERFONTEIN/LONG MEADOW/ FOUNDER'S VIEW TEMPORARY ALLOCATED TAXI RANK LOAD JOIN MODERFONTEIN ROAD R25, ON THE LEFT, OR RIGHT THEY LINK ALONG THE WAY TURN LEFT INTO N3 LINKSFIELD ROEDE JOIN R24,B OFF RAMP INTO EASTGATE SHOPPING CENTRE DROP OFF AND LOAD AND ON RAMP INTO R24 JOIN BROADWAY DROP OFF ALONG BROADWAY ROAD TURN RIGHT INTO KITCHNER ROAD PROCEED STRAIGHT INTO BEZEIDENHOUT ROAD DROP OFF AND JOIN COMMISSIONER STREET DROP OFF TURN RIGHT INTO VON WIELIGH STREET DROP OFF PROCEED STRAIGHT AND TURN IGHT INTO BREE STREET DROP OFF PROCEED STRAIGHT AND TURN LEFT INTO TWIST STREET DROP OFF PROCEED STRAIGHT AND TURN RIGHT INTO JOHANNESBURG NOORD STREET TEMPORARY ALLOCATED TAXI RANK LOAD. IN RETURN TRIP TURN RIGHT INTO CLAIM STREET PROCEED AND JOIN MOOI STREET TURN LEFT INTO MARKET STREET RETURN BACK THE SAME ROUTE TO MODDERFONTEIN/LONG MEADOW/FOUNDERS VIEW TEMPORARY ALLOCATED TAXI RANK.
- 7.1.1.6. TEMBISA THITENG TAXI RANK (Origin), JOHANNESBURG NOORD STREET TEMPORARY ALLOCATED TAXI RANK (Destination) - GPEMMJTTA1204(1001MK1001M410051809)FROM THITENG TAXI RANK LOAD TURN RIGHT INTO ANDREW MAPHETHU STREET AND JOIN ZUURFONTEIN ROAD PROCEED STRAIGHT AND JOIN S.M SONGO ROAD TURN RIGHT BARBARA ROAD TURN LEFT INTO ISANDO VALLEY ROAD TURN RIGHT INTO R24 OFF RAMP INTO EDENVALE DROP OFF AND LOAD PROCEED ON R24 OFF RAMP INTO EASTGATE SHOPPING CENTRE DROP OFF AND LOAD AND ON RAMP INTO R24 JOIN BROADWAY DROP OFF ALONG BROADWAY ROAD TURN RIGHT INTO KITCHNER ROAD PROCEED STRAIGHT INTO BEZEIDENHOUT ROAD DROP OFF AND JOIN COMMISSIONER STREET DROP OFF TURN RIGHT INTO VON WIELIGH STREET DROP OFF PROCEED STRAIGHT AND TURN RIGHT INTO BREE STREET DROP OFF PROCEED STRAIGHT AND TURN LEFT INTO TWIST STREET DROP OFF PROCEED STRAIGHT AND TURN RIGHT INTO CLAIM STREET PROCEED AND JOIN MOOI STREET TURN LEFT INTO MARKET STREET RETURN BACK THE SAME ROUTE TO THITENG TAXI RANK.
- 7.1.1.7. TEMBISA THITENG TAXI RANK (Origin), JOHANNESBURG NOORD STREET TEMPORARY ALLOCATED TAXI RANK (Destination) - GPEMMJTTA1204A1(1001MK1001M410051810)FROM THITENG TAXI RANK LOAD TURN LEFT INTO ANDREW MAPHETHU ROAD JOIN MODERFONTEIN ROAD R25, ON THE LEFT, OR RIGHT THEY LINK ALONG THE WAY TURN LEFT INTO N3 LINKSFIELD ROAD OFF RAMP M2 WEST OFF RAMP INTO CLEVELAND DROP OFF AND LOAD BACK TO M2 WEST AND OFF RAMP AT DENVER DROP OFF AND LOAD BACK TO M2 WEST OFF RAMP AT GEORGECOCH DROP OFF AND LOAD BACK TO M2 WEST INTO HARROW ROAD OFF RAMP, TURN LEFT INTO ANDERSON STREET TURN RIGHT INTO TROYE STREET AND JOIN TWIST STREET ALONG THIS ROUTE FROM ANDERSON STREET UP UNTIL JOHANNESBURG NOORD STREET TEMPORARY ALLOCATED TAXI RANK DROP OFF AND LOAD. TURN RIGHT INTO JOHANNESBURG NOORD STREET TEMPORARY ALLOCATED TAXI RANK DROP OFF AND LOAD RETURN THROUGH NOORD STREET TURN RIGHT INTO CLAIM STREET TURN LEFT INTO BREE STREET TURN LEFT INTO END STREET TURN RIGHT INTO GREEN STREET TURN RIGHT INTO HARROW ROAD ON RAMP INTO M2 EAST BACK THE SAME ROUTE TO THITENG TAXI RANK.
- 7.1.1.8. OR TAMBO INTERNATIONAL AIRPORT TEMPORARY ALLOCATED TAXI RANK (Origin), JOHANNESBURG NOORD STREET TEMPORARY ALLOCATED TAXI RANK (Destination) GPEMMJTTA1205(1001K61001M410051811)FROM JOHANNESBURG INTERNATIONAL AIRPORT TEMPORARY ALLOCATED TAXI RANK LOAD JOIN R21 PROCEED STRAIGHT TO R24 OFF RAMP INTO EDENVALE DROP OFF AND LOAD PROCEED ON R24 OFF RAMP INTO EASTGATE SHOPPING CENTRE DROP OFF AND LOAD AND ON RAMP INTO R24 JOIN BROADWAY DROP OFF ALONG BROADWAY ROAD TURN RIGHT INTO KITCHNER ROAD PROCEED STRAIGHT INTO BEZEIDENHOUT ROAD DROP OFF AND JOIN COMMISSIONER STREET DROP OFF TURN RIGHT INTO VON WIELIGH STREET DROP OFF PROCEED STRAIGHT AND TURN LEFT INTO TWIST STREET DROP OFF PROCEED STRAIGHT AND TURN LEFT INTO TWIST STREET DROP OFF PROCEED STRAIGHT INTO JOHANNESBURG NOORD STREET TEMPORARY ALLOCATED TAXI RANK LOAD. IN RETURN RIGHT INTO CLAIM STREET PROCEED AND JOIN MOOI STREET TURN LEFT INTO MARKET STREET RETURN BACK THE SAME ROUTE TO JOHANNESBURG INTERNATIONAL AIRPORT TAXI RANK.
- 7.1.1.9. OR TAMBO INTERNATIONAL AIRPORT TEMPORARY ALLOCATED TAXI RANK (Origin), JOHANNESBURG NOORD STREET TEMPORARY ALLOCATED TAXI RANK (Destination) -GPEMMJTTA1205A1(1001K61001M410051812)FROM JOHANNESBURG INTERNATIONAL AIRPORT TEMPORARY ALLOCATED TAXI RANK LOAD JOIN R21 PROCEED STRAIGHT TO R24 OFF RAMP INTO EDENVALE DROP OFF AND LOAD PROCEED ON R24 OFF RAMP LEFT INTO N3 PROCEED STRAIGHT INTO M2 WEST OFF RAMP INTO

CLEVELAND DROP OFF AND LOAD BACK TO M2 WEST AND OFF RAMP AT DENVER DROP OFF AND LOAD BACK TO M2 WEST OFF RAMP AT GEORGECOCH DROP OFF AND LOAD BACK TO M2 WEST INTO HARROW ROAD OFF RAMP, TURN LEFT INTO ANDERSON STREET TURN RIGHT INTO TROYE STREET AND JOIN TWIST STREET ALONG THIS ROUTE FROM ANDERSON STREET UP UNTIL JOHANNESBURG NOORD STREET TEMPORARY ALLOCATED TAXI RANK DROP OFF AND LOAD. TURN RIGHT INTO JOHANNESBURG NOORD STREET TEMPORARY ALLOCATED TAXI RANK DROP OFF AND LOAD RETURN THROUGH NOORD STREET TURN RIGHT INTO CLAIM STREET TURN LEFT INTO BREE STREET TURN LEFT INTO END STREET TURN RIGHT INTO GREEN STREET TURN RIGHT INTO HARROW ROAD ON RAMP INTO M2 EAST BACK THE SAME ROUTE TO JOHANNESBURG INTERNATIONAL AIRPORT TEMPORARY ALLOCATED TAXI RANK.

- 7.1.1.1 ISANDO TEMPORARY ALLOCATED TAXI RANK (Origin), JOHANNESBURG NOORD STREET TEMPORARY ALLOCATED TAXI RANK (Destination) - GPEMMJTTA1206(1205KP1001M410051813)FROM ISANDO TEMPORARY ALLOCATED TAXI RANK LOAD TURN LEFT INTO FOUNDRY STREET PROCEED STRAIGHT TURN RIGHT INTO BARBARA ZON ROAD TURN LEFT INTO R24 OFF RAMP INTO EDENVALE DROP OFF AND LOAD PROCEED ON R24 OFF RAMP LEFT INTO N3 PROCEED STRAIGHT INTO M2 WEST OFF RAMP INTO CLEVELAND DROP OFF AND LOAD BACK TO M2 WEST AND OFF RAMP AT DENVER DROP OFF AND LOAD BACK TO M2 WEST OFF RAMP AT GEORGECOCH DROP OFF AND LOAD BACK TO M2 WEST INTO HARROW ROAD OFF RAMP, TURN LEFT INTO ANDERSON STREET TURN RIGHT INTO TROYE STREET AND JOIN TWIST STREET ALONG THIS ROUTE FROM ANDERSON STREET UP UNTIL JOHANNESBURG NOORD STREET TEMPORARY ALLOCATED TAXI RANK DROP OFF AND LOAD. TURN RIGHT INTO JOHANNESBURG NOORD STREET TURN RIGHT INTO CLAIM STREET TURN LEFT INTO BREE STREET TURN NEGHT INTO END STREET TURN RIGHT INTO CLAIM STREET TURN LEFT INTO BREE STREET TURN LEFT INTO END STREET TURN RIGHT INTO CLAIM ALLOCATED TAXI RANK DROP OFF AND LOAD ON RAMP INTO M2 EAST BACK THE SAME ROUTE TO ISANDO TEMPORARY ALLOCATED TAXI RANK.
- 7.1.1.1 ISANDO TEMPORARY ALLOCATED TAXI RANK (Origin), JOHANNESBURG NOORD STREET TEMPORARY ALLOCATED TAXI RANK (Destination) - GPEMMJTTA1206A1(1205KP1001M410051814)FROM ISANDO TEMPORARY ALLOCATED TAXI RANK LOAD TURN LEFT INTO FOUNDRY STREET PROCEED STRAIGHT TURN RIGHT BARBARA ZON ROAD TURN LEFT INTO HERMAN ROAD PROCEED STRAIGHT AND TURN LEFT INTO KUSHKES STREET DROP OFF AND LOAD AND BACK TO HERMAN ROAD TURN LEFT INTO GERMISTON ROAD DROP OFF AND LOAD TURN RIGHT AND JOIN N12 (JOHANNESBURG) PROCEED STRAIGHT AND JOIN R24 OFF RAMP INTO EASTGATE SHOPPING CENTRE DROP OFF AND LOAD AND ON RAMP INTO R24 JOIN BROADWAY DROP OFF ALONG BROADWAY ROAD TURN RIGHT INTO KITCHNER ROAD PROCEED STRAIGHT INTO BEZEIDENHOUT ROAD DROP OFF AND JOIN COMMISSIONER STREET DROP OFF TURN RIGHT INTO VON WIELIGH STREET DROP OFF PROCEED STRAIGHT AND TURN RIGHT INTO BREE STREET DROP OFF PROCEED STRAIGHT AND TURN LEFT INTO TWIST STREET DROP OFF PROCEED STRAIGHT AND TURN RIGHT INTO JOHANNESBURG NOORD STREET TEMPORARY ALLOCATED TAXI RANK LOAD. IN RETURN TRIP TURN RIGHT INTO CLAIM STREET PROCEED AND JOIN MOOI STREET TURN LEFT INTO MARKET STREET RETURN BACK THE SAME ROUTE TO ISANDO TEMPORARY ALLOCATED TAXI RANK.
- 7.1.1.1 ISANDO TEMPORARY ALLOCATED TAXI RANK (Origin), JOHANNESBURG NOORD STREET TEMPORARY ALLOCATED TAXI RANK (Destination) - GPEMMJTTA1206A2(1205KP1001M410051815)FROM ISANDO TEMPORARY ALLOCATED TAXI RANK LOAD TURN LEFT INTO FOUNDRY STREET PROCEED STRAIGHT TURN RIGHT INTO BARBARA ZON ROAD TURN LEFT INTO HERMAN ROAD PROCEED STRAIGHT AND TURN LEFT INTO KUSHKES STREET DROP OFF AND LOAD AND BACK TO HERMAN ROAD TURN RIGHT INTO GERMISTON ROAD DROP OFF AND LOAD TURN LEFT AND JOIN R24 OFF RAMP INTO EASTGATE SHOPPING CENTRE DROP OFF AND LOAD AND ON RAMP INTO R24 JOIN BROADWAY DROP OFF ALONG BROADWAY ROAD TURN RIGHT INTO KITCHNER ROAD PROCEED STRAIGHT INTO BEZEIDENHOUT ROAD DROP OFF AND JOIN COMMISSIONER STREET DROP OFF TURN RIGHT INTO VON WIELIGH STREET DROP OFF PROCEED STRAIGHT AND TURN RIGHT INTO BREE STREET DROP OFF PROCEED STRAIGHT AND TURN LEFT INTO TWIST STREET DROP OFF PROCEED STRAIGHT AND TURN RIGHT INTO JOHANNESBURG NOORD STREET TEMPORARY ALLOCATED TAXI RANK LOAD. IN RETURN TRIP TURN RIGHT INTO CLAIM STREET PROCEED AND JOIN MOOI STREET TURN LEFT INTO MARKET STREET RETURN BACK THE SAME ROUTE TO ISANDO TEMPORARY ALLOCATED TAXI RANK.
- 7.1.1.1 KEMPTON PARK TEMPORARY ALLOCATED TAXI RANK(HOLDING BAY) (Origin), JOHANNESBURG NOORD STREET TEMPORARY ALLOCATED TAXI RANK (Destination) - GPEMMJTTA1207(1205KP1001M410051816)FROM KEMPTON PARK TEMPORARY ALLOCATED TAXI RANK LOAD (HOLDING AREA) TURN LEFT INTO PRETORIA ROAD, TURN RIGHT INTO CENTRAL ROAD, TURN RIGHT INTO R21, PROCEED STRAIGHT INTO R24, OFF RAMP INTO EDENVALE DROP OFF AND LOAD PROCEED ON R24 OFF RAMP INTO EASTGATE SHOPPING CENTRE DROP OFF AND LOAD AND ON RAMP INTO R24 JOIN BROADWAY DROP OFF ALONG BROADWAY ROAD TURN RIGHT INTO KITCHNER ROAD PROCEED STRAIGHT INTO BEZEIDENHOUT ROAD DROP OFF AND JOIN COMMISSIONER STREET DROP OFF TURN RIGHT INTO VON WIELIGH STREET DROP OFF PROCEED STRAIGHT AND TURN IGHT INTO BREE STREET DROP OFF PROCEED STRAIGHT AND TURN LEFT INTO TWIST ŞTREET DROP OFF PROCEED STRAIGHT AND TURN RIGHT INTO JOHANNESBURG NOORD STREET TEMPORARY ALLOCATED TAXI RANK LOAD. IN RETURN TRIP TURN RIGHT INTO CLAIM STREET PROCEED

AND JOIN MOOI STREET TURN LEFT INTO MARKET STREET RETURN BACK THE SAME ROUTE TO KEMPTON PARK TEMPORARY ALLOCATED (HOLDING AREA).

- 7.1.1.1 KEMPTON PARK TEMPORARY ALLOCATED TAXI RANK(HOLDING BAY) (Origin), JOHANNESBURG NOORD STREET TEMPORARY ALLOCATED TAXI RANK (Destination) GPEMMJTTA1207A1(1001K61001M410051817)FROM KEMPTON PARK TEMPORARY ALLOCATED TAXI RANK LOAD (HOLDING AREA) TURN LEFT INTO PRETORIA ROAD, TURN RIGHT INTO CENTRAL ROAD, TURN RIGHT INTO R21, PROCEED STRAIGHT INTOR24 OFF RAMP LEFT INTO N3 PROCEED STRAIGHT INTO M2 WEST OFF RAMP INTO CLEVELAND DROP OFF AND LOAD BACK TO M2 WEST AND OFF RAMP AT DENVER DROP OFF AND LOAD BACK TO M2 WEST OFF RAMP INTO CLEVELAND DROP OFF AND LOAD BACK TO M2 WEST AND OFF AND LOAD BACK TO M2 WEST OFF RAMP AT GEORGECOCH DROP OFF AND LOAD BACK TO M2 WEST INTO HARROW ROAD OFF RAMP, TURN LEFT INTO ANDERSON STREET TURN RIGHT INTO TROYE STREET AND JOIN TWIST STREET ALONG THIS ROUTE FROM ANDERSON STREET UP UNTIL JOHANNESBURG NOORD STREET TEMPORARY ALLOCATED TAXI RANK DROP OFF AND LOAD RETURN THROUGH NOORD STREET TURN RIGHT INTO CLAIM STREET TURN LEFT INTO BREE STREET TURN LEFT INTO BACK THE SAME ROUTE TO KEMPTON PARK TEMPORARY ALLOCATED TAXI RANK DROP OFF AND LOAD ON RAMP INTO M2 EAST BACK THE SAME ROUTE TO KEMPTON PARK TEMPORARY ALLOCATED TAXI RANK DRAD ON RAMP INTO M2 EAST BACK THE SAME ROUTE TO KEMPTON PARK TEMPORARY ALLOCATED TAXI RANK (HOLDING BAY)
- 7.1.1.1 MEADOWDALE KUSHKES STREET TEMPORARY ALLOCATED TAXI RANK (Origin), JOHANNESBURG NOORD STREET TEMPORARY ALLOCATED TAXI RANK (Destination) - GPEMMJTTA1209(1001MT1001M410051818)FROM MEADOWDALE KUSHKES STREET TEMPORARY ALLOCATED TAXI RANK LOAD TURN LEFT INTO HERMAN ROAD PROCEED STRAIGHT TURN RIGHT AND JOIN GERMISTON ROAD DROP OFF AND LOAD AND TURN LEFT AND JOIN R24 OFF RAMP INTO EASTGATE SHOPPING CENTRE DROP OFF AND LOAD AND ON RAMP INTO R24 JOIN BROADWAY DROP OFF ALONG BROADWAY ROAD TURN RIGHT INTO KITCHNER ROAD PROCEED STRAIGHT INTO BEZEIDENHOUT ROAD DROP OFF AND JOIN COMMISSIONER STREET DROP OFF TURN RIGHT INTO VON WIELIGH STREET DROP OFF PROCEED STRAIGHT AND TURN RIGHT INTO BREE STREET DROP OFF PROCEED STRAIGHT AND TURN LEFT INTO TWIST STREET DROP OFF PROCEED STRAIGHT AND TURN RIGHT INTO JOHANNESBURG NOORD STREET TEMPORARY ALLOCATED TAXI RANK LOAD. IN RETURN TRIP TURN RIGHT INTO CLAIM STREET PROCEED AND JOIN MOOI STREET TURN LEFT INTO MARKET STREET RETURN BACK THE SAME ROUTE TO MEADOWDALE KUSHKES TEMPORARY ALLOCATED TAXI RANK.
- 7.1.1.1 MEADOWDALE KUSHKES STREET TEMPORARY ALLOCATED TAXI RANK (Origin), JOHANNESBURG NOORD STREET TEMPORARY ALLOCATED TAXI RANK (Destination) - GPEMMJTTA1208(1001MT1001M410051819)FROM MEADOWDALE KUSHKES STREET TEMPORARY ALLOCATED TAXI RANK LOAD TURN LEFT INTO HERMAN ROAD PROCEED STRAIGHT TURN LEFT AND JOIN GERMISTON ROAD TURN RIGHT AND JOIN N12 (JOHANNESBURG) PROCEED STRAIGHT AND JOIN R24 OFF RAMP INTO EASTGATE SHOPPING CENTRE DROP OFF AND LOAD AND ON RAMP INTO R24 JOIN BROADWAY DROP OFF ALONG BROADWAY ROAD TURN RIGHT INTO KITCHNER ROAD PROCEED STRAIGHT INTO BEZEIDENHOUT ROAD DROP OFF AND JOIN COMMISSIONER STREET DROP OFF TURN RIGHT INTO VON WIELIGH STREET DROP OFF PROCEED STRAIGHT AND TURN RIGHT INTO BREE STREET DROP OFF PROCEED STRAIGHT AND TURN RIGHT INTO TWIST STREET DROP OFF PROCEED STRAIGHT AND TURN RIGHT INTO JOHANNESBURG NOORD STREET TEMPORARY ALLOCATED TAXI RANK LOAD. IN RETURN TRIP TURN RIGHT INTO CLAIM STREET PROCEED AND JOIN MOOI STREET TURN LEFT INTO MARKET STREET RETURN BACK THE SAME ROUTE TO MEADOWDALE KUSHKES TEMPORARY ALLOCATED TAXI RANK.
- 7.1.1.1 EDENVALE TAXI RANK (Origin), JOHANNESBURG NOORD STREET TEMPORARY ALLOCATED TAXI RANK (Destination) GPEMMJTTA1210(1001MI1001M410051820)FROM EDENVALE TAXI RANK LOAD PROCCE STRAIGHT INTO JAN VAN JASVELDT CURVE INTO ANDRIES PRETORIUS ROAD,PROCEED STRAIGHT INTO VAN RIEBECK AVENUE, TURN RIGHT INTO R24, OFF RAMP INTO EDENVALE DROP OFF AND LOAD PROCEED ON R24 OFF RAMP INTO EASTGATE SHOPPING CENTRE DROP OFF AND LOAD AND ON RAMP INTO R24 JOIN BROADWAY DROP OFF ALONG BROADWAY ROAD TURN RIGHT INTO KITCHENER ROAD PROCEED STRAIGHT INTO VON WIELIGH STREET DROP OFF PROCEED STRAIGHT AND TURN RIGHT INTO BEZUIDENHOUT ROAD DROP OFF PROCEED STRAIGHT AND TURN RIGHT INTO BREE STREET DROP OFF PROCEED STRAIGHT AND TURN RIGHT INTO BREE STREET DROP OFF PROCEED STRAIGHT AND TURN RIGHT INTO BREE STRAIGHT AND TURN LEFT INTO TWIST STREET DROP OFF PROCEED STRAIGHT AND TURN RIGHT INTO JOHANNESBURG NOORD STREET TEMPORARY ALLOCATED TAXI RANK LOAD. RETURN RIGHT INTO CLAIM STREET PROCEED AND JOIN MOOI STREET TURN LEFT INTO MARKET STREET RETURN BACK THE SAME ROUTE TO EDENVALE TAXI RANK.

1) AOGPGP0113396 2) CM GUMBI 7007250389085 9	3) 200 COMMISSIONER STREET, JOHANNESBURG, JOHANNESBURG, 2000 JOHANNESBURG ORANGE FREE STATE LONG DISTANCE TAXI ASSOCIATION
4) LGPGP0133637 Replacement of Vehicle6)	5) 1 x 21 (Seating) Gazette Number: GPG 96 (16 May 2013) 34

- 7.1.) Proposed List of Routes
- 7.1.1.) Long distance service
- 7.1.1.1. JOHANNESBURG NOORD STREET TEMPORARY ALLOCATED TAXI RANK (Origin), Welkom Central (Welkom) (Destination) - GPCOJ(JOFELDTA)3801(1001ND7204W610124866)FROM JOHANNESBURG NUMBER 80 NOORD STREET TEMPORARY ALLOCATED TAXI RANK LOAD, TURN RIGHT INTO CLAIM STREET, PROCEED INTO MOOI STREET, TURN RIGHT INTO M1 SOUTH PROCEED AND ON RAMP INTO N1 SOUTH, PROCEED STRAIGHT AND OFF RAMP AT KROONSTAD ROAD, TURN RIGHT INTO POWER ROAD PROCEED TO ODENDAAL AND DROP OFF, RETURN BACK TO POWER ROAD, TURN LEFT INTO BONGANI HOSPITAL DRIVE, PROCEED TO MENNIES TAXI RANK DROP OFF, TURN LEFT INTO MOTHUSI ROAD, PROCEED STRAIGHT TO WELKOM THABONG TAXI RANK DROP OFF AND LOAD.

RETURN BACK THE SAME ROUTE TO JOHANNESBURG NUMBER 80 NOORD STREET TEMPORARY ALLOCATED TAXI RANK.

- 7.1.1.2. JOHANNESBURG NOORD STREET TEMPORARY ALLOCATED TAXI RANK (Origin), Bloemfontein (Bloemfontein) (Destination) GPCOJ(JOFELDTA)3802(1001ND7201BZ10124867)FROM JOHANNESBURG NUMBER 80 NOORD STREET TEMPORARY ALLOCATED TAXI RANK LOAD, TURN RIGHT INTO CLAIM STREET, PROCEED INTO MOOI STREET, TURN RIGHT INTO M1 SOUTH PROCEED AND ON RAMP INTO N1 SOUTH, PROCEED STRAIGHT AND PASS VENTERSBURG, PASS WINBURG, PROCEED AND TURN LEFT INTO ANDRIES PRETORIUS IN BLOEMFONTEIN, PROCEED AND JOIN PIET AVENUE, PROCEED AND TURN LEFT INTO CHARLES STREET, PROCEED AND TURN LEFT INTO BLOEMFONTEIN TAXI RANK DROP OFF AND LOAD. RETURN BACK THE SAME ROUTE UPTO CHINESE SHOPPING CENTRE IN EVATON AND DROP OFF, AND TURN LEFT INTO R28, TURN RIGHT INTO N1. RETURN BACK THE SAME ROUTE TO JOHANNESBURG NUMBER 80 NOORD STREET TEMPORARY ALLOCATED TAXI RANK.
- 7.1.1.3. JOHANNESBURG NOORD STREET TEMPORARY ALLOCATED TAXI RANK (Origin), Maseru Bridge Taxi Rank(Ladybrand) (Destination) - GPCOJ(JOFELDTA)3803(1001ND7000VD10124868)FROM JOHANNESBURG NUMBER 80 NOORD STREET TEMPORARY ALLOCATED TAXI RANK LOAD, TURN LEFT INTO ROCKEY STREET, TURN RIGHT SIVERWRIGHT STREET, PROCEED AND JOIN AND CROSS M2, PROCEED STRAIGHT INTO HEIDELBERG ROAD, PROCEED STRAIGHT, AND TURN RIGHT INTO SOUTH RAND ROAD OR TURN LEFT INTO SOUTH RAND ROAD, PROCEED AND TURN LEFT INTO R59, PROCEED AND OFF RAMP INTO R716 PROCEED AND TURN RIGHT INTO R82, PROCEED AND TURN LEFT INTO R57, PROCEED STRAIGHT AND PASS HEILBRON, PASS PETER STEYN, TURN RIGHT INTO R707 PROCEED AND PASS LENDELY, PASS ARLINGTON, AT THE T-JUNCTION TURN RIGHT INTO N5, PROCEED AND TURN RIGHT INTO R707 IN MAQUARD, PROCEED STRAIGHT AND TURN LEFT INTO R708 CLOCOLAN DROP OFF, TURN RIGHT INTO R26 TO LADYBRAND DROP OFF, TURN LEFT INTO N8 PROCEED STRAIGHT INTO MASERU BORDER POST TEMPORARY ALLOCATED TAXI RANK DROP OFF AND LOAD.
 RETURN BACK THE SAME ROUTE TO JOHANNESBURG NUMBER 80 NOORD STREET TEMPORARY ALLOCATED TAXI RANK.
- 7.1.1.4. JOHANNESBURG NOORD STREET TEMPORARY ALLOCATED TAXI RANK (Origin), Van Rooyensgate Taxi Rank(Wepener) (Destination) - GPCOJ(JOFELDTA)3804(1001ND7000VA10124879)FROM JOHANNESBURG NUMBER 80 NOORD STREET TEMPORARY ALLOCATED TAXI RANK LOAD, TURN LEFT INTO ROCKEY STREET, TURN RIGHT SIVERWRIGHT STREET, PROCEED AND JOIN AND CROSS M2, PROCEED STRAIGHT INTO HEIDELBERG ROAD, PROCEED STRAIGHT, AND TURN RIGHT INTO SOUTH RAND ROAD OR TURN LEFT INTO SOUTH RAND ROAD, PROCEED AND TURN LEFT INTO R59, PROCEED AND OFF RAMP INTO R716 PROCEED AND TURN RIGHT INTO R82, PROCEED AND TURN LEFT INTO R57, PROCEED STRAIGHT AND PASS HEILBRON, PASS PETER STEYN, TURN RIGHT INTO R707 PROCEED AND PASS LENDELY, PASS ARLINGTON, AT THE T-JUNCTION TURN RIGHT INTO N5, PROCEED AND TURN RIGHT INTO R707 IN MAQUARD, PROCEED STRAIGHT AND TURN LEFT INTO R708 CLOCOLAN DROP OFF, TURN RIGHT INTO R26 TO LADYBRAND DROP OFF, PROCEED STRAIGHT AND TURN LEFT INTO R26 PROCEED AND PASS HOP-HOUSE, TURN LEFT INTO R702, PROCEED STRAIGHT AND TURN RIGHT INTO R26 PROCEED AND PASS HOP-HOUSE, TURN LEFT INTO R702, PROCEED STRAIGHT AND TURN RIGHT INTO VAN ROOYEN BORDER POST TEMPORARY ALLOCATED TAXI RANK DROP OFF AND LOAD.

RETURN BACK THE SAME ROUTE TO JOHANNESBURG NUMBER 80 TEMPORARY ALLOCATED TAXI RANK.

7.1.1.5. JOHANNESBURG NOORD STREET TEMPORARY ALLOCATED TAXI RANK (Origin), Kroonstad Central (Kroonstad) (Destination) - GPCOJ(JOFELDTA)3805(1001ND7204XF10124880)FROM JOHANNESBURG NUMBER 80 NOORD STREET TEMPORARY ALLOCATED TAXI RANK LOAD, TURN RIGHT INTO CLAIM STREET, PROCEED INTO MOOI STREET, TURN RIGHT INTO M1 SOUTH PROCEED AND ON RAMP INTO N1 SOUTH, PROCEED STRAIGHT AND OFF RAMP AND TURN RIGHT INTO R59 TO PARYS DROP OFF, PROCEED STRAIGHT INTO VORTREKKER STREET PROCEED STRAIGHT AND PASS VREDEFORD DROP OFF, PROCEED INTO KERK STREET IN KROONSTAD, TURN LEFT INTO RAILWAY STREET PROCEED STRAIGHT INTO KROONSTAD TAXI RANK DROP OFF AND LOAD.

RETURN BACK THE SAME ROUTE TO JOHANNESBURG NUMBER 80 NOORD STREET TEMPORARY ALLOCATED TAXI RANK.

1) AOGPGP0113412 2) M.L TWALA 5506205778088 2	 427 EQUATOR STREET, CHIEF ALBERT LUTHULI PARK, CLOVERDENE, BENONI, 1500 Benoni Taxi Association
4) LGPGP0111901 Transfer of OL	5) 1 x 13 (Seating)
6)	Gazette Number: GPG 96 (16 May 2013)

- 7.1.) Proposed List of Routes
- 7.1.1.) Minibus taxi-type service
- 7.1.1.1. LAKESIDE TAXI RANK (Lake Side Mall) (Origin), SEYISO & EISELEN STREET TEMPORARY ALLOCATED TAXI RANK (DAVEYTON) (Destination) - GPEMMBTA0103(1384361A2UYM00050996)FROM TEMPORARY ALLOCATED TAXI RANK NEXT TO LAKESIDE MALL IN BENONI LOAD TURN LEFT INTO VOORTREKKER STREET, TURN LEFT INTO KEMPSTON STREET, TURN RIGHT INTO WILLSTEAD STREET, TURN LEFT INTO PRINCESS STREET PROCEED STRAIGHT AND JOIN NEW MODDER ROAD TURN LEFT INTO DAVEYTON ROAD PROCEED STRAIGHT INTO HEALD STREET DROP OFF AND LOAD, PROCEED STRAIGHT INTO MATHEWSON STREET DROP OFF AND LOAD, PROCEED STRAIGHT INTO PHASWANA STREET DROP OFF AND LOAD, PROCEED STREET INTO NGOMANE STREET DROP OFF AND LOAD, PROCEED STRAIGHT INTO MPISANE STREET DROP OFF AND LOAD, PROCEED STRAIGHT INTO TRAFFIC CIRCLE DROP OFF AND LOAD, PROCEED STRAIGHT INTO EISELEN STREEET DROP OFF AND LOAD, PROCEED STRAIGHT INTO DAVEYTON MALL TAXI RANK DROP OFF AND LOAD, PROCEED STRAIGHT INTO EISELEN AND DUNGENI STREET DROP OFF AND LOAD, PROCEED STRAIGHT INTO WESLEY PROCEED STRAIGHT INTO GUMEDE STREET PROCEED STRAIGHT INTO THITHA THEATRE DROP OFF AND LOAD PROCEED STRAIGHT INTO TUTON STREET DROP OFF AND LOAD PROCEED STRAIGHT INTO CATHOLIC CHURCH DROP OFF AND LOAD, PROCEED STRAIGHT INTO GUMBI STREET DROP OFF AND LOAD, PROCEEED STRAIGHT INTO KWA KHUMALO SHOP DROP OFF AND LOAD, PROCEED STRAIGHT INTO POLONY PASSAGE DROP OFF AND LOAD , PROCEED STRAIGHT INTO NKABINDE STREET DROP OFF AND LOAD, PROCEED STRAIGHT INTO BHEKUZULU AND EISELEN STREET DROP OFF AND LOAD, PROCEED STRAIGHT INTO INAMA STREET DROP OFF AND LOAD, PROCEED STRAIGHT INTO SEYISO AND EISELEN TEMPORARY ALLOCATED TAXI RANK DROP- OFF AND LOAD AND RETURN BACK SAME ROUTE TO LAKESIDE TAXI RANK.
- 7.1.1.2. LAKESIDE TAXI RANK (Lake Side Mali) (Origin), SEYISO & EISELEN STREET TEMPORARY ALLOCATED TAXI RANK (DAVEYTON) (Destination) - GPEMMBTA0103A1(1000P21000P800051265)FROM TEMPORARY ALLOCATED TAXI RANK NEXT TO LAKESIDE MALL IN BENONI LOAD,TURN LEFT INTO VOORTREKKER STREET,TURN LEFT INTO KEMPSTON STREET,TURN RIGHT INTO WILLSTEAD STREET,TURN LEFT INTO PRINCESS STREET,PROCEED STRAIGHT AND JOIN NEW MODDER ROAD,TURN LEFT INTO DAVEYTON ROAD,PROCEED STRAIGHT INTO HEALD STREET DROP OFF AND LOAD,PROCEED STRAIGHT INTO MATHEWSON STREET DROP OFF AND LOAD,PROCEED STRAIGHT INTO BRITS STREET DROP OFF AND LOAD,U-TURN AT MATHEWSON STREET,TURN LEFT INTO SEHOKO STREET DROP OFF AND LOAD,PROCEED STRAIGHT INTO THONGA STREET, DROP OFF AND LOAD, TURN LEFT INTO DUNGENI STREET DROP OFF AND LOAD,U-TURN AT DUNGENI STREET, INTO EISELEN STREET TEMPORARY ALLOCATED TAXI RANK DROP OFF AND LOAD AND RETURN BACK SAME ROUTE TO LAKESIDE TAXI RANK.
- 7.1.1.3. LAKESIDE TAXI RANK (Lake Side Mall) (Origin), SEYISO & EISELEN STREET TEMPORARY ALLOCATED TAXI RANK (DAVEYTON) (Destination) - GPEMMBTA0103A2(1000P21000P800051268)FROM TEMPORARY ALLOCATED TAXI RANK NEXT TO LAKESIDE MALL IN BENONI LOAD,TURN LEFT INTO VOORTREKKER STREET,TURN LEFT INTO KEMPSTON STREET,TURN RIGHT INTO WILLSTEAD STREET,TURN LEFT INTO PRINCESS STREET,PROCEED STRAIGHT AND JOIN NEW MODDER ROAD,TURN LEFT INTO DAVEYTON ROAD,PROCEED STRAIGHT INTO HEALD STREET DROP OFF AND LOAD,PROCEED STRAIGHT INTO MATHEWSON STREET DROP OFF AND LOAD,TURN LEFT INTO PHASWANA STREET DROP OFF AND LOAD,PROCEED STRAIGHT AND TURN RIGHT INTO SEHOKO STREET DROP OFF AND LOAD,PROCEED STRAIGHT AND TURN RIGHT INTO SEHOKO STREET DROP OFF AND LOAD,PROCEED STRAIGHT AND TURN RIGHT INTO SEHOKO STREET DROP OFF AND LOAD,PROCEED STRAIGHT AND TURN RIGHT INTO GUMEDE STREET DROP- OFF AND LOAD,PROCEED STRAIGHT AND TURN RIGHT INTO GUMEDE STREET DROP- OFF AND LOAD,TURN LEFT INTO MOCKE STREET DROP OFF AND LOAD, PROCEED STRAIGHT INTO RHAMZA STREET DROP OFF AND LOAD,PROCEED STRAIGHT AND TURN RIGHT INTO GUMEDE STREET DROP- OFF AND LOAD,TURN LEFT INTO MOCKE STREET DROP OFF AND LOAD,TURN LEFT INTO EISELEN STREET DROP-OFF AND LOAD,PROCEED STRAIGHT INTO EISELEN STREET TEMPORARY ALLOCATED TAXI RANK DROP OFF AND LOAD AND RETURN BACK SAME ROUTE TO LAKESIDE MALL TAXI RANK(BENONI).
- 7.1.1.4. LAKESIDE TAXI RANK (Lake Side Mall) (Origin), SEYISO & EISELEN STREET TEMPORARY ALLOCATED TAXI RANK (DAVEYTON) (Destination) - GPEMMBTA0103A3(1000P21000P800051269)FROM TEMPORARY ALLOCATED TAXI RANK NEXT TO LAKESIDE MALL IN BENONI LOAD,TURN LEFT INTO VOORTREKKER STREET,TURN LEFT INTO KEMPSTON STREET,TURN RIGHT INTO WILLSTEAD STREET,TURN LEFT INTO PRINCESS STREET,PROCEED STRAIGHT AND JOIN NEW MODDER ROAD,TURN LEFT INTO DAVEYTON ROAD,PROCEED STRAIGHT INTO HEALD STREET DROP OFF AND LOAD,TURN LEFT INTO NGOMANI STREET DROP OFF AND LOAD,TUN RIGHT INTO SIGALO STREET DROP OFF AND LOAD,TURN RIGHT INTI GIJA STREET DROP-OFF AND LOAD,PROCEED STRAIGHT INTO HLAKWANE STREET DROP OFF AND LOAD,PROCEED STRAIGHT AND TURN LEFT INTO TUTON STREET DROP-OFF AND LOAD,PROCEED STRAIGHT INTO EISELEN DROP OFF AND LOAD,PROCEED STRAIGHT INTO SEYISO AND EISELEN STREET TEMPORARY ALLCATED TAXI RANK DROP OFF AND LOAD AND RETURN BACK SAME ROUTE TO LAKESIDE MALL TAXI RANK(BENONI).

- 7.1.1.5. LAKESIDE TAXI RANK (Lake Side Mall) (Origin), SEYISO & EISELEN STREET TEMPORARY ALLOCATED TAXI RANK (DAVEYTON) (Destination) - GPEMMBTA0103A4(1000P21000P800051271)FROM TEMPORARY ALLOCATED TAXI RANK NEXT TO LAKESIDE MALL LOAD, TURN LEFT INTO VOORTREKKER STREET, TURN LEFT INTO KEMPSTON STREET, TURN RIGHT INTO WILLSTEAD STREET, TURN LEFT INTO PRINCESS STREET, PROCEED STRAIGHT AND JOIN NEW MODDE ROAD, TURN LEFT INTO DAVEYTON ROAD, PROCEED STRAIGHT INTO HEALD STREET DROP OFF AND LOAD, PROCEED STRAIGHT AND JOIN EISELEN STREET, TURN LEFT INTO MOCKE STREET DROP OFF AND LOAD, PROCEED STRAIGHT AND TURN LEFT INTO EISELEN STREET, PROCEED STRAIGHT INTO SEYISO AND EISELEN TEMPORARY ALLOCATED TAXI RANK DROP OFF AND LOAD, AND RETURN BACK SAME ROUTE TO LAKESIDE TAXI RANK.
- 7.1.1.6. LAKESIDE TAXI RANK (Lake Side Mall) (Origin), SEYISO & EISELEN STREET TEMPORARY ALLOCATED TAXI RANK (DAVEYTON) (Destination) - GPEMMBTA0103A5(1000P21000P800051272)FROM TEMPORARY ALLOCATED TAXI RANK NEXT TO LAKESIDE MALL IN BENONI LOAD, TURN RIGHT INTO VOORTREKKER STREET, PROCEED STRAIGHT AND JOIN 7TH STREET, TURN RIGHT INTO 5TH STREEET, TURN LEFT INTO 2ND STREET DROP OFF AND LOAD, TURN RIGHT INTO ELEVENTH STREET DROP OFF AND LOAD, TURN LEFT INTO PRETORIA ROAD DROP OFF AND LOAD, TURN RIGHT INTO SPRINGS ROAD R51 DROP OFF AND LOAD, TURN RIGHT INTO CONCOURT STREET/SENTRAST STREET DROP OFF AND LOAD, TURN LEFT INTO TOTIUS STREET DROP OFF AND LOAD, TURN RIGHT AND JOIN SPRINGS ROAD DROP OFF AND LOAD, TURN RIGHT INTO KINGSWAY ROAD DROP OFF AND LOAD, TURN RIGHT AND JOIN SPRINGS ROAD DROP OFF AND LOAD, TURN RIGHT INTO KINGSWAY ROAD DROP OFF AND LOAD, TURN LEFT INTO HEALD STREET, DROP OFF AND LOAD AND PROCEED STRAIGHT INTO VARIOUS ALTERNATIVES, DROP OFF AND LOAD AND RETURN BACK TO LAKESIDE TAXI RANK.
- 7.1.1.7. SEYISO & EISELEN STREET TEMPORARY ALLOCATED TAXI RANK (DAVEYTON) (Origin), BENONI TRAFFIC CIRCLE CORNER OF LIVERPOOL, BIRNMINGHAM & READING STREET (Destination) GPEMMBTA0104(1000P81000XP00051273)FROM SEYISO & EISELEN TEMPORARY ALLOCATED TAXI RANK LOAD, TURN RIGHT INTO MOCKE STREET, TURN RIGHT5 INTO EISELEN STREET, PROCEED STRAIGHT INTO HEALD STREET, PROCEED STRAIGHT INTO DAVEYTON ROAD, TURN RIGHT INTO NEW MODDER ROAD, TURN RIGHT INTO AMPHILL AVENUE DROP OFF AND LOAD ALONG THE ROUTE, PROCEED STRAIGHT INTO KIMBOLTON ROAD DROP OFF ANHD LOAD ALONG THE ROUTE, PROCEED STRAIGHT INTO LIVERPOOL ROAD, TURN RIGHT INTO LUTON ROAD DROP OFF AND LOAD ALONG THE ROUTE, PROCEED STRAIGHT INTO LIVERPOOL ROAD, TURN RIGHT INTO LUTON ROAD DROP OFF AND LOAD ALONG THE ROUTE, PROCEED STRAIGHT AND TURN LEFT INTO BIRMINGHAM ROAD DROP OFF AND LOAD ALONG THE ROUTE PROCEED STRAIGHT INTO TURN LEFT INTO BIRMINGHAM ROAD DROP OFF AND LOAD ALONG THE ROUTE OFF AND LOAD AND RETRUN BACK SAME ROUTE TO SEYISO & EISELEN TEMPORARY ALLOCATED TAXI RANK. ORIGIN & DESTINATION VISA VERSA??????
- 7.1.1.8. ETWATWA EAST LASVEGAS TAXI RANK (Origin), DUNSWART STATION TAXI RANK (Destination) -GPEMMBTA0107(1001JI1000J200051278)FROM ETWATWA EAST LASVEGAS TAXI RANK LOAD,PROCEED STRAIGHT INTO EISELEN STREET,TURN RIGHT INTO MADIKIZELA STREET ,PROCEED STRAIGHT AND TURN RIGHT INTO HOLLFONTEIN ROAD,TURN RIGHT INTO N12,OFF RAMP INTO ATLAS ROAD,TURN RIGHT INTO COMMISIONER STREET,PROCEED STRAIGHT INTO DUNSWARD STATION TAXI RANK DROP OFF AND LOAD AND RETURN BACK SAME ROUTE TO THWATHWA EAST LASVEGAS TAXI RANK.
- 7.1.1.9. ETWATWA WEST TAXI RANK (Origin), DUNSWART STATION TAXI RANK (Destination) -GPEMMBTA0107A1(1001JI1000J300051279)FROM BARCELONA TAXI RANK LOAD, PROCEED STRAIGHT INTO TWATWA WEST TAXI RANK LOAD, PROCEED STRAIGHT INTO KOPIE MOTEBANG AVENUE, TURN RIGHT INTO HOLLFONTEIN ROAD, TURN RIGHT INTO N12, OFF RAMP INTO ATLAS ROAD, TURN RIGHT INTO COMMISIONER STREET, PROCEED STRAIGHT INTO DUNSWARD STATION TAXI RANK DROP OFF AND LOAD AND RETURN BACK SAME ROUTE TO TWATWA WEST TAXI RANK.
- 7.1.1.1 DAVEYTON CENTRAL TAXI RANK (Origin), FARAMEYER HOSPITAL ROAD TAXI RANK (Destination) -GPEMMBTA0108(1000P81000KP00051280)FROM DAVEYTON CENTRAL TAXI RANK LOAD, PROCEED STRAIGHT INTO TURTON STREET, PROCEED STRAIGHT AND JOIN LURRIE ROAD, TURN LEFT INTO KERK STREET, PROCEED STRAIGHT INTO KINGSWAY ROAD, TURN RIGHT INTO PUTFONTEIN, PROCEED STRAIGHT INTO N12, TURN LEFT INTO TOM JONES STREET, TURN RIGHT INTO GREAT NORTH ROAD, TURN LEFT INTO MAIN ROAD, TURN RIGHT INTO BAILEY ROAD, PROCEED STRAIGHT AND JOIN MERCURY STREET, TURN RIGHT INTO SOUTHY STREET, PROCEED STRAIGHT INTO KEI STREET, PROCEED STRAIGHT INTO HOSPITAL ROAD TURN LEFT INTO HOSPITAL TAXI RANK DROP OFF AND LOAD AND RETURN BACK SAME ROUTE TO DAVEYTON CENTRAL TAXI RANK.
- 7.1.1.1 LAKESIDE TAXI RANK (Lake Side Mall) (Origin), FOURWAY STOP BP GARAGE TEMPORARY ALLOCATED TAXI RANK (BAPSFONTEIN) (Destination) - GPEMMBTA0110(1000P21000P800051282)FROM BENONI LAKESIDE TAXI RANK LOAD, TURN RIGHT INTO VOORTREKKER STREET, PROCEED AND JOIN SEVENTH STREET, TURN RIGHT INTO FIFTH STREET, TURN LEFT INTO PRETORIA ROAD, PROCEED STRAIGHT INTO BAPSFONTEIN FOURWAY STOP BP GARAGE TEMPORARY ALLOCATED TAXI RANK DROP OFF AND LOAD AND RETURN BACK SAME ROUTE TO BENONI LAKESIDE TAXI RANK.
- 7.1.1.1 BARCELONA TAXI RANK (Origin), RYNFIELD TEMPORARY ALLOCATED TAXI RANK (Destination) -GPEMMBTA0155(1000PD1203E900051305)FROM BARCELONA TAXI RANK LOAD, PROCEED STRAIGHT INTO MORGAN MTEBATEBA ROAD, PROCEED STRAIGHT INTO DURANT ROAD, PROCEED STRAIGHT INTO SPRINGS ROAD DROP OFF AND LOAD, TURN LEFT INTO PRETORIA ROAD DROP OFF AND LOAD, PROCEED STRAIGHT

INTO HASSIE PARK IN RYNFIELD DROP OFF AND LOAD AND RETURN BACK SAME ROUTE TO BARCELONA TAXI RANK.

20 MAY 2013 GPGTSHW 628

- 1) AOGPGP0113420 2) SE MATHIBELA 5505056224085 5
- 4) LGPGP0142625 Amendment of Route6)
- 7.1.) Proposed List of Routes
- 7.1.1.) Minibus taxi-type service

- 3) 15945 MAMELODI EAST, P O RETHABILE, PRETORIA, 0122 MAMELODI AMALGAMATED TAXI ASSOCIATION
 5) 1 x 13 (Seating)
- Gazette Number: GPGTSHW 628 (20 May 2013)
- 7.1.1.1. DENNEBOOM STATION MAIN TAXI RANK (Origin), PRETORIA BLOED STREET MAIN TAXI RANK (Destination) -GPTSHMATA1901(1001MY1001OL00052037)FROM DENNEBOOM/MAMELODI EAST TAXI RANK, LOAD, TURN LEFT INTO TSAMAYA ROAD,PROCEED TO WATLOO ROAD, TURN RIGHT INTO OLD PRETORIA ROAD, PROCEED INTO CHURCH STREET, PROCEED AND TURN LEFT INTO PRINSLOO STREET,TURN RIGHT INTO PRETORIUS STREET, TURN RIGHT INTO VANDER WALT STREET, PROCEED AND TURN RIGHT INTO BLOED STREET TAXI RANK, OFFLOAD AND LOAD. OFFLOAD AND LOAD ALL THE WAY.

RETURN ROUTE:

FROM BLOED STREET MAIN TAXI RANK, LOAD, TURN RIGHT INTO PRINSLOO STREET, PROCEED AND TURN LEFT INTO VERMELEUN STREET, PROCEED INTO CHURCH STREET, PROCEED TO OLD PRETORIA ROAD, PROCEED AND TURN LEFT INTO WATLOO ROAD, TURN INTO ZASM STREET, TURN INTO MASAKHANE ROAD, PROCEED AND ENTER DENNEBOOM/ MAMELODI EAST TAXI RANK, OFFLOAD AND LOAD ALL THE WAY.

7.1.1.2. DENNEBOOMMAMELODI MAIN TAXI RANK (Origin), PRETORIA CBD (Destination) -GPTSHMATA1901A1(1001MY1001OL00052038)ALTERNATIVE 1. FROM DENNEBOOM STATION MAIN TAXI RANK, PROCEED AND JOIN PRETORIUS STREET, COLBAYN, PROCEED AND TURN LEFT INTO HEMILTON ROAD, TURN RIGHT IN EASLYN STREET, PROCEED TO SUNNYSIDE, JOIN SKINNER STREET, TURN RIGHT VAN DER WALT STRET, PROCEED INTO BLOED STREET, PROCEED TO BLOED STREET MAIN TAXI RANK, OFFLOAD ONLY,

RETURN ROUTE:

FROM BLOED STREET MAIN TAXI RANK, TURN RIGHT INTO BOOM STREET, TURN RIGHT INTO PRINSLOO STREET, LOAD, PROCEED AND TURN LEFT INTO SCHOEMAN STREET, PROCEED STRAIGHT INTO N4 EAST, TURN LEFT INTO WATERMEYER STREET, PROCEED STRAIGHT INTO WATLOO ROAD, PROCEED AND TURN LEFT INTO ZASM STREET, PROCEED AND TURN RIGHT INTO MASAKHANE STREET, PROCEED AND ENTER DENNEBOOM STATION MAIN TAXI RANK. OFFLOAD AND LOAD.

7.1.1.3. DENNEBOOM STATION MAIN TAXI RANK (Origin), BOSMAN STATION TAXI RANK (Destination) -GPTSHMATA1902(1001MY1001K100052041)FROM DENNEBOOM STATION MAIN TAXI RANK, LOAD, PROCEED STRAIGHT INTO MASAKHANE ROAD, PROCEED STRAIGHT INTO WATLOO ROAD, PROCEED STRAIGHT INTO WATERMEYER ROAD, PROCEED AND TURN RIGHT INTO N4 WEST, PROCEED STRAIGHT INTO PRETORIUS STREET, PROCEED AND TURN LEFT INTO GORDON ROAD, LOAD AND OFFLOAD, PROCEED AND TURN RIGHT INTO DUNCAN STREET, OFFLOAD ONLY, PROCEED AND TURN RIGHT INTO LYNWOOD ROAD, LOAD AND OFFLOAD, PROCEED AND TURN RIGHT INTO PARK STREET, OFFLOAD, PROCEED AND TURN RIGHT STADIUM, PROCEED AND TURN LEFT INTO ANDRIES STREET OFFLOAD PROCEED AND TURN RIGHT INTO BOSMAN STATION MAIN TAXI RANK, LOAD AND OFFLOAD.

RETURN USING SAME ROUTE:

7.1.1.4. DENNEBOOM/MAMELODI EAST TAXI RANK (Origin), MARABASTAD VIA GEZINA/SOUTPAN/CHAMBELIN (Destination) - GPTSHMATA1903(1001MY1001IF00052042)(A) FROM DENNEBOOM TAXI RANK, LOAD, TURN LEFT INTO TSAMAYA ROAD, PROCEED TO STORMVEOL ROAD, PROCEED TO MICHAEL BRINK STREET, TURN LEFT INTO D.F. MALAN, TURN RIGHT INTO H.F VERWOED DRIVE, PROCEED AND TURN RIGHT INTO DR SALVAGE ROAD, PROCEED TURN LEFT INTO BLOED STREET, PROCEED TURN RIGHT INTO JERUSALEM STREET, PROCEED AND ENTER JERUSALEM TAXI RANK, OFFLOAD AND LOAD ALL THE WAY.

RETURN ROUTE:

FROM JERUSALEM TAXI RANK, LOAD, PROCEED TO BOOM STREET, PROCEED AND TURN LEFT INTO DR SALVAGE STREET, PROCEED AND TURN LEFT INTO VOORTREKKER ROAD, PROCEED TURN RIGHT INTO FREDERIKA STREET, PROCEED AND STURN RIGHT INTO FRATES STREET, PROCED AND TURN LEFT INTO MICHAEL BRIK, PROCEED TO STORMVOEL ROAD, PROCEED AND TURN RIGHT INTO MASAKHANE ROAD, PROCEED AND TURN RIGHT INTO ZASM STREET, TURN RIGHT INTO MASAKHANE STREET, PROCEED AND ENTER DENNEBOOM TAXI RANK, OFFLOAD AND LOAD ALL THE WAY.

7.1.1.5. DENNEBOOM/MAMELODI EAST TAXI RANK (Origin), MARABASTAD VIA GEZINA/SOUTPAN/CHAMBELIN (Destination) - GPTSHMATA1903A1(1001MY1001IF00052044)FROM DENNEBOOM TAXI RANK, LOAD, TURN LEFT INTO TSAMAYA ROAD, PROCEED TO STORMVOEL, PROCEED AND TURN LEFT INTO SOUTPAN ROAD, PROCEED TO BLOED STREET, OFFLOAD ONLY, TURN RIGHT INTO JERUSALEM STREET, PROCEED AND ENTER JERUSALEM TAXI RANK, OFFLOAD AND LOAD ALL THE WAY.

RETURN ROUTE:

FROM JERUSALEM TAXI RANK, LOAD, TURN RIGHT INTO BOOM STREET, PROCEED TO DR SALVAGE, PROCEED TO SOUTPAN ROAD, PROCEED AND TURN LEFT INTO SOUTPAN, PROCEED INTO MICHAEL BRINK, PROCEED TO STORMVOEL, PROCEED TO MASAKHANE ROAD, PROCEED AND TURN RIGHT INTO ZASM STREET, TURN RIGHT INTO MASAKHANE STREET, PROCEED AND ENTER DENNEBOOM TAXI RANK, OFFLOAD AND LOAD ALL THE WAY.

7.1.1.6. DENNEBOOM/MAMELODI EAST TAXI RANK (Origin), MARABASTAD VIA GEZINA/SOUTPAN/CHAMBELIN (Destination) - GPTSHMATA1903A2(1001MY1001IF00052045)FROM DENNEBOOM TAXI RANK, TURN RIGHT INTO TSAMAYA ROAD, PROCEED TO STORMVOEL ROAD,PROCEED TO MICHAEL BRINK, TURN LEFT INTO CHAMBERLIAN ROAD, PROCEED TURN RIGHT INTO SOUTPAN ROAD,PROCEED TO BLOED STREET, OFFLOAD ONLY, TURN RIGHT INTO JERUSALEM STREET, PROCEED AND ENTER JERUSALEM TAXI RANK, OFFLOAD AND LOAD ALL THE WAY.

RETURN ROUTE:

FROM JERUSALEM TAXI RANK, LOAD, TURN RIGHT INTO BOOM STREET, PROCEED TO DR SALVAGE, PROCEED TO SOUTPAN ROAD, PROCEED AND TURN LEFT INTO SOUTPAN, PROCEED TO STORMVOEL, PROCEED TO MASAKHANE ROAD, PROCEED AND TURN RIGHT INTO ZASM STREET, TURN RIGHT INTO MASAKHANE STREET, PROCEED AND ENTER DENNEBOOM TAXI RANK, OFFLOAD AND LOAD ALL THE WAY

7.1.1.7. DENNEBOOM/MAMELODI EAST TAXI RANK (Origin), MARABASTAD VIA GEZINA/SOUTPAN/CHAMBELIN (Destination) - GPTSHMATA1903A3(1001MY1001IF00052051)FROM MAMELODI EAST TAXI RANK, LOAD, TURN LEFT INTO TSAMAYA ROAD, TURN RIGHT INTO CROSS ROAD, PROCEED INTO LEDWABA STREET, PROCEED INTO SIBANDA STREET, TURN RIGHT INTO TSAMAYA ROAD, PASS DENNEBOOM TAXI RANK, PROCEED TO STORMVEOL ROAD, PROCEED TO MICHAEL BRINK STREET, TURN LEFT INTO D.F. MALAN, TURN RIGHT INTO H.F VERWOED DRIVE, PROCEED AND TURN RIGHT INTO DR SALVAGE ROAD, PROCEED TURN LEFT INTO BLOED STREET, PROCEED TURN RIGHT INTO JERUSALEM STREET, PROCEED AND ENTER JERUSALEM TAXI RANK, OFFLOAD AND LOAD ALL THE WAY.

RETURN ROUTE:

FROM JERUSALEM TAXI RANK, LOAD, PROCEED TO BOOM STREET, PROCEED AND TURN LEFT INTO DR SALVAGE STREET, PROCEED AND TURN LEFT INTO VOORTREKKER ROAD, PROCEED TURN RIGHT INTO FREDERIKA STREET, PROCEED AND TURN RIGHT INTO FRATES STREET, PROCEED AND TURN LEFT INTO MICHAEL BRINK, PROCEED TO STORMVOEL ROAD, PROCEED AND TURN RIGHT INTO MASAKHANE ROAD, PROCEED INTO TSAMAYA ROAD, TURN LEFT INTO SIBANDA STREET, TURN RIGHT INTO LEDWABA STREET, PROCEED INTO CROSS ROAD, PROCEED AND TURN LEFT INTO TSAMAYA ROAD, PROCEED AND ENTER MAMELODI EAST TAXI RANK, OFFLOAD AND ALL THE WAY.

7.1.1.8. DENNEBOOM/MAMELODI EAST TAXI RANK (Origin), MARABASTAD VIA GEZINA/SOUTPAN/CHAMBELIN (Destination) - GPTSHMATA1903A4(1001MY1001IF00052052)FROM MAMELODI EAST TAXI RANK, LOAD, TURN LEFT INTO TSAMAYA ROAD, TURN RIGHT INTO CROSS ROAD, PROCEED INTO LEDWABA STREET, PROCEED INTO SIBANDA STREET, TURN RIGHT INTO TSAMAYA ROAD, PASS DENNEBOOM TAXI RANK, PROCEED TO STORMVEOL ROAD, TURN LEFT INTO SOUTPAN ROAD, PROCEED TO DR SALVAGE ROAD, PROCEED STRAIGHT INTO BLOED STREET, OFFLOAD AND LOAD, PROCEED AND TURN RIGHT INTO JERUSALEM STREET, PROCEED AND ENTER MARABASTAD MAIN TAXI RANK, OFFLOAD AND LOAD.

RETURN USING SAME ROUTE

7.1.1.9. NELLMAPIUS TAXI RANK (Origin), MARABASTAD/JERUSELEM TAXI RANK (Destination) -GPTSHMATA1904(1000PO1001IF00052069)FROM NELLMAPIUS TOWNSHIP MAIN TAXI RANK, LOAD, PROCEED TO ALWYN STREET, TURN RIGHT INTO OLD PRETORIA STREET,TURN RIGHT INTO HANS STRYDOM, TURN RIGHT INTO N4 WEST, PROCEED TO PRETORIUS STREET, PROCEED AND TURN RIGHT INTO BOSMAN STREET,PROCEED TURN LEFT INTO BLOEDSTREET, PROCEED TURN RIGHT INTO JERUSALEM STREET, PROCEED AND ENTER JERUSALEM TAXI RANK, OFFLOAD AND LOAD.

RETURN ROUTE:

FROM JERUSALEM TAXI RANK, LOAD, PROCEED TO BOOM STREET, PROCEED AND TURN RIGHTY INTO ANDRIES STREET, PROCEED AND TUR NLEFT INTO SCHOEMAN STREET, PROCEED TO N2 EAST, PROCEED, TURN HANS STRYDOM STREET, PROCEED AN D TURN LEFT INTO OLD PRETORIA ROAD, PROCEED AND TURN ALWYN STREET, PROCEED AND ENTER NELLMAPIUS TOWN, OFFLAOD AND LOAD ALL THE WAY.

7.1.1.1 NELLMAPIUS MAIN TAXI RANK (Origin), PRINSLOO TEMPORARY ALLOCATED TAXI RANK (Destination) -

GPTSHMATA1905(1000PN1000LT00052070)FROM NELLMAPIUS MAIN TAXI RANK, LOAD, PROCEED TO ALWYN STREET, TURN RIGHT INTO OLD PRETORIA ROAD, PROCEED TO CHURCH STREET, PROCEED AND TUR NLEFT IJNTO PRINSLOO STREET, TURN RIGHT INTO PRETORIA STREET, PROCEED AND TURN RIGHT INTO VANDERWALT STREET, PROCEED TO BLOED TAXI RANK, OFFLOAD, PROCEED AND TURN RIGHT INTO BOOM STREET, PROCEED INTO PRINSLOO STREET, AND ENTER PRINSLOO STREET TEMPORARY RANK, OFFLOAD AND LOAD ALL THE WAY.

RETURN ROUTE:

FROM PRINSLOO STREET TEMPORARY TAXI RANK, LOAD, PROCEED AND TURN LEFT INTO CHURCH STREET, PROCEED TO OLD PRETORIA ROAD, PROCEED AND TURN LEFT INTO ALWYN STREET, AND ENTER NELLMAPIUS TAXI RANK, OFFLOAD AND LOAD ALL THE WAY.

7.1.1.1 NELLMAPIUS MAIN TAXI RANK (Origin), BOSMAN STATION TAXI RANK (Destination) -GPTSHMATA1906(1000PN10012J00052071)FROM NELLMAPIUS TAXI RANK, LOAD, PROCEED TO ALWYN STREET, TURN LEFT INTO LESEDI STREET, PROCEED TO OLD PRETORIA ROAD, TURN LEFT INTO SIMON VERMOTEN, PROCEED AND TURN RIGHT INTO N4, PROCEED TO PRETORIUS STREET, TURN LEFT INTO PAUL KRUGER STREET, TURN RIGHT INTO SCHIDING STREET, PROCEED TO BOSMAN STATION, OFFLOAD,

RETURN BY TURNING RIGHT INTO JACOB MAREE STREET, TURN RIGHT INTO SCHOEMAN STREET, BACK INTO N4 EAST, PROCEED TURN LEFT INTO SIMON VERMOTEN, PROCEED AND TURN RIGHT INTO OLD PRETORIA ROAD, PROCEED AND ENTER NELLMAPIUS TAXI RANK, OFFLOAD AND LOAD ALL THE WAY.

7.1.1.1 NELLMAPIUS MAIN TAXI RANK (Origin), PRETORIA BLOED STREET MAIN TAXI RANK (Destination) -GPTSHMATA1907(1000PN10010L00052072)FROM NELLMIPIUS TAXI RANK, LOAD, PROCEED INTO ALWYN STREET, TURN RIGHT INTO OLD PRETORIA ROAD, PROCEED AND TURN LEFT INTO WATERMEYER ROAD, PROCEED AND TURN RIGHT INTO N4 WEST, PROCEED TO PRETORIA STREET, PROCEED AND TURN RIGHT INTO BEATRICE STREET, PROCEEDAND TURN LEFT INTO DR SALVAGE ROAD, PROCEED TO BLOED STREET, OFFLOAD AND LOAD ALL THE WAY.

RETURN ROUTE:

FROM BLOED STREET, LOAD, TURN RIGHT INTO BOOM STREET, PROCEED AND TURN RIGHT INTO PRINSLOO STREET, PROCEED AND TURN RIGHT INOT PRINSLOO STREET, PROCEED AND TURN LEFT INTO WATERMEYER ROAD, PROCEED AND TURN RIGHT INTO PRETORIA ROAD, PROCEED AND TURN LEFT INTO ALWYN STREET, PROCEED AND ENTER NELLMAPIUS TAXI RANK, OFFLOAD AND LOAD ALL THE WAY.

7.1.1.1 NELLMAPIUS MAIN TAXI RANK (Origin), PRETORIA BLOED STREET MAIN TAXI RANK (Destination) -GPTSHMATA1907A1(1000PN10010L00052073)FROM NELLMIPIUS TAXI RANK, LOAD, PROCEED ALWYN STREET, TURN RIGHT INTO OLD PRETORIA ROAD, PROCEED TRURN RIGHT INTO SILVERTON OAKLAND ROAD, PROCEED TO STORMVOEL ROAD, PROCEED TO MICHAEL BRINK ROAD, PROCEED AND TURN LEFT INTO H.F. VERWOED DRIVE, PROCEED AND TURN RIGHT INTO DOCTOR SAVAGE ROAD, PROCEDD TO BLOED STREET RANK OFFLOAD AND LOAD ALL THE WAY.

RETURN ROUTE:

FROM BLOED STREET TAXI RANK, TURN RIGHT INTO BOOM STREET, PROCEED TO DR SALVAGE ROAD, TURN LEFT INOT VOORTREKKER ROAD, PROCEED TURN RIGHT INTO FREDERIKA STREET, PROCEED AND TURN RIGHT INTO FRATES DRIVE, TURN LEFT INTO MICHAEL BRINK STREET, PROCEED TO STORMVOEL ROAD, PROCEED AND TURN RIGHT INTO SILVERTON AUCKLAND ROAD, PROCEED AND TURN RIGHT INTO PRETORIA ROAD, PROCEED AND TURN LEFT INTO ALWYN ROAD, PROCEED AND ENTER NELLMAPIUS TAXI RANK, OFFLOAD AND LOAD ALL THE WAY.

7.1.1.1 DENNEBOOM STATION MAIN TAXI RANK (Origin), BUFFERZONE/IKAGENG/PHOMOLONG/MAMELODI EXTENSION 6 TEMPORARY ALLOCATED TAXI RANK (Destination) -GPTSHMATA1908(1001MY1000GX00052074)FROM DENNEBOOM STATION MAIN TAXI RANK, LOAD, TURN RIGHT INTO TSAMAYA ROAD PROCEED INTO SERAPENG STREET, PASS MAMELODI DAY HOSPITAL PROCEED ,TURN LEFT INTO MOTIMALENYORA STREET, DROP OFF AND LOAD,PROCEED AND TURN RIGHT INTO POLOMETSI STREET, DROP OFF AND LOAD,TURN RIGHT INTO MOLOKOLOKO STREET DROP OFF AND LOAD ,PROCEED TURN RIGHT INTO HINTER LAND DRIVE,PROCEED AND PASS HANS STRYDOM ROAD, DROP OFF AND LOAD,PROCEED AND CHANGE INTO MOHWELERENG STREET PROCEED UP TO HANS STRYDOM ROAD DROP OFF AND LOAD.

RETURN BACK USING THE SAME ROUTES LOAD.

7.1.1.1 DENNEBOOM STATION MAIN TAXI RANK (Origin), SHELL GARAGE\PHOMOLONG\EXT 6 TEMPORARY ALLOCATED TAXI RANK (Destination) - GPTSHMATA1909(1001MY1000GX00052075)FROM DENNEBOOM STATION MAIN TAXI RANK, LOAD, TURN RIGHT INTO TSAMAYA ROAD PROCEED AND TURN RIGHT INTO HINTER LAND DRIVE PROCEED AND PASS HANS STRYDOM ROAD, DROP OFF AND LOAD, PROCEED AND CHANGE INTO MOHWELERENG STREET PROCEED UP TO HANS STRYDOM ROAD DROP OFF AND LOAD.

RETURN1:

FROM MAHWELERENG TURN LEFT INTO HANS STRYDOM ROAD, PROCEED TURN RIGHT INTO HINTER LAND DRIVE, PROCEED TURN LEFT INTO TSAMAYA ROAD PROCEED TURN LEFT INTO DENNEBOOM MAIN TAXI RANK, DROP OFF AND LOAD.

- 7.1.1.1 DENNEBOOM STATION MAIN TAXI RANK (Origin), LION BRIDGE\MOTIMALENYORA\EXT 4 TEMPORARY ALLOCATED TAXI RANK (Destination) - GPTSHMATA1910(1001MY1001MY00052076)FROM DENNEBOOM STATION MAIN TAXI RANK .TURN RIGHT INTO TSAMAYA ROAD PROCEED AND TURN RIGHT INTO PHIRI STREET PROCEED TURN LEFT INTO HINTER LAND DRIVE PROCEED AND TURN LEFT INTO BROADWAY DRIVE ,PROCEED AND JOIN PHATUDI STREET,PROCEED TURN LEFT INTO TSAMAYA ROAD ,PROCEED NAD TURN LEFT INTO THE DENNEBOOM MAIN TAXI RANK.DROP OFF AND LOAD.
- 7.1.1.1 DENNEBOOM STATION MAIN TAXI RANK (Origin), PHASE 5\RDP\LUSAKA\EXT1\EXT 5 TEMPORARY ALLOACTED TAXI RANK (Destination) - GPTSHMATA1911(1001MY1205RN00052079)FROM DENNEBOOM STATION MAIN TAXI RANK .TURN RIGHT INTO TSAMAYA ROAD PROCEED AND TURN RIGHT INTO SHILOBANE STREET DROP OFF AND LOAD, PROCEED TURN LEFT INTO HANS STRYDOM ROAD, PROCEED AND TURN RIGHT INTO HECTOR PIETERSON DRIVE DROP OFF AND LOAD.

RETURN BACK USING THE SAME ROUTES.

- 7.1.1.1 DENNEBOOM STATION MAIN TAXI RANK (Origin), MAHUBE\EXT10\EXT17 TEMPORARY ALLOCATED TAXI RANK (Destination) GPTSHMATA1912(1001MY1000NP00052081)FROM DENNEBOOM STATION MAIN TAXI RANK .TURN RIGHT INTO TSAMAYA ROAD PROCEED AND TURN RIGHT INTO MALULEKE STREET, JOIN HANS STRYDOM,TURN LEFT IN TSAMAYA ROAD PROCEED AND TURN LEFT INTO DENNEBOOM STATION MAIN TAXI RANK.
- 7.1.1.1 DENNEBOOM STATION MAIN TAXI RANK (Origin), SANDS\MASEKO TEMPORARY ALLOCATED TAXI RANK (Destination) - GPTSHMATA1913(1001MY138EEQ00052086)FROM DENNEBOOM STATION MAIN TAXI RANK .TURN RIGHT INTO TSAMAYA ROAD PROCEED AND TURN LEFT INTO DR REBEIRO DRIVE, TURN RIGHT INTO SHABANGU STREET, AND PROCEED PASS MASEKO SHOPPING CENTRE, PROCEED AND JOIN TSOMO STREET, TURN LEFT INTO SIBANDA STREET, DROP OFF AND LOAD PROCEED TO WATERKLOOF STREET.THEN JOIN TSAMAYA ROAD, DROP OFF AND LOAD, THE PROCEED TO DENNEBOOM STATION MAIN TAXI RANK,

RETURN BACK USING THE SAME ROUTES.

7.1.1.2 DENNEBOOM STATION MAIN TAXI RANK (Origin), SANDS\KUBONE TEMPORARY ALLOCATED TAXI RANK (Destination) - GPTSHMATA1914(1001MY138AP600052094)FROM DENNEBOOM STATION MAIN TAXI RANK .TURN LEFT INTO TSAMAYA ROAD ,TURN RIGHT INTO MAKHUBELA STREET,DROP OFF AND LOAD ,JOIN KUBONE STREET,PROCEED INTO H.M PITJE STREET,TURN LEFT INTO TSOMO STREET DROP OFF AND LOAD,PROCEED TO BALEBOGENG CENTRE,DROP OFF AND LOAD.

RETURN BACK USING THE SAME ROUTES.

7.1.1.2 DENNEBOOM STATION MAIN TAXI RANK (Origin), NEW ROAD\B3 TEMPORARY ALLOCATED TAXI RANK (Destination) - GPTSHMATA1915(1001MY13743Y00052095)FROM DENNEBOOM STATION MAIN TAXI RANK LOAD, TURN LEFT INTO TSAMAYA ROAD, TURN RIGHT INTO MAKHUBELA STREET, DROP OFF AND LOAD, TURN LEFT INTO SHABANGU STREET, DROP OFF AND LOAD, TURN RIGHT INTO SIBANDA STREET, DROP OFF AND LOAD, PROCEED AND TURN RIGHT INTO MASEHLE STREET, DROP OFF AND LOAD, TURN RIGHT INTO KUBONE STREET, DROP OFF AND LOAD,

RETURN

FROM KUBONE STREET, PROCEED INTO MAKHUBELA STREET, DROP OFF AND LOAD, PROCEED AND TURN LEFT INTO TSAMAYA ROAD, DROP OFF AND LOAD, TURN RIGHT INTO DENNEBOOM STATION MAIN TAXI RANK.DROP OFF AND LOAD.

7.1.1.2 DENNEBOOM/MAMELODI EAST TAXI RANK (Origin), WATERKLOOF VIA HYPERAMA (INFORMALTAXI RANK) (Destination) - GPTSHMATA1917(1001MY1205O400052097)FROM DENNEBOOM/MAMELODI EAST TAXI RANK LOAD, PROCEED INTO MASAKHANE ROAD, DROP OFF AND LOAD PROCEED AND JOIN WATLOO ROAD, DROP OFF AND LOAD, PROCEED AND JOIN WATER MEYER STREET, DROP OFF AND LOAD, TURN LEFT INTO GLENWOOD ROAD, DROP OFF AND LOAD PROCEED AND TURN RIGHT INTO INGERSOL ROAD DROP OFF AND LOAD, PROCEED AND JOIN LOIS AVENUE DROP OFF AND LOAD, PROCEED STRAIGHT AND TURN RIGHT INTO HYPERAMA SHOPPING CENTRE DROP OFF AND LOAD.

RETURN BACK THE SAME ROUTE TO DENNEBOOM/ MAMELODI EAST TAXI RANK DROP OFF AND LOAD.

7.1.1.2 DENNEBOOM/MAMELODI EAST TAXI RANK (Origin), WATERKLOOF VIA LYNWOOD ROAD (BROOKLYN SHOPPING CENTRE) (Destination) - GPTSHMATA1918(1001MY1205O400052098)FROM DENNEBOOM/MAMELODI EAST TAXI RANK LOAD, PROCEED INTO MASAKHANE ROAD, PROCEED AND JOIN WATLOO ROAD, PROCEED AND JOIN WATER MEYER ROAD DROP OFF AND LOAD, PROCEED AND JOIN LYNBURG STREET DROP OFF AND LOAD, PROCEED AND TURN LEFT INTO GLENWOOD ROAD DROP OFF AND LOAD, TURN RIGHT INTO LYNWOOD ROAD DROP OFF AND LOAD, PROCEED STRAIGHT AND TURN LEFT INTO DUNCAN ROAD DROP OFF AND LOAD, TURN LEFT INTO CROWN STREET DROP OFF AND LOAD, PROCEED AND TURN RIGHT INTO BROOKLYN SHOPPING CENTRE DROP OFF AND LOAD.

RETURN BACK THE SAME ROUTE, DROP OFF AND LOAD.

7.1.1.2 DENNEBOOM/MAMELODI EAST TAXI RANK (Origin), ERASMUS KLOOF TAXI RANK (Destination) -GPTSHMATA1919(1001MY10011Q00052099)FROM DENNEBOOM/MAMELODI EAST TAXI RANK LOAD, PROCEED INTO MASAKHANE ROAD, TURN LEFT INTO SIMON VER MOOTEN ROAD DROP OFF AND LOAD, PROCEED STRAIGHT AND TURN LEFT INTO LYNWOOD ROAD DROP OFF AND LOAD, TURN RIGHT INTO HANS STRYDOM ROAD DROP OFF AND LOAD, PROCEED AND TURN LEFT INTO DELFY STREET DROP OFF AND LOAD, PROCEED AND TURN RIGHT INTO RUBEN STEIN ROAD DROP OFF AND LOAD, PROCEED STRAIGHT INTO ERASMUS KLOOF TAXI RANK DROP OFF AND LOAD.

RETURN BACK THE SAME ROUTE, AND DROPPING OFF AND LOAD.

7.1.1.2 DENNEBOOM/MAMELODI EAST TAXI RANK (Origin), SILVERLAKE TEMORARY ALLOCATED TAXI RANK (Destination) - GPTSHMATA1920(1001MY1000MM00052112)FROM DENNEBOOM/MAMELODI EAST TAXI RANK LOAD, PROCEED AND JOIN MASAKHANE ROAD, PROCEED AND JOIN SIMON VER MOOTEN ROAD DROP OFF AND LOAD, PROCEED AND TURN LEFT INTO LYNWOOD ROAD DROP OFF AND LOAD, PROCEED AND PASS HANSDRIJDOM ROAD, PROCEED STRAIGHT INTO SILVERLAKE TEMPORARY ALLOCATED TAXI RANK DROP OFF AND LOAD.

RETURN

FROM SILVERLAKE TEMPORARY ALLOCATED TAXI RANK LOAD, PROCEED AND JOIN LYNWOOD ROAD, PROCEED STRAIGHT AND TURN RIGHT INTO SIMON VER MOOTEN ROAD DROP OFF AND LOAD, PROCEED AND JOIN ZASAM STREET DROP OFF AND LOAD, PROCEED AND TURN RIGHT INTO MASAKHANE ROAD, PROCEED INTO DENNEBOOM/MAMELODI EAST TAXI RANK.

7.1.1.2 DENNEBOOM/MAMELODI EAST TAXI RANK (Origin), SILVERLAKE TEMORARY ALLOCATED TAXI RANK (Destination) - GPTSHMATA1920A1(1001MY1000MM00052113)FROM DENNEBOOM/MAMELODI EAST TAXI RANK LOAD, PROCEED INTO MASAKHANE ROAD, PROCEED AND JOIN SIMON VER MOOTEN ROAD DROP OFF AND LOAD, PROCEED AND TURN LEFT INTO OLD PRETORIA ROAD DROP OFF AND LOAD, PROCEED AND TURN RIGHT INTO LIBERTAS ROAD DROP OFF AND LOAD, PROCEED AND TURN LEFT INTO STELLENBERG ROAD DROP OFF AND LOAD, PROCEED AND PASS HANSDRIJDOM ROAD, PROCEED INTO TRADE CENTRE DROP OFF AND LOAD.

RETURN BACK THE SAME ROUTE, DROP OFF AND LOAD.

7.1.1.2 DENNEBOOM/MAMELODI EAST TAXI RANK (Origin), CONSTANTIA PARK TEMPORARY ALLOCATED TAXI RANK (Destination) - GPTSHMATA1921(1001MY1205OE00052114)FROM DENNEBOOM/MAMELODI EAST TAXI RANK LOAD, PROCEED AND JOIN MASAKHANE ROAD, PROCEED AND JOIN SIMON VER MOOTEN ROAD DROP OFF AND LOAD, PROCEED AND TURN RIGHT INTO LYNWOOD ROAD DROP OFF AND LOAD, PROCEED AND TURN RIGHT INTO LYNWOOD ROAD DROP OFF AND LOAD, PROCEED AND TURN LEFT INTO GENERAL LOUIS BOTHA AVENUE DROP OFF AND LOAD, PROCEED STRAIGHT AND TURN LEFT INTO ATTER BURY ROAD DROP OFF AND LOAD, PROCEED TURN RIGHT INTO WINDSOR DRIVE DROP OFF AND LOAD, PROCEED AND TURN RIGHT INTO JAQUELINE STREET DROP OFF AND LOAD, PROCEED TURN LEFT INTO SERENE STREET DROP OFF AND LOAD, PROCEED AND TURN LEFT INTO SERENE STREET DROP OFF AND LOAD, PROCEED AND TURN LEFT INTO DUVERNOY STREET DROP OFF AND LOAD, PROCEED STRAIGHT INTO CONSTANTIA PARK TEMPORARY ALLOCATED TAXI RANK DROP OFF AND LOAD.

RETURN BACK THE SAME ROUTE, DROP OFF AND LOAD.

7.1.1.2 DENNEBOOM/MAMELODI EAST TAXI RANK (Origin), ELARDUSPARK VIA MORELETA PARK TEMPORARY ALLOCATED TAXI RANK (Destination) - GPTSHMATA1922(1001MY1205MT00052115)FROM DENNEBOOM/MAMELODI EAST TAXI RANK LOAD, PROCEED AND JOIN MASAKHANE ROAD, PROCEED AND JOIN WATLOO ROAD, PROCEED AND JOIN WATER MEYER STREET DROP OFF AND LOAD, PROCEED AND TURN RIGHT INTO CUSSONIA STREET DROP OFF AND LOAD, PROCEED AND TURN LEFT INTO MEIRING NAUDE STREET DROP OFF AND LOAD, PROCEED AND CROSS LYNWOOD ROAD, PROCEED STRAIGHT INTO N1 SOUTH, PROCEED STRIAGHT AND TURN LEFT INTO DELMAS OFF RAMP, TURN RIGHT INTO ELARDUS PARK SHOPPING CENTRE DROP OFF AND LOAD.

RETURN BACK THE SAME ROUTE, DROP OFF AND LOAD.

7.1.1.2 DENNEBOOM/MAMELODI EAST TAXI RANK (Origin), WOODLOANDS/MORELETA EAST TEMPORARY ALLOCATED TAXI RANK (Destination) - GPTSHMATA1923(1001MY1205MW00052116)FROM DENNEBOOM/MAMELODI EAST TAXI RANK LOAD, PROCEED AND JOIN MASAKHANE ROAD, TURN LEFT INTO SIMON VER MOOTEN ROAD DROP OFF AND LOAD, PROCEED AND TURN LEFT INTO OLD PRETORIA ROAD DROP OFF AND LOAD, PROCEED TURN RIGHT INTO LIBERTAS ROAD DROP OFF AND LOAD, PROCEED TURN RIGHT INTO LIBERTAS ROAD DROP OFF AND LOAD, PROCEED TURN RIGHT INTO LIBERTAS ROAD DROP OFF AND LOAD, PROCEED TURN RIGHT INTO STELLENBERG AVENUE DROP OFF AND LOAD, PROCEED AND TURN RIGHT INTO HANS STRYDOM ROAD DROP OFF AND LOAD, PROCEED AND TURN LEFT INTO OLYMPUS DRIVE DROP OFF AND LOAD, PROCEED AND JOIN DEVILLE BOIS MARVIL DRIVE DROP OFF AND LOAD, PROCEED STRAIGHT UPTO OLYMPUS DRIVE DROP OFF AND LOAD, BOULEVARD AND GOLF COURT DROP OFF AND LOAD, PROCEED STRAIGHT UPTO OLIVEWOOD CENTRE DROP OFF AND LOAD, PROCEED STRAIGHT UPTO ELARDUS PARK SHOPPING CENTRE DROP OFF AND LOAD.

RETURN BACK THE SAME ROUTE, DROP OFF AND LOAD.

7.1.1.3 DENNEBOOM/MAMELODI EAST TAXI RANK (Origin), ONBEKEND/WELBEKEND TEMPORARY ALLOCATED TAXI RANK (Destination) - GPTSHMATA1924(1001MY1205UD00052118)FROM DENNEBOOM/MAMELODI EAST TAXI RANK LOAD, PROCEED AND JOIN MASAKHANE ROAD, PROCEED AND JOIN SIMON VER MOOTEN ROAD DROP OFF AND LOAD, PROCEED AND TURN LEFT INTO LYWOOD ROAD DROP OFF AND LOAD, PROCEED AND TURN RIGHT INTO HANS STRYDOM ROAD DROP OFF AND LOAD, PROCEED AND TURN LEFT INTO GARSFONTEIN ROAD DROP OFF AND LOAD, PROCEED AND PASS PRETORIA EAST HOSPITAL DROP OFF AND LOAD, PASS WOODLANDS BOULEVARD, MOOIKLOOF, RIETFONTIEN, GROOTFONTEIN, TIERPOORT, PROCEED AND TURN LEFT INTO R25 TO BRONKHORSPRUIT, PROCEED AND TURN LEFT INTO M6(LYNWOOD ROAD) DROP OFF AND LOAD.

RETURN BACK THE SAME ROUTE, DROP OFF AND LOAD.

7.1.1.3 DENNEBOOM/MAMELODI EAST TAXI RANK (Origin), BROOKLYN TAXI RANK (Destination) -GPTSHMATA1925(1001MY1000L300052119)FROM DENNEBOOM/MAMELODI EAST TAXI RANK LOAD, PROCEED AND JOIN MASAKHANE ROAD, PROCEED AND JOIN SIMON VER MOOTEN ROAD DROP OFF AND LOAD, PROCEED AND TURN RIGHT INTO N4, TO PRETORIA, PROCEED AND TURN LEFT INTO GORDON ROAD DROP OFF AND LOAD, PROCEED AND JOIN DUNCAN ROAD DROP OFF AND LOAD, PROCEED UPTO BROOKLYN SHOPPING CENTRE TAXI RANK DROP OFF AND LOAD.

RETURN ROUTE:

FROM BROOKLYN SHOPPING CENTRE TAXI RANK LOAD, PROCEED INTO DUNCAN STREET, PROCEED AND TURN RIGHT INTO LYNWOOD ROAD DROP OFF AND LOAD, PROCEED AND TURN LEFT INTO LYNBURN ROAD DROP OFF AND LOAD, PROCEED TURN RIGHT INTO WATER MEYER STREET DROP OFF AND LOAD, PROCEED AND JOIN WATLOO ROAD, TURN LEFT INTO ZASM ROAD, PROCEED STRAIGHT INTO DENNEBOOM/MAMELODI EAST TAXI RANK.

7.1.1.3 DENNEBOOM/MAMELODI EAST TAXI RANK (Origin), CENTURION TAXI RANK (Destination) -GPTSHMATA1926(1001MY1001KT00052120)FROM DENNEBOOM/MAMELODI EAST MAIN TAXI RANK, LOAD, PROCEED INTO MASAKHANE ROAD, PROCEED INTO WATLOO ROAD, PROCEED INTO WATERMEYER ROAD, PROCEED AND TURN RIGHT INTO N4 WEST, PROCEED ANDD TURN LEFT INTO N1 SOUTH, PROCEED AND OFFRAMP LEFT INTO JOHN VOSTER DRIVE, PROCEED AND TURN RIGHT INTO LENCHEN AVENUE, TURN LEFT INTO SOUTH STREET, TURN LEFT INTO CENTURION MAIN TAXI RANK, OFFLOAD AND LOAD.

RETURN TRIP.

FROM CENTURION MAIN TAXI RANK, LOAD, TURN RIGHT INTO SOUTH STREET, PROCEED AND TURN RIGHT INTO HEUEEL STREET, PROCEED AND TURN LEFT INTO JOHN VOSTER DRIVE, PROCEED AND TURN LEFT INTO N1 NORTH, PROCEED AND TURN LEFT INTO N4 EAST, PROCEED AND TURN LEFT INTO WATERMEYER ROAD, PROCEED AINTO WATLOO ROAD, TURN LEFT INTO ZASM STREET, PROCEED AND TURN RIGHT INTO MASAKHANE ROAD, PROCEED AND ENTER DENNEBOOM STATION MAIN TAXI RANK, OFFLOAD AND LOAD, 7.1.1.3 DENNEBOOM/MAMELODI EAST TAXI RANK (Origin), MIDRAND/ALEXANDRA/SANDTON CITY (Destination) GPTSHMATA1927(1001MY1001KO10052121)FROM DENNEBOOM/MAMELODI EAST MAIN TAXI RANK, LOAD, PROCEED INTO MASAKHANE ROAD, PROCEED INTO WATLOO ROAD, PROCEED STRAIGHT INTO WATERMEYER ROAD, PROCEED AND TURN RIGHT INTO N4 WEST, PROCEED AND TURN LEFT N1 SOUTH. PROCEED AND PASS CENTURION, PROCEED TURN LEFT INTO OLD JOHANNESBURG ROAD, PROCEED AND TURN RIGHT INTO BRAKFONTEIN ROAD, PROCEED AND TURN LEFT INTO OLD JOHANNESBURG ROAD, PROCEED AND TURN RIGHT INTO R562 WEST, TURN LEFT INTO NOORDWYK LEYER ROAD, PLROCEED AND TURN LEFT INTO VODACOM BOULEVARD, OFFLOAD ONLY, TURN BACK INTO BOULEVARD ROAD, PROCEED AND TURN LEFT INTO NOORDWYK LEYER ROAD, PROCEED AND TURN LEFT INTO NEW ROAD AVENUE, PROCEED AND TURN RIGHT INTO OLD PRETORIA MAIN ROAD, PROCEED AND TURN LEFT INTO SUID STREET, PROCEED INTO MIDRAND TAXI RANK, OFFLOAD ONLY, TURN RIGHT INTO SUID STREET, TURN LEFT INTO OLD PRETORIA MAIN ROAD, PROCEED AND TURN RIGHT INTO ALLENDALE ROAD, TURN LEFT MI SOUTH, PROCEED AND OFFRAMP LEFT INTO WOODMEAD ROAD, PROCEED AND TURN LEFT INTO WOODMEAD DRIVE, PROCEED AND TURN RIGHT INTO PRETORIA MAIN ROAD, PROCEED AND TURN LEFT INTO WATT AVENUE, PROCEED AND TURN LEFT INTO THIRD AVENUE, PROCEED INTO ALEXANDER MAIN TAXI RANK, OFFLOAD ONLY, PROCEED AND TURN RIGHT INTO THIRD AVENUE, PROCEED AND TURN LEFT INTO OLD PRETORIA MAIN ROAD, PROCEED AND TURN RIGHT INTO M85 (ARTRIGHT DRIVE), PROCEED AND TURN LEFT INTO KATHERINE AVENUE, TURN RIGHT SANDTON CITY MAIN TAX! RANK, OFFLOAD AND LOAD.

RETURN BACK USING SAME ROUTE.

7.1.1.3 DENNEBOOM/MAMELODI EAST TAXI RANK (Origin), HAMMANSKRAAL/KOPANONG MAIN TAXI RANK (Destination) - GPTSHMATA1928(1001MY1001N100052122)FROM DENNEBOOM STATION MAIN TAXI RANK, LOAD, TURN LEFT INTO TSAMAYA ROAD, PROCEED STRAIGHT INTO STORMVOEL STREET, PROCEED AND TURN RIGHT INTO N1 NORTH, PROCEED TURN LEFT AT WALLMANSTHAL OFF RAMP, TURN RIGHT INTO R101 NORTH, PROCEED AND CROSS DOUGLAS ROAD, PROCEED AND TURN LEFT INTO HAMMANSKRAAL/KOPANONG MAIN TAXI RANK.

FROM HAMMANSKRAAL KOPANONG MAIN TAXI RANK, LOAD, TURN RIGHT INTO HERMAN STREET, TURN RIGHT INTO R101, TURN LEFT TOWARDS WALLMANSTHAL ROAD, PROCEED AND TURN RIGHT INTO N1 SOUTH, PROCEED AND TURN LEFT INTO STORMVOEL/MAMELODI OFF RAMP, PROCEED AND TURN LEFT STORMVOEL ROAD, PROCEED AND TURN RIGHT INTO MASAKHANE ROAD, TURN RIGHT INTO ZASM STREET, PROCEE INTO DENNEBOOM MAIN TAXI RANK. OFFLOAD AND LOAD

7.1.1.3 DENNEBOOM STATION MAIN TAXI RANK (Origin), EKANGALA TEMPORARY ALLOCATED TAXI RANK (Destination) - GPTSHMATA1929(1001MY1201D410052123)FROM DENNEBOOM STATION LOAD, TURN RIGHT INTO TSAMAYA ROAD, PROCEED AND TURN LEFT INTO BAVIAAN ROAD,PROCEED AND RIGHT INTO CULLINAN ROAD, PROCEED AND PASS CULLINAN SHOPPING CENTRE, PROCEED AND TURN LEFT INTO BRONKORSPRUIT ROAD, PROCEED AND TURN RIGHT INTO EKANGALA TAXI RANK, OFFLOAD AND LOAD.

RETURN SAME ROUTE

7.1.1.3 DENNEBOOM/MAMELODI EAST TAXI RANK (Origin), WONDERBOOM STATION/WONDERPARK/ROSSLYN (Destination) - GPTSHMATA1931(1001MY1000N800052124)FROM DENNEBOOM/MAMELODI EAST TAXI RANK LOAD, INTO TSAMAYA ROAD PROCEED AND JOIN STORMVOEL PROCEED TURN RIGHT INTO N1 TO PIETERSBURG PROCEED TURN LEFT INTO ZAMBESI DRIVE PROCEED PASS KOLONADE, SINOVILLE PROCEED AND TURN RIGHT INTO LAVENDER ROAD, TURN LEFT INTO ONDERSTEPOORT ROAD TURN LEFT INTO M1 TO PRETORIA PROCEED UPTO WONDERBOOM STATION DROP OFF AND LOAD, TURN RIGHT INTO RACHEL DE BEER STREET PROCEED PASS THERESA PARK DROP OFF, PROCEED ON RACHEL DE BEER, PROCEED AND JOIN BRITS ROAD, CROSS OVER (R80) MABOPANE HIGHWAY TURN RIGHT INTO HEINRICH AVENUE TURN RIGHT INTO WONDERPARK SHOPPING CENTRE DROP OFF AND LOAD, FROM WONDERPARK SHOPPING CENTRE TURN LEFT INTO HEINRICH AVENUE TURN LEFT INTO BRITS ROAD PROCEED AND TURN LEFT INTO R80 MABOPANE HIGHWAY PROCEED UNTIL AT ROSSLYN OFF RAMP TURN LEFT INTO BRITS ROAD PROCEED AND JOIN ROSSLYN ROAD INTO ROSSLYN SHOPPING CENTRE DROP OFF AND LOAD,

RETURN BACK SAME ROUTE TO WONDERBOOM STATION, TURN RIGHT INTO ONDERSTEPOORT ROAD PROCEED AND TURN RIGHT INTO LAVENDER ROAD PROCEED AND TURN LEFT INTO ZAMBESI ROAD PROCEED, PASS SINOVILLE, PASS KOLONADE PROCEED AND TURN RIGHT INTO N1 SOUTH PROCEED AND TURN LEFT INTO STORNVOEL / MAMELODI OFF RAMP PROCEED AND TURN LEFT STORMVOEL ROAD TURN RIGHT INTO MASAKHANE ROAD TURN RIGHT INTO ZASM STREET, TURN RIGHT INTO DENNEBOOM STATION DROP OFF.

7.1.1.3 DENNEBOOM/MAMELODI EAST TAXI RANK (Origin), WONDERBOOM STATION/WONDERPARK/ROSSLYN (Destination) - GPTSHMATA1931A1(1001MY1000N900052125)FROM DENNEBOOM/MAMELODI EAST TAXI RANK LOAD, INTO TSAMAYA ROAD PROCEED AND JOIN STORMVOEL PROCEED TURN RIGHT INTO N1 TO PIETERSBURG PROCEED TURN LEFT INTO ZAMBESI DRIVE PROCEED PASS KOLONADE, SINOVILLE PROCEED AND TURN RIGHT INTO LAVENDER ROAD, TURN LEFT INTO ONDERSTEPOORT, PROCEED AND PASS AKASIA, PROCEED AND JOIN BRITS ROAD PROCEED AND JOIN ROSSELYN ROAD, PROCEED STRAIGHT INTO ROSSLYN TAXI RANK DROP OFF AND LOAD.

RETURN BACK THE SAME ROUTE. DROP OFF AND LOAD.

7.1.1.3 DENNEBOOM/MAMELODI EAST TAXI RANK (Origin), TEMBISA OAKMOOR TAXI RANK (Destination) -GPTSHMATA1932(1001MY1001MK10052126)FROM DENNEBOOM/MAMELODI EAST TAXI RANK LOAD, PROCEED AND JOIN MASAKHANE ROAD, PROCEED AND JOIN WATLOO ROAD, PROCEED AND JOIN WATER MEYER ROAD, TURN RIGHT INTO N4 WEST, PROCEED AND TURN LEFT INTO N1 SOUTH, PROCEED TURN LEFT INTO JAN SMUTS OFF RAMP (R21) PROCEED AND TURN LEFT INTO OLIFANTSFONTEIN OFF RAMP, TURN RIGHT OLD KEMPTON PARK ROAD DROP OFF, PROCEED STRAIGHT AND TURN LEFT INTO OLD KEMPTON PARK DROP OFF ROAD, TURN RIGHT INTO TEMBISA SOUTH ROAD DROP OFF, PROCEED AND TURN LEFT INTO BRIAN MAZIBUKO STREET DROP OFF, PROCEED STRAIGHT INTO TEMBISA OAKMOOR TAXI RANK DROP OFF AND LOAD.

RETURN BACK THE SAME ROUTE.

7.1.1.3 DENNEBOOM/MAMELODI EAST TAXI RANK (Origin), TEMBISA OAKMOOR TAXI RANK (Destination) -GPTSHMATA1932A1(1001MY1001MK10052127)FROM DENNEBOOM/MAMELODI EAST TAXI RANK LOAD, PROCEED AND JOIN MASAKHANE ROAD, PROCEED AND JOIN WATLOO ROAD, PROCEED AND JOIN WATER MEYER ROAD, TURN RIGHT INTO N4 WEST, PROCEED AND TURN LEFT INTO N1 SOUTH, PROCEED TURN LEFT INTO BOTHA AVENUE, DROP OFF AT IRENE STATION, PROCEED AND JOIN IRENE ROAD, PROCEED STRAIGHT UNTIL AT OLIFANTS FONTEIN ROAD DROP OFF, PROCEED AND PASS TEMBISA HOSPITAL DROP OFF, PROCEED AND JOIN BRIAN MAZIBUKO STREET, PROCEED STRAIGHT INTO TEMBISA OAKMOOR TAXI RANK DROP OFF AND LOAD.

RETURN BACK THE SAME ROUTE.

7.1.1.4 DENNEBOOM STATION MAIN TAXI RANK (Origin), NELLMAPIUS\EXT1,2,3,4 (Destination) -GPTSHMATA1916(1001MY1001PO00052312)FROM DENNEBOOM STATION MAIN TAXI RANK .TURN LEFT INTO MASAKHANE ROAD,JOIN SIMON VERMOOTEN ROAD,DROP OFF AND LOAD,TURN LEFT INTO PRETORIA ROAD,TURN LEFT INTO LOV DRIVE AVENUE INTO NELLMAPIUS. DROP OFF AND LOAD.

RETURN BACK THE SAME ROUTES.

- 7.1.1.4 DENNEBOOM/MAMELODI EAST TAXI RANK (Origin), Cullinan (Oak Ave & R513) (Destination) -GPTSH(MATA)1930(1001QA1000Q210120460)FROM DENNEBOOM/ MAMELODI EAST TAXI RANK LOAD, TURN RIGHT INTO TSAMAYA ROAD, PROCEED AND TURN LEFT INTO BAVIAAN ROAD, PROCEED AND RIGHT INTO CULLINAN ROAD, PROCEED STRAIGHT INTO CULLINAN SHOPPING CENTRE DROP OFF AND LOAD,AND RETURN BACK SAME ROUTE TO DENNEBOOM /MAMELODI EAST TAXI RANK.
- 7.1.1.4 DENNEBOOM STATION MAIN TAXI RANK (Origin), DENNILTON MAIN TAXI RANK* (Destination) -GPSTH(MATA)1933 (1001MY10020G00170533)FROM DENNEBOOM/ MAMELODI EAST TAXI RANK LOAD, TURN RIGHT INTO TSAMAYA ROAD, PROCEED AND TURN LEFT INTO BAVIAAN ROAD, PROCEED STRAIGHT AND JOIN MOLOTO, PROCEED AND PASS MOLOTO VILLAGE, PROCEED AND TURN LEFT INTO KWAMHLANGA TAXI RANK, OFF LOAD AND RETURN BACK TO MOLOTO ROAD, PROCEED AND TURN RIGHT INTO DENNILTON ROAD, PROCEED AND OFFF LOAD AT MOTHETSI SHOPPING CENTER, PHILADELPHIA HOSPITAL, TURN RIGHT INTO VERINA ROAD, TURN LEFT INTO DENNILTON TAXI RANK, OFFLOAD AND LOAD.

RETURN BACK SAME ROUTE TO DENNEBOOM /MAMELODI EAST TAXI RANK.

- 7.1.1.4 DENNEBOOM STATION MAIN TAXI RANK (Origin), Gapamadi (Greater Groblersdal Rural) (Destination) -GPSTH(MATA)1934 (1001MY52096L10170534)DENNEBOOM /MAMELODI EAST TAXI RANK. GA-GAPANE MAIN TAXI RANK FROM DENNEBOOM/MAMELODI EAST TAXI RANK, LOAD, TURN LEFT INTO TSAMAYA ROAD, PROCEED STRAIGHT AND JOIN STORMVOEL ROAD, TURN RIGHT INTO N1 NORTH, OFFRAMP INTO TZANEEN ROAD, PROCEED AND PASS PIETERSBURG, TURN RIGHT INTO SOLOMON DALE ROAD, PROCEED AND PASS MOEKETSI RAILWAY STATION, JOIN DUIWELKLOOF ROAD, TURN LEFT INTO MODJADJI DRIVE, TURN LEFT INTO GA-KGAPANE MAIN TAXI RANK. OFF-LOAD AND LOAD. RETURN BACK SAME ROUTE TO DENNEBOOM /MAMELODI EAST TAXI RANK.
- 7.1.1.4 DENNEBOOM\MAMELODI MAIN TAXI RANK (Origin), CENTURION TAXI RANK (Destination) -GPTSH(MATA)1935(1001P91001KT00170561)ALTERNATIVE: From N1 turn left into Rigel Avenue, turn right into Rigel Avenue proceed straight and turn left into Nepture street proceed and turn left into Orion street and turn right into

Muskejaad street proceed turn right into Cliff street proceed into Skilpal street proceed and turn left into Elephant street proceed and turn left into Cliff street.

Proceed and off rand into Delmas Road turn right into Hans strydom proceed and join M10 Sunderland Ridge turn left into Kruger Avenue turn right into Hofmeyer turn left into Botha Avenue proceed and turn right into M19 Cantonment Road.

Proceed and join Rabie proceed and turn left into Jean Avenue proceed and turn right into Hendrick Verwoed Avenue. Proceed and turn left into Embarkment road proceed and turn right into Gordon Hood and turn left into Heuwel Avenue proceed and turn right into Mike Crawford street proceed into Centurion taxi rank. RETURN ROUTE FROM CENTURION TO MAMELODI

Nellmapius to John Voster.

From Centurion main taxi rank proceed and turn right into South street proceed and turn right into Heuwel street proceed and turn left into John Voster proceed and turn left into Nellmapius road proceed straight pass R21 proceed and turn left into Delmas Road proceed and turn right into N1 north proceed and join N4 proceed and turn left into Water Meyer proceed and join Watloo Road proceed and turn right into Tsamaya Road, proceed and turn right into Denneboom main taxi rank.

7.1.1.4 Silverton (Old Pretoria Rd) (Origin), EASTLYN PLAZA MAIN TAXI RANK (Destination) -

GPTSH(MATA)1936(1000PH1001TZ00170565)From Silverton station on Moreleta street proceed straight towards west turn right into Dykor street proceed straight, turn left into Stormvoel street proceed straight turn right into Malgas road and turn left into East Lynn taxi rank. Drop off and load all the way.

B. From Silverton station on Moreleta street towards west proceed straight turn right into Cresswell street proceed turn left into koedoespoort street proceed straight into Baviaanspoort road and turn left into Malgas street and turn left into East Lynn taxi tank. Drop off and load all the way.

7.1.1.4 Silverton (Old Pretoria Rd) (Origin), Silverton (Old Pretoria Rd) (Destination) -

GPTSH(MATA)1937(1000PH1000PH00170570)FROM SILVERTON RAILWAY STATION TO AROUND SILVERTON AREA

From Silverton station on Moreleta street towards west proceed straight turn left into Cresswell street proceed turn right into Pretoria Road proceed straight turn left into Cussonia street proceed straight turn left into Onida street proceed join Fakkel street proceed straight turn left into Moreleta street to Silverton station load and off load. Drop off and load all the way.

B. From Silverton station on Moreleta street toward west into Dykor street proceed straight turn left into Pretoria street proceed and turn right into Fakkel street proceed and turn left into President street proceed straight turn left into Van wyk street proceed straight turn left into Jansmyn street proceed and turn right into Fountain street proceed turn left into Moreleta street. Proceed up to Silverton station informal taxi rank, drop off and load all the way.

7.1.1.4 DENNEBOOM MAMELODI MAIN TAXI RANK (Origin), DE LA REY (Lyttleton Manor) (Destination) -

GPTSH(MATA)1938(1001P91372YD00170574)ALTERNATIVE

From Denneboom – Simon Ver Mooten turn left proceed – drop and load on corner Hans Strydom (M10) and R104 (Bronkhorstpruit) proceed straight drop and load into Mooiplaas A.H. proceed into Pienaarspoort A.H. area drop and load proceed and turn right on R515 (R25) Kempton park.

Proceed into Bapsfontein A.H. Road. Proceed drop & load in Donkerhoek A.H. area proceed drop/load in Boschkop A.H. area proceed drop/load in Kanana informal settlement area.

Proceed and turn left into R25 drop/load on Rietfontein A.H. area proceed drop/load in Dorstfontein A.H. area proceed drop/load in Vaalbank A.H. area. Proceed and turn left into Dela Ray street proceed turn right into Lamhan street informal taxi rank.

Return the same route drop off and load all the way.

RETURN ROUTE

From Onbekend informal taxi rank proceed straight on R25 Bronkhorstpruit Road proceed and pass corner M6 and R25 informal taxi rank proceed on R25 north and turn left into R515 (R25) proceed and turn left into R104 proceed and turn right into Hans Strydom proceed into Mamelodi East taxi rank drop off and load all the way.

7.1.1.4 DENNEBOOM/MAMELODI EAST TAXI RANK (Origin), SOSHANGUVE (SOSHANGUVE) (Destination) -

GPTSH(MATA)1936A(1001QA1000MW00170899)From Denneboom Taxi Rank in Mamelodi via Stormvoel Road into N1 High way join to Bakwena Platinum Road- join Mabopane High Way (R80) – join Commissioner Street- proceed and turn right into Buitekant Street – proceed and turn left into Rietgat Taxi Rank and back to Mamelodi using the same route off loading only.

From Rietgat Taxi rank in Soshanguve- turn right into Buitekant Street- proceed into Commissioner Street – join Mabopane High Way (R80) join Bakwena Platinum Road join N1 High Way into Stormvoel Road turn right into Denneboom Taxi rank off loading only and return back to Soshanguve using the same route. ALTERNATIVE ROUTE

From Denneboom Taxi Rank in Mamelodi turn left into Stormvoel road, proceed with Stormvoel road, turn right into N1 Pietersburg High Way proceed and turn left into Walmanstal R163 road proceed and turn right into Hammanskraal R101 road, turn right into Rooival R101 road proceed and turn right into Soutpans M35 road, proceed and turn left into Soshanguve road and turn right into Commissioner road proceed and turn right into Buitekant Street proceed and turn left into Rietgat Taxi Rank in Soshanguve and return using the same route(back to denneboom taxi rank) in Mamelodi.

7.1.1.4 MAMELODI EAST TEMPORARY ALLOCATED TAXI RANK (Origin), ROSSLYN MAIN TAXI RANK (Destination) -GPTSH(MATA)1931A1(10024D1001Q600170903)From Mamelodi East informal Taxi Rank join Baviaan Road proceed and turn left into Zambezi/ cullinan Road proceed, drop and load at Baviaanspoort, kameeldrift, Zambezi Shopping mall, kolonade, Sinoville proceed and turn right into Lavender road, turn left into Onderstepoort, proceed and pass Akasia proceed and join Brits Road proceed and join Rosslyn road proceed and turn left into Rosslyn Shopping Centre proceed and turn left into Rosslyn Taxi Rank drop and load all the way.

7.2.) Current List of Routes

7.2.1.) Minibus taxi-type service

7.2.1.1. DENNEBOOM STATION MAIN TAXI RANK (Origin), PRETORIA BLOED STREET MAIN TAXI RANK (Destination) -GPTSHMATA1901(1001MY1001OL00052037)FROM DENNEBOOM/MAMELODI EAST TAXI RANK, LOAD, TURN LEFT INTO TSAMAYA ROAD,PROCEED TO WATLOO ROAD, TURN RIGHT INTO OLD PRETORIA ROAD, PROCEED INTO CHURCH STREET, PROCEED AND TURN LEFT INTO PRINSLOO STREET,TURN RIGHT INTO PRETORIUS STREET, TURN RIGHT INTO VANDER WALT STREET, PROCEED AND TURN RIGHT INTO BLOED STREET TAXI RANK, OFFLOAD AND LOAD. OFFLOAD AND LOAD ALL THE WAY.

RETURN ROUTE:

FROM BLOED STREET MAIN TAXI RANK, LOAD, TURN RIGHT INTO PRINSLOO STREET, PROCEED AND TURN LEFT INTO VERMELEUN STREET, PROCEED INTO CHURCH STREET, PROCEED TO OLD PRETORIA ROAD, PROCEED AND TURN LEFT INTO WATLOO ROAD, TURN INTO ZASM STREET, TURN INTO MASAKHANE ROAD, PROCEED AND ENTER DENNEBOOM/ MAMELODI EAST TAXI RANK, OFFLOAD AND LOAD ALL THE WAY.

7.2.1.2. DENNEBOOM\MAMELODI MAIN TAXI RANK (Origin), PRETORIA CBD (Destination) - GPTSHMATA1901A1(1001MY1001OL00052038)ALTERNATIVE 1.

FROM DENNEBOOM STATION MAIN TAXI RANK, PROCEED AND JOIN PRETORIUS STREET, COLBAYN, PROCEED AND TURN LEFT INTO HEMILTON ROAD, TURN RIGHT IN EASLYN STREET, PROCEED TO SUNNYSIDE, JOIN SKINNER STREET, TURN RIGHT VAN DER WALT STRET, PROCEED INTO BLOED STREET, PROCEED TO BLOED STREET MAIN TAXI RANK, OFFLOAD ONLY,

RETURN ROUTE:

FROM BLOED STREET MAIN TAXI RANK, TURN RIGHT INTO BOOM STREET, TURN RIGHT INTO PRINSLOO STREET, LOAD, PROCEED AND TURN LEFT INTO SCHOEMAN STREET, PROCEED STRAIGHT INTO N4 EAST, TURN LEFT INTO WATERMEYER STREET, PROCEED STRAIGHT INTO WATLOO ROAD, PROCEED AND TURN LEFT INTO ZASM STREET, PROCEED AND TURN RIGHT INTO MASAKHANE STREET, PROCEED AND ENTER DENNEBOOM STATION MAIN TAXI RANK. OFFLOAD AND LOAD.

7.2.1.3. DENNEBOOM STATION MAIN TAXI RANK (Origin), BOSMAN STATION TAXI RANK (Destination) -GPTSHMATA1902(1001MY1001K100052041)FROM DENNEBOOM STATION MAIN TAXI RANK, LOAD, PROCEED STRAIGHT INTO MASAKHANE ROAD, PROCEED STRAIGHT INTO WATLOO ROAD, PROCEED STRAIGHT INTO WATERMEYER ROAD, PROCEED AND TURN RIGHT INTO N4 WEST, PROCEED STRAIGHT INTO PRETORIUS STREET, PROCEED AND TURN LEFT INTO GORDON ROAD, LOAD AND OFFLOAD, PROCEED AND TURN RIGHT INTO DUNCAN STREET, OFFLOAD ONLY, PROCEED AND TURN RIGHT INTO LYNWOOD ROAD, LOAD AND OFFLOAD, PROCEED AND TURN RIGHT INTO PARK STREET, OFFLOAD, PROCEED AND PASS LOFTUS STADIUM, PROCEED AND TURN LEFT INTO ANDRIES STREET OFFLOAD PROCEED AND TURN RIGHT INTO BOSMAN STATION MAIN TAXI RANK, LOAD AND OFFLOAD.

RETURN USING SAME ROUTE:

7.2.1.4. DENNEBOOM/MAMELODI EAST TAXI RANK (Origin), MARABASTAD VIA GEZINA/SOUTPAN/CHAMBELIN (Destination) - GPTSHMATA1903(1001MY1001IF00052042)(A) FROM DENNEBOOM TAXI RANK, LOAD, TURN LEFT INTO TSAMAYA ROAD, PROCEED TO STORMVEOL ROAD, PROCEED TO MICHAEL BRINK STREET, TURN LEFT INTO D.F. MALAN, TURN RIGHT INTO H.F VERWOED DRIVE, PROCEED AND TURN RIGHT INTO DR SALVAGE ROAD, PROCEED TURN LEFT INTO BLOED STREET, PROCEED TURN RIGHT INTO JERUSALEM STREET, PROCEED AND ENTER JERUSALEM TAXI RANK, OFFLOAD AND LOAD ALL THE WAY.

RETURN ROUTE:

FROM JERUSALEM TAXI RANK, LOAD, PROCEED TO BOOM STREET, PROCEED AND TURN LEFT INTO DR SALVAGE STREET, PROCEED AND TURN LEFT INTO VOORTREKKER ROAD, PROCEED TURN RIGHT INTO FREDERIKA STREET, PROCEED AND STURN RIGHT INTO FRATES STREET, PROCED AND TURN LEFT INTO MICHAEL BRIK, PROCEED TO STORMVOEL ROAD, PROCEED AND TURN RIGHT INTO MASAKHANE ROAD, PROCEED AND TURN RIGHT INTO ZASM STREET, TURN RIGHT INTO MASAKHANE STREET, PROCEED AND ENTER DENNEBOOM TAXI RANK, OFFLOAD AND LOAD ALL THE WAY.

7.2.1.5. DENNEBOOM/MAMELODI EAST TAXI RANK (Origin), MARABASTAD VIA GEZINA/SOUTPAN/CHAMBELIN (Destination) - GPTSHMATA1903A1(1001MY1001IF00052044)FROM DENNEBOOM TAXI RANK, LOAD, TURN LEFT INTO TSAMAYA ROAD, PROCEED TO STORMVOEL, PROCEED AND TURN LEFT INTO SOUTPAN ROAD, PROCEED TO BLOED STREET, OFFLOAD ONLY, TURN RIGHT INTO JERUSALEM STREET, PROCEED AND ENTER JERUSALEM TAXI RANK, OFFLOAD AND LOAD ALL THE WAY.

RETURN ROUTE:

FROM JERUSALEM TAXI RANK, LOAD, TURN RIGHT INTO BOOM STREET, PROCEED TO DR SALVAGE, PROCEED TO SOUTPAN ROAD, PROCEED AND TURN LEFT INTO SOUTPAN, PROCEED INTO MICHAEL BRINK, PROCEED TO STORMVOEL, PROCEED TO MASAKHANE ROAD, PROCEED AND TURN RIGHT INTO ZASM STREET, TURN RIGHT INTO MASAKHANE STREET, PROCEED AND ENTER DENNEBOOM TAXI RANK, OFFLOAD AND LOAD ALL THE WAY.

7.2.1.6. DENNEBOOM/MAMELODI EAST TAXI RANK (Origin), MARABASTAD VIA GEZINA/SOUTPAN/CHAMBELIN (Destination) - GPTSHMATA1903A2(1001MY1001IF00052045)FROM DENNEBOOM TAXI RANK, TURN RIGHT INTO TSAMAYA ROAD, PROCEED TO STORMVOEL ROAD,PROCEED TO MICHAEL BRINK, TURN LEFT INTO CHAMBERLIAN ROAD, PROCEED TURN RIGHT INTO SOUTPAN ROAD,PROCEED TO BLOED STREET, OFFLOAD ONLY, TURN RIGHT INTO JERUSALEM STREET, PROCEED AND ENTER JERUSALEM TAXI RANK, OFFLOAD AND LOAD ALL THE WAY.

RETURN ROUTE:

FROM JERUSALEM TAXI RANK, LOAD, TURN RIGHT INTO BOOM STREET, PROCEED TO DR SALVAGE, PROCEED TO SOUTPAN ROAD, PROCEED AND TURN LEFT INTO SOUTPAN, PROCEED TO STORMVOEL, PROCEED TO MASAKHANE ROAD, PROCEED AND TURN RIGHT INTO ZASM STREET, TURN RIGHT INTO MASAKHANE STREET, PROCEED AND ENTER DENNEBOOM TAXI RANK, OFFLOAD AND LOAD ALL THE WAY

7.2.1.7. DENNEBOOM/MAMELODI EAST TAXI RANK (Origin), MARABASTAD VIA GEZINA/SOUTPAN/CHAMBELIN (Destination) - GPTSHMATA1903A3(1001MY1001IF00052051)FROM MAMELODI EAST TAXI RANK, LOAD, TURN LEFT INTO TSAMAYA ROAD, TURN RIGHT INTO CROSS ROAD, PROCEED INTO LEDWABA STREET, PROCEED INTO SIBANDA STREET, TURN RIGHT INTO TSAMAYA ROAD, PASS DENNEBOOM TAXI RANK, PROCEED TO STORMVEOL ROAD, PROCEED TO MICHAEL BRINK STREET, TURN LEFT INTO D.F. MALAN, TURN RIGHT INTO H.F VERWOED DRIVE, PROCEED AND TURN RIGHT INTO DR SALVAGE ROAD, PROCEED TURN LEFT INTO BLOED STREET, PROCEED TURN RIGHT INTO JERUSALEM STREET, PROCEED AND ENTER JERUSALEM TAXI RANK, OFFLOAD AND LOAD ALL THE WAY.

RETURN ROUTE:

FROM JERUSALEM TAXI RANK, LOAD, PROCEED TO BOOM STREET, PROCEED AND TURN LEFT INTO DR SALVAGE STREET, PROCEED AND TURN LEFT INTO VOORTREKKER ROAD, PROCEED TURN RIGHT INTO FREDERIKA STREET, PROCEED AND TURN RIGHT INTO FRATES STREET, PROCEED AND TURN LEFT INTO MICHAEL BRINK, PROCEED TO STORMVOEL ROAD, PROCEED AND TURN RIGHT INTO MASAKHANE ROAD, PROCEED INTO TSAMAYA ROAD, TURN LEFT INTO SIBANDA STREET, TURN RIGHT INTO LEDWABA STREET, PROCEED INTO CROSS ROAD, PROCEED AND TURN LEFT INTO TSAMAYA ROAD, PROCEED AND ENTER MAMELODI EAST TAXI RANK, OFFLOAD AND ALL THE WAY.

7.2.1.8. DENNEBOOM/MAMELODI EAST TAXI RANK (Origin), MARABASTAD VIA GEZINA/SOUTPAN/CHAMBELIN (Destination) - GPTSHMATA1903A4(1001MY1001IF00052052)FROM MAMELODI EAST TAXI RANK, LOAD, TURN LEFT INTO TSAMAYA ROAD, TURN RIGHT INTO CROSS ROAD, PROCEED INTO LEDWABA STREET, PROCEED INTO SIBANDA STREET, TURN RIGHT INTO TSAMAYA ROAD, PASS DENNEBOOM TAXI RANK, PROCEED TO STORMVEOL ROAD, TURN LEFT INTO SOUTPAN ROAD, PROCEED TO DR SALVAGE ROAD, PROCEED STRAIGHT INTO BLOED STREET, OFFLOAD AND LOAD, PROCEED AND TURN RIGHT INTO JERUSALEM STREET, PROCEED AND ENTER MARABASTAD MAIN TAXI RANK, OFFLOAD AND LOAD.

RETURN USING SAME ROUTE

7.2.1.9. NELLMAPIUS TAXI RANK (Origin), MARABASTAD\JERUSELEM TAXI RANK (Destination) -GPTSHMATA1904(1000PO1001IF00052069)FROM NELLMAPIUS TOWNSHIP MAIN TAXI RANK, LOAD, PROCEED TO ALWYN STREET, TURN RIGHT INTO OLD PRETORIA STREET,TURN RIGHT INTO HANS STRYDOM, TURN RIGHT INTO N4 WEST, PROCEED TO PRETORIUS STREET, PROCEED AND TURN RIGHT INTO BOSMAN STREET,PROCEED TURN LEFT INTO BLOEDSTREET, PROCEED TURN RIGHT INTO JERUSALEM STREET, PROCEED AND ENTER JERUSALEM TAXI RANK, OFFLOAD AND LOAD.

RETURN ROUTE:

FROM JERUSALEM TAXI RANK, LOAD, PROCEED TO BOOM STREET, PROCEED AND TURN RIGHTY INTO ANDRIES STREET, PROCEED AND TUR NLEFT INTO SCHOEMAN STREET, PROCEED TO N2 EAST, PROCEED, TURN HANS STRYDOM STREET, PROCEED AND TURN LEFT INTO OLD PRETORIA ROAD, PROCEED AND TURN ALWYN STREET, PROCEED AND ENTER NELLMAPIUS TOWN, OFFLAOD AND LOAD ALL THE WAY.

7.2.1.1 NELLMAPIUS MAIN TAXI RANK (Origin), PRINSLOO TEMPORARY ALLOCATED TAXI RANK (Destination) -

GPTSHMATA1905(1000PN1000LT00052070)FROM NELLMAPIUS MAIN TAXI RANK, LOAD, PROCEED TO ALWYN STREET, TURN RIGHT INTO OLD PRETORIA ROAD, PROCEED TO CHURCH STREET, PROCEED AND TUR NLEFT IJNTO PRINSLOO STREET, TURN RIGHT INTO PRETORIA STREET, PROCEED AND TURN RIGHT INTO VANDERWALT STREET, PROCEED TO BLOED TAXI RANK, OFFLOAD, PROCEED AND TURN RIGHT INTO BOOM STREET, PROCEED INTO PRINSLOO STREET, AND ENTER PRINSLOO STREET TEMPORARY RANK, OFFLOAD AND LOAD ALL THE WAY.

RETURN ROUTE:

FROM PRINSLOO STREET TEMPORARY TAXI RANK, LOAD, PROCEED AND TURN LEFT INTO CHURCH STREET, PROCEED TO OLD PRETORIA ROAD, PROCEED AND TURN LEFT INTO ALWYN STREET, AND ENTER NELLMAPIUS TAXI RANK, OFFLOAD AND LOAD ALL THE WAY.

7.2.1.1 NELLMAPIUS MAIN TAXI RANK (Origin), BOSMAN STATION TAXI RANK (Destination) -GPTSHMATA1906(1000PN10012J00052071)FROM NELLMAPIUS TAXI RANK, LOAD, PROCEED TO ALWYN STREET, TURN LEFT INTO LESEDI STREET, PROCEED TO OLD PRETORIA ROAD, TURN LEFT INTO SIMON VERMOTEN, PROCEED AND TURN RIGHT INTO N4, PROCEED TO PRETORIUS STREET, TURN LEFT INTO PAUL KRUGER STREET, TURN RIGHT INTO SCHIDING STREET, PROCEED TO BOSMAN STATION, OFFLOAD,

RETURN BY TURNING RIGHT INTO JACOB MAREE STREET, TURN RIGHT INTO SCHOEMAN STREET, BACK INTO N4 EAST, PROCEED TURN LEFT INTO SIMON VERMOTEN, PROCEED AND TURN RIGHT INTO OLD PRETORIA ROAD, PROCEED AND ENTER NELLMAPIUS TAXI RANK, OFFLOAD AND LOAD ALL THE WAY.

7.2.1.1 NELLMAPIUS MAIN TAXI RANK (Origin), PRETORIA BLOED STREET MAIN TAXI RANK (Destination) -GPTSHMATA1907(1000PN10010L00052072)FROM NELLMIPIUS TAXI RANK, LOAD, PROCEED INTO ALWYN STREET, TURN RIGHT INTO OLD PRETORIA ROAD, PROCEED AND TURN LEFT INTO WATERMEYER ROAD, PROCEED AND TURN RIGHT INTO N4 WEST, PROCEED TO PRETORIA STREET, PROCEED AND TURN RIGHT INTO BEATRICE STREET, PROCEEDAND TURN LEFT INTO DR SALVAGE ROAD, PROCEED TO BLOED STREET, OFFLOAD AND LOAD ALL THE WAY.

RETURN ROUTE:

FROM BLOED STREET, LOAD, TURN RIGHT INTO BOOM STREET, PROCEED AND TURN RIGHT INTO PRINSLOO STREET, PROCEED AND TURN RIGHT INOT PRINSLOO STREET, PROCEED AND TURN LEFT INTO WATERMEYER ROAD, PROCEED AND TURN RIGHT INTO PRETORIA ROAD, PROCEED AND TURN LEFT INTO ALWYN STREET, PROCEED AND ENTER NELLMAPIUS TAXI RANK, OFFLOAD AND LOAD ALL THE WAY.

7.2.1.1 NELLMAPIUS MAIN TAXI RANK (Origin), PRETORIA BLOED STREET MAIN TAXI RANK (Destination) -GPTSHMATA1907A1(1000PN10010L00052073)FROM NELLMIPIUS TAXI RANK, LOAD, PROCEED ALWYN STREET, TURN RIGHT INTO OLD PRETORIA ROAD, PROCEED TRURN RIGHT INTO SILVERTON OAKLAND ROAD, PROCEED TO STORMVOEL ROAD, PROCEED TO MICHAEL BRINK ROAD, PROCEED AND TURN LEFT INTO H.F. VERWOED DRIVE, PROCEED AND TURN RIGHT INTO DOCTOR SAVAGE ROAD, PROCEDD TO BLOED STREET RANK OFFLOAD AND LOAD ALL THE WAY.

RETURN ROUTE:

FROM BLOED STREET TAXI RANK, TURN RIGHT INTO BOOM STREET, PROCEED TO DR SALVAGE ROAD, TURN LEFT INOT VOORTREKKER ROAD, PROCEED TURN RIGHT INTO FREDERIKA STREET, PROCEED AND TURN RIGHT INTO FRATES DRIVE, TURN LEFT INTO MICHAEL BRINK STREET, PROCEED TO STORMVOEL ROAD, PROCEED AND TURN RIGHT INTO SILVERTON AUCKLAND ROAD, PROCEED AND TURN RIGHT INTO PRETORIA ROAD, PROCEED AND TURN LEFT INTO ALWYN ROAD, PROCEED AND ENTER NELLMAPIUS TAXI RANK, OFFLOAD AND LOAD ALL THE WAY.

7.2.1.1 DENNEBOOM STATION MAIN TAXI RANK (Origin), BUFFERZONE/IKAGENG/PHOMOLONG/MAMELODI EXTENSION 6 TEMPORARY ALLOCATED TAXI RANK (Destination) -GPTSHMATA1908(1001MY1000GX00052074)FROM DENNEBOOM STATION MAIN TAXI RANK, LOAD, TURN RIGHT INTO TSAMAYA ROAD PROCEED INTO SERAPENG STREET, PASS MAMELODI DAY HOSPITAL PROCEED, TURN LEFT INTO MOTIMALENYORA STREET, DROP OFF AND LOAD,PROCEED AND TURN RIGHT INTO POLOMETSI STREET, DROP OFF AND LOAD,TURN RIGHT INTO MOLOKOLOKO STREET DROP OFF AND LOAD,PROCEED TURN RIGHT INTO HINTER LAND DRIVE,PROCEED AND PASS HANS STRYDOM ROAD, DROP OFF AND LOAD,PROCEED AND CHANGE INTO MOHWELERENG STREET PROCEED UP TO HANS STRYDOM ROAD DROP OFF AND LOAD.

RETURN BACK USING THE SAME ROUTES LOAD.

7.2.1.1 DENNEBOOM STATION MAIN TAXI RANK (Origin), SHELL GARAGE\PHOMOLONG\EXT 6 TEMPORARY ALLOCATED TAXI RANK (Destination) - GPTSHMATA1909(1001MY1000GX00052075)FROM DENNEBOOM STATION MAIN TAXI RANK, LOAD, TURN RIGHT INTO TSAMAYA ROAD PROCEED AND TURN RIGHT INTO HINTER LAND DRIVE PROCEED AND PASS HANS STRYDOM ROAD, DROP OFF AND LOAD, PROCEED AND CHANGE INTO MOHWELERENG STREET PROCEED UP TO HANS STRYDOM ROAD DROP OFF AND LOAD.

RETURN1:

FROM MAHWELERENG TURN LEFT INTO HANS STRYDOM ROAD, PROCEED TURN RIGHT INTO HINTER LAND DRIVE, PROCEED TURN LEFT INTO TSAMAYA ROAD PROCEED TURN LEFT INTO DENNEBOOM MAIN TAXI RANK, DROP OFF AND LOAD.

- 7.2.1.1 DENNEBOOM STATION MAIN TAXI RANK (Origin), LION BRIDGE\MOTIMALENYORA\EXT 4 TEMPORARY ALLOCATED TAXI RANK (Destination) - GPTSHMATA1910(1001MY1001MY00052076)FROM DENNEBOOM STATION MAIN TAXI RANK .TURN RIGHT INTO TSAMAYA ROAD PROCEED AND TURN RIGHT INTO PHIRI STREET PROCEED TURN LEFT INTO HINTER LAND DRIVE PROCEED AND TURN LEFT INTO BROADWAY DRIVE ,PROCEED AND JOIN PHATUDI STREET,PROCEED TURN LEFT INTO TSAMAYA ROAD ,PROCEED NAD TURN LEFT INTO THE DENNEBOOM MAIN TAXI RANK.DROP OFF AND LOAD.
- 7.2.1.1 DENNEBOOM STATION MAIN TAXI RANK (Origin), PHASE 5\RDP\LUSAKA\EXT1\EXT 5 TEMPORARY ALLOACTED TAXI RANK (Destination) - GPTSHMATA1911(1001MY1205RN00052079)FROM DENNEBOOM STATION MAIN TAXI RANK .TURN RIGHT INTO TSAMAYA ROAD PROCEED AND TURN RIGHT INTO SHILOBANE STREET DROP OFF AND LOAD, PROCEED TURN LEFT INTO HANS STRYDOM ROAD, PROCEED AND TURN RIGHT INTO HECTOR PIETERSON DRIVE DROP OFF AND LOAD.

RETURN BACK USING THE SAME ROUTES.

- 7.2.1.1 DENNEBOOM STATION MAIN TAXI RANK (Origin), MAHUBE\EXT10\EXT17 TEMPORARY ALLOCATED TAXI RANK (Destination) - GPTSHMATA1912(1001MY1000NP00052081)FROM DENNEBOOM STATION MAIN TAXI RANK .TURN RIGHT INTO TSAMAYA ROAD PROCEED AND TURN RIGHT INTO MALULEKE STREET, JOIN HANS STRYDOM,TURN LEFT IN TSAMAYA ROAD PROCEED AND TURN LEFT INTO DENNEBOOM STATION MAIN TAXI RANK.
- 7.2.1.1 DENNEBOOM STATION MAIN TAXI RANK (Origin), SANDS\MASEKO TEMPORARY ALLOCATED TAXI RANK (Destination) - GPTSHMATA1913(1001MY138EEQ00052086)FROM DENNEBOOM STATION MAIN TAXI RANK .TURN RIGHT INTO TSAMAYA ROAD PROCEED AND TURN LEFT INTO DR REBEIRO DRIVE, TURN RIGHT INTO SHABANGU STREET, AND PROCEED PASS MASEKO SHOPPING CENTRE, PROCEED AND JOIN TSOMO STREET, TURN LEFT INTO SIBANDA STREET, DROP OFF AND LOAD PROCEED TO WATERKLOOF STREET.THEN JOIN TSAMAYA ROAD, DROP OFF AND LOAD, THE PROCEED TO DENNEBOOM STATION MAIN TAXI RANK,

RETURN BACK USING THE SAME ROUTES.

7.2.1.2 DENNEBOOM STATION MAIN TAXI RANK (Origin), SANDS\KUBONE TEMPORARY ALLOCATED TAXI RANK (Destination) - GPTSHMATA1914(1001MY138AP600052094)FROM DENNEBOOM STATION MAIN TAXI RANK .TURN LEFT INTO TSAMAYA ROAD ,TURN RIGHT INTO MAKHUBELA STREET,DROP OFF AND LOAD ,JOIN KUBONE STREET,PROCEED INTO H.M PITJE STREET,TURN LEFT INTO TSOMO STREET DROP OFF AND LOAD,PROCEED TO BALEBOGENG CENTRE,DROP OFF AND LOAD.

RETURN BACK USING THE SAME ROUTES.

7.2.1.2 DENNEBOOM STATION MAIN TAXI RANK (Origin), NEW ROAD\B3 TEMPORARY ALLOCATED TAXI RANK (Destination) - GPTSHMATA1915(1001MY13743Y00052095)FROM DENNEBOOM STATION MAIN TAXI RANK LOAD, TURN LEFT INTO TSAMAYA ROAD, TURN RIGHT INTO MAKHUBELA STREET, DROP OFF AND LOAD, TURN LEFT INTO SHABANGU STREET, DROP OFF AND LOAD, TURN RIGHT INTO SIBANDA STREET, DROP OFF AND LOAD, PROCEED AND TURN RIGHT INTO MASEHLE STREET, DROP OFF AND LOAD, TURN RIGHT INTO KUBONE STREET, DROP OFF AND LOAD,

RETURN

FROM KUBONE STREET, PROCEED INTO MAKHUBELA STREET, DROP OFF AND LOAD, PROCEED AND TURN LEFT INTO TSAMAYA ROAD, DROP OFF AND LOAD, TURN RIGHT INTO DENNEBOOM STATION MAIN TAXI RANK.DROP OFF AND LOAD.

7.2.1.2 DENNEBOOM/MAMELODI EAST TAXI RANK (Origin), WATERKLOOF VIA HYPERAMA (INFORMALTAXI RANK) (Destination) - GPTSHMATA1917(1001MY1205O400052097)FROM DENNEBOOM/MAMELODI EAST TAXI RANK LOAD, PROCEED INTO MASAKHANE ROAD, DROP OFF AND LOAD PROCEED AND JOIN WATLOO ROAD, DROP OFF AND LOAD, PROCEED AND JOIN WATER MEYER STREET, DROP OFF AND LOAD, TURN LEFT INTO GLENWOOD ROAD, DROP OFF AND LOAD PROCEED AND TURN RIGHT INTO INGERSOL ROAD DROP OFF AND LOAD, PROCEED AND JOIN LOIS AVENUE DROP OFF AND LOAD, PROCEED STRAIGHT AND TURN RIGHT INTO HYPERAMA SHOPPING CENTRE DROP OFF AND LOAD.

RETURN BACK THE SAME ROUTE TO DENNEBOOM/ MAMELODI EAST TAXI RANK DROP OFF AND LOAD.

7.2.1.2 DENNEBOOM/MAMELODI EAST TAXI RANK (Origin), WATERKLOOF VIA LYNWOOD ROAD (BROOKLYN SHOPPING CENTRE) (Destination) - GPTSHMATA1918(1001MY1205O400052098)FROM DENNEBOOM/MAMELODI EAST TAXI RANK LOAD, PROCEED INTO MASAKHANE ROAD, PROCEED AND JOIN WATLOO ROAD, PROCEED AND JOIN WATER MEYER ROAD DROP OFF AND LOAD, PROCEED AND JOIN LYNBURG STREET DROP OFF AND LOAD, PROCEED AND TURN LEFT INTO GLENWOOD ROAD DROP OFF AND LOAD, TURN RIGHT INTO LYNWOOD ROAD DROP OFF AND LOAD, PROCEED STRAIGHT AND TURN LEFT INTO DUNCAN ROAD DROP OFF AND LOAD, TURN LEFT INTO CROWN STREET DROP OFF AND LOAD, PROCEED AND TURN RIGHT INTO BROOKLYN SHOPPING CENTRE DROP OFF AND LOAD.

RETURN BACK THE SAME ROUTE, DROP OFF AND LOAD.

7.2.1.2 DENNEBOOM/MAMELODI EAST TAXI RANK (Origin), ERASMUS KLOOF TAXI RANK (Destination) -GPTSHMATA1919(1001MY10011Q00052099)FROM DENNEBOOM/MAMELODI EAST TAXI RANK LOAD, PROCEED INTO MASAKHANE ROAD, TURN LEFT INTO SIMON VER MOOTEN ROAD DROP OFF AND LOAD, PROCEED STRAIGHT AND TURN LEFT INTO LYNWOOD ROAD DROP OFF AND LOAD, TURN RIGHT INTO HANS STRYDOM ROAD DROP OFF AND LOAD, PROCEED AND TURN LEFT INTO DELFY STREET DROP OFF AND LOAD, PROCEED AND TURN RIGHT INTO RUBEN STEIN ROAD DROP OFF AND LOAD, PROCEED STRAIGHT INTO ERASMUS KLOOF TAXI RANK DROP OFF AND LOAD.

RETURN BACK THE SAME ROUTE, AND DROPPING OFF AND LOAD.

7.2.1.2 DENNEBOOM/MAMELODI EAST TAXI RANK (Origin), SILVERLAKE TEMORARY ALLOCATED TAXI RANK (Destination) - GPTSHMATA1920(1001MY1000MM00052112)FROM DENNEBOOM/MAMELODI EAST TAXI RANK LOAD, PROCEED AND JOIN MASAKHANE ROAD, PROCEED AND JOIN SIMON VER MOOTEN ROAD DROP OFF AND LOAD, PROCEED AND TURN LEFT INTO LYNWOOD ROAD DROP OFF AND LOAD, PROCEED AND PASS HANSDRIJDOM ROAD, PROCEED STRAIGHT INTO SILVERLAKE TEMPORARY ALLOCATED TAXI RANK DROP OFF AND LOAD.

RETURN

FROM SILVERLAKE TEMPORARY ALLOCATED TAXI RANK LOAD, PROCEED AND JOIN LYNWOOD ROAD, PROCEED STRAIGHT AND TURN RIGHT INTO SIMON VER MOOTEN ROAD DROP OFF AND LOAD, PROCEED AND JOIN ZASAM STREET DROP OFF AND LOAD, PROCEED AND TURN RIGHT INTO MASAKHANE ROAD, PROCEED INTO DENNEBOOM/MAMELODI EAST TAXI RANK.

7.2.1.2 DENNEBOOM/MAMELODI EAST TAXI RANK (Origin), SILVERLAKE TEMORARY ALLOCATED TAXI RANK (Destination) - GPTSHMATA1920A1(1001MY1000MM00052113)FROM DENNEBOOM/MAMELODI EAST TAXI RANK LOAD, PROCEED INTO MASAKHANE ROAD, PROCEED AND JOIN SIMON VER MOOTEN ROAD DROP OFF AND LOAD, PROCEED AND TURN LEFT INTO OLD PRETORIA ROAD DROP OFF AND LOAD, PROCEED AND TURN RIGHT INTO LIBERTAS ROAD DROP OFF AND LOAD, PROCEED AND TURN LEFT INTO STELLENBERG ROAD DROP OFF AND LOAD, PROCEED AND PASS HANSDRIJDOM ROAD, PROCEED INTO TRADE CENTRE DROP OFF AND LOAD.

RETURN BACK THE SAME ROUTE, DROP OFF AND LOAD.

7.2.1.2 DENNEBOOM/MAMELODI EAST TAXI RANK (Origin), CONSTANTIA PARK TEMPORARY ALLOCATED TAXI RANK (Destination) - GPTSHMATA1921(1001MY1205OE00052114)FROM DENNEBOOM/MAMELODI EAST TAXI RANK LOAD, PROCEED AND JOIN MASAKHANE ROAD, PROCEED AND JOIN SIMON VER MOOTEN ROAD DROP OFF AND LOAD, PROCEED AND TURN RIGHT INTO LYNWOOD ROAD DROP OFF AND LOAD, PROCEED AND TURN LEFT INTO GENERAL LOUIS BOTHA AVENUE DROP OFF AND LOAD, PROCEED STRAIGHT AND TURN LEFT INTO ATTER BURY ROAD DROP OFF AND LOAD, PROCEED TURN RIGHT INTO WINDSOR DRIVE DROP OFF AND LOAD, PROCEED AND TURN RIGHT INTO JAQUELINE STREET DROP OFF AND LOAD, PROCEED TURN LEFT INTO SERENE STREET DROP OFF AND LOAD, PROCEED AND TURN LEFT INTO SERENE STREET DROP OFF AND LOAD, PROCEED AND TURN LEFT INTO ISIE SMUTS STREET DROP OFF AND LOAD, PROCEED AND TURN LEFT INTO DUVERNOY STREET DROP OFF AND LOAD, PROCEED STRAIGHT INTO CONSTANTIA PARK TEMPORARY ALLOCATED TAXI RANK DROP OFF AND LOAD.

RETURN BACK THE SAME ROUTE, DROP OFF AND LOAD.

7.2.1.2 DENNEBOOM/MAMELODI EAST TAXI RANK (Origin), ELARDUSPARK VIA MORELETA PARK TEMPORARY ALLOCATED TAXI RANK (Destination) - GPTSHMATA1922(1001MY1205MT00052115)FROM DENNEBOOM/MAMELODI EAST TAXI RANK LOAD, PROCEED AND JOIN MASAKHANE ROAD, PROCEED AND JOIN WATLOO ROAD, PROCEED AND JOIN WATER MEYER STREET DROP OFF AND LOAD, PROCEED AND TURN RIGHT INTO CUSSONIA STREET DROP OFF AND LOAD, PROCEED AND TURN LEFT INTO MEIRING NAUDE STREET DROP OFF AND LOAD, PROCEED AND CROSS LYNWOOD ROAD, PROCEED STRAIGHT INTO N1 SOUTH, PROCEED STRIAGHT AND TURN LEFT INTO DELMAS OFF RAMP, TURN RIGHT INTO ELARDUS PARK SHOPPING CENTRE DROP OFF AND LOAD.

RETURN BACK THE SAME ROUTE, DROP OFF AND LOAD.

7.2.1.2 DENNEBOOM/MAMELODI EAST TAXI RANK (Origin), WOODLOANDS/MORELETA EAST TEMPORARY ALLOCATED TAXI RANK (Destination) - GPTSHMATA1923(1001MY1205MW00052116)FROM DENNEBOOM/MAMELODI EAST TAXI RANK LOAD, PROCEED AND JOIN MASAKHANE ROAD, TURN LEFT INTO SIMON VER MOOTEN ROAD DROP OFF AND LOAD, PROCEED AND TURN LEFT INTO OLD PRETORIA ROAD DROP OFF AND LOAD, PROCEED TURN RIGHT INTO LIBERTAS ROAD DROP OFF AND LOAD, PROCEED TURN LEFT INTO STELLENBERG AVENUE DROP OFF AND LOAD, PROCEED AND TURN RIGHT INTO HANS STRYDOM ROAD DROP OFF AND LOAD, PROCEED AND TURN LEFT INTO OLYMPUS DRIVE DROP OFF AND LOAD, PROCEED AND JOIN DEVILLE BOIS MARVIL DRIVE DROP OFF AND LOAD, PROCEED STRAIGHT UPTO OLIVEWOOD CENTRE DROP OFF AND LOAD, PROCEED STRAIGHT UPTO ELARDUS PARK SHOPPING CENTRE DROP OFF AND LOAD.

RETURN BACK THE SAME ROUTE, DROP OFF AND LOAD.

7.2.1.3 DENNEBOOM/MAMELODI EAST TAXI RANK (Origin), ONBEKEND/WELBEKEND TEMPORARY ALLOCATED TAXI RANK (Destination) - GPTSHMATA1924(1001MY1205UD00052118)FROM DENNEBOOM/MAMELODI EAST TAXI RANK LOAD, PROCEED AND JOIN MASAKHANE ROAD, PROCEED AND JOIN SIMON VER MOOTEN ROAD DROP OFF AND LOAD, PROCEED AND TURN LEFT INTO LYWOOD ROAD DROP OFF AND LOAD, PROCEED AND TURN RIGHT INTO HANS STRYDOM ROAD DROP OFF AND LOAD, PROCEED AND TURN LEFT INTO GARSFONTEIN ROAD DROP OFF AND LOAD, PROCEED AND PASS PRETORIA EAST HOSPITAL DROP OFF AND LOAD, PASS WOODLANDS BOULEVARD, MOOIKLOOF, RIETFONTIEN, GROOTFONTEIN, TIERPOORT, PROCEED AND TURN LEFT INTO R25 TO BRONKHORSPRUIT, PROCEED AND TURN LEFT INTO M6(LYNWOOD ROAD) DROP OFF AND LOAD.

RETURN BACK THE SAME ROUTE, DROP OFF AND LOAD.

7.2.1.3 DENNEBOOM/MAMELODI EAST TAXI RANK (Origin), BROOKLYN TAXI RANK (Destination) -GPTSHMATA1925(1001MY1000L300052119)FROM DENNEBOOM/MAMELODI EAST TAXI RANK LOAD, PROCEED AND JOIN MASAKHANE ROAD, PROCEED AND JOIN SIMON VER MOOTEN ROAD DROP OFF AND LOAD, PROCEED AND TURN RIGHT INTO N4, TO PRETORIA, PROCEED AND TURN LEFT INTO GORDON ROAD DROP OFF AND LOAD, PROCEED AND JOIN DUNCAN ROAD DROP OFF AND LOAD, PROCEED UPTO BROOKLYN SHOPPING CENTRE TAXI RANK DROP OFF AND LOAD.

RETURN ROUTE:

FROM BROOKLYN SHOPPING CENTRE TAXI RANK LOAD, PROCEED INTO DUNCAN STREET, PROCEED AND TURN RIGHT INTO LYNWOOD ROAD DROP OFF AND LOAD, PROCEED AND TURN LEFT INTO LYNBURN ROAD DROP OFF AND LOAD, PROCEED TURN RIGHT INTO WATER MEYER STREET DROP OFF AND LOAD, PROCEED AND JOIN WATLOO ROAD, TURN LEFT INTO ZASM ROAD, PROCEED STRAIGHT INTO DENNEBOOM/MAMELODI EAST TAXI RANK.

7.2.1.3 DENNEBOOM/MAMELODI EAST TAXI RANK (Origin), CENTURION TAXI RANK (Destination) -GPTSHMATA1926(1001MY1001KT00052120)FROM DENNEBOOM/MAMELODI EAST MAIN TAXI RANK, LOAD, PROCEED INTO MASAKHANE ROAD, PROCEED INTO WATLOO ROAD, PROCEED INTO WATERMEYER ROAD, PROCEED AND TURN RIGHT INTO N4 WEST, PROCEED ANDD TURN LEFT INTO N1 SOUTH, PROCEED AND OFFRAMP LEFT INTO JOHN VOSTER DRIVE, PROCEED AND TURN RIGHT INTO LENCHEN AVENUE, TURN LEFT INTO SOUTH STREET, TURN LEFT INTO CENTURION MAIN TAXI RANK, OFFLOAD AND LOAD.

RETURN TRIP.

FROM CENTURION MAIN TAXI RANK, LOAD, TURN RIGHT INTO SOUTH STREET, PROCEED AND TURN RIGHT INTO HEUEEL STREET, PROCEED AND TURN LEFT INTO JOHN VOSTER DRIVE, PROCEED AND TURN LEFT INTO N1 NORTH, PROCEED AND TURN LEFT INTO N4 EAST, PROCEED AND TURN LEFT INTO WATERMEYER ROAD, PROCEED AINTO WATLOO ROAD, TURN LEFT INTO ZASM STREET, PROCEED AND TURN RIGHT INTO MASAKHANE ROAD, PROCEED AND ENTER DENNEBOOM STATION MAIN TAXI RANK, OFFLOAD AND LOAD, 7.2.1.3 DENNEBOOM/MAMELODI EAST TAXI RANK (Origin), MIDRAND/ALEXANDRA/SANDTON CITY (Destination) -GPTSHMATA1927(1001MY1001KO10052121)FROM DENNEBOOM/MAMELODI EAST MAIN TAXI RANK, LOAD, PROCEED INTO MASAKHANE ROAD, PROCEED INTO WATLOO ROAD, PROCEED STRAIGHT INTO WATERMEYER ROAD, PROCEED AND TURN RIGHT INTO N4 WEST, PROCEED AND TURN LEFT N1 SOUTH, PROCEED AND PASS CENTURION, PROCEED TURN LEFT INTO OLD JOHANNESBURG ROAD, PROCEED AND TURN RIGHT INTO BRAKFONTEIN ROAD, PROCEED AND TURN LEFT INTO OLD JOHANNESBURG ROAD, PROCEED AND TURN RIGHT INTO R562 WEST, TURN LEFT INTO NOORDWYK LEYER ROAD, PLROCEED AND TURN LEFT INTO VODACOM BOULEVARD, OFFLOAD ONLY, TURN BACK INTO BOULEVARD ROAD, PROCEED AND TURN LEFT INTO NOORDWYK LEYER ROAD, PROCEED AND TURN LEFT INTO NEW ROAD AVENUE, PROCEED AND TURN RIGHT INTO OLD PRETORIA MAIN ROAD, PROCEED AND TURN LEFT INTO SUID STREET, PROCEED INTO MIDRAND TAXI RANK, OFFLOAD ONLY, TURN RIGHT INTO SUID STREET. TURN LEFT INTO OLD PRETORIA MAIN ROAD, PROCEED AND TURN RIGHT INTO ALLENDALE ROAD, TURN LEFT MI SOUTH, PROCEED AND OFFRAMP LEFT INTO WOODMEAD ROAD, PROCEED AND TURN LEFT INTO WOODMEAD DRIVE, PROCEED AND TURN RIGHT INTO PRETORIA MAIN ROAD, PROCEED AND TURN LEFT INTO WATT AVENUE, PROCEED AND TURN LEFT INTO THIRD AVENUE, PROCEED INTO ALEXANDER MAIN TAXI RANK, OFFLOAD ONLY, PROCEED AND TURN RIGHT INTO THIRD AVENUE, PROCEED AND TURN LEFT INTO OLD PRETORIA MAIN ROAD, PROCEED AND TURN RIGHT INTO M85 (ARTRIGHT DRIVE), PROCEED AND TURN LEFT INTO KATHERINE AVENUE, TURN RIGHT SANDTON CITY MAIN TAXI RANK, OFFLOAD AND LOAD.

RETURN BACK USING SAME ROUTE.

7.2.1.3 DENNEBOOM/MAMELODI EAST TAXI RANK (Origin), HAMMANSKRAAL/KOPANONG MAIN TAXI RANK (Destination) - GPTSHMATA1928(1001MY1001N100052122)FROM DENNEBOOM STATION MAIN TAXI RANK, LOAD, TURN LEFT INTO TSAMAYA ROAD, PROCEED STRAIGHT INTO STORMVOEL STREET, PROCEED AND TURN RIGHT INTO N1 NORTH, PROCEED TURN LEFT AT WALLMANSTHAL OFF RAMP, TURN RIGHT INTO R101 NORTH, PROCEED AND CROSS DOUGLAS ROAD, PROCEED AND TURN LEFT INTO HAMMANSKRAAL/KOPANONG MAIN TAXI RANK.

FROM HAMMANSKRAAL KOPANONG MAIN TAXI RANK, LOAD, TURN RIGHT INTO HERMAN STREET, TURN RIGHT INTO R101, TURN LEFT TOWARDS WALLMANSTHAL ROAD, PROCEED AND TURN RIGHT INTO N1 SOUTH, PROCEED AND TURN LEFT INTO STORMVOEL/MAMELODI OFF RAMP, PROCEED AND TURN LEFT STORMVOEL ROAD, PROCEED AND TURN RIGHT INTO MASAKHANE ROAD, TURN RIGHT INTO ZASM STREET, PROCEE INTO DENNEBOOM MAIN TAXI RANK. OFFLOAD AND LOAD

7.2.1.3 DENNEBOOM STATION MAIN TAXI RANK (Origin), EKANGALA TEMPORARY ALLOCATED TAXI RANK (Destination) - GPTSHMATA1929(1001MY1201D410052123)FROM DENNEBOOM STATION LOAD, TURN RIGHT INTO TSAMAYA ROAD, PROCEED AND TURN LEFT INTO BAVIAAN ROAD,PROCEED AND RIGHT INTO CULLINAN ROAD, PROCEED AND PASS CULLINAN SHOPPING CENTRE, PROCEED AND TURN LEFT INTO BRONKORSPRUIT ROAD, PROCEED AND TURN RIGHT INTO EKANGALA TAXI RANK, OFFLOAD AND LOAD.

RETURN SAME ROUTE

7.2.1.3 DENNEBOOM/MAMELODI EAST TAXI RANK (Origin), WONDERBOOM STATION/WONDERPARK/ROSSLYN (Destination) - GPTSHMATA1931(1001MY1000N800052124)FROM DENNEBOOM/MAMELODI EAST TAXI RANK LOAD, INTO TSAMAYA ROAD PROCEED AND JOIN STORMVOEL PROCEED TURN RIGHT INTO N1 TO PIETERSBURG PROCEED TURN LEFT INTO ZAMBESI DRIVE PROCEED PASS KOLONADE, SINOVILLE PROCEED AND TURN RIGHT INTO LAVENDER ROAD, TURN LEFT INTO ONDERSTEPOORT ROAD TURN LEFT INTO M1 TO PRETORIA PROCEED UPTO WONDERBOOM STATION DROP OFF AND LOAD, TURN RIGHT INTO RACHEL DE BEER STREET PROCEED PASS THERESA PARK DROP OFF, PROCEED ON RACHEL DE BEER, PROCEED AND JOIN BRITS ROAD, CROSS OVER (R80) MABOPANE HIGHWAY TURN RIGHT INTO HEINRICH AVENUE TURN RIGHT INTO WONDERPARK SHOPPING CENTRE DROP OFF AND LOAD, FROM WONDERPARK SHOPPING CENTRE TURN LEFT INTO HEINRICH AVENUE TURN LEFT INTO BRITS ROAD PROCEED AND TURN LEFT INTO R80 MABOPANE HIGHWAY PROCEED UNTIL AT ROSSLYN OFF RAMP TURN LEFT INTO BRITS ROAD PROCEED AND JOIN ROSSLYN ROAD INTO ROSSLYN SHOPPING CENTRE DROP OFF AND LOAD,

RETURN BACK SAME ROUTE TO WONDERBOOM STATION, TURN RIGHT INTO ONDERSTEPOORT ROAD PROCEED AND TURN RIGHT INTO LAVENDER ROAD PROCEED AND TURN LEFT INTO ZAMBESI ROAD PROCEED, PASS SINOVILLE, PASS KOLONADE PROCEED AND TURN RIGHT INTO N1 SOUTH PROCEED AND TURN LEFT INTO STORNVOEL / MAMELODI OFF RAMP PROCEED AND TURN LEFT STORMVOEL ROAD TURN RIGHT INTO MASAKHANE ROAD TURN RIGHT INTO ZASM STREET, TURN RIGHT INTO DENNEBOOM STATION DROP OFF.

7.2.1.3 DENNEBOOM/MAMELODI EAST TAXI RANK (Origin), WONDERBOOM STATION/WONDERPARK/ROSSLYN (Destination) - GPTSHMATA1931A1(1001MY1000N900052125)FROM DENNEBOOM/MAMELODI EAST TAXI RANK LOAD, INTO TSAMAYA ROAD PROCEED AND JOIN STORMVOEL PROCEED TURN RIGHT INTO N1 TO PIETERSBURG PROCEED TURN LEFT INTO ZAMBESI DRIVE PROCEED PASS KOLONADE, SINOVILLE PROCEED AND TURN RIGHT INTO LAVENDER ROAD, TURN LEFT INTO ONDERSTEPOORT, PROCEED AND PASS AKASIA, PROCEED AND JOIN BRITS ROAD PROCEED AND JOIN ROSSELYN ROAD, PROCEED STRAIGHT INTO ROSSLYN TAXI RANK DROP OFF AND LOAD.

RETURN BACK THE SAME ROUTE. DROP OFF AND LOAD.

7.2.1.3 DENNEBOOM/MAMELODI EAST TAXI RANK (Origin), TEMBISA OAKMOOR TAXI RANK (Destination) -GPTSHMATA1932(1001MY1001MK10052126)FROM DENNEBOOM/MAMELODI EAST TAXI RANK LOAD, PROCEED AND JOIN MASAKHANE ROAD, PROCEED AND JOIN WATLOO ROAD, PROCEED AND JOIN WATER MEYER ROAD, TURN RIGHT INTO N4 WEST, PROCEED AND TURN LEFT INTO N1 SOUTH, PROCEED TURN LEFT INTO JAN SMUTS OFF RAMP (R21) PROCEED AND TURN LEFT INTO OLIFANTSFONTEIN OFF RAMP, TURN RIGHT OLD KEMPTON PARK ROAD DROP OFF, PROCEED STRAIGHT AND TURN LEFT INTO OLD KEMPTON PARK DROP OFF ROAD, TURN RIGHT INTO TEMBISA SOUTH ROAD DROP OFF, PROCEED AND TURN LEFT INTO BRIAN MAZIBUKO STREET DROP OFF, PROCEED STRAIGHT INTO TEMBISA OAKMOOR TAXI RANK DROP OFF AND LOAD.

RETURN BACK THE SAME ROUTE.

7.2.1.3 DENNEBOOM/MAMELODI EAST TAXI RANK (Origin), TEMBISA OAKMOOR TAXI RANK (Destination) -GPTSHMATA1932A1(1001MY1001MK10052127)FROM DENNEBOOM/MAMELODI EAST TAXI RANK LOAD, PROCEED AND JOIN MASAKHANE ROAD, PROCEED AND JOIN WATLOO ROAD, PROCEED AND JOIN WATER MEYER ROAD, TURN RIGHT INTO N4 WEST, PROCEED AND TURN LEFT INTO N1 SOUTH, PROCEED TURN LEFT INTO BOTHA AVENUE, DROP OFF AT IRENE STATION, PROCEED AND JOIN IRENE ROAD, PROCEED STRAIGHT UNTIL AT OLIFANTS FONTEIN ROAD DROP OFF, PROCEED AND PASS TEMBISA HOSPITAL DROP OFF, PROCEED AND JOIN BRIAN MAZIBUKO STREET, PROCEED STRAIGHT INTO TEMBISA OAKMOOR TAXI RANK DROP OFF AND LOAD.

RETURN BACK THE SAME ROUTE.

7.2.1.4 DENNEBOOM STATION MAIN TAXI RANK (Origin), NELLMAPIUS\EXT1,2,3,4 (Destination) -GPTSHMATA1916(1001MY1001PO00052312)FROM DENNEBOOM STATION MAIN TAXI RANK .TURN LEFT INTO MASAKHANE ROAD,JOIN SIMON VERMOOTEN ROAD,DROP OFF AND LOAD,TURN LEFT INTO PRETORIA ROAD,TURN LEFT INTO LOV DRIVE AVENUE INTO NELLMAPIUS. DROP OFF AND LOAD.

RETURN BACK THE SAME ROUTES.

7.2.1.4 DENNEBOOM/MAMELODI EAST TAXI RANK (Origin), Cullinan (Oak Ave & R513) (Destination) -GPTSH(MATA)1930(1001QA1000Q210120460)FROM DENNEBOOM/ MAMELODI EAST TAXI RANK LOAD, TURN RIGHT INTO TSAMAYA ROAD, PROCEED AND TURN LEFT INTO BAVIAAN ROAD, PROCEED AND RIGHT INTO CULLINAN ROAD, PROCEED STRAIGHT INTO CULLINAN SHOPPING CENTRE DROP OFF AND LOAD, AND RETURN BACK SAME ROUTE TO DENNEBOOM /MAMELODI EAST TAXI RANK.

- 1) AOGPGP0113420 2) SE MATHIBELA 5505056224085 4
- 3) 15945 MAMELODI EAST, P O RETHABILE, PRETORIA, 0122 MAMELODI AMALGAMATED TAXI ASSOCIATION
 5) 1 x 15 (Seating)

Gazette Number: GPGTSHW 628 (20 May 2013)

4) LGPGP0142624 Amendment of Route

6)

- 7.1.) Proposed List of Routes
- 7.1.1.) Minibus taxi-type service
- 7.1.1.1. DENNEBOOM STATION MAIN TAXI RANK (Origin), DENNILTON MAIN TAXI RANK* (Destination) -GPSTH(MATA)1933 (1001MY10020G00170533)FROM DENNEBOOM/ MAMELODI EAST TAXI RANK LOAD, TURN RIGHT INTO TSAMAYA ROAD, PROCEED AND TURN LEFT INTO BAVIAAN ROAD, PROCEED STRAIGHT AND JOIN MOLOTO, PROCEED AND PASS MOLOTO VILLAGE, PROCEED AND TURN LEFT INTO KWAMHLANGA TAXI RANK, OFF LOAD AND RETURN BACK TO MOLOTO ROAD, PROCEED AND TURN RIGHT INTO DENNILTON ROAD, PROCEED AND OFFF LOAD AT MOTHETSI SHOPPING CENTER, PHILADELPHIA HOSPITAL, TURN RIGHT INTO VERINA ROAD, TURN LEFT INTO DENNILTON TAXI RANK, OFFLOAD AND LOAD.

RETURN BACK SAME ROUTE TO DENNEBOOM /MAMELODI EAST TAXI RANK.

- 7.1.1.2. DENNEBOOM STATION MAIN TAXI RANK (Origin), Gapamadi (Greater Groblersdal Rural) (Destination) -GPSTH(MATA)1934 (1001MY52096L10170534)DENNEBOOM /MAMELODI EAST TAXI RANK. GA-GAPANE MAIN TAXI RANK FROM DENNEBOOM /MAMELODI EAST TAXI RANK, LOAD, TURN LEFT INTO TSAMAYA ROAD, PROCEED STRAIGHT AND JOIN STORMVOEL ROAD, TURN RIGHT INTO N1 NORTH, OFFRAMP INTO TZANEEN ROAD, PROCEED AND PASS PIETERSBURG, TURN RIGHT INTO SOLOMON DALE ROAD, PROCEED AND PASS MOEKETSI RAILWAY STATION, JOIN DUIWELKLOOF ROAD, TURN LEFT INTO MODJADJI DRIVE, TURN LEFT INTO GA-KGAPANE MAIN TAXI RANK. OFF-LOAD AND LOAD. RETURN BACK SAME ROUTE TO DENNEBOOM /MAMELODI EAST TAXI RANK.
- 7.1.1.3. DENNEBOOM\MAMELODI MAIN TAXI RANK (Origin), CENTURION TAXI RANK (Destination) -GPTSH(MATA)1935(1001P91001KT00170561)ALTERNATIVE: From N1 turn left into Rigel Avenue, turn right into Rigel Avenue proceed straight and turn left into Nepture street proceed and turn left into Orion street and turn right into Muskejaad street proceed turn right into Cliff street proceed into Skilpal street proceed and turn left into Elephant street proceed and turn left into Cliff street.

Proceed and off rand into Delmas Road turn right into Hans strydom proceed and join M10 Sunderland Ridge turn left into Kruger Avenue turn right into Hofmeyer turn left into Botha Avenue proceed and turn right into M19 Cantonment Road.

Proceed and join Rabie proceed and turn left into Jean Avenue proceed and turn right into Hendrick Verwoed Avenue. Proceed and turn left into Embarkment road proceed and turn right into Gordon Hood and turn left into Heuwel Avenue proceed and turn right into Mike Crawford street proceed into Centurion taxi rank. RETURN ROUTE FROM CENTURION TO MAMELODI

Nellmapius to John Voster.

From Centurion main taxi rank proceed and turn right into South street proceed and turn right into Heuwel street proceed and turn left into John Voster proceed and turn left into Nellmapius road proceed straight pass R21 proceed and turn left into Delmas Road proceed and turn right into N1 north proceed and join N4 proceed and turn left into Water Meyer proceed and join Watloo Road proceed and turn right into Tsamaya Road, proceed and turn right into Denneboom main taxi rank.

7.1.1.4. Silverton (Old Pretoria Rd) (Origin), EASTLYN PLAZA MAIN TAXI RANK (Destination) -

GPTSH(MATA)1936(1000PH1001TZ00170565)From Silverton station on Moreleta street proceed straight towards west turn right into Dykor street proceed straight, turn left into Stormvoel street proceed straight turn right into Malgas road and turn left into East Lynn taxi rank. Drop off and load all the way.

B. From Silverton station on Moreleta street towards west proceed straight turn right into Cresswell street proceed turn left into koedoespoort street proceed straight into Baviaanspoort road and turn left into Malgas street and turn left into East Lynn taxi tank. Drop off and load all the way.

7.1.1.5. Silverton (Old Pretoria Rd) (Origin), Silverton (Old Pretoria Rd) (Destination) -

GPTSH(MATA)1937(1000PH1000PH00170570)FROM SILVERTON RAILWAY STATION TO AROUND SILVERTON AREA

From Silverton station on Moreleta street towards west proceed straight turn left into Cresswell street proceed turn right into Pretoria Road proceed straight turn left into Cussonia street proceed straight turn left into Onida street proceed join Fakkel street proceed straight turn left into Moreleta street to Silverton station load and off load. Drop off and load all the way.

B. From Silverton station on Moreleta street toward west into Dykor street proceed straight turn left into Pretoria street proceed and turn right into Fakkel street proceed and turn left into President street proceed straight turn left into Van wyk street proceed straight turn left into Jansmyn street proceed and turn right into Fountain street proceed turn left into Moreleta street. Proceed up to Silverton station informal taxi rank, drop off and load all the way.

7.1.1.6. DENNEBOOM\MAMELODI MAIN TAXI RANK (Origin), DE LA REY (Lyttleton Manor) (Destination) -GPTSH(MATA)1938(1001P91372YD00170574)ALTERNATIVE

From Denneboom - Simon Ver Mooten turn left proceed - drop and load on corner Hans Strydom (M10) and R104 (

Bronkhorstpruit) proceed straight drop and load into Mooiplaas A.H. proceed into Pienaarspoort A.H. area drop and load proceed and turn right on R515 (R25) Kempton park.

Proceed into Bapsfontein A.H. Road. Proceed drop & load in Donkerhoek A.H. area proceed drop/load in Boschkop A.H. area proceed drop/load in Kanana informal settlement area.

Proceed and turn left into R25 drop/load on Rietfontein A.H. area proceed drop/load in Dorstfontein A.H. area proceed drop/load in Vaalbank A.H. area. Proceed and turn left into Dela Ray street proceed turn right into Lamhan street informal taxi rank.

Return the same route drop off and load all the way.

RETURN ROUTE

From Onbekend informal taxi rank proceed straight on R25 Bronkhorstpruit Road proceed and pass corner M6 and R25 informal taxi rank proceed on R25 north and turn left into R515 (R25) proceed and turn left into R104 proceed and turn right into Hans Strydom proceed into Mamelodi East taxi rank drop off and load all the way.

7.1.1.7. DENNEBOOM/MAMELODI EAST TAXI RANK (Origin), SOSHANGUVE (SOSHANGUVE) (Destination) -

GPTSH(MATA)1936A(1001QA1000MW00170899)From Denneboom Taxi Rank in Mamelodi via Stormvoel Road into N1 High way join to Bakwena Platinum Road- join Mabopane High Way (R80) - join Commissioner Street- proceed and turn right into Buitekant Street - proceed and turn left into Rietgat Taxi Rank and back to Mamelodi using the same route off loading only.

From Rietgat Taxi rank in Soshanguve- turn right into Buitekant Street- proceed into Commissioner Street - join Mabopane High Way (R80) join Bakwena Platinum Road join N1 High Way into Stormvoel Road turn right into Denneboom Taxi rank off loading only and return back to Soshanguve using the same route. ALTERNATIVE ROUTE

From Denneboom Taxi Rank in Mamelodi turn left into Stormvoel road, proceed with Stormvoel road, turn right into N1 Pietersburg High Way proceed and turn left into Walmanstal R163 road proceed and turn right into Hammanskraal R101 road, turn right into Rooival R101 road proceed and turn right into Soutpans M35 road, proceed and turn left into Soshanguve road and turn right into Commissioner road proceed and turn right into Buitekant Street proceed and turn left into Rietgat Taxi Rank in Soshanguve and return using the same route(back to denneboom taxi rank) in Mamelodi.

- 7.1.1.8. MAMELODI EAST TEMPORARY ALLOCATED TAXI RANK (Origin), ROSSLYN MAIN TAXI RANK (Destination) -GPTSH(MATA)1931A1(10024D1001Q600170903)From Mamelodi East informal Taxi Rank join Baviaan Road proceed and turn left into Zambezi/ cullinan Road proceed, drop and load at Baviaanspoort, kameeldrift, Zambezi Shopping mall, kolonade, Sinoville proceed and turn right into Lavender road, turn left into Onderstepoort, proceed and pass Akasia proceed and join Brits Road proceed and join Rosslyn road proceed and turn left into Rosslyn Shopping Centre proceed and turn left into Rosslyn Taxi Rank drop and load all the way.
- 7.1.1.9. DENNEBOOM STATION MAIN TAXI RANK (Origin), PRETORIA BLOED STREET MAIN TAXI RANK (Destination) -GPTSHMATA1901(1001MY1001OL00052037)FROM DENNEBOOM/MAMELODI EAST TAXI RANK, LOAD, TURN LEFT INTO TSAMAYA ROAD, PROCEED TO WATLOO ROAD, TURN RIGHT INTO OLD PRETORIA ROAD, PROCEED INTO CHURCH STREET, PROCEED AND TURN LEFT INTO PRINSLOO STREET, TURN RIGHT INTO PRETORIUS STREET, TURN RIGHT INTO VANDER WALT STREET, PROCEED AND TURN RIGHT INTO BLOED STREET TAXI RANK, OFFLOAD AND LOAD. OFFLOAD AND LOAD ALL THE WAY.

RETURN ROUTE:

FROM BLOED STREET MAIN TAXI RANK, LOAD, TURN RIGHT INTO PRINSLOO STREET, PROCEED AND TURN LEFT INTO VERMELEUN STREET, PROCEED INTO CHURCH STREET, PROCEED TO OLD PRETORIA ROAD, PROCEED AND TURN LEFT INTO WATLOO ROAD, TURN INTO ZASM STREET, TURN INTO MASAKHANE ROAD, PROCEED AND ENTER DENNEBOOM/ MAMELODI EAST TAXI RANK, OFFLOAD AND LOAD ALL THE WAY.

7.1.1.1 DENNEBOOM/MAMELODI MAIN TAXI RANK (Origin), PRETORIA CBD (Destination) -GPTSHMATA1901A1(1001MY1001OL00052038)ALTERNATIVE 1. FROM DENNEBOOM STATION MAIN TAXI RANK, PROCEED AND JOIN PRETORIUS STREET, COLBAYN, PROCEED AND TURN LEFT INTO HEMILTON ROAD, TURN RIGHT IN EASLYN STREET, PROCEED TO SUNNYSIDE, JOIN SKINNER STREET, TURN RIGHT VAN DER WALT STRET, PROCEED INTO BLOED STREET, PROCEED TO BLOED STREET MAIN TAXI RANK, OFFLOAD ONLY,

RETURN ROUTE:

FROM BLOED STREET MAIN TAXI RANK, TURN RIGHT INTO BOOM STREET, TURN RIGHT INTO PRINSLOO STREET, LOAD, PROCEED AND TURN LEFT INTO SCHOEMAN STREET, PROCEED STRAIGHT INTO N4 EAST, TURN LEFT INTO WATERMEYER STREET, PROCEED STRAIGHT INTO WATLOO ROAD, PROCEED AND TURN LEFT INTO ZASM STREET, PROCEED AND TURN RIGHT INTO MASAKHANE STREET, PROCEED AND ENTER DENNEBOOM STATION MAIN TAXI RANK. OFFLOAD AND LOAD.

7.1.1.1 DENNEBOOM STATION MAIN TAXI RANK (Origin), BOSMAN STATION TAXI RANK (Destination) -GPTSHMATA1902(1001MY1001K100052041)FROM DENNEBOOM STATION MAIN TAXI RANK, LOAD, PROCEED STRAIGHT INTO MASAKHANE ROAD, PROCEED STRAIGHT INTO WATLOO ROAD, PROCEED STRAIGHT INTO WATERMEYER ROAD, PROCEED AND TURN RIGHT INTO N4 WEST, PROCEED STRAIGHT INTO PRETORIUS STREET, PROCEED AND TURN LEFT INTO GORDON ROAD, LOAD AND OFFLOAD, PROCEED AND TURN RIGHT INTO DUNCAN STREET, OFFLOAD ONLY, PROCEED AND TURN RIGHT INTO LYNWOOD ROAD, LOAD AND OFFLOAD, PROCEED AND TURN RIGHT INTO PARK STREET, OFFLOAD, PROCEED AND PASS LOFTUS

STADIUM, PROCEED AND TURN LEFT INTO ANDRIES STREET OFFLOAD PROCEED AND TURN RIGHT INTO BOSMAN STATION MAIN TAXI RANK, LOAD AND OFFLOAD.

RETURN USING SAME ROUTE:

7.1.1.1 DENNEBOOM/MAMELODI EAST TAXI RANK (Origin), MARABASTAD VIA GEZINA/SOUTPAN/CHAMBELIN (Destination) - GPTSHMATA1903(1001MY1001IF00052042)(A)

FROM DENNEBOOM TAXI RANK, LOAD, TURN LEFT INTO TSAMAYA ROAD, PROCEED TO STORMVEOL ROAD, PROCEED TO MICHAEL BRINK STREET, TURN LEFT INTO D.F. MALAN, TURN RIGHT INTO H.F VERWOED DRIVE, PROCEED AND TURN RIGHT INTO DR SALVAGE ROAD, PROCEED TURN LEFT INTO BLOED STREET, PROCEED TURN RIGHT INTO JERUSALEM STREET, PROCEED AND ENTER JERUSALEM TAXI RANK, OFFLOAD AND LOAD ALL THE WAY.

RETURN ROUTE:

FROM JERUSALEM TAXI RANK, LOAD, PROCEED TO BOOM STREET, PROCEED AND TURN LEFT INTO DR SALVAGE STREET, PROCEED AND TURN LEFT INTO VOORTREKKER ROAD, PROCEED TURN RIGHT INTO FREDERIKA STREET, PROCEED AND STURN RIGHT INTO FRATES STREET, PROCED AND TURN LEFT INTO MICHAEL BRIK, PROCEED TO STORMVOEL ROAD, PROCEED AND TURN RIGHT INTO MASAKHANE ROAD, PROCEED AND TURN RIGHT INTO ZASM STREET, TURN RIGHT INTO MASAKHANE STREET, PROCEED AND ENTER DENNEBOOM TAXI RANK, OFFLOAD AND LOAD ALL THE WAY.

7.1.1.1 DENNEBOOM/MAMELODI EAST TAXI RANK (Origin), MARABASTAD VIA GEZINA/SOUTPAN/CHAMBELIN (Destination) - GPTSHMATA1903A1(1001MY1001IF00052044)FROM DENNEBOOM TAXI RANK, LOAD, TURN LEFT INTO TSAMAYA ROAD, PROCEED TO STORMVOEL, PROCEED AND TURN LEFT INTO SOUTPAN ROAD, PROCEED TO BLOED STREET, OFFLOAD ONLY, TURN RIGHT INTO JERUSALEM STREET, PROCEED AND ENTER JERUSALEM TAXI RANK, OFFLOAD AND LOAD ALL THE WAY.

RETURN ROUTE:

FROM JERUSALEM TAXI RANK, LOAD, TURN RIGHT INTO BOOM STREET, PROCEED TO DR SALVAGE, PROCEED TO SOUTPAN ROAD, PROCEED AND TURN LEFT INTO SOUTPAN, PROCEED INTO MICHAEL BRINK, PROCEED TO STORMVOEL, PROCEED TO MASAKHANE ROAD, PROCEED AND TURN RIGHT INTO ZASM STREET, TURN RIGHT INTO MASAKHANE STREET, PROCEED AND ENTER DENNEBOOM TAXI RANK, OFFLOAD AND LOAD ALL THE WAY.

7.1.1.1 DENNEBOOM/MAMELODI EAST TAXI RANK (Origin), MARABASTAD VIA GEZINA/SOUTPAN/CHAMBELIN (Destination) - GPTSHMATA1903A2(1001MY1001IF00052045)FROM DENNEBOOM TAXI RANK, TURN RIGHT INTO TSAMAYA ROAD, PROCEED TO STORMVOEL ROAD,PROCEED TO MICHAEL BRINK, TURN LEFT INTO CHAMBERLIAN ROAD, PROCEED TURN RIGHT INTO SOUTPAN ROAD,PROCEED TO BLOED STREET, OFFLOAD ONLY, TURN RIGHT INTO JERUSALEM STREET, PROCEED AND ENTER JERUSALEM TAXI RANK, OFFLOAD AND LOAD ALL THE WAY.

RETURN ROUTE:

FROM JERUSALEM TAXI RANK, LOAD, TURN RIGHT INTO BOOM STREET, PROCEED TO DR SALVAGE, PROCEED TO SOUTPAN ROAD, PROCEED AND TURN LEFT INTO SOUTPAN, PROCEED TO STORMVOEL, PROCEED TO MASAKHANE ROAD, PROCEED AND TURN RIGHT INTO ZASM STREET, TURN RIGHT INTO MASAKHANE STREET, PROCEED AND ENTER DENNEBOOM TAXI RANK, OFFLOAD AND LOAD ALL THE WAY

7.1.1.1 DENNEBOOM/MAMELODI EAST TAXI RANK (Origin), MARABASTAD VIA GEZINA/SOUTPAN/CHAMBELIN (Destination) - GPTSHMATA1903A3(1001MY1001IF00052051)FROM MAMELODI EAST TAXI RANK, LOAD, TURN LEFT INTO TSAMAYA ROAD, TURN RIGHT INTO CROSS ROAD, PROCEED INTO LEDWABA STREET, PROCEED INTO SIBANDA STREET, TURN RIGHT INTO TSAMAYA ROAD, PASS DENNEBOOM TAXI RANK, PROCEED TO STORMVEOL ROAD, PROCEED TO MICHAEL BRINK STREET, TURN LEFT INTO D.F. MALAN, TURN RIGHT INTO H.F VERWOED DRIVE, PROCEED AND TURN RIGHT INTO DR SALVAGE ROAD, PROCEED TURN LEFT INTO BLOED STREET, PROCEED TURN RIGHT INTO JERUSALEM STREET, PROCEED AND ENTER JERUSALEM TAXI RANK, OFFLOAD AND LOAD ALL THE WAY.

RETURN ROUTE:

FROM JERUSALEM TAXI RANK, LOAD, PROCEED TO BOOM STREET, PROCEED AND TURN LEFT INTO DR SALVAGE STREET, PROCEED AND TURN LEFT INTO VOORTREKKER ROAD, PROCEED TURN RIGHT INTO FREDERIKA STREET, PROCEED AND TURN RIGHT INTO FRATES STREET, PROCEED AND TURN LEFT INTO MICHAEL BRINK, PROCEED TO STORMVOEL ROAD, PROCEED AND TURN RIGHT INTO MASAKHANE ROAD, PROCEED INTO TSAMAYA ROAD, TURN LEFT INTO SIBANDA STREET, TURN RIGHT INTO LEDWABA STREET, PROCEED INTO CROSS ROAD, PROCEED AND TURN LEFT INTO TSAMAYA ROAD, PROCEED AND ENTER MAMELODI EAST TAXI RANK, OFFLOAD AND ALL THE WAY. 7.1.1.1 DENNEBOOM/MAMELODI EAST TAXI RANK (Origin), MARABASTAD VIA GEZINA/SOUTPAN/CHAMBELIN (Destination) - GPTSHMATA1903A4(1001MY1001IF00052052)FROM MAMELODI EAST TAXI RANK, LOAD, TURN LEFT INTO TSAMAYA ROAD, TURN RIGHT INTO CROSS ROAD, PROCEED INTO LEDWABA STREET, PROCEED INTO SIBANDA STREET, TURN RIGHT INTO TSAMAYA ROAD, PASS DENNEBOOM TAXI RANK, PROCEED TO STORMVEOL ROAD, TURN LEFT INTO SOUTPAN ROAD, PROCEED TO DR SALVAGE ROAD, PROCEED STRAIGHT INTO BLOED STREET, OFFLOAD AND LOAD, PROCEED AND TURN RIGHT INTO JERUSALEM STREET, PROCEED AND ENTER MARABASTAD MAIN TAXI RANK, OFFLOAD AND LOAD.

RETURN USING SAME ROUTE

7.1.1.1 NELLMAPIUS TAXI RANK (Origin), MARABASTAD\JERUSELEM TAXI RANK (Destination) -GPTSHMATA1904(1000PO1001IF00052069)FROM NELLMAPIUS TOWNSHIP MAIN TAXI RANK, LOAD, PROCEED TO ALWYN STREET, TURN RIGHT INTO OLD PRETORIA STREET, TURN RIGHT INTO HANS STRYDOM, TURN RIGHT INTO N4 WEST, PROCEED TO PRETORIUS STREET, PROCEED AND TURN RIGHT INTO BOSMAN STREET,PROCEED TURN LEFT INTO BLOEDSTREET, PROCEED TURN RIGHT INTO JERUSALEM STREET, PROCEED AND ENTER JERUSALEM TAXI RANK, OFFLOAD AND LOAD.

RETURN ROUTE:

FROM JERUSALEM TAXI RANK, LOAD, PROCEED TO BOOM STREET, PROCEED AND TURN RIGHTY INTO ANDRIES STREET, PROCEED AND TUR NLEFT INTO SCHOEMAN STREET, PROCEED TO N2 EAST, PROCEED, TURN HANS STRYDOM STREET, PROCEED AND TURN LEFT INTO OLD PRETORIA ROAD, PROCEED AND TURN ALWYN STREET, PROCEED AND ENTER NELLMAPIUS TOWN, OFFLAOD AND LOAD ALL THE WAY.

7.1.1.1 NELLMAPIUS MAIN TAXI RANK (Origin), PRINSLOO TEMPORARY ALLOCATED TAXI RANK (Destination) -GPTSHMATA1905(1000PN1000LT00052070)FROM NELLMAPIUS MAIN TAXI RANK, LOAD, PROCEED TO ALWYN STREET, TURN RIGHT INTO OLD PRETORIA ROAD, PROCEED TO CHURCH STREET, PROCEED AND TUR NLEFT IJNTO PRINSLOO STREET, TURN RIGHT INTO PRETORIA STREET, PROCEED AND TURN RIGHT INTO VANDERWALT STREET, PROCEED TO BLOED TAXI RANK, OFFLOAD, PROCEED AND TURN RIGHT INTO BOOM STREET, PROCEED INTO PRINSLOO STREET, AND ENTER PRINSLOO STREET TEMPORARY RANK, OFFLOAD AND LOAD ALL THE WAY.

RETURN ROUTE:

FROM PRINSLOO STREET TEMPORARY TAXI RANK, LOAD, PROCEED AND TURN LEFT INTO CHURCH STREET, PROCEED TO OLD PRETORIA ROAD, PROCEED AND TURN LEFT INTO ALWYN STREET, AND ENTER NELLMAPIUS TAXI RANK, OFFLOAD AND LOAD ALL THE WAY.

7.1.1.1 NELLMAPIUS MAIN TAXI RANK (Origin), BOSMAN STATION TAXI RANK (Destination) -GPTSHMATA1906(1000PN10012J00052071)FROM NELLMAPIUS TAXI RANK, LOAD, PROCEED TO ALWYN STREET, TURN LEFT INTO LESEDI STREET, PROCEED TO OLD PRETORIA ROAD, TURN LEFT INTO SIMON VERMOTEN, PROCEED AND TURN RIGHT INTO N4, PROCEED TO PRETORIUS STREET, TURN LEFT INTO PAUL KRUGER STREET, TURN RIGHT INTO SCHIDING STREET, PROCEED TO BOSMAN STATION, OFFLOAD,

RETURN BY TURNING RIGHT INTO JACOB MAREE STREET, TURN RIGHT INTO SCHOEMAN STREET, BACK INTO N4 EAST, PROCEED TURN LEFT INTO SIMON VERMOTEN, PROCEED AND TURN RIGHT INTO OLD PRETORIA ROAD, PROCEED AND ENTER NELLMAPIUS TAXI RANK, OFFLOAD AND LOAD ALL THE WAY.

7.1.1.2 NELLMAPIUS MAIN TAXI RANK (Origin), PRETORIA BLOED STREET MAIN TAXI RANK (Destination) -GPTSHMATA1907(1000PN1001OL00052072)FROM NELLMIPIUS TAXI RANK, LOAD, PROCEED INTO ALWYN STREET, TURN RIGHT INTO OLD PRETORIA ROAD, PROCEED AND TURN LEFT INTO WATERMEYER ROAD, PROCEED AND TURN RIGHT INTO N4 WEST, PROCEED TO PRETORIA STREET, PROCEED AND TURN RIGHT INTO BEATRICE STREET, PROCEEDAND TURN LEFT INTO DR SALVAGE ROAD, PROCEED TO BLOED STREET, OFFLOAD AND LOAD ALL THE WAY.

RETURN ROUTE:

FROM BLOED STREET, LOAD, TURN RIGHT INTO BOOM STREET, PROCEED AND TURN RIGHT INTO PRINSLOO STREET, PROCEED AND TURN RIGHT INOT PRINSLOO STREET, PROCEED AND TURN LEFT INTO WATERMEYER ROAD, PROCEED AND TURN RIGHT INTO PRETORIA ROAD, PROCEED AND TURN LEFT INTO ALWYN STREET, PROCEED AND ENTER NELLMAPIUS TAXI RANK, OFFLOAD AND LOAD ALL THE WAY.

7.1.1.2 NELLMAPIUS MAIN TAXI RANK (Origin), PRETORIA BLOED STREET MAIN TAXI RANK (Destination) -GPTSHMATA1907A1(1000PN10010L00052073)FROM NELLMIPIUS TAXI RANK, LOAD, PROCEED ALWYN STREET, TURN RIGHT INTO OLD PRETORIA ROAD, PROCEED TRURN RIGHT INTO SILVERTON OAKLAND ROAD, PROCEED TO STORMVOEL ROAD, PROCEED TO MICHAEL BRINK ROAD, PROCEED AND TURN LEFT INTO H.F. VERWOED DRIVE, PROCEED AND TURN RIGHT INTO DOCTOR SAVAGE ROAD, PROCEDD TO BLOED STREET RANK OFFLOAD AND LOAD ALL THE WAY. RETURN ROUTE:

FROM BLOED STREET TAXI RANK, TURN RIGHT INTO BOOM STREET, PROCEED TO DR SALVAGE ROAD, TURN LEFT INOT VOORTREKKER ROAD, PROCEED TURN RIGHT INTO FREDERIKA STREET, PROCEED AND TURN RIGHT INTO FRATES DRIVE, TURN LEFT INTO MICHAEL BRINK STREET, PROCEED TO STORMVOEL ROAD, PROCEED AND TURN RIGHT INTO SILVERTON AUCKLAND ROAD, PROCEED AND TURN RIGHT INTO PRETORIA ROAD, PROCEED AND TURN LEFT INTO ALWYN ROAD, PROCEED AND ENTER NELLMAPIUS TAXI RANK, OFFLOAD AND LOAD ALL THE WAY.

7.1.1.2 DENNEBOOM STATION MAIN TAXI RANK (Origin), BUFFERZONE/IKAGENG/PHOMOLONG/MAMELODI EXTENSION 6 TEMPORARY ALLOCATED TAXI RANK (Destination) -GPTSHMATA1908(1001MY1000GX00052074)FROM DENNEBOOM STATION MAIN TAXI RANK, LOAD, TURN RIGHT INTO TSAMAYA ROAD PROCEED INTO SERAPENG STREET, PASS MAMELODI DAY HOSPITAL PROCEED ,TURN LEFT INTO MOTIMALENYORA STREET, DROP OFF AND LOAD,PROCEED AND TURN RIGHT INTO POLOMETSI STREET, DROP OFF AND LOAD,TURN RIGHT INTO MOLOKOLOKO STREET DROP OFF AND LOAD,PROCEED TURN RIGHT INTO HINTER LAND DRIVE,PROCEED AND PASS HANS STRYDOM ROAD, DROP OFF AND LOAD,PROCEED AND CHANGE INTO MOHWELERENG STREET PROCEED UP TO HANS STRYDOM ROAD DROP OFF AND LOAD.

RETURN BACK USING THE SAME ROUTES LOAD.

7.1.1.2 DENNEBOOM STATION MAIN TAXI RANK (Origin), SHELL GARAGE\PHOMOLONG\EXT 6 TEMPORARY ALLOCATED TAXI RANK (Destination) - GPTSHMATA1909(1001MY1000GX00052075)FROM DENNEBOOM STATION MAIN TAXI RANK, LOAD, TURN RIGHT INTO TSAMAYA ROAD PROCEED AND TURN RIGHT INTO HINTER LAND DRIVE PROCEED AND PASS HANS STRYDOM ROAD, DROP OFF AND LOAD,PROCEED AND CHANGE INTO MOHWELERENG STREET PROCEED UP TO HANS STRYDOM ROAD DROP OFF AND LOAD.

RETURN1:

FROM MAHWELERENG TURN LEFT INTO HANS STRYDOM ROAD, PROCEED TURN RIGHT INTO HINTER LAND DRIVE, PROCEED TURN LEFT INTO TSAMAYA ROAD PROCEED TURN LEFT INTO DENNEBOOM MAIN TAXI RANK, DROP OFF AND LOAD.

- 7.1.1.2 DENNEBOOM STATION MAIN TAXI RANK (Origin), LION BRIDGE\MOTIMALENYORA\EXT 4 TEMPORARY ALLOCATED TAXI RANK (Destination) - GPTSHMATA1910(1001MY1001MY00052076)FROM DENNEBOOM STATION MAIN TAXI RANK .TURN RIGHT INTO TSAMAYA ROAD PROCEED AND TURN RIGHT INTO PHIRI STREET PROCEED TURN LEFT INTO HINTER LAND DRIVE PROCEED AND TURN LEFT INTO BROADWAY DRIVE ,PROCEED AND JOIN PHATUDI STREET,PROCEED TURN LEFT INTO TSAMAYA ROAD ,PROCEED NAD TURN LEFT INTO THE DENNEBOOM MAIN TAXI RANK.DROP OFF AND LOAD.
- 7.1.1.2 DENNEBOOM STATION MAIN TAXI RANK (Origin), PHASE 5\RDP\LUSAKA\EXT1\EXT 5 TEMPORARY ALLOACTED TAXI RANK (Destination) - GPTSHMATA1911(1001MY1205RN00052079)FROM DENNEBOOM STATION MAIN TAXI RANK .TURN RIGHT INTO TSAMAYA ROAD PROCEED AND TURN RIGHT INTO SHILOBANE STREET DROP OFF AND LOAD, PROCEED TURN LEFT INTO HANS STRYDOM ROAD, PROCEED AND TURN RIGHT INTO HECTOR PIETERSON DRIVE DROP OFF AND LOAD.

RETURN BACK USING THE SAME ROUTES.

- 7.1.1.2 DENNEBOOM STATION MAIN TAXI RANK (Origin), MAHUBE\EXT10\EXT17 TEMPORARY ALLOCATED TAXI RANK (Destination) - GPTSHMATA1912(1001MY1000NP00052081)FROM DENNEBOOM STATION MAIN TAXI RANK .TURN RIGHT INTO TSAMAYA ROAD PROCEED AND TURN RIGHT INTO MALULEKE STREET, JOIN HANS STRYDOM,TURN LEFT IN TSAMAYA ROAD PROCEED AND TURN LEFT INTO DENNEBOOM STATION MAIN TAXI RANK.
- 7.1.1.2 DENNEBOOM STATION MAIN TAXI RANK (Origin), SANDS\MASEKO TEMPORARY ALLOCATED TAXI RANK (Destination) - GPTSHMATA1913(1001MY138EEQ00052086)FROM DENNEBOOM STATION MAIN TAXI RANK .TURN RIGHT INTO TSAMAYA ROAD PROCEED AND TURN LEFT INTO DR REBEIRO DRIVE, TURN RIGHT INTO SHABANGU STREET, AND PROCEED PASS MASEKO SHOPPING CENTRE, PROCEED AND JOIN TSOMO STREET, TURN LEFT INTO SIBANDA STREET, DROP OFF AND LOAD PROCEED TO WATERKLOOF STREET.THEN JOIN TSAMAYA ROAD, DROP OFF AND LOAD, THE PROCEED TO DENNEBOOM STATION MAIN TAXI RANK,

RETURN BACK USING THE SAME ROUTES.

7.1.1.2 DENNEBOOM STATION MAIN TAXI RANK (Origin), SANDS\KUBONE TEMPORARY ALLOCATED TAXI RANK (Destination) - GPTSHMATA1914(1001MY138AP600052094)FROM DENNEBOOM STATION MAIN TAXI RANK .TURN LEFT INTO TSAMAYA ROAD ,TURN RIGHT INTO MAKHUBELA STREET,DROP OFF AND LOAD ,JOIN KUBONE STREET,PROCEED INTO H.M PITJE STREET,TURN LEFT INTO TSOMO STREET DROP OFF AND LOAD,PROCEED TO BALEBOGENG CENTRE,DROP OFF AND LOAD.

RETURN BACK USING THE SAME ROUTES.

7.1.1.2 DENNEBOOM STATION MAIN TAXI RANK (Origin), NEW ROAD\B3 TEMPORARY ALLOCATED TAXI RANK (Destination) - GPTSHMATA1915(1001MY13743Y00052095)FROM DENNEBOOM STATION MAIN TAXI RANK LOAD, TURN LEFT INTO TSAMAYA ROAD, TURN RIGHT INTO MAKHUBELA STREET, DROP OFF AND LOAD, TURN LEFT INTO SHABANGU STREET, DROP OFF AND LOAD, TURN RIGHT INTO SIBANDA STREET, DROP OFF AND LOAD, PROCEED AND TURN RIGHT INTO MASEHLE STREET, DROP OFF AND LOAD, TURN RIGHT INTO KUBONE STREET, DROP OFF AND LOAD,

RETURN

FROM KUBONE STREET, PROCEED INTO MAKHUBELA STREET, DROP OFF AND LOAD, PROCEED AND TURN LEFT INTO TSAMAYA ROAD, DROP OFF AND LOAD, TURN RIGHT INTO DENNEBOOM STATION MAIN TAXI RANK.DROP OFF AND LOAD.

7.1.1.3 DENNEBOOM/MAMELODI EAST TAXI RANK (Origin), WATERKLOOF VIA HYPERAMA (INFORMALTAXI RANK) (Destination) - GPTSHMATA1917(1001MY1205O400052097)FROM DENNEBOOM/MAMELODI EAST TAXI RANK LOAD, PROCEED INTO MASAKHANE ROAD, DROP OFF AND LOAD PROCEED AND JOIN WATLOO ROAD, DROP OFF AND LOAD, PROCEED AND JOIN WATER MEYER STREET, DROP OFF AND LOAD, TURN LEFT INTO GLENWOOD ROAD, DROP OFF AND LOAD PROCEED AND TURN RIGHT INTO INGERSOL ROAD DROP OFF AND LOAD, PROCEED AND JOIN LOIS AVENUE DROP OFF AND LOAD, PROCEED STRAIGHT AND TURN RIGHT INTO HYPERAMA SHOPPING CENTRE DROP OFF AND LOAD.

RETURN BACK THE SAME ROUTE TO DENNEBOOM/ MAMELODI EAST TAXI RANK DROP OFF AND LOAD.

7.1.1.3 DENNEBOOM/MAMELODI EAST TAXI RANK (Origin), WATERKLOOF VIA LYNWOOD ROAD (BROOKLYN SHOPPING CENTRE) (Destination) - GPTSHMATA1918(1001MY1205O400052098)FROM DENNEBOOM/MAMELODI EAST TAXI RANK LOAD, PROCEED INTO MASAKHANE ROAD, PROCEED AND JOIN WATLOO ROAD, PROCEED AND JOIN WATER MEYER ROAD DROP OFF AND LOAD, PROCEED AND JOIN LYNBURG STREET DROP OFF AND LOAD, PROCEED AND TURN LEFT INTO GLENWOOD ROAD DROP OFF AND LOAD, TURN RIGHT INTO LYNWOOD ROAD DROP OFF AND LOAD, PROCEED STRAIGHT AND TURN LEFT INTO DUNCAN ROAD DROP OFF AND LOAD, TURN LEFT INTO CROWN STREET DROP OFF AND LOAD, PROCEED AND TURN RIGHT INTO BROOKLYN SHOPPING CENTRE DROP OFF AND LOAD.

RETURN BACK THE SAME ROUTE, DROP OFF AND LOAD.

7.1.1.3 DENNEBOOM/MAMELODI EAST TAXI RANK (Origin), ERASMUS KLOOF TAXI RANK (Destination) -GPTSHMATA1919(1001MY10011Q00052099)FROM DENNEBOOM/MAMELODI EAST TAXI RANK LOAD, PROCEED INTO MASAKHANE ROAD, TURN LEFT INTO SIMON VER MOOTEN ROAD DROP OFF AND LOAD, PROCEED STRAIGHT AND TURN LEFT INTO LYNWOOD ROAD DROP OFF AND LOAD, TURN RIGHT INTO HANS STRYDOM ROAD DROP OFF AND LOAD, PROCEED AND TURN LEFT INTO DELFY STREET DROP OFF AND LOAD, PROCEED AND TURN RIGHT INTO RUBEN STEIN ROAD DROP OFF AND LOAD, PROCEED STRAIGHT INTO ERASMUS KLOOF TAXI RANK DROP OFF AND LOAD.

RETURN BACK THE SAME ROUTE, AND DROPPING OFF AND LOAD.

7.1.1.3 DENNEBOOM/MAMELODI EAST TAXI RANK (Origin), SILVERLAKE TEMORARY ALLOCATED TAXI RANK (Destination) - GPTSHMATA1920(1001MY1000MM00052112)FROM DENNEBOOM/MAMELODI EAST TAXI RANK LOAD, PROCEED AND JOIN MASAKHANE ROAD, PROCEED AND JOIN SIMON VER MOOTEN ROAD DROP OFF AND LOAD, PROCEED AND TURN LEFT INTO LYNWOOD ROAD DROP OFF AND LOAD, PROCEED AND PASS HANSDRIJDOM ROAD, PROCEED STRAIGHT INTO SILVERLAKE TEMPORARY ALLOCATED TAXI RANK DROP OFF AND LOAD.

RETURN

FROM SILVERLAKE TEMPORARY ALLOCATED TAXI RANK LOAD, PROCEED AND JOIN LYNWOOD ROAD, PROCEED STRAIGHT AND TURN RIGHT INTO SIMON VER MOOTEN ROAD DROP OFF AND LOAD, PROCEED AND JOIN ZASAM STREET DROP OFF AND LOAD, PROCEED AND TURN RIGHT INTO MASAKHANE ROAD, PROCEED INTO DENNEBOOM/MAMELODI EAST TAXI RANK. 7.1.1.3 DENNEBOOM/MAMELODI EAST TAXI RANK (Origin), SILVERLAKE TEMORARY ALLOCATED TAXI RANK (Destination) - GPTSHMATA1920A1(1001MY1000MM00052113)FROM DENNEBOOM/MAMELODI EAST TAXI RANK LOAD, PROCEED INTO MASAKHANE ROAD, PROCEED AND JOIN SIMON VER MOOTEN ROAD DROP OFF AND LOAD, PROCEED AND TURN LEFT INTO OLD PRETORIA ROAD DROP OFF AND LOAD, PROCEED AND TURN RIGHT INTO LIBERTAS ROAD DROP OFF AND LOAD, PROCEED AND TURN LEFT INTO STELLENBERG ROAD DROP OFF AND LOAD, PROCEED AND PASS HANSDRIJDOM ROAD, PROCEED INTO TRADE CENTRE DROP OFF AND LOAD.

RETURN BACK THE SAME ROUTE, DROP OFF AND LOAD.

7.1.1.3 DENNEBOOM/MAMELODI EAST TAXI RANK (Origin), CONSTANTIA PARK TEMPORARY ALLOCATED TAXI RANK (Destination) - GPTSHMATA1921(1001MY1205OE00052114)FROM DENNEBOOM/MAMELODI EAST TAXI RANK LOAD, PROCEED AND JOIN MASAKHANE ROAD, PROCEED AND JOIN SIMON VER MOOTEN ROAD DROP OFF AND LOAD, PROCEED AND TURN RIGHT INTO LYNWOOD ROAD DROP OFF AND LOAD, PROCEED AND TURN LEFT INTO GENERAL LOUIS BOTHA AVENUE DROP OFF AND LOAD, PROCEED STRAIGHT AND TURN LEFT INTO ATTER BURY ROAD DROP OFF AND LOAD, PROCEED TURN RIGHT INTO WINDSOR DRIVE DROP OFF AND LOAD, PROCEED AND TURN RIGHT INTO JAQUELINE STREET DROP OFF AND LOAD, PROCEED TURN LEFT INTO SERENE STREET DROP OFF AND LOAD, PROCEED AND TURN LEFT INTO SERENE STREET DROP OFF AND LOAD, PROCEED AND TURN LEFT INTO ISIE SMUTS STREET DROP OFF AND LOAD, PROCEED AND TURN LEFT INTO DIVERNOY STREET DROP OFF AND LOAD, PROCEED STRAIGHT INTO CONSTANTIA PARK TEMPORARY ALLOCATED TAXI RANK DROP OFF AND LOAD.

RETURN BACK THE SAME ROUTE, DROP OFF AND LOAD.

7.1.1.3 DENNEBOOM/MAMELODI EAST TAXI RANK (Origin), ELARDUSPARK VIA MORELETA PARK TEMPORARY ALLOCATED TAXI RANK (Destination) - GPTSHMATA1922(1001MY1205MT00052115)FROM DENNEBOOM/MAMELODI EAST TAXI RANK LOAD, PROCEED AND JOIN MASAKHANE ROAD, PROCEED AND JOIN WATLOO ROAD, PROCEED AND JOIN WATER MEYER STREET DROP OFF AND LOAD, PROCEED AND TURN RIGHT INTO CUSSONIA STREET DROP OFF AND LOAD, PROCEED AND TURN LEFT INTO MEIRING NAUDE STREET DROP OFF AND LOAD, PROCEED AND CROSS LYNWOOD ROAD, PROCEED STRAIGHT INTO N1 SOUTH, PROCEED STRIAGHT AND TURN LEFT INTO DELMAS OFF RAMP, TURN RIGHT INTO ELARDUS PARK SHOPPING CENTRE DROP OFF AND LOAD.

RETURN BACK THE SAME ROUTE, DROP OFF AND LOAD.

7.1.1.3 DENNEBOOM/MAMELODI EAST TAXI RANK (Origin), WOODLOANDS/MORELETA EAST TEMPORARY ALLOCATED TAXI RANK (Destination) - GPTSHMATA1923(1001MY1205MW00052116)FROM DENNEBOOM/MAMELODI EAST TAXI RANK LOAD, PROCEED AND JOIN MASAKHANE ROAD, TURN LEFT INTO SIMON VER MOOTEN ROAD DROP OFF AND LOAD, PROCEED AND TURN LEFT INTO OLD PRETORIA ROAD DROP OFF AND LOAD, PROCEED TURN RIGHT INTO LIBERTAS ROAD DROP OFF AND LOAD, PROCEED TURN LEFT INTO STELLENBERG AVENUE DROP OFF AND LOAD, PROCEED AND TURN RIGHT INTO HANS STRYDOM ROAD DROP OFF AND LOAD, PROCEED AND TURN LEFT INTO OLYMPUS DRIVE DROP OFF AND LOAD, PROCEED AND JOIN DEVILLE BOIS MARVIL DRIVE DROP OFF AND LOAD, PROCEED AND PASS WOOD LANDS BOULEVARD AND GOLF COURT DROP OFF AND LOAD, PROCEED STRAIGHT UPTO OLIVEWOOD CENTRE DROP OFF AND LOAD, PROCEED STRAIGHT UPTO ELARDUS PARK SHOPPING CENTRE DROP OFF AND LOAD.

RETURN BACK THE SAME ROUTE, DROP OFF AND LOAD.

7.1.1.3 DENNEBOOM/MAMELODI EAST TAXI RANK (Origin), ONBEKEND/WELBEKEND TEMPORARY ALLOCATED TAXI RANK (Destination) - GPTSHMATA1924(1001MY1205UD00052118)FROM DENNEBOOM/MAMELODI EAST TAXI RANK LOAD, PROCEED AND JOIN MASAKHANE ROAD, PROCEED AND JOIN SIMON VER MOOTEN ROAD DROP OFF AND LOAD, PROCEED AND TURN LEFT INTO LYWOOD ROAD DROP OFF AND LOAD, PROCEED AND TURN RIGHT INTO HANS STRYDOM ROAD DROP OFF AND LOAD, PROCEED AND TURN LEFT INTO GARSFONTEIN ROAD DROP OFF AND LOAD, PROCEED AND PASS PRETORIA EAST HOSPITAL DROP OFF AND LOAD, PASS WOODLANDS BOULEVARD, MOOIKLOOF, RIETFONTIEN, GROOTFONTEIN, TIERPOORT, PROCEED AND TURN LEFT INTO R25 TO BRONKHORSPRUIT, PROCEED AND TURN LEFT INTO M6(LYNWOOD ROAD) DROP OFF AND LOAD.

RETURN BACK THE SAME ROUTE, DROP OFF AND LOAD.

7.1.1.3 DENNEBOOM/MAMELODI EAST TAXI RANK (Origin), BROOKLYN TAXI RANK (Destination) -GPTSHMATA1925(1001MY1000L300052119)FROM DENNEBOOM/MAMELODI EAST TAXI RANK LOAD, PROCEED AND JOIN MASAKHANE ROAD, PROCEED AND JOIN SIMON VER MOOTEN ROAD DROP OFF AND LOAD, PROCEED AND TURN RIGHT INTO N4, TO PRETORIA, PROCEED AND TURN LEFT INTO GORDON ROAD DROP OFF AND LOAD, PROCEED AND JOIN DUNCAN ROAD DROP OFF AND LOAD, PROCEED UPTO BROOKLYN SHOPPING CENTRE TAXI RANK DROP OFF AND LOAD. **RETURN ROUTE:**

FROM BROOKLYN SHOPPING CENTRE TAXI RANK LOAD, PROCEED INTO DUNCAN STREET, PROCEED AND TURN RIGHT INTO LYNWOOD ROAD DROP OFF AND LOAD, PROCEED AND TURN LEFT INTO LYNBURN ROAD DROP OFF AND LOAD, PROCEED TURN RIGHT INTO WATER MEYER STREET DROP OFF AND LOAD, PROCEED AND JOIN WATLOO ROAD, TURN LEFT INTO ZASM ROAD, PROCEED STRAIGHT INTO DENNEBOOM/MAMELODI EAST TAXI RANK.

7.1.1.4 DENNEBOOM/MAMELODI EAST TAXI RANK (Origin), CENTURION TAXI RANK (Destination) -GPTSHMATA1926(1001MY1001KT00052120)FROM DENNEBOOM/MAMELODI EAST MAIN TAXI RANK, LOAD, PROCEED INTO MASAKHANE ROAD, PROCEED INTO WATLOO ROAD, PROCEED INTO WATERMEYER ROAD, PROCEED AND TURN RIGHT INTO N4 WEST, PROCEED ANDD TURN LEFT INTO N1 SOUTH, PROCEED AND OFFRAMP LEFT INTO JOHN VOSTER DRIVE, PROCEED AND TURN RIGHT INTO LENCHEN AVENUE, TURN LEFT INTO SOUTH STREET, TURN LEFT INTO CENTURION MAIN TAXI RANK, OFFLOAD AND LOAD.

RETURN TRIP.

FROM CENTURION MAIN TAXI RANK, LOAD, TURN RIGHT INTO SOUTH STREET, PROCEED AND TURN RIGHT INTO HEUEEL STREET, PROCEED AND TURN LEFT INTO JOHN VOSTER DRIVE, PROCEED AND TURN LEFT INTO N1 NORTH, PROCEED AND TURN LEFT INTO N4 EAST, PROCEED AND TURN LEFT INTO WATERMEYER ROAD, PROCEED AINTO WATLOO ROAD, TURN LEFT INTO ZASM STREET, PROCEED AND TURN RIGHT INTO MASAKHANE ROAD, PROCEED AND ENTER DENNEBOOM STATION MAIN TAXI RANK, OFFLOAD AND LOAD,

7.1.1.4 DENNEBOOM/MAMELODI EAST TAXI RANK (Origin), MIDRAND/ALEXANDRA/SANDTON CITY (Destination) -GPTSHMATA1927(1001MY1001KO10052121)FROM DENNEBOOM/MAMELODI EAST MAIN TAXI RANK, LOAD, PROCEED INTO MASAKHANE ROAD, PROCEED INTO WATLOO ROAD, PROCEED STRAIGHT INTO WATERMEYER ROAD, PROCEED AND TURN RIGHT INTO N4 WEST, PROCEED AND TURN LEFT N1 SOUTH. PROCEED AND PASS CENTURION, PROCEED TURN LEFT INTO OLD JOHANNESBURG ROAD, PROCEED AND TURN RIGHT INTO BRAKFONTEIN ROAD, PROCEED AND TURN LEFT INTO OLD JOHANNESBURG ROAD, PROCEED AND TURN RIGHT INTO R562 WEST, TURN LEFT INTO NOORDWYK LEYER ROAD, PLROCEED AND TURN LEFT INTO VODACOM BOULEVARD, OFFLOAD ONLY, TURN BACK INTO BOULEVARD ROAD, PROCEED AND TURN LEFT INTO NOORDWYK LEYER ROAD, PROCEED AND TURN LEFT INTO NEW ROAD AVENUE, PROCEED AND TURN RIGHT INTO OLD PRETORIA MAIN ROAD, PROCEED AND TURN LEFT INTO SUID STREET, PROCEED INTO MIDRAND TAXI RANK, OFFLOAD ONLY, TURN RIGHT INTO SUID STREET, TURN LEFT INTO OLD PRETORIA MAIN ROAD, PROCEED AND TURN RIGHT INTO ALLENDALE ROAD, TURN LEFT MI SOUTH, PROCEED AND OFFRAMP LEFT INTO WOODMEAD ROAD, PROCEED AND TURN LEFT INTO WOODMEAD DRIVE, PROCEED AND TURN RIGHT INTO PRETORIA MAIN ROAD, PROCEED AND TURN LEFT INTO WATT AVENUE, PROCEED AND TURN LEFT INTO THIRD AVENUE, PROCEED INTO ALEXANDER MAIN TAXI RANK, OFFLOAD ONLY, PROCEED AND TURN RIGHT INTO THIRD AVENUE, PROCEED AND TURN LEFT INTO OLD PRETORIA MAIN ROAD, PROCEED AND TURN RIGHT INTO M85 (ARTRIGHT DRIVE), PROCEED AND TURN LEFT INTO KATHERINE AVENUE, TURN RIGHT SANDTON CITY MAIN TAXI RANK, OFFLOAD AND LOAD.

RETURN BACK USING SAME ROUTE.

7.1.1.4 DENNEBOOM/MAMELODI EAST TAXI RANK (Origin), HAMMANSKRAAL/KOPANONG MAIN TAXI RANK (Destination) - GPTSHMATA1928(1001MY1001N100052122)FROM DENNEBOOM STATION MAIN TAXI RANK, LOAD, TURN LEFT INTO TSAMAYA ROAD, PROCEED STRAIGHT INTO STORMVOEL STREET, PROCEED AND TURN RIGHT INTO N1 NORTH, PROCEED TURN LEFT AT WALLMANSTHAL OFF RAMP, TURN RIGHT INTO R101 NORTH, PROCEED AND CROSS DOUGLAS ROAD, PROCEED AND TURN LEFT INTO HAMMANSKRAAL/KOPANONG MAIN TAXI RANK.

FROM HAMMANSKRAAL KOPANONG MAIN TAXI RANK, LOAD, TURN RIGHT INTO HERMAN STREET, TURN RIGHT INTO R101, TURN LEFT TOWARDS WALLMANSTHAL ROAD, PROCEED AND TURN RIGHT INTO N1 SOUTH, PROCEED AND TURN LEFT INTO STORMVOEL/MAMELODI OFF RAMP, PROCEED AND TURN LEFT STORMVOEL ROAD, PROCEED AND TURN RIGHT INTO MASAKHANE ROAD, TURN RIGHT INTO ZASM STREET, PROCEE INTO DENNEBOOM MAIN TAXI RANK. OFFLOAD AND LOAD

7.1.1.4 DENNEBOOM STATION MAIN TAXI RANK (Origin), EKANGALA TEMPORARY ALLOCATED TAXI RANK (Destination) - GPTSHMATA1929(1001MY1201D410052123)FROM DENNEBOOM STATION LOAD, TURN RIGHT INTO TSAMAYA ROAD, PROCEED AND TURN LEFT INTO BAVIAAN ROAD,PROCEED AND RIGHT INTO CULLINAN ROAD, PROCEED AND PASS CULLINAN SHOPPING CENTRE, PROCEED AND TURN LEFT INTO BRONKORSPRUIT ROAD, PROCEED AND TURN RIGHT INTO EKANGALA TAXI RANK, OFFLOAD AND LOAD.

RETURN SAME ROUTE

7.1.1.4 DENNEBOOM/MAMELODI EAST TAXI RANK (Origin), WONDERBOOM STATION/WONDERPARK/ROSSLYN (Destination) - GPTSHMATA1931(1001MY1000N800052124)FROM DENNEBOOM/MAMELODI EAST TAXI RANK LOAD, INTO TSAMAYA ROAD PROCEED AND JOIN STORMVOEL PROCEED TURN RIGHT INTO N1 TO PIETERSBURG PROCEED TURN LEFT INTO ZAMBESI DRIVE PROCEED PASS KOLONADE, SINOVILLE PROCEED AND TURN RIGHT INTO LAVENDER ROAD, TURN LEFT INTO ONDERSTEPOORT ROAD TURN LEFT INTO M1 TO PRETORIA PROCEED UPTO WONDERBOOM STATION DROP OFF AND LOAD, TURN RIGHT INTO RACHEL DE BEER STREET PROCEED PASS THERESA PARK DROP OFF, PROCEED ON RACHEL DE BEER, PROCEED AND JOIN BRITS ROAD, CROSS OVER (R80) MABOPANE HIGHWAY TURN RIGHT INTO HEINRICH AVENUE TURN RIGHT INTO WONDERPARK SHOPPING CENTRE DROP OFF AND LOAD, FROM WONDERPARK SHOPPING CENTRE TURN LEFT INTO HEINRICH AVENUE TURN LEFT INTO BRITS ROAD PROCEED AND TURN LEFT INTO R80 MABOPANE HIGHWAY PROCEED UNTIL AT ROSSLYN OFF RAMP TURN LEFT INTO BRITS ROAD PROCEED AND JOIN ROSSLYN ROAD INTO ROSSLYN SHOPPING CENTRE DROP OFF AND LOAD,

RETURN BACK SAME ROUTE TO WONDERBOOM STATION, TURN RIGHT INTO ONDERSTEPOORT ROAD PROCEED AND TURN RIGHT INTO LAVENDER ROAD PROCEED AND TURN LEFT INTO ZAMBESI ROAD PROCEED, PASS SINOVILLE, PASS KOLONADE PROCEED AND TURN RIGHT INTO N1 SOUTH PROCEED AND TURN LEFT INTO STORNVOEL / MAMELODI OFF RAMP PROCEED AND TURN LEFT STORMVOEL ROAD TURN RIGHT INTO MASAKHANE ROAD TURN RIGHT INTO ZASM STREET, TURN RIGHT INTO DENNEBOOM STATION DROP OFF.

7.1.1.4 DENNEBOOM/MAMELODI EAST TAXI RANK (Origin), WONDERBOOM STATION/WONDERPARK/ROSSLYN (Destination) - GPTSHMATA1931A1(1001MY1000N900052125)FROM DENNEBOOM/MAMELODI EAST TAXI RANK LOAD, INTO TSAMAYA ROAD PROCEED AND JOIN STORMVOEL PROCEED TURN RIGHT INTO N1 TO PIETERSBURG PROCEED TURN LEFT INTO ZAMBESI DRIVE PROCEED PASS KOLONADE, SINOVILLE PROCEED AND TURN RIGHT INTO LAVENDER ROAD, TURN LEFT INTO ONDERSTEPOORT, PROCEED AND PASS AKASIA, PROCEED AND JOIN BRITS ROAD PROCEED AND JOIN ROSSELYN ROAD, PROCEED STRAIGHT INTO ROSSLYN TAXI RANK DROP OFF AND LOAD.

RETURN BACK THE SAME ROUTE. DROP OFF AND LOAD.

7.1.1.4 DENNEBOOM/MAMELODI EAST TAXI RANK (Origin), TEMBISA OAKMOOR TAXI RANK (Destination) -GPTSHMATA1932(1001MY1001MK10052126)FROM DENNEBOOM/MAMELODI EAST TAXI RANK LOAD, PROCEED AND JOIN MASAKHANE ROAD, PROCEED AND JOIN WATLOO ROAD, PROCEED AND JOIN WATER MEYER ROAD, TURN RIGHT INTO N4 WEST, PROCEED AND TURN LEFT INTO N1 SOUTH, PROCEED TURN LEFT INTO JAN SMUTS OFF RAMP (R21) PROCEED AND TURN LEFT INTO OLIFANTSFONTEIN OFF RAMP, TURN RIGHT OLD KEMPTON PARK ROAD DROP OFF, PROCEED STRAIGHT AND TURN LEFT INTO OLD KEMPTON PARK DROP OFF ROAD, TURN RIGHT INTO TEMBISA SOUTH ROAD DROP OFF, PROCEED AND TURN LEFT INTO BRIAN MAZIBUKO STREET DROP OFF, PROCEED STRAIGHT INTO TEMBISA OAKMOOR TAXI RANK DROP OFF AND LOAD.

RETURN BACK THE SAME ROUTE.

7.1.1.4 DENNEBOOM/MAMELODI EAST TAXI RANK (Origin), TEMBISA OAKMOOR TAXI RANK (Destination) -GPTSHMATA1932A1(1001MY1001MK10052127)FROM DENNEBOOM/MAMELODI EAST TAXI RANK LOAD, PROCEED AND JOIN MASAKHANE ROAD, PROCEED AND JOIN WATLOO ROAD, PROCEED AND JOIN WATER MEYER ROAD, TURN RIGHT INTO N4 WEST, PROCEED AND TURN LEFT INTO N1 SOUTH, PROCEED TURN LEFT INTO BOTHA AVENUE, DROP OFF AT IRENE STATION, PROCEED AND JOIN IRENE ROAD, PROCEED STRAIGHT UNTIL AT OLIFANTS FONTEIN ROAD DROP OFF, PROCEED AND PASS TEMBISA HOSPITAL DROP OFF, PROCEED AND JOIN BRIAN MAZIBUKO STREET, PROCEED STRAIGHT INTO TEMBISA OAKMOOR TAXI RANK DROP OFF AND LOAD.

RETURN BACK THE SAME ROUTE.

7.1.1.4 DENNEBOOM STATION MAIN TAXI RANK (Origin), NELLMAPIUS\EXT1,2,3,4 (Destination) -GPTSHMATA1916(1001MY1001PO00052312)FROM DENNEBOOM STATION MAIN TAXI RANK .TURN LEFT INTO MASAKHANE ROAD,JOIN SIMON VERMOOTEN ROAD,DROP OFF AND LOAD,TURN LEFT INTO PRETORIA ROAD,TURN LEFT INTO LOV DRIVE AVENUE INTO NELLMAPIUS. DROP OFF AND LOAD.

RETURN BACK THE SAME ROUTES.

7.1.1.4 DENNEBOOM/MAMELODI EAST TAXI RANK (Origin), Cullinan (Oak Ave & R513) (Destination) -GPTSH(MATA)1930(1001QA1000Q210120460)FROM DENNEBOOM/ MAMELODI EAST TAXI RANK LOAD, TURN RIGHT INTO TSAMAYA ROAD, PROCEED AND TURN LEFT INTO BAVIAAN ROAD, PROCEED AND RIGHT INTO CULLINAN ROAD, PROCEED STRAIGHT INTO CULLINAN SHOPPING CENTRE DROP OFF AND LOAD, AND RETURN BACK SAME ROUTE TO DENNEBOOM /MAMELODI EAST TAXI RANK.

- 7.2.) Current List of Routes
- 7.2.1.) Minibus taxi-type service
- 7.2.1.1. DENNEBOOM STATION MAIN TAXI RANK (Origin), PRETORIA BLOED STREET MAIN TAXI RANK (Destination) -GPTSHMATA1901(1001MY1001OL00052037)FROM DENNEBOOM/MAMELODI EAST TAXI RANK, LOAD, TURN LEFT INTO TSAMAYA ROAD,PROCEED TO WATLOO ROAD, TURN RIGHT INTO OLD PRETORIA ROAD, PROCEED INTO CHURCH STREET, PROCEED AND TURN LEFT INTO PRINSLOO STREET,TURN RIGHT INTO PRETORIUS STREET, TURN RIGHT INTO VANDER WALT STREET, PROCEED AND TURN RIGHT INTO BLOED STREET TAXI RANK, OFFLOAD AND LOAD. OFFLOAD AND LOAD ALL THE WAY.

RETURN ROUTE:

FROM BLOED STREET MAIN TAXI RANK, LOAD, TURN RIGHT INTO PRINSLOO STREET, PROCEED AND TURN LEFT INTO VERMELEUN STREET, PROCEED INTO CHURCH STREET, PROCEED TO OLD PRETORIA ROAD, PROCEED AND TURN LEFT INTO WATLOO ROAD, TURN INTO ZASM STREET, TURN INTO MASAKHANE ROAD, PROCEED AND ENTER DENNEBOOM/ MAMELODI EAST TAXI RANK, OFFLOAD AND LOAD ALL THE WAY.

7.2.1.2. DENNEBOOM/MAMELODI MAIN TAXI RANK (Origin), PRETORIA CBD (Destination) -

GPTSHMATA1901A1(1001MY1001OL00052038)ALTERNATIVE 1. FROM DENNEBOOM STATION MAIN TAXI RANK, PROCEED AND JOIN PRETORIUS STREET, COLBAYN, PROCEED AND TURN LEFT INTO HEMILTON ROAD, TURN RIGHT IN EASLYN STREET, PROCEED TO SUNNYSIDE, JOIN SKINNER STREET, TURN RIGHT VAN DER WALT STRET, PROCEED INTO BLOED STREET, PROCEED TO BLOED STREET MAIN TAXI RANK, OFFLOAD ONLY,

RETURN ROUTE:

FROM BLOED STREET MAIN TAXI RANK, TURN RIGHT INTO BOOM STREET, TURN RIGHT INTO PRINSLOO STREET, LOAD, PROCEED AND TURN LEFT INTO SCHOEMAN STREET, PROCEED STRAIGHT INTO N4 EAST, TURN LEFT INTO WATERMEYER STREET, PROCEED STRAIGHT INTO WATLOO ROAD, PROCEED AND TURN LEFT INTO ZASM STREET, PROCEED AND TURN RIGHT INTO MASAKHANE STREET, PROCEED AND ENTER DENNEBOOM STATION MAIN TAXI RANK. OFFLOAD AND LOAD.

7.2.1.3. DENNEBOOM STATION MAIN TAXI RANK (Origin), BOSMAN STATION TAXI RANK (Destination) -GPTSHMATA1902(1001MY1001K100052041)FROM DENNEBOOM STATION MAIN TAXI RANK, LOAD, PROCEED STRAIGHT INTO MASAKHANE ROAD, PROCEED STRAIGHT INTO WATLOO ROAD, PROCEED STRAIGHT INTO WATERMEYER ROAD, PROCEED AND TURN RIGHT INTO N4 WEST, PROCEED STRAIGHT INTO PRETORIUS STREET, PROCEED AND TURN LEFT INTO GORDON ROAD, LOAD AND OFFLOAD, PROCEED AND TURN RIGHT INTO DUNCAN STREET, OFFLOAD ONLY, PROCEED AND TURN RIGHT INTO LYNWOOD ROAD, LOAD AND OFFLOAD, PROCEED AND TURN RIGHT INTO PARK STREET, OFFLOAD, PROCEED AND PASS LOFTUS STADIUM, PROCEED AND TURN LEFT INTO ANDRIES STREET OFFLOAD PROCEED AND TURN RIGHT INTO BOSMAN STATION MAIN TAXI RANK, LOAD AND OFFLOAD.

RETURN USING SAME ROUTE:

7.2.1.4. DENNEBOOM/MAMELODI EAST TAXI RANK (Origin), MARABASTAD VIA GEZINA/SOUTPAN/CHAMBELIN (Destination) - GPTSHMATA1903(1001MY1001IF00052042)(A) FROM DENNEBOOM TAXI RANK, LOAD, TURN LEFT INTO TSAMAYA ROAD, PROCEED TO STORMVEOL ROAD, PROCEED TO MICHAEL BRINK STREET, TURN LEFT INTO D.F. MALAN, TURN RIGHT INTO H.F VERWOED DRIVE, PROCEED AND TURN RIGHT INTO DR SALVAGE ROAD, PROCEED TURN LEFT INTO BLOED STREET, PROCEED TURN RIGHT INTO JERUSALEM STREET, PROCEED AND ENTER JERUSALEM TAXI RANK, OFFLOAD AND LOAD ALL THE WAY.

RETURN ROUTE:

FROM JERUSALEM TAXI RANK, LOAD, PROCEED TO BOOM STREET, PROCEED AND TURN LEFT INTO DR SALVAGE STREET, PROCEED AND TURN LEFT INTO VOORTREKKER ROAD, PROCEED TURN RIGHT INTO FREDERIKA STREET, PROCEED AND STURN RIGHT INTO FRATES STREET, PROCED AND TURN LEFT INTO MICHAEL BRIK, PROCEED TO STORMVOEL ROAD, PROCEED AND TURN RIGHT INTO MASAKHANE ROAD, PROCEED AND TURN RIGHT INTO ZASM STREET, TURN RIGHT INTO MASAKHANE STREET, PROCEED AND ENTER DENNEBOOM TAXI RANK, OFFLOAD AND LOAD ALL THE WAY.

7.2.1.5. DENNEBOOM/MAMELODI EAST TAXI RANK (Origin), MARABASTAD VIA GEZINA/SOUTPAN/CHAMBELIN (Destination) - GPTSHMATA1903A1(1001MY1001IF00052044)FROM DENNEBOOM TAXI RANK, LOAD, TURN LEFT INTO TSAMAYA ROAD, PROCEED TO STORMVOEL, PROCEED AND TURN LEFT INTO SOUTPAN ROAD, PROCEED TO BLOED STREET, OFFLOAD ONLY, TURN RIGHT INTO JERUSALEM STREET, PROCEED AND ENTER JERUSALEM TAXI RANK, OFFLOAD AND LOAD ALL THE WAY.

RETURN ROUTE:

FROM JERUSALEM TAXI RANK, LOAD, TURN RIGHT INTO BOOM STREET, PROCEED TO DR SALVAGE, PROCEED TO SOUTPAN ROAD, PROCEED AND TURN LEFT INTO SOUTPAN, PROCEED INTO MICHAEL BRINK, PROCEED TO STORMVOEL, PROCEED TO MASAKHANE ROAD, PROCEED AND TURN RIGHT INTO ZASM STREET, TURN RIGHT INTO MASAKHANE STREET, PROCEED AND ENTER DENNEBOOM TAXI RANK, OFFLOAD AND LOAD ALL THE WAY.

7.2.1.6. DENNEBOOM/MAMELODI EAST TAXI RANK (Origin), MARABASTAD VIA GEZINA/SOUTPAN/CHAMBELIN (Destination) - GPTSHMATA1903A2(1001MY1001IF00052045)FROM DENNEBOOM TAXI RANK, TURN RIGHT INTO TSAMAYA ROAD, PROCEED TO STORMVOEL ROAD,PROCEED TO MICHAEL BRINK, TURN LEFT INTO CHAMBERLIAN ROAD, PROCEED TURN RIGHT INTO SOUTPAN ROAD,PROCEED TO BLOED STREET, OFFLOAD ONLY, TURN RIGHT INTO JERUSALEM STREET, PROCEED AND ENTER JERUSALEM TAXI RANK, OFFLOAD AND LOAD ALL THE WAY.

RETURN ROUTE:

FROM JERUSALEM TAXI RANK, LOAD, TURN RIGHT INTO BOOM STREET, PROCEED TO DR SALVAGE, PROCEED TO SOUTPAN ROAD, PROCEED AND TURN LEFT INTO SOUTPAN, PROCEED TO STORMVOEL, PROCEED TO MASAKHANE ROAD, PROCEED AND TURN RIGHT INTO ZASM STREET, TURN RIGHT INTO MASAKHANE STREET, PROCEED AND ENTER DENNEBOOM TAXI RANK, OFFLOAD AND LOAD ALL THE WAY

7.2.1.7. DENNEBOOM/MAMELODI EAST TAXI RANK (Origin), MARABASTAD VIA GEZINA/SOUTPAN/CHAMBELIN (Destination) - GPTSHMATA1903A3(1001MY1001IF00052051)FROM MAMELODI EAST TAXI RANK, LOAD, TURN LEFT INTO TSAMAYA ROAD, TURN RIGHT INTO CROSS ROAD, PROCEED INTO LEDWABA STREET, PROCEED INTO SIBANDA STREET, TURN RIGHT INTO TSAMAYA ROAD, PASS DENNEBOOM TAXI RANK, PROCEED TO STORMVEOL ROAD, PROCEED TO MICHAEL BRINK STREET, TURN LEFT INTO D.F. MALAN, TURN RIGHT INTO H.F VERWOED DRIVE, PROCEED AND TURN RIGHT INTO DR SALVAGE ROAD, PROCEED TURN LEFT INTO BLOED STREET, PROCEED TURN RIGHT INTO JERUSALEM STREET, PROCEED AND ENTER JERUSALEM TAXI RANK, OFFLOAD AND LOAD ALL THE WAY.

RETURN ROUTE:

FROM JERUSALEM TAXI RANK, LOAD, PROCEED TO BOOM STREET, PROCEED AND TURN LEFT INTO DR SALVAGE STREET, PROCEED AND TURN LEFT INTO VOORTREKKER ROAD, PROCEED TURN RIGHT INTO FREDERIKA STREET, PROCEED AND TURN RIGHT INTO FRATES STREET, PROCEED AND TURN LEFT INTO MICHAEL BRINK, PROCEED TO STORMVOEL ROAD, PROCEED AND TURN RIGHT INTO MASAKHANE ROAD, PROCEED INTO TSAMAYA ROAD, TURN LEFT INTO SIBANDA STREET, TURN RIGHT INTO LEDWABA STREET, PROCEED INTO CROSS ROAD, PROCEED AND TURN LEFT INTO TSAMAYA ROAD, PROCEED AND ENTER MAMELODI EAST TAXI RANK, OFFLOAD AND ALL THE WAY.

7.2.1.8. DENNEBOOM/MAMELODI EAST TAXI RANK (Origin), MARABASTAD VIA GEZINA/SOUTPAN/CHAMBELIN (Destination) - GPTSHMATA1903A4(1001MY1001IF00052052)FROM MAMELODI EAST TAXI RANK, LOAD, TURN LEFT INTO TSAMAYA ROAD, TURN RIGHT INTO CROSS ROAD, PROCEED INTO LEDWABA STREET, PROCEED INTO SIBANDA STREET, TURN RIGHT INTO TSAMAYA ROAD, PASS DENNEBOOM TAXI RANK, PROCEED TO STORMVEOL ROAD, TURN LEFT INTO SOUTPAN ROAD, PROCEED TO DR SALVAGE ROAD, PROCEED STRAIGHT INTO BLOED STREET, OFFLOAD AND LOAD, PROCEED AND TURN RIGHT INTO JERUSALEM STREET, PROCEED AND ENTER MARABASTAD MAIN TAXI RANK, OFFLOAD AND LOAD.

RETURN USING SAME ROUTE

7.2.1.9. NELLMAPIUS TAXI RANK (Origin), MARABASTAD/JERUSELEM TAXI RANK (Destination) -GPTSHMATA1904(1000PO1001IF00052069)FROM NELLMAPIUS TOWNSHIP MAIN TAXI RANK, LOAD, PROCEED TO ALWYN STREET, TURN RIGHT INTO OLD PRETORIA STREET, TURN RIGHT INTO HANS STRYDOM, TURN RIGHT INTO N4 WEST, PROCEED TO PRETORIUS STREET, PROCEED AND TURN RIGHT INTO BOSMAN STREET,PROCEED TURN LEFT INTO BLOEDSTREET, PROCEED TURN RIGHT INTO JERUSALEM STREET, PROCEED AND ENTER JERUSALEM TAXI RANK, OFFLOAD AND LOAD.

RETURN ROUTE:

FROM JERUSALEM TAXI RANK, LOAD, PROCEED TO BOOM STREET, PROCEED AND TURN RIGHTY INTO ANDRIES STREET, PROCEED AND TUR NLEFT INTO SCHOEMAN STREET, PROCEED TO N2 EAST, PROCEED, TURN HANS STRYDOM STREET, PROCEED AN D TURN LEFT INTO OLD PRETORIA ROAD, PROCEED AND TURN ALWYN STREET, PROCEED AND ENTER NELLMAPIUS TOWN, OFFLAOD AND LOAD ALL THE WAY.

7.2.1.1 NELLMAPIUS MAIN TAXI RANK (Origin), PRINSLOO TEMPORARY ALLOCATED TAXI RANK (Destination) -

GPTSHMATA1905(1000PN1000LT00052070)FROM NELLMAPIUS MAIN TAXI RANK, LOAD, PROCEED TO ALWYN STREET, TURN RIGHT INTO OLD PRETORIA ROAD, PROCEED TO CHURCH STREET, PROCEED AND TUR NLEFT IJNTO PRINSLOO STREET, TURN RIGHT INTO PRETORIA STREET, PROCEED AND TURN RIGHT INTO VANDERWALT STREET, PROCEED TO BLOED TAXI RANK, OFFLOAD, PROCEED AND TURN RIGHT INTO BOOM STREET, PROCEED INTO PRINSLOO STREET, AND ENTER PRINSLOO STREET TEMPORARY RANK, OFFLOAD AND LOAD ALL THE WAY.

RETURN ROUTE:

FROM PRINSLOO STREET TEMPORARY TAXI RANK, LOAD, PROCEED AND TURN LEFT INTO CHURCH STREET, PROCEED TO OLD PRETORIA ROAD, PROCEED AND TURN LEFT INTO ALWYN STREET, AND ENTER NELLMAPIUS TAXI RANK, OFFLOAD AND LOAD ALL THE WAY.

7.2.1.1 NELLMAPIUS MAIN TAXI RANK (Origin), BOSMAN STATION TAXI RANK (Destination) -GPTSHMATA1906(1000PN10012J00052071)FROM NELLMAPIUS TAXI RANK, LOAD, PROCEED TO ALWYN STREET, TURN LEFT INTO LESEDI STREET, PROCEED TO OLD PRETORIA ROAD, TURN LEFT INTO SIMON VERMOTEN, PROCEED AND TURN RIGHT INTO N4, PROCEED TO PRETORIUS STREET, TURN LEFT INTO PAUL KRUGER STREET,TURN RIGHT INTO SCHIDING STREET,PROCEED TO BOSMAN STATION, OFFLOAD,

RETURN BY TURNING RIGHT INTO JACOB MAREE STREET, TURN RIGHT INTO SCHOEMAN STREET, BACK INTO N4 EAST, PROCEED TURN LEFT INTO SIMON VERMOTEN, PROCEED AND TURN RIGHT INTO OLD PRETORIA ROAD, PROCEED AND ENTER NELLMAPIUS TAXI RANK, OFFLOAD AND LOAD ALL THE WAY.

7.2.1.1 NELLMAPIUS MAIN TAXI RANK (Origin), PRETORIA BLOED STREET MAIN TAXI RANK (Destination) -GPTSHMATA1907(1000PN10010L00052072)FROM NELLMIPIUS TAXI RANK, LOAD, PROCEED INTO ALWYN STREET, TURN RIGHT INTO OLD PRETORIA ROAD, PROCEED AND TURN LEFT INTO WATERMEYER ROAD, PROCEED AND TURN RIGHT INTO N4 WEST, PROCEED TO PRETORIA STREET, PROCEED AND TURN RIGHT INTO BEATRICE STREET, PROCEEDAND TURN LEFT INTO DR SALVAGE ROAD, PROCEED TO BLOED STREET, OFFLOAD AND LOAD ALL THE WAY.

RETURN ROUTE:

FROM BLOED STREET, LOAD, TURN RIGHT INTO BOOM STREET, PROCEED AND TURN RIGHT INTO PRINSLOO STREET, PROCEED AND TURN RIGHT INOT PRINSLOO STREET, PROCEED AND TURN LEFT INTO WATERMEYER ROAD, PROCEED AND TURN RIGHT INTO PRETORIA ROAD, PROCEED AND TURN LEFT INTO ALWYN STREET, PROCEED AND ENTER NELLMAPIUS TAXI RANK, OFFLOAD AND LOAD ALL THE WAY.

7.2.1.1 NELLMAPIUS MAIN TAXI RANK (Origin), PRETORIA BLOED STREET MAIN TAXI RANK (Destination) -GPTSHMATA1907A1(1000PN10010L00052073)FROM NELLMIPIUS TAXI RANK, LOAD, PROCEED ALWYN STREET, TURN RIGHT INTO OLD PRETORIA ROAD, PROCEED TRURN RIGHT INTO SILVERTON OAKLAND ROAD, PROCEED TO STORMVOEL ROAD, PROCEED TO MICHAEL BRINK ROAD, PROCEED AND TURN LEFT INTO H.F. VERWOED DRIVE, PROCEED AND TURN RIGHT INTO DOCTOR SAVAGE ROAD, PROCEDD TO BLOED STREET RANK OFFLOAD AND LOAD ALL THE WAY.

RETURN ROUTE:

FROM BLOED STREET TAXI RANK, TURN RIGHT INTO BOOM STREET, PROCEED TO DR SALVAGE ROAD, TURN LEFT INOT VOORTREKKER ROAD, PROCEED TURN RIGHT INTO FREDERIKA STREET, PROCEED AND TURN RIGHT INTO FRATES DRIVE, TURN LEFT INTO MICHAEL BRINK STREET, PROCEED TO STORMVOEL ROAD, PROCEED AND TURN RIGHT INTO SILVERTON AUCKLAND ROAD, PROCEED AND TURN RIGHT INTO PRETORIA ROAD, PROCEED AND TURN LEFT INTO ALWYN ROAD, PROCEED AND ENTER NELLMAPIUS TAXI RANK, OFFLOAD AND LOAD ALL THE WAY.

7.2.1.1 DENNEBOOM STATION MAIN TAXI RANK (Origin), BUFFERZONE/IKAGENG/PHOMOLONG/MAMELODI EXTENSION 6 TEMPORARY ALLOCATED TAXI RANK (Destination) -GPTSHMATA1908(1001MY1000GX00052074)FROM DENNEBOOM STATION MAIN TAXI RANK, LOAD, TURN RIGHT INTO TSAMAYA ROAD PROCEED INTO SERAPENG STREET, PASS MAMELODI DAY HOSPITAL PROCEED, TURN LEFT INTO MOTIMALENYORA STREET, DROP OFF AND LOAD,PROCEED AND TURN RIGHT INTO POLOMETSI STREET, DROP OFF AND LOAD,TURN RIGHT INTO MOLOKOLOKO STREET DROP OFF AND LOAD,PROCEED TURN RIGHT INTO HINTER LAND DRIVE,PROCEED AND PASS HANS STRYDOM ROAD, DROP OFF AND LOAD,PROCEED AND CHANGE INTO MOHWELERENG STREET PROCEED UP TO HANS STRYDOM ROAD DROP OFF AND LOAD.

RETURN BACK USING THE SAME ROUTES LOAD.

7.2.1.1 DENNEBOOM STATION MAIN TAXI RANK (Origin), SHELL GARAGE\PHOMOLONG\EXT 6 TEMPORARY ALLOCATED TAXI RANK (Destination) - GPTSHMATA1909(1001MY1000GX00052075)FROM DENNEBOOM STATION MAIN TAXI RANK, LOAD, TURN RIGHT INTO TSAMAYA ROAD PROCEED AND TURN RIGHT INTO HINTER LAND DRIVE PROCEED AND PASS HANS STRYDOM ROAD, DROP OFF AND LOAD, PROCEED AND CHANGE INTO MOHWELERENG STREET PROCEED UP TO HANS STRYDOM ROAD DROP OFF AND LOAD.

RETURN1:

FROM MAHWELERENG TURN LEFT INTO HANS STRYDOM ROAD, PROCEED TURN RIGHT INTO HINTER LAND DRIVE, PROCEED TURN LEFT INTO TSAMAYA ROAD PROCEED TURN LEFT INTO DENNEBOOM MAIN TAXI RANK, DROP OFF AND LOAD.

- 7.2.1.1 DENNEBOOM STATION MAIN TAXI RANK (Origin), LION BRIDGE\MOTIMALENYORA\EXT 4 TEMPORARY ALLOCATED TAXI RANK (Destination) - GPTSHMATA1910(1001MY1001MY00052076)FROM DENNEBOOM STATION MAIN TAXI RANK .TURN RIGHT INTO TSAMAYA ROAD PROCEED AND TURN RIGHT INTO PHIRI STREET PROCEED TURN LEFT INTO HINTER LAND DRIVE PROCEED AND TURN LEFT INTO BROADWAY DRIVE ,PROCEED AND JOIN PHATUDI STREET,PROCEED TURN LEFT INTO TSAMAYA ROAD ,PROCEED NAD TURN LEFT INTO THE DENNEBOOM MAIN TAXI RANK.DROP OFF AND LOAD.
- 7.2.1.1 DENNEBOOM STATION MAIN TAXI RANK (Origin), PHASE 5\RDP\LUSAKA\EXT11\EXT 5 TEMPORARY ALLOACTED TAXI RANK (Destination) - GPTSHMATA1911(1001MY1205RN00052079)FROM DENNEBOOM STATION MAIN TAXI RANK .TURN RIGHT INTO TSAMAYA ROAD PROCEED AND TURN RIGHT INTO SHILOBANE STREET DROP OFF AND LOAD,PROCEED TURN LEFT INTO HANS STRYDOM ROAD,PROCEED AND TURN RIGHT INTO HECTOR PIETERSON DRIVE DROP OFF AND LOAD.

RETURN BACK USING THE SAME ROUTES.

- 7.2.1.1 DENNEBOOM STATION MAIN TAXI RANK (Origin), MAHUBE\EXT10\EXT17 TEMPORARY ALLOCATED TAXI RANK (Destination) - GPTSHMATA1912(1001MY1000NP00052081)FROM DENNEBOOM STATION MAIN TAXI RANK .TURN RIGHT INTO TSAMAYA ROAD PROCEED AND TURN RIGHT INTO MALULEKE STREET, JOIN HANS STRYDOM, TURN LEFT IN TSAMAYA ROAD PROCEED AND TURN LEFT INTO DENNEBOOM STATION MAIN TAXI RANK.
- 7.2.1.1 DENNEBOOM STATION MAIN TAXI RANK (Origin), SANDS\MASEKO TEMPORARY ALLOCATED TAXI RANK (Destination) - GPTSHMATA1913(1001MY138EEQ00052086)FROM DENNEBOOM STATION MAIN TAXI RANK .TURN RIGHT INTO TSAMAYA ROAD PROCEED AND TURN LEFT INTO DR REBEIRO DRIVE, TURN RIGHT INTO SHABANGU STREET, AND PROCEED PASS MASEKO SHOPPING CENTRE, PROCEED AND JOIN TSOMO STREET, TURN LEFT INTO SIBANDA STREET, DROP OFF AND LOAD PROCEED TO WATERKLOOF STREET.THEN JOIN TSAMAYA ROAD, DROP OFF AND LOAD, THE PROCEED TO DENNEBOOM STATION MAIN TAXI RANK,

RETURN BACK USING THE SAME ROUTES.

7.2.1.2 DENNEBOOM STATION MAIN TAXI RANK (Origin), SANDS\KUBONE TEMPORARY ALLOCATED TAXI RANK (Destination) - GPTSHMATA1914(1001MY138AP600052094)FROM DENNEBOOM STATION MAIN TAXI RANK .TURN LEFT INTO TSAMAYA ROAD ,TURN RIGHT INTO MAKHUBELA STREET,DROP OFF AND LOAD ,JOIN KUBONE STREET,PROCEED INTO H.M PITJE STREET,TURN LEFT INTO TSOMO STREET DROP OFF AND LOAD,PROCEED TO BALEBOGENG CENTRE,DROP OFF AND LOAD.

RETURN BACK USING THE SAME ROUTES.

7.2.1.2 DENNEBOOM STATION MAIN TAXI RANK (Origin), NEW ROAD\B3 TEMPORARY ALLOCATED TAXI RANK (Destination) - GPTSHMATA1915(1001MY13743Y00052095)FROM DENNEBOOM STATION MAIN TAXI RANK LOAD, TURN LEFT INTO TSAMAYA ROAD, TURN RIGHT INTO MAKHUBELA STREET, DROP OFF AND LOAD, TURN LEFT INTO SHABANGU STREET, DROP OFF AND LOAD, TURN RIGHT INTO SIBANDA STREET, DROP OFF AND LOAD, PROCEED AND TURN RIGHT INTO MASEHLE STREET, DROP OFF AND LOAD, TURN RIGHT INTO KUBONE STREET, DROP OFF AND LOAD,

RETURN

FROM KUBONE STREET, PROCEED INTO MAKHUBELA STREET, DROP OFF AND LOAD, PROCEED AND TURN LEFT INTO TSAMAYA ROAD, DROP OFF AND LOAD, TURN RIGHT INTO DENNEBOOM STATION MAIN TAXI RANK.DROP OFF AND LOAD.

7.2.1.2 DENNEBOOM/MAMELODI EAST TAXI RANK (Origin), WATERKLOOF VIA HYPERAMA (INFORMALTAXI RANK) (Destination) - GPTSHMATA1917(1001MY1205O400052097)FROM DENNEBOOM/MAMELODI EAST TAXI RANK LOAD, PROCEED INTO MASAKHANE ROAD, DROP OFF AND LOAD PROCEED AND JOIN WATLOO ROAD, DROP OFF AND LOAD, PROCEED AND JOIN WATER MEYER STREET, DROP OFF AND LOAD, TURN LEFT INTO GLENWOOD ROAD, DROP OFF AND LOAD PROCEED AND TURN RIGHT INTO INGERSOL ROAD DROP OFF AND LOAD, PROCEED AND JOIN LOIS AVENUE DROP OFF AND LOAD, PROCEED STRAIGHT AND TURN RIGHT INTO HYPERAMA SHOPPING CENTRE DROP OFF AND LOAD.

RETURN BACK THE SAME ROUTE TO DENNEBOOM/ MAMELODI EAST TAXI RANK DROP OFF AND LOAD.

7.2.1.2 DENNEBOOM/MAMELODI EAST TAXI RANK (Origin), WATERKLOOF VIA LYNWOOD ROAD (BROOKLYN SHOPPING CENTRE) (Destination) - GPTSHMATA1918(1001MY1205O400052098)FROM DENNEBOOM/MAMELODI EAST TAXI RANK LOAD, PROCEED INTO MASAKHANE ROAD, PROCEED AND JOIN WATLOO ROAD, PROCEED AND JOIN WATER MEYER ROAD DROP OFF AND LOAD, PROCEED AND JOIN LYNBURG STREET DROP OFF AND LOAD, PROCEED AND TURN LEFT INTO GLENWOOD ROAD DROP OFF AND LOAD, TURN RIGHT INTO LYNWOOD ROAD DROP OFF AND LOAD, PROCEED STRAIGHT AND TURN LEFT INTO DUNCAN ROAD DROP OFF AND LOAD, TURN LEFT INTO CROWN STREET DROP OFF AND LOAD, PROCEED AND TURN RIGHT INTO BROOKLYN SHOPPING CENTRE DROP OFF AND LOAD.

RETURN BACK THE SAME ROUTE, DROP OFF AND LOAD.

7.2.1.2 DENNEBOOM/MAMELODI EAST TAXI RANK (Origin), ERASMUS KLOOF TAXI RANK (Destination) -GPTSHMATA1919(1001MY10011Q00052099)FROM DENNEBOOM/MAMELODI EAST TAXI RANK LOAD, PROCEED INTO MASAKHANE ROAD, TURN LEFT INTO SIMON VER MOOTEN ROAD DROP OFF AND LOAD, PROCEED STRAIGHT AND TURN LEFT INTO LYNWOOD ROAD DROP OFF AND LOAD, TURN RIGHT INTO HANS STRYDOM ROAD DROP OFF AND LOAD, PROCEED AND TURN LEFT INTO DELFY STREET DROP OFF AND LOAD, PROCEED AND TURN RIGHT INTO RUBEN STEIN ROAD DROP OFF AND LOAD, PROCEED STRAIGHT INTO ERASMUS KLOOF TAXI RANK DROP OFF AND LOAD.

RETURN BACK THE SAME ROUTE, AND DROPPING OFF AND LOAD.

7.2.1.2 DENNEBOOM/MAMELODI EAST TAXI RANK (Origin), SILVERLAKE TEMORARY ALLOCATED TAXI RANK (Destination) - GPTSHMATA1920(1001MY1000MM00052112)FROM DENNEBOOM/MAMELODI EAST TAXI RANK LOAD, PROCEED AND JOIN MASAKHANE ROAD, PROCEED AND JOIN SIMON VER MOOTEN ROAD DROP OFF AND LOAD, PROCEED AND TURN LEFT INTO LYNWOOD ROAD DROP OFF AND LOAD, PROCEED AND PASS HANSDRIJDOM ROAD, PROCEED STRAIGHT INTO SILVERLAKE TEMPORARY ALLOCATED TAXI RANK DROP OFF AND LOAD.

RETURN

FROM SILVERLAKE TEMPORARY ALLOCATED TAXI RANK LOAD, PROCEED AND JOIN LYNWOOD ROAD, PROCEED STRAIGHT AND TURN RIGHT INTO SIMON VER MOOTEN ROAD DROP OFF AND LOAD, PROCEED AND JOIN ZASAM STREET DROP OFF AND LOAD, PROCEED AND TURN RIGHT INTO MASAKHANE ROAD, PROCEED INTO DENNEBOOM/MAMELODI EAST TAXI RANK.

7.2.1.2 DENNEBOOM/MAMELODI EAST TAXI RANK (Origin), SILVERLAKE TEMORARY ALLOCATED TAXI RANK (Destination) - GPTSHMATA1920A1(1001MY1000MM00052113)FROM DENNEBOOM/MAMELODI EAST TAXI RANK LOAD, PROCEED INTO MASAKHANE ROAD, PROCEED AND JOIN SIMON VER MOOTEN ROAD DROP OFF AND LOAD, PROCEED AND TURN LEFT INTO OLD PRETORIA ROAD DROP OFF AND LOAD, PROCEED AND TURN RIGHT INTO LIBERTAS ROAD DROP OFF AND LOAD, PROCEED AND TURN LEFT INTO STELLENBERG ROAD DROP OFF AND LOAD, PROCEED AND PASS HANSDRIJDOM ROAD, PROCEED INTO TRADE CENTRE DROP OFF AND LOAD.

RETURN BACK THE SAME ROUTE, DROP OFF AND LOAD.

7.2.1.2 DENNEBOOM/MAMELODI EAST TAXI RANK (Origin), CONSTANTIA PARK TEMPORARY ALLOCATED TAXI RANK (Destination) - GPTSHMATA1921(1001MY1205OE00052114)FROM DENNEBOOM/MAMELODI EAST TAXI RANK LOAD, PROCEED AND JOIN MASAKHANE ROAD, PROCEED AND JOIN SIMON VER MOOTEN ROAD DROP OFF AND LOAD, PROCEED AND TURN RIGHT INTO LYNWOOD ROAD DROP OFF AND LOAD, PROCEED AND TURN LEFT INTO GENERAL LOUIS BOTHA AVENUE DROP OFF AND LOAD, PROCEED STRAIGHT AND TURN LEFT INTO ATTER BURY ROAD DROP OFF AND LOAD, PROCEED TURN RIGHT INTO WINDSOR DRIVE DROP OFF AND LOAD, PROCEED AND TURN RIGHT INTO JAQUELINE STREET DROP OFF AND LOAD, PROCEED TURN LEFT INTO SERENE STREET DROP OFF AND LOAD, PROCEED AND TURN LEFT INTO SERENE STREET DROP OFF AND LOAD, PROCEED AND TURN LEFT INTO ISIE SMUTS STREET DROP OFF AND LOAD, PROCEED AND TURN LEFT INTO DUVERNOY STREET DROP OFF AND LOAD, PROCEED STRAIGHT INTO CONSTANTIA PARK TEMPORARY ALLOCATED TAXI RANK DROP OFF AND LOAD.

RETURN BACK THE SAME ROUTE, DROP OFF AND LOAD.

7.2.1.2 DENNEBOOM/MAMELODI EAST TAXI RANK (Origin), ELARDUSPARK VIA MORELETA PARK TEMPORARY ALLOCATED TAXI RANK (Destination) - GPTSHMATA1922(1001MY1205MT00052115)FROM DENNEBOOM/MAMELODI EAST TAXI RANK LOAD, PROCEED AND JOIN MASAKHANE ROAD, PROCEED AND JOIN WATLOO ROAD, PROCEED AND JOIN WATER MEYER STREET DROP OFF AND LOAD, PROCEED AND TURN RIGHT INTO CUSSONIA STREET DROP OFF AND LOAD, PROCEED AND TURN LEFT INTO MEIRING NAUDE STREET DROP OFF AND LOAD, PROCEED AND CROSS LYNWOOD ROAD, PROCEED STRAIGHT INTO N1 SOUTH, PROCEED STRIAGHT AND TURN LEFT INTO DELMAS OFF RAMP, TURN RIGHT INTO ELARDUS PARK SHOPPING CENTRE DROP OFF AND LOAD.

RETURN BACK THE SAME ROUTE, DROP OFF AND LOAD.

7.2.1.2 DENNEBOOM/MAMELODI EAST TAXI RANK (Origin), WOODLOANDS/MORELETA EAST TEMPORARY ALLOCATED TAXI RANK (Destination) - GPTSHMATA1923(1001MY1205MW00052116)FROM DENNEBOOM/MAMELODI EAST TAXI RANK LOAD, PROCEED AND JOIN MASAKHANE ROAD, TURN LEFT INTO SIMON VER MOOTEN ROAD DROP OFF AND LOAD, PROCEED AND TURN LEFT INTO OLD PRETORIA ROAD DROP OFF AND LOAD, PROCEED AND TURN LEFT INTO OLD PRETORIA ROAD DROP OFF AND LOAD, PROCEED TURN RIGHT INTO LIBERTAS ROAD DROP OFF AND LOAD, PROCEED TURN RIGHT INTO LIBERTAS ROAD DROP OFF AND LOAD, PROCEED TURN RIGHT INTO STELLENBERG AVENUE DROP OFF AND LOAD, PROCEED AND TURN RIGHT INTO HANS STRYDOM ROAD DROP OFF AND LOAD, PROCEED AND TURN LEFT INTO OLYMPUS DRIVE DROP OFF AND LOAD, PROCEED AND JOIN DEVILLE BOIS MARVIL DRIVE DROP OFF AND LOAD, PROCEED AND PROCEED AND PROCEED AND S BOULEVARD AND GOLF COURT DROP OFF AND LOAD, PROCEED STRAIGHT UPTO OLIVEWOOD CENTRE DROP OFF AND LOAD, PROCEED STRAIGHT UPTO ELARDUS PARK SHOPPING CENTRE DROP OFF AND LOAD.

RETURN BACK THE SAME ROUTE, DROP OFF AND LOAD.

7.2.1.3 DENNEBOOM/MAMELODI EAST TAXI RANK (Origin), ONBEKEND/WELBEKEND TEMPORARY ALLOCATED TAXI RANK (Destination) - GPTSHMATA1924(1001MY1205UD00052118)FROM DENNEBOOM/MAMELODI EAST TAXI RANK LOAD, PROCEED AND JOIN MASAKHANE ROAD, PROCEED AND JOIN SIMON VER MOOTEN ROAD DROP OFF AND LOAD, PROCEED AND TURN LEFT INTO LYWOOD ROAD DROP OFF AND LOAD, PROCEED AND TURN RIGHT INTO HANS STRYDOM ROAD DROP OFF AND LOAD, PROCEED AND TURN LEFT INTO GARSFONTEIN ROAD DROP OFF AND LOAD, PROCEED AND PASS PRETORIA EAST HOSPITAL DROP OFF AND LOAD, PASS WOODLANDS BOULEVARD, MOOIKLOOF, RIETFONTIEN, GROOTFONTEIN, TIERPOORT, PROCEED AND TURN LEFT INTO R25 TO BRONKHORSPRUIT, PROCEED AND TURN LEFT INTO M6(LYNWOOD ROAD) DROP OFF AND LOAD.

RETURN BACK THE SAME ROUTE, DROP OFF AND LOAD.

7.2.1.3 DENNEBOOM/MAMELODI EAST TAXI RANK (Origin), BROOKLYN TAXI RANK (Destination) -GPTSHMATA1925(1001MY1000L300052119)FROM DENNEBOOM/MAMELODI EAST TAXI RANK LOAD, PROCEED AND JOIN MASAKHANE ROAD, PROCEED AND JOIN SIMON VER MOOTEN ROAD DROP OFF AND LOAD, PROCEED AND TURN RIGHT INTO N4, TO PRETORIA, PROCEED AND TURN LEFT INTO GORDON ROAD DROP OFF AND LOAD, PROCEED AND JOIN DUNCAN ROAD DROP OFF AND LOAD, PROCEED UPTO BROOKLYN SHOPPING CENTRE TAXI RANK DROP OFF AND LOAD.

RETURN ROUTE:

FROM BROOKLYN SHOPPING CENTRE TAXI RANK LOAD, PROCEED INTO DUNCAN STREET, PROCEED AND TURN RIGHT INTO LYNWOOD ROAD DROP OFF AND LOAD, PROCEED AND TURN LEFT INTO LYNBURN ROAD DROP OFF AND LOAD, PROCEED TURN RIGHT INTO WATER MEYER STREET DROP OFF AND LOAD, PROCEED AND JOIN WATLOO ROAD, TURN LEFT INTO ZASM ROAD, PROCEED STRAIGHT INTO DENNEBOOM/MAMELODI EAST TAXI RANK.

7.2.1.3 DENNEBOOM/MAMELODI EAST TAXI RANK (Origin), CENTURION TAXI RANK (Destination) -GPTSHMATA1926(1001MY1001KT00052120)FROM DENNEBOOM/MAMELODI EAST MAIN TAXI RANK, LOAD, PROCEED INTO MASAKHANE ROAD, PROCEED INTO WATLOO ROAD, PROCEED INTO WATERMEYER ROAD, PROCEED AND TURN RIGHT INTO N4 WEST, PROCEED ANDD TURN LEFT INTO N1 SOUTH, PROCEED AND OFFRAMP LEFT INTO JOHN VOSTER DRIVE, PROCEED AND TURN RIGHT INTO LENCHEN AVENUE, TURN LEFT INTO SOUTH STREET, TURN LEFT INTO CENTURION MAIN TAXI RANK, OFFLOAD AND LOAD.

RETURN TRIP.

FROM CENTURION MAIN TAXI RANK, LOAD, TURN RIGHT INTO SOUTH STREET, PROCEED AND TURN RIGHT INTO HEUEEL STREET, PROCEED AND TURN LEFT INTO JOHN VOSTER DRIVE, PROCEED AND TURN LEFT INTO N1 NORTH, PROCEED AND TURN LEFT INTO N4 EAST, PROCEED AND TURN LEFT INTO WATERMEYER ROAD, PROCEED AINTO WATLOO ROAD, TURN LEFT INTO ZASM STREET, PROCEED AND TURN RIGHT INTO MASAKHANE ROAD, PROCEED AND ENTER DENNEBOOM STATION MAIN TAXI RANK, OFFLOAD AND LOAD, 7.2.1.3 DENNEBOOM/MAMELODI EAST TAXI RANK (Origin), MIDRAND/ALEXANDRA/SANDTON CITY (Destination) -GPTSHMATA1927(1001MY1001KO10052121)FROM DENNEBOOM/MAMELODI EAST MAIN TAXI RANK, LOAD, PROCEED INTO MASAKHANE ROAD, PROCEED INTO WATLOO ROAD, PROCEED STRAIGHT INTO WATERMEYER ROAD, PROCEED AND TURN RIGHT INTO N4 WEST, PROCEED AND TURN LEFT N1 SOUTH, PROCEED AND PASS CENTURION, PROCEED TURN LEFT INTO OLD JOHANNESBURG ROAD, PROCEED AND TURN RIGHT INTO BRAKFONTEIN ROAD, PROCEED AND TURN LEFT INTO OLD JOHANNESBURG ROAD, PROCEED AND TURN RIGHT INTO R562 WEST, TURN LEFT INTO NOORDWYK LEYER ROAD, PLROCEED AND TURN LEFT INTO VODACOM BOULEVARD, OFFLOAD ONLY, TURN BACK INTO BOULEVARD ROAD, PROCEED AND TURN LEFT INTO NOORDWYK LEYER ROAD, PROCEED AND TURN LEFT INTO NEW ROAD AVENUE PROCEED AND TURN RIGHT INTO OLD PRETORIA MAIN ROAD, PROCEED AND TURN LEFT INTO SUID STREET, PROCEED INTO MIDRAND TAXI RANK, OFFLOAD ONLY, TURN RIGHT INTO SUID STREET, TURN LEFT INTO OLD PRETORIA MAIN ROAD, PROCEED AND TURN RIGHT INTO ALLENDALE ROAD, TURN LEFT MI SOUTH, PROCEED AND OFFRAMP LEFT INTO WOODMEAD ROAD, PROCEED AND TURN LEFT INTO WOODMEAD DRIVE, PROCEED AND TURN RIGHT INTO PRETORIA MAIN ROAD, PROCEED AND TURN LEFT INTO WATT AVENUE, PROCEED AND TURN LEFT INTO THIRD AVENUE, PROCEED INTO ALEXANDER MAIN TAXI RANK, OFFLOAD ONLY, PROCEED AND TURN RIGHT INTO THIRD AVENUE, PROCEED AND TURN LEFT INTO OLD PRETORIA MAIN ROAD, PROCEED AND TURN RIGHT INTO M85 (ARTRIGHT DRIVE), PROCEED AND TURN LEFT INTO KATHERINE AVENUE, TURN RIGHT SANDTON CITY MAIN TAXI RANK, OFFLOAD AND LOAD.

RETURN BACK USING SAME ROUTE.

7.2.1.3 DENNEBOOM/MAMELODI EAST TAXI RANK (Origin), HAMMANSKRAAL/KOPANONG MAIN TAXI RANK (Destination) - GPTSHMATA1928(1001MY1001N100052122)FROM DENNEBOOM STATION MAIN TAXI RANK, LOAD, TURN LEFT INTO TSAMAYA ROAD, PROCEED STRAIGHT INTO STORMVOEL STREET, PROCEED AND TURN RIGHT INTO N1 NORTH, PROCEED TURN LEFT AT WALLMANSTHAL OFF RAMP, TURN RIGHT INTO R101 NORTH, PROCEED AND CROSS DOUGLAS ROAD, PROCEED AND TURN LEFT INTO HAMMANSKRAAL/KOPANONG MAIN TAXI RANK.

FROM HAMMANSKRAAL KOPANONG MAIN TAXI RANK, LOAD, TURN RIGHT INTO HERMAN STREET, TURN RIGHT INTO R101, TURN LEFT TOWARDS WALLMANSTHAL ROAD, PROCEED AND TURN RIGHT INTO N1 SOUTH, PROCEED AND TURN LEFT INTO STORMVOEL/MAMELODI OFF RAMP, PROCEED AND TURN LEFT STORMVOEL ROAD, PROCEED AND TURN RIGHT INTO MASAKHANE ROAD, TURN RIGHT INTO ZASM STREET, PROCEE INTO DENNEBOOM MAIN TAXI RANK. OFFLOAD AND LOAD

7.2.1.3 DENNEBOOM STATION MAIN TAXI RANK (Origin), EKANGALA TEMPORARY ALLOCATED TAXI RANK (Destination) - GPTSHMATA1929(1001MY1201D410052123)FROM DENNEBOOM STATION LOAD, TURN RIGHT INTO TSAMAYA ROAD, PROCEED AND TURN LEFT INTO BAVIAAN ROAD,PROCEED AND RIGHT INTO CULLINAN ROAD, PROCEED AND PASS CULLINAN SHOPPING CENTRE, PROCEED AND TURN LEFT INTO BRONKORSPRUIT ROAD, PROCEED AND TURN RIGHT INTO EKANGALA TAXI RANK, OFFLOAD AND LOAD.

RETURN SAME ROUTE

7.2.1.3 DENNEBOOM/MAMELODI EAST TAXI RANK (Origin), WONDERBOOM STATION/WONDERPARK/ROSSLYN (Destination) - GPTSHMATA1931(1001MY1000N800052124)FROM DENNEBOOM/MAMELODI EAST TAXI RANK LOAD, INTO TSAMAYA ROAD PROCEED AND JOIN STORMVOEL PROCEED TURN RIGHT INTO N1 TO PIETERSBURG PROCEED TURN LEFT INTO ZAMBESI DRIVE PROCEED PASS KOLONADE, SINOVILLE PROCEED AND TURN RIGHT INTO LAVENDER ROAD, TURN LEFT INTO ONDERSTEPOORT ROAD TURN LEFT INTO M1 TO PRETORIA PROCEED UPTO WONDERBOOM STATION DROP OFF AND LOAD, TURN RIGHT INTO RACHEL DE BEER STREET PROCEED PASS THERESA PARK DROP OFF, PROCEED ON RACHEL DE BEER, PROCEED AND JOIN BRITS ROAD, CROSS OVER (R80) MABOPANE HIGHWAY TURN RIGHT INTO HEINRICH AVENUE TURN RIGHT INTO WONDERPARK SHOPPING CENTRE DROP OFF AND LOAD, FROM WONDERPARK SHOPPING CENTRE TURN LEFT INTO HEINRICH AVENUE TURN LEFT INTO BRITS ROAD PROCEED AND TURN LEFT INTO R80 MABOPANE HIGHWAY PROCEED UNTIL AT ROSSLYN OFF RAMP TURN LEFT INTO BRITS ROAD PROCEED AND JOIN ROSSLYN ROAD INTO ROSSLYN SHOPPING CENTRE DROP OFF AND LOAD,

RETURN BACK SAME ROUTE TO WONDERBOOM STATION, TURN RIGHT INTO ONDERSTEPOORT ROAD PROCEED AND TURN RIGHT INTO LAVENDER ROAD PROCEED AND TURN LEFT INTO ZAMBESI ROAD PROCEED, PASS SINOVILLE, PASS KOLONADE PROCEED AND TURN RIGHT INTO N1 SOUTH PROCEED AND TURN LEFT INTO STORNVOEL / MAMELODI OFF RAMP PROCEED AND TURN LEFT STORMVOEL ROAD TURN RIGHT INTO MASAKHANE ROAD TURN RIGHT INTO ZASM STREET, TURN RIGHT INTO DENNEBOOM STATION DROP OFF.

7.2.1.3 DENNEBOOM/MAMELODI EAST TAXI RANK (Origin), WONDERBOOM STATION/WONDERPARK/ROSSLYN (Destination) - GPTSHMATA1931A1(1001MY1000N900052125)FROM DENNEBOOM/MAMELODI EAST TAXI RANK LOAD, INTO TSAMAYA ROAD PROCEED AND JOIN STORMVOEL PROCEED TURN RIGHT INTO N1 TO PIETERSBURG PROCEED TURN LEFT INTO ZAMBESI DRIVE PROCEED PASS KOLONADE, SINOVILLE PROCEED AND TURN RIGHT INTO LAVENDER ROAD, TURN LEFT INTO ONDERSTEPOORT, PROCEED AND PASS AKASIA, PROCEED AND JOIN BRITS ROAD PROCEED AND JOIN ROSSELYN ROAD, PROCEED STRAIGHT INTO ROSSLYN TAXI RANK DROP OFF AND LOAD.

RETURN BACK THE SAME ROUTE. DROP OFF AND LOAD.

7.2.1.3 DENNEBOOM/MAMELODI EAST TAXI RANK (Origin), TEMBISA OAKMOOR TAXI RANK (Destination) -GPTSHMATA1932(1001MY1001MK10052126)FROM DENNEBOOM/MAMELODI EAST TAXI RANK LOAD, PROCEED AND JOIN MASAKHANE ROAD, PROCEED AND JOIN WATLOO ROAD, PROCEED AND JOIN WATER MEYER ROAD, TURN RIGHT INTO N4 WEST, PROCEED AND TURN LEFT INTO N1 SOUTH, PROCEED TURN LEFT INTO JAN SMUTS OFF RAMP (R21) PROCEED AND TURN LEFT INTO OLIFANTSFONTEIN OFF RAMP, TURN RIGHT OLD KEMPTON PARK ROAD DROP OFF, PROCEED STRAIGHT AND TURN LEFT INTO OLD KEMPTON PARK DROP OFF ROAD, TURN RIGHT INTO TEMBISA SOUTH ROAD DROP OFF, PROCEED AND TURN LEFT INTO BRIAN MAZIBUKO STREET DROP OFF, PROCEED STRAIGHT INTO TEMBISA OAKMOOR TAXI RANK DROP OFF AND LOAD.

RETURN BACK THE SAME ROUTE.

7.2.1.3 DENNEBOOM/MAMELODI EAST TAXI RANK (Origin), TEMBISA OAKMOOR TAXI RANK (Destination) -GPTSHMATA1932A1(1001MY1001MK10052127)FROM DENNEBOOM/MAMELODI EAST TAXI RANK LOAD, PROCEED AND JOIN MASAKHANE ROAD, PROCEED AND JOIN WATLOO ROAD, PROCEED AND JOIN WATER MEYER ROAD, TURN RIGHT INTO N4 WEST, PROCEED AND TURN LEFT INTO N1 SOUTH, PROCEED TURN LEFT INTO BOTHA AVENUE, DROP OFF AT IRENE STATION, PROCEED AND JOIN IRENE ROAD, PROCEED STRAIGHT UNTIL AT OLIFANTS FONTEIN ROAD DROP OFF, PROCEED AND PASS TEMBISA HOSPITAL DROP OFF, PROCEED AND JOIN BRIAN MAZIBUKO STREET, PROCEED STRAIGHT INTO TEMBISA OAKMOOR TAXI RANK DROP OFF AND LOAD.

RETURN BACK THE SAME ROUTE.

7.2.1.4 DENNEBOOM STATION MAIN TAXI RANK (Origin), NELLMAPIUS\EXT1,2,3,4 (Destination) -GPTSHMATA1916(1001MY1001PO00052312)FROM DENNEBOOM STATION MAIN TAXI RANK .TURN LEFT INTO MASAKHANE ROAD,JOIN SIMON VERMOOTEN ROAD,DROP OFF AND LOAD,TURN LEFT INTO PRETORIA ROAD,TURN LEFT INTO LOV DRIVE AVENUE INTO NELLMAPIUS. DROP OFF AND LOAD.

RETURN BACK THE SAME ROUTES.

7.2.1.4 DENNEBOOM/MAMELODI EAST TAXI RANK (Origin), Cullinan (Oak Ave & R513) (Destination) -GPTSH(MATA)1930(1001QA1000Q210120460)FROM DENNEBOOM/ MAMELODI EAST TAXI RANK LOAD, TURN RIGHT INTO TSAMAYA ROAD, PROCEED AND TURN LEFT INTO BAVIAAN ROAD, PROCEED AND RIGHT INTO CULLINAN ROAD, PROCEED STRAIGHT INTO CULLINAN SHOPPING CENTRE DROP OFF AND LOAD, AND RETURN BACK SAME ROUTE TO DENNEBOOM /MAMELODI EAST TAXI RANK. 1) AOGPGP0113421 2) JOEWY JOSEPH MASILELA 7 5803205780085

- 4) LGPGP0113700 Amendment of Route
- 6)

7.1.) Proposed List of Routes7.1.1.) Minibus taxi-type service

- 3) BLOCK K, SOSHSNGUVE, TSHWANE, 1249 Soshanguve Taxi Owners Association
 5) 1 x 14 (Seating)
- Gazette Number: GPGTSHW 628 (20 May 2013)
- 7.1.1.1. SOSHANGUVE RIETGAT MAIN TAXI RANK (Origin), ALL LOCAL OPERATIONS (Destination) -GPTSH(SOTOA)3608(10010K1001UN00055571)FROM ALL SECTIONS OF SOSHNGUVE i.e. BLOCKS AA, BB, CC, DD, FF, GG, HH, JJ, KK, MM, NN, SS, TT, XX, UU, YY, WW, F, G, L, M, N, P, R, S, T, U, V, W, X, Y AND EXTENSIONS 1 – 13 AND ALL FUTURE EXTENSIONS AND RETURN.
- 7.1.1.2. SOSHANGUVE RIETGAT MAIN TAXI RANK (Origin), WONDERPARK SHOPPING COMPLEX TAXI RANK (Destination) - GPTSH(SOTOA)3607.A1(10010K1001UM00055570)FROM SOSHANGUVE RIETGAT MAIN TAXI RANK, LOAD, TURN RIGHT INTO BUITEKANT STREET, PROCEED AND PASS COMMISSIONER STREET, PROCEED ALONG SIDE BLOCK M, OFFLOAD AND LOAD, PROCEED STAIGHT BETWENN BLOCK UU AND WW, OFFLOAD AND LOAD. TURN LEFT INTO M20, TURN RIGHT INTO BLOCK XX, PROCEED INTO BLOCK XX INFORMAL TAXI RANK, LOAD AND OFFLOAD, PROCEED AND TURN LEFT INTO M20, TURN LEFT INTO M20 BETWEEN EXT.4,5, AND 9, PROCEED STRAIGHT INTO TURN RIGHT INTO PIET PRETORIUS STREET, TURN RIGHT INTO ROSSLYN TAXI RANK, LOAD AND OFFLOAD, PROCEED AND TURN RIGHT INTO PIET PRETORIUS STREET, TURN LEFT INTO R566, TURN RIGHT INTO DOREEN STREET, OFFLOAD AND LOAD, TURN LEFT INTO FIRST ROAD, TURN RIGHT INTO HENDRICH STREET, PROCEED AND ENTER WONERPARK SHOPPING COMPLEX INFORMAL TAXI RANK. OFFLOAD AND LOAD.

RETURN USING SAME ROUTE

- 7.1.1.3. SOSHANGUVE RIETGAT MAIN TAXI RANK (Origin), WONDERPARK SHOPPING COMPLEX TAXI RANK (Destination) - GPTSH(SOTOA)3607(10010K1001UM00055569)FROM SOSHANGUVE RIETGAT MAIN TAXI RANK, LOAD, TURN RIGHT INTO BUITEKANT STREET, PROCEED AND PASS COMMISSIONER STREET, PROCEED ALONG SIDE BLOCK M, OFFLOAD AND LOAD, TURN RIGHT INTO RUTH FIRST, OFFLOAD AND LOAD, TURN LEFT INTO M17 CENTRAL HOUSE ROAD, OFF LOAD AND LOAD, PROCEED AND TURN LEFT INTO M20 BETWEEN EXT.8 AND 3, PROCEED AND TURN RIGHT INTO M20, BETWEEN EXT.4,5, AND 9, PROCEED STRAIGHT INTO TURN RIGHT INTO PIET PRETORIUS STREET, TURN RIGHT INTO ROSSLYN TAXI RANK, LOAD AND OFFLOAD, PROCEED AND TURN RIGHT INTO PIET PRETORIUS STREET, TURN LEFT INTO R566, TURN RIGHT INTO DOREEN STREET, OFFLOAD AND LOAD, TURN LEFT INTO FIRST ROAD, TURN RIGHT INTO DOREEN STREET, PROCEED AND ENTER WONERPARK SHOPPING COMPLEX INFORMAL TAXI RANK. OFFLOAD AND LOAD.
- 7.1.1.4. SOSHANGUVE TRANSFER TEMPORARY TAXI RANK (Origin), WINTERVELD CHECKERS SHOPPING CENTRE (Destination) - GPTSHSOTOA3602(10010M12056F00052053)FROM SOSHANGUVE TRANSFER TEMPORARY TAXI RANK, LOAD, PROCEED STRAIGHT INTO COMMISSIONER STREET, OFFLOAD AND LOAD, PROCEED TO WALTER, OFFLOAD AND LOAD, PROCEED ALONG BLOCK E AND LEWATE POLICE STATION, OFFLOAD AND LOAD, PROCEED TO MAGATOE, OFFLOAD AND LOAD, PROCEED INTO CHECKERS SHOPPING CENTRE, OFFLOAD AND LOAD.

RETURN BACK USING THE SAME ROUTE.

7.1.1.5. SOSHANGUVE RIETGAT MAIN TAXI RANK (Origin), GA-RANKUWA GEORGE MUKHARI HOSPITAL TAXI RANK (Destination) - GPTSHSOTOA3604(1000MW1000MP00051942)FROM SOSHANGUVE TRANSFER TAXI RANK, LOAD, TURN RIGHT INTO BUITEKANT STREET,TURN RIGHT INTO RUTH FIRST STREET, LEFT INTO M17, PROCEED STRAIGHT BETWEEN BLOCK TT AND EXT 1, PASS M20, PROCEED STRAIGHT BETWEEN EXT 8 AND 11, AND FUTURE EXT 15, OFFLOAD AND LOAD ALL THE WAY, TURN RIGHT INTO GA-RANKUWA/ GEORGE MUKHARI HOSPITAL TAXI RANK, OFFLOAD AND LOAD.

RETURN BACK THE SAME ROUTE ... UP UNTIL SOSHANGUVE RIETGAT MAIN TAXI RANK.

7.1.1.6. SOSHANGUVE RIETGAT MAIN TAXI RANK (Origin), GA-RANKUWA GEORGE MUKHARI HOSPITAL TAXI RANK (Destination) - GPTSHSOTOA3603(1000MW1000MP00051941)FROM SOSHANGUVE TRANSFER TAXI RANK, LOAD, PROCEED INTO COMMISSIONER STREET, PASS BUITEKANT STREET, PROCEED AND TURN LEFT AT WALTER'S GARAGE, LOAD AND OFFLOAD ALL THE WAY, TURN LEFT INTO LOVEDAY STREET, TURN RIGHT IN BETWEEN BLOCK C AND UX, PROCEED AND TURN LEFT INTO LUCAS MANGOPE HIGHWAY, PROCEED STRAIGHT INTO ZONE 16, PROCEED AND TURN LEFT INTO ZONE 1, TURN LEFT INTO GA-RANKUWA GEORGE MUKHARI HOSPITAL TAXI RANK, OFFLOAD AND LOAD.

RETURN BACK USING THE SAME ROUTE......UP UNTIL SOSHANGUVE TRANSFER TEMPORARY TAXI RANK

7.1.1.7. SOSHANGUVE RIETGAT MAIN TAXI RANK (Origin), PRETORIA BLOED STREET MAIN TAXI RANK (Destination) -

GPTSHSOTOA3601A2(1000MW1001MX00051948)ALTERNATIVE ROUTE A2: FROM SOSHANGUVE RIETGAT MAIN TAXI RANK, LOAD, TURN RIGHT INTO BUITEKANT STREET, PROCEED AND PASS COMMISSIONER STREET, PROCEED ALONG SIDE BLOCK M, OFFLOAD AND LOAD, TURN RIGHT INTO RUTH FIRST, OFFLOAD AND LOAD, TURN LEFT INTO M17 CENTRAL HOUSE ROAD, OFF LOAD AND LOAD, PROCEEDAND TURN LEFT INTO M20 BETWEEN EXT.8 AND 3, PROCEED AND TURN RIGHT INTO M20, BETWEEN EXT.4,5, AND 9, PROCEED STRAIGHT INTO ROSSLYN, PASS R566 INTO DOREEN STREET, OFFLOAD AND LOAD, TURN LEFT INTO FIRST ROAD, TURN RIGHT INTO HENDRICH STREET, PROCEED AND ENTER WONERPARK SHOPPING COMPLEX, OFFLOAD AND LOAD, TURN LEFT INTO HENDRICH STREET, PROCEED AND TURN LEFT INTO R513, PROCEED STRAIGHT INTO PRETORIA NORTH, OFFLOAD AND LOAD, TURN LEFT DAN DE WIT NEL, OFFLOAD AND LOAD, TURN RIGHT INTO GERT MARITZ STREET, LOAD AND OFFLOAD, TURN LEFT INTO EMILY HOPHOUSE STREET, TURN RIGHT PRETORIA NORTH SHOPRITE CHECKERS TEMPORARY ALLOCATED TAXI RANK, OFFLOAD AND LOAD, TURN LEFT INTO FERT MARITZ STREET, TURN RIGHT INTO KOOS DE LA REY STREET, OFFLOAD AND LOAD, TURN LEFT INTO RACHEL DE BEER, PROCEED STRAIGHT INTO WONDERBOOM INFORMAL TAXI RANK, DROP OFF AND LOAD, PROCEED INTO PAUL KRUGER STREET. TURN LEFT INTO BOOM STREET, OFFLOAD ONLY, TURN RIGHT INTO ADRIES STREET, OFFLOAD ONLY, LEFT INTO VERMUELEN, OFFFLOAD ONLY, TURN LEFT INTO VAN DER WALT STREET, OFFLOAD ONLY, TURN RIGHT INTO BOOM STREET, OFFLOAD ONLY, TURN RIGHT INTO BLOED STREET, PROCEED AND TURN RIGHT INTO BLOED STREET TAXI RANK, OFFLOAD AND LOAD,

RETURN ROUTE:

FROM BLOED STREET MAIN TAXI RANK, LOAD, TURN RIGHT INTO BLOED STREET, TURN RIGHT INTO PAUL KRUGER STREET, PROCEED ON SAME ROUTE AS TAKEN WHEN COMING, UP UNTIL SOSHANGUVE REITGAT MAIN TAXI RANK.

7.1.1.8. SOSHANGUVE RIETGAT MAIN TAXI RANK (Origin), PRETORIA BLOED STREET MAIN TAXI RANK (Destination) -GPTSHSOTOA3601A3(1000MW1001MX00051947)ALTERNATIVE ROUTE: A3 FROM SOSHANGUVE RIETGAT MAIN TAXI RANK, LOAD, TURN RIGHT INTO BUITEKANT STREET, PROCEED AND PASS COMMISSIONER STREET, TURN RIGHT INTO RUTH FIRST STREET, OFFLOAD AND LOAD, TURN LEFT INTO M17, OFFLOAD AND LOAD, PROCEED AND TURN LEFT INTO M20, PROCEED TO BLOCK XX, LOAD AND OFFLOAD, AND TURN LEFT INTO R80, PROCEED AND TURN LEFT INTO BREMMER STREET, OFFLOAD ONLY, TURN LEFT INTO WILHELEM STREET, OFFLOAD ONLY, TURN LEFT INTO CLEREMONT STREET, OFFLOAD ONLY, TURN RIGHT INTO MOET STREET, OFFLOAD, TURN RIGHT INTO D.F MALAN STREET, OFFLOAD, TURN LEFT INTO BOOM STREET, OFFLOAD AND LOAD, PROCEED AND TURN RIGHT INTO BLOE STREET, PROCEED AND TURN RIGHT INTO BLOED STREET MAIN TAXI RANK, OFFLOAD AND LOAD.

RETURN ROUTE:

FORM PRETORIA BLOED STREET MAIN TAXI RANK, LOAD, TURN RIGHT INTO BLOED STREET, TURN RIGHT INTO D.F MALAN STREET,.....PROCEED ON THE SOME ROUTE AS TAKEN WHEN COMING, UP UNTIL SOSHANGUVE REITGAT MAIN TAXI RANK,

7.1.1.9. SOSHANGUVE RIETGAT MAIN TAXI RANK (Origin), PRETORIA BLOED STREET MAIN TAXI RANK (Destination) -GPTSHSOTOA3601A1(1000MW1001MX00051946)ALTERNATIVE ROUTE:A1 FROM MABOPANE STATION REITGART TAXI RANK, LOAD, TURN LEFT INTO BUITEKANT STREET, TURN RIGHT INTO MASHAMAITE FOURWAY STOP, PROCEED TO BLOCK BB AND FF, LOAD AND OFFLOAD, PROCEED TO BLOCK KK, LOAD AND OFFLOAD, TURN LEFT INTO SOUTPAN ROAD, LOAD AND OFFLOAD, PROCEED AND TURN RIGHT INTO SOSHANGUVE BLOCK T, LOAD AND OFFLOAD, PROCEED TO BLOCK V, LOAD AND OFFLOAD, TURN RIGHT INTO LUCAS MANGOPE HIGHWAY, TURN LEFT INTO BLOCK W AND BLOCK S, PROCEED STRAIGHT BETWEEN BLOCK X AND BLOCK R, LOAD AND OFFLOAD, PROCEED TO BLOCK Y AND BLOCK P, LOAD AND OFFLOAD, TURN RIGHT BETWEEN BLOCK RM AND BLOCK P, LOAD AND OFFLOAD, TURN LEFT INTO M35 (SOUTPAN ROAD), LOAD AND OFFLOAD, PROCEED AND TURN LEFT INTO R566, LOAD AND OFFLOAD, TURN RIGHT INTO LAVENDER STREET, LOAD AND OFFLOAD, TURN LEFT INTO VOORTREKKER STREET, LOAD AND OFFLOAD, TURN RIGHT INTO DOCTOR SAVAGE ROAD, OFFLOAD AND LOAD, TURN RIGHT INTO PRETORIA BLOED STREET MAIN TAXI RANK. LOAD AND OFFLOAD.

RETURN ROUTE

FROM BLOED STREET MAIN TAXI RANK. LOAD, TURN RIGHT INTO BLOED STREET, TURN RIGHT INTO VAN DER WALT STREET, TURN RIGHT INTO BOOM STREET, TURN LEFT INTO DOCTOR SAVAGE STREET, CONTINUE ON SAME ROUTE AS TAKEN WHEN COMING LOADING AND OFFLOADING FROM THIS POINT.

7.1.1.1 SOSHANGUVE RIETGAT MAIN TAXI RANK (Origin), PRETORIA BLOED STREET MAIN TAXI RANK (Destination) -GPTSHSOTOA3601A4(1000MW1001MX00051945)FROM SOSHANGUVE REIGART MAIN TAXI RANK, LOAD, TURN LEFT INTO BUITEKANT STREET, PROCEED TO BLOCK BB, OFF LOAD AND LOAD, PROCEED TO BLOCK FF, LOAD AND OFF LOAD, PROCEED TO BLOCK NN, OFFLOAD AND LOAD, PROCEED TO BLOCK GG AND LL, OFFLOAD AND LOAD, PROCEED AND PASS MANGOPE HIGHWAY, PROCEED TO BLOCK JJ AND HH, LOAD AND OFFLOAD, PROCEED STRAIGHT BETWEEN APLA AND BLOCK HH, OFFLOAD AND LOAD, PROCEED STRAIGHT ALONGSIDE BLOCK HH AND ACA JOE, OFFLOAD AND LOAD, PROCEED TO KOPANONG POLICE STATION, OFFLOAD AND LOAD, PROCEED STRAIGHT ALONG BLOCK GG, OFFLOAD AND LOAD, PROCEED ALONG BLOCK FF, OFFLOAD AND LOAD, PROCEED ALONG BLOCK BB AND BLOCK DD, OFFLOAD AND LOAD, PROCEED STRAIGHT BETWEEN BLOCK AA AND CC, OFFLOAD AND LOAD, PROCEED TO BLOCK G AND F, OFFLOAD AND LOAD, PROCEED BETWEEN BLOCK F ND H, OFFLOAD AND LOAD, TURN LEFT INTO TOTAL GARAGE, OFF LOAD AND LOAD, TURN LEFT INTO COMMISSIONER STREET, OFFLOAD AND LOAD, PROCEED TO TRANSFER TAXI RANK, OFFLOAD AND LOAD, TURN RIGHT INTO R80, PROCEED AND PASS WONDERPARK SHOPPING COMPLEX, PROCEED AND TURN RIGHT INTO D.F MALAN ROAD, LOAD AND OFFLOD, TURN LEFT INTO BOOM STREET, LOAD AND OFFLOAD, PROCEED AND TURN RIGHT INTO SCHUBBART STREET, LOAD AND OFFLOAD, TURN LEFT INTO VERMUELEN STREET, OFFLOAD AND LOAD, PROCEED STRAIGHT AND TURN LEFT INTO BEATRICE STREET, OFFLOAD AND LOAD, TURN LEFT INTO SOUTSPANBERG ROAD, OFFLOAD AND LOAD, PROCEED INTO DR SALVAGE ROAD, TURN RIGHT INTO BLOED STREET, PROCEED AND TURN RIGHT INTO PRETORIA BLOED STREET MAIN TAXI RANK OFF LOAD AND LOAD.

RETURN ROUTE:

FROM PRETORIA BLOED STREETMAIN TAXI RANK, LOAD, TURN RIGHT INTO BLOED STREET, PROCEED AND TURN RIGHT INTO DF MALAN DRIVE, PROCEED ON SAME ROUTE AS TAKEN WHEN COMING, UP TO RIETGAT TAXI RANK.

7.1.1.1 SOSHANGUVE RIETGAT MAIN TAXI RANK (Origin), PRETORIA BLOED STREET MAIN TAXI RANK (Destination) -GPTSHSOTOA3601(1000MW1001FJ00051943)FROM SOSHANGUVE RIETGART MAIN TAXI RANK, LOAD, TURN RIGHT INTO BUITEKANT STREET, PROCEED AND TURN LEFT INTO COMMISSIONER STREET, LOAD, PROCEED INTO R80, PROCEED AND WONDERPARK SHOPPING COMPLEX, PROCEED AND TURN RIGHT INTO D.F MALAN ROAD, LOAD AND OFFLOD, TURN LEFT INTO BOOM STREET, LOAD AND OFFLOAD, PROCEED AND TURN RIGHT INTO SCHUBBART STREET, LOAD AND OFFLOAD, TURN LEFT INTO VERMUELEN STREET, OFFLOAD AND LOAD, TURN LEFT INTO DU TOIT STREET, OFFLOAD AND LOAD, TURN RIGHT INTO BLOED STREET MAIN TAXI RANK. DROP OFF AND LOAD.

RETURN ROUTE

FROM PRETORIA BLOED STREET MAIN TAXI RANK, LOAD, TURN RIGHT INTO BLOED STREET, RIGHT INTO D.F MALAN, PROCEED ON THE SAME ROUTE AS TAKEN ON FORWARD JOURNEY.

- 7.2.) Current List of Routes
- 7.2.1.) Minibus taxi-type service
- 7.2.1.1. SOSHANGUVE RIETGAT MAIN TAXI RANK (Origin), ALL LOCAL OPERATIONS (Destination) -GPTSH(SOTOA)3608(1001OK1001UN00055571)FROM ALL SECTIONS OF SOSHNGUVE i.e. BLOCKS AA, BB, CC, DD, FF, GG, HH, JJ, KK, MM, NN, SS, TT, XX, UU, YY, WW, F, G, L, M, N, P, R, S, T, U, V, W, X, Y AND EXTENSIONS 1 – 13 AND ALL FUTURE EXTENSIONS AND RETURN.
- 7.2.1.2. SOSHANGUVE RIETGAT MAIN TAXI RANK (Origin), WONDERPARK SHOPPING COMPLEX TAXI RANK (Destination) - GPTSH(SOTOA)3607.A1(10010K1001UM00055570)FROM SOSHANGUVE RIETGAT MAIN TAXI RANK, LOAD, TURN RIGHT INTO BUITEKANT STREET, PROCEED AND PASS COMMISSIONER STREET, PROCEED ALONG SIDE BLOCK M, OFFLOAD AND LOAD, PROCEED STAIGHT BETWENN BLOCK UU AND WW, OFFLOAD AND LOAD. TURN LEFT INTO M20, TURN RIGHT INTO BLOCK XX, PROCEED INTO BLOCK XX INFORMAL TAXI RANK, LOAD AND OFFLOAD, PROCEED AND TURN LEFT INTO M20, TURN LEFT INTO M20 BETWEEN EXT.4,5, AND 9, PROCEED STRAIGHT INTO TURN RIGHT INTO PIET PRETORIUS STREET, TURN RIGHT INTO ROSSLYN TAXI RANK, LOAD AND OFFLOAD, PROCEED AND TURN RIGHT INTO PIET PRETORIUS STREET, TURN LEFT INTO R566, TURN RIGHT INTO DOREEN STREET, OFFLOAD AND LOAD, TURN LEFT INTO FIRST ROAD, TURN RIGHT INTO HENDRICH STREET, PROCEED AND ENTER WONERPARK SHOPPING COMPLEX INFORMAL TAXI RANK. OFFLOAD AND LOAD.

RETURN USING SAME ROUTE

- 7.2.1.3. SOSHANGUVE RIETGAT MAIN TAXI RANK (Origin), WONDERPARK SHOPPING COMPLEX TAXI RANK (Destination) - GPTSH(SOTOA)3607(10010K1001UM00055569)FROM SOSHANGUVE RIETGAT MAIN TAXI RANK, LOAD, TURN RIGHT INTO BUITEKANT STREET, PROCEED AND PASS COMMISSIONER STREET, PROCEED ALONG SIDE BLOCK M, OFFLOAD AND LOAD, TURN RIGHT INTO RUTH FIRST, OFFLOAD AND LOAD, TURN LEFT INTO M17 CENTRAL HOUSE ROAD, OFF LOAD AND LOAD, PROCEED AND TURN LEFT INTO M20 BETWEEN EXT.8 AND 3, PROCEED AND TURN RIGHT INTO M20, BETWEEN EXT.4,5, AND 9, PROCEED STRAIGHT INTO TURN RIGHT INTO PIET PRETORIUS STREET, TURN RIGHT INTO ROSSLYN TAXI RANK, LOAD AND OFFLOAD, PROCEED AND TURN RIGHT INTO PIET PRETORIUS STREET, TURN LEFT INTO R566, TURN RIGHT INTO DOREEN STREET, OFFLOAD AND LOAD, TURN LEFT INTO FIRST ROAD, TURN RIGHT INTO HENDRICH STREET, PROCEED AND ENTER WONERPARK SHOPPING COMPLEX INFORMAL TAXI RANK. OFFLOAD AND LOAD.
- 7.2.1.4. SOSHANGUVE TRANSFER TEMPORARY TAXI RANK (Origin), WINTERVELD CHECKERS SHOPPING CENTRE

(Destination) - GPTSHSOTOA3602(10010M12056F00052053)FROM SOSHANGUVE TRANSFER TEMPORARY TAXI RANK, LOAD, PROCEED STRAIGHT INTO COMMISSIONER STREET, OFFLOAD AND LOAD, PROCEED TO WALTER, OFFLOAD AND LOAD,PROCEED ALONG BLOCK E AND LEWATE POLICE STATION, OFFLOAD AND LOAD, PROCEED TO MAGATOE, OFFLOAD AND LOAD, PROCEED INTO CHECKERS SHOPPING CENTRE, OFFLOAD AND LOAD.

RETURN BACK USING THE SAME ROUTE.

7.2.1.5. SOSHANGUVE RIETGAT MAIN TAXI RANK (Origin), GA-RANKUWA GEORGE MUKHARI HOSPITAL TAXI RANK (Destination) - GPTSHSOTOA3604(1000MW1000MP00051942)FROM SOSHANGUVE TRANSFER TAXI RANK, LOAD, TURN RIGHT INTO BUITEKANT STREET, TURN RIGHT INTO RUTH FIRST STREET, LEFT INTO M17, PROCEED STRAIGHT BETWEEN BLOCK TT AND EXT 1, PASS M20, PROCEED STRAIGHT BETWEEN EXT 8 AND 11, AND FUTURE EXT 15, OFFLOAD AND LOAD ALL THE WAY, TURN RIGHT INTO GA-RANKUWA/ GEORGE MUKHARI HOSPITAL TAXI RANK, OFFLOAD AND LOAD.

RETURN BACK THE SAME ROUTE ... UP UNTIL SOSHANGUVE RIETGAT MAIN TAXI RANK.

7.2.1.6. SOSHANGUVE RIETGAT MAIN TAXI RANK (Origin), GA-RANKUWA GEORGE MUKHARI HOSPITAL TAXI RANK (Destination) - GPTSHSOTOA3603(1000MW1000MP00051941)FROM SOSHANGUVE TRANSFER TAXI RANK, LOAD, PROCEED INTO COMMISSIONER STREET, PASS BUITEKANT STREET, PROCEED AND TURN LEFT AT WALTER'S GARAGE, LOAD AND OFFLOAD ALL THE WAY, TURN LEFT INTO LOVEDAY STREET, TURN RIGHT IN BETWEEN BLOCK C AND UX, PROCEED AND TURN LEFT INTO LUCAS MANGOPE HIGHWAY, PROCEED STRAIGHT INTO ZONE 16, PROCEED AND TURN LEFT INTO ZONE 1, TURN LEFT INTO GA-RANKUWA GEORGE MUKHARI HOSPITAL TAXI RANK, OFFLOAD AND LOAD.

RETURN BACK USING THE SAME ROUTE......UP UNTIL SOSHANGUVE TRANSFER TEMPORARY TAXI RANK.

Gazette Number:

- 1) AOGPGP0113415 2) ME RAMPYAPEDI 6701010843081 5
- 3) 9861 MODJADJI STREET, ATTERIDGEVILLE, TSHWANE, 0008 Atteridgeville Saulsville Taxi Owners Association
 5) 1 x 9 (Seating)

GPGTSHW 628 (20 May 2013)

- 4) LGPGP0140287 Transfer of OL
- 6)

7.1.) Proposed List of Routes

7.1.1.) Minibus taxi-type service

7.1.1.1. MPHALANE MAIN TAXI RANK (Origin), BLOED STREET RETAIL PARK MAIN TAXI RANK (Destination) -GPTSHASTOA0201(1000K01001Q500052573)FROM MPHALANE MAIN TAXI RANK,LOAD,TURN INTO RIGHT INTO MAUNDE STREET,TURN LEFT INTO HLAHLA STREET,TURN RIGHT INTO MAREKA STREET,JOIN SEISO STREET,TURN RIGHT INTO R104, PROCEED ,DROP OFF AND LOAD,TURN LEFT INTO BOOM STREET,TURN LEFT INTO ANDRIES STREET,TURN RIGHT INTO VERMEULIN STREET,TURN LEFT INTO DU-TOIT STREET, ENTER BLOED STREET RETAIL PARK MAIN TAXI RANK.

RETURN:

FROM PRETORIA RETAIL PARK MAIN TAXI RANK, LOAD, TURN LEFT INTO BLOED STREET, TURN LEFT INTO DF MALAN ROAD, TURN RIGHT INTO R104, DROP OFF AND LOAD, PROCEED STRAIGHT, TURN LEFT INTO SEISO STREET, JOIN MAREKA STREET, TURN LEFT INTO HLAHLA STREET, TURN RIGHT MAUNDE STREET, DROP OFF AND LOAD, PROCEED INTO EXTENTION 6,7,17 DROP OFF ONLY, RETURN BACK TO MPHALANE MAIN TAXI RANK.

7.1.1.2. MPHALANE MAIN TAXI RANK (Origin), BLOED STREET RETAIL PARK MAIN TAXI RANK (Destination) -GPTSHASTOA0201A1(1000K01001Q500052574)ALTERNATIVE:A1 FROM MPHALANE MAIN TAXI RANK,LOAD,TURN RIGHT INTO R104,TURN LEFT INTO PAND ROAD,DROP OFF AND LOAD,PROCEED TO LUITUS TURN RIGHT INTO ARCADIAN,OFFRAMP INTO N4 TO KWAGAA PLAZA,JOIN VOM HAGEN STREET,TURN RIGHT DF MALN ,TURN LEFT INTO STRUBEN STREET,TURN RIGHT INTO SHURBAT STREET,TURN LEFT INTO VERMEULIN STREET,TURN LEFT INTO DU-TOIT STREET,ENTER BLOED STREET RETAIL PARK MAIN TAXI RANK.

RETURN:

FROM PRETORIA RETAIL PARK MAIN TAXI RANK, LOAD, TURN LEFT INTO BLOED STREET, TURN LEFT INTO DF MALAN ROAD, TURN LEFT INTO VOM-HAGEN STREET, JOIN N4, OFF-RAMP JOIN ARCADIAN STREET, PROCEED TURN LEFT INTO LAUTUS STREET, PASS LUITUS SECTION JOIN R104, DROP OFF, TURN LEFT INTO MASUPA STREET, ENTRE MPHALANE MAIN TAXI RANK.

7.1.1.3. MPHALANE MAIN TAXI RANK (Origin), VANDERWALT STREET TAXI RANK (Destination) -GPTSHASTOA0202(1000K01000LC00052575)FROM MPHALANE MAIN TAXI RANK,LOAD,TURN RIGHT INTO MAUNDE STREET,TURN LEFT INTO KWAGGA ROAD,TURN RIGHT INTO SOUTER STREET,DROP OFF AND LOAD,JOIN SCHUMAN STREET,DROP OFF ONLY,PROCEED,TURN LEFT INTO DU-TOIT STREET,DROP OFF,TURN LEFT INTO PRETORIUS STREET,TURN RIGHT INTO WANDER-WALT STREET, WANDER WALT TAXI RANK.

RETURN:

FROM WANDER- WALT MAIN TAXI RANK, LOAD, TURN LEFT INTO PROES STREET, TURN LEFT INTO SCHURBAT STREET, TURN RIGHT INTO SKINNNER STREET, JOIN MICHEL STREET, DROP OFF AND LOAD, TURN LEFT INTO KWAGGA ROAD, DROP OFF AND LOAD, TURN RIHGT INTO MAUNDE STREET, ENTER MPHALANE MAIN TAXI RANK.

ALTERNATIVE RETURN:

FROM WANDER- WALT MAIN TAXI RANK, LOAD, TURN LEFT INTO PROES STREET, RIGHT INTO DF MALAN ROAD TURN LEFT INTO VOM-HAGEN STREET, JOIN N4 PROCEED INTO KWAGGA PLAZAAR, OFF-RAMP AND JOIN ACADIAN STREET, PROCEED INTO KALAFONG HOSPITAL, DROP OFF ONLY, TURN RIGHT INTO MORWE STREET, TURN LEFT INTO KOMANE STREET, TURN RIGHT INTO RAMUSHU STREET, DROP OFF ONLY, TURN LEFT INTO SEKHU STREET, TURN RIGHT INTO RAMOKGOPA STREET, ENTER MPHALANE MAIN TAXI RANK.

7.1.1.4. ATTERIDGEVILLE MPHALANE MAIN TAXI RANK (Origin), LAUDIUM MAIN TAXI RANK (Destination) -GPTSHASTOA0203(1000JT1001QF00052576)FROM MPHALANE MAIN TAXI RANK,LOAD,TURN RIGHT INTO MAUNDE STREET,PROCEED STRAIGHT INTO ISCOR TAXI RANK DROP ONLY,ALONG THE ROUTE OF DROP OFF AND LOAD,TURN LEFT INTO KWAGA ROAD,TURN RIGHT INTO TRANSORANGE STREET,DROP OFF AND LOAD,TURN LEFT INTO KWAGA ROAD,TURN RIGHT INTO JEWEL STREET,TURN RIGHT INTO TANGERINE STREET,PROCEED STRAIGHT TO 9TH STREET,ENTER LAUDIUM MAIN TAXI RANK.

RETURN:

FROM LAUDIUM MAIN TAXI RANK,LOAD,TURN LEFT INTO JEWEL STREET,PROCEED AND TURN LEFT INTO KWAGA ROAD,TURN LEFT INTO ISCOR TAXI RANK DROP OFF AND LOAD,TURN RIGHT INTO MAUNDE STREET,DROP OFF ONLY,PROCEED AND DROP OFF INTO BRAZAVILLE,EXTENTION 6,DROP OFF ONLY,EXTERNTION 17, PHOMOLONG DROP OFF ONLY,JOIN MAUNDE STREET, ENTER MPHALANE MAIN TAXI RANK.

- 7.1.1.5. MPHALANE MAIN TAXI RANK (Origin), ISCOR MAIN TAXI RANK (Destination) -GPTSHASTOA0204(1000K01000K900052581)FROM MPHALANE MAIN TAXI RANK, TURN RIGHT INTO MAUNDE STREET, PROCEED STRAIGHT TURN LEFT INTO SEKHU STREET, TURN RIGHT INTO MORWE STREET, TURN LEFT INTO TLOU STREET, TURN RIGHT INTO R104, TURN LEFT INTO CITRON STREET, TURN LEFT INTO MAKHOSONKE STREET, TURN LEFT INTO RUTH FIRST, JOIN CITRON STREET, TURN LEFT INTO TLOU STREET, TURN RIGHT INTO MORWE STREET, TURN LEFT INTO SEKHU STREET, TURN LEFT INTO MAUNDE STREET, TURN RIGHT INTO MORWE STREET, TURN LEFT INTO SEKHU STREET, TUNR LEFT INTO MAUNDE STREET, PROCEED STRAIGHT INTO ISCOR MAIN TAXI RANK, RETURN SAME ROUTE
- 7.1.1.6. ATTERIDGEVILLE MPHALANE MAIN TAXI RANK (Origin), SAUSVILLE STATION MAIN TAXI RANK (Destination) -GPTSHASTOA0205(1000JT1000K100052583)FROM ATTRIDGEVILLE MAIN TAXI RANK,LOAD,TURN LEFT INTO MAUNDE STREET,TURN RIGHT INTO MASUPA STREET,PROCEED STRAIGHT,PASS SAULSVILLE STATION,DROP OFF AND LOAD,TURN RIGHT INTO SEKHU STREET,DROP OFF AND LOAD,TURN RIGHT INTO MAUNDE STREET,ENTRE MPHALANE MAIN TAXI RANK.RETURN BACK USING THE SAME ROUTE
- 7.1.1.7. ATTERIDGEVILLE MPHALANE MAIN TAXI RANK (Origin), SAUSVILLE STATION MAIN TAXI RANK (Destination) -GPSHASTOA0205A1(1000JS1000K100052586)ALTERNATIVE:A1 FROM MPHALANE MAIN TAXI RANK ,LOAD,TURN LEFT INTO MAUNDE STREET,PROCEED STRAIGHT INTO PHOMOLONG SECTION,DROP OFF AND LOAD ,BRAZAVILLE, DROP OFF AND LOAD MABUNDA SECTION,DROP OFF AND LOAD,EXTENTION 17,DROP OFF AND LOAD,SUPERMAKET DROP OFF AND LOAD,TURN LEFT INTO MOJAJI STREET,TURN LEFT INTO TLHAKOLE STREET,TURN RIGHT INTO CHAUKE STREET, PROCEED TURN LEFT INTO MASUPA STREET,PROCEED STRAIGHT INTO SAUSVILLE STATION.RETUN BACK SAME ROUTE. BACK TO MPHALANE MAIN TAXI RANK.
- 7.1.1.8. MPHALANE MAIN TAXI RANK (Origin), KALAFONG HOSPITAL TAXI RANK (Destination) -GPTSHASTOA0206(1000K01000K300052588)FROM MPHALANE MAIN TAXI RANK, ,TURN LEFT INTO MAUNDE STREET,TURN LEFT INTO KHOZA STREET,DROP OFF AND LOAD,PROCEED STRAIGHT TO TECHNICAL,DROP OFF AND LOAD,TURN RIGHT INTO KALAFONG MAIN TAXI RANK,RETURN BACK SAME ROUTE TO MPHALANE MAIN TAXI RANK
- 7.1.1.9. MPHALANE MAIN TAXI RANK (Origin), KALAFONG HOSPITAL TAXI RANK (Destination) -GPTSHASTOA0206A1(1000K01000K300052589)ALTERNATIVE A1: FROM MPHALANE MAIN TAXI RANK,LOAD,TURN RIGHT INTO MAUNDE STREET,DROP OFF AND LOAD,TURN LEFT INTO HLAHLA STREET,TURN RIGHT INTO MAREKA STREET,JOIN SEEISO STREET,DFROP OFF AND LOAD,TURN RIGHT INTO KALAFONG HOSPITAL,DROP OFF AND LOAD,RETURN BACK SAME ROUTE TO MPHALANE MAIN TAXI RANK
- 7.1.1.1 MPHALANE MAIN TAXI RANK (Origin), LAUDIUM MAIN TAXI RANK (Destination) -GPTSHASTOA0207(1000K01001QF00052590)FROM MPHALANE MAIN TAXI RANK,LOAD,TURN INTO RIGHT INTO MAUNDE STREET,DROP OFF AND LOAD,TURN RIGHT INTO KWAGA ROAD,TURN RIGHT INTO SCHURINEBERG STREET,ENTRE LADIUM MAIN TAXI RANK

RETURN:

FROM LAUDIUM MAIN TAXI RANK,LOAD,TURN RIGHT INTO SCHURINEBERG STREET,TURN LEFT INTO KWAGA ROAD,TURN LEFT INTO MAUNDE STREET,DROP OFF AND LOAD,PROCEED INTO EXTENTION 6,7,17,DROP OFF AND LOAD,RETURN BACK TO MPHALANE MAIN TAXI RANK.

- 7.1.1.1 MPHALANE MAIN TAXI RANK (Origin), ATTERIDGEVILLE STATION TAXI RANK (Destination) -GPTSHASTOA0208(1000K01000JT00052592)FROM MPHALANE MAIN TAXI RANK, TURN RIGHT INTO MAUNDE STREET, TURN RIGHT INTO HLAHLA STREER, PROCEED STRAIGHT TURN LEFT INTO LETSWALO STREET, TURN LEFT INTO MADIBA STREET, DROP OFF AND LOAD, TURN RIGHT INTO MAGOMBANE STREET, TURN LEFT INTO MAUNDE STREET, TURN RIGHT INTO HLAHLA STREET, PROCEED STRIAGHT INTO MORWE STREET, TURN LEFT INTO MAUNDE STREET, TURN RIGHT INTO HLAHLA STREET, PROCEED STRIAGHT INTO MORWE STREET, TURN RIGHT ENTER ATTRIDGEVILLE STATION, DROP OFF AND LOAD, RETURN BACK SAME ROUTE BACK TO MPHALANE MAIN TAXI RANK.
- 7.1.1.1 MPHALANE MAIN TAXI RANK (Origin), EXTENSION 6,7&17;RAZAVILLE;PHOMOLONG (Destination) -GPTSHASTOA0209(1000K01000GX00052593)FROM MPHALANE MAIN TAXI RANK,TURN LEFT INTO MAUNDE STREET,PROCEED,PASS PHOMOLONG SECTION,DROP OFF AND LOAD,BRAZAVILLE,SUPERMARKET DROP OFF AND LOAD,TURN LEFT INTO MASUPA STREET,TURN RIGHT INTO RAMOKGOPA STREET DROP OFF AND LOAD,TURN LEFT INTO KOMANE STREET,TURN RIGHT INTO MORWE STREET,RETURN BACK SAME ROUTE TO MPHALANE MAIN TAXI RANK.

7.1.1.1 MPHALANE MAIN TAXI RANK (Origin), PRETORIA RETAIL PARK MAIN TAXI RANK (Destination) -

GPTSHASTOA0210(1000K01001MX00052594)FROM MPHALANE MAIN TAXI RANK,TURN LEFT INTO MASUPA STREET,TURN RIGHT INTO CHURCH STREET (R104),TURN LEFT INTO DF MALAN ROAD,TURN RIGHT INTO BOOM STREET,TURN LEFT INTO MARABASTARD MAIN TAXI RANK,DROP OFF ONLY,TURN RIGHT INTO ANDRIES STREET,TURN LEFT INTO VERMEULIN STREET,TURN LEFT INTO VANDER-WALT MAIN TAXI RANK.

RETURN:

FROM WANDER- WALT MAIN TAXI RANK, LOAD, TURN LEFT INTO PROED STREET, RIGHT INTO DF MALAN ROAD, OFF-RAMP INTO T.U.T, TURN LEFT INTO VAN-DEMBERG STREET, TURN RIGHT INTO STAATSARTILLERIE STREET, TURN LEFT INTO DUPLESSI STREET, TURN LEFT INTO ALBERTINO STREET, TURN RIGHT INTO MOKEL STREET, TURN LEFT INTO SECHARACHANG STREET, TURN RIGHT INTO N4, OFFRAMP INTO ARCADIAN STREET, TURN LEFT INTO LAUTUS STREET, PROCEED TO LAUTUAS EXTENTION, TURN RIGHT JOIN R104, TURN LEFT INTO MASUPA STREET, TURN RIGHT INTO MAUNDE STREET, JOIN R511, TURN LEFT INTO R512, TURN LEFT INTO R104, PROCEED INTO BROEDERSTROOM TAXI RANK, DROP OFF AND LOAD, PROCEED AND TURN RIGHT INTO MPHALANE MAIN TAXI RANK.

- 1) AOGPGP0113420 2) SE MATHIBELA 5505056224085 0
- 3) 15945 MAMELODI EAST, P O RETHABILE, PRETORIA, 0122 MAMELODI AMALGAMATED TAXI ASSOCIATION
 5) 1 x 22 (Seating)

Gazette Number: GPGTSHW 628 (20 May 2013)

4) LGPGP0132941 Amendment of Route

6)

- 7.1.) Proposed List of Routes
- 7.1.1.) Minibus taxi-type service
- 7.1.1.1. DENNEBOOM/MAMELODI EAST TAXI RANK (Origin), MIDRAND/ALEXANDRA/SANDTON CITY (Destination) -GPTSHMATA1927(1001MY1001KO10052121)FROM DENNEBOOM/MAMELODI EAST MAIN TAXI RANK, LOAD, PROCEED INTO MASAKHANE ROAD, PROCEED INTO WATLOO ROAD, PROCEED STRAIGHT INTO WATERMEYER ROAD, PROCEED AND TURN RIGHT INTO N4 WEST, PROCEED AND TURN LEFT N1 SOUTH, PROCEED AND PASS CENTURION, PROCEED TURN LEFT INTO OLD JOHANNESBURG ROAD, PROCEED AND TURN RIGHT INTO BRAKFONTEIN ROAD, PROCEED AND TURN LEFT INTO OLD JOHANNESBURG ROAD. PROCEED AND TURN RIGHT INTO R562 WEST, TURN LEFT INTO NOORDWYK LEYER ROAD, PLROCEED AND TURN LEFT INTO VODACOM BOULEVARD, OFFLOAD ONLY, TURN BACK INTO BOULEVARD ROAD, PROCEED AND TURN LEFT INTO NOORDWYK LEYER ROAD, PROCEED AND TURN LEFT INTO NEW ROAD AVENUE, PROCEED AND TURN RIGHT INTO OLD PRETORIA MAIN ROAD, PROCEED AND TURN LEFT INTO SUID STREET, PROCEED INTO MIDRAND TAXI RANK, OFFLOAD ONLY, TURN RIGHT INTO SUID STREET, TURN LEFT INTO OLD PRETORIA MAIN ROAD, PROCEED AND TURN RIGHT INTO ALLENDALE ROAD, TURN LEFT MI SOUTH, PROCEED AND OFFRAMP LEFT INTO WOODMEAD ROAD, PROCEED AND TURN LEFT INTO WOODMEAD DRIVE, PROCEED AND TURN RIGHT INTO PRETORIA MAIN ROAD, PROCEED AND TURN LEFT INTO WATT AVENUE. PROCEED AND TURN LEFT INTO THIRD AVENUE, PROCEED INTO ALEXANDER MAIN TAXI RANK, OFFLOAD ONLY, PROCEED AND TURN RIGHT INTO THIRD AVENUE, PROCEED AND TURN LEFT INTO OLD PRETORIA MAIN ROAD, PROCEED AND TURN RIGHT INTO M85 (ARTRIGHT DRIVE), PROCEED AND TURN LEFT INTO KATHERINE AVENUE, TURN RIGHT SANDTON CITY MAIN TAXI RANK, OFFLOAD AND LOAD.

RETURN BACK USING SAME ROUTE.

7.1.1.2. DENNEBOOM/MAMELODI EAST TAXI RANK (Origin), HAMMANSKRAAL/KOPANONG MAIN TAXI RANK (Destination) - GPTSHMATA1928(1001MY1001N100052122)FROM DENNEBOOM STATION MAIN TAXI RANK, LOAD, TURN LEFT INTO TSAMAYA ROAD, PROCEED STRAIGHT INTO STORMVOEL STREET, PROCEED AND TURN RIGHT INTO N1 NORTH, PROCEED TURN LEFT AT WALLMANSTHAL OFF RAMP, TURN RIGHT INTO R101 NORTH, PROCEED AND CROSS DOUGLAS ROAD, PROCEED AND TURN LEFT INTO HAMMANSKRAAL/KOPANONG MAIN TAXI RANK.

FROM HAMMANSKRAAL KOPANONG MAIN TAXI RANK, LOAD, TURN RIGHT INTO HERMAN STREET, TURN RIGHT INTO R101, TURN LEFT TOWARDS WALLMANSTHAL ROAD, PROCEED AND TURN RIGHT INTO N1 SOUTH, PROCEED AND TURN LEFT INTO STORMVOEL/MAMELODI OFF RAMP, PROCEED AND TURN LEFT STORMVOEL ROAD, PROCEED AND TURN RIGHT INTO MASAKHANE ROAD, TURN RIGHT INTO ZASM STREET, PROCEE INTO DENNEBOOM MAIN TAXI RANK. OFFLOAD AND LOAD

7.1.1.3. DENNEBOOM STATION MAIN TAXI RANK (Origin), EKANGALA TEMPORARY ALLOCATED TAXI RANK (Destination) - GPTSHMATA1929(1001MY1201D410052123)FROM DENNEBOOM STATION LOAD, TURN RIGHT INTO TSAMAYA ROAD, PROCEED AND TURN LEFT INTO BAVIAAN ROAD,PROCEED AND RIGHT INTO CULLINAN ROAD, PROCEED AND PASS CULLINAN SHOPPING CENTRE, PROCEED AND TURN LEFT INTO BRONKORSPRUIT ROAD, PROCEED AND TURN RIGHT INTO EKANGALA TAXI RANK, OFFLOAD AND LOAD.

RETURN SAME ROUTE

- 7.1.1.4. DENNEBOOM/MAMELODI EAST TAXI RANK (Origin), WONDERBOOM STATION/WONDERPARK/ROSSLYN (Destination) - GPTSHMATA1931(1001MY1000N800052124)FROM DENNEBOOM/MAMELODI EAST TAXI RANK LOAD, INTO TSAMAYA ROAD PROCEED AND JOIN STORMVOEL PROCEED TURN RIGHT INTO N1 TO PIETERSBURG PROCEED TURN LEFT INTO ZAMBESI DRIVE PROCEED PASS KOLONADE, SINOVILLE PROCEED AND TURN RIGHT INTO LAVENDER ROAD, TURN LEFT INTO ONDERSTEPOORT ROAD TURN LEFT INTO M1 TO PRETORIA PROCEED UPTO WONDERBOOM STATION DROP OFF AND LOAD, TURN RIGHT INTO RACHEL DE BEER STREET PROCEED PASS THERESA PARK DROP OFF, PROCEED ON RACHEL DE BEER, PROCEED AND JOIN BRITS ROAD, CROSS OVER (R80) MABOPANE HIGHWAY TURN RIGHT INTO HEINRICH AVENUE TURN RIGHT INTO WONDERPARK SHOPPING CENTRE DROP OFF AND LOAD, FROM WONDERPARK SHOPPING CENTRE TURN LEFT INTO HEINRICH AVENUE TURN LEFT INTO BRITS ROAD PROCEED AND TURN LEFT INTO R80 MABOPANE HIGHWAY PROCEED UNTIL AT ROSSLYN OFF RAMP TURN LEFT INTO BRITS ROAD PROCEED AND JOIN ROSSLYN ROAD INTO ROSSLYN SHOPPING CENTRE DROP OFF AND LOAD,
 - RETURN BACK SAME ROUTE TO WONDERBOOM STATION, TURN RIGHT INTO ONDERSTEPOORT ROAD PROCEED AND TURN RIGHT INTO LAVENDER ROAD PROCEED AND TURN LEFT INTO ZAMBESI ROAD PROCEED, PASS SINOVILLE, PASS KOLONADE PROCEED AND TURN RIGHT INTO N1 SOUTH PROCEED AND

1

TURN LEFT INTO STORNVOEL / MAMELODI OFF RAMP PROCEED AND TURN LEFT STORMVOEL ROAD TURN RIGHT INTO MASAKHANE ROAD TURN RIGHT INTO ZASM STREET, TURN RIGHT INTO DENNEBOOM STATION DROP OFF.

7.1.1.5. DENNEBOOM/MAMELODI EAST TAXI RANK (Origin), WONDERBOOM STATION/WONDERPARK/ROSSLYN (Destination) - GPTSHMATA1931A1(1001MY1000N900052125)FROM DENNEBOOM/MAMELODI EAST TAXI RANK LOAD, INTO TSAMAYA ROAD PROCEED AND JOIN STORMVOEL PROCEED TURN RIGHT INTO N1 TO PIETERSBURG PROCEED TURN LEFT INTO ZAMBESI DRIVE PROCEED PASS KOLONADE, SINOVILLE PROCEED AND TURN RIGHT INTO LAVENDER ROAD, TURN LEFT INTO ONDERSTEPOORT, PROCEED AND PASS AKASIA, PROCEED AND JOIN BRITS ROAD PROCEED AND JOIN ROSSELYN ROAD, PROCEED STRAIGHT INTO ROSSLYN TAXI RANK DROP OFF AND LOAD.

RETURN BACK THE SAME ROUTE. DROP OFF AND LOAD.

7.1.1.6. DENNEBOOM/MAMELODI EAST TAXI RANK (Origin), TEMBISA OAKMOOR TAXI RANK (Destination) -GPTSHMATA1932(1001MY1001MK10052126)FROM DENNEBOOM/MAMELODI EAST TAXI RANK LOAD, PROCEED AND JOIN MASAKHANE ROAD, PROCEED AND JOIN WATLOO ROAD, PROCEED AND JOIN WATER MEYER ROAD, TURN RIGHT INTO N4 WEST, PROCEED AND TURN LEFT INTO N1 SOUTH, PROCEED TURN LEFT INTO JAN SMUTS OFF RAMP (R21) PROCEED AND TURN LEFT INTO OLIFANTSFONTEIN OFF RAMP, TURN RIGHT OLD KEMPTON PARK ROAD DROP OFF, PROCEED STRAIGHT AND TURN LEFT INTO OLD KEMPTON PARK DROP OFF ROAD, TURN RIGHT INTO TEMBISA SOUTH ROAD DROP OFF, PROCEED AND TURN LEFT INTO BRIAN MAZIBUKO STREET DROP OFF, PROCEED STRAIGHT INTO TEMBISA OAKMOOR TAXI RANK DROP OFF AND LOAD.

RETURN BACK THE SAME ROUTE.

7.1.1.7. DENNEBOOM/MAMELODI EAST TAXI RANK (Origin), TEMBISA OAKMOOR TAXI RANK (Destination) -GPTSHMATA1932A1(1001MY1001MK10052127)FROM DENNEBOOM/MAMELODI EAST TAXI RANK LOAD, PROCEED AND JOIN MASAKHANE ROAD, PROCEED AND JOIN WATLOO ROAD, PROCEED AND JOIN WATER MEYER ROAD, TURN RIGHT INTO N4 WEST, PROCEED AND TURN LEFT INTO N1 SOUTH, PROCEED TURN LEFT INTO BOTHA AVENUE, DROP OFF AT IRENE STATION, PROCEED AND JOIN IRENE ROAD, PROCEED STRAIGHT UNTIL AT OLIFANTS FONTEIN ROAD DROP OFF, PROCEED AND PASS TEMBISA HOSPITAL DROP OFF, PROCEED AND JOIN BRIAN MAZIBUKO STREET, PROCEED STRAIGHT INTO TEMBISA OAKMOOR TAXI RANK DROP OFF AND LOAD.

RETURN BACK THE SAME ROUTE.

7.1.1.8. DENNEBOOM STATION MAIN TAXI RANK (Origin), NELLMAPIUS\EXT1,2,3,4 (Destination) -GPTSHMATA1916(1001MY1001PO00052312)FROM DENNEBOOM STATION MAIN TAXI RANK .TURN LEFT INTO MASAKHANE ROAD,JOIN SIMON VERMOOTEN ROAD,DROP OFF AND LOAD,TURN LEFT INTO PRETORIA ROAD,TURN LEFT INTO LOV DRIVE AVENUE INTO NELLMAPIUS. DROP OFF AND LOAD.

RETURN BACK THE SAME ROUTES.

- 7.1.1.9. DENNEBOOM/MAMELODI EAST TAXI RANK (Origin), Cullinan (Oak Ave & R513) (Destination) -GPTSH(MATA)1930(1001QA1000Q210120460)FROM DENNEBOOM/ MAMELODI EAST TAXI RANK LOAD, TURN RIGHT INTO TSAMAYA ROAD, PROCEED AND TURN LEFT INTO BAVIAAN ROAD, PROCEED AND RIGHT INTO CULLINAN ROAD, PROCEED STRAIGHT INTO CULLINAN SHOPPING CENTRE DROP OFF AND LOAD,AND RETURN BACK SAME ROUTE TO DENNEBOOM /MAMELODI EAST TAXI RANK.
- 7.1.1.1 DENNEBOOM STATION MAIN TAXI RANK (Origin), PRETORIA BLOED STREET MAIN TAXI RANK (Destination) -GPTSHMATA1901(1001MY1001OL00052037)FROM DENNEBOOM/MAMELODI EAST TAXI RANK, LOAD, TURN LEFT INTO TSAMAYA ROAD,PROCEED TO WATLOO ROAD, TURN RIGHT INTO OLD PRETORIA ROAD, PROCEED INTO CHURCH STREET, PROCEED AND TURN LEFT INTO PRINSLOO STREET,TURN RIGHT INTO PRETORIUS STREET, TURN RIGHT INTO VANDER WALT STREET, PROCEED AND TURN RIGHT INTO BLOED STREET TAXI RANK, OFFLOAD AND LOAD. OFFLOAD AND LOAD ALL THE WAY.

RETURN ROUTE:

FROM BLOED STREET MAIN TAXI RANK, LOAD, TURN RIGHT INTO PRINSLOO STREET, PROCEED AND TURN LEFT INTO VERMELEUN STREET, PROCEED INTO CHURCH STREET, PROCEED TO OLD PRETORIA ROAD, PROCEED AND TURN LEFT INTO WATLOO ROAD, TURN INTO ZASM STREET, TURN INTO MASAKHANE ROAD, PROCEED AND ENTER DENNEBOOM/ MAMELODI EAST TAXI RANK, OFFLOAD AND LOAD ALL THE WAY.

7.1.1.1 DENNEBOOM/MAMELODI MAIN TAXI RANK (Origin), PRETORIA CBD (Destination) -GPTSHMATA1901A1(1001MY1001OL00052038)ALTERNATIVE 1. FROM DENNEBOOM STATION MAIN TAXI RANK, PROCEED AND JOIN PRETORIUS STREET, COLBAYN, PROCEED AND TURN LEFT INTO HEMILTON ROAD, TURN RIGHT IN EASLYN STREET, PROCEED TO SUNNYSIDE, JOIN SKINNER STREET, TURN RIGHT VAN DER WALT STRET, PROCEED INTO BLOED STREET, PROCEED TO BLOED STREET MAIN TAXI RANK, OFFLOAD ONLY,

RETURN ROUTE:

FROM BLOED STREET MAIN TAXI RANK, TURN RIGHT INTO BOOM STREET, TURN RIGHT INTO PRINSLOO STREET, LOAD, PROCEED AND TURN LEFT INTO SCHOEMAN STREET, PROCEED STRAIGHT INTO N4 EAST, TURN LEFT INTO WATERMEYER STREET, PROCEED STRAIGHT INTO WATLOO ROAD, PROCEED AND TURN LEFT INTO ZASM STREET, PROCEED AND TURN RIGHT INTO MASAKHANE STREET, PROCEED AND ENTER DENNEBOOM STATION MAIN TAXI RANK. OFFLOAD AND LOAD.

7.1.1.1 DENNEBOOM STATION MAIN TAXI RANK (Origin), BOSMAN STATION TAXI RANK (Destination) -GPTSHMATA1902(1001MY1001K100052041)FROM DENNEBOOM STATION MAIN TAXI RANK, LOAD, PROCEED STRAIGHT INTO MASAKHANE ROAD, PROCEED STRAIGHT INTO WATLOO ROAD, PROCEED STRAIGHT INTO WATERMEYER ROAD, PROCEED AND TURN RIGHT INTO N4 WEST, PROCEED STRAIGHT INTO PRETORIUS STREET, PROCEED AND TURN LEFT INTO GORDON ROAD, LOAD AND OFFLOAD, PROCEED AND TURN RIGHT INTO DUNCAN STREET, OFFLOAD ONLY, PROCEED AND TURN RIGHT INTO LYNWOOD ROAD, LOAD AND OFFLOAD, PROCEED AND TURN RIGHT INTO PARK STREET, OFFLOAD, PROCEED AND PASS LOFTUS STADIUM, PROCEED AND TURN LEFT INTO ANDRIES STREET OFFLOAD PROCEED AND TURN RIGHT INTO BOSMAN STATION MAIN TAXI RANK, LOAD AND OFFLOAD.

RETURN USING SAME ROUTE:

7.1.1.1 DENNEBOOM/MAMELODI EAST TAXI RANK (Origin), MARABASTAD VIA GEZINA/SOUTPAN/CHAMBELIN (Destination) - GPTSHMATA1903(1001MY1001IF00052042)(A) FROM DENNEBOOM TAXI RANK, LOAD, TURN LEFT INTO TSAMAYA ROAD, PROCEED TO STORMVEOL ROAD, PROCEED TO MICHAEL BRINK STREET, TURN LEFT INTO D.F. MALAN, TURN RIGHT INTO H.F VERWOED DRIVE, PROCEED AND TURN RIGHT INTO DR SALVAGE ROAD, PROCEED TURN LEFT INTO BLOED STREET, PROCEED TURN RIGHT INTO JERUSALEM STREET, PROCEED AND ENTER JERUSALEM TAXI RANK, OFFLOAD AND LOAD ALL THE WAY.

RETURN ROUTE:

FROM JERUSALEM TAXI RANK, LOAD, PROCEED TO BOOM STREET, PROCEED AND TURN LEFT INTO DR SALVAGE STREET, PROCEED AND TURN LEFT INTO VOORTREKKER ROAD, PROCEED TURN RIGHT INTO FREDERIKA STREET, PROCEED AND STURN RIGHT INTO FRATES STREET, PROCED AND TURN LEFT INTO MICHAEL BRIK, PROCEED TO STORMVOEL ROAD, PROCEED AND TURN RIGHT INTO MASAKHANE ROAD, PROCEED AND TURN RIGHT INTO ZASM STREET, TURN RIGHT INTO MASAKHANE STREET, PROCEED AND ENTER DENNEBOOM TAXI RANK, OFFLOAD AND LOAD ALL THE WAY.

7.1.1.1 DENNEBOOM/MAMELODI EAST TAXI RANK (Origin), MARABASTAD VIA GEZINA/SOUTPAN/CHAMBELIN (Destination) - GPTSHMATA1903A1(1001MY1001IF00052044)FROM DENNEBOOM TAXI RANK, LOAD, TURN LEFT INTO TSAMAYA ROAD, PROCEED TO STORMVOEL, PROCEED AND TURN LEFT INTO SOUTPAN ROAD, PROCEED TO BLOED STREET, OFFLOAD ONLY, TURN RIGHT INTO JERUSALEM STREET, PROCEED AND ENTER JERUSALEM TAXI RANK, OFFLOAD AND LOAD ALL THE WAY.

RETURN ROUTE:

FROM JERUSALEM TAXI RANK, LOAD, TURN RIGHT INTO BOOM STREET, PROCEED TO DR SALVAGE, PROCEED TO SOUTPAN ROAD, PROCEED AND TURN LEFT INTO SOUTPAN, PROCEED INTO MICHAEL BRINK, PROCEED TO STORMVOEL, PROCEED TO MASAKHANE ROAD, PROCEED AND TURN RIGHT INTO ZASM STREET, TURN RIGHT INTO MASAKHANE STREET, PROCEED AND ENTER DENNEBOOM TAXI RANK, OFFLOAD AND LOAD ALL THE WAY.

7.1.1.1 DENNEBOOM/MAMELODI EAST TAXI RANK (Origin), MARABASTAD VIA GEZINA/SOUTPAN/CHAMBELIN (Destination) - GPTSHMATA1903A2(1001MY1001IF00052045)FROM DENNEBOOM TAXI RANK, TURN RIGHT INTO TSAMAYA ROAD, PROCEED TO STORMVOEL ROAD,PROCEED TO MICHAEL BRINK, TURN LEFT INTO CHAMBERLIAN ROAD, PROCEED TURN RIGHT INTO SOUTPAN ROAD,PROCEED TO BLOED STREET, OFFLOAD ONLY, TURN RIGHT INTO JERUSALEM STREET, PROCEED AND ENTER JERUSALEM TAXI RANK, OFFLOAD AND LOAD ALL THE WAY.

RETURN ROUTE:

FROM JERUSALEM TAXI RANK, LOAD, TURN RIGHT INTO BOOM STREET, PROCEED TO DR SALVAGE, PROCEED TO SOUTPAN ROAD, PROCEED AND TURN LEFT INTO SOUTPAN, PROCEED TO STORMVOEL, PROCEED TO MASAKHANE ROAD, PROCEED AND TURN RIGHT INTO ZASM STREET, TURN RIGHT INTO MASAKHANE STREET, PROCEED AND ENTER DENNEBOOM TAXI RANK, OFFLOAD AND LOAD ALL THE WAY 7.1.1.1 DENNEBOOM/MAMELODI EAST TAXI RANK (Origin), MARABASTAD VIA GEZINA/SOUTPAN/CHAMBELIN (Destination) - GPTSHMATA1903A3(1001MY1001IF00052051)FROM MAMELODI EAST TAXI RANK, LOAD, TURN LEFT INTO TSAMAYA ROAD, TURN RIGHT INTO CROSS ROAD, PROCEED INTO LEDWABA STREET, PROCEED INTO SIBANDA STREET, TURN RIGHT INTO TSAMAYA ROAD, PASS DENNEBOOM TAXI RANK, PROCEED TO STORMVEOL ROAD, PROCEED TO MICHAEL BRINK STREET, TURN LEFT INTO D.F. MALAN, TURN RIGHT INTO H.F VERWOED DRIVE, PROCEED AND TURN RIGHT INTO DR SALVAGE ROAD, PROCEED TURN LEFT INTO BLOED STREET, PROCEED TURN RIGHT INTO JERUSALEM STREET, PROCEED AND ENTER JERUSALEM TAXI RANK, OFFLOAD AND LOAD ALL THE WAY.

RETURN ROUTE:

FROM JERUSALEM TAXI RANK, LOAD, PROCEED TO BOOM STREET, PROCEED AND TURN LEFT INTO DR SALVAGE STREET, PROCEED AND TURN LEFT INTO VOORTREKKER ROAD, PROCEED TURN RIGHT INTO FREDERIKA STREET, PROCEED AND TURN RIGHT INTO FRATES STREET, PROCEED AND TURN LEFT INTO MICHAEL BRINK, PROCEED TO STORMVOEL ROAD, PROCEED AND TURN RIGHT INTO MASAKHANE ROAD, PROCEED INTO TSAMAYA ROAD, TURN LEFT INTO SIBANDA STREET, TURN RIGHT INTO LEDWABA STREET, PROCEED INTO CROSS ROAD, PROCEED AND TURN LEFT INTO TSAMAYA ROAD, PROCEED AND ENTER MAMELODI EAST TAXI RANK, OFFLOAD AND ALL THE WAY.

7.1.1.1 DENNEBOOM/MAMELODI EAST TAXI RANK (Origin), MARABASTAD VIA GEZINA/SOUTPAN/CHAMBELIN (Destination) - GPTSHMATA1903A4(1001MY1001IF00052052)FROM MAMELODI EAST TAXI RANK, LOAD, TURN LEFT INTO TSAMAYA ROAD, TURN RIGHT INTO CROSS ROAD, PROCEED INTO LEDWABA STREET, PROCEED INTO SIBANDA STREET, TURN RIGHT INTO TSAMAYA ROAD, PASS DENNEBOOM TAXI RANK, PROCEED TO STORMVEOL ROAD, TURN LEFT INTO SOUTPAN ROAD, PROCEED TO DR SALVAGE ROAD, PROCEED STRAIGHT INTO BLOED STREET, OFFLOAD AND LOAD, PROCEED AND TURN RIGHT INTO JERUSALEM STREET, PROCEED AND ENTER MARABASTAD MAIN TAXI RANK, OFFLOAD AND LOAD.

RETURN USING SAME ROUTE

7.1.1.1 NELLMAPIUS TAXI RANK (Origin), MARABASTAD/JERUSELEM TAXI RANK (Destination) -GPTSHMATA1904(1000PO1001IF00052069)FROM NELLMAPIUS TOWNSHIP MAIN TAXI RANK, LOAD, PROCEED TO ALWYN STREET, TURN RIGHT INTO OLD PRETORIA STREET, TURN RIGHT INTO HANS STRYDOM, TURN RIGHT INTO N4 WEST, PROCEED TO PRETORIUS STREET, PROCEED AND TURN RIGHT INTO BOSMAN STREET, PROCEED TURN LEFT INTO BLOEDSTREET, PROCEED TURN RIGHT INTO JERUSALEM STREET, PROCEED AND ENTER JERUSALEM TAXI RANK, OFFLOAD AND LOAD.

RETURN ROUTE:

FROM JERUSALEM TAXI RANK, LOAD, PROCEED TO BOOM STREET, PROCEED AND TURN RIGHTY INTO ANDRIES STREET, PROCEED AND TUR NLEFT INTO SCHOEMAN STREET, PROCEED TO N2 EAST, PROCEED, TURN HANS STRYDOM STREET, PROCEED AND TURN LEFT INTO OLD PRETORIA ROAD, PROCEED AND TURN ALWYN STREET, PROCEED AND ENTER NELLMAPIUS TOWN, OFFLAOD AND LOAD ALL THE WAY.

7.1.1.1 NELLMAPIUS MAIN TAXI RANK (Origin), PRINSLOO TEMPORARY ALLOCATED TAXI RANK (Destination) -GPTSHMATA1905(1000PN1000LT00052070)FROM NELLMAPIUS MAIN TAXI RANK, LOAD, PROCEED TO ALWYN STREET, TURN RIGHT INTO OLD PRETORIA ROAD, PROCEED TO CHURCH STREET, PROCEED AND TUR NLEFT IJNTO PRINSLOO STREET, TURN RIGHT INTO PRETORIA STREET, PROCEED AND TURN RIGHT INTO VANDERWALT STREET, PROCEED TO BLOED TAXI RANK, OFFLOAD, PROCEED AND TURN RIGHT INTO BOOM STREET, PROCEED INTO PRINSLOO STREET, AND ENTER PRINSLOO STREET TEMPORARY RANK, OFFLOAD AND LOAD ALL THE WAY.

RETURN ROUTE:

FROM PRINSLOO STREET TEMPORARY TAXI RANK, LOAD, PROCEED AND TURN LEFT INTO CHURCH STREET, PROCEED TO OLD PRETORIA ROAD, PROCEED AND TURN LEFT INTO ALWYN STREET, AND ENTER NELLMAPIUS TAXI RANK, OFFLOAD AND LOAD ALL THE WAY.

7.1.1.2 NELLMAPIUS MAIN TAXI RANK (Origin), BOSMAN STATION TAXI RANK (Destination) -GPTSHMATA1906(1000PN10012J00052071)FROM NELLMAPIUS TAXI RANK, LOAD, PROCEED TO ALWYN STREET, TURN LEFT INTO LESEDI STREET, PROCEED TO OLD PRETORIA ROAD, TURN LEFT INTO SIMON VERMOTEN, PROCEED AND TURN RIGHT INTO N4, PROCEED TO PRETORIUS STREET, TURN LEFT INTO PAUL KRUGER STREET, TURN RIGHT INTO SCHIDING STREET, PROCEED TO BOSMAN STATION, OFFLOAD,

RETURN BY TURNING RIGHT INTO JACOB MAREE STREET, TURN RIGHT INTO SCHOEMAN STREET, BACK INTO N4 EAST, PROCEED TURN LEFT INTO SIMON VERMOTEN, PROCEED AND TURN RIGHT INTO OLD PRETORIA ROAD, PROCEED AND ENTER NELLMAPIUS TAXI RANK, OFFLOAD AND LOAD ALL THE WAY.

4

7.1.1.2 NELLMAPIUS MAIN TAXI RANK (Origin), PRETORIA BLOED STREET MAIN TAXI RANK (Destination) -GPTSHMATA1907(1000PN10010L00052072)FROM NELLMIPIUS TAXI RANK, LOAD, PROCEED INTO ALWYN STREET, TURN RIGHT INTO OLD PRETORIA ROAD, PROCEED AND TURN LEFT INTO WATERMEYER ROAD, PROCEED AND TURN RIGHT INTO N4 WEST, PROCEED TO PRETORIA STREET, PROCEED AND TURN RIGHT INTO BEATRICE STREET, PROCEEDAND TURN LEFT INTO DR SALVAGE ROAD, PROCEED TO BLOED STREET, OFFLOAD AND LOAD ALL THE WAY.

RETURN ROUTE:

FROM BLOED STREET, LOAD, TURN RIGHT INTO BOOM STREET, PROCEED AND TURN RIGHT INTO PRINSLOO STREET, PROCEED AND TURN RIGHT INOT PRINSLOO STREET, PROCEED AND TURN LEFT INTO WATERMEYER ROAD, PROCEED AND TURN RIGHT INTO PRETORIA ROAD, PROCEED AND TURN LEFT INTO ALWYN STREET, PROCEED AND ENTER NELLMAPIUS TAXI RANK, OFFLOAD AND LOAD ALL THE WAY.

7.1.1.2 NELLMAPIUS MAIN TAXI RANK (Origin), PRETORIA BLOED STREET MAIN TAXI RANK (Destination) -GPTSHMATA1907A1(1000PN10010L00052073)FROM NELLMIPIUS TAXI RANK, LOAD, PROCEED ALWYN STREET, TURN RIGHT INTO OLD PRETORIA ROAD, PROCEED TRURN RIGHT INTO SILVERTON OAKLAND ROAD, PROCEED TO STORMVOEL ROAD, PROCEED TO MICHAEL BRINK ROAD, PROCEED AND TURN LEFT INTO H.F. VERWOED DRIVE, PROCEED AND TURN RIGHT INTO DOCTOR SAVAGE ROAD, PROCEDD TO BLOED STREET RANK OFFLOAD AND LOAD ALL THE WAY.

RETURN ROUTE:

FROM BLOED STREET TAXI RANK, TURN RIGHT INTO BOOM STREET, PROCEED TO DR SALVAGE ROAD, TURN LEFT INOT VOORTREKKER ROAD, PROCEED TURN RIGHT INTO FREDERIKA STREET, PROCEED AND TURN RIGHT INTO FRATES DRIVE, TURN LEFT INTO MICHAEL BRINK STREET, PROCEED TO STORMVOEL ROAD, PROCEED AND TURN RIGHT INTO SILVERTON AUCKLAND ROAD, PROCEED AND TURN RIGHT INTO PRETORIA ROAD, PROCEED AND TURN LEFT INTO ALWYN ROAD, PROCEED AND ENTER NELLMAPIUS TAXI RANK, OFFLOAD AND LOAD ALL THE WAY.

7.1.1.2 DENNEBOOM STATION MAIN TAXI RANK (Origin), BUFFERZONE/IKAGENG/PHOMOLONG/MAMELODI EXTENSION 6 TEMPORARY ALLOCATED TAXI RANK (Destination) -GPTSHMATA1908(1001MY1000GX00052074)FROM DENNEBOOM STATION MAIN TAXI RANK, LOAD, TURN RIGHT INTO TSAMAYA ROAD PROCEED INTO SERAPENG STREET, PASS MAMELODI DAY HOSPITAL PROCEED ,TURN LEFT INTO MOTIMALENYORA STREET, DROP OFF AND LOAD,PROCEED AND TURN RIGHT INTO POLOMETSI STREET, DROP OFF AND LOAD,TURN RIGHT INTO MOLOKOLOKO STREET DROP OFF AND LOAD ,PROCEED TURN RIGHT INTO HINTER LAND DRIVE,PROCEED AND PASS HANS STRYDOM ROAD, DROP OFF AND LOAD,PROCEED AND CHANGE INTO MOHWELERENG STREET PROCEED UP TO HANS STRYDOM ROAD DROP OFF AND LOAD.

RETURN BACK USING THE SAME ROUTES LOAD.

7.1.1.2 DENNEBOOM STATION MAIN TAXI RANK (Origin), SHELL GARAGE\PHOMOLONG\EXT 6 TEMPORARY ALLOCATED TAXI RANK (Destination) - GPTSHMATA1909(1001MY1000GX00052075)FROM DENNEBOOM STATION MAIN TAXI RANK, LOAD, TURN RIGHT INTO TSAMAYA ROAD PROCEED AND TURN RIGHT INTO HINTER LAND DRIVE PROCEED AND PASS HANS STRYDOM ROAD, DROP OFF AND LOAD,PROCEED AND CHANGE INTO MOHWELERENG STREET PROCEED UP TO HANS STRYDOM ROAD DROP OFF AND LOAD.


RETURN1:

FROM MAHWELERENG TURN LEFT INTO HANS STRYDOM ROAD, PROCEED TURN RIGHT INTO HINTER LAND DRIVE, PROCEED TURN LEFT INTO TSAMAYA ROAD PROCEED TURN LEFT INTO DENNEBOOM MAIN TAXI RANK, DROP OFF AND LOAD.

- 7.1.1.2 DENNEBOOM STATION MAIN TAXI RANK (Origin), LION BRIDGE\MOTIMALENYORA\EXT 4 TEMPORARY ALLOCATED TAXI RANK (Destination) - GPTSHMATA1910(1001MY1001MY00052076)FROM DENNEBOOM STATION MAIN TAXI RANK .TURN RIGHT INTO TSAMAYA ROAD PROCEED AND TURN RIGHT INTO PHIRI STREET PROCEED TURN LEFT INTO HINTER LAND DRIVE PROCEED AND TURN LEFT INTO BROADWAY DRIVE ,PROCEED AND JOIN PHATUDI STREET,PROCEED TURN LEFT INTO TSAMAYA ROAD ,PROCEED NAD TURN LEFT INTO THE DENNEBOOM MAIN TAXI RANK.DROP OFF AND LOAD.
- 7.1.1.2 DENNEBOOM STATION MAIN TAXI RANK (Origin), PHASE 5\RDP\LUSAKA\EXT1\EXT 5 TEMPORARY ALLOACTED TAXI RANK (Destination) - GPTSHMATA1911(1001MY1205RN00052079)FROM DENNEBOOM STATION MAIN TAXI RANK .TURN RIGHT INTO TSAMAYA ROAD PROCEED AND TURN RIGHT INTO SHILOBANE STREET DROP OFF AND LOAD, PROCEED TURN LEFT INTO HANS STRYDOM ROAD, PROCEED AND TURN RIGHT INTO HECTOR PIETERSON DRIVE DROP OFF AND LOAD.

5

CONTINUES ON PAGE 322-PART 3



RETURN BACK USING THE SAME ROUTES.

7.1.1.2 DENNEBOOM STATION MAIN TAXI RANK (Origin), SANDS\MASEKO TEMPORARY ALLOCATED TAXI RANK (Destination) - GPTSHMATA1913(1001MY138EEQ00052086)FROM DENNEBOOM STATION MAIN TAXI RANK .TURN RIGHT INTO TSAMAYA ROAD PROCEED AND TURN LEFT INTO DR REBEIRO DRIVE, TURN RIGHT INTO SHABANGU STREET, AND PROCEED PASS MASEKO SHOPPING CENTRE, PROCEED AND JOIN TSOMO STREET, TURN LEFT INTO SIBANDA STREET, DROP OFF AND LOAD PROCEED TO WATERKLOOF STREET.THEN JOIN TSAMAYA ROAD, DROP OFF AND LOAD, THE PROCEED TO DENNEBOOM STATION MAIN TAXI RANK,

RETURN BACK USING THE SAME ROUTES.

7.1.1.2 DENNEBOOM STATION MAIN TAXI RANK (Origin), SANDS\KUBONE TEMPORARY ALLOCATED TAXI RANK (Destination) - GPTSHMATA1914(1001MY138AP600052094)FROM DENNEBOOM STATION MAIN TAXI RANK .TURN LEFT INTO TSAMAYA ROAD ,TURN RIGHT INTO MAKHUBELA STREET,DROP OFF AND LOAD ,JOIN KUBONE STREET,PROCEED INTO H.M PITJE STREET,TURN LEFT INTO TSOMO STREET DROP OFF AND LOAD,PROCEED TO BALEBOGENG CENTRE,DROP OFF AND LOAD.

RETURN BACK USING THE SAME ROUTES.

7.1.1.2 DENNEBOOM STATION MAIN TAXI RANK (Origin), NEW ROAD\B3 TEMPORARY ALLOCATED TAXI RANK (Destination) - GPTSHMATA1915(1001MY13743Y00052095)FROM DENNEBOOM STATION MAIN TAXI RANK LOAD, TURN LEFT INTO TSAMAYA ROAD, TURN RIGHT INTO MAKHUBELA STREET, DROP OFF AND LOAD, TURN LEFT INTO SHABANGU STREET, DROP OFF AND LOAD, TURN RIGHT INTO SIBANDA STREET, DROP OFF AND LOAD, PROCEED AND TURN RIGHT INTO MASEHLE STREET, DROP OFF AND LOAD, TURN RIGHT INTO KUBONE STREET, DROP OFF AND LOAD,

RETURN

FROM KUBONE STREET, PROCEED INTO MAKHUBELA STREET, DROP OFF AND LOAD, PROCEED AND TURN LEFT INTO TSAMAYA ROAD, DROP OFF AND LOAD, TURN RIGHT INTO DENNEBOOM STATION MAIN TAXI RANK.DROP OFF AND LOAD.

7.1.1.3 DENNEBOOM/MAMELODI EAST TAXI RANK (Origin), WATERKLOOF VIA HYPERAMA (INFORMALTAXI RANK) (Destination) - GPTSHMATA1917(1001MY1205O400052097)FROM DENNEBOOM/MAMELODI EAST TAXI RANK LOAD, PROCEED INTO MASAKHANE ROAD, DROP OFF AND LOAD PROCEED AND JOIN WATLOO ROAD, DROP OFF AND LOAD, PROCEED AND JOIN WATER MEYER STREET, DROP OFF AND LOAD, TURN LEFT INTO GLENWOOD ROAD, DROP OFF AND LOAD PROCEED AND TURN RIGHT INTO INGERSOL ROAD DROP OFF AND LOAD, PROCEED AND JOIN LOIS AVENUE DROP OFF AND LOAD, PROCEED STRAIGHT AND TURN RIGHT INTO HYPERAMA SHOPPING CENTRE DROP OFF AND LOAD.

RETURN BACK THE SAME ROUTE TO DENNEBOOM/ MAMELODI EAST TAXI RANK DROP OFF AND LOAD.

7.1.1.3 DENNEBOOM/MAMELODI EAST TAXI RANK (Origin), WATERKLOOF VIA LYNWOOD ROAD (BROOKLYN SHOPPING CENTRE) (Destination) - GPTSHMATA1918(1001MY1205O400052098)FROM DENNEBOOM/MAMELODI EAST TAXI RANK LOAD, PROCEED INTO MASAKHANE ROAD, PROCEED AND JOIN WATLOO ROAD, PROCEED AND JOIN WATER MEYER ROAD DROP OFF AND LOAD, PROCEED AND JOIN LYNBURG STREET DROP OFF AND LOAD, PROCEED AND TURN LEFT INTO GLENWOOD ROAD DROP OFF AND LOAD, TURN RIGHT INTO LYNWOOD ROAD DROP OFF AND LOAD, PROCEED STRAIGHT AND TURN LEFT INTO DUNCAN ROAD DROP OFF AND LOAD, TURN LEFT INTO CROWN STREET DROP OFF AND LOAD, PROCEED AND TURN RIGHT INTO BROOKLYN SHOPPING CENTRE DROP OFF AND LOAD.

RETURN BACK THE SAME ROUTE, DROP OFF AND LOAD.

7.1.1.3 DENNEBOOM/MAMELODI EAST TAXI RANK (Origin), ERASMUS KLOOF TAXI RANK (Destination) -GPTSHMATA1919(1001MY10011Q00052099)FROM DENNEBOOM/MAMELODI EAST TAXI RANK LOAD, PROCEED INTO MASAKHANE ROAD, TURN LEFT INTO SIMON VER MOOTEN ROAD DROP OFF AND LOAD, PROCEED STRAIGHT AND TURN LEFT INTO LYNWOOD ROAD DROP OFF AND LOAD, TURN RIGHT INTO HANS STRYDOM ROAD DROP OFF AND LOAD, PROCEED AND TURN LEFT INTO DELFY STREET DROP OFF AND LOAD, PROCEED AND TURN RIGHT INTO RUBEN STEIN ROAD DROP OFF AND LOAD, PROCEED STRAIGHT INTO ERASMUS KLOOF TAXI RANK DROP OFF AND LOAD.

RETURN BACK THE SAME ROUTE, AND DROPPING OFF AND LOAD.

7.1.1.3 DENNEBOOM/MAMELODI EAST TAXI RANK (Origin), SILVERLAKE TEMORARY ALLOCATED TAXI RANK (Destination) - GPTSHMATA1920(1001MY1000MM00052112)FROM DENNEBOOM/MAMELODI EAST TAXI RANK LOAD, PROCEED AND JOIN MASAKHANE ROAD, PROCEED AND JOIN SIMON VER MOOTEN ROAD DROP OFF AND LOAD, PROCEED AND TURN LEFT INTO LYNWOOD ROAD DROP OFF AND LOAD, PROCEED AND PASS HANSDRIJDOM ROAD, PROCEED STRAIGHT INTO SILVERLAKE TEMPORARY ALLOCATED TAXI RANK DROP OFF AND LOAD.

RETURN

FROM SILVERLAKE TEMPORARY ALLOCATED TAXI RANK LOAD, PROCEED AND JOIN LYNWOOD ROAD, PROCEED STRAIGHT AND TURN RIGHT INTO SIMON VER MOOTEN ROAD DROP OFF AND LOAD, PROCEED AND JOIN ZASAM STREET DROP OFF AND LOAD, PROCEED AND TURN RIGHT INTO MASAKHANE ROAD, PROCEED INTO DENNEBOOM/MAMELODI EAST TAXI RANK.

7.1.1.3 DENNEBOOM/MAMELODI EAST TAXI RANK (Origin), SILVERLAKE TEMORARY ALLOCATED TAXI RANK (Destination) - GPTSHMATA1920A1(1001MY1000MM00052113)FROM DENNEBOOM/MAMELODI EAST TAXI RANK LOAD, PROCEED INTO MASAKHANE ROAD, PROCEED AND JOIN SIMON VER MOOTEN ROAD DROP OFF AND LOAD, PROCEED AND TURN LEFT INTO OLD PRETORIA ROAD DROP OFF AND LOAD, PROCEED AND TURN RIGHT INTO LIBERTAS ROAD DROP OFF AND LOAD, PROCEED AND TURN LEFT INTO STELLENBERG ROAD DROP OFF AND LOAD, PROCEED AND PASS HANSDRIJDOM ROAD, PROCEED INTO TRADE CENTRE DROP OFF AND LOAD.

RETURN BACK THE SAME ROUTE, DROP OFF AND LOAD.

7.1.1.3 DENNEBOOM/MAMELODI EAST TAXI RANK (Origin), CONSTANTIA PARK TEMPORARY ALLOCATED TAXI RANK (Destination) - GPTSHMATA1921(1001MY1205OE00052114)FROM DENNEBOOM/MAMELODI EAST TAXI RANK LOAD, PROCEED AND JOIN MASAKHANE ROAD, PROCEED AND JOIN SIMON VER MOOTEN ROAD DROP OFF AND LOAD, PROCEED AND TURN RIGHT INTO LYNWOOD ROAD DROP OFF AND LOAD, PROCEED AND TURN LEFT INTO GENERAL LOUIS BOTHA AVENUE DROP OFF AND LOAD, PROCEED STRAIGHT AND TURN LEFT INTO ATTER BURY ROAD DROP OFF AND LOAD, PROCEED TURN RIGHT INTO WINDSOR DRIVE DROP OFF AND LOAD, PROCEED AND TURN RIGHT INTO JAQUELINE STREET DROP OFF AND LOAD, PROCEED TURN LEFT INTO SERENE STREET DROP OFF AND LOAD, PROCEED AND TURN LEFT INTO STREET DROP OFF AND LOAD, PROCEED AND TURN LEFT INTO ISIE SMUTS STREET DROP OFF AND LOAD, PROCEED AND TURN LEFT INTO DUVERNOY STREET DROP OFF AND LOAD, PROCEED STRAIGHT INTO CONSTANTIA PARK TEMPORARY ALLOCATED TAXI RANK DROP OFF AND LOAD.

RETURN BACK THE SAME ROUTE, DROP OFF AND LOAD.

7.1.1.3 DENNEBOOM/MAMELODI EAST TAXI RANK (Origin), ELARDUSPARK VIA MORELETA PARK TEMPORARY ALLOCATED TAXI RANK (Destination) - GPTSHMATA1922(1001MY1205MT00052115)FROM DENNEBOOM/MAMELODI EAST TAXI RANK LOAD, PROCEED AND JOIN MASAKHANE ROAD, PROCEED AND JOIN WATLOO ROAD, PROCEED AND JOIN WATER MEYER STREET DROP OFF AND LOAD, PROCEED AND TURN RIGHT INTO CUSSONIA STREET DROP OFF AND LOAD, PROCEED AND TURN LEFT INTO MEIRING NAUDE STREET DROP OFF AND LOAD, PROCEED AND CROSS LYNWOOD ROAD, PROCEED STRAIGHT INTO N1 SOUTH, PROCEED STRIAGHT AND TURN LEFT INTO DELMAS OFF RAMP, TURN RIGHT INTO ELARDUS PARK SHOPPING CENTRE DROP OFF AND LOAD.

RETURN BACK THE SAME ROUTE, DROP OFF AND LOAD.

7.1.1.3 DENNEBOOM/MAMELODI EAST TAXI RANK (Origin), WOODLOANDS/MORELETA EAST TEMPORARY ALLOCATED TAXI RANK (Destination) - GPTSHMATA1923(1001MY1205MW00052116)FROM DENNEBOOM/MAMELODI EAST TAXI RANK LOAD, PROCEED AND JOIN MASAKHANE ROAD, TURN LEFT INTO SIMON VER MOOTEN ROAD DROP OFF AND LOAD, PROCEED AND TURN LEFT INTO OLD PRETORIA ROAD DROP OFF AND LOAD, PROCEED TURN RIGHT INTO LIBERTAS ROAD DROP OFF AND LOAD, PROCEED TURN LEFT INTO STELLENBERG AVENUE DROP OFF AND LOAD, PROCEED AND TURN RIGHT INTO HANS STRYDOM ROAD DROP OFF AND LOAD, PROCEED AND TURN LEFT INTO OLYMPUS DRIVE DROP OFF AND LOAD, PROCEED AND JOIN DEVILLE BOIS MARVIL DRIVE DROP OFF AND LOAD, PROCEED AND PROCEED AND PROCEED BOULEVARD AND GOLF COURT DROP OFF AND LOAD, PROCEED STRAIGHT UPTO OLIVEWOOD CENTRE DROP OFF AND LOAD, PROCEED STRAIGHT UPTO ELARDUS PARK SHOPPING CENTRE DROP OFF AND LOAD.

RETURN BACK THE SAME ROUTE, DROP OFF AND LOAD.

7.1.1.3 DENNEBOOM/MAMELODI EAST TAXI RANK (Origin), ONBEKEND/WELBEKEND TEMPORARY ALLOCATED TAXI RANK (Destination) - GPTSHMATA1924(1001MY1205UD00052118)FROM DENNEBOOM/MAMELODI EAST TAXI RANK LOAD, PROCEED AND JOIN MASAKHANE ROAD, PROCEED AND JOIN SIMON VER MOOTEN ROAD DROP OFF AND LOAD, PROCEED AND TURN LEFT INTO LYWOOD ROAD DROP OFF AND LOAD, PROCEED AND TURN RIGHT INTO HANS STRYDOM ROAD DROP OFF AND LOAD, PROCEED AND TURN LEFT INTO GARSFONTEIN ROAD DROP OFF AND LOAD, PROCEED AND PASS PRETORIA EAST HOSPITAL DROP OFF AND LOAD, PASS WOODLANDS BOULEVARD, MOOIKLOOF, RIETFONTIEN, GROOTFONTEIN, TIERPOORT, PROCEED AND TURN LEFT INTO R25 TO BRONKHORSPRUIT, PROCEED AND TURN LEFT INTO M6(LYNWOOD ROAD) DROP OFF AND LOAD.

RETURN BACK THE SAME ROUTE, DROP OFF AND LOAD.

7.1.1.3 DENNEBOOM/MAMELODI EAST TAXI RANK (Origin), BROOKLYN TAXI RANK (Destination) -

GPTSHMATA1925(1001MY1000L300052119)FROM DENNEBOOM/MAMELODI EAST TAXI RANK LOAD, PROCEED AND JOIN MASAKHANE ROAD, PROCEED AND JOIN SIMON VER MOOTEN ROAD DROP OFF AND LOAD, PROCEED AND TURN RIGHT INTO N4, TO PRETORIA, PROCEED AND TURN LEFT INTO GORDON ROAD DROP OFF AND LOAD, PROCEED AND JOIN DUNCAN ROAD DROP OFF AND LOAD, PROCEED UPTO BROOKLYN SHOPPING CENTRE TAXI RANK DROP OFF AND LOAD.

RETURN ROUTE:

FROM BROOKLYN SHOPPING CENTRE TAXI RANK LOAD, PROCEED INTO DUNCAN STREET, PROCEED AND TURN RIGHT INTO LYNWOOD ROAD DROP OFF AND LOAD, PROCEED AND TURN LEFT INTO LYNBURN ROAD DROP OFF AND LOAD, PROCEED TURN RIGHT INTO WATER MEYER STREET DROP OFF AND LOAD, PROCEED AND JOIN WATLOO ROAD, TURN LEFT INTO ZASM ROAD, PROCEED STRAIGHT INTO DENNEBOOM/MAMELODI EAST TAXI RANK.

7.1.1.4 DENNEBOOM/MAMELODI EAST TAXI RANK (Origin), CENTURION TAXI RANK (Destination) -GPTSHMATA1926(1001MY1001KT00052120)FROM DENNEBOOM/MAMELODI EAST MAIN TAXI RANK, LOAD, PROCEED INTO MASAKHANE ROAD, PROCEED INTO WATLOO ROAD, PROCEED INTO WATERMEYER ROAD, PROCEED AND TURN RIGHT INTO N4 WEST, PROCEED ANDD TURN LEFT INTO N1 SOUTH, PROCEED AND OFFRAMP LEFT INTO JOHN VOSTER DRIVE, PROCEED AND TURN RIGHT INTO LENCHEN AVENUE, TURN LEFT INTO SOUTH STREET, TURN LEFT INTO CENTURION MAIN TAXI RANK, OFFLOAD AND LOAD.

RETURN TRIP.

FROM CENTURION MAIN TAXI RANK, LOAD, TURN RIGHT INTO SOUTH STREET, PROCEED AND TURN RIGHT INTO HEUEEL STREET, PROCEED AND TURN LEFT INTO JOHN VOSTER DRIVE, PROCEED AND TURN LEFT INTO N1 NORTH, PROCEED AND TURN LEFT INTO N4 EAST, PROCEED AND TURN LEFT INTO WATERMEYER ROAD, PROCEED AINTO WATLOO ROAD, TURN LEFT INTO ZASM STREET, PROCEED AND TURN RIGHT INTO MASAKHANE ROAD, PROCEED AND ENTER DENNEBOOM STATION MAIN TAXI RANK, OFFLOAD AND LOAD,

- 7.1.1.4 DENNEBOOM STATION MAIN TAXI RANK (Origin), MAHUBE\EXT10\EXT17 TEMPORARY ALLOCATED TAXI RANK (Destination) - GPTSHMATA1912(1001MY1000NP00052081)FROM DENNEBOOM STATION MAIN TAXI RANK .TURN RIGHT INTO TSAMAYA ROAD PROCEED AND TURN RIGHT INTO MALULEKE STREET, JOIN HANS STRYDOM,TURN LEFT IN TSAMAYA ROAD PROCEED AND TURN LEFT INTO DENNEBOOM STATION MAIN TAXI RANK.
- 7.1.1.4 DENNEBOOM STATION MAIN TAXI RANK (Origin), DENNILTON MAIN TAXI RANK* (Destination) -GPSTH(MATA)1933 (1001MY10020G00170533)FROM DENNEBOOM/ MAMELODI EAST TAXI RANK LOAD, TURN RIGHT INTO TSAMAYA ROAD, PROCEED AND TURN LEFT INTO BAVIAAN ROAD, PROCEED STRAIGHT AND JOIN MOLOTO, PROCEED AND PASS MOLOTO VILLAGE, PROCEED AND TURN LEFT INTO KWAMHLANGA TAXI RANK, OFF LOAD AND RETURN BACK TO MOLOTO ROAD, PROCEED AND TURN RIGHT INTO DENNILTON ROAD, PROCEED AND OFFF LOAD AT MOTHETSI SHOPPING CENTER, PHILADELPHIA HOSPITAL, TURN RIGHT INTO. VERINA ROAD, TURN LEFT INTO DENNILTON TAXI RANK, OFFLOAD AND LOAD.

RETURN BACK SAME ROUTE TO DENNEBOOM /MAMELODI EAST TAXI RANK.

- 7.1.1.4 DENNEBOOM STATION MAIN TAXI RANK (Origin), Gapamadi (Greater Groblersdal Rural) (Destination) -GPSTH(MATA)1934 (1001MY52096L10170534)DENNEBOOM /MAMELODI EAST TAXI RANK. GA-GAPANE MAIN TAXI RANK FROM DENNEBOOM/MAMELODI EAST TAXI RANK, LOAD, TURN LEFT INTO TSAMAYA ROAD, PROCEED STRAIGHT AND JOIN STORMVOEL ROAD, TURN RIGHT INTO N1 NORTH, OFFRAMP INTO TZANEEN ROAD, PROCEED AND PASS PIETERSBURG, TURN RIGHT INTO SOLOMON DALE ROAD, PROCEED AND PASS MOEKETSI RAILWAY STATION, JOIN DUIWELKLOOF ROAD, TURN LEFT INTO MODJADJI DRIVE, TURN LEFT INTO GA-KGAPANE MAIN TAXI RANK. OFF-LOAD AND LOAD. RETURN BACK SAME ROUTE TO DENNEBOOM /MAMELODI EAST TAXI RANK.
- 7.1.1.4 DENNEBOOM\MAMELODI MAIN TAXI RANK (Origin), CENTURION TAXI RANK (Destination) -GPTSH(MATA)1935(1001P91001KT00170561)ALTERNATIVE: From N1 turn left into Rigel Avenue, turn right into Rigel Avenue proceed straight and turn left into Nepture street proceed and turn left into Orion street and turn right into

Muskejaad street proceed turn right into Cliff street proceed into Skilpal street proceed and turn left into Elephant street proceed and turn left into Cliff street.

Proceed and off rand into Delmas Road turn right into Hans strydom proceed and join M10 Sunderland Ridge turn left into Kruger Avenue turn right into Hofmeyer turn left into Botha Avenue proceed and turn right into M19 Cantonment Road.

Proceed and join Rabie proceed and turn left into Jean Avenue proceed and turn right into Hendrick Verwoed Avenue. Proceed and turn left into Embarkment road proceed and turn right into Gordon Hood and turn left into Heuwel Avenue proceed and turn right into Mike Crawford street proceed into Centurion taxi rank. RETURN ROUTE FROM CENTURION TO MAMELODI

Nellmapius to John Voster.

From Centurion main taxi rank proceed and turn right into South street proceed and turn right into Heuwel street proceed and turn left into John Voster proceed and turn left into Nellmapius road proceed straight pass R21 proceed and turn left into Delmas Road proceed and turn right into N1 north proceed and join N4 proceed and turn left into Water Meyer proceed and join Watloo Road proceed and turn right into Tsamaya Road, proceed and turn right into Denneboom main taxi rank.

7.1.1.4 Silverton (Old Pretoria Rd) (Origin), EASTLYN PLAZA MAIN TAXI RANK (Destination) -

GPTSH(MATA)1936(1000PH1001TZ00170565)From Silverton station on Moreleta street proceed straight towards west turn right into Dykor street proceed straight, turn left into Stormvoel street proceed straight turn right into Malgas road and turn left into East Lynn taxi rank. Drop off and load all the way.

B. From Silverton station on Moreleta street towards west proceed straight turn right into Cresswell street proceed turn left into koedoespoort street proceed straight into Baviaanspoort road and turn left into Malgas street and turn left into East Lynn taxi tank. Drop off and load all the way.

7.1.1.4 Silverton (Old Pretoria Rd) (Origin), Silverton (Old Pretoria Rd) (Destination) -

GPTSH(MATA)1937(1000PH1000PH00170570)FROM SILVERTON RAILWAY STATION TO AROUND SILVERTON AREA

From Silverton station on Moreleta street towards west proceed straight turn left into Cresswell street proceed turn right into Pretoria Road proceed straight turn left into Cussonia street proceed straight turn left into Onida street proceed join Fakkel street proceed straight turn left into Moreleta street to Silverton station load and off load. Drop off and load all the way.

B. From Silverton station on Moreleta street toward west into Dykor street proceed straight turn left into Pretoria street proceed and turn right into Fakkel street proceed and turn left into President street proceed straight turn left into Van wyk street proceed straight turn left into Jansmyn street proceed and turn right into Fountain street proceed turn left into Moreleta street. Proceed up to Silverton station informal taxi rank, drop off and load all the way.

7.1.1.4 DENNEBOOM MAMELODI MAIN TAXI RANK (Origin), DE LA REY (Lyttleton Manor) (Destination) -

GPTSH(MATA)1938(1001P91372YD00170574)ALTERNATIVE

From Denneboom – Simon Ver Mooten turn left proceed – drop and load on corner Hans Strydom (M10) and R104 (Bronkhorstpruit) proceed straight drop and load into Mooiplaas A.H. proceed into Pienaarspoort A.H. area drop and load proceed and turn right on R515 (R25) Kempton park.

Proceed into Bapsfontein A.H. Road. Proceed drop & load in Donkerhoek A.H. area proceed drop/load in Boschkop A.H. area proceed drop/load in Kanana informal settlement area.

Proceed and turn left into R25 drop/load on Rietfontein A.H. area proceed drop/load in Dorstfontein A.H. area proceed drop/load in Vaalbank A.H. area. Proceed and turn left into Dela Ray street proceed turn right into Lamhan street informal taxi rank.

Return the same route drop off and load all the way.

RETURN ROUTE

From Onbekend informal taxi rank proceed straight on R25 Bronkhorstpruit Road proceed and pass corner M6 and R25 informal taxi rank proceed on R25 north and turn left into R515 (R25) proceed and turn left into R104 proceed and turn right into Hans Strydom proceed into Mamelodi East taxi rank drop off and load all the way.

7.1.1.4 DENNEBOOM/MAMELODI EAST TAXI RANK (Origin), SOSHANGUVE (SOSHANGUVE) (Destination) -

GPTSH(MATA)1936A(1001QA1000MW00170899)From Denneboom Taxi Rank in Mamelodi via Stormvoel Road into N1 High way join to Bakwena Platinum Road- join Mabopane High Way (R80) – join Commissioner Street- proceed and turn right into Buitekant Street – proceed and turn left into Rietgat Taxi Rank and back to Mamelodi using the same route off loading only.

From Rietgat Taxi rank in Soshanguve- turn right into Buitekant Street- proceed into Commissioner Street – join Mabopane High Way (R80) join Bakwena Platinum Road join N1 High Way into Stormvoel Road turn right into Denneboom Taxi rank off loading only and return back to Soshanguve using the same route. ALTERNATIVE ROUTE

From Denneboom Taxi Rank in Mamelodi turn left into Stormvoel road, proceed with Stormvoel road, turn right into N1 Pietersburg High Way proceed and turn left into Walmanstal R163 road proceed and turn right into Hammanskraal R101 road, turn right into Rooival R101 road proceed and turn right into Soutpans M35 road, proceed and turn left into Soshanguve road and turn right into Commissioner road proceed and turn right into Buitekant Street proceed and turn left into Rietgat Taxi Rank in Soshanguve and return using the same route(back to denneboom taxi rank) in Mamelodi.

7.1.1.4. MAMELODI EAST TEMPORARY ALLOCATED TAXI RANK (Origin), ROSSLYN MAIN TAXI RANK (Destination) -GPTSH(MATA)1931A1(10024D1001Q600170903)From Mamelodi East informal Taxi Rank join Baviaan Road proceed and turn left into Zambezi/ cullinan Road proceed, drop and load at Baviaanspoort, kameeldrift, Zambezi Shopping mall, kolonade, Sinoville proceed and turn right into Lavender road, turn left into Onderstepoort, proceed and pass Akasia proceed and join Brits Road proceed and join Rosslyn road proceed and turn left into Rosslyn Shopping Centre proceed and turn left into Rosslyn Taxi Rank drop and load all the way.

- 7.2.) Current List of Routes
- 7.2.1.) Minibus taxi-type service
- 7.2.1.1. DENNEBOOM/MAMELODI EAST TAXI RANK (Origin), MIDRAND/ALEXANDRA/SANDTON CITY (Destination) -GPTSHMATA1927(1001MY1001KO10052121)FROM DENNEBOOM/MAMELODI EAST MAIN TAXI RANK, LOAD, PROCEED INTO MASAKHANE ROAD, PROCEED INTO WATLOO ROAD, PROCEED STRAIGHT INTO WATERMEYER ROAD, PROCEED AND TURN RIGHT INTO N4 WEST, PROCEED AND TURN LEFT N1 SOUTH, PROCEED AND PASS CENTURION, PROCEED TURN LEFT INTO OLD JOHANNESBURG ROAD, PROCEED AND TURN RIGHT INTO BRAKFONTEIN ROAD, PROCEED AND TURN LEFT INTO OLD JOHANNESBURG ROAD, PROCEED AND TURN RIGHT INTO R562 WEST, TURN LEFT INTO NOORDWYK LEYER ROAD, PLROCEED AND TURN LEFT INTO VODACOM BOULEVARD, OFFLOAD ONLY, TURN BACK INTO BOULEVARD ROAD, PROCEED AND TURN LEFT INTO NOORDWYK LEYER ROAD, PROCEED AND TURN LEFT INTO NEW ROAD AVENUE, PROCEED AND TURN RIGHT INTO OLD PRETORIA MAIN ROAD, PROCEED AND TURN LEFT INTO SUID STREET, PROCEED AND TORN NORTHINTO GED THE FORM AND AND TAXE RANK, OFFLOAD ONLY, TURN RIGHT INTO SUID STREET, TURN LEFT INTO OLD PRETORIA MAIN ROAD, PROCEED AND TURN RIGHT INTO ALLENDALE ROAD, TURN LEFT MI SOUTH, PROCEED AND OFFRAMP LEFT INTO WOODMEAD ROAD, PROCEED AND TURN LEFT INTO WOODMEAD DRIVE, PROCEED AND TURN RIGHT INTO PRETORIA MAIN ROAD, PROCEED AND TURN LEFT INTO WATT AVENUE, PROCEED AND TURN LEFT INTO THIRD AVENUE, PROCEED INTO ALEXANDER MAIN TAXI RANK, OFFLOAD ONLY, PROCEED AND TURN RIGHT INTO THIRD AVENUE, PROCEED AND TURN LEFT INTO OLD PRETORIA MAIN ROAD, PROCEED AND TURN RIGHT INTO M85 (ARTRIGHT DRIVE), PROCEED AND TURN LEFT INTO KATHERINE AVENUE, TURN RIGHT SANDTON CITY MAIN TAXI RANK, OFFLOAD AND LOAD.

RETURN BACK USING SAME ROUTE.

7.2.1.2. DENNEBOOM/MAMELODI EAST TAXI RANK (Origin), HAMMANSKRAAL/KOPANONG MAIN TAXI RANK (Destination) - GPTSHMATA1928(1001MY1001N100052122)FROM DENNEBOOM STATION MAIN TAXI RANK, LOAD, TURN LEFT INTO TSAMAYA ROAD, PROCEED STRAIGHT INTO STORMVOEL STREET, PROCEED AND TURN RIGHT INTO N1 NORTH, PROCEED TURN LEFT AT WALLMANSTHAL OFF RAMP, TURN RIGHT INTO R101 NORTH, PROCEED AND CROSS DOUGLAS ROAD, PROCEED AND TURN LEFT INTO HAMMANSKRAAL/KOPANONG MAIN TAXI RANK.

FROM HAMMANSKRAAL KOPANONG MAIN TAXI RANK, LOAD, TURN RIGHT INTO HERMAN STREET, TURN RIGHT INTO R101, TURN LEFT TOWARDS WALLMANSTHAL ROAD, PROCEED AND TURN RIGHT INTO N1 SOUTH, PROCEED AND TURN LEFT INTO STORMVOEL/MAMELODI OFF RAMP, PROCEED AND TURN LEFT STORMVOEL ROAD, PROCEED AND TURN RIGHT INTO MASAKHANE ROAD, TURN RIGHT INTO ZASM STREET, PROCEE INTO DENNEBOOM MAIN TAXI RANK. OFFLOAD AND LOAD

7.2.1.3. DENNEBOOM STATION MAIN TAXI RANK (Origin), EKANGALA TEMPORARY ALLOCATED TAXI RANK (Destination) - GPTSHMATA1929(1001MY1201D410052123)FROM DENNEBOOM STATION LOAD, TURN RIGHT INTO TSAMAYA ROAD, PROCEED AND TURN LEFT INTO BAVIAAN ROAD,PROCEED AND RIGHT INTO CULLINAN ROAD, PROCEED AND PASS CULLINAN SHOPPING CENTRE, PROCEED AND TURN LEFT INTO BRONKORSPRUIT ROAD, PROCEED AND TURN RIGHT INTO EKANGALA TAXI RANK, OFFLOAD AND LOAD.

RETURN SAME ROUTE

7.2.1.4. DENNEBOOM/MAMELODI EAST TAXI RANK (Origin), WONDERBOOM STATION/WONDERPARK/ROSSLYN (Destination) - GPTSHMATA1931(1001MY1000N800052124)FROM DENNEBOOM/MAMELODI EAST TAXI RANK LOAD, INTO TSAMAYA ROAD PROCEED AND JOIN STORMVOEL PROCEED TURN RIGHT INTO N1 TO PIETERSBURG PROCEED TURN LEFT INTO ZAMBESI DRIVE PROCEED PASS KOLONADE, SINOVILLE PROCEED AND TURN RIGHT INTO LAVENDER ROAD, TURN LEFT INTO ONDERSTEPOORT ROAD TURN LEFT INTO M1 TO PRETORIA PROCEED UPTO WONDERBOOM STATION DROP OFF AND LOAD, TURN RIGHT INTO RACHEL DE BEER STREET PROCEED PASS THERESA PARK DROP OFF, PROCEED ON RACHEL DE BEER, PROCEED AND JOIN BRITS ROAD, CROSS OVER (R80) MABOPANE HIGHWAY TURN RIGHT INTO HEINRICH AVENUE TURN RIGHT INTO WONDERPARK SHOPPING CENTRE DROP OFF AND LOAD, FROM WONDERPARK SHOPPING CENTRE TURN LEFT INTO HEINRICH AVENUE TURN LEFT INTO BRITS ROAD PROCEED AND TURN LEFT INTO R80 MABOPANE HIGHWAY PROCEED UNTIL AT ROSSLYN OFF RAMP TURN LEFT INTO BRITS ROAD PROCEED AND JOIN ROSSLYN ROAD INTO ROSSLYN SHOPPING CENTRE DROP OFF AND LOAD,

RETURN BACK SAME ROUTE TO WONDERBOOM STATION, TURN RIGHT INTO ONDERSTEPOORT ROAD PROCEED AND TURN RIGHT INTO LAVENDER ROAD PROCEED AND TURN LEFT INTO ZAMBESI ROAD PROCEED, PASS SINOVILLE, PASS KOLONADE PROCEED AND TURN RIGHT INTO N1 SOUTH PROCEED AND TURN LEFT INTO STORNVOEL / MAMELODI OFF RAMP PROCEED AND TURN LEFT STORMVOEL ROAD TURN RIGHT INTO MASAKHANE ROAD TURN RIGHT INTO ZASM STREET, TURN RIGHT INTO DENNEBOOM STATION DROP OFF.

7.2.1.5. DENNEBOOM/MAMELODI EAST TAXI RANK (Origin), WONDERBOOM STATION/WONDERPARK/ROSSLYN (Destination) - GPTSHMATA1931A1(1001MY1000N900052125)FROM DENNEBOOM/MAMELODI EAST TAXI RANK LOAD, INTO TSAMAYA ROAD PROCEED AND JOIN STORMVOEL PROCEED TURN RIGHT INTO N1 TO PIETERSBURG PROCEED TURN LEFT INTO ZAMBESI DRIVE PROCEED PASS KOLONADE, SINOVILLE PROCEED AND TURN RIGHT INTO LAVENDER ROAD, TURN LEFT INTO ONDERSTEPOORT, PROCEED AND PASS AKASIA, PROCEED AND JOIN BRITS ROAD PROCEED AND JOIN ROSSELYN ROAD, PROCEED STRAIGHT INTO ROSSLYN TAXI RANK DROP OFF AND LOAD.

RETURN BACK THE SAME ROUTE. DROP OFF AND LOAD.

7.2.1.6. DENNEBOOM/MAMELODI EAST TAXI RANK (Origin), TEMBISA OAKMOOR TAXI RANK (Destination) -GPTSHMATA1932(1001MY1001MK10052126)FROM DENNEBOOM/MAMELODI EAST TAXI RANK LOAD, PROCEED AND JOIN MASAKHANE ROAD, PROCEED AND JOIN WATLOO ROAD, PROCEED AND JOIN WATER MEYER ROAD, TURN RIGHT INTO N4 WEST, PROCEED AND TURN LEFT INTO N1 SOUTH, PROCEED TURN LEFT INTO JAN SMUTS OFF RAMP (R21) PROCEED AND TURN LEFT INTO OLIFANTSFONTEIN OFF RAMP, TURN RIGHT OLD KEMPTON PARK ROAD DROP OFF, PROCEED STRAIGHT AND TURN LEFT INTO OLD KEMPTON PARK DROP OFF ROAD, TURN RIGHT INTO TEMBISA SOUTH ROAD DROP OFF, PROCEED AND TURN LEFT INTO BRIAN MAZIBUKO STREET DROP OFF, PROCEED STRAIGHT INTO TEMBISA OAKMOOR TAXI RANK DROP OFF AND LOAD.

RETURN BACK THE SAME ROUTE.

7.2.1.7. DENNEBOOM/MAMELODI EAST TAXI RANK (Origin), TEMBISA OAKMOOR TAXI RANK (Destination) -GPTSHMATA1932A1(1001MY1001MK10052127)FROM DENNEBOOM/MAMELODI EAST TAXI RANK LOAD, PROCEED AND JOIN MASAKHANE ROAD, PROCEED AND JOIN WATLOO ROAD, PROCEED AND JOIN WATER MEYER ROAD, TURN RIGHT INTO N4 WEST, PROCEED AND TURN LEFT INTO N1 SOUTH, PROCEED TURN LEFT INTO BOTHA AVENUE, DROP OFF AT IRENE STATION, PROCEED AND JOIN IRENE ROAD, PROCEED STRAIGHT UNTIL AT OLIFANTS FONTEIN ROAD DROP OFF, PROCEED AND PASS TEMBISA HOSPITAL DROP OFF, PROCEED AND JOIN BRIAN MAZIBUKO STREET, PROCEED STRAIGHT INTO TEMBISA OAKMOOR TAXI RANK DROP OFF AND LOAD.

RETURN BACK THE SAME ROUTE.

7.2.1.8. DENNEBOOM STATION MAIN TAXI RANK (Origin), NELLMAPIUS\EXT1,2,3,4 (Destination) -GPTSHMATA1916(1001MY1001PO00052312)FROM DENNEBOOM STATION MAIN TAXI RANK .TURN LEFT INTO MASAKHANE ROAD,JOIN SIMON VERMOOTEN ROAD,DROP OFF AND LOAD,TURN LEFT INTO PRETORIA ROAD,TURN LEFT INTO LOV DRIVE AVENUE INTO NELLMAPIUS. DROP OFF AND LOAD.

RETURN BACK THE SAME ROUTES.

- 7.2.1.9. DENNEBOOM/MAMELODI EAST TAXI RANK (Origin), Cullinan (Oak Ave & R513) (Destination) -GPTSH(MATA)1930(1001QA1000Q210120460)FROM DENNEBOOM/ MAMELODI EAST TAXI RANK LOAD, TURN RIGHT INTO TSAMAYA ROAD, PROCEED AND TURN LEFT INTO BAVIAAN ROAD, PROCEED AND RIGHT INTO CULLINAN ROAD, PROCEED STRAIGHT INTO CULLINAN SHOPPING CENTRE DROP OFF AND LOAD, AND RETURN BACK SAME ROUTE TO DENNEBOOM /MAMELODI EAST TAXI RANK.
- 7.2.1.1 DENNEBOOM STATION MAIN TAXI RANK (Origin), PRETORIA BLOED STREET MAIN TAXI RANK (Destination) -GPTSHMATA1901(1001MY1001OL00052037)FROM DENNEBOOM/MAMELODI EAST TAXI RANK, LOAD, TURN LEFT INTO TSAMAYA ROAD,PROCEED TO WATLOO ROAD, TURN RIGHT INTO OLD PRETORIA ROAD, PROCEED INTO CHURCH STREET, PROCEED AND TURN LEFT INTO PRINSLOO STREET,TURN RIGHT INTO PRETORIUS STREET, TURN RIGHT INTO VANDER WALT STREET, PROCEED AND TURN RIGHT INTO BLOED STREET TAXI RANK, OFFLOAD AND LOAD. OFFLOAD AND LOAD ALL THE WAY.

RETURN ROUTE:

FROM BLOED STREET MAIN TAXI RANK, LOAD, TURN RIGHT INTO PRINSLOO STREET, PROCEED AND TURN LEFT INTO VERMELEUN STREET, PROCEED INTO CHURCH STREET, PROCEED TO OLD PRETORIA ROAD, PROCEED AND TURN LEFT INTO WATLOO ROAD, TURN INTO ZASM STREET, TURN INTO MASAKHANE ROAD, PROCEED AND ENTER DENNEBOOM/ MAMELODI EAST TAXI RANK, OFFLOAD AND LOAD ALL THE WAY.

7.2.1.1 DENNEBOOM/MAMELODI MAIN TAXI RANK (Origin), PRETORIA CBD (Destination) -GPTSHMATA1901A1(1001MY1001OL00052038)ALTERNATIVE 1. FROM DENNEBOOM STATION MAIN TAXI RANK, PROCEED AND JOIN PRETORIUS STREET, COLBAYN, PROCEED AND TURN LEFT INTO HEMILTON ROAD, TURN RIGHT IN EASLYN STREET, PROCEED TO SUNNYSIDE, JOIN SKINNER STREET, TURN RIGHT VAN DER WALT STRET, PROCEED INTO BLOED STREET, PROCEED TO BLOED STREET MAIN TAXI RANK, OFFLOAD ONLY,

RETURN ROUTE:

FROM BLOED STREET MAIN TAXI RANK, TURN RIGHT INTO BOOM STREET, TURN RIGHT INTO PRINSLOO STREET, LOAD, PROCEED AND TURN LEFT INTO SCHOEMAN STREET, PROCEED STRAIGHT INTO N4 EAST, TURN LEFT INTO WATERMEYER STREET, PROCEED STRAIGHT INTO WATLOO ROAD, PROCEED AND TURN LEFT INTO ZASM STREET, PROCEED AND TURN RIGHT INTO MASAKHANE STREET, PROCEED AND ENTER DENNEBOOM STATION MAIN TAXI RANK. OFFLOAD AND LOAD.

7.2.1.1 DENNEBOOM STATION MAIN TAXI RANK (Origin), BOSMAN STATION TAXI RANK (Destination) -GPTSHMATA1902(1001MY1001K100052041)FROM DENNEBOOM STATION MAIN TAXI RANK, LOAD, PROCEED STRAIGHT INTO MASAKHANE ROAD, PROCEED STRAIGHT INTO WATLOO ROAD, PROCEED STRAIGHT INTO WATERMEYER ROAD, PROCEED AND TURN RIGHT INTO N4 WEST, PROCEED STRAIGHT INTO PRETORIUS STREET, PROCEED AND TURN LEFT INTO GORDON ROAD, LOAD AND OFFLOAD, PROCEED AND TURN RIGHT INTO DUNCAN STREET, OFFLOAD ONLY, PROCEED AND TURN RIGHT INTO LYNWOOD ROAD, LOAD AND OFFLOAD, PROCEED AND TURN RIGHT INTO PARK STREET, OFFLOAD, PROCEED AND PASS LOFTUS STADIUM, PROCEED AND TURN LEFT INTO ANDRIES STREET OFFLOAD PROCEED AND TURN RIGHT INTO BOSMAN STATION MAIN TAXI RANK, LOAD AND OFFLOAD.

RETURN USING SAME ROUTE:

7.2.1.1 DENNEBOOM/MAMELODI EAST TAXI RANK (Origin), MARABASTAD VIA GEZINA/SOUTPAN/CHAMBELIN (Destination) - GPTSHMATA1903(1001MY1001IF00052042)(A) FROM DENNEBOOM TAXI RANK, LOAD, TURN LEFT INTO TSAMAYA ROAD, PROCEED TO STORMVEOL ROAD, PROCEED TO MICHAEL BRINK STREET, TURN LEFT INTO D.F. MALAN, TURN RIGHT INTO H.F VERWOED DRIVE, PROCEED AND TURN RIGHT INTO DR SALVAGE ROAD, PROCEED TURN LEFT INTO BLOED STREET, PROCEED TURN RIGHT INTO JERUSALEM STREET, PROCEED AND ENTER JERUSALEM TAXI RANK, OFFLOAD AND LOAD ALL THE WAY.

RETURN ROUTE:

FROM JERUSALEM TAXI RANK, LOAD, PROCEED TO BOOM STREET, PROCEED AND TURN LEFT INTO DR SALVAGE STREET, PROCEED AND TURN LEFT INTO VOORTREKKER ROAD, PROCEED TURN RIGHT INTO FREDERIKA STREET, PROCEED AND STURN RIGHT INTO FRATES STREET, PROCED AND TURN LEFT INTO MICHAEL BRIK, PROCEED TO STORMVOEL ROAD, PROCEED AND TURN RIGHT INTO MASAKHANE ROAD, PROCEED AND TURN RIGHT INTO ZASM STREET, TURN RIGHT INTO MASAKHANE STREET, PROCEED AND ENTER DENNEBOOM TAXI RANK, OFFLOAD AND LOAD ALL THE WAY.

7.2.1.1 DENNEBOOM/MAMELODI EAST TAXI RANK (Origin), MARABASTAD VIA GEZINA/SOUTPAN/CHAMBELIN (Destination) - GPTSHMATA1903A1(1001MY1001IF00052044)FROM DENNEBOOM TAXI RANK, LOAD, TURN LEFT INTO TSAMAYA ROAD, PROCEED TO STORMVOEL, PROCEED AND TURN LEFT INTO SOUTPAN ROAD, PROCEED TO BLOED STREET, OFFLOAD ONLY, TURN RIGHT INTO JERUSALEM STREET, PROCEED AND ENTER JERUSALEM TAXI RANK, OFFLOAD AND LOAD ALL THE WAY.

RETURN ROUTE:

FROM JERUSALEM TAXI RANK, LOAD, TURN RIGHT INTO BOOM STREET, PROCEED TO DR SALVAGE, PROCEED TO SOUTPAN ROAD, PROCEED AND TURN LEFT INTO SOUTPAN, PROCEED INTO MICHAEL BRINK, PROCEED TO STORMVOEL, PROCEED TO MASAKHANE ROAD, PROCEED AND TURN RIGHT INTO ZASM STREET, TURN RIGHT INTO MASAKHANE STREET, PROCEED AND ENTER DENNEBOOM TAXI RANK, OFFLOAD AND LOAD ALL THE WAY.

7.2.1.1 DENNEBOOM/MAMELODI EAST TAXI RANK (Origin), MARABASTAD VIA GEZINA/SOUTPAN/CHAMBELIN (Destination) - GPTSHMATA1903A2(1001MY1001IF00052045)FROM DENNEBOOM TAXI RANK, TURN RIGHT INTO TSAMAYA ROAD, PROCEED TO STORMVOEL ROAD,PROCEED TO MICHAEL BRINK, TURN LEFT INTO CHAMBERLIAN ROAD, PROCEED TURN RIGHT INTO SOUTPAN ROAD,PROCEED TO BLOED STREET, OFFLOAD ONLY, TURN RIGHT INTO JERUSALEM STREET, PROCEED AND ENTER JERUSALEM TAXI RANK, OFFLOAD AND LOAD ALL THE WAY.

RETURN ROUTE:

FROM JERUSALEM TAXI RANK, LOAD, TURN RIGHT INTO BOOM STREET, PROCEED TO DR SALVAGE, PROCEED TO SOUTPAN ROAD, PROCEED AND TURN LEFT INTO SOUTPAN, PROCEED TO STORMVOEL, PROCEED TO MASAKHANE ROAD, PROCEED AND TURN RIGHT INTO ZASM STREET, TURN RIGHT INTO MASAKHANE STREET, PROCEED AND ENTER DENNEBOOM TAXI RANK, OFFLOAD AND LOAD ALL THE WAY 7.2.1.1 DENNEBOOM/MAMELODI EAST TAXI RANK (Origin), MARABASTAD VIA GEZINA/SOUTPAN/CHAMBELIN (Destination) - GPTSHMATA1903A3(1001MY1001IF00052051)FROM MAMELODI EAST TAXI RANK, LOAD, TURN LEFT INTO TSAMAYA ROAD, TURN RIGHT INTO CROSS ROAD, PROCEED INTO LEDWABA STREET, PROCEED INTO SIBANDA STREET, TURN RIGHT INTO TSAMAYA ROAD, PASS DENNEBOOM TAXI RANK, PROCEED TO STORMVEOL ROAD, PROCEED TO MICHAEL BRINK STREET, TURN LEFT INTO D.F. MALAN, TURN RIGHT INTO H.F VERWOED DRIVE, PROCEED AND TURN RIGHT INTO DR SALVAGE ROAD, PROCEED TURN LEFT INTO BLOED STREET, PROCEED TURN RIGHT INTO JERUSALEM STREET, PROCEED AND ENTER JERUSALEM TAXI RANK, OFFLOAD AND LOAD ALL THE WAY.

RETURN ROUTE:

FROM JERUSALEM TAXI RANK, LOAD, PROCEED TO BOOM STREET, PROCEED AND TURN LEFT INTO DR SALVAGE STREET, PROCEED AND TURN LEFT INTO VOORTREKKER ROAD, PROCEED TURN RIGHT INTO FREDERIKA STREET, PROCEED AND TURN RIGHT INTO FRATES STREET, PROCEED AND TURN LEFT INTO MICHAEL BRINK, PROCEED TO STORMVOEL ROAD, PROCEED AND TURN RIGHT INTO MASAKHANE ROAD, PROCEED INTO TSAMAYA ROAD, TURN LEFT INTO SIBANDA STREET, TURN RIGHT INTO LEDWABA STREET, PROCEED INTO CROSS ROAD, PROCEED AND TURN LEFT INTO TSAMAYA ROAD, PROCEED AND ENTER MAMELODI EAST TAXI RANK, OFFLOAD AND ALL THE WAY.

7.2.1.1 DENNEBOOM/MAMELODI EAST TAXI RANK (Origin), MARABASTAD VIA GEZINA/SOUTPAN/CHAMBELIN (Destination) - GPTSHMATA1903A4(1001MY1001IF00052052)FROM MAMELODI EAST TAXI RANK, LOAD, TURN LEFT INTO TSAMAYA ROAD, TURN RIGHT INTO CROSS ROAD, PROCEED INTO LEDWABA STREET, PROCEED INTO SIBANDA STREET, TURN RIGHT INTO TSAMAYA ROAD, PASS DENNEBOOM TAXI RANK, PROCEED TO STORMVEOL ROAD, TURN LEFT INTO SOUTPAN ROAD, PROCEED TO DR SALVAGE ROAD, PROCEED STRAIGHT INTO BLOED STREET, OFFLOAD AND LOAD, PROCEED AND TURN RIGHT INTO JERUSALEM STREET, PROCEED AND ENTER MARABASTAD MAIN TAXI RANK, OFFLOAD AND LOAD.

RETURN USING SAME ROUTE

7.2.1.1 NELLMAPIUS TAXI RANK (Origin), MARABASTAD/JERUSELEM TAXI RANK (Destination) -GPTSHMATA1904(1000PO1001IF00052069)FROM NELLMAPIUS TOWNSHIP MAIN TAXI RANK, LOAD, PROCEED TO ALWYN STREET, TURN RIGHT INTO OLD PRETORIA STREET, TURN RIGHT INTO HANS STRYDOM, TURN RIGHT INTO N4 WEST, PROCEED TO PRETORIUS STREET, PROCEED AND TURN RIGHT INTO BOSMAN STREET,PROCEED TURN LEFT INTO BLOEDSTREET, PROCEED TURN RIGHT INTO JERUSALEM STREET, PROCEED AND ENTER JERUSALEM TAXI RANK, OFFLOAD AND LOAD.

RETURN ROUTE:

FROM JERUSALEM TAXI RANK, LOAD, PROCEED TO BOOM STREET, PROCEED AND TURN RIGHTY INTO ANDRIES STREET, PROCEED AND TUR NLEFT INTO SCHOEMAN STREET, PROCEED TO N2 EAST, PROCEED, TURN HANS STRYDOM STREET, PROCEED AND TURN LEFT INTO OLD PRETORIA ROAD, PROCEED AND TURN ALWYN STREET, PROCEED AND ENTER NELLMAPIUS TOWN, OFFLAOD AND LOAD ALL THE WAY.

7.2.1.1 NELLMAPIUS MAIN TAXI RANK (Origin), PRINSLOO TEMPORARY ALLOCATED TAXI RANK (Destination) -GPTSHMATA1905(1000PN1000LT00052070)FROM NELLMAPIUS MAIN TAXI RANK, LOAD, PROCEED TO ALWYN STREET, TURN RIGHT INTO OLD PRETORIA ROAD, PROCEED TO CHURCH STREET, PROCEED AND TUR NLEFT IJNTO PRINSLOO STREET, TURN RIGHT INTO PRETORIA STREET, PROCEED AND TURN RIGHT INTO VANDERWALT STREET, PROCEED TO BLOED TAXI RANK, OFFLOAD, PROCEED AND TURN RIGHT INTO BOOM STREET, PROCEED INTO PRINSLOO STREET, AND ENTER PRINSLOO STREET TEMPORARY RANK, OFFLOAD AND LOAD ALL THE WAY.

RETURN ROUTE:

FROM PRINSLOO STREET TEMPORARY TAXI RANK, LOAD, PROCEED AND TURN LEFT INTO CHURCH STREET, PROCEED TO OLD PRETORIA ROAD, PROCEED AND TURN LEFT INTO ALWYN STREET, AND ENTER NELLMAPIUS TAXI RANK, OFFLOAD AND LOAD ALL THE WAY.

7.2.1.2 NELLMAPIUS MAIN TAXI RANK (Origin), BOSMAN STATION TAXI RANK (Destination) -GPTSHMATA1906(1000PN10012J00052071)FROM NELLMAPIUS TAXI RANK, LOAD, PROCEED TO ALWYN STREET, TURN LEFT INTO LESEDI STREET, PROCEED TO OLD PRETORIA ROAD, TURN LEFT INTO SIMON VERMOTEN, PROCEED AND TURN RIGHT INTO N4, PROCEED TO PRETORIUS STREET, TURN LEFT INTO PAUL KRUGER STREET, TURN RIGHT INTO SCHIDING STREET, PROCEED TO BOSMAN STATION, OFFLOAD,

RETURN BY TURNING RIGHT INTO JACOB MAREE STREET, TURN RIGHT INTO SCHOEMAN STREET, BACK INTO N4 EAST, PROCEED TURN LEFT INTO SIMON VERMOTEN, PROCEED AND TURN RIGHT INTO OLD PRETORIA ROAD, PROCEED AND ENTER NELLMAPIUS TAXI RANK, OFFLOAD AND LOAD ALL THE WAY. 7.2.1.2 NELLMAPIUS MAIN TAXI RANK (Origin), PRETORIA BLOED STREET MAIN TAXI RANK (Destination) -GPTSHMATA1907(1000PN10010L00052072)FROM NELLMIPIUS TAXI RANK, LOAD, PROCEED INTO ALWYN STREET, TURN RIGHT INTO OLD PRETORIA ROAD, PROCEED AND TURN LEFT INTO WATERMEYER ROAD, PROCEED AND TURN RIGHT INTO N4 WEST, PROCEED TO PRETORIA STREET, PROCEED AND TURN RIGHT INTO BEATRICE STREET, PROCEEDAND TURN LEFT INTO DR SALVAGE ROAD, PROCEED TO BLOED STREET, OFFLOAD AND LOAD ALL THE WAY.

RETURN ROUTE:

FROM BLOED STREET, LOAD, TURN RIGHT INTO BOOM STREET, PROCEED AND TURN RIGHT INTO PRINSLOO STREET, PROCEED AND TURN RIGHT INOT PRINSLOO STREET, PROCEED AND TURN LEFT INTO WATERMEYER ROAD, PROCEED AND TURN RIGHT INTO PRETORIA ROAD, PROCEED AND TURN LEFT INTO ALWYN STREET, PROCEED AND ENTER NELLMAPIUS TAXI RANK, OFFLOAD AND LOAD ALL THE WAY.

7.2.1.2 NELLMAPIUS MAIN TAXI RANK (Origin), PRETORIA BLOED STREET MAIN TAXI RANK (Destination) -GPTSHMATA1907A1(1000PN10010L00052073)FROM NELLMIPIUS TAXI RANK, LOAD, PROCEED ALWYN STREET, TURN RIGHT INTO OLD PRETORIA ROAD, PROCEED TRURN RIGHT INTO SILVERTON OAKLAND ROAD, PROCEED TO STORMVOEL ROAD, PROCEED TO MICHAEL BRINK ROAD, PROCEED AND TURN LEFT INTO H.F. VERWOED DRIVE, PROCEED AND TURN RIGHT INTO DOCTOR SAVAGE ROAD, PROCEDD TO BLOED STREET RANK OFFLOAD AND LOAD ALL THE WAY.

RETURN ROUTE:

FROM BLOED STREET TAXI RANK, TURN RIGHT INTO BOOM STREET, PROCEED TO DR SALVAGE ROAD, TURN LEFT INOT VOORTREKKER ROAD, PROCEED TURN RIGHT INTO FREDERIKA STREET, PROCEED AND TURN RIGHT INTO FRATES DRIVE, TURN LEFT INTO MICHAEL BRINK STREET, PROCEED TO STORMVOEL ROAD, PROCEED AND TURN RIGHT INTO SILVERTON AUCKLAND ROAD, PROCEED AND TURN RIGHT INTO PRETORIA ROAD, PROCEED AND TURN LEFT INTO ALWYN ROAD, PROCEED AND ENTER NELLMAPIUS TAXI RANK, OFFLOAD AND LOAD ALL THE WAY.

7.2.1.2 DENNEBOOM STATION MAIN TAXI RANK (Origin), BUFFERZONE/IKAGENG/PHOMOLONG/MAMELODI EXTENSION 6 TEMPORARY ALLOCATED TAXI RANK (Destination) -GPTSHMATA1908(1001MY1000GX00052074)FROM DENNEBOOM STATION MAIN TAXI RANK, LOAD, TURN RIGHT INTO TSAMAYA ROAD PROCEED INTO SERAPENG STREET, PASS MAMELODI DAY HOSPITAL PROCEED ,TURN LEFT INTO MOTIMALENYORA STREET, DROP OFF AND LOAD,PROCEED AND TURN RIGHT INTO POLOMETSI STREET, DROP OFF AND LOAD,TURN RIGHT INTO MOLOKOLOKO STREET DROP OFF AND LOAD ,PROCEED TURN RIGHT INTO HINTER LAND DRIVE,PROCEED AND PASS HANS STRYDOM ROAD, DROP OFF AND LOAD,PROCEED AND CHANGE INTO MOHWELERENG STREET PROCEED UP TO HANS STRYDOM ROAD DROP OFF AND LOAD.

RETURN BACK USING THE SAME ROUTES LOAD.

7.2.1.2 DENNEBOOM STATION MAIN TAXI RANK (Origin), SHELL GARAGE\PHOMOLONG\EXT 6 TEMPORARY ALLOCATED TAXI RANK (Destination) - GPTSHMATA1909(1001MY1000GX00052075)FROM DENNEBOOM STATION MAIN TAXI RANK, LOAD, TURN RIGHT INTO TSAMAYA ROAD PROCEED AND TURN RIGHT INTO HINTER LAND DRIVE PROCEED AND PASS HANS STRYDOM ROAD, DROP OFF AND LOAD,PROCEED AND CHANGE INTO MOHWELERENG STREET PROCEED UP TO HANS STRYDOM ROAD DROP OFF AND LOAD.

RETURN1:

FROM MAHWELERENG TURN LEFT INTO HANS STRYDOM ROAD, PROCEED TURN RIGHT INTO HINTER LAND DRIVE, PROCEED TURN LEFT INTO TSAMAYA ROAD PROCEED TURN LEFT INTO DENNEBOOM MAIN TAXI RANK, DROP OFF AND LOAD.

- 7.2.1.2 DENNEBOOM STATION MAIN TAXI RANK (Origin), LION BRIDGE\MOTIMALENYORA\EXT 4 TEMPORARY ALLOCATED TAXI RANK (Destination) - GPTSHMATA1910(1001MY1001MY00052076)FROM DENNEBOOM STATION MAIN TAXI RANK .TURN RIGHT INTO TSAMAYA ROAD PROCEED AND TURN RIGHT INTO PHIRI STREET PROCEED TURN LEFT INTO HINTER LAND DRIVE PROCEED AND TURN LEFT INTO BROADWAY DRIVE ,PROCEED AND JOIN PHATUDI STREET,PROCEED TURN LEFT INTO TSAMAYA ROAD ,PROCEED NAD TURN LEFT INTO THE DENNEBOOM MAIN TAXI RANK.DROP OFF AND LOAD.
- 7.2.1.2 DENNEBOOM STATION MAIN TAXI RANK (Origin), PHASE 5\RDP\LUSAKA\EXT1\EXT 5 TEMPORARY ALLOACTED TAXI RANK (Destination) - GPTSHMATA1911(1001MY1205RN00052079)FROM DENNEBOOM STATION MAIN TAXI RANK .TURN RIGHT INTO TSAMAYA ROAD PROCEED AND TURN RIGHT INTO SHILOBANE STREET DROP OFF AND LOAD,PROCEED TURN LEFT INTO HANS STRYDOM ROAD,PROCEED AND TURN RIGHT INTO HECTOR PIETERSON DRIVE DROP OFF AND LOAD.

RETURN BACK USING THE SAME ROUTES.

7.2.1.2 DENNEBOOM STATION MAIN TAXI RANK (Origin), SANDS\MASEKO TEMPORARY ALLOCATED TAXI RANK (Destination) - GPTSHMATA1913(1001MY138EEQ00052086)FROM DENNEBOOM STATION MAIN TAXI RANK.TURN RIGHT INTO TSAMAYA ROAD PROCEED AND TURN LEFT INTO DR REBEIRO DRIVE, TURN RIGHT INTO SHABANGU STREET, AND PROCEED PASS MASEKO SHOPPING CENTRE, PROCEED AND JOIN TSOMO STREET, TURN LEFT INTO SIBANDA STREET, DROP OFF AND LOAD PROCEED TO WATERKLOOF STREET.THEN JOIN TSAMAYA ROAD, DROP OFF AND LOAD, THE PROCEED TO DENNEBOOM STATION MAIN TAXI RANK,

RETURN BACK USING THE SAME ROUTES.

7.2.1.2 DENNEBOOM STATION MAIN TAXI RANK (Origin), SANDS\KUBONE TEMPORARY ALLOCATED TAXI RANK (Destination) - GPTSHMATA1914(1001MY138AP600052094)FROM DENNEBOOM STATION MAIN TAXI RANK .TURN LEFT INTO TSAMAYA ROAD ,TURN RIGHT INTO MAKHUBELA STREET,DROP OFF AND LOAD ,JOIN KUBONE STREET,PROCEED INTO H.M PITJE STREET,TURN LEFT INTO TSOMO STREET DROP OFF AND LOAD,PROCEED TO BALEBOGENG CENTRE,DROP OFF AND LOAD.

RETURN BACK USING THE SAME ROUTES.

7.2.1.2 DENNEBOOM STATION MAIN TAXI RANK (Origin), NEW ROAD\B3 TEMPORARY ALLOCATED TAXI RANK (Destination) - GPTSHMATA1915(1001MY13743Y00052095)FROM DENNEBOOM STATION MAIN TAXI RANK LOAD, TURN LEFT INTO TSAMAYA ROAD, TURN RIGHT INTO MAKHUBELA STREET, DROP OFF AND LOAD, TURN LEFT INTO SHABANGU STREET, DROP OFF AND LOAD, TURN RIGHT INTO SIBANDA STREET, DROP OFF AND LOAD, PROCEED AND TURN RIGHT INTO MASEHLE STREET, DROP OFF AND LOAD, TURN RIGHT INTO KUBONE STREET, DROP OFF AND LOAD,

RETURN

FROM KUBONE STREET, PROCEED INTO MAKHUBELA STREET, DROP OFF AND LOAD, PROCEED AND TURN LEFT INTO TSAMAYA ROAD, DROP OFF AND LOAD, TURN RIGHT INTO DENNEBOOM STATION MAIN TAXI RANK.DROP OFF AND LOAD.

7.2.1.3 DENNEBOOM/MAMELODI EAST TAXI RANK (Origin), WATERKLOOF VIA HYPERAMA (INFORMALTAXI RANK) (Destination) - GPTSHMATA1917(1001MY1205O400052097)FROM DENNEBOOM/MAMELODI EAST TAXI RANK LOAD, PROCEED INTO MASAKHANE ROAD, DROP OFF AND LOAD PROCEED AND JOIN WATLOO ROAD, DROP OFF AND LOAD, PROCEED AND JOIN WATER MEYER STREET, DROP OFF AND LOAD, TURN LEFT INTO GLENWOOD ROAD, DROP OFF AND LOAD PROCEED AND TURN RIGHT INTO INGERSOL ROAD DROP OFF AND LOAD, PROCEED AND JOIN LOIS AVENUE DROP OFF AND LOAD, PROCEED STRAIGHT AND TURN RIGHT INTO HYPERAMA SHOPPING CENTRE DROP OFF AND LOAD.

RETURN BACK THE SAME ROUTE TO DENNEBOOM/ MAMELODI EAST TAXI RANK DROP OFF AND LOAD.

7.2.1.3 DENNEBOOM/MAMELODI EAST TAXI RANK (Origin), WATERKLOOF VIA LYNWOOD ROAD (BROOKLYN SHOPPING CENTRE) (Destination) - GPTSHMATA1918(1001MY1205O400052098)FROM DENNEBOOM/MAMELODI EAST TAXI RANK LOAD, PROCEED INTO MASAKHANE ROAD, PROCEED AND JOIN WATLOO ROAD, PROCEED AND JOIN WATER MEYER ROAD DROP OFF AND LOAD, PROCEED AND JOIN LYNBURG STREET DROP OFF AND LOAD, PROCEED AND TURN LEFT INTO GLENWOOD ROAD DROP OFF AND LOAD, TURN RIGHT INTO LYNWOOD ROAD DROP OFF AND LOAD, PROCEED STRAIGHT AND TURN LEFT INTO DUNCAN ROAD DROP OFF AND LOAD, TURN LEFT INTO CROWN STREET DROP OFF AND LOAD, PROCEED AND TURN RIGHT INTO BROOKLYN SHOPPING CENTRE DROP OFF AND LOAD.

RETURN BACK THE SAME ROUTE, DROP OFF AND LOAD.

7.2.1.3 DENNEBOOM/MAMELODI EAST TAXI RANK (Origin), ERASMUS KLOOF TAXI RANK (Destination) -GPTSHMATA1919(1001MY10011Q00052099)FROM DENNEBOOM/MAMELODI EAST TAXI RANK LOAD, PROCEED INTO MASAKHANE ROAD, TURN LEFT INTO SIMON VER MOOTEN ROAD DROP OFF AND LOAD, PROCEED STRAIGHT AND TURN LEFT INTO LYNWOOD ROAD DROP OFF AND LOAD, TURN RIGHT INTO HANS STRYDOM ROAD DROP OFF AND LOAD, PROCEED AND TURN LEFT INTO DELFY STREET DROP OFF AND LOAD, PROCEED AND TURN RIGHT INTO RUBEN STEIN ROAD DROP OFF AND LOAD, PROCEED STRAIGHT INTO ERASMUS KLOOF TAXI RANK DROP OFF AND LOAD.

RETURN BACK THE SAME ROUTE, AND DROPPING OFF AND LOAD.

7.2.1.3 DENNEBOOM/MAMELODI EAST TAXI RANK (Origin), SILVERLAKE TEMORARY ALLOCATED TAXI RANK (Destination) - GPTSHMATA1920(1001MY1000MM00052112)FROM DENNEBOOM/MAMELODI EAST TAXI RANK LOAD, PROCEED AND JOIN MASAKHANE ROAD, PROCEED AND JOIN SIMON VER MOOTEN ROAD DROP OFF AND LOAD, PROCEED AND TURN LEFT INTO LYNWOOD ROAD DROP OFF AND LOAD, PROCEED AND PASS HANSDRIJDOM ROAD, PROCEED STRAIGHT INTO SILVERLAKE TEMPORARY ALLOCATED TAXI RANK DROP OFF AND LOAD.

RETURN

FROM SILVERLAKE TEMPORARY ALLOCATED TAXI RANK LOAD, PROCEED AND JOIN LYNWOOD ROAD, PROCEED STRAIGHT AND TURN RIGHT INTO SIMON VER MOOTEN ROAD DROP OFF AND LOAD, PROCEED AND JOIN ZASAM STREET DROP OFF AND LOAD, PROCEED AND TURN RIGHT INTO MASAKHANE ROAD, PROCEED INTO DENNEBOOM/MAMELODI EAST TAXI RANK.

7.2.1.3 DENNEBOOM/MAMELODI EAST TAXI RANK (Origin), SILVERLAKE TEMORARY ALLOCATED TAXI RANK (Destination) - GPTSHMATA1920A1(1001MY1000MM00052113)FROM DENNEBOOM/MAMELODI EAST TAXI RANK LOAD, PROCEED INTO MASAKHANE ROAD, PROCEED AND JOIN SIMON VER MOOTEN ROAD DROP OFF AND LOAD, PROCEED AND TURN LEFT INTO OLD PRETORIA ROAD DROP OFF AND LOAD, PROCEED AND TURN RIGHT INTO LIBERTAS ROAD DROP OFF AND LOAD, PROCEED AND TURN LEFT INTO STELLENBERG ROAD DROP OFF AND LOAD, PROCEED AND PASS HANSDRIJDOM ROAD, PROCEED INTO TRADE CENTRE DROP OFF AND LOAD.

RETURN BACK THE SAME ROUTE, DROP OFF AND LOAD.

7.2.1.3 DENNEBOOM/MAMELODI EAST TAXI RANK (Origin), CONSTANTIA PARK TEMPORARY ALLOCATED TAXI RANK (Destination) - GPTSHMATA1921(1001MY1205OE00052114)FROM DENNEBOOM/MAMELODI EAST TAXI RANK LOAD, PROCEED AND JOIN MASAKHANE ROAD, PROCEED AND JOIN SIMON VER MOOTEN ROAD DROP OFF AND LOAD, PROCEED AND TURN RIGHT INTO LYNWOOD ROAD DROP OFF AND LOAD, PROCEED AND TURN LEFT INTO GENERAL LOUIS BOTHA AVENUE DROP OFF AND LOAD, PROCEED STRAIGHT AND TURN LEFT INTO ATTER BURY ROAD DROP OFF AND LOAD, PROCEED TURN RIGHT INTO WINDSOR DRIVE DROP OFF AND LOAD, PROCEED AND TURN RIGHT INTO JAQUELINE STREET DROP OFF AND LOAD, PROCEED TURN LEFT INTO SERENE STREET DROP OFF AND LOAD, PROCEED AND TURN LEFT INTO SERENE STREET DROP OFF AND LOAD, PROCEED AND TURN LEFT INTO ISIE SMUTS STREET DROP OFF AND LOAD, PROCEED AND TURN LEFT INTO DUVERNOY STREET DROP OFF AND LOAD, PROCEED STRAIGHT INTO CONSTANTIA PARK TEMPORARY ALLOCATED TAXI RANK DROP OFF AND LOAD.

RETURN BACK THE SAME ROUTE, DROP OFF AND LOAD.

7.2.1.3 DENNEBOOM/MAMELODI EAST TAXI RANK (Origin), ELARDUSPARK VIA MORELETA PARK TEMPORARY ALLOCATED TAXI RANK (Destination) - GPTSHMATA1922(1001MY1205MT00052115)FROM DENNEBOOM/MAMELODI EAST TAXI RANK LOAD, PROCEED AND JOIN MASAKHANE ROAD, PROCEED AND JOIN WATLOO ROAD, PROCEED AND JOIN WATER MEYER STREET DROP OFF AND LOAD, PROCEED AND TURN RIGHT INTO CUSSONIA STREET DROP OFF AND LOAD, PROCEED AND TURN LEFT INTO MEIRING NAUDE STREET DROP OFF AND LOAD, PROCEED AND CROSS LYNWOOD ROAD, PROCEED STRAIGHT INTO N1 SOUTH, PROCEED STRIAGHT AND TURN LEFT INTO DELMAS OFF RAMP, TURN RIGHT INTO ELARDUS PARK SHOPPING CENTRE DROP OFF AND LOAD.

RETURN BACK THE SAME ROUTE, DROP OFF AND LOAD.

7.2.1.3 DENNEBOOM/MAMELODI EAST TAXI RANK (Origin), WOODLOANDS/MORELETA EAST TEMPORARY ALLOCATED TAXI RANK (Destination) - GPTSHMATA1923(1001MY1205MW00052116)FROM DENNEBOOM/MAMELODI EAST TAXI RANK LOAD, PROCEED AND JOIN MASAKHANE ROAD, TURN LEFT INTO SIMON VER MOOTEN ROAD DROP OFF AND LOAD, PROCEED AND TURN LEFT INTO OLD PRETORIA ROAD DROP OFF AND LOAD, PROCEED TURN RIGHT INTO LIBERTAS ROAD DROP OFF AND LOAD, PROCEED TURN LEFT INTO STELLENBERG AVENUE DROP OFF AND LOAD, PROCEED AND TURN RIGHT INTO HANS STRYDOM ROAD DROP OFF AND LOAD, PROCEED AND TURN LEFT INTO OLYMPUS DRIVE DROP OFF AND LOAD, PROCEED AND JOIN DEVILLE BOIS MARVIL DRIVE DROP OFF AND LOAD, PROCEED AND PROCEED AND PROCEED BOULEVARD AND GOLF COURT DROP OFF AND LOAD, PROCEED STRAIGHT UPTO OLIVEWOOD CENTRE DROP OFF AND LOAD, PROCEED STRAIGHT UPTO ELARDUS PARK SHOPPING CENTRE DROP OFF AND LOAD.

RETURN BACK THE SAME ROUTE, DROP OFF AND LOAD.

7.2.1.3 DENNEBOOM/MAMELODI EAST TAXI RANK (Origin), ONBEKEND/WELBEKEND TEMPORARY ALLOCATED TAXI RANK (Destination) - GPTSHMATA1924(1001MY1205UD00052118)FROM DENNEBOOM/MAMELODI EAST TAXI RANK LOAD, PROCEED AND JOIN MASAKHANE ROAD, PROCEED AND JOIN SIMON VER MOOTEN ROAD DROP OFF AND LOAD, PROCEED AND TURN LEFT INTO LYWOOD ROAD DROP OFF AND LOAD, PROCEED AND TURN RIGHT INTO HANS STRYDOM ROAD DROP OFF AND LOAD, PROCEED AND TURN LEFT INTO GARSFONTEIN ROAD DROP OFF AND LOAD, PROCEED AND PASS PRETORIA EAST HOSPITAL DROP OFF AND LOAD, PASS WOODLANDS BOULEVARD, MOOIKLOOF, RIETFONTIEN, GROOTFONTEIN, TIERPOORT, PROCEED AND TURN LEFT INTO R25 TO BRONKHORSPRUIT, PROCEED AND TURN LEFT INTO M6(LYNWOOD ROAD) DROP OFF AND LOAD.

RETURN BACK THE SAME ROUTE, DROP OFF AND LOAD.

7.2.1.3 DENNEBOOM/MAMELODI EAST TAXI RANK (Origin), BROOKLYN TAXI RANK (Destination) -

GPTSHMATA1925(1001MY1000L300052119)FROM DENNEBOOM/MAMELODI EAST TAXI RANK LOAD, PROCEED AND JOIN MASAKHANE ROAD, PROCEED AND JOIN SIMON VER MOOTEN ROAD DROP OFF AND LOAD, PROCEED AND TURN RIGHT INTO N4, TO PRETORIA, PROCEED AND TURN LEFT INTO GORDON ROAD DROP OFF AND LOAD, PROCEED AND JOIN DUNCAN ROAD DROP OFF AND LOAD, PROCEED UPTO BROOKLYN SHOPPING CENTRE TAXI RANK DROP OFF AND LOAD.

RETURN ROUTE:

FROM BROOKLYN SHOPPING CENTRE TAXI RANK LOAD, PROCEED INTO DUNCAN STREET, PROCEED AND TURN RIGHT INTO LYNWOOD ROAD DROP OFF AND LOAD, PROCEED AND TURN LEFT INTO LYNBURN ROAD DROP OFF AND LOAD, PROCEED TURN RIGHT INTO WATER MEYER STREET DROP OFF AND LOAD, PROCEED AND JOIN WATLOO ROAD, TURN LEFT INTO ZASM ROAD, PROCEED STRAIGHT INTO DENNEBOOM/MAMELODI EAST TAXI RANK.

7.2.1.4 DENNEBOOM/MAMELODI EAST TAXI RANK (Origin), CENTURION TAXI RANK (Destination) -GPTSHMATA1926(1001MY1001KT00052120)FROM DENNEBOOM/MAMELODI EAST MAIN TAXI RANK, LOAD, PROCEED INTO MASAKHANE ROAD, PROCEED INTO WATLOO ROAD, PROCEED INTO WATERMEYER ROAD, PROCEED AND TURN RIGHT INTO N4 WEST, PROCEED ANDD TURN LEFT INTO N1 SOUTH, PROCEED AND OFFRAMP LEFT INTO JOHN VOSTER DRIVE, PROCEED AND TURN RIGHT INTO LENCHEN AVENUE, TURN LEFT INTO SOUTH STREET, TURN LEFT INTO CENTURION MAIN TAXI RANK, OFFLOAD AND LOAD.

RETURN TRIP.

FROM CENTURION MAIN TAXI RANK, LOAD, TURN RIGHT INTO SOUTH STREET, PROCEED AND TURN RIGHT INTO HEUEEL STREET, PROCEED AND TURN LEFT INTO JOHN VOSTER DRIVE, PROCEED AND TURN LEFT INTO N1 NORTH, PROCEED AND TURN LEFT INTO N4 EAST, PROCEED AND TURN LEFT INTO WATERMEYER ROAD, PROCEED AINTO WATLOO ROAD, TURN LEFT INTO ZASM STREET, PROCEED AND TURN RIGHT INTO MASAKHANE ROAD, PROCEED AND ENTER DENNEBOOM STATION MAIN TAXI RANK, OFFLOAD AND LOAD,

3) 15945 MAMELODI EAST, P O RETHABILE,

Gazette Number: GPGTSHW 628 (20 May 2013)

ASSOCIATION

5) 1 x 21 (Seating)

PRETORIA, 0122 MAMELODI AMALGAMATED TAXI

- 1) AOGPGP0113420 2) SE MATHIBELA 5505056224085 2
- 4) LGPGP0135009 Amendment of Route
- 6)
- 7.1.) Proposed List of Routes
- 7.1.1.) Minibus taxi-type service
- 7.1.1.1. DENNEBOOM/MAMELODI EAST TAXI RANK (Origin), MARABASTAD VIA GEZINA/SOUTPAN/CHAMBELIN (Destination) - GPTSHMATA1903A2(1001MY1001IF00052045)FROM DENNEBOOM TAXI RANK, TURN RIGHT INTO TSAMAYA ROAD, PROCEED TO STORMVOEL ROAD,PROCEED TO MICHAEL BRINK, TURN LEFT INTO CHAMBERLIAN ROAD, PROCEED TURN RIGHT INTO SOUTPAN ROAD,PROCEED TO BLOED STREET, OFFLOAD ONLY, TURN RIGHT INTO JERUSALEM STREET, PROCEED AND ENTER JERUSALEM TAXI RANK, OFFLOAD AND

LOAD ALL THE WAY.

FROM JERUSALEM TAXI RANK, LOAD, TURN RIGHT INTO BOOM STREET, PROCEED TO DR SALVAGE, PROCEED TO SOUTPAN ROAD, PROCEED AND TURN LEFT INTO SOUTPAN, PROCEED TO STORMVOEL, PROCEED TO MASAKHANE ROAD, PROCEED AND TURN RIGHT INTO ZASM STREET, TURN RIGHT INTO MASAKHANE STREET, PROCEED AND ENTER DENNEBOOM TAXI RANK, OFFLOAD AND LOAD ALL THE WAY

7.1.1.2. DENNEBOOM/MAMELODI EAST TAXI RANK (Origin), MARABASTAD VIA GEZINA/SOUTPAN/CHAMBELIN (Destination) - GPTSHMATA1903A3(1001MY1001IF00052051)FROM MAMELODI EAST TAXI RANK, LOAD, TURN LEFT INTO TSAMAYA ROAD, TURN RIGHT INTO CROSS ROAD, PROCEED INTO LEDWABA STREET, PROCEED INTO SIBANDA STREET, TURN RIGHT INTO TSAMAYA ROAD, PASS DENNEBOOM TAXI RANK, PROCEED TO STORMVEOL ROAD, PROCEED TO MICHAEL BRINK STREET, TURN LEFT INTO D.F. MALAN, TURN RIGHT INTO H.F VERWOED DRIVE, PROCEED AND TURN RIGHT INTO DR SALVAGE ROAD, PROCEED TURN LEFT INTO BLOED STREET, PROCEED TURN RIGHT INTO JERUSALEM STREET, PROCEED AND ENTER JERUSALEM TAXI RANK, OFFLOAD AND LOAD ALL THE WAY.

RETURN ROUTE:

FROM JERUSALEM TAXI RANK, LOAD, PROCEED TO BOOM STREET, PROCEED AND TURN LEFT INTO DR SALVAGE STREET, PROCEED AND TURN LEFT INTO VOORTREKKER ROAD, PROCEED TURN RIGHT INTO FREDERIKA STREET, PROCEED AND TURN RIGHT INTO FRATES STREET, PROCEED AND TURN LEFT INTO MICHAEL BRINK, PROCEED TO STORMVOEL ROAD, PROCEED AND TURN RIGHT INTO MASAKHANE ROAD, PROCEED INTO TSAMAYA ROAD, TURN LEFT INTO SIBANDA STREET, TURN RIGHT INTO LEDWABA STREET, PROCEED INTO CROSS ROAD, PROCEED AND TURN LEFT INTO TSAMAYA ROAD, PROCEED AND ENTER MAMELODI EAST TAXI RANK, OFFLOAD AND ALL THE WAY.

7.1.1.3. DENNEBOOM/MAMELODI EAST TAXI RANK (Origin), MARABASTAD VIA GEZINA/SOUTPAN/CHAMBELIN (Destination) - GPTSHMATA1903A4(1001MY1001IF00052052)FROM MAMELODI EAST TAXI RANK, LOAD, TURN LEFT INTO TSAMAYA ROAD, TURN RIGHT INTO CROSS ROAD, PROCEED INTO LEDWABA STREET, PROCEED INTO SIBANDA STREET, TURN RIGHT INTO TSAMAYA ROAD, PASS DENNEBOOM TAXI RANK, PROCEED TO STORMVEOL ROAD, TURN LEFT INTO SOUTPAN ROAD, PROCEED TO DR SALVAGE ROAD, PROCEED STRAIGHT INTO BLOED STREET, OFFLOAD AND LOAD, PROCEED AND TURN RIGHT INTO JERUSALEM STREET, PROCEED AND ENTER MARABASTAD MAIN TAXI RANK, OFFLOAD AND LOAD.

RETURN USING SAME ROUTE

7.1.1.4. NELLMAPIUS TAXI RANK (Origin), MARABASTAD\JERUSELEM TAXI RANK (Destination) -GPTSHMATA1904(1000PO1001IF00052069)FROM NELLMAPIUS TOWNSHIP MAIN TAXI RANK, LOAD, PROCEED TO ALWYN STREET, TURN RIGHT INTO OLD PRETORIA STREET,TURN RIGHT INTO HANS STRYDOM, TURN RIGHT INTO N4 WEST,PROCEED TO PRETORIUS STREET, PROCEED AND TURN RIGHT INTO BOSMAN STREET,PROCEED TURN LEFT INTO BLOEDSTREET, PROCEED TURN RIGHT INTO JERUSALEM STREET, PROCEED AND ENTER JERUSALEM TAXI RANK, OFFLOAD AND LOAD.

RETURN ROUTE:

FROM JERUSALEM TAXI RANK, LOAD, PROCEED TO BOOM STREET, PROCEED AND TURN RIGHTY INTO ANDRIES STREET, PROCEED AND TUR NLEFT INTO SCHOEMAN STREET, PROCEED TO N2 EAST, PROCEED, TURN HANS STRYDOM STREET, PROCEED AND TURN LEFT INTO OLD PRETORIA ROAD, PROCEED AND TURN ALWYN STREET, PROCEED AND ENTER NELLMAPIUS TOWN, OFFLAOD AND LOAD ALL THE WAY.

1

7.1.1.5. NELLMAPIUS MAIN TAXI RANK (Origin), PRINSLOO TEMPORARY ALLOCATED TAXI RANK (Destination) -GPTSHMATA1905(1000PN1000LT00052070)FROM NELLMAPIUS MAIN TAXI RANK, LOAD, PROCEED TO ALWYN STREET, TURN RIGHT INTO OLD PRETORIA ROAD, PROCEED TO CHURCH STREET, PROCEED AND TUR NLEFT IJNTO PRINSLOO STREET, TURN RIGHT INTO PRETORIA STREET, PROCEED AND TURN RIGHT INTO VANDERWALT STREET, PROCEED TO BLOED TAXI RANK, OFFLOAD, PROCEED AND TURN RIGHT INTO BOOM STREET, PROCEED INTO PRINSLOO STREET, AND ENTER PRINSLOO STREET TEMPORARY RANK, OFFLOAD AND LOAD ALL THE WAY.

RETURN ROUTE:

FROM PRINSLOO STREET TEMPORARY TAXI RANK, LOAD, PROCEED AND TURN LEFT INTO CHURCH STREET, PROCEED TO OLD PRETORIA ROAD, PROCEED AND TURN LEFT INTO ALWYN STREET, AND ENTER NELLMAPIUS TAXI RANK, OFFLOAD AND LOAD ALL THE WAY.

7.1.1.6. NELLMAPIUS MAIN TAXI RANK (Origin), BOSMAN STATION TAXI RANK (Destination) -GPTSHMATA1906(1000PN10012J00052071)FROM NELLMAPIUS TAXI RANK, LOAD, PROCEED TO ALWYN STREET, TURN LEFT INTO LESEDI STREET, PROCEED TO OLD PRETORIA ROAD, TURN LEFT INTO SIMON VERMOTEN, PROCEED AND TURN RIGHT INTO N4, PROCEED TO PRETORIUS STREET, TURN LEFT INTO PAUL KRUGER STREET, TURN RIGHT INTO SCHIDING STREET, PROCEED TO BOSMAN STATION, OFFLOAD,

RETURN BY TURNING RIGHT INTO JACOB MAREE STREET, TURN RIGHT INTO SCHOEMAN STREET, BACK INTO N4 EAST, PROCEED TURN LEFT INTO SIMON VERMOTEN, PROCEED AND TURN RIGHT INTO OLD PRETORIA ROAD, PROCEED AND ENTER NELLMAPIUS TAXI RANK, OFFLOAD AND LOAD ALL THE WAY.

7.1.1.7. NELLMAPIUS MAIN TAXI RANK (Origin), PRETORIA BLOED STREET MAIN TAXI RANK (Destination) -GPTSHMATA1907(1000PN10010L00052072)FROM NELLMIPIUS TAXI RANK, LOAD, PROCEED INTO ALWYN STREET, TURN RIGHT INTO OLD PRETORIA ROAD, PROCEED AND TURN LEFT INTO WATERMEYER ROAD, PROCEED AND TURN RIGHT INTO N4 WEST, PROCEED TO PRETORIA STREET, PROCEED AND TURN RIGHT INTO BEATRICE STREET, PROCEEDAND TURN LEFT INTO DR SALVAGE ROAD, PROCEED TO BLOED STREET, OFFLOAD AND LOAD ALL THE WAY.

RETURN ROUTE:

FROM BLOED STREET, LOAD, TURN RIGHT INTO BOOM STREET, PROCEED AND TURN RIGHT INTO PRINSLOO STREET, PROCEED AND TURN RIGHT INOT PRINSLOO STREET, PROCEED AND TURN LEFT INTO WATERMEYER ROAD, PROCEED AND TURN RIGHT INTO PRETORIA ROAD, PROCEED AND TURN LEFT INTO ALWYN STREET, PROCEED AND ENTER NELLMAPIUS TAXI RANK, OFFLOAD AND LOAD ALL THE WAY.

7.1.1.8. NELLMAPIUS MAIN TAXI RANK (Origin), PRETORIA BLOED STREET MAIN TAXI RANK (Destination) -GPTSHMATA1907A1(1000PN10010L00052073)FROM NELLMIPIUS TAXI RANK, LOAD, PROCEED ALWYN STREET, TURN RIGHT INTO OLD PRETORIA ROAD, PROCEED TRURN RIGHT INTO SILVERTON OAKLAND ROAD, PROCEED TO STORMVOEL ROAD, PROCEED TO MICHAEL BRINK ROAD, PROCEED AND TURN LEFT INTO H.F. VERWOED DRIVE, PROCEED AND TURN RIGHT INTO DOCTOR SAVAGE ROAD, PROCEDD TO BLOED STREET RANK OFFLOAD AND LOAD ALL THE WAY.

RETURN ROUTE:

FROM BLOED STREET TAXI RANK, TURN RIGHT INTO BOOM STREET, PROCEED TO DR SALVAGE ROAD, TURN LEFT INOT VOORTREKKER ROAD, PROCEED TURN RIGHT INTO FREDERIKA STREET, PROCEED AND TURN RIGHT INTO FRATES DRIVE, TURN LEFT INTO MICHAEL BRINK STREET, PROCEED TO STORMVOEL ROAD, PROCEED AND TURN RIGHT INTO SILVERTON AUCKLAND ROAD, PROCEED AND TURN RIGHT INTO PRETORIA ROAD, PROCEED AND TURN LEFT INTO ALWYN ROAD, PROCEED AND ENTER NELLMAPIUS TAXI RANK, OFFLOAD AND LOAD ALL THE WAY.

7.1.1.9. DENNEBOOM STATION MAIN TAXI RANK (Origin), BUFFERZONE/IKAGENG/PHOMOLONG/MAMELODI EXTENSION 6 TEMPORARY ALLOCATED TAXI RANK (Destination) -GPTSHMATA1908(1001MY1000GX00052074)FROM DENNEBOOM STATION MAIN TAXI RANK, LOAD, TURN RIGHT INTO TSAMAYA ROAD PROCEED INTO SERAPENG STREET, PASS MAMELODI DAY HOSPITAL PROCEED ,TURN LEFT INTO MOTIMALENYORA STREET, DROP OFF AND LOAD,PROCEED AND TURN RIGHT INTO POLOMETSI STREET, DROP OFF AND LOAD,TURN RIGHT INTO MOLOKOLOKO STREET DROP OFF AND LOAD ,PROCEED TURN RIGHT INTO HINTER LAND DRIVE,PROCEED AND PASS HANS STRYDOM ROAD, DROP OFF AND LOAD,PROCEED AND CHANGE INTO MOHWELERENG STREET PROCEED UP TO HANS STRYDOM ROAD DROP OFF AND LOAD.

RETURN BACK USING THE SAME ROUTES LOAD.

7.1.1.1 DENNEBOOM STATION MAIN TAXI RANK (Origin), SHELL GARAGE\PHOMOLONG\EXT 6 TEMPORARY ALLOCATED TAXI RANK (Destination) - GPTSHMATA1909(1001MY1000GX00052075)FROM DENNEBOOM STATION MAIN TAXI RANK, LOAD, TURN RIGHT INTO TSAMAYA ROAD PROCEED AND TURN RIGHT INTO HINTER LAND DRIVE PROCEED AND PASS HANS STRYDOM ROAD, DROP OFF AND LOAD,PROCEED AND CHANGE INTO MOHWELERENG STREET PROCEED UP TO HANS STRYDOM ROAD DROP OFF AND LOAD.

RETURN1:

FROM MAHWELERENG TURN LEFT INTO HANS STRYDOM ROAD, PROCEED TURN RIGHT INTO HINTER LAND DRIVE, PROCEED TURN LEFT INTO TSAMAYA ROAD PROCEED TURN LEFT INTO DENNEBOOM MAIN TAXI RANK, DROP OFF AND LOAD.

- 7.1.1.1 DENNEBOOM STATION MAIN TAXI RANK (Origin), LION BRIDGE\MOTIMALENYORA\EXT 4 TEMPORARY ALLOCATED TAXI RANK (Destination) - GPTSHMATA1910(1001MY1001MY00052076)FROM DENNEBOOM STATION MAIN TAXI RANK .TURN RIGHT INTO TSAMAYA ROAD PROCEED AND TURN RIGHT INTO PHIRI STREET PROCEED TURN LEFT INTO HINTER LAND DRIVE PROCEED AND TURN LEFT INTO BROADWAY DRIVE ,PROCEED AND JOIN PHATUDI STREET,PROCEED TURN LEFT INTO TSAMAYA ROAD ,PROCEED NAD TURN LEFT INTO THE DENNEBOOM MAIN TAXI RANK.DROP OFF AND LOAD.
- 7.1.1.1 DENNEBOOM STATION MAIN TAXI RANK (Origin), MAHUBE\EXT10\EXT17 TEMPORARY ALLOCATED TAXI RANK (Destination) - GPTSHMATA1912(1001MY1000NP00052081)FROM DENNEBOOM STATION MAIN TAXI RANK .TURN RIGHT INTO TSAMAYA ROAD PROCEED AND TURN RIGHT INTO MALULEKE STREET, JOIN HANS STRYDOM,TURN LEFT IN TSAMAYA ROAD PROCEED AND TURN LEFT INTO DENNEBOOM STATION MAIN TAXI RANK.
- 7.1.1.1 DENNEBOOM STATION MAIN TAXI RANK (Origin), SANDS\MASEKO TEMPORARY ALLOCATED TAXI RANK (Destination) - GPTSHMATA1913(1001MY138EEQ00052086)FROM DENNEBOOM STATION MAIN TAXI RANK .TURN RIGHT INTO TSAMAYA ROAD PROCEED AND TURN LEFT INTO DR REBEIRO DRIVE, TURN RIGHT INTO SHABANGU STREET, AND PROCEED PASS MASEKO SHOPPING CENTRE, PROCEED AND JOIN TSOMO STREET, TURN LEFT INTO SIBANDA STREET, DROP OFF AND LOAD PROCEED TO WATERKLOOF STREET.THEN JOIN TSAMAYA ROAD, DROP OFF AND LOAD, THE PROCEED TO DENNEBOOM STATION MAIN TAXI RANK,

RETURN BACK USING THE SAME ROUTES.

7.1.1.1 DENNEBOOM STATION MAIN TAXI RANK (Origin), SANDS\KUBONE TEMPORARY ALLOCATED TAXI RANK (Destination) - GPTSHMATA1914(1001MY138AP600052094)FROM DENNEBOOM STATION MAIN TAXI RANK .TURN LEFT INTO TSAMAYA ROAD ,TURN RIGHT INTO MAKHUBELA STREET,DROP OFF AND LOAD ,JOIN KUBONE STREET,PROCEED INTO H.M PITJE STREET,TURN LEFT INTO TSOMO STREET DROP OFF AND LOAD,PROCEED TO BALEBOGENG CENTRE,DROP OFF AND LOAD.

RETURN BACK USING THE SAME ROUTES.

7.1.1.1 DENNEBOOM STATION MAIN TAXI RANK (Origin), NEW ROAD\B3 TEMPORARY ALLOCATED TAXI RANK (Destination) - GPTSHMATA1915(1001MY13743Y00052095)FROM DENNEBOOM STATION MAIN TAXI RANK LOAD, TURN LEFT INTO TSAMAYA ROAD, TURN RIGHT INTO MAKHUBELA STREET, DROP OFF AND LOAD, TURN LEFT INTO SHABANGU STREET, DROP OFF AND LOAD, TURN RIGHT INTO SIBANDA STREET, DROP OFF AND LOAD, PROCEED AND TURN RIGHT INTO MASEHLE STREET, DROP OFF AND LOAD, TURN RIGHT INTO KUBONE STREET, DROP OFF AND LOAD,

RETURN

FROM KUBONE STREET, PROCEED INTO MAKHUBELA STREET, DROP OFF AND LOAD, PROCEED AND TURN LEFT INTO TSAMAYA ROAD, DROP OFF AND LOAD, TURN RIGHT INTO DENNEBOOM STATION MAIN TAXI RANK DROP OFF AND LOAD.

7.1.1.1 DENNEBOOM/MAMELODI EAST TAXI RANK (Origin), WATERKLOOF VIA HYPERAMA (INFORMALTAXI RANK) (Destination) - GPTSHMATA1917(1001MY1205O400052097)FROM DENNEBOOM/MAMELODI EAST TAXI RANK LOAD, PROCEED INTO MASAKHANE ROAD, DROP OFF AND LOAD PROCEED AND JOIN WATLOO ROAD, DROP OFF AND LOAD, PROCEED AND JOIN WATER MEYER STREET, DROP OFF AND LOAD, TURN LEFT INTO GLENWOOD ROAD, DROP OFF AND LOAD PROCEED AND TURN RIGHT INTO INGERSOL ROAD DROP OFF AND LOAD, PROCEED AND JOIN LOIS AVENUE DROP OFF AND LOAD, PROCEED STRAIGHT AND TURN RIGHT INTO HYPERAMA SHOPPING CENTRE DROP OFF AND LOAD.

RETURN BACK THE SAME ROUTE TO DENNEBOOM/ MAMELODI EAST TAXI RANK DROP OFF AND LOAD.

7.1.1.1 DENNEBOOM/MAMELODI EAST TAXI RANK (Origin), WATERKLOOF VIA LYNWOOD ROAD (BROOKLYN SHOPPING CENTRE) (Destination) - GPTSHMATA1918(1001MY1205O400052098)FROM DENNEBOOM/MAMELODI

3

EAST TAXI RANK LOAD, PROCEED INTO MASAKHANE ROAD, PROCEED AND JOIN WATLOO ROAD, PROCEED AND JOIN WATER MEYER ROAD DROP OFF AND LOAD, PROCEED AND JOIN LYNBURG STREET DROP OFF AND LOAD, PROCEED AND TURN LEFT INTO GLENWOOD ROAD DROP OFF AND LOAD, TURN RIGHT INTO LYNWOOD ROAD DROP OFF AND LOAD, PROCEED STRAIGHT AND TURN LEFT INTO DUNCAN ROAD DROP OFF AND LOAD, TURN LEFT INTO CROWN STREET DROP OFF AND LOAD, PROCEED AND TURN RIGHT INTO BROOKLYN SHOPPING CENTRE DROP OFF AND LOAD.

RETURN BACK THE SAME ROUTE, DROP OFF AND LOAD.

7.1.1.1 DENNEBOOM/MAMELODI EAST.TAXI RANK (Origin), ERASMUS KLOOF TAXI RANK (Destination) -GPTSHMATA1919(1001MY10011Q00052099)FROM DENNEBOOM/MAMELODI EAST TAXI RANK LOAD, PROCEED INTO MASAKHANE ROAD, TURN LEFT INTO SIMON VER MOOTEN ROAD DROP OFF AND LOAD, PROCEED STRAIGHT AND TURN LEFT INTO LYNWOOD ROAD DROP OFF AND LOAD, TURN RIGHT INTO HANS STRYDOM ROAD DROP OFF AND LOAD, PROCEED AND TURN LEFT INTO DELFY STREET DROP OFF AND LOAD, PROCEED AND TURN RIGHT INTO RUBEN STEIN ROAD DROP OFF AND LOAD, PROCEED STRAIGHT INTO ERASMUS KLOOF TAXI RANK DROP OFF AND LOAD.

RETURN BACK THE SAME ROUTE, AND DROPPING OFF AND LOAD.

7.1.1.1 DENNEBOOM/MAMELODI EAST TAXI RANK (Origin), SILVERLAKE TEMORARY ALLOCATED TAXI RANK (Destination) - GPTSHMATA1920(1001MY1000MM00052112)FROM DENNEBOOM/MAMELODI EAST TAXI RANK LOAD, PROCEED AND JOIN MASAKHANE ROAD, PROCEED AND JOIN SIMON VER MOOTEN ROAD DROP OFF AND LOAD, PROCEED AND TURN LEFT INTO LYNWOOD ROAD DROP OFF AND LOAD, PROCEED AND PASS HANSDRIJDOM ROAD, PROCEED STRAIGHT INTO SILVERLAKE TEMPORARY ALLOCATED TAXI RANK DROP OFF AND LOAD.

RETURN

FROM SILVERLAKE TEMPORARY ALLOCATED TAXI RANK LOAD, PROCEED AND JOIN LYNWOOD ROAD, PROCEED STRAIGHT AND TURN RIGHT INTO SIMON VER MOOTEN ROAD DROP OFF AND LOAD, PROCEED AND JOIN ZASAM STREET DROP OFF AND LOAD, PROCEED AND TURN RIGHT INTO MASAKHANE ROAD, PROCEED INTO DENNEBOOM/MAMELODI EAST TAXI RANK.

7.1.1.2 DENNEBOOM/MAMELODI EAST TAXI RANK (Origin), SILVERLAKE TEMORARY ALLOCATED TAXI RANK (Destination) - GPTSHMATA1920A1(1001MY1000MM00052113)FROM DENNEBOOM/MAMELODI EAST TAXI RANK LOAD, PROCEED INTO MASAKHANE ROAD, PROCEED AND JOIN SIMON VER MOOTEN ROAD DROP OFF AND LOAD, PROCEED AND TURN LEFT INTO OLD PRETORIA ROAD DROP OFF AND LOAD, PROCEED AND TURN RIGHT INTO LIBERTAS ROAD DROP OFF AND LOAD, PROCEED AND TURN LEFT INTO STELLENBERG ROAD DROP OFF AND LOAD, PROCEED AND PASS HANSDRIJDOM ROAD, PROCEED INTO TRADE CENTRE DROP OFF AND LOAD.

RETURN BACK THE SAME ROUTE, DROP OFF AND LOAD.

7.1.1.2 DENNEBOOM/MAMELODI EAST TAXI RANK (Origin), CONSTANTIA PARK TEMPORARY ALLOCATED TAXI RANK (Destination) - GPTSHMATA1921(1001MY1205OE00052114)FROM DENNEBOOM/MAMELODI EAST TAXI RANK LOAD, PROCEED AND JOIN MASAKHANE ROAD, PROCEED AND JOIN SIMON VER MOOTEN ROAD DROP OFF AND LOAD, PROCEED AND TURN RIGHT INTO LYNWOOD ROAD DROP OFF AND LOAD, PROCEED AND TURN LEFT INTO GENERAL LOUIS BOTHA AVENUE DROP OFF AND LOAD, PROCEED STRAIGHT AND TURN LEFT INTO ATTER BURY ROAD DROP OFF AND LOAD, PROCEED TURN RIGHT INTO WINDSOR DRIVE DROP OFF AND LOAD, PROCEED AND TURN RIGHT INTO JAQUELINE STREET DROP OFF AND LOAD, PROCEED TURN LEFT INTO SERENE STREET DROP OFF AND LOAD, PROCEED AND TURN LEFT INTO SERENE STREET DROP OFF AND LOAD, PROCEED AND TURN LEFT INTO ISIE SMUTS STREET DROP OFF AND LOAD, PROCEED AND TURN LEFT INTO DUVERNOY STREET DROP OFF AND LOAD, PROCEED STRAIGHT INTO CONSTANTIA PARK TEMPORARY ALLOCATED TAXI RANK DROP OFF AND LOAD.

RETURN BACK THE SAME ROUTE, DROP OFF AND LOAD.

7.1.1.2 DENNEBOOM/MAMELODI EAST TAXI RANK (Origin), WOODLOANDS/MORELETA EAST TEMPORARY ALLOCATED TAXI RANK (Destination) - GPTSHMATA1923(1001MY1205MW00052116)FROM DENNEBOOM/MAMELODI EAST TAXI RANK LOAD, PROCEED AND JOIN MASAKHANE ROAD, TURN LEFT INTO SIMON VER MOOTEN ROAD DROP OFF AND LOAD, PROCEED AND TURN LEFT INTO OLD PRETORIA ROAD DROP OFF AND LOAD, PROCEED TURN RIGHT INTO LIBERTAS ROAD DROP OFF AND LOAD, PROCEED TURN LEFT INTO STELLENBERG AVENUE DROP OFF AND LOAD, PROCEED AND TURN RIGHT INTO HANS STRYDOM ROAD DROP OFF AND LOAD, PROCEED AND TURN LEFT INTO OLYMPUS DRIVE DROP OFF AND LOAD, PROCEED AND JOIN DEVILLE BOIS MARVIL DRIVE DROP OFF AND LOAD, PROCEED AND PASS WOOD LANDS BOULEVARD AND GOLF COURT DROP OFF AND LOAD, PROCEED STRAIGHT UPTO OLIVEWOOD CENTRE DROP OFF AND LOAD, PROCEED STRAIGHT UPTO ELARDUS PARK SHOPPING CENTRE DROP OFF AND LOAD.

4

RETURN BACK THE SAME ROUTE, DROP OFF AND LOAD.

7.1.1.2 DENNEBOOM/MAMELODI EAST TAXI RANK (Origin), ONBEKEND/WELBEKEND TEMPORARY ALLOCATED TAXI RANK (Destination) - GPTSHMATA1924(1001MY1205UD00052118)FROM DENNEBOOM/MAMELODI EAST TAXI RANK LOAD, PROCEED AND JOIN MASAKHANE ROAD, PROCEED AND JOIN SIMON VER MOOTEN ROAD DROP OFF AND LOAD, PROCEED AND TURN LEFT INTO LYWOOD ROAD DROP OFF AND LOAD, PROCEED AND TURN RIGHT INTO HANS STRYDOM ROAD DROP OFF AND LOAD, PROCEED AND TURN LEFT INTO GARSFONTEIN ROAD DROP OFF AND LOAD, PROCEED AND PASS PRETORIA EAST HOSPITAL DROP OFF AND LOAD, PASS WOODLANDS BOULEVARD, MOOIKLOOF, RIETFONTIEN, GROOTFONTEIN, TIERPOORT, PROCEED AND TURN LEFT INTO R25 TO BRONKHORSPRUIT, PROCEED AND TURN LEFT INTO M6(LYNWOOD ROAD) DROP OFF AND LOAD.

RETURN BACK THE SAME ROUTE, DROP OFF AND LOAD.

7.1.1.2 DENNEBOOM/MAMELODI EAST TAXI RANK (Origin), BROOKLYN TAXI RANK (Destination) -GPTSHMATA1925(1001MY1000L300052119)FROM DENNEBOOM/MAMELODI EAST TAXI RANK LOAD, PROCEED AND JOIN MASAKHANE ROAD, PROCEED AND JOIN SIMON VER MOOTEN ROAD DROP OFF AND LOAD, PROCEED AND TURN RIGHT INTO N4, TO PRETORIA, PROCEED AND TURN LEFT INTO GORDON ROAD DROP OFF AND LOAD, PROCEED AND JOIN DUNCAN ROAD DROP OFF AND LOAD, PROCEED UPTO BROOKLYN SHOPPING CENTRE TAXI RANK DROP OFF AND LOAD.

RETURN ROUTE:

FROM BROOKLYN SHOPPING CENTRE TAXI RANK LOAD, PROCEED INTO DUNCAN STREET, PROCEED AND TURN RIGHT INTO LYNWOOD ROAD DROP OFF AND LOAD, PROCEED AND TURN LEFT INTO LYNBURN ROAD DROP OFF AND LOAD, PROCEED TURN RIGHT INTO WATER MEYER STREET DROP OFF AND LOAD, PROCEED AND JOIN WATLOO ROAD, TURN LEFT INTO ZASM ROAD, PROCEED STRAIGHT INTO DENNEBOOM/MAMELODI EAST TAXI RANK.

7.1.1.2 DENNEBOOM/MAMELODI EAST TAXI RANK (Origin), CENTURION TAXI RANK (Destination) -GPTSHMATA1926(1001MY1001KT00052120)FROM DENNEBOOM/MAMELODI EAST MAIN TAXI RANK, LOAD, PROCEED INTO MASAKHANE ROAD, PROCEED INTO WATLOO ROAD, PROCEED INTO WATERMEYER ROAD, PROCEED AND TURN RIGHT INTO N4 WEST, PROCEED ANDD TURN LEFT INTO N1 SOUTH, PROCEED AND OFFRAMP LEFT INTO JOHN VOSTER DRIVE, PROCEED AND TURN RIGHT INTO LENCHEN AVENUE, TURN LEFT INTO SOUTH STREET, TURN LEFT INTO CENTURION MAIN TAXI RANK, OFFLOAD AND LOAD.

RETURN TRIP.

FROM CENTURION MAIN TAXI RANK, LOAD, TURN RIGHT INTO SOUTH STREET, PROCEED AND TURN RIGHT INTO HEUEEL STREET, PROCEED AND TURN LEFT INTO JOHN VOSTER DRIVE, PROCEED AND TURN LEFT INTO N1 NORTH, PROCEED AND TURN LEFT INTO N4 EAST, PROCEED AND TURN LEFT INTO WATERMEYER ROAD, PROCEED AINTO WATLOO ROAD, TURN LEFT INTO ZASM STREET, PROCEED AND TURN RIGHT INTO MASAKHANE ROAD, PROCEED AND ENTER DENNEBOOM STATION MAIN TAXI RANK, OFFLOAD AND LOAD,

7.1.1.2 DENNEBOOM/MAMELODI EAST TAXI RANK (Origin), MIDRAND/ALEXANDRA/SANDTON CITY (Destination) -GPTSHMATA1927(1001MY1001KO10052121)FROM DENNEBOOM/MAMELODI EAST MAIN TAXI RANK, LOAD, PROCEED INTO MASAKHANE ROAD, PROCEED INTO WATLOO ROAD, PROCEED STRAIGHT INTO WATERMEYER ROAD, PROCEED AND TURN RIGHT INTO N4 WEST, PROCEED AND TURN LEFT N1 SOUTH, PROCEED AND PASS CENTURION, PROCEED TURN LEFT INTO OLD JOHANNESBURG ROAD, PROCEED AND TURN RIGHT INTO BRAKFONTEIN ROAD. PROCEED AND TURN LEFT INTO OLD JOHANNESBURG ROAD. PROCEED AND TURN RIGHT INTO R562 WEST, TURN LEFT INTO NOORDWYK LEYER ROAD, PLROCEED AND TURN LEFT INTO VODACOM BOULEVARD, OFFLOAD ONLY, TURN BACK INTO BOULEVARD ROAD, PROCEED AND TURN LEFT INTO NOORDWYK LEYER ROAD, PROCEED AND TURN LEFT INTO NEW ROAD AVENUE, PROCEED AND TURN RIGHT INTO OLD PRETORIA MAIN ROAD, PROCEED AND TURN LEFT INTO SUID STREET, PROCEED INTO MIDRAND TAXI RANK, OFFLOAD ONLY, TURN RIGHT INTO SUID STREET, TURN LEFT INTO OLD PRETORIA MAIN ROAD, PROCEED AND TURN RIGHT INTO ALLENDALE ROAD, TURN LEFT MI SOUTH PROCEED AND OFFRAMP LEFT INTO WOODMEAD ROAD, PROCEED AND TURN LEFT INTO WOODMEAD DRIVE, PROCEED AND TURN RIGHT INTO PRETORIA MAIN ROAD, PROCEED AND TURN LEFT INTO WATT AVENUE, PROCEED AND TURN LEFT INTO THIRD AVENUE, PROCEED INTO ALEXANDER MAIN TAXI RANK, OFFLOAD ONLY, PROCEED AND TURN RIGHT INTO THIRD AVENUE, PROCEED AND TURN LEFT INTO OLD PRETORIA MAIN ROAD, PROCEED AND TURN RIGHT INTO M85 (ARTRIGHT DRIVE), PROCEED AND TURN LEFT INTO KATHERINE AVENUE, TURN RIGHT SANDTON CITY MAIN TAXI RANK, OFFLOAD AND LOAD.

RETURN BACK USING SAME ROUTE.

7.1.1.2 DENNEBOOM/MAMELODI EAST TAXI RANK (Origin), HAMMANSKRAAL/KOPANONG MAIN TAXI RANK (Destination) - GPTSHMATA1928(1001MY1001N100052122)FROM DENNEBOOM STATION MAIN TAXI RANK, LOAD, TURN LEFT INTO TSAMAYA ROAD, PROCEED STRAIGHT INTO STORMVOEL STREET, PROCEED AND TURN RIGHT INTO N1 NORTH, PROCEED TURN LEFT AT WALLMANSTHAL OFF RAMP, TURN RIGHT INTO R101 NORTH, PROCEED AND CROSS DOUGLAS ROAD, PROCEED AND TURN LEFT INTO HAMMANSKRAAL/KOPANONG MAIN TAXI RANK.

FROM HAMMANSKRAAL KOPANONG MAIN TAXI RANK, LOAD, TURN RIGHT INTO HERMAN STREET, TURN RIGHT INTO R101, TURN LEFT TOWARDS WALLMANSTHAL ROAD, PROCEED AND TURN RIGHT INTO N1 SOUTH, PROCEED AND TURN LEFT INTO STORMVOEL/MAMELODI OFF RAMP, PROCEED AND TURN LEFT STORMVOEL ROAD, PROCEED AND TURN RIGHT INTO MASAKHANE ROAD, TURN RIGHT INTO ZASM STREET, PROCEE INTO DENNEBOOM MAIN TAXI RANK. OFFLOAD AND LOAD

7.1.1.2 DENNEBOOM STATION MAIN TAXI RANK (Origin), EKANGALA TEMPORARY ALLOCATED TAXI RANK (Destination) - GPTSHMATA1929(1001MY1201D410052123)FROM DENNEBOOM STATION LOAD, TURN RIGHT INTO TSAMAYA ROAD, PROCEED AND TURN LEFT INTO BAVIAAN ROAD,PROCEED AND RIGHT INTO CULLINAN ROAD, PROCEED AND PASS CULLINAN SHOPPING CENTRE, PROCEED AND TURN LEFT INTO BRONKORSPRUIT ROAD, PROCEED AND TURN RIGHT INTO EKANGALA TAXI RANK, OFFLOAD AND LOAD.

RETURN SAME ROUTE

7.1.1.2 DENNEBOOM/MAMELODI EAST TAXI RANK (Origin), WONDERBOOM STATION/WONDERPARK/ROSSLYN (Destination) - GPTSHMATA1931(1001MY1000N800052124)FROM DENNEBOOM/MAMELODI EAST TAXI RANK LOAD, INTO TSAMAYA ROAD PROCEED AND JOIN STORMVOEL PROCEED TURN RIGHT INTO N1 TO PIETERSBURG PROCEED TURN LEFT INTO ZAMBESI DRIVE PROCEED PASS KOLONADE, SINOVILLE PROCEED AND TURN RIGHT INTO LAVENDER ROAD, TURN LEFT INTO ONDERSTEPOORT ROAD TURN LEFT INTO M1 TO PRETORIA PROCEED UPTO WONDERBOOM STATION DROP OFF AND LOAD, TURN RIGHT INTO RACHEL DE BEER STREET PROCEED PASS THERESA PARK DROP OFF, PROCEED ON RACHEL DE BEER, PROCEED AND JOIN BRITS ROAD, CROSS OVER (R80) MABOPANE HIGHWAY TURN RIGHT INTO HEINRICH AVENUE TURN RIGHT INTO WONDERPARK SHOPPING CENTRE DROP OFF AND LOAD, FROM WONDERPARK SHOPPING CENTRE TURN LEFT INTO HEINRICH AVENUE TURN LEFT INTO BRITS ROAD PROCEED AND TURN LEFT INTO R80 MABOPANE HIGHWAY PROCEED UNTIL AT ROSSLYN OFF RAMP TURN LEFT INTO BRITS ROAD PROCEED AND JOIN ROSSLYN ROAD INTO ROSSLYN SHOPPING CENTRE DROP OFF AND LOAD,

RETURN BACK SAME ROUTE TO WONDERBOOM STATION, TURN RIGHT INTO ONDERSTEPOORT ROAD PROCEED AND TURN RIGHT INTO LAVENDER ROAD PROCEED AND TURN LEFT INTO ZAMBESI ROAD PROCEED, PASS SINOVILLE, PASS KOLONADE PROCEED AND TURN RIGHT INTO N1 SOUTH PROCEED AND TURN LEFT INTO STORNVOEL / MAMELODI OFF RAMP PROCEED AND TURN LEFT STORMVOEL ROAD TURN RIGHT INTO MASAKHANE ROAD TURN RIGHT INTO ZASM STREET, TURN RIGHT INTO DENNEBOOM STATION DROP OFF.

7.1.1.3 DENNEBOOM STATION MAIN TAXI RANK (Origin), PRETORIA BLOED STREET MAIN TAXI RANK (Destination) -GPTSHMATA1901(1001MY10010L00052037)FROM DENNEBOOM/MAMELODI EAST TAXI RANK, LOAD, TURN LEFT INTO TSAMAYA ROAD,PROCEED TO WATLOO ROAD, TURN RIGHT INTO OLD PRETORIA ROAD, PROCEED INTO CHURCH STREET, PROCEED AND TURN LEFT INTO PRINSLOO STREET,TURN RIGHT INTO PRETORIUS STREET, TURN RIGHT INTO VANDER WALT STREET, PROCEED AND TURN RIGHT INTO BLOED STREET TAXI RANK, OFFLOAD AND LOAD. OFFLOAD AND LOAD ALL THE WAY.

RETURN ROUTE:

FROM BLOED STREET MAIN TAXI RANK, LOAD, TURN RIGHT INTO PRINSLOO STREET, PROCEED AND TURN LEFT INTO VERMELEUN STREET, PROCEED INTO CHURCH STREET, PROCEED TO OLD PRETORIA ROAD, PROCEED AND TURN LEFT INTO WATLOO ROAD, TURN INTO ZASM STREET, TURN INTO MASAKHANE ROAD, PROCEED AND ENTER DENNEBOOM/ MAMELODI EAST TAXI RANK, OFFLOAD AND LOAD ALL THE WAY.

7.1.1.3 DENNEBOOM\MAMELODI MAIN TAXI RANK (Origin), PRETORIA CBD (Destination) -GPTSHMATA1901A1(1001MY1001OL00052038)ALTERNATIVE 1. FROM DENNEBOOM STATION MAIN TAXI RANK, PROCEED AND JOIN PRETORIUS STREET, COLBAYN, PROCEED AND TURN LEFT INTO HEMILTON ROAD, TURN RIGHT IN EASLYN STREET, PROCEED TO SUNNYSIDE, JOIN SKINNER STREET, TURN RIGHT VAN DER WALT STRET, PROCEED INTO BLOED STREET, PROCEED TO BLOED STREET MAIN TAXI RANK, OFFLOAD ONLY,

RETURN ROUTE:

FROM BLOED STREET MAIN TAXI RANK, TURN RIGHT INTO BOOM STREET, TURN RIGHT INTO PRINSLOO STREET, LOAD, PROCEED AND TURN LEFT INTO SCHOEMAN STREET, PROCEED STRAIGHT INTO N4 EAST, TURN LEFT INTO WATERMEYER STREET, PROCEED STRAIGHT INTO WATLOO ROAD, PROCEED AND TURN LEFT INTO ZASM STREET, PROCEED AND TURN RIGHT INTO MASAKHANE STREET, PROCEED AND ENTER DENNEBOOM STATION MAIN TAXI RANK. OFFLOAD AND LOAD.

7.1.1.3 DENNEBOOM STATION MAIN TAXI RANK (Origin), BOSMAN STATION TAXI RANK (Destination) -GPTSHMATA1902(1001MY1001K100052041)FROM DENNEBOOM STATION MAIN TAXI RANK, LOAD, PROCEED STRAIGHT INTO MASAKHANE ROAD, PROCEED STRAIGHT INTO WATLOO ROAD, PROCEED STRAIGHT INTO WATERMEYER ROAD, PROCEED AND TURN RIGHT INTO N4 WEST, PROCEED STRAIGHT INTO PRETORIUS STREET, PROCEED AND TURN LEFT INTO GORDON ROAD, LOAD AND OFFLOAD, PROCEED AND TURN RIGHT INTO DUNCAN STREET, OFFLOAD ONLY, PROCEED AND TURN RIGHT INTO DYNWOOD ROAD, LOAD AND OFFLOAD, PROCEED AND TURN RIGHT INTO PARK STREET, OFFLOAD, PROCEED AND PASS LOFTUS STADIUM, PROCEED AND TURN LEFT INTO ANDRIES STREET OFFLOAD PROCEED AND TURN RIGHT INTO BOSMAN STATION MAIN TAXI RANK, LOAD AND OFFLOAD.

RETURN USING SAME ROUTE:

7.1.1.3 DENNEBOOM/MAMELODI EAST TAXI RANK (Origin), MARABASTAD VIA GEZINA/SOUTPAN/CHAMBELIN (Destination) - GPTSHMATA1903(1001MY1001IF00052042)(A) FROM DENNEBOOM TAXI RANK, LOAD, TURN LEFT INTO TSAMAYA ROAD, PROCEED TO STORMVEOL ROAD, PROCEED TO MICHAEL BRINK STREET, TURN LEFT INTO D.F. MALAN, TURN RIGHT INTO H.F VERWOED DRIVE, PROCEED AND TURN RIGHT INTO DR SALVAGE ROAD, PROCEED TURN LEFT INTO BLOED STREET, PROCEED TURN RIGHT INTO JERUSALEM STREET, PROCEED AND ENTER JERUSALEM TAXI RANK, OFFLOAD AND LOAD ALL THE WAY.

RETURN ROUTE:

FROM JERUSALEM TAXI RANK, LOAD, PROCEED TO BOOM STREET, PROCEED AND TURN LEFT INTO DR SALVAGE STREET, PROCEED AND TURN LEFT INTO VOORTREKKER ROAD, PROCEED TURN RIGHT INTO FREDERIKA STREET, PROCEED AND STURN RIGHT INTO FRATES STREET, PROCED AND TURN LEFT INTO MICHAEL BRIK, PROCEED TO STORMVOEL ROAD, PROCEED AND TURN RIGHT INTO MASAKHANE ROAD, PROCEED AND TURN RIGHT INTO ZASM STREET, TURN RIGHT INTO MASAKHANE STREET, PROCEED AND ENTER DENNEBOOM TAXI RANK, OFFLOAD AND LOAD ALL THE WAY.

7.1.1.3 DENNEBOOM/MAMELODI EAST TAXI RANK (Origin), WONDERBOOM STATION/WONDERPARK/ROSSLYN (Destination) - GPTSHMATA1931A1(1001MY1000N900052125)FROM DENNEBOOM/MAMELODI EAST TAXI RANK LOAD, INTO TSAMAYA ROAD PROCEED AND JOIN STORMVOEL PROCEED TURN RIGHT INTO N1 TO PIETERSBURG PROCEED TURN LEFT INTO ZAMBESI DRIVE PROCEED PASS KOLONADE, SINOVILLE PROCEED AND TURN RIGHT INTO LAVENDER ROAD, TURN LEFT INTO ONDERSTEPOORT, PROCEED AND PASS AKASIA, PROCEED AND JOIN BRITS ROAD PROCEED AND JOIN ROSSELYN ROAD, PROCEED STRAIGHT INTO ROSSLYN TAXI RANK DROP OFF AND LOAD.

RETURN BACK THE SAME ROUTE. DROP OFF AND LOAD.

7.1.1.3 DENNEBOOM/MAMELODI EAST TAXI RANK (Origin), MARABASTAD VIA GEZINA/SOUTPAN/CHAMBELIN (Destination) - GPTSHMATA1903A1(1001MY1001IF00052044)FROM DENNEBOOM TAXI RANK, LOAD, TURN LEFT INTO TSAMAYA ROAD, PROCEED TO STORMVOEL, PROCEED AND TURN LEFT INTO SOUTPAN ROAD, PROCEED TO BLOED STREET, OFFLOAD ONLY, TURN RIGHT INTO JERUSALEM STREET, PROCEED AND ENTER JERUSALEM TAXI RANK, OFFLOAD AND LOAD ALL THE WAY.

RETURN ROUTE:

FROM JERUSALEM TAXI RANK, LOAD, TURN RIGHT INTO BOOM STREET, PROCEED TO DR SALVAGE, PROCEED TO SOUTPAN ROAD, PROCEED AND TURN LEFT INTO SOUTPAN, PROCEED INTO MICHAEL BRINK, PROCEED TO STORMVOEL, PROCEED TO MASAKHANE ROAD, PROCEED AND TURN RIGHT INTO ZASM STREET, TURN RIGHT INTO MASAKHANE STREET, PROCEED AND ENTER DENNEBOOM TAXI RANK, OFFLOAD AND LOAD ALL THE WAY.

7.1.1.3 DENNEBOOM STATION MAIN TAXI RANK (Origin), PHASE 5\RDP\LUSAKA\EXT1\EXT 5 TEMPORARY ALLOACTED TAXI RANK (Destination) - GPTSHMATA1911(1001MY1205RN00052079)FROM DENNEBOOM STATION MAIN TAXI RANK .TURN RIGHT INTO TSAMAYA ROAD PROCEED AND TURN RIGHT INTO SHILOBANE STREET DROP OFF AND LOAD,PROCEED TURN LEFT INTO HANS STRYDOM ROAD,PROCEED AND TURN RIGHT INTO HECTOR PIETERSON DRIVE DROP OFF AND LOAD.

RETURN BACK USING THE SAME ROUTES.

7.1.1.3 DENNEBOOM/MAMELODI EAST TAXI RANK (Origin), ELARDUSPARK VIA MORELETA PARK TEMPORARY ALLOCATED TAXI RANK (Destination) - GPTSHMATA1922(1001MY1205MT00052115)FROM DENNEBOOM/MAMELODI EAST TAXI RANK LOAD, PROCEED AND JOIN MASAKHANE ROAD, PROCEED AND JOIN WATLOO ROAD, PROCEED AND JOIN WATER MEYER STREET DROP OFF AND LOAD, PROCEED AND TURN RIGHT INTO CUSSONIA STREET DROP OFF AND LOAD, PROCEED AND TURN LEFT INTO MEIRING NAUDE STREET DROP OFF AND LOAD, PROCEED AND CROSS LYNWOOD ROAD, PROCEED STRAIGHT INTO N1 SOUTH, PROCEED STRIAGHT AND TURN LEFT INTO DELMAS OFF RAMP, TURN RIGHT INTO ELARDUS PARK SHOPPING CENTRE DROP OFF AND LOAD.

RETURN BACK THE SAME ROUTE, DROP OFF AND LOAD.

7.1.1.3 DENNEBOOM/MAMELODI EAST TAXI RANK (Origin), TEMBISA OAKMOOR TAXI RANK (Destination) -GPTSHMATA1932(1001MY1001MK10052126)FROM DENNEBOOM/MAMELODI EAST TAXI RANK LOAD, PROCEED AND JOIN MASAKHANE ROAD, PROCEED AND JOIN WATLOO ROAD, PROCEED AND JOIN WATER MEYER ROAD, TURN RIGHT INTO N4 WEST, PROCEED AND TURN LEFT INTO N1 SOUTH, PROCEED TURN LEFT INTO JAN SMUTS OFF RAMP (R21) PROCEED AND TURN LEFT INTO OLIFANTSFONTEIN OFF RAMP, TURN RIGHT OLD KEMPTON PARK ROAD DROP OFF, PROCEED STRAIGHT AND TURN LEFT INTO OLD KEMPTON PARK DROP OFF ROAD, TURN RIGHT INTO TEMBISA SOUTH ROAD DROP OFF, PROCEED AND TURN LEFT INTO BRIAN MAZIBUKO STREET DROP OFF, PROCEED STRAIGHT INTO TEMBISA OAKMOOR TAXI RANK DROP OFF AND LOAD.

RETURN BACK THE SAME ROUTE.

7.1.1.3 DENNEBOOM/MAMELODI EAST TAXI RANK (Origin), TEMBISA OAKMOOR TAXI RANK (Destination) -GPTSHMATA1932A1(1001MY1001MK10052127)FROM DENNEBOOM/MAMELODI EAST TAXI RANK LOAD, PROCEED AND JOIN MASAKHANE ROAD, PROCEED AND JOIN WATLOO ROAD, PROCEED AND JOIN WATER MEYER ROAD, TURN RIGHT INTO N4 WEST, PROCEED AND TURN LEFT INTO N1 SOUTH, PROCEED TURN LEFT INTO BOTHA AVENUE, DROP OFF AT IRENE STATION, PROCEED AND JOIN IRENE ROAD, PROCEED STRAIGHT UNTIL AT OLIFANTS FONTEIN ROAD DROP OFF, PROCEED AND PASS TEMBISA HOSPITAL DROP OFF, PROCEED AND JOIN BRIAN MAZIBUKO STREET, PROCEED STRAIGHT INTO TEMBISA OAKMOOR TAXI RANK DROP OFF AND LOAD.

RETURN BACK THE SAME ROUTE.

7.1.1.4 DENNEBOOM STATION MAIN TAXI RANK (Origin), NELLMAPIUS\EXT1,2,3,4 (Destination) -GPTSHMATA1916(1001MY1001PO00052312)FROM DENNEBOOM STATION MAIN TAXI RANK .TURN LEFT INTO MASAKHANE ROAD,JOIN SIMON VERMOOTEN ROAD,DROP OFF AND LOAD,TURN LEFT INTO PRETORIA ROAD,TURN LEFT INTO LOV DRIVE AVENUE INTO NELLMAPIUS. DROP OFF AND LOAD.

RETURN BACK THE SAME ROUTES.

- 7.1.1.4 DENNEBOOM/MAMELODI EAST TAXI RANK (Origin), Cullinan (Oak Ave & R513) (Destination) -GPTSH(MATA)1930(1001QA1000Q210120460)FROM DENNEBOOM/ MAMELODI EAST TAXI RANK LOAD, TURN RIGHT INTO TSAMAYA ROAD, PROCEED AND TURN LEFT INTO BAVIAAN ROAD, PROCEED AND RIGHT INTO CULLINAN ROAD, PROCEED STRAIGHT INTO CULLINAN SHOPPING CENTRE DROP OFF AND LOAD, AND RETURN BACK SAME ROUTE TO DENNEBOOM /MAMELODI EAST TAXI RANK.
- 7.1.1.4 DENNEBOOM STATION MAIN TAXI RANK (Origin), DENNILTON MAIN TAXI RANK* (Destination) -GPSTH(MATA)1933 (1001MY10020G00170533)FROM DENNEBOOM/ MAMELODI EAST TAXI RANK LOAD, TURN RIGHT INTO TSAMAYA ROAD, PROCEED AND TURN LEFT INTO BAVIAAN ROAD, PROCEED STRAIGHT AND JOIN MOLOTO, PROCEED AND PASS MOLOTO VILLAGE, PROCEED AND TURN LEFT INTO KWAMHLANGA TAXI RANK, OFF LOAD AND RETURN BACK TO MOLOTO ROAD, PROCEED AND TURN RIGHT INTO DENNILTON ROAD, PROCEED AND OFFF LOAD AT MOTHETSI SHOPPING CENTER, PHILADELPHIA HOSPITAL, TURN RIGHT INTO VERINA ROAD, TURN LEFT INTO DENNILTON TAXI RANK, OFFLOAD AND LOAD.

RETURN BACK SAME ROUTE TO DENNEBOOM /MAMELODI EAST TAXI RANK.

- 7.1.1.4 DENNEBOOM STATION MAIN TAXI RANK (Origin), Gapamadi (Greater Groblersdal Rural) (Destination) -GPSTH(MATA)1934 (1001MY52096L10170534)DENNEBOOM /MAMELODI EAST TAXI RANK. GA-GAPANE MAIN TAXI RANK FROM DENNEBOOM/MAMELODI EAST TAXI RANK, LOAD, TURN LEFT INTO TSAMAYA ROAD, PROCEED STRAIGHT AND JOIN STORMVOEL ROAD, TURN RIGHT INTO N1 NORTH, OFFRAMP INTO TZANEEN ROAD, PROCEED AND PASS PIETERSBURG, TURN RIGHT INTO SOLOMON DALE ROAD, PROCEED AND PASS MOEKETSI RAILWAY STATION, JOIN DUIWELKLOOF ROAD, TURN LEFT INTO MODJADJI DRIVE, TURN LEFT INTO GA-KGAPANE MAIN TAXI RANK. OFF-LOAD AND LOAD. RETURN BACK SAME ROUTE TO DENNEBOOM /MAMELODI EAST TAXI RANK.
- 7.1.1.4 DENNEBOOM\MAMELODI MAIN TAXI RANK (Origin), CENTURION TAXI RANK (Destination) -GPTSH(MATA)1935(1001P91001KT00170561)ALTERNATIVE: From N1 turn left into Rigel Avenue, turn right into Rigel Avenue proceed straight and turn left into Nepture street proceed and turn left into Orion street and turn right into

Muskejaad street proceed turn right into Cliff street proceed into Skilpal street proceed and turn left into Elephant street proceed and turn left into Cliff street.

Proceed and off rand into Delmas Road turn right into Hans strydom proceed and join M10 Sunderland Ridge turn left into Kruger Avenue turn right into Hofmeyer turn left into Botha Avenue proceed and turn right into M19 Cantonment Road.

Proceed and join Rabie proceed and turn left into Jean Avenue proceed and turn right into Hendrick Verwoed Avenue. Proceed and turn left into Embarkment road proceed and turn right into Gordon Hood and turn left into Heuwel Avenue proceed and turn right into Mike Crawford street proceed into Centurion taxi rank. RETURN ROUTE FROM CENTURION TO MAMELODI

Nellmapius to John Voster.

From Centurion main taxi rank proceed and turn right into South street proceed and turn right into Heuwel street proceed and turn left into John Voster proceed and turn left into Nellmapius road proceed straight pass R21 proceed and turn left into Delmas Road proceed and turn right into N1 north proceed and join N4 proceed and turn left into Water Meyer proceed and join Watloo Road proceed and turn right into Tsamaya Road, proceed and turn right into Denneboom main taxi rank.

7.1.1.4 Silverton (Old Pretoria Rd) (Origin), EASTLYN PLAZA MAIN TAXI RANK (Destination) -

GPTSH(MATA)1936(1000PH1001TZ00170565)From Silverton station on Moreleta street proceed straight towards west turn right into Dykor street proceed straight, turn left into Stormvoel street proceed straight turn right into Malgas road and turn left into East Lynn taxi rank. Drop off and load all the way.

B. From Silverton station on Moreleta street towards west proceed straight turn right into Cresswell street proceed turn left into koedoespoort street proceed straight into Baviaanspoort road and turn left into Malgas street and turn left into East Lynn taxi tank. Drop off and load all the way.

7.1.1.4 Silverton (Old Pretoria Rd) (Origin), Silverton (Old Pretoria Rd) (Destination) -

GPTSH(MATA)1937(1000PH1000PH00170570)FROM SILVERTON RAILWAY STATION TO AROUND SILVERTON AREA

From Silverton station on Moreleta street towards west proceed straight turn left into Cresswell street proceed turn right into Pretoria Road proceed straight turn left into Cussonia street proceed straight turn left into Onida street proceed join Fakkel street proceed straight turn left into Moreleta street to Silverton station load and off load. Drop off and load all the way.

B. From Silverton station on Moreleta street toward west into Dykor street proceed straight turn left into Pretoria street proceed and turn right into Fakkel street proceed and turn left into President street proceed straight turn left into Van wyk street proceed straight turn left into Jansmyn street proceed and turn right into Fountain street proceed turn left into Moreleta street. Proceed up to Silverton station informal taxi rank, drop off and load all the way.

7.1.1.4 DENNEBOOMMAMELODI MAIN TAXI RANK (Origin), DE LA REY (Lyttleton Manor) (Destination) -GPTSH(MATA)1938(1001P91372YD00170574)ALTERNATIVE

From Denneboom – Simon Ver Mooten turn left proceed – drop and load on corner Hans Strydom (M10) and R104 (Bronkhorstpruit) proceed straight drop and load into Mooiplaas A.H. proceed into Pienaarspoort A.H. area drop and load proceed and turn right on R515 (R25) Kempton park.

Proceed into Bapsfontein A.H. Road. Proceed drop & load in Donkerhoek A.H. area proceed drop/load in Boschkop A.H. area proceed drop/load in Kanana informal settlement area.

Proceed and turn left into R25 drop/load on Rietfontein A.H. area proceed drop/load in Dorstfontein A.H. area proceed drop/load in Vaalbank A.H. area. Proceed and turn left into Dela Ray street proceed turn right into Lamhan street informal taxi rank.

Return the same route drop off and load all the way.

RETURN ROUTE

From Onbekend informal taxi rank proceed straight on R25 Bronkhorstpruit Road proceed and pass corner M6 and R25 informal taxi rank proceed on R25 north and turn left into R515 (R25) proceed and turn left into R104 proceed and turn right into Hans Strydom proceed into Mamelodi East taxi rank drop off and load all the way.

7.1.1.4 DENNEBOOM/MAMELODI EAST TAXI RANK (Origin), SOSHANGUVE (SOSHANGUVE) (Destination) -

GPTSH(MATA)1936A(1001QA1000MW00170899)From Denneboom Taxi Rank in Mamelodi via Stormvoel Road into N1 High way join to Bakwena Platinum Road- join Mabopane High Way (R80) – join Commissioner Street- proceed and turn right into Buitekant Street – proceed and turn left into Rietgat Taxi Rank and back to Mamelodi using the same route off loading only.

From Rietgat Taxi rank in Soshanguve- turn right into Buitekant Street- proceed into Commissioner Street – join Mabopane High Way (R80) join Bakwena Platinum Road join N1 High Way into Stormvoel Road turn right into Denneboom Taxi rank off loading only and return back to Soshanguve using the same route. ALTERNATIVE ROUTE

From Denneboom Taxi Rank in Mamelodi turn left into Stormvoel road, proceed with Stormvoel road, turn right into N1 Pietersburg High Way proceed and turn left into Walmanstal R163 road proceed and turn right into Hammanskraal R101 road, turn right into Rooival R101 road proceed and turn right into Soutpans M35 road, proceed and turn left into Soshanguve road and turn right into Commissioner road proceed and turn right into Buitekant Street proceed and turn left into Rietgat Taxi Rank in Soshanguve and return using the same route(back to denneboom taxi rank) in Mamelodi.

7.1.1.4 MAMELODI EAST TEMPORARY ALLOCATED TAXI RANK (Origin), ROSSLYN MAIN TAXI RANK (Destination) -GPTSH(MATA)1931A1(10024D1001Q600170903)From Mamelodi East informal Taxi Rank join Baviaan Road proceed and turn left into Zambezi/ cullinan Road proceed, drop and load at Baviaanspoort, kameeldrift, Zambezi Shopping mall, kolonade, Sinoville proceed and turn right into Lavender road, turn left into Onderstepoort, proceed and pass Akasia proceed and join Brits Road proceed and join Rosslyn road proceed and turn left into Rosslyn Shopping Centre proceed and turn left into Rosslyn Taxi Rank drop and load all the way.

- 7.2.) Current List of Routes
- 7.2.1.) Minibus taxi-type service
- 7.2.1.1. DENNEBOOM STATION MAIN TAXI RANK (Origin), PRETORIA BLOED STREET MAIN TAXI RANK (Destination) -GPTSHMATA1901(1001MY1001OL00052037)FROM DENNEBOOM/MAMELODI EAST TAXI RANK, LOAD, TURN LEFT INTO TSAMAYA ROAD,PROCEED TO WATLOO ROAD, TURN RIGHT INTO OLD PRETORIA ROAD, PROCEED INTO CHURCH STREET, PROCEED AND TURN LEFT INTO PRINSLOO STREET,TURN RIGHT INTO PRETORIUS STREET, TURN RIGHT INTO VANDER WALT STREET, PROCEED AND TURN RIGHT INTO BLOED STREET TAXI RANK, OFFLOAD AND LOAD. OFFLOAD AND LOAD ALL THE WAY.

RETURN ROUTE:

FROM BLOED STREET MAIN TAXI RANK, LOAD, TURN RIGHT INTO PRINSLOO STREET, PROCEED AND TURN LEFT INTO VERMELEUN STREET, PROCEED INTO CHURCH STREET, PROCEED TO OLD PRETORIA ROAD, PROCEED AND TURN LEFT INTO WATLOO ROAD, TURN INTO ZASM STREET, TURN INTO MASAKHANE ROAD, PROCEED AND ENTER DENNEBOOM/ MAMELODI EAST TAXI RANK, OFFLOAD AND LOAD ALL THE WAY.

7.2.1.2. DENNEBOOM\MAMELODI MAIN TAXI RANK (Origin), PRETORIA CBD (Destination) -GPTSHMATA1901A1(1001MY1001OL00052038)ALTERNATIVE 1. FROM DENNEBOOM STATION MAIN TAXI RANK, PROCEED AND JOIN PRETORIUS STREET, COLBAYN, PROCEED AND TURN LEFT INTO HEMILTON ROAD, TURN RIGHT IN EASLYN STREET, PROCEED TO SUNNYSIDE, JOIN SKINNER STREET, TURN RIGHT VAN DER WALT STRET, PROCEED INTO BLOED STREET,

PROCEED TO BLOED STREET MAIN TAXI RANK, OFFLOAD ONLY,

RETURN ROUTE:

FROM BLOED STREET MAIN TAXI RANK, TURN RIGHT INTO BOOM STREET, TURN RIGHT INTO PRINSLOO STREET, LOAD, PROCEED AND TURN LEFT INTO SCHOEMAN STREET, PROCEED STRAIGHT INTO N4 EAST, TURN LEFT INTO WATERMEYER STREET, PROCEED STRAIGHT INTO WATLOO ROAD, PROCEED AND TURN LEFT INTO ZASM STREET, PROCEED AND TURN RIGHT INTO MASAKHANE STREET, PROCEED AND ENTER DENNEBOOM STATION MAIN TAXI RANK. OFFLOAD AND LOAD.

7.2.1.3. DENNEBOOM STATION MAIN TAXI RANK (Origin), BOSMAN STATION TAXI RANK (Destination) -GPTSHMATA1902(1001MY1001K100052041)FROM DENNEBOOM STATION MAIN TAXI RANK, LOAD, PROCEED STRAIGHT INTO MASAKHANE ROAD, PROCEED STRAIGHT INTO WATLOO ROAD, PROCEED STRAIGHT INTO WATERMEYER ROAD, PROCEED AND TURN RIGHT INTO N4 WEST, PROCEED STRAIGHT INTO PRETORIUS STREET, PROCEED AND TURN LEFT INTO GORDON ROAD, LOAD AND OFFLOAD, PROCEED AND TURN RIGHT INTO DUNCAN STREET, OFFLOAD ONLY, PROCEED AND TURN RIGHT INTO LYNWOOD ROAD, LOAD AND OFFLOAD, PROCEED AND TURN RIGHT INTO PARK STREET, OFFLOAD, PROCEED AND PASS LOFTUS STADIUM, PROCEED AND TURN LEFT INTO ANDRIES STREET OFFLOAD PROCEED AND TURN RIGHT INTO BOSMAN STATION MAIN TAXI RANK, LOAD AND OFFLOAD.

RETURN USING SAME ROUTE:

7.2.1.4. DENNEBOOM/MAMELODI EAST TAXI RANK (Origin), MARABASTAD VIA GEZINA/SOUTPAN/CHAMBELIN (Destination) - GPTSHMATA1903(1001MY1001IF00052042)(A) FROM DENNEBOOM TAXI RANK, LOAD, TURN LEFT INTO TSAMAYA ROAD, PROCEED TO STORMVEOL ROAD, PROCEED TO MICHAEL BRINK STREET, TURN LEFT INTO D.F. MALAN, TURN RIGHT INTO H.F VERWOED DRIVE, PROCEED AND TURN RIGHT INTO DR SALVAGE ROAD, PROCEED TURN LEFT INTO BLOED STREET, PROCEED TURN RIGHT INTO JERUSALEM STREET, PROCEED AND ENTER JERUSALEM TAXI RANK, OFFLOAD AND LOAD ALL THE WAY.

RETURN ROUTE:

FROM JERUSALEM TAXI RANK, LOAD, PROCEED TO BOOM STREET, PROCEED AND TURN LEFT INTO DR SALVAGE STREET, PROCEED AND TURN LEFT INTO VOORTREKKER ROAD, PROCEED TURN RIGHT INTO FREDERIKA STREET, PROCEED AND STURN RIGHT INTO FRATES STREET, PROCED AND TURN LEFT INTO MICHAEL BRIK, PROCEED TO STORMVOEL ROAD, PROCEED AND TURN RIGHT INTO MASAKHANE ROAD, PROCEED AND TURN RIGHT INTO ZASM STREET, TURN RIGHT INTO MASAKHANE STREET, PROCEED AND ENTER DENNEBOOM TAXI RANK, OFFLOAD AND LOAD ALL THE WAY.

7.2.1.5. DENNEBOOM/MAMELODI EAST TAXI RANK (Origin), MARABASTAD VIA GEZINA/SOUTPAN/CHAMBELIN (Destination) - GPTSHMATA1903A1(1001MY1001IF00052044)FROM DENNEBOOM TAXI RANK, LOAD, TURN LEFT INTO TSAMAYA ROAD, PROCEED TO STORMVOEL, PROCEED AND TURN LEFT INTO SOUTPAN ROAD, PROCEED TO BLOED STREET, OFFLOAD ONLY, TURN RIGHT INTO JERUSALEM STREET, PROCEED AND ENTER JERUSALEM TAXI RANK, OFFLOAD AND LOAD ALL THE WAY.

RETURN ROUTE:

FROM JERUSALEM TAXI RANK, LOAD, TURN RIGHT INTO BOOM STREET, PROCEED TO DR SALVAGE, PROCEED TO SOUTPAN ROAD, PROCEED AND TURN LEFT INTO SOUTPAN, PROCEED INTO MICHAEL BRINK, PROCEED TO STORMVOEL, PROCEED TO MASAKHANE ROAD, PROCEED AND TURN RIGHT INTO ZASM STREET, TURN RIGHT INTO MASAKHANE STREET, PROCEED AND ENTER DENNEBOOM TAXI RANK, OFFLOAD AND LOAD ALL THE WAY.

7.2.1.6. DENNEBOOM/MAMELODI EAST TAXI RANK (Origin), MARABASTAD VIA GEZINA/SOUTPAN/CHAMBELIN (Destination) - GPTSHMATA1903A2(1001MY1001IF00052045)FROM DENNEBOOM TAXI RANK, TURN RIGHT INTO TSAMAYA ROAD, PROCEED TO STORMVOEL ROAD,PROCEED TO MICHAEL BRINK, TURN LEFT INTO CHAMBERLIAN ROAD, PROCEED TURN RIGHT INTO SOUTPAN ROAD,PROCEED TO BLOED STREET, OFFLOAD ONLY, TURN RIGHT INTO JERUSALEM STREET, PROCEED AND ENTER JERUSALEM TAXI RANK, OFFLOAD AND LOAD ALL THE WAY.

RETURN ROUTE:

FROM JERUSALEM TAXI RANK, LOAD, TURN RIGHT INTO BOOM STREET, PROCEED TO DR SALVAGE, PROCEED TO SOUTPAN ROAD, PROCEED AND TURN LEFT INTO SOUTPAN, PROCEED TO STORMVOEL, PROCEED TO MASAKHANE ROAD, PROCEED AND TURN RIGHT INTO ZASM STREET, TURN RIGHT INTO MASAKHANE STREET, PROCEED AND ENTER DENNEBOOM TAXI RANK, OFFLOAD AND LOAD ALL THE WAY

7.2.1.7. DENNEBOOM/MAMELODI EAST TAXI RANK (Origin), MARABASTAD VIA GEZINA/SOUTPAN/CHAMBELIN (Destination) - GPTSHMATA1903A3(1001MY1001IF00052051)FROM MAMELODI EAST TAXI RANK, LOAD, TURN LEFT INTO TSAMAYA ROAD, TURN RIGHT INTO CROSS ROAD, PROCEED INTO LEDWABA STREET, PROCEED INTO SIBANDA STREET, TURN RIGHT INTO TSAMAYA ROAD, PASS DENNEBOOM TAXI RANK, PROCEED TO STORMVEOL ROAD, PROCEED TO MICHAEL BRINK STREET, TURN LEFT INTO D.F. MALAN, TURN RIGHT INTO H.F VERWOED DRIVE, PROCEED AND TURN RIGHT INTO DR SALVAGE ROAD, PROCEED TURN LEFT INTO BLOED STREET, PROCEED TURN RIGHT INTO JERUSALEM STREET, PROCEED AND ENTER JERUSALEM TAXI RANK, OFFLOAD AND LOAD ALL THE WAY.

RETURN ROUTE:

FROM JERUSALEM TAXI RANK, LOAD, PROCEED TO BOOM STREET, PROCEED AND TURN LEFT INTO DR SALVAGE STREET, PROCEED AND TURN LEFT INTO VOORTREKKER ROAD, PROCEED TURN RIGHT INTO FREDERIKA STREET, PROCEED AND TURN RIGHT INTO FRATES STREET, PROCEED AND TURN LEFT INTO MICHAEL BRINK, PROCEED TO STORMVOEL ROAD, PROCEED AND TURN RIGHT INTO MASAKHANE ROAD, PROCEED INTO TSAMAYA ROAD, TURN LEFT INTO SIBANDA STREET, TURN RIGHT INTO LEDWABA STREET, PROCEED INTO CROSS ROAD, PROCEED AND TURN LEFT INTO TSAMAYA ROAD, PROCEED AND ENTER MAMELODI EAST TAXI RANK, OFFLOAD AND ALL THE WAY.

7.2.1.8. DENNEBOOM/MAMELODI EAST TAXI RANK (Origin), MARABASTAD VIA GEZINA/SOUTPAN/CHAMBELIN (Destination) - GPTSHMATA1903A4(1001MY1001IF00052052)FROM MAMELODI EAST TAXI RANK, LOAD, TURN LEFT INTO TSAMAYA ROAD, TURN RIGHT INTO CROSS ROAD, PROCEED INTO LEDWABA STREET, PROCEED INTO SIBANDA STREET, TURN RIGHT INTO TSAMAYA ROAD, PASS DENNEBOOM TAXI RANK, PROCEED TO STORMVEOL ROAD, TURN LEFT INTO SOUTPAN ROAD, PROCEED TO DR SALVAGE ROAD, PROCEED STRAIGHT INTO BLOED STREET, OFFLOAD AND LOAD, PROCEED AND TURN RIGHT INTO JERUSALEM STREET, PROCEED AND ENTER MARABASTAD MAIN TAXI RANK, OFFLOAD AND LOAD.

RETURN USING SAME ROUTE

7.2.1.9. NELLMAPIUS TAXI RANK (Origin), MARABASTAD\JERUSELEM TAXI RANK (Destination) -GPTSHMATA1904(1000PO1001IF00052069)FROM NELLMAPIUS TOWNSHIP MAIN TAXI RANK, LOAD, PROCEED TO ALWYN STREET, TURN RIGHT INTO OLD PRETORIA STREET, TURN RIGHT INTO HANS STRYDOM, TURN RIGHT INTO N4 WEST, PROCEED TO PRETORIUS STREET, PROCEED AND TURN RIGHT INTO BOSMAN STREET,PROCEED TURN LEFT INTO BLOEDSTREET, PROCEED TURN RIGHT INTO JERUSALEM STREET, PROCEED AND ENTER JERUSALEM TAXI RANK, OFFLOAD AND LOAD.

RETURN ROUTE:

FROM JERUSALEM TAXI RANK, LOAD, PROCEED TO BOOM STREET, PROCEED AND TURN RIGHTY INTO ANDRIES STREET, PROCEED AND TUR NLEFT INTO SCHOEMAN STREET, PROCEED TO N2 EAST, PROCEED, TURN HANS STRYDOM STREET, PROCEED AN D TURN LEFT INTO OLD PRETORIA ROAD, PROCEED AND TURN ALWYN STREET, PROCEED AND ENTER NELLMAPIUS TOWN, OFFLAOD AND LOAD ALL THE WAY.

7.2.1.1 NELLMAPIUS MAIN TAXI RANK (Origin), PRINSLOO TEMPORARY ALLOCATED TAXI RANK (Destination) -

GPTSHMATA1905(1000PN1000LT00052070)FROM NELLMAPIUS MAIN TAXI RANK, LOAD, PROCEED TO ALWYN STREET, TURN RIGHT INTO OLD PRETORIA ROAD, PROCEED TO CHURCH STREET, PROCEED AND TUR NLEFT IJNTO PRINSLOO STREET, TURN RIGHT INTO PRETORIA STREET, PROCEED AND TURN RIGHT INTO VANDERWALT STREET, PROCEED TO BLOED TAXI RANK, OFFLOAD, PROCEED AND TURN RIGHT INTO BOOM STREET, PROCEED INTO PRINSLOO STREET, AND ENTER PRINSLOO STREET TEMPORARY RANK, OFFLOAD AND LOAD ALL THE WAY.

RETURN ROUTE:

FROM PRINSLOO STREET TEMPORARY TAXI RANK, LOAD, PROCEED AND TURN LEFT INTO CHURCH STREET, PROCEED TO OLD PRETORIA ROAD, PROCEED AND TURN LEFT INTO ALWYN STREET, AND ENTER NELLMAPIUS TAXI RANK, OFFLOAD AND LOAD ALL THE WAY.

7.2.1.1 NELLMAPIUS MAIN TAXI RANK (Origin), BOSMAN STATION TAXI RANK (Destination) -GPTSHMATA1906(1000PN10012J00052071)FROM NELLMAPIUS TAXI RANK, LOAD, PROCEED TO ALWYN STREET, TURN LEFT INTO LESEDI STREET, PROCEED TO OLD PRETORIA ROAD, TURN LEFT INTO SIMON VERMOTEN, PROCEED AND TURN RIGHT INTO N4, PROCEED TO PRETORIUS STREET, TURN LEFT INTO PAUL KRUGER STREET, TURN RIGHT INTO SCHIDING STREET, PROCEED TO BOSMAN STATION, OFFLOAD,

RETURN BY TURNING RIGHT INTO JACOB MAREE STREET, TURN RIGHT INTO SCHOEMAN STREET, BACK INTO N4 EAST, PROCEED TURN LEFT INTO SIMON VERMOTEN, PROCEED AND TURN RIGHT INTO OLD PRETORIA ROAD, PROCEED AND ENTER NELLMAPIUS TAXI RANK, OFFLOAD AND LOAD ALL THE WAY.

7.2.1.1 NELLMAPIUS MAIN TAXI RANK (Origin), PRETORIA BLOED STREET MAIN TAXI RANK (Destination) -GPTSHMATA1907(1000PN10010L00052072)FROM NELLMIPIUS TAXI RANK, LOAD, PROCEED INTO ALWYN STREET, TURN RIGHT INTO OLD PRETORIA ROAD, PROCEED AND TURN LEFT INTO WATERMEYER ROAD, PROCEED AND TURN RIGHT INTO N4 WEST, PROCEED TO PRETORIA STREET, PROCEED AND TURN RIGHT INTO BEATRICE STREET, PROCEEDAND TURN LEFT INTO DR SALVAGE ROAD, PROCEED TO BLOED STREET, OFFLOAD AND LOAD ALL THE WAY.

RETURN ROUTE:

FROM BLOED STREET, LOAD, TURN RIGHT INTO BOOM STREET, PROCEED AND TURN RIGHT INTO PRINSLOO STREET, PROCEED AND TURN RIGHT INOT PRINSLOO STREET, PROCEED AND TURN LEFT INTO WATERMEYER ROAD, PROCEED AND TURN RIGHT INTO PRETORIA ROAD, PROCEED AND TURN LEFT INTO ALWYN STREET, PROCEED AND ENTER NELLMAPIUS TAXI RANK, OFFLOAD AND LOAD ALL THE WAY.

7.2.1.1 NELLMAPIUS MAIN TAXI RANK (Origin), PRETORIA BLOED STREET MAIN TAXI RANK (Destination) -GPTSHMATA1907A1(1000PN10010L00052073)FROM NELLMIPIUS TAXI RANK, LOAD, PROCEED ALWYN STREET, TURN RIGHT INTO OLD PRETORIA ROAD, PROCEED TRURN RIGHT INTO SILVERTON OAKLAND ROAD, PROCEED TO STORMVOEL ROAD, PROCEED TO MICHAEL BRINK ROAD, PROCEED AND TURN LEFT INTO H.F. VERWOED DRIVE, PROCEED AND TURN RIGHT INTO DOCTOR SAVAGE ROAD, PROCEDD TO BLOED STREET RANK OFFLOAD AND LOAD ALL THE WAY.

RETURN ROUTE:

FROM BLOED STREET TAXI RANK, TURN RIGHT INTO BOOM STREET, PROCEED TO DR SALVAGE ROAD, TURN LEFT INOT VOORTREKKER ROAD, PROCEED TURN RIGHT INTO FREDERIKA STREET, PROCEED AND TURN RIGHT INTO FRATES DRIVE, TURN LEFT INTO MICHAEL BRINK STREET, PROCEED TO STORMVOEL ROAD, PROCEED AND TURN RIGHT INTO SILVERTON AUCKLAND ROAD, PROCEED AND TURN RIGHT INTO PRETORIA ROAD, PROCEED AND TURN LEFT INTO ALWYN ROAD, PROCEED AND ENTER NELLMAPIUS TAXI RANK, OFFLOAD AND LOAD ALL THE WAY.

7.2.1.1 DENNEBOOM STATION MAIN TAXI RANK (Origin), BUFFERZONE/IKAGENG/PHOMOLONG/MAMELODI EXTENSION 6 TEMPORARY ALLOCATED TAXI RANK (Destination) -GPTSHMATA1908(1001MY1000GX00052074)FROM DENNEBOOM STATION MAIN TAXI RANK, LOAD, TURN RIGHT INTO TSAMAYA ROAD PROCEED INTO SERAPENG STREET, PASS MAMELODI DAY HOSPITAL PROCEED, TURN LEFT INTO MOTIMALENYORA STREET, DROP OFF AND LOAD,PROCEED AND TURN RIGHT INTO POLOMETSI STREET, DROP OFF AND LOAD,TURN RIGHT INTO MOLOKOLOKO STREET DROP OFF AND LOAD,PROCEED TURN RIGHT INTO HINTER LAND DRIVE,PROCEED AND PASS HANS STRYDOM ROAD, DROP OFF AND LOAD,PROCEED AND CHANGE INTO MOHWELERENG STREET PROCEED UP TO HANS STRYDOM ROAD DROP OFF AND LOAD.

RETURN BACK USING THE SAME ROUTES LOAD.

7.2.1.1 DENNEBOOM STATION MAIN TAXI RANK (Origin), SHELL GARAGE\PHOMOLONG\EXT 6 TEMPORARY ALLOCATED TAXI RANK (Destination) - GPTSHMATA1909(1001MY1000GX00052075)FROM DENNEBOOM STATION MAIN TAXI RANK, LOAD, TURN RIGHT INTO TSAMAYA ROAD PROCEED AND TURN RIGHT INTO HINTER LAND DRIVE PROCEED AND PASS HANS STRYDOM ROAD, DROP OFF AND LOAD, PROCEED AND CHANGE INTO MOHWELERENG STREET PROCEED UP TO HANS STRYDOM ROAD DROP OFF AND LOAD.

RETURN1:

FROM MAHWELERENG TURN LEFT INTO HANS STRYDOM ROAD, PROCEED TURN RIGHT INTO HINTER LAND DRIVE, PROCEED TURN LEFT INTO TSAMAYA ROAD PROCEED TURN LEFT INTO DENNEBOOM MAIN TAXI RANK, DROP OFF AND LOAD.

- 7.2.1.1 DENNEBOOM STATION MAIN TAXI RANK (Origin), LION BRIDGE\MOTIMALENYORA\EXT 4 TEMPORARY ALLOCATED TAXI RANK (Destination) - GPTSHMATA1910(1001MY1001MY00052076)FROM DENNEBOOM STATION MAIN TAXI RANK .TURN RIGHT INTO TSAMAYA ROAD PROCEED AND TURN RIGHT INTO PHIRI STREET PROCEED TURN LEFT INTO HINTER LAND DRIVE PROCEED AND TURN LEFT INTO BROADWAY DRIVE ,PROCEED AND JOIN PHATUDI STREET,PROCEED TURN LEFT INTO TSAMAYA ROAD ,PROCEED NAD TURN LEFT INTO THE DENNEBOOM MAIN TAXI RANK.DROP OFF AND LOAD.
- 7.2.1.1 DENNEBOOM STATION MAIN TAXI RANK (Origin), PHASE 5\RDP\LUSAKA\EXT1\EXT 5 TEMPORARY ALLOACTED TAXI RANK (Destination) - GPTSHMATA1911(1001MY1205RN00052079)FROM DENNEBOOM STATION MAIN TAXI RANK .TURN RIGHT INTO TSAMAYA ROAD PROCEED AND TURN RIGHT INTO SHILOBANE STREET DROP OFF AND LOAD,PROCEED TURN LEFT INTO HANS STRYDOM ROAD,PROCEED AND TURN RIGHT INTO HECTOR PIETERSON DRIVE DROP OFF AND LOAD.

RETURN BACK USING THE SAME ROUTES.

- 7.2.1.1 DENNEBOOM STATION MAIN TAXI RANK (Origin), MAHUBE\EXT10\EXT17 TEMPORARY ALLOCATED TAXI RANK (Destination) - GPTSHMATA1912(1001MY1000NP00052081)FROM DENNEBOOM STATION MAIN TAXI RANK .TURN RIGHT INTO TSAMAYA ROAD PROCEED AND TURN RIGHT INTO MALULEKE STREET, JOIN HANS STRYDOM,TURN LEFT IN TSAMAYA ROAD PROCEED AND TURN LEFT INTO DENNEBOOM STATION MAIN TAXI RANK.
- 7.2.1.1 DENNEBOOM STATION MAIN TAXI RANK (Origin), SANDS\MASEKO TEMPORARY ALLOCATED TAXI RANK (Destination) - GPTSHMATA1913(1001MY138EEQ00052086)FROM DENNEBOOM STATION MAIN TAXI RANK .TURN RIGHT INTO TSAMAYA ROAD PROCEED AND TURN LEFT INTO DR REBEIRO DRIVE, TURN RIGHT INTO SHABANGU STREET, AND PROCEED PASS MASEKO SHOPPING CENTRE, PROCEED AND JOIN TSOMO STREET, TURN LEFT INTO SIBANDA STREET, DROP OFF AND LOAD PROCEED TO WATERKLOOF STREET.THEN JOIN TSAMAYA ROAD, DROP OFF AND LOAD, THE PROCEED TO DENNEBOOM STATION MAIN TAXI RANK,

RETURN BACK USING THE SAME ROUTES.

7.2.1.2 DENNEBOOM STATION MAIN TAXI RANK (Origin), SANDS\KUBONE TEMPORARY ALLOCATED TAXI RANK (Destination) - GPTSHMATA1914(1001MY138AP600052094)FROM DENNEBOOM STATION MAIN TAXI RANK .TURN LEFT INTO TSAMAYA ROAD ,TURN RIGHT INTO MAKHUBELA STREET,DROP OFF AND LOAD ,JOIN KUBONE STREET,PROCEED INTO H.M PITJE STREET,TURN LEFT INTO TSOMO STREET DROP OFF AND LOAD,PROCEED TO BALEBOGENG CENTRE,DROP OFF AND LOAD.

RETURN BACK USING THE SAME ROUTES.

7.2.1.2 DENNEBOOM STATION MAIN TAXI RANK (Origin), NEW ROAD\B3 TEMPORARY ALLOCATED TAXI RANK (Destination) - GPTSHMATA1915(1001MY13743Y00052095)FROM DENNEBOOM STATION MAIN TAXI RANK LOAD, TURN LEFT INTO TSAMAYA ROAD, TURN RIGHT INTO MAKHUBELA STREET, DROP OFF AND LOAD, TURN LEFT INTO SHABANGU STREET, DROP OFF AND LOAD, TURN RIGHT INTO SIBANDA STREET, DROP OFF AND LOAD, PROCEED AND TURN RIGHT INTO MASEHLE STREET, DROP OFF AND LOAD, TURN RIGHT INTO KUBONE STREET, DROP OFF AND LOAD,

RETURN

FROM KUBONE STREET, PROCEED INTO MAKHUBELA STREET, DROP OFF AND LOAD, PROCEED AND TURN LEFT INTO TSAMAYA ROAD, DROP OFF AND LOAD, TURN RIGHT INTO DENNEBOOM STATION MAIN TAXI RANK.DROP OFF AND LOAD.

7.2.1.2 DENNEBOOM/MAMELODI EAST TAXI RANK (Origin), WATERKLOOF VIA HYPERAMA (INFORMALTAXI RANK) (Destination) - GPTSHMATA1917(1001MY1205O400052097)FROM DENNEBOOM/MAMELODI EAST TAXI RANK LOAD, PROCEED INTO MASAKHANE ROAD, DROP OFF AND LOAD PROCEED AND JOIN WATLOO ROAD, DROP OFF AND LOAD, PROCEED AND JOIN WATER MEYER STREET, DROP OFF AND LOAD, TURN LEFT INTO GLENWOOD ROAD, DROP OFF AND LOAD PROCEED AND TURN RIGHT INTO INGERSOL ROAD DROP OFF AND LOAD, PROCEED AND JOIN LOIS AVENUE DROP OFF AND LOAD, PROCEED STRAIGHT AND TURN RIGHT INTO HYPERAMA SHOPPING CENTRE DROP OFF AND LOAD.

RETURN BACK THE SAME ROUTE TO DENNEBOOM/ MAMELODI EAST TAXI RANK DROP OFF AND LOAD.

7.2.1.2 DENNEBOOM/MAMELODI EAST TAXI RANK (Origin), WATERKLOOF VIA LYNWOOD ROAD (BROOKLYN SHOPPING CENTRE) (Destination) - GPTSHMATA1918(1001MY1205O400052098)FROM DENNEBOOM/MAMELODI EAST TAXI RANK LOAD, PROCEED INTO MASAKHANE ROAD, PROCEED AND JOIN WATLOO ROAD, PROCEED AND JOIN WATER MEYER ROAD DROP OFF AND LOAD, PROCEED AND JOIN LYNBURG STREET DROP OFF AND LOAD, PROCEED AND TURN LEFT INTO GLENWOOD ROAD DROP OFF AND LOAD, TURN RIGHT INTO LYNWOOD ROAD DROP OFF AND LOAD, PROCEED STRAIGHT AND TURN LEFT INTO DUNCAN ROAD DROP OFF AND LOAD, TURN LEFT INTO CROWN STREET DROP OFF AND LOAD, PROCEED AND TURN RIGHT INTO BROOKLYN SHOPPING CENTRE DROP OFF AND LOAD.

RETURN BACK THE SAME ROUTE, DROP OFF AND LOAD.

7.2.1.2 DENNEBOOM/MAMELODI EAST TAXI RANK (Origin), ERASMUS KLOOF TAXI RANK (Destination) -GPTSHMATA1919(1001MY10011Q00052099)FROM DENNEBOOM/MAMELODI EAST TAXI RANK LOAD, PROCEED INTO MASAKHANE ROAD, TURN LEFT INTO SIMON VER MOOTEN ROAD DROP OFF AND LOAD, PROCEED STRAIGHT AND TURN LEFT INTO LYNWOOD ROAD DROP OFF AND LOAD, TURN RIGHT INTO HANS STRYDOM ROAD DROP OFF AND LOAD, PROCEED AND TURN LEFT INTO DELFY STREET DROP OFF AND LOAD, PROCEED AND TURN RIGHT INTO RUBEN STEIN ROAD DROP OFF AND LOAD, PROCEED STRAIGHT INTO ERASMUS KLOOF TAXI RANK DROP OFF AND LOAD.

RETURN BACK THE SAME ROUTE, AND DROPPING OFF AND LOAD.

7.2.1.2 DENNEBOOM/MAMELODI EAST TAXI RANK (Origin), SILVERLAKE TEMORARY ALLOCATED TAXI RANK (Destination) - GPTSHMATA1920(1001MY1000MM00052112)FROM DENNEBOOM/MAMELODI EAST TAXI RANK LOAD, PROCEED AND JOIN MASAKHANE ROAD, PROCEED AND JOIN SIMON VER MOOTEN ROAD DROP OFF AND LOAD, PROCEED AND TURN LEFT INTO LYNWOOD ROAD DROP OFF AND LOAD, PROCEED AND PASS HANSDRIJDOM ROAD, PROCEED STRAIGHT INTO SILVERLAKE TEMPORARY ALLOCATED TAXI RANK DROP OFF AND LOAD.

RETURN

FROM SILVERLAKE TEMPORARY ALLOCATED TAXI RANK LOAD, PROCEED AND JOIN LYNWOOD ROAD, PROCEED STRAIGHT AND TURN RIGHT INTO SIMON VER MOOTEN ROAD DROP OFF AND LOAD, PROCEED AND JOIN ZASAM STREET DROP OFF AND LOAD, PROCEED AND TURN RIGHT INTO MASAKHANE ROAD, PROCEED INTO DENNEBOOM/MAMELODI EAST TAXI RANK.

7.2.1.2 DENNEBOOM/MAMELODI EAST TAXI RANK (Origin), SILVERLAKE TEMORARY ALLOCATED TAXI RANK (Destination) - GPTSHMATA1920A1(1001MY1000MM00052113)FROM DENNEBOOM/MAMELODI EAST TAXI RANK LOAD, PROCEED INTO MASAKHANE ROAD, PROCEED AND JOIN SIMON VER MOOTEN ROAD DROP OFF AND LOAD, PROCEED AND TURN LEFT INTO OLD PRETORIA ROAD DROP OFF AND LOAD, PROCEED AND TURN RIGHT INTO LIBERTAS ROAD DROP OFF AND LOAD, PROCEED AND TURN LEFT INTO STELLENBERG ROAD DROP OFF AND LOAD, PROCEED AND PASS HANSDRIJDOM ROAD, PROCEED INTO TRADE CENTRE DROP OFF AND LOAD.

RETURN BACK THE SAME ROUTE, DROP OFF AND LOAD.

7.2.1.2 DENNEBOOM/MAMELODI EAST TAXI RANK (Origin), CONSTANTIA PARK TEMPORARY ALLOCATED TAXI RANK (Destination) - GPTSHMATA1921(1001MY12050E00052114)FROM DENNEBOOM/MAMELODI EAST TAXI RANK LOAD, PROCEED AND JOIN MASAKHANE ROAD, PROCEED AND JOIN SIMON VER MOOTEN ROAD DROP OFF AND LOAD, PROCEED AND TURN RIGHT INTO LYNWOOD ROAD DROP OFF AND LOAD, PROCEED AND TURN LEFT INTO GENERAL LOUIS BOTHA AVENUE DROP OFF AND LOAD, PROCEED STRAIGHT AND TURN LEFT INTO ATTER BURY ROAD DROP OFF AND LOAD, PROCEED TURN RIGHT INTO WINDSOR DRIVE DROP OFF AND LOAD, PROCEED AND TURN RIGHT INTO JAQUELINE STREET DROP OFF AND LOAD, PROCEED TURN LEFT INTO SERENE STREET DROP OFF AND LOAD, PROCEED AND TURN LEFT INTO SERENE STREET DROP OFF AND LOAD, PROCEED AND TURN LEFT INTO ISIE SMUTS STREET DROP OFF AND LOAD, PROCEED AND TURN LEFT INTO DUVERNOY STREET DROP OFF AND LOAD, PROCEED STRAIGHT INTO CONSTANTIA PARK TEMPORARY ALLOCATED TAXI RANK DROP OFF AND LOAD.

RETURN BACK THE SAME ROUTE, DROP OFF AND LOAD.

7.2.1.2 DENNEBOOM/MAMELODI EAST TAXI RANK (Origin), ELARDUSPARK VIA MORELETA PARK TEMPORARY ALLOCATED TAXI RANK (Destination) - GPTSHMATA1922(1001MY1205MT00052115)FROM DENNEBOOM/MAMELODI EAST TAXI RANK LOAD, PROCEED AND JOIN MASAKHANE ROAD, PROCEED AND JOIN WATLOO ROAD, PROCEED AND JOIN WATER MEYER STREET DROP OFF AND LOAD, PROCEED AND TURN RIGHT INTO CUSSONIA STREET DROP OFF AND LOAD, PROCEED AND TURN LEFT INTO MEIRING NAUDE STREET DROP OFF AND LOAD, PROCEED AND CROSS LYNWOOD ROAD, PROCEED STRAIGHT INTO N1 SOUTH, PROCEED STRIAGHT AND TURN LEFT INTO DELMAS OFF RAMP, TURN RIGHT INTO ELARDUS PARK SHOPPING CENTRE DROP OFF AND LOAD.

RETURN BACK THE SAME ROUTE, DROP OFF AND LOAD.

7.2.1.2 DENNEBOOM/MAMELODI EAST TAXI RANK (Origin), WOODLOANDS/MORELETA EAST TEMPORARY ALLOCATED TAXI RANK (Destination) - GPTSHMATA1923(1001MY1205MW00052116)FROM DENNEBOOM/MAMELODI EAST TAXI RANK LOAD, PROCEED AND JOIN MASAKHANE ROAD, TURN LEFT INTO SIMON VER MOOTEN ROAD DROP OFF AND LOAD, PROCEED AND TURN LEFT INTO OLD PRETORIA ROAD DROP OFF AND LOAD, PROCEED TURN RIGHT INTO LIBERTAS ROAD DROP OFF AND LOAD, PROCEED TURN RIGHT INTO LIBERTAS ROAD DROP OFF AND LOAD, PROCEED TURN RIGHT INTO LIBERTAS ROAD DROP OFF AND LOAD, PROCEED TURN RIGHT INTO STELLENBERG AVENUE DROP OFF AND LOAD, PROCEED AND TURN RIGHT INTO HANS STRYDOM ROAD DROP OFF AND LOAD, PROCEED AND TURN RIGHT INTO HANS STRYDOM ROAD DROP OFF AND LOAD, PROCEED AND TURN LEFT INTO OLYMPUS DRIVE DROP OFF AND LOAD, PROCEED AND JOIN DEVILLE BOIS MARVIL DRIVE DROP OFF AND LOAD, PROCEED STRAIGHT UPTO OLIVEWOOD CENTRE DROP OFF AND LOAD, PROCEED STRAIGHT UPTO OLIVEWOOD CENTRE DROP OFF AND LOAD, PROCEED STRAIGHT UPTO ELARDUS PARK SHOPPING CENTRE DROP OFF AND LOAD.

RETURN BACK THE SAME ROUTE, DROP OFF AND LOAD.

7.2.1.3 DENNEBOOM/MAMELODI EAST TAXI RANK (Origin), ONBEKEND/WELBEKEND TEMPORARY ALLOCATED TAXI RANK (Destination) - GPTSHMATA1924(1001MY1205UD00052118)FROM DENNEBOOM/MAMELODI EAST TAXI RANK LOAD, PROCEED AND JOIN MASAKHANE ROAD, PROCEED AND JOIN SIMON VER MOOTEN ROAD DROP OFF AND LOAD, PROCEED AND TURN LEFT INTO LYWOOD ROAD DROP OFF AND LOAD, PROCEED AND TURN RIGHT INTO HANS STRYDOM ROAD DROP OFF AND LOAD, PROCEED AND TURN LEFT INTO GARSFONTEIN ROAD DROP OFF AND LOAD, PROCEED AND PASS PRETORIA EAST HOSPITAL DROP OFF AND LOAD, PASS WOODLANDS BOULEVARD, MOOIKLOOF, RIETFONTIEN, GROOTFONTEIN, TIERPOORT, PROCEED AND TURN LEFT INTO R25 TO BRONKHORSPRUIT, PROCEED AND TURN LEFT INTO M6(LYNWOOD ROAD) DROP OFF AND LOAD.

RETURN BACK THE SAME ROUTE, DROP OFF AND LOAD.

7.2.1.3 DENNEBOOM/MAMELODI EAST TAXI RANK (Origin), BROOKLYN TAXI RANK (Destination) -GPTSHMATA1925(1001MY1000L300052119)FROM DENNEBOOM/MAMELODI EAST TAXI RANK LOAD, PROCEED AND JOIN MASAKHANE ROAD, PROCEED AND JOIN SIMON VER MOOTEN ROAD DROP OFF AND LOAD, PROCEED AND TURN RIGHT INTO N4, TO PRETORIA, PROCEED AND TURN LEFT INTO GORDON ROAD DROP OFF AND LOAD, PROCEED AND JOIN DUNCAN ROAD DROP OFF AND LOAD, PROCEED UPTO BROOKLYN SHOPPING CENTRE TAXI RANK DROP OFF AND LOAD.

RETURN ROUTE:

FROM BROOKLYN SHOPPING CENTRE TAXI RANK LOAD, PROCEED INTO DUNCAN STREET, PROCEED AND TURN RIGHT INTO LYNWOOD ROAD DROP OFF AND LOAD, PROCEED AND TURN LEFT INTO LYNBURN ROAD DROP OFF AND LOAD, PROCEED TURN RIGHT INTO WATER MEYER STREET DROP OFF AND LOAD, PROCEED AND JOIN WATLOO ROAD, TURN LEFT INTO ZASM ROAD, PROCEED STRAIGHT INTO DENNEBOOM/MAMELODI EAST TAXI RANK.

7.2.1.3 DENNEBOOM/MAMELODI EAST TAXI RANK (Origin), CENTURION TAXI RANK (Destination) -GPTSHMATA1926(1001MY1001KT00052120)FROM DENNEBOOM/MAMELODI EAST MAIN TAXI RANK, LOAD, PROCEED INTO MASAKHANE ROAD, PROCEED INTO WATLOO ROAD, PROCEED INTO WATERMEYER ROAD, PROCEED AND TURN RIGHT INTO N4 WEST, PROCEED ANDD TURN LEFT INTO N1 SOUTH, PROCEED AND OFFRAMP LEFT INTO JOHN VOSTER DRIVE, PROCEED AND TURN RIGHT INTO LENCHEN AVENUE, TURN LEFT INTO SOUTH STREET, TURN LEFT INTO CENTURION MAIN TAXI RANK, OFFLOAD AND LOAD.

RETURN TRIP.

FROM CENTURION MAIN TAXI RANK, LOAD, TURN RIGHT INTO SOUTH STREET, PROCEED AND TURN RIGHT INTO HEUEEL STREET, PROCEED AND TURN LEFT INTO JOHN VOSTER DRIVE, PROCEED AND TURN LEFT INTO N1 NORTH, PROCEED AND TURN LEFT INTO N4 EAST, PROCEED AND TURN LEFT INTO WATERMEYER ROAD, PROCEED AINTO WATLOO ROAD, TURN LEFT INTO ZASM STREET, PROCEED AND TURN RIGHT INTO MASAKHANE ROAD, PROCEED AND ENTER DENNEBOOM STATION MAIN TAXI RANK, OFFLOAD AND LOAD, 7.2.1.3 DENNEBOOM/MAMELODI EAST TAXI RANK (Origin), MIDRAND/ALEXANDRA/SANDTON CITY (Destination) -GPTSHMATA1927(1001MY1001KO10052121)FROM DENNEBOOM/MAMELODI EAST MAIN TAXI RANK, LOAD, PROCEED INTO MASAKHANE ROAD, PROCEED INTO WATLOO ROAD, PROCEED STRAIGHT INTO WATERMEYER ROAD, PROCEED AND TURN RIGHT INTO N4 WEST, PROCEED AND TURN LEFT N1 SOUTH, PROCEED AND PASS CENTURION, PROCEED TURN LEFT INTO OLD JOHANNESBURG ROAD, PROCEED AND TURN RIGHT INTO BRAKFONTEIN ROAD, PROCEED AND TURN LEFT INTO OLD JOHANNESBURG ROAD, PROCEED AND TURN RIGHT INTO R562 WEST, TURN LEFT INTO NOORDWYK LEYER ROAD, PLROCEED AND TURN LEFT INTO VODACOM BOULEVARD, OFFLOAD ONLY, TURN BACK INTO BOULEVARD ROAD, PROCEED AND TURN LEFT INTO NOORDWYK LEYER ROAD, PROCEED AND TURN LEFT INTO NEW ROAD AVENUE, PROCEED AND TURN RIGHT INTO OLD PRETORIA MAIN ROAD, PROCEED AND TURN LEFT INTO SUID STREET. PROCEED INTO MIDRAND TAXI RANK, OFFLOAD ONLY, TURN RIGHT INTO SUID STREET, TURN LEFT INTO OLD PRETORIA MAIN ROAD, PROCEED AND TURN RIGHT INTO ALLENDALE ROAD, TURN LEFT MI SOUTH, PROCEED AND OFFRAMP LEFT INTO WOODMEAD ROAD, PROCEED AND TURN LEFT INTO WOODMEAD DRIVE, PROCEED AND TURN RIGHT INTO PRETORIA MAIN ROAD, PROCEED AND TURN LEFT INTO WATT AVENUE. PROCEED AND TURN LEFT INTO THIRD AVENUE, PROCEED INTO ALEXANDER MAIN TAXI RANK, OFFLOAD ONLY, PROCEED AND TURN RIGHT INTO THIRD AVENUE, PROCEED AND TURN LEFT INTO OLD PRETORIA MAIN ROAD, PROCEED AND TURN RIGHT INTO M85 (ARTRIGHT DRIVE), PROCEED AND TURN LEFT INTO KATHERINE AVENUE, TURN RIGHT SANDTON CITY MAIN TAXI RANK, OFFLOAD AND LOAD.

RETURN BACK USING SAME ROUTE.

7.2.1.3 DENNEBOOM/MAMELODI EAST TAXI RANK (Origin), HAMMANSKRAAL/KOPANONG MAIN TAXI RANK (Destination) - GPTSHMATA1928(1001MY1001N100052122)FROM DENNEBOOM STATION MAIN TAXI RANK, LOAD, TURN LEFT INTO TSAMAYA ROAD, PROCEED STRAIGHT INTO STORMVOEL STREET, PROCEED AND TURN RIGHT INTO N1 NORTH, PROCEED TURN LEFT AT WALLMANSTHAL OFF RAMP, TURN RIGHT INTO R101 NORTH, PROCEED AND CROSS DOUGLAS ROAD, PROCEED AND TURN LEFT INTO HAMMANSKRAAL/KOPANONG MAIN TAXI RANK.

FROM HAMMANSKRAAL KOPANONG MAIN TAXI RANK, LOAD, TURN RIGHT INTO HERMAN STREET, TURN RIGHT INTO R101, TURN LEFT TOWARDS WALLMANSTHAL ROAD, PROCEED AND TURN RIGHT INTO N1 SOUTH, PROCEED AND TURN LEFT INTO STORMVOEL/MAMELODI OFF RAMP, PROCEED AND TURN LEFT STORMVOEL ROAD, PROCEED AND TURN RIGHT INTO MASAKHANE ROAD, TURN RIGHT INTO ZASM STREET, PROCEE INTO DENNEBOOM MAIN TAXI RANK. OFFLOAD AND LOAD

7.2.1.3 DENNEBOOM STATION MAIN TAXI RANK (Origin), EKANGALA TEMPORARY ALLOCATED TAXI RANK (Destination) - GPTSHMATA1929(1001MY1201D410052123)FROM DENNEBOOM STATION LOAD, TURN RIGHT INTO TSAMAYA ROAD, PROCEED AND TURN LEFT INTO BAVIAAN ROAD,PROCEED AND RIGHT INTO CULLINAN ROAD, PROCEED AND PASS CULLINAN SHOPPING CENTRE, PROCEED AND TURN LEFT INTO BRONKORSPRUIT ROAD, PROCEED AND TURN RIGHT INTO EKANGALA TAXI RANK, OFFLOAD AND LOAD.

RETURN SAME ROUTE

7.2.1.3 DENNEBOOM/MAMELODI EAST TAXI RANK (Origin), WONDERBOOM STATION/WONDERPARK/ROSSLYN (Destination) - GPTSHMATA1931(1001MY1000N800052124)FROM DENNEBOOM/MAMELODI EAST TAXI RANK LOAD, INTO TSAMAYA ROAD PROCEED AND JOIN STORMVOEL PROCEED TURN RIGHT INTO N1 TO PIETERSBURG PROCEED TURN LEFT INTO ZAMBESI DRIVE PROCEED PASS KOLONADE, SINOVILLE PROCEED AND TURN RIGHT INTO LAVENDER ROAD, TURN LEFT INTO ONDERSTEPOORT ROAD TURN LEFT INTO M1 TO PRETORIA PROCEED UPTO WONDERBOOM STATION DROP OFF AND LOAD, TURN RIGHT INTO RACHEL DE BEER STREET PROCEED PASS THERESA PARK DROP OFF, PROCEED ON RACHEL DE BEER, PROCEED AND JOIN BRITS ROAD, CROSS OVER (R80) MABOPANE HIGHWAY TURN RIGHT INTO HEINRICH AVENUE TURN RIGHT INTO WONDERPARK SHOPPING CENTRE DROP OFF AND LOAD, FROM WONDERPARK SHOPPING CENTRE TURN LEFT INTO HEINRICH AVENUE TURN LEFT INTO BRITS ROAD PROCEED AND TURN LEFT INTO R80 MABOPANE HIGHWAY PROCEED UNTIL AT ROSSLYN OFF RAMP TURN LEFT INTO BRITS ROAD PROCEED AND JOIN ROSSLYN ROAD INTO ROSSLYN SHOPPING CENTRE DROP OFF AND LOAD,

RETURN BACK SAME ROUTE TO WONDERBOOM STATION, TURN RIGHT INTO ONDERSTEPOORT ROAD PROCEED AND TURN RIGHT INTO LAVENDER ROAD PROCEED AND TURN LEFT INTO ZAMBESI ROAD PROCEED, PASS SINOVILLE, PASS KOLONADE PROCEED AND TURN RIGHT INTO N1 SOUTH PROCEED AND TURN LEFT INTO STORNVOEL / MAMELODI OFF RAMP PROCEED AND TURN LEFT STORMVOEL ROAD TURN RIGHT INTO MASAKHANE ROAD TURN RIGHT INTO ZASM STREET, TURN RIGHT INTO DENNEBOOM STATION DROP OFF.

7.2.1.3 DENNEBOOM/MAMELODI EAST TAXI RANK (Origin), WONDERBOOM STATION/WONDERPARK/ROSSLYN (Destination) - GPTSHMATA1931A1(1001MY1000N900052125)FROM DENNEBOOM/MAMELODI EAST TAXI RANK LOAD, INTO TSAMAYA ROAD PROCEED AND JOIN STORMVOEL PROCEED TURN RIGHT INTO N1 TO PIETERSBURG PROCEED TURN LEFT INTO ZAMBESI DRIVE PROCEED PASS KOLONADE, SINOVILLE PROCEED AND TURN RIGHT INTO LAVENDER ROAD, TURN LEFT INTO ONDERSTEPOORT, PROCEED AND PASS AKASIA, PROCEED AND JOIN BRITS ROAD PROCEED AND JOIN ROSSELYN ROAD, PROCEED STRAIGHT INTO ROSSLYN TAXI RANK DROP OFF AND LOAD.

RETURN BACK THE SAME ROUTE. DROP OFF AND LOAD.

7.2.1.3 DENNEBOOM/MAMELODI EAST TAXI RANK (Origin), TEMBISA OAKMOOR TAXI RANK (Destination) -GPTSHMATA1932(1001MY1001MK10052126)FROM DENNEBOOM/MAMELODI EAST TAXI RANK LOAD, PROCEED AND JOIN MASAKHANE ROAD, PROCEED AND JOIN WATLOO ROAD, PROCEED AND JOIN WATER MEYER ROAD, TURN RIGHT INTO N4 WEST, PROCEED AND TURN LEFT INTO N1 SOUTH, PROCEED TURN LEFT INTO JAN SMUTS OFF RAMP (R21) PROCEED AND TURN LEFT INTO OLIFANTSFONTEIN OFF RAMP, TURN RIGHT OLD KEMPTON PARK ROAD DROP OFF, PROCEED STRAIGHT AND TURN LEFT INTO OLD KEMPTON PARK DROP OFF ROAD, TURN RIGHT INTO TEMBISA SOUTH ROAD DROP OFF, PROCEED AND TURN LEFT INTO BRIAN MAZIBUKO STREET DROP OFF, PROCEED STRAIGHT INTO TEMBISA OAKMOOR TAXI RANK DROP OFF AND LOAD.

RETURN BACK THE SAME ROUTE.

7.2.1.3 DENNEBOOM/MAMELODI EAST TAXI RANK (Origin), TEMBISA OAKMOOR TAXI RANK (Destination) -GPTSHMATA1932A1(1001MY1001MK10052127)FROM DENNEBOOM/MAMELODI EAST TAXI RANK LOAD, PROCEED AND JOIN MASAKHANE ROAD, PROCEED AND JOIN WATLOO ROAD, PROCEED AND JOIN WATER MEYER ROAD, TURN RIGHT INTO N4 WEST, PROCEED AND TURN LEFT INTO N1 SOUTH, PROCEED TURN LEFT INTO BOTHA AVENUE, DROP OFF AT IRENE STATION, PROCEED AND JOIN IRENE ROAD, PROCEED STRAIGHT UNTIL AT OLIFANTS FONTEIN ROAD DROP OFF, PROCEED AND PASS TEMBISA HOSPITAL DROP OFF, PROCEED AND JOIN BRIAN MAZIBUKO STREET, PROCEED STRAIGHT INTO TEMBISA OAKMOOR TAXI RANK DROP OFF AND LOAD.

RETURN BACK THE SAME ROUTE.

7.2.1.4 DENNEBOOM STATION MAIN TAXI RANK (Origin), NELLMAPIUS\EXT1,2,3,4 (Destination) -GPTSHMATA1916(1001MY1001PO00052312)FROM DENNEBOOM STATION MAIN TAXI RANK .TURN LEFT INTO MASAKHANE ROAD,JOIN SIMON VERMOOTEN ROAD,DROP OFF AND LOAD,TURN LEFT INTO PRETORIA ROAD,TURN LEFT INTO LOV DRIVE AVENUE INTO NELLMAPIUS. DROP OFF AND LOAD.

RETURN BACK THE SAME ROUTES.

7.2.1.4 DENNEBOOM/MAMELODI EAST TAXI RANK (Origin), Cullinan (Oak Ave & R513) (Destination) -GPTSH(MATA)1930(1001QA1000Q210120460)FROM DENNEBOOM/ MAMELODI EAST TAXI RANK LOAD, TURN RIGHT INTO TSAMAYA ROAD, PROCEED AND TURN LEFT INTO BAVIAAN ROAD, PROCEED AND RIGHT INTO CULLINAN ROAD, PROCEED STRAIGHT INTO CULLINAN SHOPPING CENTRE DROP OFF AND LOAD, AND RETURN BACK SAME ROUTE TO DENNEBOOM /MAMELODI EAST TAXI RANK.

- 1) AOGPGP0113420 2) SE MATHIBELA 5505056224085
- 3) 15945 MAMELODI EAST, P O RETHABILE, PRETORIA, 0122 MAMELODI AMALGAMATED TAXI ASSOCIATION 5) 1 x 14 (Seating)

Gazette Number: GPGTSHW 628 (20 May 2013)

4) LGPGP0132934 Amendment of Route

6)

- 7.1.) Proposed List of Routes
- 7.1.1.) Minibus taxi-type service
- 7.1.1.1. DENNEBOOM STATION MAIN TAXI RANK (Origin), PRETORIA BLOED STREET MAIN TAXI RANK (Destination) -GPTSHMATA1901(1001MY10010L00052037)FROM DENNEBOOM/MAMELODI EAST TAXI RANK, LOAD, TURN LEFT INTO TSAMAYA ROAD, PROCEED TO WATLOO ROAD, TURN RIGHT INTO OLD PRETORIA ROAD, PROCEED INTO CHURCH STREET, PROCEED AND TURN LEFT INTO PRINSLOO STREET, TURN RIGHT INTO PRETORIUS STREET, TURN RIGHT INTO VANDER WALT STREET, PROCEED AND TURN RIGHT INTO BLOED STREET TAXI RANK, OFFLOAD AND LOAD. OFFLOAD AND LOAD ALL THE WAY.

RETURN ROUTE:

FROM BLOED STREET MAIN TAXI RANK, LOAD, TURN RIGHT INTO PRINSLOO STREET, PROCEED AND TURN LEFT INTO VERMELEUN STREET, PROCEED INTO CHURCH STREET, PROCEED TO OLD PRETORIA ROAD, PROCEED AND TURN LEFT INTO WATLOO ROAD, TURN INTO ZASM STREET, TURN INTO MASAKHANE ROAD, PROCEED AND ENTER DENNEBOOM/ MAMELODI EAST TAXI RANK, OFFLOAD AND LOAD ALL THE WAY.

7.1.1.2. DENNEBOOM\MAMELODI MAIN TAXI RANK (Origin), PRETORIA CBD (Destination) -

GPTSHMATA1901A1(1001MY1001OL00052038)ALTERNATIVE 1. FROM DENNEBOOM STATION MAIN TAXI RANK, PROCEED AND JOIN PRETORIUS STREET, COLBAYN, PROCEED AND TURN LEFT INTO HEMILTON ROAD, TURN RIGHT IN EASLYN STREET, PROCEED TO SUNNYSIDE, JOIN SKINNER STREET, TURN RIGHT VAN DER WALT STRET, PROCEED INTO BLOED STREET, PROCEED TO BLOED STREET MAIN TAXI RANK, OFFLOAD ONLY,

RETURN ROUTE:

FROM BLOED STREET MAIN TAXI RANK, TURN RIGHT INTO BOOM STREET, TURN RIGHT INTO PRINSLOO STREET, LOAD, PROCEED AND TURN LEFT INTO SCHOEMAN STREET, PROCEED STRAIGHT INTO N4 EAST, TURN LEFT INTO WATERMEYER STREET, PROCEED STRAIGHT INTO WATLOO ROAD, PROCEED AND TURN LEFT INTO ZASM STREET, PROCEED AND TURN RIGHT INTO MASAKHANE STREET, PROCEED AND ENTER DENNEBOOM STATION MAIN TAXI RANK. OFFLOAD AND LOAD.

- 7.1.1.3. DENNEBOOM STATION MAIN TAXI RANK (Origin), LION BRIDGE\MOTIMALENYORA\EXT 4 TEMPORARY ALLOCATED TAXI RANK (Destination) - GPTSHMATA1910(1001MY1001MY00052076)FROM DENNEBOOM STATION MAIN TAXI RANK .TURN RIGHT INTO TSAMAYA ROAD PROCEED AND TURN RIGHT INTO PHIRI STREET PROCEED TURN LEFT INTO HINTER LAND DRIVE PROCEED AND TURN LEFT INTO BROADWAY DRIVE ,PROCEED AND JOIN PHATUDI STREET, PROCEED TURN LEFT INTO TSAMAYA ROAD , PROCEED NAD TURN LEFT INTO THE DENNEBOOM MAIN TAXI RANK.DROP OFF AND LOAD.
- 7.1.1.4. DENNEBOOM STATION MAIN TAXI RANK (Origin), PHASE 5\RDP\LUSAKA\EXT11\EXT 5 TEMPORARY ALLOACTED TAXI RANK (Destination) - GPTSHMATA1911(1001MY1205RN00052079)FROM DENNEBOOM STATION MAIN TAXI RANK TURN RIGHT INTO TSAMAYA ROAD PROCEED AND TURN RIGHT INTO SHILOBANE STREET DROP OFF AND LOAD, PROCEED TURN LEFT INTO HANS STRYDOM ROAD, PROCEED AND TURN RIGHT INTO HECTOR PIETERSON DRIVE DROP OFF AND LOAD.

RETURN BACK USING THE SAME ROUTES.

7.1.1.5. DENNEBOOM STATION MAIN TAXI RANK (Origin), SANDS\MASEKO TEMPORARY ALLOCATED TAXI RANK (Destination) - GPTSHMATA1913(1001MY138EEQ00052086)FROM DENNEBOOM STATION MAIN TAXI RANK .TURN RIGHT INTÓ TSAMAYA ROAD PROCEED AND TURN LEFT INTO DR REBEIRO DRIVE, TURN RIGHT INTO SHABANGU STREET, AND PROCEED PASS MASEKO SHOPPING CENTRE, PROCEED AND JOIN TSOMO STREET, TURN LEFT INTO SIBANDA STREET, DROP OFF AND LOAD PROCEED TO WATERKLOOF STREET THEN JOIN TSAMAYA ROAD, DROP OFF AND LOAD, THE PROCEED TO DENNEBOOM STATION MAIN TAXI RANK.

RETURN BACK USING THE SAME ROUTES.

7.1.1.6. DENNEBOOM STATION MAIN TAXI RANK (Origin), BOSMAN STATION TAXI RANK (Destination) -GPTSHMATA1902(1001MY1001K100052041)FROM DENNEBOOM STATION MAIN TAXI RANK, LOAD, PROCEED STRAIGHT INTO MASAKHANE ROAD, PROCEED STRAIGHT INTO WATLOO ROAD, PROCEED STRAIGHT INTO WATERMEYER ROAD, PROCEED AND TURN RIGHT INTO N4 WEST, PROCEED STRAIGHT INTO PRETORIUS STREET, PROCEED AND TURN LEFT INTO GORDON ROAD, LOAD AND OFFLOAD, PROCEED AND TURN RIGHT 1

INTO DUNCAN STREET, OFFLOAD ONLY, PROCEED AND TURN RIGHT INTO LYNWOOD ROAD, LOAD AND OFFLOAD, PROCEED AND TURN RIGHT INTO PARK STREET, OFFLOAD, PROCEED AND PASS LOFTUS STADIUM, PROCEED AND TURN LEFT INTO ANDRIES STREET OFFLOAD PROCEED AND TURN RIGHT INTO BOSMAN STATION MAIN TAXI RANK, LOAD AND OFFLOAD.

RETURN USING SAME ROUTE:

7.1.1.7. DENNEBOOM/MAMELODI EAST TAXI RANK (Origin), MARABASTAD VIA GEZINA/SOUTPAN/CHAMBELIN (Destination) - GPTSHMATA1903(1001MY1001IF00052042)(A)

FROM DENNEBOOM TAXI RANK, LOAD, TURN LEFT INTO TSAMAYA ROAD, PROCEED TO STORMVEOL ROAD, PROCEED TO MICHAEL BRINK STREET, TURN LEFT INTO D.F. MALAN, TURN RIGHT INTO H.F VERWOED DRIVE, PROCEED AND TURN RIGHT INTO DR SALVAGE ROAD, PROCEED TURN LEFT INTO BLOED STREET, PROCEED TURN RIGHT INTO JERUSALEM STREET, PROCEED AND ENTER JERUSALEM TAXI RANK, OFFLOAD AND LOAD ALL THE WAY.

RETURN ROUTE:

FROM JERUSALEM TAXI RANK, LOAD, PROCEED TO BOOM STREET, PROCEED AND TURN LEFT INTO DR SALVAGE STREET, PROCEED AND TURN LEFT INTO VOORTREKKER ROAD, PROCEED TURN RIGHT INTO FREDERIKA STREET, PROCEED AND STURN RIGHT INTO FRATES STREET, PROCED AND TURN LEFT INTO MICHAEL BRIK, PROCEED TO STORMVOEL ROAD, PROCEED AND TURN RIGHT INTO MASAKHANE ROAD, PROCEED AND TURN RIGHT INTO ZASM STREET, TURN RIGHT INTO MASAKHANE STREET, PROCEED AND ENTER DENNEBOOM TAXI RANK, OFFLOAD AND LOAD ALL THE WAY.

7.1.1.8. DENNEBOOM/MAMELODI EAST TAXI RANK (Origin), MARABASTAD VIA GEZINA/SOUTPAN/CHAMBELIN (Destination) - GPTSHMATA1903A1(1001MY1001IF00052044)FROM DENNEBOOM TAXI RANK, LOAD, TURN LEFT INTO TSAMAYA ROAD, PROCEED TO STORMVOEL, PROCEED AND TURN LEFT INTO SOUTPAN ROAD, PROCEED TO BLOED STREET, OFFLOAD ONLY, TURN RIGHT INTO JERUSALEM STREET, PROCEED AND ENTER JERUSALEM TAXI RANK, OFFLOAD AND LOAD ALL THE WAY.

RETURN ROUTE:

FROM JERUSALEM TAXI RANK, LOAD, TURN RIGHT INTO BOOM STREET, PROCEED TO DR SALVAGE, PROCEED TO SOUTPAN ROAD, PROCEED AND TURN LEFT INTO SOUTPAN, PROCEED INTO MICHAEL BRINK, PROCEED TO STORMVOEL, PROCEED TO MASAKHANE ROAD, PROCEED AND TURN RIGHT INTO ZASM STREET, TURN RIGHT INTO MASAKHANE STREET, PROCEED AND ENTER DENNEBOOM TAXI RANK, OFFLOAD AND LOAD ALL THE WAY.

7.1.1.9. DENNEBOOM/MAMELODI EAST TAXI RANK (Origin), MARABASTAD VIA GEZINA/SOUTPAN/CHAMBELIN (Destination) - GPTSHMATA1903A2(1001MY1001IF00052045)FROM DENNEBOOM TAXI RANK, TURN RIGHT INTO TSAMAYA ROAD, PROCEED TO STORMVOEL ROAD,PROCEED TO MICHAEL BRINK, TURN LEFT INTO CHAMBERLIAN ROAD, PROCEED TURN RIGHT INTO SOUTPAN ROAD,PROCEED TO BLOED STREET, OFFLOAD ONLY, TURN RIGHT INTO JERUSALEM STREET, PROCEED AND ENTER JERUSALEM TAXI RANK, OFFLOAD AND LOAD ALL THE WAY.

RETURN ROUTE:

FROM JERUSALEM TAXI RANK, LOAD, TURN RIGHT INTO BOOM STREET, PROCEED TO DR SALVAGE, PROCEED TO SOUTPAN ROAD, PROCEED AND TURN LEFT INTO SOUTPAN, PROCEED TO STORMVOEL, PROCEED TO MASAKHANE ROAD, PROCEED AND TURN RIGHT INTO ZASM STREET, TURN RIGHT INTO MASAKHANE STREET, PROCEED AND ENTER DENNEBOOM TAXI RANK, OFFLOAD AND LOAD ALL THE WAY

7.1.1.1 DENNEBOOM/MAMELODI EAST TAXI RANK (Origin), MARABASTAD VIA GEZINA/SOUTPAN/CHAMBELIN (Destination) - GPTSHMATA1903A3(1001MY1001IF00052051)FROM MAMELODI EAST TAXI RANK, LOAD, TURN LEFT INTO TSAMAYA ROAD, TURN RIGHT INTO CROSS ROAD, PROCEED INTO LEDWABA STREET, PROCEED INTO SIBANDA STREET, TURN RIGHT INTO TSAMAYA ROAD, PASS DENNEBOOM TAXI RANK, PROCEED TO STORMVEOL ROAD, PROCEED TO MICHAEL BRINK STREET, TURN LEFT INTO D.F. MALAN, TURN RIGHT INTO H.F VERWOED DRIVE, PROCEED AND TURN RIGHT INTO DR SALVAGE ROAD, PROCEED TURN LEFT INTO BLOED STREET, PROCEED TURN RIGHT INTO JERUSALEM STREET, PROCEED AND ENTER JERUSALEM TAXI RANK, OFFLOAD AND LOAD ALL THE WAY.

RETURN ROUTE:

FROM JERUSALEM TAXI RANK, LOAD, PROCEED TO BOOM STREET, PROCEED AND TURN LEFT INTO DR SALVAGE STREET, PROCEED AND TURN LEFT INTO VOORTREKKER ROAD, PROCEED TURN RIGHT INTO FREDERIKA STREET, PROCEED AND TURN RIGHT INTO FRATES STREET, PROCEED AND TURN LEFT INTO MICHAEL BRINK, PROCEED TO STORMVOEL ROAD, PROCEED AND TURN RIGHT INTO MASAKHANE ROAD, PROCEED INTO TSAMAYA ROAD, TURN LEFT INTO SIBANDA STREET, TURN RIGHT INTO LEDWABA STREET, PROCEED INTO CROSS ROAD, PROCEED AND TURN LEFT INTO TSAMAYA ROAD, PROCEED AND ENTER MAMELODI EAST TAXI RANK, OFFLOAD AND ALL THE WAY. 7.1.1.1 DENNEBOOM/MAMELODI EAST TAXI RANK (Origin), MARABASTAD VIA GEZINA/SOUTPAN/CHAMBELIN (Destination) - GPTSHMATA1903A4(1001MY1001IF00052052)FROM MAMELODI EAST TAXI RANK, LOAD, TURN LEFT INTO TSAMAYA ROAD, TURN RIGHT INTO CROSS ROAD, PROCEED INTO LEDWABA STREET, PROCEED INTO SIBANDA STREET, TURN RIGHT INTO TSAMAYA ROAD, PASS DENNEBOOM TAXI RANK, PROCEED TO STORMVEOL ROAD, TURN LEFT INTO SOUTPAN ROAD, PROCEED TO DR SALVAGE ROAD, PROCEED STRAIGHT INTO BLOED STREET, OFFLOAD AND LOAD, PROCEED AND TURN RIGHT INTO JERUSALEM STREET, PROCEED AND ENTER MARABASTAD MAIN TAXI RANK, OFFLOAD AND LOAD.

RETURN USING SAME ROUTE

7.1.1.1 NELLMAPIUS TAXI RANK (Origin), MARABASTADJERUSELEM TAXI RANK (Destination) -GPTSHMATA1904(1000PO1001IF00052069)FROM NELLMAPIUS TOWNSHIP MAIN TAXI RANK, LOAD, PROCEED TO ALWYN STREET, TURN RIGHT INTO OLD PRETORIA STREET, TURN RIGHT INTO HANS STRYDOM, TURN RIGHT INTO N4 WEST, PROCEED TO PRETORIUS STREET, PROCEED AND TURN RIGHT INTO BOSMAN STREET,PROCEED TURN LEFT INTO BLOEDSTREET, PROCEED TURN RIGHT INTO JERUSALEM STREET, PROCEED AND ENTER JERUSALEM TAXI RANK, OFFLOAD AND LOAD.

RETURN ROUTE:

FROM JERUSALEM TAXI RANK, LOAD, PROCEED TO BOOM STREET, PROCEED AND TURN RIGHTY INTO ANDRIES STREET, PROCEED AND TUR NLEFT INTO SCHOEMAN STREET, PROCEED TO N2 EAST, PROCEED, TURN HANS STRYDOM STREET, PROCEED AN D TURN LEFT INTO OLD PRETORIA ROAD, PROCEED AND TURN ALWYN STREET, PROCEED AND ENTER NELLMAPIUS TOWN, OFFLAOD AND LOAD ALL THE WAY.

7.1.1.1 NELLMAPIUS MAIN TAXI RANK (Origin), PRINSLOO TEMPORARY ALLOCATED TAXI RANK (Destination) -GPTSHMATA1905(1000PN1000LT00052070)FROM NELLMAPIUS MAIN TAXI RANK, LOAD, PROCEED TO ALWYN STREET, TURN RIGHT INTO OLD PRETORIA ROAD, PROCEED TO CHURCH STREET, PROCEED AND TUR NLEFT IJNTO PRINSLOO STREET, TURN RIGHT INTO PRETORIA STREET, PROCEED AND TURN RIGHT INTO VANDERWALT STREET, PROCEED TO BLOED TAXI RANK, OFFLOAD, PROCEED AND TURN RIGHT INTO BOOM STREET, PROCEED INTO PRINSLOO STREET, AND ENTER PRINSLOO STREET TEMPORARY RANK, OFFLOAD AND LOAD ALL THE WAY.

RETURN ROUTE:

FROM PRINSLOO STREET TEMPORARY TAXI RANK, LOAD, PROCEED AND TURN LEFT INTO CHURCH STREET, PROCEED TO OLD PRETORIA ROAD, PROCEED AND TURN LEFT INTO ALWYN STREET, AND ENTER NELLMAPIUS TAXI RANK, OFFLOAD AND LOAD ALL THE WAY.

7.1.1.1 NELLMAPIUS MAIN TAXI RANK (Origin), BOSMAN STATION TAXI RANK (Destination) -GPTSHMATA1906(1000PN10012J00052071)FROM NELLMAPIUS TAXI RANK, LOAD, PROCEED TO ALWYN STREET, TURN LEFT INTO LESEDI STREET, PROCEED TO OLD PRETORIA ROAD, TURN LEFT INTO SIMON VERMOTEN, PROCEED AND TURN RIGHT INTO N4, PROCEED TO PRETORIUS STREET, TURN LEFT INTO PAUL KRUGER STREET, TURN RIGHT INTO SCHIDING STREET, PROCEED TO BOSMAN STATION, OFFLOAD,

RETURN BY TURNING RIGHT INTO JACOB MAREE STREET, TURN RIGHT INTO SCHOEMAN STREET, BACK INTO N4 EAST, PROCEED TURN LEFT INTO SIMON VERMOTEN, PROCEED AND TURN RIGHT INTO OLD PRETORIA ROAD, PROCEED AND ENTER NELLMAPIUS TAXI RANK, OFFLOAD AND LOAD ALL THE WAY.

7.1.1.1 NELLMAPIUS MAIN TAXI RANK (Origin), PRETORIA BLOED STREET MAIN TAXI RANK (Destination) -GPTSHMATA1907(1000PN1001OL00052072)FROM NELLMIPIUS TAXI RANK, LOAD, PROCEED INTO ALWYN STREET, TURN RIGHT INTO OLD PRETORIA ROAD, PROCEED AND TURN LEFT INTO WATERMEYER ROAD, PROCEED AND TURN RIGHT INTO N4 WEST, PROCEED TO PRETORIA STREET, PROCEED AND TURN RIGHT INTO BEATRICE STREET, PROCEEDAND TURN LEFT INTO DR SALVAGE ROAD, PROCEED TO BLOED STREET, OFFLOAD AND LOAD ALL THE WAY.

RETURN ROUTE:

FROM BLOED STREET, LOAD, TURN RIGHT INTO BOOM STREET, PROCEED AND TURN RIGHT INTO PRINSLOO STREET, PROCEED AND TURN RIGHT INOT PRINSLOO STREET, PROCEED AND TURN LEFT INTO WATERMEYER ROAD, PROCEED AND TURN RIGHT INTO PRETORIA ROAD, PROCEED AND TURN LEFT INTO ALWYN STREET, PROCEED AND ENTER NELLMAPIUS TAXI RANK, OFFLOAD AND LOAD ALL THE WAY.

7.1.1.1 NELLMAPIUS MAIN TAXI RANK (Origin), PRETORIA BLOED STREET MAIN TAXI RANK (Destination) -GPTSHMATA1907A1(1000PN10010L00052073)FROM NELLMIPIUS TAXI RANK, LOAD, PROCEED ALWYN STREET, TURN RIGHT INTO OLD PRETORIA ROAD, PROCEED TRURN RIGHT INTO SILVERTON OAKLAND ROAD, PROCEED TO STORMVOEL ROAD, PROCEED TO MICHAEL BRINK ROAD, PROCEED AND TURN LEFT INTO H.F. VERWOED DRIVE, PROCEED AND TURN RIGHT INTO DOCTOR SAVAGE ROAD, PROCEDD TO BLOED STREET RANK OFFLOAD AND LOAD ALL THE WAY.

RETURN ROUTE:

FROM BLOED STREET TAXI RANK, TURN RIGHT INTO BOOM STREET, PROCEED TO DR SALVAGE ROAD, TURN LEFT INOT VOORTREKKER ROAD, PROCEED TURN RIGHT INTO FREDERIKA STREET, PROCEED AND TURN RIGHT INTO FRATES DRIVE, TURN LEFT INTO MICHAEL BRINK STREET, PROCEED TO STORMVOEL ROAD, PROCEED AND TURN RIGHT INTO SILVERTON AUCKLAND ROAD, PROCEED AND TURN RIGHT INTO PRETORIA ROAD, PROCEED AND TURN LEFT INTO ALWYN ROAD, PROCEED AND ENTER NELLMAPIUS TAXI RANK, OFFLOAD AND LOAD ALL THE WAY.

7.1.1.1 DENNEBOOM STATION MAIN TAXI RANK (Origin), BUFFERZONE/IKAGENG/PHOMOLONG/MAMELODI EXTENSION 6 TEMPORARY ALLOCATED TAXI RANK (Destination) -GPTSHMATA1908(1001MY1000GX00052074)FROM DENNEBOOM STATION MAIN TAXI RANK, LOAD, TURN RIGHT INTO TSAMAYA ROAD PROCEED INTO SERAPENG STREET, PASS MAMELODI DAY HOSPITAL PROCEED, TURN LEFT INTO MOTIMALENYORA STREET, DROP OFF AND LOAD,PROCEED AND TURN RIGHT INTO POLOMETSI STREET, DROP OFF AND LOAD,TURN RIGHT INTO MOLOKOLOKO STREET DROP OFF AND LOAD, PROCEED TURN RIGHT INTO HINTER LAND DRIVE,PROCEED AND PASS HANS STRYDOM ROAD, DROP OFF AND LOAD,PROCEED AND CHANGE INTO MOHWELERENG STREET PROCEED UP TO HANS STRYDOM ROAD DROP OFF AND LOAD.

RETURN BACK USING THE SAME ROUTES LOAD.

7.1.1.1 DENNEBOOM STATION MAIN TAXI RANK (Origin), SHELL GARAGE\PHOMOLONG\EXT 6 TEMPORARY ALLOCATED TAXI RANK (Destination) - GPTSHMATA1909(1001MY1000GX00052075)FROM DENNEBOOM STATION MAIN TAXI RANK, LOAD, TURN RIGHT INTO TSAMAYA ROAD PROCEED AND TURN RIGHT INTO HINTER LAND DRIVE PROCEED AND PASS HANS STRYDOM ROAD, DROP OFF AND LOAD,PROCEED AND CHANGE INTO MOHWELERENG STREET PROCEED UP TO HANS STRYDOM ROAD DROP OFF AND LOAD.

RETURN1:

FROM MAHWELERENG TURN LEFT INTO HANS STRYDOM ROAD, PROCEED TURN RIGHT INTO HINTER LAND DRIVE, PROCEED TURN LEFT INTO TSAMAYA ROAD PROCEED TURN LEFT INTO DENNEBOOM MAIN TAXI RANK, DROP OFF AND LOAD.

- 7.1.1.1 DENNEBOOM STATION MAIN TAXI RANK (Origin), MAHUBE\EXT10\EXT17 TEMPORARY ALLOCATED TAXI RANK (Destination) - GPTSHMATA1912(1001MY1000NP00052081)FROM DENNEBOOM STATION MAIN TAXI RANK .TURN RIGHT INTO TSAMAYA ROAD PROCEED AND TURN RIGHT INTO MALULEKE STREET, JOIN HANS STRYDOM,TURN LEFT IN TSAMAYA ROAD PROCEED AND TURN LEFT INTO DENNEBOOM STATION MAIN TAXI RANK.
- 7.1.1.2 DENNEBOOM/MAMELODI EAST TAXI RANK (Origin), ERASMUS KLOOF TAXI RANK (Destination) -GPTSHMATA1919(1001MY10011Q00052099)FROM DENNEBOOM/MAMELODI EAST TAXI RANK LOAD, PROCEED INTO MASAKHANE ROAD, TURN LEFT INTO SIMON VER MOOTEN ROAD DROP OFF AND LOAD, PROCEED STRAIGHT AND TURN LEFT INTO LYNWOOD ROAD DROP OFF AND LOAD, TURN RIGHT INTO HANS STRYDOM ROAD DROP OFF AND LOAD, PROCEED AND TURN LEFT INTO DELFY STREET DROP OFF AND LOAD, PROCEED AND TURN RIGHT INTO RUBEN STEIN ROAD DROP OFF AND LOAD, PROCEED STRAIGHT INTO ERASMUS KLOOF TAXI RANK DROP OFF AND LOAD.

RETURN BACK THE SAME ROUTE, AND DROPPING OFF AND LOAD.

7.1.1.2 DENNEBOOM/MAMELODI EAST TAXI RANK (Origin), SILVERLAKE TEMORARY ALLOCATED TAXI RANK (Destination) - GPTSHMATA1920(1001MY1000MM00052112)FROM DENNEBOOM/MAMELODI EAST TAXI RANK LOAD, PROCEED AND JOIN MASAKHANE ROAD, PROCEED AND JOIN SIMON VER MOOTEN ROAD DROP OFF AND LOAD, PROCEED AND TURN LEFT INTO LYNWOOD ROAD DROP OFF AND LOAD, PROCEED AND PASS HANSDRIJDOM ROAD, PROCEED STRAIGHT INTO SILVERLAKE TEMPORARY ALLOCATED TAXI RANK DROP OFF AND LOAD.

RETURN

FROM SILVERLAKE TEMPORARY ALLOCATED TAXI RANK LOAD, PROCEED AND JOIN LYNWOOD ROAD, PROCEED STRAIGHT AND TURN RIGHT INTO SIMON VER MOOTEN ROAD DROP OFF AND LOAD, PROCEED AND JOIN ZASAM STREET DROP OFF AND LOAD, PROCEED AND TURN RIGHT INTO MASAKHANE ROAD, PROCEED INTO DENNEBOOM/MAMELODI EAST TAXI RANK.

7.1.1.2 DENNEBOOM/MAMELODI EAST TAXI RANK (Origin), SILVERLAKE TEMORARY ALLOCATED TAXI RANK

(Destination) - GPTSHMATA1920A1(1001MY1000MM00052113)FROM DENNEBOOM/MAMELODI EAST TAXI RANK LOAD, PROCEED INTO MASAKHANE ROAD, PROCEED AND JOIN SIMON VER MOOTEN ROAD DROP OFF AND LOAD, PROCEED AND TURN LEFT INTO OLD PRETORIA ROAD DROP OFF AND LOAD, PROCEED AND TURN RIGHT INTO LIBERTAS ROAD DROP OFF AND LOAD, PROCEED AND PASS HANSDRIJDOM ROAD, PROCEED INTO TRADE CENTRE DROP OFF AND LOAD.

RETURN BACK THE SAME ROUTE, DROP OFF AND LOAD.

7.1.1.2 DENNEBOOM/MAMELODI EAST TAXI RANK (Origin), BROOKLYN TAXI RANK (Destination) -

GPTSHMATA1925(1001MY1000L300052119)FROM DENNEBOOM/MAMELODI EAST TAXI RANK LOAD, PROCEED AND JOIN MASAKHANE ROAD, PROCEED AND JOIN SIMON VER MOOTEN ROAD DROP OFF AND LOAD, PROCEED AND TURN RIGHT INTO N4, TO PRETORIA, PROCEED AND TURN LEFT INTO GORDON ROAD DROP OFF AND LOAD, PROCEED AND JOIN DUNCAN ROAD DROP OFF AND LOAD, PROCEED UPTO BROOKLYN SHOPPING CENTRE TAXI RANK DROP OFF AND LOAD.

RETURN ROUTE:

FROM BROOKLYN SHOPPING CENTRE TAXI RANK LOAD, PROCEED INTO DUNCAN STREET, PROCEED AND TURN RIGHT INTO LYNWOOD ROAD DROP OFF AND LOAD, PROCEED AND TURN LEFT INTO LYNBURN ROAD DROP OFF AND LOAD, PROCEED TURN RIGHT INTO WATER MEYER STREET DROP OFF AND LOAD, PROCEED AND JOIN WATLOO ROAD, TURN LEFT INTO ZASM ROAD, PROCEED STRAIGHT INTO DENNEBOOM/MAMELODI EAST TAXI RANK.

7.1.1.2 DENNEBOOM/MAMELODI EAST TAXI RANK (Origin), CENTURION TAXI RANK (Destination) -GPTSHMATA1926(1001MY1001KT00052120)FROM DENNEBOOM/MAMELODI EAST MAIN TAXI RANK, LOAD, PROCEED INTO MASAKHANE ROAD, PROCEED INTO WATLOO ROAD, PROCEED INTO WATERMEYER ROAD, PROCEED AND TURN RIGHT INTO N4 WEST, PROCEED ANDD TURN LEFT INTO N1 SOUTH, PROCEED AND OFFRAMP LEFT INTO JOHN VOSTER DRIVE, PROCEED AND TURN RIGHT INTO LENCHEN AVENUE, TURN LEFT INTO SOUTH STREET, TURN LEFT INTO CENTURION MAIN TAXI RANK, OFFLOAD AND LOAD.

RETURN TRIP.

FROM CENTURION MAIN TAXI RANK, LOAD, TURN RIGHT INTO SOUTH STREET, PROCEED AND TURN RIGHT INTO HEUEEL STREET, PROCEED AND TURN LEFT INTO JOHN VOSTER DRIVE, PROCEED AND TURN LEFT INTO N1 NORTH, PROCEED AND TURN LEFT INTO N4 EAST, PROCEED AND TURN LEFT INTO WATERMEYER ROAD, PROCEED AINTO WATLOO ROAD, TURN LEFT INTO ZASM STREET, PROCEED AND TURN RIGHT INTO MASAKHANE ROAD, PROCEED AND ENTER DENNEBOOM STATION MAIN TAXI RANK, OFFLOAD AND LOAD,

7.1.1.2 DENNEBOOM/MAMELODI EAST TAXI RANK (Origin), MIDRAND/ALEXANDRA/SANDTON CITY (Destination) -GPTSHMATA1927(1001MY1001KO10052121)FROM DENNEBOOM/MAMELODI EAST MAIN TAXI RANK, LOAD, PROCEED INTO MASAKHANE ROAD, PROCEED INTO WATLOO ROAD, PROCEED STRAIGHT INTO WATERMEYER ROAD, PROCEED AND TURN RIGHT INTO N4 WEST, PROCEED AND TURN LEFT N1 SOUTH, PROCEED AND PASS CENTURION, PROCEED TURN LEFT INTO OLD JOHANNESBURG ROAD, PROCEED AND TURN RIGHT INTO BRAKFONTEIN ROAD, PROCEED AND TURN LEFT INTO OLD JOHANNESBURG ROAD, PROCEED AND TURN RIGHT INTO R562 WEST, TURN LEFT INTO NOORDWYK LEYER ROAD, PLROCEED AND TURN LEFT INTO VODACOM BOULEVARD, OFFLOAD ONLY, TURN BACK INTO BOULEVARD ROAD, PROCEED AND TURN LEFT INTO NOORDWYK LEYER ROAD, PROCEED AND TURN LEFT INTO NEW ROAD AVENUE, PROCEED AND TURN RIGHT INTO OLD PRETORIA MAIN ROAD, PROCEED AND TURN LEFT INTO SUID STREET, PROCEED INTO MIDRAND TAXI RANK, OFFLOAD ONLY, TURN RIGHT INTO SUID STREET, TURN LEFT INTO OLD PRETORIA MAIN ROAD, PROCEED AND TURN RIGHT INTO ALLENDALE ROAD, TURN LEFT MI SOUTH, PROCEED AND OFFRAMP LEFT INTO WOODMEAD ROAD, PROCEED AND TURN LEFT INTO WOODMEAD DRIVE, PROCEED AND TURN RIGHT INTO PRETORIA MAIN ROAD, PROCEED AND TURN LEFT INTO WATT AVENUE, PROCEED AND TURN LEFT INTO THIRD AVENUE, PROCEED INTO ALEXANDER MAIN TAXI RANK, OFFLOAD ONLY, PROCEED AND TURN RIGHT INTO THIRD AVENUE, PROCEED AND TURN LEFT INTO OLD PRETORIA MAIN ROAD, PROCEED AND TURN RIGHT INTO M85 (ARTRIGHT DRIVE), PROCEED AND TURN LEFT INTO KATHERINE AVENUE, TURN RIGHT SANDTON CITY MAIN TAXI RANK, OFFLOAD AND LOAD.

RETURN BACK USING SAME ROUTE.

7.1.1.2 DENNEBOOM/MAMELODI EAST TAXI RANK (Origin), WONDERBOOM STATION/WONDERPARK/ROSSLYN (Destination) - GPTSHMATA1931(1001MY1000N800052124)FROM DENNEBOOM/MAMELODI EAST TAXI RANK LOAD, INTO TSAMAYA ROAD PROCEED AND JOIN STORMVOEL PROCEED TURN RIGHT INTO N1 TO PIETERSBURG PROCEED TURN LEFT INTO ZAMBESI DRIVE PROCEED PASS KOLONADE, SINOVILLE PROCEED ÁND TURN RIGHT INTO LAVENDER ROAD, TURN LEFT INTO ONDERSTEPOORT ROAD TURN LEFT INTO M1 TO PRETORIA PROCEED UPTO WONDERBOOM STATION DROP OFF AND LOAD, TURN RIGHT INTO RACHEL DE BEER STREET PROCEED PASS THERESA PARK DROP OFF, PROCEED ON RACHEL DE BEER, PROCEED AND JOIN BRITS ROAD, CROSS OVER (R80) MABOPANE HIGHWAY TURN RIGHT INTO HEINRICH AVENUE TURN RIGHT INTO WONDERPARK SHOPPING CENTRE DROP OFF AND LOAD, FROM WONDERPARK SHOPPING CENTRE TURN LEFT INTO HEINRICH AVENUE TURN LEFT INTO BRITS ROAD PROCEED AND TURN LEFT INTO R80 MABOPANE HIGHWAY PROCEED UNTIL AT ROSSLYN OFF RAMP TURN LEFT INTO BRITS ROAD PROCEED AND PROCEED AND JOIN ROSSLYN ROAD INTO ROSSLYN SHOPPING CENTRE DROP OFF AND LOAD,

RETURN BACK SAME ROUTE TO WONDERBOOM STATION, TURN RIGHT INTO ONDERSTEPOORT ROAD PROCEED AND TURN RIGHT INTO LAVENDER ROAD PROCEED AND TURN LEFT INTO ZAMBESI ROAD PROCEED, PASS SINOVILLE, PASS KOLONADE PROCEED AND TURN RIGHT INTO N1 SOUTH PROCEED AND TURN LEFT INTO STORNVOEL / MAMELODI OFF RAMP PROCEED AND TURN LEFT STORMVOEL ROAD TURN RIGHT INTO MASAKHANE ROAD TURN RIGHT INTO ZASM STREET, TURN RIGHT INTO DENNEBOOM STATION DROP OFF.

7.1.1.2 DENNEBOOM/MAMELODI EAST TAXI RANK (Origin), WONDERBOOM STATION/WONDERPARK/ROSSLYN (Destination) - GPTSHMATA1931A1(1001MY1000N900052125)FROM DENNEBOOM/MAMELODI EAST TAXI RANK LOAD, INTO TSAMAYA ROAD PROCEED AND JOIN STORMVOEL PROCEED TURN RIGHT INTO N1 TO PIETERSBURG PROCEED TURN LEFT INTO ZAMBESI DRIVE PROCEED PASS KOLONADE, SINOVILLE PROCEED AND TURN RIGHT INTO LAVENDER ROAD, TURN LEFT INTO ONDERSTEPOORT, PROCEED AND PASS AKASIA, PROCEED AND JOIN BRITS ROAD PROCEED AND JOIN ROSSELYN ROAD, PROCEED STRAIGHT INTO ROSSLYN TAXI RANK DROP OFF AND LOAD.

RETURN BACK THE SAME ROUTE. DROP OFF AND LOAD.

7.1.1.2 DENNEBOOM/MAMELODI EAST TAXI RANK (Origin), TEMBISA OAKMOOR TAXI RANK (Destination) -GPTSHMATA1932(1001MY1001MK10052126)FROM DENNEBOOM/MAMELODI EAST TAXI RANK LOAD, PROCEED AND JOIN MASAKHANE ROAD, PROCEED AND JOIN WATLOO ROAD, PROCEED AND JOIN WATER MEYER ROAD, TURN RIGHT INTO N4 WEST, PROCEED AND TURN LEFT INTO N1 SOUTH, PROCEED TURN LEFT INTO JAN SMUTS OFF RAMP (R21) PROCEED AND TURN LEFT INTO OLIFANTSFONTEIN OFF RAMP, TURN RIGHT OLD KEMPTON PARK ROAD DROP OFF, PROCEED STRAIGHT AND TURN LEFT INTO OLD KEMPTON PARK DROP OFF ROAD, TURN RIGHT INTO TEMBISA SOUTH ROAD DROP OFF, PROCEED AND TURN LEFT INTO BRIAN MAZIBUKO STREET DROP OFF, PROCEED STRAIGHT INTO TEMBISA OAKMOOR TAXI RANK DROP OFF AND LOAD.

RETURN BACK THE SAME ROUTE.

7.1.1.2 DENNEBOOM/MAMELODI EAST TAXI RANK (Origin), TEMBISA OAKMOOR TAXI RANK (Destination) -GPTSHMATA1932A1(1001MY1001MK10052127)FROM DENNEBOOM/MAMELODI EAST TAXI RANK LOAD, PROCEED AND JOIN MASAKHANE ROAD, PROCEED AND JOIN WATLOO ROAD, PROCEED AND JOIN WATER MEYER ROAD, TURN RIGHT INTO N4 WEST, PROCEED AND TURN LEFT INTO N1 SOUTH, PROCEED TURN LEFT INTO BOTHA AVENUE, DROP OFF AT IRENE STATION, PROCEED AND JOIN IRENE ROAD, PROCEED STRAIGHT UNTIL AT OLIFANTS FONTEIN ROAD DROP OFF, PROCEED AND PASS TEMBISA HOSPITAL DROP OFF, PROCEED AND JOIN BRIAN MAZIBUKO STREET, PROCEED STRAIGHT INTO TEMBISA OAKMOOR TAXI RANK DROP OFF AND LOAD.

RETURN BACK THE SAME ROUTE.

7.1.1.3 DENNEBOOM STATION MAIN TAXI RANK (Origin), SANDS\KUBONE TEMPORARY ALLOCATED TAXI RANK (Destination) - GPTSHMATA1914(1001MY138AP600052094)FROM DENNEBOOM STATION MAIN TAXI RANK .TURN LEFT INTO TSAMAYA ROAD ,TURN RIGHT INTO MAKHUBELA STREET,DROP OFF AND LOAD ,JOIN KUBONE STREET,PROCEED INTO H.M PITJE STREET,TURN LEFT INTO TSOMO STREET DROP OFF AND LOAD,PROCEED TO BALEBOGENG CENTRE,DROP OFF AND LOAD.

RETURN BACK USING THE SAME ROUTES.

7.1.1.3 DENNEBOOM STATION MAIN TAXI RANK (Origin), NEW ROAD\B3 TEMPORARY ALLOCATED TAXI RANK (Destination) - GPTSHMATA1915(1001MY13743Y00052095)FROM DENNEBOOM STATION MAIN TAXI RANK LOAD, TURN LEFT INTO TSAMAYA ROAD, TURN RIGHT INTO MAKHUBELA STREET, DROP OFF AND LOAD, TURN LEFT INTO SHABANGU STREET, DROP OFF AND LOAD, TURN RIGHT INTO SIBANDA STREET, DROP OFF AND LOAD, PROCEED AND TURN RIGHT INTO MASEHLE STREET, DROP OFF AND LOAD, TURN RIGHT INTO KUBONE STREET, DROP OFF AND LOAD,

FROM KUBONE STREET, PROCEED INTO MAKHUBELA STREET, DROP OFF AND LOAD, PROCEED AND TURN

LEFT INTO TSAMAYA ROAD, DROP OFF AND LOAD, TURN RIGHT INTO DENNEBOOM STATION MAIN TAXI RANK.DROP OFF AND LOAD.

7.1.1.3 DENNEBOOM/MAMELODI EAST TAXI RANK (Origin), WATERKLOOF VIA HYPERAMA (INFORMALTAXI RANK) (Destination) - GPTSHMATA1917(1001MY1205O400052097)FROM DENNEBOOM/MAMELODI EAST TAXI RANK LOAD, PROCEED INTO MASAKHANE ROAD, DROP OFF AND LOAD PROCEED AND JOIN WATLOO ROAD, DROP OFF AND LOAD, PROCEED AND JOIN WATER MEYER STREET, DROP OFF AND LOAD, TURN LEFT INTO GLENWOOD ROAD, DROP OFF AND LOAD PROCEED AND TURN RIGHT INTO INGERSOL ROAD DROP OFF AND LOAD, PROCEED AND JOIN LOIS AVENUE DROP OFF AND LOAD, PROCEED STRAIGHT AND TURN RIGHT INTO HYPERAMA SHOPPING CENTRE DROP OFF AND LOAD.

RETURN BACK THE SAME ROUTE TO DENNEBOOM/ MAMELODI EAST TAXI RANK DROP OFF AND LOAD.

7.1.1.3 DENNEBOOM/MAMELODI EAST TAXI RANK (Origin), WATERKLOOF VIA LYNWOOD ROAD (BROOKLYN SHOPPING CENTRE) (Destination) - GPTSHMATA1918(1001MY1205O400052098)FROM DENNEBOOM/MAMELODI EAST TAXI RANK LOAD, PROCEED INTO MASAKHANE ROAD, PROCEED AND JOIN WATLOO ROAD, PROCEED AND JOIN WATER MEYER ROAD DROP OFF AND LOAD, PROCEED AND JOIN LYNBURG STREET DROP OFF AND LOAD, PROCEED AND TURN LEFT INTO GLENWOOD ROAD DROP OFF AND LOAD, TURN RIGHT INTO LYNWOOD ROAD DROP OFF AND LOAD, PROCEED STRAIGHT AND TURN LEFT INTO DUNCAN ROAD DROP OFF AND LOAD, TURN LEFT INTO CROWN STREET DROP OFF AND LOAD, PROCEED AND TURN RIGHT INTO BROOKLYN SHOPPING CENTRE DROP OFF AND LOAD.

RETURN BACK THE SAME ROUTE, DROP OFF AND LOAD.

7.1.1.3 DENNEBOOM/MAMELODI EAST TAXI RANK (Origin), CONSTANTIA PARK TEMPORARY ALLOCATED TAXI RANK (Destination) - GPTSHMATA1921(1001MY1205OE00052114)FROM DENNEBOOM/MAMELODI EAST TAXI RANK LOAD, PROCEED AND JOIN MASAKHANE ROAD, PROCEED AND JOIN SIMON VER MOOTEN ROAD DROP OFF AND LOAD, PROCEED AND TURN RIGHT INTO LYNWOOD ROAD DROP OFF AND LOAD, PROCEED AND TURN LEFT INTO GENERAL LOUIS BOTHA AVENUE DROP OFF AND LOAD, PROCEED STRAIGHT AND TURN LEFT INTO ATTER BURY ROAD DROP OFF AND LOAD, PROCEED TURN RIGHT INTO WINDSOR DRIVE DROP OFF AND LOAD, PROCEED AND TURN RIGHT INTO JAQUELINE STREET DROP OFF AND LOAD, PROCEED TURN LEFT INTO SERENE STREET DROP OFF AND LOAD, PROCEED AND TURN LEFT INTO SERENE STREET DROP OFF AND LOAD, PROCEED AND TURN LEFT INTO ISIE SMUTS STREET DROP OFF AND LOAD, PROCEED AND TURN LEFT INTO DUVERNOY STREET DROP OFF AND LOAD, PROCEED STRAIGHT INTO CONSTANTIA PARK TEMPORARY ALLOCATED TAXI RANK DROP OFF AND LOAD.

RETURN BACK THE SAME ROUTE, DROP OFF AND LOAD.

7.1.1.3 DENNEBOOM/MAMELODI EAST TAXI RANK (Origin), ELARDUSPARK VIA MORELETA PARK TEMPORARY ALLOCATED TAXI RANK (Destination) - GPTSHMATA1922(1001MY1205MT00052115)FROM DENNEBOOM/MAMELODI EAST TAXI RANK LOAD, PROCEED AND JOIN MASAKHANE ROAD, PROCEED AND JOIN WATLOO ROAD, PROCEED AND JOIN WATER MEYER STREET DROP OFF AND LOAD, PROCEED AND TURN RIGHT INTO CUSSONIA STREET DROP OFF AND LOAD, PROCEED AND TURN LEFT INTO MEIRING NAUDE STREET DROP OFF AND LOAD, PROCEED AND CROSS LYNWOOD ROAD, PROCEED STRAIGHT INTO N1 SOUTH, PROCEED STRIAGHT AND TURN LEFT INTO DELMAS OFF RAMP, TURN RIGHT INTO ELARDUS PARK SHOPPING CENTRE DROP OFF AND LOAD.

RETURN BACK THE SAME ROUTE, DROP OFF AND LOAD.

7.1.1.3 DENNEBOOM/MAMELODI EAST TAXI RANK (Origin), WOODLOANDS/MORELETA EAST TEMPORARY ALLOCATED TAXI RANK (Destination) - GPTSHMATA1923(1001MY1205MW00052116)FROM DENNEBOOM/MAMELODI EAST TAXI RANK LOAD, PROCEED AND JOIN MASAKHANE ROAD, TURN LEFT INTO SIMON VER MOOTEN ROAD DROP OFF AND LOAD, PROCEED AND TURN LEFT INTO OLD PRETORIA ROAD DROP OFF AND LOAD, PROCEED TURN RIGHT INTO LIBERTAS ROAD DROP OFF AND LOAD, PROCEED TURN RIGHT INTO LIBERTAS ROAD DROP OFF AND LOAD, PROCEED TURN RIGHT INTO LIBERTAS ROAD DROP OFF AND LOAD, PROCEED TURN RIGHT INTO STELLENBERG AVENUE DROP OFF AND LOAD, PROCEED AND TURN RIGHT INTO HANS STRYDOM ROAD DROP OFF AND LOAD, PROCEED AND TURN RIGHT INTO HANS STRYDOM ROAD DROP OFF AND LOAD, PROCEED AND TURN RIGHT INTO HANS STRYDOM ROAD DROP OFF AND LOAD, PROCEED AND TURN RIGHT DROP OFF AND LOAD, PROCEED AND PROCEED AND PASS WOOD LANDS BOULEVARD AND GOLF COURT DROP OFF AND LOAD, PROCEED STRAIGHT UPTO OLIVEWOOD CENTRE DROP OFF AND LOAD, PROCEED STRAIGHT UPTO OLIVEWOOD CENTRE DROP OFF AND LOAD, PROCEED STRAIGHT UPTO OLIVEWOOD CENTRE DROP OFF AND LOAD, PROCEED STRAIGHT DROP OFF AND LOAD.

RETURN BACK THE SAME ROUTE, DROP OFF AND LOAD.

7.1.1.3 DENNEBOOM/MAMELODI EAST TAXI RANK (Origin), ONBEKEND/WELBEKEND TEMPORARY ALLOCATED TAXI RANK (Destination) - GPTSHMATA1924(1001MY1205UD00052118)FROM DENNEBOOM/MAMELODI EAST TAXI RANK LOAD, PROCEED AND JOIN MASAKHANE ROAD, PROCEED AND JOIN SIMON VER MOOTEN ROAD DROP OFF AND LOAD, PROCEED AND TURN LEFT INTO LYWOOD ROAD DROP OFF AND LOAD, PROCEED AND TURN RIGHT INTO HANS STRYDOM ROAD DROP OFF AND LOAD, PROCEED AND TURN LEFT INTO GARSFONTEIN ROAD DROP OFF AND LOAD, PROCEED AND PASS PRETORIA EAST HOSPITAL DROP OFF AND LOAD, PASS WOODLANDS BOULEVARD, MOOIKLOOF, RIETFONTIEN, GROOTFONTEIN, TIERPOORT, PROCEED AND TURN LEFT INTO R25 TO BRONKHORSPRUIT, PROCEED AND TURN LEFT INTO M6(LYNWOOD ROAD) DROP OFF AND LOAD.

RETURN BACK THE SAME ROUTE, DROP OFF AND LOAD.

7.1.1.3 DENNEBOOM/MAMELODI EAST TAXI RANK (Origin), HAMMANSKRAAL/KOPANONG MAIN TAXI RANK (Destination) - GPTSHMATA1928(1001MY1001N100052122)FROM DENNEBOOM STATION MAIN TAXI RANK, LOAD, TURN LEFT INTO TSAMAYA ROAD, PROCEED STRAIGHT INTO STORMVOEL STREET, PROCEED AND TURN RIGHT INTO N1 NORTH, PROCEED TURN LEFT AT WALLMANSTHAL OFF RAMP, TURN RIGHT INTO R101 NORTH, PROCEED AND CROSS DOUGLAS ROAD, PROCEED AND TURN LEFT INTO HAMMANSKRAAL/KOPANONG MAIN TAXI RANK.

FROM HAMMANSKRAAL KOPANONG MAIN TAXI RANK, LOAD, TURN RIGHT INTO HERMAN STREET, TURN RIGHT INTO R101, TURN LEFT TOWARDS WALLMANSTHAL ROAD, PROCEED AND TURN RIGHT INTO N1 SOUTH, PROCEED AND TURN LEFT INTO STORMVOEL/MAMELODI OFF RAMP, PROCEED AND TURN LEFT STORMVOEL ROAD, PROCEED AND TURN RIGHT INTO MASAKHANE ROAD, TURN RIGHT INTO ZASM STREET, PROCEE INTO DENNEBOOM MAIN TAXI RANK. OFFLOAD AND LOAD

7.1.1.3 DENNEBOOM STATION MAIN TAXI RANK (Origin), EKANGALA TEMPORARY ALLOCATED TAXI RANK (Destination) - GPTSHMATA1929(1001MY1201D410052123)FROM DENNEBOOM STATION LOAD, TURN RIGHT INTO TSAMAYA ROAD, PROCEED AND TURN LEFT INTO BAVIAAN ROAD,PROCEED AND RIGHT INTO CULLINAN ROAD, PROCEED AND PASS CULLINAN SHOPPING CENTRE, PROCEED AND TURN LEFT INTO BRONKORSPRUIT ROAD, PROCEED AND TURN RIGHT INTO EKANGALA TAXI RANK, OFFLOAD AND LOAD.

RETURN SAME ROUTE

7.1.1.4 DENNEBOOM STATION MAIN TAXI RANK (Origin), NELLMAPIUS\EXT1,2,3,4 (Destination) -GPTSHMATA1916(1001MY1001PO00052312)FROM DENNEBOOM STATION MAIN TAXI RANK .TURN LEFT INTO MASAKHANE ROAD,JOIN SIMON VERMOOTEN ROAD,DROP OFF AND LOAD,TURN LEFT INTO PRETORIA ROAD,TURN LEFT INTO LOV DRIVE AVENUE INTO NELLMAPIUS. DROP OFF AND LOAD.

RETURN BACK THE SAME ROUTES.

- 7.1.1.4 DENNEBOOM/MAMELODI EAST TAXI RANK (Origin), Cullinan (Oak Ave & R513) (Destination) -GPTSH(MATA)1930(1001QA1000Q210120460)FROM DENNEBOOM/ MAMELODI EAST TAXI RANK LOAD, TURN RIGHT INTO TSAMAYA ROAD, PROCEED AND TURN LEFT INTO BAVIAAN ROAD, PROCEED AND RIGHT INTO CULLINAN ROAD, PROCEED STRAIGHT INTO CULLINAN SHOPPING CENTRE DROP OFF AND LOAD, AND RETURN BACK SAME ROUTE TO DENNEBOOM /MAMELODI EAST TAXI RANK.
- 7.1.1.4 DENNEBOOM STATION MAIN TAXI RANK (Origin), DENNILTON MAIN TAXI RANK* (Destination) -GPSTH(MATA)1933 (1001MY10020G00170533)FROM DENNEBOOM/ MAMELODI EAST TAXI RANK LOAD, TURN RIGHT INTO TSAMAYA ROAD, PROCEED AND TURN LEFT INTO BAVIAAN ROAD, PROCEED STRAIGHT AND JOIN MOLOTO, PROCEED AND PASS MOLOTO VILLAGE, PROCEED AND TURN LEFT INTO KWAMHLANGA TAXI RANK, OFF LOAD AND RETURN BACK TO MOLOTO ROAD, PROCEED AND TURN RIGHT INTO DENNILTON ROAD, PROCEED AND OFFF LOAD AT MOTHETSI SHOPPING CENTER, PHILADELPHIA HOSPITAL, TURN RIGHT INTO VERINA ROAD, TURN LEFT INTO DENNILTON TAXI RANK, OFFLOAD AND LOAD.

RETURN BACK SAME ROUTE TO DENNEBOOM /MAMELODI EAST TAXI RANK.

- 7.1.1.4 DENNEBOOM STATION MAIN TAXI RANK (Origin), Gapamadi (Greater Groblersdal Rural) (Destination) -GPSTH(MATA)1934 (1001MY52096L10170534)DENNEBOOM /MAMELODI EAST TAXI RANK. GA-GAPANE MAIN TAXI RANK FROM DENNEBOOM/MAMELODI EAST TAXI RANK, LOAD, TURN LEFT INTO TSAMAYA ROAD, PROCEED STRAIGHT AND JOIN STORMVOEL ROAD, TURN RIGHT INTO N1 NORTH, OFFRAMP INTO TZANEEN ROAD, PROCEED AND PASS PIETERSBURG, TURN RIGHT INTO SOLOMON DALE ROAD, PROCEED AND PASS MOEKETSI RAILWAY STATION, JOIN DUIWELKLOOF ROAD, TURN LEFT INTO MODJADJI DRIVE, TURN LEFT INTO GA-KGAPANE MAIN TAXI RANK. OFF-LOAD AND LOAD. RETURN BACK SAME ROUTE TO DENNEBOOM /MAMELODI EAST TAXI RANK.
- 7.1.1.4 DENNEBOOM\MAMELODI MAIN TAXI RANK (Origin), CENTURION TAXI RANK (Destination) -GPTSH(MATA)1935(1001P91001KT00170561)ALTERNATIVE: From N1 turn left into Rigel Avenue, turn right into Rigel Avenue proceed straight and turn left into Nepture street proceed and turn left into Orion street and turn right into

Muskejaad street proceed turn right into Cliff street proceed into Skilpal street proceed and turn left into Elephant street proceed and turn left into Cliff street.

Proceed and off rand into Delmas Road turn right into Hans strydom proceed and join M10 Sunderland Ridge turn left into Kruger Avenue turn right into Hofmeyer turn left into Botha Avenue proceed and turn right into M19 Cantonment Road.

Proceed and join Rabie proceed and turn left into Jean Avenue proceed and turn right into Hendrick Verwoed Avenue. Proceed and turn left into Embarkment road proceed and turn right into Gordon Hood and turn left into Heuwel Avenue proceed and turn right into Mike Crawford street proceed into Centurion taxi rank. RETURN ROUTE FROM CENTURION TO MAMELODI

Nellmapius to John Voster.

From Centurion main taxi rank proceed and turn right into South street proceed and turn right into Heuwel street proceed and turn left into John Voster proceed and turn left into Nellmapius road proceed straight pass R21 proceed and turn left into Delmas Road proceed and turn right into N1 north proceed and join N4 proceed and turn left into Water Meyer proceed and join Watloo Road proceed and turn right into Tsamaya Road, proceed and turn right into Denneboom main taxi rank.

7.1.1.4 Silverton (Old Pretoria Rd) (Origin), EASTLYN PLAZA MAIN TAXI RANK (Destination) -

GPTSH(MATA)1936(1000PH1001TZ00170565)From Silverton station on Moreleta street proceed straight towards west turn right into Dykor street proceed straight, turn left into Stormvoel street proceed straight turn right into Malgas road and turn left into East Lynn taxi rank. Drop off and load all the way.

B. From Silverton station on Moreleta street towards west proceed straight turn right into Cresswell street proceed turn left into koedoespoort street proceed straight into Baviaanspoort road and turn left into Malgas street and turn left into East Lynn taxi tank. Drop off and load all the way.

7.1.1.4 Silverton (Old Pretoria Rd) (Origin), Silverton (Old Pretoria Rd) (Destination) -

GPTSH(MATA)1937(1000PH1000PH00170570)FROM SILVERTON RAILWAY STATION TO AROUND SILVERTON AREA

From Silverton station on Moreleta street towards west proceed straight turn left into Cresswell street proceed turn right into Pretoria Road proceed straight turn left into Cussonia street proceed straight turn left into Onida street proceed join Fakkel street proceed straight turn left into Moreleta street to Silverton station load and off load. Drop off and load all the way.

B. From Silverton station on Moreleta street toward west into Dykor street proceed straight turn left into Pretoria street proceed and turn right into Fakkel street proceed and turn left into President street proceed straight turn left into Van wyk street proceed straight turn left into Jansmyn street proceed and turn right into Fountain street proceed turn left into Moreleta street. Proceed up to Silverton station informal taxi rank, drop off and load all the way.

7.1.1.4 DENNEBOOM\MAMELODI MAIN TAXI RANK (Origin), DE LA REY (Lyttleton Manor) (Destination) - GPTSH(MATA)1938(1001P91372YD00170574)ALTERNATIVE

From Denneboom – Simon Ver Mooten turn left proceed – drop and load on corner Hans Strydom (M10) and R104 (

Bronkhorstpruit) proceed straight drop and load into Mooiplaas A.H. proceed into Pienaarspoort A.H. area drop and load into mooiplaas A.H. proceed into Pienaarspoort A.H. area drop and load proceed and turn right on R515 (R25) Kempton park.

Proceed into Bapsfontein A.H. Road. Proceed drop & load in Donkerhoek A.H. area proceed drop/load in Boschkop A.H. area proceed drop/load in Kanana informal settlement area.

Proceed and turn left into R25 drop/load on Rietfontein A.H. area proceed drop/load in Dorstfontein A.H. area proceed drop/load in Vaalbank A.H. area. Proceed and turn left into Dela Ray street proceed turn right into Lamhan street informal taxi rank.

Return the same route drop off and load all the way.

RETURN ROUTE

From Onbekend informal taxi rank proceed straight on R25 Bronkhorstpruit Road proceed and pass corner M6 and R25 informal taxi rank proceed on R25 north and turn left into R515 (R25) proceed and turn left into R104 proceed and turn right into Hans Strydom proceed into Mamelodi East taxi rank drop off and load all the way.

7.1.1.4 DENNEBOOM/MAMELODI EAST TAXI RANK (Origin), SOSHANGUVE (SOSHANGUVE) (Destination) -

GPTSH(MATA)1936A(1001QA1000MW00170899)From Denneboom Taxi Rank in Mamelodi via Stormvoel Road into N1 High way join to Bakwena Platinum Road- join Mabopane High Way (R80) – join Commissioner Street- proceed and turn right into Buitekant Street – proceed and turn left into Rietgat Taxi Rank and back to Mamelodi using the same route off loading only.

From Rietgat Taxi rank in Soshanguve- turn right into Buitekant Street- proceed into Commissioner Street – join Mabopane High Way (R80) join Bakwena Platinum Road join N1 High Way into Stormvoel Road turn right into Denneboom Taxi rank off loading only and return back to Soshanguve using the same route. ALTERNATIVE ROUTE

From Denneboom Taxi Rank in Mamelodi turn left into Stormvoel road, proceed with Stormvoel road, turn right into N1 Pietersburg High Way proceed and turn left into Walmanstal R163 road proceed and turn right into Hammanskraal R101 road, turn right into Rooival R101 road proceed and turn right into Soutpans M35 road, proceed and turn left into Soshanguve road and turn right into Commissioner road proceed and turn right into Buitekant Street proceed and turn left into Rietgat Taxi Rank in Soshanguve and return using the same route(back to denneboom taxi rank) in Mamelodi.

7.1.1.4 MAMELODI EAST TEMPORARY ALLOCATED TAXI RANK (Origin), ROSSLYN MAIN TAXI RANK (Destination) -GPTSH(MATA)1931A1(10024D1001Q600170903)From Mamelodi East informal Taxi Rank join Baviaan Road proceed and turn left into Zambezi/ cullinan Road proceed, drop and load at Baviaanspoort, kameeldrift, Zambezi Shopping mall, kolonade, Sinoville proceed and turn right into Lavender road, turn left into Onderstepoort, proceed and pass Akasia proceed and join Brits Road proceed and join Rosslyn road proceed and turn left into Rosslyn Shopping Centre proceed and turn left into Rosslyn Taxi Rank drop and load all the way.

- 7.2.) Current List of Routes
- 7.2.1.) Minibus taxi-type service
- 7.2.1.1. DENNEBOOM STATION MAIN TAXI RANK (Origin), BOSMAN STATION TAXI RANK (Destination) -GPTSHMATA1902(1001MY1001K100052041)FROM DENNEBOOM STATION MAIN TAXI RANK, LOAD, PROCEED STRAIGHT INTO MASAKHANE ROAD, PROCEED STRAIGHT INTO WATLOO ROAD, PROCEED STRAIGHT INTO WATERMEYER ROAD, PROCEED AND TURN RIGHT INTO N4 WEST, PROCEED STRAIGHT INTO PRETORIUS STREET, PROCEED AND TURN LEFT INTO GORDON ROAD, LOAD AND OFFLOAD, PROCEED AND TURN RIGHT INTO DUNCAN STREET, OFFLOAD ONLY, PROCEED AND TURN RIGHT INTO LYNWOOD ROAD, LOAD AND OFFLOAD, PROCEED AND TURN RIGHT INTO PARK STREET, OFFLOAD, PROCEED AND PASS LOFTUS STADIUM, PROCEED AND TURN LEFT INTO ANDRIES STREET OFFLOAD PROCEED AND TURN RIGHT INTO BOSMAN STATION MAIN TAXI RANK, LOAD AND OFFLOAD.

RETURN USING SAME ROUTE:

7.2.1.2. DENNEBOOM/MAMELODI EAST TAXI RANK (Origin), MARABASTAD VIA GEZINA/SOUTPAN/CHAMBELIN (Destination) - GPTSHMATA1903(1001MY1001IF00052042)(A)

FROM DENNEBOOM TAXI RANK, LOAD, TURN LEFT INTO TSAMAYA ROAD, PROCEED TO STORMVEOL ROAD, PROCEED TO MICHAEL BRINK STREET, TURN LEFT INTO D.F. MALAN, TURN RIGHT INTO H.F VERWOED DRIVE, PROCEED AND TURN RIGHT INTO DR SALVAGE ROAD, PROCEED TURN LEFT INTO BLOED STREET, PROCEED TURN RIGHT INTO JERUSALEM STREET, PROCEED AND ENTER JERUSALEM TAXI RANK, OFFLOAD AND LOAD ALL THE WAY.

RETURN ROUTE:

FROM JERUSALEM TAXI RANK, LOAD, PROCEED TO BOOM STREET, PROCEED AND TURN LEFT INTO DR SALVAGE STREET, PROCEED AND TURN LEFT INTO VOORTREKKER ROAD, PROCEED TURN RIGHT INTO FREDERIKA STREET, PROCEED AND STURN RIGHT INTO FRATES STREET, PROCED AND TURN LEFT INTO MICHAEL BRIK, PROCEED TO STORMVOEL ROAD, PROCEED AND TURN RIGHT INTO MASAKHANE ROAD, PROCEED AND TURN RIGHT INTO ZASM STREET, TURN RIGHT INTO MASAKHANE STREET, PROCEED AND ENTER DENNEBOOM TAXI RANK, OFFLOAD AND LOAD ALL THE WAY.

7.2.1.3. DENNEBOOM/MAMELODI EAST TAXI RANK (Origin), MARABASTAD VIA GEZINA/SOUTPAN/CHAMBELIN (Destination) - GPTSHMATA1903A1(1001MY1001IF00052044)FROM DENNEBOOM TAXI RANK, LOAD, TURN LEFT INTO TSAMAYA ROAD, PROCEED TO STORMVOEL, PROCEED AND TURN LEFT INTO SOUTPAN ROAD, PROCEED TO BLOED STREET, OFFLOAD ONLY, TURN RIGHT INTO JERUSALEM STREET, PROCEED AND ENTER JERUSALEM TAXI RANK, OFFLOAD AND LOAD ALL THE WAY.

RETURN ROUTE:

FROM JERUSALEM TAXI RANK, LOAD, TURN RIGHT INTO BOOM STREET, PROCEED TO DR SALVAGE, PROCEED TO SOUTPAN ROAD, PROCEED AND TURN LEFT INTO SOUTPAN, PROCEED INTO MICHAEL BRINK, PROCEED TO STORMVOEL, PROCEED TO MASAKHANE ROAD, PROCEED AND TURN RIGHT INTO ZASM STREET, TURN RIGHT INTO MASAKHANE STREET, PROCEED AND ENTER DENNEBOOM TAXI RANK, OFFLOAD AND LOAD ALL THE WAY.

7.2.1.4. DENNEBOOM/MAMELODI EAST TAXI RANK (Origin), MARABASTAD VIA GEZINA/SOUTPAN/CHAMBELIN (Destination) - GPTSHMATA1903A2(1001MY1001IF00052045)FROM DENNEBOOM TAXI RANK, TURN RIGHT INTO TSAMAYA ROAD, PROCEED TO STORMVOEL ROAD,PROCEED TO MICHAEL BRINK, TURN LEFT INTO CHAMBERLIAN ROAD, PROCEED TURN RIGHT INTO SOUTPAN ROAD,PROCEED TO BLOED STREET, OFFLOAD ONLY, TURN RIGHT INTO JERUSALEM STREET, PROCEED AND ENTER JERUSALEM TAXI RANK, OFFLOAD AND LOAD ALL THE WAY.

RETURN ROUTE:

FROM JERUSALEM TAXI RANK, LOAD, TURN RIGHT INTO BOOM STREET, PROCEED TO DR SALVAGE, PROCEED TO SOUTPAN ROAD, PROCEED AND TURN LEFT INTO SOUTPAN, PROCEED TO STORMVOEL, PROCEED TO MASAKHANE ROAD, PROCEED AND TURN RIGHT INTO ZASM STREET, TURN RIGHT INTO MASAKHANE STREET, PROCEED AND ENTER DENNEBOOM TAXI RANK, OFFLOAD AND LOAD ALL THE WAY

7.2.1.5. DENNEBOOM/MAMELODI EAST TAXI RANK (Origin), MARABASTAD VIA GEZINA/SOUTPAN/CHAMBELIN (Destination) - GPTSHMATA1903A3(1001MY1001IF00052051)FROM MAMELODI EAST TAXI RANK, LOAD, TURN LEFT INTO TSAMAYA ROAD, TURN RIGHT INTO CROSS ROAD, PROCEED INTO LEDWABA STREET, PROCEED INTO SIBANDA STREET, TURN RIGHT INTO TSAMAYA ROAD, PASS DENNEBOOM TAXI RANK, PROCEED TO STORMVEOL ROAD, PROCEED TO MICHAEL BRINK STREET, TURN LEFT INTO D.F. MALAN, TURN RIGHT INTO H.F VERWOED DRIVE, PROCEED AND TURN RIGHT INTO DR SALVAGE ROAD, PROCEED TURN LEFT INTO BLOED STREET, PROCEED TURN RIGHT INTO JERUSALEM STREET, PROCEED AND ENTER JERUSALEM TAXI RANK, OFFLOAD AND LOAD ALL THE WAY.

RETURN ROUTE:

FROM JERUSALEM TAXI RANK, LOAD, PROCEED TO BOOM STREET, PROCEED AND TURN LEFT INTO DR SALVAGE STREET, PROCEED AND TURN LEFT INTO VOORTREKKER ROAD, PROCEED TURN RIGHT INTO FREDERIKA STREET, PROCEED AND TURN RIGHT INTO FRATES STREET, PROCEED AND TURN LEFT INTO MICHAEL BRINK, PROCEED TO STORMVOEL ROAD, PROCEED AND TURN RIGHT INTO MASAKHANE ROAD, PROCEED INTO TSAMAYA ROAD, TURN LEFT INTO SIBANDA STREET, TURN RIGHT INTO LEDWABA STREET, PROCEED INTO CROSS ROAD, PROCEED AND TURN LEFT INTO TSAMAYA ROAD, PROCEED AND ENTER MAMELODI EAST TAXI RANK, OFFLOAD AND ALL THE WAY.

7.2.1.6. DENNEBOOM/MAMELODI EAST TAXI RANK (Origin), MARABASTAD VIA GEZINA/SOUTPAN/CHAMBELIN (Destination) - GPTSHMATA1903A4(1001MY1001IF00052052)FROM MAMELODI EAST TAXI RANK, LOAD, TURN LEFT INTO TSAMAYA ROAD, TURN RIGHT INTO CROSS ROAD, PROCEED INTO LEDWABA STREET, PROCEED INTO SIBANDA STREET, TURN RIGHT INTO TSAMAYA ROAD, PASS DENNEBOOM TAXI RANK, PROCEED TO STORMVEOL ROAD, TURN LEFT INTO SOUTPAN ROAD, PROCEED TO DR SALVAGE ROAD, PROCEED STRAIGHT INTO BLOED STREET, OFFLOAD AND LOAD, PROCEED AND TURN RIGHT INTO JERUSALEM STREET, PROCEED AND ENTER MARABASTAD MAIN TAXI RANK, OFFLOAD AND LOAD.

RETURN USING SAME ROUTE

7.2.1.7. NELLMAPIUS TAXI RANK (Origin), MARABASTAD\JERUSELEM TAXI RANK (Destination) -GPTSHMATA1904(1000PO1001IF00052069)FROM NELLMAPIUS TOWNSHIP MAIN TAXI RANK, LOAD, PROCEED TO ALWYN STREET, TURN RIGHT INTO OLD PRETORIA STREET, TURN RIGHT INTO HANS STRYDOM, TURN RIGHT INTO N4 WEST, PROCEED TO PRETORIUS STREET, PROCEED AND TURN RIGHT INTO BOSMAN STREET,PROCEED TURN LEFT INTO BLOEDSTREET, PROCEED TURN RIGHT INTO JERUSALEM STREET, PROCEED AND ENTER JERUSALEM TAXI RANK, OFFLOAD AND LOAD.

RETURN ROUTE:

FROM JERUSALEM TAXI RANK, LOAD, PROCEED TO BOOM STREET, PROCEED AND TURN RIGHTY INTO ANDRIES STREET, PROCEED AND TUR NLEFT INTO SCHOEMAN STREET, PROCEED TO N2 EAST, PROCEED, TURN HANS STRYDOM STREET, PROCEED AND TURN LEFT INTO OLD PRETORIA ROAD, PROCEED AND TURN ALWYN STREET, PROCEED AND ENTER NELLMAPIUS TOWN, OFFLAOD AND LOAD ALL THE WAY.

7.2.1.8. NELLMAPIUS MAIN TAXI RANK (Origin), PRINSLOO TEMPORARY ALLOCATED TAXI RANK (Destination) -GPTSHMATA1905(1000PN1000LT00052070)FROM NELLMAPIUS MAIN TAXI RANK, LOAD, PROCEED TO ALWYN STREET, TURN RIGHT INTO OLD PRETORIA ROAD, PROCEED TO CHURCH STREET, PROCEED AND TUR NLEFT IJNTO PRINSLOO STREET, TURN RIGHT INTO PRETORIA STREET, PROCEED AND TURN RIGHT INTO VANDERWALT STREET, PROCEED TO BLOED TAXI RANK, OFFLOAD, PROCEED AND TURN RIGHT INTO BOOM STREET, PROCEED INTO PRINSLOO STREET, AND ENTER PRINSLOO STREET TEMPORARY RANK, OFFLOAD AND LOAD ALL THE WAY.

RETURN ROUTE:

FROM PRINSLOO STREET TEMPORARY TAXI RANK, LOAD, PROCEED AND TURN LEFT INTO CHURCH STREET, PROCEED TO OLD PRETORIA ROAD, PROCEED AND TURN LEFT INTO ALWYN STREET, AND ENTER NELLMAPIUS TAXI RANK, OFFLOAD AND LOAD ALL THE WAY.

7.2.1.9. NELLMAPIUS MAIN TAXI RANK (Origin), BOSMAN STATION TAXI RANK (Destination) -GPTSHMATA1906(1000PN10012J00052071)FROM NELLMAPIUS TAXI RANK, LOAD, PROCEED TO ALWYN STREET, TURN LEFT INTO LESEDI STREET, PROCEED TO OLD PRETORIA ROAD, TURN LEFT INTO SIMON VERMOTEN, PROCEED AND TURN RIGHT INTO N4, PROCEED TO PRETORIUS STREET, TURN LEFT INTO PAUL KRUGER STREET, TURN RIGHT INTO SCHIDING STREET, PROCEED TO BOSMAN STATION, OFFLOAD,

RETURN BY TURNING RIGHT INTO JACOB MAREE STREET, TURN RIGHT INTO SCHOEMAN STREET, BACK INTO N4 EAST, PROCEED TURN LEFT INTO SIMON VERMOTEN, PROCEED AND TURN RIGHT INTO OLD PRETORIA ROAD, PROCEED AND ENTER NELLMAPIUS TAXI RANK, OFFLOAD AND LOAD ALL THE WAY.

7.2.1.1 NELLMAPIUS MAIN TAXI RANK (Origin), PRETORIA BLOED STREET MAIN TAXI RANK (Destination) -GPTSHMATA1907(1000PN1001OL00052072)FROM NELLMIPIUS TAXI RANK, LOAD, PROCEED INTO ALWYN STREET, TURN RIGHT INTO OLD PRETORIA ROAD, PROCEED AND TURN LEFT INTO WATERMEYER ROAD, PROCEED AND TURN RIGHT INTO N4 WEST, PROCEED TO PRETORIA STREET, PROCEED AND TURN RIGHT INTO BEATRICE STREET, PROCEEDAND TURN LEFT INTO DR SALVAGE ROAD, PROCEED TO BLOED STREET, OFFLOAD AND LOAD ALL THE WAY.

RETURN ROUTE:

FROM BLOED STREET, LOAD, TURN RIGHT INTO BOOM STREET, PROCEED AND TURN RIGHT INTO PRINSLOO STREET, PROCEED AND TURN RIGHT INOT PRINSLOO STREET, PROCEED AND TURN LEFT INTO WATERMEYER ROAD, PROCEED AND TURN RIGHT INTO PRETORIA ROAD, PROCEED AND TURN LEFT INTO ALWYN STREET, PROCEED AND ENTER NELLMAPIUS TAXI RANK, OFFLOAD AND LOAD ALL THE WAY.

7.2.1.1 NELLMAPIUS MAIN TAXI RANK (Origin), PRETORIA BLOED STREET MAIN TAXI RANK (Destination) -GPTSHMATA1907A1(1000PN10010L00052073)FROM NELLMIPIUS TAXI RANK, LOAD, PROCEED ALWYN STREET, TURN RIGHT INTO OLD PRETORIA ROAD, PROCEED TRURN RIGHT INTO SILVERTON OAKLAND ROAD, PROCEED TO STORMVOEL ROAD, PROCEED TO MICHAEL BRINK ROAD, PROCEED AND TURN LEFT INTO H.F. VERWOED DRIVE, PROCEED AND TURN RIGHT INTO DOCTOR SAVAGE ROAD, PROCEDD TO BLOED STREET RANK OFFLOAD AND LOAD ALL THE WAY.

RETURN ROUTE:

FROM BLOED STREET TAXI RANK, TURN RIGHT INTO BOOM STREET, PROCEED TO DR SALVAGE ROAD, TURN LEFT INOT VOORTREKKER ROAD, PROCEED TURN RIGHT INTO FREDERIKA STREET, PROCEED AND TURN RIGHT INTO FRATES DRIVE, TURN LEFT INTO MICHAEL BRINK STREET, PROCEED TO STORMVOEL ROAD, PROCEED AND TURN RIGHT INTO SILVERTON AUCKLAND ROAD, PROCEED AND TURN RIGHT INTO PRETORIA ROAD, PROCEED AND TURN LEFT INTO ALWYN ROAD, PROCEED AND ENTER NELLMAPIUS TAXI RANK, OFFLOAD AND LOAD ALL THE WAY.

7.2.1.1 DENNEBOOM STATION MAIN TAXI RANK (Origin), BUFFERZONE/IKAGENG/PHOMOLONG/MAMELODI EXTENSION 6 TEMPORARY ALLOCATED TAXI RANK (Destination) -GPTSHMATA1908(1001MY1000GX00052074)FROM DENNEBOOM STATION MAIN TAXI RANK, LOAD, TURN RIGHT INTO TSAMAYA ROAD PROCEED INTO SERAPENG STREET, PASS MAMELODI DAY HOSPITAL PROCEED, TURN LEFT INTO MOTIMALENYORA STREET, DROP OFF AND LOAD,PROCEED AND TURN RIGHT INTO POLOMETSI STREET, DROP OFF AND LOAD,TURN RIGHT INTO MOLOKOLOKO STREET DROP OFF AND LOAD,PROCEED TURN RIGHT INTO HINTER LAND DRIVE,PROCEED AND PASS HANS STRYDOM ROAD, DROP OFF AND LOAD,PROCEED AND CHANGE INTO MOHWELERENG STREET PROCEED UP TO HANS STRYDOM ROAD DROP OFF AND LOAD.

RETURN BACK USING THE SAME ROUTES LOAD.

7.2.1.1 DENNEBOOM STATION MAIN TAXI RANK (Origin), SHELL GARAGE\PHOMOLONG\EXT 6 TEMPORARY ALLOCATED TAXI RANK (Destination) - GPTSHMATA1909(1001MY1000GX00052075)FROM DENNEBOOM STATION MAIN TAXI RANK, LOAD, TURN RIGHT INTO TSAMAYA ROAD PROCEED AND TURN RIGHT INTO HINTER LAND DRIVE PROCEED AND PASS HANS STRYDOM ROAD, DROP OFF AND LOAD,PROCEED AND CHANGE INTO MOHWELERENG STREET PROCEED UP TO HANS STRYDOM ROAD DROP OFF AND LOAD.

RETURN1:

FROM MAHWELERENG TURN LEFT INTO HANS STRYDOM ROAD, PROCEED TURN RIGHT INTO HINTER LAND DRIVE, PROCEED TURN LEFT INTO TSAMAYA ROAD PROCEED TURN LEFT INTO DENNEBOOM MAIN TAXI RANK, DROP OFF AND LOAD.

- 7.2.1.1 DENNEBOOM STATION MAIN TAXI RANK (Origin), MAHUBE\EXT10\EXT17 TEMPORARY ALLOCATED TAXI RANK (Destination) - GPTSHMATA1912(1001MY1000NP00052081)FROM DENNEBOOM STATION MAIN TAXI RANK .TURN RIGHT INTO TSAMAYA ROAD PROCEED AND TURN RIGHT INTO MALULEKE STREET, JOIN HANS STRYDOM,TURN LEFT IN TSAMAYA ROAD PROCEED AND TURN LEFT INTO DENNEBOOM STATION MAIN TAXI RANK.
- 7.2.1.1 DENNEBOOM/MAMELODI EAST TAXI RANK (Origin), ERASMUS KLOOF TAXI RANK (Destination) -GPTSHMATA1919(1001MY10011Q00052099)FROM DENNEBOOM/MAMELODI EAST TAXI RANK LOAD, PROCEED INTO MASAKHANE ROAD, TURN LEFT INTO SIMON VER MOOTEN ROAD DROP OFF AND LOAD, PROCEED STRAIGHT AND TURN LEFT INTO LYNWOOD ROAD DROP OFF AND LOAD, TURN RIGHT INTO HANS STRYDOM ROAD DROP OFF AND LOAD, PROCEED AND TURN LEFT INTO DELFY STREET DROP OFF AND LOAD, PROCEED AND TURN RIGHT INTO RUBEN STEIN ROAD DROP OFF AND LOAD, PROCEED STRAIGHT INTO ERASMUS KLOOF TAXI RANK DROP OFF AND LOAD.

RETURN BACK THE SAME ROUTE, AND DROPPING OFF AND LOAD.

7.2.1.1 DENNEBOOM/MAMELODI EAST TAXI RANK (Origin), SILVERLAKE TEMORARY ALLOCATED TAXI RANK

(Destination) - GPTSHMATA1920(1001MY1000MM00052112)FROM DENNEBOOM/MAMELODI EAST TAXI RANK LOAD, PROCEED AND JOIN MASAKHANE ROAD, PROCEED AND JOIN SIMON VER MOOTEN ROAD DROP OFF AND LOAD, PROCEED AND TURN LEFT INTO LYNWOOD ROAD DROP OFF AND LOAD, PROCEED AND PASS HANSDRIJDOM ROAD, PROCEED STRAIGHT INTO SILVERLAKE TEMPORARY ALLOCATED TAXI RANK DROP OFF AND LOAD.

RETURN

FROM SILVERLAKE TEMPORARY ALLOCATED TAXI RANK LOAD, PROCEED AND JOIN LYNWOOD ROAD, PROCEED STRAIGHT AND TURN RIGHT INTO SIMON VER MOOTEN ROAD DROP OFF AND LOAD, PROCEED AND JOIN ZASAM STREET DROP OFF AND LOAD, PROCEED AND TURN RIGHT INTO MASAKHANE ROAD, PROCEED INTO DENNEBOOM/MAMELODI EAST TAXI RANK.

7.2.1.1 DENNEBOOM/MAMELODI EAST TAXI RANK (Origin), SILVERLAKE TEMORARY ALLOCATED TAXI RANK (Destination) - GPTSHMATA1920A1(1001MY1000MM00052113)FROM DENNEBOOM/MAMELODI EAST TAXI RANK LOAD, PROCEED INTO MASAKHANE ROAD, PROCEED AND JOIN SIMON VER MOOTEN ROAD DROP OFF AND LOAD, PROCEED AND TURN LEFT INTO OLD PRETORIA ROAD DROP OFF AND LOAD, PROCEED AND TURN RIGHT INTO LIBERTAS ROAD DROP OFF AND LOAD, PROCEED AND TURN LEFT INTO STELLENBERG ROAD DROP OFF AND LOAD, PROCEED AND PASS HANSDRIJDOM ROAD, PROCEED INTO TRADE CENTRE DROP OFF AND LOAD.

RETURN BACK THE SAME ROUTE, DROP OFF AND LOAD.

7.2.1.1 DENNEBOOM/MAMELODI EAST TAXI RANK (Origin), BROOKLYN TAXI RANK (Destination) -

GPTSHMATA1925(1001MY1000L300052119)FROM DENNEBOOM/MAMELODI EAST TAXI RANK LOAD, PROCEED AND JOIN MASAKHANE ROAD, PROCEED AND JOIN SIMON VER MOOTEN ROAD DROP OFF AND LOAD, PROCEED AND TURN RIGHT INTO N4, TO PRETORIA, PROCEED AND TURN LEFT INTO GORDON ROAD DROP OFF AND LOAD, PROCEED AND JOIN DUNCAN ROAD DROP OFF AND LOAD, PROCEED UPTO BROOKLYN SHOPPING CENTRE TAXI RANK DROP OFF AND LOAD.

RETURN ROUTE:

FROM BROOKLYN SHOPPING CENTRE TAXI RANK LOAD, PROCEED INTO DUNCAN STREET, PROCEED AND TURN RIGHT INTO LYNWOOD ROAD DROP OFF AND LOAD, PROCEED AND TURN LEFT INTO LYNBURN ROAD DROP OFF AND LOAD, PROCEED TURN RIGHT INTO WATER MEYER STREET DROP OFF AND LOAD, PROCEED AND JOIN WATLOO ROAD, TURN LEFT INTO ZASM ROAD, PROCEED STRAIGHT INTO DENNEBOOM/MAMELODI EAST TAXI RANK.

7.2.1.1 DENNEBOOM/MAMELODI EAST TAXI RANK (Origin), CENTURION TAXI RANK (Destination) -GPTSHMATA1926(1001MY1001KT00052120)FROM DENNEBOOM/MAMELODI EAST MAIN TAXI RANK, LOAD, PROCEED INTO MASAKHANE ROAD, PROCEED INTO WATLOO ROAD, PROCEED INTO WATERMEYER ROAD, PROCEED AND TURN RIGHT INTO N4 WEST, PROCEED ANDD TURN LEFT INTO N1 SOUTH, PROCEED AND OFFRAMP LEFT INTO JOHN VOSTER DRIVE, PROCEED AND TURN RIGHT INTO LENCHEN AVENUE, TURN LEFT INTO SOUTH STREET, TURN LEFT INTO CENTURION MAIN TAXI RANK, OFFLOAD AND LOAD.

RETURN TRIP.

FROM CENTURION MAIN TAXI RANK, LOAD, TURN RIGHT INTO SOUTH STREET, PROCEED AND TURN RIGHT INTO HEUEEL STREET, PROCEED AND TURN LEFT INTO JOHN VOSTER DRIVE, PROCEED AND TURN LEFT INTO N1 NORTH, PROCEED AND TURN LEFT INTO N4 EAST, PROCEED AND TURN LEFT INTO WATERMEYER ROAD, PROCEED AINTO WATLOO ROAD, TURN LEFT INTO ZASM STREET, PROCEED AND TURN RIGHT INTO MASAKHANE ROAD, PROCEED AND ENTER DENNEBOOM STATION MAIN TAXI RANK, OFFLOAD AND LOAD,

7.2.1.2 DENNEBOOM/MAMELODI EAST TAXI RANK (Origin), MIDRAND/ALEXANDRA/SANDTON CITY (Destination) -GPTSHMATA1927(1001MY1001KO10052121)FROM DENNEBOOM/MAMELODI EAST MAIN TAXI RANK, LOAD, PROCEED INTO MASAKHANE ROAD, PROCEED INTO WATLOO ROAD, PROCEED STRAIGHT INTO WATERMEYER ROAD, PROCEED AND TURN RIGHT INTO N4 WEST, PROCEED AND TURN LEFT N1 SOUTH, PROCEED AND PASS CENTURION, PROCEED TURN LEFT INTO OLD JOHANNESBURG ROAD, PROCEED AND TURN RIGHT INTO BRAKFONTEIN ROAD, PROCEED AND TURN LEFT INTO OLD JOHANNESBURG ROAD, PROCEED AND TURN RIGHT INTO R562 WEST, TURN LEFT INTO NOORDWYK LEYER ROAD, PLROCEED AND TURN LEFT INTO VODACOM BOULEVARD, OFFLOAD ONLY, TURN BACK INTO BOULEVARD ROAD, PROCEED AND TURN LEFT INTO NOORDWYK LEYER ROAD, PROCEED AND TURN LEFT INTO NEW ROAD AVENUE, PROCEED AND TURN RIGHT INTO OLD PRETORIA MAIN ROAD, PROCEED AND TURN LEFT INTO SUID STREET, PROCEED INTO MIDRAND TAXI RANK, OFFLOAD ONLY, TURN RIGHT INTO SUID STREET, TURN LEFT INTO OLD PRETORIA MAIN ROAD, PROCEED AND TURN RIGHT INTO ALLENDALE ROAD, TURN LEFT INTO SUID STREET, PROCEED AND OFFRAMP LEFT INTO WOODMEAD ROAD, PROCEED AND TURN LEFT INTO WOODMEAD DRIVE, PROCEED AND TURN RIGHT INTO PRETORIA MAIN ROAD, PROCEED AND TURN LEFT INTO WOODMEAD DRIVE, PROCEED AND TURN RIGHT INTO PRETORIA MAIN ROAD, PROCEED AND TURN LEFT INTO WOODMEAD DRIVE, PROCEED AND TURN RIGHT INTO PRETORIA MAIN ROAD, PROCEED AND TURN LEFT INTO WOODMEAD DRIVE, PROCEED AND TURN RIGHT INTO PRETORIA MAIN ROAD, PROCEED AND TURN LEFT INTO WOODMEAD DRIVE, PROCEED AND TURN RIGHT INTO PRETORIA MAIN ROAD, PROCEED AND TURN LEFT INTO WOODMEAD DRIVE, PROCEED AND TURN RIGHT INTO PRETORIA MAIN ROAD, PROCEED AND TURN LEFT INTO WOODMEAD DRIVE, PROCEED AND TURN RIGHT INTO PRETORIA MAIN ROAD, PROCEED AND TURN LEFT INTO WOODMEAD DRIVE, PROCEED AND TURN LEFT INTO THIRD AVENUE, PROCEED INTO ALEXANDER MAIN TAXI RANK, OFFLOAD ONLY, PROCEED AND TURN RIGHT INTO THIRD AVENUE, PROCEED AND TURN LEFT INTO OLD PRETORIA MAIN ROAD, PROCEED AND TURN RIGHT INTO M85 (ARTRIGHT DRIVE), PROCEED AND TURN LEFT INTO KATHERINE AVENUE, TURN RIGHT SANDTON CITY MAIN TAXI RANK, OFFLOAD AND LOAD.

RETURN BACK USING SAME ROUTE.

7.2.1.2 DENNEBOOM/MAMELODI EAST TAXI RANK (Origin), WONDERBOOM STATION/WONDERPARK/ROSSLYN (Destination) - GPTSHMATA1931(1001MY1000N800052124)FROM DENNEBOOM/MAMELODI EAST TAXI RANK LOAD, INTO TSAMAYA ROAD PROCEED AND JOIN STORMVOEL PROCEED TURN RIGHT INTO N1 TO PIETERSBURG PROCEED TURN LEFT INTO ZAMBESI DRIVE PROCEED PASS KOLONADE, SINOVILLE PROCEED AND TURN RIGHT INTO LAVENDER ROAD, TURN LEFT INTO ONDERSTEPOORT ROAD TURN LEFT INTO M1 TO PRETORIA PROCEED UPTO WONDERBOOM STATION DROP OFF AND LOAD, TURN RIGHT INTO RACHEL DE BEER STREET PROCEED PASS THERESA PARK DROP OFF, PROCEED ON RACHEL DE BEER, PROCEED AND JOIN BRITS ROAD, CROSS OVER (R80) MABOPANE HIGHWAY TURN RIGHT INTO HEINRICH AVENUE TURN RIGHT INTO WONDERPARK SHOPPING CENTRE DROP OFF AND LOAD, FROM WONDERPARK SHOPPING CENTRE TURN LEFT INTO HEINRICH AVENUE TURN LEFT INTO BRITS ROAD PROCEED AND TURN LEFT INTO R80 MABOPANE HIGHWAY PROCEED UNTIL AT ROSSLYN OFF RAMP TURN LEFT INTO BRITS ROAD PROCEED AND JOIN ROSSLYN ROAD INTO ROSSLYN SHOPPING CENTRE DROP OFF AND LOAD,

RETURN BACK SAME ROUTE TO WONDERBOOM STATION, TURN RIGHT INTO ONDERSTEPOORT ROAD PROCEED AND TURN RIGHT INTO LAVENDER ROAD PROCEED AND TURN LEFT INTO ZAMBESI ROAD PROCEED, PASS SINOVILLE, PASS KOLONADE PROCEED AND TURN RIGHT INTO N1 SOUTH PROCEED AND TURN LEFT INTO STORNVOEL / MAMELODI OFF RAMP PROCEED AND TURN LEFT STORMVOEL ROAD TURN RIGHT INTO MASAKHANE ROAD TURN RIGHT INTO ZASM STREET, TURN RIGHT INTO DENNEBOOM STATION DROP OFF.

7.2.1.2 DENNEBOOM/MAMELODI EAST TAXI RANK (Origin), WONDERBOOM STATION/WONDERPARK/ROSSLYN (Destination) - GPTSHMATA1931A1(1001MY1000N900052125)FROM DENNEBOOM/MAMELODI EAST TAXI RANK LOAD, INTO TSAMAYA ROAD PROCEED AND JOIN STORMVOEL PROCEED TURN RIGHT INTO N1 TO PIETERSBURG PROCEED TURN LEFT INTO ZAMBESI DRIVE PROCEED PASS KOLONADE, SINOVILLE PROCEED AND TURN RIGHT INTO LAVENDER ROAD, TURN LEFT INTO ONDERSTEPOORT, PROCEED AND PASS AKASIA, PROCEED AND JOIN BRITS ROAD PROCEED AND JOIN ROSSELYN ROAD, PROCEED STRAIGHT INTO ROSSLYN TAXI RANK DROP OFF AND LOAD.

RETURN BACK THE SAME ROUTE. DROP OFF AND LOAD.

7.2.1.2 DENNEBOOM/MAMELODI EAST TAXI RANK (Origin), TEMBISA OAKMOOR TAXI RANK (Destination) -GPTSHMATA1932(1001MY1001MK10052126)FROM DENNEBOOM/MAMELODI EAST TAXI RANK LOAD, PROCEED AND JOIN MASAKHANE ROAD, PROCEED AND JOIN WATLOO ROAD, PROCEED AND JOIN WATER MEYER ROAD, TURN RIGHT INTO N4 WEST, PROCEED AND TURN LEFT INTO N1 SOUTH, PROCEED TURN LEFT INTO JAN SMUTS OFF RAMP (R21) PROCEED AND TURN LEFT INTO OLIFANTSFONTEIN OFF RAMP, TURN RIGHT OLD KEMPTON PARK ROAD DROP OFF, PROCEED STRAIGHT AND TURN LEFT INTO OLD KEMPTON PARK DROP OFF ROAD, TURN RIGHT INTO TEMBISA SOUTH ROAD DROP OFF, PROCEED AND TURN LEFT INTO BRIAN MAZIBUKO STREET DROP OFF, PROCEED STRAIGHT INTO TEMBISA OAKMOOR TAXI RANK DROP OFF AND LOAD.

RETURN BACK THE SAME ROUTE.

7.2.1.2 DENNEBOOM/MAMELODI EAST TAXI RANK (Origin), TEMBISA OAKMOOR TAXI RANK (Destination) -GPTSHMATA1932A1(1001MY1001MK10052127)FROM DENNEBOOM/MAMELODI EAST TAXI RANK LOAD, PROCEED AND JOIN MASAKHANE ROAD, PROCEED AND JOIN WATLOO ROAD, PROCEED AND JOIN WATER MEYER ROAD, TURN RIGHT INTO N4 WEST, PROCEED AND TURN LEFT INTO N1 SOUTH, PROCEED TURN LEFT INTO BOTHA AVENUE, DROP OFF AT IRENE STATION, PROCEED AND JOIN IRENE ROAD, PROCEED STRAIGHT UNTIL AT OLIFANTS FONTEIN ROAD DROP OFF, PROCEED AND PASS TEMBISA HOSPITAL DROP OFF, PROCEED AND JOIN BRIAN MAZIBUKO STREET, PROCEED STRAIGHT INTO TEMBISA OAKMOOR TAXI RANK DROP OFF AND LOAD.

RETURN BACK THE SAME ROUTE.

- 1) AOGPGP0113292 2) A MNGUNI 6609215432081 5
- 3) 2861 EXTENSION 2, MAMELODI EAST, PRETORIA, 0122 MAMELODI AMALGAMATED TAXI ASSOCIATION

Gazette Number: GPGTSHW 628 (20 May 2013)

4) LGPGP0123634 Replacement of Vehicle

6)

- 7.1.) Proposed List of Routes
- 7.1.1.) Minibus taxi-type service
- 7.1.1.1. NELLMAPIUS TAXI RANK (Origin), MARABASTAD\JERUSELEM TAXI RANK (Destination) -
 - GPTSHMATA1904(1000PO1001)F00052069)FROM NELLMAPIUS TOWNSHIP MAIN TAXI RANK, LOAD, PROCEED TO ALWYN STREET, TURN RIGHT INTO OLD PRETORIA STREET, TURN RIGHT INTO HANS STRYDOM, TURN RIGHT INTO N4 WEST, PROCEED TO PRETORIUS STREET, PROCEED AND TURN RIGHT INTO BOSMAN STREET,PROCEED TURN LEFT INTO BLOEDSTREET, PROCEED TURN RIGHT INTO JERUSALEM STREET, PROCEED AND ENTER JERUSALEM TAXI RANK, OFFLOAD AND LOAD.

5) 1 x 22 (Seating)

RETURN ROUTE:

FROM JERUSALEM TAXI RANK, LOAD, PROCEED TO BOOM STREET, PROCEED AND TURN RIGHTY INTO ANDRIES STREET, PROCEED AND TUR NLEFT INTO SCHOEMAN STREET, PROCEED TO N2 EAST, PROCEED, TURN HANS STRYDOM STREET, PROCEED AN D TURN LEFT INTO OLD PRETORIA ROAD, PROCEED AND TURN ALWYN STREET, PROCEED AND ENTER NELLMAPIUS TOWN, OFFLAOD AND LOAD ALL THE WAY.

7.1.1.2. NELLMAPIUS MAIN TAXI RANK (Origin), PRINSLOO TEMPORARY ALLOCATED TAXI RANK (Destination) -GPTSHMATA1905(1000PN1000LT00052070)FROM NELLMAPIUS MAIN TAXI RANK, LOAD, PROCEED TO ALWYN STREET, TURN RIGHT INTO OLD PRETORIA ROAD, PROCEED TO CHURCH STREET, PROCEED AND TUR NLEFT IJNTO PRINSLOO STREET, TURN RIGHT INTO PRETORIA STREET, PROCEED AND TURN RIGHT INTO VANDERWALT STREET, PROCEED TO BLOED TAXI RANK, OFFLOAD, PROCEED AND TURN RIGHT INTO BOOM STREET, PROCEED INTO PRINSLOO STREET, AND ENTER PRINSLOO STREET TEMPORARY RANK, OFFLOAD AND LOAD ALL THE WAY.

RETURN ROUTE: FROM PRINSLOO STREET TEMPORARY TAXI RANK, LOAD, PROCEED AND TURN LEFT INTO CHURCH STREET, PROCEED TO OLD PRETORIA ROAD, PROCEED AND TURN LEFT INTO ALWYN STREET, AND ENTER NELLMAPIUS TAXI RANK, OFFLOAD AND LOAD ALL THE WAY.

- 7.1.1.3. DENNEBOOM STATION MAIN TAXI RANK (Origin), MAHUBE\EXT10\EXT17 TEMPORARY ALLOCATED TAXI RANK (Destination) - GPTSHMATA1912(1001MY1000NP00052081)FROM DENNEBOOM STATION MAIN TAXI RANK .TURN RIGHT INTO TSAMAYA ROAD PROCEED AND TURN RIGHT INTO MALULEKE STREET, JOIN HANS STRYDOM,TURN LEFT IN TSAMAYA ROAD PROCEED AND TURN LEFT INTO DENNEBOOM STATION MAIN TAXI RANK.
- 7.1.1.4. DENNEBOOM STATION MAIN TAXI RANK (Origin), PHASE 5\RDP\LUSAKA\EXT11\EXT 5 TEMPORARY ALLOACTED TAXI RANK (Destination) - GPTSHMATA1911(1001MY1205RN00052079)FROM DENNEBOOM STATION MAIN TAXI RANK .TURN RIGHT INTO TSAMAYA ROAD PROCEED AND TURN RIGHT INTO SHILOBANE STREET DROP OFF AND LOAD, PROCEED TURN LEFT INTO HANS STRYDOM ROAD, PROCEED AND TURN RIGHT INTO HECTOR PIETERSON DRIVE DROP OFF AND LOAD.

RETURN BACK USING THE SAME ROUTES.

7.1.1.5. DENNEBOOM/MAMELODI EAST TAXI RANK (Origin), MARABASTAD VIA GEZINA/SOUTPAN/CHAMBELIN (Destination) - GPTSHMATA1903A4(1001MY1001IF00052052)FROM MAMELODI EAST TAXI RANK, LOAD, TURN LEFT INTO TSAMAYA ROAD, TURN RIGHT INTO CROSS ROAD, PROCEED INTO LEDWABA STREET, PROCEED INTO SIBANDA STREET, TURN RIGHT INTO TSAMAYA ROAD, PASS DENNEBOOM TAXI RANK, PROCEED TO STORMVEOL ROAD, TURN LEFT INTO SOUTPAN ROAD, PROCEED TO DR SALVAGE ROAD, PROCEED STRAIGHT INTO BLOED STREET, OFFLOAD AND LOAD, PROCEED AND TURN RIGHT INTO JERUSALEM STREET, PROCEED AND ENTER MARABASTAD MAIN TAXI RANK, OFFLOAD AND LOAD.

RETURN USING SAME ROUTE

7.1.1.6. DENNEBOOM/MAMELODI EAST TAXI RANK (Origin), MARABASTAD VIA GEZINA/SOUTPAN/CHAMBELIN (Destination) - GPTSHMATA1903A3(1001MY1001IF00052051)FROM MAMELODI EAST TAXI RANK, LOAD, TURN LEFT INTO TSAMAYA ROAD, TURN RIGHT INTO CROSS ROAD, PROCEED INTO LEDWABA STREET, PROCEED INTO SIBANDA STREET, TURN RIGHT INTO TSAMAYA ROAD, PASS DENNEBOOM TAXI RANK, PROCEED TO STORMVEOL ROAD, PROCEED TO MICHAEL BRINK STREET, TURN LEFT INTO D.F. MALAN, TURN RIGHT INTO H.F VERWOED DRIVE, PROCEED AND TURN RIGHT INTO DR SALVAGE ROAD, PROCEED TURN LEFT INTO BLOED STREET, PROCEED TURN RIGHT INTO JERUSALEM STREET, PROCEED AND ENTER JERUSALEM TAXI RANK, OFFLOAD AND LOAD ALL THE WAY.

RETURN ROUTE:

FROM JERUSALEM TAXI RANK, LOAD, PROCEED TO BOOM STREET, PROCEED AND TURN LEFT INTO DR SALVAGE STREET, PROCEED AND TURN LEFT INTO VOORTREKKER ROAD, PROCEED TURN RIGHT INTO FREDERIKA STREET, PROCEED AND TURN RIGHT INTO FRATES STREET, PROCEED AND TURN LEFT INTO MICHAEL BRINK, PROCEED TO STORMVOEL ROAD, PROCEED AND TURN RIGHT INTO MASAKHANE ROAD, PROCEED INTO TSAMAYA ROAD, TURN LEFT INTO SIBANDA STREET, TURN RIGHT INTO LEDWABA STREET, PROCEED INTO CROSS ROAD, PROCEED AND TURN LEFT INTO TSAMAYA ROAD, PROCEED AND ENTER MAMELODI EAST TAXI RANK, OFFLOAD AND ALL THE WAY.

7.1.1.7. NELLMAPIUS MAIN TAXI RANK (Origin), BOSMAN STATION TAXI RANK (Destination) -GPTSHMATA1906(1000PN10012J00052071)FROM NELLMAPIUS TAXI RANK, LOAD, PROCEED TO ALWYN STREET, TURN LEFT INTO LESEDI STREET, PROCEED TO OLD PRETORIA ROAD, TURN LEFT INTO SIMON VERMOTEN, PROCEED AND TURN RIGHT INTO N4, PROCEED TO PRETORIUS STREET, TURN LEFT INTO PAUL KRUGER STREET,TURN RIGHT INTO SCHIDING STREET,PROCEED TO BOSMAN STATION, OFFLOAD,

RETURN BY TURNING RIGHT INTO JACOB MAREE STREET, TURN RIGHT INTO SCHOEMAN STREET, BACK INTO N4 EAST, PROCEED TURN LEFT INTO SIMON VERMOTEN, PROCEED AND TURN RIGHT INTO OLD PRETORIA ROAD, PROCEED AND ENTER NELLMAPIUS TAXI RANK, OFFLOAD AND LOAD ALL THE WAY.

7.1.1.8. NELLMAPIUS MAIN TAXI RANK (Origin), PRETORIA BLOED STREET MAIN TAXI RANK (Destination) -GPTSHMATA1907(1000PN1001OL00052072)FROM NELLMIPIUS TAXI RANK, LOAD, PROCEED INTO ALWYN STREET, TURN RIGHT INTO OLD PRETORIA ROAD, PROCEED AND TURN LEFT INTO WATERMEYER ROAD, PROCEED AND TURN RIGHT INTO N4 WEST, PROCEED TO PRETORIA STREET, PROCEED AND TURN RIGHT INTO BEATRICE STREET, PROCEEDAND TURN LEFT INTO DR SALVAGE ROAD, PROCEED TO BLOED STREET, OFFLOAD AND LOAD ALL THE WAY.

RETURN ROUTE:

FROM BLOED STREET, LOAD, TURN RIGHT INTO BOOM STREET, PROCEED AND TURN RIGHT INTO PRINSLOO STREET, PROCEED AND TURN RIGHT INOT PRINSLOO STREET, PROCEED AND TURN LEFT INTO WATERMEYER ROAD, PROCEED AND TURN RIGHT INTO PRETORIA ROAD, PROCEED AND TURN LEFT INTO ALWYN STREET, PROCEED AND ENTER NELLMAPIUS TAXI RANK, OFFLOAD AND LOAD ALL THE WAY.

7.1.1.9. NELLMAPIUS MAIN TAXI RANK (Origin), PRETORIA BLOED STREET MAIN TAXI RANK (Destination) -GPTSHMATA1907A1(1000PN10010L00052073)FROM NELLMIPIUS TAXI RANK, LOAD, PROCEED ALWYN STREET, TURN RIGHT INTO OLD PRETORIA ROAD, PROCEED TRURN RIGHT INTO SILVERTON OAKLAND ROAD, PROCEED TO STORMVOEL ROAD, PROCEED TO MICHAEL BRINK ROAD, PROCEED AND TURN LEFT INTO H.F. VERWOED DRIVE, PROCEED AND TURN RIGHT INTO DOCTOR SAVAGE ROAD, PROCEDD TO BLOED STREET RANK OFFLOAD AND LOAD ALL THE WAY.

RETURN ROUTE:

FROM BLOED STREET TAXI RANK, TURN RIGHT INTO BOOM STREET, PROCEED TO DR SALVAGE ROAD, TURN LEFT INOT VOORTREKKER ROAD, PROCEED TURN RIGHT INTO FREDERIKA STREET, PROCEED AND TURN RIGHT INTO FRATES DRIVE, TURN LEFT INTO MICHAEL BRINK STREET, PROCEED TO STORMVOEL ROAD, PROCEED AND TURN RIGHT INTO SILVERTON AUCKLAND ROAD, PROCEED AND TURN RIGHT INTO PRETORIA ROAD, PROCEED AND TURN LEFT INTO ALWYN ROAD, PROCEED AND ENTER NELLMAPIUS TAXI RANK, OFFLOAD AND LOAD ALL THE WAY.

7.1.1.1 DENNEBOOM STATION MAIN TAXI RANK (Origin), BUFFERZONE/IKAGENG/PHOMOLONG/MAMELODI EXTENSION 6 TEMPORARY ALLOCATED TAXI RANK (Destination) -GPTSHMATA1908(1001MY1000GX00052074)FROM DENNEBOOM STATION MAIN TAXI RANK, LOAD, TURN RIGHT INTO TSAMAYA ROAD PROCEED INTO SERAPENG STREET, PASS MAMELODI DAY HOSPITAL PROCEED, TURN LEFT INTO MOTIMALENYORA STREET, DROP OFF AND LOAD,PROCEED AND TURN RIGHT INTO POLOMETSI STREET, DROP OFF AND LOAD,TURN RIGHT INTO MOLOKOLOKO STREET DROP OFF AND LOAD,PROCEED TURN RIGHT INTO HINTER LAND DRIVE,PROCEED AND PASS HANS STRYDOM ROAD, DROP OFF AND LOAD,PROCEED AND CHANGE INTO MOHWELERENG STREET PROCEED UP TO HANS STRYDOM ROAD DROP OFF AND LOAD.

RETURN BACK USING THE SAME ROUTES LOAD.

7.1.1.1 DENNEBOOM STATION MAIN TAXI RANK (Origin), SHELL GARAGE\PHOMOLONG\EXT 6 TEMPORARY ALLOCATED TAXI RANK (Destination) - GPTSHMATA1909(1001MY1000GX00052075)FROM DENNEBOOM STATION

2

MAIN TAXI RANK, LOAD, TURN RIGHT INTO TSAMAYA ROAD PROCEED AND TURN RIGHT INTO HINTER LAND DRIVE PROCEED AND PASS HANS STRYDOM ROAD, DROP OFF AND LOAD, PROCEED AND CHANGE INTO MOHWELERENG STREET PROCEED UP TO HANS STRYDOM ROAD DROP OFF AND LOAD.

RETURN1: FROM MAHWELERENG TURN LEFT INTO HANS STRYDOM ROAD, PROCEED TURN RIGHT INTO HINTER LAND DRIVE, PROCEED TURN LEFT INTO TSAMAYA ROAD PROCEED TURN LEFT INTO DENNEBOOM MAIN TAXI RANK, DROP OFF AND LOAD.

- 7.1.1.1 DENNEBOOM STATION MAIN TAXI RANK (Origin), LION BRIDGE\MOTIMALENYORA\EXT 4 TEMPORARY ALLOCATED TAXI RANK (Destination) - GPTSHMATA1910(1001MY1001MY00052076)FROM DENNEBOOM STATION MAIN TAXI RANK .TURN RIGHT INTO TSAMAYA ROAD PROCEED AND TURN RIGHT INTO PHIRI STREET PROCEED TURN LEFT INTO HINTER LAND DRIVE PROCEED AND TURN LEFT INTO BROADWAY DRIVE ,PROCEED AND JOIN PHATUDI STREET,PROCEED TURN LEFT INTO TSAMAYA ROAD ,PROCEED NAD TURN LEFT INTO THE DENNEBOOM MAIN TAXI RANK.DROP OFF AND LOAD.
- 7.1.1.1 DENNEBOOM STATION MAIN TAXI RANK (Origin), NELLMAPIUS\EXT1,2,3,4 (Destination) -GPTSHMATA1916(1001MY1001PO00052312)FROM DENNEBOOM STATION MAIN TAXI RANK .TURN LEFT INTO MASAKHANE ROAD,JOIN SIMON VERMOOTEN ROAD,DROP OFF AND LOAD,TURN LEFT INTO PRETORIA ROAD,TURN LEFT INTO LOV DRIVE AVENUE INTO NELLMAPIUS. DROP OFF AND LOAD.

RETURN BACK THE SAME ROUTES.

7.1.1.1 DENNEBOOM/MAMELODI EAST TAXI RANK (Origin), TEMBISA OAKMOOR TAXI RANK (Destination) -GPTSHMATA1932(1001MY1001MK10052126)FROM DENNEBOOM/MAMELODI EAST TAXI RANK LOAD, PROCEED AND JOIN MASAKHANE ROAD, PROCEED AND JOIN WATLOO ROAD, PROCEED AND JOIN WATER MEYER ROAD, TURN RIGHT INTO N4 WEST, PROCEED AND TURN LEFT INTO N1 SOUTH, PROCEED TURN LEFT INTO JAN SMUTS OFF RAMP (R21) PROCEED AND TURN LEFT INTO OLIFANTSFONTEIN OFF RAMP, TURN RIGHT OLD KEMPTON PARK ROAD DROP OFF, PROCEED STRAIGHT AND TURN LEFT INTO OLD KEMPTON PARK DROP OFF ROAD, TURN RIGHT INTO TEMBISA SOUTH ROAD DROP OFF, PROCEED AND TURN LEFT INTO BRIAN MAZIBUKO STREET DROP OFF, PROCEED STRAIGHT INTO TEMBISA OAKMOOR TAXI RANK DROP OFF AND LOAD.

RETURN BACK THE SAME ROUTE.

7.1.1.1 DENNEBOOM/MAMELODI EAST TAXI RANK (Origin), WONDERBOOM STATION/WONDERPARK/ROSSLYN (Destination) - GPTSHMATA1931A1(1001MY1000N900052125)FROM DENNEBOOM/MAMELODI EAST TAXI RANK LOAD, INTO TSAMAYA ROAD PROCEED AND JOIN STORMVOEL PROCEED TURN RIGHT INTO N1 TO PIETERSBURG PROCEED TURN LEFT INTO ZAMBESI DRIVE PROCEED PASS KOLONADE, SINOVILLE PROCEED AND TURN RIGHT INTO LAVENDER ROAD, TURN LEFT INTO ONDERSTEPOORT, PROCEED AND PASS AKASIA, PROCEED AND JOIN BRITS ROAD PROCEED AND JOIN ROSSELYN ROAD, PROCEED STRAIGHT INTO ROSSLYN TAXI RANK DROP OFF AND LOAD.

RETURN BACK THE SAME ROUTE. DROP OFF AND LOAD.

7.1.1.1 DENNEBOOM/MAMELODI EAST TAXI RANK (Origin), WONDERBOOM STATION/WONDERPARK/ROSSLYN (Destination) - GPTSHMATA1931(1001MY1000N800052124)FROM DENNEBOOM/MAMELODI EAST TAXI RANK LOAD, INTO TSAMAYA ROAD PROCEED AND JOIN STORMVOEL PROCEED TURN RIGHT INTO N1 TO PIETERSBURG PROCEED TURN LEFT INTO ZAMBESI DRIVE PROCEED PASS KOLONADE, SINOVILLE PROCEED AND TURN RIGHT INTO LAVENDER ROAD, TURN LEFT INTO ONDERSTEPOORT ROAD TURN LEFT INTO M1 TO PRETORIA PROCEED UPTO WONDERBOOM STATION DROP OFF AND LOAD, TURN RIGHT INTO RACHEL DE BEER STREET PROCEED PASS THERESA PARK DROP OFF, PROCEED ON RACHEL DE BEER, PROCEED AND JOIN BRITS ROAD, CROSS OVER (R80) MABOPANE HIGHWAY TURN RIGHT INTO HEINRICH AVENUE TURN RIGHT INTO WONDERPARK SHOPPING CENTRE DROP OFF AND LOAD, FROM WONDERPARK SHOPPING CENTRE TURN LEFT INTO HEINRICH AVENUE TURN LEFT INTO BRITS ROAD PROCEED AND TURN LEFT INTO R80 MABOPANE HIGHWAY PROCEED UNTIL AT ROSSLYN OFF RAMP TURN LEFT INTO BRITS ROAD PROCEED AND JOIN ROSSLYN ROAD INTO ROSSLYN SHOPPING CENTRE DROP OFF AND LOAD,

RETURN BACK SAME ROUTE TO WONDERBOOM STATION, TURN RIGHT INTO ONDERSTEPOORT ROAD PROCEED AND TURN RIGHT INTO LAVENDER ROAD PROCEED AND TURN LEFT INTO ZAMBESI ROAD PROCEED, PASS SINOVILLE, PASS KOLONADE PROCEED AND TURN RIGHT INTO N1 SOUTH PROCEED AND TURN LEFT INTO STORNVOEL / MAMELODI OFF RAMP PROCEED AND TURN LEFT STORMVOEL ROAD TURN RIGHT INTO MASAKHANE ROAD TURN RIGHT INTO ZASM STREET, TURN RIGHT INTO DENNEBOOM STATION DROP OFF. 7.1.1.1 DENNEBOOM STATION MAIN TAXI RANK (Origin), EKANGALA TEMPORARY ALLOCATED TAXI RANK (Destination) - GPTSHMATA1929(1001MY1201D410052123)FROM DENNEBOOM STATION LOAD, TURN RIGHT INTO TSAMAYA ROAD, PROCEED AND TURN LEFT INTO BAVIAAN ROAD,PROCEED AND RIGHT INTO CULLINAN ROAD, PROCEED AND PASS CULLINAN SHOPPING CENTRE, PROCEED AND TURN LEFT INTO BRONKORSPRUIT ROAD, PROCEED AND TURN RIGHT INTO EKANGALA TAXI RANK, OFFLOAD AND LOAD.

RETURN SAME ROUTE

7.1.1.1 DENNEBOOM/MAMELODI EAST TÁXI RANK (Origin), HAMMANSKRAAL/KOPANONG MAIN TAXI RANK (Destination) - GPTSHMATA1928(1001MY1001N100052122)FROM DENNEBOOM STATION MAIN TAXI RANK, LOAD, TURN LEFT INTO TSAMAYA ROAD, PROCEED STRAIGHT INTO STORMVOEL STREET, PROCEED AND TURN RIGHT INTO N1 NORTH, PROCEED TURN LEFT AT WALLMANSTHAL OFF RAMP, TURN RIGHT INTO R101 NORTH, PROCEED AND CROSS DOUGLAS ROAD, PROCEED AND TURN LEFT INTO HAMMANSKRAAL/KOPANONG MAIN TAXI RANK.

FROM HAMMANSKRAAL KOPANONG MAIN TAXI RANK, LOAD, TURN RIGHT INTO HERMAN STREET, TURN RIGHT INTO R101, TURN LEFT TOWARDS WALLMANSTHAL ROAD, PROCEED AND TURN RIGHT INTO N1 SOUTH, PROCEED AND TURN LEFT INTO STORMVOEL/MAMELODI OFF RAMP, PROCEED AND TURN LEFT STORMVOEL ROAD, PROCEED AND TURN RIGHT INTO MASAKHANE ROAD, TURN RIGHT INTO ZASM STREET, PROCEE INTO DENNEBOOM MAIN TAXI RANK. OFFLOAD AND LOAD

7.1.1.1 DENNEBOOM/MAMELODI EAST TAXI RANK (Origin), MIDRAND/ALEXANDRA/SANDTON CITY (Destination) -GPTSHMATA1927(1001MY1001KO10052121)FROM DENNEBOOM/MAMELODI EAST MAIN TAXI RANK, LOAD, PROCEED INTO MASAKHANE ROAD, PROCEED INTO WATLOO ROAD, PROCEED STRAIGHT INTO WATERMEYER ROAD, PROCEED AND TURN RIGHT INTO N4 WEST, PROCEED AND TURN LEFT N1 SOUTH, PROCEED AND PASS CENTURION, PROCEED TURN LEFT INTO OLD JOHANNESBURG ROAD, PROCEED AND TURN RIGHT INTO BRAKFONTEIN ROAD, PROCEED AND TURN LEFT INTO OLD JOHANNESBURG ROAD, PROCEED AND TURN RIGHT INTO R562 WEST, TURN LEFT INTO NOORDWYK LEYER ROAD, PLROCEED AND TURN LEFT INTO VODACOM BOULEVARD, OFFLOAD ONLY, TURN BACK INTO BOULEVARD ROAD, PROCEED AND TURN LEFT INTO NOORDWYK LEYER ROAD, PROCEED AND TURN LEFT INTO NEW ROAD AVENUE, PROCEED AND TURN RIGHT INTO OLD PRETORIA MAIN ROAD, PROCEED AND TURN LEFT INTO SUID STREET. PROCEED INTO MIDRAND TAXI RANK, OFFLOAD ONLY, TURN RIGHT INTO SUID STREET, TURN LEFT INTO OLD PRETORIA MAIN ROAD, PROCEED AND TURN RIGHT INTO ALLENDALE ROAD, TURN LEFT MI SOUTH, PROCEED AND OFFRAMP LEFT INTO WOODMEAD ROAD, PROCEED AND TURN LEFT INTO WOODMEAD DRIVE, PROCEED AND TURN RIGHT INTO PRETORIA MAIN ROAD, PROCEED AND TURN LEFT INTO WATT AVENUE, PROCEED AND TURN LEFT INTO THIRD AVENUE, PROCEED INTO ALEXANDER MAIN TAXI RANK, OFFLOAD ONLY, PROCEED AND TURN RIGHT INTO THIRD AVENUE, PROCEED AND TURN LEFT INTO OLD PRETORIA MAIN ROAD, PROCEED AND TURN RIGHT INTO M85 (ARTRIGHT DRIVE), PROCEED AND TURN LEFT INTO KATHERINE AVENUE, TURN RIGHT SANDTON CITY MAIN TAXI RANK, OFFLOAD AND LOAD.

RETURN BACK USING SAME ROUTE.

7.1.1.2 DENNEBOOM/MAMELODI EAST TAXI RANK (Origin), CENTURION TAXI RANK (Destination) -GPTSHMATA1926(1001MY1001KT00052120)FROM DENNEBOOM/MAMELODI EAST MAIN TAXI RANK, LOAD, PROCEED INTO MASAKHANE ROAD, PROCEED INTO WATLOO ROAD, PROCEED INTO WATERMEYER ROAD, PROCEED AND TURN RIGHT INTO N4 WEST, PROCEED ANDD TURN LEFT INTO N1 SOUTH, PROCEED AND OFFRAMP LEFT INTO JOHN VOSTER DRIVE, PROCEED AND TURN RIGHT INTO LENCHEN AVENUE, TURN LEFT INTO SOUTH STREET, TURN LEFT INTO CENTURION MAIN TAXI RANK, OFFLOAD AND LOAD.

RETURN TRIP.

FROM CENTURION MAIN TAXI RANK, LOAD, TURN RIGHT INTO SOUTH STREET, PROCEED AND TURN RIGHT INTO HEUEEL STREET, PROCEED AND TURN LEFT INTO JOHN VOSTER DRIVE, PROCEED AND TURN LEFT INTO N1 NORTH, PROCEED AND TURN LEFT INTO N4 EAST, PROCEED AND TURN LEFT INTO WATERMEYER ROAD, PROCEED AINTO WATLOO ROAD, TURN LEFT INTO ZASM STREET, PROCEED AND TURN RIGHT INTO MASAKHANE ROAD, PROCEED AND ENTER DENNEBOOM STATION MAIN TAXI RANK, OFFLOAD AND LOAD,

7.1.1.2 DENNEBOOM/MAMELODI EAST TAXI RANK (Origin), BROOKLYN TAXI RANK (Destination) -GPTSHMATA1925(1001MY1000L300052119)FROM DENNEBOOM/MAMELODI EAST TAXI RANK LOAD, PROCEED AND JOIN MASAKHANE ROAD, PROCEED AND JOIN SIMON VER MOOTEN ROAD DROP OFF AND LOAD, PROCEED AND TURN RIGHT INTO N4, TO PRETORIA, PROCEED AND TURN LEFT INTO GORDON ROAD DROP OFF AND LOAD, PROCEED AND JOIN DUNCAN ROAD DROP OFF AND LOAD, PROCEED UPTO BROOKLYN SHOPPING CENTRE TAXI RANK DROP OFF AND LOAD. **RETURN ROUTE:**

FROM BROOKLYN SHOPPING CENTRE TAXI RANK LOAD, PROCEED INTO DUNCAN STREET, PROCEED AND TURN RIGHT INTO LYNWOOD ROAD DROP OFF AND LOAD, PROCEED AND TURN LEFT INTO LYNBURN ROAD DROP OFF AND LOAD, PROCEED TURN RIGHT INTO WATER MEYER STREET DROP OFF AND LOAD, PROCEED AND JOIN WATLOO ROAD, TURN LEFT INTO ZASM ROAD, PROCEED STRAIGHT INTO DENNEBOOM/MAMELODI EAST TAXI RANK.

7.1.1.2 DENNEBOOM/MAMELODI EAST TAXI RANK (Origin), ONBEKEND/WELBEKEND TEMPORARY ALLOCATED TAXI RANK (Destination) - GPTSHMATA1924(1001MY1205UD00052118)FROM DENNEBOOM/MAMELODI EAST TAXI RANK LOAD, PROCEED AND JOIN MASAKHANE ROAD, PROCEED AND JOIN SIMON VER MOOTEN ROAD DROP OFF AND LOAD, PROCEED AND TURN LEFT INTO LYWOOD ROAD DROP OFF AND LOAD, PROCEED AND TURN RIGHT INTO HANS STRYDOM ROAD DROP OFF AND LOAD, PROCEED AND TURN LEFT INTO GARSFONTEIN ROAD DROP OFF AND LOAD, PROCEED AND PASS PRETORIA EAST HOSPITAL DROP OFF AND LOAD, PASS WOODLANDS BOULEVARD, MOOIKLOOF, RIETFONTIEN, GROOTFONTEIN, TIERPOORT, PROCEED AND TURN LEFT INTO R25 TO BRONKHORSPRUIT, PROCEED AND TURN LEFT INTO M6(LYNWOOD ROAD) DROP OFF AND LOAD.

RETURN BACK THE SAME ROUTE, DROP OFF AND LOAD.

7.1.1.2 DENNEBOOM/MAMELODI EAST TAXI RANK (Origin), WOODLOANDS/MORELETA EAST TEMPORARY ALLOCATED TAXI RANK (Destination) - GPTSHMATA1923(1001MY1205MW00052116)FROM DENNEBOOM/MAMELODI EAST TAXI RANK LOAD, PROCEED AND JOIN MASAKHANE ROAD, TURN LEFT INTO SIMON VER MOOTEN ROAD DROP OFF AND LOAD, PROCEED AND TURN LEFT INTO OLD PRETORIA ROAD DROP OFF AND LOAD, PROCEED TURN RIGHT INTO LIBERTAS ROAD DROP OFF AND LOAD, PROCEED TURN LEFT INTO STELLENBERG AVENUE DROP OFF AND LOAD, PROCEED AND TURN LEFT INTO OLYMPUS DRIVE DROP OFF AND LOAD, PROCEED AND TURN LEFT INTO OLYMPUS DRIVE DROP OFF AND LOAD, PROCEED AND JOIN DEVILLE BOIS MARVIL DRIVE DROP OFF AND LOAD, PROCEED AND PROCEED AND TURN LEFT INTO OLYMPUS DRIVE DROP OFF AND LOAD, PROCEED AND JOIN DEVILLE BOIS MARVIL DRIVE DROP OFF AND LOAD, PROCEED STRAIGHT UPTO OLIVEWOOD CENTRE DROP OFF AND LOAD, PROCEED STRAIGHT UPTO ELARDUS PARK SHOPPING CENTRE DROP OFF AND LOAD.

RETURN BACK THE SAME ROUTE, DROP OFF AND LOAD.

7.1.1.2 DENNEBOOM/MAMELODI EAST TAXI RANK (Origin), ELARDUSPARK VIA MORELETA PARK TEMPORARY ALLOCATED TAXI RANK (Destination) - GPTSHMATA1922(1001MY1205MT00052115)FROM DENNEBOOM/MAMELODI EAST TAXI RANK LOAD, PROCEED AND JOIN MASAKHANE ROAD, PROCEED AND JOIN WATLOO ROAD, PROCEED AND JOIN WATER MEYER STREET DROP OFF AND LOAD, PROCEED AND TURN RIGHT INTO CUSSONIA STREET DROP OFF AND LOAD, PROCEED AND TURN LEFT INTO MEIRING NAUDE STREET DROP OFF AND LOAD, PROCEED AND CROSS LYNWOOD ROAD, PROCEED STRAIGHT INTO N1 SOUTH, PROCEED STRIAGHT AND TURN LEFT INTO DELMAS OFF RAMP, TURN RIGHT INTO ELARDUS PARK SHOPPING CENTRE DROP OFF AND LOAD.

RETURN BACK THE SAME ROUTE, DROP OFF AND LOAD.

7.1.1.2 DENNEBOOM/MAMELODI EAST TAXI RANK (Origin), CONSTANTIA PARK TEMPORARY ALLOCATED TAXI RANK (Destination) - GPTSHMATA1921(1001MY1205OE00052114)FROM DENNEBOOM/MAMELODI EAST TAXI RANK LOAD, PROCEED AND JOIN MASAKHANE ROAD, PROCEED AND JOIN SIMON VER MOOTEN ROAD DROP OFF AND LOAD, PROCEED AND TURN RIGHT INTO LYNWOOD ROAD DROP OFF AND LOAD, PROCEED AND TURN LEFT INTO GENERAL LOUIS BOTHA AVENUE DROP OFF AND LOAD, PROCEED STRAIGHT AND TURN LEFT INTO ATTER BURY ROAD DROP OFF AND LOAD, PROCEED TURN RIGHT INTO WINDSOR DRIVE DROP OFF AND LOAD, PROCEED AND TURN RIGHT INTO JAQUELINE STREET DROP OFF AND LOAD, PROCEED TURN LEFT INTO SERENE STREET DROP OFF AND LOAD, PROCEED AND TURN LEFT INTO SERENE STREET DROP OFF AND LOAD, PROCEED AND TURN LEFT DROP OFF AND LOAD, PROCEED AND TURN LEFT INTO DUVERNOY STREET DROP OFF AND LOAD, PROCEED STRAIGHT INTO CONSTANTIA PARK TEMPORARY ALLOCATED TAXI RANK DROP OFF AND LOAD.

RETURN BACK THE SAME ROUTE, DROP OFF AND LOAD.

7.1.1.2 DENNEBOOM/MAMELODI EAST TAXI RANK (Origin), SILVERLAKE TEMORARY ALLOCATED TAXI RANK (Destination) - GPTSHMATA1920A1(1001MY1000MM00052113)FROM DENNEBOOM/MAMELODI EAST TAXI RANK LOAD, PROCEED INTO MASAKHANE ROAD, PROCEED AND JOIN SIMON VER MOOTEN ROAD DROP OFF AND LOAD, PROCEED AND TURN LEFT INTO OLD PRETORIA ROAD DROP OFF AND LOAD, PROCEED AND TURN RIGHT INTO LIBERTAS ROAD DROP OFF AND LOAD, PROCEED AND TURN LEFT INTO STELLENBERG ROAD DROP OFF AND LOAD, PROCEED AND PASS HANSDRIJDOM ROAD, PROCEED INTO TRADE CENTRE DROP OFF AND LOAD.

RETURN BACK THE SAME ROUTE, DROP OFF AND LOAD.

7.1.1.2 DENNEBOOM/MAMELODI EAST TAXI RANK (Origin), SILVERLAKE TEMORARY ALLOCATED TAXI RANK (Destination) - GPTSHMATA1920(1001MY1000MM00052112)FROM DENNEBOOM/MAMELODI EAST TAXI RANK LOAD, PROCEED AND JOIN MASAKHANE ROAD, PROCEED AND JOIN SIMON VER MOOTEN ROAD DROP OFF AND LOAD, PROCEED AND TURN LEFT INTO LYNWOOD ROAD DROP OFF AND LOAD, PROCEED AND PASS HANSDRIJDOM ROAD, PROCEED STRAIGHT INTO SILVERLAKE TEMPORARY ALLOCATED TAXI RANK DROP OFF AND LOAD.

RETURN

FROM SILVERLAKE TEMPORARY ALLOCATED TAXI RANK LOAD, PROCEED AND JOIN LYNWOOD ROAD, PROCEED STRAIGHT AND TURN RIGHT INTO SIMON VER MOOTEN ROAD DROP OFF AND LOAD, PROCEED AND JOIN ZASAM STREET DROP OFF AND LOAD, PROCEED AND TURN RIGHT INTO MASAKHANE ROAD, PROCEED INTO DENNEBOOM/MAMELODI EAST TAXI RANK.

7.1.1.2 DENNEBOOM/MAMELODI EAST TAXI RANK (Origin), ERASMUS KLOOF TAXI RANK (Destination) -GPTSHMATA1919(1001MY10011Q00052099)FROM DENNEBOOM/MAMELODI EAST TAXI RANK LOAD, PROCEED INTO MASAKHANE ROAD, TURN LEFT INTO SIMON VER MOOTEN ROAD DROP OFF AND LOAD, PROCEED STRAIGHT AND TURN LEFT INTO LYNWOOD ROAD DROP OFF AND LOAD, TURN RIGHT INTO HANS STRYDOM ROAD DROP OFF AND LOAD, PROCEED AND TURN LEFT INTO DELFY STREET DROP OFF AND LOAD, PROCEED AND TURN RIGHT INTO RUBEN STEIN ROAD DROP OFF AND LOAD, PROCEED STRAIGHT INTO ERASMUS KLOOF TAXI RANK DROP OFF AND LOAD.

RETURN BACK THE SAME ROUTE, AND DROPPING OFF AND LOAD.

7.1.1.2 DENNEBOOM/MAMELODI EAST TAXI RANK (Origin), WATERKLOOF VIA LYNWOOD ROAD (BROOKLYN SHOPPING CENTRE) (Destination) - GPTSHMATA1918(1001MY1205O400052098)FROM DENNEBOOM/MAMELODI EAST TAXI RANK LOAD, PROCEED INTO MASAKHANE ROAD, PROCEED AND JOIN WATLOO ROAD, PROCEED AND JOIN WATER MEYER ROAD DROP OFF AND LOAD, PROCEED AND JOIN LYNBURG STREET DROP OFF AND LOAD, PROCEED AND TURN LEFT INTO GLENWOOD ROAD DROP OFF AND LOAD, TURN RIGHT INTO LYNWOOD ROAD DROP OFF AND LOAD, PROCEED STRAIGHT AND TURN LEFT INTO DUNCAN ROAD DROP OFF AND LOAD, TURN LEFT INTO CROWN STREET DROP OFF AND LOAD, PROCEED AND TURN RIGHT INTO BROOKLYN SHOPPING CENTRE DROP OFF AND LOAD.

RETURN BACK THE SAME ROUTE, DROP OFF AND LOAD.

7.1.1.3 DENNEBOOM/MAMELODI EAST TAXI RANK (Origin), WATERKLOOF VIA HYPERAMA (INFORMALTAXI RANK) (Destination) - GPTSHMATA1917(1001MY1205O400052097)FROM DENNEBOOM/MAMELODI EAST TAXI RANK LOAD, PROCEED INTO MASAKHANE ROAD, DROP OFF AND LOAD PROCEED AND JOIN WATLOO ROAD, DROP OFF AND LOAD, PROCEED AND JOIN WATER MEYER STREET, DROP OFF AND LOAD, TURN LEFT INTO GLENWOOD ROAD, DROP OFF AND LOAD PROCEED AND TURN RIGHT INTO INGERSOL ROAD DROP OFF AND LOAD, PROCEED AND JOIN LOIS AVENUE DROP OFF AND LOAD, PROCEED STRAIGHT AND TURN RIGHT INTO HYPERAMA SHOPPING CENTRE DROP OFF AND LOAD.

RETURN BACK THE SAME ROUTE TO DENNEBOOM/ MAMELODI EAST TAXI RANK DROP OFF AND LOAD.

7.1.1.3 DENNEBOOM STATION MAIN TAXI RANK (Origin), NEW ROAD\B3 TEMPORARY ALLOCATED TAXI RANK (Destination) - GPTSHMATA1915(1001MY13743Y00052095)FROM DENNEBOOM STATION MAIN TAXI RANK LOAD, TURN LEFT INTO TSAMAYA ROAD, TURN RIGHT INTO MAKHUBELA STREET, DROP OFF AND LOAD, TURN LEFT INTO SHABANGU STREET, DROP OFF AND LOAD, TURN RIGHT INTO SIBANDA STREET, DROP OFF AND LOAD, PROCEED AND TURN RIGHT INTO MASEHLE STREET, DROP OFF AND LOAD, TURN RIGHT INTO KUBONE STREET, DROP OFF AND LOAD,

RETURN

FROM KUBONE STREET, PROCEED INTO MAKHUBELA STREET, DROP OFF AND LOAD, PROCEED AND TURN LEFT INTO TSAMAYA ROAD, DROP OFF AND LOAD, TURN RIGHT INTO DENNEBOOM STATION MAIN TAXI RANK.DROP OFF AND LOAD.

7.1.1.3 DENNEBOOM STATION MAIN TAXI RANK (Origin), SANDS\KUBONE TEMPORARY ALLOCATED TAXI RANK (Destination) - GPTSHMATA1914(1001MY138AP600052094)FROM DENNEBOOM STATION MAIN TAXI RANK .TURN LEFT INTO TSAMAYA ROAD ,TURN RIGHT INTO MAKHUBELA STREET,DROP OFF AND LOAD ,JOIN KUBONE STREET,PROCEED INTO H.M PITJE STREET,TURN LEFT INTO TSOMO STREET DROP OFF AND LOAD,PROCEED TO BALEBOGENG CENTRE,DROP OFF AND LOAD. RETURN BACK USING THE SAME ROUTES.

7.1.1.3 DENNEBOOM STATION MAIN TAXI RANK (Origin), SANDS\MASEKO TEMPORARY ALLOCATED TAXI RANK (Destination) - GPTSHMATA1913(1001MY138EEQ00052086)FROM DENNEBOOM STATION MAIN TAXI RANK .TURN RIGHT INTO TSAMAYA ROAD PROCEED AND TURN LEFT INTO DR REBEIRO DRIVE, TURN RIGHT INTO SHABANGU STREET, AND PROCEED PASS MASEKO SHOPPING CENTRE, PROCEED AND JOIN TSOMO STREET, TURN LEFT INTO SIBANDA STREET, DROP OFF AND LOAD PROCEED TO WATERKLOOF STREET.THEN JOIN TSAMAYA ROAD, DROP OFF AND LOAD, THE PROCEED TO DENNEBOOM STATION MAIN TAXI RANK,

RETURN BACK USING THE SAME ROUTES.

7.1.1.3 DENNEBOOM/MAMELODI EAST TAXI RANK (Origin), MARABASTAD VIA GEZINA/SOUTPAN/CHAMBELIN (Destination) - GPTSHMATA1903A2(1001MY1001IF00052045)FROM DENNEBOOM TAXI RANK, TURN RIGHT INTO TSAMAYA ROAD, PROCEED TO STORMVOEL ROAD,PROCEED TO MICHAEL BRINK, TURN LEFT INTO CHAMBERLIAN ROAD, PROCEED TURN RIGHT INTO SOUTPAN ROAD,PROCEED TO BLOED STREET, OFFLOAD ONLY, TURN RIGHT INTO JERUSALEM STREET, PROCEED AND ENTER JERUSALEM TAXI RANK, OFFLOAD AND LOAD ALL THE WAY.

RETURN ROUTE:

FROM JERUSALEM TAXI RANK, LOAD, TURN RIGHT INTO BOOM STREET, PROCEED TO DR SALVAGE, PROCEED TO SOUTPAN ROAD, PROCEED AND TURN LEFT INTO SOUTPAN, PROCEED TO STORMVOEL, PROCEED TO MASAKHANE ROAD, PROCEED AND TURN RIGHT INTO ZASM STREET, TURN RIGHT INTO MASAKHANE STREET, PROCEED AND ENTER DENNEBOOM TAXI RANK, OFFLOAD AND LOAD ALL THE WAY

7.1.1.3 DENNEBOOM/MAMELODI EAST TAXI RANK (Origin), MARABASTAD VIA GEZINA/SOUTPAN/CHAMBELIN (Destination) - GPTSHMATA1903A1(1001MY1001IF00052044)FROM DENNEBOOM TAXI RANK, LOAD, TURN LEFT INTO TSAMAYA ROAD, PROCEED TO STORMVOEL, PROCEED AND TURN LEFT INTO SOUTPAN ROAD, PROCEED TO BLOED STREET, OFFLOAD ONLY, TURN RIGHT INTO JERUSALEM STREET, PROCEED AND ENTER JERUSALEM TAXI RANK, OFFLOAD AND LOAD ALL THE WAY.

RETURN ROUTE:

FROM JERUSALEM TAXI RANK, LOAD, TURN RIGHT INTO BOOM STREET, PROCEED TO DR SALVAGE, PROCEED TO SOUTPAN ROAD, PROCEED AND TURN LEFT INTO SOUTPAN, PROCEED INTO MICHAEL BRINK, PROCEED TO STORMVOEL, PROCEED TO MASAKHANE ROAD, PROCEED AND TURN RIGHT INTO ZASM STREET, TURN RIGHT INTO MASAKHANE STREET, PROCEED AND ENTER DENNEBOOM TAXI RANK, OFFLOAD AND LOAD ALL THE WAY.

7.1.1.3 DENNEBOOM/MAMELODI EAST TAXI RANK (Origin), MARABASTAD VIA GEZINA/SOUTPAN/CHAMBELIN (Destination) - GPTSHMATA1903(1001MY1001IF00052042)(A) FROM DENNEBOOM TAXI RANK, LOAD, TURN LEFT INTO TSAMAYA ROAD, PROCEED TO STORMVEOL ROAD, PROCEED TO MICHAEL BRINK STREET, TURN LEFT INTO D.F. MALAN, TURN RIGHT INTO H.F VERWOED DRIVE, PROCEED AND TURN RIGHT INTO DR SALVAGE ROAD, PROCEED TURN LEFT INTO BLOED STREET, PROCEED TURN RIGHT INTO JERUSALEM STREET, PROCEED AND ENTER JERUSALEM TAXI RANK, OFFLOAD AND LOAD ALL THE WAY.

RETURN ROUTE:

FROM JERUSALEM TAXI RANK, LOAD, PROCEED TO BOOM STREET, PROCEED AND TURN LEFT INTO DR SALVAGE STREET, PROCEED AND TURN LEFT INTO VOORTREKKER ROAD, PROCEED TURN RIGHT INTO FREDERIKA STREET, PROCEED AND STURN RIGHT INTO FRATES STREET, PROCED AND TURN LEFT INTO MICHAEL BRIK, PROCEED TO STORMVOEL ROAD, PROCEED AND TURN RIGHT INTO MASAKHANE ROAD, PROCEED AND TURN RIGHT INTO ZASM STREET, TURN RIGHT INTO MASAKHANE STREET, PROCEED AND ENTER DENNEBOOM TAXI RANK, OFFLOAD AND LOAD ALL THE WAY.

7.1.1.3 DENNEBOOM STATION MAIN TAXI RANK (Origin), BOSMAN STATION TAXI RANK (Destination) -GPTSHMATA1902(1001MY1001K100052041)FROM DENNEBOOM STATION MAIN TAXI RANK, LOAD, PROCEED STRAIGHT INTO MASAKHANE ROAD, PROCEED STRAIGHT INTO WATLOO ROAD, PROCEED STRAIGHT INTO WATERMEYER ROAD, PROCEED AND TURN RIGHT INTO N4 WEST, PROCEED STRAIGHT INTO PRETORIUS STREET, PROCEED AND TURN LEFT INTO GORDON ROAD, LOAD AND OFFLOAD, PROCEED AND TURN RIGHT INTO DUNCAN STREET, OFFLOAD ONLY, PROCEED AND TURN RIGHT INTO LYNWOOD ROAD, LOAD AND OFFLOAD, PROCEED AND TURN RIGHT INTO PARK STREET, OFFLOAD, PROCEED AND PASS LOFTUS STADIUM, PROCEED AND TURN LEFT INTO ANDRIES STREET OFFLOAD PROCEED AND TURN RIGHT INTO BOSMAN STATION MAIN TAXI RANK, LOAD AND OFFLOAD.

RETURN USING SAME ROUTE:

7.1.1.3 DENNEBOOM/MAMELODI MAIN TAXI RANK (Origin), PRETORIA CBD (Destination) -GPTSHMATA1901A1(1001MY1001OL00052038)ALTERNATIVE 1. FROM DENNEBOOM STATION MAIN TAXI RANK, PROCEED AND JOIN PRETORIUS STREET, COLBAYN, PROCEED AND TURN LEFT INTO HEMILTON ROAD, TURN RIGHT IN EASLYN STREET, PROCEED TO SUNNYSIDE, JOIN SKINNER STREET, TURN RIGHT VAN DER WALT STRET, PROCEED INTO BLOED STREET, PROCEED TO BLOED STREET MAIN TAXI RANK, OFFLOAD ONLY,

RETURN ROUTE:

FROM BLOED STREET MAIN TAXI RANK, TURN RIGHT INTO BOOM STREET, TURN RIGHT INTO PRINSLOO STREET, LOAD, PROCEED AND TURN LEFT INTO SCHOEMAN STREET, PROCEED STRAIGHT INTO N4 EAST, TURN LEFT INTO WATERMEYER STREET, PROCEED STRAIGHT INTO WATLOO ROAD, PROCEED AND TURN LEFT INTO ZASM STREET, PROCEED AND TURN RIGHT INTO MASAKHANE STREET, PROCEED AND ENTER DENNEBOOM STATION MAIN TAXI RANK. OFFLOAD AND LOAD.

7.1.1.3 DENNEBOOM STATION MAIN TAXI RANK (Origin), PRETORIA BLOED STREET MAIN TAXI RANK (Destination) -GPTSHMATA1901(1001MY1001OL00052037)FROM DENNEBOOM/MAMELODI EAST TAXI RANK, LOAD, TURN LEFT INTO TSAMAYA ROAD,PROCEED TO WATLOO ROAD, TURN RIGHT INTO OLD PRETORIA ROAD, PROCEED INTO CHURCH STREET, PROCEED AND TURN LEFT INTO PRINSLOO STREET,TURN RIGHT INTO PRETORIUS STREET, TURN RIGHT INTO VANDER WALT STREET, PROCEED AND TURN RIGHT INTO BLOED STREET TAXI RANK, OFFLOAD AND LOAD. OFFLOAD AND LOAD ALL THE WAY.

RETURN ROUTE:

FROM BLOED STREET MAIN TAXI RANK, LOAD, TURN RIGHT INTO PRINSLOO STREET, PROCEED AND TURN LEFT INTO VERMELEUN STREET, PROCEED INTO CHURCH STREET, PROCEED TO OLD PRETORIA ROAD, PROCEED AND TURN LEFT INTO WATLOO ROAD, TURN INTO ZASM STREET, TURN INTO MASAKHANE ROAD, PROCEED AND ENTER DENNEBOOM/ MAMELODI EAST TAXI RANK, OFFLOAD AND LOAD ALL THE WAY.

7.1.1.4 DENNEBOOM/MAMELODI EAST TAXI RANK (Origin), TEMBISA OAKMOOR TAXI RANK (Destination) -GPTSHMATA1932A1(1001MY1001MK10052127)FROM DENNEBOOM/MAMELODI EAST TAXI RANK LOAD, PROCEED AND JOIN MASAKHANE ROAD, PROCEED AND JOIN WATLOO ROAD, PROCEED AND JOIN WATER MEYER ROAD, TURN RIGHT INTO N4 WEST, PROCEED AND TURN LEFT INTO N1 SOUTH, PROCEED TURN LEFT INTO BOTHA AVENUE, DROP OFF AT IRENE STATION, PROCEED AND JOIN IRENE ROAD, PROCEED STRAIGHT UNTIL AT OLIFANTS FONTEIN ROAD DROP OFF, PROCEED AND PASS TEMBISA HOSPITAL DROP OFF, PROCEED AND JOIN BRIAN MAZIBUKO STREET, PROCEED STRAIGHT INTO TEMBISA OAKMOOR TAXI RANK DROP OFF AND LOAD.

RETURN BACK THE SAME ROUTE.

7.1.1.4 DENNEBOOM/MAMELODI EAST TAXI RANK (Origin), Cullinan (Oak Ave & R513) (Destination) -GPTSH(MATA)1930(1001QA1000Q210120460)FROM DENNEBOOM/ MAMELODI EAST TAXI RANK LOAD, TURN RIGHT INTO TSAMAYA ROAD, PROCEED AND TURN LEFT INTO BAVIAAN ROAD, PROCEED AND RIGHT INTO CULLINAN ROAD, PROCEED STRAIGHT INTO CULLINAN SHOPPING CENTRE DROP OFF AND LOAD, AND RETURN BACK SAME ROUTE TO DENNEBOOM /MAMELODI EAST TAXI RANK.

- 1) AOGPGP0113343 2) EM MOYO 7212031156080 4
- 3) 805 EXT 2A, SOSHANGUVE, TSHWANE, 0152 SOSHANGUVE LOCAL & LONG DISTANCE TAXI ASSOCIATION
 5) 1 x 22 (Seating)

Gazette Number: GPGTSHW 628 (20 May 2013)

- 4) LGPGP0165400 Replacement of Vehicle
- 6)
- 7.1.) Proposed List of Routes
- 7.1.1.) Minibus taxi-type service
- 7.1.1.1. RIET-GAT TAXI RANK (MABOPANE) (Origin), PRETORIA BLOED STREET RETAIL PARK MAIN TAXI RANK (Destination) - GPTSH(SOLLDTA)3505.A1(1001KJ1001MX00056690)A1 ALTERNATIVE:A1 FROM RIETGAT MAIN TAXI RANK, LOAD, TURN RIGHT INTO BUITERKANT STREET, PROCEED AND TURN LEFT INTO COMMISIONER STREET, PROCEED STRAIGHT INTO R80, PROCEED STRAIGHT AND TURN RIGHT INTO DF MALAN ROAD, TURN LEFT INTO BOOM STREET, OFFLOAD, TURN RIGHT INTO SCHUBARD STREET, OFFLOAD, TURN LEFT INTO VERMEULEN STREET, OFFLOAD, TURN LEFT INTO DU TOIT STREET, OFFLOAD, PROCEED AND TURN LEFT INTO BLOED STREET, OFFLOAD, PROCEED AND TURN RIGHT INTO BLOED STREET RETAIL PARK MAIN TAXI RANK, DROP OFF AND LOAD.

RETURN :

FROM BLOED MAIN TAXI RANK, LOAD, TURN RIGHT INTO BLOED STREET, TURN RIGHT INTO DF MALAN ROAD, TURN LEFT INTO R80, PROCEED STRAIGHT INTO COMMISSIONER STREET, PROCEED AND TURN RIGHT INTO BUITERKANT STREET, PROCEED AND TURN LEFT IINTO RIETGAT MAIN TAXI RANK. DROP OFF.

7.1.1.2. RIET-GAT TAXI RANK (MABOPANE) (Origin), WONDERPARK SHOPPING COMPLEX TAXI RANK (Destination) -GPTSH(SOLLDTA)3504(1001KJ1001UM00056697)FROM RIETGAT MAIN TAXI RANK, LOAD, TURN RIGHT INTO BUITEKANT STREET, PROCEED AND PASS COMMISIONER STREET, TURN RIGHT INTO RUTH FIRST STREET, TURN LEFT INTO M17, TURN LEFT INTO M20 (HEBRON ROAD), PROCEED AND TURN RIGHT INTO M20 (ROSSLYN ROAD), TURN RIGHT INTO PIET PRETORIUS STREET, PROCEED AND TURN LEFT INTO DE-WAAL STREET, TURN RIGHT INTO DOREEN LAAN STREET, TURN LEFT INTO FIRST AVENUE, TURN RIGHT INTO REGINALD LAAN STREET, TURN LEFT INTO DALE LAAN, DROP OFF AND LOAD, PROCEED TO AKASIA MUNICIPALITY OFFICES, OFFLOAD AND LOAD, TURN RIGHT INTO HENDRICK STREET, TURN LEFT INTO WONDERPARK SHOPPING COMPLEX, OFFLOAD AND LOAD.

RETURN BACK USING THE SAME ROUTE.

7.1.1.3. RIET-GAT TAXI RANK (MABOPANE) (Origin), PRETORIA BLOED STREET RETAIL PARK MAIN TAXI RANK (Destination) - GPTSH(SOLLDTA)3505.A4(1001KJ1001MX00056702)ALTERNATIVE:A4 FROM RIETGAT MAIN TAXI RANK, LOAD, TURN RIGHT INTO BUITERKANT STREET, PROCEED AND TURN LEFT INTO COMMISIONER STREET, PROCEED STRAIGHT INTO R80, PROCEED AND TURN RIGHT INTO DF MALAN ROAD, TURN LEFT INTO BOOM STREET, OFFLOAD, PROCEED AND TURN RIGHT INTO PAUL KRUGER, OFFOAD, TURNLEFT INTO VERMEULIN STREET, OFFLOAD, TURN LEFT INTO VANDER WALT STREET, OFFLOAD, TURN RIGHT INTO BOOM STREET, OFFLOAD, TURN RIGHT INTO PRINSLO STREET, PROCEED AND TURN RIGHT INTO BLOED STREET RATEIL PARK MAIN TAXI RANK.

RETURN :

FROM BLOED MAIN TAXI RANK, LOAD, TURN RIGHT INTO BLOED STREET, TURN RIGHT INTO DF MALAN ROAD, TURN LEFT INTO R80, PROCEED STRAIGHT INTO COMMISSIONER STREET, PROCEED AND TURN RIGHT INTO BUITERKANT STREET, PROCEED AND TURN LEFT IINTO RIETGAT MAIN TAXI RANK. DROP OFF.

7.1.1.4. RIET-GAT TAXI RANK (MABOPANE) (Origin), PRETORIA BLOED STREET RETAIL PARK MAIN TAXI RANK (Destination) - GPTSH(SOLLDTA)3505.A5(1001KJ1001MX00056709)ALTERNATIVE :A5 FROM RIETGAT MAIN TAXI RANK, LOAD, TURN RIGHT INTO BUITERKANT STREET, PROCEED AND TURN LEFT INTO COMMISIONER STREET, PROCEED STRAIGHT INTO R80, PROCEED AND OFF-RAMP LEFT INTO BREMMER STREET, OFFLOAD, PROCEED AND TURN LEFT INTO MOOT STREET, OFFLOAD, TURN RIGHT INTO DF MALAN ROAD, OFFLOAD, PROCEED AND TURN LEFT INTO BOOM STREET, OFFLOAD, PROCEED AND TURN RIGHT INTO PRINSLO STREET, OFFLOAD, TURN RIGHT INTO BLOED STREET, PROCEED AND TURN RIGHT INTO BLOED STREET MAIN TAXI RANK.

RETURN :

FROM BLOED MAIN TAXI RANK, LOAD, TURN RIGHT INTO BLOED STREET, TURN RIGHT INTO DF MALAN ROAD, TURN LEFT INTO R80, PROCEED STRAIGHT INTO COMMISSIONER STREET, PROCEED AND TURN RIGHT INTO BUITERKANT STREET, PROCEED AND TURN LEFT IINTO RIETGAT MAIN TAXI RANK. DROP OFF.

7.1.1.5. RIET-GAT TAXI RANK (MABOPANE) (Origin), SOSHANGUVE BLOCK HH (Destination) -

GPTSH(SOLLDTA)3510(1001KJ10021100056710)FROM RIETGAT MAIN TAXI RANK, LOAD, TURN LEFT INTO BUITEKANT STREET, PROCEED TO BLOCK IA TO FF, DROP OFF AND LOAD, PROCEED TO BLOCK LL AND GG, OFFLOAD AND LOAD, PROCEED TO BLOCK JJ AND HH, DROP OFF AND LOAD, TURN RIGHT INTO BLOCK HH, DROP OFF AND LOAD,

RETURN:

FROM SOSHANGUVE BLOCK HH, LOAD, PROCEED AND TURN LEFT INTO LERATO BOTTLE STORE ROAD, OFFLOAD AND LOAD, TURN LEFT INTO BUITEKANT STREET, LOAD AND OFFLOAD, PROCEED AND TURN RIGHT INTO RIETGAT MAIN TAXI RANK.

7.1.1.6. SOSHANGUVE RIETGAT MAIN TAXI RANK (Origin), SOSHANGUVE BLOCK F, G AND H. (TRANSFER) (Destination) -GPTSH(SOLLDTA)3501.A2(1001OK10020W00056711)ALTERNATIVE : FROM REITGAT MAIN TAXI RANK, LOAD, TURN RIGHT INTO BUITEKANT STREET, TURN LEFT AT GARDEN CENTRE, PROCEED STRAIGHT AND TURN LEFT INTO TOTAL GARAGE ROAD, PROCEED AND TURN RIGHT INTO HALALA ROAD, TURN RIGHT INTO COLLEGE ROAD. PROCEED STRAIGHT UNTIL TRANSFER, DROP OFF AND LOAD ALONG THE ROUTE.

RETURN BACK THE SAME ROUTE TO RIETGAT MAIN TAXI RANK.

7.1.1.7. RIET-GAT TAXI RANK (MABOPANE) (Origin), PRETORIA BLOED STREET RETAIL PARK MAIN TAXI RANK (Destination) - GPTSH(SOLLDTA)3505.A2(1001KJ1001MX00056712)ALTERNATIVE: FROM RIETGAT MAIN TAXI RANK, LOAD, TURN RIGHT INTO BUITERKANT STREET, PROCEED AND TURN LEFT INTO COMMISIONER STREET, PROCEED STRAIGHT INTO R80, PROCEED STRAIGHT AND TURN RIGHT INTO DF MALAN, TURN LEFT INTO BOOM STREET, DROP OFF, TURN RIGH INTO SCHURBAT STREET, DROP OFF ONLY, TURN LEFT INTO VERMEULEN STREET, DROP OFF, PROCEED STRAIGHT AND TURN LEFT INTO BEATRIX STREET, DROP OFF, TURN RIGHT INTO DR SAVAGE ROAD, DROP OFF, PROCEED AND TURN RIGHT INTO BLOED STREET, DROP OFF, PROCEED AND TURN RIGHT INTO BLOED STREET MAIN TAXI RANK, DROP OFF AND LOAD.

RETURN :

FROM BLOED MAIN TAXI RANK, LOAD, TURN RIGHT INTO BLOED STREET, TURN RIGHT INTO DF MALAN ROAD, TURN LEFT INTO R80, PROCEED STRAIGHT INTO COMMISSIONER STREET, PROCEED AND TURN RIGHT INTO BUITERKANT STREET, PROCEED AND TURN LEFT IINTO RIETGAT MAIN TAXI RANK. DROP OFF.

7.1.1.8. RIET-GAT TAXI RANK (MABOPANE) (Origin), PRETORIA BLOED STREET RETAIL PARK MAIN TAXI RANK (Destination) - GPTSH(SOLLDTA)3505.A3(1001KJ1001MX00056713)ALTERNATIVE :

FROM RIETGAT MAIN TAXI RANK, LOAD, TURN RIGHT INTO BUITERKANT STREET, PROCEED AND TURN LEFT INTO COMMISIONER STREET, PROCEED UNTIL R80, PROCEED STRAIGHT AND TURN RIGHT INTO DF MALAN ROAD, TURN LEFT INTO BOOM STREET, OFFLOAD, TURN RIGHT INTO SCHURBAT STREET, DROP OFF ONLY, TURN LEFT INTO VERMEULEN STREET, OFFLOAD, PROCEED AND TURN LEFT INTO BEATRIX STREET, OFFLOAD, PROCEED AND TURN LEFT INTO PROES STREET, OFFLOAD, TURN RIGHT INTO DU TOIT STREET, OFFLOAD, PROCEED STRAIGHT AND JOIN BLOED STREET, TURN RIGHT INTO BLOED STREET MAIN TAXI RANK. DROP OFF AND LOAD.

RETURN :

FROM BLOED MAIN TAXI RANK, LOAD, TURN RIGHT INTO BLOED STREET, TURN RIGHT INTO DF MALAN ROAD, TURN LEFT INTO R80, PROCEED STRAIGHT INTO COMMISSIONER STREET, PROCEED AND TURN RIGHT INTO BUITERKANT STREET, PROCEED AND TURN LEFT IINTO RIETGAT MAIN TAXI RANK. DROP OFF.

7.1.1.9. RIET-GAT TAXI RANK (MABOPANE) (Origin), PRETORIA BELLE OMBRE MAIN TAXI RANK (Destination) -GPTSH(SOLLDTA)3506(1001KJ1001R800056714)FROM RIETGAT MAIN TAXI RANK, LOAD, TURN RIGHT INTO BUITERKANT STREET, PROCEED AND TURN LEFT INTO COMMISIONER STREET, PROCEED STRAIGHT INTO R80, OFF RAMP AND TURN LEFT INTO BREMMER STREET, OFFLOAD, PROCEED AND TURN LEFT INTO MOOT STREET, OFFLOAD, TURN RIGHT INTO DF MALAN ROAD, OFFLOAD, PROCEED AND TURN LEFT INTO BOOM STREET, OFFLOAD, PROCEED AND TURN LEFT INTO PORTGITER STREET, OFFLOAD, PROCEED AND TURN RIGHT INTO BELLE OMBRE PLAZA MAIN TAXI RANK, DROP OFF AND LOAD.

RETURN:

FROM BELLE OMBRE PLAZA MAIN TAXI RANK, LOAD, PROCEED STRAIGHT INTO SCHUBARD STREET, TURN RIGHT INTO BLOED STREET, PROCEED AND TURN RIGHT INTO DF MALAN ROAD, PROCEED AND TURN LEFT INTO R80, PROCEED STRAIGHT INTO COMMISSIONER STREET, OFFLOAD, PROCEED AND TURN RIGHT INTO BUITERKANT STREET, OFFLOAD, PROCEED AND TURN LEFT INTO RIETGAT MAIN TAXI RANK.

7.1.1.1 RIET-GAT TAXI RANK (MABOPANE) (Origin), BELLE OMBRE STATION MAIN TAXI RANK (Destination) -GPTSH(SOLLDTA)3506.A1(1001KJ1001RA00056715)ALTERNATIVE: FROM RIETGAT MAIN TAXI RANK, LOAD, TURN RIGHT INTO BUITERKANT STREET, PROCEED AND TURN LEFT

2

INTO COMMISIONER STREET, PROCEED STAIGHT INTO R80, OFF RAMP AND TURN LEFT INTO BREMMER STREET, OFFLOAD, PROCEED AND TURN LEFT INTO MOOT STREET, OFFLOAD, TURN RIGHT INTO DF MALAN ROAD, OFFLOAD, PROCEED AND TURN LEFT INTO BOOM STREET, OFFLOAD, PROCEED AND TURN LEFT INTO COWIE STREET, PROCEED AND TURN RIGHT INTO BELLE OMBRE STATION MAIN TAXI RANK, DROP OFF AND LOAD.

RETURN:

FROM BELLE OMBRE MAIN TAXI RANK, LOAD, TURN LEFT INTO COWIE STREET, TURN RIGHT INTO BLOED STREET, PROCEED AND TURN RIGHT INTO DF MALAN ROAD, TURN LEFT INTO MABOPANE HIGH-WAY (R80), PROCEED STAIGHT INTO COMMISIONER STREET, OFFLOAD, PROCEED AND TURN RIGHT INTO BUITERKANT STREET, OFFLOAD, PROCEED AND TURN LEFT INTO RIETGAT MAIN TAXI RANK, DROP OFF AND LOAD.

7.1.1.1 RIET-GAT TAXI RANK (MABOPANE) (Origin), PRETORIA BLOED STREET RETAIL PARK MAIN TAXI RANK (Destination) - GPTSH(SOLLDTA)3507(1001KJ1001MX00056716)FROM RIETGAT MAIN TAXI RANK, LOAD, TURN RIGHT INTO BUITERKANT STREET, PROCEEED AND TURN LEFT INTO COMMISIONER STREET, PROCEED STRAIGHT INTO R80, TURN LEFT INTO MOPANE ROAD, TURN RIGHT INTO SOUTPAN ROAD (M35), OFFLOAD, PROCEEED TO ONDERSTERPOORT HOSPITAL, OFFLOAD, TURN LEFT INTO R566, PROCEED AND TURN RIGHT INTO M1 SOUTH, PROCEED TO PRETORIA ROAD, DROP OFF AND LOAD, PROCEED AND TURN RIGHT INTO PAUL KRUGER STREET, OFFLOAD AND LOAD, TURN LEFT INTO BOOM STREET, OFFLOAD, TURN RIGHT INTO PRINSLOO STREET, OFFLOAD, TURN RIGHT INTO BLOED STREET, PROCEED AND TURN RIGHT INTO STREET MAIN TAXI RANK, DROP OFF AND LOAD.

RETURN:

FROM BLOED STREET MAIN TAXI RANK, LOAD, TURN RIGHT INTO BLOED STREET, TURN RIGHT INTO PAUL KRUGER STREET, PROCEED STRAIGHT INTO MANSFIELD ROAD OR PAULKRUGER STREET, OFFLOAD, PROCEED AND STRAIGHT INTO DF MALAN ROAD, TURN LEFT INTO R566, TURN RIGHT INTO M35 (SOUTPAN ROAD), OFFLOAD, TURN LEFT INTO MOPANE ROAD, OFFLOAD, TURN RIGHT INTO COMMISIONER STREET, OFFLOAD, PROCEED AND TURN RIGHT INTO BUITERKANT STREET, OFFLOAD, PROCEED AND TURN LEFT INTO RIETGAT MAIN TAXI RANK.

7.1.1.1 RIET-GAT TAXI RANK (MABOPANE) (Origin), PRETORIA BLOED STREET RETAIL PARK MAIN TAXI RANK (Destination) - GPTSH(SOLLDTA)3507.A1(1001KJ1001MX00056717)ALTERNATIVE: FROM RIETGAT MAIN TAXI RANK, LOAD, TURN RIGHT INTO BUITERKANT STREET, PROCEEED, TURN LEFT INTO COMMISIONER STREET, PROCEED STRAIGHT INTO R80, TURN LEFT INTO MOPANE ROAD, TURN RIGHT INTO SOUTPAN ROAD (M35), OFFLOAD, PROCEED TO ONDERSTERPOORT HOSPITAL, OFFLOAD, TURN LEFT INTO R556, PROCEED AND TURN RIGHT INTO M1, PROCEED AND PASS PRETORIA ROAD, DROP OFF AND LOAD, PROCEED AND TURN RIGHT INTO PAUL KRUGER STREET, DROP OFF AND LOAD, PROCEED AND TURN LEFT INTO VERMEULIN STREET, OFFLOAD, TURN LEFT INTO VAN DER WALT STREET, OFFLOAD, TURN RIGHT INTO BOOM STREET, OFFLOAD, TURN RIGHT INTO PRINSLOO STREET, OFFLOAD, PROCEED AND TURN RIGHT INTO BLOED STREET RETAIL PARK MAIN TAXI RANK, DROP OFF AND LOAD.

RETURN:

FROM BLOED STREET MAIN TAXI RANK, LOAD, TURN RIGHT INTO BLOED STREET, TURN RIGHT INTO PAUL KRUGER STREET, PROCEED STRAIGHT INTO MANSFIELD ROAD OR PAUL KRUGER STREET, PROCEED STRAIGHT INTO DF MALAN ROAD, TURN LEFT INTO R566, TURN RIGHT INTO M35 SOUTPAN ROAD, OFFLOAD, TURN LEFT INTO MOPANE ROAD, OFFLOAD, TURN RIGHT INTO COMMISIONER STREET, OFFLOAD, PROCEED AND TURN RIGHT INTO BUITERKANT STREET OFFLOAD, PROCEED AND TURN LEFT INTO RIETGAT MAIN TAXI RANK.

ALTERNATIVE RETURN:

FROM BLOED STREET MAIN TAXI RANK, LOAD, TURN RIGHT INTO BLOED STREET, TURN RIGHT INTO PAUL KRUGER STREET, PROCEED STRAIGHT INTO MANSFIELD ROAD OR PAULKRUGER STREET, PROCEED STRAIGHT INTO DF MALAN ROAD, TURN LEFT INTO R566, PROCEED STRAIGHT AND TURN LEFT INTO R80, PROCEED STRAIGHT INTO COMMISINER STREET, OFFLOAD, TURN RIGHT INTO BUITERKANT STREET, OFFLOAD, PROCEED AND TURN LEFT INTO RIETGAT MAIN TAXI RANK.

7.1.1.1 RIET-GAT TAXI RANK (MABOPANE) (Origin), PRETORIA BLOED STREET RETAIL PARK MAIN TAXI RANK (Destination) - GPTSH(SOLLDTA)3507.A3(1001KJ1001MX00056719)ALTERNATIVE: FROM RIETGAT MAIN TAXI RANK, LOAD, TURN RIGHT INTO BUITEKANT STREET, PROCEED AND TURN LEFT INTO RUTH FIRST ROAD, PROCEED TO BLOCK UU, WW, LKK, LOAD, PROCEED AND TURN LEFT INTO M20, LOAD, TURN RIGHT INTO BLOCK XX, LOAD, TURN RIGHT INTO THAPELO KHUNGWANA FUNERAL PARLOUR, LOAD, TURN RIGHT WITHIN BLOCK XX AND PROCEED TO WHITE HOUSE, LOAD, PROCEED TO BIG TIME CELL C, LOAD, TURN RIGHT INTO LETLAPENG PASSAGE, LOAD, TURN LEFT NEXT TO MASHIPISANE SHOP, LOAD, TURN RIGHT INTO UMPHOKO STREET, LAOD, TURN RIGHT INTO UMPHAFA STREET, LAOD, TURN AT PAULINE TACK SHOP, LOAD, TURN RIGHT INTO M20, TURN LEFT INTO R80, PROCEED AND TURN RIGHT INTO DF MALAN ROAD, TURN LEFT INTO BOOM STREET, OFFLOAD, TURN RIGHT INTO PRINSLOO STREET, OFFLOAD, TURN RIGHT INTO BLOED STREET, OFFLOAD, PROCEED AND TURN RIGHT INTO BLOED STREET MAIN TAXI RANK. OFFLOAD AND LOAD.

RETURN:

FROM BLOED STREET MAIN TAXI RANK, LOAD, TURN RIGHT INTO BLOED STREET, TURN RIGHT INTO DF MALAN ROAD, TURN LEFT INTO R80, PROCEED AND TURN LEFT INTO M20 (HEBRON ROAD), TURN LEFT INTO BLOCK XX, OFFLOAD, TURN RIGHT INTO THAPELO KHUNGWANA FUNERAL PARLOUR, OFFLOAD, TURN RIGHT AND PROCEED STRAIGHT TO WHITE HOUSE, OFFLOAD, PROCEED TO BIG TIME CELL C, OFFLOAD, TURN RIGHT AND TURN LEFT INTO LETLAPENG, OFFLOAD, TURN LEFT NEXT TO MASHIPISANE SHOP, OFFLOAD, TURN RIGHT INTO UMPHOKO STREET, OFFLOAD, TURN RIGHT INTO UMPHAFA STREET, OFFLOAD, TURN LEFT AND RIGHT INTO RETHUSASECHABA TUCK SHOP, OFFLOAD, PROCEED TO THANDABANTU TUCK SHOP OFFLOAD, MAKE A U-TURN TURN AT PAULINE TACK SHOP, TURN LEFT INTO M20, PROCEED AND TURN RIGHT INTO BLCKS UU AND WW, PROCEED STRAIGHT INTO BUITEKANT STREET, PROCEED AND CROSS COMMISSIONER STREET, PROCEED AND TURN LEFT INTO RIETGAT MAIN TAXI RANK. OFFLOAD AND LOAD.

7.1.1.1 RIET-GAT TAXI RANK (MABOPANE) (Origin), PRETORIA BLOED STREET RETAIL PARK MAIN TAXI RANK (Destination) - GPTSH(SOLLDTA)3505(1001KJ1001MX00056687)FROM RIETGAT MAIN TAXI RANK, LOAD, TURN RIGHT INTO BUITERKANT STREET, PROCEED AND TURN LEFT INTO COMMISIONER STREET, PROCEED STRAIGHT INTO R80, PROCEED STRAIGHT AND TURN RIGHT INTO DF MALAN ROAD, TURN LEFT INTO BOOM STREET, OFFLOAD, TURN RIGH INTO SCHURBAT STREET, DROP OFF ONLY, TURN LEFT INTO VERMEULEN STREET, DROP OFF, TURN LEFT INTO VAN DER- WALT STREET, DROP OFF ONLY, TURN RIGHT INTO BOOM STREET, DROP OFF, TURN RIGHT INTO PRINSLO STREET, TURN RIGHT INTO BLOED STREET, PROCEED AND TURN RIGHT INTO BLOED STREET RETAIL PARK MAIN TAXI RANK. DROP OFF AND LOAD.

RETURN :

FROM BLOED MAIN TAXI RANK, LOAD, TURN RIGHT INTO BLOED STREET, TURN RIGHT INTO DF MALAN ROAD, TURN LEFT INTO R80, PROCEED STRAIGHT INTO COMMISSIONER STREET, PROCEED AND TURN RIGHT INTO BUITERKANT STREET, PROCEED AND TURN LEFT IINTO RIETGAT MAIN TAXI RANK. DROP OFF.

7.1.1.1 RIET-GAT TAXI RANK (MABOPANE) (Origin), AKASIA STATION MAIN TAXI RANK (Destination) -GPTSH(SOLLDTA)3503(1001KJ10020Y00056685)FROM RIETGAT MAIN TAXI RANK, LOAD, TURN RIGHT INTO BUITEKANT STREET, PROCEED AND PASS COMMISIONER STREET, TURN RIGHT INTO RUTH FIRST STREET, TURN LEFT INTO M17, TURN LEFT INTO M20 (HEBRON ROAD), PROCEED AND TURN RIGHT INTO M20 (ROSSLYN ROAD), TURN RIGHT INTO PIET PRETORIUS STREET, PROCEED AND TURN LEFT INTO DE-WAAL STREET, TURN RIGHT INTO DOREEN LAAN STREEET, PROCEED AND TURN LEFT INTO FRED OTTO STREET, PROCEED AND ENTER AKASIA STATION MAIN TAXI RANK, DROP OFF AND LOAD.

RETURN USING SAME ROUTE

7.1.1.1 RIET-GAT TAXI RANK (MABOPANE) (Origin), SOSHANGUVE BLOCK F, G AND H. (TRANSFER) (Destination) -GPTSH(SOLLDTA)3511(1001KJ10020W00056722)3511 FROM REITGAT MAIN TAXI RANK, LOAD, TURN RIGHT INTO BUITERKANT STREET, DROP OFF AND LOAD, TURN LEFT INTO GARDEN CENTER ROAD, OFFLOAD AND LOAD, PROCEED BETWEEN BLOCK AA AND F, OFFLOAD AND LOAD, TURN LEFT INTO TOTAL GARAGE ROAD, OFFLOAD AND LOAD, TURN RIGHT INTO HALALA ROAD, DROP OFF AND LOAD, PROCEED AND TURN RIGHT INTO COLLEGE ROAD, PROCEED UNTIL TRANSFER, OFFLOAD AND LOAD.

RETURN BACK THE SAME ROUTE

7.1.1.1 RIET-GAT TAXI RANK (MABOPANE) (Origin), SOSHANGUVE BLOCK F, G AND H. (TRANSFER) (Destination) -GPTSH(SOLLDTA)3512(1001KJ10020W00056726)FROM SOSHANGUVE REITGAT MAIN TAXI RANK, LOAD, PROCEED STRAIGHT INTO CARAVAN ROAD, TURN LEFT INTO SOSHANGUVE BLOCK BB, PROCEED ACROSS FOURWAY STOP, PROCEED INTO BLOCK DD, OFFLOAD AND OFFLOAD, PROCEED AND MAKE A U-TURN AT CIRCLE, OFFLOAD AND LOAD.

RETURN USING SAME ROUTE:

3512.A1 ALTERNATIVE:A1

FROM SOSHANGUVE RIETGAT MAIN TAXI RANK, LOAD, PROCEED STRAIGHT INTO CARAVAN ROAD, OFFLOAD AND LOAD, TURN LEFT BETWEEN BLOCK BB AND DD, OFFLOAD AND LOAD, TURN RIGHT INTO BLOCK DD, OFFLOAD AND LOAD, PROCEED AND MAKE AU-TURN AT END OF ROAD CIRCLE, DROP OFF AND LOAD,

RETURN

FROM BLOCK DD END OF ROAD CIRCLE, PROCEED AND TURN RIGHT BETWEEN BLOCK DD AND BB, OFFLOAD AND LOAD, PROCEED AND TURN LEFT INTO MASHAMAITE GARAGE ROAD, OFFLOAD AND LOAD, PROCEED AND TURN LEFT INTO BUITERKANT STREET, PROCEED AND TURN RIGHT INTO RIETGAT MAIN TAXI RANK, OFFLOAD AND LOAD.

7.1.1.1 RIET-GAT TAXI RANK (MABOPANE) (Origin), SOSHANGUVE BLOCK P AND Y (Destination) -GPTSH(SOLLDTA)3513(1001KJ10021200056728)FROM SOSHANGUVE RETGAT MAIN TAXI RANK, LOAD, TURN LEFT INTO BUITEKANT STREET, PROCEED AND TURN RIGHT IN TO MASHAMAITE GARAGE ROAD, OFFLOAD AND LOAD, PROCEED AND TURN RIGHT INTO BLOCK SS, OFFLOAD AND LOAD, PROCEED STRAIGHT AND TURN LEFT INTO BLOCK P, OFFLOAD AND LOAD, PROCEED STRAIGHT INTO BLOCK Y, DROP OFF AND LOAD, TURN LEFT WITHIN BLOCK Y, OFFLOAD AND LOAD,

RETURN

FROM SOSHANGUVE BLOCK Y, LOAD, PROCEED INTO BLOCK P, TURN LEFT INTO MASHAMAITE ROAD, OFFLOAD AND LOAD, TURN LEFT INTO BUITERKANT STREET, OFFLOAD AND LOAD, PROCEED AND TURN RIGHT INTO RIETGAT MAIN TAXI RANK, DROP OFF AND LOAD.

7.1.1.1 RIET-GAT TAXI RANK (MABOPANE) (Origin), SOSHANGUVE BLOCK MM (Destination) -GPTSH(SOLLDTA)3514(1001KJ10021300056729)FROM SOSHANGUVE RETGAT MAIN TAXI RANK, LOAD, TURN LEFT INTO BUITEKANT STREET, PROCEED AND TURN RIGHT IN TO MASHAMAITE GARAGE ROAD, OFFLOAD AND LOAD, PROCEED AND TURN RIGHT INTO BLOCK SS, OFFLOAD AND LOAD, PROCEED STRAIGHT AND TURN LEFT INTO BLOCK P, OFFLOAD AND LOAD, PROCEED STRAIGHT INTO BLOCK Y, DROP OFF AND LOAD, TURN LEFT WITHIN BLOCK Y, OFFLOAD AND LOAD, PROCEED STRAIGHT AND TURN LEFT AT INTERSECTION, TURN LEFT INTO BLOCK MM, DROP OFF AND LOAD WITHIN BLOCK MM.

RETURN USING SAME ROUTE (OFFLOAD AND LOAD ALL THE WAY)

- 7.1.1.2 RIET-GAT TAXI RANK (MABOPANE) (Origin), SOSHANGUVE BLOCK KK, R, S, X AND P (Destination) -GPTSH(SOLLDTA)3515(1001KJ10021400056731)FROM RIETGAT MAIN TAXI RANK, LOAD, PROCEED AND TURN LEFT INTO BUITEKANT STREET, TURN RIGHT INTO MASHAMAITE ROAD, PROCEED TO BLOCK KK, OFFLOAD AND LOAD, TURN LEFT INTO BLOCK KK, TURN LEFT INTO SOUTPAN ROAD, PROCEED AND TURN RIGHT BETWEEEN BLOCK S AND R, OFFLOAD AND LOAD, PROCEED AND TURN RIGHT BETWEEN BLOCK R AND X, OFFLOAD AND LOAD, PROCEED AND TURN RIGHT BETWEEEN BLOCK R AND LOAD, PROCEED AND CROSS SOUTPAN ROAD, PROCEED STRAIGHT INTO MASHAMAITE ROAD, TURN LEFT INTO BUITEKANT STREET, OFFLOAD AND LOAD, PROCEED AND TURN RIGHT INTO RIETGAT MAIN TAXI RANK.
- 7.1.1.2 RIET-GAT TAXI RANK (MABOPANE) (Origin), SOSHANGUVE BLOCK X (Destination) -GPTSH(SOLLDTA)3516(1001KJ10021500056733)FROM RIETGAT MAIN TAXI RANK, LOAD, TURN LEFT INTO BUITEKANT STREET, TURN RIGHT INTO MASHAMAITE ROAD, OFFLOAD AND LOAD, PROCEED TO BLOCK KK, OFFLAOD AND LOAD, PROCEED AND TURN LEFT INTO M35, PROCEED AND TURN RIGHT BETWEEN BLOCK S AND R, PROCEED STRAIGHT AND ENTER SOSHANGUVE BLOLCK X, PROCEED AND CIRCULATE WITHIN BLOCK X, OFFLOAD AND LOAD,

RETURN WITH THE SAME ROUTE BACK TO RIETGAT TAXI RANK, OFFLOADING AND LOAD ALL THE WAY.

7.1.1.2 RIET-GAT TAXI RANK (MABOPANE) (Origin), SOSHANGUVE BLOCK S AND W (Destination) -GPTSH(SOLLDTA)3517(1001KJ10021600056734)FROM RIETGAT MAIN TAXI RANK, LOAD, PROCEED AND TURN LEFT INTO BUITEKANT STREET, TURN RIGHT INTO MASHAMAITE ROAD, PROCEED TO KK, OFFLOAD AND LOAD, PROCEED AND TURN LEFT INTO SOUTPAN ROAD (M35), OFFLOAD AND LOAD, TURN RIGHT AND PROCEED BETWEEN BLOCK S AND R, OFFLOAD AND LOAD, TURN LEFT BETWEEN BLOCK S AND W, PROCEED AND TURN RIGHT INTO BLOCK W, OFFLOAD AND LOAD,

RETURN

FROM SOSHANGUVE BLOCK S AND W, LOAD, PROCEED AND TURN RIGHT BETWEEN S AND R, OFFLOAD AND LOAD, PROCEED AND TURN LEFT INTO SOUTPAN ROAD, OFFLOAD AND LOAD, TURN RIGHT INTO MASHAMAITE ROAD, OFFLOAD AND LOAD, TURN RIGHT INTO BUITEKANT ROAD, OFFLOAD AND LOAD, PROCEED AND TURN RIGHT INTO RIETGAT MAIN TAXI RANK, OFFLOAD AND LOAD

7.1.1.2 RIET-GAT TAXI RANK (MABOPANE) (Origin), SOSHANGUVE BLOCK FF, GG AND PP (Destination) -GPTSH(SOLLDTA)3518(1001KJ10021700056735)FROM RIETGAT MAIN TAXI RANK, LOAD, PROCEED AND TURN LEFT INTO BUITEKANT STREET, PROCEED AND TURN RIGHT INTO MASHAMAITE STREET, OFFLOAD AND LOAD, TURN LEFT INTO BLOCK FF, OFFLOAD AND LOAD, PROCEED AND TURN LEFT BETWEEN BLOCK FF AND GG, OFFLOAD AND LAOD, TURN RIGHT INTO BLOCK GG, OFFLOAD AND LOAD, PROCEED AND TURN RIGHT MANGOPE HIGHWAY, PROCEED AND TURN LEFT BETWEEN BLOCK HH AND CHRIS- HANI, OFFLOAD AND LOAD, PROCEED AND TURN RIGHT INTO BLOCK PP, OFFLOAD AND LOAD,

RETURN

FROM SOSHANGUVE CHRIS HANI (BLOCK PP), LOAD, PROCEED TO BLOCK HH, OFFLOAD AND LOAD, TURN LEFT BETWEEN BLOCK HH AND JJ, OFFLOAD AND LOAD, PROCEED STRAIGHT INTO BUITEKANT STREET, OFFLOAD AND LOAD, PROCEED AND TURN RIGHT INTO RIETGAT MAIN TAXI RANK, OFFLOAD AND LOAD.

7.1.1.2 RIET-GAT TAXI RANK (MABOPANE) (Origin), SOSHANGUVE BLOCK T AND V (Destination) -GPTSH(SOLLDTA)3519(1001KJ10021800056736)FROM RIETGAT MAIN TAXI RANK, LOAD, PROCEED AND TURN LEFT INTO BUITEKANT STREET, PROCEED AND TURN RIGHT INTO MASHAMAITE STREET, PROCEED AND TURN LEFT INTO SOUTPAN ROAD, PROCEED STRAIGHT UNTIL STOOTSKOOL, OFFLOAD AND LOAD, TURN RIGHT INTO HAMMANSKRAAL ROAD, TURN LEFT INTO BLOCK T, OFFLOAD AND LOAD, PROCEED AND TURN RIGHT INTO BLOCK V, OFFLOAD AND LOAD,

RETURN

FROM SOSHANGUVE BLOCK V, PROCEED AND TURN RIGHT INTO HAMMANSKRAAL ROAD, PROCEED AND TURN LEFT INTO BLOCKS W, R, X, Y, P, S, MM, OFFLOAD AND LOD, TURN RIGHT INTO SOUTPAN ROAD, TURN LEFT INTO MASHAMAITE ROAD, PROCEED STRAIGHT AND TURN RIGHT INTO RIETGAT MAIN TAXI RANK, OFFLOAD AND LOAD, ALL THE WAY.

7.1.1.2 RIET-GAT TAXI RANK (MABOPANE) (Origin), SOSHANGUVE BLOCK T AND V (Destination) -GPTSH(SOLLDTA)3520(1001KJ10021800056737)FROM RIETGAT MAIN TAXI RANK, LOAD, TURN LEFT INTO BUITEKANT STREET, PROCEED AND TURN RIGHT INTO MASHAMAITE ROAD, PROCEED STRAIGHT UNTIL BLOCK DD CROSSROAD, TURN LEFT INTO BLOCK FF OUTLINE, PROCEED AND TURN RIGHT INTO HAMMANSKRAL ROAD, PROCEED AND TURN LEFT INTO BLOCK T, OFFLOAD AND LOAD, PROCEED AND TURN RIGHT INTO BLOCK V, PROCEED AND TURN RIGHT INTO HAMMANSKRAAL ROAD,

RETURN

ROM SOSHANGUVE BLOCK V, PROCEED AND TURN RIGHT INTO HAMMANSKRAAL ROAD, PROCEED AND TURN LEFT INTO BLOCKS W, R, X, Y, P, S, MM, OFFLOAD AND LOD, TURN RIGHT INTO SOUTPAN ROAD, TURN LEFT INTO MASHAMAITE ROAD, PROCEED STRAIGHT AND TURN RIGHT INTO RIETGAT MAIN TAXI RANK, OFFLOAD AND LOAD, ALL THE WAY.

- 7.1.1.2 RIET-GAT TAXI RANK (MABOPANE) (Origin), SOUTPAN TEMPORARY ALLOCATED TAXI RANK (Destination) -GPTSH(SOLLDTA)3521(1001KJ10021900056738)FROM RIETGAT MAIN TAXI RANK, LOAD, PROCEED AND TURN LEFT INTO BUITEKANT STREET, PROCEED AND TURN RIGHT INTO MASHAMAITE ROAD, PROCEED STRAIGHT UNTIL BLOCK DD CROSSROAD, TURN LEFT INTO BLOCK FF OUTLINE, PROCEED AND TURN RIGHT INTO HAMMANSKRAL ROAD, TURN LEFT INTO M35, PROCEED STRAIGHT UNTIL SOUTPAN TRADING STORE, OFFLOAD AND LOAD, TURN RIGHT INTO SOSHANGUVE SOUTPAN SECTION, PROCEED TO SOUTPAN TEMPORARY ALLOCATED TAXI RANK, DROP OFF AND LOAD. RETURN USING SAME ROUTE:
- 7.1.1.2 RIET-GAT TAXI RANK (MABOPANE) (Origin), GA-RANKUWA MAIN TAXI RANK (Destination) -GPTSH(SOLLDTA)3522(1001KJ10021A00056739)FROM RIETGAT MAIN TAXI RANK, LOAD, TURN RIGHT INTO BUITERKANT STREET, PROCEED AND TURN RIGHT INTO COMMISIONER STREET, PROCEED UNTIL WALTER GARAGE, TURN LEFT BETWEEN BLOCK A AND B, DROP OFF ONLY, PROCEED INTO GARANKUWA ZONE 16, PROCEED TO RAMOGODU SECTION, OFFLOAD, TURN LEFT INTO TAILUS STATION, OFFLOAD, PROCEED AND TURN RIGHT INTO HOSPITAL ROAD, OFFLOAD, PROCEED AND TURN LEFT INTO GEORGE MOKHARI HOSPITAL MAIN TAXI RANK, DROP OFF AND LOAD.

RETURN BACK THE SAME ROUTE.

- 7.1.1.2 RIET-GAT TAXI RANK (MABOPANE) (Origin), GA-RANKUWA GEORGE MUKHARI HOSPITAL TAXI RANK (Destination) - GPTSH(SOLLDTA)3522.A1(1001KJ1001ON00056740)ALTERNATIVE: FROM RIETGAT MAIN TAXI RANK, LOAD, TURN RIGHT INTO BUITERKANT STREET, PROCEED AND TURN RIGHT INTO COMMISIONER STREET, PROCEED UNTIL WALTER GARAGE, TURN LEFT BETWEEN BLOCK A AND B, PROCEED UNTIL OLD BUS TERMINUS, TURN LEFT AND PROCEED AND PROCEED AND TURN RIGHT INTO LOVEDAY STREET AT TRAFFIC CIRCLE, TURN LEFT INTO MORULA SUN ROAD, PROCEED TO HEBRON ROAD, DROP OFF ONLY, PROCEED AND TURN LEFT INTO OK SHOPPING CENTRE, DROP OFF ONLY, PROCEED STRAIGHT AND JOIN GEORGE MOKHARI ROAD, PROCEED STRAIGHT AND TURN LEFT INTO GEORGE MOKHARI HOSPITAL MAIN TAXI RANK. DROP OFF AND LOAD, RETURN BACK USING SAME ROUTE.
- 7.1.1.2 RIET-GAT TAXI RANK (MABOPANE) (Origin), Ga-Rankuwa Hospital (Ga-Rankuwa) (Destination) -GPTSH(SOLLDTA)3522.A2(1001KJ1000MP00056741)ALTERNATIVE: FROM REITGAT MAIN TAXI RANK, LOAD, TURN RIGHT INTO BUITERKANT STREET, TURN RIGHT INTO RUTH FIRST ROAD, TURN LEFT INTO M17, PROCEED STRAIGHT AND TURN RIGHT INTO GEORGE MOKHARI ROAD, PROCEED AND TURN RIGHT INTO GEORGE MOKHARI MAIN TAXI RANK ENTER MAIN TAXI RANK, DROP OFF AND LOAD,

RETURN BACK USING THE SAME ROUTE.

7.1.1.3 RIET-GAT TAXI RANK (MABOPANE) (Origin), SOSHANGUVE EXTENSION 10 (Destination) -GPTSH(SOLLDTA)3523(1001KJ10021B00056742)FROM REITGAT MAIN TAXI RANK, LOAD, TURN RIGHT INTO BUITEKANT STREET, TURN RIGHT INTO RUTH FIRST ROAD, TURN LEFT INTO M17, TURN LEFT INTO BLOCK TT SHOPPING COMPLEX, PROCEED TO REFITLHILEPELE PRIMARY SCHOOL, OFFLOAD AND LOAD, TURN RIGHT INTO COLLEN TAVERN, OFFLOAD AND LOAD, TURN LEFT INTO MADIBA PRIMARY SCHOOL, OFFLOAD AND LOAD, PROCEED AND PASS DITAUNG SECTION NEXT TO ZCC CHURCH, TURN RIGHT INTO EXTENTION 3, OFFLOAD AND LOAD, PROCEED STRAIGHT UNTIL M20 CROSS ROAD, TURN RIGHT INTO KOPANONG RAILWAY STATION, DROP OFF AND LOAD, TURN RIGHT INTO SOSHANGUVE EXTENTION 4, DROP OFF AND LOAD, PROCEED TO PHOMOLONG STATION, OFFLOAD AND LOAD, TURN LEFT INTO M20, PROCEED UNTIL SOSHANGUVE EXTENTION 5, DROP OFF AND LOAD, TURN LEFT INTO SOSHANGUVE EXTENTION 9, DROP OFF AND LOAD, TURN RIGHT INTO EXTENTION 10, DROP OFF AND LOAD, PROCEED STRAIGHT AND PASS TUMISANG DAY CARE CENTRE, PROCEED TO BOIPELO DAY CARE CENTRE, DROP OFF AND LOAD, PROCEED TO KGETHEGO DAY CARE CENTRE, DROP OFF AND LOAD, PROCEED TO AYANDA PRIMARY SCHOOL, OFFLOAD AND LOAD, PROCEED TO NEW SOUTH AFRICA HARDWARE, OFFLOAD AND LOAD, TURN LEFT INTO SOSHANGUVE EXTENTION 2, OFFLOAD AND LOAD, PROCEED AND TURN RIGHT INTO SOSHANGUVE EXTENTION 2, OFFLOAD AND LOAD, PROCEED TO AYANDA PRIMARY SCHOOL, OFFLOAD AND LOAD, DROP OFF AND LOAD, PROCEED AND TURN RIGHT INTO ITUMELENG PRIMARY SCHOOL ROAD, DROP OFF AND LOAD, TURN LEFT INTO SEKHIKHUNI STREET, PROCEED STRAIGHT AND JOIN M17, DROP OFF AND LOAD, TURN LEFT INTO SEKHIKHUNI STREET, PROCEED STRAIGHT AND JOIN M17, DROP OFF AND LOAD, TURN LEFT INTO SEKHIKHUNI STREET, PROCEED STRAIGHT AND JOIN

RETURN BACK THE SAME ROUTE

- 7.1.1.3 RIET-GAT TAXI RANK (MABOPANE) (Origin), SOSHANGUVE EXTENTION 10, 12 AND 13 (Destination) -GPTSH(SOLLDTA)3523.A1(1001KJ10021C00056744)ALTERNATIVE: FROM RIETGAT MAIN TAXI RANK, LOAD, TURN RIGHT INTO BUITERKANT STREET, TURN RIGHT INTO RUTH FIRST STREET, OFFLOAD AND LOAD, TURN LEFT INTO M17, OFFLOAD AND LOAD, PROCEED STRAIGHT BETWEEN BLOCK TT AND EXTENTION 1, OFFLOAD AND LOAD, PROCEED AND TURN LEFT IKNTO HEBRON ROAD, OFFLOAD AND LOAD, TURN LEFT INTO EXTENTION 13 AND 12, DROP OFF AND LOAD, PROCEED AND TURN LEFT INTO EXTENTION 10, DROP OFF AND LOAD, PROCEED AND TURN RIGHT INTO KGETHEGO DAY CARE CENTRE ROAD, OFFLOAD AND LOAD, PROCEED TO AYANDA DAY CARE CENTRE, OFFLOAD AND LOAD, RETURN BACK USING THE SAME ROUTE.
- 7.1.1.3 RIET-GAT TAXI RANK (MABOPANE) (Origin), SOSHANGUVE EXTENTION 1 (Destination) -GPTSH(SOLLDTA)3523.A2(1001KJ10021D00056745)ALTERNATIVE: FROM RIETGAT MAIN TAXI RANK, LOAD, TURN RIGHT INTO BUITERKANT STREET, TURN RIGHT INTO RUTH FIRST ROAD, TURN LEFT INTO M17, TURN RIGHT AT FOURWAY STOP, PROCEED AND ENTER EXTENTION 1, DROP OFF AND LOAD, RETURN: FROM SOSHANGUVE EXTENSION 1, LOAD, PROCEED STRAIGHT INTO HEBRON ROAD, OFFLOAD AND LOAD, PROCEED AND TURN LEFT INTO M17, PROCEED AND TURN RIGHT INTO RUTH FIRST ROAD, PROCEED AND
- TURN LEFT INTO BUITEKANT STREET, PROCEED AND TURN LEFT INTO RIETGAT MAIN TAXI RANK,
 7.1.1.3 RIET-GAT TAXI RANK (MABOPANE) (Origin), WONDERBOOM STATION MAIN TAXI RANK (Destination) -GPTSH(SOLLDTA)3524(1001KJ1001U300056747)FROM RIETGAT MAIN TAXI RANK, LOAD, TURN RIGHT INTO BUITERKANT STREET, TURN LEFT INTO COMMISIONER STREET, OFF- RAMP INTO R566 (ROSSLYN ROAD), TURN RIGHT INTO WILLEM KRUYWAGEL ROAD, DROP OFF AND LOAD, PROCEED AND TURN LEFT INTO DAAN DEWAT NEL ROAD, OFFLOAD AND LOAD, PROCEED AND TURN LEFT INTO GERRIET MARITZ STREET, OFFLOAD AND LOAD, PROCEED AND TO OK SHOPPING COMPLEX, OFFLOAD AND LOAD, PROCEED INTO GERITZ MARITZ STREET, OFFLOAD AND LOAD, TURN RIGHT INTO KOOS DELAREY STREET, OFFLAOD AND

RETURN

STATION MAIN TAXI RANK, DROP OFF AND LOAD.

FROM WONERBOOM MAIN TAXI RANK, LOAD, TURN RIGHT INTO RACHEL DE-BEER STREET, TURN LEFT INTO KOOS DELAREY ROAD, PROCEED AND TURN RIGHT INTO DAAN DE-WET NEL SREET, TURN LEFT INTO WILLEM KRYWAGEL ROAD, TURN RIGHT AND JOIN R566, PROCEED AND ON RAMP LEFT ONTO R80, PROCED INTO COMMISSIONER STREET, OFFLOAD, TURN RIGHT INTO BUITERKANT STREET, OFFLOAD, PROCEED AND TURN LEFT INTO RIETGAT MAIN TAXI RANK, OFFLOAD AND LAOD,

LOAD, TURN LEFT INTO RACHEL- DE BEER STREET, DROP OFF AND LOAD, PROCEED UNTIL WONDERBOOOM

7.1.1.3 RIET-GAT TAXI RANK (MABOPANE) (Origin), ROSSLYN MAIN TAXI RANK (Destination) -GPTSH(SOLLDTA)3502(1001KJ1001Q600056680)NO INFORMATION ON ARTA FORM FROM REITGAT MAIN TAXI RANK, LOAD, TURN RIGHT INTO BUITERKANT STREET, PROCEED AND PASS COMMISIONER STREET, TURN RIGHT INTO RUTH FIRST STREET, TURN LEFT INTO M17, TURN LEFT INTO M20 (HEBRON ROAD), PROCEED AND TURN RIGHT INTO M20 (ROSSLYN ROAD), TURN RIGHT INTO KITSHOFF STREET, DROP OFF ONLY, TURN LEFT INTO PIET RAUTERNBACH STREET, DROP OFF ONLY, TURN LEFT INTO R566, DROP OFF, TURN RIGHT INTO HARDIE MULLER STREET, DROP OFF, PROCEED AND TURN RIGHT INTO FRANCE DU TOIT STREET, DROP OFF, PROCEED UNTIL BMW FACTORY, DROP OFF, TURN RIGHT INTO COR DELFOS STREET, DROP OFF, TURN RIGHT INTO HENDRIC VAN ECK STREET, DROP OFF, PROCEED AND TURN RIGHT INTO ERNEST OPPENHEIMER STREET, DROP OFF, PROCEED AND TURN LEFT INTO HILIUM STREET, DROP OFF, PROCEED AND TURN RIGHT INTO M20 (ROSSLYN ROAD), PROCEED AND TURN RIGHT INTO PIET PRETORIUS STREET, PROCEED AND TURN RIGHT INTO ROSSLYN MAIN TAXI RANK, DROP OFF AND LOAD. RETURN

FROM ROSSLYN MAIN TAXI RANK, TURN LEFT INTO PIET PRETORIUS STREET, TURN LEFT INTO M20 ROSSLYN ROAD, PROCEED AND TURN LEFT M20 (HEBRON ROAD), TURN RIGHT INTO M17, PROCEED AND TURN RIGHT INTO RUTH FIRST ROAD, TURN LEFT INTO BUITEKANT STREET, PROCEED STRAIGHT TO RIETGAT MAIN TAXI RANK DROP OFF AND LOAD.

7.1.1.3 RIET-GAT TAXI RANK (MABOPANE) (Origin), SOSHANGUVE BLOCK K, L AND M ENDING AT CIRCUIT OFFICE (Destination) - GPTSH(SOLLDTA)3501.A4(1001KJ10020X00056674)ALTERNATIVE:A4 FROM RIETGAT MAIN TAXI RANK, LOAD, TURN RIGHT INTO BUITERKANT STREET, PROCEED AND TURN RIGHT UNTIL BLOCK K (POWER STATION) PROCEED WITHIN BLOCK K, PROCEED AND PASS MASHIGO FUNERAL UNDERTAKER, PROCEED TURN RIGHT AT KALALA SHOPPING CENTRE (HILTOP), PROCEED STRAIGHT UNTIL T.JUNCTION AND TURN LEFT INTO T.U.T ROAD, TURN RIGHT AND PROCEED TOWARDS T.U.T MAIN GATE, PROCEED AND TURN LEFT INTO PHILLIP ROAD, DROP OFF AND LOAD, TURN RIGHT INTO BLOCK V V, PROCEED WITHIN BLOCK V V, TURN RIGHT INTO PHILLIP ROAD, PROCEED UNTIL TRANSFER ROAD, DROP OFF AND LOAD,

PROCEED STRAIGHT AND RETURN BACK TO RIERGAT MAIN TAXI RANK.

7.1.1.3 RIET-GAT TAXI RANK (MABOPANE) (Origin), SOSHANGUVE BLOCK K, L AND M ENDING AT CIRCUIT OFFICE (Destination) - GPTSH(SOLLDTA)3501.A3(1001KJ10020X00056672)ALTERNATIVE:3 FROM RIETGAT MAIN TAXI RANK, LOAD, TURN RIGHT INTO BUITERKANT STREET, PROCEED AND TURN RIGHT INTO BLOCK K, DROP OFF AND LOAD, PROCEED STRAIGHT INTO BLOCK M, DROP OFF AND LOAD, PROCEED UNTIL SOSHANGUVE TSHWANE UNIVERSITY OF TECHNOLOGY, DROP OFF AND LOAD, TURN RIGHT INTO T.U.T ROAD, PROCEED UNTIL CIRCUIT OFFICE, DROP OFF AND LOAD.

RETURN:

FROM CIRUIT OFFICE, LOAD, PROCEED STRAIGHT UNTIL T.U.T MAIN GATE, DROP OFF AND LOAD, PROCEED AND TURN RIGHT INTO PHILLIP ROAD, TURN RIGHT INTO BLOCK V V, PROCEED WITHIN BLOCK V V, TURN RIGHT INTO PHILLIP ROAD, PROCEED UNTIL TRANSFER ROAD, DROP OFF AND LOAD, PROCEED STRAIGHT AND RETURN BACK TO RIERGAT MAIN TAXI RANK.

7.1.1.3 SOSHANGUVE RIETGAT MAIN TAXI RANK (Origin), SOSHANGUVE BLOCK F, G AND H. (TRANSFER) (Destination) - GPTSH(SOLLDTA)3501.A1(10010K10020W00056663)ALTERNATIVE :A1

FROM RIETGAT MAIN TAXI RANK, LOAD, PROCEED STRAIGHT INTO CARAVAN ROAD, TURN RIGHT INTO BLOCK AA, DROP OFF AND LOAD, PROCEED INTO NYATHIKAZI ROAD. DROP OFF AND LOAD, PROCEED AND TURN LEFT INTO BUITEKANT STREET, DROP OFF AND LOAD, TURN LEFT INTO F WEST ROAD, DROP OFF AND LOAD, PROCEED STRAIGHT AND TURN LEFT INTO OLD OFFICE ROAD, AT 3 WAY STOP TURN LEFT INTO TOTAL GARAGE ROAD BLOCK F, PROCEED STRAIGHT BETWEEN BLOCK F AND H, PROCEED STRAIGHT PASS FALALA UNTIL ENGEN GARAGE, BLOCK CC. RETURN BACK LOADING AND OFFLOADING, TURN LEFT INTO VILAKAZI ROAD, PROCEED STRAIGHT AND TURN RIGHT INTO COLLEGE ROAD PROCEED STRAIGHT UNTIL TRANSFER, DROP OFF AND LOAD ALONG THE ROUTE.

7.1.1.3 SOSHANGUVE RIETGAT MAIN TAXI RANK (Origin), SOSHANGUVE BLOCK F, G AND H. (TRANSFER) (Destination) -GPTSH(SOLLDTA)3501(10010K10020W00056661)FROM RIETGAT MAIN TAXI RANK, LOAD, TURN RIGHT INTO BUITEKANT STREET, TURN LEFT INTO F WEST ROUTE, PROCEED STRAIGHT, TURN LEFT INTO OLD OFFICE ROAD, AT 3 WAY STOP TURN LEFT INTO TOTAL GARAGE ROAD BLOCK F, PROCEED STRAIGHT BETWEEN BLOCK F AND H, PROCEED STRAIGHT PASS FALALA UNTIL ENGEN GARAGE, BLOCK CC. RETURN BACK LOADING AND OFFLOADING, TURN LEFT INTO VILAKAZI ROAD, PROCEED STRAIGHT AND TURN RIGHT INTO COLLEGE ROAD PROCEED STRAIGHT UNTIL TRANSFER, DROP OFF AND LOAD ALONG THE ROUTE.

RETURN BACK THE SAME ROUTE TO RIETGAT MAIN TAXI RANK.

7.1.1.3 SOSHANGUVE RIETGAT MAIN TAXI RANK (Origin), SOSHANGUVE BLOCK NN (Destination) -GPTSH(SOLLDTA)3508(1001OK10020200056720)FROM SOSHANGUVE RIETGAT MAIN TAXI RANK, LOAD, TURN LEFT INTO BUITEKANT STREET, PROCEED AND TURN LEFT INTO MASHAMAITE ROAD, TURN RIGHT INTO BUS DEPOT ROAD, TURN LEFT INTO BLOCK NN, DROP OFF AND LOAD,

RETURN

FROM SOSHANGUVE BLOCK NN, LOAD, TURN RIGHT INTO LUCAS MANGOPE HIGH-WAY, DROP OFF AND LOAD, TURN RIGHT INTO BUITEKANT STREET, TURN RIGHT INTO SOSHANGUVE RIETGAT MAIN TAXI RANK.

7.1.1.4 SOSHANGUVE RIETGAT MAIN TAXI RANK (Origin), SOSHANGUVE APLA SECTION (Destination) -GPTSH(SOLLDTA)3509(1001OK10021000056721)FROM RIETGAT MAIN TAXI RANK, LOAD, TURN LEFT INTO BUITEKANT STREET, PROCEED STRAIGHT TO BLOCK IA AND FF, DROP OFF AND LOAD, PROCEED TO BLOCK LL AND GG, DROP OFF AND LOAD, PROCEED TO BLOCK JJ AND HH, DROP OFF AND LOAD, TURN LEFT INTO BLOCK JJ, PROCEED STRAIGHT UNTIL SOSHANGUVE APLA SECTION, DROP OFF AND LOAD,

RETURN BACK USING THE SAME ROUTE

7.1.1.4 RIET-GAT TAXI RANK (MABOPANE) (Origin), SOSHANGUVE BLOCK NN (Destination) -GPTSH(SOLLDTA)3512.A1(1001KJ10020Z00057152)ALTERNATIVE:A1 FROM SOSHANGUVE RIETGAT MAIN TAXI RANK, LOAD, PROCEED STRAIGHT INTO CARAVAN ROAD, OFFLOAD AND LOAD, TURN LEFT BETWEEN BLOCK BB AND DD, OFFLOAD AND LOAD, TURN RIGHT INTO BLOCK DD, OFFLOAD AND LOAD, PROCEED AND MAKE A U-TURN AT END OF ROAD CIRCLE, DROP OFF AND LOAD,

RETURN

FROM BLOCK DD END OF ROAD CIRCLE, PROCEED AND TURN RIGHT BETWEEN BLOCK DD AND BB, OFFLOAD AND LOAD, PROCEED AND TURN LEFT INTO MASHAMAITE GARAGE ROAD, OFFLOAD AND LOAD, PROCEED AND TURN LEFT INTO BUITERKANT STREET, PROCEED AND TURN RIGHT INTO RIETGAT MAIN TAXI RANK, OFFLOAD AND LOAD.

- 1) AOGPGP0113296 2) V SETSHEDI 7306225855083 8
 - TSHWANE, 0183 Soshanguve Taxi Owners Association 5) 1 x 15 (Seating)

3) 24 MIAS PLACE VAN DAN STREET, PHILLIP NEL,

Gazette Number: GPGTSHW 628 (20 May 2013)

- 4) not available New OL
- 6)
- 7.1.) Proposed List of Routes
- 7.1.1.) Minibus taxi-type service
- 7.1.1.1. SOSHANGUVE RIETGAT MAIN TAXI RANK (Origin), GA-RANKUWA GEORGE MUKHARI HOSPITAL TAXI RANK (Destination) - GPTSHSOTOA3603(1000MW1000MP00051941)FROM SOSHANGUVE TRANSFER TAXI RANK, LOAD, PROCEED INTO COMMISSIONER STREET, PASS BUITEKANT STREET, PROCEED AND TURN LEFT AT WALTER'S GARAGE, LOAD AND OFFLOAD ALL THE WAY, TURN LEFT INTO LOVEDAY STREET, TURN RIGHT IN BETWEEN BLOCK C AND UX, PROCEED AND TURN LEFT INTO LUCAS MANGOPE HIGHWAY, PROCEED STRAIGHT INTO ZONE 16, PROCEED AND TURN LEFT INTO ZONE 1, TURN LEFT INTO GA-RANKUWA GEORGE MUKHARI HOSPITAL TAXI RANK, OFFLOAD AND LOAD.

RETURN BACK USING THE SAME ROUTE UP UNTIL SOSHANGUVE TRANSFER TEMPORARY TAXI RANK.

7.1.1.2. SOSHANGUVE RIETGAT MAIN TAXI RANK (Origin), GA-RANKUWA GEORGE MUKHARI HOSPITAL TAXI RANK (Destination) - GPTSHSOTOA3604(1000MW1000MP00051942)FROM SOSHANGUVE TRANSFER TAXI RANK, LOAD, TURN RIGHT INTO BUITEKANT STREET, TURN RIGHT INTO RUTH FIRST STREET, LEFT INTO M17, PROCEED STRAIGHT BETWEEN BLOCK TT AND EXT 1, PASS M20, PROCEED STRAIGHT BETWEEN EXT 8 AND 11, AND FUTURE EXT 15, OFFLOAD AND LOAD ALL THE WAY, TURN RIGHT INTO GA-RANKUWA/ GEORGE MUKHARI HOSPITAL TAXI RANK, OFFLOAD AND LOAD.

RETURN BACK THE SAME ROUTE ... UP UNTIL SOSHANGUVE RIETGAT MAIN TAXI RANK.

7.1.1.3. SOSHANGUVE RIETGAT MAIN TAXI RANK (Origin), PRETORIA BLOED STREET MAIN TAXI RANK (Destination) -GPTSHSOTOA3601(1000MW1001FJ00051943)FROM SOSHANGUVE RIETGART MAIN TAXI RANK, LOAD, TURN RIGHT INTO BUITEKANT STREET, PROCEED AND TURN LEFT INTO COMMISSIONER STREET, LOAD, PROCEED INTO R80, PROCEED AND WONDERPARK SHOPPING COMPLEX, PROCEED AND TURN RIGHT INTO D.F MALAN ROAD, LOAD AND OFFLOD, TURN LEFT INTO BOOM STREET, LOAD AND OFFLOAD, PROCEED AND TURN RIGHT INTO SCHUBBART STREET, LOAD AND OFFLOAD, TURN LEFT INTO VERMUELEN STREET, OFFLOAD AND LOAD, TURN LEFT INTO DU TOIT STREET, OFFLOAD AND LOAD, TURN RIGHT INTO BLOED STREET MAIN TAXI RANK. DROP OFF AND LOAD.

RETURN ROUTE

FROM PRETORIA BLOED STREET MAIN TAXI RANK, LOAD, TURN RIGHT INTO BLOED STREET, RIGHT INTO D.F. MALAN, PROCEED ON THE SAME ROUTE AS TAKEN ON FORWARD JOURNEY.

7.1.1.4. SOSHANGUVE RIETGAT MAIN TAXI RANK (Origin), PRETORIA BLOED STREET MAIN TAXI RANK (Destination) GPTSHSOTOA3601A4(1000MW1001MX00051945)FROM SOSHANGUVE REIGART MAIN TAXI RANK. LOAD, TURN LEFT INTO BUITEKANT STREET, PROCEED TO BLOCK BB, OFF LOAD AND LOAD, PROCEED TO BLOCK FF, LOAD AND OFF LOAD, PROCEED TO BLOCK NN, OFFLOAD AND LOAD, PROCEED TO BLOCK GG AND LL, OFFLOAD AND LOAD, PROCEED AND PASS MANGOPE HIGHWAY, PROCEED TO BLOCK JJ AND HH, LOAD AND OFFLOAD, PROCEED STRAIGHT BETWEEN APLA AND BLOCK HH, OFFLOAD AND LOAD, PROCEED STRAIGHT ALONGSIDE BLOCK HH AND ACA JOE, OFFLOAD AND LOAD, PROCEED TO KOPANONG POLICE STATION, OFFLOAD AND LOAD, PROCEED STRAIGHT ALONG BLOCK GG, OFFLOAD AND LOAD, PROCEED ALONG BLOCK FF, OFFLOAD AND LOAD, PROCEED ALONG BLOCK BB AND BLOCK DD, OFFLOAD AND LOAD, PROCEED STRAIGHT BETWEEN BLOCK AA AND CC, OFFLOAD AND LOAD, PROCEED TO BLOCK G AND F, OFFLOAD AND LOAD, PROCEED BETWEEN BLOCK F ND H, OFFLOAD AND LOAD, TURN LEFT INTO TOTAL GARAGE, OFF LOAD AND LOAD, TURN LEFT INTO COMMISSIONER STREET, OFFLOAD AND LOAD, PROCEED TO TRANSFER TAXI RANK OFFLOAD AND LOAD, TURN RIGHT INTO R80, PROCEED AND PASS WONDERPARK SHOPPING COMPLEX, PROCEED AND TURN RIGHT INTO D.F MALAN ROAD, LOAD AND OFFLOD, TURN LEFT INTO BOOM STREET LOAD AND OFFLOAD, PROCEED AND TURN RIGHT INTO SCHUBBART STREET, LOAD AND OFFLOAD, TURN LEFT INTO VERMUELEN STREET, OFFLOAD AND LOAD, PROCEED STRAIGHT AND TURN LEFT INTO BEATRICE STREET, OFFLOAD AND LOAD, TURN LEFT INTO SOUTSPANBERG ROAD, OFFLOAD AND LOAD. PROCEED INTO DR SALVAGE ROAD, TURN RIGHT INTO BLOED STREET, PROCEED AND TURN RIGHT INTO PRETORIA BLOED STREET MAIN TAXI RANK OFF LOAD AND LOAD.

RETURN ROUTE:

FROM PRETORIA BLOED STREETMAIN TAXI RANK, LOAD, TURN RIGHT INTO BLOED STREET, PROCEED AND TURN RIGHT INTO DF MALAN DRIVE, PROCEED ON SAME ROUTE AS TAKEN WHEN COMING, UP TO RIETGAT TAXI RANK.

7.1.1.5. SOSHANGUVE RIETGAT MAIN TAXI RANK (Origin), PRETORIA BLOED STREET MAIN TAXI RANK (Destination) -

GPTSHSOTOA3601A1(1000MW1001MX00051946)ALTERNATIVE ROUTE:A1 FROM MABOPANE STATION REITGART TAXI RANK, LOAD, TURN LEFT INTO BUITEKANT STREET, TURN RIGHT INTO MASHAMAITE FOURWAY STOP, PROCEED TO BLOCK BB AND FF, LOAD AND OFFLOAD, PROCEED TO BLOCK KK, LOAD AND OFFLOAD, TURN LEFT INTO SOUTPAN ROAD,LOAD AND OFFLOAD, PROCEED AND TURN RIGHT INTO SOSHANGUVE BLOCK T, LOAD AND OFFLOAD, PROCEED TO BLOCK V, LOAD AND OFFLOAD, TURN RIGHT INTO LUCAS MANGOPE HIGHWAY, TURN LEFT INTO BLOCK W AND BLOCK S, PROCEED STRAIGHT BETWEEN BLOCK X AND BLOCK R, LOAD AND OFFLOAD, PROCEED TO BLOCK Y AND BLOCK P, LOAD AND OFFLOAD, TURN RIGHT BETWEEN BLOCK MM AND BLOCK P, LOAD AND OFFLOAD, TURN LEFT INTO M35 (SOUTPAN ROAD), LOAD AND OFFLOAD, PROCEED AND TURN LEFT INTO R566, LOAD AND OFFLOAD, TURN RIGHT INTO LAVENDER STREET, LOAD AND OFFLOAD, TURN LEFT INTO VOORTREKKER STREET, LOAD AND OFFLOAD, TURN RIGHT INTO DOCTOR SAVAGE ROAD, OFFLOAD AND LOAD, TURN RIGHT INTO PRETORIA BLOED STREET MAIN TAXI RANK. LOAD AND OFFLOAD.

RETURN ROUTE

FROM BLOED STREET MAIN TAXI RANK. LOAD, TURN RIGHT INTO BLOED STREET, TURN RIGHT INTO VAN DER WALT STREET, TURN RIGHT INTO BOOM STREET, TURN LEFT INTO DOCTOR SAVAGE STREET, CONTINUE ON SAME ROUTE AS TAKEN WHEN COMING LOADING AND OFFLOADING FROM THIS POINT.

7.1.1.6. SOSHANGUVE RIETGAT MAIN TAXI RANK (Origin), PRETORIA BLOED STREET MAIN TAXI RANK (Destination) -GPTSHSOTOA3601A3(1000MW1001MX00051947)ALTERNATIVE ROUTE: A3 FROM SOSHANGUVE RIETGAT MAIN TAXI RANK, LOAD, TURN RIGHT INTO BUITEKANT STREET, PROCEED AND PASS COMMISSIONER STREET, TURN RIGHT INTO RUTH FIRST STREET, OFFLOAD AND LOAD, TURN

AND PASS COMMISSIONER STREET, TORN RIGHT INTO ROTH FIRST STREET, OFFLOAD AND LOAD, TORN LEFT INTO M17, OFFLOAD AND LOAD, PROCEED AND TURN LEFT INTO M20, PROCEED TO BLOCK XX, LOAD AND OFFLOAD, AND TURN LEFT INTO R80, PROCEED AND TURN LEFT INTO BREMMER STREET, OFFLOAD ONLY, TURN LEFT INTO WILHELEM STREET, OFFLOAD ONLY, TURN LEFT INTO CLEREMONT STREET, OFFLOAD ONLY, TURN RIGHT INTO MOET STREET, OFFLOAD, TURN RIGHT INTO D.F MALAN STREET, OFFLOAD, TURN LEFT INTO BOOM STREET, OFFLOAD AND LOAD, PROCEED AND TURN RIGHT INTO BLOE STREET, PROCEED AND TURN RIGHT INTO BLOED STREET MAIN TAXI RANK, OFFLOAD AND LOAD.

RETURN ROUTE:

FORM PRETORIA BLOED STREET MAIN TAXI RANK, LOAD, TURN RIGHT INTO BLOED STREET, TURN RIGHT INTO D.F MALAN STREET,PROCEED ON THE SOME ROUTE AS TAKEN WHEN COMING, UP UNTIL SOSHANGUVE REITGAT MAIN TAXI RANK,

7.1.1.7. SOSHANGUVE RIETGAT MAIN TAXI RANK (Origin), PRETORIA BLOED STREET MAIN TAXI RANK (Destination) -GPTSHSOTOA3601A2(1000MW1001MX00051948)ALTERNATIVE ROUTE A2: FROM SOSHANGUVE RIETGAT MAIN TAXI RANK, LOAD, TURN RIGHT INTO BUITEKANT STREET, PROCEED AND PASS COMMISSIONER STREET, PROCEED ALONG SIDE BLOCK M, OFFLOAD AND LOAD, TURN RIGHT INTO RUTH FIRST, OFFLOAD AND LOAD, TURN LEFT INTO M17 CENTRAL HOUSE ROAD, OFF LOAD AND LOAD, PROCEEDAND TURN LEFT INTO M20 BETWEEN EXT. 8 AND 3, PROCEED AND TURN RIGHT INTO M20, BETWEEN EXT 4,5, AND 9, PROCEED STRAIGHT INTO ROSSLYN, PASS R566 INTO DOREEN STREET, OFFLOAD AND LOAD, TURN LEFT INTO FIRST ROAD, TURN RIGHT INTO HENDRICH STREET, PROCEED AND ENTER WONERPARK SHOPPING COMPLEX, OFFLOAD AND LOAD, TURN LEFT INTO HENDRICH STREET, PROCEED AND TURN LEFT INTO R513, PROCEED STRAIGHT INTO PRETORIA NORTH, OFFLOAD AND LOAD, TURN LEFT DAN DE WIT NEL, OFFLOAD AND LOAD, TURN RIGHT INTO GERT MARITZ STREET, LOAD AND OFFLOAD, TURN LEFT INTO EMILY HOPHOUSE STREET, TURN RIGHT PRETORIA NORTH SHOPRITE CHECKERS TEMPORARY ALLOCATED TAXI RANK, OFFLOAD AND LOAD, TURN LEFT INTO FERT MARITZ STREET, TURN RIGHT INTO KOOS DE LA REY STREET, OFFLOAD AND LOAD, TURN LEFT INTO RACHEL DE BEER, PROCEED STRAIGHT INTO WONDERBOOM INFORMAL TAXI RANK, DROP OFF AND LOAD, PROCEED INTO PAUL KRUGER STREET, TURN LEFT INTO BOOM STREET, OFFLOAD ONLY, TURN RIGHT INTO ADRIES STREET, OFFLOAD ONLY, LEFT INTO VERMUELEN, OFFFLOAD ONLY, TURN LEFT INTO VAN DER WALT STREET, OFFLOAD ONLY, TURN RIGHT INTO BOOM STREET, OFFLOAD ONLY, TURN RIGHT INTO BLOED STREET, PROCEED AND TURN RIGHT INTO BLOED STREET TAXI RANK, OFFLOAD AND LOAD,

RETURN ROUTE:

FROM BLOED STREET MAIN TAXI RANK, LOAD, TURN RIGHT INTO BLOED STREET, TURN RIGHT INTO PAUL KRUGER STREET, PROCEED ON SAME ROUTE AS TAKEN WHEN COMING, UP UNTIL SOSHANGUVE REITGAT MAIN TAXI RANK.

7.1.1.8. SOSHANGUVE TRANSFER TEMPORARY TAXI RANK (Origin), WINTERVELD CHECKERS SHOPPING CENTRE (Destination) - GPTSHSOTOA3602(10010M12056F00052053)FROM SOSHANGUVE TRANSFER TEMPORARY TAXI RANK, LOAD, PROCEED STRAIGHT INTO COMMISSIONER STREET, OFFLOAD AND LOAD, PROCEED TO WALTER, OFFLOAD AND LOAD, PROCEED ALONG BLOCK E AND LEWATE POLICE STATION, OFFLOAD AND LOAD, PROCEED TO MAGATOE, OFFLOAD AND LOAD, PROCEED INTO CHECKERS SHOPPING CENTRE, OFFLOAD AND LOAD.

RETURN BACK USING THE SAME ROUTE.

7.1.1.9. SOSHANGUVE RIETGAT MAIN TAXI RANK (Origin), WONDERPARK SHOPPING COMPLEX TAXI RANK (Destination) - GPTSH(SOTOA)3607.A1(1001OK1001UM00055570)FROM SOSHANGUVE RIETGAT MAIN TAXI RANK, LOAD, TURN RIGHT INTO BUITEKANT STREET, PROCEED AND PASS COMMISSIONER STREET, PROCEED ALONG SIDE BLOCK M, OFFLOAD AND LOAD, PROCEED STAIGHT BETWENN BLOCK UU AND WW, OFFLOAD AND LOAD. TURN LEFT INTO M20, TURN RIGHT INTO BLOCK XX, PROCEED INTO BLOCK XX INFORMAL TAXI RANK, LOAD AND OFFLOAD, PROCEED AND TURN LEFT INTO M20, TURN LEFT INTO M20 BETWEEN EXT.4,5, AND 9, PROCEED STRAIGHT INTO TURN RIGHT INTO PIET PRETORIUS STREET, TURN RIGHT INTO ROSSLYN TAXI RANK, LOAD AND OFFLOAD, PROCEED AND TURN RIGHT INTO PIET PRETORIUS STREET, TURN LEFT INTO R566, TURN RIGHT INTO DOREEN STREET, OFFLOAD AND LOAD, TURN LEFT INTO FIRST ROAD, TURN RIGHT INTO HENDRICH STREET, PROCEED AND ENTER WONERPARK SHOPPING COMPLEX INFORMAL TAXI RANK. OFFLOAD AND LOAD.

RETURN USING SAME ROUTE

7.1.1.1 SOSHANGUVE RIETGAT MAIN TAXI RANK (Origin), ALL LOCAL OPERATIONS (Destination) -GPTSH(SOTOA)3608(10010K1001UN00055571)FROM ALL SECTIONS OF SOSHNGUVE i.e. BLOCKS AA, BB, CC, DD, FF, GG, HH, JJ, KK, MM, NN, SS, TT, XX, UU, YY, WW, F, G, L, M, N, P, R, S, T, U, V, W, X, Y AND EXTENSIONS 1 – 13 AND ALL FUTURE EXTENSIONS AND RETURN.

- 1) AOGPGP0113319 2) MJ MABUNDA 5405235684087 4
- 3) 34918 EXT 6, MAMELODI EAST, PO RETHABILE, 0122 MAMELODI AMALGAMATED TAXI ASSOCIATION
 5) 1 x 15 (Seating)

Gazette Number: GPGTSHW 628 (20 May 2013)

- 4) not available New OL
- 6)
- 7.1.) Proposed List of Routes
- 7.1.1.) Minibus taxi-type service
- 7.1.1.1. DENNEBOOM STATION MAIN TAXI RANK (Origin), PRETORIA BLOED STREET MAIN TAXI RANK (Destination) -GPTSHMATA1901(1001MY1001OL00052037)FROM DENNEBOOM/MAMELODI EAST TAXI RANK, LOAD, TURN LEFT INTO TSAMAYA ROAD,PROCEED TO WATLOO ROAD, TURN RIGHT INTO OLD PRETORIA ROAD, PROCEED INTO CHURCH STREET, PROCEED AND TURN LEFT INTO PRINSLOO STREET,TURN RIGHT INTO PRETORIUS STREET, TURN RIGHT INTO VANDER WALT STREET, PROCEED AND TURN RIGHT INTO BLOED STREET TAXI RANK, OFFLOAD AND LOAD. OFFLOAD AND LOAD ALL THE WAY.

RETURN ROUTE:

FROM BLOED STREET MAIN TAXI RANK, LOAD, TURN RIGHT INTO PRINSLOO STREET, PROCEED AND TURN LEFT INTO VERMELEUN STREET, PROCEED INTO CHURCH STREET, PROCEED TO OLD PRETORIA ROAD, PROCEED AND TURN LEFT INTO WATLOO ROAD, TURN INTO ZASM STREET, TURN INTO MASAKHANE ROAD, PROCEED AND ENTER DENNEBOOM/ MAMELODI EAST TAXI RANK, OFFLOAD AND LOAD ALL THE WAY.

7.1.1.2. DENNEBOOM\MAMELODI MAIN TAXI RANK (Origin), PRETORIA CBD (Destination) -GPTSHMATA1901A1(1001MY1001OL00052038)ALTERNATIVE 1.

FROM DENNEBOOM STATION MAIN TAXI RANK, PROCEED AND JOIN PRETORIUS STREET, COLBAYN, PROCEED AND TURN LEFT INTO HEMILTON ROAD, TURN RIGHT IN EASLYN STREET, PROCEED TO SUNNYSIDE, JOIN SKINNER STREET, TURN RIGHT VAN DER WALT STRET, PROCEED INTO BLOED STREET, PROCEED TO BLOED STREET MAIN TAXI RANK, OFFLOAD ONLY,

RETURN ROUTE:

FROM BLOED STREET MAIN TAXI RANK, TURN RIGHT INTO BOOM STREET, TURN RIGHT INTO PRINSLOO STREET, LOAD, PROCEED AND TURN LEFT INTO SCHOEMAN STREET, PROCEED STRAIGHT INTO N4 EAST, TURN LEFT INTO WATERMEYER STREET, PROCEED STRAIGHT INTO WATLOO ROAD, PROCEED AND TURN LEFT INTO ZASM STREET, PROCEED AND TURN RIGHT INTO MASAKHANE STREET, PROCEED AND ENTER DENNEBOOM STATION MAIN TAXI RANK. OFFLOAD AND LOAD.

7.1.1.3. DENNEBOOM STATION MAIN TAXI RANK (Origin), BOSMAN STATION TAXI RANK (Destination) -GPTSHMATA1902(1001MY1001K100052041)FROM DENNEBOOM STATION MAIN TAXI RANK, LOAD, PROCEED STRAIGHT INTO MASAKHANE ROAD, PROCEED STRAIGHT INTO WATLOO ROAD, PROCEED STRAIGHT INTO WATERMEYER ROAD, PROCEED AND TURN RIGHT INTO N4 WEST, PROCEED STRAIGHT INTO PRETORIUS STREET, PROCEED AND TURN LEFT INTO GORDON ROAD, LOAD AND OFFLOAD, PROCEED AND TURN RIGHT INTO DUNCAN STREET, OFFLOAD ONLY, PROCEED AND TURN RIGHT INTO LYNWOOD ROAD, LOAD AND OFFLOAD, PROCEED AND TURN RIGHT INTO PARK STREET, OFFLOAD, PROCEED AND PASS LOFTUS STADIUM, PROCEED AND TURN LEFT INTO ANDRIES STREET OFFLOAD PROCEED AND TURN RIGHT INTO BOSMAN STATION MAIN TAXI RANK, LOAD AND OFFLOAD.

RETURN USING SAME ROUTE:

7.1.1.4. DENNEBOOM/MAMELODI EAST TAXI RANK (Origin), MARABASTAD VIA GEZINA/SOUTPAN/CHAMBELIN (Destination) - GPTSHMATA1903(1001MY1001IF00052042)(A) FROM DENNEBOOM TAXI RANK, LOAD, TURN LEFT INTO TSAMAYA ROAD, PROCEED TO STORMVEOL ROAD, PROCEED TO MICHAEL BRINK STREET, TURN LEFT INTO D.F. MALAN, TURN RIGHT INTO H.F VERWOED DRIVE, PROCEED AND TURN RIGHT INTO DR SALVAGE ROAD, PROCEED TURN LEFT INTO BLOED STREET, PROCEED TURN RIGHT INTO JERUSALEM STREET, PROCEED AND ENTER JERUSALEM TAXI RANK, OFFLOAD AND LOAD ALL THE WAY.

RETURN ROUTE:

FROM JERUSALEM TAXI RANK, LOAD, PROCEED TO BOOM STREET, PROCEED AND TURN LEFT INTO DR SALVAGE STREET, PROCEED AND TURN LEFT INTO VOORTREKKER ROAD, PROCEED TURN RIGHT INTO FREDERIKA STREET, PROCEED AND STURN RIGHT INTO FRATES STREET, PROCED AND TURN LEFT INTO MICHAEL BRIK, PROCEED TO STORMVOEL ROAD, PROCEED AND TURN RIGHT INTO MASAKHANE ROAD, PROCEED AND TURN RIGHT INTO ZASM STREET, TURN RIGHT INTO MASAKHANE STREET, PROCEED AND ENTER DENNEBOOM TAXI RANK, OFFLOAD AND LOAD ALL THE WAY.

7.1.1.5. DENNEBOOM/MAMELODI EAST TAXI RANK (Origin), MARABASTAD VIA GEZINA/SOUTPAN/CHAMBELIN (Destination) - GPTSHMATA1903A1(1001MY1001IF00052044)FROM DENNEBOOM TAXI RANK, LOAD, TURN LEFT INTO TSAMAYA ROAD, PROCEED TO STORMVOEL, PROCEED AND TURN LEFT INTO SOUTPAN ROAD, PROCEED TO BLOED STREET, OFFLOAD ONLY, TURN RIGHT INTO JERUSALEM STREET, PROCEED AND

1

ENTER JERUSALEM TAXI RANK, OFFLOAD AND LOAD ALL THE WAY.

RETURN ROUTE:

FROM JERUSALEM TAXI RANK, LOAD, TURN RIGHT INTO BOOM STREET, PROCEED TO DR SALVAGE, PROCEED TO SOUTPAN ROAD, PROCEED AND TURN LEFT INTO SOUTPAN, PROCEED INTO MICHAEL BRINK, PROCEED TO STORMVOEL, PROCEED TO MASAKHANE ROAD, PROCEED AND TURN RIGHT INTO ZASM STREET, TURN RIGHT INTO MASAKHANE STREET, PROCEED AND ENTER DENNEBOOM TAXI RANK, OFFLOAD AND LOAD ALL THE WAY.

7.1.1.6. DENNEBOOM/MAMELODI EAST TAXI RANK (Origin), MARABASTAD VIA GEZINA/SOUTPAN/CHAMBELIN (Destination) - GPTSHMATA1903A2(1001MY1001IF00052045)FROM DENNEBOOM TAXI RANK, TURN RIGHT INTO TSAMAYA ROAD, PROCEED TO STORMVOEL ROAD,PROCEED TO MICHAEL BRINK, TURN LEFT INTO CHAMBERLIAN ROAD, PROCEED TURN RIGHT INTO SOUTPAN ROAD,PROCEED TO BLOED STREET, OFFLOAD ONLY, TURN RIGHT INTO JERUSALEM STREET, PROCEED AND ENTER JERUSALEM TAXI RANK, OFFLOAD AND LOAD ALL THE WAY.

RETURN ROUTE:

FROM JERUSALEM TAXI RANK, LOAD, TURN RIGHT INTO BOOM STREET, PROCEED TO DR SALVAGE, PROCEED TO SOUTPAN ROAD, PROCEED AND TURN LEFT INTO SOUTPAN, PROCEED TO STORMVOEL, PROCEED TO MASAKHANE ROAD, PROCEED AND TURN RIGHT INTO ZASM STREET, TURN RIGHT INTO MASAKHANE STREET, PROCEED AND ENTER DENNEBOOM TAXI RANK, OFFLOAD AND LOAD ALL THE WAY

7.1.1.7. DENNEBOOM/MAMELODI EAST TAXI RANK (Origin), MARABASTAD VIA GEZINA/SOUTPAN/CHAMBELIN (Destination) - GPTSHMATA1903A3(1001MY1001IF00052051)FROM MAMELODI EAST TAXI RANK, LOAD, TURN LEFT INTO TSAMAYA ROAD, TURN RIGHT INTO CROSS ROAD, PROCEED INTO LEDWABA STREET, PROCEED INTO SIBANDA STREET, TURN RIGHT INTO TSAMAYA ROAD, PASS DENNEBOOM TAXI RANK, PROCEED TO STORMVEOL ROAD, PROCEED TO MICHAEL BRINK STREET, TURN LEFT INTO D.F. MALAN, TURN RIGHT INTO H.F VERWOED DRIVE, PROCEED AND TURN RIGHT INTO DR SALVAGE ROAD, PROCEED TURN LEFT INTO BLOED STREET, PROCEED TURN RIGHT INTO JERUSALEM STREET, PROCEED AND ENTER JERUSALEM TAXI RANK, OFFLOAD AND LOAD ALL THE WAY.

RETURN ROUTE:

FROM JERUSALEM TAXI RANK, LOAD, PROCEED TO BOOM STREET, PROCEED AND TURN LEFT INTO DR SALVAGE STREET, PROCEED AND TURN LEFT INTO VOORTREKKER ROAD, PROCEED TURN RIGHT INTO FREDERIKA STREET, PROCEED AND TURN RIGHT INTO FRATES STREET, PROCEED AND TURN LEFT INTO MICHAEL BRINK, PROCEED TO STORMVOEL ROAD, PROCEED AND TURN RIGHT INTO MASAKHANE ROAD, PROCEED INTO TSAMAYA ROAD, TURN LEFT INTO SIBANDA STREET, TURN RIGHT INTO LEDWABA STREET, PROCEED INTO CROSS ROAD, PROCEED AND TURN LEFT INTO TSAMAYA ROAD, PROCEED AND ENTER MAMELODI EAST TAXI RANK, OFFLOAD AND ALL THE WAY.

7.1.1.8. DENNEBOOM/MAMELODI EAST TAXI RANK (Origin), MARABASTAD VIA GEZINA/SOUTPAN/CHAMBELIN (Destination) - GPTSHMATA1903A4(1001MY1001IF00052052)FROM MAMELODI EAST TAXI RANK, LOAD, TURN LEFT INTO TSAMAYA ROAD, TURN RIGHT INTO CROSS ROAD, PROCEED INTO LEDWABA STREET, PROCEED INTO SIBANDA STREET, TURN RIGHT INTO TSAMAYA ROAD, PASS DENNEBOOM TAXI RANK, PROCEED TO STORMVEOL ROAD, TURN LEFT INTO SOUTPAN ROAD, PROCEED TO DR SALVAGE ROAD, PROCEED STRAIGHT INTO BLOED STREET, OFFLOAD AND LOAD, PROCEED AND TURN RIGHT INTO JERUSALEM STREET, PROCEED AND ENTER MARABASTAD MAIN TAXI RANK, OFFLOAD AND LOAD.

RETURN USING SAME ROUTE

7.1.1.9. NELLMAPIUS TAXI RANK (Origin), MARABASTAD\JERUSELEM TAXI RANK (Destination) -GPTSHMATA1904(1000PO1001IF00052069)FROM NELLMAPIUS TOWNSHIP MAIN TAXI RANK, LOAD, PROCEED TO ALWYN STREET, TURN RIGHT INTO OLD PRETORIA STREET, TURN RIGHT INTO HANS STRYDOM, TURN RIGHT INTO N4 WEST, PROCEED TO PRETORIUS STREET, PROCEED AND TURN RIGHT INTO BOSMAN STREET,PROCEED TURN LEFT INTO BLOEDSTREET, PROCEED TURN RIGHT INTO JERUSALEM STREET, PROCEED AND ENTER JERUSALEM TAXI RANK, OFFLOAD AND LOAD.

RETURN ROUTE:

FROM JERUSALEM TAXI RANK, LOAD, PROCEED TO BOOM STREET, PROCEED AND TURN RIGHTY INTO ANDRIES STREET, PROCEED AND TUR NLEFT INTO SCHOEMAN STREET, PROCEED TO N2 EAST, PROCEED, TURN HANS STRYDOM STREET, PROCEED AND TURN LEFT INTO OLD PRETORIA ROAD, PROCEED AND TURN ALWYN STREET, PROCEED AND ENTER NELLMAPIUS TOWN, OFFLAOD AND LOAD ALL THE WAY.

7.1.1.1 NELLMAPIUS MAIN TAXI RANK (Origin), PRINSLOO TEMPORARY ALLOCATED TAXI RANK (Destination) -

GPTSHMATA1905(1000PN1000LT00052070)FROM NELLMAPIUS MAIN TAXI RANK, LOAD, PROCEED TO ALWYN STREET, TURN RIGHT INTO OLD PRETORIA ROAD, PROCEED TO CHURCH STREET, PROCEED AND TUR NLEFT IJNTO PRINSLOO STREET, TURN RIGHT INTO PRETORIA STREET, PROCEED AND TURN RIGHT INTO VANDERWALT STREET, PROCEED TO BLOED TAXI RANK, OFFLOAD, PROCEED AND TURN RIGHT INTO BOOM STREET, PROCEED INTO PRINSLOO STREET, AND ENTER PRINSLOO STREET TEMPORARY RANK, OFFLOAD AND LOAD ALL THE WAY.

RETURN ROUTE:

FROM PRINSLOO STREET TEMPORARY TAXI RANK, LOAD, PROCEED AND TURN LEFT INTO CHURCH STREET, PROCEED TO OLD PRETORIA ROAD, PROCEED AND TURN LEFT INTO ALWYN STREET, AND ENTER NELLMAPIUS TAXI RANK, OFFLOAD AND LOAD ALL THE WAY.

7.1.1.1 NELLMAPIUS MAIN TAXI RANK (Origin), BOSMAN STATION TAXI RANK (Destination) -GPTSHMATA1906(1000PN10012J00052071)FROM NELLMAPIUS TAXI RANK, LOAD, PROCEED TO ALWYN STREET, TURN LEFT INTO LESEDI STREET, PROCEED TO OLD PRETORIA ROAD, TURN LEFT INTO SIMON VERMOTEN, PROCEED AND TURN RIGHT INTO N4, PROCEED TO PRETORIUS STREET, TURN LEFT INTO PAUL KRUGER STREET, TURN RIGHT INTO SCHIDING STREET, PROCEED TO BOSMAN STATION, OFFLOAD,

RETURN BY TURNING RIGHT INTO JACOB MAREE STREET, TURN RIGHT INTO SCHOEMAN STREET, BACK INTO N4 EAST, PROCEED TURN LEFT INTO SIMON VERMOTEN, PROCEED AND TURN RIGHT INTO OLD PRETORIA ROAD, PROCEED AND ENTER NELLMAPIUS TAXI RANK, OFFLOAD AND LOAD ALL THE WAY.

7.1.1.1 NELLMAPIUS MAIN TAXI RANK (Origin), PRETORIA BLOED STREET MAIN TAXI RANK (Destination) -GPTSHMATA1907(1000PN1001OL00052072)FROM NELLMIPIUS TAXI RANK, LOAD, PROCEED INTO ALWYN STREET, TURN RIGHT INTO OLD PRETORIA ROAD, PROCEED AND TURN LEFT INTO WATERMEYER ROAD, PROCEED AND TURN RIGHT INTO N4 WEST, PROCEED TO PRETORIA STREET, PROCEED AND TURN RIGHT INTO BEATRICE STREET, PROCEEDAND TURN LEFT INTO DR SALVAGE ROAD, PROCEED TO BLOED STREET, OFFLOAD AND LOAD ALL THE WAY.

RETURN ROUTE:

FROM BLOED STREET, LOAD, TURN RIGHT INTO BOOM STREET, PROCEED AND TURN RIGHT INTO PRINSLOO STREET, PROCEED AND TURN RIGHT INOT PRINSLOO STREET, PROCEED AND TURN LEFT INTO WATERMEYER ROAD, PROCEED AND TURN RIGHT INTO PRETORIA ROAD, PROCEED AND TURN LEFT INTO ALWYN STREET, PROCEED AND ENTER NELLMAPIUS TAXI RANK, OFFLOAD AND LOAD ALL THE WAY.

7.1.1.1 NELLMAPIUS MAIN TAXI RANK (Origin), PRETORIA BLOED STREET MAIN TAXI RANK (Destination) -GPTSHMATA1907A1(1000PN10010L00052073)FROM NELLMIPIUS TAXI RANK, LOAD, PROCEED ALWYN STREET, TURN RIGHT INTO OLD PRETORIA ROAD, PROCEED TRURN RIGHT INTO SILVERTON OAKLAND ROAD, PROCEED TO STORMVOEL ROAD, PROCEED TO MICHAEL BRINK ROAD, PROCEED AND TURN LEFT INTO H.F. VERWOED DRIVE, PROCEED AND TURN RIGHT INTO DOCTOR SAVAGE ROAD, PROCEDD TO BLOED STREET RANK OFFLOAD AND LOAD ALL THE WAY.

RETURN ROUTE:

FROM BLOED STREET TAXI RANK, TURN RIGHT INTO BOOM STREET, PROCEED TO DR SALVAGE ROAD, TURN LEFT INOT VOORTREKKER ROAD, PROCEED TURN RIGHT INTO FREDERIKA STREET, PROCEED AND TURN RIGHT INTO FRATES DRIVE, TURN LEFT INTO MICHAEL BRINK STREET, PROCEED TO STORMVOEL ROAD, PROCEED AND TURN RIGHT INTO SILVERTON AUCKLAND ROAD, PROCEED AND TURN RIGHT INTO PRETORIA ROAD, PROCEED AND TURN LEFT INTO ALWYN ROAD, PROCEED AND ENTER NELLMAPIUS TAXI RANK, OFFLOAD AND LOAD ALL THE WAY.

7.1.1.1 DENNEBOOM STATION MAIN TAXI RANK (Origin), BUFFERZONE/IKAGENG/PHOMOLONG/MAMELODI EXTENSION 6 TEMPORARY ALLOCATED TAXI RANK (Destination) -GPTSHMATA1908(1001MY1000GX00052074)FROM DENNEBOOM STATION MAIN TAXI RANK, LOAD, TURN RIGHT INTO TSAMAYA ROAD PROCEED INTO SERAPENG STREET, PASS MAMELODI DAY HOSPITAL PROCEED ,TURN LEFT INTO MOTIMALENYORA STREET, DROP OFF AND LOAD,PROCEED AND TURN RIGHT INTO POLOMETSI STREET, DROP OFF AND LOAD,TURN RIGHT INTO MOLOKOLOKO STREET DROP OFF AND LOAD,PROCEED TURN RIGHT INTO HINTER LAND DRIVE,PROCEED AND PASS HANS STRYDOM ROAD, DROP OFF AND LOAD,PROCEED AND CHANGE INTO MOHWELERENG STREET PROCEED UP TO HANS STRYDOM ROAD DROP OFF AND LOAD.

RETURN BACK USING THE SAME ROUTES LOAD.

7.1.1.1 DENNEBOOM STATION MAIN TAXI RANK (Origin), SHELL GARAGE\PHOMOLONG\EXT 6 TEMPORARY ALLOCATED TAXI RANK (Destination) - GPTSHMATA1909(1001MY1000GX00052075)FROM DENNEBOOM STATION MAIN TAXI RANK, LOAD, TURN RIGHT INTO TSAMAYA ROAD PROCEED AND TURN RIGHT INTO HINTER LAND DRIVE PROCEED AND PASS HANS STRYDOM ROAD, DROP OFF AND LOAD, PROCEED AND CHANGE INTO MOHWELERENG STREET PROCEED UP TO HANS STRYDOM ROAD DROP OFF AND LOAD.

RETURN1:

FROM MAHWELERENG TURN LEFT INTO HANS STRYDOM ROAD, PROCEED TURN RIGHT INTO HINTER LAND DRIVE, PROCEED TURN LEFT INTO TSAMAYA ROAD PROCEED TURN LEFT INTO DENNEBOOM MAIN TAXI RANK, DROP OFF AND LOAD.

- 7.1.1.1 DENNEBOOM STATION MAIN TAXI RANK (Origin), LION BRIDGE\MOTIMALENYORA\EXT 4 TEMPORARY ALLOCATED TAXI RANK (Destination) - GPTSHMATA1910(1001MY1001MY00052076)FROM DENNEBOOM STATION MAIN TAXI RANK .TURN RIGHT INTO TSAMAYA ROAD PROCEED AND TURN RIGHT INTO PHIRI STREET PROCEED TURN LEFT INTO HINTER LAND DRIVE PROCEED AND TURN LEFT INTO BROADWAY DRIVE ,PROCEED AND JOIN PHATUDI STREET,PROCEED TURN LEFT INTO TSAMAYA ROAD ,PROCEED NAD TURN LEFT INTO THE DENNEBOOM MAIN TAXI RANK.DROP OFF AND LOAD.
- 7.1.1.1 DENNEBOOM STATION MAIN TAXI RANK (Origin), PHASE 5\RDP\LUSAKA\EXT1\EXT 5 TEMPORARY ALLOACTED TAXI RANK (Destination) - GPTSHMATA1911(1001MY1205RN00052079)FROM DENNEBOOM STATION MAIN TAXI RANK .TURN RIGHT INTO TSAMAYA ROAD PROCEED AND TURN RIGHT INTO SHILOBANE STREET DROP OFF AND LOAD,PROCEED TURN LEFT INTO HANS STRYDOM ROAD,PROCEED AND TURN RIGHT INTO HECTOR PIETERSON DRIVE DROP OFF AND LOAD.

RETURN BACK USING THE SAME ROUTES.

- 7.1.1.1 DENNEBOOM STATION MAIN TAXI RANK (Origin), MAHUBE\EXT10\EXT17 TEMPORARY ALLOCATED TAXI RANK (Destination) - GPTSHMATA1912(1001MY1000NP00052081)FROM DENNEBOOM STATION MAIN TAXI RANK .TURN RIGHT INTO TSAMAYA ROAD PROCEED AND TURN RIGHT INTO MALULEKE STREET, JOIN HANS STRYDOM,TURN LEFT IN TSAMAYA ROAD PROCEED AND TURN LEFT INTO DENNEBOOM STATION MAIN TAXI RANK.
- 7.1.1.1 DENNEBOOM STATION MAIN TAXI RANK (Origin), SANDS\MASEKO TEMPORARY ALLOCATED TAXI RANK (Destination) - GPTSHMATA1913(1001MY138EEQ00052086)FROM DENNEBOOM STATION MAIN TAXI RANK .TURN RIGHT INTO TSAMAYA ROAD PROCEED AND TURN LEFT INTO DR REBEIRO DRIVE, TURN RIGHT INTO SHABANGU STREET, AND PROCEED PASS MASEKO SHOPPING CENTRE, PROCEED AND JOIN TSOMO STREET, TURN LEFT INTO SIBANDA STREET, DROP OFF AND LOAD PROCEED TO WATERKLOOF STREET.THEN JOIN TSAMAYA ROAD, DROP OFF AND LOAD, THE PROCEED TO DENNEBOOM STATION MAIN TAXI RANK,

RETURN BACK USING THE SAME ROUTES.

7.1.1.2 DENNEBOOM STATION MAIN TAXI RANK (Origin), SANDS\KUBONE TEMPORARY ALLOCATED TAXI RANK (Destination) - GPTSHMATA1914(1001MY138AP600052094)FROM DENNEBOOM STATION MAIN TAXI RANK .TURN LEFT INTO TSAMAYA ROAD ,TURN RIGHT INTO MAKHUBELA STREET,DROP OFF AND LOAD ,JOIN KUBONE STREET,PROCEED INTO H.M PITJE STREET,TURN LEFT INTO TSOMO STREET DROP OFF AND LOAD,PROCEED TO BALEBOGENG CENTRE,DROP OFF AND LOAD.

RETURN BACK USING THE SAME ROUTES.

7.1.1.2 DENNEBOOM STATION MAIN TAXI RANK (Origin), NEW ROAD\B3 TEMPORARY ALLOCATED TAXI RANK (Destination) - GPTSHMATA1915(1001MY13743Y00052095)FROM DENNEBOOM STATION MAIN TAXI RANK LOAD, TURN LEFT INTO TSAMAYA ROAD, TURN RIGHT INTO MAKHUBELA STREET, DROP OFF AND LOAD, TURN LEFT INTO SHABANGU STREET, DROP OFF AND LOAD, TURN RIGHT INTO SIBANDA STREET, DROP OFF AND LOAD, PROCEED AND TURN RIGHT INTO MASEHLE STREET, DROP OFF AND LOAD, TURN RIGHT INTO KUBONE STREET, DROP OFF AND LOAD,

RETURN

FROM KUBONE STREET, PROCEED INTO MAKHUBELA STREET, DROP OFF AND LOAD, PROCEED AND TURN LEFT INTO TSAMAYA ROAD, DROP OFF AND LOAD, TURN RIGHT INTO DENNEBOOM STATION MAIN TAXI RANK.DROP OFF AND LOAD.

7.1.1.2 DENNEBOOM/MAMELODI EAST TAXI RANK (Origin), WATERKLOOF VIA HYPERAMA (INFORMALTAXI RANK) (Destination) - GPTSHMATA1917(1001MY1205O400052097)FROM DENNEBOOM/MAMELODI EAST TAXI RANK LOAD, PROCEED INTO MASAKHANE ROAD, DROP OFF AND LOAD PROCEED AND JOIN WATLOO ROAD, DROP

4

OFF AND LOAD, PROCEED AND JOIN WATER MEYER STREET, DROP OFF AND LOAD, TURN LEFT INTO GLENWOOD ROAD, DROP OFF AND LOAD PROCEED AND TURN RIGHT INTO INGERSOL ROAD DROP OFF AND LOAD, PROCEED AND JOIN LOIS AVENUE DROP OFF AND LOAD, PROCEED STRAIGHT AND TURN RIGHT INTO HYPERAMA SHOPPING CENTRE DROP OFF AND LOAD.

RETURN BACK THE SAME ROUTE TO DENNEBOOM/ MAMELODI EAST TAXI RANK DROP OFF AND LOAD.

7.1.1.2 DENNEBOOM/MAMELODI EAST TAXI RANK (Origin), WATERKLOOF VIA LYNWOOD ROAD (BROOKLYN SHOPPING CENTRE) (Destination) - GPTSHMATA1918(1001MY1205O400052098)FROM DENNEBOOM/MAMELODI EAST TAXI RANK LOAD, PROCEED INTO MASAKHANE ROAD, PROCEED AND JOIN WATLOO ROAD, PROCEED AND JOIN WATER MEYER ROAD DROP OFF AND LOAD, PROCEED AND JOIN LYNBURG STREET DROP OFF AND LOAD, PROCEED AND TURN LEFT INTO GLENWOOD ROAD DROP OFF AND LOAD, TURN RIGHT INTO LYNWOOD ROAD DROP OFF AND LOAD, PROCEED STRAIGHT AND TURN LEFT INTO DUNCAN ROAD DROP OFF AND LOAD, TURN LEFT INTO CROWN STREET DROP OFF AND LOAD, PROCEED AND TURN RIGHT INTO BROOKLYN SHOPPING CENTRE DROP OFF AND LOAD.

RETURN BACK THE SAME ROUTE, DROP OFF AND LOAD.

7.1.1.2 DENNEBOOM/MAMELODI EAST TAXI RANK (Origin), ERASMUS KLOOF TAXI RANK (Destination) -GPTSHMATA1919(1001MY10011Q00052099)FROM DENNEBOOM/MAMELODI EAST TAXI RANK LOAD, PROCEED INTO MASAKHANE ROAD, TURN LEFT INTO SIMON VER MOOTEN ROAD DROP OFF AND LOAD, PROCEED STRAIGHT AND TURN LEFT INTO LYNWOOD ROAD DROP OFF AND LOAD, TURN RIGHT INTO HANS STRYDOM ROAD DROP OFF AND LOAD, PROCEED AND TURN LEFT INTO DELFY STREET DROP OFF AND LOAD, PROCEED AND TURN RIGHT INTO RUBEN STEIN ROAD DROP OFF AND LOAD, PROCEED STRAIGHT INTO ERASMUS KLOOF TAXI RANK DROP OFF AND LOAD.

RETURN BACK THE SAME ROUTE, AND DROPPING OFF AND LOAD.

7.1.1.2 DENNEBOOM/MAMELODI EAST TAXI RANK (Origin), SILVERLAKE TEMORARY ALLOCATED TAXI RANK (Destination) - GPTSHMATA1920(1001MY1000MM00052112)FROM DENNEBOOM/MAMELODI EAST TAXI RANK LOAD, PROCEED AND JOIN MASAKHANE ROAD, PROCEED AND JOIN SIMON VER MOOTEN ROAD DROP OFF AND LOAD, PROCEED AND TURN LEFT INTO LYNWOOD ROAD DROP OFF AND LOAD, PROCEED AND PASS HANSDRIJDOM ROAD, PROCEED STRAIGHT INTO SILVERLAKE TEMPORARY ALLOCATED TAXI RANK DROP OFF AND LOAD.

RETURN

FROM SILVERLAKE TEMPORARY ALLOCATED TAXI RANK LOAD, PROCEED AND JOIN LYNWOOD ROAD, PROCEED STRAIGHT AND TURN RIGHT INTO SIMON VER MOOTEN ROAD DROP OFF AND LOAD, PROCEED AND JOIN ZASAM STREET DROP OFF AND LOAD, PROCEED AND TURN RIGHT INTO MASAKHANE ROAD, PROCEED INTO DENNEBOOM/MAMELODI EAST TAXI RANK.

7.1.1.2 DENNEBOOM/MAMELODI EAST TAXI RANK (Origin), SILVERLAKE TEMORARY ALLOCATED TAXI RANK (Destination) - GPTSHMATA1920A1(1001MY1000MM00052113)FROM DENNEBOOM/MAMELODI EAST TAXI RANK LOAD, PROCEED INTO MASAKHANE ROAD, PROCEED AND JOIN SIMON VER MOOTEN ROAD DROP OFF AND LOAD, PROCEED AND TURN LEFT INTO OLD PRETORIA ROAD DROP OFF AND LOAD, PROCEED AND TURN RIGHT INTO LIBERTAS ROAD DROP OFF AND LOAD, PROCEED AND TURN LEFT INTO STELLENBERG ROAD DROP OFF AND LOAD, PROCEED AND PASS HANSDRIJDOM ROAD, PROCEED INTO TRADE CENTRE DROP OFF AND LOAD.

RETURN BACK THE SAME ROUTE, DROP OFF AND LOAD.

7.1.1.2 DENNEBOOM/MAMELODI EAST TAXI RANK (Origin), CONSTANTIA PARK TEMPORARY ALLOCATED TAXI RANK (Destination) - GPTSHMATA1921(1001MY1205OE00052114)FROM DENNEBOOM/MAMELODI EAST TAXI RANK LOAD, PROCEED AND JOIN MASAKHANE ROAD, PROCEED AND JOIN SIMON VER MOOTEN ROAD DROP OFF AND LOAD, PROCEED AND TURN RIGHT INTO LYNWOOD ROAD DROP OFF AND LOAD, PROCEED AND TURN LEFT INTO GENERAL LOUIS BOTHA AVENUE DROP OFF AND LOAD, PROCEED STRAIGHT AND TURN LEFT INTO ATTER BURY ROAD DROP OFF AND LOAD, PROCEED TURN RIGHT INTO WINDSOR DRIVE DROP OFF AND LOAD, PROCEED AND TURN RIGHT INTO JAQUELINE STREET DROP OFF AND LOAD, PROCEED TURN LEFT INTO SERENE STREET DROP OFF AND LOAD, PROCEED AND TURN LEFT INTO SERENE STREET DROP OFF AND LOAD, PROCEED AND TURN LEFT INTO ISIE SMUTS STREET DROP OFF AND LOAD, PROCEED AND TURN LEFT INTO DUVERNOY STREET DROP OFF AND LOAD, PROCEED STRAIGHT INTO CONSTANTIA PARK TEMPORARY ALLOCATED TAXI RANK DROP OFF AND LOAD.

RETURN BACK THE SAME ROUTE, DROP OFF AND LOAD.

7.1.1.2 DENNEBOOM/MAMELODI EAST TAXI RANK (Origin), ELARDUSPARK VIA MORELETA PARK TEMPORARY ALLOCATED TAXI RANK (Destination) - GPTSHMATA1922(1001MY1205MT00052115)FROM DENNEBOOM/MAMELODI EAST TAXI RANK LOAD, PROCEED AND JOIN MASAKHANE ROAD, PROCEED AND JOIN WATLOO ROAD, PROCEED AND JOIN WATER MEYER STREET DROP OFF AND LOAD, PROCEED AND TURN RIGHT INTO CUSSONIA STREET DROP OFF AND LOAD, PROCEED AND TURN LEFT INTO MEIRING NAUDE STREET DROP OFF AND LOAD, PROCEED AND CROSS LYNWOOD ROAD, PROCEED STRAIGHT INTO N1 SOUTH, PROCEED STRIAGHT AND TURN LEFT INTO DELMAS OFF RAMP, TURN RIGHT INTO ELARDUS PARK SHOPPING CENTRE DROP OFF AND LOAD.

RETURN BACK THE SAME ROUTE, DROP OFF AND LOAD.

7.1.1.2 DENNEBOOM/MAMELODI EAST TAXI RANK (Origin), WOODLOANDS/MORELETA EAST TEMPORARY ALLOCATED TAXI RANK (Destination) - GPTSHMATA1923(1001MY1205MW00052116)FROM DENNEBOOM/MAMELODI EAST TAXI RANK LOAD, PROCEED AND JOIN MASAKHANE ROAD, TURN LEFT INTO SIMON VER MOOTEN ROAD DROP OFF AND LOAD, PROCEED AND TURN LEFT INTO OLD PRETORIA ROAD DROP OFF AND LOAD, PROCEED TURN RIGHT INTO LIBERTAS ROAD DROP OFF AND LOAD, PROCEED TURN LEFT INTO STELLENBERG AVENUE DROP OFF AND LOAD, PROCEED AND TURN RIGHT INTO HANS STRYDOM ROAD DROP OFF AND LOAD, PROCEED AND TURN LEFT INTO OLYMPUS DRIVE DROP OFF AND LOAD, PROCEED AND JOIN DEVILLE BOIS MARVIL DRIVE DROP OFF AND LOAD, PROCEED STRAIGHT UPTO OLIVEWOOD CENTRE DROP OFF AND LOAD, PROCEED STRAIGHT UPTO ELARDUS PARK SHOPPING CENTRE DROP OFF AND LOAD.

RETURN BACK THE SAME ROUTE, DROP OFF AND LOAD.

7.1.1.3 DENNEBOOM/MAMELODI EAST TAXI RANK (Origin), ONBEKEND/WELBEKEND TEMPORARY ALLOCATED TAXI RANK (Destination) - GPTSHMATA1924(1001MY1205UD00052118)FROM DENNEBOOM/MAMELODI EAST TAXI RANK LOAD, PROCEED AND JOIN MASAKHANE ROAD, PROCEED AND JOIN SIMON VER MOOTEN ROAD DROP OFF AND LOAD, PROCEED AND TURN LEFT INTO LYWOOD ROAD DROP OFF AND LOAD, PROCEED AND TURN RIGHT INTO HANS STRYDOM ROAD DROP OFF AND LOAD, PROCEED AND TURN LEFT INTO GARSFONTEIN ROAD DROP OFF AND LOAD, PROCEED AND PASS PRETORIA EAST HOSPITAL DROP OFF AND LOAD, PASS WOODLANDS BOULEVARD, MOOIKLOOF, RIETFONTIEN, GROOTFONTEIN, TIERPOORT, PROCEED AND TURN LEFT INTO R25 TO BRONKHORSPRUIT, PROCEED AND TURN LEFT INTO M6(LYNWOOD ROAD) DROP OFF AND LOAD.

RETURN BACK THE SAME ROUTE, DROP OFF AND LOAD.

7.1.1.3 DENNEBOOM/MAMELODI EAST TAXI RANK (Origin), BROOKLYN TAXI RANK (Destination) -GPTSHMATA1925(1001MY1000L300052119)FROM DENNEBOOM/MAMELODI EAST TAXI RANK LOAD, PROCEED AND JOIN MASAKHANE ROAD, PROCEED AND JOIN SIMON VER MOOTEN ROAD DROP OFF AND LOAD, PROCEED AND TURN RIGHT INTO N4, TO PRETORIA, PROCEED AND TURN LEFT INTO GORDON ROAD DROP OFF AND LOAD, PROCEED AND JOIN DUNCAN ROAD DROP OFF AND LOAD, PROCEED UPTO BROOKLYN SHOPPING CENTRE TAXI RANK DROP OFF AND LOAD.

RETURN ROUTE:

FROM BROOKLYN SHOPPING CENTRE TAXI RANK LOAD, PROCEED INTO DUNCAN STREET, PROCEED AND TURN RIGHT INTO LYNWOOD ROAD DROP OFF AND LOAD, PROCEED AND TURN LEFT INTO LYNBURN ROAD DROP OFF AND LOAD, PROCEED TURN RIGHT INTO WATER MEYER STREET DROP OFF AND LOAD, PROCEED AND JOIN WATLOO ROAD, TURN LEFT INTO ZASM ROAD, PROCEED STRAIGHT INTO DENNEBOOM/MAMELODI EAST TAXI RANK.

7.1.1.3 DENNEBOOM/MAMELODI EAST TAXI RANK (Origin), CENTURION TAXI RANK (Destination) -GPTSHMATA1926(1001MY1001KT00052120)FROM DENNEBOOM/MAMELODI EAST MAIN TAXI RANK, LOAD, PROCEED INTO MASAKHANE ROAD, PROCEED INTO WATLOO ROAD, PROCEED INTO WATERMEYER ROAD, PROCEED AND TURN RIGHT INTO N4 WEST, PROCEED ANDD TURN LEFT INTO N1 SOUTH, PROCEED AND OFFRAMP LEFT INTO JOHN VOSTER DRIVE, PROCEED AND TURN RIGHT INTO LENCHEN AVENUE, TURN LEFT INTO SOUTH STREET, TURN LEFT INTO CENTURION MAIN TAXI RANK, OFFLOAD AND LOAD.

RETURN TRIP.

FROM CENTURION MAIN TAXI RANK, LOAD, TURN RIGHT INTO SOUTH STREET, PROCEED AND TURN RIGHT INTO HEUEEL STREET, PROCEED AND TURN LEFT INTO JOHN VOSTER DRIVE, PROCEED AND TURN LEFT INTO N1 NORTH, PROCEED AND TURN LEFT INTO N4 EAST, PROCEED AND TURN LEFT INTO WATERMEYER ROAD, PROCEED AINTO WATLOO ROAD, TURN LEFT INTO ZASM STREET, PROCEED AND TURN RIGHT INTO MASAKHANE ROAD, PROCEED AND ENTER DENNEBOOM STATION MAIN TAXI RANK, OFFLOAD AND LOAD, 7.1.1.3 DENNEBOOM/MAMELODI EAST TAXI RANK (Origin), MIDRAND/ALEXANDRA/SANDTON CITY (Destination) -GPTSHMATA1927(1001MY1001KO10052121)FROM DENNEBOOM/MAMELODI EAST MAIN TAXI RANK, LOAD, PROCEED INTO MASAKHANE ROAD, PROCEED INTO WATLOO ROAD, PROCEED STRAIGHT INTO WATERMEYER ROAD, PROCEED AND TURN RIGHT INTO N4 WEST, PROCEED AND TURN LEFT N1 SOUTH, PROCEED AND PASS CENTURION, PROCEED TURN LEFT INTO OLD JOHANNESBURG ROAD, PROCEED AND TURN RIGHT INTO BRAKFONTEIN ROAD, PROCEED AND TURN LEFT INTO OLD JOHANNESBURG ROAD, PROCEED AND TURN RIGHT INTO R562 WEST, TURN LEFT INTO NOORDWYK LEYER ROAD, PLROCEED AND TURN LEFT INTO VODACOM BOULEVARD, OFFLOAD ONLY, TURN BACK INTO BOULEVARD ROAD, PROCEED AND TURN LEFT INTO NOORDWYK LEYER ROAD, PROCEED AND TURN LEFT INTO NEW ROAD AVENUE, PROCEED AND TURN RIGHT INTO OLD PRETORIA MAIN ROAD, PROCEED AND TURN LEFT INTO SUID STREET. PROCEED INTO MIDRAND TAXI RANK, OFFLOAD ONLY, TURN RIGHT INTO SUID STREET, TURN LEFT INTO OLD PRETORIA MAIN ROAD, PROCEED AND TURN RIGHT INTO ALLENDALE ROAD, TURN LEFT MI SOUTH, PROCEED AND OFFRAMP LEFT INTO WOODMEAD ROAD, PROCEED AND TURN LEFT INTO WOODMEAD DRIVE, PROCEED AND TURN RIGHT INTO PRETORIA MAIN ROAD, PROCEED AND TURN LEFT INTO WATT AVENUE, PROCEED AND TURN LEFT INTO THIRD AVENUE, PROCEED INTO ALEXANDER MAIN TAXI RANK, OFFLOAD ONLY, PROCEED AND TURN RIGHT INTO THIRD AVENUE, PROCEED AND TURN LEFT INTO OLD PRETORIA MAIN ROAD, PROCEED AND TURN RIGHT INTO M85 (ARTRIGHT DRIVE), PROCEED AND TURN LEFT INTO KATHERINE AVENUE, TURN RIGHT SANDTON CITY MAIN TAXI RANK, OFFLOAD AND LOAD.

RETURN BACK USING SAME ROUTE.

7.1.1.3 DENNEBOOM/MAMELODI EAST TAXI RANK (Origin), HAMMANSKRAAL/KOPANONG MAIN TAXI RANK (Destination) - GPTSHMATA1928(1001MY1001N100052122)FROM DENNEBOOM STATION MAIN TAXI RANK, LOAD, TURN LEFT INTO TSAMAYA ROAD, PROCEED STRAIGHT INTO STORMVOEL STREET, PROCEED AND TURN RIGHT INTO N1 NORTH, PROCEED TURN LEFT AT WALLMANSTHAL OFF RAMP, TURN RIGHT INTO R101 NORTH, PROCEED AND CROSS DOUGLAS ROAD, PROCEED AND TURN LEFT INTO HAMMANSKRAAL/KOPANONG MAIN TAXI RANK.

FROM HAMMANSKRAAL KOPANONG MAIN TAXI RANK, LOAD, TURN RIGHT INTO HERMAN STREET, TURN RIGHT INTO R101, TURN LEFT TOWARDS WALLMANSTHAL ROAD, PROCEED AND TURN RIGHT INTO N1 SOUTH, PROCEED AND TURN LEFT INTO STORMVOEL/MAMELODI OFF RAMP, PROCEED AND TURN LEFT STORMVOEL ROAD, PROCEED AND TURN RIGHT INTO MASAKHANE ROAD, TURN RIGHT INTO ZASM STREET, PROCEE INTO DENNEBOOM MAIN TAXI RANK. OFFLOAD AND LOAD

7.1.1.3 DENNEBOOM STATION MAIN TAXI RANK (Origin), EKANGALA TEMPORARY ALLOCATED TAXI RANK (Destination) - GPTSHMATA1929(1001MY1201D410052123)FROM DENNEBOOM STATION LOAD, TURN RIGHT INTO TSAMAYA ROAD, PROCEED AND TURN LEFT INTO BAVIAAN ROAD,PROCEED AND RIGHT INTO CULLINAN ROAD, PROCEED AND PASS CULLINAN SHOPPING CENTRE, PROCEED AND TURN LEFT INTO BRONKORSPRUIT ROAD, PROCEED AND TURN RIGHT INTO EKANGALA TAXI RANK, OFFLOAD AND LOAD.

RETURN SAME ROUTE

7.1.1.3 DENNEBOOM/MAMELODI EAST TAXI RANK (Origin), WONDERBOOM STATION/WONDERPARK/ROSSLYN (Destination) - GPTSHMATA1931(1001MY1000N800052124)FROM DENNEBOOM/MAMELODI EAST TAXI RANK LOAD, INTO TSAMAYA ROAD PROCEED AND JOIN STORMVOEL PROCEED TURN RIGHT INTO N1 TO PIETERSBURG PROCEED TURN LEFT INTO ZAMBESI DRIVE PROCEED PASS KOLONADE, SINOVILLE PROCEED AND TURN RIGHT INTO LAVENDER ROAD, TURN LEFT INTO ONDERSTEPOORT ROAD TURN LEFT INTO M1 TO PRETORIA PROCEED UPTO WONDERBOOM STATION DROP OFF AND LOAD, TURN RIGHT INTO RACHEL DE BEER STREET PROCEED PASS THERESA PARK DROP OFF, PROCEED ON RACHEL DE BEER, PROCEED AND JOIN BRITS ROAD, CROSS OVER (R80) MABOPANE HIGHWAY TURN RIGHT INTO HEINRICH AVENUE TURN RIGHT INTO WONDERPARK SHOPPING CENTRE DROP OFF AND LOAD, FROM WONDERPARK SHOPPING CENTRE TURN LEFT INTO HEINRICH AVENUE TURN LEFT INTO BRITS ROAD PROCEED AND TURN LEFT INTO R80 MABOPANE HIGHWAY PROCEED UNTIL AT ROSSLYN OFF RAMP TURN LEFT INTO BRITS ROAD PROCEED AND JOIN ROSSLYN ROAD INTO ROSSLYN SHOPPING CENTRE DROP OFF AND LOAD,

RETURN BACK SAME ROUTE TO WONDERBOOM STATION, TURN RIGHT INTO ONDERSTEPOORT ROAD PROCEED AND TURN RIGHT INTO LAVENDER ROAD PROCEED AND TURN LEFT INTO ZAMBESI ROAD PROCEED, PASS SINOVILLE, PASS KOLONADE PROCEED AND TURN RIGHT INTO N1 SOUTH PROCEED AND TURN LEFT INTO STORNVOEL / MAMELODI OFF RAMP PROCEED AND TURN LEFT STORMVOEL ROAD TURN RIGHT INTO MASAKHANE ROAD TURN RIGHT INTO ZASM STREET, TURN RIGHT INTO DENNEBOOM STATION DROP OFF.

7.1.1.3 DENNEBOOM/MAMELODI EAST TAXI RANK (Origin), WONDERBOOM STATION/WONDERPARK/ROSSLYN (Destination) - GPTSHMATA1931A1(1001MY1000N900052125)FROM DENNEBOOM/MAMELODI EAST TAXI RANK LOAD, INTO TSAMAYA ROAD PROCEED AND JOIN STORMVOEL PROCEED TURN RIGHT INTO N1 TO PIETERSBURG PROCEED TURN LEFT INTO ZAMBESI DRIVE PROCEED PASS KOLONADE, SINOVILLE PROCEED AND TURN RIGHT INTO LAVENDER ROAD, TURN LEFT INTO ONDERSTEPOORT, PROCEED AND PASS AKASIA, PROCEED AND JOIN BRITS ROAD PROCEED AND JOIN ROSSELYN ROAD, PROCEED STRAIGHT INTO ROSSLYN TAXI RANK DROP OFF AND LOAD.

RETURN BACK THE SAME ROUTE. DROP OFF AND LOAD.

7.1.1.3 DENNEBOOM/MAMELODI EAST TAXI RANK (Origin), TEMBISA OAKMOOR TAXI RANK (Destination) -GPTSHMATA1932(1001MY1001MK10052126)FROM DENNEBOOM/MAMELODI EAST TAXI RANK LOAD, PROCEED AND JOIN MASAKHANE ROAD, PROCEED AND JOIN WATLOO ROAD, PROCEED AND JOIN WATER MEYER ROAD, TURN RIGHT INTO N4 WEST, PROCEED AND TURN LEFT INTO N1 SOUTH, PROCEED TURN LEFT INTO JAN SMUTS OFF RAMP (R21) PROCEED AND TURN LEFT INTO OLIFANTSFONTEIN OFF RAMP, TURN RIGHT OLD KEMPTON PARK ROAD DROP OFF, PROCEED STRAIGHT AND TURN LEFT INTO OLD KEMPTON PARK DROP OFF ROAD, TURN RIGHT INTO TEMBISA SOUTH ROAD DROP OFF, PROCEED AND TURN LEFT INTO BRIAN MAZIBUKO STREET DROP OFF, PROCEED STRAIGHT INTO TEMBISA OAKMOOR TAXI RANK DROP OFF AND LOAD.

RETURN BACK THE SAME ROUTE.

7.1.1.3 DENNEBOOM/MAMELODI EAST TAXI RANK (Origin), TEMBISA OAKMOOR TAXI RANK (Destination) -GPTSHMATA1932A1(1001MY1001MK10052127)FROM DENNEBOOM/MAMELODI EAST TAXI RANK LOAD, PROCEED AND JOIN MASAKHANE ROAD, PROCEED AND JOIN WATLOO ROAD, PROCEED AND JOIN WATER MEYER ROAD, TURN RIGHT INTO N4 WEST, PROCEED AND TURN LEFT INTO N1 SOUTH, PROCEED TURN LEFT INTO BOTHA AVENUE, DROP OFF AT IRENE STATION, PROCEED AND JOIN IRENE ROAD, PROCEED STRAIGHT UNTIL AT OLIFANTS FONTEIN ROAD DROP OFF, PROCEED AND PASS TEMBISA HOSPITAL DROP OFF, PROCEED AND JOIN BRIAN MAZIBUKO STREET, PROCEED STRAIGHT INTO TEMBISA OAKMOOR TAXI RANK DROP OFF AND LOAD.

RETURN BACK THE SAME ROUTE.

7.1.1.4 DENNEBOOM STATION MAIN TAXI RANK (Origin), NELLMAPIUS\EXT1,2,3,4 (Destination) -GPTSHMATA1916(1001MY1001PO00052312)FROM DENNEBOOM STATION MAIN TAXI RANK .TURN LEFT INTO MASAKHANE ROAD,JOIN SIMON VERMOOTEN ROAD,DROP OFF AND LOAD,TURN LEFT INTO PRETORIA ROAD,TURN LEFT INTO LOV DRIVE AVENUE INTO NELLMAPIUS. DROP OFF AND LOAD.

RETURN BACK THE SAME ROUTES.

- 7.1.1.4 DENNEBOOM/MAMELODI EAST TAXI RANK (Origin), Cullinan (Oak Ave & R513) (Destination) -GPTSH(MATA)1930(1001QA1000Q210120460)FROM DENNEBOOM/ MAMELODI EAST TAXI RANK LOAD, TURN RIGHT INTO TSAMAYA ROAD, PROCEED AND TURN LEFT INTO BAVIAAN ROAD, PROCEED AND RIGHT INTO CULLINAN ROAD, PROCEED STRAIGHT INTO CULLINAN SHOPPING CENTRE DROP OFF AND LOAD,AND RETURN BACK SAME ROUTE TO DENNEBOOM /MAMELODI EAST TAXI RANK.
- 7.1.1.4 DENNEBOOM STATION MAIN TAXI RANK (Origin), DENNILTON MAIN TAXI RANK* (Destination) -GPSTH(MATA)1933 (1001MY10020G00170533)FROM DENNEBOOM/ MAMELODI EAST TAXI RANK LOAD, TURN RIGHT INTO TSAMAYA ROAD, PROCEED AND TURN LEFT INTO BAVIAAN ROAD, PROCEED STRAIGHT AND JOIN MOLOTO, PROCEED AND PASS MOLOTO VILLAGE, PROCEED AND TURN LEFT INTO KWAMHLANGA TAXI RANK, OFF LOAD AND RETURN BACK TO MOLOTO ROAD, PROCEED AND TURN RIGHT INTO DENNILTON ROAD, PROCEED AND OFFF LOAD AT MOTHETSI SHOPPING CENTER, PHILADELPHIA HOSPITAL, TURN RIGHT INTO VERINA ROAD, TURN LEFT INTO DENNILTON TAXI RANK, OFFLOAD AND LOAD.

RETURN BACK SAME ROUTE TO DENNEBOOM /MAMELODI EAST TAXI RANK.

- 7.1.1.4 DENNEBOOM STATION MAIN TAXI RANK (Origin), Gapamadi (Greater Groblersdal Rural) (Destination) -GPSTH(MATA)1934 (1001MY52096L10170534)DENNEBOOM /MAMELODI EAST TAXI RANK. GA-GAPANE MAIN TAXI RANK FROM DENNEBOOM/MAMELODI EAST TAXI RANK, LOAD, TURN LEFT INTO TSAMAYA ROAD, PROCEED STRAIGHT AND JOIN STORMVOEL ROAD, TURN RIGHT INTO N1 NORTH, OFFRAMP INTO TZANEEN ROAD, PROCEED AND PASS PIETERSBURG, TURN RIGHT INTO SOLOMON DALE ROAD, PROCEED AND PASS MOEKETSI RAILWAY STATION, JOIN DUIWELKLOOF ROAD, TURN LEFT INTO MODJADJI DRIVE, TURN LEFT INTO GA-KGAPANE MAIN TAXI RANK. OFF-LOAD AND LOAD. RETURN BACK SAME ROUTE TO DENNEBOOM /MAMELODI EAST TAXI RANK.
- 7.1.1.4 DENNEBOOM\MAMELODI MAIN TAXI RANK (Origin), CENTURION TAXI RANK (Destination) -GPTSH(MATA)1935(1001P91001KT00170561)ALTERNATIVE: From N1 turn left into Rigel Avenue, turn right into Rigel Avenue proceed straight and turn left into Nepture street proceed and turn left into Orion street and turn right into

8

Muskejaad street proceed turn right into Cliff street proceed into Skilpal street proceed and turn left into Elephant street proceed and turn left into Cliff street.

Proceed and off rand into Delmas Road turn right into Hans strydom proceed and join M10 Sunderland Ridge turn left into Kruger Avenue turn right into Hofmeyer turn left into Botha Avenue proceed and turn right into M19 Cantonment Road.

Proceed and join Rabie proceed and turn left into Jean Avenue proceed and turn right into Hendrick Verwoed Avenue. Proceed and turn left into Embarkment road proceed and turn right into Gordon Hood and turn left into Heuwel Avenue proceed and turn right into Mike Crawford street proceed into Centurion taxi rank. RETURN ROUTE FROM CENTURION TO MAMELODI

Nellmapius to John Voster.

From Centurion main taxi rank proceed and turn right into South street proceed and turn right into Heuwel street proceed and turn left into John Voster proceed and turn left into Nellmapius road proceed straight pass R21 proceed and turn left into Delmas Road proceed and turn right into N1 north proceed and join N4 proceed and turn left into Water Meyer proceed and join Watloo Road proceed and turn right into Tsamaya Road, proceed and turn right into Denneboom main taxi rank.

7.1.1.4 Silverton (Old Pretoria Rd) (Origin), EASTLYN PLAZA MAIN TAXI RANK (Destination) -

GPTSH(MATA)1936(1000PH1001TZ00170565)From Silverton station on Moreleta street proceed straight towards west turn right into Dykor street proceed straight, turn left into Stormvoel street proceed straight turn right into Malgas road and turn left into East Lynn taxi rank. Drop off and load all the way.

B. From Silverton station on Moreleta street towards west proceed straight turn right into Cresswell street proceed turn left into koedoespoort street proceed straight into Baviaanspoort road and turn left into Malgas street and turn left into East Lynn taxi tank. Drop off and load all the way.

7.1.1.4 Silverton (Old Pretoria Rd) (Origin), Silverton (Old Pretoria Rd) (Destination) -

GPTSH(MATA)1937(1000PH1000PH00170570)FROM SILVERTON RAILWAY STATION TO AROUND SILVERTON AREA

From Silverton station on Moreleta street towards west proceed straight turn left into Cresswell street proceed turn right into Pretoria Road proceed straight turn left into Cussonia street proceed straight turn left into Onida street proceed join Fakkel street proceed straight turn left into Moreleta street to Silverton station load and off load. Drop off and load all the way.

B. From Silverton station on Moreleta street toward west into Dykor street proceed straight turn left into Pretoria street proceed and turn right into Fakkel street proceed and turn left into President street proceed straight turn left into Van wyk street proceed straight turn left into Jansmyn street proceed and turn right into Fountain street proceed turn left into Moreleta street. Proceed up to Silverton station informal taxi rank, drop off and load all the way.

7.1.1.4 DENNEBOOM MAMELODI MAIN TAXI RANK (Origin), DE LA REY (Lyttleton Manor) (Destination) -

GPTSH(MATA)1938(1001P91372YD00170574)ALTERNATIVE

From Denneboom – Simon Ver Mooten turn left proceed – drop and load on corner Hans Strydom (M10) and R104 (Bronkhorstpruit) proceed straight drop and load into Mooiplaas A.H. proceed into Pienaarspoort A.H. area drop and load proceed and turn right on R515 (R25) Kempton park.

Proceed into Bapsfontein A.H. Road. Proceed drop & load in Donkerhoek A.H. area proceed drop/load in Boschkop A.H. area proceed drop/load in Kanana informal settlement area.

Proceed and turn left into R25 drop/load on Rietfontein A.H. area proceed drop/load in Dorstfontein A.H. area proceed drop/load in Vaalbank A.H. area. Proceed and turn left into Dela Ray street proceed turn right into Lamhan street informal taxi rank.

Return the same route drop off and load all the way.

RETURN ROUTE

From Onbekend informal taxi rank proceed straight on R25 Bronkhorstpruit Road proceed and pass corner M6 and R25 informal taxi rank proceed on R25 north and turn left into R515 (R25) proceed and turn left into R104 proceed and turn right into Hans Strydom proceed into Mamelodi East taxi rank drop off and load all the way.

7.1.1.4 DENNEBOOM/MAMELODI EAST TAXI RANK (Origin), SOSHANGUVE (SOSHANGUVE) (Destination) -

GPTSH(MATA)1936A(1001QA1000MW00170899)From Denneboom Taxi Rank in Mamelodi via Stormvoel Road into N1 High way join to Bakwena Platinum Road- join Mabopane High Way (R80) – join Commissioner Street- proceed and turn right into Buitekant Street – proceed and turn left into Rietgat Taxi Rank and back to Mamelodi using the same route off loading only.

From Rietgat Taxi rank in Soshanguve- turn right into Buitekant Street- proceed into Commissioner Street – join Mabopane High Way (R80) join Bakwena Platinum Road join N1 High Way into Stormvoel Road turn right into Denneboom Taxi rank off loading only and return back to Soshanguve using the same route. ALTERNATIVE ROUTE

From Denneboom Taxi Rank in Mamelodi turn left into Stormvoel road, proceed with Stormvoel road, turn right into N1 Pietersburg High Way proceed and turn left into Walmanstal R163 road proceed and turn right into Hammanskraal R101 road, turn right into Rooival R101 road proceed and turn right into Soutpans M35 road, proceed and turn left into Soshanguve road and turn right into Commissioner road proceed and turn right into Buitekant Street proceed and turn left into Rietgat Taxi Rank in Soshanguve and return using the same route(back to denneboom taxi rank) in Mamelodi.

7.1.1.4 MAMELODI EAST TEMPORARY ALLOCATED TAXI RANK (Origin), ROSSLYN MAIN TAXI RANK (Destination) -GPTSH(MATA)1931A1(10024D1001Q600170903)From Mamelodi East informal Taxi Rank join Baviaan Road proceed and turn left into Zambezi/ cullinan Road proceed, drop and load at Baviaanspoort, kameeldrift, Zambezi Shopping mall, kolonade, Sinoville proceed and turn right into Lavender road, turn left into Onderstepoort, proceed and pass Akasia proceed and join Brits Road proceed and join Rosslyn road proceed and turn left into Rosslyn Shopping Centre proceed and turn left into Rosslyn Taxi Rank drop and load all the way.

- 1) AOGPGP0113324 2) AM SWATHE 8610015549080 9
- 4) LGPGP0140138 Transfer of OL

3) STAND NO57 MORIPE STREET, KAMEELRIVIER, MPUMALANGA, 0449 MAMELODI AMALGAMATED TAXI ASSOCIATION 5) 1 x 9 (Seating)

Gazette Number: GPGTSHW 628 (20 May 2013)

- 6)
- 7.1.) Proposed List of Routes
- 7.1.1.) Minibus taxi-type service
- 7.1.1.1. DENNEBOOM STATION MAIN TAXI RANK (Origin), PRETORIA BLOED STREET MAIN TAXI RANK (Destination) -GPTSHMATA1901(1001MY1001OL00052037)FROM DENNEBOOM/MAMELODI EAST TAXI RANK, LOAD, TURN LEFT INTO TSAMAYA ROAD PROCEED TO WATLOO ROAD. TURN RIGHT INTO OLD PRETORIA ROAD. PROCEED INTO CHURCH STREET, PROCEED AND TURN LEFT INTO PRINSLOO STREET, TURN RIGHT INTO PRETORIUS STREET, TURN RIGHT INTO VANDER WALT STREET, PROCEED AND TURN RIGHT INTO BLOED STREET TAXI RANK, OFFLOAD AND LOAD. OFFLOAD AND LOAD ALL THE WAY.

RETURN ROUTE

FROM BLOED STREET MAIN TAXI RANK, LOAD, TURN RIGHT INTO PRINSLOO STREET, PROCEED AND TURN LEFT INTO VERMELEUN STREET, PROCEED INTO CHURCH STREET, PROCEED TO OLD PRETORIA ROAD, PROCEED AND TURN LEFT INTO WATLOO ROAD, TURN INTO ZASM STREET, TURN INTO MASAKHANE ROAD, PROCEED AND ENTER DENNEBOOM/ MAMELODI EAST TAXI RANK, OFFLOAD AND LOAD ALL THE WAY.

7.1.1.2. DENNEBOOM/MAMELODI MAIN TAXI RANK (Origin), PRETORIA CBD (Destination) -

GPTSHMATA1901A1(1001MY1001OL00052038)ALTERNATIVE 1. FROM DENNEBOOM STATION MAIN TAXI RANK, PROCEED AND JOIN PRETORIUS STREET, COLBAYN, PROCEED AND TURN LEFT INTO HEMILTON ROAD, TURN RIGHT IN EASLYN STREET, PROCEED TO SUNNYSIDE, JOIN SKINNER STREET, TURN RIGHT VAN DER WALT STRET, PROCEED INTO BLOED STREET, PROCEED TO BLOED STREET MAIN TAXI RANK, OFFLOAD ONLY,

RETURN ROUTE:

FROM BLOED STREET MAIN TAXI RANK, TURN RIGHT INTO BOOM STREET, TURN RIGHT INTO PRINSLOO STREET, LOAD, PROCEED AND TURN LEFT INTO SCHOEMAN STREET, PROCEED STRAIGHT INTO N4 EAST, TURN LEFT INTO WATERMEYER STREET, PROCEED STRAIGHT INTO WATLOO ROAD, PROCEED AND TURN LEFT INTO ZASM STREET, PROCEED AND TURN RIGHT INTO MASAKHANE STREET, PROCEED AND ENTER DENNEBOOM STATION MAIN TAXI RANK. OFFLOAD AND LOAD.

7.1.1.3. DENNEBOOM STATION MAIN TAXI RANK (Origin), BOSMAN STATION TAXI RANK (Destination) -GPTSHMATA1902(1001MY1001K100052041)FROM DENNEBOOM STATION MAIN TAXI RANK, LOAD, PROCEED STRAIGHT INTO MASAKHANE ROAD, PROCEED STRAIGHT INTO WATLOO ROAD, PROCEED STRAIGHT INTO WATERMEYER ROAD, PROCEED AND TURN RIGHT INTO N4 WEST, PROCEED STRAIGHT INTO PRETORIUS STREET, PROCEED AND TURN LEFT INTO GORDON ROAD, LOAD AND OFFLOAD, PROCEED AND TURN RIGHT INTO DUNCAN STREET, OFFLOAD ONLY, PROCEED AND TURN RIGHT INTO LYNWOOD ROAD, LOAD AND OFFLOAD, PROCEED AND TURN RIGHT INTO PARK STREET, OFFLOAD, PROCEED AND PASS LOFTUS STADIUM, PROCEED AND TURN LEFT INTO ANDRIES STREET OFFLOAD PROCEED AND TURN RIGHT INTO BOSMAN STATION MAIN TAXI RANK, LOAD AND OFFLOAD.

RETURN USING SAME ROUTE:

7.1.1.4. DENNEBOOM/MAMELODI EAST TAXI RANK (Origin), MARABASTAD VIA GEZINA/SOUTPAN/CHAMBELIN (Destination) - GPTSHMATA1903(1001MY1001IF00052042)(A) FROM DENNEBOOM TAXI RANK, LOAD, TURN LEFT INTO TSAMAYA ROAD, PROCEED TO STORMVEOL ROAD, PROCEED TO MICHAEL BRINK STREET, TURN LEFT INTO D.F. MALAN, TURN RIGHT INTO H.F VERWOED DRIVE, PROCEED AND TURN RIGHT INTO DR SALVAGE ROAD, PROCEED TURN LEFT INTO BLOED STREET, PROCEED TURN RIGHT INTO JERUSALEM STREET, PROCEED AND ENTER JERUSALEM TAXI RANK, OFFLOAD AND LOAD ALL THE WAY.

RETURN ROUTE:

FROM JERUSALEM TAXI RANK, LOAD, PROCEED TO BOOM STREET, PROCEED AND TURN LEFT INTO DR SALVAGE STREET, PROCEED AND TURN LEFT INTO VOORTREKKER ROAD, PROCEED TURN RIGHT INTO FREDERIKA STREET, PROCEED AND STURN RIGHT INTO FRATES STREET, PROCED AND TURN LEFT INTO MICHAEL BRIK, PROCEED TO STORMVOEL ROAD, PROCEED AND TURN RIGHT INTO MASAKHANE ROAD, PROCEED AND TURN RIGHT INTO ZASM STREET, TURN RIGHT INTO MASAKHANE STREET, PROCEED AND ENTER DENNEBOOM TAXI RANK, OFFLOAD AND LOAD ALL THE WAY.

7.1.1.5. DENNEBOOM/MAMELODI EAST TAXI RANK (Origin), MARABASTAD VIA GEZINA/SOUTPAN/CHAMBELIN (Destination) - GPTSHMATA1903A1(1001MY1001IF00052044)FROM DENNEBOOM TAXI RANK, LOAD, TURN LEFT INTO TSAMAYA ROAD, PROCEED TO STORMVOEL, PROCEED AND TURN LEFT INTO SOUTPAN ROAD, PROCEED TO BLOED STREET, OFFLOAD ONLY, TURN RIGHT INTO JERUSALEM STREET, PROCEED AND 1

ENTER JERUSALEM TAXI RANK, OFFLOAD AND LOAD ALL THE WAY.

RETURN ROUTE:

FROM JERUSALEM TAXI RANK, LOAD, TURN RIGHT INTO BOOM STREET, PROCEED TO DR SALVAGE, PROCEED TO SOUTPAN ROAD, PROCEED AND TURN LEFT INTO SOUTPAN, PROCEED INTO MICHAEL BRINK, PROCEED TO STORMVOEL, PROCEED TO MASAKHANE ROAD, PROCEED AND TURN RIGHT INTO ZASM STREET, TURN RIGHT INTO MASAKHANE STREET, PROCEED AND ENTER DENNEBOOM TAXI RANK, OFFLOAD AND LOAD ALL THE WAY.

7.1.1.6. DENNEBOOM/MAMELODI EAST TAXI RANK (Origin), MARABASTAD VIA GEZINA/SOUTPAN/CHAMBELIN (Destination) - GPTSHMATA1903A2(1001MY1001IF00052045)FROM DENNEBOOM TAXI RANK, TURN RIGHT INTO TSAMAYA ROAD, PROCEED TO STORMVOEL ROAD,PROCEED TO MICHAEL BRINK, TURN LEFT INTO CHAMBERLIAN ROAD, PROCEED TURN RIGHT INTO SOUTPAN ROAD,PROCEED TO BLOED STREET, OFFLOAD ONLY, TURN RIGHT INTO JERUSALEM STREET, PROCEED AND ENTER JERUSALEM TAXI RANK, OFFLOAD AND LOAD ALL THE WAY.

RETURN ROUTE:

FROM JERUSALEM TAXI RANK, LOAD, TURN RIGHT INTO BOOM STREET, PROCEED TO DR SALVAGE, PROCEED TO SOUTPAN ROAD, PROCEED AND TURN LEFT INTO SOUTPAN, PROCEED TO STORMVOEL, PROCEED TO MASAKHANE ROAD, PROCEED AND TURN RIGHT INTO ZASM STREET, TURN RIGHT INTO MASAKHANE STREET, PROCEED AND ENTER DENNEBOOM TAXI RANK, OFFLOAD AND LOAD ALL THE WAY

7.1.1.7. DENNEBOOM/MAMELODI EAST TAXI RANK (Origin), MARABASTAD VIA GEZINA/SOUTPAN/CHAMBELIN (Destination) - GPTSHMATA1903A3(1001MY1001IF00052051)FROM MAMELODI EAST TAXI RANK, LOAD, TURN LEFT INTO TSAMAYA ROAD, TURN RIGHT INTO CROSS ROAD, PROCEED INTO LEDWABA STREET, PROCEED INTO SIBANDA STREET, TURN RIGHT INTO TSAMAYA ROAD, PASS DENNEBOOM TAXI RANK, PROCEED TO STORMVEOL ROAD, PROCEED TO MICHAEL BRINK STREET, TURN LEFT INTO D.F. MALAN, TURN RIGHT INTO H.F VERWOED DRIVE, PROCEED AND TURN RIGHT INTO DR SALVAGE ROAD, PROCEED TURN LEFT INTO BLOED STREET, PROCEED TURN RIGHT INTO JERUSALEM STREET, PROCEED AND ENTER JERUSALEM TAXI RANK, OFFLOAD AND LOAD ALL THE WAY.

RETURN ROUTE:

FROM JERUSALEM TAXI RANK, LOAD, PROCEED TO BOOM STREET, PROCEED AND TURN LEFT INTO DR SALVAGE STREET, PROCEED AND TURN LEFT INTO VOORTREKKER ROAD, PROCEED TURN RIGHT INTO FREDERIKA STREET, PROCEED AND TURN RIGHT INTO FRATES STREET, PROCEED AND TURN LEFT INTO MICHAEL BRINK, PROCEED TO STORMVOEL ROAD, PROCEED AND TURN RIGHT INTO MASAKHANE ROAD, PROCEED INTO TSAMAYA ROAD, TURN LEFT INTO SIBANDA STREET, TURN RIGHT INTO LEDWABA STREET, PROCEED INTO CROSS ROAD, PROCEED AND TURN LEFT INTO TSAMAYA ROAD, PROCEED AND ENTER MAMELODI EAST TAXI RANK, OFFLOAD AND ALL THE WAY.

7.1.1.8. DENNEBOOM/MAMELODI EAST TAXI RANK (Origin), MARABASTAD VIA GEZINA/SOUTPAN/CHAMBELIN (Destination) - GPTSHMATA1903A4(1001MY1001IF00052052)FROM MAMELODI EAST TAXI RANK, LOAD, TURN LEFT INTO TSAMAYA ROAD, TURN RIGHT INTO CROSS ROAD, PROCEED INTO LEDWABA STREET, PROCEED INTO SIBANDA STREET, TURN RIGHT INTO TSAMAYA ROAD, PASS DENNEBOOM TAXI RANK, PROCEED TO STORMVEOL ROAD, TURN LEFT INTO SOUTPAN ROAD, PROCEED TO DR SALVAGE ROAD, PROCEED STRAIGHT INTO BLOED STREET, OFFLOAD AND LOAD, PROCEED AND TURN RIGHT INTO JERUSALEM STREET, PROCEED AND ENTER MARABASTAD MAIN TAXI RANK, OFFLOAD AND LOAD.

RETURN USING SAME ROUTE

7.1.1.9. NELLMAPIUS TAXI RANK (Origin), MARABASTAD/JERUSELEM TAXI RANK (Destination) -GPTSHMATA1904(1000PO1001IF00052069)FROM NELLMAPIUS TOWNSHIP MAIN TAXI RANK, LOAD, PROCEED TO ALWYN STREET, TURN RIGHT INTO OLD PRETORIA STREET, TURN RIGHT INTO HANS STRYDOM, TURN RIGHT INTO N4 WEST, PROCEED TO PRETORIUS STREET, PROCEED AND TURN RIGHT INTO BOSMAN STREET, PROCEED TURN LEFT INTO BLOEDSTREET, PROCEED TURN RIGHT INTO JERUSALEM STREET, PROCEED AND ENTER JERUSALEM TAXI RANK, OFFLOAD AND LOAD.

RETURN ROUTE:

FROM JERUSALEM TAXI RANK, LOAD, PROCEED TO BOOM STREET, PROCEED AND TURN RIGHTY INTO ANDRIES STREET, PROCEED AND TUR NLEFT INTO SCHOEMAN STREET, PROCEED TO N2 EAST, PROCEED, TURN HANS STRYDOM STREET, PROCEED AND TURN LEFT INTO OLD PRETORIA ROAD, PROCEED AND TURN ALWYN STREET, PROCEED AND ENTER NELLMAPIUS TOWN, OFFLAOD AND LOAD ALL THE WAY.

7.1.1.1 NELLMAPIUS MAIN TAXI RANK (Origin), PRINSLOO TEMPORARY ALLOCATED TAXI RANK (Destination) -

GPTSHMATA1905(1000PN1000LT00052070)FROM NELLMAPIUS MAIN TAXI RANK, LOAD, PROCEED TO ALWYN STREET, TURN RIGHT INTO OLD PRETORIA ROAD, PROCEED TO CHURCH STREET, PROCEED AND TUR NLEFT IJNTO PRINSLOO STREET, TURN RIGHT INTO PRETORIA STREET, PROCEED AND TURN RIGHT INTO VANDERWALT STREET, PROCEED TO BLOED TAXI RANK, OFFLOAD, PROCEED AND TURN RIGHT INTO BOOM STREET, PROCEED INTO PRINSLOO STREET, AND ENTER PRINSLOO STREET TEMPORARY RANK, OFFLOAD AND LOAD ALL THE WAY.

RETURN ROUTE:

FROM PRINSLOO STREET TEMPORARY TAXI RANK, LOAD, PROCEED AND TURN LEFT INTO CHURCH STREET, PROCEED TO OLD PRETORIA ROAD, PROCEED AND TURN LEFT INTO ALWYN STREET, AND ENTER NELLMAPIUS TAXI RANK, OFFLOAD AND LOAD ALL THE WAY.

7.1.1.1 NELLMAPIUS MAIN TAXI RANK (Origin), BOSMAN STATION TAXI RANK (Destination) -GPTSHMATA1906(1000PN10012J00052071)FROM NELLMAPIUS TAXI RANK, LOAD, PROCEED TO ALWYN STREET, TURN LEFT INTO LESEDI STREET, PROCEED TO OLD PRETORIA ROAD, TURN LEFT INTO SIMON VERMOTEN, PROCEED AND TURN RIGHT INTO N4, PROCEED TO PRETORIUS STREET, TURN LEFT INTO PAUL KRUGER STREET,TURN RIGHT INTO SCHIDING STREET,PROCEED TO BOSMAN STATION, OFFLOAD,

RETURN BY TURNING RIGHT INTO JACOB MAREE STREET, TURN RIGHT INTO SCHOEMAN STREET, BACK INTO N4 EAST, PROCEED TURN LEFT INTO SIMON VERMOTEN, PROCEED AND TURN RIGHT INTO OLD PRETORIA ROAD, PROCEED AND ENTER NELLMAPIUS TAXI RANK, OFFLOAD AND LOAD ALL THE WAY.

7.1.1.1 NELLMAPIUS MAIN TAXI RANK (Origin), PRETORIA BLOED STREET MAIN TAXI RANK (Destination) -GPTSHMATA1907(1000PN10010L00052072)FROM NELLMIPIUS TAXI RANK, LOAD, PROCEED INTO ALWYN STREET, TURN RIGHT INTO OLD PRETORIA ROAD, PROCEED AND TURN LEFT INTO WATERMEYER ROAD, PROCEED AND TURN RIGHT INTO N4 WEST, PROCEED TO PRETORIA STREET, PROCEED AND TURN RIGHT INTO BEATRICE STREET, PROCEEDAND TURN LEFT INTO DR SALVAGE ROAD, PROCEED TO BLOED STREET, OFFLOAD AND LOAD ALL THE WAY.

RETURN ROUTE:

FROM BLOED STREET, LOAD, TURN RIGHT INTO BOOM STREET, PROCEED AND TURN RIGHT INTO PRINSLOO STREET, PROCEED AND TURN RIGHT INOT PRINSLOO STREET, PROCEED AND TURN LEFT INTO WATERMEYER ROAD, PROCEED AND TURN RIGHT INTO PRETORIA ROAD, PROCEED AND TURN LEFT INTO ALWYN STREET, PROCEED AND ENTER NELLMAPIUS TAXI RANK, OFFLOAD AND LOAD ALL THE WAY.

7.1.1.1 NELLMAPIUS MAIN TAXI RANK (Origin), PRETORIA BLOED STREET MAIN TAXI RANK (Destination) -GPTSHMATA1907A1(1000PN10010L00052073)FROM NELLMIPIUS TAXI RANK, LOAD, PROCEED ALWYN STREET, TURN RIGHT INTO OLD PRETORIA ROAD, PROCEED TRURN RIGHT INTO SILVERTON OAKLAND ROAD, PROCEED TO STORMVOEL ROAD, PROCEED TO MICHAEL BRINK ROAD, PROCEED AND TURN LEFT INTO H.F. VERWOED DRIVE, PROCEED AND TURN RIGHT INTO DOCTOR SAVAGE ROAD, PROCEDD TO BLOED STREET RANK OFFLOAD AND LOAD ALL THE WAY.

RETURN ROUTE:

FROM BLOED STREET TAXI RANK, TURN RIGHT INTO BOOM STREET, PROCEED TO DR SALVAGE ROAD, TURN LEFT INOT VOORTREKKER ROAD, PROCEED TURN RIGHT INTO FREDERIKA STREET, PROCEED AND TURN RIGHT INTO FRATES DRIVE, TURN LEFT INTO MICHAEL BRINK STREET, PROCEED TO STORMVOEL ROAD, PROCEED AND TURN RIGHT INTO SILVERTON AUCKLAND ROAD, PROCEED AND TURN RIGHT INTO PRETORIA ROAD, PROCEED AND TURN LEFT INTO ALWYN ROAD, PROCEED AND ENTER NELLMAPIUS TAXI RANK, OFFLOAD AND LOAD ALL THE WAY.

7.1.1.1 DENNEBOOM STATION MAIN TAXI RANK (Origin), BUFFERZONE/IKAGENG/PHOMOLONG/MAMELODI EXTENSION 6 TEMPORARY ALLOCATED TAXI RANK (Destination) -GPTSHMATA1908(1001MY1000GX00052074)FROM DENNEBOOM STATION MAIN TAXI RANK, LOAD, TURN RIGHT INTO TSAMAYA ROAD PROCEED INTO SERAPENG STREET, PASS MAMELODI DAY HOSPITAL PROCEED, TURN LEFT INTO MOTIMALENYORA STREET, DROP OFF AND LOAD,PROCEED AND TURN RIGHT INTO POLOMETSI STREET, DROP OFF AND LOAD,TURN RIGHT INTO MOLOKOLOKO STREET DROP OFF AND LOAD,PROCEED TURN RIGHT INTO HINTER LAND DRIVE,PROCEED AND PASS HANS STRYDOM ROAD, DROP OFF AND LOAD,PROCEED AND CHANGE INTO MOHWELERENG STREET PROCEED UP TO HANS STRYDOM ROAD DROP OFF AND LOAD.

RETURN BACK USING THE SAME ROUTES LOAD.

7.1.1.1 DENNEBOOM STATION MAIN TAXI RANK (Origin), SHELL GARAGE\PHOMOLONG\EXT 6 TEMPORARY ALLOCATED TAXI RANK (Destination) - GPTSHMATA1909(1001MY1000GX00052075)FROM DENNEBOOM STATION MAIN TAXI RANK, LOAD, TURN RIGHT INTO TSAMAYA ROAD PROCEED AND TURN RIGHT INTO HINTER LAND DRIVE PROCEED AND PASS HANS STRYDOM ROAD, DROP OFF AND LOAD, PROCEED AND CHANGE INTO MOHWELERENG STREET PROCEED UP TO HANS STRYDOM ROAD DROP OFF AND LOAD.

RETURN1:

FROM MAHWELERENG TURN LEFT INTO HANS STRYDOM ROAD, PROCEED TURN RIGHT INTO HINTER LAND DRIVE, PROCEED TURN LEFT INTO TSAMAYA ROAD PROCEED TURN LEFT INTO DENNEBOOM MAIN TAXI RANK, DROP OFF AND LOAD.

- 7.1.1.1 DENNEBOOM STATION MAIN TAXI RANK (Origin), LION BRIDGE\MOTIMALENYORA\EXT 4 TEMPORARY ALLOCATED TAXI RANK (Destination) - GPTSHMATA1910(1001MY1001MY00052076)FROM DENNEBOOM STATION MAIN TAXI RANK .TURN RIGHT INTO TSAMAYA ROAD PROCEED AND TURN RIGHT INTO PHIRI STREET PROCEED TURN LEFT INTO HINTER LAND DRIVE PROCEED AND TURN LEFT INTO BROADWAY DRIVE ,PROCEED AND JOIN PHATUDI STREET,PROCEED TURN LEFT INTO TSAMAYA ROAD ,PROCEED NAD TURN LEFT INTO THE DENNEBOOM MAIN TAXI RANK.DROP OFF AND LOAD.
- 7.1.1.1 DENNEBOOM STATION MAIN TAXI RANK (Origin), PHASE 5\RDP\LUSAKA\EXT11\EXT 5 TEMPORARY ALLOACTED TAXI RANK (Destination) - GPTSHMATA1911(1001MY1205RN00052079)FROM DENNEBOOM STATION MAIN TAXI RANK .TURN RIGHT INTO TSAMAYA ROAD PROCEED AND TURN RIGHT INTO SHILOBANE STREET DROP OFF AND LOAD, PROCEED TURN LEFT INTO HANS STRYDOM ROAD, PROCEED AND TURN RIGHT INTO HECTOR PIETERSON DRIVE DROP OFF AND LOAD.

RETURN BACK USING THE SAME ROUTES.

- 7.1.1.1 DENNEBOOM STATION MAIN TAXI RANK (Origin), MAHUBE\EXT10\EXT17 TEMPORARY ALLOCATED TAXI RANK (Destination) - GPTSHMATA1912(1001MY1000NP00052081)FROM DENNEBOOM STATION MAIN TAXI RANK. TURN RIGHT INTO TSAMAYA ROAD PROCEED AND TURN RIGHT INTO MALULEKE STREET, JOIN HANS STRYDOM, TURN LEFT IN TSAMAYA ROAD PROCEED AND TURN LEFT INTO DENNEBOOM STATION MAIN TAXI RANK.
- 7.1.1.1 DENNEBOOM STATION MAIN TAXI RANK (Origin), SANDS\MASEKO TEMPORARY ALLOCATED TAXI RANK (Destination) - GPTSHMATA1913(1001MY138EEQ00052086)FROM DENNEBOOM STATION MAIN TAXI RANK .TURN RIGHT INTO TSAMAYA ROAD PROCEED AND TURN LEFT INTO DR REBEIRO DRIVE, TURN RIGHT INTO SHABANGU STREET, AND PROCEED PASS MASEKO SHOPPING CENTRE, PROCEED AND JOIN TSOMO STREET, TURN LEFT INTO SIBANDA STREET, DROP OFF AND LOAD PROCEED TO WATERKLOOF STREET.THEN JOIN TSAMAYA ROAD, DROP OFF AND LOAD, THE PROCEED TO DENNEBOOM STATION MAIN TAXI RANK,

RETURN BACK USING THE SAME ROUTES.

7.1.1.2 DENNEBOOM STATION MAIN TAXI RANK (Origin), SANDS\KUBONE TEMPORARY ALLOCATED TAXI RANK (Destination) - GPTSHMATA1914(1001MY138AP600052094)FROM DENNEBOOM STATION MAIN TAXI RANK .TURN LEFT INTO TSAMAYA ROAD ,TURN RIGHT INTO MAKHUBELA STREET,DROP OFF AND LOAD ,JOIN KUBONE STREET,PROCEED INTO H.M PITJE STREET,TURN LEFT INTO TSOMO STREET DROP OFF AND LOAD,PROCEED TO BALEBOGENG CENTRE,DROP OFF AND LOAD.

RETURN BACK USING THE SAME ROUTES.

7.1.1.2 DENNEBOOM STATION MAIN TAXI RANK (Origin), NEW ROAD\B3 TEMPORARY ALLOCATED TAXI RANK (Destination) - GPTSHMATA1915(1001MY13743Y00052095)FROM DENNEBOOM STATION MAIN TAXI RANK LOAD, TURN LEFT INTO TSAMAYA ROAD, TURN RIGHT INTO MAKHUBELA STREET, DROP OFF AND LOAD,TURN LEFT INTO SHABANGU STREET, DROP OFF AND LOAD, TURN RIGHT INTO SIBANDA STREET, DROP OFF AND LOAD, PROCEED AND TURN RIGHT INTO MASEHLE STREET, DROP OFF AND LOAD, TURN RIGHT INTO KUBONE STREET, DROP OFF AND LOAD,

RETURN

FROM KUBONE STREET, PROCEED INTO MAKHUBELA STREET, DROP OFF AND LOAD, PROCEED AND TURN LEFT INTO TSAMAYA ROAD, DROP OFF AND LOAD, TURN RIGHT INTO DENNEBOOM STATION MAIN TAXI RANK.DROP OFF AND LOAD.

7.1.1.2 DENNEBOOM/MAMELODI EAST TAXI RANK (Origin), WATERKLOOF VIA HYPERAMA (INFORMALTAXI RANK) (Destination) - GPTSHMATA1917(1001MY12050400052097)FROM DENNEBOOM/MAMELODI EAST TAXI RANK LOAD, PROCEED INTO MASAKHANE ROAD, DROP OFF AND LOAD PROCEED AND JOIN WATLOO ROAD, DROP OFF AND LOAD, PROCEED AND JOIN WATER MEYER STREET, DROP OFF AND LOAD, TURN LEFT INTO GLENWOOD ROAD, DROP OFF AND LOAD PROCEED AND TURN RIGHT INTO INGERSOL ROAD DROP OFF AND LOAD, PROCEED AND JOIN LOIS AVENUE DROP OFF AND LOAD, PROCEED STRAIGHT AND TURN RIGHT INTO HYPERAMA SHOPPING CENTRE DROP OFF AND LOAD.

RETURN BACK THE SAME ROUTE TO DENNEBOOM/ MAMELODI EAST TAXI RANK DROP OFF AND LOAD.

7.1.1.2 DENNEBOOM/MAMELODI EAST TAXI RANK (Origin), WATERKLOOF VIA LYNWOOD ROAD (BROOKLYN SHOPPING CENTRE) (Destination) - GPTSHMATA1918(1001MY1205O400052098)FROM DENNEBOOM/MAMELODI EAST TAXI RANK LOAD, PROCEED INTO MASAKHANE ROAD, PROCEED AND JOIN WATLOO ROAD, PROCEED AND JOIN WATER MEYER ROAD DROP OFF AND LOAD, PROCEED AND JOIN LYNBURG STREET DROP OFF AND LOAD, PROCEED AND TURN LEFT INTO GLENWOOD ROAD DROP OFF AND LOAD, TURN RIGHT INTO LYNWOOD ROAD DROP OFF AND LOAD, PROCEED STRAIGHT AND TURN LEFT INTO DUNCAN ROAD DROP OFF AND LOAD, TURN LEFT INTO CROWN STREET DROP OFF AND LOAD, PROCEED AND TURN RIGHT INTO BROOKLYN SHOPPING CENTRE DROP OFF AND LOAD.

RETURN BACK THE SAME ROUTE, DROP OFF AND LOAD.

7.1.1.2 DENNEBOOM/MAMELODI EAST TAXI RANK (Origin), ERASMUS KLOOF TAXI RANK (Destination) -GPTSHMATA1919(1001MY10011Q00052099)FROM DENNEBOOM/MAMELODI EAST TAXI RANK LOAD, PROCEED INTO MASAKHANE ROAD, TURN LEFT INTO SIMON VER MOOTEN ROAD DROP OFF AND LOAD, PROCEED STRAIGHT AND TURN LEFT INTO LYNWOOD ROAD DROP OFF AND LOAD, TURN RIGHT INTO HANS STRYDOM ROAD DROP OFF AND LOAD, PROCEED AND TURN LEFT INTO DELFY STREET DROP OFF AND LOAD, PROCEED AND TURN RIGHT INTO RUBEN STEIN ROAD DROP OFF AND LOAD, PROCEED STRAIGHT INTO ERASMUS KLOOF TAXI RANK DROP OFF AND LOAD.

RETURN BACK THE SAME ROUTE, AND DROPPING OFF AND LOAD.

7.1.1.2 DENNEBOOM/MAMELODI EAST TAXI RANK (Origin), SILVERLAKE TEMORARY ALLOCATED TAXI RANK (Destination) - GPTSHMATA1920(1001MY1000MM00052112)FROM DENNEBOOM/MAMELODI EAST TAXI RANK LOAD, PROCEED AND JOIN MASAKHANE ROAD, PROCEED AND JOIN SIMON VER MOOTEN ROAD DROP OFF AND LOAD, PROCEED AND TURN LEFT INTO LYNWOOD ROAD DROP OFF AND LOAD, PROCEED AND PASS HANSDRIJDOM ROAD, PROCEED STRAIGHT INTO SILVERLAKE TEMPORARY ALLOCATED TAXI RANK DROP OFF AND LOAD.

RETURN

FROM SILVERLAKE TEMPORARY ALLOCATED TAXI RANK LOAD, PROCEED AND JOIN LYNWOOD ROAD, PROCEED STRAIGHT AND TURN RIGHT INTO SIMON VER MOOTEN ROAD DROP OFF AND LOAD, PROCEED AND JOIN ZASAM STREET DROP OFF AND LOAD, PROCEED AND TURN RIGHT INTO MASAKHANE ROAD, PROCEED INTO DENNEBOOM/MAMELODI EAST TAXI RANK.

7.1.1.2 DENNEBOOM/MAMELODI EAST TAXI RANK (Origin), SILVERLAKE TEMORARY ALLOCATED TAXI RANK (Destination) - GPTSHMATA1920A1(1001MY1000MM00052113)FROM DENNEBOOM/MAMELODI EAST TAXI RANK LOAD, PROCEED INTO MASAKHANE ROAD, PROCEED AND JOIN SIMON VER MOOTEN ROAD DROP OFF AND LOAD, PROCEED AND TURN LEFT INTO OLD PRETORIA ROAD DROP OFF AND LOAD, PROCEED AND TURN RIGHT INTO LIBERTAS ROAD DROP OFF AND LOAD, PROCEED AND TURN LEFT INTO STELLENBERG ROAD DROP OFF AND LOAD, PROCEED AND PASS HANSDRIJDOM ROAD, PROCEED INTO TRADE CENTRE DROP OFF AND LOAD.

RETURN BACK THE SAME ROUTE, DROP OFF AND LOAD.

7.1.1.2 DENNEBOOM/MAMELODI EAST TAXI RANK (Origin), CONSTANTIA PARK TEMPORARY ALLOCATED TAXI RANK (Destination) - GPTSHMATA1921(1001MY1205OE00052114)FROM DENNEBOOM/MAMELODI EAST TAXI RANK LOAD, PROCEED AND JOIN MASAKHANE ROAD, PROCEED AND JOIN SIMON VER MOOTEN ROAD DROP OFF AND LOAD, PROCEED AND TURN RIGHT INTO LYNWOOD ROAD DROP OFF AND LOAD, PROCEED AND TURN LEFT INTO GENERAL LOUIS BOTHA AVENUE DROP OFF AND LOAD, PROCEED STRAIGHT AND TURN LEFT INTO ATTER BURY ROAD DROP OFF AND LOAD, PROCEED TURN RIGHT INTO WINDSOR DRIVE DROP OFF AND LOAD, PROCEED AND TURN RIGHT INTO JAQUELINE STREET DROP OFF AND LOAD, PROCEED TURN LEFT INTO SERENE STREET DROP OFF AND LOAD, PROCEED AND TURN LEFT INTO SERENE STREET DROP OFF AND LOAD, PROCEED AND TURN LEFT INTO ISIE SMUTS STREET DROP OFF AND LOAD, PROCEED AND TURN LEFT INTO DUVERNOY STREET DROP OFF AND LOAD, PROCEED STRAIGHT INTO CONSTANTIA PARK TEMPORARY ALLOCATED TAXI RANK DROP OFF AND LOAD.

RETURN BACK THE SAME ROUTE, DROP OFF AND LOAD.

7.1.1.2 DENNEBOOM/MAMELODI EAST TAXI RANK (Origin), ELARDUSPARK VIA MORELETA PARK TEMPORARY ALLOCATED TAXI RANK (Destination) - GPTSHMATA1922(1001MY1205MT00052115)FROM DENNEBOOM/MAMELODI EAST TAXI RANK LOAD, PROCEED AND JOIN MASAKHANE ROAD, PROCEED AND JOIN WATLOO ROAD, PROCEED AND JOIN WATER MEYER STREET DROP OFF AND LOAD, PROCEED AND TURN RIGHT INTO CUSSONIA STREET DROP OFF AND LOAD, PROCEED AND TURN LEFT INTO MEIRING NAUDE STREET DROP OFF AND LOAD, PROCEED AND CROSS LYNWOOD ROAD, PROCEED STRAIGHT INTO N1 SOUTH, PROCEED STRIAGHT AND TURN LEFT INTO DELMAS OFF RAMP, TURN RIGHT INTO ELARDUS PARK SHOPPING CENTRE DROP OFF AND LOAD.

RETURN BACK THE SAME ROUTE, DROP OFF AND LOAD.

7.1.1.2 DENNEBOOM/MAMELODI EAST TAXI RANK (Origin), WOODLOANDS/MORELETA EAST TEMPORARY ALLOCATED TAXI RANK (Destination) - GPTSHMATA1923(1001MY1205MW00052116)FROM DENNEBOOM/MAMELODI EAST TAXI RANK LOAD, PROCEED AND JOIN MASAKHANE ROAD, TURN LEFT INTO SIMON VER MOOTEN ROAD DROP OFF AND LOAD, PROCEED AND TURN LEFT INTO OLD PRETORIA ROAD DROP OFF AND LOAD, PROCEED TURN RIGHT INTO LIBERTAS ROAD DROP OFF AND LOAD, PROCEED TURN LEFT INTO STELLENBERG AVENUE DROP OFF AND LOAD, PROCEED AND TURN RIGHT INTO HANS STRYDOM ROAD DROP OFF AND LOAD, PROCEED AND TURN LEFT INTO OLYMPUS DRIVE DROP OFF AND LOAD, PROCEED AND JOIN DEVILLE BOIS MARVIL DRIVE DROP OFF AND LOAD, PROCEED STRAIGHT UPTO OLIVEWOOD CENTRE DROP OFF AND LOAD, PROCEED STRAIGHT UPTO ELARDUS PARK SHOPPING CENTRE DROP OFF AND LOAD.

RETURN BACK THE SAME ROUTE, DROP OFF AND LOAD.

7.1.1.3 DENNEBOOM/MAMELODI EAST TAXI RANK (Origin), ONBEKEND/WELBEKEND TEMPORARY ALLOCATED TAXI RANK (Destination) - GPTSHMATA1924(1001MY1205UD00052118)FROM DENNEBOOM/MAMELODI EAST TAXI RANK LOAD, PROCEED AND JOIN MASAKHANE ROAD, PROCEED AND JOIN SIMON VER MOOTEN ROAD DROP OFF AND LOAD, PROCEED AND TURN LEFT INTO LYWOOD ROAD DROP OFF AND LOAD, PROCEED AND TURN RIGHT INTO HANS STRYDOM ROAD DROP OFF AND LOAD, PROCEED AND TURN LEFT INTO GARSFONTEIN ROAD DROP OFF AND LOAD, PROCEED AND PASS PRETORIA EAST HOSPITAL DROP OFF AND LOAD, PASS WOODLANDS BOULEVARD, MOOIKLOOF, RIETFONTIEN, GROOTFONTEIN, TIERPOORT, PROCEED AND TURN LEFT INTO R25 TO BRONKHORSPRUIT, PROCEED AND TURN LEFT INTO M6(LYNWOOD ROAD) DROP OFF AND LOAD.

RETURN BACK THE SAME ROUTE, DROP OFF AND LOAD.

- 7.1.1.3 DENNEBOOM/MAMELODI EAST TAXI RANK (Origin), BROOKLYN TAXI RANK (Destination) -GPTSHMATA1925(1001MY1000L300052119)FROM DENNEBOOM/MAMELODI EAST TAXI RANK LOAD, PROCEED AND JOIN MASAKHANE ROAD, PROCEED AND JOIN SIMON VER MOOTEN ROAD DROP OFF AND LOAD, PROCEED AND TURN RIGHT INTO N4, TO PRETORIA, PROCEED AND TURN LEFT INTO GORDON ROAD DROP OFF AND LOAD, PROCEED AND JOIN DUNCAN ROAD DROP OFF AND LOAD, PROCEED UPTO BROOKLYN SHOPPING CENTRE TAXI RANK DROP OFF AND LOAD.
 - RETURN ROUTE:

FROM BROOKLYN SHOPPING CENTRE TAXI RANK LOAD, PROCEED INTO DUNCAN STREET, PROCEED AND TURN RIGHT INTO LYNWOOD ROAD DROP OFF AND LOAD, PROCEED AND TURN LEFT INTO LYNBURN ROAD DROP OFF AND LOAD, PROCEED TURN RIGHT INTO WATER MEYER STREET DROP OFF AND LOAD, PROCEED AND JOIN WATLOO ROAD, TURN LEFT INTO ZASM ROAD, PROCEED STRAIGHT INTO DENNEBOOM/MAMELODI EAST TAXI RANK.

7.1.1.3 DENNEBOOM/MAMELODI EAST TAXI RANK (Origin), CENTURION TAXI RANK (Destination) -GPTSHMATA1926(1001MY1001KT00052120)FROM DENNEBOOM/MAMELODI EAST MAIN TAXI RANK, LOAD, PROCEED INTO MASAKHANE ROAD, PROCEED INTO WATLOO ROAD, PROCEED INTO WATERMEYER ROAD, PROCEED AND TURN RIGHT INTO N4 WEST, PROCEED ANDD TURN LEFT INTO N1 SOUTH, PROCEED AND OFFRAMP LEFT INTO JOHN VOSTER DRIVE, PROCEED AND TURN RIGHT INTO LENCHEN AVENUE, TURN LEFT INTO SOUTH STREET, TURN LEFT INTO CENTURION MAIN TAXI RANK, OFFLOAD AND LOAD.

RETURN TRIP.

FROM CENTURION MAIN TAXI RANK, LOAD, TURN RIGHT INTO SOUTH STREET, PROCEED AND TURN RIGHT INTO HEUEEL STREET, PROCEED AND TURN LEFT INTO JOHN VOSTER DRIVE, PROCEED AND TURN LEFT INTO N1 NORTH, PROCEED AND TURN LEFT INTO N4 EAST, PROCEED AND TURN LEFT INTO WATERMEYER ROAD, PROCEED AINTO WATLOO ROAD, TURN LEFT INTO ZASM STREET, PROCEED AND TURN RIGHT INTO MASAKHANE ROAD, PROCEED AND ENTER DENNEBOOM STATION MAIN TAXI RANK, OFFLOAD AND LOAD, 7.1.1.3 DENNEBOOM/MAMELODI EAST TAXI RANK (Origin), MIDRAND/ALEXANDRA/SANDTON CITY (Destination) -GPTSHMATA1927(1001MY1001KO10052121)FROM DENNEBOOM/MAMELODI EAST MAIN TAXI RANK, LOAD, PROCEED INTO MASAKHANE ROAD, PROCEED INTO WATLOO ROAD, PROCEED STRAIGHT INTO WATERMEYER ROAD, PROCEED AND TURN RIGHT INTO N4 WEST, PROCEED AND TURN LEFT N1 SOUTH, PROCEED AND PASS CENTURION, PROCEED TURN LEFT INTO OLD JOHANNESBURG ROAD, PROCEED AND TURN RIGHT INTO BRAKFONTEIN ROAD, PROCEED AND TURN LEFT INTO OLD JOHANNESBURG ROAD, PROCEED AND TURN RIGHT INTO R562 WEST, TURN LEFT INTO NOORDWYK LEYER ROAD, PLROCEED AND TURN LEFT INTO VODACOM BOULEVARD, OFFLOAD ONLY, TURN BACK INTO BOULEVARD ROAD, PROCEED AND TURN LEFT INTO NOORDWYK LEYER ROAD, PROCEED AND TURN LEFT INTO NEW ROAD AVENUE PROCEED AND TURN RIGHT INTO OLD PRETORIA MAIN ROAD, PROCEED AND TURN LEFT INTO SUID STREET, PROCEED INTO MIDRAND TAXI RANK, OFFLOAD ONLY, TURN RIGHT INTO SUID STREET, TURN LEFT INTO OLD PRETORIA MAIN ROAD, PROCEED AND TURN RIGHT INTO ALLENDALE ROAD, TURN LEFT MI SOUTH, PROCEED AND OFFRAMP LEFT INTO WOODMEAD ROAD, PROCEED AND TURN LEFT INTO WOODMEAD DRIVE, PROCEED AND TURN RIGHT INTO PRETORIA MAIN ROAD, PROCEED AND TURN LEFT INTO WATT AVENUE, PROCEED AND TURN LEFT INTO THIRD AVENUE, PROCEED INTO ALEXANDER MAIN TAXI RANK, OFFLOAD ONLY, PROCEED AND TURN RIGHT INTO THIRD AVENUE, PROCEED AND TURN LEFT INTO OLD PRETORIA MAIN ROAD, PROCEED AND TURN RIGHT INTO M85 (ARTRIGHT DRIVE), PROCEED AND TURN LEFT INTO KATHERINE AVENUE, TURN RIGHT SANDTON CITY MAIN TAXI RANK, OFFLOAD AND LOAD.

RETURN BACK USING SAME ROUTE.

7.1.1.3 DENNEBOOM/MAMELODI EAST TAXI RANK (Origin), HAMMANSKRAAL/KOPANONG MAIN TAXI RANK (Destination) - GPTSHMATA1928(1001MY1001N100052122)FROM DENNEBOOM STATION MAIN TAXI RANK, LOAD, TURN LEFT INTO TSAMAYA ROAD, PROCEED STRAIGHT INTO STORMVOEL STREET, PROCEED AND TURN RIGHT INTO N1 NORTH, PROCEED TURN LEFT AT WALLMANSTHAL OFF RAMP, TURN RIGHT INTO R101 NORTH, PROCEED AND CROSS DOUGLAS ROAD, PROCEED AND TURN LEFT INTO HAMMANSKRAAL/KOPANONG MAIN TAXI RANK.

FROM HAMMANSKRAAL KOPANONG MAIN TAXI RANK, LOAD, TURN RIGHT INTO HERMAN STREET, TURN RIGHT INTO R101, TURN LEFT TOWARDS WALLMANSTHAL ROAD, PROCEED AND TURN RIGHT INTO N1 SOUTH, PROCEED AND TURN LEFT INTO STORMVOEL/MAMELODI OFF RAMP, PROCEED AND TURN LEFT STORMVOEL ROAD, PROCEED AND TURN RIGHT INTO MASAKHANE ROAD, TURN RIGHT INTO ZASM STREET, PROCEE INTO DENNEBOOM MAIN TAXI RANK. OFFLOAD AND LOAD

7.1.1.3 DENNEBOOM STATION MAIN TAXI RANK (Origin), EKANGALA TEMPORARY ALLOCATED TAXI RANK (Destination) - GPTSHMATA1929(1001MY1201D410052123)FROM DENNEBOOM STATION LOAD, TURN RIGHT INTO TSAMAYA ROAD, PROCEED AND TURN LEFT INTO BAVIAAN ROAD,PROCEED AND RIGHT INTO CULLINAN ROAD, PROCEED AND PASS CULLINAN SHOPPING CENTRE, PROCEED AND TURN LEFT INTO BRONKORSPRUIT ROAD, PROCEED AND TURN RIGHT INTO EKANGALA TAXI RANK, OFFLOAD AND LOAD.

RETURN SAME ROUTE

7.1.1.3 DENNEBOOM/MAMELODI EAST TAXI RANK (Origin), WONDERBOOM STATION/WONDERPARK/ROSSLYN (Destination) - GPTSHMATA1931(1001MY1000N800052124)FROM DENNEBOOM/MAMELODI EAST TAXI RANK LOAD, INTO TSAMAYA ROAD PROCEED AND JOIN STORMVOEL PROCEED TURN RIGHT INTO N1 TO PIETERSBURG PROCEED TURN LEFT INTO ZAMBESI DRIVE PROCEED PASS KOLONADE, SINOVILLE PROCEED AND TURN RIGHT INTO LAVENDER ROAD, TURN LEFT INTO ONDERSTEPOORT ROAD TURN LEFT INTO M1 TO PRETORIA PROCEED UPTO WONDERBOOM STATION DROP OFF AND LOAD, TURN RIGHT INTO RACHEL DE BEER STREET PROCEED PASS THERESA PARK DROP OFF, PROCEED ON RACHEL DE BEER, PROCEED AND JOIN BRITS ROAD, CROSS OVER (R80) MABOPANE HIGHWAY TURN RIGHT INTO HEINRICH AVENUE TURN RIGHT INTO WONDERPARK SHOPPING CENTRE DROP OFF AND LOAD, FROM WONDERPARK SHOPPING CENTRE TURN LEFT INTO HEINRICH AVENUE TURN LEFT INTO BRITS ROAD PROCEED AND TURN LEFT INTO R80 MABOPANE HIGHWAY PROCEED UNTIL AT ROSSLYN OFF RAMP TURN LEFT INTO BRITS ROAD PROCEED AND JOIN ROSSLYN ROAD INTO ROSSLYN SHOPPING CENTRE DROP OFF AND LOAD,

RETURN BACK SAME ROUTE TO WONDERBOOM STATION, TURN RIGHT INTO ONDERSTEPOORT ROAD PROCEED AND TURN RIGHT INTO LAVENDER ROAD PROCEED AND TURN LEFT INTO ZAMBESI ROAD PROCEED, PASS SINOVILLE, PASS KOLONADE PROCEED AND TURN RIGHT INTO N1 SOUTH PROCEED AND TURN LEFT INTO STORNVOEL / MAMELODI OFF RAMP PROCEED AND TURN LEFT STORMVOEL ROAD TURN RIGHT INTO MASAKHANE ROAD TURN RIGHT INTO ZASM STREET, TURN RIGHT INTO DENNEBOOM STATION DROP OFF.

7.1.1.3 DENNEBOOM/MAMELODI EAST TAXI RANK (Origin), WONDERBOOM STATION/WONDERPARK/ROSSLYN (Destination) - GPTSHMATA1931A1(1001MY1000N900052125)FROM DENNEBOOM/MAMELODI EAST TAXI RANK LOAD, INTO TSAMAYA ROAD PROCEED AND JOIN STORMVOEL PROCEED TURN RIGHT INTO N1 TO PIETERSBURG PROCEED TURN LEFT INTO ZAMBESI DRIVE PROCEED PASS KOLONADE, SINOVILLE PROCEED AND TURN RIGHT INTO LAVENDER ROAD, TURN LEFT INTO ONDERSTEPOORT, PROCEED AND PASS AKASIA, PROCEED AND JOIN BRITS ROAD PROCEED AND JOIN ROSSELYN ROAD, PROCEED STRAIGHT INTO ROSSLYN TAXI RANK DROP OFF AND LOAD.

RETURN BACK THE SAME ROUTE. DROP OFF AND LOAD.

7.1.1.3 DENNEBOOM/MAMELODI EAST TAXI RANK (Origin), TEMBISA OAKMOOR TAXI RANK (Destination) -GPTSHMATA1932(1001MY1001MK10052126)FROM DENNEBOOM/MAMELODI EAST TAXI RANK LOAD, PROCEED AND JOIN MASAKHANE ROAD, PROCEED AND JOIN WATLOO ROAD, PROCEED AND JOIN WATER MEYER ROAD, TURN RIGHT INTO N4 WEST, PROCEED AND TURN LEFT INTO N1 SOUTH, PROCEED TURN LEFT INTO JAN SMUTS OFF RAMP (R21) PROCEED AND TURN LEFT INTO OLIFANTSFONTEIN OFF RAMP, TURN RIGHT OLD KEMPTON PARK ROAD DROP OFF, PROCEED STRAIGHT AND TURN LEFT INTO OLD KEMPTON PARK DROP OFF ROAD, TURN RIGHT INTO TEMBISA SOUTH ROAD DROP OFF, PROCEED AND TURN LEFT INTO BRIAN MAZIBUKO STREET DROP OFF, PROCEED STRAIGHT INTO TEMBISA OAKMOOR TAXI RANK DROP OFF AND LOAD.

RETURN BACK THE SAME ROUTE.

7.1.1.3 DENNEBOOM/MAMELODI EAST TAXI RANK (Origin), TEMBISA OAKMOOR TAXI RANK (Destination) -GPTSHMATA1932A1(1001MY1001MK10052127)FROM DENNEBOOM/MAMELODI EAST TAXI RANK LOAD, PROCEED AND JOIN MASAKHANE ROAD, PROCEED AND JOIN WATLOO ROAD, PROCEED AND JOIN WATER MEYER ROAD, TURN RIGHT INTO N4 WEST, PROCEED AND TURN LEFT INTO N1 SOUTH, PROCEED TURN LEFT INTO BOTHA AVENUE, DROP OFF AT IRENE STATION, PROCEED AND JOIN IRENE ROAD, PROCEED STRAIGHT UNTIL AT OLIFANTS FONTEIN ROAD DROP OFF, PROCEED AND PASS TEMBISA HOSPITAL DROP OFF, PROCEED AND JOIN MAZIBUKO STREET, PROCEED STRAIGHT INTO TEMBISA OAKMOOR TAXI RANK DROP OFF AND LOAD.

RETURN BACK THE SAME ROUTE.

7.1.1.4 DENNEBOOM STATION MAIN TAXI RANK (Origin), NELLMAPIUS\EXT1,2,3,4 (Destination) -GPTSHMATA1916(1001MY1001PO00052312)FROM DENNEBOOM STATION MAIN TAXI RANK .TURN LEFT INTO MASAKHANE ROAD,JOIN SIMON VERMOOTEN ROAD,DROP OFF AND LOAD,TURN LEFT INTO PRETORIA ROAD,TURN LEFT INTO LOV DRIVE AVENUE INTO NELLMAPIUS. DROP OFF AND LOAD.

RETURN BACK THE SAME ROUTES.

7.1.1.4 DENNEBOOM/MAMELODI EAST TAXI RANK (Origin), Cullinan (Oak Ave & R513) (Destination) -GPTSH(MATA)1930(1001QA1000Q210120460)FROM DENNEBOOM/ MAMELODI EAST TAXI RANK LOAD, TURN RIGHT INTO TSAMAYA ROAD, PROCEED AND TURN LEFT INTO BAVIAAN ROAD, PROCEED AND RIGHT INTO CULLINAN ROAD, PROCEED STRAIGHT INTO CULLINAN SHOPPING CENTRE DROP OFF AND LOAD, AND RETURN BACK SAME ROUTE TO DENNEBOOM /MAMELODI EAST TAXI RANK.

- 1) AOGPGP0113442 2) GJ MALULEKA 6104045546086 0
- 4) LGPGP0140099 Transfer of OL

3) 137 SUURMAN, MAJANENG, HAMANSKRAAL, 0400 HAMMANSKRAAL TAXI ORGANISATION 5) 1 x 15 (Seating)

Gazette Number: GPGTSHW 628 (20 May 2013)

- 6)
- 7.1.) Proposed List of Routes
- 7.1.1.) Minibus taxi-type service
- 7.1.1.1. HAMMANSKRAAL(TEMBA CITY/KOPANONG) (Origin), PRETORIA(MARABASTAD/BELLE OMBRE) MAIN TAXI RANK (Destination) - GPTSHHATO1407(1000NU1001K100051779)FROM TEMBA CITY/HAMMANSKRAAL MAIN TAXI RANK, LOAD, TURN LEFT OR RIGHT INTO MABOPANE ROAD, TURN LEFT INTO JUBILEE ROAD, PROCEED OFFLOADING AND LOADING, TURN LEFT KUDUBE ROAD, TURN RIGHT INTO R101, PROCEED TO PETRONELLA. OFFLOAD AND LOAD, PROCEED TO VASFONTEIN, OFFLOAD AND LOAD, PROCEED TO PYRAMID, OFFLOAD AND LOAD, PROCEED TO BON ACCORD, OFFLOAD AND LOAD, PROCEED INTO LAVENDER STREET, TURN RIGHT INTO ONDERSTEPOORT ROAD, TURN LEFT INTO PAUL KRUGER STREET, OFFLOAD ONLY, PROCEED TO WONDERBOOM STATION, OFFLOAD ONLY, PROCEED AND TURN RIGHT INTO DF MALAN DRIVE, OFFLOAD ONLY, PROCEED AND TURN LEFT INTO BOOM STREET, OFFLOAD ONLY, PROCEED AND TURN LEFT INTO POTGITER STREET, PROCEED AND ENTER BELLE OMBRE MAIN TAXI RANK, OFFLOAD AND LOAD.

RETURN ROUTE

FROM PRETORIA MARABASTAD/BELLE OMBRE MAIN TAXI RANK, LOAD, TURN RIGHT INTO SCHUBART STREET, TURN LEFT INTO BOOM STREET, PROCEED AND TURN LEFT INTO PAUL KRUGER STREET, PROCEED WITH PAUL KRUGER STREET OR MANSFIELD STREET, OFFLOAD AND LOAD, PROCEED AND TURN RIGHT INTO ONDERSTEPOORT ROAD (R566), TURN LEFT INTO R101, LOAD AND OFFLOAD, PROCEED TO BON ACCORD, OFFLOAD AND LOAD, PROCEED TO PYRAMID, OFFLOAD AND LOAD, PROCEED TO VASFONTEIN, OFFLOAD AND LOAD, PROCEED TO PETRONELLA, OFFLAOD AND LOAD, PROCEED AND TURN LEFT INTO DOUGLASRENS STREET, PROCEED AND ENTER KOPANONG TAXI RANK, OFFLOAD ONLY, PROCEED INTO HERMAN STREET, TURN LEFT INTO R101, PROCEED AND TURN LEFT INTO KUDUBE ROAD, OFFLOAD, PROCEED AND TURN RIGHT INTO JUBILLE ROAD, OFFLOAD ONLY, PROCEED OFFLOADING AND TURN RIGHT INTO MABOPANE ROAD, OFFLOAD ONLY, PROCEED AND ENTER HAMMANSKRAAL/TEMBA CITY MAIN TAXI RANK. OFFLOAD AND LOAD.

7.1.1.2. HAMMANSKRAAL/(TEMBA CITY) MAIN TAXI RANK (Origin), DENNEBOOM STATION MAIN TAXI RANK (Destination) - GPTSHHATO1402(1000NU1000PM00051778)FROM HĀMMANSKRAAL/TEMBA CITY MAIN TAXI RANK, LOAD, TURN RIGHT INTO MABOPANE ROAD, PROCEED AND TURN LEFT INTO JUBILEE ROAD, LOAD ONLY, TURN LEFT INTO KUDUBE ROAD, PROCEED AND PASS HAMMANSKRAAL POLICE STATION, TURN RIGHT INTO R101, DO NOT LOAD UP TO DOUGLAS STREET, PROCEED TO PETRONELLA, OFFLOAD AND LOAD, PROCEED TO VASFONTEIN, OFFLOAD AND LOAD, TURN LEFT INTO WALLMANSTHALL ROAD, LOAD AND OFFLOAD, TURN RIGHT INTO N1 SOUTH, PROCEED AND OFFRAMP INTO WALLMANSTHALLL PETROPORT, OFFLOAD AND LOAD, PROCEED BACK INTO N1 SOUTH, PROCEED AND OFFRAMP LEFT INTO ZAMBEZI ROAD, TURN RIGHT INTO KOOS DE LAREY ROAD, TURN RIGHT INTO BAVIANSPOORT ROAD OFFLOAD ONLY, PROCEED TO EASTLYN TAXI RANK, OFFLOAD ONLY, AND TURN LEFT INTO STORMVOEL ROAD, PROCEED INTO TSAMAYA ROAD, TURN RIGHT INTO WATLOO ROAD, PROCEED AND TURN RIGHT INTO ZASM STREET, PROCEED AND ENTER INTO DENNEBOOM TAXI RANK, OFFLOAD AND LOAD.

RETURN ROUTE

FROM DENNEBOOM STATION MAIN TAXI RANK, LOAD, TURN LEFT INTO ZASM ROAD, TURN LEFT INTO WATLOO ROAD AND TURN LEFT INTO TSAMAYA ROAD , PROCEED INTO STORMVOEL ROAD , TURN RIGHT INTO BAVIANSPOORT ROAD, TURN LEFT INTO EASTLYN TAXI RANK, LOAD ONLY, PROCEED AND TURN RIGHT INTO BAVIANSPOORT ROAD, TURN RIGHT INTO STORMVOEL ROAD, TURN RIGHT TOWARDS NI NORTH AND LOAD, PROCEED INTO N1 NORTH, PROCEED AND OFFRAMP INTO WALLMANSTHALL PETROPORT, OFFLOAD AND LOAD, PROCEED BACK ONTO N1 NORTH, PROCEED AND OFFRAMP LEFT INTO WALLMANSTHALL ROAD, TURN RIGHT INTO R101, PROCEED TO VASFONTEIN, OFFLOAD AND LOAD, PROCEED TO PETRONELLA, OFFLOAD AND LOAD, PROCEED AND TURN LEFT INTO DOUGLASRENS ROAD, PROCEED AND ENTER KOPANONG TAXI RANK, OFFLOAD ONLY, PROCEED INTO HERMAN STREET, TURN LEFT INTO R101, PROCEED AND TURN LEFT INTO KUDUBE ROAD, OFFLOADING ONLY, TURN RIGHT INTO JUBILEE ROAD, OFFLOAD ONLY, PROCEED AND TURN RIGHT INTO MABOPANE ROAD, OFFLOAD ONLY ALONG THE WAY, PROCEED AND TURN LEFT INTO TEMBA CITY\HAMMANSKRAAL MAIN TAXI RANK.

7.1.1.3. HAMMANSKRAAL/(TEMBA CITY) MAIN TAXI RANK (Origin), PRETORIA BLOED STREET RETAIL PARK MAIN TAXI RANK (Destination) - GPTSHHATO1401(1000NU1001K100051777)FROM HAMMANSKRAAL/TEMBA CITY MAIN TAXI RANK, LOAD, TURN LEFT INTO DOUGLASRENS ROAD, PROCEED AND TURN RIGHT INTO R101, PROCEED TO PETRONELLA, OFFLOAD AND LOAD, PROCEED TO VASFONTEIN, OFFLOAD AND LOAD, PROCEED TO PYRAMID, OFFLOAD AND LOAD, PROCEED TO BON ACCORD, LOAD AND OFFLOAD, PROCEED INTO LAVENDER ROAD, LOAD AND OFFLOAD, TURN LEFT INTO PAUL KRUGER OR MANSFIELD AVENUE, PROCEED AND TURN LEFT BOOM STREET, TURN RIGHT ANDRIES STREET, OFFLOAD ONLY, TURN RIGHT SCHEIDING STREET, OFFLOAD ONLY PROCEED TO BOSMAN STATION, OFFLOAD ONLY, PROCEED INTO BOSMAN

STREET, TURN RIGHT BOOM STREET, PROCEED AND TURN RIGHT INTO BLOED STREET RETAIL PARK MAIN TAXI RANK.OFFLOAD AND LOAD.

RETURN ROUTE

FROM PRETORIA BLOED STREET RETAIL PARK MAIN TAXI RANK, LOAD, TURN RIGHT INTO BLOED STREET, PROCEED AND TURN RIGHT INTO PAUL KRUGER STREET, PROCEED AND TURN RIGHT INTO ONDERSTEPOORT ROAD (R566), TURN LEFT INTO R101, PROCEED TO BON ACCORD, LOAD AND OFFLOAD, PROCEED TO PYRAMID, OFFLOAD AND LOAD, PROCEED TO PETRONELLA, OFFLOAD AND LOAD, PROCEED AND TURN LEFT INTO DOUGLASRENS ROAD, TURN LEFT INTO KOPANONG TAXI RANK IN HAMMANSKRAAL, OFFLOAD ONLY, PROCEED INTO HERMAN STREET, TURN LEFT INTO R101, PROCEED AND TURN LEFT INTO KOPANONG TAXI RANK IN HAMMANSKRAAL, OFFLOAD ONLY, PROCEED INTO HERMAN STREET, TURN LEFT INTO R101, PROCEED AND TURN LEFT INTO KUDUBE AVENUE, OFFLOAD ONLY, PROCEED AND TURN RIGHT INTO JUBILEE ROAD, PROCEED AND TURN RIGHT INTO MABOPANE ROAD, PROCEED AND TURN LEFT TO ENTER TEMBA CITY/HAMMANSKRAAL MAIN TAXI RANK, OFFLOAD AND LOAD.

7.1.1.4. HAMMANSKRAAL/(TEMBA CITY) MAIN TAXI RANK (Origin), MENLYN SHOPPING CENTRE MAIN TAXI RANK (Destination) - GPTSHHATO1403(1000NU1000M800051776)FROM HAMMANSKRAAL/ TEMBA CITY MAIN TAXI RANK, LOAD, TURN RIGHT INTO MABOPANE ROAD, PROCEED AND TURN LEFT INTO JUBILEE ROAD, LOAD ONLY, TURN LEFT INTO KUDUBE ROAD, PROCEED AND PASS HAMMANSKRAAL POLICE STATION, TURN RIGHT INTO R101, DO NOT LOAD UP TO DOUGLAS STREET, PROCEED TO PERRONELLA, OFFLOAD AND LOAD, PROCEED TO VASFONTEIN, OFFLOAD AND LOAD, TURN LEFT INTO WALLMANSTHALL ROAD, LOAD AND OFFLOAD, TURN RIGHT INTO N1 SOUTH, PROCEED AND OFFRAMP INTO WALLMANSTHALL PETROPORT, OFFLOAD AND LOAD, PROCEED BACK INTO N1 SOUTH, PROCEED AND TURN LEFT INTO ATTURBURY ROAD, PROCEED AND ENTER MENLYN SHOPPING MALL MAIN TAXI RANK, OFFLOAD LOAD.

RETURN ROUTE:

FROM MENLYN SHOPPING CENTER MAIN TAXI RANK, LOAD, TURN LEFT INTO ATTERBURY, TURN LEFT INTO N1 NORTH, PROCEED AND OFFRAMP LEFT INTO ZAMBEZI ROAD, LOAD AND OFFLOAD, TURN RIGHT INTO R101, OFFLOADING AND LOADING, PROCEED TO BON ACCORD, OFFLOAD AND LOAD, PROCEED TO PYRAMID, OFFLOAD AND LOAD, PROCEED TO VASFONTEIN, OFFLOAD AND LOAD, PROCEED TO PETRONELLA, OFFLOAD AND LOAD, PROCEED AND TURN LEFT INTO DOUGLASRENS ROAD, PROCEED AND TURN LEFT INTO KOPANONG TAXI RANK, OFFLOAD ONLY, PROCEED INTO HERMAN STREET, TURN LEFT INTO R101, PROCEED AND TURN LEFT INTO KUDUBE ROAD, OFFLOAD ONLY, PROCEED AND TURN LEFT INTO KOPANONG TAXI RANK, OFFLOAD ONLY, PROCEED INTO HERMAN STREET, TURN LEFT INTO JUBILLE ROAD, OFFLOAD ONLY, TURN RIGHT INTO MABOPANE ROAD, PROCEED AND TURN LEFT INTO HAMMANSKRAAL/TEMBA CITY MAIN TAXI RANK. DROP OFF AND LOAD.

7.1.1.5. HAMMANSKRAAL MAIN TAXI RANK (Origin), GERMISTON STATION MAIN TAXI RANK (Destination) -GPTSHHATO1406(1000NU1001MM10051775)FROM HAMMANSKRAAL MAIN TAXI RANK, LOAD, TURN RIGHT INTO HERMAN STREET, PROCEED AND TURN RIGHT INTO N1 SOUTH, PROCEED AND TURN LEFT INTO R21, PROCEED TO KALFONTEIN OLD ROAD, PROCEED TO KAALFONTEIN STATION, OFFLOAD ONLY, PROCEED TO KEMPTON PARK, OFFLOAD ONLY, PROCEED INTO R24, PROCEED TO GERMISTON STATION, DROP OFF AND LOAD.

RETURN USING SAME ROUTE LOAD ON RETURN ON ALL OFFLOADING POINTS ON FORWARD JOURNEY.

7.1.1.6. HAMMANSKRAAL MAIN TAXI RANK (Origin), KEKANA GARDENS TEMPORARY ALLOCATED TAXI RANK (Destination) - GPTSHHATO1405(1000NU1204R300051774)FROM HAMMANSKRAAL MAIN TAXI RANK, LOAD, TURN RIGHT INTO HERMAN STREET, PROCEED AND PASS MANDELA SETTLEMENT, PROCEED AND TURN LEFT INTO RUS DE VENTER ROAD, TURN LEFT INTO KEKANA GARDENS FARM JR90, PORCEED TO DEWITSKRAAL, LOAD AND OFFLOAD.

RETURN USING SAME ROUTE.

7.1.1.7. HAMMANSKRAAL/(TEMBA CITY) MAIN TAXI RANK (Origin), PRETORIA BLOED STREET RETAIL PARK MAIN TAXI RANK (Destination) - GPTSHHATO1401A1(1000NU1001K100051773)ALTERNATIVE: A1 FROM HAMMANSKRAAL/TEMBA CITY MAIN TAXI RANK, LOAD, TURN RIGHT INTO MABOPANE ROAD, PROCEED AND TURN LEFT INTO JUBILEE ROAD, LOAD ONLY, TURN LEFT INTO KUDUBE ROAD, PROCEED AND PASS HAMMANSKRAAL POLICE STATION, TURN RIGHT INTO R101, DO NOT LOAD UP TO DOUGLAS RENS STREET, PROCEED TO PETRONELLA, OFFLOAD AND LOAD, PROCEED TO VASFONTEIN, OFFLOAD AND LOAD, PROCEED AND TURN LEFT INTO VOORTREKKER ROAD, PROCEED TO BON ACCORD, OFFLOAD AND LOAD, PROCEED AND TURN LEFT INTO VOORTREKKER ROAD, PROCEED AND INTO HENDRIK VERWOERD ROAD, TURN RIGHT INTO SOUTPAN ROAD, OFFLOAD ONLY, PROCEED INTO BLOED STREET, PROCEED AND TURN RIGHT INTO VAN DER WALT STREET, PROCEED AND TURN LEFT INTO PRETORIA BLOED STREET RETAIL PARK MAIN TAXI RANK, OFFLOAD AND LOAD. **RETURN ROUTE:**

FROM PRETORIA BLOED STREET RETAIL PARK MAIN TAXI RANK, LOAD, TURN RIGHT INTO BOOM STREET, PROCEED AND TURN LEFT INTO DOCTOR SAVAGE ROAD, PROCEED INTO SOUTPAN ROAD, TURN LEFT INTO VOORTREKKER ROAD, PROCEED LOADING, PROCEED AND JOIN LAVENDER ROAD, PROCEED INTO R101, OFFLOAD AND LOAD, PROCEED TO BON ACCORD, OFFLOAD AND LOAD, PROCEED TO PYRAMID, OFFLOAD AND LOAD, PROCEED TO VASFONTEIN, OFFLOAD AND LOAD, PROCEED TO PYRAMID, OFFLOAD AND LOAD, PROCEED AND TURN LEFT INTO DOUGLASRENS ROAD, PROCEED AND TURN LEFT INTO KOPANONG TAXI RANK, OFFLOAD ONLY, PROCEED INTO HERMAN STREET, TURN LEFT INTO R101, PROCEED AND TURN LEFT INTO KUDUBE ROAD, OFFLOAD ONLY, PROCEED AND TURN LEFT INTO KUDUBE ROAD, OFFLOAD ONLY, PROCEED AND TURN RIGHT INTO JUBILLE ROAD, OFFLOAD ONLY, TURN RIGHT INTO MABOPANE ROAD, PROCEED AND TURN LEFT INTO TEMBA CITY\ HAMMANSKRAAL MAIN TAXI RANK. DROP OFF AND LOAD.

7.1.1.8. HAMMANSKRAAL/(TEMBA CITY) MAIN TAXI RANK (Origin), PRETORIA BLOED STREET RETAIL PARK MAIN TAXI RANK (Destination) - GPTSHHATO1401A2(1000NU1001K100051772)ALTERNATIVE ROUTE: A2 FROM TEMBA CITY\HAMMANSKRAAL MAIN TAXI RANK, LOAD, TURN RIGHT INTO MABOPANE ROAD, PROCEED AND TURN LEFT INTO JUBILEE ROAD, PROCEED INTO KANANA, LOAD ONLY, PROCEED TO MOTSUMI BUSH CAMP, LOAD, TURN RIGHT INTO R101 SOUTH, PROCEED TO PETRONELLA, OFFLOAD AND LOAD, PROCEED TO VASFONTEIN, OFFLOAD AND LOAD, PROCEED TO PYRAMID, OFFLOAD AND LOAD, PROCEED TO BON ACCORD, LOAD AND OFFLOAD, PROCEED INTO LAVENDER ROAD, LOAD AND OFFLOAD, TURN LEFT INTO PAUL KRUGER OR MANSFIELD AVENUE, PROCEED AND TURN LEFT BOOM STREET, TURN RIGHT PRINSLOO STREET, OFFLOAD ONLY, TURN LEFT INTO SCHOEMAN STREET, OFFLOAD ONLY, PROCEED AND TURN LEFT INTO BEATRIX STREET, OFFLOAD ONLY, PROCEED INTO PROES STREET, OFFLOAD, TURN RIGHT DU TOIT STREET, PROCEED INTO BLOED STREET, TURN RIGHT INTO VAN DER WALT STREET, PROCEED AND TURN LEFT INTO BLOED STREET RETAIL PARK MAIN TAXI RANK.OFFLOAD AND LOAD.

RETURN ROUTE:

FROM BLOED STREET RETAI PARK MAIN TAXI RANK, LOAD, TURN RIGHT INTO BLOED STREET, TURN RIGHT INTO PAUL KRUGER STREET/MANSFIELD, PROCEED AND TURN RIGHT INTO ONDERSTEPOORT ROAD, PROCEED AND TURNLEFT INTO R101, OFFLOADING AND LOADING, PROCEED TO BON ACCORD, OFFLOAD AND LOAD, PROCEED TO PYRAMID, OFFLOAD AND LOAD, PROCEED TO VASFONTEIN, OFFLOAD AND LOAD, PROCEED TO PETRONELLA, OFFLOAD AND LOAD, PROCEED AND TURN LEFT INTO MOTSUMI BUSH CAMP ROAD, PROCEED AND TURN RIGHT INTO KANANA ROAD, OFFLOAD ONLY, PROCEED TO JUBILEE ROAD, OFFLOAD, TURN RIGHT INTO MABOPANE ROAD, PROCEED AND TURN LEFT INTO HAMMANSKRAAL/TEMBA CITY MAIN TAXI RANK. OFFLOAD AND LOAD.

5) 1 x 15 (Seating) Gazette Number:

3) 137 SUURMAN, MAJANENG, HAMANSKRAAL, 0400

GPGTSHW 628 (20 May 2013)

HAMMANSKRAAL TAXI ORGANISATION

- 1) AOGPGP0113442 2) GJ MALULEKA 6104045546086 Ω
- 4) LGPGP0140099 Transfer of OL
- 6)
- 7.1.) Proposed List of Routes

- 7.1.1.) Minibus taxi-type service 7.1.1.1. HAMMANSKRAAL(TEMBA CITY/KOPANONG) (Origin), PRETORIA(MARABASTAD/BELLE OMBRE) MAIN TAXI RANK (Destination) - GPTSHHATO1407(1000NU1001K100051779)FROM TEMBA CITY/HAMMANSKRAAL MAIN TAXI RANK, LOAD, TURN LEFT OR RIGHT INTO MABOPANE ROAD, TURN LEFT INTO JUBILEE ROAD, PROCEED OFFLOADING AND LOADING, TURN LEFT KUDUBE ROAD, TURN RIGHT INTO R101, PROCEED TO PETRONELLA, OFFLOAD AND LOAD, PROCEED TO VASFONTEIN, OFFLOAD AND LOAD, PROCEED TO PYRAMID, OFFLOAD AND LOAD, PROCEED TO BON ACCORD, OFFLOAD AND LOAD, PROCEED INTO LAVENDER STREET, TURN RIGHT INTO ONDERSTEPOORT ROAD, TURN LEFT INTO PAUL KRUGER STREET, OFFLOAD ONLY, PROCEED TO WONDERBOOM STATION, OFFLOAD ONLY, PROCEED AND TURN RIGHT INTO DF MALAN DRIVE, OFFLOAD ONLY, PROCEED AND TURN LEFT INTO BOOM STREET, OFFLOAD ONLY, PROCEED AND TURN LEFT INTO POTGITER STREET, PROCEED AND ENTER BELLE OMBRE MAIN TAXI RANK, OFFLOAD AND LOAD.

RETURN ROUTE:

FROM PRETORIA MARABASTAD/BELLE OMBRE MAIN TAXI RANK, LOAD, TURN RIGHT INTO SCHUBART STREET, TURN LEFT INTO BOOM STREET, PROCEED AND TURN LEFT INTO PAUL KRUGER STREET, PROCEED WITH PAUL KRUGER STREET OR MANSFIELD STREET, OFFLOAD AND LOAD, PROCEED AND TURN RIGHT INTO ONDERSTEPOORT ROAD (R566), TURN LEFT INTO R101, LOAD AND OFFLOAD, PROCEED TO BON ACCORD, OFFLOAD AND LOAD, PROCEED TO PYRAMID, OFFLOAD AND LOAD, PROCEED TO VASFONTEIN, OFFLOAD AND LOAD, PROCEED TO PETRONELLA, OFFLAOD AND LOAD, PROCEED AND TURN LEFT INTO DOUGLASRENS STREET, PROCEED AND ENTER KOPANONG TAXI RANK, OFFLOAD ONLY, PROCEED INTO HERMAN STREET, TURN LEFT INTO R101, PROCEED AND TURN LEFT INTO KUDUBE ROAD, OFFLOAD, PROCEED AND TURN RIGHT INTO JUBILLE ROAD, OFFLOAD ONLY, PROCEED OFFLOADING AND TURN RIGHT INTO MABOPANE ROAD, OFFLOAD ONLY, PROCEED AND ENTER HAMMANSKRAAL/TEMBA CITY MAIN TAXI RANK. OFFLOAD AND LOAD.

7.1.1.2. HAMMANSKRAAL/(TEMBA CITY) MAIN TAXI RANK (Origin), DENNEBOOM STATION MAIN TAXI RANK (Destination) - GPTSHHATO1402(1000NU1000PM00051778)FROM HAMMANSKRAAL/TEMBA CITY MAIN TAXI RANK, LOAD, TURN RIGHT INTO MABOPANE ROAD, PROCEED AND TURN LEFT INTO JUBILEE ROAD, LOAD ONLY, TURN LEFT INTO KUDUBE ROAD, PROCEED AND PASS HAMMANSKRAAL POLICE STATION, TURN RIGHT INTO R101, DO NOT LOAD UP TO DOUGLAS STREET, PROCEED TO PETRONELLA, OFFLOAD AND LOAD, PROCEED TO VASFONTEIN, OFFLOAD AND LOAD, TURN LEFT INTO WALLMANSTHALL ROAD, LOAD AND OFFLOAD, TURN RIGHT INTO N1 SOUTH, PROCEED AND OFFRAMP INTO WALLMANSTHALLL PETROPORT, OFFLOAD AND LOAD, PROCEED BACK INTO N1 SOUTH, PROCEED AND OFFRAMP LEFT INTO ZAMBEZI ROAD, TURN RIGHT INTO KOOS DE LAREY ROAD, TURN RIGHT INTO BAVIANSPOORT ROAD OFFLOAD ONLY, PROCEED TO EASTLYN TAXI RANK, OFFLOAD ONLY, AND TURN LEFT INTO STORMVOEL ROAD, PROCEED INTO TSAMAYA ROAD, TURN RIGHT INTO WATLOO ROAD, PROCEED AND TURN RIGHT INTO ZASM STREET, PROCEED AND ENTER INTO DENNEBOOM TAXI RANK, OFFLOAD AND LOAD.

RETURN ROUTE:

FROM DENNEBOOM STATION MAIN TAXI RANK, LOAD, TURN LEFT INTO ZASM ROAD, TURN LEFT INTO WATLOO ROAD AND TURN LEFT INTO TSAMAYA ROAD , PROCEED INTO STORMVOEL ROAD , TURN RIGHT INTO BAVIANSPOORT ROAD, TURN LEFT INTO EASTLYN TAXI RANK, LOAD ONLY, PROCEED AND TURN RIGHT INTO BAVIANSPOORT ROAD, TURN RIGHT INTO STORMVOEL ROAD, TURN RIGHT TOWARDS NI NORTH AND LOAD, PROCEED INTO N1 NORTH, PROCEED AND OFFRAMP INTO WALLMANSTHALL PETROPORT, OFFLOAD AND LOAD, PROCEED BACK ONTO N1 NORTH, PROCEED AND OFFRAMP LEFT INTO WALLMANSTHALL ROAD, TURN RIGHT INTO R101, PROCEED TO VASFONTEIN, OFFLOAD AND LOAD, PROCEED TO PETRONELLA, OFFLOAD AND LOAD, PROCEED AND TURN LEFT INTO DOUGLASRENS ROAD, PROCEED AND ENTER KOPANONG TAXI RANK, OFFLOAD ONLY, PROCEED INTO HERMAN STREET, TURN LEFT INTO R101, PROCEED AND TURN LEFT INTO KUDUBE ROAD, OFFLOADING ONLY, TURN RIGHT INTO JUBILEE ROAD, OFFLOAD ONLY, PROCEED AND TURN RIGHT INTO MABOPANE ROAD, OFFLOAD ONLY ALONG THE WAY, PROCEED AND TURN LEFT INTO TEMBA CITY\HAMMANSKRAAL MAIN TAXI RANK.

7.1.1.3. HAMMANSKRAAL/(TEMBA CITY) MAIN TAXI RANK (Origin), PRETORIA BLOED STREET RETAIL PARK MAIN TAXI RANK (Destination) - GPTSHHATO1401(1000NU1001K100051777)FROM HAMMANSKRAAL/TEMBA CITY MAIN TAXI RANK, LOAD, TURN LEFT INTO DOUGLASRENS ROAD, PROCEED AND TURN RIGHT INTO R101, PROCEED TO PETRONELLA, OFFLOAD AND LOAD, PROCEED TO VASFONTEIN, OFFLOAD AND LOAD, PROCEED TO PYRAMID, OFFLOAD AND LOAD, PROCEED TO BON ACCORD, LOAD AND OFFLOAD, PROCEED INTO LAVENDER ROAD, LOAD AND OFFLOAD, TURN LEFT INTO PAUL KRUGER OR MANSFIELD AVENUE, PROCEED AND TURN LEFT BOOM STREET, TURN RIGHT ANDRIES STREET, OFFLOAD ONLY, TURN RIGHT SCHEIDING STREET, OFFLOAD ONLY PROCEED TO BOSMAN STATION, OFFLOAD ONLY, PROCEED INTO BOSMAN

STREET, TURN RIGHT BOOM STREET, PROCEED AND TURN RIGHT INTO BLOED STREET RETAIL PARK MAIN TAXI RANK.OFFLOAD AND LOAD.

RETURN ROUTE

FROM PRETORIA BLOED STREET RETAIL PARK MAIN TAXI RANK, LOAD, TURN RIGHT INTO BLOED STREET, PROCEED AND TURN RIGHT INTO PAUL KRUGER STREET, PROCEED AND TURN RIGHT INTO ONDERSTEPOORT ROAD (R566), TURN LEFT INTO R101, PROCEED TO BON ACCORD, LOAD AND OFFLOAD, PROCEED TO PYRAMID, OFFLOAD AND LOAD, PROCEED TO PETRONELLA, OFFLOAD AND LOAD, PROCEED AND TURN LEFT INTO KOPANONG TAXI RANK IN HAMMANSKRAAL, OFFLOAD ONLY, PROCEED INTO HERMAN STREET, TURN LEFT INTO R101, PROCEED AND TURN LEFT INTO KOPANONG TAXI RANK IN HAMMANSKRAAL, OFFLOAD ONLY, PROCEED INTO HERMAN STREET, TURN LEFT INTO R101, PROCEED AND TURN LEFT INTO KOPANONG TAXI RANK IN HAMMANSKRAAL, OFFLOAD ONLY, PROCEED AND TURN STREET, TURN LEFT INTO R101, PROCEED AND TURN LEFT INTO KOPANONG TAXI RANK IN HAMMANSKRAAL, OFFLOAD ONLY, PROCEED AND TURN LEFT INTO R101, PROCEED AND TURN LEFT INTO KOPANONG TAXI RANK IN HAMMANSKRAAL, OFFLOAD ONLY, PROCEED AND TURN LEFT INTO R101, PROCEED AND TURN LEFT INTO KOPANONG TAXI RANK IN HAMMANSKRAAL, OFFLOAD ONLY, PROCEED AND TURN LEFT INTO R101, PROCEED AND TURN KUDUBE AVENUE, OFFLOAD ONLY, PROCEED AND TURN RIGHT INTO JUBILEE ROAD, PROCEED AND TURN TAXI RANK, OFFLOAD AND LOAD.

7.1.1.4. HAMMANSKRAAL/(TEMBA CITY) MAIN TAXI RANK (Origin), MENLYN SHOPPING CENTRE MAIN TAXI RANK (Destination) - GPTSHHATO1403(1000NU1000M800051776)FROM HAMMANSKRAAL/ TEMBA CITY MAIN TAXI RANK, LOAD, TURN RIGHT INTO MABOPANE ROAD, PROCEED AND TURN LEFT INTO JUBILEE ROAD, LOAD ONLY, TURN LEFT INTO KUDUBE ROAD, PROCEED AND PASS HAMMANSKRAAL POLICE STATION, TURN RIGHT INTO R101, DO NOT LOAD UP TO DOUGLAS STREET, PROCEED TO PETRONELLA, OFFLOAD AND LOAD, PROCEED TO VASFONTEIN, OFFLOAD AND LOAD, TURN LEFT INTO WALLMANSTHALL ROAD, LOAD AND OFFLOAD, TURN RIGHT INTO N1 SOUTH, PROCEED AND OFFRAMP INTO WALLMANSTHALL PETROPORT, OFFLOAD AND LOAD, PROCEED BACK INTO N1 SOUTH, PROCEED AND TURN LEFT INTO ATTURBURY ROAD, PROCEED AND ENTER MENLYN SHOPPING MALL MAIN TAXI RANK, OFFLOAD LOAD.

RETURN ROUTE:

FROM MENLYN SHOPPING CENTER MAIN TAXI RANK, LOAD, TURN LEFT INTO ATTERBURY, TURN LEFT INTO N1 NORTH, PROCEED AND OFFRAMP LEFT INTO ZAMBEZI ROAD, LOAD AND OFFLOAD, TURN RIGHT INTO R101, OFFLOAD AND LOAD, PROCEED TO BON ACCORD, OFFLOAD AND LOAD, PROCEED TO PYRAMID, OFFLOAD AND LOAD, PROCEED TO VASFONTEIN, OFFLOAD AND LOAD, PROCEED TO PYRAMID, OFFLOAD AND LOAD, PROCEED AND TURN LEFT INTO DOUGLASRENS ROAD, PROCEED AND TURN LEFT INTO KOPANONG TAXI RANK, OFFLOAD ONLY, PROCEED INTO HERMAN STREET, TURN LEFT INTO R101, PROCEED AND TURN LEFT INTO KUDUBE ROAD, OFFLOAD ONLY, PROCEED AND TURN LEFT INTO JUBILLE ROAD, OFFLOAD ONLY, TURN RIGHT INTO JUBILLE ROAD, OFFLOAD ONLY, TURN RIGHT INTO MABOPANE ROAD, PROCEED AND TURN LEFT INTO HAMMANSKRAAL/TEMBA CITY MAIN TAXI RANK. DROP OFF AND LOAD.

7.1.1.5. HAMMANSKRAAL MAIN TAXI RANK (Origin), GERMISTON STATION MAIN TAXI RANK (Destination) -GPTSHHATO1406(1000NU1001MM10051775)FROM HAMMANSKRAAL MAIN TAXI RANK, LOAD, TURN RIGHT INTO HERMAN STREET, PROCEED AND TURN RIGHT INTO N1 SOUTH, PROCEED AND TURN LEFT INTO R21, PROCEED TO KALFONTEIN OLD ROAD, PROCEED TO KAALFONTEIN STATION, OFFLOAD ONLY, PROCEED TO KEMPTON PARK, OFFLOAD ONLY, PROCEED INTO R24, PROCEED TO GERMISTON STATION, DROP OFF AND LOAD.

RETURN USING SAME ROUTE LOAD ON RETURN ON ALL OFFLOADING POINTS ON FORWARD JOURNEY.

7.1.1.6. HAMMANSKRAAL MAIN TAXI RANK (Origin), KEKANA GARDENS TEMPORARY ALLOCATED TAXI RANK (Destination) - GPTSHHATO1405(1000NU1204R300051774)FROM HAMMANSKRAAL MAIN TAXI RANK, LOAD, TURN RIGHT INTO HERMAN STREET, PROCEED AND PASS MANDELA SETTLEMENT, PROCEED AND TURN LEFT INTO RUS DE VENTER ROAD, TURN LEFT INTO KEKANA GARDENS FARM JR90, PORCEED TO DEWITSKRAAL, LOAD AND OFFLOAD.

RETURN USING SAME ROUTE.

7.1.1.7. HAMMANSKRAAL/(TEMBA CITY) MAIN TAXI RANK (Origin), PRETORIA BLOED STREET RETAIL PARK MAIN TAXI RANK (Destination) - GPTSHHATO1401A1(1000NU1001K100051773)ALTERNATIVE: A1 FROM HAMMANSKRAAL/TEMBA CITY MAIN TAXI RANK, LOAD, TURN RIGHT INTO MABOPANE ROAD, PROCEED AND TURN LEFT INTO JUBILEE ROAD, LOAD ONLY, TURN LEFT INTO KUDUBE ROAD, PROCEED AND PASS HAMMANSKRAAL POLICE STATION, TURN RIGHT INTO R101, DO NOT LOAD UP TO DOUGLAS RENS STREET, PROCEED TO PETRONELLA, OFFLOAD AND LOAD, PROCEED TO VASFONTEIN, OFFLOAD AND LOAD, PROCEED AND TURN LEFT INTO VOORTREKKER ROAD, PROCEED TO BON ACCORD, OFFLOAD AND LOAD, PROCEED AND TURN LEFT INTO VOORTREKKER ROAD, PROCEED AND INTO HENDRIK VERWOERD ROAD, TURN RIGHT INTO SOUTPAN ROAD, OFFLOAD ONLY, PROCEED INTO BLOED STREET, PROCEED AND TURN RIGHT INTO VAN DER WALT STREET, PROCEED AND TURN LEFT INTO PRETORIA BLOED STREET RETAIL PARK MAIN TAXI RANK, OFFLOAD AND LOAD. RETURN ROUTE:

FROM PRETORIA BLOED STREET RETAIL PARK MAIN TAXI RANK, LOAD, TURN RIGHT INTO BOOM STREET, PROCEED AND TURN LEFT INTO DOCTOR SAVAGE ROAD, PROCEED INTO SOUTPAN ROAD, TURN LEFT INTO VOORTREKKER ROAD, PROCEED LOADING, PROCEED AND JOIN LAVENDER ROAD, PROCEED INTO R101, OFFLOADING AND LOADING, PROCEED TO BON ACCORD, OFFLOAD AND LOAD, PROCEED TO PYRAMID, OFFLOAD AND LOAD, PROCEED TO VASFONTEIN, OFFLOAD AND LOAD, PROCEED TO PETRONELLA, OFFLOAD AND LOAD, PROCEED TO VASFONTEIN, OFFLOAD AND LOAD, PROCEED AND TURN LEFT INTO KOPANONG TAXI RANK, OFFLOAD ONLY, PROCEED INTO HERMAN STREET, TURN LEFT INTO R101, PROCEED AND TURN LEFT INTO KUDUBE ROAD, OFFLOAD ONLY, PROCEED AND TURN RIGHT INTO JUBILLE ROAD, OFFLOAD ONLY, TURN RIGHT INTO MABOPANE ROAD, PROCEED AND TURN LEFT INTO TEMBA CITY/ HAMMANSKRAAL MAIN TAXI RANK. DROP OFF AND LOAD.

7.1.1.8. HAMMANSKRAAL/(TEMBA CITY) MAIN TAXI RANK (Origin), PRETORIA BLOED STREET RETAIL PARK MAIN TAXI RANK (Destination) - GPTSHHATO1401A2(1000NU1001K100051772)ALTERNATIVE ROUTE: A2 FROM TEMBA CITY\HAMMANSKRAAL MAIN TAXI RANK, LOAD, TURN RIGHT INTO MABOPANE ROAD, PROCEED AND TURN LEFT INTO JUBILEE ROAD, PROCEED INTO KANANA, LOAD ONLY, PROCEED TO MOTSUMI BUSH CAMP, LOAD, TURN RIGHT INTO R101 SOUTH, PROCEED TO PETRONELLA, OFFLOAD AND LOAD, PROCEED TO VASFONTEIN, OFFLOAD AND LOAD, PROCEED TO PYRAMID, OFFLOAD AND LOAD, PROCEED TO BON ACCORD, LOAD AND OFFLOAD, PROCEED INTO LAVENDER ROAD, LOAD AND OFFLOAD, TURN LEFT INTO PAUL KRUGER OR MANSFIELD AVENUE, PROCEED AND TURN LEFT BOOM STREET, TURN RIGHT PRINSLOO STREET, OFFLOAD ONLY, TURN LEFT INTO SCHOEMAN STREET, OFFLOAD ONLY, PROCEED AND TURN LEFT INTO BEATRIX STREET, OFFLOAD ONLY, PROCEED INTO PROES STREET, OFFLOAD, TURN RIGHT DU TOIT STREET, PROCEED INTO BLOED STREET, TURN RIGHT INTO VAN DER WALT STREET, PROCEED AND TURN LEFT INTO BLOED STREET RETAIL PARK MAIN TAXI RANK.OFFLOAD AND LOAD.

RETURN ROUTE:

FROM BLOED STREET RETAI PARK MAIN TAXI RANK, LOAD, TURN RIGHT INTO BLOED STREET, TURN RIGHT INTO PAUL KRUGER STREET/MANSFIELD, PROCEED AND TURN RIGHT INTO ONDERSTEPOORT ROAD, PROCEED AND TURNLEFT INTO R101, OFFLOADING AND LOADING, PROCEED TO BON ACCORD, OFFLOAD AND LOAD, PROCEED TO PYRAMID, OFFLOAD AND LOAD, PROCEED TO VASFONTEIN, OFFLOAD AND LOAD, PROCEED TO PETRONELLA, OFFLOAD AND LOAD, PROCEED AND TURN LEFT INTO MOTSUMI BUSH CAMP ROAD, PROCEED AND TURN RIGHT INTO MABOPANE ROAD, OFFLOAD ONLY, PROCEED TO JUBILEE ROAD, OFFLOAD, TURN RIGHT INTO MABOPANE ROAD, PROCEED AND TURN LEFT INTO HAMMANSKRAAL/TEMBA CITY MAIN TAXI RANK. OFFLOAD AND LOAD.

- 1) AOGPGP0113439 2) Piet Bafana Masina 6810015613082 5
- 4) LGPGP0164856 Replacement of Vehicle
- 3) PO Box 12693, Tramshed, Pretoria, 0126 MAMELODI AMALGAMATED TAXI ASSOCIATION
- 5) 1 x 18 (Seating) Gazette Number: GPGTSHW 628 (20 May 2013)

- 6)
- 7.1.) Proposed List of Routes
- 7.1.1.) Minibus taxi-type service
- 7.1.1.1. DENNEBOOM/MAMELODI EAST TAXI RANK (Origin), MARABASTAD VIA GEZINA/SOUTPAN/CHAMBELIN (Destination) - GPTSHMATA1903A4(1001MY1001IF00052052)FROM MAMELODI EAST TAXI RANK, LOAD, TURN LEFT INTO TSAMAYA ROAD, TURN RIGHT INTO CROSS ROAD, PROCEED INTO LEDWABA STREET, PROCEED INTO SIBANDA STREET, TURN RIGHT INTO TSAMAYA ROAD, PASS DENNEBOOM TAXI RANK, PROCEED TO STORMVEOL ROAD, TURN LEFT INTO SOUTPAN ROAD, PROCEED TO DR SALVAGE ROAD, PROCEED STRAIGHT INTO BLOED STREET, OFFLOAD AND LOAD, PROCEED AND TURN RIGHT INTO JERUSALEM STREET, PROCEED AND ENTER MARABASTAD MAIN TAXI RANK, OFFLOAD AND LOAD.

RETURN USING SAME ROUTE

7.1.1.2. NELLMAPIUS TAXI RANK (Origin), MARABASTAD\JERUSELEM TAXI RANK (Destination) -GPTSHMATA1904(1000PO1001IF00052069)FROM NELLMAPIUS TOWNSHIP MAIN TAXI RANK, LOAD, PROCEED TO ALWYN STREET, TURN RIGHT INTO OLD PRETORIA STREET, TURN RIGHT INTO HANS STRYDOM, TURN RIGHT INTO N4 WEST, PROCEED TO PRETORIUS STREET, PROCEED AND TURN RIGHT INTO BOSMAN STREET,PROCEED TURN LEFT INTO BLOEDSTREET, PROCEED TURN RIGHT INTO JERUSALEM STREET, PROCEED AND ENTER JERUSALEM TAXI RANK, OFFLOAD AND LOAD.

RETURN ROUTE:

FROM JERUSALEM TAXI RANK, LOAD, PROCEED TO BOOM STREET, PROCEED AND TURN RIGHTY INTO ANDRIES STREET, PROCEED AND TUR NLEFT INTO SCHOEMAN STREET, PROCEED TO N2 EAST, PROCEED, TURN HANS STRYDOM STREET, PROCEED AND TURN LEFT INTO OLD PRETORIA ROAD, PROCEED AND TURN ALWYN STREET, PROCEED AND ENTER NELLMAPIUS TOWN, OFFLAOD AND LOAD ALL THE WAY.

7.1.1.3. NELLMAPIUS MAIN TAXI RANK (Origin), PRINSLOO TEMPORARY ALLOCATED TAXI RANK (Destination) -GPTSHMATA1905(1000PN1000LT00052070)FROM NELLMAPIUS MAIN TAXI RANK, LOAD, PROCEED TO ALWYN STREET, TURN RIGHT INTO OLD PRETORIA ROAD, PROCEED TO CHURCH STREET, PROCEED AND TUR NLEFT IJNTO PRINSLOO STREET, TURN RIGHT INTO PRETORIA STREET, PROCEED AND TURN RIGHT INTO VANDERWALT STREET, PROCEED TO BLOED TAXI RANK, OFFLOAD, PROCEED AND TURN RIGHT INTO BOOM STREET, PROCEED INTO PRINSLOO STREET, AND ENTER PRINSLOO STREET TEMPORARY RANK, OFFLOAD AND LOAD ALL THE WAY.

RETURN ROUTE:

FROM PRINSLOO STREET TEMPORARY TAXI RANK, LOAD, PROCEED AND TURN LEFT INTO CHURCH STREET, PROCEED TO OLD PRETORIA ROAD, PROCEED AND TURN LEFT INTO ALWYN STREET, AND ENTER NELLMAPIUS TAXI RANK, OFFLOAD AND LOAD ALL THE WAY.

7.1.1.4. NELLMAPIUS MAIN TAXI RANK (Origin), BOSMAN STATION TAXI RANK (Destination) -GPTSHMATA1906(1000PN10012J00052071)FROM NELLMAPIUS TAXI RANK, LOAD, PROCEED TO ALWYN STREET, TURN LEFT INTO LESEDI STREET, PROCEED TO OLD PRETORIA ROAD, TURN LEFT INTO SIMON VERMOTEN, PROCEED AND TURN RIGHT INTO N4, PROCEED TO PRETORIUS STREET, TURN LEFT INTO PAUL KRUGER STREET,TURN RIGHT INTO SCHIDING STREET,PROCEED TO BOSMAN STATION, OFFLOAD,

RETURN BY TURNING RIGHT INTO JACOB MAREE STREET, TURN RIGHT INTO SCHOEMAN STREET, BACK INTO N4 EAST, PROCEED TURN LEFT INTO SIMON VERMOTEN, PROCEED AND TURN RIGHT INTO OLD PRETORIA ROAD, PROCEED AND ENTER NELLMAPIUS TAXI RANK, OFFLOAD AND LOAD ALL THE WAY.

7.1.1.5. NELLMAPIUS MAIN TAXI RANK (Origin), PRETORIA BLOED STREET MAIN TAXI RANK (Destination) -GPTSHMATA1907(1000PN1001OL00052072)FROM NELLMIPIUS TAXI RANK, LOAD, PROCEED INTO ALWYN STREET, TURN RIGHT INTO OLD PRETORIA ROAD, PROCEED AND TURN LEFT INTO WATERMEYER ROAD, PROCEED AND TURN RIGHT INTO N4 WEST, PROCEED TO PRETORIA STREET, PROCEED AND TURN RIGHT INTO BEATRICE STREET, PROCEEDAND TURN LEFT INTO DR SALVAGE ROAD, PROCEED TO BLOED STREET, OFFLOAD AND LOAD ALL THE WAY.

RETURN ROUTE:

FROM BLOED STREET, LOAD, TURN RIGHT INTO BOOM STREET, PROCEED AND TURN RIGHT INTO PRINSLOO STREET, PROCEED AND TURN RIGHT INOT PRINSLOO STREET, PROCEED AND TURN LEFT INTO WATERMEYER ROAD, PROCEED AND TURN RIGHT INTO PRETORIA ROAD, PROCEED AND TURN LEFT INTO ALWYN STREET, PROCEED AND ENTER NELLMAPIUS TAXI RANK, OFFLOAD AND LOAD ALL THE WAY. 7.1.1.6. NELLMAPIUS MAIN TAXI RANK (Origin), PRETORIA BLOED STREET MAIN TAXI RANK (Destination) -GPTSHMATA1907A1(1000PN1001OL00052073)FROM NELLMIPIUS TAXI RANK, LOAD, PROCEED ALWYN STREET, TURN RIGHT INTO OLD PRETORIA ROAD, PROCEED TRURN RIGHT INTO SILVERTON OAKLAND ROAD, PROCEED TO STORMVOEL ROAD, PROCEED TO MICHAEL BRINK ROAD, PROCEED AND TURN LEFT INTO H.F. VERWOED DRIVE, PROCEED AND TURN RIGHT INTO DOCTOR SAVAGE ROAD, PROCEDD TO BLOED STREET RANK OFFLOAD AND LOAD ALL THE WAY.

RETURN ROUTE:

FROM BLOED STREET TAXI RANK, TURN RIGHT INTO BOOM STREET, PROCEED TO DR SALVAGE ROAD, TURN LEFT INOT VOORTREKKER ROAD, PROCEED TURN RIGHT INTO FREDERIKA STREET, PROCEED AND TURN RIGHT INTO FRATES DRIVE, TURN LEFT INTO MICHAEL BRINK STREET, PROCEED TO STORMVOEL ROAD, PROCEED AND TURN RIGHT INTO SILVERTON AUCKLAND ROAD, PROCEED AND TURN RIGHT INTO PRETORIA ROAD, PROCEED AND TURN LEFT INTO ALWYN ROAD, PROCEED AND ENTER NELLMAPIUS TAXI RANK, OFFLOAD AND LOAD ALL THE WAY.

7.1.1.7. DENNEBOOM STATION MAIN TAXI RANK (Origin), BUFFERZONE/IKAGENG/PHOMOLONG/MAMELODI EXTENSION 6 TEMPORARY ALLOCATED TAXI RANK (Destination) -GPTSHMATA1908(1001 MY1000GX00052074)FROM DENNEBOOM STATION MAIN TAXI RANK, LOAD, TURN RIGHT INTO TSAMAYA ROAD PROCEED INTO SERAPENG STREET, PASS MAMELODI DAY HOSPITAL PROCEED ,TURN LEFT INTO MOTIMALENYORA STREET, DROP OFF AND LOAD,PROCEED AND TURN RIGHT INTO POLOMETSI STREET, DROP OFF AND LOAD,TURN RIGHT INTO MOLOKOLOKO STREET DROP OFF AND LOAD,PROCEED TURN RIGHT INTO HINTER LAND DRIVE,PROCEED AND PASS HANS STRYDOM ROAD, DROP OFF AND LOAD,PROCEED AND CHANGE INTO MOHWELERENG STREET PROCEED UP TO HANS STRYDOM ROAD DROP OFF AND LOAD.

RETURN BACK USING THE SAME ROUTES LOAD.

7.1.1.8. DENNEBOOM STATION MAIN TAXI RANK (Origin), SHELL GARAGE\PHOMOLONG\EXT 6 TEMPORARY ALLOCATED TAXI RANK (Destination) - GPTSHMATA1909(1001MY1000GX00052075)FROM DENNEBOOM STATION MAIN TAXI RANK, LOAD, TURN RIGHT INTO TSAMAYA ROAD PROCEED AND TURN RIGHT INTO HINTER LAND DRIVE PROCEED AND PASS HANS STRYDOM ROAD, DROP OFF AND LOAD,PROCEED AND CHANGE INTO MOHWELERENG STREET PROCEED UP TO HANS STRYDOM ROAD DROP OFF AND LOAD.

RETURN1:

FROM MAHWELERENG TURN LEFT INTO HANS STRYDOM ROAD, PROCEED TURN RIGHT INTO HINTER LAND DRIVE, PROCEED TURN LEFT INTO TSAMAYA ROAD PROCEED TURN LEFT INTO DENNEBOOM MAIN TAXI RANK, DROP OFF AND LOAD.

- 7.1.1.9. DENNEBOOM STATION MAIN TAXI RANK (Origin), LION BRIDGE\MOTIMALENYORA\EXT 4 TEMPORARY ALLOCATED TAXI RANK (Destination) - GPTSHMATA1910(1001MY1001MY00052076)FROM DENNEBOOM STATION MAIN TAXI RANK .TURN RIGHT INTO TSAMAYA ROAD PROCEED AND TURN RIGHT INTO PHIRI STREET PROCEED TURN LEFT INTO HINTER LAND DRIVE PROCEED AND TURN LEFT INTO BROADWAY DRIVE ,PROCEED AND JOIN PHATUDI STREET,PROCEED TURN LEFT INTO TSAMAYA ROAD ,PROCEED NAD TURN LEFT INTO THE DENNEBOOM MAIN TAXI RANK.DROP OFF AND LOAD.
- 7.1.1.1 DENNEBOOM STATION MAIN TAXI RANK (Origin), PHASE 5\RDP\LUSAKA\EXT1\EXT 5 TEMPORARY ALLOACTED TAXI RANK (Destination) - GPTSHMATA1911(1001MY1205RN00052079)FROM DENNEBOOM STATION MAIN TAXI RANK .TURN RIGHT INTO TSAMAYA ROAD PROCEED AND TURN RIGHT INTO SHILOBANE STREET DROP OFF AND LOAD,PROCEED TURN LEFT INTO HANS STRYDOM ROAD,PROCEED AND TURN RIGHT INTO HECTOR PIETERSON DRIVE DROP OFF AND LOAD.

RETURN BACK USING THE SAME ROUTES.

- 7.1.1.1 DENNEBOOM STATION MAIN TAXI RANK (Origin), MAHUBE\EXT10\EXT17 TEMPORARY ALLOCATED TAXI RANK (Destination) - GPTSHMATA1912(1001MY1000NP00052081)FROM DENNEBOOM STATION MAIN TAXI RANK.TURN RIGHT INTO TSAMAYA ROAD PROCEED AND TURN RIGHT INTO MALULEKE STREET, JOIN HANS STRYDOM,TURN LEFT IN TSAMAYA ROAD PROCEED AND TURN LEFT INTO DENNEBOOM STATION MAIN TAXI RANK.
- 7.1.1.1 _DENNEBOOM STATION MAIN TAXI RANK (Origin), SANDS\MASEKO TEMPORARY ALLOCATED TAXI RANK (Destination) GPTSHMATA1913(1001MY138EEQ00052086)FROM DENNEBOOM STATION MAIN TAXI RANK .TURN RIGHT INTO TSAMAYA ROAD PROCEED AND TURN LEFT INTO DR REBEIRO DRIVE, TURN RIGHT INTO

SHABANGU STREET, AND PROCEED PASS MASEKO SHOPPING CENTRE, PROCEED AND JOIN TSOMO STREET, TURN LEFT INTO SIBANDA STREET, DROP OFF AND LOAD PROCEED TO WATERKLOOF STREET.THEN JOIN TSAMAYA ROAD, DROP OFF AND LOAD, THE PROCEED TO DENNEBOOM STATION MAIN TAXI RANK,

RETURN BACK USING THE SAME ROUTES.

7.1.1.1 DENNEBOOM STATION MAIN TAXI RANK (Origin), SANDS\KUBONE TEMPORARY ALLOCATED TAXI RANK (Destination) - GPTSHMATA1914(1001MY138AP600052094)FROM DENNEBOOM STATION MAIN TAXI RANK .TURN LEFT INTO TSAMAYA ROAD ,TURN RIGHT INTO MAKHUBELA STREET,DROP OFF AND LOAD ,JOIN KUBONE STREET,PROCEED INTO H.M PITJE STREET,TURN LEFT INTO TSOMO STREET DROP OFF AND LOAD,PROCEED TO BALEBOGENG CENTRE,DROP OFF AND LOAD.

RETURN BACK USING THE SAME ROUTES.

7.1.1.1 DENNEBOOM STATION MAIN TAXI RANK (Origin), NEW ROAD\B3 TEMPORARY ALLOCATED TAXI RANK (Destination) - GPTSHMATA1915(1001MY13743Y00052095)FROM DENNEBOOM STATION MAIN TAXI RANK LOAD, TURN LEFT INTO TSAMAYA ROAD, TURN RIGHT INTO MAKHUBELA STREET, DROP OFF AND LOAD, TURN LEFT INTO SHABANGU STREET, DROP OFF AND LOAD, TURN RIGHT INTO SIBANDA STREET, DROP OFF AND LOAD, PROCEED AND TURN RIGHT INTO MASEHLE STREET, DROP OFF AND LOAD, TURN RIGHT INTO KUBONE STREET, DROP OFF AND LOAD,

RETURN

FROM KUBONE STREET, PROCEED INTO MAKHUBELA STREET, DROP OFF AND LOAD, PROCEED AND TURN LEFT INTO TSAMAYA ROAD, DROP OFF AND LOAD, TURN RIGHT INTO DENNEBOOM STATION MAIN TAXI RANK.DROP OFF AND LOAD.

7.1.1.1 DENNEBOOM/MAMELODI EAST TAXI RANK (Origin), WATERKLOOF VIA HYPERAMA (INFORMALTAXI RANK) (Destination) - GPTSHMATA1917(1001MY1205O400052097)FROM DENNEBOOM/MAMELODI EAST TAXI RANK LOAD, PROCEED INTO MASAKHANE ROAD, DROP OFF AND LOAD PROCEED AND JOIN WATLOO ROAD, DROP OFF AND LOAD, PROCEED AND JOIN WATER MEYER STREET, DROP OFF AND LOAD, TURN LEFT INTO GLENWOOD ROAD, DROP OFF AND LOAD PROCEED AND TURN RIGHT INTO INGERSOL ROAD DROP OFF AND LOAD, PROCEED AND JOIN LOIS AVENUE DROP OFF AND LOAD, PROCEED STRAIGHT AND TURN RIGHT INTO HYPERAMA SHOPPING CENTRE DROP OFF AND LOAD.

RETURN BACK THE SAME ROUTE TO DENNEBOOM/ MAMELODI EAST TAXI RANK DROP OFF AND LOAD.

7.1.1.1 DENNEBOOM/MAMELODI EAST TAXI RANK (Origin), WATERKLOOF VIA LYNWOOD ROAD (BROOKLYN SHOPPING CENTRE) (Destination) - GPTSHMATA1918(1001MY1205O400052098)FROM DENNEBOOM/MAMELODI EAST TAXI RANK LOAD, PROCEED INTO MASAKHANE ROAD, PROCEED AND JOIN WATLOO ROAD, PROCEED AND JOIN WATER MEYER ROAD DROP OFF AND LOAD, PROCEED AND JOIN LYNBURG STREET DROP OFF AND LOAD, PROCEED AND TURN LEFT INTO GLENWOOD ROAD DROP OFF AND LOAD, TURN RIGHT INTO LYNWOOD ROAD DROP OFF AND LOAD, PROCEED STRAIGHT AND TURN LEFT INTO DUNCAN ROAD DROP OFF AND LOAD, TURN LEFT INTO CROWN STREET DROP OFF AND LOAD, PROCEED AND TURN RIGHT INTO BROOKLYN SHOPPING CENTRE DROP OFF AND LOAD.

RETURN BACK THE SAME ROUTE, DROP OFF AND LOAD.

7.1.1.1 DENNEBOOM/MAMELODI EAST TAXI RANK (Origin), ERASMUS KLOOF TAXI RANK (Destination) -GPTSHMATA1919(1001MY10011Q00052099)FROM DENNEBOOM/MAMELODI EAST TAXI RANK LOAD, PROCEED INTO MASAKHANE ROAD, TURN LEFT INTO SIMON VER MOOTEN ROAD DROP OFF AND LOAD, PROCEED STRAIGHT AND TURN LEFT INTO LYNWOOD ROAD DROP OFF AND LOAD, TURN RIGHT INTO HANS STRYDOM ROAD DROP OFF AND LOAD, PROCEED AND TURN LEFT INTO DELFY STREET DROP OFF AND LOAD, PROCEED AND TURN RIGHT INTO RUBEN STEIN ROAD DROP OFF AND LOAD, PROCEED STRAIGHT INTO ERASMUS KLOOF TAXI RANK DROP OFF AND LOAD.

RETURN BACK THE SAME ROUTE, AND DROPPING OFF AND LOAD.

7.1.1.1 DENNEBOOM/MAMELODI EAST TAXI RANK (Origin), MARABASTAD VIA GEZINA/SOUTPAN/CHAMBELIN (Destination) - GPTSHMATA1903A3(1001MY1001IF00052051)FROM MAMELODI EAST TAXI RANK, LOAD, TURN LEFT INTO TSAMAYA ROAD, TURN RIGHT INTO CROSS ROAD, PROCEED INTO LEDWABA STREET, PROCEED INTO SIBANDA STREET, TURN RIGHT INTO TSAMAYA ROAD, PASS DENNEBOOM TAXI RANK, PROCEED TO STORMVEOL ROAD, PROCEED TO MICHAEL BRINK STREET, TURN LEFT INTO D.F. MALAN, TURN RIGHT INTO H.F VERWOED DRIVE, PROCEED AND TURN RIGHT INTO DR SALVAGE ROAD, PROCEED TURN LEFT INTO BLOED STREET, PROCEED TURN RIGHT INTO JERUSALEM STREET, PROCEED AND ENTER JERUSALEM TAXI RANK, OFFLOAD AND LOAD ALL THE WAY.

RETURN ROUTE:

FROM JERUSALEM TAXI RANK, LOAD, PROCEED TO BOOM STREET, PROCEED AND TURN LEFT INTO DR SALVAGE STREET, PROCEED AND TURN LEFT INTO VOORTREKKER ROAD, PROCEED TURN RIGHT INTO FREDERIKA STREET, PROCEED AND TURN RIGHT INTO FRATES STREET, PROCEED AND TURN LEFT INTO MICHAEL BRINK, PROCEED TO STORMVOEL ROAD, PROCEED AND TURN RIGHT INTO MASAKHANE ROAD, PROCEED INTO TSAMAYA ROAD, TURN LEFT INTO SIBANDA STREET, TURN RIGHT INTO LEDWABA STREET, PROCEED INTO CROSS ROAD, PROCEED AND TURN LEFT INTO TSAMAYA ROAD, PROCEED AND ENTER MAMELODI EAST TAXI RANK, OFFLOAD AND ALL THE WAY.

7.1.1.1 DENNEBOOM/MAMELODI EAST TAXI RANK (Origin), SILVERLAKE TEMORARY ALLOCATED TAXI RANK (Destination) - GPTSHMATA1920A1(1001MY1000MM00052113)FROM DENNEBOOM/MAMELODI EAST TAXI RANK LOAD, PROCEED INTO MASAKHANE ROAD, PROCEED AND JOIN SIMON VER MOOTEN ROAD DROP OFF AND LOAD, PROCEED AND TURN LEFT INTO OLD PRETORIA ROAD DROP OFF AND LOAD, PROCEED AND TURN RIGHT INTO LIBERTAS ROAD DROP OFF AND LOAD, PROCEED AND TURN LEFT INTO STELLENBERG ROAD DROP OFF AND LOAD, PROCEED AND PASS HANSDRIJDOM ROAD, PROCEED INTO TRADE CENTRE DROP OFF AND LOAD.

RETURN BACK THE SAME ROUTE, DROP OFF AND LOAD.

7.1.1.2 DENNEBOOM/MAMELODI EAST TAXI RANK (Origin), CONSTANTIA PARK TEMPORARY ALLOCATED TAXI RANK (Destination) - GPTSHMATA1921(1001MY1205OE00052114)FROM DENNEBOOM/MAMELODI EAST TAXI RANK LOAD, PROCEED AND JOIN MASAKHANE ROAD, PROCEED AND JOIN SIMON VER MOOTEN ROAD DROP OFF AND LOAD, PROCEED AND TURN RIGHT INTO LYNWOOD ROAD DROP OFF AND LOAD, PROCEED AND TURN LEFT INTO GENERAL LOUIS BOTHA AVENUE DROP OFF AND LOAD, PROCEED STRAIGHT AND TURN LEFT INTO ATTER BURY ROAD DROP OFF AND LOAD, PROCEED TURN RIGHT INTO WINDSOR DRIVE DROP OFF AND LOAD, PROCEED AND TURN RIGHT INTO JAQUELINE STREET DROP OFF AND LOAD, PROCEED TURN LEFT INTO SERENE STREET DROP OFF AND LOAD, PROCEED AND TURN LEFT INTO SERENE STREET DROP OFF AND LOAD, PROCEED AND TURN LEFT INTO DATER DROP OFF AND LOAD, PROCEED AND TURN LEFT INTO STREET DROP OFF AND LOAD, PROCEED AND TURN LEFT INTO DATER DROP OFF AND LOAD, PROCEED AND TURN LEFT INTO STREET DROP OFF AND LOAD, PROCEED AND TURN LEFT INTO DATER DROP OFF AND LOAD, PROCEED AND TURN LEFT INTO STREET DROP OFF AND LOAD, PROCEED AND TURN LEFT INTO DATE DROP OFF AND LOAD, PROCEED AND TURN LEFT INTO STREET DROP OFF AND LOAD, PROCEED AND TURN LEFT INTO DATE STREET DROP OFF AND LOAD, PROCEED AND TURN LEFT INTO DATE DROP OFF AND LOAD, PROCEED AND TURN LEFT INTO DATE DATE DROP OFF AND LOAD, PROCEED AND TURN LEFT INTO DATE DATE DROP OFF AND LOAD, PROCEED AND TURN LEFT INTO DATE DATE DROP OFF AND LOAD, PROCEED AND TURN LEFT INTO DATE DATE DROP OFF AND LOAD.

RETURN BACK THE SAME ROUTE, DROP OFF AND LOAD.

7.1.1.2 DENNEBOOM/MAMELODI EAST TAXI RANK (Origin), ELARDUSPARK VIA MORELETA PARK TEMPORARY ALLOCATED TAXI RANK (Destination) - GPTSHMATA1922(1001MY1205MT00052115)FROM DENNEBOOM/MAMELODI EAST TAXI RANK LOAD, PROCEED AND JOIN MASAKHANE ROAD, PROCEED AND JOIN WATLOO ROAD, PROCEED AND JOIN WATER MEYER STREET DROP OFF AND LOAD, PROCEED AND TURN RIGHT INTO CUSSONIA STREET DROP OFF AND LOAD, PROCEED AND TURN LEFT INTO MEIRING NAUDE STREET DROP OFF AND LOAD, PROCEED AND CROSS LYNWOOD ROAD, PROCEED STRAIGHT INTO N1 SOUTH, PROCEED STRIAGHT AND TURN LEFT INTO DELMAS OFF RAMP, TURN RIGHT INTO ELARDUS PARK SHOPPING CENTRE DROP OFF AND LOAD.

RETURN BACK THE SAME ROUTE, DROP OFF AND LOAD.

7.1.1.2 DENNEBOOM/MAMELODI EAST TAXI RANK (Origin), WOODLOANDS/MORELETA EAST TEMPORARY ALLOCATED TAXI RANK (Destination) - GPTSHMATA1923(1001MY1205MW00052116)FROM DENNEBOOM/MAMELODI EAST TAXI RANK LOAD, PROCEED AND JOIN MASAKHANE ROAD, TURN LEFT INTO SIMON VER MOOTEN ROAD DROP OFF AND LOAD, PROCEED AND TURN LEFT INTO OLD PRETORIA ROAD DROP OFF AND LOAD, PROCEED TURN RIGHT INTO LIBERTAS ROAD DROP OFF AND LOAD, PROCEED TURN LEFT INTO STELLENBERG AVENUE DROP OFF AND LOAD, PROCEED AND TURN RIGHT INTO HANS STRYDOM ROAD DROP OFF AND LOAD, PROCEED AND TURN LEFT INTO OLYMPUS DRIVE DROP OFF AND LOAD, PROCEED AND JOIN DEVILLE BOIS MARVIL DRIVE DROP OFF AND LOAD, PROCEED AND PROCEED AND PROCEED BOULEVARD AND GOLF COURT DROP OFF AND LOAD, PROCEED STRAIGHT UPTO OLIVEWOOD CENTRE DROP OFF AND LOAD, PROCEED STRAIGHT UPTO ELARDUS PARK SHOPPING CENTRE DROP OFF AND LOAD.

RETURN BACK THE SAME ROUTE, DROP OFF AND LOAD.

7.1.1.2 DENNEBOOM/MAMELODI EAST TAXI RANK (Origin), ONBEKEND/WELBEKEND TEMPORARY ALLOCATED TAXI RANK (Destination) - GPTSHMATA1924(1001MY1205UD00052118)FROM DENNEBOOM/MAMELODI EAST TAXI RANK LOAD, PROCEED AND JOIN MASAKHANE ROAD, PROCEED AND JOIN SIMON VER MOOTEN ROAD DROP OFF AND LOAD, PROCEED AND TURN LEFT INTO LYWOOD ROAD DROP OFF AND LOAD, PROCEED AND TURN RIGHT INTO HANS STRYDOM ROAD DROP OFF AND LOAD, PROCEED AND TURN LEFT INTO GARSFONTEIN ROAD DROP OFF AND LOAD, PROCEED AND PASS PRETORIA EAST HOSPITAL DROP OFF AND LOAD, PASS WOODLANDS BOULEVARD, MOOIKLOOF, RIETFONTIEN, GROOTFONTEIN, TIERPOORT, PROCEED AND TURN LEFT INTO R25 TO BRONKHORSPRUIT, PROCEED AND TURN LEFT INTO M6(LYNWOOD ROAD) DROP OFF AND LOAD.

RETURN BACK THE SAME ROUTE, DROP OFF AND LOAD.

7.1.1.2 DENNEBOOM/MAMELODI EAST TAXI RANK (Origin), BROOKLYN TAXI RANK (Destination) -GPTSHMATA1925(1001MY1000L300052119)FROM DENNEBOOM/MAMELODI EAST TAXI RANK LOAD, PROCEED AND JOIN MASAKHANE ROAD, PROCEED AND JOIN SIMON VER MOOTEN ROAD DROP OFF AND LOAD, PROCEED AND TURN RIGHT INTO N4, TO PRETORIA, PROCEED AND TURN LEFT INTO GORDON ROAD DROP OFF AND LOAD, PROCEED AND JOIN DUNCAN ROAD DROP OFF AND LOAD, PROCEED UPTO BROOKLYN SHOPPING CENTRE TAXI RANK DROP OFF AND LOAD.

RETURN ROUTE:

FROM BROOKLYN SHOPPING CENTRE TAXI RANK LOAD, PROCEED INTO DUNCAN STREET, PROCEED AND TURN RIGHT INTO LYNWOOD ROAD DROP OFF AND LOAD, PROCEED AND TURN LEFT INTO LYNBURN ROAD DROP OFF AND LOAD, PROCEED TURN RIGHT INTO WATER MEYER STREET DROP OFF AND LOAD, PROCEED AND JOIN WATLOO ROAD, TURN LEFT INTO ZASM ROAD, PROCEED STRAIGHT INTO DENNEBOOM/MAMELODI EAST TAXI RANK.

7.1.1.2 DENNEBOOM/MAMELODI EAST TAXI RANK (Origin), CENTURION TAXI RANK (Destination) -GPTSHMATA1926(1001MY1001KT00052120)FROM DENNEBOOM/MAMELODI EAST MAIN TAXI RANK, LOAD, PROCEED INTO MASAKHANE ROAD, PROCEED INTO WATLOO ROAD, PROCEED INTO WATERMEYER ROAD, PROCEED AND TURN RIGHT INTO N4 WEST, PROCEED ANDD TURN LEFT INTO N1 SOUTH, PROCEED AND OFFRAMP LEFT INTO JOHN VOSTER DRIVE, PROCEED AND TURN RIGHT INTO LENCHEN AVENUE, TURN LEFT INTO SOUTH STREET, TURN LEFT INTO CENTURION MAIN TAXI RANK, OFFLOAD AND LOAD.

RETURN TRIP.

FROM CENTURION MAIN TAXI RANK, LOAD, TURN RIGHT INTO SOUTH STREET, PROCEED AND TURN RIGHT INTO HEUEEL STREET, PROCEED AND TURN LEFT INTO JOHN VOSTER DRIVE, PROCEED AND TURN LEFT INTO N1 NORTH, PROCEED AND TURN LEFT INTO N4 EAST, PROCEED AND TURN LEFT INTO WATERMEYER ROAD, PROCEED AINTO WATLOO ROAD, TURN LEFT INTO ZASM STREET, PROCEED AND TURN RIGHT INTO MASAKHANE ROAD, PROCEED AND ENTER DENNEBOOM STATION MAIN TAXI RANK, OFFLOAD AND LOAD,

7.1.1.2 DENNEBOOM/MAMELODI EAST TAXI RANK (Origin), MIDRAND/ALEXANDRA/SANDTON CITY (Destination) -GPTSHMATA1927(1001MY1001KO10052121)FROM DENNEBOOM/MAMELODI EAST MAIN TAXI RANK, LOAD, PROCEED INTO MASAKHANE ROAD, PROCEED INTO WATLOO ROAD, PROCEED STRAIGHT INTO WATERMEYER ROAD, PROCEED AND TURN RIGHT INTO N4 WEST, PROCEED AND TURN LEFT N1 SOUTH, PROCEED AND PASS CENTURION, PROCEED TURN LEFT INTO OLD JOHANNESBURG ROAD, PROCEED AND TURN RIGHT INTO BRAKFONTEIN ROAD, PROCEED AND TURN LEFT INTO OLD JOHANNESBURG ROAD, PROCEED AND TURN RIGHT INTO R562 WEST, TURN LEFT INTO NOORDWYK LEYER ROAD, PLROCEED AND TURN LEFT INTO VODACOM BOULEVARD, OFFLOAD ONLY, TURN BACK INTO BOULEVARD ROAD, PROCEED AND TURN LEFT INTO NOORDWYK LEYER ROAD, PROCEED AND TURN LEFT INTO NEW ROAD AVENUE, PROCEED AND TURN RIGHT INTO OLD PRETORIA MAIN ROAD, PROCEED AND TURN LEFT INTO SUID STREET, PROCEED INTO MIDRAND TAXI RANK, OFFLOAD ONLY, TURN RIGHT INTO SUID STREET, TURN LEFT INTO OLD PRETORIA MAIN ROAD, PROCEED AND TURN RIGHT INTO ALLENDALE ROAD, TURN LEFT MI SOUTH PROCEED AND OFFRAMP LEFT INTO WOODMEAD ROAD, PROCEED AND TURN LEFT INTO WOODMEAD DRIVE, PROCEED AND TURN RIGHT INTO PRETORIA MAIN. ROAD, PROCEED AND TURN LEFT INTO WATT AVENUE. PROCEED AND TURN LEFT INTO THIRD AVENUE, PROCEED INTO ALEXANDER MAIN TAXI RANK, OFFLOAD ONLY, PROCEED AND TURN RIGHT INTO THIRD AVENUE, PROCEED AND TURN LEFT INTO OLD PRETORIA MAIN ROAD, PROCEED AND TURN RIGHT INTO M85 (ARTRIGHT DRIVE), PROCEED AND TURN LEFT INTO KATHERINE AVENUE, TURN RIGHT SANDTON CITY MAIN TAXI RANK, OFFLOAD AND LOAD.

RETURN BACK USING SAME ROUTE.

7.1.1.2 DENNEBOOM/MAMELODI EAST TAXI RANK (Origin), HAMMANSKRAAL/KOPANONG MAIN TAXI RANK (Destination) - GPTSHMATA1928(1001MY1001N100052122)FROM DENNEBOOM STATION MAIN TAXI RANK, LOAD, TURN LEFT INTO TSAMAYA ROAD, PROCEED STRAIGHT INTO STORMVOEL STREET, PROCEED AND TURN RIGHT INTO N1 NORTH, PROCEED TURN LEFT AT WALLMANSTHAL OFF RAMP, TURN RIGHT INTO R101 NORTH, PROCEED AND CROSS DOUGLAS ROAD, PROCEED AND TURN LEFT INTO HAMMANSKRAAL/KOPANONG 'MAIN TAXI RANK.

FROM HAMMANSKRAAL KOPANONG MAIN TAXI RANK, LOAD, TURN RIGHT INTO HERMAN STREET, TURN

RIGHT INTO R101, TURN LEFT TOWARDS WALLMANSTHAL ROAD, PROCEED AND TURN RIGHT INTO N1 SOUTH, PROCEED AND TURN LEFT INTO STORMVOEL/MAMELODI OFF RAMP, PROCEED AND TURN LEFT STORMVOEL ROAD, PROCEED AND TURN RIGHT INTO MASAKHANE ROAD, TURN RIGHT INTO ZASM STREET, PROCEE INTO DENNEBOOM MAIN TAXI RANK. OFFLOAD AND LOAD

7.1.1.2 DENNEBOOM STATION MAIN TAXI RANK (Origin), EKANGALA TEMPORARY ALLOCATED TAXI RANK (Destination) - GPTSHMATA1929(1001MY1201D410052123)FROM DENNEBOOM STATION LOAD, TURN RIGHT INTO TSAMAYA ROAD, PROCEED AND TURN LEFT INTO BAVIAAN ROAD,PROCEED AND RIGHT INTO CULLINAN ROAD, PROCEED AND PASS CULLINAN SHOPPING CENTRE, PROCEED AND TURN LEFT INTO BRONKORSPRUIT ROAD, PROCEED AND TURN RIGHT INTO EKANGALA TAXI RANK, OFFLOAD AND LOAD.

RETURN SAME ROUTE

7.1.1.2 DENNEBOOM/MAMELODI EAST TAXI RANK (Origin), WONDERBOOM STATION/WONDERPARK/ROSSLYN (Destination) - GPTSHMATA1931(1001MY1000N800052124)FROM DENNEBOOM/MAMELODI EAST TAXI RANK LOAD, INTO TSAMAYA ROAD PROCEED AND JOIN STORMVOEL PROCEED TURN RIGHT INTO N1 TO PIETERSBURG PROCEED TURN LEFT INTO ZAMBESI DRIVE PROCEED PASS KOLONADE, SINOVILLE PROCEED AND TURN RIGHT INTO LAVENDER ROAD, TURN LEFT INTO ONDERSTEPOORT ROAD TURN LEFT INTO M1 TO PRETORIA PROCEED UPTO WONDERBOOM STATION DROP OFF AND LOAD, TURN RIGHT INTO RACHEL DE BEER STREET PROCEED PASS THERESA PARK DROP OFF, PROCEED ON RACHEL DE BEER, PROCEED AND JOIN BRITS ROAD, CROSS OVER (R80) MABOPANE HIGHWAY TURN RIGHT INTO HEINRICH AVENUE TURN RIGHT INTO WONDERPARK SHOPPING CENTRE DROP OFF AND LOAD, FROM WONDERPARK SHOPPING CENTRE TURN LEFT INTO HEINRICH AVENUE TURN LEFT INTO BRITS ROAD PROCEED AND TURN LEFT INTO R80 MABOPANE HIGHWAY PROCEED UNTIL AT ROSSLYN OFF RAMP TURN LEFT INTO BRITS ROAD PROCEED AND JOIN ROSSLYN ROAD INTO ROSSLYN SHOPPING CENTRE DROP OFF AND LOAD,

RETURN BACK SAME ROUTE TO WONDERBOOM STATION, TURN RIGHT INTO ONDERSTEPOORT ROAD PROCEED AND TURN RIGHT INTO LAVENDER ROAD PROCEED AND TURN LEFT INTO ZAMBESI ROAD PROCEED, PASS SINOVILLE, PASS KOLONADE PROCEED AND TURN RIGHT INTO N1 SOUTH PROCEED AND TURN LEFT INTO STORNVOEL / MAMELODI OFF RAMP PROCEED AND TURN LEFT STORMVOEL ROAD TURN RIGHT INTO MASAKHANE ROAD TURN RIGHT INTO ZASM STREET, TURN RIGHT INTO DENNEBOOM STATION DROP OFF.

7.1.1.3 DENNEBOOM/MAMELODI EAST TAXI RANK (Origin), WONDERBOOM STATION/WONDERPARK/ROSSLYN (Destination) - GPTSHMATA1931A1(1001MY1000N900052125)FROM DENNEBOOM/MAMELODI EAST TAXI RANK LOAD, INTO TSAMAYA ROAD PROCEED AND JOIN STORMVOEL PROCEED TURN RIGHT INTO N1 TO PIETERSBURG PROCEED TURN LEFT INTO ZAMBESI DRIVE PROCEED PASS KOLONADE, SINOVILLE PROCEED AND TURN RIGHT INTO LAVENDER ROAD, TURN LEFT INTO ONDERSTEPOORT, PROCEED AND PASS AKASIA, PROCEED AND JOIN BRITS ROAD PROCEED AND JOIN ROSSELYN ROAD, PROCEED STRAIGHT INTO ROSSLYN TAXI RANK DROP OFF AND LOAD.

RETURN BACK THE SAME ROUTE. DROP OFF AND LOAD.

7.1.1.3 DENNEBOOM/MAMELODI EAST TAXI RANK (Origin), TEMBISA OAKMOOR TAXI RANK (Destination) -GPTSHMATA1932(1001MY1001MK10052126)FROM DENNEBOOM/MAMELODI EAST TAXI RANK LOAD, PROCEED AND JOIN MASAKHANE ROAD, PROCEED AND JOIN WATLOO ROAD, PROCEED AND JOIN WATER MEYER ROAD, TURN RIGHT INTO N4 WEST, PROCEED AND TURN LEFT INTO N1 SOUTH, PROCEED TURN LEFT INTO JAN SMUTS OFF RAMP (R21) PROCEED AND TURN LEFT INTO OLIFANTSFONTEIN OFF RAMP, TURN RIGHT OLD KEMPTON PARK ROAD DROP OFF, PROCEED STRAIGHT AND TURN LEFT INTO OLD KEMPTON PARK DROP OFF ROAD, TURN RIGHT INTO TEMBISA SOUTH ROAD DROP OFF, PROCEED AND TURN LEFT INTO BRIAN MAZIBUKO STREET DROP OFF, PROCEED STRAIGHT INTO TEMBISA OAKMOOR TAXI RANK DROP OFF AND LOAD.

RETURN BACK THE SAME ROUTE.

7.1.1.3 DENNEBOOM/MAMELODI EAST TAXI RANK (Origin), TEMBISA OAKMOOR TAXI RANK (Destination) -GPTSHMATA1932A1(1001MY1001MK10052127)FROM DENNEBOOM/MAMELODI EAST TAXI RANK LOAD, PROCEED AND JOIN MASAKHANE ROAD, PROCEED AND JOIN WATLOO ROAD, PROCEED AND JOIN WATER MEYER ROAD, TURN RIGHT INTO N4 WEST, PROCEED AND TURN LEFT INTO N1 SOUTH, PROCEED TURN LEFT INTO BOTHA AVENUE, DROP OFF AT IRENE STATION, PROCEED AND JOIN IRENE ROAD, PROCEED STRAIGHT UNTIL AT OLIFANTS FONTEIN ROAD DROP OFF, PROCEED AND PASS TEMBISA HOSPITAL DROP OFF, PROCEED AND JOIN BRIAN MAZIBUKO STREET, PROCEED STRAIGHT INTO TEMBISA OAKMOOR TAXI RANK DROP OFF AND LOAD. RETURN BACK THE SAME ROUTE.

7.1.1.3 DENNEBOOM/MAMELODI EAST TAXI RANK (Origin), MARABASTAD VIA GEZINA/SOUTPAN/CHAMBELIN (Destination) - GPTSHMATA1903A2(1001MY1001IF00052045)FROM DENNEBOOM TAXI RANK, TURN RIGHT INTO TSAMAYA ROAD, PROCEED TO STORMVOEL ROAD,PROCEED TO MICHAEL BRINK, TURN LEFT INTO CHAMBERLIAN ROAD, PROCEED TURN RIGHT INTO SOUTPAN ROAD,PROCEED TO BLOED STREET, OFFLOAD ONLY, TURN RIGHT INTO JERUSALEM STREET, PROCEED AND ENTER JERUSALEM TAXI RANK, OFFLOAD AND LOAD ALL THE WAY.

RETURN ROUTE:

FROM JERUSALEM TAXI RANK, LOAD, TURN RIGHT INTO BOOM STREET, PROCEED TO DR SALVAGE, PROCEED TO SOUTPAN ROAD, PROCEED AND TURN LEFT INTO SOUTPAN, PROCEED TO STORMVOEL, PROCEED TO MASAKHANE ROAD, PROCEED AND TURN RIGHT INTO ZASM STREET, TURN RIGHT INTO MASAKHANE STREET, PROCEED AND ENTER DENNEBOOM TAXI RANK, OFFLOAD AND LOAD ALL THE WAY

7.1.1.3 DENNEBOOM/MAMELODI EAST TAXI RANK (Origin), MARABASTAD VIA GEZINA/SOUTPAN/CHAMBELIN (Destination) - GPTSHMATA1903A1(1001MY1001IF00052044)FROM DENNEBOOM TAXI RANK, LOAD, TURN LEFT INTO TSAMAYA ROAD, PROCEED TO STORMVOEL, PROCEED AND TURN LEFT INTO SOUTPAN ROAD, PROCEED TO BLOED STREET, OFFLOAD ONLY, TURN RIGHT INTO JERUSALEM STREET, PROCEED AND ENTER JERUSALEM TAXI RANK, OFFLOAD AND LOAD ALL THE WAY.

RETURN ROUTE:

FROM JERUSALEM TAXI RANK, LOAD, TURN RIGHT INTO BOOM STREET, PROCEED TO DR SALVAGE, PROCEED TO SOUTPAN ROAD, PROCEED AND TURN LEFT INTO SOUTPAN, PROCEED INTO MICHAEL BRINK, PROCEED TO STORMVOEL, PROCEED TO MASAKHANE ROAD, PROCEED AND TURN RIGHT INTO ZASM STREET, TURN RIGHT INTO MASAKHANE STREET, PROCEED AND ENTER DENNEBOOM TAXI RANK, OFFLOAD AND LOAD ALL THE WAY.

7.1.1.3 DENNEBOOM/MAMELODI EAST TAXI RANK (Origin), MARABASTAD VIA GEZINA/SOUTPAN/CHAMBELIN (Destination) - GPTSHMATA1903(1001MY1001IF00052042)(A) FROM DENNEBOOM TAXI RANK, LOAD, TURN LEFT INTO TSAMAYA ROAD, PROCEED TO STORMVEOL ROAD, PROCEED TO MICHAEL BRINK STREET, TURN LEFT INTO D.F. MALAN, TURN RIGHT INTO H.F VERWOED DRIVE, PROCEED AND TURN RIGHT INTO DR SALVAGE ROAD, PROCEED TURN LEFT INTO BLOED STREET, PROCEED TURN RIGHT INTO JERUSALEM STREET, PROCEED AND ENTER JERUSALEM TAXI RANK, OFFLOAD AND LOAD ALL THE WAY.

RETURN ROUTE:

FROM JERUSALEM TAXI RANK, LOAD, PROCEED TO BOOM STREET, PROCEED AND TURN LEFT INTO DR SALVAGE STREET, PROCEED AND TURN LEFT INTO VOORTREKKER ROAD, PROCEED TURN RIGHT INTO FREDERIKA STREET, PROCEED AND STURN RIGHT INTO FRATES STREET, PROCED AND TURN LEFT INTO MICHAEL BRIK, PROCEED TO STORMVOEL ROAD, PROCEED AND TURN RIGHT INTO MASAKHANE ROAD, PROCEED AND TURN RIGHT INTO ZASM STREET, TURN RIGHT INTO MASAKHANE STREET, PROCEED AND ENTER DENNEBOOM TAXI RANK, OFFLOAD AND LOAD ALL THE WAY.

7.1.1.3 DENNEBOOM STATION MAIN TAXI RANK (Origin), BOSMAN STATION TAXI RANK (Destination) -GPTSHMATA1902(1001MY1001K100052041)FROM DENNEBOOM STATION MAIN TAXI RANK, LOAD, PROCEED STRAIGHT INTO MASAKHANE ROAD, PROCEED STRAIGHT INTO WATLOO ROAD, PROCEED STRAIGHT INTO WATERMEYER ROAD, PROCEED AND TURN RIGHT INTO N4 WEST, PROCEED STRAIGHT INTO PRETORIUS STREET, PROCEED AND TURN LEFT INTO GORDON ROAD, LOAD AND OFFLOAD, PROCEED AND TURN RIGHT INTO DUNCAN STREET, OFFLOAD ONLY, PROCEED AND TURN RIGHT INTO LYNWOOD ROAD, LOAD AND OFFLOAD, PROCEED AND TURN RIGHT INTO PARK STREET, OFFLOAD, PROCEED AND PASS LOFTUS STADIUM, PROCEED AND TURN LEFT INTO ANDRIES STREET OFFLOAD PROCEED AND TURN RIGHT INTO BOSMAN STATION MAIN TAXI RANK, LOAD AND OFFLOAD.

RETURN USING SAME ROUTE:

7.1.1.3 DENNEBOOM\MAMELODI MAIN TAXI RANK (Origin), PRETORIA CBD (Destination) -GPTSHMATA1901A1(1001MY1001OL00052038)ALTERNATIVE 1. FROM DENNEBOOM STATION MAIN TAXI RANK, PROCEED AND JOIN PRETORIUS STREET, COLBAYN, PROCEED AND TURN LEFT INTO HEMILTON ROAD, TURN RIGHT IN EASLYN STREET, PROCEED TO SUNNYSIDE, JOIN SKINNER STREET, TURN RIGHT VAN DER WALT STRET, PROCEED INTO BLOED STREET, PROCEED TO BLOED STREET MAIN TAXI RANK, OFFLOAD ONLY,

RETURN ROUTE:

FROM BLOED STREET MAIN TAXI RANK, TURN RIGHT INTO BOOM STREET, TURN RIGHT INTO PRINSLOO STREET, LOAD, PROCEED AND TURN LEFT INTO SCHOEMAN STREET, PROCEED STRAIGHT INTO N4 EAST, TURN LEFT INTO WATERMEYER STREET, PROCEED STRAIGHT INTO WATLOO ROAD, PROCEED AND TURN LEFT INTO ZASM STREET, PROCEED AND TURN RIGHT INTO MASAKHANE STREET, PROCEED AND ENTER DENNEBOOM STATION MAIN TAXI RANK. OFFLOAD AND LOAD.

7.1.1.3 DENNEBOOM STATION MAIN TAXI RANK (Origin), PRETORIA BLOED STREET MAIN TAXI RANK (Destination) -GPTSHMATA1901(1001MY1001OL00052037)FROM DENNEBOOM/MAMELODI EAST TAXI RANK, LOAD, TURN LEFT INTO TSAMAYA ROAD,PROCEED TO WATLOO ROAD, TURN RIGHT INTO OLD PRETORIA ROAD, PROCEED INTO CHURCH STREET, PROCEED AND TURN LEFT INTO PRINSLOO STREET,TURN RIGHT INTO PRETORIUS STREET, TURN RIGHT INTO VANDER WALT STREET, PROCEED AND TURN RIGHT INTO BLOED STREET TAXI RANK, OFFLOAD AND LOAD. OFFLOAD AND LOAD ALL THE WAY.

RETURN ROUTE:

FROM BLOED STREET MAIN TAXI RANK, LOAD, TURN RIGHT INTO PRINSLOO STREET, PROCEED AND TURN LEFT INTO VERMELEUN STREET, PROCEED INTO CHURCH STREET, PROCEED TO OLD PRETORIA ROAD, PROCEED AND TURN LEFT INTO WATLOO ROAD, TURN INTO ZASM STREET, TURN INTO MASAKHANE ROAD, PROCEED AND ENTER DENNEBOOM/ MAMELODI EAST TAXI RANK, OFFLOAD AND LOAD ALL THE WAY.

7.1.1.3 DENNEBOOM/MAMELODI EAST TAXI RANK (Origin), SILVERLAKE TEMORARY ALLOCATED TAXI RANK (Destination) - GPTSHMATA1920(1001MY1000MM00052112)FROM DENNEBOOM/MAMELODI EAST TAXI RANK LOAD, PROCEED AND JOIN MASAKHANE ROAD, PROCEED AND JOIN SIMON VER MOOTEN ROAD DROP OFF AND LOAD, PROCEED AND TURN LEFT INTO LYNWOOD ROAD DROP OFF AND LOAD, PROCEED AND PASS HANSDRIJDOM ROAD, PROCEED STRAIGHT INTO SILVERLAKE TEMPORARY ALLOCATED TAXI RANK DROP OFF AND LOAD.

RETURN

FROM SILVERLAKE TEMPORARY ALLOCATED TAXI RANK LOAD, PROCEED AND JOIN LYNWOOD ROAD, PROCEED STRAIGHT AND TURN RIGHT INTO SIMON VER MOOTEN ROAD DROP OFF AND LOAD, PROCEED AND JOIN ZASAM STREET DROP OFF AND LOAD, PROCEED AND TURN RIGHT INTO MASAKHANE ROAD, PROCEED INTO DENNEBOOM/MAMELODI EAST TAXI RANK.

7.1.1.4 DENNEBOOM\MAMELODI MAIN TAXI RANK (Origin), DE LA REY (Lyttleton Manor) (Destination) - GPTSH(MATA)1938(1001P91372YD00170574)ALTERNATIVE

From Denneboom – Simon Ver Mooten turn left proceed – drop and load on corner Hans Strydom (M10) and R104 (Bronkhorstpruit) proceed straight drop and load into Mooiplaas A.H. proceed into Pienaarspoort A.H. area drop and load proceed and turn right on R515 (R25) Kempton park.

Proceed into Bapstontein A.H. Road. Proceed drop & load in Donkerhoek A.H. area proceed drop/load in Boschkop A.H. area proceed drop/load in Kanana informal settlement area.

Proceed and turn left into R25 drop/load on Rietfontein A.H. area proceed drop/load in Dorstfontein A.H. area proceed drop/load in Vaalbank A.H. area. Proceed and turn left into Dela Ray street proceed turn right into Lamhan street informal taxi rank.

Return the same route drop off and load all the way.

RETURN ROUTE

From Onbekend informal taxi rank proceed straight on R25 Bronkhorstpruit Road proceed and pass corner M6 and R25 informal taxi rank proceed on R25 north and turn left into R515 (R25) proceed and turn left into R104 proceed and turn right into Hans Strydom proceed into Mamelodi East taxi rank drop off and load all the way.

7.1.1.4 DENNEBOOM STATION MAIN TAXI RANK (Origin), DENNILTON MAIN TAXI RANK* (Destination) -

GPSTH(MATA)1933 (1001MY10020G00170533)FROM DENNEBOOM/ MAMELODI EAST TAXI RANK LOAD, TURN RIGHT INTO TSAMAYA ROAD, PROCEED AND TURN LEFT INTO BAVIAAN ROAD, PROCEED STRAIGHT AND JOIN MOLOTO, PROCEED AND PASS MOLOTO VILLAGE, PROCEED AND TURN LEFT INTO KWAMHLANGA TAXI RANK, OFF LOAD AND RETURN BACK TO MOLOTO ROAD, PROCEED AND TURN RIGHT INTO DENNILTON ROAD, PROCEED AND OFFF LOAD AT MOTHETSI SHOPPING CENTER, PHILADELPHIA HOSPITAL, TURN RIGHT INTO VERINA ROAD, TURN LEFT INTO DENNILTON TAXI RANK, OFFLOAD AND LOAD.

RETURN BACK SAME ROUTE TO DENNEBOOM /MAMELODI EAST TAXI RANK.

- 7.1.1.4 MAMELODI EAST TEMPORARY ALLOCATED TAXI RANK (Origin), ROSSLYN MAIN TAXI RANK (Destination) -GPTSH(MATA)1931A1(10024D1001Q600170903)From Mamelodi East informal Taxi Rank join Baviaan Road proceed and turn left into Zambezi/ cullinan Road proceed, drop and load at Baviaanspoort, kameeldrift, Zambezi Shopping mall, kolonade, Sinoville proceed and turn right into Lavender road, turn left into Onderstepoort, proceed and pass Akasia proceed and join Brits Road proceed and join Rosslyn road proceed and turn left into Rosslyn Shopping Centre proceed and turn left into Rosslyn Taxi Rank drop and load all the way.
- 7.1.1.4 DENNEBOOM STATION MAIN TAXI RANK (Origin), Gapamadi (Greater Groblersdal Rural) (Destination) -GPSTH(MATA)1934 (1001MY52096L10170534)DENNEBOOM /MAMELODI EAST TAXI RANK. GA-GAPANE MAIN TAXI RANK FROM DENNEBOOM/MAMELODI EAST TAXI RANK, LOAD, TURN LEFT INTO TSAMAYA ROAD, PROCEED STRAIGHT AND JOIN STORMVOEL ROAD, TURN RIGHT INTO N1 NORTH, OFFRAMP INTO TZANEEN ROAD, PROCEED AND PASS PIETERSBURG, TURN RIGHT INTO SOLOMON DALE ROAD, PROCEED

AND PASS MOEKETSI RAILWAY STATION, JOIN DUIWELKLOOF ROAD, TURN LEFT INTO MODJADJI DRIVE , TURN LEFT INTO GA-KGAPANE MAIN TAXI RANK. OFF-LOAD AND LOAD. RETURN BACK SAME ROUTE TO DENNEBOOM /MAMELODI EAST TAXI RANK.

7.1.1.4 DENNEBOOMWAMELODI MAIN TAXI RANK (Origin), CENTURION TAXI RANK (Destination) -

GPTSH(MATA)1935(1001P91001KT00170561)ALTERNATIVE: From N1 turn left into Rigel Avenue, turn right into Rigel Avenue proceed straight and turn left into Nepture street proceed and turn left into Orion street and turn right into Muskejaad street proceed turn right into Cliff street proceed into Skilpal street proceed and turn left into Elephant street proceed and turn left into Cliff street.

Proceed and off rand into Delmas Road turn right into Hans strydom proceed and join M10 Sunderland Ridge turn left into Kruger Avenue turn right into Hofmeyer turn left into Botha Avenue proceed and turn right into M19 Cantonment Road.

Proceed and join Rabie proceed and turn left into Jean Avenue proceed and turn right into Hendrick Verwoed Avenue. Proceed and turn left into Embarkment road proceed and turn right into Gordon Hood and turn left into Heuwel Avenue proceed and turn right into Mike Crawford street proceed into Centurion taxi rank.

RETURN ROUTE FROM CENTURION TO MAMELODI

Nellmapius to John Voster.

From Centurion main taxi rank proceed and turn right into South street proceed and turn right into Heuwel street proceed and turn left into John Voster proceed and turn left into Nellmapius road proceed straight pass R21 proceed and turn left into Delmas Road proceed and turn right into N1 north proceed and join N4 proceed and turn left into Water Meyer proceed and join Watloo Road proceed and turn right into Tsamaya Road, proceed and turn right into Denneboom main taxi rank.

7.1.1.4 Silverton (Old Pretoria Rd) (Origin), EASTLYN PLAZA MAIN TAXI RANK (Destination) -

GPTSH(MATA)1936(1000PH1001TZ00170565)From Silverton station on Moreleta street proceed straight towards west turn right into Dykor street proceed straight, turn left into Stormvoel street proceed straight turn right into Malgas road and turn left into East Lynn taxi rank. Drop off and load all the way.

B. From Silverton station on Moreleta street towards west proceed straight turn right into Cresswell street proceed turn left into koedoespoort street proceed straight into Baviaanspoort road and turn left into Malgas street and turn left into East Lynn taxi tank. Drop off and load all the way.

7.1.1.4 Silverton (Old Pretoria Rd) (Origin), Silverton (Old Pretoria Rd) (Destination) -

GPTSH(MATA)1937(1000PH1000PH00170570)FROM SILVERTON RAILWAY STATION TO AROUND SILVERTON AREA

From Silverton station on Moreleta street towards west proceed straight turn left into Cresswell street proceed turn right into Pretoria Road proceed straight turn left into Cussonia street proceed straight turn left into Onida street proceed join Fakkel street proceed straight turn left into Moreleta street to Silverton station load and off load. Drop off and load all the way.

B. From Silverton station on Moreleta street toward west into Dykor street proceed straight turn left into Pretoria street proceed and turn right into Fakkel street proceed and turn left into President street proceed straight turn left into Van wyk street proceed straight turn left into Jansmyn street proceed and turn right into Fountain street proceed turn left into Moreleta street. Proceed up to Silverton station informal taxi rank, drop off and load all the way.

7.1.1.4 DENNEBOOM/MAMELODI EAST TAXI RANK (Origin), SOSHANGUVE (SOSHANGUVE) (Destination) -

GPTSH(MATA)1936A(1001QA1000MW00170899)From Denneboom Taxi Rank in Mamelodi via Stormvoel Road into N1 High way join to Bakwena Platinum Road- join Mabopane High Way (R80) – join Commissioner Street- proceed and tum right into Buitekant Street – proceed and tum left into Rietgat Taxi Rank and back to Mamelodi using the same route off loading only.

From Rietgat Taxi rank in Soshanguve- turn right into Buitekant Street- proceed into Commissioner Street – join Mabopane High Way (R80) join Bakwena Platinum Road join N1 High Way into Stormvoel Road turn right into Denneboom Taxi rank off loading only and return back to Soshanguve using the same route. ALTERNATIVE ROUTE

From Denneboom Taxi Rank in Mamelodi turn left into Stormvoel road, proceed with Stormvoel road, turn right into N1 Pietersburg High Way proceed and turn left into Walmanstal R163 road proceed and turn right into Hammanskraal R101 road, turn right into Rooival R101 road proceed and turn right into Soutpans M35 road, proceed and turn left into Soshanguve road and turn right into Commissioner road proceed and turn right into Buitekant Street proceed and turn left into Rietgat Taxi Rank in Soshanguve and return using the same route(back to denneboom taxi rank) in Mamelodi.

7.1.1.4 DENNEBOOM STATION MAIN TAXI RANK (Origin), NELLMAPIUS\EXT1,2,3,4 (Destination) -GPTSHMATA1916(1001MY1001PO00052312)FROM DENNEBOOM STATION MAIN TAXI RANK .TURN LEFT INTO MASAKHANE ROAD,JOIN SIMON VERMOOTEN ROAD,DROP OFF AND LOAD,TURN LEFT INTO PRETORIA ROAD,TURN LEFT INTO LOV DRIVE AVENUE INTO NELLMAPIUS. DROP OFF AND LOAD.

RETURN BACK THE SAME ROUTES.

7.1.1.4 DENNEBOOM/MAMELODI EAST TAXI RANK (Origin), Cullinan (Oak Ave & R513) (Destination) -GPTSH(MATA)1930(1001QA1000Q210120460)FROM DENNEBOOM/ MAMELODI EAST TAXI RANK LOAD, TURN RIGHT INTO TSAMAYA ROAD, PROCEED AND TURN LEFT INTO BAVIAAN ROAD, PROCEED AND RIGHT INTO CULLINAN ROAD, PROCEED STRAIGHT INTO CULLINAN SHOPPING CENTRE DROP OFF AND LOAD,AND

RETURN BACK SAME ROUTE TO DENNEBOOM /MAMELODI EAST TAXI RANK.

•

- 1) AOGPGP0113444 2) MJ KHUTO 6309255701087
- 4) LGPGP0167816 Transfer of OL

- 3) 37891 EXT 22, MAMELODI EAST, PRETORIA, 0122 MAMELODI AMALGAMATED TAXI ASSOCIATION
 5) 1 x 15 (Seating)
- Gazette Number: GPGTSHW 628 (20 May 2013)

- 6)
- 7.1.) Proposed List of Routes
- 7.1.1.) Minibus taxi-type service
- 7.1.1.1 DENNEBOOM/MAMELODI EAST TAXI RANK (Origin), WOODLOANDS/MORELETA EAST TEMPORARY ALLOCATED TAXI RANK (Destination) - GPTSHMATA1923(1001MY1205MW00052116)FROM DENNEBOOM/MAMELODI EAST TAXI RANK LOAD, PROCEED AND JOIN MASAKHANE ROAD, TURN LEFT INTO SIMON VER MOOTEN ROAD DROP OFF AND LOAD, PROCEED AND TURN LEFT INTO OLD PRETORIA ROAD DROP OFF AND LOAD, PROCEED TURN RIGHT INTO LIBERTAS ROAD DROP OFF AND LOAD, PROCEED TURN LEFT INTO STELLENBERG AVENUE DROP OFF AND LOAD, PROCEED AND TURN RIGHT INTO HANS STRYDOM ROAD DROP OFF AND LOAD, PROCEED AND TURN LEFT INTO OLYMPUS DRIVE DROP OFF AND LOAD, PROCEED AND JOIN DEVILLE BOIS MARVIL DRIVE DROP OFF AND LOAD, PROCEED AND PROCEED AND PROCEED BOULEVARD AND GOLF COURT DROP OFF AND LOAD, PROCEED STRAIGHT UPTO OLIVEWOOD CENTRE DROP OFF AND LOAD, PROCEED STRAIGHT UPTO ELARDUS PARK SHOPPING CENTRE DROP OFF AND LOAD.

RETURN BACK THE SAME ROUTE, DROP OFF AND LOAD.

7.1.1.2. DENNEBOOM/MAMELODI EAST TAXI RANK (Origin), ONBEKEND/WELBEKEND TEMPORARY ALLOCATED TAXI RANK (Destination) - GPTSHMATA1924(1001MY1205UD00052118)FROM DENNEBOOM/MAMELODI EAST TAXI RANK LOAD, PROCEED AND JOIN MASAKHANE ROAD, PROCEED AND JOIN SIMON VER MOOTEN ROAD DROP OFF AND LOAD, PROCEED AND TURN LEFT INTO LYWOOD ROAD DROP OFF AND LOAD, PROCEED AND TURN RIGHT INTO HANS STRYDOM ROAD DROP OFF AND LOAD, PROCEED AND TURN LEFT INTO GARSFONTEIN ROAD DROP OFF AND LOAD, PROCEED AND PASS PRETORIA EAST HOSPITAL DROP OFF AND LOAD, PASS WOODLANDS BOULEVARD, MOOIKLOOF, RIETFONTIEN, GROOTFONTEIN, TIERPOORT, PROCEED AND TURN LEFT INTO R25 TO BRONKHORSPRUIT, PROCEED AND TURN LEFT INTO M6(LYNWOOD ROAD) DROP OFF AND LOAD.

RETURN BACK THE SAME ROUTE, DROP OFF AND LOAD.

7.1.1.3. DENNEBOOM/MAMELODI EAST TAXI RANK (Origin), BROOKLYN TAXI RANK (Destination) -GPTSHMATA1925(1001MY1000L300052119)FROM DENNEBOOM/MAMELODI EAST TAXI RANK LOAD, PROCEED AND JOIN MASAKHANE ROAD, PROCEED AND JOIN SIMON VER MOOTEN ROAD DROP OFF AND LOAD, PROCEED AND TURN RIGHT INTO N4, TO PRETORIA, PROCEED AND TURN LEFT INTO GORDON ROAD DROP OFF AND LOAD, PROCEED AND JOIN DUNCAN ROAD DROP OFF AND LOAD, PROCEED UPTO BROOKLYN SHOPPING CENTRE TAXI RANK DROP OFF AND LOAD.

RETURN ROUTE:

FROM BROOKLYN SHOPPING CENTRE TAXI RANK LOAD, PROCEED INTO DUNCAN STREET, PROCEED AND TURN RIGHT INTO LYNWOOD ROAD DROP OFF AND LOAD, PROCEED AND TURN LEFT INTO LYNBURN ROAD DROP OFF AND LOAD, PROCEED TURN RIGHT INTO WATER MEYER STREET DROP OFF AND LOAD, PROCEED AND JOIN WATLOO ROAD, TURN LEFT INTO ZASM ROAD, PROCEED STRAIGHT INTO DENNEBOOM/MAMELODI EAST TAXI RANK.

7.1.1.4. DENNEBOOM STATION MAIN TAXI RANK (Origin), PHASE 5\RDP\LUSAKA\EXT1\EXT 5 TEMPORARY ALLOACTED TAXI RANK (Destination) - GPTSHMATA1911(1001MY1205RN00052079)FROM DENNEBOOM STATION MAIN TAXI RANK .TURN RIGHT INTO TSAMAYA ROAD PROCEED AND TURN RIGHT INTO SHILOBANE STREET DROP OFF AND LOAD, PROCEED TURN LEFT INTO HANS STRYDOM ROAD, PROCEED AND TURN RIGHT INTO HECTOR PIETERSON DRIVE DROP OFF AND LOAD.

RETURN BACK USING THE SAME ROUTES.

- 7.1.1.5. DENNEBOOM STATION MAIN TAXI RANK (Origin), MAHUBE\EXT10\EXT17 TEMPORARY ALLOCATED TAXI RANK (Destination) - GPTSHMATA1912(1001MY1000NP00052081)FROM DENNEBOOM STATION MAIN TAXI RANK .TURN RIGHT INTO TSAMAYA ROAD PROCEED AND TURN RIGHT INTO MALULEKE STREET, JOIN HANS STRYDOM,TURN LEFT IN TSAMAYA ROAD PROCEED AND TURN LEFT INTO DENNEBOOM STATION MAIN TAXI RANK.
- 7.1.1.6. DENNEBOOM STATION MAIN TAXI RANK (Origin), SANDS\MASEKO TEMPORARY ALLOCATED TAXI RANK (Destination) - GPTSHMATA1913(1001MY138EEQ00052086)FROM DENNEBOOM STATION MAIN TAXI RANK .TURN RIGHT INTO TSAMAYA ROAD PROCEED AND TURN LEFT INTO DR REBEIRO DRIVE, TURN RIGHT INTO SHABANGU STREET, AND PROCEED PASS MASEKO SHOPPING CENTRE, PROCEED AND JOIN TSOMO STREET, TURN LEFT INTO SIBANDA STREET, DROP OFF AND LOAD PROCEED TO WATERKLOOF

STREET.THEN JOIN TSAMAYA ROAD, DROP OFF AND LOAD, THE PROCEED TO DENNEBOOM STATION MAIN TAXI RANK,

RETURN BACK USING THE SAME ROUTES.

7.1.1.7. DENNEBOOM STATION MAIN TAXI RANK (Origin), SANDS\KUBONE TEMPORARY ALLOCATED TAXI RANK (Destination) - GPTSHMATA1914(1001MY138AP600052094)FROM DENNEBOOM STATION MAIN TAXI RANK .TURN LEFT INTO TSAMAYA ROAD ,TURN RIGHT INTO MAKHUBELA STREET,DROP OFF AND LOAD ,JOIN KUBONE STREET,PROCEED INTO H.M PITJE STREET,TURN LEFT INTO TSOMO STREET DROP OFF AND LOAD,PROCEED TO BALEBOGENG CENTRE.DROP OFF AND LOAD.

RETURN BACK USING THE SAME ROUTES.

7.1.1.8. DENNEBOOM STATION MAIN TAXI RANK (Origin), NEW ROAD\B3 TEMPORARY ALLOCATED TAXI RANK (Destination) - GPTSHMATA1915(1001MY13743Y00052095)FROM DENNEBOOM STATION MAIN TAXI RANK LOAD, TURN LEFT INTO TSAMAYA ROAD, TURN RIGHT INTO MAKHUBELA STREET, DROP OFF AND LOAD, TURN LEFT INTO SHABANGU STREET, DROP OFF AND LOAD, TURN RIGHT INTO SIBANDA STREET, DROP OFF AND LOAD, PROCEED AND TURN RIGHT INTO MASEHLE STREET, DROP OFF AND LOAD, TURN RIGHT INTO KUBONE STREET, DROP OFF AND LOAD,

RETURN

FROM KUBONE STREET, PROCEED INTO MAKHUBELA STREET, DROP OFF AND LOAD, PROCEED AND TURN LEFT INTO TSAMAYA ROAD, DROP OFF AND LOAD, TURN RIGHT INTO DENNEBOOM STATION MAIN TAXI RANK.DROP OFF AND LOAD.

7.1.1.9. DENNEBOOM/MAMELODI EAST TAXI RANK (Origin), WATERKLOOF VIA HYPERAMA (INFORMALTAXI RANK) (Destination) - GPTSHMATA1917(1001MY1205O400052097)FROM DENNEBOOM/MAMELODI EAST TAXI RANK LOAD, PROCEED INTO MASAKHANE ROAD, DROP OFF AND LOAD PROCEED AND JOIN WATLOO ROAD, DROP OFF AND LOAD, PROCEED AND JOIN WATER MEYER STREET, DROP OFF AND LOAD, TURN LEFT INTO GLENWOOD ROAD, DROP OFF AND LOAD PROCEED AND TURN RIGHT INTO INGERSOL ROAD DROP OFF AND LOAD, PROCEED AND JOIN LOIS AVENUE DROP OFF AND LOAD, PROCEED STRAIGHT AND TURN RIGHT INTO HYPERAMA SHOPPING CENTRE DROP OFF AND LOAD.

RETURN BACK THE SAME ROUTE TO DENNEBOOM/ MAMELODI EAST TAXI RANK DROP OFF AND LOAD.

7.1.1.1 DENNEBOOM/MAMELODI EAST TAXI RANK (Origin), WATERKLOOF VIA LYNWOOD ROAD (BROOKLYN SHOPPING CENTRE) (Destination) - GPTSHMATA1918(1001MY1205O400052098)FROM DENNEBOOM/MAMELODI EAST TAXI RANK LOAD, PROCEED INTO MASAKHANE ROAD, PROCEED AND JOIN WATLOO ROAD, PROCEED AND JOIN WATER MEYER ROAD DROP OFF AND LOAD, PROCEED AND JOIN LYNBURG STREET DROP OFF AND LOAD, PROCEED AND TURN LEFT INTO GLENWOOD ROAD DROP OFF AND LOAD, TURN RIGHT INTO LYNWOOD ROAD DROP OFF AND LOAD, PROCEED STRAIGHT AND TURN LEFT INTO DUNCAN ROAD DROP OFF AND LOAD, TURN LEFT INTO CROWN STREET DROP OFF AND LOAD, PROCEED AND TURN RIGHT INTO BROOKLYN SHOPPING CENTRE DROP OFF AND LOAD.

RETURN BACK THE SAME ROUTE, DROP OFF AND LOAD.

7.1.1.1 DENNEBOOM/MAMELODI EAST TAXI RANK (Origin), ERASMUS KLOOF TAXI RANK (Destination) -GPTSHMATA1919(1001MY10011Q00052099)FROM DENNEBOOM/MAMELODI EAST TAXI RANK LOAD, PROCEED INTO MASAKHANE ROAD, TURN LEFT INTO SIMON VER MOOTEN ROAD DROP OFF AND LOAD, PROCEED STRAIGHT AND TURN LEFT INTO LYNWOOD ROAD DROP OFF AND LOAD, TURN RIGHT INTO HANS STRYDOM ROAD DROP OFF AND LOAD, PROCEED AND TURN LEFT INTO DELFY STREET DROP OFF AND LOAD, PROCEED AND TURN RIGHT INTO RUBEN STEIN ROAD DROP OFF AND LOAD, PROCEED STRAIGHT INTO ERASMUS KLOOF TAXI RANK DROP OFF AND LOAD.

RETURN BACK THE SAME ROUTE, AND DROPPING OFF AND LOAD.

7.1.1.1 DENNEBOOM/MAMELODI EAST TAXI RANK (Origin), SILVERLAKE TEMORARY ALLOCATED TAXI RANK (Destination) - GPTSHMATA1920(1001MY1000MM00052112)FROM DENNEBOOM/MAMELODI EAST TAXI RANK LOAD, PROCEED AND JOIN MASAKHANE ROAD, PROCEED AND JOIN SIMON VER MOOTEN ROAD DROP OFF AND LOAD, PROCEED AND TURN LEFT INTO LYNWOOD ROAD DROP OFF AND LOAD, PROCEED AND PASS HANSDRIJDOM ROAD, PROCEED STRAIGHT INTO SILVERLAKE TEMPORARY ALLOCATED TAXI RANK DROP OFF AND LOAD. RETURN

FROM SILVERLAKE TEMPORARY ALLOCATED TAXI RANK LOAD, PROCEED AND JOIN LYNWOOD ROAD, PROCEED STRAIGHT AND TURN RIGHT INTO SIMON VER MOOTEN ROAD DROP OFF AND LOAD, PROCEED AND JOIN ZASAM STREET DROP OFF AND LOAD, PROCEED AND TURN RIGHT INTO MASAKHANE ROAD, PROCEED INTO DENNEBOOM/MAMELODI EAST TAXI RANK.

7.1.1.1 DENNEBOOM/MAMELODI EAST TAXI RANK (Origin), SILVERLAKE TEMORARY ALLOCATED TAXI RANK (Destination) - GPTSHMATA1920A1(1001MY1000MM00052113)FROM DENNEBOOM/MAMELODI EAST TAXI RANK LOAD, PROCEED INTO MASAKHANE ROAD, PROCEED AND JOIN SIMON VER MOOTEN ROAD DROP OFF AND LOAD, PROCEED AND TURN LEFT INTO OLD PRETORIA ROAD DROP OFF AND LOAD, PROCEED AND TURN RIGHT INTO LIBERTAS ROAD DROP OFF AND LOAD, PROCEED AND TURN LEFT INTO STELLENBERG ROAD DROP OFF AND LOAD, PROCEED AND PASS HANSDRIJDOM ROAD, PROCEED INTO TRADE CENTRE DROP OFF AND LOAD.

RETURN BACK THE SAME ROUTE, DROP OFF AND LOAD.

7.1.1.1 DENNEBOOM/MAMELODI EAST TAXI RANK (Origin), CONSTANTIA PARK TEMPORARY ALLOCATED TAXI RANK (Destination) - GPTSHMATA1921(1001MY1205OE00052114)FROM DENNEBOOM/MAMELODI EAST TAXI RANK LOAD, PROCEED AND JOIN MASAKHANE ROAD, PROCEED AND JOIN SIMON VER MOOTEN ROAD DROP OFF AND LOAD, PROCEED AND TURN RIGHT INTO LYNWOOD ROAD DROP OFF AND LOAD, PROCEED AND TURN LEFT INTO GENERAL LOUIS BOTHA AVENUE DROP OFF AND LOAD, PROCEED STRAIGHT AND TURN LEFT INTO ATTER BURY ROAD DROP OFF AND LOAD, PROCEED TURN RIGHT INTO WINDSOR DRIVE DROP OFF AND LOAD, PROCEED AND TURN RIGHT INTO JAQUELINE STREET DROP OFF AND LOAD, PROCEED TURN LEFT INTO SERENE STREET DROP OFF AND LOAD, PROCEED AND TURN LEFT INTO STREET DROP OFF AND LOAD, PROCEED AND TURN LEFT INTO DIVERNOY STREET DROP OFF AND LOAD, PROCEED STRAIGHT INTO CONSTANTIA PARK TEMPORARY ALLOCATED TAXI RANK DROP OFF AND LOAD.

RETURN BACK THE SAME ROUTE, DROP OFF AND LOAD.

7.1.1.1 DENNEBOOM/MAMELODI EAST TAXI RANK (Origin), ELARDUSPARK VIA MORELETA PARK TEMPORARY ALLOCATED TAXI RANK (Destination) - GPTSHMATA1922(1001MY1205MT00052115)FROM DENNEBOOM/MAMELODI EAST TAXI RANK LOAD, PROCEED AND JOIN MASAKHANE ROAD, PROCEED AND JOIN WATLOO ROAD, PROCEED AND JOIN WATER MEYER STREET DROP OFF AND LOAD, PROCEED AND TURN RIGHT INTO CUSSONIA STREET DROP OFF AND LOAD, PROCEED AND TURN LEFT INTO MEIRING NAUDE STREET DROP OFF AND LOAD, PROCEED AND CROSS LYNWOOD ROAD, PROCEED STRAIGHT INTO N1 SOUTH, PROCEED STRIAGHT AND TURN LEFT INTO DELMAS OFF RAMP, TURN RIGHT INTO ELARDUS PARK SHOPPING CENTRE DROP OFF AND LOAD.

RETURN BACK THE SAME ROUTE, DROP OFF AND LOAD.

7.1.1.1 DENNEBOOM/MAMELODI EAST TAXI RANK (Origin), CENTURION TAXI RANK (Destination) -GPTSHMATA1926(1001MY1001KT00052120)FROM DENNEBOOM/MAMELODI EAST MAIN TAXI RANK, LOAD, PROCEED INTO MASAKHANE ROAD, PROCEED INTO WATLOO ROAD, PROCEED INTO WATERMEYER ROAD, PROCEED AND TURN RIGHT INTO N4 WEST, PROCEED ANDD TURN LEFT INTO N1 SOUTH, PROCEED AND OFFRAMP LEFT INTO JOHN VOSTER DRIVE, PROCEED AND TURN RIGHT INTO LENCHEN AVENUE, TURN LEFT INTO SOUTH STREET, TURN LEFT INTO CENTURION MAIN TAXI RANK, OFFLOAD AND LOAD.

RETURN TRIP.

FROM CENTURION MAIN TAXI RANK, LOAD, TURN RIGHT INTO SOUTH STREET, PROCEED AND TURN RIGHT INTO HEUEEL STREET, PROCEED AND TURN LEFT INTO JOHN VOSTER DRIVE, PROCEED AND TURN LEFT INTO N1 NORTH, PROCEED AND TURN LEFT INTO N4 EAST, PROCEED AND TURN LEFT INTO WATERMEYER ROAD, PROCEED AINTO WATLOO ROAD, TURN LEFT INTO ZASM STREET, PROCEED AND TURN RIGHT INTO MASAKHANE ROAD, PROCEED AND ENTER DENNEBOOM STATION MAIN TAXI RANK, OFFLOAD AND LOAD,

7.1.1.1 DENNEBOOM/MAMELODI EAST TAXI RANK (Origin), MIDRAND/ALEXANDRA/SANDTON CITY (Destination) -GPTSHMATA1927(1001MY1001KO10052121)FROM DENNEBOOM/MAMELODI EAST MAIN TAXI RANK, LOAD, PROCEED INTO MASAKHANE ROAD, PROCEED INTO WATLOO ROAD, PROCEED STRAIGHT INTO WATERMEYER ROAD, PROCEED AND TURN RIGHT INTO N4 WEST, PROCEED AND TURN LEFT N1 SOUTH, PROCEED AND PASS CENTURION, PROCEED TURN LEFT INTO OLD JOHANNESBURG ROAD, PROCEED AND TURN RIGHT INTO BRAKFONTEIN ROAD, PROCEED AND TURN LEFT INTO OLD JOHANNESBURG ROAD, PROCEED AND TURN RIGHT INTO R562 WEST, TURN LEFT INTO NOORDWYK LEYER ROAD, PROCEED AND TURN LEFT INTO VODACOM BOULEVARD, OFFLOAD ONLY, TURN BACK INTO BOULEVARD ROAD, PROCEED AND TURN LEFT INTO NOORDWYK LEYER ROAD, PROCEED AND TURN LEFT INTO NEW ROAD AVENUE, PROCEED AND TURN RIGHT INTO OLD PRETORIA MAIN ROAD, PROCEED AND TURN LEFT INTO SUID STREET, PROCEED INTO MIDRAND TAXI RANK, OFFLOAD ONLY, TURN RIGHT INTO SUID STREET, TURN LEFT INTO OLD PRETORIA MAIN ROAD, PROCEED AND TURN RIGHT INTO ALLENDALE ROAD, TURN LEFT MI SOUTH, PROCEED AND OFFRAMP LEFT INTO WOODMEAD ROAD, PROCEED AND TURN LEFT INTO WOODMEAD DRIVE, PROCEED AND TURN RIGHT INTO PRETORIA MAIN ROAD, PROCEED AND TURN LEFT INTO WATT AVENUE, PROCEED AND TURN LEFT INTO WATT AVENUE, PROCEED AND TURN LEFT INTO THIRD AVENUE, PROCEED AND TURN LEFT INTO OLD PRETORIA MAIN ROAD, PROCEED AND TURN LEFT INTO WATT AVENUE, PROCEED AND TURN LEFT INTO MAIT AVENUE, PROCEED AND TURN LEFT INTO OLD PRETORIA MAIN ROAD, PROCEED AND TURN LEFT INTO OLD PRETORIA MAIN ROAD, PROCEED AND TURN LEFT INTO OLD PRETORIA MAIN ROAD, PROCEED AND TURN LEFT INTO OLD PRETORIA MAIN ROAD, PROCEED AND TURN LEFT INTO OLD PRETORIA MAIN ROAD, PROCEED AND TURN LEFT INTO OLD PRETORIA MAIN ROAD, PROCEED AND TURN LEFT INTO OLD PRETORIA MAIN ROAD, PROCEED AND TURN LEFT INTO OLD PRETORIA MAIN ROAD, PROCEED AND TURN LEFT INTO OLD PRETORIA MAIN ROAD, PROCEED AND TURN LEFT INTO OLD PRETORIA MAIN ROAD, PROCEED AND TURN RIGHT INTO THIRD AVENUE, PROCEED AND TURN LEFT INTO OLD PRETORIA MAIN ROAD, PROCEED AND TURN LEFT INTO MAIN TAXI RANK, OFFLOAD AND LOAD.

RETURN BACK USING SAME ROUTE.

7.1.1.1 DENNEBOOM/MAMELODI EAST TAXI RANK (Origin), HAMMANSKRAAL/KOPANONG MAIN TAXI RANK (Destination) - GPTSHMATA1928(1001MY1001N100052122)FROM DENNEBOOM STATION MAIN TAXI RANK, LOAD, TURN LEFT INTO TSAMAYA ROAD, PROCEED STRAIGHT INTO STORMVOEL STREET, PROCEED AND TURN RIGHT INTO N1 NORTH, PROCEED TURN LEFT AT WALLMANSTHAL OFF RAMP, TURN RIGHT INTO R101 NORTH, PROCEED AND CROSS DOUGLAS ROAD, PROCEED AND TURN LEFT INTO HAMMANSKRAAL/KOPANONG MAIN TAXI RANK.

FROM HAMMANSKRAAL KOPANONG MAIN TAXI RANK, LOAD, TURN RIGHT INTO HERMAN STREET, TURN RIGHT INTO R101, TURN LEFT TOWARDS WALLMANSTHAL ROAD, PROCEED AND TURN RIGHT INTO N1 SOUTH, PROCEED AND TURN LEFT INTO STORMVOEL/MAMELODI OFF RAMP, PROCEED AND TURN LEFT STORMVOEL ROAD, PROCEED AND TURN RIGHT INTO MASAKHANE ROAD, TURN RIGHT INTO ZASM STREET, PROCEE INTO DENNEBOOM MAIN TAXI RANK. OFFLOAD AND LOAD

7.1.1.1 DENNEBOOM STATION MAIN TAXI RANK (Origin), EKANGALA TEMPORARY ALLOCATED TAXI RANK (Destination) - GPTSHMATA1929(1001MY1201D410052123)FROM DENNEBOOM STATION LOAD, TURN RIGHT INTO TSAMAYA ROAD, PROCEED AND TURN LEFT INTO BAVIAAN ROAD,PROCEED AND RIGHT INTO CULLINAN ROAD, PROCEED AND PASS CULLINAN SHOPPING CENTRE, PROCEED AND TURN LEFT INTO BRONKORSPRUIT ROAD, PROCEED AND TURN RIGHT INTO EKANGALA TAXI RANK, OFFLOAD AND LOAD.

RETURN SAME ROUTE

7.1.1.2 DENNEBOOM/MAMELODI EAST TAXI RANK (Origin), WONDERBOOM STATION/WONDERPARK/ROSSLYN (Destination) - GPTSHMATA1931(1001MY1000N800052124)FROM DENNEBOOM/MAMELODI EAST TAXI RANK LOAD, INTO TSAMAYA ROAD PROCEED AND JOIN STORMVOEL PROCEED TURN RIGHT INTO N1 TO PIETERSBURG PROCEED TURN LEFT INTO ZAMBESI DRIVE PROCEED PASS KOLONADE, SINOVILLE PROCEED AND TURN RIGHT INTO LAVENDER ROAD, TURN LEFT INTO ONDERSTEPOORT ROAD TURN LEFT INTO M1 TO PRETORIA PROCEED UPTO WONDERBOOM STATION DROP OFF AND LOAD, TURN RIGHT INTO RACHEL DE BEER STREET PROCEED PASS THERESA PARK DROP OFF, PROCEED ON RACHEL DE BEER, PROCEED AND JOIN BRITS ROAD, CROSS OVER (R80) MABOPANE HIGHWAY TURN RIGHT INTO HEINRICH AVENUE TURN RIGHT INTO WONDERPARK SHOPPING CENTRE DROP OFF AND LOAD, FROM WONDERPARK SHOPPING CENTRE TURN LEFT INTO HEINRICH AVENUE TURN LEFT INTO BRITS ROAD PROCEED AND TURN LEFT INTO R80 MABOPANE HIGHWAY PROCEED UNTIL AT ROSSLYN OFF RAMP TURN LEFT INTO BRITS ROAD PROCEED AND JOIN ROSSLYN ROAD INTO ROSSLYN SHOPPING CENTRE DROP OFF AND LOAD,

RETURN BACK SAME ROUTE TO WONDERBOOM STATION, TURN RIGHT INTO ONDERSTEPOORT ROAD PROCEED AND TURN RIGHT INTO LAVENDER ROAD PROCEED AND TURN LEFT INTO ZAMBESI ROAD PROCEED, PASS SINOVILLE, PASS KOLONADE PROCEED AND TURN RIGHT INTO N1 SOUTH PROCEED AND TURN LEFT INTO STORNVOEL / MAMELODI OFF RAMP PROCEED AND TURN LEFT STORMVOEL ROAD TURN RIGHT INTO MASAKHANE ROAD TURN RIGHT INTO ZASM STREET, TURN RIGHT INTO DENNEBOOM STATION DROP OFF.

7.1.1.2 DENNEBOOM/MAMELODI EAST TAXI RANK (Origin), WONDERBOOM STATION/WONDERPARK/ROSSLYN (Destination) - GPTSHMATA1931A1(1001MY1000N900052125)FROM DENNEBOOM/MAMELODI EAST TAXI RANK LOAD, INTO TSAMAYA ROAD PROCEED AND JOIN STORMVOEL PROCEED TURN RIGHT INTO N1 TO PIETERSBURG PROCEED TURN LEFT INTO ZAMBESI DRIVE PROCEED PASS KOLONADE, SINOVILLE PROCEED AND TURN RIGHT INTO LAVENDER ROAD, TURN LEFT INTO ONDERSTEPOORT, PROCEED AND PASS AKASIA, PROCEED AND JOIN BRITS ROAD PROCEED AND JOIN ROSSELYN ROAD, PROCEED STRAIGHT INTO ROSSLYN TAXI RANK DROP OFF AND LOAD.

RETURN BACK THE SAME ROUTE. DROP OFF AND LOAD.

7.1.1.2 DENNEBOOM/MAMELODI EAST TAXI RANK (Origin), TEMBISA OAKMOOR TAXI RANK (Destination) -GPTSHMATA1932(1001MY1001MK10052126)FROM DENNEBOOM/MAMELODI EAST TAXI RANK LOAD, PROCEED AND JOIN MASAKHANE ROAD, PROCEED AND JOIN WATLOO ROAD, PROCEED AND JOIN WATER MEYER ROAD, TURN RIGHT INTO N4 WEST, PROCEED AND TURN LEFT INTO N1 SOUTH, PROCEED TURN LEFT INTO JAN SMUTS OFF RAMP (R21) PROCEED AND TURN LEFT INTO OLIFANTSFONTEIN OFF RAMP, TURN RIGHT OLD KEMPTON PARK ROAD DROP OFF, PROCEED STRAIGHT AND TURN LEFT INTO OLD KEMPTON PARK DROP OFF ROAD, TURN RIGHT INTO TEMBISA SOUTH ROAD DROP OFF, PROCEED AND TURN LEFT INTO BRIAN MAZIBUKO STREET DROP OFF, PROCEED STRAIGHT INTO TEMBISA OAKMOOR TAXI RANK DROP OFF AND LOAD.

RETURN BACK THE SAME ROUTE.

7.1.1.2 DENNEBOOM/MAMELODI EAST TAXI RANK (Origin), TEMBISA OAKMOOR TAXI RANK (Destination) -GPTSHMATA1932A1(1001MY1001MK10052127)FROM DENNEBOOM/MAMELODI EAST TAXI RANK LOAD, PROCEED AND JOIN MASAKHANE ROAD, PROCEED AND JOIN WATLOO ROAD, PROCEED AND JOIN WATER MEYER ROAD, TURN RIGHT INTO N4 WEST, PROCEED AND TURN LEFT INTO N1 SOUTH, PROCEED TURN LEFT INTO BOTHA AVENUE, DROP OFF AT IRENE STATION, PROCEED AND JOIN IRENE ROAD, PROCEED STRAIGHT UNTIL AT OLIFANTS FONTEIN ROAD DROP OFF, PROCEED AND PASS TEMBISA HOSPITAL DROP OFF, PROCEED AND JOIN BRIAN MAZIBUKO STREET, PROCEED STRAIGHT INTO TEMBISA OAKMOOR TAXI RANK DROP OFF AND LOAD.

RETURN BACK THE SAME ROUTE.

7.1.1.2 DENNEBOOM STATION MAIN TAXI RANK (Origin), NELLMAPIUS\EXT1,2,3,4 (Destination) -GPTSHMATA1916(1001MY1001PO00052312)FROM DENNEBOOM STATION MAIN TAXI RANK .TURN LEFT INTO MASAKHANE ROAD, JOIN SIMON VERMOOTEN ROAD, DROP OFF AND LOAD, TURN LEFT INTO PRETORIA ROAD, TURN LEFT INTO LOV DRIVE AVENUE INTO NELLMAPIUS. DROP OFF AND LOAD.

RETURN BACK THE SAME ROUTES.

- 7.1.1.2 DENNEBOOM/MAMELODI EAST TAXI RANK (Origin), Cullinan (Oak Ave & R513) (Destination) -GPTSH(MATA)1930(1001QA1000Q210120460)FROM DENNEBOOM/ MAMELODI EAST TAXI RANK LOAD, TURN RIGHT INTO TSAMAYA ROAD, PROCEED AND TURN LEFT INTO BAVIAAN ROAD, PROCEED AND RIGHT INTO CULLINAN ROAD, PROCEED STRAIGHT INTO CULLINAN SHOPPING CENTRE DROP OFF AND LOAD, AND RETURN BACK SAME ROUTE TO DENNEBOOM /MAMELODI EAST TAXI RANK.
- 7.1.1.2 DENNEBOOM STATION MAIN TAXI RANK (Origin), DENNILTON MAIN TAXI RANK* (Destination) -GPSTH(MATA)1933 (1001MY10020G00170533)FROM DENNEBOOM/ MAMELODI EAST TAXI RANK LOAD, TURN RIGHT INTO TSAMAYA ROAD, PROCEED AND TURN LEFT INTO BAVIAAN ROAD, PROCEED STRAIGHT AND JOIN MOLOTO, PROCEED AND PASS MOLOTO VILLAGE, PROCEED AND TURN LEFT INTO KWAMHLANGA TAXI RANK, OFF LOAD AND RETURN BACK TO MOLOTO ROAD, PROCEED AND TURN RIGHT INTO DENNILTON ROAD, PROCEED AND OFFF LOAD AT MOTHETSI SHOPPING CENTER, PHILADELPHIA HOSPITAL, TURN RIGHT INTO VERINA ROAD, TURN LEFT INTO DENNILTON TAXI RANK, OFFLOAD AND LOAD.

RETURN BACK SAME ROUTE TO DENNEBOOM /MAMELODI EAST TAXI RANK.

- 7.1.1.2 DENNEBOOM STATION MAIN TAXI RANK (Origin), Gapamadi (Greater Groblersdal Rural) (Destination) -GPSTH(MATA)1934 (1001MY52096L10170534)DENNEBOOM /MAMELODI EAST TAXI RANK. GA-GAPANE MAIN TAXI RANK FROM DENNEBOOM/MAMELODI EAST TAXI RANK, LOAD, TURN LEFT INTO TSAMAYA ROAD, PROCEED STRAIGHT AND JOIN STORMVOEL ROAD, TURN RIGHT INTO N1 NORTH, OFFRAMP INTO TZANEEN ROAD, PROCEED AND PASS PIETERSBURG, TURN RIGHT INTO SOLOMON DALE ROAD, PROCEED AND PASS MOEKETSI RAILWAY STATION, JOIN DUIWELKLOOF ROAD, TURN LEFT INTO MODJADJI DRIVE, TURN LEFT INTO GA-KGAPANE MAIN TAXI RANK. OFF-LOAD AND LOAD. RETURN BACK SAME ROUTE TO DENNEBOOM /MAMELODI EAST TAXI RANK.
- 7.1.1.2 DENNEBOOM\MAMELODI MAIN TAXI RANK (Origin), CENTURION TAXI RANK (Destination) -GPTSH(MATA)1935(1001P91001KT00170561)ALTERNATIVE: From N1 turn left into Rigel Avenue, turn right into Rigel Avenue proceed straight and turn left into Nepture street proceed and turn left into Orion street and turn right into Muskejaad street proceed turn right into Cliff street proceed into Skilpal street proceed and turn left into Elephant street proceed and turn left into Cliff street.

Proceed and off rand into Delmas Road turn right into Hans strydom proceed and join M10 Sunderland Ridge turn left into Kruger Avenue turn right into Hofmeyer turn left into Botha Avenue proceed and turn right into M19 Cantonment Road.

Proceed and join Rabie proceed and turn left into Jean Avenue proceed and turn right into Hendrick Verwoed Avenue. Proceed and turn left into Embarkment road proceed and turn right into Gordon Hood and turn left into Heuwel Avenue proceed and turn right into Mike Crawford street proceed into Centurion taxi rank. RETURN ROUTE FROM CENTURION TO MAMELODI Nellmapius to John Voster.

From Centurion main taxi rank proceed and turn right into South street proceed and turn right into Heuwel street proceed and turn left into John Voster proceed and turn left into Nellmapius road proceed straight pass R21 proceed and turn left into Delmas Road proceed and turn right into N1 north proceed and join N4 proceed and turn left into Water Meyer proceed and join Watloo Road proceed and turn right into Tsamaya Road, proceed and turn right into Denneboom main taxi rank.

7.1.1.2 Silverton (Old Pretoria Rd) (Origin), EASTLYN PLAZA MAIN TAXI RANK (Destination) -

GPTSH(MATA)1936(1000PH1001TZ00170565)From Silverton station on Moreleta street proceed straight towards west turn right into Dykor street proceed straight, turn left into Stormvoel street proceed straight turn right into Malgas road and turn left into East Lynn taxi rank. Drop off and load all the way.

B. From Silverton station on Morelefa street towards west proceed straight turn right into Cresswell street proceed turn left into koedoespoort street proceed straight into Baviaanspoort road and turn left into Malgas street and turn left into East Lynn taxi tank. Drop off and load all the way.

7.1.1.3 Silverton (Old Pretoria Rd) (Origin), Silverton (Old Pretoria Rd) (Destination) -

GPTSH(MATA)1937(1000PH1000PH00170570)FROM SILVERTON RAILWAY STATION TO AROUND SILVERTON AREA

From Silverton station on Moreleta street towards west proceed straight turn left into Cresswell street proceed turn right into Pretoria Road proceed straight turn left into Cussonia street proceed straight turn left into Onida street proceed join Fakkel street proceed straight turn left into Moreleta street to Silverton station load and off load. Drop off and load all the way.

B. From Silverton station on Moreleta street toward west into Dykor street proceed straight turn left into Pretoria street proceed and turn right into Fakkel street proceed and turn left into President street proceed straight turn left into Van wyk street proceed straight turn left into Jansmyn street proceed and turn right into Fountain street proceed turn left into Moreleta street. Proceed up to Silverton station informal taxi rank, drop off and load all the way.

7.1.1.3 DENNEBOOM MAMELODI MAIN TAXI RANK (Origin), DE LA REY (Lyttleton Manor) (Destination) -

GPTSH(MATA)1938(1001P91372YD00170574)ALTERNATIVE

From Denneboom – Simon Ver Mooten turn left proceed – drop and load on corner Hans Strydom (M10) and R104 (Bronkhorstpruit) proceed straight drop and load into Mooiplaas A.H. proceed into Pienaarspoort A.H. area drop and load proceed and turn right on R515 (R25) Kempton park.

Proceed into Bapsfontein A.H. Road. Proceed drop & load in Donkerhoek A.H. area proceed drop/load in Boschkop A.H. area proceed drop/load in Kanana informal settlement area.

Proceed and turn left into R25 drop/load on Rietfontein A.H. area proceed drop/load in Dorstfontein A.H. area proceed drop/load in Vaalbank A.H. area. Proceed and turn left into Dela Ray street proceed turn right into Lamhan street informal taxi rank.

Return the same route drop off and load all the way.

RETURN ROUTE

From Onbekend informal taxi rank proceed straight on R25 Bronkhorstpruit Road proceed and pass corner M6 and R25 informal taxi rank proceed on R25 north and turn left into R515 (R25) proceed and turn left into R104 proceed and turn right into Hans Strydom proceed into Mamelodi East taxi rank drop off and load all the way.

7.1.1.3 DENNEBOOM/MAMELODI EAST TAXI RANK (Origin), SOSHANGUVE (SOSHANGUVE) (Destination) -

GPTSH(MATA)1936A(1001QA1000MW00170899)From Denneboom Taxi Rank in Mamelodi via Stormvoel Road into N1 High way join to Bakwena Platinum Road- join Mabopane High Way (R80) – join Commissioner Street- proceed and turn right into Buitekant Street – proceed and turn left into Rietgat Taxi Rank and back to Mamelodi using the same route off loading only.

From Rietgat Taxi rank in Soshanguve- turn right into Buitekant Street- proceed into Commissioner Street – join Mabopane High Way (R80) join Bakwena Platinum Road join N1 High Way into Stormvoel Road turn right into Denneboom Taxi rank off loading only and return back to Soshanguve using the same route. ALTERNATIVE ROUTE

From Denneboom Taxi Rank in Mamelodi turn left into Stormvoel road, proceed with Stormvoel road, turn right into N1 Pietersburg High Way proceed and turn left into Walmanstal R163 road proceed and turn right into Hammanskraal R101 road, turn right into Rooival R101 road proceed and turn right into Soutpans M35 road, proceed and turn left into Soshanguve road and turn right into Commissioner road proceed and turn right into Buitekant Street proceed and turn left into Rietgat Taxi Rank in Soshanguve and return using the same route(back to denneboom taxi rank) in Mamelodi.

- 7.1.1.3 MAMELODI EAST TEMPORARY ALLOCATED TAXI RANK (Origin), ROSSLYN MAIN TAXI RANK (Destination) -GPTSH(MATA)1931A1(10024D1001Q600170903)From Mamelodi East informal Taxi Rank join Baviaan Road proceed and turn left into Zambezi/ cullinan Road proceed, drop and load at Baviaanspoort, kameeldrift, Zambezi Shopping mall, kolonade, Sinoville proceed and turn right into Lavender road, turn left into Onderstepoort, proceed and pass Akasia proceed and join Brits Road proceed and join Rosslyn road proceed and turn left into Rosslyn Shopping Centre proceed and turn left into Rosslyn Taxi Rank drop and load all the way.
- 7.1.1.3 DENNEBOOM STATION MAIN TAXI RANK (Origin), PRETORIA BLOED STREET MAIN TAXI RANK (Destination) -GPTSHMATA1901(1001MY1001OL00052037)FROM DENNEBOOM/MAMELODI EAST TAXI RANK, LOAD, TURN LEFT INTO TSAMAYA ROAD,PROCEED TO WATLOO ROAD, TURN RIGHT INTO OLD PRETORIA ROAD, PROCEED INTO CHURCH STREET, PROCEED AND TURN LEFT INTO PRINSLOO STREET,TURN RIGHT INTO PRETORIUS STREET, TURN RIGHT INTO VANDER WALT STREET, PROCEED AND TURN RIGHT INTO BLOED

STREET TAXI RANK, OFFLOAD AND LOAD. OFFLOAD AND LOAD ALL THE WAY.

RETURN ROUTE:

FROM BLOED STREET MAIN TAXI RANK, LOAD, TURN RIGHT INTO PRINSLOO STREET, PROCEED AND TURN LEFT INTO VERMELEUN STREET, PROCEED INTO CHURCH STREET, PROCEED TO OLD PRETORIA ROAD, PROCEED AND TURN LEFT INTO WATLOO ROAD, TURN INTO ZASM STREET, TURN INTO MASAKHANE ROAD, PROCEED AND ENTER DENNEBOOM/ MAMELODI EAST TAXI RANK, OFFLOAD AND LOAD ALL THE WAY.

7.1.1.3 DENNEBOOMMAMELODI MAIN TAXI RANK (Origin), PRETORIA CBD (Destination) -

GPTSHMATA1901A1(1001MY1001OL00052038)ALTERNATIVE 1. FROM DENNEBOOM STATION MAIN TAXI RANK, PROCEED AND JOIN PRETORIUS STREET, COLBAYN, PROCEED AND TURN LEFT INTO HEMILTON ROAD, TURN RIGHT IN EASLYN STREET, PROCEED TO SUNNYSIDE, JOIN SKINNER STREET, TURN RIGHT VAN DER WALT STRET, PROCEED INTO BLOED STREET, PROCEED TO BLOED STREET MAIN TAXI RANK, OFFLOAD ONLY,

RETURN ROUTE:

FROM BLOED STREET MAIN TAXI RANK, TURN RIGHT INTO BOOM STREET, TURN RIGHT INTO PRINSLOO STREET, LOAD, PROCEED AND TURN LEFT INTO SCHOEMAN STREET, PROCEED STRAIGHT INTO N4 EAST, TURN LEFT INTO WATERMEYER STREET, PROCEED STRAIGHT INTO WATLOO ROAD, PROCEED AND TURN LEFT INTO ZASM STREET, PROCEED AND TURN RIGHT INTO MASAKHANE STREET, PROCEED AND ENTER DENNEBOOM STATION MAIN TAXI RANK. OFFLOAD AND LOAD.

7.1.1.3 DENNEBOOM STATION MAIN TAXI RANK (Origin), BOSMAN STATION TAXI RANK (Destination) -GPTSHMATA1902(1001MY1001K100052041)FROM DENNEBOOM STATION MAIN TAXI RANK, LOAD, PROCEED STRAIGHT INTO MASAKHANE ROAD, PROCEED STRAIGHT INTO WATLOO ROAD, PROCEED STRAIGHT INTO WATERMEYER ROAD, PROCEED AND TURN RIGHT INTO N4 WEST, PROCEED STRAIGHT INTO PRETORIUS STREET, PROCEED AND TURN LEFT INTO GORDON ROAD, LOAD AND OFFLOAD, PROCEED AND TURN RIGHT INTO DUNCAN STREET, OFFLOAD ONLY, PROCEED AND TURN RIGHT INTO LYNWOOD ROAD, LOAD AND OFFLOAD, PROCEED AND TURN RIGHT INTO PARK STREET, OFFLOAD, PROCEED AND PASS LOFTUS STADIUM, PROCEED AND TURN LEFT INTO ANDRIES STREET OFFLOAD PROCEED AND TURN RIGHT INTO BOSMAN STATION MAIN TAXI RANK, LOAD AND OFFLOAD.

RETURN USING SAME ROUTE:

7.1.1.3 DENNEBOOM/MAMELODI EAST TAXI RANK (Origin), MARABASTAD VIA GEZINA/SOUTPAN/CHAMBELIN (Destination) - GPTSHMATA1903(1001MY1001IF00052042)(A) FROM DENNEBOOM TAXI RANK, LOAD, TURN LEFT INTO TSAMAYA ROAD, PROCEED TO STORMVEOL ROAD, PROCEED TO MICHAEL BRINK STREET, TURN LEFT INTO D.F. MALAN, TURN RIGHT INTO H.F VERWOED DRIVE, PROCEED AND TURN RIGHT INTO DR SALVAGE ROAD, PROCEED TURN LEFT INTO BLOED STREET, PROCEED TURN RIGHT INTO JERUSALEM STREET, PROCEED AND ENTER JERUSALEM TAXI RANK, OFFLOAD AND LOAD ALL THE WAY.

RETURN ROUTE:

FROM JERUSALEM TAXI RANK, LOAD, PROCEED TO BOOM STREET, PROCEED AND TURN LEFT INTO DR SALVAGE STREET, PROCEED AND TURN LEFT INTO VOORTREKKER ROAD, PROCEED TURN RIGHT INTO FREDERIKA STREET, PROCEED AND STURN RIGHT INTO FRATES STREET, PROCED AND TURN LEFT INTO MICHAEL BRIK, PROCEED TO STORMVOEL ROAD, PROCEED AND TURN RIGHT INTO MASAKHANE ROAD, PROCEED AND TURN RIGHT INTO ZASM STREET, TURN RIGHT INTO MASAKHANE STREET, PROCEED AND ENTER DENNEBOOM TAXI RANK, OFFLOAD AND LOAD ALL THE WAY.

7.1.1.3 DENNEBOOM/MAMELODI EAST TAXI RANK (Origin), MARABASTAD VIA GEZINA/SOUTPAN/CHAMBELIN (Destination) - GPTSHMATA1903A1(1001MY1001IF00052044)FROM DENNEBOOM TAXI RANK, LOAD, TURN LEFT INTO TSAMAYA ROAD, PROCEED TO STORMVOEL, PROCEED AND TURN LEFT INTO SOUTPAN ROAD, PROCEED TO BLOED STREET, OFFLOAD ONLY, TURN RIGHT INTO JERUSALEM STREET, PROCEED AND ENTER JERUSALEM TAXI RANK, OFFLOAD AND LOAD ALL THE WAY.

RETURN ROUTE:

FROM JERUSALEM TAXI RANK, LOAD, TURN RIGHT INTO BOOM STREET, PROCEED TO DR SALVAGE, PROCEED TO SOUTPAN ROAD, PROCEED AND TURN LEFT INTO SOUTPAN, PROCEED INTO MICHAEL BRINK, PROCEED TO STORMVOEL, PROCEED TO MASAKHANE ROAD, PROCEED AND TURN RIGHT INTO ZASM STREET, TURN RIGHT INTO MASAKHANE STREET, PROCEED AND ENTER DENNEBOOM TAXI RANK, OFFLOAD AND LOAD ALL THE WAY.

7.1.1.3 DENNEBOOM/MAMELODI EAST TAXI RANK (Origin), MARABASTAD VIA GEZINA/SOUTPAN/CHAMBELIN (Destination) - GPTSHMATA1903A2(1001MY1001IF00052045)FROM DENNEBOOM TAXI RANK, TURN RIGHT INTO TSAMAYA ROAD, PROCEED TO STORMVOEL ROAD,PROCEED TO MICHAEL BRINK, TURN LEFT INTO CHAMBERLIAN ROAD, PROCEED TURN RIGHT INTO SOUTPAN ROAD,PROCEED TO BLOED STREET, OFFLOAD ONLY, TURN RIGHT INTO JERUSALEM STREET, PROCEED AND ENTER JERUSALEM TAXI RANK, OFFLOAD AND LOAD ALL THE WAY.

RETURN ROUTE:

FROM JERUSALEM TAXI RANK, LOAD, TURN RIGHT INTO BOOM STREET, PROCEED TO DR SALVAGE, PROCEED TO SOUTPAN ROAD, PROCEED AND TURN LEFT INTO SOUTPAN, PROCEED TO STORMVOEL, PROCEED TO MASAKHANE ROAD, PROCEED AND TURN RIGHT INTO ZASM STREET, TURN RIGHT INTO MASAKHANE STREET, PROCEED AND ENTER DENNEBOOM TAXI RANK, OFFLOAD AND LOAD ALL THE WAY

7.1.1.4 DENNEBOOM/MAMELODI EAST TAXI RANK (Origin), MARABASTAD VIA GEZINA/SOUTPAN/CHAMBELIN (Destination) - GPTSHMATA1903A3(1001MY1001IF00052051)FROM MAMELODI EAST TAXI RANK, LOAD, TURN LEFT INTO TSAMAYA ROAD, TURN RIGHT INTO CROSS ROAD, PROCEED INTO LEDWABA STREET, PROCEED INTO SIBANDA STREET, TURN RIGHT INTO TSAMAYA ROAD, PASS DENNEBOOM TAXI RANK, PROCEED TO STORMVEOL ROAD, PROCEED TO MICHAEL BRINK STREET, TURN LEFT INTO D.F. MALAN, TURN RIGHT INTO H.F VERWOED DRIVE, PROCEED AND TURN RIGHT INTO DR SALVAGE ROAD, PROCEED TURN LEFT INTO BLOED STREET, PROCEED TURN RIGHT INTO JERUSALEM STREET, PROCEED AND ENTER JERUSALEM TAXI RANK, OFFLOAD AND LOAD ALL THE WAY.

RETURN ROUTE:

FROM JERUSALEM TAXI RANK, LOAD, PROCEED TO BOOM STREET, PROCEED AND TURN LEFT INTO DR SALVAGE STREET, PROCEED AND TURN LEFT INTO VOORTREKKER ROAD, PROCEED TURN RIGHT INTO FREDERIKA STREET, PROCEED AND TURN RIGHT INTO FRATES STREET, PROCEED AND TURN LEFT INTO MICHAEL BRINK, PROCEED TO STORMVOEL ROAD, PROCEED AND TURN RIGHT INTO MASAKHANE ROAD, PROCEED INTO TSAMAYA ROAD, TURN LEFT INTO SIBANDA STREET, TURN RIGHT INTO LEDWABA STREET, PROCEED INTO CROSS ROAD, PROCEED AND TURN LEFT INTO TSAMAYA ROAD, PROCEED AND ENTER MAMELODI EAST TAXI RANK, OFFLOAD AND ALL THE WAY.

7.1.1.4 DENNEBOOM/MAMELODI EAST TAXI RANK (Origin), MARABASTAD VIA GEZINA/SOUTPAN/CHAMBELIN (Destination) - GPTSHMATA1903A4(1001MY1001IF00052052)FROM MAMELODI EAST TAXI RANK, LOAD, TURN LEFT INTO TSAMAYA ROAD, TURN RIGHT INTO CROSS ROAD, PROCEED INTO LEDWABA STREET, PROCEED INTO SIBANDA STREET, TURN RIGHT INTO TSAMAYA ROAD, PASS DENNEBOOM TAXI RANK, PROCEED TO STORMVEOL ROAD, TURN LEFT INTO SOUTPAN ROAD, PROCEED TO DR SALVAGE ROAD, PROCEED STRAIGHT INTO BLOED STREET, OFFLOAD AND LOAD, PROCEED AND TURN RIGHT INTO JERUSALEM STREET, PROCEED AND ENTER MARABASTAD MAIN TAXI RANK, OFFLOAD AND LOAD.

RETURN USING SAME ROUTE

7.1.1.4 NELLMAPIUS TAXI RANK (Origin), MARABASTAD/JERUSELEM TAXI RANK (Destination) -GPTSHMATA1904(1000PO1001IF00052069)FROM NELLMAPIUS TOWNSHIP MAIN TAXI RANK, LOAD, PROCEED TO ALWYN STREET, TURN RIGHT INTO OLD PRETORIA STREET, TURN RIGHT INTO HANS STRYDOM, TURN RIGHT INTO N4 WEST, PROCEED TO PRETORIUS STREET, PROCEED AND TURN RIGHT INTO BOSMAN STREET,PROCEED TURN LEFT INTO BLOEDSTREET, PROCEED TURN RIGHT INTO JERUSALEM STREET, PROCEED AND ENTER JERUSALEM TAXI RANK, OFFLOAD AND LOAD.

RETURN ROUTE:

FROM JERUSALEM TAXI RANK, LOAD, PROCEED TO BOOM STREET, PROCEED AND TURN RIGHTY INTO ANDRIES STREET, PROCEED AND TUR NLEFT INTO SCHOEMAN STREET, PROCEED TO N2 EAST, PROCEED, TURN HANS STRYDOM STREET, PROCEED AN D TURN LEFT INTO OLD PRETORIA ROAD, PROCEED AND TURN ALWYN STREET, PROCEED AND ENTER NELLMAPIUS TOWN, OFFLAOD AND LOAD ALL THE WAY.

7.1.1.4 NELLMAPIUS MAIN TAXI RANK (Origin), PRINSLOO TEMPORARY ALLOCATED TAXI RANK (Destination) -GPTSHMATA1905(1000PN1000LT00052070)FROM NELLMAPIUS MAIN TAXI RANK, LOAD, PROCEED TO ALWYN STREET, TURN RIGHT INTO OLD PRETORIA ROAD, PROCEED TO CHURCH STREET, PROCEED AND TUR NLEFT IJNTO PRINSLOO STREET, TURN RIGHT INTO PRETORIA STREET, PROCEED AND TURN RIGHT INTO VANDERWALT STREET, PROCEED TO BLOED TAXI RANK, OFFLOAD, PROCEED AND TURN RIGHT INTO BOOM STREET, PROCEED INTO PRINSLOO STREET, AND ENTER PRINSLOO STREET TEMPORARY RANK, OFFLOAD AND LOAD ALL THE WAY.

RETURN ROUTE:

FROM PRINSLOO STREET TEMPORARY TAXI RANK, LOAD, PROCEED AND TURN LEFT INTO CHURCH STREET, PROCEED TO OLD PRETORIA ROAD, PROCEED AND TURN LEFT INTO ALWYN STREET, AND ENTER NELLMAPIUS TAXI RANK, OFFLOAD AND LOAD ALL THE WAY.

7.1.1.4 NELLMAPIUS MAIN TAXI RANK (Origin), BOSMAN STATION TAXI RANK (Destination) -

GPTSHMATA1906(1000PN10012J00052071)FROM NELLMAPIUS TAXI RANK, LOAD, PROCEED TO ALWYN STREET, TURN LEFT INTO LESEDI STREET, PROCEED TO OLD PRETORIA ROAD, TURN LEFT INTO SIMON VERMOTEN, PROCEED AND TURN RIGHT INTO N4, PROCEED TO PRETORIUS STREET, TURN LEFT INTO PAUL KRUGER STREET,TURN RIGHT INTO SCHIDING STREET,PROCEED TO BOSMAN STATION, OFFLOAD,

RETURN BY TURNING RIGHT INTO JACOB MAREE STREET, TURN RIGHT INTO SCHOEMAN STREET, BACK INTO N4 EAST, PROCEED TURN LEFT INTO SIMON VERMOTEN, PROCEED AND TURN RIGHT INTO OLD PRETORIA ROAD, PROCEED AND ENTER NELLMAPIUS TAXI RANK, OFFLOAD AND LOAD ALL THE WAY.

7.1.1.4 NELLMAPIUS MAIN TAXI RANK (Origin), PRETORIA BLOED STREET MAIN TAXI RANK (Destination) -GPTSHMATA1907(1000PN1001OL00052072)FROM NELLMIPIUS TAXI RANK, LOAD, PROCEED INTO ALWYN STREET, TURN RIGHT INTO OLD PRETORIA ROAD, PROCEED AND TURN LEFT INTO WATERMEYER ROAD, PROCEED AND TURN RIGHT INTO N4 WEST, PROCEED TO PRETORIA STREET, PROCEED AND TURN RIGHT INTO BEATRICE STREET, PROCEEDAND TURN LEFT INTO DR SALVAGE ROAD, PROCEED TO BLOED STREET, OFFLOAD AND LOAD ALL THE WAY.

RETURN ROUTE:

FROM BLOED STREET, LOAD, TURN RIGHT INTO BOOM STREET, PROCEED AND TURN RIGHT INTO PRINSLOO STREET, PROCEED AND TURN RIGHT INOT PRINSLOO STREET, PROCEED AND TURN LEFT INTO WATERMEYER ROAD, PROCEED AND TURN RIGHT INTO PRETORIA ROAD, PROCEED AND TURN LEFT INTO ALWYN STREET, PROCEED AND ENTER NELLMAPIUS TAXI RANK, OFFLOAD AND LOAD ALL THE WAY.

7.1.1.4 NELLMAPIUS MAIN TAXI RANK (Origin), PRETORIA BLOED STREET MAIN TAXI RANK (Destination) -GPTSHMATA1907A1(1000PN10010L00052073)FROM NELLMIPIUS TAXI RANK, LOAD, PROCEED ALWYN STREET, TURN RIGHT INTO OLD PRETORIA ROAD, PROCEED TRURN RIGHT INTO SILVERTON OAKLAND ROAD, PROCEED TO STORMVOEL ROAD, PROCEED TO MICHAEL BRINK ROAD, PROCEED AND TURN LEFT INTO H.F. VERWOED DRIVE, PROCEED AND TURN RIGHT INTO DOCTOR SAVAGE ROAD, PROCEDD TO BLOED STREET RANK OFFLOAD AND LOAD ALL THE WAY.

RETURN ROUTE:

FROM BLOED STREET TAXI RANK, TURN RIGHT INTO BOOM STREET, PROCEED TO DR SALVAGE ROAD, TURN LEFT INOT VOORTREKKER ROAD, PROCEED TURN RIGHT INTO FREDERIKA STREET, PROCEED AND TURN RIGHT INTO FRATES DRIVE, TURN LEFT INTO MICHAEL BRINK STREET, PROCEED TO STORMVOEL ROAD, PROCEED AND TURN RIGHT INTO SILVERTON AUCKLAND ROAD, PROCEED AND TURN RIGHT INTO PRETORIA ROAD, PROCEED AND TURN LEFT INTO ALWYN ROAD, PROCEED AND ENTER NELLMAPIUS TAXI RANK, OFFLOAD AND LOAD ALL THE WAY.

7.1.1.4 DENNEBOOM STATION MAIN TAXI RANK (Origin), BUFFERZONE/IKAGENG/PHOMOLONG/MAMELODI EXTENSION 6 TEMPORARY ALLOCATED TAXI RANK (Destination) -GPTSHMATA1908(1001MY1000GX00052074)FROM DENNEBOOM STATION MAIN TAXI RANK, LOAD, TURN RIGHT INTO TSAMAYA ROAD PROCEED INTO SERAPENG STREET, PASS MAMELODI DAY HOSPITAL PROCEED, TURN LEFT INTO MOTIMALENYORA STREET, DROP OFF AND LOAD,PROCEED AND TURN RIGHT INTO POLOMETSI STREET, DROP OFF AND LOAD,TURN RIGHT INTO MOLOKOLOKO STREET DROP OFF AND LOAD,PROCEED TURN RIGHT INTO HINTER LAND DRIVE,PROCEED AND PASS HANS STRYDOM ROAD, DROP OFF AND LOAD,PROCEED AND CHANGE INTO MOHWELERENG STREET PROCEED UP TO HANS STRYDOM ROAD DROP OFF AND LOAD.

RETURN BACK USING THE SAME ROUTES LOAD.

7.1.1.4 DENNEBOOM STATION MAIN TAXI RANK (Origin), SHELL GARAGE\PHOMOLONG\EXT 6 TEMPORARY ALLOCATED TAXI RANK (Destination) - GPTSHMATA1909(1001MY1000GX00052075)FROM DENNEBOOM STATION MAIN TAXI RANK, LOAD, TURN RIGHT INTO TSAMAYA ROAD PROCEED AND TURN RIGHT INTO HINTER LAND DRIVE PROCEED AND PASS HANS STRYDOM ROAD, DROP OFF AND LOAD,PROCEED AND CHANGE INTO MOHWELERENG STREET PROCEED UP TO HANS STRYDOM ROAD DROP OFF AND LOAD.

RETURN1:

FROM MAHWELERENG TURN LEFT INTO HANS STRYDOM ROAD, PROCEED TURN RIGHT INTO HINTER LAND DRIVE, PROCEED TURN LEFT INTO TSAMAYA ROAD PROCEED TURN LEFT INTO DENNEBOOM MAIN TAXI RANK, DROP OFF AND LOAD.

7.1.1.4 DENNEBOOM STATION MAIN TAXI RANK (Origin), LION BRIDGE\MOTIMALENYORA\EXT 4 TEMPORARY ALLOCATED TAXI RANK (Destination) - GPTSHMATA1910(1001MY1001MY00052076)FROM DENNEBOOM STATION MAIN TAXI RANK .TURN RIGHT INTO TSAMAYA ROAD PROCEED AND TURN RIGHT INTO PHIRI STREET PROCEED TURN LEFT INTO HINTER LAND DRIVE PROCEED AND TURN LEFT INTO BROADWAY DRIVE ,PROCEED AND JOIN PHATUDI STREET,PROCEED TURN LEFT INTO TSAMAYA ROAD ,PROCEED NAD TURN LEFT INTO THE DENNEBOOM MAIN TAXI RANK.DROP OFF AND LOAD.

- 1) AOGPGP0113446 2) SR JIANE 7712010441080 2
- 3) 97 BLOULELIE STREET, ANNLIN EXTENSION 37, MONTANA, 0151 MAMELODI AMALGAMATED TAXI ASSOCIATION
 5) 1 x 22 (Seating)

Gazette Number: GPGTSHW 628 (20 May 2013)

4) LGPGP0133598 Replacement of Vehicle

6)

- 7.1.) Proposed List of Routes
- 7.1.1.) Minibus taxi-type service
- 7.1.1.1. DENNEBOOM STATION MAIN TAXI RANK (Origin), NEW ROAD\B3 TEMPORARY ALLOCATED TAXI RANK (Destination) - GPTSHMATA1915(1001MY13743Y00052095)FROM DENNEBOOM STATION MAIN TAXI RANK LOAD, TURN LEFT INTO TSAMAYA ROAD, TURN RIGHT INTO MAKHUBELA STREET, DROP OFF AND LOAD, TURN LEFT INTO SHABANGU STREET, DROP OFF AND LOAD, TURN RIGHT INTO SIBANDA STREET, DROP OFF AND LOAD, PROCEED AND TURN RIGHT INTO MASEHLE STREET, DROP OFF AND LOAD, TURN RIGHT INTO KUBONE STREET, DROP OFF AND LOAD,

RETURN

FROM KUBONE STREET, PROCEED INTO MAKHUBELA STREET, DROP OFF AND LOAD, PROCEED AND TURN LEFT INTO TSAMAYA ROAD, DROP OFF AND LOAD, TURN RIGHT INTO DENNEBOOM STATION MAIN TAXI RANK.DROP OFF AND LOAD.

7.1.1.2. DENNEBOOM/MAMELODI EAST TAXI RANK (Origin), WATERKLOOF VIA HYPERAMA (INFORMALTAXI RANK) (Destination) - GPTSHMATA1917(1001MY1205O400052097)FROM DENNEBOOM/MAMELODI EAST TAXI RANK LOAD, PROCEED INTO MASAKHANE ROAD, DROP OFF AND LOAD PROCEED AND JOIN WATLOO ROAD, DROP OFF AND LOAD, PROCEED AND JOIN WATER MEYER STREET, DROP OFF AND LOAD, TURN LEFT INTO GLENWOOD ROAD, DROP OFF AND LOAD PROCEED AND TURN RIGHT INTO INGERSOL ROAD DROP OFF AND LOAD, PROCEED AND JOIN LOIS AVENUE DROP OFF AND LOAD, PROCEED STRAIGHT AND TURN RIGHT INTO HYPERAMA SHOPPING CENTRE DROP OFF AND LOAD.

RETURN BACK THE SAME ROUTE TO DENNEBOOM/ MAMELODI EAST TAXI RANK DROP OFF AND LOAD.

7.1.1.3. DENNEBOOM/MAMELODI EAST TAXI RANK (Origin), WATERKLOOF VIA LYNWOOD ROAD (BROOKLYN SHOPPING CENTRE) (Destination) - GPTSHMATA1918(1001MY1205O400052098)FROM DENNEBOOM/MAMELODI EAST TAXI RANK LOAD, PROCEED INTO MASAKHANE ROAD, PROCEED AND JOIN WATLOO ROAD, PROCEED AND JOIN WATER MEYER ROAD DROP OFF AND LOAD, PROCEED AND JOIN LYNBURG STREET DROP OFF AND LOAD, PROCEED AND TURN LEFT INTO GLENWOOD ROAD DROP OFF AND LOAD, TURN RIGHT INTO LYNWOOD ROAD DROP OFF AND LOAD, PROCEED STRAIGHT AND TURN LEFT INTO DUNCAN ROAD DROP OFF AND LOAD, TURN LEFT INTO CROWN STREET DROP OFF AND LOAD, PROCEED AND TURN RIGHT INTO BROOKLYN SHOPPING CENTRE DROP OFF AND LOAD.

RETURN BACK THE SAME ROUTE, DROP OFF AND LOAD.

7.1.1.4. DENNEBOOM/MAMELODI EAST TAXI RANK (Origin), ERASMUS KLOOF TAXI RANK (Destination) -GPTSHMATA1919(1001MY10011Q00052099)FROM DENNEBOOM/MAMELODI EAST TAXI RANK LOAD, PROCEED INTO MASAKHANE ROAD, TURN LEFT INTO SIMON VER MOOTEN ROAD DROP OFF AND LOAD, PROCEED STRAIGHT AND TURN LEFT INTO LYNWOOD ROAD DROP OFF AND LOAD, TURN RIGHT INTO HANS STRYDOM ROAD DROP OFF AND LOAD, PROCEED AND TURN LEFT INTO DELFY STREET DROP OFF AND LOAD, PROCEED AND TURN RIGHT INTO RUBEN STEIN ROAD DROP OFF AND LOAD, PROCEED STRAIGHT INTO ERASMUS KLOOF TAXI RANK DROP OFF AND LOAD.

RETURN BACK THE SAME ROUTE, AND DROPPING OFF AND LOAD.

7.1.1.5. DENNEBOOM STATION MAIN TAXI RANK (Origin), SANDS\KUBONE TEMPORARY ALLOCATED TAXI RANK (Destination) - GPTSHMATA1914(1001MY138AP600052094)FROM DENNEBOOM STATION MAIN TAXI RANK .TURN LEFT INTO TSAMAYA ROAD ,TURN RIGHT INTO MAKHUBELA STREET,DROP OFF AND LOAD ,JOIN KUBONE STREET,PROCEED INTO H.M PITJE STREET,TURN LEFT INTO TSOMO STREET DROP OFF AND LOAD,PROCEED TO BALEBOGENG CENTRE,DROP OFF AND LOAD.

RETURN BACK USING THE SAME ROUTES.

7.1.1.6. DENNEBOOM STATION MAIN TAXI RANK (Origin), SANDS\MASEKO TEMPORARY ALLOCATED TAXI RANK (Destination) - GPTSHMATA1913(1001MY138EEQ00052086)FROM DENNEBOOM STATION MAIN TAXI RANK .TURN RIGHT INTO TSAMAYA ROAD PROCEED AND TURN LEFT INTO DR REBEIRO DRIVE, TURN RIGHT INTO SHABANGU STREET, AND PROCEED PASS MASEKO SHOPPING CENTRE, PROCEED AND JOIN TSOMO

STREET, TURN LEFT INTO SIBANDA STREET, DROP OFF AND LOAD PROCEED TO WATERKLOOF STREET.THEN JOIN TSAMAYA ROAD, DROP OFF AND LOAD, THE PROCEED TO DENNEBOOM STATION MAIN TAXI RANK,

RETURN BACK USING THE SAME ROUTES.

- 7.1.1.7. DENNEBOOM STATION MAIN TAXI RANK (Origin), MAHUBE\EXT10\EXT17 TEMPORARY ALLOCATED TAXI RANK (Destination) - GPTSHMATA1912(1001MY1000NP00052081)FROM DENNEBOOM STATION MAIN TAXI RANK .TURN RIGHT INTO TSAMAYA ROAD PROCEED AND TURN RIGHT INTO MALULEKE STREET, JOIN HANS STRYDOM,TURN LEFT IN TSAMAYA ROAD PROCEED AND TURN LEFT INTO DENNEBOOM STATION MAIN TAXI RANK.
- 7.1.1.8. DENNEBOOM STATION MAIN TAXI RANK (Origin), PHASE 5\RDP\LUSAKA\EXT11\EXT 5 TEMPORARY ALLOACTED TAXI RANK (Destination) - GPTSHMATA1911(1001MY1205RN00052079)FROM DENNEBOOM STATION MAIN TAXI RANK .TURN RIGHT INTO TSAMAYA ROAD PROCEED AND TURN RIGHT INTO SHILOBANE STREET DROP OFF AND LOAD, PROCEED TURN LEFT INTO HANS STRYDOM ROAD, PROCEED AND TURN RIGHT INTO HECTOR PIETERSON DRIVE DROP OFF AND LOAD.

RETURN BACK USING THE SAME ROUTES.

- 7.1.1.9. DENNEBOOM STATION MAIN TAXI RANK (Origin), LION BRIDGE\MOTIMALENYORA\EXT 4 TEMPORARY ALLOCATED TAXI RANK (Destination) - GPTSHMATA1910(1001MY1001MY00052076)FROM DENNEBOOM STATION MAIN TAXI RANK .TURN RIGHT INTO TSAMAYA ROAD PROCEED AND TURN RIGHT INTO PHIRI STREET PROCEED TURN LEFT INTO HINTER LAND DRIVE PROCEED AND TURN LEFT INTO BROADWAY DRIVE ,PROCEED AND JOIN PHATUDI STREET,PROCEED TURN LEFT INTO TSAMAYA ROAD ,PROCEED NAD TURN LEFT INTO THE DENNEBOOM MAIN TAXI RANK.DROP OFF AND LOAD.
- 7.1.1.1 DENNEBOOM STATION MAIN TAXI RANK (Origin), SHELL GARAGE\PHOMOLONG\EXT 6 TEMPORARY ALLOCATED TAXI RANK (Destination) - GPTSHMATA1909(1001MY1000GX00052075)FROM DENNEBOOM STATION MAIN TAXI RANK, LOAD, TURN RIGHT INTO TSAMAYA ROAD PROCEED AND TURN RIGHT INTO HINTER LAND DRIVE PROCEED AND PASS HANS STRYDOM ROAD, DROP OFF AND LOAD,PROCEED AND CHANGE INTO MOHWELERENG STREET PROCEED UP TO HANS STRYDOM ROAD DROP OFF AND LOAD.

RETURN1:

FROM MAHWELERENG TURN LEFT INTO HANS STRYDOM ROAD, PROCEED TURN RIGHT INTO HINTER LAND DRIVE, PROCEED TURN LEFT INTO TSAMAYA ROAD PROCEED TURN LEFT INTO DENNEBOOM MAIN TAXI RANK, DROP OFF AND LOAD.

7.1.1.1 DENNEBOOM STATION MAIN TAXI RANK (Origin), BUFFERZONE/IKAGENG/PHOMOLONG/MAMELODI EXTENSION 6 TEMPORARY ALLOCATED TAXI RANK (Destination) -GPTSHMATA1908(1001MY1000GX00052074)FROM DENNEBOOM STATION MAIN TAXI RANK, LOAD, TURN RIGHT INTO TSAMAYA ROAD PROCEED INTO SERAPENG STREET, PASS MAMELODI DAY HOSPITAL PROCEED ,TURN LEFT INTO MOTIMALENYORA STREET, DROP OFF AND LOAD,PROCEED AND TURN RIGHT INTO POLOMETSI STREET, DROP OFF AND LOAD,TURN RIGHT INTO MOLOKOLOKO STREET DROP OFF AND LOAD ,PROCEED TURN RIGHT INTO HINTER LAND DRIVE,PROCEED AND PASS HANS STRYDOM ROAD, DROP OFF AND LOAD,PROCEED AND CHANGE INTO MOHWELERENG STREET PROCEED UP TO HANS STRYDOM ROAD DROP OFF AND LOAD.

RETURN BACK USING THE SAME ROUTES LOAD.

7.1.1.1 DENNEBOOM/MAMELODI EAST TAXI RANK (Origin), SILVERLAKE TEMORARY ALLOCATED TAXI RANK (Destination) - GPTSHMATA1920(1001MY1000MM00052112)FROM DENNEBOOM/MAMELODI EAST TAXI RANK LOAD, PROCEED AND JOIN MASAKHANE ROAD, PROCEED AND JOIN SIMON VER MOOTEN ROAD DROP OFF AND LOAD, PROCEED AND TURN LEFT INTO LYNWOOD ROAD DROP OFF AND LOAD, PROCEED AND PASS HANSDRIJDOM ROAD, PROCEED STRAIGHT INTO SILVERLAKE TEMPORARY ALLOCATED TAXI RANK DROP OFF AND LOAD.

RETURN

FROM SILVERLAKE TEMPORARY ALLOCATED TAXI RANK LOAD, PROCEED AND JOIN LYNWOOD ROAD, PROCEED STRAIGHT AND TURN RIGHT INTO SIMON VER MOOTEN ROAD DROP OFF AND LOAD, PROCEED AND JOIN ZASAM STREET DROP OFF AND LOAD, PROCEED AND TURN RIGHT INTO MASAKHANE ROAD, PROCEED INTO DENNEBOOM/MAMELODI EAST TAXI RANK. 7.1.1.1 DENNEBOOM/MAMELODI EAST TAXI RANK (Origin), MIDRAND/ALEXANDRA/SANDTON CITY (Destination) -GPTSHMATA1927(1001MY1001KO10052121)FROM DENNEBOOM/MAMELODI EAST MAIN TAXI RANK, LOAD, PROCEED INTO MASAKHANE ROAD, PROCEED INTO WATLOO ROAD, PROCEED STRAIGHT INTO WATERMEYER ROAD, PROCEED AND TURN RIGHT INTO N4 WEST, PROCEED AND TURN LEFT N1 SOUTH, PROCEED AND PASS CENTURION, PROCEED TURN LEFT INTO OLD JOHANNESBURG ROAD, PROCEED AND TURN RIGHT INTO BRAKFONTEIN ROAD, PROCEED AND TURN LEFT INTO OLD JOHANNESBURG ROAD, PROCEED AND TURN RIGHT INTO R562 WEST, TURN LEFT INTO NOORDWYK LEYER ROAD, PLROCEED AND TURN LEFT INTO VODACOM BOULEVARD, OFFLOAD ONLY, TURN BACK INTO BOULEVARD ROAD, PROCEED AND TURN LEFT INTO NOORDWYK LEYER ROAD, PROCEED AND TURN LEFT INTO NEW ROAD AVENUE, PROCEED AND TURN RIGHT INTO OLD PRETORIA MAIN ROAD, PROCEED AND TURN LEFT INTO SUID STREET, PROCEED INTO MIDRAND TAXI RANK, OFFLOAD ONLY, TURN RIGHT INTO SUID STREET, TURN LEFT INTO OLD PRETORIA MAIN ROAD, PROCEED AND TURN RIGHT INTO ALLENDALE ROAD, TURN LEFT INTO OLD PRETORIA MAIN ROAD, PROCEED AND TURN RIGHT INTO ALLENDALE ROAD, TURN LEFT INTO WOODMEAD DRIVE, PROCEED AND OFFRAMP LEFT INTO WOODMEAD ROAD, PROCEED AND TURN LEFT INTO WOODMEAD DRIVE, PROCEED AND OFFRAMP LEFT INTO PRETORIA MAIN ROAD, PROCEED AND TURN LEFT INTO WOODMEAD DRIVE, PROCEED AND TURN RIGHT INTO PRETORIA MAIN ROAD, PROCEED AND TURN LEFT INTO WOODMEAD DRIVE, PROCEED AND TURN RIGHT INTO PRETORIA MAIN ROAD, PROCEED AND TURN LEFT INTO WOODMEAD DRIVE, PROCEED AND TURN RIGHT INTO THIRD AVENUE, PROCEED AND TURN LEFT INTO OLD PRETORIA MAIN ROAD, PROCEED AND TURN RIGHT INTO THIRD AVENUE, PROCEED AND TURN LEFT INTO OLD PRETORIA MAIN ROAD, PROCEED AND TURN RIGHT INTO THIRD AVENUE, PROCEED AND TURN LEFT INTO OLD PRETORIA MAIN ROAD, PROCEED AND TURN RIGHT INTO THIRD AVENUE, PROCEED AND TURN LEFT INTO OLD PRETORIA MAIN ROAD, PROCEED AND TURN RIGHT INTO THIRD AVENUE, PROCEED AND TURN LEFT INTO KATHERINE AVENUE, TURN RIGHT SANDTON CITY MAIN TAXI RANK, OFFLOAD AND LOAD.

RETURN BACK USING SAME ROUTE.

7.1.1.1 DENNEBOOM/MAMELODI EAST TAXI RANK (Origin), HAMMANSKRAAL/KOPANONG MAIN TAXI RANK (Destination) - GPTSHMATA1928(1001MY1001N100052122)FROM DENNEBOOM STATION MAIN TAXI RANK, LOAD, TURN LEFT INTO TSAMAYA ROAD, PROCEED STRAIGHT INTO STORMVOEL STREET, PROCEED AND TURN RIGHT INTO N1 NORTH, PROCEED TURN LEFT AT WALLMANSTHAL OFF RAMP, TURN RIGHT INTO R101 NORTH, PROCEED AND CROSS DOUGLAS ROAD, PROCEED AND TURN LEFT INTO HAMMANSKRAAL/KOPANONG MAIN TAXI RANK.

FROM HAMMANSKRAAL KOPANONG MAIN TAXI RANK, LOAD, TURN RIGHT INTO HERMAN STREET, TURN RIGHT INTO R101, TURN LEFT TOWARDS WALLMANSTHAL ROAD, PROCEED AND TURN RIGHT INTO N1 SOUTH, PROCEED AND TURN LEFT INTO STORMVOEL/MAMELODI OFF RAMP, PROCEED AND TURN LEFT STORMVOEL ROAD, PROCEED AND TURN RIGHT INTO MASAKHANE ROAD, TURN RIGHT INTO ZASM STREET, PROCEE INTO DENNEBOOM MAIN TAXI RANK. OFFLOAD AND LOAD

7.1.1.1 DENNEBOOM STATION MAIN TAXI RANK (Origin), EKANGALA TEMPORARY ALLOCATED TAXI RANK (Destination) - GPTSHMATA1929(1001MY1201D410052123)FROM DENNEBOOM STATION LOAD, TURN RIGHT INTO TSAMAYA ROAD, PROCEED AND TURN LEFT INTO BAVIAAN ROAD,PROCEED AND RIGHT INTO CULLINAN ROAD, PROCEED AND PASS CULLINAN SHOPPING CENTRE, PROCEED AND TURN LEFT INTO BRONKORSPRUIT ROAD, PROCEED AND TURN RIGHT INTO EKANGALA TAXI RANK, OFFLOAD AND LOAD.

RETURN SAME ROUTE

7.1.1.1 DENNEBOOM/MAMELODI EAST TAXI RANK (Origin), WONDERBOOM STATION/WONDERPARK/ROSSLYN (Destination) - GPTSHMATA1931(1001MY1000N800052124)FROM DENNEBOOM/MAMELODI EAST TAXI RANK LOAD, INTO TSAMAYA ROAD PROCEED AND JOIN STORMVOEL PROCEED TURN RIGHT INTO N1 TO PIETERSBURG PROCEED TURN LEFT INTO ZAMBESI DRIVE PROCEED PASS KOLONADE, SINOVILLE PROCEED AND TURN RIGHT INTO LAVENDER ROAD, TURN LEFT INTO ONDERSTEPOORT ROAD TURN LEFT INTO M1 TO PRETORIA PROCEED UPTO WONDERBOOM STATION DROP OFF AND LOAD, TURN RIGHT INTO RACHEL DE BEER STREET PROCEED PASS THERESA PARK DROP OFF, PROCEED ON RACHEL DE BEER, PROCEED AND JOIN BRITS ROAD, CROSS OVER (R80) MABOPANE HIGHWAY TURN RIGHT INTO HEINRICH AVENUE TURN RIGHT INTO WONDERPARK SHOPPING CENTRE DROP OFF AND LOAD, FROM WONDERPARK SHOPPING CENTRE TURN LEFT INTO HEINRICH AVENUE TURN LEFT INTO BRITS ROAD PROCEED AND TURN LEFT INTO R80 MABOPANE HIGHWAY PROCEED UNTIL AT ROSSLYN OFF RAMP TURN LEFT INTO BRITS ROAD PROCEED AND JOIN ROSSLYN ROAD INTO ROSSLYN SHOPPING CENTRE DROP OFF AND LOAD,

RETURN BACK SAME ROUTE TO WONDERBOOM STATION, TURN RIGHT INTO ONDERSTEPOORT ROAD PROCEED AND TURN RIGHT INTO LAVENDER ROAD PROCEED AND TURN LEFT INTO ZAMBESI ROAD PROCEED, PASS SINOVILLE, PASS KOLONADE PROCEED AND TURN RIGHT INTO N1 SOUTH PROCEED AND TURN LEFT INTO STORNVOEL / MAMELODI OFF RAMP PROCEED AND TURN LEFT STORMVOEL ROAD TURN RIGHT INTO MASAKHANE ROAD TURN RIGHT INTO ZASM STREET, TURN RIGHT INTO DENNEBOOM STATION DROP OFF.

7.1.1.1 DENNEBOOM/MAMELODI EAST TAXI RANK (Origin), WONDERBOOM STATION/WONDERPARK/ROSSLYN (Destination) - GPTSHMATA1931A1(1001MY1000N900052125)FROM DENNEBOOM/MAMELODI EAST TAXI RANK LOAD, INTO TSAMAYA ROAD PROCEED AND JOIN STORMVOEL PROCEED TURN RIGHT INTO N1 TO PIETERSBURG PROCEED TURN LEFT INTO ZAMBESI DRIVE PROCEED PASS KOLONADE, SINOVILLE PROCEED AND TURN RIGHT INTO LAVENDER ROAD, TURN LEFT INTO ONDERSTEPOORT, PROCEED AND PASS AKASIA, PROCEED AND JOIN BRITS ROAD PROCEED AND JOIN ROSSELYN ROAD, PROCEED STRAIGHT INTO ROSSLYN TAXI RANK DROP OFF AND LOAD.

RETURN BACK THE SAME ROUTE. DROP OFF AND LOAD.

7.1.1.1 DENNEBOOM/MAMELODI EAST TAXI RANK (Origin), TEMBISA OAKMOOR TAXI RANK (Destination) -GPTSHMATA1932(1001MY1001MK10052126)FROM DENNEBOOM/MAMELODI EAST TAXI RANK LOAD, PROCEED AND JOIN MASAKHANE ROAD, PROCEED AND JOIN WATLOO ROAD, PROCEED AND JOIN WATER MEYER ROAD, TURN RIGHT INTO N4 WEST, PROCEED AND TURN LEFT INTO N1 SOUTH, PROCEED TURN LEFT INTO JAN SMUTS OFF RAMP (R21) PROCEED AND TURN LEFT INTO OLIFANTSFONTEIN OFF RAMP, TURN RIGHT OLD KEMPTON PARK ROAD DROP OFF, PROCEED STRAIGHT AND TURN LEFT INTO OLD KEMPTON PARK DROP OFF ROAD, TURN RIGHT INTO TEMBISA SOUTH ROAD DROP OFF, PROCEED AND TURN LEFT INTO BRIAN MAZIBUKO STREET DROP OFF, PROCEED STRAIGHT INTO TEMBISA OAKMOOR TAXI RANK DROP OFF AND LOAD.

RETURN BACK THE SAME ROUTE.

7.1.1.1 DENNEBOOM/MAMELODI EAST TAXI RANK (Origin), TEMBISA OAKMOOR TAXI RANK (Destination) -GPTSHMATA1932A1(1001MY1001MK10052127)FROM DENNEBOOM/MAMELODI EAST TAXI RANK LOAD, PROCEED AND JOIN MASAKHANE ROAD, PROCEED AND JOIN WATLOO ROAD, PROCEED AND JOIN WATER MEYER ROAD, TURN RIGHT INTO N4 WEST, PROCEED AND TURN LEFT INTO N1 SOUTH, PROCEED TURN LEFT INTO BOTHA AVENUE, DROP OFF AT IRENE STATION, PROCEED AND JOIN IRENE ROAD, PROCEED STRAIGHT UNTIL AT OLIFANTS FONTEIN ROAD DROP OFF, PROCEED AND PASS TEMBISA HOSPITAL DROP OFF, PROCEED AND JOIN BRIAN MAZIBUKO STREET, PROCEED STRAIGHT INTO TEMBISA OAKMOOR TAXI RANK DROP OFF AND LOAD.

RETURN BACK THE SAME ROUTE.

7.1.1.2 DENNEBOOM/MAMELODI EAST TAXI RANK (Origin), SILVERLAKE TEMORARY ALLOCATED TAXI RANK (Destination) - GPTSHMATA1920A1(1001MY1000MM00052113)FROM DENNEBOOM/MAMELODI EAST TAXI RANK LOAD, PROCEED INTO MASAKHANE ROAD, PROCEED AND JOIN SIMON VER MOOTEN ROAD DROP OFF AND LOAD, PROCEED AND TURN LEFT INTO OLD PRETORIA ROAD DROP OFF AND LOAD, PROCEED AND TURN RIGHT INTO LIBERTAS ROAD DROP OFF AND LOAD, PROCEED AND TURN LEFT INTO STELLENBERG ROAD DROP OFF AND LOAD, PROCEED AND PASS HANSDRIJDOM ROAD, PROCEED INTO TRADE CENTRE DROP OFF AND LOAD.

RETURN BACK THE SAME ROUTE, DROP OFF AND LOAD.

7.1.1.2 DENNEBOOM/MAMELODI EAST TAXI RANK (Origin), CONSTANTIA PARK TEMPORARY ALLOCATED TAXI RANK (Destination) - GPTSHMATA1921(1001MY1205OE00052114)FROM DENNEBOOM/MAMELODI EAST TAXI RANK LOAD, PROCEED AND JOIN MASAKHANE ROAD, PROCEED AND JOIN SIMON VER MOOTEN ROAD DROP OFF AND LOAD, PROCEED AND TURN RIGHT INTO LYNWOOD ROAD DROP OFF AND LOAD, PROCEED AND TURN LEFT INTO GENERAL LOUIS BOTHA AVENUE DROP OFF AND LOAD, PROCEED STRAIGHT AND TURN LEFT INTO ATTER BURY ROAD DROP OFF AND LOAD, PROCEED TURN RIGHT INTO WINDSOR DRIVE DROP OFF AND LOAD, PROCEED AND TURN RIGHT INTO JAQUELINE STREET DROP OFF AND LOAD, PROCEED TURN LEFT INTO SERENE STREET DROP OFF AND LOAD, PROCEED AND TURN LEFT INTO SERENE STREET DROP OFF AND LOAD, PROCEED AND TURN LEFT INTO SERENE STREET DROP OFF AND LOAD, PROCEED AND TURN LEFT INTO ISIE SMUTS STREET DROP OFF AND LOAD, PROCEED AND TURN LEFT INTO DUVERNOY STREET DROP OFF AND LOAD, PROCEED STRAIGHT INTO CONSTANTIA PARK TEMPORARY ALLOCATED TAXI RANK DROP OFF AND LOAD.

RETURN BACK THE SAME ROUTE, DROP OFF AND LOAD.

7.1.1.2 DENNEBOOM/MAMELODI EAST TAXI RANK (Origin), ELARDUSPARK VIA MORELETA PARK TEMPORARY ALLOCATED TAXI RANK (Destination) - GPTSHMATA1922(1001MY1205MT00052115)FROM DENNEBOOM/MAMELODI EAST TAXI RANK LOAD, PROCEED AND JOIN MASAKHANE ROAD, PROCEED AND JOIN WATLOO ROAD, PROCEED AND JOIN WATER MEYER STREET DROP OFF AND LOAD, PROCEED AND TURN RIGHT INTO CUSSONIA STREET DROP OFF AND LOAD, PROCEED AND TURN LEFT INTO MEIRING NAUDE STREET DROP OFF AND LOAD, PROCEED AND CROSS LYNWOOD ROAD, PROCEED STRAIGHT INTO N1 SOUTH, PROCEED STRIAGHT AND TURN LEFT INTO DELMAS OFF RAMP, TURN RIGHT INTO ELARDUS PARK SHOPPING CENTRE DROP OFF AND LOAD.

RETURN BACK THE SAME ROUTE, DROP OFF AND LOAD.

7.1.1.2 DENNEBOOM/MAMELODI EAST TAXI RANK (Origin), WOODLOANDS/MORELETA EAST TEMPORARY ALLOCATED TAXI RANK (Destination) - GPTSHMATA1923(1001MY1205MW00052116)FROM DENNEBOOM/MAMELODI EAST TAXI RANK LOAD, PROCEED AND JOIN MASAKHANE ROAD, TURN LEFT INTO SIMON VER MOOTEN ROAD DROP OFF AND LOAD, PROCEED AND TURN LEFT INTO OLD PRETORIA ROAD DROP OFF AND LOAD, PROCEED AND TURN LEFT INTO OLD PRETORIA ROAD DROP OFF AND LOAD, PROCEED TURN RIGHT INTO LIBERTAS ROAD DROP OFF AND LOAD, PROCEED TURN RIGHT INTO LIBERTAS ROAD DROP OFF AND LOAD, PROCEED TURN NEFT INTO STELLENBERG AVENUE DROP OFF AND LOAD, PROCEED AND TURN LEFT INTO OLYMPUS DRIVE DROP OFF AND LOAD, PROCEED AND JOIN DEVILLE BOIS MARVIL DRIVE DROP OFF AND LOAD, PROCEED AND PROCEED AND PROCEED AND PROCEED AND SOULEVARD AND GOLF COURT DROP OFF AND LOAD, PROCEED STRAIGHT UPTO OLIVEWOOD CENTRE DROP OFF AND LOAD, PROCEED STRAIGHT UPTO OLIVEWOOD CENTRE

RETURN BACK THE SAME ROUTE, DROP OFF AND LOAD.

7.1.1.2 DENNEBOOM/MAMELODI EAST TAXI RANK (Origin), ONBEKEND/WELBEKEND TEMPORARY ALLOCATED TAXI RANK (Destination) - GPTSHMATA1924(1001MY1205UD00052118)FROM DENNEBOOM/MAMELODI EAST TAXI RANK LOAD, PROCEED AND JOIN MASAKHANE ROAD, PROCEED AND JOIN SIMON VER MOOTEN ROAD DROP OFF AND LOAD, PROCEED AND TURN LEFT INTO LYWOOD ROAD DROP OFF AND LOAD, PROCEED AND TURN RIGHT INTO HANS STRYDOM ROAD DROP OFF AND LOAD, PROCEED AND TURN LEFT INTO GARSFONTEIN ROAD DROP OFF AND LOAD, PROCEED AND PASS PRETORIA EAST HOSPITAL DROP OFF AND LOAD, PASS WOODLANDS BOULEVARD, MOOIKLOOF, RIETFONTIEN, GROOTFONTEIN, TIERPOORT, PROCEED AND TURN LEFT INTO R25 TO BRONKHORSPRUIT, PROCEED AND TURN LEFT INTO M6(LYNWOOD ROAD) DROP OFF AND LOAD.

RETURN BACK THE SAME ROUTE, DROP OFF AND LOAD.

7.1.1.2 DENNEBOOM/MAMELODI EAST TAXI RANK (Origin), BROOKLYN TAXI RANK (Destination) -GPTSHMATA1925(1001MY1000L300052119)FROM DENNEBOOM/MAMELODI EAST TAXI RANK LOAD, PROCEED AND JOIN MASAKHANE ROAD, PROCEED AND JOIN SIMON VER MOOTEN ROAD DROP OFF AND LOAD, PROCEED AND TURN RIGHT INTO N4, TO PRETORIA, PROCEED AND TURN LEFT INTO GORDON ROAD DROP OFF AND LOAD, PROCEED AND JOIN DUNCAN ROAD DROP OFF AND LOAD, PROCEED UPTO BROOKLYN SHOPPING CENTRE TAXI RANK DROP OFF AND LOAD.

RETURN ROUTE:

FROM BROOKLYN SHOPPING CENTRE TAXI RANK LOAD, PROCEED INTO DUNCAN STREET, PROCEED AND TURN RIGHT INTO LYNWOOD ROAD DROP OFF AND LOAD, PROCEED AND TURN LEFT INTO LYNBURN ROAD DROP OFF AND LOAD, PROCEED TURN RIGHT INTO WATER MEYER STREET DROP OFF AND LOAD, PROCEED AND JOIN WATLOO ROAD, TURN LEFT INTO ZASM ROAD, PROCEED STRAIGHT INTO DENNEBOOM/MAMELODI EAST TAXI RANK.

7.1.1.2 DENNEBOOM/MAMELODI EAST TAXI RANK (Origin), CENTURION TAXI RANK (Destination) -GPTSHMATA1926(1001MY1001KT00052120)FROM DENNEBOOM/MAMELODI EAST MAIN TAXI RANK, LOAD, PROCEED INTO MASAKHANE ROAD, PROCEED INTO WATLOO ROAD, PROCEED INTO WATERMEYER ROAD, PROCEED AND TURN RIGHT INTO N4 WEST, PROCEED ANDD TURN LEFT INTO N1 SOUTH, PROCEED AND OFFRAMP LEFT INTO JOHN VOSTER DRIVE, PROCEED AND TURN RIGHT INTO LENCHEN AVENUE, TURN LEFT INTO SOUTH STREET, TURN LEFT INTO CENTURION MAIN TAXI RANK, OFFLOAD AND LOAD.

RETURN TRIP.

FROM CENTURION MAIN TAXI RANK, LOAD, TURN RIGHT INTO SOUTH STREET, PROCEED AND TURN RIGHT INTO HEUEEL STREET, PROCEED AND TURN LEFT INTO JOHN VOSTER DRIVE, PROCEED AND TURN LEFT INTO N1 NORTH, PROCEED AND TURN LEFT INTO N4 EAST, PROCEED AND TURN LEFT INTO WATERMEYER ROAD, PROCEED AINTO WATLOO ROAD, TURN LEFT INTO ZASM STREET, PROCEED AND TURN RIGHT INTO MASAKHANE ROAD, PROCEED AND ENTER DENNEBOOM STATION MAIN TAXI RANK, OFFLOAD AND LOAD,

7.1.1.2 DENNEBOOM STATION MAIN TAXI RANK (Origin), NELLMAPIUS\EXT1,2,3,4 (Destination) -GPTSHMATA1916(1001MY1001PO00052312)FROM DENNEBOOM STATION MAIN TAXI RANK .TURN LEFT INTO MASAKHANE ROAD,JOIN SIMON VERMOOTEN ROAD,DROP OFF AND LOAD,TURN LEFT INTO PRETORIA ROAD,TURN LEFT INTO LOV DRIVE AVENUE INTO NELLMAPIUS. DROP OFF AND LOAD.

RETURN BACK THE SAME ROUTES.

7.1.1.2 DENNEBOOM/MAMELODI EAST TAXI RANK (Origin), MARABASTAD VIA GEZINA/SOUTPAN/CHAMBELIN (Destination) - GPTSHMATA1903A3(1001MY1001IF00052051)FROM MAMELODI EAST TAXI RANK, LOAD, TURN LEFT INTO TSAMAYA ROAD, TURN RIGHT INTO CROSS ROAD, PROCEED INTO LEDWABA STREET, PROCEED INTO SIBANDA STREET, TURN RIGHT INTO TSAMAYA ROAD, PASS DENNEBOOM TAXI RANK, PROCEED TO STORMVEOL ROAD, PROCEED TO MICHAEL BRINK STREET, TURN LEFT INTO D.F. MALAN, TURN RIGHT INTO H.F VERWOED DRIVE, PROCEED AND TURN RIGHT INTO DR SALVAGE ROAD, PROCEED TURN LEFT INTO BLOED STREET, PROCEED TURN RIGHT INTO JERUSALEM STREET, PROCEED AND ENTER JERUSALEM TAXI RANK, OFFLOAD AND LOAD ALL THE WAY.

RETURN ROUTE:

FROM JERUSALEM TAXI RANK, LOAD, PROCEED TO BOOM STREET, PROCEED AND TURN LEFT INTO DR SALVAGE STREET, PROCEED AND TURN LEFT INTO VOORTREKKER ROAD, PROCEED TURN RIGHT INTO FREDERIKA STREET, PROCEED AND TURN RIGHT INTO FRATES STREET, PROCEED AND TURN LEFT INTO MICHAEL BRINK, PROCEED TO STORMVOEL ROAD, PROCEED AND TURN RIGHT INTO MASAKHANE ROAD, PROCEED INTO TSAMAYA ROAD, TURN LEFT INTO SIBANDA STREET, TURN RIGHT INTO LEDWABA STREET, PROCEED INTO CROSS ROAD, PROCEED AND TURN LEFT INTO TSAMAYA ROAD, PROCEED AND ENTER MAMELODI EAST TAXI RANK, OFFLOAD AND ALL THE WAY.

7.1.1.2 DENNEBOOM/MAMELODI EAST TAXI RANK (Origin), MARABASTAD VIA GEZINA/SOUTPAN/CHAMBELIN (Destination) - GPTSHMATA1903A4(1001MY1001IF00052052)FROM MAMELODI EAST TAXI RANK, LOAD, TURN LEFT INTO TSAMAYA ROAD, TURN RIGHT INTO CROSS ROAD, PROCEED INTO LEDWABA STREET, PROCEED INTO SIBANDA STREET, TURN RIGHT INTO TSAMAYA ROAD, PASS DENNEBOOM TAXI RANK, PROCEED TO STORMVEOL ROAD, TURN LEFT INTO SOUTPAN ROAD, PROCEED TO DR SALVAGE ROAD, PROCEED STRAIGHT INTO BLOED STREET, OFFLOAD AND LOAD, PROCEED AND TURN RIGHT INTO JERUSALEM STREET, PROCEED AND ENTER MARABASTAD MAIN TAXI RANK, OFFLOAD AND LOAD.

RETURN USING SAME ROUTE

7.1.1.3 NELLMAPIUS TAXI RANK (Origin), MARABASTAD/JERUSELEM TAXI RANK (Destination) -GPTSHMATA1904(1000PO1001IF00052069)FROM NELLMAPIUS TOWNSHIP MAIN TAXI RANK, LOAD, PROCEED TO ALWYN STREET, TURN RIGHT INTO OLD PRETORIA STREET,TURN RIGHT INTO HANS STRYDOM, TURN RIGHT INTO N4 WEST,PROCEED TO PRETORIUS STREET, PROCEED AND TURN RIGHT INTO BOSMAN STREET,PROCEED TURN LEFT INTO BLOEDSTREET, PROCEED TURN RIGHT INTO JERUSALEM STREET, PROCEED AND ENTER JERUSALEM TAXI RANK, OFFLOAD AND LOAD.

RETURN ROUTE:

FROM JERUSALEM TAXI RANK, LOAD, PROCEED TO BOOM STREET, PROCEED AND TURN RIGHTY INTO ANDRIES STREET, PROCEED AND TUR NLEFT INTO SCHOEMAN STREET, PROCEED TO N2 EAST, PROCEED, TURN HANS STRYDOM STREET, PROCEED AND TURN LEFT INTO OLD PRETORIA ROAD, PROCEED AND TURN ALWYN STREET, PROCEED AND ENTER NELLMAPIUS TOWN, OFFLAOD AND LOAD ALL THE WAY.

7.1.1.3 NELLMAPIUS MAIN TAXI RANK (Origin), PRINSLOO TEMPORARY ALLOCATED TAXI RANK (Destination) -GPTSHMATA1905(1000PN1000LT00052070)FROM NELLMAPIUS MAIN TAXI RANK, LOAD, PROCEED TO ALWYN STREET, TURN RIGHT INTO OLD PRETORIA ROAD, PROCEED TO CHURCH STREET, PROCEED AND TUR NLEFT IJNTO PRINSLOO STREET, TURN RIGHT INTO PRETORIA STREET, PROCEED AND TURN RIGHT INTO VANDERWALT STREET, PROCEED TO BLOED TAXI RANK, OFFLOAD, PROCEED AND TURN RIGHT INTO BOOM STREET, PROCEED INTO PRINSLOO STREET, AND ENTER PRINSLOO STREET TEMPORARY RANK, OFFLOAD AND LOAD ALL THE WAY.

RETURN ROUTE:

FROM PRINSLOO STREET TEMPORARY TAXI RANK, LOAD, PROCEED AND TURN LEFT INTO CHURCH STREET, PROCEED TO OLD PRETORIA ROAD, PROCEED AND TURN LEFT INTO ALWYN STREET, AND ENTER NELLMAPIUS TAXI RANK, OFFLOAD AND LOAD ALL THE WAY.

7.1.1.3 NELLMAPIUS MAIN TAXI RANK (Origin), BOSMAN STATION TAXI RANK (Destination) -GPTSHMATA1906(1000PN10012J00052071)FROM NELLMAPIUS TAXI RANK, LOAD, PROCEED TO ALWYN STREET, TURN LEFT INTO LESEDI STREET, PROCEED TO OLD PRETORIA ROAD, TURN LEFT INTO SIMON VERMOTEN, PROCEED AND TURN RIGHT INTO N4, PROCEED TO PRETORIUS STREET, TURN LEFT INTO PAUL KRUGER STREET, TURN RIGHT INTO SCHIDING STREET, PROCEED TO BOSMAN STATION, OFFLOAD,

RETURN BY TURNING RIGHT INTO JACOB MAREE STREET, TURN RIGHT INTO SCHOEMAN STREET, BACK INTO N4 EAST, PROCEED TURN LEFT INTO SIMON VERMOTEN, PROCEED AND TURN RIGHT INTO OLD PRETORIA ROAD, PROCEED AND ENTER NELLMAPIUS TAXI RANK, OFFLOAD AND LOAD ALL THE WAY.

7.1.1.3 NELLMAPIUS MAIN TAXI RANK (Origin), PRETORIA BLOED STREET MAIN TAXI RANK (Destination) -GPTSHMATA1907(1000PN1001OL00052072)FROM NELLMIPIUS TAXI RANK, LOAD, PROCEED INTO ALWYN STREET, TURN RIGHT INTO OLD PRETORIA ROAD, PROCEED AND TURN LEFT INTO WATERMEYER ROAD, PROCEED AND TURN RIGHT INTO N4 WEST, PROCEED TO PRETORIA STREET, PROCEED AND TURN RIGHT INTO BEATRICE STREET, PROCEEDAND TURN LEFT INTO DR SALVAGE ROAD, PROCEED TO BLOED STREET, OFFLOAD AND LOAD ALL THE WAY.

RETURN ROUTE:

FROM BLOED STREET, LOAD, TURN RIGHT INTO BOOM STREET, PROCEED AND TURN RIGHT INTO PRINSLOO STREET, PROCEED AND TURN RIGHT INOT PRINSLOO STREET, PROCEED AND TURN LEFT INTO WATERMEYER ROAD, PROCEED AND TURN RIGHT INTO PRETORIA ROAD, PROCEED AND TURN LEFT INTO ALWYN STREET, PROCEED AND ENTER NELLMAPIUS TAXI RANK, OFFLOAD AND LOAD ALL THE WAY.

7.1.1.3 NELLMAPIUS MAIN TAXI RANK (Origin), PRETORIA BLOED STREET MAIN TAXI RANK (Destination) -GPTSHMATA1907A1(1000PN10010L00052073)FROM NELLMIPIUS TAXI RANK, LOAD, PROCEED ALWYN STREET, TURN RIGHT INTO OLD PRETORIA ROAD, PROCEED TRURN RIGHT INTO SILVERTON OAKLAND ROAD, PROCEED TO STORMVOEL ROAD, PROCEED TO MICHAEL BRINK ROAD, PROCEED AND TURN LEFT INTO H.F. VERWOED DRIVE, PROCEED AND TURN RIGHT INTO DOCTOR SAVAGE ROAD, PROCEDD TO BLOED STREET RANK OFFLOAD AND LOAD ALL THE WAY.

RETURN ROUTE:

FROM BLOED STREET TAXI RANK, TURN RIGHT INTO BOOM STREET, PROCEED TO DR SALVAGE ROAD, TURN LEFT INOT VOORTREKKER ROAD, PROCEED TURN RIGHT INTO FREDERIKA STREET, PROCEED AND TURN RIGHT INTO FRATES DRIVE, TURN LEFT INTO MICHAEL BRINK STREET, PROCEED TO STORMVOEL ROAD, PROCEED AND TURN RIGHT INTO SILVERTON AUCKLAND ROAD, PROCEED AND TURN RIGHT INTO PRETORIA ROAD, PROCEED AND TURN LEFT INTO ALWYN ROAD, PROCEED AND ENTER NELLMAPIUS TAXI RANK, OFFLOAD AND LOAD ALL THE WAY.

- 7.1.1.3 DENNEBOOM/MAMELODI EAST TAXI RANK (Origin), Cullinan (Oak Ave & R513) (Destination) -GPTSH(MATA)1930(1001QA1000Q210120460)FROM DENNEBOOM/ MAMELODI EAST TAXI RANK LOAD, TURN RIGHT INTO TSAMAYA ROAD, PROCEED AND TURN LEFT INTO BAVIAAN ROAD, PROCEED AND RIGHT INTO CULLINAN ROAD, PROCEED STRAIGHT INTO CULLINAN SHOPPING CENTRE DROP OFF AND LOAD, AND RETURN BACK SAME ROUTE TO DENNEBOOM /MAMELODI EAST TAXI RANK.
- 7.1.1.3 DENNEBOOM STATION MAIN TAXI RANK (Origin), PRETORIA BLOED STREET MAIN TAXI RANK (Destination) -GPTSHMATA1901(1001MY1001OL00052037)FROM DENNEBOOM/MAMELODI EAST TAXI RANK, LOAD, TURN LEFT INTO TSAMAYA ROAD,PROCEED TO WATLOO ROAD, TURN RIGHT INTO OLD PRETORIA ROAD, PROCEED INTO CHURCH STREET, PROCEED AND TURN LEFT INTO PRINSLOO STREET,TURN RIGHT INTO PRETORIUS STREET, TURN RIGHT INTO VANDER WALT STREET, PROCEED AND TURN RIGHT INTO BLOED STREET TAXI RANK, OFFLOAD AND LOAD. OFFLOAD AND LOAD ALL THE WAY.

RETURN ROUTE:

FROM BLOED STREET MAIN TAXI RANK, LOAD, TURN RIGHT INTO PRINSLOO STREET, PROCEED AND TURN LEFT INTO VERMELEUN STREET, PROCEED INTO CHURCH STREET, PROCEED TO OLD PRETORIA ROAD, PROCEED AND TURN LEFT INTO WATLOO ROAD, TURN INTO ZASM STREET, TURN INTO MASAKHANE ROAD, PROCEED AND ENTER DENNEBOOM/ MAMELODI EAST TAXI RANK, OFFLOAD AND LOAD ALL THE WAY.

7.1.1.3 DENNEBOOM/MAMELODI MAIN TAXI RANK (Origin), PRETORIA CBD (Destination) -GPTSHMATA1901A1(1001MY1001OL00052038)ALTERNATIVE 1. FROM DENNEBOOM STATION MAIN TAXI RANK, PROCEED AND JOIN PRETORIUS STREET, COLBAYN, PROCEED AND TURN LEFT INTO HEMILTON ROAD, TURN RIGHT IN EASLYN STREET, PROCEED TO SUNNYSIDE, JOIN SKINNER STREET, TURN RIGHT VAN DER WALT STRET, PROCEED INTO BLOED STREET, PROCEED TO BLOED STREET MAIN TAXI RANK, OFFLOAD ONLY,

RETURN ROUTE:

FROM BLOED STREET MAIN TAXI RANK, TURN RIGHT INTO BOOM STREET, TURN RIGHT INTO PRINSLOO STREET, LOAD, PROCEED AND TURN LEFT INTO SCHOEMAN STREET, PROCEED STRAIGHT INTO N4 EAST, TURN LEFT INTO WATERMEYER STREET, PROCEED STRAIGHT INTO WATLOO ROAD, PROCEED AND TURN LEFT INTO ZASM STREET, PROCEED AND TURN RIGHT INTO MASAKHANE STREET, PROCEED AND ENTER DENNEBOOM STATION MAIN TAXI RANK. OFFLOAD AND LOAD.

7.1.1.3 DENNEBOOM STATION MAIN TAXI RANK (Origin), BOSMAN STATION TAXI RANK (Destination) -GPTSHMATA1902(1001MY1001K100052041)FROM DENNEBOOM STATION MAIN TAXI RANK, LOAD, PROCEED STRAIGHT INTO MASAKHANE ROAD, PROCEED STRAIGHT INTO WATLOO ROAD, PROCEED STRAIGHT INTO WATERMEYER ROAD, PROCEED AND TURN RIGHT INTO N4 WEST, PROCEED STRAIGHT INTO PRETORIUS STREET, PROCEED AND TURN LEFT INTO GORDON ROAD, LOAD AND OFFLOAD, PROCEED AND TURN RIGHT INTO DUNCAN STREET, OFFLOAD ONLY, PROCEED AND TURN RIGHT INTO LYNWOOD ROAD, LOAD AND OFFLOAD, PROCEED AND TURN RIGHT INTO PARK STREET, OFFLOAD, PROCEED AND PASS LOFTUS STADIUM, PROCEED AND TURN LEFT INTO ANDRIES STREET OFFLOAD PROCEED AND TURN RIGHT INTO BOSMAN STATION MAIN TAXI RANK, LOAD AND OFFLOAD. RETURN USING SAME ROUTE:

7.1.1.3 DENNEBOOM/MAMELODI EAST TAXI RANK (Origin), MARABASTAD VIA GEZINA/SOUTPAN/CHAMBELIN (Destination) - GPTSHMATA1903(1001MY1001IF00052042)(A) FROM DENNEBOOM TAXI RANK, LOAD, TURN LEFT INTO TSAMAYA ROAD, PROCEED TO STORMVEOL ROAD, PROCEED TO MICHAEL BRINK STREET, TURN LEFT INTO D.F. MALAN, TURN RIGHT INTO H.F VERWOED DRIVE, PROCEED AND TURN RIGHT INTO DR SALVAGE ROAD, PROCEED TURN LEFT INTO BLOED STREET, PROCEED TURN RIGHT INTO JERUSALEM STREET, PROCEED AND ENTER JERUSALEM TAXI RANK, OFFLOAD AND LOAD ALL THE WAY.

RETURN ROUTE:

FROM JERUSALEM TAXI RANK, LOAD, PROCEED TO BOOM STREET, PROCEED AND TURN LEFT INTO DR SALVAGE STREET, PROCEED AND TURN LEFT INTO VOORTREKKER ROAD, PROCEED TURN RIGHT INTO FREDERIKA STREET, PROCEED AND STURN RIGHT INTO FRATES STREET, PROCED AND TURN LEFT INTO MICHAEL BRIK, PROCEED TO STORMVOEL ROAD, PROCEED AND TURN RIGHT INTO MASAKHANE ROAD, PROCEED AND TURN RIGHT INTO ZASM STREET, TURN RIGHT INTO MASAKHANE STREET, PROCEED AND ENTER DENNEBOOM TAXI RANK, OFFLOAD AND LOAD ALL THE WAY.

7.1.1.4 DENNEBOOM/MAMELODI EAST TAXI RANK (Origin), MARABASTAD VIA GEZINA/SOUTPAN/CHAMBELIN (Destination) - GPTSHMATA1903A1(1001MY1001IF00052044)FROM DENNEBOOM TAXI RANK, LOAD, TURN LEFT INTO TSAMAYA ROAD, PROCEED TO STORMVOEL, PROCEED AND TURN LEFT INTO SOUTPAN ROAD, PROCEED TO BLOED STREET, OFFLOAD ONLY, TURN RIGHT INTO JERUSALEM STREET, PROCEED AND ENTER JERUSALEM TAXI RANK, OFFLOAD AND LOAD ALL THE WAY.

RETURN ROUTE:

FROM JERUSALEM TAXI RANK, LOAD, TURN RIGHT INTO BOOM STREET, PROCEED TO DR SALVAGE, PROCEED TO SOUTPAN ROAD, PROCEED AND TURN LEFT INTO SOUTPAN, PROCEED INTO MICHAEL BRINK, PROCEED TO STORMVOEL, PROCEED TO MASAKHANE ROAD, PROCEED AND TURN RIGHT INTO ZASM STREET, TURN RIGHT INTO MASAKHANE STREET, PROCEED AND ENTER DENNEBOOM TAXI RANK, OFFLOAD AND LOAD ALL THE WAY.

7.1.1.4 DENNEBOOM/MAMELODI EAST TAXI RANK (Origin), MARABASTAD VIA GEZINA/SOUTPAN/CHAMBELIN (Destination) - GPTSHMATA1903A2(1001MY1001IF00052045)FROM DENNEBOOM TAXI RANK, TURN RIGHT INTO TSAMAYA ROAD, PROCEED TO STORMVOEL ROAD,PROCEED TO MICHAEL BRINK, TURN LEFT INTO CHAMBERLIAN ROAD, PROCEED TURN RIGHT INTO SOUTPAN ROAD,PROCEED TO BLOED STREET, OFFLOAD ONLY, TURN RIGHT INTO JERUSALEM STREET, PROCEED AND ENTER JERUSALEM TAXI RANK, OFFLOAD AND LOAD ALL THE WAY.

RETURN ROUTE:

FROM JERUSALEM TAXI RANK, LOAD, TURN RIGHT INTO BOOM STREET, PROCEED TO DR SALVAGE, PROCEED TO SOUTPAN ROAD, PROCEED AND TURN LEFT INTO SOUTPAN, PROCEED TO STORMVOEL, PROCEED TO MASAKHANE ROAD, PROCEED AND TURN RIGHT INTO ZASM STREET, TURN RIGHT INTO MASAKHANE STREET, PROCEED AND ENTER DENNEBOOM TAXI RANK, OFFLOAD AND LOAD ALL THE WAY

- 1) AOGPGP0113446 2) GR MAKHOKA 6807055456083 8
- NO 03 MOTHOGAPELE STREET, KALAFONG HEIGHTS, ATTERIDGEVILLE, 0008 Atteridgeville Saulsville Taxi Owners Association
 1 x 15 (Seating)

Gazette Number: GPGTSHW 628 (20 May 2013)

- 4) LGPGP0137744 Transfer of OL
- 6)
- 7.1.) Proposed List of Routes
- 7.1.1.) Minibus taxi-type service
- 7.1.1.1. MPHALANE MAIN TAXI RANK (Origin), KALAFONG HOSPITAL TAXI RANK (Destination) -GPTSHASTOA0206(1000K01000K300052588)FROM MPHALANE MAIN TAXI RANK, ,TURN LEFT INTO MAUNDE STREET,TURN LEFT INTO KHOZA STREET,DROP OFF AND LOAD,PROCEED STRAIGHT TO TECHNICAL,DROP OFF AND LOAD,TURN RIGHT INTO KALAFONG MAIN TAXI RANK,RETURN BACK SAME ROUTE TO MPHALANE MAIN TAXI RANK
- 7.1.1.2. MPHALANE MAIN TAXI RANK (Origin), KALAFONG HOSPITAL TAXI RANK (Destination) -GPTSHASTOA0206A1(1000K01000K300052589)ALTERNATIVE A1: FROM MPHALANE MAIN TAXI RANK,LOAD,TURN RIGHT INTO MAUNDE STREET,DROP OFF AND LOAD,TURN LEFT INTO HLAHLA STREET,TURN RIGHT INTO MAREKA STREET,JOIN SEEISO STREET,DFROP OFF AND LOAD,TURN RIGHT INTO KALAFONG HOSPITAL,DROP OFF AND LOAD,RETURN BACK SAME ROUTE TO MPHALANE MAIN TAXI RANK
- 7.1.1.3. MPHALANE MAIN TAXI RANK (Origin), LAUDIUM MAIN TAXI RANK (Destination) -GPTSHASTOA0207(1000K01001QF00052590)FROM MPHALANE MAIN TAXI RANK,LOAD,TURN INTO RIGHT INTO MAUNDE STREET,DROP OFF AND LOAD,TURN RIGHT INTO KWAGA ROAD,TURN RIGHT INTO SCHURINEBERG STREET,ENTRE LADIUM MAIN TAXI RANK

RETURN:

FROM LAUDIUM MAIN TAXI RANK,LOAD,TURN RIGHT INTO SCHURINEBERG STREET,TURN LEFT INTO KWAGA ROAD,TURN LEFT INTO MAUNDE STREET,DROP OFF AND LOAD,PROCEED INTO EXTENTION 6,7,17,DROP OFF AND LOAD,RETURN BACK TO MPHALANE MAIN TAXI RANK.

- 7.1.1.4. ATTERIDGEVILLE MPHALANE MAIN TAXI RANK (Origin), SAUSVILLE STATION MAIN TAXI RANK (Destination) -GPSHASTOA0205A1(1000JS1000K100052586)ALTERNATIVE:A1 FROM MPHALANE MAIN TAXI RANK ,LOAD,TURN LEFT INTO MAUNDE STREET,PROCEED STRAIGHT INTO PHOMOLONG SECTION,DROP OFF AND LOAD ,BRAZAVILLE, DROP OFF AND LOAD MABUNDA SECTION,DROP OFF AND LOAD,EXTENTION 17,DROP OFF AND LOAD,SUPERMAKET DROP OFF AND LOAD,TURN LEFT INTO MOJAJI STREET,TURN LEFT INTO TLHAKOLE STREET,TURN RIGHT INTO CHAUKE STREET, PROCEED TURN LEFT INTO MASUPA STREET,PROCEED STRAIGHT INTO SAUSVILLE STATION.RETUN BACK SAME ROUTE. BACK TO MPHALANE MAIN TAXI RANK.
- 7.1.1.5. ATTERIDGEVILLE MPHALANE MAIN TAXI RANK (Origin), SAUSVILLE STATION MAIN TAXI RANK (Destination) -GPTSHASTOA0205(1000JT1000K100052583)FROM ATTRIDGEVILLE MAIN TAXI RANK,LOAD,TURN LEFT INTO MAUNDE STREET,TURN RIGHT INTO MASUPA STREET,PROCEED STRAIGHT,PASS SAULSVILLE STATION,DROP OFF AND LOAD,TURN RIGHT INTO SEKHU STREET,DROP OFF AND LOAD,TURN RIGHT INTO MAUNDE STREET,ENTRE MPHALANE MAIN TAXI RANK.RETURN BACK USING THE SAME ROUTE
- 7.1.1.6. MPHALANE MAIN TAXI RANK (Origin), ISCOR MAIN TAXI RANK (Destination) -GPTSHASTOA0204(1000K01000K900052581)FROM MPHALANE MAIN TAXI RANK, TURN RIGHT INTO MAUNDE STREET, PROCEED STRAIGHT TURN LEFT INTO SEKHU STREET, TURN RIGHT INTO MORWE STREET, TURN LEFT INTO TLOU STREET, TURN RIGHT INTO R104, TURN LEFT INTO CITRON STREET, TURN LEFT INTO MAKHOSONKE STREET, TURN LEFT INTO RUTH FIRST, JOIN CITRON STREET, TURN LEFT INTO TLOU STREET, TURN RIGHT INTO MORWE STREET, TURN LEFT INTO SEKHU STREET, TURN LEFT INTO MOUNDE STREET, TURN RIGHT INTO MORWE STREET, TURN LEFT INTO SEKHU STREET, TURN LEFT INTO MAUNDE STREET, PROCEED STRAIGHT INTO ISCOR MAIN TAXI RANK, RETURN SAME ROUTE
- 7.1.1.7. ATTERIDGEVILLE MPHALANE MAIN TAXI RANK (Origin), LAUDIUM MAIN TAXI RANK (Destination) -GPTSHASTOA0203(1000JT1001QF00052576)FROM MPHALANE MAIN TAXI RANK,LOAD,TURN RIGHT INTO MAUNDE STREET,PROCEED STRAIGHT INTO ISCOR TAXI RANK DROP ONLY,ALONG THE ROUTE OF DROP OFF AND LOAD,TURN LEFT INTO KWAGA ROAD,TURN RIGHT INTO TRANSORANGE STREET,DROP OFF AND LOAD,TURN LEFT INTO KWAGA ROAD,TURN RIGHT INTO JEWEL STREET,TURN RIGHT INTO TANGERINE STREET,PROCEED STRAIGHT TO 9TH STREET,ENTER LAUDIUM MAIN TAXI RANK.

RETURN:

FROM LAUDIUM MAIN TAXI RANK,LOAD,TURN LEFT INTO JEWEL STREET,PROCEED AND TURN LEFT INTO KWAGA ROAD,TURN LEFT INTO ISCOR TAXI RANK DROP OFF AND LOAD,TURN RIGHT INTO MAUNDE STREET,DROP OFF ONLY,PROCEED AND DROP OFF INTO BRAZAVILLE,EXTENTION 6,DROP OFF ONLY,EXTERNTION 17, ,PHOMOLONG DROP OFF ONLY,JOIN MAUNDE STREET, ENTER MPHALANE MAIN TAXI 1 RANK.

7.1.1.8. MPHALANE MAIN TAXI RANK (Origin), VANDERWALT STREET TAXI RANK (Destination) -

GPTSHASTOA0202(1000K01000LC00052575)FROM MPHALANE MAIN TAXI RANK, LOAD, TURN RIGHT INTO MAUNDE STREET, TURN LEFT INTO KWAGGA ROAD, TURN RIGHT INTO SOUTER STREET, DROP OFF AND LOAD, JOIN SCHUMAN STREET, DROP OFF ONLY, PROCEED, TURN LEFT INTO DU-TOIT STREET, DROP OFF, TURN LEFT INTO PRETORIUS STREET, TURN RIGHT INTO WANDER-WALT STREET, WANDER WALT TAXI RANK.

RETURN:

FROM WANDER- WALT MAIN TAXI RANK, LOAD, TURN LEFT INTO PROES STREET, TURN LEFT INTO SCHURBAT STREET, TURN RIGHT INTO SKINNNER STREET, JOIN MICHEL STREET, DROP OFF AND LOAD, TURN LEFT INTO KWAGGA ROAD, DROP OFF AND LOAD, TURN RIHGT INTO MAUNDE STREET, ENTER MPHALANE MAIN TAXI RANK.

ALTERNATIVE RETURN:

FROM WANDER- WALT MAIN TAXI RANK, LOAD, TURN LEFT INTO PROES STREET, RIGHT INTO DF MALAN ROAD TURN LEFT INTO VOM-HAGEN STREET, JOIN N4 PROCEED INTO KWAGGA PLAZAAR, OFF-RAMP AND JOIN ACADIAN STREET, PROCEED INTO KALAFONG HOSPITAL, DROP OFF ONLY, TURN RIGHT INTO MORWE STREET, TURN LEFT INTO KOMANE STREET, TURN RIGHT INTO RAMUSHU STREET, DROP OFF ONLY, TURN LEFT INTO SEKHU STREET, TURN RIGHT INTO RAMOKGOPA STREET, ENTER MPHALANE MAIN TAXI RANK.

7.1.1.9. MPHALANE MAIN TAXI RANK (Origin), BLOED STREET RETAIL PARK MAIN TAXI RANK (Destination) -GPTSHASTOA0201A1(1000K01001Q500052574)ALTERNATIVE:A1 FROM MPHALANE MAIN TAXI RANK, LOAD, TURN RIGHT INTO R104, TURN LEFT INTO PAND ROAD, DROP OFF AND LOAD, PROCEED TO LUITUS TURN RIGHT INTO ARCADIAN, OFFRAMP INTO N4 TO KWAGAA PLAZA, JOIN VOM HAGEN STREET, TURN RIGHT DF MALN , TURN LEFT INTO STRUBEN STREET, TURN RIGHT INTO SHURBAT STREET, TURN LEFT INTO VERMEULIN STREET, TURN LEFT INTO DU-TOIT STREET, ENTER BLOED STREET RETAIL PARK MAIN TAXI RANK.

RETURN:

FROM PRETORIA RETAIL PARK MAIN TAXI RANK, LOAD, TURN LEFT INTO BLOED STREET, TURN LEFT INTO DF MALAN ROAD, TURN LEFT INTO VOM-HAGEN STREET, JOIN N4, OFF-RAMP JOIN ARCADIAN STREET, PROCEED TURN LEFT INTO LAUTUS STREET, PASS LUITUS SECTION JOIN R104, DROP OFF, TURN LEFT INTO MASUPA STREET, ENTRE MPHALANE MAIN TAXI RANK.

7.1.1.1 MPHALANE MAIN TAXI RANK (Origin), BLOED STREET RETAIL PARK MAIN TAXI RANK (Destination) -GPTSHASTOA0201(1000K01001Q500052573)FROM MPHALANE MAIN TAXI RANK,LOAD,TURN INTO RIGHT INTO MAUNDE STREET,TURN LEFT INTO HLAHLA STREET,TURN RIGHT INTO MAREKA STREET,JOIN SEISO STREET,TURN RIGHT INTO R104, PROCEED ,DROP OFF AND LOAD,TURN LEFT INTO BOOM STREET,TURN LEFT INTO ANDRIES STREET,TURN RIGHT INTO VERMEULIN STREET,TURN LEFT INTO DU-TOIT STREET, ENTER BLOED STREET RETAIL PARK MAIN TAXI RANK.

RETURN:

FROM PRETORIA RETAIL PARK MAIN TAXI RANK, LOAD, TURN LEFT INTO BLOED STREET, TURN LEFT INTO DF MALAN ROAD, TURN RIGHT INTO R104, DROP OFF AND LOAD, PROCEED STRAIGHT, TURN LEFT INTO SEISO STREET, JOIN MAREKA STREET, TURN LEFT INTO HLAHLA STREET, TURN RIGHT MAUNDE STREET, DROP OFF AND LOAD, PROCEED INTO EXTENTION 6,7,17 DROP OFF ONLY, RETURN BACK TO MPHALANE MAIN TAXI RANK.

- 7.1.1.1 MPHALANE MAIN TAXI RANK (Origin), ATTERIDGEVILLE STATION TAXI RANK (Destination) -GPTSHASTOA0208(1000K01000JT00052592)FROM MPHALANE MAIN TAXI RANK, TURN RIGHT INTO MAUNDE STREET, TURN RIGHT INTO HLAHLA STREER, PROCEED STRAIGHT TURN LEFT INTO LETSWALO STREET, TURN LEFT INTO MADIBA STREET, DROP OFF AND LOAD, TURN RIGHT INTO MAGOMBANE STREET, TURN LEFT INTO MAUNDE STREET, TURN RIGHT INTO HLAHLA STREET, PROCEED STRIAGHT INTO MORWE STREET, TURN LEFT INTO RIGHT ENTER ATTRIDGEVILLE STATION, DROP OFF AND LOAD, RETURN BACK SAME ROUTE BACK TO MPHALANE MAIN TAXI RANK.
- 7.1.1.1 MPHALANE MAIN TAXI RANK (Origin), EXTENSION 6,7&17;RAZAVILLE;PHOMOLONG (Destination) -GPTSHASTOA0209(1000K01000GX00052593)FROM MPHALANE MAIN TAXI RANK,TURN LEFT INTO MAUNDE STREET,PROCEED,PASS PHOMOLONG SECTION,DROP OFF AND LOAD,BRAZAVILLE,SUPERMARKET DROP OFF AND LOAD,TURN LEFT INTO MASUPA STREET,TURN RIGHT INTO RAMOKGOPA STREET DROP OFF AND LOAD,TURN LEFT INTO KOMANE STREET,TURN RIGHT INTO MORWE STREET,RETURN BACK SAME ROUTE TO MPHALANE MAIN TAXI RANK.

7.1.1.1 MPHALANE MAIN TAXI RANK (Origin), PRETORIA RETAIL PARK MAIN TAXI RANK (Destination) -

GPTSHASTOA0210(1000K01001MX00052594)FROM MPHALANE MAIN TAXI RANK,TURN LEFT INTO MASUPA STREET,TURN RIGHT INTO CHURCH STREET (R104),TURN LEFT INTO DF MALAN ROAD,TURN RIGHT INTO BOOM STREET,TURN LEFT INTO MARABASTARD MAIN TAXI RANK,DROP OFF ONLY,TURN RIGHT INTO ANDRIES STREET,TURN LEFT INTO VERMEULIN STREET,TURN LEFT INTO VANDER-WALT MAIN TAXI RANK.

RETURN:

FROM WANDER- WALT MAIN TAXI RANK, LOAD, TURN LEFT INTO PROED STREET, RIGHT INTO DF MALAN ROAD, OFF-RAMP INTO T.U.T, TURN LEFT INTO VAN-DEMBERG STREET, TURN RIGHT INTO STAATSARTILLERIE STREET, TURN LEFT INTO DUPLESSI STREET, TURN LEFT INTO ALBERTINO STREET, TURN RIGHT INTO MOKEL STREET, TURN LEFT INTO SECHARACHANG STREET, TURN RIGHT INTO N4, OFFRAMP INTO ARCADIAN STREET, TURN LEFT INTO LAUTUS STREET, PROCEED TO LAUTUAS EXTENTION, TURN RIGHT JOIN R104, TURN LEFT INTO MASUPA STREET, TURN RIGHT INTO MAUNDE STREET, JOIN R511, TURN LEFT INTO R512, TURN LEFT INTO R104, PROCEED INTO BROEDERSTROOM TAXI RANK, DROP OFF AND LOAD, PROCEED AND TURN RIGHT INTO MPHALANE MAIN TAXI RANK.

- 1) AOGPGP0113446 2) KN PHOGOLE 7703085947085
- 4) LGPGP0116938 Transfer of OL

- 3) PO BOX 126, DENNEBOOM, TSHWANE, 0600 MAMELODI AMALGAMATED TAXI ASSOCIATION
 5) 1 x 13 (Seating)
- Gazette Number: GPGTSHW 628 (20 May 2013)

- 6)
- 7.1.) Proposed List of Routes
- 7.1.1.) Minibus taxi-type service
- 7.1.1.1. DENNEBOOM/MAMELODI EAST TAXI RANK (Origin), MARABASTAD VIA GEZINA/SOUTPAN/CHAMBELIN (Destination) - GPTSHMATA1903A4(1001MY1001IF00052052)FROM MAMELODI EAST TAXI RANK, LOAD, TURN LEFT INTO TSAMAYA ROAD, TURN RIGHT INTO CROSS ROAD, PROCEED INTO LEDWABA STREET, PROCEED INTO SIBANDA STREET, TURN RIGHT INTO TSAMAYA ROAD, PASS DENNEBOOM TAXI RANK, PROCEED TO STORMVEOL ROAD, TURN LEFT INTO SOUTPAN ROAD, PROCEED TO DR SALVAGE ROAD, PROCEED STRAIGHT INTO BLOED STREET, OFFLOAD AND LOAD, PROCEED AND TURN RIGHT INTO JERUSALEM STREET, PROCEED AND ENTER MARABASTAD MAIN TAXI RANK, OFFLOAD AND LOAD.

RETURN USING SAME ROUTE

7.1.1.2. NELLMAPIUS TAXI RANK (Origin), MARABASTAD\JERUSELEM TAXI RANK (Destination) -GPTSHMATA1904(1000PO1001IF00052069)FROM NELLMAPIUS TOWNSHIP MAIN TAXI RANK, LOAD, PROCEED TO ALWYN STREET, TURN RIGHT INTO OLD PRETORIA STREET, TURN RIGHT INTO HANS STRYDOM, TURN RIGHT INTO N4 WEST, PROCEED TO PRETORIUS STREET, PROCEED AND TURN RIGHT INTO BOSMAN STREET,PROCEED TURN LEFT INTO BLOEDSTREET, PROCEED TURN RIGHT INTO JERUSALEM STREET, PROCEED AND ENTER JERUSALEM TAXI RANK, OFFLOAD AND LOAD.

RETURN ROUTE:

FROM JERUSALEM TAXI RANK, LOAD, PROCEED TO BOOM STREET, PROCEED AND TURN RIGHTY INTO ANDRIES STREET, PROCEED AND TUR NLEFT INTO SCHOEMAN STREET, PROCEED TO N2 EAST, PROCEED, TURN HANS STRYDOM STREET, PROCEED AN D TURN LEFT INTO OLD PRETORIA ROAD, PROCEED AND TURN ALWYN STREET, PROCEED AND ENTER NELLMAPIUS TOWN, OFFLAOD AND LOAD ALL THE WAY.

7.1.1.3. NELLMAPIUS MAIN TAXI RANK (Origin), PRINSLOO TEMPORARY ALLOCATED TAXI RANK (Destination) -GPTSHMATA1905(1000PN1000LT00052070)FROM NELLMAPIUS MAIN TAXI RANK, LOAD, PROCEED TO ALWYN STREET, TURN RIGHT INTO OLD PRETORIA ROAD, PROCEED TO CHURCH STREET, PROCEED AND TUR NLEFT IJNTO PRINSLOO STREET, TURN RIGHT INTO PRETORIA STREET, PROCEED AND TURN RIGHT INTO VANDERWALT STREET, PROCEED TO BLOED TAXI RANK, OFFLOAD, PROCEED AND TURN RIGHT INTO BOOM STREET, PROCEED INTO PRINSLOO STREET, AND ENTER PRINSLOO STREET TEMPORARY RANK, OFFLOAD AND LOAD ALL THE WAY.

RETURN ROUTE:

FROM PRINSLOO STREET TEMPORARY TAXI RANK, LOAD, PROCEED AND TURN LEFT INTO CHURCH STREET, PROCEED TO OLD PRETORIA ROAD, PROCEED AND TURN LEFT INTO ALWYN STREET, AND ENTER NELLMAPIUS TAXI RANK, OFFLOAD AND LOAD ALL THE WAY.

7.1.1.4. NELLMAPIUS MAIN TAXI RANK (Origin), BOSMAN STATION TAXI RANK (Destination) -GPTSHMATA1906(1000PN10012J00052071)FROM NELLMAPIUS TAXI RANK, LOAD, PROCEED TO ALWYN STREET, TURN LEFT INTO LESEDI STREET, PROCEED TO OLD PRETORIA ROAD, TURN LEFT INTO SIMON VERMOTEN, PROCEED AND TURN RIGHT INTO N4, PROCEED TO PRETORIUS STREET, TURN LEFT INTO PAUL KRUGER STREET,TURN RIGHT INTO SCHIDING STREET,PROCEED TO BOSMAN STATION, OFFLOAD,

RETURN BY TURNING RIGHT INTO JACOB MAREE STREET, TURN RIGHT INTO SCHOEMAN STREET, BACK INTO N4 EAST, PROCEED TURN LEFT INTO SIMON VERMOTEN, PROCEED AND TURN RIGHT INTO OLD PRETORIA ROAD, PROCEED AND ENTER NELLMAPIUS TAXI RANK, OFFLOAD AND LOAD ALL THE WAY.

7.1.1.5. NELLMAPIUS MAIN TAXI RANK (Origin), PRETORIA BLOED STREET MAIN TAXI RANK (Destination) -GPTSHMATA1907(1000PN10010L00052072)FROM NELLMIPIUS TAXI RANK, LOAD, PROCEED INTO ALWYN STREET, TURN RIGHT INTO OLD PRETORIA ROAD, PROCEED AND TURN LEFT INTO WATERMEYER ROAD, PROCEED AND TURN RIGHT INTO N4 WEST, PROCEED TO PRETORIA STREET, PROCEED AND TURN RIGHT INTO BEATRICE STREET, PROCEEDAND TURN LEFT INTO DR SALVAGE ROAD, PROCEED TO BLOED STREET, OFFLOAD AND LOAD ALL THE WAY.

RETURN ROUTE:

FROM BLOED STREET, LOAD, TURN RIGHT INTO BOOM STREET, PROCEED AND TURN RIGHT INTO PRINSLOO STREET, PROCEED AND TURN RIGHT INOT PRINSLOO STREET, PROCEED AND TURN LEFT INTO WATERMEYER ROAD, PROCEED AND TURN RIGHT INTO PRETORIA ROAD, PROCEED AND TURN LEFT INTO ALWYN STREET, PROCEED AND ENTER NELLMAPIUS TAXI RANK, OFFLOAD AND LOAD ALL THE WAY. 7.1.1.6. NELLMAPIUS MAIN TAXI RANK (Origin), PRETORIA BLOED STREET MAIN TAXI RANK (Destination) -GPTSHMATA1907A1(1000PN1001OL00052073)FROM NELLMIPIUS TAXI RANK, LOAD, PROCEED ALWYN STREET, TURN RIGHT INTO OLD PRETORIA ROAD, PROCEED TRURN RIGHT INTO SILVERTON OAKLAND ROAD, PROCEED TO STORMVOEL ROAD, PROCEED TO MICHAEL BRINK ROAD, PROCEED AND TURN LEFT INTO H.F. VERWOED DRIVE, PROCEED AND TURN RIGHT INTO DOCTOR SAVAGE ROAD, PROCEDD TO BLOED STREET RANK OFFLOAD AND LOAD ALL THE WAY.

RETURN ROUTE:

FROM BLOED STREET TAXI RANK; TURN RIGHT INTO BOOM STREET, PROCEED TO DR SALVAGE ROAD, TURN LEFT INOT VOORTREKKER ROAD, PROCEED TURN RIGHT INTO FREDERIKA STREET, PROCEED AND TURN RIGHT INTO FRATES DRIVE, TURN LEFT INTO MICHAEL BRINK STREET, PROCEED TO STORMVOEL ROAD, PROCEED AND TURN RIGHT INTO SILVERTON AUCKLAND ROAD, PROCEED AND TURN RIGHT INTO PRETORIA ROAD, PROCEED AND TURN LEFT INTO ALWYN ROAD, PROCEED AND ENTER NELLMAPIUS TAXI RANK, OFFLOAD AND LOAD ALL THE WAY.

7.1.1.7. DENNEBOOM STATION MAIN TAXI RANK (Origin), BUFFERZONE/IKAGENG/PHOMOLONG/MAMELODI EXTENSION 6 TEMPORARY ALLOCATED TAXI RANK (Destination) -GPTSHMATA1908(1001MY1000GX00052074)FROM DENNEBOOM STATION MAIN TAXI RANK, LOAD, TURN RIGHT INTO TSAMAYA ROAD PROCEED INTO SERAPENG STREET, PASS MAMELODI DAY HOSPITAL PROCEED ,TURN LEFT INTO MOTIMALENYORA STREET, DROP OFF AND LOAD,PROCEED AND TURN RIGHT INTO POLOMETSI STREET, DROP OFF AND LOAD,TURN RIGHT INTO MOLOKOLOKO STREET DROP OFF AND LOAD ,PROCEED TURN RIGHT INTO HINTER LAND DRIVE,PROCEED AND PASS HANS STRYDOM ROAD, DROP OFF AND LOAD,PROCEED AND CHANGE INTO MOHWELERENG STREET PROCEED UP TO HANS STRYDOM ROAD DROP OFF AND LOAD.

RETURN BACK USING THE SAME ROUTES LOAD.

7.1.1.8. DENNEBOOM STATION MAIN TAXI RANK (Origin), SHELL GARAGE\PHOMOLONG\EXT 6 TEMPORARY ALLOCATED TAXI RANK (Destination) - GPTSHMATA1909(1001MY1000GX00052075)FROM DENNEBOOM STATION MAIN TAXI RANK, LOAD, TURN RIGHT INTO TSAMAYA ROAD PROCEED AND TURN RIGHT INTO HINTER LAND DRIVE PROCEED AND PASS HANS STRYDOM ROAD, DROP OFF AND LOAD,PROCEED AND CHANGE INTO MOHWELERENG STREET PROCEED UP TO HANS STRYDOM ROAD DROP OFF AND LOAD.

RETURN1:

FROM MAHWELERENG TURN LEFT INTO HANS STRYDOM ROAD, PROCEED TURN RIGHT INTO HINTER LAND DRIVE, PROCEED TURN LEFT INTO TSAMAYA ROAD PROCEED TURN LEFT INTO DENNEBOOM MAIN TAXI RANK, DROP OFF AND LOAD.

- 7.1.1.9. DENNEBOOM STATION MAIN TAXI RANK (Origin), LION BRIDGE\MOTIMALENYORA\EXT 4 TEMPORARY ALLOCATED TAXI RANK (Destination) - GPTSHMATA1910(1001MY1001MY00052076)FROM DENNEBOOM STATION MAIN TAXI RANK .TURN RIGHT INTO TSAMAYA ROAD PROCEED AND TURN RIGHT INTO PHIRI STREET PROCEED TURN LEFT INTO HINTER LAND DRIVE PROCEED AND TURN LEFT INTO BROADWAY DRIVE ,PROCEED AND JOIN PHATUDI STREET,PROCEED TURN LEFT INTO TSAMAYA ROAD ,PROCEED NAD TURN LEFT INTO THE DENNEBOOM MAIN TAXI RANK.DROP OFF AND LOAD.
- 7.1.1.1 DENNEBOOM STATION MAIN TAXI RANK (Origin), PHASE 5\RDP\LUSAKA\EXT1\EXT 5 TEMPORARY ALLOACTED TAXI RANK (Destination) - GPTSHMATA1911(1001MY1205RN00052079)FROM DENNEBOOM STATION MAIN TAXI RANK .TURN RIGHT INTO TSAMAYA ROAD PROCEED AND TURN RIGHT INTO SHILOBANE STREET DROP OFF AND LOAD, PROCEED TURN LEFT INTO HANS STRYDOM ROAD, PROCEED AND TURN RIGHT INTO HECTOR PIETERSON DRIVE DROP OFF AND LOAD.

RETURN BACK USING THE SAME ROUTES.

- 7.1.1.1 DENNEBOOM STATION MAIN TAXI RANK (Origin), MAHUBE\EXT10\EXT17 TEMPORARY ALLOCATED TAXI RANK (Destination) - GPTSHMATA1912(1001MY1000NP00052081)FROM DENNEBOOM STATION MAIN TAXI RANK .TURN RIGHT INTO TSAMAYA ROAD PROCEED AND TURN RIGHT INTO MALULEKE STREET, JOIN HANS STRYDOM,TURN LEFT IN TSAMAYA ROAD PROCEED AND TURN LEFT INTO DENNEBOOM STATION MAIN TAXI RANK.
- 7.1.1.1 DENNEBOOM STATION MAIN TAXI RANK (Origin), SANDS\MASEKO TEMPORARY ALLOCATED TAXI RANK (Destination) - GPTSHMATA1913(1001MY138EEQ00052086)FROM DENNEBOOM STATION MAIN TAXI RANK .TURN RIGHT INTO TSAMAYA ROAD PROCEED AND TURN LEFT INTO DR REBEIRO DRIVE, TURN RIGHT INTO

SHABANGU STREET, AND PROCEED PASS MASEKO SHOPPING CENTRE, PROCEED AND JOIN TSOMO STREET, TURN LEFT INTO SIBANDA STREET, DROP OFF AND LOAD PROCEED TO WATERKLOOF STREET.THEN JOIN TSAMAYA ROAD, DROP OFF AND LOAD, THE PROCEED TO DENNEBOOM STATION MAIN TAXI RANK,

RETURN BACK USING THE SAME ROUTES.

7.1.1.1 DENNEBOOM STATION MAIN TAXI RANK (Origin), SANDS\KUBONE TEMPORARY ALLOCATED TAXI RANK (Destination) - GPTSHMATA1914(1001MY138AP600052094)FROM DENNEBOOM STATION MAIN TAXI RANK .TURN LEFT INTO TSAMAYA ROAD ,TURN RIGHT INTO MAKHUBELA STREET,DROP OFF AND LOAD ,JOIN KUBONE STREET,PROCEED INTO H.M PITJE STREET,TURN LEFT INTO TSOMO STREET DROP OFF AND LOAD,PROCEED TO BALEBOGENG CENTRE,DROP OFF AND LOAD.

RETURN BACK USING THE SAME ROUTES.

7.1.1.1 DENNEBOOM STATION MAIN TAXI RANK (Origin), NEW ROAD\B3 TEMPORARY ALLOCATED TAXI RANK (Destination) - GPTSHMATA1915(1001MY13743Y00052095)FROM DENNEBOOM STATION MAIN TAXI RANK LOAD, TURN LEFT INTO TSAMAYA ROAD, TURN RIGHT INTO MAKHUBELA STREET, DROP OFF AND LOAD, TURN LEFT INTO SHABANGU STREET, DROP OFF AND LOAD, TURN RIGHT INTO SIBANDA STREET, DROP OFF AND LOAD, PROCEED AND TURN RIGHT INTO MASEHLE STREET, DROP OFF AND LOAD, TURN RIGHT INTO KUBONE STREET, DROP OFF AND LOAD,

RETURN

FROM KUBONE STREET, PROCEED INTO MAKHUBELA STREET, DROP OFF AND LOAD, PROCEED AND TURN LEFT INTO TSAMAYA ROAD, DROP OFF AND LOAD, TURN RIGHT INTO DENNEBOOM STATION MAIN TAXI RANK.DROP OFF AND LOAD.

7.1.1.1 DENNEBOOM/MAMELODI EAST TAXI RANK (Origin), WATERKLOOF VIA HYPERAMA (INFORMALTAXI RANK) (Destination) - GPTSHMATA1917(1001MY1205O400052097)FROM DENNEBOOM/MAMELODI EAST TAXI RANK LOAD, PROCEED INTO MASAKHANE ROAD, DROP OFF AND LOAD PROCEED AND JOIN WATLOO ROAD, DROP OFF AND LOAD, PROCEED AND JOIN WATER MEYER STREET, DROP OFF AND LOAD, TURN LEFT INTO GLENWOOD ROAD, DROP OFF AND LOAD PROCEED AND TURN RIGHT INTO INGERSOL ROAD DROP OFF AND LOAD, PROCEED AND JOIN LOIS AVENUE DROP OFF AND LOAD, PROCEED STRAIGHT AND TURN RIGHT INTO HYPERAMA SHOPPING CENTRE DROP OFF AND LOAD.

RETURN BACK THE SAME ROUTE TO DENNEBOOM/ MAMELODI EAST TAXI RANK DROP OFF AND LOAD.

7.1.1.1 DENNEBOOM/MAMELODI EAST TAXI RANK (Origin), WATERKLOOF VIA LYNWOOD ROAD (BROOKLYN SHOPPING CENTRE) (Destination) - GPTSHMATA1918(1001MY1205O400052098)FROM DENNEBOOM/MAMELODI EAST TAXI RANK LOAD, PROCEED INTO MASAKHANE ROAD, PROCEED AND JOIN WATLOO ROAD, PROCEED AND JOIN WATER MEYER ROAD DROP OFF AND LOAD, PROCEED AND JOIN LYNBURG STREET DROP OFF AND LOAD, PROCEED AND TURN LEFT INTO GLENWOOD ROAD DROP OFF AND LOAD, TURN RIGHT INTO LYNWOOD ROAD DROP OFF AND LOAD, PROCEED STRAIGHT AND TURN LEFT INTO DUNCAN ROAD DROP OFF AND LOAD, TURN LEFT INTO CROWN STREET DROP OFF AND LOAD, PROCEED AND TURN RIGHT INTO BROOKLYN SHOPPING CENTRE DROP OFF AND LOAD.

RETURN BACK THE SAME ROUTE, DROP OFF AND LOAD.

7.1.1.1 DENNEBOOM/MAMELODI EAST TAXI RANK (Origin), ERASMUS KLOOF TAXI RANK (Destination) -GPTSHMATA1919(1001MY10011Q00052099)FROM DENNEBOOM/MAMELODI EAST TAXI RANK LOAD, PROCEED INTO MASAKHANE ROAD, TURN LEFT INTO SIMON VER MOOTEN ROAD DROP OFF AND LOAD, PROCEED STRAIGHT AND TURN LEFT INTO LYNWOOD ROAD DROP OFF AND LOAD, TURN RIGHT INTO HANS STRYDOM ROAD DROP OFF AND LOAD, PROCEED AND TURN LEFT INTO DELFY STREET DROP OFF AND LOAD, PROCEED AND TURN RIGHT INTO RUBEN STEIN ROAD DROP OFF AND LOAD, PROCEED STRAIGHT INTO ERASMUS KLOOF TAXI RANK DROP OFF AND LOAD.

RETURN BACK THE SAME ROUTE, AND DROPPING OFF AND LOAD.

7.1.1.1 DENNEBOOM/MAMELODI EAST TAXI RANK (Origin), MARABASTAD VIA GEZINA/SOUTPAN/CHAMBELIN (Destination) - GPTSHMATA1903A3(1001MY1001IF00052051)FROM MAMELODI EAST TAXI RANK, LOAD, TURN · LEFT INTO TSAMAYA ROAD, TURN RIGHT INTO CROSS ROAD, PROCEED INTO LEDWABA STREET, PROCEED INTO SIBANDA STREET, TURN RIGHT INTO TSAMAYA ROAD, PASS DENNEBOOM TAXI RANK, PROCEED TO STORMVEOL ROAD, PROCEED TO MICHAEL BRINK STREET, TURN LEFT INTO D.F. MALAN, TURN RIGHT INTO H.F VERWOED DRIVE, PROCEED AND TURN RIGHT INTO DR SALVAGE ROAD, PROCEED TURN LEFT INTO BLOED STREET, PROCEED TURN RIGHT INTO JERUSALEM STREET, PROCEED AND ENTER JERUSALEM TAXI RANK, OFFLOAD AND LOAD ALL THE WAY.

RETURN ROUTE:

FROM JERUSALEM TAXI RANK, LOAD, PROCEED TO BOOM STREET, PROCEED AND TURN LEFT INTO DR SALVAGE STREET, PROCEED AND TURN LEFT INTO VOORTREKKER ROAD, PROCEED TURN RIGHT INTO FREDERIKA STREET, PROCEED AND TURN RIGHT INTO FRATES STREET, PROCEED AND TURN LEFT INTO MICHAEL BRINK, PROCEED TO STORMVOEL ROAD, PROCEED AND TURN RIGHT INTO MASAKHANE ROAD, PROCEED INTO TSAMAYA ROAD, TURN LEFT INTO SIBANDA STREET, TURN RIGHT INTO LEDWABA STREET, PROCEED INTO CROSS ROAD, PROCEED AND TURN LEFT INTO TSAMAYA ROAD, PROCEED AND ENTER MAMELODI EAST TAXI RANK, OFFLOAD AND ALL THE WAY.

7.1.1.1 DENNEBOOM/MAMELODI EAST TAXI RANK (Origin), SILVERLAKE TEMORARY ALLOCATED TAXI RANK (Destination) - GPTSHMATA1920A1(1001MY1000MM00052113)FROM DENNEBOOM/MAMELODI EAST TAXI RANK LOAD, PROCEED INTO MASAKHANE ROAD, PROCEED AND JOIN SIMON VER MOOTEN ROAD DROP OFF AND LOAD, PROCEED AND TURN LEFT INTO OLD PRETORIA ROAD DROP OFF AND LOAD, PROCEED AND TURN RIGHT INTO LIBERTAS ROAD DROP OFF AND LOAD, PROCEED AND TURN LEFT INTO STELLENBERG ROAD DROP OFF AND LOAD, PROCEED AND PASS HANSDRIJDOM ROAD, PROCEED INTO TRADE CENTRE DROP OFF AND LOAD.

RETURN BACK THE SAME ROUTE, DROP OFF AND LOAD.

7.1.1.2 DENNEBOOM/MAMELODI EAST TAXI RANK (Origin), CONSTANTIA PARK TEMPORARY ALLOCATED TAXI RANK (Destination) - GPTSHMATA1921(1001MY1205OE00052114)FROM DENNEBOOM/MAMELODI EAST TAXI RANK LOAD, PROCEED AND JOIN MASAKHANE ROAD, PROCEED AND JOIN SIMON VER MOOTEN ROAD DROP OFF AND LOAD, PROCEED AND TURN RIGHT INTO LYNWOOD ROAD DROP OFF AND LOAD, PROCEED AND TURN LEFT INTO GENERAL LOUIS BOTHA AVENUE DROP OFF AND LOAD, PROCEED STRAIGHT AND TURN LEFT INTO ATTER BURY ROAD DROP OFF AND LOAD, PROCEED TURN RIGHT INTO WINDSOR DRIVE DROP OFF AND LOAD, PROCEED AND TURN RIGHT INTO JAQUELINE STREET DROP OFF AND LOAD, PROCEED TURN LEFT INTO SERENE STREET DROP OFF AND LOAD, PROCEED AND TURN LEFT INTO SIE SMUTS STREET DROP OFF AND LOAD, PROCEED AND TURN LEFT INTO DUVERNOY STREET DROP OFF AND LOAD, PROCEED STRAIGHT INTO CONSTANTIA PARK TEMPORARY ALLOCATED TAXI RANK DROP OFF AND LOAD.

RETURN BACK THE SAME ROUTE, DROP OFF AND LOAD.

7.1.1.2 DENNEBOOM/MAMELODI EAST TAXI RANK (Origin), ELARDUSPARK VIA MORELETA PARK TEMPORARY ALLOCATED TAXI RANK (Destination) - GPTSHMATA1922(1001MY1205MT00052115)FROM DENNEBOOM/MAMELODI EAST TAXI RANK LOAD, PROCEED AND JOIN MASAKHANE ROAD, PROCEED AND JOIN WATLOO ROAD, PROCEED AND JOIN WATER MEYER STREET DROP OFF AND LOAD, PROCEED AND TURN RIGHT INTO CUSSONIA STREET DROP OFF AND LOAD, PROCEED AND TURN LEFT INTO MEIRING NAUDE STREET DROP OFF AND LOAD, PROCEED AND CROSS LYNWOOD ROAD, PROCEED STRAIGHT INTO N1 SOUTH, PROCEED STRIAGHT AND TURN LEFT INTO DELMAS OFF RAMP, TURN RIGHT INTO ELARDUS PARK SHOPPING CENTRE DROP OFF AND LOAD.

RETURN BACK THE SAME ROUTE, DROP OFF AND LOAD.

7.1.1.2 DENNEBOOM/MAMELODI EAST TAXI RANK (Origin), WOODLOANDS/MORELETA EAST TEMPORARY ALLOCATED TAXI RANK (Destination) - GPTSHMATA1923(1001MY1205MW00052116)FROM DENNEBOOM/MAMELODI EAST TAXI RANK LOAD, PROCEED AND JOIN MASAKHANE ROAD, TURN LEFT INTO SIMON VER MOOTEN ROAD DROP OFF AND LOAD, PROCEED AND TURN LEFT INTO OLD PRETORIA ROAD DROP OFF AND LOAD, PROCEED TURN RIGHT INTO LIBERTAS ROAD DROP OFF AND LOAD, PROCEED TURN LEFT INTO STELLENBERG AVENUE DROP OFF AND LOAD, PROCEED AND TURN RIGHT INTO HANS STRYDOM ROAD DROP OFF AND LOAD, PROCEED AND TURN LEFT INTO OLYMPUS DRIVE DROP OFF AND LOAD, PROCEED AND JOIN DEVILLE BOIS MARVIL DRIVE DROP OFF AND LOAD, PROCEED AND PASS WOOD LANDS BOULEVARD AND GOLF COURT DROP OFF AND LOAD, PROCEED STRAIGHT UPTO OLIVEWOOD CENTRE DROP OFF AND LOAD, PROCEED STRAIGHT UPTO ELARDUS PARK SHOPPING CENTRE DROP OFF AND LOAD.

RETURN BACK THE SAME ROUTE, DROP OFF AND LOAD.

7.1.1.2 DENNEBOOM/MAMELODI EAST TAXI RANK (Origin), ONBEKEND/WELBEKEND TEMPORARY ALLOCATED TAXI RANK (Destination) - GPTSHMATA1924(1001MY1205UD00052118)FROM DENNEBOOM/MAMELODI EAST TAXI RANK LOAD, PROCEED AND JOIN MASAKHANE ROAD, PROCEED AND JOIN SIMON VER MOOTEN ROAD DROP OFF AND LOAD, PROCEED AND TURN LEFT INTO LYWOOD ROAD DROP OFF AND LOAD, PROCEED AND TURN RIGHT INTO HANS STRYDOM ROAD DROP OFF AND LOAD, PROCEED AND TURN LEFT INTO GARSFONTEIN ROAD DROP OFF AND LOAD, PROCEED AND PASS PRETORIA EAST HOSPITAL DROP OFF AND LOAD, PASS WOODLANDS BOULEVARD, MOOIKLOOF, RIETFONTIEN, GROOTFONTEIN, TIERPOORT, PROCEED AND TURN LEFT INTO R25 TO BRONKHORSPRUIT, PROCEED AND TURN LEFT INTO M6(LYNWOOD ROAD) DROP OFF AND LOAD.

RETURN BACK THE SAME ROUTE, DROP OFF AND LOAD.

7.1.1.2 DENNEBOOM/MAMELODI EAST TAXI RANK (Origin), BROOKLYN TAXI RANK (Destination) -GPTSHMATA1925(1001MY1000L300052119)FROM DENNEBOOM/MAMELODI EAST TAXI RANK LOAD, PROCEED

AND JOIN MASAKHANE ROAD, PROCEED AND JOIN SIMON VER MOOTEN ROAD DROP OFF AND LOAD, PROCEED AND TURN RIGHT INTO N4, TO PRETORIA, PROCEED AND TURN LEFT INTO GORDON ROAD DROP OFF AND LOAD, PROCEED AND JOIN DUNCAN ROAD DROP OFF AND LOAD, PROCEED UPTO BROOKLYN SHOPPING CENTRE TAXI RANK DROP OFF AND LOAD.

RETURN ROUTE:

FROM BROOKLYN SHOPPING CENTRE TAXI RANK LOAD, PROCEED INTO DUNCAN STREET, PROCEED AND TURN RIGHT INTO LYNWOOD ROAD DROP OFF AND LOAD, PROCEED AND TURN LEFT INTO LYNBURN ROAD DROP OFF AND LOAD, PROCEED TURN RIGHT INTO WATER MEYER STREET DROP OFF AND LOAD, PROCEED AND JOIN WATLOO ROAD, TURN LEFT INTO ZASM ROAD, PROCEED STRAIGHT INTO DENNEBOOM/MAMELODI EAST TAXI RANK.

7.1.1.2 DENNEBOOM/MAMELODI EAST TAXI RANK (Origin), CENTURION TAXI RANK (Destination) -GPTSHMATA1926(1001MY1001KT00052120)FROM DENNEBOOM/MAMELODI EAST MAIN TAXI RANK, LOAD, PROCEED INTO MASAKHANE ROAD, PROCEED INTO WATLOO ROAD, PROCEED INTO WATERMEYER ROAD, PROCEED AND TURN RIGHT INTO N4 WEST, PROCEED ANDD TURN LEFT INTO N1 SOUTH, PROCEED AND OFFRAMP LEFT INTO JOHN VOSTER DRIVE, PROCEED AND TURN RIGHT INTO LENCHEN AVENUE, TURN LEFT INTO SOUTH STREET, TURN LEFT INTO CENTURION MAIN TAXI RANK, OFFLOAD AND LOAD.

RETURN TRIP.

FROM CENTURION MAIN TAXI RANK, LOAD, TURN RIGHT INTO SOUTH STREET, PROCEED AND TURN RIGHT INTO HEUEEL STREET, PROCEED AND TURN LEFT INTO JOHN VOSTER DRIVE, PROCEED AND TURN LEFT INTO N1 NORTH, PROCEED AND TURN LEFT INTO N4 EAST, PROCEED AND TURN LEFT INTO WATERMEYER ROAD, PROCEED AINTO WATLOO ROAD, TURN LEFT INTO ZASM STREET, PROCEED AND TURN RIGHT INTO MASAKHANE ROAD, PROCEED AND ENTER DENNEBOOM STATION MAIN TAXI RANK, OFFLOAD AND LOAD,

7.1.1.2 DENNEBOOM/MAMELODI EAST TAXI RANK (Origin), MIDRAND/ALEXANDRA/SANDTON CITY (Destination) -GPTSHMATA1927(1001MY1001KO10052121)FROM DENNEBOOM/MAMELODI EAST MAIN TAXI RANK, LOAD, PROCEED INTO MASAKHANE ROAD, PROCEED INTO WATLOO ROAD, PROCEED STRAIGHT INTO WATERMEYER ROAD, PROCEED AND TURN RIGHT INTO N4 WEST, PROCEED AND TURN LEFT N1 SOUTH, PROCEED AND PASS CENTURION, PROCEED TURN LEFT INTO OLD JOHANNESBURG ROAD, PROCEED AND TURN RIGHT INTO BRAKFONTEIN ROAD, PROCEED AND TURN LEFT INTO OLD JOHANNESBURG ROAD, PROCEED AND TURN RIGHT INTO R562 WEST, TURN LEFT INTO NOORDWYK LEYER ROAD, PLROCEED AND TURN LEFT INTO VODACOM BOULEVARD, OFFLOAD ONLY, TURN BACK INTO BOULEVARD ROAD, PROCEED AND TURN LEFT INTO NOORDWYK LEYER ROAD, PROCEED AND TURN LEFT INTO NEW ROAD AVENUE, PROCEED AND TURN RIGHT INTO OLD PRETORIA MAIN ROAD, PROCEED AND TURN LEFT INTO SUID STREET, PROCEED INTO MIDRAND TAXI RANK, OFFLOAD ONLY, TURN RIGHT INTO SUID STREET, TURN LEFT INTO OLD PRETORIA MAIN ROAD, PROCEED AND TURN RIGHT INTO ALLENDALE ROAD, TURN LEFT MI SOUTH, PROCEED AND OFFRAMP LEFT INTO WOODMEAD ROAD, PROCEED AND TURN LEFT INTO WOODMEAD DRIVE, PROCEED AND TURN RIGHT INTO PRETORIA MAIN ROAD, PROCEED AND TURN LEFT INTO WATT AVENUE, PROCEED AND TURN LEFT INTO THIRD AVENUE, PROCEED INTO ALEXANDER MAIN TAXI RANK, OFFLOAD ONLY, PROCEED AND TURN RIGHT INTO THIRD AVENUE, PROCEED AND TURN LEFT INTO OLD PRETORIA MAIN ROAD, PROCEED AND TURN RIGHT INTO M85 (ARTRIGHT DRIVE), PROCEED AND TURN LEFT INTO KATHERINE AVENUE, TURN RIGHT SANDTON CITY MAIN TAXI RANK, OFFLOAD AND LOAD.

RETURN BACK USING SAME ROUTE.

7.1.1.2 DENNEBOOM/MAMELODI EAST TAXI RANK (Origin), HAMMANSKRAAL/KOPANONG MAIN TAXI RANK (Destination) - GPTSHMATA1928(1001MY1001N100052122)FROM DENNEBOOM STATION MAIN TAXI RANK, LOAD, TURN LEFT INTO TSAMAYA ROAD, PROCEED STRAIGHT INTO STORMVOEL STREET, PROCEED AND TURN RIGHT INTO N1 NORTH, PROCEED TURN LEFT AT WALLMANSTHAL OFF RAMP, TURN RIGHT INTO R101 NORTH, PROCEED AND CROSS DOUGLAS ROAD, PROCEED AND TURN LEFT INTO HAMMANSKRAAL/KOPANONG MAIN TAXI RANK.

FROM HAMMANSKRAAL KOPANONG MAIN TAXI RANK, LOAD, TURN RIGHT INTO HERMAN STREET, TURN

RIGHT INTO R101, TURN LEFT TOWARDS WALLMANSTHAL ROAD, PROCEED AND TURN RIGHT INTO N1 SOUTH, PROCEED AND TURN LEFT INTO STORMVOEL/MAMELODI OFF RAMP, PROCEED AND TURN LEFT STORMVOEL ROAD, PROCEED AND TURN RIGHT INTO MASAKHANE ROAD, TURN RIGHT INTO ZASM STREET, PROCEE INTO DENNEBOOM MAIN TAXI RANK. OFFLOAD AND LOAD

7.1.1.2 DENNEBOOM STATION MAIN TAXI RANK (Origin), EKANGALA TEMPORARY ALLOCATED TAXI RANK (Destination) - GPTSHMATA1929(1001MY1201D410052123)FROM DENNEBOOM STATION LOAD, TURN RIGHT INTO TSAMAYA ROAD, PROCEED AND TURN LEFT INTO BAVIAAN ROAD,PROCEED AND RIGHT INTO CULLINAN ROAD, PROCEED AND PASS CULLINAN SHOPPING CENTRE, PROCEED AND TURN LEFT INTO BRONKORSPRUIT ROAD, PROCEED AND TURN RIGHT INTO EKANGALA TAXI RANK, OFFLOAD AND LOAD.

RETURN SAME ROUTE

7.1.1.2 DENNEBOOM/MAMELODI EAST TAXI RANK (Origin), WONDERBOOM STATION/WONDERPARK/ROSSLYN (Destination) - GPTSHMATA1931(1001MY1000N800052124)FROM DENNEBOOM/MAMELODI EAST TAXI RANK LOAD, INTO TSAMAYA ROAD PROCEED AND JOIN STORMVOEL PROCEED TURN RIGHT INTO N1 TO PIETERSBURG PROCEED TURN LEFT INTO ZAMBESI DRIVE PROCEED PASS KOLONADE, SINOVILLE PROCEED AND TURN RIGHT INTO LAVENDER ROAD, TURN LEFT INTO ONDERSTEPOORT ROAD TURN LEFT INTO M1 TO PRETORIA PROCEED UPTO WONDERBOOM STATION DROP OFF AND LOAD, TURN RIGHT INTO RACHEL DE BEER STREET PROCEED PASS THERESA PARK DROP OFF, PROCEED ON RACHEL DE BEER, PROCEED AND JOIN BRITS ROAD, CROSS OVER (R80) MABOPANE HIGHWAY TURN RIGHT INTO HEINRICH AVENUE TURN RIGHT INTO WONDERPARK SHOPPING CENTRE DROP OFF AND LOAD, FROM WONDERPARK SHOPPING CENTRE TURN LEFT INTO HEINRICH AVENUE TURN LEFT INTO BRITS ROAD PROCEED AND TURN LEFT INTO R80 MABOPANE HIGHWAY PROCEED UNTIL AT ROSSLYN OFF RAMP TURN LEFT INTO BRITS ROAD PROCEED AND JOIN ROSSLYN ROAD INTO ROSSLYN SHOPPING CENTRE DROP OFF AND LOAD,

RETURN BACK SAME ROUTE TO WONDERBOOM STATION, TURN RIGHT INTO ONDERSTEPOORT ROAD PROCEED AND TURN RIGHT INTO LAVENDER ROAD PROCEED AND TURN LEFT INTO ZAMBESI ROAD PROCEED, PASS SINOVILLE, PASS KOLONADE PROCEED AND TURN RIGHT INTO N1 SOUTH PROCEED AND TURN LEFT INTO STORNVOEL / MAMELODI OFF RAMP PROCEED AND TURN LEFT STORMVOEL ROAD TURN RIGHT INTO MASAKHANE ROAD TURN RIGHT INTO ZASM STREET, TURN RIGHT INTO DENNEBOOM STATION DROP OFF.

7.1.1.3 DENNEBOOM/MAMELODI EAST TAXI RANK (Origin), WONDERBOOM STATION/WONDERPARK/ROSSLYN (Destination) - GPTSHMATA1931A1(1001MY1000N900052125)FROM DENNEBOOM/MAMELODI EAST TAXI RANK LOAD, INTO TSAMAYA ROAD PROCEED AND JOIN STORMVOEL PROCEED TURN RIGHT INTO N1 TO PIETERSBURG PROCEED TURN LEFT INTO ZAMBESI DRIVE PROCEED PASS KOLONADE, SINOVILLE PROCEED AND TURN RIGHT INTO LAVENDER ROAD, TURN LEFT INTO ONDERSTEPOORT, PROCEED AND PASS AKASIA, PROCEED AND JOIN BRITS ROAD PROCEED AND JOIN ROSSELYN ROAD, PROCEED STRAIGHT INTO ROSSLYN TAXI RANK DROP OFF AND LOAD.

RETURN BACK THE SAME ROUTE. DROP OFF AND LOAD.

7.1.1.3 DENNEBOOM/MAMELODI EAST TAXI RANK (Origin), TEMBISA OAKMOOR TAXI RANK (Destination) -GPTSHMATA1932(1001MY1001MK10052126)FROM DENNEBOOM/MAMELODI EAST TAXI RANK LOAD, PROCEED AND JOIN MASAKHANE ROAD, PROCEED AND JOIN WATLOO ROAD, PROCEED AND JOIN WATER MEYER ROAD, TURN RIGHT INTO N4 WEST, PROCEED AND TURN LEFT INTO N1 SOUTH, PROCEED TURN LEFT INTO JAN SMUTS OFF RAMP (R21) PROCEED AND TURN LEFT INTO OLIFANTSFONTEIN OFF RAMP, TURN RIGHT OLD KEMPTON PARK ROAD DROP OFF, PROCEED STRAIGHT AND TURN LEFT INTO OLD KEMPTON PARK DROP OFF ROAD, TURN RIGHT INTO TEMBISA SOUTH ROAD DROP OFF, PROCEED AND TURN LEFT INTO BRIAN MAZIBUKO STREET DROP OFF, PROCEED STRAIGHT INTO TEMBISA OAKMOOR TAXI RANK DROP OFF AND LOAD.

RETURN BACK THE SAME ROUTE.

7.1.1.3 DENNEBOOM/MAMELODI EAST TAXI RANK (Origin), TEMBISA OAKMOOR TAXI RANK (Destination) -GPTSHMATA1932A1(1001MY1001MK10052127)FROM DENNEBOOM/MAMELODI EAST TAXI RANK LOAD, PROCEED AND JOIN MASAKHANE ROAD, PROCEED AND JOIN WATLOO ROAD, PROCEED AND JOIN WATER MEYER ROAD, TURN RIGHT INTO N4 WEST, PROCEED AND TURN LEFT INTO N1 SOUTH, PROCEED TURN LEFT INTO BOTHA AVENUE, DROP OFF AT IRENE STATION, PROCEED AND JOIN IRENE ROAD, PROCEED STRAIGHT UNTIL AT OLIFANTS FONTEIN ROAD DROP OFF, PROCEED AND PASS TEMBISA HOSPITAL DROP OFF, PROCEED AND JOIN BRIAN MAZIBUKO STREET, PROCEED STRAIGHT INTO TEMBISA OAKMOOR TAXI RANK DROP OFF AND LOAD. RETURN BACK THE SAME ROUTE.

7.1.1.3 DENNEBOOM/MAMELODI EAST TAXI RANK (Origin), MARABASTAD VIA GEZINA/SOUTPAN/CHAMBELIN (Destination) - GPTSHMATA1903A2(1001MY1001IF00052045)FROM DENNEBOOM TAXI RANK, TURN RIGHT INTO TSAMAYA ROAD, PROCEED TO STORMVOEL ROAD,PROCEED TO MICHAEL BRINK, TURN LEFT INTO CHAMBERLIAN ROAD, PROCEED TURN RIGHT INTO SOUTPAN ROAD,PROCEED TO BLOED STREET, OFFLOAD ONLY, TURN RIGHT INTO JERUSALEM STREET, PROCEED AND ENTER JERUSALEM TAXI RANK, OFFLOAD AND LOAD ALL THE WAY.

RETURN ROUTE:

FROM JERUSALEM TAXI RANK, LOAD, TURN RIGHT INTO BOOM STREET, PROCEED TO DR SALVAGE, PROCEED TO SOUTPAN ROAD, PROCEED AND TURN LEFT INTO SOUTPAN, PROCEED TO STORMVOEL, PROCEED TO MASAKHANE ROAD, PROCEED AND TURN RIGHT INTO ZASM STREET, TURN RIGHT INTO MASAKHANE STREET, PROCEED AND ENTER DENNEBOOM TAXI RANK, OFFLOAD AND LOAD ALL THE WAY

7.1.1.3 DENNEBOOM/MAMELODI EAST TAXI RANK (Origin), MARABASTAD VIA GEZINA/SOUTPAN/CHAMBELIN (Destination) - GPTSHMATA1903A1(1001MY1001IF00052044)FROM DENNEBOOM TAXI RANK, LOAD, TURN LEFT INTO TSAMAYA ROAD, PROCEED TO STORMVOEL, PROCEED AND TURN LEFT INTO SOUTPAN ROAD, PROCEED TO BLOED STREET, OFFLOAD ONLY, TURN RIGHT INTO JERUSALEM STREET, PROCEED AND ENTER JERUSALEM TAXI RANK, OFFLOAD AND LOAD ALL THE WAY.

RETURN ROUTE:

FROM JERUSALEM TAXI RANK, LOAD, TURN RIGHT INTO BOOM STREET, PROCEED TO DR SALVAGE, PROCEED TO SOUTPAN ROAD, PROCEED AND TURN LEFT INTO SOUTPAN, PROCEED INTO MICHAEL BRINK, PROCEED TO STORMVOEL, PROCEED TO MASAKHANE ROAD, PROCEED AND TURN RIGHT INTO ZASM STREET, TURN RIGHT INTO MASAKHANE STREET, PROCEED AND ENTER DENNEBOOM TAXI RANK, OFFLOAD AND LOAD ALL THE WAY.

7.1.1.3 DENNEBOOM/MAMELODI EAST TAXI RANK (Origin), MARABASTAD VIA GEZINA/SOUTPAN/CHAMBELIN (Destination) - GPTSHMATA1903(1001MY1001IF00052042)(A) FROM DENNEBOOM TAXI RANK, LOAD, TURN LEFT INTO TSAMAYA ROAD, PROCEED TO STORMVEOL ROAD, PROCEED TO MICHAEL BRINK STREET, TURN LEFT INTO D.F. MALAN, TURN RIGHT INTO H.F VERWOED DRIVE, PROCEED AND TURN RIGHT INTO DR SALVAGE ROAD, PROCEED TURN LEFT INTO BLOED STREET, PROCEED TURN RIGHT INTO JERUSALEM STREET, PROCEED AND ENTER JERUSALEM TAXI RANK, OFFLOAD AND LOAD ALL THE WAY.

RETURN ROUTE:

FROM JERUSALEM TAXI RANK, LOAD, PROCEED TO BOOM STREET, PROCEED AND TURN LEFT INTO DR SALVAGE STREET, PROCEED AND TURN LEFT INTO VOORTREKKER ROAD, PROCEED TURN RIGHT INTO FREDERIKA STREET, PROCEED AND STURN RIGHT INTO FRATES STREET, PROCED AND TURN LEFT INTO MICHAEL BRIK, PROCEED TO STORMVOEL ROAD, PROCEED AND TURN RIGHT INTO MASAKHANE ROAD, PROCEED AND TURN RIGHT INTO ZASM STREET, TURN RIGHT INTO MASAKHANE STREET, PROCEED AND ENTER DENNEBOOM TAXI RANK, OFFLOAD AND LOAD ALL THE WAY.

7.1.1.3 DENNEBOOM STATION MAIN TAXI RANK (Origin), BOSMAN STATION TAXI RANK (Destination) -GPTSHMATA1902(1001MY1001K100052041)FROM DENNEBOOM STATION MAIN TAXI RANK, LOAD, PROCEED STRAIGHT INTO MASAKHANE ROAD, PROCEED STRAIGHT INTO WATLOO ROAD, PROCEED STRAIGHT INTO WATERMEYER ROAD, PROCEED AND TURN RIGHT INTO N4 WEST, PROCEED STRAIGHT INTO PRETORIUS STREET, PROCEED AND TURN LEFT INTO GORDON ROAD, LOAD AND OFFLOAD, PROCEED AND TURN RIGHT INTO DUNCAN STREET, OFFLOAD ONLY, PROCEED AND TURN RIGHT INTO LYNWOOD ROAD, LOAD AND OFFLOAD, PROCEED AND TURN RIGHT INTO PARK STREET, OFFLOAD, PROCEED AND PASS LOFTUS STADIUM, PROCEED AND TURN LEFT INTO ANDRIES STREET OFFLOAD PROCEED AND TURN RIGHT INTO BOSMAN STATION MAIN TAXI RANK, LOAD AND OFFLOAD.

RETURN USING SAME ROUTE:

7.1.1.3 DENNEBOOM\MAMELODI MAIN TAXI RANK (Origin), PRETORIA CBD (Destination) -GPTSHMATA1901A1(1001MY1001OL00052038)ALTERNATIVE 1. FROM DENNEBOOM STATION MAIN TAXI RANK, PROCEED AND JOIN PRETORIUS STREET, COLBAYN, PROCEED AND TURN LEFT INTO HEMILTON ROAD, TURN RIGHT IN EASLYN STREET, PROCEED TO SUNNYSIDE, JOIN SKINNER STREET, TURN RIGHT VAN DER WALT STRET, PROCEED INTO BLOED STREET, PROCEED TO BLOED STREET MAIN TAXI RANK, OFFLOAD ONLY,

RETURN ROUTE:

FROM BLOED STREET MAIN TAXI RANK, TURN RIGHT INTO BOOM STREET, TURN RIGHT INTO PRINSLOO STREET, LOAD, PROCEED AND TURN LEFT INTO SCHOEMAN STREET, PROCEED STRAIGHT INTO N4 EAST,

TURN LEFT INTO WATERMEYER STREET, PROCEED STRAIGHT INTO WATLOO ROAD, PROCEED AND TURN LEFT INTO ZASM STREET, PROCEED AND TURN RIGHT INTO MASAKHANE STREET, PROCEED AND ENTER DENNEBOOM STATION MAIN TAXI RANK. OFFLOAD AND LOAD.

7.1.1.3 DENNEBOOM STATION MAIN TAXI RANK (Origin), PRETORIA BLOED STREET MAIN TAXI RANK (Destination) -GPTSHMATA1901(1001MY1001OL00052037)FROM DENNEBOOM/MAMELODI EAST TAXI RANK, LOAD, TURN LEFT INTO TSAMAYA ROAD,PROCEED TO WATLOO ROAD, TURN RIGHT INTO OLD PRETORIA ROAD, PROCEED INTO CHURCH STREET, PROCEED AND TURN LEFT INTO PRINSLOO STREET,TURN RIGHT INTO PRETORIUS STREET, TURN RIGHT INTO VANDER WALT STREET, PROCEED AND TURN RIGHT INTO BLOED STREET TAXI RANK, OFFLOAD AND LOAD. OFFLOAD AND LOAD ALL THE WAY.

RETURN ROUTE:

FROM BLOED STREET MAIN TAXI RANK, LOAD, TURN RIGHT INTO PRINSLOO STREET, PROCEED AND TURN LEFT INTO VERMELEUN STREET, PROCEED INTO CHURCH STREET, PROCEED TO OLD PRETORIA ROAD, PROCEED AND TURN LEFT INTO WATLOO ROAD, TURN INTO ZASM STREET, TURN INTO MASAKHANE ROAD, PROCEED AND ENTER DENNEBOOM/ MAMELODI EAST TAXI RANK, OFFLOAD AND LOAD ALL THE WAY.

7.1.1.3 DENNEBOOM/MAMELODI EAST TAXI RANK (Origin), SILVERLAKE TEMORARY ALLOCATED TAXI RANK (Destination) - GPTSHMATA1920(1001MY1000MM00052112)FROM DENNEBOOM/MAMELODI EAST TAXI RANK LOAD, PROCEED AND JOIN MASAKHANE ROAD, PROCEED AND JOIN SIMON VER MOOTEN ROAD DROP OFF AND LOAD, PROCEED AND TURN LEFT INTO LYNWOOD ROAD DROP OFF AND LOAD, PROCEED AND PASS HANSDRIJDOM ROAD, PROCEED STRAIGHT INTO SILVERLAKE TEMPORARY ALLOCATED TAXI RANK DROP OFF AND LOAD.

RETURN

FROM SILVERLAKE TEMPORARY ALLOCATED TAXI RANK LOAD, PROCEED AND JOIN LYNWOOD ROAD, PROCEED STRAIGHT AND TURN RIGHT INTO SIMON VER MOOTEN ROAD DROP OFF AND LOAD, PROCEED AND JOIN ZASAM STREET DROP OFF AND LOAD, PROCEED AND TURN RIGHT INTO MASAKHANE ROAD, PROCEED INTO DENNEBOOM/MAMELODI EAST TAXI RANK.

7.1.1.4 DENNEBOOM STATION MAIN TAXI RANK (Origin), NELLMAPIUS\EXT1,2,3,4 (Destination) -GPTSHMATA1916(1001MY1001PO00052312)FROM DENNEBOOM STATION MAIN TAXI RANK .TURN LEFT INTO MASAKHANE ROAD,JOIN SIMON VERMOOTEN ROAD,DROP OFF AND LOAD,TURN LEFT INTO PRETORIA ROAD,TURN LEFT INTO LOV DRIVE AVENUE INTO NELLMAPIUS. DROP OFF AND LOAD.

RETURN BACK THE SAME ROUTES.

5) 1 x 15 (Seating)

- 1) AOGPGP0113446 2) GR MAKHOKA 6807055456083 8
- 3) NO 03 MOTHOGAPELE STREET, KALAFONG HEIGHTS, ATTERIDGEVILLE, 0008 Atteridgeville Saulsville Taxi Owners Association

Gazette Number: GPGTSHW 628 (20 May 2013)

- 4) LGPGP0137744 Transfer of OL
- 6)
- 7.1.) Proposed List of Routes
- 7.1.1.) Minibus taxi-type service
- 7.1.1.1. MPHALANE MAIN TAXI RANK (Origin), KALAFONG HOSPITAL TAXI RANK (Destination) -GPTSHASTOA0206(1000K01000K300052588)FROM MPHALANE MAIN TAXI RANK, ,TURN LEFT INTO MAUNDE STREET,TURN LEFT INTO KHOZA STREET,DROP OFF AND LOAD,PROCEED STRAIGHT TO TECHNICAL,DROP OFF AND LOAD,TURN RIGHT INTO KALAFONG MAIN TAXI RANK,RETURN BACK SAME ROUTE TO MPHALANE MAIN TAXI RANK
- 7.1.1.2. MPHALANE MAIN TAXI RANK (Origin), KALAFONG HOSPITAL TAXI RANK (Destination) -GPTSHASTOA0206A1(1000K01000K300052589)ALTERNATIVE A1: FROM MPHALANE MAIN TAXI RANK,LOAD,TURN RIGHT INTO MAUNDE STREET,DROP OFF AND LOAD,TURN LEFT INTO HLAHLA STREET,TURN RIGHT INTO MAREKA STREET,JOIN SEEISO STREET,DFROP OFF AND LOAD,TURN RIGHT INTO KALAFONG HOSPITAL,DROP OFF AND LOAD,RETURN BACK SAME ROUTE TO MPHALANE MAIN TAXI RANK
- 7.1.1.3. MPHALANE MAIN TAXI RANK (Origin), LAUDIUM MAIN TAXI RANK (Destination) -GPTSHASTOA0207(1000K01001QF00052590)FROM MPHALANE MAIN TAXI RANK,LOAD,TURN INTO RIGHT INTO MAUNDE STREET,DROP OFF AND LOAD,TURN RIGHT INTO KWAGA ROAD,TURN RIGHT INTO SCHURINEBERG STREET,ENTRE LADIUM MAIN TAXI RANK

RETURN:

FROM LAUDIUM MAIN TAXI RANK, LOAD, TURN RIGHT INTO SCHURINEBERG STREET, TURN LEFT INTO KWAGA ROAD, TURN LEFT INTO MAUNDE STREET, DROP OFF AND LOAD, PROCEED INTO EXTENTION 6,7, 17, DROP OFF AND LOAD, RETURN BACK TO MPHALANE MAIN TAXI RANK.

- 7.1.1.4. ATTERIDGEVILLE MPHALANE MAIN TAXI RANK (Origin), SAUSVILLE STATION MAIN TAXI RANK (Destination) -GPSHASTOA0205A1(1000JS1000K100052586)ALTERNATIVE:A1 FROM MPHALANE MAIN TAXI RANK ,LOAD,TURN LEFT INTO MAUNDE STREET,PROCEED STRAIGHT INTO PHOMOLONG SECTION,DROP OFF AND LOAD ,BRAZAVILLE, DROP OFF AND LOAD MABUNDA SECTION,DROP OFF AND LOAD,EXTENTION 17,DROP OFF AND LOAD,SUPERMAKET DROP OFF AND LOAD,TURN LEFT INTO MOJAJI STREET,TURN LEFT INTO TLHAKOLE STREET,TURN RIGHT INTO CHAUKE STREET, PROCEED TURN LEFT INTO MASUPA STREET,PROCEED STRAIGHT INTO SAUSVILLE STATION.RETUN BACK SAME ROUTE. BACK TO MPHALANE MAIN TAXI RANK.
- 7.1.1.5. ATTERIDGEVILLE MPHALANE MAIN TAXI RANK (Origin), SAUSVILLE STATION MAIN TAXI RANK (Destination) -GPTSHASTOA0205(1000JT1000K100052583)FROM ATTRIDGEVILLE MAIN TAXI RANK,LOAD,TURN LEFT INTO MAUNDE STREET,TURN RIGHT INTO MASUPA STREET,PROCEED STRAIGHT,PASS SAULSVILLE STATION,DROP OFF AND LOAD,TURN RIGHT INTO SEKHU STREET,DROP OFF AND LOAD,TURN RIGHT INTO MAUNDE STREET,ENTRE MPHALANE MAIN TAXI RANK.RETURN BACK USING THE SAME ROUTE
- 7.1.1.6. MPHALANE MAIN TAXI RANK (Origin), ISCOR MAIN TAXI RANK (Destination) -GPTSHASTOA0204(1000K01000K900052581)FROM MPHALANE MAIN TAXI RANK, TURN RIGHT INTO MAUNDE STREET, PROCEED STRAIGHT TURN LEFT INTO SEKHU STREET, TURN RIGHT INTO MORWE STREET, TURN LEFT INTO TLOU STREET, TURN RIGHT INTO R104, TURN LEFT INTO CITRON STREET, TURN LEFT INTO MAKHOSONKE STREET, TURN LEFT INTO RUTH FIRST, JOIN CITRON STREET, TURN LEFT INTO TLOU STREET, TURN RIGHT INTO MORWE STREET, TURN LEFT INTO SEKHU STREET, TURN LEFT INTO MAUNDE STREET, TURN RIGHT INTO MORWE STREET, TURN LEFT INTO SEKHU STREET, TURN LEFT INTO MAUNDE STREET, PROCEED STRAIGHT INTO ISCOR MAIN TAXI RANK, RETURN SAME ROUTE
- 7.1.1.7. ATTERIDGEVILLE MPHALANE MAIN TAXI RANK (Origin), LAUDIUM MAIN TAXI RANK (Destination) -GPTSHASTOA0203(1000JT1001QF00052576)FROM MPHALANE MAIN TAXI RANK,LOAD,TURN RIGHT INTO MAUNDE STREET,PROCEED STRAIGHT INTO ISCOR TAXI RANK DROP ONLY,ALONG THE ROUTE OF DROP OFF AND LOAD,TURN LEFT INTO KWAGA ROAD,TURN RIGHT INTO TRANSORANGE STREET,DROP OFF AND LOAD,TURN LEFT INTO KWAGA ROAD,TURN RIGHT INTO JEWEL STREET,TURN RIGHT INTO TANGERINE STREET,PROCEED STRAIGHT TO 9TH STREET,ENTER LAUDIUM MAIN TAXI RANK.

RETURN:

- FROM LAUDIUM MAIN TAXI RANK, LOAD, TURN LEFT INTO JEWEL STREET, PROCEED AND TURN LEFT INTO
- KWAGA ROAD, TURN LEFT INTO ISCOR TAXI RANK DROP OFF AND LOAD, TURN RIGHT INTO MAUNDE
- STREET, DROP OFF ONLY, PROCEED AND DROP OFF INTO BRAZAVILLE, EXTENTION 6, DROP OFF ONLY, EXTERNTION 17, PHOMOLONG DROP OFF ONLY, JOIN MAUNDE STREET, ENTER MPHALANE MAIN TAXI 1

RANK.

7.1.1.8. MPHALANE MAIN TAXI RANK (Origin), VANDERWALT STREET TAXI RANK (Destination) -

GPTSHASTOA0202(1000K01000LC00052575)FROM MPHALANE MAIN TAXI RANK,LOAD,TURN RIGHT INTO MAUNDE STREET,TURN LEFT INTO KWAGGA ROAD,TURN RIGHT INTO SOUTER STREET,DROP OFF AND LOAD,JOIN SCHUMAN STREET,DROP OFF ONLY,PROCEED ,TURN LEFT INTO DU-TOIT STREET,DROP OFF,TURN LEFT INTO PRETORIUS STREET,TURN RIGHT INTO WANDER-WALT STREET, WANDER WALT TAXI RANK.

RETURN:

FROM WANDER- WALT MAIN TAXI RANK, LOAD, TURN LEFT INTO PROES STREET, TURN LEFT INTO SCHURBAT STREET, TURN RIGHT INTO SKINNNER STREET, JOIN MICHEL STREET, DROP OFF AND LOAD, TURN LEFT INTO KWAGGA ROAD, DROP OFF AND LOAD, TURN RIHGT INTO MAUNDE STREET, ENTER MPHALANE MAIN TAXI RANK.

ALTERNATIVE RETURN:

FROM WANDER- WALT MAIN TAXI RANK,LOAD,TURN LEFT INTO PROES STREET,RIGHT INTO DF MALAN ROAD TURN LEFT INTO VOM-HAGEN STREET,JOIN N4 PROCEED INTO KWAGGA PLAZAAR,OFF-RAMP AND JOIN ACADIAN STREET,PROCEED INTO KALAFONG HOSPITAL ,DROP OFF ONLY,TURN RIGHT INTO MORWE STREET,TURN LEFT INTO KOMANE STREET,TURN RIGHT INTO RAMUSHU STREET,DROP OFF ONLY,TURN LEFT INTO SEKHU STREET,TURN RIGHT INTO RAMOKGOPA STREET,ENTER MPHALANE MAIN TAXI RANK.

7.1.1.9. MPHALANE MAIN TAXI RANK (Origin), BLOED STREET RETAIL PARK MAIN TAXI RANK (Destination) -GPTSHASTOA0201A1(1000K01001Q500052574)ALTERNATIVE:A1 FROM MPHALANE MAIN TAXI RANK,LOAD,TURN RIGHT INTO R104,TURN LEFT INTO PAND ROAD,DROP OFF AND LOAD,PROCEED TO LUITUS TURN RIGHT INTO ARCADIAN,OFFRAMP INTO N4 TO KWAGAA PLAZA,JOIN VOM HAGEN STREET,TURN RIGHT DF MALN ,TURN LEFT INTO STRUBEN STREET,TURN RIGHT INTO SHURBAT STREET,TURN LEFT INTO VERMEULIN STREET,TURN LEFT INTO DU-TOIT STREET,ENTER BLOED STREET RETAIL PARK MAIN TAXI RANK.

RETURN:

FROM PRETORIA RETAIL PARK MAIN TAXI RANK, LOAD, TURN LEFT INTO BLOED STREET, TURN LEFT INTO DF MALAN ROAD, TURN LEFT INTO VOM-HAGEN STREET, JOIN N4, OFF-RAMP JOIN ARCADIAN STREET, PROCEED TURN LEFT INTO LAUTUS STREET, PASS LUITUS SECTION JOIN R104, DROP OFF, TURN LEFT INTO MASUPA STREET, ENTRE MPHALANE MAIN TAXI RANK.

7.1.1.1 MPHALANE MAIN TAXI RANK (Origin), BLOED STREET RETAIL PARK MAIN TAXI RANK (Destination) -GPTSHASTOA0201(1000K01001Q500052573)FROM MPHALANE MAIN TAXI RANK,LOAD,TURN INTO RIGHT INTO MAUNDE STREET,TURN LEFT INTO HLAHLA STREET,TURN RIGHT INTO MAREKA STREET,JOIN SEISO STREET,TURN RIGHT INTO R104, PROCEED ,DROP OFF AND LOAD,TURN LEFT INTO BOOM STREET,TURN LEFT INTO ANDRIES STREET,TURN RIGHT INTO VERMEULIN STREET,TURN LEFT INTO DU-TOIT STREET, ENTER BLOED STREET RETAIL PARK MAIN TAXI RANK.

RETURN:

FROM PRETORIA RETAIL PARK MAIN TAXI RANK, LOAD, TURN LEFT INTO BLOED STREET, TURN LEFT INTO DF MALAN ROAD, TURN RIGHT INTO R104, DROP OFF AND LOAD, PROCEED STRAIGHT, TURN LEFT INTO SEISO STREET, JOIN MAREKA STREET, TURN LEFT INTO HLAHLA STREET, TURN RIGHT MAUNDE STREET, DROP OFF AND LOAD, PROCEED INTO EXTENTION 6,7,17 DROP OFF ONLY, RETURN BACK TO MPHALANE MAIN TAXI RANK.

- 7.1.1.1 MPHALANE MAIN TAXI RANK (Origin), ATTERIDGEVILLE STATION TAXI RANK (Destination) -GPTSHASTOA0208(1000K01000JT00052592)FROM MPHALANE MAIN TAXI RANK, TURN RIGHT INTO MAUNDE STREET, TURN RIGHT INTO HLAHLA STREER, PROCEED STRAIGHT TURN LEFT INTO LETSWALO STREET, TURN LEFT INTO MADIBA STREET, DROP OFF AND LOAD, TURN RIGHT INTO MAGOMBANE STREET, TURN LEFT INTO MAUNDE STREET, TURN RIGHT INTO HLAHLA STREET, PROCEED STRIAGHT INTO MORWE STREET, TURN LEFT INTO RIGHT ENTER ATTRIDGEVILLE STATION, DROP OFF AND LOAD, RETURN BACK SAME ROUTE BACK TO MPHALANE MAIN TAXI RANK.
- 7.1.1.1 MPHALANE MAIN TAXI RANK (Origin), EXTENSION 6,7&17;RAZAVILLE;PHOMOLONG (Destination) -GPTSHASTOA0209(1000K01000GX00052593)FROM MPHALANE MAIN TAXI RANK,TURN LEFT INTO MAUNDE STREET,PROCEED,PASS PHOMOLONG SECTION,DROP OFF AND LOAD,BRAZAVILLE,SUPERMARKET DROP OFF AND LOAD,TURN LEFT INTO MASUPA STREET,TURN RIGHT INTO RAMOKGOPA STREET DROP OFF AND LOAD,TURN LEFT INTO KOMANE STREET,TURN RIGHT INTO MORWE STREET,RETURN BACK SAME ROUTE TO MPHALANE MAIN TAXI RANK.

7.1.1.1 MPHALANE MAIN TAXI RANK (Origin), PRETORIA RETAIL PARK MAIN TAXI RANK (Destination) -

GPTSHASTOA0210(1000K01001MX00052594)FROM MPHALANE MAIN TAXI RANK,TURN LEFT INTO MASUPA STREET,TURN RIGHT INTO CHURCH STREET (R104),TURN LEFT INTO DF MALAN ROAD,TURN RIGHT INTO BOOM STREET,TURN LEFT INTO MARABASTARD MAIN TAXI RANK,DROP OFF ONLY,TURN RIGHT INTO ANDRIES STREET,TURN LEFT INTO VERMEULIN STREET,TURN LEFT INTO VANDER-WALT MAIN TAXI RANK.

RETURN:

FROM WANDER- WALT MAIN TAXI RANK, LOAD, TURN LEFT INTO PROED STREET, RIGHT INTO DF MALAN ROAD, OFF-RAMP INTO T.U.T, TURN LEFT INTO VAN-DEMBERG STREET, TURN RIGHT INTO STAATSARTILLERIE STREET, TURN LEFT INTO DUPLESSI STREET, TURN LEFT INTO ALBERTINO STREET, TURN RIGHT INTO MOKEL STREET, TURN LEFT INTO SECHARACHANG STREET, TURN RIGHT INTO N4, OFFRAMP INTO ARCADIAN STREET, TURN LEFT INTO LAUTUS STREET, PROCEED TO LAUTUAS EXTENTION, TURN RIGHT JOIN R104, TURN LEFT INTO MASUPA STREET, TURN RIGHT INTO MAUNDE STREET, JOIN R511, TURN LEFT INTO R512, TURN LEFT INTO R104, PROCEED INTO BROEDERSTROOM TAXI RANK, DROP OFF AND LOAD, PROCEED AND TURN RIGHT INTO MPHALANE MAIN TAXI RANK.

1

- 1) AOGPGP0113434 2) MS MAHLANGU 5309090784083 6
- 4) LGPGP0153327 Transfer of OL

- 3) 7345 BLOCK U, MAMELODI WEST, PRETORIA, 0122 BLOEDFONTEIN TAXI ASSOCIATION
 5) 1 x 14 (Seating)
- Gazette Number: GPGTSHW 628 (20 May 2013)

- 6)
- 7.1.) Proposed List of Routes
- 7.1.1.) Minibus taxi-type service
- 7.1.1.1. DENNEBOOM STATION MAIN TAXI RANK (Origin), Makometsane/Rhenosterkop (Dr J S Moroka Rural) (Destination) -GPTSH(BTA)0501(1001MY8201MG10128310)FROM DENNEBOOM MAIN TAXI RANK, LOAD, TURN RIGHT INTO TSAMAYA ROAD, PROCEED INTO BABIANSPOORT ROAD, PASS CULLINAN ROAD, PROCEED AND ENTER R573, PROCEED INTO WAGENDRIFT, TURN RIGHT AT THE T-JUNCTIOIN, PROCEED AND TURN RIGHT INTO MOLOTO ROAD, PROCEED TO KWAMHLANGA, TURN LEFT INTO R115 BATALION ROAD, PROCEED AND PASS KLIPFONTEIN, DROP OFF AND LOAD, PROCEED TO KAMERPOORT, OFFLOAD AND LOAD, PROCEED TO DIGWALE PROCEED AND PASS DIBANGENI, PROCEED TO MAKOMETSANE DROP OFF AND LOAD, PROCEED TO BLOEDFONTEIN TAXI RANK, OFFLOAD AND LOAD.

RETURN ON THE SAME ROUTE.

7.1.1.2. BELLE OMBRE MAIN TAXI RANK (Origin), Makometsane/Rhenosterkop (Dr J S Moroka Rural) (Destination) -GPTSH(BTA)0502(1001R98201MG10128311)FROM BELLE OMBRE MAIN TAXI RANK, LOAD, TURN LEFT INTO SOUTPAN ROAD, PROCEED AND ENTER THE TRAFFIC CIRCLE, TURN LEFT INTO EASTTLANE ROAD, PROCEED AND TURN LEFT INTO BAVIANSPOORT ROAD, PROCEED INTO MOLOTO ROAD, PROCEED TO MHLANGA, TURN LEFT INTO R115 BATALION ROAD, PROCEED AND PASS KLIPFONTEIN, DROP OFF AND LOAD, PROCEED TO KAMERPOORT, OFFLOAD AND LOAD, PROCEED TO DIGWALE PROCEED AND PASS DIBANGENI, PROCEED TO MAKOMETSANE DROP OFF AND LOAD, PROCEED TO BLOEDFONTEIN MAIN TAXI RANK.

RETURN ON THE SAME ROUTE.

- 1) AOGPGP0113436 2) PM LEFIFI 7703240678088
- 4) LGPGP0138611 Transfer of OL

- 3) 3236 SECTION K, SOSHANGUVE, TSHWANE, 0122 Pretoria Mabopane Pietersburg Taxi Association
- 5) 1 x 15 (Seating)
 - Gazette Number: GPGTSHW 628 (20 May 2013)

- 6)
- 7.1.) Proposed List of Routes
- 7.1.1.) Minibus taxi-type service
- 7.1.1.1. Dairy Mall (Bosmam Str) (Origin), Pietersburg Industrial (Pietersburg) (Destination) -GPTSH(PMPTA)2701(1000L052083S10138202)FROM DAIRY MALL CENTRE TURN INTO BOSMAN STREET & RIGHT INTO SCHOEMAN STREET, TURN LEFT INTO N1 NORTH FREEWAY & PRCEED STRAIGHT, TURN LEFT INTO NABOOMSPRUIT, DRIVE THROUGH N1 TO MOKOPANE (POTGIETERSRUS). PASS MOKOPANE TOWN TO POLOKWANE ON N1 STILL. INTO GROBELAAR STREET, TURN LEFT INTO DAHL ST & RIGHT INTO EXCELSIOR ST, OFFLOAD & PROCEED ON THE SAME STREET, TURN RIGHT INTO PRESIDENT KRUGER ST TO THE RANK TO OFFLOAD. BACK ON THE SAME ROUTE TO PRETORIA & RIGHT INTO STORMVOEL RD (M8). LEFT INTO C.R. SWART HIGHWAY & TURN RIGHT INTO M5 SOUTPANBURG RD, PROCEED STRAIGHT INTO BLOED ST, TURN LEFT INTO ANDRIES ST & RJGHT INTO SCHEIDING ST, TURN RIGHT INTO BOSMAN ST & LEFT INTO THE DAIRY
- 7.1.1.2. Dairy Mall (Bosmam Str) (Origin), Fetakgomo Rural (Destination) -GPTSH(PMPTA)2709(1000L051005L10141971)BOSMAN (DAIRY MALL TAXI RANK) APPEL/GA-NKOANA FROM DAIRY MALL CENTRE INTO BOSMAN ST & RIGHT INTO SCHOEMAN ST, TURN LEFT TO N1 NORTH RIGHT TO ZAMBEZI DR LEFT TO MOLOTO RD (R573) PASS MOLOTO ,KWA-MHLANGA, KWAGGAFONTEIN,SIYABUSWA. PROCEED STRAIGHT THROUGH MARBLE HALL PROCEED INTO 1ST ST TURN RIGHT FICUSS ST PROCEED STRAIGHT ON THE GRAVEL ROAD TO APEL (GA-NKOANA) VILLAGE TAXI RANK. BACK ON THE SAME ROUTE TO PRETORIA & RIGHT INTO STORMVOEL RD (M8). LEFT INTO C.R. SWART HIGHWAY & TURN RIGHT INTO M5 SOUTPANBURG RD, PROCEED STRAIGHT INTO BLOED ST, TURN LEFT INTO ANDRIES ST & RJGHT INTO SCHEIDING ST, TURN RIGHT INTO BOSMAN ST & LEFT INTO THE DAIRY MALL CENTRE TAXI RANK. THE PURPOSE FOR DRIVING THROUGH THE STREETS IS TO OFFLOAD.

MALL CENTRE TAXI RANK. THE PURPOSE FOR DRIVING THROUGH THE STREETS IS TO OFFLOAD.

7.1.1.3. Dairy Mall (Bosmam Str) (Origin), Bushbuckridge (Bushbuckridge Rural) (Destination) -

GPTSH(PMPTA)2712(1000L0820AMP10141974)FROM DAIRY MALL CENTRE TURN LEFT INTO BOSMAN STREET AND RIGHT INTO SCHOEMAN STREET, PROCEED STRAIGHT AND PASS THE FOLLOWING TOWNS BROKONSPRUIT, WITBANK, MIDDLEBURG, BELFAST, WATERVAL BOVEN, INTO NELSPRUIT THROUGH N4 AND TURN LEFT INTO GENERAL DAN PIENAAR(R40) AND TURN RIGHT INTO ANDREW STREET AND INTO HERSHAL STREET AND PROCEED INTO ANDREW STREET AND RIGHT INTO GENERAL DAN PIENAAR (R40) INTO WHITE RIVER PROCEED INTO KRUGER PARK STREET AND TURN RIGHT INTO THEO KLEINHANS STREET AND RIGHT INTO THE TAXI RANK. OFFLOAD AND BACK TO THEO KLEINHANS STREET (R538) PROCEED STRAIGHT INTO HAZYVIEW AND THE ROAD TURNS TO R40 AND PROCEED STRAIGHT WITH R40 PASS MARITI ON THE SAME ROUTE INTO BUSHBUCKRIDGE ON THAT ROUTE AND TURN LEFT INTO MAHIA TAXI RANK. PROCEED THROUGH R40 TO ACKON HOEK OFFLOAD AND LOAD BACK.

FROM BUSHBUCKRIDGE

INTO R40 VIA THE SAME ROUTE INTO WHITE RIVER TIL MIDDLEBURG TURN RIGHT TO FONTEIN ROAD. TURN LEFT INTO R555 AND OFFLOAD. TURN LEFT INTO KERK STREET AND PROCEED ON MIDDLEBURG ROAD R555 THEN INTO VOORTREKKER ROAD TURN RIGHT INTO MAIN STREET TURN RIGHT INTO EADIE STREET INTO THE TAXI RANK. BACK ON EADIE STREET AND PROCEED ON R555 INTO N4 TO THE WEST OF PRETORIA. OFFRAM ON R25 TO THE RIGHT. TURN LEFT INTO R104 –CHRUCH STREET AND OFFLOAD INSIDE THE TAXI RANK. PROCEED WITH R104 (CHURCH STREET) THEN TURN LEFT TO N4 INTO PRETORIUS STREET. TURN RIGHT INTO VAN DER WALT STREET OFFLOAD ON THE CORNER OF BLOED STREET AND TURN LEFT INTO BLOED STREET. TURN LEFT INTO SCHUBART STREET AND LEFT INTO JACOB MARE, RIGHT INTO DAIRY MALL TAXI RANK.

ALTERNATIVE ROUTE

FROM BUSHBUCKRIDGE ON R533 AND INTO GRASKOP AND ROCKY RAPID STREET OUT ON R533. TURN LEFT INTO R36 LYDENBURG WITH VILJOEN STREET BACK INTO R36 LYDENBURG WITH VILJOEN STREET BACKINTO R36 LYDENBURG WITH VILJOEN STREET BACK INTO R36 TURN RIGHT R540 TO DULLSTROOM AND ON THE SAME ROUTE TO BELFAST IN VOORTREKKER STREET AND TURN LEFT INTO VERMOOTER STREET (R33) AND RIGHT INTO N4.

7.1.1.4. Dairy Mall (Bosmam Str) (Origin), Giyani Taxi Rank (Destination) -

GPTSH(PMPTA)2715(1000L05001EP10141977)FROM DAIRY MALL CENTRE TURN INTO BOSMAN STREET & RIGHT INTO SCHOEMAN STREET, TURN LEFT INTO N1 NORTH FREEWAY & PRCEED STRAIGHT, TURN LEFT INTO NABOOMSPRUIT, DRIVE THROUGH N1 TO MOKOPANE (POTGIETERSRUS). PASS MOKOPANE TOWN TO POLOKWANE ON N1 STILL. INTO GROBELAAR STREET, TURN LEFT INTO R81 PROCEED STRAIGHT INTO THABAMOOPO, TURN RIGHT TO R36 & LEFT TO R81. STRAIGHT TO GIYANI TOWN TURN RIGHT INTO MAIN STREET RIGHT INTO THE GIYANI TAXI RANK. BACK ON THE SAME ROUTE TO PRETORIA & RIGHT INTO STORMVOEL RD (M8). LEFT INTO C.R. SWART HIGHWAY & TURN RIGHT INTO M5 SOUTPANBURG RD, PROCEED STRAIGHTINTO BLOED ST, TURN LEFT INTO ANDRIES ST & RJGHT INTO SCHEIDING ST, TURN RIGHT INTO BOSMAN ST & LEFT INTO THE DAIRY MALL CENTRE TAXI RANK. THE PURPOSE FOR DRIVING THROUGH THE STREETS IS TO OFFLOAD.

- 1) AOGPGP0113435 2) PM LEFIFI 7703240678088
- 4 4) LGPGP0138610 Transfer of OL
- 6)

7.1.) Proposed List of Routes7.1.1.) Minibus taxi-type service

3) 3236 SECTION K, SOSHANGUVE, TSHWANE, 0122 Pretoria Mabopane Pietersburg Taxi Association

1

- 5) 1 x 15 (Seating)
- Gazette Number: GPGTSHW 628 (20 May 2013)

7.1.1.1. Johannesburg South (Origin) - GP0130(8100NK62053U10044135)BOSMAN (DAIRY MALL TAXI RANK) - MAFIKENG

- 7.1.1.2. Johannesburg South (Origin) GP0129(8100NK6204YI10044134)BOSMAN (DAIRY MALL TAXI RANK) RUSTENBURG
- 7.1.1.3. Johannesburg South (Origin) GP0123(8100NK6201YW10044129)BOSMAN (DAIRY MALL TAXI RANK) TZANEEN
- 7.1.1.4. Johannesburg South (Origin) GP0115(8100NK1205D010044125)BOSMAN (DAIRY MALL TAXI RANK) GERMISTON

- 1) AOGPGP0113093 2) BT CHEGO 7507145674088
- 3) 04964 SECTIONP, MAMELODI WEST, TSHWANE, 0122 Mamelodi Local Long Distance Taxi Association
 5) 1 x 14 (Seating)
- Gazette Number: GPGTSHW 628 (20 May 2013)

- 6)
- 7.1.) Proposed List of Routes
- 7.1.1.) Minibus taxi-type service

4) LGPGP0135486 Transfer of OL

- 7.1.1.1 DENNEBOOM STATION MAIN TAXI RANK (Origin), BELLE OMBRE MAIN TAXI RANK (Destination) -GPTSH(MALLDTA)2001(1001MY1001R900056743)FROM DENNEBOOM STATION MAIN TAXI RANK, LOAD, TURN LEFT INTO TSAMAYA ROAD, PROCEED INTO STORMVOEL ROAD, PROCEED TO WATLOO STATION, OFFLOAD AND LOAD, PROCEED TO EERSTERUS STATION, OFFLOAD AND LOAD, PROCEED TO EASTLY SHOPPING CENTER, OFFLOAD AND LOAD, PROCEED AND TURN LEFT INTO C.R SWART AVENUE, PROCEED TO KILNER PARK SHOPPING CENTER, OFFLOAD AND LOAD, PROCEED AND TURN RIGHT INTO SOUTPANSBERG ROAD, OFFLOAD AND LOAD, PROCEED TO QUEENSWOOD SHOPPING CENTER, OFFLOAD AND LOAD, PROCEED TO RIETEN DALE OLD AGE HOSPITAL, OFFLOAD AND LOAD, PROCEED STRAIGHT INTO DOCTOR SAVAGE ROAD, TURN RIGHT INTO BLOED STREET, PROCEED TO BLOED STREET TAXI RANK, OFFLOAD, PROCEED AND TURN RIGHT INTO JERUSALEM STREET, OFFLOAD, TURN RIGHT INTO BOOM STREET, OFFLOAD, PROCEED TO MARABASTAD/BELLE OMBRE MAIN TAXI RANK, OFFLOAD AND LOAD, RETURN BACK USING THE SAME ROUTE.
- 7.1.1.2. DENNEBOOM STATION MAIN TAXI RANK (Origin), BELLE OMBRE MAIN TAXI RANK (Destination) -GPTSH(MALLDTA)2001.A1(1001MY1001R900056746)FROM DENNEBOOM STATION MAIN TAXI RANK, LOAD, TURN LEFT INTO TSAMAYA ROAD, PROCEED INTO STORMVOEL ROAD, PROCEED TO WATLOO STATION, OFFLOAD AND LOAD, PROCEED TO EERSTERUS STATION, OFFLOAD AND LOAD, PROCEED TO EASTLY SHOPPING CENTER, OFFLOAD AND LOAD, PROCEED AND TURN LEFT INTO C.R SWART AVENUE, PROCEED INTO MICHEAL BRINK STREET, PROCEED TO VILLERIA, DROP OFF AN DLOAD, PROCEED TO GEZINA, DROP OFF AND LOAD, PROCEED AND TURN LEFT INTO HEVERWOERD 9TH AVENUE, DROP OFF AND LOAD, TURN RIGHT INTO DOCTOR SAVAGE ROAD, PROCEED TO HF VERWOERD HOSPITAL, DROP OFF AND LOAD, PROCEED AND TURN RIGHT INTO BLOED STREET, PROCEED TO PRINSLOO TAXI RANK, OFFLOA, PROCEED AND TURN RIGHT INTO JERUSALEM STREET, PROCEED AND TURN RIGHT INTO BOOM STREET, OFFLOAD, PROCEED TO MARABASTAD/BELLE OMBRE MAIN TAXI RANK, OFFLOAD AND LOAD,

RETURN ROUTE:

FROM MARABASTAD/BELLE OMBRE MAIN TAXI RANK, LOAD, TURN LEFT INTO BOOM STREET, TURN LEFT INTO VOORTEKKER ROAD, PROCEED AND TURN RIGHT INTO FREDERIKA STREET, OFFLOAD AND LOAD, TURN RIGHT INTO FRATES STRET, PROCEED AND TURN LEFT INTO MICHAEL BRINK STREET, OFFLOAD AND LOAD,...CONTINUE USING SAME ROUTE AS TAKEN WHEN COMING TO BELLE OMBRE, ALL THE WAY BACK TO DENNEBOOM STATIO MAIN TAXI RANK.

7.1.1.3. DENNEBOOM STATION MAIN TAXI RANK (Origin), Pretorius & Van Der Waldt (Pretorius & Van Der Waldt) (Destination) - GPTSH(MALLDTA)2002(1001MY1000L800056748)FROM DENNEBOOM STATION MAIN TAXI RANK, LOAD, TURN LEFT INTO MASAKHANE ROAD, PROCEED STRAIGHT INTO WATLOO ROAD, TURN RIGHT INTO PRETORIA STREET, PROCEED TO SILVERTON, OFFLOAD AND LOAD, PROCEED STRAIGHT INTO CHURCH STREET, OFFLOAD AND LOAD, PROCEED AND TURN RIGHT INTO VAN DER WALT STREET, OFFLOAD AND LOAD.

RETURN ROUTE:

FROM PRETORIA VAN DER WALT STREET INFORMAL TAXI, LOAD, TURN RIGHT INTO BOOM STREET, TURN RIGHT INTO PRINSLOO STREET, PROCEED AND TURN LEFT INTO CHURCH STREET,...PROCEED USING THE SAME ROUTE BACK TO DENNEBOOM STATION MAIN TAXI RANK.

7.1.1.4. DENNEBOOM STATION MAIN TAXI RANK (Origin), MAMELODI DENNEBOOM TAXI RANK (Destination) -GPTSH(MALLDTA)2003(1001MY1001KB00056749)FROM DENNEBOOM TAXI RANK LOAD AND PROCEED AND TURN RIGHT INTO TSAMAYA, PROCEED AND TURN RIGHT INTO BUFFERZONE SECTION, OFFLOAD AND LOAD, PROCEED TO IKAGENG SECTION, OFFLOAD AND LOAD, PROCEED TO EXTENTION 6, OFFLOAD AND LOAD ALL THE WAY, PROCEED TO EXTENTION 5, OFFLOAD AND LOAD.

RETURN ROUTE, FROM EXTENTION 5 TO DENNEBOOOM, FROM EXTENTION FIVE LOAD, RETURN USING THE SAME ROUTE, LOADING AND OFFLOADNG ALL THE WAY.

7.1.1.5. DENNEBOOM STATION MAIN TAXI RANK (Origin), MAMELODI DENNEBOOM TAXI RANK (Destination) -GPTSH(MALLDTA)2004(1001MY1001KB00056750)FROM DENNEBOOM TAXI RANK , LOAD AND TURN RIGHT INTO TSAMAYA ROAD , OFFLOAD AND LOAD , PROCEED TO MAHUBE VALLEY , TURN RIGHT INTO BOKAMOSO ROAD , OFFLOAD AND LOAD , PROCEED AND TURN RIGHT INTO HECTOR PETERSON STREET , OFFLOAD AND LOAD , PROCEED AND TURN LEFT INTO TSAMAYA ROAD , OFFLOADN AND LOAD ALONG THE WAY ,AND TURN LEFT INTO DENNEBOOM TAXI RANK, OFFLOAD AND LOAD.

RETURN USING SAME ROUTE

7.1.1.6. DENNEBOOM STATION MAIN TAXI RANK (Origin), MAMELODI DENNEBOOM TAXI RANK (Destination) -GPTSH(MALLDTA)2005(1001MY1001KB00056751)FROM DENNEBOOM TAXI RANK TURN RIGHT INTO TSAMAYA ROAD, PROCEED AND TURN RIGHT INTO SHILOVANE STREET, PROCEED AND TURN LEFT INTO HANS STRYDOM STREET, PROCEED AND TURN RIGHT INTO HECTOR PETERSON, PROCEED AND PASS PHASE 5 SECTION, PROCEED TO SECTION 11, OFFLOAD AND LOAD, PROCEED TO SECTION EXTENTION 22, OFFLOAD AND LOAD AFTER TRAFFIC CIRCLE MAKE A U-TURN INTO HECTOR PETERSON AND RETURN USING THE SAME ROUTE.

- 1) AOGPGP0113468 2) PH MATLHABE 5704135425082
- 4) not available New OL
- 6)

- 3) 612 JACOB STREET, GEZINA, TSHWANE, 0084 Menlyn Taxi Association
 5) 1 x 15 (Seating)
- Gazette Number: GPGTSHW 628 (20 May 2013)

- 7.1.) Proposed List of Routes
- 7.1.1.) Minibus taxi-type service
- 7.1.1.1. BELLE OMBRE STATION MAIN TAXI RANK (Origin), GASFONTEIN MAIN TAXI RANK (Destination) -GPTSHMEPTA2302(1001RA1001UI00055451)FROM BELLE-OMBRE STATION MAIN TAXI RANK, LOAD, PROCEED INTO SCHUBART STREET, TURN LEFT INTO STRUBEN STREET, PROCEED AND TURN RIGHT INTO PRINSLOO STREET SUB-RANK, PROCEED WITH PRINSLOO STREET AND TURN LEFT INTO SCHOEMAN STREET, JOIN PARK STREET, LOAD AND OFF-LOAD, TURN RIGHT INTO KIRKNNESS STREET, LOAD AND OFF-LOAD, TURN LEFT INTO LYNWOOD ROAD, LOAD AND OFF-LOAD, PROCEED WITH LYNWOOD ROAD AND TURN RIGHT INTO GLENWOOD, ROAD LOAD AND OFF-LOAD, JOIN JACQUELINE ROAD AND PROCEED TO GARSFONTEIN EXTENSION 10 TAXI RANK, DROP OFF AND LOAD.

RETURN USING SAME ROUTE.

BELLE-OMBRE STATION MAIN TAXI RANK.

- 7.1.1.2. BELLE OMBRE STATION MAIN TAXI RANK (Origin), FARIE GLEN MAIN TAXI RANK (Destination) -GPTSHMEPTA2303(1001RA1001UJ00055453)FROM BELLE-OMBRE STATION MAIN TAXI RANK, LOAD, PROCEED INTO SCHUBART STREET, TURN LEFT INTO STRUBEN STREET, PROCEED AND TURN RIGHT INTO PRINSLOO STREET SUB-RANK, PROCEED WITH PRINSLOO STREET AND TURN LEFT INTO SCHOEMAN STREET, JOIN PARK STREET, LOAD AND OFF-LOAD, TURN RIGHT INTO KIRKNNESS STREET, LOAD AND OFF-LOAD, TURN LEFT INTO LYNWOOD ROAD, LOAD AND OFF-LOAD, PROCEED WITH LYNWOOD ROAD AND TURN RIGHT INTO ATTERBURY ROAD, OFFLOAD AND LOAD, TURN LEFT INTO CLIFFENDALE ROAD, PROCEED TO OLD FARM ROAD, TURN RIGHT INTO OBERON STREET, LOAD AND OFF-LOAD, TURN LEFT INTO ATTERBURY ROAD, LOAD AND OFF-LOAD, TURN RIGHT INTO HANS STRYDOM DRIVE. PROCEED AND TURN RIGHT INTO ATTEBURY ROAD. SAME ROUTE OPPOSITE TO BELLE-OMBRE USING THE SAME ROUTE UP TO SKINNER STREET. PROCEED WITH SKINNER STREET AND TURN RIGHT INTO VAN DER WALT STREET. PROCEED AND TURN LEFT INTO BLOED STREET. PROCEED AND TURN RIGHT INTO JERUSALEM STREET. PROCEED AND TURN RIGHT INTO BLOED STREET. PROCEED AND TURN LEFT INTO JERUSALEM STREET. PROCEED AND TURN RIGHT INTO BLOED STREET. PROCEED AND TURN LEFT INTO JERUSALEM STREET. PROCEED AND TURN RIGHT INTO BLOED STREET. PROCEED AND TURN LEFT INTO
- 7.1.1.3. BELLE OMBRE STATION MAIN TAXI RANK (Origin), CONSTANTIA PARK TAXI RANK (Destination) -GPTSHMEPTA2304(1001RA1001UK00055454)FROM BELLE-OMBRE STATION MAIN TAXI RANK, LOAD, PROCEED INTO SCHUBART STREET, TURN LEFT INTO STRUBEN STREET, PROCEED AND TURN RIGHT INTO TO PRINSLOO STREET SUB-RANK, PROCEED WITH PRINSLOO STREET, TURN LEFT INTO RISSIK STREET, LOAD AND OFF-LOAD, PROCEED WITH RISSIK STREET INTO WALKER STREET, LOAD AND OFF-LOAD, PROCEED TO CHARLES STREET, TURN RIGHT INTO FERHESEN STREET, LOAD AND OFF-LOAD AT BROOKLYN SQUARE, JOIN WATERKLOOF ROAD AND TURN LEFT INTO ALBERT STREET, TURN RIGHT INTO DELY ROAD, LOAD AND OFF-LOAD, PROCEED TO LOIS STREET AND TURN LEFT INTO ROSSLYN STREET, LOAD AND OFF-LOAD, TURN RIGHT AT GEN-LOUIS BOTHA DRIVE, TURN LEFT INTO ROSSLYN STREET, LOAD AND OFF-LOAD, TURN LEFT INTO GARSFONTEIN ROAD, PROCEED TO DELY ROAD, ENTER CONSTANTIA PARK TAXI RANK, OFFLOAD AND LOAD,

FOLLOW THE SAME ROUTE BACK TO BELLE-OMBRE VIA VAN DER WALT STREET, TURN LEFT INTO BLOED STREET, PROCEED AND JOIN JERUSALEM STREET. PROCEED AND TURN RIGHT INTO BOOM STREET. TURN LEFT INTO POTGIETER STREET, PROCEED INTO BELLE OMBRE STATION MAIN TAXI RANK.

7.1.1.4. BELLE OMBRE STATION MAIN TAXI RANK (Origin), MORELETA PARK TAXI RANK (Destination) -GPTSHMEPTA2305(1001RA1001UL00055456)FROM BELLE-OMBRE STATION MAIN TAXI RANK, LOAD, JOIN SCHUBART STREET, TURN LEFT INTO STRUBEN STREET, PROCEED AND TURN RIGHT INTO TO PRINSLOO STREET SUB-RANK, PROCEED AND TURN LEFT INTO RISSIK STREET, LOAD AND OFF-LOAD PROCEED TO WALKER STREET, LOAD AND OFF-LOAD, PROCEED TO CHARLES STREET, LOAD AND OFF-LOAD, TURN RIGHT INTO ATTERBURY ROAD, LOAD AND OFF-LOAD AT MENLYN CENTRE, TURN RIGHT INTO LOIS STREET, TURN LEFT INTO GARSFONTEIN ROAD, LOAD AND OFF-LOAD, TURN RIGHT INTO RUBENSTEIN ROAD, LOAD AND OFF-LOAD, TURN LEFT INTO WEKKER STREET, LOAD AND OFF-LOAD, TURN RIGHT INTO JACQUES STREET, TURN LEFT INTO RUBENSTEIN ROAD, LOAD AND OFF-LOAD, TURN LEFT INTO HANS STRYDOM STREET, TURN LEFT INTO RUBENSTEIN ROAD, LOAD AND OFF-LOAD, TURN LEFT INTO GARSFONTEIN ROAD, LOAD AND OFF-LOAD, TURN LEFT INTO RUBENSTEIN ROAD, LOAD AND OFF-LOAD, TURN LEFT INTO GARSFONTEIN ROAD, LOAD AND OFF-LOAD, TURN LEFT INTO RUBENSTEIN ROAD, LOAD AND OFF-LOAD, TURN LEFT INTO GARSFONTEIN ROAD, LOAD AND OFF-LOAD, TURN LEFT INTO RUBENSTEIN ROAD, LOAD AND OFF-LOAD, TURN LEFT INTO GARSFONTEIN ROAD, LOAD AND OFF-LOAD, TURN LEFT INTO GARSFONTEIN ROAD, LOAD AND OFF-LOAD, TURN LEFT INTO GARSFONTEIN ROAD, TURN RIGHT INTO LOIS STREET, PROCEED INTO GARSFONTEIN ROAD TO MOOIKLOOF RIDGE, LOAD AND OFF-LOAD. 7.1.1.5. BELLE OMBRE MAIN TAXI RANK (Origin), WILLOWS SHOPPING COMPLEX INFORMAL TAXI RANK (Destination) -GPTSH(MEPTA)2301(1001R91001R300058565)FROM BELLE OMBRE STATION MAINTAXI RANK, LOAD; PROCEED INTO PRINSLOO STREET SUB-RANK, PROCEED WITH PRINSLOO STREET, TURN LEFT INTO SCHOEMAN STREET, JOIN PARK STREET, LOAD AND OFF-LOAD, PROCEED WITH PARK STREET INTO BURNETT STREET OR TURN RIGHT INTO KIRKNESS STREET, LOAD AND OFF-LOAD, TURN LEFT INTO LYNWOOD STREET, LOAD AND OFF-LOAD, PROCEED WITH LYNWOOD ROAD, TURN RIGHT INTO SIMON VERMOOTEN STREET, TURN RIGHT INTO ROSSOUW STREET OR PROCEED STRAIGHT WITH LYNWOOD ROAD TO WAPADRAND.

THE SAME ROUTE BACK TO BELLE-OMBRE. USING SKINNER STREET, TURN RIGHT INTO VAN DER WALT STREET. PROCEED AND TURN LEFT INTO BLOED STREET. PROCEED INTO JERUSALEM STREET. TURN RIGHT INTO BOOM STREET AND TURN LEFT INTO POTGIETER STREET; PROCEED INTO BELLE-OMBRE STATION MAIN TAXI RANK.

- 1) AOGPGP0113471 2) J SELEMELA 7809235912083 7
- 3) 2442 TEMBA, TSHWANE, PRETORIA, 0407 GAMOKONE STINKWATER HAMMANSKRAAL TAXI ASSOCIATION.
 5) 1 x 15 (Seating)

Gazette Number: GPGTSHW 628 (20 May 2013)

- 4) LGPGP0154867 Amendment of Route
- 6)
- 7.1.) Proposed List of Routes
- 7.1.1.) Minibus taxi-type service
- 7.1.1.1. BLOED STREET TAXI RANK (Origin), STINKWATER (Destination) -

GPTSHGSHTA1203(10010510017500054683)FROM BLOED STREET MAIN TAXI RANK,LOAD, PROCEED AND TURN RIGHT INTO PAUL KRUGER STREET, OFFLOAD AND LOAD, PROCEED TO WONDERBOOM, OFFLOAD AND LOAD, PROCEED INTO ONDERSTEPOORT, INTO LEFT INTO ROSSLYN ROAD, TURN RIGHT INTO ROSSLYN ROAD, OFFLOAD AND LOAD, TURN RIGHT INTO SOUTPAN ROAD,PROCEED TO BLOCK R, OFFLOAD AND LOAD, TURN RIGHT INTO KUDUBE ROAD, OFFLOAD AND LOAD, PROCEED TO BLOCK T, OFFLOAD AND LOAD, PROCEED TO F4, PROCEED TO EERSTERUS, OFFLOAD AND LOAD, PROCEED TO MOGOGELO, OFFLOAD AND LOAD, PROCEED TO STINKWATER, OFFLOAD AND LOAD, PROCEED TO REFENTSE RDP SETLEMENT, OFFLOAD AND LOAD, PROCEED TO DILOPYE SUURMAN SKAMPANENG, OFF LOAD AND LOAD, PROCEED TO KANANA OFFLAOD AND LAOD.

RETURN BACK THE SAME WAY TO BLOED STREET MAIN TAXI I RANK.

7.1.1.2. SOUTPAN MAIN TAXI RANK (Origin), TEMBA MAGISTRATE COURT TAXI RANK (Destination) -GPTSH(GSHTA)1204(1001T71001T600054325)FROM SOUTPAN TAXI RANK,LOAD, PROCEED TO SOUTPAN ROAD, PROCEED STRAIGHT TO MOTLE,OFFLOAD AND LOAD, PROCEED TO MOGOGELE,OFFLOAD AND LOAD, PROCEEDAND TURN LEFT INTO STINKWATER,OFFLOAD AND LAOD, PROCEED TO DILOPYE,OFFLOAD AND LAOD, PROCEED TO SUURMAN,OFFLOAD AND LOAD, PROCEED TO SEKAMPANENG,OFFLOAD AND LOAD, PROCEED TO TEMBA MAGISTRATE COURT, OFFLOAD AND LOAD.

RETURN THE SAME ROUTE.

7.1.1.3. KOPANONG TAXI RANK (Origin), MABOPANE STATION MAIN TAXI RANK (Destination) -GPTSH(GSHTA)1205(1001T81001T900054324)FROM KOPANONG TAXI RANK, LOAD, PROCEED AND TURN LEFT INTO R101, TURN LEFT INTO KUDUBE ROAD, PROCEED TO KANAKA, OFFLOAD AND LOAD, PROCEED TO SEKAMPANENG, DROP OFF AND LOAD, PROCEED TO SUURMAN, DROP OFF AND LOAD, PROCEED TO DILOPYE DROP OFF AND LOAD, PROCEED TO STINKWATER, DROP OFF AND LOAD, PROCEED TO EESTERUS DROP OFF AND LOAD, PROCEED TO F4 DROP OFF AND LOAD PROCEED TO MABOPANE TAXI RANK DROP OFF AND LOAD RETURN BACK THE SAME ROUTE

7.1.1.4. BAZAAR MAIN TAXI RANK (Origin), MAKAPANSTAD MAIN TAXI RANK (Destination) -GPTSH(GSHTA)1202(1001TA1001T400054323)FROM BAZAAR TAXI RANK,LOAD, PROCEED TO SEVENTH STREET,PROCEED AND TURN LEFT INTO BOOM STREET,PROCEED AND TURN LEFT INTO PAUL KRUGER STREET, PROCEED TO WONDERBOOM, OFFLOAD AND LOAD, PROCEED AND TURN LEFT INTO ROSSLYN ROAD, TURN RIGHT INTO SOUTPAN ROAD,OFFLOAD AND LOAD, PROCEED TO BLOCK R,OFFLOAD AND LOAD,PROCEED TO BLOCK V,OFFLOAD AND LOAD, PROCEED TO MOTLE, OFFLOAD AND LOAD, PROCEED TO SWARTDAM, OFFLOAD AND LOAD, PROCEED TO MAKAPANSTAD TAXI RANK, OFFLOAD AND LOAD.

RETURN BACK THE SAME ROUTE TO BAZAAR.

7.1.1.5. MARABASTAD MAIN TAXI RANK (Origin), HAMMANSKRAAL/(TEMBA CITY) MAIN TAXI RANK (Destination) -GPTSHGSHTA1201(1001IF1001MW00052375)FROM MARABASTAD TAXI RANK, LOAD, PROCEED TO SEVENTH STREET, TURN RIGHT INTO BLOED STREET, TURN RIGHTI INTO D.F. MALAN STREET, PROCEED AND TURN LEFT INTO PAULKRUGER STREET TURN RIGHT INTO (ROSSLYN ROAD) R101, PROCEED AND TURN LEFT TO HAMMANSKRAAL ROAD, OFFLOAD, , , PROCEED AND TURN LEFT INTO KUDUBE ROAD, PROCEED AND TURN RIGHT INTO JUBILEE ROAD, OFFLOAD, PROCEED TO TEMBA CITY SHOPPING CENTRE TEMPORARY ALLOCATED RANK, OFFLOAD, RETURN BACK TO JUBILEE ROAD AND TURN LEFT INTO KUDUBE ROAD, PROCEED AND TURN RIGHT INTO R101, PASS HAMMANSKRAAL TAXI RANK, PROCEED WITH R101 UNTIL ROSSLYN ROAD, OFFLOAD AND LOAD, PROCEED AND TURN LEFT INTO PAUL KRUGER STREET, OFFLOAD AND LOAD, PROCEED TO WONDERBOOM OFFLOAD AND LOAD, PROCEED AND TURN RIGHT INTO D.F MALAN STREET, OFFLOAD AND LAOD, TURN LEFT INTO BOOM STREET, OFFLOAD, PROCEED AND TURN RIGHT INTO SCHURBART STREET, OFFLOOD, PROCEED AND TURN LEFT INTO VERMULEN STREET, OFFLOAD, PROCEED AND TURN LEFT INTO BEATRIX STREET, OFFLOAD, TURN LEFT INTO PROES STREET, PROCEED AND TURN RIGHT INTO DU TOIT STREET, PROCEED AND TURN LEFT INTO BLOED STREET, PROCEED AND TURN RIGHT INTO VADERWALDT STREET, PROCEED AND ENTER BLOED STREET TAXI RANK, OFFLOAD AND LOAD. NO LOADING OF PASSENGERS ON RETURN TRIP AT HAMMANSKRAAL TAXI RANK AND ON THE ROUTE IN 1

HAMMANSKRAAL.

- 7.1.1.6. HAMMANSKRAAL MAIN TAXI RANK (Origin), Thabazimbi (Thabazimbi) (Destination) -GPTSH(GSHTA)1208-INP(1001N15201JO10175864)FROM HAMMANSKRAAL TAXI RANK TO R101, PROCEED TURN LEFT AT BONACORD, PROCEED TURN RIGHT TO N4 ROAD PROCEED, TURN LEFT TO ROSLYN R566, TURN LEFT AGAIN, PROCEED ROSLYN, PROCEED STRAIGHT TO DE WILDT SETTLEMENT LOAD AND OFF LOAD, PROCEED TO BRITS AND TURN RIGHT AT R512, HENDRICVERVOED AVENUE, TURN RIGHT AT CROCODILE STREET TO BRITS TAXI RANK, LOAD AND OFF LOAD, RETURN SAME ROAD TO R566 PROCEED, TURN LEFT TO N4 ROAD PROCEED, OFF RAMP AT SUN CITY ROAD, PROCEED, TURN RIGHT TO MAJAKANENG ROAD, PROCEED AND TURN RIGHT AT FOUR WAY STOP, JOIN NORTHEM ROAD, PROCEED TILL NORTHEM TAXI RANK, LOAD AND OFF LOAD, RETURN SAME ROADS LOAD AND OFF LOAD, PROCEED TO THABAZIMBI TAXI RANK, LOAD AND OFF LOAD. RETURN SAME ROADS LOAD AND OFF LOAD.
- 7.1.1.7. MARABASTAD MAIN TAXI RANK (Origin), Umtata Main Rank (Destination) -GPTSH(GSHTA)1207-INP(1001IF30014B10175863)FROM MARABASTAD BAZAAR TAXI RANK LOAD, TURN LEFT TO SEVENTH STREET, TURN LEFT INTO BOOM STREET, TURN RIGHT TO SCHUBART STREET, TURN LEFT TO SKINNER STREET, TURN RIGHT TO PAUL KRUGER STREET, TURN RIGHT TO SCHUBART STREET, PROCEED TO BOSMAN STREET, TURN LEFT TO JACOB MARIE LOAD AT BOSMAN STATION TAXI RANK, PROCEED ON JACOB MARIE AND TURN LEFT TO NI, PROCEED TO M1 SOUTH AND PROCEED TO JOIN N1. TOWARDS JOHANNESBURG, TAKE THE EXIT TOWARDS EASTERN BYPASS/N3, KEEP LEFT TOWARDS N3 EAST AND JOIN N3 EAST TOWARDS HEIDELBURG/DURBAN/ N17 SPRINGS, PROCEED STRAIGHT AND PASS HEIDELBERG, VILLIERS, WARDEN, HARRISMITH, ESCOURT, MOOI RIVER, HOWICK, PROCEED STRAIGHT AND TURN RIGHT INTO CITY STREET AT PETERMARITZBURG, PROCEED AND TURN LEFT INTO CHURCH STREET, PROCEED AND TURN RIGHT INTO R56, PROCEED STRAIGHT PASS RICHMOND, IXOPO, UMZIMKHULU DROP OFF AND PROCEED STRAIGHT TO KOKSATAD DROP OFF, PROCEED TO MATATIELE DROP OFF AND RETURN TO KOKSTAD PROCEED AND JOIN N2 TOWARDS MT AYLIFF DROP OFF, MT FRERE DROP OFF, QUMBU DROP OFF, TSOLO DROP OFF PROCEED STRAIGHT INTO MADEIRA STREET, TURN LEFT INTO EAGLE STREET TEMPORALY ALLOCATED TAXI RANK, LOAD AND RETURN THE SAME ROUTE.
- 7.1.1.8. MARABASTAD MAIN TAXI RANK (Origin), Newcastle Taxi Rank (Destination) -GPTSH(GSHTA)1206-INP(1001IF20018Z10175862)FROM MARABASTAD BAZAAR TAXI RANK LOAD, TURN LEFT TO SEVENTH STREET, TURN LEFT INTO BOOM STREET, TURN RIGHT TO SCHUBART STREET, TURN LEFT TO SKINNER STREET, TURN RIGHT TO PAUL KRUGER STREET, TURN RIGHT TO SCHUBART STREET, PROCEED TO BOSMAN STREET, TURN LEFT TO JACOB MARIE LOAD AT BOSMAN STATION TAXI RANK, PROCEED ON JACOB MARIE AND TURN LEFT TO N1, PROCEED TO M1 SOUTH AND PROCEED TO N1, ,TURN LEFT INTO M2 EAST,TURN LEFT INTO N3, PROCEED AND TURN LEFT INTO R26 IN VILLIERS,TURN RIGHT INTO R103,PROCEED AND TURN LEFT INTO R543,TURN RIGHT INTO NEWCASTLE ROAD,PROCEED AND TURN RIGHT INTO VOLKRUST ROAD,TURN RIGHT INTO MURCHISON STREET,TURN RIGHT INTO VOORTREKKER ROAD, PROCEED AND ENTER NEWCASTLE MAIN TAXI RANK,DROP OFF AND LOAD, RETURN BACK USING THE SAME ROUTE
- 7.1.1.9. MARABASTAD MAIN TAXI RANK (Origin), Umtata Main Rank (Destination) -GPTSH(GSHTA)1207A(1001IF30014B10178613)FROM MARABASTAD BAZAAR TAXI RANK LOAD, TURN LEFT TO SEVENTH STREET, TURN LEFT INTO BOOM STREET, TURN RIGHT TO SCHUBART STREET, TURN LEFT TO SKINNER STREET, TURN RIGHT TO PAUL KRUGER STREET, TURN RIGHT TO SCHUBART STREET, PROCEED TO BOSMAN STREET, TURN LEFT TO JACOB MARIE LOAD AT BOSMAN STATION TAXI RANK, PROCEED ON JACOB MARIE AND TURN LEFT TO N1, PROCEED TO M1 SOUTH AND PROCEED TO JOIN N1. PROCEED AND PASS KROONSTAD, VENTERSBURG, WELKOM, PROCCED TO WYNBURG, PROCEED TO BLOEMFONTEIN, OFFRAMP AND JOIN N6, PROCEED TO RIEDERSBURG DROP OFF, PROCEED AND PASS SMITHFIELD, ROUXVILLE, ALIWAL NORTH DROP OFF ALL THE WAY, PROCEED AND TURN LEFT INTO R56, PROCEED TO LADYGREY, BARKLEY EAST PROCEED TO ELLIOT OFF RAMP ALL THE WAY, PROCEED TO ENGCOBO, TURN LEFT INTO R61, TURN RIGHT INTO MADEIRA STREET, TURN LEFT INTO EAGLE STREET TEMPORARY ALLOCATED TAXI RANK, OFFLOAD AND LOAD. RETURN BACK THE SAME ROUTE.
- 7.1.1.1 MARABASTAD MAIN TAXI RANK (Origin), Moria City (Polokwane Rural) (Destination) -GPTSH(GSHTA)1208A(1001IF520AI810178617)FROM MARABASTAD TAXI RANK LOAD, PROCEED AND TURN LEFT INTO SENTH STREET, TURN LEFT TO BOOM STREET, PROCEED AND TURN LEFT INTO PAUL KRUGER STREET, TURN RIGHT INTO ROSSLYN ROAD, TURN LEFT INTO R101, PROCEED AND TURN LEFT INTO HAMMANSKRAAL TAXI RANK, LOAD AND OFFLOAD, PROCEED TO JOIN N1 NORTH, PROCEED TO MOKOPANE TAXI RANK OFFLOAD, PROCEED AND JOIN N1 AGAIN TO POLOKWANE, OFFRAMP INTO GROBLER STREET, PROCEED STRAIGHT TO MORIA CITY AND RETURN BACK THE SAME ROUTE
- 7.1.1.1 MARABASTAD MAIN TAXI RANK (Origin), Postmasburg Taxi Rank (Destination) -GPTSH(GSHTA)1289INP(1001IF9001DM10181013)FROM MARABASTAD TAXI RANK, LOAD, PROCEED TO SEVENTH STREET, TURN RIGHT INTO BLOED STREET, TURN RIGHTI INTO N1, TURN LEFT INTO N14 PROCEED STRAIGHT AND TURN RIGHT INTO KRUGERSDORP TO VENTERSDORP (N.WEST)PROCEED WITH N14 TO OLIFANTSHOEK, PROCEED STRAGHT TO POSTMASBURG TAXI RANK. ALTINATIVE ROUTE: FROM N1 TURN LEFT INTO N12, PROCEED AND OFFRAMP INTO R54, PROCEED TO

2

BLOEMHOFF, PROCEED STRAIGHT TO WARRENTON, PROCEED AND TURN RIGHT INTO R374 TO BAKLY WEST, TURN RIGHT INTO R31 TO KURUMAN, PROCEED TO POSTMASBURG TAXI RANK OFF-LOAD AND LOAD, RETURN BACK THE SAME ROUTE. No. Route Description Route Name National Route Code Board Route Code Route Nodes Printed

- 7.2.) Current List of Routes
- 7.2.1.) Minibus taxi-type service
- 7.2.1.1. MARABASTAD MAIN TAXI RANK (Origin), HAMMANSKRAAL/(TEMBA CITY) MAIN TAXI RANK (Destination) -GPTSHGSHTA1201(1001IF1001MW00052375)FROM MARABASTAD TAXI RANK, LOAD, PROCEED TO SEVENTH STREET, TURN RIGHT INTO BLOED STREET, TURN RIGHTI INTO D.F. MALAN STREET, PROCEED AND TURN LEFT INTO PAULKRUGER STREET TURN RIGHT INTO (ROSSLYN ROAD) R101, PROCEED AND TURN LEFT TO HAMMANSKRAAL ROAD, OFFLOAD, , , PROCEED AND TURN LEFT INTO KUDUBE ROAD, PROCEED AND TURN RIGHT INTO JUBILEE ROAD, OFFLOAD, PROCEED TO TEMBA CITY SHOPPING CENTRE TEMPORARY ALLOCATED RANK, OFFLOAD, RETURN BACK TO JUBILEE ROAD AND TURN LEFT INTO KUDUBE ROAD PROCEED AND TURN RIGHT INTO R101, PASS HAMMANSKRAAL TAXI RANK, PROCEED WITH R101 UNTIL ROSSLYN ROAD, OFFLOAD AND LOAD, PROCEED AND TURN LEFT INTO PAUL KRUGER STREET, OFFLOAD AND LOAD, PROCEED TO WONDERBOOM OFFLOAD AND LOAD, PROCEED AND TURN RIGHT INTO D.F MALAN STREET, OFFLOAD AND LAOD, TURN LEFT INTO BOOM STREET, OFFLOAD, PROCEED AND TURN RIGHT INTO SCHURBART STREET, OFFLOAD, PROCEED AND TURN LEFT INTO VERMULEN STREET, OFFLOAD, PROCEED AND TURN LEFT INTO BEATRIX STREET, OFFLOAD, TURN LEFT INTO PROES STREET, PROCEED AND TURN RIGHT INTO DU TOIT STREET, PROCEED AND TURN LEFT INTO BLOED STREET, PROCEED AND TURN RIGHT INTO VADERWALDT STREET, PROCEED AND ENTER BLOED STREET TAXI RANK, OFFLOAD AND LOAD. NO LOADING OF PASSENGERS ON RETURN TRIP AT HAMMANSKRAAL TAXI RANK AND ON THE ROUTE IN HAMMANSKRAAL.
- 7.2.1.2. BAZAAR MAIN TAXI RANK (Origin), MAKAPANSTAD MAIN TAXI RANK (Destination) -GPTSH(GSHTA)1202(1001TA1001T400054323)FROM BAZAAR TAXI RANK,LOAD, PROCEED TO SEVENTH STREET,PROCEED AND TURN LEFT INTO BOOM STREET,PROCEED AND TURN LEFT INTO PAUL KRUGER STREET, PROCEED TO WONDERBOOM, OFFLOAD AND LOAD, PROCEED AND TURN LEFT INTO ROSSLYN ROAD, TURN RIGHT INTO SOUTPAN ROAD,OFFLOAD AND LOAD, PROCEED TO BLOCK R,OFFLOAD AND LOAD,PROCEED TO BLOCK V,OFFLOAD AND LOAD, PROCEED TO MOTLE, OFFLOAD AND LOAD, PROCEED TO SWARTDAM, OFFLOAD AND LOAD, PROCEED TO MAKAPANSTAD TAXI RANK, OFFLOAD AND LOAD.

RETURN BACK THE SAME ROUTE TO BAZAAR.

- 7.2.1.3. KOPANONG TAXI RANK (Origin), MABOPANE STATION MAIN TAXI RANK (Destination) -GPTSH(GSHTA)1205(1001T81001T900054324)FROM KOPANONG TAXI RANK, LOAD, PROCEED AND TURN LEFT INTO R101, TURN LEFT INTO KUDUBE ROAD, PROCEED TO KANAKA, OFFLOAD AND LOAD, PROCEED TO SEKAMPANENG, DROP OFF AND LOAD, PROCEED TO SUURMAN, DROP OFF AND LOAD, PROCEED TO DILOPYE DROP OFF AND LOAD, PROCEED TO STINKWATER ,DROP OFF AND LOAD, PROCEED TO EESTERUS DROP OFF AND LOAD, PROCEED TO F4 DROP OFF AND LOAD PROCEED TO MABOPANE TAXI RANK DROP OFF AND LOAD RETURN BACK THE SAME ROUTE
- 7.2.1.4. SOUTPAN MAIN TAXI RANK (Origin), TEMBA MAGISTRATE COURT TAXI RANK (Destination) -GPTSH(GSHTA)1204(1001T71001T600054325)FROM SOUTPAN TAXI RANK,LOAD, PROCEED TO SOUTPAN ROAD, PROCEED STRAIGHT TO MOTLE,OFFLOAD AND LOAD, PROCEED TO MOGOGELE,OFFLOAD AND LOAD, PROCEEDAND TURN LEFT INTO STINKWATER,OFFLOAD AND LAOD, PROCEED TO DILOPYE,OFFLOAD AND LAOD, PROCEED TO SUURMAN,OFFLOAD AND LOAD, PROCEED TO SEKAMPANENG,OFFLOAD AND LOAD, PROCEED TO TEMBA MAGISTRATE COURT, OFFLOAD AND LOAD.

RETURN THE SAME ROUTE.

7.2.1.5. BLOED STREET TAXI RANK (Origin), STINKWATER (Destination) -GPTSHGSHTA1203(1001O51001T500054683)FROM BLOED STREET MAIN TAXI RANK,LOAD, PROCEED AND TURN RIGHT INTO PAUL KRUGER STREET, OFFLOAD AND LOAD, PROCEED TO WONDERBOOM, OFFLOAD AND LOAD, PROCEED INTO ONDERSTEPOORT, INTO LEFT INTO ROSSLYN ROAD, TURN RIGHT INTO ROSSLYN ROAD, OFFLOAD AND LOAD, TURN RIGHT INTO SOUTPAN ROAD,PROCEED TO BLOCK R, OFFLOAD AND LOAD, TURN RIGHT INTO KUDUBE ROAD, OFFLOAD AND LOAD, PROCEED TO BLOCK T, OFFLOAD AND LOAD, TURN RIGHT INTO KUDUBE ROAD, OFFLOAD AND LOAD, PROCEED TO BLOCK T, OFFLOAD AND LOAD, PROCEED TO F4, PROCEED TO EERSTERUS, OFFLOAD AND LOAD, PROCEED TO MOGOGELO, OFFLOAD AND LOAD, PROCEED TO STINKWATER, OFFLOAD AND LOAD, PROCEED TO REFENTSE RDP SETLEMENT, OFFLOAD AND LOAD, PROCEED TO DILOPYE SUURMAN SKAMPANENG, OFF LOAD AND LOAD,

4

PROCEED TO KANANA OFFLAOD AND LAOD.

RETURN BACK THE SAME WAY TO BLOED STREET MAIN TAXI I RANK.

- 1) AOGPGP0113463 2) MT RIVOMBO 6804075962083 6
- 4) LGPGP0137800 Transfer of OL

- 3) 99 HLAKANI, LOTUS GARDENS, PRETORIA, 0008 Atteridgeville Saulsville Taxi Owners Association
 5) 1 x 14 (Seating)
- Gazette Number: GPGTSHW 628 (20 May 2013)

- 6)
- 7.1.) Proposed List of Routes
- 7.1.1.) Minibus taxi-type service
- 7.1.1.1. ATTERIDGEVILLE MPHALANE MAIN TAXI RANK (Origin), SAUSVILLE STATION MAIN TAXI RANK (Destination) -GPTSHASTOA0205(1000JT1000K100052583)FROM ATTRIDGEVILLE MAIN TAXI RANK,LOAD,TURN LEFT INTO MAUNDE STREET,TURN RIGHT INTO MASUPA STREET,PROCEED STRAIGHT,PASS SAULSVILLE STATION,DROP OFF AND LOAD,TURN RIGHT INTO SEKHU STREET,DROP OFF AND LOAD,TURN RIGHT INTO MAUNDE STREET,ENTRE MPHALANE MAIN TAXI RANK.RETURN BACK USING THE SAME ROUTE
- 7.1.1.2. MPHALANE MAIN TAXI RANK (Origin), ISCOR MAIN TAXI RANK (Destination) -GPTSHASTOA0204(1000K01000K900052581)FROM MPHALANE MAIN TAXI RANK, TURN RIGHT INTO MAUNDE STREET, PROCEED STRAIGHT TURN LEFT INTO SEKHU STREET, TURN RIGHT INTO MORWE STREET, TURN LEFT INTO TLOU STREET, TURN RIGHT INTO R104, TURN LEFT INTO CITRON STREET, TURN LEFT INTO MAKHOSONKE STREET, TURN LEFT INTO RUTH FIRST, JOIN CITRON STREET, TURN LEFT INTO TLOU STREET, PROCEED STRAIGHT INTO NORWE STREET, TURN LEFT INTO SEKHU STREET, TURN RIGHT INTO MAUNDE STREET, PROCEED STRAIGHT INTO ISCOR MAIN TAXI RANK, RETURN SAME ROUTE
- 7.1.1.3. ATTERIDGEVILLE MPHALANE MAIN TAXI RANK (Origin), LAUDIUM MAIN TAXI RANK (Destination) -GPTSHASTOA0203(1000JT1001QF00052576)FROM MPHALANE MAIN TAXI RANK,LOAD,TURN RIGHT INTO MAUNDE STREET,PROCEED STRAIGHT INTO ISCOR TAXI RANK DROP ONLY,ALONG THE ROUTE OF DROP OFF AND LOAD,TURN LEFT INTO KWAGA ROAD,TURN RIGHT INTO TRANSORANGE STREET,DROP OFF AND LOAD,TURN LEFT INTO KWAGA ROAD,TURN RIGHT INTO JEWEL STREET,TURN RIGHT INTO TANGERINE STREET,PROCEED STRAIGHT TO 9TH STREET,ENTER LAUDIUM MAIN TAXI RANK.

RETURN:

FROM LAUDIUM MAIN TAXI RANK,LOAD,TURN LEFT INTO JEWEL STREET,PROCEED AND TURN LEFT INTO KWAGA ROAD,TURN LEFT INTO ISCOR TAXI RANK DROP OFF AND LOAD,TURN RIGHT INTO MAUNDE STREET,DROP OFF ONLY,PROCEED AND DROP OFF INTO BRAZAVILLE,EXTENTION 6,DROP OFF ONLY,EXTERNTION 17, PHOMOLONG DROP OFF ONLY,JOIN MAUNDE STREET, ENTER MPHALANE MAIN TAXI RANK.

7.1.1.4. MPHALANE MAIN TAXI RANK (Origin), VANDERWALT STREET TAXI RANK (Destination) -GPTSHASTOA0202(1000K01000LC00052575)FROM MPHALANE MAIN TAXI RANK,LOAD,TURN RIGHT INTO MAUNDE STREET,TURN LEFT INTO KWAGGA ROAD,TURN RIGHT INTO SOUTER STREET,DROP OFF AND LOAD,JOIN SCHUMAN STREET,DROP OFF ONLY,PROCEED ,TURN LEFT INTO DU-TOIT STREET,DROP OFF,TURN LEFT INTO PRETORIUS STREET,TURN RIGHT INTO WANDER-WALT STREET, WANDER WALT TAXI RANK.

RETURN:

FROM WANDER- WALT MAIN TAXI RANK, LOAD, TURN LEFT INTO PROES STREET, TURN LEFT INTO SCHURBAT STREET, TURN RIGHT INTO SKINNNER STREET, JOIN MICHEL STREET, DROP OFF AND LOAD, TURN LEFT INTO KWAGGA ROAD, DROP OFF AND LOAD, TURN RIHGT INTO MAUNDE STREET, ENTER MPHALANE MAIN TAXI RANK.

ALTERNATIVE RETURN:

FROM WANDER- WALT MAIN TAXI RANK,LOAD,TURN LEFT INTO PROES STREET,RIGHT INTO DF MALAN ROAD TURN LEFT INTO VOM-HAGEN STREET,JOIN N4 PROCEED INTO KWAGGA PLAZAAR,OFF-RAMP AND JOIN ACADIAN STREET,PROCEED INTO KALAFONG HOSPITAL ,DROP OFF ONLY,TURN RIGHT INTO MORWE STREET,TURN LEFT INTO KOMANE STREET,TURN RIGHT INTO RAMUSHU STREET,DROP OFF ONLY,TURN LEFT INTO SEKHU STREET,TURN RIGHT INTO RAMOKGOPA STREET,ENTER MPHALANE MAIN TAXI RANK.

7.1.1.5. MPHALANE MAIN TAXI RANK (Origin), BLOED STREET RETAIL PARK MAIN TAXI RANK (Destination) -GPTSHASTOA0201A1(1000K01001Q500052574)ALTERNATIVE:A1 FROM MPHALANE MAIN TAXI RANK,LOAD,TURN RIGHT INTO R104,TURN LEFT INTO PAND ROAD,DROP OFF AND LOAD,PROCEED TO LUITUS TURN RIGHT INTO ARCADIAN,OFFRAMP INTO N4 TO KWAGAA PLAZA,JOIN

AND LOAD, PROCEED TO LUITUS TURN RIGHT INTO ARCADIAN, OFFRAMP INTO N4 TO KWAGAA PLAZA, JOIN VOM HAGEN STREET, TURN RIGHT DF MALN, TURN LEFT INTO STRUBEN STREET, TURN RIGHT INTO SHURBAT STREET, TURN LEFT INTO VERMEULIN STREET, TURN LEFT INTO DU-TOIT STREET, ENTER BLOED STREET RETAIL PARK MAIN TAXI RANK.

RETURN: FROM PRETORIA RETAIL PARK MAIN TAXI RANK,LOAD,TURN LEFT INTO BLOED STREET,TURN LEFT INTO DF

MALAN ROAD, TURN LEFT INTO VOM-HAGEN STREET, JOIN N4, OFF-RAMP JOIN ARCADIAN STREET, PROCEED TURN LEFT INTO LAUTUS STREET, PASS LUITUS SECTION JOIN R104, DROP OFF, TURN LEFT INTO MASUPA STREET, ENTRE MPHALANE MAIN TAXI RANK.

7.1.1.6. MPHALANE MAIN TAXI RANK (Origin), BLOED STREET RETAIL PARK MAIN TAXI RANK (Destination) -GPTSHASTOA0201(1000K01001Q500052573)FROM MPHALANE MAIN TAXI RANK,LOAD, TURN INTO RIGHT INTO MAUNDE STREET,TURN LEFT INTO HLAHLA STREET,TURN RIGHT INTO MAREKA STREET,JOIN SEISO STREET,TURN RIGHT INTO R104, PROCEED ,DROP OFF AND LOAD,TURN LEFT INTO BOOM STREET,TURN LEFT INTO ANDRIES STREET,TURN RIGHT INTO VERMEULIN STREET,TURN LEFT INTO DU-TOIT STREET, ENTER BLOED STREET RETAIL PARK MAIN TAXI RANK.

RETURN:

FROM PRETORIA RETAIL PARK MAIN TAXI RANK,LOAD,TURN LEFT INTO BLOED STREET,TURN LEFT INTO DF MALAN ROAD,TURN RIGHT INTO R104, DROP OFF AND LOAD,PROCEED STRAIGHT, TURN LEFT INTO SEISO STREET,JOIN MAREKA STREET,TURN LEFT INTO HLAHLA STREET, TURN RIGHT MAUNDE STREET,DROP OFF AND LOAD,PROCEED INTO EXTENTION 6,7,17 DROP OFF ONLY,RETURN BACK TO MPHALANE MAIN TAXI RANK.

- 7.1.1.7. ATTERIDGEVILLE MPHALANE MAIN TAXI RANK (Origin), SAUSVILLE STATION MAIN TAXI RANK (Destination) -GPSHASTOA0205A1(1000JS1000K100052586)ALTERNATIVE:A1 FROM MPHALANE MAIN TAXI RANK ,LOAD, TURN LEFT INTO MAUNDE STREET, PROCEED STRAIGHT INTO PHOMOLONG SECTION,DROP OFF AND LOAD ,BRAZAVILLE, DROP OFF AND LOAD MABUNDA SECTION,DROP OFF AND LOAD,EXTENTION 17,DROP OFF AND LOAD,SUPERMAKET DROP OFF AND LOAD,TURN LEFT INTO MOJAJI STREET,TURN LEFT INTO TLHAKOLE STREET,TURN RIGHT INTO CHAUKE STREET, PROCEED TURN LEFT INTO MASUPA STREET,PROCEED STRAIGHT INTO SAUSVILLE STATION.RETUN BACK SAME ROUTE. BACK TO MPHALANE MAIN TAXI RANK.
- 7.1.1.8. MPHALANE MAIN TAXI RANK (Origin), KALAFONG HOSPITAL TAXI RANK (Destination) -GPTSHASTOA0206(1000K01000K300052588)FROM MPHALANE MAIN TAXI RANK, ,TURN LEFT INTO MAUNDE STREET,TURN LEFT INTO KHOZA STREET,DROP OFF AND LOAD,PROCEED STRAIGHT TO TECHNICAL,DROP OFF AND LOAD,TURN RIGHT INTO KALAFONG MAIN TAXI RANK,RETURN BACK SAME ROUTE TO MPHALANE MAIN TAXI RANK
- 7.1.1.9. MPHALANE MAIN TAXI RANK (Origin), KALAFONG HOSPITAL TAXI RANK (Destination) -GPTSHASTOA0206A1(1000K01000K300052589)ALTERNATIVE A1: FROM MPHALANE MAIN TAXI RANK,LOAD,TURN RIGHT INTO MAUNDE STREET,DROP OFF AND LOAD,TURN LEFT INTO HLAHLA STREET,TURN RIGHT INTO MAREKA STREET,JOIN SEEISO STREET,DFROP OFF AND LOAD,TURN RIGHT INTO KALAFONG HOSPITAL,DROP OFF AND LOAD,RETURN BACK SAME ROUTE TO MPHALANE MAIN TAXI RANK
- 7.1.1.1 MPHALANE MAIN TAXI RANK (Origin), LAUDIUM MAIN TAXI RANK (Destination) -GPTSHASTOA0207(1000K01001QF00052590)FROM MPHALANE MAIN TAXI RANK,LOAD,TURN INTO RIGHT INTO MAUNDE STREET,DROP OFF AND LOAD,TURN RIGHT INTO KWAGA ROAD,TURN RIGHT INTO SCHURINEBERG STREET,ENTRE LADIUM MAIN TAXI RANK

RETURN:

FROM LAUDIUM MAIN TAXI RANK,LOAD,TURN RIGHT INTO SCHURINEBERG STREET,TURN LEFT INTO KWAGA ROAD,TURN LEFT INTO MAUNDE STREET,DROP OFF AND LOAD,PROCEED INTO EXTENTION 6,7,17,DROP OFF AND LOAD,RETURN BACK TO MPHALANE MAIN TAXI RANK.

- 7.1.1.1 MPHALANE MAIN TAXI RANK (Origin), ATTERIDGEVILLE STATION TAXI RANK (Destination) -GPTSHASTOA0208(1000K01000JT00052592)FROM MPHALANE MAIN TAXI RANK, TURN RIGHT INTO MAUNDE STREET, TURN RIGHT INTO HLAHLA STREER, PROCEED STRAIGHT TURN LEFT INTO LETSWALO STREET, TURN LEFT INTO MADIBA STREET, DROP OFF AND LOAD, TURN RIGHT INTO MAGOMBANE STREET, TURN LEFT INTO MAUNDE STREET, TURN RIGHT INTO HLAHLA STREET, PROCEED STRIAGHT INTO MORWE STREET, TURN LEFT INTO RIGHT ENTER ATTRIDGEVILLE STATION, DROP OFF AND LOAD, RETURN BACK SAME ROUTE BACK TO MPHALANE MAIN TAXI RANK.
- 7.1.1.1 MPHALANE MAIN TAXI RANK (Origin), EXTENSION 6,7&17;RAZAVILLE;PHOMOLONG (Destination) -GPTSHASTOA0209(1000K01000GX00052593)FROM MPHALANE MAIN TAXI RANK,TURN LEFT INTO MAUNDE STREET,PROCEED,PASS PHOMOLONG SECTION,DROP OFF AND LOAD,BRAZAVILLE,SUPERMARKET DROP OFF AND LOAD,TURN LEFT INTO MASUPA STREET,TURN RIGHT INTO RAMOKGOPA STREET DROP OFF AND LOAD,TURN LEFT INTO KOMANE STREET,TURN RIGHT INTO MORWE STREET,RETURN BACK SAME ROUTE TO MPHALANE MAIN TAXI RANK.
- 7.1.1.1 MPHALANE MAIN TAXI RANK (Origin), PRETORIA RETAIL PARK MAIN TAXI RANK (Destination) -GPTSHASTOA0210(1000K01001MX00052594)FROM MPHALANE MAIN TAXI RANK,TURN LEFT INTO MASUPA

STREET, TURN RIGHT INTO CHURCH STREET (R104), TURN LEFT INTO DF MALAN ROAD, TURN RIGHT INTO BOOM STREET, TURN LEFT INTO MARABASTARD MAIN TAXI RANK, DROP OFF ONLY, TURN RIGHT INTO ANDRIES STREET, TURN LEFT INTO VERMEULIN STREET, TURN LEFT INTO VANDER-WALT MAIN TAXI RANK.

RETURN:

FROM WANDER- WALT MAIN TAXI RANK, LOAD, TURN LEFT INTO PROED STREET, RIGHT INTO DF MALAN ROAD, OFF-RAMP INTO T.U.T, TURN LEFT INTO VAN-DEMBERG STREET, TURN RIGHT INTO STAATSARTILLERIE STREET, TURN LEFT INTO DUPLESSI STREET, TURN LEFT INTO ALBERTINO STREET, TURN RIGHT INTO MOKEL STREET, TURN LEFT INTO SECHARACHANG STREET, TURN RIGHT INTO N4, OFFRAMP INTO ARCADIAN STREET, TURN LEFT INTO LAUTUS STREET, PROCEED TO LAUTUAS EXTENTION, TURN RIGHT JOIN R104, TURN LEFT INTO MASUPA STREET, TURN RIGHT INTO MAUNDE STREET, JOIN R511, TURN LEFT INTO R512, TURN LEFT INTO R104, PROCEED INTO BROEDERSTROOM TAXI RANK, DROP OFF AND LOAD, PROCEED AND TURN RIGHT INTO MPHALANE MAIN TAXI RANK. 1) AOGPGP0113463 2) L S Mashishi 4311155341081 2

SHOPPING COMPLEX RETURN BACK THE SAME ROUTE.

- 4) LNWN/A70326 Transfer of OL
- 6)
- .

- 3) Box 1747, Temba, Temba, 0407 Temba Taxi Association
- 5) 1 x 13 (Seating)
- Gazette Number: GPGTSHW 628 (20 May 2013)

1

- 7.1.) Proposed List of Routes
- 7.1.1.) Minibus taxi-type service
- 7.1.1.1. Kopanong Shopping Complex (Origin), Temba NU (Moretele Rural) (Destination) -GPTSH(TTA)3902(1001DE1201GD00152882)FROM KOPANONG SHOPPING COMPLEX TAXI RANK TURN LEFT INTO HARRY GWALA STREET, PROCEED STRAIHGT TO TEMBA, PASS THROUGH KANANA VILLGE (LEHWELERENG), TEMBA VILLAGE, TAMBO VILLAGE, UNIT D VILLAGE, UNIT 5,6 AND 7, ROCKVILL, LEBONENG, MAJANENG, LEPHENG VILLAGE, SUURMAN VILLAGE (TWEEFONTEIN), DILOPYE, DRYGIN, BOSPLAAS EAST AND WEST, BABEGI, PROCEED AND JOIN R101 TO CAROUSEL, RAMOTSE, SEKAMPANENG, MAROKONG, POSION 9 AND 12, REFILWE, KEKANA GARDENS, RENS TOWN, MANDELA VILLAGE, PIENAARS RIVIER, MAUBANE VILLAGE, GREEN SIDE, ONE AND TEN, OPPERMAN, THULWE, PRISKA, POTOANE AND TEMBA CITY

1

1) AONWN/A96839	2) MODIBE SHADRACK MOHALE
	6906055553087

- 4) LGPGP0139305 Replacement of Vehicle6)
- 3) P.O. BOX 437, MJANENG, MAJANENG, 0407 Temba Taxi Association
 5) 1 x 13 (Seating)
- b) IXIS (Sealing)
- Gazette Number: GPGTSHW 628 (20 May 2013)

- 7.1.) Proposed List of Routes
- 7.1.1.) Minibus taxi-type service
- 7.1.1.1. Kopanong Shopping Complex (Origin), Temba NU (Moretele Rural) (Destination) -GPTSH(TTA)3902(1001DE1201GD00152882)FROM KOPANONG SHOPPING COMPLEX TAXI RANK TURN LEFT INTO HARRY GWALA STREET, PROCEED STRAIHGT TO TEMBA, PASS THROUGH KANANA VILLGE (LEHWELERENG), TEMBA VILLAGE, TAMBO VILLAGE, UNIT D VILLAGE, UNIT 5,6 AND 7, ROCKVILL, LEBONENG, MAJANENG, LEPHENG VILLAGE, SUURMAN VILLAGE (TWEEFONTEIN), DILOPYE, DRYGIN, BOSPLAAS EAST AND WEST, BABEGI, PROCEED AND JOIN R101 TO CAROUSEL, RAMOTSE, SEKAMPANENG, MAROKONG, POSION 9 AND 12, REFILWE, KEKANA GARDENS, RENS TOWN, MANDELA VILLAGE, PIENAARS RIVIER, MAUBANE VILLAGE, GREEN SIDE, ONE AND TEN, OPPERMAN, THULWE, PRISKA, POTOANE AND TEMBA CITY SHOPPING COMPLEX RETURN BACK THE SAME ROUTE.
- 7.1.1.2. Kopanong Shopping Complex (Origin), Makapanstad Taxi Rank (Destination) -GPTSH(TTA)3901(1001DE10011H00152883)FROM KOPANONG SHOPPING COMPLEX TAXI RANK TURN LEFT INTO HARRY GWALA STREET, PROCEED STRAIHGT TO TEMBA, PASS THROUGH MAJANENG, BABELEGI, BOSPLAAS EAST, PROCEED TO DAN HOUSE VILLAGE, THOUGH MATHIBE STAD,AND PROCEED TO MAKANSTAD TAXI RANK AND RETURN BACK THE SAME ROUTE KOPANONG SHOPPING COMLEX TAXI RANK
- 7.1.1.3. Makapanstad Taxi Rank (Origin), HAMMANSKRAAL MAIN TAXI RANK (Destination) -GPTSH(TTA)3903(10011H1001N110152884)From Makapanstad Taxi rank through Mathibistad,Dertig,Dan house bosplaas, Majaneng,Temba city ,Kopanong to Hammanskraal taxi rank and return

- 1) AOGPGP0113459 2) MS MATHEBE 6206015365080
- 0
- 4) not available New OL
- 6)

- Taxi Association 5) 1 x 15 (Seating)
 - Gazette Number: GPGTSHW 628 (20 May 2013)

3) P O BOX 57232, ARCADIA, ARCADIA, 0007 Menlyn

- 7.1.) Proposed List of Routes
- 7.1.1.) Minibus taxi-type service
- 7.1.1.1. BELLE OMBRE STATION MAIN TAXI RANK (Origin), MORELETA PARK TAXI RANK (Destination) -GPTSHMEPTA2305(1001RA1001UL00055456)FROM BELLE-OMBRE STATION MAIN TAXI RANK, LOAD, JOIN SCHUBART STREET, TURN LEFT INTO STRUBEN STREET, PROCEED AND TURN RIGHT INTO TO PRINSLOO STREET SUB-RANK, PROCEED AND TURN LEFT INTO RISSIK STREET, LOAD AND OFF-LOAD PROCEED TO WALKER STREET, LOAD AND OFF-LOAD, PROCEED TO CHARLES STREET, LOAD AND OFF-LOAD, TURN RIGHT INTO ATTERBURY ROAD, LOAD AND OFF-LOAD AT MENLYN CENTRE, TURN RIGHT INTO LOIS STREET, TURN LEFT INTO GARSFONTEIN ROAD, LOAD AND OFF-LOAD, TURN RIGHT INTO RUBENSTEIN ROAD, LOAD AND OFF-LOAD, TURN LEFT INTO WEKKER STREET, LOAD AND OFF-LOAD, TURN RIGHT INTO JACQUES STREET, TURN LEFT INTO RUBENSTEIN ROAD, LOAD AND OFF-LOAD, TURN LEFT INTO JACQUES STREET, TURN LEFT INTO RUBENSTEIN ROAD, LOAD AND OFF-LOAD, TURN LEFT INTO GARSFONTEIN ROAD, LOAD AND OFF-LOAD, TURN LEFT INTO GARSFONTEIN ROAD, LOAD AND OFF-LOAD, TURN LEFT INTO RUBENSTEIN ROAD, LOAD AND OFF-LOAD, TURN LEFT INTO RUBENSTEIN ROAD, LOAD AND OFF-LOAD, TURN LEFT INTO GARSFONTEIN ROAD, TURN RIGHT INTO LOIS STREET, PROCEED INTO GARSFONTEIN ROAD TO MOOIKLOOF RIDGE, LOAD AND OFF-LOAD.
- 7.1.1.2. BELLE OMBRE MAIN TAXI RANK (Origin), WILLOWS SHOPPING COMPLEX INFORMAL TAXI RANK (Destination) -GPTSH(MEPTA)2301(1001R91001R300058565)FROM BELLE OMBRE STATION MAINTAXI RANK, LOAD; PROCEED INTO PRINSLOO STREET SUB-RANK, PROCEED WITH PRINSLOO STREET, TURN LEFT INTO SCHOEMAN STREET, JOIN PARK STREET, LOAD AND OFF-LOAD, PROCEED WITH PARK STREET INTO BURNETT STREET OR TURN RIGHT INTO KIRKNESS STREET, LOAD AND OFF-LOAD, TURN LEFT INTO LYNWOOD STREET, LOAD AND OFF-LOAD, PROCEED WITH LYNWOOD ROAD, TURN RIGHT INTO SIMON VERMOOTEN STREET, TURN RIGHT INTO ROSSOUW STREET OR PROCEED STRAIGHT WITH LYNWOOD ROAD TO WAPADRAND.

THE SAME ROUTE BACK TO BELLE-OMBRE. USING SKINNER STREET, TURN RIGHT INTO VAN DER WALT STREET. PROCEED AND TURN LEFT INTO BLOED STREET. PROCEED INTO JERUSALEM STREET. TURN RIGHT INTO BOOM STREET AND TURN LEFT INTO POTGIETER STREET; PROCEED INTO BELLE-OMBRE STATION MAIN TAXI RANK.

7.1.1.3. BELLE OMBRE STATION MAIN TAXI RANK (Origin), CONSTANTIA PARK TAXI RANK (Destination) -GPTSHMEPTA2304(1001RA1001UK00055454)FROM BELLE-OMBRE STATION MAIN TAXI RANK, LOAD, PROCEED INTO SCHUBART STREET, TURN LEFT INTO STRUBEN STREET, PROCEED AND TURN RIGHT INTO TO PRINSLOO STREET SUB-RANK, PROCEED WITH PRINSLOO STREET, TURN LEFT INTO RISSIK STREET, LOAD AND OFF-LOAD, PROCEED WITH RISSIK STREET INTO WALKER STREET, LOAD AND OFF-LOAD, PROCEED TO CHARLES STREET, TURN RIGHT INTO FERHESEN STREET, LOAD AND OFF-LOAD AT BROOKLYN SQUARE, JOIN WATERKLOOF ROAD AND TURN LEFT INTO ALBERT STREET, TURN RIGHT INTO DELY ROAD, LOAD AND OFF-LOAD, PROCEED TO LOIS STREET AND TURN LEFT INTO ROSSLYN STREET, LOAD AND OFF-LOAD, TURN RIGHT AT GEN-LOUIS BOTHA DRIVE, TURN LEFT INTO ISSISMUTS STREET, LOAD AND OFF-LOAD, TURN LEFT INTO GARSFONTEIN ROAD, PROCEED TO DELY ROAD, ENTER CONSTANTIA PARK TAXI RANK, OFFLOAD AND LOAD,

FOLLOW THE SAME ROUTE BACK TO BELLE-OMBRE VIA VAN DER WALT STREET, TURN LEFT INTO BLOED STREET, PROCEED AND JOIN JERUSALEM STREET. PROCEED AND TURN RIGHT INTO BOOM STREET. TURN LEFT INTO POTGIETER STREET, PROCEED INTO BELLE OMBRE STATION MAIN TAXI RANK.

7.1.1.4. BELLE OMBRE STATION MAIN TAXI RANK (Origin), FARIE GLEN MAIN TAXI RANK (Destination) -GPTSHMEPTA2303(1001RA1001UJ00055453)FROM BELLE-OMBRE STATION MAIN TAXI RANK, LOAD, PROCEED INTO SCHUBART STREET, TURN LEFT INTO STRUBEN STREET, PROCEED AND TURN RIGHT INTO PRINSLOO STREET SUB-RANK, PROCEED WITH PRINSLOO STREET AND TURN LEFT INTO SCHOEMAN STREET, JOIN PARK STREET, LOAD AND OFF-LOAD, TURN RIGHT INTO KIRKNNESS STREET, LOAD AND OFF-LOAD, TURN LEFT INTO LYNWOOD ROAD, LOAD AND OFF-LOAD, PROCEED WITH LYNWOOD ROAD AND TURN RIGHT INTO ATTERBURY ROAD, OFFLOAD AND LOAD, TURN LEFT INTO CLIFFENDALE ROAD, PROCEED TO OLD FARM ROAD, TURN RIGHT INTO OBERON STREET, LOAD AND OFF-LOAD, TURN LEFT INTO ATTERBURY ROAD, LOAD AND OFF-LOAD, TURN RIGHT INTO HANS STRYDOM DRIVE. PROCEED AND TURN RIGHT INTO ATTEBURY ROAD. SAME ROUTE OPPOSITE TO BELLE-OMBRE USING THE SAME ROUTE UP TO SKINNER STREET. PROCEED WITH SKINNER STREET AND TURN RIGHT INTO VAN DER WALT STREET. PROCEED AND TURN LEFT INTO BLOED STREET. PROCEED AND TURN RIGHT INTO JERUSALEM STREET. PROCEED AND TURN RIGHT INTO BLOED STREET. PROCEED AND TURN LEFT INTO BELLE-OMBRE STATION MAIN TAXI RANK. 7.1.1.5. BELLE OMBRE STATION MAIN TAXI RANK (Origin), GASFONTEIN MAIN TAXI RANK (Destination) -GPTSHMEPTA2302(1001RA1001UI00055451)FROM BELLE-OMBRE STATION MAIN TAXI RANK, LOAD, PROCEED INTO SCHUBART STREET, TURN LEFT INTO STRUBEN STREET, PROCEED AND TURN RIGHT INTO PRINSLOO STREET SUB-RANK, PROCEED WITH PRINSLOO STREET AND TURN LEFT INTO SCHOEMAN STREET, JOIN PARK STREET, LOAD AND OFF-LOAD, TURN RIGHT INTO KIRKNNESS STREET, LOAD AND OFF-LOAD, TURN LEFT INTO LYNWOOD ROAD, LOAD AND OFF-LOAD, PROCEED WITH LYNWOOD ROAD AND TURN RIGHT INTO GLENWOOD, ROAD LOAD AND OFF-LOAD, JOIN JACQUELINE ROAD AND PROCEED TO GARSFONTEIN EXTENSION 10 TAXI RANK, DROP OFF AND LOAD.

RETURN USING SAME ROUTE.

- 1) AOGPGP0113459 2) MS MATHEBE 6206015365080
- 2
- 4) not available New OL
- 6)

- 3) P O BOX 57232, ARCADIA, ARCADIA, 0007 Menlyn Taxi Association
- 5) 1 x 15 (Seating)
- Gazette Number: GPGTSHW 628 (20 May 2013)

- ,
- 7.1.) Proposed List of Routes7.1.1.) Minibus taxi-type service
- 7.1.1.1. BELLE OMBRE MAIN TAXI RANK (Origin), WILLOWS SHOPPING COMPLEX INFORMAL TAXI RANK (Destination) -GPTSH(MEPTA)2301(1001R91001R300058565)FROM BELLE OMBRE STATION MAINTAXI RANK, LOAD; PROCEED INTO PRINSLOO STREET SUB-RANK, PROCEED WITH PRINSLOO STREET, TURN LEFT INTO SCHOEMAN STREET, JOIN PARK STREET, LOAD AND OFF-LOAD, PROCEED WITH PARK STREET INTO BURNETT STREET OR TURN RIGHT INTO KIRKNESS STREET, LOAD AND OFF-LOAD, TURN LEFT INTO LYNWOOD STREET, LOAD AND OFF-LOAD, PROCEED WITH LYNWOOD ROAD, TURN RIGHT INTO SIMON VERMOOTEN STREET, TURN RIGHT INTO ROSSOUW STREET OR PROCEED STRAIGHT WITH LYNWOOD ROAD TO WAPADRAND.

THE SAME ROUTE BACK TO BELLE-OMBRE. USING SKINNER STREET, TURN RIGHT INTO VAN DER WALT STREET. PROCEED AND TURN LEFT INTO BLOED STREET. PROCEED INTO JERUSALEM STREET. TURN RIGHT INTO BOOM STREET AND TURN LEFT INTO POTGIETER STREET; PROCEED INTO BELLE-OMBRE STATION MAIN TAXI RANK.

- 7.1.1.2. BELLE OMBRE STATION MAIN TAXI RANK (Origin), MORELETA PARK TAXI RANK (Destination) -GPTSHMEPTA2305(1001 RA1001UL00055456)FROM BELLE-OMBRE STATION MAIN TAXI RANK, LOAD, JOIN SCHUBART STREET, TURN LEFT INTO STRUBEN STREET, PROCEED AND TURN RIGHT INTO TO PRINSLOO STREET SUB-RANK, PROCEED AND TURN LEFT INTO RISSIK STREET, LOAD AND OFF-LOAD PROCEED TO WALKER STREET, LOAD AND OFF-LOAD, PROCEED TO CHARLES STREET, LOAD AND OFF-LOAD, TURN RIGHT INTO ATTERBURY ROAD, LOAD AND OFF-LOAD AT MENLYN CENTRE, TURN RIGHT INTO LOIS STREET, TURN LEFT INTO GARSFONTEIN ROAD, LOAD AND OFF-LOAD, TURN RIGHT INTO RUBENSTEIN ROAD, LOAD AND OFF-LOAD, TURN LEFT INTO WEKKER STREET, LOAD AND OFF-LOAD, TURN RIGHT INTO JACQUES STREET, TURN LEFT INTO RUBENSTEIN ROAD, LOAD AND OFF-LOAD, TURN LEFT INTO HANS STRYDOM STREET, TURN LEFT INTO RUBENSTEIN ROAD, LOAD AND OFF-LOAD, TURN LEFT INTO GARSFONTEIN ROAD, LOAD AND OFF-LOAD, TURN LEFT INTO RUBENSTEIN ROAD, LOAD AND OFF-LOAD, TURN LEFT INTO GARSFONTEIN ROAD, LOAD AND OFF-LOAD, TURN LEFT INTO RUBENSTEIN ROAD, LOAD AND OFF-LOAD, TURN LEFT INTO GARSFONTEIN ROAD, LOAD AND OFF-LOAD, TURN LEFT INTO RUBENSTEIN ROAD, LOAD AND OFF-LOAD, TURN LEFT INTO GARSFONTEIN ROAD, LOAD AND OFF-LOAD, TURN LEFT INTO GARSFONTEIN ROAD, LOAD AND OFF-LOAD, TURN LEFT INTO GARSFONTEIN ROAD, TURN LEFT INTO GEN. LOUIS BOTHA AVENUE, LOAD AND OFF-LOAD, TURN LEFT INTO GARSFONTEIN ROAD, TURN RIGHT INTO LOIS STREET, PROCEED INTO GARSFONTEIN ROAD TO MOOIKLOOF RIDGE, LOAD AND OFF-LOAD.
- 7.1.1.3. BELLE OMBRE STATION MAIN TAXI RANK (Origin), CONSTANTIA PARK TAXI RANK (Destination) -GPTSHMEPTA2304(1001RA1001UK00055454)FROM BELLE-OMBRE STATION MAIN TAXI RANK, LOAD, PROCEED INTO SCHUBART STREET, TURN LEFT INTO STRUBEN STREET, PROCEED AND TURN RIGHT INTO TO PRINSLOO STREET SUB-RANK, PROCEED WITH PRINSLOO STREET, TURN LEFT INTO RISSIK STREET, LOAD AND OFF-LOAD, PROCEED WITH RISSIK STREET INTO WALKER STREET, LOAD AND OFF-LOAD, PROCEED TO CHARLES STREET, TURN RIGHT INTO FERHESEN STREET, LOAD AND OFF-LOAD AT BROOKLYN SQUARE, JOIN WATERKLOOF ROAD AND TURN LEFT INTO ALBERT STREET, TURN RIGHT INTO DELY ROAD, LOAD AND OFF-LOAD, PROCEED TO LOIS STREET AND TURN LEFT INTO ROSSLYN STREET, LOAD AND OFF-LOAD, TURN RIGHT AT GEN-LOUIS BOTHA DRIVE, TURN LEFT INTO ISSISMUTS STREET, LOAD AND OFF-LOAD, TURN LEFT INTO GARSFONTEIN ROAD, PROCEED TO DELY ROAD, ENTER CONSTANTIA PARK TAXI RANK, OFFLOAD AND LOAD,

FOLLOW THE SAME ROUTE BACK TO BELLE-OMBRE VIA VAN DER WALT STREET, TURN LEFT INTO BLOED STREET, PROCEED AND JOIN JERUSALEM STREET. PROCEED AND TURN RIGHT INTO BOOM STREET. TURN LEFT INTO POTGIETER STREET, PROCEED INTO BELLE OMBRE STATION MAIN TAXI RANK.

7.1.1.4. BELLE OMBRE STATION MAIN TAXI RANK (Origin), FARIE GLEN MAIN TAXI RANK (Destination) -GPTSHMEPTA2303(1001 RA1001UJ00055453)FROM BELLE-OMBRE STATION MAIN TAXI RANK, LOAD, PROCEED INTO SCHUBART STREET, TURN LEFT INTO STRUBEN STREET, PROCEED AND TURN RIGHT INTO PRINSLOO STREET SUB-RANK, PROCEED WITH PRINSLOO STREET AND TURN LEFT INTO SCHOEMAN STREET, JOIN PARK STREET, LOAD AND OFF-LOAD, TURN RIGHT INTO KIRKNNESS STREET, LOAD AND OFF-LOAD, TURN LEFT INTO LYNWOOD ROAD, LOAD AND OFF-LOAD, PROCEED WITH LYNWOOD ROAD AND TURN RIGHT INTO ATTERBURY ROAD, OFFLOAD AND LOAD, TURN LEFT INTO CLIFFENDALE ROAD, PROCEED TO OLD FARM ROAD, TURN RIGHT INTO OBERON STREET, LOAD AND OFF-LOAD, TURN LEFT INTO ATTERBURY ROAD, LOAD AND OFF-LOAD, TURN RIGHT INTO HANS STRYDOM DRIVE. PROCEED AND TURN RIGHT INTO ATTEBURY ROAD. SAME ROUTE OPPOSITE TO BELLE-OMBRE USING THE SAME ROUTE UP TO SKINNER STREET. PROCEED WITH SKINNER STREET AND TURN RIGHT INTO VAN DER WALT STREET. PROCEED AND TURN LEFT INTO BLOED STREET. PROCEED AND TURN LEFT INTO JERUSALEM STREET. PROCEED AND TURN LEFT INTO BLOED STREET. PROCEED AND TURN LEFT INTO BELLE-OMBRE STATION MAIN TAXI RANK. 7.1.1.5. BELLE OMBRE STATION MAIN TAXI RANK (Origin), GASFONTEIN MAIN TAXI RANK (Destination) -GPTSHMEPTA2302(1001RA1001UI00055451)FROM BELLE-OMBRE STATION MAIN TAXI RANK, LOAD, PROCEED INTO SCHUBART STREET, TURN LEFT INTO STRUBEN STREET, PROCEED AND TURN RIGHT INTO PRINSLOO STREET SUB-RANK, PROCEED WITH PRINSLOO STREET AND TURN LEFT INTO SCHOEMAN STREET, JOIN PARK STREET, LOAD AND OFF-LOAD, TURN RIGHT INTO KIRKNNESS STREET, LOAD AND OFF-LOAD, TURN LEFT INTO LYNWOOD ROAD, LOAD AND OFF-LOAD, PROCEED WITH LYNWOOD ROAD AND TURN RIGHT INTO GLENWOOD, ROAD LOAD AND OFF-LOAD, JOIN JACQUELINE ROAD AND PROCEED TO GARSFONTEIN EXTENSION 10 TAXI RANK, DROP OFF AND LOAD.

RETURN USING SAME ROUTE.

- 1) AOGPGP0113461 2) SR THAMANE 7201017463081 3
- 4) LGPGP0140141 Transfer of OL
- 6)

7.1.) Proposed List of Routes

7.1.1.) Minibus taxi-type service

7.1.1.1. DENNEBOOM STATION MAIN TAXI RANK (Origin), BRONKHORSPRUIT MAIN TAXI RANK (Destination) -GPTSH(MALLDTA)2010.INP(1001MY10020800056761)FROM DENNEBOOM STATION MAIN TAXI RANK, LOAD, TURN LEFT INTO MASAKHANE ROAD, PROCEED STRAIGHT INTO WATLOO ROAD, TURN LEFT INTO CHURCH STREET, PROCEED SILVERTON, PROCEED INTO PRETORIA STREET, LOAD, PROCEED AND TURN LEFT INTO KRUGER STREET, PROCEED AND TURN RIGHT INTO BRONKHOSPRUIT MAIN TAXI RANK, OFFLAOD AND LOAD,

RETURN USING THE SAME ROUTE.

7.1.1.2. DENNEBOOM STATION MAIN TAXI RANK (Origin), FALBANK MAIN TAXI RANK* (Destination) -GPTSH(MALLDTA)2008.INP(1001MY10021S00056759)FROM DENNEBOOM STATION MAIN TAXI RANK, LOAD, TURN RIGHT INTO TSAMAYA ROAD, PROCEED AND TURN LEFT INTO HANS STRYDOM STREET, PROCEED STRAIGHT INTO R573, PROCEED AND TURN RIGHT INTO MOLOTO ROAD, PROCEED TO MOLOTO VILLAGE, OFFLOAD, PROCEED AND TURN INTO R568, PROCEED AND TURN LEFT INTO VALBANK ROAD, PROCEED AND TURN RIGHT INTO VALBANK MAIN TAXI RANK. OFFLOAD AND LOAD.

RETURN BACK USING SAME ROUTE

7.1.1.3. DENNEBOOM STATION MAIN TAXI RANK (Origin), KWANDEBELE – KWA MHLANGA MAIN TAXI RANK* (Destination) - GPTSH(MALLDTA)2007.INP(1001MY10021R00056758)FROM DENNEBOOM STATION MAIN TAXI RANK, LOAD, TURN RIGHT INTO TSAMAYA ROAD, PROCEED AND TURN LEFT INTO HANS STRYDOM ROAD, PROCEED STRAIGHT R573, PROCEED AND TURN RIGHT INTO MOLOTO ROAD, PROCEED AND TURN LEFT INTO KWA MHLANGA TAXI RANK, OFFLOAD AND LOAD.

RETURN BACK USING SAME ROUTE.

7.1.1.4. DENNEBOOM STATION MAIN TAXI RANK (Origin), MACHIDING MAIN TAXI RANK* (Destination) -GPTSH(MALLDTA)2006.INP(1001MY10021Q00056755)FROM DENNEBOOM STATION MAIN TAXI RANK, LOAD, TURN RIGHT INTO TSAMAYA ROAD, TURN LEFT INTO HANS STRYDOM ROAD, PROCEED STRAIGHT INTO R573, PROCEED AND TURN RIGHT INTO MOLOTO ROAD, PROCEED AND PASS KWA MHLANGA, PROCEED AND TURN RIGHT INTO DENILTON TAXI RANK, OFFLOAD ONLY, PROCEED AND TURN RIGHT INTO MOLOTO ROAD, PROCEED AND TURN LEFT INTO MACHIDING ROAD, PROCEED AND TURN RIGHT INTO MOLOTO ROAD, RIGHT INTO DENILTON TAXI RANK, OFFLOAD ONLY, PROCEED AND TURN RIGHT INTO MACHIDING MAIN TAXI RANK, OFFLOAD AND LOAD.

RETURN BACK USING SAME ROUTE:

- 36899 THOBELA STREET, MAMELODI STREET, TSHWANE, 0122 Mamelodi Local Long Distance Taxi Association
 - 5) 1 x 13 (Seating)

Gazette Number: GPGTSHW 628 (20 May 2013)

1

ASSOCIATION

5) 1 x 14 (Seating)

3) 26816 MOYO STRRET, MAMELODI EAST,

Gazette Number: GPGTSHW 628 (20 May 2013)

PRETORIA, 0122 MAMELODI AMALGAMATED TAXI

1) AOGPGP0113452 2) MASILU FREDDY MASHAPA 4 6701016484088

- 4) LGPGP0117022 Transfer of OL
- 6)
- 7.1.) Proposed List of Routes

7.1.1.) Minibus taxi-type service

7.1.1.1. DENNEBOOM STATION MAIN TAXI RANK (Origin), PRETORIA BLOED STREET MAIN TAXI RANK (Destination) -GPTSHMATA1901(1001MY1001OL00052037)FROM DENNEBOOM/MAMELODI EAST TAXI RANK, LOAD, TURN LEFT INTO TSAMAYA ROAD,PROCEED TO WATLOO ROAD, TURN RIGHT INTO OLD PRETORIA ROAD, PROCEED INTO CHURCH STREET, PROCEED AND TURN LEFT INTO PRINSLOO STREET,TURN RIGHT INTO PRETORIUS STREET, TURN RIGHT INTO VANDER WALT STREET, PROCEED AND TURN RIGHT INTO BLOED STREET TAXI RANK, OFFLOAD AND LOAD. OFFLOAD AND LOAD ALL THE WAY.

RETURN ROUTE:

FROM BLOED STREET MAIN TAXI RANK, LOAD, TURN RIGHT INTO PRINSLOO STREET, PROCEED AND TURN LEFT INTO VERMELEUN STREET, PROCEED INTO CHURCH STREET, PROCEED TO OLD PRETORIA ROAD, PROCEED AND TURN LEFT INTO WATLOO ROAD, TURN INTO ZASM STREET, TURN INTO MASAKHANE ROAD, PROCEED AND ENTER DENNEBOOM/ MAMELODI EAST TAXI RANK, OFFLOAD AND LOAD ALL THE WAY.

7.1.1.2. DENNEBOOM\MAMELODI MAIN TAXI RANK (Origin), PRETORIA CBD (Destination) -GPTSHMATA1901A1(1001MY1001OL00052038)ALTERNATIVE 1. FROM DENNEBOOM STATION MAIN TAXI RANK, PROCEED AND JOIN PRETORIUS STREET, COLBAYN, PROCEED AND TURN LEFT INTO HEMILTON ROAD, TURN RIGHT IN EASLYN STREET, PROCEED TO SUNNYSIDE, JOIN SKINNER STREET, TURN RIGHT VAN DER WALT STRET, PROCEED INTO BLOED STREET, PROCEED TO BLOED STREET MAIN TAXI RANK, OFFLOAD ONLY,

RETURN ROUTE:

FROM BLOED STREET MAIN TAXI RANK, TURN RIGHT INTO BOOM STREET, TURN RIGHT INTO PRINSLOO STREET, LOAD, PROCEED AND TURN LEFT INTO SCHOEMAN STREET, PROCEED STRAIGHT INTO N4 EAST, TURN LEFT INTO WATERMEYER STREET, PROCEED STRAIGHT INTO WATLOO ROAD, PROCEED AND TURN LEFT INTO ZASM STREET, PROCEED AND TURN RIGHT INTO MASAKHANE STREET, PROCEED AND ENTER DENNEBOOM STATION MAIN TAXI RANK. OFFLOAD AND LOAD.

7.1.1.3. DENNEBOOM STATION MAIN TAXI RANK (Origin), BOSMAN STATION TAXI RANK (Destination) -GPTSHMATA1902(1001MY1001K100052041)FROM DENNEBOOM STATION MAIN TAXI RANK, LOAD, PROCEED STRAIGHT INTO MASAKHANE ROAD, PROCEED STRAIGHT INTO WATLOO ROAD, PROCEED STRAIGHT INTO WATERMEYER ROAD, PROCEED AND TURN RIGHT INTO N4 WEST, PROCEED STRAIGHT INTO PRETORIUS STREET, PROCEED AND TURN LEFT INTO GORDON ROAD, LOAD AND OFFLOAD, PROCEED AND TURN RIGHT INTO DUNCAN STREET, OFFLOAD ONLY, PROCEED AND TURN RIGHT INTO LYNWOOD ROAD, LOAD AND OFFLOAD, PROCEED AND TURN RIGHT INTO PARK STREET, OFFLOAD, PROCEED AND PASS LOFTUS STADIUM, PROCEED AND TURN LEFT INTO ANDRIES STREET OFFLOAD PROCEED AND TURN RIGHT INTO BOSMAN STATION MAIN TAXI RANK, LOAD AND OFFLOAD.

RETURN USING SAME ROUTE:

7.1.1.4. DENNEBOOM/MAMELODI EAST TAXI RANK (Origin), MARABASTAD VIA GEZINA/SOUTPAN/CHAMBELIN (Destination) - GPTSHMATA1903(1001MY1001IF00052042)(A) FROM DENNEBOOM TAXI RANK, LOAD, TURN LEFT INTO TSAMAYA ROAD, PROCEED TO STORMVEOL ROAD, PROCEED TO MICHAEL BRINK STREET, TURN LEFT INTO D.F. MALAN, TURN RIGHT INTO H.F VERWOED DRIVE, PROCEED AND TURN RIGHT INTO DR SALVAGE ROAD, PROCEED TURN LEFT INTO BLOED STREET, PROCEED TURN RIGHT INTO JERUSALEM STREET, PROCEED AND ENTER JERUSALEM TAXI RANK, OFFLOAD AND LOAD ALL THE WAY.

RETURN ROUTE:

FROM JERUSALEM TAXI RANK, LOAD, PROCEED TO BOOM STREET, PROCEED AND TURN LEFT INTO DR SALVAGE STREET, PROCEED AND TURN LEFT INTO VOORTREKKER ROAD, PROCEED TURN RIGHT INTO FREDERIKA STREET, PROCEED AND STURN RIGHT INTO FRATES STREET, PROCED AND TURN LEFT INTO MICHAEL BRIK, PROCEED TO STORMVOEL ROAD, PROCEED AND TURN RIGHT INTO MASAKHANE ROAD, PROCEED AND TURN RIGHT INTO ZASM STREET, TURN RIGHT INTO MASAKHANE STREET, PROCEED AND ENTER DENNEBOOM TAXI RANK, OFFLOAD AND LOAD ALL THE WAY.

7.1.1.5. DENNEBOOM/MAMELODI EAST TAXI RANK (Origin), MARABASTAD VIA GEZINA/SOUTPAN/CHAMBELIN (Destination) - GPTSHMATA1903A1(1001MY1001IF00052044)FROM DENNEBOOM TAXI RANK, LOAD, TURN LEFT INTO TSAMAYA ROAD, PROCEED TO STORMVOEL, PROCEED AND TURN LEFT INTO SOUTPAN ROAD, PROCEED TO BLOED STREET, OFFLOAD ONLY, TURN RIGHT INTO JERUSALEM STREET, PROCEED AND ENTER JERUSALEM TAXI RANK, OFFLOAD AND LOAD ALL THE WAY.

RETURN ROUTE:

FROM JERUSALEM TAXI RANK, LOAD, TURN RIGHT INTO BOOM STREET, PROCEED TO DR SALVAGE, PROCEED TO SOUTPAN ROAD, PROCEED AND TURN LEFT INTO SOUTPAN, PROCEED INTO MICHAEL BRINK, PROCEED TO STORMVOEL, PROCEED TO MASAKHANE ROAD, PROCEED AND TURN RIGHT INTO ZASM STREET, TURN RIGHT INTO MASAKHANE STREET, PROCEED AND ENTER DENNEBOOM TAXI RANK, OFFLOAD AND LOAD ALL THE WAY.

7.1.1.6. DENNEBOOM/MAMELODI EAST TAXI RANK (Origin), MARABASTAD VIA GEZINA/SOUTPAN/CHAMBELIN (Destination) - GPTSHMATA1903A2(1001MY1001IF00052045)FROM DENNEBOOM TAXI RANK, TURN RIGHT INTO TSAMAYA ROAD, PROCEED TO STORMVOEL ROAD,PROCEED TO MICHAEL BRINK, TURN LEFT INTO CHAMBERLIAN ROAD, PROCEED TURN RIGHT INTO SOUTPAN ROAD,PROCEED TO BLOED STREET, OFFLOAD ONLY, TURN RIGHT INTO JERUSALEM STREET, PROCEED AND ENTER JERUSALEM TAXI RANK, OFFLOAD AND LOAD ALL THE WAY.

RETURN ROUTE:

FROM JERUSALEM TAXI RANK, LOAD, TURN RIGHT INTO BOOM STREET, PROCEED TO DR SALVAGE, PROCEED TO SOUTPAN ROAD, PROCEED AND TURN LEFT INTO SOUTPAN, PROCEED TO STORMVOEL, PROCEED TO MASAKHANE ROAD, PROCEED AND TURN RIGHT INTO ZASM STREET, TURN RIGHT INTO MASAKHANE STREET, PROCEED AND ENTER DENNEBOOM TAXI RANK, OFFLOAD AND LOAD ALL THE WAY

7.1.1.7. DENNEBOOM/MAMELODI EAST TAXI RANK (Origin), MARABASTAD VIA GEZINA/SOUTPAN/CHAMBELIN (Destination) - GPTSHMATA1903A3(1001MY1001IF00052051)FROM MAMELODI EAST TAXI RANK, LOAD, TURN LEFT INTO TSAMAYA ROAD, TURN RIGHT INTO CROSS ROAD, PROCEED INTO LEDWABA STREET, PROCEED INTO SIBANDA STREET, TURN RIGHT INTO TSAMAYA ROAD, PASS DENNEBOOM TAXI RANK, PROCEED TO STORMVEOL ROAD, PROCEED TO MICHAEL BRINK STREET, TURN LEFT INTO D.F. MALAN, TURN RIGHT INTO H.F VERWOED DRIVE, PROCEED AND TURN RIGHT INTO DR SALVAGE ROAD, PROCEED TURN LEFT INTO BLOED STREET, PROCEED TURN RIGHT INTO JERUSALEM STREET, PROCEED AND ENTER JERUSALEM TAXI RANK, OFFLOAD AND LOAD ALL THE WAY.

RETURN ROUTE:

FROM JERUSALEM TAXI RANK, LOAD, PROCEED TO BOOM STREET, PROCEED AND TURN LEFT INTO DR SALVAGE STREET, PROCEED AND TURN LEFT INTO VOORTREKKER ROAD, PROCEED TURN RIGHT INTO FREDERIKA STREET, PROCEED AND TURN RIGHT INTO FRATES STREET, PROCEED AND TURN LEFT INTO MICHAEL BRINK, PROCEED TO STORMVOEL ROAD, PROCEED AND TURN RIGHT INTO MASAKHANE ROAD, PROCEED INTO TSAMAYA ROAD, TURN LEFT INTO SIBANDA STREET, TURN RIGHT INTO LEDWABA STREET, PROCEED INTO CROSS ROAD, PROCEED AND TURN LEFT INTO TSAMAYA ROAD, PROCEED AND ENTER MAMELODI EAST TAXI RANK, OFFLOAD AND ALL THE WAY.

7.1.1.8. DENNEBOOM/MAMELODI EAST TAXI RANK (Origin), MARABASTAD VIA GEZINA/SOUTPAN/CHAMBELIN (Destination) - GPTSHMATA1903A4(1001MY1001IF00052052)FROM MAMELODI EAST TAXI RANK, LOAD, TURN LEFT INTO TSAMAYA ROAD, TURN RIGHT INTO CROSS ROAD, PROCEED INTO LEDWABA STREET, PROCEED INTO SIBANDA STREET, TURN RIGHT INTO TSAMAYA ROAD, PASS DENNEBOOM TAXI RANK, PROCEED TO STORMVEOL ROAD, TURN LEFT INTO SOUTPAN ROAD, PROCEED TO DR SALVAGE ROAD, PROCEED STRAIGHT INTO BLOED STREET, OFFLOAD AND LOAD, PROCEED AND TURN RIGHT INTO JERUSALEM STREET, PROCEED AND ENTER MARABASTAD MAIN TAXI RANK, OFFLOAD AND LOAD.

RETURN USING SAME ROUTE

7.1.1.9. NELLMAPIUS TAXI RANK (Origin), MARABASTAD\JERUSELEM TAXI RANK (Destination) -GPTSHMATA1904(1000PO1001IF00052069)FROM NELLMAPIUS TOWNSHIP MAIN TAXI RANK, LOAD, PROCEED TO ALWYN STREET, TURN RIGHT INTO OLD PRETORIA STREET,TURN RIGHT INTO HANS STRYDOM, TURN RIGHT INTO N4 WEST, PROCEED TO PRETORIUS STREET, PROCEED AND TURN RIGHT INTO BOSMAN STREET,PROCEED TURN LEFT INTO BLOEDSTREET, PROCEED TURN RIGHT INTO JERUSALEM STREET, PROCEED AND ENTER JERUSALEM TAXI RANK, OFFLOAD AND LOAD.

RETURN ROUTE:

FROM JERUSALEM TAXI RANK, LOAD, PROCEED TO BOOM STREET, PROCEED AND TURN RIGHTY INTO ANDRIES STREET, PROCEED AND TUR NLEFT INTO SCHOEMAN STREET, PROCEED TO N2 EAST, PROCEED, TURN HANS STRYDOM STREET, PROCEED AND TURN LEFT INTO OLD PRETORIA ROAD, PROCEED AND TURN ALWYN STREET, PROCEED AND ENTER NELLMAPIUS TOWN, OFFLAOD AND LOAD ALL THE WAY.

7.1.1.1 NELLMAPIUS MAIN TAXI RANK (Origin), PRINSLOO TEMPORARY ALLOCATED TAXI RANK (Destination) -

GPTSHMATA1905(1000PN1000LT00052070)FROM NELLMAPIUS MAIN TAXI RANK, LOAD, PROCEED TO ALWYN STREET, TURN RIGHT INTO OLD PRETORIA ROAD, PROCEED TO CHURCH STREET, PROCEED AND TUR NLEFT IJNTO PRINSLOO STREET, TURN RIGHT INTO PRETORIA STREET, PROCEED AND TURN RIGHT INTO VANDERWALT STREET, PROCEED TO BLOED TAXI RANK, OFFLOAD, PROCEED AND TURN RIGHT INTO BOOM STREET, PROCEED INTO PRINSLOO STREET, AND ENTER PRINSLOO STREET TEMPORARY RANK, OFFLOAD AND LOAD ALL THE WAY.

RETURN ROUTE:

FROM PRINSLOO STREET TEMPORARY TAXI RANK, LOAD, PROCEED AND TURN LEFT INTO CHURCH STREET, PROCEED TO OLD PRETORIA ROAD, PROCEED AND TURN LEFT INTO ALWYN STREET, AND ENTER NELLMAPIUS TAXI RANK, OFFLOAD AND LOAD ALL THE WAY.

7.1.1.1 NELLMAPIUS MAIN TAXI RANK (Origin), BOSMAN STATION TAXI RANK (Destination) -GPTSHMATA1906(1000PN10012J00052071)FROM NELLMAPIUS TAXI RANK, LOAD, PROCEED TO ALWYN STREET, TURN LEFT INTO LESEDI STREET, PROCEED TO OLD PRETORIA ROAD, TURN LEFT INTO SIMON VERMOTEN, PROCEED AND TURN RIGHT INTO N4, PROCEED TO PRETORIUS STREET, TURN LEFT INTO PAUL KRUGER STREET,TURN RIGHT INTO SCHIDING STREET,PROCEED TO BOSMAN STATION, OFFLOAD,

RETURN BY TURNING RIGHT INTO JACOB MAREE STREET, TURN RIGHT INTO SCHOEMAN STREET, BACK INTO N4 EAST, PROCEED TURN LEFT INTO SIMON VERMOTEN, PROCEED AND TURN RIGHT INTO OLD PRETORIA ROAD, PROCEED AND ENTER NELLMAPIUS TAXI RANK, OFFLOAD AND LOAD ALL THE WAY.

7.1.1.1 NELLMAPIUS MAIN TAXI RANK (Origin), PRETORIA BLOED STREET MAIN TAXI RANK (Destination) -GPTSHMATA1907(1000PN10010L00052072)FROM NELLMIPIUS TAXI RANK, LOAD, PROCEED INTO ALWYN STREET, TURN RIGHT INTO OLD PRETORIA ROAD, PROCEED AND TURN LEFT INTO WATERMEYER ROAD, PROCEED AND TURN RIGHT INTO N4 WEST, PROCEED TO PRETORIA STREET, PROCEED AND TURN RIGHT INTO BEATRICE STREET, PROCEEDAND TURN LEFT INTO DR SALVAGE ROAD, PROCEED TO BLOED STREET, OFFLOAD AND LOAD ALL THE WAY.

RETURN ROUTE:

FROM BLOED STREET, LOAD, TURN RIGHT INTO BOOM STREET, PROCEED AND TURN RIGHT INTO PRINSLOO STREET, PROCEED AND TURN RIGHT INOT PRINSLOO STREET, PROCEED AND TURN LEFT INTO WATERMEYER ROAD, PROCEED AND TURN RIGHT INTO PRETORIA ROAD, PROCEED AND TURN LEFT INTO ALWYN STREET, PROCEED AND ENTER NELLMAPIUS TAXI RANK, OFFLOAD AND LOAD ALL THE WAY.

7.1.1.1 NELLMAPIUS MAIN TAXI RANK (Origin), PRETORIA BLOED STREET MAIN TAXI RANK (Destination) -GPTSHMATA1907A1(1000PN10010L00052073)FROM NELLMIPIUS TAXI RANK, LOAD, PROCEED ALWYN STREET, TURN RIGHT INTO OLD PRETORIA ROAD, PROCEED TRURN RIGHT INTO SILVERTON OAKLAND ROAD, PROCEED TO STORMVOEL ROAD, PROCEED TO MICHAEL BRINK ROAD, PROCEED AND TURN LEFT INTO H.F. VERWOED DRIVE, PROCEED AND TURN RIGHT INTO DOCTOR SAVAGE ROAD, PROCEDD TO BLOED STREET RANK OFFLOAD AND LOAD ALL THE WAY.

RETURN ROUTE:

FROM BLOED STREET TAXI RANK, TURN RIGHT INTO BOOM STREET, PROCEED TO DR SALVAGE ROAD, TURN LEFT INOT VOORTREKKER ROAD, PROCEED TURN RIGHT INTO FREDERIKA STREET, PROCEED AND TURN RIGHT INTO FRATES DRIVE, TURN LEFT INTO MICHAEL BRINK STREET, PROCEED TO STORMVOEL ROAD, PROCEED AND TURN RIGHT INTO SILVERTON AUCKLAND ROAD, PROCEED AND TURN RIGHT INTO PRETORIA ROAD, PROCEED AND TURN LEFT INTO ALWYN ROAD, PROCEED AND ENTER NELLMAPIUS TAXI RANK, OFFLOAD AND LOAD ALL THE WAY.

7.1.1.1 DENNEBOOM STATION MAIN TAXI RANK (Origin), BUFFERZONE/IKAGENG/PHOMOLONG/MAMELODI EXTENSION 6 TEMPORARY ALLOCATED TAXI RANK (Destination) -GPTSHMATA1908(1001MY1000GX00052074)FROM DENNEBOOM STATION MAIN TAXI RANK, LOAD, TURN RIGHT INTO TSAMAYA ROAD PROCEED INTO SERAPENG STREET, PASS MAMELODI DAY HOSPITAL PROCEED, TURN LEFT INTO MOTIMALENYORA STREET, DROP OFF AND LOAD,PROCEED AND TURN RIGHT INTO POLOMETSI STREET, DROP OFF AND LOAD, TURN RIGHT INTO MOLOKOLOKO STREET DROP OFF AND LOAD, PROCEED TURN RIGHT INTO HINTER LAND DRIVE,PROCEED AND PASS HANS STRYDOM ROAD, DROP OFF AND LOAD,PROCEED AND CHANGE INTO MOHWELERENG STREET PROCEED UP TO HANS STRYDOM ROAD DROP OFF AND LOAD.

RETURN BACK USING THE SAME ROUTES LOAD.

7.1.1.1 DENNEBOOM STATION MAIN TAXI RANK (Origin), SHELL GARAGE\PHOMOLONG\EXT 6 TEMPORARY ALLOCATED TAXI RANK (Destination) - GPTSHMATA1909(1001MY1000GX00052075)FROM DENNEBOOM STATION MAIN TAXI RANK, LOAD, TURN RIGHT INTO TSAMAYA ROAD PROCEED AND TURN RIGHT INTO HINTER LAND DRIVE PROCEED AND PASS HANS STRYDOM ROAD, DROP OFF AND LOAD, PROCEED AND CHANGE INTO MOHWELERENG STREET PROCEED UP TO HANS STRYDOM ROAD DROP OFF AND LOAD.

RETURN1:

FROM MAHWELERENG TURN LEFT INTO HANS STRYDOM ROAD, PROCEED TURN RIGHT INTO HINTER LAND DRIVE, PROCEED TURN LEFT INTO TSAMAYA ROAD PROCEED TURN LEFT INTO DENNEBOOM MAIN TAXI RANK, DROP OFF AND LOAD.

- 7.1.1.1 DENNEBOOM STATION MAIN TAXI RANK (Origin), LION BRIDGE\MOTIMALENYORA\EXT 4 TEMPORARY ALLOCATED TAXI RANK (Destination) - GPTSHMATA1910(1001MY1001MY00052076)FROM DENNEBOOM STATION MAIN TAXI RANK .TURN RIGHT INTO TSAMAYA ROAD PROCEED AND TURN RIGHT INTO PHIRI STREET PROCEED TURN LEFT INTO HINTER LAND DRIVE PROCEED AND TURN LEFT INTO BROADWAY DRIVE ,PROCEED AND JOIN PHATUDI STREET,PROCEED TURN LEFT INTO TSAMAYA ROAD ,PROCEED NAD TURN LEFT INTO THE DENNEBOOM MAIN TAXI RANK.DROP OFF AND LOAD.
- 7.1.1.1 DENNEBOOM STATION MAIN TAXI RANK (Origin), PHASE 5\RDP\LUSAKA\EXT11\EXT 5 TEMPORARY ALLOACTED TAXI RANK (Destination) - GPTSHMATA1911(1001MY1205RN00052079)FROM DENNEBOOM STATION MAIN TAXI RANK .TURN RIGHT INTO TSAMAYA ROAD PROCEED AND TURN RIGHT INTO SHILOBANE STREET DROP OFF AND LOAD, PROCEED TURN LEFT INTO HANS STRYDOM ROAD, PROCEED AND TURN RIGHT INTO HECTOR PIETERSON DRIVE DROP OFF AND LOAD.

RETURN BACK USING THE SAME ROUTES.

- 7.1.1.1 DENNEBOOM STATION MAIN TAXI RANK (Origin), MAHUBE\EXT10\EXT17 TEMPORARY ALLOCATED TAXI RANK (Destination) - GPTSHMATA1912(1001MY1000NP00052081)FROM DENNEBOOM STATION MAIN TAXI RANK .TURN RIGHT INTO TSAMAYA ROAD PROCEED AND TURN RIGHT INTO MALULEKE STREET, JOIN HANS STRYDOM,TURN LEFT IN TSAMAYA ROAD PROCEED AND TURN LEFT INTO DENNEBOOM STATION MAIN TAXI RANK.
- 7.1.1.1 DENNEBOOM STATION MAIN TAXI RANK (Origin), SANDS\MASEKO TEMPORARY ALLOCATED TAXI RANK (Destination) - GPTSHMATA1913(1001MY138EEQ00052086)FROM DENNEBOOM STATION MAIN TAXI RANK .TURN RIGHT INTO TSAMAYA ROAD PROCEED AND TURN LEFT INTO DR REBEIRO DRIVE, TURN RIGHT INTO SHABANGU STREET, AND PROCEED PASS MASEKO SHOPPING CENTRE, PROCEED AND JOIN TSOMO STREET, TURN LEFT INTO SIBANDA STREET, DROP OFF AND LOAD PROCEED TO WATERKLOOF STREET.THEN JOIN TSAMAYA ROAD, DROP OFF AND LOAD, THE PROCEED TO DENNEBOOM STATION MAIN TAXI RANK,

RETURN BACK USING THE SAME ROUTES.

7.1.1.2 DENNEBOOM STATION MAIN TAXI RANK (Origin), SANDS\KUBONE TEMPORARY ALLOCATED TAXI RANK (Destination) - GPTSHMATA1914(1001MY138AP600052094)FROM DENNEBOOM STATION MAIN TAXI RANK .TURN LEFT INTO TSAMAYA ROAD ,TURN RIGHT INTO MAKHUBELA STREET,DROP OFF AND LOAD ,JOIN KUBONE STREET,PROCEED INTO H.M PITJE STREET,TURN LEFT INTO TSOMO STREET DROP OFF AND LOAD,PROCEED TO BALEBOGENG CENTRE,DROP OFF AND LOAD.

RETURN BACK USING THE SAME ROUTES.

7.1.1.2 DENNEBOOM STATION MAIN TAXI RANK (Origin), NEW ROAD\B3 TEMPORARY ALLOCATED TAXI RANK (Destination) - GPTSHMATA1915(1001MY13743Y00052095)FROM DENNEBOOM STATION MAIN TAXI RANK LOAD, TURN LEFT INTO TSAMAYA ROAD, TURN RIGHT INTO MAKHUBELA STREET, DROP OFF AND LOAD, TURN LEFT INTO SHABANGU STREET, DROP OFF AND LOAD, TURN RIGHT INTO SIBANDA STREET, DROP OFF AND LOAD, PROCEED AND TURN RIGHT INTO MASEHLE STREET, DROP OFF AND LOAD, TURN RIGHT INTO KUBONE STREET, DROP OFF AND LOAD,

RETURN

FROM KUBONE STREET, PROCEED INTO MAKHUBELA STREET, DROP OFF AND LOAD, PROCEED AND TURN LEFT INTO TSAMAYA ROAD, DROP OFF AND LOAD, TURN RIGHT INTO DENNEBOOM STATION MAIN TAXI RANK.DROP OFF AND LOAD.

7.1.1.2 DENNEBOOM/MAMELODI EAST TAXI RANK (Origin), WATERKLOOF VIA HYPERAMA (INFORMALTAXI RANK) (Destination) - GPTSHMATA1917(1001MY1205O400052097)FROM DENNEBOOM/MAMELODI EAST TAXI RANK LOAD, PROCEED INTO MASAKHANE ROAD, DROP OFF AND LOAD PROCEED AND JOIN WATLOO ROAD, DROP OFF AND LOAD, PROCEED AND JOIN WATER MEYER STREET, DROP OFF AND LOAD, TURN LEFT INTO GLENWOOD ROAD, DROP OFF AND LOAD PROCEED AND TURN RIGHT INTO INGERSOL ROAD DROP OFF AND LOAD, PROCEED AND JOIN LOIS AVENUE DROP OFF AND LOAD, PROCEED STRAIGHT AND TURN RIGHT INTO HYPERAMA SHOPPING CENTRE DROP OFF AND LOAD.

RETURN BACK THE SAME ROUTE TO DENNEBOOM/ MAMELODI EAST TAXI RANK DROP OFF AND LOAD.

7.1.1.2 DENNEBOOM/MAMELODI EAST TAXI RANK (Origin), WATERKLOOF VIA LYNWOOD ROAD (BROOKLYN SHOPPING CENTRE) (Destination) - GPTSHMATA1918(1001MY1205O400052098)FROM DENNEBOOM/MAMELODI EAST TAXI RANK LOAD, PROCEED INTO MASAKHANE ROAD, PROCEED AND JOIN WATLOO ROAD, PROCEED AND JOIN WATER MEYER ROAD DROP OFF AND LOAD, PROCEED AND JOIN LYNBURG STREET DROP OFF AND LOAD, PROCEED AND TURN LEFT INTO GLENWOOD ROAD DROP OFF AND LOAD, TURN RIGHT INTO LYNWOOD ROAD DROP OFF AND LOAD, PROCEED STRAIGHT AND TURN LEFT INTO DUNCAN ROAD DROP OFF AND LOAD, TURN LEFT INTO CROWN STREET DROP OFF AND LOAD, PROCEED AND TURN RIGHT INTO BROOKLYN SHOPPING CENTRE DROP OFF AND LOAD.

RETURN BACK THE SAME ROUTE, DROP OFF AND LOAD.

7.1.1.2 DENNEBOOM/MAMELODI EAST TAXI RANK (Origin), ERASMUS KLOOF TAXI RANK (Destination) -GPTSHMATA1919(1001MY10011Q00052099)FROM DENNEBOOM/MAMELODI EAST TAXI RANK LOAD, PROCEED INTO MASAKHANE ROAD, TURN LEFT INTO SIMON VER MOOTEN ROAD DROP OFF AND LOAD, PROCEED STRAIGHT AND TURN LEFT INTO LYNWOOD ROAD DROP OFF AND LOAD, TURN RIGHT INTO HANS STRYDOM ROAD DROP OFF AND LOAD, PROCEED AND TURN LEFT INTO DELFY STREET DROP OFF AND LOAD, PROCEED AND TURN RIGHT INTO RUBEN STEIN ROAD DROP OFF AND LOAD, PROCEED STRAIGHT INTO ERASMUS KLOOF TAXI RANK DROP OFF AND LOAD.

RETURN BACK THE SAME ROUTE, AND DROPPING OFF AND LOAD.

7.1.1.2 DENNEBOOM/MAMELODI EAST TAXI RANK (Origin), SILVERLAKE TEMORARY ALLOCATED TAXI RANK (Destination) - GPTSHMATA1920(1001MY1000MM00052112)FROM DENNEBOOM/MAMELODI EAST TAXI RANK LOAD, PROCEED AND JOIN MASAKHANE ROAD, PROCEED AND JOIN SIMON VER MOOTEN ROAD DROP OFF AND LOAD, PROCEED AND TURN LEFT INTO LYNWOOD ROAD DROP OFF AND LOAD, PROCEED AND PASS HANSDRIJDOM ROAD, PROCEED STRAIGHT INTO SILVERLAKE TEMPORARY ALLOCATED TAXI RANK DROP OFF AND LOAD.

RETURN

FROM SILVERLAKE TEMPORARY ALLOCATED TAXI RANK LOAD, PROCEED AND JOIN LYNWOOD ROAD, PROCEED STRAIGHT AND TURN RIGHT INTO SIMON VER MOOTEN ROAD DROP OFF AND LOAD, PROCEED AND JOIN ZASAM STREET DROP OFF AND LOAD, PROCEED AND TURN RIGHT INTO MASAKHANE ROAD, PROCEED INTO DENNEBOOM/MAMELODI EAST TAXI RANK.

7.1.1.2 DENNEBOOM/MAMELODI EAST TAXI RANK (Origin), SILVERLAKE TEMORARY ALLOCATED TAXI RANK (Destination) - GPTSHMATA1920A1(1001MY1000MM00052113)FROM DENNEBOOM/MAMELODI EAST TAXI RANK LOAD, PROCEED INTO MASAKHANE ROAD, PROCEED AND JOIN SIMON VER MOOTEN ROAD DROP OFF AND LOAD, PROCEED AND TURN LEFT INTO OLD PRETORIA ROAD DROP OFF AND LOAD, PROCEED AND TURN RIGHT INTO LIBERTAS ROAD DROP OFF AND LOAD, PROCEED AND TURN LEFT INTO STELLENBERG ROAD DROP OFF AND LOAD, PROCEED AND PASS HANSDRIJDOM ROAD, PROCEED INTO TRADE CENTRE DROP OFF AND LOAD.

RETURN BACK THE SAME ROUTE, DROP OFF AND LOAD.

7.1.1.2 DENNEBOOM/MAMELODI EAST TAXI RANK (Origin), CONSTANTIA PARK TEMPORARY ALLOCATED TAXI RANK (Destination) - GPTSHMATA1921(1001MY1205OE00052114)FROM DENNEBOOM/MAMELODI EAST TAXI RANK LOAD, PROCEED AND JOIN MASAKHANE ROAD, PROCEED AND JOIN SIMON VER MOOTEN ROAD DROP OFF AND LOAD, PROCEED AND TURN RIGHT INTO LYNWOOD ROAD DROP OFF AND LOAD, PROCEED AND TURN LEFT INTO GENERAL LOUIS BOTHA AVENUE DROP OFF AND LOAD, PROCEED STRAIGHT AND TURN LEFT INTO ATTER BURY ROAD DROP OFF AND LOAD, PROCEED TURN RIGHT INTO WINDSOR DRIVE DROP OFF AND LOAD, PROCEED AND TURN RIGHT INTO JAQUELINE STREET DROP OFF AND LOAD, PROCEED TURN LEFT INTO SERENE STREET DROP OFF AND LOAD, PROCEED AND TURN LEFT INTO SERENE STREET DROP OFF AND LOAD, PROCEED AND TURN LEFT INTO ISIE SMUTS STREET DROP OFF AND LOAD, PROCEED AND TURN LEFT INTO DUVERNOY STREET DROP OFF AND LOAD, PROCEED STRAIGHT INTO CONSTANTIA PARK TEMPORARY ALLOCATED TAXI RANK DROP OFF AND LOAD.

RETURN BACK THE SAME ROUTE, DROP OFF AND LOAD.

7.1.1.2 DENNEBOOM/MAMELODI EAST TAXI RANK (Origin), ELARDUSPARK VIA MORELETA PARK TEMPORARY ALLOCATED TAXI RANK (Destination) - GPTSHMATA1922(1001MY1205MT00052115)FROM DENNEBOOM/MAMELODI EAST TAXI RANK LOAD, PROCEED AND JOIN MASAKHANE ROAD, PROCEED AND JOIN WATLOO ROAD, PROCEED AND JOIN WATER MEYER STREET DROP OFF AND LOAD, PROCEED AND TURN RIGHT INTO CUSSONIA STREET DROP OFF AND LOAD, PROCEED AND TURN LEFT INTO MEIRING NAUDE STREET DROP OFF AND LOAD, PROCEED AND CROSS LYNWOOD ROAD, PROCEED STRAIGHT INTO N1 SOUTH, PROCEED STRIAGHT AND TURN LEFT INTO DELMAS OFF RAMP, TURN RIGHT INTO ELARDUS PARK SHOPPING CENTRE DROP OFF AND LOAD.

RETURN BACK THE SAME ROUTE, DROP OFF AND LOAD.

7.1.1.2 DENNEBOOM/MAMELODI EAST TAXI RANK (Origin), WOODLOANDS/MORELETA EAST TEMPORARY ALLOCATED TAXI RANK (Destination) - GPTSHMATA1923(1001MY1205MW00052116)FROM DENNEBOOM/MAMELODI EAST TAXI RANK LOAD, PROCEED AND JOIN MASAKHANE ROAD, TURN LEFT INTO SIMON VER MOOTEN ROAD DROP OFF AND LOAD, PROCEED AND TURN LEFT INTO OLD PRETORIA ROAD DROP OFF AND LOAD, PROCEED TURN RIGHT INTO LIBERTAS ROAD DROP OFF AND LOAD, PROCEED TURN RIGHT INTO LIBERTAS ROAD DROP OFF AND LOAD, PROCEED TURN RIGHT INTO LIBERTAS ROAD DROP OFF AND LOAD, PROCEED TURN RIGHT INTO LIBERTAS ROAD DROP OFF AND LOAD, PROCEED TURN RIGHT INTO STELLENBERG AVENUE DROP OFF AND LOAD, PROCEED AND TURN RIGHT INTO HANS STRYDOM ROAD DROP OFF AND LOAD, PROCEED AND TURN LEFT INTO OLYMPUS DRIVE DROP OFF AND LOAD, PROCEED AND JOIN DEVILLE BOIS MARVIL DRIVE DROP OFF AND LOAD, PROCEED AND PROCEED AND PASS WOOD LANDS BOULEVARD AND GOLF COURT DROP OFF AND LOAD, PROCEED STRAIGHT UPTO OLIVEWOOD CENTRE DROP OFF AND LOAD, PROCEED STRAIGHT UPTO ELARDUS PARK SHOPPING CENTRE DROP OFF AND LOAD.

RETURN BACK THE SAME ROUTE, DROP OFF AND LOAD.

7.1.1.3 DENNEBOOM/MAMELODI EAST TAXI RANK (Origin), ONBEKEND/WELBEKEND TEMPORARY ALLOCATED TAXI RANK (Destination) - GPTSHMATA1924(1001MY1205UD00052118)FROM DENNEBOOM/MAMELODI EAST TAXI RANK LOAD, PROCEED AND JOIN MASAKHANE ROAD, PROCEED AND JOIN SIMON VER MOOTEN ROAD DROP OFF AND LOAD, PROCEED AND TURN LEFT INTO LYWOOD ROAD DROP OFF AND LOAD, PROCEED AND TURN RIGHT INTO HANS STRYDOM ROAD DROP OFF AND LOAD, PROCEED AND TURN LEFT INTO GARSFONTEIN ROAD DROP OFF AND LOAD, PROCEED AND PASS PRETORIA EAST HOSPITAL DROP OFF AND LOAD, PASS WOODLANDS BOULEVARD, MOOIKLOOF, RIETFONTIEN, GROOTFONTEIN, TIERPOORT, PROCEED AND TURN LEFT INTO R25 TO BRONKHORSPRUIT, PROCEED AND TURN LEFT INTO M6(LYNWOOD ROAD) DROP OFF AND LOAD.

RETURN BACK THE SAME ROUTE, DROP OFF AND LOAD.

7.1.1.3 DENNEBOOM/MAMELODI EAST TAXI RANK (Origin), BROOKLYN TAXI RANK (Destination) -GPTSHMATA1925(1001MY1000L300052119)FROM DENNEBOOM/MAMELODI EAST TAXI RANK LOAD, PROCEED AND JOIN MASAKHANE ROAD, PROCEED AND JOIN SIMON VER MOOTEN ROAD DROP OFF AND LOAD, PROCEED AND TURN RIGHT INTO N4, TO PRETORIA, PROCEED AND TURN LEFT INTO GORDON ROAD DROP OFF AND LOAD, PROCEED AND JOIN DUNCAN ROAD DROP OFF AND LOAD, PROCEED UPTO BROOKLYN SHOPPING CENTRE TAXI RANK DROP OFF AND LOAD.

RETURN ROUTE:

FROM BROOKLYN SHOPPING CENTRE TAXI RANK LOAD, PROCEED INTO DUNCAN STREET, PROCEED AND TURN RIGHT INTO LYNWOOD ROAD DROP OFF AND LOAD, PROCEED AND TURN LEFT INTO LYNBURN ROAD DROP OFF AND LOAD, PROCEED TURN RIGHT INTO WATER MEYER STREET DROP OFF AND LOAD, PROCEED AND JOIN WATLOO ROAD, TURN LEFT INTO ZASM ROAD, PROCEED STRAIGHT INTO DENNEBOOM/MAMELODI EAST TAXI RANK.

7.1.1.3 DENNEBOOM/MAMELODI EAST TAXI RANK (Origin), CENTURION TAXI RANK (Destination) -GPTSHMATA1926(1001MY1001KT00052120)FROM DENNEBOOM/MAMELODI EAST MAIN TAXI RANK, LOAD, PROCEED INTO MASAKHANE ROAD, PROCEED INTO WATLOO ROAD, PROCEED INTO WATERMEYER ROAD, PROCEED AND TURN RIGHT INTO N4 WEST, PROCEED ANDD TURN LEFT INTO N1 SOUTH, PROCEED AND OFFRAMP LEFT INTO JOHN VOSTER DRIVE, PROCEED AND TURN RIGHT INTO LENCHEN AVENUE, TURN LEFT INTO SOUTH STREET, TURN LEFT INTO CENTURION MAIN TAXI RANK, OFFLOAD AND LOAD.

RETURN TRIP.

FROM CENTURION MAIN TAXI RANK, LOAD, TURN RIGHT INTO SOUTH STREET, PROCEED AND TURN RIGHT INTO HEUEEL STREET, PROCEED AND TURN LEFT INTO JOHN VOSTER DRIVE, PROCEED AND TURN LEFT INTO N1 NORTH, PROCEED AND TURN LEFT INTO N4 EAST, PROCEED AND TURN LEFT INTO WATERMEYER ROAD, PROCEED AINTO WATLOO ROAD, TURN LEFT INTO ZASM STREET, PROCEED AND TURN RIGHT INTO MASAKHANE ROAD, PROCEED AND ENTER DENNEBOOM STATION MAIN TAXI RANK, OFFLOAD AND LOAD, 7.1.1.3 DENNEBOOM/MAMELODI EAST TAXI RANK (Origin), MIDRAND/ALEXANDRA/SANDTON CITY (Destination) -GPTSHMATA1927(1001MY1001KO10052121)FROM DENNEBOOM/MAMELODI EAST MAIN TAXI RANK, LOAD, PROCEED INTO MASAKHANE ROAD, PROCEED INTO WATLOO ROAD, PROCEED STRAIGHT INTO WATERMEYER ROAD, PROCEED AND TURN RIGHT INTO N4 WEST, PROCEED AND TURN LEFT N1 SOUTH, PROCEED AND PASS CENTURION, PROCEED TURN LEFT INTO OLD JOHANNESBURG ROAD, PROCEED AND TURN RIGHT INTO BRAKFONTEIN ROAD, PROCEED AND TURN LEFT INTO OLD JOHANNESBURG ROAD, PROCEED AND TURN RIGHT INTO R562 WEST, TURN LEFT INTO NOORDWYK LEYER ROAD, PLROCEED AND TURN LEFT INTO VODACOM BOULEVARD, OFFLOAD ONLY, TURN BACK INTO BOULEVARD ROAD, PROCEED AND TURN LEFT INTO NOORDWYK LEYER ROAD, PROCEED AND TURN LEFT INTO NEW ROAD AVENUE PROCEED AND TURN RIGHT INTO OLD PRETORIA MAIN ROAD, PROCEED AND TURN LEFT INTO SUID STREET, PROCEED INTO MIDRAND TAXI RANK, OFFLOAD ONLY, TURN RIGHT INTO SUID STREET, TURN LEFT INTO OLD PRETORIA MAIN ROAD, PROCEED AND TURN RIGHT INTO ALLENDALE ROAD, TURN LEFT MI SOUTH, PROCEED AND OFFRAMP LEFT INTO WOODMEAD ROAD, PROCEED AND TURN LEFT INTO WOODMEAD DRIVE, PROCEED AND TURN RIGHT INTO PRETORIA MAIN ROAD, PROCEED AND TURN LEFT INTO WATT AVENUE, PROCEED AND TURN LEFT INTO THIRD AVENUE, PROCEED INTO ALEXANDER MAIN TAXI RANK, OFFLOAD ONLY, PROCEED AND TURN RIGHT INTO THIRD AVENUE, PROCEED AND TURN LEFT INTO OLD PRETORIA MAIN ROAD, PROCEED AND TURN RIGHT INTO M85 (ARTRIGHT DRIVE), PROCEED AND TURN LEFT INTO KATHERINE AVENUE, TURN RIGHT SANDTON CITY MAIN TAXI RANK, OFFLOAD AND LOAD.

RETURN BACK USING SAME ROUTE.

7.1.1.3 DENNEBOOM/MAMELODI EAST TAXI RANK (Origin), HAMMANSKRAAL/KOPANONG MAIN TAXI RANK (Destination) - GPTSHMATA1928(1001MY1001N100052122)FROM DENNEBOOM STATION MAIN TAXI RANK, LOAD, TURN LEFT INTO TSAMAYA ROAD, PROCEED STRAIGHT INTO STORMVOEL STREET, PROCEED AND TURN RIGHT INTO N1 NORTH, PROCEED TURN LEFT AT WALLMANSTHAL OFF RAMP, TURN RIGHT INTO R101 NORTH, PROCEED AND CROSS DOUGLAS ROAD, PROCEED AND TURN LEFT INTO HAMMANSKRAAL/KOPANONG MAIN TAXI RANK.

FROM HAMMANSKRAAL KOPANONG MAIN TAXI RANK, LOAD, TURN RIGHT INTO HERMAN STREET, TURN RIGHT INTO R101, TURN LEFT TOWARDS WALLMANSTHAL ROAD, PROCEED AND TURN RIGHT INTO N1 SOUTH, PROCEED AND TURN LEFT INTO STORMVOEL/MAMELODI OFF RAMP, PROCEED AND TURN LEFT STORMVOEL ROAD, PROCEED AND TURN RIGHT INTO MASAKHANE ROAD, TURN RIGHT INTO ZASM STREET, PROCEE INTO DENNEBOOM MAIN TAXI RANK. OFFLOAD AND LOAD

7.1.1.3 DENNEBOOM STATION MAIN TAXI RANK (Origin), EKANGALA TEMPORARY ALLOCATED TAXI RANK (Destination) - GPTSHMATA1929(1001MY1201D410052123)FROM DENNEBOOM STATION LOAD, TURN RIGHT INTO TSAMAYA ROAD, PROCEED AND TURN LEFT INTO BAVIAAN ROAD,PROCEED AND RIGHT INTO CULLINAN ROAD, PROCEED AND PASS CULLINAN SHOPPING CENTRE, PROCEED AND TURN LEFT INTO BRONKORSPRUIT ROAD, PROCEED AND TURN RIGHT INTO EKANGALA TAXI RANK, OFFLOAD AND LOAD.

RETURN SAME ROUTE

7.1.1.3 DENNEBOOM/MAMELODI EAST TAXI RANK (Origin), WONDERBOOM STATION/WONDERPARK/ROSSLYN (Destination) - GPTSHMATA1931(1001MY1000N800052124)FROM DENNEBOOM/MAMELODI EAST TAXI RANK LOAD, INTO TSAMAYA ROAD PROCEED AND JOIN STORMVOEL PROCEED TURN RIGHT INTO N1 TO PIETERSBURG PROCEED TURN LEFT INTO ZAMBESI DRIVE PROCEED PASS KOLONADE, SINOVILLE PROCEED AND TURN RIGHT INTO LAVENDER ROAD, TURN LEFT INTO ONDERSTEPOORT ROAD TURN LEFT INTO M1 TO PRETORIA PROCEED UPTO WONDERBOOM STATION DROP OFF AND LOAD, TURN RIGHT INTO RACHEL DE BEER STREET PROCEED PASS THERESA PARK DROP OFF, PROCEED ON RACHEL DE BEER, PROCEED AND JOIN BRITS ROAD, CROSS OVER (R80) MABOPANE HIGHWAY TURN RIGHT INTO HEINRICH AVENUE TURN RIGHT INTO WONDERPARK SHOPPING CENTRE DROP OFF AND LOAD, FROM WONDERPARK SHOPPING CENTRE TURN LEFT INTO HEINRICH AVENUE TURN LEFT INTO BRITS ROAD PROCEED AND TURN LEFT INTO R80 MABOPANE HIGHWAY PROCEED UNTIL AT ROSSLYN OFF RAMP TURN LEFT INTO BRITS ROAD PROCEED AND JOIN ROSSLYN ROAD INTO ROSSLYN SHOPPING CENTRE DROP OFF AND LOAD,

RETURN BACK SAME ROUTE TO WONDERBOOM STATION, TURN RIGHT INTO ONDERSTEPOORT ROAD PROCEED AND TURN RIGHT INTO LAVENDER ROAD PROCEED AND TURN LEFT INTO ZAMBESI ROAD PROCEED, PASS SINOVILLE, PASS KOLONADE PROCEED AND TURN RIGHT INTO N1 SOUTH PROCEED AND TURN LEFT INTO STORNVOEL / MAMELODI OFF RAMP PROCEED AND TURN LEFT STORMVOEL ROAD TURN RIGHT INTO MASAKHANE ROAD TURN RIGHT INTO ZASM STREET, TURN RIGHT INTO DENNEBOOM STATION DROP OFF.

7.1.1.3 DENNEBOOM/MAMELODI EAST TAXI RANK (Origin), WONDERBOOM STATION/WONDERPARK/ROSSLYN (Destination) - GPTSHMATA1931A1(1001MY1000N900052125)FROM DENNEBOOM/MAMELODI EAST TAXI RANK LOAD, INTO TSAMAYA ROAD PROCEED AND JOIN STORMVOEL PROCEED TURN RIGHT INTO N1 TO PIETERSBURG PROCEED TURN LEFT INTO ZAMBESI DRIVE PROCEED PASS KOLONADE, SINOVILLE PROCEED AND TURN RIGHT INTO LAVENDER ROAD, TURN LEFT INTO ONDERSTEPOORT, PROCEED AND PASS AKASIA, PROCEED AND JOIN BRITS ROAD PROCEED AND JOIN ROSSELYN ROAD, PROCEED STRAIGHT INTO ROSSLYN TAXI RANK DROP OFF AND LOAD.

RETURN BACK THE SAME ROUTE. DROP OFF AND LOAD.

7.1.1.3 DENNEBOOM/MAMELODI EAST TAXI RANK (Origin), TEMBISA OAKMOOR TAXI RANK (Destination) -GPTSHMATA1932(1001MY1001MK10052126)FROM DENNEBOOM/MAMELODI EAST TAXI RANK LOAD, PROCEED AND JOIN MASAKHANE ROAD, PROCEED AND JOIN WATLOO ROAD, PROCEED AND JOIN WATER MEYER ROAD, TURN RIGHT INTO N4 WEST, PROCEED AND TURN LEFT INTO N1 SOUTH, PROCEED TURN LEFT INTO JAN SMUTS OFF RAMP (R21) PROCEED AND TURN LEFT INTO OLIFANTSFONTEIN OFF RAMP, TURN RIGHT OLD KEMPTON PARK ROAD DROP OFF, PROCEED STRAIGHT AND TURN LEFT INTO OLD KEMPTON PARK DROP OFF ROAD, TURN RIGHT INTO TEMBISA SOUTH ROAD DROP OFF, PROCEED AND TURN LEFT INTO BRIAN MAZIBUKO STREET DROP OFF, PROCEED STRAIGHT INTO TEMBISA OAKMOOR TAXI RANK DROP OFF AND LOAD.

RETURN BACK THE SAME ROUTE.

7.1.1.3 DENNEBOOM/MAMELODI EAST TAXI RANK (Origin), TEMBISA OAKMOOR TAXI RANK (Destination) -GPTSHMATA1932A1(1001MY1001MK10052127)FROM DENNEBOOM/MAMELODI EAST TAXI RANK LOAD, PROCEED AND JOIN MASAKHANE ROAD, PROCEED AND JOIN WATLOO ROAD, PROCEED AND JOIN WATER MEYER ROAD, TURN RIGHT INTO N4 WEST, PROCEED AND TURN LEFT INTO N1 SOUTH, PROCEED TURN LEFT INTO BOTHA AVENUE, DROP OFF AT IRENE STATION, PROCEED AND JOIN IRENE ROAD, PROCEED STRAIGHT UNTIL AT OLIFANTS FONTEIN ROAD DROP OFF, PROCEED AND PASS TEMBISA HOSPITAL DROP OFF, PROCEED AND JOIN BRIAN MAZIBUKO STREET, PROCEED STRAIGHT INTO TEMBISA OAKMOOR TAXI RANK DROP OFF AND LOAD.


RETURN BACK THE SAME ROUTE.

7.1.1.4 DENNEBOOM STATION MAIN TAXI RANK (Origin), NELLMAPIUS\EXT1,2,3,4 (Destination) -GPTSHMATA1916(1001MY1001PO00052312)FROM DENNEBOOM STATION MAIN TAXI RANK .TURN LEFT INTO MASAKHANE ROAD,JOIN SIMON VERMOOTEN ROAD,DROP OFF AND LOAD,TURN LEFT INTO PRETORIA ROAD,TURN LEFT INTO LOV DRIVE AVENUE INTO NELLMAPIUS. DROP OFF AND LOAD.

RETURN BACK THE SAME ROUTES.

8

CONTINUES ON PAGE 482-PART 4



- 1) AOGPGP0113075 2) SA MSIZA 4812025257084 4
- 4) LGPGP0110214 Amendment of Route
- 3) 19318 BLOCK L, MAMELODI WEST, PRETORIA, 0101 MAMELODI AMALGAMATED TAXI ASSOCIATION 5) 1 x 22 (Seating)
- Gazette Number: GPGTSHW 628 (20 May 2013)

- 6)
- 7.1.) Proposed List of Routes
- 7.1.1.) Minibus taxi-type service
- 7.1.1.1. NELLMAPIUS MAIN TAXI RANK (Origin), PRINSLOO TEMPORARY ALLOCATED TAXI RANK (Destination) -GPTSHMATA1905(1000PN1000LT00052070)FROM NELLMAPIUS MAIN TAXI RANK, LOAD, PROCEED TO ALWYN STREET, TURN RIGHT INTO OLD PRETORIA ROAD, PROCEED TO CHURCH STREET, PROCEED AND TUR NLEFT IJNTO PRINSLOO STREET, TURN RIGHT INTO PRETORIA STREET, PROCEED AND TURN RIGHT INTO VANDERWALT STREET, PROCEED TO BLOED TAXI RANK, OFFLOAD, PROCEED AND TURN RIGHT INTO BOOM STREET, PROCEED INTO PRINSLOO STREET, AND ENTER PRINSLOO STREET TEMPORARY RANK, OFFLOAD AND LOAD ALL THE WAY.

RETURN ROUTE: FROM PRINSLOO STREET TEMPORARY TAXI RANK, LOAD, PROCEED AND TURN LEFT INTO CHURCH STREET, PROCEED TO OLD PRETORIA ROAD, PROCEED AND TURN LEFT INTO ALWYN STREET, AND ENTER NELLMAPIUS TAXI RANK, OFFLOAD AND LOAD ALL THE WAY.

7.1.1.2. DENNEBOOM/MAMELODI EAST TAXI RANK (Origin), WONDERBOOM STATION/WONDERPARK/ROSSLYN (Destination) - GPTSHMATA1931A1(1001MY1000N900052125)FROM DENNEBOOM/MAMELODI EAST TAXI RANK LOAD, INTO TSAMAYA ROAD PROCEED AND JOIN STORMVOEL PROCEED TURN RIGHT INTO N1 TO PIETERSBURG PROCEED TURN LEFT INTO ZAMBESI DRIVE PROCEED PASS KOLONADE, SINOVILLE PROCEED AND TURN RIGHT INTO LAVENDER ROAD, TURN LEFT INTO ONDERSTEPOORT, PROCEED AND PASS AKASIA, PROCEED AND JOIN BRITS ROAD PROCEED AND JOIN ROSSELYN ROAD, PROCEED STRAIGHT INTO ROSSLYN TAXI RANK DROP OFF AND LOAD.

RETURN BACK THE SAME ROUTE. DROP OFF AND LOAD.

7.1.1.3. DENNEBOOM/MAMELODI EAST TAXI RANK (Origin), TEMBISA OAKMOOR TAXI RANK (Destination) -GPTSHMATA1932(1001MY1001MK10052126)FROM DENNEBOOM/MAMELODI EAST TAXI RANK LOAD, PROCEED AND JOIN MASAKHANE ROAD, PROCEED AND JOIN WATLOO ROAD, PROCEED AND JOIN WATER MEYER ROAD, TURN RIGHT INTO N4 WEST, PROCEED AND TURN LEFT INTO N1 SOUTH, PROCEED TURN LEFT INTO JAN SMUTS OFF RAMP (R21) PROCEED AND TURN LEFT INTO OLIFANTSFONTEIN OFF RAMP, TURN RIGHT OLD KEMPTON PARK ROAD DROP OFF, PROCEED STRAIGHT AND TURN LEFT INTO OLD KEMPTON PARK DROP OFF ROAD, TURN RIGHT INTO TEMBISA SOUTH ROAD DROP OFF, PROCEED AND TURN LEFT INTO BRIAN MAZIBUKO STREET DROP OFF, PROCEED STRAIGHT INTO TEMBISA OAKMOOR TAXI RANK DROP OFF. AND LOAD.

RETURN BACK THE SAME ROUTE.

7.1.1.4. NELLMAPIUS MAIN TAXI RANK (Origin), PRETORIA BLOED STREET MAIN TAXI RANK (Destination) -GPTSHMATA1907(1000PN10010L00052072)FROM NELLMIPIUS TAXI RANK, LOAD, PROCEED INTO ALWYN STREET, TURN RIGHT INTO OLD PRETORIA ROAD, PROCEED AND TURN LEFT INTO WATERMEYER ROAD, PROCEED AND TURN RIGHT INTO N4 WEST, PROCEED TO PRETORIA STREET, PROCEED AND TURN RIGHT INTO BEATRICE STREET, PROCEEDAND TURN LEFT INTO DR SALVAGE ROAD, PROCEED TO BLOED STREET, OFFLOAD AND LOAD ALL THE WAY.

RETURN ROUTE:

FROM BLOED STREET, LOAD, TURN RIGHT INTO BOOM STREET, PROCEED AND TURN RIGHT INTO PRINSLOO STREET, PROCEED AND TURN RIGHT INOT PRINSLOO STREET, PROCEED AND TURN LEFT INTO WATERMEYER ROAD, PROCEED AND TURN RIGHT INTO PRETORIA ROAD, PROCEED AND TURN LEFT INTO ALWYN STREET, PROCEED AND ENTER NELLMAPIUS TAXI RANK, OFFLOAD AND LOAD ALL THE WAY.

7.1.1.5. NELLMAPIUS MAIN TAXI RANK (Origin), PRETORIA BLOED STREET MAIN TAXI RANK (Destination) -GPTSHMATA1907A1(1000PN10010L00052073)FROM NELLMIPIUS TAXI RANK, LOAD, PROCEED ALWYN STREET, TURN RIGHT INTO OLD PRETORIA ROAD, PROCEED TRURN RIGHT INTO SILVERTON OAKLAND ROAD, PROCEED TO STORMVOEL ROAD, PROCEED TO MICHAEL BRINK ROAD, PROCEED AND TURN LEFT INTO H.F. VERWOED DRIVE, PROCEED AND TURN RIGHT INTO DOCTOR SAVAGE ROAD, PROCEDD TO BLOED STREET RANK OFFLOAD AND LOAD ALL THE WAY.

RETURN ROUTE:

FROM BLOED STREET TAXI RANK, TURN RIGHT INTO BOOM STREET, PROCEED TO DR SALVAGE ROAD, TURN

LEFT INOT VOORTREKKER ROAD, PROCEED TURN RIGHT INTO FREDERIKA STREET, PROCEED AND TURN RIGHT INTO FRATES DRIVE, TURN LEFT INTO MICHAEL BRINK STREET, PROCEED TO STORMVOEL ROAD, PROCEED AND TURN RIGHT INTO SILVERTON AUCKLAND ROAD, PROCEED AND TURN RIGHT INTO PRETORIA ROAD, PROCEED AND TURN LEFT INTO ALWYN ROAD, PROCEED AND ENTER NELLMAPIUS TAXI RANK, OFFLOAD AND LOAD ALL THE WAY.

7.1.1.6. DENNEBOOM STATION MAIN TAXI RANK (Origin), BUFFERZONE/IKAGENG/PHOMOLONG/MAMELODI EXTENSION 6 TEMPORARY ALLOCATED TAXI RANK (Destination) -GPTSHMATA1908(1001MY1000GX00052074)FROM DENNEBOOM STATION MAIN TAXI RANK, LOAD, TURN RIGHT INTO TSAMAYA ROAD PROCEED INTO SERAPENG STREET, PASS MAMELODI DAY HOSPITAL PROCEED ,TURN LEFT INTO MOTIMALENYORA STREET, DROP OFF AND LOAD,PROCEED AND TURN RIGHT INTO POLOMETSI STREET, DROP OFF AND LOAD,TURN RIGHT INTO MOLOKOLOKO STREET DROP OFF AND LOAD ,PROCEED TURN RIGHT INTO HINTER LAND DRIVE,PROCEED AND PASS HANS STRYDOM ROAD, DROP OFF AND LOAD,PROCEED AND CHANGE INTO MOHWELERENG STREET PROCEED UP TO HANS STRYDOM ROAD DROP OFF AND LOAD.

RETURN BACK USING THE SAME ROUTES LOAD.

7.1.1.7. DENNEBOOM STATION MAIN TAXI RANK (Origin), SHELL GARAGE\PHOMOLONG\EXT 6 TEMPORARY ALLOCATED TAXI RANK (Destination) - GPTSHMATA1909(1001MY1000GX00052075)FROM DENNEBOOM STATION MAIN TAXI RANK, LOAD, TURN RIGHT INTO TSAMAYA ROAD PROCEED AND TURN RIGHT INTO HINTER LAND DRIVE PROCEED AND PASS HANS STRYDOM ROAD, DROP OFF AND LOAD,PROCEED AND CHANGE INTO MOHWELERENG STREET PROCEED UP TO HANS STRYDOM ROAD DROP OFF AND LOAD.

RETURN1:

FROM MAHWELERENG TURN LEFT INTO HANS STRYDOM ROAD, PROCEED TURN RIGHT INTO HINTER LAND DRIVE, PROCEED TURN LEFT INTO TSAMAYA ROAD PROCEED TURN LEFT INTO DENNEBOOM MAIN TAXI RANK, DROP OFF AND LOAD.

- 7.1.1.8. DENNEBOOM STATION MAIN TAXI RANK (Origin), LION BRIDGE\MOTIMALENYORA\EXT 4 TEMPORARY ALLOCATED TAXI RANK (Destination) - GPTSHMATA1910(1001MY1001MY00052076)FROM DENNEBOOM STATION MAIN TAXI RANK .TURN RIGHT INTO TSAMAYA ROAD PROCEED AND TURN RIGHT INTO PHIRI STREET PROCEED TURN LEFT INTO HINTER LAND DRIVE PROCEED AND TURN LEFT INTO BROADWAY DRIVE ,PROCEED AND JOIN PHATUDI STREET,PROCEED TURN LEFT INTO TSAMAYA ROAD ,PROCEED NAD TURN LEFT INTO THE DENNEBOOM MAIN TAXI RANK.DROP OFF AND LOAD.
- 7.1.1.9. DENNEBOOM STATION MAIN TAXI RANK (Origin), PHASE 5\RDP\LUSAKA\EXT1\EXT 5 TEMPORARY ALLOACTED TAXI RANK (Destination) - GPTSHMATA1911(1001MY1205RN00052079)FROM DENNEBOOM STATION MAIN TAXI RANK .TURN RIGHT INTO TSAMAYA ROAD PROCEED AND TURN RIGHT INTO SHILOBANE STREET DROP OFF AND LOAD,PROCEED TURN LEFT INTO HANS STRYDOM ROAD,PROCEED AND TURN RIGHT INTO HECTOR PIETERSON DRIVE DROP OFF AND LOAD.

RETURN BACK USING THE SAME ROUTES.

7.1.1.1 DENNEBOOM/MAMELODI EAST TAXI RANK (Origin), SILVERLAKE TEMORARY ALLOCATED TAXI RANK (Destination) - GPTSHMATA1920A1(1001MY1000MM00052113)FROM DENNEBOOM/MAMELODI EAST TAXI RANK LOAD, PROCEED INTO MASAKHANE ROAD, PROCEED AND JOIN SIMON VER MOOTEN ROAD DROP OFF AND LOAD, PROCEED AND TURN LEFT INTO OLD PRETORIA ROAD DROP OFF AND LOAD, PROCEED AND TURN RIGHT INTO LIBERTAS ROAD DROP OFF AND LOAD, PROCEED AND TURN LEFT INTO STELLENBERG ROAD DROP OFF AND LOAD, PROCEED AND PASS HANSDRIJDOM ROAD, PROCEED INTO TRADE CENTRE DROP OFF AND LOAD.

RETURN BACK THE SAME ROUTE, DROP OFF AND LOAD.

7.1.1.1 DENNEBOOM/MAMELODI EAST TAXI RANK (Origin), WONDERBOOM STATION/WONDERPARK/ROSSLYN (Destination) - GPTSHMATA1931(1001MY1000N800052124)FROM DENNEBOOM/MAMELODI EAST TAXI RANK LOAD, INTO TSAMAYA ROAD PROCEED AND JOIN STORMVOEL PROCEED TURN RIGHT INTO N1 TO PIETERSBURG PROCEED TURN LEFT INTO ZAMBESI DRIVE PROCEED PASS KOLONADE, SINOVILLE PROCEED AND TURN RIGHT INTO LAVENDER ROAD, TURN LEFT INTO ONDERSTEPOORT ROAD TURN LEFT INTO M1 TO PRETORIA PROCEED UPTO WONDERBOOM STATION DROP OFF AND LOAD, TURN RIGHT INTO RACHEL DE BEER STREET PROCEED PASS THERESA PARK DROP OFF, PROCEED ON RACHEL DE BEER, PROCEED AND JOIN BRITS ROAD, CROSS OVER (R80) MABOPANE HIGHWAY TURN RIGHT INTO HEINRICH AVENUE TURN RIGHT INTO WONDERPARK SHOPPING CENTRE DROP OFF AND LOAD, FROM WONDERPARK SHOPPING CENTRE TURN LEFT INTO HEINRICH AVENUE TURN LEFT INTO R80 MABOPANE HIGHWAY PROCEED UNTIL AT ROSSLYN OFF RAMP TURN LEFT INTO BRITS ROAD PROCEED AND JOIN ROSSLYN ROAD INTO ROSSLYN SHOPPING CENTRE DROP OFF AND LOAD,

RETURN BACK SAME ROUTE TO WONDERBOOM STATION, TURN RIGHT INTO ONDERSTEPOORT ROAD PROCEED AND TURN RIGHT INTO LAVENDER ROAD PROCEED AND TURN LEFT INTO ZAMBESI ROAD PROCEED, PASS SINOVILLE, PASS KOLONADE PROCEED AND TURN RIGHT INTO N1 SOUTH PROCEED AND TURN LEFT INTO STORNVOEL / MAMELODI OFF RAMP PROCEED AND TURN LEFT STORMVOEL ROAD TURN RIGHT INTO MASAKHANE ROAD TURN RIGHT INTO ZASM STREET, TURN RIGHT INTO DENNEBOOM STATION DROP OFF.

7.1.1.1 DENNEBOOM/MAMELODI EAST TAXI RANK (Origin), SILVERLAKE TEMORARY ALLOCATED TAXI RANK (Destination) - GPTSHMATA1920(1001MY1000MM00052112)FROM DENNEBOOM/MAMELODI EAST TAXI RANK LOAD, PROCEED AND JOIN MASAKHANE ROAD, PROCEED AND JOIN SIMON VER MOOTEN ROAD DROP OFF AND LOAD, PROCEED AND TURN LEFT INTO LYNWOOD ROAD DROP OFF AND LOAD, PROCEED AND PASS HANSDRIJDOM ROAD, PROCEED STRAIGHT INTO SILVERLAKE TEMPORARY ALLOCATED TAXI RANK DROP OFF AND LOAD.

RETURN

FROM SILVERLAKE TEMPORARY ALLOCATED TAXI RANK LOAD, PROCEED AND JOIN LYNWOOD ROAD, PROCEED STRAIGHT AND TURN RIGHT INTO SIMON VER MOOTEN ROAD DROP OFF AND LOAD, PROCEED AND JOIN ZASAM STREET DROP OFF AND LOAD, PROCEED AND TURN RIGHT INTO MASAKHANE ROAD, PROCEED INTO DENNEBOOM/MAMELODI EAST TAXI RANK.

7.1.1.1 DENNEBOOM/MAMELODI EAST TAXI RANK (Origin), ERASMUS KLOOF TAXI RANK (Destination) -GPTSHMATA1919(1001MY10011Q00052099)FROM DENNEBOOM/MAMELODI EAST TAXI RANK LOAD, PROCEED INTO MASAKHANE ROAD, TURN LEFT INTO SIMON VER MOOTEN ROAD DROP OFF AND LOAD, PROCEED STRAIGHT AND TURN LEFT INTO LYNWOOD ROAD DROP OFF AND LOAD, TURN RIGHT INTO HANS STRYDOM ROAD DROP OFF AND LOAD, PROCEED AND TURN LEFT INTO DELFY STREET DROP OFF AND LOAD, PROCEED AND TURN RIGHT INTO RUBEN STEIN ROAD DROP OFF AND LOAD, PROCEED STRAIGHT INTO ERASMUS KLOOF TAXI RANK DROP OFF AND LOAD.

RETURN BACK THE SAME ROUTE, AND DROPPING OFF AND LOAD.

7.1.1.1 DENNEBOOM/MAMELODI EAST TAXI RANK (Origin), WATERKLOOF VIA LYNWOOD ROAD (BROOKLYN SHOPPING CENTRE) (Destination) - GPTSHMATA1918(1001MY1205O400052098)FROM DENNEBOOM/MAMELODI EAST TAXI RANK LOAD, PROCEED INTO MASAKHANE ROAD, PROCEED AND JOIN WATLOO ROAD, PROCEED AND JOIN WATER MEYER ROAD DROP OFF AND LOAD, PROCEED AND JOIN LYNBURG STREET DROP OFF AND LOAD, PROCEED AND TURN LEFT INTO GLENWOOD ROAD DROP OFF AND LOAD, TURN RIGHT INTO LYNWOOD ROAD DROP OFF AND LOAD, PROCEED STRAIGHT AND TURN LEFT INTO DUNCAN ROAD DROP OFF AND LOAD, TURN LEFT INTO CROWN STREET DROP OFF AND LOAD, PROCEED AND TURN RIGHT INTO BROOKLYN SHOPPING CENTRE DROP OFF AND LOAD.

RETURN BACK THE SAME ROUTE, DROP OFF AND LOAD.

7.1.1.1 DENNEBOOM/MAMELODI EAST TAXI RANK (Origin), WATERKLOOF VIA HYPERAMA (INFORMALTAXI RANK) (Destination) - GPTSHMATA1917(1001MY1205O400052097)FROM DENNEBOOM/MAMELODI EAST TAXI RANK LOAD, PROCEED INTO MASAKHANE ROAD, DROP OFF AND LOAD PROCEED AND JOIN WATLOO ROAD, DROP OFF AND LOAD, PROCEED AND JOIN WATER MEYER STREET, DROP OFF AND LOAD, TURN LEFT INTO GLENWOOD ROAD, DROP OFF AND LOAD PROCEED AND TURN RIGHT INTO INGERSOL ROAD DROP OFF AND LOAD, PROCEED AND JOIN LOIS AVENUE DROP OFF AND LOAD, PROCEED STRAIGHT AND TURN RIGHT INTO HYPERAMA SHOPPING CENTRE DROP OFF AND LOAD.

RETURN BACK THE SAME ROUTE TO DENNEBOOM/ MAMELODI EAST TAXI RANK DROP OFF AND LOAD.

7.1.1.1 DENNEBOOM STATION MAIN TAXI RANK (Origin), NEW ROAD\B3 TEMPORARY ALLOCATED TAXI RANK (Destination) - GPTSHMATA1915(1001MY13743Y00052095)FROM DENNEBOOM STATION MAIN TAXI RANK LOAD, TURN LEFT INTO TSAMAYA ROAD, TURN RIGHT INTO MAKHUBELA STREET, DROP OFF AND LOAD, TURN LEFT INTO SHABANGU STREET, DROP OFF AND LOAD, TURN RIGHT INTO SIBANDA STREET, DROP OFF AND LOAD, PROCEED AND TURN RIGHT INTO MASEHLE STREET, DROP OFF AND LOAD, TURN RIGHT INTO KUBONE STREET, DROP OFF AND LOAD,

RETURN

FROM KUBONE STREET, PROCEED INTO MAKHUBELA STREET, DROP OFF AND LOAD, PROCEED AND TURN LEFT INTO TSAMAYA ROAD, DROP OFF AND LOAD, TURN RIGHT INTO DENNEBOOM STATION MAIN TAXI RANK.DROP OFF AND LOAD.

7.1.1.1 DENNEBOOM STATION MAIN TAXI RANK (Origin), SANDS\KUBONE TEMPORARY ALLOCATED TAXI RANK (Destination) - GPTSHMATA1914(1001MY138AP600052094)FROM DENNEBOOM STATION MAIN TAXI RANK .TURN LEFT INTO TSAMAYA ROAD ,TURN RIGHT INTO MAKHUBELA STREET,DROP OFF AND LOAD ,JOIN KUBONE STREET,PROCEED INTO H.M PITJE STREET,TURN LEFT INTO TSOMO STREET DROP OFF AND LOAD,PROCEED TO BALEBOGENG CENTRE,DROP OFF AND LOAD.

RETURN BACK USING THE SAME ROUTES.

7.1.1.1 DENNEBOOM STATION MAIN TAXI RANK (Origin), SANDS\MASEKO TEMPORARY ALLOCATED TAXI RANK (Destination) - GPTSHMATA1913(1001MY138EEQ00052086)FROM DENNEBOOM STATION MAIN TAXI RANK .TURN RIGHT INTO TSAMAYA ROAD PROCEED AND TURN LEFT INTO DR REBEIRO DRIVE, TURN RIGHT INTO SHABANGU STREET, AND PROCEED PASS MASEKO SHOPPING CENTRE, PROCEED AND JOIN TSOMO STREET, TURN LEFT INTO SIBANDA STREET, DROP OFF AND LOAD PROCEED TO WATERKLOOF STREET.THEN JOIN TSAMAYA ROAD, DROP OFF AND LOAD, THE PROCEED TO DENNEBOOM STATION MAIN TAXI RANK,

RETURN BACK USING THE SAME ROUTES.

7.1.1.1 DENNEBOOM STATION MAIN TAXI RANK (Origin), NELLMAPIUS\EXT1,2,3,4 (Destination) -GPTSHMATA1916(1001MY1001PO00052312)FROM DENNEBOOM STATION MAIN TAXI RANK .TURN LEFT INTO MASAKHANE ROAD,JOIN SIMON VERMOOTEN ROAD,DROP OFF AND LOAD,TURN LEFT INTO PRETORIA ROAD,TURN LEFT INTO LOV DRIVE AVENUE INTO NELLMAPIUS. DROP OFF AND LOAD.

RETURN BACK THE SAME ROUTES.

7.1.1.2 DENNEBOOM/MAMELODI EAST TAXI RANK (Origin), TEMBISA OAKMOOR TAXI RANK (Destination) -GPTSHMATA1932A1(1001MY1001MK10052127)FROM DENNEBOOM/MAMELODI EAST TAXI RANK LOAD, PROCEED AND JOIN MASAKHANE ROAD, PROCEED AND JOIN WATLOO ROAD, PROCEED AND JOIN WATER MEYER ROAD, TURN RIGHT INTO N4 WEST, PROCEED AND TURN LEFT INTO N1 SOUTH, PROCEED TURN LEFT INTO BOTHA AVENUE, DROP OFF AT IRENE STATION, PROCEED AND JOIN IRENE ROAD, PROCEED STRAIGHT UNTIL AT OLIFANTS FONTEIN ROAD DROP OFF, PROCEED AND PASS TEMBISA HOSPITAL DROP OFF, PROCEED AND JOIN BRIAN MAZIBUKO STREET, PROCEED STRAIGHT INTO TEMBISA OAKMOOR TAXI RANK DROP OFF AND LOAD.

RETURN BACK THE SAME ROUTE.

7.1.1.2 DENNEBOOM/MAMELODI EAST TAXI RANK (Origin), BROOKLYN TAXI RANK (Destination) -GPTSHMATA1925(1001MY1000L300052119)FROM DENNEBOOM/MAMELODI EAST TAXI RANK LOAD, PROCEED AND JOIN MASAKHANE ROAD, PROCEED AND JOIN SIMON VER MOOTEN ROAD DROP OFF AND LOAD, PROCEED AND TURN RIGHT INTO N4, TO PRETORIA, PROCEED AND TURN LEFT INTO GORDON ROAD DROP OFF AND LOAD, PROCEED AND JOIN DUNCAN ROAD DROP OFF AND LOAD, PROCEED UPTO BROOKLYN SHOPPING CENTRE TAXI RANK DROP OFF AND LOAD.

RETURN ROUTE:

FROM BROOKLYN SHOPPING CENTRE TAXI RANK LOAD, PROCEED INTO DUNCAN STREET, PROCEED AND TURN RIGHT INTO LYNWOOD ROAD DROP OFF AND LOAD, PROCEED AND TURN LEFT INTO LYNBURN ROAD DROP OFF AND LOAD, PROCEED TURN RIGHT INTO WATER MEYER STREET DROP OFF AND LOAD, PROCEED AND JOIN WATLOO ROAD, TURN LEFT INTO ZASM ROAD, PROCEED STRAIGHT INTO DENNEBOOM/MAMELODI EAST TAXI RANK.

7.1.1.2 DENNEBOOM/MAMELODI EAST TAXI RANK (Origin), ONBEKEND/WELBEKEND TEMPORARY ALLOCATED TAXI RANK (Destination) - GPTSHMATA1924(1001MY1205UD00052118)FROM DENNEBOOM/MAMELODI EAST TAXI RANK LOAD, PROCEED AND JOIN MASAKHANE ROAD, PROCEED AND JOIN SIMON VER MOOTEN ROAD DROP OFF AND LOAD, PROCEED AND TURN LEFT INTO LYWOOD ROAD DROP OFF AND LOAD, PROCEED AND TURN RIGHT INTO HANS STRYDOM ROAD DROP OFF AND LOAD, PROCEED AND TURN LEFT INTO GARSFONTEIN ROAD DROP OFF AND LOAD, PROCEED AND PASS PRETORIA EAST HOSPITAL DROP OFF AND LOAD, PASS WOODLANDS BOULEVARD, MOOIKLOOF, RIETFONTIEN, GROOTFONTEIN, TIERPOORT, PROCEED AND TURN LEFT INTO R25 TO BRONKHORSPRUIT, PROCEED AND TURN LEFT INTO M6(LYNWOOD ROAD) DROP OFF AND LOAD.

RETURN BACK THE SAME ROUTE, DROP OFF AND LOAD.

486 No. 36489

7.1.1.2 DENNEBOOM/MAMELODI EAST TAXI RANK (Origin), WOODLOANDS/MORELETA EAST TEMPORARY ALLOCATED TAXI RANK (Destination) - GPTSHMATA1923(1001MY1205MW00052116)FROM DENNEBOOM/MAMELODI EAST TAXI RANK LOAD, PROCEED AND JOIN MASAKHANE ROAD, TURN LEFT INTO SIMON VER MOOTEN ROAD DROP OFF AND LOAD, PROCEED AND TURN LEFT INTO OLD PRETORIA ROAD DROP OFF AND LOAD, PROCEED TURN RIGHT INTO LIBERTAS ROAD DROP OFF AND LOAD, PROCEED TURN LEFT INTO STELLENBERG AVENUE DROP OFF AND LOAD, PROCEED AND TURN RIGHT INTO HANS STRYDOM ROAD DROP OFF AND LOAD, PROCEED AND TURN LEFT INTO OLYMPUS DRIVE DROP OFF AND LOAD, PROCEED AND JOIN DEVILLE BOIS MARVIL DRIVE DROP OFF AND LOAD, PROCEED AND PROCEED AND PROCEED BOULEVARD AND GOLF COURT DROP OFF AND LOAD, PROCEED STRAIGHT UPTO OLIVEWOOD CENTRE DROP OFF AND LOAD, PROCEED STRAIGHT UPTO ELARDUS PARK SHOPPING CENTRE DROP OFF AND LOAD.

RETURN BACK THE SAME ROUTE, DROP OFF AND LOAD.

7.1.1.2 DENNEBOOM/MAMELODI EAST TAXI RANK (Origin), ELARDUSPARK VIA MORELETA PARK TEMPORARY ALLOCATED TAXI RANK (Destination) - GPTSHMATA1922(1001MY1205MT00052115)FROM DENNEBOOM/MAMELODI EAST TAXI RANK LOAD, PROCEED AND JOIN MASAKHANE ROAD, PROCEED AND JOIN WATLOO ROAD, PROCEED AND JOIN WATER MEYER STREET DROP OFF AND LOAD, PROCEED AND TURN RIGHT INTO CUSSONIA STREET DROP OFF AND LOAD, PROCEED AND TURN LEFT INTO MEIRING NAUDE STREET DROP OFF AND LOAD, PROCEED AND CROSS LYNWOOD ROAD, PROCEED STRAIGHT INTO N1 SOUTH, PROCEED STRIAGHT AND TURN LEFT INTO DELMAS OFF RAMP, TURN RIGHT INTO ELARDUS PARK SHOPPING CENTRE DROP OFF AND LOAD.

RETURN BACK THE SAME ROUTE, DROP OFF AND LOAD.

7.1.1.2 DENNEBOOM/MAMELODI EAST TAXI RANK (Origin), CONSTANTIA PARK TEMPORARY ALLOCATED TAXI RANK (Destination) - GPTSHMATA1921(1001MY1205OE00052114)FROM DENNEBOOM/MAMELODI EAST TAXI RANK LOAD, PROCEED AND JOIN MASAKHANE ROAD, PROCEED AND JOIN SIMON VER MOOTEN ROAD DROP OFF AND LOAD, PROCEED AND TURN RIGHT INTO LYNWOOD ROAD DROP OFF AND LOAD, PROCEED AND TURN LEFT INTO GENERAL LOUIS BOTHA AVENUE DROP OFF AND LOAD, PROCEED STRAIGHT AND TURN LEFT INTO ATTER BURY ROAD DROP OFF AND LOAD, PROCEED TURN RIGHT INTO WINDSOR DRIVE DROP OFF AND LOAD, PROCEED AND TURN RIGHT INTO JAQUELINE STREET DROP OFF AND LOAD, PROCEED TURN LEFT INTO SERENE STREET DROP OFF AND LOAD, PROCEED AND TURN LEFT INTO SERENE STREET DROP OFF AND LOAD, PROCEED AND TURN LEFT INTO ISIE SMUTS STREET DROP OFF AND LOAD, PROCEED AND TURN LEFT INTO DUVERNOY STREET DROP OFF AND LOAD, PROCEED STRAIGHT INTO CONSTANTIA PARK TEMPORARY ALLOCATED TAXI RANK DROP OFF AND LOAD.

RETURN BACK THE SAME ROUTE, DROP OFF AND LOAD.

7.1.1.2 NELLMAPIUS TAXI RANK (Origin), MARABASTAD\JERUSELEM TAXI RANK (Destination) -

GPTSHMATA1904(1000PO1001IF00052069)FROM NELLMAPIUS TOWNSHIP MAIN TAXI RANK, LOAD, PROCEED TO ALWYN STREET, TURN RIGHT INTO OLD PRETORIA STREET, TURN RIGHT INTO HANS STRYDOM, TURN RIGHT INTO N4 WEST, PROCEED TO PRETORIUS STREET, PROCEED AND TURN RIGHT INTO BOSMAN STREET, PROCEED TURN LEFT INTO BLOEDSTREET, PROCEED TURN RIGHT INTO JERUSALEM STREET, PROCEED AND ENTER JERUSALEM TAXI RANK, OFFLOAD AND LOAD.

RETURN ROUTE:

FROM JERUSALEM TAXI RANK, LOAD, PROCEED TO BOOM STREET, PROCEED AND TURN RIGHTY INTO ANDRIES STREET, PROCEED AND TUR NLEFT INTO SCHOEMAN STREET, PROCEED TO N2 EAST, PROCEED, TURN HANS STRYDOM STREET, PROCEED AN D TURN LEFT INTO OLD PRETORIA ROAD, PROCEED AND TURN ALWYN STREET, PROCEED AND ENTER NELLMAPIUS TOWN, OFFLAOD AND LOAD ALL THE WAY.

7.1.1.2 DENNEBOOM/MAMELODI EAST TAXI RANK (Origin), MARABASTAD VIA GEZINA/SOUTPAN/CHAMBELIN (Destination) - GPTSHMATA1903A4(1001MY1001IF00052052)FROM MAMELODI EAST TAXI RANK, LOAD, TURN LEFT INTO TSAMAYA ROAD, TURN RIGHT INTO CROSS ROAD, PROCEED INTO LEDWABA STREET, PROCEED INTO SIBANDA STREET, TURN RIGHT INTO TSAMAYA ROAD, PASS DENNEBOOM TAXI RANK, PROCEED TO STORMVEOL ROAD, TURN LEFT INTO SOUTPAN ROAD, PROCEED TO DR SALVAGE ROAD, PROCEED STRAIGHT INTO BLOED STREET, OFFLOAD AND LOAD, PROCEED AND TURN RIGHT INTO JERUSALEM STREET, PROCEED AND ENTER MARABASTAD MAIN TAXI RANK, OFFLOAD AND LOAD.

RETURN USING SAME ROUTE

7.1.1.2 DENNEBOOM/MAMELODI EAST TAXI RANK (Origin), MARABASTAD VIA GEZINA/SOUTPAN/CHAMBELIN (Destination) - GPTSHMATA1903A3(1001MY1001IF00052051)FROM MAMELODI EAST TAXI RANK, LOAD, TURN LEFT INTO TSAMAYA ROAD, TURN RIGHT INTO CROSS ROAD, PROCEED INTO LEDWABA STREET, PROCEED INTO SIBANDA STREET, TURN RIGHT INTO TSAMAYA ROAD, PASS DENNEBOOM TAXI RANK, PROCEED TO STORMVEOL ROAD, PROCEED TO MICHAEL BRINK STREET, TURN LEFT INTO D.F. MALAN, TURN RIGHT INTO H.F VERWOED DRIVE, PROCEED AND TURN RIGHT INTO DR SALVAGE ROAD, PROCEED TURN LEFT INTO BLOED STREET, PROCEED TURN RIGHT INTO JERUSALEM STREET, PROCEED AND ENTER JERUSALEM TAXI RANK, OFFLOAD AND LOAD ALL THE WAY.

RETURN ROUTE:

FROM JERUSALEM TAXI RANK, LOAD, PROCEED TO BOOM STREET, PROCEED AND TURN LEFT INTO DR SALVAGE STREET, PROCEED AND TURN LEFT INTO VOORTREKKER ROAD, PROCEED TURN RIGHT INTO FREDERIKA STREET, PROCEED AND TURN RIGHT INTO FRATES STREET, PROCEED AND TURN LEFT INTO MICHAEL BRINK, PROCEED TO STORMVOEL ROAD, PROCEED AND TURN RIGHT INTO MASAKHANE ROAD, PROCEED INTO TSAMAYA ROAD, TURN LEFT INTO SIBANDA STREET, TURN RIGHT INTO LEDWABA STREET, PROCEED INTO CROSS ROAD, PROCEED AND TURN LEFT INTO TSAMAYA ROAD, PROCEED AND ENTER MAMELODI EAST TAXI RANK, OFFLOAD AND ALL THE WAY.

7.1.1.2 DENNEBOOM/MAMELODI EAST TAXI RANK (Origin), MARABASTAD VIA GEZINA/SOUTPAN/CHAMBELIN (Destination) - GPTSHMATA1903A2(1001MY1001IF00052045)FROM DENNEBOOM TAXI RANK, TURN RIGHT INTO TSAMAYA ROAD, PROCEED TO STORMVOEL ROAD,PROCEED TO MICHAEL BRINK, TURN LEFT INTO CHAMBERLIAN ROAD, PROCEED TURN RIGHT INTO SOUTPAN ROAD,PROCEED TO BLOED STREET, OFFLOAD ONLY, TURN RIGHT INTO JERUSALEM STREET, PROCEED AND ENTER JERUSALEM TAXI RANK, OFFLOAD AND LOAD ALL THE WAY.

RETURN ROUTE:

FROM JERUSALEM TAXI RANK, LOAD, TURN RIGHT INTO BOOM STREET, PROCEED TO DR SALVAGE, PROCEED TO SOUTPAN ROAD, PROCEED AND TURN LEFT INTO SOUTPAN, PROCEED TO STORMVOEL, PROCEED TO MASAKHANE ROAD, PROCEED AND TURN RIGHT INTO ZASM STREET, TURN RIGHT INTO MASAKHANE STREET, PROCEED AND ENTER DENNEBOOM TAXI RANK, OFFLOAD AND LOAD ALL THE WAY

7.1.1.3 DENNEBOOM/MAMELODI EAST TAXI RANK (Origin), MARABASTAD VIA GEZINA/SOUTPAN/CHAMBELIN (Destination) - GPTSHMATA1903A1(1001MY1001IF00052044)FROM DENNEBOOM TAXI RANK, LOAD, TURN LEFT INTO TSAMAYA ROAD, PROCEED TO STORMVOEL, PROCEED AND TURN LEFT INTO SOUTPAN ROAD, PROCEED TO BLOED STREET, OFFLOAD ONLY, TURN RIGHT INTO JERUSALEM STREET, PROCEED AND ENTER JERUSALEM TAXI RANK, OFFLOAD AND LOAD ALL THE WAY.

RETURN ROUTE:

FROM JERUSALEM TAXI RANK, LOAD, TURN RIGHT INTO BOOM STREET, PROCEED TO DR SALVAGE, PROCEED TO SOUTPAN ROAD, PROCEED AND TURN LEFT INTO SOUTPAN, PROCEED INTO MICHAEL BRINK, PROCEED TO STORMVOEL, PROCEED TO MASAKHANE ROAD, PROCEED AND TURN RIGHT INTO ZASM STREET, TURN RIGHT INTO MASAKHANE STREET, PROCEED AND ENTER DENNEBOOM TAXI RANK, OFFLOAD AND LOAD ALL THE WAY.

7.1.1.3 DENNEBOOM/MAMELODI EAST TAXI RANK (Origin), MARABASTAD VIA GEZINA/SOUTPAN/CHAMBELIN (Destination) - GPTSHMATA1903(1001MY1001IF00052042)(A) FROM DENNEBOOM TAXI RANK, LOAD, TURN LEFT INTO TSAMAYA ROAD, PROCEED TO STORMVEOL ROAD, PROCEED TO MICHAEL BRINK STREET, TURN LEFT INTO D.F. MALAN, TURN RIGHT INTO H.F VERWOED DRIVE, PROCEED AND TURN RIGHT INTO DR SALVAGE ROAD, PROCEED TURN LEFT INTO BLOED STREET, PROCEED TURN RIGHT INTO JERUSALEM STREET, PROCEED AND ENTER JERUSALEM TAXI RANK, OFFLOAD AND LOAD ALL THE WAY.

RETURN ROUTE:

FROM JERUSALEM TAXI RANK, LOAD, PROCEED TO BOOM STREET, PROCEED AND TURN LEFT INTO DR SALVAGE STREET, PROCEED AND TURN LEFT INTO VOORTREKKER ROAD, PROCEED TURN RIGHT INTO FREDERIKA STREET, PROCEED AND STURN RIGHT INTO FRATES STREET, PROCED AND TURN LEFT INTO MICHAEL BRIK, PROCEED TO STORMVOEL ROAD, PROCEED AND TURN RIGHT INTO MASAKHANE ROAD, PROCEED AND TURN RIGHT INTO ZASM STREET, TURN RIGHT INTO MASAKHANE STREET, PROCEED AND ENTER DENNEBOOM TAXI RANK, OFFLOAD AND LOAD ALL THE WAY.

7.1.1.3 DENNEBOOM STATION MAIN TAXI RANK (Origin), BOSMAN STATION TAXI RANK (Destination) -GPTSHMATA1902(1001MY1001K100052041)FROM DENNEBOOM STATION MAIN TAXI RANK, LOAD, PROCEED STRAIGHT INTO MASAKHANE ROAD, PROCEED STRAIGHT INTO WATLOO ROAD, PROCEED STRAIGHT INTO WATERMEYER ROAD, PROCEED AND TURN RIGHT INTO N4 WEST, PROCEED STRAIGHT INTO PRETORIUS STREET, PROCEED AND TURN LEFT INTO GORDON ROAD, LOAD AND OFFLOAD, PROCEED AND TURN RIGHT INTO DUNCAN STREET, OFFLOAD ONLY, PROCEED AND TURN RIGHT INTO DUNCAN, LOAD AND OFFLOAD, PROCEED AND TURN RIGHT INTO PARK STREET, OFFLOAD, PROCEED AND TURN RIGHT INTO PARK STREET, OFFLOAD, PROCEED AND TURN RIGHT INTO STADIUM, PROCEED AND TURN LEFT INTO ANDRIES STREET OFFLOAD PROCEED AND TURN RIGHT INTO BOSMAN STATION MAIN TAXI RANK, LOAD AND OFFLOAD. RETURN USING SAME ROUTE:

7.1.1.3 DENNEBOOM\MAMELODI MAIN TAXI RANK (Origin), PRETORIA CBD (Destination) -

GPTSHMATA1901A1(1001MY1001OL00052038)ALTERNATIVE 1. FROM DENNEBOOM STATION MAIN TAXI RANK, PROCEED AND JOIN PRETORIUS STREET, COLBAYN, PROCEED AND TURN LEFT INTO HEMILTON ROAD, TURN RIGHT IN EASLYN STREET, PROCEED TO SUNNYSIDE, JOIN SKINNER STREET, TURN RIGHT VAN DER WALT STRET, PROCEED INTO BLOED STREET, PROCEED TO BLOED STREET MAIN TAXI RANK, OFFLOAD ONLY,

RETURN ROUTE:

FROM BLOED STREET MAIN TAXI RANK, TURN RIGHT INTO BOOM STREET, TURN RIGHT INTO PRINSLOO STREET, LOAD, PROCEED AND TURN LEFT INTO SCHOEMAN STREET, PROCEED STRAIGHT INTO N4 EAST, TURN LEFT INTO WATERMEYER STREET, PROCEED STRAIGHT INTO WATLOO ROAD, PROCEED AND TURN LEFT INTO ZASM STREET, PROCEED AND TURN RIGHT INTO MASAKHANE STREET, PROCEED AND ENTER DENNEBOOM STATION MAIN TAXI RANK. OFFLOAD AND LOAD.

7.1.1.3 DENNEBOOM STATION MAIN TAXI RANK (Origin), PRETORIA BLOED STREET MAIN TAXI RANK (Destination) -GPTSHMATA1901(1001MY1001OL00052037)FROM DENNEBOOM/MAMELODI EAST TAXI RANK, LOAD, TURN LEFT INTO TSAMAYA ROAD,PROCEED TO WATLOO ROAD, TURN RIGHT INTO OLD PRETORIA ROAD, PROCEED INTO CHURCH STREET, PROCEED AND TURN LEFT INTO PRINSLOO STREET,TURN RIGHT INTO PRETORIUS STREET, TURN RIGHT INTO VANDER WALT STREET, PROCEED AND TURN RIGHT INTO BLOED STREET TAXI RANK, OFFLOAD AND LOAD. OFFLOAD AND LOAD ALL THE WAY.

RETURN ROUTE:

FROM BLOED STREET MAIN TAXI RANK, LOAD, TURN RIGHT INTO PRINSLOO STREET, PROCEED AND TURN LEFT INTO VERMELEUN STREET, PROCEED INTO CHURCH STREET, PROCEED TO OLD PRETORIA ROAD, PROCEED AND TURN LEFT INTO WATLOO ROAD, TURN INTO ZASM STREET, TURN INTO MASAKHANE ROAD, PROCEED AND ENTER DENNEBOOM/ MAMELODI EAST TAXI RANK, OFFLOAD AND LOAD ALL THE WAY.

- 7.1.1.3 DENNEBOOM STATION MAIN TAXI RANK (Origin), MAHUBE\EXT10\EXT17 TEMPORARY ALLOCATED TAXI RANK (Destination) - GPTSHMATA1912(1001MY1000NP00052081)FROM DENNEBOOM STATION MAIN TAXI RANK .TURN RIGHT INTO TSAMAYA ROAD PROCEED AND TURN RIGHT INTO MALULEKE STREET, JOIN HANS STRYDOM,TURN LEFT IN TSAMAYA ROAD PROCEED AND TURN LEFT INTO DENNEBOOM STATION MAIN TAXI RANK.
- 7.1.1.3 NELLMAPIUS MAIN TAXI RANK (Origin), BOSMAN STATION TAXI RANK (Destination) -GPTSHMATA1906(1000PN10012J00052071)FROM NELLMAPIUS TAXI RANK, LOAD, PROCEED TO ALWYN STREET, TURN LEFT INTO LESEDI STREET, PROCEED TO OLD PRETORIA ROAD, TURN LEFT INTO SIMON VERMOTEN, PROCEED AND TURN RIGHT INTO N4, PROCEED TO PRETORIUS STREET, TURN LEFT INTO PAUL KRUGER STREET, TURN RIGHT INTO SCHIDING STREET, PROCEED TO BOSMAN STATION, OFFLOAD,

RETURN BY TURNING RIGHT INTO JACOB MAREE STREET, TURN RIGHT INTO SCHOEMAN STREET, BACK INTO N4 EAST, PROCEED TURN LEFT INTO SIMON VERMOTEN, PROCEED AND TURN RIGHT INTO OLD PRETORIA ROAD, PROCEED AND ENTER NELLMAPIUS TAXI RANK, OFFLOAD AND LOAD ALL THE WAY.

7.1.1.3 DENNEBOOM STATION MAIN TAXI RANK (Origin), EKANGALA TEMPORARY ALLOCATED TAXI RANK (Destination) - GPTSHMATA1929(1001MY1201D410052123)FROM DENNEBOOM STATION LOAD, TURN RIGHT INTO TSAMAYA ROAD, PROCEED AND TURN LEFT INTO BAVIAAN ROAD,PROCEED AND RIGHT INTO CULLINAN ROAD, PROCEED AND PASS CULLINAN SHOPPING CENTRE, PROCEED AND TURN LEFT INTO BRONKORSPRUIT ROAD, PROCEED AND TURN RIGHT INTO EKANGALA TAXI RANK, OFFLOAD AND LOAD.

RETURN SAME ROUTE

7.1.1.3 DENNEBOOM/MAMELODI EAST TAXI RANK (Origin), HAMMANSKRAAL/KOPANONG MAIN TAXI RANK (Destination) - GPTSHMATA1928(1001MY1001N100052122)FROM DENNEBOOM STATION MAIN TAXI RANK, LOAD, TURN LEFT INTO TSAMAYA ROAD, PROCEED STRAIGHT INTO STORMVOEL STREET, PROCEED AND TURN RIGHT INTO N1 NORTH, PROCEED TURN LEFT AT WALLMANSTHAL OFF RAMP, TURN RIGHT INTO R101 NORTH, PROCEED AND CROSS DOUGLAS ROAD, PROCEED AND TURN LEFT INTO HAMMANSKRAAL/KOPANONG MAIN TAXI RANK.

FROM HAMMANSKRAAL KOPANONG MAIN TAXI RANK, LOAD, TURN RIGHT INTO HERMAN STREET, TURN RIGHT INTO R101, TURN LEFT TOWARDS WALLMANSTHAL ROAD, PROCEED AND TURN RIGHT INTO N1 SOUTH, PROCEED AND TURN LEFT INTO STORMVOEL/MAMELODI OFF RAMP, PROCEED AND TURN LEFT STORMVOEL ROAD, PROCEED AND TURN RIGHT INTO MASAKHANE ROAD, TURN RIGHT INTO ZASM STREET, PROCEE INTO DENNEBOOM MAIN TAXI RANK. OFFLOAD AND LOAD 7.1.1.3 DENNEBOOM/MAMELODI EAST TAXI RANK (Origin), MIDRAND/ALEXANDRA/SANDTON CITY (Destination) -GPTSHMATA1927(1001MY1001KO10052121)FROM DENNEBOOM/MAMELODI EAST MAIN TAXI RANK, LOAD, PROCEED INTO MASAKHANE ROAD, PROCEED INTO WATLOO ROAD, PROCEED STRAIGHT INTO WATERMEYER ROAD, PROCEED AND TURN RIGHT INTO N4 WEST, PROCEED AND TURN LEFT N1 SOUTH, PROCEED AND PASS CENTURION, PROCEED TURN LEFT INTO OLD JOHANNESBURG ROAD, PROCEED AND TURN RIGHT INTO BRAKFONTEIN ROAD, PROCEED AND TURN LEFT INTO OLD JOHANNESBURG ROAD, PROCEED AND TURN RIGHT INTO R562 WEST, TURN LEFT INTO NOORDWYK LEYER ROAD, PLROCEED AND TURN LEFT INTO VODACOM BOULEVARD, OFFLOAD ONLY, TURN BACK INTO BOULEVARD ROAD, PROCEED AND TURN LEFT INTO NOORDWYK LEYER ROAD, PROCEED AND TURN LEFT INTO NEW ROAD AVENUE, PROCEED AND TURN RIGHT INTO OLD PRETORIA MAIN ROAD, PROCEED AND TURN LEFT INTO SUID STREET, PROCEED INTO MIDRAND TAXI RANK, OFFLOAD ONLY, TURN RIGHT INTO SUID STREET, TURN LEFT INTO OLD PRETORIA MAIN ROAD, PROCEED AND TURN RIGHT INTO ALLENDALE ROAD, TURN LEFT MI SOUTH, PROCEED AND OFFRAMP LEFT INTO WOODMEAD ROAD, PROCEED AND TURN LEFT INTO WOODMEAD DRIVE, PROCEED AND TURN RIGHT INTO PRETORIA MAIN ROAD, PROCEED AND TURN LEFT INTO WATT AVENUE, PROCEED AND TURN LEFT INTO THIRD AVENUE, PROCEED INTO ALEXANDER MAIN TAXI RANK, OFFLOAD ONLY, PROCEED AND TURN RIGHT INTO THIRD AVENUE, PROCEED AND TURN LEFT INTO OLD PRETORIA MAIN ROAD, PROCEED AND TURN RIGHT INTO M85 (ARTRIGHT DRIVE), PROCEED AND TURN LEFT INTO KATHERINE AVENUE, TURN RIGHT SANDTON CITY MAIN TAXI RANK, OFFLOAD AND LOAD.

RETURN BACK USING SAME ROUTE.

7.1.1.4 DENNEBOOM/MAMELODI EAST TAXI RANK (Origin), CENTURION TAXI RANK (Destination) -GPTSHMATA1926(1001MY1001KT00052120)FROM DENNEBOOM/MAMELODI EAST MAIN TAXI RANK, LOAD, PROCEED INTO MASAKHANE ROAD, PROCEED INTO WATLOO ROAD, PROCEED INTO WATERMEYER ROAD, PROCEED AND TURN RIGHT INTO N4 WEST, PROCEED ANDD TURN LEFT INTO N1 SOUTH, PROCEED AND OFFRAMP LEFT INTO JOHN VOSTER DRIVE, PROCEED AND TURN RIGHT INTO LENCHEN AVENUE, TURN LEFT INTO SOUTH STREET, TURN LEFT INTO CENTURION MAIN TAXI RANK, OFFLOAD AND LOAD.

RETURN TRIP.

FROM CENTURION MAIN TAXI RANK, LOAD, TURN RIGHT INTO SOUTH STREET, PROCEED AND TURN RIGHT INTO HEUEEL STREET, PROCEED AND TURN LEFT INTO JOHN VOSTER DRIVE, PROCEED AND TURN LEFT INTO N1 NORTH, PROCEED AND TURN LEFT INTO N4 EAST, PROCEED AND TURN LEFT INTO WATERMEYER ROAD, PROCEED AINTO WATLOO ROAD, TURN LEFT INTO ZASM STREET, PROCEED AND TURN RIGHT INTO MASAKHANE ROAD, PROCEED AND ENTER DENNEBOOM STATION MAIN TAXI RANK, OFFLOAD AND LOAD,

7.1.1.4 MAMELODI EAST TEMPORARY ALLOCATED TAXI RANK (Origin), ROSSLYN MAIN TAXI RANK (Destination) -GPTSH(MATA)1931A1(10024D1001Q600170903)From Mamelodi East informal Taxi Rank join Baviaan Road proceed and turn left into Zambezi/ cullinan Road proceed, drop and load at Baviaanspoort, kameeldrift, Zambezi Shopping mall, kolonade, Sinoville proceed and turn right into Lavender road, turn left into Onderstepoort, proceed and pass Akasia proceed and join Brits Road proceed and join Rosslyn road proceed and turn left into Rosslyn Shopping Centre proceed and turn left into Rosslyn Taxi Rank drop and load all the way.

7.1.1.4 DENNEBOOM/MAMELODI EAST TAXI RANK (Origin), SOSHANGUVE (SOSHANGUVE) (Destination) -

GPTSH(MATA)1936A(1001QA1000MW00170899)From Denneboom Taxi Rank in Mamelodi via Stormvoel Road into N1 High way join to Bakwena Platinum Road- join Mabopane High Way (R80) – join Commissioner Street- proceed and turn right into Buitekant Street – proceed and turn left into Rietgat Taxi Rank and back to Mamelodi using the same route off loading only.

From Rietgat Taxi rank in Soshanguve- turn right into Buitekant Street- proceed into Commissioner Street – join Mabopane High Way (R80) join Bakwena Platinum Road join N1 High Way into Stormvoel Road turn right into Denneboom Taxi rank off loading only and return back to Soshanguve using the same route. ALTERNATIVE ROUTE

From Denneboom Taxi Rank in Mamelodi turn left into Stormvoel road, proceed with Stormvoel road, turn right into N1 Pietersburg High Way proceed and turn left into Walmanstal R163 road proceed and turn right into Hammanskraal R101 road, turn right into Rooival R101 road proceed and turn right into Soutpans M35 road, proceed and turn left into Soshanguve road and turn right into Commissioner road proceed and turn right into Buitekant Street proceed and turn left into Rietgat Taxi Rank in Soshanguve and return using the same route(back to denneboom taxi rank) in Mamelodi.

7.1.1.4 DENNEBOOM\MAMELODI MAIN TAXI RANK (Origin), DE LA REY (Lyttleton Manor) (Destination) -GPTSH(MATA)1938(1001P91372YD00170574)ALTERNATIVE From Denneboom – Simon Ver Mooten turn left proceed – drop and load on corner Hans Strydom (M10) and R104 (Bronkhorstpruit) proceed straight drop and load into Mooiplaas A.H. proceed into Pienaarspoort A.H. area drop and load proceed and turn right on R515 (R25) Kempton park. Proceed into Bapsfontein A.H. Road. Proceed drop & load in Donkerhoek A.H. area proceed drop/load in Boschkop A.H. area proceed drop/load in Kanana informal settlement area. Proceed and turn left into R25 drop/load on Rietfontein A.H. area proceed drop/load in Dorstfontein A.H. area proceed

drop/load in Vaalbank A.H. area. Proceed and turn left into Dela Ray street proceed turn right into Lamhan street informal taxi rank.

Return the same route drop off and load all the way.

RETURN ROUTE

From Onbekend informal taxi rank proceed straight on R25 Bronkhorstpruit Road proceed and pass corner M6 and R25 informal taxi rank proceed on R25 north and turn left into R515 (R25) proceed and turn left into R104 proceed and turn right into Hans Strydom proceed into Mamelodi East taxi rank drop off and load all the way.

7.1.1.4 Silverton (Old Pretoria Rd) (Origin), Silverton (Old Pretoria Rd) (Destination) -

GPTSH(MATA)1937(1000PH1000PH00170570)FROM SILVERTON RAILWAY STATION TO AROUND SILVERTON AREA

From Silverton station on Moreleta street towards west proceed straight turn left into Cresswell street proceed turn right into Pretoria Road proceed straight turn left into Cussonia street proceed straight turn left into Onida street proceed join Fakkel street proceed straight turn left into Moreleta street to Silverton station load and off load. Drop off and load all the way.

B. From Silverton station on Moreleta street toward west into Dykor street proceed straight turn left into Pretoria street proceed and turn right into Fakkel street proceed and turn left into President street proceed straight turn left into Van wyk street proceed straight turn left into Jansmyn street proceed and turn right into Fountain street proceed turn left into Moreleta street. Proceed up to Silverton station informal taxi rank, drop off and load all the way.

7.1.1.4 Silverton (Old Pretoria Rd) (Origin), EASTLYN PLAZA MAIN TAXI RANK (Destination) -

GPTSH(MATA)1936(1000PH1001TZ00170565)From Silverton station on Moreleta street proceed straight towards west turn right into Dykor street proceed straight, turn left into Stormvoel street proceed straight turn right into Malgas road and turn left into East Lynn taxi rank. Drop off and load all the way.

B. From Silverton station on Moreleta street towards west proceed straight turn right into Cresswell street proceed turn left into koedoespoort street proceed straight into Baviaanspoort road and turn left into Malgas street and turn left into East Lynn taxi tank. Drop off and load all the way.

7.1.1.4 DENNEBOOM/MAMELODI MAIN TAXI RANK (Origin), CENTURION TAXI RANK (Destination) -

GPTSH(MATA)1935(1001P91001KT00170561)ALTERNATIVE: From N1 turn left into Rigel Avenue, turn right into Rigel Avenue proceed straight and turn left into Nepture street proceed and turn left into Orion street and turn right into Muskejaad street proceed turn right into Cliff street proceed into Skilpal street proceed and turn left into Elephant street proceed and turn left into Cliff street.

Proceed and off rand into Delmas Road turn right into Hans strydom proceed and join M10 Sunderland Ridge turn left into Kruger Avenue turn right into Hofmeyer turn left into Botha Avenue proceed and turn right into M19 Cantonment Road.

Proceed and join Rabie proceed and turn left into Jean Avenue proceed and turn right into Hendrick Verwoed Avenue. Proceed and turn left into Embarkment road proceed and turn right into Gordon Hood and turn left into Heuwel Avenue proceed and turn right into Mike Crawford street proceed into Centurion taxi rank. RETURN ROUTE FROM CENTURION TO MAMELODI

Nellmapius to John Voster.

From Centurion main taxi rank proceed and turn right into South street proceed and turn right into Heuwel street proceed and turn left into John Voster proceed and turn left into Nellmapius road proceed straight pass R21 proceed and turn left into Delmas Road proceed and turn right into N1 north proceed and join N4 proceed and turn left into Water Meyer proceed and join Watloo Road proceed and turn right into Tsamaya Road, proceed and turn right into Denneboom main taxi rank.

- 7.1.1.4 DENNEBOOM STATION MAIN TAXI RANK (Origin), Gapamadi (Greater Groblersdal Rural) (Destination) -GPSTH(MATA)1934 (1001MY52096L10170534)DENNEBOOM /MAMELODI EAST TAXI RANK. GA-GAPANE MAIN TAXI RANK FROM DENNEBOOM/MAMELODI EAST TAXI RANK, LOAD, TURN LEFT INTO TSAMAYA ROAD, PROCEED STRAIGHT AND JOIN STORMVOEL ROAD, TURN RIGHT INTO N1 NORTH, OFFRAMP INTO TZANEEN ROAD, PROCEED AND PASS PIETERSBURG, TURN RIGHT INTO SOLOMON DALE ROAD, PROCEED AND PASS MOEKETSI RAILWAY STATION, JOIN DUIWELKLOOF ROAD, TURN LEFT INTO MODJADJI DRIVE, TURN LEFT INTO GA-KGAPANE MAIN TAXI RANK. OFF-LOAD AND LOAD. RETURN BACK SAME ROUTE TO DENNEBOOM /MAMELODI EAST TAXI RANK.
- 7.1.1.4 DENNEBOOM STATION MAIN TAXI RANK (Origin), DENNILTON MAIN TAXI RANK* (Destination) -GPSTH(MATA)1933 (1001MY10020G00170533)FROM DENNEBOOM/ MAMELODI EAST TAXI RANK LOAD, TURN RIGHT INTO TSAMAYA ROAD, PROCEED AND TURN LEFT INTO BAVIAAN ROAD, PROCEED STRAIGHT AND JOIN MOLOTO, PROCEED AND PASS MOLOTO VILLAGE, PROCEED AND TURN LEFT INTO KWAMHLANGA TAXI RANK, OFF LOAD AND RETURN BACK TO MOLOTO ROAD, PROCEED AND TURN RIGHT INTO DENNILTON ROAD, PROCEED AND OFFF LOAD AT MOTHETSI SHOPPING CENTER, PHILADELPHIA HOSPITAL, TURN RIGHT INTO VERINA ROAD, TURN LEFT INTO DENNILTON TAXI RANK, OFFLOAD AND LOAD.

RETURN BACK SAME ROUTE TO DENNEBOOM /MAMELODI EAST TAXI RANK.

7.1.1.4 DENNEBOOM/MAMELODI EAST TAXI RANK (Origin), Cullinan (Oak Ave & R513) (Destination) -GPTSH(MATA)1930(1001QA1000Q210120460)FROM DENNEBOOM/ MAMELODI EAST TAXI RANK LOAD, TURN RIGHT INTO TSAMAYA ROAD, PROCEED AND TURN LEFT INTO BAVIAAN ROAD, PROCEED AND RIGHT INTO CULLINAN ROAD, PROCEED STRAIGHT INTO CULLINAN SHOPPING CENTRE DROP OFF AND LOAD,AND

9

RETURN BACK SAME ROUTE TO DENNEBOOM /MAMELODI EAST TAXI RANK.

7.2.) Current List of Routes

- 7.2.1.) Minibus taxi-type service
- 7.2.1.1. DENNEBOOM/MAMELODI EAST TAXI RANK (Origin), BROOKLYN TAXI RANK (Destination) -GPTSHMATA1925(1001MY1000L300052119)FROM DENNEBOOM/MAMELODI EAST TAXI RANK LOAD, PROCEED AND JOIN MASAKHANE ROAD, PROCEED AND JOIN SIMON VER MOOTEN ROAD DROP OFF AND LOAD, PROCEED AND TURN RIGHT INTO N4, TO PRETORIA, PROCEED AND TURN LEFT INTO GORDON ROAD DROP OFF AND LOAD, PROCEED AND JOIN DUNCAN ROAD DROP OFF AND LOAD, PROCEED UPTO BROOKLYN SHOPPING CENTRE TAXI RANK DROP OFF AND LOAD.

RETURN ROUTE:

FROM BROOKLYN SHOPPING CENTRE TAXI RANK LOAD, PROCEED INTO DUNCAN STREET, PROCEED AND TURN RIGHT INTO LYNWOOD ROAD DROP OFF AND LOAD, PROCEED AND TURN LEFT INTO LYNBURN ROAD DROP OFF AND LOAD, PROCEED TURN RIGHT INTO WATER MEYER STREET DROP OFF AND LOAD, PROCEED AND JOIN WATLOO ROAD, TURN LEFT INTO ZASM ROAD, PROCEED STRAIGHT INTO DENNEBOOM/MAMELODI EAST TAXI RANK.

7.2.1.2. DENNEBOOM/MAMELODI EAST TAXI RANK (Origin), CENTURION TAXI RANK (Destination) -GPTSHMATA1926(1001MY1001KT00052120)FROM DENNEBOOM/MAMELODI EAST MAIN TAXI RANK, LOAD, PROCEED INTO MASAKHANE ROAD, PROCEED INTO WATLOO ROAD, PROCEED INTO WATERMEYER ROAD, PROCEED AND TURN RIGHT INTO N4 WEST, PROCEED ANDD TURN LEFT INTO N1 SOUTH, PROCEED AND OFFRAMP LEFT INTO JOHN VOSTER DRIVE, PROCEED AND TURN RIGHT INTO LENCHEN AVENUE, TURN LEFT INTO SOUTH STREET, TURN LEFT INTO CENTURION MAIN TAXI RANK, OFFLOAD AND LOAD.

RETURN TRIP.

FROM CENTURION MAIN TAXI RANK, LOAD, TURN RIGHT INTO SOUTH STREET, PROCEED AND TURN RIGHT INTO HEUEEL STREET, PROCEED AND TURN LEFT INTO JOHN VOSTER DRIVE, PROCEED AND TURN LEFT INTO N1 NORTH, PROCEED AND TURN LEFT INTO N4 EAST, PROCEED AND TURN LEFT INTO WATERMEYER ROAD, PROCEED AINTO WATLOO ROAD, TURN LEFT INTO ZASM STREET, PROCEED AND TURN RIGHT INTO MASAKHANE ROAD, PROCEED AND ENTER DENNEBOOM STATION MAIN TAXI RANK, OFFLOAD AND LOAD,

7.2.1.3. DENNEBOOM/MAMELODI EAST TAXI RANK (Origin), MIDRAND/ALEXANDRA/SANDTON CITY (Destination) -GPTSHMATA1927(1001MY1001KO10052121)FROM DENNEBOOM/MAMELODI EAST MAIN TAXI RANK, LOAD, PROCEED INTO MASAKHANE ROAD, PROCEED INTO WATLOO ROAD, PROCEED STRAIGHT INTO WATERMEYER ROAD, PROCEED AND TURN RIGHT INTO N4 WEST, PROCEED AND TURN LEFT N1 SOUTH, PROCEED AND PASS CENTURION, PROCEED TURN LEFT INTO OLD JOHANNESBURG ROAD, PROCEED AND TURN RIGHT INTO BRAKFONTEIN ROAD, PROCEED AND TURN LEFT INTO OLD JOHANNESBURG ROAD, PROCEED AND TURN RIGHT INTO R562 WEST, TURN LEFT INTO NOORDWYK LEYER ROAD, PLROCEED AND TURN LEFT INTO VODACOM BOULEVARD, OFFLOAD ONLY, TURN BACK INTO BOULEVARD ROAD, PROCEED AND TURN LEFT INTO NOORDWYK LEYER ROAD, PROCEED AND TURN LEFT INTO NEW ROAD AVENUE, PROCEED AND TURN RIGHT INTO OLD PRETORIA MAIN ROAD, PROCEED AND TURN LEFT INTO SUID STREET, PROCEED INTO MIDRAND TAXI RANK, OFFLOAD ONLY, TURN RIGHT INTO SUID STREET, TURN LEFT INTO OLD PRETORIA MAIN ROAD, PROCEED AND TURN RIGHT INTO ALLENDALE ROAD, TURN LEFT MI SOUTH, PROCEED AND OFFRAMP LEFT INTO WOODMEAD ROAD, PROCEED AND TURN LEFT INTO WOODMEAD DRIVE, PROCEED AND TURN RIGHT INTO PRETORIA MAIN ROAD, PROCEED AND TURN LEFT INTO WATT AVENUE, PROCEED AND TURN LEFT INTO THIRD AVENUE, PROCEED INTO ALEXANDER MAIN TAXI RANK, OFFLOAD ONLY, PROCEED AND TURN RIGHT INTO THIRD AVENUE, PROCEED AND TURN LEFT INTO OLD PRETORIA MAIN ROAD, PROCEED AND TURN RIGHT INTO M85 (ARTRIGHT DRIVE), PROCEED AND TURN LEFT INTO KATHERINE AVENUE, TURN RIGHT SANDTON CITY MAIN TAXI RANK, OFFLOAD AND LOAD.

RETURN BACK USING SAME ROUTE.

7.2.1.4. DENNEBOOM/MAMELODI EAST TAXI RANK (Origin), HAMMANSKRAAL/KOPANONG MAIN TAXI RANK (Destination) - GPTSHMATA1928(1001MY1001N100052122)FROM DENNEBOOM STATION MAIN TAXI RANK, LOAD, TURN LEFT INTO TSAMAYA ROAD, PROCEED STRAIGHT INTO STORMVOEL STREET, PROCEED AND TURN RIGHT INTO N1 NORTH, PROCEED TURN LEFT AT WALLMANSTHAL OFF RAMP, TURN RIGHT INTO R101 NORTH, PROCEED AND CROSS DOUGLAS ROAD, PROCEED AND TURN LEFT INTO HAMMANSKRAAL/KOPANONG MAIN TAXI RANK.

FROM HAMMANSKRAAL KOPANONG MAIN TAXI RANK, LOAD, TURN RIGHT INTO HERMAN STREET, TURN

RIGHT INTO R101, TURN LEFT TOWARDS WALLMANSTHAL ROAD, PROCEED AND TURN RIGHT INTO N1 SOUTH, PROCEED AND TURN LEFT INTO STORMVOEL/MAMELODI OFF RAMP, PROCEED AND TURN LEFT STORMVOEL ROAD, PROCEED AND TURN RIGHT INTO MASAKHANE ROAD, TURN RIGHT INTO ZASM STREET, PROCEE INTO DENNEBOOM MAIN TAXI RANK. OFFLOAD AND LOAD

7.2.1.5. DENNEBOOM STATION MAIN TAXI RANK (Origin), EKANGALA TEMPORARY ALLOCATED TAXI RANK (Destination) - GPTSHMATA1929(1001MY1201D410052123)FROM DENNEBOOM STATION LOAD, TURN RIGHT INTO TSAMAYA ROAD, PROCEED AND TURN LEFT INTO BAVIAAN ROAD,PROCEED AND RIGHT INTO CULLINAN ROAD, PROCEED AND PASS CULLINAN SHOPPING CENTRE, PROCEED AND TURN LEFT INTO BRONKORSPRUIT ROAD, PROCEED AND TURN RIGHT INTO EKANGALA TAXI RANK, OFFLOAD AND LOAD.

RETURN SAME ROUTE

7.2.1.6. DENNEBOOM/MAMELODI EAST TAXI RANK (Origin), WONDERBOOM STATION/WONDERPARK/ROSSLYN (Destination) - GPTSHMATA1931(1001MY1000N800052124)FROM DENNEBOOM/MAMELODI EAST TAXI RANK LOAD, INTO TSAMAYA ROAD PROCEED AND JOIN STORMVOEL PROCEED TURN RIGHT INTO N1 TO PIETERSBURG PROCEED TURN LEFT INTO ZAMBESI DRIVE PROCEED PASS KOLONADE, SINOVILLE PROCEED AND TURN RIGHT INTO LAVENDER ROAD, TURN LEFT INTO ONDERSTEPOORT ROAD TURN LEFT INTO M1 TO PRETORIA PROCEED UPTO WONDERBOOM STATION DROP OFF AND LOAD, TURN RIGHT INTO RACHEL DE BEER STREET PROCEED PASS THERESA PARK DROP OFF, PROCEED ON RACHEL DE BEER, PROCEED AND JOIN BRITS ROAD, CROSS OVER (R80) MABOPANE HIGHWAY TURN RIGHT INTO HEINRICH AVENUE TURN RIGHT INTO WONDERPARK SHOPPING CENTRE DROP OFF AND LOAD, FROM WONDERPARK SHOPPING CENTRE TURN LEFT INTO HEINRICH AVENUE TURN LEFT INTO BRITS ROAD PROCEED AND TURN LEFT INTO R80 MABOPANE HIGHWAY PROCEED UNTIL AT ROSSLYN OFF RAMP TURN LEFT INTO BRITS ROAD PROCEED AND JOIN ROSSLYN ROAD INTO ROSSLYN SHOPPING CENTRE DROP OFF AND LOAD,

RETURN BACK SAME ROUTE TO WONDERBOOM STATION, TURN RIGHT INTO ONDERSTEPOORT ROAD PROCEED AND TURN RIGHT INTO LAVENDER ROAD PROCEED AND TURN LEFT INTO ZAMBESI ROAD PROCEED, PASS SINOVILLE, PASS KOLONADE PROCEED AND TURN RIGHT INTO N1 SOUTH PROCEED AND TURN LEFT INTO STORNVOEL / MAMELODI OFF RAMP PROCEED AND TURN LEFT STORMVOEL ROAD TURN RIGHT INTO MASAKHANE ROAD TURN RIGHT INTO ZASM STREET, TURN RIGHT INTO DENNEBOOM STATION DROP OFF.

7.2.1.7. DENNEBOOM/MAMELODI EAST TAXI RANK (Origin), WONDERBOOM STATION/WONDERPARK/ROSSLYN (Destination) - GPTSHMATA1931A1(1001MY1000N900052125)FROM DENNEBOOM/MAMELODI EAST TAXI RANK LOAD, INTO TSAMAYA ROAD PROCEED AND JOIN STORMVOEL PROCEED TURN RIGHT INTO N1 TO PIETERSBURG PROCEED TURN LEFT INTO ZAMBESI DRIVE PROCEED PASS KOLONADE, SINOVILLE PROCEED AND TURN RIGHT INTO LAVENDER ROAD, TURN LEFT INTO ONDERSTEPOORT, PROCEED AND PASS AKASIA, PROCEED AND JOIN BRITS ROAD PROCEED AND JOIN ROSSELYN ROAD, PROCEED STRAIGHT INTO ROSSLYN TAXI RANK DROP OFF AND LOAD.

RETURN BACK THE SAME ROUTE. DROP OFF AND LOAD.

7.2.1.8. DENNEBOOM/MAMELODI EAST TAXI RANK (Origin), TEMBISA OAKMOOR TAXI RANK (Destination) -GPTSHMATA1932(1001MY1001MK10052126)FROM DENNEBOOM/MAMELODI EAST TAXI RANK LOAD, PROCEED AND JOIN MASAKHANE ROAD, PROCEED AND JOIN WATLOO ROAD, PROCEED AND JOIN WATER MEYER ROAD, TURN RIGHT INTO N4 WEST, PROCEED AND TURN LEFT INTO N1 SOUTH, PROCEED TURN LEFT INTO JAN SMUTS OFF RAMP (R21) PROCEED AND TURN LEFT INTO OLIFANTSFONTEIN OFF RAMP, TURN RIGHT OLD KEMPTON PARK ROAD DROP OFF, PROCEED STRAIGHT AND TURN LEFT INTO OLD KEMPTON PARK DROP OFF ROAD, TURN RIGHT INTO TEMBISA SOUTH ROAD DROP OFF, PROCEED AND TURN LEFT INTO BRIAN MAZIBUKO STREET DROP OFF, PROCEED STRAIGHT INTO TEMBISA OAKMOOR TAXI RANK DROP OFF AND LOAD.

RETURN BACK THE SAME ROUTE.

7.2.1.9. DENNEBOOM/MAMELODI EAST TAXI RANK (Origin), TEMBISA OAKMOOR TAXI RANK (Destination) -GPTSHMATA1932A1(1001MY1001MK10052127)FROM DENNEBOOM/MAMELODI EAST TAXI RANK LOAD, PROCEED AND JOIN MASAKHANE ROAD, PROCEED AND JOIN WATLOO ROAD, PROCEED AND JOIN WATER MEYER ROAD, TURN RIGHT INTO N4 WEST, PROCEED AND TURN LEFT INTO N1 SOUTH, PROCEED TURN LEFT INTO BOTHA AVENUE, DROP OFF AT IRENE STATION, PROCEED AND JOIN IRENE ROAD, PROCEED STRAIGHT UNTIL AT OLIFANTS FONTEIN ROAD DROP OFF, PROCEED AND PASS TEMBISA HOSPITAL DROP OFF, PROCEED AND JOIN BRIAN MAZIBUKO STREET, PROCEED STRAIGHT INTO TEMBISA OAKMOOR TAXI RANK DROP OFF AND LOAD. RETURN BACK THE SAME ROUTE.

7.2.1.1 DENNEBOOM STATION MAIN TAXI RANK (Origin), NELLMAPIUS\EXT1,2,3,4 (Destination) -GPTSHMATA1916(1001MY1001PO00052312)FROM DENNEBOOM STATION MAIN TAXI RANK .TURN LEFT INTO MASAKHANE ROAD,JOIN SIMON VERMOOTEN ROAD,DROP OFF AND LOAD,TURN LEFT INTO PRETORIA ROAD,TURN LEFT INTO LOV DRIVE AVENUE INTO NELLMAPIUS. DROP OFF AND LOAD.

RETURN BACK THE SAME ROUTES.

7.2.1.1 DENNEBOOM STATION MAIN TAXI RANK (Origin), PRETORIA BLOED STREET MAIN TAXI RANK (Destination) -GPTSHMATA1901(1001MY1001OL00052037)FROM DENNEBOOM/MAMELODI EAST TAXI RANK, LOAD, TURN LEFT INTO TSAMAYA ROAD,PROCEED TO WATLOO ROAD, TURN RIGHT INTO OLD PRETORIA ROAD, PROCEED INTO CHURCH STREET, PROCEED AND TURN LEFT INTO PRINSLOO STREET,TURN RIGHT INTO PRETORIUS STREET, TURN RIGHT INTO VANDER WALT STREET, PROCEED AND TURN RIGHT INTO BLOED STREET TAXI RANK, OFFLOAD AND LOAD. OFFLOAD AND LOAD ALL THE WAY.

RETURN ROUTE:

FROM BLOED STREET MAIN TAXI RANK, LOAD, TURN RIGHT INTO PRINSLOO STREET, PROCEED AND TURN LEFT INTO VERMELEUN STREET, PROCEED INTO CHURCH STREET, PROCEED TO OLD PRETORIA ROAD, PROCEED AND TURN LEFT INTO WATLOO ROAD, TURN INTO ZASM STREET, TURN INTO MASAKHANE ROAD, PROCEED AND ENTER DENNEBOOM/ MAMELODI EAST TAXI RANK, OFFLOAD AND LOAD ALL THE WAY.

7.2.1.1 DENNEBOOM/MAMELODI MAIN TAXI RANK (Origin), PRETORIA CBD (Destination) -GPTSHMATA1901A1(1001MY1001OL00052038)ALTERNATIVE 1. FROM DENNEBOOM STATION MAIN TAXI RANK, PROCEED AND JOIN PRETORIUS STREET, COLBAYN, PROCEED AND TURN LEFT INTO HEMILTON ROAD, TURN RIGHT IN EASLYN STREET, PROCEED TO SUNNYSIDE, JOIN SKINNER STREET, TURN RIGHT VAN DER WALT STRET, PROCEED INTO BLOED STREET, PROCEED TO BLOED STREET MAIN TAXI RANK, OFFLOAD ONLY,

RETURN ROUTE:

FROM BLOED STREET MAIN TAXI RANK, TURN RIGHT INTO BOOM STREET, TURN RIGHT INTO PRINSLOO STREET, LOAD, PROCEED AND TURN LEFT INTO SCHOEMAN STREET, PROCEED STRAIGHT INTO N4 EAST, TURN LEFT INTO WATERMEYER STREET, PROCEED STRAIGHT INTO WATLOO ROAD, PROCEED AND TURN LEFT INTO ZASM STREET, PROCEED AND TURN RIGHT INTO MASAKHANE STREET, PROCEED AND ENTER DENNEBOOM STATION MAIN TAXI RANK. OFFLOAD AND LOAD.

7.2.1.1 DENNEBOOM STATION MAIN TAXI RANK (Origin), BOSMAN STATION TAXI RANK (Destination) -GPTSHMATA1902(1001MY1001K100052041)FROM DENNEBOOM STATION MAIN TAXI RANK, LOAD, PROCEED STRAIGHT INTO MASAKHANE ROAD, PROCEED STRAIGHT INTO WATLOO ROAD, PROCEED STRAIGHT INTO WATERMEYER ROAD, PROCEED AND TURN RIGHT INTO N4 WEST, PROCEED STRAIGHT INTO PRETORIUS STREET, PROCEED AND TURN LEFT INTO GORDON ROAD, LOAD AND OFFLOAD, PROCEED AND TURN RIGHT INTO DUNCAN STREET, OFFLOAD ONLY, PROCEED AND TURN RIGHT INTO LYNWOOD ROAD, LOAD AND OFFLOAD, PROCEED AND TURN RIGHT INTO PARK STREET, OFFLOAD, PROCEED AND PASS LOFTUS STADIUM, PROCEED AND TURN LEFT INTO ANDRIES STREET OFFLOAD PROCEED AND TURN RIGHT INTO BOSMAN STATION MAIN TAXI RANK, LOAD AND OFFLOAD.

RETURN USING SAME ROUTE:

7.2.1.1 DENNEBOOM/MAMELODI EAST TAXI RANK (Origin), MARABASTAD VIA GEZINA/SOUTPAN/CHAMBELIN (Destination) - GPTSHMATA1903(1001MY1001IF00052042)(A) FROM DENNEBOOM TAXI RANK, LOAD, TURN LEFT INTO TSAMAYA ROAD, PROCEED TO STORMVEOL ROAD, PROCEED TO MICHAEL BRINK STREET, TURN LEFT INTO D.F. MALAN, TURN RIGHT INTO H.F VERWOED DRIVE, PROCEED AND TURN RIGHT INTO DR SALVAGE ROAD, PROCEED TURN LEFT INTO BLOED STREET, PROCEED TURN RIGHT INTO JERUSALEM STREET, PROCEED AND ENTER JERUSALEM TAXI RANK, OFFLOAD AND LOAD ALL THE WAY.

RETURN ROUTE:

FROM JERUSALEM TAXI RANK, LOAD, PROCEED TO BOOM STREET, PROCEED AND TURN LEFT INTO DR SALVAGE STREET, PROCEED AND TURN LEFT INTO VOORTREKKER ROAD, PROCEED TURN RIGHT INTO FREDERIKA STREET, PROCEED AND STURN RIGHT INTO FRATES STREET, PROCED AND TURN LEFT INTO MICHAEL BRIK, PROCEED TO STORMVOEL ROAD, PROCEED AND TURN RIGHT INTO MASAKHANE ROAD, PROCEED AND TURN RIGHT INTO ZASM STREET, TURN RIGHT INTO MASAKHANE STREET, PROCEED AND ENTER DENNEBOOM TAXI RANK, OFFLOAD AND LOAD ALL THE WAY.

7.2.1.1 DENNEBOOM/MAMELODI EAST TAXI RANK (Origin), MARABASTAD VIA GEZINA/SOUTPAN/CHAMBELIN (Destination) - GPTSHMATA1903A1(1001MY1001IF00052044)FROM DENNEBOOM TAXI RANK, LOAD, TURN LEFT INTO TSAMAYA ROAD, PROCEED TO STORMVOEL, PROCEED AND TURN LEFT INTO SOUTPAN ROAD, PROCEED TO BLOED STREET, OFFLOAD ONLY, TURN RIGHT INTO JERUSALEM STREET, PROCEED AND ENTER JERUSALEM TAXI RANK, OFFLOAD AND LOAD ALL THE WAY.

RETURN ROUTE:

FROM JERUSALEM TAXI RANK, LOAD, TURN RIGHT INTO BOOM STREET, PROCEED TO DR SALVAGE, PROCEED TO SOUTPAN ROAD, PROCEED AND TURN LEFT INTO SOUTPAN, PROCEED INTO MICHAEL BRINK, PROCEED TO STORMVOEL, PROCEED TO MASAKHANE ROAD, PROCEED AND TURN RIGHT INTO ZASM STREET, TURN RIGHT INTO MASAKHANE STREET, PROCEED AND ENTER DENNEBOOM TAXI RANK, OFFLOAD AND LOAD ALL THE WAY.

7.2.1.1 DENNEBOOM/MAMELODI EAST TAXI RANK (Origin), MARABASTAD VIA GEZINA/SOUTPAN/CHAMBELIN (Destination) - GPTSHMATA1903A2(1001MY1001IF00052045)FROM DENNEBOOM TAXI RANK, TURN RIGHT INTO TSAMAYA ROAD, PROCEED TO STORMVOEL ROAD,PROCEED TO MICHAEL BRINK, TURN LEFT INTO CHAMBERLIAN ROAD, PROCEED TURN RIGHT INTO SOUTPAN ROAD,PROCEED TO BLOED STREET, OFFLOAD ONLY, TURN RIGHT INTO JERUSALEM STREET, PROCEED AND ENTER JERUSALEM TAXI RANK, OFFLOAD AND LOAD ALL THE WAY.

RETURN ROUTE:

FROM JERUSALEM TAXI RANK, LOAD, TURN RIGHT INTO BOOM STREET, PROCEED TO DR SALVAGE, PROCEED TO SOUTPAN ROAD, PROCEED AND TURN LEFT INTO SOUTPAN, PROCEED TO STORMVOEL, PROCEED TO MASAKHANE ROAD, PROCEED AND TURN RIGHT INTO ZASM STREET, TURN RIGHT INTO MASAKHANE STREET, PROCEED AND ENTER DENNEBOOM TAXI RANK, OFFLOAD AND LOAD ALL THE WAY

7.2.1.1 DENNEBOOM/MAMELODI EAST TAXI RANK (Origin), MARABASTAD VIA GEZINA/SOUTPAN/CHAMBELIN (Destination) - GPTSHMATA1903A3(1001MY1001IF00052051)FROM MAMELODI EAST TAXI RANK, LOAD, TURN LEFT INTO TSAMAYA ROAD, TURN RIGHT INTO CROSS ROAD, PROCEED INTO LEDWABA STREET, PROCEED INTO SIBANDA STREET, TURN RIGHT INTO TSAMAYA ROAD, PASS DENNEBOOM TAXI RANK, PROCEED TO STORMVEOL ROAD, PROCEED TO MICHAEL BRINK STREET, TURN LEFT INTO D.F. MALAN, TURN RIGHT INTO H.F VERWOED DRIVE, PROCEED AND TURN RIGHT INTO DR SALVAGE ROAD, PROCEED TURN LEFT INTO BLOED STREET, PROCEED TURN RIGHT INTO JERUSALEM STREET, PROCEED AND ENTER JERUSALEM TAXI RANK, OFFLOAD AND LOAD ALL THE WAY.

RETURN ROUTE:

FROM JERUSALEM TAXI RANK, LOAD, PROCEED TO BOOM STREET, PROCEED AND TURN LEFT INTO DR SALVAGE STREET, PROCEED AND TURN LEFT INTO VOORTREKKER ROAD, PROCEED TURN RIGHT INTO FREDERIKA STREET, PROCEED AND TURN RIGHT INTO FRATES STREET, PROCEED AND TURN LEFT INTO MICHAEL BRINK, PROCEED TO STORMVOEL ROAD, PROCEED AND TURN RIGHT INTO MASAKHANE ROAD, PROCEED INTO TSAMAYA ROAD, TURN LEFT INTO SIBANDA STREET, TURN RIGHT INTO LEDWABA STREET, PROCEED INTO CROSS ROAD, PROCEED AND TURN LEFT INTO TSAMAYA ROAD, PROCEED AND ENTER MAMELODI EAST TAXI RANK, OFFLOAD AND ALL THE WAY.

7.2.1.1 DENNEBOOM/MAMELODI EAST TAXI RANK (Origin), MARABASTAD VIA GEZINA/SOUTPAN/CHAMBELIN (Destination) - GPTSHMATA1903A4(1001MY1001IF00052052)FROM MAMELODI EAST TAXI RANK, LOAD, TURN LEFT INTO TSAMAYA ROAD, TURN RIGHT INTO CROSS ROAD, PROCEED INTO LEDWABA STREET, PROCEED INTO SIBANDA STREET, TURN RIGHT INTO TSAMAYA ROAD, PASS DENNEBOOM TAXI RANK, PROCEED TO STORMVEOL ROAD, TURN LEFT INTO SOUTPAN ROAD, PROCEED TO DR SALVAGE ROAD, PROCEED STRAIGHT INTO BLOED STREET, OFFLOAD AND LOAD, PROCEED AND TURN RIGHT INTO JERUSALEM STREET, PROCEED AND ENTER MARABASTAD MAIN TAXI RANK, OFFLOAD AND LOAD.

RETURN USING SAME ROUTE

7.2.1.1 NELLMAPIUS TAXI RANK (Origin), MARABASTADJERUSELEM TAXI RANK (Destination) -GPTSHMATA1904(1000PO1001IF00052069)FROM NELLMAPIUS TOWNSHIP MAIN TAXI RANK, LOAD, PROCEED TO ALWYN STREET, TURN RIGHT INTO OLD PRETORIA STREET, TURN RIGHT INTO HANS STRYDOM, TURN RIGHT INTO N4 WEST, PROCEED TO PRETORIUS STREET, PROCEED AND TURN RIGHT INTO BOSMAN STREET,PROCEED TURN LEFT INTO BLOEDSTREET, PROCEED TURN RIGHT INTO JERUSALEM STREET, PROCEED AND ENTER JERUSALEM TAXI RANK, OFFLOAD AND LOAD.

RETURN ROUTE:

FROM JERUSALEM TAXI RANK, LOAD, PROCEED TO BOOM STREET, PROCEED AND TURN RIGHTY INTO ANDRIES STREET, PROCEED AND TUR NLEFT INTO SCHOEMAN STREET, PROCEED TO N2 EAST, PROCEED, TURN HANS STRYDOM STREET, PROCEED AN D TURN LEFT INTO OLD PRETORIA ROAD, PROCEED AND TURN ALWYN STREET, PROCEED AND ENTER NELLMAPIUS TOWN, OFFLAOD AND LOAD ALL THE WAY. 7.2.1.2 NELLMAPIUS MAIN TAXI RANK (Origin), PRINSLOO TEMPORARY ALLOCATED TAXI RANK (Destination) -GPTSHMATA1905(1000PN1000LT00052070)FROM NELLMAPIUS MAIN TAXI RANK, LOAD, PROCEED TO ALWYN STREET, TURN RIGHT INTO OLD PRETORIA ROAD, PROCEED TO CHURCH STREET, PROCEED AND TUR NLEFT IJNTO PRINSLOO STREET, TURN RIGHT INTO PRETORIA STREET, PROCEED AND TURN RIGHT INTO VANDERWALT STREET, PROCEED TO BLOED TAXI RANK, OFFLOAD, PROCEED AND TURN RIGHT INTO BOOM STREET, PROCEED INTO PRINSLOO STREET, AND ENTER PRINSLOO STREET TEMPORARY RANK, OFFLOAD AND LOAD ALL THE WAY.

RETURN ROUTE:

FROM PRINSLOO STREET TEMPORARY TAXI RANK, LOAD, PROCEED AND TURN LEFT INTO CHURCH STREET, PROCEED TO OLD PRETORIA ROAD, PROCEED AND TURN LEFT INTO ALWYN STREET, AND ENTER NELLMAPIUS TAXI RANK, OFFLOAD AND LOAD ALL THE WAY.

7.2.1.2 NELLMAPIUS MAIN TAXI RANK (Origin), BOSMAN STATION TAXI RANK (Destination) -GPTSHMATA1906(1000PN10012J00052071)FROM NELLMAPIUS TAXI RANK, LOAD, PROCEED TO ALWYN STREET, TURN LEFT INTO LESEDI STREET, PROCEED TO OLD PRETORIA ROAD, TURN LEFT INTO SIMON VERMOTEN, PROCEED AND TURN RIGHT INTO N4, PROCEED TO PRETORIUS STREET, TURN LEFT INTO PAUL KRUGER STREET, TURN RIGHT INTO SCHIDING STREET, PROCEED TO BOSMAN STATION, OFFLOAD,

RETURN BY TURNING RIGHT INTO JACOB MAREE STREET, TURN RIGHT INTO SCHOEMAN STREET, BACK INTO N4 EAST, PROCEED TURN LEFT INTO SIMON VERMOTEN, PROCEED AND TURN RIGHT INTO OLD PRETORIA ROAD, PROCEED AND ENTER NELLMAPIUS TAXI RANK, OFFLOAD AND LOAD ALL THE WAY.

7.2.1.2 NELLMAPIUS MAIN TAXI RANK (Origin), PRETORIA BLOED STREET MAIN TAXI RANK (Destination) -GPTSHMATA1907(1000PN1001OL00052072)FROM NELLMIPIUS TAXI RANK, LOAD, PROCEED INTO ALWYN STREET, TURN RIGHT INTO OLD PRETORIA ROAD, PROCEED AND TURN LEFT INTO WATERMEYER ROAD, PROCEED AND TURN RIGHT INTO N4 WEST, PROCEED TO PRETORIA STREET, PROCEED AND TURN RIGHT INTO BEATRICE STREET, PROCEEDAND TURN LEFT INTO DR SALVAGE ROAD, PROCEED TO BLOED STREET, OFFLOAD AND LOAD ALL THE WAY.

RETURN ROUTE:

FROM BLOED STREET, LOAD, TURN RIGHT INTO BOOM STREET, PROCEED AND TURN RIGHT INTO PRINSLOO STREET, PROCEED AND TURN RIGHT INOT PRINSLOO STREET, PROCEED AND TURN LEFT INTO WATERMEYER ROAD, PROCEED AND TURN RIGHT INTO PRETORIA ROAD, PROCEED AND TURN LEFT INTO ALWYN STREET, PROCEED AND ENTER NELLMAPIUS TAXI RANK, OFFLOAD AND LOAD ALL THE WAY.

7.2.1.2 NELLMAPIUS MAIN TAXI RANK (Origin), PRETORIA BLOED STREET MAIN TAXI RANK (Destination) -GPTSHMATA1907A1(1000PN10010L00052073)FROM NELLMIPIUS TAXI RANK, LOAD, PROCEED ALWYN STREET, TURN RIGHT INTO OLD PRETORIA ROAD, PROCEED TRURN RIGHT INTO SILVERTON OAKLAND ROAD, PROCEED TO STORMVOEL ROAD, PROCEED TO MICHAEL BRINK ROAD, PROCEED AND TURN LEFT INTO H.F. VERWOED DRIVE, PROCEED AND TURN RIGHT INTO DOCTOR SAVAGE ROAD, PROCEDD TO BLOED STREET RANK OFFLOAD AND LOAD ALL THE WAY.

RETURN ROUTE:

FROM BLOED STREET TAXI RANK, TURN RIGHT INTO BOOM STREET, PROCEED TO DR SALVAGE ROAD, TURN LEFT INOT VOORTREKKER ROAD, PROCEED TURN RIGHT INTO FREDERIKA STREET, PROCEED AND TURN RIGHT INTO FRATES DRIVE, TURN LEFT INTO MICHAEL BRINK STREET, PROCEED TO STORMVOEL ROAD, PROCEED AND TURN RIGHT INTO SILVERTON AUCKLAND ROAD, PROCEED AND TURN RIGHT INTO PRETORIA ROAD, PROCEED AND TURN LEFT INTO ALWYN ROAD, PROCEED AND ENTER NELLMAPIUS TAXI RANK, OFFLOAD AND LOAD ALL THE WAY.

7.2.1.2 DENNEBOOM STATION MAIN TAXI RANK (Origin), BUFFERZONE/IKAGENG/PHOMOLONG/MAMELODI EXTENSION 6 TEMPORARY ALLOCATED TAXI RANK (Destination) -GPTSHMATA1908(1001MY1000GX00052074)FROM DENNEBOOM STATION MAIN TAXI RANK, LOAD, TURN RIGHT INTO TSAMAYA ROAD PROCEED INTO SERAPENG STREET, PASS MAMELODI DAY HOSPITAL PROCEED ,TURN LEFT INTO MOTIMALENYORA STREET, DROP OFF AND LOAD,PROCEED AND TURN RIGHT INTO POLOMETSI STREET, DROP OFF AND LOAD,TURN RIGHT INTO MOLOKOLOKO STREET DROP OFF AND LOAD ,PROCEED TURN RIGHT INTO HINTER LAND DRIVE,PROCEED AND PASS HANS STRYDOM ROAD, DROP OFF AND LOAD,PROCEED AND CHANGE INTO MOHWELERENG STREET PROCEED UP TO HANS STRYDOM ROAD DROP OFF AND LOAD.

RETURN BACK USING THE SAME ROUTES LOAD.

7.2.1.2 DENNEBOOM STATION MAIN TAXI RANK (Origin), SHELL GARAGE\PHOMOLONG\EXT 6 TEMPORARY

ALLOCATED TAXI RANK (Destination) - GPTSHMATA1909(1001MY1000GX00052075)FROM DENNEBOOM STATION MAIN TAXI RANK, LOAD, TURN RIGHT INTO TSAMAYA ROAD PROCEED AND TURN RIGHT INTO HINTER LAND DRIVE PROCEED AND PASS HANS STRYDOM ROAD, DROP OFF AND LOAD, PROCEED AND CHANGE INTO MOHWELERENG STREET PROCEED UP TO HANS STRYDOM ROAD DROP OFF AND LOAD.

RETURN1:

FROM MAHWELERENG TURN LEFT INTO HANS STRYDOM ROAD, PROCEED TURN RIGHT INTO HINTER LAND DRIVE, PROCEED TURN LEFT INTO TSAMAYA ROAD PROCEED TURN LEFT INTO DENNEBOOM MAIN TAXI RANK, DROP OFF AND LOAD.

- 7.2.1.2 DENNEBOOM STATION MAIN TAXI RANK (Origin), LION BRIDGE\MOTIMALENYORA\EXT 4 TEMPORARY ALLOCATED TAXI RANK (Destination) - GPTSHMATA1910(1001MY1001MY00052076)FROM DENNEBOOM STATION MAIN TAXI RANK .TURN RIGHT INTO TSAMAYA ROAD PROCEED AND TURN RIGHT INTO PHIRI STREET PROCEED TURN LEFT INTO HINTER LAND DRIVE PROCEED AND TURN LEFT INTO BROADWAY DRIVE ,PROCEED AND JOIN PHATUDI STREET,PROCEED TURN LEFT INTO TSAMAYA ROAD ,PROCEED NAD TURN LEFT INTO THE DENNEBOOM MAIN TAXI RANK.DROP OFF AND LOAD.
- 7.2.1.2 DENNEBOOM STATION MAIN TAXI RANK (Origin), PHASE 5\RDP\LUSAKA\EXT1\EXT 5 TEMPORARY ALLOACTED TAXI RANK (Destination) - GPTSHMATA1911(1001MY1205RN00052079)FROM DENNEBOOM STATION MAIN TAXI RANK .TURN RIGHT INTO TSAMAYA ROAD PROCEED AND TURN RIGHT INTO SHILOBANE STREET DROP OFF AND LOAD, PROCEED TURN LEFT INTO HANS STRYDOM ROAD, PROCEED AND TURN RIGHT INTO HECTOR PIETERSON DRIVE DROP OFF AND LOAD.

RETURN BACK USING THE SAME ROUTES.

- 7.2.1.2 DENNEBOOM STATION MAIN TAXI RANK (Origin), MAHUBE\EXT10\EXT17 TEMPORARY ALLOCATED TAXI RANK (Destination) - GPTSHMATA1912(1001MY1000NP00052081)FROM DENNEBOOM STATION MAIN TAXI RANK.TURN RIGHT INTO TSAMAYA ROAD PROCEED AND TURN RIGHT INTO MALULEKE STREET, JOIN HANS STRYDOM,TURN LEFT IN TSAMAYA ROAD PROCEED AND TURN LEFT INTO DENNEBOOM STATION MAIN TAXI RANK.
- 7.2.1.2 DENNEBOOM STATION MAIN TAXI RANK (Origin), SANDS\MASEKO TEMPORARY ALLOCATED TAXI RANK (Destination) - GPTSHMATA1913(1001MY138EEQ00052086)FROM DENNEBOOM STATION MAIN TAXI RANK .TURN RIGHT INTO TSAMAYA ROAD PROCEED AND TURN LEFT INTO DR REBEIRO DRIVE, TURN RIGHT INTO SHABANGU STREET, AND PROCEED PASS MASEKO SHOPPING CENTRE, PROCEED AND JOIN TSOMO STREET, TURN LEFT INTO SIBANDA STREET, DROP OFF AND LOAD PROCEED TO WATERKLOOF STREET.THEN JOIN TSAMAYA ROAD, DROP OFF AND LOAD, THE PROCEED TO DENNEBOOM STATION MAIN TAXI RANK,

RETURN BACK USING THE SAME ROUTES.

7.2.1.3 DENNEBOOM STATION MAIN TAXI RANK (Origin), SANDS\KUBONE TEMPORARY ALLOCATED TAXI RANK (Destination) - GPTSHMATA1914(1001MY138AP600052094)FROM DENNEBOOM STATION MAIN TAXI RANK .TURN LEFT INTO TSAMAYA ROAD ,TURN RIGHT INTO MAKHUBELA STREET,DROP OFF AND LOAD ,JOIN KUBONE STREET,PROCEED INTO H.M PITJE STREET,TURN LEFT INTO TSOMO STREET DROP OFF AND LOAD,PROCEED TO BALEBOGENG CENTRE,DROP OFF AND LOAD.

RETURN BACK USING THE SAME ROUTES.

7.2.1.3 DENNEBOOM STATION MAIN TAXI RANK (Origin), NEW ROAD\B3 TEMPORARY ALLOCATED TAXI RANK (Destination) - GPTSHMATA1915(1001MY13743Y00052095)FROM DENNEBOOM STATION MAIN TAXI RANK LOAD, TURN LEFT INTO TSAMAYA ROAD, TURN RIGHT INTO MAKHUBELA STREET, DROP OFF AND LOAD, TURN LEFT INTO SHABANGU STREET, DROP OFF AND LOAD, TURN RIGHT INTO SIBANDA STREET, DROP OFF AND LOAD, PROCEED AND TURN RIGHT INTO MASEHLE STREET, DROP OFF AND LOAD, TURN RIGHT INTO KUBONE STREET, DROP OFF AND LOAD,

RETURN

FROM KUBONE STREET, PROCEED INTO MAKHUBELA STREET, DROP OFF AND LOAD, PROCEED AND TURN LEFT INTO TSAMAYA ROAD, DROP OFF AND LOAD, TURN RIGHT INTO DENNEBOOM STATION MAIN TAXI RANK.DROP OFF AND LOAD.

7.2.1.3 DENNEBOOM/MAMELODI EAST TAXI RANK (Origin), WATERKLOOF VIA HYPERAMA (INFORMALTAXI RANK) 15 (Destination) - GPTSHMATA1917(1001MY1205O400052097)FROM DENNEBOOM/MAMELODI EAST TAXI RANK LOAD, PROCEED INTO MASAKHANE ROAD, DROP OFF AND LOAD PROCEED AND JOIN WATLOO ROAD, DROP OFF AND LOAD, PROCEED AND JOIN WATER MEYER STREET, DROP OFF AND LOAD, TURN LEFT INTO GLENWOOD ROAD, DROP OFF AND LOAD PROCEED AND TURN RIGHT INTO INGERSOL ROAD DROP OFF AND LOAD, PROCEED AND JOIN LOIS AVENUE DROP OFF AND LOAD, PROCEED STRAIGHT AND TURN RIGHT INTO HYPERAMA SHOPPING CENTRE DROP OFF AND LOAD.

RETURN BACK THE SAME ROUTE TO DENNEBOOM/ MAMELODI EAST TAXI RANK DROP OFF AND LOAD.

7.2.1.3 DENNEBOOM/MAMELODI EAST TAXI RANK (Origin), WATERKLOOF VIA LYNWOOD ROAD (BROOKLYN SHOPPING CENTRE) (Destination) - GPTSHMATA1918(1001MY1205O400052098)FROM DENNEBOOM/MAMELODI EAST TAXI RANK LOAD, PROCEED INTO MASAKHANE ROAD, PROCEED AND JOIN WATLOO ROAD, PROCEED AND JOIN WATER MEYER ROAD DROP OFF AND LOAD, PROCEED AND JOIN LYNBURG STREET DROP OFF AND LOAD, PROCEED AND TURN LEFT INTO GLENWOOD ROAD DROP OFF AND LOAD, TURN RIGHT INTO LYNWOOD ROAD DROP OFF AND LOAD, PROCEED STRAIGHT AND TURN LEFT INTO DUNCAN ROAD DROP OFF AND LOAD, TURN LEFT INTO CROWN STREET DROP OFF AND LOAD, PROCEED AND TURN RIGHT INTO BROOKLYN SHOPPING CENTRE DROP OFF AND LOAD.

RETURN BACK THE SAME ROUTE, DROP OFF AND LOAD.

7.2.1.3 DENNEBOOM/MAMELODI EAST TAXI RANK (Origin), ERASMUS KLOOF TAXI RANK (Destination) -GPTSHMATA1919(1001MY10011Q00052099)FROM DENNEBOOM/MAMELODI EAST TAXI RANK LOAD, PROCEED INTO MASAKHANE ROAD, TURN LEFT INTO SIMON VER MOOTEN ROAD DROP OFF AND LOAD, PROCEED STRAIGHT AND TURN LEFT INTO LYNWOOD ROAD DROP OFF AND LOAD, TURN RIGHT INTO HANS STRYDOM ROAD DROP OFF AND LOAD, PROCEED AND TURN LEFT INTO DELFY STREET DROP OFF AND LOAD, PROCEED AND TURN RIGHT INTO RUBEN STEIN ROAD DROP OFF AND LOAD, PROCEED STRAIGHT INTO ERASMUS KLOOF TAXI RANK DROP OFF AND LOAD.

RETURN BACK THE SAME ROUTE, AND DROPPING OFF AND LOAD.

7.2.1.3 DENNEBOOM/MAMELODI EAST TAXI RANK (Origin), SILVERLAKE TEMORARY ALLOCATED TAXI RANK (Destination) - GPTSHMATA1920(1001MY1000MM00052112)FROM DENNEBOOM/MAMELODI EAST TAXI RANK LOAD, PROCEED AND JOIN MASAKHANE ROAD, PROCEED AND JOIN SIMON VER MOOTEN ROAD DROP OFF AND LOAD, PROCEED AND TURN LEFT INTO LYNWOOD ROAD DROP OFF AND LOAD, PROCEED AND PASS HANSDRIJDOM ROAD, PROCEED STRAIGHT INTO SILVERLAKE TEMPORARY ALLOCATED TAXI RANK DROP OFF AND LOAD.

RETURN

FROM SILVERLAKE TEMPORARY ALLOCATED TAXI RANK LOAD, PROCEED AND JOIN LYNWOOD ROAD, PROCEED STRAIGHT AND TURN RIGHT INTO SIMON VER MOOTEN ROAD DROP OFF AND LOAD, PROCEED AND JOIN ZASAM STREET DROP OFF AND LOAD, PROCEED AND TURN RIGHT INTO MASAKHANE ROAD, PROCEED INTO DENNEBOOM/MAMELODI EAST TAXI RANK.

7.2.1.3 DENNEBOOM/MAMELODI EAST TAXI RANK (Origin), SILVERLAKE TEMORARY ALLOCATED TAXI RANK (Destination) - GPTSHMATA1920A1(1001MY1000MM00052113)FROM DENNEBOOM/MAMELODI EAST TAXI RANK LOAD, PROCEED INTO MASAKHANE ROAD, PROCEED AND JOIN SIMON VER MOOTEN ROAD DROP OFF AND LOAD, PROCEED AND TURN LEFT INTO OLD PRETORIA ROAD DROP OFF AND LOAD, PROCEED AND TURN RIGHT INTO LIBERTAS ROAD DROP OFF AND LOAD, PROCEED AND TURN LEFT INTO STELLENBERG ROAD DROP OFF AND LOAD, PROCEED AND PASS HANSDRIJDOM ROAD, PROCEED INTO TRADE CENTRE DROP OFF AND LOAD.

RETURN BACK THE SAME ROUTE, DROP OFF AND LOAD.

7.2.1.3 DENNEBOOM/MAMELODI EAST TAXI RANK (Origin), CONSTANTIA PARK TEMPORARY ALLOCATED TAXI RANK (Destination) - GPTSHMATA1921(1001MY1205OE00052114)FROM DENNEBOOM/MAMELODI EAST TAXI RANK LOAD, PROCEED AND JOIN MASAKHANE ROAD, PROCEED AND JOIN SIMON VER MOOTEN ROAD DROP OFF AND LOAD, PROCEED AND TURN RIGHT INTO LYNWOOD ROAD DROP OFF AND LOAD, PROCEED AND TURN LEFT INTO GENERAL LOUIS BOTHA AVENUE DROP OFF AND LOAD, PROCEED STRAIGHT AND TURN LEFT INTO ATTER BURY ROAD DROP OFF AND LOAD, PROCEED TURN RIGHT INTO WINDSOR DRIVE DROP OFF AND LOAD, PROCEED AND TURN RIGHT INTO JAQUELINE STREET DROP OFF AND LOAD, PROCEED TURN LEFT INTO SERENE STREET DROP OFF AND LOAD, PROCEED AND TURN LEFT INTO SERENE STREET DROP OFF AND LOAD, PROCEED AND TURN LEFT INTO ISIE SMUTS STREET DROP OFF AND LOAD, PROCEED AND TURN LEFT INTO DUVERNOY STREET DROP OFF AND LOAD, PROCEED STRAIGHT INTO CONSTANTIA PARK TEMPORARY ALLOCATED TAXI RANK DROP OFF AND LOAD.

RETURN BACK THE SAME ROUTE, DROP OFF AND LOAD.

7.2.1.3 DENNEBOOM/MAMELODI EAST TAXI RANK (Origin), ELARDUSPARK VIA MORELETA PARK TEMPORARY ALLOCATED TAXI RANK (Destination) - GPTSHMATA1922(1001MY1205MT00052115)FROM DENNEBOOM/MAMELODI EAST TAXI RANK LOAD, PROCEED AND JOIN MASAKHANE ROAD, PROCEED AND JOIN WATLOO ROAD, PROCEED AND JOIN WATER MEYER STREET DROP OFF AND LOAD, PROCEED AND TURN RIGHT INTO CUSSONIA STREET DROP OFF AND LOAD, PROCEED AND TURN LEFT INTO MEIRING NAUDE STREET DROP OFF AND LOAD, PROCEED AND CROSS LYNWOOD ROAD, PROCEED STRAIGHT INTO N1 SOUTH, PROCEED STRIAGHT AND TURN LEFT INTO DELMAS OFF RAMP, TURN RIGHT INTO ELARDUS PARK SHOPPING CENTRE DROP OFF AND LOAD.

RETURN BACK THE SAME ROUTE, DROP OFF AND LOAD.

7.2.1.3 DENNEBOOM/MAMELODI EAST TAXI RANK (Origin), WOODLOANDS/MORELETA EAST TEMPORARY ALLOCATED TAXI RANK (Destination) - GPTSHMATA1923(1001MY1205MW00052116)FROM DENNEBOOM/MAMELODI EAST TAXI RANK LOAD, PROCEED AND JOIN MASAKHANE ROAD, TURN LEFT INTO SIMON VER MOOTEN ROAD DROP OFF AND LOAD, PROCEED AND TURN LEFT INTO OLD PRETORIA ROAD DROP OFF AND LOAD, PROCEED AND TURN LEFT INTO OLD PRETORIA ROAD DROP OFF AND LOAD, PROCEED TURN RIGHT INTO LIBERTAS ROAD DROP OFF AND LOAD, PROCEED TURN RIGHT INTO LIBERTAS ROAD DROP OFF AND LOAD, PROCEED TURN STELLENBERG AVENUE DROP OFF AND LOAD, PROCEED AND TURN RIGHT INTO HANS STRYDOM ROAD DROP OFF AND LOAD, PROCEED AND TURN LEFT INTO OLYMPUS DRIVE DROP OFF AND LOAD, PROCEED AND JOIN DEVILLE BOIS MARVIL DRIVE DROP OFF AND LOAD, PROCEED AND PROCEED AND TURN RIGHT UPTO OLIVEWOOD CENTRE DROP OFF AND LOAD, PROCEED STRAIGHT UPTO ELARDUS PARK SHOPPING CENTRE DROP OFF AND LOAD.

RETURN BACK THE SAME ROUTE, DROP OFF AND LOAD.

7.2.1.4 DENNEBOOM/MAMELODI EAST TAXI RANK (Origin), ONBEKEND/WELBEKEND TEMPORARY ALLOCATED TAXI RANK (Destination) - GPTSHMATA1924(1001MY1205UD00052118)FROM DENNEBOOM/MAMELODI EAST TAXI RANK LOAD, PROCEED AND JOIN MASAKHANE ROAD, PROCEED AND JOIN SIMON VER MOOTEN ROAD DROP OFF AND LOAD, PROCEED AND TURN LEFT INTO LYWOOD ROAD DROP OFF AND LOAD, PROCEED AND TURN RIGHT INTO HANS STRYDOM ROAD DROP OFF AND LOAD, PROCEED AND TURN LEFT INTO GARSFONTEIN ROAD DROP OFF AND LOAD, PROCEED AND PASS PRETORIA EAST HOSPITAL DROP OFF AND LOAD, PASS WOODLANDS BOULEVARD, MOOIKLOOF, RIETFONTIEN, GROOTFONTEIN, TIERPOORT, PROCEED AND TURN LEFT INTO R25 TO BRONKHORSPRUIT, PROCEED AND TURN LEFT INTO M6(LYNWOOD ROAD) DROP OFF AND LOAD.

RETURN BACK THE SAME ROUTE, DROP OFF AND LOAD.

LIMPOPO

Address to which representations must be submitted: The Secretary, Limpopo Province Operating Licensing Board, 39 Church Street, Private Bag X9491, POLOKWANE, 0700.

Full particulars in respect of each application are open to inspection at the Local Operating Licensing Board's offices, Department of Transport, 39 Church Street, POLOKWANE, 0699.

- 1) AOLPLOLB82242 2) LUCAS MABATAMETSE MOKALAPA 3) P O BOX 85, MASEMOLA, SEKHUKHUNE, 1059
- 6203036039083 4) LLPLOLB12920 Amendment of Route
- 4) LLFLOLB 12920 Amendment of Route

6)

MASEMOLA TAXI ASSOCIATION 5) 1 x 21 (Seating) Gazette Number: GL33 (22 Mar 2013)

- 7.1.) Proposed List of Routes
- 7.1.1.) Minibus taxi-type service
- 7.1.1.1. Ga-Masemola/Moshate (Makhuduthamaga Rural) (Origin), Marble Hall (Marblehall) (Destination) -Brclp8002(52098l8201N610048845)ROUTE ONE

FROM MASEMOLA TAXI RANK DISTRICT SEKHUKHUNE LIMPOPO PROVINCE TO MARBLE HALL DISTRICT SEKHUKHUNE VIA GROBLERSDAL

RETURN JOURNEY: VIA THE SAME ROUTE IN REVERSE

7.1.1.2. Ga-Masemola/Moshate (Makhuduthamaga Rural) (Origin), Johannesburg South (Destination) -Brclp8003(52098I11008Z10048846)ROUTE 2

FROM MASEMOLA TAXI RANK DISTRICT SEKHUKHUNE, LIMPOPO PROVINCE TO JOHANNESBURG, GAUTEN PROVINCE VIA: MARBLE HALL, R573, LIBANGENI ROAD, CULLINAN, MAMELODI, TSAMAYYA ROAD, DENNEBOOM TAXI RANK, TSAMAYA ROAD, WAVERLY ROAD, CR SWARD ROAD, SOUTPANSBERG ROAD, PRETORIA - BLOED STREET, MARABASTAD TAXI RANK, BOOM STREET, SHUBART STREET, BOSMAN STREET, N1 SOUT, R21, BOTHA AVENUE, IRENE, OLIFANTSFONTEIN, OAKMOOR STATION TAXI RANK-TEMBISA, HALFWAY HOUSE, MIDRAND, MALBORO DRIVE, LOUIS BOTHA AVENUE, WYNBERG 3TD STREET, LOUIS BOTHA AVENUE, KLEIN STREET, PLEIN STREET IN JOHANNESBURG.

ALTERNATIVE ROUTE

FROM MASEMOLA TAXI RANK TO BENONI VIA BRONKHORSTSPRUIT, R25, BABSFONTEIN, PRETORIA ROAD, HEIDELBERG ROAD, BENONI- VOORTREKKER ROAD, HARBOUR AVENUE, LIVERPOOL ROAD, BENONI STATION, DUNSWART STATION.

RETURN JOURNEY: VIA THE FORWARD ROUTE IN REVERSE

7.1.1.3. Ga-Masemola/Moshate (Makhuduthamaga Rural) (Origin), Marblehall (Destination) -BRCLP911300(52098I5100CX10163204)ROUTE 1

FROM MASEMOLA TAXI RANK DISTRICT SEKHUKHUNE LIMPOPO PROVINCE TO MARBLE HALL TAXI RANK DISTRICT SEKHUKHUNE.

RETURN JOURNEY: VIA THE SAME ROUTE IN REVERSE.

7.1.1.4. Ga-Masemola/Moshate (Makhuduthamaga Rural) (Origin), polokwane pick `n pay taxi rank (Pietersburg) (Destination) -BRCLP001133(52098I520AJX10168980)ROUTE 3

FROM MASEMOLA TAXI RANK DISTRICT SEKHUKHUNE TO POLOKWANE, VIA LEBOWA-KGOMO AND PROCEED TO PICK AND PAY TAXI RANK USING ROAD R37.

RETURN JOURNEY VIA THE SAME ROUTE IN REVERSE.

SUBJECT TO THE RESTRICTION THAT NO LOADING AT LEBOWA-KGOMO ON THE FORWAD JOURNEY, BUT LOADING AT LEBOWA-KGOMO ON THE RETURN JOURNEY.

7.2.) Current List of Routes

- 7.2.1.) Minibus taxi-type service
- 7.2.1.1. Ga-Masemola/Moshate (Makhuduthamaga Rural) (Origin), Marble Hall (Marblehall) (Destination) -Brclp8002(52098l8201N610048845)ROUTE ONE

FROM MASEMOLA TAXI RANK DISTRICT SEKHUKHUNE LIMPOPO PROVINCE TO MARBLE HALL DISTRICT SEKHUKHUNE VIA GROBLERSDAL

RETURN JOURNEY: VIA THE SAME ROUTE IN REVERSE

7.2.1.2. Ga-Masemola/Moshate (Makhuduthamaga Rural) (Origin), Johannesburg South (Destination) -Brclp8003(52098I11008Z10048846)ROUTE 2 FROM MASEMOLA TAXI RANK DISTRICT SEKHUKHUNE, LIMPOPO PROVINCE TO JOHANNESBURG, GAUTEN PROVINCE VIA: MARBLE HALL, R573, LIBANGENI ROAD, CULLINAN, MAMELODI, TSAMAYYA ROAD, DENNEBOOM TAXI RANK, TSAMAYA ROAD, WAVERLY ROAD, CR SWARD ROAD, SOUTPANSBERG ROAD, PRETORIA - BLOED STREET, MARABASTAD TAXI RANK, BOOM STREET, SHUBART STREET, BOSMAN STREET, N1 SOUT, R21, BOTHA AVENUE, IRENE, OLIFANTSFONTEIN, OAKMOOR STATION TAXI RANK-TEMBISA, HALFWAY HOUSE, MIDRAND, MALBORO DRIVE, LOUIS BOTHA AVENUE, WYNBERG 3TD STREET, LOUIS BOTHA AVENUE, KLEIN STREET, PLEIN STREET IN JOHANNESBURG.

ALTERNATIVE ROUTE

FROM MASEMOLA TAXI RANK TO BENONI VIA BRONKHORSTSPRUIT, R25, BABSFONTEIN, PRETORIA ROAD, HEIDELBERG ROAD, BENONI- VOORTREKKER ROAD, HARBOUR AVENUE, LIVERPOOL ROAD, BENONI STATION, DUNSWART STATION.

RETURN JOURNEY: VIA THE FORWARD ROUTE IN REVERSE

1) AOLI	PLOLB85764	2) Sarah Shandukani Ramanyima 4504250150080	3) Box 408, Vuwani, vhembe, 0952 VUWANI TAXI ASSOCIATION
· ·	_OLB9122	Transfer of OL	5) 1 x 14 (Seating) Gazette Number: GL33 (22 Mar 2013)
6)			Gazette Number. GL33 (22 Mai 2013)
,	roposed List o Minibus taxi-i		
7.1.1.1.		ouis Trichardt Rural) (Origin), sibasa (Tho S(5208XR5209VL10046554)ROUTE 5 FF	
	T.JUNCTIO ZWIKWENG INDUSTRIA	N TURN RIGHT TO TSHIMBUPFE LOCA SANI T.JUNCTION TURN RIGHT TO PUI L PALAMARY, JJ MOTORS TURN LEFT	OADING, MABIDI LOCATION, DAVHANA LOCATION TION, TSHIMBUPFE CLINIC, VUWANI TAXI RANK, MASWOLEN NDA MALIA ROAD, TSHILIDZINI HOSPITAL, SHAYANDIMA TO PR MPHEPHU STREET, FIRST ROBOT TURN TO RIGHT HEPHU STREET VIA VENDA PLAZA TAXI RANK, SIBASA TAXI
1) AOL	PLOLB93569	2) DEVANS MASETE RAMASELELE 6103225546080	3) P.O BOX 932, GA-KGAPANE, MOPANI, 0838 Bolobedu United Taxi Association
4) LLPL 6)	OLB11013	Amendment of Route	5) 1 x 15 (Seating) Gazette Number: GL33 (22 Mar 2013)
71) Pr	roposed List a	of Routes	
,	Minibus taxi-		
, 7.1.1.)		type service	(Destination) - brclp01230(5208XA5100L710176709)Route 1
, 7.1.1.)		type service (Greater Letaba Rural) (Origin), Tzaneer	(Destination) - brclp01230(5208XA5100L710176709)Route 1
, 7.1.1.)	Shayameriri	type service (Greater Letaba Rural) (Origin), Tzaneer to Tzaneen	(Destination) - brclp01230(5208XA5100L710176709)Route 1
, 7.1.1.)	Shayameriri Shayamoriri Forward Jou From Shaya following:Mp Mokwakwaii g,Sehlakong Moooiplaas, Store,Hospi	type service (Greater Letaba Rural) (Origin), Tzaneer to Tzaneen Irney moriri Taxi Rank District Mopani to Tzane pepule,Jokong,Sekhiming, Kuranta,18 Pie a,Senopela,Polaseng,Mothobekgi,Mabul g,Mohlakamosom,Madibeng,Shotong,Mot Leeudraai,Modikong,Modjadji Cross,chic tal,Van	en Pick 'n Pay Taxi Rank,Mopani District using the
, 7.1.1.)	Shayameriri Shayamoriri Forward Jou From Shaya following:Mp Mokwakwaii g,Sehlakong Moooiplaas, Store,Hospi	type service (Greater Letaba Rural) (Origin), Tzaneer to Tzaneen Irney moriri Taxi Rank District Mopani to Tzane pepule,Jokong,Sekhiming, Kuranta,18 Pie a,Senopela,Polaseng,Mothobekgi,Mabul y,Mohlakamosom,Madibeng,Shotong,Mot Leeudraai,Modikong,Modjadji Cross,chic tal,Van kgoba),mmoleni,Westfalia,Polotsi,Gresho	een Pick 'n Pay Taxi Rank,Mopani District using the tson,17 Seapole,Mohokone ana,Kgotlabotse,Iketleng,Seshokolo,Madumane,Matswi,Madumeler sinoni,Mamphakgathi,Kgapane Taxi Rank, cen Farm,Charles Marble Street,Modjadjiskloof Taxi Rank, Menshie
, 7.1.1.)	Shayameriri Shayamoriri Forward Jou From Shaya following:Mg Mokwakwail g,Sehlakong Moooiplaas, Store,Hospi Niekerk(Mol Alternative F From Kgapa College,Rap	type service (Greater Letaba Rural) (Origin), Tzaneer to Tzaneen urney moriri Taxi Rank District Mopani to Tzane pepule,Jokong,Sekhiming, Kuranta,18 Pie la,Senopela,Polaseng,Mothobekgi,Mabul g,Mohlakamosom,Madibeng,Shotong,Mot Leeudraai,Modikong,Modjadji Cross,chic tal,Van kgoba),mmoleni,Westfalia,Polotsi,Gresho Route ane Taxi Rank,Dinoko Garage,Modjadji bitsi,Mamphakgathi,Triangle,Makaba,Khel	een Pick 'n Pay Taxi Rank,Mopani District using the tson,17 Seapole,Mohokone ana,Kgotlabotse,Iketleng,Seshokolo,Madumane,Matswi,Madumeler sinoni,Mamphakgathi,Kgapane Taxi Rank, cen Farm,Charles Marble Street,Modjadjiskloof Taxi Rank, Menshie
7.1.1.) 7.1.1.1.	Shayameriri Shayamoriri Forward Jou From Shaya following:Mp Mokwakwail g,Sehlakong Moooiplaas, Store,Hospi Niekerk(Mol Alternative F From Kgapa College,Rap road,Tzanee Taxi Rank.	type service (Greater Letaba Rural) (Origin), Tzaneer to Tzaneen urney moriri Taxi Rank District Mopani to Tzane pepule,Jokong,Sekhiming, Kuranta,18 Pie la,Senopela,Polaseng,Mothobekgi,Mabul g,Mohlakamosom,Madibeng,Shotong,Mot Leeudraai,Modikong,Modjadji Cross,chic tal,Van kgoba),mmoleni,Westfalia,Polotsi,Gresho Route ane Taxi Rank,Dinoko Garage,Modjadji bitsi,Mamphakgathi,Triangle,Makaba,Khel	ven Pick 'n Pay Taxi Rank,Mopani District using the tson,17 Seapole,Mohokone ana,Kgotlabotse,Iketleng,Seshokolo,Madumane,Matswi,Madumeler sinoni,Mamphakgathi,Kgapane Taxi Rank, ken Farm,Charles Marble Street,Modjadjiskloof Taxi Rank, Menshie ek,Taung,Merensky,Middlekop,Dinosing,BDF,Danie Joubert Street. oni,Sepotlone,Modjadjiskloof Cross,Selokwe River,Deerpark

Lekgwareng to Tzaneen

Forward Journey

From Lekgwareng Taxi Rank to Tzaneen Pick 'n Pay Taxi Rank using the

following:Boqua,Abel,Mohlele,Ramodumo,Maekgwe,Ratseke,Seapole,Mohokone,Mokwakwaila,Madumane,Senopela,Pol aseng,Mothobeng,Mabulana,Kgotlabotse,Iketleng,Seshokolo,Mothobekgi,Madumane,Matswi,Madumeleng,Sehlakong,M ohlakamosoma,Madibeng,Shotong,Motsinoni,Mamphakgathi,Kgapane Taxi Rank,Mooiplaas,Leeudraai,Modikong,Modjadji Cross,Chicken Farm,Charles Marble Street,Modjadjiskloof Taxi Rank,Menshie Store,Hospital,Van

Niekerk(Mokgobo), MMoleni, Westafalia, Politsi, Greshoek, Taung, Merensky, Middlekop, Dinosing, BDF, Danie Joubert Street proceed to Pick 'n Pay Taxi Rank.

Alternative Route

From Kgapane Taxi Rank, Dinoko Garage, Modjadji

College, Rapitsi, Mamphakgathi, Triagle, Makaba, Khetoni, Sepotlone, Modjadjiskloof Cross, Selokwe River, Deerpark road, Tzaneen road, Phalaborwa road, Danie joubert street, Agatha Street, Maanorvlei, Fairview lodge and proceed to Tzanee Pick 'n Pay Taxi Rank.

Return journey via the same route in reverse

7.1.1.3. Block Five (Duiwelskloof) (Origin), Tzaneen (Destination) - brclp09182(520B7S5100L710176872)Route 4

Block Five to Tzaneen

Forward Journey

From Block Five Taxi Rank to Tzaneen Pick 'n Pay Taxi Rank using;Block 6,Block 7,Morapalala,Madumane,Seshokholo,Mothomeng,Botludi,Morutjie,Sethone,Relela,Moleketla,Motupa,Kobjana,Deerpark, Kowokwe,Mieliekloof,Ending Farm Ton Farm,Naartjie and Turn right to Phalaborwa road,turn left into Agatha street,proceed to Tzaneen Pick 'n Pay Taxi Rank

Alternative Route

Moruji,Mohlakong,Leretjeng,Bokhuta,Fobeng,Thapane,Ngwanetsi River,Deerpark Road,Modjadji headkraal,Sethone,Relela,Moleketla,Motupa,Marirone,Kobjana,Khetoni,Deerpark,Kowekwe,Mieliekloof,Edinton Farm,Nartjie,Phalaborwa Road,Danie Joubert Street,Agatha Street,Maanorvlei,Fairview Lodge and proceed to Tzaneen Pick 'n Pay Taxi Rank.

Return Journey via the the same route in reverse

Subject to the condition that Passengers be loaded and Offloaded along the Route on both forward and return Journey.

7.1.1.4. Malematja (Duiwelskloof) (Origin), Tzaneen (Destination) - brclp0876(520B7W5100L710176900)Route 5

Malematja to Tzaneen

Forward Journey

From Malematja Taxi rank to Tzaneen Pick 'n Pay Taxi Rank using the following:Ga-Rabothata,Medingen,Ga-Rapitsi,Modjadji College,Ga-Kgapane Taxi Rank,Mooiplaas,Leeudraai,Modikong,ModjadjiCross,Chicken Farm,Charles Marble Street,Modjadjiskloof Taxi

Rank,Menshie Store,Hospital,Van Niekerk(Mokgoba),mmoleni,Westafalia,Politsi,Greshoek,Taung,Merensky,Middlekop,Dinosing,BDF,Danie Joubert Street and proceed to Tzaneen Pick 'n Pay Taxi Rank.

Alternative Route

From Kgapane Taxi Rank,Dinoko Garage,Modjadji

College, Rapitsi, Mamphakgathi, Triangle, Makaba, Khetoni, Sepotlone, Modjadjiskloof Cross, Selokwe River, Deerpark road, Tzaneen road, Phalaborwa road, Danie Joubert Street, Agatha street, Maanorvlei, Fairview Lodge and proceed to Tzaneen Pick 'n Pay Taxi Rank.

Return Journey via the same route in reverse.

Subject to the condition that Passengers be Loaded and Off-Loaded along the route on the forward and return journey

7.1.1.5. MODJADJISKLOOF (Duiwelskloof) (Origin), Makhado (Louis Trichardt Rural) (Destination) -

brclp00112(520B7X5209EZ10176911)Route 6

Modjadjiskloof to Makhado

From Modjadjiskloof Taxi Rank Mopani District to Makhado Taxi Rank Vhenbe district using:Chicken Farm,Modjadji Cross,Branboontjies,Mooketsi,Soekmekaar,Baskloof,Joppa R473,South Pamberg,Join N1,Vreyheid 418,Smith Plaats,Zwarandjies 337,Braakspruit 320,Oorg Van Doorn River 318,Nanpark,Rondebocsh 287 and proceed to Makhado Taxi Rank.

Return Journey via the same route in reverse.

Subject to the condition that Passengers may be Loaded and Off-Loaded along the route on the forward and return journey

7.1.1.6. Tzaneen (Origin), Namakgale (Ba-Phalaborwa Rural) (Destination) - brclp3310(5100L75209WS10176914)Route 7

Tzaneen to Namakgale

Forward Journey

From Tzaneen Taxi Rank to Namakgale Taxi Rank using:Danie Joubert Street, Total Garage, Phalaborwa road R71, Showground, Manorvlei, Lushof, Fairview Lodge, Mieliekloof, Tarentaalrand, Tzalema, LetsiteleCross, Rubbervalley, Gravelotte, J.C.I, Selati River, Selwana, Mashishimale Cross, Namakgale Township Area and proceed to Namakgale Taxi Rank.

Return journey via the same route in reverse.

Subject to the condition that Passengers may be Loaded and Off-Loaded along the route on the forward and return journey.

7.1.1.7. Ga-sekgopo (Greater Letaba Rural) (Origin), MODJADJISKLOOF (Duiwelskloof) (Destination) brclp47100(520AM3520B7X00176915)Route 8

Sekgopo to Modjadji

Forward Journey

From Sekgop Headkraal Taxi Rank, to Modjadji Taxi Rank using:Phaphathi Supermarket,Sekgopo,Mountain,Malatjie Garage,Raphete Supermarket,Seale Shopping Center,Fraizen Farm,Soekmekaar Cross,Mooketsi ZZ2 Market,Braanboontjies,Modjadji Cross,Modikoni,Leeudraai,Mooiplaas,Ga-Kgapane Taxi Rank,Chicken Farm,Charles Marble Street,Botha Street,Modjadji Town Area,Hospital and proceed to Modjadjiskloof Taxi Rank.

Return journey via the same route in reverse

Subject to the condition that Passengers be Loaded and Off-Loaded along the route on the Forward and Return Journey.

7.1.1.8. MODJADJISKLOOF (Duiwelskloof) (Origin), Giyani Taxi Rank (Greater Giyani Rural) (Destination) brclp60801(520B7X520AVA10176918)Route 9

Modjadjiskloof to Giyani

Forwrad Journey

From Modjadjiskloof Taxi Rank toGiyani Taxi Rank using: Chalrles Marble Street,Botha Street,Chicken Farm,Modjaji Cross,Jaagpad,Braamboontjies,ZZ2 Market,Mooketsi Filling Station,Montypol,Jaagpad,Maphalle,Lebaka,Bellevue,Mamaila,Makgakgapatje,Malenga High School,Gaza Beef,Kremetart and proceed to Giyani Taxi Rank.

Return journey via the same route in reverse.

Subject to the condition that NO Loading from Maphalle to Giyani on the Forward Journey and No Loading between Giyani and Maphalle on the Return Journey.

7.1.1.9. Ramotshinyadi (Greater Letaba Rural) (Origin), Tzaneen (Destination) - Brclp091130(520AM25100L710180151)Route 3

Ramotshinyadi to Tzaneen

Forward Journey

From Ramotshinyadi Taxi Rank to Tzaneen Pick 'n Pay Taxi Rank using the following Route: Mokwakwaila, Mokgwathi,

Lekgwareng, Mawa, Block 8,9,12, Taolome, Maekhwe, Sekhula, Thlothlokwe, Pampepe, (Mokoko), Mokwakwaila, Senopela, Polaseng, Mothobeng, Mabulana, Kgotlabotse, Iketleng, Seshokolo, Madumane, Matswi, Madumeleng, Sehlakong, Mohlakamosom, Madibeng, Shotong, Motsinoni, Mamphakgathi, Kgapane Taxi Rank, Mooiplass, Leeudraai, modikong, Modjadjicross, Chicken Farm, Charles Marble street, Modjadjiskloof Taxi Rank, Menshie store, Hospital, Van Niekerk (Makgoba), Mmoeni, Wesstafalia, Politsi, Greshoek, Merensky, Middlekop, Dinosing, Bdf, Danie Joubert Street.

Alternative Route

From Taolome Taxi Rank, Sekhula, block 8,9,12 and 13, Makgwathi, Lekgwareng, Ramotshinyadi, Merekome River, Leratlou, Lapaside, Montrose, Risava, Nwanezi River, Constetia, Letsitele, Giyani-R71 Road T-Junction, Turn right into Bushvalley, Letaba Hospital, Tarentaalrand, Mielieklof, Lushof, Manorvlei, Fairview Lodge, Showground, Total Garage, Danie Joubert street, Agatha street, Tzaneen industrial area, and proceed to Tzaneen pick 'n Pay Taxi Rank.

Return journey via the same route in reverse

7.1.1.1 Ramotshinyadi (Greater Letaba Rural) (Origin), Noord Street Taxi Rank(Joubertpark) (Destination) -Brclp991120(520AM21000RM10180152)Route 10

Ramotshinyadi to Johannesburg

Forwra Journey

From Ramotshinyadi Taxi Rank Mopani District, to Noord Street Taxi Rank Gauteng Province using, Ramotshinyadi, Mokgwathi, Lekgwareng, Boqa, Abel Mohlele, Romodumo, Ga-Kuranta, Sekhiming, Botshabelo,Nakampe, Mamaila, Bellevue, Lebaka, Maphalle, Mooketse, Sekgopo, Dikgale, Polokwane, Join N1/R101 to Pretoria,Eislen,Mamelodi and proceed to Alexandra Taxi Rand(PAN)Arkwrite(PAN) and turn to M1,N1,to Joe Slovo Avenue and turn left to Claim Street and turn to Conner Noord and Quartz Street Taxi Rank in Johannesburg.

Alternative Route

Ramotshinyadi, Wally Block 7 and 6,Morapalala,Madumane, Mothomeng, Morutji, Relela, Motupa, Deerpark, Addington Farm,Manorvlei Tzaneen Taxi Rank, Selokwe, Mokwakwaila, Madumeleng,Mamphakathi,Kgapane Taxi Rank, Mooiplass, R36 Modjadjiskloof,Mooketsi, Sekgopo, Dikgale, Polokwane, Join N1 R10 to Pretoria and proceed to Alexandra Taxi Rank(Pan)Arkwrite(Pan)and turn left to M1,N1 to Joe Slovo Avenue and turn left to Claim Street and turn to Corner Noord and Quartz street Taxi Rank in Johannesburg.

Return Journey via the same route in reverse

Subject to the condition that No Passengers may be Loaded from Sekhiming until Johannesburg on the FORWARD JOURNEY and No Passengers may be loaded between Alexandra and Ramotshinyadi but Off-Loaded from Ga-Sekgopo until Ramotshinyadi on the RETURN JOURNEY.

7.1.1.1 Lebaka (Greater Letaba Rural) (Origin), Mokwakwaila (Greater Letaba Rural) (Destination) -Brclp0890024(5209W85209W900180155)Route 11

Lebaka to Mokwakwaila

Forward Journey

From Lebaka Taxi Rank to Mokwakwaila Taxi Rank using,Kheale High School,Lebaka School,Mohlabaneng, Mononyaneng School, Ntata,Femani, Molototsi River and proceed to Mokwakwaila Taxi Rank.

Return journey via the same route in reverse.

7.2.) Current List of Routes

- 7.2.1.) Minibus taxi-type service
- 7.2.1.1. Ga-Kgapane (Duiwelskloof) (Origin), Malematsa (Greater Letaba Rural) (Destination) -Brclp09002(5208Q85208R000048907)ROUTE 2

FORWARD JOURNEY

FROM GA-KGAPANE TAXI RANK MOPANI DISTRICT TO MALEMATJA TAXI RANK MOPANI DISTRICT USING THE FOLLOWING ROUTE: MODJADJI COLLEGE, GARAPITSI, MEIDINGEN, GA MARAKA AND PROCEED TO GA MALEMATJA TAXI RANK.

RETURN JOURNEY VIA THE SAME ROUTE IN REVERSE.

SUBJECT TO THE CONDITIONS THAT PASSENGERS MAY BE LOADED AND OFFLOADED ALONG THE ENTIRE

ROUTE.

7.2.1.2. Sepekoe Grenshoek (Greater Letaba Rural) (Origin), Duiwelskloof (Duiwelskloof) (Destination) -Brclp09005(520ALW52099L00048912)ROUTE 5

FORWARD JOURNEY

FROM SEPEKOE GRENSHOEK MOPANI DISTRICT TO DUIWELSKLOOF TAXI RANK MOPANI DISTRICT USING THE OFFLOADING ROUTES: ROOIKOPPIES, WESTPHALIA, MARTIN FARM, JOKONG FARM, BELLE, TZANEEN, MMOLENI, VAN NIEKERK, MUNS'S STORE THEN TURN INTO BOTHA STREET, CHARLES MARBELY STREET, THEN ENTER DUIWELSKLOOF TAXI RANK.

RETURN JOURNEY VIA THE SAME ROUTE IN REVERSE.

SUBJECT TO THE CONDITIONS THAT PASSENGERS MAY BE LOADED AND OFFLOADED ALONG THE ENTIRE ROUTE.

7.2.1.3. Duiwelskloof (Duiwelskloof) (Origin), Tzaneen (Destination) - Brclp09007(52099L5100L710048914)ROUTE 7

FORWARD JOURNEY

FROM DUIWELSKLOOF TAXI RANK MOPANI DISTRICT TO TZANEEN PICK 'N PAY TAXI RANK MOPANI DISTRICT USING THE FOLLOWING ROUTES: CHARLES MARBLY TURN LEFT WITH BOTHA STREET, MUNSH'S STORE, VAN NIEKERK, MMOLENI, WEST PHALIA, POLITSI, TAUNG, MERENSKY, DINOSHING, BDF, TURN LEFT TO TOATAL GARAGE, TURN RIGHT DANIE JOUBERT STREET, TURN LEFT AGATHA STREET, RIGHT TO TZANEEN PICK 'N PAY.

RETURN JOURNEY VIA THE SAME ROUTE IN REVERSE.

SUBJECT TO THE CONDITIONS THAT PASSENGERS MAY BE LOADED AND OFFLOADED ALONG THE ENTIRE ROUTE.

7.2.1.4. Semakoe (Greater Letaba Rural) (Origin), Duiwelskloof (Destination) - Brclp09008(520ALX51004N00048915)ROUTE 8

FORWARD JOURNEY

FROM SEMAKOE MIDDELKOP TAXI RANK MOPANI DISTRICT TO DUIWELSKLOOF TAXI RANK MOPANI DISTRICT USING THE FOLLOWING ROUTES: MAGOEBASKLOOF ROAD, WHEELBARROW, MIELIES FARM, TAUNG, POLITSI, WEST PHALIA MMOLENE, VAN NIEKERK, MUNSH'S STORE TURN RIGHT TO CHARLES MARBLY STREET AND ENTER DUIWELSKLOOF TAXI RANK.

RETURN JOURNEY VIA THE SAME ROUTE IN REVERSE.

SUBJECT TO THE CONDITIONS THAT PASSENGERS MAY BE LOADED AND OFFLOADED ALONG THE ENTIRE ROUTE.

7.2.1.5. Ga-Kgapane (Duiwelskloof) (Origin), Duiwelskloof (Duiwelskloof) (Destination) -Brclp090019(5208Q852099L00048924)ROUTE 18

FORWARD JOURNEY

FROM GA-KGAPANE TAXI RANK MOPANI DISTRICT TO DUIWELSKLOOG TAXI RANK MOPANI DISTRICT USING THE FOLLOWING ROUTES: LOADING AND OFFLOADING, TURN RIGHT AT DINOKO GARAGE, MOOIPLAAS, LEEUDRAAI, MODIKONI, TURN LEFT TO MODJADJI CROSS, CHICKEN FARM, CHARLES MARBY'S STREET, THEN ENTER INTO BOTHA STREET PROCEED TO DUIWELSKLOOF TAXI RANK.

RETURN JOURNEY VIA THE SAME ROUTE IN REVERSE.

SUBJECT TO THE CONDITIONS THAT PASSENGERS MAY BE LOADED AND OFFLOADED ALONG THE ENTIRE ROUTE.

7.2.1.6. Ga-Kgapane (Duiwelskloof) (Origin), Tzaneen (Destination) - Brclp090022(5208Q85100L710048927)ROUTE 21

FORWARD JOURNEY

FROM GA-KGAPANE TAXI RANK MOPANI DISTRICT TO TZANEEN PICK 'N PAY MOPANI DISTRICT, USING THE FOLLOWING ROUTES: LOADING AND OFFLOADING ; TURN LEFT LEFT AT DINOKO GARAGE, MODJADJI COLLEGE, GA RAPITSI, MAMPAKGATI, TRIANGLE, SEPOTLONE, DUIWELSKLOOF CROSS, SELOKWE RIVER, TURN LEFT TO JOIN MOTUPA TZANEEN ROAD, TURN RIGHT INTO PHALABORWA ROAD TURN LEFT AT DANIE JOUBERT STREET, TURN LEFT INTO AGATHA STREET, THEN TURN RIGHT INTO DINOKO GARAGE PROCEED

TO GA-KGAPANE TAXI RANK.

RETURN JOURNEY VIA THE SAME ROUTE IN REVERSE.

SUBJECT TO THE CONDITIONS THAT PASSENGERS MAY BE LOADED AND OFFLOADED ALONG THE ENTIRE ROUTE.

7.2.1.7. Sapekoe (Greater Letaba Rural) (Origin), Tzaneen (Tzaneen) (Destination) -Brclp090023(520AM45208Q010048928)ROUTE 22

FORWARD JOURNEY

FROM SAPEKOE TAXI RANK MOPANI DISTRICT TO TZANEEN PICK 'N PAY RANK MOPANI USING THE FOLLOWING ROUTES: LOADING AND OFFLOADING, TURN RIGHT WITH MAGOEBASKLOOF ROAD, WHEELBARRW, MIELIE FARM, TAUNG, POLITSI, WEST PHALIA MMOLENE, VAN NIEKERK, TURN RIGHT AT DANIE JOUBERT STREET AND TURN LEFT INTO AGATHA STREET AND ENTER TZANEEN , PICK 'N PAY TAXI RANK.

RETURN JOURNEY VIA THE SAME ROUTE IN REVERSE.

SUBJECT TO THE CONDITIONS THAT PASSENGERS MAY BE LOADED AND OFFLOADED ALONG THE ENTIRE ROUTE.

		SUGARBERRY 1 Z060878660011		1150 1150	BURGERSFORT, SEKHUKHUNE,
4) not availat		ew OL		5) 1 x 61 (Seating)) + 2 (Standing)
6)				Gazette Number:	GL33 (22 Mar 2 013)
7.1.) Propose 7.1.1.) Staff 7.1.1.1. Stee SHII	service elpoort/Burg		eelpoort/Burgersfort(Destination) - SUGAI	R003(5100JV5100JV00194128)MORNING
MAL	PART TI LUTI LODGI SENEKAAL:	E: 06H00	STINATION TIN DE HOPE DAM: LODGE STEELPO	06H45	
DEI	PART TI HOPE DAM		T ESTINATION TIV MALUTI LODGE: ROSENEKAAI	18H00	
1) AOLPLOL	.B94758 2)	SUGARBERRY T Z060878660011	rrading 157	3) P.O BOX 2493, 1150	BURGERSFORT, SEKHUKHUNE,
4) not availat	ble Ne	ew OL		5) 1 x 64 (Seating)	+ 22 (Standing)
				Gazette Number:	GL33 (22 Mar 2013)
6)					
7.1.) Propose 7.1.1.) Staff	service				
7.1.) Propose 7.1.1.) Staff	service elpoort/Burg		əelpoort/Burgersfort(Destination) - SUGAI	R003(5100JV5100JV00194128)MORNING
SHII DEF MAL	service elpoort/Burg FT	ersfort (Origin), Ste IME: DE E: 06H00	eelpoort/Burgersfort(STINATION TIM DE HOPE DAM: LODGE STEELPO	IE: 06H45	R003(5100JV5100JV00194128)MORNING

1) AOLPLOLB94759 2) SUGARBERRY TRADING 157

3) P.O BOX 2493, BURGERSFORT, SEKHUKHUNE,

4) not available 6)	Z060878660011 New OL		1150 5) 1 x 65 (Seating) Gazette Number:	+ 18 (Standing) GL33 (22 Mar 2013)
7.1.) Proposed List (7.1.1.) Staff service				
7.1.1.1. Steelpoort/I SHIFT	Burgersfort (Origin), Steelpoort/E	Burgersfort (D	estination) - SUGAF	R003(5100JV5100JV00194128)MORNING
			06H45	
			18H00	
·	2) SUGARBERRY TRADING Z060878660011		1150	BURGERSFORT, SEKHUKHUNE,
 4) not available 6) 	New OL		5) 1 x 65 (Seating) Gazette Number:	GL33 (22 Mar 2013)
7.1.) Proposed List (7.1.1.) Staff service				
7.1.1.1. Steelpoort/I SHIFT	Burgersfort (Origin), Steelpoort/E	Burgersfort (D	estination) ~ SUGAF	R003(5100JV5100JV00194128)MORNING
			06H45	
			18H00	
1) AOLPLOLB94762	2 2) SUGARBERRY TRADING Z060878660011	157	3) P.O BOX 2493, I 1150	BURGERSFORT, SEKHUKHUNE,
4) not available 6)	New OL		5) 1 x 64 (Seating) Gazette Number:	GL33 (22 Mar 2013)
7.1.) Proposed List (7.1.1.) Staff service				
7.1.1.1. Steelpoort/I SHIFT	Burgersfort (Origin), Steelpoort/E	Burgersfort (D	estination) - SUGAR	2003(5100JV5100JV00194128)MORNING
			06H45	
			:: 18H00 18H00	
	3 2) Phillemon Phahlela 650823		MALAMULELE	MALAMULELE, GIYANI, 0982 FAXI ASSOCIATION
4) LLPLOLB5218 6)	Transfer of OL		5) 1 x 15 (Seating) Gazette Number:	GL33 (22 Mar 2013)

8

- 7.1.) Proposed List of Routes
- 7.1.1.) Minibus taxi-type service
- 7.1.1.1. Malamulele (NP343 Rural) (Origin), Hasani-Dakar (NP343 Rural) (Destination) brclp015(5208NQ5208JZ00040136)ROUTE 11

FORWARD JOURNEY

LOADING AT MALAMULELE TAXI RANK TO HASANI DAKARI TAXI RANK: USING THE FOLLOWING ROUTES: BOLTMAN 211, MALAMULELE MOTOERS, MALAMULELE POLICE STATION, TURN RIGHT TO R81 ROAD THEN TURN LEFT TO SHITLHELANI, WITH D3636, DUMELA, MALAMULA, MDABULA, MBHALATI TURN SHINGAMANI D3636 ROAD THEN PROCEED TO HASANI TAXI RANK.

RETURN JOURNEY

LOADING AT HASANI TAXI RANK TO MALAMULELE TAXI RANK: USING THE FOLLOWING ROUTES, SHINGAMANI, MBHALATI, MDABULA, MULAMULA, DUMELA, TURN RIGHT AT SHITLHELANI WITH D3636, TURN LEFT TO R81 MALAMULELE POLICE STATION, MALAMULELE MOTORS, BOLTMAN 211 PROCEED TO MALAMULELE TAXI RANK.

1) AOLPLOLB95703 2) FRANS 671001	S SETSHELE SELEKA 3) P.O. BOX 28, Seleka, Lepi 5260084 LOCAL TAXI ASSOCIATIO	
4) not available New OL	5) 1 x 22 (Seating)	
6)	Gazette Number: GL33 (22	: Mar 2013)
7.1.) Proposed List of Routes		
7.1.1.) Staff service		
7111 Lenhalale (Origin) Lenh	nalale (Destination) - WD20130227SSE(5100OH5100OH00193)	926)FROM MARAPONG

(LEPHALALE) IN THE LIMPOPO PROVINCE WATERBERG DISTRICT TO TSENA KHUTSE (WORK SITE) VIA MEDUPI POWER STATION AND LEPHALALE TOWN.

SUBJECT TO THE EXPRESS CONDITION THAT THESE WORKERS BE CONVEYED SOLELY FOR THE PURPOSE OF GOING TO WORK.

4) LLPLOLB14410	AND TOMBSTONES 200600399923 Transfer of OL	5) 1 x 15 (Seating)	
6)		, , ,	GL33 (22 Mar 2013)
7.1.) Proposed Lis	t of Routes		
7.1.1.) Minibus tax	(i-type service		
WZX0000	(Warmbad) (Origin), Phalaborwa (Ba-Phalab 0000099(5201LT5209WQ10144570)THE CC ERG DISTRICT IN LIMPOPO PROVINCE TC	DNVEYENCE OF CH	URCH MEMBERS FROM BELA-BELA,
	A-BELA, MODIMOLLE ,MOOKGOPONG, MO RVILLY, TZANEEN, LETSITELE, GRAVELLO	,	ANE, JOIN R71 TO MORIA, HAERNSBURG, BORWA.
AND RET	URN JOURNEY VIA THE SAME ROUTE IN	REVERSE.	
	ED TO THE EXPRESS CONDITION THAT N	-	
OFFLOAD	DED ALONG THE ROUTE AND THAT THE S H THE SAME MUTUAL PURPOSE OF ATTE		······································

6) 7 1) Proposed 5) 1 x 6 (Seating) Gazette Number: GL33 (22 Mar 2013)

7.1.) Proposed List of Routes

7.1.1.) Metered taxi

7.1.1.1. Area of Operation - FROM STAND NO.23 KORHAAN CRESCANT AIR FORCE BASE IN MOPANI DISTRICT MARULENG MUNICIPALITY LIMPOPO PROVINCE TO ALL AREAS AROUND MARULENG MUNICIPALITY AND RETURN. - TUK-TUK02(LP00TUK-TUK020193880)FROM STAND NO.23 KORHAAN CRESCANT AIR FORCE BASE IN MOPANI DISTRICT MARULENG MUNICIPALITY LIMPOPO PROVINCE TO ALL AREAS AROUND MARULENG MUNICIPALITY AND RETURN.

1) AOLPLOLB96336 2) RARANG EVA TJALE 5609140273080	3) P.O. Box 3122, SOVENGA, CAPRICORN, 0727
	MOLEPO LOCAL AND LONG DISTANCE TAXI
	ASSOCIATION
4) LLPLOLB28657 Transfer of OL	5) 1 x 15 (Seating)
MOLEPO LOCAL AND LONG DISTANCE TAXI ASSOCIATION BOX 4586, CALPRICORN, CALPRICORN, 0700	Gazette Number: GL33 (22 Mar 2013)
7.1.) Proposed List of Routes	

7.1.1.) Minibus taxi-type service

7.1.1.1. Ga-Molepo (Polokwane Rural) (Origin), Polokwane Rural (Destination) - brclp70008(52084F5100HA00048285)ROUTE 1

FORWARD JOURNEY

FROM GA-MOLEPO CHIEFSKRAAL, DISTRICT CAPRICORN TO POLOKWANE CHECKERS CENTRE, DISTRICT CAPRICORN VIA: MAPHAKANE, MOLEPO EATING HOUSE, BOSHEGA, MAPHETOANE, GA-MOGANO 2393, TSHEBELA, SEBJENG-MAROBO, 2375, DIHLOPHANENG 2204, BETHEL, RAMPHERI 3927, SUBIACO, ROMA 432, NOKO, MOTHAPO, HORO, GA-MALATJIE, MANTHOROANE, 83 MAJISKRAAL, D877,LEKGOTHOANE 1499, SEBATI 2903, LAASTEHOOP 3667, MMABOI 2316, NOBODY 5420,MARIPATHEKONG 201, MAKUBUNG 853, MAMATSHA 307, GA-MOLELEMANE, MAKATJANE 1143, SEKGWENG 1208, PODILE, MABI 2316 MAMATSHA, 307, MANKGAILE 2831, MOUNTAIN VIEW, BOYNE 3613 VIA MANKWENG TAXI RANK, R71 ROAD, RAMATLHODI PARK, DALMADA, THABO MBEKI STREET, SAVANNAH CENTRE CHURCH STREET, PICK 'N PAY TAXI RANK, INDIAN PLAZA, EXCELSIOR STREET, BICCARD STREET, GROBLER STREET TO CHECKERS CENTRE, POLOKWANE.

RETURN JOURNEY: VIA THE SAME ROUTE IN REVERSE

SUBJECT TO THE RESTRICTION THAT PASSENGERS NOT TO BE LOADED AT BOYNE ON THE FORWARD JOURNEY; BUT ON THE RETURN JOURNEY, LOADING UP IS ALLOWED.

1) AOI PLOI B96360	2) L.etsoalo Winston MOIFFO	3) Box 281 MASHUNG SECTION, LEFALALE.
	5202225707089	SEKHUKHUNE, 0739 Apel Taxi Association
4) LLPLOLB10475	Amendment of Route	5) 1 x 14 (Seating)
6)		Gazette Number: GL33 (22 Mar 2013)

7.1.) Proposed List of Routes

7.1.1.) Minibus taxi-type service

7.1.1.1. Apel (Fetakgomo Rural) (Origin), Lebowakgomo (Lepelle-Nkumpi Rural) (Destination) -BRCLP00312(5208YE52097V10175458)ROUTE 4

FORWARD JOURNEY

FROM APEL TAXI RANK DISTRICT SEKHUKHUNE TO LEBOWAKGOMO UNIT F DISTRICT CAPRICORN USING THE FOLLOWING ROUTES, STRYDSKRAL A AND B, TSWAING, APEL CROSS, TURN RIGHT TO JOIN NEBO-LEBOWAKGOMO ROAD R579, VEEPLAAS, MARULANENG,TOOSENG CROSS, LENTING, THAMAGANE, MOROTSE, LEBOWAKGOMO INDUSTRIAL AREA, SHAKES SHOPPING COMPLEX, PROCEED TO LEBOWAKGOMO UNIT F TAXI RANK.

RETURN JOURNEY VIA THE SAME ROUTE IN REVERSE

SUBJECT TO THE CONDITION THAT NO PASSENGERS WILL BE LOADED BETWEEN APEL AND LEBOWAKGMO ON THE FORWARD AND RETURN JOURNEY, BUT PASSENGERS MAY BE OFF-LOADED.

7.1.1.2. Apel (Fetakgomo Rural) (Origin), PARK CITY MAIN TAXI RANK (Johannesburg) (Destination) -BRCLP003190(5208YE1000Z710175465)ROUTE 5

FORWARD JOURNEY

FROM APEL TAXI RANK DISTRICT SEKHUKHUNE LIMPOPO PROVICE TO JOHANNESBURG NOORD STREET

TAXI RANK GAUTENG PROVENCE, USING THE FOLLOWING ROUTES: STRYDSKRAAL A AND B, TSWAING, APEL CROSS, CROSS R579 ROAD, VEEPLASS, MALOPE, SETLABOSWANE, TOMPI SELEKA, PHETWANE, FLAG BOSHIELO DAM, MARBLE HALL, SIYABUSWA R573 ROAD, KGOBOKWANE, SIYABUSWA-VAALBANK ROAD, GA-PHAAHLA, MORIPE GARDENS, 115 BATTALION, KWA-MHLANGA, MOLOTO ROAD, PRETORIA-ZAMBEZI DRIVE, JOIN THE N1 SOUTH, JOIN MI TO JOHANNESBURG AND PROCEED TO PARK CITY TAXI RANK.

RETURN JOURNEY VIA THE SAME ROUTE IN REVERSE

SUBJECT TO THE CONDITION THAT NO PASSENGERS WILL BE LOADED BETWEEN APEL, APEL-CROSS AND JOHANNESBURG ON THE FORWARD JOURNEY AND NO LOADING AND OFFLOADING BETWEEN JOHHANESBURG AND APEL-CROSS ON THE RETURN JOURNEY.

7.1.1.3. Apel (Fetakgomo Rural) (Origin), Bosman Station (Pretoria) (Destination) - Brclp8001(5208YE10012J10048841)ROUTE 2

FROM APEL TAXI RANK DISTRICT SEKHUKHUNE LIMPOPO PROVINCE TO PRETORIA BOSMAN DAIRY MALL TAXI RANK, PRETORIA GAUTENG PROVINCE VIA: GA-NKWANA, MADITHAME, MOOIPLAAS, STRYDSKRAAL, MOKALAPA RESTURANT, HAAKDORINGDRAAI, VLAKPLAAS, CROSS ROAD R579 VEETSPLAAS, MALOPE, SETLABOSWANE, TOMPI SELEKA, PHETWANE, FLAG BOSHIELO DAM, MARBLE HAL, SIYABUSWA R573 ROAD, KGOBOKWANE, SIYABUSWA-VABANK ROAD, GA-PHAAHLA, MORIPE GARDENS, 115 BATALLION, KWA-MHLANGA, MOLOTO ROAD, PRETORIA-ZAMBESI DRIVE, N1, PRETORIUS STREET, VAN DER WALT STREET, BLOED STREET, ANDRIES STREET, SCHEIDING STREET, BOSMAN DAIRY MALL TAXI RANK.

THE RETURN JOURNEY VIA THE SAME ROUTE IN REVERSE.

7.1.1.4. Apel (Fetakgomo Rural) (Origin), BOSMAN STREET/ DAIRY MALL TAXI RANK (Destination) -BRCLP676711(5208YE1001XR10164304)ROUTE 2

FORWARD JOURNEY

FROM APEL TAXI RANK DISTRICT SEKHUKHUNE LIMPOPO PROVINCE TO PRETORIA BOSMAN DAIRY MALL TAXI RANK PRETORIA GAUTENG PROVINCE VIA: GA-NKWANA,MADITHAME,MOOIPLAAS,STRYDSKRAAL,MOKALAPA RESTURANT,HAAKDORINGDRAAI,VLAKPLAAS,CROSS ROAD R579,VEETSPLAAS,MALOPE,SETLABOSWANE,TOMPI SELEKA,PHETWANE,FLAG BOSHIELO DAM,MARBLE HALL,SIYABUSWA,R573 ROAD,KGOBOKWANE,SIYABUSWA,VALBANK ROAD,GA-PHAAHLA,MORIPE GARDENS,115 BATALLION,KWA-MHLANGA,MOLOTO ROAD,PRETORA,ZAMBESI DRIVE,N1,PRETORIUS STREET,VAN DER WALT STREET,BLOED STREET,ANDRIES STREET,SCHEIDING STREET,BOSMAN DAIRY MALL TAXI RANK.

RETURN JOURNEY VIA THE SAME ROUTE IN REVERSE

7.1.1.5. Apel (Fetakgomo Rural) (Origin), Ga-Seroka (Fetakgomo Rural) (Destination) -BRCLP00912(5208YE52093L00164353)ROUTE 3

FORWARD JOURNEY

FROM APEL TAXI RANK TO GA-SEROKA USING ROAD(D4190),GA-NCHABELENG,MOHLALETSE,MASHILABELA CROSS,MANOGE,GA-MATLOU AND PROCEED TO GA-SEROKA.

RETURN JOURNEY VIA THE SAME ROUTE IN REVERSE.

SUBJECT TO THE CONDITION THAT, PASSENGERS MAY BE LOADED AND OFF-LOADED ALONG THE ENTIRE ROUTE.

ALTERNATIVE ROUTE

FORWARD JOURNEY

FROM APEL TAXI RANK TO GA-NCHABELENG,MOHLALETSE,GA-MAKOTANYANE,MAROTENG,GA-PHASHA,MAPULANENG,TSHWERENG,GA-MMAKOPA PROCEED TO GA-SEROKA.

RETURN JOURNEY VIA THE SAME ROUTE IN REVERSE

SUBJECT TO THE CONDITION THAT, PASSENGERS MAY BE LOADED AND OFF-LOADED ALONG THE ENTIRE ROUTE.

7.1.1.6. Apel (Fetakgomo Rural) (Origin), polokwane pick `n pay taxi rank (Pietersburg) (Destination) -Brclp8000(5208YE520AJX10048839)ROUTE ONE FROM APEL TAXI RANK DISTRICT SEKHUKHUNE TO POLOKWANE PICK N PAY TAXI RANK DISTRICT CAPRICORN VIA MADITHAME SENIOR SECONDARY SCHOOL, MOOI PLAAS,STRYDSKRAAL, VLAAKPLAAS, LEBOWAKGOMO ROAD R579, LENTING, THAMAGANE, MOROTSE, LEBOWAKGOMO INDUSTRIAL SITE, SEPANAPUDI, THOKGWANENG, ENTER CHURCH STREET, DEVENISH STREET, RISSIK STREET, KRUGER STREET POLOKWANE, PICK N PAY RETURN THE SAME ROUTE IN REVERSE

ALTERNATIVE ROUTE

FROM APEL TAXI RANK DISTRICT SEKHUKHUNE TO POLOKWANE PICK N PAY TAXI RANK DISTRICT CAPRICORN VIA GA-NKWANA, PELANGWE, MALIPSDRIFT, MASHITE, BOLOPA, PODUNGWANE, MOGODI, MOLAPOMO, TEBELE, THOKGWANENG, POLOKWANE CHURCH STREET, DEVENISH STREET, RISSIK STREET, KRUGER PARK, POLOKWANE PICK N PAY TAXI RANK AND RETURN JOURNEY VIA THE SAME ROUTE IN REVERSE

CONDITIONS AND RESTRICTIONS: NO LOADING OF PASSENGERS BETWEEN POLOKWANE AND APEL TAXI RANK ON THE RETURN JOURNEY.

7.2.) Current List of Routes

- 7.2.1.) Minibus taxi-type service
- 7.2.1.1. Apel (Fetakgomo Rural) (Origin), polokwane pick 'n pay taxi rank (Pietersburg) (Destination) -Brclp8000(5208YE520AJX10048839)ROUTE ONE

FROM APEL TAXI RANK DISTRICT SEKHUKHUNE TO POLOKWANE PICK N PAY TAXI RANK DISTRICT CAPRICORN VIA MADITHAME SENIOR SECONDARY SCHOOL, MOOI PLAAS,STRYDSKRAAL, VLAAKPLAAS, LEBOWAKGOMO ROAD R579, LENTING, THAMAGANE, MOROTSE, LEBOWAKGOMO INDUSTRIAL SITE, SEPANAPUDI, THOKGWANENG, ENTER CHURCH STREET, DEVENISH STREET, RISSIK STREET, KRUGER STREET POLOKWANE, PICK N PAY RETURN THE SAME ROUTE IN REVERSE

ALTERNATIVE ROUTE

FROM APEL TAXI RANK DISTRICT SEKHUKHUNE TO POLOKWANE PICK N PAY TAXI RANK DISTRICT CAPRICORN VIA GA-NKWANA, PELANGWE, MALIPSDRIFT, MASHITE, BOLOPA, PODUNGWANE, MOGODI, MOLAPOMO, TEBELE, THOKGWANENG, POLOKWANE CHURCH STREET, DEVENISH STREET, RISSIK STREET, KRUGER PARK, POLOKWANE PICK N PAY TAXI RANK AND RETURN JOURNEY VIA THE SAME ROUTE IN REVERSE

CONDITIONS AND RESTRICTIONS: NO LOADING OF PASSENGERS BETWEEN POLOKWANE AND APEL TAXI RANK ON THE RETURN JOURNEY.

7.2.1.2. Apel (Fetakgomo Rural) (Origin), Bosman Station (Pretoria) (Destination) - Brclp8001(5208YE10012J10048841)ROUTE 2

FROM APEL TAXI RANK DISTRICT SEKHUKHUNE LIMPOPO PROVINCE TO PRETORIA BOSMAN DAIRY MALL TAXI RANK, PRETORIA GAUTENG PROVINCE VIA: GA-NKWANA, MADITHAME, MOOIPLAAS, STRYDSKRAAL, MOKALAPA RESTURANT, HAAKDORINGDRAAI, VLAKPLAAS, CROSS ROAD R579 VEETSPLAAS, MALOPE, SETLABOSWANE, TOMPI SELEKA, PHETWANE, FLAG BOSHIELO DAM, MARBLE HAL, SIYABUSWA R573 ROAD, KGOBOKWANE, SIYABUSWA-VABANK ROAD, GA-PHAAHLA, MORIPE GARDENS, 115 BATALLION, KWA-MHLANGA, MOLOTO ROAD, PRETORIA-ZAMBESI DRIVE, N1, PRETORIUS STREET, VAN DER WALT STREET, BLOED STREET, ANDRIES STREET, SCHEIDING STREET, BOSMAN DAIRY MALL TAXI RANK.

THE RETURN JOURNEY VIA THE SAME ROUTE IN REVERSE.

7.2.1.3. Apel (Fetakgomo Rural) (Origin), BOSMAN STREET/ DAIRY MALL TAXI RANK (Destination) -BRCLP676711(5208YE1001XR10164304)ROUTE 2

FORWARD JOURNEY

FROM APEL TAXI RANK DISTRICT SEKHUKHUNE LIMPOPO PROVINCE TO PRETORIA BOSMAN DAIRY MALL TAXI RANK PRETORIA GAUTENG PROVINCE VIA: GA-NKWANA,MADITHAME,MOOIPLAAS,STRYDSKRAAL,MOKALAPA RESTURANT,HAAKDORINGDRAAI,VLAKPLAAS,CROSS ROAD R579,VEETSPLAAS,MALOPE,SETLABOSWANE,TOMPI SELEKA,PHETWANE,FLAG BOSHIELO DAM,MARBLE HALL,SIYABUSWA,R573 ROAD,KGOBOKWANE,SIYABUSWA,VALBANK ROAD,GA-PHAAHLA,MORIPE GARDENS,115 BATALLION,KWA-MHLANGA,MOLOTO ROAD,PRETORA,ZAMBESI DRIVE,N1,PRETORIUS STREET,VAN DER WALT STREET,BLOED STREET,ANDRIES STREET,SCHEIDING STREET,BOSMAN DAIRY MALL TAXI RANK. RETURN JOURNEY VIA THE SAME ROUTE IN REVERSE

7.2.1.4. Apel (Fetakgomo Rural) (Origin), Ga-Seroka (Fetakgomo Rural) (Destination) -BRCLP00912(5208YE52093L00164353)ROUTE 3

FORWARD JOURNEY

FROM APEL TAXI RANK TO GA-SEROKA USING ROAD(D4190),GA-NCHABELENG,MOHLALETSE,MASHILABELA CROSS,MANOGE,GA-MATLOU AND PROCEED TO GA-SEROKA.

RETURN JOURNEY VIA THE SAME ROUTE IN REVERSE.

SUBJECT TO THE CONDITION THAT, PASSENGERS MAY BE LOADED AND OFF-LOADED ALONG THE ENTIRE ROUTE.

ALTERNATIVE ROUTE

FORWARD JOURNEY

FROM APEL TAXI RANK TO GA-NCHABELENG,MOHLALETSE,GA-MAKOTANYANE,MAROTENG,GA-PHASHA,MAPULANENG,TSHWERENG,GA-MMAKOPA PROCEED TO GA-SEROKA.

RETURN JOURNEY VIA THE SAME ROUTE IN REVERSE

SUBJECT TO THE CONDITION THAT, PASSENGERS MAY BE LOADED AND OFF-LOADED ALONG THE ENTIRE ROUTE.

7.2.1.5. Apel (Fetakgomo Rural) (Origin), PARK CITY MAIN TAXI RANK (Johannesburg) (Destination) -BRCLP003190(5208YE1000Z710175465)ROUTE 5

FORWARD JOURNEY

FROM APEL TAXI RANK DISTRICT SEKHUKHUNE LIMPOPO PROVICE TO JOHANNESBURG NOORD STREET TAXI RANK GAUTENG PROVENCE, USING THE FOLLOWING ROUTES: STRYDSKRAAL A AND B, TSWAING, APEL CROSS, CROSS R579 ROAD, VEEPLASS, MALOPE, SETLABOSWANE, TOMPI SELEKA, PHETWANE, FLAG BOSHIELO DAM, MARBLE HALL, SIYABUSWA R573 ROAD, KGOBOKWANE, SIYABUSWA-VAALBANK ROAD, GA-PHAAHLA, MORIPE GARDENS, 115 BATTALION, KWA-MHLANGA, MOLOTO ROAD, PRETORIA-ZAMBEZI DRIVE, JOIN THE N1 SOUTH, JOIN MI TO JOHANNESBURG AND PROCEED TO PARK CITY TAXI RANK.

RETURN JOURNEY VIA THE SAME ROUTE IN REVERSE

SUBJECT TO THE CONDITION THAT NO PASSENGERS WILL BE LOADED BETWEEN APEL, APEL-CROSS AND JOHANNESBURG ON THE FORWARD JOURNEY AND NO LOADING AND OFFLOADING BETWEEN JOHHANESBURG AND APEL-CROSS ON THE RETURN JOURNEY.

MARABA 5) 1 x 15 (Seating)

3) Box 903, Doornspruit, Capricorn, 0759 MASHASHANE

Gazette Number: GL33 (22 Mar 2013)

- 1) AOLPLOLB96366 2) Thizwilondi Maria Mokwatlo 6912260408083
- 4) LLPLOLB23856 Transfer of OL
- 6) MASHASHANE MARABA BOX 472, MASHASHANE, CAPRICORN, 0743

7.1.) Proposed List of Routes

- 7.1.1.) Minibus taxi-type service
- 7.1.1.1. Kalkspruit (Aganang Rural) (Origin), Indian centre Polokwane (Pietersburg) (Destination) -Brclp0770(5208C8520AJY10048518)ROUTE ONE

FORWARD JOURNEY

FROM KALKSPRUIT TAXI RANK, DISTRICT CAPRICORN TO POLOKWANE INDIAN CENTRE TAXI RANK AND POLOKWANE SCORE TAXI RANK VIA: JOIN MATLALA ROAD NEXT TO MARABA BOTTLE STORE, CHRISTIAN, BERZICHT, WASHBANK, LEPOTLAKO, MAGONGOA, MAMADILA, CHEBENG TAXI RANK, MANYAPE, LEJANNA, MADIBA, MAPANGULA, DOORNSPRUIT, PAX, NEWLANDS, VAALKOP, MAKWEYA, SENGATANE, ALONG MATLALA ROAD, RISSIK STREET, PRESIDENT KRUGER STREET INTO POLOKWANE SCORE TAXI RANK AND POLOKWANE INDIAN CENTRE TAXI RANK, DISTRICT CAPRICORN

7.1.1.2. Mohlonong (Aganang Rural) (Origin), Mars (Aganang Rural) (Destination) - Brclp0771(5208BS5208BJ00048519)ROUTE

ONE

FORWARD JOURNEY

FROM MOHLONONG TAXI RANK, DISTRICT CAPRICORN TO LOCAL VILLAGES: MAPEDING VILLAGE, MONOTWANE, DIANA, JUPITER, KGAPHAMADI, BELLINGSGATE, VENUS, NALEDI, GLENROY AND MARS

RETURN JOURNEY: VIA THE SAME ROUTE IN REVERSE

7.1.1.3. Mohlonong (Aganang Rural) (Origin), Indian centre Polokwane (Pietersburg) (Destination) brclp0772(5208BS520AJY10048520)ROUTE TWO

FORWARD JOURNEY

FROM MOHLONONG TAXI RANK, DISTRICT CAPRICORN TO POLOKWANE INDIAN CENTRE TAXI RANK VIA: MOHLONONG, TLAKALE, MASHASHANE CLINIC, MASHASHANE-MOSHATE, MOSHITO, MAPATENG, SEGWAHLENG, MATLA, KGASHA, BOHLAPA-KOLOBE TAXI RANK, MAUNE, SEBORA, SEKELE TAXI RANK, UTJANE, MANYAPYE, SEKELE TAXI RANK, PERCY FIVEROAD, DIKOLOBENG FARM, LEEUKUIL, PASS WESTERNBURG, RISSIK STREET, KERK STREET TO INDIAN CENTRE TAXI RANK, DISTRICT CAPRICORN

RETURN JOURNEY: VIA THE SAME ROUTES IN REVERSE

7.1.1.4. Mashashane (Aganang Rural) (Origin), Potgietersrus/Mokopane (Destination) brclp0773(520ALR5100OA10048521)ROUTE 3

FORWARD JOURNEY

FROM MASHASHANE TAXI RANK, DISTRICT CAPRICORN TO MOKOPANE (POTGIETERSRUS TAXI RANK) VIA: MOHLONONG TAXI RANK, TLAKALE, MASHASHANE CLINIC, MAUNE, BOHLABAKOLOBE TAXI RANK, KGASHA, MASHASHANE-MOSHATE, MAPATENG, SEGWAHLENG, MATLAPA VILLAGE, PROCEED TO CROSS ROADS, POTTIES PRIDE, TIBANE LODGE, DINAMUNENG, PERCY FIVE, MMALEOKO ROAD, STEILOOP0 ROAD T-JUNCTION, TSHAMAHANTSHE, MABONGWA, MOSHATE, PIETERSBURG- POTGIETERSRUS ROAD TURN RIGHT INTO POTGIETERSRUS TAXI RANK

RETURN JOURNEY: VIA THE SAME ROUTE IN REVERSE

SUBJECT TO THE RESTRICTION THAT PASSENGERS MAY ONLY BE OFFLOADED AT MMALEOKO AND MOSHATE ON THE FORWARD JOURNEY

1) AOLPLOLB96377 2) ROCKY MATO 710530040808	, , , , , , , , , , , , , , , , , , , ,
 LLPLOLB25756 Transfer of OL 6) 	5) 1 x 14 (Seating) Gazette Number: GL33 (22 Mar 2013)

7.1.) Proposed List of Routes

7.1.1.) Minibus taxi-type service

7.1.1.1. Vhufuli (Thohayandou) (Origin), Thohoyandou (Thohayandou) (Destination) brclp1018(520AFG5209HL00044816)ROUTE SEVEN

FORWARD JOURNEY

LOADING AT VHUFULI DONALD FRAZER HOSPITAL TAXI RANK TO THOHOYANDOU TAXI RANK. USING THE FOLLOWING ROUTES: LOADING AND OFFLOADING: VHUFULI, MAKHUVHA, VONDWE, TURN RIGHT JOIN RANBUDA ROAD TO NGUDZA, DZINGAHE, TSHIVHULAANI, NTHUME, MAKWARELA, JOIN MPHEPHU STREET PROCEED STRAIGHT INTO R523 TURN LEFT INTO SIBASA SCORE TAXI RANK, TURN LEFT PROCEED TO MPHEPHU STREET TURN LEFT TO THOHOYANDOU VENDA TUSK HOTEL THEN TURN LEFT AND PROCEED INTO VENDA PLAZA TAXI RANK.

RETURN JOURNEY

LOADING AT VENDA PLAZA TAXI RANK TO DONALD FRAZER HOSPITAL TAXI RANK. USING THE FOLLOWING ROUTES: LOADING AND OFFLOADING, TURN LEFT THEN PROCEED STRAIGHT INTO MPHEPHU STREET TURN RIGHT PROCEED STRAIGHT INTO R523 TURN RIGHT THEN JOIN SIBASA SCORE TAXI RANK, TURN LEFT PROCEED TO MPHEPHU STREET, TURN RIGHT TO MAKWARELA JOIN RAMBUDA ROAD TO NTHUME, TSHIVHULANI, DZINGAHE, NGUDZA, VONDWE, TURN LEFT THEN JOIN TSHILAMBA ROAD OR ALTERNATIVELY USING HA MAKHUVHA, TSHITEREKE, THEN PROCEED TO DONALD FRAZER HOSPITAL TAXI RANK.

Taxi Association

5) 1 x 15 (Seating) Gazette Number:

1) AOLPLOLB9638	32)	Azwitamisi Bradley Ramusetheli	
		7404180166081	

4) LLPLOLB15352 Transfer of OL

6)

7.1.) Proposed List of Routes

- 7.1.1.) Minibus taxi-type service
- 7.1.1.1. Siloam (Louis Trichardt Rural) (Origin), Louis Trichardt (Destination) brclp1071(5208KV5100C300045248)ROUTE ONE: SILOAM TAXI RANK TO LOUIS TRICHARDT ELTIVILLAS TAXI RANK

FORWARD JOURNEY

VIA WYLLIES POORT

FROM SILOAM TAXI RANK ON TSHIVHASE 213 VHEMBE DISTRIC TURN TO RIGHT INTO R523 THOHOYANDOU-WYLIESPOORT ROAD AND PROCEED TO SENDEDZA, TSHAVHALOVHEDZI, MAKATU, MPHEPHU CHIEF'S KRAAL, MANDIWANA, RABALI, MATIDZE, TSHITUNITSHA FHASI, MOVHOI, DZANANI POLICE STATION, AND TURN TO L EFT O FTHE DZANANI TAXI RANK AND PROCEE DTO DZANANI P9ST OFFICE AND THEN NNGWENI SECONDARY SCHOOL, TURN TO THE RIGH TAND AGAIN JOIN R523, TURN TO THE LEFT AND THEN PROCEED TO TSHIROLWE, LUVHALANI, TSHIKUWI, N1 ROAD TURN TO THE LEFT PROCEED TO WYLLIESPOORT TRADING STORE, INGWE HOTEL, MOUNTAIN INN, CLLOUDS END HOTEL, SAFARI MOTORS TURN RIGHT TO STUBS STREET, PROCEED TO BURGER STREET, TURN TO LEFT PROCEED TO OK TAXI RANK TO OFF LOAD AND PROCEED TO KRUGER STREET TURN TO RIGHT PROCEED TO THE RAILWAY STATION RETURN BACK TO KRUGER STREET AND TURN TO THE RIGHT AT RISSIK STREET PROCDE DTO AYOB MOTORS AND THE TURN TO LEFT AND PROCCED TO ELTIVILLARS TAXI RANK

RETURN JOURNEY

FROM ELTIVLLARS TAXI RANK TURN RIGHT TO ORANGE STREET PROCEED TO R524 TURN TO THE LEFT AND PROCEED TO SONGOZWI STREET AT BURGER STREET TO THE RIGHT, PROCEE DAND TUN TO THE RIGHT AGAIN TO OK TAXI RANK, PROCEED TOKRUGER STREET TURN TO THE LEFT, PROCEED TO STUBS STREET TURN TO THE RIGHT, PROCEED DO N1 ROAD, TURN TO THE LEFT, PROCEED TO CLOUDS END HOTEL, MOUNTAIN INN, INGWE HOTEL, WYLIES POORT TRADING STORE, PROCEED TO R523 TURN TO THE RIGHT AND PROCEED TO TSHIKUWI, LUVHALANI, TSHIROLWE AND TURN TO RIGHT AT NGWENI SECONDARY SCHOOL AGAIN TURN TO THE LEFT TO PROCEED TO DZANANI POST OFFICE, PROCEED AND TURN TO LEFT PROCEED TO R523 TRUN TO THE RIGHT, THEN PROCEED TO DZANANI POLICE STATION, MAVHOI, TSHITUNI TSHA FHASE, MATIDZA, RABALI, MANDIWANA, MPHEPHU CHIEF'S KRAAL, MAKATU, TSHAVHALOVHEDZI, SENDEDZA, AND AT SILOAM, TURN LEFT TO SILOAM TAXI RANK.

 1) AOLPLOLB96388
 2) Azwitamisi Bradley Ramusetheli
 3) P.O.

 7404180166081
 Taxi

 4) LLPLOLB15354
 Transfer of OL
 5) 1 x 1

 6)
 Gazette

 P.O. Box 1414, MUSINA, VHEMBE, 0900 Dzanani 1 Taxi Association
 1 x 14 (Seating)
 Gazette Number: GL33 (22 Mar 2013)

3) P.O. Box 1414, MUSINA, VHEMBE, 0900 Dzanani 1

GL33 (22 Mar 2013)

7.1.) Proposed List of Routes

7.1.1.) Minibus taxi-type service

7.1.1.1. Siloam (Louis Trichardt Rural) (Origin), Louis Trichardt (Destination) - brclp1071(5208KV5100C300045248)ROUTE ONE: SILOAM TAXI RANK TO LOUIS TRICHARDT ELTIVILLAS TAXI RANK

FORWARD JOURNEY

VIA WYLLIES POORT

FROM SILOAM TAXI RANK ON TSHIVHASE 213 VHEMBE DISTRIC TURN TO RIGHT INTO R523 THOHOYANDOU-WYLIESPOORT ROAD AND PROCEED TO SENDEDZA, TSHAVHALOVHEDZI, MAKATU, MPHEPHU CHIEF'S KRAAL, MANDIWANA, RABALI, MATIDZE, TSHITUNITSHA FHASI, MOVHOI, DZANANI POLICE STATION, AND TURN TO L EFT O FTHE DZANANI TAXI RANK AND PROCEE DTO DZANANI P9ST OFFICE AND THEN NNGWENI SECONDARY SCHOOL, TURN TO THE RIGH TAND AGAIN JOIN R523, TURN TO THE LEFT AND THEN PROCEED TO TSHIROLWE, LUVHALANI, TSHIKUWI, N1 ROAD TURN TO THE LEFT PROCEED TO WYLLIESPOORT TRADING STORE, INGWE HOTEL, MOUNTAIN INN, CLLOUDS END HOTEL, SAFARI MOTORS TURN RIGHT TO STUBS STREET, PROCEED TO BURGER STREET, TURN TO LEFT PROCEED TO K TAXI RANK TO OFF LOAD AND PROCEED TO KRUGER STREET TURN TO RIGHT PROCEED TO THE RAILWAY STATION 'RETURN BACK TO KRUGER STREET AND TURN TO THE RIGHT AT RISSIK STREET PROCDE DTO AYOB MOTORS AND THE TURN TO LEFT AND PROCCED TO ELTIVILLARS TAXI RANK

RETURN JOURNEY

FROM ELTIVLLARS TAXI RANK TURN RIGHT TO ORANGE STREET PROCEED TO R524 TURN TO THE LEFT AND PROCEED TO SONGOZWI STREET AT BURGER STREET TO THE RIGHT, PROCEE DAND TUN TO THE RIGHT AGAIN TO OK TAXI RANK, PROCEED TOKRUGER STREET TURN TO THE LEFT, PROCEED TO STUBS STREET TURN TO THE RIGHT, PROCEE DTO N1 ROAD, TURN TO THE LEFT, PROCEED TO CLOUDS END HOTEL MOUNTAIN INN, INGWE HOTEL, WYLIES POORT TRADING STORE, PROCEED TO R523 TURN TO THE RIGHT AND PROCEED TO TSHIKUWI, LUVHALANI, TSHIROLWE AND TURN TO RIGHT AT NGWENI SECONDARY SCHOOL AGAIN TURN TO THE LEFT TO PROCEED TO DZANANI POST OFFICE, PROCEED AND TURN TO LEFT PROCEED TO R523 TRUN TO THE RIGHT. THEN PROCEED TO DZANANI POLICE STATION, MAVHOL TSHITUNI TSHA FHASE, MATIDZA, RABALI, MANDIWANA, MPHEPHU CHIEF'S KRAAL, MAKATU, TSHAVHALOVHEDZI, SENDEDZA, AND AT SILOAM, TURN LEFT TO SILOAM TAXI RANK.

1) AOLPLOLB96389	2) K	WENA DAVID	TLOUWAMMA	
,	4	705155293087		
4) LLPLOLB18902	Tran	sfer of OL		

4) LLPLOLB18902

3) P.O BOX 12401, MADIDENG, CAPRICORN, 0799 **Bochum Taxi Association** 5) 1 x 23 (Seating) Gazette Number: GL33 (22 Mar 2013)

6)

7.1.) Proposed List of Routes

- 7.1.1.) Minibus taxi-type service
- 7.1.1.1. Bochum (Blouberg Rural) (Origin), Elandsfontein (Germiston) (Destination) BRC0725(52085Z1205K610058192)ROUTE SIX

FORWARD JOURNEY

LOADING FROM BOCHUM TAXI RANK DISTRICT CAPRICORN IN LIMPOPO PROVINCE TO ELANDSFONTEIN TAXI RANK IN PRETORIA GAUTENG PROVINCE USING THE FOLLOWING ROUTES: FROM BOCHUM TAXI RANK TURN RIGHT AT DENDRON CROSS ROAD INTO R521 TO POLOKWANE, JOIN N1 AT LADANA, PASS POLOKWANE MOKOPANE, NABOOMSPRUIT, NYL TOLL PLAZA, THE CAROUSEL, PRETORIA JOINING R24 AT DELMAS OFF RAMP AND TO OR TAMBO INTERNATIONAL AIRPORT, PASS THE AIRPORT TO ELANDSFONTEIN TRAIN STATION TAXI RANK.

CONDITIONS: LOADING AND OFF LOADING ONLY AT BOCHUM AND ELANDSFONTEIN TAXI RANK AND NO LOADING AND OFF LOADING ALONG THE WAY.

RETURN JOURNEY: VIA THE SAME ROUTE IN REVERSE.

1) AOLPLOLB96400	2) Sekhoba Trading 2 CC 2007/08820	62/233) P.O. Box 701, In	dermark, Capricorn, 0717
not available	New OL	5) 1 x 65 (Seating)	
6)		Gazette Number:	GL33 (22 Mar 2013)

7.1.) Proposed List of Routes

7.1.1.) Minibus taxi-type service

7.1.1.1. Bochum (Blouberg Rural) (Origin), Bochum (Blouberg Rural) (Destination) -SEKHB1(52085Z5085Z00193775)Conveyance of organized group from Blouberg Muncipality to places within the republic of South Africa and return to the place where the party was picked up in the first instance. Subject to the condition that the conveyance of such a group of passengers shall only be conveyed provided the same party undertakes a forward and return journeys as a unit in the sole mutual purpose of attending one or more of the following:

- Α. A wedding
- A funeral Β.
- С. A religious gathering
- D. A sport meeting
- A school or educational trip F
- A picnic or any similar kind of organized entertainment or recreation F.
- Time table: as and when required

Tariff: as per agreement

1) AOLPLOLB96408 2) Moyahabo Elisa Mathatha 630323076408 P.O. Box 671, Nongane, Capricorn, 0930 Sekgosese

4) LLPLOLB44926 Transfer of OL

Taxi Association 5) 1 x 15 (Seating)

6) Sekgosese Taxi Association PO Box 2652, Pietersburg, Pietersburg, 0700 Gazette Number: GL33 (22 Mar 2013)

- 7.1.) Proposed List of Routes
- 7.1.1.) Minibus taxi-type service
- 7.1.1.1. Soekmekaar (Polokwane Rural) (Origin), Louis Trichardt (Destination) BRCLP1309(520AK15100C310047736)ROUTE 4.

FROM SOEKMEKAAR TAXI RANK DISTRICT CAPRICORN TO MAKHADO ELTIVILLAS SHOPPING COMPLEX TAXI RANK DISTRICT VHEMBE VIA ROAD R36, N1 NORTH, BANDELIERKOP, LALAPANZI HOTEL, ADAMS APPLE HOTEL, MAKHADO TOWN, RISSK STREET, ELTIVILLAS SHOPPING COMPLEX TAXI RANK.

RETURN JOURNEY: VIA THE FORWARD JOURNEY IN REVERSE.

SUBJECT TO THE CONDITION THAT PASSENGERS MAY BE LOADED AND OFFLOADED ALONG THE ROUTE.

7.1.1.2. Mamaila (Polokwane Rural) (Origin), ModjadjisklooF (Destination) - BRCLP1311(520AK25100O910047738)ROUTE 6.

FROM MAMAILA VILLAGE DISTRICT CAPRICORN TO MODJADJISKLOOF TAXI RANK DISTRICT MOPANI VIA SENWAMOKGOPE VILLAGE, LEMONDOKOP VILLAGE, BONGANI, R81, MOOKETSI, R36, BRANDBONTJIES, MODJADJISKLOOF BOTHA STREET, MODJADJISKLOOF TAXI RANK.

RETURN JOURNEY: VIA THE FORWARD ROUTE IN REVERSE.

1) AOLPLOLB96424	2) MATSOMA BENNY MAKHOBELA 6502055821085	3) P O BOX 106, LENYENYE, MOPANI, 0857
not available	New OL	5) 1 x 15 (Seating)
6)		Gazette Number: GL33 (22 Mar 2013)

7.1.) Proposed List of Routes

7.1.1.) Scholar Transport

7.1.1.1. Area of Operation - CONVEYANCE OF SCHOLARS

FROM STAND NO.155 MYAKAYAKA VILLAGE IN MOPANI DISTRICT TO MPUMLANE HIGH SCHOOL VIA TINGHWAZI PRIMARY SCHOOL, MATLHARHI HIGH SCHOOL AND RETURN TO MYAKAYAKA VILLAGE. - SCHOLAR001(LP0SCHOLAR0010193998)CONVEYANCE OF SCHOLARS

FROM STAND NO.155 MYAKAYAKA VILLAGE IN MOPANI DISTRICT TO MPUMLANE HIGH SCHOOL VIA TINGHWAZI PRIMARY SCHOOL, MATLHARHI HIGH SCHOOL AND RETURN TO MYAKAYAKA VILLAGE.

1) AOLPLOLB96434	2) Matlakala Salome Kuto 6804220449085	3)	Box 2059, Lebowakgomo, Capricorn, 0745
			LEBOWAKGOMO TAXI OWNERS ASSOCIATION
4) LLPLOLB21610	Transfer of OL	5)	1 x 15 (Seating)

4) LLPLOLB21610 Transfer of OL6)

Gazette Number: GL33 (22 Mar 2013)

7.1.) Proposed List of Routes

7.1.1.) Minibus taxi-type service

7.1.1.1. Lebowakgomo (Lepelle-Nkumpi Rural) (Origin), polokwane pick `n pay taxi rank (Pietersburg) (Destination) -BRCLP1312(52097V520AJX10047793)ROUTE 1.

FORWARD JOURNEY

FROM LEBOWAKGOMO UNIT A & B DISTRICT CAPRICORN TO POLOKWANE PICK 'N PAY TAXI RANK IN POLOKWANE DISTRICT CAPRICORN VIA PHUTI'S FUNERAL PARLOUR, BRAMLEY BRIDGE, METRO CASH & CARRY, POLOKWANE / BURGERSFORT ROAD, STAANPLAAS, (ALTERNATIVELY FROM LEBOWAKGOMO UNIT F VIA METROPOLITAN PLAZA SHOPPING CENTRE, JANE FURSE / POLOKWANE ROAD, CAPRICORN DISTRICT GOVERNMENT PREMISES, NPDC, MEC RESIDENCE, SEPANAPUDI VILLAGE,) MANGLEMANG, CHUENESPOORT, GA CHUENE VILLAGE, THOGWANENG VILLAGE, FYNBOS, POLOKWANE CITY VIA CHURCH STREET, POLOKWANE PICK 'N PAY TAXI RANK.

RETURN JOURNEY: VIA THE FORWARD ROUTE IN REVERSE.

SUBJECT TO THE CONDITION THAT PASSENGERS MAY BE LOADED AND OFFLOADED ALONG THE ROUTE.

7.1.1.2. Lebowakgomo (Lepelle-Nkumpi Rural) (Origin), Mathibela/Groothoek (Lepelle-Nkumpi Rural) (Destination) -BRCLP1313(52097V5208A300047794)ROUTE 2.

FORWARD JOURNEY

FROM LEBOWAKGOMO UNIT A DISTRICT CAPRICORN TO MATHIBELA VILLAGE TAXI RANK AND GROOTHOEK HOSPITAL DISTRICT CAPRICORN VIA: PADI GARAGE, MOHLAPA GARAGE, LEBOWAKGOMO HOSPITAL, SPECON, LEBOWAKGOMO COMMERCIAL SCHOOL, SJ VAN DER MERWE TECHNICAL HIGH SCHOOL, LEBOWAKGOMO METROPOLITAN SHOPPING COMPLEX, LEBOWAKGOMO UNIT F & B, MAKOTSE VILLAGE, MOTANTANYANE VILLAGE, LEDWABA VILLAGE, DITENENG VILLAGE, MATOME VILLAGE, GA RAKGWATHA VILLAGE, MATHIBELA VILLAGE AND GROOTHOEK HOSPITAL.

RETURN JOURNEY: VIA THE FORWARD ROUTE IN REVERSE.

SUBJECT TO HE CONDITION THAT PASSENGERS MAY BE LOADED AND OFFLOADED ALONG THE ROUTE.

1) AOLPLOLB96463 2) MALESELA JAN MOKOKA 5806245564088	3) P.O.BOX 3813, MOKOPANE, WATERBERG, 0600
4) not available New OL	5) 1 x 22 (Seating)
6)	Gazette Number: GL33 (22 Mar 2013)

- 7.1.) Proposed List of Routes
- 7.1.1.) Organised group
- 7.1.1.1. Mokopane (Potgietersrus/Mokopane) (Origin), Mokopane (Potgietersrus/Mokopane) (Destination) -WD20130304MMJ(520ANO520ANO00194009)THE CONVEYANCE OF AN ORGANISED GROUP OF PASSENGERS FROM STAND NO. 05, MARCO STREET, NYL PARK, MOKOPANE IN THE WATERBERG DISTRCI OFLIMPOPO PROVINCE TO PLACES OF INTEREST WITHIN THE BOUNDARIES OF SOUTH AFRICA.

SUBJECT TO THE EXPRESS CONDITION THAT THESE PASSENGERS ARE COBVEYED SOLELY WITH THE SOLE MUTUAL PURPOSE OF ATTENDING ONE OR MORE OF THE FOLLOWING: WEDDINGS, FUNERALS, SPORTS, PICNICS OR ANY OTHER FORM/TYPE OF ENTERTAINMENT.

- 1) AOLPLOLB96467 2) Tebogo Ephraim Mmamadi 8703145667086
- 4) LLPLOLB7181 Transfer of OL
- 6) KROMHOEK VIVO TAXI ASSOCIATION P O BOX 599, BABIRWA, BABIRWA, 0716
- 7.1.) Proposed List of Routes
- 7.1.1.) Minibus taxi-type service
- 7.1.1.1. Kromhoek (Blouberg Rural) (Origin), polokwane pick `n pay taxi rank (Pietersburg) (Destination) -BRCLP1317(520880520AJX10047807)ROUTE 3.

FROM KROMHOEK VILLAGE TAXI RANK, DISTRICT CAPRICORN TO POLOKWANE PICK 'N PAY TAXI RANK, POLOKWANE DISTRICT CAPRICORN VIA ROAD D1589, VIVO, R521, DENDRON, POLOKWANE, LADANNA, WITKLIP STREET, LANDDROS MAREE STREET, EXCELSIOR STREET, CHURCH STREET AND PICK 'N PAY TAXI RANK.

SUBJECT TO THE CONDITION THAT PASSENGERS MAY BE LOADED AND OFFLOADED BETWEEN KROMHOEK AND DENDRON AND LOADING AND OFFLOADING BETWEEN DENRON AND POLOKWANE.

RETURN JOURNEY: VIA THE FORWARD ROUTE IN REVERSE.

SUBJECT TO THE RESTRICTION THAT NO PASSENGERS BE LOADED BETWEEN POLOKWANE AND DENDRON AND THAT PASSENGERS MAY BE LOADED BETWEEN DENDRON AND KROMHOEK.

1) AOLPLOLB96482 2) NDAHENI MAR 540106053308 4) LLPLOLB19233 Transfer of OL 6)	
7.1) Drépend Liet of Routen	

7.1.) Proposed List of Routes

7.1.1.) Minibus taxi-type service

KROMHOEK VIVO TAXI ASSOCIATION 5) 1 x 15 (Seating) Gazette Number: GL33 (22 Mar 2013)

3) P.O. Box 168, BABIRWA, Capricorn, 0716

7.1.1.1. Giyani Taxi Rank (Greater Giyani Rural) (Origin), Sekhiming (Greater Giyani Rural) (Destination) -BRCL1111(520AVA5208X600058487)ROUTE EIGHT

FORWARD JOURNEY

FROM GIYANI TAXI RANK MOPANI DISTRICT TO SEKHIMING TAXI RANK MOPANI DISTRICT VIA: KREMETART, DZINGIDZINGI, TURN LEFT INTO DINGAMAZI VILLAGE, SHIMANGE, AND JOKONG AND INTO SEKHIMING TAXI RANK.

RETURN JOURNEY VIA THE SAME ROUTE IN REVERSE.

SUBJECT TO THE CONDITIONS THAT PASSENGERS MAY BE LOADED AND OFFLOADED ALONG THE ENTIRE ROUTE

3) BOX 2195, ELIM HOSPITAL, VHEMBE, 0960

3) 187 ZONE8, SESHEGO, CAPRICORN, 0742

Seshego/Polokwane Association

Gazette Number: GL33 (22 Mar 2013)

Hlanganani taxi association

Gazette Number: GL33 (22 Mar 2013)

5) 1 x 13 (Seating)

1) AOLPLOLB96502 2) GEZANI DALTON MATHONSI 6905095551085

4) LLPLOLB12154 Transfer of OL

6)

- 7.1.) Proposed List of Routes
- 7.1.1.) Minibus taxi-type service
- 7.1.1.1. Louis Trichardt (Origin), Giyani (Greater Giyani Rural) (Destination) BRCLP23239(5100C35208KJ10128717)ROUTE SIXTEEN

MAKHADO - GIYANI

DEPARTURE FROM MAKHADO TOWN (VHEMBE DISTRICT) AT O.K TAXI TO MASINGITA RAXI RANK AT GIYANI TOWN AND ALSO BENDSTORE TAXI RANK AT GIYANI TOWN AND FROM ELTIVILLAS TAXI RANK AS WELL, LOADING AND OFF LOADING THE FOLLOWING VILLAGES: FORWARD JOURNEY O.K TAXI RANK PROCEED TO RISSIK STREET TO SONGOZWI STREET, PROCEED TO N1 R524 PUNDA MALIA ROAD TO ELTIVILLAS TAXI RANK. FROM ELTIVILLAS TAXI RANK TO ORANGE STREET (AYOB MOTORS). PROCEED TO N1 MAKHADO -POLOKWANE ROAD TURN LEFT AT THREE (3) MILES TO BEJA, MPHENI. ELIM/MAKHADO CROSS ROAD/ELIM TAXI RANK TO WATERVAL TOWNSHIP, SHIRLEY, MBHOKOTA, CHAVANI, N'WAXINYAMANI, BUNGENI AND TURN LEFT TO BUNGENI TAXI RANK AND PROCEED AGAIN NJHAKANJAKA, HLANGANANI TOWNSHIP, SHAVUNYAMI, NKUZANI, MAJOZI, N'WAMATATANI, RDP NDENGEZA, KHOMANANI RDP, MIDDLE LETABA DAM, BABANGU, HLANIKI, MENCISI, MASWANGANYI, BODE, DZINGIDZINGI. PROCEED TO MOOKETSI - GIYANI ROAD R81 TURN LEFT PROCEED TO NKHENSANI HOSPITAL TURN LEFT PROCEED TO GIYANI TOWN AND RETURN TO THE SAME ROUTE TO MAKHADO TOWN.

- 1) AOLPLOLB96508 2) SELLO SHADRACK SETHOLE 7810055281088
- 4) LLPLOLB28653 Transfer of OL
- 6) Seshego/Polokwane Association P O BOX 946, LEBOWAKGOMO, LEBOWAKGOMO, 0746
- 7.1.) Proposed List of Routes
- 7.1.1.) Minibus taxi-type service
- res ervice

5) 1 x 14 (Seating)

7.1.1.1. seshego (Polokwane Rural) (Origin), Mall of the North taxi rank (polokwane) (Destination) -BRCLP0305060(520AJW520B5T00169984)ROUTE 2

FORWARD JOURNEY

2.1

FROM SESHEGO USING POLOKWANE DRIVE,LUTHULI PARK, EXTENSION 29 AND 69, LESEDI PARK,MAHLASEDI 1 AND 2,TURN RIGHT INTO WITKLIP STREET, TURN RIGHT INTO VEMUKULEIT STREET,TURN LEFT INTO LANDROS-MAREE, TURN RIGHT INTO VELDSPAAT STREET,TURN LEFT INTO MUNNIK AVENUE AND PROCEED TO MALL OF THE NORTH.

RETURN JOURNEY VIA THE SAME ROUTE IN REVERSE.

SUBJECT TO THE CONDITION THAT PASSENGERS WILL BE LOADED AND OFF-LOADED ALONG THE WAY ON THE FORWARD AND RETURN JOURNEY.

2.2

FROM SESHEGO EXTENSION 71,73,75,76 AND 40 VIA MATLALA ROAD,RISSIK STREET,TURN RIGHT INTO POTGIETER STREET,TURN LEFT INTO JORISSEN STREET,TURN LEFT INTO MUNNIK AVENUE AND PROCEED TO MALL OF THE NORTH. (LOADING AND OFFLOADING ALONG THE WAY)

RETURN JOURNEY FROM MALL OF THE NORTH, JOINING MUNNIK AVENUE, TURN RIGHT INTO JORISSEN STREET, TURN RIGHT INTO POTGIETER STREET, TURN LEFT INTO DEVENISH STREET AND PROCEED TO SESHEGO EXTENSION 71,73,75,76, AND 40 TAXI RANK. (LOADING AND OFF-LOADING ALONG THE WAY)

2.3

FROM INDIAN CENTRE SHOPPING COMPLEX TAXI RANK TO MALL OF THE NORTH VIA POLOKWANE INTERNATIONAL AIRPORT AND SAB, TURN LEFT INTO EXCELSIOR, TURN LEFT INTO MARKET STREET, TURN RIGHT JOINING LANDROS MAREE STREET, TURN LEFT INTO POLOKWANE INTERNATIONAL AIRPORT, SAB, TURN RIGHT INTO VELDSPAAT STREET, TURN LEFT INTO MUNNIK AVENUE AND PROCEED TO MALL OF THE NORTH. (LOADING AND OFF-LOADING ALONG THE WAY)

RETURN JOURNEY VIA THE SAME ROUTE IN REVERSE.

2.4

FROM INDIAN CENTRE SHOPING COMPLEX TAXI RANK TO MALL OF THE NORTH, TURN LEFT INTO EXCELSIOR STREET, TURN LEFT INTO MARKET STREET, TURN RIGHT INTO LANDROS MAREE STREET, TURN LEFT INTO POLOKWANE INTERNATIONAL AIRPORT, TURN RIGHT INTO LANDROS MAREE STREET VIA SAB, TURN RIGHT INTO VELDSPAAT STREET, TURN LEFT INTO MUNNIK AVENUE, PROCEED TO MALL OF THE NORTH.

RETURN JOURNEY VIA THE SAME ROUTE IN REVERSE

SUBJECT TO THE CONDITION THAT PASSENGERS WILL BE LOADED AND OFF-LOADED ON THE FORWARD AND RETURN JOURNEY.

ALTERNATIVE ROUTE (RETURN JOURNEY)

FROM MALL OF THE ,TURN RIGHT INTO MUNNIK AVENUE,TURN RIGHT INTO VELDSPAAT STREET,TURN LEFT INTO OUTSPAN STREET,TURN LEFT INTO DE VILLERS LANE,TURN RIGHT INTO DE-WET LANE,TURN LEFT INTO DE MEER STREET,TURN LEFT INTO HILLARY STREET,TURN LEFT INTO GENERAL DE LARAY,TURN RIGHT INTO GENERAL VELJOEN,TURN RIGHT INTO POTGIETER STREET,TURN LEFT INTO DIAZ STREET,TURN RIHGT INTO MAGAZYN STREET,TURN RIGHT INTO VAN DER STEL STREET, JOINING PLEIN STREET,TURN RIGHT INTO HOSPITAL STREET,TURN LEFT INTO LANDROS MARE STREET,TURN RIGHT INTO EXCELSIOR STREET AND PROCEED TO INDIAN CENTRE COMPLEX TAXI RANK.

(SUBJECT TO THE CONDITION THAT PASSENGERS WILL BE LOADED AND OFF-LOADED ALONG THE WAY)

2.5

FROM PICK AND PAY TAXI RANK, JOIN CHURCH STREET, TURN LEFT INTO RISSIK STREET, TURN RIGHT INTO POTGIETER STREET, TURN LEFT INTO JORISSEN STREET, TURN LEFT INTO MUNNIK AVENUE AND PROCEED TO MALL OF THE NORTH TAXI RANK.

RETURN JOURNEY, TURN RIGHT INTO MUNNIK AVENUE, TURN RIGHT INTO JORISSEN STREET, TURN RIGHT INTO CHURCH STREET PROCEED TO PICK AND PAY TAXI RANK.

SUBJCT TO THE CONDITION THAT PASSENGERS WILL BE LOADED AND OFF-LOADED ALONG THE WAY.

7.1.1.2. seshego (Polokwane Rural) (Origin), polokwane pick `n pay taxi rank (Pietersburg) (Destination) -BRCLP1300(520AJW520AJX00047705) SESHEGO/ POLOKWANE TAXI ASSOCIATION

ROUTE 1.

FORWARD JOURNEY

FROM SESHEGO TOWNSHIP DISTRICT CAPRICORN TO POLOKWANE PICK 'N PAY TAXI RANK, POLOKWANE DISTRICT CAPRICORN VIA: HELEN JOSEPH STREET, RIVER CROSS STREET, HECTOR PETERSON STREET, NGWAKO RAMALEPE, FREEDOM DRIVE, NEW ERA DRIVE, KHENSANI DRIVE, BRAAMFISCHER DRIVE, RE A LEBOGA STREET, ALF MAKALENG STREET, MASHININI,DITLOU DRIVE,OLIVER TAMBO STREET, NELSON MANDELA DRIVE, CHRIS HANI DRIVE, SOLOMON MAHLANGU STREET, SESHEGO HOSPITAL,MADIBA PARK, LEGAE LA BATHO, EXTENSION 44, DISTENENG, LUTHULI PARK, EXTENSION 29, LESEDI PARK, R521, POLOKWANE CITY, VERMUKULIET STREET, LADANNA, WITKLIP STREET, SCHOEMAN STREET, POLOKWANE

RING ROUTE, BODENSTEIN STREET, CHURCH STREET, POLOKWANE PICK 'N PAY TAXI RANK.

ROUTE 1.1.

FROM THE INDIAN SHOPPING COMPLEX TAXI RANK, POLOKWANE TO POLOKWANE INTERNATIONAL AIRPORT, SOUTH AFRICAN BREWERY VIA EXCELSIOR STREET, MARKET STREET, LANDDORS MAREE STREET, VELDSPRAAT STREET, OUTSPAN STREET, DE VILLIERS,LANE, DE WET DRIVE, GENERAL DE LA REY, GENERAL VILJOEN, POTGIETER STREET, DIAZ STREET,MAGAZYN STREET, PIETERSBURG STREET,VANDER STEL STREET, HOSPITAL STREET.

ROUTE 1.2

FROM SESHEGO PLAZA SHOPPING COMPLEX TAXI RANK, DISTRICT CAPRICORN TO MMOTONG WA PEREKISI VILLAGE AT NKOTSANA SHOPPING COMPLEX TAXI RANK VIA NEW ERA ROAD.

RETURN JOURNEY: VIA THE SAME ROUTE IN REVERSE.

SUBJECT TO THE FOLLOWING CONDITIONS: PASSENGERS MAY BE LOADED AND OFFLOADED ALONG THE ENTIRE ROUTE.

1) AOLPLOLB96514 2) MASHUDU JAMES MBAVE	3) P.O. BOX 1138, MUSINA, VHEMBE, 0900
5012255909087	BEITBRIGDE TAXI ASSOCIATION
 LLPLOLB26045 Amendment of Route 6) 	5) 1 x 15 (Seating) Gazette Number: GL33 (22 Mar 2013)

7.1.) Proposed List of Routes

7.1.1.) Minibus taxi-type service

7.1.1.1. Messina (Messina) (Origin), beitbridge (Messina) (Destination) - brclp03(52085653A4KS00040052)ROUTE THREE

FORWARD JOURNEY

LOADING AT MUSINA TAXI RANK TO BEITBRIDGE TAXI RANK, USIN N1 AND PROCEED TO BEITBRIDGE TAXI RANK.

RETURN JOURNEY

LOADING AT BEITBRIDGE TAXI RANK TO MUSINA TAXI RANK USING THE FOLLOWING ROUTES: JOIN N1 AND PROCEED STRAIGHT TO MUSINA TAXI RANK.

7.1.1.2. beitbridge (Messina) (Origin), sibasa (Thohayandou) (Destination) - brclp04(53A4KS5209VL10040053)ROUTE FOUR

FORWARD JOUNEY

LOADING AT BEITBRIDGE TAXI RANK TO SIBASA TAXI RANK, USING N1 ROAD PASSING MUSINA TOWN, MOPANI, WILLIESPOORT, TURN LEFT INTO THOHOYANDOU ROAD, THEN TURN INTO TSHIKUWI 724 MS, MPHEPU LOCATION 202 DZANANI, MPHEPU, LUVALANI, 717 MS, TSHIROLE 204, TSHITUNI, MAPILA 209, MPHEPU CHIEFS KRAAL, TSHAVHALOVHEDZI, SENDEZA 200, SILOAM HOSPITAL, TSHIKWAMBANE, TONONDO, VONDE, KHALAVH MADALA, THAHEVONDO FORESTRY, G.G. THOHOYANDOU, VHUTANDABOS, TSHIVHASE LOCATION 213, PHIPHIDI TSHIVHASE LOCATION 213 THOHOYANDOU 213, NGWENANI THEMELI TSHIVHASE LOCATION 213, NGOVHELA TSHIHASE LOCATION 213 THOHOYANDOU, SIBASA MPHAPHULI 278 THOHOYANDOU, ENTER SIBASA TAXI RANK.

RETURN JOURNEY

LOADING AT SIBASA TAXI RANK TO BEITBRIDGE TAXI RANK, USING N1 ROAD PASSING MPHAPHUDI 278, TSHIVHASE 213, NGOVELA, NGOWENANI, PHIPHILI, VHUTHANDABOS, THATHEVONO FORESTRY, KHALAVHA MANDALA 197, VONDWE, TSHIKOMBANE, SILOAM HOSPITAL, SENDEZA, TSHAVHALUVHEZE, MPHEPHU CHIEFS KRAAL, HA RABALI, MAPILA, TSHITUNI, THIROLE, LUVALANI, TSHIKUVHI, TURN RIGHT INTO N1, WILLIESPOORT, MOPANI MUSINA THEN PROCEED TO BEITBRIDGE TAXI RANK.

7.1.1.3. Beitbridge (Messina) (Origin), PARK CITY MAIN TAXI RANK (Johannesburg) (Destination) -BRCL004(520AEY1000Z710193056)ROUTE ONE

FORWARD JOURNEY

LOADING AT BEITBRIDGE TAXI RANK TO PARK CITY TAXI RANK, USING THE FOLLOWING ROUTES: USING N1 ROAD, ENTER MUSINA TAXI RANK LOADING, PROCEED TO MAKHADO, POLOKWANE, MOKOPANE,

MOOKGOPONG, JOIN N1 OR PROCEED VIA MODIMOLLE, BELA-BELA, PROCEED TO PRETORIA BOSMAN TAXI RANK (DROP-OFF), PROCEED JOIN BEN SCHOEMAN HIGHWAY, M1 SOUTH, TURN LEFT INTO SMITH STREET, TURN RIGHT TO HARRISON STREET, TURN LEFT TO DE VILLIERS STREET, TURN LEFT INTO WANDERERS STREET AND ENTER INTO PARK CITY TAXI RANK OFF-LOADING AND LOADING

ALTERNATIVE

FROM POLOKWANE PROCEED TO N1 PRETORIA INTO BOSMAN TAXI RANK(DROP-OFF) PROCEED JOIN BEN SCHOEMAN HIGHWAY, JOIN M1 SOUTH, TURN LEFT INTO SMITH STREET,TURN RIGHT TO HARRISON STREET,TURN LEFT TO DE VILLIERS STREET, TURN LEFT INTO WANDERERS STREET AND ENTER INTO PARK CITY TAXI RANK OFF-LOADING AND LOADING.

RETURN JOURNEY VIA THE SAME ROUTE IN REVERSE

SUBJECT TO THE CONDITION THAT NO LOADING AND OFF-LOADING ALONG THE WAY FROM MUSINA TO PARK CITY AND PARK CITY TO MUSINA TAXI RANK, ONLY DROP OFF AT BOSMAN TAXI RANK ON THE FORWARD JOUREY.

7.2.) Current List of Routes

- 7.2.1.) Minibus taxi-type service
- 7.2.1.1. beitbridge (Messina) (Origin), sibasa (Thohayandou) (Destination) brclp04(53A4KS5209VL10040053)ROUTE FOUR

FORWARD JOUNEY

LOADING AT BEITBRIDGE TAXI RANK TO SIBASA TAXI RANK, USING N1 ROAD PASSING MUSINA TOWN, MOPANI, WILLIESPOORT, TURN LEFT INTO THOHOYANDOU ROAD, THEN TURN INTO TSHIKUWI 724 MS, MPHEPU LOCATION 202 DZANANI, MPHEPU, LUVALANI, 717 MS, TSHIROLE 204, TSHITUNI, MAPILA 209, MPHEPU CHIEFS KRAAL, TSHAVHALOVHEDZI, SENDEZA 200, SILOAM HOSPITAL, TSHIKWAMBANE, TONONDO, VONDE, KHALAVH MADALA, THAHEVONDO FORESTRY, G.G. THOHOYANDOU, VHUTANDABOS, TSHIVHASE LOCATION 213, PHIPHIDI TSHIVHASE LOCATION 213 THOHOYANDOU 213, NGWENANI THEMELI TSHIVHASE LOCATION 213, NGOVHELA TSHIHASE LOCATION 213 THOHOYANDOU, SIBASA MPHAPHULI 278 THOHOYANDOU, ENTER SIBASA TAXI RANK.

RETURN JOURNEY

LOADING AT SIBASA TAXI RANK TO BEITBRIDGE TAXI RANK, USING N1 ROAD PASSING MPHAPHUDI 278, TSHIVHASE 213, NGOVELA, NGOWENANI, PHIPHILI, VHUTHANDABOS, THATHEVONO FORESTRY, KHALAVHA MANDALA 197, VONDWE, TSHIKOMBANE, SILOAM HOSPITAL, SENDEZA, TSHAVHALUVHEZE, MPHEPHU CHIEFS KRAAL, HA RABALI, MAPILA, TSHITUNI, THIROLE, LUVALANI, TSHIKUVHI, TURN RIGHT INTO N1, WILLIESPOORT, MOPANI MUSINA THEN PROCEED TO BEITBRIDGE TAXI RANK.

7.2.1.2. Messina (Messina) (Origin), beitbridge (Messina) (Destination) - brclp03(52085653A4KS00040052)ROUTE THREE

FORWARD JOURNEY

LOADING AT MUSINA TAXI RANK TO BEITBRIDGE TAXI RANK, USIN N1 AND PROCEED TO BEITBRIDGE TAXI RANK.

RETURN JOURNEY

LOADING AT BEITBRIDGE TAXI RANK TO MUSINA TAXI RANK USING THE FOLLOWING ROUTES: JOIN N1 AND PROCEED STRAIGHT TO MUSINA TAXI RANK.

7.2.1.3. Beitbridge (Messina) (Origin), Noord Street Taxi Rank(Joubertpark) (Destination) brclp01(520AEY1000RM10044723)ROUTE ONE

FORWARD JOURNEY

LOADING AT BEITBRIDGE TAXI RANK TO NOORD STREET TAXI RANK, USING THE FOLLOWING ROUTES: ENTER INTO N1 ROAD, PASSING MUSINA, MAKHADO, POLOKWANE, MOKOPANE, MOOKGOPONG, THEN TURN INTO SCHOEMAN HIGHWAY, M1 SOUTH, DE VILLIERSGRAAF, TURN LEFT INTO SMITH STREET, TURN RIGHT INTO CLAIM, TURN LEFT AND ENTER NOORD STREET TAXI RANK.

RETURN JOURNEY

LOADING AT NOORD STREET TAXI RANK TO BEITBRIDGE TAXI RANK, USING THE FOLLOWING ROUTES: TURN LEFT INTO CLAIM, THEN RIGHT INTO SMITH STREET THEN JOIN M1 NORTH THEN ENTER BEN SCHOEMAN

HIGHWAY, PASS MOOKGOPHONG, MOKOPANE, POLOKWANE, MAKHADO, MUSINA, THEN PROCEED TO BEITBRIDGE TAXI RANK.

3) POX 401 NZHELELE VHEMPE 0003 PETERDICOE

I) AUL	FLUEB9031	5404125411081	TAXI ASSOCIA	ATION
4) LLPL	_OLB22110	Amendment of Route	5) 1 x 14 (Seating)
6)			Gazette Number:	GL33 (22 Mar 2013)
7.1.) Pr	roposed List (of Routes		
7.1.1.)	Minibus taxi-	type service		
7.1.1.1.		ardt (Louis Trichardt) (Origin), PARK CIT (5208101000Z710193059)ROUTE TWO	•	ohannesburg) (Destination) -
	FORWARD	JOURNEY		
	INTO N1 R RANK(DRC RIGHT INT	DAD, VIA MATTOCKS, POLOKWANE, F	ROCEED AND JOIN N HIGHWAY, M1 SOUTH	SING THE FOLLOWING ROUTES: ENTER 11, PROCEED TO PRETORIA BOSMAN TAXI ,TURN LEFT INTO SMITH STREET, TURN EET, TURN LEFT INTO WANDERERS
	ALTERNAT	IVE		

FROM POLOKWANE PROCEED TO N1, PROCEED, OFF RAMP INTO R101 TO MOKOPANE, MOOKGOPONG, PROCEED JOIN N1 OR PROCEED VIA MODIMOLLE, BELA-BELA PRETORIA INTO BOSMAN TAXI RANK(DROP-OFF)PROCEED TO JOIN BEN SCHOEMAN HIGHWAY, M1 SOUTH, TURN LEFT INTO SMITH STREET, TURN RIGHT TO HARRISON STREET, TURN LEFT TO DE VILLIERS STREET, TURN LEFT INTO WANDERERS STREET AND ENTER INTO PARK CITY TAXI RANK OFF-LOADING AND LOADING.

RETURN JOURNEY VIA THE SAME ROUTE IN REVERSE

1) AOLDI OL BOGETE 2) VIIONANI SAMSON DODODO

SUBJECT TO THE CONDITION THAT NO LOADING AND OFF-LOADING ALONG THE WAY ON THE FORWARD AND RETURN JOURNEY

7.1.1.2. Beitbridge (Messina) (Origin), PARK CITY MAIN TAXI RANK (Johannesburg) (Destination) -BRCL004(520AEY1000Z710193056)ROUTE ONE

FORWARD JOURNEY

LOADING AT BEITBRIDGE TAXI RANK TO PARK CITY TAXI RANK, USING THE FOLLOWING ROUTES: USING N1 ROAD,ENTER MUSINA TAXI RANK LOADING,PROCEED TO MAKHADO, POLOKWANE, MOKOPANE, MOOKGOPONG,JOIN N1 OR PROCEED VIA MODIMOLLE, BELA-BELA, PROCEED TO PRETORIA BOSMAN TAXI RANK (DROP-OFF), PROCEED JOIN BEN SCHOEMAN HIGHWAY, M1 SOUTH, TURN LEFT INTO SMITH STREET,TURN RIGHT TO HARRISON STREET,TURN LEFT TO DE VILLIERS STREET, TURN LEFT INTO WANDERERS STREET AND ENTER INTO PARK CITY TAXI RANK OFF-LOADING AND LOADING

ALTERNATIVE

FROM POLOKWANE PROCEED TO N1 PRETORIA INTO BOSMAN TAXI RANK(DROP-OFF) PROCEED JOIN BEN SCHOEMAN HIGHWAY, JOIN M1 SOUTH, TURN LEFT INTO SMITH STREET,TURN RIGHT TO HARRISON STREET,TURN LEFT TO DE VILLIERS STREET, TURN LEFT INTO WANDERERS STREET AND ENTER INTO PARK CITY TAXI RANK OFF-LOADING AND LOADING.

RETURN JOURNEY VIA THE SAME ROUTE IN REVERSE

SUBJECT TO THE CONDITION THAT NO LOADING AND OFF-LOADING ALONG THE WAY FROM MUSINA TO PARK CITY AND PARK CITY TO MUSINA TAXI RANK, ONLY DROP OFF AT BOSMAN TAXI RANK ON THE FORWARD JOUREY.

- 7.2.) Current List of Routes
- 7.2.1.) Minibus taxi-type service
- 7.2.1.1. Beitbridge (Messina) (Origin), Noord Street Taxi Rank(Joubertpark) (Destination) brclp01(520AEY1000RM10044723)ROUTE ONE

FORWARD JOURNEY

LOADING AT BEITBRIDGE TAXI RANK TO NOORD STREET TAXI RANK, USING THE FOLLOWING ROUTES: ENTER INTO N1 ROAD, PASSING MUSINA, MAKHADO, POLOKWANE, MOKOPANE, MOOKGOPONG, THEN TURN INTO SCHOEMAN HIGHWAY, M1 SOUTH, DE VILLIERSGRAAF, TURN LEFT INTO SMITH STREET, TURN RIGHT INTO CLAIM, TURN LEFT AND ENTER NOORD STREET TAXI RANK.

RETURN JOURNEY

LOADING AT NOORD STREET TAXI RANK TO BEITBRIDGE TAXI RANK, USING THE FOLLOWING ROUTES: TURN LEFT INTO CLAIM, THEN RIGHT INTO SMITH STREET THEN JOIN M1 NORTH THEN ENTER BEN SCHOEMAN HIGHWAY, PASS MOOKGOPHONG, MOKOPANE, POLOKWANE, MAKHADO, MUSINA, THEN PROCEED TO BEITBRIDGE TAXI RANK.

7.2.1.2. Louis Trichardt (Origin), Noord Street Taxi Rank(Joubertpark) (Destination) - brclp02(5100C31000RM10040051)ROUTE TWO

FORWARD JOURNEY

LOADING AT ELTIVILLAS TAXI RANK TO NOORD STREET TAXI RANK, USING THE FOLLOWING ROUTES: ENTER INTO N1 ROAD, PASSING MUSINA, MAKHADO, POLOKWANE, MOKOPANE, MOOKGOPONG, THEN TURN INTO BEN SCHOEMAN HIGHWAY, M1 SOUTH, DE VILLIERSGRAAF, TURN LEFT INTO SMITH STREET, TURN RIGHT INTO CLAIM, TURN LEFT AND ENTER NOORD STREET TAXI RANK.

RETURN JOURNEY

LOADING AT NOORD STREET TAXI RANK TO BEITBRIDGE TAXI RANK, USING THE FOLLOWING ROUTES: TURN LEFT INTO CLAIM, THEN RIGHT INTO SMITH STREET THEN JOIN M1 NORTH THEN ENTER BEN SCHOEMAN HIGHWAY, P;ASS MOOKGOPHONG, MOKOPANE, POLOKWANE, MAKHADO, MUSINA THEN PROCEED TO ELTIVILLAS TAXI RANK.

1) AOLPLOLB96516 2) VHONANI SAMSON DOBORO	3) BOX 401, NZHELELE, VHEMBE, 0993 BEITBRIGDE
5404125411081	TAXI ASSOCIATION
 4) LLPLOLB22109 Amendment of Route 6) 	5) 1 x 14 (Seating) Gazette Number: GL33 (22 Mar 2013)

7.1.) Proposed List of Routes

7.1.1.) Minibus taxi-type service

7.1.1.1. Louis Trichardt (Louis Trichardt) (Origin), PARK CITY MAIN TAXI RANK (Johannesburg) (Destination) -BRCLP090(52081010002710193059)ROUTE TWO

FORWARD JOURNEY

LOADING FROM ELTIVILLAS TAXI RANK TO PARK CITY TAXI RANK, USING THE FOLLOWING ROUTES: ENTER INTO N1 ROAD, VIA MATTOCKS, POLOKWANE, PROCEED AND JOIN N1, PROCEED TO PRETORIA BOSMAN TAXI RANK(DROP-OFF)TURN INTO BEN SCHOEMAN HIGHWAY, M1 SOUTH, TURN LEFT INTO SMITH STREET, TURN RIGHT INTO HARRISON STREET, TURN LEFT INTO DE VILLIERS STREET, TURN LEFT INTO WANDERERS STREET AND ENTER PARK CITY TAXI RANK.

ALTERNATIVE

FROM POLOKWANE PROCEED TO N1, PROCEED, OFF RAMP INTO R101 TO MOKOPANE, MOOKGOPONG, PROCEED JOIN N1 OR PROCEED VIA MODIMOLLE, BELA-BELA PRETORIA INTO BOSMAN TAXI RANK(DROP-OFF)PROCEED TO JOIN BEN SCHOEMAN HIGHWAY, M1 SOUTH, TURN LEFT INTO SMITH STREET, TURN RIGHT TO HARRISON STREET, TURN LEFT TO DE VILLIERS STREET, TURN LEFT INTO WANDERERS STREET AND ENTER INTO PARK CITY TAXI RANK OFF-LOADING AND LOADING.

RETURN JOURNEY VIA THE SAME ROUTE IN REVERSE

SUBJECT TO THE CONDITION THAT NO LOADING AND OFF-LOADING ALONG THE WAY ON THE FORWARD AND RETURN JOURNEY

7.1.1.2. Beitbridge (Messina) (Origin), PARK CITY MAIN TAXI RANK (Johannesburg) (Destination) -BRCL004(520AEY1000Z710193056)ROUTE ONE

FORWARD JOURNEY

LOADING AT BEITBRIDGE TAXI RANK TO PARK CITY TAXI RANK, USING THE FOLLOWING ROUTES: USING N1 ROAD,ENTER MUSINA TAXI RANK LOADING,PROCEED TO MAKHADO, POLOKWANE, MOKOPANE, MOOKGOPONG,JOIN N1 OR PROCEED VIA MODIMOLLE, BELA-BELA, PROCEED TO PRETORIA BOSMAN TAXI RANK (DROP-OFF), PROCEED JOIN BEN SCHOEMAN HIGHWAY, M1 SOUTH, TURN LEFT INTO SMITH STREET,TURN RIGHT TO HARRISON STREET,TURN LEFT TO DE VILLIERS STREET, TURN LEFT INTO WANDERERS STREET AND ENTER INTO PARK CITY TAXI RANK OFF-LOADING AND LOADING

ALTERNATIVE

FROM POLOKWANE PROCEED TO N1 PRETORIA INTO BOSMAN TAXI RANK(DROP-OFF) PROCEED JOIN BEN SCHOEMAN HIGHWAY, JOIN M1 SOUTH, TURN LEFT INTO SMITH STREET,TURN RIGHT TO HARRISON STREET,TURN LEFT TO DE VILLIERS STREET, TURN LEFT INTO WANDERERS STREET AND ENTER INTO PARK CITY TAXI RANK OFF-LOADING AND LOADING.

RETURN JOURNEY VIA THE SAME ROUTE IN REVERSE

SUBJECT TO THE CONDITION THAT NO LOADING AND OFF-LOADING ALONG THE WAY FROM MUSINA TO PARK CITY AND PARK CITY TO MUSINA TAXI RANK, ONLY DROP OFF AT BOSMAN TAXI RANK ON THE FORWARD JOUREY.

7.2.) Current List of Routes

- 7.2.1.) Minibus taxi-type service
- 7.2.1.1. Louis Trichardt (Origin), Noord Street Taxi Rank(Joubertpark) (Destination) brclp02(5100C31000RM10040051)ROUTE TWO

FORWARD JOURNEY

LOADING AT ELTIVILLAS TAXI RANK TO NOORD STREET TAXI RANK, USING THE FOLLOWING ROUTES: ENTER INTO N1 ROAD, PASSING MUSINA, MAKHADO, POLOKWANE, MOKOPANE, MOOKGOPONG, THEN TURN INTO BEN SCHOEMAN HIGHWAY, M1 SOUTH, DE VILLIERSGRAAF, TURN LEFT INTO SMITH STREET, TURN RIGHT INTO CLAIM, TURN LEFT AND ENTER NOORD STREET TAXI RANK.

RETURN JOURNEY

LOADING AT NOORD STREET TAXI RANK TO BEITBRIDGE TAXI RANK, USING THE FOLLOWING ROUTES: TURN LEFT INTO CLAIM, THEN RIGHT INTO SMITH STREET THEN JOIN M1 NORTH THEN ENTER BEN SCHOEMAN HIGHWAY, P;ASS MOOKGOPHONG, MOKOPANE, POLOKWANE, MAKHADO, MUSINA THEN PROCEED TO ELTIVILLAS TAXI RANK.

7.2.1.2. Beitbridge (Messina) (Origin), Noord Street Taxi Rank(Joubertpark) (Destination) brclp01(520AEY1000RM10044723)ROUTE ONE

FORWARD JOURNEY

LOADING AT BEITBRIDGE TAXI RANK TO NOORD STREET TAXI RANK, USING THE FOLLOWING ROUTES: ENTER INTO N1 ROAD, PASSING MUSINA, MAKHADO, POLOKWANE, MOKOPANE, MOOKGOPONG, THEN TURN INTO SCHOEMAN HIGHWAY, M1 SOUTH, DE VILLIERSGRAAF, TURN LEFT INTO SMITH STREET, TURN RIGHT INTO CLAIM, TURN LEFT AND ENTER NOORD STREET TAXI RANK.

RETURN JOURNEY

LOADING AT NOORD STREET TAXI RANK TO BEITBRIDGE TAXI RANK, USING THE FOLLOWING ROUTES: TURN LEFT INTO CLAIM, THEN RIGHT INTO SMITH STREET THEN JOIN M1 NORTH THEN ENTER BEN SCHOEMAN 'HIGHWAY, PASS MOOKGOPHONG, MOKOPANE, POLOKWANE, MAKHADO, MUSINA, THEN PROCEED TO BEITBRIDGE TAXI RANK.

25

- 1) AOLPLOLB96524 2) ISAAC NDANGANENE PHORABATHA 3) BOX 445, MUSINA, VHEMBE, 0900 BEITBRIGDE 5309025298084 TAXI ASSOCIATION 4) LLPLOLB19876 Amendment of Route
- 6)

5) 1 x 22 (Seating) Gazette Number: GL33 (22 Mar 2013)

- 7.1.) Proposed List of Routes
- 7.1.1.) Minibus taxi-type service
- 7.1.1.1. Beitbridge (Messina) (Origin), PARK CITY MAIN TAXI RANK (Johannesburg) (Destination) -BRCL004(520AEY1000Z710193056)ROUTE ONE

FORWARD JOURNEY

LOADING AT BEITBRIDGE TAXI RANK TO PARK CITY TAXI RANK, USING THE FOLLOWING ROUTES: USING N1 ROAD, ENTER MUSINA TAXI RANK LOADING, PROCEED TO MAKHADO, POLOKWANE, MOKOPANE, MOOKGOPONG, JOIN N1 OR PROCEED VIA MODIMOLLE, BELA-BELA, PROCEED TO PRETORIA BOSMAN TAXI RANK (DROP-OFF), PROCEED JOIN BEN SCHOEMAN HIGHWAY, M1 SOUTH, TURN LEFT INTO SMITH STREET TURN RIGHT TO HARRISON STREET TURN LEFT TO DE VILLIERS STREET. TURN LEFT INTO WANDERERS STREET AND ENTER INTO PARK CITY TAXI RANK OFF-LOADING AND LOADING

ALTERNATIVE

FROM POLOKWANE PROCEED TO N1 PRETORIA INTO BOSMAN TAXI RANK(DROP-OFF) PROCEED JOIN BEN SCHOEMAN HIGHWAY, JOIN M1 SOUTH, TURN LEFT INTO SMITH STREET, TURN RIGHT TO HARRISON STREET TURN LEFT TO DE VILLIERS STREET, TURN LEFT INTO WANDERERS STREET AND ENTER INTO PARK CITY TAXI RANK OFF-LOADING AND LOADING.

RETURN JOURNEY VIA THE SAME ROUTE IN REVERSE

SUBJECT TO THE CONDITION THAT NO LOADING AND OFF-LOADING ALONG THE WAY FROM MUSINA TO PARK CITY AND PARK CITY TO MUSINA TAXI RANK, ONLY DROP OFF AT BOSMAN TAXI RANK ON THE FORWARD JOUREY.

7.2.) Current List of Routes

- 7.2.1.) Minibus taxi-type service
- 7.2.1.1. Beitbridge (Messina) (Origin), Noord Street Taxi Rank(Joubertpark) (Destination) brclp01(520AEY1000RM10044723)ROUTE ONE

FORWARD JOURNEY

LOADING AT BEITBRIDGE TAXI RANK TO NOORD STREET TAXI RANK, USING THE FOLLOWING ROUTES: ENTER INTO N1 ROAD, PASSING MUSINA, MAKHADO, POLOKWANE, MOKOPANE, MOOKGOPONG, THEN TURN INTO SCHOEMAN HIGHWAY, M1 SOUTH, DE VILLIERSGRAAF, TURN LEFT INTO SMITH STREET, TURN RIGHT INTO CLAIM, TURN LEFT AND ENTER NOORD STREET TAXI RANK.

RETURN JOURNEY

LOADING AT NOORD STREET TAXI RANK TO BEITBRIDGE TAXI RANK, USING THE FOLLOWING ROUTES: TURN LEFT INTO CLAIM, THEN RIGHT INTO SMITH STREET THEN JOIN M1 NORTH THEN ENTER BEN SCHOEMAN HIGHWAY, PASS MOOKGOPHONG, MOKOPANE, POLOKWANE, MAKHADO, MUSINA, THEN PROCEED TO BEITBRIDGE TAXI RANK.

1) AOLPLOLB96525 2) ISAAC NDANGANENE PHORABATH	A 3) BOX 445, MUSINA, VHEMBE, 0900 BEITBRIGDE
5309025298084	TAXI ASSOCIATION
4) LLPLOLB20860 Amendment of Route	5) 1 x 22 (Seating)
6)	Gazette Number: GL33 (22 Mar 2013)

7.1.) Proposed List of Routes

7.1.1.) Minibus taxi-type service

7.1.1.1. Beitbridge (Messina) (Origin), PARK CITY MAIN TAXI RANK (Johannesburg) (Destination) -BRCL004(520AEY1000Z710193056)ROUTE ONE

FORWARD JOURNEY

LOADING AT BEITBRIDGE TAXI RANK TO PARK CITY TAXI RANK, USING THE FOLLOWING ROUTES: USING N1 ROAD,ENTER MUSINA TAXI RANK LOADING,PROCEED TO MAKHADO, POLOKWANE, MOKOPANE, MOOKGOPONG,JOIN N1 OR PROCEED VIA MODIMOLLE, BELA-BELA, PROCEED TO PRETORIA BOSMAN TAXI RANK (DROP-OFF), PROCEED JOIN BEN SCHOEMAN HIGHWAY, M1 SOUTH, TURN LEFT INTO SMITH STREET,TURN RIGHT TO HARRISON STREET,TURN LEFT TO DE VILLIERS STREET, TURN LEFT INTO WANDERERS STREET AND ENTER INTO PARK CITY TAXI RANK OFF-LOADING AND LOADING

ALTERNATIVE

FROM POLOKWANE PROCEED TO N1 PRETORIA INTO BOSMAN TAXI RANK(DROP-OFF) PROCEED JOIN BEN SCHOEMAN HIGHWAY, JOIN M1 SOUTH, TURN LEFT INTO SMITH STREET,TURN RIGHT TO HARRISON STREET,TURN LEFT TO DE VILLIERS STREET, TURN LEFT INTO WANDERERS STREET AND ENTER INTO PARK CITY TAXI RANK OFF-LOADING AND LOADING.

RETURN JOURNEY VIA THE SAME ROUTE IN REVERSE

SUBJECT TO THE CONDITION THAT NO LOADING AND OFF-LOADING ALONG THE WAY FROM MUSINA TO PARK CITY AND PARK CITY TO MUSINA TAXI RANK, ONLY DROP OFF AT BOSMAN TAXI RANK ON THE FORWARD JOUREY.

7.1.1.2. Louis Trichardt (Louis Trichardt) (Origin), PARK CITY MAIN TAXI RANK (Johannesburg) (Destination) -BRCLP090(52081010002710193059)ROUTE TWO

FORWARD JOURNEY

LOADING FROM ELTIVILLAS TAXI RANK TO PARK CITY TAXI RANK, USING THE FOLLOWING ROUTES: ENTER INTO N1 ROAD, VIA MATTOCKS, POLOKWANE, PROCEED AND JOIN N1, PROCEED TO PRETORIA BOSMAN TAXI RANK(DROP-OFF)TURN INTO BEN SCHOEMAN HIGHWAY, M1 SOUTH, TURN LEFT INTO SMITH STREET, TURN RIGHT INTO HARRISON STREET, TURN LEFT INTO DE VILLIERS STREET, TURN LEFT INTO WANDERERS STREET AND ENTER PARK CITY TAXI RANK.

ALTERNATIVE

FROM POLOKWANE PROCEED TO N1, PROCEED, OFF RAMP INTO R101 TO MOKOPANE, MOOKGOPONG, PROCEED JOIN N1 OR PROCEED VIA MODIMOLLE, BELA-BELA PRETORIA INTO BOSMAN TAXI RANK(DROP-OFF)PROCEED TO JOIN BEN SCHOEMAN HIGHWAY, M1 SOUTH, TURN LEFT INTO SMITH STREET, TURN RIGHT TO HARRISON STREET, TURN LEFT TO DE VILLIERS STREET, TURN LEFT INTO WANDERERS STREET AND ENTER INTO PARK CITY TAXI RANK OFF-LOADING AND LOADING.

RETURN JOURNEY VIA THE SAME ROUTE IN REVERSE

SUBJECT TO THE CONDITION THAT NO LOADING AND OFF-LOADING ALONG THE WAY ON THE FORWARD AND RETURN JOURNEY

7.2.) Current List of Routes

- 7.2.1.) Minibus taxi-type service
- 7.2.1.1. Beitbridge (Messina) (Origin), Noord Street Taxi Rank(Joubertpark) (Destination) brclp01(520AEY1000RM10044723)ROUTE ONE

FORWARD JOURNEY

LOADING AT BEITBRIDGE TAXI RANK TO NOORD STREET TAXI RANK, USING THE FOLLOWING ROUTES: ENTER INTO N1 ROAD, PASSING MUSINA, MAKHADO, POLOKWANE, MOKOPANE, MOOKGOPONG, THEN TURN INTO SCHOEMAN HIGHWAY, M1 SOUTH, DE VILLIERSGRAAF, TURN LEFT INTO SMITH STREET, TURN RIGHT INTO CLAIM, TURN LEFT AND ENTER NOORD STREET TAXI RANK.

RETURN JOURNEY

LOADING AT NOORD STREET TAXI RANK TO BEITBRIDGE TAXI RANK, USING THE FOLLOWING ROUTES: TURN LEFT INTO CLAIM, THEN RIGHT INTO SMITH STREET THEN JOIN M1 NORTH THEN ENTER BEN SCHOEMAN

HIGHWAY, PASS MOOKGOPHONG, MOKOPANE, POLOKWANE, MAKHADO, MUSINA, THEN PROCEED TO BEITBRIDGE TAXI RANK.

7.2.1.2. Louis Trichardt (Origin), Noord Street Taxi Rank(Joubertpark) (Destination) - brclp02(5100C31000RM10040051)ROUTE TWO

FORWARD JOURNEY

LOADING AT ELTIVILLAS TAXI RANK TO NOORD STREET TAXI RANK, USING THE FOLLOWING ROUTES: ENTER INTO N1 ROAD, PASSING MUSINA, MAKHADO, POLOKWANE, MOKOPANE, MOOKGOPONG, THEN TURN INTO BEN SCHOEMAN HIGHWAY, M1 SOUTH, DE VILLIERSGRAAF, TURN LEFT INTO SMITH STREET, TURN RIGHT INTO CLAIM, TURN LEFT AND ENTER NOORD STREET TAXI RANK.

RETURN JOURNEY

LOADING AT NOORD STREET TAXI RANK TO BEITBRIDGE TAXI RANK, USING THE FOLLOWING ROUTES: TURN LEFT INTO CLAIM, THEN RIGHT INTO SMITH STREET THEN JOIN M1 NORTH THEN ENTER BEN SCHOEMAN HIGHWAY, P;ASS MOOKGOPHONG, MOKOPANE, POLOKWANE, MAKHADO, MUSINA THEN PROCEED TO ELTIVILLAS TAXI RANK.

1) AOLPLOLB96528 2) THIZWILONDI DAVID MANDIWANA	3) BOX 447, MUSINA, VHEMBE, 0900 BEITBRIGDE
5105065493084	TAXI ASSOCIATION
 LLPLOLB22830 Amendment of Route 6) 	5) 1 x 15 (Seating) Gazette Number: GL33 (22 Mar 2013)

7.1.) Proposed List of Routes

7.1.1.) Minibus taxi-type service

7.1.1.1. beitbridge (Messina) (Origin), sibasa (Thohayandou) (Destination) - brclp04(53A4KS5209VL10040053)ROUTE FOUR

FORWARD JOUNEY

LOADING AT BEITBRIDGE TAXI RANK TO SIBASA TAXI RANK, USING N1 ROAD PASSING MUSINA TOWN, MOPANI, WILLIESPOORT, TURN LEFT INTO THOHOYANDOU ROAD, THEN TURN INTO TSHIKUWI 724 MS, MPHEPU LOCATION 202 DZANANI, MPHEPU, LUVALANI, 717 MS, TSHIROLE 204, TSHITUNI, MAPILA 209, MPHEPU CHIEFS KRAAL, TSHAVHALOVHEDZI, SENDEZA 200, SILOAM HOSPITAL, TSHIKWAMBANE, TONONDO, VONDE, KHALAVH MADALA, THAHEVONDO FORESTRY, G.G. THOHOYANDOU, VHUTANDABOS, TSHIVHASE LOCATION 213, PHIPHIDI TSHIVHASE LOCATION 213 THOHOYANDOU 213, NGWENANI THEMELI TSHIVHASE LOCATION 213, NGOVHELA TSHIHASE LOCATION 213 THOHOYANDOU, SIBASA MPHAPHULI 278 THOHOYANDOU, ENTER SIBASA TAXI RANK.

RETURN JOURNEY

LOADING AT SIBASA TAXI RANK TO BEITBRIDGE TAXI RANK, USING N1 ROAD PASSING MPHAPHUDI 278, TSHIVHASE 213, NGOVELA, NGOWENANI, PHIPHILI, VHUTHANDABOS, THATHEVONO FORESTRY, KHALAVHA MANDALA 197, VONDWE, TSHIKOMBANE, SILOAM HOSPITAL, SENDEZA, TSHAVHALUVHEZE, MPHEPHU CHIEFS KRAAL, HA RABALI, MAPILA, TSHITUNI, THIROLE, LUVALANI, TSHIKUVHI, TURN RIGHT INTO N1, WILLIESPOORT, MOPANI MUSINA THEN PROCEED TO BEITBRIDGE TAXI RANK.

7.1.1.2. Louis Trichardt (Louis Trichardt) (Origin), PARK CITY MAIN TAXI RANK (Johannesburg) (Destination) -BRCLP090(52081O1000Z710193059)ROUTE TWO

FORWARD JOURNEY

LOADING FROM ELTIVILLAS TAXI RANK TO PARK CITY TAXI RANK, USING THE FOLLOWING ROUTES: ENTER INTO N1 ROAD, VIA MATTOCKS, POLOKWANE, PROCEED AND JOIN N1, PROCEED TO PRETORIA BOSMAN TAXI RANK(DROP-OFF)TURN INTO BEN SCHOEMAN HIGHWAY, M1 SOUTH, TURN LEFT INTO SMITH STREET, TURN RIGHT INTO HARRISON STREET, TURN LEFT INTO DE VILLIERS STREET, TURN LEFT INTO WANDERERS STREET AND ENTER PARK CITY TAXI RANK.

ALTERNATIVE

FROM POLOKWANE PROCEED TO N1, PROCEED, OFF RAMP INTO R101 TO MOKOPANE, MOOKGOPONG, PROCEED JOIN N1 OR PROCEED VIA MODIMOLLE, BELA-BELA PRETORIA INTO BOSMAN TAXI RANK(DROP-OFF) PROCEED TO JOIN BEN SCHOEMAN HIGHWAY, M1 SOUTH, TURN LEFT INTO SMITH STREET, TURN RIGHT TO HARRISON STREET, TURN LEFT TO DE VILLIERS STREET, TURN LEFT INTO WANDERERS STREET AND ENTER INTO PARK CITY TAXI RANK OFF-LOADING AND LOADING. RETURN JOURNEY VIA THE SAME ROUTE IN REVERSE

SUBJECT TO THE CONDITION THAT NO LOADING AND OFF-LOADING ALONG THE WAY ON THE FORWARD AND RETURN JOURNEY

7.1.1.3. Beitbridge (Messina) (Origin), PARK CITY MAIN TAXI RANK (Johannesburg) (Destination) -BRCL004(520AEY1000Z710193056)ROUTE ONE

FORWARD JOURNEY

LOADING AT BEITBRIDGE TAXI RANK TO PARK CITY TAXI RANK, USING THE FOLLOWING ROUTES: USING N1 ROAD,ENTER MUSINA TAXI RANK LOADING,PROCEED TO MAKHADO, POLOKWANE, MOKOPANE, MOOKGOPONG,JOIN N1 OR PROCEED VIA MODIMOLLE, BELA-BELA, PROCEED TO PRETORIA BOSMAN TAXI RANK (DROP-OFF), PROCEED JOIN BEN SCHOEMAN HIGHWAY, M1 SOUTH, TURN LEFT INTO SMITH STREET,TURN RIGHT TO HARRISON STREET,TURN LEFT TO DE VILLIERS STREET, TURN LEFT INTO WANDERERS STREET AND ENTER INTO PARK CITY TAXI RANK OFF-LOADING AND LOADING

ALTERNATIVE

FROM POLOKWANE PROCEED TO N1 PRETORIA INTO BOSMAN TAXI RANK(DROP-OFF) PROCEED JOIN BEN SCHOEMAN HIGHWAY, JOIN M1 SOUTH, TURN LEFT INTO SMITH STREET,TURN RIGHT TO HARRISON STREET,TURN LEFT TO DE VILLIERS STREET, TURN LEFT INTO WANDERERS STREET AND ENTER INTO PARK CITY TAXI RANK OFF-LOADING AND LOADING.

RETURN JOURNEY VIA THE SAME ROUTE IN REVERSE

SUBJECT TO THE CONDITION THAT NO LOADING AND OFF-LOADING ALONG THE WAY FROM MUSINA TO PARK CITY AND PARK CITY TO MUSINA TAXI RANK, ONLY DROP OFF AT BOSMAN TAXI RANK ON THE FORWARD JOUREY.

7.1.1.4. Messina (Messina) (Origin), beitbridge (Messina) (Destination) - brclp03(52085653A4KS00040052)ROUTE THREE

FORWARD JOURNEY

LOADING AT MUSINA TAXI RANK TO BEITBRIDGE TAXI RANK, USIN N1 AND PROCEED TO BEITBRIDGE TAXI RANK.

RETURN JOURNEY

LOADING AT BEITBRIDGE TAXI RANK TO MUSINA TAXI RANK USING THE FOLLOWING ROUTES: JOIN N1 AND PROCEED STRAIGHT TO MUSINA TAXI RANK.

7.2.) Current List of Routes

- 7.2.1.) Minibus taxi-type service
- 7.2.1.1. Messina (Messina) (Origin), beitbridge (Messina) (Destination) brclp03(52085653A4KS00040052)ROUTE THREE

FORWARD JOURNEY

LOADING AT MUSINA TAXI RANK TO BEITBRIDGE TAXI RANK, USIN N1 AND PROCEED TO BEITBRIDGE TAXI RANK.

RETURN JOURNEY

LOADING AT BEITBRIDGE TAXI RANK TO MUSINA TAXI RANK USING THE FOLLOWING ROUTES: JOIN N1 AND PROCEED STRAIGHT TO MUSINA TAXI RANK.

7.2.1.2. beitbridge (Messina) (Origin), sibasa (Thohayandou) (Destination) - brclp04(53A4KS5209VL10040053)ROUTE FOUR

FORWARD JOUNEY

LOADING AT BEITBRIDGE TAXI RANK TO SIBASA TAXI RANK, USING N1 ROAD PASSING MUSINA TOWN,

MOPANI, WILLIESPOORT, TURN LEFT INTO THOHOYANDOU ROAD, THEN TURN INTO TSHIKUWI 724 MS, MPHEPU LOCATION 202 DZANANI, MPHEPU, LUVALANI, 717 MS, TSHIROLE 204, TSHITUNI, MAPILA 209, MPHEPU CHIEFS KRAAL, TSHAVHALOVHEDZI, SENDEZA 200, SILOAM HOSPITAL, TSHIKWAMBANE, TONONDO, VONDE, KHALAVH MADALA, THAHEVONDO FORESTRY, G.G. THOHOYANDOU, VHUTANDABOS, TSHIVHASE LOCATION 213, PHIPHIDI TSHIVHASE LOCATION 213 THOHOYANDOU 213, NGWENANI THEMELI TSHIVHASE LOCATION 213, NGOVHELA TSHIHASE LOCATION 213 THOHOYANDOU, SIBASA MPHAPHULI 278 THOHOYANDOU, ENTER SIBASA TAXI RANK.

RETURN JOURNEY

LOADING AT SIBASA TAXI RANK.TO BEITBRIDGE TAXI RANK, USING N1 ROAD PASSING MPHAPHUDI 278, TSHIVHASE 213, NGOVELA, NGOWENANI, PHIPHILI, VHUTHANDABOS, THATHEVONO FORESTRY, KHALAVHA MANDALA 197, VONDWE, TSHIKOMBANE, SILOAM HOSPITAL, SENDEZA, TSHAVHALUVHEZE, MPHEPHU CHIEFS KRAAL, HA RABALI, MAPILA, TSHITUNI, THIROLE, LUVALANI, TSHIKUVHI, TURN RIGHT INTO N1, WILLIESPOORT, MOPANI MUSINA THEN PROCEED TO BEITBRIDGE TAXI RANK.

7.2.1.3. Louis Trichardt (Origin), Noord Street Taxi Rank(Joubertpark) (Destination) - brclp02(5100C31000RM10040051)ROUTE TWO

FORWARD JOURNEY

LOADING AT ELTIVILLAS TAXI RANK TO NOORD STREET TAXI RANK, USING THE FOLLOWING ROUTES: ENTER INTO N1 ROAD, PASSING MUSINA, MAKHADO, POLOKWANE, MOKOPANE, MOOKGOPONG, THEN TURN INTO BEN SCHOEMAN HIGHWAY, M1 SOUTH, DE VILLIERSGRAAF, TURN LEFT INTO SMITH STREET, TURN RIGHT INTO CLAIM, TURN LEFT AND ENTER NOORD STREET TAXI RANK.

RETURN JOURNEY

LOADING AT NOORD STREET TAXI RANK TO BEITBRIDGE TAXI RANK, USING THE FOLLOWING ROUTES: TURN LEFT INTO CLAIM, THEN RIGHT INTO SMITH STREET THEN JOIN M1 NORTH THEN ENTER BEN SCHOEMAN HIGHWAY, P;ASS MOOKGOPHONG, MOKOPANE, POLOKWANE, MAKHADO, MUSINA THEN PROCEED TO ELTIVILLAS TAXI RANK.

7.2.1.4. Beitbridge (Messina) (Origin), Noord Street Taxi Rank(Joubertpark) (Destination) brclp01(520AEY1000RM10044723)ROUTE ONE

FORWARD JOURNEY

LOADING AT BEITBRIDGE TAXI RANK TO NOORD STREET TAXI RANK, USING THE FOLLOWING ROUTES: ENTER INTO N1 ROAD, PASSING MUSINA, MAKHADO, POLOKWANE, MOKOPANE, MOOKGOPONG, THEN TURN INTO SCHOEMAN HIGHWAY, M1 SOUTH, DE VILLIERSGRAAF, TURN LEFT INTO SMITH STREET, TURN RIGHT INTO CLAIM, TURN LEFT AND ENTER NOORD STREET TAXI RANK.

RETURN JOURNEY

LOADING AT NOORD STREET TAXI RANK TO BEITBRIDGE TAXI RANK, USING THE FOLLOWING ROUTES: TURN LEFT INTO CLAIM, THEN RIGHT INTO SMITH STREET THEN JOIN M1 NORTH THEN ENTER BEN SCHOEMAN HIGHWAY, PASS MOOKGOPHONG, MOKOPANE, POLOKWANE, MAKHADO, MUSINA, THEN PROCEED TO BEITBRIDGE TAXI RANK.

1) AOLPLOLB96530 2) THIZWILONDI DAVID MANDIWANA	3) BOX 447, MUSINA, VHEMBE, 0900 BEITBRIGDE
5105065493084	TAXI ASSOCIATION
4) LLPLOLB24156 Amendment of Route6)	5) 1 x 15 (Seating) Gazette Number: GL33 (22 Mar 2013)

7.1.) Proposed List of Routes

- 7.1.1.) Minibus taxi-type service
- 7.1.1.1. Louis Trichardt (Louis Trichardt) (Origin), PARK CITY MAIN TAXI RANK (Johannesburg) (Destination) -BRCLP090(5208101000Z710193059)ROUTE TWO

FORWARD JOURNEY

LOADING FROM ELTIVILLAS TAXI RANK TO PARK CITY TAXI RANK, USING THE FOLLOWING ROUTES: ENTER INTO N1 ROAD, VIA MATTOCKS, POLOKWANE, PROCEED AND JOIN N1, PROCEED TO PRETORIA BOSMAN TAXI RANK(DROP-OFF)TURN INTO BEN SCHOEMAN HIGHWAY, M1 SOUTH,TURN LEFT INTO SMITH STREET, TURN RIGHT INTO HARRISON STREET, TURN LEFT INTO DE VILLIERS STREET, TURN LEFT INTO WANDERERS STREET AND ENTER PARK CITY TAXI RANK. ALTERNATIVE

FROM POLOKWANE PROCEED TO N1, PROCEED, OFF RAMP INTO R101 TO MOKOPANE, MOOKGOPONG, PROCEED JOIN N1 OR PROCEED VIA MODIMOLLE, BELA-BELA PRETORIA INTO BOSMAN TAXI RANK(DROP-OFF)PROCEED TO JOIN BEN SCHOEMAN HIGHWAY, M1 SOUTH, TURN LEFT INTO SMITH STREET, TURN RIGHT TO HARRISON STREET, TURN LEFT TO DE VILLIERS STREET, TURN LEFT INTO WANDERERS STREET AND ENTER INTO PARK CITY TAXI RANK OFF-LOADING AND LOADING.

RETURN JOURNEY VIA THE SAME ROUTE IN REVERSE

SUBJECT TO THE CONDITION THAT NO LOADING AND OFF-LOADING ALONG THE WAY ON THE FORWARD AND RETURN JOURNEY

7.1.1.2. Messina (Messina) (Origin), beitbridge (Messina) (Destination) - brclp03(52085653A4KS00040052)ROUTE THREE

FORWARD JOURNEY

LOADING AT MUSINA TAXI RANK TO BEITBRIDGE TAXI RANK, USIN N1 AND PROCEED TO BEITBRIDGE TAXI RANK.

RETURN JOURNEY

LOADING AT BEITBRIDGE TAXI RANK TO MUSINA TAXI RANK USING THE FOLLOWING ROUTES: JOIN N1 AND PROCEED STRAIGHT TO MUSINA TAXI RANK.

7.1.1.3. beitbridge (Messina) (Origin), sibasa (Thohayandou) (Destination) - brclp04(53A4KS5209VL10040053)ROUTE FOUR

FORWARD JOUNEY

LOADING AT BEITBRIDGE TAXI RANK TO SIBASA TAXI RANK, USING N1 ROAD PASSING MUSINA TOWN, MOPANI, WILLIESPOORT, TURN LEFT INTO THOHOYANDOU ROAD, THEN TURN INTO TSHIKUWI 724 MS, MPHEPU LOCATION 202 DZANANI, MPHEPU, LUVALANI, 717 MS, TSHIROLE 204, TSHITUNI, MAPILA 209, MPHEPU CHIEFS KRAAL, TSHAVHALOVHEDZI, SENDEZA 200, SILOAM HOSPITAL, TSHIKWAMBANE, TONONDO, VONDE, KHALAVH MADALA, THAHEVONDO FORESTRY, G.G. THOHOYANDOU, VHUTANDABOS, TSHIVHASE LOCATION 213, PHIPHIDI TSHIVHASE LOCATION 213 THOHOYANDOU 213, NGWENANI THEMELI TSHIVHASE LOCATION 213, NGOVHELA TSHIHASE LOCATION 213 THOHOYANDOU, SIBASA MPHAPHULI 278 THOHOYANDOU, ENTER SIBASA TAXI RANK.

RETURN JOURNEY

LOADING AT SIBASA TAXI RANK TO BEITBRIDGE TAXI RANK, USING N1 ROAD PASSING MPHAPHUDI 278, TSHIVHASE 213, NGOVELA, NGOWENANI, PHIPHILI, VHUTHANDABOS, THATHEVONO FORESTRY, KHALAVHA MANDALA 197, VONDWE, TSHIKOMBANE, SILOAM HOSPITAL, SENDEZA, TSHAVHALUVHEZE, MPHEPHU CHIEFS KRAAL, HA RABALI, MAPILA, TSHITUNI, THIROLE, LUVALANI, TSHIKUVHI, TURN RIGHT INTO N1, WILLIESPOORT, MOPANI MUSINA THEN PROCEED TO BEITBRIDGE TAXI RANK.

7.2.) Current List of Routes

- 7.2.1.) Minibus taxi-type service
- 7.2.1.1. Messina (Messina) (Origin), beitbridge (Messina) (Destination) brclp03(52085653A4KS00040052)ROUTE THREE

FORWARD JOURNEY

LOADING AT MUSINA TAXI RANK TO BEITBRIDGE TAXI RANK, USIN N1 AND PROCEED TO BEITBRIDGE TAXI RANK.

RETURN JOURNEY

LOADING AT BEITBRIDGE TAXI RANK TO MUSINA TAXI RANK USING THE FOLLOWING ROUTES: JOIN N1 AND PROCEED STRAIGHT TO MUSINA TAXI RANK.

7.2.1.2. beitbridge (Messina) (Origin), sibasa (Thohayandou) (Destination) - brclp04(53A4KS5209VL10040053)ROUTE FOUR

FORWARD JOUNEY

LOADING AT BEITBRIDGE TAXI RANK TO SIBASA TAXI RANK, USING N1 ROAD PASSING MUSINA TOWN, MOPANI, WILLIESPOORT, TURN LEFT INTO THOHOYANDOU ROAD, THEN TURN INTO TSHIKUWI 724 MS, MPHEPU LOCATION 202 DZANANI, MPHEPU, LUVALANI, 717 MS, TSHIROLE 204, TSHITUNI, MAPILA 209, MPHEPU CHIEFS KRAAL, TSHAVHALOVHEDZI, SENDEZA 200, SILOAM HOSPITAL, TSHIKWAMBANE, TONONDO, VONDE, KHALAVH MADALA, THAHEVONDO FORESTRY, G.G. THOHOYANDOU, VHUTANDABOS, TSHIVHASE LOCATION 213, PHIPHIDI TSHIVHASE LOCATION 213 THOHOYANDOU 213, NGWENANI THEMELI TSHIVHASE LOCATION 213, NGOVHELA TSHIHASE LOCATION 213 THOHOYANDOU, SIBASA MPHAPHULI 278 THOHOYANDOU, ENTER SIBASA TAXI RANK.

RETURN JOURNEY

LOADING AT SIBASA TAXI RANK TO BEITBRIDGE TAXI RANK, USING N1 ROAD PASSING MPHAPHUDI 278, TSHIVHASE 213, NGOVELA, NGOWENANI, PHIPHILI, VHUTHANDABOS, THATHEVONO FORESTRY, KHALAVHA MANDALA 197, VONDWE, TSHIKOMBANE, SILOAM HOSPITAL, SENDEZA, TSHAVHALUVHEZE, MPHEPHU CHIEFS KRAAL, HA RABALI, MAPILA, TSHITUNI, THIROLE, LUVALANI, TSHIKUVHI, TURN RIGHT INTO N1, WILLIESPOORT, MOPANI MUSINA THEN PROCEED TO BEITBRIDGE TAXI RANK.

7.2.1.3. Beitbridge (Messina) (Origin), Noord Street Taxi Rank(Joubertpark) (Destination) brclp01(520AEY1000RM10044723)ROUTE ONE

FORWARD JOURNEY

LOADING AT BEITBRIDGE TAXI RANK TO NOORD STREET TAXI RANK, USING THE FOLLOWING ROUTES: ENTER INTO N1 ROAD, PASSING MUSINA, MAKHADO, POLOKWANE, MOKOPANE, MOOKGOPONG, THEN TURN INTO SCHOEMAN HIGHWAY, M1 SOUTH, DE VILLIERSGRAAF, TURN LEFT INTO SMITH STREET, TURN RIGHT INTO CLAIM, TURN LEFT AND ENTER NOORD STREET TAXI RANK.

RETURN JOURNEY

LOADING AT NOORD STREET TAXI RANK TO BEITBRIDGE TAXI RANK, USING THE FOLLOWING ROUTES: TURN LEFT INTO CLAIM, THEN RIGHT INTO SMITH STREET THEN JOIN M1 NORTH THEN ENTER BEN SCHOEMAN HIGHWAY, PASS MOOKGOPHONG, MOKOPANE, POLOKWANE, MAKHADO, MUSINA, THEN PROCEED TO BEITBRIDGE TAXI RANK.

7.2.1.4. Louis Trichardt (Origin), Noord Street Taxi Rank(Joubertpark) (Destination) - brclp02(5100C31000RM10040051)ROUTE TWO

FORWARD JOURNEY

LOADING AT ELTIVILLAS TAXI RANK TO NOORD STREET TAXI RANK, USING THE FOLLOWING ROUTES: ENTER INTO N1 ROAD, PASSING MUSINA, MAKHADO, POLOKWANE, MOKOPANE, MOOKGOPONG, THEN TURN INTO BEN SCHOEMAN HIGHWAY, M1 SOUTH, DE VILLIERSGRAAF, TURN LEFT INTO SMITH STREET, TURN RIGHT INTO CLAIM, TURN LEFT AND ENTER NOORD STREET TAXI RANK.

RETURN JOURNEY

LOADING AT NOORD STREET TAXI RANK TO BEITBRIDGE TAXI RANK, USING THE FOLLOWING ROUTES: TURN LEFT INTO CLAIM, THEN RIGHT INTO SMITH STREET THEN JOIN M1 NORTH THEN ENTER BEN SCHOEMAN HIGHWAY, P;ASS MOOKGOPHONG, MOKOPANE, POLOKWANE, MAKHADO, MUSINA THEN PROCEED TO ELTIVILLAS TAXI RANK.

5) 1 x 14 (Seating)

1) AOLPLOLB96531	2)	Marang Patrick Lekota 7308295309082 3) P.O. Box 419, Ga-Mothiba, Capricorn, 0726 Mankweng	
		Taxi Association	

4) LLPLOLB9311 Transfer of OL

- 6) Mankweng Taxi Association PO Box 4268, Sovenga Location, Gazette Number: GL33 (22 Mar 2013) Sovenga Location, 0727
- 7.1.) Proposed List of Routes

7.1.1.) Minibus taxi-type service

7.1.1.1. Boyne (Polokwane Rural) (Origin), polokwane pick 'n pay taxi rank (Pietersburg) (Destination) -Brclp0718(520997520AJX00048374)ROUTE TWO

FROM BOYNE VILLAGE TAXI RANK, DISTRICT CAPRICORN TO POLOKWANE PICK AND PAY TAXI RANK, POLOKWANE DISTRICT CAPRICORN VIA R71, VIKING, THABAKGONE, BADIMONG, MALESA, MENTZ, MAMABOLO VILLAGE, MOSHATE DISTRICTCAPRICORN VIA KOMANENG TAXI RANK MASELAPHALENG VILLAGE, TSWARE TAXI RANK, SELELENG, MAILULA MOROPO, MALAHLELA, KGWARA, MAMPHAKA, SPITSKOP, THUNE, MONGWARENG, MONYOANENG, KOMANENG, R71, MAKANYE CROSS, MANKWENG UNIVERSITY OF LIMPOPO, MOTHAPO VILLAGE, MAGOWA TAXI RANK, HORO, TJATJANENG, MOSHATE, PHUTI, PHOMOLONG, MAKGWARENG, NOKO, RAMOGALE, THOKA, TINTIS, SCORE SUPERMARKET TAXI RANK, HOUTBOSDORP, MANKWENG HOSPITAL, MAGISTRATE OFFICES, R71 VIA MAKANYE, NOBODYVILLAGE, MATHIBASKRAAL, RAMATHLODI PARK, DALMADA, PEPPS, SAVANNA, THABO MBEKI STREET, CHURCH STREET, POLOKWANE PIK AND PAY TAXI RANK

RETURN: JOURNEY: VIA THE FORWARD ROUTE IN REVERSE

CONDITIONS AND RESTRICTIONS: SUBJECT TO THE CONDITION THAT PASSENGERS MAY BE LOADED AND OFFLOADED ALONG THE ENTIRE ROUTE

7.1.1.2. polokwane pick `n pay taxi rank (Pietersburg) (Origin), Tzaneen (Tzaneen) (Destination) brclp0719(520AJX5208Q010048376)ROUTE THREE

FROM POLOKWANE PICK N PAY TAXI RANK, POLOKWANE DISTRICT CAPRICORN TO TZANEEN PICK N PAY MALL, TZANNEN TOWN DISTRICT MOPANI VIA CHURCH STREET, GROBLER STREET, R71 AND/OR R528, HAENETZBURG, TZANEEN UP TO NUMBER3020 AGATHA STREET, PICK N PAY MALL

RETURN JOURNEY: VIA THE FORWARD TRIP IN REVERSE

SUBJECT TO THE RESTRICTION NO PASSENGERS BE LOADED AND OFFLOADED ALONG R71 AND/ORR528 EXCEPT AT HAENETZBURG, WHERE PASSENGERS MAY ONLY BE OFFLOADED.

7.1.1.3. Dikgale/Mantheding (Polokwane Rural) (Origin), Indian centre Polokwane (Pietersburg) (Destination) brclp0717(5208GA520AJY00048373)ROUTE ONE

FROM DIKGALE VILLAGETAXI RANK DISTRICT CAPRICORN TO POLOKWANE PICK N PAY TAXI RANK, POLOKWANE CITY DISTRICT CAPRICORN VIA MAROBALA TAXI RANK, MAKGOBA, ZZ2 GA-MAPONTO, TITIBE, DIKGOPHENG, KGWARENG, MOKGOPO, MASELAPHALENG, MANTHEDING, MADIGA, SEBAYENG TAXI RANK, SEBAYENG TOWN, SEGOPYE VILLAGE, POTSE TAXI RANK, MEHLAKONG, VAN VUURNEN, MOSHATE, NTSIMA, PHEPELE, SEFATENG, PHIRIKOLOBE, MAPHOTO, KGOKONG, RAMOSHAI, KANE TJALE, HOUTBOSDORP ROAD KAMA, MATSIE, MOTHOLO, MAMOTINTANE, SYFERKUIL, MANKWENG UNIT C, MANKWENG MAGISTRATE OFFICES, UNIVERSITY OF LIMPOPO AND RETUN VIA TURFLOOP, SOLOMONDALE, MANTHEDING MAPONDO, MMAROBALA AND PROCEED TO POLOKWANE VIA SOLOMONDALETAXI RANK, TURFLOOP/SOLOMONDALE ROAD R526, MAKOTOPONG GA MAMABOLO TAXI RANK, GA BABY, STASENG, MOKWANSHENG, MOTHIMAKO, GA-MALATJI, MAKGWARENG, GA-MOTHIBA, NOBODY: ALTERNATIVE: MAKOTOPONG T/JUNCTION, KOTISHENG T/JUNCTION, BOLOVIA LODGE, BEN DAO GARAGE, POLOKWANE - MUNNIK AVENUE, JORISSEN STREET, POLOKWANE PICK N PAY TAXI RANK, CHURCH STREET EXCELSIOR STREET, LANDROS MAREE STREET, LADANNA, VELDPAD STREET, SABC, SAB, POLOKWANE INTERNATIONAL AIRPORT AND RETURN VIA PLEIN STREET, POLOKWANE HOSPITAL, VAN DER STEL STREET, POTGIETER STREET, JORISSEN STREET BACK TO POLOKWANE PICK N PAY TAXI RANK.

RETURN JOURNEY: VIA THE FORWARD JOURNEY IN REVERSE

CONDITIONS AND RESTRICTIONS: SUBJECT TO THE CONDITIONS THAT PASSENGERS MAY BE LOADEDAND OFFLOADED ALONG THE ROUTE FROM DIKGALE TO POLOKWANE PICK N PAY TAXI RANK BUT SUBJECT TO THE RESTRICTION THAT NO PASSENGERS BE LOADED BETWEEN POLOKWANE PICK AND PAY TAXI AND POLOKWANE INTERNATIONAL AIRPORT, POLOKWANE PROVINCIAL HOSPITAL AND POLOKWANE PICK AND PAY TAXI RANK

1) AOLPLOLB96532 2) THIZWILONDI DAVID MANDIWANA	3) BOX 447, MUSINA, VHEMBE, 0900 BEITBRIGDE
5105065493084	TAXI ASSOCIATION
4) LLPLOLB22826 Amendment of Route6)	5) 1 x 28 (Seating) Gazette Number: GL33 (22 Mar 2013)

7.1.) Proposed List of Routes

7.1.1.) Minibus taxi-type service

7.1.1.1. Beitbridge (Messina) (Origin), PARK CITY MAIN TAXI RANK (Johannesburg) (Destination) -BRCL004(520AEY1000Z710193056)ROUTE ONE

FORWARD JOURNEY

LOADING AT BEITBRIDGE TAXI RANK TO PARK CITY TAXI RANK, USING THE FOLLOWING ROUTES: USING N1 ROAD, ENTER MUSINA TAXI RANK LOADING, PROCEED TO MAKHADO, POLOKWANE, MOKOPANE,

MOOKGOPONG, JOIN N1 OR PROCEED VIA MODIMOLLE, BELA-BELA, PROCEED TO PRETORIA BOSMAN TAXI RANK (DROP-OFF), PROCEED JOIN BEN SCHOEMAN HIGHWAY, M1 SOUTH, TURN LEFT INTO SMITH STREET, TURN RIGHT TO HARRISON STREET, TURN LEFT TO DE VILLIERS STREET, TURN LEFT INTO WANDERERS STREET AND ENTER INTO PARK CITY TAXI RANK OFF-LOADING AND LOADING

ALTERNATIVE

FROM POLOKWANE PROCEED TO N1 PRETORIA INTO BOSMAN TAXI RANK(DROP-OFF) PROCEED JOIN BEN SCHOEMAN HIGHWAY, JOIN M1 SOUTH, TURN LEFT INTO SMITH STREET,TURN RIGHT TO HARRISON STREET,TURN LEFT TO DE VILLIERS STREET, TURN LEFT INTO WANDERERS STREET AND ENTER INTO PARK CITY TAXI RANK OFF-LOADING AND LOADING.

RETURN JOURNEY VIA THE SAME ROUTE IN REVERSE

SUBJECT TO THE CONDITION THAT NO LOADING AND OFF-LOADING ALONG THE WAY FROM MUSINA TO PARK CITY AND PARK CITY TO MUSINA TAXI RANK, ONLY DROP OFF AT BOSMAN TAXI RANK ON THE FORWARD JOUREY.

7.1.1.2. Messina (Messina) (Origin), beitbridge (Messina) (Destination) - brclp03(52085653A4KS00040052)ROUTE THREE

FORWARD JOURNEY

LOADING AT MUSINA TAXI RANK TO BEITBRIDGE TAXI RANK, USIN N1 AND PROCEED TO BEITBRIDGE TAXI RANK.

RETURN JOURNEY

LOADING AT BEITBRIDGE TAXI RANK TO MUSINA TAXI RANK USING THE FOLLOWING ROUTES: JOIN N1 AND PROCEED STRAIGHT TO MUSINA TAXI RANK.

7.1.1.3. Louis Trichardt (Louis Trichardt) (Origin), PARK CITY MAIN TAXI RANK (Johannesburg) (Destination) -BRCLP090(5208101000Z710193059)ROUTE TWO

FORWARD JOURNEY

LOADING FROM ELTIVILLAS TAXI RANK TO PARK CITY TAXI RANK, USING THE FOLLOWING ROUTES: ENTER INTO N1 ROAD, VIA MATTOCKS, POLOKWANE, PROCEED AND JOIN N1, PROCEED TO PRETORIA BOSMAN TAXI RANK(DROP-OFF)TURN INTO BEN SCHOEMAN HIGHWAY, M1 SOUTH, TURN LEFT INTO SMITH STREET, TURN RIGHT INTO HARRISON STREET, TURN LEFT INTO DE VILLIERS STREET, TURN LEFT INTO WANDERERS STREET AND ENTER PARK CITY TAXI RANK.

ALTERNATIVE

FROM POLOKWANE PROCEED TO N1, PROCEED, OFF RAMP INTO R101 TO MOKOPANE, MOOKGOPONG, PROCEED JOIN N1 OR PROCEED VIA MODIMOLLE, BELA-BELA PRETORIA INTO BOSMAN TAXI RANK(DROP-OFF)PROCEED TO JOIN BEN SCHOEMAN HIGHWAY, M1 SOUTH, TURN LEFT INTO SMITH STREET, TURN RIGHT TO HARRISON STREET, TURN LEFT TO DE VILLIERS STREET, TURN LEFT INTO WANDERERS STREET AND ENTER INTO PARK CITY TAXI RANK OFF-LOADING AND LOADING.

RETURN JOURNEY VIA THE SAME ROUTE IN REVERSE

SUBJECT TO THE CONDITION THAT NO LOADING AND OFF-LOADING ALONG THE WAY ON THE FORWARD AND RETURN JOURNEY

7.2.) Current List of Routes

7.2.1.) Minibus taxi-type service

7.2.1.1. Messina (Messina) (Origin), beitbridge (Messina) (Destination) - brclp03(52085653A4KS00040052)ROUTE THREE

FORWARD JOURNEY

LOADING AT MUSINA TAXI RANK TO BEITBRIDGE TAXI RANK, USIN N1 AND PROCEED TO BEITBRIDGE TAXI RANK.

RETURN JOURNEY

LOADING AT BEITBRIDGE TAXI RANK TO MUSINA TAXI RANK USING THE FOLLOWING ROUTES: JOIN N1 AND PROCEED STRAIGHT TO MUSINA TAXI RANK.

7.2.1.2. Beitbridge (Messina) (Origin), Noord Street Taxi Rank(Joubertpark) (Destination) brclp01(520AEY1000RM10044723)ROUTE ONE

FORWARD JOURNEY

LOADING AT BEITBRIDGE TAXI RANK TO NOORD STREET TAXI RANK, USING THE FOLLOWING ROUTES: ENTER INTO N1 ROAD, PASSING MUSINA, MAKHADO, POLOKWANE, MOKOPANE, MOOKGOPONG, THEN TURN INTO SCHOEMAN HIGHWAY, M1 SOUTH, DE VILLIERSGRAAF, TURN LEFT INTO SMITH STREET, TURN RIGHT INTO CLAIM, TURN LEFT AND ENTER NOORD STREET TAXI RANK.

RETURN JOURNEY

LOADING AT NOORD STREET TAXI RANK TO BEITBRIDGE TAXI RANK, USING THE FOLLOWING ROUTES: TURN LEFT INTO CLAIM, THEN RIGHT INTO SMITH STREET THEN JOIN M1 NORTH THEN ENTER BEN SCHOEMAN HIGHWAY, PASS MOOKGOPHONG, MOKOPANE, POLOKWANE, MAKHADO, MUSINA, THEN PROCEED TO BEITBRIDGE TAXI RANK.

7.2.1.3. Louis Trichardt (Origin), Noord Street Taxi Rank(Joubertpark) (Destination) - brclp02(5100C31000RM10040051)ROUTE TWO

FORWARD JOURNEY

LOADING AT ELTIVILLAS TAXI RANK TO NOORD STREET TAXI RANK, USING THE FOLLOWING ROUTES: ENTER INTO N1 ROAD, PASSING MUSINA, MAKHADO, POLOKWANE, MOKOPANE, MOOKGOPONG, THEN TURN INTO BEN SCHOEMAN HIGHWAY, M1 SOUTH, DE VILLIERSGRAAF, TURN LEFT INTO SMITH STREET, TURN RIGHT INTO CLAIM, TURN LEFT AND ENTER NOORD STREET TAXI RANK.

RETURN JOURNEY

LOADING AT NOORD STREET TAXI RANK TO BEITBRIDGE TAXI RANK, USING THE FOLLOWING ROUTES: TURN LEFT INTO CLAIM, THEN RIGHT INTO SMITH STREET THEN JOIN M1 NORTH THEN ENTER BEN SCHOEMAN HIGHWAY, P;ASS MOOKGOPHONG, MOKOPANE, POLOKWANE, MAKHADO, MUSINA THEN PROCEED TO ELTIVILLAS TAXI RANK.

1) AOLPLOLB96533 2) THIZWILONDI DAVID MANDIWANA 5105065493084	3) BOX 447, MUSINA, VHEMBE, 0900 BEITBRIGDE TAXI ASSOCIATION
LLPLOLB24155 Amendment of Route	5) 1 x 15 (Seating)
6)	Gazette Number: GL33 (22 Mar 2013)

7.1.) Proposed List of Routes

7.1.1.) Minibus taxi-type service

7.1.1.1. Messina (Messina) (Origin), beitbridge (Messina) (Destination) - brclp03(52085653A4KS00040052)ROUTE THREE

FORWARD JOURNEY

LOADING AT MUSINA TAXI RANK TO BEITBRIDGE TAXI RANK, USIN N1 AND PROCEED TO BEITBRIDGE TAXI RANK.

RETURN JOURNEY

LOADING AT BEITBRIDGE TAXI RANK TO MUSINA TAXI RANK USING THE FOLLOWING ROUTES: JOIN N1 AND PROCEED STRAIGHT TO MUSINA TAXI RANK.

7.1.1.2. Beitbridge (Messina) (Origin), PARK CITY MAIN TAXI RANK (Johannesburg) (Destination) -BRCL004(520AEY1000Z710193056)ROUTE ONE

FORWARD JOURNEY

LOADING AT BEITBRIDGE TAXI RANK TO PARK CITY TAXI RANK, USING THE FOLLOWING ROUTES: USING N1 ROAD,ENTER MUSINA TAXI RANK LOADING,PROCEED TO MAKHADO, POLOKWANE, MOKOPANE, MOOKGOPONG,JOIN N1 OR PROCEED VIA MODIMOLLE, BELA-BELA, PROCEED TO PRETORIA BOSMAN TAXI RANK (DROP-OFF), PROCEED JOIN BEN SCHOEMAN HIGHWAY, M1 SOUTH, TURN LEFT INTO SMITH STREET,TURN RIGHT TO HARRISON STREET,TURN LEFT TO DE VILLIERS STREET, TURN LEFT INTO WANDERERS STREET AND ENTER INTO PARK CITY TAXI RANK OFF-LOADING AND LOADING

ALTERNATIVE

FROM POLOKWANE PROCEED TO N1 PRETORIA INTO BOSMAN TAXI RANK(DROP-OFF) PROCEED JOIN BEN SCHOEMAN HIGHWAY, JOIN M1 SOUTH, TURN LEFT INTO SMITH STREET,TURN RIGHT TO HARRISON STREET,TURN LEFT TO DE VILLIERS STREET, TURN LEFT INTO WANDERERS STREET AND ENTER INTO PARK CITY TAXI RANK OFF-LOADING AND LOADING.

RETURN JOURNEY VIA THE SAME ROUTE IN REVERSE

SUBJECT TO THE CONDITION THAT NO LOADING AND OFF-LOADING ALONG THE WAY FROM MUSINA TO PARK CITY AND PARK CITY TO MUSINA TAXI RANK, ONLY DROP OFF AT BOSMAN TAXI RANK ON THE FORWARD JOUREY.

7.1.1.3. beitbridge (Messina) (Origin), sibasa (Thohayandou) (Destination) - brclp04(53A4KS5209VL10040053)ROUTE FOUR

FORWARD JOUNEY

LOADING AT BEITBRIDGE TAXI RANK TO SIBASA TAXI RANK, USING N1 ROAD PASSING MUSINA TOWN, MOPANI, WILLIESPOORT, TURN LEFT INTO THOHOYANDOU ROAD, THEN TURN INTO TSHIKUWI 724 MS, MPHEPU LOCATION 202 DZANANI, MPHEPU, LUVALANI, 717 MS, TSHIROLE 204, TSHITUNI, MAPILA 209, MPHEPU CHIEFS KRAAL, TSHAVHALOVHEDZI, SENDEZA 200, SILOAM HOSPITAL, TSHIKWAMBANE, TONONDO, VONDE, KHALAVH MADALA, THAHEVONDO FORESTRY, G.G. THOHOYANDOU, VHUTANDABOS, TSHIVHASE LOCATION 213, PHIPHIDI TSHIVHASE LOCATION 213 THOHOYANDOU 213, NGWENANI THEMELI TSHIVHASE LOCATION 213, NGOVHELA TSHIHASE LOCATION 213 THOHOYANDOU, SIBASA MPHAPHULI 278 THOHOYANDOU, ENTER SIBASA TAXI RANK.

RETURN JOURNEY

LOADING AT SIBASA TAXI RANK TO BEITBRIDGE TAXI RANK, USING N1 ROAD PASSING MPHAPHUDI 278, TSHIVHASE 213, NGOVELA, NGOWENANI, PHIPHILI, VHUTHANDABOS, THATHEVONO FORESTRY, KHALAVHA MANDALA 197, VONDWE, TSHIKOMBANE, SILOAM HOSPITAL, SENDEZA, TSHAVHALUVHEZE, MPHEPHU CHIEFS KRAAL, HA RABALI, MAPILA, TSHITUNI, THIROLE, LUVALANI, TSHIKUVHI, TURN RIGHT INTO N1, WILLIESPOORT, MOPANI MUSINA THEN PROCEED TO BEITBRIDGE TAXI RANK.

7.1.1.4. Louis Trichardt (Louis Trichardt) (Origin), PARK CITY MAIN TAXI RANK (Johannesburg) (Destination) -BRCLP090(5208101000Z710193059)ROUTE TWO

FORWARD JOURNEY

LOADING FROM ELTIVILLAS TAXI RANK TO PARK CITY TAXI RANK, USING THE FOLLOWING ROUTES: ENTER INTO N1 ROAD, VIA MATTOCKS, POLOKWANE, PROCEED AND JOIN N1, PROCEED TO PRETORIA BOSMAN TAXI RANK(DROP-OFF)TURN INTO BEN SCHOEMAN HIGHWAY, M1 SOUTH, TURN LEFT INTO SMITH STREET, TURN RIGHT INTO HARRISON STREET, TURN LEFT INTO DE VILLIERS STREET, TURN LEFT INTO WANDERERS STREET AND ENTER PARK CITY TAXI RANK.

ALTERNATIVE

FROM POLOKWANE PROCEED TO N1, PROCEED, OFF RAMP INTO R101 TO MOKOPANE, MOOKGOPONG, PROCEED JOIN N1 OR PROCEED VIA MODIMOLLE, BELA-BELA PRETORIA INTO BOSMAN TAXI RANK(DROP-OFF) PROCEED TO JOIN BEN SCHOEMAN HIGHWAY, M1 SOUTH, TURN LEFT INTO SMITH STREET, TURN RIGHT TO HARRISON STREET, TURN LEFT TO DE VILLIERS STREET, TURN LEFT INTO WANDERERS STREET AND ENTER INTO PARK CITY TAXI RANK OFF-LOADING AND LOADING.

RETURN JOURNEY VIA THE SAME ROUTE IN REVERSE

SUBJECT TO THE CONDITION THAT NO LOADING AND OFF-LOADING ALONG THE WAY ON THE FORWARD AND RETURN JOURNEY

- 7.2.) Current List of Routes
- 7.2.1.) Minibus taxi-type service

7.2.1.1. beitbridge (Messina) (Origin), sibasa (Thohayandou) (Destination) - brclp04(53A4KS5209VL10040053)ROUTE FOUR

FORWARD JOUNEY

LOADING AT BEITBRIDGE TAXI RANK TO SIBASA TAXI RANK, USING N1 ROAD PASSING MUSINA TOWN, MOPANI, WILLIESPOORT, TURN LEFT INTO THOHOYANDOU ROAD, THEN TURN INTO TSHIKUWI 724 MS, MPHEPU LOCATION 202 DZANANI, MPHEPU, LUVALANI, 717 MS, TSHIROLE 204, TSHITUNI, MAPILA 209, MPHEPU CHIEFS KRAAL, TSHAVHALOVHEDZI, SENDEZA 200, SILOAM HOSPITAL, TSHIKWAMBANE, TONONDO, VONDE, KHALAVH MADALA, THAHEVONDO FORESTRY, G.G. THOHOYANDOU, VHUTANDABOS, TSHIVHASE LOCATION 213, PHIPHIDI TSHIVHASE LOCATION 213 THOHOYANDOU 213, NGWENANI THEMELI TSHIVHASE LOCATION 213, NGOVHELA TSHIHASE LOCATION 213 THOHOYANDOU, SIBASA MPHAPHULI 278 THOHOYANDOU, ENTER SIBASA TAXI RANK.

RETURN JOURNEY

LOADING AT SIBASA TAXI RANK TO BEITBRIDGE TAXI RANK, USING N1 ROAD PASSING MPHAPHUDI 278, TSHIVHASE 213, NGOVELA, NGOWENANI, PHIPHILI, VHUTHANDABOS, THATHEVONO FORESTRY, KHALAVHA MANDALA 197, VONDWE, TSHIKOMBANE, SILOAM HOSPITAL, SENDEZA, TSHAVHALUVHEZE, MPHEPHU CHIEFS KRAAL, HA RABALI, MAPILA, TSHITUNI, THIROLE, LUVALANI, TSHIKUVHI, TURN RIGHT INTO N1, WILLIESPOORT, MOPANI MUSINA THEN PROCEED TO BEITBRIDGE TAXI RANK.

7.2.1.2. Louis Trichardt (Origin), Noord Street Taxi Rank(Joubertpark) (Destination) - brclp02(5100C31000RM10040051)ROUTE TWO

FORWARD JOURNEY

LOADING AT ELTIVILLAS TAXI RANK TO NOORD STREET TAXI RANK, USING THE FOLLOWING ROUTES: ENTER INTO N1 ROAD, PASSING MUSINA, MAKHADO, POLOKWANE, MOKOPANE, MOOKGOPONG, THEN TURN INTO BEN SCHOEMAN HIGHWAY, M1 SOUTH, DE VILLIERSGRAAF, TURN LEFT INTO SMITH STREET, TURN RIGHT INTO CLAIM, TURN LEFT AND ENTER NOORD STREET TAXI RANK.

RETURN JOURNEY

LOADING AT NOORD STREET TAXI RANK TO BEITBRIDGE TAXI RANK, USING THE FOLLOWING ROUTES: TURN LEFT INTO CLAIM, THEN RIGHT INTO SMITH STREET THEN JOIN M1 NORTH THEN ENTER BEN SCHOEMAN HIGHWAY, P;ASS MOOKGOPHONG, MOKOPANE, POLOKWANE, MAKHADO, MUSINA THEN PROCEED TO ELTIVILLAS TAXI RANK.

7.2.1.3. Messina (Messina) (Origin), beitbridge (Messina) (Destination) - brclp03(52085653A4KS00040052)ROUTE THREE

FORWARD JOURNEY

LOADING AT MUSINA TAXI RANK TO BEITBRIDGE TAXI RANK, USIN N1 AND PROCEED TO BEITBRIDGE TAXI RANK.

RETURN JOURNEY

LOADING AT BEITBRIDGE TAXI RANK TO MUSINA TAXI RANK USING THE FOLLOWING ROUTES: JOIN N1 AND PROCEED STRAIGHT TO MUSINA TAXI RANK.

7.2.1.4. Beitbridge (Messina) (Origin), Noord Street Taxi Rank(Joubertpark) (Destination) brclp01(520AEY1000RM10044723)ROUTE ONE

FORWARD JOURNEY

LOADING AT BEITBRIDGE TAXI RANK TO NOORD STREET TAXI RANK, USING THE FOLLOWING ROUTES: ENTER INTO N1 ROAD, PASSING MUSINA, MAKHADO, POLOKWANE, MOKOPANE, MOOKGOPONG, THEN TURN INTO SCHOEMAN HIGHWAY, M1 SOUTH, DE VILLIERSGRAAF, TURN LEFT INTO SMITH STREET, TURN RIGHT INTO CLAIM, TURN LEFT AND ENTER NOORD STREET TAXI RANK.

RETURN JOURNEY

LOADING AT NOORD STREET TAXI RANK TO BEITBRIDGE TAXI RANK, USING THE FOLLOWING ROUTES: TURN LEFT INTO CLAIM, THEN RIGHT INTO SMITH STREET THEN JOIN M1 NORTH THEN ENTER BEN SCHOEMAN HIGHWAY, PASS MOOKGOPHONG, MOKOPANE, POLOKWANE, MAKHADO, MUSINA, THEN PROCEED TO BEITBRIDGE TAXI RANK.

5) 1 x 13 (Seating) Gazette Number:

GL33 (22 Mar 2013)

- 1) AOLPLOLB96534 2) Fanisa Daphne Mokoena 6707120601083) P.O. BOX 3824, TZANEEN, MOPANI, 0873 LETABA TAXI ASSOCIATION
- 4) LLPLOLB7766 Amendment of Route

6)

7.1.) Proposed List of Routes

- 7.1.1.) Minibus taxi-type service
- 7.1.1.1. Metz (Greater Tzaneen Rural) (Origin), Tzaneen (Tzaneen) (Destination) -BRCLP19001(5209WZ5208Q000192708)ROUTE ONE

FORWARD JOURNEY

FROM METZ TAXI RANK TO TZANEEN SANLAM CENTRE TAXI RANK MOPANI DISTRICT VIA:SEKORORO HOSPITAL, MADEIRA VILLAGE, SHOWGROUND, OPLIEDIG, CIRCUIT, TICKEYLINE, SOFIA VILLAGE, KANANA, MOSHATE, MASOKISI(AS PICKUP/DROP OFF POINT), LORRIANE, BALLOON, TRICHARDTSDAL, NATIONAL, THE DOWNS, LEVEL CROSSING, AFCOLACO SHOPPING CENTRE, JULESBURG, BURGERSDORP, TP MANKWENG VILLAGE, RITA SHOPPING CENTRE, MOIME, LENYENYE SHOPPING CENTRE, BRIGDEWAY, MOHLABA CROSS, KHUTSWANE CROSS, DAN VILLAGE, LETABA CROSS, MOKGOLOBOTHO VILLAGE, TZANEEN QUARRY, LEDZEE, MACDONALD, INTO SANLAM TAXI RANK.

RETURN JOURNEY VIA THE SAME ROUTE IN REVERSE.

SUBJECT TO THE CONDITION THAT PASSENGERS MAY BE LOADED AND OFFLOADED ALONG THE ENTIRE ROUTE.

7.2.) Current List of Routes

- 7.2.1.) Minibus taxi-type service
- 7.2.1.1. Metz (Greater Tzaneen Rural) (Origin), Phalaborwa (Ba-Phalaborwa Rural) (Destination) -BRCLP0702(5209WZ5209WQ10048306)ROUTE TWO

FORWARD JOURNEY

FROM METZ TAXI RANK MOPANI DISTRICT TO PHALABORWA KOEDOE TAXI RANK MOPANI DISTRICT VIA: LETSOALO, RAMATAUHIGH SCHOOL, MOATLADIMO POST OFFICE, HYPERAMA SUPERMARKET,BATANKANEPRIMARY SCHOOL, BISMARK VILLAGE, LISSATABA GAME RESERVE, PHOSA MOYA LODGE, SAMEY GARAGE, BUSHVELD TARVERN, POONA MOTEL, PHALABORWA KOEDOE TAXI RANK.

RETURN JOURNEY VIA THE SAME ROUTE IN REVERSE.

SUBJECT TO THE CONDITIONS THAT PASSENGERS MAY BE LOADED AND OFFLOADED ALONG THE ENTIRE ROUTE.

1) AOLPLOLB96539 2) Marang Patrick Lekota 7308295309082 3) P.O. Box 419, Ga-Mothiba, Capricorn, 0726 Mankweng
	Taxi Association

4) LLPLOLB9454 Transfer of OL6)

5) 1 x 14 (Seating) Gazette Number: GL33 (22 Mar 2013)

7.1.) Proposed List of Routes

- 7.1.1.) Minibus taxi-type service
- 7.1.1.1. polokwane pick `n pay taxi rank (Pietersburg) (Origin), Tzaneen (Tzaneen) (Destination) brclp0719(520AJX5208Q010048376)ROUTE THREE

FROM POLOKWANE PICK N PAY TAXI RANK, POLOKWANE DISTRICT CAPRICORN TO TZANEEN PICK N PAY MALL, TZANNEN TOWN DISTRICT MOPANI VIA CHURCH STREET, GROBLER STREET, R71 AND/OR R528, HAENETZBURG, TZANEEN UP TO NUMBER3020 AGATHA STREET, PICK N PAY MALL

RETURN JOURNEY: VIA THE FORWARD TRIP IN REVERSE

SUBJECT TO THE RESTRICTION NO PASSENGERS BE LOADED AND OFFLOADED ALONG R71 AND/ORR528 EXCEPT AT HAENETZBURG, WHERE PASSENGERS MAY ONLY BE OFFLOADED.

7.1.1.2. Dikgale/Mantheding (Polokwane Rural) (Origin), Indian centre Polokwane (Pietersburg) (Destination) brclp0717(5208GA520AJY00048373)ROUTE ONE

FROM DIKGALE VILLAGETAXI RANK DISTRICT CAPRICORN TO POLOKWANE PICK N PAY TAXI RANK, POLOKWANE CITY DISTRICT CAPRICORN VIA MAROBALA TAXI RANK, MAKGOBA, ZZ2 GA-MAPONTO, TITIBE, DIKGOPHENG, KGWARENG, MOKGOPO, MASELAPHALENG, MANTHEDING, MADIGA, SEBAYENG TAXI RANK, SEBAYENG TOWN, SEGOPYE VILLAGE, POTSE TAXI RANK, MEHLAKONG, VAN VUURNEN, MOSHATE, NTSIMA, PHEPELE, SEFATENG, PHIRIKOLOBE, MAPHOTO, KGOKONG, RAMOSHAI, KANE TJALE, HOUTBOSDORP ROAD KAMA, MATSIE, MOTHOLO, MAMOTINTANE, SYFERKUIL, MANKWENG UNIT C, MANKWENG MAGISTRATE OFFICES, UNIVERSITY OF LIMPOPO AND RETUN VIA TURFLOOP, SOLOMONDALE, MANTHEDING MAPONDO, MMAROBALA AND PROCEED TO POLOKWANE VIA SOLOMONDALETAXI RANK, TURFLOOP/SOLOMONDALE ROAD R526, MAKOTOPONG GA MAMABOLO TAXI RANK, GA BABY, STASENG, MOKWANSHENG, MOTHIMAKO, GA-MALATJI, MAKGWARENG, GA-MOTHIBA, NOBODY: ALTERNATIVE: MAKOTOPONG T/JUNCTION, KOTISHENG T/JUNCTION, BOLOVIA LODGE, BEN DAO GARAGE, POLOKWANE - MUNNIK AVENUE, JORISSEN STREET, POLOKWANE PICK N PAY TAXI RANK, CHURCH STREET EXCELSIOR STREET, LANDROS MAREE STREET, LADANNA, VELDPAD STREET, SABC, SAB, POLOKWANE INTERNATIONAL AIRPORT AND RETURN VIA PLEIN STREET, POLOKWANE HOSPITAL, VAN DER STEL STREET, POTGIETER STREET, JORISSEN STREET BACK TO POLOKWANE PICK N PAY TAXI RANK.

RETURN JOURNEY: VIA THE FORWARD JOURNEY IN REVERSE

CONDITIONS AND RESTRICTIONS: SUBJECT TO THE CONDITIONS THAT PASSENGERS MAY BE LOADEDAND OFFLOADED ALONG THE ROUTE FROM DIKGALE TO POLOKWANE PICK N PAY TAXI RANK BUT SUBJECT TO THE RESTRICTION THAT NO PASSENGERS BE LOADED BETWEEN POLOKWANE PICK AND PAY TAXI AND POLOKWANE INTERNATIONAL AIRPORT, POLOKWANE PROVINCIAL HOSPITAL AND POLOKWANE PICK AND PAY TAXI RANK

7.1.1.3. Boyne (Polokwane Rural) (Origin), polokwane pick 'n pay taxi rank (Pietersburg) (Destination) -Brclp0718(520997520AJX00048374)ROUTE TWO

FROM BOYNE VILLAGE TAXI RANK, DISTRICT CAPRICORN TO POLOKWANE PICK AND PAY TAXI RANK, POLOKWANE DISTRICT CAPRICORN VIA R71, VIKING, THABAKGONE, BADIMONG, MALESA, MENTZ, MAMABOLO VILLAGE, MOSHATE DISTRICTCAPRICORN VIA KOMANENG TAXI RANK MASELAPHALENG VILLAGE, TSWARE TAXI RANK, SELELENG, MAILULA MOROPO, MALAHLELA, KGWARA, MAMPHAKA, SPITSKOP, THUNE, MONGWARENG, MONYOANENG, KOMANENG, R71, MAKANYE CROSS, MANKWENG UNIVERSITY OF LIMPOPO, MOTHAPO VILLAGE, MAGOWA TAXI RANK, HORO, TJATJANENG, MOSHATE, PHUTI, PHOMOLONG, MAKGWARENG, NOKO, RAMOGALE, THOKA, TINTIS, SCORE SUPERMARKET TAXI RANK, HOUTBOSDORP, MANKWENG HOSPITAL, MAGISTRATE OFFICES, R71 VIA MAKANYE, NOBODYVILLAGE, MATHIBASKRAAL, RAMATHLODI PARK, DALMADA, PEPPS, SAVANNA, THABO MBEKI STREET, CHURCH STREET, POLOKWANE PIK AND PAY TAXI RANK

RETURN: JOURNEY: VIA THE FORWARD ROUTE IN REVERSE

CONDITIONS AND RESTRICTIONS: SUBJECT TO THE CONDITION THAT PASSENGERS MAY BE LOADED AND OFFLOADED ALONG THE ENTIRE ROUTE

1) AOLPLOLB96571	 Thwagadima Reginald Rapotu 5812156007083 	-,	ESHEGO, Capricorn, 0742 wane Association
4) LLPLOLB6144	Transfer of OL	5) 1 x 15 (Seating)	
6)		Gazette Number:	GL33 (22 Mar 2013)

7.1.1.1. seshego (Polokwane Rural) (Origin), polokwane pick 'n pay taxi rank (Pietersburg) (Destination) -BRCLP1300(520AJW520AJX00047705) SESHEGO/ POLOKWANE TAXI ASSOCIATION.

ROUTE 1.

7.1.) Proposed List of Routes7.1.1.) Minibus taxi-type service

FORWARD JOURNEY

FROM SESHEGO TOWNSHIP DISTRICT CAPRICORN TO POLOKWANE PICK 'N PAY TAXI RANK, POLOKWANE DISTRICT CAPRICORN VIA: HELEN JOSEPH STREET, RIVER CROSS STREET, HECTOR PETERSON STREET, NGWAKO RAMALEPE, FREEDOM DRIVE, NEW ERA DRIVE, KHENSANI DRIVE, BRAAMFISCHER DRIVE, RE A LEBOGA STREET, ALF MAKALENG STREET, MASHININI,DITLOU DRIVE, OLIVER TAMBO STREET, NELSON MANDELA DRIVE, CHRIS HANI DRIVE, SOLOMON MAHLANGU STREET, SESHEGO HOSPITAL,MADIBA PARK, LEGAE LA BATHO, EXTENSION 44, DISTENENG, LUTHULI PARK, EXTENSION 29, LESEDI PARK, R521,

POLOKWANE CITY, VERMUKULIET STREET, LADANNA, WITKLIP STREET, SCHOEMAN STREET, POLOKWANE RING ROUTE, BODENSTEIN STREET, CHURCH STREET, POLOKWANE PICK 'N PAY TAXI RANK.

ROUTE 1.1.

FROM THE INDIAN SHOPPING COMPLEX TAXI RANK, POLOKWANE TO POLOKWANE INTERNATIONAL AIRPORT, SOUTH AFRICAN BREWERY VIA EXCELSIOR STREET, MARKET STREET, LANDDORS MAREE STREET, VELDSPRAAT STREET, OUTSPAN STREET, DE VILLIERS, LANE, DE WET DRIVE, GENERAL DE LA REY, GENERAL VILJOEN, POTGIETER STREET, DIAZ STREET, MAGAZYN STREET, PIETERSBURG STREET, VANDER STEL STREET, HOSPITAL STREET.

ROUTE 1.2

FROM SESHEGO PLAZA SHOPPING COMPLEX TAXI RANK, DISTRICT CAPRICORN TO MMOTONG WA PEREKISI VILLAGE AT NKOTSANA SHOPPING COMPLEX TAX! RANK VIA NEW ERA ROAD.

RETURN JOURNEY: VIA THE SAME ROUTE IN REVERSE.

SUBJECT TO THE FOLLOWING CONDITIONS: PASSENGERS MAY BE LOADED AND OFFLOADED ALONG THE ENTIRE ROUTE.

Taxi Association

Gazette Number: GL33 (22 Mar 2013)

5) 1 x 15 (Seating)

3) P.O. Box 615, Paulusweg, Capricorn, 0814 Sekgosese

1) AOLPLOLB96623 2) Patelane Solomon Khomola 5803245292083

Transfer of OL 4) LLPLOLB7962

6) Sekgosese Taxi Association PO Box 2652, Pietersburg, Pietersburg, 0700

7.1.) Proposed List of Routes

7.1.1.) Minibus taxi-type service

7.1.1.1. Soekmekaar (Polokwane Rural) (Origin), Louis Trichardt (Destination) - BRCLP1309(520AK15100C310047736)ROUTE 4.

FROM SOEKMEKAAR TAXI RANK DISTRICT CAPRICORN TO MAKHADO ELTIVILLAS SHOPPING COMPLEX TAXI RANK DISTRICT VHEMBE VIA ROAD R36, N1 NORTH, BANDELIERKOP, LALAPANZI HOTEL, ADAMS APPLE HOTEL, MAKHADO TOWN, RISSK STREET, ELTIVILLAS SHOPPING COMPLEX TAXI RANK.

RETURN JOURNEY: VIA THE FORWARD JOURNEY IN REVERSE.

SUBJECT TO THE CONDITION THAT PASSENGERS MAY BE LOADED AND OFFLOADED ALONG THE ROUTE.

1) AOLPLOLB96635 2) Kgethedi Sophia Mehale 611115030808	38) P.O. Box 3609, Ambergate, Capricorn, 0780 Bakone
,	Taxi Association
4) LLPLOLB9509 Transfer of OL	5) 1 x 14 (Seating)
6) Bakone Taxi Association Box 482, Juno, Juno, 0748	Gazette Number: GL33 (22 Mar 2013)

7.1.) Proposed List of Routes

7.1.1.) Minibus taxi-type service

7.1.1.1. Gilead (Aganang Rural) (Origin), Polokwane Rural (Destination) - brclp7002(520AL25100HA10048279)ROUTE 2

FORWARD JOURNEY

FROM GILEAD, DISTRICT CAPRICORN TO POLOKWANE INDIAN PLAZA TAXI RANK VIA: HWIBI, GOEDGEVONDEN, MOETAGARE, ALTONA, LEKHURENG, SESHEGO-GILEAD ROAD, IPOPENG TAXI RANK, R3396 ROAD, LEKHURENG, CHIPANA, SEMORISHI, BOSLAAGTE, PROSPECT, JUNO, CHLOE-THABANENG, MABOPANE, R19 ROAD, GORDON, RAMALAPA, VLAKFONTEIN, LEPOTLAKO, MADIETANE, SCHOEMAN, MAMPHULO, SETUMONG, CHLOE, RAMOSHOANE, RAMMOBOLA, KNOBEL HOSPITAL, RAMPURU, CERES, SELEPE, MANAMELA, KOMAPE, SESHEGO-CROSS, BLOODRIVER, SESHEGO MAGISTRATE, MADIBA PARK TO POLOKWANE INDIAN PLAZA TAXI RANK, DISTRICT CAPRICORN

SUBJECT TO THE CONDITION THAT PASSENGERS MAY BE LOADED AND OFF-LOADED ON THE FORWARD AND RETURN JOURNEY BETWEEN GILEAD AND KNOBEL HOSPITAL, AND MAY OFF-LOAD ONLY BETWEEN KNOBEL HOSPITAL AND SESHEGO ON THE FORWARD JOURNEY.

RETURN JOURNEY. VIA THE SAME ROUTE IN RETURN

1) AOLPLOLB96710 2) EZAKIAL ITANI MULELE 60062059260839 P.O. BOX 67, NZHELELE, VHEMBE, 0992 BEITBRIGDE TAXI ASSOCIATION

4) LLPLOLB18805 Amendment of Route

6)

7.1.) Proposed List of Routes

- 7.1.1.) Minibus taxi-type service
- 7.1.1.1. Louis Trichardt (Louis Trichardt) (Origin), PARK CITY MAIN TAXI RANK (Johannesburg) (Destination) -BRCLP090(5208101000Z710193059)ROUTE TWO

FORWARD JOURNEY

LOADING FROM ELTIVILLAS TAXI RANK TO PARK CITY TAXI RANK, USING THE FOLLOWING ROUTES: ENTER INTO N1 ROAD, VIA MATTOCKS, POLOKWANE, PROCEED AND JOIN N1, PROCEED TO PRETORIA BOSMAN TAXI RANK(DROP-OFF)TURN INTO BEN SCHOEMAN HIGHWAY, M1 SOUTH,TURN LEFT INTO SMITH STREET, TURN RIGHT INTO HARRISON STREET, TURN LEFT INTO DE VILLIERS STREET, TURN LEFT INTO WANDERERS STREET AND ENTER PARK CITY TAXI RANK.

5) 1 x 22 (Seating)

Gazette Number: GL33 (22 Mar 2013)

ALTERNATIVE

FROM POLOKWANE PROCEED TO N1, PROCEED, OFF RAMP INTO R101 TO MOKOPANE, MOOKGOPONG, PROCEED JOIN N1 OR PROCEED VIA MODIMOLLE, BELA-BELA PRETORIA INTO BOSMAN TAXI RANK(DROP-OFF)PROCEED TO JOIN BEN SCHOEMAN HIGHWAY, M1 SOUTH, TURN LEFT INTO SMITH STREET, TURN RIGHT TO HARRISON STREET, TURN LEFT TO DE VILLIERS STREET, TURN LEFT INTO WANDERERS STREET AND ENTER INTO PARK CITY TAXI RANK OFF-LOADING AND LOADING.

RETURN JOURNEY VIA THE SAME ROUTE IN REVERSE

SUBJECT TO THE CONDITION THAT NO LOADING AND OFF-LOADING ALONG THE WAY ON THE FORWARD AND RETURN JOURNEY

7.2.) Current List of Routes

- 7.2.1.) Minibus taxi-type service
- 7.2.1.1. Louis Trichardt (Origin), Noord Street Taxi Rank(Joubertpark) (Destination) brclp02(5100C31000RM10040051)ROUTE TWO

FORWARD JOURNEY

LOADING AT ELTIVILLAS TAXI RANK TO NOORD STREET TAXI RANK, USING THE FOLLOWING ROUTES: ENTER INTO N1 ROAD, PASSING MUSINA, MAKHADO, POLOKWANE, MOKOPANE, MOOKGOPONG, THEN TURN INTO BEN SCHOEMAN HIGHWAY, M1 SOUTH, DE VILLIERSGRAAF, TURN LEFT INTO SMITH STREET, TURN RIGHT INTO CLAIM, TURN LEFT AND ENTER NOORD STREET TAXI RANK.

RETURN JOURNEY

LOADING AT NOORD STREET TAXI RANK TO BEITBRIDGE TAXI RANK, USING THE FOLLOWING ROUTES: TURN LEFT INTO CLAIM, THEN RIGHT INTO SMITH STREET THEN JOIN M1 NORTH THEN ENTER BEN SCHOEMAN HIGHWAY, P;ASS MOOKGOPHONG, MOKOPANE, POLOKWANE, MAKHADO, MUSINA THEN PROCEED TO ELTIVILLAS TAXI RANK.

1) AOLPLOLB96724 2) TAKALANI LAWRENCE NEMAANGANI 3) P.O. BOX 659, LEPHALAL	E, LEPHALALE, 0556
6801036615081	

not available	New OL
6)	

5) 1 x 15 (Seating) Gazette Number: GL33 (22 Mar 2013)

7.1.) Proposed List of Routes

7.1.1.) Staff service

7.1.1.1. Lephalale Rural (Origin), Lephalale (Via Point 1), Lephalale (Stopping Point 1), Lephalale (Stopping Point 2), Lephalale (Destination) - WD05236986(5100BS5100OH00194161)CONVEYANCE OF WORKERS FROM MARAPONG TO LEPHALALE PICK N PAY VIA: EXTENTION 4, EXTENTION 2, EXTENTION 1,MOHWELERE STREET, MANDELA DRIVE, ONVERWACHT, WALTER SESULU STREET, PHALALA STREET, MANDELA DRIVE, JAN LEE STREET THEN PROCEED TO LEPHALALE PICK N PAY

AND RETURN VIA THE SAME ROUTE IN REVERSE

TIME TABE MONDAY TO SATERDAY 5H30 AM TO 7H30 PM SUNDAY 5H30 AM TO 15H30 PM

1) AOLPLOLB96748 2) CHOCHI EPHRAIM MANAKA 5001016506084

4) LLPLOLB24776 Transfer of OL6)

 P.O.BOX 3016, POLOKWANE, CAPRICORN, 0700 Moletjie Taxi Association
 1 x 13 (Seating)
 Gazette Number: GL33 (22 Mar 2013)

- /

7.1.) Proposed List of Routes

7.1.1.) Minibus taxi-type service

7.1.1.1. moletjie (Aganang Rural) (Origin), Polokwane Rural (Destination) - BRCLP7000(520AL15100HA10048274)ROUTE 1

FORWARD JOURNEY

FROM MOLETJIE MOSHATE, DISTRICT CAPRICORN TO POLOKWANE INDIAN PLAZA TAXI RANK VIA: TELEBRUGH, BURGWAL, SCHOONVELDT, MOHLAJENG, GA-MANHLODI LEOKANENG, GA-MABITSELA, VERLIEN, GA-RAPITSI, KANANA, MASEHLONG, GA-KOLOPO, GA-MOKGEHLE, GA-TIBU, GA-SAKO, GA-KGARE, LEOHLONG, SEKURUWE, MAKGALONG, MAROWE, MOLETJANA, GA-MARIBANA, GA-PHAUDI, FLORA, GA-PHAGO, LONSDALE, GA-RAMETLOANA, KNOBEL HOSPITAL, GA-PIET, GA-RANKUWE, MONYOANENG, GA-MASHAMAITE, MAKGODU-BOREKWA, GA-CHOKWE, GA-MASHITA, MASHOBOHLENG, GA-MATAMANYANE, GA-SEMENYA, MAKGODU, RAMONGOANA, DENDRON ROAD, GA-MABITSELA-MOLETJIE, MAHWIBITSWANE, MAKGABO HIGH SCHOOL, RALEMA TAXI RANK, MOLETJIE-MOSHATE, MABOKELELE, GILEAD ROAD, CERES, GA-SETSHABA, GA-RAMPURU, GA-MANAMELA, MATSOANA, CORNELIA, GA-KGOROSHI, GA-THANTSHA, GA-SELEPE, GA-MPHELA, GA-MABILOANE, DITENGTENG, GA-RAMAKGAPHOLA, GA-MAMADILA, MATLALA ROAD, GA-MAKWEYA, CHEBENG, SENGATANE, GA-MOETI, KOMAPE MADIKOTI, MASEDIBU, GA-NGOASHENG, LEGODI, MABOTJA, GA-RAMPHELE, SESHEGO HIGH SCHOOL, MOKGOKONG, MMOTONG, SPOKO PARK, LETSOKOANE, MAKGOFE, KGOHLOANE BLOODRIVER, ENTER SESHEGO TOWNSHIP THROUGH KHENSANI DRIVE, DITLOU STREET, NEW ERA DRIVE, SESHEGO PLAZA, MAGISTRATE'S OFFICE, SESHEGO POLICE STATION, MANDELA DRIVE, MOLETJIE STREET, POLOKWANE DRIVE, MOHLAKANENG, LUTHULI PARK, MADIBA PARK, LEGAE-LA-BATHO, LESEDI PARK, WITKLIP STREET, LANDROS MARE STREET, GREENSIDE, PASSING WESTERNBURG, DISTENING, RISSIK STREET, EXCELSIOR STREET, KERK STREET, PICK N' PAY, SHOPRITE, GENERAL JOUBERT STREET, DEVINISH STREET, BUITE STREET TO HOLDING BAY AND TO POLOKWANE INDIAN PLAZA TAXI RANK, DISTRICT CAPRICORN.

RETURN JOURNEY: VIA THE SAME ROTES IN RETURN

SUBJECT TO THE CONDITION THAT PASSENGERS MAY NOT BE LOADED ON A FORWARD JOURNEY AT SESHEGO TOWNSHIP, MMAKGODU AND RAMONGWANA.

NB. ALL OPERATORS IN THE ASSOCIATION MAY BE ALLOCATED THIS ONE MAIN ROUTE.

1) AOLPLOLB96801	2) Phillemon Machuene Monoa 5807145647080	3) stand no. 343, N	Ioletjie - Ga-Mabitsela, Capricorn, 0709
 not available 6) 	New OL	5) 1 x 29 (Seating) Gazette Number:	GL33 (22 Mar 2013)

7.1.) Proposed List of Routes

7.1.1.) Organised group

7.1.1.1. Ga-Mabitsela (Aganang Rural) (Origin), Ga-Mabitsela (Aganang Rural) (Destination) mono123(5208D15208D100194225)Conveyance of organized group from Aganang Municipality to places within the republic of South Africa and return to the place where the party was picked up in the first instance. Subject to the condition that the conveyance of such a group of passengers shall only be conveyed provided the same party undertakes

a forward and return journeys as a unit in the sole mutual purpose of attending one or more of the following: A wedding А В. A funeral A religious gathering C D. A sport meeting Ε. A school or educational trip A picnic or any similar kind of organized entertainment or recreation Time table: as and when required Tariff: as per agreement 1) AOLPLOLB96803 2) Dioka Jeffrey Mothapo 7706166062088 3) Stand No. 707, POLOKWANE, Capricorn, 0700 4) not available New OI 5) 1 x 22 (Seating) Gazette Number: GL33 (22 Mar 2013) 6) 7.1.) Proposed List of Routes 7.1.1.) Organised group 7.1.1.1. Ga-Molepo (Polokwane Rural) (Origin), Ga-Molepo (Polokwane Rural) (Destination) mothap123(52084F52084F00194221)Conveyance of organized group from Polokwane Municipality to places within the republic of South Africa and return to the place where the party was picked up in the first instance. Conveyance of organized group from Lepelle Nkumpi Municipality to places within the republic of South Africa and return to the place where the party was picked up in the first instance. Subject to the condition that the conveyance of such a group of passengers shall only be conveyed provided the same party undertakes a forward and return journeys as a unit in the sole mutual purpose of attending one or more of the following: A wedding Α. Β. A funeral C. A religious gathering A sport meeting D A school or educational trip E. A picnic or any similar kind of organized entertainment or recreation Time table: as and when required Tariff: as per agreement Subject to the condition that the conveyance of such a group of passengers shall only be conveyed provided the same party undertakes a forward and return journeys as a unit in the sole mutual purpose of attending one or more of the following: A wedding Α. В. A funeral A religious gathering С A sport meeting D. A school or educational trip E. A picnic or any similar kind of organized entertainment or recreation Time table: as and when required Tariff: as per agreement 1) AOLPLOLB96816 2) ABEL MATSAWE MOTLOGELOA 3) P O BOX 6, TOMBURKE, WATERBERG, 0621 4005225208086 New OL 5) 1 x 22 (Seating) 4) not available Gazette Number: GL33 (22 Mar 2013) 6) 7.1.) Proposed List of Routes 7.1.1.) Staff service 7.1.1.1. Lephalale (Origin), Lephalale (Destination) - WD20130318MAM(5100OH5100OH00194244)THE CONVEYANCE OF KFC ELLISRAS WORKERS FROM MARÁPONG, DISTRICT WATERBERG IN LIMPOPO PROVINCE TO LEPHALALE TOWN. SUBJECT TO THE EXPRESS CONDITION THAT THESE WORKERS BE CONVEYED SOLELTY FOR THE PURPOSE OF GOING TO WORK.

1) AOLPLOLB89741 2) PIKININI TRADING PIKININI TRADING 3) BOX 466, GLEN COWIE, SEKHUKHUNE, 1061 2005/168768/23			
4) not available New OL	5) 1 x 24 (Seating)		
6)	Gazette Number: GC34 (17 Apr 2013)		
7.1.) Proposed List of Routes7.1.1.) Educational Transport			
7.1.1.1. Apel (Fetakgomo Rural) (Origin), Apel (Fetakgomo Ru CONVEYANCE OF LEARNERS/SCHOLARS FROM I REVERSE: ROUTE DESCRIPTION AND TIME TABLE: MORNING TRIP MOCHADI 06 :30 GLEN COWIE 06:50 GA MOLO RIVER SIDE 07 :00 COMPREHENSIVE 07:20	MOCHADI TO CLENCOWIE AND RETURN THE SAME ROUTE IN		
AFTERNOON TRIP COMPREHENSIVE 14:00 RIVERSIDE 14:15 GA M CLEN COWIE 15:10 MOCHADI 16:00	IOLOI 14:50		
1) AOLPLOLB91459 2) MMBULAISENI DAVID RASIVHAGA 6606016260083	3) MAKWARELA EXT 3, MAKWARELA, VHEMBE, 0970		
4) not available New OL	5) 2 x 22 (Seating)		
6)	Gazette Number: GC34 (17 Apr 2013)		
7.1.) Proposed List of Routes			
7.1.1.) Bus-type-service			
7.1.1.1. Phiphidi (Thohayandou) (Origin), Thohoyandou (Thohayandou) (Destination) - RASIVHAGA MD(5208M25209HL00195506)CONVEYANCE OF LEANERS FROM PHIPHIDI VHEMBE DITRICT LIMPOPO PROVINCE TO THOHOYANDOU VHEMBE DISTRICT LIMPOPO PROVINCE /TSHEDZA COMPREHENCIVE SCHOOL AND PROCCEED TO LIIVHA COMBINED SCHOOL AND RETURN VIA THE SAME ROUTE.			
	ANERS FROM PHIPHIDI VHEMBE DISTRICT LIMPOPO LIMPOPO PROVINCE VIA TSHEDZA COMPREHENCIVE		
	ANERS FROM PHIPHIDI VHEMBE DISTRICT LIMPOPO LIMPOPO PROVINCE VIA TSHEDZA COMPREHENCIVE		
1) AOLPLOLB93868 2) SOWASA TRANSPORT AND PROJ 2010/051190/23	EC3\$ Box 1051, Groblersdal, Sekhukhune, 0470		
4) not available New OL	5) 1 x 22 (Seating)		
6)	Gazette Number: GC34 (17 Apr 2013)		
7.1.) Proposed List of Routes 7.1.1.) Organised group			
7.1.1.1. Groblersdal (Origin), Groblersdal (Destination) - SOW PERSOANL EFFECTS FROM PLACES WITHIN THE REPUBLIC OF SOUTH AFRICA AND RETURN TO P MUNICIPALITYOF ELIAS MOTSOALEDI. SUBJECT TO THE CONDITION THAT THE CONVEY OR ATTENDING ONE OR MORE OF THE FOLLOWI (2)A FUNERAL (3)RELIGIOUS GATHERING	MUNICIPALITY OF MAKHUDUTHAMAGA WITHIN THE LACES WHERE THE PARTY WAS PICKED UP WITHIN THE /ING OF SUCH A GROUP IF THE SAME GROUP UNDERTAKES		
1) AOLPLOLB93904 2) Lepitsa Construction and Trading 2005/045169/23	3) 593 Watsonia Street, Marble Hall, Sekhukhune, 0450		
not available New OL	5) 1 x 22 (Seating)		

6)

Gazette Number: GC34 (17 Apr 2013)

- 7.1.) Proposed List of Routes
- 7.1.1.) Organised group

7.1.1.1. Groblersdal (Origin), Groblersdal (Destination) - LEPITSA01(51006V51006V500195203)ORGANISED PARTY AND THEIR PERSONAL EFFECTS FROM PLACES WITHIN THE MUNICIPALITY OF MAKHUDUTHAMAGA POINTS WITHIN THE REPUBLIC OF SOUTH AFRICA AND RETURN TO PLACES WHERE THE PARTY WAS PICKED UP WITHIN THE ELIAS MOTSWALEDI MUNICIPALITY. SUBJECT TO THE CONDITION THAT THE CONVEYING OF SUCH A GROUP IF THE SAME GROUP INDERTAKES OR ATTENDING ONE OR MORE OF THE OF THE FOLLOWING (1) A WEDDING (2) A FUNERAL (3) RELIGIOUS GATHERING (4) SPORTS ACTIVITIES OR ANY OTHER SIMILAR OF ORGANIZED ENTERTAINMENT OR RECREATION. 1) AOLPLOLB96632 2) LEHLABA PROTWCTIVE 3) PO BOX, BURGERSFORT, BURGERSFORT, 1150 42080127V0009 4) not available New OL 5) 1 x 13 (Seating) 6) Gazette Number: GC34 (17 Apr 2013) 7.1.) Proposed List of Routes 7.1.1.) Organised group 7.1.1.1. Riba Cross (Greater Tubatse Rural) (Origin), Riba Cross (Greater Tubatse Rural) (Destination) -LEHALBA01(5208Z65208Z600194801)ORGANISED GROUP AND WITH PEOPLE OF DISABILITY FROM RIBA CROSS TUBATSE MUNICIPALITY POINTS WITHIN THE REPUBLIC OF SOUTH AFRICA AND RETURN TO PLACES WHERE THE PARTY WAS PICKED UP WITHIN THE MUNICIPALITY. SUBJECT TO THE CONDITION THAT THE CONVEYING OF SUCH A GROUP IF THE SAME GROUP UNDERTAKES OR ATTENDING ONE OR MORE OF THE FOLLOWING (1)A RELIGIOUS GATHERING (2)SPORTS ACTIVITIES OR ANY OTHER SIMILAR OF ORGANISED ENTERTAINMENT OR CREATION, (3) A WEDDING OR FUNERAL 1) AOLPLOLB96871 2) JOHANNES DITSHEGO MFISA 3) P O BOX 4818, ENKELBULT, LEPHALALE, 0556 7206056041086 4) not available New OL 5) 1 x 22 (Seating) 6) Gazette Number: GC34 (17 Apr 2013)

- 7.1.) Proposed List of Routes
- 7.1.1.) Staff service
- 7.1.1.1. Lephalale (Origin), Marapong (Ellisras) (Destination) WD0365218(5100OH5201KI00194286)CONVEYANCE OF WORKERS FROM LEPHALALE TOWN, WATERBERG DISTRICT IN LIMPOPO PROVINCE TO MARAPONG

VIA ADELSA, CHURCH STREET, JAN LEE, MANDELA DRIVE, PHALALA STREET, WALTER SEZULU, TO MANDELA DRIVE, STEENBOKPAN, D1675, AND PROCEED MARAPONG EXTENSION 1, 2, 3 AND 4

AND RETURN VIA THE SAME ROUTE IN REVERSE

1) AOLPLOLB96894	2) Phumudzo	Pinky Malima 78111702060833)	P.O. Box 1447, SHAYANDIMA, Vhembe, 0945
			VUWANI TAXI ASSOCIATION
4) LLPLOLB5614	Transfer of OL	5)	1 x 13 (Seating)

6)

7.1.) Proposed List of Routes

7.1.1.) Minibus taxi-type service

7.1.1.1. Malonga (Louis Trichardt Rural) (Origin), sibasa (Thohayandou) (Destination) -BRCLP1106(5208XR5209VL10046554)ROUTE 5 FROM MALONGA TO SIBASA

> VIA THE FOLLOWING ROUTE LOADING AND OFFLOADING, MABIDI LOCATION, DAVHANA LOCATION T.JUNCTION TURN RIGHT TO TSHIMBUPFE LOCATION, TSHIMBUPFE CLINIC, VUWANI TAXI RANK, MASWOLENI, ZWIKWENGANI T.JUNCTION TURN RIGHT TO PUNDA MALIA ROAD, TSHILIDZINI HOSPITAL, SHAYANDIMA

Gazette Number: GC34 (17 Apr 2013)

INDUSTRIAL PALAMARY, JJ MOTORS TURN LEFT TO PR MPHEPHU STREET, FIRST ROBOT TURN TO RIGHT INTO MVUSUDZO TAXI RANK RETURN TO PR MPHEPHU STREET VIA VENDA PLAZA TAXI RANK, SIBASA TAXI RANK AND RETURN SAME ROUTE.

 1) AOLPLOLB96906	2) Phumudzo Pinky Malima 78111702060	83) P.O. Box 1447, SHAYANDIMA, Vhembe, 0945 VUWANI TAXI ASSOCIATION
4) LLPLOLB5605	Transfer of OL	5) 1 x 15 (Seating)
6)		Gazette Number: GC34 (17 Apr 2013)
7.1.) Proposed List c	nf Routes	
7.1.1.) Minibus taxi-		
,	is Trichardt Rural) (Origin), sibasa (Thohaya	adou) (Destination) -
	2(520AHC5209VL10046564)ROUTE 11 MA	
TURN RIGH TURN RIGH MOTORS T RETURN TO	İT TO, KURULENI, VYEBOOM, VUWANI, T İT TO PUNDA MALIA ROAD R524, TSHILIE URN TO THE LEFT INTO MPHEPHU STRE	DADING MAJOSI NEW ENGLAND, MASIA POST OFFICE SHINO, MAHEMATSHENA, ZWIKWENGANI T JUNCTION DZINI HOSPITAL, SHAYANDIMA INDUSTRIAL SITE, J.J ET TURN INTO TSHANDUKO TO MVUSULUDZO TAXI RANK, I RANK, MINISTERS HOUSE, SIBASA TAXI RANK, RETURN
 1) AOI PLOI B96923	2) AUBREY MKHACANI NGOBENI	3) BOX 889, ELIM, VHEMBE, 0960 Hlanganani taxi
	7102185402085	association
4) LLPLOLB24768	Replacement of Vehicle	5) 1 x 22 (Seating)
6)		Gazette Number: GC34 (17 Apr 2013)
7.1.) Proposed List c	of Routes	
7.1.1.) Minibus taxi-l		
7.1.1.1. Louis Tricha SIXTEEN	ırdt (Origin), Giyani (Greater Giyani Rural) (E	lestination) - BRCLP23239(5100C35208KJ10128717)ROUTE
MAKHADO	- GIYANI	
TOWN AND LOADING A RISSIK STF RANK. FRO POLOKWA TAXI RANK LEFT TO BL NKUZANI, M HLANIKI, M LEFT PROC	ALSO BENDSTORE TAXI RANK AT GIYAI ND OFF LOADING THE FOLLOWING VILL EET TO SONGOZWI STREET, PROCEED OM ELTIVILLAS TAXI RANK TO ORANGE S NE ROAD TURN LEFT AT THREE (3) MILES TO WATERVAL TOWNSHIP, SHIRLEY, ME JNGENI TAXI RANK AND PROCEED AGAII MAJOZI, N'WAMATATANI, RDP NDENGEZ/ ENCISI, MASWANGANYI, BODE, DZINGID	TRICT) AT O.K TAXI TO MASINGITA RAXI RANK AT GIYANI NI TOWN AND FROM ELTIVILLAS TAXI RANK AS WELL, AGES: FORWARD JOURNEY O.K TAXI RANK PROCEED TO TO N1 R524 PUNDA MALIA ROAD TO ELTIVILLAS TAXI TREET (AYOB MOTORS). PROCEED TO N1 MAKHADO - S TO BEJA, MPHENI. ELIM/MAKHADO CROSS ROAD/ELIM BHOKOTA, CHAVANI, N'WAXINYAMANI, BUNGENI AND TURN N NJHAKANJAKA, HLANGANANI TOWNSHIP, SHAVUNYAMI, A, KHOMANANI RDP, MIDDLE LETABA DAM, BABANGU, ZINGI. PROCEED TO MOOKETSI - GIYANI ROAD R81 TURN FT PROCEED TO GIYANI TOWN AND RETURN TO THE
 1) AOLPLOLB96925	2) Basani Queen Shivambu 720504076808	35) P.O. Box 796, SASELAMANI, VHEMBE, 0982
		MALAMULELE TAXI ASSOCIATION
4) LLPLOLB19950	Transfer of OL	5) 1 x 12 (Seating) Coast b Number: $CC24 (17 \text{ Apr 2012})$
6)		Gazette Number: GC34 (17 Apr 2013)
7.1.) Proposed List o 7.1.1.) Minibus taxi-t		

7.1.1.1. Malamulele (NP343 Rural) (Origin), Giant Reefs (Thohayandou) (Destination) brclp009(5208NQ5209W100040107)ROUTE FIVE

FORWARD JOURNEY

LOADING AT MALAMULELE TAXI RANK TO GIANT REEFS TAXI RANK,: USING THE FOLLOWING ROUTES: MALAMULELE HOSPITAL THEN TURN RIGHT AND PROCEED WITH MADONSI TO BOLTMAN B ROAD, MCHIPISI D4 ROAD TO MATSAKALI, HALAHALA, MERWE, SHISASI, JILONGO, LOMBARD, PLANGE PROCEED TO GIANT

REEEFS TAXI RANK.

RETURN JOURNEY

LOADING AT GIANT REEFS TAXI RANK TO MALAMULELE TAXI RANK, USING THE FOLLOWING ROUTES: PLANGE, LOMBARD, JILONGO, SHISASI,K MERWE, HALAHALA, MATSAKALI, MCHIPISI D4 ROAD, BOLTMAN B BROAD, MADONSI THEN PROCEED TO MALAMULELE TAXI RANK.

1) AOLPLOLB96941 2) VILANKULU JOHN MAKA	APANE 3) P.O. Box 159, Mashashane, Capricorn, 0743
4809035409085	MASHASHANE MARABA
 LLPLOLB10270 Additional Authority 6) 	5) 1 x 14 (Seating) Gazette Number: GC34 (17 Apr 2013)

- 7.1.) Proposed List of Routes
- 7.1.1.) Minibus taxi-type service
- 7.1.1.1. Mohlonong (Aganang Rural) (Origin), ALEXANDRA PAN AFRICA TAXI RANK (Destination) -BRCLP91041(5208BS1001NM10193605)ROUTE FOUR

FORWARD JOURNEY

FROM GA-MASHASHANE MOHLONONG TAXI RANK TO ALEXANDRA TAXI RANK AND QUARTZ/NOORD STREET JOHANNESBURG USING MOKOPANE, JOIN R101 ROAD TO MOOKGOPONG, PROCEED AND JOIN N1, PROCEED TO MIDRAND AND TO ALEXANRA PAN AFRICAN TAXI RANK AND QUARTZ/NOORD STREET JOHANNESBURG, OFF-LOADING AND LOADING AT ALEXANDRA PAN AFRICAN TAXI RANK AND QUARTS STREET.

RETURN JOURNEY VIA THE SAME ROUTE IN REVERSE.

ALTERNATIVE.

FROM GA-MASHASHANE MOHLONONG TAXI RANK, PROCEED TO MOKOPANE, JOIN R101 ROAD TO MOOKGOPONG, MODIMOLLE, BELA-BELA, HAMMANSKRAAL, PRETORIA, MIDRAND AND TO ALEXANDRA PAN AFRICAN TAXI RANK AND QUARTZ/NOORD STREET-JOHANNESBURG.OFF-LOADING AND LOADING AT ALEXANDRA PAN AFRICAN TAXI RANK AND QUARTZ/NOORD STREET- JOHANNESBURG.

RETURN JOURNEY VIA THE SAME ROUTE IN REVERSE.

SUBJECT TO THE CONDICTION THAT NO LOADING AND OFF-LOADING ON THE ENTIRE ROUTE ON THE FORWARD AND RETURN JOURNEY.

7.1.1.2. Kalkspruit (Aganang Rural) (Origin), Indian centre Polokwane (Pietersburg) (Destination) -Brclp0770(5208C8520AJY10048518)ROUTE ONE

FORWARD JOURNEY

FROM KALKSPRUIT TAXI RANK, DISTRICT CAPRICORN TO POLOKWANE INDIAN CENTRE TAXI RANK AND POLOKWANE SCORE TAXI RANK VIA: JOIN MATLALA ROAD NEXT TO MARABA BOTTLE STORE, CHRISTIAN, BERZICHT, WASHBANK, LEPOTLAKO, MAGONGOA, MAMADILA, CHEBENG TAXI RANK, MANYAPE, LEJANNA, MADIBA, MAPANGULA, DOORNSPRUIT, PAX, NEWLANDS, VAALKOP, MAKWEYA, SENGATANE, ALONG MATLALA ROAD, RISSIK STREET, PRESIDENT KRUGER STREET INTO POLOKWANE SCORE TAXI RANK AND POLOKWANE INDIAN CENTRE TAXI RANK, DISTRICT CAPRICORN

7.1.1.3. Mohlonong (Aganang Rural) (Origin), Mars (Aganang Rural) (Destination) - Brclp0771(5208BS5208BJ00048519)ROUTE ONE

FORWARD JOURNEY

FROM MOHLONONG TAXI RANK, DISTRICT CAPRICORN TO LOCAL VILLAGES: MAPEDING VILLAGE, MONOTWANE, DIANA, JUPITER, KGAPHAMADI, BELLINGSGATE, VENUS, NALEDI, GLENROY AND MARS

RETURN JOURNEY: VIA THE SAME ROUTE IN REVERSE

7.1.1.4. Mohlonong (Aganang Rural) (Origin), Indian centre Polokwane (Pietersburg) (Destination) brclp0772(5208BS520AJY10048520)ROUTE TWO

FORWARD JOURNEY

FROM MOHLONONG TAXI RANK, DISTRICT CAPRICORN TO POLOKWANE INDIAN CENTRE TAXI RANK VIA:

MOHLONONG, TLAKALE, MASHASHANE CLINIC, MASHASHANE-MOSHATE, MOSHITO, MAPATENG, SEGWAHLENG, MATLA, KGASHA, BOHLAPA-KOLOBE TAXI RANK, MAUNE, SEBORA, SEKELE TAXI RANK, UTJANE, MANYAPYE, SEKELE TAXI RANK, PERCY FIVEROAD, DIKOLOBENG FARM, LEEUKUIL, PASS WESTERNBURG, RISSIK STREET, KERK STREET TO INDIAN CENTRE TAXI RANK, DISTRICT CAPRICORN

RETURN JOURNEY: VIA THE SAME ROUTES IN REVERSE

7.1.1.5. Mashashane (Aganang Rural) (Origin), Potgietersrus/Mokopane (Destination) brclp0773(520ALR5100OA10048521)ROUTE 3

FORWARD JOURNEY

FROM MASHASHANE TAXI RANK, DISTRICT CAPRICORN TO MOKOPANE (POTGIETERSRUS TAXI RANK) VIA: MOHLONONG TAXI RANK, TLAKALE, MASHASHANE CLINIC, MAUNE, BOHLABAKOLOBE TAXI RANK, KGASHA, MASHASHANE-MOSHATE, MAPATENG, SEGWAHLENG, MATLAPA VILLAGE, PROCEED TO CROSS ROADS, POTTIES PRIDE, TIBANE LODGE, DINAMUNENG, PERCY FIVE, MMALEOKO ROAD, STEILOOP0 ROAD T-JUNCTION, TSHAMAHANTSHE, MABONGWA, MOSHATE, PIETERSBURG- POTGIETERSRUS ROAD TURN RIGHT INTO POTGIETERSRUS TAXI RANK

RETURN JOURNEY: VIA THE SAME ROUTE IN REVERSE

SUBJECT TO THE RESTRICTION THAT PASSENGERS MAY ONLY BE OFFLOADED AT MMALEOKO AND MOSHATE ON THE FORWARD JOURNEY

- 7.2.) Current List of Routes
- 7.2.1.) Minibus taxi-type service
- 7.2.1.1. Mashashane (Aganang Rural) (Origin), Potgietersrus/Mokopane (Destination) brclp0773(520ALR5100OA10048521)ROUTE 3

FORWARD JOURNEY

FROM MASHASHANE TAXI RANK, DISTRICT CAPRICORN TO MOKOPANE (POTGIETERSRUS TAXI RANK) VIA: MOHLONONG TAXI RANK, TLAKALE, MASHASHANE CLINIC, MAUNE, BOHLABAKOLOBE TAXI RANK, KGASHA, MASHASHANE-MOSHATE, MAPATENG, SEGWAHLENG, MATLAPA VILLAGE, PROCEED TO CROSS ROADS, POTTIES PRIDE, TIBANE LODGE, DINAMUNENG, PERCY FIVE, MMALEOKO ROAD, STEILOOP0 ROAD T-JUNCTION, TSHAMAHANTSHE, MABONGWA, MOSHATE, PIETERSBURG- POTGIETERSRUS ROAD TURN RIGHT INTO POTGIETERSRUS TAXI RANK

RETURN JOURNEY: VIA THE SAME ROUTE IN REVERSE

SUBJECT TO THE RESTRICTION THAT PASSENGERS MAY ONLY BE OFFLOADED AT MMALEOKO AND MOSHATE ON THE FORWARD JOURNEY

1) AOLPLOLB96983 2) Jan Segoahla Mogano 8209145799085 3) Box 329, SOVENGA, CAPRICORN, 0727 Mankweng Taxi Association

4) LLPLOLB30338 Transfer of OL

- 6) Mankweng Taxi Association PO Box 4268, Sovenga Location, Gazette Number: GC34 (17 Apr 2013) Sovenga Location, 0727
- 7.1.) Proposed List of Routes
- 7.1.1.) Minibus taxi-type service
- T.T.T.) Withbus taxi-type service
- 7.1.1.1. Boyne (Polokwane Rural) (Origin), polokwane pick `n pay taxi rank (Pietersburg) (Destination) -Brclp0718(520997520AJX00048374)ROUTE TWO

FROM BOYNE VILLAGE TAXI RANK, DISTRICT CAPRICORN TO POLOKWANE PICK AND PAY TAXI RANK, POLOKWANE DISTRICT CAPRICORN VIA R71, VIKING, THABAKGONE, BADIMONG, MALESA, MENTZ, MAMABOLO VILLAGE, MOSHATE DISTRICTCAPRICORN VIA KOMANENG TAXI RANK MASELAPHALENG VILLAGE, TSWARE TAXI RANK, SELELENG, MAILULA MOROPO, MALAHLELA, KGWARA, MAMPHAKA, SPITSKOP, THUNE, MONGWARENG, MONYOANENG, KOMANENG, R71, MAKANYE CROSS, MANKWENG UNIVERSITY OF LIMPOPO, MOTHAPO VILLAGE, MAGOWA TAXI RANK, HORO, TJATJANENG, MOSHATE, PHUTI, PHOMOLONG, MAKGWARENG, NOKO, RAMOGALE, THOKA, TINTIS, SCORE SUPERMARKET TAXI RANK, HOUTBOSDORP, MANKWENG HOSPITAL, MAGISTRATE OFFICES, R71 VIA MAKANYE, NOBODYVILLAGE, MATHIBASKRAAL, RAMATHLODI PARK, DALMADA, PEPPS, SAVANNA, THABO MBEKI STREET, CHURCH STREET, POLOKWANE PIK AND PAY TAXI RANK

5) 1 x 15 (Seating)

RETURN: JOURNEY: VIA THE FORWARD ROUTE IN REVERSE

CONDITIONS AND RESTRICTIONS: SUBJECT TO THE CONDITION THAT PASSENGERS MAY BE LOADED AND OFFLOADED ALONG THE ENTIRE ROUTE

1) AOLPLOLB97008 2) Moyahabo John Maloba 85062658910833) P.O. Box 795, SESHEGO, Capricorn, 0727 Mankweng

Taxi Association 5) 1 x 13 (Seating)

- 4) LLPLOLB9296 Transfer of OL 5) 1 x 13 (Seating)
 6) Mankweng Taxi Association PO Box 4268, Sovenga Location, Gazette Number: GC34 (17 Apr 2013) Sovenga Location, 0727
- Coveriga Location, 0727
- 7.1.) Proposed List of Routes
- 7.1.1.) Minibus taxi-type service
- 7.1.1.1. polokwane pick 'n pay taxi rank (Pietersburg) (Origin), Tzaneen (Tzaneen) (Destination) brclp0719(520AJX5208Q010048376)ROUTE THREE

FROM POLOKWANE PICK N PAY TAXI RANK, POLOKWANE DISTRICT CAPRICORN TO TZANEEN PICK N PAY MALL, TZANNEN TOWN DISTRICT MOPANI VIA CHURCH STREET, GROBLER STREET, R71 AND/OR R528, HAENETZBURG, TZANEEN UP TO NUMBER3020 AGATHA STREET, PICK N PAY MALL

RETURN JOURNEY: VIA THE FORWARD TRIP IN REVERSE

SUBJECT TO THE RESTRICTION NO PASSENGERS BE LOADED AND OFFLOADED ALONG R71 AND/ORR528 EXCEPT AT HAENETZBURG, WHERE PASSENGERS MAY ONLY BE OFFLOADED.

7.1.1.2. Dikgale/Mantheding (Polokwane Rural) (Origin), Indian centre Polokwane (Pietersburg) (Destination) brclp0717(5208GA520AJY00048373)ROUTE ONE

FROM DIKGALE VILLAGETAXI RANK DISTRICT CAPRICORN TO POLOKWANE PICK N PAY TAXI RANK, POLOKWANE CITY DISTRICT CAPRICORN VIA MAROBALA TAXI RANK, MAKGOBA, ZZ2 GA-MAPONTO, TITIBE, DIKGOPHENG, KGWARENG, MOKGOPO, MASELAPHALENG, MANTHEDING, MADIGA, SEBAYENG TAXI RANK, SEBAYENG TOWN, SEGOPYE VILLAGE, POTSE TAXI RANK, MEHLAKONG, VAN VUURNEN, MOSHATE, NTSIMA, PHEPELE, SEFATENG, PHIRIKOLOBE, MAPHOTO, KGOKONG, RAMOSHAI, KANE TJALE, HOUTBOSDORP ROAD KAMA, MATSIE, MOTHOLO, MAMOTINTANE, SYFERKUIL, MANKWENG UNIT C, MANKWENG MAGISTRATE OFFICES, UNIVERSITY OF LIMPOPO AND RETUN VIA TURFLOOP, SOLOMONDALE, MANTHEDING MAPONDO, MMAROBALA AND PROCEED TO POLOKWANE VIA SOLOMONDALETAXI RANK, TURFLOOP/SOLOMONDALE ROAD R526, MAKOTOPONG GA MAMABOLO TAXI RANK, GA BABY, STASENG, MOKWANSHENG, MOTHIMAKO, GA-MALATJI, MAKGWARENG, GA-MOTHIBA, NOBODY: ALTERNATIVE: MAKOTOPONG T/JUNCTION, KOTISHENG T/JUNCTION, BOLOVIA LODGE, BEN DAO GARAGE, POLOKWANE - MUNNIK AVENUE, JORISSEN STREET, POLOKWANE PICK N PAY TAXI RANK, CHURCH STREET EXCELSIOR STREET, LANDROS MAREE STREET, LADANNA, VELDPAD STREET, SABC, SAB, POLOKWANE INTERNATIONAL AIRPORT AND RETURN VIA PLEIN STREET, POLOKWANE HOSPITAL, VAN DER STEL STREET, POTGIETER STREET, JORISSEN STREET BACK TO POLOKWANE PICK N PAY TAXI RANK.

RETURN JOURNEY: VIA THE FORWARD JOURNEY IN REVERSE

CONDITIONS AND RESTRICTIONS: SUBJECT TO THE CONDITIONS THAT PASSENGERS MAY BE LOADEDAND OFFLOADED ALONG THE ROUTE FROM DIKGALE TO POLOKWANE PICK N PAY TAXI RANK BUT SUBJECT TO THE RESTRICTION THAT NO PASSENGERS BE LOADED BETWEEN POLOKWANE PICK AND PAY TAXI AND POLOKWANE INTERNATIONAL AIRPORT, POLOKWANE PROVINCIAL HOSPITAL AND POLOKWANE PICK AND PAY TAXI RANK

7.1.1.3. Boyne (Polokwane Rural) (Origin), polokwane pick `n pay taxi rank (Pietersburg) (Destination) -Brclp0718(520997520AJX00048374)ROUTE TWO

FROM BOYNE VILLAGE TAXI RANK, DISTRICT CAPRICORN TO POLOKWANE PICK AND PAY TAXI RANK, POLOKWANE DISTRICT CAPRICORN VIA R71, VIKING, THABAKGONE, BADIMONG, MALESA, MENTZ, MAMABOLO VILLAGE, MOSHATE DISTRICTCAPRICORN VIA KOMANENG TAXI RANK MASELAPHALENG VILLAGE, TSWARE TAXI RANK, SELELENG, MAILULA MOROPO, MALAHLELA, KGWARA, MAMPHAKA, SPITSKOP, THUNE, MONGWARENG, MONYOANENG, KOMANENG, R71, MAKANYE CROSS, MANKWENG UNIVERSITY OF LIMPOPO, MOTHAPO VILLAGE, MAGOWA TAXI RANK, HORO, TJATJANENG, MOSHATE, PHUTI, PHOMOLONG, MAKGWARENG, NOKO, RAMOGALE, THOKA, TINTIS, SCORE SUPERMARKET TAXI RANK, HOUTBOSDORP, MANKWENG HOSPITAL, MAGISTRATE OFFICES, R71 VIA MAKANYE, NOBODYVILLAGE, MATHIBASKRAAL, RAMATHLODI PARK, DALMADA, PEPPS, SAVANNA, THABO MBEKI STREET, CHURCH STREET, POLOKWANE PIK AND PAY TAXI RANK

RETURN: JOURNEY: VIA THE FORWARD ROUTE IN REVERSE

CONDITIONS AND RESTRICTIONS: SUBJECT TO THE CONDITION THAT PASSENGERS MAY BE LOADED AND OFFLOADED ALONG THE ENTIRE ROUTE

1) AOLPLOLB97031 2) S.J MKHONDO 6008185632087	 P O BOX 777, BURGERSFORT, BURGERSFORT, 1150 Eastern Leolo Taxi Association 		
4) LMPPB16117 Transfer of OL	5) 1 x 15 (Seating)		
6)	Gazette Number: GC34 (17 Apr 2013)		
7.1.) Proposed List of Routes			
7.1.1.) Minibus taxi-type service			
7.1.1.1. Burgersfort (Greater Tubatse Rural) (Origin), Alverton	(Greater Tubatse Rural) (Destination) -		
MPBRC0134(82093C8208ZR00038868)From Burgers			
7.1.1.2. Burgersfort (Greater Tubatse Rural) (Origin), Mafarafa	ara (Greater Tubatse Rural) (Destination) -		
MPBRC0135(82093C8208TQ00038869)From Burger			
7.1.1.3. Burgersfort (Greater Tubatse Rural) (Origin), Ohrigsta	d (Steelpoort/Burgersfort) (Destination) -		
MPBRC0136(82093C8200XK00038870)From Burgers			
7.1.1.4. Burgersfort (Greater Tubatse Rural) (Origin), Sekopun	o (Greater Tubatse Rural) (Destination) -		
MPBRC0137(82093C8208Z500038872)From Burgers			
7.1.1.5. Burgersfort (Greater Tubatse Rural) (Origin), Burgersf	ort (Greater Tubateo Rural) (Destination)		
MPBRC00015(82093C82093C00041852)From Burge			
7.1.1.6. Burgersfort (Greater Tubatse Rural) (Origin), The Oak	a (Drakanahara Bural) (Destination)		
	s (Drakensberg Rula) (Destination) - sfort to The Oaks via Spekboomrivier, Dresden, Ohrigstad,		
Califonia(Leboeng), Strydomtunnel.			
7.1.1.7. Burgersfort (Greater Tubatse Rural) (Origin), Burgersf	ort (Greater Tubatse Rural) (Destination) -		
MPBRC00021(82093C82093C00041857)From Burge	rsfort to Praktiseer via Bothashoek, Ditabaneng, Ga-Motode village.		
7.1.1.8. Burgersfort (Greater ⊺ubatse Rural) (Origin), Burgersf	ort (Greater Tubatse Rural) (Destination) -		
	MPBRC00023(82093C82093C00041858)From Burgersfort to Kataung.		
7.1.1.9. Burgersfort (Greater Tubatse Rural) (Origin), Penge (0	Greater Tubatse Rural) (Destination) -		
MPBRC00024(82093C82090100041859)From Burger	sfort to Segorong,manoge,gamakofane, gamotodi, gamolepe,		
penge, maepa and back.			
1) AOLPLOLB97042 2) SAMUEL MANZINI 6308145755089	3) P O BOX 320, NKOWAKOWA, MOPANI, 0885		
	Nkowakowa Taxi Association		
4) LLPLOLB19151 Transfer of OL 6)	5) 1 x 14 (Seating) Gazette Number: GC34 (17 Apr 2013)		
0)	Gazette Number. GC34 (17 Apr 2013)		
7.1.) Proposed List of Routes			
7.1.1.) Minibus taxi-type service			
7.1.1.1. Nkowankowa (Greater Tzaneen Rural) (Origin), Tzane ONE	en (Destination) - Brclp0730(5208PU5100L700048436)ROUTE		
FORWARD JOURNEY			
	ICT TO TZANEEN SANLAM TAXI RANK MOPANI DISTRICT VIA:		
TEBA, TIVUMBENI, MDALA STATION, BINDZULANI,	LETABA CROSS, MOKGOLOBOTO, MOROKOLOTSI, LEDZEE.		
MAWASHA, MACDONALD, METRO, TZANEEN TRAI SANLAM TAXI RANK.	FFIC DEPARTMENT, SAPIKOE, PICK AND PAY TAXI RANK OR		
JAINLAIVI TAAT KAINK.			
RETURN JOURNEY VIA THE SAME ROUTE IN REV	ERSE.		
SUBJECT TO THE CONDITIONS THAT PASSENGE	RS MAY BE LOADED AND OFFLOADED ALONG THE ENTIRE		
ROUTE.			

7.1.1.2. Burgersdorp (Greater Tzaneen Rural) (Origin), Tzaneen (Destination) - brclp0735(5208PD5100L700048441)ROUTE SIX

FORWARD JOURNEY

FROM BURGHERSDOPT TAXI RANK MOPANI DISTRICT TO TZANEEN SANLAM TAXI RANK MOPANI DISTRICT VIA: TEBA, TIVUMBENI, MDALA STATION, BINDZULANI, LETABA CROSS, MOKGOLOBOTO, MOROKOLOTSI, LEDZEE, MAWASHA, MACDONALD, METRO, TZANEEN TRAFFIC DEPARTMENT PROCEED WITH SAPIKOE, PICK AND PAY TAXI RANK OR SANLAM TAXI RANK.

RETURN JOURNEY VIA THE SAME ROUTE IN REVERSE.

SUBJECT TO THE CONDITIONS THAT PASSENGERS MAY BE LOADED AND OFFLOADED ALONG THE ENTIRE ROUTE.

1) AOLPLOLB97097 2) Donald Khomotso Mathabatha	 P.O. Box 6687, Mahlatsane Mafefe, Capricorn, 0738
7612195655084	Ikageng
 LLPLOLB6965 Transfer of OL Ikageng P.O. Box 942, Chuenespoort, Chuenespoort, 0745 	5) 1 x 13 (Seating) Gazette Number: GC34 (17 Apr 2013)

7.1.) Proposed List of Routes

7.1.1.) Minibus taxi-type service

7.1.1.1. Mafefe (Lepelle-Nkumpi Rural) (Origin), Lebowakgomo (Lepelle-Nkumpi Rural) (Destination) brclp780(52093852097V00048090)ROUTE 1

FROM MAFEFE VILLAGE KAPPA TAXI RANK DISTRICT CAPRICORN TO LEBOWAKGOMO UNIT A TAXI RANK DISTRICT CAPRICORN VIA DUBLIN, GA MAMPA, GA MADIBA, MAHLATJANE, RAMONWANE, MATHABATHA VILLAGES OF MPHANENG, LEKGWARENG, MADILELELENG 1 & 2, AND GA- MAKGOBA, LEPOROGONG, SHUSHUMELA, MPOBANA STATION, MASHITE CROSS, PHALAKWANE, BOLOPA, PODUNGWANE 1 & 2, METRO CROSS, LEBOWAKGOMO SHOW GROUNDS, MAMAOLO, LEBOWAKGOMO UNIT TAXI RANK

RETURN VIA THE SAME ROUTE IN REVERSE

SUBJECT TO THE RESTRICTION THAT NO PASSENGERS BE LOADED AT LEPOROGONG TAXI RANK ON BOTH THE FORWARD AND RETURN JOURNEYS

7.1.1.2. Mafefe (Lepelle-Nkumpi Rural) (Origin), Polokwane Rural (Destination) - brclp781(5209385100HA10048091)ROUTE 2

FROM MAFEFE VILLAGE KAPPA TAXI RANK DISTRICT CAPRICORN TO POLOKWANE PICK A PAY TAXI RANK, POLOKWANE DISTRICT CAPRICORN VIA DUBLUN, GA MAMPA, GA MADIBA, MAHLATJANE, RAMONWANE, MPHAANENG, LEKGWARENG, MADILELENG 1 & 2, MAKGOBA, JOIN R37 TO POLOKWANE, SHUSHUMELA, THEN PROCEED DIRECT TO POLOKWANE TOWN-CHURCH STREET, EXCELSIOR STREET, PAUL KRUGER STREET AND POLOKWANE PICK 'N PAY TAXI RANK

RETURN JOURNEY: VIA THE SAME ROUTE IN REVERSE

SUBJECT TO THE CONDITION THAT PASSENGERS MAY BE LOADED AND OFFLOADED FROM KAPPA TAXI RANK TO METRO CROSS AND SUBJECT TO THE RESTRICTION THAT NO PASSENGERS BE PICKED BETWEEN METRO CROSS AND POLOKWANE PICK 'N PAY TAXI RANK

1) AOLPLOLB97174 2) Phuthume Thomas Phaahlamohlaka	 Box 168, Janefurse, Sekhukhune, 1088 JANE FURSE -
8612175730088	PIETERSBURG T/A
4) LLPLOLB50725 Transfer of OL6)	5) 1 x 15 (Seating) Gazette Number: GC34 (17 Apr 2013)

7.1.) Proposed List of Routes

- 7.1.1.) Minibus taxi-type service
- 7.1.1.1. Jane Furse (Makhuduthamaga Rural) (Origin), polokwane pick `n pay taxi rank (Pietersburg) (Destination) -Brclp8005(52095E520AJX10048848)ROUTE I

JANE FURSE TAXI RANK TO POLOKWANE PICKN PAY TXI RANK

FROM JANE FURSE TAXI RANK DISTRICT SEKHUKHUNE TO POLOKWANE PICKN PAY TAXI RANK DISTRICT CAPRICORN VIA: MAMONE, TISANA, MARISHANE, PHAAHLA, LOBETHAL, DIPHAGANE, MASHABELA, MOHWELERE, MOLEBELEDI, MASEMOLA, VEEPLAAS ROUT, APEL CROSS, MARULANENG, LENTING, HABAKUK, LEBOWAKGOMO, SEPANAPUDI, R37, POLOKWANE CHURCH STREET, EXCELSIOR STREET, KRUGER STREET, PICK N PAY TAXI RANK

RETURN JOURNEY: FORWARD ROUTE IN REVERSE

CONDITIONS AND RESTRICTIONS: SUBJECT TO THE CONDITION THAT PASSENGERS MAY BE LOADEDED AND OFFLOADED FROM JANE FURSE TO LEBOWAKGOMO TAXI RANK AND NO LOADIN FROM LEBOWAKGOMO TO POLOKWANE ON THE FORWARD JOURNEY.

1) AOL	PLOLB97189	 G. Phadziri & Sons Pty Ltd 7719790070012 	3) P O Box 360, Lo	uistrichardt, Vhembe, 0920
4) nota	vailable	New OL	5) 1 x 64 (Seating)	
6)			Gazette Number:	GC34 (17 Apr 2013)
	roposed List o Organised gro			
7.1.1.1.	KUTAMAJH TO JOHANN	p (Louis Trichardt Rural) (Origin), Johannesi B2(520AAG12059J10195080)FROM KUTA NESBURG, GAUTENG PROVINCE VIA MA OURNEY: IN REVERSE OF THE FOWARD	MA ⁻ -SINTHUMULE, KHADO;POLOKWAI	VHEMBE DISTRICT, LIMPOPO PROVINCE
 1) AOL	PLOLB97282	2) CONSTANTIA BOEREVERENIGING 4059009LC0002	3) P O BOX 155, L	ETSITELE, MOPANI, 0885
4) nota	vailable	New OL	5) 1 x 38 (Seating)	
6)			Gazette Number:	GC34 (17 Apr 2013)
	roposed List o Organised gro			
7.1.1.1.		eater Tzaneen Rural) (Origin), Letsitele (Gre IA001(5209WJ5209WJ00195367)CONVEY		
		SITELE IN THE DISTRICT OF MOPANI WIT OF SOUTH AFRICA AND RETURN.	THIN LIMPOPO PRC	VENCE TO ALL PLACES WITHIN THE
 1) AOL	PLOLB97290	2) MATLOTLENG JAN MOTSUKI 6212155535086	3) P O BOX 6587,	ONVERWACHT, WATERBERG, 0557
4) not a	vailable	New OL	5) 4 x 23 (Seating)	
6)			Gazette Number:	GC34 (17 Apr 2013)
	roposed List o Staff service	fRoutes		
7.1.1.1.		sras) (Origin), Ellisras (Ellisras) (Destination) ASOL,MINES EMPLOYEES:	- M0TS1(5201KK52	201KK00195370)THE CONVEYANCE OF
		SELEKA TRUST TO MATIMBA POWER STA ORT, SHONGOANE, MARNITZ, MOONLITE	ATION, MEDUPI, SAS	SOL SITE MINES, VIA
	RETURN VI	KPOORT,STEENBOKPAN,LEPHALALE,B(A THE SAME ROUTE IN REVERSE. CONDITIONS ARE: TO START OR END ON A TAXI RANK.	ORONGBOSCH,MM	AMOJELA PARK,MARAPONG, AND
7.1.1.2.	MATIMBA,S	aras) (Origin), Ellisras (Ellisras) (Destination) ASOL,MINES EMPLOYEES:		
	ABBOTSPO MINE,STOC RETURN VI	ELEKA TRUST TO MATIMBA POWER ST/ ORT,SHONGOANE,MARNITZ,MOONLITE KPOORT,STEENBOKPAN,LEPHALALE,B(A THE SAME ROUTE IN REVERSE. CONDITIONS ARE:		
		O START OR END ON A TAXI RANK.		
7.1.1.3.	MATIMBA,S FROM GA-S	sras) (Origin), Ellisras (Ellisras) (Destination) ASOL,MINES EMPLOYEES: BELEKA TRUST TO MATIMBA POWER STA ORT,SHONGOANE,MARNITZ,MOONLITE		

MINE,STOCKPOORT,STEENBOKPAN,LEPHALALE,BORONGBOSCH,MMAMOJELA PARK,MARAPONG, AND RETURN VIA THE SAME ROUTE IN REVERSE. FURTHER CONDITIONS ARE: TRIP NOT TO START OR END ON A TAXI RANK. 7.1.1.4. Ellisras (Ellisras) (Origin), Ellisras (Ellisras) (Destination) - M0TS1(5201KK5201KK00195370)THE CONVEYANCE OF MATIMBA, SASOL, MINES EMPLOYEES: FROM GA-SELEKA TRUST TO MATIMBA POWER STATION, MEDUPI, SASOL SITE MINES, VIA ABBOTSPOORT, SHONGOANE, MARNITZ, MOONLITE MINE, STOCKPOORT, STEENBOKPAN, LEPHALALE, BORONGBOSCH, MMAMOJELA PARK, MARAPONG, AND RETURN VIA THE SAME ROUTE IN REVERSE. FURTHER CONDITIONS ARE: TRIP NOT TO START OR END ON A TAXI RANK. 3) P O BOX 6587, ONVERWACHT, WATERBERG, 0557 1) AOLPLOLB97291 2) MATLOTLENG JAN MOTSUKI 6212155535086 4) not available New OL 5) 1 x 14 (Seating)

6)

7.1.) Proposed List of Routes

7.1.1.) Staff service

 7.1.1.1. Ellisras (Ellisras) (Origin), Ellisras (Ellisras) (Destination) - MOTS02(5201KK5201KK00195371)THE CONVEYANCE OF MATIMBA,MEDUPI,SASOL MINES EMPLOYEES: FROM GA-SELEKA TRUST TO MEDUPI POWER STATION,SASOL,MATIMBA,MINES,VIA ABBOTSPOORT,SHONGOANE,MARNITZ,MOONLITE,STOCKPOORT,STEENBOKPAN,LEPHALALE,BORONGBOSC H,MMAMOJELA PARK,MARAPONG.RETURN JOURNEY VIA THE SAME ROUTE IN REVERSE. FURTHER CONDITIONS ARE: TRIP NOT TO START OR END ON A TAXI RANK.

Gazette Number: GC34 (17 Apr 2013)

1) AOLPLOLB97293 2) SENGWEGI CORNELIA MOTSHEGOA 3) P O BOX 6685, ONVERWACHT, WATERBERG, 0557 7309050315082

4) not available	New OL	5) 3 x 22 (Seating)	
6)		Gazette Number:	GC34 (17 Apr 2013)

- 7.1.) Proposed List of Routes
- 7.1.1.) Staff service
- 7.1.1.1. Ellisras (Ellisras) (Origin), Ellisras (Ellisras) (Destination) motsh03(5201KK5201KK50195372)THE CONVEYANCE OF MEDUPI POWER STATION EMPLOYEES: FROM GA-SELEKA DISTRICT WATERBERG IN LIMPOPO PROVINCE, VIA SHONGOANE STEENBOKPAN, STOCKPOORT, LEPHALALE, ONVERWACHT, MARAPONG AND PROCEED TO MEDUPI POWER STATION AND RETURN VIA THE SAME ROUTE IN REVERSE. FURTHER CONDITIONS ARE: TRIP NOT TO START OR END ON A TAXI RANK.
- 7.1.1.2. Ellisras (Ellisras) (Origin), Ellisras (Ellisras) (Destination) motsh03(5201KK5201KK00195372)THE CONVEYANCE OF MEDUPI POWER STATION EMPLOYEES: FROM GA-SELEKA DISTRICT WATERBERG IN LIMPOPO PROVINCE, VIA SHONGOANE STEENBOKPAN, STOCKPOORT, LEPHALALE, ONVERWACHT, MARAPONG AND PROCEED TO MEDUPI POWER STATION AND RETURN VIA THE SAME ROUTE IN REVERSE. FURTHER CONDITIONS ARE: TRIP NOT TO START OR END ON A TAXI RANK.

7.1.1.3. Ellisras (Ellisras) (Origin), Ellisras (Ellisras) (Destination) - motsh03(5201KK5201KK00195372)THE CONVEYANCE OF MEDUPI POWER STATION EMPLOYEES: FROM GA-SELEKA DISTRICT WATERBERG IN LIMPOPO PROVINCE, VIA SHONGOANE STEENBOKPAN, STOCKPOORT, LEPHALALE, ONVERWACHT, MARAPONG AND PROCEED TO MEDUPI POWER STATION AND RETURN VIA THE SAME ROUTE IN REVERSE. FURTHER CONDITIONS ARE: TRIP NOT TO START OR END ON A TAXI RANK.

1) AOLPLOLB97294 2) HENDRIK MODISE MOLEKWA 4601265439084 3) P O BOX 674, MAKEKENG VILLAGE, WATERBERG, 0489

 4) not available 6) 	New OL	5) 1 x 15 (Seating) Gazette Number:	GC34 (17 Apr 2013)
7.1.) Proposed List 7.1.1.) Staff service			
CONVEYA FROM VON JOURNEY FURTHER	Warmbad) (Origin), Warmbad (Warmbad) (E NCE OF WORKERS: JTINI TO BELA-BELA TOWN, VIA CYFERSI VIA THE SAME ROUTE IN REVERSE. CONDITIONS ARE: TO START OR END ON A TAXI RANK.		5201KC5201KC00195374)THE ROCEED TO BELA-BELA TOWN.RETURN
1) AOLPLOLB97296	2) SOLOMON MAKGABO CHOKWE 7502285501084	3) BOX 623, LEPH	ALALE, WATERBERG, 0555
4) not available 6)	New OL	5) 1 x 15 (Seating) Gazette Number:	GC34 (17 Apr 2013)
7.1.) Proposed List (7.1.1.) Staff service			
7.1.1.1. Ellisras (Ell HLAKO TR FROM MAF RETURN V FURTHER	isras) (Origin), Ellisras (Ellisras) (Destination ADING ENTERPRICE EMPLOYEES: RAPONG IN LEPHALALE DISTRICT WATE IA THE SAME ROUTE IN REVERSE. CONDITIONS ARE : TO START OR END ON A TAXI RANK.		
1) AOLPLOLB97297	2) MACKSON MASENYANE MABASA 6103015790088		5 SMASHERBLOCK EXT.7, NTERBERG, 0362
 not available 6) 	New OL	5) 1 x 23 (Seating) Gazette Number:	GC34 (17 Apr 2013)
7.1.) Proposed List (7.1.1.) Organised g			
CONVEYAI FROM HOU PROVINCE REVERSE. OFF-LOAD WITH THE WEDDINGS FURTHER	(Thabazimbi) (Origin), Thabazimbi (Thabaz NCE OF ORGANISED GROUP: JSE NO.1305 SMASHERBLOCK EXTENTIO TO PLACES ITHIN THE BOUNDARIES OF SUBJECT TO THE EXPRESS CONDITION ED ALONG THE WAY.SUCH PARTIES OR SOLE MUTUAL PURPOSE OF ATTENDING S,PICNICS,SPORTS,CHURCH GATHERING CONDITIONS ARE : TO START OR END ON A TAXI RANK.	ON 7 IN THABAZIMB 5 SOUTH AFRICA AN THAT NO INTERME GROUP OF PASSEI 3 ONE OR MORE OF	I DISTRICT WATERBERG IN LIMPOPO ND RETURN VIA THE SAME ROUTE IN DIATE PASSENGERS BE LOADED OR NGERS WILL BE COVEYED AS A UNIT THE FOLLOWING:
	2) MOSALA SIMON MATLOU 7406255430086	ELLISRAS LOC/	ONVERWACHT, MODIMOLLE, 0557 AL TAXI ASSOCIATION
4) LLPLOLB28721 6)	Replacement of Vehicle	5) 1 x 21 (Seating) Gazette Number:	GC34 (17 Apr 2013)
7.1.) Proposed List (7.1.1.) Minibus taxi-			
	FC Taxi Rank (Lephalale Rural) (Origin), Sti (520ANX520AO900049972)ROUTE ONE	rydom road (Lephalal	e Rural) (Destination) -
FORWARD	JOURNEY		
ROAD VIA:	HALALE KENTUCKY FRIED CHICKEN (KF WELLS STREET, JAN LEE STREET LEFT STREET, SHOPRITE TAXI RANK, FOX ODE	TURN, TURN LEFT	STRYDOM ROAD, PKA STREET,

RETURN JOURNEY: VIA THE SAME ROUTE IN REVERSE

SUBJECT TO THE CONDITION THAT PASSENGERS MAY BE LOADED AND OFFLOADED ON THE FORWARD AND RETURN JOURNEY

7.1.1.2. Lephalale KFC Taxi Rank (Lephalale Rural) (Origin), Relebogile street (Lephalale Rural) (Destination) -BRCLP81001(520ANX520ANW00049973)ROUTE TWO

FORWARD JOURNEY

FROM LEPHALALE KFC TAXI RANK, DISTRICT WATERBERG TO RELEBOGILE STREET VIA: WELLS STREET, D1765, APPIES STREET, ELLISRAS HOSPITAL, COSS D1675, TAMBOTI STREET, DFC CAMP, PHALALA STREET, TAMBOTI TURN RIGHT TO D1675 EXTENSION, D2001, D2816, RELEBOGILE STREET, MARAPONG TAXI RANK, MOHWILIRI STREET, VIA RELEBOGILE, TLOU STREET, THUTLWA STREET, D2816, RELEBOGILE STREET.

RETURN JOURNEY: VIA THE SAME ROUTE IN REVERSE

SUBJECT TO THE CONDITION THAT PASSENGERS MAY BE LOADED AND OFF-LOADED ON THE FORWARD AND RETURN JOURNEY IN REVERSE

7.1.1.3. Lephalale KFC Taxi Rank (Lephalale Rural) (Origin), Steenbok (Lephalale) (Destination) -BRCLP81002(520ANX520ANY00049974)ROUTE 3

FORWARD JOURNEY

FROM LEPHALALE KFC TAXI RANK, DISTRICT WATERBERG TO STEENBOK TAXI RANK VIA: WELLS STREET, D1675 TO STEENBOK TAXI RANK

RETURN JOURNEY: VIA THE SAME ROUTE IN REVERSE

SUBJECT TO THE CONDITION THAT PASSENGERS MAY BE LOADED AND OFF-LOADED ON THE FORWARD AND RETURN JOURNEY.

7.1.1.4. Lephalale KFC Taxi Rank (Lephalale Rural) (Origin), Stockpoort (Lephalale Rural) (Destination) -BRCLP81003(520ANX520AOA00049975)ROUTE FOUR

FORWARD JOURNEY

FROM LEPHALALE KFC TAXI RANK, DISTRICT WATERBERG TO STOCKPOORT TAXI RANK VIA: WELLS STREET, D1675, EXTENSION D001, D2916, RELEBOGILE STREET TO MARAPONG TAXI RANK, D2816, RELEBOGILE VIA D2001 TO STOCKPOORT TAXI RANK

RETURN JOURNEY: VIA THE SAME ROUTE IN REVERSE

SUBJECT TO THE CONDITION THAT PASSENGERS MAY BE LOADED AND OFFLOADED ON THE FORWARD AND RETURN JOURNEY

1) AOLPLOLB97461 2) MABUZA WILLIAM Magatla 5602265529089	 P.O Box 402, JANE-FURSE, Sekhukhune, 1085 Sekhukhune Taxi Association
4) LLPLOLB17594 Amendment of Route	5) 1 x 13 (Seating)
6)	Gazette Number: GC34 (17 Apr 2013)

7.1.) Proposed List of Routes

- 7.1.1.) Minibus taxi-type service
- 7.1.1.1. Jane Furse (Makhuduthamaga Rural) (Origin), Apel (Fetakgomo Rural) (Destination) -BRCLP8111(52095E5208YE10055011)ROUTE 3

FROM JANE FURSE TAXI RANK DISTRICT SEKHUKHUNE TO APEL TAXI RANK DISTRICT SEKHUKHUNE VIA THE FOLLOWING AREAS OR VILLAGES: TSHEHLWANENG, SCHOONOORD, MALEGALE, MOLAHLALETSE, NCHABELENG AND TO APEL TAXI RANK.

THE RETURN JOURNEY VIA THE SAME ROUTE IN REVERSE.

LOADING AND OFFLOADING ALONG THE ENTIRE ROUTE ON THE FORWARD AND RETURN JOURNEY.

7.1.1.2. Jane Furse (Makhuduthamaga Rural) (Origin), Burgersfort (Greater Tubatse Rural) (Destination) -BRCLP100009(52095E52093C10189818)ROUTE 1 FORWARD JOURNEY

FROM JANE FURSE TAXI RANK TO BURGESFORT TAXI RANK USING MORETSELE, MAKGANE, MAPHOPHA, RANTHO, MASHA, MALEKANE TURN LEFT AT ROOIBRIDGE ROAD NO.R555 TO LAVINO, STEELPOORT PROCEED TO BURGERSFORT TAXI RANK.

RETURN JOURNEY VIA THE SAME ROUTE IN REVERSE

SUBJECT TO THE CONDITION THAT PASSENGERS BE LOADED AND OFF-LOADED ALONG THE WAY ADDING VENZA AND PHEPENG(ON THE RETURN JOURNEY)

7.1.1.3. Jane Furse (Makhuduthamaga Rural) (Origin), Lydenburg (Lydenburg) (Destination) -BRCLP199990(52095E8200XJ10189820)ROUTE 4

FORWARD JOURNEY

FROM JANE FURSE TAXI RANK TO LYDENBURG TAXI RANK USING MORETSELE, MOKGANE, MAPHOPHA, RANTHO, MASHA, MALEKANE TURN LEFT AT ROOIBRIDGE ROAD ON R555 AND TURN RIGHT AT PHEPHENG T-JUNCTION TO KAALKFONTEIN, SHAGA, BOSCHFONTEIN, ROOIKRANS AND PROCEED TO LYDENBURG TAXI RANK.

RETURN JOURNEY VIA THE SAME ROUTE IN REVERSE

SUBJECT TO THE CONDITION THAT PASSENGERS BE LOADED AND OFF-LOADED ALONG THE ROUTE ADDING TSHEHLWANENG ON THE RETURN JOURNEY.

7.1.1.4. Jane Furse (Makhuduthamaga Rural) (Origin), Lydenburg (Lydenburg) (Destination) -BRCLP0800(52095E8200XJ10048748)ROUTE 1.

FROM JANE FURSE TAXI RANK DISTRICT SEKHUKHUNE TO LYDENBURG TOWN, MPUMALAGA PROVINCE, VIA MORETSELE, MOKGANE, MAPHOPHA, RANTHO, MASHA, MALEKANE, ROOIBRIDGE ROAD NO R555, STEELPOORT, BURGERSFORT TAXI RANK, PHEPHENG T JUNCTION, KAALFONTEIN, SHAGA, BOSCHFONTEIN, ROOIKRANS, LYDENBURG TAXI RANK RETURN JOURNEY VIA THE SAME ROUTE IN REVERSE.

SUBJECT TO THE CONDITION THAT PASSENGERS MAY BE LOADED AND OFF LOADED ALONG THE ENTIRE ROUTES.

7.1.1.5. Jane Furse (Makhuduthamaga Rural) (Origin), Mphanama (Makhuduthamaga Rural) (Destination) -BRCLP08001(52095E520ALT00048749)ROUTE 2

FROM JANE FURSE TAXI RANK DISTRICT SEKHUKHUNE TO MPHANAMA CROSS DISTRICT SEKHUKHUNE VIA MARULANENG, SEGOLO, RADINGWANA, AND MPHANAMA TAXI RANK, RETURN JOURNEY VIA THE SAME ROUTE IN REVERSE

SUBJECT TO THE CONDITION THAT PASSENGERS MAY BE LOADED AND OFF LOADED ALONG THE ENTIRE ROUTES

7.1.1.6. Jane Furse (Makhuduthamaga Rural) (Origin), Apel (Fetakgomo Rural) (Destination) -BRCLP20543(52095E5208YE10191481)ROUTE 3

FROM JANE FURSE TAXI RANK DISTRICT SEKHUKHUNE TO APEL TAXI RANK (GA-NKOANA) DISTRICT SEKHUKHUNE VIA THE FOLLOWING AREAS OR VILLAGES:MORETSELE, TSHEHLWANENG, SCHOONOORD, MALEGALE,GA-ORIA, SEROKA, MATSHILABELA, MOHLALETSE, NCHABELENG AND TO APEL TAXI RANK(GA-NKWANA).

RETURN JOURNEY VIA THE SAME ROUTE IN REVERSE.

SUBJECT TO THE CONDITION THAT PASSENGERS BE LOADED AND OFF-LOADED ALONG THE ENTIRE ROUTE ON THE FORWARD AND RETURN JOURNEY.

- 7.2.) Current List of Routes
- 7.2.1.) Minibus taxi-type service
- 7.2.1.1. Jane Furse (Makhuduthamaga Rural) (Origin), Mphanama (Makhuduthamaga Rural) (Destination) -BRCLP08001(52095E520ALT00048749)ROUTE 2

FROM JANE FURSE TAXI RANK DISTRICT SEKHUKHUNE TO MPHANAMA CROSS DISTRICT SEKHUKHUNE VIA

MARULANENG, SEGOLO, RADINGWANA, AND MPHANAMA TAXI RANK, RETURN JOURNEY VIA THE SAME ROUTE IN REVERSE

SUBJECT TO THE CONDITION THAT PASSENGERS MAY BE LOADED AND OFF LOADED ALONG THE ENTIRE ROUTES

7.2.1.2. Jane Furse (Makhuduthamaga Rural) (Origin), Lydenburg (Lydenburg) (Destination) -BRCLP0800(52095E8200XJ10048748)ROUTE 1.

FROM JANE FURSE TAXI RANK DISTRICT SEKHUKHUNE TO LYDENBURG TOWN, MPUMALAGA PROVINCE, VIA MORETSELE, MOKGANE, MAPHOPHA, RANTHO, MASHA, MALEKANE, ROOIBRIDGE ROAD NO R555, STEELPOORT, BURGERSFORT TAXI RANK, PHEPHENG T JUNCTION, KAALFONTEIN, SHAGA, BOSCHFONTEIN, ROOIKRANS, LYDENBURG TAXI RANK RETURN JOURNEY VIA THE SAME ROUTE IN REVERSE.

SUBJECT TO THE CONDITION THAT PASSENGERS MAY BE LOADED AND OFF LOADED ALONG THE ENTIRE ROUTES.

7.2.1.3. Jane Furse (Makhuduthamaga Rural) (Origin), Apel (Fetakgomo Rural) (Destination) -BRCLP8111(52095E5208YE10055011)ROUTE 3

FROM JANE FURSE TAXI RANK DISTRICT SEKHUKHUNE TO APEL TAXI RANK DISTRICT SEKHUKHUNE VIA THE FOLLOWING AREAS OR VILLAGES: TSHEHLWANENG, SCHOONOORD, MALEGALE, MOLAHLALETSE, NCHABELENG AND TO APEL TAXI RANK.

THE RETURN JOURNEY VIA THE SAME ROUTE IN REVERSE.

LOADING AND OFFLOADING ALONG THE ENTIRE ROUTE ON THE FORWARD AND RETURN JOURNEY.

1) AOLPLOLB97464	2) KOBATE ESROM MONYATJA
	5406105620086
4) 11 PLOI B31797	Amendment of Route

- 4) LLPLOLB31797 Amendment of Route
- P.O Box 157, Ngwaabe, Sekhukhune, 1085 Sekhukhune Taxi Association
 1 x 13 (Seating)
 Gazette Number: GC34 (17 Apr 2013)

6)

- 7.1.) Proposed List of Routes
- 7.1.1.) Minibus taxi-type service
- 7.1.1.1. Jane Furse (Makhuduthamaga Rural) (Origin), Apel (Fetakgomo Rural) (Destination) -BRCLP8111(52095E5208YE10055011)ROUTE 3

FROM JANE FURSE TAXI RANK DISTRICT SEKHUKHUNE TO APEL TAXI RANK DISTRICT SEKHUKHUNE VIA THE FOLLOWING AREAS OR VILLAGES: TSHEHLWANENG, SCHOONOORD, MALEGALE, MOLAHLALETSE, NCHABELENG AND TO APEL TAXI RANK.

THE RETURN JOURNEY VIA THE SAME ROUTE IN REVERSE.

LOADING AND OFFLOADING ALONG THE ENTIRE ROUTE ON THE FORWARD AND RETURN JOURNEY.

7.1.1.2. Jane Furse (Makhuduthamaga Rural) (Origin), Mphanama (Makhuduthamaga Rural) (Destination) -BRCLP08001(52095E520ALT00048749)ROUTE 2

FROM JANE FURSE TAXI RANK DISTRICT SEKHUKHUNE TO MPHANAMA CROSS DISTRICT SEKHUKHUNE VIA MARULANENG, SEGOLO, RADINGWANA, AND MPHANAMA TAXI RANK, RETURN JOURNEY VIA THE SAME ROUTE IN REVERSE

SUBJECT TO THE CONDITION THAT PASSENGERS MAY BE LOADED AND OFF LOADED ALONG THE ENTIRE ROUTES

7.1.1.3. Jane Furse (Makhuduthamaga Rural) (Origin), Lydenburg (Lydenburg) (Destination) -BRCLP0800(52095E8200XJ10048748)ROUTE 1.

FROM JANE FURSE TAXI RANK DISTRICT SEKHUKHUNE TO LYDENBURG TOWN, MPUMALAGA PROVINCE, VIA MORETSELE, MOKGANE, MAPHOPHA, RANTHO, MASHA, MALEKANE, ROOIBRIDGE ROAD NO R555, STEELPOORT, BURGERSFORT TAXI RANK, PHEPHENG T JUNCTION, KAALFONTEIN, SHAGA, BOSCHFONTEIN, ROOIKRANS, LYDENBURG TAXI RANK RETURN JOURNEY VIA THE SAME ROUTE IN REVERSE.

SUBJECT TO THE CONDITION THAT PASSENGERS MAY BE LOADED AND OFF LOADED ALONG THE ENTIRE ROUTES.

7.1.1.4. Jane Furse (Makhuduthamaga Rural) (Origin), Apel (Fetakgomo Rural) (Destination) -BRCLP20543(52095E5208YE10191481)ROUTE 3

FROM JANE FURSE TAXI RANK DISTRICT SEKHUKHUNE TO APEL TAXI RANK (GA-NKOANA) DISTRICT SEKHUKHUNE VIA THE FOLLOWING AREAS OR VILLAGES:MORETSELE, TSHEHLWANENG, SCHOONOORD, MALEGALE,GA-

ORIA, SEROKA, MATSHILABELA, MOHLALETSE, NCHABELENG AND TO APEL TAXI RANK(GA-NKWANA).

RETURN JOURNEY VIA THE SAME ROUTE IN REVERSE.

SUBJECT TO THE CONDITION THAT PASSENGERS BE LOADED AND OFF-LOADED ALONG THE ENTIRE ROUTE ON THE FORWARD AND RETURN JOURNEY.

7.1.1.5. Jane Furse (Makhuduthamaga Rural) (Origin), Lydenburg (Lydenburg) (Destination) -BRCLP199990(52095E8200XJ10189820)ROUTE 4

FORWARD JOURNEY

FROM JANE FURSE TAXI RANK TO LYDENBURG TAXI RANK USING MORETSELE, MOKGANE, MAPHOPHA, RANTHO, MASHA, MALEKANE TURN LEFT AT ROOIBRIDGE ROAD ON R555 AND TURN RIGHT AT PHEPHENG T-JUNCTION TO KAALKFONTEIN, SHAGA, BOSCHFONTEIN, ROOIKRANS AND PROCEED TO LYDENBURG TAXI RANK.

RETURN JOURNEY VIA THE SAME ROUTE IN REVERSE

SUBJECT TO THE CONDITION THAT PASSENGERS BE LOADED AND OFF-LOADED ALONG THE ROUTE ADDING TSHEHLWANENG ON THE RETURN JOURNEY.

7.1.1.6. Jane Furse (Makhuduthamaga Rural) (Origin), Burgersfort (Greater Tubatse Rural) (Destination) -BRCLP100009(52095E52093C10189818)ROUTE 1

FORWARD JOURNEY

FROM JANE FURSE TAXI RANK TO BURGESFORT TAXI RANK USING MORETSELE, MAKGANE, MAPHOPHA, RANTHO, MASHA, MALEKANE TURN LEFT AT ROOIBRIDGE ROAD NO.R555 TO LAVINO, STEELPOORT PROCEED TO BURGERSFORT TAXI RANK.

RETURN JOURNEY VIA THE SAME ROUTE IN REVERSE

SUBJECT TO THE CONDITION THAT PASSENGERS BE LOADED AND OFF-LOADED ALONG THE WAY ADDING VENZA AND PHEPENG(ON THE RETURN JOURNEY)

- 7.2.) Current List of Routes
- 7.2.1.) Minibus taxi-type service
- 7.2.1.1. Jane Furse (Makhuduthamaga Rural) (Origin), Lydenburg (Lydenburg) (Destination) -BRCLP0800(52095E8200XJ10048748)ROUTE 1.

FROM JANE FURSE TAXI RANK DISTRICT SEKHUKHUNE TO LYDENBURG TOWN, MPUMALAGA PROVINCE, VIA MORETSELE, MOKGANE, MAPHOPHA, RANTHO, MASHA, MALEKANE, ROOIBRIDGE ROAD NO R555, STEELPOORT, BURGERSFORT TAXI RANK, PHEPHENG T JUNCTION, KAALFONTEIN, SHAGA, BOSCHFONTEIN, ROOIKRANS, LYDENBURG TAXI RANK RETURN JOURNEY VIA THE SAME ROUTE IN REVERSE.

SUBJECT TO THE CONDITION THAT PASSENGERS MAY BE LOADED AND OFF LOADED ALONG THE ENTIRE ROUTES.

7.2.1.2. Jane Furse (Makhuduthamaga Rural) (Origin), Apel (Fetakgomo Rural) (Destination) -BRCLP8111(52095E5208YE10055011)ROUTE 3

FROM JANE FURSE TAXI RANK DISTRICT SEKHUKHUNE TO APEL TAXI RANK DISTRICT SEKHUKHUNE VIA THE FOLLOWING AREAS OR VILLAGES: TSHEHLWANENG, SCHOONOORD, MALEGALE, MOLAHLALETSE, NCHABELENG AND TO APEL TAXI RANK.

THE RETURN JOURNEY VIA THE SAME ROUTE IN REVERSE.

LOADING AND OFFLOADING ALONG THE ENTIRE ROUTE ON THE FORWARD AND RETURN JOURNEY.

1) AOLPLOLB97465 2) MOKGOPYANE PATRICK MAGOLEGO3) PO BOX 148, SEKHUKHUNE, SEKHUKHUNE, 1124

- 6202025866084
- 4) LLPLOLB11802 Amendment of Route6)

Sekhukhune Taxi Association
5) 1 x 14 (Seating)
Gazette Number: GC34 (17 Apr 2013)

- 7.1.) Proposed List of Routes
- 7.1.1.) Minibus taxi-type service
- 7.1.1.1. Jane Furse (Makhuduthamaga Rural) (Origin), Apel (Fetakgomo Rural) (Destination) -BRCLP8111(52095E5208YE10055011)ROUTE 3

FROM JANE FURSE TAXI RANK DISTRICT SEKHUKHUNE TO APEL TAXI RANK DISTRICT SEKHUKHUNE VIA THE FOLLOWING AREAS OR VILLAGES: TSHEHLWANENG, SCHOONOORD, MALEGALE, MOLAHLALETSE, NCHABELENG AND TO APEL TAXI RANK.

THE RETURN JOURNEY VIA THE SAME ROUTE IN REVERSE.

LOADING AND OFFLOADING ALONG THE ENTIRE ROUTE ON THE FORWARD AND RETURN JOURNEY.

7.1.1.2. Jane Furse (Makhuduthamaga Rural) (Origin), Lydenburg (Lydenburg) (Destination) -BRCLP199990(52095E8200XJ10189820)ROUTE 4

FORWARD JOURNEY

FROM JANE FURSE TAXI RANK TO LYDENBURG TAXI RANK USING MORETSELE, MOKGANE, MAPHOPHA, RANTHO, MASHA, MALEKANE TURN LEFT AT ROOIBRIDGE ROAD ON R555 AND TURN RIGHT AT PHEPHENG T-JUNCTION TO KAALKFONTEIN, SHAGA, BOSCHFONTEIN, ROOIKRANS AND PROCEED TO LYDENBURG TAXI RANK.

RETURN JOURNEY VIA THE SAME ROUTE IN REVERSE

SUBJECT TO THE CONDITION THAT PASSENGERS BE LOADED AND OFF-LOADED ALONG THE ROUTE ADDING TSHEHLWANENG ON THE RETURN JOURNEY.

7.1.1.3. Jane Furse (Makhuduthamaga Rural) (Origin), Burgersfort (Greater Tubatse Rural) (Destination) -BRCLP100009(52095E52093C10189818)ROUTE 1

FORWARD JOURNEY

FROM JANE FURSE TAXI RANK TO BURGESFORT TAXI RANK USING MORETSELE, MAKGANE, MAPHOPHA, RANTHO, MASHA, MALEKANE TURN LEFT AT ROOIBRIDGE ROAD NO.R555 TO LAVINO, STEELPOORT PROCEED TO BURGERSFORT TAXI RANK.

RETURN JOURNEY VIA THE SAME ROUTE IN REVERSE

SUBJECT TO THE CONDITION THAT PASSENGERS BE LOADED AND OFF-LOADED ALONG THE WAY ADDING VENZA AND PHEPENG(ON THE RETURN JOURNEY)

7.1.1.4. Jane Furse (Makhuduthamaga Rural) (Origin), Apel (Fetakgomo Rural) (Destination) -BRCLP20543(52095E5208YE10191481)ROUTE 3

FROM JANE FURSE TAXI RANK DISTRICT SEKHUKHUNE TO APEL TAXI RANK (GA-NKOANA) DISTRICT SEKHUKHUNE VIA THE FOLLOWING AREAS OR VILLAGES:MORETSELE, TSHEHLWANENG, SCHOONOORD, MALEGALE,GA-

ORIA, SEROKA, MATSHILABELA, MOHLALETSE, NCHABELENG AND TO APEL TAXI RANK(GA-NKWANA).

RETURN JOURNEY VIA THE SAME ROUTE IN REVERSE.

SUBJECT TO THE CONDITION THAT PASSENGERS BE LOADED AND OFF-LOADED ALONG THE ENTIRE ROUTE ON THE FORWARD AND RETURN JOURNEY.

7.1.1.5. Jane Furse (Makhuduthamaga Rural) (Origin), Lydenburg (Lydenburg) (Destination) -BRCLP0800(52095E8200XJ10048748)ROUTE 1.

FROM JANE FURSE TAXI RANK DISTRICT SEKHUKHUNE TO LYDENBURG TOWN, MPUMALAGA PROVINCE, VIA MORETSELE,MOKGANE, MAPHOPHA, RANTHO, MASHA, MALEKANE, ROOIBRIDGE ROAD NO R555, STEELPOORT, BURGERSFORT TAXI RANK, PHEPHENG T JUNCTION, KAALFONTEIN, SHAGA, BOSCHFONTEIN, ROOIKRANS, LYDENBURG TAXI RANK RETURN JOURNEY VIA THE SAME ROUTE IN REVERSE.

SUBJECT TO THE CONDITION THAT PASSENGERS MAY BE LOADED AND OFF LOADED ALONG THE ENTIRE

ROUTES.

7.1.1.6. Jane Furse (Makhuduthamaga Rural) (Origin), Mphanama (Makhuduthamaga Rural) (Destination) -BRCLP08001(52095E520ALT00048749)ROUTE 2

FROM JANE FURSE TAXI RANK DISTRICT SEKHUKHUNE TO MPHANAMA CROSS DISTRICT SEKHUKHUNE VIA MARULANENG, SEGOLO, RADINGWANA, AND MPHANAMA TAXI RANK, RETURN JOURNEY VIA THE SAME ROUTE IN REVERSE

SUBJECT TO THE CONDITION THAT PASSENGERS MAY BE LOADED AND OFF LOADED ALONG THE ENTIRE ROUTES

- 7.2.) Current List of Routes
- 7.2.1.) Minibus taxi-type service
- 7.2.1.1. Jane Furse (Makhuduthamaga Rural) (Origin), Lydenburg (Lydenburg) (Destination) -BRCLP0800(52095E8200XJ10048748)ROUTE 1.

FROM JANE FURSE TAXI RANK DISTRICT SEKHUKHUNE TO LYDENBURG TOWN, MPUMALAGA PROVINCE, VIA MORETSELE, MOKGANE, MAPHOPHA, RANTHO, MASHA, MALEKANE, ROOIBRIDGE ROAD NO R555, STEELPOORT, BURGERSFORT TAXI RANK, PHEPHENG T JUNCTION, KAALFONTEIN, SHAGA, BOSCHFONTEIN, ROOIKRANS, LYDENBURG TAXI RANK RETURN JOURNEY VIA THE SAME ROUTE IN REVERSE.

SUBJECT TO THE CONDITION THAT PASSENGERS MAY BE LOADED AND OFF LOADED ALONG THE ENTIRE ROUTES.

7.2.1.2. Jane Furse (Makhuduthamaga Rural) (Origin), Mphanama (Makhuduthamaga Rural) (Destination) -BRCLP08001(52095E520ALT00048749)ROUTE 2

FROM JANE FURSE TAXI RANK DISTRICT SEKHUKHUNE TO MPHANAMA CROSS DISTRICT SEKHUKHUNE VIA MARULANENG, SEGOLO, RADINGWANA, AND MPHANAMA TAXI RANK, RETURN JOURNEY VIA THE SAME ROUTE IN REVERSE

SUBJECT TO THE CONDITION THAT PASSENGERS MAY BE LOADED AND OFF LOADED ALONG THE ENTIRE ROUTES

7.2.1.3. Jane Furse (Makhuduthamaga Rural) (Origin), Apel (Fetakgomo Rural) (Destination) -BRCLP8111(52095E5208YE10055011)ROUTE 3

FROM JANE FURSE TAXI RANK DISTRICT SEKHUKHUNE TO APEL TAXI RANK DISTRICT SEKHUKHUNE VIA THE FOLLOWING AREAS OR VILLAGES: TSHEHLWANENG, SCHOONOORD, MALEGALE, MOLAHLALETSE, NCHABELENG AND TO APEL TAXI RANK.

THE RETURN JOURNEY VIA THE SAME ROUTE IN REVERSE.

LOADING AND OFFLOADING ALONG THE ENTIRE ROUTE ON THE FORWARD AND RETURN JOURNEY.

1) AOLPLOLB97467 2) NTWANE FRANS RATAU 6104205383080	 P.O Box 5196, Sekhukhune, Sekhukhune, 1124 Sekhukhune Taxi Association
 4) LLPLOLB24603 Amendment of Route 6) 	5) 1 x 14 (Seating) Gazette Number: GC34 (17 Apr 2013)
0)	Gazette Nulliber. GC34 (17 Apr 2013)

7.1.) Proposed List of Routes

- 7.1.1.) Minibus taxi-type service
- 7.1.1.1. Jane Furse (Makhuduthamaga Rural) (Origin), Apel (Fetakgomo Rural) (Destination) -BRCLP20543(52095E5208YE10191481)ROUTE 3

FROM JANE FURSE TAXI RANK DISTRICT SEKHUKHUNE TO APEL TAXI RANK (GA-NKOANA) DISTRICT SEKHUKHUNE VIA THE FOLLOWING AREAS OR VILLAGES:MORETSELE, TSHEHLWANENG, SCHOONOORD, MALEGALE, GA-

ORIA, SEROKA, MATSHILABELA, MOHLALETSE, NCHABELENG AND TO APEL TAXI RANK(GA-NKWANA).

RETURN JOURNEY VIA THE SAME ROUTE IN REVERSE.

SUBJECT TO THE CONDITION THAT PASSENGERS BE LOADED AND OFF-LOADED ALONG THE ENTIRE ROUTE ON THE FORWARD AND RETURN JOURNEY.

7.1.1.2. Jane Furse (Makhuduthamaga Rural) (Origin), Mphanama (Makhuduthamaga Rural) (Destination) - BRCLP08001(52095E520ALT00048749)ROUTE 2

FROM JANE FURSE TAXI RANK DISTRICT SEKHUKHUNE TO MPHANAMA CROSS DISTRICT SEKHUKHUNE VIA MARULANENG, SEGOLO, RADINGWANA, AND MPHANAMA TAXI RANK, RETURN JOURNEY VIA THE SAME ROUTE IN REVERSE

SUBJECT TO THE CONDITION THAT PASSENGERS MAY BE LOADED AND OFF LOADED ALONG THE ENTIRE ROUTES

7.1.1.3. Jane Furse (Makhuduthamaga Rural) (Origin), Lydenburg (Lydenburg) (Destination) -BRCLP0800(52095E8200XJ10048748)ROUTE 1.

FROM JANE FURSE TAXI RANK DISTRICT SEKHUKHUNE TO LYDENBURG TOWN, MPUMALAGA PROVINCE, VIA MORETSELE, MOKGANE, MAPHOPHA, RANTHO, MASHA, MALEKANE, ROOIBRIDGE ROAD NO R555, STEELPOORT, BURGERSFORT TAXI RANK, PHEPHENG T JUNCTION, KAALFONTEIN, SHAGA, BOSCHFONTEIN, ROOIKRANS, LYDENBURG TAXI RANK RETURN JOURNEY VIA THE SAME ROUTE IN REVERSE.

SUBJECT TO THE CONDITION THAT PASSENGERS MAY BE LOADED AND OFF LOADED ALONG THE ENTIRE ROUTES.

7.1.1.4. Jane Furse (Makhuduthamaga Rural) (Origin), Lydenburg (Lydenburg) (Destination) -BRCLP199990(52095E8200XJ10189820)ROUTE 4

FORWARD JOURNEY

FROM JANE FURSE TAXI RANK TO LYDENBURG TAXI RANK USING MORETSELE, MOKGANE, MAPHOPHA, RANTHO, MASHA, MALEKANE TURN LEFT AT ROOIBRIDGE ROAD ON R555 AND TURN RIGHT AT PHEPHENG T-JUNCTION TO KAALKFONTEIN, SHAGA, BOSCHFONTEIN, ROOIKRANS AND PROCEED TO LYDENBURG TAXI RANK.

RETURN JOURNEY VIA THE SAME ROUTE IN REVERSE

SUBJECT TO THE CONDITION THAT PASSENGERS BE LOADED AND OFF-LOADED ALONG THE ROUTE ADDING TSHEHLWANENG ON THE RETURN JOURNEY.

7.1.1.5. Jane Furse (Makhuduthamaga Rural) (Origin), Burgersfort (Greater Tubatse Rural) (Destination) -BRCLP100009(52095E52093C10189818)ROUTE 1

FORWARD JOURNEY

FROM JANE FURSE TAXI RANK TO BURGESFORT TAXI RANK USING MORETSELE, MAKGANE, MAPHOPHA, RANTHO, MASHA, MALEKANE TURN LEFT AT ROOIBRIDGE ROAD NO.R555 TO LAVINO, STEELPOORT PROCEED TO BURGERSFORT TAXI RANK.

RETURN JOURNEY VIA THE SAME ROUTE IN REVERSE

SUBJECT TO THE CONDITION THAT PASSENGERS BE LOADED AND OFF-LOADED ALONG THE WAY ADDING VENZA AND PHEPENG(ON THE RETURN JOURNEY)

- 7.2.) Current List of Routes
- 7.2.1.) Minibus taxi-type service
- 7.2.1.1. Jane Furse (Makhuduthamaga Rural) (Origin), Lydenburg (Lydenburg) (Destination) -BRCLP0800(52095E8200XJ10048748)ROUTE 1.

FROM JANE FURSE TAXI RANK DISTRICT SEKHUKHUNE TO LYDENBURG TOWN, MPUMALAGA PROVINCE, VIA MORETSELE,MOKGANE, MAPHOPHA, RANTHO, MASHA, MALEKANE, ROOIBRIDGE ROAD NO R555, STEELPOORT, BURGERSFORT TAXI RANK, PHEPHENG T JUNCTION, KAALFONTEIN, SHAGA, BOSCHFONTEIN, ROOIKRANS, LYDENBURG TAXI RANK RETURN JOURNEY VIA THE SAME ROUTE IN REVERSE.

SUBJECT TO THE CONDITION THAT PASSENGERS MAY BE LOADED AND OFF LOADED ALONG THE ENTIRE ROUTES.

7.2.1.2. Jane Furse (Makhuduthamaga Rural) (Origin), Mphanama (Makhuduthamaga Rural) (Destination) -BRCLP08001(52095E520ALT00048749)ROUTE 2 FROM JANE FURSE TAXI RANK DISTRICT SEKHUKHUNE TO MPHANAMA CROSS DISTRICT SEKHUKHUNE VIA MARULANENG, SEGOLO, RADINGWANA, AND MPHANAMA TAXI RANK, RETURN JOURNEY VIA THE SAME ROUTE IN REVERSE

SUBJECT TO THE CONDITION THAT PASSENGERS MAY BE LOADED AND OFF LOADED ALONG THE ENTIRE ROUTES

1) AOLPLOLB97468 2) NTWANE FRANS RATAU 3) P.O Box 5196, Sekhukhune, Sekhukhune, 1124 6104205383080 Sekhukhune Taxi Association 4) LLPLOLB10526 Amendment of Route 5) 1 x 12 (Seating) Gazette Number: GC34 (17 Apr 2013) 6) 7.1.) Proposed List of Routes 7.1.1.) Minibus taxi-type service 7.1.1.1. Jane Furse (Makhuduthamaga Rural) (Origin), Apel (Fetakgomo Rural) (Destination) -BRCLP20543(52095E5208YE10191481)ROUTE 3 FROM JANE FURSE TAXI RANK DISTRICT SEKHUKHUNE TO APEL TAXI RANK (GA-NKOANA) DISTRICT SEKHUKHUNE VIA THE FOLLOWING AREAS OR VILLAGES: MORETSELE, TSHEHLWANENG, SCHOONOORD, MALEGALE.GA-

ORIA, SEROKA, MATSHILABELA, MOHLALETSE, NCHABELENG AND TO APEL TAXI RANK(GA-NKWANA).

RETURN JOURNEY VIA THE SAME ROUTE IN REVERSE.

SUBJECT TO THE CONDITION THAT PASSENGERS BE LOADED AND OFF-LOADED ALONG THE ENTIRE ROUTE ON THE FORWARD AND RETURN JOURNEY.

7.1.1.2. Jane Furse (Makhuduthamaga Rural) (Origin), Lydenburg (Lydenburg) (Destination) -BRCLP0800(52095E8200XJ10048748)ROUTE 1.

FROM JANE FURSE TAXI RANK DISTRICT SEKHUKHUNE TO LYDENBURG TOWN, MPUMALAGA PROVINCE, VIA MORETSELE, MOKGANE, MAPHOPHA, RANTHO, MASHA, MALEKANE, ROOIBRIDGE ROAD NO R555, STEELPOORT, BURGERSFORT TAXI RANK, PHEPHENG T JUNCTION, KAALFONTEIN, SHAGA, BOSCHFONTEIN, ROOIKRANS, LYDENBURG TAXI RANK RETURN JOURNEY VIA THE SAME ROUTE IN REVERSE.

SUBJECT TO THE CONDITION THAT PASSENGERS MAY BE LOADED AND OFF LOADED ALONG THE ENTIRE ROUTES.

7.1.1.3. Jane Furse (Makhuduthamaga Rural) (Origin), Mphanama (Makhuduthamaga Rural) (Destination) -BRCLP08001(52095E520ALT00048749)ROUTE 2

FROM JANE FURSE TAXI RANK DISTRICT SEKHUKHUNE TO MPHANAMA CROSS DISTRICT SEKHUKHUNE VIA MARULANENG, SEGOLO, RADINGWANA, AND MPHANAMA TAXI RANK, RETURN JOURNEY VIA THE SAME ROUTE IN REVERSE

SUBJECT TO THE CONDITION THAT PASSENGERS MAY BE LOADED AND OFF LOADED ALONG THE ENTIRE ROUTES

7.1.1.4. Jane Furse (Makhuduthamaga Rural) (Origin), Burgersfort (Greater Tubatse Rural) (Destination) -BRCLP100009(52095E52093C10189818)ROUTE 1

FORWARD JOURNEY

FROM JANE FURSE TAXI RANK TO BURGESFORT TAXI RANK USING MORETSELE, MAKGANE, MAPHOPHA, RANTHO, MASHA, MALEKANE TURN LEFT AT ROOIBRIDGE ROAD NO.R555 TO LAVINO, STEELPOORT PROCEED TO BURGERSFORT TAXI RANK.

RETURN JOURNEY VIA THE SAME ROUTE IN REVERSE

SUBJECT TO THE CONDITION THAT PASSENGERS BE LOADED AND OFF-LOADED ALONG THE WAY ADDING VENZA AND PHEPENG(ON THE RETURN JOURNEY)

7.1.1.5. Jane Furse (Makhuduthamaga Rural) (Origin), Lydenburg (Lydenburg) (Destination) -BRCLP199990(52095E8200XJ10189820)ROUTE 4

FORWARD JOURNEY

FROM JANE FURSE TAXI RANK TO LYDENBURG TAXI RANK USING MORETSELE, MOKGANE, MAPHOPHA, RANTHO, MASHA, MALEKANE TURN LEFT AT ROOIBRIDGE ROAD ON R555 AND TURN RIGHT AT PHEPHENG T-JUNCTION TO KAALKFONTEIN, SHAGA, BOSCHFONTEIN, ROOIKRANS AND PROCEED TO LYDENBURG TAXI RANK.

RETURN JOURNEY VIA THE SAME ROUTE IN REVERSE

SUBJECT TO THE CONDITION THAT PASSENGERS BE LOADED AND OFF-LOADED ALONG THE ROUTE ADDING TSHEHLWANENG ON THE RETURN JOURNEY.

7.1.1.6. Jane Furse (Makhuduthamaga Rural) (Origin), Apel (Fetakgomo Rural) (Destination) -BRCLP8111(52095E5208YE10055011)ROUTE 3

FROM JANE FURSE TAXI RANK DISTRICT SEKHUKHUNE TO APEL TAXI RANK DISTRICT SEKHUKHUNE VIA THE FOLLOWING AREAS OR VILLAGES: TSHEHLWANENG, SCHOONOORD, MALEGALE, MOLAHLALETSE, NCHABELENG AND TO APEL TAXI RANK.

THE RETURN JOURNEY VIA THE SAME ROUTE IN REVERSE.

LOADING AND OFFLOADING ALONG THE ENTIRE ROUTE ON THE FORWARD AND RETURN JOURNEY.

- 7.2.) Current List of Routes
- 7.2.1.) Minibus taxi-type service
- 7.2.1.1. Jane Furse (Makhuduthamaga Rural) (Origin), Apel (Fetakgomo Rural) (Destination) -BRCLP8111(52095E5208YE10055011)ROUTE 3

FROM JANE FURSE TAXI RANK DISTRICT SEKHUKHUNE TO APEL TAXI RANK DISTRICT SEKHUKHUNE VIA THE FOLLOWING AREAS OR VILLAGES: TSHEHLWANENG, SCHOONOORD, MALEGALE, MOLAHLALETSE, NCHABELENG AND TO APEL TAXI RANK.

THE RETURN JOURNEY VIA THE SAME ROUTE IN REVERSE.

LOADING AND OFFLOADING ALONG THE ENTIRE ROUTE ON THE FORWARD AND RETURN JOURNEY.

7.2.1.2. Jane Furse (Makhuduthamaga Rural) (Origin), Lydenburg (Lydenburg) (Destination) -BRCLP0800(52095E8200XJ10048748)ROUTE 1.

FROM JANE FURSE TAXI RANK DISTRICT SEKHUKHUNE TO LYDENBURG TOWN, MPUMALAGA PROVINCE, VIA MORETSELE,MOKGANE, MAPHOPHA, RANTHO, MASHA, MALEKANE, ROOIBRIDGE ROAD NO R555, STEELPOORT, BURGERSFORT TAXI RANK, PHEPHENG T JUNCTION, KAALFONTEIN, SHAGA, BOSCHFONTEIN, ROOIKRANS, LYDENBURG TAXI RANK RETURN JOURNEY VIA THE SAME ROUTE IN REVERSE.

SUBJECT TO THE CONDITION THAT PASSENGERS MAY BE LOADED AND OFF LOADED ALONG THE ENTIRE ROUTES.

7.2.1.3. Jane Furse (Makhuduthamaga Rural) (Origin), Mphanama (Makhuduthamaga Rural) (Destination) -BRCLP08001(52095E520ALT00048749)ROUTE 2

FROM JANE FURSE TAXI RANK DISTRICT SEKHUKHUNE TO MPHANAMA CROSS DISTRICT SEKHUKHUNE VIA MARULANENG, SEGOLO, RADINGWANA, AND MPHANAMA TAXI RANK, RETURN JOURNEY VIA THE SAME ROUTE IN REVERSE

SUBJECT TO THE CONDITION THAT PASSENGERS MAY BE LOADED AND OFF LOADED ALONG THE ENTIRE ROUTES

3) P.O BOX 545, SEKHUKHUNE, SEKHUKHUNE, 1124

Sekhukhune Taxi Association

Gazette Number: GC34 (17 Apr 2013)

5) 1 x 15 (Seating)

1) AOLPLOLB97470 2)	KAMELA WILSON SEEPE
	5706045538086

4) LLPLOLB11766 Amendment of Route

6)

7.1.) Proposed List of Routes

- 7.1.1.) Minibus taxi-type service
- 7.1.1.1. Jane Furse (Makhuduthamaga Rural) (Origin), Apel (Fetakgomo Rural) (Destination) -BRCLP20543(52095E5208YE10191481)ROUTE 3

20

FROM JANE FURSE TAXI RANK DISTRICT SEKHUKHUNE TO APEL TAXI RANK (GA-NKOANA) DISTRICT SEKHUKHUNE VIA THE FOLLOWING AREAS OR VILLAGES:MORETSELE, TSHEHLWANENG, SCHOONOORD, MALEGALE,GA-

ORIA, SEROKA, MATSHILABELA, MOHLALETSE, NCHABELENG AND TO APEL TAXI RANK(GA-NKWANA).

RETURN JOURNEY VIA THE SAME ROUTE IN REVERSE.

SUBJECT TO THE CONDITION THAT PASSENGERS BE LOADED AND OFF-LOADED ALONG THE ENTIRE ROUTE ON THE FORWARD AND RETURN JOURNEY.

7.1.1.2. Jane Furse (Makhuduthamaga Rural) (Origin), Lydenburg (Lydenburg) (Destination) -BRCLP0800(52095E8200XJ10048748)ROUTE 1.

FROM JANE FURSE TAXI RANK DISTRICT SEKHUKHUNE TO LYDENBURG TOWN, MPUMALAGA PROVINCE, VIA MORETSELE, MOKGANE, MAPHOPHA, RANTHO, MASHA, MALEKANE, ROOIBRIDGE ROAD NO R555, STEELPOORT, BURGERSFORT TAXI RANK, PHEPHENG T JUNCTION, KAALFONTEIN, SHAGA, BOSCHFONTEIN, ROOIKRANS, LYDENBURG TAXI RANK RETURN JOURNEY VIA THE SAME ROUTE IN REVERSE.

SUBJECT TO THE CONDITION THAT PASSENGERS MAY BE LOADED AND OFF LOADED ALONG THE ENTIRE ROUTES.

7.1.1.3. Jane Furse (Makhuduthamaga Rural) (Origin), Mphanama (Makhuduthamaga Rural) (Destination) -BRCLP08001(52095E520ALT00048749)ROUTE 2

FROM JANE FURSE TAXI RANK DISTRICT SEKHUKHUNE TO MPHANAMA CROSS DISTRICT SEKHUKHUNE VIA MARULANENG, SEGOLO, RADINGWANA, AND MPHANAMA TAXI RANK, RETURN JOURNEY VIA THE SAME ROUTE IN REVERSE

SUBJECT TO THE CONDITION THAT PASSENGERS MAY BE LOADED AND OFF LOADED ALONG THE ENTIRE ROUTES

7.1.1.4. Jane Furse (Makhuduthamaga Rural) (Origin), Lydenburg (Lydenburg) (Destination) -BRCLP199990(52095E8200XJ10189820)ROUTE 4

FORWARD JOURNEY

FROM JANE FURSE TAXI RANK TO LYDENBURG TAXI RANK USING MORETSELE, MOKGANE, MAPHOPHA, RANTHO, MASHA, MALEKANE TURN LEFT AT ROOIBRIDGE ROAD ON R555 AND TURN RIGHT AT PHEPHENG T-JUNCTION TO KAALKFONTEIN, SHAGA, BOSCHFONTEIN, ROOIKRANS AND PROCEED TO LYDENBURG TAXI RANK.

RETURN JOURNEY VIA THE SAME ROUTE IN REVERSE

SUBJECT TO THE CONDITION THAT PASSENGERS BE LOADED AND OFF-LOADED ALONG THE ROUTE ADDING TSHEHLWANENG ON THE RETURN JOURNEY.

7.1.1.5. Jane Furse (Makhuduthamaga Rural) (Origin), Burgersfort (Greater Tubatse Rural) (Destination) -BRCLP100009(52095E52093C10189818)ROUTE 1

FORWARD JOURNEY

FROM JANE FURSE TAXI RANK TO BURGESFORT TAXI RANK USING MORETSELE, MAKGANE, MAPHOPHA, RANTHO, MASHA, MALEKANE TURN LEFT AT ROOIBRIDGE ROAD NO.R555 TO LAVINO, STEELPOORT PROCEED TO BURGERSFORT TAXI RANK.

RETURN JOURNEY VIA THE SAME ROUTE IN REVERSE

SUBJECT TO THE CONDITION THAT PASSENGERS BE LOADED AND OFF-LOADED ALONG THE WAY ADDING VENZA AND PHEPENG(ON THE RETURN JOURNEY)

7.1.1.6. Jane Furse (Makhuduthamaga Rural) (Origin), Apel (Fetakgomo Rural) (Destination) -BRCLP8111(52095E5208YE10055011)ROUTE 3

FROM JANE FURSE TAXI RANK DISTRICT SEKHUKHUNE TO APEL TAXI RANK DISTRICT SEKHUKHUNE VIA THE FOLLOWING AREAS OR VILLAGES: TSHEHLWANENG, SCHOONOORD, MALEGALE, MOLAHLALETSE, NCHABELENG AND TO APEL TAXI RANK.

THE RETURN JOURNEY VIA THE SAME ROUTE IN REVERSE.

LOADING AND OFFLOADING ALONG THE ENTIRE ROUTE ON THE FORWARD AND RETURN JOURNEY.

7.2.) Current List of Routes

7.2.1.) Minibus taxi-type service

7.2.1.1. Jane Furse (Makhuduthamaga Rural) (Origin), Apel (Fetakgomo Rural) (Destination) -BRCLP8111(52095E5208YE10055011)ROUTE 3

FROM JANE FURSE TAXI RANK DISTRICT SEKHUKHUNE TO APEL TAXI RANK DISTRICT SEKHUKHUNE VIA THE FOLLOWING AREAS OR VILLAGES: TSHEHLWANENG, SCHOONOORD, MALEGALE, MOLAHLALETSE, NCHABELENG AND TO APEL TAXI RANK.

THE RETURN JOURNEY VIA THE SAME ROUTE IN REVERSE.

LOADING AND OFFLOADING ALONG THE ENTIRE ROUTE ON THE FORWARD AND RETURN JOURNEY.

7.2.1.2. Jane Furse (Makhuduthamaga Rural) (Origin), Lydenburg (Lydenburg) (Destination) -BRCLP0800(52095E8200XJ10048748)ROUTE 1.

FROM JANE FURSE TAXI RANK DISTRICT SEKHUKHUNE TO LYDENBURG TOWN, MPUMALAGA PROVINCE, VIA MORETSELE, MOKGANE, MAPHOPHA, RANTHO, MASHA, MALEKANE, ROOIBRIDGE ROAD NO R555, STEELPOORT, BURGERSFORT TAXI RANK, PHEPHENG T JUNCTION, KAALFONTEIN, SHAGA, BOSCHFONTEIN, ROOIKRANS, LYDENBURG TAXI RANK RETURN JOURNEY VIA THE SAME ROUTE IN REVERSE.

SUBJECT TO THE CONDITION THAT PASSENGERS MAY BE LOADED AND OFF LOADED ALONG THE ENTIRE ROUTES.

7.2.1.3. Jane Furse (Makhuduthamaga Rural) (Origin), Mphanama (Makhuduthamaga Rural) (Destination) -BRCLP08001(52095E520ALT00048749)ROUTE 2

FROM JANE FURSE TAXI RANK DISTRICT SEKHUKHUNE TO MPHANAMA CROSS DISTRICT SEKHUKHUNE VIA MARULANENG, SEGOLO, RADINGWANA, AND MPHANAMA TAXI RANK, RETURN JOURNEY VIA THE SAME ROUTE IN REVERSE

SUBJECT TO THE CONDITION THAT PASSENGERS MAY BE LOADED AND OFF LOADED ALONG THE ENTIRE ROUTES

- 1) AOLPLOLB97471 2) KAMELA WILSON SEEPE 5706045538086
- 4) LLPLOLB11970 Amendment of Route6)

3) P.O BOX 545, SEKHUKHUNE, SEKHUKHUNE, 1124 Sekhukhune Taxi Association
5) 1 x 13 (Seating)

Gazette Number: GC34 (17 Apr 2013)

- 7.1.) Proposed List of Routes
- 7.1.1.) Minibus taxi-type service
- 7.1.1.1. Jane Furse (Makhuduthamaga Rural) (Origin), Apel (Fetakgomo Rural) (Destination) -

BRCLP20543(52095E5208YE10191481)ROUTE 3

FROM JANE FURSE TAXI RANK DISTRICT SEKHUKHUNE TO APEL TAXI RANK (GA-NKOANA) DISTRICT SEKHUKHUNE VIA THE FOLLOWING AREAS OR VILLAGES:MORETSELE, TSHEHLWANENG, SCHOONOORD, MALEGALE,GA-

ORIA, SEROKA, MATSHILABELA, MOHLALETSE, NCHABELENG AND TO APEL TAXI RANK(GA-NKWANA).

RETURN JOURNEY VIA THE SAME ROUTE IN REVERSE.

SUBJECT TO THE CONDITION THAT PASSENGERS BE LOADED AND OFF-LOADED ALONG THE ENTIRE ROUTE ON THE FORWARD AND RETURN JOURNEY.

7.1.1.2. Jane Furse (Makhuduthamaga Rural) (Origin), Lydenburg (Lydenburg) (Destination) -BRCLP0800(52095E8200XJ10048748)ROUTE 1.

FROM JANE FURSE TAXI RANK DISTRICT SEKHUKHUNE TO LYDENBURG TOWN, MPUMALAGA PROVINCE, VIA MORETSELE, MOKGANE, MAPHOPHA, RANTHO, MASHA, MALEKANE, ROOIBRIDGE ROAD NO R555, STEELPOORT, BURGERSFORT TAXI RANK, PHEPHENG T JUNCTION, KAALFONTEIN, SHAGA, BOSCHFONTEIN, ROOIKRANS, LYDENBURG TAXI RANK RETURN JOURNEY VIA THE SAME ROUTE IN REVERSE.

SUBJECT TO THE CONDITION THAT PASSENGERS MAY BE LOADED AND OFF LOADED ALONG THE ENTIRE ROUTES.

7.1.1.3. Jane Furse (Makhuduthamaga Rural) (Origin), Mphanama (Makhuduthamaga Rural) (Destination) -BRCLP08001(52095E520ALT00048749)ROUTE 2

FROM JANE FURSE TAXI RANK DISTRICT SEKHUKHUNE TO MPHANAMA CROSS DISTRICT SEKHUKHUNE VIA MARULANENG, SEGOLO, RADINGWANA, AND MPHANAMA TAXI RANK, RETURN JOURNEY VIA THE SAME ROUTE IN REVERSE

SUBJECT TO THE CONDITION THAT PASSENGERS MAY BE LOADED AND OFF LOADED ALONG THE ENTIRE ROUTES

7.1.1.4. Jane Furse (Makhuduthamaga Rural) (Origin), Lydenburg (Lydenburg) (Destination) -BRCLP199990(52095E8200XJ10189820)ROUTE 4

FORWARD JOURNEY

FROM JANE FURSE TAXI RANK TO LYDENBURG TAXI RANK USING MORETSELE, MOKGANE, MAPHOPHA, RANTHO, MASHA, MALEKANE TURN LEFT AT ROOIBRIDGE ROAD ON R555 AND TURN RIGHT AT PHEPHENG T-JUNCTION TO KAALKFONTEIN, SHAGA, BOSCHFONTEIN, ROOIKRANS AND PROCEED TO LYDENBURG TAXI RANK.

RETURN JOURNEY VIA THE SAME ROUTE IN REVERSE

SUBJECT TO THE CONDITION THAT PASSENGERS BE LOADED AND OFF-LOADED ALONG THE ROUTE ADDING TSHEHLWANENG ON THE RETURN JOURNEY.

7.1.1.5. Jane Furse (Makhuduthamaga Rural) (Origin), Burgersfort (Greater Tubatse Rural) (Destination) -BRCLP100009(52095E52093C10189818)ROUTE 1

FORWARD JOURNEY

FROM JANE FURSE TAXI RANK TO BURGESFORT TAXI RANK USING MORETSELE, MAKGANE, MAPHOPHA, RANTHO, MASHA, MALEKANE TURN LEFT AT ROOIBRIDGE ROAD NO.R555 TO LAVINO, STEELPOORT PROCEED TO BURGERSFORT TAXI RANK.

RETURN JOURNEY VIA THE SAME ROUTE IN REVERSE

SUBJECT TO THE CONDITION THAT PASSENGERS BE LOADED AND OFF-LOADED ALONG THE WAY ADDING VENZA AND PHEPENG(ON THE RETURN JOURNEY)

- 7.2.) Current List of Routes
- 7.2.1.) Minibus taxi-type service
- 7.2.1.1. Jane Furse (Makhuduthamaga Rural) (Origin), Lydenburg (Lydenburg) (Destination) -BRCLP0800(52095E8200XJ10048748)ROUTE 1.

FROM JANE FURSE TAXI RANK DISTRICT SEKHUKHUNE TO LYDENBURG TOWN, MPUMALAGA PROVINCE, VIA MORETSELE, MOKGANE, MAPHOPHA, RANTHO, MASHA, MALEKANE, ROOIBRIDGE ROAD NO R555, STEELPOORT, BURGERSFORT TAXI RANK, PHEPHENG T JUNCTION, KAALFONTEIN, SHAGA, BOSCHFONTEIN, ROOIKRANS, LYDENBURG TAXI RANK RETURN JOURNEY VIA THE SAME ROUTE IN REVERSE.

SUBJECT TO THE CONDITION THAT PASSENGERS MAY BE LOADED AND OFF LOADED ALONG THE ENTIRE ROUTES.

7.2.1.2. Jane Furse (Makhuduthamaga Rural) (Origin), Mphanama (Makhuduthamaga Rural) (Destination) -BRCLP08001(52095E520ALT00048749)ROUTE 2

FROM JANE FURSE TAXI RANK DISTRICT SEKHUKHUNE TO MPHANAMA CROSS DISTRICT SEKHUKHUNE VIA MARULANENG, SEGOLO, RADINGWANA, AND MPHANAMA TAXI RANK, RETURN JOURNEY VIA THE SAME ROUTE IN REVERSE

SUBJECT TO THE CONDITION THAT PASSENGERS MAY BE LOADED AND OFF LOADED ALONG THE ENTIRE ROUTES

 AOLPLOLB97472 2) KAMELA WILSON SEEPE 5706045538086
 LLPLOLB20113 Amendment of Route 3) P.O BOX 545, SEKHUKHUNE, SEKHUKHUNE, 1124 Sekhukhune Taxi Association

5) 1 x 13 (Seating)

Gazette Number: GC34 (17 Apr 2013)

6)

- 7.1.) Proposed List of Routes
- 7.1.1.) Minibus taxi-type service
- 7.1.1.1. Jane Furse (Makhuduthamaga Rural) (Origin), Apel (Fetakgomo Rural) (Destination) -BRCLP20543(52095E5208YE10191481)ROUTE 3

FROM JANE FURSE TAXI RANK DISTRICT SEKHUKHUNE TO APEL TAXI RANK (GA-NKOANA) DISTRICT SEKHUKHUNE VIA THE FOLLOWING AREAS OR VILLAGES:MORETSELE, TSHEHLWANENG, SCHOONOORD, MALEGALE,GA-

ORIA, SEROKA, MATSHILABELA, MOHLALETSE, NCHABELENG AND TO APEL TAXI RANK(GA-NKWANA).

RETURN JOURNEY VIA THE SAME ROUTE IN REVERSE.

SUBJECT TO THE CONDITION THAT PASSENGERS BE LOADED AND OFF-LOADED ALONG THE ENTIRE ROUTE ON THE FORWARD AND RETURN JOURNEY.

7.1.1.2. Jane Furse (Makhuduthamaga Rural) (Origin), Lydenburg (Lydenburg) (Destination) -BRCLP0800(52095E8200XJ10048748)ROUTE 1.

FROM JANE FURSE TAXI RANK DISTRICT SEKHUKHUNE TO LYDENBURG TOWN, MPUMALAGA PROVINCE, VIA MORETSELE, MOKGANE, MAPHOPHA, RANTHO, MASHA, MALEKANE, ROOIBRIDGE ROAD NO R555, STEELPOORT, BURGERSFORT TAXI RANK, PHEPHENG T JUNCTION, KAALFONTEIN, SHAGA, BOSCHFONTEIN, ROOIKRANS, LYDENBURG TAXI RANK RETURN JOURNEY VIA THE SAME ROUTE IN REVERSE.

SUBJECT TO THE CONDITION THAT PASSENGERS MAY BE LOADED AND OFF LOADED ALONG THE ENTIRE ROUTES.

7.1.1.3. Jane Furse (Makhuduthamaga Rural) (Origin), Mphanama (Makhuduthamaga Rural) (Destination) -BRCLP08001(52095E520ALT00048749)ROUTE 2

FROM JANE FURSE TAXI RANK DISTRICT SEKHUKHUNE TO MPHANAMA CROSS DISTRICT SEKHUKHUNE VIA MARULANENG, SEGOLO, RADINGWANA, AND MPHANAMA TAXI RANK, RETURN JOURNEY VIA THE SAME ROUTE IN REVERSE

SUBJECT TO THE CONDITION THAT PASSENGERS MAY BE LOADED AND OFF LOADED ALONG THE ENTIRE ROUTES

7.1.1.4. Jane Furse (Makhuduthamaga Rural) (Origin), Lydenburg (Lydenburg) (Destination) -BRCLP199990(52095E8200XJ10189820)ROUTE 4

FORWARD JOURNEY

FROM JANE FURSE TAXI RANK TO LYDENBURG TAXI RANK USING MORETSELE, MOKGANE, MAPHOPHA, RANTHO, MASHA, MALEKANE TURN LEFT AT ROOIBRIDGE ROAD ON R555 AND TURN RIGHT AT PHEPHENG T-JUNCTION TO KAALKFONTEIN, SHAGA, BOSCHFONTEIN, ROOIKRANS AND PROCEED TO LYDENBURG TAXI RANK.

RETURN JOURNEY VIA THE SAME ROUTE IN REVERSE

SUBJECT TO THE CONDITION THAT PASSENGERS BE LOADED AND OFF-LOADED ALONG THE ROUTE ADDING TSHEHLWANENG ON THE RETURN JOURNEY.

7.1.1.5. Jane Furse (Makhuduthamaga Rural) (Origin), Burgersfort (Greater Tubatse Rural) (Destination) -BRCLP100009(52095E52093C10189818)ROUTE 1

FORWARD JOURNEY

FROM JANE FURSE TAXI RANK TO BURGESFORT TAXI RANK USING MORETSELE, MAKGANE, MAPHOPHA, RANTHO, MASHA, MALEKANE TURN LEFT AT ROOIBRIDGE ROAD NO.R555 TO LAVINO, STEELPOORT PROCEED TO BURGERSFORT TAXI RANK.

RETURN JOURNEY VIA THE SAME ROUTE IN REVERSE

SUBJECT TO THE CONDITION THAT PASSENGERS BE LOADED AND OFF-LOADED ALONG THE WAY ADDING VENZA AND PHEPENG(ON THE RETURN JOURNEY)

7.1.1.6. Jane Furse (Makhuduthamaga Rural) (Origin), Apel (Fetakgomo Rural) (Destination) -BRCLP8111(52095E5208YE10055011)ROUTE 3 FROM JANE FURSE TAXI RANK DISTRICT SEKHUKHUNE TO APEL TAXI RANK DISTRICT SEKHUKHUNE VIA THE FOLLOWING AREAS OR VILLAGES: TSHEHLWANENG, SCHOONOORD, MALEGALE, MOLAHLALETSE, NCHABELENG AND TO APEL TAXI RANK.

THE RETURN JOURNEY VIA THE SAME ROUTE IN REVERSE.

LOADING AND OFFLOADING ALONG THE ENTIRE ROUTE ON THE FORWARD AND RETURN JOURNEY.

- 7.2.) Current List of Routes
- 7.2.1.) Minibus taxi-type service
- 7.2.1.1. Jane Furse (Makhuduthamaga Rural) (Origin), Apel (Fetakgomo Rural) (Destination) -BRCLP8111(52095E5208YE10055011)ROUTE 3

FROM JANE FURSE TAXI RANK DISTRICT SEKHUKHUNE TO APEL TAXI RANK DISTRICT SEKHUKHUNE VIA THE FOLLOWING AREAS OR VILLAGES: TSHEHLWANENG, SCHOONOORD, MALEGALE, MOLAHLALETSE, NCHABELENG AND TO APEL TAXI RANK.

THE RETURN JOURNEY VIA THE SAME ROUTE IN REVERSE.

LOADING AND OFFLOADING ALONG THE ENTIRE ROUTE ON THE FORWARD AND RETURN JOURNEY.

7.2.1.2. Jane Furse (Makhuduthamaga Rural) (Origin), Lydenburg (Lydenburg) (Destination) -BRCLP0800(52095E8200XJ10048748)ROUTE 1.

FROM JANE FURSE TAXI RANK DISTRICT SEKHUKHUNE TO LYDENBURG TOWN, MPUMALAGA PROVINCE, VIA MORETSELE,MOKGANE, MAPHOPHA, RANTHO, MASHA, MALEKANE, ROOIBRIDGE ROAD NO R555, STEELPOORT, BURGERSFORT TAXI RANK, PHEPHENG T JUNCTION, KAALFONTEIN, SHAGA, BOSCHFONTEIN, ROOIKRANS, LYDENBURG TAXI RANK RETURN JOURNEY VIA THE SAME ROUTE IN REVERSE.

SUBJECT TO THE CONDITION THAT PASSENGERS MAY BE LOADED AND OFF LOADED ALONG THE ENTIRE ROUTES.

7.2.1.3. Jane Furse (Makhuduthamaga Rural) (Origin), Mphanama (Makhuduthamaga Rural) (Destination) -BRCLP08001(52095E520ALT00048749)ROUTE 2

FROM JANE FURSE TAXI RANK DISTRICT SEKHUKHUNE TO MPHANAMA CROSS DISTRICT SEKHUKHUNE VIA MARULANENG, SEGOLO, RADINGWANA, AND MPHANAMA TAXI RANK, RETURN JOURNEY VIA THE SAME ROUTE IN REVERSE

SUBJECT TO THE CONDITION THAT PASSENGERS MAY BE LOADED AND OFF LOADED ALONG THE ENTIRE ROUTES

1) AOLPLOLB97475 2) JONAS SEHLE MATHIBA 690616587708/ P.O. Box 142, MAPELA, MODIMOLLE, 0610		
		MOGALAKWENA
 4) LLPLOLB12379 	Amendment of Route	5) 1 x 12 (Seating)

6)

7.1.) Proposed List of Routes

7.1.1.) Minibus taxi-type service

7.1.1.1. Potgietersrus (Origin), Nylstroom (Destination) - Brclp0013350(5100HL5100FW10049672)ROUTE ONE

FORWARD JOURNEY

FROM POTGIETERSRUS TAXI RANK, DISTRICT WATERBERG TO NYLSTROOM TAXI RANK VIA: RUITER STREET, VOORTREKKER STREET, N1/R101 ROAD SOUTH, NABOOMSPRUIT (MOOKGOPHONG), N1/R1001 ROAD TO NYSTROOM, VOORTREKKER, POTGIETER STREET, HERTZOG STREET INO NYSTROOM TAXI RANK.

Gazette Number: GC34 (17 Apr 2013)

RETURN JOURNEY: VIA THE SAME ROUTE IN REVERSE

7.1.1.2. Potgietersrus (Origin), Marblehall (Destination) - Brclp0013351(5100HL8100CX10049673)ROUTE 2

FORWARD JOURNEY

FROM POTGIETERSRUS TAXI RANK, DISTRICT WATERBERG TO MARBLEHALL VIA: RABE STREET, POTGIETER

STREET, RUITER STREET, VOORTREKKER STREET, N1, OFF-RAMP INTO N11 TO ROEDTAN AND PROCEED STRAIGHT WITH N11 TO MARBLEHALL, 164 EWOUD STREET, INTO WINGRIN CENTRE TAXI RANK, MARBLEHALL

RETURN JOURNEY VIA THE SAME ROUTE IN REVERSE.

ALTERNATIVE ROUTE

FROM MARBLEHALL WINGRIN CENTRE TAXI RANK TO POLOKWANE VIA: EWOUD STREET, N11 ROEDTAN, EMMERPAN, ZEBEDIELA, PASS MOLETLANE, GROOTHOEK, R518, R519, JOIN N1/R101, JOIN GROBLER STREET, KERK STREET, INDIAN CENTRE TAXI RANK, KRUGER STREET TO POLOKWANE PICK N' PAY TAXI RANK

7.1.1.3. Potgietersrus/Mokopane (Origin), polokwane pick `n pay taxi rank (Pietersburg) (Destination) -BRCLP445100(5100OA520AJX10163694)ROUTE 3

FORWARD JOURNEY

FROM OK/SHOPRITE CENTRE TAXI RANK SITUATED AT MOKOPANE AT THE CORNER OF POTGITER AND RABIE STREET INTO NELSON MANDELA STREET INTO THABO MBEKI STREET AND THEN INTO N1 NORTH TO POLOKWANE INTO GROBLER STREET, TURN LEFT INTO CHURCH STREET TO UNTIL PIETERSBURG PICK AND PAY TAXI RANK.

RETURN JOURNEY VIA THE SAME ROUTE IN REVERSRE

SUJECT TO THE CONDITION THAT PASSENGERS MAY BE LOADED AND OFF-LOADED ALONG THE ROUTE ON THE FORWARD AND RETURN JOURNEY.

- 7.2.) Current List of Routes
- 7.2.1.) Minibus taxi-type service
- 7.2.1.1. Potgietersrus (Origin), Marblehall (Destination) Brclp0013351(5100HL8100CX10049673)ROUTE 2

FORWARD JOURNEY

FROM POTGIETERSRUS TAXI RANK, DISTRICT WATERBERG TO MARBLEHALL VIA: RABE STREET, POTGIETER STREET, RUITER STREET, VOORTREKKER STREET, N1, OFF-RAMP INTO N11 TO ROEDTAN AND PROCEED STRAIGHT WITH N11 TO MARBLEHALL, 164 EWOUD STREET, INTO WINGRIN CENTRE TAXI RANK, MARBLEHALL

RETURN JOURNEY VIA THE SAME ROUTE IN REVERSE.

ALTERNATIVE ROUTE

FROM MARBLEHALL WINGRIN CENTRE TAXI RANK TO POLOKWANE VIA: EWOUD STREET, N11 ROEDTAN, EMMERPAN, ZEBEDIELA, PASS MOLETLANE, GROOTHOEK, R518, R519, JOIN N1/R101, JOIN GROBLER STREET, KERK STREET, INDIAN CENTRE TAXI RANK, KRUGER STREET TO POLOKWANE PICK N' PAY TAXI RANK

7.2.1.2. Potgietersrus (Origin), Nylstroom (Destination) - Brclp0013350(5100HL5100FW10049672)ROUTE ONE

FORWARD JOURNEY

FROM POTGIETERSRUS TAXI RANK, DISTRICT WATERBERG TO NYLSTROOM TAXI RANK VIA: RUITER STREET, VOORTREKKER STREET, N1/R101 ROAD SOUTH, NABOOMSPRUIT (MOOKGOPHONG), N1/R1001 ROAD TO NYSTROOM, VOORTREKKER, POTGIETER STREET, HERTZOG STREET INO NYSTROOM TAXI RANK.

RETURN JOURNEY: VIA THE SAME ROUTE IN REVERSE

1) AOLPLOLB97478 2) MASHAI TAXI 2004/015505/23	 P O BOX 997, MODJADJISKLOOF, MOPANI, 0835 Bolobedu United Taxi Association
 LLPLOLB10714 Amendment of Route 6) 	5) 1 x 16 (Seating) Gazette Number: GC34 (17 Apr 2013)
7.1.) Proposed List of Routes	

7.1.1.) Minibus taxi-type service

7.1.1.1. MODJADJISKLOOF (Duiwelskloof) (Origin), Makhado (Louis Trichardt Rural) (Destination) brclp00112(520B7X5209EZ10176911)Route 6

Modjadjiskloof to Makhado

From Modjadjiskloof Taxi Rank Mopani District to Makhado Taxi Rank Vhenbe district using:Chicken Farm,Modjadji Cross,Branboontjies,Mooketsi,Soekmekaar,Baskloof,Joppa R473,South Pamberg,Join N1,Vreyheid 418,Smith Plaats,Zwarandjies 337,Braakspruit 320,Oorg Van Doorn River 318,Nanpark,Rondebocsh 287 and proceed to Makhado Taxi Rank.

Return Journey via the same route in reverse.

Subject to the condition that Passengers may be Loaded and Off-Loaded along the route on the forward and return journey

7.1.1.2. Ga-sekgopo (Greater Letaba Rural) (Origin), MODJADJISKLOOF (Duiwelskloof) (Destination) brclp47100(520AM3520B7X00176915)Route 8

Sekgopo to Modjadji

Forward Journey

From Sekgop Headkraal Taxi Rank, to Modjadji Taxi Rank using:Phaphathi Supermarket,Sekgopo,Mountain,Malatjie Garage,Raphete Supermarket,Seale Shopping Center,Fraizen Farm,Soekmekaar Cross,Mooketsi ZZ2 Market,Braanboontjies,Modjadji Cross,Modikoni,Leeudraai,Mooiplaas,Ga-Kgapane Taxi Rank,Chicken Farm,Charles Marble Street,Botha Street,Modjadji Town Area,Hospital and proceed to Modjadjiskloof Taxi Rank.

Return journey via the same route in reverse

Subject to the condition that Passengers be Loaded and Off-Loaded along the route on the Forward and Return Journey.

7.1.1.3. MODJADJISKLOOF (Duiwelskloof) (Origin), Giyani Taxi Rank (Greater Giyani Rural) (Destination) brclp60801(520B7X520AVA10176918)Route 9

Modjadjiskloof to Giyani

Forwrad Journey

From Modjadjiskloof Taxi Rank toGiyani Taxi Rank using: Chalrles Marble Street,Botha Street,Chicken Farm,Modjaji Cross,Jaagpad,Braamboontjies,ZZ2 Market,Mooketsi Filling Station,Montypol,Jaagpad,Maphalle,Lebaka,Bellevue,Mamaila,Makgakgapatje,Malenga High School,Gaza Beef,Kremetart and proceed to Giyani Taxi Rank.

Return journey via the same route in reverse.

Subject to the condition that NO Loading from Maphalle to Giyani on the Forward Journey and No Loading between Giyani and Maphalle on the Return Journey.

- 7.2.) Current List of Routes
- 7.2.1.) Minibus taxi-type service
- 7.2.1.1. Duiwelskloof (Duiwelskloof) (Origin), Giyani (Greater Giyani Rural) (Destination) -Brclp090025(52099L5208KJ10048930)ROUTE 24

FORWARD JOURNEY

FROM DUIWELSKLOOF TAXI RANK MOPANI DISTRICT TAXI RANK TO GIYANI TAXI RANK MOPANI DISTRICT USING THE FOLLOWING ROUTES: TURN INTO CHARLES MARBLY STREET, TURN RIGHT INTO BOTHA STREET, CHICKEN FARM, MODJADJI CROSS, TURN RIGHT WITH JAAGPAD/ BRAANBOONTJIES, ZZ2 MARKET, MOOKETSI, TURN RIGHT AT MOOKETSI FILLING STATION MONTYPOL, JAAGPAD, MAPHALLE LEBAKA, BELLEVUE, MAMAILA, PASSING MAKGAKGAPATSANE NO LOADING AND OFFLOADING, MALENGA HIGH SCHOOL, GAZA BEEF, KREMETART AND TURN INTO GIYAN! TAXI RANK.

RETURN JOURNEY VIA THE SAME ROUTE IN REVERSE.

SUBJECT TO THE CONDITIONS THAT PASSENGERS MAY BE LOADED AND OFFLOADED ALONG THE ROUTE EXCEPT BETWEEN MAPHALLE AND GIYANI.

7.2.1.2. Duiwelskloof (Duiwelskloof) (Origin), Louis Trichardt (Louis Trichardt) (Destination) -Brclp09006(52099L52081O10048913)ROUTE 6

FORWARD JOURNEY

FROM DUIWELSKLOOF TAXI RANK MOPANI DISTRICT TO LOUIS TRICHARD TAXI RANK VHEMBE DISTRICT USING THE FOLLOWING ROUTE: CHICKEN FARM, MODJADJI CROSS, BRANDBOONJIES, MOOKETSI, SOEK MEKAAR, BASHOOF, JOPPA R473, SOUTH PAMBERG AND JOIN N1 VRYHEID 418, BANDELIERKOP 416, SMITS PLAATS, ZWARANDDJIE 337, BRAKSPRUIT 320, OOG VAN DOORN RIVIER 318, NAMPAK VIL 313, RONDEN BOSCH 287 THEN ENTER LOUIS TRICHARDT TAXI RANK.

RETURN JOURNEY VIA THE SAME ROUTE IN REVERSE.

SUBJECT TO THE CONDITIONS THAT PASSENGERS MAY BE LOADED AND OFFLOADED ALONG THE ENTIRE ROUTE.

7.2.1.3. Duiwelskloof (Duiwelskloof) (Origin), Tzaneen (Destination) - Brclp09007(52099L5100L710048914)ROUTE 7

FORWARD JOURNEY

FROM DUIWELSKLOOF TAXI RANK MOPANI DISTRICT TO TZANEEN PICK 'N PAY TAXI RANK MOPANI DISTRICT USING THE FOLLOWING ROUTES: CHARLES MARBLY TURN LEFT WITH BOTHA STREET, MUNSH'S STORE, VAN NIEKERK, MMOLENI, WEST PHALIA, POLITSI, TAUNG, MERENSKY, DINOSHING, BDF, TURN LEFT TO TOATAL GARAGE, TURN RIGHT DANIE JOUBERT STREET, TURN LEFT AGATHA STREET, RIGHT TO TZANEEN PICK 'N PAY.

RETURN JOURNEY VIA THE SAME ROUTE IN REVERSE.

SUBJECT TO THE CONDITIONS THAT PASSENGERS MAY BE LOADED AND OFFLOADED ALONG THE ENTIRE ROUTE.

1) AOLPLOLB97486 2) MALOHLE PATRICK KGAPHOLA	 PO BOX 31083, BRAAMFONTEIN, JOHANNESBURG,
6009145870080	2017 Sekhukhune Taxi Association
 LLPLOLB11768 Amendment of Route 6) 	5) 1 x 13 (Seating) Gazette Number: GC34 (17 Apr 2013)

- 7.1.) Proposed List of Routes
- 7.1.1.) Minibus taxi-type service
- 7.1.1.1. Jane Furse (Makhuduthamaga Rural) (Origin), Burgersfort (Greater Tubatse Rural) (Destination) -BRCLP100009(52095E52093C10189818)ROUTE 1

FORWARD JOURNEY

FROM JANE FURSE TAXI RANK TO BURGESFORT TAXI RANK USING MORETSELE, MAKGANE, MAPHOPHA, RANTHO, MASHA, MALEKANE TURN LEFT AT ROOIBRIDGE ROAD NO.R555 TO LAVINO, STEELPOORT PROCEED TO BURGERSFORT TAXI RANK.

RETURN JOURNEY VIA THE SAME ROUTE IN REVERSE

SUBJECT TO THE CONDITION THAT PASSENGERS BE LOADED AND OFF-LOADED ALONG THE WAY ADDING VENZA AND PHEPENG(ON THE RETURN JOURNEY)

7.1.1.2. Jane Furse (Makhuduthamaga Rural) (Origin), Lydenburg (Lydenburg) (Destination) -BRCLP199990(52095E8200XJ10189820)ROUTE 4

FORWARD JOURNEY

FROM JANE FURSE TAXI RANK TO LYDENBURG TAXI RANK USING MORETSELE, MOKGANE, MAPHOPHA, RANTHO, MASHA, MALEKANE TURN LEFT AT ROOIBRIDGE ROAD ON R555 AND TURN RIGHT AT PHEPHENG T-JUNCTION TO KAALKFONTEIN, SHAGA, BOSCHFONTEIN, ROOIKRANS AND PROCEED TO LYDENBURG TAXI RANK.

RETURN JOURNEY VIA THE SAME ROUTE IN REVERSE

SUBJECT TO THE CONDITION THAT PASSENGERS BE LOADED AND OFF-LOADED ALONG THE ROUTE ADDING TSHEHLWANENG ON THE RETURN JOURNEY.

7.1.1.3. Jane Furse (Makhuduthamaga Rural) (Origin), Mphanama (Makhuduthamaga Rural) (Destination) -BRCLP08001(52095E520ALT00048749)ROUTE 2

FROM JANE FURSE TAXI RANK DISTRICT SEKHUKHUNE TO MPHANAMA CROSS DISTRICT SEKHUKHUNE VIA MARULANENG, SEGOLO, RADINGWANA, AND MPHANAMA TAXI RANK, RETURN JOURNEY VIA THE SAME ROUTE IN REVERSE

SUBJECT TO THE CONDITION THAT PASSENGERS MAY BE LOADED AND OFF LOADED ALONG THE ENTIRE ROUTES

7.1.1.4. Jane Furse (Makhuduthamaga Rural) (Origin), Lydenburg (Lydenburg) (Destination) -BRCLP0800(52095E8200XJ10048748)ROUTE 1.

FROM JANE FURSE TAXI RANK DISTRICT SEKHUKHUNE TO LYDENBURG TOWN, MPUMALAGA PROVINCE, VIA MORETSELE, MOKGANE, MAPHOPHA, RANTHO, MASHA, MALEKANE, ROOIBRIDGE ROAD NO R555, STEELPOORT, BURGERSFORT TAXI RANK, PHEPHENG T JUNCTION, KAALFONTEIN, SHAGA, BOSCHFONTEIN, ROOIKRANS, LYDENBURG TAXI RANK RETURN JOURNEY VIA THE SAME ROUTE IN REVERSE.

SUBJECT TO THE CONDITION THAT PASSENGERS MAY BE LOADED AND OFF LOADED ALONG THE ENTIRE ROUTES.

7.1.1.5. Jane Furse (Makhuduthamaga Rural) (Origin), Apel (Fetakgomo Rural) (Destination) -BRCLP20543(52095E5208YE10191481)ROUTE 3

FROM JANE FURSE TAXI RANK DISTRICT SEKHUKHUNE TO APEL TAXI RANK (GA-NKOANA) DISTRICT SEKHUKHUNE VIA THE FOLLOWING AREAS OR VILLAGES:MORETSELE, TSHEHLWANENG, SCHOONOORD, MALEGALE,GA-ORIA, SEROKA, MATSHILABELA, MOHLALETSE, NCHABELENG AND TO APEL TAXI RANK(GA-NKWANA).

ONIA, SERONA, MATSHILABELA, MOHLALETSE, NCHABELENG AND TO APEL TAXI RANK(GA-N

RETURN JOURNEY VIA THE SAME ROUTE IN REVERSE.

SUBJECT TO THE CONDITION THAT PASSENGERS BE LOADED AND OFF-LOADED ALONG THE ENTIRE ROUTE ON THE FORWARD AND RETURN JOURNEY.

7.1.1.6. Jane Furse (Makhuduthamaga Rural) (Origin), Apel (Fetakgomo Rural) (Destination) -BRCLP8111(52095E5208YE10055011)ROUTE 3

FROM JANE FURSE TAXI RANK DISTRICT SEKHUKHUNE TO APEL TAXI RANK DISTRICT SEKHUKHUNE VIA THE FOLLOWING AREAS OR VILLAGES: TSHEHLWANENG, SCHOONOORD, MALEGALE, MOLAHLALETSE, NCHABELENG AND TO APEL TAXI RANK.

THE RETURN JOURNEY VIA THE SAME ROUTE IN REVERSE.

LOADING AND OFFLOADING ALONG THE ENTIRE ROUTE ON THE FORWARD AND RETURN JOURNEY.

- 7.2.) Current List of Routes
- 7.2.1.) Minibus taxi-type service
- 7.2.1.1. Jane Furse (Makhuduthamaga Rural) (Origin), Apel (Fetakgomo Rural) (Destination) -BRCLP8111(52095E5208YE10055011)ROUTE 3

FROM JANE FURSE TAXI RANK DISTRICT SEKHUKHUNE TO APEL TAXI RANK DISTRICT SEKHUKHUNE VIA THE FOLLOWING AREAS OR VILLAGES: TSHEHLWANENG, SCHOONOORD, MALEGALE, MOLAHLALETSE, NCHABELENG AND TO APEL TAXI RANK.

THE RETURN JOURNEY VIA THE SAME ROUTE IN REVERSE.

LOADING AND OFFLOADING ALONG THE ENTIRE ROUTE ON THE FORWARD AND RETURN JOURNEY.

7.2.1.2. Jane Furse (Makhuduthamaga Rural) (Origin), Lydenburg (Lydenburg) (Destination) -BRCLP0800(52095E8200XJ10048748)ROUTE 1.

FROM JANE FURSE TAXI RANK DISTRICT SEKHUKHUNE TO LYDENBURG TOWN, MPUMALAGA PROVINCE, VIA MORETSELE, MOKGANE, MAPHOPHA, RANTHO, MASHA, MALEKANE, ROOIBRIDGE ROAD NO R555, STEELPOORT, BURGERSFORT TAXI RANK, PHEPHENG T JUNCTION, KAALFONTEIN, SHAGA, BOSCHFONTEIN, ROOIKRANS, LYDENBURG TAXI RANK RETURN JOURNEY VIA THE SAME ROUTE IN REVERSE.

SUBJECT TO THE CONDITION THAT PASSENGERS MAY BE LOADED AND OFF LOADED ALONG THE ENTIRE

ROUTES.

7.2.1.3. Jane Furse (Makhuduthamaga Rural) (Origin), Mphanama (Makhuduthamaga Rural) (Destination) -BRCLP08001(52095E520ALT00048749)ROUTE 2

FROM JANE FURSE TAXI RANK DISTRICT SEKHUKHUNE TO MPHANAMA CROSS DISTRICT SEKHUKHUNE VIA MARULANENG, SEGOLO, RADINGWANA, AND MPHANAMA TAXI RANK, RETURN JOURNEY VIA THE SAME ROUTE IN REVERSE

SUBJECT TO THE CONDITION THAT PASSENGERS MAY BE LOADED AND OFF LOADED ALONG THE ENTIRE ROUTES

1) AOLPLOLB97487 2) MALOHLE PATRICK KGAPHOLA 6009145870080

4) LLPLOLB11769 Amendment of Route6)

 PO BOX 31083, BRAAMFONTEIN, JOHANNESBURG, 2017 Sekhukhune Taxi Association
 1 x 13 (Seating)
 Gazette Number: GC34 (17 Apr 2013)

7.1.) Proposed List of Routes

- 7.1.1.) Minibus taxi-type service
- 7.1.1.1. Jane Furse (Makhuduthamaga Rural) (Origin), Apel (Fetakgomo Rural) (Destination) -BRCLP20543(52095E5208YE10191481)ROUTE 3

FROM JANE FURSE TAXI RANK DISTRICT SEKHUKHUNE TO APEL TAXI RANK (GA-NKOANA) DISTRICT SEKHUKHUNE VIA THE FOLLOWING AREAS OR VILLAGES:MORETSELE, TSHEHLWANENG, SCHOONOORD, MALEGALE,GA-

ORIA, SEROKA, MATSHILABELA, MOHLALETSE, NCHABELENG AND TO APEL TAXI RANK(GA-NKWANA).

RETURN JOURNEY VIA THE SAME ROUTE IN REVERSE.

SUBJECT TO THE CONDITION THAT PASSENGERS BE LOADED AND OFF-LOADED ALONG THE ENTIRE ROUTE ON THE FORWARD AND RETURN JOURNEY.

7.1.1.2. Jane Furse (Makhuduthamaga Rural) (Origin), Mphanama (Makhuduthamaga Rural) (Destination) -BRCLP08001(52095E520ALT00048749)ROUTE 2

FROM JANE FURSE TAXI RANK DISTRICT SEKHUKHUNE TO MPHANAMA CROSS DISTRICT SEKHUKHUNE VIA MARULANENG, SEGOLO, RADINGWANA, AND MPHANAMA TAXI RANK, RETURN JOURNEY VIA THE SAME ROUTE IN REVERSE

SUBJECT TO THE CONDITION THAT PASSENGERS MAY BE LOADED AND OFF LOADED ALONG THE ENTIRE ROUTES

7.1.1.3. Jane Furse (Makhuduthamaga Rural) (Origin), Lydenburg (Lydenburg) (Destination) -BRCLP0800(52095E8200XJ10048748)ROUTE 1.

FROM JANE FURSE TAXI RANK DISTRICT SEKHUKHUNE TO LYDENBURG TOWN, MPUMALAGA PROVINCE, VIA MORETSELE,MOKGANE, MAPHOPHA, RANTHO, MASHA, MALEKANE, ROOIBRIDGE ROAD NO R555, STEELPOORT, BURGERSFORT TAXI RANK, PHEPHENG T JUNCTION, KAALFONTEIN, SHAGA, BOSCHFONTEIN, ROOIKRANS, LYDENBURG TAXI RANK RETURN JOURNEY VIA THE SAME ROUTE IN REVERSE.

SUBJECT TO THE CONDITION THAT PASSENGERS MAY BE LOADED AND OFF LOADED ALONG THE ENTIRE ROUTES.

7.1.1.4. Jane Furse (Makhuduthamaga Rural) (Origin), Lydenburg (Lydenburg) (Destination) -BRCLP199990(52095E8200XJ10189820)ROUTE 4

FORWARD JOURNEY

FROM JANE FURSE TAXI RANK TO LYDENBURG TAXI RANK USING MORETSELE, MOKGANE, MAPHOPHA, RANTHO, MASHA, MALEKANE TURN LEFT AT ROOIBRIDGE ROAD ON R555 AND TURN RIGHT AT PHEPHENG T-JUNCTION TO KAALKFONTEIN, SHAGA, BOSCHFONTEIN, ROOIKRANS AND PROCEED TO LYDENBURG TAXI RANK.

RETURN JOURNEY VIA THE SAME ROUTE IN REVERSE

SUBJECT TO THE CONDITION THAT PASSENGERS BE LOADED AND OFF-LOADED ALONG THE ROUTE ADDING TSHEHLWANENG ON THE RETURN JOURNEY.

7.1.1.5. Jane Furse (Makhuduthamaga Rural) (Origin), Burgersfort (Greater Tubatse Rural) (Destination) -BRCLP100009(52095E52093C10189818)ROUTE 1

FORWARD JOURNEY

FROM JANE FURSE TAXI RANK TO BURGESFORT TAXI RANK USING MORETSELE, MAKGANE, MAPHOPHA, RANTHO, MASHA, MALEKANE TURN LEFT AT ROOIBRIDGE ROAD NO.R555 TO LAVINO, STEELPOORT PROCEED TO BURGERSFORT TAXI RANK.

RETURN JOURNEY VIA THE SAME ROUTE IN REVERSE

SUBJECT TO THE CONDITION THAT PASSENGERS BE LOADED AND OFF-LOADED ALONG THE WAY ADDING VENZA AND PHEPENG(ON THE RETURN JOURNEY)

7.1.1.6. Jane Furse (Makhuduthamaga Rural) (Origin), Apel (Fetakgomo Rural) (Destination) -BRCLP8111(52095E5208YE10055011)ROUTE 3

FROM JANE FURSE TAXI RANK DISTRICT SEKHUKHUNE TO APEL TAXI RANK DISTRICT SEKHUKHUNE VIA THE FOLLOWING AREAS OR VILLAGES: TSHEHLWANENG, SCHOONOORD, MALEGALE, MOLAHLALETSE, NCHABELENG AND TO APEL TAXI RANK.

THE RETURN JOURNEY VIA THE SAME ROUTE IN REVERSE.

LOADING AND OFFLOADING ALONG THE ENTIRE ROUTE ON THE FORWARD AND RETURN JOURNEY.

- 7.2.) Current List of Routes
- 7.2.1.) Minibus taxi-type service
- 7.2.1.1. Jane Furse (Makhuduthamaga Rural) (Origin), Apel (Fetakgomo Rural) (Destination) -BRCLP8111(52095E5208YE10055011)ROUTE 3

FROM JANE FURSE TAXI RANK DISTRICT SEKHUKHUNE TO APEL TAXI RANK DISTRICT SEKHUKHUNE VIA THE FOLLOWING AREAS OR VILLAGES: TSHEHLWANENG, SCHOONOORD, MALEGALE, MOLAHLALETSE, NCHABELENG AND TO APEL TAXI RANK.

THE RETURN JOURNEY VIA THE SAME ROUTE IN REVERSE.

LOADING AND OFFLOADING ALONG THE ENTIRE ROUTE ON THE FORWARD AND RETURN JOURNEY.

7.2.1.2. Jane Furse (Makhuduthamaga Rural) (Origin), Lydenburg (Lydenburg) (Destination) -BRCLP0800(52095E8200XJ10048748)ROUTE 1.

FROM JANE FURSE TAXI RANK DISTRICT SEKHUKHUNE TO LYDENBURG TOWN, MPUMALAGA PROVINCE, VIA MORETSELE, MOKGANE, MAPHOPHA, RANTHO, MASHA, MALEKANE, ROOIBRIDGE ROAD NO R555, STEELPOORT, BURGERSFORT TAXI RANK, PHEPHENG T JUNCTION, KAALFONTEIN, SHAGA, BOSCHFONTEIN, ROOIKRANS, LYDENBURG TAXI RANK RETURN JOURNEY VIA THE SAME ROUTE IN REVERSE.

SUBJECT TO THE CONDITION THAT PASSENGERS MAY BE LOADED AND OFF LOADED ALONG THE ENTIRE ROUTES.

7.2.1.3. Jane Furse (Makhuduthamaga Rural) (Origin), Mphanama (Makhuduthamaga Rural) (Destination) -BRCLP08001(52095E520ALT00048749)ROUTE 2

FROM JANE FURSE TAXI RANK DISTRICT SEKHUKHUNE TO MPHANAMA CROSS DISTRICT SEKHUKHUNE VIA MARULANENG, SEGOLO, RADINGWANA, AND MPHANAMA TAXI RANK, RETURN JOURNEY VIA THE SAME ROUTE IN REVERSE

SUBJECT TO THE CONDITION THAT PASSENGERS MAY BE LOADED AND OFF LOADED ALONG THE ENTIRE ROUTES

1) AOLPLOLB97490 2) TSHEPHISHI SIMON MAKOFANE 5301025476083

- 4) LLPLOLB8895 Amendment of Route
- 6)

3) P.O Box 1651, Sekhukhune, Sekhukhune, 1124 Sekhukhune Taxi Association
5) 1 x 14 (Seating)
Gazette Number: GC34 (17 Apr 2013)

7.1.) Proposed List of Routes

7.1.1.) Minibus taxi-type service

7.1.1.1. Jane Furse (Makhuduthamaga Rural) (Origin), Mphanama (Makhuduthamaga Rural) (Destination) -BRCLP08001(52095E520ALT00048749)ROUTE 2

FROM JANE FURSE TAXI RANK DISTRICT SEKHUKHUNE TO MPHANAMA CROSS DISTRICT SEKHUKHUNE VIA MARULANENG, SEGOLO, RADINGWANA, AND MPHANAMA TAXI RANK, RETURN JOURNEY VIA THE SAME ROUTE IN REVERSE

SUBJECT TO THE CONDITION THAT PASSENGERS MAY BE LOADED AND OFF LOADED ALONG THE ENTIRE ROUTES

7.1.1.2. Jane Furse (Makhuduthamaga Rural) (Origin), Lydenburg (Lydenburg) (Destination) -BRCLP0800(52095E8200XJ10048748)ROUTE 1.

FROM JANE FURSE TAXI RANK DISTRICT SEKHUKHUNE TO LYDENBURG TOWN, MPUMALAGA PROVINCE, VIA MORETSELE,MOKGANE, MAPHOPHA, RANTHO, MASHA, MALEKANE, ROOIBRIDGE ROAD NO R555, STEELPOORT, BURGERSFORT TAXI RANK, PHEPHENG T JUNCTION, KAALFONTEIN, SHAGA, BOSCHFONTEIN, ROOIKRANS, LYDENBURG TAXI RANK RETURN JOURNEY VIA THE SAME ROUTE IN REVERSE.

SUBJECT TO THE CONDITION THAT PASSENGERS MAY BE LOADED AND OFF LOADED ALONG THE ENTIRE ROUTES.

7.1.1.3. Jane Furse (Makhuduthamaga Rural) (Origin), Burgersfort (Greater Tubatse Rural) (Destination) -BRCLP100009(52095E52093C10189818)ROUTE 1

FORWARD JOURNEY

FROM JANE FURSE TAXI RANK TO BURGESFORT TAXI RANK USING MORETSELE, MAKGANE, MAPHOPHA, RANTHO, MASHA, MALEKANE TURN LEFT AT ROOIBRIDGE ROAD NO.R555 TO LAVINO, STEELPOORT PROCEED TO BURGERSFORT TAXI RANK.

RETURN JOURNEY VIA THE SAME ROUTE IN REVERSE

SUBJECT TO THE CONDITION THAT PASSENGERS BE LOADED AND OFF-LOADED ALONG THE WAY ADDING VENZA AND PHEPENG(ON THE RETURN JOURNEY)

7.1.1.4. Jane Furse (Makhuduthamaga Rural) (Origin), Lydenburg (Lydenburg) (Destination) -BRCLP199990(52095E8200XJ10189820)ROUTE 4

FORWARD JOURNEY

FROM JANE FURSE TAXI RANK TO LYDENBURG TAXI RANK USING MORETSELE, MOKGANE, MAPHOPHA, RANTHO, MASHA, MALEKANE TURN LEFT AT ROOIBRIDGE ROAD ON R555 AND TURN RIGHT AT PHEPHENG T-JUNCTION TO KAALKFONTEIN, SHAGA, BOSCHFONTEIN, ROOIKRANS AND PROCEED TO LYDENBURG TAXI RANK.

RETURN JOURNEY VIA THE SAME ROUTE IN REVERSE

SUBJECT TO THE CONDITION THAT PASSENGERS BE LOADED AND OFF-LOADED ALONG THE ROUTE ADDING TSHEHLWANENG ON THE RETURN JOURNEY.

7.1.1.5. Jane Furse (Makhuduthamaga Rural) (Origin), Apel (Fetakgomo Rural) (Destination) -BRCLP20543(52095E5208YE10191481)ROUTE 3

FROM JANE FURSE TAXI RANK DISTRICT SEKHUKHUNE TO APEL TAXI RANK (GA-NKOANA) DISTRICT SEKHUKHUNE VIA THE FOLLOWING AREAS OR VILLAGES:MORETSELE, TSHEHLWANENG, SCHOONOORD, MALEGALE,GA-

ORIA, SEROKA, MATSHILABELA, MOHLALETSE, NCHABELENG AND TO APEL TAXI RANK(GA-NKWANA).

RETURN JOURNEY VIA THE SAME ROUTE IN REVERSE.

SUBJECT TO THE CONDITION THAT PASSENGERS BE LOADED AND OFF-LOADED ALONG THE ENTIRE ROUTE ON THE FORWARD AND RETURN JOURNEY.

7.1.1.6. Jane Furse (Makhuduthamaga Rural) (Origin), Apel (Fetakgomo Rural) (Destination) -BRCLP8111(52095E5208YE10055011)ROUTE 3

FROM JANE FURSE TAXI RANK DISTRICT SEKHUKHUNE TO APEL TAXI RANK DISTRICT SEKHUKHUNE VIA THE FOLLOWING AREAS OR VILLAGES: TSHEHLWANENG, SCHOONOORD, MALEGALE, MOLAHLALETSE,

NCHABELENG AND TO APEL TAXI RANK.

THE RETURN JOURNEY VIA THE SAME ROUTE IN REVERSE.

LOADING AND OFFLOADING ALONG THE ENTIRE ROUTE ON THE FORWARD AND RETURN JOURNEY.

7.2.) Current List of Routes

7.2.1.) Minibus taxi-type service

7.2.1.1. Jane Furse (Makhuduthamaga Rural) (Origin), Apel (Fetakgomo Rural) (Destination) -BRCLP8111(52095E5208YE10055011)ROUTE 3

FROM JANE FURSE TAXI RANK DISTRICT SEKHUKHUNE TO APEL TAXI RANK DISTRICT SEKHUKHUNE VIA THE FOLLOWING AREAS OR VILLAGES: TSHEHLWANENG, SCHOONOORD, MALEGALE, MOLAHLALETSE, NCHABELENG AND TO APEL TAXI RANK.

THE RETURN JOURNEY VIA THE SAME ROUTE IN REVERSE.

LOADING AND OFFLOADING ALONG THE ENTIRE ROUTE ON THE FORWARD AND RETURN JOURNEY.

7.2.1.2. Jane Furse (Makhuduthamaga Rural) (Origin), Lydenburg (Lydenburg) (Destination) -BRCLP0800(52095E8200XJ10048748)ROUTE 1.

FROM JANE FURSE TAXI RANK DISTRICT SEKHUKHUNE TO LYDENBURG TOWN, MPUMALAGA PROVINCE, VIA MORETSELE,MOKGANE, MAPHOPHA, RANTHO, MASHA, MALEKANE, ROOIBRIDGE ROAD NO R555, STEELPOORT, BURGERSFORT TAXI RANK, PHEPHENG T JUNCTION, KAALFONTEIN, SHAGA, BOSCHFONTEIN, ROOIKRANS, LYDENBURG TAXI RANK RETURN JOURNEY VIA THE SAME ROUTE IN REVERSE.

SUBJECT TO THE CONDITION THAT PASSENGERS MAY BE LOADED AND OFF LOADED ALONG THE ENTIRE ROUTES.

7.2.1.3. Jane Furse (Makhuduthamaga Rural) (Origin), Mphanama (Makhuduthamaga Rural) (Destination) -BRCLP08001(52095E520ALT00048749)ROUTE 2

FROM JANE FURSE TAXI RANK DISTRICT SEKHUKHUNE TO MPHANAMA CROSS DISTRICT SEKHUKHUNE VIA MARULANENG, SEGOLO, RADINGWANA, AND MPHANAMA TAXI RANK, RETURN JOURNEY VIA THE SAME ROUTE IN REVERSE

SUBJECT TO THE CONDITION THAT PASSENGERS MAY BE LOADED AND OFF LOADED ALONG THE ENTIRE ROUTES

1) AOLPLOLB97492	2)	Mahlomola Solly Mogashula
		7101055956089
4) LLPLOLB12869	Ar	nendment of Route

- 3) Box 787, JANEFURSE, JANEFURSE, 1025 Sekhukhune Taxi Association
- 5) 1 x 15 (Seating)

Gazette Number: GC34 (17 Apr 2013)

7.1.) Proposed List of Routes

6)

7.1.1.) Minibus taxi-type service

7.1.1.1. Jane Furse (Makhuduthamaga Rural) (Origin), Mphanama (Makhuduthamaga Rural) (Destination) -BRCLP08001(52095E520ALT00048749)ROUTE 2

FROM JANE FURSE TAXI RANK DISTRICT SEKHUKHUNE TO MPHANAMA CROSS DISTRICT SEKHUKHUNE VIA MARULANENG, SEGOLO, RADINGWANA, AND MPHANAMA TAXI RANK, RETURN JOURNEY VIA THE SAME ROUTE IN REVERSE

SUBJECT TO THE CONDITION THAT PASSENGERS MAY BE LOADED AND OFF LOADED ALONG THE ENTIRE ROUTES

7.1.1.2. Jane Furse (Makhuduthamaga Rural) (Origin), Apel (Fetakgomo Rural) (Destination) -BRCLP20543(52095E5208YE10191481)ROUTE 3

FROM JANE FURSE TAXI RANK DISTRICT SEKHUKHUNE TO APEL TAXI RANK (GA-NKOANA) DISTRICT SEKHUKHUNE VIA THE FOLLOWING AREAS OR VILLAGES:MORETSELE, TSHEHLWANENG, SCHOONOORD, MALEGALE,GA-

ORIA, SEROKA, MATSHILABELA, MOHLALETSE, NCHABELENG AND TO APEL TAXI RANK(GA-NKWANA).

RETURN JOURNEY VIA THE SAME ROUTE IN REVERSE.

SUBJECT TO THE CONDITION THAT PASSENGERS BE LOADED AND OFF-LOADED ALONG THE ENTIRE ROUTE ON THE FORWARD AND RETURN JOURNEY.

7.1.1.3. Jane Furse (Makhuduthamaga Rural) (Origin), Lydenburg (Lydenburg) (Destination) -BRCLP0800(52095E8200XJ10048748)ROUTE 1.

FROM JANE FURSE TAXI RANK DISTRICT SEKHUKHUNE TO LYDENBURG TOWN, MPUMALAGA PROVINCE, VIA MORETSELE, MOKGANE, MAPHOPHA, RANTHO, MASHA, MALEKANE, ROOIBRIDGE ROAD NO R555, STEELPOORT, BURGERSFORT TAXI RANK, PHEPHENG T JUNCTION, KAALFONTEIN, SHAGA, BOSCHFONTEIN, ROOIKRANS, LYDENBURG TAXI RANK RETURN JOURNEY VIA THE SAME ROUTE IN REVERSE.

SUBJECT TO THE CONDITION THAT PASSENGERS MAY BE LOADED AND OFF LOADED ALONG THE ENTIRE ROUTES.

7.1.1.4. Jane Furse (Makhuduthamaga Rural) (Origin), Lydenburg (Lydenburg) (Destination) -BRCLP199990(52095E8200XJ10189820)ROUTE 4

FORWARD JOURNEY

FROM JANE FURSE TAXI RANK TO LYDENBURG TAXI RANK USING MORETSELE, MOKGANE, MAPHOPHA, RANTHO, MASHA, MALEKANE TURN LEFT AT ROOIBRIDGE ROAD ON R555 AND TURN RIGHT AT PHEPHENG T-JUNCTION TO KAALKFONTEIN, SHAGA, BOSCHFONTEIN, ROOIKRANS AND PROCEED TO LYDENBURG TAXI RANK.

RETURN JOURNEY VIA THE SAME ROUTE IN REVERSE

SUBJECT TO THE CONDITION THAT PASSENGERS BE LOADED AND OFF-LOADED ALONG THE ROUTE ADDING TSHEHLWANENG ON THE RETURN JOURNEY.

7.1.1.5. Jane Furse (Makhuduthamaga Rural) (Origin), Burgersfort (Greater Tubatse Rural) (Destination) -BRCLP100009(52095E52093C10189818)ROUTE 1

FORWARD JOURNEY

FROM JANE FURSE TAXI RANK TO BURGESFORT TAXI RANK USING MORETSELE, MAKGANE, MAPHOPHA, RANTHO, MASHA, MALEKANE TURN LEFT AT ROOIBRIDGE ROAD NO.R555 TO LAVINO, STEELPOORT PROCEED TO BURGERSFORT TAXI RANK.

RETURN JOURNEY VIA THE SAME ROUTE IN REVERSE

SUBJECT TO THE CONDITION THAT PASSENGERS BE LOADED AND OFF-LOADED ALONG THE WAY ADDING VENZA AND PHEPENG(ON THE RETURN JOURNEY)

7.1.1.6. Jane Furse (Makhuduthamaga Rural) (Origin), Apel (Fetakgomo Rural) (Destination) -BRCLP8111(52095E5208YE10055011)ROUTE 3

FROM JANE FURSE TAXI RANK DISTRICT SEKHUKHUNE TO APEL TAXI RANK DISTRICT SEKHUKHUNE VIA THE FOLLOWING AREAS OR VILLAGES: TSHEHLWANENG, SCHOONOORD, MALEGALE, MOLAHLALETSE, NCHABELENG AND TO APEL TAXI RANK.

THE RETURN JOURNEY VIA THE SAME ROUTE IN REVERSE.

LOADING AND OFFLOADING ALONG THE ENTIRE ROUTE ON THE FORWARD AND RETURN JOURNEY.

- 7.2.) Current List of Routes
- 7.2.1.) Minibus taxi-type service
- 7.2.1.1. Jane Furse (Makhuduthamaga Rural) (Origin), Apel (Fetakgomo Rural) (Destination) -BRCLP8111(52095E5208YE10055011)ROUTE 3

FROM JANE FURSE TAXI RANK DISTRICT SEKHUKHUNE TO APEL TAXI RANK DISTRICT SEKHUKHUNE VIA THE FOLLOWING AREAS OR VILLAGES: TSHEHLWANENG, SCHOONOORD, MALEGALE, MOLAHLALETSE, NCHABELENG AND TO APEL TAXI RANK.

THE RETURN JOURNEY VIA THE SAME ROUTE IN REVERSE.

LOADING AND OFFLOADING ALONG THE ENTIRE ROUTE ON THE FORWARD AND RETURN JOURNEY.

7.2.1.2. Jane Furse (Makhuduthamaga Rural) (Origin), Lydenburg (Lydenburg) (Destination) -BRCLP0800(52095E8200XJ10048748)ROUTE 1.

FROM JANE FURSE TAXI RANK DISTRICT SEKHUKHUNE TO LYDENBURG TOWN, MPUMALAGA PROVINCE, VIA MORETSELE, MOKGANE, MAPHOPHA, RANTHO, MASHA, MALEKANE, ROOIBRIDGE ROAD NO R555, STEELPOORT, BURGERSFORT TAXI RANK, PHEPHENG T JUNCTION, KAALFONTEIN, SHAGA, BOSCHFONTEIN, ROOIKRANS, LYDENBURG TAXI RANK RETURN JOURNEY VIA THE SAME ROUTE IN REVERSE.

SUBJECT TO THE CONDITION THAT PASSENGERS MAY BE LOADED AND OFF LOADED ALONG THE ENTIRE ROUTES.

7.2.1.3. Jane Furse (Makhuduthamaga Rural) (Origin), Mphanama (Makhuduthamaga Rural) (Destination) -BRCLP08001(52095E520ALT00048749)ROUTE 2

FROM JANE FURSE TAXI RANK DISTRICT SEKHUKHUNE TO MPHANAMA CROSS DISTRICT SEKHUKHUNE VIA MARULANENG, SEGOLO, RADINGWANA, AND MPHANAMA TAXI RANK, RETURN JOURNEY VIA THE SAME ROUTE IN REVERSE

SUBJECT TO THE CONDITION THAT PASSENGERS MAY BE LOADED AND OFF LOADED ALONG THE ENTIRE ROUTES

1) AOLPLOLB97500	2) MAPOLOGA DANIEL MABITLA 7101065490087
4) LLPLOLB54690 6)	Amendment of Route

 P.O Box 145, Jane Furse, Sekhukhune, 1085 Sekhukhune Taxi Association
 1 x 13 (Seating)
 Gazette Number: GC34 (17 Apr 2013)

7.1.) Proposed List of Routes

7.1.1.) Minibus taxi-type service

7.1.1.1. Jane Furse (Makhuduthamaga Rural) (Origin), Apel (Fetakgomo Rural) (Destination) -BRCLP20543(52095E5208YE10191481)ROUTE 3

FROM JANE FURSE TAXI RANK DISTRICT SEKHUKHUNE TO APEL TAXI RANK (GA-NKOANA) DISTRICT SEKHUKHUNE VIA THE FOLLOWING AREAS OR VILLAGES:MORETSELE, TSHEHLWANENG, SCHOONOORD, MALEGALE,GA-ORIA SEROKA MATSHII ARELA MOULTALETSE NICHARELENC AND TO AREL TAXI RANK(GA NICHANA)

ORIA, SEROKA, MATSHILABELA, MOHLALETSE, NCHABELENG AND TO APEL TAXI RANK(GA-NKWANA).

RETURN JOURNEY VIA THE SAME ROUTE IN REVERSE.

SUBJECT TO THE CONDITION THAT PASSENGERS BE LOADED AND OFF-LOADED ALONG THE ENTIRE ROUTE ON THE FORWARD AND RETURN JOURNEY.

7.1.1.2. Jane Furse (Makhuduthamaga Rural) (Origin), Lydenburg (Lydenburg) (Destination) -BRCLP0800(52095E8200XJ10048748)ROUTE 1.

FROM JANE FURSE TAXI RANK DISTRICT SEKHUKHUNE TO LYDENBURG TOWN, MPUMALAGA PROVINCE, VIA MORETSELE,MOKGANE, MAPHOPHA, RANTHO, MASHA, MALEKANE, ROOIBRIDGE ROAD NO R555, STEELPOORT, BURGERSFORT TAXI RANK, PHEPHENG T JUNCTION, KAALFONTEIN, SHAGA, BOSCHFONTEIN, ROOIKRANS, LYDENBURG TAXI RANK RETURN JOURNEY VIA THE SAME ROUTE IN REVERSE.

SUBJECT TO THE CONDITION THAT PASSENGERS MAY BE LOADED AND OFF LOADED ALONG THE ENTIRE ROUTES.

7.1.1.3. Jane Furse (Makhuduthamaga Rural) (Origin), Mphanama (Makhuduthamaga Rural) (Destination) -BRCLP08001(52095E520ALT00048749)ROUTE 2

FROM JANE FURSE TAXI RANK DISTRICT SEKHUKHUNE TO MPHANAMA CROSS DISTRICT SEKHUKHUNE VIA MARULANENG, SEGOLO, RADINGWANA, AND MPHANAMA TAXI RANK, RETURN JOURNEY VIA THE SAME ROUTE IN REVERSE

SUBJECT TO THE CONDITION THAT PASSENGERS MAY BE LOADED AND OFF LOADED ALONG THE ENTIRE ROUTES

7.1.1.4. Jane Furse (Makhuduthamaga Rural) (Origin), Lydenburg (Lydenburg) (Destination) -BRCLP199990(52095E8200XJ10189820)ROUTE 4

FORWARD JOURNEY

FROM JANE FURSE TAXI RANK TO LYDENBURG TAXI RANK USING MORETSELE, MOKGANE, MAPHOPHA, RANTHO, MASHA, MALEKANE TURN LEFT AT ROOIBRIDGE ROAD ON R555 AND TURN RIGHT AT PHEPHENG T-JUNCTION TO KAALKFONTEIN, SHAGA, BOSCHFONTEIN, ROOIKRANS AND PROCEED TO LYDENBURG TAXI RANK.

RETURN JOURNEY VIA THE SAME ROUTE IN REVERSE

SUBJECT TO THE CONDITION THAT PASSENGERS BE LOADED AND OFF-LOADED ALONG THE ROUTE ADDING TSHEHLWANENG ON THE RETURN JOURNEY.

7.1.1.5. Jane Furse (Makhuduthamaga Rural) (Origin), Burgersfort (Greater Tubatse Rural) (Destination) -BRCLP100009(52095E52093C10189818)ROUTE 1

FORWARD JOURNEY

FROM JANE FURSE TAXI RANK TO BURGESFORT TAXI RANK USING MORETSELE, MAKGANE, MAPHOPHA, RANTHO, MASHA, MALEKANE TURN LEFT AT ROOIBRIDGE ROAD NO.R555 TO LAVINO, STEELPOORT PROCEED TO BURGERSFORT TAXI RANK.

RETURN JOURNEY VIA THE SAME ROUTE IN REVERSE

SUBJECT TO THE CONDITION THAT PASSENGERS BE LOADED AND OFF-LOADED ALONG THE WAY ADDING VENZA AND PHEPENG(ON THE RETURN JOURNEY)

7.1.1.6. Jane Furse (Makhuduthamaga Rural) (Origin), Apel (Fetakgomo Rural) (Destination) -BRCLP8111(52095E5208YE10055011)ROUTE 3

FROM JANE FURSE TAXI RANK DISTRICT SEKHUKHUNE TO APEL TAXI RANK DISTRICT SEKHUKHUNE VIA THE FOLLOWING AREAS OR VILLAGES: TSHEHLWANENG, SCHOONOORD, MALEGALE, MOLAHLALETSE, NCHABELENG AND TO APEL TAXI RANK.

THE RETURN JOURNEY VIA THE SAME ROUTE IN REVERSE.

LOADING AND OFFLOADING ALONG THE ENTIRE ROUTE ON THE FORWARD AND RETURN JOURNEY.

7.2.) Current List of Routes

- 7.2.1.) Minibus taxi-type service
- 7.2.1.1. Jane Furse (Makhuduthamaga Rural) (Origin), Apel (Fetakgomo Rural) (Destination) -BRCLP8111(52095E5208YE10055011)ROUTE 3

FROM JANE FURSE TAXI RANK DISTRICT SEKHUKHUNE TO APEL TAXI RANK DISTRICT SEKHUKHUNE VIA THE FOLLOWING AREAS OR VILLAGES: TSHEHLWANENG, SCHOONOORD, MALEGALE, MOLAHLALETSE, NCHABELENG AND TO APEL TAXI RANK.

THE RETURN JOURNEY VIA THE SAME ROUTE IN REVERSE.

LOADING AND OFFLOADING ALONG THE ENTIRE ROUTE ON THE FORWARD AND RETURN JOURNEY.

7.2.1.2. Jane Furse (Makhuduthamaga Rural) (Origin), Lydenburg (Lydenburg) (Destination) -BRCLP0800(52095E8200XJ10048748)ROUTE 1.

FROM JANE FURSE TAXI RANK DISTRICT SEKHUKHUNE TO LYDENBURG TOWN, MPUMALAGA PROVINCE, VIA MORETSELE, MOKGANE, MAPHOPHA, RANTHO, MASHA, MALEKANE, ROOIBRIDGE ROAD NO R555, STEELPOORT, BURGERSFORT TAXI RANK, PHEPHENG T JUNCTION, KAALFONTEIN, SHAGA, BOSCHFONTEIN, ROOIKRANS, LYDENBURG TAXI RANK RETURN JOURNEY VIA THE SAME ROUTE IN REVERSE.

SUBJECT TO THE CONDITION THAT PASSENGERS MAY BE LOADED AND OFF LOADED ALONG THE ENTIRE ROUTES.

7.2.1.3. Jane Furse (Makhuduthamaga Rural) (Origin), Mphanama (Makhuduthamaga Rural) (Destination) -BRCLP08001(52095E520ALT00048749)ROUTE 2

FROM JANE FURSE TAXI RANK DISTRICT SEKHUKHUNE TO MPHANAMA CROSS DISTRICT SEKHUKHUNE VIA MARULANENG, SEGOLO, RADINGWANA, AND MPHANAMA TAXI RANK, RETURN JOURNEY VIA THE SAME ROUTE IN REVERSE SUBJECT TO THE CONDITION THAT PASSENGERS MAY BE LOADED AND OFF LOADED ALONG THE ENTIRE ROUTES

1) AOLPLOLB97501 2) LESIBA LUCAS MAGASHULA 5407175743089

4) LLPLOLB8842 Amendment of Route6)

 P.O Box 787, Jane Furse, Sekhukhune, 1085 Sekhukhune Taxi Association
 1 x 15 (Seating)
 Gazette Number: GC34 (17 Apr 2013)

7.1.) Proposed List of Routes

7.1.1.) Minibus taxi-type service

7.1.1.1. Jane Furse (Makhuduthamaga Rural) (Origin), Apel (Fetakgomo Rural) (Destination) -BRCLP20543(52095E5208YE10191481)ROUTE 3

FROM JANE FURSE TAXI RANK DISTRICT SEKHUKHUNE TO APEL TAXI RANK (GA-NKOANA) DISTRICT SEKHUKHUNE VIA THE FOLLOWING AREAS OR VILLAGES:MORETSELE, TSHEHLWANENG, SCHOONOORD, MALEGALE,GA-

ORIA, SEROKA, MATSHILABELA, MOHLALETSE, NCHABELENG AND TO APEL TAXI RANK(GA-NKWANA).

RETURN JOURNEY VIA THE SAME ROUTE IN REVERSE.

SUBJECT TO THE CONDITION THAT PASSENGERS BE LOADED AND OFF-LOADED ALONG THE ENTIRE ROUTE ON THE FORWARD AND RETURN JOURNEY.

7.1.1.2. Jane Furse (Makhuduthamaga Rural) (Origin), Mphanama (Makhuduthamaga Rural) (Destination) -BRCLP08001(52095E520ALT00048749)ROUTE 2

FROM JANE FURSE TAXI RANK DISTRICT SEKHUKHUNE TO MPHANAMA CROSS DISTRICT SEKHUKHUNE VIA MARULANENG, SEGOLO, RADINGWANA, AND MPHANAMA TAXI RANK, RETURN JOURNEY VIA THE SAME ROUTE IN REVERSE

SUBJECT TO THE CONDITION THAT PASSENGERS MAY BE LOADED AND OFF LOADED ALONG THE ENTIRE ROUTES

7.1.1.3. Jane Furse (Makhuduthamaga Rural) (Origin), Lydenburg (Lydenburg) (Destination) -BRCLP0800(52095E8200XJ10048748)ROUTE 1.

FROM JANE FURSE TAXI RANK DISTRICT SEKHUKHUNE TO LYDENBURG TOWN, MPUMALAGA PROVINCE, VIA MORETSELE, MOKGANE, MAPHOPHA, RANTHO, MASHA, MALEKANE, ROOIBRIDGE ROAD NO R555, STEELPOORT, BURGERSFORT TAXI RANK, PHEPHENG T JUNCTION, KAALFONTEIN, SHAGA, BOSCHFONTEIN, ROOIKRANS, LYDENBURG TAXI RANK RETURN JOURNEY VIA THE SAME ROUTE IN REVERSE.

SUBJECT TO THE CONDITION THAT PASSENGERS MAY BE LOADED AND OFF LOADED ALONG THE ENTIRE ROUTES.

7.1.1.4. Jane Furse (Makhuduthamaga Rural) (Origin), Lydenburg (Lydenburg) (Destination) -BRCLP199990(52095E8200XJ10189820)ROUTE 4

FORWARD JOURNEY

FROM JANE FURSE TAXI RANK TO LYDENBURG TAXI RANK USING MORETSELE, MOKGANE, MAPHOPHA, RANTHO, MASHA, MALEKANE TURN LEFT AT ROOIBRIDGE ROAD ON R555 AND TURN RIGHT AT PHEPHENG T-JUNCTION TO KAALKFONTEIN, SHAGA, BOSCHFONTEIN, ROOIKRANS AND PROCEED TO LYDENBURG TAXI RANK.

RETURN JOURNEY VIA THE SAME ROUTE IN REVERSE

SUBJECT TO THE CONDITION THAT PASSENGERS BE LOADED AND OFF-LOADED ALONG THE ROUTE ADDING TSHEHLWANENG ON THE RETURN JOURNEY.

7.1.1.5. Jane Furse (Makhuduthamaga Rural) (Origin), Burgersfort (Greater Tubatse Rural) (Destination) -BRCLP100009(52095E52093C10189818)ROUTE 1

FORWARD JOURNEY

FROM JANE FURSE TAXI RANK TO BURGESFORT TAXI RANK USING MORETSELE, MAKGANE, MAPHOPHA, RANTHO, MASHA, MALEKANE TURN LEFT AT ROOIBRIDGE ROAD NO.R555 TO LAVINO, STEELPOORT

PROCEED TO BURGERSFORT TAXI RANK.

RETURN JOURNEY VIA THE SAME ROUTE IN REVERSE

SUBJECT TO THE CONDITION THAT PASSENGERS BE LOADED AND OFF-LOADED ALONG THE WAY ADDING VENZA AND PHEPENG(ON THE RETURN JOURNEY)

7.1.1.6. Jane Furse (Makhuduthamaga Rural) (Origin), Apel (Fetakgomo Rural) (Destination) -BRCLP8111(52095E5208YE10055011)ROUTE 3

FROM JANE FURSE TAXI RANK DISTRICT SEKHUKHUNE TO APEL TAXI RANK DISTRICT SEKHUKHUNE VIA THE FOLLOWING AREAS OR VILLAGES: TSHEHLWANENG, SCHOONOORD, MALEGALE, MOLAHLALETSE, NCHABELENG AND TO APEL TAXI RANK.

THE RETURN JOURNEY VIA THE SAME ROUTE IN REVERSE.

LOADING AND OFFLOADING ALONG THE ENTIRE ROUTE ON THE FORWARD AND RETURN JOURNEY.

- 7.2.) Current List of Routes
- 7.2.1.) Minibus taxi-type service
- 7.2.1.1. Jane Furse (Makhuduthamaga Rural) (Origin), Apel (Fetakgomo Rural) (Destination) -BRCLP8111(52095E5208YE10055011)ROUTE 3

FROM JANE FURSE TAXI RANK DISTRICT SEKHUKHUNE TO APEL TAXI RANK DISTRICT SEKHUKHUNE VIA THE FOLLOWING AREAS OR VILLAGES: TSHEHLWANENG, SCHOONOORD, MALEGALE, MOLAHLALETSE, NCHABELENG AND TO APEL TAXI RANK.

THE RETURN JOURNEY VIA THE SAME ROUTE IN REVERSE.

LOADING AND OFFLOADING ALONG THE ENTIRE ROUTE ON THE FORWARD AND RETURN JOURNEY.

7.2.1.2. Jane Furse (Makhuduthamaga Rural) (Origin), Lydenburg (Lydenburg) (Destination) -BRCLP0800(52095E8200XJ10048748)ROUTE 1.

FROM JANE FURSE TAXI RANK DISTRICT SEKHUKHUNE TO LYDENBURG TOWN, MPUMALAGA PROVINCE, VIA MORETSELE, MOKGANE, MAPHOPHA, RANTHO, MASHA, MALEKANE, ROOIBRIDGE ROAD NO R555 STEELPOORT, BURGERSFORT TAXI RANK, PHEPHENG T JUNCTION, KAALFONTEIN, SHAGA, BOSCHFONTEIN, ROOIKRANS, LYDENBURG TAXI RANK RETURN JOURNEY VIA THE SAME ROUTE IN REVERSE.

SUBJECT TO THE CONDITION THAT PASSENGERS MAY BE LOADED AND OFF LOADED ALONG THE ENTIRE ROUTES.

7.2.1.3. Jane Furse (Makhuduthamaga Rural) (Origin), Mphanama (Makhuduthamaga Rural) (Destination) -BRCLP08001(52095E520ALT00048749)ROUTE 2

FROM JANE FURSE TAXI RANK DISTRICT SEKHUKHUNE TO MPHANAMA CROSS DISTRICT SEKHUKHUNE VIA MARULANENG, SEGOLO, RADINGWANA, AND MPHANAMA TAXI RANK, RETURN JOURNEY VIA THE SAME ROUTE IN REVERSE

SUBJECT TO THE CONDITION THAT PASSENGERS MAY BE LOADED AND OFF LOADED ALONG THE ENTIRE ROUTES

1) AOLPLOLB97502	 LESIBA LUCAS MAGASHULA 5407175743089 	 P.O Box 787, Jane Furse, Sekhukhune Sekhukhune Taxi Association
4) LLPLOLB8841	Amendment of Route	5) 1 x 15 (Seating)
6)		Gazette Number: GC34 (17 Apr 2013)

7.1.) Proposed List of Routes

7.1.1.) Minibus taxi-type service

7.1.1.1. Jane Furse (Makhuduthamaga Rural) (Origin), Apel (Fetakgomo Rural) (Destination) -BRCLP20543(52095E5208YE10191481)ROUTE 3

FROM JANE FURSE TAXI RANK DISTRICT SEKHUKHUNE TO APEL TAXI RANK (GA-NKOANA) DISTRICT SEKHUKHUNE VIA THE FOLLOWING AREAS OR VILLAGES: MORETSELE, TSHEHLWANENG, SCHOONOORD, MALEGALE, GA-

Sekhukhune, 1085

ORIA, SEROKA, MATSHILABELA, MOHLALETSE, NCHABELENG AND TO APEL TAXI RANK(GA-NKWANA).

RETURN JOURNEY VIA THE SAME ROUTE IN REVERSE.

SUBJECT TO THE CONDITION THAT PASSENGERS BE LOADED AND OFF-LOADED ALONG THE ENTIRE ROUTE ON THE FORWARD AND RETURN JOURNEY.

7.1.1.2. Jane Furse (Makhuduthamaga Rural) (Origin), Lydenburg (Lydenburg) (Destination) -BRCLP0800(52095E8200XJ10048748)ROUTE 1.

FROM JANE FURSE TAXI RANK DISTRICT SEKHUKHUNE TO LYDENBURG TOWN, MPUMALAGA PROVINCE, VIA MORETSELE, MOKGANE, MAPHOPHA, RANTHO, MASHA, MALEKANE, ROOIBRIDGE ROAD NO R555, STEELPOORT, BURGERSFORT TAXI RANK, PHEPHENG T JUNCTION, KAALFONTEIN, SHAGA, BOSCHFONTEIN, ROOIKRANS, LYDENBURG TAXI RANK RETURN JOURNEY VIA THE SAME ROUTE IN REVERSE.

SUBJECT TO THE CONDITION THAT PASSENGERS MAY BE LOADED AND OFF LOADED ALONG THE ENTIRE ROUTES.

7.1.1.3. Jane Furse (Makhuduthamaga Rural) (Origin), Mphanama (Makhuduthamaga Rural) (Destination) -BRCLP08001(52095E520ALT00048749)ROUTE 2

FROM JANE FURSE TAXI RANK DISTRICT SEKHUKHUNE TO MPHANAMA CROSS DISTRICT SEKHUKHUNE VIA MARULANENG, SEGOLO, RADINGWANA, AND MPHANAMA TAXI RANK, RETURN JOURNEY VIA THE SAME ROUTE IN REVERSE

SUBJECT TO THE CONDITION THAT PASSENGERS MAY BE LOADED AND OFF LOADED ALONG THE ENTIRE ROUTES

7.1.1.4. Jane Furse (Makhuduthamaga Rural) (Origin), Burgersfort (Greater Tubatse Rural) (Destination) -BRCLP100009(52095E52093C10189818)ROUTE 1

FORWARD JOURNEY

FROM JANE FURSE TAXI RANK TO BURGESFORT TAXI RANK USING MORETSELE, MAKGANE, MAPHOPHA, RANTHO, MASHA, MALEKANE TURN LEFT AT ROOIBRIDGE ROAD NO.R555 TO LAVINO, STEELPOORT PROCEED TO BURGERSFORT TAXI RANK.

RETURN JOURNEY VIA THE SAME ROUTE IN REVERSE

SUBJECT TO THE CONDITION THAT PASSENGERS BE LOADED AND OFF-LOADED ALONG THE WAY ADDING VENZA AND PHEPENG(ON THE RETURN JOURNEY)

7.1.1.5. Jane Furse (Makhuduthamaga Rural) (Origin), Lydenburg (Lydenburg) (Destination) -BRCLP199990(52095E8200XJ10189820)ROUTE 4

FORWARD JOURNEY

FROM JANE FURSE TAXI RANK TO LYDENBURG TAXI RANK USING MORETSELE, MOKGANE, MAPHOPHA, RANTHO, MASHA, MALEKANE TURN LEFT AT ROOIBRIDGE ROAD ON R555 AND TURN RIGHT AT PHEPHENG T-JUNCTION TO KAALKFONTEIN, SHAGA, BOSCHFONTEIN, ROOIKRANS AND PROCEED TO LYDENBURG TAXI RANK.

RETURN JOURNEY VIA THE SAME ROUTE IN REVERSE

SUBJECT TO THE CONDITION THAT PASSENGERS BE LOADED AND OFF-LOADED ALONG THE ROUTE ADDING TSHEHLWANENG ON THE RETURN JOURNEY.

7.1.1.6. Jane Furse (Makhuduthamaga Rural) (Origin), Apel (Fetakgomo Rural) (Destination) -BRCLP8111(52095E5208YE10055011)ROUTE 3

FROM JANE FURSE TAXI RANK DISTRICT SEKHUKHUNE TO APEL TAXI RANK DISTRICT SEKHUKHUNE VIA THE FOLLOWING AREAS OR VILLAGES: TSHEHLWANENG, SCHOONOORD, MALEGALE, MOLAHLALETSE, NCHABELENG AND TO APEL TAXI RANK.

THE RETURN JOURNEY VIA THE SAME ROUTE IN REVERSE.

LOADING AND OFFLOADING ALONG THE ENTIRE ROUTE ON THE FORWARD AND RETURN JOURNEY.

- 7.2.) Current List of Routes
- 7.2.1.) Minibus taxi-type service
- 7.2.1.1. Jane Furse (Makhuduthamaga Rural) (Origin), Apel (Fetakgomo Rural) (Destination) -BRCLP8111(52095E5208YE10055011)ROUTE 3

FROM JANE FURSE TAXI RANK DISTRICT SEKHUKHUNE TO APEL TAXI RANK DISTRICT SEKHUKHUNE VIA THE FOLLOWING AREAS OR VILLAGES: TSHEHLWANENG, SCHOONOORD, MALEGALE, MOLAHLALETSE, NCHABELENG AND TO APEL TAXI RANK.

THE RETURN JOURNEY VIA THE SAME ROUTE IN REVERSE.

LOADING AND OFFLOADING ALONG THE ENTIRE ROUTE ON THE FORWARD AND RETURN JOURNEY.

7.2.1.2. Jane Furse (Makhuduthamaga Rural) (Origin), Lydenburg (Lydenburg) (Destination) -BRCLP0800(52095E8200XJ10048748)ROUTE 1.

FROM JANE FURSE TAXI RANK DISTRICT SEKHUKHUNE TO LYDENBURG TOWN, MPUMALAGA PROVINCE, VIA MORETSELE, MOKGANE, MAPHOPHA, RANTHO, MASHA, MALEKANE, ROOIBRIDGE ROAD NO R555, STEELPOORT, BURGERSFORT TAXI RANK, PHEPHENG T JUNCTION, KAALFONTEIN, SHAGA, BOSCHFONTEIN, ROOIKRANS, LYDENBURG TAXI RANK RETURN JOURNEY VIA THE SAME ROUTE IN REVERSE.

SUBJECT TO THE CONDITION THAT PASSENGERS MAY BE LOADED AND OFF LOADED ALONG THE ENTIRE ROUTES.

7.2.1.3. Jane Furse (Makhuduthamaga Rural) (Origin), Mphanama (Makhuduthamaga Rural) (Destination) -BRCLP08001(52095E520ALT00048749)ROUTE 2

FROM JANE FURSE TAXI RANK DISTRICT SEKHUKHUNE TO MPHANAMA CROSS DISTRICT SEKHUKHUNE VIA MARULANENG, SEGOLO, RADINGWANA, AND MPHANAMA TAXI RANK, RETURN JOURNEY VIA THE SAME ROUTE IN REVERSE

SUBJECT TO THE CONDITION THAT PASSENGERS MAY BE LOADED AND OFF LOADED ALONG THE ENTIRE ROUTES

Gazette Number: GC34 (17 Apr 2013)

1) AOLPLOLB97505 2) JULIUS MAGAKOE 7103045741084		 PO BOX 1101, SEKHUKHUNE, SEKHUKHUNE, 1124 Sekhukhune Taxi Association
4) LLPLOLB32077	Amendment of Route	5) 1 x 16 (Seating)

6)

7.1.) Proposed List of Routes

- 7.1.1.) Minibus taxi-type service
- 7.1.1.1. Jane Furse (Makhuduthamaga Rural) (Origin), Apel (Fetakgomo Rural) (Destination) -BRCLP20543(52095E5208YE10191481)ROUTE 3

FROM JANE FURSE TAXI RANK DISTRICT SEKHUKHUNE TO APEL TAXI RANK (GA-NKOANA) DISTRICT SEKHUKHUNE VIA THE FOLLOWING AREAS OR VILLAGES:MORETSELE, TSHEHLWANENG, SCHOONOORD, MALEGALE, GA-

ORIA, SEROKA, MATSHILABELA, MOHLALETSE, NCHABELENG AND TO APEL TAXI RANK(GA-NKWANA).

RETURN JOURNEY VIA THE SAME ROUTE IN REVERSE.

SUBJECT TO THE CONDITION THAT PASSENGERS BE LOADED AND OFF-LOADED ALONG THE ENTIRE ROUTE ON THE FORWARD AND RETURN JOURNEY.

7.1.1.2. Jane Furse (Makhuduthamaga Rural) (Origin), Mphanama (Makhuduthamaga Rural) (Destination) -BRCLP08001(52095E520ALT00048749)ROUTE 2

FROM JANE FURSE TAXI RANK DISTRICT SEKHUKHUNE TO MPHANAMA CROSS DISTRICT SEKHUKHUNE VIA MARULANENG, SEGOLO, RADINGWANA, AND MPHANAMA TAXI RANK, RETURN JOURNEY VIA THE SAME ROUTE IN REVERSE

SUBJECT TO THE CONDITION THAT PASSENGERS MAY BE LOADED AND OFF LOADED ALONG THE ENTIRE ROUTES

7.1.1.3. Jane Furse (Makhuduthamaga Rural) (Origin), Lydenburg (Lydenburg) (Destination) - BRCLP0800(52095E8200XJ10048748)ROUTE 1.

FROM JANE FURSE TAXI RANK DISTRICT SEKHUKHUNE TO LYDENBURG TOWN, MPUMALAGA PROVINCE, VIA MORETSELE, MOKGANE, MAPHOPHA, RANTHO, MASHA, MALEKANE, ROOIBRIDGE ROAD NO R555, STEELPOORT, BURGERSFORT TAXI RANK, PHEPHENG T JUNCTION, KAALFONTEIN, SHAGA, BOSCHFONTEIN, ROOIKRANS, LYDENBURG TAXI RANK RETURN JOURNEY VIA THE SAME ROUTE IN REVERSE.

SUBJECT TO THE CONDITION THAT PASSENGERS MAY BE LOADED AND OFF LOADED ALONG THE ENTIRE ROUTES.

7.1.1.4. Jane Furse (Makhuduthamaga Rural) (Origin), Lydenburg (Lydenburg) (Destination) -BRCLP199990(52095E8200XJ10189820)ROUTE 4

FORWARD JOURNEY

FROM JANE FURSE TAXI RANK TO LYDENBURG TAXI RANK USING MORETSELE, MOKGANE, MAPHOPHA, RANTHO, MASHA, MALEKANE TURN LEFT AT ROOIBRIDGE ROAD ON R555 AND TURN RIGHT AT PHEPHENG T-JUNCTION TO KAALKFONTEIN, SHAGA, BOSCHFONTEIN, ROOIKRANS AND PROCEED TO LYDENBURG TAXI RANK.

RETURN JOURNEY VIA THE SAME ROUTE IN REVERSE

SUBJECT TO THE CONDITION THAT PASSENGERS BE LOADED AND OFF-LOADED ALONG THE ROUTE ADDING TSHEHLWANENG ON THE RETURN JOURNEY.

7.1.1.5. Jane Furse (Makhuduthamaga Rural) (Origin), Burgersfort (Greater Tubatse Rural) (Destination) -BRCLP100009(52095E52093C10189818)ROUTE 1

FORWARD JOURNEY

FROM JANE FURSE TAXI RANK TO BURGESFORT TAXI RANK USING MORETSELE, MAKGANE, MAPHOPHA, RANTHO, MASHA, MALEKANE TURN LEFT AT ROOIBRIDGE ROAD NO.R555 TO LAVINO, STEELPOORT PROCEED TO BURGERSFORT TAXI RANK.

RETURN JOURNEY VIA THE SAME ROUTE IN REVERSE

SUBJECT TO THE CONDITION THAT PASSENGERS BE LOADED AND OFF-LOADED ALONG THE WAY ADDING VENZA AND PHEPENG(ON THE RETURN JOURNEY)

- 7.2.) Current List of Routes
- 7.2.1.) Minibus taxi-type service
- 7.2.1.1. Jane Furse (Makhuduthamaga Rural) (Origin), Lydenburg (Lydenburg) (Destination) -BRCLP0800(52095E8200XJ10048748)ROUTE 1.

FROM JANE FURSE TAXI RANK DISTRICT SEKHUKHUNE TO LYDENBURG TOWN, MPUMALAGA PROVINCE, VIA MORETSELE, MOKGANE, MAPHOPHA, RANTHO, MASHA, MALEKANE, ROOIBRIDGE ROAD NO R555, STEELPOORT, BURGERSFORT TAXI RANK, PHEPHENG T JUNCTION, KAALFONTEIN, SHAGA, BOSCHFONTEIN, ROOIKRANS, LYDENBURG TAXI RANK RETURN JOURNEY VIA THE SAME ROUTE IN REVERSE.

SUBJECT TO THE CONDITION THAT PASSENGERS MAY BE LOADED AND OFF LOADED ALONG THE ENTIRE ROUTES.

1) AOLPLOLB97506 2) JULIUS MAGAKOE 7103045741084	 PO BOX 1101, SEKHUKHUNE, SEKHUKHUNE, 1124 Sekhukhune Taxi Association
 4) LLPLOLB11906 Amendment of Route 6) 	5) 1 x 13 (Seating) Gazette Number: GC34 (17 Apr 2013)
,	

7.1.) Proposed List of Routes

7.1.1.) Minibus taxi-type service

7.1.1.1. Jane Furse (Makhuduthamaga Rural) (Origin), Lydenburg (Lydenburg) (Destination) -BRCLP0800(52095E8200XJ10048748)ROUTE 1.

FROM JANE FURSE TAXI RANK DISTRICT SEKHUKHUNE TO LYDENBURG TOWN, MPUMALAGA PROVINCE, VIA MORETSELE, MOKGANE, MAPHOPHA, RANTHO, MASHA, MALEKANE, ROOIBRIDGE ROAD NO R555, STEELPOORT, BURGERSFORT TAXI RANK, PHEPHENG T JUNCTION, KAALFONTEIN, SHAGA, BOSCHFONTEIN, ROOIKRANS, LYDENBURG TAXI RANK RETURN JOURNEY VIA THE SAME ROUTE IN REVERSE. SUBJECT TO THE CONDITION THAT PASSENGERS MAY BE LOADED AND OFF LOADED ALONG THE ENTIRE ROUTES.

7.1.1.2. Jane Furse (Makhuduthamaga Rural) (Origin), Mphanama (Makhuduthamaga Rural) (Destination) -BRCLP08001(52095E520ALT00048749)ROUTE 2

FROM JANE FURSE TAXI RANK DISTRICT SEKHUKHUNE TO MPHANAMA CROSS DISTRICT SEKHUKHUNE VIA MARULANENG, SEGOLO, RADINGWANA, AND MPHANAMA TAXI RANK, RETURN JOURNEY VIA THE SAME ROUTE IN REVERSE

SUBJECT TO THE CONDITION THAT PASSENGERS MAY BE LOADED AND OFF LOADED ALONG THE ENTIRE ROUTES

7.1.1.3. Jane Furse (Makhuduthamaga Rural) (Origin), Apel (Fetakgomo Rural) (Destination) -BRCLP20543(52095E5208YE10191481)ROUTE 3

FROM JANE FURSE TAXI RANK DISTRICT SEKHUKHUNE TO APEL TAXI RANK (GA-NKOANA) DISTRICT SEKHUKHUNE VIA THE FOLLOWING AREAS OR VILLAGES:MORETSELE, TSHEHLWANENG, SCHOONOORD, MALEGALE,GA-

ORIA, SEROKA, MATSHILABELA, MOHLALETSE, NCHABELENG AND TO APEL TAXI RANK(GA-NKWANA).

RETURN JOURNEY VIA THE SAME ROUTE IN REVERSE.

SUBJECT TO THE CONDITION THAT PASSENGERS BE LOADED AND OFF-LOADED ALONG THE ENTIRE ROUTE ON THE FORWARD AND RETURN JOURNEY.

7.1.1.4. Jane Furse (Makhuduthamaga Rural) (Origin), Burgersfort (Greater Tubatse Rural) (Destination) -BRCLP100009(52095E52093C10189818)ROUTE 1

FORWARD JOURNEY

FROM JANE FURSE TAXI RANK TO BURGESFORT TAXI RANK USING MORETSELE, MAKGANE, MAPHOPHA, RANTHO, MASHA, MALEKANE TURN LEFT AT ROOIBRIDGE ROAD NO.R555 TO LAVINO, STEELPOORT PROCEED TO BURGERSFORT TAXI RANK.

RETURN JOURNEY VIA THE SAME ROUTE IN REVERSE

SUBJECT TO THE CONDITION THAT PASSENGERS BE LOADED AND OFF-LOADED ALONG THE WAY ADDING VENZA AND PHEPENG(ON THE RETURN JOURNEY)

7.1.1.5. Jane Furse (Makhuduthamaga Rural) (Origin), Lydenburg (Lydenburg) (Destination) -BRCLP199990(52095E8200XJ10189820)ROUTE 4

FORWARD JOURNEY

FROM JANE FURSE TAXI RANK TO LYDENBURG TAXI RANK USING MORETSELE, MOKGANE, MAPHOPHA, RANTHO, MASHA, MALEKANE TURN LEFT AT ROOIBRIDGE ROAD ON R555 AND TURN RIGHT AT PHEPHENG T-JUNCTION TO KAALKFONTEIN, SHAGA, BOSCHFONTEIN, ROOIKRANS AND PROCEED TO LYDENBURG TAXI RANK.

RETURN JOURNEY VIA THE SAME ROUTE IN REVERSE

SUBJECT TO THE CONDITION THAT PASSENGERS BE LOADED AND OFF-LOADED ALONG THE ROUTE ADDING TSHEHLWANENG ON THE RETURN JOURNEY.

- 7.2.) Current List of Routes
- 7.2.1.) Minibus taxi-type service
- 7.2.1.1. Jane Furse (Makhuduthamaga Rural) (Origin), Mphanama (Makhuduthamaga Rural) (Destination) -BRCLP08001(52095E520ALT00048749)ROUTE 2

FROM JANE FURSE TAXI RANK DISTRICT SEKHUKHUNE TO MPHANAMA CROSS DISTRICT SEKHUKHUNE VIA MARULANENG, SEGOLO, RADINGWANA, AND MPHANAMA TAXI RANK, RETURN JOURNEY VIA THE SAME ROUTE IN REVERSE

SUBJECT TO THE CONDITION THAT PASSENGERS MAY BE LOADED AND OFF LOADED ALONG THE ENTIRE ROUTES

7.2.1.2. Jane Furse (Makhuduthamaga Rural) (Origin), Lydenburg (Lydenburg) (Destination) -BRCLP0800(52095E8200XJ10048748)ROUTE 1.

FROM JANE FURSE TAXI RANK DISTRICT SEKHUKHUNE TO LYDENBURG TOWN, MPUMALAGA PROVINCE, VIA MORETSELE,MOKGANE, MAPHOPHA, RANTHO, MASHA, MALEKANE, ROOIBRIDGE ROAD NO R555, STEELPOORT, BURGERSFORT TAXI RANK, PHEPHENG T JUNCTION, KAALFONTEIN, SHAGA, BOSCHFONTEIN, ROOIKRANS, LYDENBURG TAXI RANK RETURN JOURNEY VIA THE SAME ROUTE IN REVERSE.

SUBJECT TO THE CONDITION THAT PASSENGERS MAY BE LOADED AND OFF LOADED ALONG THE ENTIRE ROUTES.

1) AOLPLOLB97508	2) BOGOSHI NOAH MOGORU 5806055688084
4) LLPLOLB11841	Amendment of Route

 P.O Box 337, Sekhukhune, Sekhukhune, 1124 Sekhukhune Taxi Association
 1 x 15 (Seating)
 Gazette Number: GC34 (17 Apr 2013)

6)

7.1.) Proposed List of Routes

7.1.1.) Minibus taxi-type service

7.1.1.1. Jane Furse (Makhuduthamaga Rural) (Origin), Mphanama (Makhuduthamaga Rural) (Destination) -BRCLP08001(52095E520ALT00048749)ROUTE 2

FROM JANE FURSE TAXI RANK DISTRICT SEKHUKHUNE TO MPHANAMA CROSS DISTRICT SEKHUKHUNE VIA MARULANENG, SEGOLO, RADINGWANA, AND MPHANAMA TAXI RANK, RETURN JOURNEY VIA THE SAME ROUTE IN REVERSE

SUBJECT TO THE CONDITION THAT PASSENGERS MAY BE LOADED AND OFF LOADED ALONG THE ENTIRE ROUTES

7.1.1.2. Jane Furse (Makhuduthamaga Rural) (Origin), Lydenburg (Lydenburg) (Destination) -BRCLP0800(52095E8200XJ10048748)ROUTE 1.

FROM JANE FURSE TAXI RANK DISTRICT SEKHUKHUNE TO LYDENBURG TOWN, MPUMALAGA PROVINCE, VIA MORETSELE, MOKGANE, MAPHOPHA, RANTHO, MASHA, MALEKANE, ROOIBRIDGE ROAD NO R555, STEELPOORT, BURGERSFORT TAXI RANK, PHEPHENG T JUNCTION, KAALFONTEIN, SHAGA, BOSCHFONTEIN, ROOIKRANS, LYDENBURG TAXI RANK RETURN JOURNEY VIA THE SAME ROUTE IN REVERSE.

SUBJECT TO THE CONDITION THAT PASSENGERS MAY BE LOADED AND OFF LOADED ALONG THE ENTIRE ROUTES.

7.1.1.3. Jane Furse (Makhuduthamaga Rural) (Origin), Apel (Fetakgomo Rural) (Destination) -BRCLP20543(52095E5208YE10191481)ROUTE 3

FROM JANE FURSE TAXI RANK DISTRICT SEKHUKHUNE TO APEL TAXI RANK (GA-NKOANA) DISTRICT SEKHUKHUNE VIA THE FOLLOWING AREAS OR VILLAGES:MORETSELE, TSHEHLWANENG, SCHOONOORD, MALEGALE,GA-ORIA, SEROKA, MATSHILABELA, MOHLALETSE, NCHABELENG AND TO APEL TAXI RANK(GA-NKWANA).

RETURN JOURNEY VIA THE SAME ROUTE IN REVERSE.

SUBJECT TO THE CONDITION THAT PASSENGERS BE LOADED AND OFF-LOADED ALONG THE ENTIRE ROUTE ON THE FORWARD AND RETURN JOURNEY.

7.1.1.4. Jane Furse (Makhuduthamaga Rural) (Origin), Lydenburg (Lydenburg) (Destination) -BRCLP199990(52095E8200XJ10189820)ROUTE 4

FORWARD JOURNEY

FROM JANE FURSE TAXI RANK TO LYDENBURG TAXI RANK USING MORETSELE, MOKGANE, MAPHOPHA, RANTHO, MASHA, MALEKANE TURN LEFT AT ROOIBRIDGE ROAD ON R555 AND TURN RIGHT AT PHEPHENG T-JUNCTION TO KAALKFONTEIN, SHAGA, BOSCHFONTEIN, ROOIKRANS AND PROCEED TO LYDENBURG TAXI RANK.

RETURN JOURNEY VIA THE SAME ROUTE IN REVERSE

SUBJECT TO THE CONDITION THAT PASSENGERS BE LOADED AND OFF-LOADED ALONG THE ROUTE ADDING TSHEHLWANENG ON THE RETURN JOURNEY.

7.1.1.5. Jane Furse (Makhuduthamaga Rural) (Origin), Burgersfort (Greater Tubatse Rural) (Destination) -BRCLP100009(52095E52093C10189818)ROUTE 1

FORWARD JOURNEY

FROM JANE FURSE TAXI RANK TO BURGESFORT TAXI RANK USING MORETSELE, MAKGANE, MAPHOPHA, RANTHO, MASHA, MALEKANE TURN LEFT AT ROOIBRIDGE ROAD NO.R555 TO LAVINO, STEELPOORT PROCEED TO BURGERSFORT TAXI RANK.

RETURN JOURNEY VIA THE SAME ROUTE IN REVERSE

SUBJECT TO THE CONDITION THAT PASSENGERS BE LOADED AND OFF-LOADED ALONG THE WAY ADDING VENZA AND PHEPENG(ON THE RETURN JOURNEY)

7.1.1.6. Jane Furse (Makhuduthamaga Rural) (Origin), Apel (Fetakgomo Rural) (Destination) -BRCLP8111(52095E5208YE10055011)ROUTE 3

FROM JANE FURSE TAXI RANK DISTRICT SEKHUKHUNE TO APEL TAXI RANK DISTRICT SEKHUKHUNE VIA THE FOLLOWING AREAS OR VILLAGES: TSHEHLWANENG, SCHOONOORD, MALEGALE, MOLAHLALETSE, NCHABELENG AND TO APEL TAXI RANK.

THE RETURN JOURNEY VIA THE SAME ROUTE IN REVERSE.

LOADING AND OFFLOADING ALONG THE ENTIRE ROUTE ON THE FORWARD AND RETURN JOURNEY.

- 7.2.) Current List of Routes
- 7.2.1.) Minibus taxi-type service
- 7.2.1.1. Jane Furse (Makhuduthamaga Rural) (Origin), Apel (Fetakgomo Rural) (Destination) -BRCLP8111(52095E5208YE10055011)ROUTE 3

FROM JANE FURSE TAXI RANK DISTRICT SEKHUKHUNE TO APEL TAXI RANK DISTRICT SEKHUKHUNE VIA THE FOLLOWING AREAS OR VILLAGES: TSHEHLWANENG, SCHOONOORD, MALEGALE, MOLAHLALETSE, NCHABELENG AND TO APEL TAXI RANK.

THE RETURN JOURNEY VIA THE SAME ROUTE IN REVERSE.

LOADING AND OFFLOADING ALONG THE ENTIRE ROUTE ON THE FORWARD AND RETURN JOURNEY.

7.2.1.2. Jane Furse (Makhuduthamaga Rural) (Origin), Mphanama (Makhuduthamaga Rural) (Destination) -BRCLP08001(52095E520ALT00048749)ROUTE 2

FROM JANE FURSE TAXI RANK DISTRICT SEKHUKHUNE TO MPHANAMA CROSS DISTRICT SEKHUKHUNE VIA MARULANENG, SEGOLO, RADINGWANA, AND MPHANAMA TAXI RANK, RETURN JOURNEY VIA THE SAME ROUTE IN REVERSE

SUBJECT TO THE CONDITION THAT PASSENGERS MAY BE LOADED AND OFF LOADED ALONG THE ENTIRE ROUTES

7.2.1.3. Jane Furse (Makhuduthamaga Rural) (Origin), Lydenburg (Lydenburg) (Destination) -BRCLP0800(52095E8200XJ10048748)ROUTE 1.

FROM JANE FURSE TAXI RANK DISTRICT SEKHUKHUNE TO LYDENBURG TOWN, MPUMALAGA PROVINCE, VIA MORETSELE, MOKGANE, MAPHOPHA, RANTHO, MASHA, MALEKANE, ROOIBRIDGE ROAD NO R555, STEELPOORT, BURGERSFORT TAXI RANK, PHEPHENG T JUNCTION, KAALFONTEIN, SHAGA, BOSCHFONTEIN, ROOIKRANS, LYDENBURG TAXI RANK RETURN JOURNEY VIA THE SAME ROUTE IN REVERSE.

SUBJECT TO THE CONDITION THAT PASSENGERS MAY BE LOADED AND OFF LOADED ALONG THE ENTIRE ROUTES.

1) AOLPLOLB97535 2) MATLAPA WILLY KGATLE 6506175450089

- 4) LLPLOLB9998 Amendment of Route
- 6)

 P O BOX 1876, LENYENYE, MOPANI, 0857 Greater Tzaneen Taxi Association
 1 x 15 (Seating)
 Gazette Number: GC34 (17 Apr 2013)

7.1.) Proposed List of Routes

7.1.1.) Minibus taxi-type service

7.1.1.1. Lenyenye (Tzaneen) (Origin), Metz (Greater Tzaneen Rural) (Destination) -BRCLP66900(5209A95209WZ00191272)ROUTE 2

FORWARD JOURNEY

FROM LENYENYE TAXI RANK TO LETABA TAXI RANK AT METZ USING LYDENBURG ROAD VIA RITA, BURGERSDORP, OFCOLACO, TURN RGHT TO TRICHARDTSDAL, MASOKISI AND METZ TAXI RANK.

RETURN JOURNEY VIA THE SAME ROUTE IN REVERSE

7.1.1.2. Masoma (Greater Tzaneen Rural) (Origin), Tzaneen Crossing Taxi Rank (Destination) -BRCLP99100(520ALK5100QT00191271)ROUTE 1

FORWARD JOURNEY

FROM MASOMA(TOURS)TAXI RANK, VIA THE FOLLOWING VILLAGES; HWEETJI, MOGAPENE, PHARARE VIA PULANENG, SHILUVANE, MAKHWIBIDUNG, SUNNYSIDE, MAJAKANENG, MOKOMOTJI, PULANENG, KHOPO, RITA TAXI RANK PROCEED TO LENYENYE TAXI RANK, LETABA HOSPITAL, THABINE, LEOLO, MPHAME, RASEBALANE, MAHLOGWE JOIN LETSITELE VELLEY TO LETABA CROSS, MOIME, MOTJETENG, RAMOKAKO, NEW-KHOPHO, MOGOBOYA, LEPHEPANE, KHUJWANE THEN ALL ROUTES PROCEED TO TZANEEN USING LYDENBURG ROAD LOADING AND OFF-LOADING INTO BRIDGEWAY, CHICKEN FARM, DAN, MOKGOLOBOTHO, LEDZEE, GA-MAWASHA, TZANEEN INDUSTRIAL IN PLANTATION ROAD AND IN TOWN USING SEPEKOE STREET, MORGAN STREET, AGATHA STREET, DANIE JOUBERT STREET PROCEED TO TZANEEN CROSSING TAXI RANK(SANLAM)

RETURN JOURNEY VIA THE SAME ROUTE IN REVERSE

- 7.2.) Current List of Routes
- 7.2.1.) Minibus taxi-type service
- 7.2.1.1. Lenyenye (Tzaneen) (Origin), Tzaneen (Destination) Brclp0750(5209A95100L700048500)ROUTE ONE

FORWARD JOURNEY

FROM LENYENYE TOWNSHIP TAXI RANK MOPANI DISTRICT TO TZANEEN TAXI RANK MOPANI DISTRICT VIA: MOIME VILLAGE, LEPHEPHANE, KHUNJWANE VILLAGES, AND TZANEEN TAXI RANK.

RETURN JOURNEY VIA THE SAME ROUTE IN REVERSE.

SUBJECT TO THE CONDITIONS THAT PASSENGERS MAY BE LOADED AND OFFLOADED ALONG THE ENTIRE ROUTE.

7.2.1.2. Lenyenye (Tzaneen) (Origin), Metz (Greater Tzaneen Rural) (Destination) -Brclp0751(5209A95209WZ00048501)ROUTE TWO

FORWARD JOURNEY

FROM LENYENYE TOWNSHIP TAXI RANK MOPANI DISTRICT TO METZ TAXI RANK MOPANI DISTRICT VIA: RITA, MHANGWENI, SKORORO, BURGERSDORP, OFCOLACO, METZ TAXI RANK,

RETURN JOURNEY VIA THE SAME ROUTE IN REVERSE.

SUBJECT TO THE CONDITIONS THAT PASSENGERS MAY BE LOADED AND OFFLOADED ALONG THE ENTIRE ROUTE.

 AOLPLOLB97536 2) MONTSHA EDDIE NKGAPELE	 P.O. BOX 1100, LENYENYE, MOPANI, 0857 Greater
6703025334080 LLPLOLB48481 Amendment of Route 6)	Tzaneen Taxi Association 1 x 14 (Seating) Gazette Number: GC34 (17 Apr 2013)

7.1.) Proposed List of Routes

7.1.1.) Minibus taxi-type service

7.1.1.1. Masoma (Greater Tzaneen Rural) (Origin), Tzaneen Crossing Taxi Rank (Destination) -BRCLP99100(520ALK5100QT00191271)ROUTE 1

FORWARD JOURNEY

FROM MASOMA(TOURS)TAXI RANK, VIA THE FOLLOWING VILLAGES; HWEETJI, MOGAPENE, PHARARE VIA PULANENG, SHILUVANE, MAKHWIBIDUNG, SUNNYSIDE, MAJAKANENG, MOKOMOTJI, PULANENG, KHOPO, RITA TAXI RANK PROCEED TO LENYENYE TAXI RANK, LETABA HOSPITAL, THABINE, LEOLO, MPHAME, RASEBALANE, MAHLOGWE JOIN LETSITELE VELLEY TO LETABA CROSS, MOIME, MOTJETENG, RAMOKAKO, NEW-KHOPHO, MOGOBOYA, LEPHEPANE, KHUJWANE THEN ALL ROUTES PROCEED TO TZANEEN USING LYDENBURG ROAD LOADING AND OFF-LOADING INTO BRIDGEWAY, CHICKEN FARM, DAN, MOKGOLOBOTHO, LEDZEE, GA-MAWASHA, TZANEEN INDUSTRIAL IN PLANTATION ROAD AND IN TOWN USING SEPEKOE STREET, MORGAN STREET, AGATHA STREET, DANIE JOUBERT STREET PROCEED TO TZANEEN CROSSING TAXI RANK(SANLAM)

RETURN JOURNEY VIA THE SAME ROUTE IN REVERSE

7.1.1.2. Lenyenye (Tzaneen) (Origin), Metz (Greater Tzaneen Rural) (Destination) -BRCLP66900(5209A95209WZ00191272)ROUTE 2

FORWARD JOURNEY

FROM LENYENYE TAXI RANK TO LETABA TAXI RANK AT METZ USING LYDENBURG ROAD VIA RITA, BURGERSDORP, OFCOLACO, TURN RGHT TO TRICHARDTSDAL, MASOKISI AND METZ TAXI RANK.

RETURN JOURNEY VIA THE SAME ROUTE IN REVERSE

- 7.2.) Current List of Routes
- 7.2.1.) Minibus taxi-type service
- 7.2.1.1. Lenyenye (Tzaneen) (Origin), Tzaneen (Destination) Brclp0750(5209A95100L700048500)ROUTE ONE

FORWARD JOURNEY

FROM LENYENYE TOWNSHIP TAXI RANK MOPANI DISTRICT TO TZANEEN TAXI RANK MOPANI DISTRICT VIA: MOIME VILLAGE, LEPHEPHANE, KHUNJWANE VILLAGES, AND TZANEEN TAXI RANK.

RETURN JOURNEY VIA THE SAME ROUTE IN REVERSE.

SUBJECT TO THE CONDITIONS THAT PASSENGERS MAY BE LOADED AND OFFLOADED ALONG THE ENTIRE ROUTE.

7.2.1.2. Lenyenye (Tzaneen) (Origin), Metz (Greater Tzaneen Rural) (Destination) -Brclp0751(5209A95209WZ00048501)ROUTE TWO

FORWARD JOURNEY

FROM LENYENYE TOWNSHIP TAXI RANK MOPANI DISTRICT TO METZ TAXI RANK MOPANI DISTRICT VIA: RITA, MHANGWENI, SKORORO, BURGERSDORP, OFCOLACO, METZ TAXI RANK,

RETURN JOURNEY VIA THE SAME ROUTE IN REVERSE.

SUBJECT TO THE CONDITIONS THAT PASSENGERS MAY BE LOADED AND OFFLOADED ALONG THE ENTIRE ROUTE.

3) P O BOX 385, LENYENYE, MOPANI, 0857 Greater

Tzaneen Taxi Association

Gazette Number: GC34 (17 Apr 2013)

5) 1 x 22 (Seating)

1)	AOLPLOLB97538	2)	PHETOLE CARLTON MABITSEL/	А
			5410085573083	

- 4) LLPLOLB16835 Amendment of Route
- 6)

7.1.) Proposed List of Routes

7.1.1.) Minibus taxi-type service

7.1.1.1. Masoma (Greater Tzaneen Rural) (Origin), Tzaneen Crossing Taxi Rank (Destination) -BRCLP99100(520ALK5100QT00191271)ROUTE 1

46

FORWARD JOURNEY

FROM MASOMA(TOURS)TAXI RANK, VIA THE FOLLOWING VILLAGES; HWEETJI, MOGAPENE, PHARARE VIA PULANENG, SHILUVANE, MAKHWIBIDUNG, SUNNYSIDE, MAJAKANENG, MOKOMOTJI, PULANENG, KHOPO, RITA TAXI RANK PROCEED TO LENYENYE TAXI RANK, LETABA HOSPITAL, THABINE, LEOLO, MPHAME, RASEBALANE, MAHLOGWE JOIN LETSITELE VELLEY TO LETABA CROSS, MOIME, MOTJETENG, RAMOKAKO, NEW-KHOPHO, MOGOBOYA, LEPHEPANE, KHUJWANE THEN ALL ROUTES PROCEED TO TZANEEN USING LYDENBURG ROAD LOADING AND OFF-LOADING INTO BRIDGEWAY, CHICKEN FARM, DAN, MOKGOLOBOTHO, LEDZEE, GA-MAWASHA, TZANEEN INDUSTRIAL IN PLANTATION ROAD AND IN TOWN USING SEPEKOE STREET, MORGAN STREET, AGATHA STREET, DANIE JOUBERT STREET PROCEED TO TZANEEN CROSSING TAXI RANK(SANLAM)

RETURN JOURNEY VIA THE SAME ROUTE IN REVERSE

7.1.1.2. Lenyenye (Tzaneen) (Origin), Metz (Greater Tzaneen Rural) (Destination) -BRCLP66900(5209A95209WZ00191272)ROUTE 2

FORWARD JOURNEY

FROM LENYENYE TAXI RANK TO LETABA TAXI RANK AT METZ USING LYDENBURG ROAD VIA RITA, BURGERSDORP, OFCOLACO, TURN RGHT TO TRICHARDTSDAL, MASOKISI AND METZ TAXI RANK.

RETURN JOURNEY VIA THE SAME ROUTE IN REVERSE

7.1.1.3. Lenyenye (Tzaneen) (Origin), Phalaborwa/Namakgale (Destination) - BRCLP443911(5209A95100QU10191273)ROUTE 3

FORWARD JOURNEY

FROM LENYENYE TOWNSHIP TAXI RANK TO PHALABORWA TAXI RANK LOADING AND OFF-LOADING THROUGH LYDENBURG ROAD, TURN LEFT TO LETSETELE TO JOIN GRAVELOTTE ROAD AND TURN LEFT AT GRAVELOTTE STRAIGHT TO PHALABORWA/NAMAKGALE TAXI RANK.

RETURN JOURNEY VIA THE SAME ROUTE IN REVERSE.

- 7.2.) Current List of Routes
- 7.2.1.) Minibus taxi-type service
- 7.2.1.1. Lenyenye (Tzaneen) (Origin), Tzaneen (Destination) Brclp0750(5209A95100L700048500)ROUTE ONE

FORWARD JOURNEY

FROM LENYENYE TOWNSHIP TAXI RANK MOPANI DISTRICT TO TZANEEN TAXI RANK MOPANI DISTRICT VIA: MOIME VILLAGE, LEPHEPHANE, KHUNJWANE VILLAGES, AND TZANEEN TAXI RANK.

RETURN JOURNEY VIA THE SAME ROUTE IN REVERSE.

SUBJECT TO THE CONDITIONS THAT PASSENGERS MAY BE LOADED AND OFFLOADED ALONG THE ENTIRE ROUTE.

1) AOLPLOLB97562 2) MM Mosehla 7508095456088	 P.O Box 5454, Sekhukhune, Sekhukhune, 1124 Sekhukhune Taxi Association
4) LLPLOLB19105 Amendment of Route	5) 1 x 13 (Seating)
6)	Gazette Number: GC34 (17 Apr 2013)
7.1.) Proposed List of Routes7.1.1.) Minibus taxi-type service	
7.1.1.1. Jane Furse (Makhuduthamaga Rural) (Origin), BRCLP100009(52095E52093C10189818)ROL	

FORWARD JOURNEY

FROM JANE FURSE TAXI RANK TO BURGESFORT TAXI RANK USING MORETSELE, MAKGANE, MAPHOPHA, RANTHO, MASHA, MALEKANE TURN LEFT AT ROOIBRIDGE ROAD NO.R555 TO LAVINO, STEELPOORT PROCEED TO BURGERSFORT TAXI RANK.

RETURN JOURNEY VIA THE SAME ROUTE IN REVERSE

SUBJECT TO THE CONDITION THAT PASSENGERS BE LOADED AND OFF-LOADED ALONG THE WAY ADDING VENZA AND PHEPENG(ON THE RETURN JOURNEY)

7.1.1.2. Jane Furse (Makhuduthamaga Rural) (Origin), Lydenburg (Lydenburg) (Destination) -BRCLP199990(52095E8200XJ10189820)ROUTE 4

FORWARD JOURNEY

FROM JANE FURSE TAXI RANK TO LYDENBURG TAXI RANK USING MORETSELE, MOKGANE, MAPHOPHA, RANTHO, MASHA, MALEKANE TURN LEFT AT ROOIBRIDGE ROAD ON R555 AND TURN RIGHT AT PHEPHENG T-JUNCTION TO KAALKFONTEIN, SHAGA, BOSCHFONTEIN, ROOIKRANS AND PROCEED TO LYDENBURG TAXI RANK.

RETURN JOURNEY VIA THE SAME ROUTE IN REVERSE

SUBJECT TO THE CONDITION THAT PASSENGERS BE LOADED AND OFF-LOADED ALONG THE ROUTE ADDING TSHEHLWANENG ON THE RETURN JOURNEY.

7.1.1.3. Jane Furse (Makhuduthamaga Rural) (Origin), Lydenburg (Lydenburg) (Destination) -BRCLP0800(52095E8200XJ10048748)ROUTE 1.

FROM JANE FURSE TAXI RANK DISTRICT SEKHUKHUNE TO LYDENBURG TOWN, MPUMALAGA PROVINCE, VIA MORETSELE, MOKGANE, MAPHOPHA, RANTHO, MASHA, MALEKANE, ROOIBRIDGE ROAD NO R555, STEELPOORT, BURGERSFORT TAXI RANK, PHEPHENG T JUNCTION, KAALFONTEIN, SHAGA, BOSCHFONTEIN, ROOIKRANS, LYDENBURG TAXI RANK RETURN JOURNEY VIA THE SAME ROUTE IN REVERSE.

SUBJECT TO THE CONDITION THAT PASSENGERS MAY BE LOADED AND OFF LOADED ALONG THE ENTIRE ROUTES.

7.1.1.4. Jane Furse (Makhuduthamaga Rural) (Origin), Mphanama (Makhuduthamaga Rural) (Destination) -BRCLP08001(52095E520ALT00048749)ROUTE 2

FROM JANE FURSE TAXI RANK DISTRICT SEKHUKHUNE TO MPHANAMA CROSS DISTRICT SEKHUKHUNE VIA MARULANENG, SEGOLO, RADINGWANA, AND MPHANAMA TAXI RANK, RETURN JOURNEY VIA THE SAME ROUTE IN REVERSE

SUBJECT TO THE CONDITION THAT PASSENGERS MAY BE LOADED AND OFF LOADED ALONG THE ENTIRE ROUTES

7.1.1.5. Jane Furse (Makhuduthamaga Rural) (Origin), Apel (Fetakgomo Rural) (Destination) -BRCLP8111(52095E5208YE10055011)ROUTE 3

FROM JANE FURSE TAXI RANK DISTRICT SEKHUKHUNE TO APEL TAXI RANK DISTRICT SEKHUKHUNE VIA THE FOLLOWING AREAS OR VILLAGES: TSHEHLWANENG, SCHOONOORD, MALEGALE, MOLAHLALETSE, NCHABELENG AND TO APEL TAXI RANK.

THE RETURN JOURNEY VIA THE SAME ROUTE IN REVERSE.

LOADING AND OFFLOADING ALONG THE ENTIRE ROUTE ON THE FORWARD AND RETURN JOURNEY.

7.1.1.6. Jane Furse (Makhuduthamaga Rural) (Origin), Apel (Fetakgomo Rural) (Destination) -BRCLP20543(52095E5208YE10191481)ROUTE 3

FROM JANE FURSE TAXI RANK DISTRICT SEKHUKHUNE TO APEL TAXI RANK (GA-NKOANA) DISTRICT SEKHUKHUNE VIA THE FOLLOWING AREAS OR VILLAGES:MORETSELE, TSHEHLWANENG, SCHOONOORD, MALEGALE,GA-ORIA, SEROKA, MATSHILABELA, MOHLALETSE, NCHABELENG AND TO APEL TAXI RANK(GA-NKWANA).

RETURN JOURNEY VIA THE SAME ROUTE IN REVERSE.

SUBJECT TO THE CONDITION THAT PASSENGERS BE LOADED AND OFF-LOADED ALONG THE ENTIRE ROUTE ON THE FORWARD AND RETURN JOURNEY.

7.2.) Current List of Routes

- 7.2.1.) Minibus taxi-type service
- 7.2.1.1. Jane Furse (Makhuduthamaga Rural) (Origin), Apel (Fetakgomo Rural) (Destination) -BRCLP8111(52095E5208YE10055011)ROUTE 3

FROM JANE FURSE TAXI RANK DISTRICT SEKHUKHUNE TO APEL TAXI RANK DISTRICT SEKHUKHUNE VIA THE FOLLOWING AREAS OR VILLAGES: TSHEHLWANENG, SCHOONOORD, MALEGALE, MOLAHLALETSE, NCHABELENG AND TO APEL TAXI RANK.

THE RETURN JOURNEY VIA THE SAME ROUTE IN REVERSE.

LOADING AND OFFLOADING ALONG THE ENTIRE ROUTE ON THE FORWARD AND RETURN JOURNEY.

7.2.1.2. Jane Furse (Makhuduthamaga Rural) (Origin), Mphanama (Makhuduthamaga Rural) (Destination) -BRCLP08001(52095E520ALT00048749)ROUTE 2

FROM JANE FURSE TAXI RANK DISTRICT SEKHUKHUNE TO MPHANAMA CROSS DISTRICT SEKHUKHUNE VIA MARULANENG, SEGOLO, RADINGWANA, AND MPHANAMA TAXI RANK, RETURN JOURNEY VIA THE SAME ROUTE IN REVERSE

SUBJECT TO THE CONDITION THAT PASSENGERS MAY BE LOADED AND OFF LOADED ALONG THE ENTIRE ROUTES

7.2.1.3. Jane Furse (Makhuduthamaga Rural) (Origin), Lydenburg (Lydenburg) (Destination) -BRCLP0800(52095E8200XJ10048748)ROUTE 1.

FROM JANE FURSE TAXI RANK DISTRICT SEKHUKHUNE TO LYDENBURG TOWN, MPUMALAGA PROVINCE, VIA MORETSELE, MOKGANE, MAPHOPHA, RANTHO, MASHA, MALEKANE, ROOIBRIDGE ROAD NO R555, STEELPOORT, BURGERSFORT TAXI RANK, PHEPHENG T JUNCTION, KAALFONTEIN, SHAGA, BOSCHFONTEIN, ROOIKRANS, LYDENBURG TAXI RANK RETURN JOURNEY VIA THE SAME ROUTE IN REVERSE.

SUBJECT TO THE CONDITION THAT PASSENGERS MAY BE LOADED AND OFF LOADED ALONG THE ENTIRE ROUTES.

- 1) AOLPLOLB97563 2) MM Mosehla 7508095456088
- 4) LLPLOLB15837 Amendment of Route6)

3) P.O Box 5454, Sekhukhune, Sekhukhune, 1124 Sekhukhune Taxi Association
5) 1 x 13 (Seating)

Gazette Number: GC34 (17 Apr 2013)

7.1.) Proposed List of Routes

- 7.1.1.) Minibus taxi-type service
- 7.1.1.1. Jane Furse (Makhuduthamaga Rural) (Origin), Mphanama (Makhuduthamaga Rural) (Destination) -BRCLP08001(52095E520ALT00048749)ROUTE 2

FROM JANE FURSE TAXI RANK DISTRICT SEKHUKHUNE TO MPHANAMA CROSS DISTRICT SEKHUKHUNE VIA MARULANENG, SEGOLO, RADINGWANA, AND MPHANAMA TAXI RANK, RETURN JOURNEY VIA THE SAME ROUTE IN REVERSE

SUBJECT TO THE CONDITION THAT PASSENGERS MAY BE LOADED AND OFF LOADED ALONG THE ENTIRE ROUTES

7.1.1.2. Jane Furse (Makhuduthamaga Rural) (Origin), Lydenburg (Lydenburg) (Destination) -BRCLP199990(52095E8200XJ10189820)ROUTE 4

FORWARD JOURNEY

FROM JANE FURSE TAXI RANK TO LYDENBURG TAXI RANK USING MORETSELE, MOKGANE, MAPHOPHA, RANTHO, MASHA, MALEKANE TURN LEFT AT ROOIBRIDGE ROAD ON R555 AND TURN RIGHT AT PHEPHENG T-JUNCTION TO KAALKFONTEIN, SHAGA, BOSCHFONTEIN, ROOIKRANS AND PROCEED TO LYDENBURG TAXI RANK.

RETURN JOURNEY VIA THE SAME ROUTE IN REVERSE

SUBJECT TO THE CONDITION THAT PASSENGERS BE LOADED AND OFF-LOADED ALONG THE ROUTE ADDING TSHEHLWANENG ON THE RETURN JOURNEY.

7.1.1.3. Jane Furse (Makhuduthamaga Rural) (Origin), Burgersfort (Greater Tubatse Rural) (Destination) -BRCLP100009(52095E52093C10189818)ROUTE 1

FORWARD JOURNEY

FROM JANE FURSE TAXI RANK TO BURGESFORT TAXI RANK USING MORETSELE, MAKGANE, MAPHOPHA, RANTHO, MASHA, MALEKANE TURN LEFT AT ROOIBRIDGE ROAD NO.R555 TO LAVINO, STEELPOORT PROCEED TO BURGERSFORT TAXI RANK.

RETURN JOURNEY VIA THE SAME ROUTE IN REVERSE

SUBJECT TO THE CONDITION THAT PASSENGERS BE LOADED AND OFF-LOADED ALONG THE WAY ADDING VENZA AND PHEPENG(ON THE RETURN JOURNEY)

7.1.1.4. Jane Furse (Makhuduthamaga Rural) (Origin), Apel (Fetakgomo Rural) (Destination) -BRCLP20543(52095E5208YE10191481)ROUTE 3

FROM JANE FURSE TAXI RANK DISTRICT SEKHUKHUNE TO APEL TAXI RANK (GA-NKOANA) DISTRICT SEKHUKHUNE VIA THE FOLLOWING AREAS OR VILLAGES:MORETSELE, TSHEHLWANENG, SCHOONOORD, MALEGALE,GA-

ORIA, SEROKA, MATSHILABELA, MOHLALETSE, NCHABELENG AND TO APEL TAXI RANK(GA-NKWANA).

RETURN JOURNEY VIA THE SAME ROUTE IN REVERSE.

SUBJECT TO THE CONDITION THAT PASSENGERS BE LOADED AND OFF-LOADED ALONG THE ENTIRE ROUTE ON THE FORWARD AND RETURN JOURNEY.

- 7.2.) Current List of Routes
- 7.2.1.) Minibus taxi-type service
- 7.2.1.1. Jane Furse (Makhuduthamaga Rural) (Origin), Mphanama (Makhuduthamaga Rural) (Destination) -BRCLP08001(52095E520ALT00048749)ROUTE 2

FROM JANE FURSE TAXI RANK DISTRICT SEKHUKHUNE TO MPHANAMA CROSS DISTRICT SEKHUKHUNE VIA MARULANENG, SEGOLO, RADINGWANA, AND MPHANAMA TAXI RANK, RETURN JOURNEY VIA THE SAME ROUTE IN REVERSE

SUBJECT TO THE CONDITION THAT PASSENGERS MAY BE LOADED AND OFF LOADED ALONG THE ENTIRE ROUTES

 AOLPLOLB97565 2) MASHEGO ALBERT SEGANE 5606215576082
 LLPLOLB8952 Amendment of Route 3) P.O BOX 605, SEKHUKHUNE, SEKHUKHUNE, 1124 Sekhukhune Taxi Association
5) 1 x 14 (Seating)
Gazette Number: GC34 (17 Apr 2013)

7.1.) Proposed List of Routes

6)

7.1.1.) Minibus taxi-type service

7.1.1.1. Jane Furse (Makhuduthamaga Rural) (Origin), Mphanama (Makhuduthamaga Rural) (Destination) -BRCLP08001(52095E520ALT00048749)ROUTE 2

FROM JANE FURSE TAXI RANK DISTRICT SEKHUKHUNE TO MPHANAMA CROSS DISTRICT SEKHUKHUNE VIA MARULANENG, SEGOLO, RADINGWANA, AND MPHANAMA TAXI RANK, RETURN JOURNEY VIA THE SAME ROUTE IN REVERSE

SUBJECT TO THE CONDITION THAT PASSENGERS MAY BE LOADED AND OFF LOADED ALONG THE ENTIRE ROUTES

7.1.1.2. Jane Furse (Makhuduthamaga Rural) (Origin), Lydenburg (Lydenburg) (Destination) -BRCLP0800(52095E8200XJ10048748)ROUTE 1.

FROM JANE FURSE TAXI RANK DISTRICT SEKHUKHUNE TO LYDENBURG TOWN, MPUMALAGA PROVINCE, VIA MORETSELE, MOKGANE, MAPHOPHA, RANTHO, MASHA, MALEKANE, ROOIBRIDGE ROAD NO R555, STEELPOORT, BURGERSFORT TAXI RANK, PHEPHENG T JUNCTION, KAALFONTEIN, SHAGA, BOSCHFONTEIN, ROOIKRANS, LYDENBURG TAXI RANK RETURN JOURNEY VIA THE SAME ROUTE IN REVERSE.

SUBJECT TO THE CONDITION THAT PASSENGERS MAY BE LOADED AND OFF LOADED ALONG THE ENTIRE 50

ROUTES.

7.1.1.3. Jane Furse (Makhuduthamaga Rural) (Origin), Burgersfort (Greater Tubatse Rural) (Destination) -BRCLP100009(52095E52093C10189818)ROUTE 1

FORWARD JOURNEY

FROM JANE FURSE TAXI RANK TO BURGESFORT TAXI RANK USING MORETSELE, MAKGANE, MAPHOPHA, RANTHO, MASHA, MALEKANE TURN LEFT AT ROOIBRIDGE ROAD NO.R555 TO LAVINO, STEELPOORT PROCEED TO BURGERSFORT TAXI RANK.

RETURN JOURNEY VIA THE SAME ROUTE IN REVERSE

SUBJECT TO THE CONDITION THAT PASSENGERS BE LOADED AND OFF-LOADED ALONG THE WAY ADDING VENZA AND PHEPENG(ON THE RETURN JOURNEY)

7.1.1.4. Jane Furse (Makhuduthamaga Rural) (Origin), Lydenburg (Lydenburg) (Destination) -BRCLP199990(52095E8200XJ10189820)ROUTE 4

FORWARD JOURNEY

FROM JANE FURSE TAXI RANK TO LYDENBURG TAXI RANK USING MORETSELE, MOKGANE, MAPHOPHA, RANTHO, MASHA, MALEKANE TURN LEFT AT ROOIBRIDGE ROAD ON R555 AND TURN RIGHT AT PHEPHENG T-JUNCTION TO KAALKFONTEIN, SHAGA, BOSCHFONTEIN, ROOIKRANS AND PROCEED TO LYDENBURG TAXI RANK.

RETURN JOURNEY VIA THE SAME ROUTE IN REVERSE

SUBJECT TO THE CONDITION THAT PASSENGERS BE LOADED AND OFF-LOADED ALONG THE ROUTE ADDING TSHEHLWANENG ON THE RETURN JOURNEY.

7.1.1.5. Jane Furse (Makhuduthamaga Rural) (Origin), Apel (Fetakgomo Rural) (Destination) -BRCLP20543(52095E5208YE10191481)ROUTE 3

FROM JANE FURSE TAXI RANK DISTRICT SEKHUKHUNE TO APEL TAXI RANK (GA-NKOANA) DISTRICT SEKHUKHUNE VIA THE FOLLOWING AREAS OR VILLAGES:MORETSELE, TSHEHLWANENG, SCHOONOORD, MALEGALE,GA-

ORIA, SEROKA, MATSHILABELA, MOHLALETSE, NCHABELENG AND TO APEL TAXI RANK(GA-NKWANA).

RETURN JOURNEY VIA THE SAME ROUTE IN REVERSE.

SUBJECT TO THE CONDITION THAT PASSENGERS BE LOADED AND OFF-LOADED ALONG THE ENTIRE ROUTE ON THE FORWARD AND RETURN JOURNEY.

7.1.1.6. Jane Furse (Makhuduthamaga Rural) (Origin), Apel (Fetakgomo Rural) (Destination) -BRCLP8111(52095E5208YE10055011)ROUTE 3

FROM JANE FURSE TAXI RANK DISTRICT SEKHUKHUNE TO APEL TAXI RANK DISTRICT SEKHUKHUNE VIA THE FOLLOWING AREAS OR VILLAGES: TSHEHLWANENG, SCHOONOORD, MALEGALE, MOLAHLALETSE, NCHABELENG AND TO APEL TAXI RANK.

THE RETURN JOURNEY VIA THE SAME ROUTE IN REVERSE.

LOADING AND OFFLOADING ALONG THE ENTIRE ROUTE ON THE FORWARD AND RETURN JOURNEY.

7.2.) Current List of Routes

7.2.1.) Minibus taxi-type service

7.2.1.1. Jane Furse (Makhuduthamaga Rural) (Origin), Apel (Fetakgomo Rural) (Destination) -BRCLP8111(52095E5208YE10055011)ROUTE 3

FROM JANE FURSE TAXI RANK DISTRICT SEKHUKHUNE TO APEL TAXI RANK DISTRICT SEKHUKHUNE VIA THE FOLLOWING AREAS OR VILLAGES: TSHEHLWANENG, SCHOONOORD, MALEGALE, MOLAHLALETSE, NCHABELENG AND TO APEL TAXI RANK.

THE RETURN JOURNEY VIA THE SAME ROUTE IN REVERSE.

LOADING AND OFFLOADING ALONG THE ENTIRE ROUTE ON THE FORWARD AND RETURN JOURNEY.

7.2.1.2. Jane Furse (Makhuduthamaga Rural) (Origin), Lydenburg (Lydenburg) (Destination) -BRCLP0800(52095E8200XJ10048748)ROUTE 1.

FROM JANE FURSE TAXI RANK DISTRICT SEKHUKHUNE TO LYDENBURG TOWN, MPUMALAGA PROVINCE, VIA MORETSELE, MOKGANE, MAPHOPHA, RANTHO, MASHA, MALEKANE, ROOIBRIDGE ROAD NO R555, STEELPOORT, BURGERSFORT TAXI RANK, PHEPHENG T JUNCTION, KAALFONTEIN, SHAGA, BOSCHFONTEIN, ROOIKRANS, LYDENBURG TAXI RANK RETURN JOURNEY VIA THE SAME ROUTE IN REVERSE.

SUBJECT TO THE CONDITION THAT PASSENGERS MAY BE LOADED AND OFF LOADED ALONG THE ENTIRE ROUTES.

7.2.1.3. Jane Furse (Makhuduthamaga Rural) (Origin), Mphanama (Makhuduthamaga Rural) (Destination) -BRCLP08001(52095E520ALT00048749)ROUTE 2

FROM JANE FURSE TAXI RANK DISTRICT SEKHUKHUNE TO MPHANAMA CROSS DISTRICT SEKHUKHUNE VIA MARULANENG, SEGOLO, RADINGWANA, AND MPHANAMA TAXI RANK, RETURN JOURNEY VIA THE SAME ROUTE IN REVERSE

SUBJECT TO THE CONDITION THAT PASSENGERS MAY BE LOADED AND OFF LOADED ALONG THE ENTIRE ROUTES

1) AOLPLOLB97567 2) MASHEGO ALBERT SEGANE	 P.O BOX 605, SEKHUKHUNE, SEKHUKHUNE, 1124
5606215576082	Sekhukhune Taxi Association
4) LLPLOLB18887 Amendment of Route6)	5) 1 x 11 (Seating) Gazette Number: GC34 (17 Apr 2013)

- 7.1.) Proposed List of Routes
- 7.1.1.) Minibus taxi-type service
- 7.1.1.1. Jane Furse (Makhuduthamaga Rural) (Origin), Mphanama (Makhuduthamaga Rural) (Destination) -BRCLP08001(52095E520ALT00048749)ROUTE 2

FROM JANE FURSE TAXI RANK DISTRICT SEKHUKHUNE TO MPHANAMA CROSS DISTRICT SEKHUKHUNE VIA MARULANENG, SEGOLO, RADINGWANA, AND MPHANAMA TAXI RANK, RETURN JOURNEY VIA THE SAME ROUTE IN REVERSE

SUBJECT TO THE CONDITION THAT PASSENGERS MAY BE LOADED AND OFF LOADED ALONG THE ENTIRE ROUTES

7.1.1.2. Jane Furse (Makhuduthamaga Rural) (Origin), Lydenburg (Lydenburg) (Destination) -BRCLP0800(52095E8200XJ10048748)ROUTE 1.

FROM JANE FURSE TAXI RANK DISTRICT SEKHUKHUNE TO LYDENBURG TOWN, MPUMALAGA PROVINCE, VIA MORETSELE, MOKGANE, MAPHOPHA, RANTHO, MASHA, MALEKANE, ROOIBRIDGE ROAD NO R555, STEELPOORT, BURGERSFORT TAXI RANK, PHEPHENG T JUNCTION, KAALFONTEIN, SHAGA, BOSCHFONTEIN, ROOIKRANS, LYDENBURG TAXI RANK RETURN JOURNEY VIA THE SAME ROUTE IN REVERSE.

SUBJECT TO THE CONDITION THAT PASSENGERS MAY BE LOADED AND OFF LOADED ALONG THE ENTIRE ROUTES.

7.1.1.3. Jane Furse (Makhuduthamaga Rural) (Origin), Lydenburg (Lydenburg) (Destination) -BRCLP199990(52095E8200XJ10189820)ROUTE 4

FORWARD JOURNEY

FROM JANE FURSE TAXI RANK TO LYDENBURG TAXI RANK USING MORETSELE, MOKGANE, MAPHOPHA, RANTHO, MASHA, MALEKANE TURN LEFT AT ROOIBRIDGE ROAD ON R555 AND TURN RIGHT AT PHEPHENG T-JUNCTION TO KAALKFONTEIN, SHAGA, BOSCHFONTEIN, ROOIKRANS AND PROCEED TO LYDENBURG TAXI RANK.

RETURN JOURNEY VIA THE SAME ROUTE IN REVERSE

SUBJECT TO THE CONDITION THAT PASSENGERS BE LOADED AND OFF-LOADED ALONG THE ROUTE ADDING TSHEHLWANENG ON THE RETURN JOURNEY.

7.1.1.4. Jane Furse (Makhuduthamaga Rural) (Origin), Burgersfort (Greater Tubatse Rural) (Destination) -BRCLP100009(52095E52093C10189818)ROUTE 1 FORWARD JOURNEY

FROM JANE FURSE TAXI RANK TO BURGESFORT TAXI RANK USING MORETSELE, MAKGANE, MAPHOPHA, RANTHO, MASHA, MALEKANE TURN LEFT AT ROOIBRIDGE ROAD NO.R555 TO LAVINO, STEELPOORT PROCEED TO BURGERSFORT TAXI RANK.

RETURN JOURNEY VIA THE SAME ROUTE IN REVERSE

SUBJECT TO THE CONDITION THAT PASSENGERS BE LOADED AND OFF-LOADED ALONG THE WAY ADDING VENZA AND PHEPENG(ON THE RETURN JOURNEY)

7.1.1.5. Jane Furse (Makhuduthamaga Rural) (Origin), Apel (Fetakgomo Rural) (Destination) -BRCLP20543(52095E5208YE10191481)ROUTE 3

FROM JANE FURSE TAXI RANK DISTRICT SEKHUKHUNE TO APEL TAXI RANK (GA-NKOANA) DISTRICT SEKHUKHUNE VIA THE FOLLOWING AREAS OR VILLAGES:MORETSELE, TSHEHLWANENG, SCHOONOORD, MALEGALE,GA-

ORIA, SEROKA, MATSHILABELA, MOHLALETSE, NCHABELENG AND TO APEL TAXI RANK(GA-NKWANA).

RETURN JOURNEY VIA THE SAME ROUTE IN REVERSE.

SUBJECT TO THE CONDITION THAT PASSENGERS BE LOADED AND OFF-LOADED ALONG THE ENTIRE ROUTE ON THE FORWARD AND RETURN JOURNEY.

7.1.1.6. Jane Furse (Makhuduthamaga Rural) (Origin), Apel (Fetakgomo Rural) (Destination) -BRCLP8111(52095E5208YE10055011)ROUTE 3

FROM JANE FURSE TAXI RANK DISTRICT SEKHUKHUNE TO APEL TAXI RANK DISTRICT SEKHUKHUNE VIA THE FOLLOWING AREAS OR VILLAGES: TSHEHLWANENG, SCHOONOORD, MALEGALE, MOLAHLALETSE, NCHABELENG AND TO APEL TAXI RANK.

THE RETURN JOURNEY VIA THE SAME ROUTE IN REVERSE.

LOADING AND OFFLOADING ALONG THE ENTIRE ROUTE ON THE FORWARD AND RETURN JOURNEY.

- 7.2.) Current List of Routes
- 7.2.1.) Minibus taxi-type service
- 7.2.1.1. Jane Furse (Makhuduthamaga Rural) (Origin), Apel (Fetakgomo Rural) (Destination) -BRCLP8111(52095E5208YE10055011)ROUTE 3

FROM JANE FURSE TAXI RANK DISTRICT SEKHUKHUNE TO APEL TAXI RANK DISTRICT SEKHUKHUNE VIA THE FOLLOWING AREAS OR VILLAGES: TSHEHLWANENG, SCHOONOORD, MALEGALE, MOLAHLALETSE, NCHABELENG AND TO APEL TAXI RANK.

THE RETURN JOURNEY VIA THE SAME ROUTE IN REVERSE.

LOADING AND OFFLOADING ALONG THE ENTIRE ROUTE ON THE FORWARD AND RETURN JOURNEY.

7.2.1.2. Jane Furse (Makhuduthamaga Rural) (Origin), Lydenburg (Lydenburg) (Destination) -BRCLP0800(52095E8200XJ10048748)ROUTE 1.

FROM JANE FURSE TAXI RANK DISTRICT SEKHUKHUNE TO LYDENBURG TOWN, MPUMALAGA PROVINCE, VIA MORETSELE, MOKGANE, MAPHOPHA, RANTHO, MASHA, MALEKANE, ROOIBRIDGE ROAD NO R555, STEELPOORT, BURGERSFORT TAXI RANK, PHEPHENG T JUNCTION, KAALFONTEIN, SHAGA, BOSCHFONTEIN, ROOIKRANS, LYDENBURG TAXI RANK RETURN JOURNEY VIA THE SAME ROUTE IN REVERSE.

SUBJECT TO THE CONDITION THAT PASSENGERS MAY BE LOADED AND OFF LOADED ALONG THE ENTIRE ROUTES.

7.2.1.3. Jane Furse (Makhuduthamaga Rural) (Origin), Mphanama (Makhuduthamaga Rural) (Destination) -BRCLP08001(52095E520ALT00048749)ROUTE 2

FROM JANE FURSE TAXI RANK DISTRICT SEKHUKHUNE TO MPHANAMA CROSS DISTRICT SEKHUKHUNE VIA MARULANENG, SEGOLO, RADINGWANA, AND MPHANAMA TAXI RANK, RETURN JOURNEY VIA THE SAME ROUTE IN REVERSE

SUBJECT TO THE CONDITION THAT PASSENGERS MAY BE LOADED AND OFF LOADED ALONG THE ENTIRE

ROUTES

1) AOLPLOLB97568	2)	MASHEGO ALBERT SEGANE
		5606215576082

4) LLPLOLB10323 Amendment of Route

6)

7.1.) Proposed List of Routes

- 7.1.1.) Minibus taxi-type service
- 7.1.1.1. Jane Furse (Makhuduthamaga Rural) (Origin), Mphanama (Makhuduthamaga Rural) (Destination) -BRCLP08001(52095E520ALT00048749)ROUTE 2

FROM JANE FURSE TAXI RANK DISTRICT SEKHUKHUNE TO MPHANAMA CROSS DISTRICT SEKHUKHUNE VIA MARULANENG, SEGOLO, RADINGWANA, AND MPHANAMA TAXI RANK, RETURN JOURNEY VIA THE SAME ROUTE IN REVERSE

3) P.O BOX 605, SEKHUKHUNE, SEKHUKHUNE, 1124

GC34 (17 Apr 2013)

Sekhukhune Taxi Association

5) 1 x 14 (Seating)

Gazette Number:

SUBJECT TO THE CONDITION THAT PASSENGERS MAY BE LOADED AND OFF LOADED ALONG THE ENTIRE ROUTES

7.1.1.2. Jane Furse (Makhuduthamaga Rural) (Origin), Lydenburg (Lydenburg) (Destination) -BRCLP0800(52095E8200XJ10048748)ROUTE 1.

FROM JANE FURSE TAXI RANK DISTRICT SEKHUKHUNE TO LYDENBURG TOWN, MPUMALAGA PROVINCE, VIA MORETSELE,MOKGANE, MAPHOPHA, RANTHO, MASHA, MALEKANE, ROOIBRIDGE ROAD NO R555, STEELPOORT, BURGERSFORT TAXI RANK, PHEPHENG T JUNCTION, KAALFONTEIN, SHAGA, BOSCHFONTEIN, ROOIKRANS, LYDENBURG TAXI RANK RETURN JOURNEY VIA THE SAME ROUTE IN REVERSE.

SUBJECT TO THE CONDITION THAT PASSENGERS MAY BE LOADED AND OFF LOADED ALONG THE ENTIRE ROUTES.

7.1.1.3. Jane Furse (Makhuduthamaga Rural) (Origin), Burgersfort (Greater Tubatse Rural) (Destination) -BRCLP100009(52095E52093C10189818)ROUTE 1

FORWARD JOURNEY

FROM JANE FURSE TAXI RANK TO BURGESFORT TAXI RANK USING MORETSELE, MAKGANE, MAPHOPHA, RANTHO, MASHA, MALEKANE TURN LEFT AT ROOIBRIDGE ROAD NO.R555 TO LAVINO, STEELPOORT PROCEED TO BURGERSFORT TAXI RANK.

RETURN JOURNEY VIA THE SAME ROUTE IN REVERSE

SUBJECT TO THE CONDITION THAT PASSENGERS BE LOADED AND OFF-LOADED ALONG THE WAY ADDING VENZA AND PHEPENG(ON THE RETURN JOURNEY)

7.1.1.4. Jane Furse (Makhuduthamaga Rural) (Origin), Lydenburg (Lydenburg) (Destination) -BRCLP199990(52095E8200XJ10189820)ROUTE 4

FORWARD JOURNEY

FROM JANE FURSE TAXI RANK TO LYDENBURG TAXI RANK USING MORETSELE, MOKGANE, MAPHOPHA, RANTHO, MASHA, MALEKANE TURN LEFT AT ROOIBRIDGE ROAD ON R555 AND TURN RIGHT AT PHEPHENG T-JUNCTION TO KAALKFONTEIN, SHAGA, BOSCHFONTEIN, ROOIKRANS AND PROCEED TO LYDENBURG TAXI RANK.

RETURN JOURNEY VIA THE SAME ROUTE IN REVERSE

SUBJECT TO THE CONDITION THAT PASSENGERS BE LOADED AND OFF-LOADED ALONG THE ROUTE ADDING TSHEHLWANENG ON THE RETURN JOURNEY.

7.1.1.5. Jane Furse (Makhuduthamaga Rural) (Origin), Apel (Fetakgomo Rural) (Destination) -BRCLP8111(52095E5208YE10055011)ROUTE 3

FROM JANE FURSE TAXI RANK DISTRICT SEKHUKHUNE TO APEL TAXI RANK DISTRICT SEKHUKHUNE VIA THE FOLLOWING AREAS OR VILLAGES: TSHEHLWANENG, SCHOONOORD, MALEGALE, MOLAHLALETSE, NCHABELENG AND TO APEL TAXI RANK.

THE RETURN JOURNEY VIA THE SAME ROUTE IN REVERSE.

LOADING AND OFFLOADING ALONG THE ENTIRE ROUTE ON THE FORWARD AND RETURN JOURNEY.

7.1.1.6. Jane Furse (Makhuduthamaga Rural) (Origin), Apel (Fetakgomo Rural) (Destination) -BRCLP20543(52095E5208YE10191481)ROUTE 3

FROM JANE FURSE TAXI RANK DISTRICT SEKHUKHUNE TO APEL TAXI RANK (GA-NKOANA) DISTRICT SEKHUKHUNE VIA THE FOLLOWING AREAS OR VILLAGES:MORETSELE, TSHEHLWANENG, SCHOONOORD, MALEGALE,GA-

ORIA, SEROKA, MATSHILABELA, MOHLALETSE, NCHABELENG AND TO APEL TAXI RANK(GA-NKWANA).

RETURN JOURNEY VIA THE SAME ROUTE IN REVERSE.

SUBJECT TO THE CONDITION THAT PASSENGERS BE LOADED AND OFF-LOADED ALONG THE ENTIRE ROUTE ON THE FORWARD AND RETURN JOURNEY.

- 7.2.) Current List of Routes
- 7.2.1.) Minibus taxi-type service
- 7.2.1.1. Jane Furse (Makhuduthamaga Rural) (Origin), Apel (Fetakgomo Rural) (Destination) -BRCLP8111(52095E5208YE10055011)ROUTE 3

FROM JANE FURSE TAXI RANK DISTRICT SEKHUKHUNE TO APEL TAXI RANK DISTRICT SEKHUKHUNE VIA THE FOLLOWING AREAS OR VILLAGES: TSHEHLWANENG, SCHOONOORD, MALEGALE, MOLAHLALETSE, NCHABELENG AND TO APEL TAXI RANK.

THE RETURN JOURNEY VIA THE SAME ROUTE IN REVERSE.

LOADING AND OFFLOADING ALONG THE ENTIRE ROUTE ON THE FORWARD AND RETURN JOURNEY.

7.2.1.2. Jane Furse (Makhuduthamaga Rural) (Origin), Lydenburg (Lydenburg) (Destination) -BRCLP0800(52095E8200XJ10048748)ROUTE 1.

FROM JANE FURSE TAXI RANK DISTRICT SEKHUKHUNE TO LYDENBURG TOWN, MPUMALAGA PROVINCE, VIA MORETSELE,MOKGANE, MAPHOPHA, RANTHO, MASHA, MALEKANE, ROOIBRIDGE ROAD NO R555, STEELPOORT, BURGERSFORT TAXI RANK, PHEPHENG T JUNCTION, KAALFONTEIN, SHAGA, BOSCHFONTEIN, ROOIKRANS, LYDENBURG TAXI RANK RETURN JOURNEY VIA THE SAME ROUTE IN REVERSE.

SUBJECT TO THE CONDITION THAT PASSENGERS MAY BE LOADED AND OFF LOADED ALONG THE ENTIRE ROUTES.

7.2.1.3. Jane Furse (Makhuduthamaga Rural) (Origin), Mphanama (Makhuduthamaga Rural) (Destination) -BRCLP08001(52095E520ALT00048749)ROUTE 2

FROM JANE FURSE TAXI RANK DISTRICT SEKHUKHUNE TO MPHANAMA CROSS DISTRICT SEKHUKHUNE VIA MARULANENG, SEGOLO, RADINGWANA, AND MPHANAMA TAXI RANK, RETURN JOURNEY VIA THE SAME ROUTE IN REVERSE

SUBJECT TO THE CONDITION THAT PASSENGERS MAY BE LOADED AND OFF LOADED ALONG THE ENTIRE ROUTES

1) AOLPLOLB9757	2 2) SOULU JO 480425523	SEPH SEPOLWANE 5088	3) P O BOX 1273,	LEPHALALE, WATERBERG, 0555
4) not available	New OL		5) 1 x 65 (Seating)	•
6)			Gazette Number:	GC34 (17 Apr 2013)
7.1.) Proposed List	of Routes			
7.1.1.) Bus-type-se	rvice			
			on) - SEPOL07(5201K	K5201KK00195577)THE CONVEYANCE OF
		CT WATERBERG IN LIMF BBOTSPOORT.SHONGO		
FORWARE	JOURNEY	RETURN JOUR	NEY	
WITPOOR	T :0530	ELLISRAS :12H00		

55

	MALETSOAI :05H45 DITLOUNG :06H00 ABBOTSPOORT: 06H15 SHONGOANE : 06H25 ELLISRAS :06H35 WITPOORT :14H00 MALETSOAI :14H15 DITLOUNG :14H30 ABBOTSPOORT :14H55 SHONGOANE :14H55 ELLISRAS : 15H05	SHONGOANE :12H10 ABBOTSPOORT :12H20 DITLOUNG :12H35 MALETSOAI : 12H50 WITPOORT : 13H05 ELLISRAS :17H30 SHONGOANE :17H40 ABBOTSPOORT :17H50 DITLOUNG : 18H05 MALETSOAI : 18H20 WITPOORT : 18H35			
1) AOL	PLOLB97597 2) MARUPINO 500102559		3) P.O Box 466, Ja Sekhukhune Tax	ne Furse, Sekhukhune, 108 ki Association	85
4) LLPI 6)	LOLB8936 Amendment o	fRoute	5) 1 x 15 (Seating) Gazette Number:	GC34 (17 Apr 2013)	
	roposed List of Routes			()	
· ·	Minibus taxi-type service				
7.1.1 .1.	Jane Furse (Makhudutham BRCLP199990(52095E820		rg (Lydenburg) (Dest	inat io n) -	
	FORWARD JOURNEY				
	RANTHO, MASHA, MALEK	RANK TO LYDENBURG TA (ANE TURN LEFT AT ROOI DNTEIN, SHAGA, BOSCHF(BRIDGE ROAD ON F	R555 AND TURN RIGHT A	T PHEPHENG
	RETURN JOURNEY VIA T	HE SAME ROUTE IN REVE	RSE		
	SUBJECT TO THE CONDI TSHEHLWANENG ON THE	TION THAT PASSENGERS E RETURN JOURNEY.	BE LOADED AND O	FF-LOADED ALONG THE	ROUTE ADDING
7.1.1.2.	I.2. Jane Furse (Makhuduthamaga Rural) (Origin), Burgersfort (Grea BRCLP100009(52095E52093C10189818)ROUTE 1			Rural) (Destination) -	
	FORWARD JOURNEY				
	FROM JANE FURSE TAXI RANK TO BURGESFORT TAXI RANK USING MORETSELE, MAKGANE, MAPHOPHA, RANTHO, MASHA, MALEKANE TURN LEFT AT ROOIBRIDGE ROAD NO.R555 TO LAVINO, STEELPOORT PROCEED TO BURGERSFORT TAXI RANK.				
	RETURN JOURNEY VIA T	HE SAME ROUTE IN REVE	RSĘ		
		TION THAT PASSENGERS N THE RETURN JOURNEY		FF-LOADED ALONG THE	WAY ADDING
7.1.1.3.	Jane Furse (Makhudutham BRCLP08001(52095E520A		na (Makhuduthamag	a Rural) (Destination) -	
	FROM JANE FURSE TAXI MARULANENG, SEGOLO, ROUTE IN REVERSE	RANK DISTRICT SEKHUKH RADINGWANA, AND MPH/	IUNE TO MPHANAN ANAMA TAXI RANK,	IA CROSS DISTRICT SEK RETURN JOURNEY VIA T	HUKHUNE VIA ⁻ HE SAME
	SUBJECT TO THE CONDI ROUTES	TION THAT PASSENGERS	MAY BE LOADED A	ND OFF LOADED ALONG	THE ENTIRE
7.1.1.4.	Jane Furse (Makhuduthama BRCLP0800(52095E8200X		rg (Lydenburg) (Dest	ination) -	
	MORETSELE, MOKGANE, STEELPOORT, BURGERS	RANK DISTRICT SEKHUKH MAPHOPHA, RANTHO, MA FORT TAXI RANK, PHEPHI IG TAXI RANK RETURN JC	ASHA, MALEKANE, I ENG T JUNCTION, K	ROOIBRIDGE ROAD NO F AALFONTEIN, SHAGA, BO	R555, DSCHFONTE I N,
					56

SUBJECT TO THE CONDITION THAT PASSENGERS MAY BE LOADED AND OFF LOADED ALONG THE ENTIRE ROUTES.

7.1.1.5. Jane Furse (Makhuduthamaga Rural) (Origin), Apel (Fetakgomo Rural) (Destination) -BRCLP20543(52095E5208YE10191481)ROUTE 3

FROM JANE FURSE TAXI RANK DISTRICT SEKHUKHUNE TO APEL TAXI RANK (GA-NKOANA) DISTRICT SEKHUKHUNE VIA THE FOLLOWING AREAS OR VILLAGES:MORETSELE, TSHEHLWANENG, SCHOONOORD, MALEGALE, GA-

ORIA, SEROKA, MATSHILABELA, MOHLALETSE, NCHABELENG AND TO APEL TAXI RANK(GA-NKWANA).

RETURN JOURNEY VIA THE SAME ROUTE IN REVERSE.

SUBJECT TO THE CONDITION THAT PASSENGERS BE LOADED AND OFF-LOADED ALONG THE ENTIRE ROUTE ON THE FORWARD AND RETURN JOURNEY.

7.1.1.6. Jane Furse (Makhuduthamaga Rural) (Origin), Apel (Fetakgomo Rural) (Destination) -BRCLP8111(52095E5208YE10055011)ROUTE 3

FROM JANE FURSE TAXI RANK DISTRICT SEKHUKHUNE TO APEL TAXI RANK DISTRICT SEKHUKHUNE VIA THE FOLLOWING AREAS OR VILLAGES: TSHEHLWANENG, SCHOONOORD, MALEGALE, MOLAHLALETSE, NCHABELENG AND TO APEL TAXI RANK.

THE RETURN JOURNEY VIA THE SAME ROUTE IN REVERSE.

LOADING AND OFFLOADING ALONG THE ENTIRE ROUTE ON THE FORWARD AND RETURN JOURNEY.

- 7.2.) Current List of Routes
- 7.2.1.) Minibus taxi-type service
- 7.2.1.1. Jane Furse (Makhuduthamaga Rural) (Origin), Apel (Fetakgomo Rural) (Destination) -BRCLP8111(52095E5208YE10055011)ROUTE 3

FROM JANE FURSE TAXI RANK DISTRICT SEKHUKHUNE TO APEL TAXI RANK DISTRICT SEKHUKHUNE VIA THE FOLLOWING AREAS OR VILLAGES: TSHEHLWANENG, SCHOONOORD, MALEGALE, MOLAHLALETSE, NCHABELENG AND TO APEL TAXI RANK.

THE RETURN JOURNEY VIA THE SAME ROUTE IN REVERSE.

LOADING AND OFFLOADING ALONG THE ENTIRE ROUTE ON THE FORWARD AND RETURN JOURNEY.

7.2.1.2. Jane Furse (Makhuduthamaga Rural) (Origin), Lydenburg (Lydenburg) (Destination) -BRCLP0800(52095E8200XJ10048748)ROUTE 1.

FROM JANE FURSE TAXI RANK DISTRICT SEKHUKHUNE TO LYDENBURG TOWN, MPUMALAGA PROVINCE, VIA MORETSELE, MOKGANE, MAPHOPHA, RANTHO, MASHA, MALEKANE, ROOIBRIDGE ROAD NO R555, STEELPOORT, BURGERSFORT TAXI RANK, PHEPHENG T JUNCTION, KAALFONTEIN, SHAGA, BOSCHFONTEIN, ROOIKRANS, LYDENBURG TAXI RANK RETURN JOURNEY VIA THE SAME ROUTE IN REVERSE.

SUBJECT TO THE CONDITION THAT PASSENGERS MAY BE LOADED AND OFF LOADED ALONG THE ENTIRE ROUTES.

7.2.1.3. Jane Furse (Makhuduthamaga Rural) (Origin), Mphanama (Makhuduthamaga Rural) (Destination) -BRCLP08001(52095E520ALT00048749)ROUTE 2

FROM JANE FURSE TAXI RANK DISTRICT SEKHUKHUNE TO MPHANAMA CROSS DISTRICT SEKHUKHUNE VIA MARULANENG, SEGOLO, RADINGWANA, AND MPHANAMA TAXI RANK, RETURN JOURNEY VIA THE SAME ROUTE IN REVERSE

SUBJECT TO THE CONDITION THAT PASSENGERS MAY BE LOADED AND OFF LOADED ALONG THE ENTIRE ROUTES

1) AOLPLOLB97603 2) NAKAPHALA BRANDAN MAILA	3) P O BOX 776, JANE FURSE HOSPITAL, JANE
8004295349082	FURSE, 1085 Sekhukhune Taxi Association
LLPLOLB11807 Amendment of Route	5) 1 x 13 (Seating)
6)	Gazette Number: GC34 (17 Apr 2013)

- 7.1.) Proposed List of Routes
- 7.1.1.) Minibus taxi-type service
- 7.1.1.1. Jane Furse (Makhuduthamaga Rural) (Origin), Mphanama (Makhuduthamaga Rural) (Destination) -BRCLP08001(52095E520ALT00048749)ROUTE 2

FROM JANE FURSE TAXI RANK DISTRICT SEKHUKHUNE TO MPHANAMA CROSS DISTRICT SEKHUKHUNE VIA MARULANENG, SEGOLO, RADINGWANA, AND MPHANAMA TAXI RANK, RETURN JOURNEY VIA THE SAME ROUTE IN REVERSE

SUBJECT TO THE CONDITION THAT PASSENGERS MAY BE LOADED AND OFF LOADED ALONG THE ENTIRE ROUTES

7.1.1.2. Jane Furse (Makhuduthamaga Rural) (Origin), Lydenburg (Lydenburg) (Destination) -BRCLP0800(52095E8200XJ10048748)ROUTE 1.

FROM JANE FURSE TAXI RANK DISTRICT SEKHUKHUNE TO LYDENBURG TOWN, MPUMALAGA PROVINCE, VIA MORETSELE,MOKGANE, MAPHOPHA, RANTHO, MASHA, MALEKANE, ROOIBRIDGE ROAD NO R555, STEELPOORT, BURGERSFORT TAXI RANK, PHEPHENG T JUNCTION, KAALFONTEIN, SHAGA, BOSCHFONTEIN, ROOIKRANS, LYDENBURG TAXI RANK RETURN JOURNEY VIA THE SAME ROUTE IN REVERSE.

SUBJECT TO THE CONDITION THAT PASSENGERS MAY BE LOADED AND OFF LOADED ALONG THE ENTIRE ROUTES.

7.1.1.3. Jane Furse (Makhuduthamaga Rural) (Origin), Burgersfort (Greater Tubatse Rural) (Destination) -BRCLP100009(52095E52093C10189818)ROUTE 1

FORWARD JOURNEY

FROM JANE FURSE TAXI RANK TO BURGESFORT TAXI RANK USING MORETSELE, MAKGANE, MAPHOPHA, RANTHO, MASHA, MALEKANE TURN LEFT AT ROOIBRIDGE ROAD NO.R555 TO LAVINO, STEELPOORT PROCEED TO BURGERSFORT TAXI RANK.

RETURN JOURNEY VIA THE SAME ROUTE IN REVERSE

SUBJECT TO THE CONDITION THAT PASSENGERS BE LOADED AND OFF-LOADED ALONG THE WAY ADDING VENZA AND PHEPENG(ON THE RETURN JOURNEY)

7.1.1.4. Jane Furse (Makhuduthamaga Rural) (Origin), Lydenburg (Lydenburg) (Destination) -BRCLP199990(52095E8200XJ10189820)ROUTE 4

FORWARD JOURNEY

FROM JANE FURSE TAXI RANK TO LYDENBURG TAXI RANK USING MORETSELE, MOKGANE, MAPHOPHA, RANTHO, MASHA, MALEKANE TURN LEFT AT ROOIBRIDGE ROAD ON R555 AND TURN RIGHT AT PHEPHENG T-JUNCTION TO KAALKFONTEIN, SHAGA, BOSCHFONTEIN, ROOIKRANS AND PROCEED TO LYDENBURG TAXI RANK.

RETURN JOURNEY VIA THE SAME ROUTE IN REVERSE

SUBJECT TO THE CONDITION THAT PASSENGERS BE LOADED AND OFF-LOADED ALONG THE ROUTE ADDING TSHEHLWANENG ON THE RETURN JOURNEY.

7.1.1.5. Jane Furse (Makhuduthamaga Rural) (Origin), Apel (Fetakgomo Rural) (Destination) -BRCLP20543(52095E5208YE10191481)ROUTE 3

FROM JANE FURSE TAXI RANK DISTRICT SEKHUKHUNE TO APEL TAXI RANK (GA-NKOANA) DISTRICT SEKHUKHUNE VIA THE FOLLOWING AREAS OR VILLAGES:MORETSELE, TSHEHLWANENG, SCHOONOORD, MALEGALE,GA-

ORIA, SEROKA, MATSHILABELA, MOHLALETSE, NCHABELENG AND TO APEL TAXI RANK(GA-NKWANA).

RETURN JOURNEY VIA THE SAME ROUTE IN REVERSE.

SUBJECT TO THE CONDITION THAT PASSENGERS BE LOADED AND OFF-LOADED ALONG THE ENTIRE ROUTE ON THE FORWARD AND RETURN JOURNEY.

7.1.1.6. Jane Furse (Makhuduthamaga Rural) (Origin), Apel (Fetakgomo Rural) (Destination) -BRCLP8111(52095E5208YE10055011)ROUTE 3

FROM JANE FURSE TAXI RANK DISTRICT SEKHUKHUNE TO APEL TAXI RANK DISTRICT SEKHUKHUNE VIA THE 58

FOLLOWING AREAS OR VILLAGES: TSHEHLWANENG, SCHOONOORD, MALEGALE, MOLAHLALETSE, NCHABELENG AND TO APEL TAXI RANK.

THE RETURN JOURNEY VIA THE SAME ROUTE IN REVERSE.

LOADING AND OFFLOADING ALONG THE ENTIRE ROUTE ON THE FORWARD AND RETURN JOURNEY.

7.2.) Current List of Routes

- 7.2.1.) Minibus taxi-type service
- 7.2.1.1. Jane Furse (Makhuduthamaga Rural) (Origin), Apel (Fetakgomo Rural) (Destination) -BRCLP8111(52095E5208YE10055011)ROUTE 3

FROM JANE FURSE TAXI RANK DISTRICT SEKHUKHUNE TO APEL TAXI RANK DISTRICT SEKHUKHUNE VIA THE FOLLOWING AREAS OR VILLAGES: TSHEHLWANENG, SCHOONOORD, MALEGALE, MOLAHLALETSE, NCHABELENG AND TO APEL TAXI RANK.

THE RETURN JOURNEY VIA THE SAME ROUTE IN REVERSE.

LOADING AND OFFLOADING ALONG THE ENTIRE ROUTE ON THE FORWARD AND RETURN JOURNEY.

7.2.1.2. Jane Furse (Makhuduthamaga Rural) (Origin), Lydenburg (Lydenburg) (Destination) -BRCLP0800(52095E8200XJ10048748)ROUTE 1.

FROM JANE FURSE TAXI RANK DISTRICT SEKHUKHUNE TO LYDENBURG TOWN, MPUMALAGA PROVINCE, VIA MORETSELE, MOKGANE, MAPHOPHA, RANTHO, MASHA, MALEKANE, ROOIBRIDGE ROAD NO R555, STEELPOORT, BURGERSFORT TAXI RANK, PHEPHENG T JUNCTION, KAALFONTEIN, SHAGA, BOSCHFONTEIN, ROOIKRANS, LYDENBURG TAXI RANK RETURN JOURNEY VIA THE SAME ROUTE IN REVERSE.

SUBJECT TO THE CONDITION THAT PASSENGERS MAY BE LOADED AND OFF LOADED ALONG THE ENTIRE ROUTES.

7.2.1.3. Jane Furse (Makhuduthamaga Rural) (Origin), Mphanama (Makhuduthamaga Rural) (Destination) -BRCLP08001(52095E520ALT00048749)ROUTE 2

FROM JANE FURSE TAXI RANK DISTRICT SEKHUKHUNE TO MPHANAMA CROSS DISTRICT SEKHUKHUNE VIA MARULANENG, SEGOLO, RADINGWANA, AND MPHANAMA TAXI RANK, RETURN JOURNEY VIA THE SAME ROUTE IN REVERSE

SUBJECT TO THE CONDITION THAT PASSENGERS MAY BE LOADED AND OFF LOADED ALONG THE ENTIRE ROUTES

1) AOLPLOLB97606 2	2) NAPO STEVE	FENYANE 5603175363080)	PO BOX 159,	JANE FURSE, SEKHUKHUNE, 1085
			Sekhukhune 1	Taxi Association

4) LLPLOLB31141 Amendment of Route

5) 1 x 13 (Seating) Gazette Number: GC34 (17 Apr 2013)

7.1.) Proposed List of Routes

6)

- 7.1.1.) Minibus taxi-type service
- 7.1.1.1. Jane Furse (Makhuduthamaga Rural) (Origin), Mphanama (Makhuduthamaga Rural) (Destination) -BRCLP08001(52095E520ALT00048749)ROUTE 2

FROM JANE FURSE TAXI RANK DISTRICT SEKHUKHUNE TO MPHANAMA CROSS DISTRICT SEKHUKHUNE VIA MARULANENG, SEGOLO, RADINGWANA, AND MPHANAMA TAXI RANK, RETURN JOURNEY VIA THE SAME ROUTE IN REVERSE

SUBJECT TO THE CONDITION THAT PASSENGERS MAY BE LOADED AND OFF LOADED ALONG THE ENTIRE ROUTES

7.1.1.2. Jane Furse (Makhuduthamaga Rural) (Origin), Lydenburg (Lydenburg) (Destination) -BRCLP0800(52095E8200XJ10048748)ROUTE 1.

FROM JANE FURSE TAXI RANK DISTRICT SEKHUKHUNE TO LYDENBURG TOWN, MPUMALAGA PROVINCE, VIA MORETSELE,MOKGANE, MAPHOPHA, RANTHO, MASHA, MALEKANE, ROOIBRIDGE ROAD NO R555, STEELPOORT, BURGERSFORT TAXI RANK, PHEPHENG T JUNCTION, KAALFONTEIN, SHAGA, BOSCHFONTEIN, ROOIKRANS, LYDENBURG TAXI RANK RETURN JOURNEY VIA THE SAME ROUTE IN REVERSE. SUBJECT TO THE CONDITION THAT PASSENGERS MAY BE LOADED AND OFF LOADED ALONG THE ENTIRE ROUTES.

7.1.1.3. Jane Furse (Makhuduthamaga Rural) (Origin), Lydenburg (Lydenburg) (Destination) -BRCLP199990(52095E8200XJ10189820)ROUTE 4

FORWARD JOURNEY

FROM JANE FURSE TAXI RANK TO LYDENBURG TAXI RANK USING MORETSELE, MOKGANE, MAPHOPHA, RANTHO, MASHA, MALEKANE TURN LEFT AT ROOIBRIDGE ROAD ON R555 AND TURN RIGHT AT PHEPHENG T-JUNCTION TO KAALKFONTEIN, SHAGA, BOSCHFONTEIN, ROOIKRANS AND PROCEED TO LYDENBURG TAXI RANK.

RETURN JOURNEY VIA THE SAME ROUTE IN REVERSE

SUBJECT TO THE CONDITION THAT PASSENGERS BE LOADED AND OFF-LOADED ALONG THE ROUTE ADDING TSHEHLWANENG ON THE RETURN JOURNEY.

7.1.1.4. Jane Furse (Makhuduthamaga Rural) (Origin), Burgersfort (Greater Tubatse Rural) (Destination) -BRCLP100009(52095E52093C10189818)ROUTE 1

FORWARD JOURNEY

FROM JANE FURSE TAXI RANK TO BURGESFORT TAXI RANK USING MORETSELE, MAKGANE, MAPHOPHA, RANTHO, MASHA, MALEKANE TURN LEFT AT ROOIBRIDGE ROAD NO.R555 TO LAVINO, STEELPOORT PROCEED TO BURGERSFORT TAXI RANK.

RETURN JOURNEY VIA THE SAME ROUTE IN REVERSE

SUBJECT TO THE CONDITION THAT PASSENGERS BE LOADED AND OFF-LOADED ALONG THE WAY ADDING VENZA AND PHEPENG(ON THE RETURN JOURNEY)

7.1.1.5. Jane Furse (Makhuduthamaga Rural) (Origin), Apel (Fetakgomo Rural) (Destination) -BRCLP20543(52095E5208YE10191481)ROUTE 3

FROM JANE FURSE TAXI RANK DISTRICT SEKHUKHUNE TO APEL TAXI RANK (GA-NKOANA) DISTRICT SEKHUKHUNE VIA THE FOLLOWING AREAS OR VILLAGES:MORETSELE, TSHEHLWANENG, SCHOONOORD, MALEGALE,GA-

ORIA, SEROKA, MATSHILABELA, MOHLALETSE, NCHABELENG AND TO APEL TAXI RANK(GA-NKWANA).

RETURN JOURNEY VIA THE SAME ROUTE IN REVERSE.

SUBJECT TO THE CONDITION THAT PASSENGERS BE LOADED AND OFF-LOADED ALONG THE ENTIRE ROUTE ON THE FORWARD AND RETURN JOURNEY.

- 7.2.) Current List of Routes
- 7.2.1.) Minibus taxi-type service
- 7.2.1.1. Jane Furse (Makhuduthamaga Rural) (Origin), Lydenburg (Lydenburg) (Destination) -BRCLP0800(52095E8200XJ10048748)ROUTE 1.

FROM JANE FURSE TAXI RANK DISTRICT SEKHUKHUNE TO LYDENBURG TOWN, MPUMALAGA PROVINCE, VIA MORETSELE, MOKGANE, MAPHOPHA, RANTHO, MASHA, MALEKANE, ROOIBRIDGE ROAD NO R555, STEELPOORT, BURGERSFORT TAXI RANK, PHEPHENG T JUNCTION, KAALFONTEIN, SHAGA, BOSCHFONTEIN, ROOIKRANS, LYDENBURG TAXI RANK RETURN JOURNEY VIA THE SAME ROUTE IN REVERSE.

SUBJECT TO THE CONDITION THAT PASSENGERS MAY BE LOADED AND OFF LOADED ALONG THE ENTIRE ROUTES.

1) A	OLPLOLB97613 2) NKWANE PETRUS PHASHA	PO BOX 231, SEKHUKHUNE, SEKHUKHUNE, 0739
	6908235519087	Sekhukhune Taxi Association
4) Ll	PLOLB13461 Amendment of Route	5) 1 x 15 (Seating)
6)		Gazette Number: GC34 (17 Apr 2013)
	,	

7.1.) Proposed List of Routes

7.1.1.) Minibus taxi-type service

7.1.1.1. Jane Furse (Makhuduthamaga Rural) (Origin), Lydenburg (Lydenburg) (Destination) -BRCLP0800(52095E8200XJ10048748)ROUTE 1.

FROM JANE FURSE TAXI RANK DISTRICT SEKHUKHUNE TO LYDENBURG TOWN, MPUMALAGA PROVINCE, VIA MORETSELE,MOKGANE, MAPHOPHA, RANTHO, MASHA, MALEKANE, ROOIBRIDGE ROAD NO R555, STEELPOORT, BURGERSFORT TAXI RANK, PHEPHENG T JUNCTION, KAALFONTEIN, SHAGA, BOSCHFONTEIN, ROOIKRANS, LYDENBURG TAXI RANK RETURN JOURNEY VIA THE SAME ROUTE IN REVERSE.

SUBJECT TO THE CONDITION THAT PASSENGERS MAY BE LOADED AND OFF LOADED ALONG THE ENTIRE ROUTES.

7.1.1.2. Jane Furse (Makhuduthamaga Rural) (Origin), Mphanama (Makhuduthamaga Rural) (Destination) -BRCLP08001(52095E520ALT00048749)ROUTE 2

FROM JANE FURSE TAXI RANK DISTRICT SEKHUKHUNE TO MPHANAMA CROSS DISTRICT SEKHUKHUNE VIA MARULANENG, SEGOLO, RADINGWANA, AND MPHANAMA TAXI RANK, RETURN JOURNEY VIA THE SAME ROUTE IN REVERSE

SUBJECT TO THE CONDITION THAT PASSENGERS MAY BE LOADED AND OFF LOADED ALONG THE ENTIRE ROUTES

7.1.1.3. Jane Furse (Makhuduthamaga Rural) (Origin), Burgersfort (Greater Tubatse Rural) (Destination) -BRCLP100009(52095E52093C10189818)ROUTE 1

FORWARD JOURNEY

FROM JANE FURSE TAXI RANK TO BURGESFORT TAXI RANK USING MORETSELE, MAKGANE, MAPHOPHA, RANTHO, MASHA, MALEKANE TURN LEFT AT ROOIBRIDGE ROAD NO.R555 TO LAVINO, STEELPOORT PROCEED TO BURGERSFORT TAXI RANK.

RETURN JOURNEY VIA THE SAME ROUTE IN REVERSE

SUBJECT TO THE CONDITION THAT PASSENGERS BE LOADED AND OFF-LOADED ALONG THE WAY ADDING VENZA AND PHEPENG(ON THE RETURN JOURNEY)

7.1.1.4. Jane Furse (Makhuduthamaga Rural) (Origin), Lydenburg (Lydenburg) (Destination) -BRCLP199990(52095E8200XJ10189820)ROUTE 4

FORWARD JOURNEY

FROM JANE FURSE TAXI RANK TO LYDENBURG TAXI RANK USING MORETSELE, MOKGANE, MAPHOPHA, RANTHO, MASHA, MALEKANE TURN LEFT AT ROOIBRIDGE ROAD ON R555 AND TURN RIGHT AT PHEPHENG T-JUNCTION TO KAALKFONTEIN, SHAGA, BOSCHFONTEIN, ROOIKRANS AND PROCEED TO LYDENBURG TAXI RANK.

RETURN JOURNEY VIA THE SAME ROUTE IN REVERSE

SUBJECT TO THE CONDITION THAT PASSENGERS BE LOADED AND OFF-LOADED ALONG THE ROUTE ADDING TSHEHLWANENG ON THE RETURN JOURNEY.

7.1.1.5. Jane Furse (Makhuduthamaga Rural) (Origin), Apel (Fetakgomo Rural) (Destination) -BRCLP20543(52095E5208YE10191481)ROUTE 3

FROM JANE FURSE TAXI RANK DISTRICT SEKHUKHUNE TO APEL TAXI RANK (GA-NKOANA) DISTRICT SEKHUKHUNE VIA THE FOLLOWING AREAS OR VILLAGES:MORETSELE, TSHEHLWANENG, SCHOONOORD, MALEGALE,GA-

ORIA, SEROKA, MATSHILABELA, MOHLALETSE, NCHABELENG AND TO APEL TAXI RANK(GA-NKWANA).

RETURN JOURNEY VIA THE SAME ROUTE IN REVERSE.

SUBJECT TO THE CONDITION THAT PASSENGERS BE LOADED AND OFF-LOADED ALONG THE ENTIRE ROUTE ON THE FORWARD AND RETURN JOURNEY.

7.1.1.6. Jane Furse (Makhuduthamaga Rural) (Origin), Apel (Fetakgomo Rural) (Destination) -BRCLP8111(52095E5208YE10055011)ROUTE 3

FROM JANE FURSE TAXI RANK DISTRICT SEKHUKHUNE TO APEL TAXI RANK DISTRICT SEKHUKHUNE VIA THE FOLLOWING AREAS OR VILLAGES: TSHEHLWANENG, SCHOONOORD, MALEGALE, MOLAHLALETSE,

NCHABELENG AND TO APEL TAXI RANK.

THE RETURN JOURNEY VIA THE SAME ROUTE IN REVERSE.

LOADING AND OFFLOADING ALONG THE ENTIRE ROUTE ON THE FORWARD AND RETURN JOURNEY.

- 7.2.) Current List of Routes
- 7.2.1.) Minibus taxi-type service
- 7.2.1.1. Jane Furse (Makhuduthamaga Rural) (Origin), Apel (Fetakgomo Rural) (Destination) -BRCLP8111(52095E5208YE10055011)ROUTE 3

FROM JANE FURSE TAXI RANK DISTRICT SEKHUKHUNE TO APEL TAXI RANK DISTRICT SEKHUKHUNE VIA THE FOLLOWING AREAS OR VILLAGES: TSHEHLWANENG, SCHOONOORD, MALEGALE, MOLAHLALETSE, NCHABELENG AND TO APEL TAX! RANK.

THE RETURN JOURNEY VIA THE SAME ROUTE IN REVERSE.

LOADING AND OFFLOADING ALONG THE ENTIRE ROUTE ON THE FORWARD AND RETURN JOURNEY.

7.2.1.2. Jane Furse (Makhuduthamaga Rural) (Origin), Mphanama (Makhuduthamaga Rural) (Destination) -BRCLP08001(52095E520ALT00048749)ROUTE 2

FROM JANE FURSE TAXI RANK DISTRICT SEKHUKHUNE TO MPHANAMA CROSS DISTRICT SEKHUKHUNE VIA MARULANENG, SEGOLO, RADINGWANA, AND MPHANAMA TAXI RANK, RETURN JOURNEY VIA THE SAME ROUTE IN REVERSE

SUBJECT TO THE CONDITION THAT PASSENGERS MAY BE LOADED AND OFF LOADED ALONG THE ENTIRE ROUTES

7.2.1.3. Jane Furse (Makhuduthamaga Rural) (Origin), Lydenburg (Lydenburg) (Destination) -BRCLP0800(52095E8200XJ10048748)ROUTE 1.

FROM JANE FURSE TAXI RANK DISTRICT SEKHUKHUNE TO LYDENBURG TOWN, MPUMALAGA PROVINCE, VIA MORETSELE,MOKGANE, MAPHOPHA, RANTHO, MASHA, MALEKANE, ROOIBRIDGE ROAD NO R555, STEELPOORT, BURGERSFORT TAXI RANK, PHEPHENG T JUNCTION, KAALFONTEIN, SHAGA, BOSCHFONTEIN, ROOIKRANS, LYDENBURG TAXI RANK RETURN JOURNEY VIA THE SAME ROUTE IN REVERSE.

SUBJECT TO THE CONDITION THAT PASSENGERS MAY BE LOADED AND OFF LOADED ALONG THE ENTIRE ROUTES.

3) PO BOX 231, SEKHUKHUNE, SEKHUKHUNE, 0739

GC34 (17 Apr 2013)

Sekhukhune Taxi Association

5) 1 x 15 (Seating)

Gazette Number:

1) AOLPLOLB97616 2) NKWANE PETRUS PHASHA 6908235519087

- 4) LLPLOLB13547 Amendment of Route
- 6)

7.1.) Proposed List of Routes

7.1.1.) Minibus taxi-type service

7.1.1.1. Jane Furse (Makhuduthamaga Rural) (Origin), Lydenburg (Lydenburg) (Destination) -BRCLP0800(52095E8200XJ10048748)ROUTE 1.

FROM JANE FURSE TAXI RANK DISTRICT SEKHUKHUNE TO LYDENBURG TOWN, MPUMALAGA PROVINCE, VIA MORETSELE,MOKGANE, MAPHOPHA, RANTHO, MASHA, MALEKANE, ROOIBRIDGE ROAD NO R555, STEELPOORT, BURGERSFORT TAXI RANK, PHEPHENG T JUNCTION, KAALFONTEIN, SHAGA, BOSCHFONTEIN, ROOIKRANS, LYDENBURG TAXI RANK RETURN JOURNEY VIA THE SAME ROUTE IN REVERSE.

SUBJECT TO THE CONDITION THAT PASSENGERS MAY BE LOADED AND OFF LOADED ALONG THE ENTIRE ROUTES.

7.1.1.2. Jane Furse (Makhuduthamaga Rural) (Origin), Apel (Fetakgomo Rural) (Destination) -BRCLP20543(52095E5208YE10191481)ROUTE 3

FROM JANE FURSE TAXI RANK DISTRICT SEKHUKHUNE TO APEL TAXI RANK (GA-NKOANA) DISTRICT SEKHUKHUNE VIA THE FOLLOWING AREAS OR VILLAGES:MORETSELE, TSHEHLWANENG, SCHOONOORD, MALEGALE,GA-

ORIA, SEROKA, MATSHILABELA, MOHLALETSE, NCHABELENG AND TO APEL TAXI RANK(GA-NKWANA).

RETURN JOURNEY VIA THE SAME ROUTE IN REVERSE.

SUBJECT TO THE CONDITION THAT PASSENGERS BE LOADED AND OFF-LOADED ALONG THE ENTIRE ROUTE ON THE FORWARD AND RETURN JOURNEY.

7.1.1.3. Jane Furse (Makhuduthamaga Rural) (Origin), Mphanama (Makhuduthamaga Rural) (Destination) -BRCLP08001(52095E520ALT00048749)ROUTE 2

FROM JANE FURSE TAXI RANK DISTRICT SEKHUKHUNE TO MPHANAMA CROSS DISTRICT SEKHUKHUNE VIA MARULANENG, SEGOLO, RADINGWANA, AND MPHANAMA TAXI RANK, RETURN JOURNEY VIA THE SAME ROUTE IN REVERSE

SUBJECT TO THE CONDITION THAT PASSENGERS MAY BE LOADED AND OFF LOADED ALONG THE ENTIRE ROUTES

7.1.1.4. Jane Furse (Makhuduthamaga Rural) (Origin), Burgersfort (Greater Tubatse Rural) (Destination) -BRCLP100009(52095E52093C10189818)ROUTE 1

FORWARD JOURNEY

FROM JANE FURSE TAXI RANK TO BURGESFORT TAXI RANK USING MORETSELE, MAKGANE, MAPHOPHA, RANTHO, MASHA, MALEKANE TURN LEFT AT ROOIBRIDGE ROAD NO.R555 TO LAVINO, STEELPOORT PROCEED TO BURGERSFORT TAXI RANK.

RETURN JOURNEY VIA THE SAME ROUTE IN REVERSE

SUBJECT TO THE CONDITION THAT PASSENGERS BE LOADED AND OFF-LOADED ALONG THE WAY ADDING VENZA AND PHEPENG(ON THE RETURN JOURNEY)

7.1.1.5. Jane Furse (Makhuduthamaga Rural) (Origin), Lydenburg (Lydenburg) (Destination) -BRCLP199990(52095E8200XJ10189820)ROUTE 4

FORWARD JOURNEY

FROM JANE FURSE TAXI RANK TO LYDENBURG TAXI RANK USING MORETSELE, MOKGANE, MAPHOPHA, RANTHO, MASHA, MALEKANE TURN LEFT AT ROOIBRIDGE ROAD ON R555 AND TURN RIGHT AT PHEPHENG T-JUNCTION TO KAALKFONTEIN, SHAGA, BOSCHFONTEIN, ROOIKRANS AND PROCEED TO LYDENBURG TAXI RANK.

RETURN JOURNEY VIA THE SAME ROUTE IN REVERSE

SUBJECT TO THE CONDITION THAT PASSENGERS BE LOADED AND OFF-LOADED ALONG THE ROUTE ADDING TSHEHLWANENG ON THE RETURN JOURNEY.

7.1.1.6. Jane Furse (Makhuduthamaga Rural) (Origin), Apel (Fetakgomo Rural) (Destination) -BRCLP8111(52095E5208YE10055011)ROUTE 3

FROM JANE FURSE TAXI RANK DISTRICT SEKHUKHUNE TO APEL TAXI RANK DISTRICT SEKHUKHUNE VIA THE FOLLOWING AREAS OR VILLAGES: TSHEHLWANENG, SCHOONOORD, MALEGALE, MOLAHLALETSE, NCHABELENG AND TO APEL TAXI RANK.

THE RETURN JOURNEY VIA THE SAME ROUTE IN REVERSE.

LOADING AND OFFLOADING ALONG THE ENTIRE ROUTE ON THE FORWARD AND RETURN JOURNEY.

- 7.2.) Current List of Routes
- 7.2.1.) Minibus taxi-type service
- 7.2.1.1. Jane Furse (Makhuduthamaga Rural) (Origin), Apel (Fetakgomo Rural) (Destination) -BRCLP8111(52095E5208YE10055011)ROUTE 3

FROM JANE FURSE TAXI RANK DISTRICT SEKHUKHUNE TO APEL TAXI RANK DISTRICT SEKHUKHUNE VIA THE FOLLOWING AREAS OR VILLAGES: TSHEHLWANENG, SCHOONOORD, MALEGALE, MOLAHLALETSE, NCHABELENG AND TO APEL TAXI RANK.

THE RETURN JOURNEY VIA THE SAME ROUTE IN REVERSE.

LOADING AND OFFLOADING ALONG THE ENTIRE ROUTE ON THE FORWARD AND RETURN JOURNEY.

7.2.1.2. Jane Furse (Makhuduthamaga Rural) (Origin), Mphanama (Makhuduthamaga Rural) (Destination) -BRCLP08001(52095E520ALT00048749)ROUTE 2

FROM JANE FURSE TAXI RANK DISTRICT SEKHUKHUNE TO MPHANAMA CROSS DISTRICT SEKHUKHUNE VIA MARULANENG, SEGOLO, RADINGWANA, AND MPHANAMA TAXI RANK, RETURN JOURNEY VIA THE SAME ROUTE IN REVERSE

SUBJECT TO THE CONDITION THAT PASSENGERS MAY BE LOADED AND OFF LOADED ALONG THE ENTIRE ROUTES

7.2.1.3. Jane Furse (Makhuduthamaga Rural) (Origin), Lydenburg (Lydenburg) (Destination) -BRCLP0800(52095E8200XJ10048748)ROUTE 1.

FROM JANE FURSE TAXI RANK DISTRICT SEKHUKHUNE TO LYDENBURG TOWN, MPUMALAGA PROVINCE, VIA MORETSELE, MOKGANE, MAPHOPHA, RANTHO, MASHA, MALEKANE, ROOIBRIDGE ROAD NO R555, STEELPOORT, BURGERSFORT TAXI RANK, PHEPHENG T JUNCTION, KAALFONTEIN, SHAGA, BOSCHFONTEIN, ROOIKRANS, LYDENBURG TAXI RANK RETURN JOURNEY VIA THE SAME ROUTE IN REVERSE.

SUBJECT TO THE CONDITION THAT PASSENGERS MAY BE LOADED AND OFF LOADED ALONG THE ENTIRE ROUTES.

1) AOLPLOLB97619	2) KANTANA PIET MAPHAKE
	4607045350087
4) LLPLOLB12135	Amendment of Route

3) P.O. BOX 161, JANE-FURSE, SEKHUKHUNE, 1085 Sekhukhune Taxi Association
5) 1 x 13 (Seating)
Gazette Number: GC34 (17 Apr 2013)

7.1.) Proposed List of Routes

6)

- 7.1.1.) Minibus taxi-type service
- 7.1.1.1. Jane Furse (Makhuduthamaga Rural) (Origin), Lydenburg (Lydenburg) (Destination) -BRCLP0800(52095E8200XJ10048748)ROUTE 1.

FROM JANE FURSE TAXI RANK DISTRICT SEKHUKHUNE TO LYDENBURG TOWN, MPUMALAGA PROVINCE, VIA MORETSELE,MOKGANE, MAPHOPHA, RANTHO, MASHA, MALEKANE, ROOIBRIDGE ROAD NO R555, STEELPOORT, BURGERSFORT TAXI RANK, PHEPHENG T JUNCTION, KAALFONTEIN, SHAGA, BOSCHFONTEIN, ROOIKRANS, LYDENBURG TAXI RANK RETURN JOURNEY VIA THE SAME ROUTE IN REVERSE.

SUBJECT TO THE CONDITION THAT PASSENGERS MAY BE LOADED AND OFF LOADED ALONG THE ENTIRE ROUTES.

7.1.1.2. Jane Furse (Makhuduthamaga Rural) (Origin), Mphanama (Makhuduthamaga Rural) (Destination) -BRCLP08001(52095E520ALT00048749)ROUTE 2

FROM JANE FURSE TAXI RANK DISTRICT SEKHUKHUNE TO MPHANAMA CROSS DISTRICT SEKHUKHUNE VIA MARULANENG, SEGOLO, RADINGWANA, AND MPHANAMA TAXI RANK, RETURN JOURNEY VIA THE SAME ROUTE IN REVERSE

SUBJECT TO THE CONDITION THAT PASSENGERS MAY BE LOADED AND OFF LOADED ALONG THE ENTIRE ROUTES

7.1.1.3. Jane Furse (Makhuduthamaga Rural) (Origin), Lydenburg (Lydenburg) (Destination) -BRCLP199990(52095E8200XJ10189820)ROUTE 4

FORWARD JOURNEY

FROM JANE FURSE TAXI RANK TO LYDENBURG TAXI RANK USING MORETSELE, MOKGANE, MAPHOPHA, RANTHO, MASHA, MALEKANE TURN LEFT AT ROOIBRIDGE ROAD ON R555 AND TURN RIGHT AT PHEPHENG T-JUNCTION TO KAALKFONTEIN, SHAGA, BOSCHFONTEIN, ROOIKRANS AND PROCEED TO LYDENBURG TAXI RANK.

RETURN JOURNEY VIA THE SAME ROUTE IN REVERSE

SUBJECT TO THE CONDITION THAT PASSENGERS BE LOADED AND OFF-LOADED ALONG THE ROUTE ADDING TSHEHLWANENG ON THE RETURN JOURNEY.

7.1.1.4. Jane Furse (Makhuduthamaga Rural) (Origin), Burgersfort (Greater Tubatse Rural) (Destination) -

BRCLP100009(52095E52093C10189818)ROUTE 1

FORWARD JOURNEY

FROM JANE FURSE TAXI RANK TO BURGESFORT TAXI RANK USING MORETSELE, MAKGANE, MAPHOPHA, RANTHO, MASHA, MALEKANE TURN LEFT AT ROOIBRIDGE ROAD NO.R555 TO LAVINO, STEELPOORT PROCEED TO BURGERSFORT TAXI RANK.

RETURN JOURNEY VIA THE SAME ROUTE IN REVERSE

SUBJECT TO THE CONDITION THAT PASSENGERS BE LOADED AND OFF-LOADED ALONG THE WAY ADDING VENZA AND PHEPENG(ON THE RETURN JOURNEY)

7.1.1.5. Jane Furse (Makhuduthamaga Rural) (Origin), Apel (Fetakgomo Rural) (Destination) -BRCLP20543(52095E5208YE10191481)ROUTE 3

FROM JANE FURSE TAXI RANK DISTRICT SEKHUKHUNE TO APEL TAXI RANK (GA-NKOANA) DISTRICT SEKHUKHUNE VIA THE FOLLOWING AREAS OR VILLAGES: MORETSELE, TSHEHLWANENG, SCHOONOORD, MALEGALE, GA-

ORIA, SEROKA, MATSHILABELA, MOHLALETSE, NCHABELENG AND TO APEL TAXI RANK(GA-NKWANA).

RETURN JOURNEY VIA THE SAME ROUTE IN REVERSE.

SUBJECT TO THE CONDITION THAT PASSENGERS BE LOADED AND OFF-LOADED ALONG THE ENTIRE ROUTE ON THE FORWARD AND RETURN JOURNEY.

7.2.) Current List of Routes

- 7.2.1.) Minibus taxi-type service
- 7.2.1.1. Jane Furse (Makhuduthamaga Rural) (Origin), Mphanama (Makhuduthamaga Rural) (Destination) -BRCLP08001(52095E520ALT00048749)ROUTE 2

FROM JANE FURSE TAXI RANK DISTRICT SEKHUKHUNE TO MPHANAMA CROSS DISTRICT SEKHUKHUNE VIA MARULANENG, SEGOLO, RADINGWANA, AND MPHANAMA TAXI RANK, RETURN JOURNEY VIA THE SAME ROUTE IN REVERSE

SUBJECT TO THE CONDITION THAT PASSENGERS MAY BE LOADED AND OFF LOADED ALONG THE ENTIRE ROUTES

7.2.1.2. Jane Furse (Makhuduthamaga Rural) (Origin), Lydenburg (Lydenburg) (Destination) -BRCLP0800(52095E8200XJ10048748)ROUTE 1.

FROM JANE FURSE TAXI RANK DISTRICT SEKHUKHUNE TO LYDENBURG TOWN, MPUMALAGA PROVINCE, VIA MORETSELE, MOKGANE, MAPHOPHA, RANTHO, MASHA, MALEKANE, ROOIBRIDGE ROAD NO R555, STEELPOORT, BURGERSFORT TAXI RANK, PHEPHENG T JUNCTION, KAALFONTEIN, SHAGA, BOSCHFONTEIN, ROOIKRANS, LYDENBURG TAXI RANK RETURN JOURNEY VIA THE SAME ROUTE IN REVERSE.

SUBJECT TO THE CONDITION THAT PASSENGERS MAY BE LOADED AND OFF LOADED ALONG THE ENTIRE ROUTES.

1) AOLPLOLB97620 2) KANTANA PIET MAPHAKE 4607045350087	 P.O. BOX 161, JANE-FURSE, SEKHUKHUNE, 1085 Sekhukhune Taxi Association
4) LLPLOLB24871 Amendment of Route	5) 1 x 15 (Seating)
6)	Gazette Number: GC34 (17 Apr 2013)

7.1.) Proposed List of Routes

7.1.1.) Minibus taxi-type service

7.1.1.1. Jane Furse (Makhuduthamaga Rural) (Origin), Lydenburg (Lydenburg) (Destination) -BRCLP0800(52095E8200XJ10048748)ROUTE 1.

FROM JANE FURSE TAXI RANK DISTRICT SEKHUKHUNE TO LYDENBURG TOWN, MPUMALAGA PROVINCE , VIA MORETSELE, MOKGANE, MAPHOPHA, RANTHO, MASHA, MALEKANE, ROOIBRIDGE ROAD NO R555. STEELPOORT, BURGERSFORT TAXI RANK, PHEPHENG T JUNCTION, KAALFONTEIN, SHAGA, BOSCHFONTEIN, ROOIKRANS, LYDENBURG TAXI RANK RETURN JOURNEY VIA THE SAME ROUTE IN REVERSE.

SUBJECT TO THE CONDITION THAT PASSENGERS MAY BE LOADED AND OFF LOADED ALONG THE ENTIRE

ROUTES.

7.1.1.2. Jane Furse (Makhuduthamaga Rural) (Origin), Mphanama (Makhuduthamaga Rural) (Destination) -BRCLP08001(52095E520ALT00048749)ROUTE 2

FROM JANE FURSE TAXI RANK DISTRICT SEKHUKHUNE TO MPHANAMA CROSS DISTRICT SEKHUKHUNE VIA MARULANENG, SEGOLO, RADINGWANA, AND MPHANAMA TAXI RANK, RETURN JOURNEY VIA THE SAME ROUTE IN REVERSE

SUBJECT TO THE CONDITION THAT PASSENGERS MAY BE LOADED AND OFF LOADED ALONG THE ENTIRE ROUTES

7.1.1.3. Jane Furse (Makhuduthamaga Rural) (Origin), Burgersfort (Greater Tubatse Rural) (Destination) -BRCLP100009(52095E52093C10189818)ROUTE 1

FORWARD JOURNEY

FROM JANE FURSE TAXI RANK TO BURGESFORT TAXI RANK USING MORETSELE, MAKGANE, MAPHOPHA, RANTHO, MASHA, MALEKANE TURN LEFT AT ROOIBRIDGE ROAD NO.R555 TO LAVINO, STEELPOORT PROCEED TO BURGERSFORT TAXI RANK.

RETURN JOURNEY VIA THE SAME ROUTE IN REVERSE

SUBJECT TO THE CONDITION THAT PASSENGERS BE LOADED AND OFF-LOADED ALONG THE WAY ADDING VENZA AND PHEPENG(ON THE RETURN JOURNEY)

7.1.1.4. Jane Furse (Makhuduthamaga Rural) (Origin), Lydenburg (Lydenburg) (Destination) -BRCLP199990(52095E8200XJ10189820)ROUTE 4

FORWARD JOURNEY

FROM JANE FURSE TAXI RANK TO LYDENBURG TAXI RANK USING MORETSELE, MOKGANE, MAPHOPHA, RANTHO, MASHA, MALEKANE TURN LEFT AT ROOIBRIDGE ROAD ON R555 AND TURN RIGHT AT PHEPHENG T-JUNCTION TO KAALKFONTEIN, SHAGA, BOSCHFONTEIN, ROOIKRANS AND PROCEED TO LYDENBURG TAXI RANK.

RETURN JOURNEY VIA THE SAME ROUTE IN REVERSE

SUBJECT TO THE CONDITION THAT PASSENGERS BE LOADED AND OFF-LOADED ALONG THE ROUTE ADDING TSHEHLWANENG ON THE RETURN JOURNEY.

7.1.1.5. Jane Furse (Makhuduthamaga Rural) (Origin), Apel (Fetakgomo Rural) (Destination) -BRCLP20543(52095E5208YE10191481)ROUTE 3

FROM JANE FURSE TAXI RANK DISTRICT SEKHUKHUNE TO APEL TAXI RANK (GA-NKOANA) DISTRICT SEKHUKHUNE VIA THE FOLLOWING AREAS OR VILLAGES:MORETSELE, TSHEHLWANENG, SCHOONOORD, MALEGALE,GA-

ORIA, SEROKA, MATSHILABELA, MOHLALETSE, NCHABELENG AND TO APEL TAXI RANK(GA-NKWANA).

RETURN JOURNEY VIA THE SAME ROUTE IN REVERSE.

SUBJECT TO THE CONDITION THAT PASSENGERS BE LOADED AND OFF-LOADED ALONG THE ENTIRE ROUTE ON THE FORWARD AND RETURN JOURNEY.

7.1.1.6. Jane Furse (Makhuduthamaga Rural) (Origin), Apel (Fetakgomo Rural) (Destination) -BRCLP8111(52095E5208YE10055011)ROUTE 3

FROM JANE FURSE TAXI RANK DISTRICT SEKHUKHUNE TO APEL TAXI RANK DISTRICT SEKHUKHUNE VIA THE FOLLOWING AREAS OR VILLAGES: TSHEHLWANENG, SCHOONOORD, MALEGALE, MOLAHLALETSE, NCHABELENG AND TO APEL TAXI RANK.

THE RETURN JOURNEY VIA THE SAME ROUTE IN REVERSE.

LOADING AND OFFLOADING ALONG THE ENTIRE ROUTE ON THE FORWARD AND RETURN JOURNEY.

7.2.) Current List of Routes

7.2.1.) Minibus taxi-type service

7.2.1.1. Jane Furse (Makhuduthamaga Rural) (Origin), Apel (Fetakgomo Rural) (Destination) -BRCLP8111(52095E5208YE10055011)ROUTE 3

FROM JANE FURSE TAXI RANK DISTRICT SEKHUKHUNE TO APEL TAXI RANK DISTRICT SEKHUKHUNE VIA THE FOLLOWING AREAS OR VILLAGES: TSHEHLWANENG, SCHOONOORD, MALEGALE, MOLAHLALETSE, NCHABELENG AND TO APEL TAXI RANK.

THE RETURN JOURNEY VIA THE SAME ROUTE IN REVERSE.

LOADING AND OFFLOADING ALONG THE ENTIRE ROUTE ON THE FORWARD AND RETURN JOURNEY.

7.2.1.2. Jane Furse (Makhuduthamaga Rural) (Origin), Lydenburg (Lydenburg) (Destination) -BRCLP0800(52095E8200XJ10048748)ROUTE 1.

FROM JANE FURSE TAXI RANK DISTRICT SEKHUKHUNE TO LYDENBURG TOWN, MPUMALAGA PROVINCE, VIA MORETSELE, MOKGANE, MAPHOPHA, RANTHO, MASHA, MALEKANE, ROOIBRIDGE ROAD NO R555, STEELPOORT, BURGERSFORT TAXI RANK, PHEPHENG T JUNCTION, KAALFONTEIN, SHAGA, BOSCHFONTEIN, ROOIKRANS, LYDENBURG TAXI RANK RETURN JOURNEY VIA THE SAME ROUTE IN REVERSE.

SUBJECT TO THE CONDITION THAT PASSENGERS MAY BE LOADED AND OFF LOADED ALONG THE ENTIRE ROUTES.

7.2.1.3. Jane Furse (Makhuduthamaga Rural) (Origin), Mphanama (Makhuduthamaga Rural) (Destination) -BRCLP08001(52095E520ALT00048749)ROUTE 2

FROM JANE FURSE TAXI RANK DISTRICT SEKHUKHUNE TO MPHANAMA CROSS DISTRICT SEKHUKHUNE VIA MARULANENG, SEGOLO, RADINGWANA, AND MPHANAMA TAXI RANK, RETURN JOURNEY VIA THE SAME ROUTE IN REVERSE

SUBJECT TO THE CONDITION THAT PASSENGERS MAY BE LOADED AND OFF LOADED ALONG THE ENTIRE ROUTES

1) AOLPLOLB97621 2) KANTANA PIET MAPHAKE 4607045350087

4) LLPLOLB10354 Amendment of Route6)

3) P.O. BOX 161, JANE-FURSE, SEKHUKHUNE, 1085 Sekhukhune Taxi Association
5) 1 x 15 (Seating)
Gazette Number: GC34 (17 Apr 2013)

- 7.1.) Proposed List of Routes
- 7.1.1.) Minibus taxi-type service
- 7.1.1.1. Jane Furse (Makhuduthamaga Rural) (Origin), Mphanama (Makhuduthamaga Rural) (Destination) -BRCLP08001(52095E520ALT00048749)ROUTE 2

FROM JANE FURSE TAXI RANK DISTRICT SEKHUKHUNE TO MPHANAMA CROSS DISTRICT SEKHUKHUNE VIA MARULANENG, SEGOLO, RADINGWANA, AND MPHANAMA TAXI RANK, RETURN JOURNEY VIA THE SAME ROUTE IN REVERSE

SUBJECT TO THE CONDITION THAT PASSENGERS MAY BE LOADED AND OFF LOADED ALONG THE ENTIRE ROUTES

7.1.1.2. Jane Furse (Makhuduthamaga Rural) (Origin), Lydenburg (Lydenburg) (Destination) -BRCLP0800(52095E8200XJ10048748)ROUTE 1.

FROM JANE FURSE TAXI RANK DISTRICT SEKHUKHUNE TO LYDENBURG TOWN, MPUMALAGA PROVINCE, VIA MORETSELE,MOKGANE, MAPHOPHA, RANTHO, MASHA, MALEKANE, ROOIBRIDGE ROAD NO R555, STEELPOORT, BURGERSFORT TAXI RANK, PHEPHENG T JUNCTION, KAALFONTEIN, SHAGA, BOSCHFONTEIN, ROOIKRANS, LYDENBURG TAXI RANK RETURN JOURNEY VIA THE SAME ROUTE IN REVERSE.

SUBJECT TO THE CONDITION THAT PASSENGERS MAY BE LOADED AND OFF LOADED ALONG THE ENTIRE ROUTES.

7.1.1.3. Jane Furse (Makhuduthamaga Rural) (Origin), Lydenburg (Lydenburg) (Destination) -BRCLP199990(52095E8200XJ10189820)ROUTE 4

FORWARD JOURNEY

FROM JANE FURSE TAXI RANK TO LYDENBURG TAXI RANK USING MORETSELE, MOKGANE, MAPHOPHA, RANTHO, MASHA, MALEKANE TURN LEFT AT ROOIBRIDGE ROAD ON R555 AND TURN RIGHT AT PHEPHENG

T-JUNCTION TO KAALKFONTEIN, SHAGA, BOSCHFONTEIN, ROOIKRANS AND PROCEED TO LYDENBURG TAXI RANK.

RETURN JOURNEY VIA THE SAME ROUTE IN REVERSE

SUBJECT TO THE CONDITION THAT PASSENGERS BE LOADED AND OFF-LOADED ALONG THE ROUTE ADDING TSHEHLWANENG ON THE RETURN JOURNEY.

7.1.1.4. Jane Furse (Makhuduthamaga Rural) (Origin), Burgersfort (Greater Tubatse Rural) (Destination) -BRCLP100009(52095E52093C10189818)ROUTE 1

FORWARD JOURNEY

FROM JANE FURSE TAXI RANK TO BURGESFORT TAXI RANK USING MORETSELE, MAKGANE, MAPHOPHA, RANTHO, MASHA, MALEKANE TURN LEFT AT ROOIBRIDGE ROAD NO.R555 TO LAVINO, STEELPOORT PROCEED TO BURGERSFORT TAXI RANK.

RETURN JOURNEY VIA THE SAME ROUTE IN REVERSE

SUBJECT TO THE CONDITION THAT PASSENGERS BE LOADED AND OFF-LOADED ALONG THE WAY ADDING VENZA AND PHEPENG(ON THE RETURN JOURNEY)

7.1.1.5. Jane Furse (Makhuduthamaga Rural) (Origin), Apel (Fetakgomo Rural) (Destination) -BRCLP20543(52095E5208YE10191481)ROUTE 3

FROM JANE FURSE TAXI RANK DISTRICT SEKHUKHUNE TO APEL TAXI RANK (GA-NKOANA) DISTRICT SEKHUKHUNE VIA THE FOLLOWING AREAS OR VILLAGES:MORETSELE, TSHEHLWANENG, SCHOONOORD, MALEGALE,GA-ORIA SEROKA MATSHII ARELA MOHLALETSE, NCHARELENC, AND TO AREL TAXI RANK(GA NKAKANA)

ORIA, SEROKA, MATSHILABELA, MOHLALETSE, NCHABELENG AND TO APEL TAXI RANK(GA-NKWANA).

RETURN JOURNEY VIA THE SAME ROUTE IN REVERSE.

SUBJECT TO THE CONDITION THAT PASSENGERS BE LOADED AND OFF-LOADED ALONG THE ENTIRE ROUTE ON THE FORWARD AND RETURN JOURNEY.

7.1.1.6. Jane Furse (Makhuduthamaga Rural) (Origin), Apel (Fetakgomo Rural) (Destination) -BRCLP8111(52095E5208YE10055011)ROUTE 3

FROM JANE FURSE TAXI RANK DISTRICT SEKHUKHUNE TO APEL TAXI RANK DISTRICT SEKHUKHUNE VIA THE FOLLOWING AREAS OR VILLAGES: TSHEHLWANENG, SCHOONOORD, MALEGALE, MOLAHLALETSE, NCHABELENG AND TO APEL TAXI RANK.

THE RETURN JOURNEY VIA THE SAME ROUTE IN REVERSE.

LOADING AND OFFLOADING ALONG THE ENTIRE ROUTE ON THE FORWARD AND RETURN JOURNEY.

- 7.2.) Current List of Routes
- 7.2.1.) Minibus taxi-type service
- 7.2.1.1. Jane Furse (Makhuduthamaga Rural) (Origin), Apel (Fetakgomo Rural) (Destination) -BRCLP8111(52095E5208YE10055011)ROUTE 3

FROM JANE FURSE TAXI RANK DISTRICT SEKHUKHUNE TO APEL TAXI RANK DISTRICT SEKHUKHUNE VIA THE FOLLOWING AREAS OR VILLAGES: TSHEHLWANENG, SCHOONOORD, MALEGALE, MOLAHLALETSE, NCHABELENG AND TO APEL TAXI RANK.

THE RETURN JOURNEY VIA THE SAME ROUTE IN REVERSE.

LOADING AND OFFLOADING ALONG THE ENTIRE ROUTE ON THE FORWARD AND RETURN JOURNEY.

7.2.1.2. Jane Furse (Makhuduthamaga Rural) (Origin), Lydenburg (Lydenburg) (Destination) -BRCLP0800(52095E8200XJ10048748)ROUTE 1.

FROM JANE FURSE TAXI RANK DISTRICT SEKHUKHUNE TO LYDENBURG TOWN, MPUMALAGA PROVINCE, VIA MORETSELE,MOKGANE, MAPHOPHA, RANTHO, MASHA, MALEKANE, ROOIBRIDGE ROAD NO R555, STEELPOORT, BURGERSFORT TAXI RANK, PHEPHENG T JUNCTION, KAALFONTEIN, SHAGA, BOSCHFONTEIN, ROOIKRANS, LYDENBURG TAXI RANK RETURN JOURNEY VIA THE SAME ROUTE IN REVERSE. SUBJECT TO THE CONDITION THAT PASSENGERS MAY BE LOADED AND OFF LOADED ALONG THE ENTIRE ROUTES.

7.2.1.3. Jane Furse (Makhuduthamaga Rural) (Origin), Mphanama (Makhuduthamaga Rural) (Destination) -BRCLP08001(52095E520ALT00048749)ROUTE 2

FROM JANE FURSE TAXI RANK DISTRICT SEKHUKHUNE TO MPHANAMA CROSS DISTRICT SEKHUKHUNE VIA MARULANENG, SEGOLO, RADINGWANA, AND MPHANAMA TAXI RANK, RETURN JOURNEY VIA THE SAME ROUTE IN REVERSE

SUBJECT TO THE CONDITION THAT PASSENGERS MAY BE LOADED AND OFF LOADED ALONG THE ENTIRE ROUTES

ROUTES	
1) AOLPLOLB97623 2) MF MAKEKE 3602015467087	 PO BOX 1121, DENNILTON, DENNILTON, 1030 Groblersdal taxi Association
4) LMPPB113853 Transfer of OL	5) 1 x 15 (Seating)
6)	Gazette Number: GC34 (17 Apr 2013)
7.1.) Proposed List of Routes	
7.1.1.) Minibus taxi-type service	
7.1.1.1. Groblersdal (Groblersdal) (Origin), Groblersdal (Grob MPBRC000241(8201NM8201NM00042101)From G	
7.1.1.2. Groblersdal (Groblersdal) (Origin), Matshiding (Dr J S MPBRC000242(8201NM8200UO10042102)From Gr	
7.1.1.3. Groblersdal (Groblersdal) (Origin), Pietersburg Centr MPBRC000243(8201NM52090G10042103)From Gro	
7.1.1.4. Groblersdal (Groblersdal) (Origin), Groblersdal (Grob MPBRC000244(8201NM8201NM00042104)From Gr	
7.1.1.5. Groblersdal (Origin) - mpbrc00129(81006V10039936	6)From Groblersdal to Stoffberg.
7.1.1.6. Groblersdal (Origin), Groblersdal (Destination) - mpb	rc00127(81006V81006V00039937)From Groblersdal to Maleoskop.
7.1.1.7. Groblersdal (Groblersdal) (Origin), Groblersdal (Grob MPBRC000447(8201NM8201NM00042407)From Gr	
1) AOLPLOLB97625 2) MP MAHLANGU 5711095255086	3) P O BOX 220, DENNILTON, DENNILTON, 1030 DENNILTON TAXI ASSOCIATION
4) LMPPB18383 Transfer of OL 6)	5) 1 x 15 (Seating) Gazette Number: GC34 (17 Apr 2013)
0)	Gazette Number. GC34 (17 Apr 2013)
7.1.) Proposed List of Routes	
7.1.1.) Minibus taxi-type service	
7.1.1.1. Dennilton (Greater Groblersdal Rural) (Origin), Temb MPBRC000445(8200UX1205LZ10042405)From Mot	isa (Midrand/Rabie Ridge/Ivory Park) (Destination) - eti to Tembisa via Kalkfontein.
7.1.1.2. Moteti (Greater Groblersdal Rural) (Origin), Tembisa MPBRC000446(8200UR1205LZ10042406)From Mot	
7.1.1.3. Dennilton (Greater Groblersdal Rural) (Origin), Ntwar MPBRC000443(8200UX8203FT00042403)From Der	ne (Greater Groblersdal Rural) (Destination) - milton to Ntwane/Thabakhubedu.
7.1.1.4. Dennilton (Greater Groblersdal Rural) (Origin), Denni MPBRC000444(8200UX8200UX00042404)From Der	ilton (Greater Groblersdal Rural) (Destination) - nnilton to Phooko.
7.1.1.5. Dennilton (Greater Groblersdal Rural) (Origin), Siyab MPBRC000433(8200UX8201MS10042392)From Phi	uswa (Dr J S Moroka Rural) (Destination) - iladelphia to Siyabuswa.
7.1.1.6. Dennilton (Greater Groblersdal Rural) (Origin), Denni MPBRC000434(8200UX8200UX00042393)From Phi	
	69

- 7.1.1.7. Dennilton (Greater Groblersdal Rural) (Origin), Marble Hall (Marblehall) (Destination) -MPBRC000435(8200UX8201N610042394)From Philadelphia to Marble Hall.
- 7.1.1.8. Dennilton (Greater Groblersdal Rural) (Origin), Kwamhlanga (Kwamahlanga) (Destination) -MPBRC000436(8200UX8201D610042395)From Philadelphia to Verena.
- 7.1.1.9. Groblersdal (Groblersdal) (Origin), Groblersdal (Groblersdal) (Destination) -MPBRC000437(8201NM8201NM00042396)From Philadelphia to Groblersdal.
- 7.1.1.1 Dennilton (Greater Groblersdal Rural) (Origin), Loskop Dam (Greater Groblersdal Rural) (Destination) -MPBRC000438(8200UX8209VY00042397)From Philadelphia to Loskopdam.
- 7.1.1.1 Dennilton (Greater Groblersdal Rural) (Origin), Dennilton (Greater Groblersdal Rural) (Destination) -MPBRC000439(8200UX8200UX00042398)From Philadelphia to Makuleng.
- 7.1.1.1 Dennilton (Greater Groblersdal Rural) (Origin), Mpheleng (Greater Groblersdal Rural) (Destination) -MPBRC000440(8200UX8203FM00042399)From Philadelphia to Mpheleng.
- 7.1.1.1 Dennilton (Greater Groblersdal Rural) (Origin), Marble Hall (Marblehall) (Destination) -MPBRC000441(8200UX8201N610042400)From Kgobokwane to Marble hall
- 7.1.1.1 Dennilton (Greater Groblersdal Rural) (Origin), Dennilton (Greater Groblersdal Rural) (Destination) -MPBRC000442(8200UX8200UX00042401)From Dennilton to Makuleng.

 1) AOLI	PLOLB97627 2) JS MOKONE 6803075790080	3) P O BOX 1010, DENNILTON, DENNILTON, 1030 DENNILTON TAXI ASSOCIATION
4) LLPI	OLB49448 Transfer of OL	5) 1 x 14 (Seating)
6)		Gazette Number: GC34 (17 Apr 2013)
0)		Gazette Humber. GG34 (17 Apr 2013)
,	oposed List of Routes	
7.1.1.)	Minibus taxi-type service	
7.1.1.1.	Dennilton (Greater Groblersdal Rural) (Origin), Dennilto MPBRC000442(8200UX8200UX00042401)From Denn	
7.1.1. 2 .	Dennilton (Greater Groblersdal Rural) (Origin), Ntwane MPBRC000443(8200UX8203FT00042403)From Denni	
7.1.1.3.	Dennilton (Greater Groblersdal Rural) (Origin), Mpheler MPBRC000440(8200UX8203FM00042399)From Philad	ng (Greater Groblersdal Rural) (Destination) - delphia to Mpheleng.
7.1.1.4.	Dennilton (Greater Groblersdal Rural) (Origin), Marble I MPBRC000441(8200UX8201N610042400)From Kgobo	
7.1.1.5.	Dennilton (Greater Groblersdal Rural) (Origin), Loskop MPBRC000438(8200UX8209VY00042397)From Philad	
7.1.1.6.	Dennilton (Greater Groblersdal Rural) (Origin), Dennilto MPBRC000439(8200UX8200UX00042398)From Philac	
7.1.1.7.	Dennilton (Greater Groblersdal Rural) (Origin), Kwamhl MPBRC000436(8200UX8201D610042395)From Philad	
7.1.1.8.	Groblersdal (Groblersdal) (Origin), Groblersdal (Grobler MPBRC000437(8201NM8201NM00042396)From Phila	
7.1.1.9.	Dennilton (Greater Groblersdal Rural) (Origin), Dennilto MPBRC000434(8200UX8200UX00042393)From Philac	
7.1.1.1	Dennilton (Greater Groblersdal Rural) (Origin), Marble H MPBRC000435(8200UX8201N610042394)From Philad	
7.1.1.1	Dennilton (Greater Groblersdal Rural) (Origin), Siyabus MPBRC000433(8200UX8201MS10042392)From Philac	
7.1.1.1	Dennilton (Greater Groblersdal Rural) (Origin), Dennilto MPBRC000444(8200UX8200UX00042404)From Denni	n (Greater Groblersdal Rural) (Destination) - Iton to Phooko.
		70

7.1.1.1 Dennilton (Greater Groblersdal Rural) (Origin), Tembisa (Midrand/Rabie Ridge/Ivory Park) (Destination) -MPBRC000445(8200UX1205LZ10042405)From Moteti to Tembisa via Kalkfontein.

1)	AOLPLOLB97654	2)	MATOME PHILLEMON LEBANG
			5311185265085

4) LLPLOLB13396 Replacement of Vehicle6)

3) BOX 205, BOCHUM, SENWABARWANA, 0790 Bochum Taxi Association
5) 1 x 21 (Seating)
Gazette Number: GC34 (17 Apr 2013)

7.1.1.1. Indermark/Dikgomong (Blouberg Rural) (Origin), Bochum (Blouberg Rural) (Destination) brclp0720(52087152085Z00048378)ROUTE ONE

FORWARD JOURNEY

7.1.) Proposed List of Routes7.1.1.) Minibus taxi-type service

FROM INDERMARK TAXI RANK, DISTRICT CAPRICORN TO BOCHUM TAXI RANK VIA: DE GLADE, DANSIG, SEPHEKA, GIDEION, MENZ, KANANA, NORMA, GA-SAKO TO BOCHUM TAXI RANK, DISTRICT CAPRICORN

RETURN JOURNEY: VIA THE SAME ROUTE IN REVERSE

7.1.1.2. Bochum (Blouberg Rural) (Origin), Dendron (Molemole Rural) (Destination) brclp0721(52085Z52086O10048379)ROUTE TWO

FORWARD JOURNEY

FROM BOCHUM TAXI RANK, DISTRICT CAPRICORN TO DENDRON TAXI RANK VIA: WESTPHALIA, GA-MAPONTO, MOHODI TO DENDRON TAXI RANK, DISTRICT CAPRICORN

RETURN JOURNEY: VIA THE SAME ROUTE IN REVERSE

7.1.1.3. Dendron (Molemole Rural) (Origin), ga-masubelele (Molemole Rural) (Destination) brclp0722(52086O520ALG00048385)ROUTE 3

FORWARD JOURNEY

FROM DENDRON TAXI RANK, DISTRICT CAPRICORN TO GA-MASUBELELE TAXI RANK AT MATOKS VIA: LEGRAAL, TURN RIGHT AND LEFT AT SEKAKENG, AND PROCEED TO GA-MASUBELELE TAXI RANK, DISTRICT CAPRICORN

RETURN JOURNEY: VIA THE SAME ROUTE IN REVERSE

7.1.1.4. Bochum (Blouberg Rural) (Origin), polokwane pick `n pay taxi rank (Pietersburg) (Destination) brclp0724(52085Z520AJX10048386)ROUTE FIVE

FORWARD JOURNEY

FROM BOCHUM TAXI RANK, DISTRICT CAPRICORN TO POLOKWANE PICK N PAY TAXI RANK VIA: GA-MATIPANE, DENDRON TAXI RANK, JOIN R521 ROAD, KALKBANK, KALKFONTEIN WINKEL, GAHLAHLA GATE, GA SEMENYA GATE, MMAKGODU, LADANNA, WITKLIP STREET, LANDROS MARE STREET, EXCESIOR, STREET, KERK STREET AND ENTER POLOKWANE PICK N PAY TAXI RANK, DISTRICT CAPRICORN

RETURN JOURNEY: VIA THE SAME ROUTE IN REVERSE

SUBJECT TO THE RESTRICTION THAT PASSENGERS NOT TO BE LOADED BETWEEN MATEKERENG AND POLOKWANE ON THE FORWARD JOURNEY

7.1.1.5. langlagte (Blouberg Rural) (Origin), Galakwena (Mogalakwena Rural) (Destination) brclp0365(520ALQ5208EN10049601)ROUTE 4

FORWARD JOURNEY

FROM LANGALAGTE TAXI RANK, DISTRICT CAPRICORN TO STEILOOP TAXI RANK VIA: GROOTDRAAI, PAPEGAAI, DRIEKOPPIES, SEWATE, MOTZ, NOMBRALL, BRIDDAH, DOORN, MONTE CHRISTO, GALAKWENA AND PROCCED TO STEILOOP TAXI RANK,

RETURN JOURNEY: VIA THE SAME ROUTES IN REVERSE

1) AOLPLOLB97656 2) GEZANI BETHUEL MALULEKE

5201075812080

4) LLPLOLB27298 Amendment of Route

6)

7.1.) Proposed List of Routes

- 7.1.1.) Minibus taxi-type service
- 7.1.1.1. dzumeri (Greater Giyani Rural) (Origin), Giyani (Greater Giyani Rural) (Destination) brclp7070(520ALC5208KJ00048344)ROUTE SIX

FORWARD JOURNEY

FROM DZUMERI TAXI RANK MOPANI DISTRICT TO GIYANI TAXI RANK MOPANI DISTRICT VIA: MAGEVA, BAMBENI, SEKHUNYANI, MAKHOMA KRAAL, KREMETART, BEND STORE, GIYANI TAXI RANK.

RETURN JOURNEY VIA THE SAME ROUTE IN REVERSE.

SUBJECT TO THE CONDITIONS THAT PASSENGERS MAY BE LOADED AND OFFLOADED ALONG THE ENTIRE ROUTE.

7.1.1.2. Giyani Taxi Rank (Greater Giyani Rural) (Origin), Mushiyani (Greater Giyani Rural) (Destination) -BRCLP43490(520AVA5208W800193603)ROUTE NINE

FORWARD JOURNEY

FROM GIYANI TAXI RANK MOPANI DISTRICT TO MUSHIYANI, MOPANI DISTRICT USING KREMETART PROCEED AND TURN LEFT ON TZANEEN ROAD, PROCEED TO SEKHUNYANI, BAMBENI, GUWELA, KHEYI INTO MUSHIYANI TAXI RANK

RETURN JOURNEY VIA THE SAME ROUTE IN REVERSE.

SUBJECT TO THE CONDITION THAT PASSENGERS MAY BE LOADED AND OFF-LOADED ALONG THE WAY FROM BAMBENI TO MUSHIYANI.

7.2.) Current List of Routes

- 7.2.1.) Minibus taxi-type service
- 7.2.1.1. dzumeri (Greater Giyani Rural) (Origin), Giyani (Greater Giyani Rural) (Destination) brclp7070(520ALC5208KJ00048344)ROUTE SIX

FORWARD JOURNEY

FROM DZUMERI TAXI RANK MOPANI DISTRICT TO GIYANI TAXI RANK MOPANI DISTRICT VIA: MAGEVA, BAMBENI, SEKHUNYANI, MAKHOMA KRAAL, KREMETART, BEND STORE, GIYANI TAXI RANK.

RETURN JOURNEY VIA THE SAME ROUTE IN REVERSE.

SUBJECT TO THE CONDITIONS THAT PASSENGERS MAY BE LOADED AND OFFLOADED ALONG THE ENTIRE ROUTE

1) AOLPLOLB97700 2) SONTAGA PIET MACHETHE 5605035261081	 P O BOX 5164, MOLOTOTSI, MOPANI, 0827 Bolobedu United Taxi Association
4) LLPLOLB10999 Transfer of OL	5) 1 x 15 (Seating)
6)	Gazette Number: GC34 (17 Apr 2013)

7.1.) Proposed List of Routes

7.1.1.) Minibus taxi-type service

7.1.1.1. Ramotshinyadi (Greater Letaba Rural) (Origin), Tzaneen (Tzaneen) (Destination) -Brclp090026(520AM25208Q010048931)ROUTE 25

FORWARD JOURNEY

3) P O BOX 3987, GIYANI, MOPANI, 0826 Giyani Taxi Association 5) 1 x 14 (Seating) Gazette Number: GC34 (17 Apr 2013)

FROM RAMOTSHINYADI TAXI RANK MOPANI DISTRICT TO TZANEEN PICK 'N PAY TAXI RANK MOPANI DISTRICT USING THE FOLLOWING ROUTES: LOADING AND OFFLOADING, TAULOME, SEKHULA, BLOCK 8, 9, 12 & 13, MOKGOATI MEREGOMA, LERULATLOU RIVER, LAPASITE, MONTROSE, RISAVA, NWANEZI RIVER, CONSTATIA, BUSHVALLEY, LETABA, TARENTAALRAND, MIELIESKLOOF, LUSHOF, MANORVLEI, SHOWGROUND, TURN LEFT AT TOTAL GARAGE, JOIN DANIE JOUBERT STREET AND TURN LEFT INTO INTO AGATHA STREET, TURN RIGHT ENTER TZANEEN PICK 'N PAY TAXI RANK.

RETURN JOURNEY VIA THE SAME ROUTE IN REVERSE.

SUBJECT TO THE CONDITIONS THAT PASSENGERS MAY BE LOADED AND OFFLOADED ALONG THE ENTIRE ROUTE.

7.1.1.2. Mokwakwaila (Greater Letaba Rural) (Origin), Ga-Kgapane (Duiwelskloof) (Destination) -Brclp09004(5209W95208Q800048911)ROUTE 4

FORWARD JOURNEY

FROM MOKWAKWAILA TAXI RANK MOPANI DISTRICT TO GA-KGAPANE TAXI RANK MOPANI DISTRICT USING THE FOLLOWING ROUTE: MOLOTOTSI, POSENG, POSENG, MOTHOBHEKI, MABULANE, GOTLABOTSE, BOSHAKA, MAHLAKONG, BODUPE, MAMPHAKGATI, GA-RAPITSI, MODJDJI COLLEGE, GA0KGAPANE HOSPITAL TURN RIGHT INTO DINOKO GARAGE ENTER GA-KGAPANE TAXI RANK.

RETURN JOURNEY VIA THE SAME ROUTE IN REVERSE.

SUBJECT TO THE CONDITIONS THAT PASSENGERS MAY BE LOADED AND OFFLOADED ALONG THE ENTIRE ROUTE.

7.1.1.3. Ramotshinyadi (Greater Letaba Rural) (Origin), Mokwakwaila (Greater Letaba Rural) (Destination) -Brclp090016(520AM25209W900048922)ROUTE 16

FORWARD JOURNEY

FROM RAMOTSHINYADI TAXI RANK MOPANI DISTRICT TO MOKWAKWAILA TAXI RANK MOPANI DISTRICT USING THE FOLLOWING ROUTES: MOKGWATHI BLOCK 10, WALLY, WALALA BLOCK 8,9 &12, SEKHULA, HLOHLOKWE, MOKORO,THEN TURN LEFT INTO MOKWAKWAILA ROAD, KHEHLANI RIVER, ENTER MOKWAKWAILA TAXI RANK.

RETURN JOURNEY VIA THE SAME ROUTE IN REVERSE.

SUBJECT TO THE CONDITIONS THAT PASSENGERS MAY BE LOADED AND OFFLOADED ALONG THE ENTIRE ROUTE.

7.1.1.4. Ga-Kgapane (Duiwelskloof) (Origin), Tzaneen (Destination) - Brclp090022(5208Q85100L710048927)ROUTE 21

FORWARD JOURNEY

FROM GA-KGAPANE TAXI RANK MOPANI DISTRICT TO TZANEEN PICK 'N PAY MOPANI DISTRICT, USING THE FOLLOWING ROUTES: LOADING AND OFFLOADING ; TURN LEFT LEFT AT DINOKO GARAGE, MODJADJI COLLEGE, GA RAPITSI, MAMPAKGATI, TRIANGLE, SEPOTLONE, DUIWELSKLOOF CROSS, SELOKWE RIVER, TURN LEFT TO JOIN MOTUPA TZANEEN ROAD, TURN RIGHT INTO PHALABORWA ROAD TURN LEFT AT DANIE JOUBERT STREET, TURN LEFT INTO AGATHA STREET, THEN TURN RIGHT INTO DINOKO GARAGE PROCEED TO GA-KGAPANE TAXI RANK.

RETURN JOURNEY VIA THE SAME ROUTE IN REVERSE.

SUBJECT TO THE CONDITIONS THAT PASSENGERS MAY BE LOADED AND OFFLOADED ALONG THE ENTIRE ROUTE.

1) AOLPLOLB97707 2) Mbabane Samuel Mokobotedi	 3570 KIAAT STREET, OLIVENHOUTBOSCH,
6512165558089	CENTURION, 0187 Kudu Taxi Association
4) LLPLOLB30640 Transfer of OL6)	5) 1 x 9 (Seating) Gazette Number: GC34 (17 Apr 2013)

7.1.) Proposed List of Routes

7.1.1.) Minibus taxi-type service

7.1.1.1. Mongalo (Warmbad) (Origin), Ellisras (Destination) - Brclp0618(520ANL51005610049634)KUDU TAXI ASSOCIATION

ROUTE 1

FORWARD JOURNEY

FROM MONGALO, DISTRICT WATERBERG TO LEPHALALE SHOPRITE CHECKERS TAXI RANK VIA: WITPOORT HOSPITAL, MONGALO D693, VAN LION 1800, MALINDA D171, KITTY D2650, ENTERPRICE D1758, TLHALAKWENA 3110, MALETSWAI, OLIFANTSDRIFT, MARTINIQUE, ABBOTSPOORT TAXI RANK, WAGENSVLEI, LANGPLAAS D3109, BACK TO ABBOTSPOORT, HARRISMITH, OTHERWORLD D3123, SHONGOANE 03, 02 AND SHONGOANE 01 TAXI RANK D3122, R518 ROAD TO LEPHALALE VIA P84/1, TURN RIGHT TO JANLEE STREET, TO KENTUCKY TAXI RANK, BACK TO JANLEE STREET TO SHOPRITE/CHECKERS TAXI RANK.

RETURN JOURNEY: VIA THE SAME ROUTE IN REVERSE

7.1.1.2. Lephalale (Origin), Polokwane Rural (Destination) - Brclp0619(5100OH5100HA10049635)ROUTE 2

FORWARD JOURNEY

FROM LEPHALALE, DISTRICT WATERBERG TO POLOKWANE INDIAN PLAZA TAXI RANK, DISTRICT CAPRICORN VIA: SHONGOANE 01, TAXI RANK, ON D1711P, THROUGH N11 ROAD, SESHEGO CROSS ROAD, TIBANEFONTEIN TAXI RANK, BLAZER STREET TO POLOWANE INDIAN PLAZA TAXI RANK.

RETURN JOURNEY; VIA THE SAME ROUTE IN REVERSE

SUBJECT TO THE RESTRICTION THAT NO LOADING AND OFF-LOADING EXCEPT AT SHONGOANE AND TIBANEFONTEIN.

7.1.1.3. Witpoort (Lephalale Rural) (Origin), Alexandra (Alexandra) (Destination) - Brclp0620(5201KS1205IE10049636)ROUTE 3

FORWARD JOURNEY

FROM WITPOORT HOSPITAL TAXI RANK, DISTRICT WATERBERG TO ALEXANDRA TOWNSHIP (JOHANNESBURG) VIA: MALETSWAI, OLIFANTSDRIFT, MARTINIQUE, ABBOTSPOORT TAXI RANK, SHONGOANE 03, 02 AND SHONGOANE 01 TAXI RANK, R533 TO VAALWATER, MODIMOLLE, N1 TO HAMMANSKRAAL, OFFRAMP, HAMMANSKRAAL TAXI RANK, BACK TO N1 THROUGH ONRAMP TO N1, MALBORO OFFRAMP, LOUIS BOTHA STREET TO ALEXANDRA TOWNSHIP (JHB).

RETURN JOURNEY: VIA THE SAME ROUTE IN REVERSE.

1) AOLPLOLB97708	2) NYAKAZA MACKSON MASHABA 6202026164083	 P.O. BOX 1327, ELIM HOSPITAL, VHEMBE, 0960 Hlanganani taxi association
4) LLPLOLB21728 6)	Transfer of OL	5) 1 x 15 (Seating) Gazette Number: GC34 (17 Apr 2013)

7.1.) Proposed List of Routes

7.1.1.) Minibus taxi-type service

FORWARD JOURNEY

FROM BUNGENI ROAD D3748 TAXI RANK LOADING AND OFF LOADING ALONG THE FOLLOWING VILLAGES.

BUNGENI TAXI RANK PROCEED TO ELIM GIYANI ROAD R576 TURN LEFT PROCEED TO NJAKANJAKA, NKUZANI, MAJOZI, NWAMATATANI, RDP LOCATION, MIDDLE LITABA, BABANGU, HLANEKI, MENCISI, MASWANGANYI, BODE, DZUNGIDZINGI PROCEED INTO MOKETSI GIYANI ROAD R81 TURN LEFT, PROCEED TO MASINGITA SHOPPING COMPLEX, TURN RIGHT INTO GIYANI TOWN MAIN ROAD PROCEED TO NKHENSANI HOSPITAL TURN LEFT PROCEED TO GIYANI TAXI RANK IN GIYANI AND PROCEED TO MASINGITA PLAZA TAXI RANK.

RETURN JOURNEY

FROM MASINGITA PLAZA TAXI RANK PROCEED TO GIYANI TAXI RANK IN GIYANI, NKHENSANI HOSPITAL, TURN LEFT INTO GIYANI TOWN MAIN ROAD, MASINGITA SHOPPING COMPLEX, MOKETSI GIYNI ROAD R81,DZINGIDZINGI, BODE, MASWANGANYI, MENCISI, HLANEKI, BABANGU, MIDDLE LITABA, RDP LOCATION, NWAMATATANI, MOJOZI, NKUZANI, NJAKANJAKA, ELIM GIYANI ROAD R576 TO BUNGENI TAXI RANK.

^{7.1.1.1.} Bungeni (Louis Trichardt Rural) (Origin), Giyani (Greater Giyani Rural) (Destination) -BRCLP1056(5208T55208KJ10045139)ROUTE ONE: BUNGENI TO GIYANI

3) BOX 4753, GA KGAPANE, MOPANI, 0838 Bolobedu

GC34 (17 Apr 2013)

United Taxi Association

5) 1 x 15 (Seating)

Gazette Number:

1) AOLPLOLB97713 2) MOKGADI JOYCE MALATSI 6912090379082

4) LLPLOLB11072 Amendment of Route

6)

7.1.) Proposed List of Routes

7.1.1.) Minibus taxi-type service

7.1.1.1. Shayameriri (Greater Letaba Rural) (Origin), Tzaneen (Destination) - brclp01230(5208XA5100L710176709)Route 1

Shayamoriri to Tzaneen

Forward Journey

From Shayamoriri Taxi Rank District Mopani to Tzaneen Pick 'n Pay Taxi Rank,Mopani District using the following:Mpepule,Jokong,Sekhiming, Kuranta,18 Pietson,17 Seapole,Mohokone Mokwakwaila,Senopela,Polaseng,Mothobekgi,Mabulana,Kgotlabotse,Iketleng,Seshokolo,Madumane,Matswi,Madumelen g,Sehlakong,Mohlakamosom,Madibeng,Shotong,Motsinoni,Mamphakgathi,Kgapane Taxi Rank, Moooiplaas,Leeudraai,Modikong,Modjadji Cross,chicken Farm,Charles Marble Street,Modjadjiskloof Taxi Rank, Menshie

Store, Hospital, Van Niekerk (Mokgoba), mmoleni, Westfalia, Polotsi, Greshoek, Taung, Merensky, Middlekop, Dinosing, BDF, Danie Joubert Street.

Alternative Route

From Kgapane Taxi Rank, Dinoko Garage, Modjadji

College, Rapitsi, Mamphakgathi, Triangle, Makaba, Khetoni, Sepotlone, Modjadjiskloof Cross, Selokwe River, Deerpark road, Tzaneen road, Phalaborwa road, Danie Joubert Street, Agatha street, Maanorvlei, Fairview Lodge, Tzaneen Pick 'n Pay Taxi Rank.

Return Journey via the same route in reverse.

7.1.1.2. Block Five (Duiwelskloof) (Origin), Tzaneen (Destination) - brclp09182(520B7S5100L710176872)Route 4

Block Five to Tzaneen

Forward Journey

From Block Five Taxi Rank to Tzaneen Pick 'n Pay Taxi Rank using;Block 6,Block 7,Morapalala,Madumane,Seshokholo,Mothomeng,Botludi,Morutjie,Sethone,Relela,Moleketla,Motupa,Kobjana,Deerpark, Kowokwe,Mieliekloof,Ending Farm Ton Farm,Naartjie and Turn right to Phalaborwa road,turn left into Agatha street,proceed to Tzaneen Pick 'n Pay Taxi Rank

Alternative Route

Moruji,Mohlakong,Leretjeng,Bokhuta,Fobeng,Thapane,Ngwanetsi River,Deerpark Road,Modjadji headkraal,Sethone,Relela,Moleketla,Motupa,Marirone,Kobjana,Khetoni,Deerpark,Kowekwe,Mieliekloof,Edinton Farm,Nartjie,Phalaborwa Road,Danie Joubert Street,Agatha Street,Maanorvlei,Fairview Lodge and proceed to Tzaneen Pick 'n Pay Taxi Rank.

Return Journey via the the same route in reverse

Subject to the condition that Passengers be loaded and Offloaded along the Route on both forward and return Journey.

7.1.1.3. Ga-sekgopo (Greater Letaba Rural) (Origin), MODJADJISKLOOF (Duiwelskloof) (Destination) brclp47100(520AM3520B7X00176915)Route 8

Sekgopo to Modjadji

Forward Journey

From Sekgop Headkraal Taxi Rank, to Modjadji Taxi Rank using:Phaphathi Supermarket,Sekgopo,Mountain,Malatjie Garage,Raphete Supermarket,Seale Shopping Center,Fraizen Farm,Soekmekaar Cross,Mooketsi ZZ2 Market,Braanboontjies,Modjadji Cross,Modikoni,Leeudraai,Mooiplaas,Ga-Kgapane Taxi Rank,Chicken Farm,Charles Marble Street,Botha Street,Modjadji Town Area,Hospital and proceed to Modjadjiskloof Taxi Rank.

Return journey via the same route in reverse

Subject to the condition that Passengers be Loaded and Off-Loaded along the route on the Forward and Return Journey.

- 7.2.) Current List of Routes
- 7.2.1.) Minibus taxi-type service
- 7.2.1.1. Lekgwareng (Greater Letaba Rural) (Origin), Mokwakwaila (Greater Letaba Rural) (Destination) -Brclp090021(5208X25209W900048926)ROUTE 20

FORWARD JOURNEY

FROM LEKGOARENG TAXI RANK MOPANI DISTRICT TO MOKWAKWAILA TAXI RANK MOPANI DISTRICT USING THE FOLLOWING ROUTES: BOQUA, ABEL, MOTHELE, RAMODUMO, MOTHELE, ABEL, BOQUA THEN ENTER LEKGOARENG TAXI RANK.

RETURN JOURNEY VIA THE SAME ROUTE IN REVERSE.

SUBJECT TO THE CONDITIONS THAT PASSENGERS MAY BE LOADED AND OFFLOADED ALONG THE ENTIRE ROUTE.

7.2.1.2. Mokwakwaila (Greater Letaba Rural) (Origin), Ga-Kgapane (Duiwelskloof) (Destination) -Brclp09004(5209W95208Q800048911)ROUTE 4

FORWARD JOURNEY

FROM MOKWAKWAILA TAXI RANK MOPANI DISTRICT TO GA-KGAPANE TAXI RANK MOPANI DISTRICT USING THE FOLLOWING ROUTE: MOLOTOTSI, POSENG, POSENG, MOTHOBHEKI, MABULANE, GOTLABOTSE, BOSHAKA, MAHLAKONG, BODUPE, MAMPHAKGATI, GA-RAPITSI, MODJDJI COLLEGE, GA0KGAPANE HOSPITAL TURN RIGHT INTO DINOKO GARAGE ENTER GA-KGAPANE TAXI RANK.

RETURN JOURNEY VIA THE SAME ROUTE IN REVERSE.

SUBJECT TO THE CONDITIONS THAT PASSENGERS MAY BE LOADED AND OFFLOADED ALONG THE ENTIRE ROUTE.

7.2.1.3. Mohlele (Greater Letaba Rural) (Origin), Mokhwathi (Greater Letaba Rural) (Destination) -Brclp090012(520ALZ520ALF00048918)ROUTE 11

FORWARD JOURNEY

FROM MOHLELE TAXI RANK MOPANI DISTRICT TO MOKGWATI TAXI RANK MOPANI DISTRICT USING THE FOLLOWING ROUTES, ABEL, BOQUA, LEKGOARENG ENTER MOKGWATI TAXI RANK.

RETURN JOURNEY VIA THE SAME ROUTE IN REVERSE.

SUBJECT TO THE CONDITIONS THAT PASSENGERS MAY BE LOADED AND OFFLOADED ALONG THE ENTIRE ROUTE.

7.2.1.4. Shayameriri (Greater Letaba Rural) (Origin), Mokwakwaila (Greater Letaba Rural) (Destination) -BRCLP090013(5208XA5209W900048919)ROUTE 12

FORWARD JOURNEY

FROM SHAYAMORIRI TAXI RANK MOPANI DISTRICT TO MOKWAKWAILA TAXI RANK MOPANI DISTRICT USING THE FOLLOWING ROUTES: MPEPULE, JOKONG, SEKHIMING, GA-KOERANTA BLOCK 19, PITISONI BLOCK 18, SEAPHOLE BLOCK 17, MOHOKONI, THEN ENTER MOKWAKWAILA TAXI RANK.

RETURN JOURNEY VIA THE SAME ROUTE IN REVERSE.

SUBJECT TO THE CONDITIONS THAT PASSENGERS MAY BE LOADED AND OFFLOADED ALONG THE ENTIRE ROUTE.

7.2.1.5. Lebaka (Greater Letaba Rural) (Origin), Mokwakwaila (Greater Letaba Rural) (Destination) -Brclp090014(5209W85209W900048920)ROUTE 13

FORWARD JOURNEY

FROM LEBAKA TAXI RANK MOPANI DISTRICT TO MOKWAKWAILA TAXI RANK MOPANI DISTRICT USING THE FOLLOWING ROUTES: KHEALE HIGH SCHOOL, LEBAKA SCHOOL, MOHLABANENG, MANONYANENG SCHOOL, NTATA, FEMANI, MOLOTOTSI RIVER, THEN ENTER MOKWAKWAILA TAXI RANK. RETURN JOURNEY VIA THE SAME ROUTE IN REVERSE.

SUBJECT TO THE CONDITIONS THAT PASSENGERS MAY BE LOADED AND OFFLOADED ALONG THE ENTIRE ROUTE.

7.2.1.6. Ramotshinyadi (Greater Letaba Rural) (Origin), Mokwakwaila (Greater Letaba Rural) (Destination) -Brclp090016(520AM25209VV900048922)ROUTE 16

FORWARD JOURNEY

FROM RAMOTSHINYADI TAXI RANK MOPANI DISTRICT TO MOKWAKWAILA TAXI RANK MOPANI DISTRICT USING THE FOLLOWING ROUTES: MOKGWATHI BLOCK 10, WALLY, WALALA BLOCK 8,9 &12, SEKHULA, HLOHLOKWE, MOKORO, THEN TURN LEFT INTO MOKWAKWAILA ROAD, KHEHLANI RIVER, ENTER MOKWAKWAILA TAXI RANK.

RETURN JOURNEY VIA THE SAME ROUTE IN REVERSE.

SUBJECT TO THE CONDITIONS THAT PASSENGERS MAY BE LOADED AND OFFLOADED ALONG THE ENTIRE ROUTE.

1) AOLPLOLB97714	2) RHABELA THOMPSON MACHEBE 3811285144082	3) P.O BOX 1773, Association	GIYANI, MOPANI, 0826 Giyani Taxi
4) LLPLOLB8210 6)	Amendment of Route	5) 1 x 13 (Seating) Gazette Number:	GC34 (17 Apr 2013)

7.1.) Proposed List of Routes

7.1.1.) Minibus taxi-type service

7.1.1.1. Giyani Taxi Rank (Greater Giyani Rural) (Origin), Mushiyani (Greater Giyani Rural) (Destination) -BRCLP43490(520AVA5208W800193603)ROUTE NINE

FORWARD JOURNEY

FROM GIYANI TAXI RANK MOPANI DISTRICT TO MUSHIYANI, MOPANI DISTRICT USING KREMETART PROCEED AND TURN LEFT ON TZANEEN ROAD, PROCEED TO SEKHUNYANI, BAMBENI, GUWELA, KHEYI INTO MUSHIYANI TAXI RANK.

RETURN JOURNEY VIA THE SAME ROUTE IN REVERSE.

SUBJECT TO THE CONDITION THAT PASSENGERS MAY BE LOADED AND OFF-LOADED ALONG THE WAY FROM BAMBENI TO MUSHIYANI.

7.1.1.2. Giyani (Greater Giyani Rural) (Origin), Tzaneen (Destination) - brclp0706(5208KJ5100L710048322)ROUTE TWO

FORWARD JOURNEY

FROM GIYANI TAXI RANK MOPANI DISTRICT TO TZANEEN PICK AND PAY TAXI RANK MOPANI DISTRICT VIA: DZINGIDZINGI, N`WAMANKENA, MAPHALLE, DUIWELSKLOOF, TZANEEN PICK AND PAY TAXI RANK.

ON CONDITIONS THAT PASSENGERS BE OFLOADED ON THE FORWARD JOURNEY AND LOADING ON THE RETURN JOURNEY FROM DUIWELSKLOOF TAXI RAN.

ALTERNATIVE ROUTE

FROM GIYANI TAXI RANK MOPANI DISTRICT TO TZANEEN PICK AND PAY TAXI RANK MOPANI DISTRICT VIA: SEKHUNYANI, DZUMERI, BUSH VALLEY, TARENTAALRAND, LETSITELE, NKOWANKOWA, TZANEEN PICK AND PAY TAXI RANK.

RETURN JOURNEY VIA THE SAME ROUTE IN REVERSE.

SUBJECT TO THE CONDITIONS THAT PASSENGERS MAY BE LOADED AND OFFLOADED ON THE A POINT AND B POINT.

7.2.) Current List of Routes

- 7.2.1.) Minibus taxi-type service
- 7.2.1.1. Giyani (Greater Giyani Rural) (Origin), Tzaneen (Destination) brclp0706(5208KJ5100L710048322)ROUTE TWO

FORWARD JOURNEY

FROM GIYANI TAXI RANK MOPANI DISTRICT TO TZANEEN PICK AND PAY TAXI RANK MOPANI DISTRICT VIA: DZINGIDZINGI, N'WAMANKENA, MAPHALLE, DUIWELSKLOOF, TZANEEN PICK AND PAY TAXI RANK.

ON CONDITIONS THAT PASSENGERS BE OFLOADED ON THE FORWARD JOURNEY AND LOADING ON THE RETURN JOURNEY FROM DUIWELSKLOOF TAXI RAN.

ALTERNATIVE ROUTE

FROM GIYANI TAXI RANK MOPANI DISTRICT TO TZANEEN PICK AND PAY TAXI RANK MOPANI DISTRICT VIA: SEKHUNYANI, DZUMERI, BUSH VALLEY, TARENTAALRAND, LETSITELE, NKOWANKOWA, TZANEEN PICK AND PAY TAXI RANK.

RETURN JOURNEY VIA THE SAME ROUTE IN REVERSE.

SUBJECT TO THE CONDITIONS THAT PASSENGERS MAY BE LOADED AND OFFLOADED ON THE A POINT AND B POINT.

1) AOLPLOLB97716 2) Moraka Lucky Nkwana 7211185564081 3) P.O. BOX 1620, TZANEEN, MOPANI, 0850 Greater

4) LLPLOLB8543 Transfer of OL

Tzaneen Taxi Association 5) 1 x 15 (Seating) Gazette Number: GC34 (17 Apr 2013)

GC34 (17 Apr 2013)

7.1.) Proposed List of Routes

6)

7.1.1.) Minibus taxi-type service

7.1.1.1. Lenyenye (Tzaneen) (Origin), Tzaneen (Destination) - Brclp0750(5209A95100L700048500)ROUTE ONE

FORWARD JOURNEY

FROM LENYENYE TOWNSHIP TAXI RANK MOPANI DISTRICT TO TZANEEN TAXI RANK MOPANI DISTRICT VIA: MOIME VILLAGE, LEPHEPHANE, KHUNJWANE VILLAGES, AND TZANEEN TAXI RANK.

RETURN JOURNEY VIA THE SAME ROUTE IN REVERSE.

SUBJECT TO THE CONDITIONS THAT PASSENGERS MAY BE LOADED AND OFFLOADED ALONG THE ENTIRE ROUTE.

7.1.1.2. Lenyenye (Tzaneen) (Origin), Tzaneen (Destination) - Brclp0753(5209A95100L700048503)ROUTE FOUR

FORWARD JOURNEY

FROM LENYENYE TOWNSHIP TAXI RANK MOPANI DISTRICT TO TZANEEN TAXI RANK MOPANI DISTRICT USING RAMOKAKO, BRIDGEWAY, LEPHEPHANE, KHUJWANE VILLAGES AND TO TZANEEN TAXI RANK.

RETURN JOURNEY VIA THE SAME ROUTE IN REVERSE.

SUBJECT TO THE CONDITIONS THAT PASSENGERS MAY BE LOADED AND OFFLOADED ALONG THE ENTIRE ROUTE.

1) AOLPLOLB97717	2) XIGOMUDYANI ROBERT MACHEVE	3) P O BOX 1773, GIYANI, MOPANI, 0826 Giyani Taxi
	5907165502080	Association
4) LLPLOLB7738	Amendment of Route	5) 1 x 12 (Seating)

Gazette Number:

7.1.) Proposed List of Routes

6)

7.1.1.) Minibus taxi-type service

7.1.1.1. Giyani (Greater Giyani Rural) (Origin), Tzaneen (Destination) - brclp0706(5208KJ5100L710048322)ROUTE TWO

FORWARD JOURNEY

FROM GIYANI TAXI RANK MOPANI DISTRICT TO TZANEEN PICK AND PAY TAXI RANK MOPANI DISTRICT VIA: DZINGIDZINGI, N`WAMANKENA, MAPHALLE, DUIWELSKLOOF, TZANEEN PICK AND PAY TAXI RANK.

ON CONDITIONS THAT PASSENGERS BE OFLOADED ON THE FORWARD JOURNEY AND LOADING ON THE RETURN JOURNEY FROM DUIWELSKLOOF TAXI RAN.

ALTERNATIVE ROUTE

FROM GIYANI TAXI RANK MOPANI DISTRICT TO TZANEEN PICK AND PAY TAXI RANK MOPANI DISTRICT VIA: SEKHUNYANI, DZUMERI, BUSH VALLEY, TARENTAALRAND, LETSITELE, NKOWANKOWA, TZANEEN PICK AND PAY TAXI RANK.

RETURN JOURNEY VIA THE SAME ROUTE IN REVERSE.

SUBJECT TO THE CONDITIONS THAT PASSENGERS MAY BE LOADED AND OFFLOADED ON THE A POINT AND B POINT.

7.1.1.2. Giyani Taxi Rank (Greater Giyani Rural) (Origin), Mushiyani (Greater Giyani Rural) (Destination) -BRCLP43490(520AVA5208W800193603)ROUTE NINE

FORWARD JOURNEY

FROM GIYANI TAXI RANK MOPANI DISTRICT TO MUSHIYANI, MOPANI DISTRICT USING KREMETART PROCEED AND TURN LEFT ON TZANEEN ROAD, PROCEED TO SEKHUNYANI, BAMBENI, GUWELA, KHEYI INTO MUSHIYANI TAXI RANK.

RETURN JOURNEY VIA THE SAME ROUTE IN REVERSE.

SUBJECT TO THE CONDITION THAT PASSENGERS MAY BE LOADED AND OFF-LOADED ALONG THE WAY FROM BAMBENI TO MUSHIYANI.

7.2.) Current List of Routes

- 7.2.1.) Minibus taxi-type service
- 7.2.1.1. Giyani (Greater Giyani Rural) (Origin), Tzaneen (Destination) brclp0706(5208KJ5100L710048322)ROUTE TWO

FORWARD JOURNEY

FROM GIYANI TAXI RANK MOPANI DISTRICT TO TZANEEN PICK AND PAY TAXI RANK MOPANI DISTRICT VIA: DZINGIDZINGI, N`WAMANKENA, MAPHALLE, DUIWELSKLOOF, TZANEEN PICK AND PAY TAXI RANK.

ON CONDITIONS THAT PASSENGERS BE OFLOADED ON THE FORWARD JOURNEY AND LOADING ON THE RETURN JOURNEY FROM DUIWELSKLOOF TAXI RAN.

ALTERNATIVE ROUTE

FROM GIYANI TAXI RANK MOPANI DISTRICT TO TZANEEN PICK AND PAY TAXI RANK MOPANI DISTRICT VIA: SEKHUNYANI, DZUMERI, BUSH VALLEY, TARENTAALRAND, LETSITELE, NKOWANKOWA, TZANEEN PICK AND PAY TAXI RANK.

RETURN JOURNEY VIA THE SAME ROUTE IN REVERSE.

SUBJECT TO THE CONDITIONS THAT PASSENGERS MAY BE LOADED AND OFFLOADED ON THE A POINT AND B POINT.

1) AOLPLOLB97718	2) QWETA ISHWELL MABUNDA 4303125331086	 BOX 4472, Giyani, MOPANI, 0826 Giyani Taxi Association
4) LLPLOLB15112	Amendment of Route	5) 1 x 13 (Seating)
6)		Gazette Number: GC34 (17 Apr 2013)

7.1.) Proposed List of Routes

7.1.1.) Minibus taxi-type service

7.1.1.1. Giyani (Greater Giyani Rural) (Origin), Tzaneen (Destination) - brclp0706(5208KJ5100L710048322)ROUTE TWO

FORWARD JOURNEY

FROM GIYANI TAXI RANK MOPANI DISTRICT TO TZANEEN PICK AND PAY TAXI RANK MOPANI DISTRICT VIA: DZINGIDZINGI, N'WAMANKENA, MAPHALLE, DUIWELSKLOOF, TZANEEN PICK AND PAY TAXI RANK.

ON CONDITIONS THAT PASSENGERS BE OFLOADED ON THE FORWARD JOURNEY AND LOADING ON THE RETURN JOURNEY FROM DUIWELSKLOOF TAXI RAN.

ALTERNATIVE ROUTE

FROM GIYANI TAXI RANK MOPANI DISTRICT TO TZANEEN PICK AND PAY TAXI RANK MOPANI DISTRICT VIA: SEKHUNYANI, DZUMERI, BUSH VALLEY, TARENTAALRAND, LETSITELE, NKOWANKOWA, TZANEEN PICK AND PAY TAXI RANK.

RETURN JOURNEY VIA THE SAME ROUTE IN REVERSE.

SUBJECT TO THE CONDITIONS THAT PASSENGERS MAY BE LOADED AND OFFLOADED ON THE A POINT AND B POINT.

7.1.1.2. Giyani Taxi Rank (Greater Giyani Rural) (Origin), Mushiyani (Greater Giyani Rural) (Destination) -BRCLP43490(520AVA5208W800193603)ROUTE NINE

FORWARD JOURNEY

FROM GIYANI TAXI RANK MOPANI DISTRICT TO MUSHIYANI, MOPANI DISTRICT USING KREMETART PROCEED AND TURN LEFT ON TZANEEN ROAD, PROCEED TO SEKHUNYANI, BAMBENI, GUWELA, KHEYI INTO MUSHIYANI TAXI RANK.

RETURN JOURNEY VIA THE SAME ROUTE IN REVERSE.

SUBJECT TO THE CONDITION THAT PASSENGERS MAY BE LOADED AND OFF-LOADED ALONG THE WAY FROM BAMBENI TO MUSHIYANI.

7.2.) Current List of Routes

- 7.2.1.) Minibus taxi-type service
- 7.2.1.1. Giyani (Greater Giyani Rural) (Origin), Tzaneen (Destination) brclp0706(5208KJ5100L710048322)ROUTE TWO

FORWARD JOURNEY

FROM GIYANI TAXI RANK MOPANI DISTRICT TO TZANEEN PICK AND PAY TAXI RANK MOPANI DISTRICT VIA: DZINGIDZINGI, N`WAMANKENA, MAPHALLE, DUIWELSKLOOF, TZANEEN PICK AND PAY TAXI RANK.

ON CONDITIONS THAT PASSENGERS BE OFLOADED ON THE FORWARD JOURNEY AND LOADING ON THE RETURN JOURNEY FROM DUIWELSKLOOF TAXI RAN.

ALTERNATIVE ROUTE

FROM GIYANI TAXI RANK MOPANI DISTRICT TO TZANEEN PICK AND PAY TAXI RANK MOPANI DISTRICT VIA: SEKHUNYANI, DZUMERI, BUSH VALLEY, TARENTAALRAND, LETSITELE, NKOWANKOWA, TZANEEN PICK AND PAY TAXI RANK.

RETURN JOURNEY VIA THE SAME ROUTE IN REVERSE.

SUBJECT TO THE CONDITIONS THAT PASSENGERS MAY BE LOADED AND OFFLOADED ON THE A POINT AND B POINT.

Gazette Number: GC34 (17 Apr 2013)

1) AOLPLOLB97719	2) Madlawa Lizzy Baloyi 6904150603089	3)	P.O. BOX 1363, GIYANI, MOPANI, 0826 Giyani Taxi
			Association
4) LLPLOLB8220	Amendment of Route	5)	1 x 12 (Seating)

6)

7.1.) Proposed List of Routes

- 7.1.1.) Minibus taxi-type service
- 7.1.1.1. Giyani Taxi Rank (Greater Giyani Rural) (Origin), Mushiyani (Greater Giyani Rural) (Destination) -BRCLP43490(520AVA5208W800193603)ROUTE NINE

FORWARD JOURNEY

FROM GIYANI TAXI RANK MOPANI DISTRICT TO MUSHIYANI, MOPANI DISTRICT USING KREMETART PROCEED AND TURN LEFT ON TZANEEN ROAD, PROCEED TO SEKHUNYANI, BAMBENI, GUWELA, KHEYI INTO MUSHIYANI TAXI RANK.

RETURN JOURNEY VIA THE SAME ROUTE IN REVERSE.

SUBJECT TO THE CONDITION THAT PASSENGERS MAY BE LOADED AND OFF-LOADED ALONG THE WAY FROM BAMBENI TO MUSHIYANI.

7.1.1.2. Giyani (Greater Giyani Rural) (Origin), Tzaneen (Destination) - brclp0706(5208KJ5100L710048322)ROUTE TWO

FORWARD JOURNEY

FROM GIYANI TAXI RANK MOPANI DISTRICT TO TZANEEN PICK AND PAY TAXI RANK MOPANI DISTRICT VIA: DZINGIDZINGI, N'WAMANKENA, MAPHALLE, DUIWELSKLOOF, TZANEEN PICK AND PAY TAXI RANK.

ON CONDITIONS THAT PASSENGERS BE OFLOADED ON THE FORWARD JOURNEY AND LOADING ON THE RETURN JOURNEY FROM DUIWELSKLOOF TAXI RAN.

ALTERNATIVE ROUTE

FROM GIYANI TAXI RANK MOPANI DISTRICT TO TZANEEN PICK AND PAY TAXI RANK MOPANI DISTRICT VIA: SEKHUNYANI, DZUMERI, BUSH VALLEY, TARENTAALRAND, LETSITELE, NKOWANKOWA, TZANEEN PICK AND PAY TAXI RANK.

RETURN JOURNEY VIA THE SAME ROUTE IN REVERSE.

SUBJECT TO THE CONDITIONS THAT PASSENGERS MAY BE LOADED AND OFFLOADED ON THE A POINT AND B POINT.

7.2.) Current List of Routes

- 7.2.1.) Minibus taxi-type service
- 7.2.1.1. Giyani (Greater Giyani Rural) (Origin), Tzaneen (Destination) brclp0706(5208KJ5100L710048322)ROUTE TWO

FORWARD JOURNEY

FROM GIYANI TAXI RANK MOPANI DISTRICT TO TZANEEN PICK AND PAY TAXI RANK MOPANI DISTRICT VIA: DZINGIDZINGI, N'WAMANKENA, MAPHALLE, DUIWELSKLOOF, TZANEEN PICK AND PAY TAXI RANK.

ON CONDITIONS THAT PASSENGERS BE OFLOADED ON THE FORWARD JOURNEY AND LOADING ON THE RETURN JOURNEY FROM DUIWELSKLOOF TAXI RAN.

ALTERNATIVE ROUTE

FROM GIYANI TAXI RANK MOPANI DISTRICT TO TZANEEN PICK AND PAY TAXI RANK MOPANI DISTRICT VIA: SEKHUNYANI, DZUMERI, BUSH VALLEY, TARENTAALRAND, LETSITELE, NKOWANKOWA, TZANEEN PICK AND PAY TAXI RANK.

RETURN JOURNEY VIA THE SAME ROUTE IN REVERSE.

SUBJECT TO THE CONDITIONS THAT PASSENGERS MAY BE LOADED AND OFFLOADED ON THE A POINT AND B POINT.

1) AOLPLOLB97740 2) NDWAMBI EDWARD SENGANI 5804045076080 4) LLPLOLB29488 Transfer of OL 3) BOX 5354, THOHOYANDOU, VHEMBE, 0950 Thohoyandou Taxi Association

5) 1 x 13 (Seating)

6)

Gazette Number: GC34 (17 Apr 2013)

3) P O BOX 26, APEL, APEL, 1124 Sekhukhune Taxi

GC34 (17 Apr 2013)

7.1.) Proposed List of Routes

- 7.1.1.) Minibus taxi-type service
- 7.1.1.1. Duthuni (Thohayandou) (Origin), sibasa (Thohayandou) (Destination) brclp1022(520AFJ5209VL00044826)ROUTE ELEVEN

FORWARD JOURNEY

LOADING AT DUTHUNI TSHIAWELO TO SIBASA TAXI RANK, USING THE FOLLOWING ROUTES: LOADING AND OFFLOADING:DUTHUNI, TSHISAULU,TSHILILO COMPLEX, TURN LEFT, JOIN R524 PUNDA MALIA ROAD, PROCEED TO TSHILIDZINI, SHAYANDIMA INDUSTRIAL SITE, MULEDANE, J.J. MOTORS, TURN LEFT INTO MPHEPHU STREET PROCEED TO CALTEX GARAGE TURN RIGHT INTO TSHANDUKO STREET, PROCEED TO MVUSULUDZO TAXI RANK,TURN RIGHT INTO MPHEPHU STREET PROCEED TO VENDA TUSK HOTEL, STRAIGHT TO SIBASA TURN RIGHT INTO R523 PROCEED TO SIBASA SCORE TAXI RANK.

RETURN JOURNEY

LOADING AT SIBASA SCORE TAXI RANK TO DUTHUNI TSHIAWELO TAXI RANK, USING THE FOLLOWING ROUTES : LOADING AND OFFLOADING: TURN LEFT, PROCEED TO MPHEPHU STREET, TURN LEFT TO THOHOYANDOU CALTEX GARAGE, LEFT INTO TSHANDUKO STREET, PROCEED TO MVUSULUDZO TAXI RANK. TURN RIGHT INTO TSHANDUKO STREET PROCEED TO CALTEX GARAGE, TURN LEFT TO J.J. MOTORS, TURN RIGHT INTO R524 TO MULEDANE, SHAYANDIMA INDUSTRIAL SITE, TSHILIDZINI, PROCEED STRAIGHT TO TSHILILO COMPLEX TURN RIGHT ALONG TSHISAULU, DUTHUNI TSHIAWELO TAXI RANK.

Association

5) 1 x 14 (Seating)

Gazette Number:

1) AOLPLOLB97751 2) MANTWADI SIMON LESUFI 5610235353084

4) LLPLOLB25333 Amendment of Route

6)

7.1.) Proposed List of Routes

7.1.1.) Minibus taxi-type service

7.1.1.1. Jane Furse (Makhuduthamaga Rural) (Origin), Burgersfort (Greater Tubatse Rural) (Destination) -BRCLP100009(52095E52093C10189818)ROUTE 1

FORWARD JOURNEY

FROM JANE FURSE TAXI RANK TO BURGESFORT TAXI RANK USING MORETSELE, MAKGANE, MAPHOPHA, RANTHO, MASHA, MALEKANE TURN LEFT AT ROOIBRIDGE ROAD NO.R555 TO LAVINO, STEELPOORT PROCEED TO BURGERSFORT TAXI RANK.

RETURN JOURNEY VIA THE SAME ROUTE IN REVERSE

SUBJECT TO THE CONDITION THAT PASSENGERS BE LOADED AND OFF-LOADED ALONG THE WAY ADDING VENZA AND PHEPENG(ON THE RETURN JOURNEY)

7.1.1.2. Jane Furse (Makhuduthamaga Rural) (Origin), Lydenburg (Lydenburg) (Destination) -BRCLP199990(52095E8200XJ10189820)ROUTE 4

FORWARD JOURNEY

FROM JANE FURSE TAXI RANK TO LYDENBURG TAXI RANK USING MORETSELE, MOKGANE, MAPHOPHA, RANTHO, MASHA, MALEKANE TURN LEFT AT ROOIBRIDGE ROAD ON R555 AND TURN RIGHT AT PHEPHENG T-JUNCTION TO KAALKFONTEIN, SHAGA, BOSCHFONTEIN, ROOIKRANS AND PROCEED TO LYDENBURG TAXI RANK.

RETURN JOURNEY VIA THE SAME ROUTE IN REVERSE

SUBJECT TO THE CONDITION THAT PASSENGERS BE LOADED AND OFF-LOADED ALONG THE ROUTE ADDING TSHEHLWANENG ON THE RETURN JOURNEY.

7.1.1.3. Jane Furse (Makhuduthamaga Rural) (Origin), Mphanama (Makhuduthamaga Rural) (Destination) -BRCLP08001(52095E520ALT00048749)ROUTE 2

FROM JANE FURSE TAXI RANK DISTRICT SEKHUKHUNE TO MPHANAMA CROSS DISTRICT SEKHUKHUNE VIA MARULANENG, SEGOLO, RADINGWANA, AND MPHANAMA TAXI RANK, RETURN JOURNEY VIA THE SAME

ROUTE IN REVERSE

SUBJECT TO THE CONDITION THAT PASSENGERS MAY BE LOADED AND OFF LOADED ALONG THE ENTIRE ROUTES

7.1.1.4. Jane Furse (Makhuduthamaga Rural) (Origin), Apel (Fetakgomo Rural) (Destination) -BRCLP20543(52095E5208YE10191481)ROUTE 3

FROM JANE FURSE TAXI RANK DISTRICT SEKHUKHUNE TO APEL TAXI RANK (GA-NKOANA) DISTRICT SEKHUKHUNE VIA THE FOLLOWING AREAS OR VILLAGES:MORETSELE, TSHEHLWANENG, SCHOONOORD, MALEGALE, GA-

ORIA, SEROKA, MATSHILABELA, MOHLALETSE, NCHABELENG AND TO APEL TAXI RANK(GA-NKWANA).

RETURN JOURNEY VIA THE SAME ROUTE IN REVERSE.

SUBJECT TO THE CONDITION THAT PASSENGERS BE LOADED AND OFF-LOADED ALONG THE ENTIRE ROUTE ON THE FORWARD AND RETURN JOURNEY.

7.1.1.5. Jane Furse (Makhuduthamaga Rural) (Origin), Lydenburg (Lydenburg) (Destination) -BRCLP0800(52095E8200XJ10048748)ROUTE 1.

FROM JANE FURSE TAXI RANK DISTRICT SEKHUKHUNE TO LYDENBURG TOWN, MPUMALAGA PROVINCE, VIA MORETSELE, MOKGANE, MAPHOPHA, RANTHO, MASHA, MALEKANE, ROOIBRIDGE ROAD NO R555, STEELPOORT, BURGERSFORT TAXI RANK, PHEPHENG T JUNCTION, KAALFONTEIN, SHAGA, BOSCHFONTEIN, ROOIKRANS, LYDENBURG TAXI RANK RETURN JOURNEY VIA THE SAME ROUTE IN REVERSE.

SUBJECT TO THE CONDITION THAT PASSENGERS MAY BE LOADED AND OFF LOADED ALONG THE ENTIRE ROUTES.

7.1.1.6. Jane Furse (Makhuduthamaga Rural) (Origin), Apel (Fetakgomo Rural) (Destination) -BRCLP8111(52095E5208YE10055011)ROUTE 3

FROM JANE FURSE TAXI RANK DISTRICT SEKHUKHUNE TO APEL TAXI RANK DISTRICT SEKHUKHUNE VIA THE FOLLOWING AREAS OR VILLAGES: TSHEHLWANENG, SCHOONOORD, MALEGALE, MOLAHLALETSE, NCHABELENG AND TO APEL TAXI RANK.

THE RETURN JOURNEY VIA THE SAME ROUTE IN REVERSE.

LOADING AND OFFLOADING ALONG THE ENTIRE ROUTE ON THE FORWARD AND RETURN JOURNEY.

- 7.2.) Current List of Routes
- 7.2.1.) Minibus taxi-type service
- 7.2.1.1. Jane Furse (Makhuduthamaga Rural) (Origin), Apel (Fetakgomo Rural) (Destination) -BRCLP8111(52095E5208YE10055011)ROUTE 3

FROM JANE FURSE TAXI RANK DISTRICT SEKHUKHUNE TO APEL TAXI RANK DISTRICT SEKHUKHUNE VIA THE FOLLOWING AREAS OR VILLAGES: TSHEHLWANENG, SCHOONOORD, MALEGALE, MOLAHLALETSE, NCHABELENG AND TO APEL TAXI RANK.

THE RETURN JOURNEY VIA THE SAME ROUTE IN REVERSE.

LOADING AND OFFLOADING ALONG THE ENTIRE ROUTE ON THE FORWARD AND RETURN JOURNEY.

7.2.1.2. Jane Furse (Makhuduthamaga Rural) (Origin), Lydenburg (Lydenburg) (Destination) -BRCLP0800(52095E8200XJ10048748)ROUTE 1.

FROM JANE FURSE TAXI RANK DISTRICT SEKHUKHUNE TO LYDENBURG TOWN, MPUMALAGA PROVINCE, VIA MORETSELE, MOKGANE, MAPHOPHA, RANTHO, MASHA, MALEKANE, ROOIBRIDGE ROAD NO R555, STEELPOORT, BURGERSFORT TAXI RANK, PHEPHENG T JUNCTION, KAALFONTEIN, SHAGA, BOSCHFONTEIN, ROOIKRANS, LYDENBURG TAXI RANK RETURN JOURNEY VIA THE SAME ROUTE IN REVERSE.

SUBJECT TO THE CONDITION THAT PASSENGERS MAY BE LOADED AND OFF LOADED ALONG THE ENTIRE ROUTES.

7.2.1.3. Jane Furse (Makhuduthamaga Rural) (Origin), Mphanama (Makhuduthamaga Rural) (Destination) -BRCLP08001(52095E520ALT00048749)ROUTE 2

FROM JANE FURSE TAXI RANK DISTRICT SEKHUKHUNE TO MPHANAMA CROSS DISTRICT SEKHUKHUNE VIA MARULANENG, SEGOLO, RADINGWANA, AND MPHANAMA TAXI RANK, RETURN JOURNEY VIA THE SAME ROUTE IN REVERSE

SUBJECT TO THE CONDITION THAT PASSENGERS MAY BE LOADED AND OFF LOADED ALONG THE ENTIRE ROUTES

3) BOX 1099, JANE FURSE, SEKHUKHUNE, 1085 1) AOLPLOLB97756 2) NKETE LUCKY MOSEHLA 8002285613087 Sekhukhune Taxi Association 4) LLPLOLB46087 Amendment of Route 5) 1 x 13 (Seating) Gazette Number: GC34 (17 Apr 2013)

6)

7.1.) Proposed List of Routes

7.1.1.) Minibus taxi-type service

7.1.1.1. Jane Furse (Makhuduthamaga Rural) (Origin), Mphanama (Makhuduthamaga Rural) (Destination) -BRCLP08001(52095E520ALT00048749)ROUTE 2

FROM JANE FURSE TAXI RANK DISTRICT SEKHUKHUNE TO MPHANAMA CROSS DISTRICT SEKHUKHUNE VIA MARULANENG, SEGOLO, RADINGWANA, AND MPHANAMA TAXI RANK, RETURN JOURNEY VIA THE SAME ROUTE IN REVERSE

SUBJECT TO THE CONDITION THAT PASSENGERS MAY BE LOADED AND OFF LOADED ALONG THE ENTIRE ROUTES

7.1.1.2. Jane Furse (Makhuduthamaga Rural) (Origin), Apel (Fetakgomo Rural) (Destination) -BRCLP20543(52095E5208YE10191481)ROUTE 3

FROM JANE FURSE TAXI RANK DISTRICT SEKHUKHUNE TO APEL TAXI RANK (GA-NKOANA) DISTRICT SEKHUKHUNE VIA THE FOLLOWING AREAS OR VILLAGES:MORETSELE, TSHEHLWANENG, SCHOONOORD, MALEGALE, GA-

ORIA, SEROKA, MATSHILABELA, MOHLALETSE, NCHABELENG AND TO APEL TAXI RANK(GA-NKWANA).

RETURN JOURNEY VIA THE SAME ROUTE IN REVERSE.

SUBJECT TO THE CONDITION THAT PASSENGERS BE LOADED AND OFF-LOADED ALONG THE ENTIRE ROUTE ON THE FORWARD AND RETURN JOURNEY.

7.1.1.3. Jane Furse (Makhuduthamaga Rural) (Origin), Lydenburg (Lydenburg) (Destination) -BRCLP0800(52095E8200XJ10048748)ROUTE 1.

FROM JANE FURSE TAXI RANK DISTRICT SEKHUKHUNE TO LYDENBURG TOWN, MPUMALAGA PROVINCE , VIA MORETSELE, MOKGANE, MAPHOPHA, RANTHO, MASHA, MALEKANE, ROOIBRIDGE ROAD NO R555, STEELPOORT, BURGERSFORT TAXI RANK, PHEPHENG T JUNCTION, KAALFONTEIN, SHAGA, BOSCHFONTEIN. ROOIKRANS, LYDENBURG TAXI RANK RETURN JOURNEY VIA THE SAME ROUTE IN REVERSE.

SUBJECT TO THE CONDITION THAT PASSENGERS MAY BE LOADED AND OFF LOADED ALONG THE ENTIRE ROUTES.

7.1.1.4. Jane Furse (Makhuduthamaga Rural) (Origin), Lydenburg (Lydenburg) (Destination) -BRCLP199990(52095E8200XJ10189820)ROUTE 4

FORWARD JOURNEY

FROM JANE FURSE TAXI RANK TO LYDENBURG TAXI RANK USING MORETSELE, MOKGANE, MAPHOPHA, RANTHO, MASHA, MALEKANE TURN LEFT AT ROOIBRIDGE ROAD ON R555 AND TURN RIGHT AT PHEPHENG T-JUNCTION TO KAALKFONTEIN, SHAGA, BOSCHFONTEIN, ROOIKRANS AND PROCEED TO LYDENBURG TAXI RANK

RETURN JOURNEY VIA THE SAME ROUTE IN REVERSE

SUBJECT TO THE CONDITION THAT PASSENGERS BE LOADED AND OFF-LOADED ALONG THE ROUTE ADDING TSHEHLWANENG ON THE RETURN JOURNEY.

7.1.1.5. Jane Furse (Makhuduthamaga Rural) (Origin), Burgersfort (Greater Tubatse Rural) (Destination) -BRCLP100009(52095E52093C10189818)ROUTE 1

FORWARD JOURNEY

FROM JANE FURSE TAXI RANK TO BURGESFORT TAXI RANK USING MORETSELE, MAKGANE, MAPHOPHA, RANTHO, MASHA, MALEKANE TURN LEFT AT ROOIBRIDGE ROAD NO.R555 TO LAVINO, STEELPOORT PROCEED TO BURGERSFORT TAXI RANK.

RETURN JOURNEY VIA THE SAME ROUTE IN REVERSE

SUBJECT TO THE CONDITION THAT PASSENGERS BE LOADED AND OFF-LOADED ALONG THE WAY ADDING VENZA AND PHEPENG(ON THE RETURN JOURNEY)

7.1.1.6. Jane Furse (Makhuduthamaga Rural) (Origin), Apel (Fetakgomo Rural) (Destination) -BRCLP8111(52095E5208YE10055011)ROUTE 3

FROM JANE FURSE TAXI RANK DISTRICT SEKHUKHUNE TO APEL TAXI RANK DISTRICT SEKHUKHUNE VIA THE FOLLOWING AREAS OR VILLAGES: TSHEHLWANENG, SCHOONOORD, MALEGALE, MOLAHLALETSE, NCHABELENG AND TO APEL TAXI RANK.

THE RETURN JOURNEY VIA THE SAME ROUTE IN REVERSE.

LOADING AND OFFLOADING ALONG THE ENTIRE ROUTE ON THE FORWARD AND RETURN JOURNEY.

- 7.2.) Current List of Routes
- 7.2.1.) Minibus taxi-type service
- 7.2.1.1. Jane Furse (Makhuduthamaga Rural) (Origin), Apel (Fetakgomo Rural) (Destination) -BRCLP8111(52095E5208YE10055011)ROUTE 3

FROM JANE FURSE TAXI RANK DISTRICT SEKHUKHUNE TO APEL TAXI RANK DISTRICT SEKHUKHUNE VIA THE FOLLOWING AREAS OR VILLAGES: TSHEHLWANENG, SCHOONOORD, MALEGALE, MOLAHLALETSE, NCHABELENG AND TO APEL TAX! RANK.

THE RETURN JOURNEY VIA THE SAME ROUTE IN REVERSE.

LOADING AND OFFLOADING ALONG THE ENTIRE ROUTE ON THE FORWARD AND RETURN JOURNEY.

7.2.1.2. Jane Furse (Makhuduthamaga Rural) (Origin), Lydenburg (Lydenburg) (Destination) -BRCLP0800(52095E8200XJ10048748)ROUTE 1.

FROM JANE FURSE TAXI RANK DISTRICT SEKHUKHUNE TO LYDENBURG TOWN, MPUMALAGA PROVINCE , VIA MORETSELE, MOKGANE, MAPHOPHA, RANTHO, MASHA, MALEKANE, ROOIBRIDGE ROAD NO R555, STEELPOORT, BURGERSFORT TAXI RANK, PHEPHENG T JUNCTION, KAALFONTEIN, SHAGA, BOSCHFONTEIN, ROOIKRANS, LYDENBURG TAXI RANK RETURN JOURNEY VIA THE SAME ROUTE IN REVERSE.

SUBJECT TO THE CONDITION THAT PASSENGERS MAY BE LOADED AND OFF LOADED ALONG THE ENTIRE ROUTES.

1) AOLPLOLB97781	2)	MODIA JANE MOKWANA
,		7212150496085

4) LLPLOLB13200 Amendment of Route

6)

- 7.1.) Proposed List of Routes
- 7.1.1.) Minibus taxi-type service
- 7.1.1.1. Jane Furse (Makhuduthamaga Rural) (Origin), Lydenburg (Lydenburg) (Destination) -BRCLP199990(52095E8200XJ10189820)ROUTE 4

FORWARD JOURNEY

FROM JANE FURSE TAXI RANK TO LYDENBURG TAXI RANK USING MORETSELE, MOKGANE, MAPHOPHA. RANTHO, MASHA, MALEKANE TURN LEFT AT ROOIBRIDGE ROAD ON R555 AND TURN RIGHT AT PHEPHENG T-JUNCTION TO KAALKFONTEIN, SHAGA, BOSCHFONTEIN, ROOIKRANS AND PROCEED TO LYDENBURG TAXI RANK.

RETURN JOURNEY VIA THE SAME ROUTE IN REVERSE

SUBJECT TO THE CONDITION THAT PASSENGERS BE LOADED AND OFF-LOADED ALONG THE ROUTE ADDING 85

- 3) BOX 662, SEKHUKHUNE, SEKHUKHUNE, 1124 Sekhukhune Taxi Association 5) 1 x 13 (Seating)
 - Gazette Number: GC34 (17 Apr 2013)

TSHEHLWANENG ON THE RETURN JOURNEY.

7.1.1.2. Jane Furse (Makhuduthamaga Rural) (Origin), Burgersfort (Greater Tubatse Rural) (Destination) -BRCLP100009(52095E52093C10189818)ROUTE 1

FORWARD JOURNEY

FROM JANE FURSE TAXI RANK TO BURGESFORT TAXI RANK USING MORETSELE, MAKGANE, MAPHOPHA, RANTHO, MASHA, MALEKANE TURN LEFT AT ROOIBRIDGE ROAD NO.R555 TO LAVINO, STEELPOORT PROCEED TO BURGERSFORT TAXI RANK.

RETURN JOURNEY VIA THE SAME ROUTE IN REVERSE

SUBJECT TO THE CONDITION THAT PASSENGERS BE LOADED AND OFF-LOADED ALONG THE WAY ADDING VENZA AND PHEPENG(ON THE RETURN JOURNEY)

7.1.1.3. Jane Furse (Makhuduthamaga Rural) (Origin), Lydenburg (Lydenburg) (Destination) -BRCLP0800(52095E8200XJ10048748)ROUTE 1.

FROM JANE FURSE TAXI RANK DISTRICT SEKHUKHUNE TO LYDENBURG TOWN, MPUMALAGA PROVINCE, VIA MORETSELE,MOKGANE, MAPHOPHA, RANTHO, MASHA, MALEKANE, ROOIBRIDGE ROAD NO R555, STEELPOORT, BURGERSFORT TAXI RANK, PHEPHENG T JUNCTION, KAALFONTEIN, SHAGA, BOSCHFONTEIN, ROOIKRANS, LYDENBURG TAXI RANK RETURN JOURNEY VIA THE SAME ROUTE IN REVERSE.

SUBJECT TO THE CONDITION THAT PASSENGERS MAY BE LOADED AND OFF LOADED ALONG THE ENTIRE ROUTES.

7.1.1.4. Jane Furse (Makhuduthamaga Rural) (Origin), Apel (Fetakgomo Rural) (Destination) -BRCLP20543(52095E5208YE10191481)ROUTE 3

FROM JANE FURSE TAXI RANK DISTRICT SEKHUKHUNE TO APEL TAXI RANK (GA-NKOANA) DISTRICT SEKHUKHUNE VIA THE FOLLOWING AREAS OR VILLAGES:MORETSELE, TSHEHLWANENG, SCHOONOORD, MALEGALE,GA-

ORIA, SEROKA, MATSHILABELA, MOHLALETSE, NCHABELENG AND TO APEL TAXI RANK(GA-NKWANA).

RETURN JOURNEY VIA THE SAME ROUTE IN REVERSE.

SUBJECT TO THE CONDITION THAT PASSENGERS BE LOADED AND OFF-LOADED ALONG THE ENTIRE ROUTE ON THE FORWARD AND RETURN JOURNEY.

7.1.1.5. Jane Furse (Makhuduthamaga Rural) (Origin), Mphanama (Makhuduthamaga Rural) (Destination) -BRCLP08001(52095E520ALT00048749)ROUTE 2

FROM JANE FURSE TAXI RANK DISTRICT SEKHUKHUNE TO MPHANAMA CROSS DISTRICT SEKHUKHUNE VIA MARULANENG, SEGOLO, RADINGWANA, AND MPHANAMA TAXI RANK, RETURN JOURNEY VIA THE SAME ROUTE IN REVERSE

SUBJECT TO THE CONDITION THAT PASSENGERS MAY BE LOADED AND OFF LOADED ALONG THE ENTIRE ROUTES

- 7.2.) Current List of Routes
- 7.2.1.) Minibus taxi-type service
- 7.2.1.1. Jane Furse (Makhuduthamaga Rural) (Origin), Mphanama (Makhuduthamaga Rural) (Destination) -BRCLP08001(52095E520ALT00048749)ROUTE 2

FROM JANE FURSE TAXI RANK DISTRICT SEKHUKHUNE TO MPHANAMA CROSS DISTRICT SEKHUKHUNE VIA MARULANENG, SEGOLO, RADINGWANA, AND MPHANAMA TAXI RANK, RETURN JOURNEY VIA THE SAME ROUTE IN REVERSE

SUBJECT TO THE CONDITION THAT PASSENGERS MAY BE LOADED AND OFF LOADED ALONG THE ENTIRE ROUTES

7.2.1.2. Jane Furse (Makhuduthamaga Rural) (Origin), Lydenburg (Lydenburg) (Destination) -BRCLP0800(52095E8200XJ10048748)ROUTE 1.

FROM JANE FURSE TAXI RANK DISTRICT SEKHUKHUNE TO LYDENBURG TOWN, MPUMALAGA PROVINCE , VIA MORETSELE, MOKGANE, MAPHOPHA, RANTHO, MASHA, MALEKANE, ROOIBRIDGE ROAD NO R555, STEELPOORT, BURGERSFORT TAXI RANK, PHEPHENG T JUNCTION, KAALFONTEIN, SHAGA, BOSCHFONTEIN, ROOIKRANS, LYDENBURG TAXI RANK RETURN JOURNEY VIA THE SAME ROUTE IN REVERSE.

SUBJECT TO THE CONDITION THAT PASSENGERS MAY BE LOADED AND OFF LOADED ALONG THE ENTIRE ROUTES.

1) AOLPLOLB84071 2) MJ PHOSHOKO 6008255298082

4) LLPLOLB27711 Amendment of Route

- 3) P O BOX 1348, SOVENGA, CAPRICORN, 0727 Pusela Taxi Association
- 5) 1 x 22 (Seating)
- Gazette Number: GL35 (03 May 2013)

6)

7.1.) Proposed List of Routes7.1.1.) Minibus taxi-type service

7.1.1.1. Tzaneen (Tzaneen) (Origin), PARK CITY MAIN TAXI RANK (Johannesburg) (Destination) -BRCLP00019(5208Q01000Z710193587)ROUTE ONE

FORWARD JOURNEY

FROM TZANEEN TAXI RANK, MOPANI DISTRICT TO PARK CITY TAXI RANK IN JOHANNESBURG MUNICIPALITY IN GAUTENG PROVINCE VIA: MAKGOEBASKLOOF, HAENESBURG, BOYNE,POLOKWANE, MOKOPANE, MOOKGOPONG, MODIMOLLE, BELA-BELA, HAMMANSKRAAL PRETORIA, CENTURIAN N1, ALEXANDER,LOUIS BOTHA AVENUE, CLARENDON STREET, KLEIN STREET, WOLMARANS STREET, HARRISON STREET,DEVILLERS STREET, WONDERERS STREET AND INTO PARK CITY TAXI RANK.

RETURN JOURNEY VIA THE SAME ROUTE IN REVERSE.

ALTERNATIVE

FORWARD JOURNEY

FROM TZANEEN TAXI RANK, MOPANI DISTRICT TO PARK CITY TAXI RANK IN JOHANNESBURG MUNICIPALITY IN GAUTENG PROVINCE VIA: GEORGE'S VALLEY, HAENESBURG, BOYNE, POLOKWANE,N1 NYL PLAZA TOLL GATE, KRANSKOP TOLL GATE, CARAOUSEL PLAZA TOLL GATE, PHUMLANI MAIN PLAZA TOLL GATE, N1 WATERKLOOF, N1 MIDRAND, JOE SLOVO STREET, JAN SMUTS AVENUE, SMITH STREET, HARRISON STREET, DE VILLIERS STREET AND INTO PARK CITY TAXI RANK.

RETURN JOURNEY VIA THE SAME ROUTE IN REVERSE.

SUBJECT TO THE CONDITIONS THAT PASSENGERS MAY BE LOADED AND OFFLOADED IN THE TZANEEN, CENTURION, ALEXANDER AND PARK CITY TAXI RANK.

7.1.1.2. Tzaneen (Tzaneen) (Origin), BOSMAN STATION TAXI RANK (Destination) -BRCLP000049(5208Q01001PF10193588)ROUTE TWO

FORWARD JOURNEY

FROM TZANEEN TAXI RANK, MOPANI DISTRICT TO BOSMAN TAXI RANK IN PRETORIA THSWANE MUNICIPALITY IN GAUTENG PROVINCE VIA: MAKGOEBASKLOOF, HAENESBURG, BOYNE, POLOKWANE, R101 MOKOPANE, MOOKGOPONG, MODIMOLLE, BELA-BELA, HAMMANSKRAAL, PAUL KRUGER STREET, BOOM STREET, VAN DER WALT STREET, BLOED STREET, ANDRIES STREET, SCHEIDING STREET, BOSMAN STREET, JEFF MASEMOLA STREET INTO BOSMAN TAXI RANK.

RETURN JOURNEY VIA THE SAME ROUTE IN REVERSE.

ALTERNATIVE

ROUTE TWO

FORWARD JOURNEY

FROM TZANEEN TAXI RANK, MOPANI DISTRICT TO BOSMAN TAXI RANK IN PRETORIA THSWANE MUNICIPALITY IN GAUTENG PROVINCE VIA: GEORGE'S VALLEY, HAENESBURG, BOYNE, POLOKWANE, N1 NYL PLAZA TOLL GATE, KRANSKOP TOLL GATE, CAROUSEL PLAZA TOLL GATE, PHUMLANI MAIN PLAZA TOLL GATE:

(A) EASTLYN, SOUTPANSBERG STREET, DR SAVAGE STREET, BLOED STREET, ANDRIES STREET, SCHEIDING STREET, BOSMAN STREET, JEFF MASEMOLA STREET INTO BOSMAN TAXI RANK (B)PRETORIUS STREET, NELSON MANDELA DRIVE, SCHEIDING STREET, BOSMAN STREET, JEFF MASEMOLA STREET INTO BOSMAN TAXI RANK.

RETURN JOURNEY VIA THE SAME ROUTE IN REVERSE.

SUBJECT TO THE CONDITIONS THAT PASSENGERS MAY BE LOADED AND OFFLOADED IN THE TZANEEN AND BOSMAN TAXI RANK AND OFFLOADED AT BELABELA AND HAMANSKRAAL ON THE FORWARD JOURNEY...

- 7.2.) Current List of Routes
- 7.2.1.) Minibus taxi-type service
- 7.2.1.1. Tzaneen (Tzaneen) (Origin), Johannesburg South (Destination) BRCLP057(5208Q011008Z10049578)ROUTE ONE

FORWARD JOURNEY

FROM TZANEEN TAXI RANK, MOPANI DISTRICT TO INTERSITE TAXI RANK IN JOHANNESBURG MUNICIPALITY IN GAUTENG PROVINCE VIA: MAKGOEBASKLOOF, HAENESBURG, BOYNE, MOKOPANI, NABOOMSPRUIT, HAMMANSKRAAL VIA PRETORIA AND CENTURIAN, ALEXANDER, HARROW ROAD, LOUIS BOTHA AVENUE, CLERANDAN STREET, KLEIN STREET, WOLMARANS STREET, SIMMONS STREET, DEVILLERS STREET AND INTO INTERSITE TAXI RANK.

RETURN JOURNEY VIA THE SAME ROUTE IN REVERSE.

SUBJECT TO THE CONDITIONS THAT PASSENGERS MAY BE LOADED AND OFFLOADED IN THE TZANEEN, CENTURION, ALEXANDER AND INTERSITE TAXI RANK.

7.2.1.2. Tzaneen (Tzaneen) (Origin), Pretoria (Destination) - BRCLP058(5208Q01100HM10049579)ROUTE TWO

FORWARD JOURNEY

FROM TZANEEN TAXI RANK, MOPANI DISTRICT TO DAIRY MALL TAXI RANK IN PRETORIA THSWANE MUNICIPALITY IN GAUTENG PROVINCE VIA: MAKGOEBASKLOOF, HAENESBURG, BOYNE, MOKOPANI, NABOOMSPRUIT, HAMMANSKRAAL, EASTLANE, MICHAEL BRINZ STREET, PRINSLO AND PROES STREET, ANDRIES STREET, SCAIDING STREET AND INTO DAIRY MALL TAXI RANK.

RETURN JOURNEY VIA THE SAME ROUTE IN REVERSE.

SUBJECT TO THE CONDITIONS THAT PASSENGERS MAY BE LOADED AND OFFLOADED IN THE TZANEEN AND DAIRY MALL TAXI RANK AND OFFLOADED AT BELABELA AND HAMANSKRAAL ON THE FORWARD JOURNEY...

1) AOLPLOLB88897	2) BILLY MAKUMULE 5211275311080	 BOX 5857, THOHOYANDOU, VHEMBE, 0 Trichardt Sibasa Taxi Association 	950 Louis
4) LLPLOLB29311 6)	Transfer of OL	5) 1 x 15 (Seating) Gazette Number: GL35 (03 May 2013)	

- 7.1.) Proposed List of Routes
- 7.1.1.) Minibus taxi-type service
- 7.1.1.1. sibasa (Thohayandou) (Origin), Pietersburg (Destination) brclp1044(5209VL5100H410044888)ROUTE TWO: SIBASA TAXI RANK TO PIETERSBURG POLOKWANE CENTRE

FORWARD JOURNEY

FROM SIBASA SHOPRITE TAXI RANK LOADING AND TURN RIGHT INTO R523 WYLLIESPOORT ROAD SHORT TURN LEFT INTO MPHEPHU STREET PROCEED TO VENDA TASK HOTEL TURN LEFT PROCEED TO VENDA PLAZA TAXI RANK TURN RIGHT INTO VENDA PLAZA TAXI RANK LOADING THEN PROCEED AND TURN RIGHT PROCEE DTO OLD PHALAPHALA F.M BUILDING TURN RIGHT INTO TSHANDUKO STREET PROCEED AND TURN RIGHT INTO MVUSULUDZO TAXI RANK AT THOHOYANDOU LOADING PROCEED AND TURN RIGHT INTO TSHANDUKO STREET PROCEED AND TURN LEFT INTO PHEHPHU STREET PROCEED AND TURN RIGHT AT JJ MOTORS INTO R524 PUNDA MALIA ROAD ALONG THE FOLLOWING VILLAGES AND FARMS WITHOUT LOADING AND OFFLOADING AT MULEDANE, SHAYANDIMA, TSHISAULU, LWANMONDO, HA MUTSHA, TSHAKHUMA, BORDER MOTORS, HA RATOMBO, LUONDE, PIESANGHOEK, MARNADELA DAIRY PROCEED AND JOING N1 SOUTH TURN LEFT PROCEED BY N1 TO BANDELIERKOP, BOTLOKWA, SOLONONDALE, S.A. BOTTLING CO. PROCEE AND TURN RIGHT INTO EXCEISIOR STREET WEST AND TURN RIGHT INTO INDIAN CENTRE TAXI RANK OFFLOANDING

RETURN JOURNEY

FROM INDIAN CENTRE TAXI RANK LOADING TURN LEFT INTO EXCEISIOR STREET PROCEED AND TURN LEFT ITNO MARKET STREET TRUN RIGHT INTO HOSPITAL STREET AND TURN LEDT INTO N1 NORTH PROCEED BY

N1 TO BOTLOKWA, BANDELIERKOP, PROCEED TO LOUISTRICHARDT AND JOIN R524 PUNDA MALIA ROAD TURN RIGHT PROCEED ALONG THE FOLLOWING FARMERS AND VILLAGES MARANDELA DAIRY, PIESANGHOEK LUONDE, ALBASIN DAM, HARATOMBO, BORDER MOTORS, CONTINUE WITHOUT LOADING BUT OFFLOADING AT TSHAKHUMA, HA MUTSHA LWAMONDO, TSHISAULU, SHAYANDIMA, MULEDANE, JJ MOTORS, TURN LEFT JOIN MPHEPHU STREET PROCEED AND TURN RIGHT INTO TSHANDUKO STREET PROCEED AND TURN LEFT INTO MVUSULUDZO TAXI TANK OFFLOADING. PROCEED AND TURN LEFT INTO TSHANDUKO STREET PROCEED TO OLD PHALAPHALA F.M. BUILDIGN TURN LEFT PROCEED TO VENDA PLAZA TAXI RANK TURN LEFT INTO VENA PLAZA TAXI RANK OFFLOADING PROCEED AND TURN LEFT AT VENDA TASK HOTEL ENTRANCE PROCEED AND TRUN RIGHT INTO MPHEPHU STREET PROCEED TO SIBASA TURN RIGHT INTO R523 WYLLIESPOORT AND PROCEED AND TURN LEFT INTO SIBASA SHOPRITE TAXI RANK OFFLOADING.

3) BOX 1138, MUSINA, VHEMBE, 0900 BEITBRIGDE

TAXI ASSOCIATION 5) 1 x 13 (Seating)

Gazette Number: GL35 (03 May 2013)

1) AOLPLOLB96513 2) NTHATHENI MACKSON MANAGA 4502095447083

- 4) LLPLOLB15189 Amendment of Route
- 6)
- 7.1.) Proposed List of Routes
- 7.1.1.) Minibus taxi-type service
- 7.1.1.1. Beitbridge (Messina) (Origin), Noord Street Taxi Rank(Joubertpark) (Destination) brclp01(520AEY1000RM10044723)ROUTE ONE

FORWARD JOURNEY

LOADING AT BEITBRIDGE TAXI RANK TO NOORD STREET TAXI RANK, USING THE FOLLOWING ROUTES: ENTER INTO N1 ROAD, PASSING MUSINA, MAKHADO, POLOKWANE, MOKOPANE, MOOKGOPONG, THEN TURN INTO SCHOEMAN HIGHWAY, M1 SOUTH, DE VILLIERSGRAAF, TURN LEFT INTO SMITH STREET, TURN RIGHT INTO CLAIM, TURN LEFT AND ENTER NOORD STREET TAXI RANK.

RETURN JOURNEY

LOADING AT NOORD STREET TAXI RANK TO BEITBRIDGE TAXI RANK, USING THE FOLLOWING ROUTES: TURN LEFT INTO CLAIM, THEN RIGHT INTO SMITH STREET THEN JOIN M1 NORTH THEN ENTER BEN SCHOEMAN HIGHWAY, PASS MOOKGOPHONG, MOKOPANE, POLOKWANE, MAKHADO, MUSINA, THEN PROCEED TO BEITBRIDGE TAXI RANK.

7.2.) Current List of Routes

- 7.2.1.) Minibus taxi-type service
- 7.2.1.1. Beitbridge (Messina) (Origin), Noord Street Taxi Rank(Joubertpark) (Destination) brclp01(520AEY1000RM10044723)ROUTE ONE

FORWARD JOURNEY

LOADING AT BEITBRIDGE TAXI RANK TO NOORD STREET TAXI RANK, USING THE FOLLOWING ROUTES: ENTER INTO N1 ROAD, PASSING MUSINA, MAKHADO, POLOKWANE, MOKOPANE, MOOKGOPONG, THEN TURN INTO SCHOEMAN HIGHWAY, M1 SOUTH, DE VILLIERSGRAAF, TURN LEFT INTO SMITH STREET, TURN RIGHT INTO CLAIM, TURN LEFT AND ENTER NOORD STREET TAXI RANK.

RETURN JOURNEY

LOADING AT NOORD STREET TAXI RANK TO BEITBRIDGE TAXI RANK, USING THE FOLLOWING ROUTES: TURN LEFT INTO CLAIM, THEN RIGHT INTO SMITH STREET THEN JOIN M1 NORTH THEN ENTER BEN SCHOEMAN HIGHWAY, PASS MOOKGOPHONG, MOKOPANE, POLOKWANE, MAKHADO, MUSINA, THEN PROCEED TO BEITBRIDGE TAXI RANK.

1) AOLPLOLB97370 2) Simon Kekana 8408175799086	 Box 2060, Marishane, Sekhukhune, 1064 JANE FURSE PIETERSBURG T/A
4) LLPLOLB15424 Transfer of OL6)	5) 1 x 15 (Seating) Gazette Number: GL35 (03 May 2013)

_ .. _ ..

7.1.) Proposed List of Routes7.1.1.) Minibus taxi-type service

7.1.1.1. Jane Furse (Makhuduthamaga Rural) (Origin), polokwane pick `n pay taxi rank (Pietersburg) (Destination) -

Brclp8005(52095E520AJX10048848)ROUTE I

JANE FURSE TAXI RANK TO POLOKWANE PICKN PAY TXI RANK

FROM JANE FURSE TAXI RANK DISTRICT SEKHUKHUNE TO POLOKWANE PICKN PAY TAXI RANK DISTRICT CAPRICORN VIA: MAMONE, TISANA, MARISHANE, PHAAHLA, LOBETHAL, DIPHAGANE, MASHABELA, MOHWELERE, MOLEBELEDI, MASEMOLA, VEEPLAAS ROUT, APEL CROSS, MARULANENG, LENTING, HABAKUK, LEBOWAKGOMO, SEPANAPUDI, R37, POLOKWANE CHURCH STREET, EXCELSIOR STREET, KRUGER STREET, PICK N PAY TAXI RANK

RETURN JOURNEY: FORWARD ROUTE IN REVERSE

CONDITIONS AND RESTRICTIONS: SUBJECT TO THE CONDITION THAT PASSENGERS MAY BE LOADEDED AND OFFLOADED FROM JANE FURSE TO LEBOWAKGOMO TAXI RANK AND NO LOADIN FROM LEBOWAKGOMO TO POLOKWANE ON THE FORWARD JOURNEY.

1) AOLPLOLB97755	2) KGAGUDI DAVID MOKGOATJANE	3) BOX 46, JANE-FURSE, SEKHUKHUNE, 1085
	7506145443080	Sekhukhune Taxi Association
4) LLPLOLB8913	Amendment of Route	5) 1 x 13 (Seating)
6)		Gazette Number: GL35 (03 May 2013)

7.1.) Proposed List of Routes

- 7.1.1.) Minibus taxi-type service
- 7.1.1.1. Jane Furse (Makhuduthamaga Rural) (Origin), Apel (Fetakgomo Rural) (Destination) -BRCLP8111(52095E5208YE10055011)ROUTE 3

FROM JANE FURSE TAXI RANK DISTRICT SEKHUKHUNE TO APEL TAXI RANK DISTRICT SEKHUKHUNE VIA THE FOLLOWING AREAS OR VILLAGES: TSHEHLWANENG, SCHOONOORD, MALEGALE, MOLAHLALETSE, NCHABELENG AND TO APEL TAXI RANK.

THE RETURN JOURNEY VIA THE SAME ROUTE IN REVERSE.

LOADING AND OFFLOADING ALONG THE ENTIRE ROUTE ON THE FORWARD AND RETURN JOURNEY.

7.1.1.2. Jane Furse (Makhuduthamaga Rural) (Origin), Burgersfort (Greater Tubatse Rural) (Destination) -BRCLP100009(52095E52093C10189818)ROUTE 1

FORWARD JOURNEY

FROM JANE FURSE TAXI RANK TO BURGESFORT TAXI RANK USING MORETSELE, MAKGANE, MAPHOPHA, RANTHO, MASHA, MALEKANE TURN LEFT AT ROOIBRIDGE ROAD NO.R555 TO LAVINO, STEELPOORT PROCEED TO BURGERSFORT TAXI RANK.

RETURN JOURNEY VIA THE SAME ROUTE IN REVERSE

SUBJECT TO THE CONDITION THAT PASSENGERS BE LOADED AND OFF-LOADED ALONG THE WAY ADDING VENZA AND PHEPENG(ON THE RETURN JOURNEY)

7.1.1.3. Jane Furse (Makhuduthamaga Rural) (Origin), Lydenburg (Lydenburg) (Destination) -BRCLP199990(52095E8200XJ10189820)ROUTE 4

FORWARD JOURNEY

FROM JANE FURSE TAXI RANK TO LYDENBURG TAXI RANK USING MORETSELE, MOKGANE, MAPHOPHA, RANTHO, MASHA, MALEKANE TURN LEFT AT ROOIBRIDGE ROAD ON R555 AND TURN RIGHT AT PHEPHENG T-JUNCTION TO KAALKFONTEIN, SHAGA, BOSCHFONTEIN, ROOIKRANS AND PROCEED TO LYDENBURG TAXI RANK.

RETURN JOURNEY VIA THE SAME ROUTE IN REVERSE

SUBJECT TO THE CONDITION THAT PASSENGERS BE LOADED AND OFF-LOADED ALONG THE ROUTE ADDING TSHEHLWANENG ON THE RETURN JOURNEY.

7.1.1.4. Jane Furse (Makhuduthamaga Rural) (Origin), Apel (Fetakgomo Rural) (Destination) -BRCLP20543(52095E5208YE10191481)ROUTE 3

FROM JANE FURSE TAXI RANK DISTRICT SEKHUKHUNE TO APEL TAXI RANK (GA-NKOANA) DISTRICT

SEKHUKHUNE VIA THE FOLLOWING AREAS OR VILLAGES:MORETSELE, TSHEHLWANENG, SCHOONOORD, MALEGALE,GA-

ORIA, SEROKA, MATSHILABELA, MOHLALETSE, NCHABELENG AND TO APEL TAXI RANK(GA-NKWANA).

RETURN JOURNEY VIA THE SAME ROUTE IN REVERSE.

SUBJECT TO THE CONDITION THAT PASSENGERS BE LOADED AND OFF-LOADED ALONG THE ENTIRE ROUTE ON THE FORWARD AND RETURN JOURNEY.

7.1.1.5. Jane Furse (Makhuduthamaga Rural) (Origin), Lydenburg (Lydenburg) (Destination) -BRCLP0800(52095E8200XJ10048748)ROUTE 1.

FROM JANE FURSE TAXI RANK DISTRICT SEKHUKHUNE TO LYDENBURG TOWN, MPUMALAGA PROVINCE, VIA MORETSELE, MOKGANE, MAPHOPHA, RANTHO, MASHA, MALEKANE, ROOIBRIDGE ROAD NO R555, STEELPOORT, BURGERSFORT TAXI RANK, PHEPHENG T JUNCTION, KAALFONTEIN, SHAGA, BOSCHFONTEIN, ROOIKRANS, LYDENBURG TAXI RANK RETURN JOURNEY VIA THE SAME ROUTE IN REVERSE.

SUBJECT TO THE CONDITION THAT PASSENGERS MAY BE LOADED AND OFF LOADED ALONG THE ENTIRE ROUTES.

7.1.1.6. Jane Furse (Makhuduthamaga Rural) (Origin), Mphanama (Makhuduthamaga Rural) (Destination) -BRCLP08001(52095E520ALT00048749)ROUTE 2

FROM JANE FURSE TAXI RANK DISTRICT SEKHUKHUNE TO MPHANAMA CROSS DISTRICT SEKHUKHUNE VIA MARULANENG, SEGOLO, RADINGWANA, AND MPHANAMA TAXI RANK, RETURN JOURNEY VIA THE SAME ROUTE IN REVERSE

SUBJECT TO THE CONDITION THAT PASSENGERS MAY BE LOADED AND OFF LOADED ALONG THE ENTIRE ROUTES

7.2.) Current List of Routes

- 7.2.1.) Minibus taxi-type service
- 7.2.1.1. Jane Furse (Makhuduthamaga Rural) (Origin), Mphanama (Makhuduthamaga Rural) (Destination) -BRCLP08001(52095E520ALT00048749)ROUTE 2

FROM JANE FURSE TAXI RANK DISTRICT SEKHUKHUNE TO MPHANAMA CROSS DISTRICT SEKHUKHUNE VIA MARULANENG, SEGOLO, RADINGWANA, AND MPHANAMA TAXI RANK, RETURN JOURNEY VIA THE SAME ROUTE IN REVERSE

SUBJECT TO THE CONDITION THAT PASSENGERS MAY BE LOADED AND OFF LOADED ALONG THE ENTIRE ROUTES

7.2.1.2. Jane Furse (Makhuduthamaga Rural) (Origin), Lydenburg (Lydenburg) (Destination) -BRCLP0800(52095E8200XJ10048748)ROUTE 1.

FROM JANE FURSE TAXI RANK DISTRICT SEKHUKHUNE TO LYDENBURG TOWN, MPUMALAGA PROVINCE, VIA MORETSELE, MOKGANE, MAPHOPHA, RANTHO, MASHA, MALEKANE, ROOIBRIDGE ROAD NO R555, STEELPOORT, BURGERSFORT TAXI RANK, PHEPHENG T JUNCTION, KAALFONTEIN, SHAGA, BOSCHFONTEIN, ROOIKRANS, LYDENBURG TAXI RANK RETURN JOURNEY VIA THE SAME ROUTE IN REVERSE.

SUBJECT TO THE CONDITION THAT PASSENGERS MAY BE LOADED AND OFF LOADED ALONG THE ENTIRE ROUTES.

7.2.1.3. Jane Furse (Makhuduthamaga Rural) (Origin), Apel (Fetakgomo Rural) (Destination) -BRCLP8111(52095E5208YE10055011)ROUTE 3

FROM JANE FURSE TAXI RANK DISTRICT SEKHUKHUNE TO APEL TAXI RANK DISTRICT SEKHUKHUNE VIA THE FOLLOWING AREAS OR VILLAGES: TSHEHLWANENG, SCHOONOORD, MALEGALE, MOLAHLALETSE, NCHABELENG AND TO APEL TAXI RANK.

THE RETURN JOURNEY VIA THE SAME ROUTE IN REVERSE.

LOADING AND OFFLOADING ALONG THE ENTIRE ROUTE ON THE FORWARD AND RETURN JOURNEY.

4) LLPLOLB8891 Amendment of Route

6)

5) 1 x 14 (Seating) Gazette Number: GL35 (03 May 2013)

- 7.1.) Proposed List of Routes
- 7.1.1.) Minibus taxi-type service
- 7.1.1.1. Jane Furse (Makhuduthamaga Rural) (Origin), Apel (Fetakgomo Rural) (Destination) -BRCLP20543(52095E5208YE10191481)ROUTE 3

FROM JANE FURSE TAXI RANK DISTRICT SEKHUKHUNE TO APEL TAXI RANK (GA-NKOANA) DISTRICT SEKHUKHUNE VIA THE FOLLOWING AREAS OR VILLAGES:MORETSELE, TSHEHLWANENG, SCHOONOORD, MALEGALE,GA-

ORIA, SEROKA, MATSHILABELA, MOHLALETSE, NCHABELENG AND TO APEL TAXI RANK(GA-NKWANA).

RETURN JOURNEY VIA THE SAME ROUTE IN REVERSE.

SUBJECT TO THE CONDITION THAT PASSENGERS BE LOADED AND OFF-LOADED ALONG THE ENTIRE ROUTE ON THE FORWARD AND RETURN JOURNEY.

7.1.1.2. Jane Furse (Makhuduthamaga Rural) (Origin), Lydenburg (Lydenburg) (Destination) -BRCLP199990(52095E8200XJ10189820)ROUTE 4

FORWARD JOURNEY

FROM JANE FURSE TAXI RANK TO LYDENBURG TAXI RANK USING MORETSELE, MOKGANE, MAPHOPHA, RANTHO, MASHA, MALEKANE TURN LEFT AT ROOIBRIDGE ROAD ON R555 AND TURN RIGHT AT PHEPHENG T-JUNCTION TO KAALKFONTEIN, SHAGA, BOSCHFONTEIN, ROOIKRANS AND PROCEED TO LYDENBURG TAXI RANK.

RETURN JOURNEY VIA THE SAME ROUTE IN REVERSE

SUBJECT TO THE CONDITION THAT PASSENGERS BE LOADED AND OFF-LOADED ALONG THE ROUTE ADDING TSHEHLWANENG ON THE RETURN JOURNEY.

7.1.1.3. Jane Furse (Makhuduthamaga Rural) (Origin), Burgersfort (Greater Tubatse Rural) (Destination) -BRCLP100009(52095E52093C10189818)ROUTE 1

FORWARD JOURNEY

FROM JANE FURSE TAXI RANK TO BURGESFORT TAXI RANK USING MORETSELE, MAKGANE, MAPHOPHA, RANTHO, MASHA, MALEKANE TURN LEFT AT ROOIBRIDGE ROAD NO.R555 TO LAVINO, STEELPOORT PROCEED TO BURGERSFORT TAXI RANK.

RETURN JOURNEY VIA THE SAME ROUTE IN REVERSE

SUBJECT TO THE CONDITION THAT PASSENGERS BE LOADED AND OFF-LOADED ALONG THE WAY ADDING VENZA AND PHEPENG(ON THE RETURN JOURNEY)

7.1.1.4. Jane Furse (Makhuduthamaga Rural) (Origin), Mphanama (Makhuduthamaga Rural) (Destination) -BRCLP08001(52095E520ALT00048749)ROUTE 2

FROM JANE FURSE TAXI RANK DISTRICT SEKHUKHUNE TO MPHANAMA CROSS DISTRICT SEKHUKHUNE VIA MARULANENG, SEGOLO, RADINGWANA, AND MPHANAMA TAXI RANK, RETURN JOURNEY VIA THE SAME ROUTE IN REVERSE

SUBJECT TO THE CONDITION THAT PASSENGERS MAY BE LOADED AND OFF LOADED ALONG THE ENTIRE ROUTES

7.1.1.5. Jane Furse (Makhuduthamaga Rural) (Origin), Lydenburg (Lydenburg) (Destination) -BRCLP0800(52095E8200XJ10048748)ROUTE 1.

FROM JANE FURSE TAXI RANK DISTRICT SEKHUKHUNE TO LYDENBURG TOWN, MPUMALAGA PROVINCE, VIA MORETSELE, MOKGANE, MAPHOPHA, RANTHO, MASHA, MALEKANE, ROOIBRIDGE ROAD NO R555, STEELPOORT, BURGERSFORT TAXI RANK, PHEPHENG T JUNCTION, KAALFONTEIN, SHAGA, BOSCHFONTEIN, ROOIKRANS, LYDENBURG TAXI RANK RETURN JOURNEY VIA THE SAME ROUTE IN REVERSE.

SUBJECT TO THE CONDITION THAT PASSENGERS MAY BE LOADED AND OFF LOADED ALONG THE ENTIRE ROUTES.

- 7.2.) Current List of Routes
- 7.2.1.) Minibus taxi-type service
- 7.2.1.1. Jane Furse (Makhuduthamaga Rural) (Origin), Lydenburg (Lydenburg) (Destination) -BRCLP0800(52095E8200XJ10048748)ROUTE 1.

FROM JANE FURSE TAXI RANK DISTRICT SEKHUKHUNE TO LYDENBURG TOWN, MPUMALAGA PROVINCE, VIA MORETSELE, MOKGANE, MAPHOPHA, RANTHO, MASHA, MALEKANE, ROOIBRIDGE ROAD NO R555, STEELPOORT, BURGERSFORT TAXI RANK, PHEPHENG T JUNCTION, KAALFONTEIN, SHAGA, BOSCHFONTEIN, ROOIKRANS, LYDENBURG TAXI RANK RETURN JOURNEY VIA THE SAME ROUTE IN REVERSE.

SUBJECT TO THE CONDITION THAT PASSENGERS MAY BE LOADED AND OFF LOADED ALONG THE ENTIRE ROUTES.

7.2.1.2. Jane Furse (Makhuduthamaga Rural) (Origin), Mphanama (Makhuduthamaga Rural) (Destination) -BRCLP08001(52095E520ALT00048749)ROUTE 2

FROM JANE FURSE TAXI RANK DISTRICT SEKHUKHUNE TO MPHANAMA CROSS DISTRICT SEKHUKHUNE VIA MARULANENG, SEGOLO, RADINGWANA, AND MPHANAMA TAXI RANK, RETURN JOURNEY VIA THE SAME ROUTE IN REVERSE

SUBJECT TO THE CONDITION THAT PASSENGERS MAY BE LOADED AND OFF LOADED ALONG THE ENTIRE ROUTES

1) AOLPLOLB97759 2) SEDIKANYANE DONALD MAWELA	 P.O Box 8028, Sekhukhune, Sekhukhune, 1124
7006025757089	Sekhukhune Taxi Association
 LLPLOLB13537 Amendment of Route 6) 	5) 1 x 14 (Seating) Gazette Number: GL35 (03 May 2013)

7.1.) Proposed List of Routes

- 7.1.1.) Minibus taxi-type service
- 7.1.1.1. Jane Furse (Makhuduthamaga Rural) (Origin), Apel (Fetakgomo Rural) (Destination) -BRCLP8111(52095E5208YE10055011)ROUTE 3

FROM JANE FURSE TAXI RANK DISTRICT SEKHUKHUNE TO APEL TAXI RANK DISTRICT SEKHUKHUNE VIA THE FOLLOWING AREAS OR VILLAGES: TSHEHLWANENG, SCHOONOORD, MALEGALE, MOLAHLALETSE, NCHABELENG AND TO APEL TAXI RANK.

THE RETURN JOURNEY VIA THE SAME ROUTE IN REVERSE.

LOADING AND OFFLOADING ALONG THE ENTIRE ROUTE ON THE FORWARD AND RETURN JOURNEY.

7.1.1.2. Jane Furse (Makhuduthamaga Rural) (Origin), Burgersfort (Greater Tubatse Rural) (Destination) -BRCLP100009(52095E52093C10189818)ROUTE 1

FORWARD JOURNEY

FROM JANE FURSE TAXI RANK TO BURGESFORT TAXI RANK USING MORETSELE, MAKGANE, MAPHOPHA, RANTHO, MASHA, MALEKANE TURN LEFT AT ROOIBRIDGE ROAD NO.R555 TO LAVINO, STEELPOORT PROCEED TO BURGERSFORT TAXI RANK.

RETURN JOURNEY VIA THE SAME ROUTE IN REVERSE

SUBJECT TO THE CONDITION THAT PASSENGERS BE LOADED AND OFF-LOADED ALONG THE WAY ADDING VENZA AND PHEPENG(ON THE RETURN JOURNEY)

7.1.1.3. Jane Furse (Makhuduthamaga Rural) (Origin), Lydenburg (Lydenburg) (Destination) -BRCLP199990(52095E8200XJ10189820)ROUTE 4

FORWARD JOURNEY

FROM JANE FURSE TAXI RANK TO LYDENBURG TAXI RANK USING MORETSELE, MOKGANE, MAPHOPHA, RANTHO, MASHA, MALEKANE TURN LEFT AT ROOIBRIDGE ROAD ON R555 AND TURN RIGHT AT PHEPHENG T-JUNCTION TO KAALKFONTEIN, SHAGA, BOSCHFONTEIN, ROOIKRANS AND PROCEED TO LYDENBURG TAXI RANK.

RETURN JOURNEY VIA THE SAME ROUTE IN REVERSE

SUBJECT TO THE CONDITION THAT PASSENGERS BE LOADED AND OFF-LOADED ALONG THE ROUTE ADDING TSHEHLWANENG ON THE RETURN JOURNEY.

7.1.1.4. Jane Furse (Makhuduthamaga Rural) (Origin), Apel (Fetakgomo Rural) (Destination) -BRCLP20543(52095E5208YE10191481)ROUTE 3

FROM JANE FURSE TAXI RANK DISTRICT SEKHUKHUNE TO APEL TAXI RANK (GA-NKOANA) DISTRICT SEKHUKHUNE VIA THE FOLLOWING AREAS OR VILLAGES:MORETSELE, TSHEHLWANENG, SCHOONOORD, MALEGALE,GA-

ORIA, SEROKA, MATSHILABELA, MOHLALETSE, NCHABELENG AND TO APEL TAXI RANK(GA-NKWANA).

RETURN JOURNEY VIA THE SAME ROUTE IN REVERSE.

SUBJECT TO THE CONDITION THAT PASSENGERS BE LOADED AND OFF-LOADED ALONG THE ENTIRE ROUTE ON THE FORWARD AND RETURN JOURNEY.

7.1.1.5. Jane Furse (Makhuduthamaga Rural) (Origin), Lydenburg (Lydenburg) (Destination) -BRCLP0800(52095E8200XJ10048748)ROUTE 1.

FROM JANE FURSE TAXI RANK DISTRICT SEKHUKHUNE TO LYDENBURG TOWN, MPUMALAGA PROVINCE, VIA MORETSELE, MOKGANE, MAPHOPHA, RANTHO, MASHA, MALEKANE, ROOIBRIDGE ROAD NO R555, STEELPOORT, BURGERSFORT TAXI RANK, PHEPHENG T JUNCTION, KAALFONTEIN, SHAGA, BOSCHFONTEIN, ROOIKRANS, LYDENBURG TAXI RANK RETURN JOURNEY VIA THE SAME ROUTE IN REVERSE.

SUBJECT TO THE CONDITION THAT PASSENGERS MAY BE LOADED AND OFF LOADED ALONG THE ENTIRE ROUTES.

7.1.1.6. Jane Furse (Makhuduthamaga Rural) (Origin), Mphanama (Makhuduthamaga Rural) (Destination) -BRCLP08001(52095E520ALT00048749)ROUTE 2

FROM JANE FURSE TAXI RANK DISTRICT SEKHUKHUNE TO MPHANAMA CROSS DISTRICT SEKHUKHUNE VIA MARULANENG, SEGOLO, RADINGWANA, AND MPHANAMA TAXI RANK, RETURN JOURNEY VIA THE SAME ROUTE IN REVERSE

SUBJECT TO THE CONDITION THAT PASSENGERS MAY BE LOADED AND OFF LOADED ALONG THE ENTIRE ROUTES

- 7.2.) Current List of Routes
- 7.2.1.) Minibus taxi-type service
- 7.2.1.1. Jane Furse (Makhuduthamaga Rural) (Origin), Lydenburg (Lydenburg) (Destination) -BRCLP0800(52095E8200XJ10048748)ROUTE 1.

FROM JANE FURSE TAXI RANK DISTRICT SEKHUKHUNE TO LYDENBURG TOWN, MPUMALAGA PROVINCE, VIA MORETSELE, MOKGANE, MAPHOPHA, RANTHO, MASHA, MALEKANE, ROOIBRIDGE ROAD NO R555, STEELPOORT, BURGERSFORT TAXI RANK, PHEPHENG T JUNCTION, KAALFONTEIN, SHAGA, BOSCHFONTEIN, ROOIKRANS, LYDENBURG TAXI RANK RETURN JOURNEY VIA THE SAME ROUTE IN REVERSE.

SUBJECT TO THE CONDITION THAT PASSENGERS MAY BE LOADED AND OFF LOADED ALONG THE ENTIRE ROUTES.

7.2.1.2. Jane Furse (Makhuduthamaga Rural) (Origin), Apel (Fetakgomo Rural) (Destination) -BRCLP8111(52095E5208YE10055011)ROUTE 3

FROM JANE FURSE TAXI RANK DISTRICT SEKHUKHUNE TO APEL TAXI RANK DISTRICT SEKHUKHUNE VIA THE FOLLOWING AREAS OR VILLAGES: TSHEHLWANENG, SCHOONOORD, MALEGALE, MOLAHLALETSE, NCHABELENG AND TO APEL TAXI RANK.

THE RETURN JOURNEY VIA THE SAME ROUTE IN REVERSE.

LOADING AND OFFLOADING ALONG THE ENTIRE ROUTE ON THE FORWARD AND RETURN JOURNEY.

7.2.1.3. Jane Furse (Makhuduthamaga Rural) (Origin), Mphanama (Makhuduthamaga Rural) (Destination) -BRCLP08001(52095E520ALT00048749)ROUTE 2

FROM JANE FURSE TAXI RANK DISTRICT SEKHUKHUNE TO MPHANAMA CROSS DISTRICT SEKHUKHUNE VIA MARULANENG, SEGOLO, RADINGWANA, AND MPHANAMA TAXI RANK, RETURN JOURNEY VIA THE SAME

ROUTE IN REVERSE

SUBJECT TO THE CONDITION THAT PASSENGERS MAY BE LOADED AND OFF LOADED ALONG THE ENTIRE ROUTES


4) not available Additional Vehicle 5) 2 x 65 (Geating) 6) Gazette Number: GL35 (03 May 2013) 7.1.) Proposed List of Routes 7.1.1 Potgietersrus (Potgietersrus) (Origin), Potgletersrus (Potgietersrus) (Destination) - VM66(5201NE5201NE50172721)T C/NVEYANCE OF ORGANISED GROUP: FROM 61 KLEPERSOL STREET AAKSI A IN MOKOPANE DISTRICT WATEREBER IN LIMPOPO PROVINCE TO PLACES WITHIN THE BOUNDARIES OF SOUTH AFRICA AND RETURN VIA THE SAME ROUTE IN REVERSE. SUBJECT TO THE EXPRESS CONDITION THAT NO INTERMEDIATE PASSENCERS BE LOADED OR OF-LOADED ALONG THE ROUTE. SUCH GROUP WID BE CONVEYED AS A UNIT WITH THE SOLE MUTUAL PURPOSE OF ATTENDING ONE OR MORE OF THE FOLLOWING:SPORTS, WEDDINGS CHURCH SERVICES, PICNICS AND ALL OTHER KINDS OF ENTERTAINMENT FURTHER CONDITIONS ARE: 71.12. Potgletersrus (Potgletersrus) (Origin), Potgletersrus (Potgletersrus) (Destination) - VM66(5201NE5201NE00172721)T CONVEYANCE OF ORGANISED GROUP: FROM 61 KLEPERSOL STREET AAKSI A IN MOKOPANE DISTRICT WATEREBER IN LIMPOPO PROVINCE TO PLACES WITHIN THE BOUNDARIES OF SOUTH AFRICA AND RETURN VIA THE SAME ROUTE IN REVERSE. SUBJECT TO THE EXPRESS CONDITION THATNO NITERMEDIATE PASSENSERS BE LOADED ON OF LOADED ALONG THE ROUTE SUCH GROUP WID BE CONVEYED AS A UNIT WITH THE SOLE MUTUAL PURPOSE OF ATTENDING ONE OR MORE OF THE FOLLOWINGSPORTS, WEDDINGS CHURCH SERVICES, PICNICS AND ALL OTHER KINDS OF ENTERTAINMENT FURTHER CONDITIONS ARE: 71.12. Potgletersrus (Origin), Potgletersrus (Potgletersrus) (Dustination) - VM66(5201NE5201NE00172721)T CONVEYED AS A UN	1) AOLPLOLB97798 2) VUKI CHUENE TOURISM 2005/133830/23	 PO BOX 14 MAHWELERENG, MOKOPANE, WATERBERG, 0600
 7.1.) Proposed List of Routes 7.1.1. Potgietersrus (Potgietersrus) (Origin), Potgietersrus (Potgietersrus) (Destination) - VM68(5201NE5201NE00172721)T CONVEYANCE OF ORGANISED GROUP: FROM 81 KIEPERSOL STREET AKASI A IN MOKOPANE DISTRICT WATERBERG IN LIMPOPO PROVINCE TO PLACES WITHIN THE BOUNDARIES OF SOUTH AFRICA AND RETURN VIA THE SAME ROUTE IN REVERSE SUBJECT TO THE EXPRESS CONDITION THAT NO INTERMEDIATE PASSENGERS BE LOADED OR OFF-LOADED ALONG THE EXDITES SUCH GROUP WI BE CONVEYED AS A UNIT WITH THE SOLE MUTULAL PURPOSE OF ATTENDING ONE OR MORE OF THE FOLLOWING:SPORTS, WEDDINGS, CHURCH SERVICES, PICNICS AND ALL OTHER KINDS OF ENTERTAINMENT FORTHER CONDITIONS ARE: TRIP NOT TO START OR END ON A TAXI RANK. THE PERMIT HOLDER SHOULD CARRY PASSENGER BLIST AT THE DURATION OF THE TRIP. FURTHER CONDITIONS ARE: 7.1.1.2. Potgietersrus (Potgietersrus (Potgietersrus) (Destination) - VM68(5201NE5201NE00172721)T CONVEYANCE OF ORGANISED GROUP: FROM 61 KIEPERSOL STREET AKASI A IN MOKOPANE DISTRICT WATERBERG IN LIMPOPO PROVINCE TO PLACES WITHIN THE BOUNDARIES OF SOUTH AFRICA AND RETURN VIA THE SAME ROUTE IN REVERSE SUBJECT TO THE EXPRESS CONDITION THAT NO INTERMEDIATE PASSENGERS BE LOADED OR OFF-LOADED ALONG THE ROUTE. SUCH GROUP WI BE CONVEYED AS A UNIT WITH THE SOLE MUTULAL PURPOSE OF ATTENDING ONE OR MORE OF THE FOLLOWING:SPORTS, WEDDINGS CHURCH SERVICES, PICNICS AND ALL OTHER KINDS OF ENTERTAINMENT FURTHER CONDITIONS ARE: TRIP NOT TO START OR END ON A TAXI RANK. THE PERMIT HOLDER SHOULD CARRY PASSENGER LIST AT THE DURATION OF THE TRIP. FURTHER CONDITIONS ARE: 1) AOLPLOLBER759 2). VUKI CHUENE TOURISM 2005/13383023 4) PO BOX 14 MAHWELERENG, MOKOPANE, WATERBERG, 0600 5) 2 x 22 (Seating) G) Gazette Number: GL35 (03 May 2013) 7.1.1 Potgietersrus (Potgietersrus (Potgietersrus) (Destination) - VM66(5201NE5201NE00172721)T CONVEYANCE OF ORGANISED GROUP. FROM 61 KIEPERSOL STREET AKASI A NIM MOKOPANE DISTRICT WATERBERG IN LIMPOPO PROVINCE TO PL		5) 2 x 65 (Seating)
 7.1.1) Örganised group 7.1.1. Potgietersrus (Potgietersrus) (Origin), Potgietersrus (Potgietersrus) (Destination) - VM66(5201NE5201NE00172721)T CONVEYANCE OF ORGANISED GROUP: FROM 61 KIEPERSOL STREET AKASI A IN MOKOPANE DISTRICT WATERBERG IN LIMPOPO PROVINCE TO PLACES WITHIN THE BOUNDARIES OF SOUTH AFRICA AND RETURN VIA THE SAME ROUTE IN REVERSE. SUBJECT TO THE EXPRESS CONDITION THAT NO INTERMEDIATE PASSENGERS BE LOADED OR OFF-LOADED ALONG THE EXPRESS CONDITION THAT NO INTERMEDIATE PASSENGERS BE LOADED OR OFF-LOADED ALONG THE ROUTE. SUCH GROUP WI BE CONVEYED AS A UNIT WITH THE SOLE MUTUAL PURPOSE OF ATTENDING ONE OR MORE OF THE FOLLOWING:SPORTS WEDDINOS, CHURCH SERVICES, PICNICS AND ALL OTHER KINDS OF ENTERTAINMENT FURTHER CONDITIONS ARE: TRIP NOT TO START OR END ON A TAXI RANK. THE PERMIT HOLDER SHOULD CARRY PASSENGER LIST AT THE DURATION OF THE TRIP. FURTHER CONDITIONS ARE: 7.1.12. Potgietersrus (Potgietersrus (Potgietersrus) (Destination) - VM66(5201NE5201NE00172721)T CONVEYANCE OF ORGANISED GROUP: FROM 61 KIEPERSOL STREET AKASI A IN MOKOPANE DISTRICT WATERBERG IN LIMPOPO PROVINCE TO PLACES WITHIN THE BOUNDARIES OF SOUTH AFRICA AND RETURN VIA THE SAME ROUTE IN REVERSE SUBJECT TO THE EXPRESS CONDITION THAT NO INTERMEDIATE PASSENGERS BE LOADED OR OFF-LOADED ALONG THE ROUTE.SUCH GROUP WI BE CONVEYED AS A UNIT WITH THE SOLE MUTUAL PURPOSE OF ATTENDING ONE OR MORE OF THE FOLLOWING:SPORTS, WEDDINGS, CHURCH SERVICES, PICNICS AND ALL OTHER KINDS OF ENTERTAINMENT FURTHER CONDITIONS ARE: 1) AOLPLOLB97799 2) VUKI CHUENE TOURISM 2005/13383023 1) AOLPLOLBER START OR END ON A TAXI RANK. THE PERMIT HOLDER SHOULD CARRY PASSENGER LIST AT THE DURATION OF THE TRIP. FURTHER CONDITIONS ARE: 1) AOLPLOLB97799 2) VUKI CHUENE TOURISM 2005/13383023 1) Proposed List of Routes 1.11. Potgietersrus (Potgietersrus (Potgietersrus) (Destination) - VM66(5201NE5201NE00172721)T CONVEYANCE OF ORGANISED GOROUP. FROM 61 KIEPERSOL STREET AKASI A IN MOKOPANE DISTRICT WATE	6)	Gazette Number: GL35 (03 May 2013)
 7.1.1. Potgietersrus (Potgietersrus) (Origin), Potgietersrus (Potgietersrus) (Destination) - VM66(5201NE5201NE00172721)T CONVEYANCE OF ORGANISED GROUP: FROM 61 KIEPERSOL STREET AIKASI A IN MOKOPANE DISTRICT WATERBERG IN LIMPOPO PROVINCE TO PLACES WITHIN THE BOUNDARIES OF SOUTH AFRICA AND RETURN VIA THE SAME ROUTE IN REVERSE SUBJECT TO THE EXPRESS CONDITION THAT NO INTERMEDIATE PASSENGERS BE LOADED OR OFF-LOADED ALONG THE ROUTE. SUCH GROUP WI BE CONVEYED AS A UNIT WITH THE SOLE MUTUAL PURPOSE OF ATTENDING ONE OR MORE OF THE FOLLOWING:SPORTS, WEDDINGS, CHURCH SERVICES, PICNICS AND ALL OTHER KINDS OF ENTERTAINMENT FURTHER CONDITIONS ARE: TRIP NOT TO START OR END ON A TAXI RANK. THE PERMIT HOLDER SHOULD CARRY PASSENGER LIST AT THE DURATION OF THE TRIP. FURTHER CONDITIONS ARE: TRIP NOT TO START OR END ON A TAXI RANK. THE PERMIT HOLDER SHOULD CARRY PASSENGER LIST AT THE DURATION OF THE TRIP. FURTHER CONDITIONS ARE: TRIP NOT TO START OR END ON A TAXI RANK. THE PERMIT HOLDER SHOULD CARRY PASSENGER IS ELOADED OR OFF-LOADED ALONG THE ROUTE.SUCH GROUP WI A IN MOKOPANE DISTRICT WATERBERG IN LIMPOPO PROVINCE TO PLACES WITHIN THE BOUNDARIES OF SOUTH AFRICA AND RETURN VIA THE SAME ROUTE IN REVERSE SUBJECT TO THE EXPRESS CONDITION THAT NO INTERMEDIATE PASSENGERS BE LOADED OR OFF-LOADED ALONG THE ROUTE.SUCH GROUP WI BE CONVEYED AS A UNIT WITH THE SOLE MUTUAL PURPOSE OF ATTENDING ONE OR MORE OF THE FOULOWING:SPORTS, WEDDINGS, CHURCH SERVICES, PICNICS AND ALL OTHER KINDS OF ENTERTAINMENT FURTHER CONDITIONS ARE: TRIP NOT TO START OR END ON A TAXI RANK. TRIP PORT TO START OR END ON A TAXI RANK. THE PERMIT HOLDER SHOULD CARRY PASSENGER LIST AT THE DURATION OF THE TRIP. FURTHER CONDITIONS ARE: TO ADDIETORY AND RETURN VIA THE SAME ROUTE IN THE DURATION OF THE TRIP. FURTHER CONDITIONS ARE: TRIP NOT TO START OR END ON A TAXI RANK. THE PERMIT HOLDER SHOULD CARRY PASSENGERS US OF OTHER KINDS OF ENTERTAINMENT FURTHER CONDITIONS ARE: FROM 81 KIEPERSOL STREET AKASI A IN MOKOPANE DISTRICT WATERBERG IN LI	7.1.) Proposed List of Routes	
CONVEYANCE OF ORGANISED GROUP: FROM 61 KIEPERSOL STREET AKASI A IN MOKOPANE DISTRICT WATERBERG IN LIMPOPO PROVINCE TO PLACES WITHIN THE BOUNDARIES OF SOUTH AFRICA AND RETURN VIA THE SAME ROUTE IN REVERSE SUBJECT TO THE EXPRESS CONDITION THAT NO INTERMEDIATE PASSENGERS BE LOADED OR OFF-LOADED ALONG THE ROUTE. SUCH GROUP WI BE CONVEYED AS A UNIT WITH THE SOLE MUTUAL PURPOSE OF ATTENDING ONE OR MORE OF THE FOLLOWING:SPORTS, WEDDINGS, CHURCH SERVICES, PICNICS AND ALL OTHER KINDS OF ENTERTAINMENT FURTHER CONDITIONS ARE: TRIP NOT TO START OR END ON A TAXI RANK. THE PERMIT HOLDER SHOULD CARRY PASSENGER LIST AT THE DURATION OF THE TRIP. FURTHER CONDITIONS ARE: 7.1.12. Potgletersrus (Orgin), Potgletersrus (Potgletersrus) (Destination) - VM66(5201NE5201NE00172721)T CONVEYANCE OF ORGANISED GROUP: FROM 61 KIEPERSOL STREET AKASI A IN MOKOPANE DISTRICT WATERBERG IN LIMPOPO PROVINCE TO PLACES WITHIN THE BOUNDARIES OF SOUTH AFRICA AND RETURN VIA THE SAME ROUTE IN REVERSE SUBJECT TO THE EXPRESS CONDITION THAT NO INTERMEDIATE PASSENGERS BE LOADED OR OFF-LOADED ALONG THE ROUTE SUCH GROUP WI BE CONVEYED AS A UNIT WITH THE SOLE MUTUAL PURPOSE OF ATTENDING ONE OR MORE OF THE FOULDWING:SPORTS, WEDDINGS, CHURCH SERVICES, PICNICES AND ALL OTHER KINDS OF ENTERTAINMENT FURTHER CONDITIONS ARE: 1) AOLPLOLB97799 2) VUKI CHUENE TOURISM 4) not available Additional Vehicle 5) 2 x 22 (Seating) 6) 7.1.1) Proposed List of ROUES 7.1.1) Organised group 7.1.1.1) Organised group 7.1.1.1 Polgietersrus (Polgietersrus) (Origin), Polgietersrus (Polgietersrus) (Destination) - VM66(5201NE5201NE00172721)T CONVEYANCE OF ORGANISED GROUP: FROM 61 KIEPERSOL STREET AKASI 7.1.1) Organised group 7.1.1.1 Polgietersrus (Polgietersrus) (Origin), Polgietersrus (Polgietersrus) (Destination) - VM66(5201NE5201NE00172721)T CONVEYANCE OF ORGANISED GROUP: FROM 61 KIEPERSOL STREET AKASI 7.1.1 MOKOPANE DISTRICT WATERBERG IN LIMPOPO PROVINCE TO PLACES WITHIN THE BOUNDARIES OF SOUTH AFRICA AND RETURN VIA THE SAME ROUTE IN REVERSE SUBJECT THE EX	7.1.1.) Organised group	
COÑVEYANCE OF ORGANISED GROUP: FROM 61 KIEPERSOL STREET AKASI A IN MOKOPANE DISTRICT WATERBERG IN LIMPOPO PROVINCE TO PLACES WITHIN THE BOUNDARIES OF SOUTH AFRICA AND RETURN VIA THE SAME ROUTE IN REVERSE SUBJECT TO THE EXPRESS CONDITION THAT NO INTERMEDIATE PASSENGERS BE LOADED OR OFF-LOADED ALONG THE ROUTE.SUCH GROUP WI BE CONVEYED AS A UNIT WITH THE SOLE MUTUAL PURPOSE OF ATTENDING ONE OR MORE OF THE FOLLOWING:SPORTS, WEDDINGS, CHURCH SERVICES, PICNICS AND ALL OTHER KINDS OF ENTERTAINMENT FURTHER CONDITIONS ARE: TRIP NOT TO START OR END ON A TAXI RANK. THE PERMIT HOLDER SHOULD CARRY PASSENGER LIST AT THE DURATION OF THE TRIP. FURTHER CONDITIONS ARE: 1) AOLPLOLB97799 2) VUKI CHUENE TOURISM 2005/133830/23 WATERBERG, 0600 4) not available Additional Vehicle 5) 2 x 22 (Seating) 6) Gazette Number: GL35 (03 May 2013) 7.1.) Proposed List of Routes 7.1.1.) Organised group 7.1.1.1. Potgietersrus (Potgietersrus (Potgietersrus (Destination) - VM66(5201NE5201NE00172721)TI CONVEYANCE OF ORGANISED GROUP: FROM 61 KIEPERSOL STREET AKASI A IN MOKOPANE DISTRICT WATERBERG IN LIMPOPO PROVINCE TO PLACES WITHIN THE BOUNDARIES OF SOUTH AFRICA AND RETURN VIA THE SAME ROUTE IN REVERSE.SUBJECT TO THE EXPRESS CONDITION THAT NO INTERMEDIATE PASSENGERS BE LOADED OR OFF-LOADED ALONG THE RUNT SUCH GROUP WI BE CONVEYED AS A UNIT WITH THE SOLE MUTUAL PURPOSE OF ATTENDING ONE OR MORE OF THE FOLLOWING:SPORTS, WEDDINGS, CHURCH SERVICES, PICNICS AND ALL OTHER KINDS OF ENTERTAINMENT FURTHER CONDITIONS ARE: TRIP NOT TO START OR END ON A TAXI RANK.	CONVEYANCE OF ORGANISED GROUP: FROM 61 KIEPERSOL STREET AKASI A IN MOKOPANE DISTRICT WATERBERG IN LIMPC SOUTH AFRICA AND RETURN VIA THE SAME ROU THAT NO INTERMEDIATE PASSENGERS BE LOADI BE CONVEYED AS A UNIT WITH THE SOLE MUTUA FOLLOWING:SPORTS, WEDDINGS, CHURCH SERVI FURTHER CONDITIONS ARE: TRIP NOT TO START OR END ON A TAXI RANK. THE PERMIT HOLDER SHOULD CARRY PASSENGE	DPO PROVINCE TO PLACES WITHIN THE BOUNDARIES OF ITE IN REVERSE.SUBJECT TO THE EXPRESS CONDITION ED OR OFF-LOADED ALONG THE ROUTE.SUCH GROUP WILL AL PURPOSE OF ATTENDING ONE OR MORE OF THE ICES,PICNICS AND ALL OTHER KINDS OF ENTERTAINMENTS.
2005/133830/23 WATERBERG, 0600 4) not available Additional Vehicle 5) 2 x 22 (Seating) 6) Gazette Number: GL35 (03 May 2013) 7.1.) Proposed List of Routes 7.1.1.) Organised group 7.1.1.1. Potgietersrus (Potgietersrus) (Origin), Potgietersrus (Potgietersrus) (Destination) - VM66(5201NE5201NE00172721)TI CONVEYANCE OF ORGANISED GROUP: FROM 61 KIEPERSOL STREET AKASI A IN MOKOPANE DISTRICT WATERBERG IN LIMPOPO PROVINCE TO PLACES WITHIN THE BOUNDARIES OF SOUTH AFRICA AND RETURN VIA THE SAME ROUTE IN REVERSE.SUBJECT TO THE EXPRESS CONDITION THAT NO INTERMEDIATE PASSENGERS BE LOADED OR OFF-LOADED ALONG THE ROUTE.SUCH GROUP WI BE CONVEYED AS A UNIT WITH THE SOLE MUTUAL PURPOSE OF ATTENDING ONE OR MORE OF THE FOLLOWING:SPORTS, WEDDINGS, CHURCH SERVICES, PICNICS AND ALL OTHER KINDS OF ENTERTAINMENT FURTHER CONDITIONS ARE: TRIP NOT TO START OR END ON A TAXI RANK.	CONVEYANCE OF ORGANISED GROUP: FROM 61 KIEPERSOL STREET AKASI A IN MOKOPANE DISTRICT WATERBERG IN LIMPC SOUTH AFRICA AND RETURN VIA THE SAME ROU THAT NO INTERMEDIATE PASSENGERS BE LOADI BE CONVEYED AS A UNIT WITH THE SOLE MUTUA FOLLOWING:SPORTS, WEDDINGS, CHURCH SERVI FURTHER CONDITIONS ARE: TRIP NOT TO START OR END ON A TAXI RANK. THE PERMIT HOLDER SHOULD CARRY PASSENGI	OPO PROVINCE TO PLACES WITHIN THE BOUNDARIES OF ITE IN REVERSE.SUBJECT TO THE EXPRESS CONDITION ED OR OFF-LOADED ALONG THE ROUTE.SUCH GROUP WILL AL PURPOSE OF ATTENDING ONE OR MORE OF THE ICES,PICNICS AND ALL OTHER KINDS OF ENTERTAINMENTS.
 4) not available Additional Vehicle 5) 2 x 22 (Seating) Gazette Number: GL35 (03 May 2013) 7.1.) Proposed List of Routes 7.1.1.) Organised group 7.1.1.1. Potgietersrus (Potgietersrus) (Origin), Potgietersrus (Potgietersrus) (Destination) - VM66(5201NE5201NE00172721)TI CONVEYANCE OF ORGANISED GROUP: FROM 61 KIEPERSOL STREET AKASI A IN MOKOPANE DISTRICT WATERBERG IN LIMPOPO PROVINCE TO PLACES WITHIN THE BOUNDARIES OF SOUTH AFRICA AND RETURN VIA THE SAME ROUTE IN REVERSE. SUBJECT TO THE EXPRESS CONDITION THAT NO INTERMEDIATE PASSENGERS BE LOADED OR OFF-LOADED ALONG THE ROUTE.SUCH GROUP WI BE CONVEYED AS A UNIT WITH THE SOLE MUTUAL PURPOSE OF ATTENDING ONE OR MORE OF THE FOLLOWING:SPORTS, WEDDINGS, CHURCH SERVICES, PICNICS AND ALL OTHER KINDS OF ENTERTAINMENT FURTHER CONDITIONS ARE: TRIP NOT TO START OR END ON A TAXI RANK. 		
 7.1.) Proposed List of Routes 7.1.1.) Organised group 7.1.1.1. Potgietersrus (Potgietersrus) (Origin), Potgietersrus (Potgietersrus) (Destination) - VM66(5201NE5201NE00172721)TI CONVEYANCE OF ORGANISED GROUP: FROM 61 KIEPERSOL STREET AKASI A IN MOKOPANE DISTRICT WATERBERG IN LIMPOPO PROVINCE TO PLACES WITHIN THE BOUNDARIES OF SOUTH AFRICA AND RETURN VIA THE SAME ROUTE IN REVERSE SUBJECT TO THE EXPRESS CONDITION THAT NO INTERMEDIATE PASSENGERS BE LOADED OR OFF-LOADED ALONG THE ROUTE.SUCH GROUP WI BE CONVEYED AS A UNIT WITH THE SOLE MUTUAL PURPOSE OF ATTENDING ONE OR MORE OF THE FOLLOWING:SPORTS,WEDDINGS,CHURCH SERVICES,PICNICS AND ALL OTHER KINDS OF ENTERTAINMENT FURTHER CONDITIONS ARE: TRIP NOT TO START OR END ON A TAXI RANK. 		
 7.1.1.) Organised group 7.1.1.1. Potgietersrus (Potgietersrus) (Origin), Potgietersrus (Potgietersrus) (Destination) - VM66(5201NE5201NE00172721)TI CONVEYANCE OF ORGANISED GROUP: FROM 61 KIEPERSOL STREET AKASI A IN MOKOPANE DISTRICT WATERBERG IN LIMPOPO PROVINCE TO PLACES WITHIN THE BOUNDARIES OF SOUTH AFRICA AND RETURN VIA THE SAME ROUTE IN REVERSE.SUBJECT TO THE EXPRESS CONDITION THAT NO INTERMEDIATE PASSENGERS BE LOADED OR OFF-LOADED ALONG THE ROUTE.SUCH GROUP WI BE CONVEYED AS A UNIT WITH THE SOLE MUTUAL PURPOSE OF ATTENDING ONE OR MORE OF THE FOLLOWING:SPORTS,WEDDINGS,CHURCH SERVICES,PICNICS AND ALL OTHER KINDS OF ENTERTAINMENT FURTHER CONDITIONS ARE: TRIP NOT TO START OR END ON A TAXI RANK. 	6)	Gazette Number: GL35 (03 May 2013)
7.1.1.1. Potgietersrus (Potgietersrus) (Origin), Potgietersrus (Potgietersrus) (Destination) - VM66(5201NE5201NE00172721)TI CONVEYANCE OF ORGANISED GROUP: FROM 61 KIEPERSOL STREET AKASI A IN MOKOPANE DISTRICT WATERBERG IN LIMPOPO PROVINCE TO PLACES WITHIN THE BOUNDARIES OF SOUTH AFRICA AND RETURN VIA THE SAME ROUTE IN REVERSE.SUBJECT TO THE EXPRESS CONDITION THAT NO INTERMEDIATE PASSENGERS BE LOADED OR OFF-LOADED ALONG THE ROUTE.SUCH GROUP WI BE CONVEYED AS A UNIT WITH THE SOLE MUTUAL PURPOSE OF ATTENDING ONE OR MORE OF THE FOLLOWING:SPORTS,WEDDINGS,CHURCH SERVICES,PICNICS AND ALL OTHER KINDS OF ENTERTAINMENT FURTHER CONDITIONS ARE: TRIP NOT TO START OR END ON A TAXI RANK.	7.1.) Proposed List of Routes	
CONVEYANCE OF ORGANISED GROUP: FROM 61 KIEPERSOL STREET AKASI A IN MOKOPANE DISTRICT WATERBERG IN LIMPOPO PROVINCE TO PLACES WITHIN THE BOUNDARIES OF SOUTH AFRICA AND RETURN VIA THE SAME ROUTE IN REVERSE.SUBJECT TO THE EXPRESS CONDITION THAT NO INTERMEDIATE PASSENGERS BE LOADED OR OFF-LOADED ALONG THE ROUTE.SUCH GROUP WI BE CONVEYED AS A UNIT WITH THE SOLE MUTUAL PURPOSE OF ATTENDING ONE OR MORE OF THE FOLLOWING:SPORTS,WEDDINGS,CHURCH SERVICES,PICNICS AND ALL OTHER KINDS OF ENTERTAINMENT FURTHER CONDITIONS ARE: TRIP NOT TO START OR END ON A TAXI RANK.	7.1.1.) Organised group	
THE FERVIT HOLDER OF OUD CARRY PASSENGER LIST AT THE DOMATION OF THE TRIP.	CONVEYANCE OF ORGANISED GROUP: FROM 61 KIEPERSOL STREET AKASI A IN MOKOPANE DISTRICT WATERBERG IN LIMPO SOUTH AFRICA AND RETURN VIA THE SAME ROU THAT NO INTERMEDIATE PASSENGERS BE LOADI BE CONVEYED AS A UNIT WITH THE SOLE MUTUA FOLLOWING:SPORTS,WEDDINGS,CHURCH SERVI FURTHER CONDITIONS ARE: TRIP NOT TO START OR END ON A TAXI RANK.	DPO PROVINCE TO PLACES WITHIN THE BOUNDARIES OF ITE IN REVERSE SUBJECT TO THE EXPRESS CONDITION ED OR OFF-LOADED ALONG THE ROUTE SUCH GROUP WILL AL PURPOSE OF ATTENDING ONE OR MORE OF THE ICES, PICNICS AND ALL OTHER KINDS OF ENTERTAINMENTS.

FURTHER CONDITIONS ARE:

7.1.1.2. Potgietersrus (Potgietersrus) (Origin), Potgietersrus (Potgietersrus) (Destination) - VM66(5201NE5201NE00172721)THE CONVEYANCE OF ORGANISED GROUP: FROM 61 KIEPERSOL STREET AKASI

A IN MOKOPANE DISTRICT WATERBERG IN LIMPOPO PROVINCE TO PLACES WITHIN THE BOUNDARIES OF SOUTH AFRICA AND RETURN VIA THE SAME ROUTE IN REVERSE.SUBJECT TO THE EXPRESS CONDITION THAT NO INTERMEDIATE PASSENGERS BE LOADED OR OFF-LOADED ALONG THE ROUTE.SUCH GROUP WILL BE CONVEYED AS A UNIT WITH THE SOLE MUTUAL PURPOSE OF ATTENDING ONE OR MORE OF THE FOLLOWING:SPORTS,WEDDINGS,CHURCH SERVICES,PICNICS AND ALL OTHER KINDS OF ENTERTAINMENTS. FURTHER CONDITIONS ARE: TRIP NOT TO START OR END ON A TAXI RANK. THE PERMIT HOLDER SHOULD CARRY PASSENGER LIST AT THE DURATION OF THE TRIP.				
FURTHER CONDITIONS ARE:				
 AOLPLOLB97800 2) VUKI CHUENE TOURISM 2005/133830/23 not available Additional Vehicle 6) 	 3) PO BOX 14 MAHWELERENG, MOKOPANE, WATERBERG, 0600 5) 1 x 35 (Seating) Gazette Number: GL35 (03 May 2013) 			
7.1.) Proposed List of Routes 7.1.1.) Organised group				
CONVEYANCE OF ORGANISED GROUP: FROM 61 KIEPERSOL STREET AKASI A IN MOKOPANE DISTRICT WATERBERG IN LIMP SOUTH AFRICA AND RETURN VIA THE SAME RO THAT NO INTERMEDIATE PASSENGERS BE LOAI BE CONVEYED AS A UNIT WITH THE SOLE MUTU	Potgietersrus) (Destination) - VM66(5201NE5201NE00172721)THE POPO PROVINCE TO PLACES WITHIN THE BOUNDARIES OF UTE IN REVERSE.SUBJECT TO THE EXPRESS CONDITION DED OR OFF-LOADED ALONG THE ROUTE.SUCH GROUP WILL JAL PURPOSE OF ATTENDING ONE OR MORE OF THE VICES,PICNICS AND ALL OTHER KINDS OF ENTERTAINMENTS. GER LIST AT THE DURATION OF THE TRIP.			
1) AOLPLOLB97801 2) VUKI CHUENE TOURISM 2005/133830/23	3) PO BOX 14 MAHWELERENG, MOKOPANE, WATERBERG, 0600			
4) LLPLOLB44343 Transfer of OL6)	5) 1 x 16 (Seating) Gazette Number: GL35 (03 May 2013)			
7.1.) Proposed List of Routes7.1.1.) Tourist service				
 7.1.1.1. Area of Operation - THE CONVEYANCE OF TOURISTS: FROM HOUT KAPPOLAAN 186 MOOKGOPONG DISTRICT WATERBERG IN LIMPOPO PROVINCE CONVEYING TOURISTS FROM AND TO AIRPORTS TO DIFFERENT PLACES ARROUND SOUTH AFRICA AND RETURN. FURTHER CONDITIONS ARE: TRIP NOT TO START OR END ON A TAXI RANK. THE PERMIT HOLDER SHOULD CARRY PASSENGER LIST AT THE DURATION OF THE TRIP WD0223698789(LPWD0223698780161306)THE CONVEYANCE OF TOURISTS: FROM HOUT KAPPOLAAN 186 MOOKGOPONG DISTRICT WATERBERG IN LIMPOPO PROVINCE CONVEYING TOURISTS FROM AND TO AIRPORTS TO DIFFERENT PLACES ARROUND SOUTH AFRICA AND RETURN. FURTHER CONDITIONS ARE: TRIP NOT TO START OR END ON A TAXI RANK. THE PERMIT HOLDER SHOULD CARRY PASSENGER LIST AT THE DURATION OF THE TRIP. 				
1) AOLPLOLB97802 2) HD MALEPE 5506175547083 4) not available New OL 6)	3) P O BOX 1155, Burgersfort, Burgersfort, 1150 5) 1 x 4 (Seating) Gazette Number: GL35 (03 May 2013)			
7.1.) Proposed List of Routes 7.1.1.) Metered taxi				
7.1.1.1. Area of Operation - THE CONVAYANCE OF PASSE WITHIN BURGERSFORT TOWN IN SEKHUKHUNE - FROM LOCAL TAXI RANK TOWARDS TEMBA FIL				

- SHOULD NOT GO BEYOND ST THOMAS SCHOOL ON R555 TOWARDS ORIHGSTAD - SHOULD NOT GO BEYOND ALOE RIDGE ON R37 TOWARDS LYDENBURG SDM01(LP000000SDM010156337)THE CONVAYANCE OF PASSENGERS LOADING FROM GREATER TUBATSE MUNICIPALITY WITHIN BURGERSFORT TOWN IN SEKHUKHUNE DISTRICT - FROM LOCAL TAXI RANK TOWARDS TEMBA FILLING STATION (ENGINE GARAGE ON R37) - SHOULD NOT GO BEYOND ST THOMAS SCHOOL ON R555 TOWARDS ORIHGSTAD - SHOULD NOT GO BEYOND ALOE RIDGE ON R37 TOWARDS LYDENBURG 1) AOLPLOLB97809 2) KWENA BRO TRANSPORT AND GEN 3) P O BOX 1233, JANE FURSE, SEKHUKHUNE, 1085 TRD 4206014710006 5) 1 x 61 (Seating) + 28 (Standing) New OL 4) not available Gazette Number: GL35 (03 May 2013) 6) 7.1.) Proposed List of Routes 7.1.1.) Organised group 7.1.1.1. Jane Furse (Makhuduthamaga Rural) (Origin), Jane Furse (Makhuduthamaga Rural) (Destination) -MLM01(52095E52095E00195764)THE CONVAYANCE OF ORGANISED GROUP AND THEIR PERSONAL BELONGINGS FROM MAKHUDUTHAMAGA MUNICIPALITY (JANE FURSE) IN LIMPOPO PROVINCE TO PLACES WITHIN THE REPUBLIC OF SOUTH AFRICA. NO PASSENGERS MAYBE NOT BE PICKED UP ALONG THE ROAD. SUCH GROUP MIGHT BE TRANSPORTED FOR THE FOLLOWING OCCASSIONS: **1 SOCIAL CLUBS** 2.WEDDINGS **3.CHURCH SERVICES 4.SPORTS ACTIVITIES** 1) AOLPLOLB97810 2) KWENA BRO TRANSPORT AND GEN 3) P O BOX 1233, JANE FURSE, SEKHUKHUNE, 1085 TRD 4206014710006 4) not available New OL 5) 1 x 68 (Seating) + 10 (Standing) Gazette Number: GL35 (03 May 2013) 6) 7.1.) Proposed List of Routes 7.1.1.) Organised group 7.1.1.1. Jane Furse (Makhuduthamaga Rural) (Origin), Jane Furse (Makhuduthamaga Rural) (Destination) -MLM01(52095E52095E00195764)THE CONVAYANCE OF ORGANISED GROUP AND THEIR PERSONAL BELONGINGS FROM MAKHUDUTHAMAGA MUNICIPALITY(JANE FURSE) IN LIMPOPO PROVINCE TO PLACES WITHIN THE REPUBLIC OF SOUTH AFRICA. NO PASSENGERS MAYBE NOT BE PICKED UP ALONG THE ROAD. SUCH GROUP MIGHT BE TRANSPORTED FOR THE FOLLOWING OCCASSIONS: **1.SOCIAL CLUBS** 2.WEDDINGS **3.CHURCH SERVICES 4.SPORTS ACTIVITIES** 1) AOLPLOLB97811 2) KWENA BRO TRANSPORT AND GEN 3) P O BOX 1233, JANE FURSE, SEKHUKHUNE, 1085 TRD 4206014710006 5) 1 x 67 (Seating) + 10 (Standing) New OL 4) not available Gazette Number: GL35 (03 May 2013) 6) 7.1.) Proposed List of Routes 7.1.1.) Organised group 7.1.1.1. Jane Furse (Makhuduthamaga Rural) (Origin), Jane Furse (Makhuduthamaga Rural) (Destination) -MLM01(52095E52095E00195764)THE CONVAYANCE OF ORGANISED GROUP AND THEIR PERSONAL BELONGINGS FROM MAKHUDUTHAMAGA MUNICIPALITY (JANE FURSE) IN LIMPOPO PROVINCE TO PLACES WITHIN THE REPUBLIC OF SOUTH AFRICA. NO PASSENGERS MAYBE NOT BE PICKED UP ALONG THE ROAD. SUCH GROUP MIGHT BE TRANSPORTED FOR THE FOLLOWING OCCASSIONS: **1.SOCIAL CLUBS** 2.WEDDINGS 3.CHURCH SERVICES **4.SPORTS ACTIVITIES** 11



1) AOLI	PLOLB97812		VENA MOTOR SPI ATER Y970105560		. 3) BOX 1233, JANI	E FURSE, SEKHUKHUNE, 1085	
4) not a	vailable	New C			5) 1 x 65 (Seating)	+ 13 (Standing)	
6)					Gazette Number:	GL35 (03 May 2013)	
71) Dr	oposed List c		ne l				
	Organised gr		.5				
			duthamaga Dural)		an (Makhuduthamag	a Rusal) (Destination)	
7.1.1,1.	MLM01(520 BELONGIN WITHIN TH	95E520 GS FRO E REPL OUP MIC CLUBS GS SERVIO	095E00195764)THE DM MAKHUDUTHA JBLIC OF SOUTH JHT BE TRANSPO CES	E CONVAYANCE MAGA MUNICIP AFRICA, NO PAS	OF ORGANISED GI ALITY(JANE FURSE	ja Rural) (Destination) - ROUP AND THEIR PERSONAL E) IN LIMPOPO PROVINCE TO P NOT BE PICKED UP ALONG TH SSIONS:	
 1) AOLI	PLOLB97813		VENA MOTOR SPI ATER Y970105560		3) BOX 1233, JAN	E FURSE, SEKHUKHUNE, 1085	
4) not a	vailable	New C		1010	5) 1 x 69 (Seating)		
6)					Gazette Number:	GL35 (03 May 2013)	
71) Pr	oposed List o	of Route	ac a				
	Organised gr						
	BELONGIN WITHIN TH	GS FRO E REPL OUP MIC CLUBS GS SERVII	DM MAKHUDUTHA JBLIC OF SOUTH GHT BE TRANSPO CES	MAGA MUNICIP AFRICA. NO PAS	ALITY(JANE FURSE	ROUP AND THEIR PERSONAL IN LIMPOPO PROVINCE TO P NOT BE PICKED UP ALONG TH SSIONS:	
1) AOLI	PLOLB97814	2) JD	A SMITH 4041003	630000	3) P.O. BOX 479, F Phalaborwa Tax	PHALABORWA, MOPANI, 1390 i Transport	
	OLB18274	Transf	fer of OL		5) 1 x 14 (Seating)		
6)					Gazette Number:	GL35 (03 May 2013)	
7.1.) Pr	oposed List o	of Route	s				
7.1.1.)	Minibus taxi-	type ser	rvice				
7.1.1.1. Mashishimale (Ba-Phalaborwa Rural) (Origin), Phalaborwa (Ba-Phalaborwa Rural) (Destination) - brclp0755(520ALL5209WQ00048507)ROUTE ONE							
	FORWARD	JOURN	NEY				
FROM MASHISHIMALE TAXI RANK MOPANI DISTRICT TO PHALABORWA MOPANI DISTRICT VIA: NAMAKGALE, MAKUSHANE, MASEKE, PHALABORWA TAXI RANK.							
RETURN JOURNEY VIA THE SAME ROUTE IN REVERSE.							
	SUBJECT 1 ROUTE.	TO THE	CONDITIONS TH	AT PASSENGER	S MAY BE LOADED	AND OFFLOADED ALONG THE	ENTIRE
7.1.1.2.			alaborwa Rural) (C 010010Z10048512)		on Taxi Rank(Johann	esburg) (Destination) -	
	FORWARD	JOURN	NEY				
							12

FROM PHALABORWA TAXI RANK MOPANI DISTRICT TO PARK STATION TAXI RANK JOHANNESBURG, GAUTENG PROVINCE VIA: NAMAKGALE, MAKHUSHANE DAIRY, DE AOKS, DULLSTROOM AND BELFAST, WITBANK, SPRINGS, DAVYTON, PARK STATION TAXI RANK

ALTERNATIVE ROUTE

FROM PHALABORWA TAXI RANK MOPANI DISTRICT TO NOORD STREET TAXI RANK JOHANNESBURG, GAUTENG PROVINCE VIA: NAMAKGALE, MAKHUSHANE DAIRY, DE AOKS, DULLSTROOM AND BELFAST, N4 FREEWAY, PRETORIA - BOSMAN STREET TAXI RANK

RETURN JOURNEY VIA THE SAME ROUTE IN REVERSE

SUBJECT TO THE CONDITIONS THAT PASSENGERS MAY BE LOADED AND OFFLOADED AT PHALABORWA, PRETORIA, AND JOHANNESBURG.

1) AOLPLOLB97827 2) TAMOLELA DEVEL 6303255581086	OPERS3) P O BOX 221, REBONE, WATERBERG, 0617
4) not available New OL	5) 1 x 7 (Seating)
6)	Gazette Number: GL35 (03 May 2013)

7.1.) Proposed List of Routes

7.1.1.) Metered taxi

- 7.1.1.1. Area of Operation THE CONVEYANCE OF PERSONS ON A METRED TAXI: FROM MOKOPANE TOWN DISTRICT WATERBERG IN LIMPOPO PROVINCE TO STEILLOOP AND ALL PLACES WITHIN THE PLACES AROUND MOKOPANE AND RETURN VIA THE SAME ROUTE IN REVERSE. mol04(LP000000mol040195813)THE CONVEYANCE OF PERSONS ON A METRED TAXI: FROM MOKOPANE TOWN DISTRICT WATERBERG IN LIMPOPO PROVINCE TO STEILLOOP AND ALL PLACES WITHIN THE PLACES AROUND MOKOPANE AND RETURN VIA THE SAME ROUTE IN REVERSE.
- 1) AOLPLOLB978372) MAHLABANYANE FRANS MOLEKE
67050253330873) BOX 160, SEKHUKHUNE, SEKHUKHUNE, 1124
Sekhukhune Taxi Association4) LLPLOLB13751Amendment of Route5) 1 x 14 (Seating)
Gazette Number:6)Gazette Number:GL35 (03 May 2013)

7.1.) Proposed List of Routes

- 7.1.1.) Minibus taxi-type service
- 7.1.1.1. Jane Furse (Makhuduthamaga Rural) (Origin), Lydenburg (Lydenburg) (Destination) -BRCLP0800(52095E8200XJ10048748)ROUTE 1.

FROM JANE FURSE TAXI RANK DISTRICT SEKHUKHUNE TO LYDENBURG TOWN, MPUMALAGA PROVINCE, VIA MORETSELE,MOKGANE, MAPHOPHA, RANTHO, MASHA, MALEKANE, ROOIBRIDGE ROAD NO R555, STEELPOORT, BURGERSFORT TAXI RANK, PHEPHENG T JUNCTION, KAALFONTEIN, SHAGA, BOSCHFONTEIN, ROOIKRANS, LYDENBURG TAXI RANK RETURN JOURNEY VIA THE SAME ROUTE IN REVERSE.

SUBJECT TO THE CONDITION THAT PASSENGERS MAY BE LOADED AND OFF LOADED ALONG THE ENTIRE ROUTES.

7.1.1.2. Jane Furse (Makhuduthamaga Rural) (Origin), Mphanama (Makhuduthamaga Rural) (Destination) -BRCLP08001(52095E520ALT00048749)ROUTE 2

FROM JANE FURSE TAXI RANK DISTRICT SEKHUKHUNE TO MPHANAMA CROSS DISTRICT SEKHUKHUNE VIA MARULANENG, SEGOLO, RADINGWANA, AND MPHANAMA TAXI RANK, RETURN JOURNEY VIA THE SAME ROUTE IN REVERSE

SUBJECT TO THE CONDITION THAT PASSENGERS MAY BE LOADED AND OFF LOADED ALONG THE ENTIRE ROUTES

7.1.1.3. Jane Furse (Makhuduthamaga Rural) (Origin), Apel (Fetakgomo Rural) (Destination) -BRCLP8111(52095E5208YE10055011)ROUTE 3

FROM JANE FURSE TAXI RANK DISTRICT SEKHUKHUNE TO APEL TAXI RANK DISTRICT SEKHUKHUNE VIA THE FOLLOWING AREAS OR VILLAGES: TSHEHLWANENG, SCHOONOORD, MALEGALE, MOLAHLALETSE, NCHABELENG AND TO APEL TAXI RANK.

THE RETURN JOURNEY VIA THE SAME ROUTE IN REVERSE.

LOADING AND OFFLOADING ALONG THE ENTIRE ROUTE ON THE FORWARD AND RETURN JOURNEY.

7.1.1.4. Jane Furse (Makhuduthamaga Rural) (Origin), Apel (Fetakgomo Rural) (Destination) -BRCLP20543(52095E5208YE10191481)ROUTE 3

FROM JANE FURSE TAXI RANK DISTRICT SEKHUKHUNE TO APEL TAXI RANK (GA-NKOANA) DISTRICT SEKHUKHUNE VIA THE FOLLOWING AREAS OR VILLAGES:MORETSELE, TSHEHLWANENG, SCHOONOORD, MALEGALE,GA-

ORIA, SEROKA, MATSHILABELA, MOHLALETSE, NCHABELENG AND TO APEL TAXI RANK(GA-NKWANA).

RETURN JOURNEY VIA THE SAME ROUTE IN REVERSE.

SUBJECT TO THE CONDITION THAT PASSENGERS BE LOADED AND OFF-LOADED ALONG THE ENTIRE ROUTE ON THE FORWARD AND RETURN JOURNEY.

7.1.1.5. Jane Furse (Makhuduthamaga Rural) (Origin), Burgersfort (Greater Tubatse Rural) (Destination) -BRCLP100009(52095E52093C10189818)ROUTE 1

FORWARD JOURNEY

FROM JANE FURSE TAXI RANK TO BURGESFORT TAXI RANK USING MORETSELE, MAKGANE, MAPHOPHA, RANTHO, MASHA, MALEKANE TURN LEFT AT ROOIBRIDGE ROAD NO.R555 TO LAVINO, STEELPOORT PROCEED TO BURGERSFORT TAXI RANK.

RETURN JOURNEY VIA THE SAME ROUTE IN REVERSE

SUBJECT TO THE CONDITION THAT PASSENGERS BE LOADED AND OFF-LOADED ALONG THE WAY ADDING VENZA AND PHEPENG(ON THE RETURN JOURNEY)

7.1.1.6. Jane Furse (Makhuduthamaga Rural) (Origin), Lydenburg (Lydenburg) (Destination) -BRCLP199990(52095E8200XJ10189820)ROUTE 4

FORWARD JOURNEY

FROM JANE FURSE TAXI RANK TO LYDENBURG TAXI RANK USING MORETSELE, MOKGANE, MAPHOPHA, RANTHO, MASHA, MALEKANE TURN LEFT AT ROOIBRIDGE ROAD ON R555 AND TURN RIGHT AT PHEPHENG T-JUNCTION TO KAALKFONTEIN, SHAGA, BOSCHFONTEIN, ROOIKRANS AND PROCEED TO LYDENBURG TAXI RANK.

RETURN JOURNEY VIA THE SAME ROUTE IN REVERSE

SUBJECT TO THE CONDITION THAT PASSENGERS BE LOADED AND OFF-LOADED ALONG THE ROUTE ADDING TSHEHLWANENG ON THE RETURN JOURNEY.

- 7.2.) Current List of Routes
- 7.2.1.) Minibus taxi-type service
- 7.2.1.1. Jane Furse (Makhuduthamaga Rural) (Origin), Apel (Fetakgomo Rural) (Destination) -BRCLP8111(52095E5208YE10055011)ROUTE 3

FROM JANE FURSE TAXI RANK DISTRICT SEKHUKHUNE TO APEL TAXI RANK DISTRICT SEKHUKHUNE VIA THE FOLLOWING AREAS OR VILLAGES: TSHEHLWANENG, SCHOONOORD, MALEGALE, MOLAHLALETSE, NCHABELENG AND TO APEL TAXI RANK.

THE RETURN JOURNEY VIA THE SAME ROUTE IN REVERSE.

LOADING AND OFFLOADING ALONG THE ENTIRE ROUTE ON THE FORWARD AND RETURN JOURNEY.

7.2.1.2. Jane Furse (Makhuduthamaga Rural) (Origin), Lydenburg (Lydenburg) (Destination) -BRCLP0800(52095E8200XJ10048748)ROUTE 1.

FROM JANE FURSE TAXI RANK DISTRICT SEKHUKHUNE TO LYDENBURG TOWN, MPUMALAGA PROVINCE, VIA MORETSELE, MOKGANE, MAPHOPHA, RANTHO, MASHA, MALEKANE, ROOIBRIDGE ROAD NO R555, STEELPOORT, BURGERSFORT TAXI RANK, PHEPHENG T JUNCTION, KAALFONTEIN, SHAGA, BOSCHFONTEIN, ROOIKRANS, LYDENBURG TAXI RANK RETURN JOURNEY VIA THE SAME ROUTE IN REVERSE. SUBJECT TO THE CONDITION THAT PASSENGERS MAY BE LOADED AND OFF LOADED ALONG THE ENTIRE ROUTES

7,2,1,3. Jane Furse (Makhuduthamaga Rural) (Origin), Mphanama (Makhuduthamaga Rural) (Destination) -BRCLP08001(52095E520ALT00048749)ROUTE 2

FROM JANE FURSE TAXI RANK DISTRICT SEKHUKHUNE TO MPHANAMA CROSS DISTRICT SEKHUKHUNE VIA MARULANENG, SEGOLO, RADINGWANA, AND MPHANAMA TAXI RANK, RETURN JOURNEY VIA THE SAME ROUTE IN REVERSE

SUBJECT TO THE CONDITION THAT PASSENGERS MAY BE LOADED AND OFF LOADED ALONG THE ENTIRE ROUTES

1) AOLPLOLB97845 2) MOLEPO DAVID NKOANA 6105305706088

4) LLPLOLB20871 Transfer of OL

- 6) Moletjie Taxi Association P O Box 5877, Pietersburg North, Pietersburg North, 0750
- 7.1.) Proposed List of Routes
- 7.1.1.) Minibus taxi-type service
- 7.1.1.1. moletjie (Aganang Rural) (Origin), Polokwane Rural (Destination) BRCLP7000(520AL15100HA10048274)ROUTE 1

FORWARD JOURNEY

FROM MOLETJIE MOSHATE, DISTRICT CAPRICORN TO POLOKWANE INDIAN PLAZA TAXI RANK VIA: TELEBRUGH, BURGWAL, SCHOONVELDT, MOHLAJENG, GA-MANHLODI, LEOKANENG, GA-MABITSELA, VERLIEN, GA-RAPITSI, KANANA, MASEHLONG, GA-KOLOPO, GA-MOKGEHLE, GA-TIBU, GA-SAKO, GA-KGARE, LEOHLONG, SEKURUWE, MAKGALONG, MAROWE, MOLETJANA, GA-MARIBANA, GA-PHAUDI, FLORA, GA-PHAGO, LONSDALE, GA-RAMETLOANA, KNOBEL HOSPITAL, GA-PIET, GA-RANKUWE, MONYOANENG, GA-MASHAMAITE, MAKGODU-BOREKWA, GA-CHOKWE, GA-MASHITA, MASHOBOHLENG, GA-MATAMANYANE, GA-SEMENYA, MAKGODU, RAMONGOANA, DENDRON ROAD, GA-MABITSELA-MOLETJIE, MAHWIBITSWANE, MAKGABO HIGH SCHOOL, RALEMA TAXI RANK, MOLETJIE-MOSHATE, MABOKELELE, GILEAD ROAD, CERES, GA-SETSHABA, GA-RAMPURU, GA-MANAMELA, MATSOANA, CORNELIA, GA-KGOROSHI, GA-THANTSHA, GA-SELEPE, GA-MPHELA, GA-MABILOANE DITENGTENG, GA-RAMAKGAPHOLA, GA-MAMADILA, MATLALA ROAD, GA-MAKWEYA, CHEBENG, SENGATANE, GA-MOETI, KÓMAPE MADIKOTI, MASEDIBU, GA-NGOASHENG, LEGODI, MABOTJA, GA-RAMPHELE, SESHEGO HIGH SCHOOL, MOKGOKONG, MMOTONG, SPOKO PARK, LETSOKOANE, MAKGOFE, KGOHLOANE BLOODRIVER, ENTER SESHEGO TOWNSHIP THROUGH KHENSANI DRIVE, DITLOU STREET, NEW ERA DRIVE, SESHEGO PLAZA, MAGISTRATE'S OFFICE, SESHEGO POLICE STATION, MANDELA DRIVE, MOLETJIE STREET, POLOKWANE DRIVE, MOHLAKANENG, LUTHULI PARK, MADIBA PARK, LEGAE-LA-BATHO, LESEDI PARK WITKLIP STREET, LANDROS MARE STREET, GREENSIDE, PASSING WESTERNBURG, DISTENING, RISSIK STREET, EXCELSIOR STREET, KERK STREET, PICK N' PAY, SHOPRITE, GENERAL JOUBERT STREET, DEVINISH STREET, BUITE STREET TO HOLDING BAY AND TO POLOKWANE INDIAN PLAZA TAXI RANK, DISTRICT CAPRICORN.

RETURN JOURNEY: VIA THE SAME ROTES IN RETURN

SUBJECT TO THE CONDITION THAT PASSENGERS MAY NOT BE LOADED ON A FORWARD JOURNEY AT SESHEGO TOWNSHIP, MMAKGODU AND RAMONGWANA.

NB. ALL OPERATORS IN THE ASSOCIATION MAY BE ALLOCATED THIS ONE MAIN ROUTE.

1) AOLPLOLB97848 2) MASETSHELO ELIAS NKGAPELE	 P O BOX 80, SHILUVANE, MOPANI, 0873 Greater
4811225488085	Tzaneen Taxi Association
4) LLPLOLB8581 Amendment of Route6)	5) 1 x 15 (Seating) Gazette Number: GL35 (03 May 2013)

7.1.) Proposed List of Routes

7.1.1.) Minibus taxi-type service

7.1.1.1. Masoma (Greater Tzaneen Rural) (Origin), Tzaneen Crossing Taxi Rank (Destination) -BRCLP99100(520ALK5100QT00191271)ROUTE 1

3) P O BOX 240, MARIBANA, MARIBANA, 0778 Moletjie Taxi Association 5) 1 x 15 (Seating)

Gazette Number: GL35 (03 May 2013)

FORWARD JOURNEY

FROM MASOMA(TOURS)TAXI RANK, VIA THE FOLLOWING VILLAGES; HWEETJI, MOGAPENE, PHARARE VIA PULANENG, SHILUVANE, MAKHWIBIDUNG, SUNNYSIDE, MAJAKANENG, MOKOMOTJI, PULANENG, KHOPO, RITA TAXI RANK PROCEED TO LENYENYE TAXI RANK, LETABA HOSPITAL, THABINE, LEOLO, MPHAME, RASEBALANE, MAHLOGWE JOIN LETSITELE VELLEY TO LETABA CROSS, MOIME, MOTJETENG, RAMOKAKO, NEW-KHOPHO, MOGOBOYA, LEPHEPANE, KHUJWANE THEN ALL ROUTES PROCEED TO TZANEEN USING LYDENBURG ROAD LOADING AND OFF-LOADING INTO BRIDGEWAY, CHICKEN FARM, DAN, MOKGOLOBOTHO, LEDZEE, GA-MAWASHA, TZANEEN INDUSTRIAL IN PLANTATION ROAD AND IN TOWN USING SEPEKOE STREET, MORGAN STREET, AGATHA STREET, DANIE JOUBERT STREET PROCEED TO TZANEEN CROSSING TAXI RANK(SANLAM)

RETURN JOURNEY VIA THE SAME ROUTE IN REVERSE

7.1.1.2. Lenyenye (Tzaneen) (Origin), Metz (Greater Tzaneen Rural) (Destination) -BRCLP66900(5209A95209WZ00191272)ROUTE 2

FORWARD JOURNEY

FROM LENYENYE TAXI RANK TO LETABA TAXI RANK AT METZ USING LYDENBURG ROAD VIA RITA, BURGERSDORP, OFCOLACO, TURN RGHT TO TRICHARDTSDAL, MASOKISI AND METZ TAXI RANK.

RETURN JOURNEY VIA THE SAME ROUTE IN REVERSE

7.1.1.3. Lenyenye (Tzaneen) (Origin), Phalaborwa/Namakgale (Destination) - BRCLP443911(5209A95100QU10191273)ROUTE

FORWARD JOURNEY

FROM LENYENYE TOWNSHIP TAXI RANK TO PHALABORWA TAXI RANK LOADING AND OFF-LOADING THROUGH LYDENBURG ROAD, TURN LEFT TO LETSETELE TO JOIN GRAVELOTTE ROAD AND TURN LEFT AT GRAVELOTTE STRAIGHT TO PHALABORWA/NAMAKGALE TAXI RANK.

RETURN JOURNEY VIA THE SAME ROUTE IN REVERSE.

7.2.) Current List of Routes

- 7.2.1.) Minibus taxi-type service
- 7.2.1.1. Lenyenye (Tzaneen) (Origin), Phalaborwa (Ba-Phalaborwa Rural) (Destination) -Brclp0752(5209A95209WQ10048502)ROUTE THREE

FORWARD JOURNEY

FROM LENYENYE TOWNSHIP TAXI RANK MOPANI DISTRICT TO PHALABORWA TAXI RANK MOPANI DISTRICT VIA: LYDENBURG ROAD, LETSETELE, GRAVELOTTE, NAMAKGALE TAXI RANK, PHALABORWA TAXI RANK.

RETURN JOURNEY VIA THE SAME ROUTE IN REVERSE.

SUBJECT TO THE CONDITIONS THAT PASSENGERS MAY BE LOADED AND OFFLOADED ALONG THE ENTIRE ROUTE.

7.2.1.2. Masoma (Greater Tzaneen Rural) (Origin), Tzaneen (Destination) - brclp0754(520ALK5100L700048505)ROUTE FIVE

FORWARD JOURNEY

FROM MASOMA TAXI RANK MOPANI DISTRICT TO TZANEEN TAXI RANK MOPANI DISTRICT VIA: MOGAPENG, SHILUVANE HOSPITAL, PARARE VILLAGE, CN PHATUDI HOSPITAL, MAAKE ROYAL KRAAL, SUNNYSIDE, TICKELINE, THLALAMPSA, RITA, LENYENYE TOWNSHIP, USING MOGOBOYA ROAD, LEOLO VILLAGE TO TZANEEN TAXI RANK.

RETURN JOURNEY VIA THE SAME ROUTE IN REVERSE.

SUBJECT TO THE CONDITIONS THAT PASSENGERS MAY BE LOADED AND OFFLOADED ALONG THE ENTIRE ROUTE.

1) AOLPLOLB97849 2) MASETSHELO ELIAS NKGAPELE 4811225488085

Amendment of Route 4) LLPLOLB8579

6)

- 3) P O BOX 80, SHILUVANE, MOPANI, 0873 Greater Tzaneen Taxi Association 5) 1 x 15 (Seating) Gazette Number: GL35 (03 May 2013)
- 7.1.1.1. Masoma (Greater Tzaneen Rural) (Origin), Tzaneen Crossing Taxi Rank (Destination) -BRCLP99100(520ALK5100QT00191271)ROUTE 1

FORWARD JOURNEY

7.1.) Proposed List of Routes 7.1.1.) Minibus taxi-type service

> FROM MASOMA(TOURS)TAXI RANK, VIA THE FOLLOWING VILLAGES; HWEETJI, MOGAPENE, PHARARE VIA PULANENG SHILUVANE, MAKHWIBIDUNG SUNNYSIDE, MAJAKANENG, MOKOMOTJI, PULANENG, KHOPO RITA TAXI RANK PROCEED TO LENYENYE TAXI RANK, LETABA HOSPITAL, THABINE, LEOLO, MPHAME RASEBALANE, MAHLOGWE JOIN LETSITELE VELLEY TO LETABA CROSS, MOIME, MOTJETENG, RAMOKAKO, NEW-KHOPHO, MOGOBOYA, LEPHEPANE, KHUJWANE THEN ALL ROUTES PROCEED TO TZANEEN USING LYDENBURG ROAD LOADING AND OFF-LOADING INTO BRIDGEWAY, CHICKEN FARM, DAN, MOKGOLOBOTHO, LEDZEE, GA-MAWASHA, TZANEEN INDUSTRIAL IN PLANTATION ROAD AND IN TOWN USING SEPEKOE STREET, MORGAN STREET, AGATHA STREET, DANIE JOUBERT STREET PROCEED TO FLORA-PARK, AQUAR PARK VIA LIFESTYLE, COACH HOUSE USING CLAUDE WHEATLY STREET PROCEED TO TZANEEN CROSSING TAXI RANK(SANLAM)

RETURN JOURNEY VIA THE SAME ROUTE IN REVERSE

7.1.1.2. Lenyenye (Tzaneen) (Origin), Metz (Greater Tzaneen Rural) (Destination) -BRCLP66900(5209A95209WZ00191272)ROUTE 2

FORWARD JOURNEY

FROM LENYENYE TAXI RANK TO LETABA TAXI RANK AT METZ USING LYDENBURG ROAD VIA RITA, BURGERSDORP, OFCOLACO, TURN RGHT TO TRICHARDTSDAL, MASOKISI AND METZ TAXI RANK.

RETURN JOURNEY VIA THE SAME ROUTE IN REVERSE

7.1.1.3. Lenyenye (Tzaneen) (Origin), Phalaborwa/Namakgale (Destination) - BRCLP443911(5209A95100QU10191273)ROUTE 3

FORWARD JOURNEY

FROM LENYENYE TOWNSHIP TAXI RANK TO PHALABORWA TAXI RANK LOADING AND OFF-LOADING THROUGH LYDENBURG ROAD, TURN LEFT TO LETSETELE TO JOIN GRAVELOTTE ROAD AND TURN LEFT AT GRAVELOTTE STRAIGHT TO PHALABORWA/NAMAKGALE TAXI RANK.

RETURN JOURNEY VIA THE SAME ROUTE IN REVERSE.

- 7.2.) Current List of Routes
- 7.2.1.) Minibus taxi-type service
- 7.2.1.1. Lenyenye (Tzaneen) (Origin), Phalaborwa (Ba-Phalaborwa Rural) (Destination) -Brclp0752(5209A95209WQ10048502)ROUTE THREE

FORWARD JOURNEY

FROM LENYENYE TOWNSHIP TAXI RANK MOPANI DISTRICT TO PHALABORWA TAXI RANK MOPANI DISTRICT VIA: LYDENBURG ROAD, LETSETELE, GRAVELOTTE, NAMAKGALE TAXI RANK, PHALABORWA TAXI RANK.

RETURN JOURNEY VIA THE SAME ROUTE IN REVERSE.

SUBJECT TO THE CONDITIONS THAT PASSENGERS MAY BE LOADED AND OFFLOADED ALONG THE ENTIRE ROUTE.

7.2.1.2. Masoma (Greater Tzaneen Rural) (Origin), Tzaneen (Destination) - brclp0754(520ALK5100L700048505)ROUTE FIVE

FORWARD JOURNEY

FROM MASOMA TAXI RANK MOPANI DISTRICT TO TZANEEN TAXI RANK MOPANI DISTRICT VIA: MOGAPENG, SHILUVANE HOSPITAL, PARARE VILLAGE, CN PHATUDI HOSPITAL, MAAKE ROYAL KRAAL, SUNNYSIDE, TICKELINE, THLALAMPSA, RITA, LENYENYE TOWNSHIP, USING MOGOBOYA ROAD, LEOLO VILLAGE TO TZANEEN TAXI RANK.

RETURN JOURNEY VIA THE SAME ROUTE IN REVERSE.

SUBJECT TO THE CONDITIONS THAT PASSENGERS MAY BE LOADED AND OFFLOADED ALONG THE ENTIRE ROUTE.

1) AOLPLOLB97855 2) SEDIKANYANE DONALD MAWELA	3) P.O Box 8028, Sekhukhune, Sekhukhune, 1124
7006025757089	Sekhukhune Taxi Association
4) LLPLOLB13024 Amendment of Route	5) 1 x 12 (Seating)
6)	Gazette Number: GL35 (03 May 2013)

7.1.) Proposed List of Routes

7.1.1.) Minibus taxi-type service

7.1.1.1. Jane Furse (Makhuduthamaga Rural) (Origin), Mphanama (Makhuduthamaga Rural) (Destination) -BRCLP08001(52095E520ALT00048749)ROUTE 2

FROM JANE FURSE TAXI RANK DISTRICT SEKHUKHUNE TO MPHANAMA CROSS DISTRICT SEKHUKHUNE VIA MARULANENG, SEGOLO, RADINGWANA, AND MPHANAMA TAXI RANK, RETURN JOURNEY VIA THE SAME ROUTE IN REVERSE

SUBJECT TO THE CONDITION THAT PASSENGERS MAY BE LOADED AND OFF LOADED ALONG THE ENTIRE ROUTES

7.1.1.2. Jane Furse (Makhuduthamaga Rural) (Origin), Lydenburg (Lydenburg) (Destination) -BRCLP0800(52095E8200XJ10048748)ROUTE 1.

FROM JANE FURSE TAXI RANK DISTRICT SEKHUKHUNE TO LYDENBURG TOWN, MPUMALAGA PROVINCE, VIA MORETSELE,MOKGANE, MAPHOPHA, RANTHO, MASHA, MALEKANE, ROOIBRIDGE ROAD NO R555, STEELPOORT, BURGERSFORT TAXI RANK, PHEPHENG T JUNCTION, KAALFONTEIN, SHAGA, BOSCHFONTEIN, ROOIKRANS, LYDENBURG TAXI RANK RETURN JOURNEY VIA THE SAME ROUTE IN REVERSE.

SUBJECT TO THE CONDITION THAT PASSENGERS MAY BE LOADED AND OFF LOADED ALONG THE ENTIRE ROUTES.

7.1.1.3. Jane Furse (Makhuduthamaga Rural) (Origin), Apel (Fetakgomo Rural) (Destination) -BRCLP8111(52095E5208YE10055011)ROUTE 3

FROM JANE FURSE TAXI RANK DISTRICT SEKHUKHUNE TO APEL TAXI RANK DISTRICT SEKHUKHUNE VIA THE FOLLOWING AREAS OR VILLAGES: TSHEHLWANENG, SCHOONOORD, MALEGALE, MOLAHLALETSE, NCHABELENG AND TO APEL TAXI RANK.

THE RETURN JOURNEY VIA THE SAME ROUTE IN REVERSE.

LOADING AND OFFLOADING ALONG THE ENTIRE ROUTE ON THE FORWARD AND RETURN JOURNEY.

7.1.1.4. Jane Furse (Makhuduthamaga Rural) (Origin), Lydenburg (Lydenburg) (Destination) -BRCLP199990(52095E8200XJ10189820)ROUTE 4

FORWARD JOURNEY

FROM JANE FURSE TAXI RANK TO LYDENBURG TAXI RANK USING MORETSELE, MOKGANE, MAPHOPHA, RANTHO, MASHA, MALEKANE TURN LEFT AT ROOIBRIDGE ROAD ON R555 AND TURN RIGHT AT PHEPHENG T-JUNCTION TO KAALKFONTEIN, SHAGA, BOSCHFONTEIN, ROOIKRANS AND PROCEED TO LYDENBURG TAXI RANK.

RETURN JOURNEY VIA THE SAME ROUTE IN REVERSE

SUBJECT TO THE CONDITION THAT PASSENGERS BE LOADED AND OFF-LOADED ALONG THE ROUTE ADDING TSHEHLWANENG ON THE RETURN JOURNEY.

7.1.1.5. Jane Furse (Makhuduthamaga Rural) (Origin), Burgersfort (Greater Tubatse Rural) (Destination) -BRCLP100009(52095E52093C10189818)ROUTE 1 FORWARD JOURNEY

FROM JANE FURSE TAXI RANK TO BURGESFORT TAXI RANK USING MORETSELE, MAKGANE, MAPHOPHA, RANTHO, MASHA, MALEKANE TURN LEFT AT ROOIBRIDGE ROAD NO.R555 TO LAVINO, STEELPOORT PROCEED TO BURGERSFORT TAXI RANK.

RETURN JOURNEY VIA THE SAME ROUTE IN REVERSE

SUBJECT TO THE CONDITION THAT PASSENGERS BE LOADED AND OFF-LOADED ALONG THE WAY ADDING VENZA AND PHEPENG(ON THE RETURN JOURNEY)

7.1.1.6. Jane Furse (Makhuduthamaga Rural) (Origin), Apel (Fetakgomo Rural) (Destination) -BRCLP20543(52095E5208YE10191481)ROUTE 3

FROM JANE FURSE TAXI RANK DISTRICT SEKHUKHUNE TO APEL TAXI RANK (GA-NKOANA) DISTRICT SEKHUKHUNE VIA THE FOLLOWING AREAS OR VILLAGES: MORETSELE, TSHEHLWANENG, SCHOONOORD, MALEGALE, GA-

ORIA, SEROKA, MATSHILABELA, MOHLALETSE, NCHABELENG AND TO APEL TAXI RANK(GA-NKWANA).

RETURN JOURNEY VIA THE SAME ROUTE IN REVERSE.

SUBJECT TO THE CONDITION THAT PASSENGERS BE LOADED AND OFF-LOADED ALONG THE ENTIRE ROUTE ON THE FORWARD AND RETURN JOURNEY.

- 7.2.) Current List of Routes
- 7.2.1.) Minibus taxi-type service
- 7.2.1.1. Jane Furse (Makhuduthamaga Rural) (Origin), Apel (Fetakgomo Rural) (Destination) -BRCLP8111(52095E5208YE10055011)ROUTE 3

FROM JANE FURSE TAXI RANK DISTRICT SEKHUKHUNE TO APEL TAXI RANK DISTRICT SEKHUKHUNE VIA THE FOLLOWING AREAS OR VILLAGES: TSHEHLWANENG, SCHOONOORD, MALEGALE, MOLAHLALETSE, NCHABELENG AND TO APEL TAXI RANK.

THE RETURN JOURNEY VIA THE SAME ROUTE IN REVERSE.

LOADING AND OFFLOADING ALONG THE ENTIRE ROUTE ON THE FORWARD AND RETURN JOURNEY.

7.2.1.2. Jane Furse (Makhuduthamaga Rural) (Origin), Mphanama (Makhuduthamaga Rural) (Destination) -BRCLP08001(52095E520ALT00048749)ROUTE 2

FROM JANE FURSE TAXI RANK DISTRICT SEKHUKHUNE TO MPHANAMA CROSS DISTRICT SEKHUKHUNE VIA MARULANENG, SEGOLO, RADINGWANA, AND MPHANAMA TAXI RANK, RETURN JOURNEY VIA THE SAME ROUTE IN REVERSE

SUBJECT TO THE CONDITION THAT PASSENGERS MAY BE LOADED AND OFF LOADED ALONG THE ENTIRE ROUTES

7.2.1.3. Jane Furse (Makhuduthamaga Rural) (Origin), Lydenburg (Lydenburg) (Destination) -BRCLP0800(52095E8200XJ10048748)ROUTE 1.

> FROM JANE FURSE TAXI RANK DISTRICT SEKHUKHUNE TO LYDENBURG TOWN, MPUMALAGA PROVINCE , VIA MORETSELE, MOKGANE, MAPHOPHA, RANTHO, MASHA, MALEKANE, ROOIBRIDGE ROAD NO R555, STEELPOORT, BURGERSFORT TAXI RANK, PHEPHENG T JUNCTION, KAALFONTEIN, SHAGA, BOSCHFONTEIN. ROOIKRANS, LYDENBURG TAXI RANK RETURN JOURNEY VIA THE SAME ROUTE IN REVERSE.

SUBJECT TO THE CONDITION THAT PASSENGERS MAY BE LOADED AND OFF LOADED ALONG THE ENTIRE ROUTES.

Gazette Number: GL35 (03 May 2013)

1) AOLPLOLB97864 2) NKETE LUCKY MOSEHLA	3) BOX 1099, JANE FURSE, SEKHUKHUNE, 1085
8002285613087	Sekhukhune Taxi Association
4) LLPLOLB12996 Amendment of Route	5) 1 x 14 (Seating)

6)

7.1.) Proposed List of Routes

7.1.1.) Minibus taxi-type service

7.1.1.1. Jane Furse (Makhuduthamaga Rural) (Origin), Lydenburg (Lydenburg) (Destination) -BRCLP0800(52095E8200XJ10048748)ROUTE 1.

> FROM JANE FURSE TAXI RANK DISTRICT SEKHUKHUNE TO LYDENBURG TOWN, MPUMALAGA PROVINCE, VIA MORETSELE, MOKGANE, MAPHOPHA, RANTHO, MASHA, MALEKANE, ROOIBRIDGE ROAD NO R555, STEELPOORT, BURGERSFORT TAXI RANK, PHEPHENG T JUNCTION, KAALFONTEIN, SHAGA, BOSCHFONTEIN, ROOIKRANS, LYDENBURG TAXI RANK RETURN JOURNEY VIA THE SAME ROUTE IN REVERSE.

SUBJECT TO THE CONDITION THAT PASSENGERS MAY BE LOADED AND OFF LOADED ALONG THE ENTIRE ROUTES.

7.1.1.2. Jane Furse (Makhuduthamaga Rural) (Origin), Apel (Fetakgomo Rural) (Destination) -BRCLP8111(52095E5208YE10055011)ROUTE 3

FROM JANE FURSE TAXI RANK DISTRICT SEKHUKHUNE TO APEL TAXI RANK DISTRICT SEKHUKHUNE VIA THE FOLLOWING AREAS OR VILLAGES: TSHEHLWANENG, SCHOONOORD, MALEGALE, MOLAHLALETSE, NCHABELENG AND TO APEL TAXI RANK.

THE RETURN JOURNEY VIA THE SAME ROUTE IN REVERSE.

LOADING AND OFFLOADING ALONG THE ENTIRE ROUTE ON THE FORWARD AND RETURN JOURNEY.

7.1.1.3. Jane Furse (Makhuduthamaga Rural) (Origin), Mphanama (Makhuduthamaga Rural) (Destination) -BRCLP08001(52095E520ALT00048749)ROUTE 2

FROM JANE FURSE TAXI RANK DISTRICT SEKHUKHUNE TO MPHANAMA CROSS DISTRICT SEKHUKHUNE VIA MARULANENG, SEGOLO, RADINGWANA, AND MPHANAMA TAXI RANK, RETURN JOURNEY VIA THE SAME ROUTE IN REVERSE

SUBJECT TO THE CONDITION THAT PASSENGERS MAY BE LOADED AND OFF LOADED ALONG THE ENTIRE ROUTES

7.1.1.4. Jane Furse (Makhuduthamaga Rural) (Origin), Apel (Fetakgomo Rural) (Destination) -BRCLP20543(52095E5208YE10191481)ROUTE 3

FROM JANE FURSE TAXI RANK DISTRICT SEKHUKHUNE TO APEL TAXI RANK (GA-NKOANA) DISTRICT SEKHUKHUNE VIA THE FOLLOWING AREAS OR VILLAGES:MORETSELE, TSHEHLWANENG, SCHOONOORD, MALEGALE,GA-

ORIA, SEROKA, MATSHILABELA, MOHLALETSE, NCHABELENG AND TO APEL TAXI RANK(GA-NKWANA).

RETURN JOURNEY VIA THE SAME ROUTE IN REVERSE.

SUBJECT TO THE CONDITION THAT PASSENGERS BE LOADED AND OFF-LOADED ALONG THE ENTIRE ROUTE ON THE FORWARD AND RETURN JOURNEY.

7.1.1.5. Jane Furse (Makhuduthamaga Rural) (Origin), Burgersfort (Greater Tubatse Rural) (Destination) -BRCLP100009(52095E52093C10189818)ROUTE 1

FORWARD JOURNEY

FROM JANE FURSE TAXI RANK TO BURGESFORT TAXI RANK USING MORETSELE, MAKGANE, MAPHOPHA, RANTHO, MASHA, MALEKANE TURN LEFT AT ROOIBRIDGE ROAD NO.R555 TO LAVINO, STEELPOORT PROCEED TO BURGERSFORT TAXI RANK.

RETURN JOURNEY VIA THE SAME ROUTE IN REVERSE

SUBJECT TO THE CONDITION THAT PASSENGERS BE LOADED AND OFF-LOADED ALONG THE WAY ADDING VENZA AND PHEPENG(ON THE RETURN JOURNEY)

7.1.1.6. Jane Furse (Makhuduthamaga Rural) (Origin), Lydenburg (Lydenburg) (Destination) -BRCLP199990(52095E8200XJ10189820)ROUTE 4

FORWARD JOURNEY

FROM JANE FURSE TAXI RANK TO LYDENBURG TAXI RANK USING MORETSELE, MOKGANE, MAPHOPHA, RANTHO, MASHA, MALEKANE TURN LEFT AT ROOIBRIDGE ROAD ON R555 AND TURN RIGHT AT PHEPHENG T-JUNCTION TO KAALKFONTEIN, SHAGA, BOSCHFONTEIN, ROOIKRANS AND PROCEED TO LYDENBURG TAXI RANK.

RETURN JOURNEY VIA THE SAME ROUTE IN REVERSE

SUBJECT TO THE CONDITION THAT PASSENGERS BE LOADED AND OFF-LOADED ALONG THE ROUTE ADDING TSHEHLWANENG ON THE RETURN JOURNEY.

- 7.2.) Current List of Routes
- 7.2.1.) Minibus taxi-type service
- 7.2.1.1. Jane Furse (Makhuduthamaga Rural) (Origin), Apel (Fetakgomo Rural) (Destination) -BRCLP8111(52095E5208YE10055011)ROUTE 3

FROM JANE FURSE TAXI RANK DISTRICT SEKHUKHUNE TO APEL TAXI RANK DISTRICT SEKHUKHUNE VIA THE FOLLOWING AREAS OR VILLAGES: TSHEHLWANENG, SCHOONOORD, MALEGALE, MOLAHLALETSE, NCHABELENG AND TO APEL TAXI RANK.

THE RETURN JOURNEY VIA THE SAME ROUTE IN REVERSE.

LOADING AND OFFLOADING ALONG THE ENTIRE ROUTE ON THE FORWARD AND RETURN JOURNEY.

7.2.1.2. Jane Furse (Makhuduthamaga Rural) (Origin), Lydenburg (Lydenburg) (Destination) -BRCLP0800(52095E8200XJ10048748)ROUTE 1.

FROM JANE FURSE TAXI RANK DISTRICT SEKHUKHUNE TO LYDENBURG TOWN, MPUMALAGA PROVINCE, VIA MORETSELE,MOKGANE, MAPHOPHA, RANTHO, MASHA, MALEKANE, ROOIBRIDGE ROAD NO R555, STEELPOORT, BURGERSFORT TAXI RANK, PHEPHENG T JUNCTION, KAALFONTEIN, SHAGA, BOSCHFONTEIN, ROOIKRANS, LYDENBURG TAXI RANK RETURN JOURNEY VIA THE SAME ROUTE IN REVERSE.

SUBJECT TO THE CONDITION THAT PASSENGERS MAY BE LOADED AND OFF LOADED ALONG THE ENTIRE ROUTES.

7.2.1.3. Jane Furse (Makhuduthamaga Rural) (Origin), Mphanama (Makhuduthamaga Rural) (Destination) -BRCLP08001(52095E520ALT00048749)ROUTE 2

FROM JANE FURSE TAXI RANK DISTRICT SEKHUKHUNE TO MPHANAMA CROSS DISTRICT SEKHUKHUNE VIA MARULANENG, SEGOLO, RADINGWANA, AND MPHANAMA TAXI RANK, RETURN JOURNEY VIA THE SAME ROUTE IN REVERSE

SUBJECT TO THE CONDITION THAT PASSENGERS MAY BE LOADED AND OFF LOADED ALONG THE ENTIRE ROUTES

5) 1 x 15 (Seating)

Gazette Number: GL35 (03 May 2013)

1) AOLPLOLB97916 2) Phokha Abram Manaso 93050754430893) P.O. BOX767, TRICHARDTSDAL, MOPANI, 0890 Pusela Taxi Association

4) LLPLOLB7668 Transfer of OL

6)

7.1.) Proposed List of Routes

- 7.1.1.) Minibus taxi-type service
- 7.1.1.1. Tzaneen (Origin), Johannesburg South (Destination) brclp41(5100L711008Z10041564) ROUTE ONE

FORWARD JOURNEY

FROM TZANEEN TAXI RANK, MOPANI DISTRICT TO INTERSITE TAXI RANK IN JOHANNESBURG MUNICIPALITY IN GAUTENG PROVINCE VIA: MAKGOEBASKLOOF, HAENESBURG, BOYNE, MOKOPANI, NABOOMSPRUIT, HAMMANSKRAAL VIA PRETORIA AND CENTURIAN, ALEXANDER, HARROW ROAD, LOUIS BOTHA AVENUE, CLERANDAN STREET, KLEIN STREET, WOLMARANS STREET, SIMMONS STREET, DEVILLERS STREET AND INTO INTERSITE TAXI RANK.

RETURN JOURNEY VIA THE SAME ROUTE IN REVERSE.

SUBJECT TO THE CONDITIONS THAT PASSENGERS MAY BE LOADED AND OFFLOADED IN THE TZANEEN, CENTURION, ALEXANDER AND INTERSITE TAXI RANK.

1) AOLPLOLB97925 2) JOHN PHIDA 7911205577084 4) not available New OL 3) P O BOX 739, MUSINA, VHEMBE, 09005) 1 x 4 (Seating)

6)

Gazette Number: GL35 (03 May 2013)

7.1.) Proposed List of Routes

7.1.1.) Metered taxi

7.1.1.1. Area of Operation - THE CONVEYANCE OF METERED TAXI PASSENGERS FROM MUSINA TOWN IN THE MUSINA MUNICIPALITY TO PLACES WITHIN THE BOUNDARIES OF MUSINA MUNICIPALITY -MU1(LP0000000MU10159577)THE CONVEYANCE OF METERED TAXI PASSENGERS FROM MUSINA TOWN IN THE MUSINA MUNICIPALITY TO PLACES WITHIN THE BOUNDARIES OF MUSINA MUNICIPALITY

1) AOLPLOLB97931	2) NDINANNYI REGIONALD MAKUNGO	3) STAND NO 677, GABA VILLAGE, VHEMBE, 0987
	7407225858083	Thohoyandou Taxi Association
4) LLPLOLB5598	Transfer of OL	5) 1 x 14 (Seating)
6)		Gazette Number: GL35 (03 May 2013)

7.1.) Proposed List of Routes

7.1.1.) Minibus taxi-type service

7.1.1.1. Tshiulungoma (Thohayandou) (Origin), Thohoyandou (Thohayandou) (Destination) brclp1034(520AFT5209HL00044867)ROUTE TWENTY-THREE

FORWARD JOURNEY

LOADING AT TSHIULUNGOMA TAXI RANK TO THOHOYANDOU TAXI RANK USING THE FOLLOWING ROUTES: LOADING AND OFFLOADING:MANINI BLOCK L & M PROCEED TO BLOCK G LOCATION TURN LEFT TO BLOCK F LOCATION, PROCEED TO GREEN VALLEY COMPLEX, TURN LEFT TO THOHOYANDOU TELEPHONE EXCHANGE, THEN RIGHT TO THOHOYANDOU BUS TERMINUS THEN LEFT INTO TSHANDUKO STREET, PROCEED TO THOHOYANDOU, MVUSULUDZO TAXI RANK.

RETURN JOURNEY

LOADING AT THOHOYANDOU TAXI RANK TO TSHIULUNGOMA TAXI RANK USING THE FOLLOWING ROUTES: LOADING AND OFFLOADING: TURN LEFT INTO TSHANDUKO STREET, TURN RIGHT AT THOHOYANDOU BUS TERMINUS THEN PROCEED, TURN LEFT AT THOHOYANDOU TELEPHONE EXCHANGE PROCEED TO GREEN VALLEY TURN RIGHT TO BLOCK G THEN RIGHT TO MANINI, BLOCK L & M AND PROCEED TO TSHIULUNGOMA TAXI RRANK.

1) AOLPLOLB97932 2) THANYANI WILSON MUDAU	 P.O. BOX 4009, THOHOYANDOU, VHEMBE, 0950
4707265113080	Thohoyandou Taxi Association
4) LLPLOLB24092 Transfer of OL	5) 1 x 14 (Seating)
6)	Gazette Number: GL35 (03 May 2013)

7.1.) Proposed List of Routes

7.1.1.) Minibus taxi-type service

FORWARD JOURNEY

LOADING AT VHUFULI DONALD FRAZER HOSPITAL TAXI RANK TO THOHOYANDOU TAXI RANK. USING THE FOLLOWING ROUTES: LOADING AND OFFLOADING: VHUFULI, MAKHUVHA, VONDWE, TURN RIGHT JOIN RANBUDA ROAD TO NGUDZA, DZINGAHE, TSHIVHULAANI, NTHUME, MAKWARELA, JOIN MPHEPHU STREET PROCEED STRAIGHT INTO R523 TURN LEFT INTO SIBASA SCORE TAXI RANK, TURN LEFT PROCEED TO MPHEPHU STREET TURN LEFT TO THOHOYANDOU VENDA TUSK HOTEL THEN TURN LEFT AND PROCEED INTO VENDA PLAZA TAXI RANK.

RETURN JOURNEY

LOADING AT VENDA PLAZA TAXI RANK TO DONALD FRAZER HOSPITAL TAXI RANK. USING THE FOLLOWING ROUTES: LOADING AND OFFLOADING, TURN LEFT THEN PROCEED STRAIGHT INTO MPHEPHU STREET TURN RIGHT PROCEED STRAIGHT INTO R523 TURN RIGHT THEN JOIN SIBASA SCORE TAXI RANK, TURN LEFT PROCEED TO MPHEPHU STREET, TURN RIGHT TO MAKWARELA JOIN RAMBUDA ROAD TO NTHUME, TSHIVHULANI, DZINGAHE, NGUDZA, VONDWE, TURN LEFT THEN JOIN TSHILAMBA ROAD OR ALTERNATIVELY USING HA MAKHUVHA, TSHITEREKE, THEN PROCEED TO DONALD FRAZER HOSPITAL TAXI RANK.

^{7.1.1.1.} Vhufuli (Thohayandou) (Origin), Thohoyandou (Thohayandou) (Destination) brclp1018(520AFG5209HL00044816)ROUTE SEVEN

1) AOLPLOLB97940 2) TSHIADADZA NYAMUKAMAPI MUDZWIRI 5105170481081

- 4) LLPLOLB22174 Transfer of OL

3) BOX 1592, DZANANI, VHEMBE, 0955 Dzanani 1 Taxi Association 5) 1 x 13 (Seating) Gazette Number: GL35 (03 May 2013)

- 6)
- 7.1.) Proposed List of Routes
- 7.1.1.) Minibus taxi-type service
- 7.1.1.1. Siloam (Louis Trichardt Rural) (Origin), Louis Trichardt (Destination) brclp1071(5208KV5100C300045248)ROUTE ONE: SILOAM TAXI RANK TO LOUIS TRICHARDT ELTIVILLAS TAXI RANK

FORWARD JOURNEY

VIA WYLLIES POORT

FROM SILOAM TAXI RANK ON TSHIVHASE 213 VHEMBE DISTRIC TURN TO RIGHT INTO R523 THOHOYANDOU-WYLIESPOORT ROAD AND PROCEED TO SENDEDZA, TSHAVHALOVHEDZI, MAKATU, MPHEPHU CHIEF'S KRAAL, MANDIWANA, RABALI, MATIDZE, TSHITUNITSHA FHASI, MOVHOI, DZANANI POLICE STATION, AND TURN TO LEFT O FTHE DZANANI TAXI RANK AND PROCEE DTO DZANANI P9ST OFFICE AND THEN NNGWENI SECONDARY SCHOOL, TURN TO THE RIGH TAND AGAIN JOIN R523, TURN TO THE LEFT AND THEN PROCEED TO TSHIROLWE, LUVHALANI, TSHIKUWI, N1 ROAD TURN TO THE LEFT PROCEED TO WYLLIESPOORT TRADING STORE, INGWE HOTEL, MOUNTAIN INN, CLLOUDS END HOTEL, SAFARI MOTORS TURN RIGHT TO STUBS STREET, PROCEED TO BURGER STREET, TURN TO LEFT PROCEED TO OK TAXI RANK TO OFF LOAD AND PROCEED TO KRUGER STREET TURN TO RIGHT PROCEED TO THE RAILWAY STATION RETURN BACK TO KRUGER STREET AND TURN TO THE RIGHT AT RISSIK STREET PROCDE DTO AYOB MOTORS AND THE TURN TO LEFT AND PROCCED TO ELTIVILLARS TAXI RANK

RETURN JOURNEY

FROM ELTIVLLARS TAXI RANK TURN RIGHT TO ORANGE STREET PROCEED TO R524 TURN TO THE LEFT AND PROCEED TO SONGOZWI STREET AT BURGER STREET TO THE RIGHT, PROCEE DAND TUN TO THE RIGHT AGAIN TO OK TAXI RANK, PROCEED TOKRUGER STREET TURN TO THE LEFT, PROCEED TO STUBS STREET TURN TO THE RIGHT, PROCEE DTO N1 ROAD, TURN TO THE LEFT, PROCEED TO CLOUDS END HOTEL, MOUNTAIN INN, INGWE HOTEL, WYLIES POORT TRADING STORE, PROCEED TO R523 TURN TO THE RIGHT AND PROCEED TO TSHIKUWI, LUVHALANI, TSHIROLWE AND TURN TO RIGHT AT NGWENI SECONDARY SCHOOL AGAIN TURN TO THE LEFT TO PROCEED TO DZANANI POST OFFICE, PROCEED AND TURN TO LEFT PROCEED TO R523 TRUN TO THE RIGHT , THEN PROCEED TO DZANANI POLICE STATION, MAVHOI, TSHITUNI TSHA FHASE, MATIDZA, RABALI, MANDIWANA, MPHEPHU CHIEF'S KRAAL, MAKATU, TSHAVHALOVHEDZI, SENDEDZA, AND AT SILOAM, TURN LEFT TO SILOAM TAXI RANK.

- 1) AOLPLOLB97947 2) Tshifhiwa James Bele 6703235074088 3) Box 1239, SIBASA, VHEMBE, 0970 5) 1 x 15 (Seating) New OL 4) not available Gazette Number: GL35 (03 May 2013) 6)

7.1.) Proposed List of Routes

- 7.1.1.) Organised group
- 7.1.1.1. Thohoyandou (Thohayandou) (Origin), Grahamstown (Destination) BELE TJ(5209HL31006E10195876)THE CONVEYANCE OF ORGANISED GROUP OF PASSENGERS AND THEIR PERSONAL EFFECTS FROM ANY POINT WITHIN THE MUNICIPAL OF THULAMELA IN VHEMBE DISTRICT (LIMPOPO PROVINCE) TO PLACE WITHIN THE REPUBLIC OF SOUTH AFRICA AND RETURN TO WHERE THE PARTY WAS PICKED.SUBJECT TO THE CONDITION THAT THE CONVEYANCE OF SUCH A GROUP PASSENGER SHALL ONLY BE CONVEYED IF THEY TAKE FORWARD AND RETURN JOURNEY WITH SOLE MUTUAL PURPOSE OF ATTENDING ONE OR MORE OF THE FOLLOWING.A WEDDING, FUNERALS, SPORTS, MEETINGS, ANY SIMILAR KIND OF ORGANIZED ENTERTAINMENT RECREATION.

1) AOLPLOLB97956	2) Fulufhelo Joseph Lutshila	7303156676083)	P.O. Box 136, M	akonde, Vhembe, 0984
not available	New OL	5)	1 x 40 (Seating)	
6)		Ga	zette Number:	GL35 (03 May 2013)

6)

7.1.) Proposed List of Routes

7.1.1.) Organised group

23

7.1.1.1. Thohoyandou (Thohayandou) (Origin), Thohoyandou (Thohayandou) (Destination) - LUTSHILA FJ(5209HL31006B10195878)ROUTE ONE:

THE CONVEYANCE OF SCHOLARS AND THEIR PERSONAL EFFECTS FROM FROM THEIR RESPECTIVE HOMES TO TSHIVHASE SECONDARY SCHOOL, GUMANI TECHNICAL HIGH SCHOOL AND ST AUGUSTINE RESIDENTIAL SCHOOL AND RETURN TO APPLICANT HOME MAKONDE VILLAGE.

TIME TABLE

FORWARD JOURNEY:TSHIVHASE SECONDARY SCHOOL:05:30 GUMANI TSCHNICAL HIGH SCHOOL:06:30 ST AUGUSTINE RESIDÉNTIAL SCHOOL:06:45

RETURN JOURNEY: TSHIVHASE SECONDARY SCHOOL:15:30 GUMANI TECHNICAL HIGH SCHOOL:16:00 ST AUGUSTINE RESIDENTIAL SCHOOL:14:30

ROUTE TWO:

THE CONVEYANCE OF ORGANIZED GROUP FROM ANY POINT WITHIN THE MUNICIPAL OF THULAMELA IN VHEMBE DISTRICT (LIMPOPO PROVINCE) TO PLACED WITHIN THE REPUBLIC OF SOUTH AFRICA AND RETURN TO WHERE THE PARTY WAS PICKED.SUBJECT TO THE CONDITION THAT THE CONVEYANCE OF SUCH A GROUP OF PASSENGERS SHALL ONLY BE CONVEYED IF THEY TAKE FORWARD AND RETURN JOURNEY.WITH SOLE MUTUAL PURPOSE OF ATTENDING ONE OR MORE OF THE FOLLOWING: A WEDDING,FUNERALS,CHURCHES,SPORTS,MEETINGS,ANY SIMILAR KIND OF ORGANIZED ENTERTAINMENT RECREATION.

1) AOLI	PLOLB97979 2) VUTHI SEGWEKA TRANSPORT Z110618830018	 P O BOX 2431, BURGERSFORT, SEKHUKHUNE, 1129
4) not a		5) 1 x 61 (Seating) + 8 (Standing)
6)		Gazette Number: GL35 (03 May 2013)
,	oposed List of Routes	
7.1.1.)	Scheduled service	
7.1.1.1.	Driekop (Greater Tubatse Rural) (Origin), Steelpoort/Bu NO.1	urgersfort (Destination) - VTT01(5208YX5100JV00195909)ROUTE
	MORNING SHIFT	
	DEPART FROM DEPART FROM MORNING SHIFT MALOKELA MOROKE 04H45 12H30 MATHIPA DRIEKOP 05H45 13H00 DRIEKOP MODIKWA MIN 05H50 13H30	AFTERNOON SHIFT NIGHT SHFT 20H30 20H45 21H00
	RETURN TRIP	
	DEPART FROM TIME DEPART FROM TIME MODIKWA MINE 06H00 DRIEKOP 06H40 MATHIPA 06H50 MOROKE 07H10 MOROKE 07H10 MALOKELA 07H50)
	AFTERNOON SHIFT	
	DEPART FROM TIME DEPART FROM TIME MALOKELA 12H00 MOROKE 12H30 MATHIPA 12H50 DRIEKOP 13H00 DRIEKOP 13H15 MODIKWA MINE 13H30)
	ROUTE NO.2	
	MORNING SHIFT	
	DEPART FROM TIME DEPART FROM TIME NTSWANENG 04H45 DIPHALE 05H00 DIPHALE 05H05 MAHLOKWANE 05H15 MANDAGSOEK 05H30 MOIHOEK 05H40	24

MOIHOEK DRIEKOP	05H45 06H10	DRIEKOP MODIKWA MINE	6H00 06H30
RETURN SHIFT			
DEPART FROM MODIKWA MINE MOIHOEK MANDAGSOEK MAHLAKWANE DRIEKOP	TIME 06H45 07H00 07H40 08H00 08H30	MANDAGSOEK MAHLAKWANE DRIEKOP	TIME 06H50 07H25 07H45 08H15 08H45
AFTERNOON SH	HIFT		
DEPART FROM NTSWANENG DIPHALE MAHLOKWANE MANDAGSOEK DRIEKOP	TIME 12H00 12H40 13H00 13H45 14H15	DEPART FROM DIPHALE MAHLOKWANE MANDAGSOEK DRIEKOP MODIKWA MINE	TIME 12H20 12H45 13H15 14H00 14H30

NIGHT SHIFT

DEPART FROM	TIME	DEPART FROM	TIME
NTSWANENG	20H00	DIPHALE 2	0H30
DIPHALE	20H40	MAHLOKWANE	20H45
MANDAGSOEK	20H50	MOIHOEK	21H00
MOIHOEK	21H15	DRIEKOP 21	120
DRIEKOP	21H40	MODIKWA MINE	21H50

ROUTE NO.3

MORNING SHIFT

TIME	DEPART FROM	TIME
05H00	PRAKTESIER	05H15
05H20	BURGERSFORT	05H30
05H35	5 RIVE CROSS	05H55
06H00	MODIKWA MINE	06H10
	05H00 05H20 05H35	05H00 PRAKTESIER 05H20 BURGERSFORT 05H35 RIVE CROSS

RETURN SHIFT

DEPART FROM	TIME	DEPART FROM	TIME
MODIKWA MINE	06H30	RIVE CROSS	06H50
RIVE CROSS 0	7H10 I	BURGERSFORT	07H30
BURGERSFORT	07H45	PRAKTESIER	07H50
PRAKTESIER 0	00H8	MABOCHA	08H20

AFTERNOON SHIFT

DEPART FROM	TIME	DEPART FROM	TIME
MABOCHA	12H00	PRAKTESIER	12H15
PRAKTESIER	12H30	BURGERSFORT	12H45
BURGERSFORT	· 12H50) RIVE CROSS	13H10
RIVE CROSS	13H15	MODIKWA MINE	13H45

NIGHT SHIFT

DEPART FROM	TIME	DEPART FROM	TIME
MABOCHA	20H00	PRAKTESIER	20H15
PRAKTESIER	20H30	BURGERSFORT	05H30
BURGERSFORT	- 05H35	RIVE CROSS	20H50
RIVE CROSS	21H00	MODIKWA MINE	21H15

ROUTE NO.4 MORNING SHIFT

DEPART FROM	TIME	DEPART FROM	TIME

JANE FURSE 04H00 MAPHOPHA 04H30 MAPHOPHA 04H35 MALOKELA 05H00 MALOKELA 05H30 STEELPOORT 05H45 STEELPOORT 05H50 RIVER CROSS 06H15 RIVER CROSS 06H20 MODIKWA MINE 06H50

RETURN SHIFT

DEPART FROM TIME DEPART FROM TIME MODIKWA MINE 07H30 RIVER CROSS 07H45 RIVER CROSS 08H00 STEELPOORT 08H15 STEELPOORT 08H30 MALOKELA 08H45 MALOKELA 09H00 MAPHOPHA 09H20 MAPHOPHA 09H45 JANE FURSE 10H20

AFTERNOON SHIFT

DEPART FROM TIME DEPART FROM TIME JANE FURSE 12H00 MAPHOPHA 12H30 MAPHOPHA 12H35 MALOKELA 13H00 MALOKELA 13H10 STEELPOORT 13H25 STEELPOORT 13H45 RIVER CROSS 13H50 RIVER CROSS 14H20 MODIKWA MINE 14H45

1) AOLPLOLB97980 2) MARUDISHE COLLINS MALEKANA	3) P O BOX 308, SEKHUKHUNE, SEKHUKHUNE, 1124
6903135652088	Sekhukhune Taxi Association
4) LLPLOLB9936 Transfer of OL	5) 1 x 15 (Seating)
6)	Gazette Number: GL35 (03 May 2013)

7.1.) Proposed List of Routes

- 7.1.1.) Minibus taxi-type service
- 7.1.1.1. Jane Furse (Makhuduthamaga Rural) (Origin), Lydenburg (Lydenburg) (Destination) -BRCLP0800(52095E8200XJ10048748)ROUTE 1.

FROM JANE FURSE TAXI RANK DISTRICT SEKHUKHUNE TO LYDENBURG TOWN, MPUMALAGA PROVINCE, VIA MORETSELE, MOKGANE, MAPHOPHA, RANTHO, MASHA, MALEKANE, ROOIBRIDGE ROAD NO R555, STEELPOORT, BURGERSFORT TAXI RANK, PHEPHENG T JUNCTION, KAALFONTEIN, SHAGA, BOSCHFONTEIN, ROOIKRANS, LYDENBURG TAXI RANK RETURN JOURNEY VIA THE SAME ROUTE IN REVERSE.

SUBJECT TO THE CONDITION THAT PASSENGERS MAY BE LOADED AND OFF LOADED ALONG THE ENTIRE ROUTES.

7.1.1.2. Jane Furse (Makhuduthamaga Rural) (Origin), Mphanama (Makhuduthamaga Rural) (Destination) -BRCLP08001(52095E520ALT00048749)ROUTE 2

FROM JANE FURSE TAXI RANK DISTRICT SEKHUKHUNE TO MPHANAMA CROSS DISTRICT SEKHUKHUNE VIA MARULANENG, SEGOLO, RADINGWANA, AND MPHANAMA TAXI RANK, RETURN JOURNEY VIA THE SAME ROUTE IN REVERSE

SUBJECT TO THE CONDITION THAT PASSENGERS MAY BE LOADED AND OFF LOADED ALONG THE ENTIRE ROUTES

7.1.1.3. Jane Furse (Makhuduthamaga Rural) (Origin), Apel (Fetakgomo Rural) (Destination) -BRCLP8111(52095E5208YE10055011)ROUTE 3

FROM JANE FURSE TAXI RANK DISTRICT SEKHUKHUNE TO APEL TAXI RANK DISTRICT SEKHUKHUNE VIA THE FOLLOWING AREAS OR VILLAGES: TSHEHLWANENG, SCHOONOORD, MALEGALE, MOLAHLALETSE, NCHABELENG AND TO APEL TAXI RANK.

THE RETURN JOURNEY VIA THE SAME ROUTE IN REVERSE.

LOADING AND OFFLOADING ALONG THE ENTIRE ROUTE ON THE FORWARD AND RETURN JOURNEY.

1) AOLPLOLB97981 2) VUTHI SEGWEKA TRANSPORT	3) P O BOX 2431, BURGERSFORT, SEKHUKHUNE,
Z110618830018	1129

5) 1 x 65 (Seating) + 8 (Standing) 4) not available New OL Gazette Number: GL35 (03 May 2013) 6) 7.1.) Proposed List of Routes 7.1.1.) Organised group 7.1.1.1. Driekop (Greater Tubatse Rural) (Origin), Steelpoort/Burgersfort (Destination) - VTT01(5208YX5100JV00195909)ROUTE NO.1 MORNING SHIFT DEPART FROM DEPART FROM MORNING SHIFT AFTERNOON SHIFT NIGHT SHFT MALOKELA MOROKE 04H45 MATHIPA DRIEKOP 05H45 12H30 20H30 20H45 13H00 21H00 MODIKWA MIN 05H50 13H30 DRIEKOP RETURN TRIP TIME DEPART FROM TIME DEPART FROM MODIKWA MINE 06H00 DRIEKOP 06H40 06H50 MOROKE 07H10 MATHIPA MALOKELA 07H50 07H10 MOROKE AFTERNOON SHIFT DEPART FROM TIME DEPART FROM TIME MALOKELA 12H00 MOROKE 12H30 13H00 12H50 DRIEKOP MATHIPA 13H15 MODIKWA MINE 13H30 DRIFKOP **ROUTE NO.2** MORNING SHIFT DEPART FROM TIME DEPART FROM TIME NTSWANENG 04H45 05H00 DIPHALE MAHLOKWANE 05H15 DIPHALE 05H05 MANDAGSOEK 05H30 MOIHOEK 05H40 MOIHOEK 05H45 DRIEKOP 6H00 06H10 MODIKWA MINE 06H30 DRIEKOP **RETURN SHIFT** DEPART FROM TIME DEPART FROM TIME 06H45 MOIHOEK 06H50 MODIKWA MINE MOIHOEK 07H00 MANDAGSOEK 07H25 MANDAGSOEK 07H40 MAHLAKWANE 07H45 08H00 DRIEKOP 08H15 MAHLAKWANE NTSWANENG 08H45 DRIEKOP 08H30 AFTERNOON SHIFT DEPART FROM TIME DEPART FROM TIME NTSWANENG 12H00 DIPHALE 12H20 MAHLOKWANE 12H40 12H45 DIPHALE 13H00 13H45 MANDAGSOEK 13H15 MAHLOKWANE MANDAGSOEK DRIEKOP 14H00 14H15 MODIKWA MINE 14H30 DRIEKOP **NIGHT SHIFT** TIME DEPART FROM TIME DEPART FROM NTSWANENG 20H00 DIPHALE 20H30 20H45 DIPHALE 20H40 MAHLOKWANE MANDAGSOEK 20H50 MOIHOEK 21H00 DRIEKOP 21H20 MOIHOEK 21H15 21H40 MODIKWA MINE 21H50 DRIEKOP **ROUTE NO.3** 27

MORNING SHIFT

DEPART FROM	TIME	DEPART FROM	TIME
MABOCHA	05H00	PRAKTESIER	05H15
PRAKTESIER	05H20	BURGERSFORT	05H30
BURGERSFORT	05H35	RIVE CROSS	05H55
RIVE CROSS	06H00	MODIKWA MINE	06H10

RETURN SHIFT

DEPART FROM TIME DEPART FROM TIME MODIKWA MINE 06H30 RIVE CROSS 06H50 RIVE CROSS 07H10 BURGERSFORT 07H30 BURGERSFORT 07H45 PRAKTESIER 07H50 PRAKTESIER 08H00 MABOCHA 08H20

AFTERNOON SHIFT

DEPART FROM	TIME	DEPART FROM	TIME
MABOCHA	12H00	PRAKTESIER	12H15
PRAKTESIER	12H30	BURGERSFORT	12H45
BURGERSFORT	- 12H50	RIVE CROSS	13H10
RIVE CROSS	13H15	MODIKWA MINE	13H 4 5

NIGHT SHIFT

DEPART FROMTIMEDEPART FROMTIMEMABOCHA20H00PRAKTESIER20H15PRAKTESIER20H30BURGERSFORT05H30BURGERSFORT05H35RIVE CROSS20H50RIVE CROSS21H00MODIKWA MINE21H15

ROUTE NO.4 MORNING SHIFT

DEPART FROM TIME DEPART FROM TIME JANE FURSE 04H00 MAPHOPHA 04H30 MAPHOPHA 04H35 MALOKELA 05H00 MALOKELA 05H30 STEELPOORT 05H45 STEELPOORT 05H50 RIVER CROSS 06H15 RIVER CROSS 06H20 MODIKWA MINE 06H50

RETURN SHIFT

DEPART FROM TIME DEPART FROM TIME MODIKWA MINE 07H30 RIVER CROSS 07H45 RIVER CROSS 08H00 STEELPOORT 08H15 STEELPOORT 08H30 MALOKELA 08H45 MALOKELA 09H00 MAPHOPHA 09H20 MAPHOPHA 09H45 JANE FURSE 10H20

AFTERNOON SHIFT

DEPART FROM TIME DEPART FROM TIME JANE FURSE 12H00 MAPHOPHA 12H30 MAPHOPHA 12H35 MALOKELA 13H00 MALOKELA 13H10 STEELPOORT 13H25 STEELPOORT 13H45 RIVER CROSS 13H50 RIVER CROSS 14H20 MODIKWA MINE 14H45

 AOLPLOLB97982 2) VUTHI SEGWEKA TRANSPORT Z110618830018
 not available New OL

6)

3) P O BOX 2431, BURGERSFORT, SEKHUKHUNE, 1129
5) 1 x 61 (Seating) + 8 (Standing)
Gazette Number: GL35 (03 May 2013)

7.1.) Proposed List of Routes

28

No. 36489 659

7.1.1.) Organised group

7.1.1.1. Driekop (Greater Tubatse Rural) (Origin), Steelpoort/Burgersfort (Destination) - VTT01(5208YX5100JV00195909)ROUTE NO.1

MORNING SHIFT

DEPART FROM DEPART FROMMORNING SHIFT AFTERNOON SHIFT NIGHT SHFTMALOKELAMOROKE04H4512H3020H30MATHIPADRIEKOP05H4513H0020H45DRIEKOPMODIKWA MIN 05H5013H3021H00

RETURN TRIP

DEPART FROM	TIME	DEPART FROM	M TIME
MODIKWA MINE	06H00	DRIEKOP	06H40
MATHIPA	06H50	MOROKE	07H10
MOROKE	07H10	MALOKELA	07H50

AFTERNOON SHIFT

DEPART FRO	M TIME	DEPART FI	ROM TIME
MALOKELA	12H00 N	IOROKE	12H30
MATHIPA	12H50	DRIEKOP	13H00
DRIEKOP	13H15	MODIKWA	MINE 13H30

ROUTE NO.2

MORNING SHIFT

DEPART FROM	TIME	DEPART FROM	TIME
NTSWANENG	04H45	DIPHALE	05H00
DIPHALE	05H05	MAHLOKWANE	05H15
MANDAGSOEK	05H30	MOIHOEK	05H40
MOIHOEK	05H45	DRIEKOP	6H00
DRIEKOP	06H10	MODIKWA MINE	06H30

RETURN SHIFT

DEPART FROM	TIME	DEPART FROM	TIME
MODIKWA MINE	06H45	MOIHOEK	06H50
MOIHOEK	07H00	MANDAGSOEK	07H25
MANDAGSOEK	07H40	MAHLAKWANE	07H45
MAHLAKWANE	08H00	DRIEKOP	08H15
DRIEKOP	08H30	NTSWANENG	08H45

AFTERNOON SHIFT

DEPART FROM	TIME	DEPART FROM	TIME
NTSWANENG	12H00	DIPHALE	12H20
DIPHALE	12H 4 0	MAHLOKWANE	12H 45
MAHLOKWANE	13H00	MANDAGSOEK	13H15
MANDAGSOEK	13H45	DRIEKOP	14H00
DRIEKOP	14H15	MODIKWA MINE	14H30

NIGHT SHIFT

DEPART FROM	TIME	DEPART FROM	TIME
NTSWANENG	20H00	DIPHALE	20H30
DIPHALE	20H40	MAHLOKWANE	20H 45
MANDAGSOEK	20H50	MOIHOEK	21H00
MOIHOEK	21H15	DRIEKOP 2	1H20
DRIEKOP	21H40	MODIKWA MINE	21H50

ROUTE NO.3

MORNING SHIFT

DEPART FROM	TIME	DEPART FROM	TIME
MABOCHA	05H00	PRAKTESIER	05H15

PRAKTESIER	05H20	BURGERSFORT	05H30
BURGERSFOR	T 05H3	5 RIVE CROSS	05H55
RIVE CROSS	06H00	MODIKWA MINE	06H10

RETURN SHIFT

DEPART FROM	TIME	DEPART FROM	TIME
MODIKWA MINE	06H30	RIVE CROSS	06H50
RIVE CROSS 0	7H10 I	BURGERSFORT	07H30
BURGERSFORT	07H45	PRAKTESIER	07H50
PRAKTESIER 0	00H80	MABOCHA	08H20

AFTERNOON SHIFT

DEPART FROM TIME DEPART FROM TIME MABOCHA 12H00 PRAKTESIER 12H15 PRAKTESIER 12H30 BURGERSFORT 12H45 BURGERSFORT 12H50 RIVE CROSS 13H10 RIVE CROSS 13H15 MODIKWA MINE 13H45

NIGHT SHIFT

DEPART FROM	TIME	DEPART FROM	TIME
MABOCHA	20H00	PRAKTESIER	20H15
PRAKTESIER	20H30	BURGERSFORT	05H30
BURGERSFOR1	05H35	RIVE CROSS	20H50
RIVE CROSS	21H00	MODIKWA MINE	21H15

ROUTE NO.4 MORNING SHIFT

DEPART FROM TIME DEPART FROM TIME JANE FURSE 04H00 MAPHOPHA 04H30 MAPHOPHA 04H35 MALOKELA 05H00 MALOKELA 05H30 STEELPOORT 05H45 STEELPOORT 05H50 RIVER CROSS 06H15 RIVER CROSS 06H20 MODIKWA MINE 06H50

RETURN SHIFT

DEPART FROM TIME DEPART FROM TIME MODIKWA MINE 07H30 RIVER CROSS 07H45 RIVER CROSS 08H00 STEELPOORT 08H15 STEELPOORT 08H30 MALOKELA 08H45 MALOKELA 09H00 MAPHOPHA 09H20 MAPHOPHA 09H45 JANE FURSE 10H20

AFTERNOON SHIFT

DEPART FROM TIME DEPART FROM TIME JANE FURSE 12H00 MAPHOPHA 12H30 MAPHOPHA 12H35 MALOKELA 13H00 MALOKELA 13H10 STEELPOORT 13H25 STEELPOORT 13H45 RIVER CROSS 13H50 RIVER CROSS 14H20 MODIKWA MINE 14H45

1) AOLPLOLB97983 2) VUTHI SEGWEKA TRANSPORT Z110618830018

4) not available New OL

3) P O BOX 2431, BURGERSFORT, SEKHUKHUNE, 1129
5) 1 x 61 (Seating) + 8 (Standing)

Gazette Number: GL35 (03 May 2013)

7.1.) Proposed List of Routes

7.1.1.) Organised group

6)

7.1.1.1. Driekop (Greater Tubatse Rural) (Origin), Steelpoort/Burgersfort (Destination) - VTT01(5208YX5100JV00195909)ROUTE NO.1

30

MORNING SHIFT

DEPART FROM DEPART FROM MORNING SHIFT AFTERNOON SHIFT NIGHT SHFT MALOKELA MOROKE 04H45 MATHIPA DRIEKOP 05H45 12H30 20H30 13H00 20H45 MODIKWA MIN 05H50 13H30 21H00 DRIEKOP **RETURN TRIP** DEPART FROM TIME DEPART FROM TIME MODIKWA MINE 06H00 DRIEKOP 06H4 06H40 06H50 MOROKE 07H10 MATHIPA MOROKE 07H10 MALOKELA 07H50 AFTERNOON SHIFT DEPART FROM TIME DEPART FROM TIME MALOKELA 12H00 MOROKE 12H30 12H50 DRIEKOP 13H00 MATHIPA 13H15 MODIKWA MINE 13H30 DRIEKOP ROUTE NO.2 MORNING SHIFT DEPART FROM TIME DEPART FROM TIME NTSWANENG 04H45 DIPHALE 05H00 MAHLOKWANE 05H15 DIPHALE 05H05 MANDAGSOEK 05H30 MOIHOEK 05H40 DRIEKOP 6H00 05H45 MOIHOFK MODIKWA MINE 06H30 DRIEKOP 06H10 **RETURN SHIFT** DEPART FROM TIME DEPART FROM TIME MODIKWA MINE 06H45 MOIHOEK 06H50 07H00 MANDAGSOEK 07H25 MOIHOEK MANDAGSOEK 07H40 MAHLAKWANE 07H45 MAHLAKWANE 08H00 DRIEKOP 08H15 DRIEKOP 08H30 NTSWANENG 08H45 AFTERNOON SHIFT DEPART FROM TIME DEPART FROM TIME NTSWANENG 12H00 DIPHALE 12H20 MAHLOKWANE 12H45 DIPHALE 12H40 MAHLOKWANE 13H00 MANDAGSOEK 13H15 MANDAGSOEK 13H45 DRIEKOP 14H00 14H15 MODIKWA MINE 14H30 DRIEKOP NIGHT SHIFT DEPART FROM TIME DEPART FROM TIME NTSWANENG 20H00 DIPHALE 20H30 MAHLOKWANE 20H45 DIPHALE 20H40 MANDAGSOEK 20H50 MOIHOEK 21H00 21H20 MOIHOEK 21H15 DRIEKOP DRIEKOP 21H40 MODIKWA MINE 21H50 ROUTE NO.3 MORNING SHIFT DEPART FROM TIME DEPART FROM TIME MABOCHA 05H00 PRAKTESIER 05H15 PRAKTESIER 05H20 BURGERSFORT 05H30 BURGERSFORT 05H35 RIVE CROSS

05H55

06H10

RIVE CROSS 06H00 MODIKWA MINE

RETURN SHIFT

DEPART FROM	TIME	DEPART FROM	TIME
MODIKWA MINE	06H30	RIVE CROSS	06H50
RIVE CROSS 0	7H10	BURGERSFORT	07H30
BURGERSFORT	07H45	PRAKTESIER	07H50
PRAKTESIER 0	8H00	MABOCHA	08H20

AFTERNOON SHIFT

DEPART FROM TIME DEPART FROM TIME MABOCHA 12H00 PRAKTESIER 12H15 PRAKTESIER 12H30 BURGERSFORT 12H45 BURGERSFORT 12H50 RIVE CROSS 13H10 RIVE CROSS 13H15 MODIKWA MINE 13H45

NIGHT SHIFT

DEPART FROM	TIME	DEPART FROM	TIME
МАВОСНА	20H00	PRAKTESIER	20H15
PRAKTESIER	20H30	BURGERSFORT	05H30
BURGERSFOR1	05H35	6 RIVE CROSS	20H50
RIVE CROSS	21H00	MODIKWA MINE	21H15

ROUTE NO.4 MORNING SHIFT

DEPART FROM TIME DEPART FROM TIME JANE FURSE 04H00 MAPHOPHA 04H30 MAPHOPHA 04H35 MALOKELA 05H00 MALOKELA 05H30 STEELPOORT 05H45 STEELPOORT 05H50 RIVER CROSS 06H15 RIVER CROSS 06H20 MODIKWA MINE 06H50

RETURN SHIFT

DEPART FROM TIME DEPART FROM TIME MODIKWA MINE 07H30 RIVER CROSS 07H45 RIVER CROSS 08H00 STEELPOORT 08H15 STEELPOORT 08H30 MALOKELA 08H45 MALOKELA 09H00 MAPHOPHA 09H20 MAPHOPHA 09H45 JANE FURSE 10H20

AFTERNOON SHIFT

DEPART FROM TIME DEPART FROM TIME JANE FURSE 12H00 MAPHOPHA 12H30 MAPHOPHA 12H35 MALOKELA 13H00 MALOKELA 13H10 STEELPOORT 13H25 STEELPOORT 13H45 RIVER CROSS 13H50 RIVER CROSS 14H20 MODIKWA MINE 14H45

1) AOLPLOLB97984 2) VUTHI SEGWEKA TRANSPORT Z110618830018	 P O BOX 2431, BURGERSFORT, SEKHUKHUNE, 1129
4) not available New OL6)	5) 1 x 61 (Seating) + 8 (Standing) Gazette Number: GL35 (03 May 2013)
7.1.) Proposed List of Routes	

7.1.1.) Organised group

7.1.1.1. Driekop (Greater Tubatse Rural) (Origin), Steelpoort/Burgersfort (Destination) - VTT01(5208YX5100JV00195909)ROUTE NO.1

MORNING SHIFT

DEPART FROM DEPART FROM MORNING SHIFT AFTERNOON SHIFT NIGHT SHFT

110.00-00 000	No.	36489	663
---------------	-----	-------	-----

MALOKELA	MOROKE	04H45	12H30	20H30
MATHIPA	DRIEKOP	05H 4 5	13H00	20H 4 5
DRIEKOP	MODIKWA	MIN 05H50	13H30	21H00

RETURN TRIP

DEPART FROM	TIME	DEPART FROM	M TIME
MODIKWA MINE	06H00	DRIEKOP	06H 4 0
MATHIPA	06H50	MOROKE	07H10
MOROKE	07H10	MALOKELA	07H50

AFTERNOON SHIFT

DEPART FRO	M TIME	DEPART F	ROM TIME
MALOKELA	12H00	MOROKE	12H30
MATHIPA	12H50	DRIEKOP	13H00
DRIEKOP	13H15	MODIKWA	MINE 13H30

ROUTE NO.2

MORNING SHIFT

DEPART FROM	TIME	DEPART FROM	TIME
NTSWANENG	04H45	DIPHALE	05H00
DIPHALE	05H05	MAHLOKWANE	05H15
MANDAGSOEK	05H30	MOIHOEK	05H 4 0
MOIHOEK	05H 4 5	DRIEKOP	6H00
DRIEKOP	06H10	MODIKWA MINE	06H30

RETURN SHIFT

DEPART FROM	TIME	DEPART FROM	TIME
MODIKWA MINE	06H 4 5	MOIHOEK	06H50
MOIHOEK	07H00	MANDAGSOEK	07H25
MANDAGSOEK	07H40	MAHLAKWANE	07H 4 5
MAHLAKWANE	08H00	DRIEKOP	08H15
DRIEKOP	08H30	NTSWANENG	08H45

AFTERNOON SHIFT

DEPART FROM	TIME	DEPART FROM	TIME
NTSWANENG	12H00	DIPHALE	12H20
DIPHALE	12H40	MAHLOKWANE	12H45
MAHLOKWANE	13H00	MANDAGSOEK	13H15
MANDAGSOEK	13H45	DRIEKOP	14H00
DRIEKOP	14H15	MODIKWA MINE	14H30

NIGHT SHIFT

DEPART FROM	TIME	DEPART FROM	TIME
NTSWANENG	20H00	DIPHALE	20H30
DIPHALE	20H40	MAHLOKWANE	20H 4 5
MANDAGSOEK	20H50	MOIHOEK	21H00
MOIHOEK	21H15	DRIEKOP 21	IH20
DRIEKOP	21H 4 0	MODIKWA MINE	21H50

ROUTE NO.3

MORNING SHIFT

DEPART FROM	TIME	DEPART FROM	TIME
MABOCHA	05H00	PRAKTESIER	05H15
PRAKTESIER	05H20	BURGERSFORT	05H30
BURGERSFORT	05H35	RIVE CROSS	05H55
RIVE CROSS	06H00	MODIKWA MINE	06H10

RETURN SHIFT

DEPART FROM	TIME	DEPART FROM	TIME
MODIKWA MINE	06H30	RIVE CROSS	06H50

RIVE CROSS 07H10 BURGERSFORT 07H30 BURGERSFORT 07H45 PRAKTESIER 07H50 PRAKTESIER 08H00 MABOCHA 08H20	
AFTERNOON SHIFT	
DEPART FROM TIME DEPART FROM TIME MABOCHA 12H00 PRAKTESIER 12H15 PRAKTESIER 12H30 BURGERSFORT 12H45 BURGERSFORT 12H50 RIVE CROSS 13H10 RIVE CROSS 13H15 MODIKWA MINE 13H45	
NIGHT SHIFT	
DEPART FROM TIME DEPART FROM TIME MABOCHA 20H00 PRAKTESIER 20H15 PRAKTESIER 20H30 BURGERSFORT 05H30 BURGERSFORT 05H35 RIVE CROSS 20H50 RIVE CROSS 21H00 MODIKWA MINE 21H15	
ROUTE NO.4 MORNING SHIFT	
DEPART FROM TIME DEPART FROM TIME JANE FURSE 04H00 MAPHOPHA 04H30 MAPHOPHA 04H35 MALOKELA 05H00 MALOKELA 05H30 STEELPOORT 05H45 STEELPOORT 05H50 RIVER CROSS 06H15 RIVER CROSS 06H20 MODIKWA MINE 06H50	
RETURN SHIFT	
DEPART FROM TIME DEPART FROM TIME MODIKWA MINE 07H30 RIVER CROSS 07H45 RIVER CROSS 08H00 STEELPOORT 08H15 STEELPOORT 08H30 MALOKELA 08H45 MALOKELA 09H00 MAPHOPHA 09H20 MAPHOPHA 09H45 JANE FURSE 10H20	
AFTERNOON SHIFT	
DEPART FROM TIME DEPART FROM TIME JANE FURSE 12H00 MAPHOPHA 12H30 MAPHOPHA 12H35 MALOKELA 13H00 MALOKELA 13H10 STEELPOORT 13H25 STEELPOORT 13H45 RIVER CROSS 13H50 RIVER CROSS 14H20 MODIKWA MINE 14H45	
1) AOLPLOLB97985 2) VUTHI SEGWEKA TRANSPORT	3) P O BOX 2431, BURGERSFORT, SEKHUKHUNE,
Z110618830018 4) not available New OL 6)	1129 5) 1 x 61 (Seating) + 8 (Standing) Gazette Number: GL35 (03 May 2013)
7.1.) Proposed List of Routes 7.1.1.) Organised group	
	rgersfort (Destination) - VTT01(5208YX5100JV00195909)ROUTE
MORNING SHIFT	
	AFTERNOON SHIFT NIGHT SHFT 20H30 20H45 21H00

RETURN TRIP

DEPART FROM	TIME	DEPART FROM	M TIME
MODIKWA MINE	06H00	DRIEKOP	06H40
MATHIPA	06H50	MOROKE	07H10
MOROKE	07H10	MALOKELA	07H50

AFTERNOON SHIFT

DEPART FRO	M TIME	DEPART FRO	M TIME
MALOKELA	12H00 M	IOROKE	12H30
MATHIPA	12H50	DRIEKOP	13H00
DRIEKOP	13H15	MODIKWA MI	NE 13H30

ROUTE NO.2

MORNING SHIFT

DEPART FROM	TIME	DEPART FROM	TIME
NTSWANENG	04H45	DIPHALE	05H00
DIPHALE	05H05	MAHLOKWANE	05H15
MANDAGSOEK	05H30	MOIHOEK	05H40
MOIHOEK	05H 4 5	DRIEKOP	6H00
DRIEKOP	06H10	MODIKWA MINE	06H30

RETURN SHIFT

DEPART FROM	TIME	DEPART FROM	TIME
MODIKWA MINE	06H45	MOIHOEK	06H50
MOIHOEK	07H00	MANDAGSOEK	07H25
MANDAGSOEK	07H40	MAHLAKWANE	07H45
MAHLAKWANE	08H00	DRIEKOP	08H15
DRIEKOP	08H30	NTSWANENG	08H 4 5

AFTERNOON SHIFT

DEPART FROM	TIME	DEPART FROM	TIME
NTSWANENG	12H00	DIPHALE	12H20
DIPHALE	12H40	MAHLOKWANE	12H45
MAHLOKWANE	13H00	MANDAGSOEK	13H15
MANDAGSOEK	13H45	DRIEKOP	14H00
DRIEKOP	14H15	MODIKWA MINE	14H30

NIGHT SHIFT

DEPART FROM	TIME	DEPART FROM	TIME
NTSWANENG	20H00	DIPHALE	20H30
DIPHALE	20H40	MAHLOKWANE	20H 4 5
MANDAGSOEK	20H50	MOIHOEK	21H00
MOIHOEK	21H15	DRIEKOP 2'	1H20
DRIEKOP	21H40	MODIKWA MINE	21H50

ROUTE NO.3

MORNING SHIFT

DEPART FROM	TIME	DEPART FROM	TIME
MABOCHA	05H00	PRAKTESIER	05H15
PRAKTESIER	05H20	BURGERSFORT	05H30
BURGERSFOR1	r 05H35	RIVE CROSS	05H55
RIVE CROSS	06H00	MODIKWA MINE	06H10

RETURN SHIFT

DEPART FROM TIME DEPART FROM TIME MODIKWA MINE 06H30 RIVE CROSS 06H50 RIVE CROSS 07H10 BURGERSFORT 07H30 BURGERSFORT 07H45 PRAKTESIER 07H50 PRAKTESIER 08H00 MABOCHA 08H20

AFTERNOON SHIFT

DEPART FROM TIME DEPART FROM TIME MABOCHA 12H00 PRAKTESIER 12H15 PRAKTESIER 12H30 BURGERSFORT 12H4 BURGERSFORT 12H50 RIVE CROSS 13H10 RIVE CROSS 13H15 MODIKWA MINE 13H4	5
NIGHT SHIFT	
DEPART FROM TIME DEPART FROM TIME MABOCHA 20H00 PRAKTESIER 20H15 PRAKTESIER 20H30 BURGERSFORT 05H30 BURGERSFORT 05H35 RIVE CROSS 20H50 RIVE CROSS 21H00 MODIKWA MINE 21H15	
ROUTE NO.4 MORNING SHIFT	
DEPART FROM TIME DEPART FROM TIME JANE FURSE 04H00 MAPHOPHA 04H30 MAPHOPHA 04H35 MALOKELA 05H00 MALOKELA 05H30 STEELPOORT 05H45 STEELPOORT 05H50 RIVER CROSS 06H15 RIVER CROSS 06H20 MODIKWA MINE 06H	
RETURN SHIFT	
DEPART FROM TIME DEPART FROM TIME MODIKWA MINE 07H30 RIVER CROSS 07H- RIVER CROSS 08H00 STEELPOORT 08H15 STEELPOORT 08H30 MALOKELA 08H45 MALOKELA 09H00 MAPHOPHA 09H20 MAPHOPHA 09H45 JANE FURSE 10H20	
AFTERNOON SHIFT	
DEPART FROM TIME DEPART FROM TIME JANE FURSE 12H00 MAPHOPHA 12H30 MAPHOPHA 12H35 MALOKELA 13H00 MALOKELA 13H10 STEELPOORT 13H25 STEELPOORT 13H45 RIVER CROSS 13H50 RIVER CROSS 14H20 MODIKWA MINE 14H	
1) AOLPLOLB97986 2) Boyi Josias Baloyi 4903255234081	3) P O BOX 218, GIYANI, MOPANI, 0826 Twananani Taxi
4) LLPLOLB8282 Transfer of OL6)	Association 5) 1 x 13 (Seating) Gazette Number: GL35 (03 May 2013)
7.1.) Proposed List of Routes7.1.1.) Minibus taxi-type service	
7.1.1.1. Phalaubeni (Greater Giyani Rural) (Origin), Giyani (G BRCLP0209(5208KJ5209WR10048381)ROUTE TWO	
FORWARD JOURNEY	
FROM PHALAWUBENI TAXI RANK MOPANI DISTR	ICT TO GIYANI TAXI RANK MOPANI DISTRICT VIA: MBAULA,

FROM PHALAWUBENI TAXI RANK MOPANI DISTRICT TO GIYANI TAXI RANK MOPANI DISTRICT VIA: MBAULA, MAKHUBA, MISHIYANI, KHEYI, GUWELA, SHIKHUMBA, SHAWELA, NKOMO A, B,C, , NGOVE, KREMETART, GIYANI TAXI RANK.

RETURN JOURNEY VIA THE SAME ROUTE IN REVERSE.

SUBJECT TO THE CONDITIONS THAT PASSENGERS MAY BE LOADED AND OFFLOADED ALONG THE ENTIRE ROUTE

7.1.1.2. Giyani (Greater Giyani Rural) (Origin), Lulekani (Ba-Phalaborwa Rural) (Destination) -BRCLP0202(5208KJ5209WR10048388)ROUTE THREE

FORWARD JOURNEY

FROM GIYANI TAXI RANK MOPANI DISTRICT TO LULEKANI TAXI RANK MOPANI DISTRICT VIA: KREMETART, NGOBE, , NKOMO A, B, & C, SHAWELA, SHIKHUMBA, SAVULANI, MAKHUBA, MBAWULA, SILWANI, LETABA RANCH, NAMAKGALE, LULEKANI TAXI RANK.

RETURN JOURNEY VIA THE SAME ROUTE IN REVERSE.

SUBJECT TO THE CONDITIONS THAT PASSENGERS MAY BE LOADED OFFLOADED ALONG THE ENTIRE ROUTE.

1) AOLPLOLB97987	2) VUTHI SEGWEKA TRANSPORT Z110618830018	3) P O BOX 2431, BURGERSFORT, SEKHUKHUNE, 1129
 4) not available 6) 	New OL	5) 1 x 61 (Seating) + 8 (Standing) Gazette Number: GL35 (03 May 2013)

- 7.1.) Proposed List of Routes
- 7.1.1.) Organised group
- 7.1.1.1. Driekop (Greater Tubatse Rural) (Origin), Steelpoort/Burgersfort (Destination) VTT01(5208YX5100JV00195909)ROUTE NO.1

MORNING SHIFT

DEPART FROM DEPART FROM MORNING SHIFT AFTERNOON SHIFT NIGHT SHFT MALOKELA MOROKE 04H45 12H30 20H30 MATHIPA DRIEKOP 05H45 13H00 20H45 DRIEKOP MODIKWA MIN 05H50 13H30 21H00

RETURN TRIP

DEPART FROMTIMEDEPART FROMTIMEMODIKWA MINE06H00DRIEKOP06H40MATHIPA06H50MOROKE07H10MOROKE07H10MALOKELA07H50

AFTERNOON SHIFT

DEPART FROM TIME DEPART FROM TIME MALOKELA 12H00 MOROKE 12H30 MATHIPA 12H50 DRIEKOP 13H00 DRIEKOP 13H15 MODIKWA MINE 13H30

ROUTE NO.2

MORNING SHIFT

DEPART FROM	TIME	DEPART FROM	TIME
NTSWANENG	04H45	DIPHALE	05H00
DIPHALE	05H05	MAHLOKWANE	05H15
MANDAGSOEK	05H30	MOIHOEK	05H40
MOIHOEK	05H45	DRIEKOP	6H00
DRIEKOP	06H10	MODIKWA MINE	06H30

RETURN SHIFT

DEPART FROM	TIME	DEPART FROM	TIME
MODIKWA MINE	06H45	MOIHOEK	06H50
MOIHOEK	07H00	MANDAGSOEK	07H25
MANDAGSOEK	07H40	MAHLAKWANE	07H45
MAHLAKWANE	08H00	DRIEKOP	08H15
DRIEKOP	08H30	NTSWANENG	08H45

AFTERNOON SHIFT

DEPART FROM	TIME	DEPART FROM	TIME
NTSWANENG	12H00	DIPHALE	12H20
DIPHALE	12H40	MAHLOKWANE	12H45
MAHLOKWANE	13H00	MANDAGSOEK	13H15
MANDAGSOEK	13H45	DRIEKOP	14H00
DRIEKOP	14H15	MODIKWA MINE	14H30

NIGHT SHIFT

DEPART FROM	TIME	DEPART FROM	TIME
NTSWANENG	20H00	DIPHALE	20H30
DIPHALE	20H40	MAHLOKWANE	20H 4 5
MANDAGSOEK	20H50	MOIHOEK	21H00
MOIHOEK	21H15	DRIEKOP 21	H20
DRIEKOP	21H 4 0	MODIKWA MINE	21H50

ROUTE NO.3

MORNING SHIFT

DEPART FROM	TIME	DEPART FROM	TIME
MABOCHA	05H00	PRAKTESIER	05H15
PRAKTESIER	05H20	BURGERSFORT	05H30
BURGERSFOR1	05H35	RIVE CROSS	05H55
RIVE CROSS	06H00	MODIKWA MINE	06H10

RETURN SHIFT

DEPART FROM TIME DEPART FROM TIME MODIKWA MINE 06H30 RIVE CROSS 06H50 RIVE CROSS 07H10 BURGERSFORT 07H30 BURGERSFORT 07H45 PRAKTESIER 07H50 PRAKTESIER 08H00 MABOCHA 08H20

AFTERNOON SHIFT

DEPART FROM	TIME	DEPART FROM	TIME
MABOCHA	12H00	PRAKTESIER	12H15
PRAKTESIER	12H30	BURGERSFORT	12H45
BURGERSFORT	⁻ 12H50	RIVE CROSS	13H10
RIVE CROSS	13H15	MODIKWA MINE	13H45

NIGHT SHIFT

DEPART FROMTIMEDEPART FROMTIMEMABOCHA20H00PRAKTESIER20H15PRAKTESIER20H30BURGERSFORT05H30BURGERSFORT05H35RIVE CROSS20H50RIVE CROSS21H00MODIKWA MINE21H15

ROUTE NO.4 MORNING SHIFT

DEPART FROM TIME DEPART FROM TIME JANE FURSE 04H00 MAPHOPHA 04H30 MAPHOPHA 04H35 MALOKELA 05H00 MALOKELA 05H30 STEELPOORT 05H45 STEELPOORT 05H50 RIVER CROSS 06H15 RIVER CROSS 06H20 MODIKWA MINE 06H50

RETURN SHIFT

DEPART FROM TIME DEPART FROM TIME MODIKWA MINE 07H30 RIVER CROSS 07H45 RIVER CROSS 08H00 STEELPOORT 08H15 STEELPOORT 08H30 MALOKELA 08H45 MALOKELA 09H00 MAPHOPHA 09H20 MAPHOPHA 09H45 JANE FURSE 10H20

AFTERNOON SHIFT

DEPART FROM TIME DEPART FROM TIME JANE FURSE 12H00 MAPHOPHA 12H30 MAPHOPHA 12H35 MALOKELA 13H00 MALOKELA 13H10 STEELPOORT 13H25 STEELPOORT 13H45 RIVER CROSS 13H50 RIVER CROSS 14H20 MODIKWA MINE 14H45

1) AOLPLOLB97988 2) VUTHI SEGWEKA TRANSPORT Z110618830018

New OL

not available
 6)

,

7.1.) Proposed List of Routes

7.1.1.) Organised group

7.1.1.1. Driekop (Greater Tubatse Rural) (Origin), Steelpoort/Burgersfort (Destination) - VTT01(5208YX5100JV00195909)ROUTE NO.1

1129

3) P O BOX 2431, BURGERSFORT, SEKHUKHUNE,

5) 1 x 61 (Seating) + 8 (Standing) Gazette Number: GL35 (03 May 2013)

MORNING SHIFT

DEPART FROM DEPART FROMMORNING SHIFT AFTERNOON SHIFT NIGHT SHFTMALOKELAMOROKE04H4512H3020H30MATHIPADRIEKOP05H4513H0020H45DRIEKOPMODIKWA MIN 05H5013H3021H00

RETURN TRIP

DEPART FROM	TIME	DEPART FROM	Μ ΤΙΜΕ
MODIKWA MINE	06H00	DRIEKOP	06H 4 0
MATHIPA	06H50	MOROKE	07H10
MOROKE	07H10	MALOKELA	07H50

AFTERNOON SHIFT

DEPART FROM TIME DEPART FROM TIME MALOKELA 12H00 MOROKE 12H30 MATHIPA 12H50 DRIEKOP 13H00 DRIEKOP 13H15 MODIKWA MINE 13H30

ROUTE NO.2

MORNING SHIFT

DEPART FROM	TIME	DEPART FROM	TIME
NTSWANENG	04H45	DIPHALE	05H00
DIPHALE	05H05	MAHLOKWANE	05H15
MANDAGSOEK	05H30	MOIHOEK	05H 4 0
MOIHOEK	05H45	DRIEKOP	6H00
DRIEKOP	06H10	MODIKWA MINE	06H30

RETURN SHIFT

DEPART FROM	TIME	DEPART FROM	TIME
MODIKWA MINE	06H 4 5	MOIHOEK	06H50
MOIHOEK	07H00	MANDAGSOEK	07H25
MANDAGSOEK	07H40	MAHLAKWANE	07H 4 5
MAHLAKWANE	08H00	DRIEKOP	08H15
DRIEKOP	08H30	NTSWANENG	08H45

AFTERNOON SHIFT

DEPART FROM	TIME	DEPART FROM	TIME
NTSWANENG	12H00	DIPHALE	12H20
DIPHALE	12H40	MAHLOKWANE	12H45
MAHLOKWANE	13H00	MANDAGSOEK	13H15

MANDAGSOEK	13H45	DRIEKOP	14H00
DRIEKOP	14H15	MODIKWA MINE	14H30

NIGHT SHIFT

DEPART FROM	TIME	DEPART FROM	TIME
NTSWANENG	20H00	DIPHALE	20H30
DIPHALE	20H40	MAHLOKWANE	20H45
MANDAGSOEK	20H50	MOIHOEK	21H00
MOIHOEK	21H15	DRIEKOP 2	1H20
DRIEKOP	21H40	MODIKWA MINE	21H50

ROUTE NO.3

MORNING SHIFT

DEPART FROM	TIME	DEPART FROM	TIME
MABOCHA	05H00	PRAKTESIER	05H15
PRAKTESIER	05H20	BURGERSFORT	05H30
BURGERSFORT	- 05H35	RIVE CROSS	05H55
RIVE CROSS	06H00	MODIKWA MINE	06H10

RETURN SHIFT

DEPART FROM TIME DEPART FROM TIME MODIKWA MINE 06H30 RIVE CROSS 06H50 RIVE CROSS 07H10 BURGERSFORT 07H30 BURGERSFORT 07H45 PRAKTESIER 07H50 PRAKTESIER 08H00 MABOCHA 08H20

AFTERNOON SHIFT

DEPART FROM	TIME	DEPART FROM	TIME
MABOCHA	12H00	PRAKTESIER	12H15
PRAKTESIER	12H30	BURGERSFORT	12H45
BURGERSFORT	12H50	RIVE CROSS	13H10
RIVE CROSS	13H15	MODIKWA MINE	13H45

NIGHT SHIFT

DEPART FROMTIMEDEPART FROMTIMEMABOCHA20H00PRAKTESIER20H15PRAKTESIER20H30BURGERSFORT05H30BURGERSFORT05H35RIVE CROSS20H50RIVE CROSS21H00MODIKWA MINE21H15

ROUTE NO.4 MORNING SHIFT

DEPART FROM TIME DEPART FROM TIME JANE FURSE 04H00 MAPHOPHA 04H30 MAPHOPHA 04H35 MALOKELA 05H00 MALOKELA 05H30 STEELPOORT 05H45 STEELPOORT 05H50 RIVER CROSS 06H15 RIVER CROSS 06H20 MODIKWA MINE 06H50

RETURN SHIFT

DEPART FROM TIME DEPART FROM TIME MODIKWA MINE 07H30 RIVER CROSS 07H45 RIVER CROSS 08H00 STEELPOORT 08H15 STEELPOORT 08H30 MALOKELA 08H45 MALOKELA 09H00 MAPHOPHA 09H20 MAPHOPHA 09H45 JANE FURSE 10H20

AFTERNOON SHIFT

DEPART FROM TIME DEPART FROM TIME

JANE FURSE 12H00 MAPHOPHA 12H30 12H35 MAPHOPHA MALOKELA 13H00 13H25 STEELPOORT MALOKELA 13H10 STEELPOORT 13H45 RIVER CROSS 13H50 RIVER CROSS 14H20 MODIKWA MINE 14H45 1) AOLPLOLB97989 2) VUTHI SEGWEKA TRANSPORT 3) P O BOX 2431, BURGERSFORT, SEKHUKHUNE, Z110618830018 1129 4) not available New OL 5) 1 x 61 (Seating) + 8 (Standing) Gazette Number: GL35 (03 May 2013) 6) 7.1.) Proposed List of Routes 7.1.1.) Organised group 7.1.1.1. Driekop (Greater Tubatse Rural) (Origin), Steelpoort/Burgersfort (Destination) - VTT01(5208YX5100JV00195909)ROUTE NO.1 MORNING SHIFT MORNING SHIFT AFTERNOON SHIFT NIGHT SHFT DEPART FROM DEPART FROM MALOKELA MOROKE 04H45 12H30 20H30 DRIEKOP 05H45 13H00 20H45 MATHIPA 21H00 DRIEKOP MODIKWA MIN 05H50 13H30 **RETURN TRIP** TIME DEPART FROM DEPART FROM TIME MODIKWA MINE 06H00 DRIEKOP 06H40 MATHIPA 06H50 MOROKE 07H10 MALOKELA 07H50 07H10 MOROKE AFTERNOON SHIFT TIME DEPART FROM DEPART FROM TIME MALOKELA 12H00 MOROKE 12H30 13H00 MATHIPA 12H50 DRIEKOP 13H15 MODIKWA MINE 13H30 DRIFKOF ROUTE NO.2 MORNING SHIFT DEPART FROM TIME DEPART FROM TIME NTSWANENG 04H45 05H00 DIPHALE MAHLOKWANE 05H15 DIPHALE 05H05 MANDAGSOEK 05H30 MOIHOEK 05H40 MOIHOEK 05H45 DRIEKOP 6H00 DRIFKOP 06H10 MODIKWA MINE 06H30 **RETURN SHIFT** DEPART FROM TIME DEPART FROM TIME 06H45 MOIHOEK MODIKWA MINE 06H50 MOIHOEK 07H00 MANDAGSOEK 07H25 MANDAGSOEK MAHLAKWANE 07H45 07H40 MAHLAKWANE 08H00 DRIEKOP 08H15 DRIEKOP 08H30 NTSWANENG 08H45 AFTERNOON SHIFT DEPART FROM TIME DEPART FROM TIME NTSWANENG 12H00 DIPHALE 12H20 12H40 MAHLOKWANE 12H45 DIPHALE MANDAGSOEK 13H00 13H15 MAHLOKWANE MANDAGSOEK 13H45 DRIEKOP 14H00 DRIEKOP 14H15 MODIKWA MINE 14H30 NIGHT SHIFT

DEPART FROM	TIME	DEPART FROM	TIME
NTSWANENG	20H00	DIPHALE	20H30
DIPHALE	20H40	MAHLOKWANE	20H45
MANDAGSOEK	20H50	MOIHOEK	21H00
MOIHOEK	21H15	DRIEKOP 2	1H20
DRIEKOP	21H40	MODIKWA MINE	E 21H50

ROUTE NO.3

MORNING SHIFT

DEPART FROMTIMEDEPART FROMTIMEMABOCHA05H00PRAKTESIER05H15PRAKTESIER05H20BURGERSFORT05H30BURGERSFORT05H35RIVE CROSS05H55RIVE CROSS06H00MODIKWA MINE06H10

RETURN SHIFT

DEPART FROM	TIME	DEPART FROM	TIME
MODIKWA MINE	06H30	RIVE CROSS	06H50
RIVE CROSS 0	7H10 I	BURGERSFORT	07H30
BURGERSFORT	07H45	PRAKTESIER	07H50
PRAKTESIER 0	8H00	МАВОСНА	08H20

AFTERNOON SHIFT

DEPART FROMTIMEDEPART FROMTIMEMABOCHA12H00PRAKTESIER12H15PRAKTESIER12H30BURGERSFORT12H45BURGERSFORT12H50RIVE CROSS13H10RIVE CROSS13H15MODIKWA MINE13H45

NIGHT SHIFT

DEPART FROM	TIME	DEPART FROM	TIME
MABOCHA	20H00	PRAKTESIER	20H15
PRAKTESIER	20H30	BURGERSFORT	05H30
BURGERSFOR1	- 05H35	RIVE CROSS	20H50
RIVE CROSS	21H00	MODIKWA MINE	21H15

ROUTE NO.4 MORNING SHIFT

DEPART FROM TIME DEPART FROM TIME JANE FURSE 04H00 MAPHOPHA 04H30 MAPHOPHA 04H35 MALOKELA 05H00 MALOKELA 05H30 STEELPOORT 05H45 STEELPOORT 05H50 RIVER CROSS 06H15 RIVER CROSS 06H20 MODIKWA MINE 06H50

RETURN SHIFT

DEPART FROM TIME DEPART FROM TIME MODIKWA MINE 07H30 RIVER CROSS 07H45 RIVER CROSS 08H00 STEELPOORT 08H15 STEELPOORT 08H30 MALOKELA 08H45 MALOKELA 09H00 MAPHOPHA 09H20 MAPHOPHA 09H45 JANE FURSE 10H20

AFTERNOON SHIFT

DEPART FROM TIME DEPART FROM TIME JANE FURSE 12H00 MAPHOPHA 12H30 MAPHOPHA 12H35 MALOKELA 13H00 MALOKELA 13H10 STEELPOORT 13H25 STEELPOORT 13H45 RIVER CROSS 13H50

No. 36489 673

	RIVER CROSS 14H20 MODIKWA MINE 14H45	
1) AOLF	PLOLB97990 2) VUTHI SEGWEKA TRANSPORT Z110618830018	3) P O BOX 2431, BURGERSFORT, SEKHUKHUNE, 1129
4) not a 6)	available New OL	5) 1 x 61 (Seating) + 8 (Standing) Gazette Number: GL35 (03 May 2013)
	roposed List of Routes Organised group	
7.1.1.1.	Driekop (Greater Tubatse Rural) (Origin), Steelpoort/Bu NO.1	rgersfort (Destination) - VTT01(5208YX5100JV00195909)ROUTE
	MORNING SHIFT	
		AFTERNOON SHIFT NIGHT SHFT 20H30 20H45 21H00
	RETURN TRIP	
	DEPART FROM TIME DEPART FROM TIME MODIKWA MINE 06H00 DRIEKOP 06H40 MATHIPA 06H50 MOROKE 07H10 MOROKE 07H10 MALOKELA 07H50	
	AFTERNOON SHIFT	
	DEPART FROM TIME DEPART FROM TIME MALOKELA 12H00 MOROKE 12H30 MATHIPA 12H50 DRIEKOP 13H00 DRIEKOP 13H15 MODIKWA MINE 13H30	
	ROUTE NO.2	
	MORNING SHIFT	
	DEPART FROMTIMEDEPART FROMTIMENTSWANENG04H45DIPHALE05H00DIPHALE05H05MAHLOKWANE05H15MANDAGSOEK05H30MOIHOEK05H40MOIHOEK05H45DRIEKOP6H00DRIEKOP06H10MODIKWA MINE06H30	
	RETURN SHIFT	
	DEPART FROM TIME DEPART FROM TIME MODIKWA MINE 06H45 MOIHOEK 06H50 MOIHOEK 07H00 MANDAGSOEK 07H25 MANDAGSOEK 07H40 MAHLAKWANE 07H45 MAHLAKWANE 08H00 DRIEKOP 08H15 DRIEKOP 08H30 NTSWANENG 08H45	
	AFTERNOON SHIFT	
	DEPART FROMTIMEDEPART FROMTIMENTSWANENG12H00DIPHALE12H20DIPHALE12H40MAHLOKWANE12H45MAHLOKWANE13H00MANDAGSOEK13H15MANDAGSOEK13H45DRIEKOP14H00DRIEKOP14H15MODIKWA MINE14H30	
	NIGHT SHIFT	
	DEPART FROM TIME DEPART FROM TIME NTSWANENG 20H00 DIPHALE 20H30 DIPHALE 20H40 MAHLOKWANE 20H45	43

MANDAGSOEK	20H50	MOIHOEK		21H00
MOIHOEK	21H15	DRIEKOP	21H	20
DRIEKOP	21H40	MODIKWA M	INE	21H50

ROUTE NO.3

MORNING SHIFT

DEPART FROM	TIME	DEPART FROM	TIME
MABOCHA	05H00	PRAKTESIER	05H15
PRAKTESIER	05H20	BURGERSFORT	05H30
BURGERSFOR1	05H35	RIVE CROSS	05H55
RIVE CROSS	06H00	MODIKWA MINE	06H10

RETURN SHIFT

DEPART FROM TIME DEPART FROM TIME MODIKWA MINE 06H30 RIVE CROSS 06H50 RIVE CROSS 07H10 BURGERSFORT 07H30 BURGERSFORT 07H45 PRAKTESIER 07H50 PRAKTESIER 08H00 MABOCHA 08H20

AFTERNOON SHIFT

DEPART FROM	TIME	DEPART FROM	TIME
MABOCHA	12H00	PRAKTESIER	12H15
PRAKTESIER	12H30	BURGERSFORT	12H 4 5
BURGERSFOR1	12H50	RIVE CROSS	13H10
RIVE CROSS	13H15	MODIKWA MINE	13H45

NIGHT SHIFT

DEPART FROM	TIME	DEPART FROM	TIME
MABOCHA	20H00	PRAKTESIER	20H15
PRAKTESIER	20H30	BURGERSFORT	05H30
BURGERSFORT	г 05H35	RIVE CROSS	20H50
RIVE CROSS	21H00	MODIKWA MINE	21H15

ROUTE NO.4 MORNING SHIFT

DEPART FROM TIME DEPART FROM TIME JANE FURSE 04H00 MAPHOPHA 04H30 MAPHOPHA 04H35 MALOKELA 05H00 MALOKELA 05H30 STEELPOORT 05H45 STEELPOORT 05H50 RIVER CROSS 06H15 RIVER CROSS 06H20 MODIKWA MINE 06H50

RETURN SHIFT

DEPART FROM TIME DEPART FROM TIME MODIKWA MINE 07H30 RIVER CROSS 07H45 RIVER CROSS 08H00 STEELPOORT 08H15 STEELPOORT 08H30 MALOKELA 08H45 MALOKELA 09H00 MAPHOPHA 09H20 MAPHOPHA 09H45 JANE FURSE 10H20

AFTERNOON SHIFT

DEPART FROM TIME DEPART FROM TIME JANE FURSE 12H00 MAPHOPHA 12H30 MAPHOPHA 12H35 MALOKELA 13H00 MALOKELA 13H10 STEELPOORT 13H25 STEELPOORT 13H45 RIVER CROSS 13H50 RIVER CROSS 14H20 MODIKWA MINE 14H45

1) AOLPLOLB97991 2) VUTHI SEGWEKA TRANSPORT	 P O BOX 2431, BURGERSFORT, SEKHUKHUNE, 1129
Z110618830018 4) not available New OL 6)	5) 1 x 61 (Seating) + 8 (Standing) Gazette Number: GL35 (03 May 2013)
7.1.) Proposed List of Routes7.1.1.) Organised group	
	urgersfort (Destination) - VTT01(5208YX5100JV00195909)ROUTE
MORNING SHIFT	
	AFTERNOON SHIFT NIGHT SHFT 20H30 20H45 21H00
RETURN TRIP	
DEPART FROM TIME DEPART FROM TIME MODIKWA MINE 06H00 DRIEKOP 06H40 MATHIPA 06H50 MOROKE 07H10 MOROKE 07H10 MALOKELA 07H50	
AFTERNOON SHIFT	
DEPART FROM TIME DEPART FROM TIME MALOKELA 12H00 MOROKE 12H30 MATHIPA 12H50 DRIEKOP 13H00 DRIEKOP 13H15 MODIKWA MINE 13H30	
ROUTE NO.2	
MORNING SHIFT	
DEPART FROM TIME DEPART FROM TIME NTSWANENG 04H45 DIPHALE 05H00 DIPHALE 05H05 MAHLOKWANE 05H15 MANDAGSOEK 05H30 MOIHOEK 05H40 MOIHOEK 05H45 DRIEKOP 6H00 DRIEKOP 06H10 MODIKWA MINE 06H30	
RETURN SHIFT	
DEPART FROM TIME DEPART FROM TIME MODIKWA MINE 06H45 MOIHOEK 06H50 MOIHOEK 07H00 MANDAGSOEK 07H25 MANDAGSOEK 07H40 MAHLAKWANE 07H45 MAHLAKWANE 08H00 DRIEKOP 08H15 DRIEKOP 08H30 NTSWANENG 08H45	
AFTERNOON SHIFT	
DEPART FROM TIME DEPART FROM TIME NTSWANENG 12H00 DIPHALE 12H20 DIPHALE 12H40 MAHLOKWANE 12H45 MAHLOKWANE 13H00 MANDAGSOEK 13H15 MANDAGSOEK 13H45 DRIEKOP 14H00 DRIEKOP 14H15 MODIKWA MINE 14H30	
NIGHT SHIFT	
DEPART FROM TIME DEPART FROM TIME NTSWANENG 20H00 DIPHALE 20H30 DIPHALE 20H40 MAHLOKWANE 20H45 MANDAGSOEK 20H50 MOIHOEK 21H00 MOIHOEK 21H15 DRIEKOP 21H20 DRIEKOP 21H40 MODIKWA MINE 21H50	
	45

ROUTE NO.3

MORNING SHIFT

DEPART FROM	TIME	DEPART FROM	TIME
МАВОСНА	05H00	PRAKTESIER	05H15
PRAKTESIER	05H20	BURGERSFORT	05H30
BURGERSFORT	- 05H35	6 RIVE CROSS	05H55
RIVE CROSS	06H00	MODIKWA MINE	06H10

RETURN SHIFT

DEPART FROM TIME DEPART FROM TIME MODIKWA MINE 06H30 RIVE CROSS 06H50 RIVE CROSS 07H10 BURGERSFORT 07H30 BURGERSFORT 07H45 PRAKTESIER 07H50 PRAKTESIER 08H00 MABOCHA 08H20

AFTERNOON SHIFT

DEPART FROM	TIME	DEPART FROM	TIME
MABOCHA	12H00	PRAKTESIER	12H15
PRAKTESIER	12H30	BURGERSFORT	12H45
BURGERSFORT	12H50	RIVE CROSS	13H10
RIVE CROSS	13H15	MODIKWA MINE	13H45

NIGHT SHIFT

DEPART FROM TIME DEPART FROM TIME MABOCHA 20H00 PRAKTESIER 20H15 PRAKTESIER 20H30 BURGERSFORT 05H30 BURGERSFORT 05H35 RIVE CROSS 20H50 RIVE CROSS 21H00 MODIKWA MINE 21H15

ROUTE NO.4 MORNING SHIFT

DEPART FROM TIME DEPART FROM TIME JANE FURSE 04H00 MAPHOPHA 04H30 MAPHOPHA 04H35 MALOKELA 05H00 MALOKELA 05H30 STEELPOORT 05H45 STEELPOORT 05H50 RIVER CROSS 06H15 RIVER CROSS 06H20 MODIKWA MINE 06H50

RETURN SHIFT

DEPART FROM TIME DEPART FROM TIME MODIKWA MINE 07H30 RIVER CROSS 07H45 RIVER CROSS 08H00 STEELPOORT 08H15 STEELPOORT 08H30 MALOKELA 08H45 MALOKELA 09H00 MAPHOPHA 09H20 MAPHOPHA 09H45 JANE FURSE 10H20

AFTERNOON SHIFT

DEPART FROM TIME DEPART FROM TIME JANE FURSE 12H00 MAPHOPHA 12H30 MAPHOPHA 12H35 MALOKELA 13H00 MALOKELA 13H10 STEELPOORT 13H25 STEELPOORT 13H45 RIVER CROSS 13H50 RIVER CROSS 14H20 MODIKWA MINE 14H45

1) AOLPLOLB97992 2) VUTHI SEGWEKA TRANSPORT Z110618830018	P O BOX 2431, BURGERSFORT, SEKHUKHUNE, 1129
4) not available New OL	5) 1 x 61 (Seating) + 8 (Standing)
6)	Gazette Number: GL35 (03 May 2013)

7.1.) Proposed List of Routes

- 7.1.1.) Organised group
- 7.1.1.1. Driekop (Greater Tubatse Rural) (Origin), Steelpoort/Burgersfort (Destination) VTT01(5208YX5100JV00195909)ROUTE NO.1

MORNING SHIFT

DEPART FROM DEPART FROM MORNING SHIFT AFTERNOON SHIFT NIGHT SHFT MALOKELA MOROKE 04H45 12H30 20H30 MATHIPA DRIEKOP 05H45 13H00 20H45 DRIEKOP MODIKWA MIN 05H50 13H30 21H00

RETURN TRIP

DEPART FROM	TIME	DEPART FROM	/ TIME
MODIKWA MINE	06H00	DRIEKOP	06H40
MATHIPA	06H50	MOROKE	07H10
MOROKE	07H10	MALOKELA	07H50

AFTERNOON SHIFT

DEPART FRO	M TIME	DEPART FF	ROM TIME
MALOKELA	12H00 N	<i>I</i> OROKE	12H30
MATHIPA	12H50	DRIEKOP	13H00
DRIEKOP	13H15	MODIKWA	MINE 13H30

ROUTE NO.2

MORNING SHIFT

DEPART FROM	TIME	DEPART FROM	TIME
NTSWANENG	04H45	DIPHALE	05H00
DIPHALE	05H05	MAHLOKWANE	05H15
MANDAGSOEK	05H30	MOIHOEK	05H 4 0
MOIHOEK	05H45	DRIEKOP	6H00
DRIEKOP	06H10	MODIKWA MINE	06H30

RETURN SHIFT

DEPART FROM	TIME	DEPART FROM	TIME
MODIKWA MINE	06H45	MOIHOEK	06H50
MOIHOEK	07H00	MANDAGSOEK	07H25
MANDAGSOEK	07H 4 0	MAHLAKWANE	07H45
MAHLAKWANE	08H00	DRIEKOP	08H15
DRIEKOP	08H30	NTSWANENG	0 8H4 5

AFTERNOON SHIFT

DEPART FROM	TIME	DEPART FROM	TIME
NTSWANENG	12H00	DIPHALE	12H20
DIPHALE	12H40	MAHLOKWANE	12H45
MAHLOKWANE	13H00	MANDAGSOEK	(13H15
MANDAGSOEK	13H45	DRIEKOP	14H00
DRIEKOP	14H15	MODIKWA MINE	14H30

NIGHT SHIFT

DEPART FROM	TIME	DEPART FROM	TIME
NTSWANENG	20H00	DIPHALE 2	0H30
DIPHALE	20H40	MAHLOKWANE	20H 4 5
MANDAGSOEK	20H50	MOIHOEK	21H00
MOIHOEK	21H15	DRIEKOP 21	H20
DRIEKOP	21H40	MODIKWA MINE	21H50

ROUTE NO.3

MORNING SHIFT

DEPART FROM	TIME	DEPART FROM	TIME
МАВОСНА	05H00	PRAKTESIER	05H15
PRAKTESIER	05H20	BURGERSFORT	05H30
BURGERSFORT	. 05H35	5 RIVE CROSS	05H55
RIVE CROSS	06H00	MODIKWA MINE	06H10

RETURN SHIFT

DEPART FROM	TIME	DEPART FROM	TIME
MODIKWA MINE	06H30	RIVE CROSS	06H50
RIVE CROSS 0	7H10 I	BURGERSFORT	07H30
BURGERSFORT	07H45	PRAKTESIER	07H50
PRAKTESIER (08H00	MABOCHA	08H20

AFTERNOON SHIFT

DEPART FROM	TIME	DEPART FROM	TIME
MABOCHA	12H00	PRAKTESIER	12H15
PRAKTESIER	12H30	BURGERSFORT	12H45
BURGERSFORT	· 12H50) RIVE CROSS	13H10
RIVE CROSS	13H15	MODIKWA MINE	13H45

NIGHT SHIFT

TIME	DEPART FROM	TIME
20H00	PRAKTESIER	20H15
20H30	BURGERSFORT	05H30
05H35	5 RIVE CROSS	20H50
21H00	MODIKWA MINE	21H15
	20H00 20H30 05H35	20H00 PRAKTESIER 20H30 BURGERSFORT 05H35 RIVE CROSS

ROUTE NO.4 MORNING SHIFT

DEPART FROM TIME DEPART FROM TIME JANE FURSE 04H00 MAPHOPHA 04H30 MAPHOPHA 04H35 MALOKELA 05H00 MALOKELA 05H30 STEELPOORT 05H45 STEELPOORT 05H50 RIVER CROSS 06H15 RIVER CROSS 06H20 MODIKWA MINE 06H50

RETURN SHIFT

DEPART FROM TIME DEPART FROM TIME MODIKWA MINE 07H30 RIVER CROSS 07H45 RIVER CROSS 08H00 STEELPOORT 08H15 STEELPOORT 08H30 MALOKELA 08H45 MALOKELA 09H00 MAPHOPHA 09H20 MAPHOPHA 09H45 JANE FURSE 10H20

AFTERNOON SHIFT

DEPART FROM TIME DEPART FROM TIME JANE FURSE 12H00 MAPHOPHA 12H30 MAPHOPHA 12H35 MALOKELA 13H00 MALOKELA 13H10 STEELPOORT 13H25 STEELPOORT 13H45 RIVER CROSS 13H50 RIVER CROSS 14H20 MODIKWA MINE 14H45

 AOLPLOLB97993 2) VUTHI SEGWEKA TRANSPORT Z110618830018
 not available New OL

6)

7.1.) Proposed List of Routes

7.1.1.) Organised group

3) P O BOX 2431, BURGERSFORT, SEKHUKHUNE, 1129
5) 1 x 61 (Seating) + 8 (Standing)
Gazette Number: GL35 (03 May 2013)

7.1.1.1. Driekop (Greater Tubatse Rural) (Origin), Steelpoort/Burgersfort (Destination) - VTT01(5208YX5100JV00195909)ROUTE NO.1

MORNING SHIFT

DEPART FROM DEPART FROM MORNING SHIFT AFTERNOON SHIFT NIGHT SHFT MALOKELA MOROKE 04H45 12H30 20H30 MATHIPA DRIEKOP 05H45 13H00 20H45 DRIEKOP MODIKWA MIN 05H50 13H30 21H00
RETURN TRIP
DEPART FROM TIME DEPART FROM TIME MODIKWA MINE 06H00 DRIEKOP 06H40 MATHIPA 06H50 MOROKE 07H10 MOROKE 07H10 MALOKELA 07H50
AFTERNOON SHIFT
DEPART FROM TIME DEPART FROM TIME MALOKELA 12H00 MOROKE 12H30 MATHIPA 12H50 DRIEKOP 13H00 DRIEKOP 13H15 MODIKWA MINE 13H30
ROUTE NO.2
MORNING SHIFT
DEPART FROM TIME DEPART FROM TIME NTSWANENG 04H45 DIPHALE 05H00 DIPHALE 05H05 MAHLOKWANE 05H15 MANDAGSOEK 05H30 MOIHOEK 05H40 MOIHOEK 05H45 DRIEKOP 6H00 DRIEKOP 06H10 MODIKWA MINE 06H30
RETURN SHIFT
DEPART FROM TIME DEPART FROM TIME MODIKWA MINE 06H45 MOIHOEK 06H50 MOIHOEK 07H00 MANDAGSOEK 07H25 MANDAGSOEK 07H40 MAHLAKWANE 07H45 MAHLAKWANE 08H00 DRIEKOP 08H15 DRIEKOP 08H30 NTSWANENG 08H45
AFTERNOON SHIFT
DEPART FROM TIME DEPART FROM TIME NTSWANENG 12H00 DIPHALE 12H20 DIPHALE 12H40 MAHLOKWANE 12H45 MAHLOKWANE 13H00 MANDAGSOEK 13H15 MANDAGSOEK 13H45 DRIEKOP 14H00 DRIEKOP 14H15 MODIKWA MINE 14H30
NIGHT SHIFT
DEPART FROM TIME DEPART FROM TIME NTSWANENG 20H00 DIPHALE 20H30 DIPHALE 20H40 MAHLOKWANE 20H45 MANDAGSOEK 20H50 MOIHOEK 21H00 MOIHOEK 21H15 DRIEKOP 21H20 DRIEKOP 21H40 MODIKWA MINE 21H50
ROUTE NO.3
MORNING SHIFT
DEPART FROM TIME DEPART FROM TIME MABOCHA 05H00 PRAKTESIER 05H15 PRAKTESIER 05H20 BURGERSFORT 05H30 BURGERSFORT 05H35 RIVE CROSS 05H55

RIVE CROSS 06H00 MODIKWA MINE 06H10

RETURN SHIFT

DEPART FROM	TIME	DEPART FROM	TIME
MODIKWA MINE	06H30	RIVE CROSS	06H50
RIVE CROSS 0	7H10	BURGERSFORT	07H30
BURGERSFORT	07H45	5 PRAKTESIER	07H50
PRAKTESIER 0	00H8	MABOCHA	08H20

AFTERNOON SHIFT

DEPART FROM TIME DEPART FROM TIME MABOCHA 12H00 PRAKTESIER 12H15 PRAKTESIER 12H30 BURGERSFORT 12H45 BURGERSFORT 12H50 RIVE CROSS 13H10 RIVE CROSS 13H15 MODIKWA MINE 13H45

NIGHT SHIFT

DEPART FROM	TIME	DEPART FROM	TIME
MABOCHA	20H00	PRAKTESIER	20H15
PRAKTESIER	20H30	BURGERSFORT	05H30
BURGERSFORT	r 05H35	5 RIVE CROSS	20H50
RIVE CROSS	21H00	MODIKWA MINE	21H15

ROUTE NO.4 MORNING SHIFT

DEPART FROM TIME DEPART FROM TIME JANE FURSE 04H00 MAPHOPHA 04H30 MAPHOPHA 04H35 MALOKELA 05H00 MALOKELA 05H30 STEELPOORT 05H45 STEELPOORT 05H50 RIVER CROSS 06H15 RIVER CROSS 06H20 MODIKWA MINE 06H50

RETURN SHIFT

DEPART FROM TIME DEPART FROM TIME MODIKWA MINE 07H30 RIVER CROSS 07H45 RIVER CROSS 08H00 STEELPOORT 08H15 STEELPOORT 08H30 MALOKELA 08H45 MALOKELA 09H00 MAPHOPHA 09H20 MAPHOPHA 09H45 JANE FURSE 10H20

AFTERNOON SHIFT

DEPART FROM TIME DEPART FROM TIME JANE FURSE 12H00 MAPHOPHA 12H30 MAPHOPHA 12H35 MALOKELA 13H00 MALOKELA 13H10 STEELPOORT 13H25 STEELPOORT 13H45 RIVER CROSS 13H50 RIVER CROSS 14H20 MODIKWA MINE 14H45

 AOLPLOLB97994 2) NONONO VIOLET PHELANE 5805170626086
 LLPLOLB32537 Transfer of OL

4) LLPLOLB325376)

3) P O BOX 88, JANE FURSE, SEKHUKHUNE, 1085 JANE FURSE - PIETERSBURG T/A
5) 1 x 15 (Seating)
Gazette Number: GL35 (03 May 2013)

7.1.) Proposed List of Routes

7.1.1.) Minibus taxi-type service

7.1.1.1. Jane Furse (Makhuduthamaga Rural) (Origin), polokwane pick `n pay taxi rank (Pietersburg) (Destination) -Brclp8005(52095E520AJX10048848)ROUTE I

JANE FURSE TAXI RANK TO POLOKWANE PICKN PAY TXI RANK

FROM JANE FURSE TAXI RANK DISTRICT SEKHUKHUNE TO POLOKWANE PICKN PAY TAXI RANK DISTRICT CAPRICORN VIA: MAMONE, TISANA, MARISHANE, PHAAHLA, LOBETHAL, DIPHAGANE, MASHABELA, MOHWELERE, MOLEBELEDI, MASEMOLA, VEEPLAAS ROUT, APEL CROSS, MARULANENG, LENTING, HABAKUK, LEBOWAKGOMO, SEPANAPUDI, R37, POLOKWANE CHURCH STREET, EXCELSIOR STREET, KRUGER STREET, PICK N PAY TAXI RANK

RETURN JOURNEY: FORWARD ROUTE IN REVERSE

CONDITIONS AND RESTRICTIONS: SUBJECT TO THE CONDITION THAT PASSENGERS MAY BE LOADEDED AND OFFLOADED FROM JANE FURSE TO LEBOWAKGOMO TAXI RANK AND NO LOADIN FROM LEBOWAKGOMO TO POLOKWANE ON THE FORWARD JOURNEY.

1) AOLPLOLB97996 2) Molefeng Lidchi Nkadimeng	 Box 509, Janefurse, Sekhukhune, 1085 JANE FURSE -
7706065398088	PIETERSBURG T/A
 LLPLOLB13294 Transfer of OL 6) 	5) 1 x 15 (Seating) Gazette Number: GL35 (03 May 2013)

7.1.) Proposed List of Routes

7.1.1.) Minibus taxi-type service

7.1.1.1. Jane Furse (Makhuduthamaga Rural) (Origin), polokwane pick `n pay taxi rank (Pietersburg) (Destination) -Brclp8005(52095E520AJX10048848)ROUTE I

JANE FURSE TAXI RANK TO POLOKWANE PICKN PAY TXI RANK

FROM JANE FURSE TAXI RANK DISTRICT SEKHUKHUNE TO POLOKWANE PICKN PAY TAXI RANK DISTRICT CAPRICORN VIA: MAMONE, TISANA, MARISHANE, PHAAHLA, LOBETHAL, DIPHAGANE, MASHABELA, MOHWELERE, MOLEBELEDI, MASEMOLA, VEEPLAAS ROUT, APEL CROSS, MARULANENG, LENTING, HABAKUK, LEBOWAKGOMO, SEPANAPUDI, R37, POLOKWANE CHURCH STREET, EXCELSIOR STREET, KRUGER STREET, PICK N PAY TAXI RANK

RETURN JOURNEY: FORWARD ROUTE IN REVERSE

CONDITIONS AND RESTRICTIONS: SUBJECT TO THE CONDITION THAT PASSENGERS MAY BE LOADEDED AND OFFLOADED FROM JANE FURSE TO LEBOWAKGOMO TAXI RANK AND NO LOADIN FROM LEBOWAKGOMO TO POLOKWANE ON THE FORWARD JOURNEY.

1) AOLPLOLB98002 2) Sela 2007	 O. Box 562, BELABELA, Waterberg, 0408 ARMBATHS TAXI ASSOCIATION
 4) LLPLOLB52840 Transfer 6) 	x 14 (Seating) tte Number: GL35 (03 May 2013)

7.1.) Proposed List of Routes

7.1.1.) Minibus taxi-type service

7.1.1.1. Warmbad (Warmbad) (Origin), Nylstroom (Destination) - brclp0610(5201KC5100FW10048645)WARMBAD TAXI ASSOCIATION

ROUTE 1

FORWARD JOURNEY

FROM WARMBAD TAXI RANK, DISTRICT WATERBERG TO NYLSTROOM TAXI RANK VIA: R101 ROAD, EERSTBEWOOND TO NYLSTROOM TAXI RANK.

RETURN JOURNEY: VIA THE SAME ROUTE IN REVERS

7.1.1.2. Warmbad (Warmbad) (Origin), Cyferskuil (Moretele Rural) (Destination) - BRCLP0613(5201KC6201K910049003)ROUTE

FORWARD JOURNEY

FROM WARMBAD TAXI RANK TO CYFERSKUIL TAXI RANK VIA: R101 ROAD, RADIUM R116 ROAD TO CYFERSKUIL TAXI RANK.

RETURN JOURNEY: VIA THE SAME ROUTE IN REVERSE

7.1.1.3. Warmbad Taxi Rank (Warmbad) (Origin), Bela-Bela Local (Warmbad) (Destination) -BRCLP516512(520AXE520AXF00120625)ROAD 9

WARMTHS TAXI RANK TO BELA-BELA LOCAL

FROM WARMBATH TAXI RANK JOIN POTGIETER STREET TURN LEFT VOORTREKKER ROAD TO JINNARPARK, SPARPARK AND BACK TO VOORTREKKER ROAD TO POTGIETER STREET TURN LEFT TO R101 TURN RIGHT TO BELA-BELA LOCATION EXT 1,2,3,4,5 AND 6 TO LETHLABILE TAXI RANK AT BELA-BELA, AND RETURN BACK TO WARMBATHS TAXI RANK USING THE SAME ROUTE OFF LOADING AND LOADING ALONG THE ROUTE.

5) 1 x 14 (Seating)

3) P.O. Box 562, BELABELA, Waterberg, 0408

WARMBATHS TAXI ASSOCIATION

Gazette Number: GL35 (03 May 2013)

1) AOLPLOLB98003 2) Selake Transport Services 2007/092513/23

4) LLPLOLB14923 Transfer of OL

6)

7.1.) Proposed List of Routes

- 7.1.1.) Minibus taxi-type service
- 7.1.1.1. Warmbad (Warmbad) (Origin), Nylstroom (Destination) brclp0610(5201KC5100FW10048645)WARMBAD TAXI ASSOCIATION

ROUTE 1

FORWARD JOURNEY

FROM WARMBAD TAXI RANK, DISTRICT WATERBERG TO NYLSTROOM TAXI RANK VIA: R101 ROAD, EERSTBEWOOND TO NYLSTROOM TAXI RANK.

RETURN JOURNEY: VIA THE SAME ROUTE IN REVERS

7.1.1.2. Warmbad (Warmbad) (Origin), Cyferskuil (Moretele Rural) (Destination) - BRCLP0613(5201KC6201K910049003)ROUTE 4

FORWARD JOURNEY

FROM WARMBAD TAXI RANK TO CYFERSKUIL TAXI RANK VIA: R101 ROAD, RADIUM R116 ROAD TO CYFERSKUIL TAXI RANK.

RETURN JOURNEY: VIA THE SAME ROUTE IN REVERSE

7.1.1.3. Warmbad (Origin), Hammanskraal (Hammanskraal) (Destination) - brclp0611(5100M61204R310048646)ROUTE 2

FORWARD JOURNEY

FROM WARMBAD TAXI RANK, DISTRICT WATERBERG TO HAMMANSKRAAL (KOPANONG TAXI RANK) VIA: R101 ROAD, CYFERSKUIL, RADIUM, PIENAARSRIVIER, CAROUSEL, RAMOTSE TO KOPANONG TAXI RANK.

RETURN JOURNEY: VIA THE SAME ROUTES IN REVERSE

7.1.1.4. Warmbad (Warmbad) (Origin), Pretoria (Destination) - brclp0612(5201KC1100HM10048647)ROUTE 3

FORWARD JOURNEY

FROM WARMBAD TAXI RANK, DISTRICT WATERBERG TO PRETORIA BLOED STREET TAXI RANK VIA: R101 ROAD, RADIUM, CYFERSKUIL, PIENAARSRIVIER, CAROUSEL, RAMOTSE, HAMMANSKRAAL, PYRAMID, BON ACCORD, WONDERBOOM, PAUL KRUGER STREET, BOOM STREET, PRINSLOO STREET, SCHOEMAN STREET, BOSMAN STATION, AND BACK TOBLOED STREET TAXI RANK.

RETURN JOURNEY: VIA THE SAME ROUTE IN REVERSE

7.1.1.5. Warmbad (Origin), Alma (Nylstroom) (Destination) - Brdlp0616(5100M6520ANH10049632)ROUTE 7

FORWARD JOURNEY

FROM WARMBAD TAXI RANK, DISTRICT WATERBERG TO ALMA VIA: RANKANSPASS, R633 ROAD TO ALMA.

RETURN JOURNEY: VIA THE SAME ROUTE IN REVERSE

7.1.1.6. Warmbad (Origin), Polokwane Rural (Destination) - Brclp0617(5100M65100HA10049633)ROUTE 8

FORWARD JOURNEY

FROM WARMBAD TAXI RANK, DISTRICT WATERBERG TO POLOKWANE SHOPRITE TAXI RANK VIA: R101 ROAD,NABOOMSPRUIT, POTGIETERSRUS/ MOKOPANE USING R101 ROAD TO POLOKWANE.

RETURN JOURNEY: VIA THE SAME ROUTE IN REVERSE

1) AOLPLOLB98004 2) Mohlaki Rosina Matlala 72030704100823) P.O. Box 1514, Mahwelereng, Waterberg, 0600

4) LLPLOLB11800 Transfer of OL6)

ZEBEDIELA/PPRUST TAXI ASSOCIATION 5) 1 x 13 (Seating) Gazette Number: GL35 (03 May 2013)

7.1.) Proposed List of Routes

7.1.1.) Minibus taxi-type service

7.1.1.1. Mathibela/Groothoek (Lepelle-Nkumpi Rural) (Origin), Potgietersrus (Destination) -Brclp13357(5208A35100HL10049677)ROUTE I

FORWARD JOURNEY

FROM MATHIBELA TAXIRANK TO POTGIETERSRUS VIA: R518 ROAD, ZEBEDIELA ESTATE, ZEBEDIELA SHOPPING COMPLEX, RETURN TO R518 ROAD, MOKOPANE, VAN RIEBEECK STREET, HOOGE STREET, MANDELA DRIVE, CALTEX GARAGE, JOIN MANDELA DRIVE, RUITERWEG TO OK TAXI RANK

RETURN JOURNEY: FROM OK TAXI RANK TO MATHIBELA TAXI RANK VIA: PRETORIUS STREET, VAN RIEBEECK STREET, R518 ROAD, MOLETLANE VILLAGE, MAGATLE ROAD, ZELLDTA TAXI RANK, MALEKA SCRAP YARD, MAJANENG CHIEFSKRAAL, R518 ROAD TO GROOTHOEK HOSPITAL AND MATHIBELA TAXI RANK. SUBJECT TO THE CONDITION THAT PASSENGERS MAY BE LOADED AND OFF-LOADED ON THE FORWARD AND RETURN JOURNEY.

1) AOLPLOLB98007 2) Daniel Moloanyama 8810295358083	3) P.O. Box 366, Ga-Magongoa, Waterberg, 0626
	Mokopane Taxi Association
4) LLPLOLB20288 Transfer of OL	5) 2 x 13 (Seating)
6)	Gazette Number: GL35 (03 May 2013)

7.1.) Proposed List of Routes

7.1.1.) Minibus taxi-type service

7.1.1.1. Ga-Mokaba (Mogalakwena Rural) (Origin), Mokopane (Potgietersrus/Mokopane) (Destination) -Brclp0013340(5208B0520ANO00049671)ROUTE 1

FORWARD JOURNEY

FROM GA-MOKABA TAXI RANK, DISTRICT WATERBERG TO MOKOPANE SHPRITE TAXI RANK VIA: GA-MOKABA, MASODI VILLAGE, MALEPETLEKE TAXI RANK, MOSHATE MAHWELEREING ROUTE, SEKGAKGAPENG, SEKGAKGAPENG EXTENSION 19, MOUNTAINVIEW, PHOLA PARK, MARKEN ROAD, STEILLOOP ROAD, GA-MAGONGOA ZONE 3, ZONE 2, ZONE 1, SEKGOBOKO, KGOBUDI TAXI RANK, MAHWELERENG INDUSTRIAL AREA GEYSER STREET, STEILLOOP ROAD, TSHAMAHANZI TAXI RANK, MALEPETLEKE, MASODI VILLAGE, MOSHATE, SEKGAKGAPENG VILLAGE, VREDENBURG STREET, PRETORIUS STREET, RABE STREET, MARIBASHOEK, FIRST STREET, SECOND STREET, DE KLERK STREET, THABO MBEKI DRIVE, VAN RIEBEECK STREET, POTGIETER STREET, RUITER STREET, DE KLERK STREET, SUSSEX STREET, CHARLOS STREET, HEREFORD STREET, AND TO MOKOPANE SHOPRITE TAXI RANK.

RETURN JOURNEY: VIA THE SAME ROUTE IN REVERSE

SUBJECT TO THE CONDITION THAT NO LOADING OF PASSENGERS BETWEEN MAHWELERENG AND MOKOPANE

7.1.1.2. Ga-Mokaba (Mogalakwena Rural) (Origin), Mokopane (Potgietersrus/Mokopane) (Destination) -Brclp0013340(5208B0520ANO00049671)ROUTE 1

FORWARD JOURNEY

FROM GA-MOKABA TAXI RANK, DISTRICT WATERBERG TO MOKOPANE SHPRITE TAXI RANK VIA: GA-MOKABA, MASODI VILLAGE, MALEPETLEKE TAXI RANK, MOSHATE MAHWELEREING ROUTE, SEKGAKGAPENG, SEKGAKGAPENG EXTENSION 19, MOUNTAINVIEW, PHOLA PARK, MARKEN ROAD, STEILLOOP ROAD, GA-MAGONGOA ZONE 3, ZONE 2, ZONE 1, SEKGOBOKO, KGOBUDI TAXI RANK, MAHWELERENG INDUSTRIAL AREA GEYSER STREET, STEILLOOP ROAD, TSHAMAHANZI TAXI RANK, MALEPETLEKE, MASODI VILLAGE, MOSHATE, SEKGAKGAPENG VILLAGE, VREDENBURG STREET, PRETORIUS STREET, RABE STREET MARIBASHOEK, FIRST STREET, SECOND STREET, DE KLERK STREET, THABO MBEKI DRIVE, VAN RIEBEECK STREET, POTGIETER STREET, RUITER STREET, DE KLERK STREET, SUSSEX STREET, CHARLOS STREET, HEREFORD STREET, AND TO MOKOPANE SHOPRITE TAXI RANK.

RETURN JOURNEY: VIA THE SAME ROUTE IN REVERSE

SUBJECT TO THE CONDITION THAT NO LOADING OF PASSENGERS BETWEEN MAHWELERENG AND MOKOPANE

1) AOLPLOLB98015 2) TAKALANI PHILEMON TSHIVHENGA 3) BOX 3878, MAKHADO, VHEMBE, 0920 Dzanani 2 taxi 4901017097085 association Transfer of OL 5) 1 x 13 (Seating) 4) LLPLOLB5125 Gazette Number: GL35 (03 May 2013)

6)

7.1.) Proposed List of Routes

7.1.1.) Minibus taxi-type service

7.1.1.1. Louis Trichardt (Origin), Tshikwarani (Louis Trichardt) (Destination) - BRCLP1083(5100C352081H00045153)ROUTE ONE

FORWARD JOURNEY

FROM OK BAZAAR TAXI RANK AT LOUIS TRICHARDT TOWN ON THE FARM BERGVLEIT 288, DISTRICT VHEMBE, DIRECT TO TSHIKWARANI ON KUTAMA LOCATION 225. DISTRICT VHEMBE AND RETURN ALONG THE SAME ROUTE

FROM OK BAZAAR, PROCEED ALONG KRUGER STREET, THEN TURN LEFT INTO TRICHARDT STREET (SWONGOZWI). PROCEED ALONG TRICHARDT STREET (SWONGOZWI PASS N1 WHICH LATER BECOMES ROUTE R524. THEN TURN RIGHT INTO ELTIVILLAS TAXI RANK, OFF LOADING AND LOADING RETURN TO OK BAZAAR USING SAME ROUTE OFF LOADING AND LOADING AT OK BAZAAR TAXI RANK PROCEED ALONG KRUGER STREET THEN TURN RIGHT TO VOSTER STREET PROCEED VOSTER STREET THEN TURN LEFT KROGH STREET PROCEED ALONG KROGH STREET THEN TURN RIGHT TO SINGUULE ROAD AND PASS THE FOLLOWING PLACES SON FARMS.

DISTRICT BERGVLEIT 288 SOUTPANSBERG (VHEMBE) RIETFLY 276. LEDIG 289, NOOITGEDATCH 290, MADOMBIDZHA ON SINTHUMULE 291 DZANANI 2 LOADING AND OFF LOADING PROCEED ALONG SINTHUMULE ROAD TO RATHIDILI LOADING AND OFF LOADING RETURN BACK TO MADOMBIDZAH TO PROCEED TO SINTHUMULE ROAD 291 TURN PASS THE FOLLOWING VILLAGES LOADING AND OFF LOADING, TSHIOZWI 291 GOGOBOLE, RAMANTSHA, RAVEL, MADABANI PROCEED TO KUTAMA AND THE RAOAD BECOMES KUTAMA 225 TO PLACES MADODONGA, MUDULUNI, TSHIKWARANI, MANAVHELA MUNGADI (ZAMENKOMST) 223 THEN TO MAEBANI, MIDORONI AND MAKHITHA.

RETURN JOURNEY

FROM MIDORONI/MAEBANI TAXI RANK PROCEED TO MAKHITHA AND RETURN ALONG THE SAME ROAD AND TURN LEFT TO R524 VIVI-L.T.T ROAD, THEN TURN TO LEFT TO TSHIKWARANI IN VHEMBE DISTRICT MUDULUNI, OFF LOADING AND LOADING, MADODONGA, RAVELE, RAMANTHA OFF LOADING AND LOADING, GOGOBOLE, TSHIOZWI TO TURN TO THE RIGHT TO MADOMBIDZHA AND JOIN SINTHUMULE ROAD, AND PROCEED TO RATHIDILI. THEN RETURN USING THE SAME ROUTE WHICH IS SINTHUMULE ROAD 291 TEHN PASSES NOOITGEDATCH 290, LEDIG 289, RIETFLY ON VHEMBE DISTRICT SOUTPANSBERG AND VERGVLEIT 288 THEN LEFT AND JOIN KROGH STREET THEN TURN RIGHT TO THE VOSTER STREET THEN TURN LEFT JOIN KRUGER STREET, THEN JOINING SWONGOZWI TURN RIGHT TO BURGHER STREET THEN ENTER OK BAZAAR TAXI RANK

7.1.1.2. Louis Trichardt (Origin), Mara Post Office and Railway Station (Louis Trichardt Rural) (Destination) -

BRCLP1084(5100C3520AG700045154)ROUTE TWO

FORWARD JOURNEY

FROM OK BAZAAR TAXI RANK AT LOUIS TRICHARDT TOWN ON THE FARM BERGVLEIT DISTRICT ZOUTPANSBERG (VHEMBE), TO MARA POST OFFICE AND RAILWAY STATION.

FORWARD JOURNEY

FROM OK BAZAAR TAXI RANK PROCEED ALONG KRUGER STREET THAN TURN TO RIGHT TO RISSIK STREET THAN RISSIK BECIMES ROUTE R524 VIVO L.T.T. PROCEED ALONG THAT ROAD PASSES THE FOLLOWING FARMS PLACES, SCHOEMANDAL. CILLIERUS, MARA POST OFFICE TO MAEBANI TAXI RANK.

RETURN JOURNEY

FROM MARA TAXI RANK PROCEED ALONG THAT ROAD PASSES THE FOLLOWISNG FARMS PLACES, MARA POST OFFICE CILIERUS, SCHOEMANDALS, TURN RIGHT TO RISSIK STREET THEN RISSIK BECOMES ROUTE R524 VIVO L.T.T, KRUGER STREET TO OK BAZAARS TAXI RANK.

1) AOLPLOLB98016 2) MAVIS MUNYAI 7412240622084	 BOX 495, ELIM HOSPITAL, VHEMBE, 0960 Hlanganani taxi association
4) LLPLOLB29590 Transfer of OL6)	5) 1 x 14 (Seating) Gazette Number: GL35 (03 May 2013)

7.1.) Proposed List of Routes

7.1.1.) Minibus taxi-type service

7.1.1.1. Bungeni (Louis Trichardt Rural) (Origin), Giyani (Greater Giyani Rural) (Destination) -BRCLP1056(5208K55208KJ10045139)ROUTE ONE: BUNGENI TO GIYANI

FORWARD JOURNEY

FROM BUNGENI ROAD D3748 TAXI RANK LOADING AND OFF LOADING ALONG THE FOLLOWING VILLAGES.

BUNGENI TAXI RANK PROCEED TO ELIM GIYANI ROAD R576 TURN LEFT PROCEED TO NJAKANJAKA, NKUZANI, MAJOZI, NWAMATATANI, RDP LOCATION, MIDDLE LITABA, BABANGU, HLANEKI, MENCISI, MASWANGANYI, BODE, DZUNGIDZINGI PROCEED INTO MOKETSI GIYANI ROAD R81 TURN LEFT, PROCEED TO MASINGITA SHOPPING COMPLEX, TURN RIGHT INTO GIYANI TOWN MAIN ROAD PROCEED TO NKHENSANI HOSPITAL TURN LEFT PROCEED TO GIYANI TAXI RANK IN GIYANI AND PROCEED TO MASINGITA PLAZA TAXI RANK.

RETURN JOURNEY

FROM MASINGITA PLAZA TAXI RANK PROCEED TO GIYANI TAXI RANK IN GIYANI, NKHENSANI HOSPITAL, TURN LEFT INTO GIYANI TOWN MAIN ROAD, MASINGITA SHOPPING COMPLEX, MOKETSI GIYNI ROAD R81,DZINGIDZINGI, BODE, MASWANGANYI, MENCISI, HLANEKI, BABANGU, MIDDLE LITABA, RDP LOCATION, NWAMATATANI, MOJOZI, NKUZANI, NJAKANJAKA, ELIM GIYANI ROAD R576 TO BUNGENI TAXI RANK.

1) AOLPLOLB98017 2) NANGA PETRUS MUZILA	 BOX 706, SINTHUMULE, VHEMBE, 0921 Makhado
6204245412087	Local and Long Distance Taxi Association
4) LLPLOLB28760 Transfer of OL6)	5) 1 x 14 (Seating) Gazette Number: GL35 (03 May 2013)

7.1.) Proposed List of Routes

- 7.1.1.) Minibus taxi-type service
- 7.1.1.1. Eltivillas (Louis Trichardt) (Origin), Pietersburg (Destination) BRCLP1012(520AF95100H410044780)ROUTE ONE

FORWARD JOURNEY

FROM ELTIVILAS (MAKHADO)TAXI RANK VHEMBE DISTRICT TO POLOKWANE INDIAN SHOPPING CENTRE CAPRICORN DISTRICT USING THE FOLLOWING ROUTES: LOADING AT ELTIVILLAS TAXI RANK, INTO COMMERCIAL STREET, PROCEED ALONG AND TURN LEFT INTO N1 SOUTH. PROCEED TO POLOKWANE USING BANDELIERKOP, TROPIC OF CAPRICORN, TOLLGATE, MATOKS

LOCATION PROCEED AND ENTER POLOKWANE ALONG LANDROS MARE STREET AND CROSS HOSPITAL STREET. TURN RIGHT INTO EXCELSIOR STREET. PROCEED ACROSS MARKET STREET, GEN JOURBERT STREET AND KRUGER STREET. TURN RIGHT INTO INDIAN PLAZA POLOKWANE TAXI RANK.

RETURN JOURNEY

LOADING AT INDIAN COMPLEX POLOKWANE TAXI RANK TO OK BAZAAR TAXI RANK MAKHADO, USING THE FOLLOWING ROUTES: PROCEED AND TURN LEFT INTO EXCELSIOR STREET, CROSS KRUGER STREET, GEN JOUBERT STREET. AT MARKET TURN LEFT INTO AND PROCEED ALONG MARKET STREET, CROSS TO HOSPITAL STREET AND PROCEED INTO N1 NORTH DIRECT TO OK BAZAARS TAXI RANK MAKHADO. CROSS COMMERCIAL STREET, TURN LEFT INTO TRICHARDT STREET AND CROSS GROBLER STREET, PRESIDENT, KRUGER STREET UNTIL BURGHER STREET. TURN RIGHT TO OK BAZAAR TAXI RANK, MAKHADO, ALONG COMMERICAL STREET PROCEED TO ELTIVILLAS TAXI RANK MAKHADO.

1) AOLPLOLB98043 2) MJ PHOSHOKO 6008255298082

4) LLPLOLB27712 Amendment of Route

3) P O BOX 1348, SOVENGA, CAPRICORN, 0727 Pusela Taxi Association
5) 1 x 21 (Seating)
Gazette Number: GL35 (03 May 2013)

- 6)
- 7.1.) Proposed List of Routes
- 7.1.1.) Minibus taxi-type service
- 7.1.1.1. Tzaneen (Tzaneen) (Origin), PARK CITY MAIN TAXI RANK (Johannesburg) (Destination) -BRCLP00019(5208Q01000Z710193587)ROUTE ONE

FORWARD JOURNEY

FROM TZANEEN TAXI RANK, MOPANI DISTRICT TO PARK CITY TAXI RANK IN JOHANNESBURG MUNICIPALITY IN GAUTENG PROVINCE VIA: MAKGOEBASKLOOF, HAENESBURG, BOYNE, POLOKWANE, MOKOPANE, MOOKGOPONG, MODIMOLLE, BELA-BELA, HAMMANSKRAAL PRETORIA, CENTURIAN N1, ALEXANDER,LOUIS BOTHA AVENUE, CLARENDON STREET, KLEIN STREET, WOLMARANS STREET, HARRISON STREET,DEVILLERS STREET, WONDERERS STREET AND INTO PARK CITY TAXI RANK.

RETURN JOURNEY VIA THE SAME ROUTE IN REVERSE.

ALTERNATIVE

FORWARD JOURNEY

FROM TZANEEN TAXI RANK, MOPANI DISTRICT TO PARK CITY TAXI RANK IN JOHANNESBURG MUNICIPALITY IN GAUTENG PROVINCE VIA: GEORGE'S VALLEY, HAENESBURG, BOYNE, POLOKWANE,N1 NYL PLAZA TOLL GATE, KRANSKOP TOLL GATE, CARAOUSEL PLAZA TOLL GATE, PHUMLANI MAIN PLAZA TOLL GATE, N1 WATERKLOOF, N1 MIDRAND, JOE SLOVO STREET, JAN SMUTS AVENUE, SMITH STREET, HARRISON STREET, DE VILLIERS STREET AND INTO PARK CITY TAXI RANK.

RETURN JOURNEY VIA THE SAME ROUTE IN REVERSE.

SUBJECT TO THE CONDITIONS THAT PASSENGERS MAY BE LOADED AND OFFLOADED IN THE TZANEEN, CENTURION, ALEXANDER AND PARK CITY TAXI RANK.

7.1.1.2. Tzaneen (Tzaneen) (Origin), BOSMAN STATION TAXI RANK (Destination) -BRCLP000049(5208Q01001PF10193588)ROUTE TWO

FORWARD JOURNEY

FROM TZANEEN TAXI RANK, MOPANI DISTRICT TO BOSMAN TAXI RANK IN PRETORIA THSWANE MUNICIPALITY IN GAUTENG PROVINCE VIA: MAKGOEBASKLOOF, HAENESBURG, BOYNE, POLOKWANE, R101 MOKOPANE, MOOKGOPONG, MODIMOLLE, BELA-BELA, HAMMANSKRAAL, PAUL KRUGER STREET, BOOM STREET, VAN DER WALT STREET, BLOED STREET, ANDRIES STREET, SCHEIDING STREET, BOSMAN STREET, JEFF MASEMOLA STREET INTO BOSMAN TAXI RANK.

RETURN JOURNEY VIA THE SAME ROUTE IN REVERSE.

ALTERNATIVE

ROUTE TWO

FORWARD JOURNEY

FROM TZANEEN TAXI RANK, MOPANI DISTRICT TO BOSMAN TAXI RANK IN PRETORIA THSWANE MUNICIPALITY IN GAUTENG PROVINCE VIA: GEORGE'S VALLEY, HAENESBURG, BOYNE, POLOKWANE, N1 NYL PLAZA TOLL GATE, KRANSKOP TOLL GATE, CAROUSEL PLAZA TOLL GATE, PHUMLANI MAIN PLAZA TOLL GATE:

(A) EASTLYN, SOUTPANSBERG STREET, DR SAVAGE STREET, BLOED STREET, ANDRIES STREET, SCHEIDING STREET, BOSMAN STREET, JEFF MASEMOLA STREET INTO BOSMAN TAXI RANK (B)PRETORIUS STREET, NELSON MANDELA DRIVE, SCHEIDING STREET, BOSMAN STREET, JEFF MASEMOLA STREET INTO BOSMAN TAXI RANK.

RETURN JOURNEY VIA THE SAME ROUTE IN REVERSE.

SUBJECT TO THE CONDITIONS THAT PASSENGERS MAY BE LOADED AND OFFLOADED IN THE TZANEEN AND BOSMAN TAXI RANK AND OFFLOADED AT BELABELA AND HAMANSKRAAL ON THE FORWARD JOURNEY..

- 7.2.) Current List of Routes
- 7.2.1.) Minibus taxi-type service
- 7.2.1.1. Tzaneen (Tzaneen) (Origin), Johannesburg South (Destination) BRCLP057(5208Q011008Z10049578)ROUTE ONE

FORWARD JOURNEY

FROM TZANEEN TAXI RANK, MOPANI DISTRICT TO INTERSITE TAXI RANK IN JOHANNESBURG MUNICIPALITY IN GAUTENG PROVINCE VIA: MAKGOEBASKLOOF, HAENESBURG, BOYNE, MOKOPANI, NABOOMSPRUIT, HAMMANSKRAAL VIA PRETORIA AND CENTURIAN, ALEXANDER, HARROW ROAD, LOUIS BOTHA AVENUE, CLERANDAN STREET, KLEIN STREET, WOLMARANS STREET, SIMMONS STREET, DEVILLERS STREET AND INTO INTERSITE TAXI RANK.

RETURN JOURNEY VIA THE SAME ROUTE IN REVERSE.

SUBJECT TO THE CONDITIONS THAT PASSENGERS MAY BE LOADED AND OFFLOADED IN THE TZANEEN, CENTURION, ALEXANDER AND INTERSITE TAXI RANK.

7.2.1.2. Tzaneen (Tzaneen) (Origin), Pretoria (Destination) - BRCLP058(5208Q01100HM10049579)ROUTE TWO

FORWARD JOURNEY

FROM TZANEEN TAXI RANK, MOPANI DISTRICT TO DAIRY MALL TAXI RANK IN PRETORIA THSWANE MUNICIPALITY IN GAUTENG PROVINCE VIA: MAKGOEBASKLOOF, HAENESBURG, BOYNE, MOKOPANI, NABOOMSPRUIT, HAMMANSKRAAL, EASTLANE, MICHAEL BRINZ STREET, PRINSLO AND PROES STREET, ANDRIES STREET, SCAIDING STREET AND INTO DAIRY MALL TAXI RANK.

RETURN JOURNEY VIA THE SAME ROUTE IN REVERSE.

SUBJECT TO THE CONDITIONS THAT PASSENGERS MAY BE LOADED AND OFFLOADED IN THE TZANEEN AND DAIRY MALL TAXI RANK AND OFFLOADED AT BELABELA AND HAMANSKRAAL ON THE FORWARD JOURNEY...

1) AOLPLOLB98045	5 2) THABACHIRUGA TRANSPORT CC 200704523523	3) P.O BOX 155, SE	EKHUKHUNE, SEKHUKHUNE, 1124
 4) not available 6) 	New OL	5) 1 x 22 (Seating) Gazette Number:	GL35 (03 May 2013)

7.1.) Proposed List of Routes

7.1.1.) Organised group

7.1.1.1. Jane Furse (Makhuduthamaga Rural) (Origin), Jane Furse (Makhuduthamaga Rural) (Destination) -MLM01(52095E52095E00195764)THE CONVAYANCE OF ORGANISED GROUP AND THEIR PERSONAL BELONGINGS FROM MAKHUDUTHAMAGA MUNICIPALITY(JANE FURSE) IN LIMPOPO PROVINCE TO PLACES WITHIN THE REPUBLIC OF SOUTH AFRICA. NO PASSENGERS MAYBE NOT BE PICKED UP ALONG THE ROAD. SUCH GROUP MIGHT BE TRANSPORTED FOR THE FOLLOWING OCCASSIONS: 1.SOCIAL CLUBS 2.WEDDINGS 3.CHURCH SERVICES 4.SPORTS ACTIVITIES

- 1) AOLPLOLB98070 2) Mokgadi Onicca Makwela 5411230755088 P.O. Box 186, Tholongwe, CAPRICORN, 0734 Mankweng Taxi Association
- 4) LLPLOLB25207 Transfer of OL

5) 1 x 14 (Seating)

- 6) Mankweng Taxi Association PO Box 4268, Sovenga Location, Gazette Number: GL35 (03 May 2013) Sovenga Location, 0727
- 7.1.) Proposed List of Routes
- 7.1.1.) Minibus taxi-type service
- 7.1.1.1. Dikgale/Mantheding (Polokwane Rural) (Origin), Indian centre Polokwane (Pietersburg) (Destination) brclp0717(5208GA520AJY00048373)ROUTE ONE

FROM DIKGALE VILLAGETAXI RANK DISTRICT CAPRICORN TO POLOKWANE PICK N PAY TAXI RANK, POLOKWANE CITY DISTRICT CAPRICORN VIA MAROBALA TAXI RANK, MAKGOBA, ZZ2 GA-MAPONTO, TITIBE, DIKGOPHENG, KGWARENG, MOKGOPO, MASELAPHALENG, MANTHEDING, MADIGA, SEBAYENG TAXI RANK, SEBAYENG TOWN, SEGOPYE VILLAGE, POTSE TAXI RANK, MEHLAKONG, VAN VUURNEN, MOSHATE, NTSIMA, PHEPELE, SEFATENG, PHIRIKOLOBE, MAPHOTO, KGOKONG, RAMOSHAI, KANE TJALE, HOUTBOSDORP ROAD KAMA, MATSIE, MOTHOLO, MAMOTINTANE, SYFERKUIL, MANKWENG UNIT C, MANKWENG MAGISTRATE OFFICES, UNIVERSITY OF LIMPOPO AND RETUN VIA TURFLOOP, SOLOMONDALE, MANTHEDING MAPONDO, MMAROBALA AND PROCEED TO POLOKWANE VIA SOLOMONDALETAXI RANK, TURFLOOP/SOLOMONDALE ROAD R526, MAKOTOPONG GA MAMABOLO TAXI RANK, GA BABY, STASENG, MOKWANSHENG, MOTHIMAKO, GA-MALATJI, MAKGWARENG, GA-MOTHIBA, NOBODY: ALTERNATIVE: MAKOTOPONG T/JUNCTION, KOTISHENG T/JUNCTION, BOLOVIA LODGE, BEN DAO GARAGE, POLOKWANE - MUNNIK AVENUE, JORISSEN STREET, POLOKWANE PICK N PAY TAXI RANK, CHURCH STREET EXCELSIOR STREET, LANDROS MAREE STREET, POLOKWANE HOSPITAL, VAN DER STEL STREET, POTGIETER STREET, JORISSEN STREET BACK TO POLOKWANE PICK N PAY TAXI RANK.

RETURN JOURNEY: VIA THE FORWARD JOURNEY IN REVERSE

CONDITIONS AND RESTRICTIONS: SUBJECT TO THE CONDITIONS THAT PASSENGERS MAY BE LOADEDAND OFFLOADED ALONG THE ROUTE FROM DIKGALE TO POLOKWANE PICK N PAY TAXI RANK BUT SUBJECT TO THE RESTRICTION THAT NO PASSENGERS BE LOADED BETWEEN POLOKWANE PICK AND PAY TAXI AND POLOKWANE INTERNATIONAL AIRPORT, POLOKWANE PROVINCIAL HOSPITAL AND POLOKWANE PICK AND PAY TAXI RANK

7.1.1.2. Boyne (Polokwane Rural) (Origin), polokwane pick `n pay taxi rank (Pietersburg) (Destination) -Brclp0718(520997520AJX00048374)ROUTE TWO

FROM BOYNE VILLAGE TAXI RANK, DISTRICT CAPRICORN TO POLOKWANE PICK AND PAY TAXI RANK, POLOKWANE DISTRICT CAPRICORN VIA R71, VIKING, THABAKGONE, BADIMONG, MALESA, MENTZ, MAMABOLO VILLAGE, MOSHATE DISTRICTCAPRICORN VIA KOMANENG TAXI RANK MASELAPHALENG VILLAGE, TSWARE TAXI RANK, SELELENG, MAILULA MOROPO, MALAHLELA, KGWARA, MAMPHAKA, SPITSKOP, THUNE, MONGWARENG, MONYOANENG, KOMANENG, R71, MAKANYE CROSS, MANKWENG UNIVERSITY OF LIMPOPO, MOTHAPO VILLAGE, MAGOWA TAXI RANK, HORO, TJATJANENG, MOSHATE, PHUTI, PHOMOLONG, MAKGWARENG, NOKO, RAMOGALE, THOKA, TINTIS, SCORE SUPERMARKET TAXI RANK, HOUTBOSDORP, MANKWENG HOSPITAL, MAGISTRATE OFFICES, R71 VIA MAKANYE, NOBODYVILLAGE, MATHIBASKRAAL, RAMATHLODI PARK, DALMADA, PEPPS, SAVANNA, THABO MBEKI STREET, CHURCH STREET, POLOKWANE PIK AND PAY TAXI RANK

RETURN: JOURNEY: VIA THE FORWARD ROUTE IN REVERSE

CONDITIONS AND RESTRICTIONS: SUBJECT TO THE CONDITION THAT PASSENGERS MAY BE LOADED AND OFFLOADED ALONG THE ENTIRE ROUTE

7.1.1.3. polokwane pick `n pay taxi rank (Pietersburg) (Origin), Tzaneen (Tzaneen) (Destination) brclp0719(520AJX5208Q010048376)ROUTE THREE

FROM POLOKWANE PICK N PAY TAXI RANK, POLOKWANE DISTRICT CAPRICORN TO TZANEEN PICK N PAY MALL, TZANNEN TOWN DISTRICT MOPANI VIA CHURCH STREET, GROBLER STREET, R71 AND/OR R528, HAENETZBURG, TZANEEN UP TO NUMBER3020 AGATHA STREET, PICK N PAY MALL

RETURN JOURNEY: VIA THE FORWARD TRIP IN REVERSE

SUBJECT TO THE RESTRICTION NO PASSENGERS BE LOADED AND OFFLOADED ALONG R71 AND/ORR528 EXCEPT AT HAENETZBURG, WHERE PASSENGERS MAY ONLY BE OFFLOADED.

1) AOLPLOLB34070 2) MATSOBANE GILBERT TSWELENG 4808035327081 3) PO BOX 14, LIMBERG, STEILOOP, 0617 Steilloop Taxi Association

4) LLPLOLB16624 Transfer of OL

7.1.) Proposed List of Routes7.1.1.) Minibus taxi-type service

6)

 PO BOX 14, LIMBERG, STEILOOP, 0617 Steilloop Taxi Association
 1 x 15 (Seating)
 Gazette Number: GL36 (31 May 2013)

7.1.1.1. Teneriff (Mogalakwena Rural) (Origin), Matopa (Mogalakwena Rural) (Destination) -BRCLP99880(52089852089100051760)ROUTE ONE

TERNIRIF TO MATHAPO

FROM TERNIRIF TAXI RANK TO MATHAPO, SERAPPIES TAXI RANK, MAKOBE, HLOGO YA NKU, TURN LEFT TO, BLINKWATER, HAM 1 & 2, GILEAD. ON CONDITION THAT PASSENGERS MAY BE LOADED AND OFF LOADED ALONG THE WAY. THE RETURN JOURNEY TRANSVERSE THE SAME ROUTE IN REVERSE

7.1.1.2. Uitsight (Mogalakwena Rural) (Origin), Indian centre Polokwane (Pietersburg) (Destination) -BRCLP99881(520AOQ520AOR00051761)ROUTE TWO

UITSIGHT TAXI RANK TO POLOKWANE

FROM UITSIGHT TAXI RANK TO PIETERSBURG ON R35 ROAD TURN LEFT AT SESHEGO SIDE JUNCTION. NO LOADING AFTER TURNING ON SESHEGO SIDE JUNTION. OFF LOADING ONLY AT THE FOLLOWING VILLAGES, HWIBI, GOEDGEVONDEN, TIBANE, SERIES, MOLETJIE, SESHEGO, PROCEED ON MANDELA DRIVE, JOIN RISSIK STREET OFF LOAD ONLY, TURN LEFT AT POUL KRUGER STREET PROCEED TO INDIAN CENTRE TAXI RANK.

RETURN JOURNEY IN REVERSE LOADING AT INDIAN CENTRE ON CONDITION THAT NO PASSEGERS WILL BE DROPPED AND PICKED UP ALONG THE WAY UNTIL AT SESHEGO MOKOPANE GROBLERSBURG "T" JUNCTION.THEREAFTER PASSENGERS MAY BE LOADED AND OFF LOADED ALONG THE WAY.

7.1.1.3. Seirappies (Mogalakwena Rural) (Origin), Mokopane (Potgietersrus/Mokopane) (Destination) -BRCLP99882(520AOS520AOR00051762)ROUTE THREE

SEIRAPPIES TO MOKOPANE

FROM SEIRAPPIES TAXI RANK TO MOKOPANE ON R11 ROOAD, SESHEGO SIDE JUNCTION PROCEED TO LIMBURG, MAHWELERENG PROCEED TO MOSHATE CROSS TURN LEFT AT DUDU MADISHA OR ALTERNATIVELY PROCEED STRAIGHT ON R11 MAIN ROAD VIA SEKGAKGAPENG UNTIL JOINING NELSON MANDELA DRIVE TURN LEFT TO RUITER STREET TURN LEFT INTO THE TAXI RANK. ON CONDITION THAT NO PASSENGERS MAY BE LOADED FROM LIMBURG TO MOKOPANE, THEY WILL ONLY BE OFF LOADED BETWEEN LIMBURG AND MOKOPANE. RETURN JOURNEY IN REVERSE ON CONDITION THAT PASSEGERS MAY BE LOADED AT MOKOPANE TAXI RANK AND NO PASSENGERS WILL BE PICKED UP AND DROPPED BETWEEEN MOKOPANE AND LIMBURG,THERE AFTER PASSENGERS MAY BE LOADED AND OFF LOADED ALONG THE WAY.

7.1.1.4. Uitsight (Mogalakwena Rural) (Origin), Marken (Potgietersrus/Mokopane) (Destination) -BRCLP99884(520AOT520AOR00051763)ROUTE FOUR

UITSIGHT TO MARKEN

FROM UITSIGGHT TO MARKEN VIA STERKWATER, PROCEED ON NKIDIKITLANA MAIN ROAD TO MONARE TURN RIGHT TO RAPADI, PROCEED TO MARKEN TAXI RANK. ON CONDITION THAT PASSENGERS MAY BE LOADED AND OFF LOADED ALONG THE WAY THE RETURN JOURNEY TRANSVERSE THE SAME ROUTE IN REVERSE

7.1.1.5. Marken (Potgietersrus/Mokopane) (Origin), Lephalale Shoprite (Lephalale Rural) (Destination) -BRCLP99885(520AOR520ALH00051764)ROUTE FIVE

MARKEN TO LEPHALALE

FROM MARKEN TO LEPHALALE ON THE MAIN ROAD, SHONGOANE PROCEED TO KENTUCKY AT LEPHALALE SHOPPING CENTRE THEN PROCEED TO SHOPRITE TAXI RANK.

ON CONDITION THAT PASSENGERS MAY ONLY BE OFF LOADED ALONG THE WAY. PASSENGERS MAY BE LOADED AND OFF LOADED AT PLACES AROUND MARKEN

RETURN JOURNEY IN REVERSE ON CONDITION THAT PASSENGERS WILL BE LOADED AT SHOPRITE TAXI RANK AND NO PASSENGERS WILL BE PICKED AND DROPPED ALONG THE WAY.

7.1.1.6. Marken (Potgietersrus/Mokopane) (Origin), Vaalwater (Modimolle Rural) (Destination) -BRCLP99886(520AOR5100HL00051765)ROUTE EIGHT

FROM MARKEN TO VAALWATER OFF LOAD KUKULWANE UITSPAN 24 RIVER TO VAALWATER COMPLEX AND RETURN IN REVERSE START OFF LOADING AT MAMATLAKALA, RANTLAKANE, BASTEESPAD TO PLACES AROUND MARKEN TAXI RANK.

7.1.1.7. Deviliers (Mogalakwena Rural) (Origin), Uitsight (Mogalakwena Rural) (Destination) -BRCLP99887(52089L520AOV00051766)ROUTE SIX

DEVILLIERSDALE TO UITSIGHT

FROM DEVILLIERSDALE TO UITSIGHT VIA MATSITSILENG, GA-RAPADI, GALALIA, SODOMA, PROCEED TO UITSIGHT. ON CONDITION THAT PASSENGERS MAY BE LOADED AND OFF LOADED ALONG THE WAY.

5) 1 x 15 (Seating)

3) BOX 1297, MALAMULELE, VHEMBE, 0982

Gazette Number: GL36 (31 May 2013)

THE RETURN JOURNEY TRANSVERSE THE SAME ROUTE IN REVERSE

- 1) AOLPLOLB88478 2) H.L MTSETWENI 5612315718087
- 4) not available New OL

6)

690

- 7.1.) Proposed List of Routes
- 7.1.1.) Scholar Transport
- 7.1.1.1. Malamulele (NP343 Rural) (Origin), Halahala (NP343 Rural) (Destination) BUY1(5208NQ5208NM00186770)TO CONVEY TEACHERS FROM MALAMULELE TOWNSHIP AT BOLTMAN 211,DISTRICT OF VHEMBE TO HALAHALA AT SHIKATSA H.P SCHOOL AT MALAMULELE DISTRICT OF VHEMBE AND BACK VIA THE SAME ROUTES. VEHICLE WILL BE STATIONED AT MALAMULELE HOUSE NO 520 SECTION C

1) AOLPLOLB91969 2) Zachariah Bokgolana Colly Rangoako	-,
7407275668085 4) LLPLOLB22172 Transfer of OL	WARMBATHS TAXI ASSOCIATION 5) 1 x 15 (Seating)
6)	Gazette Number: GL36 (31 May 2013)

- 7.1.) Proposed List of Routes
- 7.1.1.) Minibus taxi-type service
- 7.1.1.1. Warmbad (Origin), Lebotloane (Moretele Rural) (Destination) BRCLP090991(5100M66201JV10119899)ROUTE 5

FORWARD JOURNEY

FROM WARMBAD TAXI RANK, DISTRICT WATERBERG TO HAAKDERRINGLAAGTE (LEBOTLOANE) TAXI RANK VIA: R516 ROAD, R116 ROAD TO NGOBI, SLAGBOOM AND TO HAAKDERRINGLAAGTE TAXI RANK AND THABAZIMBI.

RETURN JOURNEY: VIA THE SAME ROUTE IN REVERSE

7.1.1.2. Lebotloane (Thabazimbi) (Origin), Thabazimbi (Thabazimbi) (Destination) -BRCLP516516(520AXD5201JO00120618)ROUTE 6

FORWARD JOURNEY

FROM HAAKDERRINGLAAGTE (LEBOTLWANE) TAXI RANK, DISTRICT WATERBERG TO THABAZIMBI TAXI RANK VIA: RUIGTESLOOT, LEEUPOORT, R516 ROAD, NORTHERN PLATINUM MINE TO THABAZIMBI TAXI RANK.

RETURN JOURNEY: VIA THE SAME ROUTE IN REVERSE

7.1.1.3. Warmbad Taxi Rank (Warmbad) (Origin), Bela-Bela Local (Warmbad) (Destination) -BRCLP516512(520AXE520AXF00120625)ROAD 9

WARMTHS TAXI RANK TO BELA-BELA LOCAL

FROM WARMBATH TAXI RANK JOIN POTGIETER STREET TURN LEFT VOORTREKKER ROAD TO JINNARPARK,

SPARPARK AND BACK TO VOORTREKKER ROAD TO POTGIETER STREET TURN LEFT TO R101 TURN RIGHT TO BELA-BELA LOCATION EXT 1,2,3,4,5 AND 6 TO LETHLABILE TAXI RANK AT BELA-BELA, AND RETURN BACK TO WARMBATHS TAXI RANK USING THE SAME ROUTE OFF LOADING AND LOADING ALONG THE ROUTE.

7.1.1.4. Warmbad (Warmbad) (Origin), Cyferskuil (Moretele Rural) (Destination) - BRCLP0613(5201KC6201K910049003)ROUTE 4

FORWARD JOURNEY

FROM WARMBAD TAXI RANK TO CYFERSKUIL TAXI RANK VIA: R101 ROAD, RADIUM R116 ROAD TO CYFERSKUIL TAXI RANK.

RETURN JOURNEY: VIA THE SAME ROUTE IN REVERSE

7.1.1.5. Warmbad (Warmbad) (Origin), Nylstroom (Destination) - brclp0610(5201KC5100FW10048645)WARMBAD TAXI ASSOCIATION

ROUTE 1

FORWARD JOURNEY

FROM WARMBAD TAXI RANK, DISTRICT WATERBERG TO NYLSTROOM TAXI RANK VIA: R101 ROAD, EERSTBEWOOND TO NYLSTROOM TAXI RANK.

RETURN JOURNEY: VIA THE SAME ROUTE IN REVERS

7.1.1.6. Warmbad (Origin), Hammanskraal (Hammanskraal) (Destination) - brclp0611(5100M61204R310048646)ROUTE 2

FORWARD JOURNEY

FROM WARMBAD TAXI RANK, DISTRICT WATERBERG TO HAMMANSKRAAL (KOPANONG TAXI RANK) VIA: R101 ROAD, CYFERSKUIL, RADIUM DISNAADSDIVIED, CADOLISEL, DAMOTOS TO KORDANONO TAXI RANK

RADIUM, PIENAARSRIVIER, CAROUSEL, RAMOTSE TO KOPANONG TAXI RANK.

RETURN JOURNEY: VIA THE SAME ROUTES IN REVERSE

7.1.1.7. Warmbad (Warmbad) (Origin), Pretoria (Destination) - brclp0612(5201KC1100HM10048647)ROUTE 3

FORWARD JOURNEY

FROM WARMBAD TAXI RANK, DISTRICT WATERBERG TO PRETORIA BLOED STREET TAXI RANK VIA: R101 ROAD, RADIUM, CYFERSKUIL, PIENAARSRIVIER, CAROUSEL, RAMOTSE, HAMMANSKRAAL, PYRAMID, BON ACCORD, WONDERBOOM, PAUL KRUGER STREET, BOOM STREET, PRINSLOO STREET, SCHOEMAN STREET, BOSMAN STATION, AND BACK TOBLOED STREET TAXI RANK.

RETURN JOURNEY: VIA THE SAME ROUTE IN REVERSE

7.1.1.8. Warmbad (Origin), Alma (Nylstroom) (Destination) - Brdlp0616(5100M6520ANH10049632)ROUTE 7

FORWARD JOURNEY

FROM WARMBAD TAXI RANK, DISTRICT WATERBERG TO ALMA VIA: RANKANSPASS, R633 ROAD TO ALMA.

RETURN JOURNEY: VIA THE SAME ROUTE IN REVERSE

7.1.1.9. Warmbad (Origin), Polokwane Rural (Destination) - Brclp0617(5100M65100HA10049633)ROUTE 8

FORWARD JOURNEY

FROM WARMBAD TAXI RANK, DISTRICT WATERBERG TO POLOKWANE SHOPRITE TAXI RANK VIA: R101 ROAD,NABOOMSPRUIT, POTGIETERSRUS/ MOKOPANE USING R101 ROAD TO POLOKWANE.

RETURN JOURNEY: VIA THE SAME ROUTE IN REVERSE

1) AOLPLOLB92912 2) MOGALAKWENA TRANSPORT SERVICES MOGALAKWENA 2005/094024/23

4) LLPLOLB22932 Replacement of Vehicle

6)

- 7.1.) Proposed List of Routes
- 7.1.1.) Minibus taxi-type service
- 7.1.1.1. Potgietersrus (Origin), Nylstroom (Destination) Brclp0013350(5100HL5100FW10049672)ROUTE ONE

FORWARD JOURNEY

FROM POTGIETERSRUS TAXI RANK, DISTRICT WATERBERG TO NYLSTROOM TAXI RANK VIA: RUITER STREET, VOORTREKKER STREET, N1/R101 ROAD SOUTH, NABOOMSPRUIT (MOOKGOPHONG), N1/R1001 ROAD TO NYSTROOM, VOORTREKKER, POTGIETER STREET, HERTZOG STREET INO NYSTROOM TAXI RANK.

RETURN JOURNEY: VIA THE SAME ROUTE IN REVERSE

7.1.1.2. Potgietersrus (Origin), Marblehall (Destination) - Brclp0013351(5100HL8100CX10049673)ROUTE 2

FORWARD JOURNEY

FROM POTGIETERSRUS TAXI RANK, DISTRICT WATERBERG TO MARBLEHALL VIA: RABE STREET, POTGIETER STREET, RUITER STREET, VOORTREKKER STREET, N1, OFF-RAMP INTO N11 TO ROEDTAN AND PROCEED STRAIGHT WITH N11 TO MARBLEHALL, 164 EWOUD STREET, INTO WINGRIN CENTRE TAXI RANK, MARBLEHALL

RETURN JOURNEY VIA THE SAME ROUTE IN REVERSE.

ALTERNATIVE ROUTE

FROM MARBLEHALL WINGRIN CENTRE TAXI RANK TO POLOKWANE VIA: EWOUD STREET, N11 ROEDTAN, EMMERPAN, ZEBEDIELA, PASS MOLETLANE, GROOTHOEK, R518, R519, JOIN N1/R101, JOIN GROBLER STREET, KERK STREET, INDIAN CENTRE TAXI RANK, KRUGER STREET TO POLOKWANE PICK N' PAY TAXI RANK

1) AOLPLOLB95028 2) MAFAMANE PIET BALOI 5712265414083) P.O. BOX 78, SELEKA, SELEKA, 0555 Lephalale Taxi

4) LLPLOLB15247 Transfer of OL6)

Association 5) 1 x 15 (Seating) Gazette Number: GL36 (31 May 2013)

7.1.) Proposed List of Routes

7.1.1.) Minibus taxi-type service

7.1.1.1. Lephalale (Origin), Johannesburg South (Destination) - Brclp0013320(5100OH11008Z10049658)ROUTE 1

FORWARD JOURNEY

FROM LEPHALALE TAXI RANK, DISTRICT WATERBERG TO JOHANNESBURG VIA: PISTORIUS STREET, HENDRIK STREET, PIKA STREET, TURN TO R33 ROAD TO NYLSTROOM VIA VAALWATER, NYLSTROOM, N1, HAMMANSKRAAL TAXI RANK,, N1, N4, PRETORIUS STREET (PRETORIA), DU TOIT STREET, BOOM STREET, BLOOD STREET, BLOOD STREET TAXI RANK, ANDRIES STREET, SCHEIDING STREET, TURN TO BOSMAN STREET TAXI RANK, JACOB MARE STREET, POTGIETERS STREET, SCHEIDING STREET, N1, TEMBISA TAXI RANK, SMITH STREET (JHB), KING GEORGE STREET, KING GOERGE TAXI RANK, JOHANNESBURG.

RETURN JOURNEY: FROM KING GEORGE TAXI RANK (JHB) TO LEPHALALE TAXI RANK VIA: WOLMARANS STREET, N1 NORTH , PRETORIA ARES, VIA THE SAME ROUTE IN REVERSE

SUBJECT TO THE CONDITION THAT PASSENGERS MAY BE OFF-LOADED AT HAMMANSKRAAL TAXI RANK, BOSMAN TAXI RANK, BLOOD STREET TAXI RANK, TEMBISA TAXI RANK AND KING GEORGE TAXI RANK ON THE FORWARD JOURNEY.

7.1.1.2. Lephalale (Origin), Vaalwater (Modimolle Rural) (Destination) - Brclp00133021(5100OH5201KD10049659)ROUTE 2

FORWARD JOURNEY

3) P.O.BOX 780, MOKOPANE, WATERBERG, 0600 MOGALAKWENA

5) 1 x 21 (Seating) Gazette Number: GL36 (31 May 2013) FROM LEPHALALE TAXI RANK, DISTRICT WATERBERG TO VAALWATER TAXI RANK VIA: PISTORIUS STREET, HENDRIK STREET, PIKA STREET,, TURN RIGHT TO NYLSTROOM ROAD, R510 ROA, R33 TO VAALWATER, PAUL KRUGER STREET, RABBI STREET AND TO VAALWATER TAXI RANK. RETURN JOURNEY: VIA THE SAME ROUTE IN REVERSE

SUBJECT TO THE CONDITION THAT PASSENGERS MAY BE LOADED AND OFF-LOADED ON THE FORWARD AND RETURN JOURNEY IN REVERSE.

7.1.1.3. Lephalale (Origin), Thabazimbi (Thabazimbi) (Destination) - Brclp0013322(5100OH5201JO10049660)ROUTE 3

FORWARD JOURNEY

FROM LEPHALALE TAXI RANK, DISTRICT WATERBERG TO THABAZIMBI TAXI RANK VIA: PISTORIUS STREET, TURN RIGHT TO HENDRIK STREET, PIKA STREET, TURN RIGHT TO NYLSTROOM ROAD, PROCEED WITH R510 UNTIL THABAZIMBI, TURN LEFT TO WARMBATH ROAD, TURN RIGHT TO ELAND STREET, LEFT TO VAN DER BIJL STREET, TURN LEFT TO THABAZIMBI TAXI RANK.

RETURN JOURNEY: VIA THE SAME ROUTE IN REVERSE

SUBJECT TO THE CONDITION THAT PASSENGERS MAY BE LOADED AND OFF-LOADED ON THE FORWARD AND RETURN JOURNEY

7.1.1.4. Lephalale (Origin), Groglersbrug (Lephalale) (Destination) - Brclp00013323(5100OH520AO300049684)ROUTE 4

FORWARD JOURNEY

FROM LEPHALALE TAXI RANK, DISTRICT WATERBERG TO GROBLERSBRUG BORDER POST VIA: TURN LEFT TO PISTORIUS STREET, TURN RIGHT TO HENDRIK STREET, TURN LEFT TO PIKKA STREET, TURN TO NYLSTROOM ROAD, PROCEED WITH R510, TURN RIGHT TO R572, TURN LEFT TO N11 AND TO GROBLERSBRUG BOARDER POST.

RETURN JOURNEY: VIA THE SAME ROUTE IN REVERSE

SUBJECT TO THE CONDITION THAT PASSENGERS MAY BE LOADED AND OFF-LOADED ON THE FORWARD AND RETURN JOURNEY

1) AOLPLOLB95053	2) THABO PRINCE MATHAVHA	3) BOX 30,	MAKHAI	DO, VHEMBE, 09	20 Dzanani 2 taxi
	7809045675086	associati	ion		
4) LLPLOLB5619	Transfer of OL	5) 1 x 13 (S	Seati n g)		
6)		Gazette Nur	mber: (GL36 (31 May 201	13)

7.1.) Proposed List of Routes

7.1.1.) Minibus taxi-type service

7.1.1.1. Louis Trichardt (Origin), Tshikwarani (Louis Trichardt) (Destination) - BRCLP1083(5100C352081H00045153)ROUTE ONE

FORWARD JOURNEY

FROM OK BAZAAR TAXI RANK AT LOUIS TRICHARDT TOWN ON THE FARM BERGVLEIT 288, DISTRICT VHEMBE, DIRECT TO TSHIKWARANI ON KUTAMA LOCATION 225, DISTRICT VHEMBE AND RETURN ALONG THE SAME ROUTE

FROM OK BAZAAR, PROCEED ALONG KRUGER STREET, THEN TURN LEFT INTO TRICHARDT STREET (SWONGOZWI). PROCEED ALONG TRICHARDT STREET (SWONGOZWI PASS N1 WHICH LATER BECOMES ROUTE R524, THEN TURN RIGHT INTO ELTIVILLAS TAXI RANK, OFF LOADING AND LOADING RETURN TO OK BAZAAR USING SAME ROUTE OFF LOADING AND LOADING AT OK BAZAAR TAXI RANK PROCEED ALONG KRUGER STREET THEN TURN RIGHT TO VOSTER STREET PROCEED VOSTER STREET THEN TURN LEFT KROGH STREET PROCEED ALONG KROGH STREET THEN TURN RIGHT TO SINGUULE ROAD AND PASS THE FOLLOWING PLACES SON FARMS.

DISTRICT BERGVLEIT 288 SOUTPANSBERG (VHEMBE) RIETFLY 276. LEDIG 289, NOOITGEDATCH 290, MADOMBIDZHA ON SINTHUMULE 291 DZANANI 2 LOADING AND OFF LOADING PROCEED ALONG SINTHUMULE ROAD TO RATHIDILI LOADING AND OFF LOADING RETURN BACK TO MADOMBIDZAH TO PROCEED TO SINTHUMULE ROAD 291 TURN PASS THE FOLLOWING VILLAGES LOADING AND OFF LOADING, TSHIOZWI 291 GOGOBOLE, RAMANTSHA, RAVEL, MADABANI PROCEED TO KUTAMA AND THE RAOAD BECOMES KUTAMA 225 TO PLACES MADODONGA, MUDULUNI, TSHIKWARANI, MANAVHELA MUNGADI (ZAMENKOMST) 223 THEN TO MAEBANI, MIDORONI AND MAKHITHA. **RETURN JOURNEY**

FROM MIDORONI/MAEBANI TAXI RANK PROCEED TO MAKHITHA AND RETURN ALONG THE SAME ROAD AND TURN LEFT TO R524 VIVI-L.T.T ROAD, THEN TURN TO LEFT TO TSHIKWARANI IN VHEMBE DISTRICT MUDULUNI, OFF LOADING AND LOADING, MADODONGA, RAVELE, RAMANTHA OFF LOADING AND LOADING, GOGOBOLE, TSHIOZWI TO TURN TO THE RIGHT TO MADOMBIDZHA AND JOIN SINTHUMULE ROAD, AND PROCEED TO RATHIDILI. THEN RETURN USING THE SAME ROUTE WHICH IS SINTHUMULE ROAD 291 TEHN PASSES NOOITGEDATCH 290, LEDIG 289, RIETFLY ON VHEMBE DISTRICT SOUTPANSBERG AND VERGVLEIT 288 THEN LEFT AND JOIN KROGH STREET THEN TURN RIGHT TO THE VOSTER STREET THEN TURN LEFT JOIN KRUGER STREET, THEN JOINING SWONGOZWI TURN RIGHT TO BURGHER STREET THEN ENTER OK BAZAAR TAXI RANK.

7.1.1.2. Louis Trichardt (Origin), Mara Post Office and Railway Station (Louis Trichardt Rural) (Destination) -BRCLP1084(5100C3520AG700045154)ROUTE TWO

FORWARD JOURNEY

FROM OK BAZAAR TAXI RANK AT LOUIS TRICHARDT TOWN ON THE FARM BERGVLEIT DISTRICT ZOUTPANSBERG (VHEMBE), TO MARA POST OFFICE AND RAILWAY STATION.

FORWARD JOURNEY

FROM OK BAZAAR TAXI RANK PROCEED ALONG KRUGER STREET THAN TURN TO RIGHT TO RISSIK STREET THAN RISSIK BECIMES ROUTE R524 VIVO L.T.T. PROCEED ALONG THAT ROAD PASSES THE FOLLOWING FARMS PLACES, SCHOEMANDAL. CILLIERUS, MARA POST OFFICE TO MAEBANI TAXI RANK.

RETURN JOURNEY

FROM MARA TAXI RANK PROCEED ALONG THAT ROAD PASSES THE FOLLOWISNG FARMS PLACES, MARA POST OFFICE CILIERUS, SCHOEMANDALS, TURN RIGHT TO RISSIK STREET THEN RISSIK BECOMES ROUTE R524 VIVO L.T.T, KRUGER STREET TO OK BAZAARS TAXI RANK.

1) AOLPLOLB97503	2) MMUTSHWANE FRANS Phakane
	5508035433082
4) LLPLOLB20173	Amendment of Route

6)

 P.O Box 1010, Sekhukhune, Sekhukhune, 1124 Sekhukhune Taxi Association
 1 x 13 (Seating)
 Gazette Number: GL36 (31 May 2013)

- 7.1.) Proposed List of Routes
- 7.1.1.) Minibus taxi-type service
- 7.1.1.1. Jane Furse (Makhuduthamaga Rural) (Origin), Apel (Fetakgomo Rural) (Destination) -BRCLP8111(52095E5208YE10055011)ROUTE 3

FROM JANE FURSE TAXI RANK DISTRICT SEKHUKHUNE TO APEL TAXI RANK DISTRICT SEKHUKHUNE VIA THE FOLLOWING AREAS OR VILLAGES: TSHEHLWANENG, SCHOONOORD, MALEGALE, MOLAHLALETSE, NCHABELENG AND TO APEL TAXI RANK.

THE RETURN JOURNEY VIA THE SAME ROUTE IN REVERSE.

LOADING AND OFFLOADING ALONG THE ENTIRE ROUTE ON THE FORWARD AND RETURN JOURNEY.

7.1.1.2. Jane Furse (Makhuduthamaga Rural) (Origin), Burgersfort (Greater Tubatse Rural) (Destination) -BRCLP100009(52095E52093C10189818)ROUTE 1

FORWARD JOURNEY

FROM JANE FURSE TAXI RANK TO BURGESFORT TAXI RANK USING MORETSELE, MAKGANE, MAPHOPHA, RANTHO, MASHA, MALEKANE TURN LEFT AT ROOIBRIDGE ROAD NO.R555 TO LAVINO, STEELPOORT PROCEED TO BURGERSFORT TAXI RANK.

RETURN JOURNEY VIA THE SAME ROUTE IN REVERSE

SUBJECT TO THE CONDITION THAT PASSENGERS BE LOADED AND OFF-LOADED ALONG THE WAY ADDING VENZA AND PHEPENG(ON THE RETURN JOURNEY)

7.1.1.3. Jane Furse (Makhuduthamaga Rural) (Origin), Lydenburg (Lydenburg) (Destination) -BRCLP199990(52095E8200XJ10189820)ROUTE 4 FORWARD JOURNEY

FROM JANE FURSE TAXI RANK TO LYDENBURG TAXI RANK USING MORETSELE, MOKGANE, MAPHOPHA, RANTHO, MASHA, MALEKANE TURN LEFT AT ROOIBRIDGE ROAD ON R555 AND TURN RIGHT AT PHEPHENG T-JUNCTION TO KAALKFONTEIN, SHAGA, BOSCHFONTEIN, ROOIKRANS AND PROCEED TO LYDENBURG TAXI RANK.

RETURN JOURNEY VIA THE SAME ROUTE IN REVERSE

SUBJECT TO THE CONDITION THAT PASSENGERS BE LOADED AND OFF-LOADED ALONG THE ROUTE ADDING TSHEHLWANENG ON THE RETURN JOURNEY.

7.1.1.4. Jane Furse (Makhuduthamaga Rural) (Origin), Apel (Fetakgomo Rural) (Destination) -BRCLP20543(52095E5208YE10191481)ROUTE 3

FROM JANE FURSE TAXI RANK DISTRICT SEKHUKHUNE TO APEL TAXI RANK (GA-NKOANA) DISTRICT SEKHUKHUNE VIA THE FOLLOWING AREAS OR VILLAGES:MORETSELE, TSHEHLWANENG, SCHOONOORD, MALEGALE,GA-

ORIA, SEROKA, MATSHILABELA, MOHLALETSE, NCHABELENG AND TO APEL TAXI RANK(GA-NKWANA).

RETURN JOURNEY VIA THE SAME ROUTE IN REVERSE.

SUBJECT TO THE CONDITION THAT PASSENGERS BE LOADED AND OFF-LOADED ALONG THE ENTIRE ROUTE ON THE FORWARD AND RETURN JOURNEY.

7.1.1.5. Jane Furse (Makhuduthamaga Rural) (Origin), Lydenburg (Lydenburg) (Destination) -BRCLP0800(52095E8200XJ10048748)ROUTE 1.

FROM JANE FURSE TAXI RANK DISTRICT SEKHUKHUNE TO LYDENBURG TOWN, MPUMALAGA PROVINCE, VIA MORETSELE, MOKGANE, MAPHOPHA, RANTHO, MASHA, MALEKANE, ROOIBRIDGE ROAD NO R555, STEELPOORT, BURGERSFORT TAXI RANK, PHEPHENG T JUNCTION, KAALFONTEIN, SHAGA, BOSCHFONTEIN, ROOIKRANS, LYDENBURG TAXI RANK RETURN JOURNEY VIA THE SAME ROUTE IN REVERSE.

SUBJECT TO THE CONDITION THAT PASSENGERS MAY BE LOADED AND OFF LOADED ALONG THE ENTIRE ROUTES.

7.1.1.6. Jane Furse (Makhuduthamaga Rural) (Origin), Mphanama (Makhuduthamaga Rural) (Destination) -BRCLP08001(52095E520ALT00048749)ROUTE 2

FROM JANE FURSE TAXI RANK DISTRICT SEKHUKHUNE TO MPHANAMA CROSS DISTRICT SEKHUKHUNE VIA MARULANENG, SEGOLO, RADINGWANA, AND MPHANAMA TAXI RANK, RETURN JOURNEY VIA THE SAME ROUTE IN REVERSE

SUBJECT TO THE CONDITION THAT PASSENGERS MAY BE LOADED AND OFF LOADED ALONG THE ENTIRE ROUTES

- 7.2.) Current List of Routes
- 7.2.1.) Minibus taxi-type service
- 7.2.1.1. Jane Furse (Makhuduthamaga Rural) (Origin), Lydenburg (Lydenburg) (Destination) -BRCLP0800(52095E8200XJ10048748)ROUTE 1.

FROM JANE FURSE TAXI RANK DISTRICT SEKHUKHUNE TO LYDENBURG TOWN, MPUMALAGA PROVINCE, VIA MORETSELE, MOKGANE, MAPHOPHA, RANTHO, MASHA, MALEKANE, ROOIBRIDGE ROAD NO R555, STEELPOORT, BURGERSFORT TAXI RANK, PHEPHENG T JUNCTION, KAALFONTEIN, SHAGA, BOSCHFONTEIN, ROOIKRANS, LYDENBURG TAXI RANK RETURN JOURNEY VIA THE SAME ROUTE IN REVERSE.

SUBJECT TO THE CONDITION THAT PASSENGERS MAY BE LOADED AND OFF LOADED ALONG THE ENTIRE ROUTES.

7.2.1.2. Jane Furse (Makhuduthamaga Rural) (Origin), Mphanama (Makhuduthamaga Rural) (Destination) -BRCLP08001(52095E520ALT00048749)ROUTE 2

FROM JANE FURSE TAXI RANK DISTRICT SEKHUKHUNE TO MPHANAMA CROSS DISTRICT SEKHUKHUNE VIA MARULANENG, SEGOLO, RADINGWANA, AND MPHANAMA TAXI RANK, RETURN JOURNEY VIA THE SAME ROUTE IN REVERSE SUBJECT TO THE CONDITION THAT PASSENGERS MAY BE LOADED AND OFF LOADED ALONG THE ENTIRE ROUTES

7.2.1.3. Jane Furse (Makhuduthamaga Rural) (Origin), Apel (Fetakgomo Rural) (Destination) -BRCLP8111(52095E5208YE10055011)ROUTE 3

FROM JANE FURSE TAXI RANK DISTRICT SEKHUKHUNE TO APEL TAXI RANK DISTRICT SEKHUKHUNE VIA THE FOLLOWING AREAS OR VILLAGES: TSHEHLWANENG, SCHOONOORD, MALEGALE, MOLAHLALETSE, NCHABELENG AND TO APEL TAXI RANK.

THE RETURN JOURNEY VIA THE SAME ROUTE IN REVERSE.

LOADING AND OFFLOADING ALONG THE ENTIRE ROUTE ON THE FORWARD AND RETURN JOURNEY.

1) AOLPLOLB97504 2) MMUTSHWANE FRANS Phakane	3) P.O Box 1010, Sekhukhune, Sekhukhune, 1124
5508035433082	Sekhukhune Taxi Association
4) LLPLOLB9910 Amendment of Route	5) 1 x 13 (Seating)
6)	Gazette Number: GL36 (31 May 2013)

7.1.) Proposed List of Routes

- 7.1.1.) Minibus taxi-type service
- 7.1.1.1. Jane Furse (Makhuduthamaga Rural) (Origin), Apel (Fetakgomo Rural) (Destination) -BRCLP8111(52095E5208YE10055011)ROUTE 3

FROM JANE FURSE TAXI RANK DISTRICT SEKHUKHUNE TO APEL TAXI RANK DISTRICT SEKHUKHUNE VIA THE FOLLOWING AREAS OR VILLAGES: TSHEHLWANENG, SCHOONOORD, MALEGALE, MOLAHLALETSE, NCHABELENG AND TO APEL TAXI RANK.

THE RETURN JOURNEY VIA THE SAME ROUTE IN REVERSE.

LOADING AND OFFLOADING ALONG THE ENTIRE ROUTE ON THE FORWARD AND RETURN JOURNEY.

7.1.1.2. Jane Furse (Makhuduthamaga Rural) (Origin), Lydenburg (Lydenburg) (Destination) -BRCLP199990(52095E8200XJ10189820)ROUTE 4

FORWARD JOURNEY

FROM JANE FURSE TAXI RANK TO LYDENBURG TAXI RANK USING MORETSELE, MOKGANE, MAPHOPHA, RANTHO, MASHA, MALEKANE TURN LEFT AT ROOIBRIDGE ROAD ON R555 AND TURN RIGHT AT PHEPHENG T-JUNCTION TO KAALKFONTEIN, SHAGA, BOSCHFONTEIN, ROOIKRANS AND PROCEED TO LYDENBURG TAXI RANK.

RETURN JOURNEY VIA THE SAME ROUTE IN REVERSE

SUBJECT TO THE CONDITION THAT PASSENGERS BE LOADED AND OFF-LOADED ALONG THE ROUTE ADDING TSHEHLWANENG ON THE RETURN JOURNEY.

7.1.1.3. Jane Furse (Makhuduthamaga Rural) (Origin), Burgersfort (Greater Tubatse Rural) (Destination) -BRCLP100009(52095E52093C10189818)ROUTE 1

FORWARD JOURNEY

FROM JANE FURSE TAXI RANK TO BURGESFORT TAXI RANK USING MORETSELE, MAKGANE, MAPHOPHA, RANTHO, MASHA, MALEKANE TURN LEFT AT ROOIBRIDGE ROAD NO.R555 TO LAVINO, STEELPOORT PROCEED TO BURGERSFORT TAXI RANK.

RETURN JOURNEY VIA THE SAME ROUTE IN REVERSE

SUBJECT TO THE CONDITION THAT PASSENGERS BE LOADED AND OFF-LOADED ALONG THE WAY ADDING VENZA AND PHEPENG(ON THE RETURN JOURNEY)

7.1.1.4. Jane Furse (Makhuduthamaga Rural) (Origin), Apel (Fetakgomo Rural) (Destination) -BRCLP20543(52095E5208YE10191481)ROUTE 3

FROM JANE FURSE TAXI RANK DISTRICT SEKHUKHUNE TO APEL TAXI RANK (GA-NKOANA) DISTRICT SEKHUKHUNE VIA THE FOLLOWING AREAS OR VILLAGES:MORETSELE, TSHEHLWANENG, SCHOONOORD, MALEGALE,GA- ORIA, SEROKA, MATSHILABELA, MOHLALETSE, NCHABELENG AND TO APEL TAXI RANK(GA-NKWANA).

RETURN JOURNEY VIA THE SAME ROUTE IN REVERSE.

SUBJECT TO THE CONDITION THAT PASSENGERS BE LOADED AND OFF-LOADED ALONG THE ENTIRE ROUTE ON THE FORWARD AND RETURN JOURNEY.

7.1.1.5. Jane Furse (Makhuduthamaga Rural) (Origin), Mphanama (Makhuduthamaga Rural) (Destination) -BRCLP08001(52095E520ALT00048749)ROUTE 2

FROM JANE FURSE TAXI RANK DISTRICT SEKHUKHUNE TO MPHANAMA CROSS DISTRICT SEKHUKHUNE VIA MARULANENG, SEGOLO, RADINGWANA, AND MPHANAMA TAXI RANK, RETURN JOURNEY VIA THE SAME ROUTE IN REVERSE

SUBJECT TO THE CONDITION THAT PASSENGERS MAY BE LOADED AND OFF LOADED ALONG THE ENTIRE ROUTES

7.1.1.6. Jane Furse (Makhuduthamaga Rural) (Origin), Lydenburg (Lydenburg) (Destination) -BRCLP0800(52095E8200XJ10048748)ROUTE 1.

FROM JANE FURSE TAXI RANK DISTRICT SEKHUKHUNE TO LYDENBURG TOWN, MPUMALAGA PROVINCE, VIA MORETSELE, MOKGANE, MAPHOPHA, RANTHO, MASHA, MALEKANE, ROOIBRIDGE ROAD NO R555, STEELPOORT, BURGERSFORT TAXI RANK, PHEPHENG T JUNCTION, KAALFONTEIN, SHAGA, BOSCHFONTEIN, ROOIKRANS, LYDENBURG TAXI RANK RETURN JOURNEY VIA THE SAME ROUTE IN REVERSE.

SUBJECT TO THE CONDITION THAT PASSENGERS MAY BE LOADED AND OFF LOADED ALONG THE ENTIRE ROUTES.

7.2.) Current List of Routes

- 7.2.1.) Minibus taxi-type service
- 7.2.1.1. Jane Furse (Makhuduthamaga Rural) (Origin), Lydenburg (Lydenburg) (Destination) -BRCLP0800(52095E8200XJ10048748)ROUTE 1.

FROM JANE FURSE TAXI RANK DISTRICT SEKHUKHUNE TO LYDENBURG TOWN, MPUMALAGA PROVINCE, VIA MORETSELE, MOKGANE, MAPHOPHA, RANTHO, MASHA, MALEKANE, ROOIBRIDGE ROAD NO R555, STEELPOORT, BURGERSFORT TAXI RANK, PHEPHENG T JUNCTION, KAALFONTEIN, SHAGA, BOSCHFONTEIN, ROOIKRANS, LYDENBURG TAXI RANK RETURN JOURNEY VIA THE SAME ROUTE IN REVERSE.

SUBJECT TO THE CONDITION THAT PASSENGERS MAY BE LOADED AND OFF LOADED ALONG THE ENTIRE ROUTES.

7.2.1.2. Jane Furse (Makhuduthamaga Rural) (Origin), Apel (Fetakgomo Rural) (Destination) -BRCLP8111(52095E5208YE10055011)ROUTE 3

FROM JANE FURSE TAXI RANK DISTRICT SEKHUKHUNE TO APEL TAXI RANK DISTRICT SEKHUKHUNE VIA THE FOLLOWING AREAS OR VILLAGES: TSHEHLWANENG, SCHOONOORD, MALEGALE, MOLAHLALETSE, NCHABELENG AND TO APEL TAXI RANK.

THE RETURN JOURNEY VIA THE SAME ROUTE IN REVERSE.

LOADING AND OFFLOADING ALONG THE ENTIRE ROUTE ON THE FORWARD AND RETURN JOURNEY.

7.2.1.3. Jane Furse (Makhuduthamaga Rural) (Origin), Mphanama (Makhuduthamaga Rural) (Destination) -BRCLP08001(52095E520ALT00048749)ROUTE 2

FROM JANE FURSE TAXI RANK DISTRICT SEKHUKHUNE TO MPHANAMA CROSS DISTRICT SEKHUKHUNE VIA MARULANENG, SEGOLO, RADINGWANA, AND MPHANAMA TAXI RANK, RETURN JOURNEY VIA THE SAME ROUTE IN REVERSE

SUBJECT TO THE CONDITION THAT PASSENGERS MAY BE LOADED AND OFF LOADED ALONG THE ENTIRE ROUTES

1) AOLPLOLB97733 2) LUCAS TSHIDINO 7412125758086	3) BOX 3054, DZANANI, VHEMBE, 0955
4) not available New OL	5) 1 x 40 (Seating)
6)	Gazette Number: GL36 (31 May 2013)

- 7.1.) Proposed List of Routes
- 7.1.1.) Bus-type-service
- 7.1.1.1. Makushu (Louis Trichardt Rural) (Origin), Thohoyandou (Thohayandou) (Destination) -LUCAS(5209FK5209HL10196810)THE CONVEYANCE OF BUS ROUTE FROM MAKUSHU VHEMBE DISTRICT LIMPOPO PROVINCE TO THOHOYANDOU VHEMBE DISTRICT LIMPOPO PROVINCE VIA MUSEKWA PFUMEMBE,MAANGANI,TSHITUNI TSHA FHASI(GAVHE)MAVHOI,DZANANI TOWNSHIP(BIABA BUS TERMINAL).THE VEHICLE TURN TO THE ROAD(WYLLIESPOORT TO SIBASA) AND PROCEED TO THE EASTERN SIDE VIA MAVHOI,TSHITUNI,MATIDZA,MULELU,RAMAVHOYA,RABALI,MANDIWANA,MPHEPHU VILLAGE,TSHAVHALOVHEDZI,SILOAM,TSHIRENZHENI,TSHKOMBANI,MANDALA,FONDWE,KHALAVHA,PHIPHIDI, NGOVHELA,SOKOUTENDA.AT THE ROBOT THE VEHICLE WILL TURN TO THE LEFT AND PROCEED TO WARDS VHEMBE FET COLLEGE AND THEN TURN RIGHT ALONG MAKWARELA ROAD AND STOP AT MAKWARELA GOVERNMENT BUILDING.AND THEN PROCEED TOWARDS FORMER SAPS BASE AND AT THE T-JUNCTION TURN RIGHR AND PROCEED TO SIBASA BUS RANK.

THE VEHICLE WILL THE PROCEED AND AT SIBASA ROBOT TURN LEFT AND PROCEED VIA MILUWANI AND AT THE ROBOT NEXT VENDA SUN LEFT TOWARDS THOHOYANDOU GOVERNMENT BUILDING. THE VEHICLE WILL THEN PROCEED TO THOHOYANDOU BUS RANK. THE VEHICLE WILL TRAVERSE GOING BACK ON THE SAME ROUTE. ALL VILLAGES WILL SERVE AS A PICK-UP/DROP-OFF POINTS. THE VEHICLE WILL BE PARKED AT KHOMELE.

TIME TABLE

DEPARTURE		ARRIVAL	
MAKUSHU	05H00	THOHOYANDOU	07H30
THOHOYANDOU	10H00	MAKUSHU	12H30
MAKUSHU	13H30	THOHOYANDOU	16H00
THOHOYANDOU	17H00	MAKUSHU	19H00

1) AOLPLOLB97784 2) MABALE MIGAL BOGOPA	 P.O BOX 858, GA-MAKUERU, SEKHUKHUNE, 1124
6201220813081	Sekhukhune Taxi Association
 4) LLPLOLB13305 Amendment of Route 6) 	5) 1 x 13 (Seating) Gazette Number: GL36 (31 May 2013)

7.1.) Proposed List of Routes

- 7.1.1.) Minibus taxi-type service
- 7.1.1.1. Jane Furse (Makhuduthamaga Rural) (Origin), Burgersfort (Greater Tubatse Rural) (Destination) -BRCLP100009(52095E52093C10189818)ROUTE 1

FORWARD JOURNEY

FROM JANE FURSE TAXI RANK TO BURGESFORT TAXI RANK USING MORETSELE, MAKGANE, MAPHOPHA, RANTHO, MASHA, MALEKANE TURN LEFT AT ROOIBRIDGE ROAD NO.R555 TO LAVINO, STEELPOORT PROCEED TO BURGERSFORT TAXI RANK.

RETURN JOURNEY VIA THE SAME ROUTE IN REVERSE

SUBJECT TO THE CONDITION THAT PASSENGERS BE LOADED AND OFF-LOADED ALONG THE WAY ADDING VENZA AND PHEPENG(ON THE RETURN JOURNEY)

7.1.1.2. Jane Furse (Makhuduthamaga Rural) (Origin), Apel (Fetakgomo Rural) (Destination) -BRCLP20543(52095E5208YE10191481)ROUTE 3

FROM JANE FURSE TAXI RANK DISTRICT SEKHUKHUNE TO APEL TAXI RANK (GA-NKOANA) DISTRICT SEKHUKHUNE VIA THE FOLLOWING AREAS OR VILLAGES:MORETSELE, TSHEHLWANENG, SCHOONOORD, MALEGALE,GA-

ORIA, SEROKA, MATSHILABELA, MOHLALETSE, NCHABELENG AND TO APEL TAXI RANK(GA-NKWANA).

RETURN JOURNEY VIA THE SAME ROUTE IN REVERSE.

SUBJECT TO THE CONDITION THAT PASSENGERS BE LOADED AND OFF-LOADED ALONG THE ENTIRE ROUTE ON THE FORWARD AND RETURN JOURNEY.

7.1.1.3. Jane Furse (Makhuduthamaga Rural) (Origin), Lydenburg (Lydenburg) (Destination) -BRCLP199990(52095E8200XJ10189820)ROUTE 4

FORWARD JOURNEY

FROM JANE FURSE TAXI RANK TO LYDENBURG TAXI RANK USING MORETSELE, MOKGANE, MAPHOPHA, RANTHO, MASHA, MALEKANE TURN LEFT AT ROOIBRIDGE ROAD ON R555 AND TURN RIGHT AT PHEPHENG T-JUNCTION TO KAALKFONTEIN, SHAGA, BOSCHFONTEIN, ROOIKRANS AND PROCEED TO LYDENBURG TAXI RANK.

RETURN JOURNEY VIA THE SAME ROUTE IN REVERSE

SUBJECT TO THE CONDITION THAT PASSENGERS BE LOADED AND OFF-LOADED ALONG THE ROUTE ADDING TSHEHLWANENG ON THE RETURN JOURNEY.

7.1.1.4. Jane Furse (Makhuduthamaga Rural) (Origin), Lydenburg (Lydenburg) (Destination) -BRCLP0800(52095E8200XJ10048748)ROUTE 1.

FROM JANE FURSE TAXI RANK DISTRICT SEKHUKHUNE TO LYDENBURG TOWN, MPUMALAGA PROVINCE, VIA MORETSELE,MOKGANE, MAPHOPHA, RANTHO, MASHA, MALEKANE, ROOIBRIDGE ROAD NO R555, STEELPOORT, BURGERSFORT TAXI RANK, PHEPHENG T JUNCTION, KAALFONTEIN, SHAGA, BOSCHFONTEIN, ROOIKRANS, LYDENBURG TAXI RANK RETURN JOURNEY VIA THE SAME ROUTE IN REVERSE.

SUBJECT TO THE CONDITION THAT PASSENGERS MAY BE LOADED AND OFF LOADED ALONG THE ENTIRE ROUTES.

7.1.1.5. Jane Furse (Makhuduthamaga Rural) (Origin), Mphanama (Makhuduthamaga Rural) (Destination) -BRCLP08001(52095E520ALT00048749)ROUTE 2

FROM JANE FURSE TAXI RANK DISTRICT SEKHUKHUNE TO MPHANAMA CROSS DISTRICT SEKHUKHUNE VIA MARULANENG, SEGOLO, RADINGWANA, AND MPHANAMA TAXI RANK, RETURN JOURNEY VIA THE SAME ROUTE IN REVERSE

SUBJECT TO THE CONDITION THAT PASSENGERS MAY BE LOADED AND OFF LOADED ALONG THE ENTIRE ROUTES

- 7.2.) Current List of Routes
- 7.2.1.) Minibus taxi-type service
- 7.2.1.1. Jane Furse (Makhuduthamaga Rural) (Origin), Mphanama (Makhuduthamaga Rural) (Destination) -BRCLP08001(52095E520ALT00048749)ROUTE 2

FROM JANE FURSE TAXI RANK DISTRICT SEKHUKHUNE TO MPHANAMA CROSS DISTRICT SEKHUKHUNE VIA MARULANENG, SEGOLO, RADINGWANA, AND MPHANAMA TAXI RANK, RETURN JOURNEY VIA THE SAME ROUTE IN REVERSE

SUBJECT TO THE CONDITION THAT PASSENGERS MAY BE LOADED AND OFF LOADED ALONG THE ENTIRE ROUTES

7.2.1.2. Jane Furse (Makhuduthamaga Rural) (Origin), Lydenburg (Lydenburg) (Destination) -BRCLP0800(52095E8200XJ10048748)ROUTE 1.

FROM JANE FURSE TAXI RANK DISTRICT SEKHUKHUNE TO LYDENBURG TOWN, MPUMALAGA PROVINCE, VIA MORETSELE, MOKGANE, MAPHOPHA, RANTHO, MASHA, MALEKANE, ROOIBRIDGE ROAD NO R555, STEELPOORT, BURGERSFORT TAXI RANK, PHEPHENG T JUNCTION, KAALFONTEIN, SHAGA, BOSCHFONTEIN, ROOIKRANS, LYDENBURG TAXI RANK RETURN JOURNEY VIA THE SAME ROUTE IN REVERSE.

SUBJECT TO THE CONDITION THAT PASSENGERS MAY BE LOADED AND OFF LOADED ALONG THE ENTIRE ROUTES.

1) AOLPLOLB97786 2) TSEKE JOHANNES KGAPHOLA 6311275820087	 P.O Box 545, Sekhukhune, Sekhukhune, 1124 Sekhukhune Taxi Association
4) LLPLOLB32299 Amendment of Route	5) 1 x 13 (Seating)
6)	Gazette Number: GL36 (31 May 2013)

7.1.) Proposed List of Routes

7.1.1.) Minibus taxi-type service

7.1.1.1. Jane Furse (Makhuduthamaga Rural) (Origin), Mphanama (Makhuduthamaga Rural) (Destination) -BRCLP08001(52095E520ALT00048749)ROUTE 2 FROM JANE FURSE TAXI RANK DISTRICT SEKHUKHUNE TO MPHANAMA CROSS DISTRICT SEKHUKHUNE VIA MARULANENG, SEGOLO, RADINGWANA, AND MPHANAMA TAXI RANK, RETURN JOURNEY VIA THE SAME ROUTE IN REVERSE

SUBJECT TO THE CONDITION THAT PASSENGERS MAY BE LOADED AND OFF LOADED ALONG THE ENTIRE ROUTES

7.2.) Current List of Routes

- 7.2.1.) Minibus taxi-type service
- 7.2.1.1. Jane Furse (Makhuduthamaga Rural) (Origin), Mphanama (Makhuduthamaga Rural) (Destination) -BRCLP08001(52095E520ALT00048749)ROUTE 2

FROM JANE FURSE TAXI RANK DISTRICT SEKHUKHUNE TO MPHANAMA CROSS DISTRICT SEKHUKHUNE VIA MARULANENG, SEGOLO, RADINGWANA, AND MPHANAMA TAXI RANK, RETURN JOURNEY VIA THE SAME ROUTE IN REVERSE

SUBJECT TO THE CONDITION THAT PASSENGERS MAY BE LOADED AND OFF LOADED ALONG THE ENTIRE ROUTES

1) AOLPLOLB98041 2) MASHEGO DEBORAH MOSEHLA	 PO BOX 1203, JANEFURSE, SEKHUKHUNE, 1085
6307270426086	Sekhukhune Taxi Association
4) LLPLOLB11766 Transfer of OL6)	5) 1 x 15 (Seating) Gazette Number: GL36 (31 May 2013)

- 7.1.) Proposed List of Routes
- 7.1.1.) Minibus taxi-type service
- 7.1.1.1. Jane Furse (Makhuduthamaga Rural) (Origin), Apel (Fetakgomo Rural) (Destination) -BRCLP8111(52095E5208YE10055011)ROUTE 3

FROM JANE FURSE TAXI RANK DISTRICT SEKHUKHUNE TO APEL TAXI RANK DISTRICT SEKHUKHUNE VIA THE FOLLOWING AREAS OR VILLAGES: TSHEHLWANENG, SCHOONOORD, MALEGALE, MOLAHLALETSE, NCHABELENG AND TO APEL TAXI RANK.

THE RETURN JOURNEY VIA THE SAME ROUTE IN REVERSE.

LOADING AND OFFLOADING ALONG THE ENTIRE ROUTE ON THE FORWARD AND RETURN JOURNEY.

7.1.1.2. Jane Furse (Makhuduthamaga Rural) (Origin), Lydenburg (Lydenburg) (Destination) -BRCLP0800(52095E8200XJ10048748)ROUTE 1.

FROM JANE FURSE TAXI RANK DISTRICT SEKHUKHUNE TO LYDENBURG TOWN, MPUMALAGA PROVINCE, VIA MORETSELE, MOKGANE, MAPHOPHA, RANTHO, MASHA, MALEKANE, ROOIBRIDGE ROAD NO R555, STEELPOORT, BURGERSFORT TAXI RANK, PHEPHENG T JUNCTION, KAALFONTEIN, SHAGA, BOSCHFONTEIN, ROOIKRANS, LYDENBURG TAXI RANK RETURN JOURNEY VIA THE SAME ROUTE IN REVERSE.

SUBJECT TO THE CONDITION THAT PASSENGERS MAY BE LOADED AND OFF LOADED ALONG THE ENTIRE ROUTES.

7.1.1.3. Jane Furse (Makhuduthamaga Rural) (Origin), Mphanama (Makhuduthamaga Rural) (Destination) -BRCLP08001(52095E520ALT00048749)ROUTE 2

FROM JANE FURSE TAXI RANK DISTRICT SEKHUKHUNE TO MPHANAMA CROSS DISTRICT SEKHUKHUNE VIA MARULANENG, SEGOLO, RADINGWANA, AND MPHANAMA TAXI RANK, RETURN JOURNEY VIA THE SAME ROUTE IN REVERSE

SUBJECT TO THE CONDITION THAT PASSENGERS MAY BE LOADED AND OFF LOADED ALONG THE ENTIRE ROUTES

7.1.1.4. Jane Furse (Makhuduthamaga Rural) (Origin), Apel (Fetakgomo Rural) (Destination) -BRCLP20543(52095E5208YE10191481)ROUTE 3

FROM JANE FURSE TAXI RANK DISTRICT SEKHUKHUNE TO APEL TAXI RANK (GA-NKOANA) DISTRICT SEKHUKHUNE VIA THE FOLLOWING AREAS OR VILLAGES:MORETSELE, TSHEHLWANENG, SCHOONOORD, MALEGALE,GA-ORIA SEROKA MATSHII ARELA MOHLALETSE NCHARELENC AND TO AREL TAXI RANK(GA NKWANA)

ORIA, SEROKA, MATSHILABELA, MOHLALETSE, NCHABELENG AND TO APEL TAXI RANK(GA-NKWANA).

RETURN JOURNEY VIA THE SAME ROUTE IN REVERSE.

SUBJECT TO THE CONDITION THAT PASSENGERS BE LOADED AND OFF-LOADED ALONG THE ENTIRE ROUTE ON THE FORWARD AND RETURN JOURNEY.

7.1.1.5. Jane Furse (Makhuduthamaga Rural) (Origin), Burgersfort (Greater Tubatse Rural) (Destination) -BRCLP100009(52095E52093C10189818)ROUTE 1

FORWARD JOURNEY

FROM JANE FURSE TAXI RANK TO BURGESFORT TAXI RANK USING MORETSELE, MAKGANE, MAPHOPHA, RANTHO, MASHA, MALEKANE TURN LEFT AT ROOIBRIDGE ROAD NO.R555 TO LAVINO, STEELPOORT PROCEED TO BURGERSFORT TAXI RANK.

RETURN JOURNEY VIA THE SAME ROUTE IN REVERSE

SUBJECT TO THE CONDITION THAT PASSENGERS BE LOADED AND OFF-LOADED ALONG THE WAY ADDING VENZA AND PHEPENG(ON THE RETURN JOURNEY)

7.1.1.6. Jane Furse (Makhuduthamaga Rural) (Origin), Lydenburg (Lydenburg) (Destination) -BRCLP199990(52095E8200XJ10189820)ROUTE 4

FORWARD JOURNEY

FROM JANE FURSE TAXI RANK TO LYDENBURG TAXI RANK USING MORETSELE, MOKGANE, MAPHOPHA, RANTHO, MASHA, MALEKANE TURN LEFT AT ROOIBRIDGE ROAD ON R555 AND TURN RIGHT AT PHEPHENG T-JUNCTION TO KAALKFONTEIN, SHAGA, BOSCHFONTEIN, ROOIKRANS AND PROCEED TO LYDENBURG TAXI RANK.

RETURN JOURNEY VIA THE SAME ROUTE IN REVERSE

SUBJECT TO THE CONDITION THAT PASSENGERS BE LOADED AND OFF-LOADED ALONG THE ROUTE ADDING TSHEHLWANENG ON THE RETURN JOURNEY.

1) AOLPLOLB98099 2) Fanie Thomas Tsotetsi 841214	5949086 3) P.O. Box 1377, Dennilton, Sekhukhune, 1030 DENNILTON TAXI ASSOCIATION
4) LLPLOLB29569 Transfer of OL	5) 1 x 12 (Seating)
6)	Gazette Number: GL36 (31 May 2013)
7.1.) Proposed List of Routes 7.1.1.) Minibus taxi-type service	
7.1.1.1. Dennilton (Greater Groblersdal Rural) (Origin), S MPBRC000433(8200UX8201MS10042392)Fror	
7.1.1.2. Dennilton (Greater Groblersdal Rural) (Origin), E MPBRC000434(8200UX8200UX00042393)From	
7.1.1.3 Denniton (Greater Groblersdal Rural) (Origin)	Marble Hall (Marbleball) (Destination) -

- 7.1.1.3. Dennilton (Greater Groblersdal Rural) (Origin), Marble Hall (Marblehall) (Destination) -MPBRC000435(8200UX8201N610042394)From Philadelphia to Marble Hall.
- 7.1.1.4. Dennilton (Greater Groblersdal Rural) (Origin), Kwamhlanga (Kwamahlanga) (Destination) -MPBRC000436(8200UX8201D610042395)From Philadelphia to Verena.
- 7.1.1.5. Groblersdal (Groblersdal) (Origin), Groblersdal (Groblersdal) (Destination) -MPBRC000437(8201NM8201NM00042396)From Philadelphia to Groblersdal.
- 7.1.1.6. Dennilton (Greater Groblersdal Rural) (Origin), Loskop Dam (Greater Groblersdal Rural) (Destination) -MPBRC000438(8200UX8209VY00042397)From Philadelphia to Loskopdam.
- 7.1.1.7. Dennilton (Greater Groblersdal Rural) (Origin), Dennilton (Greater Groblersdal Rural) (Destination) -MPBRC000439(8200UX8200UX00042398)From Philadelphia to Makuleng.
- 7.1.1.8. Dennilton (Greater Groblersdal Rural) (Origin), Mpheleng (Greater Groblersdal Rural) (Destination) -MPBRC000440(8200UX8203FM00042399)From Philadelphia to Mpheleng.
- 7.1.1.9. Dennilton (Greater Groblersdal Rural) (Origin), Marble Hall (Marblehall) (Destination) -

MPBRC000441(8200UX8201N610042400)From Kgobokwane to Marble hall

- 7.1.1.1 Dennilton (Greater Groblersdal Rural) (Origin), Dennilton (Greater Groblersdal Rural) (Destination) MPBRC000442(8200UX8200UX00042401)From Dennilton to Makuleng.
- 7.1.1.1 Dennilton (Greater Groblersdal Rural) (Origin), Ntwane (Greater Groblersdal Rural) (Destination) MPBRC000443(8200UX8203FT00042403)From Dennilton to Ntwane/Thabakhubedu.
- 7.1.1.1 Dennilton (Greater Groblersdal Rural) (Origin), Dennilton (Greater Groblersdal Rural) (Destination) -MPBRC000444(8200UX8200UX00042404)From Dennilton to Phooko.
- 7.1.1.1 Dennilton (Greater Groblersdal Rural) (Origin), Tembisa (Midrand/Rabie Ridge/Ivory Park) (Destination) -MPBRC000445(8200UX1205LZ10042405)From Moteti to Tembisa via Kalkfontein.
- 7.1.1.1 Moteti (Greater Groblersdal Rural) (Origin), Tembisa (Midrand/Rabie Ridge/Ivory Park) (Destination) -MPBRC000446(8200UR1205LZ10042406)From Moteti to Tembisa via Pretoria

1) AOLPLOLB98278 2) Kwena Petrus Phooko 5603295500082 3) P.O. Box 1763, KOLOTI, CAPRIC ORN, 0709 Moletjie

- Taxi Association fer of OL 5) 1 x 14 (Seating)
- 4) LLPLOLB8016 Transfer of OL

 Moletjie Taxi Association P O Box 5877, Pietersburg North, Gazette Number: GL36 (31 May 2013) Pietersburg North, 0750

7.1.) Proposed List of Routes

7.1.1.) Minibus taxi-type service

7.1.1.1. moletjie (Aganang Rural) (Origin), Polokwane Rural (Destination) - BRCLP7000(520AL15100HA10048274)ROUTE 1

FORWARD JOURNEY

FROM MOLETJIE MOSHATE, DISTRICT CAPRICORN TO POLOKWANE INDIAN PLAZA TAXI RANK VIA: TELEBRUGH, BURGWAL, SCHOONVELDT, MOHLAJENG, GA-MANHLODI. LEOKANENG, GA-MABITSELA, VERLIEN, GA-RAPITSI, KANANA, MASEHLONG, GA-KOLOPO, GA-MOKGEHLE, GA-TIBU, GA-SAKO, GA-KGARE, LEOHLONG, SEKURUWE, MAKGALONG, MAROWE, MOLETJANA, GA-MARIBANA, GA-PHAUDI, FLORA, GA-PHAGO, LONSDALE, GA-RAMETLOANA, KNOBEL HOSPITAL, GA-PIET, GA-RANKUWE, MONYOANENG, GA-MASHAMAITE, MAKGODU-BOREKWA, GA-CHOKWE, GA-MASHITA, MASHOBOHLENG, GA-MATAMANYANE, GA-SEMENYA, MAKGODU, RAMONGOANA, DENDRON ROAD, GA-MABITSELA-MOLETJIE, MAHWIBITSWANE, MAKGABO HIGH SCHOOL, RALEMA TAXI RANK MOLETJIE-MOSHATE, MABOKELELE, GILEAD ROAD, CERES, GA-SETSHABA, GA-RAMPURU, GA-MANAMELA, MATSOANA, CORNELIA, GA-KGOROSHI, GA-THANTSHA, GA-SELEPE, GA-MPHELA, GA-MABILOANE, DITENGTENG, GA-RAMAKGAPHOLA, GA-MAMADILA, MATLALA ROAD, GA-MAKWEYA, CHEBENG, SENGATANE, GA-MOETI, KOMAPE MADIKOTI, MASEDIBU, GA-NGOASHENG, LEGODI, MABOTJA, GA-RAMPHELE, SESHEGO HIGH SCHOOL, MOKGOKONG, MMOTONG, SPOKO PARK, LETSOKOANE, MAKGOFE, KGOHLOANE BLOODRIVER, ENTER SESHEGO TOWNSHIP THROUGH KHENSANI DRIVE, DITLOU STREET, NEW ERA DRIVE, SESHEGO PLÁZA, MAGISTRATE'S OFFICE, SESHEGO POLICE STATION, MANDELA DRIVE, MOLETJIE STREET, POLOKWANE DRIVE, MOHLAKANENG, LUTHULI PARK, MADIBA PARK, LEGAE-LA-BATHO, LESEDI PARK, WITKLIP STREET, LANDROS MARE STREET, GREENSIDE, PASSING WESTERNBURG, DISTENING, RISSIK STREET, EXCELSIOR STREET, KERK STREET, PICK N' PAY, SHOPRITE, GENERAL JOUBERT STREET, DEVINISH STREET, BUITE STREET TO HOLDING BAY AND TO POLOKWANE INDIAN PLAZA TAXI RANK, DISTRICT CAPRICORN

RETURN JOURNEY: VIA THE SAME ROTES IN RETURN

SUBJECT TO THE CONDITION THAT PASSENGERS MAY NOT BE LOADED ON A FORWARD JOURNEY AT SESHEGO TOWNSHIP, MMAKGODU AND RAMONGWANA.

NB. ALL OPERATORS IN THE ASSOCIATION MAY BE ALLOCATED THIS ONE MAIN ROUTE.

1) AOLPLOLB98315 2) NNOME PHILIP LANGA 550	71652460823) BOX 1108, MAHWELERENG, WATERBERG, 0626
	MOGALAKWENA
LLPLOLB13919 Amendment of Route	5) 1 x 13 (Seating)
6)	Gazette Number: GL36 (31 May 2013)

7.1.) Proposed List of Routes

7.1.1.) Minibus taxi-type service

7.1.1.1. Potgietersrus/Mokopane (Origin), Nylstroom (Destination) - BRCLP006712(5100OA5100FW10163686)ROUTE 1

FORWARD JOURNEY

FROM POTGIETERSRUS TAXI RANK DISTRICT WATERBERG TO NYLSTROOM(MODIMOLLE) TAXI RANK VIA: RUITER STREET,VOORTREKKER STREET,NI/R101 ROAD SOUTH,NABOOMSPRUIT(MOOKGOPONG)N1/R101 ROAD TO NYLSTROOM(MODIMOLLE),VOORREKKER,POTGIETER STREET,HERTZOG STREET INTO NYLSTROOM(MODIMOLLE) TAXI RANK.

RETURN JOURNEY VIA THE SAME ROUTE IN REVERSE

SUBJECT TO THE CONTITION THAT PASSENGERS MAY BE LOADED AND OFF-LOADED ALONG THE ROUTE ON THE FORWARD AND THE RETURN JOURNEY.

7.1.1.2. Potgietersrus/Mokopane (Origin), Marble Hall (Marblehall) (Destination) -BRCLP1100023(5100OA5201N610163690)ROUTE 2

FORWARD JOURNEY

FROM POTGIETERSUS TAXI RANK, DISTRICT WATERBERG TO MARBLEHALL VIA, RABE STREET, POTGITER STREET, RUITER STREET, VOORTREKKER STREET, N1, OFF-RAMP INTO N11 TOROETAN AND PROCEED STRAIGHT WITH N11 TO MARBLEHALL, 164 EWOUD STREET, INTO WINGRIN CENTRE TAXI RANK MARBLEHALL.

RETURN JOURNEY VIA THE SAME ROUTE IN REVERSE.

ALTERNATIVE ROUTE

FROM MARBLEHALL WINGRIN CENTTRE TAXI RANK TO POLOKWANE VIA EWOUD STREET,N11 ROEDTAN,EMMERPAN,ZEBEDIEL,PASS MOLETLANE,GROOTHOEK,R518,JOIN N1/R101,JOIN GROBLER STREET,KERK STREET,INDIAN CENTRE TAXI RANK,KRUGER STREET TO POLOKWANE PICK N' PAY TAXI RANK.

RETURN JOURNEY VIA THE SAME ROUTE IN REVERSE.

7.1.1.3. Potgietersrus/Mokopane (Origin), polokwane pick `n pay taxi rank (Pietersburg) (Destination) -BRCLP445100(5100OA520AJX10163694)ROUTE 3

FORWARD JOURNEY

FROM OK/SHOPRITE CENTRE TAXI RANK SITUATED AT MOKOPANE AT THE CORNER OF POTGITER AND RABIE STREET INTO NELSON MANDELA STREET INTO THABO MBEKI STREET AND THEN INTO N1 NORTH TO POLOKWANE INTO GROBLER STREET, TURN LEFT INTO CHURCH STREET TO UNTIL PIETERSBURG PICK AND PAY TAXI RANK.

RETURN JOURNEY VIA THE SAME ROUTE IN REVERSRE

SUJECT TO THE CONDITION THAT PASSENGERS MAY BE LOADED AND OFF-LOADED ALONG THE ROUTE ON THE FORWARD AND RETURN JOURNEY.

- 7.2.) Current List of Routes
- 7.2.1.) Minibus taxi-type service
- 7.2.1.1. Potgietersrus/Mokopane (Origin), polokwane pick `n pay taxi rank (Pietersburg) (Destination) -BRCLP445100(5100OA520AJX10163694)ROUTE 3

FORWARD JOURNEY

FROM OK/SHOPRITE CENTRE TAXI RANK SITUATED AT MOKOPANE AT THE CORNER OF POTGITER AND RABIE STREET INTO NELSON MANDELA STREET INTO THABO MBEKI STREET AND THEN INTO N1 NORTH TO POLOKWANE INTO GROBLER STREET, TURN LEFT INTO CHURCH STREET TO UNTIL PIETERSBURG PICK AND PAY TAXI RANK.

RETURN JOURNEY VIA THE SAME ROUTE IN REVERSRE

SUJECT TO THE CONDITION THAT PASSENGERS MAY BE LOADED AND OFF-LOADED ALONG THE ROUTE ON THE FORWARD AND RETURN JOURNEY.

7.2.1.2. Potgietersrus (Origin), Nylstroom (Destination) - BrcIp0013350(5100HL5100FW10049672)ROUTE ONE

FORWARD JOURNEY

FROM POTGIETERSRUS TAXI RANK, DISTRICT WATERBERG TO NYLSTROOM TAXI RANK VIA: RUITER STREET, VOORTREKKER STREET, N1/R101 ROAD SOUTH, NABOOMSPRUIT (MOOKGOPHONG), N1/R1001 ROAD TO NYSTROOM, VOORTREKKER, POTGIETER STREET, HERTZOG STREET INO NYSTROOM TAXI RANK.

RETURN JOURNEY: VIA THE SAME ROUTE IN REVERSE

 1) AOLPLOLB98320	2) MALESELA SOLOMON MONARE 8806095376085	3) P O BOX 6928, ONVERWACHT, LEPHALALE, 0557
4) not available	New OL	5) 1 x 14 (Seating)
6)		Gazette Number: GL36 (31 May 2013)
7.1.) Proposed List o	f Routes	
7.1.1.) Staff service		
		n) - MONA001(5201KK5201KK00196479)THE CONVEYANCE OF
	SUPER MARKET:	
		RBERG IN LIMPOPO PROVINCE TO CHOPPIES SUPER /ACHT AND MMA MOJELA PARK AND RETURN VIA THE SAME
ROUTE IN F		
	ONDITIONS ARE:	
	O START OR END ON A TAXI RANK.	
THE PERMI	HOLDER SHOULD CARRY PASSENGE	R LIST AT THE DURATION OF THE TRIP.
 1) AOLPLOLB98323	 NKIBELO JULIUS CHOKWE 8009015763082 	3) P O BOX 78, TOMBURKE, WATERBERG, 0621
4) not available	New OL	5) 1 x 15 (Seating)
6)		Gazette Number: GL36 (31 May 2013)
		(, , , , , , , , , , , , , , , , , , ,
7.1.) Proposed List o	fRoutes	
7.1.1.) Staff service		
		n) - CHOK001(5201KK5201KK00196481)THE CONVEYANCE
	UPER MARKET EMPLOYEES:	
		RBERG IN LIMPOPO PROVINCE TO CHOPPIES SUPER
REVERSE.		JELA PARK AND RETURN VIA THE SAME ROUTE IN
	CONDITIONS ARE:	
	O START OR END ON A TAXI RANK.	
THE PERMI	T HOLDER SHOULD CARRY PASSENGE	R LIST AT THE DURATION OF THE TRIP.
 1) AOLPLOLB98324	2) MALESELA REUBEN BOYA	3) P O BOX 742, REBONE, WATERBERG, 0617
	6406245348084	
4) not available	New OL	5) 1 x 14 (Seating)
6)		Gazette Number: GL36 (31 May 2013)
7.1.) Proposed List o	f Routes	
7.1.1.) Staff service		
,	vraa) (Origin) Elliproa (Elliproa) (Destination	
	WER STATION EMPLOYEES:	n) - BOY003(5201KK5201KK00196483)THE CONVEYANCE OF
		JPI POWER STATION, VIA LEPHALALE TOWN DISTRICT
		AND PROCEED TO MEDUPI POWER STATION AND RETURN
	ME ROUTE IN REVERSE.	
	CONDITIONS ARE:	
	O START OR END ON A TAXI RANK. T HOI DER SHOUI D CARRY PASSENGE	R LIST AT THE DURATION OF THE TRIP.
 1) AOLPLOLB98343	2) NTSANWISI THOMAS MALULEKE	3) P.O BOX 2108, GIYANI, MOPANI, 0826 Giyani Taxi
,	6905115498085	Association

- 4) LLPLOLB7759 Amendment of Route
- 6)

5) 1 x 14 (Seating) Gazette Number: GL36 (31 May 2013)

- 7.1.) Proposed List of Routes
- 7.1.1.) Minibus taxi-type service
- 7.1.1.1. Giyani Taxi Rank (Greater Giyani Rural) (Origin), Witbank (Destination) -BRCLP011734(520AVA8100MX10194356)ROUTE ELEVEN

FROM SHOPRITE TAXI RANK IN GIYANI TURN LEFT ON R81, PROCEED VIA KREMETART AND TURN LEFT, JOIN R529/R71 ROAD, PROCEED VIA SIKHUNYANI, BAMBENI, MAGEVA, DZUMERI, PHAGANI, NKAMBAKO, PROCEED AND TURN LEFT ON R71 ROAD (TZANEEN/GRAVELOTTE), PROCEED TURN RIGHT, JOIN R529 ROAD, PROCEED VIA LETSITELE, MAFARANA, PROCEED, TURN LEFT ON R36 ROAD (TZANEEN/LYDENBURG), PROCEED ON R36 ROAD VIA AFCOLACO SHOPPING CENTRE, THE OAKS, PROCEED AND TURN RIGHT ON R527/R36 ROAD, PROCEED ON R36, VIA STRYDOM TUNNEL, TSWENYANI, LEBOENG, MORABA MAKGABANE, MOKGELANE, STRYIDFONTEIN, OHRISTAD, VLAKFONTEIN, MASHISHING, PROCEED TO LYDENBURG, PROCEED AND TURN RIGHT, JOIN VOORTREKKER ROAD AND TURN RIGHT, JOIN VELJOEN STREET, PROCEED, TURN RIGHT TO DULLSTROOM ROAD R540, PROCEED TO BELFAST, PROCEED ON R33, PROCEED, JOIN N4 AND TURN LEFT, JOIN K105, PROCEED TO LYDENB AND TURN LEFT, JOIN K105, PROCEED TO BLFAST, PROCEED TO AND ENTER INTO WITBANK TAXI RAND (NEXT TO EDGARS AND K.F.C CONER ROSCHELAND AND EDDY STREET. OFFLOADING AND LOADING.

RETURN JOURNEY VIA THE SAME ROUTE IN REVERSE.

SUBJECT TO THE CONDITION THAT NO LOADING AND OFF-LOADING ON THE FORWARD JOURNEY, BUT PASSENGERS MAY BE OFFLOADED ONLY FROM LETSITELE TO GIYANE ON THE RETURN JOURNEY.

7.1.1.2. Giyani (Greater Giyani Rural) (Origin), Acornhoek (Bushbuckridge Rural) (Destination) brclp0712(5208KJ52099L10048329)ROUTE FIVE

FORWARD JOURNEY

FROM GIYANI SPAR TAXI RANK MOPANI DISTRICT TO ACORNHOEK TAXI RANK BOHLABELA DISTRICT VIA: EILAND ROAD, LETSITELE ROAD, GRAVELLOTE, PHALABORWA, MICA, HOEDSPRUIT, KLASERIE, ACORNHOEK PLAZA TAXI.

RETURN JOURNEY VIA THE SAME ROUTE IN REVERSE.

SUBJECT TO THE CONDITIONS THAT PASSENGERS MAY BE LOADED AND OFFLOADED ALONG THE ENTIRE ROUTE

- 7.2.) Current List of Routes
- 7.2.1.) Minibus taxi-type service
- 7.2.1.1. Giyani (Greater Giyani Rural) (Origin), Acornhoek (Bushbuckridge Rural) (Destination) brclp0712(5208KJ52099L10048329)ROUTE FIVE

FORWARD JOURNEY

FROM GIYANI SPAR TAXI RANK MOPANI DISTRICT TO ACORNHOEK TAXI RANK BOHLABELA DISTRICT VIA: EILAND ROAD, LETSITELE ROAD, GRAVELLOTE, PHALABORWA, MICA, HOEDSPRUIT, KLASERIE, ACORNHOEK PLAZA TAXI.

RETURN JOURNEY VIA THE SAME ROUTE IN REVERSE.

SUBJECT TO THE CONDITIONS THAT PASSENGERS MAY BE LOADED AND OFFLOADED ALONG THE ENTIRE ROUTE

1) AOLPLOLB98344 2) TINYIKO NANCY M	ASWANGANYI 3) BOX 1702, GIYANI, MOPANI, 0826 Giyani Taxi
5808030966080	Association
4) LLPLOLB7716 Amendment of Route6)	5) 1 x 14 (Seating) Gazette Number: GL36 (31 May 2013)

7.1.) Proposed List of Routes

7.1.1.) Minibus taxi-type service

7.1.1.1. Giyani Taxi Rank (Greater Giyani Rural) (Origin), Witbank (Destination) -BRCLP011734(520AVA8100MX10194356)ROUTE ELEVEN FROM SHOPRITE TAXI RANK IN GIYANI TURN LEFT ON R81, PROCEED VIA KREMETART AND TURN LEFT, JOIN R529/R71 ROAD, PROCEED VIA SIKHUNYANI, BAMBENI, MAGEVA, DZUMERI, PHAGANI, NKAMBAKO, PROCEED AND TURN LEFT ON R71 ROAD (TZANEEN/GRAVELOTTE), PROCEED TURN RIGHT, JOIN R529 ROAD, PROCEED VIA LETSITELE, MAFARANA, PROCEED, TURN LEFT ON R36 ROAD(TZANEEN/LYDENBURG), PROCEED ON R36 ROAD VIA AFCOLACO SHOPPING CENTRE, THE OAKS, PROCEED AND TURN RIGHT ON R527/R36 ROAD, PROCEED ON R36, VIA STRYDOM TUNNEL, TSWENYANI, LEBOENG, MORABA MAKGABANE, MOKGELANE, STRYIDFONTEIN, OHRISTAD, VLAKFONTEIN, MASHISHING, PROCEED TO LYDENBURG, PROCEED AND TURN LEFT, JOIN VOORTREKKER ROAD AND TURN RIGHT, JOIN VELJOEN STREET, PROCEED, TURN RIGHT TO DULLSTROOM ROAD R540, PROCEED TO BELFAST, PROCEED ON R33, PROCEED, JOIN N4 AND TURN LEFT, JOIN R105, PROCEED, TURN RIGHT, JOIN MANDELA DRIVE, PROCEED TO AND ENTER INTO WITBANK TAXI RAND (NEXT TO EDGARS AND K.F.C CONER ROSCHELAND AND EDDY STREET. OFFLOADING AND LOADING.

RETURN JOURNEY VIA THE SAME ROUTE IN REVERSE.

SUBJECT TO THE CONDITION THAT NO LOADING AND OFF-LOADING ON THE FORWARD JOURNEY, BUT PASSENGERS MAY BE OFFLOADED ONLY FROM LETSITELE TO GIYANE ON THE RETURN JOURNEY.

7.1.1.2. Giyani (Greater Giyani Rural) (Origin), Tzaneen (Destination) - brclp0706(5208KJ5100L710048322)ROUTE TWO

FORWARD JOURNEY

FROM GIYANI TAXI RANK MOPANI DISTRICT TO TZANEEN PICK AND PAY TAXI RANK MOPANI DISTRICT VIA: DZINGIDZINGI, N`WAMANKENA, MAPHALLE, DUIWELSKLOOF, TZANEEN PICK AND PAY TAXI RANK.

ON CONDITIONS THAT PASSENGERS BE OFLOADED ON THE FORWARD JOURNEY AND LOADING ON THE RETURN JOURNEY FROM DUIWELSKLOOF TAXI RAN.

ALTERNATIVE ROUTE

FROM GIYANI TAXI RANK MOPANI DISTRICT TO TZANEEN PICK AND PAY TAXI RANK MOPANI DISTRICT VIA: SEKHUNYANI, DZUMERI, BUSH VALLEY, TARENTAALRAND, LETSITELE, NKOWANKOWA, TZANEEN PICK AND PAY TAXI RANK.

RETURN JOURNEY VIA THE SAME ROUTE IN REVERSE.

SUBJECT TO THE CONDITIONS THAT PASSENGERS MAY BE LOADED AND OFFLOADED ON THE A POINT AND B POINT.

7.2.) Current List of Routes

- 7.2.1.) Minibus taxi-type service
- 7.2.1.1. Giyani (Greater Giyani Rural) (Origin), Tzaneen (Destination) brclp0706(5208KJ5100L710048322)ROUTE TWO

FORWARD JOURNEY

FROM GIYANI TAXI RANK MOPANI DISTRICT TO TZANEEN PICK AND PAY TAXI RANK MOPANI DISTRICT VIA: DZINGIDZINGI, N'WAMANKENA, MAPHALLE, DUIWELSKLOOF, TZANEEN PICK AND PAY TAXI RANK.

ON CONDITIONS THAT PASSENGERS BE OFLOADED ON THE FORWARD JOURNEY AND LOADING ON THE RETURN JOURNEY FROM DUIWELSKLOOF TAXI RAN.

ALTERNATIVE ROUTE

FROM GIYANI TAXI RANK MOPANI DISTRICT TO TZANEEN PICK AND PAY TAXI RANK MOPANI DISTRICT VIA: SEKHUNYANI, DZUMERI, BUSH VALLEY, TARENTAALRAND, LETSITELE, NKOWANKOWA, TZANEEN PICK AND PAY TAXI RANK.

RETURN JOURNEY VIA THE SAME ROUTE IN REVERSE.

SUBJECT TO THE CONDITIONS THAT PASSENGERS MAY BE LOADED AND OFFLOADED ON THE A POINT AND B POINT.

1) AOLPLOLB98346	2) MARHUMBINI REKSON MABUZA	3) P O BOX 2632,	TZANEEN, MOPANI, 0826 Giyani	Taxi
	5503165573088	Association		
4) LLPLOLB13398	Amendment of Route	5) 1 x 14 (Seating)		
6)		Gazette Number:	GL36 (31 May 2013)	40

- 7.1.) Proposed List of Routes
- 7.1.1.) Minibus taxi-type service
- 7.1.1.1. dzumeri (Greater Giyani Rural) (Origin), Giyani (Greater Giyani Rural) (Destination) brclp7070(520ALC5208KJ00048344)ROUTE SIX

FORWARD JOURNEY

FROM DZUMERI TAXI RANK MOPANI DISTRICT TO GIYANI TAXI RANK MOPANI DISTRICT VIA: MAGEVA, BAMBENI, SEKHUNYANI, MAKHOMA KRAAL, KREMETART, BEND STORE, GIYANI TAXI RANK.

RETURN JOURNEY VIA THE SAME ROUTE IN REVERSE.

SUBJECT TO THE CONDITIONS THAT PASSENGERS MAY BE LOADED AND OFFLOADED ALONG THE ENTIRE ROUTE.

7.1.1.2. Giyani (Greater Giyani Rural) (Origin), Tzaneen (Destination) - brclp0706(5208KJ5100L710048322)ROUTE TWO

FORWARD JOURNEY

FROM GIYANI TAXI RANK MOPANI DISTRICT TO TZANEEN PICK AND PAY TAXI RANK MOPANI DISTRICT VIA: DZINGIDZINGI, N'WAMANKENA, MAPHALLE, DUIWELSKLOOF, TZANEEN PICK AND PAY TAXI RANK.

ON CONDITIONS THAT PASSENGERS BE OFLOADED ON THE FORWARD JOURNEY AND LOADING ON THE RETURN JOURNEY FROM DUIWELSKLOOF TAXI RAN.

ALTERNATIVE ROUTE

FROM GIYANI TAXI RANK MOPANI DISTRICT TO TZANEEN PICK AND PAY TAXI RANK MOPANI DISTRICT VIA: SEKHUNYANI, DZUMERI, BUSH VALLEY, TARENTAALRAND, LETSITELE, NKOWANKOWA, TZANEEN PICK AND PAY TAXI RANK.

RETURN JOURNEY VIA THE SAME ROUTE IN REVERSE.

SUBJECT TO THE CONDITIONS THAT PASSENGERS MAY BE LOADED AND OFFLOADED ON THE A POINT AND B POINT.

7.1.1.3. Giyani Taxi Rank (Greater Giyani Rural) (Origin), Witbank (Destination) -BRCLP011734(520AVA8100MX10194356)ROUTE ELEVEN

FROM SHOPRITE TAXI RANK IN GIYANI TURN LEFT ON R81, PROCEED VIA KREMETART AND TURN LEFT, JOIN R529/R71 ROAD, PROCEED VIA SIKHUNYANI, BAMBENI, MAGEVA, DZUMERI, PHAGANI, NKAMBAKO, PROCEED AND TURN LEFT ON R71 ROAD (TZANEEN/GRAVELOTTE), PROCEED TURN RIGHT, JOIN R529 ROAD, PROCEED VIA LETSITELE, MAFARANA, PROCEED, TURN LEFT ON R36 ROAD (TZANEEN/LYDENBURG), PROCEED ON R36 ROAD VIA AFCOLACO SHOPPING CENTRE, THE OAKS, PROCEED AND TURN RIGHT ON R527/R36 ROAD, PROCEED ON R36, VIA STRYDOM TUNNEL, TSWENYANI, LEBOENG, MORABA MAKGABANE, MOKGELANE, STRYIDFONTEIN, OHRISTAD, VLAKFONTEIN, MASHISHING, PROCEED TO LYDENBURG, PROCEED AND TURN LEFT, JOIN VOORTREKKER ROAD AND TURN RIGHT, JOIN VELJOEN STREET, PROCEED, TURN RIGHT TO DULLSTROOM ROAD R540, PROCEED TO BELFAST, PROCEED ON R33, PROCEED, JOIN N4 AND TURN LEFT, JOIN K105, PROCEED, TURN RIGHT, JOIN MANDELA DRIVE, PROCEED TO AND ENTER INTO WITBANK TAXI RAND (NEXT TO EDGARS AND K.F.C CONER ROSCHELAND AND EDDY STREET. OFFLOADING AND LOADING.

RETURN JOURNEY VIA THE SAME ROUTE IN REVERSE.

SUBJECT TO THE CONDITION THAT NO LOADING AND OFF-LOADING ON THE FORWARD JOURNEY, BUT PASSENGERS MAY BE OFFLOADED ONLY FROM LETSITELE TO GIYANE ON THE RETURN JOURNEY.

7.2.) Current List of Routes

7.2.1.) Minibus taxi-type service

7.2.1.1. Giyani (Greater Giyani Rural) (Origin), Tzaneen (Destination) - brclp0706(5208KJ5100L710048322)ROUTE TWO

FORWARD JOURNEY

FROM GIYANI TAXI RANK MOPANI DISTRICT TO TZANEEN PICK AND PAY TAXI RANK MOPANI DISTRICT VIA: DZINGIDZINGI, N'WAMANKENA, MAPHALLE, DUIWELSKLOOF, TZANEEN PICK AND PAY TAXI RANK.

ON CONDITIONS THAT PASSENGERS BE OFLOADED ON THE FORWARD JOURNEY AND LOADING ON THE RETURN JOURNEY FROM DUIWELSKLOOF TAXI RAN.

ALTERNATIVE ROUTE

FROM GIYANI TAXI RANK MOPANI DISTRICT TO TZANEEN PICK AND PAY TAXI RANK MOPANI DISTRICT VIA: SEKHUNYANI, DZUMERI, BUSH VALLEY, TARENTAALRAND, LETSITELE, NKOWANKOWA, TZANEEN PICK AND PAY TAXI RANK.

RETURN JOURNEY VIA THE SAME ROUTE IN REVERSE.

SUBJECT TO THE CONDITIONS THAT PASSENGERS MAY BE LOADED AND OFFLOADED ON THE A POINT AND B POINT.

7.2.1.2. dzumeri (Greater Giyani Rural) (Origin), Giyani (Greater Giyani Rural) (Destination) brclp7070(520ALC5208KJ00048344)ROUTE SIX

FORWARD JOURNEY

FROM DZUMERI TAXI RANK MOPANI DISTRICT TO GIYANI TAXI RANK MOPANI DISTRICT VIA: MAGEVA, BAMBENI, SEKHUNYANI, MAKHOMA KRAAL, KREMETART, BEND STORE, GIYANI TAXI RANK.

RETURN JOURNEY VIA THE SAME ROUTE IN REVERSE.

SUBJECT TO THE CONDITIONS THAT PASSENGERS MAY BE LOADED AND OFFLOADED ALONG THE ENTIRE ROUTE.

Association

5) 1 x 15 (Seating)

3) BOX 4472, Giyani, MOPANI, 0826 Giyani Taxi

Gazette Number: GL36 (31 May 2013)

1) AOLPLOLB98349 2) QWETA ISHWELL MABUNDA 4303125331086

4) LLPLOLB7703 Amendment of Route

6)

- 7.1.) Proposed List of Routes
- 7.1.1.) Minibus taxi-type service
- 7.1.1.1. Giyani (Greater Giyani Rural) (Origin), polokwane pick `n pay taxi rank (Pietersburg) (Destination) brclp0708(5208KJ520AJX10048324)ROUTE FOUR

FORWARD JOURNEY

FROM GIYANI TAXI RANK MOPANI DISTRICT TO POLOKWANE PICK AND PAY TAXI RANK CAPRICORN DISTRICT VIA KREMETART, DZINGIDZINGI, MAGONYA, DINGAMAZI, N`WAMANKENA/BASANI, GANDLANANI, MAKGAKGABATSI, PHAPHADI, BELVIEW, JAMELA, MAPHALLE. JAGHTPAD,MOOKETSI, SEKGOPO, MUNNIK, DIKGALE, SOLOMONDALE, MAKOTOPONG, POLOKWANE PICK AND PAY TAXI RANK.

RETURN JOURNEY VIA THE SAME ROUTE IN REVERSE.

SUBJECT TO THE CONDITIONS THAT PASSENGERS TO POLOKWANE MAY BE LOADED BETWEEN GIYANI AND MAPHALLE ON THE FORWARD JOUNEY AND OFFLOADED FROM MAPHALLE TO GIYANI ON THE RETURN JOURNEY.

7.1.1.2. Giyani Taxi Rank (Greater Giyani Rural) (Origin), Witbank (Destination) -BRCLP011734(520AVA8100MX10194356)ROUTE ELEVEN

FROM SHOPRITE TAXI RANK IN GIYANI TURN LEFT ON R81, PROCEED VIA KREMETART AND TURN LEFT, JOIN R529/R71 ROAD, PROCEED VIA SIKHUNYANI, BAMBENI, MAGEVA, DZUMERI, PHAGANI, NKAMBAKO, PROCEED AND TURN LEFT ON R71 ROAD (TZANEEN/GRAVELOTTE), PROCEED TURN RIGHT, JOIN R529 ROAD, PROCEED VIA LETSITELE, MAFARANA, PROCEED, TURN LEFT ON R36 ROAD(TZANEEN/LYDENBURG), PROCEED ON R36 ROAD VIA AFCOLACO SHOPPING CENTRE, THE OAKS, PROCEED AND TURN RIGHT ON R527/R36 ROAD, PROCEED ON R36, VIA STRYDOM TUNNEL, TSWENYANI, LEBOENG, MORABA MAKGABANE, MOKGELANE, STRYIDFONTEIN, OHRISTAD, VLAKFONTEIN, MASHISHING, PROCEED TO LYDENBURG, PROCEED AND TURN LEFT, JOIN VOORTREKKER ROAD AND TURN RIGHT, JOIN VELJOEN STREET, PROCEED, TURN RIGHT TO DULLSTROOM ROAD R540, PROCEED TO BELFAST, PROCEED ON R33, PROCEED, JOIN N4 AND TURN LEFT, JOIN R105, PROCEED, TURN RIGHT, JOIN MANDELA DRIVE, PROCEED TO AND ENTER INTO WITBANK TAXI RAND (NEXT TO EDGARS AND K.F.C CONER ROSCHELAND AND EDDY STREET. OFFLOADING AND LOADING.

RETURN JOURNEY VIA THE SAME ROUTE IN REVERSE.

SUBJECT TO THE CONDITION THAT NO LOADING AND OFF-LOADING ON THE FORWARD JOURNEY, BUT PASSENGERS MAY BE OFFLOADED ONLY FROM LETSITELE TO GIVANE ON THE RETURN JOURNEY.

- 7.2.) Current List of Routes
- 7.2.1.) Minibus taxi-type service
- 7.2.1.1. Giyani (Greater Giyani Rural) (Origin), polokwane pick `n pay taxi rank (Pietersburg) (Destination) brclp0708(5208KJ520AJX10048324)ROUTE FOUR

FORWARD JOURNEY

FROM GIYANI TAXI RANK MOPANI DISTRICT TO POLOKWANE PICK AND PAY TAXI RANK CAPRICORN DISTRICT VIA KREMETART, DZINGIDZINGI, MAGONYA, DINGAMAZI, N`WAMANKENA/BASANI, GANDLANANI, MAKGAKGABATSI, PHAPHADI, BELVIEW, JAMELA, MAPHALLE. JAGHTPAD,MOOKETSI, SEKGOPO, MUNNIK, DIKGALE, SOLOMONDALE, MAKOTOPONG, POLOKWANE PICK AND PAY TAXI RANK.

RETURN JOURNEY VIA THE SAME ROUTE IN REVERSE.

SUBJECT TO THE CONDITIONS THAT PASSENGERS TO POLOKWANE MAY BE LOADED BETWEEN GIYANI AND MAPHALLE ON THE FORWARD JOUNEY AND OFFLOADED FROM MAPHALLE TO GIYANI ON THE RETURN JOURNEY.

1) AOLPLOLB98350	2) BUTANA RICHARD MABUZA 6105025445082
 4) LLPLOLB15567 6) 	Amendment of Route

 P.O. BOX 1003, LETSITELE, MOPANI, 0885 Giyani Taxi Association
 1 x 15 (Seating) Gazette Number: GL36 (31 May 2013)

- 7.1.) Proposed List of Routes
- 7.1.1.) Minibus taxi-type service
- 7.1.1.1. Giyani Taxi Rank (Greater Giyani Rural) (Origin), Witbank (Destination) -BRCLP011734(520AVA8100MX10194356)ROUTE ELEVEN

FROM SHOPRITE TAXI RANK IN GIYANI TURN LEFT ON R81, PROCEED VIA KREMETART AND TURN LEFT, JOIN R529/R71 ROAD, PROCEED VIA SIKHUNYANI, BAMBENI, MAGEVA, DZUMERI, PHAGANI, NKAMBAKO, PROCEED AND TURN LEFT ON R71 ROAD (TZANEEN/GRAVELOTTE), PROCEED TURN RIGHT, JOIN R529 ROAD, PROCEED VIA LETSITELE, MAFARANA, PROCEED, TURN LEFT ON R36 ROAD (TZANEEN/LYDENBURG), PROCEED ON R36 ROAD VIA AFCOLACO SHOPPING CENTRE, THE OAKS, PROCEED AND TURN RIGHT ON R527/R36 ROAD, PROCEED ON R36, VIA STRYDOM TUNNEL, TSWENYANI, LEBOENG, MORABA MAKGABANE, MOKGELANE, STRYIDFONTEIN, OHRISTAD, VLAKFONTEIN, MASHISHING, PROCEED TO LYDENBURG, PROCEED AND TURN LEFT, JOIN VOORTREKKER ROAD AND TURN RIGHT, JOIN VELJOEN STREET, PROCEED, TURN RIGHT TO DULLSTROOM ROAD R540, PROCEED TO BELFAST, PROCEED ON R33, PROCEED, JOIN N4 AND TURN LEFT, JOIN R105, PROCEED TO LURN RIGHT, JOIN MANDELA DRIVE, PROCEED TO AND ENTER INTO WITBANK TAXI RAND (NEXT TO EDGARS AND K.F.C CONER ROSCHELAND AND EDDY STREET. OFFLOADING AND LOADING.

RETURN JOURNEY VIA THE SAME ROUTE IN REVERSE.

SUBJECT TO THE CONDITION THAT NO LOADING AND OFF-LOADING ON THE FORWARD JOURNEY, BUT PASSENGERS MAY BE OFFLOADED ONLY FROM LETSITELE TO GIYANE ON THE RETURN JOURNEY.

7.1.1.2. Giyani (Greater Giyani Rural) (Origin), Acornhoek (Bushbuckridge Rural) (Destination) -BRCLP710(5208KJ5209C110049241)ROUTE FIVE

FORWARD JOURNEY

FROM GIYANI SPAR TAXI RANK MOPANI DISTRICT TO ACORNHOEK TAXI RANK BOHLABELA DISTRICT VIA: EILAND ROAD, LETSITELE ROAD, GRAVELLOTE, PHALABORWA, MICA, HOEDSPRUIT, KLASERIE, ACORNHOEK PLAZA TAXI.

RETURN JOURNEY VIA THE SAME ROUTE IN REVERSE.

SUBJECT TO THE CONDITIONS THAT PASSENGERS MAY BE LOADED AND OFFLOADED ALONG THE ENTIRE ROUTE

7.2.) Current List of Routes

7.2.1.) Minibus taxi-type service

7.2.1.1. Giyani (Greater Giyani Rural) (Origin), Acornhoek (Bushbuckridge Rural) (Destination) -BRCLP710(5208KJ5209C110049241)ROUTE FIVE

FORWARD JOURNEY

FROM GIYANI SPAR TAXI RANK MOPANI DISTRICT TO ACORNHOEK TAXI RANK BOHLABELA DISTRICT VIA: EILAND ROAD, LETSITELE ROAD, GRAVELLOTE, PHALABORWA, MICA, HOEDSPRUIT, KLASERIE, ACORNHOEK PLAZA TAXI.

RETURN JOURNEY VIA THE SAME ROUTE IN REVERSE.

SUBJECT TO THE CONDITIONS THAT PASSENGERS MAY BE LOADED AND OFFLOADED ALONG THE ENTIRE ROUTE

Association

5) 1 x 15 (Seating) Gazette Number:

3) P.O BOX 3438, GIYANI, MOPANI, 0826 Giyani Taxi

GL36 (31 May 2013)

1) AOLPLOLB98353 2) MOHALE FRANS RAMOLLO 6012135427085

- 4) LLPLOLB7705 Amendment of Route
- 6)
- 7.1.) Proposed List of Routes
- 7.1.1.) Minibus taxi-type service
- 7.1.1.1. Giyani Taxi Rank (Greater Giyani Rural) (Origin), Witbank (Destination) -BRCLP011734(520AVA8100MX10194356)ROUTE ELEVEN

FROM SHOPRITE TAXI RANK IN GIYANI TURN LEFT ON R81, PROCEED VIA KREMETART AND TURN LEFT, JOIN R529/R71 ROAD, PROCEED VIA SIKHUNYANI, BAMBENI, MAGEVA, DZUMERI, PHAGANI, NKAMBAKO, PROCEED AND TURN LEFT ON R71 ROAD (TZANEEN/GRAVELOTTE), PROCEED TURN RIGHT, JOIN R529 ROAD, PROCEED VIA LETSITELE, MAFARANA, PROCEED, TURN LEFT ON R36 ROAD (TZANEEN/LYDENBURG), PROCEED ON R36 ROAD VIA AFCOLACO SHOPPING CENTRE, THE OAKS, PROCEED AND TURN RIGHT ON R527/R36 ROAD, PROCEED ON R36, VIA STRYDOM TUNNEL, TSWENYANI, LEBOENG, MORABA MAKGABANE, MOKGELANE, STRYIDFONTEIN, OHRISTAD, VLAKFONTEIN, MASHISHING, PROCEED TO LYDENBURG, PROCEED AND TURN LEFT, JOIN VOORTREKKER ROAD AND TURN RIGHT, JOIN VELJOEN STREET, PROCEED, TURN RIGHT TO DULLSTROOM ROAD R540, PROCEED TO BELFAST, PROCEED ON R33, PROCEED, JOIN N4 AND TURN LEFT, JOIN R105, PROCEED, TURN RIGHT, JOIN MANDELA DRIVE, PROCEED TO AND ENTER INTO WITBANK TAXI RAND (NEXT TO EDGARS AND K.F.C CONER ROSCHELAND AND EDDY STREET. OFFLOADING AND LOADING.

RETURN JOURNEY VIA THE SAME ROUTE IN REVERSE.

SUBJECT TO THE CONDITION THAT NO LOADING AND OFF-LOADING ON THE FORWARD JOURNEY, BUT PASSENGERS MAY BE OFFLOADED ONLY FROM LETSITELE TO GIYANE ON THE RETURN JOURNEY.

7.1.1.2. Giyani (Greater Giyani Rural) (Origin), polokwane pick `n pay taxi rank (Pietersburg) (Destination) brclp0708(5208KJ520AJX10048324)ROUTE FOUR

FORWARD JOURNEY

FROM GIYANI TAXI RANK MOPANI DISTRICT TO POLOKWANE PICK AND PAY TAXI RANK CAPRICORN DISTRICT VIA KREMETART, DZINGIDZINGI, MAGONYA, DINGAMAZI, N`WAMANKENA/BASANI, GANDLANANI, MAKGAKGABATSI, PHAPHADI, BELVIEW, JAMELA, MAPHALLE. JAGHTPAD,MOOKETSI, SEKGOPO, MUNNIK, DIKGALE, SOLOMONDALE, MAKOTOPONG, POLOKWANE PICK AND PAY TAXI RANK.

RETURN JOURNEY VIA THE SAME ROUTE IN REVERSE.

SUBJECT TO THE CONDITIONS THAT PASSENGERS TO POLOKWANE MAY BE LOADED BETWEEN GIYANI AND MAPHALLE ON THE FORWARD JOUNEY AND OFFLOADED FROM MAPHALLE TO GIYANI ON THE RETURN JOURNEY.

- 7.2.) Current List of Routes
- 7.2.1.) Minibus taxi-type service
- 7.2.1.1. Giyani (Greater Giyani Rural) (Origin), polokwane pick `n pay taxi rank (Pietersburg) (Destination) brclp0708(5208KJ520AJX10048324)ROUTE FOUR

FORWARD JOURNEY

FROM GIYANI TAXI RANK MOPANI DISTRICT TO POLOKWANE PICK AND PAY TAXI RANK CAPRICORN DISTRICT VIA KREMETART, DZINGIDZINGI, MAGONYA, DINGAMAZI, N`WAMANKENA/BASANI, GANDLANANI, MAKGAKGABATSI, PHAPHADI, BELVIEW, JAMELA, MAPHALLE. JAGHTPAD,MOOKETSI, SEKGOPO, MUNNIK, DIKGALE, SOLOMONDALE, MAKOTOPONG, POLOKWANE PICK AND PAY TAXI RANK.

RETURN JOURNEY VIA THE SAME ROUTE IN REVERSE.

SUBJECT TO THE CONDITIONS THAT PASSENGERS TO POLOKWANE MAY BE LOADED BETWEEN GIYANI AND MAPHALLE ON THE FORWARD JOUNEY AND OFFLOADED FROM MAPHALLE TO GIYANI ON THE RETURN JOURNEY.

1) AOLPLOLB98362	2) MOLOKE GEORGE MASHILO 7104135426081	3) E
4) LLPLOLB9072	Amendment of Route	5) 1
6)		Gaz

3) BOX 277, SEKHUKHUNE, SEKHUKHUNE, 1124 Sekhukhune Taxi Association
5) 1 x 13 (Seating)
Gazette Number: GL36 (31 May 2013)

7.1.) Proposed List of Routes

7.1.1.) Minibus taxi-type service

7.1.1.1. Jane Furse (Makhuduthamaga Rural) (Origin), Burgersfort (Greater Tubatse Rural) (Destination) -BRCLP100009(52095E52093C10189818)ROUTE 1

FORWARD JOURNEY

FROM JANE FURSE TAXI RANK TO BURGESFORT TAXI RANK USING MORETSELE, MAKGANE, MAPHOPHA, RANTHO, MASHA, MALEKANE TURN LEFT AT ROOIBRIDGE ROAD NO.R555 TO LAVINO, STEELPOORT PROCEED TO BURGERSFORT TAXI RANK.

RETURN JOURNEY VIA THE SAME ROUTE IN REVERSE

SUBJECT TO THE CONDITION THAT PASSENGERS BE LOADED AND OFF-LOADED ALONG THE WAY ADDING VENZA AND PHEPENG(ON THE RETURN JOURNEY)

7.1.1.2. Jane Furse (Makhuduthamaga Rural) (Origin), Apel (Fetakgomo Rural) (Destination) -BRCLP20543(52095E5208YE10191481)ROUTE 3

FROM JANE FURSE TAXI RANK DISTRICT SEKHUKHUNE TO APEL TAXI RANK (GA-NKOANA) DISTRICT SEKHUKHUNE VIA THE FOLLOWING AREAS OR VILLAGES:MORETSELE, TSHEHLWANENG, SCHOONOORD, MALEGALE,GA-

ORIA, SEROKA, MATSHILABELA, MOHLALETSE, NCHABELENG AND TO APEL TAXI RANK(GA-NKWANA).

RETURN JOURNEY VIA THE SAME ROUTE IN REVERSE.

SUBJECT TO THE CONDITION THAT PASSENGERS BE LOADED AND OFF-LOADED ALONG THE ENTIRE ROUTE ON THE FORWARD AND RETURN JOURNEY.

7.1.1.3. Jane Furse (Makhuduthamaga Rural) (Origin), Lydenburg (Lydenburg) (Destination) -BRCLP199990(52095E8200XJ10189820)ROUTE 4

FORWARD JOURNEY

FROM JANE FURSE TAXI RANK TO LYDENBURG TAXI RANK USING MORETSELE, MOKGANE, MAPHOPHA, RANTHO, MASHA, MALEKANE TURN LEFT AT ROOIBRIDGE ROAD ON R555 AND TURN RIGHT AT PHEPHENG T-JUNCTION TO KAALKFONTEIN, SHAGA, BOSCHFONTEIN, ROOIKRANS AND PROCEED TO LYDENBURG TAXI RANK.

RETURN JOURNEY VIA THE SAME ROUTE IN REVERSE

SUBJECT TO THE CONDITION THAT PASSENGERS BE LOADED AND OFF-LOADED ALONG THE ROUTE ADDING TSHEHLWANENG ON THE RETURN JOURNEY.

7.1.1.4. Jane Furse (Makhuduthamaga Rural) (Origin), Mphanama (Makhuduthamaga Rural) (Destination) -BRCLP08001(52095E520ALT00048749)ROUTE 2

FROM JANE FURSE TAXI RANK DISTRICT SEKHUKHUNE TO MPHANAMA CROSS DISTRICT SEKHUKHUNE VIA MARULANENG, SEGOLO, RADINGWANA, AND MPHANAMA TAXI RANK, RETURN JOURNEY VIA THE SAME ROUTE IN REVERSE

SUBJECT TO THE CONDITION THAT PASSENGERS MAY BE LOADED AND OFF LOADED ALONG THE ENTIRE ROUTES

7.1.1.5. Jane Furse (Makhuduthamaga Rural) (Origin), Lydenburg (Lydenburg) (Destination) -BRCLP0800(52095E8200XJ10048748)ROUTE 1.

FROM JANE FURSE TAXI RANK DISTRICT SEKHUKHUNE TO LYDENBURG TOWN, MPUMALAGA PROVINCE, VIA MORETSELE, MOKGANE, MAPHOPHA, RANTHO, MASHA, MALEKANE, ROOIBRIDGE ROAD NO R555, STEELPOORT, BURGERSFORT TAXI RANK, PHEPHENG T JUNCTION, KAALFONTEIN, SHAGA, BOSCHFONTEIN, ROOIKRANS, LYDENBURG TAXI RANK RETURN JOURNEY VIA THE SAME ROUTE IN REVERSE.

SUBJECT TO THE CONDITION THAT PASSENGERS MAY BE LOADED AND OFF LOADED ALONG THE ENTIRE ROUTES.

7.1.1.6. Jane Furse (Makhuduthamaga Rural) (Origin), Apel (Fetakgomo Rural) (Destination) -BRCLP8111(52095E5208YE10055011)ROUTE 3

FROM JANE FURSE TAXI RANK DISTRICT SEKHUKHUNE TO APEL TAXI RANK DISTRICT SEKHUKHUNE VIA THE FOLLOWING AREAS OR VILLAGES: TSHEHLWANENG, SCHOONOORD, MALEGALE, MOLAHLALETSE, NCHABELENG AND TO APEL TAXI RANK.

THE RETURN JOURNEY VIA THE SAME ROUTE IN REVERSE.

LOADING AND OFFLOADING ALONG THE ENTIRE ROUTE ON THE FORWARD AND RETURN JOURNEY.

- 7.2.) Current List of Routes
- 7.2.1.) Minibus taxi-type service
- 7.2.1.1. Jane Furse (Makhuduthamaga Rural) (Origin), Mphanama (Makhuduthamaga Rural) (Destination) -BRCLP08001(52095E520ALT00048749)ROUTE 2

FROM JANE FURSE TAXI RANK DISTRICT SEKHUKHUNE TO MPHANAMA CROSS DISTRICT SEKHUKHUNE VIA MARULANENG, SEGOLO, RADINGWANA, AND MPHANAMA TAXI RANK, RETURN JOURNEY VIA THE SAME ROUTE IN REVERSE

SUBJECT TO THE CONDITION THAT PASSENGERS MAY BE LOADED AND OFF LOADED ALONG THE ENTIRE ROUTES

7.2.1.2. Jane Furse (Makhuduthamaga Rural) (Origin), Apel (Fetakgomo Rural) (Destination) -BRCLP8111(52095E5208YE10055011)ROUTE 3

FROM JANE FURSE TAXI RANK DISTRICT SEKHUKHUNE TO APEL TAXI RANK DISTRICT SEKHUKHUNE VIA THE FOLLOWING AREAS OR VILLAGES: TSHEHLWANENG, SCHOONOORD, MALEGALE, MOLAHLALETSE, NCHABELENG AND TO APEL TAXI RANK.

THE RETURN JOURNEY VIA THE SAME ROUTE IN REVERSE.

LOADING AND OFFLOADING ALONG THE ENTIRE ROUTE ON THE FORWARD AND RETURN JOURNEY.

7.2.1.3. Jane Furse (Makhuduthamaga Rural) (Origin), Lydenburg (Lydenburg) (Destination) -BRCLP0800(52095E8200XJ10048748)ROUTE 1.

FROM JANE FURSE TAXI RANK DISTRICT SEKHUKHUNE TO LYDENBURG TOWN, MPUMALAGA PROVINCE, VIA MORETSELE, MOKGANE, MAPHOPHA, RANTHO, MASHA, MALEKANE, ROOIBRIDGE ROAD NO R555, STEELPOORT, BURGERSFORT TAXI RANK, PHEPHENG T JUNCTION, KAALFONTEIN, SHAGA, BOSCHFONTEIN, ROOIKRANS, LYDENBURG TAXI RANK RETURN JOURNEY VIA THE SAME ROUTE IN REVERSE.

SUBJECT TO THE CONDITION THAT PASSENGERS MAY BE LOADED AND OFF LOADED ALONG THE ENTIRE ROUTES.

1) AOLPLOLB98364 2) MABULE IMMANUEL MOGANENG 3) 6701155473082

- 4) LLPLOLB13259 Amendment of Route
- 3) P.O Box 1863, Jane Furse, Sekhukhune, 1085 Sekhukhune Taxi Association
 5) 1 x 15 (Seating) Gazette Number: GL36 (31 May 2013)

6)

7.1.) Proposed List of Routes

- 7.1.1.) Minibus taxi-type service
- 7.1.1.1. Jane Furse (Makhuduthamaga Rural) (Origin), Lydenburg (Lydenburg) (Destination) -BRCLP199990(52095E8200XJ10189820)ROUTE 4

FORWARD JOURNEY

FROM JANE FURSE TAXI RANK TO LYDENBURG TAXI RANK USING MORETSELE, MOKGANE, MAPHOPHA, RANTHO, MASHA, MALEKANE TURN LEFT AT ROOIBRIDGE ROAD ON R555 AND TURN RIGHT AT PHEPHENG T-JUNCTION TO KAALKFONTEIN, SHAGA, BOSCHFONTEIN, ROOIKRANS AND PROCEED TO LYDENBURG TAXI RANK.

RETURN JOURNEY VIA THE SAME ROUTE IN REVERSE

SUBJECT TO THE CONDITION THAT PASSENGERS BE LOADED AND OFF-LOADED ALONG THE ROUTE ADDING TSHEHLWANENG ON THE RETURN JOURNEY.

7.1.1.2. Jane Furse (Makhuduthamaga Rural) (Origin), Apel (Fetakgomo Rural) (Destination) -BRCLP20543(52095E5208YE10191481)ROUTE 3

FROM JANE FURSE TAXI RANK DISTRICT SEKHUKHUNE TO APEL TAXI RANK (GA-NKOANA) DISTRICT SEKHUKHUNE VIA THE FOLLOWING AREAS OR VILLAGES:MORETSELE, TSHEHLWANENG, SCHOONOORD, MALEGALE,GA-ORIA SEROKA MATCHINAPELA MOUNTALETSE NCHARELENC AND TO APEL TAXI RANK(CA NKANA)

ORIA, SEROKA, MATSHILABELA, MOHLALETSE, NCHABELENG AND TO APEL TAXI RANK(GA-NKWANA).

RETURN JOURNEY VIA THE SAME ROUTE IN REVERSE.

SUBJECT TO THE CONDITION THAT PASSENGERS BE LOADED AND OFF-LOADED ALONG THE ENTIRE ROUTE ON THE FORWARD AND RETURN JOURNEY.

7.1.1.3. Jane Furse (Makhuduthamaga Rural) (Origin), Lydenburg (Lydenburg) (Destination) -BRCLP0800(52095E8200XJ10048748)ROUTE 1.

FROM JANE FURSE TAXI RANK DISTRICT SEKHUKHUNE TO LYDENBURG TOWN, MPUMALAGA PROVINCE, VIA MORETSELE, MOKGANE, MAPHOPHA, RANTHO, MASHA, MALEKANE, ROOIBRIDGE ROAD NO R555, STEELPOORT, BURGERSFORT TAXI RANK, PHEPHENG T JUNCTION, KAALFONTEIN, SHAGA, BOSCHFONTEIN, ROOIKRANS, LYDENBURG TAXI RANK RETURN JOURNEY VIA THE SAME ROUTE IN REVERSE.

SUBJECT TO THE CONDITION THAT PASSENGERS MAY BE LOADED AND OFF LOADED ALONG THE ENTIRE ROUTES.

7.1.1.4. Jane Furse (Makhuduthamaga Rural) (Origin), Mphanama (Makhuduthamaga Rural) (Destination) -BRCLP08001(52095E520ALT00048749)ROUTE 2

FROM JANE FURSE TAXI RANK DISTRICT SEKHUKHUNE TO MPHANAMA CROSS DISTRICT SEKHUKHUNE VIA MARULANENG, SEGOLO, RADINGWANA, AND MPHANAMA TAXI RANK, RETURN JOURNEY VIA THE SAME ROUTE IN REVERSE

SUBJECT TO THE CONDITION THAT PASSENGERS MAY BE LOADED AND OFF LOADED ALONG THE ENTIRE ROUTES

7.1.1.5. Jane Furse (Makhuduthamaga Rural) (Origin), Burgersfort (Greater Tubatse Rural) (Destination) -BRCLP100009(52095E52093C10189818)ROUTE 1

FORWARD JOURNEY

FROM JANE FURSE TAXI RANK TO BURGESFORT TAXI RANK USING MORETSELE, MAKGANE, MAPHOPHA, RANTHO, MASHA, MALEKANE TURN LEFT AT ROOIBRIDGE ROAD NO.R555 TO LAVINO, STEELPOORT PROCEED TO BURGERSFORT TAXI RANK.

RETURN JOURNEY VIA THE SAME ROUTE IN REVERSE

SUBJECT TO THE CONDITION THAT PASSENGERS BE LOADED AND OFF-LOADED ALONG THE WAY ADDING VENZA AND PHEPENG(ON THE RETURN JOURNEY)

7.1.1.6. Jane Furse (Makhuduthamaga Rural) (Origin), Apel (Fetakgomo Rural) (Destination) -BRCLP8111(52095E5208YE10055011)ROUTE 3

FROM JANE FURSE TAXI RANK DISTRICT SEKHUKHUNE TO APEL TAXI RANK DISTRICT SEKHUKHUNE VIA THE

FOLLOWING AREAS OR VILLAGES: TSHEHLWANENG, SCHOONOORD, MALEGALE, MOLAHLALETSE, NCHABELENG AND TO APEL TAXI RANK.

THE RETURN JOURNEY VIA THE SAME ROUTE IN REVERSE.

LOADING AND OFFLOADING ALONG THE ENTIRE ROUTE ON THE FORWARD AND RETURN JOURNEY.

- 7.2.) Current List of Routes
- 7.2.1.) Minibus taxi-type service
- 7.2.1.1. Jane Furse (Makhuduthamaga Rural) (Origin), Apel (Fetakgomo Rural) (Destination) -BRCLP8111(52095E5208YE10055011)ROUTE 3

FROM JANE FURSE TAXI RANK DISTRICT SEKHUKHUNE TO APEL TAXI RANK DISTRICT SEKHUKHUNE VIA THE FOLLOWING AREAS OR VILLAGES: TSHEHLWANENG, SCHOONOORD, MALEGALE, MOLAHLALETSE, NCHABELENG AND TO APEL TAXI RANK.

THE RETURN JOURNEY VIA THE SAME ROUTE IN REVERSE.

LOADING AND OFFLOADING ALONG THE ENTIRE ROUTE ON THE FORWARD AND RETURN JOURNEY.

7.2.1.2. Jane Furse (Makhuduthamaga Rural) (Origin), Mphanama (Makhuduthamaga Rural) (Destination) -BRCLP08001(52095E520ALT00048749)ROUTE 2

FROM JANE FURSE TAXI RANK DISTRICT SEKHUKHUNE TO MPHANAMA CROSS DISTRICT SEKHUKHUNE VIA MARULANENG, SEGOLO, RADINGWANA, AND MPHANAMA TAXI RANK, RETURN JOURNEY VIA THE SAME ROUTE IN REVERSE

SUBJECT TO THE CONDITION THAT PASSENGERS MAY BE LOADED AND OFF LOADED ALONG THE ENTIRE ROUTES

7.2.1.3. Jane Furse (Makhuduthamaga Rural) (Origin), Lydenburg (Lydenburg) (Destination) -BRCLP0800(52095E8200XJ10048748)ROUTE 1.

FROM JANE FURSE TAXI RANK DISTRICT SEKHUKHUNE TO LYDENBURG TOWN, MPUMALAGA PROVINCE , VIA MORETSELE, MOKGANE, MAPHOPHA, RANTHO, MASHA, MALEKANE, ROOIBRIDGE ROAD NO R555, STEELPOORT, BURGERSFORT TAXI RANK, PHEPHENG T JUNCTION, KAALFONTEIN, SHAGA, BOSCHFONTEIN, ROOIKRANS, LYDENBURG TAXI RANK RETURN JOURNEY VIA THE SAME ROUTE IN REVERSE.

SUBJECT TO THE CONDITION THAT PASSENGERS MAY BE LOADED AND OFF LOADED ALONG THE ENTIRE ROUTES.

1) AOLPLOLB98365 2) MABULE IMMANUEL MOGANENG 6701155473082	 P.O Box 1863, Jane Furse, Sekhukhune, 1085 Sekhukhune Taxi Association
4) LLPLOLB8950 Amendment of Route	5) 1 x 15 (Seating)
6)	Gazette Number: GL36 (31 May 2013)

6)

7.1.) Proposed List of Routes

7.1.1.) Minibus taxi-type service

7.1.1.1. Jane Furse (Makhuduthamaga Rural) (Origin), Lydenburg (Lydenburg) (Destination) -BRCLP199990(52095E8200XJ10189820)ROUTE 4

FORWARD JOURNEY

FROM JANE FURSE TAXI RANK TO LYDENBURG TAXI RANK USING MORETSELE, MOKGANE, MAPHOPHA, RANTHO, MASHA, MALEKANE TURN LEFT AT ROOIBRIDGE ROAD ON R555 AND TURN RIGHT AT PHEPHENG T-JUNCTION TO KAALKFONTEIN, SHAGA, BOSCHFONTEIN, ROOIKRANS AND PROCEED TO LYDENBURG TAXI RANK.

RETURN JOURNEY VIA THE SAME ROUTE IN REVERSE

SUBJECT TO THE CONDITION THAT PASSENGERS BE LOADED AND OFF-LOADED ALONG THE ROUTE ADDING TSHEHLWANENG ON THE RETURN JOURNEY.

7.1.1.2. Jane Furse (Makhuduthamaga Rural) (Origin), Apel (Fetakgomo Rural) (Destination) -BRCLP20543(52095E5208YE10191481)ROUTE 3

FROM JANE FURSE TAXI RANK DISTRICT SEKHUKHUNE TO APEL TAXI RANK (GA-NKOANA) DISTRICT SEKHUKHUNE VIA THE FOLLOWING AREAS OR VILLAGES:MORETSELE, TSHEHLWANENG, SCHOONOORD, MALEGALE,GA-

ORIA, SEROKA, MATSHILABELA, MOHLALETSE, NCHABELENG AND TO APEL TAXI RANK(GA-NKWANA).

RETURN JOURNEY VIA THE SAME ROUTE IN REVERSE.

SUBJECT TO THE CONDITION THAT PASSENGERS BE LOADED AND OFF-LOADED ALONG THE ENTIRE ROUTE ON THE FORWARD AND RETURN JOURNEY.

7.1.1.3. Jane Furse (Makhuduthamaga Rural) (Origin), Mphanama (Makhuduthamaga Rural) (Destination) -BRCLP08001(52095E520ALT00048749)ROUTE 2

FROM JANE FURSE TAXI RANK DISTRICT SEKHUKHUNE TO MPHANAMA CROSS DISTRICT SEKHUKHUNE VIA MARULANENG, SEGOLO, RADINGWANA, AND MPHANAMA TAXI RANK, RETURN JOURNEY VIA THE SAME ROUTE IN REVERSE

SUBJECT TO THE CONDITION THAT PASSENGERS MAY BE LOADED AND OFF LOADED ALONG THE ENTIRE ROUTES

7.1.1.4. Jane Furse (Makhuduthamaga Rural) (Origin), Lydenburg (Lydenburg) (Destination) -BRCLP0800(52095E8200XJ10048748)ROUTE 1.

FROM JANE FURSE TAXI RANK DISTRICT SEKHUKHUNE TO LYDENBURG TOWN, MPUMALAGA PROVINCE, VIA MORETSELE, MOKGANE, MAPHOPHA, RANTHO, MASHA, MALEKANE, ROOIBRIDGE ROAD NO R555, STEELPOORT, BURGERSFORT TAXI RANK, PHEPHENG T JUNCTION, KAALFONTEIN, SHAGA, BOSCHFONTEIN, ROOIKRANS, LYDENBURG TAXI RANK RETURN JOURNEY VIA THE SAME ROUTE IN REVERSE.

SUBJECT TO THE CONDITION THAT PASSENGERS MAY BE LOADED AND OFF LOADED ALONG THE ENTIRE ROUTES.

7.1.1.5. Jane Furse (Makhuduthamaga Rural) (Origin), Burgersfort (Greater Tubatse Rural) (Destination) -BRCLP100009(52095E52093C10189818)ROUTE 1

FORWARD JOURNEY

FROM JANE FURSE TAXI RANK TO BURGESFORT TAXI RANK USING MORETSELE, MAKGANE, MAPHOPHA, RANTHO, MASHA, MALEKANE TURN LEFT AT ROOIBRIDGE ROAD NO.R555 TO LAVINO, STEELPOORT PROCEED TO BURGERSFORT TAXI RANK.

RETURN JOURNEY VIA THE SAME ROUTE IN REVERSE

SUBJECT TO THE CONDITION THAT PASSENGERS BE LOADED AND OFF-LOADED ALONG THE WAY ADDING VENZA AND PHEPENG(ON THE RETURN JOURNEY)

7.1.1.6. Jane Furse (Makhuduthamaga Rural) (Origin), Apel (Fetakgomo Rural) (Destination) -BRCLP8111(52095E5208YE10055011)ROUTE 3

FROM JANE FURSE TAXI RANK DISTRICT SEKHUKHUNE TO APEL TAXI RANK DISTRICT SEKHUKHUNE VIA THE FOLLOWING AREAS OR VILLAGES: TSHEHLWANENG, SCHOONOORD, MALEGALE, MOLAHLALETSE, NCHABELENG AND TO APEL TAXI RANK.

THE RETURN JOURNEY VIA THE SAME ROUTE IN REVERSE.

LOADING AND OFFLOADING ALONG THE ENTIRE ROUTE ON THE FORWARD AND RETURN JOURNEY.

- 7.2.) Current List of Routes
- 7.2.1.) Minibus taxi-type service
- 7.2.1.1. Jane Furse (Makhuduthamaga Rural) (Origin), Apel (Fetakgomo Rural) (Destination) -BRCLP8111(52095E5208YE10055011)ROUTE 3

FROM JANE FURSE TAXI RANK DISTRICT SEKHUKHUNE TO APEL TAXI RANK DISTRICT SEKHUKHUNE VIA THE FOLLOWING AREAS OR VILLAGES: TSHEHLWANENG, SCHOONOORD, MALEGALE, MOLAHLALETSE, NCHABELENG AND TO APEL TAXI RANK.

THE RETURN JOURNEY VIA THE SAME ROUTE IN REVERSE.

LOADING AND OFFLOADING ALONG THE ENTIRE ROUTE ON THE FORWARD AND RETURN JOURNEY.

7.2.1.2. Jane Furse (Makhuduthamaga Rural) (Origin), Lydenburg (Lydenburg) (Destination) -BRCLP0800(52095E8200XJ10048748)ROUTE 1.

FROM JANE FURSE TAXI RANK DISTRICT SEKHUKHUNE TO LYDENBURG TOWN, MPUMALAGA PROVINCE , VIA MORETSELE, MOKGANE, MAPHOPHA, RANTHO, MASHA, MALEKANE, ROOIBRIDGE ROAD NO R555 STEELPOORT, BURGERSFORT TAXI RANK, PHEPHENG T JUNCTION, KAALFONTEIN, SHAGA, BOSCHFONTEIN, ROOIKRANS, LYDENBURG TAXI RANK RETURN JOURNEY VIA THE SAME ROUTE IN REVERSE.

SUBJECT TO THE CONDITION THAT PASSENGERS MAY BE LOADED AND OFF LOADED ALONG THE ENTIRE ROUTES.

7.2.1.3. Jane Furse (Makhuduthamaga Rural) (Origin), Mphanama (Makhuduthamaga Rural) (Destination) -BRCLP08001(52095E520ALT00048749)ROUTE 2

FROM JANE FURSE TAXI RANK DISTRICT SEKHUKHUNE TO MPHANAMA CROSS DISTRICT SEKHUKHUNE VIA MARULANENG, SEGOLO, RADINGWANA, AND MPHANAMA TAXI RANK, RETURN JOURNEY VIA THE SAME ROUTE IN REVERSE

SUBJECT TO THE CONDITION THAT PASSENGERS MAY BE LOADED AND OFF LOADED ALONG THE ENTIRE ROUTES

1) AOLPLOLB98366	3 2) MAVHUNGU GODFREY MUKHAV	HULI3) P O BOX 1431, THIHOYANDOU, VHEMBE, 0950
	7803036056083	Nancefield Taxi Association
4) LLPLOLB26601	Transfer of OL	5) 1 x 15 (Seating)
6)		Gazette Number: GL36 (31 May 2013)

6)

- 7.1.) Proposed List of Routes
- 7.1.1.) Minibus taxi-type service
- 7.1.1.1. Musina Rural (Origin), CAMPBELL (Messina) (Destination) BRCLP101087(5100EP520AEI00046465)ROUTE TWO

FROM MESSINA TAXI RANK TO NANCEFIELD, HARPER, CAMPBELL TAXI RANK

FORWARD JOURNEY

FROM MESSINA TAXI RANK INTO THE N1-R10 ROAD AND TURN LEFT AND PROCEED STRAIGH TO THE NORTH AND TURN RIGHT WITH STEVEN MARUPING ROAD TO MSHONGO VILLAGE AND INTERCEPT WITH SAMIEL RAMABULANA ROAD STRAIGHT TO THE WEST AND TRUN LEFT TO ELIAS RAMUTHIVHELI ROAD STRAIGHT TO THE SOUTH AND INTERCEPT WITH RALPH SMAIL ROAD, AND TURN RIGHT AT THE STADIUM WITH FREEDON STREET STRAIGHT TO MMATSOALE TO HARPER LOCATION STRAIGHT TO THE AIRPORT ON WEST AND TURN LEFT AND PROCEED WITH CAMPBELL ROAD TO THE WEST AND PROCEED STRAIGHT TO THE CAMPBELL TAXI RANK

RETURN JOURNEY

FROM CAMPBEL TAX! RANK PROCEED STRAIGHT TO CAMPBEL ROAD TO THE WEST AND PROCEED AND TURNLEFT TO THE AIRPORT ON WEST STRAIGHT TO THE HARPER LOCATION, MMATSOALE STRAIGHT TO FREEDOM STREET, AND TURN RIGHT AT THE STADIUM, RALPH SMAIL ROAD, STRAIGHT TO THE SOUTH, ELIAS RAMUTHIVHELI ROAD TURN LEFT TO THE WEST STRAIGHT TO SAMIEL RAMABULANA ROAD, MSHONGO VILLAGE. STEVEN MARUPING ROAD TURN RIGHT NORTH PROCEED STRAIGH AND TURN LEFT N1 R10 INT MESSINA TAXI RANK

1) AOLPLOLB98367	2)	Thokozani Mampa 8609135567089	3)	Box

4) LMPPB16982 Transfer of OL

5198, BURGERSFORT, SEKHUKHUNE, 1150 Burgersfort Local and Long Distance Taxi Association 5) 1 x 15 (Seating) Gazette Number: GL36 (31 May 2013)

7.1.) Proposed List of Routes

6)

- 7.1.1.) Minibus taxi-type service
- 7.1.1.1. Burgersfort (Greater Tubatse Rural) (Origin) MPBRC00207(82093C10039956) From Burgersfort To Johannesburg Via Springs

7.1.1.2. Burgersfort (Greater Tubatse Rural) (Origin), Hartenbos (Mosselbay) (Destination) -MPBRC00208(82093C4200HM10039957)From Burgersfort To Pretoria Via Witbank

1) AOL	PLOLB98368 2) KGOROBA JESAYA RATAU 6801025787081	 P.O Box 5509, Sekhukhune, Sekhukhune, 1124 Sekhukhune Taxi Association
,	LOLB21163 Amendment of Route	5) 1 x 16 (Seating)
6)		Gazette Number: GL36 (31 May 2013)
	roposed List of Routes	
,	Minibus taxi-type service Jane Furse (Makhuduthamaga Rural) (Origin), Apel (I	Estakaomo Rural) (Destination)
7.1.1.1.	BRCLP8111(52095E5208YE10055011)ROUTE 3	
		KHUNE TO APEL TAXI RANK DISTRICT SEKHUKHUNE VIA THE ENG, SCHOONOORD, MALEGALE, MOLAHLALETSE,
	THE RETURN JOURNEY VIA THE SAME ROUTE IN	I REVERSE.
	LOADING AND OFFLOADING ALONG THE ENTIRE	ROUTE ON THE FORWARD AND RETURN JOURNEY.
7.1.1.2.	Jane Furse (Makhuduthamaga Rural) (Origin), Lyden BRCLP0800(52095E8200XJ10048748)ROUTE 1.	burg (Lydenburg) (Destination) -
	MORETSELE, MOKGANE, MAPHOPHA, RANTHO,	KHUNE TO LYDENBURG TOWN, MPUMALAGA PROVINCE , VIA MASHA, MALEKANE, ROOIBRIDGE ROAD NO R555, HENG T JUNCTION, KAALFONTEIN, SHAGA, BOSCHFONTEIN, JOURNEY VIA THE SAME ROUTE IN REVERSE.
	SUBJECT TO THE CONDITION THAT PASSENGER ROUTES.	S MAY BE LOADED AND OFF LOADED ALONG THE ENTIRE
7.1.1.3.	Jane Furse (Makhuduthamaga Rural) (Origin), Mphar BRCLP08001(52095E520ALT00048749)ROUTE 2	nama (Makhuduthamaga Rural) (Destination) -
		KHUNE TO MPHANAMA CROSS DISTRICT SEKHUKHUNE VIA HANAMA TAXI RANK, RETURN JOURNEY VIA THE SAME
	SUBJECT TO THE CONDITION THAT PASSENGER ROUTES	S MAY BE LOADED AND OFF LOADED ALONG THE ENTIRE
7.1.1.4.	Jane Furse (Makhuduthamaga Rural) (Origin), Lyden BRCLP199990(52095E8200XJ10189820)ROUTE 4	burg (Lydenburg) (Destination) -
	FORWARD JOURNEY	
	RANTHO, MASHA, MALEKANE TURN LEFT AT RO	TAXI RANK USING MORETSELE, MOKGANE, MAPHOPHA, DIBRIDGE ROAD ON R555 AND TURN RIGHT AT PHEPHENG IFONTEIN, ROOIKRANS AND PROCEED TO LYDENBURG TAXI
	RETURN JOURNEY VIA THE SAME ROUTE IN REV	/ERSE
	SUBJECT TO THE CONDITION THAT PASSENGER TSHEHLWANENG ON THE RETURN JOURNEY.	S BE LOADED AND OFF-LOADED ALONG THE ROUTE ADDING
7.1.1.5.	Jane Furse (Makhuduthamaga Rural) (Origin), Apel (I BRCLP20543(52095E5208YE10191481)ROUTE 3	Fetakgomo Rural) (Destination) -
	SEKHUKHUNE VIA THE FOLLOWING AREAS OR V MALEGALE,GA-	KHUNE TO APEL TAXI RANK (GA-NKOANA) DISTRICT IILLAGES:MORETSELE, TSHEHLWANENG, SCHOONOORD, ICHABELENG AND TO APEL TAXI RANK(GA-NKWANA).
	RETURN JOURNEY VIA THE SAME ROUTE IN REV	
		29

SUBJECT TO THE CONDITION THAT PASSENGERS BE LOADED AND OFF-LOADED ALONG THE ENTIRE ROUTE ON THE FORWARD AND RETURN JOURNEY.

7.1.1.6. Jane Furse (Makhuduthamaga Rural) (Origin), Burgersfort (Greater Tubatse Rural) (Destination) -BRCLP100009(52095E52093C10189818)ROUTE 1

FORWARD JOURNEY

FROM JANE FURSE TAXI RANK TO BURGESFORT TAXI RANK USING MORETSELE, MAKGANE, MAPHOPHA, RANTHO, MASHA, MALEKANE TURN LEFT AT ROOIBRIDGE ROAD NO.R555 TO LAVINO, STEELPOORT PROCEED TO BURGERSFORT TAXI RANK.

RETURN JOURNEY VIA THE SAME ROUTE IN REVERSE

SUBJECT TO THE CONDITION THAT PASSENGERS BE LOADED AND OFF-LOADED ALONG THE WAY ADDING VENZA AND PHEPENG(ON THE RETURN JOURNEY)

- 7.2.) Current List of Routes
- 7.2.1.) Minibus taxi-type service
- 7.2.1.1. Jane Furse (Makhuduthamaga Rural) (Origin), Lydenburg (Lydenburg) (Destination) -BRCLP0800(52095E8200XJ10048748)ROUTE 1.

FROM JANE FURSE TAXI RANK DISTRICT SEKHUKHUNE TO LYDENBURG TOWN, MPUMALAGA PROVINCE, VIA MORETSELE, MOKGANE, MAPHOPHA, RANTHO, MASHA, MALEKANE, ROOIBRIDGE ROAD NO R555, STEELPOORT, BURGERSFORT TAXI RANK, PHEPHENG T JUNCTION, KAALFONTEIN, SHAGA, BOSCHFONTEIN, ROOIKRANS, LYDENBURG TAXI RANK RETURN JOURNEY VIA THE SAME ROUTE IN REVERSE.

SUBJECT TO THE CONDITION THAT PASSENGERS MAY BE LOADED AND OFF LOADED ALONG THE ENTIRE ROUTES.

7.2.1.2. Jane Furse (Makhuduthamaga Rural) (Origin), Mphanama (Makhuduthamaga Rural) (Destination) -BRCLP08001(52095E520ALT00048749)ROUTE 2

FROM JANE FURSE TAXI RANK DISTRICT SEKHUKHUNE TO MPHANAMA CROSS DISTRICT SEKHUKHUNE VIA MARULANENG, SEGOLO, RADINGWANA, AND MPHANAMA TAXI RANK, RETURN JOURNEY VIA THE SAME ROUTE IN REVERSE

SUBJECT TO THE CONDITION THAT PASSENGERS MAY BE LOADED AND OFF LOADED ALONG THE ENTIRE ROUTES

7.2.1.3. Jane Furse (Makhuduthamaga Rural) (Origin), Apel (Fetakgomo Rural) (Destination) -BRCLP8111(52095E5208YE10055011)ROUTE 3

FROM JANE FURSE TAXI RANK DISTRICT SEKHUKHUNE TO APEL TAXI RANK DISTRICT SEKHUKHUNE VIA THE FOLLOWING AREAS OR VILLAGES: TSHEHLWANENG, SCHOONOORD, MALEGALE, MOLAHLALETSE, NCHABELENG AND TO APEL TAXI RANK.

THE RETURN JOURNEY VIA THE SAME ROUTE IN REVERSE.

LOADING AND OFFLOADING ALONG THE ENTIRE ROUTE ON THE FORWARD AND RETURN JOURNEY.

1) AOLPLOLB98369 2) KGOROBA JESAYA RATAU	 P.O Box 5509, Sekhukhune, Sekhukhune, 1124
6801025787081	Sekhukhune Taxi Association
 4) LLPLOLB21169 Amendment of Route 6) 	5) 1 x 14 (Seating) Gazette Number: GL36 (31 May 2013)

7.1.) Proposed List of Routes

7.1.1.) Minibus taxi-type service

7.1.1.1. Jane Furse (Makhuduthamaga Rural) (Origin), Apel (Fetakgomo Rural) (Destination) -BRCLP8111(52095E5208YE10055011)ROUTE 3

FROM JANE FURSE TAXI RANK DISTRICT SEKHUKHUNE TO APEL TAXI RANK DISTRICT SEKHUKHUNE VIA THE FOLLOWING AREAS OR VILLAGES: TSHEHLWANENG, SCHOONOORD, MALEGALE, MOLAHLALETSE, NCHABELENG AND TO APEL TAXI RANK.

THE RETURN JOURNEY VIA THE SAME ROUTE IN REVERSE.

LOADING AND OFFLOADING ALONG THE ENTIRE ROUTE ON THE FORWARD AND RETURN JOURNEY.

7.1.1.2. Jane Furse (Makhuduthamaga Rural) (Origin), Mphanama (Makhuduthamaga Rural) (Destination) -BRCLP08001(52095E520ALT00048749)ROUTE 2

FROM JANE FURSE TAXI RANK DISTRICT SEKHUKHUNE TO MPHANAMA CROSS DISTRICT SEKHUKHUNE VIA MARULANENG, SEGOLO, RADINGWANA, AND MPHANAMA TAXI RANK, RETURN JOURNEY VIA THE SAME ROUTE IN REVERSE

SUBJECT TO THE CONDITION THAT PASSENGERS MAY BE LOADED AND OFF LOADED ALONG THE ENTIRE ROUTES

7.1.1.3. Jane Furse (Makhuduthamaga Rural) (Origin), Lydenburg (Lydenburg) (Destination) -BRCLP0800(52095E8200XJ10048748)ROUTE 1.

FROM JANE FURSE TAXI RANK DISTRICT SEKHUKHUNE TO LYDENBURG TOWN, MPUMALAGA PROVINCE, VIA MORETSELE, MOKGANE, MAPHOPHA, RANTHO, MASHA, MALEKANE, ROOIBRIDGE ROAD NO R555, STEELPOORT, BURGERSFORT TAXI RANK, PHEPHENG T JUNCTION, KAALFONTEIN, SHAGA, BOSCHFONTEIN, ROOIKRANS, LYDENBURG TAXI RANK RETURN JOURNEY VIA THE SAME ROUTE IN REVERSE.

SUBJECT TO THE CONDITION THAT PASSENGERS MAY BE LOADED AND OFF LOADED ALONG THE ENTIRE ROUTES.

7.1.1.4. Jane Furse (Makhuduthamaga Rural) (Origin), Lydenburg (Lydenburg) (Destination) -BRCLP199990(52095E8200XJ10189820)ROUTE 4

FORWARD JOURNEY

FROM JANE FURSE TAXI RANK TO LYDENBURG TAXI RANK USING MORETSELE, MOKGANE, MAPHOPHA, RANTHO, MASHA, MALEKANE TURN LEFT AT ROOIBRIDGE ROAD ON R555 AND TURN RIGHT AT PHEPHENG T-JUNCTION TO KAALKFONTEIN, SHAGA, BOSCHFONTEIN, ROOIKRANS AND PROCEED TO LYDENBURG TAXI RANK.

RETURN JOURNEY VIA THE SAME ROUTE IN REVERSE

SUBJECT TO THE CONDITION THAT PASSENGERS BE LOADED AND OFF-LOADED ALONG THE ROUTE ADDING TSHEHLWANENG ON THE RETURN JOURNEY.

7.1.1.5. Jane Furse (Makhuduthamaga Rural) (Origin), Apel (Fetakgomo Rural) (Destination) -BRCLP20543(52095E5208YE10191481)ROUTE 3

FROM JANE FURSE TAXI RANK DISTRICT SEKHUKHUNE TO APEL TAXI RANK (GA-NKOANA) DISTRICT SEKHUKHUNE VIA THE FOLLOWING AREAS OR VILLAGES:MORETSELE, TSHEHLWANENG, SCHOONOORD, MALEGALE,GA-ORIA, SEROKA, MATSHILABELA, MOHLALETSE, NCHABELENG AND TO APEL TAXI RANK(GA-NKWANA).

RETURN JOURNEY VIA THE SAME ROUTE IN REVERSE.

SUBJECT TO THE CONDITION THAT PASSENGERS BE LOADED AND OFF-LOADED ALONG THE ENTIRE ROUTE ON THE FORWARD AND RETURN JOURNEY.

7.1.1.6. Jane Furse (Makhuduthamaga Rural) (Origin), Burgersfort (Greater Tubatse Rural) (Destination) -BRCLP100009(52095E52093C10189818)ROUTE 1

FORWARD JOURNEY

FROM JANE FURSE TAXI RANK TO BURGESFORT TAXI RANK USING MORETSELE, MAKGANE, MAPHOPHA, RANTHO, MASHA, MALEKANE TURN LEFT AT ROOIBRIDGE ROAD NO.R555 TO LAVINO, STEELPOORT PROCEED TO BURGERSFORT TAXI RANK.

RETURN JOURNEY VIA THE SAME ROUTE IN REVERSE

SUBJECT TO THE CONDITION THAT PASSENGERS BE LOADED AND OFF-LOADED ALONG THE WAY ADDING VENZA AND PHEPENG(ON THE RETURN JOURNEY)

7.2.) Current List of Routes

- 7.2.1.) Minibus taxi-type service
- 7.2.1.1. Jane Furse (Makhuduthamaga Rural) (Origin), Lydenburg (Lydenburg) (Destination) -BRCLP0800(52095E8200XJ10048748)ROUTE 1.

FROM JANE FURSE TAXI RANK DISTRICT SEKHUKHUNE TO LYDENBURG TOWN, MPUMALAGA PROVINCE, VIA MORETSELE,MOKGANE, MAPHOPHA, RANTHO, MASHA, MALEKANE, ROOIBRIDGE ROAD NO R555, STEELPOORT, BURGERSFORT TAXI RANK, PHEPHENG T JUNCTION, KAALFONTEIN, SHAGA, BOSCHFONTEIN, ROOIKRANS, LYDENBURG TAXI RANK RETURN JOURNEY VIA THE SAME ROUTE IN REVERSE.

SUBJECT TO THE CONDITION THAT PASSENGERS MAY BE LOADED AND OFF LOADED ALONG THE ENTIRE ROUTES.

7.2.1.2. Jane Furse (Makhuduthamaga Rural) (Origin), Mphanama (Makhuduthamaga Rural) (Destination) -BRCLP08001(52095E520ALT00048749)ROUTE 2

FROM JANE FURSE TAXI RANK DISTRICT SEKHUKHUNE TO MPHANAMA CROSS DISTRICT SEKHUKHUNE VIA MARULANENG, SEGOLO, RADINGWANA, AND MPHANAMA TAXI RANK, RETURN JOURNEY VIA THE SAME ROUTE IN REVERSE

SUBJECT TO THE CONDITION THAT PASSENGERS MAY BE LOADED AND OFF LOADED ALONG THE ENTIRE ROUTES

7.2.1.3. Jane Furse (Makhuduthamaga Rural) (Origin), Apel (Fetakgomo Rural) (Destination) -BRCLP8111(52095E5208YE10055011)ROUTE 3

FROM JANE FURSE TAXI RANK DISTRICT SEKHUKHUNE TO APEL TAXI RANK DISTRICT SEKHUKHUNE VIA THE FOLLOWING AREAS OR VILLAGES: TSHEHLWANENG, SCHOONOORD, MALEGALE, MOLAHLALETSE, NCHABELENG AND TO APEL TAXI RANK.

THE RETURN JOURNEY VIA THE SAME ROUTE IN REVERSE.

LOADING AND OFFLOADING ALONG THE ENTIRE ROUTE ON THE FORWARD AND RETURN JOURNEY.

1) AOLPLOLB98370 2) KGOROBA JESAYA RATAU 6801025787081	 P.O Box 5509, Sekhukhune, Sekhukhune, 1124 Sekhukhune Taxi Association
4) LLPLOLB21168 Amendment of Route	5) 1 x 14 (Seating)
6)	Gazette Number: GL36 (31 May 2013)

7.1.) Proposed List of Routes

- 7.1.1.) Minibus taxi-type service
- 7.1.1.1. Jane Furse (Makhuduthamaga Rural) (Origin), Apel (Fetakgomo Rural) (Destination) -BRCLP8111(52095E5208YE10055011)ROUTE 3

FROM JANE FURSE TAXI RANK DISTRICT SEKHUKHUNE TO APEL TAXI RANK DISTRICT SEKHUKHUNE VIA THE FOLLOWING AREAS OR VILLAGES: TSHEHLWANENG, SCHOONOORD, MALEGALE, MOLAHLALETSE, NCHABELENG AND TO APEL TAXI RANK.

THE RETURN JOURNEY VIA THE SAME ROUTE IN REVERSE.

LOADING AND OFFLOADING ALONG THE ENTIRE ROUTE ON THE FORWARD AND RETURN JOURNEY.

7.1.1.2. Jane Furse (Makhuduthamaga Rural) (Origin), Mphanama (Makhuduthamaga Rural) (Destination) -BRCLP08001(52095E520ALT00048749)ROUTE 2

FROM JANE FURSE TAXI RANK DISTRICT SEKHUKHUNE TO MPHANAMA CROSS DISTRICT SEKHUKHUNE VIA MARULANENG, SEGOLO, RADINGWANA, AND MPHANAMA TAXI RANK, RETURN JOURNEY VIA THE SAME ROUTE IN REVERSE

SUBJECT TO THE CONDITION THAT PASSENGERS MAY BE LOADED AND OFF LOADED ALONG THE ENTIRE ROUTES

7.1.1.3. Jane Furse (Makhuduthamaga Rural) (Origin), Lydenburg (Lydenburg) (Destination) -BRCLP0800(52095E8200XJ10048748)ROUTE 1.

FROM JANE FURSE TAXI RANK DISTRICT SEKHUKHUNE TO LYDENBURG TOWN, MPUMALAGA PROVINCE, VIA MORETSELE, MOKGANE, MAPHOPHA, RANTHO, MASHA, MALEKANE, ROOIBRIDGE ROAD NO R555,

STEELPOORT, BURGERSFORT TAXI RANK, PHEPHENG T JUNCTION, KAALFONTEIN, SHAGA, BOSCHFONTEIN, ROOIKRANS, LYDENBURG TAXI RANK RETURN JOURNEY VIA THE SAME ROUTE IN REVERSE.

SUBJECT TO THE CONDITION THAT PASSENGERS MAY BE LOADED AND OFF LOADED ALONG THE ENTIRE ROUTES.

7.1.1.4. Jane Furse (Makhuduthamaga Rural) (Origin), Apel (Fetakgomo Rural) (Destination) -BRCLP20543(52095E5208YE10191481)ROUTE 3

FROM JANE FURSE TAXI RANK DISTRICT SEKHUKHUNE TO APEL TAXI RANK (GA-NKOANA) DISTRICT SEKHUKHUNE VIA THE FOLLOWING AREAS OR VILLAGES:MORETSELE, TSHEHLWANENG, SCHOONOORD, MALEGALE,GA-

ORIA, SEROKA, MATSHILABELA, MOHLALETSE, NCHABELENG AND TO APEL TAXI RANK(GA-NKWANA).

RETURN JOURNEY VIA THE SAME ROUTE IN REVERSE.

SUBJECT TO THE CONDITION THAT PASSENGERS BE LOADED AND OFF-LOADED ALONG THE ENTIRE ROUTE ON THE FORWARD AND RETURN JOURNEY.

7.1.1.5. Jane Furse (Makhuduthamaga Rural) (Origin), Lydenburg (Lydenburg) (Destination) -BRCLP199990(52095E8200XJ10189820)ROUTE 4

FORWARD JOURNEY

FROM JANE FURSE TAXI RANK TO LYDENBURG TAXI RANK USING MORETSELE, MOKGANE, MAPHOPHA, RANTHO, MASHA, MALEKANE TURN LEFT AT ROOIBRIDGE ROAD ON R555 AND TURN RIGHT AT PHEPHENG T-JUNCTION TO KAALKFONTEIN, SHAGA, BOSCHFONTEIN, ROOIKRANS AND PROCEED TO LYDENBURG TAXI RANK.

RETURN JOURNEY VIA THE SAME ROUTE IN REVERSE

SUBJECT TO THE CONDITION THAT PASSENGERS BE LOADED AND OFF-LOADED ALONG THE ROUTE ADDING TSHEHLWANENG ON THE RETURN JOURNEY.

7.1.1.6. Jane Furse (Makhuduthamaga Rural) (Origin), Burgersfort (Greater Tubatse Rural) (Destination) -BRCLP100009(52095E52093C10189818)ROUTE 1

FORWARD JOURNEY

FROM JANE FURSE TAXI RANK TO BURGESFORT TAXI RANK USING MORETSELE, MAKGANE, MAPHOPHA, RANTHO, MASHA, MALEKANE TURN LEFT AT ROOIBRIDGE ROAD NO.R555 TO LAVINO, STEELPOORT PROCEED TO BURGERSFORT TAXI RANK.

RETURN JOURNEY VIA THE SAME ROUTE IN REVERSE

SUBJECT TO THE CONDITION THAT PASSENGERS BE LOADED AND OFF-LOADED ALONG THE WAY ADDING VENZA AND PHEPENG(ON THE RETURN JOURNEY)

- 7.2.) Current List of Routes
- 7.2.1.) Minibus taxi-type service
- 7.2.1.1. Jane Furse (Makhuduthamaga Rural) (Origin), Lydenburg (Lydenburg) (Destination) -BRCLP0800(52095E8200XJ10048748)ROUTE 1.

FROM JANE FURSE TAXI RANK DISTRICT SEKHUKHUNE TO LYDENBURG TOWN, MPUMALAGA PROVINCE, VIA MORETSELE, MOKGANE, MAPHOPHA, RANTHO, MASHA, MALEKANE, ROOIBRIDGE ROAD NO R555, STEELPOORT, BURGERSFORT TAXI RANK, PHEPHENG T JUNCTION, KAALFONTEIN, SHAGA, BOSCHFONTEIN, ROOIKRANS, LYDENBURG TAXI RANK RETURN JOURNEY VIA THE SAME ROUTE IN REVERSE.

SUBJECT TO THE CONDITION THAT PASSENGERS MAY BE LOADED AND OFF LOADED ALONG THE ENTIRE ROUTES.

7.2.1.2. Jane Furse (Makhuduthamaga Rural) (Origin), Mphanama (Makhuduthamaga Rural) (Destination) -BRCLP08001(52095E520ALT00048749)ROUTE 2

FROM JANE FURSE TAXI RANK DISTRICT SEKHUKHUNE TO MPHANAMA CROSS DISTRICT SEKHUKHUNE VIA MARULANENG, SEGOLO, RADINGWANA, AND MPHANAMA TAXI RANK, RETURN JOURNEY VIA THE SAME ROUTE IN REVERSE SUBJECT TO THE CONDITION THAT PASSENGERS MAY BE LOADED AND OFF LOADED ALONG THE ENTIRE ROUTES

7.2.1.3. Jane Furse (Makhuduthamaga Rural) (Origin), Apel (Fetakgomo Rural) (Destination) -BRCLP8111(52095E5208YE10055011)ROUTE 3

FROM JANE FURSE TAXI RANK DISTRICT SEKHUKHUNE TO APEL TAXI RANK DISTRICT SEKHUKHUNE VIA THE FOLLOWING AREAS OR VILLAGES: TSHEHLWANENG, SCHOONOORD, MALEGALE, MOLAHLALETSE, NCHABELENG AND TO APEL TAXI RANK.

THE RETURN JOURNEY VIA THE SAME ROUTE IN REVERSE.

LOADING AND OFFLOADING ALONG THE ENTIRE ROUTE ON THE FORWARD AND RETURN JOURNEY.

1) AOLPLOLB98371	2) MATHEMANE MARCUS KGAREA 6202245686080	 P.O Box 1654, Sekhukhune, Sekhukhune, 1124 Sekhukhune Taxi Association
4) LLPLOLB9869 6)	Amendment of Route	5) 1 x 15 (Seating) Gazette Number: GL36 (31 May 2013)

- 7.1.) Proposed List of Routes
- 7.1.1.) Minibus taxi-type service
- 7.1.1.1. Jane Furse (Makhuduthamaga Rural) (Origin), Apel (Fetakgomo Rural) (Destination) -BRCLP8111(52095E5208YE10055011)ROUTE 3

FROM JANE FURSE TAXI RANK DISTRICT SEKHUKHUNE TO APEL TAXI RANK DISTRICT SEKHUKHUNE VIA THE FOLLOWING AREAS OR VILLAGES: TSHEHLWANENG, SCHOONOORD, MALEGALE, MOLAHLALETSE, NCHABELENG AND TO APEL TAXI RANK.

THE RETURN JOURNEY VIA THE SAME ROUTE IN REVERSE.

LOADING AND OFFLOADING ALONG THE ENTIRE ROUTE ON THE FORWARD AND RETURN JOURNEY.

7.1.1.2. Jane Furse (Makhuduthamaga Rural) (Origin), Mphanama (Makhuduthamaga Rural) (Destination) -BRCLP08001(52095E520ALT00048749)ROUTE 2

FROM JANE FURSE TAXI RANK DISTRICT SEKHUKHUNE TO MPHANAMA CROSS DISTRICT SEKHUKHUNE VIA MARULANENG, SEGOLO, RADINGWANA, AND MPHANAMA TAXI RANK, RETURN JOURNEY VIA THE SAME ROUTE IN REVERSE

SUBJECT TO THE CONDITION THAT PASSENGERS MAY BE LOADED AND OFF LOADED ALONG THE ENTIRE ROUTES

7.1.1.3. Jane Furse (Makhuduthamaga Rural) (Origin), Lydenburg (Lydenburg) (Destination) -BRCLP0800(52095E8200XJ10048748)ROUTE 1.

FROM JANE FURSE TAXI RANK DISTRICT SEKHUKHUNE TO LYDENBURG TOWN, MPUMALAGA PROVINCE, VIA MORETSELE, MOKGANE, MAPHOPHA, RANTHO, MASHA, MALEKANE, ROOIBRIDGE ROAD NO R555, STEELPOORT, BURGERSFORT TAXI RANK, PHEPHENG T JUNCTION, KAALFONTEIN, SHAGA, BOSCHFONTEIN, ROOIKRANS, LYDENBURG TAXI RANK RETURN JOURNEY VIA THE SAME ROUTE IN REVERSE.

SUBJECT TO THE CONDITION THAT PASSENGERS MAY BE LOADED AND OFF LOADED ALONG THE ENTIRE ROUTES.

7.1.1.4. Jane Furse (Makhuduthamaga Rural) (Origin), Lydenburg (Lydenburg) (Destination) -BRCLP199990(52095E8200XJ10189820)ROUTE 4

FORWARD JOURNEY

FROM JANE FURSE TAXI RANK TO LYDENBURG TAXI RANK USING MORETSELE, MOKGANE, MAPHOPHA, RANTHO, MASHA, MALEKANE TURN LEFT AT ROOIBRIDGE ROAD ON R555 AND TURN RIGHT AT PHEPHENG T-JUNCTION TO KAALKFONTEIN, SHAGA, BOSCHFONTEIN, ROOIKRANS AND PROCEED TO LYDENBURG TAXI RANK.

RETURN JOURNEY VIA THE SAME ROUTE IN REVERSE

SUBJECT TO THE CONDITION THAT PASSENGERS BE LOADED AND OFF-LOADED ALONG THE ROUTE ADDING

TSHEHLWANENG ON THE RETURN JOURNEY.

7.1.1.5. Jane Furse (Makhuduthamaga Rural) (Origin), Apel (Fetakgomo Rural) (Destination) -BRCLP20543(52095E5208YE10191481)ROUTE 3

FROM JANE FURSE TAXI RANK DISTRICT SEKHUKHUNE TO APEL TAXI RANK (GA-NKOANA) DISTRICT SEKHUKHUNE VIA THE FOLLOWING AREAS OR VILLAGES:MORETSELE, TSHEHLWANENG, SCHOONOORD, MALEGALE,GA-

ORIA, SEROKA, MATSHILABELA, MOHLALETSE, NCHABELENG AND TO APEL TAXI RANK(GA-NKWANA).

RETURN JOURNEY VIA THE SAME ROUTE IN REVERSE.

SUBJECT TO THE CONDITION THAT PASSENGERS BE LOADED AND OFF-LOADED ALONG THE ENTIRE ROUTE ON THE FORWARD AND RETURN JOURNEY.

7.1.1.6. Jane Furse (Makhuduthamaga Rural) (Origin), Burgersfort (Greater Tubatse Rural) (Destination) -BRCLP100009(52095E52093C10189818)ROUTE 1

FORWARD JOURNEY

FROM JANE FURSE TAXI RANK TO BURGESFORT TAXI RANK USING MORETSELE, MAKGANE, MAPHOPHA, RANTHO, MASHA, MALEKANE TURN LEFT AT ROOIBRIDGE ROAD NO.R555 TO LAVINO, STEELPOORT PROCEED TO BURGERSFORT TAXI RANK.

RETURN JOURNEY VIA THE SAME ROUTE IN REVERSE

SUBJECT TO THE CONDITION THAT PASSENGERS BE LOADED AND OFF-LOADED ALONG THE WAY ADDING VENZA AND PHEPENG(ON THE RETURN JOURNEY)

- 7.2.) Current List of Routes
- 7.2.1.) Minibus taxi-type service
- 7.2.1.1. Jane Furse (Makhuduthamaga Rural) (Origin), Lydenburg (Lydenburg) (Destination) -BRCLP0800(52095E8200XJ10048748)ROUTE 1.

FROM JANE FURSE TAXI RANK DISTRICT SEKHUKHUNE TO LYDENBURG TOWN, MPUMALAGA PROVINCE, VIA MORETSELE, MOKGANE, MAPHOPHA, RANTHO, MASHA, MALEKANE, ROOIBRIDGE ROAD NO R555, STEELPOORT, BURGERSFORT TAXI RANK, PHEPHENG T JUNCTION, KAALFONTEIN, SHAGA, BOSCHFONTEIN, ROOIKRANS, LYDENBURG TAXI RANK RETURN JOURNEY VIA THE SAME ROUTE IN REVERSE.

SUBJECT TO THE CONDITION THAT PASSENGERS MAY BE LOADED AND OFF LOADED ALONG THE ENTIRE ROUTES.

7.2.1.2. Jane Furse (Makhuduthamaga Rural) (Origin), Mphanama (Makhuduthamaga Rural) (Destination) -BRCLP08001(52095E520ALT00048749)ROUTE 2

FROM JANE FURSE TAXI RANK DISTRICT SEKHUKHUNE TO MPHANAMA CROSS DISTRICT SEKHUKHUNE VIA MARULANENG, SEGOLO, RADINGWANA, AND MPHANAMA TAXI RANK, RETURN JOURNEY VIA THE SAME ROUTE IN REVERSE

SUBJECT TO THE CONDITION THAT PASSENGERS MAY BE LOADED AND OFF LOADED ALONG THE ENTIRE ROUTES

7.2.1.3. Jane Furse (Makhuduthamaga Rural) (Origin), Apel (Fetakgomo Rural) (Destination) -BRCLP8111(52095E5208YE10055011)ROUTE 3

FROM JANE FURSE TAXI RANK DISTRICT SEKHUKHUNE TO APEL TAXI RANK DISTRICT SEKHUKHUNE VIA THE FOLLOWING AREAS OR VILLAGES: TSHEHLWANENG, SCHOONOORD, MALEGALE, MOLAHLALETSE, NCHABELENG AND TO APEL TAXI RANK.

THE RETURN JOURNEY VIA THE SAME ROUTE IN REVERSE.

LOADING AND OFFLOADING ALONG THE ENTIRE ROUTE ON THE FORWARD AND RETURN JOURNEY.

1) AOLPLOLB98373 2) MATHEMANE MARCUS KGAREA 6202245686080

- 3) P.O Box 1654, Sekhukhune, Sekhukhune, 1124 Sekhukhune Taxi Association
- 4) LLPLOLB10837 Amendment of Route
- 5) 1 x 14 (Seating)

35

Gazette Number: GL36 (31 May 2013)

6)

- 7.1.) Proposed List of Routes
- 7.1.1.) Minibus taxi-type service
- 7.1.1.1. Jane Furse (Makhuduthamaga Rural) (Origin), Apel (Fetakgomo Rural) (Destination) -BRCLP8111(52095E5208YE10055011)ROUTE 3

FROM JANE FURSE TAXI RANK DISTRICT SEKHUKHUNE TO APEL TAXI RANK DISTRICT SEKHUKHUNE VIA THE FOLLOWING AREAS OR VILLAGES: TSHEHLWANENG, SCHOONOORD, MALEGALE, MOLAHLALETSE, NCHABELENG AND TO APEL TAXI RANK.

THE RETURN JOURNEY VIA THE SAME ROUTE IN REVERSE.

LOADING AND OFFLOADING ALONG THE ENTIRE ROUTE ON THE FORWARD AND RETURN JOURNEY.

7.1.1.2. Jane Furse (Makhuduthamaga Rural) (Origin), Mphanama (Makhuduthamaga Rural) (Destination) -BRCLP08001(52095E520ALT00048749)ROUTE 2

FROM JANE FURSE TAXI RANK DISTRICT SEKHUKHUNE TO MPHANAMA CROSS DISTRICT SEKHUKHUNE VIA MARULANENG, SEGOLO, RADINGWANA, AND MPHANAMA TAXI RANK, RETURN JOURNEY VIA THE SAME ROUTE IN REVERSE

SUBJECT TO THE CONDITION THAT PASSENGERS MAY BE LOADED AND OFF LOADED ALONG THE ENTIRE ROUTES

7.1.1.3. Jane Furse (Makhuduthamaga Rural) (Origin), Lydenburg (Lydenburg) (Destination) -BRCLP0800(52095E8200XJ10048748)ROUTE 1.

FROM JANE FURSE TAXI RANK DISTRICT SEKHUKHUNE TO LYDENBURG TOWN, MPUMALAGA PROVINCE, VIA MORETSELE, MOKGANE, MAPHOPHA, RANTHO, MASHA, MALEKANE, ROOIBRIDGE ROAD NO R555, STEELPOORT, BURGERSFORT TAXI RANK, PHEPHENG T JUNCTION, KAALFONTEIN, SHAGA, BOSCHFONTEIN, ROOIKRANS, LYDENBURG TAXI RANK RETURN JOURNEY VIA THE SAME ROUTE IN REVERSE.

SUBJECT TO THE CONDITION THAT PASSENGERS MAY BE LOADED AND OFF LOADED ALONG THE ENTIRE ROUTES.

7.1.1.4. Jane Furse (Makhuduthamaga Rural) (Origin), Apel (Fetakgomo Rural) (Destination) -BRCLP20543(52095E5208YE10191481)ROUTE 3

FROM JANE FURSE TAXI RANK DISTRICT SEKHUKHUNE TO APEL TAXI RANK (GA-NKOANA) DISTRICT SEKHUKHUNE VIA THE FOLLOWING AREAS OR VILLAGES:MORETSELE, TSHEHLWANENG, SCHOONOORD, MALEGALE,GA-ORIA, SEROKA, MATSHILABELA, MOHLALETSE, NCHABELENG AND TO APEL TAXI RANK(GA-NKWANA).

ORIA, SERORA, MATSHILABELA, MONLALETSE, NONABELENG AND TO APEL TAXI RANK(GA-N

RETURN JOURNEY VIA THE SAME ROUTE IN REVERSE.

SUBJECT TO THE CONDITION THAT PASSENGERS BE LOADED AND OFF-LOADED ALONG THE ENTIRE ROUTE ON THE FORWARD AND RETURN JOURNEY.

7.1.1.5. Jane Furse (Makhuduthamaga Rural) (Origin), Burgersfort (Greater Tubatse Rural) (Destination) -BRCLP100009(52095E52093C10189818)ROUTE 1

FORWARD JOURNEY

FROM JANE FURSE TAXI RANK TO BURGESFORT TAXI RANK USING MORETSELE, MAKGANE, MAPHOPHA, RANTHO, MASHA, MALEKANE TURN LEFT AT ROOIBRIDGE ROAD NO.R555 TO LAVINO, STEELPOORT PROCEED TO BURGERSFORT TAXI RANK.

RETURN JOURNEY VIA THE SAME ROUTE IN REVERSE

SUBJECT TO THE CONDITION THAT PASSENGERS BE LOADED AND OFF-LOADED ALONG THE WAY ADDING VENZA AND PHEPENG(ON THE RETURN JOURNEY)

7.1.1.6. Jane Furse (Makhuduthamaga Rural) (Origin), Lydenburg (Lydenburg) (Destination) -BRCLP199990(52095E8200XJ10189820)ROUTE 4

FORWARD JOURNEY

FROM JANE FURSE TAXI RANK TO LYDENBURG TAXI RANK USING MORETSELE, MOKGANE, MAPHOPHA,

RANTHO, MASHA, MALEKANE TURN LEFT AT ROOIBRIDGE ROAD ON R555 AND TURN RIGHT AT PHEPHENG T-JUNCTION TO KAALKFONTEIN, SHAGA, BOSCHFONTEIN, ROOIKRANS AND PROCEED TO LYDENBURG TAXI RANK.

RETURN JOURNEY VIA THE SAME ROUTE IN REVERSE

SUBJECT TO THE CONDITION THAT PASSENGERS BE LOADED AND OFF-LOADED ALONG THE ROUTE ADDING TSHEHLWANENG ON THE RETURN JOURNEY.

7.2.) Current List of Routes

7.2.1.) Minibus taxi-type service

7.2.1.1. Jane Furse (Makhuduthamaga Rural) (Origin), Lydenburg (Lydenburg) (Destination) -BRCLP0800(52095E8200XJ10048748)ROUTE 1.

FROM JANE FURSE TAXI RANK DISTRICT SEKHUKHUNE TO LYDENBURG TOWN, MPUMALAGA PROVINCE, VIA MORETSELE, MOKGANE, MAPHOPHA, RANTHO, MASHA, MALEKANE, ROOIBRIDGE ROAD NO R555, STEELPOORT, BURGERSFORT TAXI RANK, PHEPHENG T JUNCTION, KAALFONTEIN, SHAGA, BOSCHFONTEIN, ROOIKRANS, LYDENBURG TAXI RANK RETURN JOURNEY VIA THE SAME ROUTE IN REVERSE.

SUBJECT TO THE CONDITION THAT PASSENGERS MAY BE LOADED AND OFF LOADED ALONG THE ENTIRE ROUTES.

7.2.1.2. Jane Furse (Makhuduthamaga Rural) (Origin), Mphanama (Makhuduthamaga Rural) (Destination) -BRCLP08001(52095E520ALT00048749)ROUTE 2

FROM JANE FURSE TAXI RANK DISTRICT SEKHUKHUNE TO MPHANAMA CROSS DISTRICT SEKHUKHUNE VIA MARULANENG, SEGOLO, RADINGWANA, AND MPHANAMA TAXI RANK, RETURN JOURNEY VIA THE SAME ROUTE IN REVERSE

SUBJECT TO THE CONDITION THAT PASSENGERS MAY BE LOADED AND OFF LOADED ALONG THE ENTIRE ROUTES

7.2.1.3. Jane Furse (Makhuduthamaga Rural) (Origin), Apel (Fetakgomo Rural) (Destination) -BRCLP8111(52095E5208YE10055011)ROUTE 3

FROM JANE FURSE TAXI RANK DISTRICT SEKHUKHUNE TO APEL TAXI RANK DISTRICT SEKHUKHUNE VIA THE FOLLOWING AREAS OR VILLAGES: TSHEHLWANENG, SCHOONOORD, MALEGALE, MOLAHLALETSE, NCHABELENG AND TO APEL TAXI RANK.

THE RETURN JOURNEY VIA THE SAME ROUTE IN REVERSE.

LOADING AND OFFLOADING ALONG THE ENTIRE ROUTE ON THE FORWARD AND RETURN JOURNEY.

1) AOLPLOLB98374 2) MATHEMANE MARCUS (6202245686080	(GAREA 3) P.O Box 1654, Sekhukhune, Sekhukhune, 1124 Sekhukhune Taxi Association
4) LLPLOLB30875 Amendment of Route	5) 1×15 (Seating)
6)	Gazette Number: GL36 (31 May 2013)

7.1.) Proposed List of Routes

- 7.1.1.) Minibus taxi-type service
- 7.1.1.1. Jane Furse (Makhuduthamaga Rural) (Origin), Mphanama (Makhuduthamaga Rural) (Destination) -BRCLP08001(52095E520ALT00048749)ROUTE 2

FROM JANE FURSE TAXI RANK DISTRICT SEKHUKHUNE TO MPHANAMA CROSS DISTRICT SEKHUKHUNE VIA MARULANENG, SEGOLO, RADINGWANA, AND MPHANAMA TAXI RANK, RETURN JOURNEY VIA THE SAME ROUTE IN REVERSE

SUBJECT TO THE CONDITION THAT PASSENGERS MAY BE LOADED AND OFF LOADED ALONG THE ENTIRE ROUTES

7.1.1.2. Jane Furse (Makhuduthamaga Rural) (Origin), Apel (Fetakgomo Rural) (Destination) -BRCLP20543(52095E5208YE10191481)ROUTE 3

FROM JANE FURSE TAXI RANK DISTRICT SEKHUKHUNE TO APEL TAXI RANK (GA-NKOANA) DISTRICT SEKHUKHUNE VIA THE FOLLOWING AREAS OR VILLAGES:MORETSELE, TSHEHLWANENG, SCHOONOORD,

MALEGALE,GA-

ORIA, SEROKA, MATSHILABELA, MOHLALETSE, NCHABELENG AND TO APEL TAXI RANK(GA-NKWANA).

RETURN JOURNEY VIA THE SAME ROUTE IN REVERSE.

SUBJECT TO THE CONDITION THAT PASSENGERS BE LOADED AND OFF-LOADED ALONG THE ENTIRE ROUTE ON THE FORWARD AND RETURN JOURNEY.

7.1.1.3. Jane Furse (Makhuduthamaga Rural) (Origin), Lydenburg (Lydenburg) (Destination) -BRCLP199990(52095E8200XJ10189820)ROUTE 4

FORWARD JOURNEY

FROM JANE FURSE TAXI RANK TO LYDENBURG TAXI RANK USING MORETSELE, MOKGANE, MAPHOPHA, RANTHO, MASHA, MALEKANE TURN LEFT AT ROOIBRIDGE ROAD ON R555 AND TURN RIGHT AT PHEPHENG T-JUNCTION TO KAALKFONTEIN, SHAGA, BOSCHFONTEIN, ROOIKRANS AND PROCEED TO LYDENBURG TAXI RANK.

RETURN JOURNEY VIA THE SAME ROUTE IN REVERSE

SUBJECT TO THE CONDITION THAT PASSENGERS BE LOADED AND OFF-LOADED ALONG THE ROUTE ADDING TSHEHLWANENG ON THE RETURN JOURNEY.

7.1.1.4. Jane Furse (Makhuduthamaga Rural) (Origin), Burgersfort (Greater Tubatse Rural) (Destination) -BRCLP100009(52095E52093C10189818)ROUTE 1

FORWARD JOURNEY

FROM JANE FURSE TAXI RANK TO BURGESFORT TAXI RANK USING MORETSELE, MAKGANE, MAPHOPHA, RANTHO, MASHA, MALEKANE TURN LEFT AT ROOIBRIDGE ROAD NO.R555 TO LAVINO, STEELPOORT PROCEED TO BURGERSFORT TAXI RANK.

RETURN JOURNEY VIA THE SAME ROUTE IN REVERSE

SUBJECT TO THE CONDITION THAT PASSENGERS BE LOADED AND OFF-LOADED ALONG THE WAY ADDING VENZA AND PHEPENG(ON THE RETURN JOURNEY)

7.2.) Current List of Routes

- 7.2.1.) Minibus taxi-type service
- 7.2.1.1. Jane Furse (Makhuduthamaga Rural) (Origin), Mphanama (Makhuduthamaga Rural) (Destination) -BRCLP08001(52095E520ALT00048749)ROUTE 2

FROM JANE FURSE TAXI RANK DISTRICT SEKHUKHUNE TO MPHANAMA CROSS DISTRICT SEKHUKHUNE VIA MARULANENG, SEGOLO, RADINGWANA, AND MPHANAMA TAXI RANK, RETURN JOURNEY VIA THE SAME ROUTE IN REVERSE

SUBJECT TO THE CONDITION THAT PASSENGERS MAY BE LOADED AND OFF LOADED ALONG THE ENTIRE ROUTES

5) 1 x 15 (Seating)

3) P.O. Box 743, Dwarsriver, Capricorn, 0813 Machaka-Ramokgopa Taxi Association

Gazette Number: GL36 (31 May 2013)

1) AOLPLOLB98393 2)	Ngoakoana Hildah Mafeelane
	5801150862080

- 4) LLPLOLB29189 Transfer of OL
- 6) Machaka-Ramokgopa Taxi Association P O Box 439, DWARSRIVER, DWARSRIVER, 0812

7.1.) Proposed List of Routes

- 7.1.1.) Minibus taxi-type service
- 7.1.1.1. ga-masubelele (Molemole Rural) (Origin), Indian centre Polokwane (Pietersburg) (Destination) brc1010(520ALG520AJY10049603)indROUTE 1

FORWARD JOURNEY

FROM BOTLOKWA GA-MASUBELELE TAXI RANK DISTRICT CAPRICORN TO POLOKWANE INDIAN CENTRE TAXI RANK VIA: PERSEVERANCE FILLING STATION, BJATLADI BAR LOUNGE, MUNNIK CROSS, GA-MPHOPHA FARM, ROODEWAL, LEGKRAAL, DROOS, NO-NAME STORE, ZZ2, PALMIETFONTEIN, 24 HOUR FILLING STATION, SAB, GATEWAY INTERNATIONAL AIRPORT, SUNBAKE BAKERY, TRADE CENTRE, BACK TO N1, LANDROS MARE STREET, VIA THE RING ROUTE TO POLOKWANE INDIAN CENTRE TAXI RANK.

RETURN JOURNEY: VIA THE SAME ROUTE IN RETURN

SUBJECT TO THE RESTRICTION THAT NO LOADING BUT ONLY OFFLOADING OF PASSENGERS AT SAB ON THE FORWARD JOURNEY AND NO OFFLOADING BUT ONLY LOADING OF PASSENGERS AT SAB ON THE RETURN JOURNEY.

3) P.O. Box 5966, Polokwane North, Capricorn, 0700

Mankweng Taxi Association

Gazette Number: GL36 (31 May 2013)

5) 1 x 14 (Seating)

1) AOLPLOLB98405	2) MOHWELA ISAAC Malope	е
	5801135647085	
4) LLPLOLB29235	Transfer of OL	

6)

7.1.) Proposed List of Routes

7.1.1.) Minibus taxi-type service

7.1.1.1. Dikgale/Mantheding (Polokwane Rural) (Origin), Indian centre Polokwane (Pietersburg) (Destination) brclp0717(5208GA520AJY00048373)ROUTE ONE

FROM DIKGALE VILLAGETAXI RANK DISTRICT CAPRICORN TO POLOKWANE PICK N PAY TAXI RANK, POLOKWANE CITY DISTRICT CAPRICORN VIA MAROBALA TAXI RANK, MAKGOBA, ZZ2 GA-MAPONTO, TITIBE, DIKGOPHENG, KGWARENG, MOKGOPO, MASELAPHALENG, MANTHEDING, MADIGA, SEBAYENG TAXI RANK, SEBAYENG TOWN, SEGOPYE VILLAGE, POTSE TAXI RANK, MEHLAKONG, VAN VUURNEN, MOSHATE, NTSIMA, PHEPELE, SEFATENG, PHIRIKOLOBE, MAPHOTO, KGOKONG, RAMOSHAI, KANE TJALE, HOUTBOSDORP ROAD KAMA, MATSIE, MOTHOLO, MAMOTINTANE, SYFERKUIL, MANKWENG UNIT C, MANKWENG MAGISTRATE OFFICES, UNIVERSITY OF LIMPOPO AND RETUN VIA TURFLOOP, SOLOMONDALE, MANTHEDING MAPONDO, MMAROBALA AND PROCEED TO POLOKWANE VIA SOLOMONDALETAXI RANK, TURFLOOP/SOLOMONDALE ROAD R526, MAKOTOPONG GA MAMABOLO TAXI RANK, GA BABY, STASENG, MOKWANSHENG, MOTHIMAKO, GA-MALATJI, MAKGWARENG, GA-MOTHIBA, NOBODY: ALTERNATIVE: MAKOTOPONG T/JUNCTION, KOTISHENG T/JUNCTION, BOLOVIA LODGE, BEN DAO GARAGE, POLOKWANE - MUNNIK AVENUE, JORISSEN STREET, POLOKWANE PICK N PAY TAXI RANK, CHURCH STREET EXCELSIOR STREET, LANDROS MAREE STREET, LADANNA, VELDPAD STREET, SABC, SAB, POLOKWANE INTERNATIONAL AIRPORT AND RETURN VIA PLEIN STREET, POLOKWANE HOSPITAL, VAN DER STEL STREET, POTGIETER STREET, JORISSEN STREET BACK TO POLOKWANE PICK N PAY TAXI RANK.

RETURN JOURNEY: VIA THE FORWARD JOURNEY IN REVERSE

CONDITIONS AND RESTRICTIONS: SUBJECT TO THE CONDITIONS THAT PASSENGERS MAY BE LOADEDAND OFFLOADED ALONG THE ROUTE FROM DIKGALE TO POLOKWANE PICK N PAY TAXI RANK BUT SUBJECT TO THE RESTRICTION THAT NO PASSENGERS BE LOADED BETWEEN POLOKWANE PICK AND PAY TAXI AND POLOKWANE INTERNATIONAL AIRPORT, POLOKWANE PROVINCIAL HOSPITAL AND POLOKWANE PICK AND PAY TAXI RANK

7.1.1.2. Boyne (Polokwane Rural) (Origin), polokwane pick `n pay taxi rank (Pietersburg) (Destination) -Brclp0718(520997520AJX00048374)ROUTE TWO

FROM BOYNE VILLAGE TAXI RANK, DISTRICT CAPRICORN TO POLOKWANE PICK AND PAY TAXI RANK, POLOKWANE DISTRICT CAPRICORN VIA R71, VIKING, THABAKGONE, BADIMONG, MALESA, MENTZ, MAMABOLO VILLAGE, MOSHATE DISTRICTCAPRICORN VIA KOMANENG TAXI RANK MASELAPHALENG VILLAGE, TSWARE TAXI RANK, SELELENG, MAILULA MOROPO, MALAHLELA, KGWARA, MAMPHAKA, SPITSKOP, THUNE, MONGWARENG, MONYOANENG, KOMANENG, R71, MAKANYE CROSS, MANKWENG UNIVERSITY OF LIMPOPO, MOTHAPO VILLAGE, MAGOWA TAXI RANK, HORO, TJATJANENG, MOSHATE, PHUTI, PHOMOLONG, MAKGWARENG, NOKO, RAMOGALE, THOKA, TINTIS, SCORE SUPERMARKET TAXI RANK, HOUTBOSDORP, MANKWENG HOSPITAL, MAGISTRATE OFFICES, R71 VIA MAKANYE, NOBODYVILLAGE, MATHIBASKRAAL, RAMATHLODI PARK, DALMADA, PEPPS, SAVANNA, THABO MBEKI STREET, CHURCH STREET, POLOKWANE PIK AND PAY TAXI RANK

RETURN: JOURNEY: VIA THE FORWARD ROUTE IN REVERSE

CONDITIONS AND RESTRICTIONS: SUBJECT TO THE CONDITION THAT PASSENGERS MAY BE LOADED AND OFFLOADED ALONG THE ENTIRE ROUTE

1) AOLPLOLB98412 2) Lesetja Alpheus Mogale 56012154310813) P.O. Box 4270, Sovenga, Capricorn, 0727 Mankweng Taxi Association 4) LLPLOLB22928 Transfer of OL

5) 1 x 13 (Seating)

- 6) Mankweng Taxi Association PO Box 4268, Sovenga Location, Gazette Number: GL36 (31 May 2013) Sovenga Location, 0727
- 7.1.) Proposed List of Routes
- 7.1.1.) Minibus taxi-type service
- 7.1.1.1. polokwane pick 'n pay taxi rank (Pietersburg) (Origin), Tzaneen (Tzaneen) (Destination) brclp0719(520AJX5208Q010048376)ROUTE THREE

FROM POLOKWANE PICK N PAY TAXI RANK, POLOKWANE DISTRICT CAPRICORN TO TZANEEN PICK N PAY MALL, TZANNEN TOWN DISTRICT MOPANI VIA CHURCH STREET, GROBLER STREET, R71 AND/OR R528, HAENETZBURG, TZANEEN UP TO NUMBER3020 AGATHA STREET, PICK N PAY MALL

RETURN JOURNEY: VIA THE FORWARD TRIP IN REVERSE

SUBJECT TO THE RESTRICTION NO PASSENGERS BE LOADED AND OFFLOADED ALONG R71 AND/ORR528 EXCEPT AT HAENETZBURG, WHERE PASSENGERS MAY ONLY BE OFFLOADED.

7.1.1.2. Dikgale/Mantheding (Polokwane Rural) (Origin), Indian centre Polokwane (Pietersburg) (Destination) brclp0717(5208GA520AJY00048373)ROUTE ONE

FROM DIKGALE VILLAGETAXI RANK DISTRICT CAPRICORN TO POLOKWANE PICK N PAY TAXI RANK, POLOKWANE CITY DISTRICT CAPRICORN VIA MAROBALA TAXI RANK, MAKGOBA, ZZ2 GA-MAPONTO, TITIBE, DIKGOPHENG, KGWARENG, MOKGOPO, MASELAPHALENG, MANTHEDING, MADIGA, SEBAYENG TAXI RANK, SEBAYENG TOWN, SEGOPYE VILLAGE, POTSE TAXI RANK, MEHLAKONG, VAN VUURNEN, MOSHATE, NTSIMA, PHEPELE, SEFATENG, PHIRIKOLOBE, MAPHOTO, KGOKONG, RAMOSHAI, KANE TJALE, HOUTBOSDORP ROAD KAMA, MATSIE, MOTHOLO, MAMOTINTANE, SYFERKUIL, MANKWENG UNIT C, MANKWENG MAGISTRATE OFFICES, UNIVERSITY OF LIMPOPO AND RETUN VIA TURFLOOP, SOLOMONDALE, MANTHEDING MAPONDO, MMAROBALA AND PROCEED TO POLOKWANE VIA SOLOMONDALETAXI RANK, TURFLOOP/SOLOMONDALE ROAD R526, MAKOTOPONG GA MAMABOLO TAXI RANK, GA BABY, STASENG, MOKWANSHENG, MOTHIMAKO, GA-MALATJI, MAKGWARENG, GA-MOTHIBA, NOBODY: ALTERNATIVE: MAKOTOPONG T/JUNCTION, KOTISHENG T/JUNCTION, BOLOVIA LODGE, BEN DAO GARAGE, POLOKWANE - MUNNIK AVENUE, JORISSEN STREET, POLOKWANE PICK N PAY TAXI RANK, CHURCH STREET EXCELSIOR STREET, LANDROS MAREE STREET, POLOKWANE HOSPITAL, VAN DER STEL STREET, POTGIETER STREET, JORISSEN STREET BACK TO POLOKWANE PICK N PAY TAXI RANK.

RETURN JOURNEY: VIA THE FORWARD JOURNEY IN REVERSE

CONDITIONS AND RESTRICTIONS: SUBJECT TO THE CONDITIONS THAT PASSENGERS MAY BE LOADEDAND OFFLOADED ALONG THE ROUTE FROM DIKGALE TO POLOKWANE PICK N PAY TAXI RANK BUT SUBJECT TO THE RESTRICTION THAT NO PASSENGERS BE LOADED BETWEEN POLOKWANE PICK AND PAY TAXI AND POLOKWANE INTERNATIONAL AIRPORT, POLOKWANE PROVINCIAL HOSPITAL AND POLOKWANE PICK AND PAY TAXI RANK

7.1.1.3. Boyne (Polokwane Rural) (Origin), polokwane pick 'n pay taxi rank (Pietersburg) (Destination) -Brclp0718(520997520AJX00048374)ROUTE TWO

FROM BOYNE VILLAGE TAXI RANK, DISTRICT CAPRICORN TO POLOKWANE PICK AND PAY TAXI RANK, POLOKWANE DISTRICT CAPRICORN VIA R71, VIKING, THABAKGONE, BADIMONG, MALESA, MENTZ, MAMABOLO VILLAGE, MOSHATE DISTRICTCAPRICORN VIA KOMANENG TAXI RANK MASELAPHALENG VILLAGE, TSWARE TAXI RANK, SELELENG, MAILULA MOROPO, MALAHLELA, KGWARA, MAMPHAKA, SPITSKOP, THUNE, MONGWARENG, MONYOANENG, KOMANENG, R71, MAKANYE CROSS, MANKWENG UNIVERSITY OF LIMPOPO, MOTHAPO VILLAGE, MAGOWA TAXI RANK, HORO, TJATJANENG, MOSHATE, PHUTI, PHOMOLONG, MAKGWARENG, NOKO, RAMOGALE, THOKA, TINTIS, SCORE SUPERMARKET TAXI RANK, HOUTBOSDORP, MANKWENG HOSPITAL, MAGISTRATE OFFICES, R71 VIA MAKANYE, NOBODYVILLAGE, MATHIBASKRAAL, RAMATHLODI PARK, DALMADA, PEPPS, SAVANNA, THABO MBEKI STREET, CHURCH STREET, POLOKWANE PIK AND PAY TAXI RANK

RETURN: JOURNEY: VIA THE FORWARD ROUTE IN REVERSE

CONDITIONS AND RESTRICTIONS: SUBJECT TO THE CONDITION THAT PASSENGERS MAY BE LOADED AND OFFLOADED ALONG THE ENTIRE ROUTE

1) AOLPLOLB98454	2) MTHAVINI ESTER MAKHUVELE	3)	P.O Box 3623, GIYANI, MOPANI, 0826 Giyani Taxi
	5707170468081		Association
4) LLPLOLB15089	Amendment of Route	5)	1 x 13 (Seating)

Gazette Number: GL36 (31 May 2013)

6)

7.1.) Proposed List of Routes

- 7.1.1.) Minibus taxi-type service
- 7.1.1.1. Giyani (Greater Giyani Rural) (Origin), polokwane pick `n pay taxi rank (Pietersburg) (Destination) brclp0708(5208KJ520AJX10048324)ROUTE FOUR

FORWARD JOURNEY

FROM GIYANI TAXI RANK MOPANI DISTRICT TO POLOKWANE PICK AND PAY TAXI RANK CAPRICORN DISTRICT VIA KREMETART, DZINGIDZINGI, MAGONYA, DINGAMAZI, N`WAMANKENA/BASANI, GANDLANANI, MAKGAKGABATSI, PHAPHADI, BELVIEW, JAMELA, MAPHALLE. JAGHTPAD,MOOKETSI, SEKGOPO, MUNNIK, DIKGALE, SOLOMONDALE, MAKOTOPONG, POLOKWANE PICK AND PAY TAXI RANK.

RETURN JOURNEY VIA THE SAME ROUTE IN REVERSE.

SUBJECT TO THE CONDITIONS THAT PASSENGERS TO POLOKWANE MAY BE LOADED BETWEEN GIYANI AND MAPHALLE ON THE FORWARD JOUNEY AND OFFLOADED FROM MAPHALLE TO GIYANI ON THE RETURN JOURNEY.

7.1.1.2. Giyani Taxi Rank (Greater Giyani Rural) (Origin), Witbank (Destination) -BRCLP011734(520AVA8100MX10194356)ROUTE ELEVEN

FROM SHOPRITE TAXI RANK IN GIYANI TURN LEFT ON R81, PROCEED VIA KREMETART AND TURN LEFT, JOIN R529/R71 ROAD, PROCEED VIA SIKHUNYANI, BAMBENI, MAGEVA, DZUMERI, PHAGANI, NKAMBAKO, PROCEED AND TURN LEFT ON R71 ROAD (TZANEEN/GRAVELOTTE), PROCEED TURN RIGHT, JOIN R529 ROAD, PROCEED VIA LETSITELE, MAFARANA, PROCEED, TURN LEFT ON R36 ROAD (TZANEEN/LYDENBURG), PROCEED ON R36 ROAD VIA AFCOLACO SHOPPING CENTRE, THE OAKS, PROCEED AND TURN RIGHT ON R527/R36 ROAD, PROCEED ON R36, VIA STRYDOM TUNNEL, TSWENYANI, LEBOENG, MORABA MAKGABANE, MOKGELANE, STRYIDFONTEIN, OHRISTAD, VLAKFONTEIN, MASHISHING, PROCEED TO LYDENBURG, PROCEED AND TURN RIGHT, JOIN VOORTREKKER ROAD AND TURN RIGHT, JOIN VELJOEN STREET, PROCEED, TURN RIGHT TO DULLSTROOM ROAD R540, PROCEED TO BELFAST, PROCEED ON R33, PROCEED, JOIN N4 AND TURN LEFT, JOIN R105, PROCEED, TURN RIGHT, JOIN MANDELA DRIVE, PROCEED TO AND ENTER INTO WITBANK TAXI RAND (NEXT TO EDGARS AND K.F.C CONER ROSCHELAND AND EDDY STREET. OFFLOADING AND LOADING.

RETURN JOURNEY VIA THE SAME ROUTE IN REVERSE.

SUBJECT TO THE CONDITION THAT NO LOADING AND OFF-LOADING ON THE FORWARD JOURNEY, BUT PASSENGERS MAY BE OFFLOADED ONLY FROM LETSITELE TO GIYANE ON THE RETURN JOURNEY.

- 7.2.) Current List of Routes
- 7.2.1.) Minibus taxi-type service
- 7.2.1.1. Giyani (Greater Giyani Rural) (Origin), polokwane pick `n pay taxi rank (Pietersburg) (Destination) brclp0708(5208KJ520AJX10048324)ROUTE FOUR

FORWARD JOURNEY

FROM GIYANI TAXI RANK MOPANI DISTRICT TO POLOKWANE PICK AND PAY TAXI RANK CAPRICORN DISTRICT VIA KREMETART, DZINGIDZINGI, MAGONYA, DINGAMAZI, N`WAMANKENA/BASANI, GANDLANANI, MAKGAKGABATSI, PHAPHADI, BELVIEW, JAMELA, MAPHALLE. JAGHTPAD,MOOKETSI, SEKGOPO, MUNNIK, DIKGALE, SOLOMONDALE, MAKOTOPONG, POLOKWANE PICK AND PAY TAXI RANK.

RETURN JOURNEY VIA THE SAME ROUTE IN REVERSE.

SUBJECT TO THE CONDITIONS THAT PASSENGERS TO POLOKWANE MAY BE LOADED BETWEEN GIYANI AND MAPHALLE ON THE FORWARD JOUNEY AND OFFLOADED FROM MAPHALLE TO GIYANI ON THE RETURN JOURNEY.

1) AOLPLOLB98461	2)	MALOSE MICHAEL BAMBO
		6001035738089

- not available New OL
- 6)

7.1.) Proposed List of Routes

3) P O BOX 957, MAHWELERENG, WATERBERG, 0626

5) 1 x 22 (Seating) Gazette Number: GL36 (31 May 2013)

7.1.1.) Organised group

7.1.1.1. Mahwelereng (Potgietersrus) (Origin), Mahwelereng (Potgietersrus) (Destination) -

WD20130509BMM(5201ND5201ND00196662)CONVEYANCE OF AN ORGANISED GROUP OF PASSENGERS, FROM HOUSE NO 963, UNIT C, MAHWELERENG , DISTRICT WATERBERG IN LIMPOPO PROVINCE TO PLACES OF INTEREST WITHIN THE BOUNDARIES OF SOUTH AFRICA.

SUBJECT TO THE CONDITION THAT NO INTERMEDIATE PASSENGERS WILL BE LOADED AND OFFLOADED ALONG THE ROUTE AND THAT THE SAME GROUP OF PASSENGERS BE CONVEYED AS A UNIT WITH THE SAME MUTUAL REASON OF ATTENDING WEDDINGS, PICNICS, FUNERALS, CHURCH SERVICES AND ALL OTHER KINDS OF ENTERTAINMENT

1) AOLPLOLB98472 2) LESETJA AUGUSTUS MATHIBELA	3) BOX 4613, MOKOPANE, WATERBERG, 0600
5312315579080	Mokopane Taxi Association
4) LLPLOLB12625 Transfer of OL	5) 1 x 15 (Seating)
6)	Gazette Number: GL36 (31 May 2013)

7.1.) Proposed List of Routes

- 7.1.1.) Minibus taxi-type service
- 7.1.1.1. Ga-Mokaba (Mogalakwena Rural) (Origin), Mokopane (Potgietersrus/Mokopane) (Destination) -Brclp0013340(5208B0520ANO00049671)ROUTE 1

FORWARD JOURNEY

FROM GA-MOKABA TAXI RANK, DISTRICT WATERBERG TO MOKOPANE SHPRITE TAXI RANK VIA: GA-MOKABA, MASODI VILLAGE, MALEPETLEKE TAXI RANK, MOSHATE MAHWELEREING ROUTE, SEKGAKGAPENG, SEKGAKGAPENG EXTENSION 19, MOUNTAINVIEW, PHOLA PARK, MARKEN ROAD, STEILLOOP ROAD, GA-MAGONGOA ZONE 3, ZONE 2, ZONE 1, SEKGOBOKO, KGOBUDI TAXI RANK, MAHWELERENG INDUSTRIAL AREA GEYSER STREET, STEILLOOP ROAD, TSHAMAHANZI TAXI RANK, MALEPETLEKE, MASODI VILLAGE, MOSHATE, SEKGAKGAPENG VILLAGE, VREDENBURG STREET, PRETORIUS STREET, RABE STREET, MARIBASHOEK, FIRST STREET, SECOND STREET, DE KLERK STREET, THABO MBEKI DRIVE, VAN RIEBEECK STREET, POTGIETER STREET, RUITER STREET, DE KLERK STREET, SUSSEX STREET, CHARLOS STREET, HEREFORD STREET, AND TO MOKOPANE SHOPRITE TAXI RANK.

RETURN JOURNEY: VIA THE SAME ROUTE IN REVERSE

SUBJECT TO THE CONDITION THAT NO LOADING OF PASSENGERS BETWEEN MAHWELERENG AND MOKOPANE

1) AOLPLOLB98473 2) NAKEDI JOHANNES MMAKOBELA	3) BOX 1270, Bochum, CAPRICORN, 0790 Bochum Taxi
5210025339086	Association
4) LLPLOLB16758 Transfer of OL	5) 1 x 13 (Seating)
6)	Gazette Number: GL36 (31 May 2013)

7.1.) Proposed List of Routes

7.1.1.) Minibus taxi-type service

7.1.1.1. langlagte (Blouberg Rural) (Origin), Galakwena (Mogalakwena Rural) (Destination) brclp0365(520ALQ5208EN10049601)ROUTE 4

FORWARD JOURNEY

FROM LANGALAGTE TAXI RANK, DISTRICT CAPRICORN TO STEILOOP TAXI RANK VIA: GROOTDRAAI, PAPEGAAI, DRIEKOPPIES, SEWATE, MOTZ, NOMBRALL, BRIDDAH, DOORN, MONTE CHRISTO, GALAKWENA AND PROCCED TO STEILOOP TAXI RANK,

RETURN JOURNEY: VIA THE SAME ROUTES IN REVERSE

7.1.1.2. Indermark/Dikgomong (Blouberg Rural) (Origin), Bochum (Blouberg Rural) (Destination) brclp0720(52087152085Z00048378)ROUTE ONE

FORWARD JOURNEY

FROM INDERMARK TAXI RANK, DISTRICT CAPRICORN TO BOCHUM TAXI RANK VIA: DE GLADE, DANSIG, SEPHEKA, GIDEION, MENZ, KANANA, NORMA, GA-SAKO TO BOCHUM TAXI RANK, DISTRICT CAPRICORN

RETURN JOURNEY: VIA THE SAME ROUTE IN REVERSE

7.1.1.3. Bochum (Blouberg Rural) (Origin), Dendron (Molemole Rural) (Destination) brclp0721(52085Z52086O10048379)ROUTE TWO

FORWARD JOURNEY

FROM BOCHUM TAXI RANK, DISTRICT CAPRICORN TO DENDRON TAXI RANK VIA: WESTPHALIA, GA-MAPONTO, MOHODI TO DENDRON TAXI RANK, DISTRICT CAPRICORN

RETURN JOURNEY: VIA THE SAME ROUTE IN REVERSE

7.1.1.4. Dendron (Molemole Rural) (Origin), ga-masubelele (Molemole Rural) (Destination) brclp0722(52086O520ALG00048385)ROUTE 3

FORWARD JOURNEY

FROM DENDRON TAXI RANK, DISTRICT CAPRICORN TO GA-MASUBELELE TAXI RANK AT MATOKS VIA: LEGRAAL, TURN RIGHT AND LEFT AT SEKAKENG, AND PROCEED TO GA-MASUBELELE TAXI RANK, DISTRICT CAPRICORN

RETURN JOURNEY: VIA THE SAME ROUTE IN REVERSE

7.1.1.5. Bochum (Blouberg Rural) (Origin), polokwane pick 'n pay taxi rank (Pietersburg) (Destination) brclp0724(52085Z520AJX10048386)ROUTE FIVE

FORWARD JOURNEY

FROM BOCHUM TAXI RANK, DISTRICT CAPRICORN TO POLOKWANE PICK N PAY TAXI RANK VIA: GA-MATIPANE, DENDRON TAXI RANK, JOIN R521 ROAD, KALKBANK, KALKFONTEIN WINKEL, GAHLAHLA GATE, GA SEMENYA GATE, MMAKGODU, LADANNA, WITKLIP STREET, LANDROS MARE STREET, EXCESIOR, STREET, KERK STREET AND ENTER POLOKWANE PICK N PAY TAXI RANK, DISTRICT CAPRICORN

RETURN JOURNEY: VIA THE SAME ROUTE IN REVERSE

SUBJECT TO THE RESTRICTION THAT PASSENGERS NOT TO BE LOADED BETWEEN MATEKERENG AND POLOKWANE ON THE FORWARD JOURNEY

1) AOLPL	OLB98477 2) THIATHU GODFREY NETSHAI 6804085970084	NZHE 3) NGULUMBI VILLAGE, THOHOYANDOU, VHEMBE, 0950
4) not ava	ailable New OL	5) 1 x 15 (Seating)
6)		Gazette Number: GL36 (31 May 2013)
, ,	posed List of Routes rganised group	
C	CONVEYANCE OF ORGANISED GROUP OF S IMPOPOPROVINCE TO TSWINGA VHEMBE	(Thohayandou) (Destination) - THIATHU(5209HL5209HQ00196718)TH SECURITY FRON THOHOYANDOU VHEMBE DISTRICT DISTRICT LIMPOPO PROVINCE VIA THOHOYANDOU SHELL ARAGE,MASALA EATING HOUSE,SOKOU TENDA

BUSTOP, NGWENANI, NGOVHELA STRONG TRAINING ACADEMY TO TSWINGA VILLAGE STRONG TRAINING
ACADEMY SHOOTING RANGE FOR PRACTICALS AND RETURN VIA THE SAME ROUTE.

1) AOLPLOLB98490 2) KALANTSO DAVID NCHA 5509035507081 4) LLPLOLB12931 Amendment of Route 6)	 BELENG 3) P O BOX 1115, MASEMOLA, SEKHUKHUNE, 1060 MASEMOLA TAXI ASSOCIATION 5) 1 x 13 (Seating) Gazette Number: GL36 (31 May 2013) 	
7.1.) Proposed List of Routes		
7.1.1.) Minibus taxi-type service		

7.1.1.1. Ga-Masemola/Moshate (Makhuduthamaga Rural) (Origin), Marble Hall (Marblehall) (Destination) -Brclp8002(52098l8201N610048845)ROUTE ONE

FROM MASEMOLA TAXI RANK DISTRICT SEKHUKHUNE LIMPOPO PROVINCE TO MARBLE HALL DISTRICT

43

SEKHUKHUNE VIA GROBLERSDAL

RETURN JOURNEY: VIA THE SAME ROUTE IN REVERSE

7.1.1.2. Ga-Masemola/Moshate (Makhuduthamaga Rural) (Origin), Johannesburg South (Destination) -Brclp8003(52098i11008Z10048846)ROUTE 2

FROM MASEMOLA TAXI RANK DISTRICT SEKHUKHUNE, LIMPOPO PROVINCE TO JOHANNESBURG, GAUTEN PROVINCE VIA: MARBLE HALL, R573, LIBANGENI ROAD, CULLINAN, MAMELODI, TSAMAYYA ROAD, DENNEBOOM TAXI RANK, TSAMAYA ROAD, WAVERLY ROAD, CR SWARD ROAD, SOUTPANSBERG ROAD, PRETORIA - BLOED STREET, MARABASTAD TAXI RANK, BOOM STREET, SHUBART STREET, BOSMAN STREET, N1 SOUT, R21, BOTHA AVENUE, IRENE, OLIFANTSFONTEIN, OAKMOOR STATION TAXI RANK-TEMBISA, HALFWAY HOUSE, MIDRAND, MALBORO DRIVE, LOUIS BOTHA AVENUE, WYNBERG 3TD STREET, LOUIS BOTHA AVENUE, KLEIN STREET, PLEIN STREET IN JOHANNESBURG.

ALTERNATIVE ROUTE

FROM MASEMOLA TAXI RANK TO BENONI VIA BRONKHORSTSPRUIT, R25, BABSFONTEIN, PRETORIA ROAD, HEIDELBERG ROAD, BENONI- VOORTREKKER ROAD, HARBOUR AVENUE, LIVERPOOL ROAD, BENONI STATION, DUNSWART STATION.

RETURN JOURNEY: VIA THE FORWARD ROUTE IN REVERSE

7.1.1.3. Ga-Masemola/Moshate (Makhuduthamaga Rural) (Origin), polokwane pick `n pay taxi rank (Pietersburg) (Destination) -BRCLP001133(52098I520AJX10168980)ROUTE 3

FROM MASEMOLA TAXI RANK DISTRICT SEKHUKHUNE TO POLOKWANE, VIA LEBOWA-KGOMO AND PROCEED TO PICK AND PAY TAXI RANK USING ROAD R37.

RETURN JOURNEY VIA THE SAME ROUTE IN REVERSE.

SUBJECT TO THE RESTRICTION THAT NO LOADING AT LEBOWA-KGOMO ON THE FORWAD JOURNEY, BUT LOADING AT LEBOWA-KGOMO ON THE RETURN JOURNEY.

7.1.1.4. Ga-Masemola/Moshate (Makhuduthamaga Rural) (Origin), Marblehall (Destination) -BRCLP911300(52098I5100CX10163204)ROUTE 1

FROM MASEMOLA TAXI RANK DISTRICT SEKHUKHUNE LIMPOPO PROVINCE TO MARBLE HALL TAXI RANK DISTRICT SEKHUKHUNE.

RETURN JOURNEY: VIA THE SAME ROUTE IN REVERSE.

- 7.2.) Current List of Routes
- 7.2.1.) Minibus taxi-type service
- 7.2.1.1. Ga-Masemola/Moshate (Makhuduthamaga Rural) (Origin), Johannesburg South (Destination) -Brclp8003(52098I11008Z10048846)ROUTE 2

FROM MASEMOLA TAXI RANK DISTRICT SEKHUKHUNE, LIMPOPO PROVINCE TO JOHANNESBURG, GAUTEN PROVINCE VIA: MARBLE HALL, R573, LIBANGENI ROAD, CULLINAN, MAMELODI, TSAMAYYA ROAD, DENNEBOOM TAXI RANK, TSAMAYA ROAD, WAVERLY ROAD, CR SWARD ROAD, SOUTPANSBERG ROAD, PRETORIA - BLOED STREET, MARABASTAD TAXI RANK, BOOM STREET, SHUBART STREET, BOSMAN STREET, N1 SOUT, R21, BOTHA AVENUE, IRENE, OLIFANTSFONTEIN, OAKMOOR STATION TAXI RANK-TEMBISA, HALFWAY HOUSE, MIDRAND, MALBORO DRIVE, LOUIS BOTHA AVENUE, WYNBERG 3TD STREET, LOUIS BOTHA AVENUE, KLEIN STREET, PLEIN STREET IN JOHANNESBURG.

ALTERNATIVE ROUTE

FROM MASEMOLA TAXI RANK TO BENONI VIA BRONKHORSTSPRUIT, R25, BABSFONTEIN, PRETORIA ROAD, HEIDELBERG ROAD, BENONI- VOORTREKKER ROAD, HARBOUR AVENUE, LIVERPOOL ROAD, BENONI STATION, DUNSWART STATION.

RETURN JOURNEY: VIA THE FORWARD ROUTE IN REVERSE

7.2.1.2. Ga-Masemola/Moshate (Makhuduthamaga Rural) (Origin), Marble Hall (Marblehall) (Destination) -Brclp8002(52098I8201N610048845)ROUTE ONE

FROM MASEMOLA TAXI RANK DISTRICT SEKHUKHUNE LIMPOPO PROVINCE TO MARBLE HALL DISTRICT

SEKHUKHUNE VIA GROBLERSDAL

RETURN JOURNEY: VIA THE SAME ROUTE IN REVERSE

	1) AOLPLOLB98491 2) KALANTSO DAVID NCHABELENG 5509035507081	3) P O BOX 1115, MASEMOLA, SEKHUKHUNE, 1060 MASEMOLA TAXI ASSOCIATION
	4) LLPLOLB12158 Amendment of Route	5) 1 x 21 (Seating)
	6)	Gazette Number: GL36 (31 May 2013)
	7.1.) Proposed List of Routes	
	7.1.1.) Minibus taxi-type service	
7.1.1.1. Ga-Masemola/Moshate (Makhuduthamaga Rural) (Origin), Marble Hall (Marblehall) (Destination) - Brclp8002(52098l8201N610048845)ROUTE ONE		
	FROM MASEMOLA TAXI RANK DISTRICT SEKHUKI SEKHUKHUNE VIA GROBLERSDAL	HUNE LIMPOPO PROVINCE TO MARBLE HALL DISTRICT
	RETURN JOURNEY: VIA THE SAME ROUTE IN REV	/ERSE
	7.1.1.2. Ga-Masemola/Moshate (Makhuduthamaga Rural) (Ori Brclp8003(52098I11008Z10048846)ROUTE 2	gin), Johannesburg South (Destination) -
	PROVINCE VIA: MARBLE HALL, R573, LIBANGENI I DENNEBOOM TAXI RANK, TSAMAYA ROAD, WAVI PRETORIA - BLOED STREET, MARABASTAD TAXI N1 SOUT, R21, BOTHA AVENUE, IRENE, OLIFANTS	ERLY ROAD, CR ŚWARD ROAD, SOUTPANSBERG ROAD, RANK, BOOM STREET, SHUBART STREET, BOSMAN STREET, SFONTEIN, OAKMOOR STATION TAXI RANK-TEMBISA, OUIS BOTHA AVENUE, WYNBERG 3TD STREET, LOUIS

ALTERNATIVE ROUTE

FROM MASEMOLA TAXI RANK TO BENONI VIA BRONKHORSTSPRUIT, R25, BABSFONTEIN, PRETORIA ROAD, HEIDELBERG ROAD, BENONI- VOORTREKKER ROAD, HARBOUR AVENUE, LIVERPOOL ROAD, BENONI STATION, DUNSWART STATION.

RETURN JOURNEY: VIA THE FORWARD ROUTE IN REVERSE

7.1.1.3. Ga-Masemola/Moshate (Makhuduthamaga Rural) (Origin), Marblehall (Destination) -BRCLP911300(52098I5100CX10163204)ROUTE 1

FROM MASEMOLA TAXI RANK DISTRICT SEKHUKHUNE LIMPOPO PROVINCE TO MARBLE HALL TAXI RANK DISTRICT SEKHUKHUNE.

RETURN JOURNEY: VIA THE SAME ROUTE IN REVERSE.

7.1.1.4. Ga-Masemola/Moshate (Makhuduthamaga Rural) (Origin), polokwane pick `n pay taxi rank (Pietersburg) (Destination) -BRCLP001133(52098I520AJX10168980)ROUTE 3

FROM MASEMOLA TAXI RANK DISTRICT SEKHUKHUNE TO POLOKWANE, VIA LEBOWA-KGOMO AND PROCEED TO PICK AND PAY TAXI RANK USING ROAD R37.

RETURN JOURNEY VIA THE SAME ROUTE IN REVERSE.

SUBJECT TO THE RESTRICTION THAT NO LOADING AT LEBOWA-KGOMO ON THE FORWAD JOURNEY, BUT LOADING AT LEBOWA-KGOMO ON THE RETURN JOURNEY.

- 7.2.) Current List of Routes
- 7.2.1.) Minibus taxi-type service
- 7.2.1.1. Ga-Masemola/Moshate (Makhuduthamaga Rural) (Origin), Johannesburg South (Destination) -Brclp8003(52098I11008Z10048846)ROUTE 2

FROM MASEMOLA TAXI RANK DISTRICT SEKHUKHUNE, LIMPOPO PROVINCE TO JOHANNESBURG, GAUTEN PROVINCE VIA: MARBLE HALL, R573, LIBANGENI ROAD, CULLINAN, MAMELODI, TSAMAYYA ROAD, DENNEBOOM TAXI RANK, TSAMAYA ROAD, WAVERLY ROAD, CR SWARD ROAD, SOUTPANSBERG ROAD,

45

PRETORIA - BLOED STREET, MARABASTAD TAXI RANK, BOOM STREET, SHUBART STREET, BOSMAN STREET, N1 SOUT, R21, BOTHA AVENUE, IRENE, OLIFANTSFONTEIN, OAKMOOR STATION TAXI RANK-TEMBISA, HALFWAY HOUSE, MIDRAND, MALBORO DRIVE, LOUIS BOTHA AVENUE, WYNBERG 3TD STREET, LOUIS BOTHA AVENUE, KLEIN STREET, PLEIN STREET IN JOHANNESBURG.

ALTERNATIVE ROUTE

FROM MASEMOLA TAXI RANK TO BENONI VIA BRONKHORSTSPRUIT, R25, BABSFONTEIN, PRETORIA ROAD, HEIDELBERG ROAD, BENONI- VOORTREKKER ROAD, HARBOUR AVENUE, LIVERPOOL ROAD, BENONI STATION, DUNSWART STATION.

RETURN JOURNEY: VIA THE FORWARD ROUTE IN REVERSE

7.2.1.2. Ga-Masemola/Moshate (Makhuduthamaga Rural) (Origin), Marble Hall (Marblehall) (Destination) -Brclp8002(52098l8201N610048845)ROUTE ONE

FROM MASEMOLA TAXI RANK DISTRICT SEKHUKHUNE LIMPOPO PROVINCE TO MARBLE HALL DISTRICT SEKHUKHUNE VIA GROBLERSDAL

RETURN JOURNEY: VIA THE SAME ROUTE IN REVERSE

1) AOLPLOLB98501	2) THINGAHANGWI ARNOLD MURENDI 6909245089087	3) BOX 6076, MAKONDE, THOHOYANDOU, 0950
 not available 6) 	New OL	5) 1 x 26 (Seating) Gazette Number: GL36 (31 May 2013)
7.1.) Proposed List o	fRoutes	
7.1.1.) Organised gr	oup	
CONVEYAN VHEMBE DI	ICE OF SCHOLAR MUTSHENZHENI VHEN	u) (Destination) - MURENDI TA(5209X9520BFL00196767)THE IBE DISTRICT LIMPOPO PROVINCE TO MATANGARI E,VONDO GUMANI TECNICAL HIGH SCHOOL,SIBASA MBILWI
THOHOYAN	IDOU,MBAHELA.TSHIOMBO,MAKONDE,S	T.AUGUSTINE SCHOOL, THENGWE SEC SCHOOL AND
MBAHELA,1	AROUND TSHILAMBA TO MATAVHELA SE "SHIBVUMO,TSHAPASHA,PILE,TSHANDA A SEC SCHOOL).	MA(ST.AUGUSTINE SCHOOL, THENGW SEC SCHOOL TO
MATANGAF		GUMANI TECHNICAL HIGH SCHOOL, TSHIVHASE SEC
1) AOLPLOLB98507	2) VHONANI PRECILLA NEMBILWI 9601160474082	3) BOX 94, TSHIDIMBINI, VHEMBE, 0972
4) not available	New OL	5) 1 x 40 (Seating)
6)		Gazette Number: GL36 (31 May 2013)
7.1.) Proposed List o		
7.1.1.) Organised gr	•	
VHONÁNI(5 PERSONAL PROVINCE) PICKED.UB ONLY BE C ATTENDING	EFFECTS FROM ANY POINT WITHIN TH TO PLACE WITHIN THE REPUBLIC OF S JECT TO THE CONDITION THAT THE CO ONVEYED IF THEY TAKE FORWARD AND	Grahamstown) (Destination) - CE OF ORGANISED GROUP OF PASSENGERS AND THEIR E MUNICIPAL OF THULAMELA IN VHEMBE DISTRIT(LIMPOPO OUTH AFRICA AND RETURN TO WHERE THE PARTY WAS NVEYANCE OF SUCH A GROUP OF PASSENGERS SHALL D RETURN JOURNEY.WITH SOLE MUTUAL PURPOSE OF /EDDING,FUNERALS,SPORTS.MEETINGS,ANY SIMILAR KIND
	2) AGNES MANANI MATHEVULA	3) P O BOX 2597, GIYANI, MOPANI, 0826 Twananani
,	7604260391083	Taxi Association
4) LLPLOLB15871	Transfer of OL	5) 1 x 13 (Seating)
6)		Gazette Number: GL36 (31 May 2013)
7.1.) Proposed List o		
7.1.1.) Minibus taxi-t	ype service	40
		46

7.1.1.1. Ngove (Greater Giyani Rural) (Origin), Giyani (Greater Giyani Rural) (Destination) -BRCLP209(5208KK5208KJ00048270)ROUTE ONE

FORWARD JOURNEY

FROM NGOVE TAXI RANK MOPANI DISTRICT TO GIYANI TAXI RANK MOPANI DISTRICT VIA: SEKHUNYANI, DOG UNIT, MAKHOMA KRAAL, GAZA BEEF, KREMETART, GIYANI TAXI RANK.

RETURN JOURNEY VIA THE SAME ROUTE IN REVERSE.

SUBJECT TO THE CONDITIONS THAT PASSENGERS MAY BE LOADED AND OFFLOADED ALONG THE ENTIRE ROUTE

ALTERNATIVE ROUTE

FROM NGOVE TAXI RANK MOPANI DISTRICT TO GIYANI TAXI RANK MOPANI DISTRICT VIA: VAHLAVE PRIMARY SCHOOL, GIJA - NGOVE HIGH SCHOOL, NGOVE SUPER MARKET, SISAL FARM, KREMETART, GIYANI TAXI RANK.

RETURN JOURNEY VIA THE SAME ROUTE IN REVERSE.

SUBJECT TO THE CONDITIONS THAT PASSENGERS MAY BE LOADED AND OFFLOADED ALONG THE ENTIRE ROUTE

7.1.1.2. Giyani (Greater Giyani Rural) (Origin), Lulekani (Ba-Phalaborwa Rural) (Destination) -BRCLP0202(5208KJ5209WR10048388)ROUTE THREE

FORWARD JOURNEY

FROM GIYANI TAXI RANK MOPANI DISTRICT TO LULEKANI TAXI RANK MOPANI DISTRICT VIA: KREMETART, NGOBE, , NKOMO A, B, & C, SHAWELA, SHIKHUMBA, SAVULANI, MAKHUBA, MBAWULA, SILWANI, LETABA RANCH, NAMAKGALE, LULEKANI TAXI RANK.

RETURN JOURNEY VIA THE SAME ROUTE IN REVERSE.

SUBJECT TO THE CONDITIONS THAT PASSENGERS MAY BE LOADED OFFLOADED ALONG THE ENTIRE ROUTE.

1) AOLPLOLB98539	2) NGWAKO ALFRED SEKGOTA 5306125351086	 P.O Box 705, Giyani, MOPANI, 0826 Giyani Taxi Association
 4) LLPLOLB7870 6) 	Amendment of Route	5) 1 x 15 (Seating) Gazette Number: GL36 (31 May 2013)

7.1.) Proposed List of Routes

- 7.1.1.) Minibus taxi-type service
- 7.1.1.1. Giyani Taxi Rank (Greater Giyani Rural) (Origin), Witbank (Destination) -BRCLP011734(520AVA8100MX10194356)ROUTE ELEVEN

FROM SHOPRITE TAXI RANK IN GIYANI TURN LEFT ON R81, PROCEED VIA KREMETART AND TURN LEFT, JOIN R529/R71 ROAD, PROCEED VIA SIKHUNYANI, BAMBENI, MAGEVA, DZUMERI, PHAGANI, NKAMBAKO, PROCEED AND TURN LEFT ON R71 ROAD (TZANEEN/GRAVELOTTE), PROCEED TURN RIGHT, JOIN R529 ROAD, PROCEED VIA LETSITELE, MAFARANA, PROCEED, TURN LEFT ON R36 ROAD(TZANEEN/LYDENBURG), PROCEED ON R36 ROAD VIA AFCOLACO SHOPPING CENTRE, THE OAKS, PROCEED AND TURN RIGHT ON R527/R36 ROAD, PROCEED ON R36, VIA STRYDOM TUNNEL, TSWENYANI, LEBOENG, MORABA MAKGABANE, MOKGELANE, STRYIDFONTEIN, OHRISTAD, VLAKFONTEIN, MASHISHING, PROCEED TO LYDENBURG, PROCEED AND TURN LEFT, JOIN VOORTREKKER ROAD AND TURN RIGHT, JOIN VELJOEN STREET, PROCEED, TURN RIGHT TO DULLSTROOM ROAD R540, PROCEED TO BELFAST, PROCEED ON R33, PROCEED, JOIN N4 AND TURN LEFT, JOIN K105, PROCEED, TURN RIGHT, JOIN MANDELA DRIVE, PROCEED TO AND ENTER INTO WITBANK TAXI RAND (NEXT TO EDGARS AND K.F.C CONER ROSCHELAND AND EDDY STREET. OFFLOADING AND LOADING.

RETURN JOURNEY VIA THE SAME ROUTE IN REVERSE.

SUBJECT TO THE CONDITION THAT NO LOADING AND OFF-LOADING ON THE FORWARD JOURNEY, BUT PASSENGERS MAY BE OFFLOADED ONLY FROM LETSITELE TO GIYANE ON THE RETURN JOURNEY.

7.1.1.2. Giyani (Greater Giyani Rural) (Origin), Tzaneen (Destination) - brclp0706(5208KJ5100L710048322)ROUTE TWO

FORWARD JOURNEY

FROM GIYANI TAXI RANK MOPANI DISTRICT TO TZANEEN PICK AND PAY TAXI RANK MOPANI DISTRICT VIA: DZINGIDZINGI, N'WAMANKENA, MAPHALLE, DUIWELSKLOOF, TZANEEN PICK AND PAY TAXI RANK.

ON CONDITIONS THAT PASSENGERS BE OFLOADED ON THE FORWARD JOURNEY AND LOADING ON THE RETURN JOURNEY FROM DUIWELSKLOOF TAXI RAN.

ALTERNATIVE ROUTE

FROM GIYANI TAXI RANK MOPANI DISTRICT TO TZANEEN PICK AND PAY TAXI RANK MOPANI DISTRICT VIA: SEKHUNYANI, DZUMERI, BUSH VALLEY, TARENTAALRAND, LETSITELE, NKOWANKOWA, TZANEEN PICK AND PAY TAXI RANK.

RETURN JOURNEY VIA THE SAME ROUTE IN REVERSE.

SUBJECT TO THE CONDITIONS THAT PASSENGERS MAY BE LOADED AND OFFLOADED ON THE A POINT AND B POINT.

7.2.) Current List of Routes

- 7.2.1.) Minibus taxi-type service
- 7.2.1.1. Giyani (Greater Giyani Rural) (Origin), Tzaneen (Destination) brclp0706(5208KJ5100L710048322)ROUTE TWO

FORWARD JOURNEY

FROM GIYANI TAXI RANK MOPANI DISTRICT TO TZANEEN PICK AND PAY TAXI RANK MOPANI DISTRICT VIA: DZINGIDZINGI, N'WAMANKENA, MAPHALLE, DUIWELSKLOOF, TZANEEN PICK AND PAY TAXI RANK.

ON CONDITIONS THAT PASSENGERS BE OFLOADED ON THE FORWARD JOURNEY AND LOADING ON THE RETURN JOURNEY FROM DUIWELSKLOOF TAX! RAN.

ALTERNATIVE ROUTE

FROM GIYANI TAXI RANK MOPANI DISTRICT TO TZANEEN PICK AND PAY TAXI RANK MOPANI DISTRICT VIA: SEKHUNYANI, DZUMERI, BUSH VALLEY, TARENTAALRAND, LETSITELE, NKOWANKOWA, TZANEEN PICK AND PAY TAXI RANK.

RETURN JOURNEY VIA THE SAME ROUTE IN REVERSE.

SUBJECT TO THE CONDITIONS THAT PASSENGERS MAY BE LOADED AND OFFLOADED ON THE A POINT AND B POINT.

1) AOLPLOLB98542 2) Matshidze Nicholas Ramuvhundu 7909045508087	3) P.O. Box 2050, Mutale, Vhembe, 0956 VUWANI TAXI ASSOCIATION
4) LLPLOLB6830 Transfer of OL	5) 1 x 15 (Seating)
6)	Gazette Number: GL36 (31 May 2013)
7.1.) Proposed List of Routes7.1.1.) Minibus taxi-type service	

7.1.1.1. Diambele (Thohoyandou Rural) (Origin), sibasa (Thohayandou) (Destination) -BRCLP1109(520AHB5209HT00046559)ROUTE 8 DIAMBELE TO SIBASA

> VIA THE FOLOWING ROUTE LOADING AND OFFLOADING DENVIEW, TSHAKHUMA POST OFFICE, TSHAKHUMA MARKET TURN TO LEFT ON PUNDA MALIA ROAD LWAMONDO TSHILIDZINI HOSPITAL, J.J MOTORS TURN TO RIGHT ON PR MPHEPHU STREET, MVUSULUDZO TAXI RANK, VENDA PLAZA TAXI RANK, MINISTERS HOUSE, SIBASA TAXI RANK RETURN JOURNEY THE SAME ROUTES.

1) AOLPLOLB98543	2) WILLIAM SOZE MATHEBULA 5008115427088	3) P.O BOX 3940, Association	GIYANI, MOPANI, 0826 Giyani Tax	ci
4) LLPLOLB8046	Amendment of Route	5) 1 x 14 (Seating)		
6)		Gazette Number:	GL36 (31 May 2013)	40

48

- 7.1.) Proposed List of Routes
- 7.1.1.) Minibus taxi-type service
- 7.1.1.1. Giyani (Greater Giyani Rural) (Origin), Acornhoek (Bushbuckridge Rural) (Destination) brclp0712(5208KJ52099L10048329)ROUTE FIVE

FORWARD JOURNEY

FROM GIYANI SPAR TAXI RANK MOPANI DISTRICT TO ACORNHOEK TAXI RANK BOHLABELA DISTRICT VIA: EILAND ROAD, LETSITELE ROAD, GRAVELLOTE, PHALABORWA, MICA, HOEDSPRUIT, KLASERIE, ACORNHOEK PLAZA TAXI.

RETURN JOURNEY VIA THE SAME ROUTE IN REVERSE.

SUBJECT TO THE CONDITIONS THAT PASSENGERS MAY BE LOADED AND OFFLOADED ALONG THE ENTIRE ROUTE

7.1.1.2. Giyani Taxi Rank (Greater Giyani Rural) (Origin), Witbank (Destination) -BRCLP011734(520AVA8100MX10194356)ROUTE ELEVEN

FROM SHOPRITE TAXI RANK IN GIYANI TURN LEFT ON R81, PROCEED VIA KREMETART AND TURN LEFT, JOIN R529/R71 ROAD, PROCEED VIA SIKHUNYANI, BAMBENI, MAGEVA, DZUMERI, PHAGANI, NKAMBAKO, PROCEED AND TURN LEFT ON R71 ROAD (TZANEEN/GRAVELOTTE), PROCEED TURN RIGHT, JOIN R529 ROAD, PROCEED VIA LETSITELE, MAFARANA, PROCEED, TURN LEFT ON R36 ROAD (TZANEEN/LYDENBURG), PROCEED ON R36 ROAD VIA AFCOLACO SHOPPING CENTRE, THE OAKS, PROCEED AND TURN RIGHT ON R527/R36 ROAD, PROCEED ON R36, VIA STRYDOM TUNNEL, TSWENYANI, LEBOENG, MORABA MAKGABANE, MOKGELANE, STRYIDFONTEIN, OHRISTAD, VLAKFONTEIN, MASHISHING, PROCEED TO LYDENBURG, PROCEED AND TURN RIGHT, JOIN VOORTREKKER ROAD AND TURN RIGHT, JOIN VELJOEN STREET, PROCEED, TURN RIGHT TO DULLSTROOM ROAD R540, PROCEED TO BELFAST, PROCEED ON R33, PROCEED, JOIN N4 AND TURN LEFT, JOIN K105, PROCEED, TURN RIGHT, JOIN MANDELA DRIVE, PROCEED TO AND ENTER INTO WITBANK TAXI RAND (NEXT TO EDGARS AND K.F.C CONER ROSCHELAND AND EDDY STREET. OFFLOADING AND LOADING.

RETURN JOURNEY VIA THE SAME ROUTE IN REVERSE.

SUBJECT TO THE CONDITION THAT NO LOADING AND OFF-LOADING ON THE FORWARD JOURNEY, BUT PASSENGERS MAY BE OFFLOADED ONLY FROM LETSITELE TO GIYANE ON THE RETURN JOURNEY.

- 7.2.) Current List of Routes
- 7.2.1.) Minibus taxi-type service
- 7.2.1.1. Giyani (Greater Giyani Rural) (Origin), Acornhoek (Bushbuckridge Rural) (Destination) brclp0712(5208KJ52099L10048329)ROUTE FIVE

FORWARD JOURNEY

FROM GIYANI SPAR TAXI RANK MOPANI DISTRICT TO ACORNHOEK TAXI RANK BOHLABELA DISTRICT VIA: EILAND ROAD, LETSITELE ROAD, GRAVELLOTE, PHALABORWA, MICA, HOEDSPRUIT, KLASERIE, ACORNHOEK PLAZA TAXI.

RETURN JOURNEY VIA THE SAME ROUTE IN REVERSE.

SUBJECT TO THE CONDITIONS THAT PASSENGERS MAY BE LOADED AND OFFLOADED ALONG THE ENTIRE ROUTE

1) AOLPLOLB98544	2)	Matshidze Nicholas Ramuvhundu	3
		7909045508087	

4) LLPLOLB5671 Transfer of OL6)

3) P.O. Box 2050, Mutale, Vhembe, 0956 VUWANI TAXI ASSOCIATION
5) 1 x 15 (Seating)

Gazette Number: GL36 (31 May 2013)

7.1.) Proposed List of Routes

7.1.1.) Minibus taxi-type service

7.1.1.1. Diambele (Thohoyandou Rural) (Origin), sibasa (Thohayandou) (Destination) -BRCLP1109(520AHB5209HT00046559)ROUTE 8 DIAMBELE TO SIBASA

VIA THE FOLOWING ROUTE LOADING AND OFFLOADING DENVIEW, TSHAKHUMA POST OFFICE, TSHAKHUMA

49

MARKET TURN TO LEFT ON PUNDA MALIA ROAD LWAMONDO TSHILIDZINI HOSPITAL, J.J MOTORS TURN TO RIGHT ON PR MPHEPHU STREET, MVUSULUDZO TAXI RANK, VENDA PLAZA TAXI RANK, MINISTERS HOUSE, SIBASA TAXI RANK RETURN JOURNEY THE SAME ROUTES.

1) AOLPLOLB98545 2) Matshidze Nicholas Ramuvhur 7909045508087	ASSOCIATION
4) LLPLOLB7434 Transfer of OL 6)	5) 1 x 14 (Seating) Gazette Number: GL36 (31 May 2013)
7.1.) Proposed List of Routes 7.1.1.) Minibus taxi-type service	
7.1.1.1. Diambele (Thohoyandou Rural) (Origin), sibasa BRCLP1109(520AHB5209HT00046559)ROUT	
MARKET TURN TO LEFT ON PUNDA MALIA	OFFLOADING DENVIEW, TSHAKHUMA POST OFFICE, TSHAKHUMA ROAD LWAMONDO TSHILIDZINI HOSPITAL, J.J MOTORS TURN TO UDZO TAXI RANK, VENDA PLAZA TAXI RANK, MINISTERS HOUSE, SAME ROUTES.
1) AOLPLOLB98546 2) VINNAH GIRLY MONGWE 6301090705084	 P O BOX 4680, GIYANI, MOPANI, 0826 Giyani Taxi Association
 LLPLOLB8656 Amendment of Route 6) 	5) 1 x 15 (Seating) Gazette Number: GL36 (31 May 2013)
7.1.) Proposed List of Routes	
7.1.1.) Minibus taxi-type service7.1.1.1. Giyani Taxi Rank (Greater Giyani Rural) (Origin	n), Witbank (Destination) -
BRCLP011734(520AVA8100MX10194356)RO	
R529/R71 ROAD, PROCEED VIA SIKHUNYAI AND TURN LEFT ON R71 ROAD (TZANEEN/ VIA LETSITELE, MAFARANA, PROCEED, TU ROAD VIA AFCOLACO SHOPPING CENTRE, PROCEED ON R36, VIA STRYDOM TUNNEL STRYIDFONTEIN, OHRISTAD, VLAKFONTEI LEFT, JOIN VOORTREKKER ROAD AND TUF DULLSTROOM ROAD R540, PROCEED TO E JOIN R105, PROCEED, TURN RIGHT, JOIN M	RN LEFT ON R81, PROCEED VIA KREMETART AND TURN LEFT, JOIN NI, BAMBENI, MAGEVA, DZUMERI, PHAGANI, NKAMBAKO, PROCEED /GRAVELOTTE),PROCEED TURN RIGHT,JOIN R529 ROAD, PROCEED RN LEFT ON R36 ROAD(TZANEEN/LYDENBURG), PROCEED ON R36 , THE OAKS, PROCEED AND TURN RIGHT ON R527/R36 ROAD, , TSWENYANI, LEBOENG,MORABA MAKGABANE, MOKGELANE, N, MASHISHING, PROCEED TO LYDENBURG, PROCEED AND TURN RN RIGHT, JOIN VELJOEN STREET, PROCEED, TURN RIGHT TO BELFAST, PROCEED ON R33, PROCEED, JOIN N4 AND TURN LEFT, MANDELA DRIVE, PROCEED TO AND ENTER INTO WITBANK TAXI R ROSCHELAND AND EDDY STREET. OFFLOADING AND LOADING.
RETURN JOURNEY VIA THE SAME ROUTE	IN REVERSE.
	ADING AND OFF-LOADING ON THE FORWARD JOURNEY,BUT FROM LETSITELE TO GIYANE ON THE RETURN JOURNEY.
7.1.1.2. Giyani (Greater Giyani Rural) (Origin), Ramodu brclp0705(5208KJ520ALE10048321)ROUTE C	
FORWARD JOURNEY	
	T TO RAMODUMO TAXI RANK MOPANI DISTRICT VIA: KREMETART, BHI, DANIEL, LEGOARENG, RAMODUMO TAXI RANK.
RETURN JOURNEY VIA THE SAME ROUTE	IN REVERSE.
SUBJECT TO THE CONDITIONS THAT PASS ROUTE	SENGERS MAY BE LOADED AND OFFLOADED ALONG THE ENTIRE
7.2.) Current List of Routes	

- 7.2.1.) Minibus taxi-type service
- 7.2.1.1. Giyani (Greater Giyani Rural) (Origin), Ramodumo (Duiwelskloof) (Destination) -

brclp0705(5208KJ520ALE10048321)ROUTE ONE

FORWARD JOURNEY

FROM GIYANI TAXI RANK MOPANI DISTRICT TO RAMODUMO TAXI RANK MOPANI DISTRICT VIA: KREMETART, SEKHUNYANI, BAMBENI, MAGEVA, NDHAMBHI, DANIEL, LEGOARENG, RAMODUMO TAXI RANK.

RETURN JOURNEY VIA THE SAME ROUTE IN REVERSE.

SUBJECT TO THE CONDITIONS THAT PASSENGERS MAY BE LOADED AND OFFLOADED ALONG THE ENTIRE ROUTE

1) AOLPLOLB98547	2) RHABELA THOMPSON MACHEBE 3811285144082	 P.O BOX 1773, GIYANI, MOPANI, 0826 Giyani Ta Association 	axi
4) LLPLOLB8211 6)	Amendment of Route	5) 1 x 13 (Seating) Gazette Number: GL36 (31 May 2013)	

7.1.) Proposed List of Routes

7.1.1.) Minibus taxi-type service

7.1.1.1. Giyani Taxi Rank (Greater Giyani Rural) (Origin), Witbank (Destination) -BRCLP011734(520AVA8100MX10194356)ROUTE ELEVEN

FROM SHOPRITE TAXI RANK IN GIYANI TURN LEFT ON R81, PROCEED VIA KREMETART AND TURN LEFT, JOIN R529/R71 ROAD, PROCEED VIA SIKHUNYANI, BAMBENI, MAGEVA, DZUMERI, PHAGANI, NKAMBAKO, PROCEED AND TURN LEFT ON R71 ROAD (TZANEEN/GRAVELOTTE), PROCEED TURN RIGHT, JOIN R529 ROAD, PROCEED VIA LETSITELE, MAFARANA, PROCEED, TURN LEFT ON R36 ROAD (TZANEEN/LYDENBURG), PROCEED ON R36 ROAD VIA AFCOLACO SHOPPING CENTRE, THE OAKS, PROCEED AND TURN RIGHT ON R527/R36 ROAD, PROCEED ON R36, VIA STRYDOM TUNNEL, TSWENYANI, LEBOENG, MORABA MAKGABANE, MOKGELANE, STRYIDFONTEIN, OHRISTAD, VLAKFONTEIN, MASHISHING, PROCEED TO LYDENBURG, PROCEED AND TURN LEFT, JOIN VOORTREKKER ROAD AND TURN RIGHT, JOIN VELJOEN STREET, PROCEED, TURN RIGHT TO DULLSTROOM ROAD R540, PROCEED TO BELFAST, PROCEED ON R33, PROCEED, JOIN N4 AND TURN LEFT, JOIN R105, PROCEED, TURN RIGHT, JOIN MANDELA DRIVE, PROCEED TO AND ENTER INTO WITBANK TAXI RAND (NEXT TO EDGARS AND K.F.C CONER ROSCHELAND AND EDDY STREET. OFFLOADING AND LOADING.

RETURN JOURNEY VIA THE SAME ROUTE IN REVERSE.

SUBJECT TO THE CONDITION THAT NO LOADING AND OFF-LOADING ON THE FORWARD JOURNEY, BUT PASSENGERS MAY BE OFFLOADED ONLY FROM LETSITELE TO GIYANE ON THE RETURN JOURNEY.

7.1.1.2. Giyani (Greater Giyani Rural) (Origin), Acornhoek (Bushbuckridge Rural) (Destination) brclp0712(5208KJ52099L10048329)ROUTE FIVE

FORWARD JOURNEY

FROM GIYANI SPAR TAXI RANK MOPANI DISTRICT TO ACORNHOEK TAXI RANK BOHLABELA DISTRICT VIA: EILAND ROAD, LETSITELE ROAD, GRAVELLOTE, PHALABORWA, MICA, HOEDSPRUIT, KLASERIE, ACORNHOEK PLAZA TAXI.

RETURN JOURNEY VIA THE SAME ROUTE IN REVERSE.

SUBJECT TO THE CONDITIONS THAT PASSENGERS MAY BE LOADED AND OFFLOADED ALONG THE ENTIRE ROUTE

7.2.) Current List of Routes

- 7.2.1.) Minibus taxi-type service
- 7.2.1.1. Giyani (Greater Giyani Rural) (Origin), Acornhoek (Bushbuckridge Rural) (Destination) brclp0712(5208KJ52099L10048329)ROUTE FIVE

FORWARD JOURNEY

FROM GIYANI SPAR TAXI RANK MOPANI DISTRICT TO ACORNHOEK TAXI RANK BOHLABELA DISTRICT VIA: EILAND ROAD, LETSITELE ROAD, GRAVELLOTE, PHALABORWA, MICA, HOEDSPRUIT, KLASERIE, ACORNHOEK PLAZA TAXI.

RETURN JOURNEY VIA THE SAME ROUTE IN REVERSE.

SUBJECT TO THE CONDITIONS THAT PASSENGERS MAY BE LOADED AND OFFLOADED ALONG THE ENTIRE ROUTE

1) AOLPLOLB98548 2) Lawrence Masindi 8011055371081	 P.O. Box 1066, Phangani, vhembe, 0950 VUWANI TAXI ASSOCIATION
4) LLPLOLB24952 Transfer of OL6)	5) 1 x 12 (Seating) Gazette Number: GL36 (31 May 2013)

7.1.) Proposed List of Routes

7.1.1.) Minibus taxi-type service

7.1.1.1. Diambele (Thohoyandou Rural) (Origin), sibasa (Thohayandou) (Destination) -BRCLP1109(520AHB5209HT00046559)ROUTE 8 DIAMBELE TO SIBASA

> VIA THE FOLOWING ROUTE LOADING AND OFFLOADING DENVIEW, TSHAKHUMA POST OFFICE, TSHAKHUMA MARKET TURN TO LEFT ON PUNDA MALIA ROAD LWAMONDO TSHILIDZINI HOSPITAL, J.J MOTORS TURN TO RIGHT ON PR MPHEPHU STREET, MVUSULUDZO TAXI RANK, VENDA PLAZA TAXI RANK, MINISTERS HOUSE, SIBASA TAXI RANK RETURN JOURNEY THE SAME ROUTES.

1) AOLPLOLB98561	 Mmasefako Onnica Letwaba 5809220944085 	3) P.O. Box 532, PHAGAMENG, Modimolle, 0510 WATERBERG TAXI ASSOCIATION
4) LLPLOLB14619 6)	Transfer of OL	5) 1 x 12 (Seating) Gazette Number: GL36 (31 May 2013)

7.1.) Proposed List of Routes

- 7.1.1.) Minibus taxi-type service
- 7.1.1.1. Phagameng (Nylstroom) (Origin), Nylstroom (Nylstroom) (Destination) Brclp010060(5201LV5201LU00049158)ROUTE 1

FORWARD JOURNEY

FROM PHAGAMENG TAXI RANK, DISTRICT WATERBERG TO SURROUNDING AREAS WITHIN MODIMOLLE VIA: H.F. ODENDAAL HOSPITAL, STATION STREET, POTGIETER STREET, LEFT TO INDIAN CENTRE AND FACTORIES, VILLIEN INDUSTRY, KOKANJE, WEESGERUS, BERG STREET, VOORTREKKER STREET, HERTZOG STREET, CHURCH STREET, DE BEER STREET, BISHOFF STREET, MAROELA STREET, OLIENHOUT STREET, KAREE STREET, MODIMOLLE TAXI RANK,MAGWAZA STREET, MORUDU STREET, MOHAPI STREET, KEKANA STREET, SETHOLE STREET,R33 TO KOKANJE.

RETURN JOURNEY: VIA THE SAME ROUTE IN REVERSE

7.1.1.2. modimolle (Nylstroom) (Origin), Vaalwater (Modimolle Rural) (Destination) -Brclp010061(520ANG5201KD00049159)ROUTE 2

FORWARD JOURNEY

FROM MODIMOLLE TAXI RANK, DISTRICT WATERBURG TO VAALWATER TAXI RANK VIA: R33 ROAD TO VAALWATER TAXI RANK.

RETURN JOURNEY: VIA THE SAME ROUTE IN REVERSE.

SUBJECT TO THE CONDITION THAT PASSENGERS MAY BE LOADED AND OFF-LOADED ON THE FORWARD AND RETURN JOURNEY.

7.1.1.3. modimolle (Nylstroom) (Origin), Leseding Informal (Modimolle Rural) (Destination) -Brclp010062(520ANG5201KF00049160)ROUTE 3

FORWARD JOURNEY

FROM VAALWATER TAXI RANK, DISTRICT WATERBERG TO LESEDING VIA: ROUTE D972, TURN RIGHT HAND SIDE TO LESEDING EXT. 1 AND 2, VIA LETSHOGOHLA STREET AND MABUSELA STREET TO LESEDING.

RETURN JOURNEY: VIATHE SAME ROUTE IN REVERSE

SUBJECT TO THE CONDITION THAT PASSENGERS MAY BE LOADED AND OFF-LOADED ON THE FORWARD AND RETURN JOURNEY

7.1.1.4. Vaalwater (Modimolle Rural) (Origin), mokolo (Lephalale) (Destination) - brclp010066(5201KD520ANN10049637)ROUTE 8

FORWARD JOURNEY

FROM VAALWATER TAXI RANK, DISTRICT WATERBERG TO MOKOLO (ELLISRAS) OK BAZAAR TAXI RANK VIA: R33 ROAD, BULGERIVIER (OUPAD) TO MOKOLO (ELLISRAS) OK BAZAAR TAXI RANK.

RETURN JOURNEY: VIA THE SAME ROUTE IN REVERSE

SUBJECT TO THE CONDITION THAT PASSENGERS MAY BE LOADED AND OFF-LOADED ON THE FORWARD AND RETURN JOURNEY.

7.1.1.5. modimolle (Nylstroom) (Origin), mokopane (Potgietersrus/Mokopane) (Destination) -Brclp010063(520ANG520ALH10049161)ROUTE 4

FROM MODIMOLLE TAXI RANK, DISTRICT WATERBERG TO MOKOPANE TAXI RANK VIA: ROAD R101, NABOOMSPRUIT TAXI RANK, MOKOPANE OK BAZAAR TAXI RANK.

RETURN JOURNEY: VIA THE SAME ROUTE IN REVERSE

SUBJECT TO THE CONDITION THAT PASSENGERS MAY BE LOADED AND OFF-LOADED ON THE FORWARD AND RETURN JOURNEY.

7.1.1.6. modimolle (Nylstroom) (Origin), Alma (Nylstroom) (Destination) - Brclp010064(520ANG520ANH00049162)ROUTE 5

FORWARD JOURNEY

FROM MODIMOLLE TAXI RANK, DISTRICT WATERBERG TO ALMA(NO TAXI RANK) VIA: ROUTE R33, TURN LEFT, JOIN ROUTE P240.1 VIA LOUBAD (MODIMOLLE BRICKS).

RETURN JOURNEY: VIA THE SAME ROUTE IN REVERSE

SUBJECT TO THE CONDITION THAT PASSENGERS MAY BE LOADED AND OFF-LOADED ON THE FORWARD AND RETURN JOURNEY.

Taxi Association

5) 1 x 15 (Seating)

3) Box 1625, Lwamondo, VHEMBE, 0985 Thohoyandou

Gazette Number: GL36 (31 May 2013)

- 1) AOLPLOLB98569 2) Kanukani Agripa Ratshilumela 7105175806082
- 4) LLPLOLB24105 Replacement of Vehicle

6)

7.1.) Proposed List of Routes

- 7.1.1.) Minibus taxi-type service
- 7.1.1.1. sibasa (Thohayandou) (Origin), Shayandima (Thohayandou) (Destination) brclp1024(5209VL520AFL00044835)ROUTE THIRTEEN

FORWARD JOURNEY

LOADING AT SIBASA SCORE TAXI RANK TO SHAYANDIMA/ ITSANI TAXI RANK USING THE FOLLOWING ROUTES: LOADING AND OFFLOADING, TURN LEFT, PROCEED AND JOIN MPHEPHU STREET TURN LEFT TO VENDA PLAZA TAXI RANK, LOADING AND OFFLOADING, THEN TURN LEFT AND JOIN MPHEPHU STREET TURN LEFT TO CALTEX GARAGE THEN LEFT INTO TSHANDUKO STREET, PROCEED TO MVUSULUDZO TAXI RANK. TURN RIGHT INTO TSHANDUKO STREET, PROCEED TO MPHEPHU STREET THEN TURN LEFT TO JJ MOTORS, JOIN R524 TURN RIGHT TO MULLLLEDANI, SHAYANDIMA INDUSTRIAL SITE, TURN LEFT TO SHAYANDIMA LOCATION PROCEED ALONG MAINSTREET IN SHAYANDIMA AND MAINSTREET BECOMES ITSANI ROAD, PROCEED TO SHAYANDIMA/ ITSANI TAXI RANK

RETURN JOURNEY

LOADING AT SHAYANDIMA/ ITSANI TAXI RANK TO SIBASA SCORE TAXI RANK USING THE FOLLOWING

ROUTES: LOADING AND OFFLOADING, JOIN R524 AT TSHILILO COMPLEX TURN RIGHT TO TSHISAULU, TSHILIDZINI, SHAYANDIMA INDUSTRIAL SITE, MULEDANE, J.J MOTORS, TURN LEFT INTO MPHEPHU STTREET, TO CALTEX GARAGE TURN RIGHT INTO TSHANDUKO STREET PROCEED TO MVUSULUDZO TAXI RANK LOADING AND OFFLOADING. TURN RIGHT INTO TSHANDUKO STREET BACK TO CALTEX GARAGE TURN RIGHT INTO MPHEPHU STREET, PROCEED TO VENDA TUSK HOTEL PROCEED TO SIBASA TOWN THEN JOIN R523 ROAD TURN RIGHT PROCEED TO SIBASA SCORE TAXI RANK.

ALTERNATIVELY

LOADING AT ITSANI LOCATION PROCEED INTO ITSANI ROAD TO SHAYANDIMA LOADO\ING AND OFFLOADING PROCEED TO JOIN R524 TURN RIGHT TO SHAYANDIMA INDUSTRIAL SITE, MULEDANE, J.J. MOTORS TURN LEFT JOIN MPHEPHU STREET TO PROCEED CALTEX GARAGE THEN TURN RIGHT TO MVUSULUDZO TAXI RANK, TURN LEFT TO THOHOYANDOU BUS TERMINUS STRAIGHT TURN LEFT AT PHALAPHALA F.M. BUILDING PROCEED AND TURN LEFT INTO VENDA PLAZA TAXI RANK THEN PROCEED AND JOIN MPHEPHU STREET TURN RIGHT TO SIBASA TOWN PROCEED AND JOIN R523 TURN RIGHT TO SIBASA SCORE TAXI RANK.

1) AOLPLOLB98572 2) KAMPVUUR BEL MAKUTSI SPA 7045970070014	3) P.O BOX 598, TZANEEN, MOPANI, 0850
4) LLPLOLB54930 Replacement of Vehicle	5) 1 x 13 (Seating)
6)	Gazette Number: GL36 (31 May 2013)

7.1.) Proposed List of Routes

7.1.1.) Tourist service

7.1.1.1. Area of Operation - THE CONVEYANCE OF TOURITS

FROM MAKUTSI GAME RESERVE CAMP DISTRICT MOPANI IN LIMPOPO PROVINCE TO JOHANNESBURG/OLIVER TAMBO INTERNATIONAL AIRPORT AND BACK. - KAMPVUUR 086(LPKAMPVUUR 080179940)THE CONVEYANCE OF TOURITS

FROM MAKUTSI GAME RESERVE CAMP DISTRICT MOPANI IN LIMPOPO PROVINCE TO JOHANNESBURG/OLIVER TAMBO INTERNATIONAL AIRPORT AND BACK.

1) AOLPLOLB98579 2) Makwarela Anna Netshifhefhe	 Box 1185, THOHOYANDOU, VHEMBE, 0950
4807130650082	Thohoyandou Taxi Association
4) LLPLOLB15470 Transfer of OL6)	5) 1 x 15 (Seating) Gazette Number: GL36 (31 May 2013)

7.1.) Proposed List of Routes

7.1.1.) Minibus taxi-type service

7.1.1.1. Tshikhudini (Thohayandou) (Origin), Thohoyandou (Thohayandou) (Destination) brclp1035(5209I15209HL00044869)ROUTE TWENTY-FOUR

FORWARD JOURNEY

LOADING AT TSHIKHUDINI TAXI RANK TO THOHOYANDOU TAXI RANK USING THE FOLLOWING ROUTES: LOADING AND OFFLOADING: TURN TO OLD MAVAMBE ROAD, PROCEED TO BUDELI VILLAGE, DUMASI, PROCEED INTO R524 PUNDA MALIA ROAD, PROCEED TURN LEFT ALONG TSHISELE, HOLLYWOOD MOTORS, PROCEED TO THOHOYANDOU BLOCK G LOCATION, TURN RIGHT PROCEED T, TURN LEFT TO THOHOYANDOU BLOCK F LOCATION STRAIGHT TO GREEN VALLEY COMPLEX TURN LEFT TO THOHOYANDOU TELEPHONE EXCHANGE THEN RIGHT TO THOHOYANDOU BUS TERMINUS THEN LEFT INTO TSHANDUKO STREET TO MVUSULUDZO, THOHOYANDOU TAXI RANK.

RETURN JOURNEY

LOADING AT THOHOYANDOU TAXI RANK TO TSHIKHUDINI TAXI RANK USING THE FOLLOWING ROUTES: LOADING AND OFFLOADING: TURN LEFT INTO TSHANDUKO STREET PROCEED TO THOHOYANDOU BUS TERMINUS THEN RIGHT TO THOHOYANDOU TELEPHONE EXCHANGE THEN LEFT TO GREEN VALLEY COMPLEX THEN RIGHT TO BLOCK F PROCEED TO BLOCK G TURN RIGHT AND LEFT INTO R524 PUNDA MALIA ROAD PROCEED TO HOLLYWOOD MOTORS THEN PROCEED TO TSHISELE TO HA DUMASI, HA BUDELI THEN FINALLY PROCEED TO TSHIKHUDINI TAXI RANK.

1) AOLPLOLB98621 2) DAVID HENDRICK MDAKA

	7409085532089	
4) n ot available 6)	New OL	5) 1 x 13 (Seating) Gazette Number: GL36 (31 May 2013)
7.1.) Proposed Lis 7.1.1.) Scholar Tra		
	ena (Greater Giyani Rural) (Origin), Giyani 5208WW5208KJ00196848)CONVEYANCE	
FORWAR MORNING	D JOURNEY. 3 TRIP.	
GIYANI LO PROCEEI	OCATION VIA: BODE, HIVUYERIWILE SEC	GREATER GIYANI MUNICIPALITY TO VARIOUS SCHOOLS AT CONDARY SCHOOL AT DZINGIDZINGI VILLAGE,KREMETAART GH SCHOOL ANDRITLHAVILE SECONDARY SCHOOL. STRATE
	JOURNEY DON TRIP.	
HIVUYER		GH SCHOOL,GIYANI HIGH SCHOOL KREMETAART THEN TO IDZINGI VILLAGE COLLECTING LEARNERS ONLY TO BODE
1) AOLPLOLB9862	29 2) MAIJITLE PHINEAS MMAMOSEBO 5707175468086	3) PO BOX 1705, CHUENESPOORT, CAPRICORN, 0745
4) not available 6)	New OL	5) 1 x 13 (Seating) Gazette Number: GL36 (31 May 2013)
7.1.) Proposed Lis 7.1.1.) Educationa		
BRCLMM S TO GA- DEPARTU		wakgomo (Lepelle-Nkumpi Rural) (Destination) - ANCE OF LEARNERS FROM LEBOWAKGOMO ZONE A, B, AND HA PRIMARY SCHOOL.
 AOLPLOLB9863 LLPLOLB14621 	 38 2) Malose Marcus Moselakgomo 7404245894081 Transfer of OL 	 3) P O BOX 5447, MODIMOLLE, WATERBERG, 0510 WATERBERG TAXI ASSOCIATION 5) 1 x 13 (Seating)
6)		Gazette Number: GL36 (31 May 2013)
7.1.) Proposed List		
7.1.1.) Minibus tax	•••	estination) - Brclp010064(520ANG520ANH00049162)ROUTE 5
	D JOURNEY	
FROM MC		RBERG TO ALMA(NO TAXI RANK) VIA: ROUTE R33, TURN LEFT RICKS).
RETURN	JOURNEY: VIA THE SAME ROUTE IN RE	VERSE
	TO THE CONDITION THAT PASSENGER URN JOURNEY.	RS MAY BE LOADED AND OFF-LOADED ON THE FORWARD
7.1.1.2. Vaalwater 8	(Modimolle Rural) (Origin), mokolo (Lepha	lale) (Destination) - brclp010066(5201KD520ANN10049637)ROUTE
FORWAR	D JOURNEY	

FROM VAALWATER TAXI RANK, DISTRICT WATERBERG TO MOKOLO (ELLISRAS) OK BAZAAR TAXI RANK VIA: R33 ROAD, BULGERIVIER (OUPAD) TO MOKOLO (ELLISRAS) OK BAZAAR TAXI RANK.

RETURN JOURNEY: VIA THE SAME ROUTE IN REVERSE

SUBJECT TO THE CONDITION THAT PASSENGERS MAY BE LOADED AND OFF-LOADED ON THE FORWARD AND RETURN JOURNEY.

7.1.1.3. modimolle (Nylstroom) (Origin), Leseding Informal (Modimolle Rural) (Destination) -Brclp010062(520ANG5201KF00049160)ROUTE 3

FORWARD JOURNEY

FROM VAALWATER TAXI RANK, DISTRICT WATERBERG TO LESEDING VIA: ROUTE D972, TURN RIGHT HAND SIDE TO LESEDING EXT. 1 AND 2, VIA LETSHOGOHLA STREET AND MABUSELA STREET TO LESEDING.

RETURN JOURNEY: VIATHE SAME ROUTE IN REVERSE

SUBJECT TO THE CONDITION THAT PASSENGERS MAY BE LOADED AND OFF-LOADED ON THE FORWARD AND RETURN JOURNEY

7.1.1.4. modimolle (Nylstroom) (Origin), mokopane (Potgietersrus/Mokopane) (Destination) -Brclp010063(520ANG520ALH10049161)ROUTE 4

FROM MODIMOLLE TAXI RANK, DISTRICT WATERBERG TO MOKOPANE TAXI RANK VIA: ROAD R101, NABOOMSPRUIT TAXI RANK, MOKOPANE OK BAZAAR TAXI RANK.

RETURN JOURNEY: VIA THE SAME ROUTE IN REVERSE

SUBJECT TO THE CONDITION THAT PASSENGERS MAY BE LOADED AND OFF-LOADED ON THE FORWARD AND RETURN JOURNEY.

7.1.1.5. Phagameng (Nylstroom) (Origin), Nylstroom (Nylstroom) (Destination) - Brclp010060(5201LV5201LU00049158)ROUTE

FORWARD JOURNEY

FROM PHAGAMENG TAXI RANK, DISTRICT WATERBERG TO SURROUNDING AREAS WITHIN MODIMOLLE VIA: H.F. ODENDAAL HOSPITAL, STATION STREET, POTGIETER STREET, LEFT TO INDIAN CENTRE AND FACTORIES, VILLIEN INDUSTRY, KOKANJE, WEESGERUS, BERG STREET, VOORTREKKER STREET, HERTZOG STREET, CHURCH STREET, DE BEER STREET, BISHOFF STREET, MAROELA STREET, OLIENHOUT STREET, KAREE STREET, MODIMOLLE TAXI RANK, MAGWAZA STREET, MORUDU STREET, MOHAPI STREET, KEKANA STREET, SETHOLE STREET, R33 TO KOKANJE.

RETURN JOURNEY: VIA THE SAME ROUTE IN REVERSE

7.1.1.6. modimolle (Nylstroom) (Origin), Vaalwater (Modimolle Rural) (Destination) -Brclp010061(520ANG5201KD00049159)ROUTE 2

FORWARD JOURNEY

FROM MODIMOLLE TAXI RANK, DISTRICT WATERBURG TO VAALWATER TAXI RANK VIA: R33 ROAD TO VAALWATER TAXI RANK.

RETURN JOURNEY: VIA THE SAME ROUTE IN REVERSE.

SUBJECT TO THE CONDITION THAT PASSENGERS MAY BE LOADED AND OFF-LOADED ON THE FORWARD AND RETURN JOURNEY.

1) AOLPLOLB98643 2) KOENA ELIAS HLAKO 7809015367(0863) 373 ZONE 4, SESHEGO, SESHEGO, 0742 Seshego/Polokwane Association
4) LLPLOLB29735 Transfer of OL	5) 1 x 22 (Seating)
 Seshego/Polokwane Association P O BOX 946, LEBOWAKGOMO, LEBOWAKGOMO, 0746 	Gazette Number: GL36 (31 May 2013)
	56

7.1.) Proposed List of Routes

- 7.1.1.) Minibus taxi-type service
- 7.1.1.1. seshego (Polokwane Rural) (Origin), polokwane pick 'n pay taxi rank (Pietersburg) (Destination) -BRCLP1300(520AJW520AJX00047705) SESHEGO/ POLOKWANE TAXI ASSOCIATION.

ROUTE 1.

FORWARD JOURNEY

FROM SESHEGO TOWNSHIP DISTRICT CAPRICORN TO POLOKWANE PICK 'N PAY TAXI RANK, POLOKWANE DISTRICT CAPRICORN VIA: HELEN JOSEPH STREET, RIVER CROSS STREET, HECTOR PETERSON STREET, NGWAKO RAMALEPE, FREEDOM DRIVE, NEW ERA DRIVE, KHENSANI DRIVE, BRAAMFISCHER DRIVE, RE LEBOGA STREET, ALF MAKALENG STREET, MASHININI,DITLOU DRIVE,OLIVER TAMBO STREET, NELSON MANDELA DRIVE, CHRIS HANI DRIVE, SOLOMON MAHLANGU STREET, SESHEGO HOSPITAL,MADIBA PARK, LEGAE LA BATHO, EXTENSION 44, DISTENENG, LUTHULI PARK, EXTENSION 29, LESEDI PARK, R521, POLOKWANE CITY, VERMUKULIET STREET, LADANNA, WITKLIP STREET, SCHOEMAN STREET, POLOKWANE RING ROUTE, BODENSTEIN STREET, CHURCH STREET, POLOKWANE PICK 'N PAY TAXI RANK.

ROUTE 1.1.

FROM THE INDIAN SHOPPING COMPLEX TAXI RANK, POLOKWANE TO POLOKWANE INTERNATIONAL AIRPORT, SOUTH AFRICAN BREWERY VIA EXCELSIOR STREET, MARKET STREET, LANDDORS MAREE STREET, VELDSPRAAT STREET, OUTSPAN STREET, DE VILLIERS,LANE, DE WET DRIVE, GENERAL DE LA REY, GENERAL VILJOEN, POTGIETER STREET, DIAZ STREET,MAGAZYN STREET, PIETERSBURG STREET,VANDER STEL STREET, HOSPITAL STREET.

ROUTE 1.2

FROM SESHEGO PLAZA SHOPPING COMPLEX TAXI RANK, DISTRICT CAPRICORN TO MMOTONG WA PEREKISI VILLAGE AT NKOTSANA SHOPPING COMPLEX TAXI RANK VIA NEW ERA ROAD.

RETURN JOURNEY: VIA THE SAME ROUTE IN REVERSE.

SUBJECT TO THE FOLLOWING CONDITIONS: PASSENGERS MAY BE LOADED AND OFFLOADED ALONG THE ENTIRE ROUTE.

1) AOLPLOLB98648 2) NTSHENGEDZENI NANCY MULELE	3) P.O. Box 67, NZHELELE, VHEMBE, 0993 LOUIS
6305170775081	TRICHARDT/MESSINA TAXI ASSOCIATION
4) LLPLOLB21894 Transfer of OL	5) 1 x 13 (Seating)
6)	Gazette Number: GL36 (31 May 2013)

7.1.) Proposed List of Routes

7.1.1.) Minibus taxi-type service

FORWARD JOURNEY

LOADING AT ELTIVILLAS TAXI RANK TO SASOL TAXI RANK, USING THE FOLLOWING ROUTES: LOADING AND OFFLOADING TURN LEFT INTO R524 AND PROCEED TO N1 TURN RIGHT INTO N1 MAIN ROAD TO MUSINA TOWN. WYLIESPOORRT/NDZHELELE (R523) TURN OFF. H.K. PATEL TRADING STORE, TURN OFF NZHELELE DAM, TURN OFF HUNTLEIGH, ,,BOKMAKIRIE GARAGE,TSHIPISE (R525 ROAD) TURN OFF MOPANI, VERBAAARD,SADNF, PROCEED ALONG N1 AT MUSINA TOWN AND TURN LEFT INTO MUSINA SASOL TAXI RANK.

RETURN JOURNEY

LOADING AT MUSINA SASOL TAXI RANK TO ELTIVILLAS TAXI RANK, USING THE FOLLOWING ROUTES: LOADING AND OFFLOADING, TURN RIGHT INTO N1 MAIN ROAD AND PROCEED SSOOOUTH TO MAKHADO (LOUIS TRICHADT) TOWN. SANDF TURN OFF VERBAARD. BOKMAKERIE GARAGE, TSHIPISE (R525 ROAD) TURN OFF, MOPANI TURN HUTLEIGH, NZHELELE DAM TURN AT H.K. PATEL TRADING STORE, WATERPROOF (R523) TURN OFF INGWE 799, WITVLAG MOUNTAIN INN 804 WITVLAG TURN OFF, CLOUDS END OFFLOADING ONLY. PROCEED TO TURN LEFT INTO OK BAZAAR/SHOPRITE TAXI RANK. LOADING AT OK BAZAAR / SHOPRITE TAXI RANK TURN INTO KRUGER STREET. PROCEED TO TURN LEFT INTO SHONGOZWI STREET. PROCEED TO R524 ROAD. TURN RIGHT INTO ORANGE STREET AND ENTER INTO ELTIVILAS TAXI RANK

^{7.1.1.1.} Eltivillas (Louis Trichardt) (Origin), Messina (Messina) (Destination) - brclp1010(520AF9520AF800044769)ROUTE ONE

PROCEED TO TURN TO RIGHT INTO 1st STREET. PROCEED TO RISSIK STREET, PROCEED TO TURN RIGHT INTO KRUGER STREET, RAILWAY STATION, TURN BACK ALONG KRUGER STREET. PROCEED TO TURN RIGHT INTO RISSIK STREET. PROCEED TO 1st STREET. TURN LEFT TO ELTIVILLAS TAXI RANK.

ALTERNATIVE ROUTE

FORWARD JOURNEY

LOADING AT ELTIVILLAS TAXI RANK TO MUSINA TAXI RANK USING THE FOLLOWING ROUTES: LOADING AND OFFLOADING TURN LEFT INTO R524 AND PROCEED TO N1. TURN RIGHT INTO N1 MAIN ROAD AND PROCEED NORTH TOWARDS MUSINA TOWN. PROCEED FROM N1 TURN RIGHT INTO R525). TURN OFF AT NZHELELE DAM, SCHUITDRIFT, MASWIRI BORDERY. LOADING AND OFFLOADING AT ALICEDALE, TSHIPISE AVENTURA RESORT,, TURN BACK ALONG R525 AND PROCEED TO TURN INTO R508 TSHIPISE/MUSINA ROAD. DOREEN ESTATE TURN OFF MALALA DRIFTT PROCEED ALONG R508 TO TURN RIGHT INTO N1 MAIN ROAD. PROCEED TO TURN LEFT INTO MUSINA SASOL TAXI RANK.

RETURN JOURNEY

LOADING AT MUSINA SASOL TAXI RANK TO ELTIVILLAS TAXI RANK, USING THE FOLLOWING ROUTES: TURN RIGHT INTO N1 MAIN ROAD. PROCEED AND TURN LEFT INTO R508. PROCEED ALONG R508 AND TURN LEFT INTO R525, PROCEED RIGHT TO TSHIPISE AVENTURA RESORT.LOADING AT TSHIPISE AVENTURA RESORT TURN LEFT INTO R525. ALICEDALE, TURN OFF AT NZHELELE DAM, TURN LEFT INTO N1 BOKMAKERIE GARAGE, HUTLEIGH, NZHELELE DAM, H.K. PATEL TRADING STORE. WATERPOORT (R523) TURN OFF AT WILLIESPOORT/NZHELELE (R523) TURN OFF, INGWE 799, WITVLAG TURN OFF AT MOUNTAIN INN 804. TURN OFF AT WITVLAG, CLOUDS END. PROCEED TO TURN RIGHT INTO STUBBS STREET. TURN LEFT INTO BURGER STREET. PROCEED TO TURN LEFT INTO OK BAZAAR/SHOPRITE TAXI RANK. LOADING AT OK BAZAAR/ SHOPRITE TAXI RANK RIGHT INTO KRUGER STREET. TURN LEFT INTO SONGOZWI STREET, WHICH BECOMES R524 ROAD. TURN RIGHT INTO ORANGE STREET. PROCEED TO ELTIVILLAS TAXI RANK.

1) AOLPLOLB98652 2) SEJA LORRAIN SEMENYA 5812060419085	3) PO BOX 395, POLOKWANE, CAPRICORN, 0700
4) not available New OL	5) 1 x 13 (Seating)
6)	Gazette Number: GL36 (31 May 2013)
7.1.) Proposed List of Routes	
7.1.1.) Educational Transport	
AT ARROUND 5H00 , PROCEED TO IVY PARK PIC PICKING LEARNERS AT ARROUND 06H20 AND O ARROUND 6H30, PROCEED TO GEN PIET JOU PRIMARY AND HIGH SCHOOL AT ARROUND 7H0 SCHOOL PICKING UP LEARNERS AT ARROUND 7	Polokwane Rural) (Destination) - CE OF LEARNERS FROM MANKWENG PICKING UP CHILDREN CKING UP LEARNERS AT ARROUND 06H00, WETERNBURG IFFLOADING LEARNERS AT TOM NAUDE HIGH SCHOOL AT BERT SCHOOL AT ARROUND 6H45, PROCEED TO FLORA PARK 0. RETURN JOURNEY: FROM FLORA PARK PRIMARY AND HIGH 14H00, PROCEED TO PIET JOUBERT AT ARROUND 14H20, AND OFFLOADING THEM AT WESTRENBURG, IVYPARK AND
1) AOLPLOLB98653 2) MOKGADI RUBBY MAKGAI 7407240529081	3) PO BOX 1073, CHUENESPOORT, CAPRICORN, 0745
4) not available New OL	5) 1 x 10 (Seating)
6)	Gazette Number: GL36 (31 May 2013)
7.1.) Proposed List of Routes 7.1.1.) Educational Transport	
7.1.1.1. Lebowakgomo (Lepelle-Nkumpi Rural) (Origin), Lebo BRCLMAKG1(52097V52097V00196842)CONVEYA AND ZONE R TO MOGODUMO PRIMARY SCHOO DEPARTURE TIME: 5H50 TO 7H00 RETURN TIME:14H30 TO 16H00	NCE OF LEARNERS FROM LEBOWAKGOMO PHASE 2, ZONE S
1) AOLPLOLB98658 2) MMAPULA THABITHA SELWANA	3) PO BOX 3886, MOKOPANE, WATERBERG, 0600
7602030970087	
4) not available New OL	5) 1 x 59 (Seating)
	58

....

6)	Gazette Number: GL36 (31 May 2013)				
7.1.) Proposed List of Routes 7.1.1.) Organised group					
the republic of South Africa and return to the place wh	f organized group from Lepelle Nkumpi Municipality to places within ere the party was picked up in the first instance. Subject to the engers shall only be conveyed provided the same party undertakes ual purpose of attending one or more of the following:				
1) AOLPLOLB98663 2) RONI PHINEAS MKHONTO 4910215368081	3) P.O BOX 100, SHATALE, BUSHBUCKRIDGE, 1282				
4) not available New OL 6)	5) 1 x 11 (Seating) Gazette Number: GL36 (31 May 2013)				
7.1.) Proposed List of Routes 7.1.1.) Scholar Transport					
7.1.1.1. Namakgale (Ba-Phalaborwa Rural) (Origin), Mashishir 01(5209WS520ALL00196872)CONVEYANCE OF SC					
FORWARD MORNING TRIPS					
,MAPHOKWANE,AND NAMAKGALE,LETHABONG E	FROM NAMAKGALE HOUSE NO 1782 TOP VILLAGE TO FOLLOWING SCHOOLS AROUND MASHISHIMALE ,MAPHOKWANE,AND NAMAKGALE,LETHABONG EARLY LEARNING CENTRE,RETHABILE PRIMARY SCHOOL,NAMAKGALE PRIMARY SCHOOL PHALABORWA PRIMARY SCHOOL AND PROCEED TO GAZA LOWER PRIMARY SCHOOL				
BREAK					
	CHOOL,PHALABORWA PRIMARY SCHOOL,NAMAKGALE .,LETHABONG EARLY LEARNING CENTRE,MAPHOKWANE 782 NAMKGALE TOP VILLAGE FOR PARKING				
1) AOLPLOLB98672 2) MOHALE FRANS RAMOLLO 6012135427085	3) P.O BOX 3438, GIYANI, MOPANI, 0826 Giyani Taxi Association				
4) LLPLOLB27290 Transfer of OL6)	5) 1 x 15 (Seating) Gazette Number: GL36 (31 May 2013)				
7.1.) Proposed List of Routes7.1.1.) Minibus taxi-type service					
7.1.1.1. Giyani (Greater Giyani Rural) (Origin), Acornhoek (Bu BRCLP710(5208KJ5209C110049241)ROUTE FIVE	I.1. Giyani (Greater Giyani Rural) (Origin), Acornhoek (Bushbuckridge Rural) (Destination) - BRCLP710(5208KJ5209C110049241)ROUTE FIVE				
FORWARD JOURNEY	FORWARD JOURNEY				
	FROM GIYANI SPAR TAXI RANK MOPANI DISTRICT TO ACORNHOEK TAXI RANK BOHLABELA DISTRICT VIA: EILAND ROAD, LETSITELE ROAD, GRAVELLOTE, PHALABORWA, MICA, HOEDSPRUIT, KLASERIE, ACORNHOEK PLAZA TAXI.				
RETURN JOURNEY VIA THE SAME ROUTE IN REV	ERSE.				
SUBJECT TO THE CONDITIONS THAT PASSENGERS MAY BE LOADED AND OFFLOADED ALONG THE ENTIRE ROUTE					

.....

.....

1) AOLPLOLB98679 2) Marubini Selina Tshikombeni 6506220123087	3) BOX 969, LOUISTRICHARDT, Vhembe, 0920 TSHITALE TAXI ASSOCIATION			
4) LLPLOLB27010 Transfer of OL	5) 1 x 13 (Seating)			
6)	Gazette Number: GL36 (31 May 2013)			
7.1.) Proposed List of Routes				
7.1.1.) Minibus taxi-type service				
7.1.1.1. Muwaweni (Louis Trichardt Rural) (Origin), Makhado (Louis Trichardt Rural) (Destination) - BRCLP101(5208IY5209EZ00050991)ROUTE 7: FROM MUWAWENI TO MAKHADO TAXI RANK				
FORWARD JOURNEY				
FROM MUWAWENI TO MAKHADO TAXI RANK VIA MASHAMBA, MUKONDENI, TSHIVHUYUNI, MBOKOTA, ELIM, MPHENI, DRIEMILE, AND INTO MAKHADO OK TAXI RANK.				
THE RETURN JOURNEY TRANSVERSE THE SAME	ROUTE IN REVERSE.			
1) AOLPLOLB98685 2) B T MAKINE 7706235412082	3) P O BOX 189, ACORNHOEK, ACORNHOEK, 1360			
4) not available New OL	5) 1 x 64 (Seating) + 22 (Standing)			
6)	Gazette Number: GL36 (31 May 2013)			
7.1.) Proposed List of Routes				
7.1.1.) Scheduled service				
7.1.1.1. Steelpoort/Burgersfort (Origin), Steelpoort/Burgersfort (Destination) - PHEHLANE01(5100JV5100JV00196890)MORNING SHIFT				
MORNING PICK UP TIME PLACE - OFFLOA GA-MAROGA 04H10 TWEEFOTEIN	D TIME 06H00			
AFTERNOON SHIFT				
AFTERNOON TIME PLACE- OFFLOAD TWEEFONTAIN 14H30 PRAKTISEER VIA	TIME 18H30			

- 1) AOLPLOLB98090 2) Moshiane Lehlogonolo Mokoena 3) P.O. Box 607, APEL, SEKHUKHUNE, 0739 9203060618080 Sekhukhune Taxi Association 5) 1 x 15 (Seating) 4) LLPLOLB13330 Transfer of OL Gazette Number: GL35 (03 May 2013) 6) 7.1.) Proposed List of Routes 7.1.1.) Minibus taxi-type service 7.1.1.1. Jane Furse (Makhuduthamaga Rural) (Origin), Lydenburg (Lydenburg) (Destination) -BRCLP0800(52095E8200XJ10048748)ROUTE 1. FROM JANE FURSE TAXI RANK DISTRICT SEKHUKHUNE TO LYDENBURG TOWN, MPUMALAGA PROVINCE , VIA MORETSELE, MOKGANE, MAPHOPHA, RANTHO, MASHA, MALEKANE, ROOIBRIDGE ROAD NO R555, STEELPOORT, BURGERSFORT TAXI RANK, PHEPHENG T JUNCTION, KAALFONTEIN, SHAGA, BOSCHFONTEIN, ROOIKRANS, LYDENBURG TAXI RANK RETURN JOURNEY VIA THE SAME ROUTE IN REVERSE. SUBJECT TO THE CONDITION THAT PASSENGERS MAY BE LOADED AND OFF LOADED ALONG THE ENTIRE ROUTES. 7.1.1.2. Jane Furse (Makhuduthamaga Rural) (Origin), Mphanama (Makhuduthamaga Rural) (Destination) -
- 7.1.1.2. Jane Furse (Makhuduthamaga Rural) (Origin), Mphanama (Makhuduthamaga Rural) (Destination) -BRCLP08001(52095E520ALT00048749)ROUTE 2

FROM JANE FURSE TAXI RANK DISTRICT SEKHUKHUNE TO MPHANAMA CROSS DISTRICT SEKHUKHUNE VIA MARULANENG, SEGOLO, RADINGWANA, AND MPHANAMA TAXI RANK, RETURN JOURNEY VIA THE SAME ROUTE IN REVERSE

SUBJECT TO THE CONDITION THAT PASSENGERS MAY BE LOADED AND OFF LOADED ALONG THE ENTIRE ROUTES

1) AOLPLOLB98109	2) Malesela Julius Mashakane 6408275508082	 Box 2555, Mokopane, Waterberg, 0610 MOLEKANE TAXI ASSOCIATION
 4) LLPLOLB12998 6) 	Transfer of OL	5) 1 x 15 (Seating) Gazette Number: GL35 (03 May 2013)

7.1.) Proposed List of Routes

62

7.1.1.) Minibus taxi-type service

7.1.1.1. mokopane (Potgietersrus/Mokopane) (Origin), Polokwane Rural (Destination) - Brclp0013352(520ALH5100HA10049674) ROUTE 1

FORWARD JOURNEY

FROM MOKOPANE SHOPRITE TAXI RANK, DISTRICT WATERBERG TO POLOKWANE PICK N' PAY TAXI RANK: VIA POTGIETER STREET, N1/R101 TO POLOKWANE, GROBLER STREET, KERK STREET, INDIAN SHOPPING CENTRE TAXI RANK, KRUGER STREET AND TO POLOKWANE PICK N' PAY TAXKI RANK

RETURN JOURNEY: VIA THE SAME ROUTE IN REVERSE

7.1.1.2. Sekuruwe (Mogalakwena Rural) (Origin), Mokopane (Potgietersrus/Mokopane) (Destination) -BRCLP0334158(5208BF520ANO00057588)ROUTE TWO

FORWARD JOURNEY

FROM SEKURUWE, ROOIBOK FONTEIN, ARMOEDE, MOLEKANA, PPL MINE, MATSHIKIRI, MMALEOKO TO MOKOPANE SHOPRITE TAXI RANK. VIA N11 TO MOKOPANE SHOPRITE TAXI RANK.

RETURN JOURNEY:

VIA THE SAME ROUTE IN REVERSE

1) AOLPLOLB98118 2) Elizabeth Buys 7212010381089

- 4) LLPLOLB22563 Transfer of OL
- 6) Seshego/Polokwane Association P O BOX 946, LEBOWAKGOMO, LEBOWAKGOMO, 0746
- 7.1.) Proposed List of Routes
- 7.1.1.) Minibus taxi-type service

- 3) NO. 2147 Zone 2, SESHEGO, Capricorn, 0742 Seshego/Polokwane Association
 5) 1 x 14 (Seating)
 Gazette Number: GL35 (03 May 2013)
- 7.1.1.1. seshego (Polokwane Rural) (Origin), polokwane pick `n pay taxi rank (Pietersburg) (Destination) -BRCLP1300(520AJW520AJX00047705) SESHEGO/ POLOKWANE TAXI ASSOCIATION.

ROUTE 1.

FORWARD JOURNEY

FROM SESHEGO TOWNSHIP DISTRICT CAPRICORN TO POLOKWANE PICK 'N PAY TAXI RANK, POLOKWANE DISTRICT CAPRICORN VIA: HELEN JOSEPH STREET, RIVER CROSS STREET, HECTOR PETERSON STREET, NGWAKO RAMALEPE, FREEDOM DRIVE, NEW ERA DRIVE, KHENSANI DRIVE, BRAAMFISCHER DRIVE, RE A LEBOGA STREET, ALF MAKALENG STREET, MASHININI, DITLOU DRIVE, OLIVER TAMBO STREET, NELSON MANDELA DRIVE, CHRIS HANI DRIVE, SOLOMON MAHLANGU STREET, SESHEGO HOSPITAL, MADIBA PARK, LEGAE LA BATHO, EXTENSION 44, DISTENENG, LUTHULI PARK, EXTENSION 29, LESEDI PARK, R521, POLOKWANE CITY, VERMUKULIET STREET, LADANNA, WITKLIP STREET, SCHOEMAN STREET, POLOKWANE RING ROUTE, BODENSTEIN STREET, CHURCH STREET, POLOKWANE PICK 'N PAY TAXI RANK.

ROUTE 1.1.

FROM THE INDIAN SHOPPING COMPLEX TAXI RANK, POLOKWANE TO POLOKWANE INTERNATIONAL AIRPORT, SOUTH AFRICAN BREWERY VIA EXCELSIOR STREET, MARKET STREET, LANDDORS MAREE STREET, VELDSPRAAT STREET, OUTSPAN STREET, DE VILLIERS, LANE, DE WET DRIVE, GENERAL DE LA REY, GENERAL VILJOEN, POTGIETER STREET, DIAZ STREET, MAGAZYN STREET, PIETERSBURG STREET, VANDER STEL STREET, HOSPITAL STREET.

ROUTE 1.2

FROM SESHEGO PLAZA SHOPPING COMPLEX TAXI RANK, DISTRICT CAPRICORN TO MMOTONG WA PEREKISI VILLAGE AT NKOTSANA SHOPPING COMPLEX TAXI RANK VIA NEW ERA ROAD.

RETURN JOURNEY: VIA THE SAME ROUTE IN REVERSE.

SUBJECT TO THE FOLLOWING CONDITIONS: PASSENGERS MAY BE LOADED AND OFFLOADED ALONG THE ENTIRE ROUTE.

1) AOLPLOLB98138 2) M	OJA TRANSPORT 2012/127739/07	 PRIVATE BAG X 1627, BELA BEL, WATERBERG, 0480
) LLPLOLB54354 Trans	fer of OL	5) 1 x 13 (Seating)
5)		Gazette Number: GL35 (03 May 2013)
(.1.) Proposed List of Route	S	
(1.1.) Staff service		
CONVEYANCE OF WATERBERG IN L DISSTRICT WATE ODENDAAL HOSP FURTHER CONDI TRIP NOT TO STA	WORKERS FROM HOUSE NUMB IMPOPO PROVINCE TO THE DEP RBERG CONVEYING WORKERS F TTAL, AND RETURN VIA THE THE TIONS ARE: RT OR END ON A TAXI RANK.	Destination) - MH31(5201KC5201KC00163259)THE ER 12 BLINKBLAAR STREET IN BELA-BELA TOWN DISTRICT ARTMENT OF EDUCATION DISTRICT OFFICE IN MODIMOLLE FROM BELA-BELA TOWNSHIP VIA R101 ROAD AND FH SAME ROUTE IN REVERSE. ER LIST AT THE DURATION OF THE TRIP.
770	AMAFA LENFORD HLAHLA 03037446087	3) P O BOX 1717, KOLOTI, MOLETJIE, 0709 Moletjie Taxi Association
	fer of OL P O Box 5877, Pietersburg North,	5) 1 x 14 (Seating) Gazette Number: GL35 (03 May 2013)
7.1.) Proposed List of Route		
7.1.1.) Minibus taxi-type se		
7.1.1.1. moletjie (Aganang	Rural) (Origin), Polokwane Rural (De	estination) - BRCLP7000(520AL15100HA10048274)ROUTE 1
FORWARD JOURI	NEY	
INDIAN PLAZA TA LEOKANENG, GA- GA-TIBU, GA-SAK GA-MARIBANA, G GA-RANKUWE, MU MASHOBOHLENG GA-MABITSELA-M MOLETJIE-MOSH, MATSOANA.CORI	MABITSELA, VERLIEN, GA-RAPIT O, GA-KGARE, LEOHLONG, SEKU A-PHAUDI, FLORA, GA-PHAGO, L ONYOANENG, GA-MASHAMAITE, S,GA-MATAMANYANE, GA-SEMEN IOLETJIE, MAHWIBITSWANE, MAK ATE, MABOKELELE, GILEAD ROAI NELIA, GA-KGOROSHI, GA-THANT	SWAL, SCHOONVELDT, MOHLAJENG, GA-MANHLODI, SI, KANANA, MASEHLONG, GA-KOLOPO, GA-MOKGEHLE, IRUWE, MAKGALONG, MAROWE, MOLETJANA, ONSDALE, GA-RAMETLOANA, KNOBEL HOSPITAL, GA-PIET, MAKGODU-BOREKWA, GA-CHOKWE, GA-MASHITA, YA, MAKGODU, RAMONGOANA, DENDRON ROAD, KGABO HIGH SCHOOL, RALEMA TAXI RANK, D, CERES, GA-SETSHABA, GA-RAMPURU, GA-MANAMELA,
DITENGTENG, GA GA-MOETI, KOMA HIGH SCHOOL, M BLOODRIVER, EN SESHEGO PLAZA POLOKWANE DRI WITKLIP STREET STREET, EXCELS STREET, BUITE S CAPRICORN.	A-RAMAKGAPHOLA, GA-MAMADILA PE MADIKOTI, MASEDIBU, GA-NG IOKGOKONG, MMOTONG, SPOKO ITER SESHEGO TOWNSHIP THRC I, MAGISTRATE'S OFFICE, SESHE IVE, MOHLAKANENG, LUTHULI PA , LANDROS MARE STREET, GREE IOR STREET, KERK STREET, PICI TREET TO HOLDING BAY AND TO	SHA, GA-SELEPE, GA-MPHELA, GA-MABILOANE, A, MATLALA ROAD, GA-MAKWEYA, CHEBENG, SENGATANE, SOASHENG, LEGODI, MABOTJA, GA-RAMPHELE, SESHEGO PARK, LETSOKOANE, MAKGOFE, KGOHLOANE, DUGH KHENSANI DRIVE, DITLOU STREET, NEW ERA DRIVE, GO POLICE STATION, MANDELA DRIVE, MOLETJIE STREET, ARK, MADIBA PARK, LEGAE-LA-BATHO, LESEDI PARK, ENSIDE, PASSING WESTERNBURG, DISTENING, RISSIK K N' PAY, SHOPRITE, GENERAL JOUBERT STREET, DEVINISH D POLOKWANE INDIAN PLAZA TAXI RANK, DISTRICT
DITENGTENG, GA GA-MOETI, KOMA HIGH SCHOOL, M BLOODRIVER, EN SESHEGO PLAZA POLOKWANE DRI WITKLIP STREET STREET, EXCELS STREET, BUITE S CAPRICORN.	A-RAMAKGAPHOLA, GA-MAMADILA PE MADIKOTI, MASEDIBU, GA-NG IOKGOKONG, MMOTONG, SPOKO ITER SESHEGO TOWNSHIP THRC , MAGISTRATE'S OFFICE, SESHE IVE, MOHLAKANENG, LUTHULI PA , LANDROS MARE STREET, GREE IOR STREET, KERK STREET, PIC	SHA, GA-SELEPE, GA-MPHELA, GA-MABILOANE, A, MATLALA ROAD, GA-MAKWEYA, CHEBENG, SENGATANE, SOASHENG, LEGODI, MABOTJA, GA-RAMPHELE, SESHEGO PARK, LETSOKOANE, MAKGOFE, KGOHLOANE, DUGH KHENSANI DRIVE, DITLOU STREET, NEW ERA DRIVE, GO POLICE STATION, MANDELA DRIVE, MOLETJIE STREET, ARK, MADIBA PARK, LEGAE-LA-BATHO, LESEDI PARK, ENSIDE, PASSING WESTERNBURG, DISTENING, RISSIK K N' PAY, SHOPRITE, GENERAL JOUBERT STREET, DEVINISH D POLOKWANE INDIAN PLAZA TAXI RANK, DISTRICT
DITENGTENG, GA GA-MOETI, KOMA HIGH SCHOOL, M BLOODRIVER, EN SESHEGO PLAZA POLOKWANE DRI WITKLIP STREET STREET, EXCELS STREET, BUITE S CAPRICORN. RETURN JOURNE SUBJECT TO THE SESHEGO TOWN	A-RAMAKGAPHOLA, GA-MAMADILA PE MADIKOTI, MASEDIBU, GA-NG OKGOKONG, MMOTONG, SPOKO ITER SESHEGO TOWNSHIP THRC , MAGISTRATE'S OFFICE, SESHE IVE, MOHLAKANENG, LUTHULI PA , LANDROS MARE STREET, GREE IOR STREET, KERK STREET, PIC TREET TO HOLDING BAY AND TO EY: VIA THE SAME ROTES IN RETU E CONDITION THAT PASSENGERS SHIP, MMAKGODU AND RAMONG	SHA, GA-SELEPE, GA-MPHELA, GA-MABILOANE, A, MATLALA ROAD, GA-MAKWEYA, CHEBENG, SENGATANE, BOASHENG, LEGODI, MABOTJA, GA-RAMPHELE, SESHEGO PARK, LETSOKOANE, MAKGOFE, KGOHLOANE, DUGH KHENSANI DRIVE, DITLOU STREET, NEW ERA DRIVE, GO POLICE STATION, MANDELA DRIVE, MOLETJIE STREET, ARK, MADIBA PARK, LEGAE-LA-BATHO, LESEDI PARK, ENSIDE, PASSING WESTERNBURG, DISTENING, RISSIK K N' PAY, SHOPRITE, GENERAL JOUBERT STREET, DEVINISH D POLOKWANE INDIAN PLAZA TAXI RANK, DISTRICT URN S MAY NOT BE LOADED ON A FORWARD JOURNEY AT WWANA.
DITENGTENG, GA GA-MOETI, KOMA HIGH SCHOOL, M BLOODRIVER, EN SESHEGO PLAZA POLOKWANE DRI WITKLIP STREET STREET, EXCELS STREET, BUITE S CAPRICORN. RETURN JOURNE SUBJECT TO THE SESHEGO TOWN	A-RAMAKGAPHOLA, GA-MAMADILA PE MADIKOTI, MASEDIBU, GA-NG OKGOKONG, MMOTONG, SPOKO ITER SESHEGO TOWNSHIP THRC , MAGISTRATE'S OFFICE, SESHE IVE, MOHLAKANENG, LUTHULI PA , LANDROS MARE STREET, GREE IOR STREET, KERK STREET, PIC TREET TO HOLDING BAY AND TO EY: VIA THE SAME ROTES IN RETU E CONDITION THAT PASSENGERS SHIP, MMAKGODU AND RAMONG	SHA, GA-SELEPE, GA-MPHELA, GA-MABILOANE, A, MATLALA ROAD, GA-MAKWEYA, CHEBENG, SENGATANE, GOASHENG, LEGODI, MABOTJA, GA-RAMPHELE, SESHEGO PARK, LETSOKOANE, MAKGOFE, KGOHLOANE, DUGH KHENSANI DRIVE, DITLOU STREET, NEW ERA DRIVE, GO POLICE STATION, MANDELA DRIVE, MOLETJIE STREET, ARK, MADIBA PARK, LEGAE-LA-BATHO, LESEDI PARK, SINSIDE, PASSING WESTERNBURG, DISTENING, RISSIK K N' PAY, SHOPRITE, GENERAL JOUBERT STREET, DEVINISH D POLOKWANE INDIAN PLAZA TAXI RANK, DISTRICT URN
DITENGTENG, GA GA-MOETI, KOMA HIGH SCHOOL, M BLOODRIVER, EN SESHEGO PLAZA POLOKWANE DRI WITKLIP STREET, STREET, EXCELS STREET, BUITE S CAPRICORN. RETURN JOURNE SUBJECT TO THE SESHEGO TOWN NB. ALL OPERATO	A-RAMAKGAPHOLA, GA-MAMADILA PE MADIKOTI, MASEDIBU, GA-NG OKGOKONG, MMOTONG, SPOKO ITER SESHEGO TOWNSHIP THRC , MAGISTRATE'S OFFICE, SESHE IVE, MOHLAKANENG, LUTHULI PA , LANDROS MARE STREET, GREE IOR STREET, KERK STREET, PIC TREET TO HOLDING BAY AND TO EY: VIA THE SAME ROTES IN RETU E CONDITION THAT PASSENGERS SHIP, MMAKGODU AND RAMONG	SHA, GA-SELEPE, GA-MPHELA, GA-MABILOANE, A, MATLALA ROAD, GA-MAKWEYA, CHEBENG, SENGATANE, BOASHENG, LEGODI, MABOTJA, GA-RAMPHELE, SESHEGO PARK, LETSOKOANE, MAKGOFE, KGOHLOANE, DUGH KHENSANI DRIVE, DITLOU STREET, NEW ERA DRIVE, GO POLICE STATION, MANDELA DRIVE, MOLETJIE STREET, ARK, MADIBA PARK, LEGAE-LA-BATHO, LESEDI PARK, ENSIDE, PASSING WESTERNBURG, DISTENING, RISSIK K N' PAY, SHOPRITE, GENERAL JOUBERT STREET, DEVINISH D POLOKWANE INDIAN PLAZA TAXI RANK, DISTRICT URN S MAY NOT BE LOADED ON A FORWARD JOURNEY AT WWANA.

7.1.) Proposed List of Routes

- 7.1.1.) Minibus taxi-type service
- 7.1.1.1. Selwane (Ba-Phalaborwa Rural) (Origin), Tzaneen (Destination) Brclp0764(5208W75100L710048515)ROUTE NINE

FORWARD JOURNEY

FROM SILOANE TAXI RANK MOPANI DISTRICT TO TZANEENTAXI RANK MOPANI DISTRICT VIA: SELWANE CLINIC, XITLAKATI, MAJEJE 4, HANS MARENSKY, A -Z ENGINEERING, MARITE, CONSTATIA, GRAVELOTTE, LETSITELE, TARANTARA, DEERPARK, SHOW GROUN, PICK AND PA TAXI RANK

RETURN JOURNEY VIA THE SAME ROUTE IN REVERSE

SUBJECT TO THE CONDITIONS THAT PASSENGERS MAY BE LOADED AND OFFLOADED ALONG THE ENTIRE ROUTE

7.1.1.2. Mashishimale (Ba-Phalaborwa Rural) (Origin), Phalaborwa (Ba-Phalaborwa Rural) (Destination) brclp0755(520ALL5209WQ00048507)ROUTE ONE

FORWARD JOURNEY

FROM MASHISHIMALE TAXI RANK MOPANI DISTRICT TO PHALABORWA MOPANI DISTRICT VIA: NAMAKGALE, MAKUSHANE, MASEKE, PHALABORWA TAXI RANK.

RETURN JOURNEY VIA THE SAME ROUTE IN REVERSE.

SUBJECT TO THE CONDITIONS THAT PASSENGERS MAY BE LOADED AND OFFLOADED ALONG THE ENTIRE ROUTE.

7.1.1.3. Phalaborwa (Ba-Phalaborwa Rural) (Origin), Park Station Taxi Rank(Johannesburg) (Destination) -Brclp0760(5209WQ10010Z10048512)ROUTE SIX

FORWARD JOURNEY

FROM PHALABORWA TAXI RANK MOPANI DISTRICT TO PARK STATION TAXI RANK JOHANNESBURG, GAUTENG PROVINCE VIA: NAMAKGALE, MAKHUSHANE DAIRY, DE AOKS, DULLSTROOM AND BELFAST, WITBANK, SPRINGS, DAVYTON, PARK STATION TAXI RANK

ALTERNATIVE ROUTE

FROM PHALABORWA TAXI RANK MOPANI DISTRICT TO NOORD STREET TAXI RANK JOHANNESBURG, GAUTENG PROVINCE VIA: NAMAKGALE, MAKHUSHANE DAIRY, DE AOKS, DULLSTROOM AND BELFAST, N4 FREEWAY, PRETORIA - BOSMAN STREET TAXI RANK

RETURN JOURNEY VIA THE SAME ROUTE IN REVERSE

SUBJECT TO THE CONDITIONS THAT PASSENGERS MAY BE LOADED AND OFFLOADED AT PHALABORWA, PRETORIA, AND JOHANNESBURG.

 AOLPLOLB98215 2) MATHABATHA HEBRON KADIAKA 	3) Box 78, THOLONGWE, MOPANI, 0734 Pusela Taxi
4404035234087	Association
4) LLPLOLB7686 Amendment of Route	5) 1 x 15 (Seating)
6)	Gazette Number: GL35 (03 May 2013)

7.1.) Proposed List of Routes

- 7.1.1.) Minibus taxi-type service
- 7.1.1.1. Tzaneen (Tzaneen) (Origin), BOSMAN STATION TAXI RANK (Destination) -BRCLP000049(5208Q01001PF10193588)ROUTE TWO

FORWARD JOURNEY

FROM TZANEEN TAXI RANK, MOPANI DISTRICT TO BOSMAN TAXI RANK IN PRETORIA THSWANE MUNICIPALITY IN GAUTENG PROVINCE VIA: MAKGOEBASKLOOF, HAENESBURG, BOYNE, POLOKWANE, R101 MOKOPANE, MOOKGOPONG, MODIMOLLE, BELA-BELA, HAMMANSKRAAL, PAUL KRUGER STREET, BOOM STREET, VAN DER WALT STREET, BLOED STREET, ANDRIES STREET, SCHEIDING STREET, BOSMAN STREET, JEFF MASEMOLA STREET INTO BOSMAN TAXI RANK.

RETURN JOURNEY VIA THE SAME ROUTE IN REVERSE.

ALTERNATIVE

ROUTE TWO

FORWARD JOURNEY

FROM TZANEEN TAXI RANK, MOPANI DISTRICT TO BOSMAN TAXI RANK IN PRETORIA THSWANE MUNICIPALITY IN GAUTENG PROVINCE VIA: GEORGE'S VALLEY, HAENESBURG, BOYNE, POLOKWANE, N1 NYL PLAZA TOLL GATE, KRANSKOP TOLL GATE, CAROUSEL PLAZA TOLL GATE, PHUMLANI MAIN PLAZA TOLL GATE:

(A) EASTLYN, SOUTPANSBERG STREET, DR SAVAGE STREET, BLOED STREET, ANDRIES STREET, SCHEIDING STREET, BOSMAN STREET, JEFF MASEMOLA STREET INTO BOSMAN TAXI RANK (B)PRETORIUS STREET, NELSON MANDELA DRIVE, SCHEIDING STREET, BOSMAN STREET, JEFF MASEMOLA STREET INTO BOSMAN TAXI RANK.

RETURN JOURNEY VIA THE SAME ROUTE IN REVERSE.

SUBJECT TO THE CONDITIONS THAT PASSENGERS MAY BE LOADED AND OFFLOADED IN THE TZANEEN AND BOSMAN TAXI RANK AND OFFLOADED AT BELABELA AND HAMANSKRAAL ON THE FORWARD JOURNEY..

7.1.1.2. Tzaneen (Tzaneen) (Origin), PARK CITY MAIN TAXI RANK (Johannesburg) (Destination) -BRCLP00019(5208Q01000Z710193587)ROUTE ONE

FORWARD JOURNEY

FROM TZANEEN TAXI RANK, MOPANI DISTRICT TO PARK CITY TAXI RANK IN JOHANNESBURG MUNICIPALITY IN GAUTENG PROVINCE VIA: MAKGOEBASKLOOF, HAENESBURG, BOYNE,POLOKWANE, MOKOPANE, MOOKGOPONG, MODIMOLLE, BELA-BELA, HAMMANSKRAAL PRETORIA, CENTURIAN N1, ALEXANDER,LOUIS BOTHA AVENUE, CLARENDON STREET, KLEIN STREET, WOLMARANS STREET, HARRISON STREET,DEVILLERS STREET, WONDERERS STREET AND INTO PARK CITY TAXI RANK.

RETURN JOURNEY VIA THE SAME ROUTE IN REVERSE.

ALTERNATIVE

FORWARD JOURNEY

FROM TZANEEN TAXI RANK, MOPANI DISTRICT TO PARK CITY TAXI RANK IN JOHANNESBURG MUNICIPALITY IN GAUTENG PROVINCE VIA: GEORGE'S VALLEY, HAENESBURG, BOYNE, POLOKWANE,N1 NYL PLAZA TOLL GATE, KRANSKOP TOLL GATE, CARAOUSEL PLAZA TOLL GATE, PHUMLANI MAIN PLAZA TOLL GATE, N1 WATERKLOOF, N1 MIDRAND, JOE SLOVO STREET, JAN SMUTS AVENUE, SMITH STREET, HARRISON STREET, DE VILLIERS STREET AND INTO PARK CITY TAXI RANK.

RETURN JOURNEY VIA THE SAME ROUTE IN REVERSE.

SUBJECT TO THE CONDITIONS THAT PASSENGERS MAY BE LOADED AND OFFLOADED IN THE TZANEEN, CENTURION, ALEXANDER AND PARK CITY TAXI RANK.

7.2.) Current List of Routes

- 7.2.1.) Minibus taxi-type service
- 7.2.1.1. Tzaneen (Origin), Johannesburg South (Destination) brclp41(5100L711008Z10041564) ROUTE ONE

FORWARD JOURNEY

FROM TZANEEN TAXI RANK, MOPANI DISTRICT TO INTERSITE TAXI RANK IN JOHANNESBURG MUNICIPALITY IN GAUTENG PROVINCE VIA: MAKGOEBASKLOOF, HAENESBURG, BOYNE, MOKOPANI, NABOOMSPRUIT, HAMMANSKRAAL VIA PRETORIA AND CENTURIAN, ALEXANDER, HARROW ROAD, LOUIS BOTHA AVENUE, CLERANDAN STREET, KLEIN STREET, WOLMARANS STREET, SIMMONS STREET, DEVILLERS STREET AND INTO INTERSITE TAXI RANK. RETURN JOURNEY VIA THE SAME ROUTE IN REVERSE.

SUBJECT TO THE CONDITIONS THAT PASSENGERS MAY BE LOADED AND OFFLOADED IN THE TZANEEN, CENTURION, ALEXANDER AND INTERSITE TAXI RANK.

1) AOLPLOLB98218	3 2) MELITA MALEHO MAMOROBELA 6401011507088	 Box 2343, TZANEEN, MOPANI, 0850 Pusela Taxi Association
4) LLPLOLB7897 6)	Amendment of Route	5) 1 x 21 (Seating) Gazette Number: GL35 (03 May 2013)

7.1.) Proposed List of Routes

7.1.1.) Minibus taxi-type service

7.1.1.1. Tzaneen (Tzaneen) (Origin), PARK CITY MAIN TAXI RANK (Johannesburg) (Destination) -BRCLP00019(5208Q01000Z710193587)ROUTE ONE

FORWARD JOURNEY

FROM TZANEEN TAXI RANK, MOPANI DISTRICT TO PARK CITY TAXI RANK IN JOHANNESBURG MUNICIPALITY IN GAUTENG PROVINCE VIA: MAKGOEBASKLOOF, HAENESBURG, BOYNE, POLOKWANE, MOKOPANE, MOOKGOPONG, MODIMOLLE, BELA-BELA, HAMMANSKRAAL PRETORIA, CENTURIAN N1, ALEXANDER,LOUIS BOTHA AVENUE, CLARENDON STREET, KLEIN STREET, WOLMARANS STREET, HARRISON STREET,DEVILLERS STREET, WONDERERS STREET AND INTO PARK CITY TAXI RANK.

RETURN JOURNEY VIA THE SAME ROUTE IN REVERSE.

ALTERNATIVE

FORWARD JOURNEY

FROM TZANEEN TAXI RANK, MOPANI DISTRICT TO PARK CITY TAXI RANK IN JOHANNESBURG MUNICIPALITY IN GAUTENG PROVINCE VIA: GEORGE'S VALLEY, HAENESBURG, BOYNE, POLOKWANE,N1 NYL PLAZA TOLL GATE, KRANSKOP TOLL GATE, CARAOUSEL PLAZA TOLL GATE, PHUMLANI MAIN PLAZA TOLL GATE, N1 WATERKLOOF, N1 MIDRAND, JOE SLOVO STREET, JAN SMUTS AVENUE, SMITH STREET, HARRISON STREET, DE VILLIERS STREET AND INTO PARK CITY TAXI RANK.

RETURN JOURNEY VIA THE SAME ROUTE IN REVERSE.

SUBJECT TO THE CONDITIONS THAT PASSENGERS MAY BE LOADED AND OFFLOADED IN THE TZANEEN, CENTURION, ALEXANDER AND PARK CITY TAXI RANK.

7.1.1.2. Tzaneen (Tzaneen) (Origin), BOSMAN STATION TAXI RANK (Destination) -BRCLP000049(5208Q01001PF10193588)ROUTE TWO

FORWARD JOURNEY

FROM TZANEEN TAXI RANK, MOPANI DISTRICT TO BOSMAN TAXI RANK IN PRETORIA THSWANE MUNICIPALITY IN GAUTENG PROVINCE VIA: MAKGOEBASKLOOF, HAENESBURG, BOYNE,POLOKWANE,R101 MOKOPANE, MOOKGOPONG,MODIMOLLE, BELA-BELA, HAMMANSKRAAL, PAUL KRUGER STREET,BOOM STREET, VAN DER WALT STREET, BLOED STREET, ANDRIES STREET, SCHEIDING STREET, BOSMAN STREET, JEFF MASEMOLA STREET INTO BOSMAN TAXI RANK.

RETURN JOURNEY VIA THE SAME ROUTE IN REVERSE.

ALTERNATIVE

ROUTE TWO

FORWARD JOURNEY

FROM TZANEEN TAXI RANK, MOPANI DISTRICT TO BOSMAN TAXI RANK IN PRETORIA THSWANE MUNICIPALITY IN GAUTENG PROVINCE VIA: GEORGE'S VALLEY, HAENESBURG, BOYNE, POLOKWANE, N1 NYL PLAZA TOLL GATE, KRANSKOP TOLL GATE, CAROUSEL PLAZA TOLL GATE, PHUMLANI MAIN PLAZA TOLL GATE: (A) EASTLYN, SOUTPANSBERG STREET, DR SAVAGE STREET, BLOED STREET, ANDRIES STREET, SCHEIDING STREET, BOSMAN STREET, JEFF MASEMOLA STREET INTO BOSMAN TAXI RANK (B)PRETORIUS STREET, NELSON MANDELA DRIVE, SCHEIDING STREET, BOSMAN STREET, JEFF MASEMOLA STREET INTO BOSMAN TAXI RANK.

RETURN JOURNEY VIA THE SAME ROUTE IN REVERSE.

SUBJECT TO THE CONDITIONS THAT PASSENGERS MAY BE LOADED AND OFFLOADED IN THE TZANEEN AND BOSMAN TAXI RANK AND OFFLOADED AT BELABELA AND HAMANSKRAAL ON THE FORWARD JOURNEY..

- 7.2.) Current List of Routes
- 7.2.1.) Minibus taxi-type service
- 7.2.1.1. Tzaneen (Origin), Johannesburg South (Destination) brclp41(5100L711008Z10041564) ROUTE ONE

FORWARD JOURNEY

FROM TZANEEN TAXI RANK, MOPANI DISTRICT TO INTERSITE TAXI RANK IN JOHANNESBURG MUNICIPALITY IN GAUTENG PROVINCE VIA: MAKGOEBASKLOOF, HAENESBURG, BOYNE, MOKOPANI, NABOOMSPRUIT, HAMMANSKRAAL VIA PRETORIA AND CENTURIAN, ALEXANDER, HARROW ROAD, LOUIS BOTHA AVENUE, CLERANDAN STREET, KLEIN STREET, WOLMARANS STREET, SIMMONS STREET, DEVILLERS STREET AND INTO INTERSITE TAXI RANK.

RETURN JOURNEY VIA THE SAME ROUTE IN REVERSE.

SUBJECT TO THE CONDITIONS THAT PASSENGERS MAY BE LOADED AND OFFLOADED IN THE TZANEEN, CENTURION, ALEXANDER AND INTERSITE TAXI RANK.

1) AOLPLOLB98226 2) SELETE JOEL TJALE 6604045381087	7 3) P O BOX 3160, MPHOGODIBA, MOPANI, 0727 Pusela
	Taxi Association

4) LLPLOLB8441 Amendment of Route

5) 1 x 22 (Seating) Gazette Number: GL35 (03 May 2013)

_ . . _

6)

- 7.1.) Proposed List of Routes7.1.1.) Minibus taxi-type service
- 7.1.1.1. Tzaneen (Tzaneen) (Origin), PARK CITY MAIN TAXI RANK (Johannesburg) (Destination) -BRCLP00019(5208Q01000Z710193587)ROUTE ONE

FORWARD JOURNEY

FROM TZANEEN TAXI RANK, MOPANI DISTRICT TO PARK CITY TAXI RANK IN JOHANNESBURG MUNICIPALITY IN GAUTENG PROVINCE VIA: MAKGOEBASKLOOF, HAENESBURG, BOYNE, POLOKWANE, MOKOPANE, MOOKGOPONG, MODIMOLLE, BELA-BELA, HAMMANSKRAAL PRETORIA, CENTURIAN N1, ALEXANDER, LOUIS BOTHA AVENUE, CLARENDON STREET, KLEIN STREET, WOLMARANS STREET, HARRISON STREET, DEVILLERS STREET, WONDERERS STREET AND INTO PARK CITY TAXI RANK.

RETURN JOURNEY VIA THE SAME ROUTE IN REVERSE.

ALTERNATIVE

FORWARD JOURNEY

FROM TZANEEN TAXI RANK, MOPANI DISTRICT TO PARK CITY TAXI RANK IN JOHANNESBURG MUNICIPALITY IN GAUTENG PROVINCE VIA: GEORGE'S VALLEY, HAENESBURG, BOYNE, POLOKWANE,N1 NYL PLAZA TOLL GATE, KRANSKOP TOLL GATE, CARAOUSEL PLAZA TOLL GATE, PHUMLANI MAIN PLAZA TOLL GATE, N1 WATERKLOOF, N1 MIDRAND, JOE SLOVO STREET, JAN SMUTS AVENUE, SMITH STREET, HARRISON STREET, DE VILLIERS STREET AND INTO PARK CITY TAXI RANK.

RETURN JOURNEY VIA THE SAME ROUTE IN REVERSE.

SUBJECT TO THE CONDITIONS THAT PASSENGERS MAY BE LOADED AND OFFLOADED IN THE TZANEEN, CENTURION, ALEXANDER AND PARK CITY TAXI RANK.

7.1.1.2. Tzaneen (Tzaneen) (Origin), BOSMAN STATION TAXI RANK (Destination) -BRCLP000049(5208Q01001PF10193588)ROUTE TWO

FORWARD JOURNEY

FROM TZANEEN TAXI RANK, MOPANI DISTRICT TO BOSMAN TAXI RANK IN PRETORIA THSWANE MUNICIPALITY IN GAUTENG PROVINCE VIA: MAKGOEBASKLOOF, HAENESBURG, BOYNE, POLOKWANE, R101 MOKOPANE, MOOKGOPONG, MODIMOLLE, BELA-BELA, HAMMANSKRAAL, PAUL KRUGER STREET, BOOM STREET, VAN DER WALT STREET, BLOED STREET, ANDRIES STREET, SCHEIDING STREET, BOSMAN STREET, JEFF MASEMOLA STREET INTO BOSMAN TAXI RANK.

RETURN JOURNEY VIA THE SAME ROUTE IN REVERSE.

ALTERNATIVE

ROUTE TWO

FORWARD JOURNEY

FROM TZANEEN TAXI RANK, MOPANI DISTRICT TO BOSMAN TAXI RANK IN PRETORIA THSWANE MUNICIPALITY IN GAUTENG PROVINCE VIA: GEORGE'S VALLEY, HAENESBURG, BOYNE, POLOKWANE, N1 NYL PLAZA TOLL GATE, KRANSKOP TOLL GATE, CAROUSEL PLAZA TOLL GATE, PHUMLANI MAIN PLAZA TOLL GATE:

(A) EASTLYN, SOUTPANSBERG STREET, DR SAVAGE STREET, BLOED STREET, ANDRIES STREET, SCHEIDING STREET, BOSMAN STREET, JEFF MASEMOLA STREET INTO BOSMAN TAXI RANK (B)PRETORIUS STREET, NELSON MANDELA DRIVE, SCHEIDING STREET, BOSMAN STREET, JEFF MASEMOLA STREET INTO BOSMAN TAXI RANK.

RETURN JOURNEY VIA THE SAME ROUTE IN REVERSE.

SUBJECT TO THE CONDITIONS THAT PASSENGERS MAY BE LOADED AND OFFLOADED IN THE TZANEEN AND BOSMAN TAXI RANK AND OFFLOADED AT BELABELA AND HAMANSKRAAL ON THE FORWARD JOURNEY.

7.2.) Current List of Routes

- 7.2.1.) Minibus taxi-type service
- 7.2.1.1. Tzaneen (Origin), Johannesburg South (Destination) brclp41(5100L711008Z10041564) ROUTE ONE

FORWARD JOURNEY

FROM TZANEEN TAXI RANK, MOPANI DISTRICT TO INTERSITE TAXI RANK IN JOHANNESBURG MUNICIPALITY IN GAUTENG PROVINCE VIA: MAKGOEBASKLOOF, HAENESBURG, BOYNE, MOKOPANI, NABOOMSPRUIT, HAMMANSKRAAL VIA PRETORIA AND CENTURIAN, ALEXANDER, HARROW ROAD, LOUIS BOTHA AVENUE, CLERANDAN STREET, KLEIN STREET, WOLMARANS STREET, SIMMONS STREET, DEVILLERS STREET AND INTO INTERSITE TAXI RANK.

RETURN JOURNEY VIA THE SAME ROUTE IN REVERSE.

SUBJECT TO THE CONDITIONS THAT PASSENGERS MAY BE LOADED AND OFFLOADED IN THE TZANEEN, CENTURION, ALEXANDER AND INTERSITE TAXI RANK.

1) AOLPLOLB98227	2) SELETE JOEL TJALE 6604045381087	3) P O BOX 3160, I	MPHOGODIBA, MOPANI, 0727 Pusela
		Taxi Association	
4) LLPLOLB8439	Amendment of Route	5) 1 x 15 (Seating)	
6)		Gazette Number:	GL35 (03 May 2013)
7.1.) Proposed List o	f Route s		

7.1.1.) Minibus taxi-type service

7.1.1.1. Tzaneen (Tzaneen) (Origin), PARK CITY MAIN TAXI RANK (Johannesburg) (Destination) -

BRCLP00019(5208Q01000Z710193587)ROUTE ONE

FORWARD JOURNEY

FROM TZANEEN TAXI RANK, MOPANI DISTRICT TO PARK CITY TAXI RANK IN JOHANNESBURG MUNICIPALITY IN GAUTENG PROVINCE VIA: MAKGOEBASKLOOF, HAENESBURG, BOYNE, POLOKWANE, MOKOPANE, MOOKGOPONG, MODIMOLLE, BELA-BELA, HAMMANSKRAAL PRETORIA, CENTURIAN N1, ALEXANDER,LOUIS BOTHA AVENUE, CLARENDON STREET, KLEIN STREET, WOLMARANS STREET, HARRISON STREET,DEVILLERS STREET, WONDERERS STREET AND INTO PARK CITY TAXI RANK.

RETURN JOURNEY VIA THE SAME ROUTE IN REVERSE.

ALTERNATIVE

FORWARD JOURNEY

FROM TZANEEN TAXI RANK, MOPANI DISTRICT TO PARK CITY TAXI RANK IN JOHANNESBURG MUNICIPALITY IN GAUTENG PROVINCE VIA: GEORGE'S VALLEY, HAENESBURG, BOYNE, POLOKWANE,N1 NYL PLAZA TOLL GATE, KRANSKOP TOLL GATE, CARAOUSEL PLAZA TOLL GATE, PHUMLANI MAIN PLAZA TOLL GATE, N1 WATERKLOOF, N1 MIDRAND, JOE SLOVO STREET, JAN SMUTS AVENUE, SMITH STREET, HARRISON STREET, DE VILLIERS STREET AND INTO PARK CITY TAXI RANK.

RETURN JOURNEY VIA THE SAME ROUTE IN REVERSE.

SUBJECT TO THE CONDITIONS THAT PASSENGERS MAY BE LOADED AND OFFLOADED IN THE TZANEEN, CENTURION, ALEXANDER AND PARK CITY TAXI RANK.

7.1.1.2. Tzaneen (Tzaneen) (Origin), BOSMAN STATION TAXI RANK (Destination) -BRCLP000049(5208Q01001PF10193588)ROUTE TWO

FORWARD JOURNEY

FROM TZANEEN TAXI RANK, MOPANI DISTRICT TO BOSMAN TAXI RANK IN PRETORIA THSWANE MUNICIPALITY IN GAUTENG PROVINCE VIA: MAKGOEBASKLOOF, HAENESBURG, BOYNE, POLOKWANE, R101 MOKOPANE, MOOKGOPONG, MODIMOLLE, BELA-BELA, HAMMANSKRAAL, PAUL KRUGER STREET, BOOM STREET, VAN DER WALT STREET, BLOED STREET, ANDRIES STREET, SCHEIDING STREET, BOSMAN STREET, JEFF MASEMOLA STREET INTO BOSMAN TAXI RANK.

RETURN JOURNEY VIA THE SAME ROUTE IN REVERSE.

ALTERNATIVE

ROUTE TWO

FORWARD JOURNEY

FROM TZANEEN TAXI RANK, MOPANI DISTRICT TO BOSMAN TAXI RANK IN PRETORIA THSWANE MUNICIPALITY IN GAUTENG PROVINCE VIA: GEORGE'S VALLEY, HAENESBURG, BOYNE, POLOKWANE, N1 NYL PLAZA TOLL GATE, KRANSKOP TOLL GATE, CAROUSEL PLAZA TOLL GATE, PHUMLANI MAIN PLAZA TOLL GATE:

(A) EASTLYN, SOUTPANSBERG STREET, DR SAVAGE STREET, BLOED STREET, ANDRIES STREET, SCHEIDING STREET, BOSMAN STREET, JEFF MASEMOLA STREET INTO BOSMAN TAXI RANK (B)PRETORIUS STREET, NELSON MANDELA DRIVE, SCHEIDING STREET, BOSMAN STREET, JEFF MASEMOLA STREET INTO BOSMAN TAXI RANK.

RETURN JOURNEY VIA THE SAME ROUTE IN REVERSE.

SUBJECT TO THE CONDITIONS THAT PASSENGERS MAY BE LOADED AND OFFLOADED IN THE TZANEEN AND BOSMAN TAXI RANK AND OFFLOADED AT BELABELA AND HAMANSKRAAL ON THE FORWARD JOURNEY..

7.2.) Current List of Routes

7.2.1.) Minibus taxi-type service

7.2.1.1. Tzaneen (Origin), Johannesburg South (Destination) - brclp41(5100L711008Z10041564) ROUTE ONE

FORWARD JOURNEY

FROM TZANEEN TAXI RANK, MOPANI DISTRICT TO INTERSITE TAXI RANK IN JOHANNESBURG MUNICIPALITY IN GAUTENG PROVINCE VIA: MAKGOEBASKLOOF, HAENESBURG, BOYNE, MOKOPANI, NABOOMSPRUIT, HAMMANSKRAAL VIA PRETORIA AND CENTURIAN, ALEXANDER, HARROW ROAD, LOUIS BOTHA AVENUE. CLERANDAN STREET, KLEIN STREET, WOLMARANS STREET, SIMMONS STREET, DEVILLERS STREET AND INTO INTERSITE TAXI RANK

RETURN JOURNEY VIA THE SAME ROUTE IN REVERSE.

SUBJECT TO THE CONDITIONS THAT PASSENGERS MAY BE LOADED AND OFFLOADED IN THE TZANEEN, CENTURION, ALEXANDER AND INTERSITE TAXI RANK.

5) 1 x 14 (Seating)

- 1) AOLPLOLB98228 2) Pheagane Juda Moseri 7312295388088 3) P.O. Box 5056, SOVENGA, CAPRICORN, 0727 MOLEPO LOCAL AND LONG DISTANCE TAXI ASSOCIATION
- 4) LLPLOLB12217 Transfer of OL
- 6) MOLEPO LOCAL AND LONG DISTANCE TAXI ASSOCIATION BOX 4586, CALPRICORN, CALPRICORN, 0700

Gazette Number: GL35 (03 May 2013)

7.1.) Proposed List of Routes

7.1.1.) Minibus taxi-type service

7.1.1.1. Boyne (Polokwane Rural) (Origin), Lebowakgomo (Lepelle-Nkumpi Rural) (Destination) brclp070009(52099752097V10049685)ROUTE TWO

FORWARD JOURNEY

FROM BOYNE ON MACLEAN FARM TAXI RANK 1046 TO LEBOWAKGOMO VIA MOUNTAINVIEW, MMANKGAILE 2831 PROCEED ON ROAD D4020, RAMPHERI 3927, TSHEBELA ZAMENLOOP 188, SEBJENG MOTHAPO ONE 2375. DIHLOPANENG ON ROAD D4040, SEKGWENG, MAKTSANE, GA-MMAKATA, GA-THABA UITVA FARM 186. POORTJIE FARM 240, STEELPADSNEK FARM 183, JASKRAAL FARM 244, DOORNDRAAI FARM 245, LUCASRUST FARM 256, KOPERMYN FARM 255, 258 AND 259. UNNAMED FARM 265 CHUENES LOCATION 263. CHUENESPOORT. 361 STAANPLAATS 357, MORGECON 371, UITLOOP 372, BOOMPLAAT 446, MIDDLEKOP 445, MPHAHLELE LOCATION 457, LEBOWAKGOMO ON DE BEER 448 AND VOORSPOED 449 ZONE F LEBOWAKGOMO.

RETURN JOURNEY: VIA THE SAME ROUTE IN REVERSE

SUBJECT TO THE CONDITION THAT PASSENGERS MAY BE LOADED AND OFFLOADED ALONG THE ROUTE

7.1.1.2. Ga-Molepo (Polokwane Rural) (Origin), Polokwane Rural (Destination) - brclp70008(52084F5100HA00048285)ROUTE 1

FORWARD JOURNEY

FROM GA-MOLEPO CHIEFSKRAAL, DISTRICT CAPRICORN TO POLOKWANE CHECKERS CENTRE, DISTRICT CAPRICORN VIA: MAPHAKANE, MOLEPO EATING HOUSE, BOSHEGA, MAPHETOANE, GA-MOGANO 2393, TSHEBELA, SEBJENG-MAROBO, 2375, DIHLOPHANENG 2204, BETHEL, RAMPHERI 3927, SUBIACO, ROMA 432, NOKO, MOTHAPO, HORO, GA-MALATJIE, MANTHOROANE, 83 MAJISKRAAL, D877, LEKGOTHOANE 1499, SEBATI 2903, LAASTEHOOP 3667, MMABOI 2316, NOBODY 5420, MARIPATHEKONG 201, MAKUBUNG 853, MAMATSHA 307, GA-MOLELEMANE, MAKATJANE 1143, SEKGWENG 1208, PODILE, MABI 2316 MAMATSHA, 307, MANKGAILE 2831, MOUNTAIN VIEW, BOYNE 3613 VIA MANKWENG TAXI RANK, R71 ROAD, RAMATLHODI PARK, DALMADA, THABO MBEKI STREET, SAVANNAH CENTRE CHURCH STREET, PICK 'N PAY TAXI RANK, INDIAN PLAZA, EXCELSIOR STREET, BICCARD STREET, GROBLER STREET TO CHECKERS CENTRE, POLOKWANE.

RETURN JOURNEY: VIA THE SAME ROUTE IN REVERSE

SUBJECT TO THE RESTRICTION THAT PASSENGERS NOT TO BE LOADED AT BOYNE ON THE FORWARD JOURNEY; BUT ON THE RETURN JOURNEY, LOADING UP IS ALLOWED.

1) AOLPLOLB98229 2) MOGANWA WILLIAM MASHIANE 5508195409088

3) P.O. BOX 303, THOLONGWE, MOPANI, 0734 Pusela Taxi Association

71

4) LLPLOLB11603 Amendment of Route

6)

5) 1 x 21 (Seating) Gazette Number: GL35 (03 May 2013)

- 7.1.) Proposed List of Routes
- 7.1.1.) Minibus taxi-type service
- 7.1.1.1. Tzaneen (Tzaneen) (Origin), PARK CITY MAIN TAXI RANK (Johannesburg) (Destination) -BRCLP00019(5208Q01000Z710193587)ROUTE ONE

FORWARD JOURNEY

FROM TZANEEN TAXI RANK, MOPANI DISTRICT TO PARK CITY TAXI RANK IN JOHANNESBURG MUNICIPALITY IN GAUTENG PROVINCE VIA: MAKGOEBASKLOOF, HAENESBURG, BOYNE, POLOKWANE, MOKOPANE, MOOKGOPONG, MODIMOLLE, BELA-BELA, HAMMANSKRAAL PRETORIA, CENTURIAN N1, ALEXANDER, LOUIS BOTHA AVENUE, CLARENDON STREET, KLEIN STREET, WOLMARANS STREET, HARRISON STREET, DEVILLERS STREET, WONDERERS STREET AND INTO PARK CITY TAXI RANK.

RETURN JOURNEY VIA THE SAME ROUTE IN REVERSE.

ALTERNATIVE

FORWARD JOURNEY

FROM TZANEEN TAXI RANK, MOPANI DISTRICT TO PARK CITY TAXI RANK IN JOHANNESBURG MUNICIPALITY IN GAUTENG PROVINCE VIA: GEORGE'S VALLEY, HAENESBURG, BOYNE, POLOKWANE,N1 NYL PLAZA TOLL GATE, KRANSKOP TOLL GATE, CARAOUSEL PLAZA TOLL GATE, PHUMLANI MAIN PLAZA TOLL GATE, N1 WATERKLOOF, N1 MIDRAND, JOE SLOVO STREET, JAN SMUTS AVENUE, SMITH STREET, HARRISON STREET, DE VILLIERS STREET AND INTO PARK CITY TAXI RANK.

RETURN JOURNEY VIA THE SAME ROUTE IN REVERSE.

SUBJECT TO THE CONDITIONS THAT PASSENGERS MAY BE LOADED AND OFFLOADED IN THE TZANEEN, CENTURION, ALEXANDER AND PARK CITY TAXI RANK.

7.1.1.2. Tzaneen (Tzaneen) (Origin), BOSMAN STATION TAXI RANK (Destination) -BRCLP000049(5208Q01001PF10193588)ROUTE TWO

FORWARD JOURNEY

FROM TZANEEN TAXI RANK, MOPANI DISTRICT TO BOSMAN TAXI RANK IN PRETORIA THSWANE MUNICIPALITY IN GAUTENG PROVINCE VIA: MAKGOEBASKLOOF, HAENESBURG, BOYNE, POLOKWANE, R101 MOKOPANE, MOOKGOPONG, MODIMOLLE, BELA-BELA, HAMMANSKRAAL, PAUL KRUGER STREET, BOOM STREET, VAN DER WALT STREET, BLOED STREET, ANDRIES STREET, SCHEIDING STREET, BOSMAN STREET, JEFF MASEMOLA STREET INTO BOSMAN TAXI RANK.

RETURN JOURNEY VIA THE SAME ROUTE IN REVERSE.

ALTERNATIVE

ROUTE TWO

FORWARD JOURNEY

FROM TZANEEN TAXI RANK, MOPANI DISTRICT TO BOSMAN TAXI RANK IN PRETORIA THSWANE MUNICIPALITY IN GAUTENG PROVINCE VIA: GEORGE'S VALLEY, HAENESBURG, BOYNE, POLOKWANE, N1 NYL PLAZA TOLL GATE, KRANSKOP TOLL GATE, CAROUSEL PLAZA TOLL GATE, PHUMLANI MAIN PLAZA TOLL GATE:

(A) EASTLYN, SOUTPANSBERG STREET, DR SAVAGE STREET, BLOED STREET, ANDRIES STREET, SCHEIDING STREET, BOSMAN STREET, JEFF MASEMOLA STREET INTO BOSMAN TAXI RANK (B)PRETORIUS STREET, NELSON MANDELA DRIVE, SCHEIDING STREET, BOSMAN STREET, JEFF MASEMOLA STREET INTO BOSMAN TAXI RANK.

RETURN JOURNEY VIA THE SAME ROUTE IN REVERSE.

SUBJECT TO THE CONDITIONS THAT PASSENGERS MAY BE LOADED AND OFFLOADED IN THE TZANEEN AND BOSMAN TAXI RANK AND OFFLOADED AT BELABELA AND HAMANSKRAAL ON THE FORWARD JOURNEY..

7.2.) Current List of Routes

7.2.1.) Minibus taxi-type service

7.2.1.1. Tzaneen (Tzaneen) (Origin), Johannesburg South (Destination) - BRCLP057(5208Q011008Z10049578)ROUTE ONE

FORWARD JOURNEY

FROM TZANEEN TAXI RANK, MOPANI DISTRICT TO INTERSITE TAXI RANK IN JOHANNESBURG MUNICIPALITY IN GAUTENG PROVINCE VIA: MAKGOEBASKLOOF, HAENESBURG, BOYNE, MOKOPANI, NABOOMSPRUIT, HAMMANSKRAAL VIA PRETORIA AND CENTURIAN, ALEXANDER, HARROW ROAD, LOUIS BOTHA AVENUE, CLERANDAN STREET, KLEIN STREET, WOLMARANS STREET, SIMMONS STREET, DEVILLERS STREET AND INTO INTERSITE TAXI RANK.

RETURN JOURNEY VIA THE SAME ROUTE IN REVERSE.

SUBJECT TO THE CONDITIONS THAT PASSENGERS MAY BE LOADED AND OFFLOADED IN THE TZANEEN, CENTURION, ALEXANDER AND INTERSITE TAXI RANK.

1) AOLPLOLB98231 2) MOGANWA WILLIAM MASHIANE 5508195409088	 P.O. BOX 303, THOLONGWE, MOPANI, 0734 Pusela Taxi Association
4) LLPLOLB11607 Amendment of Route	5) 1 x 18 (Seating)
6)	Gazette Number: GL35 (03 May 2013)

7.1.) Proposed List of Routes

- 7.1.1.) Minibus taxi-type service
- 7.1.1.1. Tzaneen (Tzaneen) (Origin), PARK CITY MAIN TAXI RANK (Johannesburg) (Destination) -BRCLP00019(5208Q01000Z710193587)ROUTE ONE

FORWARD JOURNEY

FROM TZANEEN TAXI RANK, MOPANI DISTRICT TO PARK CITY TAXI RANK IN JOHANNESBURG MUNICIPALITY IN GAUTENG PROVINCE VIA: MAKGOEBASKLOOF, HAENESBURG, BOYNE, POLOKWANE, MOKOPANE, MOOKGOPONG, MODIMOLLE, BELA-BELA, HAMMANSKRAAL PRETORIA, CENTURIAN N1, ALEXANDER, LOUIS BOTHA AVENUE, CLARENDON STREET, KLEIN STREET, WOLMARANS STREET, HARRISON STREET, DEVILLERS STREET, WONDERERS STREET AND INTO PARK CITY TAXI RANK.

RETURN JOURNEY VIA THE SAME ROUTE IN REVERSE.

ALTERNATIVE

FORWARD JOURNEY

FROM TZANEEN TAXI RANK, MOPANI DISTRICT TO PARK CITY TAXI RANK IN JOHANNESBURG MUNICIPALITY IN GAUTENG PROVINCE VIA: GEORGE'S VALLEY, HAENESBURG, BOYNE, POLOKWANE,N1 NYL PLAZA TOLL GATE, KRANSKOP TOLL GATE, CARAOUSEL PLAZA TOLL GATE, PHUMLANI MAIN PLAZA TOLL GATE, N1 WATERKLOOF, N1 MIDRAND, JOE SLOVO STREET, JAN SMUTS AVENUE, SMITH STREET, HARRISON STREET, DE VILLIERS STREET AND INTO PARK CITY TAXI RANK.

RETURN JOURNEY VIA THE SAME ROUTE IN REVERSE.

SUBJECT TO THE CONDITIONS THAT PASSENGERS MAY BE LOADED AND OFFLOADED IN THE TZANEEN, CENTURION, ALEXANDER AND PARK CITY TAXI RANK.

7.1.1.2. Tzaneen (Tzaneen) (Origin), BOSMAN STATION TAXI RANK (Destination) -BRCLP000049(5208Q01001PF10193588)ROUTE TWO

FORWARD JOURNEY

FROM TZANEEN TAXI RANK, MOPANI DISTRICT TO BOSMAN TAXI RANK IN PRETORIA THSWANE MUNICIPALITY IN GAUTENG PROVINCE VIA: MAKGOEBASKLOOF, HAENESBURG, BOYNE, POLOKWANE, R101 MOKOPANE, MOOKGOPONG,MODIMOLLE, BELA-BELA, HAMMANSKRAAL, PAUL KRUGER STREET,BOOM STREET, VAN DER WALT STREET, BLOED STREET, ANDRIES STREET, SCHEIDING STREET, BOSMAN STREET, JEFF MASEMOLA STREET INTO BOSMAN TAXI RANK.

RETURN JOURNEY VIA THE SAME ROUTE IN REVERSE.

ALTERNATIVE

ROUTE TWO

FORWARD JOURNEY

FROM TZANEEN TAXI RANK, MOPANI DISTRICT TO BOSMAN TAXI RANK IN PRETORIA THSWANE MUNICIPALITY IN GAUTENG PROVINCE VIA: GEORGE'S VALLEY, HAENESBURG, BOYNE, POLOKWANE, N1 NYL PLAZA TOLL GATE, KRANSKOP TOLL GATE, CAROUSEL PLAZA TOLL GATE, PHUMLANI MAIN PLAZA TOLL GATE:

(A) EASTLYN, SOUTPANSBERG STREET, DR SAVAGE STREET, BLOED STREET, ANDRIES STREET, SCHEIDING STREET, BOSMAN STREET, JEFF MASEMOLA STREET INTO BOSMAN TAXI RANK (B)PRETORIUS STREET, NELSON MANDELA DRIVE, SCHEIDING STREET, BOSMAN STREET, JEFF MASEMOLA STREET INTO BOSMAN TAXI RANK.

RETURN JOURNEY VIA THE SAME ROUTE IN REVERSE.

SUBJECT TO THE CONDITIONS THAT PASSENGERS MAY BE LOADED AND OFFLOADED IN THE TZANEEN AND BOSMAN TAXI RANK AND OFFLOADED AT BELABELA AND HAMANSKRAAL ON THE FORWARD JOURNEY..

7.2.) Current List of Routes

- 7.2.1.) Minibus taxi-type service
- 7.2.1.1. Tzaneen (Tzaneen) (Origin), Johannesburg South (Destination) BRCLP057(5208Q011008Z10049578)ROUTE ONE

FORWARD JOURNEY

FROM TZANEEN TAXI RANK, MOPANI DISTRICT TO INTERSITE TAXI RANK IN JOHANNESBURG MUNICIPALITY IN GAUTENG PROVINCE VIA: MAKGOEBASKLOOF, HAENESBURG, BOYNE, MOKOPANI, NABOOMSPRUIT, HAMMANSKRAAL VIA PRETORIA AND CENTURIAN, ALEXANDER, HARROW ROAD, LOUIS BOTHA AVENUE, CLERANDAN STREET, KLEIN STREET, WOLMARANS STREET, SIMMONS STREET, DEVILLERS STREET AND INTO INTERSITE TAXI RANK.

RETURN JOURNEY VIA THE SAME ROUTE IN REVERSE.

SUBJECT TO THE CONDITIONS THAT PASSENGERS MAY BE LOADED AND OFFLOADED IN THE TZANEEN, CENTURION, ALEXANDER AND INTERSITE TAXI RANK.

1) AOLPLOLB98242	2) NYANASEDZA MMBANGISENI TSHIVHENGWA 5210101190080	 PO BOX 628, SHAYANDIMA, VHEMBE, 0982 Venda Johannesburg Taxi Association
4) LLPLOLB22702 6)	Transfer of OL	5) 1 x 22 (Seating) Gazette Number: GL35 (03 May 2013)
0)		

7.1.) Proposed List of Routes7.1.1.) Minibus taxi-type service

- 7.1.1.) Willious taxi-type service
- 7.1.1.1. Eltivillas (Louis Trichardt) (Origin), Johannesburg CBD (Central Region) (Destination) -BRCLP0032(520AF91205GJ10048608)ROUTE TWO

THE CONVEYANCE OF TAXI PASSENGER

FROM ELITIVILLAS TAXI RANK AT LOUIS TRICHADT TOWN ON THE FARM BERGVILIET 288 DISTRICT OF SOUTPANSBERG DIRECT TO JOHANNESBURG TAXI RANK ALONG THE FOLLOWING ROUTE:

FORWARD JOURNEY: FROM ELITIVILLAS TAXI RANK, ENTRE N1 MAIN ROD TO POLOKWANE VIA LANDROS MARE STREET RIGHT INTO THABO MBEKI INTO M1 SOUTH, THEN R101, N1 POTGIETERSRUS, THABO MBEKI DRIVE N1 TO NABOOMSPRUIT NI PRETORIA, PROCEED ALONG THE TOLL GATE ROAD WHICH LATER BECOME BEN SCHOEMAN HIGHWAY-M1 SOUTH TO M10 SMITH STREET TURN RIGHT HARRISON STR LEFT INTO DEVILLIERS STREET INTO JOHANNESBURG TAXI RANK. RETURN JOURNEY: FROM THE JHB TAXI RANK VIA THE FOLLOWING POINT/ROAD/STREET: DEVILIERS STREET, TURN RIGHT INTO RISSIK STREET, LEFT INTO WOLMARANS STREET RIGHT INTO MIN PRETORIA, N1 POLOKWANE (ALTERNATIVE ROAD VIA NABOOMSPRUIT AND POTGIETERSRUST TO POLOKWANE) VIA GROBLAAR STREET, RIGHT INTO MARKET STREET, THEN N1 LOUIS TRICHADT TURN RIGHT ELITIVILLAS TAXI RANK. SUBJECT TO THE CONDITION THAT NO INTERMEDIATE PASSENGERS BE CONVEYED.

7.1.1.2. sibasa (Thohayandou) (Origin), Johannesburg CBD (Central Region) (Destination) -BRCLP0033(5209VL1205GJ10048648)ROUTE ONE

FORWARD JOURNEY

FROM AMBI TRAIDING STORE AT SIBASA ON MPHAPHULI LOCATION 278 DISTRICTS OF THOHOYANDOU AND JOHANNESBURG TAXI RANK VIA THE FOLLOWING POINTS/ROADS/STREETS:-PRESIDENT PALACE MPHAPHULI LOCATION 278 DISTRICT T/NDOU TUST VENDA SUN HOTEL ON MPHAPHULI LOCATION DISTRICT T/NDOU TURN LEFT ON TSHANDUKO STREET INT MVUSULUDZO STREET TO VENDA BRIDGE GARAGE ON MPHAPHULI LOCATION 278 DISTRICT T/NDOU R524 TO LOUIS TRICHARDT, N1 TO POLOKWANE LANDROS MAREE STREET, TURN RIGHT TO THABO MBEKI STREET INTO N1 SOUTH THEN R101, N1 TO POTGETERSRUST, THABO MBEKI DRIVE N1 TO NABOOMSPRUIT N1 TO PRETORIA, TURN LEFT TO R513 RIGHT TO ZAMBEDZI DRVE LEFT ON LEVENDER ROAD R101 TO PRETORIA,N1 TO JHB VIA DF MALAN STR R28 TURN RIGHT TO SCHUBART STR INTO BEN SCHOEMAN HIGHWAY M1 JOHANNESBURG LEFT TO M60 MARLBORO, RIGHT IN PRETORIA MAIN ROAD, LEFT INTO CHARDWORTH STR TO 1ST AVENUE 3RD AVENUE WYNBERG, RIGHT IN WATT STREET INTO LOUIS BOTHA AVENUE , RIGHT INTO CORLETT DRIVE TO M1 SOUTH JHB TO M10 SMITH STREET THEN RIGHT IN HARRISON STREET, LEFT INTO DEVILIERS STREET TO JOHANNESBURG TAXI RANK.

RETURN JOURNEY:

JOHANNESBURG TAXI RANK VIA FOLLOWING POINT/ROAD/STREETS: DEVILIERS STEEET TURN ROUND INTO MIN PRETORIA THEN N1 TO PIETERSBURG, R289 NABOOMSPRUIT (ALTERNATIVE ROUTE IS N1 PIETERSBURG VIA N1 PLAZA) N1 TO MOKOPANE (POTGIETERSRUS) THABO MBEKI DRIVE N1 TO POLOKWANE, THEN INTO GROBELAAR STREET RIGHT INTO MARKET STREET THEN N1 LOUIS TRICHADT, RIGHT INTO R578 (ELIM/GIYANI ROAD) LEFT INTO LEVUBU ROAD, PROCEED TO THOHOYANDOU VIA TSHAKHUMA RIGHT INTO R524 EAST, LEFT TO VENDA BRIDGE GARAGE ON MPHAPHULI LOCATION 278 DISRICT T/NDOU, LEFT TSHANDUKO STREET TO MVUSULUDZO TAXI RANK IN THOHOYANDOU, TURN RIGHT NORTH INTO MPHEPHU STREET VENDA SUN ALONG MPHEPHU STREET TO AMBI TRADING STORE.

RISTRICTION:

ON THE FORWARD JOURNEY TO JOHANNESBURG TAXI RANK (DEVILLIERS STR) NO PASSENGERS WILL BE PICKED UP OR SETDOWN AFTER LEAVING AMBI TRADING STORE AND MVUSUDZO TAXI RANK AND BEFORE ARRIVING AT ALEXANDRA AND JOHANNESBURG TAXI RANK.

1) AOLPLOLB98243 2) NNDANDULENI MASWIME	 P.O. BOX 24, SIBASA, VHEMBE, 0970 Thohoyandou
6806166978084	Taxi Association
4) LLPLOLB13022 Transfer of OL	5) 1 x 13 (Seating)
6)	Gazette Number: GL35 (03 May 2013)

7.1.) Proposed List of Routes

- 7.1.1.) Minibus taxi-type service
- 7.1.1.1. sibasa (Thohayandou) (Origin), Shayandima (Thohayandou) (Destination) brclp1024(5209VL520AFL00044835)ROUTE THIRTEEN

FORWARD JOURNEY

LOADING AT SIBASA SCORE TAXI RANK TO SHAYANDIMA/ ITSANI TAXI RANK USING THE FOLLOWING ROUTES: LOADING AND OFFLOADING, TURN LEFT, PROCEED AND JOIN MPHEPHU STREET TURN LEFT TO VENDA PLAZA TAXI RANK, LOADING AND OFFLOADING, THEN TURN LEFT AND JOIN MPHEPHU STREET TURN LEFT TO CALTEX GARAGE THEN LEFT INTO TSHANDUKO STREET, PROCEED TO MVUSULUDZO TAXI RANK. TURN RIGHT INTO TSHANDUKO STREET, PROCEED TO MPHEPHU STREET THEN TURN LEFT TO JJ MOTORS, JOIN R524 TURN RIGHT TO MULLLLEDANI, SHAYANDIMA INDUSTRIAL SITE, TURN LEFT TO SHAYANDIMA LOCATION PROCEED ALONG MAINSTREET IN SHAYANDIMA AND MAINSTREET BECOMES ITSANI ROAD, PROCEED TO SHAYANDIMA/ ITSANI TAXI RANK

RETURN JOURNEY

LOADING AT SHAYANDIMA/ ITSANI TAXI RANK TO SIBASA SCORE TAXI RANK USING THE FOLLOWING

ROUTES: LOADING AND OFFLOADING, JOIN R524 AT TSHILILO COMPLEX TURN RIGHT TO TSHISAULU, TSHILIDZINI, SHAYANDIMA INDUSTRIAL SITE, MULEDANE, J.J MOTORS, TURN LEFT INTO MPHEPHU STTREET, TO CALTEX GARAGE TURN RIGHT INTO TSHANDUKO STREET PROCEED TO MVUSULUDZO TAXI RANK LOADING AND OFFLOADING. TURN RIGHT INTO TSHANDUKO STREET BACK TO CALTEX GARAGE TURN RIGHT INTO MPHEPHU STREET, PROCEED TO VENDA TUSK HOTEL PROCEED TO SIBASA TOWN THEN JOIN R523 ROAD TURN RIGHT PROCEED TO SIBASA SCORE TAXI RANK.

ALTERNATIVELY

LOADING AT ITSANI LOCATION PROCEED INTO ITSANI ROAD TO SHAYANDIMA LOADO\ING AND OFFLOADING PROCEED TO JOIN R524 TURN RIGHT TO SHAYANDIMA INDUSTRIAL SITE, MULEDANE, J.J. MOTORS TURN LEFT JOIN MPHEPHU STREET TO PROCEED CALTEX GARAGE THEN TURN RIGHT TO MVUSULUDZO TAXI RANK, TURN LEFT TO THOHOYANDOU BUS TERMINUS STRAIGHT TURN LEFT AT PHALAPHALA F.M. BUILDING PROCEED AND TURN LEFT INTO VENDA PLAZA TAXI RANK THEN PROCEED AND JOIN MPHEPHU STREET TURN RIGHT TO SIBASA TOWN PROCEED AND JOIN R523 TURN RIGHT TO SIBASA SCORE TAXI RANK.

1) AOLPLOLB98247 2) VHUTSHILO NOBERT MUTHALA 8108015457081	 P.O BOX 530, MUSINA, VHEMBE, 0900 Nancefield Taxi Association
4) LLPLOLB29776 Transfer of OL	5) 1 x 9 (Seating)
6)	Gazette Number: GL35 (03 May 2013)

7.1.) Proposed List of Routes

7.1.1.) Minibus taxi-type service

7.1.1.1. Musina Rural (Origin), CAMPBELL (Messina) (Destination) - BRCLP101087(5100EP520AEI00046465)ROUTE TWO

FROM MESSINA TAXI RANK TO NANCEFIELD, HARPER, CAMPBELL TAXI RANK

FORWARD JOURNEY

FROM MESSINA TAXI RANK INTO THE N1-R10 ROAD AND TURN LEFT AND PROCEED STRAIGH TO THE NORTH AND TURN RIGHT WITH STEVEN MARUPING ROAD TO MSHONGO VILLAGE AND INTERCEPT WITH SAMIEL RAMABULANA ROAD STRAIGHT TO THE WEST AND TRUN LEFT TO ELIAS RAMUTHIVHELI ROAD STRAIGHT TO THE SOUTH AND INTERCEPT WITH RALPH SMAIL ROAD, AND TURN RIGHT AT THE STADIUM WITH FREEDON STREET STRAIGHT TO MMATSOALE TO HARPER LOCATION STRAIGHT TO THE AIRPORT ON WEST AND TURN LEFT AND PROCEED WITH CAMPBELL ROAD TO THE WEST AND PROCEED STRAIGHT TO THE CAMPBELL TAXI RANK

RETURN JOURNEY

FROM CAMPBEL TAXI RANK PROCEED STRAIGHT TO CAMPBEL ROAD TO THE WEST AND PROCEED AND TURNLEFT TO THE AIRPORT ON WEST STRAIGHT TO THE HARPER LOCATION, MMATSOALE STRAIGHT TO FREEDOM STREET, AND TURN RIGHT AT THE STADIUM, RALPH SMAIL ROAD, STRAIGHT TO THE SOUTH, ELIAS RAMUTHIVHELI ROAD TURN LEFT TO THE WEST STRAIGHT TO SAMIEL RAMABULANA ROAD, MSHONGO VILLAGE, STEVEN MARUPING ROAD TURN RIGHT NORTH PROCEED STRAIGH AND TURN LEFT N1 R10 INT MESSINA TAXI RANK

1) AOLPLOLB98249	2) TAMOLELA DEVELOPERS 200200608223	3) P O BOX 221, F	REBONE, WATERBERG, 0617
4) not available	New OL	5) 1 x 7 (Seating)	OL 25 (02 May 2012)
6)		Gazette Number:	GL35 (03 May 2013)

7.1.) Proposed List of Routes

7.1.1.) Metered taxi

7.1.1.1. Area of Operation - THE CONVEYANCE OF PEOPLES ON A METERED TAXI: FROM MOKOPANE TOWN DISTRICT WATERBER IN LIMPOPO PROVINCE TO STEILLOOP, AND ALL PLACES AROUND MOKOPANE AND RETURN VIA THE SAME ROUTE. FURTHER CONDITIONS ARE: TRIP NOT TO START OR END ON A TAXI RANK. - TAMO01(LP00000TAMO010196343)THE CONVEYANCE OF PEOPLES ON A METERED TAXI: FROM MOKOPANE TOWN DISTRICT WATERBER IN LIMPOPO PROVINCE TO STEILLOOP, AND ALL PLACES AROUND MOKOPANE AND RETURN VIA THE SAME ROUTE. FURTHER CONDITIONS ARE:

TRIP NOT TO START OR END ON A TAXI RANK.

3) 481 ZONE 4, SESHEGO, CAPRICORN, 0742

Seshego/Polokwane Association

Gazette Number: GL35 (03 May 2013)

5) 1 x 15 (Seating)

1) AOLPLOLB98268 2) MANTJIBUDI FRANS SETHOSA 5010295344083

4) LLPLOLB27223 Transfer of OL

6)

7.1.) Proposed List of Routes

7.1.1.) Minibus taxi-type service

7.1.1.1. seshego (Polokwane Rural) (Origin), polokwane pick `n pay taxi rank (Pietersburg) (Destination) -BRCLP1300(520AJW520AJX00047705) SESHEGO/ POLOKWANE TAXI ASSOCIATION.

ROUTE 1.

FORWARD JOURNEY

FROM SESHEGO TOWNSHIP DISTRICT CAPRICORN TO POLOKWANE PICK 'N PAY TAXI RANK, POLOKWANE DISTRICT CAPRICORN VIA: HELEN JOSEPH STREET, RIVER CROSS STREET, HECTOR PETERSON STREET, NGWAKO RAMALEPE, FREEDOM DRIVE, NEW ERA DRIVE, KHENSANI DRIVE, BRAAMFISCHER DRIVE, RE A LEBOGA STREET, ALF MAKALENG STREET, MASHININI, DITLOU DRIVE, OLIVER TAMBO STREET, NELSON MANDELA DRIVE, CHRIS HANI DRIVE, SOLOMON MAHLANGU STREET, SESHEGO HOSPITAL, MADIBA PARK, LEGAE LA BATHO, EXTENSION 44, DISTENENG, LUTHULI PARK, EXTENSION 29, LESEDI PARK, R521, POLOKWANE CITY, VERMUKULIET STREET, LADANNA, WITKLIP STREET, SCHOEMAN STREET, POLOKWANE RING ROUTE, BODENSTEIN STREET, CHURCH STREET, POLOKWANE PICK 'N PAY TAXI RANK.

ROUTE 1.1.

FROM THE INDIAN SHOPPING COMPLEX TAXI RANK, POLOKWANE TO POLOKWANE INTERNATIONAL AIRPORT, SOUTH AFRICAN BREWERY VIA EXCELSIOR STREET, MARKET STREET, LANDDORS MAREE STREET, VELDSPRAAT STREET, OUTSPAN STREET, DE VILLIERS, LANE, DE WET DRIVE, GENERAL DE LA REY, GENERAL VILJOEN, POTGIETER STREET, DIAZ STREET, MAGAZYN STREET, PIETERSBURG STREET, VANDER STEL STREET, HOSPITAL STREET.

ROUTE 1.2

FROM SESHEGO PLAZA SHOPPING COMPLEX TAXI RANK, DISTRICT CAPRICORN TO MMOTONG WA PEREKISI VILLAGE AT NKOTSANA SHOPPING COMPLEX TAXI RANK VIA NEW ERA ROAD.

RETURN JOURNEY: VIA THE SAME ROUTE IN REVERSE.

SUBJECT TO THE FOLLOWING CONDITIONS: PASSENGERS MAY BE LOADED AND OFFLOADED ALONG THE ENTIRE ROUTE.

1) AOLPLOLB98364 2) MABULE IMMANUEL MOGANENG 6701155473082 3) P.O Box 1863, Jane Furse, Sekhukhune, 1085 Sekhukhune Taxi Association 4) LLPLOLB13259 Amendment of Route 5) 1 x 15 (Seating) 6) Gazette Number: GL36 (31 May 2013) 7.1.) Proposed List of Routes 7.1.1.) Minibus taxi-type service 7.1.1.1. Jane Furse (Makhuduthamaga Rural) (Origin), Lydenburg (Lydenburg) (Destination) -BRCLP0800(52095E8200XJ10048748)ROUTE 1. FROM JANE FURSE TAXI RANK DISTRICT SEKHUKHUNE TO LYDENBURG TOWN. MPUMALAGA PROVINCE, VIA MORETSELE, MOKGANE, MAPHOPHA, RANTHO, MASHA, MALEKANE, ROOIBRIDGE ROAD NO R555. STEELPOORT, BURGERSFORT TAXI RANK, PHEPHENG T JUNCTION, KAALFONTEIN, SHAGA, BOSCHFONTEIN, ROOIKRANS, LYDENBURG TAXI RANK RETURN JOURNEY VIA THE SAME ROUTE IN REVERSE. SUBJECT TO THE CONDITION THAT PASSENGERS MAY BE LOADED AND OFF LOADED ALONG THE ENTIRE ROUTES. Jane Furse (Makhuduthamaga Rural) (Origin), Mphanama (Makhuduthamaga Rural) (Destination) -BRCLP08001(52095E520ALT00048749)ROUTE 2 FROM JANE FURSE TAXI RANK DISTRICT SEKHUKHUNE TO MPHANAMA CROSS DISTRICT SEKHUKHUNE VIA MARULANENG, SEGOLO, RADINGWANA, AND MPHANAMA TAXI RANK, RETURN JOURNEY VIA THE SAME ROUTE IN REVERSE SUBJECT TO THE CONDITION THAT PASSENGERS MAY BE LOADED AND OFF LOADED ALONG THE ENTIRE ROUTES 7.1.1.2. Jane Furse (Makhuduthamaga Rural) (Origin), Burgersfort (Greater Tubatse Rural) (Destination) -BRCLP100009(52095E52093C10189818)ROUTE 1 FORWARD JOURNEY FROM JANE FURSE TAXI RANK TO BURGESFORT TAXI RANK USING MORETSELE, MAKGANE, MAPHOPHA, RANTHO, MASHA, MALEKANE TURN LEFT AT ROOIBRIDGE ROAD NO.R555 TO LAVINO. STEELPOORT PROCEED TO BURGERSFORT TAXI RANK. RETURN JOURNEY VIA THE SAME ROUTE IN REVERSE SUBJECT TO THE CONDITION THAT PASSENGERS BE LOADED AND OFF-LOADED ALONG THE WAY ADDING VENZA AND PHEPENG(ON THE RETURN JOURNEY) 7.1.1.3. Jane Furse (Makhuduthamaga Rural) (Origin), Apel (Fetakgomo Rural) (Destination) -BRCLP20543(52095E5208YE10191481)ROUTE 3 FROM JANE FURSE TAXI RANK DISTRICT SEKHUKHUNE TO APEL TAXI RANK (GA-NKOANA) DISTRICT SEKHUKHUNE VIA THE FOLLOWING AREAS OR VILLAGES: MORETSELE, TSHEHLWANENG. SCHOONOORD, MALEGALE, GAORIA, SEROKA, MATSHILABELA, MOHLALETSE, NCHABELENG AND TO APEL TAXI RANK(GA-NKWANA). RETURN JOURNEY VIA THE SAME ROUTE IN REVERSE. SUBJECT TO THE CONDITION THAT PASSENGERS BE LOADED AND OFF-LOADED ALONG THE ENTIRE ROUTE ON THE FORWARD AND RETURN JOURNEY. 7.1.1.4.

Jane Furse (Makhuduthamaga Rural) (Origin), Lydenburg (Lydenburg) (Destination) -BRCLP199990(52095E8200XJ10189820)ROUTE 4 FORWARD JOURNEY FROM JANE FURSE TAXI RANK TO LYDENBURG TAXI RANK USING MORETSELE, MOKGANE, MAPHOPHA, RANTHO, MASHA, MALEKANE TURN LEFT AT ROOIBRIDGE ROAD ON R555 AND TURN RIGHT AT PHEPHENG T-JUNCTION TO KAALKFONTEIN, SHAGA, BOSCHFONTEIN, ROOIKRANS AND PROCEED TO LYDENBURG TAXI RANK. RETURN JOURNEY VIA THE SAME ROUTE IN REVERSE SUBJECT TO THE CONDITION THAT PASSENGERS BE LOADED AND OFF-LOADED ALONG THE ROUTE ADDING TSHEHLWANENG ON THE RETURN JOURNEY. 7.1.1.5. Jane Furse (Makhuduthamaga Rural) (Origin), Apel (Fetakgomo Rural) (Destination) -BRCLP8111(52095E5208YE10055011)ROUTE 3 FROM JANE FURSE TAXI RANK DISTRICT SEKHUKHUNE TO APEL TAXI RANK DISTRICT SEKHUKHUNE VIA THE FOLLOWING AREAS OR VILLAGES: TSHEHLWANENG, SCHOONOORD, MALEGALE, MOLAHLALETSE, NCHABELENG AND TO APEL TAXI RANK. THE RETURN JOURNEY VIA THE SAME ROUTE IN REVERSE. 7.1.1.6. LOADING AND OFFLOADING ALONG THE ENTIRE ROUTE ON THE FORWARD AND RETURN JOURNEY. 7.2.) Current List of Routes 7.2.1.) Minibus taxi-type service Jane Furse (Makhuduthamaga Rural) (Origin), Apel (Fetakgomo Rural) (Destination) -BRCLP8111(52095E5208YE10055011)ROUTE 3 FROM JANE FURSE TAXI RANK DISTRICT SEKHUKHUNE TO APEL TAXI RANK DISTRICT SEKHUKHUNE VIA THE FOLLOWING AREAS OR VILLAGES: TSHEHLWANENG, SCHOONOORD, MALEGALE, MOLAHLALETSE, NCHABELENG AND TO APEL TAXI RANK. THE RETURN JOURNEY VIA THE SAME ROUTE IN REVERSE. LOADING AND OFFLOADING ALONG THE ENTIRE ROUTE ON THE FORWARD AND RETURN JOURNEY. 7.2.1.1. Jane Furse (Makhuduthamaga Rural) (Origin), Lydenburg (Lydenburg) (Destination) -BRCLP0800(52095E8200XJ10048748)ROUTE 1. FROM JANE FURSE TAXI RANK DISTRICT SEKHUKHUNE TO LYDENBURG TOWN, MPUMALAGA PROVINCE, VIA MORETSELE, MOKGANE, MAPHOPHA, RANTHO, MASHA, MALEKANE, ROOIBRIDGE ROAD NO R555. STEELPOORT, BURGERSFORT TAXI RANK, PHEPHENG T JUNCTION, KAALFONTEIN, SHAGA, BOSCHFONTEIN. ROOIKRANS, LYDENBURG TAXI RANK RETURN JOURNEY VIA THE SAME ROUTE IN REVERSE SUBJECT TO THE CONDITION THAT PASSENGERS MAY BE LOADED AND OFF LOADED ALONG THE ENTIRE ROUTES. 7.2.1.2. Jane Furse (Makhuduthamaga Rural) (Origin), Mphanama (Makhuduthamaga Rural) (Destination) -BRCLP08001(52095E520ALT00048749)ROUTE 2 FROM JANE FURSE TAXI RANK DISTRICT SEKHUKHUNE TO MPHANAMA CROSS DISTRICT SEKHUKHUNE VIA MARULANENG, SEGOLO, RADINGWANA, AND MPHANAMA TAXI RANK, RETURN JOURNEY VIA THE SAME

ROUTE IN REVERSE SUBJECT TO THE CONDITION THAT PASSENGERS MAY BE LOADED AND OFF LOADED ALONG THE ENTIRE ROUTES 7.2.1.3. 1) AOLPLOLB98365 2) MABULE IMMANUEL MOGANENG 6701155473082 3) P.O Box 1863, Jane Furse, Sekhukhune, 1085 Sekhukhune Taxi Association 4) LLPLOLB8950 Amendment of Route 5) 1 x 15 (Seating) 6) Gazette Number: GL36 (31 May 2013) 7.1.) Proposed List of Routes 7.1.1.) Minibus taxi-type service Jane Furse (Makhuduthamaga Rural) (Origin), Mphanama (Makhuduthamaga Rural) (Destination) -BRCLP08001(52095E520ALT00048749)ROUTE 2 FROM JANE FURSE TAXI RANK DISTRICT SEKHUKHUNE TO MPHANAMA CROSS DISTRICT SEKHUKHUNE VIA MARULANENG, SEGOLO, RADINGWANA, AND MPHANAMA TAXI RANK, RETURN JOURNEY VIA THE SAME ROUTE IN REVERSE SUBJECT TO THE CONDITION THAT PASSENGERS MAY BE LOADED AND OFF LOADED ALONG THE ENTIRE ROUTES 7.1.1.1. Jane Furse (Makhuduthamaga Rural) (Origin), Burgersfort (Greater Tubatse Rural) (Destination) -BRCLP100009(52095E52093C10189818)ROUTE 1 FORWARD JOURNEY FROM JANE FURSE TAXI RANK TO BURGESFORT TAXI RANK USING MORETSELE. MAKGANE, MAPHOPHA, RANTHO, MASHA, MALEKANE TURN LEFT AT ROOIBRIDGE ROAD NO.R555 TO LAVINO. STEELPOORT PROCEED TO BURGERSFORT TAXI RANK. RETURN JOURNEY VIA THE SAME ROUTE IN REVERSE 7.1.1.2. SUBJECT TO THE CONDITION THAT PASSENGERS BE LOADED AND OFF-LOADED ALONG THE WAY ADDING VENZA AND PHEPENG(ON THE RETURN JOURNEY) Jane Furse (Makhuduthamaga Rural) (Origin), Lydenburg (Lydenburg) (Destination) -BRCLP0800(52095E8200XJ10048748)ROUTE 1. FROM JANE FURSE TAXI RANK DISTRICT SEKHUKHUNE TO LYDENBURG TOWN. MPUMALAGA PROVINCE, VIA MORETSELE, MOKGANE, MAPHOPHA, RANTHO, MASHA, MALEKANE, ROOIBRIDGE ROAD NO R555. STEELPOORT, BURGERSFORT TAXI RANK, PHEPHENG T JUNCTION, KAALFONTEIN, SHAGA, BOSCHFONTEIN. ROOIKRANS, LYDENBURG TAXI RANK RETURN JOURNEY VIA THE SAME ROUTE IN REVERSE. SUBJECT TO THE CONDITION THAT PASSENGERS MAY BE LOADED AND OFF LOADED ALONG THE ENTIRE ROUTES. 7.1.1.3. Jane Furse (Makhuduthamaga Rural) (Origin), Apel (Fetakgomo Rural) (Destination) -BRCLP8111(52095E5208YE10055011)ROUTE 3 FROM JANE FURSE TAXI RANK DISTRICT SEKHUKHUNE TO APEL TAXI RANK DISTRICT SEKHUKHUNE VIA THE FOLLOWING AREAS OR VILLAGES: TSHEHLWANENG, SCHOONOORD, MALEGALE. MOLAHLALETSE NCHABELENG AND TO APEL TAXI RANK. THE RETURN JOURNEY VIA THE SAME ROUTE IN REVERSE.

LOADING AND OFFLOADING ALONG THE ENTIRE ROUTE ON THE FORWARD AND RETURN JOURNEY. 7.1.1.4. Jane Furse (Makhuduthamaga Rural) (Origin), Lydenburg (Lydenburg) (Destination) -BRCLP199990(52095E8200XJ10189820)ROUTE 4 FORWARD JOURNEY FROM JANE FURSE TAXI RANK TO LYDENBURG TAXI RANK USING MORETSELE, MOKGANE, MAPHOPHA, RANTHO, MASHA, MALEKANE TURN LEFT AT ROOIBRIDGE ROAD ON R555 AND TURN RIGHT AT PHEPHENG T-JUNCTION TO KAALKFONTEIN, SHAGA, BOSCHFONTEIN, ROOIKRANS AND PROCEED TO LYDENBURG TAXI RANK. RETURN JOURNEY VIA THE SAME ROUTE IN REVERSE SUBJECT TO THE CONDITION THAT PASSENGERS BE LOADED AND OFF-LOADED ALONG THE ROUTE ADDING TSHEHLWANENG ON THE RETURN JOURNEY. 7.1.1.5. Jane Furse (Makhuduthamaga Rural) (Origin), Apel (Fetakgomo Rural) (Destination) -BRCLP20543(52095E5208YE10191481)ROUTE 3 FROM JANE FURSE TAXI RANK DISTRICT SEKHUKHUNE TO APEL TAXI RANK (GA-NKOANA) DISTRICT SEKHUKHUNE VIA THE FOLLOWING AREAS OR VILLAGES: MORETSELE, TSHEHLWANENG, SCHOONOORD, MALEGALE, GAORIA, SEROKA, MATSHILABELA, MOHLALETSE, NCHABELENG AND TO APEL TAXI RANK(GA-NKWANA). RETURN JOURNEY VIA THE SAME ROUTE IN REVERSE. SUBJECT TO THE CONDITION THAT PASSENGERS BE LOADED AND OFF-LOADED ALONG THE ENTIRE ROUTE ON THE FORWARD AND RETURN JOURNEY. 7.1.1.6. 7.2.) Current List of Routes 7.2.1.) Minibus taxi-type service Jane Furse (Makhuduthamaga Rural) (Origin), Apel (Fetakgomo Rural) (Destination) -BRCLP8111(52095E5208YE10055011)ROUTE 3 FROM JANE FURSE TAXI RANK DISTRICT SEKHUKHUNE TO APEL TAXI RANK DISTRICT SEKHUKHUNE VIA THE FOLLOWING AREAS OR VILLAGES: TSHEHLWANENG, SCHOONOORD, MALEGALE. MOLAHLALETSE. NCHABELENG AND TO APEL TAXI RANK. THE RETURN JOURNEY VIA THE SAME ROUTE IN REVERSE. LOADING AND OFFLOADING ALONG THE ENTIRE ROUTE ON THE FORWARD AND RETURN JOURNEY. 7.2.1.1. 7.2.1.2. Jane Furse (Makhuduthamaga Rural) (Origin), Mphanama (Makhuduthamaga Rural) (Destination) -BRCLP08001(52095E520ALT00048749)ROUTE 2 FROM JANE FURSE TAXI RANK DISTRICT SEKHUKHUNE TO MPHANAMA CROSS DISTRICT SEKHUKHUNE VIA MARULANENG, SEGOLO, RADINGWANA, AND MPHANAMA TAXI RANK, RETURN JOURNEY VIA THE SAME ROUTE IN REVERSE SUBJECT TO THE CONDITION THAT PASSENGERS MAY BE LOADED AND OFF LOADED ALONG THE ENTIRE ROUTES Jane Furse (Makhuduthamaga Rural) (Origin), Lydenburg (Lydenburg) (Destination) -BRCLP0800(52095E8200XJ10048748)ROUTE 1.

FROM JANE FURSE TAXI RANK DISTRICT SEKHUKHUNE TO LYDENBURG TOWN, MPUMALAGA PROVINCE, VIA MORETSELE, MOKGANE, MAPHOPHA, RANTHO, MASHA, MALEKANE, ROOIBRIDGE ROAD NO R555, STEELPOORT, BURGERSFORT TAXI RANK, PHEPHENG T JUNCTION, KAALFONTEIN, SHAGA, BOSCHFONTEIN, ROOIKRANS, LYDENBURG TAXI RANK RETURN JOURNEY VIA THE SAME ROUTE IN REVERSE. SUBJECT TO THE CONDITION THAT PASSENGERS MAY BE LOADED AND OFF LOADED ALONG THE ENTIRE ROUTES. 7.2.1.3. 1) AOLPLOLB98366 2) MAVHUNGU GODFREY MUKHAVHULI 7803036056083 3) P O BOX 1431, THIHOYANDOU, VHEMBE, 0950 Nancefield Taxi Association 4) LLPLOLB26601 Transfer of OL 5) 1 x 15 (Seating) 6) Gazette Number: GL36 (31 May 2013) 7.1.) Proposed List of Routes 7.1.1.) Minibus taxi-type service Musina Rural (Origin), CAMPBELL (Messina) (Destination) -BRCLP101087(5100EP520AEI00046465)ROUTE TWO FROM MESSINA TAXI RANK TO NANCEFIELD, HARPER, CAMPBELL TAXI RANK FORWARD JOURNEY FROM MESSINA TAXI RANK INTO THE N1-R10 ROAD AND TURN LEFT AND PROCEED STRAIGH TO THE NORTH AND TURN RIGHT WITH STEVEN MARUPING ROAD TO MSHONGO VILLAGE AND INTERCEPT WITH SAMIEL RAMABULANA ROAD STRAIGHT TO THE WEST AND TRUN LEFT TO ELIAS RAMUTHIVHELI ROAD STRAIGHT TO THE SOUTH AND INTERCEPT WITH RALPH SMAIL ROAD, AND TURN RIGHT AT THE STADIUM WITH FREEDON STREET STRAIGHT TO MMATSOALE TO HARPER LOCATION STRAIGHT TO THE AIRPORT ON WEST AND TURN LEFT AND PROCEED WITH CAMPBELL ROAD TO THE WEST AND PROCEED STRAIGHT TO THE CAMPBELL TAXI RANK **RETURN JOURNEY** FROM CAMPBEL TAXI RANK PROCEED STRAIGHT TO CAMPBEL ROAD TO THE WEST AND PROCEED AND TURNLEFT TO THE AIRPORT ON WEST STRAIGHT TO THE HARPER LOCATION, MMATSOALE STRAIGHT TO FREEDOM STREET, AND TURN RIGHT AT THE STADIUM, RALPH SMAIL ROAD, STRAIGHT TO THE SOUTH, ELIAS RAMUTHIVHELI ROAD TURN LEFT TO THE WEST STRAIGHT TO SAMIEL RAMABULANA ROAD, MSHONGO VILLAGE, STEVEN MARUPING ROAD TURN RIGHT NORTH PROCEED STRAIGH AND TURN LEFT N1 R10 INT MESSINA TAXI RANK 7.1.1.1. 1) AOLPLOLB98367 2) Thokozani Mampa 8609135567089 3) Box 5198, BURGERSFORT, SEKHUKHUNE, 1150 Burgersfort Local and Long Distance Taxi Association 4) LMPPB16982 Transfer of OL 5) 1 x 15 (Seating) 6) Gazette Number: GL36 (31 May 2013) 7.1.) Proposed List of Routes 7.1.1.) Minibus taxi-type service Burgersfort (Greater Tubatse Rural) (Origin), Hartenbos (Mosselbay) (Destination) -MPBRC00208(82093C4200HM10039957)From Burgersfort To Pretoria Via Witbank 7.1.1.1.

Burgersfort (Greater Tubatse Rural) (Origin) - MPBRC00207(82093C10039956)From Burgersfort To Johannesburg Via Springs 7.1.1.2. 1) AOLPLOLB98368 2) KGOROBA JESAYA RATAU 6801025787081 3) P.O Box 5509, Sekhukhune, Sekhukhune, 1124 Sekhukhune Taxi Association 4) LLPLOLB21163 Amendment of Route 5) 1 x 16 (Seating) 6) Gazette Number: GL36 (31 May 2013) 7.1.) Proposed List of Routes 7.1.1.) Minibus taxi-type service Jane Furse (Makhuduthamaga Rural) (Origin), Apel (Fetakgomo Rural) (Destination) -BRCLP8111(52095E5208YE10055011)ROUTE 3 FROM JANE FURSE TAXI RANK DISTRICT SEKHUKHUNE TO APEL TAXI RANK DISTRICT SEKHUKHUNE VIA THE FOLLOWING AREAS OR VILLAGES: TSHEHLWANENG, SCHOONOORD, MALEGALE, MOLAHLALETSE, NCHABELENG AND TO APEL TAXI RANK. THE RETURN JOURNEY VIA THE SAME ROUTE IN REVERSE. LOADING AND OFFLOADING ALONG THE ENTIRE ROUTE ON THE FORWARD AND RETURN JOURNEY. 7.1.1.1. Jane Furse (Makhuduthamaga Rural) (Origin), Apel (Fetakgomo Rural) (Destination) -BRCLP20543(52095E5208YE10191481)ROUTE 3 FROM JANE FURSE TAXI RANK DISTRICT SEKHUKHUNE TO APEL TAXI RANK (GA-NKOANA) DISTRICT SEKHUKHUNE VIA THE FOLLOWING AREAS OR VILLAGES:MORETSELE, TSHEHLWANENG, SCHOONOORD, MALEGALE, GAORIA, SEROKA, MATSHILABELA, MOHLALETSE, NCHABELENG AND TO APEL TAXI RANK(GA-NKWANA). RETURN JOURNEY VIA THE SAME ROUTE IN REVERSE. SUBJECT TO THE CONDITION THAT PASSENGERS BE LOADED AND OFF-LOADED ALONG THE ENTIRE ROUTE ON THE FORWARD AND RETURN JOURNEY. 7.1.1.2. Jane Furse (Makhuduthamaga Rural) (Origin), Mphanama (Makhuduthamaga Rural) (Destination) -BRCLP08001(52095E520ALT00048749)ROUTE 2 FROM JANE FURSE TAXI RANK DISTRICT SEKHUKHUNE TO MPHANAMA CROSS DISTRICT SEKHUKHUNE VIA MARULANENG, SEGOLO, RADINGWANA, AND MPHANAMA TAXI RANK, RETURN JOURNEY VIA THE SAME ROUTE IN REVERSE SUBJECT TO THE CONDITION THAT PASSENGERS MAY BE LOADED AND OFF LOADED ALONG THE ENTIRE ROUTES 7.1.1.3. Jane Furse (Makhuduthamaga Rural) (Origin), Burgersfort (Greater Tubatse Rural) (Destination) -BRCLP100009(52095E52093C10189818)ROUTE 1 FORWARD JOURNEY FROM JANE FURSE TAXI RANK TO BURGESFORT TAXI RANK USING MORETSELE, MAKGANE, MAPHOPHA, RANTHO, MASHA, MALEKANE TURN LEFT AT ROOIBRIDGE ROAD NO.R555 TO LAVINO. STEELPOORT PROCEED TO BURGERSFORT TAXI RANK. RETURN JOURNEY VIA THE SAME ROUTE IN REVERSE SUBJECT TO THE CONDITION THAT PASSENGERS BE LOADED AND OFF-LOADED ALONG THE WAY ADDING

VENZA AND PHEPENG(ON THE RETURN JOURNEY) 7.1.1.4. Jane Furse (Makhuduthamaga Rural) (Origin), Lydenburg (Lydenburg) (Destination) -BRCLP199990(52095E8200XJ10189820)ROUTE 4 FORWARD JOURNEY FROM JANE FURSE TAXI RANK TO LYDENBURG TAXI RANK USING MORETSELE, MOKGANE, MAPHOPHA, RANTHO, MASHA, MALEKANE TURN LEFT AT ROOIBRIDGE ROAD ON R555 AND TURN RIGHT AT PHEPHENG T-JUNCTION TO KAALKFONTEIN, SHAGA, BOSCHFONTEIN, ROOIKRANS AND PROCEED TO LYDENBURG TAXI RANK. RETURN JOURNEY VIA THE SAME ROUTE IN REVERSE SUBJECT TO THE CONDITION THAT PASSENGERS BE LOADED AND OFF-LOADED ALONG THE ROUTE ADDING 7.1.1.5. TSHEHLWANENG ON THE RETURN JOURNEY. Jane Furse (Makhuduthamaga Rural) (Origin), Lydenburg (Lydenburg) (Destination) -BRCLP0800(52095E8200XJ10048748)ROUTE 1. FROM JANE FURSE TAXI RANK DISTRICT SEKHUKHUNE TO LYDENBURG TOWN, MPUMALAGA PROVINCE, VIA MORETSELE, MOKGANE, MAPHOPHA, RANTHO, MASHA, MALEKANE, ROOIBRIDGE ROAD NO R555 STEELPOORT, BURGERSFORT TAXI RANK, PHEPHENG T JUNCTION, KAALFONTEIN, SHAGA, BOSCHFONTEIN. ROOIKRANS, LYDENBURG TAXI RANK RETURN JOURNEY VIA THE SAME ROUTE IN REVERSE SUBJECT TO THE CONDITION THAT PASSENGERS MAY BE LOADED AND OFF LOADED ALONG THE ENTIRE ROUTES. 7.1.1.6. 7.2.) Current List of Routes 7.2.1.) Minibus taxi-type service Jane Furse (Makhuduthamaga Rural) (Origin), Lydenburg (Lydenburg) (Destination) -BRCLP0800(52095E8200XJ10048748)ROUTE 1. FROM JANE FURSE TAX! RANK DISTRICT SEKHUKHUNE TO LYDENBURG TOWN. MPUMALAGA PROVINCE . VIA MORETSELE, MOKGANE, MAPHOPHA, RANTHO, MASHA, MALEKANE, ROOIBRIDGE ROAD NO R555. STEELPOORT, BURGERSFORT TAXI RANK, PHEPHENG T JUNCTION, KAALFONTEIN, SHAGA, BOSCHFONTEIN, ROOIKRANS, LYDENBURG TAXI RANK RETURN JOURNEY VIA THE SAME ROUTE IN REVERSE SUBJECT TO THE CONDITION THAT PASSENGERS MAY BE LOADED AND OFF LOADED ALONG THE ENTIRE ROUTES. 7.2.1.1. Jane Furse (Makhuduthamaga Rural) (Origin), Mphanama (Makhuduthamaga Rural) (Destination) -BRCLP08001(52095E520ALT00048749)ROUTE 2 FROM JANE FURSE TAXI RANK DISTRICT SEKHUKHUNE TO MPHANAMA CROSS DISTRICT SEKHUKHUNE VIA MARULANENG, SEGOLO, RADINGWANA, AND MPHANAMA TAXI RANK, RETURN JOURNEY VIA THE SAME ROUTE IN REVERSE SUBJECT TO THE CONDITION THAT PASSENGERS MAY BE LOADED AND OFF LOADED ALONG THE ENTIRE ROUTES 7.2.1.2

Jane Furse (Makhuduthamaga Rural) (Origin), Apel (Fetakgomo Rural) (Destination) -

BRCLP8111(52095E5208YE10055011)ROUTE 3 FROM JANE FURSE TAXI RANK DISTRICT SEKHUKHUNE TO APEL TAXI RANK DISTRICT SEKHUKHUNE VIA THE FOLLOWING AREAS OR VILLAGES: TSHEHLWANENG, SCHOONOORD, MALEGALE, MOLAHLALETSE, NCHABELENG AND TO APEL TAXI RANK. THE RETURN JOURNEY VIA THE SAME ROUTE IN REVERSE. LOADING AND OFFLOADING ALONG THE ENTIRE ROUTE ON THE FORWARD AND RETURN JOURNEY. 7.2.1.3. 1) AOLPLOLB98369 2) KGOROBA JESAYA RATAU 6801025787081 3) P.O Box 5509, Sekhukhune, Sekhukhune, 1124 Sekhukhune Taxi Association 4) LLPLOLB21169 Amendment of Route 5) 1 x 14 (Seating) 6) Gazette Number: GL36 (31 May 2013) 7.1.) Proposed List of Routes 7.1.1.) Minibus taxi-type service Jane Furse (Makhuduthamaga Rural) (Origin), Apel (Fetakgomo Rural) (Destination) -BRCLP8111(52095E5208YE10055011)ROUTE 3 FROM JANE FURSE TAXI RANK DISTRICT SEKHUKHUNE TO APEL TAXI RANK DISTRICT SEKHUKHUNE VIA THE FOLLOWING AREAS OR VILLAGES: TSHEHLWANENG, SCHOONOORD, MALEGALE, MOLAHLALETSE. NCHABELENG AND TO APEL TAXI RANK. THE RETURN JOURNEY VIA THE SAME ROUTE IN REVERSE. LOADING AND OFFLOADING ALONG THE ENTIRE ROUTE ON THE FORWARD AND RETURN JOURNEY. 7.1.1.1. Jane Furse (Makhuduthamaga Rural) (Origin), Apel (Fetakgomo Rural) (Destination) -BRCLP20543(52095E5208YE10191481)ROUTE 3 FROM JANE FURSE TAXI RANK DISTRICT SEKHUKHUNE TO APEL TAXI RANK (GA-NKOANA) DISTRICT SEKHUKHUNE VIA THE FOLLOWING AREAS OR VILLAGES: MORETSELE, TSHEHLWANENG, SCHOONOORD, MALEGALE, GAORIA, SEROKA, MATSHILABELA, MOHLALETSE, NCHABELENG AND TO APEL TAXI RANK(GA-NKWANA). RETURN JOURNEY VIA THE SAME ROUTE IN REVERSE. SUBJECT TO THE CONDITION THAT PASSENGERS BE LOADED AND OFF-LOADED ALONG THE ENTIRE ROUTE ON THE FORWARD AND RETURN JOURNEY. 7.1.1.2. Jane Furse (Makhuduthamaga Rural) (Origin), Burgersfort (Greater Tubatse Rural) (Destination) -BRCLP100009(52095E52093C10189818)ROUTE 1 FORWARD JOURNEY FROM JANE FURSE TAXI RANK TO BURGESFORT TAXI RANK USING MORETSELE, MAKGANE, MAPHOPHA RANTHO, MASHA, MALEKANE TURN LEFT AT ROOIBRIDGE ROAD NO.R555 TO LAVINO. STEELPOORT PROCEED TO BURGERSFORT TAXI RANK. RETURN JOURNEY VIA THE SAME ROUTE IN REVERSE SUBJECT TO THE CONDITION THAT PASSENGERS BE LOADED AND OFF-LOADED ALONG THE WAY ADDING VENZA AND PHEPENG(ON THE RETURN JOURNEY) 7.1.1.3 Jane Furse (Makhuduthamaga Rural) (Origin), Lydenburg (Lydenburg) (Destination) -BRCLP199990(52095E8200XJ10189820)ROUTE 4 FORWARD JOURNEY

FROM JANE FURSE TAXI RANK TO LYDENBURG TAXI RANK USING MORETSELE, MOKGANE, MAPHOPHA, RANTHO, MASHA, MALEKANE TURN LEFT AT ROOIBRIDGE ROAD ON R555 AND TURN RIGHT AT PHEPHENG T-JUNCTION TO KAALKFONTEIN, SHAGA, BOSCHFONTEIN, ROOIKRANS AND PROCEED TO LYDENBURG TAXI RANK. RETURN JOURNEY VIA THE SAME ROUTE IN REVERSE SUBJECT TO THE CONDITION THAT PASSENGERS BE LOADED AND OFF-LOADED ALONG THE ROUTE ADDING TSHEHLWANENG ON THE RETURN JOURNEY. 7.1.1.4. Jane Furse (Makhuduthamaga Rural) (Origin), Mphanama (Makhuduthamaga Rural) (Destination) -BRCLP08001(52095E520ALT00048749)ROUTE 2 FROM JANE FURSE TAXI RANK DISTRICT SEKHUKHUNE TO MPHANAMA CROSS DISTRICT SEKHUKHUNE VIA MARULANENG, SEGOLO, RADINGWANA, AND MPHANAMA TAXI RANK, RETURN JOURNEY VIA THE SAME ROUTE IN REVERSE SUBJECT TO THE CONDITION THAT PASSENGERS MAY BE LOADED AND OFF LOADED ALONG THE ENTIRE ROUTES 7.1.1.5. Jane Furse (Makhuduthamaga Rural) (Origin), Lydenburg (Lydenburg) (Destination) -BRCLP0800(52095E8200XJ10048748)ROUTE 1. FROM JANE FURSE TAXI RANK DISTRICT SEKHUKHUNE TO LYDENBURG TOWN, MPUMALAGA PROVINCE, VIA MORETSELE, MOKGANE, MAPHOPHA, RANTHO, MASHA, MALEKANE, ROOIBRIDGE ROAD NO R555. STEELPOORT, BURGERSFORT TAXI RANK, PHEPHENG T JUNCTION, KAALFONTEIN, SHAGA, BOSCHFONTEIN, ROOIKRANS, LYDENBURG TAXI RANK RETURN JOURNEY VIA THE SAME ROUTE IN REVERSE. SUBJECT TO THE CONDITION THAT PASSENGERS MAY BE LOADED AND OFF LOADED ALONG THE ENTIRE ROUTES. 7.1.1.6. 7.2.) Current List of Routes 7.2.1.) Minibus taxi-type service Jane Furse (Makhuduthamaga Rural) (Origin), Mphanama (Makhuduthamaga Rural) (Destination) -BRCLP08001(52095E520ALT00048749)ROUTE 2 7.2.1.1. FROM JANE FURSE TAXI RANK DISTRICT SEKHUKHUNE TO MPHANAMA CROSS DISTRICT SEKHUKHUNE VIA MARULANENG, SEGOLO, RADINGWANA, AND MPHANAMA TAXI RANK, RETURN JOURNEY VIA THE SAME ROUTE IN REVERSE SUBJECT TO THE CONDITION THAT PASSENGERS MAY BE LOADED AND OFF LOADED ALONG THE ENTIRE ROUTES Jane Furse (Makhuduthamaga Rural) (Origin), Lydenburg (Lydenburg) (Destination) -BRCLP0800(52095E8200XJ10048748)ROUTE 1. FROM JANE FURSE TAXI RANK DISTRICT SEKHUKHUNE TO LYDENBURG TOWN. MPUMALAGA PROVINCE, VIA MORETSELE, MOKGANE, MAPHOPHA, RANTHO, MASHA, MALEKANE, ROOIBRIDGE ROAD NO R555. STEELPOORT, BURGERSFORT TAXI RANK, PHEPHENG T JUNCTION, KAALFONTEIN, SHAGA, BOSCHFONTEIN,

ROOIKRANS, LYDENBURG TAXI RANK RETURN JOURNEY VIA THE SAME ROUTE IN REVERSE. SUBJECT TO THE CONDITION THAT PASSENGERS MAY BE LOADED AND OFF LOADED ALONG THE ENTIRE ROUTES. 7.2.1.2. Jane Furse (Makhuduthamaga Rural) (Origin), Apel (Fetakgomo Rural) (Destination) -BRCLP8111(52095E5208YE10055011)ROUTE 3 FROM JANE FURSE TAXI RANK DISTRICT SEKHUKHUNE TO APEL TAXI RANK DISTRICT SEKHUKHUNE VIA THE FOLLOWING AREAS OR VILLAGES: TSHEHLWANENG, SCHOONOORD, MALEGALE, MOLAHLALETSE, NCHABELENG AND TO APEL TAXI RANK. THE RETURN JOURNEY VIA THE SAME ROUTE IN REVERSE. LOADING AND OFFLOADING ALONG THE ENTIRE ROUTE ON THE FORWARD AND RETURN JOURNEY. 7.2.1.3. 1) AOLPLOLB98370 2) KGOROBA JESAYA RATAU 6801025787081 3) P.O Box 5509, Sekhukhune, Sekhukhune, 1124 Sekhukhune Taxi Association 4) LLPLOLB21168 Amendment of Route 5) 1 x 14 (Seating) 6) Gazette Number: GL36 (31 May 2013) 7.1.) Proposed List of Routes 7.1.1.) Minibus taxi-type service Jane Furse (Makhuduthamaga Rural) (Origin), Apel (Fetakgomo Rural) (Destination) -BRCLP20543(52095E5208YE10191481)ROUTE 3 FROM JANE FURSE TAXI RANK DISTRICT SEKHUKHUNE TO APEL TAXI RANK (GA-NKOANA) DISTRICT SEKHUKHUNE VIA THE FOLLOWING AREAS OR VILLAGES: MORETSELE, TSHEHLWANENG, SCHOONOORD. MALEGALE.GAORIA. SEROKA, MATSHILABELA, MOHLALETSE, NCHABELENG AND TO APEL TAXI RANK(GA-NKWANA). RETURN JOURNEY VIA THE SAME ROUTE IN REVERSE. SUBJECT TO THE CONDITION THAT PASSENGERS BE LOADED AND OFF-LOADED ALONG THE ENTIRE ROUTE ON THE FORWARD AND RETURN JOURNEY. 7.1.1.1. Jane Furse (Makhuduthamaga Rural) (Origin), Lydenburg (Lydenburg) (Destination) -BRCLP199990(52095E8200XJ10189820)ROUTE 4 FORWARD JOURNEY FROM JANE FURSE TAXI RANK TO LYDENBURG TAXI RANK USING MORETSELE, MOKGANE, MAPHOPHA. RANTHO, MASHA, MALEKANE TURN LEFT AT ROOIBRIDGE ROAD ON R555 AND TURN RIGHT AT PHEPHENG T-JUNCTION TO KAALKFONTEIN, SHAGA, BOSCHFONTEIN, ROOIKRANS AND PROCEED TO LYDENBURG TAXI RANK. RETURN JOURNEY VIA THE SAME ROUTE IN REVERSE SUBJECT TO THE CONDITION THAT PASSENGERS BE LOADED AND OFF-LOADED ALONG THE ROUTE ADDING TSHEHLWANENG ON THE RETURN JOURNEY. 7112 Jane Furse (Makhuduthamaga Rural) (Origin), Apel (Fetakgomo Rural) (Destination) -BRCLP8111(52095E5208YE10055011)ROUTE 3 7.1.1.3.

FROM JANE FURSE TAXI RANK DISTRICT SEKHUKHUNE TO APEL TAXI RANK DISTRICT SEKHUKHUNE VIA THE

FOLLOWING AREAS OR VILLAGES: TSHEHLWANENG, SCHOONOORD, MALEGALE, MOLAHLALETSE, NCHABELENG AND TO APEL TAXI RANK. THE RETURN JOURNEY VIA THE SAME ROUTE IN REVERSE. LOADING AND OFFLOADING ALONG THE ENTIRE ROUTE ON THE FORWARD AND RETURN JOURNEY. Jane Furse (Makhuduthamaga Rural) (Origin), Burgersfort (Greater Tubatse Rural) (Destination) -BRCLP100009(52095E52093C10189818)ROUTE 1 FORWARD JOURNEY FROM JANE FURSE TAXI RANK TO BURGESFORT TAXI RANK USING MORETSELE, MAKGANE, MAPHOPHA, RANTHO, MASHA, MALEKANE TURN LEFT AT ROOIBRIDGE ROAD NO.R555 TO LAVINO. STEELPOORT PROCEED TO BURGERSFORT TAXI RANK. RETURN JOURNEY VIA THE SAME ROUTE IN REVERSE SUBJECT TO THE CONDITION THAT PASSENGERS BE LOADED AND OFF-LOADED ALONG THE WAY ADDING VENZA AND PHEPENG(ON THE RETURN JOURNEY) 7.1.1.4. Jane Furse (Makhuduthamaga Rural) (Origin), Mphanama (Makhuduthamaga Rural) (Destination) -BRCLP08001(52095E520ALT00048749)ROUTE 2 FROM JANE FURSE TAXI RANK DISTRICT SEKHUKHUNE TO MPHANAMA CROSS DISTRICT SEKHUKHUNE VIA MARULANENG, SEGOLO, RADINGWANA, AND MPHANAMA TAXI RANK, RETURN JOURNEY VIA THE SAME ROUTE IN REVERSE SUBJECT TO THE CONDITION THAT PASSENGERS MAY BE LOADED AND OFF LOADED ALONG THE ENTIRE ROUTES 7.1.1.5. Jane Furse (Makhuduthamaga Rural) (Origin), Lydenburg (Lydenburg) (Destination) -BRCLP0800(52095E8200XJ10048748)ROUTE 1. FROM JANE FURSE TAXI RANK DISTRICT SEKHUKHUNE TO LYDENBURG TOWN, MPUMALAGA PROVINCE, VIA MORETSELE, MOKGANE, MAPHOPHA, RANTHO, MASHA, MALEKANE, ROOIBRIDGE ROAD NO R555, STEELPOORT, BURGERSFORT TAXI RANK, PHEPHENG T JUNCTION, KAALFONTEIN, SHAGA, BOSCHFONTEIN. ROOIKRANS, LYDENBURG TAXI RANK RETURN JOURNEY VIA THE SAME ROUTE IN REVERSE. SUBJECT TO THE CONDITION THAT PASSENGERS MAY BE LOADED AND OFF LOADED ALONG THE ENTIRE ROUTES. 7.1.1.6. 7.2.) Current List of Routes 7.2.1.) Minibus taxi-type service Jane Furse (Makhuduthamaga Rural) (Origin), Lydenburg (Lydenburg) (Destination) -BRCLP0800(52095E8200XJ10048748)ROUTE 1. FROM JANE FURSE TAXI RANK DISTRICT SEKHUKHUNE TO LYDENBURG TOWN, MPUMALAGA PROVINCE, VIA MORETSELE, MOKGANE, MAPHOPHA, RANTHO, MASHA, MALEKANE, ROOIBRIDGE ROAD NO R555. STEELPOORT, BURGERSFORT TAXI RANK, PHEPHENG T JUNCTION, KAALFONTEIN, SHAGA, BOSCHFONTEIN. ROOIKRANS, LYDENBURG TAXI RANK RETURN JOURNEY VIA THE SAME ROUTE IN REVERSE. SUBJECT TO THE CONDITION THAT PASSENGERS MAY BE LOADED AND OFF LOADED ALONG THE ENTIRE ROUTES. 7.2.1.1.

Jane Furse (Makhuduthamaga Rural) (Origin), Mphanama (Makhuduthamaga Rural) (Destination) -BRCLP08001(52095E520ALT00048749)ROUTE 2 FROM JANE FURSE TAXI RANK DISTRICT SEKHUKHUNE TO MPHANAMA CROSS DISTRICT SEKHUKHUNE VIA MARULANENG, SEGOLO, RADINGWANA, AND MPHANAMA TAXI RANK, RETURN JOURNEY VIA THE SAME **ROUTE IN REVERSE** SUBJECT TO THE CONDITION THAT PASSENGERS MAY BE LOADED AND OFF LOADED ALONG THE ENTIRE ROUTES 7.2.1.2. Jane Furse (Makhuduthamaga Rural) (Origin), Apel (Fetakgomo Rural) (Destination) -BRCLP8111(52095E5208YE10055011)ROUTE 3 FROM JANE FURSE TAXI RANK DISTRICT SEKHUKHUNE TO APEL TAXI RANK DISTRICT SEKHUKHUNE VIA THE FOLLOWING AREAS OR VILLAGES: TSHEHLWANENG, SCHOONOORD, MALEGALE, MOLAHLALETSE, NCHABELENG AND TO APEL TAXI RANK. THE RETURN JOURNEY VIA THE SAME ROUTE IN REVERSE. LOADING AND OFFLOADING ALONG THE ENTIRE ROUTE ON THE FORWARD AND RETURN JOURNEY. 7.2.1.3. 1) AOLPLOLB98371 2) MATHEMANE MARCUS KGAREA 6202245686080 3) P.O Box 1654, Sekhukhune, Sekhukhune, 1124 Sekhukhune Taxi Association 4) LLPLOLB9869 Amendment of Route 5) 1 x 15 (Seating) 6) Gazette Number: GL36 (31 May 2013) 7.1.) Proposed List of Routes 7.1.1.) Minibus taxi-type service Jane Furse (Makhuduthamaga Rural) (Origin), Apel (Fetakgomo Rural) (Destination) -BRCLP20543(52095E5208YE10191481)ROUTE 3 FROM JANE FURSE TAXI RANK DISTRICT SEKHUKHUNE TO APEL TAXI RANK (GA-NKOANA) DISTRICT SEKHUKHUNE VIA THE FOLLOWING AREAS OR VILLAGES: MORETSELE, TSHEHLWANENG, SCHOONOORD. MALEGALE, GAORIA, SEROKA, MATSHILABELA, MOHLALETSE, NCHABELENG AND TO APEL TAXI RANK(GA-NKWANA). RETURN JOURNEY VIA THE SAME ROUTE IN REVERSE. SUBJECT TO THE CONDITION THAT PASSENGERS BE LOADED AND OFF-LOADED ALONG THE ENTIRE ROUTE ON THE FORWARD AND RETURN JOURNEY. 7.1.1.1. Jane Furse (Makhuduthamaga Rural) (Origin), Apel (Fetakgomo Rural) (Destination) -BRCLP8111(52095E5208YE10055011)ROUTE 3 FROM JANE FURSE TAXI RANK DISTRICT SEKHUKHUNE TO APEL TAXI RANK DISTRICT SEKHUKHUNE VIA THE FOLLOWING AREAS OR VILLAGES: TSHEHLWANENG, SCHOONOORD, MALEGALE. MOLAHLALETSE. NCHABELENG AND TO APEL TAXI RANK. THE RETURN JOURNEY VIA THE SAME ROUTE IN REVERSE. LOADING AND OFFLOADING ALONG THE ENTIRE ROUTE ON THE FORWARD AND RETURN JOURNEY. 7.1.1.2. Jane Furse (Makhuduthamaga Rural) (Origin), Mphanama (Makhuduthamaga Rural) (Destination) -BRCLP08001(52095E520ALT00048749)ROUTE 2 FROM JANE FURSE TAXI RANK DISTRICT SEKHUKHUNE TO MPHANAMA CROSS DISTRICT SEKHUKHUNE VIA

MARULANENG, SEGOLO, RADINGWANA, AND MPHANAMA TAXI RANK, RETURN JOURNEY VIA THE SAME ROUTE IN REVERSE SUBJECT TO THE CONDITION THAT PASSENGERS MAY BE LOADED AND OFF LOADED ALONG THE ENTIRE ROUTES 7.1.1.3. Jane Furse (Makhuduthamaga Rural) (Origin), Lydenburg (Lydenburg) (Destination) -BRCLP199990(52095E8200XJ10189820)ROUTE 4 FORWARD JOURNEY FROM JANE FURSE TAXI RANK TO LYDENBURG TAXI RANK USING MORETSELE, MOKGANE, MAPHOPHA. RANTHO, MASHA, MALEKANE TURN LEFT AT ROOIBRIDGE ROAD ON R555 AND TURN RIGHT AT PHEPHENG T-JUNCTION TO KAALKFONTEIN, SHAGA, BOSCHFONTEIN, ROOIKRANS AND PROCEED TO LYDENBURG TAXI RANK. RETURN JOURNEY VIA THE SAME ROUTE IN REVERSE SUBJECT TO THE CONDITION THAT PASSENGERS BE LOADED AND OFF-LOADED ALONG THE ROUTE ADDING TSHEHLWANENG ON THE RETURN JOURNEY. 7.1.1.4. Jane Furse (Makhuduthamaga Rural) (Origin), Burgersfort (Greater Tubatse Rural) (Destination) -BRCLP100009(52095E52093C10189818)ROUTE 1 FORWARD JOURNEY FROM JANE FURSE TAXI RANK TO BURGESFORT TAXI RANK USING MORETSELE. MAKGANE, MAPHOPHA, RANTHO, MASHA, MALEKANE TURN LEFT AT ROOIBRIDGE ROAD NO.R555 TO LAVINO. STEELPOORT PROCEED TO BURGERSFORT TAXI RANK. RETURN JOURNEY VIA THE SAME ROUTE IN REVERSE SUBJECT TO THE CONDITION THAT PASSENGERS BE LOADED AND OFF-LOADED ALONG THE WAY ADDING VENZA AND PHEPENG(ON THE RETURN JOURNEY) 7.1.1.5. Jane Furse (Makhuduthamaga Rural) (Origin), Lydenburg (Lydenburg) (Destination) -BRCLP0800(52095E8200XJ10048748)ROUTE 1. FROM JANE FURSE TAXI RANK DISTRICT SEKHUKHUNE TO LYDENBURG TOWN, MPUMALAGA PROVINCE . VIA MORETSELE, MOKGANE, MAPHOPHA, RANTHO, MASHA, MALEKANE, ROOIBRIDGE ROAD NO R555. STEELPOORT, BURGERSFORT TAXI RANK, PHEPHENG T JUNCTION, KAALFONTEIN, SHAGA, BOSCHFONTEIN, ROOIKRANS, LYDENBURG TAXI RANK RETURN JOURNEY VIA THE SAME ROUTE IN REVERSE SUBJECT TO THE CONDITION THAT PASSENGERS MAY BE LOADED AND OFF LOADED ALONG THE ENTIRE ROUTES. 7.1.1.6. 7.2.) Current List of Routes 7.2.1.) Minibus taxi-type service Jane Furse (Makhuduthamaga Rural) (Origin), Mphanama (Makhuduthamaga Rural) (Destination) -BRCLP08001(52095E520ALT00048749)ROUTE 2 FROM JANE FURSE TAXI RANK DISTRICT SEKHUKHUNE TO MPHANAMA CROSS DISTRICT SEKHUKHUNE VIA MARULANENG, SEGOLO, RADINGWANA, AND MPHANAMA TAXI RANK, RETURN JOURNEY VIA THE SAME ROUTE IN REVERSE SUBJECT TO THE CONDITION THAT PASSENGERS MAY BE LOADED AND OFF LOADED ALONG THE ENTIRE

ROUTES 7.2.1.1. Jane Furse (Makhuduthamaga Rural) (Origin), Lydenburg (Lydenburg) (Destination) -BRCLP0800(52095E8200XJ10048748)ROUTE 1. FROM JANE FURSE TAXI RANK DISTRICT SEKHUKHUNE TO LYDENBURG TOWN, MPUMALAGA PROVINCE, VIA MORETSELE, MOKGANE, MAPHOPHA, RANTHO, MASHA, MALEKANE, ROOIBRIDGE ROAD NO R555. STEELPOORT, BURGERSFORT TAXI RANK, PHEPHENG T JUNCTION, KAALFONTEIN, SHAGA, BOSCHFONTEIN, ROOIKRANS, LYDENBURG TAXI RANK RETURN JOURNEY VIA THE SAME ROUTE IN REVERSE SUBJECT TO THE CONDITION THAT PASSENGERS MAY BE LOADED AND OFF LOADED ALONG THE ENTIRE ROUTES. 7.2.1.2. Jane Furse (Makhuduthamaga Rural) (Origin), Apel (Fetakgomo Rural) (Destination) -BRCLP8111(52095E5208YE10055011)ROUTE 3 FROM JANE FURSE TAXI RANK DISTRICT SEKHUKHUNE TO APEL TAXI RANK DISTRICT SEKHUKHUNE VIA THE FOLLOWING AREAS OR VILLAGES: TSHEHLWANENG, SCHOONOORD, MALEGALE, MOLAHLALETSE. NCHABELENG AND TO APEL TAXI RANK. THE RETURN JOURNEY VIA THE SAME ROUTE IN REVERSE. LOADING AND OFFLOADING ALONG THE ENTIRE ROUTE ON THE FORWARD AND RETURN JOURNEY. 7.2.1.3. 1) AOLPLOLB98373 2) MATHEMANE MARCUS KGAREA 6202245686080 3) P.O Box 1654, Sekhukhune, Sekhukhune, 1124 Sekhukhune Taxi Association 4) LLPLOLB10837 Amendment of Route 5) 1 x 14 (Seating) 6) Gazette Number: GL36 (31 May 2013) 7.1.) Proposed List of Routes 7.1.1.) Minibus taxi-type service Jane Furse (Makhuduthamaga Rural) (Origin), Lydenburg (Lydenburg) (Destination) -BRCLP199990(52095E8200XJ10189820)ROUTE 4 FORWARD JOURNEY FROM JANE FURSE TAXI RANK TO LYDENBURG TAXI RANK USING MORETSELE, MOKGANE, MAPHOPHA RANTHO, MASHA, MALEKANE TURN LEFT AT ROOIBRIDGE ROAD ON R555 AND TURN RIGHT AT PHEPHENG T-JUNCTION TO KAALKFONTEIN, SHAGA, BOSCHFONTEIN, ROOIKRANS AND PROCEED TO LYDENBURG TAXI RANK. RETURN JOURNEY VIA THE SAME ROUTE IN REVERSE SUBJECT TO THE CONDITION THAT PASSENGERS BE LOADED AND OFF-LOADED ALONG THE ROUTE ADDING TSHEHLWANENG ON THE RETURN JOURNEY. 7.1.1.1. Jane Furse (Makhuduthamaga Rural) (Origin), Apel (Fetakgomo Rural) (Destination) -BRCLP20543(52095E5208YE10191481)ROUTE 3 FROM JANE FURSE TAXI RANK DISTRICT SEKHUKHUNE TO APEL TAXI RANK (GA-NKOANA) DISTRICT SEKHUKHUNE VIA THE FOLLOWING AREAS OR VILLAGES: MORETSELE, TSHEHLWANENG. SCHOONOORD. MALEGALE, GAORIA, SEROKA, MATSHILABELA, MOHLALETSE, NCHABELENG AND TO APEL TAXI RANK(GA-NKWANA) RETURN JOURNEY VIA THE SAME ROUTE IN REVERSE.

SUBJECT TO THE CONDITION THAT PASSENGERS BE LOADED AND OFF-LOADED ALONG THE ENTIRE ROUTE ON THE FORWARD AND RETURN JOURNEY. 7.1.1.2 Jane Furse (Makhuduthamaga Rural) (Origin), Apel (Fetakgomo Rural) (Destination) -BRCLP8111(52095E5208YE10055011)ROUTE 3 FROM JANE FURSE TAXI RANK DISTRICT SEKHUKHUNE TO APEL TAXI RANK DISTRICT SEKHUKHUNE VIA THE FOLLOWING AREAS OR VILLAGES: TSHEHLWANENG, SCHOONOORD, MALEGALE, MOLAHLALETSE, NCHABELENG AND TO APEL TAXI RANK. THE RETURN JOURNEY VIA THE SAME ROUTE IN REVERSE. LOADING AND OFFLOADING ALONG THE ENTIRE ROUTE ON THE FORWARD AND RETURN JOURNEY. 7.1.1.3. Jane Furse (Makhuduthamaga Rural) (Origin), Mphanama (Makhuduthamaga Rural) (Destination) -BRCLP08001(52095E520ALT00048749)ROUTE 2 FROM JANE FURSE TAXI RANK DISTRICT SEKHUKHUNE TO MPHANAMA CROSS DISTRICT SEKHUKHUNE VIA MARULANENG, SEGOLO, RADINGWANA, AND MPHANAMA TAXI RANK, RETURN JOURNEY VIA THE SAME ROUTE IN REVERSE SUBJECT TO THE CONDITION THAT PASSENGERS MAY BE LOADED AND OFF LOADED ALONG THE ENTIRE ROUTES 7.1.1.4. Jane Furse (Makhuduthamaga Rural) (Origin), Burgersfort (Greater Tubatse Rural) (Destination) -BRCLP100009(52095E52093C10189818)ROUTE 1 FORWARD JOURNEY FROM JANE FURSE TAXI RANK TO BURGESFORT TAXI RANK USING MORETSELE, MAKGANE, MAPHOPHA, RANTHO, MASHA, MALEKANE TURN LEFT AT ROOIBRIDGE ROAD NO.R555 TO LAVINO, STEELPOORT PROCEED TO BURGERSFORT TAXI RANK. RETURN JOURNEY VIA THE SAME ROUTE IN REVERSE SUBJECT TO THE CONDITION THAT PASSENGERS BE LOADED AND OFF-LOADED ALONG THE WAY ADDING VENZA AND PHEPENG(ON THE RETURN JOURNEY) 7.1.1.5. Jane Furse (Makhuduthamaga Rural) (Origin), Lydenburg (Lydenburg) (Destination) -BRCLP0800(52095E8200XJ10048748)ROUTE 1. FROM JANE FURSE TAXI RANK DISTRICT SEKHUKHUNE TO LYDENBURG TOWN. MPUMALAGA PROVINCE, VIA MORETSELE, MOKGANE, MAPHOPHA, RANTHO, MASHA, MALEKANE, ROOIBRIDGE ROAD NO R555, 7.1.1.6. STEELPOORT, BURGERSFORT TAXI RANK, PHEPHENG T JUNCTION, KAALFONTEIN, SHAGA, BOSCHFONTEIN. ROOIKRANS, LYDENBURG TAXI RANK RETURN JOURNEY VIA THE SAME ROUTE IN REVERSE SUBJECT TO THE CONDITION THAT PASSENGERS MAY BE LOADED AND OFF LOADED ALONG THE ENTIRE ROUTES. 7.2.) Current List of Routes 7.2.1.) Minibus taxi-type service Jane Furse (Makhuduthamaga Rural) (Origin), Lydenburg (Lydenburg) (Destination) -BRCLP0800(52095E8200XJ10048748)ROUTE 1. FROM JANE FURSE TAXI RANK DISTRICT SEKHUKHUNE TO LYDENBURG TOWN, MPUMALAGA PROVINCE, VIA

MORETSELE, MOKGANE, MAPHOPHA, RANTHO, MASHA, MALEKANE, ROOIBRIDGE ROAD NO R555. STEELPOORT, BURGERSFORT TAXI RANK, PHEPHENG T JUNCTION, KAALFONTEIN, SHAGA, BOSCHFONTEIN, ROOIKRANS, LYDENBURG TAXI RANK RETURN JOURNEY VIA THE SAME ROUTE IN REVERSE. SUBJECT TO THE CONDITION THAT PASSENGERS MAY BE LOADED AND OFF LOADED ALONG THE ENTIRE ROUTES. 7.2.1.1. Jane Furse (Makhuduthamaga Rural) (Origin), Mphanama (Makhuduthamaga Rural) (Destination) -BRCLP08001(52095E520ALT00048749)ROUTE 2 FROM JANE FURSE TAXI RANK DISTRICT SEKHUKHUNE TO MPHANAMA CROSS DISTRICT SEKHUKHUNE VIA MARULANENG, SEGOLO, RADINGWANA, AND MPHANAMA TAXI RANK, RETURN JOURNEY VIA THE SAME ROUTE IN REVERSE SUBJECT TO THE CONDITION THAT PASSENGERS MAY BE LOADED AND OFF LOADED ALONG THE ENTIRE ROUTES 7.2.1.2. Jane Furse (Makhuduthamaga Rural) (Origin), Apel (Fetakgomo Rural) (Destination) -BRCLP8111(52095E5208YE10055011)ROUTE 3 FROM JANE FURSE TAXI RANK DISTRICT SEKHUKHUNE TO APEL TAXI RANK DISTRICT SEKHUKHUNE VIA THE FOLLOWING AREAS OR VILLAGES: TSHEHLWANENG, SCHOONOORD, MALEGALE, MOLAHLALETSE, NCHABELENG AND TO APEL TAXI RANK. THE RETURN JOURNEY VIA THE SAME ROUTE IN REVERSE. LOADING AND OFFLOADING ALONG THE ENTIRE ROUTE ON THE FORWARD AND RETURN JOURNEY. 7.2.1.3. 1) AOLPLOLB98374 2) MATHEMANE MARCUS KGAREA 6202245686080 3) P.O Box 1654, Sekhukhune, Sekhukhune, 1124 Sekhukhune Taxi Association 4) LLPLOLB30875 Amendment of Route 5) 1 x 15 (Seating) 6) Gazette Number: GL36 (31 May 2013) 7.1.) Proposed List of Routes 7.1.1.) Minibus taxi-type service Jane Furse (Makhuduthamaga Rural) (Origin), Apel (Fetakgomo Rural) (Destination) -BRCLP20543(52095E5208YE10191481)ROUTE 3 FROM JANE FURSE TAXI RANK DISTRICT SEKHUKHUNE TO APEL TAXI RANK (GA-NKOANA) DISTRICT SEKHUKHUNE VIA THE FOLLOWING AREAS OR VILLAGES: MORETSELE, TSHEHLWANENG, SCHOONOORD. MALEGALE, GAORIA, SEROKA, MATSHILABELA, MOHLALETSE, NCHABELENG AND TO APEL TAXI RANK(GA-NKWANA). RETURN JOURNEY VIA THE SAME ROUTE IN REVERSE. SUBJECT TO THE CONDITION THAT PASSENGERS BE LOADED AND OFF-LOADED ALONG THE ENTIRE ROUTE ON THE FORWARD AND RETURN JOURNEY. 7.1.1.1. Jane Furse (Makhuduthamaga Rural) (Origin), Mphanama (Makhuduthamaga Rural) (Destination) -BRCLP08001(52095E520ALT00048749)ROUTE 2 FROM JANE FURSE TAXI RANK DISTRICT SEKHUKHUNE TO MPHANAMA CROSS DISTRICT SEKHUKHUNE VIA MARULANENG, SEGOLO, RADINGWANA, AND MPHANAMA TAXI RANK, RETURN JOURNEY VIA THE SAME

7.1.1.2. ROUTE IN REVERSE SUBJECT TO THE CONDITION THAT PASSENGERS MAY BE LOADED AND OFF LOADED ALONG THE ENTIRE ROUTES Jane Furse (Makhuduthamaga Rural) (Origin), Lydenburg (Lydenburg) (Destination) -BRCLP199990(52095E8200XJ10189820)ROUTE 4 FORWARD JOURNEY FROM JANE FURSE TAXI RANK TO LYDENBURG TAXI RANK USING MORETSELE, MOKGANE, MAPHOPHA, RANTHO, MASHA, MALEKANE TURN LEFT AT ROOIBRIDGE ROAD ON R555 AND TURN RIGHT AT PHEPHENG T-JUNCTION TO KAALKFONTEIN, SHAGA, BOSCHFONTEIN, ROOIKRANS AND PROCEED TO LYDENBURG TAXI RANK. RETURN JOURNEY VIA THE SAME ROUTE IN REVERSE SUBJECT TO THE CONDITION THAT PASSENGERS BE LOADED AND OFF-LOADED ALONG THE ROUTE ADDING TSHEHLWANENG ON THE RETURN JOURNEY. 7.1.1.3. Jane Furse (Makhuduthamaga Rural) (Origin), Burgersfort (Greater Tubatse Rural) (Destination) -BRCLP100009(52095E52093C10189818)ROUTE 1 FORWARD JOURNEY FROM JANE FURSE TAXI RANK TO BURGESFORT TAXI RANK USING MORETSELE, MAKGANE, MAPHOPHA, RANTHO, MASHA, MALEKANE TURN LEFT AT ROOIBRIDGE ROAD NO.R555 TO LAVINO. STEELPOORT PROCEED TO BURGERSFORT TAXI RANK. RETURN JOURNEY VIA THE SAME ROUTE IN REVERSE SUBJECT TO THE CONDITION THAT PASSENGERS BE LOADED AND OFF-LOADED ALONG THE WAY ADDING VENZA AND PHEPENG(ON THE RETURN JOURNEY) 7.1.1.4. 7.2.) Current List of Routes 7.2.1.) Minibus taxi-type service Jane Furse (Makhuduthamaga Rural) (Origin), Mphanama (Makhuduthamaga Rural) (Destination) -BRCLP08001(52095E520ALT00048749)ROUTE 2 FROM JANE FURSE TAXI RANK DISTRICT SEKHUKHUNE TO MPHANAMA CROSS DISTRICT SEKHUKHUNE VIA MARULANENG, SEGOLO, RADINGWANA, AND MPHANAMA TAXI RANK, RETURN JOURNEY VIA THE SAME ROUTE IN REVERSE SUBJECT TO THE CONDITION THAT PASSENGERS MAY BE LOADED AND OFF LOADED ALONG THE ENTIRE ROUTES 7.2.1.1. 1) AOLPLOLB98393 2) Ngoakoana Hildah Mafeelane 5801150862080 3) P.O. Box 743, Dwarsriver, Capricorn, 0813 Machaka-Ramokgopa Taxi Association 4) LLPLOLB29189 Transfer of OL 5) 1 x 15 (Seating) 6) Machaka-Ramokgopa Taxi Association P O Box 439, DWARSRIVER, DWARSRIVER, 0812 Gazette Number: GL36 (31 May 2013) 7.1.) Proposed List of Routes 7.1.1.) Minibus taxi-type service ga-masubelele (Molemole Rural) (Origin), Indian centre Polokwane (Pietersburg) (Destination) brc1010(520ALG520AJY10049603)indROUTE 1 FORWARD JOURNEY FROM BOTLOKWA GA-MASUBELELE TAXI RANK DISTRICT CAPRICORN TO

POLOKWANE INDIAN CENTRE TAXI RANK VIA: PERSEVERANCE FILLING STATION, BJATLADI BAR LOUNGE. MUNNIK CROSS, GA-MPHOPHA FARM, ROODEWAL, LEGKRAAL, DROOS, NO-NAME STORE, ZZ2, PALMIETFONTEIN, 24 HOUR FILLING STATION, SAB, GATEWAY INTERNATIONAL AIRPORT, SUNBAKE BAKERY, TRADE CENTRE, BACK TO N1, LANDROS MARE STREET, VIA THE RING ROUTE TO POLOKWANE INDIAN CENTRE TAXI RANK. 7.1.1.1. RETURN JOURNEY: VIA THE SAME ROUTE IN RETURN SUBJECT TO THE RESTRICTION THAT NO LOADING BUT ONLY OFFLOADING OF PASSENGERS AT SAB ON THE FORWARD JOURNEY AND NO OFFLOADING BUT ONLY LOADING OF PASSENGERS AT SAB ON THE RETURN JOURNEY. 1) AOLPLOLB98405 2) MOHWELA ISAAC Malope 5801135647085 3) P.O. Box 5966, Polokwane North, Capricorn, 0700 Mankweng Taxi Association 4) LLPLOLB29235 Transfer of OL 5) 1 x 14 (Seating) 6) Gazette Number: GL36 (31 May 2013) 7.1.) Proposed List of Routes 7.1.1.) Minibus taxi-type service Dikgale/Mantheding (Polokwane Rural) (Origin), Indian centre Polokwane (Pietersburg) (Destination) brclp0717(5208GA520AJY00048373)ROUTE ONE FROM DIKGALE VILLAGETAXI RANK DISTRICT CAPRICORN TO POLOKWANE PICK N PAY TAXI RANK, POLOKWANE CITY DISTRICT CAPRICORN VIA MAROBALA TAXI RANK, MAKGOBA, ZZ2 GA-MAPONTO, TITIBE, DIKGOPHENG, KGWARENG, MOKGOPO, MASELAPHALENG, MANTHEDING, MADIGA, SEBAYENG TAXI RANK, SEBAYENG TOWN, SEGOPYE VILLAGE, POTSE TAXI RANK, MEHLAKONG, VAN VUURNEN, MOSHATE, NTSIMA PHEPELE, SEFATENG, PHIRIKOLOBE, MAPHOTO, KGOKONG, RAMOSHAI, KANE TJALE, HOUTBOSDORP ROAD KAMA, MATSIE, MOTHOLO, MAMOTINTANE, SYFERKUIL, MANKWENG UNIT C, MANKWENG MAGISTRATE OFFICES, UNIVERSITY OF LIMPOPO AND RETUN VIA TURFLOOP, SOLOMONDALE, MANTHEDING MAPONDO, MMAROBALA AND PROCEED TO POLOKWANE VIA SOLOMONDALETAXI RANK. TURFLOOP/SOLOMONDALE ROAD R526, MAKOTOPONG GA MAMABOLO TAXI RANK, GA BABY, STASENG, MOKWANSHENG, MOTHIMAKO, GA-MALATJI, MAKGWARENG, GA-MOTHIBA, NOBODY: ALTERNATIVE: MAKOTOPONG T/JUNCTION, KOTISHENG T/JUNCTION, BOLOVIA LODGE, BEN DAO GARAGE, POLOKWANE - MUNNIK AVENUE, JORISSEN STREET, POLOKWANE PICK N PAY TAXI RANK, CHURCH STREET EXCELSIOR STREET, LANDROS MAREE STREET, LADANNA, VELDPAD STREET, SABC, SAB, POLOKWANE INTERNATIONAL AIRPORT AND RETURN VIA PLEIN STREET, POLOKWANE HOSPITAL, VAN DER STEL STREET, POTGIETER STREET. JORISSEN STREET BACK TO POLOKWANE PICK N PAY TAXI RANK. RETURN JOURNEY: VIA THE FORWARD JOURNEY IN REVERSE CONDITIONS AND RESTRICTIONS: SUBJECT TO THE CONDITIONS THAT PASSENGERS MAY **BE LOADEDAND** OFFLOADED ALONG THE ROUTE FROM DIKGALE TO POLOKWANE PICK N PAY TAXI RANK BUT SUBJECT TO

THE RESTRICTION THAT NO PASSENGERS BE LOADED BETWEEN POLOKWANE PICK AND PAY TAXI AND POLOKWANE INTERNATIONAL AIRPORT, POLOKWANE PROVINCIAL HOSPITAL AND POLOKWANE PICK AND PAY TAXI RANK 7.1.1.1. Boyne (Polokwane Rural) (Origin), polokwane pick `n pay taxi rank (Pietersburg) (Destination) -Brclp0718(520997520AJX00048374)ROUTE TWO FROM BOYNE VILLAGE TAXI RANK, DISTRICT CAPRICORN TO POLOKWANE PICK AND PAY TAXI RANK, POLOKWANE DISTRICT CAPRICORN VIA R71, VIKING, THABAKGONE, BADIMONG, MALESA, MENTZ, MAMABOLO VILLAGE, MOSHATE DISTRICTCAPRICORN VIA KOMANENG TAXI RANK MASELAPHALENG VILLAGE, TSWARE TAXI RANK, SELELENG, MAILULA MOROPO, MALAHLELA, KGWARA, MAMPHAKA, SPITSKOP, THUNE, MONGWARENG, MONYOANENG, KOMANENG, R71, MAKANYE CROSS, MANKWENG UNIVERSITY OF LIMPOPO, MOTHAPO VILLAGE, MAGOWA TAXI RANK, HORO, TJATJANENG, MOSHATE, PHUTI, PHOMOLONG, MAKGWARENG, NOKO, RAMOGALE, THOKA, TINTIS, SCORE SUPERMARKET TAXI RANK, HOUTBOSDORP, MANKWENG HOSPITAL, MAGISTRATE OFFICES, R71 VIA MAKANYE, NOBODYVILLAGE, MATHIBASKRAAL, RAMATHLODI PARK, DALMADA, PEPPS, SAVANNA, THABO MBEKI STREET. CHURCH STREET, POLOKWANE PIK AND PAY TAXI RANK RETURN: JOURNEY: VIA THE FORWARD ROUTE IN REVERSE CONDITIONS AND RESTRICTIONS: SUBJECT TO THE CONDITION THAT PASSENGERS MAY **BE LOADED AND** OFFLOADED ALONG THE ENTIRE ROUTE 7.1.1.2. 1) AOLPLOLB98412 2) Lesetja Alpheus Mogale 56012154310813) P.O. Box 4270, Sovenga, Capricorn, 0727 Mankweng Taxi Association 4) LLPLOLB22928 Transfer of OL 5) 1 x 13 (Seating) 6) Mankweng Taxi Association PO Box 4268, Sovenga Location, Sovenga Location, 0727 Gazette Number: GL36 (31 May 2013) Sovenga Location, 0727 7.1.) Proposed List of Routes 7.1.1.) Minibus taxi-type service Boyne (Polokwane Rural) (Origin), polokwane pick `n pay taxi rank (Pietersburg) (Destination) -Brclp0718(520997520AJX00048374)ROUTE TWO FROM BOYNE VILLAGE TAXI RANK, DISTRICT CAPRICORN TO POLOKWANE PICK AND PAY TAXI RANK. POLOKWANE DISTRICT CAPRICORN VIA R71, VIKING, THABAKGONE, BADIMONG, MALESA, MENTZ. MAMABOLO VILLAGE, MOSHATE DISTRICTCAPRICORN VIA KOMANENG TAXI RANK MASELAPHALENG VILLAGE, TSWARE TAXI RANK, SELELENG, MAILULA MOROPO, MALAHLELA, KGWARA. MAMPHAKA, SPITSKOP, THUNE, MONGWARENG, MONYOANENG, KOMANENG, R71, MAKANYE CROSS, MANKWENG UNIVERSITY OF LIMPOPO, MOTHAPO VILLAGE, MAGOWA TAXI RANK, HORO, TJATJANENG, MOSHATE. PHUTI. PHOMOLONG, MAKGWARENG, NOKO, RAMOGALE, THOKA, TINTIS, SCORE SUPERMARKET TAXI RANK. HOUTBOSDORP, MANKWENG HOSPITAL, MAGISTRATE OFFICES, R71 VIA MAKANYE. NOBODYVILLAGE.

MATHIBASKRAAL, RAMATHLODI PARK, DALMADA, PEPPS, SAVANNA, THABO MBEKI STREET. CHURCH STREET, POLOKWANE PIK AND PAY TAXI RANK RETURN: JOURNEY: VIA THE FORWARD ROUTE IN REVERSE CONDITIONS AND RESTRICTIONS: SUBJECT TO THE CONDITION THAT PASSENGERS MAY **BE LOADED AND** OFFLOADED ALONG THE ENTIRE ROUTE 7.1.1.1. polokwane pick `n pay taxi rank (Pietersburg) (Origin), Tzaneen (Tzaneen) (Destination) brclp0719(520AJX5208Q010048376)ROUTE THREE FROM POLOKWANE PICK N PAY TAXI RANK, POLOKWANE DISTRICT CAPRICORN TO TZANEEN PICK N PAY MALL, TZANNEN TOWN DISTRICT MOPANI VIA CHURCH STREET, GROBLER STREET, R71 AND/OR R528, HAENETZBURG, TZANEEN UP TO NUMBER3020 AGATHA STREET, PICK N PAY MALL RETURN JOURNEY: VIA THE FORWARD TRIP IN REVERSE SUBJECT TO THE RESTRICTION NO PASSENGERS BE LOADED AND OFFLOADED ALONG **R71 AND/ORR528** EXCEPT AT HAENETZBURG, WHERE PASSENGERS MAY ONLY BE OFFLOADED. 7.1.1.2. Dikgale/Mantheding (Polokwane Rural) (Origin), Indian centre Polokwane (Pietersburg) (Destination) brclp0717(5208GA520AJY00048373)ROUTE ONE FROM DIKGALE VILLAGETAXI RANK DISTRICT CAPRICORN TO POLOKWANE PICK N PAY TAXI RANK. POLOKWANE CITY DISTRICT CAPRICORN VIA MAROBALA TAXI RANK, MAKGOBA, ZZ2 GA-MAPONTO, TITIBE, DIKGOPHENG, KGWARENG, MOKGOPO, MASELAPHALENG, MANTHEDING, MADIGA, SEBAYENG TAXI RANK, SEBAYENG TOWN, SEGOPYE VILLAGE, POTSE TAXI RANK, MEHLAKONG, VAN VUURNEN, MOSHATE, NTSIMA, PHEPELE, SEFATENG, PHIRIKOLOBE, MAPHOTO, KGOKONG, RAMOSHAI, KANE TJALE, HOUTBOSDORP ROAD KAMA, MATSIE, MOTHOLO, MAMOTINTANE, SYFERKUIL, MANKWENG UNIT C, MANKWENG MAGISTRATE OFFICES, UNIVERSITY OF LIMPOPO AND RETUN VIA TURFLOOP, SOLOMONDALE, MANTHEDING MAPONDO. MMAROBALA AND PROCEED TO POLOKWANE VIA SOLOMONDALETAXI RANK. TURFLOOP/SOLOMONDALE ROAD R526, MAKOTOPONG GA MAMABOLO TAXI RANK, GA BABY, STASENG, MOKWANSHENG, MOTHIMAKO GA-MALATJI, MAKGWARENG, GA-MOTHIBA, NOBODY: ALTERNATIVE: MAKOTOPONG T/JUNCTION. KOTISHENG T/JUNCTION, BOLOVIA LODGE, BEN DAO GARAGE, POLOKWANE - MUNNIK AVENUE, JORISSEN STREET, POLOKWANE PICK N PAY TAXI RANK, CHURCH STREET EXCELSIOR STREET. LANDROS MAREE STREET, LADANNA, VELDPAD STREET, SABC, SAB, POLOKWANE INTERNATIONAL AIRPORT AND RETURN VIA PLEIN STREET, POLOKWANE HOSPITAL, VAN DER STEL STREET, POTGIETER STREET, JORISSEN STREET BACK TO POLOKWANE PICK N PAY TAXI RANK. RETURN JOURNEY: VIA THE FORWARD JOURNEY IN REVERSE CONDITIONS AND RESTRICTIONS: SUBJECT TO THE CONDITIONS THAT PASSENGERS MAY **BE LOADEDAND** OFFLOADED ALONG THE ROUTE FROM DIKGALE TO POLOKWANE PICK N PAY TAXI RANK BUT SUBJECT TO THE RESTRICTION THAT NO PASSENGERS BE LOADED BETWEEN POLOKWANE PICK AND PAY TAXI AND

POLOKWANE INTERNATIONAL AIRPORT, POLOKWANE PROVINCIAL HOSPITAL AND POLOKWANE PICK AND PAY TAXI RANK 7.1.1.3.

APPLICATION FOR EXTENSION OF ADDITIONAL ROUTES / EXTENSION OF AUTHORITY: PEACE, IKAGENG, DRUTA, LEPOROGONG LONG DISTANCE TAXI ASSOCIATION AND LEBOWAKGOMO TAXI OWNERS ASSOCITION.

PEACE TAXI ASSOCIATION

(ROUTE 2)

FROM ATOK TAXI RANK DISTRICT CAPRICORN TO LEBOWAKGOMO UNIT A TAXI RANK DISTRICT CAPRICORN VIA SHUSHUMELA, MPOBANE STATION, HWELESHANENG, BOLOPA, SEROBANENG, PODUNGWANE 1 & 2, MOGODI, METRO CROSS, BRAMLEY ROAD, LEBOWAKGOMOSHOWGROUNDS TO LEBOWAKGOMO UNIT A TAXI RANK.

RETURN: VIA THE FORWARD JOURNEY IN REVERSE

SUBJECT TO THE CONDITION THAT PASSENGERS MAY BE LOADED AND OFFLOADED ALONG THE ENTRIRE ROUTE.

ALTERNATIVE

FROM ATOK TAXI RANK DISTRICT CAPRICORN TO LEBOWAKGOMO UNIT F TAXI RANK DISTRICT CAPRICORN VIA SHUSHUMELA, MPOBANE STATION, HWELESHANENG, BOLOPA, SEROBANENG, PODUNGWANE 1 & 2, MOGODI, METRO CROSS, BRAMLEY ROAD, LEBOWAKGOMO SHOWGROUNDS PROCEED TO LEBOWAKGOMO HOSPITALCOMMERCIAL SCHOOL (OFF-LOADING ONLY) TO LEBOWAKGOMO UNIT F TAXI RANK.

RETURN: VIA THE FORWARD JOURNEY IN REVERSE SUBJECT TO THE CONDITION THAT PASSENGERS MAY BE LOADED AND OFFLOADED FROM UNIT A TAXI RANK ON THE RETURN JOURNEY.

LEPOROGONG LONG DISTANCE TAXI ASSOCIATION

(ROUTE 1)

From Mafefe/Mathabatha Taxi Rank to JHB via Atok, Lebowa-Kgomo, Zebediela,

Roedtan Police Station, Crecy farm, Tuinplaas, Settlers, Hammanskraal Taxi Rank next to Railway station, Pretoria, Dairy mall building into Bosman to Commissioner street in the city of JHB, Troye street, Tall street, Park Station Taxi Rank (Loading only in Park City and Off-Loading along the route until park city).Return journey via the same route in reverse.

ALTERANTIVE ROUTE

From **Mafefe/Mathabatha Taxi Rank to Oakmore Station Taxi Rank** via Atok, Lebowa-Kgomo, Zebediela, Roedtan Police Station, Crecy farm, Tuinplaas, Settlers,

1 Page

Hammanskraal Taxi Rank next to Railway station, Eastlyne Taxi Rank, Olifantsfontein, Tembisa via Hospital view to Oakmore Station Taxi Rank and then to JHB International Airport(Loading and Off-Loading). Return journey via the same route in reverse.

DILOKONG REHLOPHEGILE UNITED TAXI ASSOCIATION.

(ROUTE 12)

To extend the authority of **Dilokong Rehlophegile United Taxi Association** from Atok via Podungwane as Drop-off/Pick-up points and proceed to Lebowakgomo Zone F Taxi

Rank using R37, Mogodu, turn left Metro and turn right Brammley Bridge

Lebowakgomo Hospital Zone A, Commercial school proceed to Lebowakgomo

Metropolitan Complex Zone F Taxi Rank.

Return journey via the same route in reverse.

Subject to the condition that passengers be loaded from Podugwane on the forward and return journey and not use Podungwana as a rank

LEBOWAKGOMO TAXI OWNERS ASSOCIATION

(ROUTE 3)

FORWARD JOURNEY

FROM LEBOWAKGOMO ZONE A TAXI RANK, TURN RIGHT TO BRAMLEY BRIDGE, TURN LEFT TO METRO MOGODI AND TURN RIGHT TO JOIN THE BURGERSFORT ROAD AND PROCEED STRAIGHT TO PODUNGWANE ZCC ,(DROP/PICK-UP POINTS), PROCEED TO ATOK TAXI RANK RETURN JOURNEY VIA THE SAME ROUTE IN REVERSE. LOADING AND OFF-LOADING ALONG THE WAY.

ALTERNATIVE ROUTE

FORWARD JOURNEY

FROM LEBOWAKGOMO ZONE F(SHOPRITE)TAXI RANK, TURN RIGHT AT THE ROBOT TO SJ VAN DER MERWE SCHOOL.LEBOWAKGOMO HOSPITAL.LEBOWAKGOMO ZONE A, BRAMLEY, TURN LEFT TO METRO MOGODI AND TURN RIGHT TO JOIN THE BURGERSFORT ROAD AND PROCEED STRAIGHT TO PODUNGWANE (DROP/PICK-UP POINT),. PROCEED TO ATOK TAXI RANK RETURN JOURNEY VIA THE SAME ROUTE IN REVERSE. LOADING AND OFF-LOADING ALONG THE WAY

RESTRICTIONS: Taxis may not bind at Podungwane (Z.C.C) because there is no official ranking facility.

2 | Page

Printed by and obtainable from the Government Printer, Bosman Street, Private Bag X85, Pretoria, 0001 Publications: Tel: (012) 334-4508, 334-4509, 334-4510 Advertisements: Tel: (012) 334-4673, 334-4674, 334-4504 Subscriptions: Tel: (012) 334-4735, 334-4736, 334-4737 Cape Town Branch: Tel: (021) 465-7531 Gedruk deur en verkrygbaar by die Staatsdrukker, Bosmanstraat, Privaatsak X85, Pretoria, 0001 Publikasies: Tel: (012) 334-4673, 334-4509, 334-4510 Advertensies: Tel: (012) 334-4673, 334-4674, 334-4504 Subskripsies: Tel: (012) 334-4735, 334-4736, 334-4737 Kaapstad-tak: Tel: (021) 465-7531