

## **IMPORTANT NOTICE**

The Government Printing Works will not be held responsible for faxed documents not received due to errors on the fax machine or faxes received which are unclear or incomplete. Please be advised that an "OK" slip, received from a fax machine, will not be accepted as proof that documents were received by the GPW for printing. If documents are faxed to the GPW it will be the sender's responsibility to phone and confirm that the documents were received in good order.

Furthermore the Government Printing Works will also not be held responsible for cancellations and amendments which have not been done on original documents received from clients.

	CONTENTS				INHOUD		
No.		Page No.	Gazette No.	No.		Bladsy No.	Koerant No.
Transpo	rt, Department of			Vervoei	r, Departement van		
	Cross Border Road Transport Agency Applications for permits:	/:			Oorgrenspadvervoeragentskap aansoe permitte:	k-	
	Menlyn	3	37983		Menlyn	3	37983
	Applications concerning Operating Licences:				Aansoeke aangaande Bedryfslisensies	5	
	Aliwal North	220	37983		Aliwal Noord		37983
	East London		37983		Oos-Londen		37983
	Goodwood	681	37983		Goodwood		37983
	Johannesburg	8	37983		Johannesburg		37983
	Mthatha		37983		Mthahta		37983
	Limpopo		37983		Limpopo		37983
	Port Elizabeth	88	37983		Port Elizabeth	88	37983

# CROSS-BORDER ROAD TRANSPORT AGENCY

## APPLICATIONS FOR PERMITS

Particulars in respect of applications for permits as submitted to the Cross-Border Road Transport Agency, indicating, firstly, the reference number, and then-

- (i) the name of the applicant and the name of the applicant's representative, if applicable;
- (ii) the country of departure, destination and, where applicable, transit;
- (iii) the applicant's postal address or, in the case of a representative applying on behalf of the applicant, the representative's postal address;
- (iv) the number and type of vehicles, including the carrying capacity of each vehicle; and
- (v) a full route description

Particulars concerning any existing authorization of the applicant must be available for scrutiny at the offices of the Agency.

In terms of the regulation 3 of the Cross-Border Road Transport Regulations, 1998, if any interested party wants to object to an application being granted, he or she has to do so by putting the reasons therefor in writing and handing over five copies thereof personally, or by posting them by registered post, to the Regulatory Committee, and so handing over or posting one copy thereof to the applicant or his or her representative, within 21 days of the publication in the Gazette.

# MENLYN

Address to which representations must be submitted:

The Chief Executive Officer, PO Box 560, Menlyn, 0063 and the respective applicant.

Full particulars in respect of each applicant are open to inspection at the Regulatory Committee, Glen Manor Office Block, Building No 3, Frikkie de Beer Street, Menlyn, Pretoria, 0063.

**O.P. 704225**(2) ATANASIO A N I.N. 6610185235181(3) Regions: Republic of South Africa/Mozambique (4) C/O BOKSBURG CROSS BORDER TAXI ASSOCIATION KIMAX BUILDING 69 MARKET STREET 1ST FLOOR 2 BOKSBURG 1460(5) **New Permit**(6) 1 x 16 passenger Micro bus(7) Taxi and their personal effects from Market Taxi Rank in Boksburg, onto the R21, onto the N4 pass Benoni, Springs, Delmas, Ogies, Witbank, Middelburg, Belfast, Machadodorp, Waterval Boven, Ngodwana, Nelspruit, Kaapmuiden, Hectorspruit, Malelane and Komatipoort through the RSA/Mozambique border at Lebombo/Ressano Garcia border post, onto the EN4 pass Ressano Garcia, Matola, Maputo, Marraquene, Manhica and Chissano, onto the EN1 pass Xai-Xai, Chidenguele, Madender, Zandamela, Quissico, Inharrime, Cumbana, Lundela, Inhambane, Maxixe, Marombene to Massinga Taxi Rank. Return via the same route in reverse. Subject to the condition that on the forward journey passengers may only be picked up from Market Taxi Rank and set down at Massinga Taxi Rank in Mozambique and that on the return journey passengers may only be picked up from Massinga Taxi Rank in Mozambique and set down at Market Taxi Rank in Boksburg. No intermediate passengers may be conveyed on the route.

**O.P. 704758**(2) MUDAU E I.N. 7003190369089 (3) Regions: Republic of South Africa/Zimbabwe (4) C/O MUSINA HARARE CROSS BORDER TRANSPORT SERVICES P O BOX 842 MUSINA 0900(5) **New Permit**(6) 2 x 14 passenger Micro bus(7) Taxi Passengers and their personal effects from Musina Taxi Rank, into Alec Erwin Road to RSA/Zimbabwe border at Beit Bridge border post pass Bulawayo, onto the A1 pass Masvingo, into Robert Mugabe, onto the R1 pass Chatsworth, Mvuma, Chivhu, Beatrice and Mbudzi, into New Road Chitungwiza, into the industrial road Zengezi Drive, into Chimorenga Road to Chitungwiza Taxi Rank in Zimbabwe. Return via same route in reverse. Subject to the condition that on the forward journey passengers may only be picked up from Musina Taxi Rank and set down at Chitungwiza Taxi Rank in Zimbabwe and that on the return journey passengers may only be picked up from Chitungwiza Taxi Rank in Zimbabwe and set down at Musina Taxi Rank. No intermediate passengers may be conveyed on the route.

**O.P. 704832**(2) NDUMO R M I.N. 6107285626088(3) Regions: Republic of South Africa/Swaziland (4) C/O RUSTENBURG-SWAZILAND-MOZAMBIQUE TAXI ASSOCIATION P O BOX 979 RUSTENBURG 0300(5) **New Permit**(6) 1 x 16 passenger Micro bus(7) Taxi passengers and their personal effects from Rustenburg Taxi Rank in Rustenburg, into Bethlehem Drive, into Oliver Tambo Drive, into Bosch Street, onto the R27, onto the R24, onto the N4 pass Marikana, Brits and Pretoria, onto the N1, onto the N4, onto the N17, pass Bronkhorstspruit, Witbank, Middelburg, onto the R33, into Voortrekker Street, onto the N17, pass Warburton, Lochiel, Hartbeeskop and through the RSA/Swaziland Border at the Oshoek Border Post, onto the MR3, onto the MR1 to Piggs Peak, onto the MR3, pass Mangwaneni, Lozitha and Matsapha through to Manzini, left into Nkosihlaza Street into Manzini Taxi Rank. Return via the same route in reverse. Subject to the condition that on the forward journey passengers may be picked up only from Rustenburg Taxi Rank and set down at Rustenburg Taxi Rank. No intermediate passengers may be conveyed on the route.

**O.P. 705355**(2) NGOBENI A F I.N. 8010206048184(3) Regions: Republic of South Africa/Mozambique (4) C/O BENONI TAXI ASSOCIATION P O BOX 2585 BENONI 1500(5) New Permit(6) 1 x 15 passenger Micro bus(7) Taxi Passengers and their personal effects from Benoni Station Taxi Rank, into Luton Road, into Liverpool, into Humper Road, into Bunyani Road, onto the N12 pass Daveyton, onto the N4 at Witbank pass Middelburg, Belfast, Machadodorp, Waterval Boven, Ngodwana, Nelspruit, Kaapmuiden, Malelane and Komatipoort through the RSA/Mozambique border at Lebombo/ Ressano Garcia border post, onto the EN4 pass Ressano Garcia, Moamba, Matola, Maputo, Xai-Xai, Madender, Zandamela, Quissico, Inharrime, Cumbana, Lundela, Inhambane, Maxixe and Marombene to Massinga Taxi Rank Return via the same route in reverse. Subject to the condition that on the forward journey passengers may be picked up only from Benoni Station Taxi Rank and set down at Benoni Station Taxi Rank. No intermediate passengers may be conveyed on the route.

**O.P. 705357**(2) MKHABELA P I.N. 6606205427089(3) Regions: Republic of South Africa/Mozambique (4) C/O BENONI TAXI ASSOCIATION PO BOX 2585 BENONI 1500(5) **New Permit**(6) 1 x 14 passenger Micro bus(7) Taxi Passengers and their personal effects from Benoni Station Taxi Rank, into Luton Road, into Liverpool, into Humper Road, into Bunyani Road, onto the N12 pass Daveyton, onto the N4 at Witbank pass Middelburg, Belfast, Machadodorp, Waterval Boven, Ngodwana, Nelspruit, Kaapmuiden, Malelane and Komatipoort through the RSA/Mozambique border at Lebombo/ Ressano Garcia border post, onto the EN4 pass Ressano Garcia, Moamba, Matola, Maputo, Xai-Xai, Madender, Zandamela, Quissico, Inharrime, Cumbana, Lundela, Inhambane, Maxixe and Marombene to Massinga Taxi Rank Return via the same route in reverse. Subject to the condition that on the forward journey passengers may be picked up only from Benoni Station Taxi Rank and set down at Massinga Taxi Rank and that on the return journey passengers may be picked up from Massinga Taxi Rank and set down at Benoni Station Taxi Rank. No intermediate passengers may be conveyed on the route.

**O.P. 705694**(2) MAFUNISA J M I.N. 4807045586082(3) Regions: Republic of South Africa/Zimbabwe (4) C/O BEITBRIDGE TAXI ASSOCIATION P O BOX 1138 MUSINA 0900 (5) **New Permit** (6) 1 x 16 passenger Micro bus (7) Taxi passengers and their personal effects from Musina Taxi Rank, onto the N1 North through the RSA/Zimbabwe border at Beit Bridge border post to Dulubadzimu Bus and Taxi Rank. Return via the same route in reverse. Subject to the condition that on the forward

journey passengers may be picked up from Musina Taxi Rank and set down at Dulubadzimu Bus and Taxi Rank and that on the return journey passengers may be picked up from Dulubadzimu Bus and Taxi Rank and set down at Musina Taxi Rank. No intermediate passengers may be conveyed on the route.

## APPLICATIONS CONCERNING OPERATING LICENCES

Particulars in respect of applications concerning operating licences and permits (as submitted to the respective Provincial Regulatory Entities/Operating Licensing Boards or the National Public Transport Regulator) indicating, firstly, the reference number, and then—

- (a) the name of the applicant;
- (b) the place where the applicant conducts his/her/its business or wishes to conduct such business, as well as his/her/its postal address;
- (c) the nature of the application, that is whether it is an application for-
  - (i) the granting of an operating licence;
  - (ii) the granting of additional authority;
  - (iii) the amendment of a route;
  - (iv) the amendment of a time-table;
  - (v) the amendment of tariffs;
  - (vi) the transfer of an operating licence or permit;
  - (vii) the change of the name of the undertaking concerned;
  - (viii) an additional vehicle with existing authorisation; or,
  - (ix) the conversion of a permit to an operating licence (conversion from radius/area based permit to route specific operating licence in case of a minibus taxi-type or scheduled service);

as well as, in the case of an application contemplated in (ii) to (ix)-

- (x) the number of the operating licence or permit concerned.
- (d) the number and type of the vehicle or vehicles, including the passenger carrying capacity of the vehicle or vehicles involved in the application;
- (e) the nature of the public transport or proposed public transport; and
- (f) the points between or the route or routes along or the area or areas within which the public transport is conducted or the proposed public transport is to be conducted,

where any of (a) to (f) above are applicable, are published below in terms of section 59 of the National Land Transport Act, 2009 (Act No. 5 of 2009).

In terms of regulation 17 (4) of the National Land Transport Regulations, 2009, written representations supporting or opposing these applications must be lodged by hand with, or sent by registered post, electronic mail (e-mail) or fax to, the Provincial Regulatory Entity/Operating Licensing Board concerned/Public Transport Regulatory Entity, in quadruplicate and lodged by hand with, or sent by registered post, e-mail or fax to, the applicant at his/her/its advertised address [see (b) above], in single copy, within 21 (twenty-one) days from the date of this publication.

## AANSOEKE AANGAANDE BEDRYFSLISENSIES

Besonderhede ten opsigte van aansoeke om bedryfslisensies en permitte (soos by die onderskeie Provinsiale Reguleringsentiteite/Bedryfslisensierade of die Nasionale Openbare Vervoerreguleerder), met aanduiding van, eerstens die verwysingsnommer, en dan-

- (a) die naam van die aansoeker;
- (b) die plek waar die aansoeker sy/haar besigheid dryf of wil dryf, asook sy/haar posadres;
- (c) die aard van die aansoek, dit wil sê of dit 'n aansoek is om-
  - (i) die toestaan van 'n bedryfslisensie;
  - (ii) die toestaan van bykomende magtiging;
  - (iii) die wysiging van 'n roete;

- (iv) die wysiging van 'n tydtafel;
- (v) die wysiging van tariewe;
- (vi) die oordrag van 'n bedryfslisensie of permit;
- (vii) die verandering van die naam van die betrokke onderneming;
- (viii) 'n bykomende voertuig met bestaande magtiging; of
- (ix) die omskakeling van 'n permit in 'n bedryfslisensie (omskakeling van radius/gebiedgebaseerde permit na roetespesifieke bedryfslisensie in die geval van 'n minibus taxitipe of geskeduleerde diens);

asook in die geval van 'n aansoek in (ii) tot (ix) bedoel-

- (x) die nommer van die betrokke bedryfslisensie of permit;
- (d) die getal en tipe voertuig of voertuie, met inbegrip van die passasierdravermoë van die voertuig of voertuie wat by die aansoek betrokke is;
- (e) die aard van die openbare vervoer of voorgenome openbare vervoer; en,
- (f) die punte waartussen, die roete of roetes waaroor, of die gebied of geiede waarbinne die openbare vervoer of voorgestelde openbare vervoer onderneem word of staan te word,

waar enige van (a) tot (f) hierbo van toepassing is, word ingevolge artikel 59 van die Wet op Nasionale Landvervoer, 2009 (Wet No. 5 van 2009), hieronder gepubliseer.

Ingevolge regulasie 17 (4) van die Nasionale Landvervoerregulasies, 2009, moet skriftelike vertoë ter ondersteuning of bestryding van hierdie aansoeke, binne 21 (een-en-twintig) dae vanaf die datum van hierdie publikasie, in viervoud, óf per hand ingedien word by, óf per geregistreerde pos gestuur word aan, die betrokke Provinsiale Reguleringsentiteit/Bedryfslisensieraad of die Nasionale Openbare Vervoerreguleerder en in enkelvoud óf per hand ingedien word óf per geregistreerde pos gestuur word aan die aansoeker by sy gepubliseerde adres [kyk (b) hierbo].

## JOHANNESBURG

Address to which representations must be submitted: The Secretary, Local Road Transportation Board, Private Bag X12, Johannesburg, 2000, and the respective applicant.

Adres waarheen vertoë gerig moet word: Die Sekretaris, Plaaslike Padvervoerraad, Privaat Sak X12, Johannesburg, 2000, en die betrokke applikant.

Full particulars in respect of each application are open to inspection at the Local Road Transportation Board's office.

Volle besonderhede ten opsigte van elke aansoek lê ter insae by die Plaaslike Padvervoerraad se kantoor.

from/van	0	2014/08/28	to/tot	9	2014/08/28
from/van	0 0	b207	to/tot		

OP.8399694. (2) ASIBEMUNYE TRANSPORT TRUST ID NO 931140623. (3) DISTRICT: JOHANNESBURG. POSTAL ADDRESS: P.O BOX 430, LENASIA, 1820. (4) CHANGE OF PARTICULARS, PERMIT NO. 192837/8 FROM ASIBEMUNYE TRANSPORT TRUST (64 X PASSENGERS, DISTRICT: JOHANNESBURG). (5) 1 X 64 PASSENGERS. (6) THE CONVEYANCE OF OTHER. (7) AUTHORITY: Permit NO. 192837/8 THE CONVEYANCE OF OBCINISED DADDTICS (AND THE CONVEYANCE) THE CONVEYANCE OF ORGANISED PARTIES [AND THEIR PERSONAL EFFECTS] WHO CHARTER BUSES AS A GROUP FROM POINTS WITHIN THE MAGISTERIAL DISTRICTS OF JOHANNESBURG, ROODEPOORT AND RANDBURG TO POINTS WITHIN SOUTH AFRICA AND RETURN. ROUTE NO 511 LENASIA EAST - FORDSBURG ROUTE NO SII LENASIA EAST - FORDSBURG FORWARD ROUTE CAPELLA FLATS VIA CAPELLA RIGHT AT TAXI RANK, CAPELLA, LEFT DAXINA, LEFT VAAL, LEFT VOLTA, LEFT ARCTURUS, LEFT SCORPIO, RIGHT NIRVANA EAST, LEFT GOLDEN HIGHWAY, M1 NORTH, EXIT BOOYSENS, BOOYSENS, LEFT LONG, LEFT OPHIR BOOYSENS, RIGHT OPHIR, KIMBERLEY, BOOYSENS, EARP, WEBBER, WESTEX, WEST, LEF COMMISSIONER, RIGHT MARKET, MAIN, RIGHT LILIAN, RIGHT 6TH DIGUT HIGH LEFT RIGHT HIGH. RETURN HIGH, LEFT MAIN, MARKET, RIGHT LOVEDAY, RIGHT WEBBER, LEFT WEBBER, WESTEX, EARP, LONG, RIGHT BOOYSENS, M1 SOUTH, GOLD HIGHWAY, RIGHT NIRVANA EAST, LEFT SCORPIO, RIGHT ARCTURUS, RIGHT WEBBER, LEFT ENS, M1 SOUTH, GOLDEN RIGHT VOLTA, RIGHT VAAL, RIGHT DAXINA, RIGHT CAPELLA, LEFT AT TAXI RANK TO FLATS. TIMETABLE AS BELOW PLUS ADDITIONAL TRIPS AS AND WHEN REQUIRED IN CONSULTATION WITH GAUTRANS. FARES AS PER AGREEMENT WITH GAUTRANS ROUTE NO 512 LENASIA EAST - FORDSBURG VIA SOUTHGATE FORWARD ROUTE FORWARD ROUTE CAPELLA FLATS VIA CAPELLA, RIGHT AT TAXI RANK, CAPELLA, LEFT DAXINA, LEFT VAAL, LEFT VOLTA, LEFT ARCTURUS, LEFT SCORPIO, RIGHT NIRVANA EAST, LEFT GOLDEN HIGHWAY, RIGHT COUMBINE, LEFT RIFLE RANGE, SOUTH GATE SHOPPING CENTRE, RIFLE RANGE, LEFT NASREC, RIGHT M1 NORTH, EXIT BOOYSENS, BOOYSENS, LEFT LONG, LEFT OPHIR BOOYSENS, RIGHT OPHIR, KIMBERLEY, BOOYSENS, EARP, WEBBER, WESTEX, WEST, LEFT COMMISSIONER STREET, RIGHT MARKET MAIN, RIGHT LILIAN, RIGHT 6TH, RIGHT HIGH. RETURN HIGH, LEFT MAIN, MARKET, RIGHT LOVEDAY, RIGHT WEBBER, LEFT WEBBER, WESTEX, EARP, LONG, RIGHT BOOYSENS, M1 SOUTH, EXIT NASREC, RIGHT RIFLE RANGE, SOUTHGATE SHOPPING CENTRE, RIFL RANGE, RIGHT COLUMBINE, LEFT GOLDEN HIGHWAY, RIGHT NIRVANA EAST, LEFT SCORPIO, RIGHT ARCTURUS, RIGHT VOLTA, RIGHT VAA RIGHT DAXINA, RIGHT CAPELLA, LEFT AT TAXI RANK TO FLATS RIFLE RIGHT VAAL, TIMETABLE AS BELOW PLUS ADDITIONAL TRIPS AS AND WHEN REQUIRED IN CONSULTATION WITH GAUTRANS. FARES AS PER AGREEMENT WITH GAUTRANS. ROUTE NO 513 LENASIA EAST - CITY CENTRE FORWARD ROUTE CAPELLA FLATS VIA CAPELLA, RIGHT AT TAXI RANK, CAPELLA, LEFT DAXINA, LEFT VAAL, LEFT VOLTA, LEFT ARCTURUS, LEFT SCORPIO, RIGHT NIRVANA EAST, LEFT GOLDEN HIGHWAY, M1 NORTH, EXIT BOOYSENS, BOOYSENS LEFT LONG, LEFT OPHIR BOOYSENS, RIGHT OPHIR, KIMBERLEY BOOYSENS, EARP, WEBBER, WESTEX, WEST, RIGHT MARKET TO LOVEDAY. FORWARD ROUTE RETURN LOVEDAY AT MARKET VIA LOVEDAY, RIGHT WEBBER, LEFT WEBBER, WESTEX, EARP, LONG, RIGHT BOOYSENS, M1 SOUTH GOLDEN HIGHWAY, RIGHT NIRVANA EAST, LEFT SCORPIO, RIGHT ARCTURUS, RIGHT VOLTA, RIGHT VAAL, RIGHT DAXINA, RIGHT COPELLA, LEFT AT TAXI RANK TO FLATS. TIMETABLE AS BELOW PLUS ADDITIONAL TRIPS AS AND WHEN REQUIRED IN CONSULTATION WITH GAUTRANS. FARES: AS PER AGREEMENT WITH GAUTRANS. FARES: AS PER AGREEMENT WITH GAUTRANS. ROUTE NO 514 LENASIA EAST - DOORNFONTEIN FORWARD ROUTE CAPELLA FLATS VIA CAPELLA, RIGHT AT TAXI RANK, CAPELLA, LEF DAXINA, LEFT VAAL, LEFT VOLTA, LEFT ARCUTRUS, LEFT SCORPIO, RIGHT NIRVANA EAST, LEFT GOLDEN HIGHWAY, M1 NORTH, RIGHT M2 EAST, EXIT MOOI, LEFT MOOI, RIGHT DURBAN, LEFT END, RIGHT SIEMERT, LEFT MOSELY, RIGHT END, LEFT JEPPE, LEFT MOOI TO ANDERSON. LEFT

RETURN, END AT DURBAN VIA END, RIGHT SIEMERT, LEFT MOSELY, RIGHT END, LEFT JEPPE, LEFT MOOI, RIGHT M2 WEST, LEFT M1 SOUTH, GOLDEN HIGHWAY, RIGHT NIRVANA EAST, LEFT SCORPIO, RIGHT ARCTURUS, RIGHT VOLTA, RIGHT VAAL, RIGHT DAXINA, RIGHT CAPELLA, LEFT AT TAXI RANK TO FLATS. TIMETABLE AS BELOW PLUS ADDITIONAL TRIPS AS AND WHEN REQUIRED IN CONSULTATION WITH GAUTRANS. FARES AS PER AGREEMENT WITH GAUTRANS. ROUTE NO 515 LENASIA EAST - DOORNFONTEIN FORWARD ROUTE FORWARD ROUTE CAPELLA FLATS VIA CAPELLA, RIGHT AT TAXI RANK, CAPELLA, LEFT DAXINA, LEFT VAAL, LEFT VOLTA, LEFT ARCTURUS, LEFT SCORPIO, RIGHT NIRVANA EAST, LEFT GOLDEN HIGHWAY, M1 NORTH, RIGHT M2 EAST, EXIT MOOI, LEFT MOOI, RIGHT MARSHALL, RIGHT JOHN PAGE, RIGHT WOLHUTER TO MARITZBURG. LEFT RETURN WOLHUTER AT MARITZBURG VIA WOLHUTER, LEFT JOHN PAGE, LEFT ANDERSON LEFT MOOI, RIGHT M2 WEST, LEFT M1 SOUTH, GOLDEN HIGHWAY, RIGHT NIRVANA EAST, LEFT SCORPIO, RIGHT ARCTURUS, RIGHT VOLTA, RIGHT VAAL, RIGHT DAXINA, RIGHT CAPELLA, LEFT AT TAXI RANK TO FLATS. TIMETABLE AS BELOW PLUS ADDITIONAL TRIPS AS AND WHEN REQUIRED IN CONSULTATION WITH GAUTRANS. FARES AS PER AGREEMENT WITH GAUTRANS. OP.8400402. (2) MASK EXPEDITIONS (PTY) LTD ID NO 200700983207. (3) DISTRICT: JOHANNESBURG. POSTAL ADDRESS: 1/97 LACHLAN ROAD, GLENFERNESS, KAYALAMI, MIDRAND, 2158. (4) NEW APPLICATION. (5) 1 X 18 PASSENGERS. (6) THE CONVEYANCE OF TOURISTS. (7) AUTHORITY: THE CONVEYANCE :TOURIST SERVICE NATIONAL ROUTE CODE: NATIONAL ROUTE CODE: BOARD ROUTE CODE: DESTINATION:TO ALL TOURIST ATTRACTIONS WITHIN THE REPUBLIC OF SOUTH AFRICA. ORIGN:FROM POINTS WITHIN GAUTENG. DESCRIPTION:TOURIST AND THEIR PERSONAL EFFECTS FROM POINTS WITHIN GAUTENG TO TOURIST ATTRACTION WITHIN THE REPUBLIS OF SOUTH AFRICA AND RETURN. TO TOURIST ATTRACTION WITHIN THE REPUBLIS OF SOUTH AFRICA AND RETURN. TIME TABLES:ON PRE-ARRANGED TRIPS. SERVICE CONDITIONS IMPOSED BY THE GAUTENG PROVINCIAL REGULATORY ENTITY: 1.THIS OPERATING LICENCE IS SUBJECT TO ALL RELEVENT PROVISIONS OF THE NATIONAL LAND TRANSPORT ACT 05 OF 2009, THE NATIONAL LAND TRANSPORT REGULATIONS OF 2009 THE REGULATIONS OF GAUTENG PUBLIC TRANSPORT REGULATORY ENTITY OF 2011, NATIONAL ROAD TRAFFIC ACT 93 OF 1996, REGULATIONS IN TERMS OF THE NATIONAL ROAD TRAFFIC ACT .1996 AND ALL THE BY-LAWS RELEVANT TO THE LOCAL AUTHOR THE SUBPRET OF OPERATES LOCAL AUTHORITIES WHERE THE OPERATOR OPERATES. 2.A VALID CERTIFICATE OF FITNESS (COF) MUST BE SUBMITTED TO THE GAUTENG PROVINCIAL REGULATORY ENTITY ON AN ANNUAL BASIS , THAT IS ONE YEAR FROM THE DATE OF ISSUE DATE OF ISSUE. 3. THE DISTINGUISHING MARK ISSUED WITH THE OPERATING LICENCE MUST BE DISPLAYED ON THE VEHICLE AT ALL TIMES IN THE MANNER PRESCRIBED. 4.NO DAILY SCHEDULED SERVICE OPERATING IN ACCORDANCE WITH A TIMETABLE WILL BE UNDERTAKEN BY THE HOLDER OF THIS OPERATING LICENCE IN TERMS OF THIS AUTHORITY FROM ANY POINT REFERRED TO IN THE SAID AUTHORITY TO ANY OTHER POINT REFERRED TO HEREIN. 5.THE SAME TOURIST SHALL EMBARKING NOT WITHSTANDING THAT THE POINT OF EMBARKING MAY DIFFER FROM THE POINT OF DISEMBARKING. 6.TOURIST TRAVEL AS A GROUP AND THE TOURIST .THE COMPRISING SUCH A GROUP SHALL EMBARK AND DISEMBARK AS A GROUP AT THE SAME POINT OF EMBARKING NOT WITHSTANDING THAT THE POINT OF EMBARKING MAY DIFFER FROM THE POINT OF DISEMBARKING DISEMBARKING DISEMBARKING. 7.WHEN TOURISTS ARE CONVEYED THE DRIVER OF THE VEHICLE TO WHICH THIS OPERATING LICENCE RELATES OR ANY OTHER PERSON ACCOMPANYING THE TOURISTS, FURNISHES SUCH TOURISTS WITH INFORMATION OR COMMENTS WITH REGARD TO ANY MATTER, SUCH A DRIVER OR ANY OTHER PERSON MUST BE REGISTERED AS A TOURIST GUIDE FOR THE RELEVANT GEOGRAPHICAL AREA IN WHICH THE CONVEYANCE TAKES PLACE OR BE REGISTERD AS A SPECIALIST TOUR GUIDE (SECTION 21 OF THE TOURISTM ACT) TOUR GUIDE APPROPRIATE TO THAT AREA OR RELEVANT MATTER. 8.IN THE CASE OF A VEHICLE TRANSPORTING LESS THAN NINE PASSENGERS THE DRIVER CAN ALSO ACT AS THE TOUR GUIDE PROVIDED THAT HE/SHE IS QUALIFIED TO DO SO DO SO. 9.THE 9. THE VEHICLE THAT WAS APPROVED FOR THE OPERATIONS SHALL NOT BE ALTERED WITHOUT THE THE GAUTENG PROVINCIAL REGULATORY ENTITY APPROVAL . 10. THE AUTHORITY AND CONDITIONS CONTAINED HEREIN MAY BE REVIEWED AT ANY TIME.

NOTE: THESE CONDITIONS MUST BE DISPLAYED WITHIN THE VEHICLE ALL TIMES.

OP.8400428. (2) NAIDOO R ID NO 7302115013081. POSTAL ADDRESS: UNIT 28 INGWELELA, VREDENHOF ROAD, MULBARTON, 2091. (4) TRANSFER OF PERMIT, PERMIT NO. 7095217/0 FROM CALLAKOPPEN CC (3 X PASSENGERS, DISTRICT: JOHANNESBURG). (7) AUTHORITY AS IN LAST MENTIONED PERMIT(S).

OP.8400596. (2) DYUBENI VE ID NO 5311105745083. POSTAL ADDRESS: 4 BLOUHAAR CRESCENT, MARAISSTEYN PARK, EDENVALE, 1609. (4) TRANSFER OF PERMIT, PERMIT NO. 7093920/0 FROM ASTRO TRIP CC (16 X PASSENGERS, DISTRICT: JOHANNESBURG). (7) AUTHORITY AS IN LAST MENTIONED PERMIT(S).

- 4) AOGPGP0114634 2) NCE MOLAHLEHI 7808135209087
- 4) not available New OL

6)

- 7.1.) Proposed List of Routes
- 7.1.1.) Tourist service

7.1.1.1. Area of Operation - The conveyance: Tourist service.

- National Route code:
- Board route code:

Destination: To all tourist attractions within the Republic of South Africa.

Origin: From points within Gauteng.

Description: Tourists and their personal effects from points within Gauteng to tourist attractions within the Republic of South Africa and return.

Time Tables: On pre-arranged trips.

Service conditions imposed by the Gauteng Provincial Regulatory Entity:

1. This operating license is subject to all relevant provisions of the National Land Transport Act 05 of 2009, the National Land Transport Regulations of 2009, the Regulations of Gauteng Public Transport Regulatory Entity of 2011, National Road Traffic Act 93 of 1996, Regulations in terms of the National Road Traffic Act, 1996 and all the by-laws relevant to the local authorities where the operator operates.

2. A valid certificate of fitness (COF) must be submitted to the Gauteng Provincial Regulatory Entity on an annual basis, that is, one year from the date of issue.

3. The distinguishing mark issued with the operating licence must be displayed on the vehicle at all times in the manner prescribed.

4. No daily scheduled services operating in accordance with a timetable will be undertaken by the holder of this operating license in terms of this authority from any point referred to in the said authority to any other point referred to herein.5. The same tourist shall embark and disembark at the same point of embarking not withstanding that the point of

embarking may differ from the point of disembarking.

6. Tourists travel as a group and the tourists. The comprising such a group shall embark and disembark as a group at the same point of embarking not withstanding that the point of embarking may differ from the point of disembarking.

7. When tourists are conveyed the driver of the vehicle to which this operating license relates or any other person accompanying the tourists, furnishes such tourists with information or comments with regard to any matter, such a driver or any other person must be registered as a tourist guide for the relevant geographical area in which the conveyance takes place or be registered as a specialist tour guide (section 21 of the Tourism Act) tour guide appropriate to that area or relevant matter.

8. In the case of a vehicle transporting less than nine passengers the driver can also act as the tour guide provided that he/she is qualified to do so.

9. The vehicle that was approved for the operations shall not be altered without the the Gauteng Provincial Regulatory Entity approval

10. The authority and conditions contained herein may be reviewed at any time.

NOTE: THESE CONDITIONS MUST BE DISPLAYED WITHIN THE VEHICLE AT ALL TIMES.

- GPBRCTOURIST1(GPGPBRCTOURIS0204266)The conveyance: Tourist service.

National Route code:

Board route code:

Destination: To all tourist attractions within the Republic of South Africa.

Origin: From points within Gauteng.

Description: Tourists and their personal effects from points within Gauteng to tourist attractions within the Republic of South Africa and return.

Time Tables: On pre-arranged trips.

Service conditions imposed by the Gauteng Provincial Regulatory Entity:

1. This operating license is subject to all relevant provisions of the National Land Transport Act 05 of 2009, the National Land Transport Regulations of 2009, the Regulations of Gauteng Public Transport Regulatory Entity of 2011, National Road Traffic Act 93 of 1996, Regulations in terms of the National Road Traffic Act, 1996 and all the by-laws relevant to the local authorities where the operator operates.

2. A valid certificate of fitness (COF) must be submitted to the Gauteng Provincial Regulatory Entity on an annual basis, that is, one year from the date of issue.

3. The distinguishing mark issued with the operating licence must be displayed on the vehicle at all times in the manner prescribed.

4. No daily scheduled services operating in accordance with a timetable will be undertaken by the holder of this operating license in terms of this authority from any point referred to in the said authority to any other point referred to herein.
5. The same tourist shall embark and disembark at the same point of embarking not withstanding that the point of embarking may differ from the point of disembarking.

6. Tourists travel as a group and the tourists. The comprising such a group shall embark and disembark as a group at the same point of embarking not withstanding that the point of embarking may differ from the point of disembarking.

7. When tourists are conveyed the driver of the vehicle to which this operating license relates or any other person accompanying the tourists, furnishes such tourists with information or comments with regard to any matter, such a driver or any other person must be registered as a tourist guide for the relevant geographical area in which the conveyance takes place or be registered as a specialist tour guide (section 21 of the Tourism Act) tour guide appropriate to that area or relevant matter.

 12 SPANKER STREET, KENSINGTON, JOHANNESBURG, 2094

5) 1 x 5 (Seating)

Gazette Number: nmbjhb106 (02 Oct 2014)

ै, In the case of a vehicle transporting less than nine passengers the driver can also act as the tour guide provided that he/she is qualified to do so.

9. The vehicle that was approved for the operations shall not be altered without the the Gauteng Provincial Regulatory Entity approval

10. The authority and conditions contained herein may be reviewed at any time.

NOTE: THESE CONDITIONS MUST BE DISPLAYED WITHIN THE VEHICLE AT ALL TIMES.

7.1.1.2. Area of Operation - The conveyance: Tourist service.

## National Route code:

Board route code:

Destination: To all tourist attractions within the Republic of South Africa.

Origin: From points within Gauteng.

Description: Tourists and their personal effects from points within Gauteng to tourist attractions within the Republic of South Africa and return.

Time Tables: On pre-arranged trips.

Service conditions imposed by the Gauteng Provincial Regulatory Entity:

1. This operating license is subject to all relevant provisions of the National Land Transport Act 05 of 2009, the National Land Transport Regulations of 2009, the Regulations of Gauteng Public Transport Regulatory Entity of 2011, National Road Traffic Act 93 of 1996, Regulations in terms of the National Road Traffic Act, 1996 and all the by-laws relevant to the local authorities where the operator operates.

2. A valid certificate of fitness (COF) must be submitted to the Gauteng Provincial Regulatory Entity on an annual basis, that is, one year from the date of issue.

3. The distinguishing mark issued with the operating licence must be displayed on the vehicle at all times in the manner prescribed.

No daily scheduled services operating in accordance with a timetable will be undertaken by the holder of this operating license in terms of this authority from any point referred to in the said authority to any other point referred to herein.
 The same tourist shall embark and disembark at the same point of embarking not withstanding that the point of embarking may differ from the point of disembarking.

Tourists travel as a group and the tourists. The comprising such a group shall embark and disembark as a group at the same point of embarking not withstanding that the point of embarking may differ from the point of disembarking.
 When tourists are conveyed the driver of the vehicle to which this operating license relates or any other person

accompanying the tourists are conveyed the driver of the vehicle to which this operating incrise relates of any other person accompanying the tourists, furnishes such tourists with information or comments with regard to any matter, such a driver or any other person must be registered as a tourist guide for the relevant geographical area in which the conveyance takes place or be registered as a specialist tour guide (section 21 of the Tourism Act) tour guide appropriate to that area or relevant matter.

8. In the case of a vehicle transporting less than nine passengers the driver can also act as the tour guide provided that he/she is qualified to do so.

9. The vehicle that was approved for the operations shall not be altered without the the Gauteng Provincial Regulatory Entity approval

10. The authority and conditions contained herein may be reviewed at any time.

NOTE: THESE CONDITIONS MUST BE DISPLAYED WITHIN THE VEHICLE AT ALL TIMES.

- GPBRCTOURIST2(GPGPBRCTOURIS0204268)The conveyance: Tourist service.

National Route code:

Board route code:

Destination: To all tourist attractions within the Republic of South Africa.

Origin: From points within Gauteng.

Description: Tourists and their personal effects from points within Gauteng to tourist attractions within the Republic of South Africa and return.

Time Tables: On pre-arranged trips.

Service conditions imposed by the Gauteng Provincial Regulatory Entity:

1. This operating license is subject to all relevant provisions of the National Land Transport Act 05 of 2009, the National Land Transport Regulations of 2009, the Regulations of Gauteng Public Transport Regulatory Entity of 2011, National Road Traffic Act 93 of 1996, Regulations in terms of the National Road Traffic Act, 1996 and all the by-laws relevant to the local authorities where the operator operates.

2. A valid certificate of fitness (COF) must be submitted to the Gauteng Provincial Regulatory Entity on an annual basis, that is, one year from the date of issue.

3. The distinguishing mark issued with the operating licence must be displayed on the vehicle at all times in the manner prescribed.

No daily scheduled services operating in accordance with a timetable will be undertaken by the holder of this operating license in terms of this authority from any point referred to in the said authority to any other point referred to herein.
 The same tourist shall embark and disembark at the same point of embarking not withstanding that the point of embarking may differ from the point of disembarking.

6. Tourists travel as a group and the tourists. The comprising such a group shall embark and disembark as a group at the same point of embarking not withstanding that the point of embarking may differ from the point of disembarking.

7. When tourists are conveyed the driver of the vehicle to which this operating license relates or any other person accompanying the tourists, furnishes such tourists with information or comments with regard to any matter, such a driver or any other person must be registered as a tourist guide for the relevant geographical area in which the conveyance takes place or be registered as a specialist tour guide (section 21 of the Tourism Act) tour guide appropriate to that area or relevant matter.

8. In the case of a vehicle transporting less than nine passengers the driver can also act as the tour guide provided that

ne/she is qualified to do so.

9. The vehicle that was approved for the operations shall not be altered without the the Gauteng Provincial Regulatory Entity approval

10. The authority and conditions contained herein may be reviewed at any time.

NOTE: THESE CONDITIONS MUST BE DISPLAYED WITHIN THE VEHICLE AT ALL TIMES.

7.1.1.3. Johannesburg Other (Johannesburg South) (Origin), Johannesburg Other (Johannesburg South) (Destination) - GPBRCTOURIST(12059J12059J00204015)The conveyance: Tourist service.

National Route code:

Board route code:

Destination: To all tourist attractions within the Republic of South Africa.

Origin: From points within Gauteng.

Description: Tourists and their personal effects from points within Gauteng to tourist attractions within the Republic of South Africa and return.

Time Tables: On pre-arranged trips.

Service conditions imposed by the Gauteng Provincial Regulatory Entity:

1. This operating license is subject to all relevant provisions of the National Land Transport Act 05 of 2009, the National Land Transport Regulations of 2009, the Regulations of Gauteng Public Transport Regulatory Entity of 2011, National Road Traffic Act 93 of 1996, Regulations in terms of the National Road Traffic Act, 1996 and all the by-laws relevant to the local authorities where the operator operates.

2. A valid certificate of fitness (COF) must be submitted to the Gauteng Provincial Regulatory Entity on an annual basis, that is, one year from the date of issue.

3. The distinguishing mark issued with the operating licence must be displayed on the vehicle at all times in the manner prescribed.

4. No daily scheduled services operating in accordance with a timetable will be undertaken by the holder of this operating license in terms of this authority from any point referred to in the said authority to any other point referred to herein.
5. The same tourist shall embark and disembark at the same point of embarking not withstanding that the point of embarking may differ from the point of disembarking.

Tourists travel as a group and the tourists. The comprising such a group shall embark and disembark as a group at the same point of embarking not withstanding that the point of embarking may differ from the point of disembarking.
 When tourists are conveyed the driver of the vehicle to which this operating license relates or any other person accompanying the tourists, furnishes such tourists with information or comments with regard to any matter, such a driver or any other person must be registered as a tourist guide for the relevant geographical area in which the conveyance

takes place or be registered as a specialist tour guide (section 21 of the Tourism Act) tour guide appropriate to that area or relevant matter.

8. In the case of a vehicle transporting less than nine passengers the driver can also act as the tour guide provided that he/she is qualified to do so.

9. The vehicle that was approved for the operations shall not be altered without the the Gauteng Provincial Regulatory Entity approval

10. The authority and conditions contained herein may be reviewed at any time.

NOTE: THESE CONDITIONS MUST BE DISPLAYED WITHIN THE VEHICLE AT ALL TIMES.

1) AOGPGP0115051 2) JOHN ALEXANDER SINCLAIR	3) P.O BOX 69599, BRYANSTON, JOHANNESBURG,
6 4707115051084	2021
4) not available New OL	5) 1 x 4 (Seating)
6)	Gazette Number: nmbjhb106 (02 Oct 2014)

7.1.) Proposed List of Routes

7.1.1.) Unscheduled service

7.1.1.1. Sandton other (Sandton / Rosebank) (Origin), Kempton Park Other (Lethabong (East Rand)) (Destination) -GPBRCSHUSDN(1205HF1205LP10204122)The conveyance: Shuttle service. National Route code:

National Route code Board route code:

Destination: List destinations/hotels.

Origin: List of starting points.

Description: Shuttle service means a public passenger road transport service provided:

in the following limited area:

SANDTON, RANDBURG, ROSEBANK, OR TAMBO INTERNATIONAL AIRPORT

Time Tables: This is a unscheduled services.

Service conditions imposed by the Gauteng Public Transport Regulatory Entity :

1. This operating license is subject to all relevant provisions of the National Land Transport Act 05 of 2009, the National Land Transport Regulations of 2009, the Regulations of Gauteng Public Transport Regulatory Entity of 2011, National Road Traffic Act 93 of 1996, Regulations in terms of the National Road Traffic Act, 1996 and all the by-laws relevant to the local authorities where the operator operates.

2.A valid certificate of fitness (COF) must be submitted to the Gauteng Provincial Regulatory Entity on an annual basis, that is, one year from the date of issue.

3. The distinguishing mark issued with the operating licence must be displayed on the vehicle at all times in the manner

4

prescribed

4. A predetermined tariff of SEE ATTACHED per route which is advertised at GAUTENG PROVINCE as approved by the Gauteng Provincial Regulatory Entity will be charged.

5. The vehicle must be marked in the prescribed manner.

6. The vehicle that was approved for the operations shall not be altered without the Gauteng Provincial Regulatory Entity approval.

7. The authority and conditions contained herein may be reviewed at any time.

NOTE: THESE CONDITIONS MUST BE DISPLAYED WITHIN THE VEHICLE AT ALL TIMES.

7.1.1.2. Sandton other (Sandton / Rosebank) (Origin), Kempton Park Other (Lethabong (East Rand)) (Destination) -

GPBRCSHUSDN1(1205HF1205LP10204194)The conveyance: Shuttle service.

National Route code:

Board route code:

Destination: OR TAMBO INTERNATIONAL AIRPORT IN JOHANNESBURG.

Origin: SANDTON IN JOHANNESBURG.

Description: Shuttle service means a public passenger road transport service provided:

in the following limited area: SANDTON, ROSEBANK, RANDBURG, FOURWAYS, OR TAMBO INTERNATIONAL

AIRPORT

Time Tables: This is a unscheduled service

Service conditions imposed by the Gauteng Public Transport Regulatory Entity :

1. This operating license is subject to all relevant provisions of the National Land Transport Act 05 of 2009, the National Land Transport Regulations of 2009, the Regulations of Gauteng Public Transport Regulatory Entity of 2011, National Road Traffic Act 93 of 1996, Regulations in terms of the National Road Traffic Act, 1996 and all the by-laws relevant to the local authorities where the operator operates.

2. A valid certificate of fitness (COF) must be submitted to the Gauteng Provincial Regulatory Entity on an annual basis, that is, one year from the date of issue.

3. The distinguishing mark issued with the operating licence must be displayed on the vehicle at all times in the manner prescribed.

4. A predetermined tariff of SEE ATTACHED per route which is advertised at GAUTENG PROVINCE as approved by the Gauteng Provincial Regulatory Entity will be charged.

5. The vehicle must be marked in the prescribed manner.

6. The vehicle that was approved for the operations shall not be altered without the Gauteng Provincial Regulatory Entity approval

7. The authority and conditions contained herein may be reviewed at any time.

NOTE: THESE CONDITIONS MUST BE DISPLAYED WITHIN THE VEHICLE AT ALL TIMES.

7.1.1.3. Sandton (Northcliff) (Origin), Pretoria CBD (Pretoria) (Destination) - GPBRCSHUSDN2(12061K1205N910204285)The conveyance: Shuttle service.

National Route code:

Board route code:

Destination: PRETORIA, BOKSBURG, OR TAMBO INTERNATIONAL AIRPORT

Origin: SANDTON.

Description: Shuttle service means a public passenger road transport service provided:

Time Tables: This is an unscheduled service

Service conditions imposed by the Gauteng Public Transport Regulatory Entity :

1. This operating license is subject to all relevant provisions of the National Land Transport Act 05 of 2009, the National Land Transport Regulations of 2009, the Regulations of Gauteng Public Transport Regulatory Entity of 2011, National Road Traffic Act 93 of 1996, Regulations in terms of the National Road Traffic Act, 1996 and all the by-laws relevant to the local authorities where the operator operates.

2. A valid certificate of fitness (COF) must be submitted to the Gauteng Provincial Regulatory Entity on an annual basis, that is, one year from the date of issue.

3. The distinguishing mark issued with the operating licence must be displayed on the vehicle at all times in the manner prescribed.

4. A predetermined tariff of SEE ATTACHED per route which is advertised at GAUTENG as approved by the Gauteng Provincial Regulatory Entity will be charged.

5. The vehicle must be marked in the prescribed manner.

6. The vehicle that was approved for the operations shall not be altered without the Gauteng Provincial Regulatory Entity approval

7. The authority and conditions contained herein may be reviewed at any time. NOTE: THESE CONDITIONS MUST BE DISPLAYED

7.1.1.4. Johannesburg Other (Johannesburg South) (Origin), Kempton Park Other (Lethabong (East Rand)) (Destination) -GPBRCSHUSDN3(12059J1205LP10204320)The conveyance: Shuttle service. National Route code: Board route code: Destination: OR TAMBO INTERNATIONAL AIRPORT. Origin: SANDTON. Description: Shuttle service means a public passenger road transport service provided:

This gazette is also available free online at **www.gpwonline.co.za** 

Time Tables: This is an unscheduled service.

Service conditions imposed by the Gauteng Public Transport Regulatory Entity :

1. This operating license is subject to all relevant provisions of the National Land Transport Act 05 of 2009, the National Land Transport Regulations of 2009, the Regulations of Gauteng Public Transport Regulatory Entity of 2011, National Road Traffic Act 93 of 1996, Regulations in terms of the National Road Traffic Act, 1996 and all the by-laws relevant to the local authorities where the operator operates.

2. A valid certificate of fitness (COF) must be submitted to the Gauteng Provincial Regulatory Entity on an annual basis, that is, one year from the date of issue.

3. The distinguishing mark issued with the operating licence must be displayed on the vehicle at all times in the manner prescribed.

4. A predetermined tariff of SEE ATTACHED per route which is advertised at GAUTENG as approved by the Gauteng Provincial Regulatory Entity will be charged.

5. The vehicle must be marked in the prescribed manner.

6. The vehicle that was approved for the operations shall not be altered without the Gauteng Provincial Regulatory Entity approval.

7. The authority and conditions contained herein may be reviewed at any time.

NOTE: THESE CONDITIONS MUST BE DISPLAYED WITHIN THE VEHICLE AT ALL TIMES.

7.1.1.5. Sandton (Northcliff) (Origin), Kempton Park Other (Lethabong (East Rand)) (Destination) -

GPBRCSHUSDN4(12061K1205LP10204322)The conveyance: Shuttle service. National Route code:

Board route code:

Destination: RANDBURG, ALEXANDER, MIDRAND, KAYALAMI, HOUGHTON, SOWETO, AUCKLAND PARK, JOHANNESBURG, TEMBISA, OR TAMBO INTERNATIONAL AIRPORT.

Origin:SANDTON.

Description: Shuttle service means a public passenger road transport service provided:

Time Tables: This is an unscheduled service.

Service conditions imposed by the Gauteng Public Transport Regulatory Entity :

1. This operating license is subject to all relevant provisions of the National Land Transport Act 05 of 2009, the National Land Transport Regulations of 2009, the Regulations of Gauteng Public Transport Regulatory Entity of 2011, National Road Traffic Act 93 of 1996, Regulations in terms of the National Road Traffic Act, 1996 and all the by-laws relevant to the local authorities where the operator operates.

2. A valid certificate of fitness (COF) must be submitted to the Gauteng Provincial Regulatory Entity on an annual basis, that is, one year from the date of issue.

3. The distinguishing mark issued with the operating licence must be displayed on the vehicle at all times in the manner prescribed.

4. A predetermined tariff of SEE ATTACHED per route which is advertised at GAUTENG as approved by the Gauteng Provincial Regulatory Entity will be charged.

5. The vehicle must be marked in the prescribed manner.

6. The vehicle that was approved for the operations shall not be altered without the Gauteng Provincial Regulatory Entity approval.

7. The authority and conditions contained herein may be reviewed at any time.

NOTE: THESE CONDITIONS MUST BE DISPLAYED WITHIN THE VEHICLE AT ALL TIMES.

7.1.1.6. Sandton (Northcliff) (Origin), Johannesburg Other (Johannesburg South) (Destination) -

GPBRCSHUSDN5(12061K12059J00204488)The conveyance: Shuttle service.

National Route code:

Board route code:

Destination: JOHANNESBURG CBD, ROSEBANK, KEPMTON

PARK, ALBERTON, VEERENIGING, BENONI, SOWETO, VOSLOORUS, KATLEHONG

GERMISTON, RANDBURG, MIDRAND, CENTURION, PRETORIA CBD.

Origin: SANDTON.

Description: Shuttle service means a public passenger road transport service provided:

Time Tables: This is an unscheduled service.

Service conditions imposed by the Gauteng Public Transport Regulatory Entity :

1. This operating license is subject to all relevant provisions of the National Land Transport Act 05 of 2009, the National Land Transport Regulations of 2009, the Regulations of Gauteng Public Transport Regulatory Entity of 2011, National Road Traffic Act 93 of 1996, Regulations in terms of the National Road Traffic Act, 1996 and all the by-laws relevant to the local authorities where the operator operates.

2. A valid certificate of fitness (COF) must be submitted to the Gauteng Provincial Regulatory Entity on an annual basis, that is, one year from the date of issue.

3. The distinguishing mark issued with the operating license must be displayed on the vehicle at all times in the manner prescribed.

4. A predetermined tariff of SEE ATTACHED per route which is advertised at GAUTENG as approved by the Gauteng Provincial Regulatory Entity will be charged.

5. The vehicle must be marked in the prescribed manner.

6. The vehicle that was approved for the operations shall not be altered without the Gauteng Provincial Regulatory Entity approval.

7. The authority and conditions contained herein may be reviewed at any time.

## NOTE: THESE CONDITIONS MUST BE DISPLAYED WITHIN THE VEHICLE AT ALL TIMES.

7.1.1.7. Sandton (Northcliff) (Origin), Johannesburg Other (Johannesburg South) (Destination) -

GPBRCSHUSDN6(12061K12059J00204526)The conveyance: Shuttle service.

National Route code:

Board route code:

Destination: FOURWAYS, SOWETO, AUKLAND PARK, WELTEVREDEN PARK, MIDRAND, EASTRAND, MOHLAKENG, Origin: SANDTON, BRYANSTON

Description: Shuttle service means a public passenger road transport service provided:

Time Tables: This is an unscheduled service. Service conditions imposed by the Gauteng Public Transport Regulatory Entity :

1. This operating license is subject to all relevant provisions of the National Land Transport Act 05 of 2009, the National Land Transport Regulations of 2009, the Regulations of Gauteng Public Transport Regulatory Entity of 2011, National Road Traffic Act 93 of 1996, Regulations in terms of the National Road Traffic Act, 1996 and all the by-laws relevant to the local authorities where the operator operates.

2. A valid certificate of fitness (COF) must be submitted to the Gauteng Provincial Regulatory Entity on an annual basis, that is, one year from the date of issue.

3. The distinguishing mark issued with the operating license must be displayed on the vehicle at all times in the manner prescribed.

4. A predetermined tariff of SEE ATTACHED per route which is advertised at GAUTENG as approved by the Gauteng Provincial Regulatory Entity will be charged.

5. The vehicle must be marked in the prescribed manner.

6. The vehicle that was approved for the operations shall not be altered without the Gauteng Provincial Regulatory Entity approval.

7. The authority and conditions contained herein may be reviewed at any time.

NOTE: THESE CONDITIONS MUST BE DISPLAYED WITHIN THE VEHICLE AT ALL TIMES.

7.1.1.8. Sandton (Northcliff) (Origin), Johannesburg Other (Johannesburg South) (Destination) -

GPBRCSHUSDN7(12061K12059J00204543)The conveyance: Shuttle service.

National Route code:

Board route code:

Destination: BEDFORDVIEW, MIDRAND, FOURWAYS, CLEAR WATER MALL.

Origin: SANDTON .

Description: Shuttle service means a public passenger road transport service provided:

Time Tables: This is an unscheduled service.

Service conditions imposed by the Gauteng Public Transport Regulatory Entity :

1. This operating license is subject to all relevant provisions of the National Land Transport Act 05 of 2009, the National Land Transport Regulations of 2009, the Regulations of Gauteng Public Transport Regulatory Entity of 2011, National Road Traffic Act 93 of 1996, Regulations in terms of the National Road Traffic Act, 1996 and all the by-laws relevant to the local authorities where the operator operates.

2. A valid certificate of fitness (COF) must be submitted to the Gauteng Provincial Regulatory Entity on an annual basis, that is, one year from the date of issue.

3. The distinguishing mark issued with the operating licence must be displayed on the vehicle at all times in the manner prescribed.

4. A predetermined tariff of SEE ATTACHED per route which is advertised at GAUTENG as approved by the Gauteng Provincial Regulatory Entity will be charged.

5. The vehicle must be marked in the prescribed manner.

6. The vehicle that was approved for the operations shall not be altered without the Gauteng Provincial Regulatory Entity approval.

7. The authority and conditions contained herein may be reviewed at any time.

NOTE: THESE CONDITIONS MUST BE DISPLAYED WITHIN THE VEHICLE AT ALL TIMES.

7.1.1.9. Sandton (Northcliff) (Origin), Kempton Park Other (Lethabong (East Rand)) (Destination) -

GPBRCSHUSDN8(12061K1205LP10204601)The conveyance: Shuttle service.

National Route code:

Board route code:

Destination: MIDRAND, ROSEBANK, FOURWAYS, LANSERIA AIRPORT, OR TAMBO INTERNATIONAL AIRPORT. Origin: SANDTON.

Description: shuttle service means a public passenger road transport service provided:

Time Tables: This is an unscheduled service.

Service conditions imposed by the Gauteng Public Transport Regulatory Entity :

1. This operating license is subject to all relevant provisions of the National Land Transport Act 05 of 2009, the National Land Transport Regulations of 2009, the Regulations of Gauteng Public Transport Regulatory Entity of 2011, National Road Traffic Act 93 of 1996, Regulations in terms of the National Road Traffic Act, 1996 and all the by-laws relevant to the local authorities where the operator operates.

2. A valid certificate of fitness (COF) must be submitted to the Gauteng Provincial Regulatory Entity on an annual basis,

that is, one year from the date of issue.

3. The distinguishing mark issued with the operating licence must be displayed on the vehicle at all times in the manner prescribed.

4. A predetermined tariff of SEE ATTACHED per route which is advertised at GAUTENG as approved by the Gauteng Provincial Regulatory Entity will be charged.

5. The vehicle must be marked in the prescribed manner.

6. The vehicle that was approved for the operations shall not be altered without the Gauteng Provincial Regulatory Entity approval.

7. The authority and conditions contained herein may be reviewed at any time.

NOTE: THESE CONDITIONS MUST BE DISPLAYED WITHIN THE VEHICLE AT ALL TIMES.

7.1.1.1 Sandton (Northcliff) (Origin), Kempton Park Other (Lethabong (East Rand)) (Destination) -

GPBRCSHUSDN9(12061K1205LP10204696)The conveyance: Shuttle service.

National Route code:

Board route code: Destination: FOURWAYS, JOHANNESBURG

CBD, PARKTOWN, ROSEBANK, ILLOVO, BRYANSTON, PARKVIEW, LINDEN, MELVILLE, AUKLAND

PARK,NORTHGATE,NORTHCLIFF, EDENVALE,GERMISTON,ALBERTON,LANSERIA AIRPORT, OR TAMBO INTERNATIONAL AIRPORT.

Origin: SANDTON.

Description: shuttle service means a public passenger road transport service provided:

Time Tables: This is an unscheduled service.

Service conditions imposed by the Gauteng Public Transport Regulatory Entity :

1. This operating license is subject to all relevant provisions of the National Land Transport Act 05 of 2009, the National Land Transport Regulations of 2009, the Regulations of Gauteng Public Transport Regulatory Entity of 2011, National Road Traffic Act 93 of 1996, Regulations in terms of the National Road Traffic Act, 1996 and all the by-laws relevant to the local authorities where the operator operates.

2. A valid certificate of fitness (COF) must be submitted to the Gauteng Provincial Regulatory Entity on an annual basis, that is, one year from the date of issue.

3. The distinguishing mark issued with the operating licence must be displayed on the vehicle at all times in the manner prescribed.

4. A predetermined tariff of SEE ATTACHED per route which is advertised at GAUTENG as approved by the Gauteng Provincial Regulatory Entity will be charged.

5. The vehicle must be marked in the prescribed manner.

6. The vehicle that was approved for the operations shall not be altered without the Gauteng Provincial Regulatory Entity approval.

RANDBURG, 2188 5) 1 x 13 (Seating)

Gazette Number: nmbjhb106 (02 Oct 2014)

7. The authority and conditions contained herein may be reviewed at any time.

NOTE: THESE CONDITIONS MUST BE DISPLAYED WITHIN THE VEHICLE AT ALL TIMES.

#### 1) AOGPGP0115068 2) RAMOON TOURS AND TRANSFERS 3) 57 TENNESSEE AVENUE, COSMO CITY, 1 (PTY) LTD 2011/101799/07 RANDBURG, 2188

4) not available New OL

6)

7.1.) Proposed List of Routes

7.1.1.) Tourist service

7.1.1.1. Area of Operation - The conveyance: Tourist service.

National Route code:

Board route code:

Destination: To all tourist attractions within the Republic of South Africa.

Origin: From points within Gauteng.

Description: Tourists and their personal effects from points within Gauteng to tourist attractions within the Republic of South Africa and return.

Time Tables: On pre-arranged trips.

Service conditions imposed by the Gauteng Provincial Regulatory Entity:

1. This operating license is subject to all relevant provisions of the National Land Transport Act 05 of 2009, the National Land Transport Regulations of 2009, the Regulations of Gauteng Public Transport Regulatory Entity of 2011, National Road Traffic Act 93 of 1996, Regulations in terms of the National Road Traffic Act, 1996 and all the by-laws relevant to the local authorities where the operator operates.

2. A valid certificate of fitness (COF) must be submitted to the Gauteng Provincial Regulatory Entity on an annual basis, that is, one year from the date of issue.

3. The distinguishing mark issued with the operating licence must be displayed on the vehicle at all times in the manner prescribed.

4. No daily scheduled services operating in accordance with a timetable will be undertaken by the holder of this operating license in terms of this authority from any point referred to in the said authority to any other point referred to herein.

5'. The same tourist shall embark and disembark at the same point of embarking not withstanding that the point of embarking may differ from the point of disembarking.

Tourists travel as a group and the tourists. The comprising such a group shall embark and disembark as a group at the same point of embarking not withstanding that the point of embarking may differ from the point of disembarking.
 When tourists are conveyed the driver of the vehicle to which this operating license relates or any other person

accompanying the tourists, furnishes such tourists with information or comments with regard to any matter, such a driver or any other person must be registered as a tourist guide for the relevant geographical area in which the conveyance takes place or be registered as a specialist tour guide (section 21 of the Tourism Act) tour guide appropriate to that area or relevant matter.

8. In the case of a vehicle transporting less than nine passengers the driver can also act as the tour guide provided that he/she is qualified to do so.

9. The vehicle that was approved for the operations shall not be altered without the the Gauteng Provincial Regulatory Entity approval

10. The authority and conditions contained herein may be reviewed at any time.

NOTE: THESE CONDITIONS MUST BE DISPLAYED WITHIN THE VEHICLE AT ALL TIMES.

- GPBRCTOURIST2(GPGPBRCTOURIS0204268)The conveyance: Tourist service.

National Route code:

Board route code:

Destination: To all tourist attractions within the Republic of South Africa.

Origin: From points within Gauteng.

Description: Tourists and their personal effects from points within Gauteng to tourist attractions within the Republic of South Africa and return.

Time Tables: On pre-arranged trips.

Service conditions imposed by the Gauteng Provincial Regulatory Entity:

1. This operating license is subject to all relevant provisions of the National Land Transport Act 05 of 2009, the National Land Transport Regulations of 2009, the Regulations of Gauteng Public Transport Regulatory Entity of 2011, National Road Traffic Act 93 of 1996, Regulations in terms of the National Road Traffic Act, 1996 and all the by-laws relevant to the local authorities where the operator operates.

2. A valid certificate of fitness (COF) must be submitted to the Gauteng Provincial Regulatory Entity on an annual basis, that is, one year from the date of issue.

3. The distinguishing mark issued with the operating licence must be displayed on the vehicle at all times in the manner prescribed.

No daily scheduled services operating in accordance with a timetable will be undertaken by the holder of this operating license in terms of this authority from any point referred to in the said authority to any other point referred to herein.
 The same tourist shall embark and disembark at the same point of embarking not withstanding that the point of

embarking may differ from the point of disembarking.

6. Tourists travel as a group and the tourists. The comprising such a group shall embark and disembark as a group at the same point of embarking not withstanding that the point of embarking may differ from the point of disembarking.

7. When tourists are conveyed the driver of the vehicle to which this operating license relates or any other person accompanying the tourists, furnishes such tourists with information or comments with regard to any matter, such a driver or any other person must be registered as a tourist guide for the relevant geographical area in which the conveyance takes place or be registered as a specialist tour guide (section 21 of the Tourism Act) tour guide appropriate to that area or relevant matter.

8. In the case of a vehicle transporting less than nine passengers the driver can also act as the tour guide provided that he/she is gualified to do so.

9. The vehicle that was approved for the operations shall not be altered without the the Gauteng Provincial Regulatory Entity approval

10. The authority and conditions contained herein may be reviewed at any time.

NOTE: THESE CONDITIONS MUST BE DISPLAYED WITHIN THE VEHICLE AT ALL TIMES.

 ´3		2) MNCEDISI CHARLTO 7209136029089		MIDRAND, 145	LA STREET, KLIPFONTEIN VIEW, 9	
4) not a	vailable	New OL		5) 1 x 4 (Seating)		
6)				Gazette Number:	nmbjhb106 (02 Oct 2014)	
, 7.1.1.)	oposed List of Unscheduled	service	(Origin) Kempton F	Park Other (Lethab	ong (East Rand)) (Destination) -	
7.1.1.1.	GPBRCSHU National Rou	SDN(1205HF1205LP102 te code:				
	Board route	List destinations/hotels.				
		f starting points.				
	Description:	Shuttle service means a p ng limited area:	oublic passenger ro	ad transport servic	e provided:	

SANDTON, RANDBURG, ROSEBANK, OR TAMBO INTERNATIONAL AIRPORT Time Tables: This is a unscheduled services. Service conditions imposed by the Gauteng Public Transport Regulatory Entity :

1. This operating license is subject to all relevant provisions of the National Land Transport Act 05 of 2009, the National Land Transport Regulations of 2009, the Regulations of Gauteng Public Transport Regulatory Entity of 2011, National Road Traffic Act 93 of 1996, Regulations in terms of the National Road Traffic Act, 1996 and all the by-laws relevant to the local authorities where the operator operates.

2.A valid certificate of fitness (COF) must be submitted to the Gauteng Provincial Regulatory Entity on an annual basis, that is, one year from the date of issue.

3. The distinguishing mark issued with the operating licence must be displayed on the vehicle at all times in the manner prescribed.

4. A predetermined tariff of SEE ATTACHED per route which is advertised at GAUTENG PROVINCE as approved by the Gauteng Provincial Regulatory Entity will be charged.

5. The vehicle must be marked in the prescribed manner.

6. The vehicle that was approved for the operations shall not be altered without the Gauteng Provincial Regulatory Entity approval.

7. The authority and conditions contained herein may be reviewed at any time.

NOTE: THESE CONDITIONS MUST BE DISPLAYED WITHIN THE VEHICLE AT ALL TIMES.

7.1.1.2. Sandton other (Sandton / Rosebank) (Origin), Kempton Park Other (Lethabong (East Rand)) (Destination) -GPBRCSHUSDN1(1205HF1205LP10204194)The conveyance: Shuttle service.

National Route code:

Board route code:

Destination: OR TAMBO INTERNATIONAL AIRPORT IN JOHANNESBURG.

Origin: SANDTON IN JOHANNESBURG.

Description: Shuttle service means a public passenger road transport service provided:

in the following limited area: SANDTON,ROSEBANK,RANDBURG,FOURWAYS,OR TAMBO INTERNATIONAL AIRPORT

Time Tables: This is a unscheduled service

Service conditions imposed by the Gauteng Public Transport Regulatory Entity :

1. This operating license is subject to all relevant provisions of the National Land Transport Act 05 of 2009, the National Land Transport Regulations of 2009, the Regulations of Gauteng Public Transport Regulatory Entity of 2011, National Road Traffic Act 93 of 1996, Regulations in terms of the National Road Traffic Act, 1996 and all the by-laws relevant to the local authorities where the operator operates.

2. A valid certificate of fitness (COF) must be submitted to the Gauteng Provincial Regulatory Entity on an annual basis, that is, one year from the date of issue.

3. The distinguishing mark issued with the operating licence must be displayed on the vehicle at all times in the manner prescribed.

4. A predetermined tariff of SEE ATTACHED per route which is advertised at GAUTENG PROVINCE as approved by the Gauteng Provincial Regulatory Entity will be charged.

5. The vehicle must be marked in the prescribed manner.

6. The vehicle that was approved for the operations shall not be altered without the Gauteng Provincial Regulatory Entity approval.

7. The authority and conditions contained herein may be reviewed at any time.

NOTE: THESE CONDITIONS MUST BE DISPLAYED WITHIN THE VEHICLE AT ALL TIMES.

7.1.1.3. Sandton (Northcliff) (Origin), Pretoria CBD (Pretoria) (Destination) - GPBRCSHUSDN2(12061K1205N910204285)The conveyance: Shuttle service.

National Route code:

Board route code:

Destination: PRETORIA, BOKSBURG, OR TAMBO INTERNATIONAL AIRPORT

Origin: SANDTON.

Description: Shuttle service means a public passenger road transport service provided:

Time Tables: This is an unscheduled service

Service conditions imposed by the Gauteng Public Transport Regulatory Entity :

1. This operating license is subject to all relevant provisions of the National Land Transport Act 05 of 2009, the National Land Transport Regulations of 2009, the Regulations of Gauteng Public Transport Regulatory Entity of 2011, National Road Traffic Act 93 of 1996, Regulations in terms of the National Road Traffic Act, 1996 and all the by-laws relevant to the local authorities where the operator operates.

2. A valid certificate of fitness (COF) must be submitted to the Gauteng Provincial Regulatory Entity on an annual basis, that is, one year from the date of issue.

3. The distinguishing mark issued with the operating licence must be displayed on the vehicle at all times in the manner prescribed.

4. A predetermined tariff of SEE ATTACHED per route which is advertised at GAUTENG as approved by the Gauteng Provincial Regulatory Entity will be charged.

5. The vehicle must be marked in the prescribed manner.

6. The vehicle that was approved for the operations shall not be altered without the Gauteng Provincial Regulatory Entity approval.

7. The authority and conditions contained herein may be reviewed at any time.

NOTE: THESE CONDITIONS MUST BE DISPLAYED

7.\*.1.4. Johannesburg Other (Johannesburg South) (Origin), Kempton Park Other (Lethabong (East Rand)) (Destination) -GPBRCSHUSDN3(12059J1205LP10204320)The conveyance: Shuttle service.

- National Route code:
- Board route code:

Destination: OR TAMBO INTERNATIONAL AIRPORT.

Origin: SANDTON.

Description: Shuttle service means a public passenger road transport service provided:

Time Tables: This is an unscheduled service.

Service conditions imposed by the Gauteng Public Transport Regulatory Entity :

1. This operating license is subject to all relevant provisions of the National Land Transport Act 05 of 2009, the National Land Transport Regulations of 2009, the Regulations of Gauteng Public Transport Regulatory Entity of 2011, National Road Traffic Act 93 of 1996, Regulations in terms of the National Road Traffic Act, 1996 and all the by-laws relevant to the local authorities where the operator operates.

2. A valid certificate of fitness (COF) must be submitted to the Gauteng Provincial Regulatory Entity on an annual basis, that is, one year from the date of issue.

3. The distinguishing mark issued with the operating licence must be displayed on the vehicle at all times in the manner prescribed.

4. A predetermined tariff of SEE ATTACHED per route which is advertised at GAUTENG as approved by the Gauteng Provincial Regulatory Entity will be charged.

5. The vehicle must be marked in the prescribed manner.

6. The vehicle that was approved for the operations shall not be altered without the Gauteng Provincial Regulatory Entity approval.

7. The authority and conditions contained herein may be reviewed at any time.

NOTE: THESE CONDITIONS MUST BE DISPLAYED WITHIN THE VEHICLE AT ALL TIMES.

7.1.1.5. Sandton (Northcliff) (Origin), Kempton Park Other (Lethabong (East Rand)) (Destination) -

GPBRCSHUSDN4(12061K1205LP10204322)The conveyance: Shuttle service.

National Route code:

Board route code:

Destination: RANDBURG, ALEXANDER, MIDRAND, KAYALAMI, HOUGHTON, SOWETO, AUCKLAND PARK, JOHANNESBURG, TEMBISA, OR TAMBO INTERNATIONAL AIRPORT.

Origin: SANDTON.

Description: Shuttle service means a public passenger road transport service provided:

Time Tables: This is an unscheduled service.

Service conditions imposed by the Gauteng Public Transport Regulatory Entity :

1. This operating license is subject to all relevant provisions of the National Land Transport Act 05 of 2009, the National Land Transport Regulations of 2009, the Regulations of Gauteng Public Transport Regulatory Entity of 2011, National Road Traffic Act 93 of 1996, Regulations in terms of the National Road Traffic Act, 1996 and all the by-laws relevant to the local authorities where the operator operates.

2. A valid certificate of fitness (COF) must be submitted to the Gauteng Provincial Regulatory Entity on an annual basis, that is, one year from the date of issue.

3. The distinguishing mark issued with the operating licence must be displayed on the vehicle at all times in the manner prescribed.

4. A predetermined tariff of SEE ATTACHED per route which is advertised at GAUTENG as approved by the Gauteng Provincial Regulatory Entity will be charged.

5. The vehicle must be marked in the prescribed manner.

6. The vehicle that was approved for the operations shall not be altered without the Gauteng Provincial Regulatory Entity approval.

7. The authority and conditions contained herein may be reviewed at any time.

NOTE: THESE CONDITIONS MUST BE DISPLAYED WITHIN THE VEHICLE AT ALL TIMES.

7.1.1.6. Sandton (Northcliff) (Origin), Johannesburg Other (Johannesburg South) (Destination) -GPBRCSHUSDN5(12061K12059J00204488)The conveyance: Shuttle service.

National Route code:

Board route code:

Destination: JOHANNESBURG CBD, ROSEBANK, KEPMTON

PARK, ALBERTON, VEERENIGING, BENONI, SOWETO, VOSLOORUS, KATLEHONG

GERMISTON, RANDBURG, MIDRAND, CENTURION, PRETORIA CBD.

Origin: SANDTON.

Description: Shuttle service means a public passenger road transport service provided:

Time Tables: This is an unscheduled service.

Service conditions imposed by the Gauteng Public Transport Regulatory Entity :

1. This operating license is subject to all relevant provisions of the National Land Transport Act 05 of 2009, the National Land Transport Regulations of 2009, the Regulations of Gauteng Public Transport Regulatory Entity of 2011, National Road Traffic Act 93 of 1996, Regulations in terms of the National Road Traffic Act, 1996 and all the by-laws relevant to the local authorities where the operator operates.

2. A valid certificate of fitness (COF) must be submitted to the Gauteng Provincial Regulatory Entity on an annual basis, that is, one year from the date of issue.

3. The distinguishing mark issued with the operating license must be displayed on the vehicle at all times in the manner prescribed.

4. A predetermined tariff of SEE ATTACHED per route which is advertised at GAUTENG as approved by the Gauteng Provincial Regulatory Entity will be charged.

5. The vehicle must be marked in the prescribed manner.

6. The vehicle that was approved for the operations shall not be altered without the Gauteng Provincial Regulatory Entity approval.

7. The authority and conditions contained herein may be reviewed at any time.

NOTE: THESE CONDITIONS MUST BE DISPLAYED WITHIN THE VEHICLE AT ALL TIMES.

7.1.1.7. Sandton (Northcliff) (Origin), Johannesburg Other (Johannesburg South) (Destination) -

GPBRCSHUSDN6(12061K12059J00204526)The conveyance: Shuttle service.

National Route code:

Board route code:

Destination: FOURWAYS, SOWETO, AUKLAND PARK, WELTEVREDEN PARK, MIDRAND, EASTRAND, MOHLAKENG. Origin: SANDTON, BRYANSTON.

Description: Shuttle service means a public passenger road transport service provided:

Time Tables: This is an unscheduled service.

Service conditions imposed by the Gauteng Public Transport Regulatory Entity :

1. This operating license is subject to all relevant provisions of the National Land Transport Act 05 of 2009, the National Land Transport Regulations of 2009, the Regulations of Gauteng Public Transport Regulatory Entity of 2011, National Road Traffic Act 93 of 1996, Regulations in terms of the National Road Traffic Act, 1996 and all the by-laws relevant to the local authorities where the operator operates.

2. A valid certificate of fitness (COF) must be submitted to the Gauteng Provincial Regulatory Entity on an annual basis, that is, one year from the date of issue.

3. The distinguishing mark issued with the operating license must be displayed on the vehicle at all times in the manner prescribed.

4. A predetermined tariff of SEE ATTACHED per route which is advertised at GAUTENG as approved by the Gauteng Provincial Regulatory Entity will be charged.

5. The vehicle must be marked in the prescribed manner.

6. The vehicle that was approved for the operations shall not be altered without the Gauteng Provincial Regulatory Entity approval.

7. The authority and conditions contained herein may be reviewed at any time.

NOTE: THESE CONDITIONS MUST BE DISPLAYED WITHIN THE VEHICLE AT ALL TIMES.

7.1.1.8. Sandton (Northcliff) (Origin), Johannesburg Other (Johannesburg South) (Destination) -

GPBRCSHUSDN7(12061K12059J00204543)The conveyance: Shuttle service.

National Route code:

Board route code:

Destination: BEDFORDVIEW, MIDRAND, FOURWAYS, CLEAR WATER MALL.

Origin: SANDTON .

Description: Shuttle service means a public passenger road transport service provided:

Time Tables: This is an unscheduled service.

Service conditions imposed by the Gauteng Public Transport Regulatory Entity :

1. This operating license is subject to all relevant provisions of the National Land Transport Act 05 of 2009, the National Land Transport Regulations of 2009, the Regulations of Gauteng Public Transport Regulatory Entity of 2011, National Road Traffic Act 93 of 1996, Regulations in terms of the National Road Traffic Act, 1996 and all the by-laws relevant to the local authorities where the operator operates.

2. A valid certificate of fitness (COF) must be submitted to the Gauteng Provincial Regulatory Entity on an annual basis, that is, one year from the date of issue.

3. The distinguishing mark issued with the operating licence must be displayed on the vehicle at all times in the manner prescribed.

4. A predetermined tariff of SEE ATTACHED per route which is advertised at GAUTENG as approved by the Gauteng Provincial Regulatory Entity will be charged.

5. The vehicle must be marked in the prescribed manner.

6. The vehicle that was approved for the operations shall not be altered without the Gauteng Provincial Regulatory Entity approval.

7. The authority and conditions contained herein may be reviewed at any time.

NOTE: THESE CONDITIONS MUST BE DISPLAYED WITHIN THE VEHICLE AT ALL TIMES.

7.1.1.9. Sandton (Northcliff) (Origin), Kempton Park Other (Lethabong (East Rand)) (Destination) -GPBRCSHUSDN8(12061K1205LP10204601)The conveyance: Shuttle service.

National Route code:

Board route code:

Destination: MIDRAND, ROSEBANK, FOURWAYS, LANSERIA AIRPORT, OR TAMBO INTERNATIONAL AIRPORT. Origin: SANDTON.

Description: shuttle service means a public passenger road transport service provided: Time Tables: This is an unscheduled service.

Service conditions imposed by the Gauteng Public Transport Regulatory Entity :

1. This operating license is subject to all relevant provisions of the National Land Transport Act 05 of 2009, the National Land Transport Regulations of 2009, the Regulations of Gauteng Public Transport Regulatory Entity of 2011, National Road Traffic Act 93 of 1996, Regulations in terms of the National Road Traffic Act, 1996 and all the by-laws relevant to the local authorities where the operator operates.

2. A valid certificate of fitness (COF) must be submitted to the Gauteng Provincial Regulatory Entity on an annual basis, that is, one year from the date of issue.

3. The distinguishing mark issued with the operating licence must be displayed on the vehicle at all times in the manner prescribed.

4. A predetermined tariff of SEE ATTACHED per route which is advertised at GAUTENG as approved by the Gauteng Provincial Regulatory Entity will be charged.

5. The vehicle must be marked in the prescribed manner.

6. The vehicle that was approved for the operations shall not be altered without the Gauteng Provincial Regulatory Entity approval.

7. The authority and conditions contained herein may be reviewed at any time.

NOTE: THESE CONDITIONS MUST BE DISPLAYED WITHIN THE VEHICLE AT ALL TIMES.

7.1.1.1 Sandton (Northcliff) (Origin), Kempton Park Other (Lethabong (East Rand)) (Destination) -

GPBRCSHUSDN9(12061K1205LP10204696)The conveyance: Shuttle service.

National Route code: Board route code:

Destination: FOURWAYS, JOHANNESBURG

CBD, PARKTOWN, ROSEBANK, ILLOVO, BRYANSTON, PARKVIEW, LINDEN, MELVILLE, AUKLAND PARK,NORTHGATE,NORTHCLIFF, EDENVALE,GERMISTON,ALBERTON,LANSERIA AIRPORT,OR TAMBO INTERNATIONAL AIRPORT.

Origin: SANDTON.

Description: shuttle service means a public passenger road transport service provided:

Time Tables: This is an unscheduled service.

Service conditions imposed by the Gauteng Public Transport Regulatory Entity :

1. This operating license is subject to all relevant provisions of the National Land Transport Act 05 of 2009, the National Land Transport Regulations of 2009, the Regulations of Gauteng Public Transport Regulatory Entity of 2011, National Road Traffic Act 93 of 1996, Regulations in terms of the National Road Traffic Act, 1996 and all the by-laws relevant to the local authorities where the operator operates.

2. A valid certificate of fitness (COF) must be submitted to the Gauteng Provincial Regulatory Entity on an annual basis, that is, one year from the date of issue.

3. The distinguishing mark issued with the operating licence must be displayed on the vehicle at all times in the manner prescribed.

4. A predetermined tariff of SEE ATTACHED per route which is advertised at GAUTENG as approved by the Gauteng Provincial Regulatory Entity will be charged.

5. The vehicle must be marked in the prescribed manner.

6. The vehicle that was approved for the operations shall not be altered without the Gauteng Provincial Regulatory Entity approval.

7. The authority and conditions contained herein may be reviewed at any time.

NOTE: THESE CONDITIONS MUST BE DISPLAYED WITHIN THE VEHICLE AT ALL TIMES.

1) AOGPGP011508 2	1 2) UNFORGETTABLE AFRICAN JOURNEYS CC 2000/046464/23	<ol> <li>P.O BOX 1389, KEMP 1627</li> </ol>	TON PARK, EKURHULENI,
4) not available	New OL	5) 1 x 8 (Seating) Gazette Number: nmbi	bb106 (02 Oct 2014)
6)		Gazette Number. ninbj	hb106 (02 Oct 2014)

7.1.) Proposed List of Routes

7.1.1.) Tourist service

7,1,1,1. Johannesburg Other (Johannesburg South) (Origin), Johannesburg Other (Johannesburg South) (Destination) -GPBRCTOURIST(12059J12059J00204015)The conveyance: Tourist service.

National Route code:

Board route code: Destination: To all tourist attractions within the Republic of South Africa.

Origin: From points within Gauteng.

Description: Tourists and their personal effects from points within Gauteng to tourist attractions within the Republic of South Africa and return.

Time Tables: On pre-arranged trips.

Service conditions imposed by the Gauteng Provincial Regulatory Entity:

1. This operating license is subject to all relevant provisions of the National Land Transport Act 05 of 2009, the National

12

Land Transport Regulations of 2009, the Regulations of Gauteng Public Transport Regulatory Entity of 2011, National Road Traffic Act 93 of 1996, Regulations in terms of the National Road Traffic Act, 1996 and all the by-laws relevant to the local authorities where the operator operates.

2. A valid certificate of fitness (COF) must be submitted to the Gauteng Provincial Regulatory Entity on an annual basis, that is, one year from the date of issue.

3. The distinguishing mark issued with the operating licence must be displayed on the vehicle at all times in the manner prescribed.

4. No daily scheduled services operating in accordance with a timetable will be undertaken by the holder of this operating license in terms of this authority from any point referred to in the said authority to any other point referred to herein.
5. The same tourist shall embark and disembark at the same point of embarking not withstanding that the point of

embarking may differ from the point of disembarking.

6. Tourists travel as a group and the tourists. The comprising such a group shall embark and disembark as a group at the same point of embarking not withstanding that the point of embarking may differ from the point of disembarking.

7. When tourists are conveyed the driver of the vehicle to which this operating license relates or any other person accompanying the tourists, furnishes such tourists with information or comments with regard to any matter, such a driver or any other person must be registered as a tourist guide for the relevant geographical area in which the conveyance takes place or be registered as a specialist tour guide (section 21 of the Tourism Act) tour guide appropriate to that area or relevant matter.

8. In the case of a vehicle transporting less than nine passengers the driver can also act as the tour guide provided that he/she is gualified to do so.

9. The vehicle that was approved for the operations shall not be altered without the the Gauteng Provincial Regulatory Entity approval

10. The authority and conditions contained herein may be reviewed at any time.

NOTE: THESE CONDITIONS MUST BE DISPLAYED WITHIN THE VEHICLE AT ALL TIMES.

7.1.1.2. Area of Operation - The conveyance: Tourist service.

National Route code:

Board route code:

Destination: To all tourist attractions within the Republic of South Africa.

Origin: From points within Gauteng.

Description: Tourists and their personal effects from points within Gauteng to tourist attractions within the Republic of South Africa and return.

Time Tables: On pre-arranged trips.

Service conditions imposed by the Gauteng Provincial Regulatory Entity:

1. This operating license is subject to all relevant provisions of the National Land Transport Act 05 of 2009, the National Land Transport Regulations of 2009, the Regulations of Gauteng Public Transport Regulatory Entity of 2011, National Road Traffic Act 93 of 1996, Regulations in terms of the National Road Traffic Act, 1996 and all the by-laws relevant to the local authorities where the operator operates.

2. A valid certificate of fitness (COF) must be submitted to the Gauteng Provincial Regulatory Entity on an annual basis, that is, one year from the date of issue.

3. The distinguishing mark issued with the operating licence must be displayed on the vehicle at all times in the manner prescribed.

4. No daily scheduled services operating in accordance with a timetable will be undertaken by the holder of this operating license in terms of this authority from any point referred to in the said authority to any other point referred to herein.
5. The same tourist shall embark and disembark at the same point of embarking not withstanding that the point of embarking may differ from the point of disembarking.

6. Tourists travel as a group and the tourists. The comprising such a group shall embark and disembark as a group at the same point of embarking not withstanding that the point of embarking may differ from the point of disembarking.

7. When tourists are conveyed the driver of the vehicle to which this operating license relates or any other person accompanying the tourists, furnishes such tourists with information or comments with regard to any matter, such a driver or any other person must be registered as a tourist guide for the relevant geographical area in which the conveyance takes place or be registered as a specialist tour guide (section 21 of the Tourism Act) tour guide appropriate to that area or relevant matter.

8. In the case of a vehicle transporting less than nine passengers the driver can also act as the tour guide provided that he/she is gualified to do so.

9. The vehicle that was approved for the operations shall not be altered without the the Gauteng Provincial Regulatory Entity approval

10. The authority and conditions contained herein may be reviewed at any time.

NOTE: THESE CONDITIONS MUST BE DISPLAYED WITHIN THE VEHICLE AT ALL TIMES.

- GPBRCTOURIST1(GPGPBRCTOURIS0204266)The conveyance: Tourist service.

National Route code:

Board route code:

Destination: To all tourist attractions within the Republic of South Africa.

Origin: From points within Gauteng.

Description: Tourists and their personal effects from points within Gauteng to tourist attractions within the Republic of South Africa and return.

Time Tables: On pre-arranged trips.

Service conditions imposed by the Gauteng Provincial Regulatory Entity:

1. This operating license is subject to all relevant provisions of the National Land Transport Act 05 of 2009, the National Land Transport Regulations of 2009, the Regulations of Gauteng Public Transport Regulatory Entity of 2011, National

13

Road Traffic Act 93 of 1996, Regulations in terms of the National Road Traffic Act, 1996 and all the by-laws relevant to the local authorities where the operator operates.

2. A valid certificate of fitness (COF) must be submitted to the Gauteng Provincial Regulatory Entity on an annual basis, that is, one year from the date of issue.

3. The distinguishing mark issued with the operating licence must be displayed on the vehicle at all times in the manner prescribed.

4. No daily scheduled services operating in accordance with a timetable will be undertaken by the holder of this operating license in terms of this authority from any point referred to in the said authority to any other point referred to herein.
5. The same tourist shall embark and disembark at the same point of embarking not withstanding that the point of embarking may differ from the point of disembarking.

6. Tourists travel as a group and the tourists. The comprising such a group shall embark and disembark as a group at the same point of embarking not withstanding that the point of embarking may differ from the point of disembarking.

7. When tourists are conveyed the driver of the vehicle to which this operating license relates or any other person accompanying the tourists, furnishes such tourists with information or comments with regard to any matter, such a driver or any other person must be registered as a tourist guide for the relevant geographical area in which the conveyance takes place or be registered as a specialist tour guide (section 21 of the Tourism Act) tour guide appropriate to that area or relevant matter.

8. In the case of a vehicle transporting less than nine passengers the driver can also act as the tour guide provided that he/she is qualified to do so.

9. The vehicle that was approved for the operations shall not be altered without the the Gauteng Provincial Regulatory Entity approval

10. The authority and conditions contained herein may be reviewed at any time.

NOTE: THESE CONDITIONS MUST BE DISPLAYED WITHIN THE VEHICLE AT ALL TIMES.

7.1.1.3. Area of Operation - The conveyance: Tourist service.

National Route code:

Board route code:

Destination: To all tourist attractions within the Republic of South Africa.

Origin: From points within Gauteng.

Description: Tourists and their personal effects from points within Gauteng to tourist attractions within the Republic of South Africa and return.

Time Tables: On pre-arranged trips.

Service conditions imposed by the Gauteng Provincial Regulatory Entity:

1. This operating license is subject to all relevant provisions of the National Land Transport Act 05 of 2009, the National Land Transport Regulations of 2009, the Regulations of Gauteng Public Transport Regulatory Entity of 2011, National Road Traffic Act 93 of 1996, Regulations in terms of the National Road Traffic Act, 1996 and all the by-laws relevant to the local authorities where the operator operates.

2. A valid certificate of fitness (COF) must be submitted to the Gauteng Provincial Regulatory Entity on an annual basis, that is, one year from the date of issue.

3. The distinguishing mark issued with the operating licence must be displayed on the vehicle at all times in the manner prescribed.

No daily scheduled services operating in accordance with a timetable will be undertaken by the holder of this operating license in terms of this authority from any point referred to in the said authority to any other point referred to herein.
 The same tourist shall embark and disembark at the same point of embarking not withstanding that the point of embarking may differ from the point of disembarking.

6. Tourists travel as a group and the tourists. The comprising such a group shall embark and disembark as a group at the same point of embarking not withstanding that the point of embarking may differ from the point of disembarking.

7. When tourists are conveyed the driver of the vehicle to which this operating license relates or any other person accompanying the tourists, furnishes such tourists with information or comments with regard to any matter, such a driver or any other person must be registered as a tourist guide for the relevant geographical area in which the conveyance takes place or be registered as a specialist tour guide (section 21 of the Tourism Act) tour guide appropriate to that area or relevant matter.

8. In the case of a vehicle transporting less than nine passengers the driver can also act as the tour guide provided that he/she is qualified to do so.

9. The vehicle that was approved for the operations shall not be altered without the the Gauteng Provincial Regulatory Entity approval

10. The authority and conditions contained herein may be reviewed at any time.

NOTE: THESE CONDITIONS MUST BE DISPLAYED WITHIN THE VEHICLE AT ALL TIMES.

- GPBRCTOURIST2(GPGPBRCTOURIS0204268)The conveyance: Tourist service.

National Route code:

Board route code:

Destination: To all tourist attractions within the Republic of South Africa.

Origin: From points within Gauteng.

Description: Tourists and their personal effects from points within Gauteng to tourist attractions within the Republic of South Africa and return.

Time Tables: On pre-arranged trips.

Service conditions imposed by the Gauteng Provincial Regulatory Entity:

1. This operating license is subject to all relevant provisions of the National Land Transport Act 05 of 2009, the National Land Transport Regulations of 2009, the Regulations of Gauteng Public Transport Regulatory Entity of 2011, National Road Traffic Act 93 of 1996, Regulations in terms of the National Road Traffic Act, 1996 and all the by-laws relevant to

the local authorities where the operator operates.

2. A valid certificate of fitness (COF) must be submitted to the Gauteng Provincial Regulatory Entity on an annual basis, that is, one year from the date of issue.

3. The distinguishing mark issued with the operating licence must be displayed on the vehicle at all times in the manner prescribed.

4. No daily scheduled services operating in accordance with a timetable will be undertaken by the holder of this operating license in terms of this authority from any point referred to in the said authority to any other point referred to herein.
5. The same tourist shall embark and disembark at the same point of embarking not withstanding that the point of

embarking may differ from the point of disembarking.

6. Tourists travel as a group and the tourists. The comprising such a group shall embark and disembark as a group at the same point of embarking not withstanding that the point of embarking may differ from the point of disembarking.

7. When tourists are conveyed the driver of the vehicle to which this operating license relates or any other person accompanying the tourists, furnishes such tourists with information or comments with regard to any matter, such a driver or any other person must be registered as a tourist guide for the relevant geographical area in which the conveyance takes place or be registered as a specialist tour guide (section 21 of the Tourism Act) tour guide appropriate to that area or relevant matter.

8. In the case of a vehicle transporting less than nine passengers the driver can also act as the tour guide provided that he/she is qualified to do so.

9. The vehicle that was approved for the operations shall not be altered without the the Gauteng Provincial Regulatory Entity approval

10. The authority and conditions contained herein may be reviewed at any time.

NOTE: THESE CONDITIONS MUST BE DISPLAYED WITHIN THE VEHICLE AT ALL TIMES.

<ol> <li>AOGPGP0115081 2) UNFORGETTABLE AFRICAN</li> <li>G JOURNEYS CC 2000/046464/23</li> <li>4) not available New OL</li> <li>6)</li> </ol>	<ol> <li>P.O BOX 1389, KEMPTON PARK, EKURHULENI, 1627</li> <li>1 x 4 (Seating)</li> <li>Gazette Number: nmbjhb106 (02 Oct 2014)</li> </ol>			
7.1.) Proposed List of Routes 7.1.1.) Tourist service				
7.1.1.1. Area of Operation - The conveyance: Tourist service.				

National Route code: Board route code:

Destination: To all tourist attractions within the Republic of South Africa.

Origin: From points within Gauteng.

Description: Tourists and their personal effects from points within Gauteng to tourist attractions within the Republic of South Africa and return.

Time Tables: On pre-arranged trips.

Service conditions imposed by the Gauteng Provincial Regulatory Entity:

1. This operating license is subject to all relevant provisions of the National Land Transport Act 05 of 2009, the National Land Transport Regulations of 2009, the Regulations of Gauteng Public Transport Regulatory Entity of 2011, National Road Traffic Act 93 of 1996, Regulations in terms of the National Road Traffic Act, 1996 and all the by-laws relevant to the local authorities where the operator operates.

2. A valid certificate of fitness (COF) must be submitted to the Gauteng Provincial Regulatory Entity on an annual basis, that is, one year from the date of issue.

3. The distinguishing mark issued with the operating licence must be displayed on the vehicle at all times in the manner prescribed.

4. No daily scheduled services operating in accordance with a timetable will be undertaken by the holder of this operating license in terms of this authority from any point referred to in the said authority to any other point referred to herein. 5. The same tourist shall embark and disembark at the same point of embarking not withstanding that the point of

embarking may differ from the point of disembarking.

6. Tourists travel as a group and the tourists. The comprising such a group shall embark and disembark as a group at the same point of embarking not withstanding that the point of embarking may differ from the point of disembarking.

7. When tourists are conveyed the driver of the vehicle to which this operating license relates or any other person accompanying the tourists, furnishes such tourists with information or comments with regard to any matter, such a driver or any other person must be registered as a tourist guide for the relevant geographical area in which the conveyance takes place or be registered as a specialist tour guide (section 21 of the Tourism Act) tour guide appropriate to that area or relevant matter.

8. In the case of a vehicle transporting less than nine passengers the driver can also act as the tour guide provided that he/she is qualified to do so.

9. The vehicle that was approved for the operations shall not be altered without the the Gauteng Provincial Regulatory Entity approval

10. The authority and conditions contained herein may be reviewed at any time.

NOTE: THESE CONDITIONS MUST BE DISPLAYED WITHIN THE VEHICLE AT ALL TIMES.

- GPBRCTOURIST1(GPGPBRCTOURIS0204266)The conveyance: Tourist service.

National Route code:

Board route code:

Destination: To all tourist attractions within the Republic of South Africa.

Origin: From points within Gauteng.

Description: Tourists and their personal effects from points within Gauteng to tourist attractions within the Republic of South Africa and return.

Time Tables: On pre-arranged trips.

Service conditions imposed by the Gauteng Provincial Regulatory Entity:

1. This operating license is subject to all relevant provisions of the National Land Transport Act 05 of 2009, the National Land Transport Regulations of 2009, the Regulations of Gauteng Public Transport Regulatory Entity of 2011, National Road Traffic Act 93 of 1996, Regulations in terms of the National Road Traffic Act, 1996 and all the by-laws relevant to the local authorities where the operator operates.

2. A valid certificate of fitness (COF) must be submitted to the Gauteng Provincial Regulatory Entity on an annual basis, that is, one year from the date of issue.

3. The distinguishing mark issued with the operating licence must be displayed on the vehicle at all times in the manner prescribed.

4. No daily scheduled services operating in accordance with a timetable will be undertaken by the holder of this operating license in terms of this authority from any point referred to in the said authority to any other point referred to herein.
5. The same tourist shall embark and disembark at the same point of embarking not withstanding that the point of

embarking may differ from the point of disembarking.

6. Tourists travel as a group and the tourists. The comprising such a group shall embark and disembark as a group at the same point of embarking not withstanding that the point of embarking may differ from the point of disembarking.

7. When tourists are conveyed the driver of the vehicle to which this operating license relates or any other person accompanying the tourists, furnishes such tourists with information or comments with regard to any matter, such a driver or any other person must be registered as a tourist guide for the relevant geographical area in which the conveyance takes place or be registered as a specialist tour guide (section 21 of the Tourism Act) tour guide appropriate to that area or relevant matter.

8. In the case of a vehicle transporting less than nine passengers the driver can also act as the tour guide provided that he/she is qualified to do so.

9. The vehicle that was approved for the operations shall not be altered without the the Gauteng Provincial Regulatory Entity approval

10. The authority and conditions contained herein may be reviewed at any time.

NOTE: THESE CONDITIONS MUST BE DISPLAYED WITHIN THE VEHICLE AT ALL TIMES.

7.1.1.2. Area of Operation - The conveyance: Tourist service.

National Route code:

Board route code:

Destination: To all tourist attractions within the Republic of South Africa.

Origin: From points within Gauteng.

Description: Tourists and their personal effects from points within Gauteng to tourist attractions within the Republic of South Africa and return.

Time Tables: On pre-arranged trips.

Service conditions imposed by the Gauteng Provincial Regulatory Entity:

1. This operating license is subject to all relevant provisions of the National Land Transport Act 05 of 2009, the National Land Transport Regulations of 2009, the Regulations of Gauteng Public Transport Regulatory Entity of 2011, National Road Traffic Act 93 of 1996, Regulations in terms of the National Road Traffic Act, 1996 and all the by-laws relevant to the local authorities where the operator operates.

2. A valid certificate of fitness (COF) must be submitted to the Gauteng Provincial Regulatory Entity on an annual basis, that is, one year from the date of issue.

3. The distinguishing mark issued with the operating licence must be displayed on the vehicle at all times in the manner prescribed.

4. No daily scheduled services operating in accordance with a timetable will be undertaken by the holder of this operating license in terms of this authority from any point referred to in the said authority to any other point referred to herein.
5. The same tourist shall embark and disembark at the same point of embarking not withstanding that the point of embarking may differ from the point of disembarking.

6. Tourists travel as a group and the tourists. The comprising such a group shall embark and disembark as a group at the same point of embarking not withstanding that the point of embarking may differ from the point of disembarking.

7. When tourists are conveyed the driver of the vehicle to which this operating license relates or any other person accompanying the tourists, furnishes such tourists with information or comments with regard to any matter, such a driver or any other person must be registered as a tourist guide for the relevant geographical area in which the conveyance takes place or be registered as a specialist tour guide (section 21 of the Tourism Act) tour guide appropriate to that area or relevant matter.

8. In the case of a vehicle transporting less than nine passengers the driver can also act as the tour guide provided that he/she is qualified to do so.

9. The vehicle that was approved for the operations shall not be altered without the the Gauteng Provincial Regulatory Entity approval

10. The authority and conditions contained herein may be reviewed at any time.

NOTE: THESE CONDITIONS MUST BE DISPLAYED WITHIN THE VEHICLE AT ALL TIMES.

- GPBRCTOURIST2(GPGPBRCTOURIS0204268)The conveyance: Tourist service.

National Route code:

Board route code:

Destination: To all tourist attractions within the Republic of South Africa.

Origin: From points within Gauteng.

Description: Tourists and their personal effects from points within Gauteng to tourist attractions within the Republic of South Africa and return.

Time Tables: On pre-arranged trips.

Service conditions imposed by the Gauteng Provincial Regulatory Entity:

1. This operating license is subject to all relevant provisions of the National Land Transport Act 05 of 2009, the National Land Transport Regulations of 2009, the Regulations of Gauteng Public Transport Regulatory Entity of 2011, National Road Traffic Act 93 of 1996, Regulations in terms of the National Road Traffic Act, 1996 and all the by-laws relevant to the local authorities where the operator operates.

2. A valid certificate of fitness (COF) must be submitted to the Gauteng Provincial Regulatory Entity on an annual basis, that is, one year from the date of issue.

3. The distinguishing mark issued with the operating licence must be displayed on the vehicle at all times in the manner prescribed.

4. No daily scheduled services operating in accordance with a timetable will be undertaken by the holder of this operating license in terms of this authority from any point referred to in the said authority to any other point referred to herein. 5. The same tourist shall embark and disembark at the same point of embarking not withstanding that the point of embarking may differ from the point of disembarking.

6. Tourists travel as a group and the tourists. The comprising such a group shall embark and disembark as a group at the same point of embarking not withstanding that the point of embarking may differ from the point of disembarking.

7. When tourists are conveyed the driver of the vehicle to which this operating license relates or any other person accompanying the tourists, furnishes such tourists with information or comments with regard to any matter, such a driver or any other person must be registered as a tourist guide for the relevant geographical area in which the conveyance takes place or be registered as a specialist tour guide (section 21 of the Tourism Act) tour guide appropriate to that area or relevant matter

8. In the case of a vehicle transporting less than nine passengers the driver can also act as the tour guide provided that he/she is qualified to do so.

9. The vehicle that was approved for the operations shall not be altered without the the Gauteng Provincial Regulatory Entity approval

10. The authority and conditions contained herein may be reviewed at any time.

NOTE: THESE CONDITIONS MUST BE DISPLAYED WITHIN THE VEHICLE AT ALL TIMES.

#### 7.1.1.3. Johannesburg Other (Johannesburg South) (Origin), Johannesburg Other (Johannesburg South) (Destination) -GPBRCTOURIST(12059J12059J00204015)The conveyance: Tourist service.

National Route code:

Board route code:

Destination: To all tourist attractions within the Republic of South Africa.

Origin: From points within Gauteng.

Description: Tourists and their personal effects from points within Gauteng to tourist attractions within the Republic of South Africa and return.

Time Tables: On pre-arranged trips.

Service conditions imposed by the Gauteng Provincial Regulatory Entity:

1. This operating license is subject to all relevant provisions of the National Land Transport Act 05 of 2009, the National Land Transport Regulations of 2009, the Regulations of Gauteng Public Transport Regulatory Entity of 2011, National Road Traffic Act 93 of 1996, Regulations in terms of the National Road Traffic Act, 1996 and all the by-laws relevant to the local authorities where the operator operates.

2. A valid certificate of fitness (COF) must be submitted to the Gauteng Provincial Regulatory Entity on an annual basis, that is, one year from the date of issue.

3. The distinguishing mark issued with the operating licence must be displayed on the vehicle at all times in the manner prescribed.

4. No daily scheduled services operating in accordance with a timetable will be undertaken by the holder of this operating license in terms of this authority from any point referred to in the said authority to any other point referred to herein. 5. The same tourist shall embark and disembark at the same point of embarking not withstanding that the point of embarking may differ from the point of disembarking.

6. Tourists travel as a group and the tourists. The comprising such a group shall embark and disembark as a group at the same point of embarking not withstanding that the point of embarking may differ from the point of disembarking. 7. When tourists are conveyed the driver of the vehicle to which this operating license relates or any other person accompanying the tourists, furnishes such tourists with information or comments with regard to any matter, such a driver or any other person must be registered as a tourist guide for the relevant geographical area in which the conveyance takes place or be registered as a specialist tour guide (section 21 of the Tourism Act) tour guide appropriate to that area or relevant matter.

8. In the case of a vehicle transporting less than nine passengers the driver can also act as the tour guide provided that he/she is qualified to do so

9. The vehicle that was approved for the operations shall not be altered without the the Gauteng Provincial Regulatory Entity approval

10. The authority and conditions contained herein may be reviewed at any time.

NOTE: THESE CONDITIONS MUST BE DISPLAYED WITHIN THE VEHICLE AT ALL TIMES.

1) AOGPGP0115110 2) FHULUFHELO TOURS AND

3) PO BOX180, RANDBURG, JOHANNESBURG, 2125

#### 1

PROMOTION CC 2000/067621/23 New OL

4) not available6)

5) 1 x 6 (Seating) Gazette Number:

Gazette Number: nmbjhb106 (02 Oct 2014)

7.1.) Proposed List of Routes

7.1.1.) Tourist service

7.1.1.1. Johannesburg Other (Johannesburg South) (Origin), Johannesburg Other (Johannesburg South) (Destination) - GPBRCTOURIST(12059J12059J00204015)The conveyance: Tourist service.

National Route code:

Board route code:

Destination: To all tourist attractions within the Republic of South Africa.

Origin: From points within Gauteng.

Description: Tourists and their personal effects from points within Gauteng to tourist attractions within the Republic of South Africa and return.

Time Tables: On pre-arranged trips.

Service conditions imposed by the Gauteng Provincial Regulatory Entity:

1. This operating license is subject to all relevant provisions of the National Land Transport Act 05 of 2009, the National Land Transport Regulations of 2009, the Regulations of Gauteng Public Transport Regulatory Entity of 2011, National Road Traffic Act 93 of 1996, Regulations in terms of the National Road Traffic Act, 1996 and all the by-laws relevant to the local authorities where the operator operates.

2. A valid certificate of fitness (COF) must be submitted to the Gauteng Provincial Regulatory Entity on an annual basis, that is, one year from the date of issue.

3. The distinguishing mark issued with the operating licence must be displayed on the vehicle at all times in the manner prescribed.

No daily scheduled services operating in accordance with a timetable will be undertaken by the holder of this operating license in terms of this authority from any point referred to in the said authority to any other point referred to herein.
 The same tourist shall embark and disembark at the same point of embarking not withstanding that the point of embarking may differ from the point of disembarking.

6. Tourists travel as a group and the tourists. The comprising such a group shall embark and disembark as a group at the same point of embarking not withstanding that the point of embarking may differ from the point of disembarking.

7. When tourists are conveyed the driver of the vehicle to which this operating license relates or any other person accompanying the tourists, furnishes such tourists with information or comments with regard to any matter, such a driver or any other person must be registered as a tourist guide for the relevant geographical area in which the conveyance takes place or be registered as a specialist tour guide (section 21 of the Tourism Act) tour guide appropriate to that area or relevant matter.

8. In the case of a vehicle transporting less than nine passengers the driver can also act as the tour guide provided that he/she is qualified to do so.

9. The vehicle that was approved for the operations shall not be altered without the the Gauteng Provincial Regulatory Entity approval

10. The authority and conditions contained herein may be reviewed at any time.

NOTE: THESE CONDITIONS MUST BE DISPLAYED WITHIN THE VEHICLE AT ALL TIMES.

### 7.1.1.2. Area of Operation - The conveyance: Tourist service.

National Route code:

Board route code:

Destination: To all tourist attractions within the Republic of South Africa.

Origin: From points within Gauteng.

Description: Tourists and their personal effects from points within Gauteng to tourist attractions within the Republic of South Africa and return.

Time Tables: On pre-arranged trips.

Service conditions imposed by the Gauteng Provincial Regulatory Entity.

1. This operating license is subject to all relevant provisions of the National Land Transport Act 05 of 2009, the National Land Transport Regulations of 2009, the Regulations of Gauteng Public Transport Regulatory Entity of 2011, National Road Traffic Act 93 of 1996, Regulations in terms of the National Road Traffic Act, 1996 and all the by-laws relevant to the local authorities where the operator operates.

2. A valid certificate of fitness (COF) must be submitted to the Gauteng Provincial Regulatory Entity on an annual basis, that is, one year from the date of issue.

3. The distinguishing mark issued with the operating licence must be displayed on the vehicle at all times in the manner prescribed.

4. No daily scheduled services operating in accordance with a timetable will be undertaken by the holder of this operating license in terms of this authority from any point referred to in the said authority to any other point referred to herein.
5. The same tourist shall embark and disembark at the same point of embarking not withstanding that the point of embarking may differ from the point of disembarking.

Tourists travel as a group and the tourists. The comprising such a group shall embark and disembark as a group at the same point of embarking not withstanding that the point of embarking may differ from the point of disembarking.
 When tourists are conveyed the driver of the vehicle to which this operating license relates or any other person accompanying the tourists, furnishes such tourists with information or comments with regard to any matter, such a driver or any other person must be registered as a tourist guide for the relevant geographical area in which the conveyance takes place or be registered as a specialist tour guide (section 21 of the Tourism Act) tour guide appropriate to that area

or relevant matter.

8. In the case of a vehicle transporting less than nine passengers the driver can also act as the tour guide provided that he/she is qualified to do so.

9. The vehicle that was approved for the operations shall not be altered without the the Gauteng Provincial Regulatory Entity approval

10. The authority and conditions contained herein may be reviewed at any time.

NOTE: THESE CONDITIONS MUST BE DISPLAYED WITHIN THE VEHICLE AT ALL TIMES.

- GPBRCTOURIST1(GPGPBRCTOURIS0204266)The conveyance: Tourist service.

National Route code:

Board route code:

Destination: To all tourist attractions within the Republic of South Africa.

Origin: From points within Gauteng.

Description: Tourists and their personal effects from points within Gauteng to tourist attractions within the Republic of South Africa and return.

Time Tables: On pre-arranged trips.

Service conditions imposed by the Gauteng Provincial Regulatory Entity:

1. This operating license is subject to all relevant provisions of the National Land Transport Act 05 of 2009, the National Land Transport Regulations of 2009, the Regulations of Gauteng Public Transport Regulatory Entity of 2011, National Road Traffic Act 93 of 1996, Regulations in terms of the National Road Traffic Act, 1996 and all the by-laws relevant to the local authorities where the operator operates.

2. A valid certificate of fitness (COF) must be submitted to the Gauteng Provincial Regulatory Entity on an annual basis, that is, one year from the date of issue.

3. The distinguishing mark issued with the operating licence must be displayed on the vehicle at all times in the manner prescribed.

A. No daily scheduled services operating in accordance with a timetable will be undertaken by the holder of this operating license in terms of this authority from any point referred to in the said authority to any other point referred to herein.
 The same tourist shall embark and disembark at the same point of embarking not withstanding that the point of embarking may differ from the point of disembarking.

 Tourists travel as a group and the tourists. The comprising such a group shall embark and disembark as a group at the same point of embarking not withstanding that the point of embarking may differ from the point of disembarking.
 When tourists are conveyed the driver of the vehicle to which this operating license relates or any other person

accompanying the tourists, furnishes such tourists with information or comments with regard to any matter, such a driver or any other person must be registered as a tourist guide for the relevant geographical area in which the conveyance takes place or be registered as a specialist tour guide (section 21 of the Tourism Act) tour guide appropriate to that area or relevant matter.

8. In the case of a vehicle transporting less than nine passengers the driver can also act as the tour guide provided that he/she is qualified to do so.

9. The vehicle that was approved for the operations shall not be altered without the the Gauteng Provincial Regulatory Entity approval

10. The authority and conditions contained herein may be reviewed at any time.

NOTE: THESE CONDITIONS MUST BE DISPLAYED WITHIN THE VEHICLE AT ALL TIMES.

#### 7.1.1.3. Area of Operation - The conveyance: Tourist service.

National Route code:

Board route code:

Destination: To all tourist attractions within the Republic of South Africa.

Origin: From points within Gauteng.

Description: Tourists and their personal effects from points within Gauteng to tourist attractions within the Republic of South Africa and return.

Time Tables: On pre-arranged trips.

Service conditions imposed by the Gauteng Provincial Regulatory Entity:

1. This operating license is subject to all relevant provisions of the National Land Transport Act 05 of 2009, the National Land Transport Regulations of 2009, the Regulations of Gauteng Public Transport Regulatory Entity of 2011, National Road Traffic Act 93 of 1996, Regulations in terms of the National Road Traffic Act, 1996 and all the by-laws relevant to the local authorities where the operator operates.

2. A valid certificate of fitness (COF) must be submitted to the Gauteng Provincial Regulatory Entity on an annual basis, that is, one year from the date of issue.

3. The distinguishing mark issued with the operating licence must be displayed on the vehicle at all times in the manner prescribed.

4. No daily scheduled services operating in accordance with a timetable will be undertaken by the holder of this operating license in terms of this authority from any point referred to in the said authority to any other point referred to herein.
5. The same tourist shall embark and disembark at the same point of embarking not withstanding that the point of embarking may differ from the point of disembarking.

6. Tourists travel as a group and the tourists. The comprising such a group shall embark and disembark as a group at the same point of embarking not withstanding that the point of embarking may differ from the point of disembarking.

7. When tourists are conveyed the driver of the vehicle to which this operating license relates or any other person accompanying the tourists, furnishes such tourists with information or comments with regard to any matter, such a driver or any other person must be registered as a tourist guide for the relevant geographical area in which the conveyance takes place or be registered as a specialist tour guide (section 21 of the Tourism Act) tour guide appropriate to that area or relevant matter.

8. In the case of a vehicle transporting less than nine passengers the driver can also act as the tour guide provided that he/she is qualified to do so.

9. The vehicle that was approved for the operations shall not be altered without the the Gauteng Provincial Regulatory Entity approval

10. The authority and conditions contained herein may be reviewed at any time.

NOTE: THESE CONDITIONS MUST BE DISPLAYED WITHIN THE VEHICLE AT ALL TIMES.

- GPBRCTOURIST2(GPGPBRCTOURIS0204268)The conveyance: Tourist service.

National Route code:

Board route code:

Destination: To all tourist attractions within the Republic of South Africa.

Origin: From points within Gauteng.

Description: Tourists and their personal effects from points within Gauteng to tourist attractions within the Republic of South Africa and return.

Time Tables: On pre-arranged trips.

Service conditions imposed by the Gauteng Provincial Regulatory Entity:

1. This operating license is subject to all relevant provisions of the National Land Transport Act 05 of 2009, the National Land Transport Regulations of 2009, the Regulations of Gauteng Public Transport Regulatory Entity of 2011, National Road Traffic Act 93 of 1996, Regulations in terms of the National Road Traffic Act, 1996 and all the by-laws relevant to the local authorities where the operator operates.

2. A valid certificate of fitness (COF) must be submitted to the Gauteng Provincial Regulatory Entity on an annual basis, that is, one year from the date of issue.

3. The distinguishing mark issued with the operating licence must be displayed on the vehicle at all times in the manner prescribed.

4. No daily scheduled services operating in accordance with a timetable will be undertaken by the holder of this operating license in terms of this authority from any point referred to in the said authority to any other point referred to herein.
5. The same tourist shall embark and disembark at the same point of embarking not withstanding that the point of embarking may differ from the point of disembarking.

6. Tourists travel as a group and the tourists. The comprising such a group shall embark and disembark as a group at the same point of embarking not withstanding that the point of embarking may differ from the point of disembarking.

7. When tourists are conveyed the driver of the vehicle to which this operating license relates or any other person accompanying the tourists, furnishes such tourists with information or comments with regard to any matter, such a driver or any other person must be registered as a tourist guide for the relevant geographical area in which the conveyance takes place or be registered as a specialist tour guide (section 21 of the Tourism Act) tour guide appropriate to that area or relevant matter.

8. In the case of a vehicle transporting less than nine passengers the driver can also act as the tour guide provided that he/she is gualified to do so.

9. The vehicle that was approved for the operations shall not be altered without the the Gauteng Provincial Regulatory Entity approval

10. The authority and conditions contained herein may be reviewed at any time.

NOTE: THESE CONDITIONS MUST BE DISPLAYED WITHIN THE VEHICLE AT ALL TIMES.

### 1) AOGPGP0115110 2) FHULUFHELO TOURS AND 2 PROMOTION CC 2000/067621/23

4) not available New OL
6)

3) PO BOX180, RANDBURG, JOHANNESBURG, 2125

5) 1 x 13 (Seating) Gazette Number: nmbjhb106 (02 Oct 2014)

#### 7.1.) Proposed List of Routes

7.1.1.) Tourist service

7.1.1.1. Area of Operation - The conveyance: Tourist service.

National Route code:

Board route code:

Destination: To all tourist attractions within the Republic of South Africa.

Origin: From points within Gauteng.

Description: Tourists and their personal effects from points within Gauteng to tourist attractions within the Republic of South Africa and return.

Time Tables: On pre-arranged trips.

Service conditions imposed by the Gauteng Provincial Regulatory Entity:

1. This operating license is subject to all relevant provisions of the National Land Transport Act 05 of 2009, the National Land Transport Regulations of 2009, the Regulations of Gauteng Public Transport Regulatory Entity of 2011, National Road Traffic Act 93 of 1996, Regulations in terms of the National Road Traffic Act, 1996 and all the by-laws relevant to the local authorities where the operator operates.

2. A valid certificate of fitness (COF) must be submitted to the Gauteng Provincial Regulatory Entity on an annual basis, that is, one year from the date of issue.

3. The distinguishing mark issued with the operating licence must be displayed on the vehicle at all times in the manner prescribed.

4. No daily scheduled services operating in accordance with a timetable will be undertaken by the holder of this operating license in terms of this authority from any point referred to in the said authority to any other point referred to herein.

5. The same tourist shall embark and disembark at the same point of embarking not withstanding that the point of embarking may differ from the point of disembarking.

Tourists travel as a group and the tourists. The comprising such a group shall embark and disembark as a group at the same point of embarking not withstanding that the point of embarking may differ from the point of disembarking.
 When tourists are conveyed the driver of the vehicle to which this operating license relates or any other person

accompanying the tourists, furnishes such tourists with information or comments with regard to any matter, such a driver or any other person must be registered as a tourist guide for the relevant geographical area in which the conveyance takes place or be registered as a specialist tour guide (section 21 of the Tourism Act) tour guide appropriate to that area or relevant matter.

8. In the case of a vehicle transporting less than nine passengers the driver can also act as the tour guide provided that he/she is qualified to do so.

9. The vehicle that was approved for the operations shall not be altered without the the Gauteng Provincial Regulatory Entity approval

10. The authority and conditions contained herein may be reviewed at any time.

NOTE: THESE CONDITIONS MUST BE DISPLAYED WITHIN THE VEHICLE AT ALL TIMES.

- GPBRCTOURIST1(GPGPBRCTOURIS0204266)The conveyance: Tourist service.

National Route code:

Board route code:

Destination: To all tourist attractions within the Republic of South Africa.

Origin: From points within Gauteng.

Description: Tourists and their personal effects from points within Gauteng to tourist attractions within the Republic of South Africa and return.

Time Tables: On pre-arranged trips.

Service conditions imposed by the Gauteng Provincial Regulatory Entity:

1. This operating license is subject to all relevant provisions of the National Land Transport Act 05 of 2009, the National Land Transport Regulations of 2009, the Regulations of Gauteng Public Transport Regulatory Entity of 2011, National Road Traffic Act 93 of 1996, Regulations in terms of the National Road Traffic Act, 1996 and all the by-laws relevant to the local authorities where the operator operates.

2. A valid certificate of fitness (COF) must be submitted to the Gauteng Provincial Regulatory Entity on an annual basis, that is, one year from the date of issue.

3. The distinguishing mark issued with the operating licence must be displayed on the vehicle at all times in the manner prescribed.

4. No daily scheduled services operating in accordance with a timetable will be undertaken by the holder of this operating license in terms of this authority from any point referred to in the said authority to any other point referred to herein. 5. The same tourist shall embark and disembark at the same point of embarking not withstanding that the point of

embarking may differ from the point of disembarking.

6. Tourists travel as a group and the tourists. The comprising such a group shall embark and disembark as a group at the same point of embarking not withstanding that the point of embarking may differ from the point of disembarking.

7. When tourists are conveyed the driver of the vehicle to which this operating license relates or any other person accompanying the tourists, furnishes such tourists with information or comments with regard to any matter, such a driver or any other person must be registered as a tourist guide for the relevant geographical area in which the conveyance takes place or be registered as a specialist tour guide (section 21 of the Tourism Act) tour guide appropriate to that area or relevant matter.

8. In the case of a vehicle transporting less than nine passengers the driver can also act as the tour guide provided that he/she is gualified to do so.

9. The vehicle that was approved for the operations shall not be altered without the the Gauteng Provincial Regulatory Entity approval

10. The authority and conditions contained herein may be reviewed at any time.

NOTE: THESE CONDITIONS MUST BE DISPLAYED WITHIN THE VEHICLE AT ALL TIMES.

7.1.1.2. Area of Operation - The conveyance: Tourist service.

National Route code:

Board route code:

Destination: To all tourist attractions within the Republic of South Africa.

Origin: From points within Gauteng.

Description: Tourists and their personal effects from points within Gauteng to tourist attractions within the Republic of South Africa and return.

Time Tables: On pre-arranged trips.

Service conditions imposed by the Gauteng Provincial Regulatory Entity:

1. This operating license is subject to all relevant provisions of the National Land Transport Act 05 of 2009, the National Land Transport Regulations of 2009, the Regulations of Gauteng Public Transport Regulatory Entity of 2011, National Road Traffic Act 93 of 1996, Regulations in terms of the National Road Traffic Act, 1996 and all the by-laws relevant to the local authorities where the operator operates.

2. A valid certificate of fitness (COF) must be submitted to the Gauteng Provincial Regulatory Entity on an annual basis, that is, one year from the date of issue.

3. The distinguishing mark issued with the operating licence must be displayed on the vehicle at all times in the manner prescribed.

4. No daily scheduled services operating in accordance with a timetable will be undertaken by the holder of this operating license in terms of this authority from any point referred to in the said authority to any other point referred to herein.

5. The same tourist shall embark and disembark at the same point of embarking not withstanding that the point of

embarking may differ from the point of disembarking.

6. Tourists travel as a group and the tourists. The comprising such a group shall embark and disembark as a group at the same point of embarking not withstanding that the point of embarking may differ from the point of disembarking.
7. When tourists are conveyed the driver of the vehicle to which this operating license relates or any other person

accompanying the tourists are conveyed the driver of the vehicle to which this operating incrise relates of any other person or any other person must be registered as a tourist guide for the relevant geographical area in which the conveyance takes place or be registered as a specialist tour guide (section 21 of the Tourism Act) tour guide appropriate to that area or relevant matter.

8. In the case of a vehicle transporting less than nine passengers the driver can also act as the tour guide provided that he/she is gualified to do so.

9. The vehicle that was approved for the operations shall not be altered without the the Gauteng Provincial Regulatory Entity approval

10. The authority and conditions contained herein may be reviewed at any time.

NOTE: THESE CONDITIONS MUST BE DISPLAYED WITHIN THE VEHICLE AT ALL TIMES.

- GPBRCTOURIST2(GPGPBRCTOURIS0204268)The conveyance: Tourist service.

National Route code:

Board route code:

Destination: To all tourist attractions within the Republic of South Africa.

Origin: From points within Gauteng.

Description: Tourists and their personal effects from points within Gauteng to tourist attractions within the Republic of South Africa and return.

Time Tables: On pre-arranged trips.

Service conditions imposed by the Gauteng Provincial Regulatory Entity:

1. This operating license is subject to all relevant provisions of the National Land Transport Act 05 of 2009, the National Land Transport Regulations of 2009, the Regulations of Gauteng Public Transport Regulatory Entity of 2011, National Road Traffic Act 93 of 1996, Regulations in terms of the National Road Traffic Act, 1996 and all the by-laws relevant to the local authorities where the operator operates.

2. A valid certificate of fitness (COF) must be submitted to the Gauteng Provincial Regulatory Entity on an annual basis, that is, one year from the date of issue.

3. The distinguishing mark issued with the operating licence must be displayed on the vehicle at all times in the manner prescribed.

 No daily scheduled services operating in accordance with a timetable will be undertaken by the holder of this operating license in terms of this authority from any point referred to in the said authority to any other point referred to herein.
 The same tourist shall embark and disembark at the same point of embarking not withstanding that the point of embarking may differ from the point of disembarking.

6. Tourists travel as a group and the tourists. The comprising such a group shall embark and disembark as a group at the same point of embarking not withstanding that the point of embarking may differ from the point of disembarking.

7. When tourists are conveyed the driver of the vehicle to which this operating license relates or any other person accompanying the tourists, furnishes such tourists with information or comments with regard to any matter, such a driver or any other person must be registered as a tourist guide for the relevant geographical area in which the conveyance takes place or be registered as a specialist tour guide (section 21 of the Tourism Act) tour guide appropriate to that area or relevant matter.

8. In the case of a vehicle transporting less than nine passengers the driver can also act as the tour guide provided that he/she is qualified to do so.

9. The vehicle that was approved for the operations shall not be altered without the the Gauteng Provincial Regulatory Entity approval

10. The authority and conditions contained herein may be reviewed at any time.

NOTE: THESE CONDITIONS MUST BE DISPLAYED WITHIN THE VEHICLE AT ALL TIMES.

1) AOGPGP0115111 2) TRITON EXPRESS (PTY) LTD TRITON 3) P O BOX 1933, LONG MEADOW, EDENVALE, 1609 6 EXPRESS (PTY) LTD 1999/008122/07

4) not available	New OL	5) 1 x 13 (Seating	·
6)		Gazette Number:	nmbjhb106 (02 Oct 2014)
7.1.) Proposed L	ist of Routes		
7.1.1.) Staff serv	ice		
GPBRC Nationa Board ro Destina Origin: I VOSLO Descript employe exclusiv	STAFFTE(1205WX1205WX0 Route code: ion: LONGMEADOW(places imployees will be transported DRUS, TSAKANE, ALEXANE ion: Staff service means a pu	from THEMBISA-KEMPTON PARK, I DRA, JOHANNESBURG, SOWETO(the blic transport service by road provided bublic transport operator in terms of a c employer's employees;	nsport service: DAVEYTON, EDENVALE, GERMISTON, eir places of residence).
			22

Service conditions imposed by the Gauteng Provincial Regulatory Entity:

1. This operating license is subject to all relevant provisions of the National Land Transport Act 05 of 2009, the National Land Transport Regulations of 2009, the Regulations of Gauteng Public Transport Regulatory Entity of 2011, National Road Traffic Act 93 of 1996, Regulations in terms of the National Road Traffic Act, 1996 and all the by-laws relevant to the local authorities where the operator operates.

2. A valid certificate of fitness (COF) must be submitted to the the Gauteng Provincial Regulatory Entity on an annual basis, that is, one year from the date of issue.

3. The distinguishing mark issued with the operating licence must be displayed on the vehicle at all times in the manner prescribed.

4. The vehicle that was approved for the operations shall not be altered without the Gauteng Provincial Regulatory Entity approval.

5. The authority and conditions contained herein may be reviewed at any time.

NOTE: THESE CONDITIONS MUST BE DISPLAYED WITHIN THE VEHICLE AT ALL TIMES.

1) AOGPGP0115111 2) TRITON EXPRESS (PTY) LTD TRITON 3) P O BOX 1933, LONG MEADOW, EDENVALE, 1609 EXPRESS (PTY) LTD 1999/008122/07 7

4) not available	New OL	5) 1 x 13 (Seating)	
6)		Gazette Number:	nmbjhb106 (02 Oct 2014)

7.1.) Proposed List of Routes

7.1.1.) Staff service

7.1.1.1. Edenvale (Lethabong (East Rand)) (Origin), Edenvale (Lethabong (East Rand)) (Destination) -

GPBRCSTAFFTE(1205WX1205WX00204169)The conveyance of Staff transport service:

National Route code:

Board route code:

Destination: LONGMEADOW(places of work)

Origin: Employees will be transported from THEMBISA-KEMPTON PARK, DAVEYTON, EDENVALE, GERMISTON, VOSLOORUS, TSAKANE, ALEXANDRA, JOHANNESBURG, SOWETO(their places of residence). Description: Staff service means a public transport service by road provided by means of a vehicle owned by an employer or a vehicle provided by a public transport operator in terms of a contract with the employer, when used exclusively for the conveyance of the employer's employees;

Time Tables: The UNschedules for this service.

Service conditions imposed by the Gauteng Provincial Regulatory Entity:

1. This operating license is subject to all relevant provisions of the National Land Transport Act 05 of 2009, the National Land Transport Regulations of 2009, the Regulations of Gauteng Public Transport Regulatory Entity of 2011, National Road Traffic Act 93 of 1996, Regulations in terms of the National Road Traffic Act, 1996 and all the by-laws relevant to the local authorities where the operator operates.

2. A valid certificate of fitness (COF) must be submitted to the the Gauteng Provincial Regulatory Entity on an annual basis, that is, one year from the date of issue.

3. The distinguishing mark issued with the operating licence must be displayed on the vehicle at all times in the manner prescribed.

4. The vehicle that was approved for the operations shall not be altered without the Gauteng Provincial Regulatory Entity approval.

5. The authority and conditions contained herein may be reviewed at any time.

NOTE: THESE CONDITIONS MUST BE DISPLAYED WITHIN THE VEHICLE AT ALL TIMES.

1) AOGPGP0115111 2) TRITON EXPRESS (PTY) LTD TRITON 3) P O BOX 1933, LONG MEADOW, EDENVALE, 1609 EXPRESS (PTY) LTD 1999/008122/07 8 .. . . 

<ol> <li>4) not available</li> <li>6)</li> </ol>	New OL	5) 1 x 13 (Seating Gazette Number:	,
7.1.) Proposed List 7.1.1.) Staff service			
GPBRCST National R Board rout Destination Origin: Em VOSLOOF Description employer o exclusively	(Lethabong (East Rand)) (Origin), Edenvale AFFTE(1205WX1205WX00204169)The con oute code: e code: n: LONGMEADOW(places of work) ployees will be transported from THEMBISA RUS, TSAKANE, ALEXANDRA, JOHANNES n: Staff service means a public transport ser or a vehicle provided by a public transport op of the conveyance of the employer's emplo es: The UNschedules for this service.	NVEYANCE OF Staff trai N-KEMPTON PARK, 1 BURG, SOWETO(th vice by road provided berator in terms of a d	nsport service: DAVEYTON, EDENVALE, GERMISTON, eir places of residence). I by means of a vehicle owned by an

Service conditions imposed by the Gauteng Provincial Regulatory Entity:

1. This operating license is subject to all relevant provisions of the National Land Transport Act 05 of 2009, the National Land Transport Regulations of 2009, the Regulations of Gauteng Public Transport Regulatory Entity of 2011, National Road Traffic Act 93 of 1996, Regulations in terms of the National Road Traffic Act, 1996 and all the by-laws relevant to the local authorities where the operator operates.

2. A valid certificate of fitness (COF) must be submitted to the the Gauteng Provincial Regulatory Entity on an annual basis, that is, one year from the date of issue.

3. The distinguishing mark issued with the operating licence must be displayed on the vehicle at all times in the manner prescribed.

4. The vehicle that was approved for the operations shall not be altered without the Gauteng Provincial Regulatory Entity approval.

5. The authority and conditions contained herein may be reviewed at any time.

NOTE: THESE CONDITIONS MUST BE DISPLAYED WITHIN THE VEHICLE AT ALL TIMES.

 1) AOGPGP0115115 2 4	) NTHEDIKGWADI TRANSPORT SERVICES CC NTHEDIKGWADI TRANSPORT SERVICES CC 2014/047633/07		DURT, CORNER BAKER AND MELROSE, 2196	
4) not available N 6)	lew OL	5) 1 x 4 (Seating) Gazette Number:	nmbjhb106 (02 Oct 2014)	
7.1.) Proposed List of F 7.1.1.) Unscheduled se				
GPBRCSHUM National Route Board route co Destination:SA Origin: MELRO Description: SI Time Tables: T Service conditi 1. This operatii Land Transpor Road Traffic A the local autho 2. A valid certii that is, one yea 3. The distingu prescribed. 4. A predeten Provincial Reg 5. The vehicle 6. The vehicle approval. 7. The authorit NOTE: THESI	Inde: INDTON, PRETORIA, OR TAMBO INTERI- DSE. Inuttle service means a public passenger r This is an unscheduled service. Ions imposed by the Gauteng Public Tran- ing license is subject to all relevant provisi t Regulations of 2009, the Regulations of t 3 of 1996, Regulations in terms of the rities where the operator operates. ficate of fitness (COF) must be submitted ar from the date of issue. Inishing mark issued with the operating lice mined tariff of SEE ATTACHED per route ulatory Entity will be charged. must be marked in the prescribed manne that was approved for the operations shaily y and conditions contained herein may be E CONDITIONS MUST BE DISPLAYED V	vance: Shuttle service NATIONAL AIRPOR oad transport service sport Regulatory Ent Gauteng Public Tran National Road Traff to the Gauteng Prov nce must be display which is advertised r. Il not be altered with previewed at any tim WITHIN THE VEHIC	ie. T,LANSERIA AIRPORT. e provided: ity : .and Transport Act 05 of 2009, the Na nsport Regulatory Entity of 2011, Nati ic Act, 1996 and all the by-laws releva incial Regulatory Entity on an annual ed on the vehicle at all times in the m at GAUTENG as approved by the Ga but the Gauteng Provincial Regulator ie. LE AT ALL TIMES.	ional ant to basis, nanner auteng
1) AOGPGP0115115 2 5	) NTHEDIKGWADI TRANSPORT SERVICES CC NTHEDIKGWADI TRANSPORT SERVICES CC 2014/047633/07		DURT, CORNER BAKER AND MELROSE, 2196	
4) not available N	lew OL	5) 1 x 4 (Seating)		
6)		Gazette Number:	nmbjhb106 (02 Oct 2014)	
7.1.) Proposed List of F	Routes			
7.1.1.) Unscheduled se				
GPBRCSHUM National Route Board route co Destination:SA Origin: MELRC	ide: NDTON,PRETORIA,OR TAMBO INTERI	vance: Shuttle servic	æ. T,LANSERIA AIRPORT.	
Description. Si				24

Time Tables: This is an unscheduled service.

Service conditions imposed by the Gauteng Public Transport Regulatory Entity :

1. This operating license is subject to all relevant provisions of the National Land Transport Act 05 of 2009, the National Land Transport Regulations of 2009, the Regulations of Gauteng Public Transport Regulatory Entity of 2011, National Road Traffic Act 93 of 1996, Regulations in terms of the National Road Traffic Act, 1996 and all the by-laws relevant to the local authorities where the operator operates.

2. A valid certificate of fitness (COF) must be submitted to the Gauteng Provincial Regulatory Entity on an annual basis, that is, one year from the date of issue.

3. The distinguishing mark issued with the operating licence must be displayed on the vehicle at all times in the manner prescribed.

4. A predetermined tariff of SEE ATTACHED per route which is advertised at GAUTENG as approved by the Gauteng Provincial Regulatory Entity will be charged.

5. The vehicle must be marked in the prescribed manner.

6. The vehicle that was approved for the operations shall not be altered without the Gauteng Provincial Regulatory Entity approval.

7. The authority and conditions contained herein may be reviewed at any time.

NOTE: THESE CONDITIONS MUST BE DISPLAYED WITHIN THE VEHICLE AT ALL TIMES.

1) AOGF 6	GP0115271	2) LETS SHARE TRADING 74 CC 2009/146669/23	3) 55 Andries stree	et, Brockendoms, Alberton, 1448
4) not av 6)	vailable	New OL	5) 1 x 4 (Seating) Gazette Number:	NMBJHB97 (15 Sep 2014)
•	posed List o Jnscheduled			
	conveyance National Rou Board route Destination: Origin: ALBE Description:	code: SANDTON,OR TAMBO INTERNATIONA	L AIRPORT.	
	Time Tables	: This is a unscheduled service.		
	1. This opera Land Transp Road Traffic the local aut	port Regulations of 2009, the Regulations Act 93 of 1996, Regulations in terms of t horities where the operator operates.	sions of the National L of Gauteng Public Tra he National Road Traff	tity : and Transport Act 05 of 2009, the National nsport Regulatory Entity of 2011, National fic Act, 1996 and all the by-laws relevant to vincial Regulatory Entity on an annual basis,
	that is, one y	year from the date of issue.		yed on the vehicle at all times in the manner
	prescribed. 4. A predet Provincial R 5. The vehic 6. The vehic	ermined tariff of SEE ATTACHED per rou egulatory Entity will be charged. cle must be marked in the prescribed mar	ite which is advertised	at GAUTENG as approved by the Gauteng out the Gauteng Provincial Regulatory Entity
		ority and conditions contained herein may SEE CONDITIONS MUST BE DISPLAYED		
			tination) - GPBRCSHU	JALB1(1205C912061K10205091)The
	Destination: Origin: ALB	SANDTON, OR TAMBO INTERNATIONA	L AIRPORT.	
	Description:	Shuttle service means a public passenge ing limited area:	r road transport servic	e provided:
	Time Tables	This is a unscheduled service.		
	1. This opera Land Transp Road Traffic the local aut 2. A valid co that is, one y	port Regulations of 2009, the Regulations Act 93 of 1996, Regulations in terms of t horities where the operator operates. ertificate of fitness (COF) must be submitt year from the date of issue.	sions of the National L of Gauteng Public Tra he National Road Traff ed to the Gauteng Pro	and Transport Act 05 of 2009, the National nsport Regulatory Entity of 2011, National fic Act, 1996 and all the by-laws relevant to vincial Regulatory Entity on an annual basis,
	<ol><li>The distinprescribed.</li></ol>	nguishing mark issued with the operating	icence must be displa	yed on the vehicle at all times in the manner

4. A predetermined tariff of SEE ATTACHED per route which is advertised at GAUTENG as approved by the Gauteng Provincial Regulatory Entity will be charged.

5. The vehicle must be marked in the prescribed manner.

6. The vehicle that was approved for the operations shall not be altered without the Gauteng Provincial Regulatory Entity approval.

7. The authority and conditions contained herein may be reviewed at any time. NOTE: THESE CONDITIONS MUST BE DISPLAYED WITHIN THE VEHICLE AT ALL TIMES.

1) AOG 2	PGP0115279	2) THATHAZONKE INVESTMENTS LTD 2013/088285/07	(PTY)3) .P.O BOX 1493,	Roodekop ext21, jhb, 1401
4) not a	vailable	New OL	5) 1 x 4 (Seating)	
6)			Gazette Number:	NMBJHB97 (15 Sep 2014)
7.1.) Pr	oposed List of	Routes		
7.1.1.)	Charter servic	e		
7.1.1.1.	conveyance: National Rou Board route of Destination: Origin: ALBE Description: in the followi SANDTON,R	code: SANDTON,ROSEBANK,HYDEPARK,	OR TAMBO INTERNATIO	DNAL AIRPORT.
	Service cond 1.This operat Land Transp Road Traffic the local auth 2. A valid ce that is, one y 3. The distin prescribed. 4. A predete Provincial Re 5. The vehicl approval. 7. The author	itions imposed by the Gauteng Public ting license is subject to all relevant pr ort Regulations of 2009, the Regulatio Act 93 of 1996, Regulations in terms of norities where the operator operates. rtificate of fitness (COF) must be subn ear from the date of issue. guishing mark issued with the operatir ermined tariff of SEE ATTACHED per to egulatory Entity will be charged. le must be marked in the prescribed m	ovisions of the National Lans of Gauteng Public Tran of the National Road Traffinitted to the Gauteng Prov- ng licence must be display route which is advertised nanner. Is shall not be altered with may be reviewed at any tin	and Transport Act 05 of 2009, the National hsport Regulatory Entity of 2011, National ic Act, 1996 and all the by-laws relevant to vincial Regulatory Entity on an annual basis, ved on the vehicle at all times in the manner at GAUTENG as approved by the Gauteng but the Gauteng Provincial Regulatory Entity ne.
7.1.1.2.	conveyance: National Rou Board route of Destination: Origin: ALBE Description:	code: SANDTON,OR TAMBO INTERNATIO	NAL AIRPORT.	

Time Tables: This is a unscheduled service.

Service conditions imposed by the Gauteng Public Transport Regulatory Entity :

1. This operating license is subject to all relevant provisions of the National Land Transport Act 05 of 2009, the National Land Transport Regulations of 2009, the Regulations of Gauteng Public Transport Regulatory Entity of 2011, National Road Traffic Act 93 of 1996, Regulations in terms of the National Road Traffic Act, 1996 and all the by-laws relevant to the local authorities where the operator operates.

2. A valid certificate of fitness (COF) must be submitted to the Gauteng Provincial Regulatory Entity on an annual basis, that is, one year from the date of issue.

3. The distinguishing mark issued with the operating licence must be displayed on the vehicle at all times in the manner prescribed.

4. A predetermined tariff of SEE ATTACHED per route which is advertised at GAUTENG as approved by the Gauteng Provincial Regulatory Entity will be charged.

5. The vehicle must be marked in the prescribed manner.

6. The vehicle that was approved for the operations shall not be altered without the Gauteng Provincial Regulatory Entity approval.

7. The authority and conditions contained herein may be reviewed at any time.

- 7.1.1.3. Alberton (Alberton) (Origin), Sandton (Northcliff) (Destination) GPBRCSHUALB(1205C912061K10204917)The conveyance: Shuttle service.
  - National Route code:
  - Board route code:
  - Destination: SANDTON, ROSEBANK, HYDEPARK, OR TAMBO INTERNATIONAL AIRPORT.
  - Origin: ALBERTON.

Description: Shuttle service means a public passenger road transport service provided:

in the following limited areas:

SANDTON, ROSEBANK, HYDEPARK, OR TAMBO INTERNATIONAL AIRPORT

Time Tables: This is a unscheduled service.

Service conditions imposed by the Gauteng Public Transport Regulatory Entity :

1. This operating license is subject to all relevant provisions of the National Land Transport Act 05 of 2009, the National Land Transport Regulations of 2009, the Regulations of Gauteng Public Transport Regulatory Entity of 2011, National Road Traffic Act 93 of 1996, Regulations in terms of the National Road Traffic Act, 1996 and all the by-laws relevant to the local authorities where the operator operates.

2. A valid certificate of fitness (COF) must be submitted to the Gauteng Provincial Regulatory Entity on an annual basis, that is, one year from the date of issue.

3. The distinguishing mark issued with the operating licence must be displayed on the vehicle at all times in the manner prescribed.

4. A predetermined tariff of SEE ATTACHED per route which is advertised at GAUTENG as approved by the Gauteng Provincial Regulatory Entity will be charged.

5. The vehicle must be marked in the prescribed manner.

6. The vehicle that was approved for the operations shall not be altered without the Gauteng Provincial Regulatory Entity approval.

7. The authority and conditions contained herein may be reviewed at any time.

NOTE: THESE CONDITIONS MUST BE DISPLAYED WITHIN THE VEHICLE AT ALL TIMES.

7.1.1.4. Alberton (Alberton) (Origin), Sandton (Northcliff) (Destination) - GPBRCSHUALB1(1205C912061K10205091)The conveyance: Shuttle service.

National Route code: Board route code: Destination: SANDTON,OR TAMBO INTERNATIONAL AIRPORT. Origin: ALBERTON. Description: Shuttle service means a public passenger road transport service provided: in the following limited area:

Time Tables: This is a unscheduled service.

Service conditions imposed by the Gauteng Public Transport Regulatory Entity :

1. This operating license is subject to all relevant provisions of the National Land Transport Act 05 of 2009, the National Land Transport Regulations of 2009, the Regulations of Gauteng Public Transport Regulatory Entity of 2011, National Road Traffic Act 93 of 1996, Regulations in terms of the National Road Traffic Act, 1996 and all the by-laws relevant to the local authorities where the operator operates.

3. The distinguishing mark issued with the operating licence must be displayed on the vehicle at all times in the manner prescribed.

4. A predetermined tariff of SEE ATTACHED per route which is advertised at GAUTENG as approved by the Gauteng Provincial Regulatory Entity will be charged.

5. The vehicle must be marked in the prescribed manner.

6. The vehicle that was approved for the operations shall not be altered without the Gauteng Provincial Regulatory Entity approval.

7. The authority and conditions contained herein may be reviewed at any time.

NOTE: THESE CONDITIONS MUST BE DISPLAYED WITHIN THE VEHICLE AT ALL TIMES.

1) AOGPGP0115290 2)	R1 TRAVEL AND TOURS PTY LTD
9	2011/008483/07

4) not available New OL

7.1.) Proposed List of Routes7.1.1.) Unscheduled service

6)

3) P.O BOX 785440, SANDTON, JOHANNESBURG, 2146

not available New OL

o)

5) 1 x 4 (Seating) Gazette Number: NMBJHB97 (15 Sep 2014)

<sup>2.</sup> A valid certificate of fitness (COF) must be submitted to the Gauteng Provincial Regulatory Entity on an annual basis, that is, one year from the date of issue.

 7.1.1.1. Sandton (Northcliff) (Origin), Kempton Park Other (Lethabong (East Rand)) (Destination) -GPBRCSHUSD13(12061K1205LP10205387)The conveyance: Shuttle service. National Route code: Board route code: Destination: RANDBURG,FOURWAYS,MIDRAND,ROSEBANK,MORNINGSIDE,PARKTOWN,SOWETO,OR TAMBO INTERNATIONAL AIRPORT. Origin: SANDTON.

Description: Shuttle service means a public passenger road transport service provided:

in the following limited area:

Time Tables: This is a unscheduled service.

Service conditions imposed by the Gauteng Public Transport Regulatory Entity :

1. This operating license is subject to all relevant provisions of the National Land Transport Act 05 of 2009, the National Land Transport Regulations of 2009, the Regulations of Gauteng Public Transport Regulatory Entity of 2011, National Road Traffic Act 93 of 1996, Regulations in terms of the National Road Traffic Act, 1996 and all the by-laws relevant to the local authorities where the operator operates.

2. A valid certificate of fitness (COF) must be submitted to the Gauteng Provincial Regulatory Entity on an annual basis, that is, one year from the date of issue.

3. The distinguishing mark issued with the operating licence must be displayed on the vehicle at all times in the manner prescribed.

4. A predetermined tariff of SEE ATTACHED per route which is advertised at GAUTENG as approved by the Gauteng Provincial Regulatory Entity will be charged.

5. The vehicle must be marked in the prescribed manner.

6. The vehicle that was approved for the operations shall not be altered without the Gauteng Provincial Regulatory Entity approval.

7. The authority and conditions contained herein may be reviewed at any time.

NOTE: THESE CONDITIONS MUST BE DISPLAYED WITHIN THE VEHICLE AT ALL TIMES.

 7.1.1.2. Sandton (Northcliff) (Origin), Kempton Park Other (Lethabong (East Rand)) (Destination) -GPBRCSHUSD13(12061K1205LP10205387)The conveyance: Shuttle service. National Route code: Board route code: Destination: RANDBURG,FOURWAYS,MIDRAND,ROSEBANK,MORNINGSIDE,PARKTOWN,SOWETO,OR TAMBO INTERNATIONAL AIRPORT. Origin: SANDTON.

Description: Shuttle service means a public passenger road transport service provided:

in the following limited area:

Time Tables: This is a unscheduled service.

Service conditions imposed by the Gauteng Public Transport Regulatory Entity :

1. This operating license is subject to all relevant provisions of the National Land Transport Act 05 of 2009, the National Land Transport Regulations of 2009, the Regulations of Gauteng Public Transport Regulatory Entity of 2011, National Road Traffic Act 93 of 1996, Regulations in terms of the National Road Traffic Act, 1996 and all the by-laws relevant to the local authorities where the operator operates.

2. A valid certificate of fitness (COF) must be submitted to the Gauteng Provincial Regulatory Entity on an annual basis, that is, one year from the date of issue.

3. The distinguishing mark issued with the operating licence must be displayed on the vehicle at all times in the manner prescribed.

4. A predetermined tariff of SEE ATTACHED per route which is advertised at GAUTENG as approved by the Gauteng Provincial Regulatory Entity will be charged.

5. The vehicle must be marked in the prescribed manner.

6. The vehicle that was approved for the operations shall not be altered without the Gauteng Provincial Regulatory Entity approval.

7. The authority and conditions contained herein may be reviewed at any time.

NOTE: THESE CONDITIONS MUST BE DISPLAYED WITHIN THE VEHICLE AT ALL TIMES.

1) AOGPGP0115291 2	) TWN PROPERTIES CC 2006/224453/23) p.o box 67388, highveld, centurion, 0169
--------------------	--

9

- 4) not available New OL
- 6)

5) 1 x 15 (Seating) Gazette Number: NMBJHB97 (15 Sep 2014)

7.1.) Proposed List of Routes

7.1.1.) Charter service

7.1.1.1. Johannesburg Other (Johannesburg South) (Origin), Johannesburg Other (Johannesburg South) (Destination) - GPBRCCHARTER(12059J12059J00204008)The conveyance : Charter type service.

National Route code:

Board route code:

Destination: To points with a common destination within the boundaries of the Republic of South Africa and back to points within the province of Gauteng.

Origin: From points situated within the Province of Gauteng.

Description: Trips must be between points situated within the Province of Gauteng to points with a common destination within the boundaries of the Republic of South Africa and transporting the same group back to the starting points within the Province of Gauteng.

Time Tables: Pre-arranged trips.

Service conditions imposed by the :

1. This operating license is subject to all relevant provisions of the National Land Transport Act 05 of 2009, the National Land Transport Regulations of 2009, the Regulations of Gauteng Public Transport Regulatory Entity of 2011, National Road Traffic Act 93 of 1996, Regulations in terms of the National Road Traffic Act, 1996 and all the by-laws relevant to the local authority within the applicant's area of operation.

2. A valid certificate of fitness (COF) must be submitted to the Gauteng Provincial Regulatory Entity on an annual basis, that is, one year from the date of issue.

3. The vehicle that was approved for the operations shall not be altered without the approval of the Gauteng Provincial Regulatory Entity.

4. The distinguishing mark issued with the operating licence must be displayed on the vehicle at all times in the manner prescribed.

. 5. This service is for the conveyance of groups of passengers on pre-arranged trips including special events with a chauffer driven vehicle.

6. A "special event" means a cultural, marriage, funerals, religious, sporting (supporters or participants), recreational event, or any entertainment, conference, exhibition or show, which is to occur or be held on a specific day or a number of specific consecutive days at a predetermined venue or venues.

7. The vehicle must be marked in the prescribed manner.

8. In the case of a long distance service the holder must keep in the vehicle a complete passenger list as prescribed, namely, name of passenger, contact person, contact number and address.

9. The authority and conditions contained herein may be reviewed at any time.

NOTE: THESE CONDITIONS MUST BE DISPLAYED WITHIN THE VEHICLE AT ALL TIMES.

7.1.1.2. Johannesburg Other (Johannesburg South) (Origin), Johannesburg Other (Johannesburg South) (Destination) - GPBRCCHARTER(12059J12059J00204008)The conveyance : Charter type service.

National Route code:

Board route code:

Destination: To points with a common destination within the boundaries of the Republic of South Africa and back to points within the province of Gauteng.

Origin: From points situated within the Province of Gauteng.

Description: Trips must be between points situated within the Province of Gauteng to points with a common destination within the boundaries of the Republic of South Africa and transporting the same group back to the starting points within the Province of Gauteng.

Time Tables: Pre-arranged trips.

Service conditions imposed by the :

1. This operating license is subject to all relevant provisions of the National Land Transport Act 05 of 2009, the National Land Transport Regulations of 2009, the Regulations of Gauteng Public Transport Regulatory Entity of 2011, National Road Traffic Act 93 of 1996, Regulations in terms of the National Road Traffic Act, 1996 and all the by-laws relevant to the local authority within the applicant's area of operation.

2. A valid certificate of fitness (COF) must be submitted to the Gauteng Provincial Regulatory Entity on an annual basis, that is, one year from the date of issue.

3. The vehicle that was approved for the operations shall not be altered without the approval of the Gauteng Provincial Regulatory Entity.

4. The distinguishing mark issued with the operating licence must be displayed on the vehicle at all times in the manner prescribed.

5. This service is for the conveyance of groups of passengers on pre-arranged trips including special events with a chauffer driven vehicle.

6. A "special event" means a cultural, marriage, funerals, religious, sporting (supporters or participants), recreational event, or any entertainment, conference, exhibition or show, which is to occur or be held on a specific day or a number of specific consecutive days at a predetermined venue or venues.

7. The vehicle must be marked in the prescribed manner.

8. In the case of a long distance service the holder must keep in the vehicle a complete passenger list as prescribed, namely, name of passenger, contact person, contact number and address.

9. The authority and conditions contained herein may be reviewed at any time.

1) AOG 1	PGP0115292	2) TWN PROPER	RTIES CC 2006/224453/	23) p.o box 67388, ł	nighveld, centurion, 0169	
4) not a 6)	vailable	New OL		5) 1 x 14 (Seating) Gazette Number:	NMBJHB97 (15 Sep 2014)	
	oposed List o Charter servio					
7.1.1.1.	GPBRCCHA National Rou Board route Destination: within the province Time Tables Service cond 1. This opera Land Transp Road Traffic the local auti 2. A valid ce that is, one y 3. The vehic Regulatory E 4. The disting prescribed. 5. This servic chauffer driv 6. A "special event, or any specific cons 7. The vehicl 8. In the case namely, nam 9. The autho	RTER(12059J1205         ite code:         code:         To points with a coprince of Gauteng.         points situated with         Trips must be between undaries of the Report of Gauteng.         :       Pre-arranged trips         itions imposed by the trips of Gauteng.         :       Pre-arranged trips         itions imposed by the trips of Cauteng.         :       Pre-arranged trips         itions imposed by the trips of Cauteng.         :       Pre-arranged trips         itions imposed by the trips         oft Regulations of 2         Act 93 of 1996, Remover the trips         ortificate of fitness (cauteng).         ear from the date of the trips         ce is for the conveyence the trips         enventive.         guishing mark issued         ce is for the conveyence the trips of a convertive days at a performed at the trips.         e must be marked         e of a long distance         e of a long distance	59J00204008)The conve mmon destination within nin the Province of Gaute een points situated within bublic of South Africa an s. the : ect to all relevant provisi 2009, the Regulations of gulations in terms of the plicant's area of operatio COF) must be submitted of fissue. ed for the operations sha ed with the operating lice ance of groups of passe ultural, marriage, funerals ofference, exhibition or sh redetermined venue or v in the prescribed manne	the boundaries of the eng. n the Province of Ga d transporting the sai ons of the National L Gauteng Public Trar National Road Traffin. to the Gauteng Prov all not be altered with ence must be displayed ngers on pre-arranged s, religious, sporting of now, which is to occur renues. r. keep in the vehicle a mber and address.	e Republic of South Africa and back to uteng to points with a common destin me group back to the starting points v and Transport Act 05 of 2009, the Na hsport Regulatory Entity of 2011, National c Act, 1996 and all the by-laws relevant vincial Regulatory Entity on an annual out the approval of the Gauteng Provided on the vehicle at all times in the material d trips including special events with a (supporters or participants), recreation r or be held on a specific day or a nur a complete passenger list as prescribe e.	ation vithin tional onal nt to basis, incial anner a nal nber of
7.1.1.2.	GPBRCCHA National Rou Board route Destination: within the province Time Tables Service cond 1. This opera Land Transp Road Traffic the local auti 2. A valid ce that is, one y 3. The vehic Regulatory E 4. The disting prescribed. 5. This servic chauffer driv 6. A "special event, or any	RTER(12059J1205 ite code: code: To points with a co points situated with Trips must be betw undaries of the Rej of Gauteng. Pre-arranged trips litions imposed by f ating license is subj ort Regulations of 2 Act 93 of 1996, Re nority within the app rtificate of fitness ( ear from the date of that was approve intity. guishing mark issue ce is for the convey en vehicle. event" means a cu	mmon destination within nin the Province of Gaute een points situated within bublic of South Africa and the : ect to all relevant provisi 2009, the Regulations of gulations in terms of the blicant's area of operation COF) must be submitted of issue. ed for the operations sha ed with the operating lice ance of groups of passe ultural, marriage, funerals	the boundaries of the eng. n the Province of Ga d transporting the sar ons of the National L Gauteng Public Trar National Road Traffi n. to the Gauteng Prov all not be altered with ence must be displaye ngers on pre-arrange s, religious, sporting ( now, which is to occu	ohannesburg South) (Destination) - e service. e Republic of South Africa and back to uteng to points with a common destin me group back to the starting points v and Transport Act 05 of 2009, the Na isport Regulatory Entity of 2011, Natio c Act, 1996 and all the by-laws relevation rincial Regulatory Entity on an annual out the approval of the Gauteng Provided on the vehicle at all times in the material ded trips including special events with a (supporters or participants), recreation r or be held on a specific day or a nur	ation vithin tional onal nt to basis, incial anner
					·	

7.	The	vęhicle	must	be mar	ked in	the į	prescribed	manner
----	-----	---------	------	--------	--------	-------	------------	--------

8. In the case of a long distance service the holder must keep in the vehicle a complete passenger list as prescribed,

- namely, name of passenger, contact person, contact number and address.

9. The authority and conditions contained herein may be reviewed at any time. NOTE: THESE CONDITIONS MUST BE DISPLAYED WITHIN THE VEHICLE AT ALL TIMES.

1) AOGPGP0115298 2) AGGREY SIHLANGU MKHWANANZI 3) 3724 clayville street, ext33, jhb, 1666

	9	5806116037081				
4) 6)	not available	New OL		<ul> <li>5) 1 x 15 (Seating)</li> <li>Gazette Number:</li> </ul>	NMBJHB97 (15 Sep 20	014)
	.) Proposed List c .1.) Charter servi					
	.1.1. Johannesbu GPBRCCH/ National Ro Board route Destination: within the pr Origin: From Description: within the bo the Province Time Tables Service con 1. This oper Land Transp Road Traffic the local aut 2. A valid c that is, one ' 3. The vehi Regulatory ' 4. The distir prescribed. 5. This serv chauffer driv 6. A ''specia event, or an specific con 7. The vehia 8. In the cas namely, nar 9. The author	arg Other (Johannesburg 3 ARTER(12059J12059J00) ute code: code: To points with a commor ovince of Gauteng. points situated within the Trips must be between p bundaries of the Republic of Gauteng. Pre-arranged trips. ditions imposed by the : ating license is subject to port Regulations of 2009, chority within the applicant erificate of fitness (COF) year from the date of issu cle that was approved for Entity. guishing mark issued with	204008) The conveya a destination within the e Province of Gauten ionts situated within of South Africa and all relevant provision the Regulations of G ons in terms of the N t's area of operation. must be submitted to e. the operations shall h the operating licent of groups of passeng , marriage, funerals, nce, exhibition or sho ermined venue or ve prescribed manner. ice the holder must k person, contact num ined herein may be r	ance : Charter type the boundaries of the g. the Province of Ga transporting the sau his of the National L auteng Public Trar ational Road Traffi to the Gauteng Prov not be altered with ce must be displaye gers on pre-arrange religious, sporting of w, which is to occu nues. eep in the vehicle a ber and address.	e service. e Republic of South Afri uteng to points with a co me group back to the st and Transport Act 05 of isport Regulatory Entity c Act, 1996 and all the t incial Regulatory Entity out the approval of the 0 ed on the vehicle at all ti ed trips including specia (supporters or participar r or be held on a specifi a complete passenger lit e.	ica and back to points ommon destination arting points within f 2009, the National of 2011, National oy-laws relevant to on an annual basis, Gauteng Provincial imes in the manner I events with a hts), recreational ic day or a number of
7.1	GPBRCCH/ National Ro Board route Destination: within the province Time Tables Service con 1. This oper Land Transp Road Traffic the local au 2. A valid c that is, one 3. The vehi Regulatory	code: To points with a commor rovince of Gauteng. In points situated within the Trips must be between p bundaries of the Republic e of Gauteng. It Pre-arranged trips. ditions imposed by the : ating license is subject to port Regulations of 2009, c Act 93 of 1996, Regulati thority within the applicami ertificate of fitness (COF) year from the date of issu cle that was approved for	204008) The conveyant destination within the Province of Gauternoints situated within of South Africa and all relevant provision the Regulations of Gons in terms of the N t's area of operation. must be submitted to e. the operations shall	ance : Charter type he boundaries of the g. the Province of Ga transporting the sau hs of the National L sauteng Public Trar lational Road Traffi to the Gauteng Prov not be altered with	e service. e Republic of South Afri uteng to points with a co me group back to the st and Transport Act 05 of isport Regulatory Entity c Act, 1996 and all the b vincial Regulatory Entity out the approval of the 0	ica and back to points ommon destination arting points within f 2009, the National of 2011, National oy-laws relevant to on an annual basis, Gauteng Provincial

prescribed.

5. This service is for the conveyance of groups of passengers on pre-arranged trips including special events with a chauffer driven vehicle.

6. A "special event" means a cultural, marriage, funerals, religious, sporting (supporters or participants), recreational event, or any entertainment, conference, exhibition or show, which is to occur or be held on a specific day or a number of specific consecutive days at a predetermined venue or venues.

7. The vehicle must be marked in the prescribed manner.

8. In the case of a long distance service the holder must keep in the vehicle a complete passenger list as prescribed,

namely, name of passenger, contact person, contact number and address.

9. The authority and conditions contained herein may be reviewed at any time.

1) AOG 7	PGP0115299 2) NINAWENA TRADING ENTERPRISE 2007/103351/23	<ol> <li>45 PERTH ROAD, WESTDENE, JOHANNESBURG, 2092</li> </ol>
-	available New OL	5) 1 x 22 (Seating)
6)		Gazette Number: NMBJHB97 (15 Sep 2014)
7.1.) Pr	roposed List of Routes	
7.1.1.)	Charter service	
	<ul> <li>within the province of Gauteng.</li> <li>Origin: From points situated within the Province of Gauteng.</li> <li>Description: Trips must be between points situated within within the boundaries of the Republic of South Africa and the Province of Gauteng.</li> <li>Time Tables: Pre-arranged trips.</li> <li>Service conditions imposed by the : <ol> <li>This operating license is subject to all relevant provisi Land Transport Regulations of 2009, the Regulations of Road Traffic Act 93 of 1996, Regulations in terms of the the local authority within the applicant's area of operatio</li> <li>A valid certificate of fitness (COF) must be submitted that is, one year from the date of issue.</li> <li>The vehicle that was approved for the operating license prescribed.</li> <li>This service is for the conveyance of groups of passe chauffer driven vehicle.</li> <li>A "special event" means a cultural, marriage, funerals event, or any entertainment, conference, exhibition or st specific consecutive days at a predetermined venue or V.</li> <li>The vehicle must be marked in the prescribed manne</li> <li>In the case of a long distance service the holder must namely, name of passenger, contact person, contact nu</li> <li>The set CONDITIONS MUST BE DISPLAYED V.</li> </ol></li></ul>	yance : Charter type service. the boundaries of the Republic of South Africa and back to points eng. n the Province of Gauteng to points with a common destination d transporting the same group back to the starting points within ons of the National Land Transport Act 05 of 2009, the National Gauteng Public Transport Regulatory Entity of 2011, National National Road Traffic Act, 1996 and all the by-laws relevant to n. to the Gauteng Provincial Regulatory Entity on an annual basis, all not be altered without the approval of the Gauteng Provincial ence must be displayed on the vehicle at all times in the manner ngers on pre-arranged trips including special events with a s, religious, sporting (supporters or participants), recreational how, which is to occur or be held on a specific day or a number of venues. r. keep in the vehicle a complete passenger list as prescribed, mber and address. a reviewed at any time. WITHIN THE VEHICLE AT ALL TIMES.
7.1.1.2.	within the province of Gauteng. Origin: From points situated within the Province of Gaute Description: Trips must be between points situated withi within the boundaries of the Republic of South Africa an the Province of Gauteng. Time Tables: Pre-arranged trips. Service conditions imposed by the : 1. This operating license is subject to all relevant provisi Land Transport Regulations of 2009, the Regulations of	yance : Charter type service. the boundaries of the Republic of South Africa and back to points

the local-authority within the applicant's area of operation.

2. A valid certificate of fitness (COF) must be submitted to the Gauteng Provincial Regulatory Entity on an annual basis, that is, one year from the date of issue.

3. The vehicle that was approved for the operations shall not be altered without the approval of the Gauteng Provincial Regulatory Entity.

4. The distinguishing mark issued with the operating licence must be displayed on the vehicle at all times in the manner prescribed.

5. This service is for the conveyance of groups of passengers on pre-arranged trips including special events with a chauffer driven vehicle.

6. A "special event" means a cultural, marriage, funerals, religious, sporting (supporters or participants), recreational event, or any entertainment, conference, exhibition or show, which is to occur or be held on a specific day or a number of specific consecutive days at a predetermined venue or venues.

7. The vehicle must be marked in the prescribed manner.

8. In the case of a long distance service the holder must keep in the vehicle a complete passenger list as prescribed, namely, name of passenger, contact person, contact number and address.

9. The authority and conditions contained herein may be reviewed at any time.

NOTE: THESE CONDITIONS MUST BE DISPLAYED WITHIN THE VEHICLE AT ALL TIMES.

1) AOGPGP0115306 2) SAFARI BROTHERS CC 2002/002404/23) P.O BOPX 596, CRAMEVIEW, JOHANNESBURG,

8		2060
<ol><li>not available</li></ol>	New OL	5) 1 x 14 (Seating)
6)		Gazette Number: NMBJHB97 (15 Sep 2014)

6)

7.1.) Proposed List of Routes

7.1.1.) Tourist service

7.1.1.1. Johannesburg Other (Johannesburg South) (Origin), Johannesburg Other (Johannesburg South) (Destination) -GPBRCTOURIST(12059J12059J00204015)The conveyance: Tourist service.

National Route code: Board route code:

Destination: To all tourist attractions within the Republic of South Africa.

Origin: From points within Gauteng.

Description: Tourists and their personal effects from points within Gauteng to tourist attractions within the Republic of South Africa and return.

Time Tables: On pre-arranged trips.

Service conditions imposed by the Gauteng Provincial Regulatory Entity:

1. This operating license is subject to all relevant provisions of the National Land Transport Act 05 of 2009, the National Land Transport Regulations of 2009, the Regulations of Gauteng Public Transport Regulatory Entity of 2011, National Road Traffic Act 93 of 1996, Regulations in terms of the National Road Traffic Act, 1996 and all the by-laws relevant to the local authorities where the operator operates.

2. A valid certificate of fitness (COF) must be submitted to the Gauteng Provincial Regulatory Entity on an annual basis, that is, one year from the date of issue.

3. The distinguishing mark issued with the operating licence must be displayed on the vehicle at all times in the manner prescribed.

4. No daily scheduled services operating in accordance with a timetable will be undertaken by the holder of this operating license in terms of this authority from any point referred to in the said authority to any other point referred to herein. 5. The same tourist shall embark and disembark at the same point of embarking not withstanding that the point of embarking may differ from the point of disembarking.

6. Tourists travel as a group and the tourists. The comprising such a group shall embark and disembark as a group at the same point of embarking not withstanding that the point of embarking may differ from the point of disembarking.

7. When tourists are conveyed the driver of the vehicle to which this operating license relates or any other person accompanying the tourists, furnishes such tourists with information or comments with regard to any matter, such a driver or any other person must be registered as a tourist guide for the relevant geographical area in which the conveyance takes place or be registered as a specialist tour guide (section 21 of the Tourism Act) tour guide appropriate to that area or relevant matter.

8. In the case of a vehicle transporting less than nine passengers the driver can also act as the tour guide provided that he/she is qualified to do so.

9. The vehicle that was approved for the operations shall not be altered without the the Gauteng Provincial Regulatory Entity approval

10. The authority and conditions contained herein may be reviewed at any time.

NOTE: THESE CONDITIONS MUST BE DISPLAYED WITHIN THE VEHICLE AT ALL TIMES.

7.1.1.2. Johannesburg Other (Johannesburg South) (Origin), Johannesburg Other (Johannesburg South) (Destination) -GPBRCTOURIST(12059J12059J00204015)The conveyance: Tourist service. National Route code: Board route code: Destination: To all tourist attractions within the Republic of South Africa. Origin: From points within Gauteng.

Description: Tourists and their personal effects from points within Gauteng to tourist attractions within the Republic of South Africa and return.

Time Tables: On pre-arranged trips.

Service conditions imposed by the Gauteng Provincial Regulatory Entity:

1. This operating license is subject to all relevant provisions of the National Land Transport Act 05 of 2009, the National Land Transport Regulations of 2009, the Regulations of Gauteng Public Transport Regulatory Entity of 2011, National Road Traffic Act 93 of 1996, Regulations in terms of the National Road Traffic Act, 1996 and all the by-laws relevant to the local authorities where the operator operates.

2. A valid certificate of fitness (COF) must be submitted to the Gauteng Provincial Regulatory Entity on an annual basis, that is, one year from the date of issue.

3. The distinguishing mark issued with the operating licence must be displayed on the vehicle at all times in the manner prescribed.

A. No daily scheduled services operating in accordance with a timetable will be undertaken by the holder of this operating license in terms of this authority from any point referred to in the said authority to any other point referred to herein.
 The same tourist shall embark and disembark at the same point of embarking not withstanding that the point of embarking may differ from the point of disembarking.

6. Tourists travel as a group and the tourists. The comprising such a group shall embark and disembark as a group at the same point of embarking not withstanding that the point of embarking may differ from the point of disembarking.

7. When tourists are conveyed the driver of the vehicle to which this operating license relates or any other person accompanying the tourists, furnishes such tourists with information or comments with regard to any matter, such a driver or any other person must be registered as a tourist guide for the relevant geographical area in which the conveyance takes place or be registered as a specialist tour guide (section 21 of the Tourism Act) tour guide appropriate to that area or relevant matter.

8. In the case of a vehicle transporting less than nine passengers the driver can also act as the tour guide provided that he/she is qualified to do so.

9. The vehicle that was approved for the operations shall not be altered without the the Gauteng Provincial Regulatory Entity approval

10. The authority and conditions contained herein may be reviewed at any time.

NOTE: THESE CONDITIONS MUST BE DISPLAYED WITHIN THE VEHICLE AT ALL TIMES.

7.1.1.3. Area of Operation - The conveyance: Tourist service.

National Route code:

Board route code:

Destination: To all tourist attractions within the Republic of South Africa.

Origin: From points within Gauteng.

Description: Tourists and their personal effects from points within Gauteng to tourist attractions within the Republic of South Africa and return.

Time Tables: On pre-arranged trips.

Service conditions imposed by the Gauteng Provincial Regulatory Entity:

1. This operating license is subject to all relevant provisions of the National Land Transport Act 05 of 2009, the National Land Transport Regulations of 2009, the Regulations of Gauteng Public Transport Regulatory Entity of 2011, National Road Traffic Act 93 of 1996, Regulations in terms of the National Road Traffic Act, 1996 and all the by-laws relevant to the local authorities where the operator operates.

2. A valid certificate of fitness (COF) must be submitted to the Gauteng Provincial Regulatory Entity on an annual basis, that is, one year from the date of issue.

3. The distinguishing mark issued with the operating licence must be displayed on the vehicle at all times in the manner prescribed.

4. No daily scheduled services operating in accordance with a timetable will be undertaken by the holder of this operating license in terms of this authority from any point referred to in the said authority to any other point referred to herein.5. The same tourist shall embark and disembark at the same point of embarking not withstanding that the point of

embarking may differ from the point of disembarking.

6. Tourists travel as a group and the tourists. The comprising such a group shall embark and disembark as a group at the same point of embarking not withstanding that the point of embarking may differ from the point of disembarking.

7. When tourists are conveyed the driver of the vehicle to which this operating license relates or any other person accompanying the tourists, furnishes such tourists with information or comments with regard to any matter, such a driver or any other person must be registered as a tourist guide for the relevant geographical area in which the conveyance takes place or be registered as a specialist tour guide (section 21 of the Tourism Act) tour guide appropriate to that area or relevant matter.

8. In the case of a vehicle transporting less than nine passengers the driver can also act as the tour guide provided that he/she is gualified to do so.

9. The vehicle that was approved for the operations shall not be altered without the the Gauteng Provincial Regulatory Entity approval

10. The authority and conditions contained herein may be reviewed at any time.

NOTE: THESE CONDITIONS MUST BE DISPLAYED WITHIN THE VEHICLE AT ALL TIMES.

- GPBRCTOURIST1(GPGPBRCTOURIS0204266)The conveyance: Tourist service.

National Route code:

Board route code:

Destination: To all tourist attractions within the Republic of South Africa.

Origin: From points within Gauteng.

Description: Tourists and their personal effects from points within Gauteng to tourist attractions within the Republic of

South Africa and return.

Time Tables: On pre-arranged trips.

Service conditions imposed by the Gauteng Provincial Regulatory Entity:

1. This operating license is subject to all relevant provisions of the National Land Transport Act 05 of 2009, the National Land Transport Regulations of 2009, the Regulations of Gauteng Public Transport Regulatory Entity of 2011, National Road Traffic Act 93 of 1996, Regulations in terms of the National Road Traffic Act, 1996 and all the by-laws relevant to the local authorities where the operator operates.

2. A valid certificate of fitness (COF) must be submitted to the Gauteng Provincial Regulatory Entity on an annual basis, that is, one year from the date of issue.

3. The distinguishing mark issued with the operating licence must be displayed on the vehicle at all times in the manner prescribed.

4. No daily scheduled services operating in accordance with a timetable will be undertaken by the holder of this operating license in terms of this authority from any point referred to in the said authority to any other point referred to herein.
5. The same tourist shall embark and disembark at the same point of embarking not withstanding that the point of embarking may differ from the point of disembarking.

6. Tourists travel as a group and the tourists. The comprising such a group shall embark and disembark as a group at the same point of embarking not withstanding that the point of embarking may differ from the point of disembarking.

7. When tourists are conveyed the driver of the vehicle to which this operating license relates or any other person accompanying the tourists, furnishes such tourists with information or comments with regard to any matter, such a driver or any other person must be registered as a tourist guide for the relevant geographical area in which the conveyance takes place or be registered as a specialist tour guide (section 21 of the Tourism Act) tour guide appropriate to that area or relevant matter.

8. In the case of a vehicle transporting less than nine passengers the driver can also act as the tour guide provided that he/she is gualified to do so.

9. The vehicle that was approved for the operations shall not be altered without the the Gauteng Provincial Regulatory Entity approval

10. The authority and conditions contained herein may be reviewed at any time.

NOTE: THESE CONDITIONS MUST BE DISPLAYED WITHIN THE VEHICLE AT ALL TIMES.

## 7.1.1.4. Area of Operation - The conveyance: Tourist service.

National Route code:

Board route code:

Destination: To all tourist attractions within the Republic of South Africa.

Origin: From points within Gauteng.

Description: Tourists and their personal effects from points within Gauteng to tourist attractions within the Republic of South Africa and return.

Time Tables: On pre-arranged trips.

Service conditions imposed by the Gauteng Provincial Regulatory Entity:

1. This operating license is subject to all relevant provisions of the National Land Transport Act 05 of 2009, the National Land Transport Regulations of 2009, the Regulations of Gauteng Public Transport Regulatory Entity of 2011, National Road Traffic Act 93 of 1996, Regulations in terms of the National Road Traffic Act, 1996 and all the by-laws relevant to the local authorities where the operator operates.

2. A valid certificate of fitness (COF) must be submitted to the Gauteng Provincial Regulatory Entity on an annual basis, that is, one year from the date of issue.

3. The distinguishing mark issued with the operating licence must be displayed on the vehicle at all times in the manner prescribed.

No daily scheduled services operating in accordance with a timetable will be undertaken by the holder of this operating license in terms of this authority from any point referred to in the said authority to any other point referred to herein.
 The same tourist shall embark and disembark at the same point of embarking not withstanding that the point of

embarking may differ from the point of disembarking.

6. Tourists travel as a group and the tourists. The comprising such a group shall embark and disembark as a group at the same point of embarking not withstanding that the point of embarking may differ from the point of disembarking.

7. When tourists are conveyed the driver of the vehicle to which this operating license relates or any other person accompanying the tourists, furnishes such tourists with information or comments with regard to any matter, such a driver or any other person must be registered as a tourist guide for the relevant geographical area in which the conveyance takes place or be registered as a specialist tour guide (section 21 of the Tourism Act) tour guide appropriate to that area or relevant matter.

8. In the case of a vehicle transporting less than nine passengers the driver can also act as the tour guide provided that he/she is gualified to do so.

9. The vehicle that was approved for the operations shall not be altered without the the Gauteng Provincial Regulatory Entity approval

10. The authority and conditions contained herein may be reviewed at any time.

NOTE: THESE CONDITIONS MUST BE DISPLAYED WITHIN THE VEHICLE AT ALL TIMES.

- GPBRCTOURIST2(GPGPBRCTOURIS0204268)The conveyance: Tourist service.

National Route code:

Board route code:

Destination: To all tourist attractions within the Republic of South Africa.

Origin: From points within Gauteng.

Description: Tourists and their personal effects from points within Gauteng to tourist attractions within the Republic of South Africa and return.

Time Tables: On pre-arranged trips.

Service conditions imposed by the Gauteng Provincial Regulatory Entity:

1. This operating license is subject to all relevant provisions of the National Land Transport Act 05 of 2009, the National Land Transport Regulations of 2009, the Regulations of Gauteng Public Transport Regulatory Entity of 2011, National Road Traffic Act 93 of 1996, Regulations in terms of the National Road Traffic Act, 1996 and all the by-laws relevant to the local authorities where the operator operates.

2. A valid certificate of fitness (COF) must be submitted to the Gauteng Provincial Regulatory Entity on an annual basis, that is, one year from the date of issue.

3. The distinguishing mark issued with the operating licence must be displayed on the vehicle at all times in the manner prescribed.

No daily scheduled services operating in accordance with a timetable will be undertaken by the holder of this operating license in terms of this authority from any point referred to in the said authority to any other point referred to herein.
 The same tourist shall embark and disembark at the same point of embarking not withstanding that the point of embarking may differ from the point of disembarking.

6. Tourists travel as a group and the tourists. The comprising such a group shall embark and disembark as a group at the same point of embarking not withstanding that the point of embarking may differ from the point of disembarking.

7. When tourists are conveyed the driver of the vehicle to which this operating license relates or any other person accompanying the tourists, furnishes such tourists with information or comments with regard to any matter, such a driver or any other person must be registered as a tourist guide for the relevant geographical area in which the conveyance takes place or be registered as a specialist tour guide (section 21 of the Tourism Act) tour guide appropriate to that area or relevant matter.

8. In the case of a vehicle transporting less than nine passengers the driver can also act as the tour guide provided that he/she is gualified to do so.

9. The vehicle that was approved for the operations shall not be altered without the the Gauteng Provincial Regulatory Entity approval

10. The authority and conditions contained herein may be reviewed at any time.

NOTE: THESE CONDITIONS MUST BE DISPLAYED WITHIN THE VEHICLE AT ALL TIMES.

7.1.1.5. Area of Operation - The conveyance: Tourist service.

National Route code:

Board route code:

Destination: To all tourist attractions within the Republic of South Africa.

Origin: From points within Gauteng.

Description: Tourists and their personal effects from points within Gauteng to tourist attractions within the Republic of South Africa and return.

Time Tables: On pre-arranged trips.

Service conditions imposed by the Gauteng Provincial Regulatory Entity:

1. This operating license is subject to all relevant provisions of the National Land Transport Act 05 of 2009, the National Land Transport Regulations of 2009, the Regulations of Gauteng Public Transport Regulatory Entity of 2011, National Road Traffic Act 93 of 1996, Regulations in terms of the National Road Traffic Act, 1996 and all the by-laws relevant to the local authorities where the operator operates.

2. A valid certificate of fitness (COF) must be submitted to the Gauteng Provincial Regulatory Entity on an annual basis, that is, one year from the date of issue.

3. The distinguishing mark issued with the operating licence must be displayed on the vehicle at all times in the manner prescribed.

No daily scheduled services operating in accordance with a timetable will be undertaken by the holder of this operating license in terms of this authority from any point referred to in the said authority to any other point referred to herein.
 The same tourist shall embark and disembark at the same point of embarking not withstanding that the point of embarking may differ from the point of disembarking.

6. Tourists travel as a group and the tourists. The comprising such a group shall embark and disembark as a group at the same point of embarking not withstanding that the point of embarking may differ from the point of disembarking.

7. When tourists are conveyed the driver of the vehicle to which this operating license relates or any other person accompanying the tourists, furnishes such tourists with information or comments with regard to any matter, such a driver or any other person must be registered as a tourist guide for the relevant geographical area in which the conveyance takes place or be registered as a specialist tour guide (section 21 of the Tourism Act) tour guide appropriate to that area or relevant matter.

8. In the case of a vehicle transporting less than nine passengers the driver can also act as the tour guide provided that he/she is qualified to do so.

9. The vehicle that was approved for the operations shall not be altered without the the Gauteng Provincial Regulatory Entity approval

10. The authority and conditions contained herein may be reviewed at any time.

NOTE: THESE CONDITIONS MUST BE DISPLAYED WITHIN THE VEHICLE AT ALL TIMES.

- GPBRCTOURIST1(GPGPBRCTOURIS0204266)The conveyance: Tourist service.

National Route code:

Board route code:

Destination: To all tourist attractions within the Republic of South Africa.

Origin: From points within Gauteng.

Description: Tourists and their personal effects from points within Gauteng to tourist attractions within the Republic of South Africa and return.

Time Tables: On pre-arranged trips.

Service conditions imposed by the Gauteng Provincial Regulatory Entity:

1. This operating license is subject to all relevant provisions of the National Land Transport Act 05 of 2009, the National Land Transport Regulations of 2009, the Regulations of Gauteng Public Transport Regulatory Entity of 2011, National Road Traffic Act 93 of 1996, Regulations in terms of the National Road Traffic Act, 1996 and all the by-laws relevant to the local authorities where the operator operates.

2. A valid certificate of fitness (COF) must be submitted to the Gauteng Provincial Regulatory Entity on an annual basis, that is, one year from the date of issue.

3. The distinguishing mark issued with the operating licence must be displayed on the vehicle at all times in the manner prescribed.

No daily scheduled services operating in accordance with a timetable will be undertaken by the holder of this operating license in terms of this authority from any point referred to in the said authority to any other point referred to herein.
 The same tourist shall embark and disembark at the same point of embarking not withstanding that the point of embarking may differ from the point of disembarking.

6. Tourists travel as a group and the tourists. The comprising such a group shall embark and disembark as a group at the same point of embarking not withstanding that the point of embarking may differ from the point of disembarking.

7. When tourists are conveyed the driver of the vehicle to which this operating license relates or any other person accompanying the tourists, furnishes such tourists with information or comments with regard to any matter, such a driver or any other person must be registered as a tourist guide for the relevant geographical area in which the conveyance takes place or be registered as a specialist tour guide (section 21 of the Tourism Act) tour guide appropriate to that area or relevant matter.

8. In the case of a vehicle transporting less than nine passengers the driver can also act as the tour guide provided that he/she is gualified to do so.

9. The vehicle that was approved for the operations shall not be altered without the the Gauteng Provincial Regulatory Entity approval

10. The authority and conditions contained herein may be reviewed at any time.

NOTE: THESE CONDITIONS MUST BE DISPLAYED WITHIN THE VEHICLE AT ALL TIMES.

# 7.1.1.6. Area of Operation - The conveyance: Tourist service.

National Route code:

Board route code:

Destination: To all tourist attractions within the Republic of South Africa.

Origin: From points within Gauteng.

Description: Tourists and their personal effects from points within Gauteng to tourist attractions within the Republic of South Africa and return.

Time Tables: On pre-arranged trips.

Service conditions imposed by the Gauteng Provincial Regulatory Entity:

1. This operating license is subject to all relevant provisions of the National Land Transport Act 05 of 2009, the National Land Transport Regulations of 2009, the Regulations of Gauteng Public Transport Regulatory Entity of 2011, National Road Traffic Act 93 of 1996, Regulations in terms of the National Road Traffic Act, 1996 and all the by-laws relevant to the local authorities where the operator operates.

2. A valid certificate of fitness (COF) must be submitted to the Gauteng Provincial Regulatory Entity on an annual basis, that is, one year from the date of issue.

3. The distinguishing mark issued with the operating licence must be displayed on the vehicle at all times in the manner prescribed.

No daily scheduled services operating in accordance with a timetable will be undertaken by the holder of this operating license in terms of this authority from any point referred to in the said authority to any other point referred to herein.
 The same tourist shall embark and disembark at the same point of embarking not withstanding that the point of embarking may differ from the point of disembarking.

6. Tourists travel as a group and the tourists. The comprising such a group shall embark and disembark as a group at the same point of embarking not withstanding that the point of embarking may differ from the point of disembarking.

7. When tourists are conveyed the driver of the vehicle to which this operating license relates or any other person accompanying the tourists, furnishes such tourists with information or comments with regard to any matter, such a driver or any other person must be registered as a tourist guide for the relevant geographical area in which the conveyance takes place or be registered as a specialist tour guide (section 21 of the Tourism Act) tour guide appropriate to that area or relevant matter.

8. In the case of a vehicle transporting less than nine passengers the driver can also act as the tour guide provided that he/she is gualified to do so.

9. The vehicle that was approved for the operations shall not be altered without the the Gauteng Provincial Regulatory Entity approval

10. The authority and conditions contained herein may be reviewed at any time.

NOTE: THESE CONDITIONS MUST BE DISPLAYED WITHIN THE VEHICLE AT ALL TIMES.

- GPBRCTOURIST2(GPGPBRCTOURIS0204268)The conveyance: Tourist service.

National Route code:

Board route code:

Destination: To all tourist attractions within the Republic of South Africa.

Origin: From points within Gauteng.

Description: Tourists and their personal effects from points within Gauteng to tourist attractions within the Republic of South Africa and return.

Time Tables: On pre-arranged trips.

Service conditions imposed by the Gauteng Provincial Regulatory Entity:

1) AOGPGP0115090 2) LETS SHARE TRADING 74 CC 3) 55 Andries street, Brockendoms, Alberton, 1448 2009/146669/23 4) not available New OL 5) 1 x 15 (Seating) Gazette Number: NMBJHB108 (07 Oct 2014) 6) 7.1.) Proposed List of Routes 7.1.1.) Staff service 7.1.1.1. Johannesburg Other (Johannesburg South) (Origin), Soweto Other (Diepkloof / Meadowlands) (Destination) -GPBRCSTAFFLS(12059J12058V00204179)The conveyance of Staff transport service: National Route code: Board route code: Destination: MARKET THEATRE(JOHANNESBURG) Origin: Employees will be transported from ORLANDO, PIMVILLE, MEADOWLANDS, MOFOLO, CENTRAL DOBSENVILLE, ZOLA, CHIAWELO, PROTEA GLEN, WHITE CITY, PHIRI. Description: Staff service means a public transport service by road provided by means of a vehicle owned by an employer or a vehicle provided by a public transport operator in terms of a contract with the employer, when used exclusively for the conveyance of the employer's employees; Time Tables: The unschedules for this service are as follows: Service conditions imposed by the Gauteng Provincial Regulatory Entity: 1. This operating license is subject to all relevant provisions of the National Land Transport Act 05 of 2009, the National Land Transport Regulations of 2009, the Regulations of Gauteng Public Transport Regulatory Entity of 2011, National Road Traffic Act 93 of 1996, Regulations in terms of the National Road Traffic Act, 1996 and all the by-laws relevant to the local authorities where the operator operates. 2. A valid certificate of fitness (COF) must be submitted to the the Gauteng Provincial Regulatory Entity on an annual basis, that is, one year from the date of issue. 3. The distinguishing mark issued with the operating licence must be displayed on the vehicle at all times in the manner prescribed. 4. The vehicle that was approved for the operations shall not be altered without the Gauteng Provincial Regulatory Entity approval. 5. The authority and conditions contained herein may be reviewed at any time. NOTE: THESE CONDITIONS MUST BE DISPLAYED WITHIN THE VEHICLE AT ALL TIMES.

 1) AOGPGP0115372 2) DIKGABANE CONSULTANCY CC
 3) 8781 pimville zone5, moroka street, soweto, 1809

 9
 2005/174351/23

 4) not available
 New OL

 6)
 5) 1 x 5 (Seating)

 Gazette Number:
 NMBJHB108 (07 Oct 2014)

- 7.1.) Proposed List of Routes
- 7.1.1.) Unscheduled service

7.1.1.1. Sandton (Northcliff) (Origin), Kempton Park Other (Lethabong (East Rand)) (Destination) -GPBRCSHUSD15(12061K1205LP10205418)The conveyance: Shuttle service. National Route code: Board route code:

Destination: ROSEBANK,MELROSE,OT TAMBO INTERNATIONAL AIRPORT. Origin: SANDTON. Description: Shuttle service means a public passenger road transport service provided: in the following limited area:

Time Tables: This is a unscheduled service.

Service conditions imposed by the Gauteng Public Transport Regulatory Entity :

1. This operating license is subject to all relevant provisions of the National Land Transport Act 05 of 2009, the National Land Transport Regulations of 2009, the Regulations of Gauteng Public Transport Regulatory Entity of 2011, National Road Traffic Act 93 of 1996, Regulations in terms of the National Road Traffic Act, 1996 and all the by-laws relevant to the local authorities where the operator operates.

2. A valid certificate of fitness (COF) must be submitted to the Gauteng Provincial Regulatory Entity on an annual basis, that is, one year from the date of issue.

4. A predetermined tariff of SEE ATTACHED per route which is advertised at GAUTENG as approved by the Gauteng Provincial Regulatory Entity will be charged.

5. The vehicle must be marked in the prescribed manner.

<sup>3.</sup> The distinguishing mark issued with the operating licence must be displayed on the vehicle at all times in the manner prescribed.

<sup>6.</sup> The vehicle that was approved for the operations shall not be altered without the Gauteng Provincial Regulatory Entity approval.

<sup>7.</sup> The authority and conditions contained herein may be reviewed at any time.

# NOTE: THESE CONDITIONS MUST BE DISPLAYED WITHIN THE VEHICLE AT ALL TIMES.

.....

· · · · · · · · · · · · · · · · · · ·	
1) AOGPGP0115394 2) VILA-MORA TOURS AND TRANSF 0 2008/160134/23	ERS) 23 ALBERTINA SISULU STREET, FLORIDA, JOHANNESBURG, 1715
4) not available New OL	5) 1 x 13 (Seating)
6)	Gazette Number: NMBJHB108 (07 Oct 2014)
7.4.) Drawsond List of Doutes	
7.1.) Proposed List of Routes	
7.1.1.) Tourist service	
7.1.1.1. Johannesburg Other (Johannesburg South) (Origin), GPBRCTOURIST(12059J12059J00204015)The conv National Route code: Board route code:	
Destination: To all tourist attractions within the Repub Origin: From points within Gauteng.	lic of South Africa.
South Africa and return.	points within Gauteng to tourist attractions within the Republic of
Time Tables: On pre-arranged trips.	N Pogulatory Entity:
Land Transport Regulations of 2009, the Regulations	visions of the National Land Transport Act 05 of 2009, the National of Gauteng Public Transport Regulatory Entity of 2011, National he National Road Traffic Act, 1996 and all the by-laws relevant to
	ed to the Gauteng Provincial Regulatory Entity on an annual basis,
<ol><li>The distinguishing mark issued with the operating I prescribed.</li></ol>	icence must be displayed on the vehicle at all times in the manner
<ol> <li>No daily scheduled services operating in accordan- license in terms of this authority from any point referred</li> </ol>	ce with a timetable will be undertaken by the holder of this operating ed to in the said authority to any other point referred to herein. he same point of embarking not withstanding that the point of
6. Tourists travel as a group and the tourists. The consame point of embarking not withstanding that the po 7. When tourists are conveyed the driver of the vehicl accompanying the tourists, furnishes such tourists will or any other person must be registered as a tourist gut takes place or be registered as a specialist tour guide	nprising such a group shall embark and disembark as a group at the int of embarking may differ from the point of disembarking. le to which this operating license relates or any other person th information or comments with regard to any matter, such a driver uide for the relevant geographical area in which the conveyance e (section 21 of the Tourism Act) tour guide appropriate to that area
or relevant matter. 8. In the case of a vehicle transporting less than nine he/she is qualified to do so.	passengers the driver can also act as the tour guide provided that
<ol><li>The vehicle that was approved for the operations s Entity approval</li></ol>	hall not be altered without the the Gauteng Provincial Regulatory
10. The authority and conditions contained herein ma NOTE: THESE CONDITIONS MUST BE DISPLAYE	
1) AOGPGP0115394 2) VILA-MORA TOURS AND TRANSF 1 2008/160134/23	ERS) 23 ALBERTINA SISULU STREET, FLORIDA, JOHANNESBURG, 1715
4) not available New OL	5) 1 x 53 (Seating)
6)	Gazette Number: NMBJHB108 (07 Oct 2014)
7.1.) Proposed List of Routes	
7.1.1.) Tourist service	
7.1.1.1. Johannesburg Other (Johannesburg South) (Origin), GPBRCTOURIST(12059J12059J00204015)The conv National Route code:	
Board route code: Destination: To all tourist attractions within the Reput Origin: From points within Gauteng.	blic of South Africa.
Description: Tourists and their personal effects from p South Africa and return.	points within Gauteng to tourist attractions within the Republic of
Time Tables: On pre-arranged trips. Service conditions imposed by the Gauteng Provincia	al Regulatory Entity:
	visions of the National Land Transport Act 05 of 2009, the National
	2

Land Transport Regulations of 2009, the Regulations of Gauteng Public Transport Regulatory Entity of 2011, National Road Traffic Act 93 of 1996, Regulations in terms of the National Road Traffic Act, 1996 and all the by-laws relevant to the local authorities where the operator operates.

2. A valid certificate of fitness (COF) must be submitted to the Gauteng Provincial Regulatory Entity on an annual basis, that is, one year from the date of issue.

3. The distinguishing mark issued with the operating licence must be displayed on the vehicle at all times in the manner prescribed.

4. No daily scheduled services operating in accordance with a timetable will be undertaken by the holder of this operating license in terms of this authority from any point referred to in the said authority to any other point referred to herein. 5. The same tourist shall embark and disembark at the same point of embarking not withstanding that the point of embarking may differ from the point of disembarking.

6. Tourists travel as a group and the tourists. The comprising such a group shall embark and disembark as a group at the same point of embarking not withstanding that the point of embarking may differ from the point of disembarking. 7. When tourists are conveyed the driver of the vehicle to which this operating license relates or any other person accompanying the tourists, furnishes such tourists with information or comments with regard to any matter, such a driver or any other person must be registered as a tourist guide for the relevant geographical area in which the conveyance takes place or be registered as a specialist tour guide (section 21 of the Tourism Act) tour guide appropriate to that area or relevant matter.

8. In the case of a vehicle transporting less than nine passengers the driver can also act as the tour guide provided that he/she is gualified to do so.

9. The vehicle that was approved for the operations shall not be altered without the the Gauteng Provincial Regulatory Entity approval

10. The authority and conditions contained herein may be reviewed at any time.

NOTE: THESE CONDITIONS MUST BE DISPLAYED WITHIN THE VEHICLE AT ALL TIMES.

1)	AOGPGP0115394 2	) VILA-MORA TO	URS AND TRANSFERS	23 ALBERTINA	SISULU STREET, FLORIDA,	
	2	2008/160134/23		JOHANNESBUR	RG, 1715	
4)	not available	New OL	5	) 1 x 16 (Seating)		
6)			G	azette Number:	NMBJHB108 (07 Oct 2014)	

6)

7.1.) Proposed List of Routes

7.1.1.) Tourist service

7.1.1.1. Johannesburg Other (Johannesburg South) (Origin), Johannesburg Other (Johannesburg South) (Destination) -GPBRCTOURIST(12059J12059J00204015)The conveyance: Tourist service.

National Route code:

Board route code:

Destination: To all tourist attractions within the Republic of South Africa.

Origin: From points within Gauteng.

Description: Tourists and their personal effects from points within Gauteng to tourist attractions within the Republic of South Africa and return.

Time Tables: On pre-arranged trips.

Service conditions imposed by the Gauteng Provincial Regulatory Entity:

1. This operating license is subject to all relevant provisions of the National Land Transport Act 05 of 2009, the National Land Transport Regulations of 2009, the Regulations of Gauteng Public Transport Regulatory Entity of 2011, National Road Traffic Act 93 of 1996, Regulations in terms of the National Road Traffic Act, 1996 and all the by-laws relevant to the local authorities where the operator operates.

2. A valid certificate of fitness (COF) must be submitted to the Gauteng Provincial Regulatory Entity on an annual basis, that is, one year from the date of issue.

3. The distinguishing mark issued with the operating licence must be displayed on the vehicle at all times in the manner prescribed.

4. No daily scheduled services operating in accordance with a timetable will be undertaken by the holder of this operating license in terms of this authority from any point referred to in the said authority to any other point referred to herein. 5. The same tourist shall embark and disembark at the same point of embarking not withstanding that the point of

embarking may differ from the point of disembarking.

6. Tourists travel as a group and the tourists. The comprising such a group shall embark and disembark as a group at the same point of embarking not withstanding that the point of embarking may differ from the point of disembarking. 7. When tourists are conveyed the driver of the vehicle to which this operating license relates or any other person

accompanying the tourists, furnishes such tourists with information or comments with regard to any matter, such a driver or any other person must be registered as a tourist guide for the relevant geographical area in which the conveyance takes place or be registered as a specialist tour guide (section 21 of the Tourism Act) tour guide appropriate to that area or relevant matter.

8. In the case of a vehicle transporting less than nine passengers the driver can also act as the tour guide provided that he/she is qualified to do so.

9. The vehicle that was approved for the operations shall not be altered without the the Gauteng Provincial Regulatory Entity approval

10. The authority and conditions contained herein may be reviewed at any time.

<ul> <li>6)</li> <li>7.1.) Proposed List of Routes</li> <li>7.1.1.) Tourist service</li> <li>7.1.1.1. Johannesburg Other (Johannesburg South) (Origin), Joha GPBRCTOURIST(12059J12059J00204015)The conveyar National Route code: Board route code: Board route code: Destination: To all tourist attractions within the Republic of Origin: From points within Gauteng. Description: Tourists and their personal effects from points South Africa and return. Time Tables: On pre-arranged trips. Service conditions imposed by the Gauteng Provincial Ref.</li> <li>1. This operating license is subject to all relevant provision Land Transport Regulations of 2009, the Regulations of G Road Traffic Act 93 of 1996, Regulations in terms of the N the local authorities where the operator operates.</li> <li>2. A valid certificate of fitness (COF) must be submitted to that is, one year from the date of issue.</li> <li>3. The distinguishing mark issued with the operating licence w license in terms of this authority from any point referred to 5. The same tourist shall embark and disembark at the same point of embarking not withstanding that the point of 7. When tourists are conveyed the driver of the vehicle to accompanying the tourists, furnishes such tourists with inf or any other person must be registered as a tourist guide takes place or be registered as a specialist tour guide (see or relevant matter.</li> <li>8. In the case of a vehicle transporting less than nine pass he/she is qualified to do so.</li> </ul>	JOHANNESBURG, 1715 ) 1 x 19 (Seating) Gazette Number: NMBJHB108 (07 Oct 2014) nnesburg Other (Johannesburg South) (Destination) - nce: Tourist service. South Africa. South Africa. Within Gauteng to tourist attractions within the Republic of gulatory Entity: Is of the National Land Transport Act 05 of 2009, the National auteng Public Transport Regulatory Entity of 2011, National ational Road Traffic Act, 1996 and all the by-laws relevant to the Gauteng Provincial Regulatory Entity on an annual basis we must be displayed on the vehicle at all times in the manner th a timetable will be undertaken by the holder of this operation in the said authority to any other point referred to herein. The point of embarking not withstanding that the point of the manner of the said authority of the the said authority to any other point of disembark as a group at the marking may differ from the point of disembarking.
<ul> <li>6) C</li> <li>7.1.) Proposed List of Routes</li> <li>7.1.1.) Tourist service</li> <li>7.1.1.1. Johannesburg Other (Johannesburg South) (Origin), Joha GPBRCTOURIST(12059J12059J00204015)The conveyar National Route code: Board route code:</li> <li>Destination: To all tourist attractions within the Republic of Origin: From points within Gauteng.</li> <li>Description: Tourists and their personal effects from points South Africa and return.</li> <li>Time Tables: On pre-arranged trips.</li> <li>Service conditions imposed by the Gauteng Provincial Ref 1. This operating license is subject to all relevant provisior Land Transport Regulations of 2009, the Regulations of G Road Traffic Act 93 of 1996, Regulations in terms of the N the local authorities where the operator operates.</li> <li>2. A valid certificate of fitness (COF) must be submitted to that is, one year from the date of issue.</li> <li>3. The distinguishing mark issued with the operating licent prescribed.</li> <li>4. No daily scheduled services operating in accordance w license in terms of this authority from any point referred to 5. The same tourist shall embark and disembark at the same mbarking may differ from the point of disembarking.</li> <li>6. Tourists travel as a group and the tourists. The compris same point of embarking not withstanding that the point of 7. When tourists are conveyed the driver of the vehicle to accompanying the tourists, furnishes such tourist guide takes place or be registered as a specialist tour guide (see or relevant matter.</li> <li>8. In the case of a vehicle transporting less than nine pass he/she is qualified to do so.</li> <li>9. The vehicle that was approved for the operations shall in Entity approval</li> <li>10. The authority and conditions contained herein may be NOTE: THESE CONDITIONS MUST BE DISPLAYED With the operation of the set of</li></ul>	Sazette Number: NMBJHB108 (07 Oct 2014) nnesburg Other (Johannesburg South) (Destination) - nce: Tourist service. South Africa. South Africa. Within Gauteng to tourist attractions within the Republic of gulatory Entity: Is of the National Land Transport Act 05 of 2009, the National auteng Public Transport Regulatory Entity of 2011, National ational Road Traffic Act, 1996 and all the by-laws relevant to the Gauteng Provincial Regulatory Entity on an annual basis we must be displayed on the vehicle at all times in the manner th a timetable will be undertaken by the holder of this operation in the said authority to any other point referred to herein. me point of embarking not withstanding that the point of ing such a group shall embark and disembark as a group at embarking may differ from the point of disembarking. which this operating license relates or any other person ormation or comments with regard to any matter, such a driv for the relevant geographical area in which the conveyance
<ul> <li>7.1.) Proposed List of Routes</li> <li>7.1.1.) Tourist service</li> <li>7.1.1.1. Johannesburg Other (Johannesburg South) (Origin), Joha GPBRCTOURIST(12059J12059J00204015)The conveyar National Route code: Board route code: Destination: To all tourist attractions within the Republic of Origin: From points within Gauteng. Description: Tourists and their personal effects from points South Africa and return. Time Tables: On pre-arranged trips. Service conditions imposed by the Gauteng Provincial Ref.</li> <li>1. This operating license is subject to all relevant provisior Land Transport Regulations of 2009, the Regulations of G Road Traffic Act 93 of 1996, Regulations in terms of the N the local authorities where the operator operates.</li> <li>2. A valid certificate of fitness (COF) must be submitted to that is, one year from the date of issue.</li> <li>3. The distinguishing mark issued with the operating licence prescribed.</li> <li>4. No daily scheduled services operating in accordance w license in terms of this authority from any point referred to 5. The same tourist shall embark and disembark at the samebarking may differ from the point of disembarking.</li> <li>6. Tourists travel as a group and the tourists. The compris same point of embarking not withstanding that the point of 7. When tourists are conveyed the driver of the vehicle to accompanying the tourists, furnishes such tourists with inf or any other person must be registered as a tourist guide takes place or be registered as a specialist tour guide (sec or relevant matter.</li> <li>8. In the case of a vehicle transporting less than nine pass he/she is qualified to do so.</li> <li>9. The vehicle that was approved for the operations shall in Entity approval</li> <li>10. The authority and conditions contained herein may be NOTE: THESE CONDITIONS MUST BE DISPLAYED With the formation of the set of</li></ul>	nnesburg Other (Johannesburg South) (Destination) - nce: Tourist service. South Africa. South Africa. Within Gauteng to tourist attractions within the Republic of gulatory Entity: as of the National Land Transport Act 05 of 2009, the National auteng Public Transport Regulatory Entity of 2011, National ational Road Traffic Act, 1996 and all the by-laws relevant to the Gauteng Provincial Regulatory Entity on an annual basis we must be displayed on the vehicle at all times in the manner th a timetable will be undertaken by the holder of this operat in the said authority to any other point referred to herein. me point of embarking not withstanding that the point of ing such a group shall embark and disembark as a group at embarking may differ from the point of disembarking. which this operating license relates or any other person ormation or comments with regard to any matter, such a driv for the relevant geographical area in which the conveyance
<ul> <li>7.1.1.) Tourist service</li> <li>7.1.1.1 Johannesburg Other (Johannesburg South) (Origin), Joha GPBRCTOURIST(12059J12059J00204015)The conveyar National Route code: Board route code: Destination: To all tourist attractions within the Republic of Origin: From points within Gauteng. Description: Tourists and their personal effects from points South Africa and return. Time Tables: On pre-arranged trips. Service conditions imposed by the Gauteng Provincial Red 1. This operating license is subject to all relevant provisor Land Transport Regulations of 2009, the Regulations of G Road Traffic Act 93 of 1996, Regulations in terms of the N the local authorities where the operator operates.</li> <li>2. A valid certificate of fitness (COF) must be submitted to that is, one year from the date of issue.</li> <li>3. The distinguishing mark issued with the operating licence w license in terms of this authority from any point referred to 5. The same tourist shall embark and disembark at the sa embarking may differ from the point of disembarking.</li> <li>6. Tourists travel as a group and the tourists. The compris same point of embarking not withstanding that the point of 7. When tourists are conveyed the driver of the vehicle to accompanying the tourists, furnishes such tour guide (see or relevant matter.</li> <li>8. In the case of a vehicle transporting less than nine pass he/she is qualified to do so.</li> <li>9. The vehicle that was approved for the operations shall or Entity approval</li> <li>10. The authority and conditions contained herein may be NOTE: THESE CONDITIONS MUST BE DISPLAYED With the submitted to that is proving and conditions contained herein may be NOTE: THESE CONDITIONS MUST BE DISPLAYED With the proving the tourist of the senter of the</li></ul>	nce: Tourist service. South Africa. Swithin Gauteng to tourist attractions within the Republic of gulatory Entity: Is of the National Land Transport Act 05 of 2009, the National auteng Public Transport Regulatory Entity of 2011, National ational Road Traffic Act, 1996 and all the by-laws relevant to the Gauteng Provincial Regulatory Entity on an annual basis we must be displayed on the vehicle at all times in the manner th a timetable will be undertaken by the holder of this operat in the said authority to any other point referred to herein. me point of embarking not withstanding that the point of sing such a group shall embark and disembark as a group at embarking may differ from the point of disembarking. which this operating license relates or any other person formation or comments with regard to any matter, such a driv for the relevant geographical area in which the conveyance
<ul> <li>7.1.1.1 Johannesburg Other (Johannesburg South) (Origin), Joha GPBRCTOURIST(12059J12059J00204015)The conveyar National Route code: Board route code: Destination: To all tourist attractions within the Republic of Origin: From points within Gauteng. Description: Tourists and their personal effects from points South Africa and return. Time Tables: On pre-arranged trips. Service conditions imposed by the Gauteng Provincial Ref. 1. This operating license is subject to all relevant provisior Land Transport Regulations of 2009, the Regulations of G Road Traffic Act 93 of 1996, Regulations in terms of the N the local authorities where the operator operates.</li> <li>2. A valid certificate of fitness (COF) must be submitted to that is, one year from the date of issue.</li> <li>3. The distinguishing mark issued with the operating licence prescribed.</li> <li>4. No daily scheduled services operating in accordance w license in terms of this authority from any point referred to 5. The same tourist shall embark and disembark at the same point of embarking not withstanding that the point of 7. When tourists are conveyed the driver of the vehicle to accompanying the tourists, furnishes such tourists with inf or any other person must be registered as a tourist guide takes place or be registered as a specialist tour guide (see or relevant matter.</li> <li>8. In the case of a vehicle transporting less than nine pass he/she is qualified to do so.</li> <li>9. The vehicle that was approved for the operations shall infinity approval</li> <li>10. The authority and conditions contained herein may be NOTE: THESE CONDITIONS MUST BE DISPLAYED Withows</li> </ul>	nce: Tourist service. South Africa. Swithin Gauteng to tourist attractions within the Republic of gulatory Entity: Is of the National Land Transport Act 05 of 2009, the National auteng Public Transport Regulatory Entity of 2011, National ational Road Traffic Act, 1996 and all the by-laws relevant to the Gauteng Provincial Regulatory Entity on an annual basis we must be displayed on the vehicle at all times in the manner th a timetable will be undertaken by the holder of this operat in the said authority to any other point referred to herein. me point of embarking not withstanding that the point of sing such a group shall embark and disembark as a group at embarking may differ from the point of disembarking. which this operating license relates or any other person formation or comments with regard to any matter, such a driv for the relevant geographical area in which the conveyance
<ul> <li>GPBRCTOURIST(12059J12059J00204015)The conveyar National Route code:</li> <li>Board route code:</li> <li>Destination: To all tourist attractions within the Republic of Origin: From points within Gauteng.</li> <li>Description: Tourists and their personal effects from points South Africa and return.</li> <li>Time Tables: On pre-arranged trips.</li> <li>Service conditions imposed by the Gauteng Provincial Ref.</li> <li>1. This operating license is subject to all relevant provisor Land Transport Regulations of 2009, the Regulations of G Road Traffic Act 93 of 1996, Regulations in terms of the N the local authorities where the operator operates.</li> <li>2. A valid certificate of fitness (COF) must be submitted to that is, one year from the date of issue.</li> <li>3. The distinguishing mark issued with the operating licence prescribed.</li> <li>4. No daily scheduled services operating in accordance w license in terms of this authority from any point referred to 5. The same tourist shall embark and disembark at the sambarking may differ from the point of disembarking.</li> <li>6. Tourists travel as a group and the tourists. The compris same point of embarking not withstanding that the point of 7. When tourists are conveyed the driver of the vehicle to accompanying the tourists, furnishes such tourists with inf or any other person must be registered as a tourist guide takes place or be registered as a specialist tour guide (sec or relevant matter.</li> <li>8. In the case of a vehicle transporting less than nine pass he/she is qualified to do so.</li> <li>9. The vehicle that was approved for the operations shall tentity approval</li> <li>10. The authority and conditions contained herein may be NOTE: THESE CONDITIONS MUST BE DISPLAYED With the operation shall tentity approval</li> </ul>	nce: Tourist service. South Africa. Swithin Gauteng to tourist attractions within the Republic of gulatory Entity: Is of the National Land Transport Act 05 of 2009, the National auteng Public Transport Regulatory Entity of 2011, National ational Road Traffic Act, 1996 and all the by-laws relevant to the Gauteng Provincial Regulatory Entity on an annual basis we must be displayed on the vehicle at all times in the manner th a timetable will be undertaken by the holder of this operat in the said authority to any other point referred to herein. me point of embarking not withstanding that the point of sing such a group shall embark and disembark as a group at embarking may differ from the point of disembarking. which this operating license relates or any other person formation or comments with regard to any matter, such a driv for the relevant geographical area in which the conveyance
<ul> <li>Destination: To all tourist attractions within the Republic of Origin: From points within Gauteng.</li> <li>Description: Tourists and their personal effects from points South Africa and return.</li> <li>Time Tables: On pre-arranged trips.</li> <li>Service conditions imposed by the Gauteng Provincial Ref 1. This operating license is subject to all relevant provision Land Transport Regulations of 2009, the Regulations of GR and Traffic Act 93 of 1996, Regulations in terms of the N the local authorities where the operator operates.</li> <li>2. A valid certificate of fitness (COF) must be submitted to that is, one year from the date of issue.</li> <li>3. The distinguishing mark issued with the operating licence prescribed.</li> <li>4. No daily scheduled services operating in accordance w license in terms of this authority from any point referred to 5. The same tourist shall embark and disembark at the sa embarking may differ from the point of disembarking.</li> <li>6. Tourists travel as a group and the tourists. The compriss same point of embarking not withstanding that the point of 7. When tourists are conveyed the driver of the vehicle to accompanying the tourists, furnishes such tourists with inf or any other person must be registered as a tourist guide takes place or be registered as a specialist tour guide (see or relevant matter.</li> <li>8. In the case of a vehicle transporting less than nine pass he/she is qualified to do so.</li> <li>9. The vehicle that was approved for the operations shall tentity approval</li> <li>10. The authority and conditions contained herein may be NOTE: THESE CONDITIONS MUST BE DISPLAYED With the same tourist and conditions contained herein may be not the same tourist and conditions contained herein may be not the same tourist and conditions contained herein may be not the same tourist and conditions contained herein may be not the same tourist and conditions contained herein may be not the same tourist and conditions contained herein may be not the same tourist and condit</li></ul>	within Gauteng to tourist attractions within the Republic of gulatory Entity: as of the National Land Transport Act 05 of 2009, the National auteng Public Transport Regulatory Entity of 2011, National ational Road Traffic Act, 1996 and all the by-laws relevant to the Gauteng Provincial Regulatory Entity on an annual basis we must be displayed on the vehicle at all times in the manner th a timetable will be undertaken by the holder of this operat in the said authority to any other point referred to herein. me point of embarking not withstanding that the point of ing such a group shall embark and disembark as a group at embarking may differ from the point of disembarking. which this operating license relates or any other person ormation or comments with regard to any matter, such a driv for the relevant geographical area in which the conveyance
<ul> <li>Description: Tourists and their personal effects from points South Africa and return.</li> <li>Time Tables: On pre-arranged trips.</li> <li>Service conditions imposed by the Gauteng Provincial Reg.</li> <li>1. This operating license is subject to all relevant provision Land Transport Regulations of 2009, the Regulations of G Road Traffic Act 93 of 1996, Regulations in terms of the N the local authorities where the operator operates.</li> <li>2. A valid certificate of fitness (COF) must be submitted to that is, one year from the date of issue.</li> <li>3. The distinguishing mark issued with the operating licent prescribed.</li> <li>4. No daily scheduled services operating in accordance w license in terms of this authority from any point referred to 5. The same tourist shall embark and disembark at the same mbarking may differ from the point of disembarking.</li> <li>6. Tourists travel as a group and the tourists. The compris same point of embarking not withstanding that the point of 7. When tourists are conveyed the driver of the vehicle to accompanying the tourists, furnishes such tourists with inf or any other person must be registered as a tourist guide takes place or be registered as a specialist tour guide (see or relevant matter.</li> <li>8. In the case of a vehicle transporting less than nine pass he/she is qualified to do so.</li> <li>9. The vehicle that was approved for the operations shall tentity approval</li> <li>10. The authority and conditions contained herein may be NOTE: THESE CONDITIONS MUST BE DISPLAYED Windom sections and the sections of the sections of the sections and the sections approved for the sections and the sections approved for the sections ap</li></ul>	gulatory Entity: is of the National Land Transport Act 05 of 2009, the National auteng Public Transport Regulatory Entity of 2011, National ational Road Traffic Act, 1996 and all the by-laws relevant to the Gauteng Provincial Regulatory Entity on an annual basis we must be displayed on the vehicle at all times in the manner th a timetable will be undertaken by the holder of this operat in the said authority to any other point referred to herein. me point of embarking not withstanding that the point of ing such a group shall embark and disembark as a group at embarking may differ from the point of disembarking. which this operating license relates or any other person ormation or comments with regard to any matter, such a driv for the relevant geographical area in which the conveyance
<ul> <li>Time Tables: On pre-arranged trips.</li> <li>Service conditions imposed by the Gauteng Provincial Ref.</li> <li>1. This operating license is subject to all relevant provision Land Transport Regulations of 2009, the Regulations of G Road Traffic Act 93 of 1996, Regulations in terms of the N the local authorities where the operator operates.</li> <li>2. A valid certificate of fitness (COF) must be submitted to that is, one year from the date of issue.</li> <li>3. The distinguishing mark issued with the operating licent prescribed.</li> <li>4. No daily scheduled services operating in accordance w license in terms of this authority from any point referred to 5. The same tourist shall embark and disembark at the same mbarking may differ from the point of disembarking.</li> <li>6. Tourists travel as a group and the tourists. The compriss same point of embarking not withstanding that the point of 7. When tourists are conveyed the driver of the vehicle to accompanying the tourists, furnishes such tourists with inf or any other person must be registered as a tourist guide (see or relevant matter.</li> <li>8. In the case of a vehicle transporting less than nine pass he/she is qualified to do so.</li> <li>9. The vehicle that was approved for the operations shall the Entity approval</li> <li>10. The authority and conditions contained herein may be NOTE: THESE CONDITIONS MUST BE DISPLAYED With the operation of the set of</li></ul>	is of the National Land Transport Act 05 of 2009, the National auteng Public Transport Regulatory Entity of 2011, National ational Road Traffic Act, 1996 and all the by-laws relevant to the Gauteng Provincial Regulatory Entity on an annual basis we must be displayed on the vehicle at all times in the manner th a timetable will be undertaken by the holder of this operat in the said authority to any other point referred to herein. me point of embarking not withstanding that the point of ing such a group shall embark and disembark as a group at embarking may differ from the point of disembarking. which this operating license relates or any other person ormation or comments with regard to any matter, such a driv for the relevant geographical area in which the conveyance
<ol> <li>This operating license is subject to all relevant provision Land Transport Regulations of 2009, the Regulations of G Road Traffic Act 93 of 1996, Regulations in terms of the N the local authorities where the operator operates.</li> <li>A valid certificate of fitness (COF) must be submitted to that is, one year from the date of issue.</li> <li>The distinguishing mark issued with the operating licend prescribed.</li> <li>No daily scheduled services operating in accordance w license in terms of this authority from any point referred to 5. The same tourist shall embark and disembark at the sal embarking may differ from the point of disembarking.</li> <li>Tourists travel as a group and the tourists. The compris same point of embarking not withstanding that the point of 7. When tourists are conveyed the driver of the vehicle to accompanying the tourists, furnishes such tourists with inf or any other person must be registered as a tourist guide is takes place or be registered as a specialist tour guide (sec or relevant matter.</li> <li>In the case of a vehicle transporting less than nine pass he/she is qualified to do so.</li> <li>The vehicle that was approved for the operations shall in Entity approval</li> <li>The sathority and conditions contained herein may be NOTE: THESE CONDITIONS MUST BE DISPLAYED WI</li> </ol>	is of the National Land Transport Act 05 of 2009, the National auteng Public Transport Regulatory Entity of 2011, National ational Road Traffic Act, 1996 and all the by-laws relevant to the Gauteng Provincial Regulatory Entity on an annual basis we must be displayed on the vehicle at all times in the manner th a timetable will be undertaken by the holder of this operat in the said authority to any other point referred to herein. me point of embarking not withstanding that the point of ing such a group shall embark and disembark as a group at embarking may differ from the point of disembarking. which this operating license relates or any other person ormation or comments with regard to any matter, such a driv for the relevant geographical area in which the conveyance
<ul> <li>Land Transport Regulations of 2009, the Regulations of G Road Traffic Act 93 of 1996, Regulations in terms of the N the local authorities where the operator operates.</li> <li>2. A valid certificate of fitness (COF) must be submitted to that is, one year from the date of issue.</li> <li>3. The distinguishing mark issued with the operating licent prescribed.</li> <li>4. No daily scheduled services operating in accordance w license in terms of this authority from any point referred to 5. The same tourist shall embark and disembark at the sa embarking may differ from the point of disembarking.</li> <li>6. Tourists travel as a group and the tourists. The compris same point of embarking not withstanding that the point of 7. When tourists are conveyed the driver of the vehicle to accompanying the tourists, furnishes such tourists with inf or any other person must be registered as a tourist guide i takes place or be registered as a specialist tour guide (sec or relevant matter.</li> <li>8. In the case of a vehicle transporting less than nine pass he/she is qualified to do so.</li> <li>9. The vehicle that was approved for the operations shall in Entity approval</li> <li>10. The authority and conditions contained herein may be NOTE: THESE CONDITIONS MUST BE DISPLAYED WI</li> </ul>	auteng Public Transport Regulatory Entity of 2011, National ational Road Traffic Act, 1996 and all the by-laws relevant to the Gauteng Provincial Regulatory Entity on an annual basi- exe must be displayed on the vehicle at all times in the manne- th a timetable will be undertaken by the holder of this operat in the said authority to any other point referred to herein. me point of embarking not withstanding that the point of ing such a group shall embark and disembark as a group at embarking may differ from the point of disembarking. which this operating license relates or any other person ormation or comments with regard to any matter, such a driv for the relevant geographical area in which the conveyance
<ol> <li>A valid certificate of fitness (COF) must be submitted to that is, one year from the date of issue.</li> <li>The distinguishing mark issued with the operating licence prescribed.</li> <li>No daily scheduled services operating in accordance w license in terms of this authority from any point referred to 5. The same tourist shall embark and disembark at the sa embarking may differ from the point of disembarking.</li> <li>Tourists travel as a group and the tourists. The compris same point of embarking not withstanding that the point of 7. When tourists are conveyed the driver of the vehicle to accompanying the tourists, furnishes such tourists with infor or any other person must be registered as a tourist guide takes place or be registered as a specialist tour guide (see or relevant matter.</li> <li>In the case of a vehicle transporting less than nine pass he/she is qualified to do so.</li> <li>The vehicle that was approved for the operations shall of Entity approval</li> <li>The authority and conditions contained herein may be NOTE: THESE CONDITIONS MUST BE DISPLAYED WI</li> </ol>	the must be displayed on the vehicle at all times in the manner th a timetable will be undertaken by the holder of this operat in the said authority to any other point referred to herein. me point of embarking not withstanding that the point of ing such a group shall embark and disembark as a group at embarking may differ from the point of disembarking. which this operating license relates or any other person ormation or comments with regard to any matter, such a driv for the relevant geographical area in which the conveyance
<ol> <li>The distinguishing mark issued with the operating licent prescribed.</li> <li>No daily scheduled services operating in accordance whicense in terms of this authority from any point referred to 5. The same tourist shall embark and disembark at the same mbarking may differ from the point of disembarking.</li> <li>Tourists travel as a group and the tourists. The compris same point of embarking not withstanding that the point of 7. When tourists are conveyed the driver of the vehicle to accompanying the tourists, furnishes such tourists with inf or any other person must be registered as a tourist guide (see or relevant matter.</li> <li>In the case of a vehicle transporting less than nine pass he/she is qualified to do so.</li> <li>The vehicle that was approved for the operations shall in Entity approval</li> <li>The set CONDITIONS MUST BE DISPLAYED With the point of the set of the set of the point of a set of the point of a set of the point of the point of the point of the point of a set of a vehicle transporting less than nine pass he/she is qualified to do so.</li> </ol>	th a timetable will be undertaken by the holder of this operat in the said authority to any other point referred to herein. me point of embarking not withstanding that the point of ing such a group shall embark and disembark as a group at embarking may differ from the point of disembarking. which this operating license relates or any other person ormation or comments with regard to any matter, such a driv for the relevant geographical area in which the conveyance
<ul> <li>4. No daily scheduled services operating in accordance w license in terms of this authority from any point referred to 5. The same tourist shall embark and disembark at the same mbarking may differ from the point of disembarking.</li> <li>6. Tourists travel as a group and the tourists. The comprist same point of embarking not withstanding that the point of 7. When tourists are conveyed the driver of the vehicle to accompanying the tourists, furnishes such tourists with inf or any other person must be registered as a tourist guide (see or relevant matter.</li> <li>8. In the case of a vehicle transporting less than nine pass he/she is qualified to do so.</li> <li>9. The vehicle that was approved for the operations shall in Entity approval</li> <li>10. The authority and conditions contained herein may be NOTE: THESE CONDITIONS MUST BE DISPLAYED With the same provide in the provide provide the provide provide provide provide the provide provid</li></ul>	in the said authority to any other point referred to herein. me point of embarking not withstanding that the point of ing such a group shall embark and disembark as a group at embarking may differ from the point of disembarking. which this operating license relates or any other person ormation or comments with regard to any matter, such a driv for the relevant geographical area in which the conveyance
<ul> <li>6. Tourists travel as a group and the tourists. The compriss same point of embarking not withstanding that the point of 7. When tourists are conveyed the driver of the vehicle to accompanying the tourists, furnishes such tourists with inf or any other person must be registered as a tourist guide takes place or be registered as a specialist tour guide (see or relevant matter.</li> <li>8. In the case of a vehicle transporting less than nine pass he/she is qualified to do so.</li> <li>9. The vehicle that was approved for the operations shall in Entity approval</li> <li>10. The authority and conditions contained herein may be NOTE: THESE CONDITIONS MUST BE DISPLAYED With the second second</li></ul>	embarking may differ from the point of disembarking. which this operating license relates or any other person ormation or comments with regard to any matter, such a driv for the relevant geographical area in which the conveyance
<ul> <li>8. In the case of a vehicle transporting less than nine pass he/she is qualified to do so.</li> <li>9. The vehicle that was approved for the operations shall in Entity approval</li> <li>10. The authority and conditions contained herein may be NOTE: THESE CONDITIONS MUST BE DISPLAYED WI</li> </ul>	
Entity approval 10. The authority and conditions contained herein may be NOTE: THESE CONDITIONS MUST BE DISPLAYED WI	engers the driver can also act as the tour guide provided that
NOTE: THESE CONDITIONS MUST BE DISPLAYED W	not be altered without the the Gauteng Provincial Regulatory
1) AOGPGP0115394 2) VILA-MORA TOURS AND TRANSFERS	
	) 23 ALBERTINA SISULU STREET, FLORIDA,
4 2008/160134/23	JOHANNESBURG, 1715
	i) 1 x 19 (Seating) Gazette Number: NMBJHB108 (07 Oct 2014)
	· · · · · · ·
7.1.) Proposed List of Routes	
7.1.1.) Tourist service	
7.1.1.1. Johannesburg Other (Johannesburg South) (Origin), Joha GPBRCTOURIST(12059J12059J00204015)The conveya National Route code: Board route code:	
Destination: To all tourist attractions within the Republic o Origin: From points within Gauteng.	South Africa.
South Africa and return. Time Tables: On pre-arranged trips.	
Service conditions imposed by the Gauteng Provincial Re 1. This operating license is subject to all relevant provision Land Transport Regulations of 2009, the Regulations of G	gulatory Entity:

the local authorities where the operator operates.

2. A valid certificate of fitness (COF) must be submitted to the Gauteng Provincial Regulatory Entity on an annual basis, that is, one year from the date of issue.

3. The distinguishing mark issued with the operating licence must be displayed on the vehicle at all times in the manner prescribed.

No daily scheduled services operating in accordance with a timetable will be undertaken by the holder of this operating license in terms of this authority from any point referred to in the said authority to any other point referred to herein.
 The same tourist shall embark and disembark at the same point of embarking not withstanding that the point of embarking may differ from the point of disembarking.

6. Tourists travel as a group and the tourists. The comprising such a group shall embark and disembark as a group at the same point of embarking not withstanding that the point of embarking may differ from the point of disembarking.

7. When tourists are conveyed the driver of the vehicle to which this operating license relates or any other person accompanying the tourists, furnishes such tourists with information or comments with regard to any matter, such a driver or any other person must be registered as a tourist guide for the relevant geographical area in which the conveyance takes place or be registered as a specialist tour guide (section 21 of the Tourism Act) tour guide appropriate to that area or relevant matter.

8. In the case of a vehicle transporting less than nine passengers the driver can also act as the tour guide provided that he/she is qualified to do so.

9. The vehicle that was approved for the operations shall not be altered without the the Gauteng Provincial Regulatory Entity approval

10. The authority and conditions contained herein may be reviewed at any time.

1) AOGPGP0115361 2	2) STABUS TOURS CC 2003/036850/23	3) PO BOX 1821, I	FLORIDA, JOHANNESBURG, 1710
4) not available 6)	New OL	5) 1 x 66 (Seating) Gazette Number:	NMBJHB109 (08 Oct 2014)
7.1.) Proposed List of 7.1.1.) Charter servic			
<ul> <li>7.1.1.1. Johannesbur GPBRCCHAI National Rou Board route of Destination: T within the prov Origin: From Description: T within the boo the Province Time Tables: Service cond 1. This opera Land Transpo Road Traffic the local auth 2. A valid cent that is, one y 3. The vehicl Regulatory E 4. The disting prescribed.</li> <li>5. This service chauffer drive 6. A "special event, or any specific conse 7. The vehicl 8. In the case namely, name</li> <li>9. The author</li> </ul>	rg Other (Johannesburg South) (Origin), Jo RTER(12059J12059J00204008)The conve ite code: To points with a common destination within ovince of Gauteng. points situated within the Province of Gaut Trips must be between points situated within undaries of the Republic of South Africa an of Gauteng. Pre-arranged trips. litions imposed by the : sting license is subject to all relevant provisi ort Regulations of 2009, the Regulations of Act 93 of 1996, Regulations in terms of the nority within the applicant's area of operatio witificate of fitness (COF) must be submitted ear from the date of issue. Ite that was approved for the operations sha intity. guishing mark issued with the operating lice ce is for the conveyance of groups of passe en vehicle. event'' means a cultural, marriage, funeral-	the boundaries of the eng. n the Province of Ga d transporting the sa ons of the National L Gauteng Public Tran National Road Traff n. to the Gauteng Prov all not be altered with ence must be display ngers on pre-arrange s, religious, sporting now, which is to occu- venues. r. keep in the vehicle mber and address.	e service. The Republic of South Africa and back to points auteng to points with a common destination time group back to the starting points within Land Transport Act 05 of 2009, the National insport Regulatory Entity of 2011, National ic Act, 1996 and all the by-laws relevant to vincial Regulatory Entity on an annual basis, nout the approval of the Gauteng Provincial red on the vehicle at all times in the manner ed trips including special events with a (supporters or participants), recreational ur or be held on a specific day or a number of a complete passenger list as prescribed, ne.
3	2) STABUS TOURS CC 2003/036850/23	•	
4) not available 6)	New OL	5) 1 x 66 (Seating) Gazette Number:	
7.1.) Proposed List of 7.1.1) Charter servic			
GPBRCCHAI National Rou Board route of Destination: " within the pro Origin: From Description: " within the boo the Province Time Tables: Service cond 1. This opera	code: To points with a common destination within ovince of Gauteng. points situated within the Province of Gaut Trips must be between points situated withi undaries of the Republic of South Africa an of Gauteng. : Pre-arranged trips. litions imposed by the :	the boundaries of the eng. n the Province of Ga d transporting the sa ons of the National L	e service. The Republic of South Africa and back to points auteng to points with a common destination time group back to the starting points within Land Transport Act 05 of 2009, the National

of 2009, the Regulation Road Traffic Act 93 of 1996, Regulations in terms of the National Road Traffic Act, 1996 and all the by-laws relevant to the local authority within the applicant's area of operation. 2. A valid certificate of fitness (COF) must be submitted to the Gauteng Provincial Regulatory Entity on an annual basis,

that is, one year from the date of issue.

3. The vehicle that was approved for the operations shall not be altered without the approval of the Gauteng Provincial

Regulatory Entity.

4. The distinguishing mark issued with the operating licence must be displayed on the vehicle at all times in the manner prescribed.

5. This service is for the conveyance of groups of passengers on pre-arranged trips including special events with a chauffer driven vehicle.

6. A "special event" means a cultural, marriage, funerals, religious, sporting (supporters or participants), recreational event, or any entertainment, conference, exhibition or show, which is to occur or be held on a specific day or a number of specific consecutive days at a predetermined venue or venues.

7. The vehicle must be marked in the prescribed manner.

8. In the case of a long distance service the holder must keep in the vehicle a complete passenger list as prescribed, namely, name of passenger, contact person, contact number and address.

9. The authority and conditions contained herein may be reviewed at any time.

NOTE: THESE CONDITIONS MUST BE DISPLAYED WITHIN THE VEHICLE AT ALL TIMES.

1) AOGPGP0115361 2) STABUS TOURS CC 2003/036850/23 3) PO BOX 1821, FLORIDA, JOHANNESBURG, 1710

4

4) not available New OL6)

5) 1 x 59 (Seating) Gazette Number: NMBJHB109 (08 Oct 2014)

7.1.) Proposed List of Routes

7.1.1.) Charter service

7.1.1.) Charter service

7.1.1.1. Johannesburg Other (Johannesburg South) (Origin), Johannesburg Other (Johannesburg South) (Destination) -GPBRCCHARTER(12059J12059J00204008)The conveyance : Charter type service. National Route code:

Board route code:

Destination: To points with a common destination within the boundaries of the Republic of South Africa and back to points within the province of Gauteng.

Origin: From points situated within the Province of Gauteng.

Description: Trips must be between points situated within the Province of Gauteng to points with a common destination within the boundaries of the Republic of South Africa and transporting the same group back to the starting points within the Province of Gauteng.

Time Tables: Pre-arranged trips.

Service conditions imposed by the :

1. This operating license is subject to all relevant provisions of the National Land Transport Act 05 of 2009, the National Land Transport Regulations of 2009, the Regulations of Gauteng Public Transport Regulatory Entity of 2011, National Road Traffic Act 93 of 1996, Regulations in terms of the National Road Traffic Act, 1996 and all the by-laws relevant to the local authority within the applicant's area of operation.

2. A valid certificate of fitness (COF) must be submitted to the Gauteng Provincial Regulatory Entity on an annual basis, that is, one year from the date of issue.

3. The vehicle that was approved for the operations shall not be altered without the approval of the Gauteng Provincial Regulatory Entity.

4. The distinguishing mark issued with the operating licence must be displayed on the vehicle at all times in the manner prescribed.

5. This service is for the conveyance of groups of passengers on pre-arranged trips including special events with a chauffer driven vehicle.

6. A "special event" means a cultural, marriage, funerals, religious, sporting (supporters or participants), recreational event, or any entertainment, conference, exhibition or show, which is to occur or be held on a specific day or a number of specific consecutive days at a predetermined venue or venues.

7. The vehicle must be marked in the prescribed manner.

8. In the case of a long distance service the holder must keep in the vehicle a complete passenger list as prescribed, namely, name of passenger, contact person, contact number and address.

9. The authority and conditions contained herein may be reviewed at any time.

NOTE: THESE CONDITIONS MUST BE DISPLAYED WITHIN THE VEHICLE AT ALL TIMES.

#### 1) AOGPGP0115361 2) STABUS TOURS CC 2003/036850/23 3) PO BOX 1821, FLORIDA, JOHANNESBURG, 1710

	5
4)	not available

~) !!!

6)

5) 1 x 59 (Seating) Gazette Number: NMBJHB109 (08 Oct 2014)

### 7.1.) Proposed List of Routes

New OL

7.1.1.) Charter service

7.1.1.1. Johannesburg Other (Johannesburg South) (Origin), Johannesburg Other (Johannesburg South) (Destination) -GPBRCCHARTER(12059J12059J00204008)The conveyance : Charter type service. National Route code: Board route code:

Destination: To points with a common destination within the boundaries of the Republic of South Africa and back to points within the province of Gauteng.

Origin: From points situated within the Province of Gauteng.

Description: Trips must be between points situated within the Province of Gauteng to points with a common destination within the boundaries of the Republic of South Africa and transporting the same group back to the starting points within the Province of Gauteng.

Time Tables: Pre-arranged trips.

Service conditions imposed by the :

1. This operating license is subject to all relevant provisions of the National Land Transport Act 05 of 2009, the National Land Transport Regulations of 2009, the Regulations of Gauteng Public Transport Regulatory Entity of 2011, National Road Traffic Act 93 of 1996, Regulations in terms of the National Road Traffic Act, 1996 and all the by-laws relevant to the local authority within the applicant's area of operation.

2. A valid certificate of fitness (COF) must be submitted to the Gauteng Provincial Regulatory Entity on an annual basis, that is, one year from the date of issue.

3. The vehicle that was approved for the operations shall not be altered without the approval of the Gauteng Provincial Regulatory Entity.

4. The distinguishing mark issued with the operating licence must be displayed on the vehicle at all times in the manner prescribed.

5. This service is for the conveyance of groups of passengers on pre-arranged trips including special events with a chauffer driven vehicle.

6. A "special event" means a cultural, marriage, funerals, religious, sporting (supporters or participants), recreational event, or any entertainment, conference, exhibition or show, which is to occur or be held on a specific day or a number of specific consecutive days at a predetermined venue or venues.

7. The vehicle must be marked in the prescribed manner.

8. In the case of a long distance service the holder must keep in the vehicle a complete passenger list as prescribed, namely, name of passenger, contact person, contact number and address.

9. The authority and conditions contained herein may be reviewed at any time.

NOTE: THESE CONDITIONS MUST BE DISPLAYED WITHIN THE VEHICLE AT ALL TIMES.

# 1) AOGPGP0115361 2) STABUS TOURS CC 2003/036850/23 3) PO BOX 1821, FLORIDA, JOHANNESBURG, 1710

4) not available New OL

6)

6

5) 1 x 36 (Seating) Gazette Number: NMBJHB109 (08 Oct 2014)

#### 7.1.) Proposed List of Routes

7.1.1.) Charter service

7.1.1.1. Johannesburg Other (Johannesburg South) (Origin), Johannesburg Other (Johannesburg South) (Destination) - GPBRCCHARTER(12059J12059J00204008)The conveyance : Charter type service.

National Route code:

Board route code:

Destination: To points with a common destination within the boundaries of the Republic of South Africa and back to points within the province of Gauteng.

Origin: From points situated within the Province of Gauteng.

Description: Trips must be between points situated within the Province of Gauteng to points with a common destination within the boundaries of the Republic of South Africa and transporting the same group back to the starting points within the Province of Gauteng.

Time Tables: Pre-arranged trips.

Service conditions imposed by the :

1. This operating license is subject to all relevant provisions of the National Land Transport Act 05 of 2009, the National Land Transport Regulations of 2009, the Regulations of Gauteng Public Transport Regulatory Entity of 2011, National Road Traffic Act 93 of 1996, Regulations in terms of the National Road Traffic Act, 1996 and all the by-laws relevant to the local authority within the applicant's area of operation.

2. A valid certificate of fitness (COF) must be submitted to the Gauteng Provincial Regulatory Entity on an annual basis, that is, one year from the date of issue.

3. The vehicle that was approved for the operations shall not be altered without the approval of the Gauteng Provincial Regulatory Entity.

4. The distinguishing mark issued with the operating licence must be displayed on the vehicle at all times in the manner prescribed.

5. This service is for the conveyance of groups of passengers on pre-arranged trips including special events with a chauffer driven vehicle.

6. A "special event" means a cultural, marriage, funerals, religious, sporting (supporters or participants), recreational event, or any entertainment, conference, exhibition or show, which is to occur or be held on a specific day or a number of specific consecutive days at a predetermined venue or venues.

7. The vehicle must be marked in the prescribed manner.

8. In the case of a long distance service the holder must keep in the vehicle a complete passenger list as prescribed, namely, name of passenger, contact person, contact number and address.

9. The authority and conditions contained herein may be reviewed at any time. NOTE: THESE CONDITIONS MUST BE DISPLAYED WITHIN THE VEHICLE AT ALL TIMES.

1) AOGPGP011536	51 2) STABUS TOURS CC 2003/036850/23	3) PO BOX 1821, FLORIDA, JOHANNESBURG, 1710
7		
<ol> <li>4) not available</li> <li>6)</li> </ol>	New OL	5) 1 x 66 (Seating) Gazette Number: NMBJHB109 (08 Oct 2014)
7.1.) Proposed List 7.1.1.) Charter serv		
GPBRCCH National R Board rout Destination within the p Origin: Fro Description within the b the Provind Time Table Service co 1. This ope Land Trans Road Traff the local at 2. A valid that is, one 3. The vef Regulatory 4. The dist prescribed 5. This ser chauffer dr 6. A "speci event, or a specific co 7. The veh 8. In the ca namely, na 9. The auti	ARTER(12059J12059J00204008)The conv oute code: e code: h. To points with a common destination within province of Gauteng. m points situated within the Province of Gauteng. Trips must be between points situated with boundaries of the Republic of South Africa a ce of Gauteng. es: Pre-arranged trips. Inditions imposed by the : erating license is subject to all relevant provises port Regulations of 2009, the Regulations of ic Act 93 of 1996, Regulations in terms of the uthority within the applicant's area of operati- certificate of fitness (COF) must be submitted ayear from the date of issue. hicle that was approved for the operations show that we have a subject of groups of pass iven vehicle. ial event'' means a cultural, marriage, funerar ny entertainment, conference, exhibition or so nescutive days at a predetermined venue or icle must be marked in the prescribed mann	In the boundaries of the Republic of South Africa and back to points teng. In the Province of Gauteng to points with a common destination and transporting the same group back to the starting points within sions of the National Land Transport Act 05 of 2009, the National f Gauteng Public Transport Regulatory Entity of 2011, National e National Road Traffic Act, 1996 and all the by-laws relevant to on. d to the Gauteng Provincial Regulatory Entity on an annual basis, all not be altered without the approval of the Gauteng Provincial ence must be displayed on the vehicle at all times in the manner engers on pre-arranged trips including special events with a ls, religious, sporting (supporters or participants), recreational whow, which is to occur or be held on a specific day or a number of venues. er. it keep in the vehicle a complete passenger list as prescribed, umber and address. e reviewed at any time.
<ol> <li>AOGPGP011536</li> <li>8</li> <li>4) not available</li> </ol>	New OL	<ol> <li>3) PO BOX 1821, FLORIDA, JOHANNESBURG, 1710</li> <li>5) 1 x 59 (Seating)</li> </ol>
6)		Gazette Number: NMBJHB109 (08 Oct 2014)
7.1.) Proposed List 7.1.1.) Charter sen		
GPBRCCH National R Board rout Destination within the p Origin: Fro Description within the l the Provin Time Table Service co 1. This ope	ARTER(12059J12059J00204008)The conv oute code: e code: n: To points with a common destination withi province of Gauteng. m points situated within the Province of Gau n: Trips must be between points situated with pooundaries of the Republic of South Africa a ce of Gauteng. es: Pre-arranged trips. nditions imposed by the : erating license is subject to all relevant provis	n the boundaries of the Republic of South Africa and back to points

Road Traffic Act 93 of 1996, Regulations in terms of the National Road Traffic Act, 1996 and all the by-laws relevant to the local authority within the applicant's area of operation.

2. A valid certificate of fitness (COF) must be submitted to the Gauteng Provincial Regulatory Entity on an annual basis, that is, one year from the date of issue.

3. The vehicle that was approved for the operations shall not be altered without the approval of the Gauteng Provincial Regulatory Entity.

4. The distinguishing mark issued with the operating licence must be displayed on the vehicle at all times in the manner prescribed.

5. This service is for the conveyance of groups of passengers on pre-arranged trips including special events with a chauffer driven vehicle.

6. A "special event" means a cultural, marriage, funerals, religious, sporting (supporters or participants), recreational event, or any entertainment, conference, exhibition or show, which is to occur or be held on a specific day or a number of specific consecutive days at a predetermined venue or venues.

7. The vehicle must be marked in the prescribed manner.

8. In the case of a long distance service the holder must keep in the vehicle a complete passenger list as prescribed, namely, name of passenger, contact person, contact number and address.

9. The authority and conditions contained herein may be reviewed at any time.

NOTE: THESE CONDITIONS MUST BE DISPLAYED WITHIN THE VEHICLE AT ALL TIMES.

7.1.) Proposed List of Routes

7.1.1.) Charter service

7.1.1.1. Johannesburg Other (Johannesburg South) (Origin), Johannesburg Other (Johannesburg South) (Destination) - GPBRCCHARTER(12059J12059J00204008)The conveyance : Charter type service.

National Route code:

Board route code:

Destination: To points with a common destination within the boundaries of the Republic of South Africa and back to points within the province of Gauteng.

Origin: From points situated within the Province of Gauteng.

Description: Trips must be between points situated within the Province of Gauteng to points with a common destination within the boundaries of the Republic of South Africa and transporting the same group back to the starting points within the Province of Gauteng.

Time Tables: Pre-arranged trips.

Service conditions imposed by the :

1. This operating license is subject to all relevant provisions of the National Land Transport Act 05 of 2009, the National Land Transport Regulations of 2009, the Regulations of Gauteng Public Transport Regulatory Entity of 2011, National Road Traffic Act 93 of 1996, Regulations in terms of the National Road Traffic Act, 1996 and all the by-laws relevant to the local authority within the applicant's area of operation.

2. A valid certificate of fitness (COF) must be submitted to the Gauteng Provincial Regulatory Entity on an annual basis, that is, one year from the date of issue.

3. The vehicle that was approved for the operations shall not be altered without the approval of the Gauteng Provincial Regulatory Entity.

4. The distinguishing mark issued with the operating licence must be displayed on the vehicle at all times in the manner prescribed.

5. This service is for the conveyance of groups of passengers on pre-arranged trips including special events with a chauffer driven vehicle.

6. A "special event" means a cultural, marriage, funerals, religious, sporting (supporters or participants), recreational event, or any entertainment, conference, exhibition or show, which is to occur or be held on a specific day or a number of specific consecutive days at a predetermined venue or venues.

7. The vehicle must be marked in the prescribed manner.

8. In the case of a long distance service the holder must keep in the vehicle a complete passenger list as prescribed,

namely, name of passenger, contact person, contact number and address.

9. The authority and conditions contained herein may be reviewed at any time.

NOTE: THESE CONDITIONS MUST BE DISPLAYED WITHIN THE VEHICLE AT ALL TIMES.

1)	AOGPGP0115362	2) STABUS TOURS CC 2003/036850/23	3) PO BOX 1821, FLORIDA, JOHANNESBURG, 1710
	2		
4)	not available	New OL	5) 1 x 59 (Seating)

6)

7.1.) Proposed List of Routes

7.1.1.) Charter service

7.1.1.1. Johannesburg Other (Johannesburg South) (Origin), Johannesburg Other (Johannesburg South) (Destination) - GPBRCCHARTER(12059J12059J00204008)The conveyance : Charter type service.

National Route code:

Board route code:

Destination: To points with a common destination within the boundaries of the Republic of South Africa and back to points within the province of Gauteng.

Gazette Number: NMBJHB109 (08 Oct 2014)

Origin: From points situated within the Province of Gauteng.

Description: Trips must be between points situated within the Province of Gauteng to points with a common destination within the boundaries of the Republic of South Africa and transporting the same group back to the starting points within the Province of Gauteng.

Time Tables: Pre-arranged trips.

Service conditions imposed by the :

1. This operating license is subject to all relevant provisions of the National Land Transport Act 05 of 2009, the National Land Transport Regulations of 2009, the Regulations of Gauteng Public Transport Regulatory Entity of 2011, National Road Traffic Act 93 of 1996, Regulations in terms of the National Road Traffic Act, 1996 and all the by-laws relevant to the local authority within the applicant's area of operation.

2. A valid certificate of fitness (COF) must be submitted to the Gauteng Provincial Regulatory Entity on an annual basis, that is, one year from the date of issue.

3. The vehicle that was approved for the operations shall not be altered without the approval of the Gauteng Provincial Regulatory Entity.

4. The distinguishing mark issued with the operating licence must be displayed on the vehicle at all times in the manner prescribed.

5. This service is for the conveyance of groups of passengers on pre-arranged trips including special events with a chauffer driven vehicle.

6. A "special event" means a cultural, marriage, funerals, religious, sporting (supporters or participants), recreational

event, or any entertainment, conference, exhibition or show, which is to occur or be held on a specific day or a number of specific consecutive days at a predetermined venue or venues.

7. The vehicle must be marked in the prescribed manner.

8. In the case of a long distance service the holder must keep in the vehicle a complete passenger list as prescribed,

namely, name of passenger, contact person, contact number and address.

9. The authority and conditions contained herein may be reviewed at any time.

NOTE: THESE CONDITIONS MUST BE DISPLAYED WITHIN THE VEHICLE AT ALL TIMES.

1) AOGPGP0115362 2) STABUS TOURS CC 2003/036850/23 3) PO BOX 1821, FLORIDA, JOHANNESBURG, 1710 3

4) not available New OL

6)

7.1.) Proposed List of Routes

7.1.1.) Charter service

7.1.1.1. Johannesburg Other (Johannesburg South) (Origin), Johannesburg Other (Johannesburg South) (Destination) -GPBRCCHARTER(12059J12059J00204008)The conveyance : Charter type service. National Route code:

Board route code:

Destination: To points with a common destination within the boundaries of the Republic of South Africa and back to points within the province of Gauteng.

5) 1 x 54 (Seating)

Gazette Number: NMBJHB109 (08 Oct 2014)

Origin: From points situated within the Province of Gauteng.

Description: Trips must be between points situated within the Province of Gauteng to points with a common destination within the boundaries of the Republic of South Africa and transporting the same group back to the starting points within the Province of Gauteng.

Time Tables: Pre-arranged trips.

Service conditions imposed by the :

1. This operating license is subject to all relevant provisions of the National Land Transport Act 05 of 2009, the National Land Transport Regulations of 2009, the Regulations of Gauteng Public Transport Regulatory Entity of 2011, National Road Traffic Act 93 of 1996, Regulations in terms of the National Road Traffic Act, 1996 and all the by-laws relevant to the local authority within the applicant's area of operation.

2. A valid certificate of fitness (COF) must be submitted to the Gauteng Provincial Regulatory Entity on an annual basis, that is, one year from the date of issue.

3. The vehicle that was approved for the operations shall not be altered without the approval of the Gauteng Provincial Regulatory Entity.

4. The distinguishing mark issued with the operating licence must be displayed on the vehicle at all times in the manner prescribed.

5. This service is for the conveyance of groups of passengers on pre-arranged trips including special events with a chauffer driven vehicle.

6. A "special event" means a cultural, marriage, funerals, religious, sporting (supporters or participants), recreational event, or any entertainment, conference, exhibition or show, which is to occur or be held on a specific day or a number of specific consecutive days at a predetermined venue or venues.

7. The vehicle must be marked in the prescribed manner.

8. In the case of a long distance service the holder must keep in the vehicle a complete passenger list as prescribed,

namely, name of passenger, contact person, contact number and address.

9. The authority and conditions contained herein may be reviewed at any time.

NOTE: THESE CONDITIONS MUST BE DISPLAYED WITHIN THE VEHICLE AT ALL TIMES.

1) AOGPGP0115362 2) STABUS TOURS CC 2003/036850/23 3) PO BOX 1821, FLORIDA, JOHANNESBURG, 1710 4

<ol><li>not available</li></ol>	New OL	5) 1 x 36 (Seating)	
6)		Gazette Number:	NMBJHB109 (08 Oct 2014)
7.1.) Proposed List	of Routes		

7.1.1.) Charter service

7.1.1.1. Johannesburg Other (Johannesburg South) (Origin), Johannesburg Other (Johannesburg South) (Destination) -

GPBRCCHARTER(12059J12059J00204008)The conveyance : Charter type service.

National Route code: Board route code:

Destination: To points with a common destination within the boundaries of the Republic of South Africa and back to points within the province of Gauteng.

Origin: From points situated within the Province of Gauteng.

Description: Trips must be between points situated within the Province of Gauteng to points with a common destination within the boundaries of the Republic of South Africa and transporting the same group back to the starting points within

the Province of Gauteng.

Time Tables: Pre-arranged trips.

Service conditions imposed by the :

1. This operating license is subject to all relevant provisions of the National Land Transport Act 05 of 2009, the National Land Transport Regulations of 2009, the Regulations of Gauteng Public Transport Regulatory Entity of 2011, National Road Traffic Act 93 of 1996, Regulations in terms of the National Road Traffic Act, 1996 and all the by-laws relevant to the local authority within the applicant's area of operation.

2. A valid certificate of fitness (COF) must be submitted to the Gauteng Provincial Regulatory Entity on an annual basis, that is, one year from the date of issue.

3. The vehicle that was approved for the operations shall not be altered without the approval of the Gauteng Provincial Regulatory Entity.

4. The distinguishing mark issued with the operating licence must be displayed on the vehicle at all times in the manner prescribed.

5. This service is for the conveyance of groups of passengers on pre-arranged trips including special events with a chauffer driven vehicle.

6. A "special event" means a cultural, marriage, funerals, religious, sporting (supporters or participants), recreational event, or any entertainment, conference, exhibition or show, which is to occur or be held on a specific day or a number of specific consecutive days at a predetermined venue or venues.

7. The vehicle must be marked in the prescribed manner.

8. In the case of a long distance service the holder must keep in the vehicle a complete passenger list as prescribed,

namely, name of passenger, contact person, contact number and address. 9. The authority and conditions contained herein may be reviewed at any time.

1) AOGPGP0115362 2) PERTUNIA MANTOA LEBUSA 8 7004090386082	3) 1369 william adolph, ext1 geluksdal, brakpan, 1550
8 7004090386082 4) not available New OL	5) 1 x 12 (Seating)
6)	Gazette Number: NMBJHB110 (09 Oct 2014)
<ul><li>7.1.) Proposed List of Routes</li><li>7.1.1.) Scholar Transport</li></ul>	
<ul> <li>supervisors between places of residence (their) and Edu Time Tables: The schedules for this service is as follows Departure times:06:00 TO 07:40</li> <li>Return times:14:00 TO 15:20</li> <li>Service conditions imposed by the Gauteng Provincial F 1. This operating license is subject to all relevant provisi Land Transport Regulations of 2009, the Regulations of Road Traffic Act 93 of 1996, Regulations in terms of the the local authorities where the operator operates.</li> <li>2. A valid certificate of fitness (COF) must be submitted of issue.</li> <li>3. The distinguishing mark issued with the operating lice prescribed.</li> <li>4. The operator is also allowed to transport individuals of their educational institution on unscheduled trips that are 5. The holder of this operating licence must have in their name, contact person, contact number and address of e</li> </ul>	conveyance of learners, students, pre-school children, and ucation, institutions. S: Regulatory Entity: ons of the National Land Transport Act 05 of 2009, the National Gauteng Public Transport Regulatory Entity of 2011, National National Road Traffic Act, 1996 and all the by-laws relevant to to the Board on an annual basis, that is, one year from the date ence must be displayed on the vehicle at all times in the manner r groups of passengers (Learners and educators) to and from e concerned exclusively with education-related activities. r vehicle, at all times, a completed passenger list reflecting the each passenger. Il not be altered without the Gauteng Provincial Regulatory Entity e reviewed at any time.
1) AOGPGP0115363 2) THANDI ALEXINA SONGO 1 6512310438088	3) 11519 kelly street, kwa tema, springs, 1520
<ul><li>4) not available New OL</li><li>6)</li></ul>	5) 1 x 24 (Seating) Gazette Number: NMBJHB110 (09 Oct 2014)
<ul><li>7.1.) Proposed List of Routes</li><li>7.1.1.) Scholar Transport</li></ul>	
<ul> <li>7.1.1.1. Tsakane (Brakpan) (Origin), Brakpan CBD (Brakpan) (D conveyance of Education service: National Route code:</li> </ul>	estination) - GPBRCEDUSON2(1205PO1205QG00205514)The

name, contact person, contact number and address of each passenger.

6. The vehicle that was approved for the operations shall not be altered without the Gauteng Provincial Regulatory Entity approval.

7. The authority and conditions contained herein may be reviewed at any time. NOTE: THESE CONDITIONS MUST BE DISPLAYED WITHIN THE VEHICLE AT ALL TIMES.

1) AOGPGP01 3	15363 2) ER	NEST MPOSTOLI NKOSI 02215774080	3) 1006 ndabezitha	a street, tsakane, brakpan, 1550
4) not available			5) 1 x 13 (Seating)	
6)			Gazette Number:	NMBJHB110 (09 Oct 2014)
7.1.) Proposed 7.1.1.) Schola		PS		
conve Nation Board Destir Origin Descr super Time Depar Returi Servic 1. Thi Land Road the lo 2. A v of issu 3. The presc 4. The their e 5. The name 6. The appro 7. The	eyance of Edu nal Route code: nation: ANZA( ETRAKANE iption: The Ed visors betwee Tables: The s rture times:06 n times:14:00 ce conditions s operating lid Transport Rey Traffic Act 93 cal authorities alid certificate ue. e distinguishin ribed. e operator is a educational in e holder of this , contact pers e vehicle that val. e authority and	cation service: e: C PRIMARY SCHOOL ducation service is specifically for the in places of residence (their) and Ed inchedules for this service is as follow :30 TO 07:45 TO 15:30 imposed by the Gauteng Provincial cense is subject to all relevant provision gulations of 2009, the Regulations of of 1996, Regulations in terms of the where the operator operates. e of fitness (COF) must be submitted also allowed to transport individuals stitution on unscheduled trips that a s operating licence must have in the on, contact number and address of	e conveyance of learn ducation, institutions. vs: Regulatory Entity: sions of the National L of Gauteng Public Tran e National Road Traffi d to the Board on an a cence must be displaye or groups of passenger re concerned exclusiv eir vehicle, at all times, each passenger. all not be altered witho	
1) AOGPGP01 2	I15364 2) JO	HN PULE SONGO 6410075279088	3 3) 11519 kelly stree	et, kwa tema, tsakane, 1520
<ul><li>4) not available</li><li>6)</li></ul>	e New (	DL	5) 1 x 13 (Seating) Gazette Number:	NMBJHB110 (09 Oct 2014)
7.1.) Proposed 7.1.1.) Schola		25		
conve Nation Board Destin Origin Descr Super Time Depa Retur Servid 1. Thi Land	eyance of Edu nal Route code: nation: ANZAG : TSAKANE ription: The Ed visors betwee Tables: The s rture times:106 n times:15:00 ce conditions s operating lid Transport Re	cation service: e: C PRIMARY SCHOOL ducation service is specifically for th en places of residence (their) and Ec schedules for this service is as follow :00 imposed by the Gauteng Provincial cense is subject to all relevant provi gulations of 2009, the Regulations of	e conveyance of learn ducation, institutions. vs: Regulatory Entity: sions of the National L of Gauteng Public Trar	EDUSON3(1205PO1205QG00205515)The hers, students, pre-school children, and hand Transport Act 05 of 2009, the National hsport Regulatory Entity of 2011, National c Act, 1996 and all the by-laws relevant to

the local authorities where the operator operates.

2. A valid certificate of fitness (COF) must be submitted to the Board on an annual basis, that is, one year from the date of issue.

3. The distinguishing mark issued with the operating licence must be displayed on the vehicle at all times in the manner prescribed.

 The operator is also allowed to transport individuals or groups of passengers (Learners and educators) to and from their educational institution on unscheduled trips that are concerned exclusively with education-related activities.
 The holder of this operating licence must have in their vehicle, at all times, a completed passenger list reflecting the name, contact person, contact number and address of each passenger.

6. The vehicle that was approved for the operations shall not be altered without the Gauteng Provincial Regulatory Entity approval.

7. The authority and conditions contained herein may be reviewed at any time.

NOTE: THESE CONDITIONS MUST BE DISPLAYED WITHIN THE VEHICLE AT ALL TIMES.

1) AOGPGP0115364 2) JOHN PULE SONGO 6410075279088 3) 11519 kelly street, kwa tema, tsakane, 1520 4) not available New OL 5) 1 x 13 (Seating) 6) Gazette Number: NMBJHB110 (09 Oct 2014) 7.1.) Proposed List of Routes 7.1.1.) Scholar Transport 7.1.1.1. Tsakane (Brakpan) (Origin), Brakpan CBD (Brakpan) (Destination) - GPBRCEDUSON1(1205PO1205QG00205513)The conveyance of Education service: National Route code: Board route code: Destination: LAERSKOOL KOMMANDO Origin: TSAKANE Description: The Education service is specifically for the conveyance of learners, students, pre-school children, and supervisors between places of residence (their) and Education, institutions. Time Tables: The schedules for this service is as follows: Departure times:06:00 Return times:15:00 Service conditions imposed by the Gauteng Provincial Regulatory Entity: 1. This operating license is subject to all relevant provisions of the National Land Transport Act 05 of 2009, the National Land Transport Regulations of 2009, the Regulations of Gauteng Public Transport Regulatory Entity of 2011, National Road Traffic Act 93 of 1996, Regulations in terms of the National Road Traffic Act, 1996 and all the by-laws relevant to the local authorities where the operator operates. 2. A valid certificate of fitness (COF) must be submitted to the Board on an annual basis, that is, one year from the date of issue 3. The distinguishing mark issued with the operating licence must be displayed on the vehicle at all times in the manner prescribed. 4. The operator is also allowed to transport individuals or groups of passengers (Learners and educators) to and from their educational institution on unscheduled trips that are concerned exclusively with education-related activities. 5. The holder of this operating licence must have in their vehicle, at all times, a completed passenger list reflecting the name, contact person, contact number and address of each passenger. 6. The vehicle that was approved for the operations shall not be altered without the Gauteng Provincial Regulatory Entity approval 7. The authority and conditions contained herein may be reviewed at any time. NOTE: THESÉ CONDITIONS MUST BE DISPLAYED WITHIN THE VEHICLE AT ALL TIMES. 1) AOGPGP0115364 2) MOSES THAMI MKHONDWANA 3) 684 Khulani street, Ext1 Tsakane, Brakpan, 1550 5902175717083 6 4) not available New OL 5) 1 x 14 (Seating) 6) Gazette Number: NMBJHB110 (09 Oct 2014) 7.1.) Proposed List of Routes 7.1.1.) Scholar Transport 7.1.1.1. Tsakane (Brakpan) (Origin), Brakpan CBD (Brakpan) (Destination) - GPBRCEDUMKH4(1205PO1205QG00205493)The conveyance of Education service: National Route code: Board route code: Destination: BRENTHURST PRIMARY SCHOOL Origin: TSAKANE Description: The Education service is specifically for the conveyance of learners, students, pre-school children, and 3

supervisors between places of residence (their) and Education, institutions.
Time Tables: The schedules for this service is as follows:
Departure times:06:00
Return times:15:00
Service conditions imposed by the Gauteng Provincial Regulatory Entity:
1. This operating license is subject to all relevant provisions of the National Land Transport Act 05 of 2009, the National Land Transport Regulations of 2009, the Regulations of Gauteng Public Transport Regulatory Entity of 2011, National Road Traffic Act 93 of 1996, Regulations in terms of the National Road Traffic Act, 1996 and all the by-laws relevant to the local authorities where the operator operates.
2. A valid certificate of fitness (COF) must be submitted to the Board on an annual basis, that is, one year from the date of issue.

3. The distinguishing mark issued with the operating licence must be displayed on the vehicle at all times in the manner prescribed.

4. The operator is also allowed to transport individuals or groups of passengers (Learners and educators) to and from their educational institution on unscheduled trips that are concerned exclusively with education-related activities.
5. The holder of this operating licence must have in their vehicle, at all times, a completed passenger list reflecting the name, contact person, contact number and address of each passenger.

6. The vehicle that was approved for the operations shall not be altered without the Gauteng Provincial Regulatory Entity approval.

5) 1 x 6 (Seating) Gazette Number:

NMBJHB110 (09 Oct 2014)

7. The authority and conditions contained herein may be reviewed at any time.

NOTE: THESE CONDITIONS MUST BE DISPLAYED WITHIN THE VEHICLE AT ALL TIMES.

1) AOGPGP0115364 2) JOB SHIKWANA MOAGI 5807115738083) 10529 magudulela street, Tsakane, Brakpan, 1550 g

<ol><li>not available</li></ol>	New OL
6)	

7.1.) Proposed List of Routes

7.1.1.) Scholar Transport

7.1.1.1 Tsakane (Brakpan) (Origin), Brakpan CBD (Brakpan) (Destination) - GPBRCEDUMOA1(1205PO1205QG00205520)The conveyance of Education service:

National Route code:

Board route code:

Destination: BRAKPAN PRIMARY Origin: Places of residence to be listed.

Description: The Education service is specifically for the conveyance of learners, students, pre-school children, and supervisors between places of residence (their) and Education, institutions.

Time Tables: The schedules for this service is as follows:

Departure times:06:00 TO 07:20

Return times:14:00 TO 15:20

Service conditions imposed by the Gauteng Provincial Regulatory Entity:

1. This operating license is subject to all relevant provisions of the National Land Transport Act 05 of 2009, the National Land Transport Regulations of 2009, the Regulations of Gauteng Public Transport Regulatory Entity of 2011, National Road Traffic Act 93 of 1996, Regulations in terms of the National Road Traffic Act, 1996 and all the by-laws relevant to the local authorities where the operator operates.

2. A valid certificate of fitness (COF) must be submitted to the Board on an annual basis, that is, one year from the date of issue.

3. The distinguishing mark issued with the operating licence must be displayed on the vehicle at all times in the manner prescribed.

 The operator is also allowed to transport individuals or groups of passengers (Learners and educators) to and from their educational institution on unscheduled trips that are concerned exclusively with education-related activities.
 The holder of this operating licence must have in their vehicle, at all times, a completed passenger list reflecting the name, contact person, contact number and address of each passenger.

6. The vehicle that was approved for the operations shall not be altered without the Gauteng Provincial Regulatory Entity approval.

7. The authority and conditions contained herein may be reviewed at any time.

NOTE: THESE CONDITIONS MUST BE DISPLAYED WITHIN THE VEHICLE AT ALL TIMES.

1) AOGPGP0115365 6	5 2) MOSES THAMI MKHONDWANA 5902175717083	3) 684 Khulani street, Ext1 Tsakane, Brakpan, 1550
<ul><li>4) not available</li><li>6)</li></ul>	New OL	5) 1 x 15 (Seating) Gazette Number: NMBJHB110 (09 Oct 2014)

7.1.) Proposed List of Routes

7.1.1.) Scholar Transport

- 7.1.1.1. Tsakane (Brakpan) (Origin), Brakpan CBD (Brakpan) (Destination) GPBRCEDUMKH3(1205PO1205QG00205492)The conveyance of Education service:
  - National Route code:

Board route code: Destination: ANZAC PRIMARY SCHOOL

Origin: TSAKANE

Description: The Education service is specifically for the conveyance of learners, students, pre-school children, and supervisors between places of residence (their) and Education, institutions.

Time Tables: The schedules for this service is as follows:

Departure times:06:30

Return times:15:60

Service conditions imposed by the Gauteng Provincial Regulatory Entity:

1. This operating license is subject to all relevant provisions of the National Land Transport Act 05 of 2009, the National Land Transport Regulations of 2009, the Regulations of Gauteng Public Transport Regulatory Entity of 2011, National Road Traffic Act 93 of 1996, Regulations in terms of the National Road Traffic Act, 1996 and all the by-laws relevant to the local authorities where the operator operates.

2. A valid certificate of fitness (COF) must be submitted to the Board on an annual basis, that is, one year from the date of issue.

3. The distinguishing mark issued with the operating licence must be displayed on the vehicle at all times in the manner prescribed.

4. The operator is also allowed to transport individuals or groups of passengers (Learners and educators) to and from their educational institution on unscheduled trips that are concerned exclusively with education-related activities.
 5. The holder of this operating licence must have in their vehicle, at all times, a completed passenger list reflecting the name, contact person, contact number and address of each passenger.

6. The vehicle that was approved for the operations shall not be altered without the Gauteng Provincial Regulatory Entity approval.

7. The authority and conditions contained herein may be reviewed at any time.

NOTE: THESE CONDITIONS MUST BE DISPLAYED WITHIN THE VEHICLE AT ALL TIMES.

1) AOGPGP0115365 2) MAGGIE SHEILA MKHONDWANA	3) 684 khulane street, tsakane, brakpan, 1550
9 6009010847080	
4) not available New OL	5) 1 x 7 (Seating)
6)	Gazette Number: NMBJHB110 (09 Oct 2014)

7.1.) Proposed List of Routes

7.1.1.) Scholar Transport

7.1.1.1. Tsakane (Brakpan) (Origin), Brakpan CBD (Brakpan) (Destination) - GPBRCEDUMKH5(1205PO1205QG00205505)The conveyance of Education service:

National Route code:

Board route code:

Destination: BRENTHURST PRIMARY SCHOOL

Origin: TSAKANE

Description: The Education service is specifically for the conveyance of learners, students, pre-school children, and supervisors between places of residence (their) and Education, institutions.

Time Tables: The schedules for this service is as follows:

Departure times:06:00

Return times:15:00

Service conditions imposed by the Gauteng Provincial Regulatory Entity:

1. This operating license is subject to all relevant provisions of the National Land Transport Act 05 of 2009, the National Land Transport Regulations of 2009, the Regulations of Gauteng Public Transport Regulatory Entity of 2011, National Road Traffic Act 93 of 1996, Regulations in terms of the National Road Traffic Act, 1996 and all the by-laws relevant to the local authorities where the operator operates.

2. A valid certificate of fitness (COF) must be submitted to the Board on an annual basis, that is, one year from the date of issue.

3. The distinguishing mark issued with the operating licence must be displayed on the vehicle at all times in the manner prescribed.

 The operator is also allowed to transport individuals or groups of passengers (Learners and educators) to and from their educational institution on unscheduled trips that are concerned exclusively with education-related activities.
 The holder of this operating licence must have in their vehicle, at all times, a completed passenger list reflecting the

arme, contact person, contact number and address of each passenger.

6. The vehicle that was approved for the operations shall not be altered without the Gauteng Provincial Regulatory Entity approval.

7. The authority and conditions contained herein may be reviewed at any time.

<ol> <li>AOGPGP01153</li> <li>1</li> </ol>	68 2) CAROL XABA 70033103950	<ul><li>3) 16620 ingalo street, ext26, vosloorus, 1475</li></ul>
4) not available 6)	New OL	5) 1 x 9 (Seating) Gazette Number: NMBJHB110 (09 Oct 2014)
7.1.) Proposed Lis	t of Routes	
7.1.1.) Scholar Tr		
conveyan National F Board rou Destinatic Origin: VC Descriptic superviso Time Tab Departure Return tin Service co 1. This op Land Trar Road Trai the local a 2. A valid of issue. 3. The dis prescribea 4. The op their educ 5. The ho name, col	ce of Education service: Route code: In: ST MICHAELS PRIVATE SCHC OSLOORUS. In: The Education service is specific rs between places of residence (the les: The schedules for this service is a times:06:00AM nes:14:00PM onditions imposed by the Gauteng I berating license is subject to all rele- nsport Regulations of 2009, the Reg ffic Act 93 of 1996, Regulations in to authorities where the operator opera certificate of fitness (COF) must be stinguishing mark issued with the op d. erator is also allowed to transport ir autonal institution on unscheduled to lder of this operating licence must he ntact person, contact number and a	cally for the conveyance of learners, students, pre-school children, and eir) and Education, institutions. is as follows: Provincial Regulatory Entity: vant provisions of the National Land Transport Act 05 of 2009, the National gulations of Gauteng Public Transport Regulatory Entity of 2011, National erms of the National Road Traffic Act, 1996 and all the by-laws relevant to ates. e submitted to the Board on an annual basis, that is, one year from the date perating licence must be displayed on the vehicle at all times in the manner individuals or groups of passengers (Learners and educators) to and from trips that are concerned exclusively with education-related activities. have in their vehicle, at all times, a completed passenger list reflecting the
approval. 7. The au	thority and conditions contained he	
approval. 7. The au NOTE: T 1) AOGPGP01153	thority and conditions contained he HESE CONDITIONS MUST BE DI	rein may be reviewed at any time.
approval. 7. The au NOTE: T 1) AOGPGP01153 8 4) not available	thority and conditions contained he HESE CONDITIONS MUST BE DI	rein may be reviewed at any time. SPLAYED WITHIN THE VEHICLE AT ALL TIMES. 15594088 3) 480 phuphu street, vosloorus, boksburg, 1475 5) 1 x 8 (Seating)
approval. 7. The au NOTE: T 1) AOGPGP01153 8	thority and conditions contained he HESE CONDITIONS MUST BE DIS 369 2) JOHN NKADIMENG 511224	rein may be reviewed at any time. SPLAYED WITHIN THE VEHICLE AT ALL TIMES. 15594088 3) 480 phuphu street, vosloorus, boksburg, 1475
approval. 7. The au NOTE: T 1) AOGPGP01153 8 4) not available 6) 7.1.) Proposed Lis	thority and conditions contained he HESE CONDITIONS MUST BE DIS 369 2) JOHN NKADIMENG 511224 New OL	rein may be reviewed at any time. SPLAYED WITHIN THE VEHICLE AT ALL TIMES. 15594088 3) 480 phuphu street, vosloorus, boksburg, 1475 5) 1 x 8 (Seating)
approval. 7. The au NOTE: T 1) AOGPGP01153 8 4) not available 6) 7.1.) Proposed Lis 7.1.1.) Scholar Tr 7.1.1.1. Vosloorus conveyan National F Board rou Destinatic Origin: VC	thority and conditions contained he HESE CONDITIONS MUST BE DIS (69 2) JOHN NKADIMENG 511224 New OL to of Routes ansport (Boksburg) (Origin), Boksburg (Bo ce of Education service: Route code: no: PARKDENE PRIMARY SCHOO DSLOORUS.	rein may be reviewed at any time. SPLAYED WITHIN THE VEHICLE AT ALL TIMES. 15594088 3) 480 phuphu street, vosloorus, boksburg, 1475 5) 1 x 8 (Seating) Gazette Number: NMBJHB110 (09 Oct 2014) oksburg) (Destination) - GPBRCEDUNKA(1205CN1205DO00205357)The DL.
approval. 7. The au NOTE: T 1) AOGPGP01153 8 4) not available 6) 7.1.) Proposed Lis 7.1.1.) Scholar Tr 7.1.1.1. Vosloorus conveyan National F Board rou Destinatio Origin: VC Descriptic superviso Time Tab Departure Return tin	thority and conditions contained he HESE CONDITIONS MUST BE DIS (69 2) JOHN NKADIMENG 511224 New OL (t of Routes ansport (s (Boksburg) (Origin), Boksburg (Bo ce of Education service: Route code: (te code: (	rein may be reviewed at any time. SPLAYED WITHIN THE VEHICLE AT ALL TIMES. 15594088 3) 480 phuphu street, vosloorus, boksburg, 1475 5) 1 x 8 (Seating) Gazette Number: NMBJHB110 (09 Oct 2014) oksburg) (Destination) - GPBRCEDUNKA(1205CN1205DO00205357)The PL. cally for the conveyance of learners, students, pre-school children, and pir) and Education, institutions. is as follows:
approval. 7. The au NOTE: T 1) AOGPGP01153 8 4) not available 6) 7.1.) Proposed Lis 7.1.1.) Scholar Tri 7.1.1.1. Vosloorus conveyan National F Board rou Destinatic Origin: VC Descriptic superviso Time Tab Departure Return tin Service ca 1. This op Land Trar Road Tra the local a 2. A valid	thority and conditions contained he HESE CONDITIONS MUST BE DIS (69 2) JOHN NKADIMENG 511224 New OL (a) New OL (b) New OL (c) of Routes (c) of Routes (c) of Routes (c) of Education service: (c) of Education service: (c) of Education service: (c) of Education service) (c) of Edu	rein may be reviewed at any time. SPLAYED WITHIN THE VEHICLE AT ALL TIMES. 15594088 3) 480 phuphu street, vosloorus, boksburg, 1475 5) 1 x 8 (Seating) Gazette Number: NMBJHB110 (09 Oct 2014) 100 O
approval. 7. The au NOTE: T 1) AOGPGP01153 8 4) not available 6) 7.1.) Proposed Lis 7.1.1.) Scholar Tri 7.1.1.1. Vosloorus conveyan National F Board rou Destinatic Origin: VC Descriptic superviso Time Tab Departure Return tin Service ci 1. This op Land Trar Road Tra the local a 2. A valid of issue. 3. The dis	thority and conditions contained he HESE CONDITIONS MUST BE DIS (69 2) JOHN NKADIMENG 511224 New OL (a) of Routes ansport (a) (Boksburg) (Origin), Boksburg (Bo (c) of Education service: Route code: (b) (C) (Origin), Boksburg (Bo (c) of Education service: Route code: (c) of Education service: Route code: (c) (C) (C) (C) (C) (C) (C) (C) (C) (C) (C) (C) (C) (C) (C) (C) (C) (C) (C) (C)	rein may be reviewed at any time. SPLAYED WITHIN THE VEHICLE AT ALL TIMES. 15594088 3) 480 phuphu street, vosloorus, boksburg, 1475 5) 1 x 8 (Seating) Gazette Number: NMBJHB110 (09 Oct 2014) wksburg) (Destination) - GPBRCEDUNKA(1205CN1205DO00205357)The PL. cally for the conveyance of learners, students, pre-school children, and air) and Education, institutions. is as follows: Provincial Regulatory Entity: vant provisions of the National Land Transport Act 05 of 2009, the National gulations of Gauteng Public Transport Regulatory Entity of 2011, National erms of the National Road Traffic Act, 1996 and all the by-laws relevant to ates.
approval. 7. The au NOTE: T 1) AOGPGP01153 8 4) not available 6) 7.1.) Proposed Lis 7.1.1.) Scholar Tra 7.1.1.1. Vosloorus conveyan National F Board rou Destinatio Origin: VC Descriptio superviso Time Tab Departure Return tin Service co 1. This op Land Trar Road Tra the local a 2. A valid of issue. 3. The dis prescribed	thority and conditions contained he HESE CONDITIONS MUST BE DIS 269 2) JOHN NKADIMENG 511224 New OL at of Routes ansport (Boksburg) (Origin), Boksburg (Bo ce of Education service: Route code: the code: on: PARKDENE PRIMARY SCHOO DSLOORUS. on: The Education service is specific rs between places of residence (the les: The schedules for this service is to times:06:00AM nes:14:00PM onditions imposed by the Gauteng I berating license is subject to all rele- nsport Regulations of 2009, the Reg ffic Act 93 of 1996, Regulations in t authorities where the operator oper- certificate of fitness (COF) must be stinguishing mark issued with the op d.	rein may be reviewed at any time. SPLAYED WITHIN THE VEHICLE AT ALL TIMES. 15594088 3) 480 phuphu street, vosloorus, boksburg, 1475 5) 1 x 8 (Seating) Gazette Number: NMBJHB110 (09 Oct 2014) oksburg) (Destination) - GPBRCEDUNKA(1205CN1205DO00205357)The PL. cally for the conveyance of learners, students, pre-school children, and air) and Education, institutions. is as follows: Provincial Regulatory Entity: vant provisions of the National Land Transport Act 05 of 2009, the National gulations of Gauteng Public Transport Regulatory Entity of 2011, National erms of the National Road Traffic Act, 1996 and all the by-laws relevant to ates. a submitted to the Board on an annual basis, that is, one year from the date

5. The holder of this operating licence must have in their vehicle, at all times, a completed passenger list reflecting the name, contact person, contact number and address of each passenger.

6. The vehicle that was approved for the operations shall not be altered without the Gauteng Provincial Regulatory Entity approval.

7. The authority and conditions contained herein may be reviewed at any time. NOTE: THESE CONDITIONS MUST BE DISPLAYED WITHIN THE VEHICLE AT ALL TIMES.

	******						
1) AOGPGP01153 7	71 2) MATSELA ELIAS SKHOSANA 4704115274089	3) P.O BOX 203, DEVON, MPUMALANGA, 2260					
4) not available	New OL	5) 1 x 24 (Seating)					
6)		Gazette Number: NMBJHB110 (09 Oct 2014)					
7.1.) Proposed List of Routes							
7.1.1.) Scholar Transport							
7.1.1.1. Kwathema Ext (Springs) (Origin), Leandra/Leslie (Highveld East Rural) (Destination) - GPBRCEDUSKH1(1205QB8203DS10205364)The conveyance of Education service:							
National Route code:							
Board route code: Destination: LAERSKOOL LEANDRA.							
	Origin: KWATHEMA.						
Descriptio	n: The Education service is specifically for	he conveyance of learners, students, pre-school children, and					
supervisor Time Tabl	rs between places of residence (their) and l	Education, institutions.					
Time Tables: The schedules for this service is as follows: Departure times:06:00AM							
Return tim	es:14:00PM						
Service conditions imposed by the Gauteng Provincial Regulatory Entity:							
1. This operating license is subject to all relevant provisions of the National Land Transport Act 05 of 2009, the National Land Transport Regulations of 2009, the Regulations of Gauteng Public Transport Regulatory Entity of 2011, National							
Road Traf	fic Act 93 of 1996, Regulations in terms of	he National Road Traffic Act, 1996 and all the by-laws relevant to					
	uthorities where the operator operates.	ed to the Board on an annual basis, that is, one year from the date					
of issue.							
		icence must be displayed on the vehicle at all times in the manner					
prescribed 4 The ope		s or groups of passengers (Learners and educators) to and from					
their educ	ational institution on unscheduled trips that	are concerned exclusively with education-related activities.					
		eir vehicle, at all times, a completed passenger list reflecting the					
	ntact person, contact number and address of nicle that was approved for the operations s	ir each passenger. hall not be altered without the Gauteng Provincial Regulatory Entit	iv				
approval.			.,				
7. The authority and conditions contained herein may be reviewed at any time. NOTE: THESE CONDITIONS MUST BE DISPLAYED WITHIN THE VEHICLE AT ALL TIMES.							
NOTE: II	HESE CONDITIONS MUST BE DISPLATE	D WITHIN THE VEHICLE AT ALL TIMES.					
()							
1) AUGPGP01153 9	71 2) DANIEL VUSUMUZI MOTAU 6704135478080	<li>3) 9779 MPEPETWA STREET, KWA -THEMA, TSAKANE, 1775</li>					
4) not available	New OL	5) 1 x 13 (Seating)					
6)		Gazette Number: NMBJHB110 (09 Oct 2014)					
	h of Douteo						
7.1.) Proposed Lis							
7.1.1.) Scholar Tra							
7.1.1.1. Kwathema Ext (Springs) (Origin), Springs (Springs) (Destination) - GPBRCEDUMOT(1205QB1203D500205310)The							
conveyance of Education service: National Route code:							
Board route code:							
Destination: STRUBENVALE PRIMARY SCHOOL.							
Origin: KWATHEMA. Description: The Education service is specifically for the conveyance of learners, students, pre-school children, and							
supervisors between places of residence (their) and Education, institutions.							
Time Tables: The schedules for this service is as follows: Departure times:06:00AM							
Return times:14:00PM							
Service conditions imposed by the Gauteng Provincial Regulatory Entity:							
		7					

1. This operating license is subject to all relevant provisions of the National Land Transport Act 05 of 2009, the National Land Transport Regulations of 2009, the Regulations of Gauteng Public Transport Regulatory Entity of 2011, National Road Traffic Act 93 of 1996, Regulations in terms of the National Road Traffic Act, 1996 and all the by-laws relevant to the local authorities where the operator operates.

2. A valid certificate of fitness (COF) must be submitted to the Board on an annual basis, that is, one year from the date of issue.

3. The distinguishing mark issued with the operating licence must be displayed on the vehicle at all times in the manner prescribed.

4. The operator is also allowed to transport individuals or groups of passengers (Learners and educators) to and from their educational institution on unscheduled trips that are concerned exclusively with education-related activities.
5. The holder of this operating licence must have in their vehicle, at all times, a completed passenger list reflecting the name, contact person, contact number and address of each passenger.

6. The vehicle that was approved for the operations shall not be altered without the Gauteng Provincial Regulatory Entity approval.

7. The authority and conditions contained herein may be reviewed at any time.

1) AOGPGP0115372 2) RAMODISE DAVID MOLEFE 0 4205025503088	3) 202 sam ngema street, kwa thema, tsakane, 1575					
<ul><li>4) not available New OL</li><li>6)</li></ul>	5) 1 x 15 (Seating) Gazette Number: NMBJHB110 (09 Oct 2014)					
7.1.) Proposed List of Routes 7.1.1.) Scholar Transport						
<ul> <li>conveyance of Education service: National Route code: Board route code: Destination: LAERSKOOL WERDA. Origin: KWATHEMA.</li> <li>Description: The Education service is specifically for supervisors between places of residence (their) and Time Tables: The schedules for this service is as foll Departure times:06:00AM AND 07:00AM Return times: 14:00PM AND 15:00PM Service conditions imposed by the Gauteng Provincia 1. This operating license is subject to all relevant pro Land Transport Regulations of 2009, the Regulations Road Traffic Act 93 of 1996, Regulations in terms of the local authorities where the operator operates.</li> <li>2. A valid certificate of fitness (COF) must be submitt of issue.</li> <li>3. The distinguishing mark issued with the operating prescribed.</li> <li>4. The operator is also allowed to transport individua their educational institution on unscheduled trips that 5. The holder of this operating licence must have in t name, contact person, contact number and address of 6. The vehicle that was approved for the operations s approval.</li> <li>7. The authority and conditions contained herein may NOTE: THESE CONDITIONS MUST BE DISPLAYE</li> </ul>	al Regulatory Entity: visions of the National Land Transport Act 05 of 2009, the National s of Gauteng Public Transport Regulatory Entity of 2011, National the National Road Traffic Act, 1996 and all the by-laws relevant to ted to the Board on an annual basis, that is, one year from the date licence must be displayed on the vehicle at all times in the manner ls or groups of passengers (Learners and educators) to and from are concerned exclusively with education-related activities. heir vehicle, at all times, a completed passenger list reflecting the of each passenger. shall not be altered without the Gauteng Provincial Regulatory Entity y be reviewed at any time. D WITHIN THE VEHICLE AT ALL TIMES.					
1) AOGPGP0115372 2) PETRUS PIET SKHOSANA 2 5204055674082	3) 12343 mnisi street, kwa thema ext 4, tsakane, 1575					
<ul><li>4) not available New OL</li><li>6)</li></ul>	5) 1 x 6 (Seating) Gazette Number: NMBJHB110 (09 Oct 2014)					
<ul><li>7.1.) Proposed List of Routes</li><li>7.1.1.) Scholar Transport</li></ul>						
7.1.1.1. Kwathema Ext (Springs) (Origin), Springs (Springs) (Destination) - GPBRCEDUSKH3(1205QB1203D500205688)The conveyance of Education service:						
	8					

Description: The Education service is specifically for the conveyance of learners, students, pre-school children, and

1. This operating license is subject to all relevant provisions of the National Land Transport Act 05 of 2009, the National Land Transport Regulations of 2009, the Regulations of Gauteng Public Transport Regulatory Entity of 2011, National Road Traffic Act 93 of 1996, Regulations in terms of the National Road Traffic Act, 1996 and all the by-laws relevant to

supervisors between places of residence (their) and Education, institutions.

Service conditions imposed by the Gauteng Provincial Regulatory Entity:

Time Tables: The schedules for this service is as follows:

National Route code: Board route code:

Origin: KWATHEMA.

Departure times:06:00AM Return times:13:30PM

Destination: LAERSKOOL WERDA.

the local authorities where the operator operates. 2. A valid certificate of fitness (COF) must be submitted to the Board on an annual basis, that is, one year from the date of issue 3. The distinguishing mark issued with the operating licence must be displayed on the vehicle at all times in the manner prescribed. 4. The operator is also allowed to transport individuals or groups of passengers (Learners and educators) to and from their educational institution on unscheduled trips that are concerned exclusively with education-related activities. 5. The holder of this operating licence must have in their vehicle, at all times, a completed passenger list reflecting the name, contact person, contact number and address of each passenger. 6. The vehicle that was approved for the operations shall not be altered without the Gauteng Provincial Regulatory Entity approval. 7. The authority and conditions contained herein may be reviewed at any time. NOTE: THESE CONDITIONS MUST BE DISPLAYED WITHIN THE VEHICLE AT ALL TIMES. 1) AOGPGP0115373 2) FANYANA PAULOS SIBAYA 3) 10254 moshe street, kwa thema, tsakane, 1775 4212225562088 4) not available New OL 5) 1 x 13 (Seating) Gazette Number: NMBJHB110 (09 Oct 2014) 6) 7.1.) Proposed List of Routes 7.1.1.) Scholar Transport 7.1.1.1. Kwathema Ext (Springs) (Origin), Springs (Springs) (Destination) - GPBRCEDUSIB3(1205QB1203D500205326)The conveyance of Education service: National Route code: Board route code: Destination: LAERSKOOL WERDA . Origin: KWATHEMA. Description: The Education service is specifically for the conveyance of learners, students, pre-school children, and supervisors between places of residence (their) and Education, institutions. Time Tables: The schedules for this service is as follows: Departure times:06:00AM Return times:14:00PM Service conditions imposed by the Gauteng Provincial Regulatory Entity: 1. This operating license is subject to all relevant provisions of the National Land Transport Act 05 of 2009, the National Land Transport Regulations of 2009, the Regulations of Gauteng Public Transport Regulatory Entity of 2011, National Road Traffic Act 93 of 1996, Regulations in terms of the National Road Traffic Act, 1996 and all the by-laws relevant to the local authorities where the operator operates. 2. A valid certificate of fitness (COF) must be submitted to the Board on an annual basis, that is, one year from the date of issue. 3. The distinguishing mark issued with the operating licence must be displayed on the vehicle at all times in the manner prescribed 4. The operator is also allowed to transport individuals or groups of passengers (Learners and educators) to and from their educational institution on unscheduled trips that are concerned exclusively with education-related activities. 5. The holder of this operating licence must have in their vehicle, at all times, a completed passenger list reflecting the name, contact person, contact number and address of each passenger. 6. The vehicle that was approved for the operations shall not be altered without the Gauteng Provincial Regulatory Entity approval. 7. The authority and conditions contained herein may be reviewed at any time. NOTE: THESE CONDITIONS MUST BE DISPLAYED WITHIN THE VEHICLE AT ALL TIMES.

1) AOGP@P0115373 2) GB DUZE 5202045802086 3		<ol> <li>10704 MARULE STREET, KWATHEMA, SPRINGS, 1575</li> </ol>					
4) not available	New OL	5) 1 x 13 (Seating)					
6)		Gazette Number:	NMBJHB110 (09 Oct 2014)				
<ul> <li>7.1.) Proposed List of Routes</li> <li>7.1.1.) Scholar Transport</li> <li>7.1.1.1. Kwathema Ext (Springs) (Origin), Springs (Springs) (Destination) - GPBRCEDUDUZ(1205QB1203D500205640)The</li> </ul>							
conveyance of Education service: National Route code: Board route code: Destination:ENDICOTT SCHOOL.							
Origin: KWATHEMA Description: The Education service is specifically for the conveyance of learners, students, pre-school children, and supervisors between places of residence (their) and Education, institutions. Time Tables: The schedules for this service is as follows: Departure times:06:00AM							
	Return times:13:30PM Service conditions imposed by the Gauteng Provincial Regulatory Entity:						
<ol> <li>This operating license is subject to all relevant provisions of the National Land Transport Act 05 of 2009, the National Land Transport Regulations of 2009, the Regulations of Gauteng Public Transport Regulatory Entity of 2011, National Road Traffic Act 93 of 1996, Regulations in terms of the National Road Traffic Act, 1996 and all the by-laws relevant to the local authorities where the operator operates.</li> </ol>							
of issue.							
<ol> <li>The disting prescribed.</li> </ol>	3. The distinguishing mark issued with the operating licence must be displayed on the vehicle at all times in the manner prescribed						
<ol> <li>The operator is also allowed to transport individuals or groups of passengers (Learners and educators) to and from their educational institution on unscheduled trips that are concerned exclusively with education-related activities.</li> </ol>							
5. The hold	er of this operating licence must have in thei act person, contact number and address of e	r vehicle, at all times					
6. The vehicle that was approved for the operations shall not be altered without the Gauteng Provincial Regulatory Entity							
approval. 7. The authority and conditions contained herein may be reviewed at any time. NOTE: THESE CONDITIONS MUST BE DISPLAYED WITHIN THE VEHICLE AT ALL TIMES.							
1) AOGPGP0115379 9	9 2) IRENE NONTLANTLA NGUZA 6604290460081	3) 459 gama street	t, vosloorus, boksburg, 1475				
4) not available	New OL	5) 1 x 6 (Seating)					
6)		Gazette Number:	NMBJHB110 (09 Oct 2014)				
7.1.) Proposed List of Routes							

7.1.1.) Scholar Transport

7.1.1.1. Vosloorus (Boksburg) (Origin), Boksburg (Boksburg) (Destination) - GPBRCEDUNGU(1205CN1205DO00205648)The conveyance of Education service: National Route code:

Board route code:

Destination: VAN DYK PRIMARY SCHOOL.

Origin: VOSLOORUS.

Description: The Education service is specifically for the conveyance of learners, students, pre-school children, and supervisors between places of residence (their) and Education, institutions.

Time Tables: The schedules for this service is as follows:

Departure times:06:00AM

Return times:13:30PM

Service conditions imposed by the Gauteng Provincial Regulatory Entity:

1. This operating license is subject to all relevant provisions of the National Land Transport Act 05 of 2009, the National Land Transport Regulations of 2009, the Regulations of Gauteng Public Transport Regulatory Entity of 2011, National Road Traffic Act 93 of 1996, Regulations in terms of the National Road Traffic Act, 1996 and all the by-laws relevant to the local authorities where the operator operates.

2. A valid certificate of fitness (COF) must be submitted to the Board on an annual basis, that is, one year from the date of issue.

3. The distinguishing mark issued with the operating licence must be displayed on the vehicle at all times in the manner prescribed.

4. The operator is also allowed to transport individuals or groups of passengers (Learners and educators) to and from their educational institution on unscheduled trips that are concerned exclusively with education-related activities.

5. The holder of this operating licence must have in their vehicle, at all times, a completed passenger list reflecting the name, contact person, contact number and address of each passenger.

6. The vehicle that was approved for the operations shall not be altered without the Gauteng Provincial Regulatory Entity approval.

7. The authority and conditions contained herein may be reviewed at any time. NOTE: THESE CONDITIONS MUST BE DISPLAYED WITHIN THE VEHICLE AT ALL TIMES.

### **EAST LONDON • OOS-LONDEN**

Address to which representations must be submitted: The Secretary, Local Road Transportation Board, Private Bag X9009, East London, 5200, and the respective applicant.

Adres waarheen vertoë gerig moet word: Die Sekretaris, Plaaslike Padvervoerraad, Privaat Sak X9009, Oos-Londen, 5200, en die betrokke applikant.

Full particulars in respect of each application are open to inspection at the Local Road Transportation Board's office.

Volle besonderhede ten opsigte van elke aansoek lê ter insae by die Plaaslike Padvervoerraad se kantoor.

1) AOECALB98743 2) L. Tetyana 7212257210082 3) P.O. Box 1232, Butterworth, 4960 Butterworth Taxi Association

4) not available New OL 5) 1 x 14 (Seating)

6) Gazette Number: Taxis 130914 (13 Sep 2014)

7.1.) Proposed List of Routes 7.1.1.) Minibus taxi-type service – ANNEXURE BTTA

1) AOECALB98749 2) PATRICK NGELENGELE PAMLA 5604045897083 3) 639 IBIKA TOWNSHIP, BUTTERWORTH, 4960 Butterworth Taxi Association

4) not available New OL 5) 1 x 15 (Seating)
6) Gazette Number: Taxis 130914 (13 Sep 2014)

7.1.) Proposed List of Routes

7.1.1.) Minibus taxi-type service – ANNEXURE BTTA

1) AOECALB98877 2) K. MXOKOZELI 8701195877084 3) 6416 Ext 24, BUTTERWORTH, 4960 Butterworth Taxi Association 4) not available New OL 5) 1 x 13 (Seating)

6) Gazette Number: Taxis 130914 (13 Sep 2014)

7.1.) Proposed List of Routes

7.1.1.) Minibus taxi-type service – ANNEXURE BTTA

1) AOECALB98955 2) MM VITSHIMA 5012305171084 3) MAZIZINI LOCATION, CEGCUWANA A/A, BUTTERWORTH, 4960 Butterworth Taxi Association

4) LECALB65916 Additional Authority 5) 1 x 13 (Seating)

6) Gazette Number: Taxis 130914 (13 Sep 2014)

7.1.) Proposed List of Routes

7.1.1.) Minibus taxi-type service - ANNEXURE BTTA

7.2.) Current List of Routes

7.2.1.) Minibus taxi-type service

Butterworth (Origin), Kentani (Destination) - ecbrcad093(31002F31009G00044830)From authorized Butterworth Rank, along unmarked road to Kentani Rank and return.

7.2.1.1.

Butterworth (Origin), Nqamakwe (Destination) - ecbrcad094(31002F3100FQ00044831)From authorized Butterworth Rank, along N2, join R409 to Nqamakwe and return.

7.2.1.2. Butterworth (Origin), Mazeppa Bay (Destination) - ecbrcad095(31002F3100NR00044836)From authorized Butterworth Rank, along N2, turn right at Ibika Junction via Tafalofefe to Mazeppa Bay and return.

Hank, along N2, turn right at Ibika Junction via Tafalofete to Mazeppa Bay and return. 7.2.1.3.

Butterworth (Origin), Willowvale (Destination) - ecbrcad097(31002F3100MS10044838)From authorized Butterworth Rank, along N2 to Idutywa, along unmarked road Willowvale Rank and return. 7.2.1.4.

Butterworth (Origin), Tsomo (Destination) - ecbrcad100(31002F3100L210044842)From authorized Butterworth Rank, along N2, join R409 via Nqamakwe to Tsomo and return.

7.2.1.5.

Butterworth (Origin), Engcobo (Destination) - ecbrcad101(31002F31005D10044843)From Butterworth Rank, along N2, right along R409 via Ngqamakwe, Tsomo, join R61 to Engcobo and return.

7.2.1.6.

Butterworth (Origin), Mnquma Rural (Destination) - ecbrcad092a(31002F3100DZ00162693)From authorized Butterworth Rank to Locations within 15 km, as well as to Msobomvu, Cuba, Ibika, Ndabakazi, Mission Location and Zagwityi and return.

7.2.1.7.

## ANNEXURE BTTA

- 1. Butterworth (Origin), Kentani (Destination) ecbrcad093(31002F31009G00044830)From authorized Butterworth Rank, along unmarked road to Kentani Rank and return.
- 2. Butterworth (Origin), Nqamakwe (Destination) ecbrcad094(31002F3100FQ00044831)From authorized Butterworth Rank, along N2, join R409 to Nqamakwe and return.
- Butterworth (Origin), Mazeppa Bay (Destination) ecbrcad095(31002F3100NR00044836)From authorized Butterworth Rank, along N2, turn right at Ibika Junction via Tafalofefe to Mazeppa Bay and return. Butterworth (Origin), Willowvale (Destination) - ecbrcad097(31002F3100MS10044838)From authorized Butterworth Rank, along N2 to Idutywa, along unmarked road Willowvale Rank and return.
- 4. Butterworth (Origin), Siwalala Taxi Rank (Destination) ecbrcad098(31002F30014I10044839)From authorized Butterworth Rank, along N2 to authorized Umtata Rank and return.
- 5. Butterworth (Origin), Ngqeleni (Destination) ecbrcad099(31002F3100F710044840)From authorized Butterworth Rank, along N2 to Umtata, along R61, turn right to Ngqeleni and return.
- 6. Butterworth (Origin), Tsomo (Destination) ecbrcad100(31002F3100L210044842)From authorized Butterworth Rank, along N2, join R409 via Nqamakwe to Tsomo and return.
- 7. Butterworth (Origin), Engcobo (Destination) ecbrcad101(31002F31005D10044843)From Butterworth Rank, along N2, right along R409 via Ngqamakwe, Tsomo, join R61 to Engcobo and return.

- Butterworth (Origin), King Williams Town Taxi Rank (Destination) ecbrcad103(31002F30012U10044846)From authorized Butterworth Rank, along N2 to Komga, along R63 via Kei Road to authorized King Williams Town Rank and return.
- 9. Butterworth (Origin), East London Taxi Rank (Destination) ecbrcad104(31002F30012M10044848)From authorized Butterworth Rank, along N2, join Northeast Expressway to authorized East London Rank and return.
- 10. Butterworth (Origin), Port Elizabeth (Destination) ecbrcad105(31002F3100NP10044850)From authorized Butterworth Rank, along N2 to East London, join R72 via Port Alfred, join N2 to authorized Port Elizabeth Rank and return.
- 11. Butterworth (Origin), Port Elizabeth (Destination) ecbrcad106(31002F3100NP10044851)From authorized Butterworth Rank, along N2 to Komga, join R63 to King Williams Town, join N2 to authorized Port Elizabeth Rank and return.

Butterworth (Origin), Graaff-Reinet (Destination) - ecbrcad107(31002F31006B10044853)From authorized Butterworth Rank, along N2 to Komga, join R63 via King Williams Town Somerset East, join R75 to N9, along N9 to authorized Graaff-Reinet Rank and return.

- Butterworth (Origin), Cape Town Taxi Rank(Cape Town) (Destination) ecbrcad108(31002F4000WB10044854)From authorized Butterworth Rank, along N2 to East London, join R72 via Port Alfred, join N2 via Port Elizabeth and Somerset West to authorized Cape Town Rank and return.
- Butterworth (Origin), Cape Town Taxi Rank(Cape Town) (Destination) ecbrcad109(31002F4000WB10044855)From authorized Butterworth Rank, along N2 to Komga, join R63 via King Williams Town and Somerset East, join R75 to N9, along N9 to Aberdeen, along R61 to Beaufort West, along N1 through Laingsburg and Paarl to authorized Cape Town Rank and return.
- Butterworth (Origin), Bloemfontein (Destination) ecbrcad110(31002F71001G10044856)From Butterworth Rank, along N2, right along R409 via Nqamakwe, join R61 to Engcobo, along R50 to Elliot, along R58 via Barkly East, right along R392, R393, then R726 via Zastron, join R26 and R702 via Dewetsdorp to authorized Bloemfontein Rank and return.
- Butterworth (Origin), Johannesburg Taxi Rank (Destination) ecbrcad114(31002F1000Z310044864)From authorized Butterworth Rank, join R409 via Nqamakwe to R61, along R61, join N6 via Queenstown, join N1 bypassing Bloemfontein via Kroonstad to authorized Johannesburg Rank and return.
- Butterworth (Origin), Johannesburg Taxi Rank (Destination) ecbrcad115(31002F1000Z310044866)From authorized Butterworth Rank, join R409 via Nqamakwe to R61, along R61, join N6 to Bloemfontein, join R30 to Klerksdorp, join N12 to Potchefstroom, turn right to Carletonville, then right to authorized Johannesburg Rank and return.
- 17. Butterworth (Origin), Johannesburg Taxi Rank (Destination) ecbrcad116(31002F1000Z310044872)From authorized Butterworth Rank, along N2 through Mount Frere, join R56 to Kokstad, then along R617 via Franklin and Edendale towards Pietermaritzburg, join N3 via Howick, join R34, then R26 via Frankfort to Heilbron, along R57 via Sasolburg to authorized Johannesburg Rank and return.
- Butterworth (Origin), Port St. Johns (Destination) ecbrcad117(31002F3100NS10044878)From authorized Butterworth Rank, along N2 to Umtata, along R61 to Libode and Port St Johns and return.
- 19. Butterworth (Origin), Durban Taxi Rank (Destination) ecbrcad118(31002F20018410044879)From authorized Butterworth Rank, along N2 to authorized Durban Rank and return.
- 20. Butterworth (Origin), Durban Taxi Rank (Destination) ecbrcad119(31002F20018410044881)From authorized Butterworth Rank, along N2 through Mount Frere, join R56 to Kokstad, turn back to N2, join R56 via Umzimkulu and Richmond to Pietermaritzburg, join N3 to authorized Durban Rank and return.
- Butterworth (Origin), Mnquma Rural (Destination) ecbrcad092a(31002F3100DZ00162693)From authorized Butterworth Rank to Locations within 15 km, as well as to Msobornvu, Cuba, Ibika, Ndabakazi, Mission Location and Zagwityi and return.
- 22. Butterworth (Origin), Cape Town Taxi Rank (Cape Town) (Destination) ecbrcad0924(31002F4000WB10201454)From Butterworth Taxi Rank join N2 via East London, join R72 via Port Alfred, Alendria, or take R63 via Komga, Bisho, King William's Town, Peddie, Grahamstown, Port Elizabeth, Humansdorp, Plettenbergbay, Knysna, Wilderness, George, Mosselbay, Albertina, Riversdale, Heidelberg, Swellendam, Riversonderend, Caledon, Botrivier, Grabouw, Strand, Somerset West, Khayelitsha, or via Hermanus along R320 or along N2 join R60 via Ashton, Robertson, Worcester, or along R43 via Villersdorp, or towards Alice, Fort Beautfort, Adelaide, Bedford, Cookhouse, Somerset East, Pearston, Graaff-Reinet, join N9 towards Aberdeen, join R61 via Beaufort West, join N1 via Laingsburg, Touws River, Worcester, Paarl, Bellville, or towards Ndabakazi Junction, join R409 via Ngqamakwe, Tsomo, join R61 via Queenstown, Tarkastad, Cradock, join N10 take R61 and join N9 towards Graaff-Reinet to Cape Town and return either way on the same route.
- 23. Butterworth (Origin), Durban Taxi Rank (Destination) ecbrcad0925(31002F20018410201455)From Butterworth Taxi Rank via Idutywa join N2 via Mthatha, Tsolo, Qumbu, Mount Frere, Mount Ayliff, Kokstad, Harding, Port Shepstone, or along R61 via Port st Johns, Lusikisiki, Flagstaff, Bizana, Port Edward, or along R56 via UMzimkhulu, Ixopo, Richmond, Pietermaritzburg, join N3 to Durban and return either way on the same route.
- 24. Butterworth (Origin), Johannesburg Taxi Rank (Destination) ecbrcad0926(31002F1000Z310201456)From Butterworth Taxi Rank via Idutywa, join R408 towards Ngcobo, join R61 via Cofimvaba, Queenstown, join N6 via Jamestown, Aliwal North, Rouxville, Smithfield, Reddersburg, Bloemfontein, join N1 via Kroonstad, or join R30 via Braamfort, Theunissen, Virginia, Welkom, Odendaalsrus, Bothaville, Orkney, Klerksdorp, Ventersdorp, Derby, Rustenburg, join R510 towards, Northam, join N12 or via Potchefstroom, take R26 via Zastron, Wepener, Hobhouse, join N8 towards Ladybrand, via Bethlehem, join R714 towards Warden, along N3 join R103 towards Vrede, join R546 via Standerton, Secunda, join N17

or along N2 via Mthatha, Mount Frere, Kokstad, join R617 via Franklin, Underberg, Bulwer, join N3 via Howick, Mooi River, Escourt, Van Renen, Harrismith, Warden, Villiers, or join R393 towards Elliot, via Barkly East, Along R58 turn off R392 towards Sterkspruit, join R726 towards N1 join N5 via Winburg, Senekal to Johannesburg and return either on the same route.

1) AOECALB98796 2) LINDANI PHILLIP NJOBE 63042456010833) P.O. Box 820, FORT BEAUFORT, 5720

Fort Beaufort Uncedo Service Taxi Association 4) not available New OL 5) 1 x 9 (Seating)

6) Gazette Number: Taxis 130914 (13 Sep 2014)

7.1.) Proposed List of Routes

7.1.1.) Minibus taxi-type service – ANNEXURE FBUTA

1) AOECALB98920 2) KB Banzi 5511275676089 3) 26 Campbell Street, Fort Beaufort, 5720 Fort Beaufort Uncedo Service Taxi Association 4) LECALB58990 Additional Authority 5) 1 x 14 (Seating)

6) Gazette Number: Taxis 130914 (13 Sep 2014)

7.1.) Proposed List of Routes

7.1.1.) Minibus taxi-type service - ANNEXURE FBUTA

7.2.) Current List of Routes

7.2.1.) Minibus taxi-type service

Fort Beaufort (Origin), Nkonkobe Rural (Destination) - ecbrcad134a(31005Q3100Fl00162783)From authorized Fort Beaufort Rank to Cape College, Thubalethu, Healdtown Villages, Tinis, Zwide, Dorrington and Newtown and return. 7.2.1.1.

Fort Beaufort (Origin), Kokstad (Destination) - ecbrcad150(31005Q21009Z10044925)From authorized Fort Beaufort Rank, along R63, join N2 to King Williams Town, along R63 via Kei Road to Komga, along N2 via Mount Frere, join R56 to authorized Kokstad Rank and return. 7.2.1.2.

Fort Beaufort (Origin), Humansdorp (Destination) - ecbrcad145(31005Q31008810044920)From authorized Fort Beaufort Rank, along R67, join N2 to authorized Humansdorp Rank and return.

7.2.1.3.

Fort Beaufort (Origin), Grahamstown (Destination) - ecbrcad143(31005Q31006E10044917)From authorized Fort Beaufort Rank, along R67, join N2 to authorized Grahamstown Rank and return. 7.2.1.4.

Fort Beaufort (Origin), Somerset East (Destination) - ecbrcad142(31005Q3100JI10044916)From authorized Fort Beaufort Rank, along R63, join N10 to Cookhouse, along R63 to authorized Somerset East Rank and return. 7.2.1.5.

Fort Beaufort (Origin), Cradock (Destination) - ecbrcad141(31005Q31003H10044914)From authorized Fort Beaufort Rank, along R63, join N10 to authorized Cradock Rank and return.

7.2.1.6. Fort Beaufort (Origin), Queenstown (Destination) - ecbrcad140(31005Q3100HT10044913)From authorized Fort Beaufort Rank, along R67 via Whittlesea, join R61 to authorized Queenstown Rank and return.

7.2.1.7. Fort Beaufort (Origin), Whittlesea/Sada (Destination) - ecbrcad139(31005Q3100MO10044911)From authorized Fort Beaufort Rank, along R67 to authorized Whittlesea Rank and return.

7.2.1.8. Fort Beaufort (Origin), King Williams Town (Destination) - ecbrcad138(31005Q31009P10044910)From authorized Fort

Beaufort Rank, along R63, join N2 to authorized King Williams Town Rank and return. 7.2.1.9.

Fort Beaufort (Origin), Seymore (Destination) - ecbrcad137(31005Q3100JE00044909)From authorized Fort Beaufort Rank, along R67 to Seymour Rank and return.

7.2.1.1

Fort Beaufort (Origin), Alice (Destination) - ecbrcad135(31005Q31000B00044907)From authorized Fort Beaufort Rank, along R63 to Alice Rank and return.

7.2.1.1

# **ANNEXURE FBUTA**

- 1. Fort Beaufort (Origin), Humansdorp (Destination) ecbrcad145(31005Q31008810044920)From authorized Fort Beaufort Rank, along R67, join N2 to authorized Humansdorp Rank and return.
- 2. Fort Beaufort (Origin), Cape Town Taxi Rank(Cape Town) (Destination) ecbrcad146(31005Q4000WB10044921)From authorized Fort Beaufort Rank, along R67, join N2 via Port Elizabeth and Somerset West to authorized Cape Town Rank and return.
- 3. Fort Beaufort (Origin), Cape Town Taxi Rank(Cape Town) (Destination) ecbrcad147(31005Q4000WB10044922)From authorized Fort Beaufort Rank, along R63 via Somerset East, right into the R75 to Graaff Reinet, along N9 to Aberdeen, along R61 to Beaufort West, along N1 via Paarl to authorized Cape Town Rank and return.
- 4. Fort Beaufort (Origin), Johannesburg Taxi Rank (Destination) ecbrcad148(31005Q1000Z310044923)From authorized Fort Beaufort Rank, along R67 via Whittlesea, join R61 to Queenstown, along N6 via Aliwal North, join N1 bypassing Bloemfontein via Kroonstad and Vanderbijlpark to authorized Johannesburg Rank and return.
- Fort Beaufort (Origin), Johannesburg Taxi Rank (Destination) ecbrcad149(31005Q1000Z310044924)From authorized Fort Beaufort Rank, along R63, along N10 via Cradock, along N9, along N1 via Edenburg to authorized Johannesburg Rank and return.

- Fort Beaufort (Origin), Kokstad (Destination) ecbrcad150(31005Q21009Z10044925)From authorized Fort Beaufort Rank, along R63, join N2 to King Williams Town, along R63 via Kei Road to Komga, along N2 via Mount Frere, join R56 to authorized Kokstad Rank and return.
- Fort Beaufort (Origin), Durban Taxi Rank (Destination) ecbrcad151(31005Q20018410044926)From authorized Fort Beaufort Rank, along R63, join N2 to King Williams Town, along R63 via Kei Road to Komga, along N2 to authorized Durban Rank and return.
- Fort Beaufort (Origin), Nkonkobe Rural (Destination) ecbrcad134a(31005Q3100Fl00162783)From authorized Fort Beaufort Rank to Cape College, Thubalethu, Healdtown Villages, Tinis, Zwide, Dorrington and Newtown and return.
- Fort Beaufort (Origin), Alice (Destination) ecbrcad135(31005Q31000B00044907)From authorized Fort Beaufort Rank, along R63 to Alice Rank and return.
- 10. Fort Beaufort (Origin), Adelaide (Destination) ecbrcad136(31005Q31000310044908)From authorized Fort Beaufort Rank, along R63 to Adelaide Rank and return.
- 11. Fort Beaufort (Origin), Seymore (Destination) ecbrcad137(31005Q3100JE00044909)From authorized Fort Beaufort Rank, along R67 to Seymour Rank and return.
- 12. Fort Beaufort (Origin), King Williams Town (Destination) ecbrcad138(31005Q31009P10044910)From authorized Fort Beaufort Rank, along R63, join N2 to authorized King Williams Town Rank and return.
- Fort Beaufort (Origin), Whittlesea/Sada (Destination) ecbrcad139(31005Q3100MO10044911)From authorized Fort Beaufort Rank, along R67 to authorized Whittlesea Rank and return.
- 14. Fort Beaufort (Origin), Queenstown (Destination) ecbrcad140(31005Q3100HT10044913)From authorized Fort Beaufort Rank, along R67 via Whittlesea, join R61 to authorized Queenstown Rank and return.
- Fort Beaufort (Origin), Cradock (Destination) ecbrcad141(31005Q31003H10044914)From authorized Fort Beaufort Rank, along R63, join N10 to authorized Cradock Rank and return.
- Fort Beaufort (Origin), Somerset East (Destination) ecbrcad142(31005Q3100JI10044916)From authorized Fort Beaufort Rank, along R63, join N10 to Cookhouse, along R63 to authorized Somerset East Rank and return.
- Fort Beaufort (Origin), Grahamstown (Destination) ecbrcad143(31005Q31006E10044917)From authorized Fort Beaufort Rank, along R67, join N2 to authorized Grahamstown Rank and return.
- Fort Beaufort (Origin), Port Elizabeth (Destination) ecbrcad144(31005Q3100NP10044918) From authorized Fort Beaufort Rank, along R67, join N2 to authorized Port Elizabeth Rank and return.

 AOECALB98798 2) ZUKISANI DLELAPHANTSI 7604125794083 3) P.O. BOX 112, KEISKAMMAHOEK, 5070 KEISKAMMAHOEK TAXI ASSOCIATION
 not available New OL 5) 1 x 15 (Seating)
 Gazette Number: Taxis 130914 (13 Sep 2014)
 7.1.) Proposed List of Routes
 7.1.1.) Minibus taxi-type service – ANNEXURE KHTA

## ANNEXURE KHTA

- Keiskammahoek (Origin), Keiskammahoek (Destination) ecbrcad173(31009D31009D00044993)From Keiskammahoek Rank to Gxulu, Mnyamneni, Cata, Mqukwana, Kom, Mthwaku, Gwili Gwili, Zingcuka, Ngqumeya, Zanyokwe, Lenye Burnshill, Tshoxa, Rabula, Magcumeni and Gongqo.
- 2. Keiskammahoek (Origin), Queenstown Taxi Rank (Destination) ecbrcad174(31009D30012K10044995)From Keiskammahoek Rank, along R352 to Stutterheim, join N6 to authorized Queenstown Rank and return.
- Keiskammahoek (Origin), Queenstown Taxi Rank (Destination) ecbrcad175(31009D30012K10044997)From authorized Keiskammahoek Rank, along R352, along R63 to King Williams Town, where passengers may be picked up, along R346, join N6 to authorized Queenstown Rank and return.
- 4. Keiskammahoek (Origin), King Williams Town (Destination) ecbrcad176(31009D31009P10044998)From Keiskammahoek Rank, along R352, join R63 to authorized King Williams Town Rank and return.
- Keiskammahoek (Origin), Port Elizabeth (Destination) ecbrcad177(31009D3100NP10045000)From authorized Keiskammahoek Rank, along R352, along R63 to authorized King Williams Town Rank, where more passengers may be picked up (no drop offs), then along N2 via Grahamstown to authorized Port Elizabeth Rank and return.
- Keiskammahoek (Origin), Cape Town Taxi Rank(Cape Town) (Destination) ecbrcad178(31009D4000WB10045001)From authorized Keiskammahoek Rank, along R352, along R63 to authorized King Williams Town Rank, where more passengers may be picked up (no drop offs), then along N2 via Port Elizabeth and Somerset West to authorized Cape Town Rank and return.

- Keiskammahoek (Origin), Cape Town Taxi Rank(Cape Town) (Destination) ecbrcad179(31009D4000WB10045002)From authorized Keiskammahoek Rank, along R352, along R63 to via Cookhouse and Pearston to Graaff-Reinet, along N9 to Aberdeen, along R61 to Beaufort West, along N1 through Laingsburg and Paarl to authorized Cape Town and Rank and return.
- Keiskammahoek (Origin), Johannesburg Taxi Rank (Destination) ecbrcad180(31009D1000Z310045003)From 8. authorized Keiskammahoek Rank, along R352, along R63 to authorized King Williams Town Rank, where more passengers may be picked up (no drop offs), then along R346, join N6 via Queenstown and Aliwal North, join N1 and bypass Bloemfontein via Kroonstad to authorized Johannesburg Rank and return.

AOECALB98917 2) NG Sohuma 6806062019082 3) P.O. Box 2575, IDUTYWA, 5000 IDUTYWA Uncedo Service Taxi Association
 not available New OL 5) 1 x 6 (Seating)
 Gazette Number: Taxis 130914 (13 Sep 2014)

7.1.) Proposed List of Routes

7.1.1.) Minibus taxi-type service - ANNEXURE IDUTA

1) AOECALB98952 2) S.S. LOLWANA 7906035818088 3) P.O. BOX 1940, DUTYWA, 5000 IDUTYWA Uncedo Service Taxi Association 4) not available New OL 5) 1 x 15 (Seating)

6) Gazette Number: Taxis 130914 (13 Sep 2014)

7.1.) Proposed List of Routes

7.1.1.) Minibus taxi-type service - ANNEXURE IDUTA

# **ANNEXURE IDUTA**

- ldutywa (Origin), Idutywa (Destination) ecbrcad153(31008B31008B00044928)From authorized Idutywa Rank to any 1. point within Idutywa and return.
- Idutywa (Origin), Willowvale AA (Willowvale) (Destination) ecbrcad155(31008B3203XT00044930)From authorized 2. Idutywa Rank, along unmarked road to Willowvale Rank and return.
- Idutywa (Origin), Butterworth (Destination) ecbrcad156(31008B31002F10044931)From authorized Idutywa Rank, along 3. N2 to Butterworth Rank and return.
- Idutywa (Origin), King Williams Town (Destination) ecbrcad157(31008B31009P10044932) From authorized Idutywa 4. Rank, along N2 to Komga, along R63 via Kei Road to authorized King Williams Town Rank and return.
- 5. Idutywa (Origin), East London Taxi Rank (Destination) - ecbrcad158(31008B30012M10044933)From authorized Idutywa Rank, along N2, join Northeast Expressway to authorized East London Rank and return.
- Idutywa (Origin), Siwalala Taxi Rank (Destination) ecbrcad159(31008B30014I10044934) From authorized Idutywa Rank, 6. along N2 to authorized Umtata Rank and return.
- Idutywa (Origin), Engcobo (Destination) ecbrcad160(31008B31005D10044935)From Idutywa Rank, along N2, right 7. along R409 via Ngqamakwe to R61, along R61 to Engcobo Rank and return.
- Idutywa (Origin), Port Elizabeth (Destination) ecbrcad161(31008B3100NP10044977)From authorized Idutywa Rank, 8. along N2 to East London, join R72 via Port Alfred, join N2 to authorized Port Elizabeth Rank and return.
- Idutywa (Origin), Port Elizabeth (Destination) ecbrcad162(31008B3100NP10044978)From authorized Idutywa Rank, 9. along N2 to Komga, join R63 via King Williams Town, along N2 to authorized Port Elizabeth Rank and return.
- Idutywa (Origin), Cape Town Taxi Rank(Cape Town) (Destination) ecbrcad163(31008B4000WB10044979)From authorized Idutywa Rank, along N2 to East London, join R72 via Port Alfred, join N2 via Port Elizabeth, Plettenberg Bay, Knysna, by-pass George, Mossel Bay, and Somerset West to Cape Town Taxi Rank and return.
- 11. Idutywa (Origin), Cape Town Taxi Rank(Cape Town) (Destination) ecbrcad164(31008B4000WB10044981)From Idutywa Taxi Rank, join N2 towards Butterworth, turn right at Ndabakazi at the junction towards Ngqamakwe, pass Tsomo, join R61 towards Queenstown, along R61 towards Tarkastad, Cradock, Graaf-Reinet, Aberdeen, join N1 at Beaufort West, pass through Laingsburg, Worcester, Paarl to Cape Town Taxi Rank and return the same route.
- 12. Idutywa (Origin), Johannesburg Taxi Rank (Destination) ecbrcad165(31008B1000Z310044982)From authorized Idutywa Rank, turn-off via Nqamakwe and Tsomo to R61, along R61, join N6 via Queenstown, join N1 bypassing Bloemfontein via Kroonstad to authorized Johannesburg Rank and return.
- 13. Idutywa (Origin), Durban Taxi Rank (Destination) ecbrcad166(31008B20018410044984)From authorized Idutywa Rank, along N2 to authorized Durban Rank and return.
- 14. Idutywa (Origin), Mbhashe Rural (Destination) ecbrcad154a(31008B3100DA00162690)From authorized Idutywa Rank to Locations within 15 km, as well as to Xhora (Elliotdale), Coughlan, Weza, Gwadana, Cizele and Mputi and return.
- 15. Idutywa AA (Idutywa) (Origin), Idutywa (Destination) ecbrcad0153(3203Y131008B00186182)From Doti,Colosa, Govan Mbeki, Timane, Xhomo, Mazwayi, Candu, Mtentu, Chizele, Collywobles or towards Good Hope, Sofute, Ngeingwana, Malingatshoni, Taleni, Bobeni, or towards Ngxakaxa, Wakeni, emgcwe, Sinqumeni, Hlobo, Mbewuleni, Ziwundwana, Kukhethi, Sikhobeni, Kulindini, Mgonci, Ngonyama, Tshazibana, Khothana, Gwadand, Dadamba, Clarkebury, or towards

Bende, Fort Malan, Dakland, Lubomvini to Dutywa Taxi Rank and return either way on the same routes.

- 16. Idutywa (Origin), Cape Town Taxi Rank(Cape Town) (Destination) ecbrcad0154(31008B4000WB10186183)From Dutywa Taxi Rank along N2 via Butterworth, East London, join R72 via Port Alfred, Alexandria, join N2 via Port Elizabeth, Humansdorp, Plettenberg Bay, Knysna, George, Mossel Bay, Albertinia, Riversdale, Heidelberg, Swellendam, Riverssonderedn, Caledon, Botrivier, Grabouw, Strand, Somerset West, Khayelitsha or via Hermanus along R320 or alond N2 join R60 via Ashton, Robertson, Worceter, or along R43 via Villiesdorp or along N2 jon R63 via Komga, King William's Town, Alice, Fort Beautfort, Adelaide, Bedford, Cookhouse, Somerset East, Pearston, Graaff-Reinet, join N9 towards Aberdee, join R61 towards Beaufort West, join N1 via Lainsburg, Touws Rivier, Worcerter, Paarl, Bellville, or along N2 via Peddie, Grahamstown or towards Ndabakazi Junction join R409 via Nggamakhwe, Tsomo, join R61 via Queenstown, Tarkastad, Cradock, join N10 and take R61 and join N9 to Cape Town Taxi Rank and return either way on the same routes.
- 17. Idutywa (Origin), Durban Taxi Rank (Destination) ecbrcad0155(31008B20018410186184)From Dutywa Taxi Rank along N2 via Mthatha, Tsolo, Qumbu, Mount Frere, Mount Ayliff, Kokstad, Harding, Port Shepstone or along R61 via Port st. Johns, Lusikisiki, Flagstaff, Bizana, Port Edward or along R56 via Umzimkhulu, Ixopo, Richmond, Pietermaritzburg, join N3 to Durban and return either way on the same routes.
- 18. Idutywa (Origin), Johannesburg Taxi Rank (Destination) ecbrcad0156(31008B1000Z310186185)From Dutywa Taxi Rank along R408 towards Ngcobo and join R61 via Cofimvaba, Queenstown, join N6 via Jamestown, Aliwal North, Rouxbille, Smithfield, Reddersburg, Bloemfontein, join N1 via Kroonstad or join R721 via Parys, join R500 via Fochville,
- Carletonville, join N12 or join R30 via Brandfort, Theunissen, Virginia, Welkom, Odendaalsrus, Bothaville, Orkney, Klerksdorp, Ventersdorp, Derby, Rustenburg, join R510 via Northam, join N12 via Klerksdorp, Potchefstroom or via 19. Rouxville along R26 via Zastron, Wepenaar, Hobhouse, join N8 towards Ladybrand, via Bethlehem, join R714 towards Warden, along N3 join R103 towards Vrede join R546 via Standerton, Secuunda, join N17 or along N2 via Mthatha, Mount Frere, Kokstad, join R617,via Franklin, Underberg, Bulwer, join N3 via Howick, Mooi River, Escourt, Van Reenen, Harrismith, Warden, Villiers or along R393 towards Elliot via Barkly East, join R58 and turn off along R392 towards Sterkspruit, join R726 towards Zastron or along N1, join N5 via Winburg, Senekal, Bethlehem to Johannesburg Taxi Rank and return either way on the same routes.

1) AOECALB98922 2) NOBULU JETU 6402115721088 3) P.O. Box 95, KENTANE, 4980 KENTANE UNCEDO SERVICE TAXI ASSOCIATION 4) LECALB59244 Additional Authority 5) 1 x 15 (Seating)

6) Gazette Number: Taxis 130914 (13 Sep 2014)

7.1.) Proposed List of Routes

7.1.1.) Minibus taxi-type service - ANNEXURE KTUTA

7.2.) Current List of Routes

7.2.1.) Minibus taxi-type service

Kentani (Origin), Qobo-Qobo AA (Mnguma Rural) (Destination) - ecbrcad361(31009G3204H000048154)From Kentani Rank, along unmarked gravel roads to Qolora, Ngcizele, Cere, Qombolo, Tafalofefe, Sigangala, Qina, Qobo-qobo or Teko Springs and return.

7.2.1.1

Kentani (Origin), Butterworth (Destination) - ecbrcad362(31009G31002F00048155)From Kentani Rank, along unmarked gravel road to Butterworth Rank and return

7.2.1.2

Kentani (Origin), Idutywa (Destination) - ecbrcad363(31009G31008B10048156)From Kentani Rank, along gravel road to Butterworth, along N2 to Idutywa Rank and return. 7.2.1.3.

Kentani (Origin), Siwalala Taxi Rank (Destination) - ecbrcad364(31009G30014I10048157)From Kentani Rank, along gravel road to Butterworth, along N2 to Umtata Rank and return. 7.2.1.4.

Kentani (Origin), Tsomo (Via Point 1), Queenstown (Destination) - ecbrcad365(31009G3100HT10048159)From Kentani Rank, along gravel road to Butterworth, along N2, along R409 via Ngamakwe and Tsomo, along R61, along N6 to 7.2.1.5

authorized Queenstown Rank and return.

Kentani (Origin), Butterworth (Via Point 1), Komga (Via Point 2), King Williams Town (Destination) -

ecbrcad366(31009G31009P10048160)From Kentani Rank, along gravel road to Butterworth, along N2 to Komga, along R63 via Kei Road to authorized King Williams Town Rank and return. 7.2.1.6.

Kentani (Origin), East London (Destination) - ecbrcad367(31009G31004U10048161)From Kentani Rank, along gravel road to Butterworth, along N2, join Northeast Expressway to authorized East London Rank and return. 7.2.1.7

Kentani (Origin), Butterworth (Via Point 1), Tsomo (Via Point 2), Queenstown (Via Point 3), Aliwal North (Via Point 4), Bloemfontein (Via Point 5), Theunissen (Via Point 6), Welkom (Destination) -

ecbrcad369(31009G7100MF10048163) From Kentani Rank, along gravel road to Butterworth, along N2, along R409 via Nqamakwe and Tsomo to R61, along R61, along N6 via Queenstown and Aliwal North to Bloemfontein, join R30, continue through Theunissen to authorized Welkom Rank and return.

7.2.1.8.

1) AOECALB98957 2) Petelele Nobudiele 5306155754084 3) PO Box 24, Kenane, 4980 KENTANE UNCEDO SERVICE TAXI ASSOCIATION 4) not available New OL 5) 1 x 15 (Seating)
6) Gazette Number: Taxis 130914 (13 Sep 2014)

7.1.) Proposed List of Routes

7.1.1.) Minibus taxi-type service - ANNEXURE KTUTA

## **ANNEXURE KTUTA**

- 1. Kentane Taxi Rank (Origin), Durban Taxi Rank (Destination) ecbrcad0372(3001BZ20018410192933)From authorized Kentane Taxi Rank to Durban join N2 towards mthatha, join R61 towards Libode, Port st Johns, Lusikisiki, Flagstaff, via Emagusheni Junction towards Bizana, Mzamba, Margate, Port Edward, or N2 towards Qumbu, Mt Frere, Mt Ayliff, Kokstad, Umzimkhulu, IXopo, Richmond, Pietermaritzburg, Pine Town to Durban Taxi Rank and return either way.
- 2. Kentane Taxi Rank (Origin), Cape Town Taxi Rank(Cape Town) (Destination) ecbrcad0371(3001BZ4000WB10192932)From authorized Kentane Taxi Rank to Cape Town towards Butterworth, join N2 towrds East London, join R72 towards Port Alfred, Alexandria, or towards Komga, King William's Town, Peddie, Grahamstown, Port elizabeth, Hurnansdorp, Storms River, Plettenburg Bay, Knysna, George, or towards Alice, Fort Beautfort, Bedford, Adealaide, Somerset East, or towards Ngqamakwe, Tsomo, Cofimvaba, Queenstown, Tarkastad, Cradock, Graaf Reinet, Aberdeen, Pearston, Mosselbay, Riversdale, Swellendam, Somerset West or Leinsburg, Worceter, Robertson, Paarl, Stellenbosch, Belville, Khayelitsha, Nyanga, Phillipi, Langa, to Cape Town and return either way.
- 3. Kentane Taxi Rank (Origin), Rustenburg Taxi Rank(Rustenburg) (Destination) ecbrcad0370(3001BZ6000YJ10192930)From authorized Kentane Taxi Rank to Rustenburg along T34 towards Butterworth turn left join N2 towards Dutywa, turn left towards Engcobo, join R50 via Elliot, Barkly East, Sterkspruit, Zastron, Wepenaar, Lady Brand, Clocolan, Marquad, or towards Ngqamakwe, Tsomo, Cofimvaba, Queenstown, along N6 towards Jarnestown, Aliwal North, Rouxville, Smithfield, Reddersburg, Bloemfontein via Kroonstad, Heidelberg, Nigel, Germiston, Springs, Johannesburg, Krugersdorp, or towrds Brandfort, Theunessen, Virginia, Welkom, Odendaalrus, Bothaville, Wolmaranstad, Orkney, Klerksdorp, Stilfontein, Potchefstroom, Ventersdorp to Rustenburg mines and return either way.
- 4. Kentani (Origin), Kentani (Destination) ecbrcad0361(31009G31009G00192929)From Wavecrest, Nguzele, Ncirhana, Nombanjana, Qolora, Cebe, Tafalofefe, Qombolo, Qina, Teko-Fihla, Nkondwana, Xobani, Fama, Feni, Mazeppa, Rwantsana, Teko-Springs, Qobo-Qobo, Gobe, Ngunduza, Centule, Holela, Gqunge, Msintsana, Himile, Teko-Kona to authorized Kentane Taxi Rank and return.
- Kentani (Origin), Butterworth (Via Point 1), Umtata (Via Point 2), Port Shepstone (Via Point 3), Durban Taxi Rank (Destination) - ecbrcad371(31009G20018410048166)From Kentani Rank, along gravel road to Butterworth, along N2 via Umtata and Port Shepstone to authorized Durban Rank and return.
- 6. Kentani (Origin), Butterworth (Via Point 1), Tsomo (Via Point 2), Queenstown (Via Point 3), Kroonstad (Via Point 4), Johannesburg Taxi Rank (Destination) ecbrcad370(31009G1000Z310048165)From Kentani Rank, along gravel road to Butterworth, along N2, along R409 via Nqamakwe and Tsomo to R61, along R61, join N6 via Queenstown, join N1 bypassing Bloemfontein via Kroonstad to authorized Johannesburg Rank and return.
- 7. Kentani (Origin), Butterworth (Via Point 1), Tsomo (Via Point 2), Queenstown (Via Point 3), Aliwal North (Via Point 4), Bloemfontein (Via Point 5), Theunissen (Via Point 6), Welkom (Destination) ecbrcad369(31009G7100MF10048163)From Kentani Rank, along gravel road to Butterworth, along N2, along R409 via Nqamakwe and Tsomo to R61, along R61, along N6 via Queenstown and Aliwal North to Bloemfontein, join R30, continue through Theunissen to authorized Welkom Rank and return.
- Kentani (Origin), Komga (Via Point 1), King Williams Town (Via Point 2), Grahamstown (Via Point 3), Port Elizabeth (Destination) - ecbrcad368(31009G3100NP10048162)From Kentani Rank, along gravel road to Butterworth, along N2 to Komga, join R63 via King Williams Town, along N2 via Grahamstown to authorized Port Elizabeth Rank and return.
- 9. Kentani (Origin), East London (Destination) ecbrcad367(31009G31004U10048161)From Kentani Rank, along gravel road to Butterworth, along N2, join Northeast Expressway to authorized East London Rank and return.
- Kentani (Origin), Butterworth (Via Point 1), Komga (Via Point 2), King Williams Town (Destination) ecbrcad366(31009G31009P10048160)From Kentani Rank, along gravel road to Butterworth, along N2 to Komga, along R63 via Kei Road to authorized King Williams Town Rank and return.
- Kentani (Origin), Tsomo (Via Point 1), Queenstown (Destination) ecbrcad365(31009G3100HT10048159)From Kentani Rank, along gravel road to Butterworth, along N2, along R409 via Nqamakwe and Tsomo, along R61, along N6 to authorized Queenstown Rank and return.
- Kentani (Origin), Siwalala Taxi Rank (Destination) ecbrcad364(31009G30014I10048157)From Kentani Rank, along gravel road to Butterworth, along N2 to Umtata Rank and return.
- 13. Kentani (Origin), Idutywa (Destination) ecbrcad363(31009G31008B10048156)From Kentani Rank, along gravel road to Butterworth, along N2 to Idutywa Rank and return.
- 14. Kentani (Origin), Butterworth (Destination) ecbrcad362(31009G31002F00048155)From Kentani Rank, along unmarked gravel road to Butterworth Rank and return
- Kentani (Origin), Qobo-Qobo AA (Mnquma Rural) (Destination) ecbrcad361(31009G3204H000048154)From Kentani Rank, along unmarked gravel roads to Qolora, Ngcizele, Cere, Qombolo, Tafalofefe, Sigangala, Qina, Qobo-qobo or Teko Springs and return.

1) AOECALB98924 2) ZAMANI JOHN MBAWULI 4509305403087 3) P.O. Box 4467, KING WILLIAMS TOWN, 5600 XESI DEBE TAXI ASSOCIATION

4) LECALB58802 Additional Authority 5) 1 x 15 (Seating) 6) Gazette Number: Taxis 130914 (13 Sep 2014) 7.1.) Proposed List of Routes 7.1.1.) Minibus taxi-type service - ANNEXURE XDTA 7.2.) Current List of Routes 7.2.1.) Minibus taxi-type service Middeldrift (Middeldrift) (Origin), Siwalala Taxi Rank (Destination) - ecbrcad280(3204EF30014l10045128)From Middeldrift Rank, along R63 via King Williams Town to Komga, along N2 to authorized Umtata Rank and return. 7.2.1.1 Middeldrift (Middeldrift) (Origin), Queenstown Taxi Rank (Destination) - ecbrcad274(3204EF30012K10045119)From Middeldrift Rank, along R63 to King Williams Town, along R346 to Stutterheim, along N6 to authorized Queenstown Rank and return. 7.2.1.2 Middeldrift (Middeldrift) (Origin), Queenstown Taxi Rank (Destination) - ecbrcad273(3204EF30012K10045118)From Middeldrift Rank, along R63 to Fort Beaufort, along R67 via Whittlesea, along R61 to authorized Queenstown Rank and return. 7.2.1.3 Middeldrift (Middeldrift) (Origin), King Williams Town (Destination) - ecbrcad272(3204EF31009P10045116)From Middeldrift Rank, along R63 to authorized King Williams Town Rank and return. 7214 Middeldrift (Middeldrift) (Origin), Alice (Destination) - ecbrcad271(3204EF31000B00045115)From Middeldrift Rank, along R63 to Alice Rank and return. 7.2.1.5. Middeldrift (Middeldrift) (Origin), Middeldrift (Middeldrift) (Destination) - ecbrcad270(3204EF3204EF00045114)From Middeldrift Rank, along R63 and unmarked gravel roads to Cildara, Burnshill, Amatola Basin, Ngcabasa, Debe Marele, Gqadushe, Cwaru, Ngcwazi, Dikidikana and Saki Villages and return. 7.2.1.6. 1) AOECALB98925 2) Mandlekosi Memani 7406036258087 3) Private Bag X6, MIDDLEDRIFT, 5685 XESI DEBE TAXI ASSOCIATION 4) LECALB64486 Additional Authority 5) 1 x 15 (Seating) 6) Gazette Number: Taxis 130914 (13 Sep 2014) 7.1.) Proposed List of Routes 7.1.1.) Minibus taxi-type service - ANNEXURE XDTA 7.2.) Current List of Routes 7.2.1.) Minibus taxi-type service Middeldrift (Middeldrift) (Origin), Middeldrift (Middeldrift) (Destination) - ecbrcad270(3204EF3204EF00045114)From Middeldrift Rank, along R63 and unmarked gravel roads to Cildara, Burnshill, Amatola Basin, Ngcabasa, Debe Marele, Gqadushe, Cwaru, Ngcwazi, Dikidikana and Saki Villages and return. 7.2.1.1. Middeldrift (Middeldrift) (Origin), Alice (Destination) - ecbrcad271(3204EF31000B00045115)From Middeldrift Rank, along R63 to Alice Rank and return. 7.2.1.2. Middeldrift (Middeldrift) (Origin), King Williams Town (Destination) - ecbrcad272(3204EF31009P10045116)From Middeldrift Rank, along R63 to authorized King Williams Town Rank and return. 7.2.1.3 Middeldrift (Middeldrift) (Origin), Queenstown Taxi Rank (Destination) - ecbrcad273(3204EF30012K10045118)From Middeldrift Rank, along R63 to Fort Beaufort, along R67 via Whittlesea, along R61 to authorized Queenstown Rank and return. 7.2.1.4 Middeldrift (Middeldrift) (Origin), Queenstown Taxi Rank (Destination) - ecbrcad274(3204EF30012K10045119)From Middeldrift Rank, along R63 to King Williams Town, along R346 to Stutterheim, along N6 to authorized Queenstown Rank and return 7.2.1.5. Middeldrift (Middeldrift) (Origin), Johannesburg Taxi Rank (Destination) - ecbrcad279(3204EF1000Z310045125)From Middeldrift Rank, R63 to Alice, along R67, along R61 to Queenstown, along N6 via Aliwal North, along N1 bypassing Bloemfontein via Kroonstad and Vanderbijlpark to authorized Johannesburg Rank and return. 7.2.1.6 Middeldrift (Middeldrift) (Origin), Durban Taxi Rank (Destination) - ecbrcad281(3204EF20018410045129)From Middeldrift Rank, along R63 via King Williams Town and Kei Road to Komga, along N2 to authorized Durban Rank and return. 7.2.1.7. **ANNEXURE XDTA** 

- Middeldrift (Middeldrift) (Origin), Port Elizabeth (Destination) ecbrcad276(3204EF3100NP10045121)From Middeldrift Rank, along R63 to Fort Beaufort Rank, along R67, along N2 via Grahamstown to authorized Port Elizabeth Rank and return.
- Middeldrift (Middeldrift) (Origin), Queenstown Taxi Rank (Destination) ecbrcad273(3204EF30012K10045118)From Middeldrift Rank, along R63 to Fort Beaufort, along R67 via Whittlesea, along R61 to authorized Queenstown Rank and return.
- Middeldrift (Middeldrift) (Origin), Queenstown Taxi Rank (Destination) ecbrcad274(3204EF30012K10045119)From Middeldrift Rank, along R63 to King Williams Town, along R346 to Stutterheim, along N6 to authorized Queenstown Rank and return.

- 4. Middeldrift (Middeldrift) (Origin), Middeldrift (Middeldrift) (Destination) ecbrcad270(3204EF3204EF00045114)From Middeldrift Rank, along R63 and unmarked gravel roads to Cildara, Burnshill, Amatola Basin, Ngcabasa, Debe Marele, Gqadushe, Cwaru, Ngcwazi, Dikidikana and Saki Villages and return.
- Middeldrift (Middeldrift) (Origin), Alice (Destination) ecbrcad271(3204EF31000B00045115)From Middeldrift Rank, along 5. R63 to Alice Rank and return.
- Middeldrift (Middeldrift) (Origin), King Williams Town (Destination) ecbrcad272(3204EF31009P10045116)From 6. Middeldrift Rank, along R63 to authorized King Williams Town Rank and return.
- 7. Middeldrift (Middeldrift) (Origin), Durban Taxi Rank (Destination) - ecbrcad281(3204EF20018410045129)From Middeldrift Rank, along R63 via King Williams Town and Kei Road to Komga, along N2 to authorized Durban Rank and return.
- 8. Middeldrift (Middeldrift) (Origin), Port Elizabeth (Destination) - ecbrcad275(3204EF3100NP10045120)From Middeldrift Rank, along R63, along N10 via Cookhouse, along N2 to authorized Port Elizabeth Rank and return.
- Middeldrift (Middeldrift) (Origin), Cape Town Taxi Rank(Cape Town) (Destination) -ecbrcad277(3204EF4000WB10045122)From Middeldrift Rank, along R63 to Fort Beaufort, along R67, along N2 via 9. Grahamstown and Somerset West to authorized Cape Town Rank and return.
- 10. Middeldrift (Middeldrift) (Origin), Cape Town Taxi Rank(Cape Town) (Destination) ecbrcad278(3204EF4000WB10045124)From Middeldrift Rank, along R63, along N10 via Cookhouse, along N2 via Port Elizabeth and Somerset West to authorized Cape Town Rank and return.
- 11. Middeldrift (Middeldrift) (Origin), Johannesburg Taxi Rank (Destination) ecbrcad279(3204EF1000Z310045125)From Middeldrift Rank, R63 to Alice, along R67, along R61 to Queenstown, along N6 via Aliwal North, along N1 bypassing Bloemfontein via Kroonstad and Vanderbijlpark to authorized Johannesburg Rank and return.
- 12. Middeldrift (Middeldrift) (Origin), Siwalala Taxi Rank (Destination) ecbrcad280(3204EF30014I10045128)From Middeldrift Rank, along R63 via King Williams Town to Komga, along N2 to authorized Umtata Rank and return.

1) AOECALB98947 2) JONGUMZI VICE MAKAPELA 7404066117083 3) P.O.BOX 935, BUTTERWORTH, 4960 Butterworth Uncedo Service Taxi Association

4) not available New OL 5) 1 x 15 (Seating)
6) Gazette Number: Taxis 130914 (13 Sep 2014)

7.1.) Proposed List of Routes

7.1.1.) Minibus taxi-type service - ANNEXURE BTUTA

1) AOECALB98951 2) JONGUMZI VICE MAKAPELA 7404066117083 3) P.O.BOX 935, BUTTERWORTH, 4960 Butterworth Uncedo Service Taxi Association 4) LECALB59329 Additional Authority 5) 1 x 15 (Seating) 6) Gazette Number: Taxis 130914 (13 Sep 2014) 7.1.) Proposed List of Routes 7.1.1.) Minibus taxi-type service - ANNEXURE BTUTA 7.2.) Current List of Routes 7.2.1.) Minibus taxi-type service Butterworth (Origin), Kentani (Destination) - ecbrcad093(31002F31009G00044830) From authorized Butterworth Rank, along unmarked road to Kentani Rank and return. 7.2.1.1. Butterworth (Origin), Nqamakwe (Destination) - ecbrcad094(31002F3100FQ00044831)From authorized Butterworth Rank, along N2, join R409 to Ngamakwe and return. 7.2.1.2 Butterworth (Origin), Idutywa (Destination) - ecbrcad096(31002F31008B10044837)From authorized Butterworth Rank, along N2 to Idutywa Rank and return. 7.2.1.3 Butterworth (Origin), Willowvale (Destination) - ecbrcad097(31002F3100MS10044838)From authorized Butterworth Rank, along N2 to Idutywa, along unmarked road Willowvale Rank and return. 7.2.1.4. Butterworth (Origin), Siwalala Taxi Rank (Destination) - ecbrcad098(31002F30014l10044839)From authorized Butterworth Rank, along N2 to authorized Umtata Rank and return. 7.2.1.5. Butterworth (Origin), Tsomo (Destination) - ecbrcad100(31002F3100L210044842)From authorized Butterworth Rank, along N2, join R409 via Nqamakwe to Tsomo and return. 7.2.1.6 Butterworth (Origin), Queenstown Taxi Rank (Destination) - ecbrcad102(31002F30012K10044845)From Butterworth Rank, along N2, join R409 via Tsomo, join R61, join N6 to authorized Queenstown Rank and return. 7.2.1.7. Butterworth (Origin), King Williams Town Taxi Rank (Destination) - ecbrcad103(31002F30012U10044846)From authorized Butterworth Rank, along N2 to Komga, along R63 via Kei Road to authorized King Williams Town Rank and 7.2.1.8. return.

Butterworth (Origin), East London Taxi Rank (Destination) - ecbrcad104(31002F30012M10044848)From authorized Butterworth Rank, along N2, join Northeast Expressway to authorized East London Rank and return. 7.2.1.9

Butterworth (Origin), Welkom (Destination) - ecbrcad111(31002F7100MF10044858)From authorized Butterworth Rank, join R409 via Ngamakwe to R61, along R61, join N6 to Bloemfontein, join R30 to authorized Welkom Rank and return.

7.2.1.1

Butterworth (Origin), Carletonville (Destination) - ecbrcad113(31002F11002P10044863)From authorized Butterworth Rank, join R409 via Nqamakwe to R61, along R61, join N6 to Bloemfontein, join R30 to Klerksdorp, along N12 via Potchefstroom to authorized Carletonville Rank and return. 7.2.1.1

Butterworth (Origin), Mnquma Rural (Destination) - ecbrcad092a(31002F3100DZ00162693)From authorized Butterworth Rank to Locations within 15 km, as well as to Msobomvu, Cuba, Ibika, Ndabakazi, Mission Location and Zagwityi and return.

7.2.1.1

1) AOECALB98965 2) B Nhlahlo 6008085944087 3) P.O. Box 6135, Butterworth, 4960 Butterworth Uncedo Service Taxi Association 4) LECALB59346 Additional Authority 5) 1 x 14 (Seating)

6) Gazette Number: Taxis 130914 (13 Sep 2014)

7.1.) Proposed List of Routes

7.1.1.) Minibus taxi-type service - ANNEXURE BTUTA

7.2.) Current List of Routes

7.2.1.) Minibus taxi-type service

Butterworth (Origin), Mnquma Rural (Destination) - ecbrcad092a(31002F3100DZ00162693)From authorized Butterworth Rank to Locations within 15 km, as well as to Msobomvu, Cuba, Ibika, Ndabakazi, Mission Location and Zagwityi and return.

7211

Butterworth (Origin), Carletonville (Destination) - ecbrcad113(31002F11002P10044863)From authorized Butterworth Rank, join R409 via Nqamakwe to R61, along R61, join N6 to Bloemfontein, join R30 to Klerksdorp, along N12 via Potchefstroom to authorized Carletonville Rank and return.

7.2.1.2. Butterworth (Origin), East London Taxi Rank (Destination) - ecbrcad104(31002F30012M10044848)From authorized Butterworth Rank, along N2, join Northeast Expressway to authorized East London Rank and return.

#### 7.2.1.3.

7.2.1.5

Butterworth (Origin), Queenstown Taxi Rank (Destination) - ecbrcad102(31002F30012K10044845)From Butterworth Rank, along N2, join R409 via Tsomo, join R61, join N6 to authorized Queenstown Rank and return. 7.2.1.4.

Butterworth (Origin), Siwalala Taxi Rank (Destination) - ecbrcad098(31002F30014I10044839)From authorized Butterworth Rank, along N2 to authorized Umtata Rank and return.

Butterworth (Origin), Nqamakwe (Destination) - ecbrcad094(31002F3100FQ00044831)From authorized Butterworth Rank, along N2, join R409 to Nqamakwe and return. 7.2.1.6.

Butterworth (Origin), Kentani (Destination) - ecbrcad093(31002F31009G00044830)From authorized Butterworth Rank, along unmarked road to Kentani Rank and return.

7.2.1.7.

Butterworth (Origin), Idutywa (Destination) - ecbrcad096(31002F31008B10044837)From authorized Butterworth Rank, along N2 to Idutywa Rank and return.

7.2.1.8.

Butterworth (Origin), Willowvale (Destination) - ecbrcad097(31002F3100MS10044838)From authorized Butterworth Rank, along N2 to Idutywa, along unmarked road Willowvale Rank and return. 7.2.1.9.

Butterworth (Origin), Tsomo (Destination) - ecbrcad100(31002F3100L210044842)From authorized Butterworth Rank, along N2, join R409 via Nqamakwe to Tsomo and return.

7.2.1.1

Butterworth (Origin), King Williams Town Taxi Rank (Destination) - ecbrcad103(31002F30012U10044846)From authorized Butterworth Rank, along N2 to Komga, along R63 via Kei Road to authorized King Williams Town Rank and return. 7.2.1.1

Butterworth (Origin), Welkom (Destination) - ecbrcad111(31002F7100MF10044858)From authorized Butterworth Rank, join R409 via Nqamakwe to R61, along R61, join N6 to Bloemfontein, join R30 to authorized Welkom Rank and return. 7.2.1.1

# **ANNEXURE BTUTA**

- 1. Butterworth (Origin), Mnquma Rural (Destination) ecbrcad092a(31002F3100DZ00162693)From authorized Butterworth Rank to Locations within 15 km, as well as to Msobomvu, Cuba, Ibika, Ndabakazi, Mission Location and Zagwityi and return.
- 2. Butterworth (Origin), Cape Town Taxi Rank(Cape Town) (Destination) ecbrcad0920(31002F4000WB10201448)From Butterworth Taxi Rank join N2 via East London, join R72 via Port Alfred, Alexandria, or take R63 via Komga, Bisho join N2 via Port King William's Town, Peddie, Grahamstown, Port Elizabeth, Humansdorp, Plettenbergbay, Knysna, Wilderness, George, Mosselbay, Albertina, Riversdale, Heidelberg, Swellendam, Riversonderend, Caledon, Botrivier, Grabouw, Strand, Somerset West, Khayelitsha, or via Hermanus along R320 or along N2 join R60 via Ashton, Robertson, Worcester, or along R43 via Villersdorp, or towards Alice, Fort Beautfort, Adelaide, Bedford, Cookhouse, Somerset East, Pearston, Graaff-Reinet, join N9 towards Aberdeen, join R61 towards Beaufort West, join N1 via Laingsburg, Touws River, Worcester, Paarl, Bellville, or along N2 via Peddie, Grahamstown, or at Ndabakazi Junction, join R409 via Ngqamakhwe, Tsomo, join R61 via Queenstown, Tarkastard, Cradock, join N10 take R61 and join N9 towards Graaff-Reinet to Cape Town Taxi Rank and return either way on the same routes.
- 3. Butterworth (Origin), Durban Taxi Rank (Destination) ecbrcad0922(31002F20018410201452)From Butterworth Taxi Rank via Idutywa join N2 via Umtata, Tsolo, Qumbu, Mount Frere, Mount Aliff, Kokstad, Harding, Port Shepstone, or

along R61 via Port st Johns, Lusikisiki, Flagstaff, Bizana, Port Edward, or along via, Umzikhulu, Ixopo, Richmond, Pietermaritzburg, join N3 to Durban and either way on the same way.

- 4. Butterworth (Origin), Johannesburg Taxi Rank (Destination) ecbrcad0923(31002F1000Z310201453)From Butterworth Taxi Rank via Idutywa, join R408 towards Ngcobo, join R61 via Cofimvaba, Queenstown, join N6 via Jamestown, Aliwal North, Rouxville, Smithfield, Reddersburg, Bloemfontein, join N1 via Kronstad, or join R721 via Parys, join R500 via Fouchville, Carletonville, join N12 or join R30 via Bramfort, Theunnissen, Virginia, Welkom, Odendaalsrus, Bothaville, Orkney, Klerksdorp, Ventersdorp, Derby, Rustenburg, join R510 towards Northam, join N12 or via Potchefstroom or via Rouxville along R26 via Zastron, Wepener, Hobhouse, join N8 towards Ladybrand, via Bethlehem, join R714 towards Warden, along N3 join R103 towards Vrede, join R546 via Standerton, Secunda, join N17 or along N2 via Mthatha, Mount Frere, Kokstad, join R617 via Franklin, Underberg, Bulwer, join N3 via Howick, Mooi River, Escourt, Van Renen, Harrismith, Warden, Villiers, or join R393 towards, Elliot, via Barkly East, along R58 turn off R392 towards Sterkspruit, join R726 towards N1 join N5 via Winburg, Senekal to Johannesburg and return either way on the same route.
- 5. Butterworth (Origin), Kentani (Destination) ecbrcad093(31002F31009G00044830)From authorized Butterworth Rank, along unmarked road to Kentani Rank and return.
- Butterworth (Origin), Ngamakwe (Destination) ecbrcad094(31002F3100FQ00044831)From authorized Butterworth Rank, along N2, join R409 to Ngamakwe and return.
- 7. Butterworth (Origin), Idutywa (Destination) ecbrcad096(31002F31008B10044837)From authorized Butterworth Rank, along N2 to Idutywa Rank and return.
- 8. Butterworth (Origin), Willowvale (Destination) ecbrcad097(31002F3100MS10044838)From authorized Butterworth Rank, along N2 to Idutywa, along unmarked road Willowvale Rank and return.
- Butterworth (Origin), Siwalala Taxi Rank (Destination) ecbrcad098(31002F30014I10044839)From authorized Butterworth Rank, along N2 to authorized Umtata Rank and return.
- Butterworth (Origin), Tsomo (Destination) ecbrcad100(31002F3100L210044842)From authorized Butterworth Rank, along N2, join R409 via Nqamakwe to Tsomo and return.
- 11. Butterworth (Origin), Queenstown Taxi Rank (Destination) ecbrcad102(31002F30012K10044845)From Butterworth Rank, along N2, join R409 via Tsomo, join R61, join N6 to authorized Queenstown Rank and return.
- 12. Butterworth (Origin), King Williams Town Taxi Rank (Destination) ecbrcad103(31002F30012U10044846)From authorized Butterworth Rank, along N2 to Komga, along R63 via Kei Road to authorized King Williams Town Rank and return.
- 13. Butterworth (Origin), East London Taxi Rank (Destination) ecbrcad104(31002F30012M10044848)From authorized Butterworth Rank, along N2, join Northeast Expressway to authorized East London Rank and return.
- 14. Butterworth (Origin), Port Elizabeth (Destination) ecbrcad105(31002F3100NP10044850)From authorized Butterworth Rank, along N2 to East London, join R72 via Port Alfred, join N2 to authorized Port Elizabeth Rank and return.
- 15. Butterworth (Origin), Port Elizabeth (Destination) ecbrcad106(31002F3100NP10044851)From authorized Butterworth Rank, along N2 to Komga, join R63 to King Williams Town, join N2 to authorized Port Elizabeth Rank and return.
- Butterworth (Origin), Cape Town Taxi Rank (Cape Town) (Destination) ecbrcad108(31002F4000WB10044854)From authorized Butterworth Rank, along N2 to East London, join R72 via Port Alfred, join N2 via Port Elizabeth and Somerset West to authorized Cape Town Rank and return.
- 17. Butterworth (Origin), Cape Town Taxi Rank(Cape Town) (Destination) ecbrcad109(31002F4000WB10044855)From authorized Butterworth Rank, along N2 to Komga, join R63 via King Williams Town and Somerset East, join R75 to N9, along N9 to Aberdeen, along R61 to Beaufort West, along N1 through Laingsburg and Paarl to authorized Cape Town Rank and return.
- 18. Butterworth (Origin), Welkom (Destination) ecbrcad111(31002F7100MF10044858)From authorized Butterworth Rank, join R409 via Nqamakwe to R61, along R61, join N6 to Bloemfontein, join R30 to authorized Welkom Rank and return.
- Butterworth (Origin), Klerksdorp Taxi Rank(Klerksdorp) (Destination) ecbrcad112(31002F6000XZ10044860)From authorized Butterworth Rank, join R409 via Nqamakwe R61, along R61, join N6 to Bloemfontein, join R30 to authorized Klerksdorp Rank and return.
- Butterworth (Origin), Carletonville (Destination) ecbrcad113(31002F11002P10044863)From authorized Butterworth Rank, join R409 via Ngamakwe to R61, along R61, join N6 to Bloemfontein, join R30 to Klerksdorp, along N12 via Potchefstroom to authorized Carletonville Rank and return.
- 21. Butterworth (Origin), Johannesburg Taxi Rank (Destination) ecbrcad114(31002F1000Z310044864)From authorized Butterworth Rank, join R409 via Nqamakwe to R61, along R61, join N6 via Queenstown, join N1 bypassing Bloemfontein via Kroonstad to authorized Johannesburg Rank and return.
- 22. Butterworth (Origin), Johannesburg Taxi Rank (Destination) ecbrcad115(31002F1000Z310044866)From authorized Butterworth Rank, join R409 via Nqamakwe to R61, along R61, join N6 to Bloemfontein, join R30 to Klerksdorp, join N12 to Potchefstroom, turn right to Carletonville, then right to authorized Johannesburg Rank and return.
- 23. Butterworth (Origin), Durban Taxi Rank (Destination) ecbrcad118(31002F20018410044879)From authorized Butterworth Rank, along N2 to authorized Durban Rank and return.

- 1) AOECALB99037 2) Linda Cici 6207175263081 3) 6903 Zizamele Township, Butterworth, 4960 KENTANE TAXI ASSOCIATION 4) not available New OL 5) 1 x 15 (Seating)
- 6) Gazette Number: Taxis 130914 (13 Sep 2014)
- 7.1.) Proposed List of Routes
- 7.1.1.) Minibus taxi-type service ANNEXURE KTTA

# ANNEXURE KTTA

- Kentane Taxi Rank (Origin), Cape Town Taxi Rank (Cape Town) (Destination) -1. ecbrcad0184(3001BZ4000WB10192928)From authorized Kentane Rank to Cape Town, towards Butterworth, join N2 towards East London, join R72 towards Port Alfred, Alexandria, or towards Komga, King William's town,Peddie, Grahamstown, Port Elizabeth, Humansdorp, Storms River, Plettenburg bay, Knysna, George, or towards Alice, Fort Beaufort, Bedford, Adelaide, Somerset East, or towards Ngqamakhwe, Tsomo, Cofimvaba, Queenstown, Tarkastad, Cradock, Graaf Reinet, Aberdeen, Pearston, Mosselbay, Riversdale, Swellendam, Somerset West or Laingsburg, Worcester, Robertson, Paarl, Stellenbosch, Belville, Khayelitsha, Nyanga, Phillipi, Langa, to Cape Town and return either wav.
- Kentane Taxi Rank (Origin), Durban Taxi Rank (Destination) ecbrcad0183(3001BZ20018410192927) From authorized 2. Kentane rank to Durban join N2 towards Umtata, join R61 towards Libode, Port st Johns, Lusikisiki, Flagstaff, via Emagusheni junction towards Bizana, Margate, Port Edward, or join N2 towards Qumbu, Mount Frere, Mount Ayliff, Kokstad, Harding, Port-Shepstone, Scottsburgh, Amanzimtoti or Umzimkhulu, Ixopo, Richmond, Pietermaritzburg, Pine Town to Durban Taxi Rank and return either way.
- Kentani (Origin), Rustenburg Taxi Rank(Rustenburg) (Destination) ecbrcad0182(31009G6000YJ10192926)From authorized Kentane Taxi Rank to Rustenburg along T34 towards Butterworth turn left join N2 towards Dutywa, turn left 3. towards Engcobo, join R50 via Elliot, Barkly East, Šterkspruit, Zastron, Wepenaar, Lady Brand, Clocolan, Marquad, or towards Nqamakwe, Tsomo, Cofimvaba, Queenstown along N6 towards Jamestown, Alwal North, Rouxville, Smithfield, Reddersburg, Bloemfontein via Kroonstad,Helbron,Koppies, Vredefort, Parys, Sasolburg, Vanderbjlpark, Vereeniging, Foschiville, Carltonville Evaton, Heidelberg, Nigel, Germiston, Springs, Johannesburg, Krugersdorp, OR towards Brandfort, Theunessen, Virginia, Welkom, Odendaalrus, Bothaville, Wolmaranstad, Orkney, Klerksdorp, Stilfontein, Potchefstroom, Ventersdorp, Koster to Rustenburg mines and return etheir way.
- Kentani (Origin), Kentani (Destination) ecbrcad0181(31009G31009G00192925)From Wavecrest, Nguzela, Ncerana, Qolora, Nombanjana, Cebe, Tafalofefe, Qombolo, Qina, Xobani, Teko-Fihla, Nkondwane, Fama, Feni, Gqunqe, 4. Mazepha, Gobe, Ngunduza, Rwantsana, Teko Springs, Qobo-Qobo, Holela, Himile, Msintsana, Centuli, Teko-kona to authorised Kentane Taxi Rank and return.
- Kentane Taxi Rank (Origin), Rustenburg Taxi Rank (Rustenburg) (Destination) -5. ecbrcad0198(3001BZ6000YJ10192907)From authorized Taxi Rank, join N2, join N6 via Bloemfontein, join R30 via Welkom, Klerksdorp, Ventersburg to authorized Rustenburb Taxi Rank and return.
- Kentani (Origin), Durban Taxi Rank (Destination) ecbrcad197(31009G20018410045026) From authorized Kentani Rank, 6. along gravel road to Butterworth, along N2 to authorized Durban Rank and return.
- Kentani (Origin), Kokstad Taxi Rank (Destination) ecbrcad196(31009G20018910045025)From authorized Kentani 7. Rank, along gravel road to Butterworth, along N2 via Mount Frere, join R56 to authorized Kokstad Rank and return.
- Kentani (Origin), Rustenburg (Destination) ecbrcad195(31009G6100IN10045023)From authorized Kentani Rank, along 8. gravel road to Butterworth, along N2, join R409 via Nqamakwe, along R61, join N6 to Bloemfontein, join R30 via Klerksdorp and Ventersburg to authorized Rustenburg Rank and return.
- Kentani (Origin), Johannesburg Taxi Rank (Destination) ecbrcad194(31009G1000Z310045022)From authorized Kentani Rank, along gravel road to Butterworth, along N2, join R409 via Nqamakwe, along R61, join N6 via Queenstown, join N1 9. bypassing Bloemfontein via Kroonstad to authorized Johannesburg Rank and return.
- 10. Kentani (Origin), Bloemfontein (Destination) ecbrcad193(31009G71001G10045021) From authorized Kentani Rank, along gravel road to Butterworth, along N2, join R409 via via Ngamakwe, along R61, join N6 to authorized Bloemfontein Rank and return.
- Kentani (Origin), Cape Town Taxi Rank(Cape Town) (Destination) ecbrcad192(31009G4000WB10045020)From authorized Kentani Rank, along gravel road to Butterworth, along N2 to Komga, join R63 via King Williams Town and Pearston, join R75, join N9 to Aberdeen, along R61 to Beaufort West, along N1 via Paarl to authorized Cape Town Rank and return
- 12. Kentani (Origin), Port Elizabeth (Destination) ecbrcad191(31009G3100NP10045019)From authorized Kentani Rank, along gravel road to Butterworth, along N2 to Komga, join R63 via King Williams Town, along N2 via Grahamstown to authorized Port Elizabeth Rank and return
- 13. Kentani (Origin), East London Taxi Rank (Destination) ecbrcad190(31009G30012M10045018)From authorized Kentani Rank, along gravel road to Butterworth, along N2, join Northeast Expressway to authorized East London Rank and return.
- Kentani (Origin), King Williams Town (Destination) ecbrcad189(31009G31009P10045017)From authorized Kentani Rank, along gravel road to Butterworth, along N2 to Komga, along R63 via Kei Road to authorized King Williams Town Rank and return.
- 15. Kentani (Origin), Queenstown (Destination) ecbrcad188(31009G3100HT10045016)From authorized Kentani Rank, along gravel road to Butterworth, along N2, join R409 via Ngamakwe, join R61, join N6 to authorized Queenstown Rank

and return.

- Kentani (Origin), Engcobo (Destination) ecbrcad187(31009G31005D10045014)From authorized Kentani Rank, along unmarked road to Butterworth, along N2, join R409 via Nqamakwe, join R61 to Engcobo Rank and return.
- 17. Kentani (Origin), Tsomo (Destination) ecbrcad186(31009G3100L210045013)From authorized Kentani Rank, along gravel road to Butterworth, along N2, join R409 via Nqamakwe to Tsomo and return.
- Kentani (Origin), Nqamakwe (Destination) ecbrcad185(31009G3100FQ00045012)From authorized Kentani Rank, along gravel road to Butterworth, along N2, join R409 to Nqamakwe Rank and return.
- Kentani (Origin), Siwalala Taxi Rank (Destination) ecbrcad184(31009G30014I10045011)From authorized Kentani Rank, along gravel road to Butterworth, along N2 to authorized Umtata Rank and return.
- Kentani (Origin), Idutywa (Destination) ecbrcad183(31009G31008B10045010)From authorized Kentani Rank, along gravel road to Butterworth, along N2 to Idutywa Rank and return.
- 21. Kentani (Origin), Butterworth (Destination) ecbrcad182(31009G31002F00045009)From Kentani Rank, along unmarked gravel road to authorized Butterworth Rank and return.
- 22. Kentani (Origin), Kentani (Destination) ecbrcad181(31009G31009G00045008)From Kentani Rank, along unmarked gravel roads to Wavecrest, Nguzela, Nombanjana, Nurana, Qolora, Cebe, Tafalofefe, Qombolo and Fama and return.
- 1) AOECALB99041 2) RNN MBEJE 4803090672083 3) P.O. BOX 38, NGQAMAKWE, 4990 Ngqamakwe Taxi Association 4) LECALB22028 Transfer of OL 5) 1 x 15 (Seating)
- 6) Gazette Number: Taxis 130914 (13 Sep 2014)
- 7.1.) Proposed List of Routes
- 7.1.1.) Minibus taxi-type service

Nqamakwe (Origin), Nqamakwe (Destination) - ecbrcad282(3100FQ3100FQ00045130)From Nqamakwe Rank to Locations within 15 km, including Hlobo, Nyidlana and Kotane and return.

7.1.1.1

Nqamakwe (Origin), Butterworth (Destination) - ecbrcad283(3100FQ31002F00045131)From Nqamakwe Rank, along R409, join N2 to Butterworth and return.

7.1.1.2.

Nqamakwe (Origin), Tsomo (Destination) - ecbrcad285(3100FQ3100L210045134)From Nqamakwe Rank, along R409 to Tsomo and return. 7.1.1.3.

Nqamakwe (Origin), Idutywa (Destination) - ecbrcad284(3100FQ31008B10045133)From Nqamakwe Rank, along R409, join N2 to Idutywa Rank and return.

7.1.1.4.

### PORT ELIZABETH

Address to which representations must be submitted: The Secretary, Local Road Transportation Board, Private Bag X6010, Port Elizabeth, 6056, and the respective applicant.

Adres waarheen vertoë gerig moet word: Die Sekretaris, Plaaslike Padvervoerraad, Privaat Sak X6010, Port Elizabeth, 6056, en die betrokke applikant.

Full particulars in respect of each application are open to inspection at the Local Road Transportation Board's office.

Volle besonderhede ten opsigte van elke aansoek lê ter insae by die Plaaslike Padvervoerraad se kantoor.

- 1) AOECWDLB9686 2) MANTELLA TRADING 364 3) 44 MANGCAKA STREET, KWA MAGXAKI, PORT 2002/008676/23 ELIZABETH, 6205 8 5) 1 x 15 (Seating) 4) not available New OL Gazette Number: GGECWD220 (12 Sep 2014) 6) 7.1.) Proposed List of Routes 7.1.1.) Charter service 7.1.1.1. Nelson Mandela Metropolitan area (Origin), Nelson Mandela Metropolitan area (Destination) -ECBRCWDCHART001 (3100P03100P000128167) FROM POINTS SITUATED WITHIN THE NELSON MANDELA METROPOLITAN AREA OF PORT ELIZABETH TO POINTS SITUATED WITHIN THE REPUBLIC OF SOUTH AFRICA AND RETURN. 1) AOECWDLB9717 2) Gladys Budaza 6009230552080 3) 11365, CHATTY, BOOYSEN PARK, PORT ELIZABETH, 6200 PORT ELIZABETH AND Δ DISTRICTS TAXI ASSOCIATION 5) 1 x 15 (Seating) 4) not available New OL 6) PORT ELIZABETH AND DISTRICTS TAXI ASSOCIATION Gazette Number: GGECWD220 (12 Sep 2014) 801 CORNER HOUSE, MAIN STREET, PORT ELIZABETH, 6001 7.1.) Proposed List of Routes 7.1.1.) Minibus taxi-type service 7.1.1.1. Njoli Square (Nelson Mandela Rural) (Origin), Griffin Street Taxi Rank (Port Elizabeth) (Destination) ecbrcwd021 (3209UO320AG900045298) From Njoli Square, Kwazakhele along Njoli Rd into Ntshekisa Str into Commercial Rd, Govan Mbeki Ave to Griffen Str Taxi Rank and return via Holland Str into Govan Mbeki Ave onto Settlers Freeway into Burman Road into Old Grahamstown Rd into Ferguson via Mendi Rd into Ngesi str into Ntshekisa Rd into Nioli Road to Nioli Square, Kwazakhele. 7.1.1.2. NU6 Motherwell (Nelson Mandela Rural) (Origin), Griffin Street Taxi Rank (Port Elizabeth) (Destination) ecbrcwd038(3209UR320AG900045315)From NU6 taxi rank, Weza Str, Motherwell into Nzunga Str onto M17 into old Grahamstown Rd through Swartkops, onto N2 freeway through to Griffen Str taxi rank and return via M17 into Nzunga Str into Weza Str into Nyara str into Kaulela Str into Tyityaba Str into Nkcembe Str to Xhama str taxi rank, N12, Motherwell. 7.1.1.3. GOVAN MBEKI (PE-Central) (Origin), UPE (Urban) (Nelson Mandela Rural) (Destination) ecbrcwd042(332AG83209UN00045342)From Griffen str taxi rank, Holland Str into Govan Mbeki Ave onto Settlers freeway into Humewood Dr into 2nd Ave into College Campus, into 3rd Ave into Erasmus dr into Admirelity Dr into University Drive and turn at UPE Entrance and return via the same route. 7.1.1.4. MKWENKWE (KwaDwesi) (Origin), Griffin Street Taxi Rank (Port Elizabeth) (Destination) ecbrcwd046(332EVB320AG900045349)From Mkwenkwe str taxi rank, Kwadwesi along Mkwenkwe str cross Uitenhage rd into Ralo str into Bethelsdorp rd into Uitenhage rd into Commercial rd into Govan Mbeki Ave into Griffen str taxi rank and return via the same route. 7.1.1.5. NJOLI (Kwazakhele) (Origin), Durban Metro (Destination) - ecbrcwd056(332GEE21004R10045359)From Singlemen's Quarters taxi rank, Njoli Rd, Kwazakhele into Ntshekisa Str into Ferguson Rd into old Grahamstown rd onto N2 via Nanaga via Grahamstown via Peddie via King William's Town via Komga via Butterworth (drop off) via Idutywa (drop off), via Umtata Main rank, York rd (drop off & pick up) via Qumbu (drop off) via Mount Frere via Mount Ayliff via Kokstad via Hardin via Port Shepstone via Empangeni to Beria Str taxi rank, Durban (pick up & drop off) and return via the same route. 7.1.1.6. NJOLI (Kwazakhele) (Origin), Engcobo (Destination) - ecbrcwd058(332GEE31005D10045362)From Singlemen's Quarters taxi rank, Njoli rd, Kwazakhele into Ntshekisa Str into Ferguson Rd into old Grahamstown Rdn into Baxter Rd into Burman Rd onto N2 via Nanaga via Grahamstown, via Fort Beaufort via Seymour via Whittlesea via Queenstown via Cofimvaba to Engcobo High str taxi rank (pick up & drop off) and return via the same route. 7.1.1.7. Griffin Street Taxi Rank (Port Elizabeth) (Origin), Humansdorp (Destination) ecbrcwd062(320AG931008810045366)From Griffin Str taxi rank Holland Str into Govan Mbeki Ave onto Settlers Freeway, onto N2 via R330 to Hankey Main Rd taxi rank (pick up & drop off) proceed R330 to Meerblock taxi rank, Jeffreys Bay (pick up & drop off) back onto R330 onto R102 to Humansdorp taxi rank (pick up & drop off) and return via R102 onto N2 to Griffen Str taxi rank, Port Elizabeth. 7.1.1.8. KwaNoxolo (Nelson Mandela Rural) (Origin), Korsten (Nelson Mandela Rural) (Destination) ecbrcwd031 (3200793200CY00047119) From KwaNoxolo Township taxi rank into old Uitenhage Rd through Kleinskool, into Main Rd, Missionvale, into Main Rd, Algoa Park into Chase Str into Standford Rd into Durban Rd taxi rank, Korsten
  - 1

and return via the same route.

- 3) 9374 MJIBA STREET, BOOYSEN PARK, PORT 1) AOECWDLB9728 2) DC Sogoni 6806085949083 ELIZABETH, 6059 PORT ELIZABETH AND DISTRICTS TAXI ASSOCIATION 4) not available New OL 5) 1 x 15 (Seating) 6) PORT ELIZABETH AND DISTRICTS TAXI ASSOCIATION Gazette Number: GGECWD220 (12 Sep 2014) 801 CORNER HOUSE, MAIN STREET, PORT ELIZABETH, 6001 7.1.) Proposed List of Routes 7.1.1.) Minibus taxi-type service 7.1.1.1. Njoli Square (Nelson Mandela Rural) (Origin), Griffin Street Taxi Rank (Port Elizabeth) (Destination) ecbrcwd021(3209UO320AG900045298)From Njoli Square, Kwazakhele along Njoli Rd into Ntshekisa Str into Commercial Rd Govan Mbeki Ave to Griffen Str Taxi Rank and return via Holland Str into Govan Mbeki Ave onto Settlers Freeway into Burman Road into Old Grahamstown Rd into Ferguson via Mendi Rd into Ngesi str into Ntshekisa Rd into Njoli Road to Njoli Square,Kwazakhele. 7.1.1.2. NU6 Motherwell (Nelson Mandela Rural) (Origin), Griffin Street Taxi Rank (Port Elizabeth) (Destination) ecbrcwd038(3209UR320AG900045315) From NU6 taxi rank, Weza Str, Motherwell into Nzunga Str onto M17 into old Grahamstown Rd through Swartkops, onto N2 freeway through to Griffen Str taxi rank and return via M17 into Nzunga Str into Weza Str into Nyara str into Kaulela Str into Tyityaba Str into Nkcembe Str to Xhama str taxi rank, N12, Motherwell. 7.1.1.3. GOVAN MBEKI (PE-Central) (Origin), UPE (Urban) (Nelson Mandela Rural) (Destination) ecbrcwd042(332AG83209UN00045342)From Griffen str taxi rank, Holland Str into Govan Mbeki Ave onto Settlers freeway into Humewood Dr into 2nd Ave into College Campus, into 3rd Ave into Erasmus dr into Admirelity Dr into University Drive and turn at UPE Entrance and return via the same route. 7.1.1.4. MKWENKWE (KwaDwesi) (Origin), Griffin Street Taxi Rank (Port Elizabeth) (Destination) ecbrcwd046(332EVB320AG900045349)From Mkwenkwe str taxi rank, Kwadwesi along Mkwenkwe str cross Uitenhage rd into Ralo str into Bethelsdorp rd into Uitenhage rd into Commercial rd into Govan Mbeki Ave into Griffen str taxi rank and return via the same route. 7.1.1.5. NJOLI (Kwazakhele) (Origin), Siwalala Taxi Rank (Destination) - ecbrcwd057(332GEE30014I10045360)From Singlemen's Quarters taxi rank, Njoli Rd, Kwazakhele into Ntshekisa Str into Ferguson Rd into old Grahamstown rd onto N2 via Nanaga via Grahamstown via Peddie via King William's Town via Komga via Butterworth (drop off) via Idutywa (drop off), via Umtata Main rank, York rd (pick up & drop off) and return via the same route. 7.1.1.6. NJOLI (Kwazakhele) (Origin), Engcobo (Destination) - ecbrcwd058(332GEE31005D10045362)From Singlemen's Quarters taxi rank, Njoli rd, Kwazakhele into Ntshekisa Str into Ferguson Rd into old Grahamstown Rdn into Baxter Rd into Burman Rd onto N2 via Nanaga via Grahamstown, via Fort Beaufort via Seymour via Whittlesea via Queenstown via Cofimvaba to Engcobo High str taxi rank (pick up & drop off) and return via the same route. 7.1.1.7. Griffin Street Taxi Rank (Port Elizabeth) (Origin), Humansdorp (Destination) ecbrcwd062(320AG931008810045366)From Griffin Str taxi rank Holland Str into Govan Mbeki Ave onto Settlers Freeway, onto N2 via R330 to Hankey Main Rd taxi rank (pick up & drop off) proceed R330 to Meerblock taxi rank, Jeffreys Bay (pick up & drop off) back onto R330 onto R102 to Humansdorp taxi rank (pick up & drop off) and return via R102 onto N2 to Griffen Str taxi rank, Port Elizabeth. 7.1.1.8. KwaNoxolo (Nelson Mandela Rural) (Origin), Korsten (Nelson Mandela Rural) (Destination) ecbrcwd031(3200793200CY00047119)From KwaNoxolo Township taxi rank into old Uitenhage Rd through Kleinskool, into Main Rd, Missionvale, into Main Rd, Algoa Park into Chase Str into Standford Rd into Durban Rd taxi rank, Korsten and return via the same route. 1) AOECWDLB9728 2) DC Sogoni 6806085949083 3) 9374 MJIBA STREET, BOOYSEN PARK, PORT ELIZABETH, 6059 PORT ELIZABETH AND 2 DISTRICTS TAXI ASSOCIATION 4) not available New OL 5) 1 x 15 (Seating) 6) PORT ELIZABETH AND DISTRICTS TAXI ASSOCIATION Gazette Number: GGECWD220 (12 Sep 2014) 801 CORNER HOUSE, MAIN STREET, PORT ELIZABETH,
  - 7.1.) Proposed List of Routes

6001

7.1.1.) Minibus taxi-type service

7.1.1.1. Seyisi Square (Nelson Mandela Rural) (Origin), Griffin Street Taxi Rank (Port Elizabeth) (Destination) -

ecbrcwd023(3209UP320AG900045300)From Seyisi Square taxi rank, Kwazakhele along Seyisi Str into Maqanda Str into Moduka Str into Ntshekisa Str into Commercial Rd into Govan Mbeki Ave to Griffin Str taxi rank and return via Holland Str into Govan Mbeki Ave onto Settlers Freeway into Burman Road into Old Grahamstown Rd into Ferguson Rd into Ave A into Tshangana Str into Maqanda Str into Seyisi Square taxi rank.

- 7.1.1.2. Njoli Square (Nelson Mandela Rural) (Origin), Griffin Street Taxi Rank (Port Elizabeth) (Destination) ecbrcwd021 (3209UO320AG900045298)From Njoli Square, Kwazakhele along Njoli Rd into Ntshekisa Str into Commercial Rd, Govan Mbeki Ave to Griffen Str Taxi Rank and return via Holland Str into Govan Mbeki Ave onto Settlers Freeway into Burman Road into Old Grahamstown Rd into Ferguson via Mendi Rd into Ngesi str into Ntshekisa Rd into Njoli Road to Njoli Square,Kwazakhele.
- 7.1.1.3. NU6 Motherwell (Nelson Mandela Rural) (Origin), Griffin Street Taxi Rank (Port Elizabeth) (Destination) ecbrcwd038(3209UR320AG900045315)From NU6 taxi rank, Weza Str, Motherwell into Nzunga Str onto M17 into old Grahamstown Rd through Swartkops, onto N2 freeway through to Griffen Str taxi rank and return via M17 into Nzunga Str into Weza Str into Nyara str into Kaulela Str into Tyityaba Str into Nkcembe Str to Xhama str taxi rank, N12, Motherwell.
- 7.1.1.4. GOVAN MBEKI (PE-Central) (Origin), UPE (Urban) (Nelson Mandela Rural) (Destination) ecbrcwd042(332AG83209UN00045342)From Griffen str taxi rank, Holland Str into Govan Mbeki Ave onto Settlers freeway into Humewood Dr into 2nd Ave into College Campus, into 3rd Ave into Erasmus dr into Admirelity Dr into University Drive and turn at UPE Entrance and return via the same route.
- 7.1.1.5. MKWENKWE (KwaDwesi) (Origin), Griffin Street Taxi Rank (Port Elizabeth) (Destination) ecbrcwd046(332EVB320AG900045349)From Mkwenkwe str taxi rank, Kwadwesi along Mkwenkwe str cross Uitenhage rd into Ralo str into Bethelsdorp rd into Uitenhage rd into Commercial rd into Govan Mbeki Ave into Griffen str taxi rank and return via the same route.
- 7.1.1.6. NJOLI (Kwazakhele) (Origin), Siwalala Taxi Rank (Destination) ecbrcwd057(332GEE30014I10045360)From Singlemen's Quarters taxi rank, Njoli Rd, Kwazakhele into Ntshekisa Str into Ferguson Rd into old Grahamstown rd onto N2 via Nanaga via Grahamstown via Peddie via King William's Town via Komga via Butterworth (drop off) via Idutywa (drop off), via Umtata Main rank, York rd (pick up & drop off) and return via the same route.
- 7.1.1.7. NJOLI (Kwazakhele) (Origin), Engcobo (Destination) ecbrcwd058(332GEE31005D10045362)From Singlemen's Quarters taxi rank, Njoli rd, Kwazakhele into Ntshekisa Str into Ferguson Rd into old Grahamstown Rdn into Baxter Rd into Burman Rd onto N2 via Nanaga via Grahamstown, via Fort Beaufort via Seymour via Whittlesea via Queenstown via Cofimvaba to Engcobo High str taxi rank (pick up & drop off) and return via the same route.
- 7.1.1.8. Griffin Street Taxi Rank (Port Elizabeth) (Origin), Humansdorp (Destination) ecbrcwd062(320AG931008810045366)From Griffin Str taxi rank Holland Str into Govan Mbeki Ave onto Settlers Freeway, onto N2 via R330 to Hankey Main Rd taxi rank (pick up & drop off) proceed R330 to Meerblock taxi rank, Jeffreys Bay (pick up & drop off) back onto R330 onto R102 to Humansdorp taxi rank (pick up & drop off) and return via R102 onto N2 to Griffen Str taxi rank, Port Elizabeth.
- 1) AOECWDLB9729 2) BB Mashalaba 5302095697087
   3) 17 Mbolekwa Str, Zwide, Port Elizabeth, 6201 PORT ELIZABETH UNCEDO SERVICE TAXI ASSOCIATION

   4) not available
   New OL
   5) 1 x 11 (Seating)

   6) PORT ELIZABETH UNCEDO SERVICE TAXI ASSOCIATION
   5) 1 x 11 (Seating)
- 6) PORT ELIZABETH UNCEDO SERVICE TAXI ASSOCIATION Gazette Number: GGECWD220 (12 Sep 2014) P.O. Box 145, Main street, Port Elizabeth, 6001

7.1.) Proposed List of Routes

- 7.1.1.) Minibus taxi-type service
- 7.1.1.1. Port Elizabeth (Origin), Uitenhage (Destination) ecbrcwd429(3100NP3100L900045876)From Njoli Square taxi rank, Kwazakhele up Daku Rd, into Struandale Rd into Spondo Str into Uitenhage Rd via Despatch then join Algoa Rd turn into Drostdy Str into Constitution Rd taxi rank, Uitenhage and return via Kwamagxaki Ralo Str then Koyana Str into Njoli Rd to Njoli Square taxi rank.
- 7.1.1.2. Port Elizabeth (Origin), Port Elizabeth (Destination) ecbrcwd433(3100NP3100NP00045881)From Ngonyama taxi rank, Motherwell into Ngonyama Rd into Maku Rd into Addo Rd onto the N2 turn left to Kempston Rd off ramp up CJ Langenhoven Rd into Cape Rd into William Moffett Rd into Buffelsfontein Rd proceed till end of the Road at the Chinese Shop (Mount Pleasant) and return via the same route.
- 7.1.1.3. Port Elizabeth (Origin), Port Elizabeth (Destination) ecbrcwd434(3100NP3100NP00045883)From Ngonyama taxi rank, Motherwell into Ngonyama Rd into Maku Rd into Addo Rd onto the N2 turn left to city off ramp M4 turn left to Humewood then into University Rd proceed to UPE Entrance, Summerstrand (drop off only) and return via the same route.
- 7.1.1.4. Port Elizabeth (Origin), Port Elizabeth (Destination) ecbrcwd438(3100NP3100NP00045887)From Daku taxi rank, Kwazakhele into Daku Rd into Njoli Rd into Ntshekisa Rd into Mati Rd into Commercial Rd into Uitenhage Rd to Govan

Mbeki Ave into Holland Str into Victoria Quay to Cawood Str taxi rank, North End and return via the same route.

- 7.1.1.5. Motherwell (Nelson Mandela Rural) (Origin), Korsten (Nelson Mandela Rural) (Destination) ecbrcwd440(3200JS3200CY00045895)From Ngonyama taxi rank, Motherwell into Ngonyama Rd into Maku Rd into Addo Rd onto the N2 join Uitenhage Rd turn left then turn right into Cadle Str into Sutton Rd into Lindsay Rd into Standford Rd into Cottrell Str to Berg Str taxi rank, Korsten and return via the same route.
- 7.1.1.6. Njoli Square (Nelson Mandela Rural) (Origin), Durban Metro (Destination) ecbrcwd441(3209UO21004R10045896)From Njoli taxi rank, Kwazakhele down Daku Rd then onto the M17 into Addo Rd onto the N2 via Grahamstown, Raglan Str taxi rank (drop off & pick up) via Peddie taxi rank (drop off & pick up) via King William's Town, Market Square taxi rank (drop off & pick up) via Komga via Butterworth, Grubb Str taxi rank (drop off & pick up) then via Idutywa, via Umtata, Eagle Str taxi rank (drop off & pick up) via Qumba, via Mount Frere, via Mount Ayliff, via Kokstad, via Hardin, via Port Shepstone, proceed to the Swintin Str taxi rank next to the Walmer Hostel, Durban (drop off & pick up) and return via the same route.
- 7.1.1.7. Njoli Square (Nelson Mandela Rural) (Origin), Khayelitsha (Khayelitsha) (Destination) ecbrcwd443(3209UO4200P910045899)From Njoli taxi rank, Kwazakhele alond Daku Rd, into Struandale Rd, into Ntshekisa Rd, into Uitenhage Rd onto the N2, via Humansdorp, via Plettenberg Bay, Skosana taxi rank, (drop off & pick up) via Knysna, Nelson Str taxi rank (drop off & pick up) via George, Cradock Str taxi rank (drop off & pick up) via Mosselbay, Bill Jeffrey Dr taxi rank (drop off & pick up) via Riversdale, via Riviersonderend, via Swellendam, via Caledon, via Grabouw via Somerset West proceed to the Khayelitsha taxi rank, Cape Town (drop off & pick up) and return via the same route.
- 7.1.1.8. Njoli Square (Nelson Mandela Rural) (Origin), Johannesburg Other (Johannesburg South) (Destination) ecbrcwd444(3209UO12059J10045901)From Njoli taxi rank, Kwazakhele down Daku Rd then onto the M17 into Addo Rd onto the N2 Freeway, then onto the R67 via Whittlesea taxi rank (drop off & pick up) via Queenstown, turn onto the N6 via Aliwal North, via Rouxville, via Smithfield, via Reddersburg, via Bloemfontein, via Kroonstad, via Ventersburg then proceed to the Park Station taxi rank, Johannesburg (drop off & pick up) and return via Colesburg, onto the N9, via Noupoort, via Middelburg, via Cradock then onto the N10 via Cookhouse, via Paterson, onto the N2, into Addo Rd, onto M17 then into Daku Rd to Njoli taxi rank, Kwazakhele, Port Elizabeth.
- 1) AOECWDLB9730 2) L. MADOBO 8303155684087
- 4) not available New OL
- 6) PORT ELIZABETH AND DISTRICTS TAXI ASSOCIATION 801 CORNER HOUSE, MAIN STREET, PORT ELIZABETH, 6001

3) 11 MASITHOLE STREET, KWADWESI, PORT ELIZABETH, 6201 PORT ELIZABETH AND DISTRICTS TAXI ASSOCIATION
5) 1 x 15 (Seating)

Gazette Number: GGECWD220 (12 Sep 2014)

- 7.1.) Proposed List of Routes
- 7.1.1.) Minibus taxi-type service
- 7.1.1.1. Njoli Square (Nelson Mandela Rural) (Origin), Griffin Street Taxi Rank (Port Elizabeth) (Destination) ecbrcwd021 (3209UO320AG900045298)From Njoli Square, Kwazakhele along Njoli Rd into Ntshekisa Str into Commercial Rd, Govan Mbeki Ave to Griffen Str Taxi Rank and return via Holland Str into Govan Mbeki

Ave onto Settlers Freeway into Burman Road into Old Grahamstown Rd into Ferguson via Mendi Rd into Ngesi str into Ntshekisa Rd into Njoli Road to Njoli Square,Kwazakhele.

- 7.1.1.2. Seyisi Square (Nelson Mandela Rural) (Origin), Griffin Street Taxi Rank (Port Elizabeth) (Destination) ecbrcwd023(3209UP320AG900045300)From Seyisi Square taxi rank, Kwazakhele along Seyisi Str into Maqanda Str into Moduka Str into Ntshekisa Str into Commercial Rd into Govan Mbeki Ave to Griffin Str taxi rank and return via Holland Str into Govan Mbeki Ave onto Settlers Freeway into Burman Road into Old Grahamstown Rd into Ferguson Rd into Ave A into Tshangana Str into Maqanda Str into Seyisi Square taxi rank.
- 7.1.1.3. NU6 Motherwell (Nelson Mandela Rural) (Origin), Griffin Street Taxi Rank (Port Elizabeth) (Destination) ecbrcwd038(3209UR320AG900045315)From NU6 taxi rank, Weza Str, Motherwell into Nzunga Str onto M17 into old Grahamstown Rd through Swartkops, onto N2 freeway through to Griffen Str taxi rank and return via M17 into Nzunga Str into Weza Str into Nyara str into Kaulela Str into Tyityaba Str into Nkcembe Str to Xhama str taxi rank, N12, Motherwell.
- 7.1.1.4. GOVAN MBEKI (PE-Central) (Origin), UPE (Urban) (Nelson Mandela Rural) (Destination) ecbrcwd042(332AG83209UN00045342)From Griffen str taxi rank, Holland Str into Govan Mbeki Ave onto Settlers freeway into Humewood Dr into 2nd Ave into College Campus, into 3rd Ave into Erasmus dr into Admirelity Dr into University Drive and turn at UPE Entrance and return via the same route.
- 7.1.1.5. MKWENKWE (KwaDwesi) (Origin), Griffin Street Taxi Rank (Port Elizabeth) (Destination) ecbrcwd046(332EVB320AG900045349)From Mkwenkwe str taxi rank, Kwadwesi along Mkwenkwe str cross Uitenhage rd into Ralo str into Bethelsdorp rd into Uitenhage rd into Commercial rd into Govan Mbeki Ave into Griffen str taxi rank

4

and return via the same route.

- 7.1.1.6. NJOLI (Kwazakhele) (Origin), Siwalala Taxi Rank (Destination) ecbrcwd057(332GEE30014I10045360)From Singlemen's Quarters taxi rank, Njoli Rd, Kwazakhele into Ntshekisa Str into Ferguson Rd into old Grahamstown rd onto N2 via Nanaga via Grahamstown via Peddie via King William's Town via Komga via Butterworth (drop off) via Idutywa (drop off), via Umtata Main rank, York rd (pick up & drop off) and return via the same route.
- 7.1.1.7. NJOLI (Kwazakhele) (Origin), Engcobo (Destination) ecbrcwd058(332GEE31005D10045362)From Singlemen's Quarters taxi rank, Njoli rd, Kwazakhele into Ntshekisa Str into Ferguson Rd into old Grahamstown Rdn into Baxter Rd into Burman Rd onto N2 via Nanaga via Grahamstown, via Fort Beaufort via Seymour via Whittlesea via Queenstown via Cofimvaba to Engcobo High str taxi rank (pick up & drop off) and return via the same route.
- 7.1.1.8. Griffin Street Taxi Rank (Port Elizabeth) (Origin), Humansdorp (Destination) ecbrcwd062(320AG931008810045366)From Griffin Str taxi rank Holland Str into Govan Mbeki Ave onto Settlers Freeway, onto N2 via R330 to Hankey Main Rd taxi rank (pick up & drop off) proceed R330 to Meerblock taxi rank, Jeffreys Bay (pick up & drop off) back onto R330 onto R102 to Humansdorp taxi rank (pick up & drop off) and return via R102 onto N2 to Griffen Str taxi rank, Port Elizabeth.
- AOECWDLB9730 2) L. MADOBO 8303155684087
   11 MASITHOLE STREET, KWADWESI, PORT ELIZABETH, 6201 PORT ELIZABETH AND DISTRICTS TAXI ASSOCIATION
   not available New OL
   PORT ELIZABETH AND DISTRICTS TAXI ASSOCIATION 801 CORNER HOUSE, MAIN STREET, PORT ELIZABETH,
   BORT ELIZABETH AND STREET, PORT ELIZABETH,
- 7.1.) Proposed List of Routes

6001

- 7.1.1.) Minibus taxi-type service
- 7.1.1.1. NU6 Motherwell (Nelson Mandela Rural) (Origin), Griffin Street Taxi Rank (Port Elizabeth) (Destination) ecbrcwd038(3209UR320AG900045315)From NU6 taxi rank, Weza Str, Motherwell into Nzunga Str onto M17 into old Grahamstown Rd through Swartkops, onto N2 freeway through to Griffen Str taxi rank and return via M17 into Nzunga Str into Weza Str into Nyara str into Kaulela Str into Tyityaba Str into Nkcembe Str to Xhama str taxi rank, N12, Motherwell.
- 7.1.1.2. GOVAN MBEKI (PE-Central) (Origin), UPE (Urban) (Nelson Mandela Rural) (Destination) ecbrcwd042(332AG83209UN00045342)From Griffen str taxi rank, Holland Str into Govan Mbeki Ave onto Settlers freeway into Humewood Dr into 2nd Ave into College Campus, into 3rd Ave into Erasmus dr into Admirelity Dr into University Drive and turn at UPE Entrance and return via the same route.
- 7.1.1.3. Griffin Street Taxi Rank (Port Elizabeth) (Origin), Mount Pleasant B(Urban) (Nelson Mandela Rural) (Destination) ecbrcwd044(320AG93209US00045347)From Griffen Str taxi rank, Holland Str into Govan Mbeki Ave onto Settlers freeway into Walmer Boulevard into 5th Ave into Villiers Rd into 6th Ave into Main Road (Walmer) into William Moffat Str into Harold Str (Charlo) into Walter Rd into Buffelsfontein Rd (Mount Pleasant) into Athlone Str into Cyrill Str taxi rank and return via High Str same route or Buffelsfontein, Walmer Boulevard, onto Settlers freeway, Strand Str to Griffen Str taxi rank.
- 7.1.1.4. Griffin Street Taxi Rank (Port Elizabeth) (Origin), Walmer (Nelson Mandela Rural) (Destination) ecbrcwd045(320AG93200CH00045348)From Griffen Str taxi rank, Holland Str into Govan Mbeki Ave into Russell Rd via Cape Rd into Target Kloof Str into River Rd into 8th Ave into Main Road (Walmer) into 9th Ave cross Heugh Rd into Fountain Str to Fountain Str taxi rank and return via the same route, or via Heugh Rd into 6th Ave into Target Kloof, into Cape Rd, Russell Rd to Griffen Str taxi rank.
- 7.1.1.5. MKWENKWE (KwaDwesi) (Origin), Griffin Street Taxi Rank (Port Elizabeth) (Destination) ecbrcwd046(332EVB320AG900045349)From Mkwenkwe str taxi rank, Kwadwesi along Mkwenkwe str cross Uitenhage rd into Ralo str into Bethelsdorp rd into Uitenhage rd into Commercial rd into Govan Mbeki Ave into Griffen str taxi rank and return via the same route.
- 7.1.1.6. NJOLI (Kwazakhele) (Origin), Siwalala Taxi Rank (Destination) ecbrcwd057(332GEE30014I10045360)From Singlemen's Quarters taxi rank, Njoli Rd, Kwazakhele into Ntshekisa Str into Ferguson Rd into old Grahamstown rd onto N2 via Nanaga via Grahamstown via Peddie via King William's Town via Komga via Butterworth (drop off) via Idutywa (drop off), via Umtata Main rank, York rd (pick up & drop off) and return via the same route.
- 7.1.1.7. NJOLI (Kwazakhele) (Origin), Engcobo (Destination) ecbrcwd058(332GEE31005D10045362)From Singlemen's Quarters taxi rank, Njoli rd, Kwazakhele into Ntshekisa Str into Ferguson Rd into old Grahamstown Rdn into Baxter Rd into Burman Rd onto N2 via Nanaga via Grahamstown, via Fort Beaufort via Seymour via Whittlesea via Queenstown via Cofimvaba to Engcobo High str taxi rank (pick up & drop off) and return via the same route.
- 7.1.1.8. Griffin Street Taxi Rank (Port Elizabeth) (Origin), Humansdorp (Destination) -

ecbrcwd062(320AG931008810045366)From Griffin Str taxi rank Holland Str into Govan Mbeki Ave onto Settlers Freeway, onto N2 via R330 to Hankey Main Rd taxi rank (pick up & drop off) proceed R330 to Meerblock taxi rank, Jeffreys Bay (pick up & drop off) back onto R330 onto R102 to Humansdorp taxi rank (pick up & drop off) and return via R102 onto N2 to Griffen Str taxi rank, Port Elizabeth.

 1) AOECWDLB9730 2) L. MADOBO 8303155684087 8	3) 11 MASITHOLE STREET, KWADWESI, PORT ELIZABETH, 6201 PORT ELIZABETH AND DISTRICTS TAXI ASSOCIATION			
4) not available New OL	5) 1 x 13 (Seating)			
<ul> <li>6) PORT ELIZABETH AND DISTRICTS TAXI ASSOCIATION 801 CORNER HOUSE, MAIN STREET, PORT ELIZABETH, 6001</li> </ul>	Gazette Number: GGECWD220 (12 Sep 2014)			
7.1.) Proposed List of Routes				
7.1.1.) Minibus taxi-type service				
7.1.1.1. NU6 Motherwell (Nelson Mandela Rural) (Origin), Griffin Street Taxi Rank (Port Elizabeth) (Destination) - ecbrcwd038(3209UR320AG900045315)From NU6 taxi rank, Weza Str, Motherwell into Nzunga Str onto M17 into old Grahamstown Rd through Swartkops, onto N2 freeway through to Griffen Str taxi rank and return via M17 into Nzunga Str into Weza Str into Nyara str into Kaulela Str into Tyityaba Str into Nkcembe Str to Xhama str taxi rank, N12, Motherwell.				
	1.1.2. GOVAN MBEKI (PE-Central) (Origin), UPE (Urban) (Nelson Mandela Rural) (Destination) - ecbrcwd042(332AG83209UN00045342)From Griffen str taxi rank, Holland Str into Govan Mbeki Ave onto Settlers			

- ecbrcwd042(332AG83209UN00045342)From Griffen str taxi rank, Holland Str into Govan Mbeki Ave onto Settlers freeway into Humewood Dr into 2nd Ave into College Campus, into 3rd Ave into Erasmus dr into Admirelity Dr into University Drive and turn at UPE Entrance and return via the same route.
- 7.1.1.3. Griffin Street Taxi Rank (Port Elizabeth) (Origin), Mount Pleasant B(Urban) (Nelson Mandela Rural) (Destination) ecbrcwd044(320AG93209US00045347)From Griffen Str taxi rank, Holland Str into Govan Mbeki Ave onto Settlers freeway into Walmer Boulevard into 5th Ave into Villiers Rd into 6th Ave into Main Road (Walmer) into William Moffat Str into Harold Str (Charlo) into Walter Rd into Buffelsfontein Rd (Mount Pleasant) into Athlone Str into Cyrill Str taxi rank and return via High Str same route or Buffelsfontein, Walmer Boulevard, onto Settlers freeway, Strand Str to Griffen Str taxi rank.
- 7.1.1.4. Griffin Street Taxi Rank (Port Elizabeth) (Origin), Walmer (Nelson Mandela Rural) (Destination) ecbrcwd045(320AG93200CH00045348)From Griffen Str taxi rank, Holland Str into Govan Mbeki Ave into Russell Rd via Cape Rd into Target Kloof Str into River Rd into 8th Ave into Main Road (Walmer) into 9th Ave cross Heugh Rd into Fountain Str to Fountain Str taxi rank and return via the same route, or via Heugh Rd into 6th Ave into Target Kloof, into Cape Rd, Russell Rd to Griffen Str taxi rank.
- 7.1.1.5. MKWENKWE (KwaDwesi) (Origin), Griffin Street Taxi Rank (Port Elizabeth) (Destination) ecbrcwd046(332EVB320AG900045349)From Mkwenkwe str taxi rank, Kwadwesi along Mkwenkwe str cross Uitenhage rd into Ralo str into Bethelsdorp rd into Uitenhage rd into Commercial rd into Govan Mbeki Ave into Griffen str taxi rank and return via the same route.
- 7.1.1.6. NJOLI (Kwazakhele) (Origin), Siwalala Taxi Rank (Destination) ecbrcwd057(332GEE30014I10045360)From Singlemen's Quarters taxi rank, Njoli Rd, Kwazakhele into Ntshekisa Str into Ferguson Rd into old Grahamstown rd onto N2 via Nanaga via Grahamstown via Peddie via King William's Town via Komga via Butterworth (drop off) via Idutywa (drop off), via Umtata Main rank, York rd (pick up & drop off) and return via the same route.
- 7.1.1.7. NJOLI (Kwazakhele) (Origin), Engcobo (Destination) ecbrcwd058(332GEE31005D10045362)From Singlemen's Quarters taxi rank, Njoli rd, Kwazakhele into Ntshekisa Str into Ferguson Rd into old Grahamstown Rdn into Baxter Rd into Burman Rd onto N2 via Nanaga via Grahamstown, via Fort Beaufort via Seymour via Whittlesea via Queenstown via Cofimvaba to Engcobo High str taxi rank (pick up & drop off) and return via the same route.
- 7.1.1.8. Griffin Street Taxi Rank (Port Elizabeth) (Origin), Humansdorp (Destination) ecbrcwd062(320AG931008810045366)From Griffin Str taxi rank Holland Str into Govan Mbeki Ave onto Settlers Freeway, onto N2 via R330 to Hankey Main Rd taxi rank (pick up & drop off) proceed R330 to Meerblock taxi rank, Jeffreys Bay (pick up & drop off) back onto R330 onto R102 to Humansdorp taxi rank (pick up & drop off) and return via R102 onto N2 to Griffen Str taxi rank, Port Elizabeth.

1) AOECWDLB9732 2) A.M. Adams 6411105693082 8	3) 04 Dayimane Street, Kwamagxaki, Port Elizabeth, 6001 PORT ELIZABETH AND DISTRICTS TAXI ASSOCIATION
4) not available New OL	5) 1 x 15 (Seating)
<li>6) PORT ELIZABETH AND DISTRICTS TAXI ASSOCIATION 801 CORNER HOUSE, MAIN STREET, PORT ELIZABETH,</li>	Gazette Number: GGECWD220 (12 Sep 2014)

6001

7.1.) Proposed List of Routes

- 7.1.1.) Minibus taxi-type service
- 7.1.1.1. Njoli Square (Nelson Mandela Rural) (Origin), Griffin Street Taxi Rank (Port Elizabeth) (Destination) ecbrcwd021 (3209UO320AG900045298)From Njoli Square, Kwazakhele along Njoli Rd into Ntshekisa Str into Commercial Rd, Govan Mbeki Ave to Griffen Str Taxi Rank and return via Holland Str into Govan Mbeki Ave onto Settlers Freeway into Burman Road into Old Grahamstown Rd into Ferguson via Mendi Rd into Ngesi str into Ntshekisa Rd into Njoli Road to Njoli Square,Kwazakhele.
- 7.1.1.2. Seyisi Square (Nelson Mandela Rural) (Origin), Griffin Street Taxi Rank (Port Elizabeth) (Destination) ecbrcwd023(3209UP320AG900045300)From Seyisi Square taxi rank, Kwazakhele along Seyisi Str into Maqanda Str into Moduka Str into Ntshekisa Str into Commercial Rd into Govan Mbeki Ave to Griffin Str taxi rank and return via Holland Str into Govan Mbeki Ave onto Settlers Freeway into Burman Road into Old Grahamstown Rd into Ferguson Rd into Ave A into Tshangana Str into Maqanda Str into Seyisi Square taxi rank.
- 7.1.1.3. XHAMA (Motherwell) (Origin), Griffin Street Taxi Rank (Port Elizabeth) (Destination) ecbrcwd040(3328W2320AG900045340)From Xhama Str taxi rank, NU12, Motherwell into Nkcembe str into Ngedle str into Addo rd onto N2 Freeway (Settlers) via Russell rd to Griffen str taxi rank and return via the same route.
- 7.1.1.4. MKWENKWE (KwaDwesi) (Origin), DURBAN (Korsten) (Destination) ecbrcwd047(332EVB332AQQ00045350)From Mkwenkwe str taxi rank, Kwadwesi along Mkwenkwe str cross Uitenhage rd into Ralo str into Bethelsdorp rd into Uitenhage rd into Chase str into Keeton str into Lindsay rd into Standford rd into Durban rd taxi rank, Korsten and return via the same route.
- 7.1.1.5. NJOLI (Kwazakhele) (Origin), Siwalala Taxi Rank (Destination) ecbrcwd057(332GEE30014I10045360)From Singlemen's Quarters taxi rank, Njoli Rd, Kwazakhele into Ntshekisa Str into Ferguson Rd into old Grahamstown rd onto N2 via Nanaga via Grahamstown via Peddie via King William's Town via Komga via Butterworth (drop off) via Idutywa (drop off), via Umtata Main rank, York rd (pick up & drop off) and return via the same route.
- 7.1.1.6. NJOLI (Kwazakhele) (Origin), Engcobo (Destination) ecbrcwd058(332GEE31005D10045362)From Singlemen's Quarters taxi rank, Njoli rd, Kwazakhele into Ntshekisa Str into Ferguson Rd into old Grahamstown Rdn into Baxter Rd into Burman Rd onto N2 via Nanaga via Grahamstown, via Fort Beaufort via Seymour via Whittlesea via Queenstown via Cofimvaba to Engcobo High str taxi rank (pick up & drop off) and return via the same route.
- 7.1.1.7. Griffin Street Taxi Rank (Port Elizabeth) (Origin), Humansdorp (Destination) ecbrcwd062(320AG931008810045366)From Griffin Str taxi rank Holland Str into Govan Mbeki Ave onto Settlers Freeway, onto N2 via R330 to Hankey Main Rd taxi rank (pick up & drop off) proceed R330 to Meerblock taxi rank, Jeffreys Bay (pick up & drop off) back onto R330 onto R102 to Humansdorp taxi rank (pick up & drop off) and return via R102 onto N2 to Griffen Str taxi rank, Port Elizabeth.
- 7.1.1.8. Seyisi Square (Nelson Mandela Rural) (Origin), DURBAN (Korsten) (Destination) ecbrcwd024(3209UP332AQQ00045301)From Seyisi Square taxi rank, Kwazakhele along Seyisi Str into Maqanda Str into Moduka Str into Ntshekisa Str into Chase Str into Keeton Str into Rd into Standford Rd into Durban Road taxi rank, Korsten and return via the same route.
- 1) AOECWDLB9732 2) A.M. Adams 6411105693082 3) 04 Dayimane Street, Kwamagxaki, Port Elizabeth, 6001 PORT ELIZABETH AND DISTRICTS TAXI ASSOCIATION 5) 1 x 15 (Seating) 4) not available New OI 6) PORT ELIZABETH AND DISTRICTS TAXI ASSOCIATION Gazette Number: GGECWD220 (12 Sep 2014) 801 CORNER HOUSE, MAIN STREET, PORT ELIZABETH, 6001 7.1.) Proposed List of Routes 7.1.1.) Minibus taxi-type service 7.1.1.1. Njoli Square (Nelson Mandela Rural) (Origin), Griffin Street Taxi Rank (Port Elizabeth) (Destination) ecbrcwd021 (3209UO320AG900045298) From Njoli Square, Kwazakhele along Njoli Rd into Ntshekisa Str into Commercial Rd. Govan Mbeki Ave to Griffen Str Taxi Rank and return via Holland Str into Govan Mbeki Ave onto Settlers Freeway into Burman Road into Old Grahamstown Rd into Ferguson via Mendi Rd into Ngesi str into Ntshekisa Rd into Njoli Road to Njoli Square, Kwazakhele.
  - 7.1.1.2. KwaNoxolo (Nelson Mandela Rural) (Origin), Griffin Street Taxi Rank (Port Elizabeth) (Destination) ecbrcwd032(320079320AG900045309)From KwaNoxolo Township taxi rank into old Uitenhage Rd through Kleinskool,

7

Main Rd, Missionvale into Uitenhage Rd into Commercial Rd, into Govan Mbeki Ave into Griffen Str taxi rank and return via Holland str onto Settlers Freeway into Commercial Rd into Litenhage Rd, Main Rd, Missionvale, Kleinakoel ta Kuehlevale taxi rank

- Rd into Uitenhage Rd, Main Rd, Missionvale, Kleinskool to KwaNoxolo taxi rank.
- 7.1.1.3. XHAMA (Motherwell) (Origin), Griffin Street Taxi Rank (Port Elizabeth) (Destination) ecbrcwd040(3328W2320AG900045340)From Xhama Str taxi rank, NU12, Motherwell into Nkcembe str into Ngedle str into Addo rd onto N2 Freeway (Settlers) via Russell rd to Griffen str taxi rank and return via the same route.
- 7.1.1.4. GOVAN MBEKI (PE-Central) (Origin), UPE (Urban) (Nelson Mandela Rural) (Destination) ecbrcwd042(332AG83209UN00045342)From Griffen str taxi rank, Holland Str into Govan Mbeki Ave onto Settlers freeway into Humewood Dr into 2nd Ave into College Campus, into 3rd Ave into Erasmus dr into Admirelity Dr into University Drive and turn at UPE Entrance and return via the same route.
- 7.1.1.5. MKWENKWE (KwaDwesi) (Origin), Griffin Street Taxi Rank (Port Elizabeth) (Destination) ecbrcwd046(332EVB320AG900045349)From Mkwenkwe str taxi rank, Kwadwesi along Mkwenkwe str cross Uitenhage rd into Ralo str into Bethelsdorp rd into Uitenhage rd into Commercial rd into Govan Mbeki Ave into Griffen str taxi rank and return via the same route.
- 7.1.1.6. NJOLI (Kwazakhele) (Origin), Durban Metro (Destination) ecbrcwd056(332GEE21004R10045359)From Singlemen's Quarters taxi rank, Njoli Rd, Kwazakhele into Ntshekisa Str into Ferguson Rd into old Grahamstown rd onto N2 via Nanaga via Grahamstown via Peddie via King William's Town via Komga via Butterworth (drop off) via Idutywa (drop off), via Umtata Main rank, York rd (drop off & pick up) via Qumbu (drop off) via Mount Frere via Mount Ayliff via Kokstad via Hardin via Port Shepstone via Empangeni to Beria Str taxi rank, Durban (pick up & drop off) and return via the same route.
- 7.1.1.7. NJOLI (Kwazakhele) (Origin), Engcobo (Destination) ecbrcwd058(332GEE31005D10045362)From Singlemen's Quarters taxi rank, Njoli rd, Kwazakhele into Ntshekisa Str into Ferguson Rd into old Grahamstown Rdn into Baxter Rd into Burman Rd onto N2 via Nanaga via Grahamstown, via Fort Beaufort via Seymour via Whittlesea via Queenstown via Cofimvaba to Engcobo High str taxi rank (pick up & drop off) and return via the same route.
- 7.1.1.8. Griffin Street Taxi Rank (Port Elizabeth) (Origin), Humansdorp (Destination) ecbrcwd062(320AG931008810045366)From Griffin Str taxi rank Holland Str into Govan Mbeki Ave onto Settlers Freeway, onto N2 via R330 to Hankey Main Rd taxi rank (pick up & drop off) proceed R330 to Meerblock taxi rank, Jeffreys Bay (pick up & drop off) back onto R330 onto R102 to Humansdorp taxi rank (pick up & drop off) and return via R102 onto N2 to Griffen Str taxi rank, Port Elizabeth.

1) AOECWDLB9734 2) MAURICE JOHN WILLIAMS 3 5103045047088	3) 10 HAYWOOD ROAD, HEATH PARK, PORT ELIZABETH, 6059 NORTHERN AREAS TAXI
3 3103043047088	ASSOCIATION
4) not available New OL	5) 1 x 15 (Seating)
<ol> <li>NORTHERN AREAS TAXI ASSOCIATION 64 De Grass street, Bethelsdorp ext 21, Port Elizabeth, 6051</li> </ol>	Gazette Number: GGECWD220 (12 Sep 2014)

7.1.) Proposed List of Routes

7.1.1.) Minibus taxi-type service

7.1.1.1. Port Elizabeth (Origin), Port Elizabeth (Destination) - ecbrcwd309(3100NP3100NP00045724)From Kleinskool Main Rd (Café) into Rensburg Str into Soudien Rd into Rensburg Str proceed to Stanford Rd, Salt Lake taxi rank, via Windvogel terminus via Baatjies Str to Gelvan Terminus, Kobus Rd into Springbok Str into Beetlestone Rd into Stanford Rd into Ablett Str taxi rank, Korsten then into Highfield Rd into Cottrell Str into Stanford Rd into Harrower Rd into Govan Mbeki Ave into Strand Str taxi rank

or

from Harrower Rd into Fettes Rd into Theale Str then into Govan Mbeki ave into Strand Str taxi rank return via the same route

or return via Strand str into Govan Mbeki Ave into Uitenhage Rd in Kempston Rd into Standford Rd.

7.1.1.2. Port Elizabeth (Origin), Humansdorp (Destination) - ecbrcwd312(3100NP31008810045727)From Strand Str Taxi Terminus into Govan Mbeki Ave onto the N2 Freeway into Old Cape Rd via Thornhill Railway Station (pick up & drop off), via Block Terminus, Jeffreys Bay (pick up & drop off) and then proceed to Humansdorp Taxi Rank (drop off only) and return via the same route. or

return via Thornhill cross the N2 Freeway to Loerie taxi rank (drop off & pick up) and then proceed to Hankey and Patensie taxi ranks (pick up & drop off) and return via the same route.

7.1.1.3. Port Elizabeth (Origin), Port Elizabeth (Destination) - ecbrcwd310(3100NP3100NP00045725)From Booysens Park Shopping Centre, Booysens Park Dr into Stanford Rd, Salt Lake taxi rank, via Windvogel terminus via Baatjies Str to Gelvan Terminus, Kobus Rd into Springbok Str into Beetlestone Rd into Stanford Rd into Ablett Str taxi rank, Korsten then into Highfield Rd into Cottrell Str into Stanford Rd into Harrower Rd into Govan Mbeki Ave into Strand Str taxi rank or

from Harrower Rd into Fettes Rd into Theale Str then into Govan Mbeki ave into Strand Str taxi rank return via the same route

or return via Strand str into Govan Mbeki Ave into Uitenhage Rd in Kempston Rd into Standford Rd.

7.1.1.4. Port Elizabeth (Origin), Port Elizabeth (Destination) - ecbrcwd308(3100NP3100NP00045723)From Bloemendal Extensions 21, 23, 27, 28, 31, 32 into William Slammert Str into Soudien Rd into Rensburg Str proceed to Stanford Rd, Salt Lake taxi rank, via Windvogel terminus via Baatjies Str to Gelvan Terminus, Kobus Rd into Springbok Str into Beetlestone Rd into Stanford Rd into Ablett Str taxi rank, Korsten then into Highfield Rd into Cottrell Str into Stanford Rd into Harrower Rd into Govan Mbeki Ave into Strand Str taxi rank or

from Harrower Rd into Fettes Rd into Theale Str then into Govan Mbeki ave into Strand Str taxi rank return via the same route

or return via Strand str into Govan Mbeki Ave into Uitenhage Rd in Kempston Rd into Standford Rd.

7.1.1.5. Port Elizabeth (Origin), Port Elizabeth (Destination) - ecbrcwd311(3100NP3100NP00045726)From Vista University, Old Uitenhage Rd into Bethelsdorp Rd, into Dyke Rd into St Leonards Dr into Rottingdean Str into Ditchling into Chase str into Ablett Str taxi rank, Korsten then into Highfield Rd into Cottrell Str into Stanford Rd into Harrower Rd into Govan Mbeki Ave into Strand Str taxi rank or

from Harrower Rd into Fettes Rd into Theale Str then into Govan Mbeki ave into Strand Str taxi rank return via the same route

ASSOCIATION

5) 1 x 15 (Seating)

3) 17 SIBIDLA STREET, ZWIDE, PORT ELIZABETH,

6205 PORT ELIZABETH AND DISTRICTS TAXI

Gazette Number: GGECWD220 (12 Sep 2014)

or return via Strand str into Govan Mbeki Ave into Uitenhage Rd in Kempston Rd into Standford Rd.

- 1) AOECWDLB9735 2) M MADEMFU 6212095368085 0
- 4) not available New OL
- PORT ELIZABETH AND DISTRICTS TAXI ASSOCIATION 801 CORNER HOUSE, MAIN STREET, PORT ELIZABETH, 6001
- 7.1.) Proposed List of Routes
- 7.1.1.) Minibus taxi-type service
- 7.1.1.1. Njoli Square (Nelson Mandela Rural) (Origin), Griffin Street Taxi Rank (Port Elizabeth) (Destination) ecbrcwd021 (3209UO320AG900045298)From Njoli Square, Kwazakhele along Njoli Rd into Ntshekisa Str into Commercial Rd, Govan Mbeki Ave to Griffen Str Taxi Rank and return via Holland Str into Govan Mbeki

Ave onto Settlers Freeway into Burman Road into Old Grahamstown Rd into Ferguson via Mendi Rd into Ngesi str into Ntshekisa Rd into Njoli Road to Njoli Square,Kwazakhele.

- 7.1.1.2. Soweto-on-Sea (Nelson Mandela Rural) (Origin), DURBAN (Korsten) (Destination) ecbrcwd026(3200D9332AQQ00045304)From Soweto taxi rank, Johnson Rd, Zwide along Johnson Road into Koyana Str into Spondo Str into Uitenhage Rd into Chase Str into Keeton Str into Lindsay Rd into Standford Rd into Durban Rd taxi rank, Korsten and return via the same route.
- 7.1.1.3. GOVAN MBEKI (PE-Central) (Origin), UPE (Urban) (Nelson Mandela Rural) (Destination) ecbrcwd042(332AG83209UN00045342)From Griffen str taxi rank, Holland Str into Govan Mbeki Ave onto Settlers freeway into Humewood Dr into 2nd Ave into College Campus, into 3rd Ave into Erasmus dr into Admirelity Dr into University Drive and turn at UPE Entrance and return via the same route.
- 7.1.1.4. DURBAN (Korsten) (Origin), St. Albans Prison (Nelson Mandela Rural) (Destination) ecbrcwd048(332AQQ32001O00045351)From Durban rd taxi rank, Korsten into Kempston rd into Bird Dr into Cape Rd to St. Albans Prison taxi rank and return via the same route.
- 7.1.1.5. NJOLI (Kwazakhele) (Origin), Siwalala Taxi Rank (Destination) ecbrcwd057(332GEE30014I10045360)From Singlemen's Quarters taxi rank, Njoli Rd, Kwazakhele into Ntshekisa Str into Ferguson Rd into old Grahamstown rd onto N2 via Nanaga via Grahamstown via Peddie via King William's Town via Komga via Butterworth (drop off) via Idutywa (drop off), via Umtata Main rank, York rd (pick up & drop off) and return via the same route.
- 7.1.1.6. NJOLI (Kwazakhele) (Origin), Engcobo (Destination) ecbrcwd058(332GEE31005D10045362)From Singlemen's Quarters taxi rank, Njoli rd, Kwazakhele into Ntshekisa Str into Ferguson Rd into old Grahamstown Rdn into Baxter Rd into Burman Rd onto N2 via Nanaga via Grahamstown, via Fort Beaufort via Seymour via Whittlesea via Queenstown via Cofimvaba to Engcobo High str taxi rank (pick up & drop off) and return via the same route.
- 7.1.1.7. Griffin Street Taxi Rank (Port Elizabeth) (Origin), Humansdorp (Destination) ecbrcwd062(320AG931008810045366)From Griffin Str taxi rank Holland Str into Govan Mbeki Ave onto Settlers

Freeway, onto N2 via R330 to Hankey Main Rd taxi rank (pick up & drop off) proceed R330 to Meerblock taxi rank, Jeffreys Bay (pick up & drop off) back onto R330 onto R102 to Humansdorp taxi rank (pick up & drop off) and return via R102 onto N2 to Griffen Str taxi rank, Port Elizabeth.

7.1.1.8. NU6 Motherwell (Nelson Mandela Rural) (Origin), Griffin Street Taxi Rank (Port Elizabeth) (Destination) ecbrcwd038(3209UR320AG900045315)From NU6 taxi rank, Weza Str, Motherwell into Nzunga Str onto M17 into old Grahamstown Rd through Swartkops, onto N2 freeway through to Griffen Str taxi rank and return via M17 into Nzunga Str into Weza Str into Nyara str into Kaulela Str into Tyityaba Str into Nkcembe Str to Xhama str taxi rank, N12, Motherwell.

1)	AOECWDLB9735 6	2) NB Mankayi 5908275503083	, ,	Street, Kwa-Zakhele, Port Elizabeth, ZABETH UNCEDO SERVICE TAXI
4)	not available	New OL	5) 1 x 15 (Seating)	
6)		UNCEDO SERVICE TAXI ASSOCIATION	Gazette Number:	GGECWD220 (12 Sep 2014)
	P.O. Box 145, Mai	n street, Port Elizabeth, 6001		

- 7.1.) Proposed List of Routes
- 7.1.1.) Minibus taxi-type service
- 7.1.1.1. Njoli Square (Nelson Mandela Rural) (Origin), Umtata (Destination) ecbrcwd448(3209UO3100Ll10045905)From Njoli taxi rank, Kwazakhele down Daku Rd then onto the M17 into Addo Rd onto the N2 via Grahamstown, Raglan Str taxi rank (drop off & pick up) via Peddie taxi rank (drop off & pick up) via Komga via Butterworth, Grubb Str taxi rank (drop off & pick up) then via Idutywa to Eagle Str taxi rank, Umtata (drop off & pick up) and return via the same route.
- 7.1.1.2. Njoli Square (Nelson Mandela Rural) (Origin), Khayelitsha (Khayelitsha) (Destination) ecbrcwd443(3209UO4200P910045899)From Njoli taxi rank, Kwazakhele alond Daku Rd, into Struandale Rd, into Ntshekisa Rd, into Uitenhage Rd onto the N2, via Humansdorp, via Plettenberg Bay, Skosana taxi rank, (drop off & pick up) via Knysna, Nelson Str taxi rank (drop off & pick up) via George, Cradock Str taxi rank (drop off & pick up) via Mosselbay, Bill Jeffrey Dr taxi rank (drop off & pick up) via Riversdale, via Riviersonderend, via Swellendam, via Caledon, via Grabouw via Somerset West proceed to the Khayelitsha taxi rank, Cape Town (drop off & pick up) and return via the same route.
- 7.1.1.3. Njoli Square (Nelson Mandela Rural) (Origin), Johannesburg Other (Johannesburg South) (Destination) ecbrcwd444(3209UO12059J10045901)From Njoli taxi rank, Kwazakhele down Daku Rd then onto the M17 into Addo Rd onto the N2 Freeway, then onto the R67 via Whittlesea taxi rank (drop off & pick up) via Queenstown, turn onto the N6 via Aliwal North, via Rouxville, via Smithfield, via Reddersburg, via Bloemfontein, via Kroonstad, via Ventersburg then proceed to the Park Station taxi rank, Johannesburg (drop off & pick up) and return via Colesburg, onto the N9, via Noupoort, via Middelburg, via Cradock then onto the N10 via Cookhouse, via Paterson, onto the N2, into Addo Rd, onto M17 then into Daku Rd to Njoli taxi rank, Kwazakhele, Port Elizabeth.
- 7.1.1.4. Port Elizabeth (Origin), Port Elizabeth (Destination) ecbrcwd435(3100NP3100NP00045884)From Ngonyama taxi rank, Motherwell into Ngonyama Rd into Maku Rd into Addo Rd onto the N2 turn left to Kempston Rd off ramp up CJ Langenhoven Rd turn left to Greenacres Shopping Complex taxi rank and return via the same Route
- 7.1.1.5. Port Elizabeth (Origin), Port Elizabeth (Destination) ecbrcwd433(3100NP3100NP00045881)From Ngonyama taxi rank, Motherwell into Ngonyama Rd into Maku Rd into Addo Rd onto the N2 turn left to Kempston Rd off ramp up CJ Langenhoven Rd into Cape Rd into William Moffett Rd into Buffelsfontein Rd proceed till end of the Road at the Chinese Shop (Mount Pleasant) and return via the same route.
- 7.1.1.6. Port Elizabeth (Origin), Port Elizabeth (Destination) ecbrcwd434(3100NP3100NP00045883)From Ngonyama taxi rank, Motherwell into Ngonyama Rd into Maku Rd into Addo Rd onto the N2 turn left to city off ramp M4 turn left to Humewood then into University Rd proceed to UPE Entrance, Summerstrand (drop off only) and return via the same route.
- 7.1.1.7. Port Elizabeth (Origin), Port Elizabeth (Destination) ecbrcwd428(3100NP3100NP00045875)From NU2 taxi rank, Motherwell turn into Ngonyama Rd, then into Maku Rd into Addo Rd into NU2, turn left to city off ramp M4 to Sidon Str into Darling Str into Govan Mbeki Ave, turn into Cawood Str, North End and return via the same route.
- 7.1.1.8. Port Elizabeth (Origin), Uitenhage (Destination) ecbrcwd429(3100NP3100L900045876)From Njoli Square taxi rank, Kwazakhele up Daku Rd, into Struandale Rd into Spondo Str into Uitenhage Rd via Despatch then join Algoa Rd turn into Drostdy Str into Constitution Rd taxi rank, Uitenhage and return via Kwamagxaki Ralo Str then Koyana Str into Njoli Rd to Njoli Square taxi rank.

1) AOECWDLB9735 2) BEVAN EZRA GROEP 8601095144082 3) 155 HARRINGTON STREET, SALT LANE, PORT 8 ELIZABETH, 6059 NORTHERN AREAS TAXI ASSOCIATION

- 4) not available New OL
- 6) NORTHERN AREAS TAXI ASSOCIATION 64 De Grass street, Bethelsdorp ext 21, Port Elizabeth, 6051

5) 1 x 13 (Seating) Gazette Number: GGECWD220 (12 Sep 2014)

7.1.) Proposed List of Routes

7.1.1.) Minibus taxi-type service

7.1.1.1. Port Elizabeth (Origin), Port Elizabeth (Destination) - ecbrcwd309(3100NP3100NP00045724)From Kleinskool Main Rd (Café) into Rensburg Str into Soudien Rd into Rensburg Str proceed to Stanford Rd, Salt Lake taxi rank, via Windvogel terminus via Baatjies Str to Gelvan Terminus, Kobus Rd into Springbok Str into Beetlestone Rd into Stanford Rd into Ablett Str taxi rank, Korsten then into Highfield Rd into Cottrell Str into Stanford Rd into Harrower Rd into Govan Mbeki Ave into Strand Str taxi rank

or

from Harrower Rd into Fettes Rd into Theale Str then into Govan Mbeki ave into Strand Str taxi rank return via the same route

or return via Strand str into Govan Mbeki Ave into Uitenhage Rd in Kempston Rd into Standford Rd.

7.1.1.2. Port Elizabeth (Origin), Port Elizabeth (Destination) - ecbrcwd310(3100NP3100NP00045725)From Booysens Park Shopping Centre, Booysens Park Dr into Stanford Rd, Salt Lake taxi rank, via Windvogel terminus via Baatjies Str to Gelvan Terminus, Kobus Rd into Springbok Str into Beetlestone Rd into Stanford Rd into Ablett Str taxi rank, Korsten then into Highfield Rd into Cottrell Str into Stanford Rd into Harrower Rd into Govan Mbeki Ave into Strand Str taxi rank or

from Harrower Rd into Fettes Rd into Theale Str then into Govan Mbeki ave into Strand Str taxi rank return via the same route

or return via Strand str into Govan Mbeki Ave into Uitenhage Rd in Kempston Rd into Standford Rd.

7.1.1.3. Port Elizabeth (Origin), Port Elizabeth (Destination) - ecbrcwd311(3100NP3100NP00045726)From Vista University, Old Uitenhage Rd into Bethelsdorp Rd, into Dyke Rd into St Leonards Dr into Rottingdean Str into Ditchling into Chase str into Ablett Str taxi rank, Korsten then into Highfield Rd into Cottrell Str into Stanford Rd into Harrower Rd into Govan Mbeki Ave into Strand Str taxi rank

or

from Harrower Rd into Fettes Rd into Theale Str then into Govan Mbeki ave into Strand Str taxi rank return via the same route

or return via Strand str into Govan Mbeki Ave into Uitenhage Rd in Kempston Rd into Standford Rd.

7.1.1.4. Port Elizabeth (Origin), Humansdorp (Destination) - ecbrcwd312(3100NP31008810045727)From Strand Str Taxi Terminus into Govan Mbeki Ave onto the N2 Freeway into Old Cape Rd via Thornhill Railway Station (pick up & drop off), via Block Terminus, Jeffreys Bay (pick up & drop off) and then proceed to Humansdorp Taxi Rank (drop off only) and return via the same route. or

return via Thornhill cross the N2 Freeway to Loerie taxi rank (drop off & pick up) and then proceed to Hankey and Patensie taxi ranks (pick up & drop off) and return via the same route.

7.1.1.5. Port Elizabeth (Origin), Port Elizabeth (Destination) - ecbrcwd308(3100NP3100NP00045723)From Bloemendal Extensions 21, 23, 27, 28, 31, 32 into William Slammert Str into Soudien Rd into Rensburg Str proceed to Stanford Rd, Salt Lake taxi rank, via Windvogel terminus via Baatjies Str to Gelvan Terminus, Kobus Rd into Springbok Str into Beetlestone Rd into Stanford Rd into Ablett Str taxi rank, Korsten then into Highfield Rd into Cottrell Str into Stanford Rd into Harrower Rd into Govan Mbeki Ave into Strand Str taxi rank or

from Harrower Rd into Fettes Rd into Theale Str then into Govan Mbeki ave into Strand Str taxi rank return via the same route

or return via Strand str into Govan Mbeki Ave into Uitenhage Rd in Kempston Rd into Standford Rd.

1)	AOECWDLB9737	2) NCUMISA MURIEL JACK 56122309290	82 13 SECOND AV	ENUE, ALGOA PARK, PORT
	7		ELIZABETH, 600	01 PORT ELIZABETH AND
			DISTRICTS TAX	(I ASSOCIATION
4)	not available	New OL	5) 1 x 15 (Seating)	
6)	PORT ELIZABETH	AND DISTRICTS TAXI ASSOCIATION	Gazette Number:	GGECWD220 (12 Sep 2014)

 PORT ELIZABETH AND DISTRICTS TAXI ASSOCIATION 801 CORNER HOUSE, MAIN STREET, PORT ELIZABETH, 6001

7.1.) Proposed List of Routes

7.1.1.) Minibus taxi-type service

7.1.1.1. Seyisi Square (Nelson Mandela Rural) (Origin), Griffin Street Taxi Rank (Port Elizabeth) (Destination) ecbrcwd023(3209UP320AG900045300)From Seyisi Square taxi rank, Kwazakhele along Seyisi Str into Maqanda Str into Moduka Str into Ntshekisa Str into Commercial Rd into Govan Mbeki Ave to Griffin Str taxi rank and return via Holland Str into Govan Mbeki Ave onto Settlers Freeway into Burman Road into Old Grahamstown Rd into Ferguson Rd into Ave A into Tshangana Str into Maqanda Str into Seyisi Square taxi rank.

11

- 7.1.1.2. Njoli Square (Nelson Mandela Rural) (Origin), Griffin Street Taxi Rank (Port Elizabeth) (Destination) ecbrcwd021 (3209UO320AG900045298) From Njoli Square, Kwazakhele along Njoli Rd into Ntshekisa Str into Commercial Rd, Govan Mbeki Ave to Griffen Str Taxi Rank and return via Holland Str into Govan Mbeki Ave onto Settlers Freeway into Burman Road into Old Grahamstown Rd into Ferguson via Mendi Rd into Ngesi str into Ntshekisa Rd into Njoli Road to Njoli Square, Kwazakhele.
- 7.1.1.3. NU6 Motherwell (Nelson Mandela Rural) (Origin), Griffin Street Taxi Rank (Port Elizabeth) (Destination) ecbrcwd038(3209UR320AG900045315)From NU6 taxi rank, Weza Str, Motherwell into Nzunga Str onto M17 into old Grahamstown Rd through Swartkops, onto N2 freeway through to Griffen Str taxi rank and return via M17 into Nzunga Str into Weza Str into Nyara str into Kaulela Str into Tyityaba Str into Nkcembe Str to Xhama str taxi rank, N12, Motherwell.
- 7.1.1.4. GOVAN MBEKI (PE-Central) (Origin), UPE (Urban) (Nelson Mandela Rural) (Destination) ecbrcwd042(332AG83209UN00045342)From Griffen str taxi rank, Holland Str into Govan Mbeki Ave onto Settlers freeway into Humewood Dr into 2nd Ave into College Campus, into 3rd Ave into Erasmus dr into Admirelity Dr into University Drive and turn at UPE Entrance and return via the same route.
- 7.1.1.5. MKWENKWE (KwaDwesi) (Origin), Griffin Street Taxi Rank (Port Elizabeth) (Destination) ecbrcwd046(332EVB320AG900045349)From Mkwenkwe str taxi rank, Kwadwesi along Mkwenkwe str cross Uitenhage rd into Ralo str into Bethelsdorp rd into Uitenhage rd into Commercial rd into Govan Mbeki Ave into Griffen str taxi rank and return via the same route.
- 7.1.1.6. NJOLI (Kwazakhele) (Origin), Engcobo (Destination) ecbrcwd058(332GEE31005D10045362)From Singlemen's Quarters taxi rank, Njoli rd, Kwazakhele into Ntshekisa Str into Ferguson Rd into old Grahamstown Rdn into Baxter Rd into Burman Rd onto N2 via Nanaga via Grahamstown, via Fort Beaufort via Seymour via Whittlesea via Queenstown via Cofimvaba to Engcobo High str taxi rank (pick up & drop off) and return via the same route.
- 7.1.1.7. Griffin Street Taxi Rank (Port Elizabeth) (Origin), Humansdorp (Destination) ecbrcwd062(320AG931008810045366)From Griffin Str taxi rank Holland Str into Govan Mbeki Ave onto Settlers Freeway, onto N2 via R330 to Hankey Main Rd taxi rank (pick up & drop off) proceed R330 to Meerblock taxi rank, Jeffreys Bay (pick up & drop off) back onto R330 onto R102 to Humansdorp taxi rank (pick up & drop off) and return via R102 onto N2 to Griffen Str taxi rank, Port Elizabeth.
- 7.1.1.8. NJOLI (Kwazakhele) (Origin), Durban Metro (Destination) ecbrcwd056(332GEE21004R10045359)From Singlemen's Quarters taxi rank, Nioli Rd, Kwazakhele into Ntshekisa Str into Ferguson Rd into old Grahamstown rd onto N2 via Nanaga via Grahamstown via Peddie via King William's Town via Komga via Butterworth (drop off) via Idutywa (drop off), via Umtata Main rank, York rd (drop off & pick up) via Qumbu (drop off) via Mount Frere via Mount Ayliff via Kokstad via Hardin via Port Shepstone via Empangeni to Beria Str taxi rank, Durban (pick up & drop off) and return via the same route.

1) AOECWDLB9738 2) W FICK 5003155094088	<ol> <li>15 CALISTE COURT, AUBREY STREET,</li></ol>		
8	GELVANPARK, PORT ELIZABETH, 6020		
4) not available New OL	5) 1 x 6 (Seating)		
6)	Gazette Number: GGECWD220 (12 Sep 2014)		

7.1.) Proposed List of Routes

7.1.1.) Metered taxi

- 7.1.1.1. Area of Operation FROM POINTS SITUATED WITHIN THE NELSON MANDELA METROPOLITAN AREA OF PORT ELIZABETH TO POINTS SITUATED WITHIN THE PROVINCE OF THE EASTERN CAPE AND RETURN. ECBRCWDMCAB002(ECECBRCWDMCAB0128722)FROM POINTS SITUATED WITHIN THE NELSON MANDELA METROPOLITAN AREA OF PORT ELIZABETH TO POINTS SITUATED WITHIN THE PROVINCE OF THE EASTERN CAPE AND RETURN.
- 1) AOECWDLB9739 2) ANDILE AUBREY STEMELE 6707195516087 Ω
- 4) not available New OL
- 6) PORT ELIZABETH AND DISTRICTS TAXI ASSOCIATION 801 CORNER HOUSE, MAIN STREET, PORT ELIZABETH, 6001

7.1.) Proposed List of Routes

7.1.1.) Minibus taxi-type service

3) 2524 SITE AND SERVICE, KWAZAKHELE, PORT ELIZABETH, 6205 PORT ELIZABETH AND DISTRICTS TAXI ASSOCIATION 5) 1 x 13 (Seating) Gazette Number: GGECWD220 (12 Sep 2014)

7.1.1.1. Njoli Square (Nelson Mandela Rural) (Origin), Griffin Street Taxi Rank (Port Elizabeth) (Destination) ecbrcwd021 (3209UO320AG900045298)From Njoli Square, Kwazakhele along Njoli Rd into Ntshekisa Str into Commercial Rd, Govan Mbeki Ave to Griffen Str Taxi Rank and return via Holland Str into Govan Mbeki Ave onto Settlers Freeway into Burman Road into Old Grahamstown Rd into Ferguson

via Mendi Rd into Ngesi str into Ntshekisa Rd into Njoli Road to Njoli Square,Kwazakhele.

- 7.1.1.2. Njoli Square (Nelson Mandela Rural) (Origin), Korsten (Nelson Mandela Rural) (Destination) ecbrcwd022(3209UO3200CY00045299)From Njoli Square, Kwazakhele along Njoli Rd into Ntshekisa Str into Chase Str into Keeton Str into Lindsay Rd into Standford Rd into Durban Rd taxi rank, Korsten and return via the same route.
- 7.1.1.3. Veeplaas (Nelson Mandela Rural) (Origin), Griffin Street Taxi Rank (Port Elizabeth) (Destination) ecbrcwd030(32007X320AG900045308)From Crown taxi rank, Koyana Str, Veeplaas along Koyana Str into Njoli Rd into Ntshekisa str into Commercial Rd into Govan Mbeki Ave into Griffen Str taxi rank And return via the same route or via Settlers freeway into Commercial Rd into Uitenhage Rd into Spondo Str into Soweto Square into Mbane str into Koyana Str to Crown taxi rank, Koyana Str.
- 7.1.1.4. NU6 Motherwell (Nelson Mandela Rural) (Origin), Griffin Street Taxi Rank (Port Elizabeth) (Destination) ecbrcwd038(3209UR320AG900045315)From NU6 taxi rank, Weza Str, Motherwell into Nzunga Str onto M17 into old Grahamstown Rd through Swartkops, onto N2 freeway through to Griffen Str taxi rank and return via M17 into Nzunga Str into Weza Str into Nyara str into Kaulela Str into Tyityaba Str into Nkcembe Str to Xhama str taxi rank, N12, Motherwell.
- 7.1.1.5. MKWENKWE (KwaDwesi) (Origin), Griffin Street Taxi Rank (Port Elizabeth) (Destination) ecbrcwd046(332EVB320AG900045349)From Mkwenkwe str taxi rank, Kwadwesi along Mkwenkwe str cross Uitenhage rd into Ralo str into Bethelsdorp rd into Uitenhage rd into Commercial rd into Govan Mbeki Ave into Griffen str taxi rank and return via the same route.
- 7.1.1.6. NJOLI (Kwazakhele) (Origin), Durban Metro (Destination) ecbrcwd056(332GEE21004R10045359)From Singlemen's Quarters taxi rank, Njoli Rd, Kwazakhele into Ntshekisa Str into Ferguson Rd into old Grahamstown rd onto N2 via Nanaga via Grahamstown via Peddie via King William's Town via Komga via Butterworth (drop off) via Idutywa (drop off), via Umtata Main rank, York rd (drop off & pick up) via Qumbu (drop off) via Mount Frere via Mount Ayliff via Kokstad via Hardin via Port Shepstone via Empangeni to Beria Str taxi rank, Durban (pick up & drop off) and return via the same route.
- 7.1.1.7. NJOLI (Kwazakhele) (Origin), Engcobo (Destination) ecbrcwd058(332GEE31005D10045362)From Singlemen's Quarters taxi rank, Njoli rd, Kwazakhele into Ntshekisa Str into Ferguson Rd into old Grahamstown Rdn into Baxter Rd into Burman Rd onto N2 via Nanaga via Grahamstown, via Fort Beaufort via Seymour via Whittlesea via Queenstown via Cofimvaba to Engcobo High str taxi rank (pick up & drop off) and return via the same route.
- 7.1.1.8. Griffin Street Taxi Rank (Port Elizabeth) (Origin), Humansdorp (Destination) ecbrcwd062(320AG931008810045366)From Griffin Str taxi rank Holland Str into Govan Mbeki Ave onto Settlers Freeway, onto N2 via R330 to Hankey Main Rd taxi rank (pick up & drop off) proceed R330 to Meerblock taxi rank, Jeffreys Bay (pick up & drop off) back onto R330 onto R102 to Humansdorp taxi rank (pick up & drop off) and return via R102 onto N2 to Griffen Str taxi rank, Port Elizabeth.

3) 532103 SOWETO ON SEA, PORT ELIZABETH, 6200

PORT ELIZABETH AND DISTRICTS TAXI

Gazette Number: GGECWD220 (12 Sep 2014)

ASSOCIATION

5) 1 x 15 (Seating)

- 1) AOECWDLB9739 2) N VELA 5307045744087 1
- 4) not available New OL
- 6) PORT ELIZABETH AND DISTRICTS TAXI ASSOCIATION 801 CORNER HOUSE, MAIN STREET, PORT ELIZABETH, 6001
- 7.1.) Proposed List of Routes
- 7.1.1.) Minibus taxi-type service
- 7.1.1.1. Njoli Square (Nelson Mandela Rural) (Origin), Griffin Street Taxi Rank (Port Elizabeth) (Destination) ecbrcwd021(3209UO320AG900045298)From Njoli Square, Kwazakhele along Njoli Rd into Ntshekisa Str into Commercial Rd, Govan Mbeki Ave to Griffen Str Taxi Rank and return via Holland Str into Govan Mbeki

Ave onto Settlers Freeway into Burman Road into Old Grahamstown Rd into Ferguson via Mendi Rd into Ngesi str into Ntshekisa Rd into Njoli Road to Njoli Square,Kwazakhele.

7.1.1.2. Seyisi Square (Nelson Mandela Rural) (Origin), Griffin Street Taxi Rank (Port Elizabeth) (Destination) ecbrcwd023(3209UP320AG900045300)From Seyisi Square taxi rank, Kwazakhele along Seyisi Str into Maqanda Str into Moduka Str into Ntshekisa Str into Commercial Rd into Govan Mbeki Ave to Griffin Str taxi rank and return via Holland Str into Govan Mbeki Ave onto Settlers Freeway into Burman Road into Old Grahamstown Rd into Ferguson Rd into Ave A into Tshangana Str into Maqanda Str into Seyisi Square taxi rank.

- 7.1.1.3. NU6 Motherwell (Nelson Mandela Rural) (Origin), Griffin Street Taxi Rank (Port Elizabeth) (Destination) ecbrcwd038(3209UR320AG900045315)From NU6 taxi rank, Weza Str, Motherwell into Nzunga Str onto M17 into old Grahamstown Rd through Swartkops, onto N2 freeway through to Griffen Str taxi rank and return via M17 into Nzunga Str into Weza Str into Nyara str into Kaulela Str into Tyityaba Str into Nkcembe Str to Xhama str taxi rank, N12, Motherwell.
- 7.1.1.4. GOVAN MBEKI (PE-Central) (Origin), UPE (Urban) (Nelson Mandela Rural) (Destination) ecbrcwd042(332AG83209UN00045342)From Griffen str taxi rank, Holland Str into Govan Mbeki Ave onto Settlers freeway into Humewood Dr into 2nd Ave into College Campus, into 3rd Ave into Erasmus dr into Admirelity Dr into University Drive and turn at UPE Entrance and return via the same route.
- 7.1.1.5. MKWENKWE (KwaDwesi) (Origin), Griffin Street Taxi Rank (Port Elizabeth) (Destination) ecbrcwd046(332EVB320AG900045349)From Mkwenkwe str taxi rank, Kwadwesi along Mkwenkwe str cross Uitenhage rd into Ralo str into Bethelsdorp rd into Uitenhage rd into Commercial rd into Govan Mbeki Ave into Griffen str taxi rank and return via the same route.
- 7.1.1.6. NJOLI (Kwazakhele) (Origin), Durban Metro (Destination) ecbrcwd056(332GEE21004R10045359)From Singlemen's Quarters taxi rank, Njoli Rd, Kwazakhele into Ntshekisa Str into Ferguson Rd into old Grahamstown rd onto N2 via Nanaga via Grahamstown via Peddie via King William's Town via Komga via Butterworth (drop off) via Idutywa (drop off), via Umtata Main rank, York rd (drop off & pick up) via Qumbu (drop off) via Mount Frere via Mount Ayliff via Kokstad via Hardin via Port Shepstone via Empangeni to Beria Str taxi rank, Durban (pick up & drop off) and return via the same route.
- 7.1.1.7. NJOLI (Kwazakhele) (Origin), Engcobo (Destination) ecbrcwd058(332GEE31005D10045362)From Singlemen's Quarters taxi rank, Njoli rd, Kwazakhele into Ntshekisa Str into Ferguson Rd into old Grahamstown Rdn into Baxter Rd into Burman Rd onto N2 via Nanaga via Grahamstown, via Fort Beaufort via Seymour via Whittlesea via Queenstown via Cofimvaba to Engcobo High str taxi rank (pick up & drop off) and return via the same route.
- 7.1.1.8. Griffin Street Taxi Rank (Port Elizabeth) (Origin), Humansdorp (Destination) ecbrcwd062(320AG931008810045366)From Griffin Str taxi rank Holland Str into Govan Mbeki Ave onto Settlers Freeway, onto N2 via R330 to Hankey Main Rd taxi rank (pick up & drop off) proceed R330 to Meerblock taxi rank, Jeffreys Bay (pick up & drop off) back onto R330 onto R102 to Humansdorp taxi rank (pick up & drop off) and return via R102 onto N2 to Griffen Str taxi rank, Port Elizabeth.
- 1) AOECWDLB9739 2) N VELA 5307045744087 3) 532103 SOWETO ON SEA, PORT ELIZABETH, 6200 2 PORT ELIZABETH AND DISTRICTS TAXI ASSOCIATION 5) 1 x 15 (Seating) 4) not available New OL 6) PORT ELIZABETH AND DISTRICTS TAXI ASSOCIATION Gazette Number: GGECWD220 (12 Sep 2014) 801 CORNER HOUSE, MAIN STREET, PORT ELIZABETH, 6001 7.1.) Proposed List of Routes 7.1.1.) Minibus taxi-type service 7.1.1.1. Njoli Square (Nelson Mandela Rural) (Origin), Griffin Street Taxi Rank (Port Elizabeth) (Destination) ecbrcwd021 (3209UO320AG900045298) From Njoli Square, Kwazakhele along Njoli Rd into Ntshekisa Str into Commercial Rd, Govan Mbeki Ave to Griffen Str Taxi Rank and return via Holland Str into Govan Mbeki Ave onto Settlers Freeway into Burman Road into Old Grahamstown Rd into Ferguson via Mendi Rd into Ngesi str into Ntshekisa Rd into Njoli Road to Njoli Square, Kwazakhele. 7.1.1.2. NU6 Motherwell (Nelson Mandela Rural) (Origin), Griffin Street Taxi Rank (Port Elizabeth) (Destination) ecbrcwd038(3209UR320AG900045315)From NU6 taxi rank, Weza Str, Motherwell into Nzunga Str onto M17 into old Grahamstown Rd through Swartkops, onto N2 freeway through to Griffen Str taxi rank and return via M17 into Nzunga Str into Weza Str into Nyara str into Kaulela Str into Tyityaba Str into Nkcembe Str to Xhama str taxi rank, N12, Motherwell.
- 7.1.1.3. GOVAN MBEKI (PE-Central) (Origin), UPE (Urban) (Nelson Mandela Rural) (Destination) ecbrcwd042(332AG83209UN00045342)From Griffen str taxi rank, Holland Str into Govan Mbeki Ave onto Settlers freeway into Humewood Dr into 2nd Ave into College Campus, into 3rd Ave into Erasmus dr into Admirelity Dr into University Drive and turn at UPE Entrance and return via the same route.
- 7.1.1.4. NJOLI (Kwazakhele) (Origin), Durban Metro (Destination) ecbrcwd056(332GEE21004R10045359)From Singlemen's Quarters taxi rank, Njoli Rd, Kwazakhele into Ntshekisa Str into Ferguson Rd into old Grahamstown rd onto N2 via Nanaga via Grahamstown via Peddie via King William's Town via Komga via Butterworth (drop off) via Idutywa (drop off), via Umtata Main rank, York rd (drop off & pick up) via Qumbu (drop off) via Mount Frere via Mount Ayliff via Kokstad via Hardin via Port Shepstone via Empangeni to Beria Str taxi rank, Durban (pick up & drop off) and return via the same route.

- 7.1.1.5. NJOLI (Kwazakhele) (Origin), Engcobo (Destination) ecbrcwd058(332GEE31005D10045362)From Singlemen's Quarters taxi rank, Njoli rd, Kwazakhele into Ntshekisa Str into Ferguson Rd into old Grahamstown Rdn into Baxter Rd into Burman Rd onto N2 via Nanaga via Grahamstown, via Fort Beaufort via Seymour via Whittlesea via Queenstown via Cofimvaba to Engcobo High str taxi rank (pick up & drop off) and return via the same route.
- 7.1.1.6. Griffin Street Taxi Rank (Port Elizabeth) (Origin), Humansdorp (Destination) ecbrcwd062(320AG931008810045366)From Griffin Str taxi rank Holland Str into Govan Mbeki Ave onto Settlers Freeway, onto N2 via R330 to Hankey Main Rd taxi rank (pick up & drop off) proceed R330 to Meerblock taxi rank, Jeffreys Bay (pick up & drop off) back onto R330 onto R102 to Humansdorp taxi rank (pick up & drop off) and return via R102 onto N2 to Griffen Str taxi rank, Port Elizabeth.
- 7.1.1.7. Seyisi Square (Nelson Mandela Rural) (Origin), Griffin Street Taxi Rank (Port Elizabeth) (Destination) ecbrcwd023(3209UP320AG900045300)From Seyisi Square taxi rank, Kwazakhele along Seyisi Str into Maqanda Str into Moduka Str into Ntshekisa Str into Commercial Rd into Govan Mbeki Ave to Griffin Str taxi rank and return via Holland Str into Govan Mbeki Ave onto Settlers Freeway into Burman Road into Old Grahamstown Rd into Ferguson Rd into Ave A into Tshangana Str into Maqanda Str into Seyisi Square taxi rank.
- 7.1.1.8. MKWENKWE (KwaDwesi) (Origin), Griffin Street Taxi Rank (Port Elizabeth) (Destination) ecbrcwd046(332EVB320AG900045349)From Mkwenkwe str taxi rank, Kwadwesi along Mkwenkwe str cross Uitenhage rd into Ralo str into Bethelsdorp rd into Uitenhage rd into Commercial rd into Govan Mbeki Ave into Griffen str taxi rank and return via the same route.

3) 532103 SOWETO ON SEA, PORT ELIZABETH, 6200

PORT ELIZABETH AND DISTRICTS TAXI

Gazette Number: GGECWD220 (12 Sep 2014)

ASSOCIATION

5) 1 x 15 (Seating)

- 1) AOECWDLB9739 2) N VELA 5307045744087 3
- 4) not available New OL
- 6) PORT ELIZABETH AND DISTRICTS TAXI ASSOCIATION 801 CORNER HOUSE, MAIN STREET, PORT ELIZABETH, 6001

7.1.) Proposed List of Routes

- 7.1.1.) Minibus taxi-type service
- 7.1.1.1. Njoli Square (Nelson Mandela Rural) (Origin), Griffin Street Taxi Rank (Port Elizabeth) (Destination) ecbrcwd021 (3209UO320AG900045298)From Njoli Square, Kwazakhele along Njoli Rd into Ntshekisa Str into Commercial Rd, Govan Mbeki Ave to Griffen Str Taxi Rank and return via Holland Str into Govan Mbeki Ave onto Settlers Freeway into Burman Road into Old Grahamstown Rd into Ferguson via Mendi Rd into Ngesi str into Ntshekisa Rd into Njoli Road to Njoli Square,Kwazakhele.
- 7.1.1.2. Seyisi Square (Nelson Mandela Rural) (Origin), Griffin Street Taxi Rank (Port Elizabeth) (Destination) ecbrcwd023(3209UP320AG900045300)From Seyisi Square taxi rank, Kwazakhele along Seyisi Str into Maqanda Str into Moduka Str into Ntshekisa Str into Commercial Rd into Govan Mbeki Ave to Griffin Str taxi rank and return via Holland Str into Govan Mbeki Ave onto Settlers Freeway into Burman Road into Old Grahamstown Rd into Ferguson Rd into Ave A into Tshangana Str into Maqanda Str into Seyisi Square taxi rank.
- 7.1.1.3. NU6 Motherwell (Nelson Mandela Rural) (Origin), Griffin Street Taxi Rank (Port Elizabeth) (Destination) ecbrcwd038(3209UR320AG900045315)From NU6 taxi rank, Weza Str, Motherwell into Nzunga Str onto M17 into old Grahamstown Rd through Swartkops, onto N2 freeway through to Griffen Str taxi rank and return via M17 into Nzunga Str into Weza Str into Nyara str into Kaulela Str into Tyityaba Str into Nkcembe Str to Xhama str taxi rank, N12, Motherwell.
- 7.1.1.4. GOVAN MBEKI (PE-Central) (Origin), UPE (Urban) (Nelson Mandela Rural) (Destination) ecbrcwd042(332AG83209UN00045342)From Griffen str taxi rank, Holland Str into Govan Mbeki Ave onto Settlers freeway into Humewood Dr into 2nd Ave into College Campus, into 3rd Ave into Erasmus dr into Admirelity Dr into University Drive and turn at UPE Entrance and return via the same route.
- 7.1.1.5. MKWENKWE (KwaDwesi) (Origin), Griffin Street Taxi Rank (Port Elizabeth) (Destination) ecbrcwd046(332EVB320AG900045349)From Mkwenkwe str taxi rank, Kwadwesi along Mkwenkwe str cross Uitenhage rd into Ralo str into Bethelsdorp rd into Uitenhage rd into Commercial rd into Govan Mbeki Ave into Griffen str taxi rank and return via the same route.
- 7.1.1.6. NJOLI (Kwazakhele) (Origin), Durban Metro (Destination) ecbrcwd056(332GEE21004R10045359)From Singlemen's Quarters taxi rank, Njoli Rd, Kwazakhele into Ntshekisa Str into Ferguson Rd into old Grahamstown rd onto N2 via Nanaga via Grahamstown via Peddie via King William's Town via Komga via Butterworth (drop off) via Idutywa (drop off), via Umtata Main rank, York rd (drop off & pick up) via Qumbu (drop off) via Mount Frere via Mount Ayliff via Kokstad via Hardin via Port Shepstone via Empangeni to Beria Str taxi rank, Durban (pick up & drop off) and return via the same route.

- 7.1.1.7. NJOLI (Kwazakhele) (Origin), Engcobo (Destination) ecbrcwd058(332GEE31005D10045362)From Singlemen's Quarters taxi rank, Njoli rd, Kwazakhele into Ntshekisa Str into Ferguson Rd into old Grahamstown Rdn into Baxter Rd into Burman Rd onto N2 via Nanaga via Grahamstown, via Fort Beaufort via Seymour via Whittlesea via Queenstown via Cofimvaba to Engcobo High str taxi rank (pick up & drop off) and return via the same route.
- 7.1.1.8. Griffin Street Taxi Rank (Port Elizabeth) (Origin), Humansdorp (Destination) ecbrcwd062(320AG931008810045366)From Griffin Str taxi rank Holland Str into Govan Mbeki Ave onto Settlers Freeway, onto N2 via R330 to Hankey Main Rd taxi rank (pick up & drop off) proceed R330 to Meerblock taxi rank, Jeffreys Bay (pick up & drop off) back onto R330 onto R102 to Humansdorp taxi rank (pick up & drop off) and return via R102 onto N2 to Griffen Str taxi rank, Port Elizabeth.

1) AOECWDLB9740 2	2) SUN VALLEY TRANSPORT CC 200003479323	3) P.O. BOX 431, KIRWOOD, 6120
<ol> <li>4) not available</li> <li>6)</li> </ol>	New OL	5) 1 x 119 (Seating) Gazette Number: GGECWD220 (12 Sep 2014)

7.1.) Proposed List of Routes

- 7.1.1.) Unscheduled service
- 7.1.1.1. Kirkwood (Origin), Kirkwood (Destination) ECBRCWDUNSCHED052(31009Q31009Q00201514)EMPLOYEES IN THE EMPLOYMENT OF VARIOUS CITRUS PACKHOUSES AND FARMS FROM PLACES OF RESIDENCE IN KIRKWOOD, ADDO, SUNLAND TO VARIOUS CITRUS PACKHOUSES AND FARMS WITHIN THE SUNDAYS RIVER VALLEY.
- 7.1.2.) Charter service
- 7.1.2.1. Kirkwood (Origin), Kirkwood (Destination) ECBRCWDCHART057(31009Q31009Q00128404)FROM POINTS SITUATED WITHIN THE SUNDAYS RIVER VALLEY MUNICIPAL AREA OF KIRKWOOD TO POINTS SITUATED WITHIN THE REPUBLIC OF SOUTH AFRICA AND RETURN.

1) AOECWDLB9740 2) MS Mbewu 5805025357085 8	3) 173 Ponana Tini Road, Kwa-Nobuhle T/Ship, UITENHAGE, 6242 UITENHAGE UNCEDO SERVICE TAXI ASSOCIATION
4) not available New OL	5) 1 x 13 (Seating)
<ol> <li>UITENHAGE UNCEDO SERVICE TAXI ASSOCIATION PO BOX 1384, UITENHAGE, UITENHAGE, 6230</li> </ol>	Gazette Number: GGECWD220 (12 Sep 2014)
7.1.) Proposed List of Routes	

7.1.1.) Minibus taxi-type service

- 7.1.1.1. Uitenhage (Origin), Uitenhage (Via Point 1), Uitenhage (Destination) ecbrcwd457(3100L93100L900045915)From Constitution Str taxi rank, into Drostdy Str into Durban Str into Magennis Str into Melbrookes Str into Matanzima Rd into Jabavu Str into Mabandla Rd into Hopa Str into Bucwa Str into Philmon Kona Str into Zolile Nogcazi into Douz Str into Triza Str back to Zolile Nogcazi Str into Philmon Kona Str into Fundam Str into Bucwa Str into Bantom Str into Mabandla Rd into Matanzima Rd, Melbrookes Ave, into Magennis Str, Durban Str, Drostdy Str back to Constitution Str taxi rank.
- 7.1.1.2. Uitenhage (Origin), Uitenhage (Destination) ecbrcwd458(3100L93100L900045916)From Constitution Str taxi rank, into Drostdy Str across Durban Str into Magennis Str into Melbrookes Str into Matanzima Rd, into Ponana Tini Rd, into Pityana Str into Dlala Str into Mtyingizane Str into Kinikini Str into Mondile Str into Philani Ntsika Str into Ngeyakhe Str into 1st Ave into 2nd Ave, into Ngeyakhe Str into Philani Ntsika Str, right into Lawrence Vinqi Str and return via the same route.
- 7.1.1.3. Uitenhage (Origin), Uitenhage (Destination) ecbrcwd459(3100L93100L900045917)From Constitution Str taxi rank, into Drostdy Str into Durban Rd, into Magennis Str into Melbrookes Str into Matanzima Rd, into Ponana Tini Rd, into Tize Str into Ponana Tini Rd, into Lawrence Vinqi Str into Cushe Str into Matomela Str into Tenth Ave stop at Ntili Str and return into Tenth Ave into Lawrence Vinqi Str into Ponana Tini Rd, and return to Constitution Str taxi rank via Matanzima Rd, Melbrookes Str, Magennis Str, Durban Str and Drostdy Str.
- 7.1.1.4. Uitenhage (Origin), Korsten (Nelson Mandela Rural) (Destination) ecbrcwd462(3100L93200CY00045921)ROUTE 1 From Constitution Str taxi rank, Uitenhage into upper Drostdy Str, into Caledon Str, proceed to Union Rd and join Old Uitenhage Rd, into Algoa Rd into Commercial Rd into upper Kempston Rd into Stanford Rd into Berg Str Square taxi rank, Korsten (pick up & drop off)and return past Livingstone Hospital, right into Chase Str into Algoa Rd and into old Uitenhage Rd to Constitution Str taxi rank, Uitenhage.

**ROUTE 2** 

From Constitution Str taxi rank, Uitenhage into upper Drostdy Str into Caledon Str proceed to Union Rd and join old Uitenhage Rd into Algoa Rd into Chase Rd, into Keeton Str, into Lindsay Rd, into Stanford Rd, into Jackson Str,

into Durban Rd, down Cottrell Str into Stanford Rd and turn into Berg Str Square taxi rank, Korsten (pick up & drop off) and return via Kempston Rd into Commercial Rd onto Uitenhage Rd, into Despatch Main Rd into Durban Rd into Drostdy and proceed to Constitution Str taxi rank, Uitenhage.

ROUTE 3

From Constitution Str taxi rank, Uitenhage into Ralo Str (Kwamagxaki) into Koyana Str turn left at Njoli Square and proceed with upper Daku Rd into Struandale Rd proceed into Spondo Str, into Algoa Rd down Chase Str into Stanford Rd proceed and turn into Newell Str into Durban Rd down Cottrell Str into Stanford Rd to Berg Str Square taxi rank, Korsten (pick up & drop off) and return via the same route.

7.1.1.5. Uitenhage (Origin), Motherwell (Nelson Mandela Rural) (Destination) - ecbrcwd463(3100L93200JS00045922)ROUTE 1 From Constitution Taxi Rank, Uitenhage into Constitution Rd, into Chase Str, into Caledon Str, into Van der Stel Str, into Daniel Pienaar, into Amanzi Estate, back to Coega Rd, into Addo Rd, into Maku Rd, into Ngonyama Rd, straight to Edolweni taxi rank, Motherwell (pick up & drop off) and return via the same route.

### ROUTE 2

From Constitution Taxi Rank, Uitenhage into Constitution Rd, into Upper Drostdy, into Caledon Str, down Union to R333, into R20, into Coega Rd, into Addo Rd, into Maku Rd, into Ngonyama Rd, straight to Edolweni taxi rank, Motherwell (pick up & drop off) and return via the same route.

7.1.1.6. Uitenhage (Origin), Johannesburg Other (Johannesburg South) (Destination) -

ecbrcwd467(3100L912059J10045928)ROUTE 1

From Constitution Rd taxi rank, Uitenhage via Paterson via Cookhouse via Bedford via Adelaide via Fort Beaufort proceed to Seymour to Whittlesea proceed to Queenstown and proceed to Aliwal North to Bloemfontein, proceed with N1 to Kokstad and to Park Station, Johannesburg (drop off) and return via the same route.

**ROUTE 2** 

From Constitution Rd taxi rank, Uitenhage via Jansenville via Graaff-Reinet via Middelburg via Noupoort via Colesburg via Springfontein via Bloemfontein to Kroonstad and to Park Station, Johannesburg (drop off) and return via the same route.

- 7.1.1.7. Uitenhage (Origin), Durban Metro (Destination) ecbrcwd468(3100L921004R10045929)From Constitution Rd taxi rank, Uitenhage via Grahamstown via Peddie via King William's Town via Komga to Butterworth via Umtata go pass Qumbu pass Mount Ayliff via Kokstad via Port Shepstone and to Walmer Hostel, Durban (drop off) and return via the same route.
- 7.1.1.8. Uitenhage (Origin), Khayelitsha (Khayelitsha) (Destination) ecbrcwd469(3100L94200P910045930)From Kwamboya taxi rank, Kwanobuhle into Mabandla Rd into Matanzima Rd into Melbrookes Ave into Magennis Str into Durban Str into Cuyler Str onto Old Cape Rd via Rocklands via JeffreysBay via Hankey via Boskor past Humansdorp (N2) via Plettenberg Bay via Knysna (N2) via Thembalethu taxi rank, George (pick up & drop off) via Mossel Bay via Riversdale via Heidelberg (N2) via Swellendam via Riviersonderend via Caledon via Grabouw (N2) via Somerset West via Strand to Site "C" taxi rank, Khayelitsha, Cape Town (drop off & pick up) and return via the same route.
- 1) AOECWDLB9741 2) S Jeyi 6608255183083
- 0
- 4) not available New OL
- 6) UITENHAGE UNCEDO SERVICE TAXI ASSOCIATION PO Gazette Number: GGECWD220 (12 Sep 2014) BOX 1384, UITENHAGE, UITENHAGE, 6230
- 7.1.) Proposed List of Routes
- 7.1.1.) Minibus taxi-type service

- 14 Tailor Bird Street, Rosedale, Uitenhage, 6230 UITENHAGE UNCEDO SERVICE TAXI ASSOCIATION
   1 x 15 (Seating)
   Gazette Number: GGECWD220 (12 Sep 2014)
- 7.1.1.1. Uitenhage (Origin), Khayelitsha (Khayelitsha) (Destination) ecbrcwd469(3100L94200P910045930)From Kwamboya taxi rank, Kwanobuhle into Mabandla Rd into Matanzima Rd into Melbrookes Ave into Magennis Str into Durban Str into Cuyler Str onto Old Cape Rd via Rocklands via JeffreysBay via Hankey via Boskor past Humansdorp (N2) via Plettenberg Bay via Knysna (N2) via Thembalethu taxi rank, George (pick up & drop off) via Mossel Bay via Riversdale via Heidelberg (N2) via Swellendam via Riviersonderend via Caledon via Grabouw (N2) via Somerset West via Strand to Site "C" taxi rank, Khayelitsha, Cape Town (drop off & pick up) and return via the same route.
- 7.1.1.2. Uitenhage (Origin), Durban Metro (Destination) ecbrcwd468(3100L921004R10045929)From Constitution Rd taxi rank, Uitenhage via Grahamstown via Peddie via King William's Town via Komga to Butterworth via Umtata go pass Qumbu pass Mount Ayliff via Kokstad via Port Shepstone and to Walmer Hostel, Durban (drop off) and return via the same route.
- 7.1.1.3. Uitenhage (Origin), Johannesburg Other (Johannesburg South) (Destination) ecbrcwd467(3100L912059J10045928)ROUTE 1
  From Constitution Rd taxi rank, Uitenhage via Paterson via Cookhouse via Bedford via Adelaide via Fort Beaufort
  proceed to Seymour to Whittlesea proceed to Queenstown and proceed to Aliwal North to Bloemfontein, proceed with N1
  to Kokstad and to Park Station, Johannesburg (drop off) and return via the same route.

#### ROUTE 2

From Constitution Rd taxi rank, Uitenhage via Jansenville via Graaff-Reinet via Middelburg via Noupoort via Colesburg via Springfontein via Bloemfontein to Kroonstad and to Park Station, Johannesburg (drop off) and return via the same route.

7.1.1.4. Uitenhage (Origin), Motherwell (Nelson Mandela Rural) (Destination) - ecbrcwd463(3100L93200JS00045922)ROUTE 1 From Constitution Taxi Rank, Uitenhage into Constitution Rd, into Chase Str, into Caledon Str, into Van der Stel Str, into Daniel Pienaar, into Amanzi Estate, back to Coega Rd, into Addo Rd, into Maku Rd, into Ngonyama Rd, straight to Edolweni taxi rank, Motherwell (pick up & drop off) and return via the same route.

### **ROUTE 2**

From Constitution Taxi Rank, Uitenhage into Constitution Rd, into Upper Drostdy, into Caledon Str, down Union to R333, into R20, into Coega Rd, into Addo Rd, into Maku Rd, into Ngonyama Rd, straight to Edolweni taxi rank, Motherwell (pick up & drop off) and return via the same route.

7.1.1.5. Uitenhage (Origin), Korsten (Nelson Mandela Rural) (Destination) - ecbrcwd462(3100L93200CY00045921)ROUTE 1 From Constitution Str taxi rank, Uitenhage into upper Drostdy Str, into Caledon Str, proceed to Union Rd and join Old Uitenhage Rd, into Algoa Rd into Commercial Rd into upper Kempston Rd into Stanford Rd into Berg Str Square taxi rank, Korsten (pick up & drop off)and return past Livingstone Hospital, right into Chase Str into Algoa Rd and into old Uitenhage Rd to Constitution Str taxi rank, Uitenhage.

#### ROUTE 2

From Constitution Str taxi rank, Uitenhage into upper Drostdy Str into Caledon Str proceed to Union Rd and join old Uitenhage Rd into Algoa Rd into Chase Rd, into Keeton Str, into Lindsay Rd, into Stanford Rd, into Jackson Str, into Durban Rd, down Cottrell Str into Stanford Rd and turn into Berg Str Square taxi rank, Korsten (pick up & drop off) and return via Kempston Rd into Commercial Rd onto Uitenhage Rd, into Despatch Main Rd into Durban Rd into Drostdy and proceed to Constitution Str taxi rank, Uitenhage.

#### ROUTE 3

From Constitution Str taxi rank, Uitenhage into Ralo Str (Kwamagxaki) into Koyana Str turn left at Njoli Square and proceed with upper Daku Rd into Struandale Rd proceed into Spondo Str, into Algoa Rd down Chase Str into Stanford Rd proceed and turn into Newell Str into Durban Rd down Cottrell Str into Stanford Rd to Berg Str Square taxi rank, Korsten (pick up & drop off) and return via the same route.

- 7.1.1.6. Uitenhage (Origin), Uitenhage (Destination) ecbrcwd458(3100L93100L900045916)From Constitution Str taxi rank, into Drostdy Str across Durban Str into Magennis Str into Melbrookes Str into Matanzima Rd, into Ponana Tini Rd, into Pityana Str into Dlala Str into Mtyingizane Str into Kinikini Str into Mondile Str into Philani Ntsika Str into Ngeyakhe Str into 1st Ave into 2nd Ave, into Ngeyakhe Str into Philani Ntsika Str, right into Lawrence Vinqi Str and return via the same route.
- 7.1.1.7. Uitenhage (Origin), Uitenhage (Destination) ecbrcwd459(3100L93100L900045917)From Constitution Str taxi rank, into Drostdy Str into Durban Rd, into Magennis Str into Melbrookes Str into Matanzima Rd, into Ponana Tini Rd, into Tize Str into Ponana Tini Rd, into Lawrence Vinqi Str into Cushe Str into Matomela Str into Tenth Ave stop at Ntili Str and return into Tenth Ave into Lawrence Vinqi Str into Ponana Tini Rd, and return to Constitution Str taxi rank via Matanzima Rd, Melbrookes Str, Magennis Str, Durban Str and Drostdy Str.
- 7.1.1.8. Uitenhage (Origin), Uitenhage (Via Point 1), Uitenhage (Destination) ecbrcwd457(3100L93100L900045915)From Constitution Str taxi rank, into Drostdy Str into Durban Str into Magennis Str into Melbrookes Str into Matanzima Rd into Jabavu Str into Mabandla Rd into Hopa Str into Bucwa Str into Philmon Kona Str into Zolile Nogcazi into Douz Str into Triza Str back to Zolile Nogcazi Str into Philmon Kona Str into Fundam Str into Bucwa Str into Bantom Str into Mabandla Rd into Matanzima Rd, Melbrookes Ave, into Magennis Str, Durban Str, Drostdy Str back to Constitution Str taxi rank.

1)	AOECWDLB9741 1	2) Andile Austin Andries 7701275771083	, , ,	Kwa-Nobuhle, Uitenhage, 6242 NCEDO SERVICE TAXI ASSOCIATION
4)	not available	New OL	5) 1 x 15 (Seating)	
		EDO SERVICE TAXI ASSOCIATION PO HAGE, UITENHAGE, 6230	Gazette Number:	GGECWD220 (12 Sep 2014)
7.1	.) Proposed List o	f Routes		
7.1	.1.) Minibus taxi-t	ype service		

- 7.1.1.1. Uitenhage (Origin), Uitenhage (Via Point 1), Uitenhage (Destination) ecbrcwd457(3100L93100L900045915)From Constitution Str taxi rank, into Drostdy Str into Durban Str into Magennis Str into Melbrookes Str into Matanzima Rd into Jabavu Str into Mabandla Rd into Hopa Str into Bucwa Str into Philmon Kona Str into Zolile Nogcazi into Douz Str into Triza Str back to Zolile Nogcazi Str into Philmon Kona Str into Fundam Str into Bucwa Str into Bantom Str into Mabandla Rd into Matanzima Rd, Melbrookes Ave, into Magennis Str, Durban Str, Drostdy Str back to Constitution Str taxi rank.
- 7.1.1.2. Uitenhage (Origin), Uitenhage (Destination) ecbrcwd459(3100L93100L930045917)From Constitution Str taxi rank, into

Drostdy Str into Durban Rd, into Magennis Str into Melbrookes Str into Matanzima Rd, into Ponana Tini Rd, into Tize Str into Ponana Tini Rd, into Lawrence Vinqi Str into Cushe Str into Matomela Str into Tenth Ave stop at Ntili Str and return into Tenth Ave into Lawrence Vinqi Str into Ponana Tini Rd, and return to Constitution Str taxi rank via Matanzima Rd, Melbrookes Str, Magennis Str, Durban Str and Drostdy Str.

- 7.1.1.3. Uitenhage (Origin), Uitenhage (Destination) ecbrcwd458(3100L93100L900045916)From Constitution Str taxi rank, into Drostdy Str across Durban Str into Magennis Str into Melbrookes Str into Matanzima Rd, into Ponana Tini Rd, into Pityana Str into Dlala Str into Mtyingizane Str into Kinikini Str into Mondile Str into Philani Ntsika Str into Ngeyakhe Str into 1st Ave into 2nd Ave, into Ngeyakhe Str into Philani Ntsika Str, right into Lawrence Vinqi Str and return via the same route.
- 7.1.1.4. Uitenhage (Origin), Korsten (Nelson Mandela Rural) (Destination) ecbrcwd462(3100L93200CY00045921)ROUTE 1 From Constitution Str taxi rank, Uitenhage into upper Drostdy Str, into Caledon Str, proceed to Union Rd and join Old Uitenhage Rd, into Algoa Rd into Commercial Rd into upper Kempston Rd into Stanford Rd into Berg Str Square taxi rank, Korsten (pick up & drop off)and return past Livingstone Hospital, right into Chase Str into Algoa Rd and into old Uitenhage Rd to Constitution Str taxi rank, Uitenhage.

#### ROUTE 2

From Constitution Str taxi rank, Uitenhage into upper Drostdy Str into Caledon Str proceed to Union Rd and join old Uitenhage Rd into Algoa Rd into Chase Rd, into Keeton Str, into Lindsay Rd, into Stanford Rd, into Jackson Str, into Durban Rd, down Cottrell Str into Stanford Rd and turn into Berg Str Square taxi rank, Korsten (pick up & drop off) and return via Kempston Rd into Commercial Rd onto Uitenhage Rd, into Despatch Main Rd into Durban Rd into Drostdy and proceed to Constitution Str taxi rank, Uitenhage.

#### ROUTE 3

From Constitution Str taxi rank, Uitenhage into Ralo Str (Kwamagxaki) into Koyana Str turn left at Njoli Square and proceed with upper Daku Rd into Struandale Rd proceed into Spondo Str, into Algoa Rd down Chase Str into Stanford Rd proceed and turn into Newell Str into Durban Rd down Cottrell Str into Stanford Rd to Berg Str Square taxi rank, Korsten (pick up & drop off) and return via the same route.

7.1.1.5. Uitenhage (Origin), Motherwell (Nelson Mandela Rural) (Destination) - ecbrcwd463(3100L93200JS00045922)ROUTE 1 From Constitution Taxi Rank, Uitenhage into Constitution Rd, into Chase Str, into Caledon Str, into Van der Stel Str, into Daniel Pienaar, into Amanzi Estate, back to Coega Rd, into Addo Rd, into Maku Rd, into Ngonyama Rd, straight to Edolweni taxi rank, Motherwell (pick up & drop off) and return via the same route.

### **ROUTE 2**

From Constitution Taxi Rank, Uitenhage into Constitution Rd, into Upper Drostdy, into Caledon Str, down Union to R333, into R20, into Coega Rd, into Addo Rd, into Maku Rd, into Ngonyama Rd, straight to Edolweni taxi rank, Motherwell (pick up & drop off) and return via the same route.

- 7.1.1.6. Uitenhage (Origin), Durban Metro (Destination) ecbrcwd468(3100L921004R10045929)From Constitution Rd taxi rank, Uitenhage via Grahamstown via Peddie via King William's Town via Komga to Butterworth via Umtata go pass Qumbu pass Mount Ayliff via Kokstad via Port Shepstone and to Walmer Hostel, Durban (drop off) and return via the same route.
- 7.1.1.7. Uitenhage (Origin), Johannesburg Other (Johannesburg South) (Destination) ecbrcwd467(3100L912059J10045928)ROUTE 1
  From Constitution Rd taxi rank, Uitenhage via Paterson via Cookhouse via Bedford via Adelaide via Fort Beaufort
  proceed to Seymour to Whittlesea proceed to Queenstown and proceed to Aliwal North to Bloemfontein, proceed with N1
  to Kokstad and to Park Station, Johannesburg (drop off) and return via the same route.

### **ROUTE 2**

From Constitution Rd taxi rank, Uitenhage via Jansenville via Graaff-Reinet via Middelburg via Noupoort via Colesburg via Springfontein via Bloemfontein to Kroonstad and to Park Station, Johannesburg (drop off) and return via the same route.

- 7.1.1.8. Uitenhage (Origin), Khayelitsha (Khayelitsha) (Destination) ecbrcwd469(3100L94200P910045930)From Kwamboya taxi rank, Kwanobuhle into Mabandla Rd into Matanzima Rd into Melbrookes Ave into Magennis Str into Durban Str into Cuyler Str onto Old Cape Rd via Rocklands via JeffreysBay via Hankey via Boskor past Humansdorp (N2) via Plettenberg Bay via Knysna (N2) via Thembalethu taxi rank, George (pick up & drop off) via Mossel Bay via Riversdale via Heidelberg (N2) via Swellendam via Riviersonderend via Caledon via Grabouw (N2) via Somerset West via Strand to Site "C" taxi rank, Khayelitsha, Cape Town (drop off & pick up) and return via the same route.
- 1) AOECWDLB9741 2) M NXANISA 5112125310084
- 4) not available New OL
- 6) UITENHAGE UNCEDO SERVICE TAXI ASSOCIATION PO BOX 1384, UITENHAGE, UITENHAGE, 6230

3) 3 LUNDIE STREET, PENFORD, UITENHAGE, 6230 UITENHAGE UNCEDO SERVICE TAXI ASSOCIATION
5) 1 x 15 (Seating) Gazette Number: GGECWD220 (12 Sep 2014)

- 7.1.) Proposed List of Routes
- 7.1.1.) Minibus taxi-type service
- 7.1.1.1. Uitenhage (Origin), Durban Metro (Destination) ecbrcwd468(3100L921004R10045929)From Constitution Rd taxi rank, Uitenhage via Grahamstown via Peddie via King William's Town via Komga to Butterworth via Umtata go pass Qumbu pass Mount Ayliff via Kokstad via Port Shepstone and to Walmer Hostel, Durban (drop off) and return via the same route.
- 7.1.1.2. Uitenhage (Origin), Khayelitsha (Khayelitsha) (Destination) ecbrcwd469(3100L94200P910045930)From Kwamboya taxi rank, Kwanobuhle into Mabandla Rd into Matanzima Rd into Melbrookes Ave into Magennis Str into Durban Str into Cuyler Str onto Old Cape Rd via Rocklands via JeffreysBay via Hankey via Boskor past Humansdorp (N2) via Plettenberg Bay via Knysna (N2) via Thembalethu taxi rank, George (pick up & drop off) via Mossel Bay via Riversdale via Heidelberg (N2) via Swellendam via Riviersonderend via Caledon via Grabouw (N2) via Somerset West via Strand to Site "C" taxi rank, Khayelitsha, Cape Town (drop off & pick up) and return via the same route.
- 7.1.1.3. Uitenhage (Origin), Johannesburg Other (Johannesburg South) (Destination) ecbrcwd467(3100L912059J10045928)ROUTE 1

From Constitution Rd taxi rank, Uitenhage via Paterson via Cookhouse via Bedford via Adelaide via Fort Beaufort proceed to Seymour to Whittlesea proceed to Queenstown and proceed to Aliwal North to Bloemfontein, proceed with N1 to Kokstad and to Park Station, Johannesburg (drop off) and return via the same route.

#### **ROUTE 2**

From Constitution Rd taxi rank, Uitenhage via Jansenville via Graaff-Reinet via Middelburg via Noupoort via Colesburg via Springfontein via Bloemfontein to Kroonstad and to Park Station, Johannesburg (drop off) and return via the same route.

7.1.1.4. Uitenhage (Origin), Motherwell (Nelson Mandela Rural) (Destination) - ecbrcwd463(3100L93200JS00045922)ROUTE 1 From Constitution Taxi Rank, Uitenhage into Constitution Rd, into Chase Str, into Caledon Str, into Van der Stel Str, into Daniel Pienaar, into Amanzi Estate, back to Coega Rd, into Addo Rd, into Maku Rd, into Ngonyama Rd, straight to Edolweni taxi rank, Motherwell (pick up & drop off) and return via the same route.

#### ROUTE 2

From Constitution Taxi Rank, Uitenhage into Constitution Rd, into Upper Drostdy, into Caledon Str, down Union to R333, into R20, into Coega Rd, into Addo Rd, into Maku Rd, into Ngonyama Rd, straight to Edolweni taxi rank, Motherwell (pick up & drop off) and return via the same route.

7.1.1.5. Uitenhage (Origin), Korsten (Nelson Mandela Rural) (Destination) - ecbrcwd462(3100L93200CY00045921)ROUTE 1 From Constitution Str taxi rank, Uitenhage into upper Drostdy Str, into Caledon Str, proceed to Union Rd and join Old Uitenhage Rd, into Algoa Rd into Commercial Rd into upper Kempston Rd into Stanford Rd into Berg Str Square taxi rank, Korsten (pick up & drop off)and return past Livingstone Hospital, right into Chase Str into Algoa Rd and into old Uitenhage Rd to Constitution Str taxi rank, Uitenhage.

### **ROUTE 2**

From Constitution Str taxi rank, Uitenhage into upper Drostdy Str into Caledon Str proceed to Union Rd and join old Uitenhage Rd into Algoa Rd into Chase Rd, into Keeton Str, into Lindsay Rd, into Stanford Rd, into Jackson Str, into Durban Rd, down Cottrell Str into Stanford Rd and turn into Berg Str Square taxi rank, Korsten (pick up & drop off) and return via Kempston Rd into Commercial Rd onto Uitenhage Rd, into Despatch Main Rd into Durban Rd into Drostdy and proceed to Constitution Str taxi rank, Uitenhage.

#### **ROUTE 3**

From Constitution Str taxi rank, Uitenhage into Ralo Str (Kwamagxaki) into Koyana Str turn left at Njoli Square and proceed with upper Daku Rd into Struandale Rd proceed into Spondo Str, into Algoa Rd down Chase Str into Stanford Rd proceed and turn into Newell Str into Durban Rd down Cottrell Str into Stanford Rd to Berg Str Square taxi rank, Korsten (pick up & drop off) and return via the same route.

- 7.1.1.6. Uitenhage (Origin), Uitenhage (Destination) ecbrcwd458(3100L93100L900045916)From Constitution Str taxi rank, into Drostdy Str across Durban Str into Magennis Str into Melbrookes Str into Matanzima Rd, into Ponana Tini Rd, into Pityana Str into Dlala Str into Mtyingizane Str into Kinikini Str into Mondile Str into Philani Ntsika Str into Ngeyakhe Str into 1st Ave into 2nd Ave, into Ngeyakhe Str into Philani Ntsika Str, right into Lawrence Vinqi Str and return via the same route.
- 7.1.1.7. Uitenhage (Origin), Uitenhage (Destination) ecbrcwd459(3100L93100L900045917)From Constitution Str taxi rank, into Drostdy Str into Durban Rd, into Magennis Str into Melbrookes Str into Matanzima Rd, into Ponana Tini Rd, into Tize Str into Ponana Tini Rd, into Lawrence Vinqi Str into Cushe Str into Matomela Str into Tenth Ave stop at Ntili Str and return into Tenth Ave into Lawrence Vinqi Str into Ponana Tini Rd, and return to Constitution Str taxi rank via Matanzima Rd, Melbrookes Str, Magennis Str, Durban Str and Drostdy Str.
- 7.1.1.8. Uitenhage (Origin), Uitenhage (Via Point 1), Uitenhage (Destination) ecbrcwd457(3100L93100L900045915)From Constitution Str taxi rank, into Drostdy Str into Durban Str into Magennis Str into Melbrookes Str into Matanzima Rd into Jabavu Str into Mabandla Rd into Hopa Str into Bucwa Str into Philmon Kona Str into Zolile Nogcazi into Douz Str into Triza Str back to Zolile Nogcazi Str into Philmon Kona Str into Fundam Str into Bucwa Str into Bantom Str into Mabandla

Rd into Matanzima Rd, Melbrookes Ave, into Magennis Str, Durban Str, Drostdy Str back to Constitution Str taxi rank.

- 1) AOECWDLB9741 2) ZC PUNGULWA 5503205760083 5
- 4) not available New OL
- UITENHAGE UNCEDO SERVICE TAXI ASSOCIATION PO Gazette Number: GGECWD220 (12 Sep 2014) BOX 1384, UITENHAGE, UITENHAGE, 6230
- 7.1.) Proposed List of Routes
- 7.1.1.) Minibus taxi-type service

- 3) 1 SUME STREET, KWANOBUHLE, UITENHAGE, 6230 UITENHAGE UNCEDO SERVICE TAXI ASSOCIATION
  5) 1 x 15 (Seating)
  Gazette Number: GGECWD220 (12 Sep 2014)
- 7.1.1.1. Uitenhage (Origin), Uitenhage (Via Point 1), Uitenhage (Destination) ecbrcwd457(3100L93100L900045915)From Constitution Str taxi rank, into Drostdy Str into Durban Str into Magennis Str into Melbrookes Str into Matanzima Rd into Jabavu Str into Mabandla Rd into Hopa Str into Bucwa Str into Philmon Kona Str into Zolile Nogcazi into Douz Str into Triza Str back to Zolile Nogcazi Str into Philmon Kona Str into Fundam Str into Bucwa Str into Bantom Str into Mabandla Rd into Matanzima Rd, Melbrookes Ave, into Magennis Str, Durban Str, Drostdy Str back to Constitution Str taxi rank.
- 7.1.1.2. Uitenhage (Origin), Uitenhage (Destination) ecbrcwd458(3100L93100L900045916)From Constitution Str taxi rank, into Drostdy Str across Durban Str into Magennis Str into Melbrookes Str into Matanzima Rd, into Ponana Tini Rd, into Pityana Str into Dlala Str into Mtyingizane Str into Kinikini Str into Mondile Str into Philani Ntsika Str into Ngeyakhe Str into 1st Ave into 2nd Ave, into Ngeyakhe Str into Philani Ntsika Str, right into Lawrence Vinqi Str and return via the same route.
- 7.1.1.3. Uitenhage (Origin), Uitenhage (Destination) ecbrcwd459(3100L93100L900045917)From Constitution Str taxi rank, into Drostdy Str into Durban Rd, into Magennis Str into Melbrookes Str into Matanzima Rd, into Ponana Tini Rd, into Tize Str into Ponana Tini Rd, into Lawrence Vinqi Str into Cushe Str into Matomela Str into Tenth Ave stop at Ntili Str and return into Tenth Ave into Lawrence Vinqi Str into Ponana Tini Rd, and return to Constitution Str taxi rank via Matanzima Rd, Melbrookes Str, Magennis Str, Durban Str and Drostdy Str.
- 7.1.1.4. Uitenhage (Origin), Korsten (Nelson Mandela Rural) (Destination) ecbrcwd462(3100L93200CY00045921)ROUTE 1 From Constitution Str taxi rank, Uitenhage into upper Drostdy Str, into Caledon Str, proceed to Union Rd and join Old Uitenhage Rd, into Algoa Rd into Commercial Rd into upper Kempston Rd into Stanford Rd into Berg Str Square taxi rank, Korsten (pick up & drop off)and return past Livingstone Hospital, right into Chase Str into Algoa Rd and into old Uitenhage Rd to Constitution Str taxi rank, Uitenhage.

## ROUTE 2

From Constitution Str taxi rank, Uitenhage into upper Drostdy Str into Caledon Str proceed to Union Rd and join old Uitenhage Rd into Algoa Rd into Chase Rd, into Keeton Str, into Lindsay Rd, into Stanford Rd, into Jackson Str, into Durban Rd, down Cottrell Str into Stanford Rd and turn into Berg Str Square taxi rank, Korsten (pick up & drop off) and return via Kempston Rd into Commercial Rd onto Uitenhage Rd, into Despatch Main Rd into Durban Rd into Drostdy and proceed to Constitution Str taxi rank, Uitenhage.

#### ROUTE 3

From Constitution Str taxi rank, Uitenhage into Ralo Str (Kwamagxaki) into Koyana Str turn left at Njoli Square and proceed with upper Daku Rd into Struandale Rd proceed into Spondo Str, into Algoa Rd down Chase Str into Stanford Rd proceed and turn into Newell Str into Durban Rd down Cottrell Str into Stanford Rd to Berg Str Square taxi rank, Korsten (pick up & drop off) and return via the same route.

7.1.1.5. Uitenhage (Origin), Motherwell (Nelson Mandela Rural) (Destination) - ecbrcwd463(3100L93200JS00045922)ROUTE 1 From Constitution Taxi Rank, Uitenhage into Constitution Rd, into Chase Str, into Caledon Str, into Van der Stel Str, into Daniel Pienaar, into Amanzi Estate, back to Coega Rd, into Addo Rd, into Maku Rd, into Ngonyama Rd, straight to Edolweni taxi rank, Motherwell (pick up & drop off) and return via the same route.

#### ROUTE 2

From Constitution Taxi Rank, Uitenhage into Constitution Rd, into Upper Drostdy, into Caledon Str, down Union to R333, into R20, into Coega Rd, into Addo Rd, into Maku Rd, into Ngonyama Rd, straight to Edolweni taxi rank, Motherwell (pick up & drop off) and return via the same route.

# 7.1.1.6. Uitenhage (Origin), Johannesburg Other (Johannesburg South) (Destination) -

ecbrcwd467(3100L912059J10045928)ROUTE 1

From Constitution Rd taxi rank, Uitenhage via Paterson via Cookhouse via Bedford via Adelaide via Fort Beaufort proceed to Seymour to Whittlesea proceed to Queenstown and proceed to Aliwal North to Bloemfontein, proceed with N1 to Kokstad and to Park Station, Johannesburg (drop off) and return via the same route.

## ROUTE 2

From Constitution Rd taxi rank, Uitenhage via Jansenville via Graaff-Reinet via Middelburg via Noupoort via Colesburg via Springfontein via Bloemfontein to Kroonstad and to Park Station, Johannesburg (drop off) and return via the same route.

- 7.1.1.7. Uitenhage (Origin), Khayelitsha (Khayelitsha) (Destination) ecbrcwd469(3100L94200P910045930)From Kwamboya taxi rank, Kwanobuhle into Mabandla Rd into Matanzima Rd into Melbrookes Ave into Magennis Str into Durban Str into Cuyler Str onto Old Cape Rd via Rocklands via JeffreysBay via Hankey via Boskor past Humansdorp (N2) via Plettenberg Bay via Knysna (N2) via Thembalethu taxi rank, George (pick up & drop off) via Mossel Bay via Riversdale via Heidelberg (N2) via Swellendam via Riviersonderend via Caledon via Grabouw (N2) via Somerset West via Strand to Site "C" taxi rank, Khayelitsha, Cape Town (drop off & pick up) and return via the same route.
- 7.1.1.8. Uitenhage (Origin), Durban Metro (Destination) ecbrcwd468(3100L921004R10045929)From Constitution Rd taxi rank, Uitenhage via Grahamstown via Peddie via King William's Town via Komga to Butterworth via Umtata go pass Qumbu pass Mount Ayliff via Kokstad via Port Shepstone and to Walmer Hostel, Durban (drop off) and return via the same route.

 1) AOECWDLB9741 2) KG Makeleni 5904115527085 6	<ol> <li>43 Gqubule Street, Kwanobuhle, Kwa Nobuhle, 6242</li> <li>UITENHAGE UNCEDO SERVICE TAXI ASSOCIATION</li> </ol>
4) not available New OL	5) 1 x 15 (Seating)
6) UITENHAGE UNCEDO SERVICE TAXI ASSOCIATION PO BOX 1384, UITENHAGE, UITENHAGE, 6230	Gazette Number: GGECWD220 (12 Sep 2014)

<sup>7.1.)</sup> Proposed List of Routes

- 7.1.1.1. Uitenhage (Origin), Durban Metro (Destination) ecbrcwd468(3100L921004R10045929)From Constitution Rd taxi rank, Uitenhage via Grahamstown via Peddie via King William's Town via Komga to Butterworth via Umtata go pass Qumbu pass Mount Ayliff via Kokstad via Port Shepstone and to Walmer Hostel, Durban (drop off) and return via the same route.
- 7.1.1.2. Uitenhage (Origin), Johannesburg Other (Johannesburg South) (Destination)
  - ecbrcwd467(3100L912059J10045928)ROUTE 1

From Constitution Rd taxi rank, Uitenhage via Paterson via Cookhouse via Bedford via Adelaide via Fort Beaufort proceed to Seymour to Whittlesea proceed to Queenstown and proceed to Aliwal North to Bloemfontein, proceed with N1 to Kokstad and to Park Station, Johannesburg (drop off) and return via the same route.

### ROUTE 2

From Constitution Rd taxi rank, Uitenhage via Jansenville via Graaff-Reinet via Middelburg via Noupoort via Colesburg via Springfontein via Bloemfontein to Kroonstad and to Park Station, Johannesburg (drop off) and return via the same route.

7.1.1.3. Uitenhage (Origin), Motherwell (Nelson Mandela Rural) (Destination) - ecbrcwd463(3100L93200JS00045922)ROUTE 1 From Constitution Taxi Rank, Uitenhage into Constitution Rd, into Chase Str, into Caledon Str, into Van der Stel Str, into Daniel Pienaar, into Amanzi Estate, back to Coega Rd, into Addo Rd, into Maku Rd, into Ngonyama Rd, straight to Edolweni taxi rank, Motherwell (pick up & drop off) and return via the same route.

### **ROUTE 2**

From Constitution Taxi Rank, Uitenhage into Constitution Rd, into Upper Drostdy, into Caledon Str, down Union to R333, into R20, into Coega Rd, into Addo Rd, into Maku Rd, into Ngonyama Rd, straight to Edolweni taxi rank, Motherwell (pick up & drop off) and return via the same route.

7.1.1.4. Uitenhage (Origin), Korsten (Nelson Mandela Rural) (Destination) - ecbrcwd462(3100L93200CY00045921)ROUTE 1 From Constitution Str taxi rank, Uitenhage into upper Drostdy Str, into Caledon Str, proceed to Union Rd and join Old Uitenhage Rd, into Algoa Rd into Commercial Rd into upper Kempston Rd into Stanford Rd into Berg Str Square taxi rank, Korsten (pick up & drop off)and return past Livingstone Hospital, right into Chase Str into Algoa Rd and into old Uitenhage Rd to Constitution Str taxi rank, Uitenhage.

### ROUTE 2

From Constitution Str taxi rank, Uitenhage into upper Drostdy Str into Caledon Str proceed to Union Rd and join old Uitenhage Rd into Algoa Rd into Chase Rd, into Keeton Str, into Lindsay Rd, into Stanford Rd, into Jackson Str, into Durban Rd, down Cottrell Str into Stanford Rd and turn into Berg Str Square taxi rank, Korsten (pick up & drop off) and return via Kempston Rd into Commercial Rd onto Uitenhage Rd, into Despatch Main Rd into Durban Rd into Drostdy and proceed to Constitution Str taxi rank, Uitenhage.

ROUTE 3

From Constitution Str taxi rank, Uitenhage into Ralo Str (Kwamagxaki) into Koyana Str turn left at Njoli Square and proceed with upper Daku Rd into Struandale Rd proceed into Spondo Str, into Algoa Rd down Chase Str into Stanford Rd proceed and turn into Newell Str into Durban Rd down Cottrell Str into Stanford Rd to Berg Str Square taxi rank, Korsten (pick up & drop off) and return via the same route.

7.1.1.5. Uitenhage (Origin), Khayelitsha (Khayelitsha) (Destination) - ecbrcwd469(3100L94200P910045930)From Kwamboya taxi rank, Kwanobuhle into Mabandla Rd into Matanzima Rd into Melbrookes Ave into Magennis Str into Durban Str into Cuyler Str onto Old Cape Rd via Rocklands via JeffreysBay via Hankey via Boskor past Humansdorp (N2) via Plettenberg Bay via Knysna (N2) via Thembalethu taxi rank, George (pick up & drop off) via Mossel Bay via Riversdale

22

<sup>7.1.1.)</sup> Minibus taxi-type service

via Heidelberg (N2) via Swellendam via Riviersonderend via Caledon via Grabouw (N2) via Somerset West via Strand to Site "C" taxi rank, Khayelitsha, Cape Town (drop off & pick up) and return via the same route.

- 7.1.1.6. Uitenhage (Origin), Uitenhage (Destination) ecbrcwd459(3100L93100L900045917)From Constitution Str taxi rank, into Drostdy Str into Durban Rd, into Magennis Str into Melbrookes Str into Matanzima Rd, into Ponana Tini Rd, into Tize Str into Ponana Tini Rd, into Lawrence Vinqi Str into Cushe Str into Matomela Str into Tenth Ave stop at Ntili Str and return into Tenth Ave into Lawrence Vinqi Str into Ponana Tini Rd, and return to Constitution Str taxi rank via Matanzima Rd, Melbrookes Str, Magennis Str, Durban Str and Drostdy Str.
- 7.1.1.7. Uitenhage (Origin), Uitenhage (Destination) ecbrcwd458(3100L93100L900045916)From Constitution Str taxi rank, into Drostdy Str across Durban Str into Magennis Str into Melbrookes Str into Matanzima Rd, into Ponana Tini Rd, into Pityana Str into Dlala Str into Mtyingizane Str into Kinikini Str into Mondile Str into Philani Ntsika Str into Ngeyakhe Str into 1st Ave into 2nd Ave, into Ngeyakhe Str into Philani Ntsika Str, right into Lawrence Vinqi Str and return via the same route.
- 7.1.1.8. Uitenhage (Origin), Uitenhage (Via Point 1), Uitenhage (Destination) ecbrcwd457(3100L93100L900045915)From Constitution Str taxi rank, into Drostdy Str into Durban Str into Magennis Str into Melbrookes Str into Matanzima Rd into Jabavu Str into Mabandla Rd into Hopa Str into Bucwa Str into Philmon Kona Str into Zolile Nogcazi into Douz Str into Triza Str back to Zolile Nogcazi Str into Philmon Kona Str into Fundam Str into Bucwa Str into Bantom Str into Mabandla Rd into Matanzima Rd, Melbrookes Ave, into Magennis Str, Durban Str, Drostdy Str back to Constitution Str taxi rank.

1) AOECWDLB9741 2) VUYISILE SIDWELL JAMDA 7 4709075604084	3) 5 THORN STREET, LOWER CENTRAL, UITENHAGE, 6230 UITENHAGE UNCEDO SERVICE TAXI ASSOCIATION
4) not available New OL	5) 1 x 14 (Seating)
6) UITENHAGE UNCEDO SERVICE TAXI ASSOCIATION PO BOX 1384, UITENHAGE, UITENHAGE, 6230	Gazette Number: GGECWD220 (12 Sep 2014)

7.1.) Proposed List of Routes

- 7.1.1.1. Uitenhage (Origin), Uitenhage (Via Point 1), Uitenhage (Destination) ecbrcwd457(3100L93100L900045915)From Constitution Str taxi rank, into Drostdy Str into Durban Str into Magennis Str into Melbrookes Str into Matanzima Rd into Jabavu Str into Mabandla Rd into Hopa Str into Bucwa Str into Philmon Kona Str into Zolile Nogcazi into Douz Str into Triza Str back to Zolile Nogcazi Str into Philmon Kona Str into Fundam Str into Bucwa Str into Bantom Str into Mabandla Rd into Matanzima Rd, Melbrookes Ave, into Magennis Str, Durban Str, Drostdy Str back to Constitution Str taxi rank.
- 7.1.1.2. Uitenhage (Origin), Uitenhage (Destination) ecbrcwd458(3100L93100L900045916)From Constitution Str taxi rank, into Drostdy Str across Durban Str into Magennis Str into Melbrookes Str into Matanzima Rd, into Ponana Tini Rd, into Pityana Str into Dlala Str into Mtyingizane Str into Kinikini Str into Mondile Str into Philani Ntsika Str into Ngeyakhe Str into 1st Ave into 2nd Ave, into Ngeyakhe Str into Philani Ntsika Str, right into Lawrence Vinqi Str and return via the same route.
- 7.1.1.3. Uitenhage (Origin), Uitenhage (Destination) ecbrcwd459(3100L93100L900045917)From Constitution Str taxi rank, into Drostdy Str into Durban Rd, into Magennis Str into Melbrookes Str into Matanzima Rd, into Ponana Tini Rd, into Tize Str into Ponana Tini Rd, into Lawrence Vinqi Str into Cushe Str into Matomela Str into Tenth Ave stop at Ntili Str and return into Tenth Ave into Lawrence Vinqi Str into Ponana Tini Rd, and return to Constitution Str taxi rank via Matanzima Rd, Melbrookes Str, Magennis Str, Durban Str and Drostdy Str.
- 7.1.1.4. Uitenhage (Origin), Khayelitsha (Khayelitsha) (Destination) ecbrcwd469(3100L94200P910045930)From Kwamboya taxi rank, Kwanobuhle into Mabandla Rd into Matanzima Rd into Melbrookes Ave into Magennis Str into Durban Str into Cuyler Str onto Old Cape Rd via Rocklands via JeffreysBay via Hankey via Boskor past Humansdorp (N2) via Plettenberg Bay via Knysna (N2) via Thembalethu taxi rank, George (pick up & drop off) via Mossel Bay via Riversdale via Heidelberg (N2) via Swellendam via Riviersonderend via Caledon via Grabouw (N2) via Somerset West via Strand to Site "C" taxi rank, Khayelitsha, Cape Town (drop off & pick up) and return via the same route.
- 7.1.1.5. Uitenhage (Origin), Motherwell (Nelson Mandela Rural) (Destination) ecbrcwd463(3100L93200JS00045922)ROUTE 1 From Constitution Taxi Rank, Uitenhage into Constitution Rd, into Chase Str, into Caledon Str, into Van der Stel Str, into Daniel Pienaar, into Amanzi Estate, back to Coega Rd, into Addo Rd, into Maku Rd, into Ngonyama Rd, straight to Edolweni taxi rank, Motherwell (pick up & drop off) and return via the same route.

ROUTE 2

From Constitution Taxi Rank, Uitenhage into Constitution Rd, into Upper Drostdy, into Caledon Str, down Union to R333, into R20, into Coega Rd, into Addo Rd, into Maku Rd, into Ngonyama Rd, straight to Edolweni taxi rank, Motherwell (pick up & drop off) and return via the same route.

7.1.1.6. Uitenhage (Origin), Korsten (Nelson Mandela Rural) (Destination) - ecbrcwd462(3100L93200CY00045921)ROUTE 1 From Constitution Str taxi rank, Uitenhage into upper Drostdy Str, into Caledon Str, proceed to Union Rd and join Old

<sup>7.1.1.)</sup> Minibus taxi-type service

Uitenhage Rd, into Algoa Rd into Commercial Rd into upper Kempston Rd into Stanford Rd into Berg Str Square taxi rank, Korsten (pick up & drop off)and return past Livingstone Hospital, right into Chase Str into Algoa Rd and into old Uitenhage Rd to Constitution Str taxi rank, Uitenhage.

#### BOUTE 2

From Constitution Str taxi rank, Uitenhage into upper Drostdy Str into Caledon Str proceed to Union Rd and join old Uitenhage Rd into Algoa Rd into Chase Rd, into Keeton Str, into Lindsay Rd, into Stanford Rd, into Jackson Str, into Durban Rd, down Cottrell Str into Stanford Rd and turn into Berg Str Square taxi rank, Korsten (pick up & drop off) and return via Kempston Rd into Commercial Rd onto Uitenhage Rd, into Despatch Main Rd into Durban Rd into Drostdy and proceed to Constitution Str taxi rank, Uitenhage.

### BOUTE 3

From Constitution Str taxi rank, Uitenhage into Ralo Str (Kwamagxaki) into Koyana Str turn left at Njoli Square and proceed with upper Daku Rd into Struandale Rd proceed into Spondo Str, into Algoa Rd down Chase Str into Stanford Rd proceed and turn into Newell Str into Durban Rd down Cottrell Str into Stanford Rd to Berg Str Square taxi rank, Korsten (pick up & drop off) and return via the same route.

## 7.1.1.7. Uitenhage (Origin), Johannesburg Other (Johannesburg South) (Destination) -

ecbrcwd467(3100L912059J10045928)ROUTE 1 From Constitution Rd taxi rank, Uitenhage via Paterson via Cookhouse via Bedford via Adelaide via Fort Beaufort proceed to Seymour to Whittlesea proceed to Queenstown and proceed to Aliwal North to Bloemfontein, proceed with N1 to Kokstad and to Park Station, Johannesburg (drop off) and return via the same route.

BOUTE 2

From Constitution Rd taxi rank, Uitenhage via Jansenville via Graaff-Reinet via Middelburg via Noupoort via Colesburg via Springfontein via Bloemfontein to Kroonstad and to Park Station, Johannesburg (drop off) and return via the same route.

7.1.1.8. Uitenhage (Origin), Durban Metro (Destination) - ecbrcwd468(3100L921004R10045929) From Constitution Rd taxi rank, Uitenhage via Grahamstown via Peddie via King William's Town via Komga to Butterworth via Umtata go pass Qumbu pass Mount Ayliff via Kokstad via Port Shepstone and to Walmer Hostel, Durban (drop off) and return via the same route.

1) AOECWDLB9741 2) ZWELENDABA SMELLVINE SONTO	3) 17 VUKUKHANYE STREET, KWA-NOBUHLE,
8 6309155656084	UITENHAGE, 6242 UITENHAGE UNCEDO SERVICE
	TAXI ASSOCIATION
4) not available New OL	5) 1 x 14 (Seating)
6) UITENHAGE UNCEDO SERVICE TAXI ASSOCIATION PO	Gazette Number: GGECWD220 (12 Sep 2014)

- BOX 1384, UITENHAGE, UITENHAGE, 6230
- 7.1.) Proposed List of Routes
- 7.1.1.) Minibus taxi-type service
- 7.1.1.1. Uitenhage (Origin), Durban Metro (Destination) ecbrcwd468(3100L921004R10045929)From Constitution Rd taxi rank, Uitenhage via Grahamstown via Peddie via King William's Town via Komga to Butterworth via Umtata go pass Qumbu pass Mount Ayliff via Kokstad via Port Shepstone and to Walmer Hostel, Durban (drop off) and return via the same route.
- 7.1.1.2. Uitenhage (Origin), Johannesburg Other (Johannesburg South) (Destination) ecbrcwd467(3100L912059J10045928)ROUTE 1 From Constitution Rd taxi rank, Uitenhage via Paterson via Cookhouse via Bedford via Adelaide via Fort Beaufort proceed to Seymour to Whittlesea proceed to Queenstown and proceed to Aliwal North to Bloemfontein, proceed with N1 to Kokstad and to Park Station, Johannesburg (drop off) and return via the same route.

### **ROUTE 2**

From Constitution Rd taxi rank, Uitenhage via Jansenville via Graaff-Reinet via Middelburg via Noupoort via Colesburg via Springfontein via Bloemfontein to Kroonstad and to Park Station, Johannesburg (drop off) and return via the same route.

- 7.1.1.3. Uitenhage (Origin), Khayelitsha (Khayelitsha) (Destination) ecbrcwd469(3100L94200P910045930)From Kwamboya taxi rank, Kwanobuhle into Mabandla Rd into Matanzima Rd into Melbrookes Ave into Magennis Str into Durban Str into Cuyler Str onto Old Cape Rd via Rocklands via JeffreysBay via Hankey via Boskor past Humansdorp (N2) via Plettenberg Bay via Knysna (N2) via Thembalethu taxi rank, George (pick up & drop off) via Mossel Bay via Riversdale via Heidelberg (N2) via Swellendam via Riviersonderend via Caledon via Grabouw (N2) via Somerset West via Strand to Site "C" taxi rank, Khayelitsha, Cape Town (drop off & pick up) and return via the same route.
- 7.1.1.4. Uitenhage (Origin), Korsten (Nelson Mandela Rural) (Destination) ecbrcwd462(3100L93200CY00045921)ROUTE 1 From Constitution Str taxi rank, Uitenhage into upper Drostdy Str, into Caledon Str, proceed to Union Rd and join Old Uitenhage Rd, into Algoa Rd into Commercial Rd into upper Kempston Rd into Stanford Rd into Berg Str Square taxi rank, Korsten (pick up & drop off)and return past Livingstone Hospital, right into Chase Str into Algoa Rd and into old

Uitenhage Rd to Constitution Str taxi rank, Uitenhage.

ROUTE 2

From Constitution Str taxi rank, Uitenhage into upper Drostdy Str into Caledon Str proceed to Union Rd and join old Uitenhage Rd into Algoa Rd into Chase Rd, into Keeton Str, into Lindsay Rd, into Stanford Rd, into Jackson Str, into Durban Rd, down Cottrell Str into Stanford Rd and turn into Berg Str Square taxi rank, Korsten (pick up & drop off) and return via Kempston Rd into Commercial Rd onto Uitenhage Rd, into Despatch Main Rd into Durban Rd into Drostdy and proceed to Constitution Str taxi rank, Uitenhage.

ROUTE 3

From Constitution Str taxi rank, Uitenhage into Ralo Str (Kwamagxaki) into Koyana Str turn left at Njoli Square and proceed with upper Daku Rd into Struandale Rd proceed into Spondo Str, into Algoa Rd down Chase Str into Stanford Rd proceed and turn into Newell Str into Durban Rd down Cottrell Str into Stanford Rd to Berg Str Square taxi rank, Korsten (pick up & drop off) and return via the same route.

7.1.1.5. Uitenhage (Origin), Motherwell (Nelson Mandela Rural) (Destination) - ecbrcwd463(3100L93200JS00045922)ROUTE 1 From Constitution Taxi Rank, Uitenhage into Constitution Rd, into Chase Str, into Caledon Str, into Van der Stel Str, into Daniel Pienaar, into Amanzi Estate, back to Coega Rd, into Addo Rd, into Maku Rd, into Ngonyama Rd, straight to Edolweni taxi rank, Motherwell (pick up & drop off) and return via the same route.

**ROUTE 2** 

From Constitution Taxi Rank, Uitenhage into Constitution Rd, into Upper Drostdy, into Caledon Str, down Union to R333, into R20, into Coega Rd, into Addo Rd, into Maku Rd, into Ngonyama Rd, straight to Edolweni taxi rank, Motherwell (pick up & drop off) and return via the same route.

- 7.1.1.6. Uitenhage (Origin), Uitenhage (Destination) ecbrcwd459(3100L93100L900045917)From Constitution Str taxi rank, into Drostdy Str into Durban Rd, into Magennis Str into Melbrookes Str into Matanzima Rd, into Ponana Tini Rd, into Tize Str into Ponana Tini Rd, into Lawrence Vinqi Str into Cushe Str into Matomela Str into Tenth Ave stop at Ntili Str and return into Tenth Ave into Lawrence Vinqi Str into Ponana Tini Rd, and return to Constitution Str taxi rank via Matanzima Rd, Melbrookes Str, Magennis Str, Durban Str and Drostdy Str.
- 7.1.1.7. Uitenhage (Origin), Uitenhage (Destination) ecbrcwd458(3100L93100L900045916)From Constitution Str taxi rank, into Drostdy Str across Durban Str into Magennis Str into Melbrookes Str into Matanzima Rd, into Ponana Tini Rd, into Pityana Str into Dlala Str into Mtyingizane Str into Kinikini Str into Mondile Str into Philani Ntsika Str into Ngeyakhe Str into 1st Ave into 2nd Ave, into Ngeyakhe Str into Philani Ntsika Str, right into Lawrence Vinqi Str and return via the same route.
- 7.1.1.8. Uitenhage (Origin), Uitenhage (Via Point 1), Uitenhage (Destination) ecbrcwd457(3100L93100L900045915)From Constitution Str taxi rank, into Drostdy Str into Durban Str into Magennis Str into Melbrookes Str into Matanzima Rd into Jabavu Str into Mabandla Rd into Hopa Str into Bucwa Str into Philmon Kona Str into Zolile Nogcazi into Douz Str into Triza Str back to Zolile Nogcazi Str into Philmon Kona Str into Fundam Str into Bucwa Str into Bantom Str into Mabandla Rd into Matanzima Rd, Melbrookes Ave, into Magennis Str, Durban Str, Drostdy Str back to Constitution Str taxi rank.

ASSOCIATION

5) 1 x 15 (Seating)

3) 32 HUNA STREET, KWANOBUHLE, UITENHAGE, 6242 UITENHAGE UNCEDO SERVICE TAXI

Gazette Number: GGECWD220 (12 Sep 2014)

- 1) AOECWDLB9741 2) TT Luphondwana 4712125290086 9
- 4) not available New OL
- 6) UITENHAGE UNCEDO SERVICE TAXI ASSOCIATION PO BOX 1384, UITENHAGE, UITENHAGE, 6230
- 7.1.) Proposed List of Routes
- 7.1.) Froposed List of Houles
- 7.1.1.) Minibus taxi-type service
- 7.1.1.1. Uitenhage (Origin), Uitenhage (Via Point 1), Uitenhage (Destination) ecbrcwd457(3100L93100L900045915)From Constitution Str taxi rank, into Drostdy Str into Durban Str into Magennis Str into Melbrookes Str into Matanzima Rd into Jabavu Str into Mabandla Rd into Hopa Str into Bucwa Str into Philmon Kona Str into Zolile Nogcazi into Douz Str into Triza Str back to Zolile Nogcazi Str into Philmon Kona Str into Fundam Str into Bucwa Str into Bantom Str into Mabandla Rd into Matanzima Rd, Melbrookes Ave, into Magennis Str, Durban Str, Drostdy Str back to Constitution Str taxi rank.
- 7.1.1.2. Uitenhage (Origin), Uitenhage (Destination) ecbrcwd458(3100L93100L900045916)From Constitution Str taxi rank, into Drostdy Str across Durban Str into Magennis Str into Melbrookes Str into Matanzima Rd, into Ponana Tini Rd, into Pityana Str into Dlala Str into Mtyingizane Str into Kinikini Str into Mondile Str into Philani Ntsika Str into Ngeyakhe Str into 1st Ave into 2nd Ave, into Ngeyakhe Str into Philani Ntsika Str, right into Lawrence Vinqi Str and return via the same route.
- 7.1.1.3. Uitenhage (Origin), Uitenhage (Destination) ecbrcwd459(3100L93100L93100L900045917)From Constitution Str taxi rank, into Drostdy Str into Durban Rd, into Magennis Str into Melbrookes Str into Matanzima Rd, into Ponana Tini Rd, into Tize Str into Ponana Tini Rd, into Lawrence Vinqi Str into Cushe Str into Matomela Str into Tenth Ave stop at Ntili Str and return

into Tenth Ave into Lawrence Vingi Str into Ponana Tini Rd, and return to Constitution Str taxi rank via Matanzima Rd, Melbrookes Str, Magennis Str, Durban Str and Drostdy Str.

7.1.1.4. Uitenhage (Origin), Motherwell (Nelson Mandela Rural) (Destination) - ecbrcwd463(3100L93200JS00045922)ROUTE 1 From Constitution Taxi Rank, Ultenhage into Constitution Rd, into Chase Str, into Caledon Str, into Van der Stel Str, into Daniel Pienaar, into Amanzi Estate, back to Coega Rd, into Addo Rd, into Maku Rd, into Ngonyama Rd, straight to Edolweni taxi rank, Motherwell (pick up & drop off) and return via the same route.

## **ROUTE 2**

From Constitution Taxi Rank, Uitenhage into Constitution Rd, into Upper Drostdy, into Caledon Str, down Union to R333, into R20, into Coega Rd, into Addo Rd, into Maku Rd, into Ngonyama Rd, straight to Edolweni taxi rank, Motherwell (pick up & drop off) and return via the same route.

## 7.1.1.5. Uitenhage (Origin), Johannesburg Other (Johannesburg South) (Destination) -

## ecbrcwd467(3100L912059J10045928)ROUTE 1

From Constitution Rd taxi rank, Uitenhage via Paterson via Cookhouse via Bedford via Adelaide via Fort Beaufort proceed to Seymour to Whittlesea proceed to Queenstown and proceed to Aliwal North to Bloemfontein, proceed with N1 to Kokstad and to Park Station, Johannesburg (drop off) and return via the same route.

#### BOUTE 2

From Constitution Rd taxi rank. Uitenhage via Jansenville via Graaff-Reinet via Middelburg via Noupoort via Colesburg via Springfontein via Bloemfontein to Kroonstad and to Park Station, Johannesburg (drop off) and return via the same route.

7.1.1.6. Uitenhage (Origin), Korsten (Nelson Mandela Rural) (Destination) - ecbrcwd462(3100L93200CY00045921)ROUTE 1 From Constitution Str taxi rank, Uitenhage into upper Drostdy Str, into Caledon Str, proceed to Union Rd and join Old Uitenhage Rd, into Algoa Rd into Commercial Rd into upper Kempston Rd into Stanford Rd into Berg Str Square taxi rank, Korsten (pick up & drop off)and return past Livingstone Hospital, right into Chase Str into Algoa Rd and into old Uitenhage Rd to Constitution Str taxi rank, Uitenhage.

#### **BOUTE 2**

From Constitution Str taxi rank, Uitenhage into upper Drostdy Str into Caledon Str proceed to Union Rd and ioin old Uitenhage Rd into Algoa Rd into Chase Rd, into Keeton Str, into Lindsay Rd, into Stanford Rd, into Jackson Str, into Durban Rd, down Cottrell Str into Stanford Rd and turn into Berg Str Square taxi rank, Korsten (pick up & drop off) and return via Kempston Rd into Commercial Rd onto Uitenhage Rd, into Despatch Main Rd into Durban Rd into Drostdy and proceed to Constitution Str taxi rank, Uitenhage.

#### BOUTE 3

From Constitution Str taxi rank, Uitenhage into Ralo Str (Kwamagxaki) into Koyana Str turn left at Njoli Square and proceed with upper Daku Rd into Struandale Rd proceed into Spondo Str, into Algoa Rd down Chase Str into Stanford Rd proceed and turn into Newell Str into Durban Rd down Cottrell Str into Stanford Rd to Berg Str Square taxi rank, Korsten , (pick up & drop off) and return via the same route.

- 7.1.1.7. Uitenhage (Origin), Khayelitsha (Khayelitsha) (Destination) ecbrcwd469(3100L94200P910045930)From Kwamboya taxi rank, Kwanobuhle into Mabandla Rd into Matanzima Rd into Melbrookes Ave into Magennis Str into Durban Str into Cuyler Str onto Old Cape Rd via Rocklands via JeffreysBay via Hankey via Boskor past Humansdorp (N2) via Plettenberg Bay via Knysna (N2) via Thembalethu taxi rank, George (pick up & drop off) via Mossel Bay via Riversdale via Heidelberg (N2) via Swellendam via Riviersonderend via Caledon via Grabouw (N2) via Somerset West via Strand to Site "C" taxi rank, Khayelitsha, Cape Town (drop off & pick up) and return via the same route.
- 7.1.1.8. Uitenhage (Origin), Durban Metro (Destination) ecbrcwd468(3100L921004R10045929) From Constitution Rd taxi rank, Uitenhage via Grahamstown via Peddie via King William's Town via Komga to Butterworth via Umtata go pass Qumbu pass Mount Ayliff via Kokstad via Port Shepstone and to Walmer Hostel, Durban (drop off) and return via the same route.

1) AOECWDLB9742	2)	TD Stock 5611215701086
0		

4) not available New OL

- 6) UITENHAGE UNCEDO SERVICE TAXI ASSOCIATION PO Gazette Number: GGECWD220 (12 Sep 2014) BOX 1384, UITENHAGE, UITENHAGE, 6230
- 3) 65 10TH AVENUE, KHAYELITSHA, UITENHAGE, 6242 UITENHAGE UNCEDO SERVICE TAXI ASSOCIATION 5) 1 x 15 (Seating)

7.1.) Proposed List of Routes

7.1.1.) Minibus taxi-type service

- 7.1.1.1. Uitenhage (Origin), Durban Metro (Destination) ecbrcwd468(3100L921004R10045929)From Constitution Rd taxi rank, Uitenhage via Grahamstown via Peddie via King William's Town via Komga to Butterworth via Umtata go pass Qumbu pass Mount Ayliff via Kokstad via Port Shepstone and to Walmer Hostel, Durban (drop off) and return via the same route.
- 7.1.1.2. Uitenhage (Origin), Khayelitsha (Khayelitsha) (Destination) ecbrcwd469(3100L94200P910045930)From Kwamboya taxi

rank, Kwanobuhle into Mabandla Rd into Matanzima Rd into Melbrookes Ave into Magennis Str into Durban Str into Cuyler Str onto Old Cape Rd via Rocklands via JeffreysBay via Hankey via Boskor past Humansdorp (N2) via Plettenberg Bay via Knysna (N2) via Thembalethu taxi rank, George (pick up & drop off) via Mossel Bay via Riversdale via Heidelberg (N2) via Swellendam via Riviersonderend via Caledon via Grabouw (N2) via Somerset West via Strand to Site "C" taxi rank, Khayelitsha, Cape Town (drop off & pick up) and return via the same route.

7.1.1.3. Uitenhage (Origin), Korsten (Nelson Mandela Rural) (Destination) - ecbrcwd462(3100L93200CY00045921)ROUTE 1 From Constitution Str taxi rank, Uitenhage into upper Drostdy Str, into Caledon Str, proceed to Union Rd and join Old Uitenhage Rd, into Algoa Rd into Commercial Rd into upper Kempston Rd into Stanford Rd into Berg Str Square taxi rank, Korsten (pick up & drop off)and return past Livingstone Hospital, right into Chase Str into Algoa Rd and into old Uitenhage Rd to Constitution Str taxi rank, Uitenhage.

### ROUTE 2

From Constitution Str taxi rank, Uitenhage into upper Drostdy Str into Caledon Str proceed to Union Rd and join old Uitenhage Rd into Algoa Rd into Chase Rd, into Keeton Str, into Lindsay Rd, into Stanford Rd, into Jackson Str, into Durban Rd, down Cottrell Str into Stanford Rd and turn into Berg Str Square taxi rank, Korsten (pick up & drop off) and return via Kempston Rd into Commercial Rd onto Uitenhage Rd, into Despatch Main Rd into Durban Rd into Drostdy and proceed to Constitution Str taxi rank, Uitenhage.

#### ROUTE 3

From Constitution Str taxi rank, Uitenhage into Ralo Str (Kwamagxaki) into Koyana Str turn left at Njoli Square and proceed with upper Daku Rd into Struandale Rd proceed into Spondo Str, into Algoa Rd down Chase Str into Stanford Rd proceed and turn into Newell Str into Durban Rd down Cottrell Str into Stanford Rd to Berg Str Square taxi rank, Korsten (pick up & drop off) and return via the same route.

7.1.1.4. Uitenhage (Origin), Johannesburg Other (Johannesburg South) (Destination) -

ecbrcwd467(3100L912059J10045928)ROUTE 1

From Constitution Rd taxi rank, Uitenhage via Paterson via Cookhouse via Bedford via Adelaide via Fort Beaufort proceed to Seymour to Whittlesea proceed to Queenstown and proceed to Aliwal North to Bloemfontein, proceed with N1 to Kokstad and to Park Station, Johannesburg (drop off) and return via the same route.

#### ROUTE 2

From Constitution Rd taxi rank, Uitenhage via Jansenville via Graaff-Reinet via Middelburg via Noupoort via Colesburg via Springfontein via Bloemfontein to Kroonstad and to Park Station, Johannesburg (drop off) and return via the same route.

7.1.1.5. Uitenhage (Origin), Motherwell (Nelson Mandela Rural) (Destination) - ecbrcwd463(3100L93200JS00045922)ROUTE 1 From Constitution Taxi Rank, Uitenhage into Constitution Rd, into Chase Str, into Caledon Str, into Van der Stel Str, into Daniel Pienaar, into Amanzi Estate, back to Coega Rd, into Addo Rd, into Maku Rd, into Ngonyama Rd, straight to Edolweni taxi rank, Motherwell (pick up & drop off) and return via the same route.

## ROUTE 2

From Constitution Taxi Rank, Uitenhage into Constitution Rd, into Upper Drostdy, into Caledon Str, down Union to R333, into R20, into Coega Rd, into Addo Rd, into Maku Rd, into Ngonyama Rd, straight to Edolweni taxi rank, Motherwell (pick up & drop off) and return via the same route.

- 7.1.1.6. Uitenhage (Origin), Uitenhage (Destination) ecbrcwd459(3100L93100L900045917)From Constitution Str taxi rank, into Drostdy Str into Durban Rd, into Magennis Str into Melbrookes Str into Matanzima Rd, into Ponana Tini Rd, into Tize Str into Ponana Tini Rd, into Lawrence Vinqi Str into Cushe Str into Matomela Str into Tenth Ave stop at Ntili Str and return into Tenth Ave into Lawrence Vinqi Str into Ponana Tini Rd, and return to Constitution Str taxi rank via Matanzima Rd, Melbrookes Str, Magennis Str, Durban Str and Drostdy Str.
- 7.1.1.7. Uitenhage (Origin), Uitenhage (Destination) ecbrcwd458(3100L93100L900045916)From Constitution Str taxi rank, into Drostdy Str across Durban Str into Magennis Str into Melbrookes Str into Matanzima Rd, into Ponana Tini Rd, into Pityana Str into Dlala Str into Mtyingizane Str into Kinikini Str into Mondile Str into Philani Ntsika Str into Ngeyakhe Str into 1st Ave into 2nd Ave, into Ngeyakhe Str into Philani Ntsika Str, right into Lawrence Vinqi Str and return via the same route.
- 7.1.1.8. Uitenhage (Origin), Uitenhage (Via Point 1), Uitenhage (Destination) ecbrcwd457(3100L93100L900045915)From Constitution Str taxi rank, into Drostdy Str into Durban Str into Magennis Str into Melbrookes Str into Matanzima Rd into Jabavu Str into Mabandla Rd into Hopa Str into Bucwa Str into Philmon Kona Str into Zolile Nogcazi into Douz Str into Triza Str back to Zolile Nogcazi Str into Philmon Kona Str into Fundam Str into Bucwa Str into Bantom Str into Mabandla Rd into Matanzima Rd, Melbrookes Ave, into Magennis Str, Durban Str, Drostdy Str back to Constitution Str taxi rank.

1) AOECWDLB9742 2) W Mfabane 4804175611087 2	<ol> <li>40 Kondile Street, Kwa-Nobuhle, Uitenhage, 6242</li> <li>UITENHAGE UNCEDO SERVICE TAXI ASSOCIATION</li> </ol>
4) not available New OL	5) 1 x 15 (Seating)
6) UITENHAGE UNCEDO SERVICE TAXI ASSOCIATION PO	Gazette Number: GGECWD220 (12 Sep 2014) 27

## BOX 1384, UITENHAGE, UITENHAGE, 6230

- 7.1.) Proposed List of Routes
- 7.1.1.) Minibus taxi-type service
- 7.1.1.1. Uitenhage (Origin), Uitenhage (Destination) ecbrcwd458(3100L93100L900045916)From Constitution Str taxi rank, into Drostdy Str across Durban Str into Magennis Str into Melbrookes Str into Matanzima Rd, into Ponana Tini Rd, into Pityana Str into Dlala Str into Mtyingizane Str into Kinikini Str into Mondile Str into Philani Ntsika Str into Ngeyakhe Str into 1st Ave into 2nd Ave, into Ngeyakhe Str into Philani Ntsika Str, right into Lawrence Vinqi Str and return via the same route.
- 7.1.1.2. Uitenhage (Origin), Uitenhage (Via Point 1), Uitenhage (Destination) ecbrcwd457(3100L93100L900045915)From Constitution Str taxi rank, into Drostdy Str into Durban Str into Magennis Str into Melbrookes Str into Matanzima Rd into Jabavu Str into Mabandla Rd into Hopa Str into Bucwa Str into Philmon Kona Str into Zolile Nogcazi into Douz Str into Triza Str back to Zolile Nogcazi Str into Philmon Kona Str into Fundam Str into Bucwa Str into Bantom Str into Mabandla Rd into Matanzima Rd, Melbrookes Ave, into Magennis Str, Durban Str, Drostdy Str back to Constitution Str taxi rank.
- 7.1.1.3. Uitenhage (Origin), Uitenhage (Destination) ecbrcwd459(3100L93100L900045917)From Constitution Str taxi rank, into Drostdy Str into Durban Rd, into Magennis Str into Melbrookes Str into Matanzima Rd, into Ponana Tini Rd, into Tize Str into Ponana Tini Rd, into Lawrence Vinqi Str into Cushe Str into Matomela Str into Tenth Ave stop at Ntili Str and return into Tenth Ave into Lawrence Vinqi Str into Ponana Tini Rd, and return to Constitution Str taxi rank via Matanzima Rd, Melbrookes Str, Magennis Str, Durban Str and Drostdy Str.
- 7.1.1.4. Uitenhage (Origin), Johannesburg Other (Johannesburg South) (Destination) ecbrcwd467(3100L912059J10045928)ROUTE 1
  From Constitution Rd taxi rank, Uitenhage via Paterson via Cookhouse via Bedford via Adelaide via Fort Beaufort
  proceed to Seymour to Whittlesea proceed to Queenstown and proceed to Aliwal North to Bloemfontein, proceed with N1
  to Kokstad and to Park Station, Johannesburg (drop off) and return via the same route.

### ROUTE 2

From Constitution Rd taxi rank, Uitenhage via Jansenville via Graaff-Reinet via Middelburg via Noupoort via Colesburg via Springfontein via Bloemfontein to Kroonstad and to Park Station, Johannesburg (drop off) and return via the same route.

7.1.1.5. Uitenhage (Origin), Korsten (Nelson Mandela Rural) (Destination) - ecbrcwd462(3100L93200CY00045921)ROUTE 1 From Constitution Str taxi rank, Uitenhage into upper Drostdy Str, into Caledon Str, proceed to Union Rd and join Old Uitenhage Rd, into Algoa Rd into Commercial Rd into upper Kempston Rd into Stanford Rd into Berg Str Square taxi rank, Korsten (pick up & drop off)and return past Livingstone Hospital, right into Chase Str into Algoa Rd and into old Uitenhage Rd to Constitution Str taxi rank, Uitenhage.

### ROUTE 2

From Constitution Str taxi rank, Uitenhage into upper Drostdy Str into Caledon Str proceed to Union Rd and join old Uitenhage Rd into Algoa Rd into Chase Rd, into Keeton Str, into Lindsay Rd, into Stanford Rd, into Jackson Str, into Durban Rd, down Cottrell Str into Stanford Rd and turn into Berg Str Square taxi rank, Korsten (pick up & drop off) and return via Kempston Rd into Commercial Rd onto Uitenhage Rd, into Despatch Main Rd into Durban Rd into Drostdy and proceed to Constitution Str taxi rank, Uitenhage.

#### ROUTE 3

From Constitution Str taxi rank, Uitenhage into Ralo Str (Kwamagxaki) into Koyana Str turn left at Njoli Square and proceed with upper Daku Rd into Struandale Rd proceed into Spondo Str, into Algoa Rd down Chase Str into Stanford Rd proceed and turn into Newell Str into Durban Rd down Cottrell Str into Stanford Rd to Berg Str Square taxi rank, Korsten (pick up & drop off) and return via the same route.

7.1.1.6. Uitenhage (Origin), Motherwell (Nelson Mandela Rural) (Destination) - ecbrcwd463(3100L93200JS00045922)ROUTE 1 From Constitution Taxi Rank, Uitenhage into Constitution Rd, into Chase Str, into Caledon Str, into Van der Stel Str, into Daniel Pienaar, into Amanzi Estate, back to Coega Rd, into Addo Rd, into Maku Rd, into Ngonyama Rd, straight to Edolweni taxi rank, Motherwell (pick up & drop off) and return via the same route.

## ROUTE 2

From Constitution Taxi Rank, Uitenhage into Constitution Rd, into Upper Drostdy, into Caledon Str, down Union to R333, into R20, into Coega Rd, into Addo Rd, into Maku Rd, into Ngonyama Rd, straight to Edolweni taxi rank, Motherwell (pick up & drop off) and return via the same route.

7.1.1.7. Uitenhage (Origin), Khayelitsha (Khayelitsha) (Destination) - ecbrcwd469(3100L94200P910045930)From Kwamboya taxi rank, Kwanobuhle into Mabandla Rd into Matanzima Rd into Melbrookes Ave into Magennis Str into Durban Str into Cuyler Str onto Old Cape Rd via Rocklands via JeffreysBay via Hankey via Boskor past Humansdorp (N2) via Plettenberg Bay via Knysna (N2) via Thembalethu taxi rank, George (pick up & drop off) via Mossel Bay via Riversdale via Heidelberg (N2) via Swellendam via Riviersonderend via Caledon via Grabouw (N2) via Somerset West via Strand to Site "C" taxi rank, Khayelitsha, Cape Town (drop off & pick up) and return via the same route.

7.1.1.8. Uitenhage (Origin), Durban Metro (Destination) - ecbrcwd468(3100L921004R10045929)From Constitution Rd taxi rank, Uitenhage via Grahamstown via Peddie via King William's Town via Komga to Butterworth via Umtata go pass Qumbu pass Mount Ayliff via Kokstad via Port Shepstone and to Walmer Hostel, Durban (drop off) and return via the same route.

1) AOE 3	CWDLB9742	2) F.S Matoti 5011035750084	,		REE, VANES ESTATE, UITENHAGE, RE UNCEDO SERVICE TAXI
4) not a	vailable	New OL	5)	1 x 15 (Seating)	
		EDO SERVICE TAXI ASSOCIATION PO HAGE, UITENHAGE, 6230	Ga	azette Number:	GGECWD220 (12 Sep 2014)
7.1.) Pr	oposed List o	f Routes			
7.1.1.)	Minibus taxi-t	ype service			
7.1.1.1.	Uitenhage v	Drigin), Durban Metro (Destination) - ecbrcw ia Grahamstown via Peddie via King William Ayliff via Kokstad via Port Shepstone and to	n's T	Γοwn via Komga tα	
7.1.1.2.	ecbrcwd467 From Consti proceed to S	Drigin), Johannesburg Other (Johannesburg (3100L912059J10045928)ROUTE 1 tution Rd taxi rank, Uitenhage via Paterson Seymour to Whittlesea proceed to Queensto and to Park Station, Johannesburg (drop off	via ( own a	Cookhouse via Be and proceed to Al	edford via Adelaide via Fort Beaufort iwal North to Bloemfontein, proceed with N1
		tution Rd taxi rank, Uitenhage via Jansenvil ntein via Bloemfontein to Kroonstad and to I			

- 7.1.1.3. Uitenhage (Origin), Khayelitsha (Khayelitsha) (Destination) ecbrcwd469(3100L94200P910045930)From Kwamboya taxi rank, Kwanobuhle into Mabandla Rd into Matanzima Rd into Melbrookes Ave into Magennis Str into Durban Str into Cuyler Str onto Old Cape Rd via Rocklands via JeffreysBay via Hankey via Boskor past Humansdorp (N2) via Plettenberg Bay via Knysna (N2) via Thembalethu taxi rank, George (pick up & drop off) via Mossel Bay via Riversdale via Heidelberg (N2) via Swellendam via Riviersonderend via Caledon via Grabouw (N2) via Somerset West via Strand to Site "C" taxi rank, Khayelitsha, Cape Town (drop off & pick up) and return via the same route.
- 7.1.1.4. Uitenhage (Origin), Motherwell (Nelson Mandela Rural) (Destination) ecbrcwd463(3100L93200JS00045922)ROUTE 1 From Constitution Taxi Rank, Uitenhage into Constitution Rd, into Chase Str, into Caledon Str, into Van der Stel Str, into Daniel Pienaar, into Amanzi Estate, back to Coega Rd, into Addo Rd, into Maku Rd, into Ngonyama Rd, straight to Edolweni taxi rank, Motherwell (pick up & drop off) and return via the same route.

#### ROUTE 2

From Constitution Taxi Rank, Uitenhage into Constitution Rd, into Upper Drostdy, into Caledon Str, down Union to R333, into R20, into Coega Rd, into Addo Rd, into Maku Rd, into Ngonyama Rd, straight to Edolweni taxi rank, Motherwell (pick up & drop off) and return via the same route.

7.1.1.5. Uitenhage (Origin), Korsten (Nelson Mandela Rural) (Destination) - ecbrcwd462(3100L93200CY00045921)ROUTE 1 From Constitution Str taxi rank, Uitenhage into upper Drostdy Str, into Caledon Str, proceed to Union Rd and join Old Uitenhage Rd, into Algoa Rd into Commercial Rd into upper Kempston Rd into Stanford Rd into Berg Str Square taxi rank, Korsten (pick up & drop off)and return past Livingstone Hospital, right into Chase Str into Algoa Rd and into old Uitenhage Rd to Constitution Str taxi rank, Uitenhage.

#### ROUTE 2

From Constitution Str taxi rank, Uitenhage into upper Drostdy Str into Caledon Str proceed to Union Rd and join old Uitenhage Rd into Algoa Rd into Chase Rd, into Keeton Str, into Lindsay Rd, into Stanford Rd, into Jackson Str, into Durban Rd, down Cottrell Str into Stanford Rd and turn into Berg Str Square taxi rank, Korsten (pick up & drop off) and return via Kempston Rd into Commercial Rd onto Uitenhage Rd, into Despatch Main Rd into Durban Rd into Drostdy and proceed to Constitution Str taxi rank, Uitenhage.

#### ROUTE 3

From Constitution Str taxi rank, Uitenhage into Ralo Str (Kwamagxaki) into Koyana Str turn left at Njoli Square and proceed with upper Daku Rd into Struandale Rd proceed into Spondo Str, into Algoa Rd down Chase Str into Stanford Rd proceed and turn into Newell Str into Durban Rd down Cottrell Str into Stanford Rd to Berg Str Square taxi rank, Korsten (pick up & drop off) and return via the same route.

7.1.1.6. Uitenhage (Origin), Uitenhage (Destination) - ecbrcwd459(3100L93100L900045917)From Constitution Str taxi rank, into Drostdy Str into Durban Rd, into Magennis Str into Melbrookes Str into Matanzima Rd, into Ponana Tini Rd, into Tize Str into Ponana Tini Rd, into Lawrence Vinqi Str into Cushe Str into Matomela Str into Tenth Ave stop at Ntili Str and return

into Tenth Ave into Lawrence Vinqi Str into Ponana Tini Rd, and return to Constitution Str taxi rank via Matanzima Rd, Melbrookes Str, Magennis Str, Durban Str and Drostdy Str.

- 7.1.1.7. Uitenhage (Origin), Uitenhage (Via Point 1), Uitenhage (Destination) ecbrcwd457(3100L93100L900045915)From Constitution Str taxi rank, into Drostdy Str into Durban Str into Magennis Str into Melbrookes Str into Matanzima Rd into Jabavu Str into Mabandla Rd into Hopa Str into Bucwa Str into Philmon Kona Str into Zolile Nogcazi into Douz Str into Triza Str back to Zolile Nogcazi Str into Philmon Kona Str into Fundam Str into Bucwa Str into Bantom Str into Mabandla Rd into Matanzima Rd, Melbrookes Ave, into Magennis Str, Durban Str, Drostdy Str back to Constitution Str taxi rank.
- 7.1.1.8. Uitenhage (Origin), Uitenhage (Destination) ecbrcwd458(3100L93100L900045916)From Constitution Str taxi rank, into Drostdy Str across Durban Str into Magennis Str into Melbrookes Str into Matanzima Rd, into Ponana Tini Rd, into Pityana Str into Dlala Str into Mtyingizane Str into Kinikini Str into Mondile Str into Philani Ntsika Str into Ngeyakhe Str into 1st Ave into 2nd Ave, into Ngeyakhe Str into Philani Ntsika Str, right into Lawrence Vinqi Str and return via the same route.
- 1) AOECWDLB9742 2) Mzimkulu Irvin Songwiqi 59092257620849) PO BOX 793, UITENHAGE, 6230 UITENHAGE 4 UNCEDO SERVICE TAXI ASSOCIATION
- 4) not available New OL
- UITENHAGE UNCEDO SERVICE TAXI ASSOCIATION PO Gazette Number: GGECWD220 (12 Sep 2014) BOX 1384, UITENHAGE, UITENHAGE, 6230

5) 1 x 15 (Seating) Gazette Number: GGECWD220 (12 Sep 2014

- 7.1.) Proposed List of Routes
- 7.1.1.) Minibus taxi-type service
- 7.1.1.1. Uitenhage (Origin), Uitenhage (Destination) ecbrcwd458(3100L93100L900045916)From Constitution Str taxi rank, into Drostdy Str across Durban Str into Magennis Str into Melbrookes Str into Matanzima Rd, into Ponana Tini Rd, into Pityana Str into Dlala Str into Mtyingizane Str into Kinikini Str into Mondile Str into Philani Ntsika Str into Ngeyakhe Str into 1st Ave into 2nd Ave, into Ngeyakhe Str into Philani Ntsika Str, right into Lawrence Vinqi Str and return via the same route.
- 7.1.1.2. Uitenhage (Origin), Uitenhage (Destination) ecbrcwd459(3100L93100L900045917)From Constitution Str taxi rank, into Drostdy Str into Durban Rd, into Magennis Str into Melbrookes Str into Matanzima Rd, into Ponana Tini Rd, into Tize Str into Ponana Tini Rd, into Lawrence Vinqi Str into Cushe Str into Matomela Str into Tenth Ave stop at Ntili Str and return into Tenth Ave into Lawrence Vinqi Str into Ponana Tini Rd, and return to Constitution Str taxi rank via Matanzima Rd, Melbrookes Str, Magennis Str, Durban Str and Drostdy Str.
- 7.1.1.3. Uitenhage (Origin), Uitenhage (Via Point 1), Uitenhage (Destination) ecbrcwd457(3100L93100L900045915)From Constitution Str taxi rank, into Drostdy Str into Durban Str into Magennis Str into Melbrookes Str into Matanzima Rd into Jabavu Str into Mabandla Rd into Hopa Str into Bucwa Str into Philmon Kona Str into Zolile Nogcazi into Douz Str into Triza Str back to Zolile Nogcazi Str into Philmon Kona Str into Fundam Str into Bucwa Str into Bantom Str into Mabandla Rd into Matanzima Rd, Melbrookes Ave, into Magennis Str, Durban Str, Drostdy Str back to Constitution Str taxi rank.
- 7.1.1.4. Uitenhage (Origin), Korsten (Nelson Mandela Rural) (Destination) ecbrcwd462(3100L93200CY00045921)ROUTE 1 From Constitution Str taxi rank, Uitenhage into upper Drostdy Str, into Caledon Str, proceed to Union Rd and join Old Uitenhage Rd, into Algoa Rd into Commercial Rd into upper Kempston Rd into Stanford Rd into Berg Str Square taxi rank, Korsten (pick up & drop off)and return past Livingstone Hospital, right into Chase Str into Algoa Rd and into old Uitenhage Rd to Constitution Str taxi rank, Uitenhage.

### ROUTE 2

From Constitution Str taxi rank, Uitenhage into upper Drostdy Str into Caledon Str proceed to Union Rd and join old Uitenhage Rd into Algoa Rd into Chase Rd, into Keeton Str, into Lindsay Rd, into Stanford Rd, into Jackson Str, into Durban Rd, down Cottrell Str into Stanford Rd and turn into Berg Str Square taxi rank, Korsten (pick up & drop off) and return via Kempston Rd into Commercial Rd onto Uitenhage Rd, into Despatch Main Rd into Durban Rd into Drostdy and proceed to Constitution Str taxi rank, Uitenhage.

## ROUTE 3

From Constitution Str taxi rank, Uitenhage into Ralo Str (Kwamagxaki) into Koyana Str turn left at Njoli Square and proceed with upper Daku Rd into Struandale Rd proceed into Spondo Str, into Algoa Rd down Chase Str into Stanford Rd proceed and turn into Newell Str into Durban Rd down Cottrell Str into Stanford Rd to Berg Str Square taxi rank, Korsten (pick up & drop off) and return via the same route.

7.1.1.5. Uitenhage (Origin), Motherwell (Nelson Mandela Rural) (Destination) - ecbrcwd463(3100L93200JS00045922)ROUTE 1 From Constitution Taxi Rank, Uitenhage into Constitution Rd, into Chase Str, into Caledon Str, into Van der Stel Str, into Daniel Pienaar, into Amanzi Estate, back to Coega Rd, into Addo Rd, into Maku Rd, into Ngonyama Rd, straight to Edolweni taxi rank, Motherwell (pick up & drop off) and return via the same route.

### ROUTE 2

From Constitution Taxi Rank, Uitenhage into Constitution Rd, into Upper Drostdy, into Caledon Str, down Union to R333,

into R20, into Coega Rd, into Addo Rd, into Maku Rd, into Ngonyama Rd, straight to Edolweni taxi rank, Motherwell (pick up & drop off) and return via the same route.

- 7.1.1.6. Uitenhage (Origin), Khayelitsha (Khayelitsha) (Destination) ecbrcwd469(3100L94200P910045930)From Kwamboya taxi rank, Kwanobuhle into Mabandla Rd into Matanzima Rd into Melbrookes Ave into Magennis Str into Durban Str into Cuyler Str onto Old Cape Rd via Rocklands via JeffreysBay via Hankey via Boskor past Humansdorp (N2) via Plettenberg Bay via Knysna (N2) via Thembalethu taxi rank, George (pick up & drop off) via Mossel Bay via Riversdale via Heidelberg (N2) via Swellendam via Riviersonderend via Caledon via Grabouw (N2) via Somerset West via Strand to Site "C" taxi rank, Khayelitsha, Cape Town (drop off & pick up) and return via the same route.
- 7.1.1.7. Uitenhage (Origin), Johannesburg Other (Johannesburg South) (Destination) ecbrcwd467(3100L912059J10045928)ROUTE 1
  From Constitution Rd taxi rank, Uitenhage via Paterson via Cookhouse via Bedford via Adelaide via Fort Beaufort
  proceed to Seymour to Whittlesea proceed to Queenstown and proceed to Aliwal North to Bloemfontein, proceed with N1
  to Kokstad and to Park Station, Johannesburg (drop off) and return via the same route.

#### ROUTE 2

From Constitution Rd taxi rank, Uitenhage via Jansenville via Graaff-Reinet via Middelburg via Noupoort via Colesburg via Springfontein via Bloemfontein to Kroonstad and to Park Station, Johannesburg (drop off) and return via the same route.

7.1.1.8. Uitenhage (Origin), Durban Metro (Destination) - ecbrcwd468(3100L921004R10045929)From Constitution Rd taxi rank, Uitenhage via Grahamstown via Peddie via King William's Town via Komga to Butterworth via Umtata go pass Qumbu pass Mount Ayliff via Kokstad via Port Shepstone and to Walmer Hostel, Durban (drop off) and return via the same route.

1) AOECWDLB9742 2) G Rockman 5901295136083	3) P.O. Box 17159, Saltville, Port Elizabeth, 6059 Algoa
6	Taxi Association
4) not available New OL	5) 1 x 15 (Seating)
6) Algoa Taxi Association PO Box 82, Cleary Estate, Port	Gazette Number: GGECWD220 (12 Sep 2014)
Elizabeth, 6059	

- 7.1.) Proposed List of Routes
- 7.1.1.) Minibus taxi-type service
- 7.1.1.1. Cleary Park (Nelson Mandela Rural) (Origin), STRAND(S/B) (PE-Central) (Destination) ecbrcwd008(3209PK332F7Y00045282)a) From Cleary Park taxi rank into University rd into Standford rd into Gail rd into Kobus rd into Beetlestone rd into Standford rd into Ablett str into Highfield rd into Cottrell str into Standford rd across into Harrower rd into Fettes rd left at Traffic circle to Hennens and into Govan Mbeki ave proceed until Russell rd and then into Strand str until rank and return via the same route.

b) From Cleary Park taxi rank into University rd into Standford rd proceed until Bridge turn left on N2 and proceed to town into Strand str until taxi rank and return via Govan Mbeki into Harrower rd across into Standford rd proceed into University rd into Cleary Park taxi rank.

7.1.1.2. Cleary Park (Nelson Mandela Rural) (Origin), Bloemendal (Nelson Mandela Rural) (Destination) ecbrcwd010(3209PK32007P00045284)a) From Cleary Park taxi rank into Norman Middleton into Standford rd proceed until Heathcote rd and into William Slammert and proceed to corner of William Slammert & Lawrence Erasmus dr and return via the same route.

b) From Cleary Park taxi rank into Norman Middleton across into Rensburg str into Soudien rd into William Slammert into Kroonenberg then into William Slammert and return via the same route.

7.1.1.3. Cleary Park (Nelson Mandela Rural) (Origin), Booysens Park (Nelson Mandela Rural) (Destination) - ecbrcwd011(3209PK32007600045286)(a) From Cleary Park taxi rank into Norman Middleton into Standford rd into Booysens Park dr until the 4th stop. Turn into William Slammert dr proceed to Ext 3 & 4 and return via the same route to Booysens Park dr then into Coriander str into Sapphire Cresc into Coral rd to the corner of Coral & Booysens Park dr and turn to new area Ext 3 & 4 and return along the same route.

(b) From Cleary Park taxi rank into Norman Middleton into Standford Rd into Booysens Park drive until Booysens Park Shopping Centre taxi rank and return via the same route

1) AOECWDLB9742 2) G Rockman 5901295136083	3) P.O. Box 17159, Saltville, Port Elizabeth, 6059 Algoa
7	Taxi Association
4) not available New OL	5) 1 x 15 (Seating)
6) Algoa Taxi Association PO Box 82, Cleary Estate, Port	Gazette Number: GGECWD220 (12 Sep 2014)
Elizabeth, 6059	

- 7.1.) Proposed List of Routes
- 7.1.1.) Minibus taxi-type service
- 7.1.1.1. Cleary Park (Nelson Mandela Rural) (Origin), Booysens Park (Nelson Mandela Rural) (Destination) ecbrcwd011(3209PK32007600045286)(a) From Cleary Park taxi rank into Norman Middleton into Standford rd into Booysens Park dr until the 4th stop. Turn into William Slammert dr proceed to Ext 3 & 4 and return via the same route to Booysens Park dr then into Coriander str into Sapphire Cresc into Coral rd to the corner of Coral & Booysens Park dr and turn to new area Ext 3 & 4 and return along the same route.

(b) From Cleary Park taxi rank into Norman Middleton into Standford Rd into Booysens Park drive until Booysens Park Shopping Centre taxi rank and return via the same route

7.1.1.2. Cleary Park (Nelson Mandela Rural) (Origin), Bloemendal (Nelson Mandela Rural) (Destination) ecbrcwd010(3209PK32007P00045284)a) From Cleary Park taxi rank into Norman Middleton into Standford rd proceed until Heathcote rd and into William Slammert and proceed to corner of William Slammert & Lawrence Erasmus dr and return via the same route.

b) From Cleary Park taxi rank into Norman Middleton across into Rensburg str into Soudien rd into William Slammert into Kroonenberg then into William Slammert and return via the same route.

7.1.1.3. Cleary Park (Nelson Mandela Rural) (Origin), STRAND(S/B) (PE-Central) (Destination) -

ecbrcwd008(3209PK332F7Y00045282)a) From Cleary Park taxi rank into University rd into Standford rd into Gail rd into Kobus rd into Beetlestone rd into Standford rd into Ablett str into Highfield rd into Cottrell str into Standford rd across into Harrower rd into Fettes rd left at Traffic circle to Hennens and into Govan Mbeki ave proceed until Russell rd and then into Strand str until rank and return via the same route.

b) From Cleary Park taxi rank into University rd into Standford rd proceed until Bridge turn left on N2 and proceed to town into Strand str until taxi rank and return via Govan Mbeki into Harrower rd across into Standford rd proceed into University rd into Cleary Park taxi rank.

- 1) AOECWDLB9742 2) G Rockman 5901295136083
- 4) not available New OL
- 6) Algoa Taxi Association PO Box 82, Cleary Estate, Port Elizabeth, 6059

 P.O. Box 17159, Saltville, Port Elizabeth, 6059 Algoa Taxi Association
 1 x 15 (Seating)
 Gazette Number: GGECWD220 (12 Sep 2014)

7.1.) Proposed List of Routes

- 7.1.1.) Minibus taxi-type service
- 7.1.1.1. Cleary Park (Nelson Mandela Rural) (Origin), STRAND(S/B) (PE-Central) (Destination) ecbrcwd008(3209PK332F7Y00045282)a) From Cleary Park taxi rank into University rd into Standford rd into Gail rd into Kobus rd into Beetlestone rd into Standford rd into Ablett str into Highfield rd into Cottrell str into Standford rd across into Harrower rd into Fettes rd left at Traffic circle to Hennens and into Govan Mbeki ave proceed until Russell rd and then into Strand str until rank and return via the same route.

b) From Cleary Park taxi rank into University rd into Standford rd proceed until Bridge turn left on N2 and proceed to town into Strand str until taxi rank and return via Govan Mbeki into Harrower rd across into Standford rd proceed into University rd into Cleary Park taxi rank.

7.1.1.2. Cleary Park (Nelson Mandela Rural) (Origin), Bloemendal (Nelson Mandela Rural) (Destination) ecbrcwd010(3209PK32007P00045284)a) From Cleary Park taxi rank into Norman Middleton into Standford rd proceed until Heathcote rd and into William Slammert and proceed to corner of William Slammert & Lawrence Erasmus dr and return via the same route.

b) From Cleary Park taxi rank into Norman Middleton across into Rensburg str into Soudien rd into William Slammert into Kroonenberg then into William Slammert and return via the same route.

7.1.1.3. Cleary Park (Nelson Mandela Rural) (Origin), Booysens Park (Nelson Mandela Rural) (Destination) ecbrcwd011(3209PK32007600045286)(a) From Cleary Park taxi rank into Norman Middleton into Standford rd into Booysens Park dr until the 4th stop. Turn into William Slammert dr proceed to Ext 3 & 4 and return via the same route to Booysens Park dr then into Coriander str into Sapphire Cresc into Coral rd to the corner of Coral & Booysens Park dr and turn to new area Ext 3 & 4 and return along the same route.

(b) From Cleary Park taxi rank into Norman Middleton into Standford Rd into Booysens Park drive until Booysens Park Shopping Centre taxi rank and return via the same route

1) AOECWDLB9742 2) G Rockman 5901295136083

3) P.O. Box 17159, Saltville, Port Elizabeth, 6059 Algoa 32

- 9
- 4) not available New OL

Taxi Association 5) 1 x 15 (Seating)

Gazette Number: GGECWD220 (12 Sep 2014)

6) Algoa Taxi Association PO Box 82, Cleary Estate, Port Elizabeth, 6059

7.1.) Proposed List of Routes

- 7.1.1.) Minibus taxi-type service
- 7.1.1.1. Cleary Park (Nelson Mandela Rural) (Origin), Booysens Park (Nelson Mandela Rural) (Destination) ecbrcwd011 (3209PK32007600045286) (a) From Cleary Park taxi rank into Norman Middleton into Standford rd into Booysens Park dr until the 4th stop. Turn into William Slammert dr proceed to Ext 3 & 4 and return via the same route to Booysens Park dr then into Coriander str into Sapphire Cresc into Coral rd to the corner of Coral & Booysens Park dr and turn to new area Ext 3 & 4 and return along the same route.

From Cleary Park taxi rank into Norman Middleton into Standford Rd into Booysens Park drive until Booysens (b) Park Shopping Centre taxi rank and return via the same route

7.1.1.2. Cleary Park (Nelson Mandela Rural) (Origin), Bloemendal (Nelson Mandela Rural) (Destination) ecbrcwd010(3209PK32007P00045284)a) From Cleary Park taxi rank into Norman Middleton into Standford rd proceed until Heathcote rd and into William Slammert and proceed to corner of William Slammert & Lawrence Erasmus dr and return via the same route.

b) From Cleary Park taxi rank into Norman Middleton across into Rensburg str into Soudien rd into William Slammert into Kroonenberg then into William Slammert and return via the same route.

7.1.1.3. Cleary Park (Nelson Mandela Rural) (Origin), STRAND(S/B) (PE-Central) (Destination) -ecbrcwd008(3209PK332F7Y00045282)a) From Cleary Park taxi rank into University rd into Standford rd into Gail rd into Kobus rd into Beetlestone rd into Standford rd into Ablett str into Highfield rd into Cottrell str into Standford rd across into Harrower rd into Fettes rd left at Traffic circle to Hennens and into Govan Mbeki ave proceed until Russell rd and then into Strand str until rank and return via the same route.

From Cleary Park taxi rank into University rd into Standford rd proceed until Bridge turn left on N2 and proceed to b) town into Strand str until taxi rank and return via Govan Mbeki into Harrower rd across into Standford rd proceed into University rd into Cleary Park taxi rank.

1) AOECWDLB9743 2) G Rockman 5901295136083	<ol> <li>P.O. Box 17159, Saltville, Port Elizabeth, 6059 Algoa Taxi Association</li> </ol>
4) not available New OL	5) 1 x 15 (Seating)
6) Algoa Taxi Association PO Box 82, Cleary Estate, Port	Gazette Number: GGECWD220 (12 Sep 2014)
Elizabeth, 6059	

7.1.) Proposed List of Routes

7.1.1.) Minibus taxi-type service

7.1.1.1. Cleary Park (Nelson Mandela Rural) (Origin), STRAND(S/B) (PE-Central) (Destination) ecbrcwd008(3209PK332F7Y00045282)a) From Cleary Park taxi rank into University rd into Standford rd into Gail rd into Kobus rd into Beetlestone rd into Standford rd into Ablett str into Highfield rd into Cottrell str into Standford rd across into Harrower rd into Fettes rd left at Traffic circle to Hennens and into Govan Mbeki ave proceed until Russell rd and then into Strand str until rank and return via the same route.

From Cleary Park taxi rank into University rd into Standford rd proceed until Bridge turn left on N2 and proceed to b) town into Strand str until taxi rank and return via Govan Mbeki into Harrower rd across into Standford rd proceed into University rd into Cleary Park taxi rank.

7.1.1.2. Cleary Park (Nelson Mandela Rural) (Origin), Bloemendal (Nelson Mandela Rural) (Destination) ecbrcwd010(3209PK32007P00045284)a) From Cleary Park taxi rank into Norman Middleton into Standford rd proceed until Heathcote rd and into William Slammert and proceed to corner of William Slammert & Lawrence Erasmus dr and return via the same route.

From Cleary Park taxi rank into Norman Middleton across into Rensburg str into Soudien rd into William b) Slammert into Kroonenberg then into William Slammert and return via the same route.

- 7.1.1.3. Cleary Park (Nelson Mandela Rural) (Origin), Booysens Park (Nelson Mandela Rural) (Destination) ecbrcwd011(3209PK32007600045286)(a) From Cleary Park taxi rank into Norman Middleton into Standford rd into Booysens Park dr until the 4th stop. Turn into William Slammert dr proceed to Ext 3 & 4 and return via the same route to Booysens Park dr then into Coriander str into Sapphire Cresc into Coral rd to the corner of Coral & Booysens Park dr and turn to new area Ext 3 & 4 and return along the same route.
  - From Cleary Park taxi rank into Norman Middleton into Standford Rd into Booysens Park drive until Booysens (b)

33

Park Shopping Centre taxi rank and return via the same route

1) AOECWDLB9743 2) G Rockman 5901295136083	<ol> <li>P.O. Box 17159, Saltville, Port Elizabeth, 6059 Algoa Taxi Association</li> </ol>		
4) not available New OL	5) 1 x 15 (Seating)		
<ul> <li>Álgoa Taxi Association PO Box 82, Cleary Estate, Port Elizabeth, 6059</li> </ul>	Gazette Number: GGECWD220 (12 Sep 2014)		
7.1.) Proposed List of Routes			
7.1.1.) Minibus taxi-type service			
Booysens Park dr until the 4th stop. Turn into William S	ary Park taxi rank into Norman Middleton into Standford rd into ilammert dr proceed to Ext 3 & 4 and return via the same route to Cresc into Coral rd to the corner of Coral & Booysens Park dr and		
(b) From Cleary Park taxi rank into Norman Middleto Park Shopping Centre taxi rank and return via the same	n into Standford Rd into Booysens Park drive until Booysens e route		
7.1.1.2. Cleary Park (Nelson Mandela Rural) (Origin), Bloemendal (Nelson Mandela Rural) (Destination) - ecbrcwd010(3209PK32007P00045284)a) From Cleary Park taxi rank into Norman Middleton into Standford rd proceed until Heathcote rd and into William Slammert and proceed to corner of William Slammert & Lawrence Erasmus dr and return via the same route.			
<ul> <li>b) From Cleary Park taxi rank into Norman Middletor Slammert into Kroonenberg then into William Slammert</li> </ul>	across into Rensburg str into Soudien rd into William and return via the same route.		
ecbrowd008(3209PK332F7Y00045282)a) From Clea rd into Kobus rd into Beetlestone rd into Standford rd in across into Harrower rd into Fettes rd left at Traffic circl	1.1.3. Cleary Park (Nelson Mandela Rural) (Origin), STRAND(S/B) (PE-Central) (Destination) - ecbrcwd008(3209PK332F7Y00045282)a) From Cleary Park taxi rank into University rd into Standford rd into Gail rd into Kobus rd into Beetlestone rd into Standford rd into Ablett str into Highfield rd into Cottrell str into Standford rd across into Harrower rd into Fettes rd left at Traffic circle to Hennens and into Govan Mbeki ave proceed until Russell rd and then into Strand str until rank and return via the same route.		
	Standford rd proceed until Bridge turn left on N2 and proceed to Mbeki into Harrower rd across into Standford rd proceed into		
1) AOECWDLB9743 2) G Rockman 5901295136083	3) P.O. Box 17159, Saltville, Port Elizabeth, 6059 Algoa		
2 4) not available New OL	Taxi Association 5) 1 x 15 (Seating)		
<ul> <li>6) Algoa Taxi Association PO Box 82, Cleary Estate, Port Elizabeth, 6059</li> </ul>	Gazette Number: GGECWD220 (12 Sep 2014)		
<ul><li>7.1.) Proposed List of Routes</li><li>7.1.1.) Minibus taxi-type service</li></ul>			
,	(S/P) (PE Control) (Doctingtion)		
ecbrowd008(3209PK332F7Y00045282)a) From Clea rd into Kobus rd into Beetlestone rd into Standford rd in across into Harrower rd into Fettes rd left at Traffic circl	7.1.1.1. Cleary Park (Nelson Mandela Rural) (Origin), STRAND(S/B) (PE-Central) (Destination) - ecbrcwd008(3209PK332F7Y00045282)a) From Cleary Park taxi rank into University rd into Standford rd into Gail rd into Kobus rd into Beetlestone rd into Standford rd into Ablett str into Highfield rd into Cottrell str into Standford rd across into Harrower rd into Fettes rd left at Traffic circle to Hennens and into Govan Mbeki ave proceed until Russell rd and then into Strand str until rank and return via the same route.		
	Standford rd proceed until Bridge turn left on N2 and proceed to Mbeki into Harrower rd across into Standford rd proceed into		

7.1.1.2. Cleary Park (Nelson Mandela Rural) (Origin), Bloemendal (Nelson Mandela Rural) (Destination) ecbrcwd010(3209PK32007P00045284)a) From Cleary Park taxi rank into Norman Middleton into Standford rd proceed until Heathcote rd and into William Slammert and proceed to corner of William Slammert & Lawrence Erasmus dr and return via the same route.

b) From Cleary Park taxi rank into Norman Middleton across into Rensburg str into Soudien rd into William Slammert into Kroonenberg then into William Slammert and return via the same route.

7.1.1.3. Cleary Park (Nelson Mandela Rural) (Origin), Booysens Park (Nelson Mandela Rural) (Destination) ecbrcwd011(3209PK32007600045286)(a) From Cleary Park taxi rank into Norman Middleton into Standford rd into

34

Booysens Park dr until the 4th stop. Turn into William Slammert dr proceed to Ext 3 & 4 and return via the same route to Booysens Park dr then into Coriander str into Sapphire Cresc into Coral rd to the corner of Coral & Booysens Park dr and turn to new area Ext 3 & 4 and return along the same route.

From Cleary Park taxi rank into Norman Middleton into Standford Rd into Booysens Park drive until Booysens Park Shopping Centre taxi rank and return via the same route

- 1) AOECWDLB9743 2) G Rockman 5901295136083 3
- 4) not available New OL
- 6) Algoa Taxi Association PO Box 82, Cleary Estate, Port Elizabeth, 6059

3) P.O. Box 17159, Saltville, Port Elizabeth, 6059 Algoa Taxi Association 5) 1 x 15 (Seating)

3) P.O. Box 17159, Saltville, Port Elizabeth, 6059 Algoa

Gazette Number: GGECWD220 (12 Sep 2014)

Gazette Number: GGECWD220 (12 Sep 2014)

7.1.) Proposed List of Routes

- 7.1.1.) Minibus taxi-type service
- 7.1.1.1. Cleary Park (Nelson Mandela Rural) (Origin), Booysens Park (Nelson Mandela Rural) (Destination) ecbrcwd011 (3209PK32007600045286) (a) From Cleary Park taxi rank into Norman Middleton into Standford rd into Booysens Park dr until the 4th stop. Turn into William Slammert dr proceed to Ext 3 & 4 and return via the same route to Booysens Park dr then into Coriander str into Sapphire Cresc into Coral rd to the corner of Coral & Booysens Park dr and turn to new area Ext 3 & 4 and return along the same route.

From Cleary Park taxi rank into Norman Middleton into Standford Rd into Booysens Park drive until Booysens (b) Park Shopping Centre taxi rank and return via the same route

7.1.1.2. Cleary Park (Nelson Mandela Rural) (Origin), Bloemendal (Nelson Mandela Rural) (Destination) ecbrcwd010(3209PK32007P00045284)a) From Cleary Park taxi rank into Norman Middleton into Standford rd proceed until Heathcote rd and into William Slammert and proceed to corner of William Slammert & Lawrence Erasmus dr and return via the same route.

From Cleary Park taxi rank into Norman Middleton across into Rensburg str into Soudien rd into William b) Slammert into Kroonenberg then into William Slammert and return via the same route.

Cleary Park (Nelson Mandela Rural) (Origin), STRAND(S/B) (PE-Central) (Destination) - ecbrcwd008(3209PK332F7Y00045282)a) From Cleary Park taxi rank into University rd into Standford rd into Gail 7.1.1.3. rd into Kobus rd into Beetlestone rd into Standford rd into Ablett str into Highfield rd into Cottrell str into Standford rd across into Harrower rd into Fettes rd left at Traffic circle to Hennens and into Govan Mbeki ave proceed until Russell rd and then into Strand str until rank and return via the same route.

From Cleary Park taxi rank into University rd into Standford rd proceed until Bridge turn left on N2 and proceed to b) town into Strand str until taxi rank and return via Govan Mbeki into Harrower rd across into Standford rd proceed into University rd into Cleary Park taxi rank.

Taxi Association

5) 1 x 15 (Seating)

- 1) AOECWDLB9743 2) G Rockman 5901295136083
- 4
- 4) not available New OL
- 6) Algoa Taxi Association PO Box 82, Cleary Estate, Port Elizabeth, 6059

7.1.) Proposed List of Routes

- 7.1.1.) Minibus taxi-type service
- 7.1.1.1. Cleary Park (Nelson Mandela Rural) (Origin), STRAND(S/B) (PE-Central) (Destination) -ecbrcwd008(3209PK332F7Y00045282)a) From Cleary Park taxi rank into University rd into Standford rd into Gail

rd into Kobus rd into Beetlestone rd into Standford rd into Ablett str into Highfield rd into Cottrell str into Standford rd across into Harrower rd into Fettes rd left at Traffic circle to Hennens and into Govan Mbeki ave proceed until Russell rd and then into Strand str until rank and return via the same route.

From Cleary Park taxi rank into University rd into Standford rd proceed until Bridge turn left on N2 and proceed to b) town into Strand str until taxi rank and return via Govan Mbeki into Harrower rd across into Standford rd proceed into University rd into Cleary Park taxi rank.

7.1.1.2. Cleary Park (Nelson Mandela Rural) (Origin), COMMERCIAL (Korsten) (Destination) -

ecbrcwd009(3209PK332GZ600045283) From Cleary Park taxi rank into University rd into Standford rd into Bethelsdorp rd into

Uitenhage rd until taxi rank in Commercial rd and return via the same route or

alternatively from Cleary Park taxi rank into Uitenhage rd into Standford rd into Berry's

Corner into Whiteleaf dr through Algoa Park then right at Uitenhage rd into taxi rank at Commercial rd and return along the same route.

- 7.1.1.3. Cleary Park (Nelson Mandela Rural) (Origin), EXT 31 (Port Elizabeth) (Destination) ecbrcwd012(3209PK320AG800045287)From Cleary Park taxi rank into Norman Middleton into Rensburg str into Soudien rd into Ackeer into Lawrence Erasmus dr into Rensbug str into Barberry around into Strelitzia into Barberry into Pinchusion into Rensburg str into Butterlilly then into Barberry into Rensburg str into Lawrence Erasmus into Ackeer into Soudien rd into Rensburg str into Norman Middleton back into Cleary Park taxi rank.
- 7.1.1.4. Cleary Park (Nelson Mandela Rural) (Origin), Bloemendal (Nelson Mandela Rural) (Destination) ecbrcwd013(3209PK32007P00045288)a) From Cleary Park taxi rank into Norman Middleton over Standford into Rensburg str into Soudien rd through William Slammert over Lawrence Erasmus dr into Kroonenberg str into Kayser str into William Slammert dr then into Lingelelie into Mputho str to Jacksonville and return via the same route.

b) From Cleary Park taxi rank into Norman Middleton into Standford rd into Lawrence Erasmus dr into William Slammert and across until in Timothy Valley and return via the same route.

- 1) AOECWDLB9743 2) G Rockman 5901295136083<br/>53) P.O. Box 17159, Saltville, Port Elizabeth, 6059 Algoa<br/>Taxi Association4) not availableNew OL5) 1 x 15 (Seating)6) Algoa Taxi Association PO Box 82, Cleary Estate, Port<br/>Elizabeth, 6059Gazette Number: GGECWD220 (12 Sep 2014)
- 7.1.) Proposed List of Routes

7.1.1.1. Cleary Park (Nelson Mandela Rural) (Origin), Bloemendal (Nelson Mandela Rural) (Destination) ecbrcwd010(3209PK32007P00045284)a) From Cleary Park taxi rank into Norman Middleton into Standford rd proceed until Heathcote rd and into William Slammert and proceed to corner of William Slammert & Lawrence Erasmus dr and return via the same route.

b) From Cleary Park taxi rank into Norman Middleton across into Rensburg str into Soudien rd into William Slammert into Kroonenberg then into William Slammert and return via the same route.

7.1.1.2. Cleary Park (Nelson Mandela Rural) (Origin), Booysens Park (Nelson Mandela Rural) (Destination) ecbrcwd011(3209PK32007600045286)(a) From Cleary Park taxi rank into Norman Middleton into Standford rd into Booysens Park dr until the 4th stop. Turn into William Slammert dr proceed to Ext 3 & 4 and return via the same route to Booysens Park dr then into Coriander str into Sapphire Cresc into Coral rd to the corner of Coral & Booysens Park dr and turn to new area Ext 3 & 4 and return along the same route.

(b) From Cleary Park taxi rank into Norman Middleton into Standford Rd into Booysens Park drive until Booysens Park Shopping Centre taxi rank and return via the same route

7.1.1.3. Cleary Park (Nelson Mandela Rural) (Origin), STRAND(S/B) (PE-Central) (Destination) -

ecbrcwd008(3209PK332F7Y00045282)a) From Cleary Park taxi rank into University rd into Standford rd into Gail rd into Kobus rd into Beetlestone rd into Standford rd into Ablett str into Highfield rd into Cottrell str into Standford rd across into Harrower rd into Fettes rd left at Traffic circle to Hennens and into Govan Mbeki ave proceed until Russell rd and then into Strand str until rank and return via the same route.

b) From Cleary Park taxi rank into University rd into Standford rd proceed until Bridge turn left on N2 and proceed to town into Strand str until taxi rank and return via Govan Mbeki into Harrower rd across into Standford rd proceed into University rd into Cleary Park taxi rank.

1) AOECWDLB9743 2) G Rockman 5901295136083

- 4) not available New OL
- 6) Algoa Taxi Association PO Box 82, Cleary Estate, Port Elizabeth, 6059

3) P.O. Box 17159, Saltville, Port Elizabeth, 6059 Algoa Taxi Association
5) 1 x 15 (Seating)

Gazette Number: GGECWD220 (12 Sep 2014)

7.1.) Proposed List of Routes

7.1.1.) Minibus taxi-type service

7.1.1.1. Cleary Park (Nelson Mandela Rural) (Origin), STRAND(S/B) (PE-Central) (Destination) -

ecbrcwd008(3209PK332F7Y00045282)a) From Cleary Park taxi rank into University rd into Standford rd into Gail rd into Kobus rd into Beetlestone rd into Standford rd into Ablett str into Highfield rd into Cottrell str into Standford rd across into Harrower rd into Fettes rd left at Traffic circle to Hennens and into Govan Mbeki ave proceed until Russell rd and then into Strand str until rank and return via the same route.

<sup>7.1.1.)</sup> Minibus taxi-type service

b) From Cleary Park taxi rank into University rd into Standford rd proceed until Bridge turn left on N2 and proceed to town into Strand str until taxi rank and return via Govan Mbeki into Harrower rd across into Standford rd proceed into University rd into Cleary Park taxi rank.

7.1.1.2. Cleary Park (Nelson Mandela Rural) (Origin), Booysens Park (Nelson Mandela Rural) (Destination) ecbrcwd011(3209PK32007600045286)(a) From Cleary Park taxi rank into Norman Middleton into Standford rd into Booysens Park dr until the 4th stop. Turn into William Slammert dr proceed to Ext 3 & 4 and return via the same route to Booysens Park dr then into Coriander str into Sapphire Cresc into Coral rd to the corner of Coral & Booysens Park dr and turn to new area Ext 3 & 4 and return along the same route.

(b) From Cleary Park taxi rank into Norman Middleton into Standford Rd into Booysens Park drive until Booysens Park Shopping Centre taxi rank and return via the same route

7.1.1.3. Cleary Park (Nelson Mandela Rural) (Origin), Bloemendal (Nelson Mandela Rural) (Destination) ecbrcwd010(3209PK32007P00045284)a) From Cleary Park taxi rank into Norman Middleton into Standford rd proceed until Heathcote rd and into William Slammert and proceed to corner of William Slammert & Lawrence Erasmus dr and return via the same route.

b) From Cleary Park taxi rank into Norman Middleton across into Rensburg str into Soudien rd into William Slammert into Kroonenberg then into William Slammert and return via the same route.

1) AOECWDLB9743 2) G Rockman 5901295136083 8	<ol> <li>P.O. Box 17159, Saltville, Port Elizabeth, 6059 Algoa Taxi Association</li> </ol>
4) not available New OL	5) 1 x 15 (Seating)
<ol> <li>Algoa Taxi Association PO Box 82, Cleary Estate, Port Elizabeth, 6059</li> </ol>	Gazette Number: GGECWD220 (12 Sep 2014)

7.1.) Proposed List of Routes

7.1.1.) Minibus taxi-type service

7.1.1.1. Cleary Park (Nelson Mandela Rural) (Origin), Bloemendal (Nelson Mandela Rural) (Destination) ecbrcwd010(3209PK32007P00045284)a) From Cleary Park taxi rank into Norman Middleton into Standford rd proceed until Heathcote rd and into William Slammert and proceed to corner of William Slammert & Lawrence Erasmus dr and return via the same route.

b) From Cleary Park taxi rank into Norman Middleton across into Rensburg str into Soudien rd into William Slammert into Kroonenberg then into William Slammert and return via the same route.

7.1.1.2. Cleary Park (Nelson Mandela Rural) (Origin), Booysens Park (Nelson Mandela Rural) (Destination) ecbrcwd011(3209PK32007600045286)(a) From Cleary Park taxi rank into Norman Middleton into Standford rd into Booysens Park dr until the 4th stop. Turn into William Slammert dr proceed to Ext 3 & 4 and return via the same route to Booysens Park dr then into Coriander str into Sapphire Cresc into Coral rd to the corner of Coral & Booysens Park dr and turn to new area Ext 3 & 4 and return along the same route.

(b) From Cleary Park taxi rank into Norman Middleton into Standford Rd into Booysens Park drive until Booysens Park Shopping Centre taxi rank and return via the same route

7.1.1.3. Cleary Park (Nelson Mandela Rural) (Origin), STRAND(S/B) (PE-Central) (Destination) ecbrcwd008(3209PK332F7Y00045282)a) From Cleary Park taxi rank into University rd into Standford rd into Gail rd into Kobus rd into Beetlestone rd into Standford rd into Ablett str into Highfield rd into Cottrell str into Standford rd across into Harrower rd into Fettes rd left at Traffic circle to Hennens and into Govan Mbeki ave proceed until Russell rd

b) From Cleary Park taxi rank into University rd into Standford rd proceed until Bridge turn left on N2 and proceed to town into Strand str until taxi rank and return via Govan Mbeki into Harrower rd across into Standford rd proceed into University rd into Cleary Park taxi rank.

- 1) AOECWDLB9743 2) G Rockman 5901295136083
- 4) not available New OL
- 6) Algoa Taxi Association PO Box 82, Cleary Estate, Port Elizabeth, 6059

and then into Strand str until rank and return via the same route.

7.1.) Proposed List of Routes

7.1.1.) Minibus taxi-type service

3) P.O. Box 17159, Saltville, Port Elizabeth, 6059 Algoa Taxi Association
5) 1 x 15 (Seating)
Gazette Number: GGECWD220 (12 Sep 2014)

37

7.1.1.1. Cleary Park (Nelson Mandela Rural) (Origin), STRAND(S/B) (PE-Central) (Destination) ecbrcwd008(3209PK332F7Y00045282)a) From Cleary Park taxi rank into University rd into Standford rd into Gail rd into Kobus rd into Beetlestone rd into Standford rd into Ablett str into Highfield rd into Cottrell str into Standford rd across into Harrower rd into Fettes rd left at Traffic circle to Hennens and into Govan Mbeki ave proceed until Russell rd and then into Strand str until rank and return via the same route.

b) From Cleary Park taxi rank into University rd into Standford rd proceed until Bridge turn left on N2 and proceed to town into Strand str until taxi rank and return via Govan Mbeki into Harrower rd across into Standford rd proceed into University rd into Cleary Park taxi rank.

7.1.1.2. Cleary Park (Nelson Mandela Rural) (Origin), Booysens Park (Nelson Mandela Rural) (Destination) - ecbrcwd011(3209PK32007600045286)(a) From Cleary Park taxi rank into Norman Middleton into Standford rd into Booysens Park dr until the 4th stop. Turn into William Slammert dr proceed to Ext 3 & 4 and return via the same route to Booysens Park dr then into Coriander str into Sapphire Cresc into Coral rd to the corner of Coral & Booysens Park dr and turn to new area Ext 3 & 4 and return along the same route.

(b) From Cleary Park taxi rank into Norman Middleton into Standford Rd into Booysens Park drive until Booysens Park Shopping Centre taxi rank and return via the same route

7.1.1.3. Cleary Park (Nelson Mandela Rural) (Origin), Bloemendal (Nelson Mandela Rural) (Destination) ecbrcwd010(3209PK32007P00045284)a) From Cleary Park taxi rank into Norman Middleton into Standford rd proceed until Heathcote rd and into William Slammert and proceed to corner of William Slammert & Lawrence Erasmus dr and return via the same route.

b) From Cleary Park taxi rank into Norman Middleton across into Rensburg str into Soudien rd into William Slammert into Kroonenberg then into William Slammert and return via the same route.

- 1) AOECWDLB9744 2) G Rockman 5901295136083 1
- 4) not available New OL
- 6) Algoa Taxi Association PO Box 82, Cleary Estate, Port Elizabeth, 6059

 P.O. Box 17159, Saltville, Port Elizabeth, 6059 Algoa Taxi Association
 1 x 15 (Seating)
 Gazette Number: GGECWD220 (12 Sep 2014)

- 7.1.) Proposed List of Routes
- 7.1.1.) Minibus taxi-type service
- 7.1.1.1. Cleary Park (Nelson Mandela Rural) (Origin), Booysens Park (Nelson Mandela Rural) (Destination) ecbrcwd011(3209PK32007600045286)(a) From Cleary Park taxi rank into Norman Middleton into Standford rd into Booysens Park dr until the 4th stop. Turn into William Slammert dr proceed to Ext 3 & 4 and return via the same route to Booysens Park dr then into Coriander str into Sapphire Cresc into Coral rd to the corner of Coral & Booysens Park dr and turn to new area Ext 3 & 4 and return along the same route.

(b) From Cleary Park taxi rank into Norman Middleton into Standford Rd into Booysens Park drive until Booysens Park Shopping Centre taxi rank and return via the same route

7.1.1.2. Cleary Park (Nelson Mandela Rural) (Origin), Bloemendal (Nelson Mandela Rural) (Destination) ecbrcwd010(3209PK32007P00045284)a) From Cleary Park taxi rank into Norman Middleton into Standford rd proceed until Heathcote rd and into William Slammert and proceed to corner of William Slammert & Lawrence Erasmus dr and return via the same route.

b) From Cleary Park taxi rank into Norman Middleton across into Rensburg str into Soudien rd into William Slammert into Kroonenberg then into William Slammert and return via the same route.

7.1.1.3. Cleary Park (Nelson Mandela Rural) (Origin), STRAND(S/B) (PE-Central) (Destination) -

ecbrcwd008(3209PK332F7Y00045282)a) From Cleary Park taxi rank into University rd into Standford rd into Gail rd into Kobus rd into Beetlestone rd into Standford rd into Ablett str into Highfield rd into Cottrell str into Standford rd across into Harrower rd into Fettes rd left at Traffic circle to Hennens and into Govan Mbeki ave proceed until Russell rd and then into Strand str until rank and return via the same route.

b) From Cleary Park taxi rank into University rd into Standford rd proceed until Bridge turn left on N2 and proceed to town into Strand str until taxi rank and return via Govan Mbeki into Harrower rd across into Standford rd proceed into University rd into Cleary Park taxi rank.

1) AOECWDLB9744 2) G Rockman 5901295136083

3) P.O. Box 17159, Saltville, Port Elizabeth, 6059 Algoa Taxi Association
5) 1 x 15 (Seating)

4) not available New OL

38

6) Algoa Taxi Association PO Box 82, Cleary Estate, Port Elizabeth, 6059 Gazette Number: GGECWD220 (12 Sep 2014)

- 7.1.) Proposed List of Routes
- 7.1.1.) Minibus taxi-type service
- 7.1.1.1. Cleary Park (Nelson Mandela Rural) (Origin), STRAND(S/B) (PE-Central) (Destination) -

ecbrcwd008(3209PK332F7Y00045282)a) From Cleary Park taxi rank into University rd into Standford rd into Gail rd into Kobus rd into Beetlestone rd into Standford rd into Ablett str into Highfield rd into Cottrell str into Standford rd across into Harrower rd into Fettes rd left at Traffic circle to Hennens and into Govan Mbeki ave proceed until Russell rd and then into Strand str until rank and return via the same route.

b) From Cleary Park taxi rank into University rd into Standford rd proceed until Bridge turn left on N2 and proceed to town into Strand str until taxi rank and return via Govan Mbeki into Harrower rd across into Standford rd proceed into University rd into Cleary Park taxi rank.

7.1.1.2. Cleary Park (Nelson Mandela Rural) (Origin), Bloemendal (Nelson Mandela Rural) (Destination) ecbrcwd010(3209PK32007P00045284)a) From Cleary Park taxi rank into Norman Middleton into Standford rd proceed until Heathcote rd and into William Slammert and proceed to corner of William Slammert & Lawrence Erasmus dr and return via the same route.

b) From Cleary Park taxi rank into Norman Middleton across into Rensburg str into Soudien rd into William Slammert into Kroonenberg then into William Slammert and return via the same route.

7.1.1.3. Cleary Park (Nelson Mandela Rural) (Origin), Booysens Park (Nelson Mandela Rural) (Destination) - ecbrcwd011 (3209PK32007600045286)(a) From Cleary Park taxi rank into Norman Middleton into Standford rd into Booysens Park dr until the 4th stop. Turn into William Slammert dr proceed to Ext 3 & 4 and return via the same route to Booysens Park dr then into Coriander str into Sapphire Cresc into Coral rd to the corner of Coral & Booysens Park dr and turn to new area Ext 3 & 4 and return along the same route.

(b) From Cleary Park taxi rank into Norman Middleton into Standford Rd into Booysens Park drive until Booysens Park Shopping Centre taxi rank and return via the same route

 1) AOECWDLB9744 2) MOEGAMAT SADICK ABRAHAMS 5 5807185187088	3) 14 FREEMAN STREET, SALT LANE, PORT ELIZABETH, 6059 NORTHERN AREAS TAXI ASSOCIATION
4) not available New OL	5) 1 x 15 (Seating)
<ol> <li>NORTHERN AREAS TAXI ASSOCIATION 64 De Grass street, Bethelsdorp ext 21, Port Elizabeth, 6051</li> </ol>	Gazette Number: GGECWD220 (12 Sep 2014)
7.1.) Proposed List of Routes	
7.1.1.) Minibus taxi-type service	
off), via Block Terminus, Jeffreys Bay (pick up & drop o and return via the same route. or	into Old Cape Rd via Thornhill Railway Station (pick up & drop off) and then proceed to Humansdorp Taxi Rank (drop off only) ki rank (drop off & pick up) and then proceed to Hankey and
Salt Lake taxi rank, via Windvogel terminus via Baatjie	t Str into Soudien Rd into Rensburg Str proceed to Stanford Rd, s Str to Gelvan Terminus, Kobus Rd into Springbok Str into k, Korsten then into Highfield Rd into Cottrell Str into Stanford Rd

from Harrower Rd into Fettes Rd into Theale Str then into Govan Mbeki ave into Strand Str taxi rank return via the same route

or return via Strand str into Govan Mbeki Ave into Uitenhage Rd in Kempston Rd into Standford Rd.

7.1.1.3. Port Elizabeth (Origin), Port Elizabeth (Destination) - ecbrcwd311(3100NP3100NP00045726)From Vista University, Old Uitenhage Rd into Bethelsdorp Rd, into Dyke Rd into St Leonards Dr into Rottingdean Str into Ditchling into Chase str into Ablett Str taxi rank, Korsten then into Highfield Rd into Cottrell Str into Stanford Rd into Harrower Rd into Govan Mbeki Ave into Strand Str taxi rank or

from Harrower Rd into Fettes Rd into Theale Str then into Govan Mbeki ave into Strand Str taxi rank return via the same route

or return via Strand str into Govan Mbeki Ave into Uitenhage Rd in Kempston Rd into Standford Rd.

or

7.1.1.4. Port Elizabeth (Origin), Port Elizabeth (Destination) - ecbrcwd309(3100NP3100NP00045724)From Kleinskool Main Rd (Café) into Rensburg Str into Soudien Rd into Rensburg Str proceed to Stanford Rd, Salt Lake taxi rank, via Windvogel terminus via Baatjies Str to Gelvan Terminus, Kobus Rd into Springbok Str into Beetlestone Rd into Stanford Rd into Ablett Str taxi rank, Korsten then into Highfield Rd into Cottrell Str into Stanford Rd into Harrower Rd into Govan Mbeki Ave into Strand Str taxi rank

from Harrower Rd into Fettes Rd into Theale Str then into Govan Mbeki ave into Strand Str taxi rank return via the same route

or return via Strand str into Govan Mbeki Ave into Uitenhage Rd in Kempston Rd into Standford Rd.

7.1.1.5. Port Elizabeth (Origin), Port Elizabeth (Destination) - ecbrcwd310(3100NP3100NP00045725)From Booysens Park Shopping Centre, Booysens Park Dr into Stanford Rd, Salt Lake taxi rank, via Windvogel terminus via Baatjies Str to Gelvan Terminus, Kobus Rd into Springbok Str into Beetlestone Rd into Stanford Rd into Ablett Str taxi rank, Korsten then into Highfield Rd into Cottrell Str into Stanford Rd into Harrower Rd into Govan Mbeki Ave into Strand Str taxi rank or

from Harrower Rd into Fettes Rd into Theale Str then into Govan Mbeki ave into Strand Str taxi rank return via the same route

or return via Strand str into Govan Mbeki Ave into Uitenhage Rd in Kempston Rd into Standford Rd.

1) AOECWDLB9747 2) CRESWELL VAN HEERDEN 3 7812085189083	3) 30 GLENDENNING STREET, SCHAUDERVILLE, PORT ELIZABETH, 6020 NORTHERN AREAS TAXI ASSOCIATION
4) not available New OL	5) 1 x 15 (Seating)
<ol> <li>NORTHERN AREAS TAXI ASSOCIATION 64 De Grass street, Bethelsdorp ext 21, Port Elizabeth, 6051</li> </ol>	Gazette Number: GGECWD220 (12 Sep 2014)
<ul><li>7.1.) Proposed List of Routes</li><li>7.1.1.) Minibus taxi-type service</li></ul>	
, ,	

7.1.1.1. Port Elizabeth (Origin), Port Elizabeth (Destination) - ecbrcwd310(3100NP3100NP00045725)From Booysens Park Shopping Centre, Booysens Park Dr into Stanford Rd, Salt Lake taxi rank, via Windvogel terminus via Baatjies Str to Gelvan Terminus, Kobus Rd into Springbok Str into Beetlestone Rd into Stanford Rd into Ablett Str taxi rank, Korsten then into Highfield Rd into Cottrell Str into Stanford Rd into Harrower Rd into Govan Mbeki Ave into Strand Str taxi rank or

from Harrower Rd into Fettes Rd into Theale Str then into Govan Mbeki ave into Strand Str taxi rank return via the same route

or return via Strand str into Govan Mbeki Ave into Uitenhage Rd in Kempston Rd into Standford Rd.

7.1.1.2. Port Elizabeth (Origin), Port Elizabeth (Destination) - ecbrcwd309(3100NP3100NP00045724)From Kleinskool Main Rd (Café) into Rensburg Str into Soudien Rd into Rensburg Str proceed to Stanford Rd, Salt Lake taxi rank, via Windvogel terminus via Baatjies Str to Gelvan Terminus, Kobus Rd into Springbok Str into Beetlestone Rd into Stanford Rd into Ablett Str taxi rank, Korsten then into Highfield Rd into Cottrell Str into Stanford Rd into Harrower Rd into Govan Mbeki Ave into Strand Str taxi rank or

from Harrower Rd into Fettes Rd into Theale Str then into Govan Mbeki ave into Strand Str taxi rank return via the same route

or return via Strand str into Govan Mbeki Ave into Uitenhage Rd in Kempston Rd into Standford Rd.

7.1.1.3. Port Elizabeth (Origin), Port Elizabeth (Destination) - ecbrcwd311(3100NP3100NP00045726)From Vista University, Old Uitenhage Rd into Bethelsdorp Rd, into Dyke Rd into St Leonards Dr into Rottingdean Str into Ditchling into Chase str into Ablett Str taxi rank, Korsten then into Highfield Rd into Cottrell Str into Stanford Rd into Harrower Rd into Govan Mbeki Ave into Strand Str taxi rank

or from Harrower Rd into Fettes Rd into Theale Str then into Govan Mbeki ave into Strand Str taxi rank return via the same route

or return via Strand str into Govan Mbeki Ave into Uitenhage Rd in Kempston Rd into Standford Rd.

7.1.1.4. Port Elizabeth (Origin), Humansdorp (Destination) - ecbrcwd312(3100NP31008810045727)From Strand Str Taxi Terminus into Govan Mbeki Ave onto the N2 Freeway into Old Cape Rd via Thornhill Railway Station (pick up & drop off), via Block Terminus, Jeffreys Bay (pick up & drop off) and then proceed to Humansdorp Taxi Rank (drop off only) and return via the same route. or

return via Thornhill cross the N2 Freeway to Loerie taxi rank (drop off & pick up) and then proceed to Hankey and Patensie taxi ranks (pick up & drop off) and return via the same route.

7.1.1.5. Port Elizabeth (Origin), Port Elizabeth (Destination) - ecbrcwd308(3100NP3100NP00045723)From Bloemendal Extensions 21, 23, 27, 28, 31, 32 into William Slammert Str into Soudien Rd into Rensburg Str proceed to Stanford Rd,

40

Salt Lake taxi rank, via Windvogel terminus via Baatjies Str to Gelvan Terminus, Kobus Rd into Springbok Str into Beetlestone Rd into Stanford Rd into Ablett Str taxi rank, Korsten then into Highfield Rd into Cottrell Str into Stanford Rd into Harrower Rd into Govan Mbeki Ave into Strand Str taxi rank or

from Harrower Rd into Fettes Rd into Theale Str then into Govan Mbeki ave into Strand Str taxi rank return via the same route

ASSOCIATION

5) 1 x 15 (Seating)

3) 37 LARCH AVENUE, HOLLAND PARK, PORT

Gazette Number: GGECWD220 (12 Sep 2014)

ELIZABETH, 6020 NORTHERN AREAS TAXI

or return via Strand str into Govan Mbeki Ave into Uitenhage Rd in Kempston Rd into Standford Rd.

1) AOECWDLB9747 2) SEITH JAMES TERBLANCHE 4 8612305146080

- 4) not available New OL
- 6) NORTHERN AREAS TAXI ASSOCIATION 64 De Grass street, Bethelsdorp ext 21, Port Elizabeth, 6051

7.1.) Proposed List of Routes

or

7.1.1.) Minibus taxi-type service

7.1.1.1. Port Elizabeth (Origin), Humansdorp (Destination) - ecbrcwd312(3100NP31008810045727)From Strand Str Taxi Terminus into Govan Mbeki Ave onto the N2 Freeway into Old Cape Rd via Thornhill Railway Station (pick up & drop off), via Block Terminus, Jeffreys Bay (pick up & drop off) and then proceed to Humansdorp Taxi Rank (drop off only) and return via the same route.

return via Thornhill cross the N2 Freeway to Loerie taxi rank (drop off & pick up) and then proceed to Hankey and Patensie taxi ranks (pick up & drop off) and return via the same route.

7.1.1.2. Port Elizabeth (Origin), Port Elizabeth (Destination) - ecbrcwd311(3100NP3100NP00045726)From Vista University, Old Uitenhage Rd into Bethelsdorp Rd, into Dyke Rd into St Leonards Dr into Rottingdean Str into Ditchling into Chase str into Ablett Str taxi rank, Korsten then into Highfield Rd into Cottrell Str into Stanford Rd into Harrower Rd into Govan Mbeki Ave into Strand Str taxi rank or

from Harrower Rd into Fettes Rd into Theale Str then into Govan Mbeki ave into Strand Str taxi rank return via the same route

or return via Strand str into Govan Mbeki Ave into Uitenhage Rd in Kempston Rd into Standford Rd.

7.1.1.3. Port Elizabeth (Origin), Port Elizabeth (Destination) - ecbrcwd309(3100NP3100NP00045724)From Kleinskool Main Rd (Café) into Rensburg Str into Soudien Rd into Rensburg Str proceed to Stanford Rd, Salt Lake taxi rank, via Windvogel terminus via Baatjies Str to Gelvan Terminus, Kobus Rd into Springbok Str into Beetlestone Rd into Stanford Rd into Ablett Str taxi rank, Korsten then into Highfield Rd into Cottrell Str into Stanford Rd into Harrower Rd into Govan Mbeki Ave into Strand Str taxi rank or

from Harrower Rd into Fettes Rd into Theale Str then into Govan Mbeki ave into Strand Str taxi rank return via the same route

or return via Strand str into Govan Mbeki Ave into Uitenhage Rd in Kempston Rd into Standford Rd.

7.1.1.4. Port Elizabeth (Origin), Port Elizabeth (Destination) - ecbrcwd308(3100NP3100NP00045723)From Bloemendal Extensions 21, 23, 27, 28, 31, 32 into William Slammert Str into Soudien Rd into Rensburg Str proceed to Stanford Rd, Salt Lake taxi rank, via Windvogel terminus via Baatjies Str to Gelvan Terminus, Kobus Rd into Springbok Str into Beetlestone Rd into Stanford Rd into Ablett Str taxi rank, Korsten then into Highfield Rd into Cottrell Str into Stanford Rd into Harrower Rd into Govan Mbeki Ave into Strand Str taxi rank or

from Harrower Rd into Fettes Rd into Theale Str then into Govan Mbeki ave into Strand Str taxi rank return via the same route

or return via Strand str into Govan Mbeki Ave into Uitenhage Rd in Kempston Rd into Standford Rd.

7.1.1.5. Port Elizabeth (Origin), Port Elizabeth (Destination) - ecbrcwd310(3100NP3100NP00045725)From Booysens Park Shopping Centre, Booysens Park Dr into Stanford Rd, Salt Lake taxi rank, via Windvogel terminus via Baatjies Str to Gelvan Terminus, Kobus Rd into Springbok Str into Beetlestone Rd into Stanford Rd into Ablett Str taxi rank, Korsten then into Highfield Rd into Cottrell Str into Stanford Rd into Harrower Rd into Govan Mbeki Ave into Strand Str taxi rank or

from Harrower Rd into Fettes Rd into Theale Str then into Govan Mbeki ave into Strand Str taxi rank return via the same route

or return via Strand str into Govan Mbeki Ave into Uitenhage Rd in Kempston Rd into Standford Rd.

1) AOECWDLB9747 2) DAVID GORDON NAZER 5706145137086 13 MORRIS STREET, KORSTEN, PORT ELIZABETH, 5 6020 -----

4) not availal 6)	ble New OL	5) 1 x 4 (Seating) Gazette Number:	GGECWD220 (12 Sep 2014)	
7.1.) Proposed List of Routes 7.1.1.) Metered taxi				
7.1.1.1. Area of Operation - FROM POINTS SITUATED WITHIN THE NELSON MANDELA METROPOLITAN AREA OF PORT ELIZABETH TO POINTS SITUATED WITHIN THE PROVINCE OF THE EASTERN CAPE AND RETURN ECBRCWDMCAB002(ECECBRCWDMCAB0128722)FROM POINTS SITUATED WITHIN THE NELSON MANDELA METROPOLITAN AREA OF PORT ELIZABETH TO POINTS SITUATED WITHIN THE PROVINCE OF THE EASTERN CAPE AND RETURN.				
1) AOECWD 1	LB9749 2) Irvine Reginald Rayners 810429512	240873) 34 AREND DRI	VE, ROSEDALE, UITENHAGE, 6421	
4) not availa 6)	ble New OL	5) 1 x 9 (Seating) Gazette Number:	GGECWD220 (12 Sep 2014)	
7.1.) Propos 7.1.1.) Char	ed List of Routes ter service			
7.1.1.1 Uitenhage (Origin), Uitenhage (Destination) - ECBRCWDCHART004(3100L93100L900128177)FROM POINTS SITUATED WITHIN THE NELSON MANDELA METROPOLITAN AREA OF UITENHAGE TO POINTS SITUATED WITHIN THE REPUBLIC OF SOUTH AFRICA AND RETURN.				
1) AOECWD 3	DLB9749 2) M.A. Green 4506260141082	3) 7 Bokmakierie S Uitenhage Taxi	Street, Rosedale, Uitenhage, 6230 Association	
	ble New OL e Taxi Association 24 Stormvoel Street, Mountair untain View, 6241	5) 1 x 13 (Seating) n Gazette Number:		
, ,	ed List of Routes ous taxi-type service			
7.1.1.1. Uitenhage (Origin), Uitenhage (Destination) - ecbrcwd391(3100L93100L900045830)From Johan Cronje Taxi Rank, Johan Cronje Str into Rich Str into Market Str into Caledon Str into 24th Ave into Seagull Dr into Aasvoel Str into Heron Dr into Falcon Str into Lovebird Str into Acasia Str into Kwevoel Str into Osprey Str into Lanner Str into Warbler Str into Hadedah Str into Grasvoel Str into Kamesh Rd into Caledon Str into Bird Str into Johan Cronje taxi rank.				
Cro Str	enhage (Origin), Uitenhage (Destination) - ecbrown nje Str into Rich Str into Market Str into Caledon into Carl Vianncy Str into Van Rooyen Str into D nje taxi rank.	Str into Kamesh Rd into	o Acasia Str into Chestnut Str into Bloekom	
Cro Goo	enhage (Origin), Uitenhage (Destination) - ecbrcv nje Str into Rich Str into Constitution Rd into Stil odyear proceed to Volkswagen in Algoa Rd and nje taxi rank.	I Rd into Bubbs Ave to L	litenhage Station into Still Rd into Algoa Rd to	
	enhage (Origin), Uitenhage (Destination) - ecbrow I Str into Durban Rd into Cuyler Str into Fitzpatric	•	· ·	
Ricl Str	enhage (Origin), Uitenhage (Destination) - ecbrow h Str into Market Str into Caledon Str into Kames into Lovebird Str into Pappegaai Str into Muscor Caledon Str into Bird Str into Johan Cronje taxi	sh Rd into Mountain Dr i ny Str into Patrys Str into	nto Rooibok Str into Tuna Str into Barracuda	
Joh	enhage (Origin), Uitenhage (Destination) - ecbrov an Cronje Str into Rich Str into Market Str into C naar Str (Daniel Pienaar School) and return via t	aledon Str into Graaff R		
Joh	enhage (Origin), Uitenhage (Destination) - ecbrov an Cronje Str into Rich Str into Market Str into C pon Cresc into Tuna Dr into Lapland and return	aledon Str into Kamesh		
	enhage (Origin), Norwich (Nelson Mandela Rural nje taxi rank into Johan Cronje Str into Rich Str i			
			10	

-----

.....

via Sansuzi, via Kleinskool, via Missionvale into Old Bethelsdorp Rd into Dyke Rd into St. Leonard Str into Rottingdean Str into Dyke Rd into Uitenhage Rd into Commercial Rd into Uitenhage Rd into Govan Mbeki Ave into Victoria Quay into Strand Str to Norwich taxi rank, Port Elizabeth (drop off & pick up) and return via the same route.

- 7.1.1.9. Uitenhage (Origin), Norwich (Nelson Mandela Rural) (Destination) ecbrcwd399(3100L93209UM00045842)From Johan Cronje taxi rank into Baird str into Durban rd into Old Port Elizabeth/Uitenhage rd into Nooitgedacht into Standford rd to Saltlake taxi rank (drop off & pick up), back into Standford rd into Cotrell str into Durban rd to Westa taxi rank (drop off & pick up) into Kempston rd into Fettes rd into Harrower rd into Mount rd over freeway into Strand str to Norwich taxi rank, Port Elizabeth (drop off & pick up) and return via the same route.
- 7.1.1.1 Uitenhage (Origin), Pearston (Destination) ecbrcwd400(3100L93100GO10045843)From Johan Cronje taxi rank into Baird str into Caledon str into Church Lane onto R334 onto Graaff-Reinet rd into Daniel Pienaar str then onto R102 onto N2 via Clay str taxi rank, Paterson (drop off & pick up) onto N10 via Alicedale taxi rank (drop off & pick up) via Cookhouse (drop off & pick up) proceed to Grens str taxi rank, Pearston (drop off & pick up) and return via the same route.
- 7.1.1.1 Uitenhage (Origin), Middelburg EC (Destination) ecbrcwd401(3100L93100DM10045844)From Johan Cronje taxi rank into Baird str into Caledon str into Church Lane onto R334 onto Graaff-Reinet rd into Daniel Pienaar str then onto R102 onto N2 via Clay str taxi rank, Paterson (drop off & pick up) onto N10 via Alicedale taxi rank (drop off & pick up) via Cookhouse (drop off & pick up) proceed to Beeren str taxi rank, Cradock (drop off & pick up) and return via the same route.
- 7.1.1.1 Uitenhage (Origin), Aberdeen (Aberdeen) (Destination) ecbrcwd402(3100L932005H10045845)From Johan Cronje taxi rank into Baird str into Caledon str into Church Lane onto R334 onto Graaff-Reinet rd R75 via Glenconner via Springbok str, Jansenville (drop off & pick up) via taxi rank on the corner of Narsing & Snowdrop str, Graaff-Reinet (drop off & pick up) proceed via N9 to Jones str taxi rank, Aberdeen (drop off & pick up) and return via the same route.
- 7.1.1.1 Uitenhage (Origin), Cape Town CBD (City of Cape Town) (Destination) ecbrcwd403(3100L94209SS10045846)From Johan Cronje taxi rank into Baird str into Durban str into Cuyler str onto R334 proceed then turn onto N2 via Humansdorp taxi rank (drop off & pick up) via New Horizon taxi rank, Plettenberg Bay (drop off & pick up) via Nelson str taxi rank, Knysna (drop off & pick up) via St. Marks Square taxi rank, George (drop off & pick up) via taxi rank in Bill Jeffrey Dr, Mossel Bay (drop off & pick up) proceed to Belville, Belhar Delft taxi rank on the corner of Alabama & Hanover rd, Cape Town (drop off & pick up) and return via the same route.
- 7.1.1.1 Uitenhage (Origin), Willowmore (Destination) ecbrcwd404(3100L93100MR10045848)From Johan Cronje taxi rank into Baird str into Caledon str into Church Lane onto R334 onto Graaff-Reinet rd R75 via Glenconner via Kleinpoort via Steytlerville taxi rank to Dam str taxi rank, Willowmore (drop off & pick up) and return via the same route.
- 7.1.1.1 Uitenhage (Origin), Oudtshoorn (Destination) ecbrcwd405(3100L94100GA10045849)From Johan Cronje taxi rank into Baird str into Durban str into Cuyler str onto R334 proceed then turn onto N2 via Humansdorp taxi rank (drop off & pick up) via Uitkyk str taxi rank, Kareedouw (drop off & pick up) via taxi rank on the corner of Canvada str and Main str, Joubertina (drop off & pick up) onto R62 via Rooi Appel str taxi rank, Louterwater (drop off & pick up) via Haarlem Busshelter (drop off & pick up) via Uniondale busshelter (drop off & pick up) via Dysseldorp taxi rank (drop off & pick up) proceed to Unieplein taxi rank, Oudtshoorn (drop off & pick up) and return via the same route.
- 1) AOECWDLB9749 2) V.M. Thorne 7707180187083 9
- 4) LECWDLB10199 Transfer of OL
- 6) Uitenhage Taxi Association 24 Stormvoel Street, Mountain View, Mountain View, 6241
- 12 Falcon Road, Rosedale, Uitenhage, 6241 Uitenhage Taxi Association
- 5) 1 x 13 (Seating)
- Gazette Number: GGECWD220 (12 Sep 2014)

- 7.1.) Proposed List of Routes
- 7.1.1.) Minibus taxi-type service
- 7.1.1.1. Uitenhage (Origin), Willowmore (Destination) ecbrcwd404(3100L93100MR10045848)From Johan Cronje taxi rank into Baird str into Caledon str into Church Lane onto R334 onto Graaff-Reinet rd R75 via Glenconner via Kleinpoort via Steytlerville taxi rank to Dam str taxi rank, Willowmore (drop off & pick up) and return via the same route.
- 7.1.1.2. Uitenhage (Origin), Aberdeen (Aberdeen) (Destination) ecbrcwd402(3100L932005H10045845)From Johan Cronje taxi rank into Baird str into Caledon str into Church Lane onto R334 onto Graaff-Reinet rd R75 via Glenconner via Springbok str, Jansenville (drop off & pick up) via taxi rank on the corner of Narsing & Snowdrop str, Graaff-Reinet (drop off & pick up) proceed via N9 to Jones str taxi rank, Aberdeen (drop off & pick up) and return via the same route.
- 7.1.1.3. Uitenhage (Origin), Pearston (Destination) ecbrcwd400(3100L93100GO10045843)From Johan Cronje taxi rank into Baird str into Caledon str into Church Lane onto R334 onto Graaff-Reinet rd into Daniel Pienaar str then onto R102 onto N2 via Clay str taxi rank, Paterson (drop off & pick up) onto N10 via Alicedale taxi rank (drop off & pick up) via Cookhouse (drop off & pick up) proceed to Grens str taxi rank, Pearston (drop off & pick up) and return via the same route.

- 7.1.1.4. Uitenhage (Origin), Middelburg EC (Destination) ecbrcwd401(3100L93100DM10045844)From Johan Cronje taxi rank into Baird str into Caledon str into Church Lane onto R334 onto Graaff-Reinet rd into Daniel Pienaar str then onto R102 onto N2 via Clay str taxi rank, Paterson (drop off & pick up) onto N10 via Alicedale taxi rank (drop off & pick up) via Cookhouse (drop off & pick up) proceed to Beeren str taxi rank, Cradock (drop off & pick up) and return via the same route.
- 7.1.1.5. Uitenhage (Origin), Norwich (Nelson Mandela Rural) (Destination) ecbrcwd398(3100L93209UM00045841)From Johan Cronje taxi rank into Johan Cronje Str into Rich Str into Market Str into Durban Rd into Algoa Rd into Old Uitenhage Rd via Sansuzi, via Kleinskool, via Missionvale into Old Bethelsdorp Rd into Dyke Rd into St. Leonard Str into Rottingdean Str into Dyke Rd into Uitenhage Rd into Commercial Rd into Uitenhage Rd into Govan Mbeki Ave into Victoria Quay into Strand Str to Norwich taxi rank, Port Elizabeth (drop off & pick up) and return via the same route.
- 7.1.1.6. Uitenhage (Origin), Norwich (Nelson Mandela Rural) (Destination) ecbrcwd399(3100L93209UM00045842)From Johan Cronje taxi rank into Baird str into Durban rd into Old Port Elizabeth/Uitenhage rd into Nooitgedacht into Standford rd to Saltlake taxi rank (drop off & pick up), back into Standford rd into Cotrell str into Durban rd to Westa taxi rank (drop off & pick up) into Kempston rd into Fettes rd into Harrower rd into Mount rd over freeway into Strand str to Norwich taxi rank, Port Elizabeth (drop off & pick up) and return via the same route.
- 7.1.1.7. Uitenhage (Origin), Uitenhage (Destination) ecbrcwd396(3100L93100L900045837)From Johan Cronje taxi rank into Johan Cronje Str into Rich Str into Market Str into Caledon Str into Graaff Reinet Rd into Van der Stel Str into Daniel Pienaar Str (Daniel Pienaar School) and return via the same route.
- 7.1.1.8. Uitenhage (Origin), Uitenhage (Destination) ecbrcwd397(3100L93100L930045840)From Johan Cronje taxi rank into Johan Cronje Str into Rich Str into Market Str into Caledon Str into Kamesh Str into Caledon Str into Kamesh Rd into Tarpon Cresc into Tuna Dr into Lapland and return via the same route.
- 7.1.1.9. Uitenhage (Origin), Uitenhage (Destination) ecbrcwd394(3100L93100L900045834)From Johan Cronje taxi rank into Bird Str into Durban Rd into Cuyler Str into Fitzpatrick Str to Hella Factory and return via the same route.
- 7.1.1.1 Uitenhage (Origin), Uitenhage (Destination) ecbrcwd395(3100L93100L900045835)From Johan Cronje taxi rank into Rich Str into Market Str into Caledon Str into Kamesh Rd into Mountain Dr into Rooibok Str into Tuna Str into Barracuda Str into Lovebird Str into Pappegaai Str into Muscony Str into Patrys Str into Starling Dr into Acasia Dr into Kamesh Rd into Caledon Str into Bird Str into Johan Cronje taxi rank.
- 7.1.1.1 Uitenhage (Origin), Uitenhage (Destination) ecbrcwd392(3100L93100L900045831)From Johan Cronje taxi rank, Johan Cronje Str into Rich Str into Market Str into Caledon Str into Kamesh Rd into Acasia Str into Chestnut Str into Bloekom Str into Carl Vianncy Str into Van Rooyen Str into Dower Str into Gibbon Str into Durban Rd into Bird Str into Johan Cronje taxi rank.
- 7.1.1.1 Uitenhage (Origin), Uitenhage (Destination) ecbrcwd393(3100L93100L900045833)From Johan Cronje taxi rank, Johan Cronje Str into Rich Str into Constitution Rd into Still Rd into Bubbs Ave to Uitenhage Station into Still Rd into Algoa Rd to Goodyear proceed to Volkswagen in Algoa Rd and back into Durban Rd into Market Str into Rich Str and return to Johan Cronje taxi rank.
- 7.1.1.1 Uitenhage (Origin), Uitenhage (Destination) ecbrcwd391(3100L93100L900045830)From Johan Cronje Taxi Rank, Johan Cronje Str into Rich Str into Market Str into Caledon Str into 24th Ave into Seagull Dr into Aasvoel Str into Heron Dr into Falcon Str into Lovebird Str into Acasia Str into Kwevoel Str into Osprey Str into Lanner Str into Warbler Str into Hadedah Str into Grasvoel Str into Kamesh Rd into Caledon Str into Bird Str into Johan Cronje taxi rank.

1) AOECWDLB9750 2) L.C Vesele 7812025260085 4	<ol> <li>7 GREY STREET, VAN RIEBEECK HOOGTE, UITENHAGE, 6230 Uitenhage and District Taxi Association</li> </ol>
4) not available New OL	5) 1 x 15 (Seating)
<ol> <li>6) Uitenhage and District Taxi Association PO Box 1330, Uitenhage, Uitenhage, 6230</li> </ol>	Gazette Number: GGECWD220 (12 Sep 2014)
7.1.) Proposed List of Routes	
7.1.1.) Minibus taxi-type service	
7.1.1.1. Uitenhage (Origin), Uitenhage (Destination) - ecbrowd into Durban Str into Magennis Str into MelBrookes Av Str cross Pityana Str into Mondile Rd, join Ponana Tir	ve cross the bridge into Matanzima Rd into Ponana Tini Rd into Zinto
b) From Durban Str Taxi Rank into Durban Str into	Magennis Str into MelBrookes Ave cross the bridge into

Matanzima Rd into Ponana Tini Rd into Mondile rd into Pilani Ntsiko Rd into Ngeyakhe Str into 1st Ave into Pilani Ntsiko Rd into Lawrence Vinqi Rd into Ponana Tini Rd and return via the same route.

c) From Durban Str Taxi Rank into Durban Str into Magennis Str into MelBrookes Ave cross the bridge into

Matanzima Rd into Ponana Tini Rd into Mbengo Rd into Pilani Ntsiko Rd into Lawrence Vinqi into Ponana Tini Rd and return via the same route.

d) From Durban Str Taxi Rank into Durban Str into Magennis Str into MelBrooks Ave cross the bridge into Matanzima Rd into Ponana Tini Rd into Mondile str into Makapa Str into Dlala Str into Ponana Tini Rd and return via the same route or

From Makapa Str into Nyanda Str into Nxarane Str cross Pityana Str into Ponana Tini Rd and return to Durban Str Taxi Rank.

- 7.1.1.2. Uitenhage (Origin), Graaff-Reinet (Destination) ecbrcwd384(3100L931006B10045822)From Durban Str Taxi Rank, Uitenhage into Durban Str into Market Str into Caledon Str into Church Str join Graaff-Reinet Rd onto the R75 via Bricks Field str, Jansenville (pick up & drop off) to Goedhals Square, Graaff-Reinet (pick up & drop off) and return via the same route.
- 7.1.1.3. Uitenhage (Origin), Uitenhage (Destination) ecbrcwd376(3100L93100L900045814)a) From Durban Str Taxi Rank into Durban Str into Magennis Rd into MelBrooks Rd into Matanzima Rd into Kama Str into Ngangelizwe into Ndlambe into Potao Str into Tshiwo Str into Phalo Str into Khozi into Hlungulu into Hintsa into Phalo Str into Matanzima Rd into Nkulu Str into Siwasa Str into Siwani into Tyhulu Str into Rayi Str into Relu Str joining Bucwa Str into Kwinana Str into Lindani Cresc then into Mabandla Square and return via the same route.

b) From Durban Str Taxi Rank into Durban Str into Magennis Rd into Melbrooks Rd into Matanzima Rd into Mabandla Rd into Bantom Str cross Bucwa Str then cross Nkohli Str then cross Zolile Nogcazi Str down into Bantom to the end of Tyok's ville, then into Helen Joseph into Philemon Kona into Fundam into Bucwa into Kwinana into Lindani Cresc into Mabandla Square and return via the same route.

- 7.1.1.4. Uitenhage (Origin), Kirkwood (Destination) ecbrcwd377(3100L931009Q10045815)From Durban Str Taxi Rank, Uitenhage into lower Drostdy join Caledon into Church Str then Graaff-Reinet Rd, turn onto R75 to Moses Mabida taxi rank, Kirkwood (pick up & drop off) and return via the same route. Or alternatively via Addo taxi rank.
- 7.1.1.5. Uitenhage (Origin), Port Elizabeth (Destination) ecbrcwd378(3100L93100NP00045816)From Durban Str Taxi Rank, Uitenhage into Durban Str into Algoa Rd via Despatch join R75 then into Uitenhage Road via Kwamagxaki and Kwadwesi then into Govan Mbeki ave into Holland Str into Strand Str Taxi Rank, Port Elizabeth and return via the same route.
- 7.1.1.6. Uitenhage (Origin), Njoli Square (Nelson Mandela Rural) (Destination) ecbrcwd379(3100L93209UO00045817)From Durban Str Taxi Rank, Uitenhage into Durban Str into Algoa Rd via Despatch, join R75 into Ralo then into Koyana then into Njoli Square taxi rank and return via Daku Rd, Struandale Rd, Koyana Str and join R75 back to Durban Str Taxi Rank, Uitenhage.
- 7.1.1.7. Uitenhage (Origin), Uitenhage (Destination) ecbrcwd380(3100L93100L900045818)From Durban Str Taxi rank into Durban Str into Gibon Str into Kamesh Rd then turn into 24th Ave into Maduna Rd into 20th Ave, Tambo Village, then join 24th Ave and return via the same route.
- 7.1.1.8. Uitenhage (Origin), Despatch (Destination) ecbrcwd381(3100L931004700045819)From Durban Str taxi rank proceed into Algoa Rd pass Goodyear and Volkswagen factories pass the bridge and turn into Botha Rd into Main Rd, Despatch proceed across the robot into Azalia Park and turn back into Main Rd, Despatch proceed until turn into Handel Str into Berg Str into Bergsig Str proceed to Daleview pass Resevoir Hills proceed and turn into Lorrie Rd pass Kayamnandi Cemetary into Thobil Busakwe Str down to 4-way stop proceed into Fort Calata Str proceed pass Nomathamsanqa School into Nonthinga Str proceed to J Moroko Str join Busakwe Str into Chief Albert Luthuli Rd into Voortrekker Str into Botha Str proceed into Durban Str to Durban str taxi rank, Uitenhage.
- 7.1.1.9. Uitenhage (Origin), Uitenhage (Destination) ecbrcwd382(3100L93100L900045820)From Durban Str taxi rank into Caledon Str proceed into Market Str into Birds Str into John Str (pick up and drop off) proceed into Cuyler Str cross bridge to join Rocklands Rd (pick up and drop off) to Rocklands turn into Wide Horizon Rd and to all farms surroundings or proceed straight to Rocklands garage (pick up & drop off), proceed via Thornhill and all surroundings farms and via Fairview (pick up and drop off) proceed to St. Albans (pick up & drop off) and return via the same route.
- 7.1.1.1 Uitenhage (Origin), Umtata (Destination) ecbrcwd383(3100L93100L110045821)From Durban Str Taxi Rank, Uitenhage into Durban Str into Drostdy Rd into Caledon Str to Riebeeck Hoogte into Daniel Pienaar Rd into Addo Rd into Coega Rd join the N2 via Beaufort str taxi rank, Grahamstown (pick up & drop off) via Peddie (pick up & drop off) via Walker str taxi rank, King William's Town (pick up & drop off) via Main str, Bisho (pick up & drop off) via Butterworth via Main str, Komga (pick up & drop off) via Main str, Idutywa (pick up & drop off) straight into Mandela Dr into the taxi rank at York Rd, Umtata (pick up & drop off) and return via the same route.

1) AOECWDLB9750 2) L.C Vesele 7812025260085 5

3) 7 GREY STREET, VAN RIEBEECK HOOGTE, UITENHAGE, 6230 Uitenhage and District Taxi Association

- 4) not available New OL
- 6) Uitenhage and District Taxi Association PO Box 1330, Uitenhage , Uitenhage , 6230

5) 1 x 15 (Seating) Gazette Number: GGECWD220 (12 Sep 2014)

- 7.1.) Proposed List of Routes
- 7.1.1.) Minibus taxi-type service
- 7.1.1.1. Uitenhage (Origin), Umtata (Destination) ecbrcwd383(3100L93100L110045821)From Durban Str Taxi Rank, Uitenhage into Durban Str into Drostdy Rd into Caledon Str to Riebeeck Hoogte into Daniel Pienaar Rd into Addo Rd into Coega Rd join the N2 via Beaufort str taxi rank, Grahamstown (pick up & drop off) via Peddie (pick up & drop off) via Walker str taxi rank, King William's Town (pick up & drop off) via Main str, Bisho (pick up & drop off) via Butterworth via Main str, Komga (pick up & drop off) via Main str, Idutywa (pick up & drop off) straight into Mandela Dr into the taxi rank at York Rd, Umtata (pick up & drop off) and return via the same route.
- 7.1.1.2. Uitenhage (Origin), Despatch (Destination) ecbrcwd381(3100L931004700045819)From Durban Str taxi rank proceed into Algoa Rd pass Goodyear and Volkswagen factories pass the bridge and turn into Botha Rd into Main Rd, Despatch proceed across the robot into Azalia Park and turn back into Main Rd, Despatch proceed until turn into Handel Str into Berg Str into Bergsig Str proceed to Daleview pass Resevoir Hills proceed and turn into Lorrie Rd pass Kayamnandi Cemetary into Thobil Busakwe Str down to 4-way stop proceed into Fort Calata Str proceed pass Nomathamsanqa School into Nonthinga Str proceed to J Moroko Str join Busakwe Str into Chief Albert Luthuli Rd into Voortrekker Str into Botha Str proceed into Durban Str to Durban str taxi rank, Uitenhage.
- 7.1.1.3. Uitenhage (Origin), Uitenhage (Destination) ecbrcwd382(3100L93100L900045820)From Durban Str taxi rank into Caledon Str proceed into Market Str into Birds Str into John Str (pick up and drop off) proceed into Cuyler Str cross bridge to join Rocklands Rd (pick up and drop off) to Rocklands turn into Wide Horizon Rd and to all farms surroundings or proceed straight to Rocklands garage (pick up & drop off), proceed via Thornhill and all surroundings farms and via Fairview (pick up and drop off) proceed to St. Albans (pick up & drop off) and return via the same route.
- 7.1.1.4. Uitenhage (Origin), Uitenhage (Destination) ecbrcwd380(3100L93100L900045818)From Durban Str Taxi rank into Durban Str into Gibon Str into Kamesh Rd then turn into 24th Ave into Maduna Rd into 20th Ave, Tambo Village, then join 24th Ave and return via the same route.
- 7.1.1.5. Uitenhage (Origin), Njoli Square (Nelson Mandela Rural) (Destination) ecbrcwd379(3100L93209UO00045817)From Durban Str Taxi Rank, Uitenhage into Durban Str into Algoa Rd via Despatch, join R75 into Ralo then into Koyana then into Njoli Square taxi rank and return via Daku Rd, Struandale Rd, Koyana Str and join R75 back to Durban Str Taxi Rank, Uitenhage.
- 7.1.1.6. Uitenhage (Origin), Port Elizabeth (Destination) ecbrcwd378(3100L93100NP00045816)From Durban Str Taxi Rank, Uitenhage into Durban Str into Algoa Rd via Despatch join R75 then into Uitenhage Road via Kwamagxaki and Kwadwesi then into Govan Mbeki ave into Holland Str into Strand Str Taxi Rank, Port Elizabeth and return via the same route.
- 7.1.1.7. Uitenhage (Origin), Kirkwood (Destination) ecbrcwd377(3100L931009Q10045815)From Durban Str Taxi Rank, Uitenhage into lower Drostdy join Caledon into Church Str then Graaff-Reinet Rd, turn onto R75 to Moses Mabida taxi rank, Kirkwood (pick up & drop off) and return via the same route. Or alternatively via Addo taxi rank.
- 7.1.1.8. Uitenhage (Origin), Uitenhage (Destination) ecbrcwd376(3100L93100L900045814)a) From Durban Str Taxi Rank into Durban Str into Magennis Rd into MelBrooks Rd into Matanzima Rd into Kama Str into Ngangelizwe into Ndlambe into Potao Str into Tshiwo Str into Phalo Str into Khozi into Hlungulu into Hintsa into Phalo Str into Matanzima Rd into Nkulu Str into Siwasa Str into Siwani into Tyhulu Str into Rayi Str into Relu Str joining Bucwa Str into Kwinana Str into Lindani Cresc then into Mabandla Square and return via the same route.

b) From Durban Str Taxi Rank into Durban Str into Magennis Rd into Melbrooks Rd into Matanzima Rd into Mabandla Rd into Bantom Str cross Bucwa Str then cross Nkohli Str then cross Zolile Nogcazi Str down into Bantom to the end of Tyok's ville, then into Helen Joseph into Philemon Kona into Fundam into Bucwa into Kwinana into Lindani Cresc into Mabandla Square and return via the same route.

- 7.1.1.9. Uitenhage (Origin), Graaff-Reinet (Destination) ecbrcwd384(3100L931006B10045822)From Durban Str Taxi Rank, Uitenhage into Durban Str into Market Str into Caledon Str into Church Str join Graaff-Reinet Rd onto the R75 via Bricks Field str, Jansenville (pick up & drop off) to Goedhals Square, Graaff-Reinet (pick up & drop off) and return via the same route.
- 7.1.1.1 Uitenhage (Origin), Uitenhage (Destination) ecbrcwd375(3100L93100L900045813)a) From Durban Str Taxi Rank into Durban Str into Magennis Str into MelBrookes Ave cross the bridge into Matanzima Rd into Ponana Tini Rd into Zinto Str cross Pityana Str into Mondile Rd, join Ponana Tini Rd again and return via the same route.

b) From Durban Str Taxi Rank into Durban Str into Magennis Str into MelBrookes Ave cross the bridge into Matanzima Rd into Ponana Tini Rd into Mondile rd into Pilani Ntsiko Rd into Ngeyakhe Str into 1st Ave into Pilani Ntsiko Rd into Lawrence Vinqi Rd into Ponana Tini Rd and return via the same route.

c) From Durban Str Taxi Rank into Durban Str into Magennis Str into MelBrookes Ave cross the bridge into Matanzima Rd into Ponana Tini Rd into Mbengo Rd into Pilani Ntsiko Rd into Lawrence Vinqi into Ponana Tini Rd and return via the same route.

d) From Durban Str Taxi Rank into Durban Str into Magennis Str into MelBrooks Ave cross the bridge into Matanzima Rd into Ponana Tini Rd into Mondile str into Makapa Str into Dlala Str into Ponana Tini Rd and return via the same route

From Makapa Str into Nyanda Str into Nxarane Str cross Pityana Str into Ponana Tini Rd and return to Durban Str Taxi Rank.

- 1) AOECWDLB9750 2) S.Z MARWAYI 7009195369081 6
- 4) not available New OL

3) 15 CORNELIUS STREET, VAN REEBECK STREET, UITENHAGE, 6229 Uitenhage and District Taxi Association
5) 1 x 15 (Seating)

Gazette Number: GGECWD220 (12 Sep 2014)

- 6) Uitenhage and District Taxi Association PO Box 1330, Uitenhage, Uitenhage, 6230
- 7.1.) Proposed List of Routes
- 7.1.1.) Minibus taxi-type service
- 7.1.1.1. Uitenhage (Origin), Uitenhage (Destination) ecbrcwd375(3100L93100L900045813)a) From Durban Str Taxi Rank into Durban Str into Magennis Str into MelBrookes Ave cross the bridge into Matanzima Rd into Ponana Tini Rd into Zinto Str cross Pityana Str into Mondile Rd, join Ponana Tini Rd again and return via the same route.

b) From Durban Str Taxi Rank into Durban Str into Magennis Str into MelBrookes Ave cross the bridge into Matanzima Rd into Ponana Tini Rd into Mondile rd into Pilani Ntsiko Rd into Ngeyakhe Str into 1st Ave into Pilani Ntsiko Rd into Lawrence Vingi Rd into Ponana Tini Rd and return via the same route.

c) From Durban Str Taxi Rank into Durban Str into Magennis Str into MelBrookes Ave cross the bridge into Matanzima Rd into Ponana Ţini Rd into Mbengo Rd into Pilani Ntsiko Rd into Lawrence Vinqi into Ponana Tini Rd and return via the same route.

d) From Durban Str Taxi Rank into Durban Str into Magennis Str into MelBrooks Ave cross the bridge into Matanzima Rd into Ponana Tini Rd into Mondile str into Makapa Str into Dlala Str into Ponana Tini Rd and return via the same route or

From Makapa Str into Nyanda Str into Nxarane Str cross Pityana Str into Ponana Tini Rd and return to Durban Str Taxi Rank.

- 7.1.1.2. Uitenhage (Origin), Uitenhage (Destination) ecbrcwd382(3100L93100L900045820)From Durban Str taxi rank into Caledon Str proceed into Market Str into Birds Str into John Str (pick up and drop off) proceed into Cuyler Str cross bridge to join Rocklands Rd (pick up and drop off) to Rocklands turn into Wide Horizon Rd and to all farms surroundings or proceed straight to Rocklands garage (pick up & drop off), proceed via Thornhill and all surroundings farms and via Fairview (pick up and drop off) proceed to St. Albans (pick up & drop off) and return via the same route.
- 7.1.1.3. Uitenhage (Origin), Graaff-Reinet (Destination) ecbrcwd384(3100L931006B10045822)From Durban Str Taxi Rank, Uitenhage into Durban Str into Market Str into Caledon Str into Church Str join Graaff-Reinet Rd onto the R75 via Bricks Field str, Jansenville (pick up & drop off) to Goedhals Square, Graaff-Reinet (pick up & drop off) and return via the same route.
- 7.1.1.4. Uitenhage (Origin), Uitenhage (Destination) ecbrcwd376(3100L93100L900045814)a) From Durban Str Taxi Rank into Durban Str into Magennis Rd into MelBrooks Rd into Matanzima Rd into Kama Str into Ngangelizwe into Ndlambe into Potao Str into Tshiwo Str into Phalo Str into Khozi into Hlungulu into Hintsa into Phalo Str into Matanzima Rd into Nkulu Str into Siwasa Str into Siwani into Tyhulu Str into Rayi Str into Relu Str joining Bucwa Str into Kwinana Str into Lindani Cresc then into Mabandla Square and return via the same route.

b) From Durban Str Taxi Rank into Durban Str into Magennis Rd into Melbrooks Rd into Matanzima Rd into Mabandla Rd into Bantom Str cross Bucwa Str then cross Nkohli Str then cross Zolile Nogcazi Str down into Bantom to the end of Tyok's ville, then into Helen Joseph into Philemon Kona into Fundam into Bucwa into Kwinana into Lindani Cresc into Mabandla Square and return via the same route.

- 7.1.1.5. Uitenhage (Origin), Kirkwood (Destination) ecbrcwd377(3100L931009Q10045815)From Durban Str Taxi Rank, Uitenhage into lower Drostdy join Caledon into Church Str then Graaff-Reinet Rd, turn onto R75 to Moses Mabida taxi rank, Kirkwood (pick up & drop off) and return via the same route. Or alternatively via Addo taxi rank.
- 7.1.1.6. Uitenhage (Origin), Port Elizabeth (Destination) ecbrcwd378(3100L93100NP00045816)From Durban Str Taxi Rank,

Uitenhage into Durban Str into Algoa Rd via Despatch join R75 then into Uitenhage Road via Kwamagxaki and Kwadwesi then into Govan Mbeki ave into Holland Str into Strand Str Taxi Rank, Port Elizabeth and return via the same route.

- 7.1.1.7. Uitenhage (Origin), Njoli Square (Nelson Mandela Rural) (Destination) ecbrcwd379(3100L93209UO00045817)From Durban Str Taxi Rank, Uitenhage into Durban Str into Algoa Rd via Despatch, join R75 into Ralo then into Koyana then into Njoli Square taxi rank and return via Daku Rd, Struandale Rd, Koyana Str and join R75 back to Durban Str Taxi Rank, Uitenhage.
- 7.1.1.8. Uitenhage (Origin), Uitenhage (Destination) ecbrcwd380(3100L93100L900045818)From Durban Str Taxi rank into Durban Str into Gibon Str into Kamesh Rd then turn into 24th Ave into Maduna Rd into 20th Ave, Tambo Village, then join 24th Ave and return via the same route.
- 7.1.1.9. Uitenhage (Origin), Despatch (Destination) ecbrcwd381(3100L931004700045819)From Durban Str taxi rank proceed into Algoa Rd pass Goodyear and Volkswagen factories pass the bridge and turn into Botha Rd into Main Rd, Despatch proceed across the robot into Azalia Park and turn back into Main Rd, Despatch proceed until turn into Handel Str into Berg Str into Bergsig Str proceed to Daleview pass Resevoir Hills proceed and turn into Lorrie Rd pass Kayamnandi Cemetary into Thobil Busakwe Str down to 4-way stop proceed into Fort Calata Str proceed pass Nomathamsanqa School into Nonthinga Str proceed to J Moroko Str join Busakwe Str into Chief Albert Luthuli Rd into Voortrekker Str into Botha Str proceed into Durban Str to Durban str taxi rank, Uitenhage.
- 7.1.1.1 Uitenhage (Origin), Umtata (Destination) ecbrcwd383(3100L93100L110045821)From Durban Str Taxi Rank, Uitenhage into Durban Str into Drostdy Rd into Caledon Str to Riebeeck Hoogte into Daniel Pienaar Rd into Addo Rd into Coega Rd join the N2 via Beaufort str taxi rank, Grahamstown (pick up & drop off) via Peddie (pick up & drop off) via Walker str taxi rank, King William's Town (pick up & drop off) via Main str, Bisho (pick up & drop off) via Butterworth via Main str, Komga (pick up & drop off) via Main str, Idutywa (pick up & drop off) straight into Mandela Dr into the taxi rank at York Rd, Umtata (pick up & drop off) and return via the same route.
- 1) AOECWDLB9750 2) S.Z MARWAYI 7009195369081 8

3) 15 CORNELIUS STREET, VAN REEBECK STREET, UITENHAGE, 6229 Uitenhage and District Taxi Association
5) 1 x 15 (Seating) Gazette Number: GGECWD220 (12 Sep 2014)

- 4) not available New OL
- 6) Uitenhage and District Taxi Association PO Box 1330, Uitenhage , Uitenhage , 6230
- 7.1.) Proposed List of Routes
- 7.1.1.) Minibus taxi-type service
- 7.1.1.1. Uitenhage (Origin), Despatch (Destination) ecbrcwd381(3100L931004700045819)From Durban Str taxi rank proceed into Algoa Rd pass Goodyear and Volkswagen factories pass the bridge and turn into Botha Rd into Main Rd, Despatch proceed across the robot into Azalia Park and turn back into Main Rd, Despatch proceed until turn into Handel Str into Berg Str into Bergsig Str proceed to Daleview pass Resevoir Hills prceed and turn into Lorrie Rd pass Kayamnandi Cemetary into Thobil Busakwe Str down to 4-way stop proceed into Fort Calata Str proceed pass Nomathamsanqa School into Nonthinga Str proceed to J Moroko Str join Busakwe Str into Chief Albert Luthuli Rd into Voortrekker Str into Botha Str proceed into Durban Str to Durban str taxi rank, Uitenhage.
- 7.1.1.2. Uitenhage (Origin), Uitenhage (Destination) ecbrcwd382(3100L93100L900045820)From Durban Str taxi rank into Caledon Str proceed into Market Str into Birds Str into John Str (pick up and drop off) proceed into Cuyler Str cross bridge to join Rocklands Rd (pick up and drop off) to Rocklands turn into Wide Horizon Rd and to all farms surroundings or proceed straight to Rocklands garage (pick up & drop off), proceed via Thornhill and all surroundings farms and via Fairview (pick up and drop off) proceed to St. Albans (pick up & drop off) and return via the same route.
- 7.1.1.3. Uitenhage (Origin), Kirkwood (Destination) ecbrcwd377(3100L931009Q10045815)From Durban Str Taxi Rank, Uitenhage into lower Drostdy join Caledon into Church Str then Graaff-Reinet Rd, turn onto R75 to Moses Mabida taxi rank, Kirkwood (pick up & drop off) and return via the same route. Or alternatively via Addo taxi rank.
- 7.1.1.4. Uitenhage (Origin), Port Elizabeth (Destination) ecbrcwd378(3100L93100NP00045816)From Durban Str Taxi Rank, Uitenhage into Durban Str into Algoa Rd via Despatch join R75 then into Uitenhage Road via Kwamagxaki and Kwadwesi then into Govan Mbeki ave into Holland Str into Strand Str Taxi Rank, Port Elizabeth and return via the same route.
- 7.1.1.5. Uitenhage (Origin), Uitenhage (Destination) ecbrcwd375(3100L93100L900045813)a) From Durban Str Taxi Rank into Durban Str into Magennis Str into MelBrookes Ave cross the bridge into Matanzima Rd into Ponana Tini Rd into Zinto Str cross Pityana Str into Mondile Rd, join Ponana Tini Rd again and return via the same route.

b) From Durban Str Taxi Rank into Durban Str into Magennis Str into MelBrookes Ave cross the bridge into Matanzima Rd into Ponana Tini Rd into Mondile rd into Pilani Ntsiko Rd into Ngeyakhe Str into 1st Ave into Pilani Ntsiko Rd into Lawrence Vingi Rd into Ponana Tini Rd and return via the same route.

c) From Durban Str Taxi Rank into Durban Str into Magennis Str into MelBrookes Ave cross the bridge into Matanzima Rd into Ponana Tini Rd into Mbengo Rd into Pilani Ntsiko Rd into Lawrence Vinqi into Ponana Tini Rd and return via the same route.

d) From Durban Str Taxi Rank into Durban Str into Magennis Str into MelBrooks Ave cross the bridge into Matanzima Rd into Ponana Tini Rd into Mondile str into Makapa Str into Dlala Str into Ponana Tini Rd and return via the same route

From Makapa Str into Nyanda Str into Nxarane Str cross Pityana Str into Ponana Tini Rd and return to Durban Str Taxi Rank.

- 7.1.1.6. Uitenhage (Origin), Umtata (Destination) ecbrcwd383(3100L93100L110045821)From Durban Str Taxi Rank, Uitenhage into Durban Str into Drostdy Rd into Caledon Str to Riebeeck Hoogte into Daniel Pienaar Rd into Addo Rd into Coega Rd join the N2 via Beaufort str taxi rank, Grahamstown (pick up & drop off) via Peddie (pick up & drop off) via Walker str taxi rank, King William's Town (pick up & drop off) via Main str, Bisho (pick up & drop off) via Butterworth via Main str, Komga (pick up & drop off) via Main str, Idutywa (pick up & drop off) straight into Mandela Dr into the taxi rank at York Rd, Umtata (pick up & drop off) and return via the same route.
- 7.1.1.7. Uitenhage (Origin), Graaff-Reinet (Destination) ecbrcwd384(3100L931006B10045822)From Durban Str Taxi Rank, Uitenhage into Durban Str into Market Str into Caledon Str into Church Str join Graaff-Reinet Rd onto the R75 via Bricks Field str, Jansenville (pick up & drop off) to Goedhals Square, Graaff-Reinet (pick up & drop off) and return via the same route.
- 1) AOECWDLB9750 2) S.M. Mooi 7803205338080 9
- 4) not available New OL
- 6) Uitenhage and District Taxi Association PO Box 1330, Uitenhage , Uitenhage , 6230
- 7.1.) Proposed List of Routes
- 7.1.1.) Minibus taxi-type service

3) 7 MANKAYI STREET, KWA-NOBUHLE, UITENHAGE, 6242 Uitenhage and District Taxi Association
5) 1 x 15 (Seating)
Gazette Number: GGECWD220 (12 Sep 2014)

- 7.1.1.1. Uitenhage (Origin), Graaff-Reinet (Destination) ecbrcwd384(3100L931006B10045822)From Durban Str Taxi Rank, Uitenhage into Durban Str into Market Str into Caledon Str into Church Str join Graaff-Reinet Rd onto the R75 via Bricks Field str, Jansenville (pick up & drop off) to Goedhals Square, Graaff-Reinet (pick up & drop off) and return via the same route.
- 7.1.1.2. Uitenhage (Origin), Umtata (Destination) ecbrcwd383(3100L93100L110045821)From Durban Str Taxi Rank, Uitenhage into Durban Str into Drostdy Rd into Caledon Str to Riebeeck Hoogte into Daniel Pienaar Rd into Addo Rd into Coega Rd join the N2 via Beaufort str taxi rank, Grahamstown (pick up & drop off) via Peddie (pick up & drop off) via Walker str taxi rank, King William's Town (pick up & drop off) via Main str, Bisho (pick up & drop off) via Butterworth via Main str, Komga (pick up & drop off) via Main str, Idutywa (pick up & drop off) straight into Mandela Dr into the taxi rank at York Rd, Umtata (pick up & drop off) and return via the same route.
- 7.1.1.3. Uitenhage (Origin), Uitenhage (Destination) ecbrcwd376(3100L93100L900045814)a) From Durban Str Taxi Rank into Durban Str into Magennis Rd into MelBrooks Rd into Matanzima Rd into Kama Str into Ngangelizwe into Ndlambe into Potao Str into Tshiwo Str into Phalo Str into Khozi into Hlungulu into Hintsa into Phalo Str into Matanzima Rd into Nkulu Str into Siwasa Str into Siwani into Tyhulu Str into Rayi Str into Relu Str joining Bucwa Str into Kwinana Str into Lindani Cresc then into Mabandla Square and return via the same route.

b) From Durban Str Taxi Rank into Durban Str into Magennis Rd into Melbrooks Rd into Matanzima Rd into Mabandla Rd into Bantom Str cross Bucwa Str then cross Nkohli Str then cross Zolile Nogcazi Str down into Bantom to the end of Tyok's ville, then into Helen Joseph into Philemon Kona into Fundam into Bucwa into Kwinana into Lindani Cresc into Mabandla Square and return via the same route.

- 7.1.1.4. Uitenhage (Origin), Port Elizabeth (Destination) ecbrcwd378(3100L93100NP00045816)From Durban Str Taxi Rank, Uitenhage into Durban Str into Algoa Rd via Despatch join R75 then into Uitenhage Road via Kwamagxaki and Kwadwesi then into Govan Mbeki ave into Holland Str into Strand Str Taxi Rank, Port Elizabeth and return via the same route.
- 7.1.1.5. Uitenhage (Origin), Kirkwood (Destination) ecbrcwd377(3100L931009Q10045815)From Durban Str Taxi Rank, Uitenhage into lower Drostdy join Caledon into Church Str then Graaff-Reinet Rd, turn onto R75 to Moses Mabida taxi rank, Kirkwood (pick up & drop off) and return via the same route. Or alternatively via Addo taxi rank.
- 7.1.1.6. Uitenhage (Origin), Uitenhage (Destination) ecbrcwd382(3100L93100L900045820)From Durban Str taxi rank into Caledon Str proceed into Market Str into Birds Str into John Str (pick up and drop off) proceed into Cuyler Str cross bridge to join Rocklands Rd (pick up and drop off) to Rocklands turn into Wide Horizon Rd and to all farms surroundings or proceed straight to Rocklands garage (pick up & drop off), proceed via Thornhill and all surroundings farms and via

Fairview (pick up and drop off) proceed to St. Albans (pick up & drop off) and return via the same route.

- 7.1.1.7. Uitenhage (Origin), Njoli Square (Nelson Mandela Rural) (Destination) ecbrcwd379(3100L93209UO00045817)From Durban Str Taxi Rank, Uitenhage into Durban Str into Algoa Rd via Despatch, join R75 into Ralo then into Koyana then into Njoli Square taxi rank and return via Daku Rd, Struandale Rd, Koyana Str and join R75 back to Durban Str Taxi Rank, Uitenhage.
- 1) AOECWDLB9751 2) VP Kopo 6912135524080

6) Uitenhage and District Taxi Association PO Box 1330, Uitenhage , Uitenhage , 6230

7.1.1.) Minibus taxi-type service

- 8 SANDILE STREET, KWANOBUHLE, UITENHAGE, 6242 Uitenhage and District Taxi Association
   1 x 15 (Seating)
   Gazette Number: GGECWD220 (12 Sep 2014)
- 7.1.1.1. Uitenhage (Origin), Despatch (Destination) ecbrcwd381(3100L931004700045819)From Durban Str taxi rank proceed into Algoa Rd pass Goodyear and Volkswagen factories pass the bridge and turn into Botha Rd into Main Rd, Despatch proceed across the robot into Azalia Park and turn back into Main Rd, Despatch proceed until turn into Handel Str into Berg Str into Bergsig Str proceed to Daleview pass Resevoir Hills prceed and turn into Lorrie Rd pass Kayamnandi Cemetary into Thobil Busakwe Str down to 4-way stop proceed into Fort Calata Str proceed pass Nomathamsanqa School into Nonthinga Str proceed to J Moroko Str join Busakwe Str into Chief Albert Luthuli Rd into Voortrekker Str into Botha Str proceed into Durban Str to Durban str taxi rank, Uitenhage.
- 7.1.1.2. Uitenhage (Origin), Uitenhage (Destination) ecbrcwd382(3100L93100L900045820)From Durban Str taxi rank into Caledon Str proceed into Market Str into Birds Str into John Str (pick up and drop off) proceed into Cuyler Str cross bridge to join Rocklands Rd (pick up and drop off) to Rocklands turn into Wide Horizon Rd and to all farms surroundings or proceed straight to Rocklands garage (pick up & drop off), proceed via Thornhill and all surroundings farms and via Fairview (pick up and drop off) proceed to St. Albans (pick up & drop off) and return via the same route.
- 7.1.1.3. Uitenhage (Origin), Port Elizabeth (Destination) ecbrcwd378(3100L93100NP00045816)From Durban Str Taxi Rank, Uitenhage into Durban Str into Algoa Rd via Despatch join R75 then into Uitenhage Road via Kwamagxaki and Kwadwesi then into Govan Mbeki ave into Holland Str into Strand Str Taxi Rank, Port Elizabeth and return via the same route.
- 7.1.1.4. Uitenhage (Origin), Uitenhage (Destination) ecbrcwd376(3100L93100L900045814)a) From Durban Str Taxi Rank into Durban Str into Magennis Rd into MelBrooks Rd into Matanzima Rd into Kama Str into Ngangelizwe into Ndlambe into Potao Str into Tshiwo Str into Phalo Str into Khozi into Hlungulu into Hintsa into Phalo Str into Matanzima Rd into Nkulu Str into Siwasa Str into Siwani into Tyhulu Str into Rayi Str into Relu Str joining Bucwa Str into Kwinana Str into Lindani Cresc then into Mabandla Square and return via the same route.

b) From Durban Str Taxi Rank into Durban Str into Magennis Rd into Melbrooks Rd into Matanzima Rd into Mabandla Rd into Bantom Str cross Bucwa Str then cross Nkohli Str then cross Zolile Nogcazi Str down into Bantom to the end of Tyok's ville, then into Helen Joseph into Philemon Kona into Fundam into Bucwa into Kwinana into Lindani Cresc into Mabandla Square and return via the same route.

- 7.1.1.5. Uitenhage (Origin), Kirkwood (Destination) ecbrcwd377(3100L931009Q10045815)From Durban Str Taxi Rank, Uitenhage into lower Drostdy join Caledon into Church Str then Graaff-Reinet Rd, turn onto R75 to Moses Mabida taxi rank, Kirkwood (pick up & drop off) and return via the same route. Or alternatively via Addo taxi rank.
- 7.1.1.6. Uitenhage (Origin), Umtata (Destination) ecbrcwd383(3100L93100L110045821)From Durban Str Taxi Rank, Uitenhage into Durban Str into Drostdy Rd into Caledon Str to Riebeeck Hoogte into Daniel Pienaar Rd into Addo Rd into Coega Rd join the N2 via Beaufort str taxi rank, Grahamstown (pick up & drop off) via Peddie (pick up & drop off) via Walker str taxi rank, King William's Town (pick up & drop off) via Main str, Bisho (pick up & drop off) via Butterworth via Main str, Komga (pick up & drop off) via Main str, Idutywa (pick up & drop off) straight into Mandela Dr into the taxi rank at York Rd, Umtata (pick up & drop off) and return via the same route.
- 7.1.1.7. Uitenhage (Origin), Graaff-Reinet (Destination) ecbrcwd384(3100L931006B10045822)From Durban Str Taxi Rank, Uitenhage into Durban Str into Market Str into Caledon Str into Church Str join Graaff-Reinet Rd onto the R75 via Bricks Field str, Jansenville (pick up & drop off) to Goedhals Square, Graaff-Reinet (pick up & drop off) and return via the same route.
- 1) AOECWDLB9751 2) Regina Gouws 5307050205081
- 4) LECWDLB11245 Transfer of OL
- 6) Uitenhage and District Taxi Association PO Box 1330,
- 3) 11 Bleshoender Street, Rosedale, Uitenhage, 6230 Uitenhage and District Taxi Association
  5) 1 x 13 (Seating)
- Gazette Number: GGECWD220 (12 Sep 2014)

<sup>4)</sup> not available New OL

<sup>7.1.)</sup> Proposed List of Routes

Uitenhage, Uitenhage, 6230

- 7.1.) Proposed List of Routes
- 7.1.1.) Minibus taxi-type service
- 7.1.1.1. Uitenhage (Origin), Graaff-Reinet (Destination) ecbrcwd384(3100L931006B10045822)From Durban Str Taxi Rank, Uitenhage into Durban Str into Market Str into Caledon Str into Church Str join Graaff-Reinet Rd onto the R75 via Bricks Field str, Jansenville (pick up & drop off) to Goedhals Square, Graaff-Reinet (pick up & drop off) and return via the same route.
- 7.1.1.2. Uitenhage (Origin), Kirkwood (Destination) ecbrcwd377(3100L931009Q10045815)From Durban Str Taxi Rank, Uitenhage into lower Drostdy join Caledon into Church Str then Graaff-Reinet Rd, turn onto R75 to Moses Mabida taxi rank, Kirkwood (pick up & drop off) and return via the same route. Or alternatively via Addo taxi rank.
- 7.1.1.3. Uitenhage (Origin), Uitenhage (Destination) ecbrcwd376(3100L93100L900045814)a) From Durban Str Taxi Rank into Durban Str into Magennis Rd into MelBrooks Rd into Matanzima Rd into Kama Str into Ngangelizwe into Ndlambe into Potao Str into Tshiwo Str into Phalo Str into Khozi into Hlungulu into Hintsa into Phalo Str into Matanzima Rd into Nkulu Str into Siwasa Str into Siwani into Tyhulu Str into Rayi Str into Relu Str joining Bucwa Str into Kwinana Str into Lindani Cresc then into Mabandla Square and return via the same route.

b) From Durban Str Taxi Rank into Durban Str into Magennis Rd into Melbrooks Rd into Matanzima Rd into Mabandla Rd into Bantom Str cross Bucwa Str then cross Nkohli Str then cross Zolile Nogcazi Str down into Bantom to the end of Tyok's ville, then into Helen Joseph into Philemon Kona into Fundam into Bucwa into Kwinana into Lindani Cresc into Mabandla Square and return via the same route.

- 7.1.1.4. Uitenhage (Origin), Port Elizabeth (Destination) ecbrcwd378(3100L93100NP00045816)From Durban Str Taxi Rank, Uitenhage into Durban Str into Algoa Rd via Despatch join R75 then into Uitenhage Road via Kwamagxaki and Kwadwesi then into Govan Mbeki ave into Holland Str into Strand Str Taxi Rank, Port Elizabeth and return via the same route.
- 7.1.1.5. Uitenhage (Origin), Despatch (Destination) ecbrcwd381(3100L931004700045819)From Durban Str taxi rank proceed into Algoa Rd pass Goodyear and Volkswagen factories pass the bridge and turn into Botha Rd into Main Rd, Despatch proceed across the robot into Azalia Park and turn back into Main Rd, Despatch proceed until turn into Handel Str into Berg Str into Bergsig Str proceed to Daleview pass Resevoir Hills proceed and turn into Lorrie Rd pass Kayamnandi Cemetary into Thobil Busakwe Str down to 4-way stop proceed into Fort Calata Str proceed pass Nomathamsanqa School into Nonthinga Str proceed to J Moroko Str join Busakwe Str into Chief Albert Luthuli Rd into Voortrekker Str into Botha Str proceed into Durban Str to Durban str taxi rank, Uitenhage.
- 7.1.1.6. Uitenhage (Origin), Umtata (Destination) ecbrcwd383(3100L93100L110045821)From Durban Str Taxi Rank, Uitenhage into Durban Str into Drostdy Rd into Caledon Str to Riebeeck Hoogte into Daniel Pienaar Rd into Addo Rd into Coega Rd join the N2 via Beaufort str taxi rank, Grahamstown (pick up & drop off) via Peddie (pick up & drop off) via Walker str taxi rank, King William's Town (pick up & drop off) via Main str, Bisho (pick up & drop off) via Butterworth via Main str, Komga (pick up & drop off) via Main str, Idutywa (pick up & drop off) straight into Mandela Dr into the taxi rank at York Rd, Umtata (pick up & drop off) and return via the same route.
- 7.1.1.7. Uitenhage (Origin), Uitenhage (Destination) ecbrcwd380(3100L93100L900045818)From Durban Str Taxi rank into Durban Str into Gibon Str into Kamesh Rd then turn into 24th Ave into Maduna Rd into 20th Ave, Tambo Village, then join 24th Ave and return via the same route.
- 7.1.1.8. Uitenhage (Origin), Njoli Square (Nelson Mandela Rural) (Destination) ecbrcwd379(3100L93209UO00045817)From Durban Str Taxi Rank, Uitenhage into Durban Str into Algoa Rd via Despatch, join R75 into Ralo then into Koyana then into Njoli Square taxi rank and return via Daku Rd, Struandale Rd, Koyana Str and join R75 back to Durban Str Taxi Rank, Uitenhage.
- 7.1.1.9. Uitenhage (Origin), Uitenhage (Destination) ecbrcwd375(3100L93100L900045813)a) From Durban Str Taxi Rank into Durban Str into Magennis Str into MelBrookes Ave cross the bridge into Matanzima Rd into Ponana Tini Rd into Zinto Str cross Pityana Str into Mondile Rd, join Ponana Tini Rd again and return via the same route.

b) From Durban Str Taxi Rank into Durban Str into Magennis Str into MelBrookes Ave cross the bridge into Matanzima Rd into Ponana Tini Rd into Mondile rd into Pilani Ntsiko Rd into Ngeyakhe Str into 1st Ave into Pilani Ntsiko Rd into Lawrence Vingi Rd into Ponana Tini Rd and return via the same route.

c) From Durban Str Taxi Rank into Durban Str into Magennis Str into MelBrookes Ave cross the bridge into Matanzima Rd into Ponana Tini Rd into Mbengo Rd into Pilani Ntsiko Rd into Lawrence Vinqi into Ponana Tini Rd and return via the same route.

d) From Durban Str Taxi Rank into Durban Str into Magennis Str into MelBrooks Ave cross the bridge into Matanzima Rd into Ponana Tini Rd into Mondile str into Makapa Str into Dlala Str into Ponana Tini Rd and return via the same route or

.....

From Makapa Str into Nyanda Str into Nxarane Str cross Pityana Str into Ponana Tini Rd and return to Durban Str Taxi Rank.

1) AOECWDLB9753 2) MBUZELI NOGQALA 7311195385087 3) 9139 SITE AND SERVICE, BUYAMBO STREET, 2 ELIZABETH AND DISTRICTS TAXI ASSOCIATION		
<ul> <li>4) not available New OL</li> <li>5) 1 x 15 (Seating)</li> <li>6) PORT ELIZABETH AND DISTRICTS TAXI ASSOCIATION Gazette Number: GGECWD220 (12 Sep 2014) 801 CORNER HOUSE, MAIN STREET, PORT ELIZABETH, 6001</li> </ul>		
<ul><li>7.1.) Proposed List of Routes</li><li>7.1.1.) Minibus taxi-type service</li></ul>		
<ul> <li>Njoli Square (Nelson Mandela Rural) (Origin), Griffin Street Taxi Rank (Port Elizabeth) (Destination) -</li> <li>ecbrcwd021(3209UO320AG900045298)From Njoli Square, Kwazakhele along Njoli Rd into Ntshekisa Str into</li> <li>Commercial Rd,</li> <li>Govan Mbeki Ave to Griffen Str Taxi Rank and return via Holland Str into Govan Mbeki</li> <li>Ave onto Settlers Freeway into Burman Road into Old Grahamstown Rd into Ferguson</li> </ul>		
via Mendi Rd into Ngesi str into Ntshekisa Rd into Njoli Road to Njoli Square,Kwazakhele. 7.1.1.2. Seyisi Square (Nelson Mandela Rural) (Origin), Griffin Street Taxi Rank (Port Elizabeth) (Destination) - ecbrcwd023(3209UP320AG900045300)From Seyisi Square taxi rank, Kwazakhele along Seyisi Str into Maqanda Str into Moduka Str into Ntshekisa Str into Commercial Rd into Govan Mbeki Ave to Griffin Str taxi rank and return via Holland Str into Govan Mbeki Ave onto Settlers Freeway into Burman Road into Old Grahamstown Rd into Ferguson Rd into Ave A into Tshangana Str into Maqanda Str into Seyisi Square taxi rank.		
7.1.1.3. Seyisi Square (Nelson Mandela Rural) (Origin), DURBAN (Korsten) (Destination) - ecbrcwd024(3209UP332AQQ00045301)From Seyisi Square taxi rank, Kwazakhele along Seyisi Str into Maqanda Str into Moduka Str into Ntshekisa Str into Chase Str into Keeton Str into Rd into Standford Rd into Durban Road taxi rank, Korsten and return via the same route.		
7.1.1.4. XHAMA (Motherwell) (Origin), Griffin Street Taxi Rank (Port Elizabeth) (Destination) - ecbrcwd040(3328W2320AG900045340)From Xhama Str taxi rank, NU12, Motherwell into Nkcembe str into Ngedle str into Addo rd onto N2 Freeway (Settlers) via Russell rd to Griffen str taxi rank and return via the same route.		
7.1.1.5. MKWENKWE (KwaDwesi) (Origin), DURBAN (Korsten) (Destination) - ecbrcwd047(332EVB332AQQ00045350)From Mkwenkwe str taxi rank, Kwadwesi along Mkwenkwe str cross Uitenhage rd into Ralo str into Bethelsdorp rd into Uitenhage rd into Chase str into Keeton str into Lindsay rd into Standford rd into Durban rd taxi rank, Korsten and return via the same route.		
7.1.1.6. NJOLI (Kwazakhele) (Origin), Durban Metro (Destination) - ecbrcwd056(332GEE21004R10045359)From Singlemen's Quarters taxi rank, Njoli Rd, Kwazakhele into Ntshekisa Str into Ferguson Rd into old Grahamstown rd onto N2 via Nanaga via Grahamstown via Peddie via King William's Town via Komga via Butterworth (drop off) via Idutywa (drop off), via Umtata Main rank, York rd (drop off & pick up) via Qumbu (drop off) via Mount Frere via Mount Ayliff via Kokstad via Hardin via Port Shepstone via Empangeni to Beria Str taxi rank, Durban (pick up & drop off) and return via the same route.		
7.1.1.7. NJOLI (Kwazakhele) (Origin), Engcobo (Destination) - ecbrcwd058(332GEE31005D10045362)From Singlemen's Quarters taxi rank, Njoli rd, Kwazakhele into Ntshekisa Str into Ferguson Rd into old Grahamstown Rdn into Baxter Rd into Burman Rd onto N2 via Nanaga via Grahamstown, via Fort Beaufort via Seymour via Whittlesea via Queenstown via Cofimvaba to Engcobo High str taxi rank (pick up & drop off) and return via the same route.		
7.1.1.8. Griffin Street Taxi Rank (Port Elizabeth) (Origin), Humansdorp (Destination) - ecbrcwd062(320AG931008810045366)From Griffin Str taxi rank Holland Str into Govan Mbeki Ave onto Settlers Freeway, onto N2 via R330 to Hankey Main Rd taxi rank (pick up & drop off) proceed R330 to Meerblock taxi rank, Jeffreys Bay (pick up & drop off) back onto R330 onto R102 to Humansdorp taxi rank (pick up & drop off) and return via R102 onto N2 to Griffen Str taxi rank, Port Elizabeth.		
1) AOECWDLB9753 2) MBUZELI NOGQALA 7311195385087 3) 9139 SITE AND SERVICE, BUYAMBO STREET, 4 KWAZAKHELE, PORT ELIZABETH, 6205 PORT		
<ul> <li>4) LECWDLB13151 Additional Authority</li> <li>5) 1 x 15 (Seating)</li> <li>6) PORT ELIZABETH AND DISTRICTS TAXI ASSOCIATION Gazette Number: GGECWD220 (12 Sep 2014) 801 CORNER HOUSE, MAIN STREET, PORT ELIZABETH, 6001</li> </ul>		

- 7.1.) Proposed List of Routes
- 7.1.1.) Minibus taxi-type service
- 7.1.1.1. Griffin Street Taxi Rank (Port Elizabeth) (Origin), East London (Destination) ecbrcwd055(320AG931004U10045358)From Griffen Str taxi rank Holland Str into Govan Mbeki Avenue onto Settlers Freeway, N2 north via Colchester, via Grahamstown, via Beaufort Street taxi rank (drop off) via Peddie taxi rank (drop off) to Cathcart Str taxi rank, King William's Town (pick up & drop off) proceed onto N2 to Mdantsane, Qumza High Way taxi rank, East London (pick up & drop off) and return via the same route.
- 7.1.1.2. NJOLI (Kwazakhele) (Origin), Durban Metro (Destination) ecbrcwd056(332GEE21004R10045359)From Singlemen's Quarters taxi rank, Njoli Rd, Kwazakhele into Ntshekisa Str into Ferguson Rd into old Grahamstown rd onto N2 via Nanaga via Grahamstown via Peddie via King William's Town via Komga via Butterworth (drop off) via Idutywa (drop off), via Umtata Main rank, York rd (drop off & pick up) via Qumbu (drop off) via Mount Frere via Mount Ayliff via Kokstad via Hardin via Port Shepstone via Empangeni to Beria Str taxi rank, Durban (pick up & drop off) and return via the same route.
- 7.1.1.3. NJOLI (Kwazakhele) (Origin), Siwalala Taxi Rank (Destination) ecbrcwd057(332GEE30014I10045360)From Singlemen's Quarters taxi rank, Njoli Rd, Kwazakhele into Ntshekisa Str into Ferguson Rd into old Grahamstown rd onto N2 via Nanaga via Grahamstown via Peddie via King William's Town via Komga via Butterworth (drop off) via Idutywa (drop off), via Umtata Main rank, York rd (pick up & drop off) and return via the same route.
- 7.1.1.4. NJOLI (Kwazakhele) (Origin), Engcobo (Destination) ecbrcwd058(332GEE31005D10045362)From Singlemen's Quarters taxi rank, Njoli rd, Kwazakhele into Ntshekisa Str into Ferguson Rd into old Grahamstown Rdn into Baxter Rd into Burman Rd onto N2 via Nanaga via Grahamstown, via Fort Beaufort via Seymour via Whittlesea via Queenstown via Cofimvaba to Engcobo High str taxi rank (pick up & drop off) and return via the same route.
- 7.1.1.5. NGONYAMA (Motherwell) (Origin), Uitenhage (Destination) ecbrcwd059(332KSP3100L900045363)From Ngxungxu taxi rank, NU1, Ngonyama str, Motherwell along Ngoyama str into Maku rd into Addo rd onto M20 onto M6 Despatch rd into Durban rd taxi rank, Uitenhage (pick up & drop off) and return via the same route.
- 7.1.1.6. NGONYAMA (Motherwell) (Origin), Kirkwood (Destination) ecbrcwd060(332KSP31009Q10045364)From Ngxungxu taxi rank, NU1, Ngonyama str, Motherwell along Ngoyama str into Maku rd into Addo rd into Nomathamsanqa Township taxi rank, Addo (pick up & drop off) and proceed to Hoof Str taxi rank, Kirkwood (pick up & drop off) and return via the same route.
- 7.1.1.7. NGONYAMA (Motherwell) (Origin), Alicedale (Destination) ecbrcwd061(332KSP31000C10045365)From Ngxungxu taxi rank, NU1, Ngonyama str, Motherwell along Ngoyama str into Maku rd into Addo rd onto N2 via Paterson (pick up & drop off) proceed to taxi rank in Matthew Str, Alicedale (pick up & drop off) and return via the same route.
- 7.1.1.8. Griffin Street Taxi Rank (Port Elizabeth) (Origin), Humansdorp (Destination) ecbrcwd062(320AG931008810045366)From Griffin Str taxi rank Holland Str into Govan Mbeki Ave onto Settlers Freeway, onto N2 via R330 to Hankey Main Rd taxi rank (pick up & drop off) proceed R330 to Meerblock taxi rank, Jeffreys Bay (pick up & drop off) back onto R330 onto R102 to Humansdorp taxi rank (pick up & drop off) and return via R102 onto N2 to Griffen Str taxi rank, Port Elizabeth.
- 7.1.1.9. Njoli Square (Nelson Mandela Rural) (Origin), Griffin Street Taxi Rank (Port Elizabeth) (Destination) ecbrcwd021 (3209UO320AG900045298)From Njoli Square, Kwazakhele along Njoli Rd into Ntshekisa Str into Commercial Rd, Govan Mbeki Ave to Griffen Str Taxi Rank and return via Holland Str into Govan Mbeki Ave onto Settlers Freeway into Burman Road into Old Grahamstown Rd into Ferguson via Mendi Rd into Ngesi str into Ntshekisa Rd into Njoli Road to Njoli Square,Kwazakhele.
- 7.1.1.1 Seyisi Square (Nelson Mandela Rural) (Origin), DURBAN (Korsten) (Destination) ecbrcwd024(3209UP332AQQ00045301)From Seyisi Square taxi rank, Kwazakhele along Seyisi Str into Maqanda Str into Moduka Str into Ntshekisa Str into Chase Str into Keeton Str into Rd into Standford Rd into Durban Road taxi rank, Korsten and return via the same route.
- 7.1.1.1 KwaNoxolo (Nelson Mandela Rural) (Origin), Griffin Street Taxi Rank (Port Elizabeth) (Destination) ecbrcwd032(320079320AG900045309)From KwaNoxolo Township taxi rank into old Uitenhage Rd through Kleinskool, Main Rd, Missionvale into Uitenhage Rd into Commercial Rd, into Govan Mbeki Ave into Griffen Str taxi rank and return via Holland str onto Settlers Freeway into Commercial Rd into Uitenhage Rd, Main Rd, Missionvale, Kleinskool to KwaNoxolo taxi rank.
- 7.1.1.1 NU6 Motherwell (Nelson Mandela Rural) (Origin), Griffin Street Taxi Rank (Port Elizabeth) (Destination) ecbrcwd038(3209UR320AG900045315)From NU6 taxi rank, Weza Str, Motherwell into Nzunga Str onto M17 into old Grahamstown Rd through Swartkops, onto N2 freeway through to Griffen Str taxi rank and return via M17 into Nzunga Str into Weza Str into Nyara str into Kaulela Str into Tyityaba Str into Nkcembe Str to Xhama str taxi rank, N12, Motherwell.
- 7.1.1.1 MKWENKWE (KwaDwesi) (Origin), Griffin Street Taxi Rank (Port Elizabeth) (Destination) -

ecbrcwd046(332EVB320AG900045349)From Mkwenkwe str taxi rank, Kwadwesi along Mkwenkwe str cross Uitenhage rd into Ralo str into Bethelsdorp rd into Uitenhage rd into Commercial rd into Govan Mbeki Ave into Griffen str taxi rank and return via the same route.

- 7.2.) Current List of Routes
- 7.2.1.) Minibus taxi-type service
- 7.2.1.1. Njoli Square (Nelson Mandela Rural) (Origin), Griffin Street Taxi Rank (Port Elizabeth) (Destination) ecbrcwd021 (3209UO320AG900045298)From Njoli Square, Kwazakhele along Njoli Rd into Ntshekisa Str into Commercial Rd, Govan Mbeki Ave to Griffen Str Taxi Rank and return via Holland Str into Govan Mbeki Ave onto Settlers Freeway into Burman Road into Old Grahamstown Rd into Ferguson via Mendi Rd into Ngesi str into Ntshekisa Rd into Njoli Road to Njoli Square,Kwazakhele.
- 7.2.1.2. Seyisi Square (Nelson Mandela Rural) (Origin), DURBAN (Korsten) (Destination) ecbrcwd024(3209UP332AQQ00045301)From Seyisi Square taxi rank, Kwazakhele along Seyisi Str into Maqanda Str into Moduka Str into Ntshekisa Str into Chase Str into Keeton Str into Rd into Standford Rd into Durban Road taxi rank, Korsten and return via the same route.
- 7.2.1.3. KwaNoxolo (Nelson Mandela Rural) (Origin), Griffin Street Taxi Rank (Port Elizabeth) (Destination) ecbrcwd032(320079320AG900045309)From KwaNoxolo Township taxi rank into old Uitenhage Rd through Kleinskool, Main Rd, Missionvale into Uitenhage Rd into Commercial Rd, into Govan Mbeki Ave into Griffen Str taxi rank and return via Holland str onto Settlers Freeway into Commercial Rd into Uitenhage Rd, Main Rd, Missionvale, Kleinskool to KwaNoxolo taxi rank.
- 7.2.1.4. NU6 Motherwell (Nelson Mandela Rural) (Origin), Griffin Street Taxi Rank (Port Elizabeth) (Destination) ecbrcwd038(3209UR320AG900045315)From NU6 taxi rank, Weza Str, Motherwell into Nzunga Str onto M17 into old Grahamstown Rd through Swartkops, onto N2 freeway through to Griffen Str taxi rank and return via M17 into Nzunga Str into Weza Str into Nyara str into Kaulela Str into Tyityaba Str into Nkcembe Str to Xhama str taxi rank, N12, Motherwell.
- 7.2.1.5. MKWENKWE (KwaDwesi) (Origin), Griffin Street Taxi Rank (Port Elizabeth) (Destination) ecbrcwd046(332EVB320AG900045349)From Mkwenkwe str taxi rank, Kwadwesi along Mkwenkwe str cross Uitenhage rd into Ralo str into Bethelsdorp rd into Uitenhage rd into Commercial rd into Govan Mbeki Ave into Griffen str taxi rank and return via the same route.

1) AOECWDLB9753 2) MBUZELI NOGQALA 7311195385087 6	3) 9139 SITE AND SERVICE, BUYAMBO STREET, KWAZAKHELE, PORT ELIZABETH, 6205 PORT ELIZABETH AND DISTRICTS TAXI ASSOCIATION
<ol> <li>LECWDLB13073 Additional Authority</li> <li>PORT ELIZABETH AND DISTRICTS TAXI ASSOCIATION 801 CORNER HOUSE, MAIN STREET, PORT ELIZABETH, 6001</li> </ol>	5) 1 x 15 (Seating) Gazette Number: GGECWD220 (12 Sep 2014)

7.1.) Proposed List of Routes

7.1.1.) Minibus taxi-type service

- 7.1.1.1. Griffin Street Taxi Rank (Port Elizabeth) (Origin), East London (Destination) ecbrcwd055(320AG931004U10045358)From Griffen Str taxi rank Holland Str into Govan Mbeki Avenue onto Settlers Freeway, N2 north via Colchester, via Grahamstown, via Beaufort Street taxi rank (drop off) via Peddie taxi rank (drop off) to Cathcart Str taxi rank, King William's Town (pick up & drop off) proceed onto N2 to Mdantsane, Qumza High Way taxi rank, East London (pick up & drop off) and return via the same route.
- 7.1.1.2. NJOLI (Kwazakhele) (Origin), Durban Metro (Destination) ecbrcwd056(332GEE21004R10045359)From Singlemen's Quarters taxi rank, Njoli Rd, Kwazakhele into Ntshekisa Str into Ferguson Rd into old Grahamstown rd onto N2 via Nanaga via Grahamstown via Peddie via King William's Town via Komga via Butterworth (drop off) via Idutywa (drop off), via Umtata Main rank, York rd (drop off & pick up) via Qumbu (drop off) via Mount Frere via Mount Ayliff via Kokstad via Hardin via Port Shepstone via Empangeni to Beria Str taxi rank, Durban (pick up & drop off) and return via the same route.
- 7.1.1.3. NJOLI (Kwazakhele) (Origin), Siwalala Taxi Rank (Destination) ecbrcwd057(332GEE30014I10045360)From Singlemen's Quarters taxi rank, Njoli Rd, Kwazakhele into Ntshekisa Str into Ferguson Rd into old Grahamstown rd onto N2 via Nanaga via Grahamstown via Peddie via King William's Town via Komga via Butterworth (drop off) via Idutywa (drop off), via Umtata Main rank, York rd (pick up & drop off) and return via the same route.
- 7.1.1.4. NJOLI (Kwazakhele) (Origin), Engcobo (Destination) ecbrcwd058(332GEE31005D10045362)From Singlemen's Quarters taxi rank, Njoli rd, Kwazakhele into Ntshekisa Str into Ferguson Rd into old Grahamstown Rdn into Baxter Rd into Burman Rd onto N2 via Nanaga via Grahamstown, via Fort Beaufort via Seymour via Whittlesea via Queenstown via

Cofimvaba to Engcobo High str taxi rank (pick up & drop off) and return via the same route.

- 7.1.1.5. NGONYAMA (Motherwell) (Origin), Uitenhage (Destination) ecbrcwd059(332KSP3100L900045363)From Ngxungxu taxi rank, NU1, Ngonyama str, Motherwell along Ngoyama str into Maku rd into Addo rd onto M20 onto M6 Despatch rd into Durban rd taxi rank, Uitenhage (pick up & drop off) and return via the same route.
- 7.1.1.6. NGONYAMA (Motherwell) (Origin), Kirkwood (Destination) ecbrcwd060(332KSP31009Q10045364)From Ngxungxu taxi rank, NU1, Ngonyama str, Motherwell along Ngoyama str into Maku rd into Addo rd into Nomathamsanqa Township taxi rank, Addo (pick up & drop off) and proceed to Hoof Str taxi rank, Kirkwood (pick up & drop off) and return via the same route.
- 7.1.1.7. NGONYAMA (Motherwell) (Origin), Alicedale (Destination) ecbrcwd061(332KSP31000C10045365)From Ngxungxu taxi rank, NU1, Ngonyama str, Motherwell along Ngoyama str into Maku rd into Addo rd onto N2 via Paterson (pick up & drop off) proceed to taxi rank in Matthew Str, Alicedale (pick up & drop off) and return via the same route.
- 7.1.1.8. Griffin Street Taxi Rank (Port Elizabeth) (Origin), Humansdorp (Destination) ecbrcwd062(320AG931008810045366)From Griffin Str taxi rank Holland Str into Govan Mbeki Ave onto Settlers Freeway, onto N2 via R330 to Hankey Main Rd taxi rank (pick up & drop off) proceed R330 to Meerblock taxi rank, Jeffreys Bay (pick up & drop off) back onto R330 onto R102 to Humansdorp taxi rank (pick up & drop off) and return via R102 onto N2 to Griffen Str taxi rank, Port Elizabeth.
- 7.1.1.9. Njoli Square (Nelson Mandela Rural) (Origin), Griffin Street Taxi Rank (Port Elizabeth) (Destination) ecbrcwd021 (3209UO320AG900045298)From Njoli Square, Kwazakhele along Njoli Rd into Ntshekisa Str into Commercial Rd, Govan Mbeki Ave to Griffen Str Taxi Rank and return via Holland Str into Govan Mbeki Ave onto Settlers Freeway into Burman Road into Old Grahamstown Rd into Ferguson via Mendi Rd into Ngesi str into Ntshekisa Rd into Njoli Road to Njoli Square,Kwazakhele.
- 7.1.1.1 Seyisi Square (Nelson Mandela Rural) (Origin), DURBAN (Korsten) (Destination) ecbrcwd024(3209UP332AQQ00045301)From Seyisi Square taxi rank, Kwazakhele along Seyisi Str into Maqanda Str into Moduka Str into Ntshekisa Str into Chase Str into Keeton Str into Rd into Standford Rd into Durban Road taxi rank, Korsten and return via the same route.
- 7.1.1.1 KwaNoxolo (Nelson Mandela Rural) (Origin), Griffin Street Taxi Rank (Port Elizabeth) (Destination) ecbrcwd032(320079320AG900045309)From KwaNoxolo Township taxi rank into old Uitenhage Rd through Kleinskool, Main Rd, Missionvale into Uitenhage Rd into Commercial Rd, into Govan Mbeki Ave into Griffen Str taxi rank and return via Holland str onto Settlers Freeway into Commercial Rd into Uitenhage Rd, Main Rd, Missionvale, Kleinskool to KwaNoxolo taxi rank.
- 7.1.1.1 NU6 Motherwell (Nelson Mandela Rural) (Origin), Griffin Street Taxi Rank (Port Elizabeth) (Destination) ecbrcwd038(3209UR320AG900045315)From NU6 taxi rank, Weza Str, Motherwell into Nzunga Str onto M17 into old Grahamstown Rd through Swartkops, onto N2 freeway through to Griffen Str taxi rank and return via M17 into Nzunga Str into Weza Str into Nyara str into Kaulela Str into Tyityaba Str into Nkcembe Str to Xhama str taxi rank, N12, Motherwell.
- 7.1.1.1 MKWENKWE (KwaDwesi) (Origin), Griffin Street Taxi Rank (Port Elizabeth) (Destination) ecbrcwd046(332EVB320AG900045349)From Mkwenkwe str taxi rank, Kwadwesi along Mkwenkwe str cross Uitenhage rd into Ralo str into Bethelsdorp rd into Uitenhage rd into Commercial rd into Govan Mbeki Ave into Griffen str taxi rank and return via the same route.

## 7.2.) Current List of Routes

- 7.2.1.) Minibus taxi-type service
- 7.2.1.1. Njoli Square (Nelson Mandela Rural) (Origin), Griffin Street Taxi Rank (Port Elizabeth) (Destination) ecbrcwd021 (3209UO320AG900045298)From Njoli Square, Kwazakhele along Njoli Rd into Ntshekisa Str into Commercial Rd, Govan Mbeki Ave to Griffen Str Taxi Rank and return via Holland Str into Govan Mbeki Ave onto Settlers Freeway into Burman Road into Old Grahamstown Rd into Ferguson via Mendi Rd into Ngesi str into Ntshekisa Rd into Njoli Road to Njoli Square,Kwazakhele.
- 7.2.1.2. Seyisi Square (Nelson Mandela Rural) (Origin), DURBAN (Korsten) (Destination) ecbrcwd024(3209UP332AQQ00045301)From Seyisi Square taxi rank, Kwazakhele along Seyisi Str into Maqanda Str into Moduka Str into Ntshekisa Str into Chase Str into Keeton Str into Rd into Standford Rd into Durban Road taxi rank, Korsten and return via the same route.
- 7.2.1.3. KwaNoxolo (Nelson Mandela Rural) (Origin), Griffin Street Taxi Rank (Port Elizabeth) (Destination) ecbrcwd032(320079320AG900045309)From KwaNoxolo Township taxi rank into old Uitenhage Rd through Kleinskool, Main Rd, Missionvale into Uitenhage Rd into Commercial Rd, into Govan Mbeki Ave into Griffen Str taxi rank and return via Holland str onto Settlers Freeway into Commercial

Rd into Uitenhage Rd, Main Rd, Missionvale, Kleinskool to KwaNoxolo taxi rank.

- 7.2.1.4. NU6 Motherwell (Nelson Mandela Rural) (Origin), Griffin Street Taxi Rank (Port Elizabeth) (Destination) ecbrcwd038(3209UR320AG900045315)From NU6 taxi rank, Weza Str, Motherwell into Nzunga Str onto M17 into old Grahamstown Rd through Swartkops, onto N2 freeway through to Griffen Str taxi rank and return via M17 into Nzunga Str into Weza Str into Nyara str into Kaulela Str into Tyityaba Str into Nkcembe Str to Xhama str taxi rank, N12, Motherwell.
- 7.2.1.5. MKWENKWE (KwaDwesi) (Origin), Griffin Street Taxi Rank (Port Elizabeth) (Destination) ecbrcwd046(332EVB320AG900045349)From Mkwenkwe str taxi rank, Kwadwesi along Mkwenkwe str cross Uitenhage rd into Ralo str into Bethelsdorp rd into Uitenhage rd into Commercial rd into Govan Mbeki Ave into Griffen str taxi rank and return via the same route.
- 1) AOECWDLB9754 2) VUYISWA JOYCE FANI 55041203360823) 10 MJIJWA STREET, ZWIDE, PORT ELIZABETH, 4 6201 PORT ELIZABETH UNCEDO SERVICE TAXI ASSOCIATION
- 4) LECWDLB7496 Transfer of OL
- 6) PORT ELIZABETH UNCEDO SERVICE TAXI ASSOCIATION Gazette Number: GGECWD220 (12 Sep 2014) P.O. Box 145, Main street, Port Elizabeth, 6001
- 7.1.) Proposed List of Routes
- 7.1.1.) Minibus taxi-type service
- 7.1.1.1. Port Elizabeth (Origin), Port Elizabeth (Destination) ecbrcwd432(3100NP3100NP00045880)From Ngonyama taxi rank, Motherwell into Ngonyama Rd into Maku Rd into Addo Rd onto the N2 turn left to city off ramp M4 to Sidon Str into Darling Str into Govan Mbeki Ave into Holland Str into Victoria Quay to Cawood Str taxi rank, North End and return via the same route.

5) 1 x 15 (Seating)

- 7.1.1.2. Port Elizabeth (Origin), Port Elizabeth (Destination) ecbrcwd433(3100NP3100NP00045881)From Ngonyama taxi rank, Motherwell into Ngonyama Rd into Maku Rd into Addo Rd onto the N2 turn left to Kempston Rd off ramp up CJ Langenhoven Rd into Cape Rd into William Moffett Rd into Buffelsfontein Rd proceed till end of the Road at the Chinese Shop (Mount Pleasant) and return via the same route.
- 7.1.1.3. Port Elizabeth (Origin), Port Elizabeth (Destination) ecbrcwd435(3100NP3100NP00045884)From Ngonyama taxi rank, Motherwell into Ngonyama Rd into Maku Rd into Addo Rd onto the N2 turn left to Kempston Rd off ramp up CJ Langenhoven Rd turn left to Greenacres Shopping Complex taxi rank and return via the same Route
- 7.1.1.4. Port Elizabeth (Origin), Port Elizabeth (Destination) ecbrcwd436(3100NP3100NP00045885)From Salamntu taxi rank, Kwazakhele into Daku Rd into Seyisi Str into Matomela through to Maqanda Str into Tshangana Str through to Ave A into Ferguson Rd into old Grahamstown Rd into Baxter Rd into Burman Rd through to M4 to Govan Mbeki Ave to Cawood Str taxi rank, North End and return via the same route.
- 7.1.1.5. Njoli Square (Nelson Mandela Rural) (Origin), Queenstown (Destination) ecbrcwd442(3209UO3100HT10045898)From Njoli taxi rank, Kwazakhele down Daku Rd then onto the M17 into Addo Rd onto the N2 via Grahamstown, Raglan Str taxi rank (drop off & pick up) turn back onto the N2, and join the R67, onto the R63 via Fort Beaufort, Camble Str taxi rank (drop off & pick up) via Seymore taxi rank (drop off & pick up) via Whittlesea taxi rank (drop off & pick up) proceed to the Victoria Rd city taxi rank, Queenstown (drop off & pick up) and return via the same route.
- 7.1.1.6. Motherwell (Nelson Mandela Rural) (Origin), Korsten (Nelson Mandela Rural) (Destination) ecbrcwd440(3200JS3200CY00045895)From Ngonyama taxi rank, Motherwell into Ngonyama Rd into Maku Rd into Addo Rd onto the N2 join Uitenhage Rd turn left then turn right into Cadle Str into Sutton Rd into Lindsay Rd into Standford Rd into Cottrell Str to Berg Str taxi rank, Korsten and return via the same route.
- 7.1.1.7. Njoli Square (Nelson Mandela Rural) (Origin), Umtata (Destination) ecbrcwd448(3209UO3100Ll10045905)From Njoli taxi rank, Kwazakhele down Daku Rd then onto the M17 into Addo Rd onto the N2 via Grahamstown, Raglan Str taxi rank (drop off & pick up) via Peddie taxi rank (drop off & pick up) via King William's Town, Market Square taxi rank (drop off & pick up) via Komga via Butterworth, Grubb Str taxi rank (drop off & pick up) then via Idutywa to Eagle Str taxi rank, Umtata (drop off & pick up) and return via the same route.
- 7.1.1.8. Njoli Square (Nelson Mandela Rural) (Origin), East London (Destination) ecbrcwd445(3209UO31004U10045902)From Njoli taxi rank, Kwazakhele down Daku Rd then onto the M17 into Addo Rd onto the N2 via Ncanaha onto the R72 via Alexandria taxi rank (drop off & pick up) via Kenton-on-sea taxi rank (drop off & pick up) via Port Alfred taxi rank (drop off & pick up) proceed to North Str taxi rank, East London (drop off & pick up) and return via the same route.

1) AOECWDLB9754	2) JOHANNES CORNELIUS PIETERSE	3) 33 ASPELING STREET, BLOEMENDAAL, PORT
5	7202145222084	ELIZABETH, 6059 Algoa Taxi Association
4) not available	New OL	5) 1 x 13 (Seating)

No. 37983 145

6) Algoa Taxi Association PO Box 82, Cleary Estate, Port Elizabeth, 6059 Gazette Number: GGECWD220 (12 Sep 2014)

Gazette Number: GGECWD220 (12 Sep 2014)

- 7.1.) Proposed List of Routes
- 7.1.1.) Minibus taxi-type service
- 7.1.1.1. Cleary Park (Nelson Mandela Rural) (Origin), Greenacres (Nelson Mandela Rural) (Destination) ecbrcwd014(3209PK3209PF00045289)From Cleary Park taxi rank into Standford rd into Kempston rd into Langenhoven dr into

Ring rd into taxi rank at Checkers at Greenacres and return via the same route.

7.1.1.2. Cleary Park (Nelson Mandela Rural) (Origin), STRAND(S/B) (PE-Central) (Destination) ecbrcwd008(3209PK332F7Y00045282)a) From Cleary Park taxi rank into University rd into Standford rd into Gail rd into Kobus rd into Beetlestone rd into Standford rd into Ablett str into Highfield rd into Cottrell str into Standford rd across into Harrower rd into Fettes rd left at Traffic circle to Hennens and into Govan Mbeki ave proceed until Russell rd and then into Strand str until rank and return via the same route.

b) From Cleary Park taxi rank into University rd into Standford rd proceed until Bridge turn left on N2 and proceed to town into Strand str until taxi rank and return via Govan Mbeki into Harrower rd across into Standford rd proceed into University rd into Cleary Park taxi rank.

7.1.1.3. Cleary Park (Nelson Mandela Rural) (Origin), Bloemendal (Nelson Mandela Rural) (Destination) ecbrcwd010(3209PK32007P00045284)a) From Cleary Park taxi rank into Norman Middleton into Standford rd proceed until Heathcote rd and into William Slammert and proceed to corner of William Slammert & Lawrence Erasmus dr and return via the same route.

b) From Cleary Park taxi rank into Norman Middleton across into Rensburg str into Soudien rd into William Slammert into Kroonenberg then into William Slammert and return via the same route.

- 7.1.1.4. Cleary Park (Nelson Mandela Rural) (Origin), EXT 31 (Port Elizabeth) (Destination) ecbrcwd012(3209PK320AG800045287)From Cleary Park taxi rank into Norman Middleton into Rensburg str into Soudien rd into Ackeer into Lawrence Erasmus dr into Rensbug str into Barberry around into Strelitzia into Barberry into Pinchusion into Rensburg str into Butterlilly then into Barberry into Rensburg str into Lawrence Erasmus into Ackeer into Soudien rd into Rensburg str into Norman Middleton back into Cleary Park taxi rank.
- 7.1.1.5. Cleary Park (Nelson Mandela Rural) (Origin), Bloemendal (Nelson Mandela Rural) (Destination) ecbrcwd013(3209PK32007P00045288)a) From Cleary Park taxi rank into Norman Middleton over Standford into Rensburg str into Soudien rd through William Slammert over Lawrence Erasmus dr into Kroonenberg str into Kayser str into William Slammert dr then into Lingelelie into Mputho str to Jacksonville and return via the same route.

b) From Cleary Park taxi rank into Norman Middleton into Standford rd into Lawrence Erasmus dr into William Slammert and across until in Timothy Valley and return via the same route.

- 1) AOECWDLB97542) JOHANNES CORNELIUS PIETERSE<br/>72021452220843) 33 ASPELING STREET, BLOEMENDAAL, PORT<br/>ELIZABETH, 6059 Algoa Taxi Association4) not availableNew OL5) 1 x 13 (Seating)
- Algoa Taxi Association PO Box 82, Cleary Estate, Port Elizabeth, 6059
- 7.1.) Proposed List of Routes
- 7.1.1.) Minibus taxi-type service
- 7.1.1.1. Cleary Park (Nelson Mandela Rural) (Origin), EXT 31 (Port Elizabeth) (Destination) ecbrcwd012(3209PK320AG800045287)From Cleary Park taxi rank into Norman Middleton into Rensburg str into Soudien rd into Ackeer into Lawrence Erasmus dr into Rensbug str into Barberry around into Strelitzia into Barberry into Pinchusion into Rensburg str into Butterlilly then into Barberry into Rensburg str into Lawrence Erasmus into Ackeer into Soudien rd into Rensburg str into Norman Middleton back into Cleary Park taxi rank.
- 7.1.1.2. Cleary Park (Nelson Mandela Rural) (Origin), Bloemendal (Nelson Mandela Rural) (Destination) ecbrcwd010(3209PK32007P00045284)a) From Cleary Park taxi rank into Norman Middleton into Standford rd proceed until Heathcote rd and into William Slammert and proceed to corner of William Slammert & Lawrence Erasmus dr and return via the same route.

b) From Cleary Park taxi rank into Norman Middleton across into Rensburg str into Soudien rd into William Slammert into Kroonenberg then into William Slammert and return via the same route.

- 7.1.1.3. Cleary Park (Nelson Mandela Rural) (Origin), STRAND(S/B) (PE-Central) (Destination) ecbrcwd008(3209PK332F7Y00045282)a) From Cleary Park taxi rank into University rd into Standford rd into Gail rd into Kobus rd into Beetlestone rd into Standford rd into Ablett str into Highfield rd into Cottrell str into Standford rd
  - 57

across into Harrower rd into Fettes rd left at Traffic circle to Hennens and into Govan Mbeki ave proceed until Russell rd and then into Strand str until rank and return via the same route.

b) From Cleary Park taxi rank into University rd into Standford rd proceed until Bridge turn left on N2 and proceed to town into Strand str until taxi rank and return via Govan Mbeki into Harrower rd across into Standford rd proceed into University rd into Cleary Park taxi rank.

7.1.1.4. Cleary Park (Nelson Mandela Rural) (Origin), Greenacres (Nelson Mandela Rural) (Destination) ecbrcwd014(3209PK3209PF00045289)From Cleary Park taxi rank into Standford rd into Kempston rd into Langenhoven dr into

Ring rd into taxi rank at Checkers at Greenacres and return via the same route.

7.1.1.5. Cleary Park (Nelson Mandela Rural) (Origin), Bloemendal (Nelson Mandela Rural) (Destination) ecbrcwd013(3209PK32007P00045288)a) From Cleary Park taxi rank into Norman Middleton over Standford into Rensburg str into Soudien rd through William Slammert over Lawrence Erasmus dr into Kroonenberg str into Kayser str into William Slammert dr then into Lingelelie into Mputho str to Jacksonville and return via the same route.

b) From Cleary Park taxi rank into Norman Middleton into Standford rd into Lawrence Erasmus dr into William Slammert and across until in Timothy Valley and return via the same route.

1) AOECWDLB9754 2) JOHANNES CORNELIUS PIETERSE 7 7202145222084	3) 33 ASPELING STREET, BLOEMENDAAL, PORT ELIZABETH, 6059 Algoa Taxi Association			
4) not available New OL	5) 1 x 13 (Seating)			
<ol> <li>Algoa Taxi Association PO Box 82, Cleary Estate, Port Elizabeth, 6059</li> </ol>	Gazette Number: GGECWD220 (12 Sep 2014)			
7.1.) Proposed List of Routes				
7.1.1.) Minibus taxi-type service				
7.1.1.1. Cleary Park (Nelson Mandela Rural) (Origin), Greenacr ecbrcwd014(3209PK3209PF00045289)From Cleary Pa dr into	es (Nelson Mandela Rural) (Destination) - ırk taxi rank into Standford rd into Kempston rd into Langenhoven			
Ring rd into taxi rank at Checkers at Greenacres and return via the same route.				
rd into Kobus rd into Beetlestone rd into Standford rd in	(S/B) (PE-Central) (Destination) - ury Park taxi rank into University rd into Standford rd into Gail to Ablett str into Highfield rd into Cottrell str into Standford rd e to Hennens and into Govan Mbeki ave proceed until Russell rd			

across into Harrower rd into Fettes rd left at Traffic circle to Hennens and into Govan Mbeki ave proceed until Russell ro and then into Strand str until rank and return via the same route. b) From Cleary Park taxi rank into University rd into Standford rd proceed until Bridge turn left on N2 and proceed to

town into Strand str until taxi rank and return via Govan Mbeki into Harrower rd across into Standford rd proceed into University rd into Cleary Park taxi rank.

7.1.1.3. Cleary Park (Nelson Mandela Rural) (Origin), Bloemendal (Nelson Mandela Rural) (Destination) ecbrcwd010(3209PK32007P00045284)a) From Cleary Park taxi rank into Norman Middleton into Standford rd proceed until Heathcote rd and into William Slammert and proceed to corner of William Slammert & Lawrence Erasmus dr and return via the same route.

b) From Cleary Park taxi rank into Norman Middleton across into Rensburg str into Soudien rd into William Slammert into Kroonenberg then into William Slammert and return via the same route.

- 7.1.1.4. Cleary Park (Nelson Mandela Rural) (Origin), EXT 31 (Port Elizabeth) (Destination) ecbrcwd012(3209PK320AG800045287)From Cleary Park taxi rank into Norman Middleton into Rensburg str into Soudien rd into Ackeer into Lawrence Erasmus dr into Rensbug str into Barberry around into Strelitzia into Barberry into Pinchusion into Rensburg str into Butterlilly then into Barberry into Rensburg str into Lawrence Erasmus into Ackeer into Soudien rd into Rensburg str into Norman Middleton back into Cleary Park taxi rank.
- 7.1.1.5. Cleary Park (Nelson Mandela Rural) (Origin), Bloemendal (Nelson Mandela Rural) (Destination) ecbrcwd013(3209PK32007P00045288)a) From Cleary Park taxi rank into Norman Middleton over Standford into Rensburg str into Soudien rd through William Slammert over Lawrence Erasmus dr into Kroonenberg str into Kayser str into William Slammert dr then into Lingelelie into Mputho str to Jacksonville and return via the same route.

b) From Cleary Park taxi rank into Norman Middleton into Standford rd into Lawrence Erasmus dr into William Slammert and across until in Timothy Valley and return via the same route.

5) 1 x 13 (Seating)

ELIZABETH, 6059 Algoa Taxi Association

Gazette Number: GGECWD220 (12 Sep 2014)

- 1) AOECWDLB9754 2) JOHANNES CORNELIUS PIETERSE 3) 33 ASPELING STREET, BLOEMENDAAL, PORT 7202145222084 8
- 4) not available New OL
- 6) Algoa Taxi Association PO Box 82, Cleary Estate, Port Elizabeth, 6059
- 7.1.) Proposed List of Routes
- 7.1.1.) Minibus taxi-type service
- 7.1.1.1. Cleary Park (Nelson Mandela Rural) (Origin), Bloemendal (Nelson Mandela Rural) (Destination) -ecbrcwd013(3209PK32007P00045288)a) From Cleary Park taxi rank into Norman Middleton over Standford into Rensburg str into Soudien rd through William Slammert over Lawrence Erasmus dr into Kroonenberg str into Kayser str into William Slammert dr then into Lingelelie into Mputho str to Jacksonville and return via the same route.

From Cleary Park taxi rank into Norman Middleton into Standford rd into Lawrence Erasmus dr into William Slammert and across until in Timothy Valley and return via the same route.

- 7.1.1.2. Cleary Park (Nelson Mandela Rural) (Origin), EXT 31 (Port Elizabeth) (Destination) ecbrcwd012(3209PK320AG800045287) From Cleary Park taxi rank into Norman Middleton into Rensburg str into Soudien rd into Ackeer into Lawrence Erasmus dr into Rensbug str into Barberry around into Strelitzia into Barberry into Pinchusion into Rensburg str into Butterlilly then into Barberry into Rensburg str into Lawrence Erasmus into Ackeer into Soudien rd into Rensburg str into Norman Middleton back into Cleary Park taxi rank.
- 7.1.1.3. Cleary Park (Nelson Mandela Rural) (Origin), Bloemendal (Nelson Mandela Rural) (Destination) ecbrcwd010(3209PK32007P00045284)a) From Cleary Park taxi rank into Norman Middleton into Standford rd proceed until Heathcote rd and into William Slammert and proceed to corner of William Slammert & Lawrence Erasmus dr and return via the same route.

From Cleary Park taxi rank into Norman Middleton across into Rensburg str into Soudien rd into William b) Slammert into Kroonenberg then into William Slammert and return via the same route.

7.1.1.4. Cleary Park (Nelson Mandela Rural) (Origin), STRAND(S/B) (PE-Central) (Destination) ecbrcwd008(3209PK332F7Y00045282)a) From Cleary Park taxi rank into University rd into Standford rd into Gail rd into Kobus rd into Beetlestone rd into Standford rd into Ablett str into Highfield rd into Cottrell str into Standford rd across into Harrower rd into Fettes rd left at Traffic circle to Hennens and into Govan Mbeki ave proceed until Russell rd and then into Strand str until rank and return via the same route.

From Cleary Park taxi rank into University rd into Standford rd proceed until Bridge turn left on N2 and proceed to b) town into Strand str until taxi rank and return via Govan Mbeki into Harrower rd across into Standford rd proceed into University rd into Cleary Park taxi rank.

7.1.1.5. Cleary Park (Nelson Mandela Rural) (Origin), Greenacres (Nelson Mandela Rural) (Destination) ecbrcwd014(3209PK3209PF00045289)From Cleary Park taxi rank into Standford rd into Kempston rd into Langenhoven dr into

Ring rd into taxi rank at Checkers at Greenacres and return via the same route.

1) AOECWDLB9756 2) MANTELLA TRADING 364 9 2002/008676/23	<li>3) 44 MANGCAKA STREET, KWA MAGXAKI, PORT ELIZABETH, 6205</li>
4) not available New OL	5) 1 x 21 (Seating)
6)	Gazette Number: GGECWD220 (12 Sep 2014)

7.1.) Proposed List of Routes

7.1.1.) Charter service

7.1.1.1. Nelson Mandela Metropolitan area (Origin), Nelson Mandela Metropolitan area (Destination) -ECBRCWDCHART001 (3100P03100P000128167) FROM POINTS SITUATED WITHIN THE NELSON MANDELA METROPOLITAN AREA OF PORT ELIZABETH TO POINTS SITUATED WITHIN THE REPUBLIC OF SOUTH AFRICA AND RETURN.

1) AOECWDLB9757 2) CHESLYN MORNE PRINSLOO 7 8202085258089	3) 26 ALBRECHT STREET, BLOEMENDAL, PORT ELIZABETH, 6059 NORTHERN AREAS TAXI ASSOCIATION
4) not available New OL	5) 1 x 15 (Seating)
<ol> <li>NORTHERN AREAS TAXI ASSOCIATION 64 De Grass street, Bethelsdorp ext 21, Port Elizabeth, 6051</li> </ol>	Gazette Number: GGECWD220 (12 Sep 2014)

7.1.) Proposed List of Routes

OI

7.1.1.) Minibus taxi-type service

7.1.1.1. Port Elizabeth (Origin), Port Elizabeth (Destination) - ecbrcwd311(3100NP3100NP00045726)From Vista University, Old Uitenhage Rd into Bethelsdorp Rd, into Dyke Rd into St Leonards Dr into Rottingdean Str into Ditchling into Chase str into Ablett Str taxi rank, Korsten then into Highfield Rd into Cottrell Str into Stanford Rd into Harrower Rd into Govan Mbeki Ave into Strand Str taxi rank

from Harrower Rd into Fettes Rd into Theale Str then into Govan Mbeki ave into Strand Str taxi rank return via the same route

or return via Strand str into Govan Mbeki Ave into Uitenhage Rd in Kempston Rd into Standford Rd.

7.1.1.2. Port Elizabeth (Origin), Humansdorp (Destination) - ecbrcwd312(3100NP31008810045727)From Strand Str Taxi Terminus into Govan Mbeki Ave onto the N2 Freeway into Old Cape Rd via Thornhill Railway Station (pick up & drop off), via Block Terminus, Jeffreys Bay (pick up & drop off) and then proceed to Humansdorp Taxi Rank (drop off only) and return via the same route. or

return via Thornhill cross the N2 Freeway to Loerie taxi rank (drop off & pick up) and then proceed to Hankey and Patensie taxi ranks (pick up & drop off) and return via the same route.

7.1.1.3. Port Elizabeth (Origin), Port Elizabeth (Destination) - ecbrcwd308(3100NP3100NP00045723)From Bloemendal Extensions 21, 23, 27, 28, 31, 32 into William Slammert Str into Soudien Rd into Rensburg Str proceed to Stanford Rd, Salt Lake taxi rank, via Windvogel terminus via Baatjies Str to Gelvan Terminus, Kobus Rd into Springbok Str into Beetlestone Rd into Stanford Rd into Ablett Str taxi rank, Korsten then into Highfield Rd into Cottrell Str into Stanford Rd into Harrower Rd into Govan Mbeki Ave into Strand Str taxi rank or

from Harrower Rd into Fettes Rd into Theale Str then into Govan Mbeki ave into Strand Str taxi rank return via the same route

or return via Strand str into Govan Mbeki Ave into Uitenhage Rd in Kempston Rd into Standford Rd.

7.1.1.4. Port Elizabeth (Origin), Port Elizabeth (Destination) - ecbrcwd310(3100NP3100NP00045725)From Booysens Park Shopping Centre, Booysens Park Dr into Stanford Rd, Salt Lake taxi rank, via Windvogel terminus via Baatjies Str to Gelvan Terminus, Kobus Rd into Springbok Str into Beetlestone Rd into Stanford Rd into Ablett Str taxi rank, Korsten then into Highfield Rd into Cottrell Str into Stanford Rd into Harrower Rd into Govan Mbeki Ave into Strand Str taxi rank or

from Harrower Rd into Fettes Rd into Theale Str then into Govan Mbeki ave into Strand Str taxi rank return via the same route

or return via Strand str into Govan Mbeki Ave into Uitenhage Rd in Kempston Rd into Standford Rd.

7.1.1.5. Port Elizabeth (Origin), Port Elizabeth (Destination) - ecbrcwd309(3100NP3100NP00045724)From Kleinskool Main Rd (Café) into Rensburg Str into Soudien Rd into Rensburg Str proceed to Stanford Rd, Salt Lake taxi rank, via Windvogel terminus via Baatjies Str to Gelvan Terminus, Kobus Rd into Springbok Str into Beetlestone Rd into Stanford Rd into Ablett Str taxi rank, Korsten then into Highfield Rd into Cottrell Str into Stanford Rd into Harrower Rd into Govan Mbeki Ave into Strand Str taxi rank

or

from Harrower Rd into Fettes Rd into Theale Str then into Govan Mbeki ave into Strand Str taxi rank return via the same route

or return via Strand str into Govan Mbeki Ave into Uitenhage Rd in Kempston Rd into Standford Rd.

 1) AOECWDLB9758 8	2) A NTANDO 7504115481081	3) 44 MANGCAKA ELIZABETH, 60	STREET, KWAMAGXAKI, PORT 25
<ol><li>not available</li></ol>	New OL	5) 1 x 21 (Seating)	
6)		Gazette Number:	GGECWD220 (12 Sep 2014)
7.1.) Proposed List or	fRoutes		
7.1.1.) Charter servic	ce		
ECBRCWDO		I POINTS SITUATE	
1) AOECWDLB9758 9	2) Jeffrey Manuel 5708285171081	,	reet, Ext 28 Bethelsdorp, Port Algoa Taxi Association
<ol> <li>not available</li> </ol>	New OL	5) 1 x 15 (Seating)	
6) Algoa Taxi Associa Elizabeth, 6059	ation PO Box 82, Cleary Estate, Port	Gazette Number:	GGECWD220 (12 Sep 2014)

7.1.) Proposed List of Routes

7.1.1.) Minibus taxi-type service

7.1.1.1. Cleary Park (Nelson Mandela Rural) (Origin), STRAND(S/B) (PE-Central) (Destination) ecbrcwd008(3209PK332F7Y00045282)a) From Cleary Park taxi rank into University rd into Standford rd into Gail rd into Kobus rd into Beetlestone rd into Standford rd into Ablett str into Highfield rd into Cottrell str into Standford rd across into Harrower rd into Fettes rd left at Traffic circle to Hennens and into Govan Mbeki ave proceed until Russell rd and then into Strand str until rank and return via the same route.

From Cleary Park taxi rank into University rd into Standford rd proceed until Bridge turn left on N2 and proceed to b) town into Strand str until taxi rank and return via Govan Mbeki into Harrower rd across into Standford rd proceed into University rd into Cleary Park taxi rank.

- 7.1.1.2. Cleary Park (Nelson Mandela Rural) (Origin), EXT 31 (Port Elizabeth) (Destination) ecbrcwd012(3209PK320AG800045287) From Cleary Park taxi rank into Norman Middleton into Rensburg str into Soudien rd into Ackeer into Lawrence Erasmus dr into Rensbug str into Barberry around into Strelitzia into Barberry into Pinchusion into Rensburg str into Butterlilly then into Barberry into Rensburg str into Lawrence Erasmus into Ackeer into Soudien rd into Rensburg str into Norman Middleton back into Cleary Park taxi rank.
- 7.1.1.3. Cleary Park (Nelson Mandela Rural) (Origin), Booysens Park (Nelson Mandela Rural) (Destination) -ecbrcwd011(3209PK32007600045286)(a) From Cleary Park taxi rank into Norman Middleton into Standford rd into Booysens Park dr until the 4th stop. Turn into William Slammert dr proceed to Ext 3 & 4 and return via the same route to Booysens Park dr then into Coriander str into Sapphire Cresc into Coral rd to the corner of Coral & Booysens Park dr and turn to new area Ext 3 & 4 and return along the same route.

From Cleary Park taxi rank into Norman Middleton into Standford Rd into Booysens Park drive until Booysens (b) Park Shopping Centre taxi rank and return via the same route

7.1.1.4. Cleary Park (Nelson Mandela Rural) (Origin), Bloemendal (Nelson Mandela Rural) (Destination) -ecbrcwd013(3209PK32007P00045288)a) From Cleary Park taxi rank into Norman Middleton over Standford into Rensburg str into Soudien rd through William Slammert over Lawrence Erasmus dr into Kroonenberg str into Kayser str into William Slammert dr then into Lingelelie into Mputho str to Jacksonville and return via the same route.

From Cleary Park taxi rank into Norman Middleton into Standford rd into Lawrence Erasmus dr into William b) Slammert and across until in Timothy Valley and return via the same route.

7.1.1.5. Cleary Park (Nelson Mandela Rural) (Origin), Greenacres (Nelson Mandela Rural) (Destination) ecbrcwd014(3209PK3209PF00045289)From Cleary Park taxi rank into Standford rd into Kempston rd into Langenhoven dr into Ring rd into taxi rank at Checkers at Greenacres and return via the same route.

1) AOECWDLB9759 2) Jeffrey Manuel 5708285171081 1	<ol> <li>46 St Francis Street, Ext 28 Bethelsdorp, Port Elizabeth, 6001 Algoa Taxi Association</li> </ol>
4) not available New OL	5) 1 x 15 (Seating)
6) Algoa Taxi Association PO Box 82, Cleary Estate, Port	Gazette Number: GGECWD220 (12 Sep 2014)

- Elizabeth, 6059
- 7.1.) Proposed List of Routes
- 7.1.1.) Minibus taxi-type service
- 7.1.1.1. Cleary Park (Nelson Mandela Rural) (Origin), Greenacres (Nelson Mandela Rural) (Destination) ecbrcwd014(3209PK3209PF00045289)From Cleary Park taxi rank into Standford rd into Kempston rd into Langenhoven dr into

Ring rd into taxi rank at Checkers at Greenacres and return via the same route.

7.1.1.2. Cleary Park (Nelson Mandela Rural) (Origin), Bloemendal (Nelson Mandela Rural) (Destination) ecbrcwd013(3209PK32007P00045288)a) From Cleary Park taxi rank into Norman Middleton over Standford into Rensburg str into Soudien rd through William Slammert over Lawrence Erasmus dr into Kroonenberg str into Kayser str into William Slammert dr then into Lingelelie into Mputho str to Jacksonville and return via the same route.

b) From Cleary Park taxi rank into Norman Middleton into Standford rd into Lawrence Erasmus dr into William Slammert and across until in Timothy Valley and return via the same route.

7.1.1.3. Cleary Park (Nelson Mandela Rural) (Origin), EXT 31 (Port Elizabeth) (Destination) ecbrcwd012(3209PK320AG800045287) From Cleary Park taxi rank into Norman Middleton into Rensburg str into Soudien rd into Ackeer into Lawrence Erasmus dr into Rensbug str into Barberry around into Strelitzia into Barberry into Pinchusion into Rensburg str into Butterlilly then into Barberry into Rensburg str into Lawrence Erasmus into Ackeer into Soudien rd into Rensburg str into Norman Middleton back into Cleary Park taxi rank.

7.1.1.4. Cleary Park (Nelson Mandela Rural) (Origin), Booysens Park (Nelson Mandela Rural) (Destination) ecbrcwd011(3209PK32007600045286)(a) From Cleary Park taxi rank into Norman Middleton into Standford rd into Booysens Park dr until the 4th stop. Turn into William Slammert dr proceed to Ext 3 & 4 and return via the same route to Booysens Park dr then into Coriander str into Sapphire Cresc into Coral rd to the corner of Coral & Booysens Park dr and turn to new area Ext 3 & 4 and return along the same route.

(b) From Cleary Park taxi rank into Norman Middleton into Standford Rd into Booysens Park drive until Booysens Park Shopping Centre taxi rank and return via the same route

7.1.1.5. Cleary Park (Nelson Mandela Rural) (Origin), STRAND(S/B) (PE-Central) (Destination) -

ecbrcwd008(3209PK332F7Y00045282)a) From Cleary Park taxi rank into University rd into Standford rd into Gail rd into Kobus rd into Beetlestone rd into Standford rd into Ablett str into Highfield rd into Cottrell str into Standford rd across into Harrower rd into Fettes rd left at Traffic circle to Hennens and into Govan Mbeki ave proceed until Russell rd and then into Strand str until rank and return via the same route.

b) From Cleary Park taxi rank into University rd into Standford rd proceed until Bridge turn left on N2 and proceed to town into Strand str until taxi rank and return via Govan Mbeki into Harrower rd across into Standford rd proceed into University rd into Cleary Park taxi rank.

1) AOECWDLB9759	2) TSWELLA TRADING & CC	3) 24 TSHABANQA	A STREET, MOTHERWELL NU1,
3	Z040834930013	PORT ELIZABE	TH, 6211 PORT ELIZABETH UNCEDO
		SERVICE TAXI	ASSOCIATION
<ol><li>not available</li></ol>	New OL	5) 1 x 15 (Seating)	
6) PORT ELIZABETH	UNCEDO SERVICE TAXI ASSOCIATION	Gazette Number:	GGECWD220 (12 Sep 2014)
P.O. Box 145, Mai	n street, Port Elizabeth, 6001		

- 7.1.) Proposed List of Routes
- 7.1.1.) Minibus taxi-type service
- 7.1.1.1. Port Elizabeth (Origin), Port Elizabeth (Destination) ecbrcwd428(3100NP3100NP00045875)From NU2 taxi rank, Motherwell turn into Ngonyama Rd, then into Maku Rd into Addo Rd into NU2, turn left to city off ramp M4 to Sidon Str into Darling Str into Govan Mbeki Ave, turn into Cawood Str, North End and return via the same route.
- 7.1.1.2. Port Elizabeth (Origin), Uitenhage (Destination) ecbrcwd429(3100NP3100L900045876)From Njoli Square taxi rank, Kwazakhele up Daku Rd, into Struandale Rd into Spondo Str into Uitenhage Rd via Despatch then join Algoa Rd turn into Drostdy Str into Constitution Rd taxi rank, Uitenhage and return via Kwamagxaki Ralo Str then Koyana Str into Njoli Rd to Njoli Square taxi rank.
- 7.1.1.3. Port Elizabeth (Origin), Port Elizabeth (Destination) ecbrcwd432(3100NP3100NP00045880)From Ngonyama taxi rank, Motherwell into Ngonyama Rd into Maku Rd into Addo Rd onto the N2 turn left to city off ramp M4 to Sidon Str into Darling Str into Govan Mbeki Ave into Holland Str into Victoria Quay to Cawood Str taxi rank, North End and return via the same route.
- 7.1.1.4. Port Elizabeth (Origin), Port Elizabeth (Destination) ecbrcwd430(3100NP3100NP00045877)From Kwalamani taxi rank, Kwazakhele into Koyana Str through to Spondo Str into Uitenhage Rd into Chase Str into Keeton Str into Lindsay Rd into Standford Rd into Harrower Rd to New Law Courts, North End and return via the same route.
- 7.1.1.5. Port Elizabeth (Origin), Port Elizabeth (Destination) ecbrcwd431(3100NP3100NP00045879)From Kwalamani taxi rank, Kwazakhele into Koyana Str through to Spondo Str into Uitenhage Rd into Govan Mbeki Ave into Holland Str into Victoria Quay to Cawood Str taxi rank, North End and return via the same route.
- 7.1.1.6. Njoli Square (Nelson Mandela Rural) (Origin), Johannesburg Other (Johannesburg South) (Destination) ecbrcwd444(3209UO12059J10045901)From Njoli taxi rank, Kwazakhele down Daku Rd then onto the M17 into Addo Rd onto the N2 Freeway, then onto the R67 via Whittlesea taxi rank (drop off & pick up) via Queenstown, turn onto the N6 via Aliwal North, via Rouxville, via Smithfield, via Reddersburg, via Bloemfontein, via Kroonstad, via Ventersburg then proceed to the Park Station taxi rank, Johannesburg (drop off & pick up) and return via Colesburg, onto the N9, via Noupoort, via Middelburg, via Cradock then onto the N10 via Cookhouse, via Paterson, onto the N2, into Addo Rd, onto M17 then into Daku Rd to Njoli taxi rank, Kwazakhele, Port Elizabeth.
- 7.1.1.7. Njoli Square (Nelson Mandela Rural) (Origin), Durban Metro (Destination) ecbrcwd441(3209UO21004R10045896)From Njoli taxi rank, Kwazakhele down Daku Rd then onto the M17 into Addo Rd onto the N2 via Grahamstown, Raglan Str taxi rank (drop off & pick up) via Peddie taxi rank (drop off & pick up) via King William's Town, Market Square taxi rank (drop off & pick up) via Komga via Butterworth, Grubb Str taxi rank (drop off & pick up) then via Idutywa, via Umtata, Eagle Str taxi rank (drop off & pick up) via Qumba, via Mount Frere, via Mount Ayliff, via Kokstad, via Hardin, via Port Shepstone, proceed to the Swintin Str taxi rank next to the Walmer Hostel, Durban (drop off & pick up) and return via the same route.

- 7.1.1.8. Njoli Square (Nelson Mandela Rural) (Origin), Queenstown (Destination) ecbrcwd442(3209UO3100HT10045898)From Njoli taxi rank, Kwazakhele down Daku Rd then onto the M17 into Addo Rd onto the N2 via Grahamstown, Raglan Str taxi rank (drop off & pick up) turn back onto the N2, and join the R67, onto the R63 via Fort Beaufort, Camble Str taxi rank (drop off & pick up) via Seymore taxi rank (drop off & pick up) via Whittlesea taxi rank (drop off & pick up) proceed to the Victoria Rd city taxi rank, Queenstown (drop off & pick up) and return via the same route.
- 7.1.1.9. Njoli Square (Nelson Mandela Rural) (Origin), Khayelitsha (Khayelitsha) (Destination) ecbrcwd443(3209UO4200P910045899)From Njoli taxi rank, Kwazakhele alond Daku Rd, into Struandale Rd, into Ntshekisa Rd, into Uitenhage Rd onto the N2, via Humansdorp, via Plettenberg Bay, Skosana taxi rank, (drop off & pick up) via Knysna, Nelson Str taxi rank (drop off & pick up) via George, Cradock Str taxi rank (drop off & pick up) via Mosselbay, Bill Jeffrey Dr taxi rank (drop off & pick up) via Riversdale, via Riviersonderend, via Swellendam, via Caledon, via Grabouw via Somerset West proceed to the Khayelitsha taxi rank, Cape Town (drop off & pick up) and return via the same route.
- 1) AOECWDLB9760 2) ANNIE STOKES 5608080167088<br/>63) 25 OOSTHUIZEN STREET, ARCADIA, PORT<br/>ELIZABETH, 6059 Algoa Taxi Association4) LECWDLB51933 Transfer of OL5) 1 x 15 (Seating)6) Algoa Taxi Association PO Box 82, Cleary Estate, Port<br/>Elizabeth, 6059Gazette Number: GGECWD220 (12 Sep 2014)
- 7.1.) Proposed List of Routes
- 7.1.1.) Minibus taxi-type service
- 7.1.1.1. Cleary Park (Nelson Mandela Rural) (Origin), Arcadia (Nelson Mandela Rural) (Destination) ecbrcwd007(3209PK32007S00045281)a) From Cleary Park taxi rank into Norman Middleton into Rensburg str into Harrington str into Esterhuizen str into Imbuia str into Hickory str into Imbuia str and return via the same route.

b) From Cleary Park taxi rank into Norman Middleton into Rensburg str into Harrington str into Esterhuizen str into Imbuia str into Hickory str into Esterhuizen str into Rensburg str into Norman Middleton back into Cleary Park taxi rank.

c) From Cleary Park taxi rank into Norman Middleton into Rensburg str into Harrington str into Esterhuizen str into Imbuia str into Hickory str into Esterhuizen str into Marock rd into Standford rd into Norman Middleton back into Cleary Park taxi rank.

7.1.1.2. Cleary Park (Nelson Mandela Rural) (Origin), STRAND(S/B) (PE-Central) (Destination) ecbrcwd008(3209PK332F7Y00045282)a) From Cleary Park taxi rank into University rd into Standford rd into Gail rd into Kobus rd into Beetlestone rd into Standford rd into Ablett str into Highfield rd into Cottrell str into Standford rd across into Harrower rd into Fettes rd left at Traffic circle to Hennens and into Govan Mbeki ave proceed until Russell rd and then into Strand str until rank and return via the same route.

b) From Cleary Park taxi rank into University rd into Standford rd proceed until Bridge turn left on N2 and proceed to town into Strand str until taxi rank and return via Govan Mbeki into Harrower rd across into Standford rd proceed into University rd into Cleary Park taxi rank.

7.1.1.3. Cleary Park (Nelson Mandela Rural) (Origin), Booysens Park (Nelson Mandela Rural) (Destination) ecbrcwd011(3209PK32007600045286)(a) From Cleary Park taxi rank into Norman Middleton into Standford rd into Booysens Park dr until the 4th stop. Turn into William Slammert dr proceed to Ext 3 & 4 and return via the same route to Booysens Park dr then into Coriander str into Sapphire Cresc into Coral rd to the corner of Coral & Booysens Park dr and turn to new area Ext 3 & 4 and return along the same route.

(b) From Cleary Park taxi rank into Norman Middleton into Standford Rd into Booysens Park drive until Booysens Park Shopping Centre taxi rank and return via the same route

7.1.1.4. Cleary Park (Nelson Mandela Rural) (Origin), Bloemendal (Nelson Mandela Rural) (Destination) ecbrcwd010(3209PK32007P00045284)a) From Cleary Park taxi rank into Norman Middleton into Standford rd proceed until Heathcote rd and into William Slammert and proceed to corner of William Slammert & Lawrence Erasmus dr and return via the same route.

b) From Cleary Park taxi rank into Norman Middleton across into Rensburg str into Soudien rd into William Slammert into Kroonenberg then into William Slammert and return via the same route.

7.1.1.5. Cleary Park (Nelson Mandela Rural) (Origin), EXT 31 (Port Elizabeth) (Destination) ecbrcwd012(3209PK320AG800045287)From Cleary Park taxi rank into Norman Middleton into Rensburg str into Soudien rd into Ackeer into Lawrence Erasmus dr into Rensbug str into Barberry around into Strelitzia into Barberry into Pinchusion into Rensburg str into Butterlilly then into Barberry into Rensburg str into Lawrence Erasmus into Ackeer into Soudien rd into Rensburg str into Norman Middleton back into Cleary Park taxi rank.

- 1) AOECWDLB9760 2) ANNIE STOKES 5608080167088 7
- 4) LECWDLB7378 Transfer of OL
- 6) Algoa Taxi Association PO Box 82, Cleary Estate, Port Elizabeth, 6059
- 3) 25 OOSTHUIZEN STREET, ARCADIA, PORT ELIZABETH, 6059 Algoa Taxi Association
   5) 1 x 13 (Seating)
   Gazette Number: GGECWD220 (12 Sep 2014)
- Gazelle Number. GGEGWD220 (12 Sep 2014)

- 7.1.) Proposed List of Routes
- 7.1.1.) Minibus taxi-type service
- 7.1.1.1. Cleary Park (Nelson Mandela Rural) (Origin), EXT 31 (Port Elizabeth) (Destination) ecbrcwd012(3209PK320AG800045287)From Cleary Park taxi rank into Norman Middleton into Rensburg str into Soudien rd into Ackeer into Lawrence Erasmus dr into Rensbug str into Barberry around into Strelitzia into Barberry into Pinchusion into Rensburg str into Butterlilly then into Barberry into Rensburg str into Lawrence Erasmus into Ackeer into Soudien rd into Rensburg str into Norman Middleton back into Cleary Park taxi rank.
- 7.1.1.2. Cleary Park (Nelson Mandela Rural) (Origin), Kleinskool (Nelson Mandela Rural) (Destination) ecbrcwd016(3209PK32007T00045291)From Cleary Park taxi rank into Norman Middleton across into Rensburg str into Soudien rd into Kleinskool rd and return along the same route.
- 7.1.1.3. Cleary Park (Nelson Mandela Rural) (Origin), Bloemendal (Nelson Mandela Rural) (Destination) ecbrcwd010(3209PK32007P00045284)a) From Cleary Park taxi rank into Norman Middleton into Standford rd proceed until Heathcote rd and into William Slammert and proceed to corner of William Slammert & Lawrence Erasmus dr and return via the same route.

b) From Cleary Park taxi rank into Norman Middleton across into Rensburg str into Soudien rd into William Slammert into Kroonenberg then into William Slammert and return via the same route.

7.1.1.4. Cleary Park (Nelson Mandela Rural) (Origin), STRAND(S/B) (PE-Central) (Destination) -

ecbrcwd008(3209PK332F7Y00045282)a) From Cleary Park taxi rank into University rd into Standford rd into Gail rd into Kobus rd into Beetlestone rd into Standford rd into Ablett str into Highfield rd into Cottrell str into Standford rd across into Harrower rd into Fettes rd left at Traffic circle to Hennens and into Govan Mbeki ave proceed until Russell rd and then into Strand str until rank and return via the same route.

b) From Cleary Park taxi rank into University rd into Standford rd proceed until Bridge turn left on N2 and proceed to town into Strand str until taxi rank and return via Govan Mbeki into Harrower rd across into Standford rd proceed into University rd into Cleary Park taxi rank.

1) AOECWDLB97612) Keith Reginald Lindon Bagley164110351370854) not availableNew OL

6) NORTHERN AREAS TAXI ASSOCIATION 64 De Grass street, Bethelsdorp ext 21, Port Elizabeth, 6051

7.1.) Proposed List of Routes

7.1.1.) Minibus taxi-type service

 3) 39 A Sydenham Road, Sydenham, Port Elizabeth, 6001 NORTHERN AREAS TAXI ASSOCIATION
 5) 1 x 15 (Seating)
 Gazette Number: GGECWD220 (12 Sep 2014)

7.1.1.1. Port Elizabeth (Origin), Humansdorp (Destination) - ecbrcwd312(3100NP31008810045727)From Strand Str Taxi Terminus into Govan Mbeki Ave onto the N2 Freeway into Old Cape Rd via Thornhill Railway Station (pick up & drop off), via Block Terminus, Jeffreys Bay (pick up & drop off) and then proceed to Humansdorp Taxi Rank (drop off only) and return via the same route. or

return via Thornhill cross the N2 Freeway to Loerie taxi rank (drop off & pick up) and then proceed to Hankey and Patensie taxi ranks (pick up & drop off) and return via the same route.

7.1.1.2. Port Elizabeth (Origin), Port Elizabeth (Destination) - ecbrcwd310(3100NP3100NP00045725)From Booysens Park Shopping Centre, Booysens Park Dr into Stanford Rd, Salt Lake taxi rank, via Windvogel terminus via Baatjies Str to Gelvan Terminus, Kobus Rd into Springbok Str into Beetlestone Rd into Stanford Rd into Ablett Str taxi rank, Korsten then into Highfield Rd into Cottrell Str into Stanford Rd into Harrower Rd into Govan Mbeki Ave into Strand Str taxi rank or

from Harrower Rd into Fettes Rd into Theale Str then into Govan Mbeki ave into Strand Str taxi rank return via the same route

or return via Strand str into Govan Mbeki Ave into Uitenhage Rd in Kempston Rd into Standford Rd.

7.1.1.3. Port Elizabeth (Origin), Port Elizabeth (Destination) - ecbrcwd308(3100NP3100NP00045723)From Bloemendal Extensions 21, 23, 27, 28, 31, 32 into William Slammert Str into Soudien Rd into Rensburg Str proceed to Stanford Rd, Salt Lake taxi rank, via Windvogel terminus via Baatjies Str to Gelvan Terminus, Kobus Rd into Springbok Str into Beetlestone Rd into Stanford Rd into Ablett Str taxi rank, Korsten then into Highfield Rd into Cottrell Str into Stanford Rd

into Harrower Rd into Govan Mbeki Ave into Strand Str taxi rank or

from Harrower Rd into Fettes Rd into Theale Str then into Govan Mbeki ave into Strand Str taxi rank return via the same route

or return via Strand str into Govan Mbeki Ave into Uitenhage Rd in Kempston Rd into Standford Rd.

7.1.1.4. Port Elizabeth (Origin), Port Elizabeth (Destination) - ecbrcwd311(3100NP3100NP00045726)From Vista University, Old Uitenhage Rd into Bethelsdorp Rd, into Dyke Rd into St Leonards Dr into Rottingdean Str into Ditchling into Chase str into Ablett Str taxi rank, Korsten then into Highfield Rd into Cottrell Str into Stanford Rd into Harrower Rd into Govan Mbeki Ave into Strand Str taxi rank

from Harrower Rd into Fettes Rd into Theale Str then into Govan Mbeki ave into Strand Str taxi rank return via the same route

or return via Strand str into Govan Mbeki Ave into Uitenhage Rd in Kempston Rd into Standford Rd.

7.1.1.5. Port Elizabeth (Origin), Port Elizabeth (Destination) - ecbrcwd309(3100NP3100NP00045724)From Kleinskool Main Rd (Café) into Rensburg Str into Soudien Rd into Rensburg Str proceed to Stanford Rd, Salt Lake taxi rank, via Windvogel terminus via Baatjies Str to Gelvan Terminus, Kobus Rd into Springbok Str into Beetlestone Rd into Stanford Rd into Ablett Str taxi rank, Korsten then into Highfield Rd into Cottrell Str into Stanford Rd into Harrower Rd into Govan Mbeki Ave into Strand Str taxi rank or

from Harrower Rd into Fettes Rd into Theale Str then into Govan Mbeki ave into Strand Str taxi rank return via the same route

or return via Strand str into Govan Mbeki Ave into Uitenhage Rd in Kempston Rd into Standford Rd.

1) AOECWDLB9761 2) CJ KLOPPER 7705065243088 2	3) PO BOX 63754, NORTH END, PORT ELIZABETH, 6057 NORTHERN AREAS TAXI ASSOCIATION
4) not available New OL	5) 1 x 15 (Seating)
<ol> <li>NORTHERN AREAS TAXI ASSOCIATION 64 De Grass street, Bethelsdorp ext 21, Port Elizabeth, 6051</li> </ol>	Gazette Number: GGECWD220 (12 Sep 2014)

7.1.) Proposed List of Routes

or

or

- 7.1.1.) Minibus taxi-type service
- 7.1.1.1. Port Elizabeth (Origin), Port Elizabeth (Destination) ecbrcwd309(3100NP3100NP00045724)From Kleinskool Main Rd (Café) into Rensburg Str into Soudien Rd into Rensburg Str proceed to Stanford Rd, Salt Lake taxi rank, via Windvogel terminus via Baatjies Str to Gelvan Terminus, Kobus Rd into Springbok Str into Beetlestone Rd into Stanford Rd into Ablett Str taxi rank, Korsten then into Highfield Rd into Cottrell Str into Stanford Rd into Harrower Rd into Govan Mbeki Ave into Strand Str taxi rank

from Harrower Rd into Fettes Rd into Theale Str then into Govan Mbeki ave into Strand Str taxi rank return via the same route

or return via Strand str into Govan Mbeki Ave into Uitenhage Rd in Kempston Rd into Standford Rd.

7.1.1.2. Port Elizabeth (Origin), Port Elizabeth (Destination) - ecbrcwd310(3100NP3100NP00045725)From Booysens Park Shopping Centre, Booysens Park Dr into Stanford Rd, Salt Lake taxi rank, via Windvogel terminus via Baatjies Str to Gelvan Terminus, Kobus Rd into Springbok Str into Beetlestone Rd into Stanford Rd into Ablett Str taxi rank, Korsten then into Highfield Rd into Cottrell Str into Stanford Rd into Harrower Rd into Govan Mbeki Ave into Strand Str taxi rank or

from Harrower Rd into Fettes Rd into Theale Str then into Govan Mbeki ave into Strand Str taxi rank return via the same route

or return via Strand str into Govan Mbeki Ave into Uitenhage Rd in Kempston Rd into Standford Rd.

7.1.1.3. Port Elizabeth (Origin), Port Elizabeth (Destination) - ecbrcwd311(3100NP3100NP00045726)From Vista University, Old Uitenhage Rd into Bethelsdorp Rd, into Dyke Rd into St Leonards Dr into Rottingdean Str into Ditchling into Chase str into Ablett Str taxi rank, Korsten then into Highfield Rd into Cottrell Str into Stanford Rd into Harrower Rd into Govan Mbeki Ave into Strand Str taxi rank or

from Harrower Rd into Fettes Rd into Theale Str then into Govan Mbeki ave into Strand Str taxi rank return via the same route

or return via Strand str into Govan Mbeki Ave into Uitenhage Rd in Kempston Rd into Standford Rd.

7.1.1.4. Port Elizabeth (Origin), Port Elizabeth (Destination) - ecbrcwd308(3100NP3100NP00045723)From Bloemendal Extensions 21, 23, 27, 28, 31, 32 into William Slammert Str into Soudien Rd into Rensburg Str proceed to Stanford Rd, Salt Lake taxi rank, via Windvogel terminus via Baatjies Str to Gelvan Terminus, Kobus Rd into Springbok Str into Beetlestone Rd into Stanford Rd into Ablett Str taxi rank, Korsten then into Highfield Rd into Cottrell Str into Stanford Rd into Harrower Rd into Govan Mbeki Ave into Strand Str taxi rank or from Harrower Rd into Fettes Rd into Theale Str then into Govan Mbeki ave into Strand Str taxi rank return via the same route

or return via Strand str into Govan Mbeki Ave into Uitenhage Rd in Kempston Rd into Standford Rd.

7.1.1.5. Port Elizabeth (Origin), Humansdorp (Destination) - ecbrcwd312(3100NP31008810045727)From Strand Str Taxi Terminus into Govan Mbeki Ave onto the N2 Freeway into Old Cape Rd via Thornhill Railway Station (pick up & drop off), via Block Terminus, Jeffreys Bay (pick up & drop off) and then proceed to Humansdorp Taxi Rank (drop off only) and return via the same route. or

return via Thornhill cross the N2 Freeway to Loerie taxi rank (drop off & pick up) and then proceed to Hankey and Patensie taxi ranks (pick up & drop off) and return via the same route.

1) AOECWDLB9761 2) NJ Mpati 5702190837084 8	3) 31 VAN REBEECK STREET, VAN REBEECK HOOGTE, UITENHAGE, 6229 UITENHAGE UNCEDO SERVICE TAXI ASSOCIATION
4) not available New OL	5) 1 x 14 (Seating)
6) UITENHAGE UNCEDO SERVICE TAXI ASSOCIATION PO BOX 1384, UITENHAGE, UITENHAGE, 6230	Gazette Number: GGECWD220 (12 Sep 2014)

- 7.1.) Proposed List of Routes
- 7.1.1.) Minibus taxi-type service
- 7.1.1.1. Uitenhage (Origin), Uitenhage (Via Point 1), Uitenhage (Destination) ecbrcwd457(3100L93100L900045915)From Constitution Str taxi rank, into Drostdy Str into Durban Str into Magennis Str into Melbrookes Str into Matanzima Rd into Jabavu Str into Mabandla Rd into Hopa Str into Bucwa Str into Philmon Kona Str into Zolile Nogcazi into Douz Str into Triza Str back to Zolile Nogcazi Str into Philmon Kona Str into Fundam Str into Bucwa Str into Bantom Str into Mabandla Rd into Matanzima Rd, Melbrookes Ave, into Magennis Str, Durban Str, Drostdy Str back to Constitution Str taxi rank.
- 7.1.1.2. Uitenhage (Origin), Uitenhage (Destination) ecbrcwd459(3100L93100L900045917)From Constitution Str taxi rank, into Drostdy Str into Durban Rd, into Magennis Str into Melbrookes Str into Matanzima Rd, into Ponana Tini Rd, into Tize Str into Ponana Tini Rd, into Lawrence Vinqi Str into Cushe Str into Matomela Str into Tenth Ave stop at Ntili Str and return into Tenth Ave into Lawrence Vinqi Str into Ponana Tini Rd, and return to Constitution Str taxi rank via Matanzima Rd, Melbrookes Str, Magennis Str, Durban Str and Drostdy Str.
- 7.1.1.3. Uitenhage (Origin), Korsten (Nelson Mandela Rural) (Destination) ecbrcwd462(3100L93200CY00045921)ROUTE 1 From Constitution Str taxi rank, Uitenhage into upper Drostdy Str, into Caledon Str, proceed to Union Rd and join Old Uitenhage Rd, into Algoa Rd into Commercial Rd into upper Kempston Rd into Stanford Rd into Berg Str Square taxi rank, Korsten (pick up & drop off)and return past Livingstone Hospital, right into Chase Str into Algoa Rd and into old Uitenhage Rd to Constitution Str taxi rank, Uitenhage.

### ROUTE 2

From Constitution Str taxi rank, Uitenhage into upper Drostdy Str into Caledon Str proceed to Union Rd and join old Uitenhage Rd into Algoa Rd into Chase Rd, into Keeton Str, into Lindsay Rd, into Stanford Rd, into Jackson Str, into Durban Rd, down Cottrell Str into Stanford Rd and turn into Berg Str Square taxi rank, Korsten (pick up & drop off) and return via Kempston Rd into Commercial Rd onto Uitenhage Rd, into Despatch Main Rd into Durban Rd into Drostdy and proceed to Constitution Str taxi rank, Uitenhage.

#### ROUTE 3

From Constitution Str taxi rank, Uitenhage into Ralo Str (Kwamagxaki) into Koyana Str turn left at Njoli Square and proceed with upper Daku Rd into Struandale Rd proceed into Spondo Str, into Algoa Rd down Chase Str into Stanford Rd proceed and turn into Newell Str into Durban Rd down Cottrell Str into Stanford Rd to Berg Str Square taxi rank, Korsten (pick up & drop off) and return via the same route.

- 7.1.1.4. Uitenhage (Origin), Uitenhage (Destination) ecbrcwd458(3100L93100L900045916)From Constitution Str taxi rank, into Drostdy Str across Durban Str into Magennis Str into Melbrookes Str into Matanzima Rd, into Ponana Tini Rd, into Pityana Str into Dlala Str into Mtyingizane Str into Kinikini Str into Mondile Str into Philani Ntsika Str into Ngeyakhe Str into 1st Ave into 2nd Ave, into Ngeyakhe Str into Philani Ntsika Str, right into Lawrence Vinqi Str and return via the same route.
- 7.1.1.5. Uitenhage (Origin), Durban Metro (Destination) ecbrcwd468(3100L921004R10045929)From Constitution Rd taxi rank, Uitenhage via Grahamstown via Peddie via King William's Town via Komga to Butterworth via Umtata go pass Qumbu pass Mount Ayliff via Kokstad via Port Shepstone and to Walmer Hostel, Durban (drop off) and return via the same route.
- 7.1.1.6. Uitenhage (Origin), Khayelitsha (Khayelitsha) (Destination) ecbrcwd469(3100L94200P910045930)From Kwamboya taxi rank, Kwanobuhle into Mabandla Rd into Matanzima Rd into Melbrookes Ave into Magennis Str into Durban Str into Cuyler Str onto Old Cape Rd via Rocklands via JeffreysBay via Hankey via Boskor past Humansdorp (N2) via Plettenberg Bay via Knysna (N2) via Thembalethu taxi rank, George (pick up & drop off) via Mossel Bay via Riversdale via Heidelberg (N2) via Swellendam via Riviersonderend via Caledon via Grabouw (N2) via Somerset West via Strand to

Site "C" taxi rank, Khayelitsha, Cape Town (drop off & pick up) and return via the same route.

7.1.1.7. Uitenhage (Origin), Johannesburg Other (Johannesburg South) (Destination) -

ecbrcwd467(3100L912059J10045928)ROUTE 1

From Constitution Rd taxi rank, Uitenhage via Paterson via Cookhouse via Bedford via Adelaide via Fort Beaufort proceed to Seymour to Whittlesea proceed to Queenstown and proceed to Aliwal North to Bloemfontein, proceed with N1 to Kokstad and to Park Station, Johannesburg (drop off) and return via the same route.

### ROUTE 2

From Constitution Rd taxi rank, Uitenhage via Jansenville via Graaff-Reinet via Middelburg via Noupoort via Colesburg via Springfontein via Bloemfontein to Kroonstad and to Park Station, Johannesburg (drop off) and return via the same route.

7.1.1.8. Uitenhage (Origin), Motherwell (Nelson Mandela Rural) (Destination) - ecbrcwd463(3100L93200JS00045922)ROUTE 1 From Constitution Taxi Rank, Uitenhage into Constitution Rd, into Chase Str, into Caledon Str, into Van der Stel Str, into Daniel Pienaar, into Amanzi Estate, back to Coega Rd, into Addo Rd, into Maku Rd, into Ngonyama Rd, straight to Edolweni taxi rank, Motherwell (pick up & drop off) and return via the same route.

#### **ROUTE 2**

From Constitution Taxi Rank, Uitenhage into Constitution Rd, into Upper Drostdy, into Caledon Str, down Union to R333, into R20, into Coega Rd, into Addo Rd, into Maku Rd, into Ngonyama Rd, straight to Edolweni taxi rank, Motherwell (pick up & drop off) and return via the same route.

1)	AOECWDLB9762	2)	HJ Buwa 4606015250087
	4		
4)	not available	Ne	

4) not available New OL

6) Western Suburbs Taxi Association Highfield Road Kempstone Motors, Port Elizabeth , Port Elizabeth , 6001

7.1.) Proposed List of Routes

7.1.1.) Minibus taxi-type service

3) 10 FINCH STREET, COTSWOLD, PORT ELIZABETH, 6025 Western Suburbs Taxi Association
5) 1 x 13 (Seating)
Gazette Number: GGECWD220 (12 Sep 2014)

- 7.1.1.1. Greenbushes (Nelson Mandela Rural) (Origin), Korsten (Nelson Mandela Rural) (Destination) ecbrcwd001(3209U33200CY00045270)From Kuyga taxi rank, Greenbushes into Old Cape Rd onto Freeway (N2), into Disa Ave into Burt Dr into Kempston Rd into Durban Rd, into Cottrell Str into taxi rank on the corner of Cottrell Str and Highfield Rd, Korsten and return via the same route.
- 7.1.1.2. Korsten (Nelson Mandela Rural) (Origin), Korsten (Nelson Mandela Rural) (Destination) ecbrcwd002(3200CY3200CY00045271)From taxi rank on the corner of Cottrell Str and Highfield Rd, Korsten into Cottrell Str into Durban Rd into Kempston Rd into Burt Dr into Disa Ave into Warbler Str (or from taxi rank into Highfield Rd into Ablett Str into Standford Rd onto N2 in Warbler Str – no pick up) to Westering area and return via Boshoff Str onto the Freeway (N2) into Disa Ave into Burt Drive into Kempston Rd into Durban Rd into Cottrell Str into the taxi rank on the corner of Cottrell Str and Highfield Road, Korsten.

7.1.1.3. COTTERELL (Korsten) (Origin), Draaifontein (Nelson Mandela Rural) (Destination) -

ecbrcwd003(332l363209U800045272)From taxi rank on the corner of Cottrell Str and Highfield Rd, Korsten into Cottrell Str into Durban Rd into Kempston Rd into Burt Dr into Disa Ave onto Freeway (N2), (or from taxi rank into Highfield Rd into Ablett Str into Standford Rd onto N2 Freeway – no pick up) left at turn-off to Kragga Kamma Rd, via Sunridge Park, Lorraine, Theescombe, Richmond, Lakeside, Colleen Glen to Seaview and Draaifontein area and return via the same route or

Return via Colleen Glen, Lakeside, Richmond, Theescombe, Lorraine, Sunridge Park into Kragga Kamma Rd onto Old Cape Road via Newton Park, Greenacres, down Langenhoven Dr into Kempston Rd into Durban Rd into Cottrell Str into taxi rank on the corner of Cottrell Str and Highfield Rd, Korsten.

- 7.1.1.4. COTTERELL (Korsten) (Origin), Kabega Park (Nelson Mandela Rural) (Destination) ecbrcwd004(332I7O3200E000045273)From taxi rank on the corner of Cottrell Str and Highfield Rd, Korsten into Cottrell Str into Durban Rd into Kempston Rd into Burt Dr into Disa Ave onto Freeway (N2), (or from taxi rank into Highfield Rd into Ablett Str into Standford Rd onto N2 Freeway – no pick up) into second turn-off into Samantha Rd into Frikkie Kotze Dr into Walker Dr (Sherwood area) into Devon Rd into Caledon Str into Headingley Rd into Penridge Rd into Delt Str into Avondale Rd, Kabega Park into Northumberland Ave into Old Cape Rd onto Freeway (N2) into Disa Ave into Burt Drive into Kempston Rd into Durban Rd into Cottrell Str into taxi rank on the corner of Cottrell Str and Highfield Road, Korsten.
- 7.1.1.5. COTTERELL (Korsten) (Origin), Lorraine (Nelson Mandela Rural) (Destination) ecbrcwd005(332I7O3200E100045274)From taxi rank on the corner of Cottrell Str and Highfield Rd into Cottrell Str into Durban Rd into Kempston Rd into Burt Dr into Disa Ave onto Freeway (N2), (or from taxi rank into Highfield Rd into Ablett Str into Standford Rd onto N2 Freeway – no pick up), left turn-off to Kragga Kamma turn at robot in Circular dr into Van Eck Str into Luneville Rd into Kragga Kamma Rd onto Freeway (N2), into Disa Ave into Burt Dr into Kempston Rd into

Durban Rd to taxi rank at the corner of Cottrell Str and Highfield rd, Korsten or

Return from Luneville Rd into Van Eck Str into Pine Ave into William Moffett Expressway to Old Cape Rd into Langenhoven Dr into Kempston Rd into Gately Rd into Cottrell Str into taxi rank at the corner of Cottrell Str and Highfield Rd, Korsten.

3) 25 OOSTHUIZEN STREET, ARCADIA, PORT ELIZABETH, 6059 Algoa Taxi Association

Gazette Number: GGECWD220 (12 Sep 2014)

- 7.1.1.6. COTTERELL (Korsten) (Origin), THORNHILL (Mount Croix) (Destination) ecbrcwd006(332I7O3329YE00045275)From taxi rank on the corner of Cottrell Str and Highfield Rd, Korsten into Cottrell Str into Durban Rd into Kempston Rd into Burt Dr into Disa Ave onto Freeway (N2) into Old Cape Rd, (or from taxi rank into Highfield Rd into Ablett Str into Standford Rd onto N2 Freeway into Old Cape Rd no pick up) via Linton Grange, Kabega Park, Rowallan Park to Kuyga taxi rank, Greenbushes proceed to St. Albans, to Witteklip(Woodridge School) proceed to Thornhill station (pick up & drop off) and return via the same route.
- 1) AOECWDLB9762 2) ANNIE STOKES 5608080167088 5

4) LECWDLB7377 Transfer of OL

- 6) Algoa Taxi Association PO Box 82, Cleary Estate, Port Elizabeth, 6059
- 7.1.) Proposed List of Routes
- 7.1.1.) Minibus taxi-type service
- 7.1.1.1. Cleary Park (Nelson Mandela Rural) (Origin), STRAND(S/B) (PE-Central) (Destination) -

ecbrcwd008(3209PK332F7Y00045282)a) From Cleary Park taxi rank into University rd into Standford rd into Gail rd into Kobus rd into Beetlestone rd into Standford rd into Ablett str into Highfield rd into Cottrell str into Standford rd across into Harrower rd into Fettes rd left at Traffic circle to Hennens and into Govan Mbeki ave proceed until Russell rd and then into Strand str until rank and return via the same route.

5) 1 x 13 (Seating)

b) From Cleary Park taxi rank into University rd into Standford rd proceed until Bridge turn left on N2 and proceed to town into Strand str until taxi rank and return via Govan Mbeki into Harrower rd across into Standford rd proceed into University rd into Cleary Park taxi rank.

- 7.1.1.2. Kleinskool (Nelson Mandela Rural) (Origin), Cleary Park (Nelson Mandela Rural) (Destination) ecbrcwd017(32007T3209PK00045292)From Lee Samuels/Landon str, Ext 36, Kleinskool into Kleinskool Main rd into Bethelsdorp rd serving Ext 27, 28, 29 and then into Rensburg str via Arcadia to Cleary Park taxi rank and return via the same route.
- 7.1.1.3. Kleinskool (Nelson Mandela Rural) (Origin), STRAND(S/B) (PE-Central) (Destination) ecbrcwd018(32007T332F7Y00045295)From Lee Samuels/Landon str, Ext 36, Kleinskool into Kleinskool Main rd through Missionvale Main rd turning into Algoa Park, Dyke rd into Young Park via Lindsay rd through Hope str or Commercial rd to Berry's Corner through Uitenhage rd into Govan Mbeki ave to Strand str until taxi rank and return via the same route.
- 7.1.1.4. Cleary Park (Nelson Mandela Rural) (Origin), Uitenhage (Destination) ecbrcwd019(3209PK3100L900045296)a) From Cleary Park taxi rank into Norman Middleton into Standford rd into Nooitgedacht into Old Uitenhage rd into Algoa rd into Durban rd into Mark str OK taxi rank and return via the same route.

b) From Cleary Park taxi rank into Norman Middleton into Rensburg str into Soudien rd into Lawrence Erasmus into Rensburg str into Old Uitenhage rd into Algoa rd into Durban rd into Mark str OK taxi rank and return via the same route.

7.1.1.5. Cleary Park (Nelson Mandela Rural) (Origin), Booysens Park (Nelson Mandela Rural) (Destination) ecbrcwd011(3209PK32007600045286)(a) From Cleary Park taxi rank into Norman Middleton into Standford rd into Booysens Park dr until the 4th stop. Turn into William Slammert dr proceed to Ext 3 & 4 and return via the same route to Booysens Park dr then into Coriander str into Sapphire Cresc into Coral rd to the corner of Coral & Booysens Park dr and turn to new area Ext 3 & 4 and return along the same route.

(b) From Cleary Park taxi rank into Norman Middleton into Standford Rd into Booysens Park drive until Booysens Park Shopping Centre taxi rank and return via the same route

1) AOECWDLB9763 2) Lester Allan Oliver 7005075596082 8

- 6) NORTHERN AREAS TAXI ASSOCIATION 64 De Grass street, Bethelsdorp ext 21, Port Elizabeth, 6051
- 7.1.) Proposed List of Routes
- 7.1.1.) Minibus taxi-type service

 3) 3 Coltman Street, Gelvandale, Port Elizabeth, 6020 NORTHERN AREAS TAXI ASSOCIATION
 5) 1 x 13 (Seating)
 Gazette Number: GGECWD220 (12 Sep 2014)

<sup>4)</sup> not available New OL

7.1.1.1. Port Elizabeth (Origin), Humansdorp (Destination) - ecbrcwd312(3100NP31008810045727)From Strand Str Taxi Terminus into Govan Mbeki Ave onto the N2 Freeway into Old Cape Rd via Thornhill Railway Station (pick up & drop off), via Block Terminus, Jeffreys Bay (pick up & drop off) and then proceed to Humansdorp Taxi Rank (drop off only) and return via the same route. or

return via Thornhill cross the N2 Freeway to Loerie taxi rank (drop off & pick up) and then proceed to Hankey and Patensie taxi ranks (pick up & drop off) and return via the same route.

7.1.1.2. Port Elizabeth (Origin), Port Elizabeth (Destination) - ecbrcwd308(3100NP3100NP00045723)From Bloemendal Extensions 21, 23, 27, 28, 31, 32 into William Slammert Str into Soudien Rd into Rensburg Str proceed to Stanford Rd, Salt Lake taxi rank, via Windvogel terminus via Baatjies Str to Gelvan Terminus, Kobus Rd into Springbok Str into Beetlestone Rd into Stanford Rd into Ablett Str taxi rank, Korsten then into Highfield Rd into Cottrell Str into Stanford Rd into Harrower Rd into Govan Mbeki Ave into Strand Str taxi rank or

from Harrower Rd into Fettes Rd into Theale Str then into Govan Mbeki ave into Strand Str taxi rank return via the same route

or return via Strand str into Govan Mbeki Ave into Uitenhage Rd in Kempston Rd into Standford Rd.

7.1.1.3. Port Elizabeth (Origin), Port Elizabeth (Destination) - ecbrcwd310(3100NP3100NP00045725)From Booysens Park Shopping Centre, Booysens Park Dr into Stanford Rd, Salt Lake taxi rank, via Windvogel terminus via Baatijes Str to Gelvan Terminus, Kobus Rd into Springbok Str into Beetlestone Rd into Stanford Rd into Ablett Str taxi rank, Korsten then into Highfield Rd into Cottrell Str into Stanford Rd into Harrower Rd into Govan Mbeki Ave into Strand Str taxi rank or

from Harrower Rd into Fettes Rd into Theale Str then into Govan Mbeki ave into Strand Str taxi rank return via the same route

or return via Strand str into Govan Mbeki Ave into Uitenhage Rd in Kempston Rd into Standford Rd.

7.1.1.4. Port Elizabeth (Origin), Port Elizabeth (Destination) - ecbrcwd311(3100NP3100NP00045726)From Vista University, Old Uitenhage Rd into Bethelsdorp Rd, into Dyke Rd into St Leonards Dr into Rottingdean Str into Ditchling into Chase str into Ablett Str taxi rank, Korsten then into Highfield Rd into Cottrell Str into Stanford Rd into Harrower Rd into Govan Mbeki Ave into Strand Str taxi rank or

from Harrower Rd into Fettes Rd into Theale Str then into Govan Mbeki ave into Strand Str taxi rank return via the same route

or return via Strand str into Govan Mbeki Ave into Uitenhage Rd in Kempston Rd into Standford Rd.

7.1.1.5. Port Elizabeth (Origin), Port Elizabeth (Destination) - ecbrcwd309(3100NP3100NP00045724) From Kleinskool Main Rd (Café) into Rensburg Str into Soudien Rd into Rensburg Str proceed to Stanford Rd, Salt Lake taxi rank, via Windvogel terminus via Baatjies Str to Gelvan Terminus, Kobus Rd into Springbok Str into Beetlestone Rd into Stanford Rd into Ablett Str taxi rank, Korsten then into Highfield Rd into Cottrell Str into Stanford Rd into Harrower Rd into Govan Mbeki Ave into Strand Str taxi rank or

from Harrower Rd into Fettes Rd into Theale Str then into Govan Mbeki ave into Strand Str taxi rank return via the same route

5) 1 x 13 (Seating)

Gazette Number:

3) 17 OOSTHUIZEN STREET, ARCADIA, PORT

ELIZABETH, 6059 Algoa Taxi Association

GGECWD220 (12 Sep 2014)

or return via Strand str into Govan Mbeki Ave into Uitenhage Rd in Kempston Rd into Standford Rd.

- 1) AOECWDLB9764 2) FERGUS GARRISON DEVEROUX 9012045234081 6 New OL
- 4) not available

6) Algoa Taxi Association PO Box 82, Cleary Estate, Port Elizabeth, 6059

- 7.1.) Proposed List of Routes
- 7.1.1.) Minibus taxi-type service
- 7.1.1.1. Cleary Park (Nelson Mandela Rural) (Origin), STRAND(S/B) (PE-Central) (Destination) ecbrcwd008(3209PK332F7Y00045282)a) From Cleary Park taxi rank into University rd into Standford rd into Gail rd into Kobus rd into Beetlestone rd into Standford rd into Ablett str into Highfield rd into Cottrell str into Standford rd across into Harrower rd into Fettes rd left at Traffic circle to Hennens and into Govan Mbeki ave proceed until Russell rd and then into Strand str until rank and return via the same route.

b) From Cleary Park taxi rank into University rd into Standford rd proceed until Bridge turn left on N2 and proceed to town into Strand str until taxi rank and return via Govan Mbeki into Harrower rd across into Standford rd proceed into University rd into Cleary Park taxi rank.

# 7.1.1.2. Cleary Park (Nelson Mandela Rural) (Origin), COMMERCIAL (Korsten) (Destination) -

ecbrcwd009(3209PK332GZ600045283)From Cleary Park taxi rank into University rd into Standford rd into Bethelsdorp rd into

Uitenhage rd until taxi rank in Commercial rd and return via the same route or alternatively from Cleary Park taxi rank into Uitenhage rd into Standford rd into Berry's Corner into Whiteleaf dr through Algoa Park then right at Uitenhage rd into taxi rank at Commercial rd and return along the same route.

7.1.1.3. Cleary Park (Nelson Mandela Rural) (Origin), Booysens Park (Nelson Mandela Rural) (Destination) ecbrcwd011(3209PK32007600045286)(a) From Cleary Park taxi rank into Norman Middleton into Standford rd into Booysens Park dr until the 4th stop. Turn into William Slammert dr proceed to Ext 3 & 4 and return via the same route to Booysens Park dr then into Coriander str into Sapphire Cresc into Coral rd to the corner of Coral & Booysens Park dr and turn to new area Ext 3 & 4 and return along the same route.

(b) From Cleary Park taxi rank into Norman Middleton into Standford Rd into Booysens Park drive until Booysens Park Shopping Centre taxi rank and return via the same route

7.1.1.4. Cleary Park (Nelson Mandela Rural) (Origin), Bloemendal (Nelson Mandela Rural) (Destination) ecbrcwd013(3209PK32007P00045288)a) From Cleary Park taxi rank into Norman Middleton over Standford into Rensburg str into Soudien rd through William Slammert over Lawrence Erasmus dr into Kroonenberg str into Kayser str into William Slammert dr then into Lingelelie into Mputho str to Jacksonville and return via the same route.

b) From Cleary Park taxi rank into Norman Middleton into Standford rd into Lawrence Erasmus dr into William Slammert and across until in Timothy Valley and return via the same route.

7.1.1.5. Cleary Park (Nelson Mandela Rural) (Origin), Greenacres (Nelson Mandela Rural) (Destination) ecbrcwd014(3209PK3209PF00045289)From Cleary Park taxi rank into Standford rd into Kempston rd into Langenhoven dr into

Ring rd into taxi rank at Checkers at Greenacres and return via the same route.

- 1) AOECWDLB9764 2) AJ NYAMAKAZI 5803036088088 7
- 4) not available New OL
- 6) Uitenhage and District Taxi Association PO Box 1330, Uitenhage, Uitenhage, 6230
- 7.1.) Proposed List of Routes
- 7.1.1.) Minibus taxi-type service
- 7.1.1.1. Uitenhage (Origin), Uitenhage (Destination) ecbrcwd375(3100L93100L900045813)a) From Durban Str Taxi Rank into Durban Str into Magennis Str into MelBrookes Ave cross the bridge into Matanzima Rd into Ponana Tini Rd into Zinto Str cross Pityana Str into Mondile Rd, join Ponana Tini Rd again and return via the same route.

b) From Durban Str Taxi Rank into Durban Str into Magennis Str into MelBrookes Ave cross the bridge into Matanzima Rd into Ponana Tini Rd into Mondile rd into Pilani Ntsiko Rd into Ngeyakhe Str into 1st Ave into Pilani Ntsiko Rd into Lawrence Vingi Rd into Ponana Tini Rd and return via the same route.

5) 1 x 15 (Seating)

3) 146 4th Avenue, KwaNobuhle, Uitenhage, 6242

Gazette Number: GGECWD220 (12 Sep 2014)

Uitenhage and District Taxi Association

c) From Durban Str Taxi Rank into Durban Str into Magennis Str into MelBrookes Ave cross the bridge into Matanzima Rd into Ponana Tini Rd into Mbengo Rd into Pilani Ntsiko Rd into Lawrence Vinqi into Ponana Tini Rd and return via the same route.

d) From Durban Str Taxi Rank into Durban Str into Magennis Str into MelBrooks Ave cross the bridge into Matanzima Rd into Ponana Tini Rd into Mondile str into Makapa Str into Dlala Str into Ponana Tini Rd and return via the same route or

From Makapa Str into Nyanda Str into Nxarane Str cross Pityana Str into Ponana Tini Rd and return to Durban Str Taxi Rank.

- 7.1.1.2. Uitenhage (Origin), Graaff-Reinet (Destination) ecbrcwd384(3100L931006B10045822)From Durban Str Taxi Rank, Uitenhage into Durban Str into Market Str into Caledon Str into Church Str join Graaff-Reinet Rd onto the R75 via Bricks Field str, Jansenville (pick up & drop off) to Goedhals Square, Graaff-Reinet (pick up & drop off) and return via the same route.
- 7.1.1.3. Uitenhage (Origin), Njoli Square (Nelson Mandela Rural) (Destination) ecbrcwd379(3100L93209UO00045817)From Durban Str Taxi Rank, Uitenhage into Durban Str into Algoa Rd via Despatch, join R75 into Ralo then into Koyana then into Njoli Square taxi rank and return via Daku Rd, Struandale Rd, Koyana Str and join R75 back to Durban Str Taxi Rank, Uitenhage.
- 7.1.1.4. Uitenhage (Origin), Uitenhage (Destination) ecbrcwd382(3100L93100L900045820)From Durban Str taxi rank into Caledon Str proceed into Market Str into Birds Str into John Str (pick up and drop off) proceed into Cuyler Str cross bridge to join Rocklands Rd (pick up and drop off) to Rocklands turn into Wide Horizon Rd and to all farms surroundings

or proceed straight to Rocklands garage (pick up & drop off), proceed via Thornhill and all surroundings farms and via Fairview (pick up and drop off) proceed to St. Albans (pick up & drop off) and return via the same route.

- 7.1.1.5. Uitenhage (Origin), Umtata (Destination) ecbrcwd383(3100L93100L110045821)From Durban Str Taxi Rank, Uitenhage into Durban Str into Drostdy Rd into Caledon Str to Riebeeck Hoogte into Daniel Pienaar Rd into Addo Rd into Coega Rd join the N2 via Beaufort str taxi rank, Grahamstown (pick up & drop off) via Peddie (pick up & drop off) via Walker str taxi rank, King William's Town (pick up & drop off) via Main str, Bisho (pick up & drop off) via Butterworth via Main str, Komga (pick up & drop off) via Main str, Idutywa (pick up & drop off) straight into Mandela Dr into the taxi rank at York Rd, Umtata (pick up & drop off) and return via the same route.
- 7.1.1.6. Uitenhage (Origin), Kirkwood (Destination) ecbrcwd377(3100L931009Q10045815)From Durban Str Taxi Rank, Uitenhage into lower Drostdy join Caledon into Church Str then Graaff-Reinet Rd, turn onto R75 to Moses Mabida taxi rank, Kirkwood (pick up & drop off) and return via the same route. Or alternatively via Addo taxi rank.
- 7.1.1.7. Uitenhage (Origin), Uitenhage (Destination) ecbrcwd376(3100L93100L900045814)a) From Durban Str Taxi Rank into Durban Str into Magennis Rd into MelBrooks Rd into Matanzima Rd into Kama Str into Ngangelizwe into Ndlambe into Potao Str into Tshiwo Str into Phalo Str into Khozi into Hlungulu into Hintsa into Phalo Str into Matanzima Rd into Nkulu Str into Siwasa Str into Siwani into Tyhulu Str into Rayi Str into Relu Str joining Bucwa Str into Kwinana Str into Lindani Cresc then into Mabandla Square and return via the same route.

b) From Durban Str Taxi Rank into Durban Str into Magennis Rd into Melbrooks Rd into Matanzima Rd into Mabandla Rd into Bantom Str cross Bucwa Str then cross Nkohli Str then cross Zolile Nogcazi Str down into Bantom to the end of Tyok's ville, then into Helen Joseph into Philemon Kona into Fundam into Bucwa into Kwinana into Lindani Cresc into Mabandla Square and return via the same route.

5) 1 x 15 (Seating)

3) 24 RESIDENTIAL ROAD, SYDENHAM, PORT

Gazette Number: GGECWD220 (12 Sep 2014)

ELIZABETH, 6001 Western Suburbs Taxi Association

1) AOECWDLB9767 2) LL SEBEZO 5001100387086

not available New OL

- 6) Western Suburbs Taxi Association Highfield Road Kempstone Motors, Port Elizabeth , Port Elizabeth , 6001
- 7.1.) Proposed List of Routes
- 7.1.1.) Minibus taxi-type service
- 7.1.1.1. Greenbushes (Nelson Mandela Rural) (Origin), Korsten (Nelson Mandela Rural) (Destination) ecbrcwd001 (3209U33200CY00045270)From Kuyga taxi rank, Greenbushes into Old Cape Rd onto Freeway (N2), into Disa Ave into Burt Dr into Kempston Rd into Durban Rd, into Cottrell Str into taxi rank on the corner of Cottrell Str and Highfield Rd, Korsten and return via the same route.
- 7.1.1.2. Korsten (Nelson Mandela Rural) (Origin), Korsten (Nelson Mandela Rural) (Destination) ecbrcwd002(3200CY3200CY00045271)From taxi rank on the corner of Cottrell Str and Highfield Rd, Korsten into Cottrell Str into Durban Rd into Kempston Rd into Burt Dr into Disa Ave into Warbler Str (or from taxi rank into Highfield Rd into Ablett Str into Standford Rd onto N2 in Warbler Str – no pick up) to Westering area and return via Boshoff Str onto the Freeway (N2) into Disa Ave into Burt Drive into Kempston Rd into Durban Rd into Cottrell Str into the taxi rank on the corner of Cottrell Str and Highfield Road, Korsten.
- 7.1.1.3. COTTERELL (Korsten) (Origin), Draaifontein (Nelson Mandela Rural) (Destination) -

ecbrcwd003(332I363209U800045272)From taxi rank on the corner of Cottrell Str and Highfield Rd, Korsten into Cottrell Str into Durban Rd into Kempston Rd into Burt Dr into Disa Ave onto Freeway (N2), (or from taxi rank into Highfield Rd into Ablett Str into Standford Rd onto N2 Freeway – no pick up) left at turn-off to Kragga Kamma Rd, via Sunridge Park, Lorraine, Theescombe, Richmond, Lakeside, Colleen Glen to Seaview and Draaifontein area and return via the same route or

Return via Colleen Glen, Lakeside, Richmond, Theescombe, Lorraine, Sunridge Park into Kragga Kamma Rd onto Old Cape Road via Newton Park, Greenacres, down Langenhoven Dr into Kempston Rd into Durban Rd into Cottrell Str into taxi rank on the corner of Cottrell Str and Highfield Rd, Korsten.

- 7.1.1.4. COTTERELL (Korsten) (Origin), Kabega Park (Nelson Mandela Rural) (Destination) ecbrcwd004(332I7O3200E000045273)From taxi rank on the corner of Cottrell Str and Highfield Rd, Korsten into Cottrell Str into Durban Rd into Kempston Rd into Burt Dr into Disa Ave onto Freeway (N2), (or from taxi rank into Highfield Rd into Ablett Str into Standford Rd onto N2 Freeway – no pick up) into second turn-off into Samantha Rd into Frikkie Kotze Dr into Walker Dr (Sherwood area) into Devon Rd into Caledon Str into Headingley Rd into Penridge Rd into Delt Str into Avondale Rd, Kabega Park into Northumberland Ave into Old Cape Rd onto Freeway (N2) into Disa Ave into Burt Drive into Kempston Rd into Durban Rd into Cottrell Str into taxi rank on the corner of Cottrell Str and Highfield Road, Korsten.
- 7.1.1.5. COTTERELL (Korsten) (Origin), Lorraine (Nelson Mandela Rural) (Destination) ecbrcwd005(332I7O3200E100045274)From taxi rank on the corner of Cottrell Str and Highfield Rd into Cottrell Str into

<sup>4</sup> 

Durban Rd into Kempston Rd into Burt Dr into Disa Ave onto Freeway (N2), (or from taxi rank into Highfield Rd into Ablett Str into Standford Rd onto N2 Freeway – no pick up), left turn-off to Kragga Kamma turn at robot in Circular dr into Van Eck Str into Luneville Rd into Kragga Kamma Rd onto Freeway (N2), into Disa Ave into Burt Dr into Kempston Rd into Durban Rd to taxi rank at the corner of Cottrell Str and Highfield rd, Korsten or

Return from Luneville Rd into Van Eck Str into Pine Ave into William Moffett Expressway to Old Cape Rd into Langenhoven Dr into Kempston Rd into Gately Rd into Cottrell Str into taxi rank at the corner of Cottrell Str and Highfield Rd, Korsten.

3) 28 Dodo Street, Rosedale, UITENHAGE, 6241

Gazette Number: GGECWD220 (12 Sep 2014)

Uitenhage Taxi Association


5) 1 x 13 (Seating)

- 7.1.1.6. COTTERELL (Korsten) (Origin), THORNHILL (Mount Croix) (Destination) ecbrcwd006(332I7O3329YE00045275)From taxi rank on the corner of Cottrell Str and Highfield Rd, Korsten into Cottrell Str into Durban Rd into Kempston Rd into Burt Dr into Disa Ave onto Freeway (N2) into Old Cape Rd, (or from taxi rank into Highfield Rd into Ablett Str into Standford Rd onto N2 Freeway into Old Cape Rd no pick up) via Linton Grange, Kabega Park, Rowallan Park to Kuyga taxi rank, Greenbushes proceed to St. Albans, to Witteklip(Woodridge School) proceed to Thornhill station (pick up & drop off) and return via the same route.
- 1) AOECWDLB9769 2) Klaas Peters 4405285110083
- I
- 4) not available New OL
- 6) Uitenhage Taxi Association 24 Stormvoel Street, Mountain View, Mountain View, 6241

7.1.) Proposed List of Routes

- 7.1.1.) Minibus taxi-type service
- 7.1.1.1. Uitenhage (Origin), Uitenhage (Destination) ecbrcwd391(3100L93100L900045830)From Johan Cronje Taxi Rank, Johan Cronje Str into Rich Str into Market Str into Caledon Str into 24th Ave into Seagull Dr into Aasvoel Str into Heron Dr into Falcon Str into Lovebird Str into Acasia Str into Kwevoel Str into Osprey Str into Lanner Str into Warbler Str into Hadedah Str into Grasvoel Str into Kamesh Rd into Caledon Str into Bird Str into Johan Cronje taxi rank.
- 7.1.1.2. Uitenhage (Origin), Uitenhage (Destination) ecbrcwd393(3100L93100L900045833)From Johan Cronje taxi rank, Johan Cronje Str into Rich Str into Constitution Rd into Still Rd into Bubbs Ave to Uitenhage Station into Still Rd into Algoa Rd to Goodyear proceed to Volkswagen in Algoa Rd and back into Durban Rd into Market Str into Rich Str and return to Johan Cronje taxi rank.
- 7.1.1.3. Uitenhage (Origin), Uitenhage (Destination) ecbrcwd392(3100L93100L900045831)From Johan Cronje taxi rank, Johan Cronje Str into Rich Str into Market Str into Caledon Str into Kamesh Rd into Acasia Str into Chestnut Str into Bloekom Str into Carl Vianncy Str into Van Rooyen Str into Dower Str into Gibbon Str into Durban Rd into Bird Str into Johan Cronje taxi rank.
- 7.1.1.4. Uitenhage (Origin), Uitenhage (Destination) ecbrcwd395(3100L93100L900045835)From Johan Cronje taxi rank into Rich Str into Market Str into Caledon Str into Kamesh Rd into Mountain Dr into Rooibok Str into Tuna Str into Barracuda Str into Lovebird Str into Pappegaai Str into Muscony Str into Patrys Str into Starling Dr into Acasia Dr into Kamesh Rd into Caledon Str into Bird Str into Johan Cronje taxi rank.
- 7.1.1.5. Uitenhage (Origin), Uitenhage (Destination) ecbrcwd394(3100L93100L900045834)From Johan Cronje taxi rank into Bird Str into Durban Rd into Cuyler Str into Fitzpatrick Str to Hella Factory and return via the same route.
- 7.1.1.6. Uitenhage (Origin), Uitenhage (Destination) ecbrcwd397(3100L93100L900045840)From Johan Cronje taxi rank into Johan Cronje Str into Rich Str into Market Str into Caledon Str into Kamesh Str into Caledon Str into Kamesh Rd into Tarpon Cresc into Tuna Dr into Lapland and return via the same route.
- 7.1.1.7. Uitenhage (Origin), Uitenhage (Destination) ecbrcwd396(3100L93100L900045837)From Johan Cronje taxi rank into Johan Cronje Str into Rich Str into Market Str into Caledon Str into Graaff Reinet Rd into Van der Stel Str into Daniel Pienaar Str (Daniel Pienaar School) and return via the same route.
- 7.1.1.8. Uitenhage (Origin), Norwich (Nelson Mandela Rural) (Destination) ecbrcwd399(3100L93209UM00045842)From Johan Cronje taxi rank into Baird str into Durban rd into Old Port Elizabeth/Uitenhage rd into Nooitgedacht into Standford rd to Saltlake taxi rank (drop off & pick up), back into Standford rd into Cotrell str into Durban rd to Westa taxi rank (drop off & pick up) into Kempston rd into Fettes rd into Harrower rd into Mount rd over freeway into Strand str to Norwich taxi rank, Port Elizabeth (drop off & pick up) and return via the same route.
- 7.1.1.9. Uitenhage (Origin), Norwich (Nelson Mandela Rural) (Destination) ecbrcwd398(3100L93209UM00045841)From Johan Cronje taxi rank into Johan Cronje Str into Rich Str into Market Str into Durban Rd into Algoa Rd into Old Uitenhage Rd via Sansuzi, via Kleinskool, via Missionvale into Old Bethelsdorp Rd into Dyke Rd into St. Leonard Str into Rottingdean Str into Dyke Rd into Uitenhage Rd into Commercial Rd into Uitenhage Rd into Govan Mbeki Ave into Victoria Quay into Strand Str to Norwich taxi rank, Port Elizabeth (drop off & pick up) and return via the same route.





- 7.1.1.1 Uitenhage (Origin), Middelburg EC (Destination) ecbrcwd401(3100L93100DM10045844)From Johan Cronje taxi rank into Baird str into Caledon str into Church Lane onto R334 onto Graaff-Reinet rd into Daniel Pienaar str then onto R102 onto N2 via Clay str taxi rank, Paterson (drop off & pick up) onto N10 via Alicedale taxi rank (drop off & pick up) via Cookhouse (drop off & pick up) proceed to Beeren str taxi rank, Cradock (drop off & pick up) and return via the same route.
- 7.1.1.1 Uitenhage (Origin), Pearston (Destination) ecbrcwd400(3100L93100GO10045843)From Johan Cronje taxi rank into Baird str into Caledon str into Church Lane onto R334 onto Graaff-Reinet rd into Daniel Pienaar str then onto R102 onto N2 via Clay str taxi rank, Paterson (drop off & pick up) onto N10 via Alicedale taxi rank (drop off & pick up) via Cookhouse (drop off & pick up) proceed to Grens str taxi rank, Pearston (drop off & pick up) and return via the same route.
- 7.1.1.1 Uitenhage (Origin), Cape Town CBD (City of Cape Town) (Destination) ecbrcwd403(3100L94209SS10045846)From Johan Cronje taxi rank into Baird str into Durban str into Cuyler str onto R334 proceed then turn onto N2 via Humansdorp taxi rank (drop off & pick up) via New Horizon taxi rank, Plettenberg Bay (drop off & pick up) via Nelson str taxi rank, Knysna (drop off & pick up) via St. Marks Square taxi rank, George (drop off & pick up) via taxi rank in Bill Jeffrey Dr, Mossel Bay (drop off & pick up) proceed to Belville, Belhar Delft taxi rank on the corner of Alabama & Hanover rd, Cape Town (drop off & pick up) and return via the same route.
- 7.1.1.1 Uitenhage (Origin), Aberdeen (Aberdeen) (Destination) ecbrcwd402(3100L932005H10045845)From Johan Cronje taxi rank into Baird str into Caledon str into Church Lane onto R334 onto Graaff-Reinet rd R75 via Glenconner via Springbok str, Jansenville (drop off & pick up) via taxi rank on the corner of Narsing & Snowdrop str, Graaff-Reinet (drop off & pick up) proceed via N9 to Jones str taxi rank, Aberdeen (drop off & pick up) and return via the same route.
- 7.1.1.1 Uitenhage (Origin), Oudtshoorn (Destination) ecbrcwd405(3100L94100GA10045849)From Johan Cronje taxi rank into Baird str into Durban str into Cuyler str onto R334 proceed then turn onto N2 via Humansdorp taxi rank (drop off & pick up) via Uitkyk str taxi rank, Kareedouw (drop off & pick up) via taxi rank on the corner of Canvada str and Main str, Joubertina (drop off & pick up) onto R62 via Rooi Appel str taxi rank, Louterwater (drop off & pick up) via Haarlem Busshelter (drop off & pick up) via Uniondale busshelter (drop off & pick up) via De Rust taxi rak (drop off & pick up) via Dysseldorp taxi rank (drop off & pick up) proceed to Unieplein taxi rank, Oudtshoorn (drop off & pick up) and return via the same route.
- 7.1.1.1 Uitenhage (Origin), Willowmore (Destination) - ecbrcwd404(3100L93100MR10045848)From Johan Cronje taxi rank into Baird str into Caledon str into Church Lane onto R334 onto Graaff-Reinet rd R75 via Glenconner via Kleinpoort via Steytlerville taxi rank to Dam str taxi rank, Willowmore (drop off & pick up) and return via the same route.
- 1) AOECWDLB9769 2) T.E. PAYI 6912140471087 3
- 4) not available New OL
- 6) Western Suburbs Taxi Association Highfield Road
- 3) 1195 MISSION ROAD, GREENBUSHES, PORT ELIZABETH, 6009 Western Suburbs Taxi Association 5) 1 x 15 (Seating) Gazette Number: GGECWD220 (12 Sep 2014)
- Kempstone Motors, Port Elizabeth , Port Elizabeth , 6001
- 7.1.) Proposed List of Routes
- 7.1.1.) Minibus taxi-type service
- 7.1.1.1. Greenbushes (Nelson Mandela Rural) (Origin), Korsten (Nelson Mandela Rural) (Destination) ecbrcwd001 (3209U33200CY00045270) From Kuyga taxi rank, Greenbushes into Old Cape Rd onto Freeway (N2), into Disa Ave into Burt Dr into Kempston Rd into Durban Rd, into Cottrell Str into taxi rank on the corner of Cottrell Str and Highfield Rd, Korsten and return via the same route.
- 7.1.1.2. Korsten (Nelson Mandela Rural) (Origin), Korsten (Nelson Mandela Rural) (Destination) ecbrcwd002(3200CY3200CY00045271)From taxi rank on the corner of Cottrell Str and Highfield Rd, Korsten into Cottrell Str into Durban Rd into Kempston Rd into Burt Dr into Disa Ave into Warbler Str (or from taxi rank into Highfield Rd into Ablett Str into Standford Rd onto N2 in Warbler Str - no pick up) to Westering area and return via Boshoff Str onto the Freeway (N2) into Disa Ave into Burt Drive into Kempston Rd into Durban Rd into Cottrell Str into the taxi rank on the corner of Cottrell Str and Highfield Road, Korsten.
- 7.1.1.3. COTTERELL (Korsten) (Origin), Draaifontein (Nelson Mandela Rural) (Destination) ecbrcwd003(332I363209U800045272)From taxi rank on the corner of Cottrell Str and Highfield Rd, Korsten into Cottrell Str into Durban Rd into Kempston Rd into Burt Dr into Disa Ave onto Freeway (N2), (or from taxi rank into Highfield Rd into Ablett Str into Standford Rd onto N2 Freeway - no pick up) left at turn-off to Kragga Kamma Rd, via Sunridge Park, Lorraine. Theescombe, Richmond, Lakeside, Colleen Glen to Seaview and Draaifontein area and return via the same route or

Return via Colleen Glen, Lakeside, Richmond, Theescombe, Lorraine, Sunridge Park into Kragga Kamma Rd onto Old Cape Road via Newton Park, Greenacres, down Langenhoven Dr into Kempston Rd into Durban Rd into Cottrell Str into taxi rank on the corner of Cottrell Str and Highfield Rd, Korsten.

7.1.1.4. COTTERELL (Korsten) (Origin), Kabega Park (Nelson Mandela Rural) (Destination) -

ecbrcwd004(332I7O3200E000045273)From taxi rank on the corner of Cottrell Str and Highfield Rd, Korsten into Cottrell Str into Durban Rd into Kempston Rd into Burt Dr into Disa Ave onto Freeway (N2), (or from taxi rank into Highfield Rd into Ablett Str into Standford Rd onto N2 Freeway – no pick up) into second turn-off into Samantha Rd into Frikkie Kotze Dr into Walker Dr (Sherwood area) into Devon Rd into Caledon Str into Headingley Rd into Penridge Rd into Delt Str into Avondale Rd, Kabega Park into Northumberland Ave into Old Cape Rd onto Freeway (N2) into Disa Ave into Burt Drive into Kempston Rd into Durban Rd into Cottrell Str into taxi rank on the corner of Cottrell Str and Highfield Road, Korsten.

7.1.1.5. COTTERELL (Korsten) (Origin), Lorraine (Nelson Mandela Rural) (Destination) -

ecbrcwd005(33217O3200E100045274)From taxi rank on the corner of Cottrell Str and Highfield Rd into Cottrell Str into Durban Rd into Kempston Rd into Burt Dr into Disa Ave onto Freeway (N2), (or from taxi rank into Highfield Rd into Ablett Str into Standford Rd onto N2 Freeway – no pick up), left turn-off to Kragga Kamma turn at robot in Circular dr into Van Eck Str into Luneville Rd into Kragga Kamma Rd onto Freeway (N2), into Disa Ave into Burt Dr into Kempston Rd into Durban Rd to taxi rank at the corner of Cottrell Str and Highfield rd, Korsten or

Return from Luneville Rd into Van Eck Str into Pine Ave into William Moffett Expressway to Old Cape Rd into Langenhoven Dr into Kempston Rd into Gately Rd into Cottrell Str into taxi rank at the corner of Cottrell Str and Highfield Rd, Korsten.

- 7.1.1.6. COTTERELL (Korsten) (Origin), THORNHILL (Mount Croix) (Destination) ecbrcwd006(332I7O3329YE00045275)From taxi rank on the corner of Cottrell Str and Highfield Rd, Korsten into Cottrell Str into Durban Rd into Kempston Rd into Burt Dr into Disa Ave onto Freeway (N2) into Old Cape Rd, (or from taxi rank into Highfield Rd into Ablett Str into Standford Rd onto N2 Freeway into Old Cape Rd no pick up) via Linton Grange, Kabega Park, Rowallan Park to Kuyga taxi rank, Greenbushes proceed to St. Albans, to Witteklip(Woodridge School) proceed to Thornhill station (pick up & drop off) and return via the same route.
- 1) AOECWDLB9769
   2) NONO THOZAMILE MFIHLO
   3) 51 ROLIHAHLA STREET, SOWETO ON SEA, PORT

   5
   6510265544082
   ELIZABETH, 6001 PORT ELIZABETH AND

   4) not available
   New OL
   5) 1 x 15 (Seating)

   6) PORT ELIZABETH AND DISTRICTS TAXI ASSOCIATION 801 CORNER HOUSE, MAIN STREET, PORT ELIZABETH,
   Gazette Number:
   GGECWD220 (12 Sep 2014)
- 7.1.) Proposed List of Routes

- 7.1.1.) Minibus taxi-type service
- 7.1.1.1. Njoli Square (Nelson Mandela Rural) (Origin), Griffin Street Taxi Rank (Port Elizabeth) (Destination) ecbrcwd021(3209UO320AG900045298)From Njoli Square, Kwazakhele along Njoli Rd into Ntshekisa Str into Commercial Rd, Govan Mbeki Ave to Griffen Str Taxi Rank and return via Holland Str into Govan Mbeki Ave onto Settlers Freeway into Burman Road into Old Grahamstown Rd into Ferguson
  - via Mendi Rd into Ngesi str into Ntshekisa Rd into Njoli Road to Njoli Square, Kwazakhele.
- 7.1.1.2. Seyisi Square (Nelson Mandela Rural) (Origin), Griffin Street Taxi Rank (Port Elizabeth) (Destination) ecbrcwd023(3209UP320AG900045300)From Seyisi Square taxi rank, Kwazakhele along Seyisi Str into Maqanda Str into Moduka Str into Ntshekisa Str into Commercial Rd into Govan Mbeki Ave to Griffin Str taxi rank and return via Holland Str into Govan Mbeki Ave onto Settlers Freeway into Burman Road into Old Grahamstown Rd into Ferguson Rd into Ave A into Tshangana Str into Maqanda Str into Seyisi Square taxi rank.
- 7.1.1.3. NU6 Motherwell (Nelson Mandela Rural) (Origin), Griffin Street Taxi Rank (Port Elizabeth) (Destination) ecbrcwd038(3209UR320AG900045315)From NU6 taxi rank, Weza Str, Motherwell into Nzunga Str onto M17 into old Grahamstown Rd through Swartkops, onto N2 freeway through to Griffen Str taxi rank and return via M17 into Nzunga Str into Weza Str into Nyara str into Kaulela Str into Tyityaba Str into Nkcembe Str to Xhama str taxi rank, N12, Motherwell.
- 7.1.1.4. GOVAN MBEKI (PE-Central) (Origin), UPE (Urban) (Nelson Mandela Rural) (Destination) ecbrcwd042(332AG83209UN00045342)From Griffen str taxi rank, Holland Str into Govan Mbeki Ave onto Settlers freeway into Humewood Dr into 2nd Ave into College Campus, into 3rd Ave into Erasmus dr into Admirelity Dr into University Drive and turn at UPE Entrance and return via the same route.
- 7.1.1.5. MKWENKWE (KwaDwesi) (Origin), Griffin Street Taxi Rank (Port Elizabeth) (Destination) ecbrcwd046(332EVB320AG900045349)From Mkwenkwe str taxi rank, Kwadwesi along Mkwenkwe str cross Uitenhage rd into Ralo str into Bethelsdorp rd into Uitenhage rd into Commercial rd into Govan Mbeki Ave into Griffen str taxi rank and return via the same route.
- 7.1.1.6. NJOLI (Kwazakhele) (Origin), Durban Metro (Destination) ecbrcwd056(332GEE21004R10045359)From Singlemen's Quarters taxi rank, Njoli Rd, Kwazakhele into Ntshekisa Str into Ferguson Rd into old Grahamstown rd onto N2 via Nanaga via Grahamstown via Peddie via King William's Town via Komga via Butterworth (drop off) via Idutywa (drop off), via Umtata Main rank, York rd (drop off & pick up) via Qumbu (drop off) via Mount Frere via Mount Ayliff via Kokstad via

Hardin via Port Shepstone via Empangeni to Beria Str taxi rank, Durban (pick up & drop off) and return via the same route.

7.1.1.7. NJOLI (Kwazakhele) (Origin), Engcobo (Destination) - ecbrcwd058(332GEE31005D10045362)From Singlemen's Quarters taxi rank, Njoli rd, Kwazakhele into Ntshekisa Str into Ferguson Rd into old Grahamstown Rdn into Baxter Rd into Burman Rd onto N2 via Nanaga via Grahamstown, via Fort Beaufort via Seymour via Whittlesea via Queenstown via Cofimvaba to Engcobo High str taxi rank (pick up & drop off) and return via the same route.

7.1.1.8. Griffin Street Taxi Rank (Port Elizabeth) (Origin), Humansdorp (Destination) ecbrcwd062(320AG931008810045366)From Griffin Str taxi rank Holland Str into Govan Mbeki Ave onto Settlers Freeway, onto N2 via R330 to Hankey Main Rd taxi rank (pick up & drop off) proceed R330 to Meerblock taxi rank, Jeffreys Bay (pick up & drop off) back onto R330 onto R102 to Humansdorp taxi rank (pick up & drop off) and return via R102 onto N2 to Griffen Str taxi rank, Port Elizabeth.

- 1) AOECWDLB9769 2) Welcome Siphiwo Futhuse 7 7003235583082
- 3) 2687 RAYI STREET, PORT ALFRED, 6170 Port Alfred Uncedo Service Taxi Association
- 4) not available New OL
- 5) 1 x 15 (Seating)
- 6) Port Alfred Uncedo Service Taxi Association P.O. Box 62, Port Gazette Number: GGECWD220 (12 Sep 2014) Alfred, Port Alfred, 6170
- 7.1.) Proposed List of Routes
- 7.1.1.) Minibus taxi-type service
- 7.1.1.1. Port Alfred (Origin), Port Alfred (Destination) ecbrcwd368(3100HC3100HC00045806)From Nemato taxi rank, Runeli Dr proceed with Runeli Dr untill Joe Slovo Dr proceed until Ekoneni junction then proceed with Joe Slovo Dr and u-turn at containers back to Runeli Dr then onto the R67 into Biscay Str into Port Alfred Town taxi rank and return via the same route (with stops all along the way).
- 7.1.1.2. Port Alfred (Origin), East London (Destination) ecbrcwd369(3100HC31004U10045807)From Nemato taxi rank, Runeli Dr, Port Alfred onto R67 onto R72 proceed until Fleet Str into taxi rank in Buffalo Str, East London (pick up & drop off) and return via the same route.
- 7.1.1.3. Port Alfred (Origin), East London (Destination) ecbrcwd370(3100HC31004U10045808)From Nemato taxi rank, Runeli Dr, Port Alfred onto the R67 onto R72 via Kleinemonde, Fish River Sun, Mpekweni Sun, Wesley turn off at Loverstwist via Peddie joining N2 via King William's Town via Highway taxi rank, Mdantsane (pick up & drop off) to taxi rank in Buffalo Str, East London (pick up & drop off) and return via the same route.
- 7.1.1.4. Port Alfred (Origin), Bathurst (Destination) ecbrcwd371(3100HC31000X00045809)From Port Alfred Town taxi rank into Biscay Str joining Port Alfred Main Rd onto R67 to taxi rank in Nolukhanyo Township, Bathurst (pick up & drop off) and return via the same route.
- 7.1.1.5. Port Alfred (Origin), New Brighton (Nelson Mandela Rural) (Destination) ecbrcwd372(3100HC3200D710045810)From Nemato taxi rank, Runeli Dr, Port Alfred onto R67 via Port Alfred Main Str joining R72 via Kenton-on-Sea, Marsele and Alexandria proceed onto N2 turn-off to Motherwell into Addo Rd to Nzunga Rd, Motherwell proceed to Njoli Square, Kwazakhele proceed to Qeqe Rd, Zwide and to Ntshekisa Rd, New Brighton, Port Elizabeth (pick up & drop off) and return via the same route.
- 7.1.1.6. Port Alfred (Origin), Grahamstown (Destination) ecbrcwd373(3100HC31006E10045811)From Nemato taxi rank, Runeli Dr, Port Alfred onto R67 via taxi rank in Nolukhanyo Township, Bathurst (pick up & drop off) proceed to George Str to the back of Shoprite/Checkers, Grahamstown (pick up & drop off) and return via the same route.
- 7.1.1.7. Port Alfred (Origin), Peddie (Destination) ecbrcwd374(3100HC3100GP10045812)From Port Alfred Town taxi rank into Biscay Str joining R72 via Kleinemonde Police Station back onto R72 via Fish River Sun across R72 to Prudoe Location, Mgababa Location and Mpekweni Location, Peddie (pick up & drop off) and return via the same route.

1) AOECWDLB976	9 2) Welcome Siphiwo Futhuse	3) 2687 RAYI STREET, PORT ALFRED, 6170 Port Alfred
8	7003235583082	Uncedo Service Taxi Association
<ol> <li>not available</li> </ol>	New OI	5) 1 x 15 (Seating)

6) Port Alfred Uncedo Service Taxi Association P.O. Box 62, Port Gazette Number: GGECWD220 (12 Sep 2014) Alfred, Port Alfred, 6170

7.1.1.1. Port Alfred (Origin), Peddie (Destination) - ecbrcwd374(3100HC3100GP10045812)From Port Alfred Town taxi rank into Biscay Str joining R72 via Kleinemonde Police Station back onto R72 via Fish River Sun across R72 to Prudoe Location, Mgababa Location and Mpekweni Location, Peddie (pick up & drop off) and return via the same route.

<sup>7.1.)</sup> Proposed List of Routes

<sup>7.1.1.)</sup> Minibus taxi-type service

- 7.1.1.2. Port Alfred (Origin), Bathurst (Destination) ecbrcwd371(3100HC31000X00045809)From Port Alfred Town taxi rank into Biscay Str joining Port Alfred Main Rd onto R67 to taxi rank in Nolukhanyo Township, Bathurst (pick up & drop off) and return via the same route.
- 7.1.1.3. Port Alfred (Origin), Grahamstown (Destination) ecbrcwd373(3100HC31006E10045811)From Nemato taxi rank, Runeli Dr, Port Alfred onto R67 via taxi rank in Nolukhanyo Township, Bathurst (pick up & drop off) proceed to George Str to the back of Shoprite/Checkers, Grahamstown (pick up & drop off) and return via the same route.
- 7.1.1.4. Port Alfred (Origin), New Brighton (Nelson Mandela Rural) (Destination) ecbrcwd372(3100HC3200D710045810)From Nemato taxi rank, Runeli Dr, Port Alfred onto R67 via Port Alfred Main Str joining R72 via Kenton-on-Sea, Marsele and Alexandria proceed onto N2 turn-off to Motherwell into Addo Rd to Nzunga Rd, Motherwell proceed to Njoli Square, Kwazakhele proceed to Qeqe Rd, Zwide and to Ntshekisa Rd, New Brighton, Port Elizabeth (pick up & drop off) and return via the same route.
- 7.1.1.5. Port Alfred (Origin), East London (Destination) ecbrcwd370(3100HC31004U10045808)From Nemato taxi rank, Runeli Dr, Port Alfred onto the R67 onto R72 via Kleinemonde, Fish River Sun, Mpekweni Sun, Wesley turn off at Loverstwist via Peddie joining N2 via King William's Town via Highway taxi rank, Mdantsane (pick up & drop off) to taxi rank in Buffalo Str, East London (pick up & drop off) and return via the same route.
- 7.1.1.6. Port Alfred (Origin), Port Alfred (Destination) ecbrcwd368(3100HC3100HC00045806)From Nemato taxi rank, Runeli Dr proceed with Runeli Dr untill Joe Slovo Dr proceed until Ekoneni junction then proceed with Joe Slovo Dr and u-turn at containers back to Runeli Dr then onto the R67 into Biscay Str into Port Alfred Town taxi rank and return via the same route (with stops all along the way).
- 7.1.1.7. Port Alfred (Origin), East London (Destination) ecbrcwd369(3100HC31004U10045807)From Nemato taxi rank, Runeli Dr, Port Alfred onto R67 onto R72 proceed until Fleet Str into taxi rank in Buffalo Str, East London (pick up & drop off) and return via the same route.
- 1) AOECWDLB9769 2) SP Futuse 6706105473082

4) not available New OL

- 3) P.O. BOX 62, PORT PORT ALFRED, 6170 Port Alfred Uncedo Service Taxi Association
   5) 1 x 13 (Seating)
- 6) Port Alfred Uncedo Service Taxi Association P.O. Box 62, Port Gazette Number: GGECWD220 (12 Sep 2014) Alfred, Port Alfred, 6170
- 7.1.) Proposed List of Routes
- 7.1.1.) Minibus taxi-type service
- 7.1.1.1. Port Alfred (Origin), East London (Destination) ecbrcwd369(3100HC31004U10045807)From Nemato taxi rank, Runeli Dr, Port Alfred onto R67 onto R72 proceed until Fleet Str into taxi rank in Buffalo Str, East London (pick up & drop off) and return via the same route.
- 7.1.1.2. Port Alfred (Origin), Port Alfred (Destination) ecbrcwd368(3100HC3100HC00045806)From Nemato taxi rank , Runeli Dr proceed with Runeli Dr untill Joe Slovo Dr proceed until Ekoneni junction then proceed with Joe Slovo Dr and u-turn at containers back to Runeli Dr then onto the R67 into Biscay Str into Port Alfred Town taxi rank and return via the same route (with stops all along the way).
- 7.1.1.3. Port Alfred (Origin), East London (Destination) ecbrcwd370(3100HC31004U10045808)From Nemäto taxi rank, Runeli Dr, Port Alfred onto the R67 onto R72 via Kleinemonde, Fish River Sun, Mpekweni Sun, Wesley turn off at Loverstwist via Peddie joining N2 via King William's Town via Highway taxi rank, Mdantsane (pick up & drop off) to taxi rank in Buffalo Str, East London (pick up & drop off) and return via the same route.
- 7.1.1.4. Port Alfred (Origin), New Brighton (Nelson Mandela Rural) (Destination) ecbrcwd372(3100HC3200D710045810)From Nemato taxi rank, Runeli Dr, Port Alfred onto R67 via Port Alfred Main Str joining R72 via Kenton-on-Sea, Marsele and Alexandria proceed onto N2 turn-off to Motherwell into Addo Rd to Nzunga Rd, Motherwell proceed to Njoli Square, Kwazakhele proceed to Qeqe Rd, Zwide and to Ntshekisa Rd, New Brighton, Port Elizabeth (pick up & drop off) and return via the same route.
- 7.1.1.5. Port Alfred (Origin), Grahamstown (Destination) ecbrcwd373(3100HC31006E10045811)From Nemato taxi rank, Runeli Dr, Port Alfred onto R67 via taxi rank in Nolukhanyo Township, Bathurst (pick up & drop off) proceed to George Str to the back of Shoprite/Checkers, Grahamstown (pick up & drop off) and return via the same route.
- 7.1.1.6. Port Alfred (Origin), Bathurst (Destination) ecbrcwd371(3100HC31000X00045809)From Port Alfred Town taxi rank into Biscay Str joining Port Alfred Main Rd onto R67 to taxi rank in Nolukhanyo Township, Bathurst (pick up & drop off) and return via the same route.
- 7.1.1.7. Port Alfred (Origin), Peddie (Destination) ecbrcwd374(3100HC3100GP10045812)From Port Alfred Town taxi rank into Biscay Str joining R72 via Kleinemonde Police Station back onto R72 via Fish River Sun across R72 to Prudoe Location,

Mgababa Location and Mpekweni Location, Peddie (pick up & drop off) and return via the same route.

- 3) P.O. BOX 62, PORT PORT ALFRED, 6170 Port Alfred 1) AOECWDLB9770 2) SP Futuse 6706105473082 Uncedo Service Taxi Association 0 4) not available New OL 5) 1 x 15 (Seating) 6) Port Alfred Uncedo Service Taxi Association P.O. Box 62, Port Gazette Number: GGECWD220 (12 Sep 2014) Alfred, Port Alfred, 6170 7.1.) Proposed List of Routes 7.1.1.) Minibus taxi-type service 7.1.1.1. Port Alfred (Origin), Peddie (Destination) - ecbrcwd374(3100HC3100GP10045812)From Port Alfred Town taxi rank into Biscay Str joining R72 via Kleinemonde Police Station back onto R72 via Fish River Sun across R72 to Prudoe Location, Mgababa Location and Mpekweni Location, Peddie (pick up & drop off) and return via the same route. 7.1.1.2. Port Alfred (Origin), Bathurst (Destination) - ecbrcwd371(3100HC31000X00045809)From Port Alfred Town taxi rank into Biscay Str joining Port Alfred Main Rd onto R67 to taxi rank in Nolukhanyo Township, Bathurst (pick up & drop off) and return via the same route. 7.1.1.3. Port Alfred (Origin), Grahamstown (Destination) - ecbrcwd373(3100HC31006E10045811) From Nemato taxi rank, Runeli Dr, Port Alfred onto R67 via taxi rank in Nolukhanyo Township, Bathurst (pick up & drop off) proceed to George Str to the back of Shoprite/Checkers, Grahamstown (pick up & drop off) and return via the same route. 7.1.1.4. Port Alfred (Origin), New Brighton (Nelson Mandela Rural) (Destination) - ecbrcwd372(3100HC3200D710045810)From Nemato taxi rank, Runeli Dr, Port Alfred onto R67 via Port Alfred Main Str joining R72 via Kenton-on-Sea, Marsele and Alexandria proceed onto N2 turn-off to Motherwell into Addo Rd to Nzunga Rd, Motherwell proceed to Njoli Square, Kwazakhele proceed to Qege Rd, Zwide and to Ntshekisa Rd, New Brighton, Port Elizabeth (pick up & drop off) and return via the same route. 7.1.1.5. Port Alfred (Origin), East London (Destination) - ecbrcwd370(3100HC31004U10045808)From Nemato taxi rank, Runeli Dr, Port Alfred onto the R67 onto R72 via Kleinemonde, Fish River Sun, Mpekweni Sun, Wesley turn off at Loverstwist via Peddie joining N2 via King William's Town via Highway taxi rank, Mdantsane (pick up & drop off) to taxi rank in Buffalo Str, East London (pick up & drop off) and return via the same route. 7.1.1.6. Port Alfred (Origin), Port Alfred (Destination) - ecbrcwd368(3100HC3100HC30045806)From Nemato taxi rank , Runeli Dr
  - proceed with Runeli Dr untill Joe Slovo Dr proceed until Ekoneni junction then proceed with Joe Slovo Dr and u-turn at containers back to Runeli Dr then onto the R67 into Biscay Str into Port Alfred Town taxi rank and return via the same route (with stops all along the way).
  - 7.1.1.7. Port Alfred (Origin), East London (Destination) ecbrcwd369(3100HC31004U10045807)From Nemato taxi rank, Runeli Dr, Port Alfred onto R67 onto R72 proceed until Fleet Str into taxi rank in Buffalo Str, East London (pick up & drop off) and return via the same route.
- 1) AOECWDLB9770 2) Glenmon Marshal Jooste 6804155139083) 90 De Chavonnes Street, Kabega Park, Port Elizabeth, 6025 Algoa Taxi Association 2

4) not available New OL

6) Algoa Taxi Association PO Box 82, Cleary Estate, Port Elizabeth, 6059

5) 1 x 15 (Seating)

Gazette Number: GGECWD220 (12 Sep 2014)

7.1.) Proposed List of Routes

7.1.1.) Minibus taxi-type service

7.1.1.1. Cleary Park (Nelson Mandela Rural) (Origin), Greenacres (Nelson Mandela Rural) (Destination) ecbrcwd014(3209PK3209PF00045289)From Cleary Park taxi rank into Standford rd into Kempston rd into Langenhoven dr into Ring rd into taxi rank at Checkers at Greenacres and return via the same route.

- 7.1.1.2. Cleary Park (Nelson Mandela Rural) (Origin), Bloemendal (Nelson Mandela Rural) (Destination) ecbrcwd013(3209PK32007P00045288)a) From Cleary Park taxi rank into Norman Middleton over Standford into Rensburg str into Soudien rd through William Slammert over Lawrence Erasmus dr into Kroonenberg str into Kayser str into William Slammert dr then into Lingelelie into Mputho str to Jacksonville and return via the same route.

From Cleary Park taxi rank into Norman Middleton into Standford rd into Lawrence Erasmus dr into William Slammert and across until in Timothy Valley and return via the same route.

7.1.1.3. Cleary Park (Nelson Mandela Rural) (Origin), Booysens Park (Nelson Mandela Rural) (Destination) ecbrcwd011 (3209PK32007600045286) (a) From Cleary Park taxi rank into Norman Middleton into Standford rd into Booysens Park dr until the 4th stop. Turn into William Slammert dr proceed to Ext 3 & 4 and return via the same route to Booysens Park dr then into Coriander str into Sapphire Cresc into Coral rd to the corner of Coral & Booysens Park dr and turn to new area Ext 3 & 4 and return along the same route.

From Cleary Park taxi rank into Norman Middleton into Standford Rd into Booysens Park drive until Booysens Park Shopping Centre taxi rank and return via the same route

7.1.1.4. Cleary Park (Nelson Mandela Rural) (Origin), Bloemendal (Nelson Mandela Rural) (Destination) ecbrcwd010(3209PK32007P00045284)a) From Cleary Park taxi rank into Norman Middleton into Standford rd proceed until Heathcote rd and into William Slammert and proceed to corner of William Slammert & Lawrence Erasmus dr and return via the same route.

From Cleary Park taxi rank into Norman Middleton across into Rensburg str into Soudien rd into William b) Slammert into Kroonenberg then into William Slammert and return via the same route.

## 7.1.1.5. Cleary Park (Nelson Mandela Rural) (Origin), STRAND(S/B) (PE-Central) (Destination) -

ecbrcwd008(3209PK332F7Y00045282)a) From Cleary Park taxi rank into University rd into Standford rd into Gail rd into Kobus rd into Beetlestone rd into Standford rd into Ablett str into Highfield rd into Cottrell str into Standford rd across into Harrower rd into Fettes rd left at Traffic circle to Hennens and into Govan Mbeki ave proceed until Russell rd and then into Strand str until rank and return via the same route.

From Cleary Park taxi rank into University rd into Standford rd proceed until Bridge turn left on N2 and proceed to b) town into Strand str until taxi rank and return via Govan Mbeki into Harrower rd across into Standford rd proceed into University rd into Cleary Park taxi rank.

Gazette Number: GGECWD220 (12 Sep 2014)

1) AOECWDLB9770	2) Glenmon Marshal	Jooste 6804155139083)	90 De Chavonnes Street, Kabega Park, Port Elizabeth,
3			6025 Algoa Taxi Association
<ol><li>not available</li></ol>	New OL	5)	1 x 15 (Seating)

- 4) not available New OL
- 6) Algoa Taxi Association PO Box 82, Cleary Estate, Port Elizabeth, 6059

7.1.) Proposed List of Routes

- 7.1.1.) Minibus taxi-type service
- 7.1.1.1. Cleary Park (Nelson Mandela Rural) (Origin), STRAND(S/B) (PE-Central) (Destination) ecbrcwd008(3209PK332F7Y00045282)a) From Cleary Park taxi rank into University rd into Standford rd into Gail rd into Kobus rd into Beetlestone rd into Standford rd into Ablett str into Highfield rd into Cottrell str into Standford rd across into Harrower rd into Fettes rd left at Traffic circle to Hennens and into Govan Mbeki ave proceed until Russell rd and then into Strand str until rank and return via the same route.

From Cleary Park taxi rank into University rd into Standford rd proceed until Bridge turn left on N2 and proceed to b) town into Strand str until taxi rank and return via Govan Mbeki into Harrower rd across into Standford rd proceed into University rd into Cleary Park taxi rank.

7.1.1.2. Cleary Park (Nelson Mandela Rural) (Origin), Bloemendal (Nelson Mandela Rural) (Destination) ecbrcwd010(3209PK32007P00045284)a) From Cleary Park taxi rank into Norman Middleton into Standford rd proceed until Heathcote rd and into William Slammert and proceed to corner of William Slammert & Lawrence Erasmus dr and return via the same route.

From Cleary Park taxi rank into Norman Middleton across into Rensburg str into Soudien rd into William b) Slammert into Kroonenberg then into William Slammert and return via the same route.

7.1.1.3. Cleary Park (Nelson Mandela Rural) (Origin), Booysens Park (Nelson Mandela Rural) (Destination) ecbrcwd011(3209PK32007600045286)(a) From Cleary Park taxi rank into Norman Middleton into Standford rd into Booysens Park dr until the 4th stop. Turn into William Slammert dr proceed to Ext 3 & 4 and return via the same route to Booysens Park dr then into Coriander str into Sapphire Cresc into Coral rd to the corner of Coral & Booysens Park dr and turn to new area Ext 3 & 4 and return along the same route.

From Cleary Park taxi rank into Norman Middleton into Standford Rd into Booysens Park drive until Booysens (b) Park Shopping Centre taxi rank and return via the same route

7.1.1.4. Cleary Park (Nelson Mandela Rural) (Origin), Bloemendal (Nelson Mandela Rural) (Destination) ecbrcwd013(3209PK32007P00045288)a) From Cleary Park taxi rank into Norman Middleton over Standford into Rensburg str into Soudien rd through William Slammert over Lawrence Erasmus dr into Kroonenberg str into Kayser str into William Slammert dr then into Lingelelie into Mputho str to Jacksonville and return via the same route.

From Cleary Park taxi rank into Norman Middleton into Standford rd into Lawrence Erasmus dr into William Slammert and across until in Timothy Valley and return via the same route.

7.1.1.5. Cleary Park (Nelson Mandela Rural) (Origin), Greenacres (Nelson Mandela Rural) (Destination) ecbrcwd014(3209PK3209PF00045289)From Cleary Park taxi rank into Standford rd into Kempston rd into Langenhoven dr into

Ring rd into taxi rank at Checkers at Greenacres and return via the same route.

1) AOECWDLB9770 2) P FITI 6808085657088 3) 59 BUNYULUZA STREET NU8, MOTHERWELL, PORT ELIZABETH, 6211 PORT ELIZABETH AND 4 DISTRICTS TAXI ASSOCIATION 5) 1 x 11 (Seating) 4) not available New OL 6) PORT ELIZABETH AND DISTRICTS TAXI ASSOCIATION Gazette Number: GGECWD220 (12 Sep 2014) 801 CORNER HOUSE, MAIN STREET, PORT ELIZABETH, 6001 7.1.) Proposed List of Routes 7.1.1.) Minibus taxi-type service 7.1.1.1. Njoli Square (Nelson Mandela Rural) (Origin), Griffin Street Taxi Rank (Port Elizabeth) (Destination) ecbrcwd021(3209UO320AG900045298)From Njoli Square, Kwazakhele along Njoli Rd into Ntshekisa Str into Commercial Rd. Govan Mbeki Ave to Griffen Str Taxi Rank and return via Holland Str into Govan Mbeki Ave onto Settlers Freeway into Burman Road into Old Grahamstown Rd into Ferguson via Mendi Rd into Ngesi str into Ntshekisa Rd into Njoli Road to Njoli Square, Kwazakhele. 7.1.1.2. NU6 Motherwell (Nelson Mandela Rural) (Origin), Griffin Street Taxi Rank (Port Elizabeth) (Destination) ecbrcwd038(3209UR320AG900045315)From NU6 taxi rank, Weza Str, Motherwell into Nzunga Str onto M17 into old Grahamstown Rd through Swartkops, onto N2 freeway through to Griffen Str taxi rank and return via M17 into Nzunga Str into Weza Str into Nyara str into Kaulela Str into Tyityaba Str into Nkcembe Str to Xhama str taxi rank, N12, Motherwell. 7.1.1.3. GOVAN MBEKI (PE-Central) (Origin), UPE (Urban) (Nelson Mandela Rural) (Destination) ecbrcwd042(332AG83209UN00045342)From Griffen str taxi rank, Holland Str into Govan Mbeki Ave onto Settlers freeway into Humewood Dr into 2nd Ave into College Campus, into 3rd Ave into Erasmus dr into Admirelity Dr into University Drive and turn at UPE Entrance and return via the same route. 7.1.1.4. MKWENKWE (KwaDwesi) (Origin), Griffin Street Taxi Rank (Port Elizabeth) (Destination) ecbrcwd046(332EVB320AG900045349)From Mkwenkwe str taxi rank, Kwadwesi along Mkwenkwe str cross Uitenhage rd into Ralo str into Bethelsdorp rd into Uitenhage rd into Commercial rd into Govan Mbeki Ave into Griffen str taxi rank and return via the same route. 7.1.1.5. KwaNoxolo (Nelson Mandela Rural) (Origin), Korsten (Nelson Mandela Rural) (Destination) ecbrcwd031 (3200793200CY00047119) From KwaNoxolo Township taxi rank into old Uitenhage Rd through Kleinskool, into Main Rd, Missionvale, into Main Rd, Algoa Park into Chase Str into Standford Rd into Durban Rd taxi rank, Korsten and return via the same route. 7.1.1.6. NJOLI (Kwazakhele) (Origin), Durban Metro (Destination) - ecbrcwd056(332GEE21004R10045359)From Singlemen's Quarters taxi rank, Njoli Rd, Kwazakhele into Ntshekisa Str into Ferguson Rd into old Grahamstown rd onto N2 via Nanaga via Grahamstown via Peddie via King William's Town via Komga via Butterworth (drop off) via Idutywa (drop off), via Umtata Main rank, York rd (drop off & pick up) via Qumbu (drop off) via Mount Frere via Mount Ayliff via Kokstad via Hardin via Port Shepstone via Empangeni to Beria Str taxi rank, Durban (pick up & drop off) and return via the same route 7.1.1.7. NJOLI (Kwazakhele) (Origin), Engcobo (Destination) - ecbrcwd058(332GEE31005D10045362)From Singlemen's Quarters taxi rank, Njoli rd, Kwazakhele into Ntshekisa Str into Ferguson Rd into old Grahamstown Rdn into Baxter Rd into Burman Rd onto N2 via Nanaga via Grahamstown, via Fort Beaufort via Seymour via Whittlesea via Queenstown via Cofimvaba to Engcobo High str taxi rank (pick up & drop off) and return via the same route. 7.1.1.8. Griffin Street Taxi Rank (Port Elizabeth) (Origin), Humansdorp (Destination) ecbrcwd062(320AG931008810045366)From Griffin Str taxi rank Holland Str into Govan Mbeki Ave onto Settlers Freeway, onto N2 via R330 to Hankey Main Rd taxi rank (pick up & drop off) proceed R330 to Meerblock taxi rank, Jeffreys Bay (pick up & drop off) back onto R330 onto R102 to Humansdorp taxi rank (pick up & drop off) and return via R102 onto N2 to Griffen Str taxi rank, Port Elizabeth. 1) AOECWDLB9770 2) SM MPANDA 6305155940080 3) 28 CADLE STREET, SIDWELL, PORT ELIZABETH, 6000 PORT ELIZABETH AND DISTRICTS TAXI ASSOCIATION 5) 1 x 15 (Seating) 4) not available New OL

Gazette Number: GGECWD220 (12 Sep 2014)

801 CORNER HOUSE, MAIN STREET, PORT ELIZABETH, 6001

- 7.1.) Proposed List of Routes
- 7.1.1.) Minibus taxi-type service
- 7.1.1.1. Njoli Square (Nelson Mandela Rural) (Origin), Griffin Street Taxi Rank (Port Elizabeth) (Destination) ecbrcwd021(3209UO320AG900045298)From Njoli Square, Kwazakhele along Njoli Rd into Ntshekisa Str into Commercial Rd, Govan Mbeki Ave to Griffen Str Taxi Rank and return via Holland Str into Govan Mbeki Ave onto Settlers Freeway into Burman Road into Old Grahamstown Rd into Ferguson via Mendi Rd into Ngesi str into Ntshekisa Rd into Njoli Road to Njoli Square,Kwazakhele.
- 7.1.1.2. Seyisi Square (Nelson Mandela Rural) (Origin), Griffin Street Taxi Rank (Port Elizabeth) (Destination) ecbrcwd023(3209UP320AG900045300)From Seyisi Square taxi rank, Kwazakhele along Seyisi Str into Maqanda Str into Moduka Str into Ntshekisa Str into Commercial Rd into Govan Mbeki Ave to Griffin Str taxi rank and return via Holland Str into Govan Mbeki Ave onto Settlers Freeway into Burman Road into Old Grahamstown Rd into Ferguson Rd into Ave A into Tshangana Str into Maqanda Str into Seyisi Square taxi rank.
- 7.1.1.3. NU6 Motherwell (Nelson Mandela Rural) (Origin), Griffin Street Taxi Rank (Port Elizabeth) (Destination) ecbrcwd038(3209UR320AG900045315)From NU6 taxi rank, Weza Str, Motherwell into Nzunga Str onto M17 into old Grahamstown Rd through Swartkops, onto N2 freeway through to Griffen Str taxi rank and return via M17 into Nzunga Str into Weza Str into Nyara str into Kaulela Str into Tyityaba Str into Nkcembe Str to Xhama str taxi rank, N12, Motherwell.
- 7.1.1.4. GOVAN MBEKI (PE-Central) (Origin), UPE (Urban) (Nelson Mandela Rural) (Destination) ecbrcwd042(332AG83209UN00045342)From Griffen str taxi rank, Holland Str into Govan Mbeki Ave onto Settlers freeway into Humewood Dr into 2nd Ave into College Campus, into 3rd Ave into Erasmus dr into Admirelity Dr into University Drive and turn at UPE Entrance and return via the same route.
- 7.1.1.5. MKWENKWE (KwaDwesi) (Origin), Griffin Street Taxi Rank (Port Elizabeth) (Destination) ecbrcwd046(332EVB320AG900045349)From Mkwenkwe str taxi rank, Kwadwesi along Mkwenkwe str cross Uitenhage rd into Ralo str into Bethelsdorp rd into Uitenhage rd into Commercial rd into Govan Mbeki Ave into Griffen str taxi rank and return via the same route.
- 7.1.1.6. NJOLI (Kwazakhele) (Origin), Durban Metro (Destination) ecbrcwd056(332GEE21004R10045359)From Singlemen's Quarters taxi rank, Njoli Rd, Kwazakhele into Ntshekisa Str into Ferguson Rd into old Grahamstown rd onto N2 via Nanaga via Grahamstown via Peddie via King William's Town via Komga via Butterworth (drop off) via Idutywa (drop off), via Umtata Main rank, York rd (drop off & pick up) via Qumbu (drop off) via Mount Frere via Mount Ayliff via Kokstad via Hardin via Port Shepstone via Empangeni to Beria Str taxi rank, Durban (pick up & drop off) and return via the same route.
- 7.1.1.7. NJOLI (Kwazakhele) (Origin), Engcobo (Destination) ecbrcwd058(332GEE31005D10045362)From Singlemen's Quarters taxi rank, Njoli rd, Kwazakhele into Ntshekisa Str into Ferguson Rd into old Grahamstown Rdn into Baxter Rd into Burman Rd onto N2 via Nanaga via Grahamstown, via Fort Beaufort via Seymour via Whittlesea via Queenstown via Cofimvaba to Engcobo High str taxi rank (pick up & drop off) and return via the same route.
- 7.1.1.8. Griffin Street Taxi Rank (Port Elizabeth) (Origin), Humansdorp (Destination) ecbrcwd062(320AG931008810045366)From Griffin Str taxi rank Holland Str into Govan Mbeki Ave onto Settlers Freeway, onto N2 via R330 to Hankey Main Rd taxi rank (pick up & drop off) proceed R330 to Meerblock taxi rank, Jeffreys Bay (pick up & drop off) back onto R330 onto R102 to Humansdorp taxi rank (pick up & drop off) and return via R102 onto N2 to Griffen Str taxi rank, Port Elizabeth.

1)	AOECWDLB9771 0	2) SM MPANDA 6305155940080	3) 28 CADLE STREET, SIDWELL, PORT ELIZABETH, 6000 PORT ELIZABETH AND DISTRICTS TAXI ASSOCIATION	
4)	not available	New OL	5) 1 x 15 (Seating)	
,		I AND DISTRICTS TAXI ASSOCIATION USE, MAIN STREET, PORT ELIZABETH,	Gazette Number: GGECWD220 (12 Sep 2014)	
7.1	I.) Proposed List o	fRoutes		
7.1	.1.) Minibus taxi-t	ype service		
7.1	ecbrcwd021 Commercial	(3209UO320AG900045298)From Njoli Squ	eet Taxi Rank (Port Elizabeth) (Destination) - are, Kwazakhele along Njoli Rd into Ntshekisa Str into a Holland Str into Govan Mbeki	

Ave onto Settlers Freeway into Burman Road into Old Grahamstown Rd into Ferguson

via Mendi Rd into Ngesi str into Ntshekisa Rd into Njoli Road to Njoli Square, Kwazakhele.

- 7.1.1.2. NU6 Motherwell (Nelson Mandela Rural) (Origin), Griffin Street Taxi Rank (Port Elizabeth) (Destination) ecbrcwd038(3209UR320AG900045315)From NU6 taxi rank, Weza Str, Motherwell into Nzunga Str onto M17 into old Grahamstown Rd through Swartkops, onto N2 freeway through to Griffen Str taxi rank and return via M17 into Nzunga Str into Weza Str into Nyara str into Kaulela Str into Tyityaba Str into Nkcembe Str to Xhama str taxi rank, N12, Motherwell.
- 7.1.1.3. GOVAN MBEKI (PE-Central) (Origin), UPE (Urban) (Nelson Mandela Rural) (Destination) ecbrcwd042(332AG83209UN00045342)From Griffen str taxi rank, Holland Str into Govan Mbeki Ave onto Settlers freeway into Humewood Dr into 2nd Ave into College Campus, into 3rd Ave into Erasmus dr into Admirelity Dr into University Drive and turn at UPE Entrance and return via the same route.
- 7.1.1.4. MKWENKWE (KwaDwesi) (Origin), Griffin Street Taxi Rank (Port Elizabeth) (Destination) ecbrcwd046(332EVB320AG900045349)From Mkwenkwe str taxi rank, Kwadwesi along Mkwenkwe str cross Uitenhage rd into Ralo str into Bethelsdorp rd into Uitenhage rd into Commercial rd into Govan Mbeki Ave into Griffen str taxi rank and return via the same route.
- 7.1.1.5. NJOLI (Kwazakhele) (Origin), Durban Metro (Destination) ecbrcwd056(332GEE21004R10045359)From Singlemen's Quarters taxi rank, Njoli Rd, Kwazakhele into Ntshekisa Str into Ferguson Rd into old Grahamstown rd onto N2 via Nanaga via Grahamstown via Peddie via King William's Town via Komga via Butterworth (drop off) via Idutywa (drop off), via Umtata Main rank, York rd (drop off & pick up) via Qumbu (drop off) via Mount Frere via Mount Ayliff via Kokstad via Hardin via Port Shepstone via Empangeni to Beria Str taxi rank, Durban (pick up & drop off) and return via the same route.
- 7.1.1.6. NJOLI (Kwazakhele) (Origin), Engcobo (Destination) ecbrcwd058(332GEE31005D10045362)From Singlemen's Quarters taxi rank, Njoli rd, Kwazakhele into Ntshekisa Str into Ferguson Rd into old Grahamstown Rdn into Baxter Rd into Burman Rd onto N2 via Nanaga via Grahamstown, via Fort Beaufort via Seymour via Whittlesea via Queenstown via Cofimvaba to Engcobo High str taxi rank (pick up & drop off) and return via the same route.
- 7.1.1.7. Griffin Street Taxi Rank (Port Elizabeth) (Origin), Humansdorp (Destination) ecbrcwd062(320AG931008810045366)From Griffin Str taxi rank Holland Str into Govan Mbeki Ave onto Settlers Freeway, onto N2 via R330 to Hankey Main Rd taxi rank (pick up & drop off) proceed R330 to Meerblock taxi rank, Jeffreys Bay (pick up & drop off) back onto R330 onto R102 to Humansdorp taxi rank (pick up & drop off) and return via R102 onto N2 to Griffen Str taxi rank, Port Elizabeth.
- 7.1.1.8. KwaNoxolo (Nelson Mandela Rural) (Origin), Korsten (Nelson Mandela Rural) (Destination) ecbrcwd031(3200793200CY00047119)From KwaNoxolo Township taxi rank into old Uitenhage Rd through Kleinskool, into Main Rd, Missionvale, into Main Rd, Algoa Park into Chase Str into Standford Rd into Durban Rd taxi rank, Korsten and return via the same route.

1) AOECV 1	VDLB9771 2) SM MPANDA 630515594	40080 3) 28 CADLE STREET, SIDWELL, PORT ELIZABETH, 6000 PORT ELIZABETH AND DISTRICTS TAXI ASSOCIATION
<ol><li>not ava</li></ol>	ilable New OL	5) 1 x 15 (Seating)
'	ELIZABETH AND DISTRICTS TAXI ASS DRNER HOUSE, MAIN STREET, PORT E	

7.1.) Proposed List of Routes

7.1.1.) Minibus taxi-type service

- 7.1.1.1. Njoli Square (Nelson Mandela Rural) (Origin), Griffin Street Taxi Rank (Port Elizabeth) (Destination) ecbrcwd021 (3209UO320AG900045298)From Njoli Square, Kwazakhele along Njoli Rd into Ntshekisa Str into
  Commercial Rd,
  Govan Mbeki Ave to Griffen Str Taxi Rank and return via Holland Str into Govan Mbeki
  Ave onto Settlers Freeway into Burman Road into Old Grahamstown Rd into Ferguson
  - via Mendi Rd into Ngesi str into Ntshekisa Rd into Njoli Road to Njoli Square, Kwazakhele.
- 7.1.1.2. NU6 Motherwell (Nelson Mandela Rural) (Origin), Griffin Street Taxi Rank (Port Elizabeth) (Destination) ecbrcwd038(3209UR320AG900045315)From NU6 taxi rank, Weza Str, Motherwell into Nzunga Str onto M17 into old Grahamstown Rd through Swartkops, onto N2 freeway through to Griffen Str taxi rank and return via M17 into Nzunga Str into Weza Str into Nyara str into Kaulela Str into Tyityaba Str into Nkcembe Str to Xhama str taxi rank, N12, Motherwell.
- 7.1.1.3. Motherwell (Nelson Mandela Rural) (Origin), DURBAN (Korsten) (Destination) ecbrcwd039(3200JS332AQQ00045316)From NU1 taxi rank, Motherwell along Ngonyama str into Maku rd into Addo rd onto N2 Freeway into Kempston rd into Durban rd taxi rank, Korsten and return via Kempston rd, N2, Addo rd, onto M17 into Tyinirha str into Ngonyama str to NU6 taxi rank.

- 7.1.1.4. GOVAN MBEKI (PE-Central) (Origin), UPE (Urban) (Nelson Mandela Rural) (Destination) ecbrcwd042(332AG83209UN00045342)From Griffen str taxi rank, Holland Str into Govan Mbeki Ave onto Settlers freeway into Humewood Dr into 2nd Ave into College Campus, into 3rd Ave into Erasmus dr into Admirelity Dr into University Drive and turn at UPE Entrance and return via the same route.
- 7.1.1.5. MKWENKWE (KwaDwesi) (Origin), Griffin Street Taxi Rank (Port Elizabeth) (Destination) ecbrcwd046(332EVB320AG900045349)From Mkwenkwe str taxi rank, Kwadwesi along Mkwenkwe str cross Uitenhage rd into Ralo str into Bethelsdorp rd into Uitenhage rd into Commercial rd into Govan Mbeki Ave into Griffen str taxi rank and return via the same route.
- 7.1.1.6. NJOLI (Kwazakhele) (Origin), Siwalala Taxi Rank (Destination) ecbrcwd057(332GEE30014I10045360)From Singlemen's Quarters taxi rank, Njoli Rd, Kwazakhele into Ntshekisa Str into Ferguson Rd into old Grahamstown rd onto N2 via Nanaga via Grahamstown via Peddie via King William's Town via Komga via Butterworth (drop off) via Idutywa (drop off), via Umtata Main rank, York rd (pick up & drop off) and return via the same route.
- 7.1.1.7. NJOLI (Kwazakhele) (Origin), Engcobo (Destination) ecbrcwd058(332GEE31005D10045362)From Singlemen's Quarters taxi rank, Njoli rd, Kwazakhele into Ntshekisa Str into Ferguson Rd into old Grahamstown Rdn into Baxter Rd into Burman Rd onto N2 via Nanaga via Grahamstown, via Fort Beaufort via Seymour via Whittlesea via Queenstown via Cofimvaba to Engcobo High str taxi rank (pick up & drop off) and return via the same route.
- 7.1.1.8. Griffin Street Taxi Rank (Port Elizabeth) (Origin), Humansdorp (Destination) ecbrcwd062(320AG931008810045366)From Griffin Str taxi rank Holland Str into Govan Mbeki Ave onto Settlers Freeway, onto N2 via R330 to Hankey Main Rd taxi rank (pick up & drop off) proceed R330 to Meerblock taxi rank, Jeffreys Bay (pick up & drop off) back onto R330 onto R102 to Humansdorp taxi rank (pick up & drop off) and return via R102 onto N2 to Griffen Str taxi rank, Port Elizabeth.

ASSOCIATION

5) 1 x 15 (Seating)

3) 28 CADLE STREER, SIDWELL, PORT ELIZABETH,

6001 PORT ELIZABETH AND DISTRICTS TAXI

Gazette Number: GGECWD220 (12 Sep 2014)

- 1) AOECWDLB9771 2) ND NGQASE 6005090733083 2
- 4) not available New OL
- 6) PORT ELIZABETH AND DISTRICTS TAXI ASSOCIATION 801 CORNER HOUSE, MAIN STREET, PORT ELIZABETH, 6001
- 7.1.) Proposed List of Routes
- 7.1.1.) Minibus taxi-type service
- 7.1.1.1. Njoli Square (Nelson Mandela Rural) (Origin), Griffin Street Taxi Rank (Port Elizabeth) (Destination) ecbrcwd021 (3209UO320AG900045298)From Njoli Square, Kwazakhele along Njoli Rd into Ntshekisa Str into Commercial Rd, Govan Mbeki Ave to Griffen Str Taxi Rank and return via Holland Str into Govan Mbeki Ave onto Settlers Freeway into Burman Road into Old Grahamstown Rd into Ferguson via Mendi Rd into Ngesi str into Ntshekisa Rd into Njoli Road to Njoli Square,Kwazakhele.
- 7.1.1.2. NU6 Motherwell (Nelson Mandela Rural) (Origin), Griffin Street Taxi Rank (Port Elizabeth) (Destination) ecbrcwd038(3209UR320AG900045315)From NU6 taxi rank, Weza Str, Motherwell into Nzunga Str onto M17 into old Grahamstown Rd through Swartkops, onto N2 freeway through to Griffen Str taxi rank and return via M17 into Nzunga Str into Weza Str into Nyara str into Kaulela Str into Tyityaba Str into Nkcembe Str to Xhama str taxi rank, N12, Motherwell.
- 7.1.1.3. GOVAN MBEKI (PE-Central) (Origin), UPE (Urban) (Nelson Mandela Rural) (Destination) ecbrcwd042(332AG83209UN00045342)From Griffen str taxi rank, Holland Str into Govan Mbeki Ave onto Settlers freeway into Humewood Dr into 2nd Ave into College Campus, into 3rd Ave into Erasmus dr into Admirelity Dr into University Drive and turn at UPE Entrance and return via the same route.
- 7.1.1.4. MKWENKWE (KwaDwesi) (Origin), Griffin Street Taxi Rank (Port Elizabeth) (Destination) ecbrcwd046(332EVB320AG900045349)From Mkwenkwe str taxi rank, Kwadwesi along Mkwenkwe str cross Uitenhage rd into Ralo str into Bethelsdorp rd into Uitenhage rd into Commercial rd into Govan Mbeki Ave into Griffen str taxi rank and return via the same route.
- 7.1.1.5. NJOLI (Kwazakhele) (Origin), Durban Metro (Destination) ecbrcwd056(332GEE21004R10045359)From Singlemen's Quarters taxi rank, Njoli Rd, Kwazakhele into Ntshekisa Str into Ferguson Rd into old Grahamstown rd onto N2 via Nanaga via Grahamstown via Peddie via King William's Town via Komga via Butterworth (drop off) via Idutywa (drop off), via Umtata Main rank, York rd (drop off & pick up) via Qumbu (drop off) via Mount Frere via Mount Ayliff via Kokstad via Hardin via Port Shepstone via Empangeni to Beria Str taxi rank, Durban (pick up & drop off) and return via the same route.
- 7.1.1.6. NJOLI (Kwazakhele) (Origin), Engcobo (Destination) ecbrcwd058(332GEE31005D10045362)From Singlemen's Quarters taxi rank, Njoli rd, Kwazakhele into Ntshekisa Str into Ferguson Rd into old Grahamstown Rdn into Baxter Rd

into Burman Rd onto N2 via Nanaga via Grahamstown, via Fort Beaufort via Seymour via Whittlesea via Queenstown via Cofimvaba to Engcobo High str taxi rank (pick up & drop off) and return via the same route.

- 7.1.1.7. Griffin Street Taxi Rank (Port Elizabeth) (Origin), Humansdorp (Destination) ecbrcwd062(320AG931008810045366)From Griffin Str taxi rank Holland Str into Govan Mbeki Ave onto Settlers Freeway, onto N2 via R330 to Hankey Main Rd taxi rank (pick up & drop off) proceed R330 to Meerblock taxi rank, Jeffreys Bay (pick up & drop off) back onto R330 onto R102 to Humansdorp taxi rank (pick up & drop off) and return via R102 onto N2 to Griffen Str taxi rank, Port Elizabeth.
- 7.1.1.8. KwaNoxolo (Nelson Mandela Rural) (Origin), Korsten (Nelson Mandela Rural) (Destination) ecbrcwd031(3200793200CY00047119)From KwaNoxolo Township taxi rank into old Uitenhage Rd through Kleinskool, into Main Rd, Missionvale, into Main Rd, Algoa Park into Chase Str into Standford Rd into Durban Rd taxi rank, Korsten and return via the same route.
- 1) AOECWDLB9771 2) PW MAKINANA 7301015692085 3
- 4) not available New OL

7.1.) Proposed List of Routes7.1.1.) Minibus taxi-type service

- 6) PORT ELIZABETH AND DISTRICTS TAXI ASSOCIATION 801 CORNER HOUSE, MAIN STREET, PORT ELIZABETH, 6001
- DISTRICTS TAXI ASSOCIATION 5) 1 x 15 (Seating) Gazette Number: GGECWD220 (12 Sep 2014)

3) 4221 FRANS STREET, KWANOXOLO, PORT ELIZABETH, 6059 PORT ELIZABETH AND

- 7.1.1.1. Njoli Square (Nelson Mandela Rural) (Origin), Griffin Street Taxi Rank (Port Elizabeth) (Destination) ecbrcwd021(3209UO320AG900045298)From Njoli Square, Kwazakhele along Njoli Rd into Ntshekisa Str into Commercial Rd, Govan Mbeki Ave to Griffen Str Taxi Rank and return via Holland Str into Govan Mbeki Ave onto Settlers Freeway into Burman Road into Old Grahamstown Rd into Ferguson via Mendi Rd into Ngesi str into Ntshekisa Rd into Njoli Road to Njoli Square,Kwazakhele.
- 7.1.1.2. KwaNoxolo (Nelson Mandela Rural) (Origin), Griffin Street Taxi Rank (Port Elizabeth) (Destination) ecbrcwd032(320079320AG900045309)From KwaNoxolo Township taxi rank into old Uitenhage Rd through Kleinskool, Main Rd, Missionvale into Uitenhage Rd into Commercial Rd, into Govan Mbeki Ave into Griffen Str taxi rank and return via Holland str onto Settlers Freeway into Commercial Rd into Uitenhage Rd, Main Rd, Missionvale, Kleinskool to KwaNoxolo taxi rank.
- 7.1.1.3. NU6 Motherwell (Nelson Mandela Rural) (Origin), Griffin Street Taxi Rank (Port Elizabeth) (Destination) ecbrcwd038(3209UR320AG900045315)From NU6 taxi rank, Weza Str, Motherwell into Nzunga Str onto M17 into old Grahamstown Rd through Swartkops, onto N2 freeway through to Griffen Str taxi rank and return via M17 into Nzunga Str into Weza Str into Nyara str into Kaulela Str into Tyityaba Str into Nkcembe Str to Xhama str taxi rank, N12, Motherwell.
- 7.1.1.4. GOVAN MBEKI (PE-Central) (Origin), UPE (Urban) (Nelson Mandela Rural) (Destination) ecbrcwd042(332AG83209UN00045342)From Griffen str taxi rank, Holland Str into Govan Mbeki Ave onto Settlers freeway into Humewood Dr into 2nd Ave into College Campus, into 3rd Ave into Erasmus dr into Admirelity Dr into University Drive and turn at UPE Entrance and return via the same route.
- 7.1.1.5. Griffin Street Taxi Rank (Port Elizabeth) (Origin), Walmer (Nelson Mandela Rural) (Destination) ecbrcwd045(320AG93200CH00045348)From Griffen Str taxi rank, Holland Str into Govan Mbeki Ave into Russell Rd via Cape Rd into Target Kloof Str into River Rd into 8th Ave into Main Road (Walmer) into 9th Ave cross Heugh Rd into Fountain Str to Fountain Str taxi rank and return via the same route, or via Heugh Rd into 6th Ave into Target Kloof, into Cape Rd, Russell Rd to Griffen Str taxi rank.
- 7.1.1.6. NJOLI (Kwazakhele) (Origin), Durban Metro (Destination) ecbrcwd056(332GEE21004R10045359)From Singlemen's Quarters taxi rank, Njoli Rd, Kwazakhele into Ntshekisa Str into Ferguson Rd into old Grahamstown rd onto N2 via Nanaga via Grahamstown via Peddie via King William's Town via Komga via Butterworth (drop off) via Idutywa (drop off), via Umtata Main rank, York rd (drop off & pick up) via Qumbu (drop off) via Mount Frere via Mount Ayliff via Kokstad via Hardin via Port Shepstone via Empangeni to Beria Str taxi rank, Durban (pick up & drop off) and return via the same route.
- 7.1.1.7. NJOLI (Kwazakhele) (Origin), Engcobo (Destination) ecbrcwd058(332GEE31005D10045362)From Singlemen's Quarters taxi rank, Njoli rd, Kwazakhele into Ntshekisa Str into Ferguson Rd into old Grahamstown Rdn into Baxter Rd into Burman Rd onto N2 via Nanaga via Grahamstown, via Fort Beaufort via Seymour via Whittlesea via Queenstown via Cofimvaba to Engcobo High str taxi rank (pick up & drop off) and return via the same route.
- 7.1.1.8. Griffin Street Taxi Rank (Port Elizabeth) (Origin), Humansdorp (Destination) ecbrcwd062(320AG931008810045366)From Griffin Str taxi rank Holland Str into Govan Mbeki Ave onto Settlers

Freeway, onto N2 via R330 to Hankey Main Rd taxi rank (pick up & drop off) proceed R330 to Meerblock taxi rank, Jeffreys Bay (pick up & drop off) back onto R330 onto R102 to Humansdorp taxi rank (pick up & drop off) and return via R102 onto N2 to Griffen Str taxi rank, Port Elizabeth.

1) AOE 5	CWDLB9771 2) SIYABONGA VICTOR DLAMBEWU 6706206177087	3) 5 FIBI STREET, ZWIDE, PORT ELIZABETH, 6000 PORT ELIZABETH AND DISTRICTS TAXI ASSOCIATION					
4) not a	vailable New OL	5) 1 x 15 (Seating)					
6) POR	T ELIZABETH AND DISTRICTS TAXI ASSOCIATION CORNER HOUSE, MAIN STREET, PORT ELIZABETH,	Gazette Number: GGECWD220 (12 Sep 2014)					
7.1.) Pr	oposed List of Routes						
7.1.1.)	Minibus taxi-type service						
7.1.1.1.	Njoli Square (Nelson Mandela Rural) (Origin), Griffin Street Taxi Rank (Port Elizabeth) (Destination) - ecbrcwd021 (3209UO320AG900045298)From Njoli Square, Kwazakhele along Njoli Rd into Ntshekisa Str into Commercial Rd, Govan Mbeki Ave to Griffen Str Taxi Rank and return via Holland Str into Govan Mbeki Ave onto Settlers Freeway into Burman Road into Old Grahamstown Rd into Ferguson via Mendi Rd into Ngesi str into Ntshekisa Rd into Njoli Road to Njoli Square,Kwazakhele.						
7.1.1.2.	Moduka Str into Ntshekisa Str into Commercial Rd into	uare taxi rank, Kwazakhele along Seyisi Str Into Maqanda Str into Govan Mbeki Ave to Griffin Str taxi rank and return via Holland Str an Road into Old Grahamstown Rd into Ferguson Rd into Ave A					
7.1.1.3.		N (Korsten) (Destination) - quare taxi rank, Kwazakhele along Seyisi Str into Maqanda Str Keeton Str into Rd into Standford Rd into Durban Road taxi rank,					
7.1.1.4.	Mkwenkwe str taxi rank, Kwadwesi along Mkwenkwe st	(Destination) - ecbrcwd047(332EVB332AQQ00045350)From r cross Uitenhage rd into Ralo str into Bethelsdorp rd into rd into Standford rd into Durban rd taxi rank, Korsten and return					
7.1.1.5.	Quarters taxi rank, Njoli Rd, Kwazakhele into Ntshekisa Nanaga via Grahamstown via Peddie via King William's via Umtata Main rank, York rd (drop off & pick up) via G	n) - ecbrcwd056(332GEE21004R10045359)From Singlemen's Str into Ferguson Rd into old Grahamstown rd onto N2 via Town via Komga via Butterworth (drop off) via Idutywa (drop off), umbu (drop off) via Mount Frere via Mount Ayliff via Kokstad via taxi rank, Durban (pick up & drop off) and return via the same					
7.1.1.6.	Quarters taxi rank, Njoli rd, Kwazakhele into Ntshekisa	ccbrcwd058(332GEE31005D10045362)From Singlemen's Str into Ferguson Rd into old Grahamstown Rdn into Baxter Rd , via Fort Beaufort via Seymour via Whittlesea via Queenstown via p off) and return via the same route.					
7.1.1.7.	Freeway, onto N2 via R330 to Hankey Main Rd taxi ran	nsdorp (Destination) - taxi rank Holland Str into Govan Mbeki Ave onto Settlers k (pick up & drop off) proceed R330 to Meerblock taxi rank, 102 to Humansdorp taxi rank (pick up & drop off) and return via					
7.1.1.8.	XHAMA (Motherwell) (Origin), Griffin Street Taxi Rank ( ecbrcwd040(3328W2320AG900045340)From Xhama S into Addo rd onto N2 Freeway (Settlers) via Russell rd t	tr taxi rank, NU12, Motherwell into Nkcembe str into Ngedle str					

1) AOECWDLB9773 7	2) Peter Arthur Allanson 6702265176086	3) 47 12th Avenue,	Walmer, Port Elizabeth, 6070
<ol> <li>4) not available</li> <li>6)</li> </ol>	New OL	5) 1 x 7 (Seating) Gazette Number:	GGECWD220 (12 Sep 2014)
7.1.) Proposed List of	of Routes		

## 7.1.1.) Unscheduled service

7.1.1.1. Port Elizabeth (Origin), Port Elizabeth (Destination) - ECBRCWDUNSCHED053(3100NP3100NP00201515)SHUTTLE SERVICE BETWEEN PORT ELIZABETH AIRPORT AND B&B'S, HOTELS AND GAME RESERVES WITHIN THE EASTERN CAPE.

1) AOECWDLB9774 2) VK Nyati 7403035484087 8	<ol> <li>24 H BOOI STREET, MANDELA, UITENHAGE, 6229 Uitenhage and District Taxi Association</li> </ol>
4) not available New OL	5) 1 x 13 (Seating)
<ol> <li>6) Uitenhage and District Taxi Association PO Box 1330, Uitenhage, Uitenhage, 6230</li> </ol>	Gazette Number: GGECWD220 (12 Sep 2014)

7.1.) Proposed List of Routes

7.1.1.) Minibus taxi-type service

7.1.1.1. Uitenhage (Origin), Uitenhage (Destination) - ecbrcwd376(3100L93100L900045814)a) From Durban Str Taxi Rank into Durban Str into Magennis Rd into MelBrooks Rd into Matanzima Rd into Kama Str into Ngangelizwe into Ndlambe into Potao Str into Tshiwo Str into Phalo Str into Khozi into Hlungulu into Hintsa into Phalo Str into Matanzima Rd into Nkulu Str into Siwasa Str into Siwani into Tyhulu Str into Rayi Str into Relu Str joining Bucwa Str into Kwinana Str into Lindani Cresc then into Mabandla Square and return via the same route.

b) From Durban Str Taxi Rank into Durban Str into Magennis Rd into Melbrooks Rd into Matanzima Rd into Mabandla Rd into Bantom Str cross Bucwa Str then cross Nkohli Str then cross Zolile Nogcazi Str down into Bantom to the end of Tyok's ville, then into Helen Joseph into Philemon Kona into Fundam into Bucwa into Kwinana into Lindani Cresc into Mabandla Square and return via the same route.

- 7.1.1.2. Uitenhage (Origin), Kirkwood (Destination) ecbrcwd377(3100L931009Q10045815)From Durban Str Taxi Rank, Uitenhage into lower Drostdy join Caledon into Church Str then Graaff-Reinet Rd, turn onto R75 to Moses Mabida taxi rank, Kirkwood (pick up & drop off) and return via the same route. Or alternatively via Addo taxi rank.
- 7.1.1.3. Uitenhage (Origin), Port Elizabeth (Destination) ecbrcwd378(3100L93100NP00045816)From Durban Str Taxi Rank, Uitenhage into Durban Str into Algoa Rd via Despatch join R75 then into Uitenhage Road via Kwamagxaki and Kwadwesi then into Govan Mbeki ave into Holland Str into Strand Str Taxi Rank, Port Elizabeth and return via the same route.
- 7.1.1.4. Uitenhage (Origin), Njoli Square (Nelson Mandela Rural) (Destination) ecbrcwd379(3100L93209UO00045817)From Durban Str Taxi Rank, Uitenhage into Durban Str into Algoa Rd via Despatch, join R75 into Ralo then into Koyana then into Njoli Square taxi rank and return via Daku Rd, Struandale Rd, Koyana Str and join R75 back to Durban Str Taxi Rank, Uitenhage.
- 7.1.1.5. Uitenhage (Origin), Umtata (Destination) ecbrcwd383(3100L93100L110045821)From Durban Str Taxi Rank, Uitenhage into Durban Str into Drostdy Rd into Caledon Str to Riebeeck Hoogte into Daniel Pienaar Rd into Addo Rd into Coega Rd join the N2 via Beaufort str taxi rank, Grahamstown (pick up & drop off) via Peddie (pick up & drop off) via Walker str taxi rank, King William's Town (pick up & drop off) via Main str, Bisho (pick up & drop off) via Butterworth via Main str, Komga (pick up & drop off) via Main str, Idutywa (pick up & drop off) straight into Mandela Dr into the taxi rank at York Rd, Umtata (pick up & drop off) and return via the same route.
- 7.1.1.6. Uitenhage (Origin), Uitenhage (Destination) ecbrcwd380(3100L93100L900045818)From Durban Str Taxi rank into Durban Str into Gibon Str into Kamesh Rd then turn into 24th Ave into Maduna Rd into 20th Ave, Tambo Village, then join 24th Ave and return via the same route.
- 7.1.1.7. Uitenhage (Origin), Despatch (Destination) ecbrcwd381(3100L931004700045819)From Durban Str taxi rank proceed into Algoa Rd pass Goodyear and Volkswagen factories pass the bridge and turn into Botha Rd into Main Rd, Despatch proceed across the robot into Azalia Park and turn back into Main Rd, Despatch proceed until turn into Handel Str into Berg Str into Bergsig Str proceed to Daleview pass Resevoir Hills prceed and turn into Lorrie Rd pass Kayamnandi Cemetary into Thobil Busakwe Str down to 4-way stop proceed into Fort Calata Str proceed pass Nomathamsanqa School into Nonthinga Str proceed to J Moroko Str join Busakwe Str into Chief Albert Luthuli Rd into Voortrekker Str into Botha Str proceed into Durban Str to Durban str taxi rank, Uitenhage.
- 7.1.1.8. Uitenhage (Origin), Uitenhage (Destination) ecbrcwd375(3100L93100L900045813)a) From Durban Str Taxi Rank into Durban Str into Magennis Str into MelBrookes Ave cross the bridge into Matanzima Rd into Ponana Tini Rd into Zinto Str cross Pityana Str into Mondile Rd, join Ponana Tini Rd again and return via the same route.

b) From Durban Str Taxi Rank into Durban Str into Magennis Str into MelBrookes Ave cross the bridge into Matanzima Rd into Ponana Tini Rd into Mondile rd into Pilani Ntsiko Rd into Ngeyakhe Str into 1st Ave into Pilani Ntsiko Rd into Lawrence Vingi Rd into Ponana Tini Rd and return via the same route.

c) From Durban Str Taxi Rank into Durban Str into Magennis Str into MelBrookes Ave cross the bridge into Matanzima Rd into Ponana Tini Rd into Mbengo Rd into Pilani Ntsiko Rd into Lawrence Vinqi into Ponana Tini Rd and

return via the same route.

d) From Durban Str Taxi Rank into Durban Str into Magennis Str into MelBrooks Ave cross the bridge into Matanzima Rd into Ponana Tini Rd into Mondile str into Makapa Str into Dlala Str into Ponana Tini Rd and return via the same route

From Makapa Str into Nyanda Str into Nxarane Str cross Pityana Str into Ponana Tini Rd and return to Durban Str Taxi Rank.

- 7.1.1.9. Uitenhage (Origin), Graaff-Reinet (Destination) ecbrcwd384(3100L931006B10045822)From Durban Str Taxi Rank, Uitenhage into Durban Str into Market Str into Caledon Str into Church Str join Graaff-Reinet Rd onto the R75 via Bricks Field str, Jansenville (pick up & drop off) to Goedhals Square, Graaff-Reinet (pick up & drop off) and return via the same route.
- 1) AOECWDLB9774 2) VK Nyati 7403035484087 9

or

- ) Uitenhage and District Taxi Association PO Box 1330, Uitenhage , Uitenhage , 6230
- 24 H BOOI STREET, MANDELA, UITENHAGE, 6229 Uitenhage and District Taxi Association
   1 x 13 (Seating) Gazette Number: GGECWD220 (12 Sep 2014)

- 7.1.) Proposed List of Routes
- 7.1.1.) Minibus taxi-type service
- 7.1.1.1. Uitenhage (Origin), Graaff-Reinet (Destination) ecbrcwd384(3100L931006B10045822)From Durban Str Taxi Rank, Uitenhage into Durban Str into Market Str into Caledon Str into Church Str join Graaff-Reinet Rd onto the R75 via Bricks Field str, Jansenville (pick up & drop off) to Goedhals Square, Graaff-Reinet (pick up & drop off) and return via the same route.
- 7.1.1.2. Uitenhage (Origin), Uitenhage (Destination) ecbrcwd375(3100L93100L900045813)a) From Durban Str Taxi Rank into Durban Str into Magennis Str into MelBrookes Ave cross the bridge into Matanzima Rd into Ponana Tini Rd into Zinto Str cross Pityana Str into Mondile Rd, join Ponana Tini Rd again and return via the same route.

b) From Durban Str Taxi Rank into Durban Str into Magennis Str into MelBrookes Ave cross the bridge into Matanzima Rd into Ponana Tini Rd into Mondile rd into Pilani Ntsiko Rd into Ngeyakhe Str into 1st Ave into Pilani Ntsiko Rd into Lawrence Vingi Rd into Ponana Tini Rd and return via the same route.

c) From Durban Str Taxi Rank into Durban Str into Magennis Str into MelBrookes Ave cross the bridge into Matanzima Rd into Ponana Tini Rd into Mbengo Rd into Pilani Ntsiko Rd into Lawrence Vinqi into Ponana Tini Rd and return via the same route.

d) From Durban Str Taxi Rank into Durban Str into Magennis Str into MelBrooks Ave cross the bridge into Matanzima Rd into Ponana Tini Rd into Mondile str into Makapa Str into Dlala Str into Ponana Tini Rd and return via the same route or

From Makapa Str into Nyanda Str into Nxarane Str cross Pityana Str into Ponana Tini Rd and return to Durban Str Taxi Rank.

- 7.1.1.3. Uitenhage (Origin), Despatch (Destination) ecbrcwd381(3100L931004700045819)From Durban Str taxi rank proceed into Algoa Rd pass Goodyear and Volkswagen factories pass the bridge and turn into Botha Rd into Main Rd, Despatch proceed across the robot into Azalia Park and turn back into Main Rd, Despatch proceed until turn into Handel Str into Berg Str into Bergsig Str proceed to Daleview pass Resevoir Hills prceed and turn into Lorrie Rd pass Kayamnandi Cemetary into Thobil Busakwe Str down to 4-way stop proceed into Fort Calata Str proceed pass Nomathamsanqa School into Nonthinga Str proceed to J Moroko Str join Busakwe Str into Chief Albert Luthuli Rd into Voortrekker Str into Botha Str proceed into Durban Str to Durban str taxi rank, Uitenhage.
- 7.1.1.4. Uitenhage (Origin), Uitenhage (Destination) ecbrcwd380(3100L93100L900045818)From Durban Str Taxi rank into Durban Str into Gibon Str into Kamesh Rd then turn into 24th Ave into Maduna Rd into 20th Ave, Tambo Village, then join 24th Ave and return via the same route.
- 7.1.1.5. Uitenhage (Origin), Umtata (Destination) ecbrcwd383(3100L93100L10045821)From Durban Str Taxi Rank, Uitenhage into Durban Str into Drostdy Rd into Caledon Str to Riebeeck Hoogte into Daniel Pienaar Rd into Addo Rd into Coega Rd join the N2 via Beaufort str taxi rank, Grahamstown (pick up & drop off) via Peddie (pick up & drop off) via Walker str taxi rank, King William's Town (pick up & drop off) via Main str, Bisho (pick up & drop off) via Butterworth via Main str, Komga (pick up & drop off) via Main str, Idutywa (pick up & drop off) straight into Mandela Dr into the taxi rank at York Rd, Umtata (pick up & drop off) and return via the same route.
- 7.1.1.6. Uitenhage (Origin), Njoli Square (Nelson Mandela Rural) (Destination) ecbrcwd379(3100L93209UO00045817)From Durban Str Taxi Rank, Uitenhage into Durban Str into Algoa Rd via Despatch, join R75 into Ralo then into Koyana then

<sup>4)</sup> not available New OL

into Njoli Square taxi rank and return via Daku Rd, Struandale Rd, Koyana Str and join R75 back to Durban Str Taxi Rank, Uitenhage.

- 7.1.1.7. Uitenhage (Origin), Port Elizabeth (Destination) ecbrcwd378(3100L93100NP00045816)From Durban Str Taxi Rank, Uitenhage into Durban Str into Algoa Rd via Despatch join R75 then into Uitenhage Road via Kwamagxaki and Kwadwesi then into Govan Mbeki ave into Holland Str into Strand Str Taxi Rank, Port Elizabeth and return via the same route.
- 7.1.1.8. Uitenhage (Origin), Kirkwood (Destination) ecbrcwd377(3100L931009Q10045815)From Durban Str Taxi Rank, Uitenhage into lower Drostdy join Caledon into Church Str then Graaff-Reinet Rd, turn onto R75 to Moses Mabida taxi rank, Kirkwood (pick up & drop off) and return via the same route. Or alternatively via Addo taxi rank.
- 7.1.1.9. Uitenhage (Origin), Uitenhage (Destination) ecbrcwd376(3100L93100L900045814)a) From Durban Str Taxi Rank into Durban Str into Magennis Rd into MelBrooks Rd into Matanzima Rd into Kama Str into Ngangelizwe into Ndlambe into Potao Str into Tshiwo Str into Phalo Str into Khozi into Hlungulu into Hintsa into Phalo Str into Matanzima Rd into Nkulu Str into Siwasa Str into Siwani into Tyhulu Str into Rayi Str into Relu Str joining Bucwa Str into Kwinana Str into Lindani Cresc then into Mabandla Square and return via the same route.

b) From Durban Str Taxi Rank into Durban Str into Magennis Rd into Melbrooks Rd into Matanzima Rd into Mabandla Rd into Bantom Str cross Bucwa Str then cross Nkohli Str then cross Zolile Nogcazi Str down into Bantom to the end of Tyok's ville, then into Helen Joseph into Philemon Kona into Fundam into Bucwa into Kwinana into Lindani Cresc into Mabandla Square and return via the same route.

1) AOECWDLB9775 2) A.C. THOBA 7101016337080 8	3) 4 GUBU STREET, WELLS ESTATE, MOTHERWELL, PORT ELIZABETH, 6211 PORT ELIZABETH AND DISTRICTS TAXI ASSOCIATION
4) not available New OL	5) 1 x 15 (Seating)
6) PORT ELIZABETH AND DISTRICTS TAXI ASSOCIATION 801 CORNER HOUSE, MAIN STREET, PORT ELIZABETH, 6001	Gazette Number: GGECWD220 (12 Sep 2014)

- 7.1.) Proposed List of Routes
- 7.1.1.) Minibus taxi-type service
- 7.1.1.1. Njoli Square (Nelson Mandela Rural) (Origin), Griffin Street Taxi Rank (Port Elizabeth) (Destination) ecbrcwd021 (3209UO320AG900045298)From Njoli Square, Kwazakhele along Njoli Rd into Ntshekisa Str into Commercial Rd, Govan Mbeki Ave to Griffen Str Taxi Rank and return via Holland Str into Govan Mbeki

Ave onto Settlers Freeway into Burman Road into Old Grahamstown Rd into Ferguson via Mendi Rd into Ngesi str into Ntshekisa Rd into Njoli Road to Njoli Square,Kwazakhele.

- 7.1.1.2. NU6 Motherwell (Nelson Mandela Rural) (Origin), Griffin Street Taxi Rank (Port Elizabeth) (Destination) ecbrcwd038(3209UR320AG900045315)From NU6 taxi rank, Weza Str, Motherwell into Nzunga Str onto M17 into old Grahamstown Rd through Swartkops, onto N2 freeway through to Griffen Str taxi rank and return via M17 into Nzunga Str into Weza Str into Nyara str into Kaulela Str into Tyityaba Str into Nkcembe Str to Xhama str taxi rank, N12, Motherwell.
- 7.1.1.3. GOVAN MBEKI (PE-Central) (Origin), UPE (Urban) (Nelson Mandela Rural) (Destination) ecbrcwd042(332AG83209UN00045342)From Griffen str taxi rank, Holland Str into Govan Mbeki Ave onto Settlers freeway into Humewood Dr into 2nd Ave into College Campus, into 3rd Ave into Erasmus dr into Admirelity Dr into University Drive and turn at UPE Entrance and return via the same route.
- 7.1.1.4. MKWENKWE (KwaDwesi) (Origin), Griffin Street Taxi Rank (Port Elizabeth) (Destination) ecbrcwd046(332EVB320AG900045349)From Mkwenkwe str taxi rank, Kwadwesi along Mkwenkwe str cross Uitenhage rd into Ralo str into Bethelsdorp rd into Uitenhage rd into Commercial rd into Govan Mbeki Ave into Griffen str taxi rank and return via the same route.
- 7.1.1.5. NJOLI (Kwazakhele) (Origin), Durban Metro (Destination) ecbrcwd056(332GEE21004R10045359)From Singlemen's Quarters taxi rank, Njoli Rd, Kwazakhele into Ntshekisa Str into Ferguson Rd into old Grahamstown rd onto N2 via Nanaga via Grahamstown via Peddie via King William's Town via Komga via Butterworth (drop off) via Idutywa (drop off), via Umtata Main rank, York rd (drop off & pick up) via Qumbu (drop off) via Mount Frere via Mount Ayliff via Kokstad via Hardin via Port Shepstone via Empangeni to Beria Str taxi rank, Durban (pick up & drop off) and return via the same route.
- 7.1.1.6. NJOLI (Kwazakhele) (Origin), Engcobo (Destination) ecbrcwd058(332GEE31005D10045362)From Singlemen's Quarters taxi rank, Njoli rd, Kwazakhele into Ntshekisa Str into Ferguson Rd into old Grahamstown Rdn into Baxter Rd into Burman Rd onto N2 via Nanaga via Grahamstown, via Fort Beaufort via Seymour via Whittlesea via Queenstown via Cofimvaba to Engcobo High str taxi rank (pick up & drop off) and return via the same route.

- 7.1.1.7. Griffin Street Taxi Rank (Port Elizabeth) (Origin), Humansdorp (Destination) ecbrcwd062(320AG931008810045366)From Griffin Str taxi rank Holland Str into Govan Mbeki Ave onto Settlers Freeway, onto N2 via R330 to Hankey Main Rd taxi rank (pick up & drop off) proceed R330 to Meerblock taxi rank, Jeffreys Bay (pick up & drop off) back onto R330 onto R102 to Humansdorp taxi rank (pick up & drop off) and return via R102 onto N2 to Griffen Str taxi rank, Port Elizabeth.
- 7.1.1.8. KwaNoxolo (Nelson Mandela Rural) (Origin), Korsten (Nelson Mandela Rural) (Destination) ecbrcwd031(3200793200CY00047119)From KwaNoxolo Township taxi rank into old Uitenhage Rd through Kleinskool, into Main Rd, Missionvale, into Main Rd, Algoa Park into Chase Str into Standford Rd into Durban Rd taxi rank, Korsten and return via the same route.

1)	AOECWDLB9782 8	2) NV NZUZO 7010150826081	3)	17281 Gcina Street, Govan Mbeki, Avenue, Port Elizabeth, 6059 PORT ELIZABETH UNCEDO SERVICE TAXI ASSOCIATION	
4)	not available	New OL	5)	1 x 15 (Seating)	
2		LINGERO OFFICIAL ACCOUNTION	~		

6) PORT ELIZABETH UNCEDO SERVICE TAXI ASSOCIATION Gazette Number: GGECWD220 (12 Sep 2014) P.O. Box 145, Main street, Port Elizabeth, 6001

7.1.) Proposed List of Routes

- 7.1.1.) Minibus taxi-type service
- 7.1.1.1. Port Elizabeth (Origin), Port Elizabeth (Destination) ecbrcwd431(3100NP3100NP00045879)From Kwalamani taxi rank, Kwazakhele into Koyana Str through to Spondo Str into Uitenhage Rd into Govan Mbeki Ave into Holland Str into Victoria Quay to Cawood Str taxi rank, North End and return via the same route.
- 7.1.1.2. Port Elizabeth (Origin), Port Elizabeth (Destination) ecbrcwd428(3100NP3100NP00045875)From NU2 taxi rank, Motherwell turn into Ngonyama Rd, then into Maku Rd into Addo Rd into NU2, turn left to city off ramp M4 to Sidon Str into Darling Str into Govan Mbeki Ave, turn into Cawood Str, North End and return via the same route.
- 7.1.1.3. Port Elizabeth (Origin), Port Elizabeth (Destination) ecbrcwd433(3100NP3100NP00045881)From Ngonyama taxi rank, Motherwell into Ngonyama Rd into Maku Rd into Addo Rd onto the N2 turn left to Kempston Rd off ramp up CJ Langenhoven Rd into Cape Rd into William Moffett Rd into Buffelsfontein Rd proceed till end of the Road at the Chinese Shop (Mount Pleasant) and return via the same route.
- 7.1.1.4. Port Elizabeth (Origin), Port Elizabeth (Destination) ecbrcwd434(3100NP3100NP00045883)From Ngonyama taxi rank, Motherwell into Ngonyama Rd into Maku Rd into Addo Rd onto the N2 turn left to city off ramp M4 turn left to Humewood then into University Rd proceed to UPE Entrance, Summerstrand (drop off only) and return via the same route.
- 7.1.1.5. Njoli Square (Nelson Mandela Rural) (Origin), Khayelitsha (Khayelitsha) (Destination) ecbrcwd443(3209UO4200P910045899)From Njoli taxi rank, Kwazakhele alond Daku Rd, into Struandale Rd, into Ntshekisa Rd, into Uitenhage Rd onto the N2, via Humansdorp, via Plettenberg Bay, Skosana taxi rank, (drop off & pick up) via Knysna, Nelson Str taxi rank (drop off & pick up) via George, Cradock Str taxi rank (drop off & pick up) via Mosselbay, Bill Jeffrey Dr taxi rank (drop off & pick up) via Riversdale, via Riviersonderend, via Swellendam, via Caledon, via Grabouw via Somerset West proceed to the Khayelitsha taxi rank, Cape Town (drop off & pick up) and return via the same route.
- 7.1.1.6. Njoli Square (Nelson Mandela Rural) (Origin), Durban Metro (Destination) ecbrcwd441(3209UO21004R10045896)From Njoli taxi rank, Kwazakhele down Daku Rd then onto the M17 into Addo Rd onto the N2 via Grahamstown, Raglan Str taxi rank (drop off & pick up) via Peddie taxi rank (drop off & pick up) via King William's Town, Market Square taxi rank (drop off & pick up) via Komga via Butterworth, Grubb Str taxi rank (drop off & pick up) then via Idutywa, via Umtata, Eagle Str taxi rank (drop off & pick up) via Qumba, via Mount Frere, via Mount Ayliff, via Kokstad, via Hardin, via Port Shepstone, proceed to the Swintin Str taxi rank next to the Walmer Hostel, Durban (drop off & pick up) and return via the same route.
- 7.1.1.7. Port Elizabeth (Origin), Port Elizabeth (Destination) ecbrcwd438(3100NP3100NP00045887)From Daku taxi rank, Kwazakhele into Daku Rd into Njoli Rd into Ntshekisa Rd into Mati Rd into Commercial Rd into Uitenhage Rd to Govan Mbeki Ave into Holland Str into Victoria Quay to Cawood Str taxi rank, North End and return via the same route.
- 7.1.1.8. Njoli Square (Nelson Mandela Rural) (Origin), Johannesburg Other (Johannesburg South) (Destination) ecbrcwd444(3209UO12059J10045901)From Njoli taxi rank, Kwazakhele down Daku Rd then onto the M17 into Addo Rd onto the N2 Freeway, then onto the R67 via Whittlesea taxi rank (drop off & pick up) via Queenstown, turn onto the N6 via Aliwal North, via Rouxville, via Smithfield, via Reddersburg, via Bloemfontein, via Kroonstad, via Ventersburg then proceed to the Park Station taxi rank, Johannesburg (drop off & pick up) and return via Colesburg, onto the N9, via Noupoort, via Middelburg, via Cradock then onto the N10 via Cookhouse, via Paterson, onto the N2, into Addo Rd, onto M17 then into Daku Rd to Njoli taxi rank, Kwazakhele, Port Elizabeth.

5) 1 x 13 (Seating)

3) 59 HOPE STREET, PEARSTON, 5860 NORWICH

LONG DISTANCE TAXI ASSOCIATION

- 1) AOECWDLB9783 2) SE JULIES 5904015105081
- 4) not available New OL
- NORWICH LONG DISTANCE TAXI ASSOCIATION PO BOX Gazette Number: GGECWD220 (12 Sep 2014) 22078, MAIN STREET, PORT ELIZABETH, 6001

7.1.) Proposed List of Routes

7.1.1.) Minibus taxi-type service

- 7.1.1.1. Graaff-Reinet (Origin), Graaff-Reinet (Destination) ecbrcwd248(31006B31006B00045652)From Geluksdal taxi rank in Gousblom str, into Cockscomb Str, into Arm str into Willie Deysel Str into Vygie Str into Narsing str into Asher str into Breë Str into Protea str into Vink Str into Springbok Str into Fabriek Oval Dr into Kerk Str into Somerset Str into Markplein Str taxi rank and return via the same route.
- 7.1.1.2. Graaff-Reinet (Origin), Bloemfontein (Destination) ecbrcwd256(31006B71001G10045660)From taxi rank on the corner of Narsing & Snowdrop Str, Graaff-Reinet onto N9 via Bethesda (pick up & drop off) via Middelburg (pick up & drop off) via Rosmead (pick up & drop off) via Noupoort (pick up & drop off) onto N1 via Colesberg via Springfontein via Trompsburg via Edenburg to Mangaung taxi rank, Peet Str, Bloemfontein (pick up & drop off) and return via the same route.
- 7.1.1.3. Graaff-Reinet (Origin), Calvinia (Destination) ecbrcwd255(31006B91002J10045659)From taxi rank on the corner of Narsing & Snowdrop Str, Graaff-Reinet onto R63 via Murraysburg, via Victoria West to Calvinia (drop off only) and return via the same route.
- 7.1.1.4. Graaff-Reinet (Origin), King Williams Town (Destination) ecbrcwd254(31006B31009P10045658)From taxi rank on the corner of Narsing & Snowdrop Str, Graaff-Reinet onto R75 Proceed via Adendorp onto R63 via Pearston (pick up & drop off) via Norwich taxi rank, Francis str, Somerset East (pick up & drop off) via Cookhouse (pick up & drop off) onto R32 via Bedford (pick up & drop off) via Adelaide (pick up & drop off) via Fort Beaufort (pick up & drop off) via Alice (pick up & drop off) proceed to Forum taxi rank in Lookey Str, King William's Town (pick up & drop off) and return via the same route.
- 7.1.1.5. Graaff-Reinet (Origin), Queenstown (Destination) ecbrcwd253(31006B3100HT10045657)From taxi rank on the corner of Narsing & Snowdrop Str, Graaff-Reinet onto N9 onto R61 via Beeren Str taxi rank, Cradock(pick up & drop off), via Tarkastad (pick up & Drop off) to Queenstown taxi rank (drop off only) and return via the same route.
- 7.1.1.6. Graaff-Reinet (Origin), George (Destination) ecbrcwd252(31006B41006410045656)From taxi rank on the corner of Narsing & Snowdrop Str, Graaff-Reinet via R75 and Then onto N9 via Jones Str, Aberdeen (pick up & drop off), via Dam Str, Willowmore (pick up & drop off) via Uniondale (pick up & drop off) to St. Marks Square, George (pick up & drop off) and return via the same route.
- 7.1.1.7. Graaff-Reinet (Origin), Cape Town CBD (City of Cape Town) (Destination) ecbrcwd251 (31006B4209SS10045655)From taxi rank on the corner of Narsing & Snowdrop Str, Graaff-Reinet onto N9 via Jones str, Aberdeen (pick up & drop off) onto R61 via Beaufort West onto N1 via Leeugamka via Prins Albert via Lainsburg via Touwsriver via De Doorns via Worcester

Station via Paarl to Belhar taxi rank on the corner of Alabama & Hanover Str, Cape Town (pick up & drop off) and return via the same route.

- 7.1.1.8. Graaff-Reinet (Origin), Norwich (Nelson Mandela Rural) (Destination) ecbrcwd250(31006B3209UM10045654)From taxi rank on the corner of Narsing & Snowdrop Str, Graaff-Reinet via R75 to Springbok str, Jansenville (pick up & drop off) proceed via Wolwefontein (pick up & Drop off) via Kleinpoort (pick up & drop off) via Glenconner (pick up & drop off) proceed via Constitution taxi rank, in Durban str, Uitenhage (pick up & drop off) via old Uitenhage Rd via Kleinskool via Missionvale, via Uitenhage rd via Commercial rd into Govan Mbeki Ave proceed to Norwich taxi rank, Strand str, Port Elizabeth (pick up & drop off) and return via the same route.
- 7.1.1.9. Graaff-Reinet (Origin), Graaff-Reinet (Destination) ecbrcwd249(31006B31006B00045653)From Markplein taxi rank, Murrays Str into Fabriek Oval Dr into Springbok Str, in Republic Str, in Du Plessis Str, into Mimosa Str into East Str, into Vink Str into Protea Str, into Bree Str, into Asher Str, into Narsing Str, into Vygies Str, into Willie Deysel Str, into Arm Str, into Cockscomb Str into Gouwsblom Str to Geluksdal Taxi Rank and return via the same route.

1) AOECWDLB9789 2) AGNI STEELS SA (PTY) LTD 1 200502412807	<ol> <li>PO BOX 612108, BLUEWATER BAY, PORT ELIZABETH, 6212</li> </ol>
<ul><li>4) not available New OL</li><li>6)</li></ul>	5) 1 x 61 (Seating) Gazette Number: GGECWD220 (12 Sep 2014)
7.1.) Proposed List of Routes	

7.1.1.) Staff service

7.1.1.1. Markman (Nelson Mandela Rural) (Origin), Coega (Nelson Mandela Rural) (Destination) -

ECBRCWDSTAFF054(3209IG3209NL00204894)OWN EMPLOYEES OF AGNI STEELS SA (PTY) LTD FROM VULINDLELA VILLAGE, MARKMAN TOWNSHIP, PORT ELIZABETH TO PLACE OF EMPLOYMENT AT AGNI STEELS SA, ZONE 6, COEGA ID2, PORT ELIZABETH AND RETURN VIA THE SAME ROUTE.

1) AOECWDLB9790 2) Kurt Anton Tobias 7201115282086 1	<ol> <li>28 Dower Street, Springdale, Port Elizabeth, 6020 Algoa Taxi Association</li> </ol>						
<ol> <li>4) not available New OL</li> <li>6) Algoa Taxi Association PO Box 82, Cleary Estate, Port</li> </ol>	5) 1 x 15 (Seating) Gazette Number: GGECWD220 (12 Sep 2014)						
Elizabeth, 6059 7.1.) Proposed List of Routes							
7.1.1.) Minibus taxi-type service							
7.1.1.1. Cleary Park (Nelson Mandela Rural) (Origin), BURMAN ecbrcwd020(3209PK332GR700045297)From Cleary Pa Burman rd and return via the same route.	I (Swartkops) (Destination) - ark taxi rank into Standford rd onto N2 (Gelvan Bridge) into						
Booysens Park dr until the 4th stop. Turn into William S	ary Park taxi rank into Norman Middleton into Standford rd into lammert dr proceed to Ext 3 & 4 and return via the same route to Cresc into Coral rd to the corner of Coral & Booysens Park dr and						
(b) From Cleary Park taxi rank into Norman Middleto Park Shopping Centre taxi rank and return via the same	n into Standford Rd into Booysens Park drive until Booysens e route						
7.1.1.3. Cleary Park (Nelson Mandela Rural) (Origin), COMMEF ecbrcwd009(3209PK332GZ600045283)From Cleary Pa into	RCIAL (Korsten) (Destination) - ark taxi rank into University rd into Standford rd into Bethelsdorp rd						
Uitenhage rd until taxi rank in Commercial rd and return alternatively from Cleary Park taxi rank into Uitenhage r Corner into Whiteleaf dr through Algoa Park then right at Commercial rd and return along the same route.	rd into Standford rd into Berry's						
rd into Kobus rd into Beetlestone rd into Standford rd in	ry Park taxi rank into University rd into Standford rd into Gail to Ablett str into Highfield rd into Cottrell str into Standford rd e to Hennens and into Govan Mbeki ave proceed until Russell rd						
b) From Cleary Park taxi rank into University rd into Standford rd proceed until Bridge turn left on N2 and proceed to town into Strand str until taxi rank and return via Govan Mbeki into Harrower rd across into Standford rd proceed into University rd into Cleary Park taxi rank.							
7.1.1.5. Cleary Park (Nelson Mandela Rural) (Origin), Greenacres (Nelson Mandela Rural) (Destination) - ecbrcwd014(3209PK3209PF00045289)From Cleary Park taxi rank into Standford rd into Kempston rd into Langenhover dr into							
Ring rd into taxi rank at Checkers at Greenacres and re	eturn via the same route.						
1) AOECWDLB9790 2) M A Mabele 7506305392085	3) 36 TSHUMA STREET, EXT 4, HANKEY, 6350 Humansdorp Taxi Association						
<ul> <li>4) not available New OL</li> <li>5) 1 x 6 (Seating)</li> <li>6) Humansdorp Taxi Association P.O Box 1359, Humansdorp, Gazette Number: GGECWD220 (12 Sep 2014)</li> </ul>							
Humansdorp, 6300							
<ul><li>7.1.) Proposed List of Routes</li><li>7.1.1.) Minibus taxi-type service</li></ul>							
7.1.1.1. Hankey (Origin), Patensie (Destination) - ecbrcwd117(3 Patensie taxi rank and return via the same route.	3100743100GK00045486)From Hankey taxi rank onto R331 to						
7.1.1.2. Hankey (Origin), Griffin Street Taxi Rank (Port Elizabet	h) (Destination) - ecbrcwd118(310074320AG910045487)From						

Hankey taxi rank onto R330 via Humansdorp taxi rank (pick up & drop off) onto R102 to Friendly Grocer taxi rank, Jeffreys Bay (pick up & drop off) via Thornhill station (pick up & drop off) onto N2 to Port Elizabeth via Stanford Rd, stop at

Cleary Park taxi rank (pick up & drop off), Livingstone Hospital (pick up & drop off), Mercantile Hospital (pick up & drop off) to Griffen Str taxi rank (pick up & drop off) and return via the same route.

- 7.1.1.3. Humansdorp (Origin), Griffin Street Taxi Rank (Port Elizabeth) (Destination) ecbrcwd119(310088320AG910045489)From Hankey taxi rank onto R331 via Loerie onto R102 via Thornhill station (pick up & drop off) onto N2 to Port Elizabeth via Stanford Rd, stop at Cleary Park taxi rank (pick up & drop off), Livingstone Hospital (pick up & drop off), Mercantile Hospital (pick up & drop off) to Griffen Str taxi rank (pick up & drop off) and return via the same route.
- 7.1.1.4. Hankey (Origin), Uitenhage (Destination) ecbrcwd120(3100743100L910045490)From Hankey taxi rank onto R331 via Loerie onto N2 onto R334 to Durban Rd taxi rank, Uitenhage (pick up & drop off) and return via the same route.
- 7.1.1.5. Hankey (Origin), Mosselbay (Destination) ecbrcwd121(3100744100EE10045491)From Hankey taxi rank onto R330 via Humansdorp taxi rank (pick up & drop off) onto R102 via Clarkson shelters (pick up & drop off) onto N2 via Stormsriver Post Office (drop off & pick up), via Kwanokuthula taxi rank, Plettenberg Bay (drop off) via Thembalethu taxi rank, George (drop off) to Kwanonqaba taxi rank, Mossel Bay (drop off) and return via the same route.
- 7.1.1.6. Hankey (Origin), Port Shepstone (Destination) ecbrcwd124(3100742100HE10045496)From Hankey taxi rank onto the R331 onto the N2 via Port Elizabeth via Grahamstown via Bisho via Butterworth via Umtata via Mount Frere via Bizana to Sgodini taxi rank, Port Shepstone (pick up & drop off) and return via the same route.
- 7.1.1.7. Hankey (Origin), Middelburg EC (Destination) ecbrcwd125(3100743100DM10045497)From Hankey taxi rank onto the R331 via Humansdorp onto the R102 onto R62 via Kareedouw via Misgund via Uniondale onto N9 via Aberdeen via Graaff-Reinet to Thembalethu taxi rank, Middleburg (pick up & drop off) and return via the same route.
- 7.1.1.8. Hankey (Origin), Oudtshoorn (Destination) ecbrcwd127(3100744100GA10045499)From Hankey taxi rank onto the R331 via Humansdorp onto the R102 onto R62 via Kareedouw via Joubertina via Avontuur onto R29 to Unieplein taxi rank, Oudtshoorn (pick up & drop off) and return via the same route.

	1) AOECWDLB9790 2) LIKANYE TRANSPORT 2006137028233) P.O. BOX 414, HUMANSDORP, 6300 7						
	4) not available 6)	New OL	5) 1 x 21 (Seating) Gazette Number: GGECWD220 (12 Sep 2014)				
	7.1.) Proposed List o 7.1.1.) Charter servi						
	SITUATED		RCWDCHART015(31008831008800128188)FROM POINTS OF HUMANSDORP TO POINTS SITUATED WITHIN THE				
	5	2) W.A. Simons 6603125238084	3) 12 Link Road, Kabega, Port Elizabeth, 6025 NORWICH LONG DISTANCE TAXI ASSOCIATION				
		New OL DISTANCE TAXI ASSOCIATION PO BOX REET, PORT ELIZABETH, 6001	5) 1 x 15 (Seating) Gazette Number: GGECWD220 (12 Sep 2014)				
	7.1.) Proposed List o	of Routes					
	7.1.1.) Minibus taxi-1	type service					
	7.1.1.1. Norwich (Nelson Mandela Rural) (Origin), Graaff-Reinet (Destination) - ecbrcwd208(3209UM31006B10045606)From Norwich Taxi Rank into Strand Str into Victoria Quay into Manchester Str, Into Govan Mbeki Ave onto N2 North via Colchester via Paterson rank (pick up & drop off)(N10) via Cookhouse station (pick up & drop off) via Francis Str taxi rank, Somerset East (pick up & drop off) via Pearston (pick up & drop off) to taxi rank on corner of Narsing & Snowdrop Str, Graaff-Reinet (pick up & drop off) and return via Jansenville, Glenconnor, Uitenhage to Strand Str, Port Elizabeth.						
7.1.1.2. Norwich (Nelson Mandela Rural) (Origin), East London Taxi City Rank (Destination) - ecbrcwd205(3209UM30013F10045596)From Norwich Taxi Rank into Strand Str into Victoria Quay into Manchester Str, into Govan Mbeki Ave, onto N2 north via Colchester, Alexandria, Port Alfred to East London City Taxi Rank (drop off only) and return via the same route.							
	Taxi Rank ir Paterson ra	nto Strand Str into Victoria Quay into Manch ank (pick up & drop off), via Cookhouse Stati Somerset East (pick up & drop off) to Beere	stination) - ecbrcwd203(3209UM31003H10045594)From Norwich ester Str, into Govan Mbeki Ave onto N2 via Colchester, via ion (pick up & drop off) via Norwich Long Distance Taxi Rank, en Str taxi rank, Cradock (pick up & drop off) and return via the				
	7.1.1.4. Norwich (Ne	elson Mandela Rural) (Origin), Uitenhage (D	estination) - ecbrcwd194(3209UM3100L900045581)From				
			91				

Norwich rank along Strand Street into Russell Rd, into Govan Mbeki Ave, Along Commercial Rd, into Uitenhage Rd, into Dyke Rd, into Old Uitenhage Rd, into Constitution rank, Uitenhage and return via the same route.

- 7.1.1.5. Norwich (Nelson Mandela Rural) (Origin), Forest Hill (Nelson Mandela Rural) (Destination) ecbrcwd193(3209UM3200CR00045580)From Norwich rank along Strand Street into Walmer Boulevard into Mitchell Str. along Forest Hill Drive until end at bus shelters and return via the same route.
- 7.1.1.6. Norwich (Nelson Mandela Rural) (Origin), UPE (Urban) (Nelson Mandela Rural) (Destination) ecbrcwd192(3209UM3209UN00045579)From Norwich rank along Strand Str into Humewood Dr right on 2nd Avenue, into College Campus into 3rd Avenue, into Erasmus Dr into Admirelity Dr into University Dr turn into rank at UPE and return via the same route.
- 7.1.1.7. Norwich (Nelson Mandela Rural) (Origin), UPE (Urban) (Nelson Mandela Rural) (Destination) ecbrcwd191(3209UM3209UN00045578) From Norwich rank along Strand Str. into Humewood Dr into Admirelity Dr into University dr and turn into rank at UPE and return via the same route.
- 7.1.1.8. Norwich (Nelson Mandela Rural) (Origin), Cape Town CBD (City of Cape Town) (Destination) ecbrcwd200(3209UM4209SS10045590)From Norwich taxi rank into Strand Str into Victoria Quay, into Manchester Str, into Govan Mbeki Ave into Mount Rd, onto the N2 via Kareedouw (pick up & drop off) via Canvada Str bus shelters, Joubertina (pick up & drop off) via Krakeel via Louterwater (pick up & drop off) via Misqund (pick up & drop off) via Haarlem (pick up & drop off) via Avontuur (pick up & drop off) via Uniondale (R62) (pick up & drop off) via De Rust (R339) (pick up & drop off) via Dysselsdorp (N12) via Springbok Avenue Circle, Oudtshoorn (pick up & drop off) via Calitzdorp (R62) via Ladismith via Barrydale via Montagu via Ashton (N15) via Robertson via Worcester (N1) via Paarl to Belhar taxi rank on the corner of Alabama & Hanover Str, Cape Town (pick up & drop off) and return via the same route.
- 7.1.1.9. Norwich (Nelson Mandela Rural) (Origin), Cape Town CBD (City of Cape Town) (Destination) ecbrcwd199(3209UM4209SS10045588)From Norwich Taxi Rank into Strand Str into Victoria Quay, into Manchester Str, into Govan Mbeki Ave into Mount Rd onto the N2, via Humansdorp Taxi Rank (drop off & pick up) via the New Horizons taxi rank, Plettenberg Bay (drop off & pick up) via Knysna Taxi Rank in Nelson Street (drop off & pick up) via Norwich Taxi Rank, St. Marks Square, George (pick up & drop off) via Mossel Bay Taxi rank in Bill Jeffrey Dr (pick up & drop off) to Belhar taxi rank on the corner of Alabama & Hanover Str, Cape Town (pick up & drop off) and return via the same route.
- 7.1.1.1 Norwich (Nelson Mandela Rural) (Origin), Missionvale (Nelson Mandela Rural) (Destination) ecbrcwd196(3209UM32007W00045584)From Norwich rank along Strand Str into Russell Rd into Govan Mbeki Ave into Uitenhage Rd into Commercial Rd into Úitenhage Rd into Dyke Rd into Rottingdean Rd into St. Leonards Rd into Dyke Road into Old Bethelsdorp Rd into Old Uitenhage Rd (Missionvale) to bus shelters at Vista University and return via the same route.
- 7.1.1.1 Norwich (Nelson Mandela Rural) (Origin), Seaview (Seaview) (Destination) ecbrcwd195(3209UM32001J00045583)From Norwich rank along Strand Str into M9 into Walmer Boulevard into Fifth Ave, into Villiers Rd into Sixth Ave into Main Rd (Walmer) into 17th Ave into Harold Str (Charlo) into Walter Rd into Buffelsfontein Rd (Mount Pleasant) into Seaview Rd into Old Seaview Road Bus shelters and return via the same route.
- 1) AOECWDLB9796 2) MALINGE VICTOR MJELE 6708255600084
- 4) not available
- 6) PORT ELIZABETH AND DISTRICTS TAXI ASSOCIATION 801 CORNER HOUSE, MAIN STREET, PORT ELIZABETH, 6001
- 3) 31A LIVINGSTONE DRIVE, ZWIDE, PORT ELIZABETH, 6001 PORT ELIZABETH AND DISTRICTS TAXI ASSOCIATION

Gazette Number: GGECWD220 (12 Sep 2014)

New OL

5) 1 x 13 (Seating)

- 7.1.) Proposed List of Routes
- 7.1.1.) Minibus taxi-type service
- 7.1.1.1. Njoli Square (Nelson Mandela Rural) (Origin), Griffin Street Taxi Rank (Port Elizabeth) (Destination) ecbrcwd021 (3209UO320AG900045298) From Njoli Square, Kwazakhele along Njoli Rd into Ntshekisa Str into Commercial Rd. Govan Mbeki Ave to Griffen Str Taxi Rank and return via Holland Str into Govan Mbeki Ave onto Settlers Freeway into Burman Road into Old Grahamstown Rd into Ferguson via Mendi Rd into Ngesi str into Ntshekisa Rd into Njoli Road to Njoli Square, Kwazakhele.
- 7.1.1.2. Soweto-on-Sea (Nelson Mandela Rural) (Origin), DURBAN (Korsten) (Destination) ecbrcwd026(3200D9332AQQ00045304)From Soweto taxi rank, Johnson Rd, Zwide along Johnson Road into Koyana Str into Spondo Str into Uitenhage Rd into Chase Str into Keeton Str into Lindsay Rd into Standford Rd into Durban Rd taxi rank, Korsten and return via the same route.
- 7.1.1.3. NU6 Motherwell (Nelson Mandela Rural) (Origin), Griffin Street Taxi Rank (Port Elizabeth) (Destination) -

ecbrcwd038(3209UR320AG900045315)From NU6 taxi rank, Weza Str, Motherwell into Nzunga Str onto M17 into old Grahamstown Rd through Swartkops, onto N2 freeway through to Griffen Str taxi rank and return via M17 into Nzunga Str into Weza Str into Nyara str into Kaulela Str into Tyityaba Str into Nkcembe Str to Xhama str taxi rank, N12, Motherwell.

- 7.1.1.4. GOVAN MBEKI (PE-Central) (Origin), UPE (Urban) (Nelson Mandela Rural) (Destination) ecbrcwd042(332AG83209UN00045342)From Griffen str taxi rank, Holland Str into Govan Mbeki Ave onto Settlers freeway into Humewood Dr into 2nd Ave into College Campus, into 3rd Ave into Erasmus dr into Admirelity Dr into University Drive and turn at UPE Entrance and return via the same route.
- 7.1.1.5. DURBAN (Korsten) (Origin), St. Albans Prison (Nelson Mandela Rural) (Destination) ecbrcwd048(332AQQ32001000045351)From Durban rd taxi rank, Korsten into Kempston rd into Bird Dr into Cape Rd to St. Albans Prison taxi rank and return via the same route.
- 7.1.1.6. NJOLI (Kwazakhele) (Origin), Durban Metro (Destination) ecbrcwd056(332GEE21004R10045359)From Singlemen's Quarters taxi rank, Njoli Rd, Kwazakhele into Ntshekisa Str into Ferguson Rd into old Grahamstown rd onto N2 via Nanaga via Grahamstown via Peddie via King William's Town via Komga via Butterworth (drop off) via Idutywa (drop off), via Umtata Main rank, York rd (drop off & pick up) via Qumbu (drop off) via Mount Frere via Mount Ayliff via Kokstad via Hardin via Port Shepstone via Empangeni to Beria Str taxi rank, Durban (pick up & drop off) and return via the same route.
- 7.1.1.7. NJOLI (Kwazakhele) (Origin), Engcobo (Destination) ecbrcwd058(332GEE31005D10045362)From Singlemen's Quarters taxi rank, Njoli rd, Kwazakhele into Ntshekisa Str into Ferguson Rd into old Grahamstown Rdn into Baxter Rd into Burman Rd onto N2 via Nanaga via Grahamstown, via Fort Beaufort via Seymour via Whittlesea via Queenstown via Cofimvaba to Engcobo High str taxi rank (pick up & drop off) and return via the same route.
- 7.1.1.8. Griffin Street Taxi Rank (Port Elizabeth) (Origin), Humansdorp (Destination) ecbrcwd062(320AG931008810045366)From Griffin Str taxi rank Holland Str into Govan Mbeki Ave onto Settlers Freeway, onto N2 via R330 to Hankey Main Rd taxi rank (pick up & drop off) proceed R330 to Meerblock taxi rank, Jeffreys Bay (pick up & drop off) back onto R330 onto R102 to Humansdorp taxi rank (pick up & drop off) and return via R102 onto N2 to Griffen Str taxi rank, Port Elizabeth.
- 1) AOECWDLB9797 2) Mayenzeke Mnukwa 8110245467088
- 4) LECWDLB66587 Amendment of Route
- 6) PORT ELIZABETH AND DISTRICTS TAXI ASSOCIATION 801 CORNER HOUSE, MAIN STREET, PORT ELIZABETH, 6001

3) 25 Garreth Nombiba Street, Walmer Township, PORT ELIZABETH, 6070 PORT ELIZABETH AND DISTRICTS TAXI ASSOCIATION
5) 1 x 14 (Seating)

Gazette Number: GGECWD220 (12 Sep 2014)

- 7.1.) Proposed List of Routes
- 7.1.1.) Minibus taxi-type service
- 7.1.1.1. NU6 Motherwell (Nelson Mandela Rural) (Origin), Griffin Street Taxi Rank (Port Elizabeth) (Destination) ecbrcwd038(3209UR320AG900045315)From NU6 taxi rank, Weza Str, Motherwell into Nzunga Str onto M17 into old Grahamstown Rd through Swartkops, onto N2 freeway through to Griffen Str taxi rank and return via M17 into Nzunga Str into Weza Str into Nyara str into Kaulela Str into Tyityaba Str into Nkcembe Str to Xhama str taxi rank, N12, Motherwell.
- 7.1.1.2. GOVAN MBEKI (PE-Central) (Origin), UPE (Urban) (Nelson Mandela Rural) (Destination) ecbrcwd042(332AG83209UN00045342)From Griffen str taxi rank, Holland Str into Govan Mbeki Ave onto Settlers freeway into Humewood Dr into 2nd Ave into College Campus, into 3rd Ave into Erasmus dr into Admirelity Dr into University Drive and turn at UPE Entrance and return via the same route.
- 7.1.1.3. Griffin Street Taxi Rank (Port Elizabeth) (Origin), Mount Pleasant B(Urban) (Nelson Mandela Rural) (Destination) ecbrcwd044(320AG93209US00045347)From Griffen Str taxi rank, Holland Str into Govan Mbeki Ave onto Settlers freeway into Walmer Boulevard into 5th Ave into Villiers Rd into 6th Ave into Main Road (Walmer) into William Moffat Str into Harold Str (Charlo) into Walter Rd into Buffelsfontein Rd (Mount Pleasant) into Athlone Str into Cyrill Str taxi rank and return via High Str same route or Buffelsfontein, Walmer Boulevard, onto Settlers freeway, Strand Str to Griffen Str taxi rank.
- 7.1.1.4. Griffin Street Taxi Rank (Port Elizabeth) (Origin), Walmer (Nelson Mandela Rural) (Destination) ecbrcwd045(320AG93200CH00045348)From Griffen Str taxi rank, Holland Str into Govan Mbeki Ave into Russell Rd via Cape Rd into Target Kloof Str into River Rd into 8th Ave into Main Road (Walmer) into 9th Ave cross Heugh Rd into Fountain Str to Fountain Str taxi rank and return via the same route, or via Heugh Rd into 6th Ave into Target Kloof, into Cape Rd, Russell Rd to Griffen Str taxi rank.
- 7.1.1.5. MKWENKWE (KwaDwesi) (Origin), Griffin Street Taxi Rank (Port Elizabeth) (Destination) ecbrcwd046(332EVB320AG900045349)From Mkwenkwe str taxi rank, Kwadwesi along Mkwenkwe str cross Uitenhage rd into Ralo str into Bethelsdorp rd into Uitenhage rd into Commercial rd into Govan Mbeki Ave into Griffen str taxi rank

and return via the same route.

- 7.1.1.6. Griffin Street Taxi Rank (Port Elizabeth) (Origin), East London (Destination) ecbrcwd055(320AG931004U10045358)From Griffen Str taxi rank Holland Str into Govan Mbeki Avenue onto Settlers Freeway, N2 north via Colchester, via Grahamstown, via Beaufort Street taxi rank (drop off) via Peddie taxi rank (drop off) to Cathcart Str taxi rank, King William's Town (pick up & drop off) proceed onto N2 to Mdantsane, Qumza High Way taxi rank, East London (pick up & drop off) and return via the same route.
- 7.1.1.7. Griffin Street Taxi Rank (Port Elizabeth) (Origin), Humansdorp (Destination) ecbrcwd062(320AG931008810045366)From Griffin Str taxi rank Holland Str into Govan Mbeki Ave onto Settlers Freeway, onto N2 via R330 to Hankey Main Rd taxi rank (pick up & drop off) proceed R330 to Meerblock taxi rank, Jeffreys Bay (pick up & drop off) back onto R330 onto R102 to Humansdorp taxi rank (pick up & drop off) and return via R102 onto N2 to Griffen Str taxi rank, Port Elizabeth.
- 7.1.1.8. NJOLI (Kwazakhele) (Origin), Durban Metro (Destination) ecbrcwd056(332GEE21004R10045359)From Singlemen's Quarters taxi rank, Njoli Rd, Kwazakhele into Ntshekisa Str into Ferguson Rd into old Grahamstown rd onto N2 via Nanaga via Grahamstown via Peddie via King William's Town via Komga via Butterworth (drop off) via Idutywa (drop off), via Umtata Main rank, York rd (drop off & pick up) via Qumbu (drop off) via Mount Frere via Mount Ayliff via Kokstad via Hardin via Port Shepstone via Empangeni to Beria Str taxi rank, Durban (pick up & drop off) and return via the same route.
- 7.2.) Current List of Routes
- 7.2.1.) Minibus taxi-type service
- 7.2.1.1. NU6 Motherwell (Nelson Mandela Rural) (Origin), Griffin Street Taxi Rank (Port Elizabeth) (Destination) ecbrcwd038(3209UR320AG900045315)From NU6 taxi rank, Weza Str, Motherwell into Nzunga Str onto M17 into old Grahamstown Rd through Swartkops, onto N2 freeway through to Griffen Str taxi rank and return via M17 into Nzunga Str into Weza Str into Nyara str into Kaulela Str into Tyityaba Str into Nkcembe Str to Xhama str taxi rank, N12, Motherwell.
- 7.2.1.2. GOVAN MBEKI (PE-Central) (Origin), UPE (Urban) (Nelson Mandela Rural) (Destination) ecbrcwd042(332AG83209UN00045342)From Griffen str taxi rank, Holland Str into Govan Mbeki Ave onto Settlers freeway into Humewood Dr into 2nd Ave into College Campus, into 3rd Ave into Erasmus dr into Admirelity Dr into University Drive and turn at UPE Entrance and return via the same route.
- 7.2.1.3. Griffin Street Taxi Rank (Port Elizabeth) (Origin), Mount Pleasant B(Urban) (Nelson Mandela Rural) (Destination) ecbrcwd044(320AG93209US00045347)From Griffen Str taxi rank, Holland Str into Govan Mbeki Ave onto Settlers freeway into Walmer Boulevard into 5th Ave into Villiers Rd into 6th Ave into Main Road (Walmer) into William Moffat Str into Harold Str (Charlo) into Walter Rd into Buffelsfontein Rd (Mount Pleasant) into Athlone Str into Cyrill Str taxi rank and return via High Str same route or Buffelsfontein, Walmer Boulevard, onto Settlers freeway, Strand Str to Griffen Str taxi rank.
- 7.2.1.4. Griffin Street Taxi Rank (Port Elizabeth) (Origin), Walmer (Nelson Mandela Rural) (Destination) ecbrcwd045(320AG93200CH00045348)From Griffen Str taxi rank, Holland Str into Govan Mbeki Ave into Russell Rd via Cape Rd into Target Kloof Str into River Rd into 8th Ave into Main Road (Walmer) into 9th Ave cross Heugh Rd into Fountain Str to Fountain Str taxi rank and return via the same route, or via Heugh Rd into 6th Ave into Target Kloof, into Cape Rd, Russell Rd to Griffen Str taxi rank.
- 7.2.1.5. MKWENKWE (KwaDwesi) (Origin), Griffin Street Taxi Rank (Port Elizabeth) (Destination) ecbrcwd046(332EVB320AG900045349)From Mkwenkwe str taxi rank, Kwadwesi along Mkwenkwe str cross Uitenhage rd into Ralo str into Bethelsdorp rd into Uitenhage rd into Commercial rd into Govan Mbeki Ave into Griffen str taxi rank and return via the same route.
- 7.2.1.6. Griffin Street Taxi Rank (Port Elizabeth) (Origin), East London (Destination) ecbrcwd055(320AG931004U10045358)From Griffen Str taxi rank Holland Str into Govan Mbeki Avenue onto Settlers Freeway, N2 north via Colchester, via Grahamstown, via Beaufort Street taxi rank (drop off) via Peddie taxi rank (drop off) to Cathcart Str taxi rank, King William's Town (pick up & drop off) proceed onto N2 to Mdantsane, Qumza High Way taxi rank, East London (pick up & drop off) and return via the same route.
- 7.2.1.7. Griffin Street Taxi Rank (Port Elizabeth) (Origin), Humansdorp (Destination) ecbrcwd062(320AG931008810045366)From Griffin Str taxi rank Holland Str into Govan Mbeki Ave onto Settlers Freeway, onto N2 via R330 to Hankey Main Rd taxi rank (pick up & drop off) proceed R330 to Meerblock taxi rank, Jeffreys Bay (pick up & drop off) back onto R330 onto R102 to Humansdorp taxi rank (pick up & drop off) and return via R102 onto N2 to Griffen Str taxi rank, Port Elizabeth.

1) AOECWDLB9797 2) G. Borens 6908085737086 2

3) 23004 Honour Street, Ext.35, Bethelsdorp, Port Elizabeth, 6059 NORWICH LONG DISTANCE TAXI 4) not available

# ASSOCIATION

5) 1 x 15 (Seating)

- NORWICH LONG DISTANCE TAXI ASSOCIATION PO BOX Gazette Number: GGECWD220 (12 Sep 2014) 22078, MAIN STREET, PORT ELIZABETH, 6001
- 7.1.) Proposed List of Routes
- 7.1.1.) Minibus taxi-type service

New OL

- 7.1.1.1. Norwich (Nelson Mandela Rural) (Origin), Seaview (Seaview) (Destination) ecbrcwd195(3209UM32001J00045583)From Norwich rank along Strand Str into M9 into Walmer Boulevard into Fifth Ave, into Villiers Rd into Sixth Ave into Main Rd (Walmer) into 17th Ave into Harold Str (Charlo) into Walter Rd into Buffelsfontein Rd (Mount Pleasant) into Seaview Rd into Old Seaview Road Bus shelters and return via the same route.
- 7.1.1.2. Norwich (Nelson Mandela Rural) (Origin), Uitenhage (Destination) ecbrcwd194(3209UM3100L900045581)From Norwich rank along Strand Street into Russell Rd, into Govan Mbeki Ave, Along Commercial Rd, into Uitenhage Rd, into Dyke Rd, into Old Uitenhage Rd, into Constitution rank, Uitenhage and return via the same route.
- 7.1.1.3. Norwich (Nelson Mandela Rural) (Origin), Missionvale (Nelson Mandela Rural) (Destination) ecbrcwd196(3209UM32007W00045584)From Norwich rank along Strand Str into Russell Rd into Govan Mbeki Ave into Uitenhage Rd into Commercial Rd into Uitenhage Rd into Dyke Rd into Rottingdean Rd into St. Leonards Rd into Dyke Road into Old Bethelsdorp Rd into Old Uitenhage Rd (Missionvale) to bus shelters at Vista University and return via the same route.
- 7.1.1.4. Norwich (Nelson Mandela Rural) (Origin), Aberdeen (Destination) ecbrcwd201(3209UM31000110045591)From Norwich Taxi Rank into Strand Str into Victoria Quay, into Manchester Str, into Govan Mbeki Aven into Commercial Rd into Uitenhage Rd via Constitution taxi rank, Uitenhage (pick up & drop off) via Glenconnor (R75) via Springbok Str, Jansenville (pick up & drop off) via taxi rank on corner of Narsing & Snowdrop Str, Graaff-Reinet (pick up & drop off) via the N9 to Jones Str, Aberdeen (pick up & drop off) and return via the same route.
- 7.1.1.5. Norwich (Nelson Mandela Rural) (Origin), Cape Town CBD (City of Cape Town) (Destination) ecbrcwd200(3209UM4209SS10045590)From Norwich taxi rank into Strand Str into Victoria Quay, into Manchester Str, into Govan Mbeki Ave into Mount Rd, onto the N2 via Kareedouw (pick up & drop off) via Canvada Str bus shelters, Joubertina (pick up & drop off) via Krakeel via Louterwater (pick up & drop off) via Misgund (pick up & drop off) via Haarlem (pick up & drop off) via Avontuur (pick up & drop off) via Uniondale (R62) (pick up & drop off) via De Rust (R339) (pick up & drop off) via Dysselsdorp (N12) via Springbok Avenue Circle, Oudtshoorn (pick up & drop off) via Calitzdorp (R62) via Ladismith via Barrydale via Montagu via Ashton (N15) via Robertson via Worcester (N1) via Paarl to Belhar taxi rank on the corner of Alabama & Hanover Str, Cape Town (pick up & drop off) and return via the same route.
- 7.1.1.6. Norwich (Nelson Mandela Rural) (Origin), East London Taxi City Rank (Destination) ecbrcwd205(3209UM30013F10045596)From Norwich Taxi Rank into Strand Str into Victoria Quay into Manchester Str, into Govan Mbeki Ave, onto N2 north via Colchester, Alexandria, Port Alfred to East London City Taxi Rank (drop off only) and return via the same route.
- 7.1.1.7. Norwich (Nelson Mandela Rural) (Origin), East London Taxi City Rank (Destination) ecbrcwd204(3209UM30013F10045595)From Norwich Taxi Rank into Strand Str into Victoria Quay into Manchester Str, into Govan Mbeki Ave, onto N2 north via Colchester, Grahamstown, Peddie, King William's Town to East London City Taxi Rank (drop off only) and return via the same route.
- 3) 84 TSHANGANA STREET, NEW BRIGHTON, PORT 1) AOECWDLB9797 2) Nkululeko Msuthu 8105195268080 ELIZABETH, 6200 PORT ELIZABETH AND 9 DISTRICTS TAXI ASSOCIATION 4) not available New OL 5) 1 x 13 (Seating) 6) PORT ELIZABETH AND DISTRICTS TAXI ASSOCIATION Gazette Number: GGECWD220 (12 Sep 2014) 801 CORNER HOUSE, MAIN STREET, PORT ELIZABETH, 6001 7.1.) Proposed List of Routes 7.1.1.) Minibus taxi-type service 7.1.1.1. Njoli Square (Nelson Mandela Rural) (Origin), Griffin Street Taxi Rank (Port Elizabeth) (Destination) ecbrcwd021 (3209UO320AG900045298) From Njoli Square, Kwazakhele along Njoli Rd into Ntshekisa Str into Commercial Rd, Govan Mbeki Ave to Griffen Str Taxi Rank and return via Holland Str into Govan Mbeki Ave onto Settlers Freeway into Burman Road into Old Grahamstown Rd into Ferguson via Mendi Rd into Ngesi str into Ntshekisa Rd into Njoli Road to Njoli Square, Kwazakhele. 7.1.1.2. Seyisi Square (Nelson Mandela Rural) (Origin), Griffin Street Taxi Rank (Port Elizabeth) (Destination) ecbrcwd023(3209UP320AG900045300)From Sevisi Square taxi rank, Kwazakhele along Sevisi Str into Maganda Str into
  - Moduka Str into Ntshekisa Str into Commercial Rd into Govan Mbeki Ave to Griffin Str taxi rank and return via Holland Str 95

into Govan Mbeki Ave onto Settlers Freeway into Burman Road into Old Grahamstown Rd into Ferguson Rd into Ave A into Tshangana Str into Maqanda Str into Seyisi Square taxi rank.

- 7.1.1.3. NU6 Motherwell (Nelson Mandela Rural) (Origin), Griffin Street Taxi Rank (Port Elizabeth) (Destination) ecbrcwd038(3209UR320AG900045315)From NU6 taxi rank, Weza Str, Motherwell into Nzunga Str onto M17 into old Grahamstown Rd through Swartkops, onto N2 freeway through to Griffen Str taxi rank and return via M17 into Nzunga Str into Weza Str into Nyara str into Kaulela Str into Tyityaba Str into Nkcembe Str to Xhama str taxi rank, N12, Motherwell.
- 7.1.1.4. GOVAN MBEKI (PE-Central) (Origin), UPE (Urban) (Nelson Mandela Rural) (Destination) ecbrcwd042(332AG83209UN00045342)From Griffen str taxi rank, Holland Str into Govan Mbeki Ave onto Settlers freeway into Humewood Dr into 2nd Ave into College Campus, into 3rd Ave into Erasmus dr into Admirelity Dr into University Drive and turn at UPE Entrance and return via the same route.
- 7.1.1.5. MKWENKWE (KwaDwesi) (Origin), Griffin Street Taxi Rank (Port Elizabeth) (Destination) ecbrcwd046(332EVB320AG900045349)From Mkwenkwe str taxi rank, Kwadwesi along Mkwenkwe str cross Uitenhage rd into Ralo str into Bethelsdorp rd into Uitenhage rd into Commercial rd into Govan Mbeki Ave into Griffen str taxi rank and return via the same route.
- 7.1.1.6. NJOLI (Kwazakhele) (Origin), Durban Metro (Destination) ecbrcwd056(332GEE21004R10045359)From Singlemen's Quarters taxi rank, Njoli Rd, Kwazakhele into Ntshekisa Str into Ferguson Rd into old Grahamstown rd onto N2 via Nanaga via Grahamstown via Peddie via King William's Town via Komga via Butterworth (drop off) via Idutywa (drop off), via Umtata Main rank, York rd (drop off & pick up) via Qumbu (drop off) via Mount Frere via Mount Ayliff via Kokstad via Hardin via Port Shepstone via Empangeni to Beria Str taxi rank, Durban (pick up & drop off) and return via the same route.
- 7.1.1.7. NJOLI (Kwazakhele) (Origin), Engcobo (Destination) ecbrcwd058(332GEE31005D10045362)From Singlemen's Quarters taxi rank, Njoli rd, Kwazakhele into Ntshekisa Str into Ferguson Rd into old Grahamstown Rdn into Baxter Rd into Burman Rd onto N2 via Nanaga via Grahamstown, via Fort Beaufort via Seymour via Whittlesea via Queenstown via Cofimvaba to Engcobo High str taxi rank (pick up & drop off) and return via the same route.
- 7.1.1.8. Griffin Street Taxi Rank (Port Elizabeth) (Origin), Humansdorp (Destination) ecbrcwd062(320AG931008810045366)From Griffin Str taxi rank Holland Str into Govan Mbeki Ave onto Settlers Freeway, onto N2 via R330 to Hankey Main Rd taxi rank (pick up & drop off) proceed R330 to Meerblock taxi rank, Jeffreys Bay (pick up & drop off) back onto R330 onto R102 to Humansdorp taxi rank (pick up & drop off) and return via R102 onto N2 to Griffen Str taxi rank, Port Elizabeth.

1) AOECWDLB9798 2) THEMBELANI YOKO 7307085364083 2	3) 15 MAKINA STREET, ZWIDE, PORT ELIZABETH, 6000 PORT ELIZABETH AND DISTRICTS TAXI ASSOCIATION
4) not available New OL	5) 1 x 15 (Seating)
6) PORT ELIZABETH AND DISTRICTS TAXI ASSOCIATION 801 CORNER HOUSE, MAIN STREET, PORT ELIZABETH, 6001	Gazette Number: GGECWD220 (12 Sep 2014)

7.1.) Proposed List of Routes

7.1.1.) Minibus taxi-type service

- 7.1.1.1. Njoli Square (Nelson Mandela Rural) (Origin), Griffin Street Taxi Rank (Port Elizabeth) (Destination) ecbrcwd021 (3209UO320AG900045298)From Njoli Square, Kwazakhele along Njoli Rd into Ntshekisa Str into Commercial Rd, Govan Mbeki Ave to Griffen Str Taxi Rank and return via Holland Str into Govan Mbeki Ave onto Settlers Freeway into Burman Road into Old Grahamstown Rd into Ferguson via Mendi Rd into Ngesi str into Ntshekisa Rd into Njoli Road to Njoli Square,Kwazakhele.
- 7.1.1.2. NU6 Motherwell (Nelson Mandela Rural) (Origin), Griffin Street Taxi Rank (Port Elizabeth) (Destination) ecbrcwd038(3209UR320AG900045315)From NU6 taxi rank, Weza Str, Motherwell into Nzunga Str onto M17 into old Grahamstown Rd through Swartkops, onto N2 freeway through to Griffen Str taxi rank and return via M17 into Nzunga Str into Weza Str into Nyara str into Kaulela Str into Tyityaba Str into Nkcembe Str to Xhama str taxi rank, N12, Motherwell.
- 7.1.1.3. GOVAN MBEKI (PE-Central) (Origin), UPE (Urban) (Nelson Mandela Rural) (Destination) ecbrcwd042(332AG83209UN00045342)From Griffen str taxi rank, Holland Str into Govan Mbeki Ave onto Settlers freeway into Humewood Dr into 2nd Ave into College Campus, into 3rd Ave into Erasmus dr into Admirelity Dr into University Drive and turn at UPE Entrance and return via the same route.
- 7.1.1.4. MKWENKWE (KwaDwesi) (Origin), Griffin Street Taxi Rank (Port Elizabeth) (Destination) ecbrcwd046(332EVB320AG900045349)From Mkwenkwe str taxi rank, Kwadwesi along Mkwenkwe str cross Uitenhage rd into Ralo str into Bethelsdorp rd into Uitenhage rd into Commercial rd into Govan Mbeki Ave into Griffen str taxi rank and return via the same route.

- 7.1.1.5. NJOLI (Kwazakhele) (Origin), Durban Metro (Destination) ecbrcwd056(332GEE21004R10045359)From Singlemen's Quarters taxi rank, Njoli Rd, Kwazakhele into Ntshekisa Str into Ferguson Rd into old Grahamstown rd onto N2 via Nanaga via Grahamstown via Peddie via King William's Town via Komga via Butterworth (drop off) via Idutywa (drop off), via Umtata Main rank, York rd (drop off & pick up) via Qumbu (drop off) via Mount Frere via Mount Ayliff via Kokstad via Hardin via Port Shepstone via Empangeni to Beria Str taxi rank, Durban (pick up & drop off) and return via the same route.
- 7.1.1.6. NJOLI (Kwazakhele) (Origin), Engcobo (Destination) ecbrcwd058(332GEE31005D10045362)From Singlemen's Quarters taxi rank, Njoli rd, Kwazakhele into Ntshekisa Str into Ferguson Rd into old Grahamstown Rdn into Baxter Rd into Burman Rd onto N2 via Nanaga via Grahamstown, via Fort Beaufort via Seymour via Whittlesea via Queenstown via Cofimvaba to Engcobo High str taxi rank (pick up & drop off) and return via the same route.
- 7.1.1.7. Griffin Street Taxi Rank (Port Elizabeth) (Origin), Humansdorp (Destination) ecbrcwd062(320AG931008810045366)From Griffin Str taxi rank Holland Str into Govan Mbeki Ave onto Settlers Freeway, onto N2 via R330 to Hankey Main Rd taxi rank (pick up & drop off) proceed R330 to Meerblock taxi rank, Jeffreys Bay (pick up & drop off) back onto R330 onto R102 to Humansdorp taxi rank (pick up & drop off) and return via R102 onto N2 to Griffen Str taxi rank, Port Elizabeth.
- 7.1.1.8. Seyisi Square (Nelson Mandela Rural) (Origin), Griffin Street Taxi Rank (Port Elizabeth) (Destination) ecbrcwd023(3209UP320AG900045300)From Sevisi Square taxi rank, Kwazakhele along Sevisi Str into Maganda Str into Moduka Str into Ntshekisa Str into Commercial Rd into Govan Mbeki Ave to Griffin Str taxi rank and return via Holland Str into Govan Mbeki Ave onto Settlers Freeway into Burman Road into Old Grahamstown Rd into Ferguson Rd into Ave A into Tshangana Str into Maqanda Str into Seyisi Square taxi rank.

3) 6367 HALANI LOCATION, GRAHAMSTOWN,

SERVICE TAXI ASSOCIATION

GRAHAMSTOWN, 6139 GRAHAMSTOWN UNCEDO

1) AOECWDLB9798 2) M. Mgqobele 5405115272086 6

4) not available New OL

5) 1 x 9 (Seating) 6) GRAHAMSTOWN UNCEDO SERVICE TAXI ASSOCIATION Gazette Number: GGECWD220 (12 Sep 2014) P O BOX 140, GRAHAMSTOWN, GRAHAMSTOWN, 6140

- 7.1.) Proposed List of Routes
- 7.1.1.) Minibus taxi-type service
- 7.1.1.1. Grahamstown (Origin), Grahamstown (Destination) ecbrcwd422(31006E31006E00045869)1. From Extension 6, 8 and 9 Joza Township taxi ranks via Sonny Str into Vellem Str, Nompondo Str down Mandela Str into Albert Str down Raglan and Beaufort Str into Hill Str or Bathurst Str into High Str into Somerset Str - up Cradock Rd to upside Army Base and back down Cradock Rd through Howick Str into Constitution and up Milner Str to Settlers Hospital and back into Bathurst Str into Baufort Str into Raglan Rd up N2 into Ncame Str into Sonny Str to Extension 6, 8 and 9 Joza Township taxi rank.

Or

From Extension 6, 8 and 9 Joza Township taxi rank via Sonny Str into Vellem,

Nompondo Str through Mandela and Albert Str into Raglan Road through Beaufort into Hill Str or Bathurst Str into High into Somerset Str via Constitution Str into Milner Str via Settlers Hospital and back up Ilchester down Taunton Rd and back down Templeton Drive into Park Rd into Caldicott into Albany Road into Fitchat Str via Mandela to Joza route and return via the same route.

2. From OK-Checkers taxi rank in High Str via Bathurst or Hill Str down Beaufort Str, Raglan Rd into Albert Str up Mandela Str down Ncame Str to Extension 7, 8 and 9 Joza Township taxi ranks and return via the same route.

From Shoprite Taxi rank into Market Str into York Str down Beaufort Str joining Raglan Rd through Mandela Str 3. and Sonny via Extension 5 to Extension 7, 8 and 9 Joza Township taxi rank and return via the same route. Or

From Shoprite Taxi rank down Market Str into York Str down Beaufort Str - Raglan Road into Albert Str up Victoria Road to Hlalani Location pass Lombo Str into Mandela Str via Xolani Location and return into "O" Str through Mandela Str to Shoprite Taxi rank and return.

From Queen Str Sheltered Taxi rank into Link Str though Beaufort Str and up Raglan Rd through N2 National Road into Ncame Str into Sonny Str via Extension 5 to Extension 6 and return via the same route.

7.1.1.2. Grahamstown (Origin), Khayelitsha (Khayelitsha) (Destination) - ecbrcwd423(31006E4200P910045870)From Uncedo Taxi rank, upper Raglan Rd down Raglan Rd then straight up Beaufort Str and then turn onto N2 then turn via Motherwell or down Daku Rd taxi rank, Port Elizabeth (drop off & pick up) again up Daku Rd then turn Struandale Rd then turn Ntshekisa Rd then turn Uitenhage Rd then turn right Cape Rd then onto the N2 via Humansdorp to Skosana Taxi rank, Plettenberg Bay (pick up & drop off) via Nelson Str, Knysna to Cradock Str Taxi Rank, George (drop off & pick up) to taxi rank in Bill Jeffrey Drive, Mosselbay (pick up & drop off) via Riversdale, River Sonderend, via Swellendam, Caledon, Grabouw, Somerset West then to Khayelitsha taxi rank, Cape Town (pick up & drop off) and return via the same route.

- 7.1.1.3. Grahamstown (Origin), Durban Metro (Destination) ecbrcwd424(31006E21004R10045871)From Uncedo Taxi Rank upper Raglan Rd up Raglan Rd then M2 via Peddie Taxi rank (drop off & pick up) via King William's Town Market Square taxi rank (drop off & pick up) via Komga via Butterworth, Grubb Street taxi rank (drop off & pick up) then via Idutywa then to Umtata, Eagle Str taxi rank (drop off & pick up) then to Qumba via Mount Frere, via Mount Ayliff via Kokstad, via Hardin Port Shepstone to Swintin Str taxi rank next to Walmer Hostel, Durban (drop off & pick up) and return via the same route.
- 7.1.1.4. Grahamstown (Origin), Kwazakhele (Nelson Mandela Rural) (Destination) ecbrcwd425(31006E3200DA10045872)From Uncedo taxi rank upper Raglan Rd, down Raglan Rd joining Beaufort Str via Shoprite Local Taxi rank (pick up) up George Str onto N2 via Bathurst Taxi Rank (George Str) (drop off & pick up) via Port Alfred Taxi rank (drop off & pick up) and onto R72 via Kenton on Sea taxi rank (drop off & pick up) then onto R72 then turn left via Ncanara onto N2, then down Daku Rd to Njoli Square taxi rank, Kwazakhele, Port Elizabeth (drop off & pick up) and return via the same route.
- 7.1.1.5. Grahamstown (Origin), Queenstown (Destination) ecbrcwd426(31006E3100HT10045873)From Uncedo taxi rank, upper Raglan Rd, onto N2, onto R67, onto R63 via Fort Beaufort, Camble Str taxi rank (drop off & pick up) and turn Camble Str and onto R67 Alice Taxi rank (drop off & pick up) and return through R67 then Camble Str then onto R67 via Seymour Taxi Rank (drop off & pick up) via Whittlesea Taxi Rank (drop off & pick up) to Victoria Rd Taxi Rank, Queenstown (drop off & pick up) and return via the same route.
- 7.1.1.6. Grahamstown (Origin), Johannesburg Other (Johannesburg South) (Destination) ecbrcwd427(31006E12059J10045874)From Uncedo Taxi Rank upper Raglan Rd, then onto N2 onto R67, onto R63 via Fort Beaufort Camble Str taxi rank (drop off & pick up) turn Camble Str, onto R67 to Alice Taxi rank (drop off & pick up) and return through R67 then Camble Str, join R67 via Seymour Taxi Rank (drop off & pick up) and via Whittlesea Taxi rank (drop off & pick up) to Queenstown turn onto N6 via Aliwal North via Boxville via Smithfield via Reddersburg then via Bloemfontein via Kroonstad via Ventersburg to Johannesburg Park Station Taxi Rank (drop off & pick up) and return via the same route.
- AOECWDLB9799 2) RT MAKASI 4211035520088
   3) 23 DU PLOOY STREET, ROWALLAN PARK, PORT ELIZABETH, 6000 PORT ELIZABETH AND DISTRICTS TAXI ASSOCIATION
   not available New OL
   PORT ELIZABETH AND DISTRICTS TAXI ASSOCIATION 801 CORNER HOUSE, MAIN STREET, PORT ELIZABETH, 6001
   23 DU PLOOY STREET, ROWALLAN PARK, PORT ELIZABETH, 6000 PORT ELIZABETH AND DISTRICTS TAXI ASSOCIATION
   3) 23 DU PLOOY STREET, ROWALLAN PARK, PORT ELIZABETH, 6000 PORT ELIZABETH AND DISTRICTS TAXI ASSOCIATION
   5) 1 x 15 (Seating)
   Gazette Number: GGECWD220 (12 Sep 2014)
- 7.1.) Proposed List of Routes
- 7.1.1.) Minibus taxi-type service
- 7.1.1.1. Veeplaas (Nelson Mandela Rural) (Origin), DURBAN (Korsten) (Destination) ecbrcwd029(32007X332AQQ00045307)From Crown taxi rank, Koyana Str, Veeplaas along Koyana Str into Spondo Str into Uitenhage Rd into Chase Str into Keeton Str into Lindsay Rd into Standford Rd into Durban Rd taxi rank, Korsten and return via the same route.
- 7.1.1.2. Soweto-on-Sea (Nelson Mandela Rural) (Origin), DURBAN (Korsten) (Destination) ecbrcwd026(3200D9332AQQ00045304)From Soweto taxi rank, Johnson Rd, Zwide along Johnson Road into Koyana Str into Spondo Str into Uitenhage Rd into Chase Str into Keeton Str into Lindsay Rd into Standford Rd into Durban Rd taxi rank, Korsten and return via the same route.
- 7.1.1.3. NU6 Motherwell (Nelson Mandela Rural) (Origin), Griffin Street Taxi Rank (Port Elizabeth) (Destination) ecbrcwd038(3209UR320AG900045315)From NU6 taxi rank, Weza Str, Motherwell into Nzunga Str onto M17 into old Grahamstown Rd through Swartkops, onto N2 freeway through to Griffen Str taxi rank and return via M17 into Nzunga Str into Weza Str into Nyara str into Kaulela Str into Tyityaba Str into Nkcembe Str to Xhama str taxi rank, N12, Motherwell.
- 7.1.1.4. GOVAN MBEKI (PE-Central) (Origin), UPE (Urban) (Nelson Mandela Rural) (Destination) ecbrcwd041(332AG83209UN00045341)From Griffen str taxi rank, Holland Str into Govan Mbeki Ave onto Settlers Freeway into Humewood Dr into Admirelity Dr into University Dr and turn at UPE Entrance and return via the same route.
- 7.1.1.5. MBEKI (New Brighton) (Origin), DURBAN (Korsten) (Destination) ecbrcwd050(332GQT332AQQ00045353)From Zinyoka taxi rank, Mbeki rd along Mbeki rd into Gxilishe str into old Uitenhage rd through Missionvale into Main rd, Algoa Park into Chase str into Standford rd into Durban Rd taxi rank, Korsten and return via the same route.
- 7.1.1.6. Griffin Street Taxi Rank (Port Elizabeth) (Origin), East London (Destination) ecbrcwd055(320AG931004U10045358)From Griffen Str taxi rank Holland Str into Govan Mbeki Avenue onto Settlers Freeway, N2 north via Colchester, via Grahamstown, via Beaufort Street taxi rank (drop off) via Peddie taxi rank (drop off) to Cathcart Str taxi rank, King William's Town (pick up & drop off) proceed onto N2 to Mdantsane, Qumza High Way taxi rank, East London (pick up & drop off) and return via the same route.

1) AOECWDLB9801 2) E.E. Goliath 8111285095086 2	3) 5 Pleasent Street, Ext. 32 Bethelsdorp, Port Elzabeth, 6059 NORWICH LONG DISTANCE TAXI ASSOCIATION
4) not available New OL	5) 1 x 15 (Seating)
<ul> <li>6) NORWICH LONG DISTANCE TAXI ASSOCIATION PO BOX 22078, MAIN STREET, PORT ELIZABETH, 6001</li> </ul>	
7.1.) Proposed List of Routes	
7.1.1.) Minibus taxi-type service	
Taxi Rank into Strand Str into Victoria Quay, into Manch Uitenhage Rd via Constitution taxi rank, Uitenhage (picl	estination) - ecbrcwd201(3209UM31000110045591)From Norwich nester Str, into Govan Mbeki Aven into Commercial Rd into k up & drop off) via Glenconnor (R75) via Springbok Str, of Narsing & Snowdrop Str, Graaff-Reinet (pick up & drop off) via return via the same route.
Colchester via Paterson rank (pick up & drop off)(N10) rank, Somerset East (pick up & drop off) via Pearston (p	t (Destination) - ecbrcwd208(3209UM31006B10045606)From to Manchester Str, Into Govan Mbeki Ave onto N2 North via via Cookhouse station (pick up & drop off) via Francis Str taxi pick up & drop off) to taxi rank on corner of Narsing & Snowdrop unsenville, Glenconnor, Uitenhage to Strand Str, Port Elizabeth.
Ave, into Villiers Rd into Sixth Ave into Main Rd (Walme	aview) (Destination) - ank along Strand Str into M9 into Walmer Boulevard into Fifth er) into 17th Ave into Harold Str (Charlo) into Walter Rd into o Old Seaview Road Bus shelters and return via the same route.
7.1.1.4. Norwich (Nelson Mandela Rural) (Origin), Uitenhage (D Norwich rank along Strand Street into Russell Rd, into O Dyke Rd, into Old Uitenhage Rd, into Constitution rank,	Govan Mbeki Ave, Along Commercial Rd, into Uitenhage Rd, into
into Govan Ňbeki Ave into Mount Rd onto the N2, via H taxi rank, Plettenberg Bay (drop off & pick up) via Knys Taxi Rank, St. Marks Square, George (pick up & drop o	CBD (City of Cape Town) (Destination) - Taxi Rank into Strand Str into Victoria Quay, into Manchester Str, lumansdorp Taxi Rank (drop off & pick up) via the New Horizons sna Taxi Rank in Nelson Street (drop off & pick up) via Norwich (ff) via Mossel Bay Taxi rank in Bill Jeffrey Dr (pick up & drop off) r Str, Cape Town (pick up & drop off) and return via the same
Uitenhage Rd into Commercial Rd into Uitenhage Rd in	Nelson Mandela Rural) (Destination) - rank along Strand Str into Russell Rd into Govan Mbeki Ave into to Dyke Rd into Rottingdean Rd into St. Leonards Rd into Dyke /lissionvale) to bus shelters at Vista University and return via the
1) AOECWDLB9801 2) WM Mpange 5606235427084 8	<ol> <li>4742 Site and Service, Kwazakhele, Port Elizabeth,</li> <li>6205 Western Suburbs Taxi Association</li> </ol>

4) not available New OL

6) Western Suburbs Taxi Association Highfield Road Kempstone Motors, Port Elizabeth , Port Elizabeth , 6001

7.1.) Proposed List of Routes

- 7.1.1.) Minibus taxi-type service
- 7.1.1.1. Greenbushes (Nelson Mandela Rural) (Origin), Korsten (Nelson Mandela Rural) (Destination) ecbrcwd001(3209U33200CY00045270)From Kuyga taxi rank, Greenbushes into Old Cape Rd onto Freeway (N2), into Disa Ave into Burt Dr into Kempston Rd into Durban Rd, into Cottrell Str into taxi rank on the corner of Cottrell Str and Highfield Rd, Korsten and return via the same route.

5) 1 x 15 (Seating)

Gazette Number: GGECWD220 (12 Sep 2014)

- 7.1.1.2. Korsten (Nelson Mandela Rural) (Origin), Korsten (Nelson Mandela Rural) (Destination) ecbrcwd002(3200CY3200CY00045271)From taxi rank on the corner of Cottrell Str and Highfield Rd, Korsten into Cottrell Str into Durban Rd into Kempston Rd into Burt Dr into Disa Ave into Warbler Str (or from taxi rank into Highfield Rd into Ablett Str into Standford Rd onto N2 in Warbler Str – no pick up) to Westering area and return via Boshoff Str onto the Freeway (N2) into Disa Ave into Burt Drive into Kempston Rd into Durban Rd into Cottrell Str into the taxi rank on the corner of Cottrell Str and Highfield Road, Korsten.
- 7.1.1.3. COTTERELL (Korsten) (Origin), Draaifontein (Nelson Mandela Rural) (Destination) -

ecbrcwd003(332I363209U800045272)From taxi rank on the corner of Cottrell Str and Highfield Rd, Korsten into Cottrell Str into Durban Rd into Kempston Rd into Burt Dr into Disa Ave onto Freeway (N2), (or from taxi rank into Highfield Rd into Ablett Str into Standford Rd onto N2 Freeway – no pick up) left at turn-off to Kragga Kamma Rd, via Sunridge Park, Lorraine, Theescombe, Richmond, Lakeside, Colleen Glen to Seaview and Draaifontein area and return via the same route

Return via Colleen Glen, Lakeside, Richmond, Theescombe, Lorraine, Sunridge Park into Kragga Kamma Rd onto Old Cape Road via Newton Park, Greenacres, down Langenhoven Dr into Kempston Rd into Durban Rd into Cottrell Str into taxi rank on the corner of Cottrell Str and Highfield Rd, Korsten.

7.1.1.4. COTTERELL (Korsten) (Origin), Kabega Park (Nelson Mandela Rural) (Destination) ecbrcwd004(332I7O3200E000045273)From taxi rank on the corner of Cottrell Str and Highfield Rd, Korsten into Cottrell Str into Durban Rd into Kempston Rd into Burt Dr into Disa Ave onto Freeway (N2), (or from taxi rank into Highfield Rd into Ablett Str into Standford Rd onto N2 Freeway – no pick up) into second turn-off into Samantha Rd into Frikkie Kotze Dr into Walker Dr (Sherwood area) into Devon Rd into Caledon Str into Headingley Rd into Penridge Rd into Delt Str into Avondale Rd, Kabega Park into Northumberland Ave into Old Cape Rd onto Freeway (N2) into Disa Ave into Burt Drive into Kempston Rd into Durban Rd into Cottrell Str into taxi rank on the corner of Cottrell Str and Highfield Road, Korsten.

or

7.1.1.5. COTTERELL (Korsten) (Origin), Lorraine (Nelson Mandela Rural) (Destination) ecbrcwd005(33217O3200E100045274)From taxi rank on the corner of Cottrell Str and Highfield Rd into Cottrell Str into Durban Rd into Kempston Rd into Burt Dr into Disa Ave onto Freeway (N2), (or from taxi rank into Highfield Rd into Ablett Str into Standford Rd onto N2 Freeway – no pick up), left turn-off to Kragga Kamma turn at robot in Circular dr into Van Eck Str into Luneville Rd into Kragga Kamma Rd onto Freeway (N2), into Disa Ave into Burt Dr into Kempston Rd into Durban Rd to taxi rank at the corner of Cottrell Str and Highfield rd, Korsten or

Return from Luneville Rd into Van Eck Str into Pine Ave into William Moffett Expressway to Old Cape Rd into Langenhoven Dr into Kempston Rd into Gately Rd into Cottrell Str into taxi rank at the corner of Cottrell Str and Highfield Rd, Korsten.

7.1.1.6. COTTERELL (Korsten) (Origin), THORNHILL (Mount Croix) (Destination) - ecbrcwd006(332I7O3329YE00045275)From taxi rank on the corner of Cottrell Str and Highfield Rd, Korsten into Cottrell Str into Durban Rd into Kempston Rd into Burt Dr into Disa Ave onto Freeway (N2) into Old Cape Rd, (or from taxi rank into Highfield Rd into Ablett Str into Standford Rd onto N2 Freeway into Old Cape Rd – no pick up) via Linton Grange, Kabega Park, Rowallan Park to Kuyga taxi rank, Greenbushes proceed to St. Albans, to Witteklip(Woodridge School) proceed to Thornhill station (pick up & drop off) and return via the same route.

1) AOECWDLB9802 2) GARY FRANKLIN TOBIAS 1 6305265115086	<li>3) 7 KEET CRESCENT, OVERBAAKENS, PORT ELIZABETH, 6070</li>
4) not available New OL	5) 1 x 6 (Seating)
6)	Gazette Number: GGECWD220 (12 Sep 2014)
7.1.) Proposed List of Routes	
7.1.1.) Metered taxi	
1) AOECWDLB9803 2) NOMAKHWEZI PRUDENCE NCEDE 2 7905260618080	3) 1607 SOLOMON MAHLANGU, PORT ALFRED, 6170
4) not available New OL	5) 1 x 15 (Seating)
6)	Gazette Number: GGECWD220 (12 Sep 2014)
7.1.) Proposed List of Routes	
7.1.1.) Charter service	
7.1.1.1. Port Alfred (Origin), Port Alfred (Destination) - ECBRCW SITUATED WITHIN THE NDLAMBE MUNICIPAL AREA REPUBLIC OF SOUTH AFRICA AND RETURN.	VDCHART031(3100HC3100HC00128378)FROM POINTS A OF PORT ALFRED TO POINTS SITUATED WITHIN THE

1) AOECWDLB9804 2) Mluleki Percival Gedze 7410106215084 3) 81 Ndakana Street Nu7, Motherwell, Port Elizabeth, 0 6211 PORT ELIZABETH AND DISTRICTS TAXI

ASSOCIATION

Gazette Number: GGECWD220 (12 Sep 2014)

5) 1 x 15 (Seating)

- 4) not available New OL
- PORT ELIZABETH AND DISTRICTS TAXI ASSOCIATION 801 CORNER HOUSE, MAIN STREET, PORT ELIZABETH, 6001
- 7.1.) Proposed List of Routes
- 7.1.1.) Minibus taxi-type service
- 7.1.1.1. GOVAN MBEKI (PE-Central) (Origin), UPE (Urban) (Nelson Mandela Rural) (Destination) ecbrcwd041(332AG83209UN00045341)From Griffen str taxi rank, Holland Str into Govan Mbeki Ave onto Settlers Freeway into Humewood Dr into Admirelity Dr into University Dr and turn at UPE Entrance and return via the same route.
- 7.1.1.2. NU6 Motherwell (Nelson Mandela Rural) (Origin), Griffin Street Taxi Rank (Port Elizabeth) (Destination) ecbrcwd038(3209UR320AG900045315)From NU6 taxi rank, Weza Str, Motherwell into Nzunga Str onto M17 into old Grahamstown Rd through Swartkops, onto N2 freeway through to Griffen Str taxi rank and return via M17 into Nzunga Str into Weza Str into Nyara str into Kaulela Str into Tyityaba Str into Nkcembe Str to Xhama str taxi rank, N12, Motherwell.
- 7.1.1.3. XHAMA (Motherwell) (Origin), Griffin Street Taxi Rank (Port Elizabeth) (Destination) ecbrcwd040(3328W2320AG900045340)From Xhama Str taxi rank, NU12, Motherwell into Nkcembe str into Ngedle str into Addo rd onto N2 Freeway (Settlers) via Russell rd to Griffen str taxi rank and return via the same route.
- 7.1.1.4. Griffin Street Taxi Rank (Port Elizabeth) (Origin), Mount Pleasant B(Urban) (Nelson Mandela Rural) (Destination) ecbrcwd044(320AG93209US00045347)From Griffen Str taxi rank, Holland Str into Govan Mbeki Ave onto Settlers freeway into Walmer Boulevard into 5th Ave into Villiers Rd into 6th Ave into Main Road (Walmer) into William Moffat Str into Harold Str (Charlo) into Walter Rd into Buffelsfontein Rd (Mount Pleasant) into Athlone Str into Cyrill Str taxi rank and return via High Str same route or Buffelsfontein, Walmer Boulevard, onto Settlers freeway, Strand Str to Griffen Str taxi rank.
- 7.1.1.5. Griffin Street Taxi Rank (Port Elizabeth) (Origin), Walmer (Nelson Mandela Rural) (Destination) ecbrcwd045(320AG93200CH00045348)From Griffen Str taxi rank, Holland Str into Govan Mbeki Ave into Russell Rd via Cape Rd into Target Kloof Str into River Rd into 8th Ave into Main Road (Walmer) into 9th Ave cross Heugh Rd into Fountain Str to Fountain Str taxi rank and return via the same route, or via Heugh Rd into 6th Ave into Target Kloof, into Cape Rd, Russell Rd to Griffen Str taxi rank.
- 7.1.1.6. NJOLI (Kwazakhele) (Origin), Durban Metro (Destination) ecbrcwd056(332GEE21004R10045359)From Singlemen's Quarters taxi rank, Njoli Rd, Kwazakhele into Ntshekisa Str into Ferguson Rd into old Grahamstown rd onto N2 via Nanaga via Grahamstown via Peddie via King William's Town via Komga via Butterworth (drop off) via Idutywa (drop off), via Umtata Main rank, York rd (drop off & pick up) via Qumbu (drop off) via Mount Frere via Mount Ayliff via Kokstad via Hardin via Port Shepstone via Empangeni to Beria Str taxi rank, Durban (pick up & drop off) and return via the same route.
- 7.1.1.7. NJOLI (Kwazakhele) (Origin), Engcobo (Destination) ecbrcwd058(332GEE31005D10045362)From Singlemen's Quarters taxi rank, Njoli rd, Kwazakhele into Ntshekisa Str into Ferguson Rd into old Grahamstown Rdn into Baxter Rd into Burman Rd onto N2 via Nanaga via Grahamstown, via Fort Beaufort via Seymour via Whittlesea via Queenstown via Cofimvaba to Engcobo High str taxi rank (pick up & drop off) and return via the same route.
- 7.1.1.8. Griffin Street Taxi Rank (Port Elizabeth) (Origin), Humansdorp (Destination) ecbrcwd062(320AG931008810045366)From Griffin Str taxi rank Holland Str into Govan Mbeki Ave onto Settlers Freeway, onto N2 via R330 to Hankey Main Rd taxi rank (pick up & drop off) proceed R330 to Meerblock taxi rank, Jeffreys Bay (pick up & drop off) back onto R330 onto R102 to Humansdorp taxi rank (pick up & drop off) and return via R102 onto N2 to Griffen Str taxi rank, Port Elizabeth.

1) AOECWDLB9804 2	2) NK Dyasi 5001075689086	3)		EET, COOKHOUSE, COOKHOUSE, ZABETH UNCEDO SERVICE TAXI
<ol><li>not available</li></ol>	New OL	5)	1 x 15 (Seating)	
,	I UNCEDO SERVICE TAXI ASSOCIATION n street, Port Elizabeth, 6001	Ga	azette Number:	GGECWD220 (12 Sep 2014)
7.1.) Proposed List or	fRoutes			

- 7.1.1.) Minibus taxi-type service
- 7.1.1.1. Somerset East (Origin), Somerset East (Destination) ecbrcwd449(3100JI3100JI00045906)From Uncedo taxi rank, Glen Avon rd into Glen Avon rd into Nojoli str proceed until Suurberg rd. At Aeroville entrance turn into Coetzee dr, turn into 2nd rd into Perseverance way and into Grace Crescent into Hope str into Bird ave into Carnation str and return via the same route.

- 7.1.1.2. Somerset East (Origin), Somerset East (Destination) ecbrcwd450(3100JI3100JI00045907)From Uncedo taxi rank, Glen Avon rd into Glen Avon rd into Francis str into 8th ave and return via the same route.
- 7.1.1.3. Somerset East (Origin), Somerset East (Destination) ecbrcwd451(3100JI3100JI00045908)From Uncedo taxi rank, Glen Avon rd into Glen Avon rd into 1st ave, New Brighton into Mjadu str and return via the same route.
- 7.1.1.4. Somerset East (Origin), Somerset East (Destination) ecbrcwd452(3100JI3100JI00045909)From Uncedo taxi rank, Glen Avon rd into Glen Avon rd into Francis str proceed to T-junction turn into Belgravia rd into Primrose str into Protea str and return via the same route.
- 7.1.1.5. Somerset East (Origin), Njoli Square (Nelson Mandela Rural) (Destination) ecbrcwd453(3100JI3209UO10045910)From Uncedo taxi rank, Glen Avon rd into Glen Avon rd into Worchester str into Caries str onto R63 via Cookhouse taxi rank (pick up & drop off) onto N10 via Golden Valley bus shelters (pick up & drop off) via Middleton bus shelters (pick up & drop off) via Kommadagga bus shelters (pick up & drop off) via Paterson bus shelters (pick up & drop off) via Colchester bus shelters (pick up & drop off) onto N2 proceed to Uncedo taxi rank at Njoli Square, Port Elizabeth (pick up & drop off) and return via the same route.

1) AOECWDLB9804 2) Z.W. Skoboyi 6512315576080 7	3) 6155 MAVAVANA STREET, KWAZAKHELE, PORT ELIZABETH, 6205 PORT ELIZABETH AND DISTRICTS TAXI ASSOCIATION
4) not available New OL	5) 1 x 15 (Seating)
<li>6) PORT ELIZABETH AND DISTRICTS TAXI ASSOCIATION 801 CORNER HOUSE, MAIN STREET, PORT ELIZABETH, 6001</li>	Gazette Number: GGECWD220 (12 Sep 2014)

- 7.1.) Proposed List of Routes
- 7.1.1.) Minibus taxi-type service
- 7.1.1.1. Seyisi Square (Nelson Mandela Rural) (Origin), DURBAN (Korsten) (Destination) ecbrcwd024(3209UP332AQQ00045301)From Seyisi Square taxi rank, Kwazakhele along Seyisi Str into Maqanda Str into Moduka Str into Ntshekisa Str into Chase Str into Keeton Str into Rd into Standford Rd into Durban Road taxi rank, Korsten and return via the same route.
- 7.1.1.2. KwaNoxolo (Nelson Mandela Rural) (Origin), Griffin Street Taxi Rank (Port Elizabeth) (Destination) ecbrcwd032(320079320AG900045309)From KwaNoxolo Township taxi rank into old Uitenhage Rd through Kleinskool, Main Rd, Missionvale into Uitenhage Rd into Commercial Rd, into Govan Mbeki Ave into Griffen Str taxi rank and return via Holland str onto Settlers Freeway into Commercial Rd into Uitenhage Rd, Main Rd, Missionvale, Kleinskool to KwaNoxolo taxi rank.
- 7.1.1.3. NU6 Motherwell (Nelson Mandela Rural) (Origin), Griffin Street Taxi Rank (Port Elizabeth) (Destination) ecbrcwd038(3209UR320AG900045315)From NU6 taxi rank, Weza Str, Motherwell into Nzunga Str onto M17 into old Grahamstown Rd through Swartkops, onto N2 freeway through to Griffen Str taxi rank and return via M17 into Nzunga Str into Weza Str into Nyara str into Kaulela Str into Tyityaba Str into Nkcembe Str to Xhama str taxi rank, N12, Motherwell.
- 7.1.1.4. GOVAN MBEKI (PE-Central) (Origin), UPE (Urban) (Nelson Mandela Rural) (Destination) ecbrcwd042(332AG83209UN00045342)From Griffen str taxi rank, Holland Str into Govan Mbeki Ave onto Settlers freeway into Humewood Dr into 2nd Ave into College Campus, into 3rd Ave into Erasmus dr into Admirelity Dr into University Drive and turn at UPE Entrance and return via the same route.
- 7.1.1.5. Griffin Street Taxi Rank (Port Elizabeth) (Origin), Mount Pleasant B(Urban) (Nelson Mandela Rural) (Destination) ecbrcwd044(320AG93209US00045347)From Griffen Str taxi rank, Holland Str into Govan Mbeki Ave onto Settlers freeway into Walmer Boulevard into 5th Ave into Villiers Rd into 6th Ave into Main Road (Walmer) into William Moffat Str into Harold Str (Charlo) into Walter Rd into Buffelsfontein Rd (Mount Pleasant) into Athlone Str into Cyrill Str taxi rank and return via High Str same route or Buffelsfontein, Walmer Boulevard, onto Settlers freeway, Strand Str to Griffen Str taxi rank.
- 7.1.1.6. NJOLI (Kwazakhele) (Origin), Durban Metro (Destination) ecbrcwd056(332GEE21004R10045359)From Singlemen's Quarters taxi rank, Njoli Rd, Kwazakhele into Ntshekisa Str into Ferguson Rd into old Grahamstown rd onto N2 via Nanaga via Grahamstown via Peddie via King William's Town via Komga via Butterworth (drop off) via Idutywa (drop off), via Umtata Main rank, York rd (drop off & pick up) via Qumbu (drop off) via Mount Frere via Mount Ayliff via Kokstad via Hardin via Port Shepstone via Empangeni to Beria Str taxi rank, Durban (pick up & drop off) and return via the same route.
- 7.1.1.7. NJOLI (Kwazakhele) (Origin), Engcobo (Destination) ecbrcwd058(332GEE31005D10045362)From Singlemen's Quarters taxi rank, Njoli rd, Kwazakhele into Ntshekisa Str into Ferguson Rd into old Grahamstown Rdn into Baxter Rd into Burman Rd onto N2 via Nanaga via Grahamstown, via Fort Beaufort via Seymour via Whittlesea via Queenstown via Cofimvaba to Engcobo High str taxi rank (pick up & drop off) and return via the same route.

7.1.1.8. Griffin Street Taxi Rank (Port Elizabeth) (Origin), Humansdorp (Destination) ecbrcwd062(320AG931008810045366)From Griffin Str taxi rank Holland Str into Govan Mbeki Ave onto Settlers Freeway, onto N2 via R330 to Hankey Main Rd taxi rank (pick up & drop off) proceed R330 to Meerblock taxi rank, Jeffreys Bay (pick up & drop off) back onto R330 onto R102 to Humansdorp taxi rank (pick up & drop off) and return via R102 onto N2 to Griffen Str taxi rank, Port Elizabeth.

1) AOECWDLB9804 2) Z.W. Skoboyi 6512315576080 8	3) 6155 MAVAVANA STREET, KWAZAKHELE, PORT ELIZABETH, 6205 PORT ELIZABETH AND DISTRICTS TAXI ASSOCIATION
4) not available New OL	5) 1 x 15 (Seating)
6) PORT ELIZABETH AND DISTRICTS TAXI ASSOCIATION 801 CORNER HOUSE, MAIN STREET, PORT ELIZABETH, 6001	Gazette Number: GGECWD220 (12 Sep 2014)

7.1.) Proposed List of Routes

7.1.1.) Minibus taxi-type service

- 7.1.1.1. Njoli Square (Nelson Mandela Rural) (Origin), Griffin Street Taxi Rank (Port Elizabeth) (Destination) ecbrcwd021(3209UO320AG900045298)From Njoli Square, Kwazakhele along Njoli Rd into Ntshekisa Str into Commercial Rd, Govan Mbeki Ave to Griffen Str Taxi Rank and return via Holland Str into Govan Mbeki Ave onto Settlers Freeway into Burman Road into Old Grahamstown Rd into Ferguson via Mendi Rd into Ngesi str into Ntshekisa Rd into Njoli Road to Njoli Square,Kwazakhele.
- 7.1.1.2. Seyisi Square (Nelson Mandela Rural) (Origin), Griffin Street Taxi Rank (Port Elizabeth) (Destination) ecbrcwd023(3209UP320AG900045300)From Seyisi Square taxi rank, Kwazakhele along Seyisi Str into Maqanda Str into Moduka Str into Ntshekisa Str into Commercial Rd into Govan Mbeki Ave to Griffin Str taxi rank and return via Holland Str into Govan Mbeki Ave onto Settlers Freeway into Burman Road into Old Grahamstown Rd into Ferguson Rd into Ave A into Tshangana Str into Maqanda Str into Seyisi Square taxi rank.
- 7.1.1.3. NU6 Motherwell (Nelson Mandela Rural) (Origin), Griffin Street Taxi Rank (Port Elizabeth) (Destination) ecbrcwd038(3209UR320AG900045315)From NU6 taxi rank, Weza Str, Motherwell into Nzunga Str onto M17 into old Grahamstown Rd through Swartkops, onto N2 freeway through to Griffen Str taxi rank and return via M17 into Nzunga Str into Weza Str into Nyara str into Kaulela Str into Tyityaba Str into Nkcembe Str to Xhama str taxi rank, N12, Motherwell.
- 7.1.1.4. GOVAN MBEKI (PE-Central) (Origin), UPE (Urban) (Nelson Mandela Rural) (Destination) ecbrcwd042(332AG83209UN00045342)From Griffen str taxi rank, Holland Str into Govan Mbeki Ave onto Settlers freeway into Humewood Dr into 2nd Ave into College Campus, into 3rd Ave into Erasmus dr into Admirelity Dr into University Drive and turn at UPE Entrance and return via the same route.
- 7.1.1.5. MKWENKWE (KwaDwesi) (Origin), Griffin Street Taxi Rank (Port Elizabeth) (Destination) ecbrcwd046(332EVB320AG900045349)From Mkwenkwe str taxi rank, Kwadwesi along Mkwenkwe str cross Uitenhage rd into Ralo str into Bethelsdorp rd into Uitenhage rd into Commercial rd into Govan Mbeki Ave into Griffen str taxi rank and return via the same route.
- 7.1.1.6. NJOLI (Kwazakhele) (Origin), Durban Metro (Destination) ecbrcwd056(332GEE21004R10045359)From Singlemen's Quarters taxi rank, Njoli Rd, Kwazakhele into Ntshekisa Str into Ferguson Rd into old Grahamstown rd onto N2 via Nanaga via Grahamstown via Peddie via King William's Town via Komga via Butterworth (drop off) via Idutywa (drop off), via Umtata Main rank, York rd (drop off & pick up) via Qumbu (drop off) via Mount Frere via Mount Ayliff via Kokstad via Hardin via Port Shepstone via Empangeni to Beria Str taxi rank, Durban (pick up & drop off) and return via the same route.
- 7.1.1.7. NJOLI (Kwazakhele) (Origin), Engcobo (Destination) ecbrcwd058(332GEE31005D10045362)From Singlemen's Quarters taxi rank, Njoli rd, Kwazakhele into Ntshekisa Str into Ferguson Rd into old Grahamstown Rdn into Baxter Rd into Burman Rd onto N2 via Nanaga via Grahamstown, via Fort Beaufort via Seymour via Whittlesea via Queenstown via Cofimvaba to Engcobo High str taxi rank (pick up & drop off) and return via the same route.
- 7.1.1.8. Griffin Street Taxi Rank (Port Elizabeth) (Origin), Humansdorp (Destination) ecbrcwd062(320AG931008810045366)From Griffin Str taxi rank Holland Str into Govan Mbeki Ave onto Settlers Freeway, onto N2 via R330 to Hankey Main Rd taxi rank (pick up & drop off) proceed R330 to Meerblock taxi rank, Jeffreys Bay (pick up & drop off) back onto R330 onto R102 to Humansdorp taxi rank (pick up & drop off) and return via R102 onto N2 to Griffen Str taxi rank, Port Elizabeth.

1) AOECWDLB9805 0	5 2) NH Mangwana 5805305381086	<ol> <li>95 Mbane Str, Zwide, Port Elizabeth, 6201 PORT ELIZABETH UNCEDO SERVICE TAXI ASSOCIATION</li> </ol>
4) not available	New OL	5) 1 x 15 (Seating)

- 6) PORT ELIZABETH UNCEDO SERVICE TAXI ASSOCIATION Gazette Number: GGECWD220 (12 Sep 2014) P.O. Box 145, Main street, Port Elizabeth, 6001
- 7.1.) Proposed List of Routes
- 7.1.1.) Minibus taxi-type service
- 7.1.1.1. Port Elizabeth (Origin), Port Elizabeth (Destination) ecbrcwd432(3100NP3100NP00045880)From Ngonyama taxi rank, Motherwell into Ngonyama Rd into Maku Rd into Addo Rd onto the N2 turn left to city off ramp M4 to Sidon Str into Darling Str into Govan Mbeki Ave into Holland Str into Victoria Quay to Cawood Str taxi rank, North End and return via the same route.
- 7.1.1.2. Port Elizabeth (Origin), Port Elizabeth (Destination) ecbrcwd434(3100NP3100NP00045883)From Ngonyama taxi rank, Motherwell into Ngonyama Rd into Maku Rd into Addo Rd onto the N2 turn left to city off ramp M4 turn left to Humewood then into University Rd proceed to UPE Entrance, Summerstrand (drop off only) and return via the same route.
- 7.1.1.3. Port Elizabeth (Origin), Port Elizabeth (Destination) ecbrcwd438(3100NP3100NP00045887)From Daku taxi rank, Kwazakhele into Daku Rd into Njoli Rd into Ntshekisa Rd into Mati Rd into Commercial Rd into Uitenhage Rd to Govan Mbeki Ave into Holland Str into Victoria Quay to Cawood Str taxi rank, North End and return via the same route.
- 7.1.1.4. Port Elizabeth (Origin), Port Elizabeth (Destination) ecbrcwd435(3100NP3100NP00045884)From Ngonyama taxi rank, Motherwell into Ngonyama Rd into Maku Rd into Addo Rd onto the N2 turn left to Kempston Rd off ramp up CJ Langenhoven Rd turn left to Greenacres Shopping Complex taxi rank and return via the same Route
- 7.1.1.5. Motherwell (Nelson Mandela Rural) (Origin), Korsten (Nelson Mandela Rural) (Destination) ecbrcwd440(3200JS3200CY00045895)From Ngonyama taxi rank, Motherwell into Ngonyama Rd into Maku Rd into Addo Rd onto the N2 join Uitenhage Rd turn left then turn right into Cadle Str into Sutton Rd into Lindsay Rd into Standford Rd into Cottrell Str to Berg Str taxi rank, Korsten and return via the same route.
- 7.1.1.6. Njoli Square (Nelson Mandela Rural) (Origin), Queenstown (Destination) ecbrcwd442(3209UO3100HT10045898)From Njoli taxi rank, Kwazakhele down Daku Rd then onto the M17 into Addo Rd onto the N2 via Grahamstown, Raglan Str taxi rank (drop off & pick up) turn back onto the N2, and join the R67, onto the R63 via Fort Beaufort, Camble Str taxi rank (drop off & pick up) via Seymore taxi rank (drop off & pick up) via Seymore taxi rank (drop off & pick up) via Whittlesea taxi rank (drop off & pick up) proceed to the Victoria Rd city taxi rank, Queenstown (drop off & pick up) and return via the same route.
- 7.1.1.7. Njoli Square (Nelson Mandela Rural) (Origin), Durban Metro (Destination) ecbrcwd441(3209UO21004R10045896)From Njoli taxi rank, Kwazakhele down Daku Rd then onto the M17 into Addo Rd onto the N2 via Grahamstown, Raglan Str taxi rank (drop off & pick up) via Peddie taxi rank (drop off & pick up) via King William's Town, Market Square taxi rank (drop off & pick up) via Komga via Butterworth, Grubb Str taxi rank (drop off & pick up) then via Idutywa, via Umtata, Eagle Str taxi rank (drop off & pick up) via Qumba, via Mount Frere, via Mount Ayliff, via Kokstad, via Hardin, via Port Shepstone, proceed to the Swintin Str taxi rank next to the Walmer Hostel, Durban (drop off & pick up) and return via the same route.
- 7.1.1.8. Njoli Square (Nelson Mandela Rural) (Origin), Khayelitsha (Khayelitsha) (Destination) ecbrcwd443(3209UO4200P910045899)From Njoli taxi rank, Kwazakhele alond Daku Rd, into Struandale Rd, into Ntshekisa Rd, into Uitenhage Rd onto the N2, via Humansdorp, via Plettenberg Bay, Skosana taxi rank, (drop off & pick up) via Knysna, Nelson Str taxi rank (drop off & pick up) via George, Cradock Str taxi rank (drop off & pick up) via Mosselbay, Bill Jeffrey Dr taxi rank (drop off & pick up) via Riversdale, via Riviersonderend, via Swellendam, via Caledon, via Grabouw via Somerset West proceed to the Khayelitsha taxi rank, Cape Town (drop off & pick up) and return via the same route.

 1) AOECWDLB9806
 2) LUNTEN BRAMWELL SELWYN SWARTS
 8 NICO SWART SINGEL, HUMANSDORP,

 1
 8103035193089
 HUMANSDORP, 6300 Humansdorp Taxi Association

- 4) not available New OL
  5) 1 x 15 (Seating)
  6) Humansdorp Taxi Association P.O Box 1359, Humansdorp, Gazette Number: GGECWD220 (12 Sep 2014) Humansdorp, 6300
- 7.1.) Proposed List of Routes

7.1.1.) Minibus taxi-type service

- 7.1.1.1. Humansdorp (Origin), St Francis Bay (Destination) ecbrcwd100(3100883100JP00045463)From Humansdorp taxi rank, Voortrekker rd, into main rd, via the Kwanomzamo township (pick up & drop off Main road) proceed to China Camp taxi rank, St Francis Bay (pick up & drop off) and return via the same route.
- 7.1.1.2. Humansdorp (Origin), Jeffrey's Bay (Destination) ecbrcwd101(31008831008Y00045464)From Humansdorp taxi rank, Voortrekker rd onto the R102 proceed to the Friendly Grocer taxi rank, Jeffreys Bay (pick up & drop off) and return via the same route.

- 7.1.1.3. Humansdorp (Origin), Patensie (Destination) ecbrcwd102(3100883100GK00045465)From Humansdorp taxi rank, Voortrekker rd onto the R331 via the Hankey taxi rank in Main road (pick up & drop off) and proceed on the R331 to Patensie taxi rank, Ramaposa Location (pick up & drop off) and return via the same route.
- 7.1.1.4. Humansdorp (Origin), Kareedouw (Destination) ecbrcwd103(31008831009810045466)From Humansdorp taxi rank, Voortrekker rd onto the R102, turn onto the R62 proceed to the Uitkyk taxi rank, Kareedouw (pick up and drop off) and return via the same route.
- 7.1.1.5. Humansdorp (Origin), Griffin Street Taxi Rank (Port Elizabeth) (Destination) ecbrcwd104(310088320AG910045467)From Humansdorp taxi rank, Voortrekker rd onto the R102 via Jeffreys Bay, Friendly Grocer (pick up & drop off) then onto the N2 Freeway to Port Elizabeth onto Stanford rd, with stops at Cleary Park taxi rank (pick up & drop off), Livingstone Hospital (pick up & drop off), Mercantile Hospital (pick up & drop off) to Griffen Str taxi rank (pick up & drop off) and return via the same route.
- 7.1.1.6. Humansdorp (Origin), Keiskammahoek (Destination) ecbrcwd107(31008831009D10045470)From Humansdorp taxi rank, Voortrekker rd onto the N2 Freeway via Port Elizabeth, via Grahamstown, via King Williams Town onto the R63 then onto the R62 to Keiskamma Hoek Township taxi rank (pick up & drop off) and return via the same route.
- 7.1.1.7. Humansdorp (Origin), Middelburg EC (Destination) ecbrcwd108(3100883100DM10045471)From Humansdorp taxi rank, Voortrekker rd onto the N2 Freeway then onto the R334 via Rocklands, via Durban road taxi rank, Uitenhage (pick up & drop off) via Enon taxi rank, Kirkwood (pick up & drop off) via Wolwefontein, via Kwazamukucinga taxi rank, Jansenville (pick up & drop off) via Mark Plein taxi rank, Graaff-Reinet (drop off only) to Kwanonzame taxi rank, Middelburg (pick up & drop off) and return via the same route.
- 7.1.1.8. Humansdorp (Origin), Khayelitsha (Khayelitsha) (Destination) ecbrcwd109(3100884200P910045472)From Humansdorp taxi rank, Voortrekker rd onto the R102 via Clarkson taxi rank (pick up & drop off) via Witelsbos shelters (pick up & drop off) via Thornham & Sundrift shelters (pick up & drop off) via Stormriver Post Office (pick up & drop off) via Boskor Factory Entrance (pick up & drop off) via Witcher factory, Coldstream (pick up & drop off) and then left onto the N2 Freeway via the Toll Gate via Kwanokuthula taxi rank, Plettenberg Bay (drop off) via Knysna taxi rank in Nelson street (drop off) via Thembalethu taxi rank, George (drop off) via Kwanonqaba taxi rank, Mossel Bay (drop off) to Khayelitsha taxi rank, Cape Town (drop off) and return via the same route.
- 1) AOECWDLB9806 2) S FELIX 7005245171089 2 3) PO BOX 545, HUMANSDORP, 6300 Humansdorp Taxi Association
- 4) not available New OL

 Humansdorp Taxi Association P.O Box 1359, Humansdorp, Gazette Number: GGECWD220 (12 Sep 2014) Humansdorp, 6300

5) 1 x 6 (Seating) Gazette Number: GGECWD220 (12 Sep 2014)

- 7.1.) Proposed List of Routes
- 7.1.1.) Minibus taxi-type service
- 7.1.1.1. Jeffrey's Bay (Origin), Middelburg EC (Destination) ecbrcwd159(31008Y3100DM10045535)From Jeffreys Bay taxi rank onto R102 via Humansdorp taxi rank onto R62 via Kareedouw via Misgund via Uniondale onto N9 via Aberdeen via Graaff-Reinet to Thembalethu taxi rank, Middleburg (pick up & drop off) and return via the same route.
- 7.1.1.2. Jeffrey's Bay (Origin), Humansdorp (Destination) ecbrcwd149(31008Y31008800045524)From the Friendly Grocer taxi rank, Jeffreys Bay onto R102 to Humansdorp taxi rank (pick up & drop off) and return via the same route.
- 7.1.1.3. Jeffrey's Bay (Origin), Patensie (Destination) ecbrcwd150(31008Y3100GK00045525)From the Friendly Grocer taxi rank, Jeffreys Bay onto R102 to Humansdorp taxi rank (pick up & drop off) onto R330 via Hankey taxi rank (pick up & drop off) to Patensie taxi rank (pick up & drop off) and return via the same route.
- 7.1.1.4. Jeffrey's Bay (Origin), Griffin Street Taxi Rank (Port Elizabeth) (Destination) ecbrcwd151(31008Y320AG910045526)From the Friendly Grocer taxi rank, Jeffreys Bay via Thornhill station (pick up & drop off) onto the N2 to Port Elizabeth onto Stanford Road with stops at Cleary Park taxi rank (pick up & drop off), Livingstone Hospital (pick up & drop off), Mercantile Hospital (pick up & drop off) to Griffen Str taxi rank (pick up & drop off) and return via the same route.
- 7.1.1.5. Jeffrey's Bay (Origin), Misgund (Destination) ecbrcwd152(31008Y3100NW10045528)From the Friendly Grocer taxi rank, Jeffreys Bay via Humansdorp taxi rank (pick up & drop off) via Uitkyk taxi rank, Kareedouw (pick up & drop off) via Louterwater shelter (pick up & drop off) to Misgund, Kritzingers Garage (pick up & drop off) and return via the same route.
- 7.1.1.6. Jeffrey's Bay (Origin), Mosselbay (Destination) ecbrcwd153(31008Y4100EE10045529)From the Friendly Grocer taxi rank, Jeffreys Bay onto R102 via Humansdorp taxi rank (pick up & drop off) via Clarkson shelters (pick up & drop off) onto N2 via Stormsriver Post Office (pick up & drop off), via Kwanokuthula taxk rank, Plettenberg Bay (drop off)via Thembalethu taxi rank, George (drop off) to Kwanonqaba taxi rank, Mossel Bay (drop off) and return via the same route.
- 7.1.1.7. Jeffrey's Bay (Origin), King Williams Town (Destination) ecbrcwd154(31008Y31009P10045530)From the Friendly

Grocer taxi rank, Jeffreys Bay onto the N2 via Port Elizabeth via Grahamstown via Peddie to the Forum taxi rank, King William,s Town (pick up & drop off) and return via the same route.

7.1.1.8. Jeffrey's Bay (Origin), Kirkwood (Destination) - ecbrcwd156(31008Y31009Q10045532)From the Friendly Grocer taxi rank, Jeffreys Bay onto the N2 via Thornhill station (pick up & drop off) onto R334 via Durban rd taxi rank, Uitenhage (pick up & drop off) to Enon taxi rank, Kirkwood (pick up & drop off) and return via the same route.

1) AOECWDLB9810 2) SL ADONIS 6711105755082 8	3) 41 MIMOSA DRIVE, FAIRBRIDGE HEIGHTS, UITENHAGE, 6220 UITENHAGE UNCEDO SERVICE TAXI ASSOCIATION
4) not available New OL	5) 1 x 13 (Seating)
6) UITENHAGE UNCEDO SERVICE TAXI ASSOCIATION PO BOX 1384, UITENHAGE, UITENHAGE, 6230	Gazette Number: GGECWD220 (12 Sep 2014)

## 7.1.) Proposed List of Routes

#### 7.1.1.) Minibus taxi-type service

- 7.1.1.1. Uitenhage (Origin), Uitenhage (Via Point 1), Uitenhage (Destination) ecbrcwd457(3100L93100L900045915)From Constitution Str taxi rank, into Drostdy Str into Durban Str into Magennis Str into Melbrookes Str into Matanzima Rd into Jabavu Str into Mabandla Rd into Hopa Str into Bucwa Str into Philmon Kona Str into Zolile Nogcazi into Douz Str into Triza Str back to Zolile Nogcazi Str into Philmon Kona Str into Fundam Str into Bucwa Str into Bantom Str into Mabandla Rd into Matanzima Rd, Melbrookes Ave, into Magennis Str, Durban Str, Drostdy Str back to Constitution Str taxi rank.
- 7.1.1.2. Uitenhage (Origin), Uitenhage (Destination) ecbrcwd458(3100L93100L900045916)From Constitution Str taxi rank, into Drostdy Str across Durban Str into Magennis Str into Melbrookes Str into Matanzima Rd, into Ponana Tini Rd, into Pityana Str into Dlala Str into Mtyingizane Str into Kinikini Str into Mondile Str into Philani Ntsika Str into Ngeyakhe Str into 1st Ave into 2nd Ave, into Ngeyakhe Str into Philani Ntsika Str, right into Lawrence Vinqi Str and return via the same route.
- 7.1.1.3. Uitenhage (Origin), Uitenhage (Destination) ecbrcwd459(3100L93100L900045917)From Constitution Str taxi rank, into Drostdy Str into Durban Rd, into Magennis Str into Melbrookes Str into Matanzima Rd, into Ponana Tini Rd, into Tize Str into Ponana Tini Rd, into Lawrence Vinqi Str into Cushe Str into Matomela Str into Tenth Ave stop at Ntili Str and return into Tenth Ave into Lawrence Vinqi Str into Ponana Tini Rd, and return to Constitution Str taxi rank via Matanzima Rd, Melbrookes Str, Magennis Str, Durban Str and Drostdy Str.
- 7.1.1.4. Uitenhage (Origin), Uitenhage (Destination) ecbrcwd460(3100L93100L900045918)From Constitution Str taxi rank, into Drostdy Str into Durban Str turn into Gibbon Str turn to Dover Ave into Van Rooyen Str into Carl Vianey Str into McCarthy Str into Bloekom Str into Chestnut Str onto Acacia Str into Pappegaai Str into Patrys Str into Muscovey Str into Lovebird Str left into Kamesh Rd, into Lapland into Tuna Str into Kamesh Rd and return via the same route. OR

Return from Tuna Str Circle, straight into Kamesh Str, into Lanner Str turn into Acacia Str, into Tired Rd, into Malad Str into Seagull Str into Plover Str into Rosedale Dr, into Acacia Str into Kamesh Str, straight into Caledon Str, turn into Bird Str into Johan Cronje Square through Rich Str and return to Constitution Str taxi rank.

- 7.1.1.5. Uitenhage (Origin), Uitenhage (Destination) ecbrcwd461(3100L93100L900045919)From Constitution Str taxi rank, turn left into Upper Drostdy Str into Constitution Str, into Chase Str, into Caledon Str, straight into Kamesh Str, into Bloekom Str, into Chestnut Str, into Acacia Str, into Pappegaai Str, into Patrys Str, into Muscovey Str, on to Lovebird Str, into Kamesh Str, over the bridge into Lapland, into Tuna Str and stop at Tuna Circle and return via the same route to Constitution Str taxi rank.
- 7.1.1.6. Uitenhage (Origin), Motherwell (Nelson Mandela Rural) (Destination) ecbrcwd463(3100L93200JS00045922)ROUTE 1 From Constitution Taxi Rank, Uitenhage into Constitution Rd, into Chase Str, into Caledon Str, into Van der Stel Str, into Daniel Pienaar, into Amanzi Estate, back to Coega Rd, into Addo Rd, into Maku Rd, into Ngonyama Rd, straight to Edolweni taxi rank, Motherwell (pick up & drop off) and return via the same route.

## ROUTE 2

From Constitution Taxi Rank, Uitenhage into Constitution Rd, into Upper Drostdy, into Caledon Str, down Union to R333, into R20, into Coega Rd, into Addo Rd, into Maku Rd, into Ngonyama Rd, straight to Edolweni taxi rank, Motherwell (pick up & drop off) and return via the same route.

7.1.1.7. Uitenhage (Origin), Addo (Sunday's River Valley Rural) (Destination) - ecbrcwd464(3100L932006B10045923)ROUTE 1 From Constitution Str Taxi Rank, Uitenhage into Constitution Rd, into Chase Str into Caldedon Str, into Van Der Stel Str, into Daniel Pienaar, into Amanzi Estate, back to Coega Rd, into Addo Rd, into Maku Rd, into Ngonyama Rd, into Nomathamsanqa Rd to Addo Taxi Rank, Addo (pick up & drop off) and return via the same route.

## ROUTE 2

From Constitution Str Taxi Rank, Uitenhage into Constitution Rd, into Upper Drostdy, into Caledon Str down Union to R333 into R20, into Coega Rd, into Addo Rd into Maku Rd, into Ngonyama Rd into Nomathamsanga Rd, to Addo Taxi

Rank, Addo (pick up & drop off) and return via the same route.

- 7.1.1.8. Uitenhage (Origin), Mdantsane (East London) (Destination) ecbrcwd465(3100L93204IW10045925)From Kwamboya taxi rank, Kwanobuhle, into Mabandla Rd into Matanzima Rd, into Melbrookes Ave into Coega Rd onto N2 to Makanas Kop Taxi rank, Raglan Rd, Grahamstown (pick up & drop off), via Peddie to Cathcart Str taxi rank, King William's Town (drop off), via Berlin, Fort Jackson to Uncedo Highway Taxi Rank, Mdantsane, East London (pick up & drop off) and return via the same route.
- 7.1.1.9. Uitenhage (Origin), Queenstown (Destination) ecbrcwd466(3100L93100HT10045927)From Kwamboya taxi rank, Kwanobuhle, into Mabandla Rd into Matanzima Rd, into Melbrookes Ave into Coega Rd onto N2 through Patterson, via Zuurberg, via Kommadagga, via Rippon, via Somerset-East, via Cookhouse (Shell Garage)(pick up & drop off) proceed to Uncedo Taxi Rank, Bedford (pick up & drop off), to Uncedo Taxi Rank, Queen Str, Adelaide (pick up & drop off) onto Uncedo Taxi Rank, Campbell Str, Fort Beaufort (pick up & drop off), via Balfour, via Seymour, to Whittle Sea Taxi Rank, (pick up & drop off) to Uncedo Taxi Rank, Somerset Str, Queenstown (drop off) and return via the same route.
- 7.1.1.1 Uitenhage (Origin), Johannesburg Other (Johannesburg South) (Destination) ecbrcwd467(3100L912059J10045928)ROUTE 1
  From Constitution Rd taxi rank, Uitenhage via Paterson via Cookhouse via Bedford via Adelaide via Fort Beaufort
  proceed to Seymour to Whittlesea proceed to Queenstown and proceed to Aliwal North to Bloemfontein, proceed with N1
  to Kokstad and to Park Station, Johannesburg (drop off) and return via the same route.

ROUTE 2

From Constitution Rd taxi rank, Uitenhage via Jansenville via Graaff-Reinet via Middelburg via Noupoort via Colesburg via Springfontein via Bloemfontein to Kroonstad and to Park Station, Johannesburg (drop off) and return via the same route.

- 7.1.1.1 Uitenhage (Origin), Khayelitsha (Khayelitsha) (Destination) ecbrcwd469(3100L94200P910045930)From Kwamboya taxi rank, Kwanobuhle into Mabandla Rd into Matanzima Rd into Melbrookes Ave into Magennis Str into Durban Str into Cuyler Str onto Old Cape Rd via Rocklands via JeffreysBay via Hankey via Boskor past Humansdorp (N2) via Plettenberg Bay via Knysna (N2) via Thembalethu taxi rank, George (pick up & drop off) via Mossel Bay via Riversdale via Heidelberg (N2) via Swellendam via Riviersonderend via Caledon via Grabouw (N2) via Somerset West via Strand to Site "C" taxi rank, Khayelitsha, Cape Town (drop off & pick up) and return via the same route.
- 7.1.1.1 Uitenhage (Origin), Graaff-Reinet (Destination) ecbrcwd470(3100L931006B10045931)From Constitution Str taxi rank, Uitenhage into Drostdy Str, into Constitution Str into Market Str into Caledon Str, into Church Str onto Graaff-Reinet Rd, right onto R75 via Kleinpoort, Wolwefontein, Jansenville onto Graaff-Reinet Uncedo taxi rank at Goedals Square (drop off & pick up) and return via the same route.
- 7.1.1.1 Uitenhage (Origin), Steytlerville (Destination) ecbrcwd471(3100L93100K510045933)From Constitution Str taxi rank, Uitenhage into Drostdy Str into Constitution Str into Market Str, into Caledon Str, into Church Str onto Graaff-Reinet Rd, onto R75 via Kleinpoort via Wolwefontein onto R329 via Baroe into Mandela Rd Taxi Rank, Piet Retief Str Steytlerville (drop off & pick up) and return via the same route.
- 7.1.1.1 Uitenhage (Origin), Klipplaat (Destination) ecbrcwd472(3100L931009U10045934)From Constitution Str taxi rank, Uitenhage into Drostdy Str into Constitution Str into Market Str into Caledon Str into Church Str onto Graaff-Reinet Rd, onto R75 via Kleinpoort, Glenconnor, through Wolwefontein onto R329 to Baroe, turn onto gravel Rd to Klipplaat taxi rank (drop off & pick up) and return via the same route.
- 7.1.1.1 Uitenhage (Origin), Willowmore (Destination) ecbrcwd473(3100L93100MR10045935)From Constitution Str taxi rank, Uitenhage into Drostdy Str into Constitution Str into Market Str, into Caledon Str into Church Str onto Graaff-Reinet Rd, onto R75 via Kleinpoort, Glen Connor, Wolwefontein onto R329 to Baroe and onto Steytlerville into Mandela Rd Taxi Rank, Piet Retief Str, Steytlerville (drop off & pick up), into Dam Str tax rank, Willowmore (drop off & pick up) and return via the same route.
- 7.1.1.1 Uitenhage (Origin), Umtata (Destination) ecbrcwd474(3100L93100LI10045937)From Kwamboya taxi rank, Kwanobuhle, down Mabandla Rd, into Matanzima Rd to Melbrookes Ave, into Coega Rd, onto N2 through Grahamstown, via Fort Brown, via Fort Beaufort, via Alice, via Middeldrift to Cathcart Str taxi rank, King William's Town, via Komga to Station Str taxi rank, Butterworth via Idutywa, Mqanduli Main Rd Taxi rank, via Engcobo, via Tsolo to York Rd taxi rank, Umtata (drop off & pick up) and return via the same route.
- 7.1.1.1 Uitenhage (Origin), Durban Metro (Destination) ecbrcwd468(3100L921004R10045929)From Constitution Rd taxi rank, Uitenhage via Grahamstown via Peddie via King William's Town via Komga to Butterworth via Umtata go pass Qumbu pass Mount Ayliff via Kokstad via Port Shepstone and to Walmer Hostel, Durban (drop off) and return via the same route.

1) AOECWDLB9811 7	2) THAMSANQA WINSTON NTAMO 7212085958084	<ol> <li>808 MDODA STREET, PORT ALFRED, PORT ALFRED, 6170 Port Alfred Uncedo Service Taxi Association</li> </ol>	
4) not available	New OL	5) 1 x 15 (Seating)	4

- 6) Port Alfred Uncedo Service Taxi Association P.O. Box 62, Port Gazette Number: GGECWD220 (12 Sep 2014) Alfred, Port Alfred, 6170
- 7.1.) Proposed List of Routes
- 7.1.1.) Minibus taxi-type service
- 7.1.1.1. Port Alfred (Origin), Port Alfred (Destination) ecbrcwd368(3100HC3100HC00045806)From Nemato taxi rank, Runeli Dr proceed with Runeli Dr untill Joe Slovo Dr proceed until Ekoneni junction then proceed with Joe Slovo Dr and u-turn at containers back to Runeli Dr then onto the R67 into Biscay Str into Port Alfred Town taxi rank and return via the same route (with stops all along the way).
- 7.1.1.2. Port Alfred (Origin), East London (Destination) ecbrcwd369(3100HC31004U10045807)From Nemato taxi rank, Runeli Dr, Port Alfred onto R67 onto R72 proceed until Fleet Str into taxi rank in Buffalo Str, East London (pick up & drop off) and return via the same route.
- 7.1.1.3. Port Alfred (Origin), East London (Destination) ecbrcwd370(3100HC31004U10045808)From Nemato taxi rank, Runeli Dr, Port Alfred onto the R67 onto R72 via Kleinemonde, Fish River Sun, Mpekweni Sun, Wesley turn off at Loverstwist via Peddie joining N2 via King William's Town via Highway taxi rank, Mdantsane (pick up & drop off) to taxi rank in Buffalo Str, East London (pick up & drop off) and return via the same route.
- 7.1.1.4. Port Alfred (Origin), Bathurst (Destination) ecbrcwd371(3100HC31000X00045809)From Port Alfred Town taxi rank into Biscay Str joining Port Alfred Main Rd onto R67 to taxi rank in Nolukhanyo Township, Bathurst (pick up & drop off) and return via the same route.
- 7.1.1.5. Port Alfred (Origin), New Brighton (Nelson Mandela Rural) (Destination) ecbrcwd372(3100HC3200D710045810)From Nemato taxi rank, Runeli Dr, Port Alfred onto R67 via Port Alfred Main Str joining R72 via Kenton-on-Sea, Marsele and Alexandria proceed onto N2 turn-off to Motherwell into Addo Rd to Nzunga Rd, Motherwell proceed to Njoli Square, Kwazakhele proceed to Qeqe Rd, Zwide and to Ntshekisa Rd, New Brighton, Port Elizabeth (pick up & drop off) and return via the same route.
- 7.1.1.6. Port Alfred (Origin), Grahamstown (Destination) ecbrcwd373(3100HC31006E10045811)From Nemato taxi rank, Runeli Dr, Port Alfred onto R67 via taxi rank in Nolukhanyo Township, Bathurst (pick up & drop off) proceed to George Str to the back of Shoprite/Checkers, Grahamstown (pick up & drop off) and return via the same route.
- 7.1.1.7. Port Alfred (Origin), Peddie (Destination) ecbrcwd374(3100HC3100GP10045812)From Port Alfred Town taxi rank into Biscay Str joining R72 via Kleinemonde Police Station back onto R72 via Fish River Sun across R72 to Prudoe Location, Mgababa Location and Mpekweni Location, Peddie (pick up & drop off) and return via the same route.

1) AOECWDLB9812 2) BANTU ERIC SONDLO 65091558770813) 47 KULA STREET, ZWIDE, PORT ELIZABETH, 6001 0 PORT ELIZABETH AND DISTRICTS TAXI ASSOCIATION

- 4) not available New OL
- 6) PORT ELIZABETH AND DISTRICTS TAXI ASSOCIATION 801 CORNER HOUSE, MAIN STREET, PORT ELIZABETH, 6001

ASSOCIATION 5) 1 x 15 (Seating) Gazette Number: GGECWD220 (12 Sep 2014)

7.1.) Proposed List of Routes

7.1.1.) Minibus taxi-type service

- 7.1.1.1. DURBAN (Korsten) (Origin), St. Albans Prison (Nelson Mandela Rural) (Destination) ecbrcwd048(332AQQ32001O00045351)From Durban rd taxi rank, Korsten into Kempston rd into Bird Dr into Cape Rd to St. Albans Prison taxi rank and return via the same route.
- 7.1.1.2. NJOLI (Kwazakhele) (Origin), Durban Metro (Destination) ecbrcwd056(332GEE21004R10045359)From Singlemen's Quarters taxi rank, Njoli Rd, Kwazakhele into Ntshekisa Str into Ferguson Rd into old Grahamstown rd onto N2 via Nanaga via Grahamstown via Peddie via King William's Town via Komga via Butterworth (drop off) via Idutywa (drop off), via Umtata Main rank, York rd (drop off & pick up) via Qumbu (drop off) via Mount Frere via Mount Ayliff via Kokstad via Hardin via Port Shepstone via Empangeni to Beria Str taxi rank, Durban (pick up & drop off) and return via the same route.
- 7.1.1.3. NJOLI (Kwazakhele) (Origin), Engcobo (Destination) ecbrcwd058(332GEE31005D10045362)From Singlemen's Quarters taxi rank, Njoli rd, Kwazakhele into Ntshekisa Str into Ferguson Rd into old Grahamstown Rdn into Baxter Rd into Burman Rd onto N2 via Nanaga via Grahamstown, via Fort Beaufort via Seymour via Whittlesea via Queenstown via Cofimvaba to Engcobo High str taxi rank (pick up & drop off) and return via the same route.
- 7.1.1.4. Griffin Street Taxi Rank (Port Elizabeth) (Origin), Humansdorp (Destination) ecbrcwd062(320AG931008810045366)From Griffin Str taxi rank Holland Str into Govan Mbeki Ave onto Settlers Freeway, onto N2 via R330 to Hankey Main Rd taxi rank (pick up & drop off) proceed R330 to Meerblock taxi rank,

Jeffreys Bay (pick up & drop off) back onto R330 onto R102 to Humansdorp taxi rank (pick up & drop off) and return via R102 onto N2 to Griffen Str taxi rank, Port Elizabeth.

- 7.1.1.5. GOVAN MBEKI (PE-Central) (Origin), UPE (Urban) (Nelson Mandela Rural) (Destination) ecbrcwd042(332AG83209UN00045342)From Griffen str taxi rank, Holland Str into Govan Mbeki Ave onto Settlers freeway into Humewood Dr into 2nd Ave into College Campus, into 3rd Ave into Erasmus dr into Admirelity Dr into University Drive and turn at UPE Entrance and return via the same route.
- 7.1.1.6. NU6 Motherwell (Nelson Mandela Rural) (Origin), Griffin Street Taxi Rank (Port Elizabeth) (Destination) ecbrcwd038(3209UR320AG900045315)From NU6 taxi rank, Weza Str, Motherwell into Nzunga Str onto M17 into old Grahamstown Rd through Swartkops, onto N2 freeway through to Griffen Str taxi rank and return via M17 into Nzunga Str into Weza Str into Nyara str into Kaulela Str into Tyityaba Str into Nkcembe Str to Xhama str taxi rank, N12, Motherwell.
- 7.1.1.7. Soweto-on-Sea (Nelson Mandela Rural) (Origin), DURBAN (Korsten) (Destination) ecbrcwd026(3200D9332AQQ00045304)From Soweto taxi rank, Johnson Rd, Zwide along Johnson Road into Koyana Str into Spondo Str into Uitenhage Rd into Chase Str into Keeton Str into Lindsay Rd into Standford Rd into Durban Rd taxi rank, Korsten and return via the same route.
- 7.1.1.8. Njoli Square (Nelson Mandela Rural) (Origin), Griffin Street Taxi Rank (Port Elizabeth) (Destination) ecbrcwd021 (3209UO320AG900045298) From Njoli Square, Kwazakhele along Njoli Rd into Ntshekisa Str into Commercial Rd. Govan Mbeki Ave to Griffen Str Taxi Rank and return via Holland Str into Govan Mbeki Ave onto Settlers Freeway into Burman Road into Old Grahamstown Rd into Ferguson via Mendi Rd into Ngesi str into Ntshekisa Rd into Njoli Road to Njoli Square, Kwazakhele.
- 1) AOECWDLB9812 2) FRANCOIS EUGENE ELVIS KAPANK 3) 59 WILLIAM STEWART STREET, JOUBERTINA, 6410 8110265046085 2 NORWICH LONG DISTANCE TAXI ASSOCIATION
- New OL 4) not available

- 5) 1 x 15 (Seating)
- 6) NORWICH LONG DISTANCE TAXI ASSOCIATION PO BOX Gazette Number: GGECWD220 (12 Sep 2014) 22078, MAIN STREET, PORT ELIZABETH, 6001
- 7.1.) Proposed List of Routes
- 7.1.1.) Minibus taxi-type service
- 7.1.1.1. Joubertina (Origin), King Williams Town (Destination) ecbrcwd247(31009031009P10045651)From taxi rank on the corner of Canvada str & Main Rd onto R62 via Uitkyk str taxi rank, Kareedouw (drop off & pick up) via Humansdorp taxi rank (drop off & pick up) via Jeffreys Bay taxi rank (drop off & pick up) proceed to Govan Mbeki Ave into Russell Rd into Strand str to Norwich taxi rank, Port Elizabeth (drop off & pick up) proceed via Grahamstown via Peddie to Lookey str taxi rank, King Williams Town (drop off & pick up) and return via the same route.
- 7.1.1.2. Joubertina (Origin), Cape Town CBD (City of Cape Town) (Destination) ecbrcwd246(3100904209SS10045650)From taxi rank on the corner of Canvada str & Main Rd onto R62 via Rooi Appel str taxi rank, Louterwater (drop off & pick up) via Haarlem Post Office Busshelter (drop off & pick up) onto N9 via St. Marks Square taxi rank, George (drop off & pick up) via Mossel Bay taxi rank in Bill Jeffrey Dr (drop off & pick up) proceed to Belhar taxi rank on the corner of Alabama & Hanover Str, Cape Town (drop off & pick up) and return via the same route.
- 7.1.1.3. Joubertina (Origin), Cape Town CBD (City of Cape Town) (Destination) ecbrcwd245(3100904209SS10045649)From taxi rank on the corner of Canvada str & Main Rd onto R62 via Rooi Appel str taxi rank, Louterwater (drop off & pick up) via Haarlem Post Office Busshelter (drop off & pick up) via Uniondale Post Office busshelter (drop off & pick up) via De Rust busshelter (drop off & pick up) via Dysseldorp taxi rank (drop off & pick up) via Unieplein taxi rank, Oudtshoorn (drop off & pick up) via Calitzdorp via Ladismith via Montagu via Robertson proceed to Belhar taxi rank on the corner of Alabama & Hanover Str, Cape Town (drop off & pick up) and return via the same route.
- 7.1.1.4. Joubertina (Origin), Cookhouse (Destination) ecbrcwd244(31009031003E10045648)From taxi rank on the corner of Canvada str & Main Rd onto R62 via Rooi Appel str taxi rank, Louterwater (drop off & pick up) via Haarlem Post Office Busshelter (drop off & pick up) via Uniondale Post Office busshelter (drop off & pick up) onto N9 via Dam str taxi rank, Willowmore (drop off & pick up) via Jones str taxi rank, Aberdeen (drop off & pick up) via taxi rank on the corner of Narsing str & Snowdrop str, Graaff-Reinet (drop off & pick up) via Van der Walt str taxi rank, Middelburg (drop off & pick up) via Beeren str taxi rank, Cradock (drop off & pick up) to Cookhouse busshelter (drop off & pick up) and return via the same route.
- 7.1.1.5. Joubertina (Origin), Norwich (Nelson Mandela Rural) (Destination) ecbrcwd243(3100903209UM10045647)From taxi rank on the corner of Canvada str & Main Rd onto R62 via Rooi Appel str taxi rank, Louterwater (drop off & pick up) via Haarlem Post Office Busshelter (drop off & pick up) via Uniondale Post Office busshelter (drop off & pick up) onto N9 via Dam Str taxi rank, Willowmore (drop off & pick up) via Jones str taxi rank, Aberdeen (drop off & pick up) via taxi rank on the corner of Narsing str & Snowdrop str, Graaff-Reinet (drop off & pick up) via Grens str taxi rank, Pearston (drop off & pick up) via Francis str taxi rank, Somerset East (drop off & pick up) via Alicedale taxi rank (drop off & pick up) via Paterson taxi rank (drop off & pick up) back onto N2 onto Settlers freeway into Strand str to Norwich taxi rank (drop off &

pick up), Port Elizabeth and return via the same route.

- 7.1.1.6. Joubertina (Origin), Norwich (Nelson Mandela Rural) (Destination) ecbrcwd242(3100903209UM10045646)From taxi rank on the corner of Canvada str & Main Rd onto R62 via Uitkyk str taxi rank, Kareedouw (drop off & pick up) via Humansdorp taxi rank (drop off & pick up) via Jeffreys Bay taxi rank (drop off & pick up) proceed to Govan Mbeki Ave into Russell Rd into Strand str to Norwich taxi rank, Port Elizabeth (drop off & pick up) and return via the same route.
- 7.1.1.7. Joubertina (Origin), Joubertina (Destination) ecbrcwd241(31009031009000045645)From taxi rank on the corner of Canvada str & Main Rd onto R62 into Kritzingers str via old railway station via Heide str into Alberta str into L.F. Manuel str back to the taxi rank on the corner of Canvada str & Main Rd.

1	) AOECWDLB9812 3	2) F KAPANK 5311285175085	3)		eet, JOUBERTINA, 6410 NORWICH CE TAXI ASSOCIATION
4	) not available	New OL	5)	1 x 15 (Seating)	
6	) NORWICH LONG	DISTANCE TAXI ASSOCIATION PO BOX	Ga	azette Number:	GGECWD220 (12 Sep 2014)
	22078. MAIN STR	EET. PORT ELIZABETH. 6001			

7.1.1.) Minibus taxi-type service

- 7.1.1.1. Joubertina (Origin), Norwich (Nelson Mandela Rural) (Destination) ecbrcwd242(3100903209UM10045646)From taxi rank on the corner of Canvada str & Main Rd onto R62 via Uitkyk str taxi rank, Kareedouw (drop off & pick up) via Humansdorp taxi rank (drop off & pick up) via Jeffreys Bay taxi rank (drop off & pick up) proceed to Govan Mbeki Ave into Russell Rd into Strand str to Norwich taxi rank, Port Elizabeth (drop off & pick up) and return via the same route.
- 7.1.1.2. Joubertina (Origin), King Williams Town (Destination) ecbrcwd247(31009031009P10045651)From taxi rank on the corner of Canvada str & Main Rd onto R62 via Uitkyk str taxi rank, Kareedouw (drop off & pick up) via Humansdorp taxi rank (drop off & pick up) via Jeffreys Bay taxi rank (drop off & pick up) proceed to Govan Mbeki Ave into Russell Rd into Strand str to Norwich taxi rank, Port Elizabeth (drop off & pick up) proceed via Grahamstown via Peddie to Lookey str taxi rank, King Williams Town (drop off & pick up) and return via the same route.
- 7.1.1.3. Joubertina (Origin), Cape Town CBD (City of Cape Town) (Destination) ecbrcwd245(3100904209SS10045649)From taxi rank on the corner of Canvada str & Main Rd onto R62 via Rooi Appel str taxi rank, Louterwater (drop off & pick up) via Haarlem Post Office Busshelter (drop off & pick up) via Uniondale Post Office busshelter (drop off & pick up) via De Rust busshelter (drop off & pick up) via Dysseldorp taxi rank (drop off & pick up) via Unieplein taxi rank, Oudtshoorn (drop off & pick up) via Calitzdorp via Ladismith via Montagu via Robertson proceed to Belhar taxi rank on the corner of Alabama & Hanover Str, Cape Town (drop off & pick up) and return via the same route.
- 7.1.1.4. Joubertina (Origin), Norwich (Nelson Mandela Rural) (Destination) ecbrcwd243(3100903209UM10045647)From taxi rank on the corner of Canvada str & Main Rd onto R62 via Rooi Appel str taxi rank, Louterwater (drop off & pick up) via Haarlem Post Office Busshelter (drop off & pick up) via Uniondale Post Office busshelter (drop off & pick up) onto N9 via Dam Str taxi rank, Willowmore (drop off & pick up) via Jones str taxi rank, Aberdeen (drop off & pick up) via taxi rank on the corner of Narsing str & Snowdrop str, Graaff-Reinet (drop off & pick up) via Grens str taxi rank, Pearston (drop off & pick up) via Prancis str taxi rank, Somerset East (drop off & pick up) via Alicedale taxi rank (drop off & pick up) via Paterson taxi rank (drop off & pick up) back onto N2 onto Settlers freeway into Strand str to Norwich taxi rank (drop off & pick up), Port Elizabeth and return via the same route.
- 7.1.1.5. Joubertina (Origin), Joubertina (Destination) ecbrcwd241(31009031009000045645)From taxi rank on the corner of Canvada str & Main Rd onto R62 into Kritzingers str via old railway station via Heide str into Alberta str into L.F. Manuel str back to the taxi rank on the corner of Canvada str & Main Rd.
- 7.1.1.6. Joubertina (Origin), Cookhouse (Destination) ecbrcwd244(31009031003E10045648)From taxi rank on the corner of Canvada str & Main Rd onto R62 via Rooi Appel str taxi rank, Louterwater (drop off & pick up) via Haarlem Post Office Busshelter (drop off & pick up) via Uniondale Post Office busshelter (drop off & pick up) onto N9 via Dam str taxi rank, Willowmore (drop off & pick up) via Jones str taxi rank, Aberdeen (drop off & pick up) via taxi rank on the corner of Narsing str & Snowdrop str, Graaff-Reinet (drop off & pick up) via Van der Walt str taxi rank, Middelburg (drop off & pick up) via Beeren str taxi rank, Cradock (drop off & pick up) to Cookhouse busshelter (drop off & pick up) and return via the same route.
- 7.1.1.7. Joubertina (Origin), Cape Town CBD (City of Cape Town) (Destination) ecbrcwd246(3100904209SS10045650)From taxi rank on the corner of Canvada str & Main Rd onto R62 via Rooi Appel str taxi rank, Louterwater (drop off & pick up) via Haarlem Post Office Busshelter (drop off & pick up) onto N9 via St. Marks Square taxi rank, George (drop off & pick up) via Mossel Bay taxi rank in Bill Jeffrey Dr (drop off & pick up) proceed to Belhar taxi rank on the corner of Alabama & Hanover Str, Cape Town (drop off & pick up) and return via the same route.

1) AOECWDLB9812 2) F KAPANK 5311285175085

3) 49 Canvada Street, JOUBERTINA, 6410 NORWICH

<sup>7.1.)</sup> Proposed List of Routes

4

4) not available New OL

LONG DISTANCE TAXI ASSOCIATION

5) 1 x 15 (Seating)

- NORWICH LONG DISTANCE TAXI ASSOCIATION PO BOX Gazette Number: GGECWD220 (12 Sep 2014) 22078, MAIN STREET, PORT ELIZABETH, 6001
- 7.1.) Proposed List of Routes
- 7.1.1.) Minibus taxi-type service
- 7.1.1.1. Joubertina (Origin), Cape Town CBD (City of Cape Town) (Destination) ecbrcwd246(3100904209SS10045650)From taxi rank on the corner of Canvada str & Main Rd onto R62 via Rooi Appel str taxi rank, Louterwater (drop off & pick up) via Haarlem Post Office Busshelter (drop off & pick up) onto N9 via St. Marks Square taxi rank, George (drop off & pick up) via Mossel Bay taxi rank in Bill Jeffrey Dr (drop off & pick up) proceed to Belhar taxi rank on the corner of Alabama & Hanover Str, Cape Town (drop off & pick up) and return via the same route.
- 7.1.1.2. Joubertina (Origin), Cape Town CBD (City of Cape Town) (Destination) ecbrcwd245(3100904209SS10045649)From taxi rank on the corner of Canvada str & Main Rd onto R62 via Rooi Appel str taxi rank, Louterwater (drop off & pick up) via Haarlem Post Office Busshelter (drop off & pick up) via Uniondale Post Office busshelter (drop off & pick up) via De Rust busshelter (drop off & pick up) via Dysseldorp taxi rank (drop off & pick up) via Unieplein taxi rank, Oudtshoorn (drop off & pick up) via Calitzdorp via Ladismith via Montagu via Robertson proceed to Belhar taxi rank on the corner of Alabama & Hanover Str, Cape Town (drop off & pick up) and return via the same route.
- 7.1.1.3. Joubertina (Origin), Cookhouse (Destination) ecbrcwd244(31009031003E10045648)From taxi rank on the corner of Canvada str & Main Rd onto R62 via Rooi Appel str taxi rank, Louterwater (drop off & pick up) via Haarlem Post Office Busshelter (drop off & pick up) via Uniondale Post Office busshelter (drop off & pick up) onto N9 via Dam str taxi rank, Willowmore (drop off & pick up) via Jones str taxi rank, Aberdeen (drop off & pick up) via taxi rank on the corner of Narsing str & Snowdrop str, Graaff-Reinet (drop off & pick up) via Van der Walt str taxi rank, Middelburg (drop off & pick up) via Beeren str taxi rank, Cradock (drop off & pick up) to Cookhouse busshelter (drop off & pick up) and return via the same route.
- 7.1.1.4. Joubertina (Origin), Norwich (Nelson Mandela Rural) (Destination) ecbrcwd243(3100903209UM10045647)From taxi rank on the corner of Canvada str & Main Rd onto R62 via Rooi Appel str taxi rank, Louterwater (drop off & pick up) via Haarlem Post Office Busshelter (drop off & pick up) via Uniondale Post Office busshelter (drop off & pick up) onto N9 via Dam Str taxi rank, Willowmore (drop off & pick up) via Jones str taxi rank, Aberdeen (drop off & pick up) via taxi rank on the corner of Narsing str & Snowdrop str, Graaff-Reinet (drop off & pick up) via Grens str taxi rank, Pearston (drop off & pick up) via Prancis str taxi rank, Somerset East (drop off & pick up) via Alicedale taxi rank (drop off & pick up) via Paterson taxi rank (drop off & pick up) back onto N2 onto Settlers freeway into Strand str to Norwich taxi rank (drop off & pick up), Port Elizabeth and return via the same route.
- 7.1.1.5. Joubertina (Origin), Norwich (Nelson Mandela Rural) (Destination) ecbrcwd242(3100903209UM10045646)From taxi rank on the corner of Canvada str & Main Rd onto R62 via Uitkyk str taxi rank, Kareedouw (drop off & pick up) via Humansdorp taxi rank (drop off & pick up) via Jeffreys Bay taxi rank (drop off & pick up) proceed to Govan Mbeki Ave into Russell Rd into Strand str to Norwich taxi rank, Port Elizabeth (drop off & pick up) and return via the same route.
- 7.1.1.6. Joubertina (Origin), Joubertina (Destination) ecbrcwd241(31009031009000045645)From taxi rank on the corner of Canvada str & Main Rd onto R62 into Kritzingers str via old railway station via Heide str into Alberta str into L.F. Manuel str back to the taxi rank on the corner of Canvada str & Main Rd.
- 7.1.1.7. Joubertina (Origin), King Williams Town (Destination) ecbrcwd247(31009031009P10045651)From taxi rank on the corner of Canvada str & Main Rd onto R62 via Uitkyk str taxi rank, Kareedouw (drop off & pick up) via Humansdorp taxi rank (drop off & pick up) via Jeffreys Bay taxi rank (drop off & pick up) proceed to Govan Mbeki Ave into Russell Rd into Strand str to Norwich taxi rank, Port Elizabeth (drop off & pick up) proceed via Grahamstown via Peddie to Lookey str taxi rank, King Williams Town (drop off & pick up) and return via the same route.

 AOECWDLB9812 2) BJ WASA 5310105602088
 132 KHETSHE STREET, NU3 MOTHERWELL, PORT ELIZABETH, 6001 PORT ELIZABETH AND DISTRICTS TAXI ASSOCIATION
 not available New OL
 PORT ELIZABETH AND DISTRICTS TAXI ASSOCIATION 801 CORNER HOUSE, MAIN STREET, PORT ELIZABETH, 6001
 Proposed List of Routes
 1.1.) Minibus taxi-type service
 T.1.1. Njoli Square (Nelson Mandela Rural) (Origin), Griffin Street Taxi Rank (Port Elizabeth) (Destination) heneod (2004) (2020 A CO2004 500) (Server Nick Screet Taxi Rank (Port Elizabeth) (Destination) -

ecbrcwd021(3209UO320AG900045298)From Njoli Square, Kwazakhele along Njoli Rd into Ntshekisa Str into Commercial Rd, Govan Mbeki Ave to Griffen Str Taxi Rank and return via Holland Str into Govan Mbeki

Ave onto Settlers Freeway into Burman Road into Old Grahamstown Rd into Ferguson

via Mendi Rd into Ngesi str into Ntshekisa Rd into Njoli Road to Njoli Square, Kwazakhele.

- 7.1.1.2. NU6 Motherwell (Nelson Mandela Rural) (Origin), Griffin Street Taxi Rank (Port Elizabeth) (Destination) ecbrcwd038(3209UR320AG900045315)From NU6 taxi rank, Weza Str, Motherwell into Nzunga Str onto M17 into old Grahamstown Rd through Swartkops, onto N2 freeway through to Griffen Str taxi rank and return via M17 into Nzunga Str into Weza Str into Nyara str into Kaulela Str into Tyityaba Str into Nkcembe Str to Xhama str taxi rank, N12, Motherwell.
- 7.1.1.3. GOVAN MBEKI (PE-Central) (Origin), UPE (Urban) (Nelson Mandela Rural) (Destination) ecbrcwd042(332AG83209UN00045342)From Griffen str taxi rank, Holland Str into Govan Mbeki Ave onto Settlers freeway into Humewood Dr into 2nd Ave into College Campus, into 3rd Ave into Erasmus dr into Admirelity Dr into University Drive and turn at UPE Entrance and return via the same route.
- 7.1.1.4. KwaNoxolo (Nelson Mandela Rural) (Origin), Korsten (Nelson Mandela Rural) (Destination) ecbrcwd031 (3200793200CY00047119)From KwaNoxolo Township taxi rank into old Uitenhage Rd through Kleinskool, into Main Rd, Missionvale, into Main Rd, Algoa Park into Chase Str into Standford Rd into Durban Rd taxi rank, Korsten and return via the same route.
- 7.1.1.5. Griffin Street Taxi Rank (Port Elizabeth) (Origin), Humansdorp (Destination) ecbrcwd062(320AG931008810045366)From Griffin Str taxi rank Holland Str into Govan Mbeki Ave onto Settlers Freeway, onto N2 via R330 to Hankey Main Rd taxi rank (pick up & drop off) proceed R330 to Meerblock taxi rank, Jeffreys Bay (pick up & drop off) back onto R330 onto R102 to Humansdorp taxi rank (pick up & drop off) and return via R102 onto N2 to Griffen Str taxi rank, Port Elizabeth.
- 7.1.1.6. NJOLI (Kwazakhele) (Origin), Engcobo (Destination) ecbrcwd058(332GEE31005D10045362)From Singlemen's Quarters taxi rank, Njoli rd, Kwazakhele into Ntshekisa Str into Ferguson Rd into old Grahamstown Rdn into Baxter Rd into Burman Rd onto N2 via Nanaga via Grahamstown, via Fort Beaufort via Seymour via Whittlesea via Queenstown via Cofimvaba to Engcobo High str taxi rank (pick up & drop off) and return via the same route.
- 7.1.1.7. NJOLI (Kwazakhele) (Origin), Durban Metro (Destination) ecbrcwd056(332GEE21004R10045359)From Singlemen's Quarters taxi rank, Njoli Rd, Kwazakhele into Ntshekisa Str into Ferguson Rd into old Grahamstown rd onto N2 via Nanaga via Grahamstown via Peddie via King William's Town via Komga via Butterworth (drop off) via Idutywa (drop off), via Umtata Main rank, York rd (drop off & pick up) via Qumbu (drop off) via Mount Frere via Mount Ayliff via Kokstad via Hardin via Port Shepstone via Empangeni to Beria Str taxi rank, Durban (pick up & drop off) and return via the same route.
- 7.1.1.8. MKWENKWE (KwaDwesi) (Origin), Griffin Street Taxi Rank (Port Elizabeth) (Destination) ecbrcwd046(332EVB320AG900045349)From Mkwenkwe str taxi rank, Kwadwesi along Mkwenkwe str cross Uitenhage rd into Ralo str into Bethelsdorp rd into Uitenhage rd into Commercial rd into Govan Mbeki Ave into Griffen str taxi rank and return via the same route.

1) AOECWDLB9812 2) Xola, Cherrington Nomadwayi 8 5811255857083	<ol> <li>15 Mboya Street, Langa Location, UITENHAGE, 6229 Uitenhage and District Taxi Association</li> </ol>
4) not available New OL	5) 1 x 15 (Seating)
<ol> <li>6) Uitenhage and District Taxi Association PO Box 1330, Uitenhage, Uitenhage, 6230</li> </ol>	Gazette Number: GGECWD220 (12 Sep 2014)

7.1.) Proposed List of Routes

7.1.1.) Minibus taxi-type service

7.1.1.1. Uitenhage (Origin), Uitenhage (Destination) - ecbrcwd375(3100L93100L900045813)a) From Durban Str Taxi Rank into Durban Str into Magennis Str into MelBrookes Ave cross the bridge into Matanzima Rd into Ponana Tini Rd into Zinto Str cross Pityana Str into Mondile Rd, join Ponana Tini Rd again and return via the same route.

b) From Durban Str Taxi Rank into Durban Str into Magennis Str into MelBrookes Ave cross the bridge into Matanzima Rd into Ponana Tini Rd into Mondile rd into Pilani Ntsiko Rd into Ngeyakhe Str into 1st Ave into Pilani Ntsiko Rd into Lawrence Vingi Rd into Ponana Tini Rd and return via the same route.

c) From Durban Str Taxi Rank into Durban Str into Magennis Str into MelBrookes Ave cross the bridge into Matanzima Rd into Ponana Tini Rd into Mbengo Rd into Pilani Ntsiko Rd into Lawrence Vinqi into Ponana Tini Rd and return via the same route.

d) From Durban Str Taxi Rank into Durban Str into Magennis Str into MelBrooks Ave cross the bridge into Matanzima Rd into Ponana Tini Rd into Mondile str into Makapa Str into Dlala Str into Ponana Tini Rd and return via the same route

or

From Makapa Str into Nyanda Str into Nxarane Str cross Pityana Str into Ponana Tini Rd and return to Durban Str Taxi Rank.

- 7.1.1.2. Uitenhage (Origin), Graaff-Reinet (Destination) ecbrcwd384(3100L931006B10045822)From Durban Str Taxi Rank, Uitenhage into Durban Str into Market Str into Caledon Str into Church Str join Graaff-Reinet Rd onto the R75 via Bricks Field str, Jansenville (pick up & drop off) to Goedhals Square, Graaff-Reinet (pick up & drop off) and return via the same route.
- 7.1.1.3. Uitenhage (Origin), Uitenhage (Destination) ecbrcwd376(3100L93100L900045814)a) From Durban Str Taxi Rank into Durban Str into Magennis Rd into MelBrooks Rd into Matanzima Rd into Kama Str into Ngangelizwe into Ndlambe into Potao Str into Tshiwo Str into Phalo Str into Khozi into Hlungulu into Hintsa into Phalo Str into Matanzima Rd into Nkulu Str into Siwasa Str into Siwani into Tyhulu Str into Rayi Str into Relu Str joining Bucwa Str into Kwinana Str into Lindani Cresc then into Mabandla Square and return via the same route.

b) From Durban Str Taxi Rank into Durban Str into Magennis Rd into Melbrooks Rd into Matanzima Rd into Mabandla Rd into Bantom Str cross Bucwa Str then cross Nkohli Str then cross Zolile Nogcazi Str down into Bantom to the end of Tyok's ville, then into Helen Joseph into Philemon Kona into Fundam into Bucwa into Kwinana into Lindani Cresc into Mabandla Square and return via the same route.

- 7.1.1.4. Uitenhage (Origin), Kirkwood (Destination) ecbrcwd377(3100L931009Q10045815)From Durban Str Taxi Rank, Uitenhage into lower Drostdy join Caledon into Church Str then Graaff-Reinet Rd, turn onto R75 to Moses Mabida taxi rank, Kirkwood (pick up & drop off) and return via the same route. Or alternatively via Addo taxi rank.
- 7.1.1.5. Uitenhage (Origin), Port Elizabeth (Destination) ecbrcwd378(3100L93100NP00045816)From Durban Str Taxi Rank, Uitenhage into Durban Str into Algoa Rd via Despatch join R75 then into Uitenhage Road via Kwamagxaki and Kwadwesi then into Govan Mbeki ave into Holland Str into Strand Str Taxi Rank, Port Elizabeth and return via the same route.
- 7.1.1.6. Uitenhage (Origin), Njoli Square (Nelson Mandela Rural) (Destination) ecbrcwd379(3100L93209UO00045817)From Durban Str Taxi Rank, Uitenhage into Durban Str into Algoa Rd via Despatch, join R75 into Ralo then into Koyana then into Njoli Square taxi rank and return via Daku Rd, Struandale Rd, Koyana Str and join R75 back to Durban Str Taxi Rank, Uitenhage.
- 7.1.1.7. Uitenhage (Origin), Umtata (Destination) ecbrcwd383(3100L93100L110045821)From Durban Str Taxi Rank, Uitenhage into Durban Str into Drostdy Rd into Caledon Str to Riebeeck Hoogte into Daniel Pienaar Rd into Addo Rd into Coega Rd join the N2 via Beaufort str taxi rank, Grahamstown (pick up & drop off) via Peddie (pick up & drop off) via Walker str taxi rank, King William's Town (pick up & drop off) via Main str, Bisho (pick up & drop off) via Butterworth via Main str, Komga (pick up & drop off) via Main str, Idutywa (pick up & drop off) straight into Mandela Dr into the taxi rank at York Rd, Umtata (pick up & drop off)and return via the same route.
- 7.1.1.8. Uitenhage (Origin), Uitenhage (Destination) ecbrcwd382(3100L93100L900045820)From Durban Str taxi rank into Caledon Str proceed into Market Str into Birds Str into John Str (pick up and drop off) proceed into Cuyler Str cross bridge to join Rocklands Rd (pick up and drop off) to Rocklands turn into Wide Horizon Rd and to all farms surroundings or proceed straight to Rocklands garage (pick up & drop off), proceed via Thornhill and all surroundings farms and via Fairview (pick up and drop off) proceed to St. Albans (pick up & drop off) and return via the same route.
- 7.1.1.9. Uitenhage (Origin), Uitenhage (Destination) ecbrcwd380(3100L93100L900045818)From Durban Str Taxi rank into Durban Str into Gibon Str into Kamesh Rd then turn into 24th Ave into Maduna Rd into 20th Ave, Tambo Village, then join 24th Ave and return via the same route.
- 7.1.1.1 Uitenhage (Origin), Despatch (Destination) ecbrcwd381(3100L931004700045819)From Durban Str taxi rank proceed into Algoa Rd pass Goodyear and Volkswagen factories pass the bridge and turn into Botha Rd into Main Rd, Despatch proceed across the robot into Azalia Park and turn back into Main Rd, Despatch proceed until turn into Handel Str into Berg Str into Bergsig Str proceed to Daleview pass Resevoir Hills prceed and turn into Lorrie Rd pass Kayamnandi Cemetary into Thobil Busakwe Str down to 4-way stop proceed into Fort Calata Str proceed pass Nomathamsanqa School into Nonthinga Str proceed to J Moroko Str join Busakwe Str into Chief Albert Luthuli Rd into Voortrekker Str into Botha Str proceed into Durban Str to Durban str taxi rank, Uitenhage.

1) AOECWDLB9814 2) Tembela Dlakwe 8001305665085 8	3) 64 SICGAWU STREET, AREA B, WALMER, PORT ELIZABETH, 6070 PORT ELIZABETH AND DISTRICTS TAXI ASSOCIATION
4) not available New OL	5) 1 x 15 (Seating)
<ol> <li>PORT ELIZABETH AND DISTRICTS TAXI ASSOCIATION 801 CORNER HOUSE, MAIN STREET, PORT ELIZABETH, 6001</li> </ol>	Gazette Number: GGECWD220 (12 Sep 2014)

7.1.) Proposed List of Routes

7.1.1.) Minibus taxi-type service

7.1.1.1. MKWENKWE (KwaDwesi) (Origin), Griffin Street Taxi Rank (Port Elizabeth) (Destination) ecbrcwd046(332EVB320AG900045349)From Mkwenkwe str taxi rank, Kwadwesi along Mkwenkwe str cross Uitenhage

rd into Ralo str into Bethelsdorp rd into Uitenhage rd into Commercial rd into Govan Mbeki Ave into Griffen str taxi rank and return via the same route.

- 7.1.1.2. GOVAN MBEKI (PE-Central) (Origin), UPE (Urban) (Nelson Mandela Rural) (Destination) ecbrcwd042(332AG83209UN00045342)From Griffen str taxi rank, Holland Str into Govan Mbeki Ave onto Settlers freeway into Humewood Dr into 2nd Ave into College Campus, into 3rd Ave into Erasmus dr into Admirelity Dr into University Drive and turn at UPE Entrance and return via the same route.
- 7.1.1.3. Griffin Street Taxi Rank (Port Elizabeth) (Origin), Mount Pleasant B(Urban) (Nelson Mandela Rural) (Destination) ecbrcwd044(320AG93209US00045347)From Griffen Str taxi rank, Holland Str into Govan Mbeki Ave onto Settlers freeway into Walmer Boulevard into 5th Ave into Villiers Rd into 6th Ave into Main Road (Walmer) into William Moffat Str into Harold Str (Charlo) into Walter Rd into Buffelsfontein Rd (Mount Pleasant) into Athlone Str into Cyrill Str taxi rank and return via High Str same route or Buffelsfontein, Walmer Boulevard, onto Settlers freeway, Strand Str to Griffen Str taxi rank.
- 7.1.1.4. Griffin Street Taxi Rank (Port Elizabeth) (Origin), Walmer (Nelson Mandela Rural) (Destination) ecbrcwd045(320AG93200CH00045348)From Griffen Str taxi rank, Holland Str into Govan Mbeki Ave into Russell Rd via Cape Rd into Target Kloof Str into River Rd into 8th Ave into Main Road (Walmer) into 9th Ave cross Heugh Rd into Fountain Str to Fountain Str taxi rank and return via the same route, or via Heugh Rd into 6th Ave into Target Kloof, into Cape Rd, Russell Rd to Griffen Str taxi rank.
- 7.1.1.5. NJOLI (Kwazakhele) (Origin), Siwalala Taxi Rank (Destination) ecbrcwd057(332GEE30014I10045360)From Singlemen's Quarters taxi rank, Njoli Rd, Kwazakhele into Ntshekisa Str into Ferguson Rd into old Grahamstown rd onto N2 via Nanaga via Grahamstown via Peddie via King William's Town via Komga via Butterworth (drop off) via Idutywa (drop off), via Umtata Main rank, York rd (pick up & drop off) and return via the same route.
- 7.1.1.6. NJOLI (Kwazakhele) (Origin), Durban Metro (Destination) ecbrcwd056(332GEE21004R10045359)From Singlemen's Quarters taxi rank, Njoli Rd, Kwazakhele into Ntshekisa Str into Ferguson Rd into old Grahamstown rd onto N2 via Nanaga via Grahamstown via Peddie via King William's Town via Komga via Butterworth (drop off) via Idutywa (drop off), via Umtata Main rank, York rd (drop off & pick up) via Qumbu (drop off) via Mount Frere via Mount Ayliff via Kokstad via Hardin via Port Shepstone via Empangeni to Beria Str taxi rank, Durban (pick up & drop off) and return via the same route.
- 7.1.1.7. NJOLI (Kwazakhele) (Origin), Engcobo (Destination) ecbrcwd058(332GEE31005D10045362)From Singlemen's Quarters taxi rank, Njoli rd, Kwazakhele into Ntshekisa Str into Ferguson Rd into old Grahamstown Rdn into Baxter Rd into Burman Rd onto N2 via Nanaga via Grahamstown, via Fort Beaufort via Seymour via Whittlesea via Queenstown via Cofimvaba to Engcobo High str taxi rank (pick up & drop off) and return via the same route.
- 7.1.1.8. NU6 Motherwell (Nelson Mandela Rural) (Origin), Griffin Street Taxi Rank (Port Elizabeth) (Destination) ecbrcwd038(3209UR320AG900045315)From NU6 taxi rank, Weza Str, Motherwell into Nzunga Str onto M17 into old Grahamstown Rd through Swartkops, onto N2 freeway through to Griffen Str taxi rank and return via M17 into Nzunga Str into Weza Str into Nyara str into Kaulela Str into Tyityaba Str into Nkcembe Str to Xhama str taxi rank, N12, Motherwell.

ASSOCIATION

5) 1 x 15 (Seating)

3) 34 NCAPAI, NEW BRIGHTON, PORT ELIZABETH, 6205 PORT ELIZABETH AND DISTRICTS TAXI

Gazette Number: GGECWD220 (12 Sep 2014)

- 1) AOECWDLB9814 2) B WALESE 7001265875089 9
- 4) not available New OL
- 6) PORT ELIZABETH AND DISTRICTS TAXI ASSOCIATION 801 CORNER HOUSE, MAIN STREET, PORT ELIZABETH, 6001
- 7.1.) Proposed List of Routes
- 7.1.1.) Minibus taxi-type service
- 7.1.1.1. NU6 Motherwell (Nelson Mandela Rural) (Origin), Griffin Street Taxi Rank (Port Elizabeth) (Destination) ecbrcwd038(3209UR320AG900045315)From NU6 taxi rank, Weza Str, Motherwell into Nzunga Str onto M17 into old Grahamstown Rd through Swartkops, onto N2 freeway through to Griffen Str taxi rank and return via M17 into Nzunga Str into Weza Str into Nyara str into Kaulela Str into Tyityaba Str into Nkcembe Str to Xhama str taxi rank, N12, Motherwell.
- 7.1.1.2. Seyisi Square (Nelson Mandela Rural) (Origin), Griffin Street Taxi Rank (Port Elizabeth) (Destination) ecbrcwd023(3209UP320AG900045300)From Seyisi Square taxi rank, Kwazakhele along Seyisi Str into Maqanda Str into Moduka Str into Ntshekisa Str into Commercial Rd into Govan Mbeki Ave to Griffin Str taxi rank and return via Holland Str into Govan Mbeki Ave onto Settlers Freeway into Burman Road into Old Grahamstown Rd into Ferguson Rd into Ave A into Tshangana Str into Maqanda Str into Seyisi Square taxi rank.
- 7.1.1.3. Njoli Square (Nelson Mandela Rural) (Origin), Griffin Street Taxi Rank (Port Elizabeth) (Destination) ecbrcwd021 (3209UO320AG900045298)From Njoli Square, Kwazakhele along Njoli Rd into Ntshekisa Str into Commercial Rd,

Govan Mbeki Ave to Griffen Str Taxi Rank and return via Holland Str into Govan Mbeki Ave onto Settlers Freeway into Burman Road into Old Grahamstown Rd into Ferguson via Mendi Rd into Ngesi str into Ntshekisa Rd into Njoli Road to Njoli Square, Kwazakhele.

- 7.1.1.4. NJOLI (Kwazakhele) (Origin), Engcobo (Destination) ecbrcwd058(332GEE31005D10045362)From Singlemen's Quarters taxi rank, Njoli rd, Kwazakhele into Ntshekisa Str into Ferguson Rd into old Grahamstown Rdn into Baxter Rd into Burman Rd onto N2 via Nanaga via Grahamstown, via Fort Beaufort via Seymour via Whittlesea via Queenstown via Cofimvaba to Engcobo High str taxi rank (pick up & drop off) and return via the same route.
- 7.1.1.5. Griffin Street Taxi Rank (Port Elizabeth) (Origin), Humansdorp (Destination) ecbrcwd062(320AG931008810045366)From Griffin Str taxi rank Holland Str into Govan Mbeki Ave onto Settlers Freeway, onto N2 via R330 to Hankey Main Rd taxi rank (pick up & drop off) proceed R330 to Meerblock taxi rank, Jeffreys Bay (pick up & drop off) back onto R330 onto R102 to Humansdorp taxi rank (pick up & drop off) and return via R102 onto N2 to Griffen Str taxi rank, Port Elizabeth.
- 7.1.1.6. NJOLI (Kwazakhele) (Origin), Durban Metro (Destination) ecbrcwd056(332GEE21004R10045359)From Singlemen's Quarters taxi rank, Njoli Rd, Kwazakhele into Ntshekisa Str into Ferguson Rd into old Grahamstown rd onto N2 via Nanaga via Grahamstown via Peddie via King William's Town via Komga via Butterworth (drop off) via Idutywa (drop off), via Umtata Main rank, York rd (drop off & pick up) via Qumbu (drop off) via Mount Frere via Mount Ayliff via Kokstad via Hardin via Port Shepstone via Empangeni to Beria Str taxi rank, Durban (pick up & drop off) and return via the same route.
- 7.1.1.7. GOVAN MBEKI (PE-Central) (Origin), UPE (Urban) (Nelson Mandela Rural) (Destination) ecbrcwd042(332AG83209UN00045342)From Griffen str taxi rank, Holland Str into Govan Mbeki Ave onto Settlers freeway into Humewood Dr into 2nd Ave into College Campus, into 3rd Ave into Erasmus dr into Admirelity Dr into University Drive and turn at UPE Entrance and return via the same route.
- 7.1.1.8. MKWENKWE (KwaDwesi) (Origin), Griffin Street Taxi Rank (Port Elizabeth) (Destination) ecbrcwd046(332EVB320AG900045349)From Mkwenkwe str taxi rank, Kwadwesi along Mkwenkwe str cross Uitenhage rd into Ralo str into Bethelsdorp rd into Uitenhage rd into Commercial rd into Govan Mbeki Ave into Griffen str taxi rank and return via the same route.

<ol> <li>AOECWDLB9815 2) ECO CAR HIRE CC 200620430423</li> <li>4</li> <li>4) not available New OL</li> </ol>	<ul> <li>3) PO BOX 13523, HUMEWOOD, PORT ELIZABETH,</li> <li>6013</li> <li>5) 1 x 4 (Seating)</li> </ul>
6)	Gazette Number: GGECWD220 (12 Sep 2014)
<ul><li>7.1.) Proposed List of Routes</li><li>7.1.1.) Charter service</li></ul>	
	andela Metropolitan area (Destination) - DM POINTS SITUATED WITHIN THE NELSON MANDELA OINTS SITUATED WITHIN THE REPUBLIC OF SOUTH AFRICA
1) AOECWDLB9815 2) ECO CAR HIRE CC 200620430423 6	3) PO BOX 13523, HUMEWOOD, PORT ELIZABETH, 6013
4) not available New OL	5) 1 x 9 (Seating)
6)	Gazette Number: GGECWD220 (12 Sep 2014)
<ul><li>7.1.) Proposed List of Routes</li><li>7.1.1.) Charter service</li></ul>	
	andela Metropolitan area (Destination) - DM POINTS SITUATED WITHIN THE NELSON MANDELA OINTS SITUATED WITHIN THE REPUBLIC OF SOUTH AFRICA
1) AOECWDLB9815 2) ECO CAR HIRE CC 200620430423 7	3) PO BOX 13523, HUMEWOOD, PORT ELIZABETH, 6013
4) not available New OL	5) 1 x 7 (Seating)
6)	Gazette Number: GGECWD220 (12 Sep 2014)
7.1.) Proposed List of Routes	
	115

7.1.1.) Charter service

7.1.1.1. Nelson Mandela Metropolitan area (Origin), Nelson Mandela Metropolitan area (Destination) -ECBRCWDCHART001(3100P03100P000128167)FROM POINTS SITUATED WITHIN THE NELSON MANDELA METROPOLITAN AREA OF PORT ELIZABETH TO POINTS SITUATED WITHIN THE REPUBLIC OF SOUTH AFRICA AND RETURN.

1) AOECWDLB9817 2) T Zinto-Hani 7404110365084 9	3) 13 KNIGHTSBRIDGE CLOSE, CHARLO, PORT ELIZABETH, 6070 PORT ELIZABETH AND DISTRICTS TAXI ASSOCIATION
4) not available New OL	5) 1 x 15 (Seating)
<li>6) PORT ELIZABETH AND DISTRICTS TAXI ASSOCIATION 801 CORNER HOUSE, MAIN STREET, PORT ELIZABETH, 6001</li>	Gazette Number: GGECWD220 (12 Sep 2014)

7.1.) Proposed List of Routes

7.1.1.) Minibus taxi-type service

7.1.1.1. MKWENKWE (KwaDwesi) (Origin), Griffin Street Taxi Rank (Port Elizabeth) (Destination) ecbrcwd046(332EVB320AG900045349)From Mkwenkwe str taxi rank, Kwadwesi along Mkwenkwe str cross Uitenhage rd into Ralo str into Bethelsdorp rd into Uitenhage rd into Commercial rd into Govan Mbeki Ave into Griffen str taxi rank and return via the same route.

- 7.1.1.2. GOVAN MBEKI (PE-Central) (Origin), UPE (Urban) (Nelson Mandela Rural) (Destination) ecbrcwd042(332AG83209UN00045342)From Griffen str taxi rank, Holland Str into Govan Mbeki Ave onto Settlers freeway into Humewood Dr into 2nd Ave into College Campus, into 3rd Ave into Erasmus dr into Admirelity Dr into University Drive and turn at UPE Entrance and return via the same route.
- 7.1.1.3. NJOLI (Kwazakhele) (Origin), Durban Metro (Destination) ecbrcwd056(332GEE21004R10045359)From Singlemen's Quarters taxi rank, Njoli Rd, Kwazakhele into Ntshekisa Str into Ferguson Rd into old Grahamstown rd onto N2 via Nanaga via Grahamstown via Peddie via King William's Town via Komga via Butterworth (drop off) via Idutywa (drop off), via Umtata Main rank, York rd (drop off & pick up) via Qumbu (drop off) via Mount Frere via Mount Ayliff via Kokstad via Hardin via Port Shepstone via Empangeni to Beria Str taxi rank, Durban (pick up & drop off) and return via the same route.
- 7.1.1.4. Griffin Street Taxi Rank (Port Elizabeth) (Origin), Humansdorp (Destination) ecbrcwd062(320AG931008810045366)From Griffin Str taxi rank Holland Str into Govan Mbeki Ave onto Settlers Freeway, onto N2 via R330 to Hankey Main Rd taxi rank (pick up & drop off) proceed R330 to Meerblock taxi rank, Jeffreys Bay (pick up & drop off) back onto R330 onto R102 to Humansdorp taxi rank (pick up & drop off) and return via R102 onto N2 to Griffen Str taxi rank, Port Elizabeth.
- 7.1.1.5. NJOLI (Kwazakhele) (Origin), Engcobo (Destination) ecbrcwd058(332GEE31005D10045362)From Singlemen's Quarters taxi rank, Njoli rd, Kwazakhele into Ntshekisa Str into Ferguson Rd into old Grahamstown Rdn into Baxter Rd into Burman Rd onto N2 via Nanaga via Grahamstown, via Fort Beaufort via Seymour via Whittlesea via Queenstown via Cofimvaba to Engcobo High str taxi rank (pick up & drop off) and return via the same route.
- 7.1.1.6. Njoli Square (Nelson Mandela Rural) (Origin), Griffin Street Taxi Rank (Port Elizabeth) (Destination) ecbrcwd021(3209UO320AG900045298)From Njoli Square, Kwazakhele along Njoli Rd into Ntshekisa Str into Commercial Rd, Govan Mbeki Ave to Griffen Str Taxi Rank and return via Holland Str into Govan Mbeki Ave onto Settlers Freeway into Burman Road into Old Grahamstown Rd into Ferguson via Mendi Rd into Ngesi str into Ntshekisa Rd into Njoli Road to Njoli Square,Kwazakhele.
- 7.1.1.7. XHAMA (Motherwell) (Origin), Griffin Street Taxi Rank (Port Elizabeth) (Destination) ecbrcwd040(3328W2320AG900045340)From Xhama Str taxi rank, NU12, Motherwell into Nkcembe str into Ngedle str into Addo rd onto N2 Freeway (Settlers) via Russell rd to Griffen str taxi rank and return via the same route.
- 7.1.1.8. KwaNoxolo (Nelson Mandela Rural) (Origin), Griffin Street Taxi Rank (Port Elizabeth) (Destination) ecbrcwd032(320079320AG900045309)From KwaNoxolo Township taxi rank into old Uitenhage Rd through Kleinskool, Main Rd, Missionvale into Uitenhage Rd into Commercial Rd, into Govan Mbeki Ave into Griffen Str taxi rank and return via Holland str onto Settlers Freeway into Commercial Rd into Uitenhage Rd, Main Rd, Missionvale, Kleinskool to KwaNoxolo taxi rank.

1) AOECWDLB9818 2) T Zinto-Hani 7404110365084 0 3) 13 KNIGHTSBRIDGE CLOSE, CHARLO, PORT ELIZABETH, 6070 PORT ELIZABETH AND DISTRICTS TAXI ASSOCIATION

- 4) not available New OL
- 6) PORT ELIZABETH AND DISTRICTS TAXI ASSOCIATION 801 CORNER HOUSE, MAIN STREET, PORT ELIZABETH, 6001

5) 1 x 15 (Seating) Gazette Number: GGECWD220 (12 Sep 2014)

- 7.1.) Proposed List of Routes
- 7.1.1.) Minibus taxi-type service
- 7.1.1.1. XHAMA (Motherwell) (Origin), Griffin Street Taxi Rank (Port Elizabeth) (Destination) ecbrcwd040(3328W2320AG900045340)From Xhama Str taxi rank, NU12, Motherwell into Nkcembe str into Ngedle str into Addo rd onto N2 Freeway (Settlers) via Russell rd to Griffen str taxi rank and return via the same route.
- 7.1.1.2. GOVAN MBEKI (PE-Central) (Origin), UPE (Urban) (Nelson Mandela Rural) (Destination) ecbrcwd042(332AG83209UN00045342)From Griffen str taxi rank, Holland Str into Govan Mbeki Ave onto Settlers freeway into Humewood Dr into 2nd Ave into College Campus, into 3rd Ave into Erasmus dr into Admirelity Dr into University Drive and turn at UPE Entrance and return via the same route.
- 7.1.1.3. KwaNoxolo (Nelson Mandela Rural) (Origin), Griffin Street Taxi Rank (Port Elizabeth) (Destination) ecbrcwd032(320079320AG900045309)From KwaNoxolo Township taxi rank into old Uitenhage Rd through Kleinskool, Main Rd, Missionvale into Uitenhage Rd into Commercial Rd, into Govan Mbeki Ave into Griffen Str taxi rank and return via Holland str onto Settlers Freeway into Commercial Rd into Uitenhage Rd, Main Rd, Missionvale, Kleinskool to KwaNoxolo taxi rank.
- 7.1.1.4. Njoli Square (Nelson Mandela Rural) (Origin), Griffin Street Taxi Rank (Port Elizabeth) (Destination) ecbrcwd021(3209UO320AG900045298)From Njoli Square, Kwazakhele along Njoli Rd into Ntshekisa Str into Commercial Rd, Govan Mbeki Ave to Griffen Str Taxi Rank and return via Holland Str into Govan Mbeki Ave onto Settlers Freeway into Burman Road into Old Grahamstown Rd into Ferguson via Mendi Rd into Ngesi str into Ntshekisa Rd into Njoli Road to Njoli Square,Kwazakhele.
- 7.1.1.5. NJOLI (Kwazakhele) (Origin), Engcobo (Destination) ecbrcwd058(332GEE31005D10045362)From Singlemen's Quarters taxi rank, Njoli rd, Kwazakhele into Ntshekisa Str into Ferguson Rd into old Grahamstown Rdn into Baxter Rd into Burman Rd onto N2 via Nanaga via Grahamstown, via Fort Beaufort via Seymour via Whittlesea via Queenstown via Cofimvaba to Engcobo High str taxi rank (pick up & drop off) and return via the same route.
- 7.1.1.6. NJOLI (Kwazakhele) (Origin), Durban Metro (Destination) ecbrcwd056(332GEE21004R10045359)From Singlemen's Quarters taxi rank, Njoli Rd, Kwazakhele into Ntshekisa Str into Ferguson Rd into old Grahamstown rd onto N2 via Nanaga via Grahamstown via Peddie via King William's Town via Komga via Butterworth (drop off) via Idutywa (drop off), via Umtata Main rank, York rd (drop off & pick up) via Qumbu (drop off) via Mount Frere via Mount Ayliff via Kokstad via Hardin via Port Shepstone via Empangeni to Beria Str taxi rank, Durban (pick up & drop off) and return via the same route.
- 7.1.1.7. Griffin Street Taxi Rank (Port Elizabeth) (Origin), Humansdorp (Destination) ecbrcwd062(320AG931008810045366)From Griffin Str taxi rank Holland Str into Govan Mbeki Ave onto Settlers Freeway, onto N2 via R330 to Hankey Main Rd taxi rank (pick up & drop off) proceed R330 to Meerblock taxi rank, Jeffreys Bay (pick up & drop off) back onto R330 onto R102 to Humansdorp taxi rank (pick up & drop off) and return via R102 onto N2 to Griffen Str taxi rank, Port Elizabeth.
- 7.1.1.8. MKWENKWE (KwaDwesi) (Origin), Griffin Street Taxi Rank (Port Elizabeth) (Destination) ecbrcwd046(332EVB320AG900045349)From Mkwenkwe str taxi rank, Kwadwesi along Mkwenkwe str cross Uitenhage rd into Ralo str into Bethelsdorp rd into Uitenhage rd into Commercial rd into Govan Mbeki Ave into Griffen str taxi rank and return via the same route.

3) 71 PIENAAR STREET, GELVANDALE, PORT ELIZABETH, 6020 NORTHERN AREAS TAXI

Gazette Number: GGECWD220 (12 Sep 2014)

ASSOCIATION

5) 1 x 15 (Seating)

1)	AOECWDLB9818	2)	DR	HENDRICKS	8911165209	9081
	1					

- 4) not available New OL
- 6) NORTHERN AREAS TAXI ASSOCIATION 64 De Grass street, Bethelsdorp ext 21, Port Elizabeth, 6051

7.1.) Proposed List of Routes

- 7.1.1.) Minibus taxi-type service
- 7.1.1.1. Port Elizabeth (Origin), Port Elizabeth (Destination) ecbrcwd311(3100NP3100NP00045726)From Vista University, Old Uitenhage Rd into Bethelsdorp Rd, into Dyke Rd into St Leonards Dr into Rottingdean Str into Ditchling into Chase str into Ablett Str taxi rank, Korsten then into Highfield Rd into Cottrell Str into Stanford Rd into Harrower Rd into Govan Mbeki Ave into Strand Str taxi rank

from Harrower Rd into Fettes Rd into Theale Str then into Govan Mbeki ave into Strand Str taxi rank return via the same 117

route

or return via Strand str into Govan Mbeki Ave into Uitenhage Rd in Kempston Rd into Standford Rd.

7.1.1.2. Port Elizabeth (Origin), Humansdorp (Destination) - ecbrcwd312(3100NP31008810045727)From Strand Str Taxi Terminus into Govan Mbeki Ave onto the N2 Freeway into Old Cape Rd via Thornhill Railway Station (pick up & drop off), via Block Terminus, Jeffreys Bay (pick up & drop off) and then proceed to Humansdorp Taxi Rank (drop off only) and return via the same route. or

return via Thornhill cross the N2 Freeway to Loerie taxi rank (drop off & pick up) and then proceed to Hankey and Patensie taxi ranks (pick up & drop off) and return via the same route.

7.1.1.3. Port Elizabeth (Origin), Port Elizabeth (Destination) - ecbrcwd308(3100NP3100NP00045723)From Bloemendal Extensions 21, 23, 27, 28, 31, 32 into William Slammert Str into Soudien Rd into Rensburg Str proceed to Stanford Rd, Salt Lake taxi rank, via Windvogel terminus via Baatjies Str to Gelvan Terminus, Kobus Rd into Springbok Str into Beetlestone Rd into Stanford Rd into Ablett Str taxi rank, Korsten then into Highfield Rd into Cottrell Str into Stanford Rd into Harrower Rd into Govan Mbeki Ave into Strand Str taxi rank or

from Harrower Rd into Fettes Rd into Theale Str then into Govan Mbeki ave into Strand Str taxi rank return via the same route

or return via Strand str into Govan Mbeki Ave into Uitenhage Rd in Kempston Rd into Standford Rd.

7.1.1.4. Port Elizabeth (Origin), Port Elizabeth (Destination) - ecbrcwd310(3100NP3100NP00045725)From Booysens Park Shopping Centre, Booysens Park Dr into Stanford Rd, Salt Lake taxi rank, via Windvogel terminus via Baatjies Str to Gelvan Terminus, Kobus Rd into Springbok Str into Beetlestone Rd into Stanford Rd into Ablett Str taxi rank, Korsten then into Highfield Rd into Cottrell Str into Stanford Rd into Harrower Rd into Govan Mbeki Ave into Strand Str taxi rank or

from Harrower Rd into Fettes Rd into Theale Str then into Govan Mbeki ave into Strand Str taxi rank return via the same route

or return via Strand str into Govan Mbeki Ave into Uitenhage Rd in Kempston Rd into Standford Rd.

7.1.1.5. Port Elizabeth (Origin), Port Elizabeth (Destination) - ecbrcwd309(3100NP3100NP00045724)From Kleinskool Main Rd (Café) into Rensburg Str into Soudien Rd into Rensburg Str proceed to Stanford Rd, Salt Lake taxi rank, via Windvogel terminus via Baatjies Str to Gelvan Terminus, Kobus Rd into Springbok Str into Beetlestone Rd into Stanford Rd into Ablett Str taxi rank, Korsten then into Highfield Rd into Cottrell Str into Stanford Rd into Harrower Rd into Govan Mbeki Ave into Strand Str taxi rank or

from Harrower Rd into Fettes Rd into Theale Str then into Govan Mbeki ave into Strand Str taxi rank return via the same route

or return via Strand str into Govan Mbeki Ave into Uitenhage Rd in Kempston Rd into Standford Rd.

1) AOECWDLB9818 2) M.G. KOSE 6905195331081 3	3) 2017 MBILINI ROAD, KWAZAKHELE, PORT ELIZABETH, 6205 PORT ELIZABETH AND DISTRICTS TAXI ASSOCIATION
4) not available New OL	5) 1 x 15 (Seating)
6) PORT ELIZABETH AND DISTRICTS TAXI ASSOCIATION 801 CORNER HOUSE, MAIN STREET, PORT ELIZABETH,	Gazette Number: GGECWD220 (12 Sep 2014)
6001	

#### 7.1.) Proposed List of Routes

7.1.1.) Minibus taxi-type service

- 7.1.1.1. MKWENKWE (KwaDwesi) (Origin), Griffin Street Taxi Rank (Port Elizabeth) (Destination) ecbrcwd046(332EVB320AG900045349)From Mkwenkwe str taxi rank, Kwadwesi along Mkwenkwe str cross Uitenhage rd into Ralo str into Bethelsdorp rd into Uitenhage rd into Commercial rd into Govan Mbeki Ave into Griffen str taxi rank and return via the same route.
- 7.1.1.2. GOVAN MBEKI (PE-Central) (Origin), UPE (Urban) (Nelson Mandela Rural) (Destination) ecbrcwd042(332AG83209UN00045342)From Griffen str taxi rank, Holland Str into Govan Mbeki Ave onto Settlers freeway into Humewood Dr into 2nd Ave into College Campus, into 3rd Ave into Erasmus dr into Admirelity Dr into University Drive and turn at UPE Entrance and return via the same route.
- 7.1.1.3. NJOLI (Kwazakhele) (Origin), Durban Metro (Destination) ecbrcwd056(332GEE21004R10045359)From Singlemen's Quarters taxi rank, Njoli Rd, Kwazakhele into Ntshekisa Str into Ferguson Rd into old Grahamstown rd onto N2 via Nanaga via Grahamstown via Peddie via King William's Town via Komga via Butterworth (drop off) via Idutywa (drop off), via Umtata Main rank, York rd (drop off & pick up) via Qumbu (drop off) via Mount Frere via Mount Ayliff via Kokstad via Hardin via Port Shepstone via Empangeni to Beria Str taxi rank, Durban (pick up & drop off) and return via the same route.

- 7.1.1.4. Griffin Street Taxi Rank (Port Elizabeth) (Origin), Humansdorp (Destination) ecbrcwd062(320AG931008810045366)From Griffin Str taxi rank Holland Str into Govan Mbeki Ave onto Settlers Freeway, onto N2 via R330 to Hankey Main Rd taxi rank (pick up & drop off) proceed R330 to Meerblock taxi rank, Jeffreys Bay (pick up & drop off) back onto R330 onto R102 to Humansdorp taxi rank (pick up & drop off) and return via R102 onto N2 to Griffen Str taxi rank, Port Elizabeth.
- 7.1.1.5. NJOLI (Kwazakhele) (Origin), Engcobo (Destination) ecbrcwd058(332GEE31005D10045362)From Singlemen's Quarters taxi rank, Nioli rd, Kwazakhele into Ntshekisa Str into Ferguson Rd into old Grahamstown Rdn into Baxter Rd into Burman Rd onto N2 via Nanaga via Grahamstown, via Fort Beaufort via Seymour via Whittlesea via Queenstown via Cofimvaba to Engcobo High str taxi rank (pick up & drop off) and return via the same route.
- 7.1.1.6. Njoli Square (Nelson Mandela Rural) (Origin), Griffin Street Taxi Rank (Port Elizabeth) (Destination) ecbrcwd021 (3209UO320AG900045298) From Njoli Square, Kwazakhele along Njoli Rd into Ntshekisa Str into Commercial Rd. Govan Mbeki Ave to Griffen Str Taxi Rank and return via Holland Str into Govan Mbeki Ave onto Settlers Freeway into Burman Road into Old Grahamstown Rd into Ferguson via Mendi Rd into Ngesi str into Ntshekisa Rd into Njoli Road to Njoli Square, Kwazakhele.
- 7.1.1.7. Seyisi Square (Nelson Mandela Rural) (Origin), Griffin Street Taxi Rank (Port Elizabeth) (Destination) ecbrcwd023(3209UP320AG900045300)From Sevisi Square taxi rank, Kwazakhele along Sevisi Str into Maganda Str into Moduka Str into Ntshekisa Str into Commercial Rd into Govan Mbeki Ave to Griffin Str taxi rank and return via Holland Str into Govan Mbeki Ave onto Settlers Freeway into Burman Road into Old Grahamstown Rd into Ferguson Rd into Ave A into Tshangana Str into Maqanda Str into Seyisi Square taxi rank.
- 7.1.1.8. NU6 Motherwell (Nelson Mandela Rural) (Origin), Griffin Street Taxi Rank (Port Elizabeth) (Destination) ecbrcwd038(3209UR320AG900045315)From NU6 taxi rank, Weza Str, Motherwell into Nzunga Str onto M17 into old Grahamstown Rd through Swartkops, onto N2 freeway through to Griffen Str taxi rank and return via M17 into Nzunga Str into Weza Str into Nyara str into Kaulela Str into Tyityaba Str into Nkcembe Str to Xhama str taxi rank, N12, Motherwell.
- 1) AOECWDLB9818 2) Sebenzile Jan Funde 5805265809084 3) 97 Ndebe Street, NU7 Motherwell, Port Elizabeth, 6211 Western Suburbs Taxi Association
- 4) not available New OL
- 6) Western Suburbs Taxi Association Highfield Road Kempstone Motors, Port Elizabeth , Port Elizabeth , 6001

5) 1 x 15 (Seating)

- Gazette Number: GGECWD220 (12 Sep 2014)
- 7.1.) Proposed List of Routes 7.1.1.) Minibus taxi-type service
- 7.1.1.1. Greenbushes (Nelson Mandela Rural) (Origin), Korsten (Nelson Mandela Rural) (Destination) ecbrcwd001(3209U33200CY00045270)From Kuyga taxi rank, Greenbushes into Old Cape Rd onto Freeway (N2), into Disa Ave into Burt Dr into Kempston Rd into Durban Rd, into Cottrell Str into taxi rank on the corner of Cottrell Str and Highfield Rd, Korsten and return via the same route.
- 7.1.1.2. Korsten (Nelson Mandela Rural) (Origin), Korsten (Nelson Mandela Rural) (Destination) ecbrcwd002(3200CY3200CY00045271) From taxi rank on the corner of Cottrell Str and Highfield Rd, Korsten into Cottrell Str into Durban Rd into Kempston Rd into Burt Dr into Disa Ave into Warbler Str (or from taxi rank into Highfield Rd into Ablett Str into Standford Rd onto N2 in Warbler Str - no pick up) to Westering area and return via Boshoff Str onto the Freeway (N2) into Disa Ave into Burt Drive into Kempston Rd into Durban Rd into Cottrell Str into the taxi rank on the corner of Cottrell Str and Highfield Road, Korsten.
- 7.1.1.3. COTTERELL (Korsten) (Origin), Draaifontein (Nelson Mandela Rural) (Destination)
  - ecbrcwd003(332l363209U800045272)From taxi rank on the corner of Cottrell Str and Highfield Rd, Korsten into Cottrell Str into Durban Rd into Kempston Rd into Burt Dr into Disa Ave onto Freeway (N2), (or from taxi rank into Highfield Rd into Ablett Str into Standford Rd onto N2 Freeway - no pick up) left at turn-off to Kragga Kamma Rd, via Sunridge Park, Lorraine, Theescombe, Richmond, Lakeside, Colleen Glen to Seaview and Draaifontein area and return via the same route or

Return via Colleen Glen, Lakeside, Richmond, Theescombe, Lorraine, Sunridge Park into Kragga Kamma Rd onto Old Cape Road via Newton Park, Greenacres, down Langenhoven Dr into Kempston Rd into Durban Rd into Cottrell Str into taxi rank on the corner of Cottrell Str and Highfield Rd, Korsten.

7.1.1.4. COTTERELL (Korsten) (Origin), Kabega Park (Nelson Mandela Rural) (Destination) -

ecbrcwd004(332I7O3200E000045273) From taxi rank on the corner of Cottrell Str and Highfield Rd, Korsten into Cottrell Str into Durban Rd into Kempston Rd into Burt Dr into Disa Ave onto Freeway (N2), (or from taxi rank into Highfield Rd into Ablett Str into Standford Rd onto N2 Freeway - no pick up) into second turn-off into Samantha Rd into Frikkie Kotze Dr into Walker Dr (Sherwood area) into Devon Rd into Caledon Str into Headingley Rd into Penridge Rd into Delt Str into Avondale Rd, Kabega Park into Northumberland Ave into Old Cape Rd onto Freeway (N2) into Disa Ave into Burt Drive into Kempston Rd into Durban Rd into Cottrell Str into taxi rank on the corner of Cottrell Str and Highfield Road, Korsten. 7.1.1.5. COTTERELL (Korsten) (Origin), Lorraine (Nelson Mandela Rural) (Destination) -

ecbrcwd005(332I7O3200E100045274)From taxi rank on the corner of Cottrell Str and Highfield Rd into Cottrell Str into Durban Rd into Kempston Rd into Burt Dr into Disa Ave onto Freeway (N2), (or from taxi rank into Highfield Rd into Ablett Str into Standford Rd onto N2 Freeway – no pick up), left turn-off to Kragga Kamma turn at robot in Circular dr into Van Eck Str into Luneville Rd into Kragga Kamma Rd onto Freeway (N2), into Disa Ave into Burt Dr into Kempston Rd into Durban Rd to taxi rank at the corner of Cottrell Str and Highfield rd, Korsten

Return from Luneville Rd into Van Eck Str into Pine Ave into William Moffett Expressway to Old Cape Rd into Langenhoven Dr into Kempston Rd into Gately Rd into Cottrell Str into taxi rank at the corner of Cottrell Str and Highfield Rd, Korsten.

Gazette Number: GGECWD220 (12 Sep 2014)

- 7.1.1.6. COTTERELL (Korsten) (Origin), THORNHILL (Mount Croix) (Destination) ecbrcwd006(332I7O3329YE00045275)From taxi rank on the corner of Cottrell Str and Highfield Rd, Korsten into Cottrell Str into Durban Rd into Kempston Rd into Burt Dr into Disa Ave onto Freeway (N2) into Old Cape Rd, (or from taxi rank into Highfield Rd into Ablett Str into Standford Rd onto N2 Freeway into Old Cape Rd - no pick up) via Linton Grange, Kabega Park, Rowallan Park to Kuyga taxi rank, Greenbushes proceed to St. Albans, to Witteklip(Woodridge School) proceed to Thornhill station (pick up & drop off) and return via the same route.
- 1) AOECWDLB9818 2) Sebenzile Jan Funde 5805265809084 3) 97 Ndebe Street, NU7 Motherwell, Port Elizabeth, 6211 Western Suburbs Taxi Association 5 5) 1 x 15 (Seating)
- 4) not available New OL
- 6) Western Suburbs Taxi Association Highfield Road Kempstone Motors, Port Elizabeth , Port Elizabeth , 6001
- 7.1.) Proposed List of Routes
- 7.1.1.) Minibus taxi-type service
- 7.1.1.1. Greenbushes (Nelson Mandela Rural) (Origin), Korsten (Nelson Mandela Rural) (Destination) ecbrcwd001(3209U33200CY00045270)From Kuyga taxi rank, Greenbushes into Old Cape Rd onto Freeway (N2), into Disa Ave into Burt Dr into Kempston Rd into Durban Rd, into Cottrell Str into taxi rank on the corner of Cottrell Str and Highfield Rd, Korsten and return via the same route.
- 7.1.1.2. Korsten (Nelson Mandela Rural) (Origin), Korsten (Nelson Mandela Rural) (Destination) -

ecbrcwd002(3200CY3200CY00045271)From taxi rank on the corner of Cottrell Str and Highfield Rd, Korsten into Cottrell Str into Durban Rd into Kempston Rd into Burt Dr into Disa Ave into Warbler Str (or from taxi rank into Highfield Rd into Ablett Str into Standford Rd onto N2 in Warbler Str - no pick up) to Westering area and return via Boshoff Str onto the Freeway (N2) into Disa Ave into Burt Drive into Kempston Rd into Durban Rd into Cottrell Str into the taxi rank on the corner of Cottrell Str and Highfield Road, Korsten.

7.1.1.3. COTTERELL (Korsten) (Origin), Draaifontein (Nelson Mandela Rural) (Destination) -

ecbrcwd003(332l363209U800045272)From taxi rank on the corner of Cottrell Str and Highfield Rd, Korsten into Cottrell Str into Durban Rd into Kempston Rd into Burt Dr into Disa Ave onto Freeway (N2), (or from taxi rank into Highfield Rd into Ablett Str into Standford Rd onto N2 Freeway – no pick up) left at turn-off to Kragga Kamma Rd, via Sunridge Park, Lorraine, Theescombe, Richmond, Lakeside, Colleen Glen to Seaview and Draaifontein area and return via the same route or

Return via Colleen Glen, Lakeside, Richmond, Theescombe, Lorraine, Sunridge Park into Kragga Kamma Rd onto Old Cape Road via Newton Park, Greenacres, down Langenhoven Dr into Kempston Rd into Durban Rd into Cottrell Str into taxi rank on the corner of Cottrell Str and Highfield Rd, Korsten.

7.1.1.4. COTTERELL (Korsten) (Origin), Kabega Park (Nelson Mandela Rural) (Destination) -

ecbrcwd004(332I7O3200E000045273)From taxi rank on the corner of Cottrell Str and Highfield Rd, Korsten into Cottrell Str into Durban Rd into Kempston Rd into Burt Dr into Disa Ave onto Freeway (N2), (or from taxi rank into Highfield Rd into Ablett Str into Standford Rd onto N2 Freeway - no pick up) into second turn-off into Samantha Rd into Frikkie Kotze Dr into Walker Dr (Sherwood area) into Devon Rd into Caledon Str into Headingley Rd into Penridge Rd into Delt Str into Avondale Rd, Kabega Park into Northumberland Ave into Old Cape Rd onto Freeway (N2) into Disa Ave into Burt Drive into Kempston Rd into Durban Rd into Cottrell Str into taxi rank on the corner of Cottrell Str and Highfield Road, Korsten.

7.1.1.5. COTTERELL (Korsten) (Origin), Lorraine (Nelson Mandela Rural) (Destination) ecbrcwd005(332I7O3200E100045274)From taxi rank on the corner of Cottrell Str and Highfield Rd into Cottrell Str into Durban Rd into Kempston Rd into Burt Dr into Disa Ave onto Freeway (N2), (or from taxi rank into Highfield Rd into Ablett Str into Standford Rd onto N2 Freeway – no pick up), left turn-off to Kragga Kamma turn at robot in Circular dr into Van Eck Str into Luneville Rd into Kragga Kamma Rd onto Freeway (N2), into Disa Ave into Burt Dr into Kempston Rd into Durban Rd to taxi rank at the corner of Cottrell Str and Highfield rd, Korsten or

Return from Luneville Rd into Van Eck Str into Pine Ave into William Moffett Expressway to Old Cape Rd into Langenhoven Dr into Kempston Rd into Gately Rd into Cottrell Str into taxi rank at the corner of Cottrell Str and Highfield Rd. Korsten.

7.1.1.6. COTTERELL (Korsten) (Origin), THORNHILL (Mount Croix) (Destination) - ecbrcwd006(332I7O3329YE00045275)From taxi rank on the corner of Cottrell Str and Highfield Rd, Korsten into Cottrell Str into Durban Rd into Kempston Rd into Burt Dr into Disa Ave onto Freeway (N2) into Old Cape Rd, (or from taxi rank into Highfield Rd into Ablett Str into Standford Rd onto N2 Freeway into Old Cape Rd – no pick up) via Linton Grange, Kabega Park, Rowallan Park to Kuyga taxi rank, Greenbushes proceed to St. Albans, to Witteklip(Woodridge School) proceed to Thornhill station (pick up & drop off) and return via the same route.

3) 6155 MAVAVANA STREET, KWAZAKHELE, PORT ELIZABETH, 6205 PORT ELIZABETH AND

Gazette Number: GGECWD220 (12 Sep 2014)

DISTRICTS TAXI ASSOCIATION

5) 1 x 15 (Seating)

- 1) AOECWDLB9818 2) Z.W. Skoboyi 6512315576080 7
- 4) not available New OL
- 6) PORT ELIZABETH AND DISTRICTS TAXI ASSOCIATION 801 CORNER HOUSE, MAIN STREET, PORT ELIZABETH, 6001

7.1.) Proposed List of Routes

7.1.1.) Minibus taxi-type service

- 7.1.1.1. Njoli Square (Nelson Mandela Rural) (Origin), Griffin Street Taxi Rank (Port Elizabeth) (Destination) ecbrcwd021 (3209UO320AG900045298)From Njoli Square, Kwazakhele along Njoli Rd into Ntshekisa Str into Commercial Rd, Govan Mbeki Ave to Griffen Str Taxi Rank and return via Holland Str into Govan Mbeki Ave onto Settlers Freeway into Burman Road into Old Grahamstown Rd into Ferguson via Mendi Rd into Ngesi str into Ntshekisa Rd into Njoli Road to Njoli Square,Kwazakhele.
- 7.1.1.2. Seyisi Square (Nelson Mandela Rural) (Origin), Griffin Street Taxi Rank (Port Elizabeth) (Destination) ecbrcwd023(3209UP320AG900045300)From Seyisi Square taxi rank, Kwazakhele along Seyisi Str into Maqanda Str into Moduka Str into Ntshekisa Str into Commercial Rd into Govan Mbeki Ave to Griffin Str taxi rank and return via Holland Str into Govan Mbeki Ave onto Settlers Freeway into Burman Road into Old Grahamstown Rd into Ferguson Rd into Ave A into Tshangana Str into Maqanda Str into Seyisi Square taxi rank.
- 7.1.1.3. NU6 Motherwell (Nelson Mandela Rural) (Origin), Griffin Street Taxi Rank (Port Elizabeth) (Destination) ecbrcwd038(3209UR320AG900045315)From NU6 taxi rank, Weza Str, Motherwell into Nzunga Str onto M17 into old Grahamstown Rd through Swartkops, onto N2 freeway through to Griffen Str taxi rank and return via M17 into Nzunga Str into Weza Str into Nyara str into Kaulela Str into Tyityaba Str into Nkcembe Str to Xhama str taxi rank, N12, Motherwell.
- 7.1.1.4. GOVAN MBEKI (PE-Central) (Origin), UPE (Urban) (Nelson Mandela Rural) (Destination) ecbrcwd042(332AG83209UN00045342)From Griffen str taxi rank, Holland Str into Govan Mbeki Ave onto Settlers freeway into Humewood Dr into 2nd Ave into College Campus, into 3rd Ave into Erasmus dr into Admirelity Dr into University Drive and turn at UPE Entrance and return via the same route.
- 7.1.1.5. MKWENKWE (KwaDwesi) (Origin), Griffin Street Taxi Rank (Port Elizabeth) (Destination) ecbrcwd046(332EVB320AG900045349)From Mkwenkwe str taxi rank, Kwadwesi along Mkwenkwe str cross Uitenhage rd into Ralo str into Bethelsdorp rd into Uitenhage rd into Commercial rd into Govan Mbeki Ave into Griffen str taxi rank and return via the same route.
- 7.1.1.6. NJOLI (Kwazakhele) (Origin), Durban Metro (Destination) ecbrcwd056(332GEE21004R10045359)From Singlemen's Quarters taxi rank, Njoli Rd, Kwazakhele into Ntshekisa Str into Ferguson Rd into old Grahamstown rd onto N2 via Nanaga via Grahamstown via Peddie via King William's Town via Komga via Butterworth (drop off) via Idutywa (drop off), via Umtata Main rank, York rd (drop off & pick up) via Qumbu (drop off) via Mount Frere via Mount Ayliff via Kokstad via Hardin via Port Shepstone via Empangeni to Beria Str taxi rank, Durban (pick up & drop off) and return via the same route.
- 7.1.1.7. NJOLI (Kwazakhele) (Origin), Engcobo (Destination) ecbrcwd058(332GEE31005D10045362)From Singlemen's Quarters taxi rank, Njoli rd, Kwazakhele into Ntshekisa Str into Ferguson Rd into old Grahamstown Rdn into Baxter Rd into Burman Rd onto N2 via Nanaga via Grahamstown, via Fort Beaufort via Seymour via Whittlesea via Queenstown via Cofimvaba to Engcobo High str taxi rank (pick up & drop off) and return via the same route.
- 7.1.1.8. Griffin Street Taxi Rank (Port Elizabeth) (Origin), Humansdorp (Destination) ecbrcwd062(320AG931008810045366)From Griffin Str taxi rank Holland Str into Govan Mbeki Ave onto Settlers Freeway, onto N2 via R330 to Hankey Main Rd taxi rank (pick up & drop off) proceed R330 to Meerblock taxi rank, Jeffreys Bay (pick up & drop off) back onto R330 onto R102 to Humansdorp taxi rank (pick up & drop off) and return via R102 onto N2 to Griffen Str taxi rank, Port Elizabeth.

1) AOECWDLB9818 2) A.S. Nqakwana 8303025685082 8

3) 25011 SAMORA STREET, SOWETO ON SEA, PORT ELIZABETH, 6201 PORT ELIZABETH AND

DISTRICTS TAXI ASSOCIATION

Gazette Number: GGECWD220 (12 Sep 2014)

5) 1 x 15 (Seating)

- 4) not available New OL
- 6) PORT ELIZABETH AND DISTRICTS TAXI ASSOCIATION 801 CORNER HOUSE, MAIN STREET, PORT ELIZABETH, 6001
- 7.1.) Proposed List of Routes
- 7.1.1.) Minibus taxi-type service
- 7.1.1.1. Njoli Square (Nelson Mandela Rural) (Origin), Griffin Street Taxi Rank (Port Elizabeth) (Destination) ecbrcwd021 (3209UO320AG900045298)From Njoli Square, Kwazakhele along Njoli Rd into Ntshekisa Str into Commercial Rd, Govan Mbeki Ave to Griffen Str Taxi Rank and return via Holland Str into Govan Mbeki Ave onto Sattlers Fraction into Ruman Read into Old Grahamstania Rd into Fractiona
  - Ave onto Settlers Freeway into Burman Road into Old Grahamstown Rd into Ferguson via Mendi Rd into Ngesi str into Ntshekisa Rd into Njoli Road to Njoli Square,Kwazakhele.
- 7.1.1.2. Soweto-on-Sea (Nelson Mandela Rural) (Origin), DURBAN (Korsten) (Destination) ecbrcwd026(3200D9332AQQ00045304)From Soweto taxi rank, Johnson Rd, Zwide along Johnson Road into Koyana Str into Spondo Str into Uitenhage Rd into Chase Str into Keeton Str into Lindsay Rd into Standford Rd into Durban Rd taxi rank, Korsten and return via the same route.
- 7.1.1.3. NU6 Motherwell (Nelson Mandela Rural) (Origin), Griffin Street Taxi Rank (Port Elizabeth) (Destination) ecbrcwd038(3209UR320AG900045315)From NU6 taxi rank, Weza Str, Motherwell into Nzunga Str onto M17 into old Grahamstown Rd through Swartkops, onto N2 freeway through to Griffen Str taxi rank and return via M17 into Nzunga Str into Weza Str into Nyara str into Kaulela Str into Tyityaba Str into Nkcembe Str to Xhama str taxi rank, N12, Motherwell.
- 7.1.1.4. GOVAN MBEKI (PE-Central) (Origin), UPE (Urban) (Nelson Mandela Rural) (Destination) ecbrcwd042(332AG83209UN00045342)From Griffen str taxi rank, Holland Str into Govan Mbeki Ave onto Settlers freeway into Humewood Dr into 2nd Ave into College Campus, into 3rd Ave into Erasmus dr into Admirelity Dr into University Drive and turn at UPE Entrance and return via the same route.
- 7.1.1.5. DURBAN (Korsten) (Origin), St. Albans Prison (Nelson Mandela Rural) (Destination) ecbrcwd048(332AQQ32001Q00045351)From Durban rd taxi rank, Korsten into Kempston rd into Bird Dr into Cape Rd to St. Albans Prison taxi rank and return via the same route.
- 7.1.1.6. NJOLI (Kwazakhele) (Origin), Durban Metro (Destination) ecbrcwd056(332GEE21004R10045359)From Singlemen's Quarters taxi rank, Njoli Rd, Kwazakhele into Ntshekisa Str into Ferguson Rd into old Grahamstown rd onto N2 via Nanaga via Grahamstown via Peddie via King William's Town via Komga via Butterworth (drop off) via Idutywa (drop off), via Umtata Main rank, York rd (drop off & pick up) via Qumbu (drop off) via Mount Frere via Mount Ayliff via Kokstad via Hardin via Port Shepstone via Empangeni to Beria Str taxi rank, Durban (pick up & drop off) and return via the same route.
- 7.1.1.7. NJOLI (Kwazakhele) (Origin), Engcobo (Destination) ecbrcwd058(332GEE31005D10045362)From Singlemen's Quarters taxi rank, Njoli rd, Kwazakhele into Ntshekisa Str into Ferguson Rd into old Grahamstown Rdn into Baxter Rd into Burman Rd onto N2 via Nanaga via Grahamstown, via Fort Beaufort via Seymour via Whittlesea via Queenstown via Cofimvaba to Engcobo High str taxi rank (pick up & drop off) and return via the same route.
- 7.1.1.8. Griffin Street Taxi Rank (Port Elizabeth) (Origin), Humansdorp (Destination) ecbrcwd062(320AG931008810045366)From Griffin Str taxi rank Holland Str into Govan Mbeki Ave onto Settlers Freeway, onto N2 via R330 to Hankey Main Rd taxi rank (pick up & drop off) proceed R330 to Meerblock taxi rank, Jeffreys Bay (pick up & drop off) back onto R330 onto R102 to Humansdorp taxi rank (pick up & drop off) and return via R102 onto N2 to Griffen Str taxi rank, Port Elizabeth.

1) AOE 5	CWDLB9820 2) LULAMA JANGAZI 6412175585083	, ,	AS, PORT ELIZABETH, 6205 PORT D DISTRICTS TAXI ASSOCIATION			
4) not a	vailable New OL	5) 1 x 15 (Seating)				
,	IT ELIZABETH AND DISTRICTS TAXI ASSOCIATION CORNER HOUSE, MAIN STREET, PORT ELIZABETH,	Gazette Number:	GGECWD220 (12 Sep 2014)			
7.1.) Pr	oposed List of Routes					
7.1.1.) Minibus taxi-type service						
7.1.1.1. Njoli Square (Nelson Mandela Rural) (Origin), Griffin Street Taxi Rank (Port Elizabeth) (Destination) - ecbrcwd021(3209UO320AG900045298)From Njoli Square, Kwazakhele along Njoli Rd into Ntshekisa Str into Commercial Rd, Govan Mbeki Ave to Griffen Str Taxi Rank and return via Holland Str into Govan Mbeki Ave onto Settlers Freeway into Burman Road into Old Grahamstown Rd into Ferguson via Mendi Rd into Ngesi str into Ntshekisa Rd into Njoli Road to Njoli Square,Kwazakhele.						

- 7.1.1.2. Soweto-on-Sea (Nelson Mandela Rural) (Origin), DURBAN (Korsten) (Destination) ecbrcwd026(3200D9332AQQ00045304)From Soweto taxi rank, Johnson Rd, Zwide along Johnson Road into Koyana Str into Spondo Str into Uitenhage Rd into Chase Str into Keeton Str into Lindsay Rd into Standford Rd into Durban Rd taxi rank, Korsten and return via the same route.
- 7.1.1.3. NU6 Motherwell (Nelson Mandela Rural) (Origin), Griffin Street Taxi Rank (Port Elizabeth) (Destination) ecbrcwd038(3209UR320AG900045315)From NU6 taxi rank, Weza Str, Motherwell into Nzunga Str onto M17 into old Grahamstown Rd through Swartkops, onto N2 freeway through to Griffen Str taxi rank and return via M17 into Nzunga Str into Weza Str into Nyara str into Kaulela Str into Tyityaba Str into Nkcembe Str to Xhama str taxi rank, N12, Motherwell.
- 7.1.1.4. GOVAN MBEKI (PE-Central) (Origin), UPE (Urban) (Nelson Mandela Rural) (Destination) ecbrcwd042(332AG83209UN00045342)From Griffen str taxi rank, Holland Str into Govan Mbeki Ave onto Settlers freeway into Humewood Dr into 2nd Ave into College Campus, into 3rd Ave into Erasmus dr into Admirelity Dr into University Drive and turn at UPE Entrance and return via the same route.
- 7.1.1.5. Griffin Street Taxi Rank (Port Elizabeth) (Origin), Humansdorp (Destination) ecbrcwd062(320AG931008810045366)From Griffin Str taxi rank Holland Str into Govan Mbeki Ave onto Settlers Freeway, onto N2 via R330 to Hankey Main Rd taxi rank (pick up & drop off) proceed R330 to Meerblock taxi rank, Jeffreys Bay (pick up & drop off) back onto R330 onto R102 to Humansdorp taxi rank (pick up & drop off) and return via R102 onto N2 to Griffen Str taxi rank, Port Elizabeth.
- 7.1.1.6. NJOLI (Kwazakhele) (Origin), Engcobo (Destination) ecbrcwd058(332GEE31005D10045362)From Singlemen's Quarters taxi rank, Njoli rd, Kwazakhele into Ntshekisa Str into Ferguson Rd into old Grahamstown Rdn into Baxter Rd into Burman Rd onto N2 via Nanaga via Grahamstown, via Fort Beaufort via Seymour via Whittlesea via Queenstown via Cofimvaba to Engcobo High str taxi rank (pick up & drop off) and return via the same route.
- 7.1.1.7. DURBAN (Korsten) (Origin), St. Albans Prison (Nelson Mandela Rural) (Destination) ecbrcwd048(332AQQ32001000045351)From Durban rd taxi rank, Korsten into Kempston rd into Bird Dr into Cape Rd to St. Albans Prison taxi rank and return via the same route.
- 7.1.1.8. NJOLI (Kwazakhele) (Origin), Durban Metro (Destination) ecbrcwd056(332GEE21004R10045359)From Singlemen's Quarters taxi rank, Njoli Rd, Kwazakhele into Ntshekisa Str into Ferguson Rd into old Grahamstown rd onto N2 via Nanaga via Grahamstown via Peddie via King William's Town via Komga via Butterworth (drop off) via Idutywa (drop off), via Umtata Main rank, York rd (drop off & pick up) via Qumbu (drop off) via Mount Frere via Mount Ayliff via Kokstad via Hardin via Port Shepstone via Empangeni to Beria Str taxi rank, Durban (pick up & drop off) and return via the same route.

ASSOCIATION 5) 1 x 13 (Seating)

3) 310 Thobile Busakwe Str, Khayamnandi, Despatch, 6220 PORT ELIZABETH AND DISTRICTS TAXI

Gazette Number: GGECWD220 (12 Sep 2014)

- 1) AOECWDLB9820 2) Tamsanqa Colbert Majova 6 6907175917087
- 4) not available New OL
- 6) PORT ELIZABETH AND DISTRICTS TAXI ASSOCIATION 801 CORNER HOUSE, MAIN STREET, PORT ELIZABETH, 6001

7.1.) Proposed List of Routes

7.1.1.) Minibus taxi-type service

- 7.1.1.1. NJOLI (Kwazakhele) (Origin), Siwalala Taxi Rank (Destination) ecbrcwd057(332GEE30014I10045360)From Singlemen's Quarters taxi rank, Njoli Rd, Kwazakhele into Ntshekisa Str into Ferguson Rd into old Grahamstown rd onto N2 via Nanaga via Grahamstown via Peddie via King William's Town via Komga via Butterworth (drop off) via Idutywa (drop off), via Umtata Main rank, York rd (pick up & drop off) and return via the same route.
- 7.1.1.2. NJOLI (Kwazakhele) (Origin), Engcobo (Destination) ecbrcwd058(332GEE31005D10045362)From Singlemen's Quarters taxi rank, Njoli rd, Kwazakhele into Ntshekisa Str into Ferguson Rd into old Grahamstown Rdn into Baxter Rd into Burman Rd onto N2 via Nanaga via Grahamstown, via Fort Beaufort via Seymour via Whittlesea via Queenstown via Cofimvaba to Engcobo High str taxi rank (pick up & drop off) and return via the same route.
- 7.1.1.3. MKWENKWE (KwaDwesi) (Origin), Griffin Street Taxi Rank (Port Elizabeth) (Destination) ecbrcwd046(332EVB320AG900045349)From Mkwenkwe str taxi rank, Kwadwesi along Mkwenkwe str cross Uitenhage rd into Ralo str into Bethelsdorp rd into Uitenhage rd into Commercial rd into Govan Mbeki Ave into Griffen str taxi rank and return via the same route.
- 7.1.1.4. Griffin Street Taxi Rank (Port Elizabeth) (Origin), Humansdorp (Destination) ecbrcwd062(320AG931008810045366)From Griffin Str taxi rank Holland Str into Govan Mbeki Ave onto Settlers Freeway, onto N2 via R330 to Hankey Main Rd taxi rank (pick up & drop off) proceed R330 to Meerblock taxi rank, Jeffreys Bay (pick up & drop off) back onto R330 onto R102 to Humansdorp taxi rank (pick up & drop off) and return via

R102 onto N2 to Griffen Str taxi rank, Port Elizabeth.

- 7.1.1.5. NU6 Motherwell (Nelson Mandela Rural) (Origin), Griffin Street Taxi Rank (Port Elizabeth) (Destination) ecbrcwd038(3209UR320AG900045315)From NU6 taxi rank, Weza Str, Motherwell into Nzunga Str onto M17 into old Grahamstown Rd through Swartkops, onto N2 freeway through to Griffen Str taxi rank and return via M17 into Nzunga Str into Weza Str into Nyara str into Kaulela Str into Tyityaba Str into Nkcembe Str to Xhama str taxi rank, N12, Motherwell.
- 7.1.1.6. Veeplaas (Nelson Mandela Rural) (Origin), Griffin Street Taxi Rank (Port Elizabeth) (Destination) ecbrcwd030(32007X320AG900045308)From Crown taxi rank, Koyana Str, Veeplaas along Koyana Str into Njoli Rd into Ntshekisa str into Commercial Rd into Govan Mbeki Ave into Griffen Str taxi rank And return via the same route or via Settlers freeway into Commercial Rd into Uitenhage Rd into Spondo Str into Soweto Square into Mbane str into Koyana Str to Crown taxi rank, Koyana Str.
- 7.1.1.7. Seyisi Square (Nelson Mandela Rural) (Origin), DURBAN (Korsten) (Destination) ecbrcwd024(3209UP332AQQ00045301)From Seyisi Square taxi rank, Kwazakhele along Seyisi Str into Maqanda Str into Moduka Str into Ntshekisa Str into Chase Str into Keeton Str into Rd into Standford Rd into Durban Road taxi rank, Korsten and return via the same route.
- 7.1.1.8. Njoli Square (Nelson Mandela Rural) (Origin), Griffin Street Taxi Rank (Port Elizabeth) (Destination) ecbrcwd021 (3209UO320AG900045298)From Njoli Square, Kwazakhele along Njoli Rd into Ntshekisa Str into Commercial Rd, Govan Mbeki Ave to Griffen Str Taxi Rank and return via Holland Str into Govan Mbeki Ave onto Settlers Freeway into Burman Road into Old Grahamstown Rd into Ferguson via Mendi Rd into Ngesi str into Ntshekisa Rd into Njoli Road to Njoli Square,Kwazakhele.

1)	AOECWDLB9820 7	2) PZ VICE 6406305655089	,	PORT ELIZABE	reet, NU 5 SWARTKOPS VALLEY, TH, 6210 PORT ELIZABETH AND (I ASSOCIATION
4)	not available	New OL	5)	1 x 15 (Seating)	
6)		I AND DISTRICTS TAXI ASSOCIATION JSE, MAIN STREET, PORT ELIZABETH,	Ga	zette Number:	GGECWD220 (12 Sep 2014)

7.1.) Proposed List of Routes

- 7.1.1.) Minibus taxi-type service
- 7.1.1.1. Njoli Square (Nelson Mandela Rural) (Origin), Griffin Street Taxi Rank (Port Elizabeth) (Destination) ecbrcwd021 (3209UO320AG900045298)From Njoli Square, Kwazakhele along Njoli Rd into Ntshekisa Str into Commercial Rd, Govan Mbeki Ave to Griffen Str Taxi Rank and return via Holland Str into Govan Mbeki Ave to Griffen Str Taxi Rank and return via Holland Str into Govan Mbeki
  - Ave onto Settlers Freeway into Burman Road into Old Grahamstown Rd into Ferguson via Mendi Rd into Ngesi str into Ntshekisa Rd into Njoli Road to Njoli Square, Kwazakhele.
- 7.1.1.2. NU6 Motherwell (Nelson Mandela Rural) (Origin), Griffin Street Taxi Rank (Port Elizabeth) (Destination) ecbrcwd038(3209UR320AG900045315)From NU6 taxi rank, Weza Str, Motherwell into Nzunga Str onto M17 into old Grahamstown Rd through Swartkops, onto N2 freeway through to Griffen Str taxi rank and return via M17 into Nzunga Str into Weza Str into Nyara str into Kaulela Str into Tyityaba Str into Nkcembe Str to Xhama str taxi rank, N12, Motherwell.
- 7.1.1.3. Motherwell (Nelson Mandela Rural) (Origin), DURBAN (Korsten) (Destination) ecbrcwd039(3200JS332AQQ00045316)From NU1 taxi rank, Motherwell along Ngonyama str into Maku rd into Addo rd onto N2 Freeway into Kempston rd into Durban rd taxi rank, Korsten and return via Kempston rd, N2, Addo rd, onto M17 into Tyinirha str into Ngonyama str to NU6 taxi rank.
- 7.1.1.4. Griffin Street Taxi Rank (Port Elizabeth) (Origin), Humansdorp (Destination) ecbrcwd062(320AG931008810045366)From Griffin Str taxi rank Holland Str into Govan Mbeki Ave onto Settlers Freeway, onto N2 via R330 to Hankey Main Rd taxi rank (pick up & drop off) proceed R330 to Meerblock taxi rank, Jeffreys Bay (pick up & drop off) back onto R330 onto R102 to Humansdorp taxi rank (pick up & drop off) and return via R102 onto N2 to Griffen Str taxi rank, Port Elizabeth.
- 7.1.1.5. MKWENKWE (KwaDwesi) (Origin), Griffin Street Taxi Rank (Port Elizabeth) (Destination) ecbrcwd046(332EVB320AG900045349)From Mkwenkwe str taxi rank, Kwadwesi along Mkwenkwe str cross Uitenhage rd into Ralo str into Bethelsdorp rd into Uitenhage rd into Commercial rd into Govan Mbeki Ave into Griffen str taxi rank and return via the same route.
- 7.1.1.6. GOVAN MBEKI (PE-Central) (Origin), UPE (Urban) (Nelson Mandela Rural) (Destination) ecbrcwd042(332AG83209UN00045342)From Griffen str taxi rank, Holland Str into Govan Mbeki Ave onto Settlers freeway into Humewood Dr into 2nd Ave into College Campus, into 3rd Ave into Erasmus dr into Admirelity Dr into University Drive and turn at UPE Entrance and return via the same route.

- 7.1.1.7. Griffin Street Taxi Rank (Port Elizabeth) (Origin), East London (Destination) ecbrcwd055(320AG931004U10045358)From Griffen Str taxi rank Holland Str into Govan Mbeki Avenue onto Settlers Freeway, N2 north via Colchester, via Grahamstown, via Beaufort Street taxi rank (drop off) via Peddie taxi rank (drop
  - Freeway, N2 north via Colchester, via Grahamstown, via Beaufort Street taxi rank (drop off) via Peddie taxi rank (drop off) to Cathcart Str taxi rank, King William's Town (pick up & drop off) proceed onto N2 to Mdantsane, Qumza High Way taxi rank, East London (pick up & drop off) and return via the same route.
- 7.1.1.8. NJOLI (Kwazakhele) (Origin), Durban Metro (Destination) ecbrcwd056(332GEE21004R10045359)From Singlemen's Quarters taxi rank, Njoli Rd, Kwazakhele into Ntshekisa Str into Ferguson Rd into old Grahamstown rd onto N2 via Nanaga via Grahamstown via Peddie via King William's Town via Komga via Butterworth (drop off) via Idutywa (drop off), via Umtata Main rank, York rd (drop off & pick up) via Qumbu (drop off) via Mount Frere via Mount Ayliff via Kokstad via Hardin via Port Shepstone via Empangeni to Beria Str taxi rank, Durban (pick up & drop off) and return via the same route.

3) 49 Chalumna Street, NU 5 SWARTKOPS VALLEY, PORT ELIZABETH, 6210 PORT ELIZABETH AND

Gazette Number: GGECWD220 (12 Sep 2014)

DISTRICTS TAXI ASSOCIATION

5) 1 x 15 (Seating)

- 1) AOECWDLB9820 2) PZ VICE 6406305655089 8
- 4) not available New OL
- 6) PORT ELIZABETH AND DISTRICTS TAXI ASSOCIATION 801 CORNER HOUSE, MAIN STREET, PORT ELIZABETH, 6001
- 7.1.) Proposed List of Routes
- 7.1.1.) Minibus taxi-type service
- 7.1.1.1. NJOLI (Kwazakhele) (Origin), Durban Metro (Destination) ecbrcwd056(332GEE21004R10045359)From Singlemen's Quarters taxi rank, Njoli Rd, Kwazakhele into Ntshekisa Str into Ferguson Rd into old Grahamstown rd onto N2 via Nanaga via Grahamstown via Peddie via King William's Town via Komga via Butterworth (drop off) via Idutywa (drop off), via Umtata Main rank, York rd (drop off & pick up) via Qumbu (drop off) via Mount Frere via Mount Ayliff via Kokstad via Hardin via Port Shepstone via Empangeni to Beria Str taxi rank, Durban (pick up & drop off) and return via the same route.
- 7.1.1.2. MKWENKWE (KwaDwesi) (Origin), Griffin Street Taxi Rank (Port Elizabeth) (Destination) ecbrcwd046(332EVB320AG900045349)From Mkwenkwe str taxi rank, Kwadwesi along Mkwenkwe str cross Uitenhage rd into Ralo str into Bethelsdorp rd into Uitenhage rd into Commercial rd into Govan Mbeki Ave into Griffen str taxi rank and return via the same route.
- 7.1.1.3. NJOLI (Kwazakhele) (Origin), Engcobo (Destination) ecbrcwd058(332GEE31005D10045362)From Singlemen's Quarters taxi rank, Njoli rd, Kwazakhele into Ntshekisa Str into Ferguson Rd into old Grahamstown Rdn into Baxter Rd into Burman Rd onto N2 via Nanaga via Grahamstown, via Fort Beaufort via Seymour via Whittlesea via Queenstown via Cofimvaba to Engcobo High str taxi rank (pick up & drop off) and return via the same route.
- 7.1.1.4. Griffin Street Taxi Rank (Port Elizabeth) (Origin), Humansdorp (Destination) ecbrcwd062(320AG931008810045366)From Griffin Str taxi rank Holland Str into Govan Mbeki Ave onto Settlers Freeway, onto N2 via R330 to Hankey Main Rd taxi rank (pick up & drop off) proceed R330 to Meerblock taxi rank, Jeffreys Bay (pick up & drop off) back onto R330 onto R102 to Humansdorp taxi rank (pick up & drop off) and return via R102 onto N2 to Griffen Str taxi rank, Port Elizabeth.
- 7.1.1.5. Motherwell (Nelson Mandela Rural) (Origin), DURBAN (Korsten) (Destination) ecbrcwd039(3200JS332AQQ00045316)From NU1 taxi rank, Motherwell along Ngonyama str into Maku rd into Addo rd onto N2 Freeway into Kempston rd into Durban rd taxi rank, Korsten and return via Kempston rd, N2, Addo rd, onto M17 into Tyinirha str into Ngonyama str to NU6 taxi rank.
- 7.1.1.6. GOVAN MBEKI (PE-Central) (Origin), UPE (Urban) (Nelson Mandela Rural) (Destination) ecbrcwd042(332AG83209UN00045342)From Griffen str taxi rank, Holland Str into Govan Mbeki Ave onto Settlers freeway into Humewood Dr into 2nd Ave into College Campus, into 3rd Ave into Erasmus dr into Admirelity Dr into University Drive and turn at UPE Entrance and return via the same route.
- 7.1.1.7. NU6 Motherwell (Nelson Mandela Rural) (Origin), Griffin Street Taxi Rank (Port Elizabeth) (Destination) ecbrcwd038(3209UR320AG900045315)From NU6 taxi rank, Weza Str, Motherwell into Nzunga Str onto M17 into old Grahamstown Rd through Swartkops, onto N2 freeway through to Griffen Str taxi rank and return via M17 into Nzunga Str into Weza Str into Nyara str into Kaulela Str into Tyityaba Str into Nkcembe Str to Xhama str taxi rank, N12, Motherwell.
- 7.1.1.8. Njoli Square (Nelson Mandela Rural) (Origin), Griffin Street Taxi Rank (Port Elizabeth) (Destination) ecbrcwd021 (3209UO320AG900045298)From Njoli Square, Kwazakhele along Njoli Rd into Ntshekisa Str into Commercial Rd, Govan Mbeki Ave to Griffen Str Taxi Rank and return via Holland Str into Govan Mbeki Ave onto Settlers Freeway into Burman Road into Old Grahamstown Rd into Ferguson via Mendi Rd into Ngesi str into Ntshekisa Rd into Njoli Road to Njoli Square,Kwazakhele.

- 3) 310 Thobile Busakwe Str, Khayamnandi, Despatch, 1) AOECWDLB9820 2) Tamsanqa Colbert Majova a 6907175917087 6220 PORT ELIZABETH AND DISTRICTS TAXI ASSOCIATION 4) not available New OL 5) 1 x 13 (Seating) 6) PORT ELIZABETH AND DISTRICTS TAXI ASSOCIATION Gazette Number: GGECWD220 (12 Sep 2014) 801 CORNER HOUSE, MAIN STREET, PORT ELIZABETH, 6001 7.1.) Proposed List of Routes 7.1.1.) Minibus taxi-type service 7.1.1.1. Njoli Square (Nelson Mandela Rural) (Origin), Griffin Street Taxi Rank (Port Elizabeth) (Destination) ecbrcwd021 (3209UO320AG900045298) From Njoli Square, Kwazakhele along Njoli Rd into Ntshekisa Str into Commercial Bd Govan Mbeki Ave to Griffen Str Taxi Rank and return via Holland Str into Govan Mbeki Ave onto Settlers Freeway into Burman Road into Old Grahamstown Rd into Ferguson via Mendi Rd into Ngesi str into Ntshekisa Rd into Njoli Road to Njoli Square,Kwazakhele. 7.1.1.2. NU6 Motherwell (Nelson Mandela Rural) (Origin), Griffin Street Taxi Rank (Port Elizabeth) (Destination) ecbrcwd038(3209UR320AG900045315)From NU6 taxi rank, Weza Str, Motherwell into Nzunga Str onto M17 into old Grahamstown Rd through Swartkops, onto N2 freeway through to Griffen Str taxi rank and return via M17 into Nzunga Str into Weza Str into Nyara str into Kaulela Str into Tyityaba Str into Nkcembe Str to Xhama str taxi rank, N12, Motherwell. 7.1.1.3. Veeplaas (Nelson Mandela Rural) (Origin), Griffin Street Taxi Rank (Port Elizabeth) (Destination) ecbrcwd030(32007X320AG900045308)From Crown taxi rank, Koyana Str, Veeplaas along Koyana Str into Njoli Rd into Ntshekisa str into Commercial Rd into Govan Mbeki Ave into Griffen Str taxi rank And return via the same route or via Settlers freeway into Commercial Rd into Uitenhage Rd into Spondo Str into Soweto Square into Mbane str into Koyana Str to Crown taxi rank, Koyana Str. 7.1.1.4. Seyisi Square (Nelson Mandela Rural) (Origin), DURBAN (Korsten) (Destination) ecbrcwd024(3209UP332AQQ00045301)From Seyisi Square taxi rank, Kwazakhele along Seyisi Str into Maganda Str into Moduka Str into Ntshekisa Str into Chase Str into Keeton Str into Rd into Standford Rd into Durban Road taxi rank, Korsten and return via the same route. 7.1.1.5. Griffin Street Taxi Rank (Port Elizabeth) (Origin), Humansdorp (Destination) ecbrcwd062(320AG931008810045366)From Griffin Str taxi rank Holland Str into Govan Mbeki Ave onto Settlers Freeway, onto N2 via R330 to Hankey Main Rd taxi rank (pick up & drop off) proceed R330 to Meerblock taxi rank, Jeffreys Bay (pick up & drop off) back onto R330 onto R102 to Humansdorp taxi rank (pick up & drop off) and return via R102 onto N2 to Griffen Str taxi rank, Port Elizabeth. 7.1.1.6. MKWENKWE (KwaDwesi) (Origin), Griffin Street Taxi Rank (Port Elizabeth) (Destination) ecbrcwd046(332EVB320AG900045349)From Mkwenkwe str taxi rank, Kwadwesi along Mkwenkwe str cross Uitenhage rd into Ralo str into Bethelsdorp rd into Uitenhage rd into Commercial rd into Govan Mbeki Ave into Griffen str taxi rank and return via the same route. 7.1.1.7. NJOLI (Kwazakhele) (Origin), Engcobo (Destination) - ecbrcwd058(332GEE31005D10045362)From Singlemen's Quarters taxi rank, Njoli rd, Kwazakhele into Ntshekisa Str into Ferguson Rd into old Grahamstown Rdn into Baxter Rd into Burman Rd onto N2 via Nanaga via Grahamstown, via Fort Beaufort via Seymour via Whittlesea via Queenstown via Cofimvaba to Engcobo High str taxi rank (pick up & drop off) and return via the same route. 7.1.1.8. NJOLI (Kwazakhele) (Origin), Siwalala Taxi Rank (Destination) - ecbrcwd057(332GEE30014I10045360)From Singlemen's Quarters taxi rank, Njoli Rd, Kwazakhele into Ntshekisa Str into Ferguson Rd into old Grahamstown rd onto
- Singlemen's Quarters taxi rank, Njoli Rd, Kwazakhele into Ntshekisa Str into Ferguson Rd into old Grahamstown rd onto N2 via Nanaga via Grahamstown via Peddie via King William's Town via Komga via Butterworth (drop off) via Idutywa (drop off), via Umtata Main rank, York rd (pick up & drop off) and return via the same route.

1)	AOECWDLB9821 0	2) Tamsanqa Colbert Majova 6907175917087	3) 310 Thobile Busakwe Str, Khayamnandi, Despatch, 6220 PORT ELIZABETH AND DISTRICTS TAXI ASSOCIATION		
4)	not available	New OL	5) 1 x 13 (Seating)		
6)		I AND DISTRICTS TAXI ASSOCIATION JSE, MAIN STREET, PORT ELIZABETH,	Gazette Number:	GGECWD220 (12 Sep 2014)	
7.	1.) Proposed List o	Routes			

7.1.1.) Minibus taxi-type service

- 7.1.1.1. NJOLI (Kwazakhele) (Origin), Durban Metro (Destination) ecbrcwd056(332GEE21004R10045359)From Singlemen's Quarters taxi rank, Njoli Rd, Kwazakhele into Ntshekisa Str into Ferguson Rd into old Grahamstown rd onto N2 via Nanaga via Grahamstown via Peddie via King William's Town via Komga via Butterworth (drop off) via Idutywa (drop off), via Umtata Main rank, York rd (drop off & pick up) via Qumbu (drop off) via Mount Frere via Mount Ayliff via Kokstad via Hardin via Port Shepstone via Empangeni to Beria Str taxi rank, Durban (pick up & drop off) and return via the same route.
- 7.1.1.2. Griffin Street Taxi Rank (Port Elizabeth) (Origin), Walmer (Nelson Mandela Rural) (Destination) ecbrcwd045(320AG93200CH00045348)From Griffen Str taxi rank, Holland Str into Govan Mbeki Ave into Russell Rd via Cape Rd into Target Kloof Str into River Rd into 8th Ave into Main Road (Walmer) into 9th Ave cross Heugh Rd into Fountain Str to Fountain Str taxi rank and return via the same route, or via Heugh Rd into 6th Ave into Target Kloof, into Cape Rd, Russell Rd to Griffen Str taxi rank.
- 7.1.1.3. GOVAN MBEKI (PE-Central) (Origin), UPE (Urban) (Nelson Mandela Rural) (Destination) ecbrcwd042(332AG83209UN00045342)From Griffen str taxi rank, Holland Str into Govan Mbeki Ave onto Settlers freeway into Humewood Dr into 2nd Ave into College Campus, into 3rd Ave into Erasmus dr into Admirelity Dr into University Drive and turn at UPE Entrance and return via the same route.
- 7.1.1.4. Griffin Street Taxi Rank (Port Elizabeth) (Origin), Humansdorp (Destination) ecbrcwd062(320AG931008810045366)From Griffin Str taxi rank Holland Str into Govan Mbeki Ave onto Settlers Freeway, onto N2 via R330 to Hankey Main Rd taxi rank (pick up & drop off) proceed R330 to Meerblock taxi rank, Jeffreys Bay (pick up & drop off) back onto R330 onto R102 to Humansdorp taxi rank (pick up & drop off) and return via R102 onto N2 to Griffen Str taxi rank, Port Elizabeth.
- 7.1.1.5. NJOLI (Kwazakhele) (Origin), Engcobo (Destination) ecbrcwd058(332GEE31005D10045362)From Singlemen's Quarters taxi rank, Njoli rd, Kwazakhele into Ntshekisa Str into Ferguson Rd into old Grahamstown Rdn into Baxter Rd into Burman Rd onto N2 via Nanaga via Grahamstown, via Fort Beaufort via Seymour via Whittlesea via Queenstown via Cofimvaba to Engcobo High str taxi rank (pick up & drop off) and return via the same route.
- 7.1.1.6. KwaNoxolo (Nelson Mandela Rural) (Origin), Griffin Street Taxi Rank (Port Elizabeth) (Destination) ecbrcwd032(320079320AG900045309)From KwaNoxolo Township taxi rank into old Uitenhage Rd through Kleinskool, Main Rd, Missionvale into Uitenhage Rd into Commercial Rd, into Govan Mbeki Ave into Griffen Str taxi rank and return via Holland str onto Settlers Freeway into Commercial Rd into Uitenhage Rd, Main Rd, Missionvale, Kleinskool to KwaNoxolo taxi rank.
- 7.1.1.7. NU6 Motherwell (Nelson Mandela Rural) (Origin), Griffin Street Taxi Rank (Port Elizabeth) (Destination) ecbrcwd038(3209UR320AG900045315)From NU6 taxi rank, Weza Str, Motherwell into Nzunga Str onto M17 into old Grahamstown Rd through Swartkops, onto N2 freeway through to Griffen Str taxi rank and return via M17 into Nzunga Str into Weza Str into Nyara str into Kaulela Str into Tyityaba Str into Nkcembe Str to Xhama str taxi rank, N12, Motherwell.
- 7.1.1.8. Njoli Square (Nelson Mandela Rural) (Origin), Griffin Street Taxi Rank (Port Elizabeth) (Destination) ecbrcwd021(3209UO320AG900045298)From Njoli Square, Kwazakhele along Njoli Rd into Ntshekisa Str into Commercial Rd,

Govan Mbeki Ave to Griffen Str Taxi Rank and return via Holland Str into Govan Mbeki Ave onto Settlers Freeway into Burman Road into Old Grahamstown Rd into Ferguson via Mendi Rd into Ngesi str into Ntshekisa Rd into Njoli Road to Njoli Square,Kwazakhele.

- 1) AOECWDLB9821 2) Z.S. Zatu 7510040375082
   3) 39 KANJENI DRIVE, GREENBUSHES, PORT

   7
   ELIZABETH, 6000 Western Suburbs Taxi Association

   4) not available
   New OL
   5) 1 x 15 (Seating)

   6) Western Suburbs Taxi Association Highfield Road
   Gazette Number: GGECWD220 (12 Sep 2014)
- 7.1.) Proposed List of Routes
- 7.1.1.) Minibus taxi-type service
- 7.1.1.1. Greenbushes (Nelson Mandela Rural) (Origin), Korsten (Nelson Mandela Rural) (Destination) ecbrcwd001(3209U33200CY00045270)From Kuyga taxi rank, Greenbushes into Old Cape Rd onto Freeway (N2), into Disa Ave into Burt Dr into Kempston Rd into Durban Rd, into Cottrell Str into taxi rank on the corner of Cottrell Str and Highfield Rd, Korsten and return via the same route.
- 7.1.1.2. Korsten (Nelson Mandela Rural) (Origin), Korsten (Nelson Mandela Rural) (Destination) ecbrcwd002(3200CY3200CY00045271)From taxi rank on the corner of Cottrell Str and Highfield Rd, Korsten into Cottrell Str into Durban Rd into Kempston Rd into Burt Dr into Disa Ave into Warbler Str (or from taxi rank into Highfield Rd into Ablett Str into Standford Rd onto N2 in Warbler Str – no pick up) to Westering area and return via Boshoff Str onto the Freeway (N2) into Disa Ave into Burt Drive into Kempston Rd into Durban Rd into Cottrell Str into the taxi rank on the corner of Cottrell Str and Highfield Road, Korsten.

7.1.1.3. COTTERELL (Korsten) (Origin), Draaifontein (Nelson Mandela Rural) (Destination) -

ecbrcwd003(332I363209U800045272)From taxi rank on the corner of Cottrell Str and Highfield Rd, Korsten into Cottrell Str into Durban Rd into Kempston Rd into Burt Dr into Disa Ave onto Freeway (N2), (or from taxi rank into Highfield Rd into Ablett Str into Standford Rd onto N2 Freeway – no pick up) left at turn-off to Kragga Kamma Rd, via Sunridge Park, Lorraine, Theescombe, Richmond, Lakeside, Colleen Glen to Seaview and Draaifontein area and return via the same route

Return via Colleen Glen, Lakeside, Richmond, Theescombe, Lorraine, Sunridge Park into Kragga Kamma Rd onto Old Cape Road via Newton Park, Greenacres, down Langenhoven Dr into Kempston Rd into Durban Rd into Cottrell Str into taxi rank on the corner of Cottrell Str and Highfield Rd, Korsten.

7.1.1.4. COTTERELL (Korsten) (Origin), Kabega Park (Nelson Mandela Rural) (Destination) ecbrcwd004(33217O3200E000045273)From taxi rank on the corner of Cottrell Str and Highfield Rd, Korsten into Cottrell Str into Durban Rd into Kempston Rd into Burt Dr into Disa Ave onto Freeway (N2), (or from taxi rank into Highfield Rd into Ablett Str into Standford Rd onto N2 Freeway – no pick up) into second turn-off into Samantha Rd into Frikkie Kotze Dr into Walker Dr (Sherwood area) into Devon Rd into Caledon Str into Headingley Rd into Penridge Rd into Delt Str into Avondale Rd, Kabega Park into Northumberland Ave into Old Cape Rd onto Freeway (N2) into Disa Ave into Burt Drive into Kempston Rd into Durban Rd into Cottrell Str into taxi rank on the corner of Cottrell Str and Highfield Road, Korsten.

7.1.1.5. COTTERELL (Korsten) (Origin), Lorraine (Nelson Mandela Rural) (Destination) ecbrcwd005(332I7O3200E100045274)From taxi rank on the corner of Cottrell Str and Highfield Rd into Cottrell Str into Durban Rd into Kempston Rd into Burt Dr into Disa Ave onto Freeway (N2), (or from taxi rank into Highfield Rd into Ablett Str into Standford Rd onto N2 Freeway – no pick up), left turn-off to Kragga Kamma turn at robot in Circular dr into Van Eck Str into Luneville Rd into Kragga Kamma Rd onto Freeway (N2), into Disa Ave into Burt Dr into Kempston Rd into Durban Rd to taxi rank at the corner of Cottrell Str and Highfield rd, Korsten or

Return from Luneville Rd into Van Eck Str into Pine Ave into William Moffett Expressway to Old Cape Rd into Langenhoven Dr into Kempston Rd into Gately Rd into Cottrell Str into taxi rank at the corner of Cottrell Str and Highfield Rd, Korsten.

7.1.1.6. COTTERELL (Korsten) (Origin), THORNHILL (Mount Croix) (Destination) - ecbrcwd006(332I7O3329YE00045275)From taxi rank on the corner of Cottrell Str and Highfield Rd, Korsten into Cottrell Str into Durban Rd into Kempston Rd into Burt Dr into Disa Ave onto Freeway (N2) into Old Cape Rd, (or from taxi rank into Highfield Rd into Ablett Str into Standford Rd onto N2 Freeway into Old Cape Rd – no pick up) via Linton Grange, Kabega Park, Rowallan Park to Kuyga taxi rank, Greenbushes proceed to St. Albans, to Witteklip(Woodridge School) proceed to Thornhill station (pick up & drop off) and return via the same route.

1) AOECWDLB982 7	22 2) EF Nqondolo 6107065546084	<ol> <li>16 Nkwenta Street, Zwide, Port Elizabeth, 6201 PO ELIZABETH UNCEDO SERVICE TAXI ASSOCIATI</li> </ol>	
4) not available	New OL	5) 1 x 15 (Seating)	
6) PORT ELIZABE	TH UNCEDO SERVICE TAXI ASSOCIATIO	TION Gazette Number: GGECWD220 (12 Sep 2014)	
P.O. Box 145, N	lain street, Port Elizabeth, 6001		

7.1.) Proposed List of Routes

or

7.1.1.) Minibus taxi-type service

- 7.1.1.1. Njoli Square (Nelson Mandela Rural) (Origin), East London (Destination) ecbrcwd445(3209UO31004U10045902)From Njoli taxi rank, Kwazakhele down Daku Rd then onto the M17 into Addo Rd onto the N2 via Ncanaha onto the R72 via Alexandria taxi rank (drop off & pick up) via Kenton-on-sea taxi rank (drop off & pick up) via Port Alfred taxi rank (drop off & pick up) proceed to North Str taxi rank, East London (drop off & pick up) and return via the same route.
- 7.1.1.2. Njoli Square (Nelson Mandela Rural) (Origin), Umtata (Destination) ecbrcwd448(3209UO3100Ll10045905)From Njoli taxi rank, Kwazakhele down Daku Rd then onto the M17 into Addo Rd onto the N2 via Grahamstown, Raglan Str taxi rank (drop off & pick up) via Peddie taxi rank (drop off & pick up) via King William's Town, Market Square taxi rank (drop off & pick up) via Komga via Butterworth, Grubb Str taxi rank (drop off & pick up) then via Idutywa to Eagle Str taxi rank, Umtata (drop off & pick up) and return via the same route.
- 7.1.1.3. Njoli Square (Nelson Mandela Rural) (Origin), Khayelitsha (Khayelitsha) (Destination) ecbrcwd443(3209UO4200P910045899)From Njoli taxi rank, Kwazakhele alond Daku Rd, into Struandale Rd, into Ntshekisa Rd, into Uitenhage Rd onto the N2, via Humansdorp, via Plettenberg Bay, Skosana taxi rank, (drop off & pick up) via Knysna, Nelson Str taxi rank (drop off & pick up) via George, Cradock Str taxi rank (drop off & pick up) via Mosselbay, Bill Jeffrey Dr taxi rank (drop off & pick up) via Riversdale, via Riviersonderend, via Swellendam, via Caledon, via Grabouw via Somerset West proceed to the Khayelitsha taxi rank, Cape Town (drop off & pick up) and return via the same route.
- 7.1.1.4. Njoli Square (Nelson Mandela Rural) (Origin), Johannesburg Other (Johannesburg South) (Destination) ecbrcwd444(3209UO12059J10045901)From Njoli taxi rank, Kwazakhele down Daku Rd then onto the M17 into Addo Rd onto the N2 Freeway, then onto the R67 via Whittlesea taxi rank (drop off & pick up) via Queenstown, turn onto the N6

via Aliwal North, via Rouxville, via Smithfield, via Reddersburg, via Bloemfontein, via Kroonstad, via Ventersburg then proceed to the Park Station taxi rank, Johannesburg (drop off & pick up) and return via Colesburg, onto the N9, via Noupoort, via Middelburg, via Cradock then onto the N10 via Cookhouse, via Paterson, onto the N2, into Addo Rd, onto M17 then into Daku Rd to Njoli taxi rank, Kwazakhele, Port Elizabeth.

- 7.1.1.5. Port Elizabeth (Origin), Port Elizabeth (Destination) ecbrcwd435(3100NP3100NP00045884)From Ngonyama taxi rank, Motherwell into Ngonyama Rd into Maku Rd into Addo Rd onto the N2 turn left to Kempston Rd off ramp up CJ Langenhoven Rd turn left to Greenacres Shopping Complex taxi rank and return via the same Route
- 7.1.1.6. Port Elizabeth (Origin), Port Elizabeth (Destination) ecbrcwd438(3100NP3100NP00045887)From Daku taxi rank, Kwazakhele into Daku Rd into Njoli Rd into Ntshekisa Rd into Mati Rd into Commercial Rd into Uitenhage Rd to Govan Mbeki Ave into Holland Str into Victoria Quay to Cawood Str taxi rank, North End and return via the same route.
- 7.1.1.7. Port Elizabeth (Origin), Port Elizabeth (Destination) ecbrcwd433(3100NP3100NP00045881)From Ngonyama taxi rank, Motherwell into Ngonyama Rd into Maku Rd into Addo Rd onto the N2 turn left to Kempston Rd off ramp up CJ Langenhoven Rd into Cape Rd into William Moffett Rd into Buffelsfontein Rd proceed till end of the Road at the Chinese Shop (Mount Pleasant) and return via the same route.
- 7.1.1.8. Port Elizabeth (Origin), Port Elizabeth (Destination) ecbrcwd434(3100NP3100NP00045883)From Ngonyama taxi rank, Motherwell into Ngonyama Rd into Maku Rd into Addo Rd onto the N2 turn left to city off ramp M4 turn left to Humewood then into University Rd proceed to UPE Entrance, Summerstrand (drop off only) and return via the same route.
- 7.1.1.9. Port Elizabeth (Origin), Port Elizabeth (Destination) ecbrcwd428(3100NP3100NP00045875)From NU2 taxi rank, Motherwell turn into Ngonyama Rd, then into Maku Rd into Addo Rd into NU2, turn left to city off ramp M4 to Sidon Str into Darling Str into Govan Mbeki Ave, turn into Cawood Str, North End and return via the same route.
- 1) AOECWDLB9824 2) M.F. THYSSEN 4906100173081 4
- 4) not available New OL
- 6) NORTHERN AREAS TAXI ASSOCIATION 64 De Grass street, Bethelsdorp ext 21, Port Elizabeth, 6051
- 7.1.) Proposed List of Routes

or

- 7.1.1.) Minibus taxi-type service
- 7.1.1.1. Port Elizabeth (Origin), Port Elizabeth (Destination) ecbrcwd309(3100NP3100NP00045724)From Kleinskool Main Rd (Café) into Rensburg Str into Soudien Rd into Rensburg Str proceed to Stanford Rd, Salt Lake taxi rank, via Windvogel terminus via Baatjies Str to Gelvan Terminus, Kobus Rd into Springbok Str into Beetlestone Rd into Stanford Rd into Ablett Str taxi rank, Korsten then into Highfield Rd into Cottrell Str into Stanford Rd into Harrower Rd into Govan Mbeki Ave into Strand Str taxi rank

from Harrower Rd into Fettes Rd into Theale Str then into Govan Mbeki ave into Strand Str taxi rank return via the same route

3) 14 SABLE STREET, GELVANDALE, PORT ELIZABETH, 6000 NORTHERN AREAS TAXI

Gazette Number: GGECWD220 (12 Sep 2014)

ASSOCIATION

5) 1 x 15 (Seating)

or return via Strand str into Govan Mbeki Ave into Uitenhage Rd in Kempston Rd into Standford Rd.

7.1.1.2. Port Elizabeth (Origin), Port Elizabeth (Destination) - ecbrcwd308(3100NP3100NP00045723)From Bloemendal Extensions 21, 23, 27, 28, 31, 32 into William Slammert Str into Soudien Rd into Rensburg Str proceed to Stanford Rd, Salt Lake taxi rank, via Windvogel terminus via Baatjies Str to Gelvan Terminus, Kobus Rd into Springbok Str into Beetlestone Rd into Stanford Rd into Ablett Str taxi rank, Korsten then into Highfield Rd into Cottrell Str into Stanford Rd into Harrower Rd into Govan Mbeki Ave into Strand Str taxi rank or

from Harrower Rd into Fettes Rd into Theale Str then into Govan Mbeki ave into Strand Str taxi rank return via the same route

or return via Strand str into Govan Mbeki Ave into Uitenhage Rd in Kempston Rd into Standford Rd.

7.1.1.3. Port Elizabeth (Origin), Port Elizabeth (Destination) - ecbrcwd310(3100NP3100NP00045725)From Booysens Park Shopping Centre, Booysens Park Dr into Stanford Rd, Salt Lake taxi rank, via Windvogel terminus via Baatjies Str to Gelvan Terminus, Kobus Rd into Springbok Str into Beetlestone Rd into Stanford Rd into Ablett Str taxi rank, Korsten then into Highfield Rd into Cottrell Str into Stanford Rd into Harrower Rd into Govan Mbeki Ave into Strand Str taxi rank or

from Harrower Rd into Fettes Rd into Theale Str then into Govan Mbeki ave into Strand Str taxi rank return via the same route

or return via Strand str into Govan Mbeki Ave into Uitenhage Rd in Kempston Rd into Standford Rd.

7.1.1.4. Port Elizabeth (Origin), Humansdorp (Destination) - ecbrcwd312(3100NP31008810045727)From Strand Str Taxi Terminus into Govan Mbeki Ave onto the N2 Freeway into Old Cape Rd via Thornhill Railway Station (pick up & drop off), via Block Terminus, Jeffreys Bay (pick up & drop off) and then proceed to Humansdorp Taxi Rank (drop off only) and return via the same route.

or

return via Thornhill cross the N2 Freeway to Loerie taxi rank (drop off & pick up) and then proceed to Hankey and Patensie taxi ranks (pick up & drop off) and return via the same route.

7.1.1.5. Port Elizabeth (Origin), Port Elizabeth (Destination) - ecbrcwd311(3100NP3100NP00045726)From Vista University, Old Uitenhage Rd into Bethelsdorp Rd, into Dyke Rd into St Leonards Dr into Rottingdean Str into Ditchling into Chase str into Ablett Str taxi rank, Korsten then into Highfield Rd into Cottrell Str into Stanford Rd into Harrower Rd into Govan Mbeki Ave into Strand Str taxi rank or

from Harrower Rd into Fettes Rd into Theale Str then into Govan Mbeki ave into Strand Str taxi rank return via the same route

or return via Strand str into Govan Mbeki Ave into Uitenhage Rd in Kempston Rd into Standford Rd.

# **ALIWAL NORTH**

Address to which representations must be submitted: The Secretary, Local Road Transportation Board, Private Bag X1001, Aliwal North, 9750; Mill Building, Ground Floor, No. 14 Queens Terrace Street, Aliwal North, 9750.

### 1) AOECULB93249 2) TSIETSI IGNATIUS LEKHORI 6912195569082

4) LECCHLB14690 Amendment of Route

6)

3) 33B DAN PIENAAR STREET, SPRINGS, ALIWAL NORTH, 9750 Aliwal North Taxi Association
5) 1 x 21 (Seating)
Gazette Number: ukgn-new2/14 (29 Aug 2014)

- 7.1.) Proposed List of Routes
- 7.1.1.) Minibus taxi-type service
- 7.1.1.1. Aliwal North (Origin), Aliwal North (Destination) ecbrcud001(31000D31000D00046267)From authorized Aliwal North Rank to Hilton, Dukathole, Radio Hot Springs and Abaview and return.
- 7.1.1.2. Aliwal North (Origin), Sterkspruit (Destination) ecbrcud002(31000D3100K110046268)From authorized Aliwal North Rank, along R58, join R392 to authorized Sterkspruit Rank and return.
- 7.1.1.3. Aliwal North (Origin), Elliot (Destination) ecbrcud003(31000D31005410046270)From authorized Aliwal North Rank, along R58 to Elliot Rank and return.
- 7.1.1.4. Aliwal North (Origin), Queenstown (Destination) ecbrcud004(31000D3100HT10046271)From authorized Aliwal North Rank, along N6 to authorized Queenstown Rank and return.
- 7.1.1.5. Aliwal North (Origin), Burgersdorp (Destination) ecbrcud005(31000D31002C10046272)From authorized Aliwal North Rank, along R58 to authorized Burgersdorp Rank and return.
- 7.1.1.6. Aliwal North (Origin), Cape Town CBD (City of Cape Town) (Destination) ecbrcud006(31000D4209SS10046273)From authorized Aliwal North Rank, along R58 via Venterstad to Colesberg, join N1 via Beaufort West and Paarl to authorized Cape Town Rank and return.
- 7.1.1.7. Aliwal North (Origin), Bloemfontein (Destination) ecbrcud007(31000D71001G10046274)From authorized Aliwal North Rank via Jamestown to authorized Bloemfontein Rank and return.
- 7.1.1.8. Aliwal North (Origin), Johannesburg Other (Johannesburg South) (Destination) ecbrcud008(31000D12059J10046275)From authorized Aliwal North Rank, along N6 via Smithfield, join the N1 and bypass Bloemfontein, along N1 via Kroonstad and the Kroonval Toll Gate to authorized Johannesburg Rank and return.
- 7.1.1.9. Aliwal North (Origin), Durban Metro (Destination) ecbrcud009(31000D21004R10046276)From authorized Aliwal North Rank, along R58 via Barkley East to Elliot, along R56 to Maclear, join R396 to Tsolo, along N2 via Port Shepstone to authorized Durban Rank and return.
- 7.1.1.1 Aliwal North (Origin), Rustenburg (Destination) ecbrcud00091(31000D6100IN10198597)From Aliwal North Taxi Rank join R726 via Zastron, Wepener, Hobhouse, Lady-Brand, turn left via Marquad, Senekal, Pietrust Styn, Heilbron, Sasolburg, Vereniging, Germiston or turn left and join R709 via Tweedspruit, Excelsior, Verkeedevlei, turn right and join N1 via Winburg, Ventersburg, Kroonstad, Koppies, Vredefort, Parys, Vanderbylpark, Foschville, Carlletonville via Evaton, Nigel, Springs, Johannesburg, Krugersdorp or join R726 via Dewetsdorp join N8 via Bloemfontein, via Kimberly or join N1 and take off-ramp via Brandfort, Theunissen, Virginia, Welkom, Odendaalsrus, Bothalville, Wolmaranstad, Orkney, Klerksdorp, Stilfontein, Potchefstroon, Ventersdorp, Korster, Derby, to Rustenburg Mines and return back either way.
- 7.1.1.1 Aliwal North (Origin), Cape Town Taxi Rank(Cape Town) (Destination) ecbrcud00092(31000D4000WB10198600)From Aliwal North taxi rank join R392 via Burgersdorp, Venterstad, Colesburg join N1 via Hanover, Richmont, Beautfortwest or join R726 via Rouxville, Smithfield, Bethulie or join N6 via Queenstown, Cathcart, Stutterheim, East London or join R6 via Tarkastad, Steynsburg, Cradock, Cookhouse, Peterston or join R58 via Barkley East, Elliot, Engcobo join R61 via, Mthatha join N2 via Idutywa, Butterworth, join R63 via Komga join N2 via King William's Town, Peddie, Somer, Grahamstown, Port Elizabeth, Humansdorp, Plettenbergbay, Knysna, George or join R67 via Fort Beautfort, Adelaide, Somerset East, Graaff-Reinet, Aberdeen, Willmore, Jourbetina, Mosselbay, Riversdale, Swellendam, Somerset West or via Lainsburg, Worcester, Wellington, Ceres, Boland Areas, Kraaaifontein, Robertson, Paarl, Stellenbosch, Bellville, Khayelitsha, Nyanga, Phillipi to Cape Town and return back either way.
- 7.1.1.1 Aliwal North (Origin), Durban Taxi Rank (Warwick Avenue) (Destination) ecbrcud00093(31000D20019810198602)From Aliwal North Taxi Rank join R392 via Lady-Grey join R58 via Elliot turn left and join R56 via Maclear, Tsolo, join N2 via Qumba, Mount Ayliff or join R726 via Fourisburg, Harrismith join N3 via Escourt, Pietermaritzburg, Pineton or join R56 via Mount Fletcher, Matatiele, Kokstad join N2 to Durban and return back either way.
- 7.1.1.1 Aliwal-North (Aliwal North) (Origin), Aliwal North (Destination) ecbrcud00094(32044T31000D00198607)From Area 13, Dukathole, Hilton, Hongerbelt, Hot Sprins, Upper View, Joe Gqabi to Aliwal North Taxi Rank and return back
- 7.2.) Current List of Routes
- 7.2.1.) Minibus taxi-type service
- 7.2.1.1. Aliwal North (Origin), Aliwal North (Destination) ecbrcud001(31000D31000D00046267) From authorized Aliwal North

Rank to Hilton, Dukathole, Radio Hot Springs and Abaview and return.

- 7.2.1.2. Aliwal North (Origin), Sterkspruit (Destination) ecbrcud002(31000D3100K110046268)From authorized Aliwal North Rank, along R58, join R392 to authorized Sterkspruit Rank and return.
- 7.2.1.3. Aliwal North (Origin), Elliot (Destination) ecbrcud003(31000D31005410046270)From authorized Aliwal North Rank, along R58 to Elliot Rank and return.
- 7.2.1.4. Aliwal North (Origin), Queenstown (Destination) ecbrcud004(31000D3100HT10046271)From authorized Aliwal North Rank, along N6 to authorized Queenstown Rank and return.
- 7.2.1.5. Aliwal North (Origin), Burgersdorp (Destination) ecbrcud005(31000D31002C10046272)From authorized Aliwal North Rank, along R58 to authorized Burgersdorp Rank and return.
- 7.2.1.6. Aliwal North (Origin), Cape Town CBD (City of Cape Town) (Destination) ecbrcud006(31000D4209SS10046273)From authorized Aliwal North Rank, along R58 via Venterstad to Colesberg, join N1 via Beaufort West and Paarl to authorized Cape Town Rank and return.
- 7.2.1.7. Aliwal North (Origin), Bloemfontein (Destination) ecbrcud007(31000D71001G10046274)From authorized Aliwal North Rank via Jamestown to authorized Bloemfontein Rank and return.
- 7.2.1.8. Aliwal North (Origin), Johannesburg Other (Johannesburg South) (Destination) ecbrcud008(31000D12059J10046275)From authorized Aliwal North Rank, along N6 via Smithfield, join the N1 and bypass Bloemfontein, along N1 via Kroonstad and the Kroonval Toll Gate to authorized Johannesburg Rank and return.
- 7.2.1.9. Aliwal North (Origin), Durban Metro (Destination) ecbrcud009(31000D21004R10046276)From authorized Aliwal North Rank, along R58 via Barkley East to Elliot, along R56 to Maclear, join R396 to Tsolo, along N2 via Port Shepstone to authorized Durban Rank and return.

1) AOECULB93461	2) SEHLOHO JEREMIAH MOSALA 6506245729082	3) PRIVATE BAG X5036, STERKSPRUIT, STERKSPRUIT, 9762 HERSCHEL UNITED TAXI
	•	ASSOCIATION
4) LECCHLB12953	Amendment of Route	5) 1 x 14 (Seating)
6)		Gazette Number: ukgn-new2/14 (29 Aug 2014)

- 7.1.) Proposed List of Routes
- 7.1.1.) Minibus taxi-type service
- 7.1.1.1. Sterkspruit (Origin), JOHANNESBURG PARK CITY MAIN TAXI RANK (Destination) -ECBRCUD0115(3100K11001S010192454)From Sterkspruit Taxi Rank, join R726 towards Zastron, Wepenaar, Hobhouse, Ladybrand, turn left towards Marquard, Senekal, Arlington, Petrus Styn, Heilbron, Sasolburg, Vereeniging via Germiston, OR turn left and join R709 towards Tweespruit, Excelsior, Verkeedevlei, turn right and join N1 towards Winburg, Ventersburg, Kroonstad to Johannesburg and return either way.
- 7.1.1.2. Sterkspruit (Origin), Sterkspruit (Destination) ECBRCUD0116(3100K13100K100192458)From Musong, Qhoboshiyane, Tele Bridge, Hohobeng, Palmitfotein, Qhimirha, Rooiwal, St Terressa, Mbohili, Thabalisuba, turn left towards Makhethang OR from Nomlengana towards Dangershoed, Mabele, Makumsha, Bebeza, Boemplaas, turn left towards Pelandaba, Blinkana, turn back towards Majuba, Tyinindini, turn left towards Mfici, Mlamli, Kroomspruit, OR from Jozana towards Bensovale, Tienbank OR from Mdlokovana, Nkopane, Tabakoloi, Zava, Naledi, Mbonisweni, turn left towards Coville, Hercshel, turn right towards Lady Grey, Herschel Smith, Bluegums, May, Bamboespruit OR towards Ntsimekweni, Manxeba, Silindeni, OR from Reitfontein Majuba, Mlamli, Kroomspruit via Voyizana, Ngquba, Lepotsa to Sterkspruit and return either way.
- 7.1.1.3. Sterkspruit (Origin), Cape Town Taxi Rank(Cape Town) (Destination) ECBRCUD0117(3100K14000WB10192459)From Sterkspruit Taxi Rank, join R392 towards Aliwal North, Burgersdorp, Venterstad, Colesburg, join N1 towards Hanover, Richmond, Beautfort Eest, Worcester, Wellington, Ceres, Bond Areas OR join N1 towards Kraaifontein to Cape Town and return either way.
- 7.1.1.4. Sterkspruit (Origin), Standerton (Destination) ECBRCUD0118(3100K18100JS10192545)From Sterkspruit Taxi Rank, join R726 towards Ficksburg, Fourisburg, Bethlehem, Warden, Vrede, Standerton to Secunda and return the same route
- 7.1.1.5. Sterkspruit (Origin), Rustenburg Taxi Rank(Rustenburg) (Destination) ecbrcud0095(3100K16000YJ10193682)From Sterkspruit Taxi Rank to Rustenburg join R726 via Zastron, Wepenaar, Hobhouse, Ladybrand, turn left via Marquard, Senekal, Arlington, Petrus Styn, Heilbron, Sasolburg, Vereeniging, Germiston, or turn left and join R709 via Tweespruit, Excelsior, Verkeedevlei, turn right and join N1 via Winburg, Ventersburg, Kronstad, Koppies, Vredefort, Parys, Vanderbjlpark, Foschville, Carletonville, Evaton, Nigel, Springs, Johannesburg, Krugersdorp, or join R726 via Dewetsdorp, join N8 via Bloemfontein (off loading) via Kimberly (off loading) or join N1 and take off-ramp via Brandfort, Theunissen, Virginia, Welkom, (off loading), Odendaalsrus, Bothaville, Wolmaranstad, Orkney, Klerksdorp, Stillfontein,

Potchefstroon, ventersdorp, Koster, Derby to Rustenburg mines and return back either way.

- 7.1.1.6. Sterkspruit (Origin), Durban Taxi Rank (Destination) ecbrcud0099(3100K120018410193687)From Sterkspruit Taxi Rank, join R392 via Lady Grey, join R58 via Elliot, turn left and join R56 via Maclear, Tsolo,join N2 via Qumbu, Mount Frere, Mount Ayliff OR join R726 via Fourisburg,Harrismith,join N3 via Escort, Pietermaritzburg, Pinetown OR join R56, via Mouth Fletcher,Matatiele, Kokstad, join N2 to Durban and return either way
- 7.1.1.7. Sterkspruit (Origin), Cape Town Taxi Rank(Cape Town) (Destination) ecbrcud0100(3100K14000WB10193688)From Sterkspruit to Cape Town, join R392 via Aliwal North, Burgersdorp, Venterstad, Colesberg, join N1 via Hanover, Richmond, Beaufort West or join R726 via Rouxville, Smithfield, Bethulie, or join N6 via Queenstown, Cathcart, Stutterheim, East London, or join R61 via Tarkastad, Steynsburg, Cradock, Cookhouse, Peterson, or join R58 via Barkley East, Elliot, Engcobo, join R61 via Mthatha, join N2 via Idutywa, Butterworth, join R63 via Komga, join N2 via King William's Town, Peddie, Grahamstown, Port Elizabeth, Humansdorp, Plettenburgbay, Knysna, George, or join R67 via Fort Beaufort, Adelaide, Somerset East, Graaf-Reinet, Aberdeen, Willmore, Jourbetina, Mosselbay, Riversdale, Swellendam, Somerset West, or via Laingsburg, Worcester, Wellington, Ceres, Boland Areas, Kraaifontein, Robertson, Paarl, Stellenbosch, Belville, Khayelitsha, Nyanga, Phillipi to Cape Town and return either way
- 7.1.1.8. Sterkspruit (Origin), Johannesburg Other (Johannesburg South) (Destination) ecbrcud095(3100K112059J10046983)Taxi passengers and their personnal effects from Sterkspruit Taxi Rank join R726 to Johannesburg via Zastron, Wepenaar, Hobehouse, Ladybrand, Clocolan,turn right towards Marquard via Senekall, Alington, Petrus Styn,Heibron and Vereeniging returning on the same route
- 7.1.1.9. Sterkspruit (Origin), Standerton (Destination) ecbrcud096(3100K18100JS10046985)From Sterkspruit Taxi Rank join R726 to SEcunda via zastron, wepenaar, hobhouse, ladybrand, Clocolan, Ficksburg, Fourieburg, Bethlehem, Warden and Standon returning the same route
- 7.1.1.1 Sterkspruit (Origin), East London (Destination) ecbrcud099(3100K131004U10046986)From Sterkspruit taxi rank join R392 to East London without loading en-route via Aliwal North, join N6 towards Jamestown, Queenstown, King William's town, and return the same route off-loading but without loading en-route.
- 7.1.1.1 Sterkspruit (Origin), Durban CBD (Durban Metro) (Destination) ecbrcud100(3100K12206LS10046987)From Sterkspruit taxi rank join R392 turn left join R58 to Durban via Barkley East, Elliot, Ngcobo, join R61 towards Mthatha and returning the same route off-loading but without loading en-route
- 7.1.1.1 Sterkspruit (Origin), Johannesburg Other (Johannesburg South) (Destination) ecbrcud101(3100K112059J10046988)From Sterkspruit taxi rank join R726 to Johannesburg via Zastron, Wepenaar, turn left join R709 towards Tweespruit, Verteerdevlei turn right and join N1 towards Ventersburg and Kroonstad, and returning the same route off-loading but without loading en-route both directions.
- 7.1.1.1 Sterkspruit (Origin), Rustenburg Taxi Rank(Rustenburg) (Destination) ecbrcud097(3100K16100IN10046990)From Sterkspruit taxi rank join R726 to Rustenburg via Dewetsdorp, Bloemfontein join N1 and take off-ramp towards Brandford, Theunissen, Welkom, Odendalsrus, Bothaville, Klerksdorp, Ventersdorp and Derby, and returning the same route off-loading but without loading en-route to both directions.
- 7.1.1.1 Sterkspruit (Origin), Phillipi Station (Ngulube Road) (Destination) ecbrcud098(3100K14200OG10046991)From Sterkspruit taxi rank join R392 to Capetown via Aliwal North, Burgersdorp, Venterstad, Colesburg, join N1 towards Hanover, Richmond, Beaufort West, Worcester, Wellington, Ceres, Boland areas and returning the same route off-loading but without loading en-route to both directions.
- 7.1.1.1 Sterkspruit (Origin), Mossel Bay Taxi Rank (Destination) ecbrcud102(3100K14100EE10046992)From Sterkspruit taxi rank join R392 to Mossebaai via Aliwal North, Burgersdorp, Steynsburg, Graafreinet, Aberdeen, Willowmore, Joubertina, George, and return the same route off-loading but without loading en-route to both directions.
- 7.1.1.1 Sterkspruit (Origin), Durban Metro (Destination) ecbrcud103(3100K121004R10046993)From Sterkspruit taxi rank join R726 to Zastron, join R26 to Wepenaar, Ladybrand, to Durban and return.
- 7.1.1.1 Sterkspruit (Origin), Durban Metro (Destination) ecbrcud104(3100K121004R10046994)From Sterkspruit taxi rank join R392 to Lady Grey, join R58 to Elliot turn left join R56 to Maclear join R56 to Tsolo, join N2 to Durban and return.
- 7.1.1.1 Sterkspruit (Origin), East London (Destination) ecbrcud105(3100K131004U10046995)From Sterkspruit taxi rank join R392 turn left join R58 to Elliot, Ngcobo join R61 to Umthatha join N2 to Idutywa, Butterworth, East London and return
- 7.1.1.1 Sterkspruit (Origin), Port Elizabeth (Destination) ecbrcud106(3100K13100NP10046996)From Sterkspruit taxi rank join R392 to Aliwal North, Burgersdorp, Steynsburg, join R390 to Cradock, join R32 to Peterson, join N2 to Port Elizabeth and back
- 7.1.1.2 Sterkspruit (Origin), Port Elizabeth (Destination) ecbrcud107(3100K13100NP10046997)From Sterkspruit taxi rank join R392 to Aliwal North join N6 to Queenstown join R67 to Grahamstown join N2 to Port Elizabeth and return.

- 7.1.1.2 Sterkspruit (Origin), Kimberley (Destination) ecbrcud108(3100K191009M10046998)From Sterkspruit taxi rank, join R726 to Zastron, Bloemfontein; join R64 or R48 to Kimberly and return.
- 7.1.1.2 Sterkspruit (Origin), Sterkspruit (Destination) ecbrcud109(3100K13100K100046999)From Musong, Qhoboshiyane, Tele Bridge, Hohobeng, Palmitfotein, Qhimirha, Rooiwal, St Terressa, Mbohili, Thabalisuba, turn left to Makhethang, Sterkspruit and return.
- 7.1.1.2 Nomlengana (Senqu Rural) (Origin), Sterkspruit (Destination) ecbrcud110(320AKR3100K100047941)From Nomlengana to Dangershoek, Mabele, Makumsha, Bebeza Boemplaas, turn left to Pelandaba, Blinkana, then back to Majuba Tyinindini, turn left to Mfici back to Majuba, Mlamli, Kroomspruit, Sterkspruit and return.
- 7.1.1.2 Jozana (Senqu Rural) (Origin), Sterkspruit (Destination) ecbrcud111(320AKS3100K100047942)From Jozana to Bensovale, Tienbank, Sterkspruit and return
- 7.1.1.2 Mdlokovana (Senqu Rural) (Origin), Bamboespruit (Senqu Rural) (Destination) ecbrcud112(320AKT320AKU00047943)From Mdlokovana, Nkopane, Tabakoloi, Zava, Naledi, Mbonisweni, turn left to Coville, Hercshel, turn right to Lady Grey, back to Herschel Smith, Bluegums, May, Bamboespruit abd return.
- 7.1.1.2 Herschel AA (Senqu Rural) (Origin), Sterkspruit (Destination) ecbrcud113(32045C3100K100047945)From Herschel to Ntsimekweni, Manxeba, Silindeni, Sterkspruit and return
- 7.1.1.2 Rietfontein AA (Senqu Rural) (Origin), Sterkspruit (Destination) ecbrcud114(3202ZJ3100K100047946)From Reitfontein Majuba, Mlamli, Kroomspruit, via Voyizana, Ngquba, Lepotsa, Sterkspruit and return
- 7.2.) Current List of Routes
- 7.2.1.) Minibus taxi-type service
- 7.2.1.1. Sterkspruit (Origin), Johannesburg Other (Johannesburg South) (Destination) ecbrcud095(3100K112059J10046983)Taxi passengers and their personnal effects from Sterkspruit Taxi Rank join R726 to Johannesburg via Zastron, Wepenaar, Hobehouse, Ladybrand, Clocolan,turn right towards Marquard via Senekall, Alington, Petrus Styn,Heibron and Vereeniging returning on the same route
- 7.2.1.2. Sterkspruit (Origin), Standerton (Destination) ecbrcud096(3100K18100JS10046985)From Sterkspruit Taxi Rank join R726 to SEcunda via zastron, wepenaar, hobhouse, ladybrand, Clocolan, Ficksburg, Fourieburg, Bethlehem, Warden and Standon returning the same route
- 7.2.1.3. Sterkspruit (Origin), East London (Destination) ecbrcud099(3100K131004U10046986)From Sterkspruit taxi rank join R392 to East London without loading en-route via Aliwal North, join N6 towards Jamestown, Queenstown, King William's town, and return the same route off-loading but without loading en-route.
- 7.2.1.4. Sterkspruit (Origin), Durban CBD (Durban Metro) (Destination) ecbrcud100(3100K12206LS10046987)From Sterkspruit taxi rank join R392 turn left join R58 to Durban via Barkley East, Elliot, Ngcobo, join R61 towards Mthatha and returning the same route off-loading but without loading en-route
- 7.2.1.5. Sterkspruit (Origin), Johannesburg Other (Johannesburg South) (Destination) ecbrcud101(3100K112059J10046988)From Sterkspruit taxi rank join R726 to Johannesburg via Zastron, Wepenaar, turn left join R709 towards Tweespruit, Verteerdevlei turn right and join N1 towards Ventersburg and Kroonstad, and returning the same route off-loading but without loading en-route both directions.
- 7.2.1.6. Sterkspruit (Origin), Rustenburg Taxi Rank(Rustenburg) (Destination) ecbrcud097(3100K16100IN10046990)From Sterkspruit taxi rank join R726 to Rustenburg via Dewetsdorp, Bloemfontein join N1 and take off-ramp towards Brandford, Theunissen, Welkom, Odendalsrus, Bothaville, Klerksdorp, Ventersdorp and Derby, and returning the same route off-loading but without loading en-route to both directions.
- 7.2.1.7. Sterkspruit (Origin), Phillipi Station (Ngulube Road) (Destination) ecbrcud098(3100K14200OG10046991)From Sterkspruit taxi rank join R392 to Capetown via Aliwal North, Burgersdorp, Venterstad, Colesburg, join N1 towards Hanover, Richmond, Beaufort West, Worcester, Wellington, Ceres, Boland areas and returning the same route off-loading but without loading en-route to both directions.
- 7.2.1.8. Sterkspruit (Origin), Mossel Bay Taxi Rank (Destination) ecbrcud102(3100K14100EE10046992)From Sterkspruit taxi rank join R392 to Mossebaai via Aliwal North, Burgersdorp, Steynsburg, Graafreinet, Aberdeen, Willowmore, Joubertina, George, and return the same route off-loading but without loading en-route to both directions.
- 7.2.1.9. Sterkspruit (Origin), Durban Metro (Destination) ecbrcud103(3100K121004R10046993)From Sterkspruit taxi rank join R726 to Zastron, join R26 to Wepenaar, Ladybrand, to Durban and return.
- 7.2.1.1 Sterkspruit (Origin), Durban Metro (Destination) ecbrcud104(3100K121004R10046994)From Sterkspruit taxi rank join R392 to Lady Grey, join R58 to Elliot turn left join R56 to Maclear join R56 to Tsolo, join N2 to Durban and return.

- 7.2.1.1 Sterkspruit (Origin), East London (Destination) ecbrcud105(3100K131004U10046995)From Sterkspruit taxi rank join R392 turn left join R58 to Elliot, Ngcobo join R61 to Umthatha join N2 to Idutywa, Butterworth, East London and return
- 7.2.1.1 Sterkspruit (Origin), Port Elizabeth (Destination) ecbrcud106(3100K13100NP10046996)From Sterkspruit taxi rank join R392 to Aliwal North, Burgersdorp, Steynsburg, join R390 to Cradock, join R32 to Peterson, join N2 to Port Elizabeth and back
- 7.2.1.1 Sterkspruit (Origin), Port Elizabeth (Destination) ecbrcud107(3100K13100NP10046997)From Sterkspruit taxi rank join R392 to Aliwal North join N6 to Queenstown join R67 to Grahamstown join N2 to Port Elizabeth and return.
- 7.2.1.1 Sterkspruit (Origin), Kimberley (Destination) ecbrcud108(3100K191009M10046998)From Sterkspruit taxi rank, join R726 to Zastron, Bloemfontein; join R64 or R48 to Kimberly and return.
- 7.2.1.1 Sterkspruit (Origin), Sterkspruit (Destination) ecbrcud109(3100K13100K100046999)From Musong, Qhoboshiyane, Tele Bridge, Hohobeng, Palmitfotein, Qhimirha, Rooiwal, St Terressa, Mbohili, Thabalisuba, turn left to Makhethang, Sterkspruit and return.
- 7.2.1.1 Nomlengana (Senqu Rural) (Origin), Sterkspruit (Destination) ecbrcud110(320AKR3100K100047941)From Nomlengana to Dangershoek, Mabele, Makumsha, Bebeza Boemplaas, turn left to Pelandaba, Blinkana, then back to Majuba Tyinindini, turn left to Mfici back to Majuba, Mlamli, Kroomspruit, Sterkspruit and return.
- 7.2.1.1 Jozana (Senqu Rural) (Origin), Sterkspruit (Destination) ecbrcud111(320AKS3100K100047942)From Jozana to Bensovale, Tienbank, Sterkspruit and return
- 7.2.1.1 Mdlokovana (Senqu Rural) (Origin), Bamboespruit (Senqu Rural) (Destination) ecbrcud112(320AKT320AKU00047943)From Mdlokovana, Nkopane, Tabakoloi, Zava, Naledi, Mbonisweni, turn left to Coville, Hercshel, turn right to Lady Grey, back to Herschel Smith, Bluegums, May, Bamboespruit abd return.
- 7.2.1.1 Herschel AA (Senqu Rural) (Origin), Sterkspruit (Destination) ecbrcud113(32045C3100K100047945)From Herschel to Ntsimekweni, Manxeba, Silindeni, Sterkspruit and return
- 7.2.1.2 Rietfontein AA (Senqu Rural) (Origin), Sterkspruit (Destination) ecbrcud114(3202ZJ3100K100047946)From Reitfontein Majuba, Mlamli, Kroomspruit, via Voyizana, Ngquba, Lepotsa, Sterkspruit and return

1) AOECULB93464	2) SEHLOHO JEREMIAH MOSALA	3) PRIVATE BAG X5036, STERKSPRUIT,
,	6506245729082	STERKSPRUIT, 9762 HERSCHEL UNITED TAXI
		ASSOCIATION
4) LECCHLB12244	Amendment of Route	5) 1 x 13 (Seating)
6)		Gazette Number: ukgn-new2/14 (29 Aug 2014)

- 7.1.) Proposed List of Routes
- 7.1.1.) Minibus taxi-type service
- 7.1.1.1. Sterkspruit (Origin), JOHANNESBURG PARK CITY MAIN TAXI RANK (Destination) -ECBRCUD0115(3100K11001S010192454)From Sterkspruit Taxi Rank, join R726 towards Zastron, Wepenaar, Hobhouse, Ladybrand, turn left towards Marquard, Senekal, Arlington, Petrus Styn, Heilbron, Sasolburg, Vereeniging via Germiston, OR turn left and join R709 towards Tweespruit, Excelsior, Verkeedevlei, turn right and join N1 towards Winburg, Ventersburg, Kroonstad to Johannesburg and return either way.
- 7.1.1.2. Sterkspruit (Origin), Sterkspruit (Destination) ECBRCUD0116(3100K13100K100192458)From Musong, Qhoboshiyane, Tele Bridge, Hohobeng, Palmitfotein, Qhimirha, Rooiwal, St Terressa, Mbohili, Thabalisuba, turn left towards Makhethang OR from Nomlengana towards Dangershoed, Mabele, Makumsha, Bebeza, Boemplaas, turn left towards Pelandaba, Blinkana, turn back towards Majuba, Tyinindini, turn left towards Mfici, Mlamli, Kroomspruit, OR from Jozana towards Bensovale, Tienbank OR from Mdlokovana, Nkopane, Tabakoloi, Zava, Naledi, Mbonisweni, turn left towards Coville, Hercshel, turn right towards Lady Grey, Herschel Smith, Bluegums, May, Bamboespruit OR towards Ntsimekweni, Manxeba, Silindeni, OR from Reitfontein Majuba, Mlamli, Kroomspruit via Voyizana, Ngquba, Lepotsa to Sterkspruit and return either way.
- 7.1.1.3. Sterkspruit (Origin), Cape Town Taxi Rank(Cape Town) (Destination) ECBRCUD0117(3100K14000WB10192459)From Sterkspruit Taxi Rank, join R392 towards Aliwal North, Burgersdorp, Venterstad, Colesburg, join N1 towards Hanover, Richmond, Beautfort Eest, Worcester, Wellington, Ceres, Bond Areas OR join N1 towards Kraaifontein to Cape Town and return either way.
- 7.1.1.4. Sterkspruit (Origin), Standerton (Destination) ECBRCUD0118(3100K18100JS10192545)From Sterkspruit Taxi Rank, join R726 towards Ficksburg, Fourisburg, Bethlehem, Warden, Vrede, Standerton to Secunda and return the same route
- 7.1.1.5. Sterkspruit (Origin), Rustenburg Taxi Rank (Rustenburg) (Destination) ecbrcud0095(3100K16000YJ10193682)From

Sterkspruit Taxi Rank to Rustenburg join R726 via Zastron, Wepenaar, Hobhouse, Ladybrand, turn left via Marquard, Senekal, Arlington, Petrus Styn, Heilbron, Sasolburg, Vereeniging, Germiston, or turn left and join R709 via Tweespruit, Excelsior, Verkeedevlei, turn right and join N1 via Winburg, Ventersburg, Kronstad, Koppies, Vredefort, Parys, Vanderbilpark, Foschville, Carletonville, Evaton, Nigel, Springs, Johannesburg, Krugersdorp, or join R726 via Dewetsdorp, join N8 via Bloemfontein (off loading) via Kimberly (off loading) or join N1 and take off-ramp via Brandfort, Theunissen, Virginia, Welkom, (off loading), Odendaalsrus, Bothaville, Wolmaranstad, Orkney, Klerksdorp, Stillfontein, Potchefstroon, ventersdorp, Koster, Derby to Rustenburg mines and return back either way.

- 7.1.1.6. Sterkspruit (Origin), Durban Taxi Rank (Destination) ecbrcud0099(3100K120018410193687)From Sterkspruit Taxi Rank, join R392 via Lady Grey, join R58 via Elliot, turn left and join R56 via Maclear, Tsolo,join N2 via Qumbu, Mount Frere, Mount Ayliff OR join R726 via Fourisburg,Harrismith,join N3 via Escort, Pietermaritzburg, Pinetown OR join R56, via Mouth Fletcher,Matatiele, Kokstad, join N2 to Durban and return either way
- 7.1.1.7. Sterkspruit (Origin), Cape Town Taxi Rank(Cape Town) (Destination) ecbrcud0100(3100K14000WB10193688)From Sterkspruit to Cape Town, join R392 via Aliwal North, Burgersdorp, Venterstad, Colesberg, join N1 via Hanover, Richmond, Beaufort West or join R726 via Rouxville, Smithfield, Bethulie, or join N6 via Queenstown, Cathcart, Stutterheim, East London, or join R61 via Tarkastad, Steynsburg, Cradock, Cookhouse, Peterson, or join R58 via Barkley East, Elliot, Engcobo, join R61 via Mthatha, join N2 via Idutywa, Butterworth, join R63 via Komga, join N2 via King William's Town, Peddie, Grahamstown, Port Elizabeth, Humansdorp, Plettenburgbay, Knysna, George, or join R67 via Fort Beaufort, Adelaide, Somerset East, Graaf-Reinet, Aberdeen, Willmore, Jourbetina, Mosselbay, Riversdale, Swellendam, Somerset West, or via Laingsburg, Worcester, Wellington, Ceres, Boland Areas, Kraaifontein, Robertson, Paarl, Stellenbosch, Belville, Khayelitsha, Nyanga, Phillipi to Cape Town and return either way
- 7.1.1.8. Mdlokovana (Senqu Rural) (Origin), Bamboespruit (Senqu Rural) (Destination) ecbrcud112(320AKT320AKU00047943)From Mdlokovana, Nkopane, Tabakoloi, Zava, Naledi, Mbonisweni, turn left to Coville, Hercshel, turn right to Lady Grey, back to Herschel Smith, Bluegums, May, Bamboespruit abd return.
- 7.1.1.9. Herschel AA (Senqu Rural) (Origin), Sterkspruit (Destination) ecbrcud113(32045C3100K100047945)From Herschel to Ntsimekweni, Manxeba, Silindeni, Sterkspruit and return
- 7.1.1.1 Rietfontein AA (Senqu Rural) (Origin), Sterkspruit (Destination) ecbrcud114(3202ZJ3100K100047946)From Reitfontein Majuba, Mlamli, Kroomspruit, via Voyizana, Ngquba, Lepotsa, Sterkspruit and return
- 7.1.1.1 Sterkspruit (Origin), Johannesburg Other (Johannesburg South) (Destination) ecbrcud095(3100K112059J10046983)Taxi passengers and their personnal effects from Sterkspruit Taxi Rank join R726 to Johannesburg via Zastron, Wepenaar, Hobehouse, Ladybrand, Clocolan,turn right towards Marquard via Senekall, Alington, Petrus Styn,Heibron and Vereeniging returning on the same route
- 7.1.1.1 Sterkspruit (Origin), Standerton (Destination) ecbrcud096(3100K18100JS10046985)From Sterkspruit Taxi Rank join R726 to SEcunda via zastron, wepenaar, hobhouse, ladybrand, Clocolan, Ficksburg, Fourieburg, Bethlehem, Warden and Standon returning the same route
- 7.1.1.1 Sterkspruit (Origin), East London (Destination) ecbrcud099(3100K131004U10046986)From Sterkspruit taxi rank join R392 to East London without loading en-route via Aliwal North, join N6 towards Jamestown, Queenstown, King William's town, and return the same route off-loading but without loading en-route.
- 7.1.1.1 Sterkspruit (Origin), Durban CBD (Durban Metro) (Destination) ecbrcud100(3100K12206LS10046987)From Sterkspruit taxi rank join R392 turn left join R58 to Durban via Barkley East, Elliot, Ngcobo, join R61 towards Mthatha and returning the same route off-loading but without loading en-route
- 7.1.1.1 Sterkspruit (Origin), Johannesburg Other (Johannesburg South) (Destination) ecbrcud101(3100K112059J10046988)From Sterkspruit taxi rank join R726 to Johannesburg via Zastron, Wepenaar, turn left join R709 towards Tweespruit, Verteerdevlei turn right and join N1 towards Ventersburg and Kroonstad, and returning the same route off-loading but without loading en-route both directions.
- 7.1.1.1 Sterkspruit (Origin), Rustenburg Taxi Rank(Rustenburg) (Destination) ecbrcud097(3100K16100IN10046990)From Sterkspruit taxi rank join R726 to Rustenburg via Dewetsdorp, Bloemfontein join N1 and take off-ramp towards Brandford, Theunissen, Welkom, Odendalsrus, Bothaville, Klerksdorp, Ventersdorp and Derby, and returning the same route off-loading but without loading en-route to both directions.
- 7.1.1.1 Sterkspruit (Origin), Phillipi Station (Ngulube Road) (Destination) ecbrcud098(3100K14200OG10046991)From Sterkspruit taxi rank join R392 to Capetown via Aliwal North, Burgersdorp, Venterstad, Colesburg, join N1 towards Hanover, Richmond, Beaufort West, Worcester, Wellington, Ceres, Boland areas and returning the same route off-loading but without loading en-route to both directions.
- 7.1.1.1 Sterkspruit (Origin), Mossel Bay Taxi Rank (Destination) ecbrcud102(3100K14100EE10046992)From Sterkspruit taxi rank join R392 to Mossebaai via Aliwal North, Burgersdorp, Steynsburg, Graafreinet, Aberdeen, Willowmore, Joubertina, George, and return the same route off-loading but without loading en-route to both directions.

- 7.1.1.1 Sterkspruit (Origin), Durban Metro (Destination) ecbrcud103(3100K121004R10046993)From Sterkspruit taxi rank join R726 to Zastron, join R26 to Wepenaar, Ladybrand, to Durban and return.
- 7.1.1.2 Sterkspruit (Origin), Durban Metro (Destination) ecbrcud104(3100K121004R10046994)From Sterkspruit taxi rank join R392 to Lady Grey, join R58 to Elliot turn left join R56 to Maclear join R56 to Tsolo, join N2 to Durban and return.
- 7.1.1.2 Sterkspruit (Origin), East London (Destination) ecbrcud105(3100K131004U10046995)From Sterkspruit taxi rank join R392 turn left join R58 to Elliot, Ngcobo join R61 to Umthatha join N2 to Idutywa, Butterworth, East London and return
- 7.1.1.2 Sterkspruit (Origin), Port Elizabeth (Destination) ecbrcud106(3100K13100NP10046996)From Sterkspruit taxi rank join R392 to Aliwal North, Burgersdorp, Steynsburg, join R390 to Cradock, join R32 to Peterson, join N2 to Port Elizabeth and back
- 7.1.1.2 Sterkspruit (Origin), Port Elizabeth (Destination) ecbrcud107(3100K13100NP10046997)From Sterkspruit taxi rank join R392 to Aliwal North join N6 to Queenstown join R67 to Grahamstown join N2 to Port Elizabeth and return.
- 7.1.1.2 Sterkspruit (Origin), Kimberley (Destination) ecbrcud108(3100K191009M10046998)From Sterkspruit taxi rank, join R726 to Zastron, Bloemfontein; join R64 or R48 to Kimberly and return.
- 7.1.1.2 Sterkspruit (Origin), Sterkspruit (Destination) ecbrcud109(3100K13100K100046999)From Musong, Qhoboshiyane, Tele Bridge, Hohobeng, Palmitfotein, Qhimirha, Rooiwal, St Terressa, Mbohili, Thabalisuba, turn left to Makhethang, Sterkspruit and return.
- 7.1.1.2 Nomlengana (Senqu Rural) (Origin), Sterkspruit (Destination) ecbrcud110(320AKR3100K100047941)From Nomlengana to Dangershoek, Mabele, Makumsha, Bebeza Boemplaas, turn left to Pelandaba, Blinkana, then back to Majuba Tyinindini, turn left to Mfici back to Majuba, Mlamli, Kroomspruit, Sterkspruit and return.
- 7.1.1.2 Jozana (Senqu Rural) (Origin), Sterkspruit (Destination) ecbrcud111(320AKS3100K100047942)From Jozana to Bensovale, Tienbank, Sterkspruit and return
- 7.2.) Current List of Routes
- 7.2.1.) Minibus taxi-type service
- 7.2.1.1. Mdlokovana (Senqu Rural) (Origin), Bamboespruit (Senqu Rural) (Destination) ecbrcud112(320AKT320AKU00047943)From Mdlokovana, Nkopane, Tabakoloi, Zava, Naledi, Mbonisweni, turn left to Coville, Hercshel, turn right to Lady Grey, back to Herschel Smith, Bluegums, May, Bamboespruit abd return.
- 7.2.1.2. Herschel AA (Senqu Rural) (Origin), Sterkspruit (Destination) ecbrcud113(32045C3100K100047945)From Herschel to Ntsimekweni, Manxeba, Silindeni, Sterkspruit and return
- 7.2.1.3. Rietfontein AA (Senqu Rural) (Origin), Sterkspruit (Destination) ecbrcud114(3202ZJ3100K100047946)From Reitfontein Majuba, Mlamli, Kroomspruit, via Voyizana, Ngquba, Lepotsa, Sterkspruit and return
- 7.2.1.4. Sterkspruit (Origin), Johannesburg Other (Johannesburg South) (Destination) ecbrcud095(3100K112059J10046983)Taxi passengers and their personnal effects from Sterkspruit Taxi Rank join R726 to Johannesburg via Zastron, Wepenaar, Hobehouse, Ladybrand, Clocolan,turn right towards Marquard via Senekall, Alington, Petrus Styn,Heibron and Vereeniging returning on the same route
- 7.2.1.5. Sterkspruit (Origin), Standerton (Destination) ecbrcud096(3100K18100JS10046985)From Sterkspruit Taxi Rank join R726 to SEcunda via zastron, wepenaar, hobhouse, ladybrand, Clocolan, Ficksburg, Fourieburg, Bethlehem, Warden and Standon returning the same route
- 7.2.1.6. Sterkspruit (Origin), East London (Destination) ecbrcud099(3100K131004U10046986)From Sterkspruit taxi rank join R392 to East London without loading en-route via Aliwal North, join N6 towards Jamestown, Queenstown, King William's town, and return the same route off-loading but without loading en-route.
- 7.2.1.7. Sterkspruit (Origin), Durban CBD (Durban Metro) (Destination) ecbrcud100(3100K12206LS10046987)From Sterkspruit taxi rank join R392 turn left join R58 to Durban via Barkley East, Elliot, Ngcobo, join R61 towards Mthatha and returning the same route off-loading but without loading en-route
- 7.2.1.8. Sterkspruit (Origin), Johannesburg Other (Johannesburg South) (Destination) ecbrcud101(3100K112059J10046988)From Sterkspruit taxi rank join R726 to Johannesburg via Zastron, Wepenaar, turn left join R709 towards Tweespruit, Verteerdevlei turn right and join N1 towards Ventersburg and Kroonstad, and returning the same route off-loading but without loading en-route both directions.
- 7.2.1.9. Sterkspruit (Origin), Rustenburg Taxi Rank(Rustenburg) (Destination) ecbrcud097(3100K16100IN10046990)From Sterkspruit taxi rank join R726 to Rustenburg via Dewetsdorp, Bloemfontein join N1 and take off-ramp towards Brandford, Theunissen, Welkom, Odendalsrus, Bothaville, Klerksdorp, Ventersdorp and Derby, and returning the same route

off-loading but without loading en-route to both directions.

- 7.2.1.1 Sterkspruit (Origin), Phillipi Station (Ngulube Road) (Destination) ecbrcud098(3100K14200OG10046991)From Sterkspruit taxi rank join R392 to Capetown via Aliwal North, Burgersdorp, Venterstad, Colesburg, join N1 towards Hanover, Richmond, Beaufort West, Worcester, Wellington, Ceres, Boland areas and returning the same route off-loading but without loading en-route to both directions.
- 7.2.1.1 Sterkspruit (Origin), Mossel Bay Taxi Rank (Destination) ecbrcud102(3100K14100EE10046992)From Sterkspruit taxi rank join R392 to Mossebaai via Aliwal North, Burgersdorp, Steynsburg, Graafreinet, Aberdeen, Willowmore, Joubertina, George, and return the same route off-loading but without loading en-route to both directions.
- 7.2.1.1 Sterkspruit (Origin), Durban Metro (Destination) ecbrcud103(3100K121004R10046993)From Sterkspruit taxi rank join R726 to Zastron, join R26 to Wepenaar, Ladybrand, to Durban and return.
- 7.2.1.1 Sterkspruit (Origin), Durban Metro (Destination) ecbrcud104(3100K121004R10046994)From Sterkspruit taxi rank join R392 to Lady Grey, join R58 to Elliot turn left join R56 to Maclear join R56 to Tsolo, join N2 to Durban and return.
- 7.2.1.1 Sterkspruit (Origin), East London (Destination) ecbrcud105(3100K131004U10046995)From Sterkspruit taxi rank join R392 turn left join R58 to Elliot, Ngcobo join R61 to Umthatha join N2 to Idutywa, Butterworth, East London and return
- 7.2.1.1 Sterkspruit (Origin), Port Elizabeth (Destination) ecbrcud106(3100K13100NP10046996)From Sterkspruit taxi rank join R392 to Aliwal North, Burgersdorp, Steynsburg, join R390 to Cradock, join R32 to Peterson, join N2 to Port Elizabeth and back
- 7.2.1.1 Sterkspruit (Origin), Port Elizabeth (Destination) ecbrcud107(3100K13100NP10046997)From Sterkspruit taxi rank join R392 to Aliwal North join N6 to Queenstown join R67 to Grahamstown join N2 to Port Elizabeth and return.
- 7.2.1.1 Sterkspruit (Origin), Kimberley (Destination) ecbrcud108(3100K191009M10046998)From Sterkspruit taxi rank, join R726 to Zastron, Bloemfontein; join R64 or R48 to Kimberly and return.
- 7.2.1.1 Sterkspruit (Origin), Sterkspruit (Destination) ecbrcud109(3100K13100K100046999)From Musong, Qhoboshiyane, Tele Bridge, Hohobeng, Palmitfotein, Qhimirha, Rooiwal, St Terressa, Mbohili, Thabalisuba, turn left to Makhethang, Sterkspruit and return.
- 7.2.1.1 Nomlengana (Senqu Rural) (Origin), Sterkspruit (Destination) ecbrcud110(320AKR3100K100047941)From Nomlengana to Dangershoek, Mabele, Makumsha, Bebeza Boemplaas, turn left to Pelandaba, Blinkana, then back to Majuba Tyinindini, turn left to Mfici back to Majuba, Mlamli, Kroomspruit, Sterkspruit and return.
- 7.2.1.2 Jozana (Senqu Rural) (Origin), Sterkspruit (Destination) ecbrcud111(320AKS3100K100047942)From Jozana to Bensovale, Tienbank, Sterkspruit and return
- 1) AOECULB93574 2) LE Maponopono 7907275500089 3

4) not available New OL6)

3) P.O. Box 120, Sterkspruit, Sterkspruit, 9762 HERSCHEL UNITED TAXI ASSOCIATION
5) 1 x 14 (Seating)
Gazette Number: ukgn-new2/14 (29 Aug 2014)

- 7.1.) Proposed List of Routes
- 7.1.1.) Minibus taxi-type service
- 7.1.1.1. Nomlengana (Senqu Rural) (Origin), Sterkspruit (Destination) ecbrcud110(320AKR3100K10004794)From Nomlengana to Dangershoek, Mabele, Makumsha, Bebeza Boemplaas, turn left to Pelandaba, Blinkana, then back to Majuba Tyinindini, turn left to Mfici back to Majuba, Mlamli, Kroomspruit, Sterkspruit and return.
- 7.1.1.2. Jozana (Senqu Rural) (Origin), Sterkspruit (Destination) ecbrcud111(320AKS3100K100047942)From Jozana to Bensovale, Tienbank, Sterkspruit and return
- 7.1.1.3. Mdlokovana (Senqu Rural) (Origin), Bamboespruit (Senqu Rural) (Destination) ecbrcud112(320AKT320AKU00047943)From Mdlokovana, Nkopane, Tabakoloi, Zava, Naledi, Mbonisweni, turn left to Coville, Hercshel, turn right to Lady Grey, back to Herschel Smith, Bluegums, May, Bamboespruit abd return.
- 7.1.1.4. Herschel AA (Senqu Rural) (Origin), Sterkspruit (Destination) ecbrcud113(32045C3100K100047945)From Herschel to Ntsimekweni, Manxeba, Silindeni, Sterkspruit and return
- 7.1.1.5. Sterkspruit (Origin), JOHANNESBURG PARK CITY MAIN TAXI RANK (Destination) -ECBRCUD0115(3100K11001S010192454)From Sterkspruit Taxi Rank, join R726 towards Zastron, Wepenaar, Hobhouse, Ladybrand, turn left towards Marquard, Senekal, Arlington, Petrus Styn, Heilbron, Sasolburg, Vereeniging via Germiston, OR turn left and join R709 towards Tweespruit, Excelsior, Verkeedevlei, turn right and join N1 towards

Winburg, Ventersburg, Kroonstad to Johannesburg and return either way.

- 7.1.1.6. Sterkspruit (Origin), Sterkspruit (Destination) ECBRCUD0116(3100K13100K100192458) From Musong, Qhoboshiyane, Tele Bridge, Hohobeng, Palmitfotein, Qhimirha, Rooiwal, St Terressa, Mbohili, Thabalisuba, turn left towards Makhethang OR from Nomlengana towards Dangershoed, Mabele, Makumsha, Bebeza, Boemplaas, turn left towards Pelandaba, Blinkana, turn back towards Majuba, Tvinindini, turn left towards Mfici, Mlamli, Kroomspruit, OR from Jozana towards Bensovale, Tienbank OR from Mdlokovana, Nkopane, Tabakoloi, Zava, Naledi, Mbonisweni, turn left towards Coville, Hercshel, turn right towards Lady Grey, Herschel Smith, Bluegums, May, Bamboespruit OR towards Ntsimekweni, Manxeba, Silindeni, OR from Reitfontein Majuba, Mlamli, Kroomspruit via Voyizana, Ngquba, Lepotsa to Sterkspruit and return either way.
- 7.1.1.7. Sterkspruit (Origin), Rustenburg Taxi Rank(Rustenburg) (Destination) ecbrcud0095(3100K16000YJ10193682)From Sterkspruit Taxi Rank to Rustenburg join R726 via Zastron, Wepenaar, Hobhouse, Ladybrand, turn left via Marguard, Senekal, Arlington, Petrus Styn, Heilbron, Sasolburg, Vereeniging, Germiston, or turn left and join R709 via Tweespruit, Excelsior, Verkeedevlei, turn right and join N1 via Winburg, Ventersburg, Kronstad, Koppies, Vredefort, Parys, Vanderbilpark, Foschville, Carletonville, Evaton, Nigel, Springs, Johannesburg, Krugersdorp, or join R726 via Dewetsdorp, join N8 via Bloemfontein (off loading) via Kimberly (off loading) or join N1 and take off-ramp via Brandfort, Theunissen, Virginia, Welkom, (off loading), Odendaalsrus, Bothaville, Wolmaranstad, Orkney, Klerksdorp, Stillfontein, Potchefstroon, ventersdorp, Koster, Derby to Rustenburg mines and return back either way.
- 7.1.1.8. Sterkspruit (Origin), Cape Town Taxi Rank(Cape Town) (Destination) ecbrcud0100(3100K14000WB10193688)From Sterkspruit to Cape Town, join R392 via Aliwal North, Burgersdorp, Venterstad, Colesberg, join N1 via Hanover, Richmond, Beaufort West or join R726 via Rouxville, Smithfield, Bethulie, or join N6 via Queenstown, Cathcart, Stutterheim, East London, or join R61 via Tarkastad, Steynsburg, Cradock, Cookhouse, Peterson, or join R58 via Barkley East, Elliot, Engcobo, join R61 via Mthatha, join N2 via Idutywa, Butterworth, join R63 via Komga, join N2 via King William's Town, Peddie, Grahamstown, Port Elizabeth, Humansdorp, Plettenburgbay, Knysna, George, or join R67 via Fort Beaufort, Adelaide, Somerset East, Graaf-Reinet, Aberdeen, Willmore, Jourbetina, Mosselbay, Riversdale, Swellendam, Somerset West, or via Laingsburg, Worcester, Wellington, Ceres, Boland Areas, Kraaifontein, Robertson, Paarl, Stellenbosch, Belville, Khayelitsha, Nyanga, Phillipi to Cape Town and return either way

1) AOECULB93637	2) SIMILO MASTER KLAAS 82043059190	863) 3240 JOE GQABI, ALIWAL- NORTH, ALIWAL -
		NORTH, 9750 Aliwal North Taxi Association
<ol><li>not available</li></ol>	New OL	5) 1 x 15 (Seating)

4) not available New OL 6)

Gazette Number: ukgn-new2/14 (29 Aug 2014)

- 7.1.) Proposed List of Routes
- 7.1.1.) Minibus taxi-type service
- 7.1.1.1. Aliwal North (Origin), Aliwal North (Destination) ecbrcud001(31000D31000D00046267)From authorized Aliwal North Rank to Hilton, Dukathole, Radio Hot Springs and Abaview and return.
- 7.1.1.2. Aliwal North (Origin). Sterkspruit (Destination) ecbrcud002(31000D3100K110046268)From authorized Aliwal North Rank, along R58, join R392 to authorized Sterkspruit Rank and return.
- 7.1.1.3. Aliwal North (Origin), Burgersdorp (Destination) ecbrcud005(31000D31002C10046272) From authorized Aliwal North Rank, along R58 to authorized Burgersdorp Rank and return.
- 7.1.1.4. Aliwal North (Origin), Bloemfontein (Destination) ecbrcud007(31000D71001G10046274) From authorized Aliwal North Rank via Jamestown to authorized Bloemfontein Rank and return.
- 7.1.1.5. Aliwal North (Origin), Rustenburg (Destination) ecbrcud00091(31000D6100IN10198597)From Aliwal North Taxi Rank join R726 via Zastron, Wepener, Hobhouse, Lady-Brand, turn left via Marquad, Senekal, Pietrust Styn, Heilbron, Sasolburg, Vereniging, Germiston or turn left and join R709 via Tweedspruit, Excelsior, Verkeedevlei, turn right and join N1 via Winburg, Ventersburg, Kroonstad, Koppies, Vredefort, Parys, Vanderbylpark, Foschville, Carlletonville via Evaton, Nigel, Springs, Johannesburg, Krugersdorp or join R726 via Dewetsdorp join N8 via Bloemfontein, via Kimberly or join N1 and take off-ramp via Brandfort, Theunissen, Virginia, Welkom, Odendaalsrus, Bothalville, Wolmaranstad, Orkney, Klerksdorp, Stilfontein, Potchefstroon, Ventersdorp, Korster, Derby, to Rustenburg Mines and return back either way.
- 7.1.1.6. Aliwal North (Origin), Cape Town Taxi Rank(Cape Town) (Destination) ecbrcud00092(31000D4000WB10198600)From Aliwal North taxi rank join R392 via Burgersdorp, Venterstad, Colesburg join N1 via Hanover, Richmont, Beautfortwest or join R726 via Rouxville, Smithfield, Bethulie or join N6 via Queenstown, Cathcart, Stutterheim, East London or join R6 via Tarkastad, Steynsburg, Cradock, Cookhouse, Peterston or join R58 via Barkley East, Elliot, Engcobo join R61 via, Mthatha join N2 via Idutywa, Butterworth, join R63 via Komga join N2 via King William's Town, Peddie, Somer, Grahamstown, Port Elizabeth, Humansdorp, Plettenbergbay, Knysna, George or join R67 via Fort Beautfort, Adelaide, Somerset East, Graaff-Reinet, Aberdeen, Willmore, Jourbetina, Mosselbay, Riversdale, Swellendam, Somerset West or via Lainsburg, Worcester, Wellington, Ceres, Boland Areas, Kraaaifontein, Robertson, Paarl, Stellenbosch, Bellville, Khayelitsha, Nyanga, Phillipi to Cape Town and return back either way.

- 7.1.1.7. Aliwal North (Origin), Durban Taxi Rank (Warwick Avenue) (Destination) ecbrcud00093(31000D20019810198602)From Aliwal North Taxi Rank join R392 via Lady-Grey join R58 via Elliot turn left and join R56 via Maclear, Tsolo, join N2 via Qumba, Mount Ayliff or join R726 via Fourisburg, Harrismith join N3 via Escourt, Pietermaritzburg, Pineton or join R56 via Mount Fletcher, Matatiele, Kokstad join N2 to Durban and return back either way.
- 7.1.1.8. Aliwal-North (Aliwal North) (Origin), Aliwal North (Destination) ecbrcud00094(32044T31000D00198607)From Area 13, Dukathole, Hilton, Hongerbelt, Hot Sprins, Upper View, Joe Gqabi to Aliwal North Taxi Rank and return back

1)	AOECULB93648	2) XOLANI COLMAN MAJODINA	3) KGOTSONG 3400, ZASTRON, ZASTRON, 9950
		6611155704081	HERSCHEL UNITED TAXI ASSOCIATION
4)	not available	New OL	5) 1 x 15 (Seating)
6)			Gazette Number: ukgn-new2/14 (29 Aug 2014)

7.1.) Proposed List of Routes

7.1.1.) Minibus taxi-type service

- 7.1.1.1. Nomlengana (Senqu Rural) (Origin), Sterkspruit (Destination) ecbrcud110(320AKR3100K100047941)From Nomlengana to Dangershoek, Mabele, Makumsha, Bebeza Boemplaas, turn left to Pelandaba, Blinkana, then back to Majuba Tyinindini, turn left to Mfici back to Majuba, Mlamli, Kroomspruit, Sterkspruit and return.
- 7.1.1.2. Jozana (Senqu Rural) (Origin), Sterkspruit (Destination) ecbrcud111(320AKS3100K100047942)From Jozana to Bensovale, Tienbank, Sterkspruit and return
- 7.1.1.3. Mdlokovana (Senqu Rural) (Origin), Bamboespruit (Senqu Rural) (Destination) ecbrcud112(320AKT320AKU00047943)From Mdlokovana, Nkopane, Tabakoloi, Zava, Naledi, Mbonisweni, turn left to Coville, Hercshel, turn right to Lady Grey, back to Herschel Smith, Bluegums, May, Bamboespruit abd return.
- 7.1.1.4. Herschel AA (Senqu Rural) (Origin), Sterkspruit (Destination) ecbrcud113(32045C3100K100047945)From Herschel to Ntsimekweni, Manxeba, Silindeni, Sterkspruit and return
- 7.1.1.5. Sterkspruit (Origin), JOHANNESBURG PARK CITY MAIN TAXI RANK (Destination) -ECBRCUD0115(3100K11001S010192454)From Sterkspruit Taxi Rank, join R726 towards Zastron, Wepenaar, Hobhouse, Ladybrand, turn left towards Marquard, Senekal, Arlington, Petrus Styn, Heilbron, Sasolburg, Vereeniging via Germiston, OR turn left and join R709 towards Tweespruit, Excelsior, Verkeedevlei, turn right and join N1 towards Winburg, Ventersburg, Kroonstad to Johannesburg and return either way.
- 7.1.1.6. Sterkspruit (Origin), Sterkspruit (Destination) ECBRCUD0116(3100K13100K100192458)From Musong, Qhoboshiyane, Tele Bridge, Hohobeng, Palmitfotein, Qhimirha, Rooiwal, St Terressa, Mbohili, Thabalisuba, turn left towards Makhethang OR from Nomlengana towards Dangershoed, Mabele, Makumsha, Bebeza, Boemplaas, turn left towards Pelandaba, Blinkana, turn back towards Majuba, Tyinindini, turn left towards Mfici, Mlamli, Kroomspruit, OR from Jozana towards Bensovale, Tienbank OR from Mdlokovana, Nkopane, Tabakoloi, Zava, Naledi, Mbonisweni, turn left towards Coville, Hercshel, turn right towards Lady Grey, Herschel Smith, Bluegums, May, Bamboespruit OR towards Ntsimekweni, Manxeba, Silindeni, OR from Reitfontein Majuba, Mlamli, Kroomspruit via Voyizana, Ngquba, Lepotsa to Sterkspruit and return either way.
- 7.1.1.7. Sterkspruit (Origin), Rustenburg Taxi Rank(Rustenburg) (Destination) ecbrcud0095(3100K16000YJ10193682)From Sterkspruit Taxi Rank to Rustenburg join R726 via Zastron, Wepenaar, Hobhouse, Ladybrand, turn left via Marquard, Senekal, Arlington, Petrus Styn, Heilbron, Sasolburg, Vereeniging, Germiston, or turn left and join R709 via Tweespruit, Excelsior, Verkeedevlei, turn right and join N1 via Winburg, Ventersburg, Kronstad, Koppies, Vredefort, Parys, Vanderbjlpark, Foschville, Carletonville, Evaton, Nigel, Springs, Johannesburg, Krugersdorp, or join R726 via Dewetsdorp, join N8 via Bloemfontein (off loading) via Kimberly (off loading) or join N1 and take off-ramp via Brandfort, Theunissen, Virginia, Welkom, (off loading), Odendaalsrus, Bothaville, Wolmaranstad, Orkney, Klerksdorp, Stillfontein, Potchefstroon, ventersdorp, Koster, Derby to Rustenburg mines and return back either way.
- 7.1.1.8. Sterkspruit (Origin), Cape Town Taxi Rank(Cape Town) (Destination) ecbrcud0100(3100K14000WB10193688)From Sterkspruit to Cape Town, join R392 via Aliwal North, Burgersdorp, Venterstad, Colesberg, join N1 via Hanover, Richmond, Beaufort West or join R726 via Rouxville, Smithfield, Bethulie, or join N6 via Queenstown, Cathcart, Stutterheim, East London, or join R61 via Tarkastad, Steynsburg, Cradock, Cookhouse, Peterson, or join R58 via Barkley East, Elliot, Engcobo, join R61 via Mthatha, join N2 via Idutywa, Butterworth, join R63 via Komga, join N2 via King William's Town, Peddie, Grahamstown, Port Elizabeth, Humansdorp, Plettenburgbay, Knysna, George, or join R67 via Fort Beaufort, Adelaide, Somerset East, Graaf-Reinet, Aberdeen, Willmore, Jourbetina, Mosselbay, Riversdale, Swellendam, Somerset West, or via Laingsburg, Worcester, Wellington, Ceres, Boland Areas, Kraaifontein, Robertson, Paarl, Stellenbosch, Belville, Khayelitsha, Nyanga, Phillipi to Cape Town and return either way

1) AOECULB93731 2) MS MAPONOPONO 7910135285081

3) P.O. BOX 6, PALMIETFONTEIN, STERKSPRUIT, 9762 HERSCHEL UNITED TAXI ASSOCIATION

4) not available New OL

6)

5) 1 x 15 (Seating) Gazette Number: ukgn-new2/14 (29 Aug 2014)

7.1.) Proposed List of Routes

7.1.1.) Minibus taxi-type service

- 7.1.1.1. Nomlengana (Senqu Rural) (Origin), Sterkspruit (Destination) ecbrcud110(320AKR3100K100047941)From Nomlengana to Dangershoek, Mabele, Makumsha, Bebeza Boemplaas, turn left to Pelandaba, Blinkana, then back to Majuba Tyinindini, turn left to Mfici back to Majuba, Mlamli, Kroomspruit, Sterkspruit and return.
- 7.1.1.2. Jozana (Senqu Rural) (Origin), Sterkspruit (Destination) ecbrcud111(320AKS3100K100047942)From Jozana to Bensovale, Tienbank, Sterkspruit and return
- 7.1.1.3. Mdlokovana (Senqu Rural) (Origin), Bamboespruit (Senqu Rural) (Destination) ecbrcud112(320AKT320AKU00047943)From Mdlokovana, Nkopane, Tabakoloi, Zava, Naledi, Mbonisweni, turn left to Coville, Hercshel, turn right to Lady Grey, back to Herschel Smith, Bluegums, May, Bamboespruit abd return.
- 7.1.1.4. Herschel AA (Senqu Rural) (Origin), Sterkspruit (Destination) ecbrcud113(32045C3100K100047945)From Herschel to Ntsimekweni, Manxeba, Silindeni, Sterkspruit and return
- 7.1.1.5. Sterkspruit (Origin), JOHANNESBURG PARK CITY MAIN TAXI RANK (Destination) -ECBRCUD0115(3100K11001S010192454)From Sterkspruit Taxi Rank, join R726 towards Zastron, Wepenaar, Hobhouse, Ladybrand, turn left towards Marquard, Senekal, Arlington, Petrus Styn, Heilbron, Sasolburg, Vereeniging via Germiston, OR turn left and join R709 towards Tweespruit, Excelsior, Verkeedevlei, turn right and join N1 towards Winburg, Ventersburg, Kroonstad to Johannesburg and return either way.
- 7.1.1.6. Sterkspruit (Origin), Sterkspruit (Destination) ECBRCUD0116(3100K13100K100192458)From Musong, Qhoboshiyane, Tele Bridge, Hohobeng, Palmitfotein, Qhimirha, Rooiwal, St Terressa, Mbohili, Thabalisuba, turn left towards Makhethang OR from Nomlengana towards Dangershoed, Mabele, Makumsha, Bebeza, Boemplaas, turn left towards Pelandaba, Blinkana, turn back towards Majuba, Tyinindini, turn left towards Mfici, Mlamli, Kroomspruit, OR from Jozana towards Bensovale, Tienbank OR from Mdlokovana, Nkopane, Tabakoloi, Zava, Naledi, Mbonisweni, turn left towards Coville, Hercshel, turn right towards Lady Grey, Herschel Smith, Bluegums, May, Bamboespruit OR towards Ntsimekweni, Manxeba, Silindeni, OR from Reitfontein Majuba, Mlamli, Kroomspruit via Voyizana, Ngquba, Lepotsa to Sterkspruit and return either way.
- 7.1.1.7. Sterkspruit (Origin), Rustenburg Taxi Rank(Rustenburg) (Destination) ecbrcud0095(3100K16000YJ10193682)From Sterkspruit Taxi Rank to Rustenburg join R726 via Zastron, Wepenaar, Hobhouse, Ladybrand, turn left via Marquard, Senekal, Arlington, Petrus Styn, Heilbron, Sasolburg, Vereeniging, Germiston, or turn left and join R709 via Tweespruit, Excelsior, Verkeedevlei, turn right and join N1 via Winburg, Ventersburg, Kronstad, Koppies, Vredefort, Parys, Vanderbjlpark, Foschville, Carletonville, Evaton, Nigel, Springs, Johannesburg, Krugersdorp, or join R726 via Dewetsdorp, join N8 via Bloemfontein (off loading) via Kimberly (off loading) or join N1 and take off-ramp via Brandfort, Theunissen, Virginia, Welkom, (off loading), Odendaalsrus, Bothaville, Wolmaranstad, Orkney, Klerksdorp, Stillfontein, Potchefstroon, ventersdorp, Koster, Derby to Rustenburg mines and return back either way.
- 7.1.1.8. Sterkspruit (Origin), Cape Town Taxi Rank(Cape Town) (Destination) ecbrcud0100(3100K14000WB10193688)From Sterkspruit to Cape Town, join R392 via Aliwal North, Burgersdorp, Venterstad, Colesberg, join N1 via Hanover, Richmond, Beaufort West or join R726 via Rouxville, Smithfield, Bethulie, or join N6 via Queenstown, Cathcart, Stutterheim, East London, or join R61 via Tarkastad, Steynsburg, Cradock, Cookhouse, Peterson, or join R58 via Barkley East, Elliot, Engcobo, join R61 via Mthatha, join N2 via Idutywa, Butterworth, join R63 via Komga, join N2 via King William's Town, Peddie, Grahamstown, Port Elizabeth, Humansdorp, Plettenburgbay, Knysna, George, or join R67 via Fort Beaufort, Adelaide, Somerset East, Graaf-Reinet, Aberdeen, Willmore, Jourbetina, Mosselbay, Riversdale, Swellendam, Somerset West, or via Laingsburg, Worcester, Wellington, Ceres, Boland Areas, Kraaifontein, Robertson, Paarl, Stellenbosch, Belville, Khayelitsha, Nyanga, Phillipi to Cape Town and return either way

1) AOECULB93741	2) V W NDZAKANA 5805215575082	3) P.O. BOX 120, STERKSPRUIT, STERKSPRUIT, 9762
4) not available	New OL	HERSCHEL UNITED TAXI ASSOCIATION 5) 1 x 15 (Seating)
6)		Gazette Number: ukgn-new2/14 (29 Aug 2014)

- 7.1.) Proposed List of Routes
- 7.1.1.) Minibus taxi-type service
- 7.1.1.1. Nomlengana (Senqu Rural) (Origin), Sterkspruit (Destination) ecbrcud110(320AKR3100K100047941)From Nomlengana to Dangershoek, Mabele, Makumsha, Bebeza Boemplaas, turn left to Pelandaba, Blinkana, then back to Majuba Tyinindini, turn left to Mfici back to Majuba, Mlamli, Kroomspruit, Sterkspruit and return.
- 7.1.1.2. Jozana (Senqu Rural) (Origin), Sterkspruit (Destination) ecbrcud111(320AKS3100K100047942)From Jozana to Bensovale, Tienbank, Sterkspruit and return

- 7.1.1.3. Mdlokovana (Sengu Rural) (Origin), Bamboespruit (Sengu Rural) (Destination) ecbrcud112(320AKT320AKU00047943)From Mdlokovana, Nkopane, Tabakoloi, Zava, Naledi, Mbonisweni, turn left to Coville, Hercshel, turn right to Lady Grey, back to Herschel Smith, Bluegums, May, Bamboespruit abd return.
- 7.1.1.4. Herschel AA (Sengu Rural) (Origin), Sterkspruit (Destination) ecbrcud113(32045C3100K100047945)From Herschel to Ntsimekweni, Manxeba, Silindeni, Sterkspruit and return
- 7.1.1.5. Sterkspruit (Origin), JOHANNESBURG PARK CITY MAIN TAXI RANK (Destination) -ECBRCUD0115(3100K11001S010192454)From Sterkspruit Taxi Rank, join R726 towards Zastron, Wepenaar, Hobhouse, Ladybrand, turn left towards Marquard, Senekal, Arlington, Petrus Styn, Heilbron, Sasolburg, Vereeniging via Germiston, OR turn left and join R709 towards Tweespruit, Excelsior, Verkeedevlei, turn right and join N1 towards Winburg, Ventersburg, Kroonstad to Johannesburg and return either way.
- 7.1.1.6. Sterkspruit (Origin), Sterkspruit (Destination) ECBRCUD0116(3100K13100K100192458)From Musong, Qhoboshivane, Tele Bridge, Hohobeng, Palmitfotein, Qhimirha, Rooiwal, St Terressa, Mbohili, Thabalisuba, turn left towards Makhethang OR from Nomlengana towards Dangershoed, Mabele, Makumsha, Bebeza, Boemplaas, turn left towards Pelandaba, Blinkana, turn back towards Majuba, Tyinindini, turn left towards Mfici, Mlamli, Kroomspruit, OR from Jozana towards Bensovale, Tienbank OR from Mdlokovana, Nkopane, Tabakoloi, Zava, Naledi, Mbonisweni, turn left towards Coville, Hercshel, turn right towards Lady Grey, Herschel Smith, Bluegums, May, Bamboespruit OR towards Ntsimekweni, Manxeba, Silindeni, OR from Reitfontein Majuba, Mlamli, Kroomspruit via Voyizana, Ngquba, Lepotsa to Sterkspruit and return either way.
- 7.1.1.7. Sterkspruit (Origin), Rustenburg Taxi Rank(Rustenburg) (Destination) ecbrcud0095(3100K16000YJ10193682)From Sterkspruit Taxi Rank to Rustenburg join R726 via Zastron, Wepenaar, Hobhouse, Ladybrand, turn left via Marquard, Senekal, Arlington, Petrus Styn, Heilbron, Sasolburg, Vereeniging, Germiston, or turn left and join R709 via Tweespruit, Excelsior, Verkeedevlei, turn right and join N1 via Winburg, Ventersburg, Kronstad, Koppies, Vredefort, Parys, Vanderbjlpark, Foschville, Carletonville, Evaton, Nigel, Springs, Johannesburg, Krugersdorp, or join R726 via Dewetsdorp, join N8 via Bloemfontein (off loading) via Kimberly (off loading) or join N1 and take off-ramp via Brandfort, Theunissen, Virginia, Welkom, (off loading), Odendaalsrus, Bothaville, Wolmaranstad, Orkney, Klerksdorp, Stillfontein, Potchefstroon, ventersdorp, Koster, Derby to Rustenburg mines and return back either way.
- 7.1.1.8. Sterkspruit (Origin), Cape Town Taxi Rank(Cape Town) (Destination) ecbrcud0100(3100K14000WB10193688)From Sterkspruit to Cape Town, join R392 via Aliwal North, Burgersdorp, Venterstad, Colesberg, join N1 via Hanover, Richmond, Beaufort West or join R726 via Rouxville, Smithfield, Bethulie, or join N6 via Queenstown, Cathcart, Stutterheim, East London, or join R61 via Tarkastad, Steynsburg, Cradock, Cookhouse, Peterson, or join R58 via Barkley East, Elliot, Engcobo, join R61 via Mthatha, join N2 via Idutywa, Butterworth, join R63 via Komga, join N2 via King William's Town, Peddie, Grahamstown, Port Elizabeth, Humansdorp, Plettenburgbay, Knysna, George, or join R67 via Fort Beaufort, Adelaide, Somerset East, Graaf-Reinet, Aberdeen, Willmore, Jourbetina, Mosselbay, Riversdale, Swellendam, Somerset West, or via Laingsburg, Worcester, Wellington, Ceres, Boland Areas, Kraaifontein, Robertson, Paarl, Stellenbosch, Belville, Khayelitsha, Nyanga, Phillipi to Cape Town and return either way

## 1) AOECHI B93817 2) MYEKENI LUCKEOBD MAGAWII

1) AOECULB93817	2) MYEKENI LUCKFORD MAGAWU	3) P.O BOX 3, STERKSPRUIT, STERKSPRUIT, 9762
	5808035771089	HERSCHEL UNITED TAXI ASSOCIATION
<ol><li>not available</li></ol>	New OL	5) 1 x 18 (Seating)
6)		Gazette Number: ukgn-new2/14 (29 Aug 2014)

- 7.1.) Proposed List of Routes
- 7.1.1.) Minibus taxi-type service
- 7.1.1.1. Nomlengana (Sengu Rural) (Origin), Sterkspruit (Destination) ecbrcud110(320AKR3100K100047941)From Nomlengana to Dangershoek, Mabele, Makumsha, Bebeza Boemplaas, turn left to Pelandaba, Blinkana, then back to Majuba Tyinindini, turn left to Mfici back to Majuba, Mlamli, Kroomspruit, Sterkspruit and return.
- 7.1.1.2. Jozana (Senqu Rural) (Origin), Sterkspruit (Destination) ecbrcud111(320AKS3100K100047942)From Jozana to Bensovale, Tienbank, Sterkspruit and return
- 7.1.1.3. Mdlokovana (Senqu Rural) (Origin), Bamboespruit (Senqu Rural) (Destination) ecbrcud112(320AKT320AKU00047943)From Mdlokovana, Nkopane, Tabakoloi, Zava, Naledi, Mbonisweni, turn left to Coville, Hercshel, turn right to Lady Grey, back to Herschel Smith, Bluegums, May, Bamboespruit abd return.
- 7.1.1.4. Herschel AA (Senqu Rural) (Origin), Sterkspruit (Destination) ecbrcud113(32045C3100K100047945)From Herschel to Ntsimekweni, Manxeba, Silindeni, Sterkspruit and return
- 7.1.1.5. Sterkspruit (Origin), JOHANNESBURG PARK CITY MAIN TAXI RANK (Destination) -ECBRCUD0115(3100K11001S010192454)From Sterkspruit Taxi Rank, join R726 towards Zastron, Wepenaar, Hobhouse, Ladybrand, turn left towards Marquard, Senekal, Arlington, Petrus Styn, Heilbron, Sasolburg, Vereeniging via Germiston, OR turn left and join R709 towards Tweespruit, Excelsior, Verkeedevlei, turn right and join N1 towards

Winburg, Ventersburg, Kroonstad to Johannesburg and return either way.

- 7.1.1.6. Sterkspruit (Origin), Sterkspruit (Destination) ECBRCUD0116(3100K13100K100192458)From Musong, Qhoboshiyane, Tele Bridge, Hohobeng, Palmitfotein, Qhimirha, Rooiwal, St Terressa, Mbohili, Thabalisuba, turn left towards Makhethang OR from Nomlengana towards Dangershoed, Mabele, Makumsha, Bebeza, Boemplaas, turn left towards Pelandaba, Blinkana, turn back towards Majuba, Tyinindini, turn left towards Mfici, Mlamli, Kroomspruit, OR from Jozana towards Bensovale, Tienbank OR from Mdlokovana, Nkopane, Tabakoloi, Zava, Naledi, Mbonisweni, turn left towards Coville, Hercshel, turn right towards Lady Grey, Herschel Smith, Bluegums, May, Bamboespruit OR towards Ntsimekweni, Manxeba, Silindeni, OR from Reitfontein Majuba, Mlamli, Kroomspruit via Voyizana, Ngquba, Lepotsa to Sterkspruit and return either way.
- 7.1.1.7. Sterkspruit (Origin), Rustenburg Taxi Rank(Rustenburg) (Destination) ecbrcud0095(3100K16000YJ10193682)From Sterkspruit Taxi Rank to Rustenburg join R726 via Zastron, Wepenaar, Hobhouse, Ladybrand, turn left via Marquard, Senekal, Arlington, Petrus Styn, Heilbron, Sasolburg, Vereeniging, Germiston, or turn left and join R709 via Tweespruit, Excelsior, Verkeedevlei, turn right and join N1 via Winburg, Ventersburg, Kronstad, Koppies, Vredefort, Parys, Vanderbilpark, Foschville, Carletonville, Evaton, Nigel, Springs, Johannesburg, Krugersdorp, or join R726 via Dewetsdorp, join N8 via Bloemfontein (off loading) via Kimberly (off loading) or join N1 and take off-ramp via Brandfort, Theunissen, Virginia, Welkom, (off loading), Odendaalsrus, Bothaville, Wolmaranstad, Orkney, Klerksdorp, Stillfontein, Potchefstroon, ventersdorp, Koster, Derby to Rustenburg mines and return back either way.
- 7.1.1.8. Sterkspruit (Origin), Cape Town Taxi Rank(Cape Town) (Destination) ecbrcud0100(3100K14000WB10193688)From Sterkspruit to Cape Town, join R392 via Aliwal North, Burgersdorp, Venterstad, Colesberg, join N1 via Hanover, Richmond, Beaufort West or join R726 via Rouxville, Smithfield, Bethulie, or join N6 via Queenstown, Cathcart, Stutterheim, East London, or join R61 via Tarkastad, Steynsburg, Cradock, Cookhouse, Peterson, or join R58 via Barkley East, Elliot, Engcobo, join R61 via Mthatha, join N2 via Idutywa, Butterworth, join R63 via Komga, join N2 via King William's Town, Peddie, Grahamstown, Port Elizabeth, Humansdorp, Plettenburgbay, Knysna, George, or join R67 via Fort Beaufort, Adelaide, Somerset East, Graaf-Reinet, Aberdeen, Willmore, Jourbetina, Mosselbay, Riversdale, Swellendam, Somerset West, or via Laingsburg, Worcester, Wellington, Ceres, Boland Areas, Kraaifontein, Robertson, Paarl, Stellenbosch, Belville, Khayelitsha, Nyanga, Phillipi to Cape Town and return either way
- 1) AOECULB93897 2) FB GXABUZA 5212125871083

4) not available New OL

6)

3) PO BOX 77, MACACUME VILLAGE, STERKSPRUIT, 9762 HERSCHEL UNITED TAXI ASSOCIATION
5) 1 x 21 (Seating)
Gazette Number: ukgn-new2/14 (29 Aug 2014)

- 0)
- 7.1.) Proposed List of Routes
- 7.1.1.) Minibus taxi-type service
- 7.1.1.1. Nomlengana (Senqu Rural) (Origin), Sterkspruit (Destination) ecbrcud110(320AKR3100K100047941)From Nomlengana to Dangershoek, Mabele, Makumsha, Bebeza Boemplaas, turn left to Pelandaba, Blinkana, then back to Majuba Tyinindini, turn left to Mfici back to Majuba, Mlamli, Kroomspruit, Sterkspruit and return.
- 7.1.1.2. Jozana (Senqu Rural) (Origin), Sterkspruit (Destination) ecbrcud111(320AKS3100K100047942)From Jozana to Bensovale, Tienbank, Sterkspruit and return
- 7.1.1.3. Mdlokovana (Senqu Rural) (Origin), Bamboespruit (Senqu Rural) (Destination) ecbrcud112(320AKT320AKU00047943)From Mdlokovana, Nkopane, Tabakoloi, Zava, Naledi, Mbonisweni, turn left to Coville, Hercshel, turn right to Lady Grey, back to Herschel Smith, Bluegums, May, Bamboespruit abd return.
- 7.1.1.4. Herschel AA (Senqu Rural) (Origin), Sterkspruit (Destination) ecbrcud113(32045C3100K100047945)From Herschel to Ntsimekweni, Manxeba, Silindeni, Sterkspruit and return
- 7.1.1.5. Sterkspruit (Origin), JOHANNESBURG PARK CITY MAIN TAXI RANK (Destination) -ECBRCUD0115(3100K11001S010192454)From Sterkspruit Taxi Rank, join R726 towards Zastron, Wepenaar, Hobhouse, Ladybrand, turn left towards Marquard, Senekal, Arlington, Petrus Styn, Heilbron, Sasolburg, Vereeniging via Germiston, OR turn left and join R709 towards Tweespruit, Excelsior, Verkeedevlei, turn right and join N1 towards Winburg, Ventersburg, Kroonstad to Johannesburg and return either way.
- 7.1.1.6. Sterkspruit (Origin), Sterkspruit (Destination) ECBRCUD0116(3100K13100K100192458)From Musong, Qhoboshiyane, Tele Bridge, Hohobeng, Palmitfotein, Qhimirha, Rooiwal, St Terressa, Mbohili, Thabalisuba, turn left towards Makhethang OR from Nomlengana towards Dangershoed, Mabele, Makumsha, Bebeza, Boemplaas, turn left towards Pelandaba, Blinkana, turn back towards Majuba, Tyinindini, turn left towards Mfici, Mlamli, Kroomspruit, OR from Jozana towards Bensovale, Tienbank OR from Mdlokovana, Nkopane, Tabakoloi, Zava, Naledi, Mbonisweni, turn left towards Coville, Hercshel, turn right towards Lady Grey, Herschel Smith, Bluegums, May, Bamboespruit OR towards Ntsimekweni, Manxeba, Silindeni, OR from Reitfontein Majuba, Mlamli, Kroomspruit via Voyizana, Ngquba, Lepotsa to Sterkspruit and return either way.
- 7.1.1.7. Sterkspruit (Origin), Rustenburg Taxi Rank(Rustenburg) (Destination) ecbrcud0095(3100K16000YJ10193682)From

Sterkspruit Taxi Rank to Rustenburg join R726 via Zastron, Wepenaar, Hobhouse, Ladybrand, turn left via Marquard, Senekal, Arlington, Petrus Styn, Heilbron, Sasolburg, Vereeniging, Germiston, or turn left and join R709 via Tweespruit, Excelsior, Verkeedevlei, turn right and join N1 via Winburg, Ventersburg, Kronstad, Koppies, Vredefort, Parys, Vanderbjlpark, Foschville, Carletonville, Evaton, Nigel, Springs, Johannesburg, Krugersdorp, or join R726 via Dewetsdorp, join N8 via Bloemfontein (off loading) via Kimberly (off loading) or join N1 and take off-ramp via Brandfort, Theunissen, Virginia, Welkom, (off loading), Odendaalsrus, Bothaville, Wolmaranstad, Orkney, Klerksdorp, Stillfontein, Potchefstroon, ventersdorp, Koster, Derby to Rustenburg mines and return back either way.

- 7.1.1.8. Sterkspruit (Origin), Cape Town Taxi Rank(Cape Town) (Destination) ecbrcud0100(3100K14000WB10193688)From Sterkspruit to Cape Town, join R392 via Aliwal North, Burgersdorp, Venterstad, Colesberg, join N1 via Hanover, Richmond, Beaufort West or join R726 via Rouxville, Smithfield, Bethulie, or join N6 via Queenstown, Cathcart, Stutterheim, East London, or join R61 via Tarkastad, Steynsburg, Cradock, Cookhouse, Peterson, or join R58 via Barkley East, Elliot, Engcobo, join R61 via Mthatha, join N2 via Idutywa, Butterworth, join R63 via Komga, join N2 via King William's Town, Peddie, Grahamstown, Port Elizabeth, Humansdorp, Plettenburgbay, Knysna, George, or join R67 via Fort Beaufort, Adelaide, Somerset East, Graaf-Reinet, Aberdeen, Willmore, Jourbetina, Mosselbay, Riversdale, Swellendam, Somerset West, or via Laingsburg, Worcester, Wellington, Ceres, Boland Areas, Kraaifontein, Robertson, Paarl, Stellenbosch, Belville, Khayelitsha, Nyanga, Phillipi to Cape Town and return either way
- 1) AOECULB93899
   2) SIMPHIWE RAPHOYIYA 82092857760833)
   26 MOWBRAY STREET, BENONI, EKURHULENI, 1500 HERSCHEL UNITED TAXI ASSOCIATION

   4) not available
   New OL
   5) 1 x 13 (Seating)
- 6)

7.1.) Proposed List of Routes

- 7.1.1.) Minibus taxi-type service
- 7.1.1.1. Nomlengana (Senqu Rural) (Origin), Sterkspruit (Destination) ecbrcud110(320AKR3100K100047941)From Nomlengana to Dangershoek, Mabele, Makumsha, Bebeza Boemplaas, turn left to Pelandaba, Blinkana, then back to Majuba Tyinindini, turn left to Mfici back to Majuba, Mlamli, Kroomspruit, Sterkspruit and return.

Gazette Number: ukgn-new2/14 (29 Aug 2014)

- 7.1.1.2. Jozana (Senqu Rural) (Origin), Sterkspruit (Destination) ecbrcud111(320AKS3100K100047942)From Jozana to Bensovale, Tienbank, Sterkspruit and return
- 7.1.1.3. Mdlokovana (Senqu Rural) (Origin), Bamboespruit (Senqu Rural) (Destination) ecbrcud112(320AKT320AKU00047943)From Mdlokovana, Nkopane, Tabakoloi, Zava, Naledi, Mbonisweni, turn left to Coville, Hercshel, turn right to Lady Grey, back to Herschel Smith, Bluegums, May, Bamboespruit abd return.
- 7.1.1.4. Herschel AA (Senqu Rural) (Origin), Sterkspruit (Destination) ecbrcud113(32045C3100K100047945)From Herschel to Ntsimekweni, Manxeba, Silindeni, Sterkspruit and return
- 7.1.1.5. Sterkspruit (Origin), JOHANNESBURG PARK CITY MAIN TAXI RANK (Destination) -ECBRCUD0115(3100K11001S010192454)From Sterkspruit Taxi Rank, join R726 towards Zastron, Wepenaar, Hobhouse, Ladybrand, turn left towards Marquard, Senekal, Arlington, Petrus Styn, Heilbron, Sasolburg, Vereeniging via Germiston, OR turn left and join R709 towards Tweespruit, Excelsior, Verkeedevlei, turn right and join N1 towards Winburg, Ventersburg, Kroonstad to Johannesburg and return either way.
- 7.1.1.6. Sterkspruit (Origin), Sterkspruit (Destination) ECBRCUD0116(3100K13100K100192458)From Musong, Qhoboshiyane, Tele Bridge, Hohobeng, Palmitfotein, Qhimirha, Rooiwal, St Terressa, Mbohili, Thabalisuba, turn left towards Makhethang OR from Nomlengana towards Dangershoed, Mabele, Makumsha, Bebeza, Boemplaas, turn left towards Pelandaba, Blinkana, turn back towards Majuba, Tyinindini, turn left towards Mfici, Mlamli, Kroomspruit, OR from Jozana towards Bensovale, Tienbank OR from Mdlokovana, Nkopane, Tabakoloi, Zava, Naledi, Mbonisweni, turn left towards Coville, Hercshel, turn right towards Lady Grey, Herschel Smith, Bluegums, May, Bamboespruit OR towards Ntsimekweni, Manxeba, Silindeni, OR from Reitfontein Majuba, Mlamli, Kroomspruit via Voyizana, Ngquba, Lepotsa to Sterkspruit and return either way.
- 7.1.1.7. Sterkspruit (Origin), Rustenburg Taxi Rank(Rustenburg) (Destination) ecbrcud0095(3100K16000YJ10193682)From Sterkspruit Taxi Rank to Rustenburg join R726 via Zastron, Wepenaar, Hobhouse, Ladybrand, turn left via Marquard, Senekal, Arlington, Petrus Styn, Heilbron, Sasolburg, Vereeniging, Germiston, or turn left and join R709 via Tweespruit, Excelsior, Verkeedevlei, turn right and join N1 via Winburg, Ventersburg, Kronstad, Koppies, Vredefort, Parys, Vanderbjlpark, Foschville, Carletonville, Evaton, Nigel, Springs, Johannesburg, Krugersdorp, or join R726 via Dewetsdorp, join N8 via Bloemfontein (off loading) via Kimberly (off loading) or join N1 and take off-ramp via Brandfort, Theunissen, Virginia, Welkom, (off loading), Odendaalsrus, Bothaville, Wolmaranstad, Orkney, Klerksdorp, Stillfontein, Potchefstroon, ventersdorp, Koster, Derby to Rustenburg mines and return back either way.
- 7.1.1.8. Sterkspruit (Origin), Cape Town Taxi Rank(Cape Town) (Destination) ecbrcud0100(3100K14000WB10193688)From Sterkspruit to Cape Town, join R392 via Aliwal North, Burgersdorp, Venterstad, Colesberg, join N1 via Hanover, Richmond, Beaufort West or join R726 via Rouxville, Smithfield, Bethulie, or join N6 via Queenstown, Cathcart, Stutterheim, East London, or join R61 via Tarkastad, Steynsburg, Cradock, Cookhouse, Peterson, or join R58 via Barkley

East, Elliot, Engcobo, join R61 via Mthatha, join N2 via Idutywa, Butterworth, join R63 via Komga, join N2 via King William's Town, Peddie, Grahamstown, Port Elizabeth, Humansdorp, Plettenburgbay, Knysna, George, or join R67 via Fort Beaufort, Adelaide, Somerset East, Graaf-Reinet, Aberdeen, Willmore, Jourbetina, Mosselbay, Riversdale, Swellendam, Somerset West, or via Laingsburg, Worcester, Wellington, Ceres, Boland Areas, Kraaifontein, Robertson, Paarl, Stellenbosch, Belville, Khayelitsha, Nyanga, Phillipi to Cape Town and return either way

5) 1 x 18 (Seating)

3) P O BOX 3, STERKSPRUIT, STERKSPRUIT, 9762 HERSCHEL UNITED TAXI ASSOCIATION

Gazette Number: ukgn-new2/14 (29 Aug 2014)

1) AOECULB93902 2) M SOYIKWA 4002285433084

4) not available New OL6)

- 6)
- 7.1.) Proposed List of Routes
- 7.1.1.) Minibus taxi-type service
- 7.1.1.1. Nomlengana (Senqu Rural) (Origin), Sterkspruit (Destination) ecbrcud110(320AKR3100K100047941)From Nomlengana to Dangershoek, Mabele, Makumsha, Bebeza Boemplaas, turn left to Pelandaba, Blinkana, then back to Majuba Tyinindini, turn left to Mfici back to Majuba, Mlamli, Kroomspruit, Sterkspruit and return.
- 7.1.1.2. Jozana (Senqu Rural) (Origin), Sterkspruit (Destination) ecbrcud111(320AKS3100K100047942)From Jozana to Bensovale, Tienbank, Sterkspruit and return
- 7.1.1.3. Mdlokovana (Senqu Rural) (Origin), Bamboespruit (Senqu Rural) (Destination) ecbrcud112(320AKT320AKU00047943)From Mdlokovana, Nkopane, Tabakoloi, Zava, Naledi, Mbonisweni, turn left to Coville, Hercshel, turn right to Lady Grey, back to Herschel Smith, Bluegums, May, Bamboespruit abd return.
- 7.1.1.4. Herschel AA (Senqu Rural) (Origin), Sterkspruit (Destination) ecbrcud113(32045C3100K100047945)From Herschel to Ntsimekweni, Manxeba, Silindeni, Sterkspruit and return
- 7.1.1.5. Sterkspruit (Origin), JOHANNESBURG PARK CITY MAIN TAXI RANK (Destination) -ECBRCUD0115(3100K11001S010192454)From Sterkspruit Taxi Rank, join R726 towards Zastron, Wepenaar, Hobhouse, Ladybrand, turn left towards Marquard, Senekal, Arlington, Petrus Styn, Heilbron, Sasolburg, Vereeniging via Germiston, OR turn left and join R709 towards Tweespruit, Excelsior, Verkeedevlei, turn right and join N1 towards Winburg, Ventersburg, Kroonstad to Johannesburg and return either way.
- 7.1.1.6. Sterkspruit (Origin), Sterkspruit (Destination) ECBRCUD0116(3100K13100K100192458)From Musong, Qhoboshiyane, Tele Bridge, Hohobeng, Palmitfotein, Qhimirha, Rooiwal, St Terressa, Mbohili, Thabalisuba, turn left towards Makhethang OR from Nomlengana towards Dangershoed, Mabele, Makumsha, Bebeza, Boemplaas, turn left towards Pelandaba, Blinkana, turn back towards Majuba, Tyinindini, turn left towards Mfici, Mlamli, Kroomspruit, OR from Jozana towards Bensovale, Tienbank OR from Mdlokovana, Nkopane, Tabakoloi, Zava, Naledi, Mbonisweni, turn left towards Coville, Hercshel, turn right towards Lady Grey, Herschel Smith, Bluegums, May, Bamboespruit OR towards Ntsimekweni, Manxeba, Silindeni, OR from Reitfontein Majuba, Mlamli, Kroomspruit via Voyizana, Ngquba, Lepotsa to Sterkspruit and return either way.
- 7.1.1.7. Sterkspruit (Origin), Rustenburg Taxi Rank(Rustenburg) (Destination) ecbrcud0095(3100K16000YJ10193682)From Sterkspruit Taxi Rank to Rustenburg join R726 via Zastron, Wepenaar, Hobhouse, Ladybrand, turn left via Marquard, Senekal, Arlington, Petrus Styn, Heilbron, Sasolburg, Vereeniging, Germiston, or turn left and join R709 via Tweespruit, Excelsior, Verkeedevlei, turn right and join N1 via Winburg, Ventersburg, Kronstad, Koppies, Vredefort, Parys, Vanderbjlpark, Foschville, Carletonville, Evaton, Nigel, Springs, Johannesburg, Krugersdorp, or join R726 via Dewetsdorp, join N8 via Bloemfontein (off loading) via Kimberly (off loading) or join N1 and take off-ramp via Brandfort, Theunissen, Virginia, Welkom, (off loading), Odendaalsrus, Bothaville, Wolmaranstad, Orkney, Klerksdorp, Stillfontein, Potchefstroon, ventersdorp, Koster, Derby to Rustenburg mines and return back either way.
- 7.1.1.8. Sterkspruit (Origin), Cape Town Taxi Rank(Cape Town) (Destination) ecbrcud0100(3100K14000WB10193688)From Sterkspruit to Cape Town, join R392 via Aliwal North, Burgersdorp, Venterstad, Colesberg, join N1 via Hanover, Richmond, Beaufort West or join R726 via Rouxville, Smithfield, Bethulie, or join N6 via Queenstown, Cathcart, Stutterheim, East London, or join R61 via Tarkastad, Steynsburg, Cradock, Cookhouse, Peterson, or join R58 via Barkley East, Elliot, Engcobo, join R61 via Mthatha, join N2 via Idutywa, Butterworth, join R63 via Komga, join N2 via King William's Town, Peddie, Grahamstown, Port Elizabeth, Humansdorp, Plettenburgbay, Knysna, George, or join R67 via Fort Beaufort, Adelaide, Somerset East, Graaf-Reinet, Aberdeen, Willmore, Jourbetina, Mosselbay, Riversdale, Swellendam, Somerset West, or via Laingsburg, Worcester, Wellington, Ceres, Boland Areas, Kraaifontein, Robertson, Paarl, Stellenbosch, Belville, Khayelitsha, Nyanga, Phillipi to Cape Town and return either way

1)	AOECULB93904	2) MOEKETSI PATRICK KHOMARI 5706045884084	3) 1032 BLOCK G NORTH, 9750	, DUKATHOLE TOWNSHIP, ALIWA	
4) 6)	not available		5) 1 x 15 (Seating) Gazette Number:	ukgn-new2/14 (29 Aug 2014)	15

- 7.1.) Proposed List of Routes 7.1.1.) Scholar Transport 7.1.1.1. Aliwal North (Origin), Aliwal North (Destination) - ecbrcudle119(31000D31000D00165650)Conveyance of learners and educators and their personal effects from Vergenoeg location, via Dukathole location, via Area thirteen, via Hilton to Aliwal - North (Pelomosa primary School, Eggili Secondary School, Alheit van der Merwe primary school and Aliwal -North Primary School and return via the same route and back as per attached contract/s. 7.1.2.) Charter service 7.1.2.1. Aliwal North (Origin), Aliwal North (Destination) - ecbrcudchar0001(31000D31000D00128165) The conveyence of persons and their personal effect on pre-arranged trips from Aliwal North to points situated within the Republic of South Africa and return with the same persons, subject to specified conditions. 1) AOECULB93907 2) DANILE ISAAC YAPHI 55110557010813) P.O BOX 280, BARKLY EAST, BARKLY EAST, 9786 4) not available New OL 5) 1 x 14 (Seating) Gazette Number: ukgn-new2/14 (29 Aug 2014) 6) 7.1.) Proposed List of Routes 7.1.1.) Charter service 7.1.1.1. Barkly East (Origin), Barkly East (Destination) - ecbrcudchar0074(31000U31000U00196476) The conveyance of persons and their personal effects on pre-arranged trips from Barkly East to points within RSA and return, subject to specified conditions. 1) AOECULB93908 2) S.B. JONASE 6002025990086 3) BHEBEZA VILLAGE, STERKSPRUIT, STERKSPRUIT. 9762 HERSCHEL UNITED TAXI ASSOCIATION 4) not available New OL 5) 1 x 14 (Seating) Gazette Number: ukgn-new2/14 (29 Aug 2014) 6) 7.1.) Proposed List of Routes 7.1.1.) Minibus taxi-type service 7.1.1.1. Nomlengana (Senqu Rural) (Origin), Sterkspruit (Destination) - ecbrcud110(320AKR3100K100047941)From Nomlengana to Dangershoek, Mabele, Makumsha, Bebeza Boemplaas, turn left to Pelandaba, Blinkana, then back to Majuba Tyinindini, turn left to Mfici back to Majuba, Mlamli, Kroomspruit, Sterkspruit and return. 7.1.1.2. Jozana (Sengu Rural) (Origin), Sterkspruit (Destination) - ecbrcud111(320AKS3100K100047942)From Jozana to Bensovale, Tienbank, Sterkspruit and return 7.1.1.3. Mdlokovana (Sengu Rural) (Origin), Bamboespruit (Sengu Rural) (Destination) ecbrcud112(320AKT320AKU00047943)From Mdlokovana, Nkopane, Tabakoloi, Zava, Naledi, Mbonisweni, turn left to Coville, Hercshel, turn right to Lady Grey, back to Herschel Smith, Bluegums, May, Bamboespruit abd return.
- 7.1.1.4. Herschel AA (Senqu Rural) (Origin), Sterkspruit (Destination) ecbrcud113(32045C3100K100047945)From Herschel to Ntsimekweni, Manxeba, Silindeni, Sterkspruit and return
- 7.1.1.5. Sterkspruit (Origin), JOHANNESBURG PARK CITY MAIN TAXI RANK (Destination) -ECBRCUD0115(3100K11001S010192454)From Sterkspruit Taxi Rank, join R726 towards Zastron, Wepenaar, Hobhouse, Ladybrand, turn left towards Marquard, Senekal, Arlington, Petrus Styn, Heilbron, Sasolburg, Vereeniging via Germiston, OR turn left and join R709 towards Tweespruit, Excelsior, Verkeedevlei, turn right and join N1 towards Winburg, Ventersburg, Kroonstad to Johannesburg and return either way.
- 7.1.1.6. Sterkspruit (Origin), Sterkspruit (Destination) ECBRCUD0116(3100K13100K100192458)From Musong, Qhoboshiyane, Tele Bridge, Hohobeng, Palmitfotein, Qhimirha, Rooiwal, St Terressa, Mbohili, Thabalisuba, turn left towards Makhethang OR from Nomlengana towards Dangershoed, Mabele, Makumsha, Bebeza, Boemplaas, turn left towards Pelandaba, Blinkana, turn back towards Majuba, Tyinindini, turn left towards Mfici, Mlamli, Kroomspruit, OR from Jozana towards Bensovale, Tienbank OR from Mdlokovana, Nkopane, Tabakoloi, Zava, Naledi, Mbonisweni, turn left towards Coville, Hercshel, turn right towards Lady Grey, Herschel Smith, Bluegums, May, Bamboespruit OR towards Ntsimekweni, Manxeba, Silindeni, OR from Reitfontein Majuba, Mlamli, Kroomspruit via Voyizana, Ngquba, Lepotsa to Sterkspruit and return either way.
- 7.1.1.7. Sterkspruit (Origin), Rustenburg Taxi Rank(Rustenburg) (Destination) ecbrcud0095(3100K16000YJ10193682)From Sterkspruit Taxi Rank to Rustenburg join R726 via Zastron, Wepenaar, Hobhouse, Ladybrand, turn left via Marquard,

Senekal, Arlington, Petrus Styn, Heilbron, Sasolburg, Vereeniging, Germiston, or turn left and join R709 via Tweespruit, Excelsior, Verkeedevlei, turn right and join N1 via Winburg, Ventersburg, Kronstad, Koppies, Vredefort, Parys, Vanderbilpark, Foschville, Carletonville, Evaton, Nigel, Springs, Johannesburg, Krugersdorp, or join R726 via Dewetsdorp, join N8 via Bloemfontein (off loading) via Kimberly (off loading) or join N1 and take off-ramp via Brandfort, Theunissen, Virginia, Welkom, (off loading), Odendaalsrus, Bothaville, Wolmaranstad, Orkney, Klerksdorp, Stillfontein, Potchefstroon, ventersdorp, Koster, Derby to Rustenburg mines and return back either way.

7.1.1.8. Sterkspruit (Origin), Cape Town Taxi Rank(Cape Town) (Destination) - ecbrcud0100(3100K14000WB10193688)From Sterkspruit to Cape Town, join R392 via Aliwal North, Burgersdorp, Venterstad, Colesberg, join N1 via Hanover, Richmond, Beaufort West or join R726 via Rouxville, Smithfield, Bethulie, or join N6 via Queenstown, Cathcart, Stutterheim, East London, or join R61 via Tarkastad, Steynsburg, Cradock, Cookhouse, Peterson, or join R58 via Barkley East, Elliot, Engcobo, join R61 via Mthatha, join N2 via Idutywa, Butterworth, join R63 via Komga, join N2 via King William's Town, Peddie, Grahamstown, Port Elizabeth, Humansdorp, Plettenburgbay, Knysna, George, or join R67 via Fort Beaufort, Adelaide, Somerset East, Graaf-Reinet, Aberdeen, Willmore, Jourbetina, Mosselbay, Riversdale, Swellendam, Somerset West, or via Laingsburg, Worcester, Wellington, Ceres, Boland Areas, Kraaifontein, Robertson, Paarl, Stellenbosch, Belville, Khayelitsha, Nyanga, Phillipi to Cape Town and return either way

1) AOECULB93999	2) TAHO PETROSE DUMBISA	3) 1373 BLOCK S, ALIWAL NORTH, ALIWAL NORTH,
	5105285328086	9750 Aliwal North Taxi Association
<ol><li>not available</li></ol>	New OL	5) 1 x 15 (Seating)
6)		Gazette Number: ukgn-new2/14 (29 Aug 2014)

7.1.) Proposed List of Routes

7.1.1.) Minibus taxi-type service

- 7.1.1.1. Aliwal North (Origin), Sterkspruit (Destination) ecbrcud002(31000D3100K110046268)From authorized Aliwal North Rank, along R58, join R392 to authorized Sterkspruit Rank and return.
- 7.1.1.2. Aliwal North (Origin), Queenstown (Destination) ecbrcud004(31000D3100HT10046271)From authorized Aliwal North Rank, along N6 to authorized Queenstown Rank and return.
- 7.1.1.3. Aliwal North (Origin), Bloemfontein (Destination) ecbrcud007(31000D71001G10046274)From authorized Aliwal North Rank via Jamestown to authorized Bloemfontein Rank and return.
- 7.1.1.4. Aliwal North (Origin), Johannesburg Other (Johannesburg South) (Destination) ecbrcud008(31000D12059J10046275)From authorized Aliwal North Rank, along N6 via Smithfield, join the N1 and bypass Bloemfontein, along N1 via Kroonstad and the Kroonval Toll Gate to authorized Johannesburg Rank and return.
- 7.1.1.5. Aliwal North (Origin), Rustenburg (Destination) ecbrcud00091(31000D6100IN10198597)From Aliwal North Taxi Rank join R726 via Zastron, Wepener, Hobhouse, Lady-Brand, turn left via Marquad, Senekal, Pietrust Styn, Heilbron, Sasolburg, Vereniging, Germiston or turn left and join R709 via Tweedspruit, Excelsior, Verkeedevlei, turn right and join N1 via Winburg, Ventersburg, Kroonstad, Koppies, Vredefort, Parys, Vanderbylpark, Foschville, Carlletonville via Evaton, Nigel, Springs, Johannesburg, Krugersdorp or join R726 via Dewetsdorp join N8 via Bloemfontein, via Kimberly or join N1 and take off-ramp via Brandfort, Theunissen, Virginia, Welkom, Odendaalsrus, Bothalville, Wolmaranstad, Orkney, Klerksdorp, Stilfontein, Potchefstroon, Ventersdorp, Korster, Derby, to Rustenburg Mines and return back either way.
- 7.1.1.6. Aliwal North (Origin), Cape Town Taxi Rank(Cape Town) (Destination) ecbrcud00092(31000D4000WB10198600)From Aliwal North taxi rank join R392 via Burgersdorp, Venterstad, Colesburg join N1 via Hanover, Richmont, Beautfortwest or join R726 via Rouxville, Smithfield, Bethulie or join N6 via Queenstown, Cathcart, Stutterheim, East London or join R6 via Tarkastad, Steynsburg, Cradock, Cookhouse, Peterston or join R58 via Barkley East, Elliot, Engcobo join R61 via, Mthatha join N2 via Idutywa, Butterworth, join R63 via Komga join N2 via King William's Town, Peddie, Somer, Grahamstown, Port Elizabeth, Humansdorp, Plettenbergbay, Knysna, George or join R67 via Fort Beautfort, Adelaide, Somerset East, Graaff-Reinet, Aberdeen, Willmore, Jourbetina, Mosselbay, Riversdale, Swellendam, Somerset West or via Lainsburg, Worcester, Wellington, Ceres, Boland Areas, Kraaaifontein, Robertson, Paarl, Stellenbosch, Bellville, Khayelitsha, Nyanga, Phillipi to Cape Town and return back either way.
- 7.1.1.7. Aliwal-North (Aliwal North) (Origin), Aliwal North (Destination) ecbrcud00094(32044T31000D00198607)From Area 13, Dukathole, Hilton, Hongerbelt, Hot Sprins, Upper View, Joe Gqabi to Aliwal North Taxi Rank and return back
- 7.1.1.8. Aliwal North (Origin), Burgersdorp (Destination) ecbrcud005(31000D31002C10046272)From authorized Aliwal North Rank, along R58 to authorized Burgersdorp Rank and return.

1) AOECULB94091	2) SIMON MZINGISI MTLOMELO 5309015830086	3) PO BOX 660, STERKSPRUIT, STERKSPRUIT, 9762 HERSCHEL UNITED TAXI ASSOCIATION
4) LECCHLB15151 6)	Amendment of Route	5) 1 x 14 (Seating) Gazette Number: ukgn-new2/14 (29 Aug 2014) 17

- 7.1.) Proposed List of Routes
- 7.1.1.) Minibus taxi-type service
- 7.1.1.1. Sterkspruit (Origin), Johannesburg Other (Johannesburg South) (Destination) ecbrcud095(3100K112059J10046983)Taxi passengers and their personnal effects from Sterkspruit Taxi Rank join R726 to Johannesburg via Zastron, Wepenaar, Hobehouse, Ladybrand, Clocolan,turn right towards Marquard via Senekall, Alington, Petrus Styn,Heibron and Vereeniging returning on the same route
- 7.1.1.2. Sterkspruit (Origin), Standerton (Destination) ecbrcud096(3100K18100JS10046985)From Sterkspruit Taxi Rank join R726 to SEcunda via zastron, wepenaar, hobhouse, ladybrand, Clocolan, Ficksburg, Fourieburg, Bethlehem, Warden and Standon returning the same route
- 7.1.1.3. Sterkspruit (Origin), East London (Destination) ecbrcud099(3100K131004U10046986)From Sterkspruit taxi rank join R392 to East London without loading en-route via Aliwal North, join N6 towards Jamestown, Queenstown, King William's town, and return the same route off-loading but without loading en-route.
- 7.1.1.4. Sterkspruit (Origin), Durban CBD (Durban Metro) (Destination) ecbrcud100(3100K12206LS10046987)From Sterkspruit taxi rank join R392 turn left join R58 to Durban via Barkley East, Elliot, Ngcobo, join R61 towards Mthatha and returning the same route off-loading but without loading en-route
- 7.1.1.5. Sterkspruit (Origin), Johannesburg Other (Johannesburg South) (Destination) ecbrcud101(3100K112059J10046988)From Sterkspruit taxi rank join R726 to Johannesburg via Zastron, Wepenaar, turn left join R709 towards Tweespruit, Verteerdevlei turn right and join N1 towards Ventersburg and Kroonstad, and returning the same route off-loading but without loading en-route both directions.
- 7.1.1.6. Sterkspruit (Origin), Rustenburg Taxi Rank(Rustenburg) (Destination) ecbrcud097(3100K16100IN10046990)From Sterkspruit taxi rank join R726 to Rustenburg via Dewetsdorp, Bloemfontein join N1 and take off-ramp towards Brandford, Theunissen, Welkom, Odendalsrus, Bothaville, Klerksdorp, Ventersdorp and Derby, and returning the same route off-loading but without loading en-route to both directions.
- 7.1.1.7. Sterkspruit (Origin), Phillipi Station (Ngulube Road) (Destination) ecbrcud098(3100K14200OG10046991)From Sterkspruit taxi rank join R392 to Capetown via Aliwal North, Burgersdorp, Venterstad, Colesburg, join N1 towards Hanover, Richmond, Beaufort West, Worcester, Wellington, Ceres, Boland areas and returning the same route off-loading but without loading en-route to both directions.
- 7.1.1.8. Sterkspruit (Origin), Mossel Bay Taxi Rank (Destination) ecbrcud102(3100K14100EE10046992)From Sterkspruit taxi rank join R392 to Mossebaai via Aliwal North, Burgersdorp, Steynsburg, Graafreinet, Aberdeen, Willowmore, Joubertina, George, and return the same route off-loading but without loading en-route to both directions.
- 7.1.1.9. Sterkspruit (Origin), Durban Metro (Destination) ecbrcud103(3100K121004R10046993)From Sterkspruit taxi rank join R726 to Zastron, join R26 to Wepenaar, Ladybrand, to Durban and return.
- 7.1.1.1 Sterkspruit (Origin), Durban Metro (Destination) ecbrcud104(3100K121004R10046994)From Sterkspruit taxi rank join R392 to Lady Grey, join R58 to Elliot turn left join R56 to Maclear join R56 to Tsolo, join N2 to Durban and return.
- 7.1.1.1 Sterkspruit (Origin), East London (Destination) ecbrcud105(3100K131004U10046995)From Sterkspruit taxi rank join R392 turn left join R58 to Elliot, Ngcobo join R61 to Umthatha join N2 to Idutywa, Butterworth, East London and return
- 7.1.1.1 Sterkspruit (Origin), Port Elizabeth (Destination) ecbrcud106(3100K13100NP10046996)From Sterkspruit taxi rank join R392 to Aliwal North, Burgersdorp, Steynsburg, join R390 to Cradock, join R32 to Peterson, join N2 to Port Elizabeth and back
- 7.1.1.1 Sterkspruit (Origin), Port Elizabeth (Destination) ecbrcud107(3100K13100NP10046997)From Sterkspruit taxi rank join R392 to Aliwal North join N6 to Queenstown join R67 to Grahamstown join N2 to Port Elizabeth and return.
- 7.1.1.1 Sterkspruit (Origin), Kimberley (Destination) ecbrcud108(3100K191009M10046998)From Sterkspruit taxi rank, join R726 to Zastron, Bloemfontein; join R64 or R48 to Kimberly and return.
- 7.1.1.1 Sterkspruit (Origin), Sterkspruit (Destination) ecbrcud109(3100K13100K100046999)From Musong, Qhoboshiyane, Tele Bridge, Hohobeng, Palmitfotein, Qhimirha, Rooiwal, St Terressa, Mbohili, Thabalisuba, turn left to Makhethang, Sterkspruit and return.
- 7.1.1.1 Nomlengana (Senqu Rural) (Origin), Sterkspruit (Destination) ecbrcud110(320AKR3100K100047941)From Nomlengana to Dangershoek, Mabele, Makumsha, Bebeza Boemplaas, turn left to Pelandaba, Blinkana, then back to Majuba Tyinindini, turn left to Mfici back to Majuba, Mlamli, Kroomspruit, Sterkspruit and return.
- 7.1.1.1 Jozana (Senqu Rural) (Origin), Sterkspruit (Destination) ecbrcud111(320AKS3100K100047942)From Jozana to Bensovale, Tienbank, Sterkspruit and return

- 7.1.1.1 Mdlokovana (Senqu Rural) (Origin), Bamboespruit (Senqu Rural) (Destination) ecbrcud112(320AKT320AKU00047943)From Mdlokovana, Nkopane, Tabakoloi, Zava, Naledi, Mbonisweni, turn left to Coville, Hercshel, turn right to Lady Grey, back to Herschel Smith, Bluegums, May, Bamboespruit abd return.
- 7.1.1.1 Herschel AA (Senqu Rural) (Origin), Sterkspruit (Destination) ecbrcud113(32045C3100K100047945)From Herschel to Ntsimekweni, Manxeba, Silindeni, Sterkspruit and return
- 7.1.1.2 Rietfontein AA (Senqu Rural) (Origin), Sterkspruit (Destination) ecbrcud114(3202ZJ3100K100047946)From Reitfontein Majuba, Mlamli, Kroomspruit, via Voyizana, Ngquba, Lepotsa, Sterkspruit and return
- 7.1.1.2 Sterkspruit (Origin), JOHANNESBURG PARK CITY MAIN TAXI RANK (Destination) -ECBRCUD0115(3100K11001S010192454)From Sterkspruit Taxi Rank, join R726 towards Zastron, Wepenaar, Hobhouse, Ladybrand, turn left towards Marquard, Senekal, Arlington, Petrus Styn, Heilbron, Sasolburg, Vereeniging via Germiston, OR turn left and join R709 towards Tweespruit, Excelsior, Verkeedevlei, turn right and join N1 towards Winburg, Ventersburg, Kroonstad to Johannesburg and return either way.
- 7.1.1.2 Sterkspruit (Origin), Rustenburg Taxi Rank(Rustenburg) (Destination) ecbrcud0095(3100K16000YJ10193682)From Sterkspruit Taxi Rank to Rustenburg join R726 via Zastron, Wepenaar, Hobhouse, Ladybrand, turn left via Marquard, Senekal, Arlington, Petrus Styn, Heilbron, Sasolburg, Vereeniging, Germiston, or turn left and join R709 via Tweespruit, Excelsior, Verkeedevlei, turn right and join N1 via Winburg, Ventersburg, Kronstad, Koppies, Vredefort, Parys, Vanderbjlpark, Foschville, Carletonville, Evaton, Nigel, Springs, Johannesburg, Krugersdorp, or join R726 via Dewetsdorp, join N8 via Bloemfontein (off loading) via Kimberly (off loading) or join N1 and take off-ramp via Brandfort, Theunissen, Virginia, Welkom, (off loading), Odendaalsrus, Bothaville, Wolmaranstad, Orkney, Klerksdorp, Stillfontein, Potchefstroon, ventersdorp, Koster, Derby to Rustenburg mines and return back either way.
- 7.1.1.2 Sterkspruit (Origin), Durban Taxi Rank (Destination) ecbrcud0099(3100K120018410193687)From Sterkspruit Taxi Rank, join R392 via Lady Grey, join R58 via Elliot, turn left and join R56 via Maclear, Tsolo,join N2 via Qumbu, Mount Frere, Mount Ayliff OR join R726 via Fourisburg,Harrismith,join N3 via Escort, Pietermaritzburg, Pinetown OR join R56, via Mouth Fletcher,Matatiele, Kokstad, join N2 to Durban and return either way
- 7.1.1.2 Sterkspruit (Origin), Cape Town Taxi Rank(Cape Town) (Destination) ecbrcud0100(3100K14000WB10193688)From Sterkspruit to Cape Town, join R392 via Aliwal North, Burgersdorp, Venterstad, Colesberg, join N1 via Hanover, Richmond, Beaufort West or join R726 via Rouxville, Smithfield, Bethulie, or join N6 via Queenstown, Cathcart, Stutterheim, East London, or join R61 via Tarkastad, Steynsburg, Cradock, Cookhouse, Peterson, or join R58 via Barkley East, Elliot, Engcobo, join R61 via Mthatha, join N2 via Idutywa, Butterworth, join R63 via Komga, join N2 via King William's Town, Peddie, Grahamstown, Port Elizabeth, Humansdorp, Plettenburgbay, Knysna, George, or join R67 via Fort Beaufort, Adelaide, Somerset East, Graaf-Reinet, Aberdeen, Willmore, Jourbetina, Mosselbay, Riversdale, Swellendam, Somerset West, or via Laingsburg, Worcester, Wellington, Ceres, Boland Areas, Kraaifontein, Robertson, Paarl, Stellenbosch, Belville, Khayelitsha, Nyanga, Phillipi to Cape Town and return either way
- 7.1.1.2 Sterkspruit (Origin), Sterkspruit (Destination) ECBRCUD0116(3100K13100K100192458)From Musong, Qhoboshiyane, Tele Bridge, Hohobeng, Palmitfotein, Qhimirha, Rooiwal, St Terressa, Mbohili, Thabalisuba, turn left towards Makhethang OR from Nomlengana towards Dangershoed, Mabele, Makumsha, Bebeza, Boemplaas, turn left towards Pelandaba, Blinkana, turn back towards Majuba, Tyinindini, turn left towards Mfici, Mlamli, Kroomspruit, OR from Jozana towards Bensovale, Tienbank OR from Mdlokovana, Nkopane, Tabakoloi, Zava, Naledi, Mbonisweni, turn left towards Coville, Hercshel, turn right towards Lady Grey, Herschel Smith, Bluegums, May, Bamboespruit OR towards Ntsimekweni, Manxeba, Silindeni, OR from Reitfontein Majuba, Mlamli, Kroomspruit via Voyizana, Ngquba, Lepotsa to Sterkspruit and return either way.
- 7.1.1.2 Sterkspruit (Origin), Cape Town Taxi Rank(Cape Town) (Destination) ECBRCUD0117(3100K14000WB10192459)From Sterkspruit Taxi Rank, join R392 towards Aliwal North, Burgersdorp, Venterstad, Colesburg, join N1 towards Hanover, Richmond, Beautfort Eest, Worcester, Wellington, Ceres, Bond Areas OR join N1 towards Kraaifontein to Cape Town and return either way.
- 7.1.1.2 Sterkspruit (Origin), Standerton (Destination) ECBRCUD0118(3100K18100JS10192545)From Sterkspruit Taxi Rank, join R726 towards Ficksburg, Fourisburg, Bethlehem, Warden, Vrede, Standerton to Secunda and return the same route
- 7.2.) Current List of Routes
- 7.2.1.) Minibus taxi-type service
- 7.2.1.1. Sterkspruit (Origin), Johannesburg Other (Johannesburg South) (Destination) ecbrcud095(3100K112059J10046983)Taxi passengers and their personnal effects from Sterkspruit Taxi Rank join R726 to Johannesburg via Zastron, Wepenaar, Hobehouse, Ladybrand, Clocolan,turn right towards Marquard via Senekall, Alington, Petrus Styn,Heibron and Vereeniging returning on the same route
- 7.2.1.2. Sterkspruit (Origin), Standerton (Destination) ecbrcud096(3100K18100JS10046985)From Sterkspruit Taxi Rank join R726 to SEcunda via zastron, wepenaar, hobhouse, ladybrand, Clocolan, Ficksburg, Fourieburg, Bethlehem, Warden and Standon returning the same route

- 7.2.1.3. Sterkspruit (Origin), East London (Destination) ecbrcud099(3100K131004U10046986)From Sterkspruit taxi rank join R392 to East London without loading en-route via Aliwal North, join N6 towards Jamestown, Queenstown, King William's town, and return the same route off-loading but without loading en-route.
- 7.2.1.4. Sterkspruit (Origin), Durban CBD (Durban Metro) (Destination) ecbrcud100(3100K12206LS10046987)From Sterkspruit taxi rank join R392 turn left join R58 to Durban via Barkley East, Elliot, Ngcobo, join R61 towards Mthatha and returning the same route off-loading but without loading en-route
- 7.2.1.5. Sterkspruit (Origin), Johannesburg Other (Johannesburg South) (Destination) ecbrcud101(3100K112059J10046988)From Sterkspruit taxi rank join R726 to Johannesburg via Zastron, Wepenaar, turn left join R709 towards Tweespruit, Verteerdevlei turn right and join N1 towards Ventersburg and Kroonstad, and returning the same route off-loading but without loading en-route both directions.
- 7.2.1.6. Sterkspruit (Origin), Rustenburg Taxi Rank(Rustenburg) (Destination) ecbrcud097(3100K16100IN10046990)From Sterkspruit taxi rank join R726 to Rustenburg via Dewetsdorp, Bloemfontein join N1 and take off-ramp towards Brandford, Theunissen, Welkom, Odendalsrus, Bothaville, Klerksdorp, Ventersdorp and Derby, and returning the same route off-loading but without loading en-route to both directions.
- 7.2.1.7. Sterkspruit (Origin), Phillipi Station (Ngulube Road) (Destination) ecbrcud098(3100K14200OG10046991)From Sterkspruit taxi rank join R392 to Capetown via Aliwal North, Burgersdorp, Venterstad, Colesburg, join N1 towards Hanover, Richmond, Beaufort West, Worcester, Wellington, Ceres, Boland areas and returning the same route off-loading but without loading en-route to both directions.
- 7.2.1.8. Sterkspruit (Origin), Mossel Bay Taxi Rank (Destination) ecbrcud102(3100K14100EE10046992)From Sterkspruit taxi rank join R392 to Mossebaai via Aliwal North, Burgersdorp, Steynsburg, Graafreinet, Aberdeen, Willowmore, Joubertina, George, and return the same route off-loading but without loading en-route to both directions.
- 7.2.1.9. Sterkspruit (Origin), Durban Metro (Destination) ecbrcud103(3100K121004R10046993)From Sterkspruit taxi rank join R726 to Zastron, join R26 to Wepenaar, Ladybrand, to Durban and return.
- 7.2.1.1 Sterkspruit (Origin), Durban Metro (Destination) ecbrcud104(3100K121004R10046994)From Sterkspruit taxi rank join R392 to Lady Grey, join R58 to Elliot turn left join R56 to Maclear join R56 to Tsolo, join N2 to Durban and return.
- 7.2.1.1 Sterkspruit (Origin), East London (Destination) ecbrcud105(3100K131004U10046995)From Sterkspruit taxi rank join R392 turn left join R58 to Elliot, Ngcobo join R61 to Umthatha join N2 to Idutywa, Butterworth, East London and return
- 7.2.1.1 Sterkspruit (Origin), Port Elizabeth (Destination) ecbrcud106(3100K13100NP10046996)From Sterkspruit taxi rank join R392 to Aliwal North, Burgersdorp, Steynsburg, join R390 to Cradock, join R32 to Peterson, join N2 to Port Elizabeth and back
- 7.2.1.1 Sterkspruit (Origin), Port Elizabeth (Destination) ecbrcud107(3100K13100NP10046997)From Sterkspruit taxi rank join R392 to Aliwal North join N6 to Queenstown join R67 to Grahamstown join N2 to Port Elizabeth and return.
- 7.2.1.1 Sterkspruit (Origin), Kimberley (Destination) ecbrcud108(3100K191009M10046998)From Sterkspruit taxi rank, join R726 to Zastron, Bloemfontein; join R64 or R48 to Kimberly and return.
- 7.2.1.1 Sterkspruit (Origin), Sterkspruit (Destination) ecbrcud109(3100K13100K100046999)From Musong, Qhoboshiyane, Tele Bridge, Hohobeng, Palmitfotein, Qhimirha, Rooiwal, St Terressa, Mbohili, Thabalisuba, turn left to Makhethang, Sterkspruit and return.
- 7.2.1.1 Nomlengana (Senqu Rural) (Origin), Sterkspruit (Destination) ecbrcud110(320AKR3100K100047941)From Nomlengana to Dangershoek, Mabele, Makumsha, Bebeza Boemplaas, turn left to Pelandaba, Blinkana, then back to Majuba Tyinindini, turn left to Mfici back to Majuba, Mlamli, Kroomspruit, Sterkspruit and return.
- 7.2.1.1 Jozana (Senqu Rural) (Origin), Sterkspruit (Destination) ecbrcud111(320AKS3100K100047942)From Jozana to Bensovale, Tienbank, Sterkspruit and return
- 7.2.1.1 Mdlokovana (Senqu Rural) (Origin), Bamboespruit (Senqu Rural) (Destination) ecbrcud112(320AKT320AKU00047943)From Mdlokovana, Nkopane, Tabakoloi, Zava, Naledi, Mbonisweni, turn left to Coville, Hercshel, turn right to Lady Grey, back to Herschel Smith, Bluegums, May, Bamboespruit abd return.
- 7.2.1.1 Herschel AA (Senqu Rural) (Origin), Sterkspruit (Destination) ecbrcud113(32045C3100K100047945)From Herschel to Ntsimekweni, Manxeba, Silindeni, Sterkspruit and return
- 7.2.1.2 Rietfontein AA (Senqu Rural) (Origin), Sterkspruit (Destination) ecbrcud114(3202ZJ3100K100047946)From Reitfontein Majuba, Mlamli, Kroomspruit, via Voyizana, Ngquba, Lepotsa, Sterkspruit and return
- 7.2.1.2 Sterkspruit (Origin), JOHANNESBURG PARK CITY MAIN TAXI RANK (Destination) -ECBRCUD0115(3100K11001S010192454)From Sterkspruit Taxi Rank, join R726 towards Zastron, Wepenaar,

Hobhouse, Ladybrand, turn left towards Marquard, Senekal, Arlington, Petrus Styn, Heilbron, Sasolburg, Vereeniging via Germiston, OR turn left and join R709 towards Tweespruit, Excelsior, Verkeedevlei, turn right and join N1 towards Winburg, Ventersburg, Kroonstad to Johannesburg and return either way.

- 7.2.1.2 Sterkspruit (Origin), Rustenburg Taxi Rank(Rustenburg) (Destination) ecbrcud0095(3100K16000YJ10193682)From Sterkspruit Taxi Rank to Rustenburg join R726 via Zastron, Wepenaar, Hobhouse, Ladybrand, turn left via Marquard, Senekal, Arlington, Petrus Styn, Heilbron, Sasolburg, Vereeniging, Germiston, or turn left and join R709 via Tweespruit, Excelsior, Verkeedevlei, turn right and join N1 via Winburg, Ventersburg, Kronstad, Koppies, Vredefort, Parys, Vanderbjlpark, Foschville, Carletonville, Evaton, Nigel, Springs, Johannesburg, Krugersdorp, or join R726 via Dewetsdorp, join N8 via Bloemfontein (off loading) via Kimberly (off loading) or join N1 and take off-ramp via Brandfort, Theunissen, Virginia, Welkom, (off loading), Odendaalsrus, Bothaville, Wolmaranstad, Orkney, Klerksdorp, Stillfontein, Potchefstroon, ventersdorp, Koster, Derby to Rustenburg mines and return back either way.
- 7.2.1.2 Sterkspruit (Origin), Durban Taxi Rank (Destination) ecbrcud0099(3100K120018410193687)From Sterkspruit Taxi Rank, join R392 via Lady Grey, join R58 via Elliot, turn left and join R56 via Maclear, Tsolo,join N2 via Qumbu, Mount Frere, Mount Ayliff OR join R726 via Fourisburg,Harrismith,join N3 via Escort, Pietermaritzburg, Pinetown OR join R56, via Mouth Fletcher,Matatiele, Kokstad, join N2 to Durban and return either way
- 7.2.1.2 Sterkspruit (Origin), Cape Town Taxi Rank(Cape Town) (Destination) ecbrcud0100(3100K14000WB10193688)From Sterkspruit to Cape Town, join R392 via Aliwal North, Burgersdorp, Venterstad, Colesberg, join N1 via Hanover, Richmond, Beaufort West or join R726 via Rouxville, Smithfield, Bethulie, or join N6 via Queenstown, Cathcart, Stutterheim, East London, or join R61 via Tarkastad, Steynsburg, Cradock, Cookhouse, Peterson, or join R58 via Barkley East, Elliot, Engcobo, join R61 via Mthatha, join N2 via Idutywa, Butterworth, join R63 via Komga, join N2 via King William's Town, Peddie, Grahamstown, Port Elizabeth, Humansdorp, Plettenburgbay, Knysna, George, or join R67 via Fort Beaufort, Adelaide, Somerset East, Graaf-Reinet, Aberdeen, Willmore, Jourbetina, Mosselbay, Riversdale, Swellendam, Somerset West, or via Laingsburg, Worcester, Wellington, Ceres, Boland Areas, Kraaifontein, Robertson, Paarl, Stellenbosch, Belville, Khayelitsha, Nyanga, Phillipi to Cape Town and return either way

1) AOECULB94219	2) Phumelela Bonifacious Taitai 7707125373087	3) Mkhunyazo Village, P.O. Blikana, Sterkspruit, HERSCHEL UNITED TAXI ASSOCIATION
<ol> <li>4) not available</li> <li>6)</li> </ol>	New OL .	5) 1 x 21 (Seating) Gazette Number: ukgn-new2/14 (29 Aug 2014)

- 7.1.) Proposed List of Routes
- 7.1.1.) Minibus taxi-type service
- 7.1.1.1. Sterkspruit (Origin), Kimberley (Destination) ecbrcud108(3100K191009M10046998)From Sterkspruit taxi rank, join R726 to Zastron, Bloemfontein; join R64 or R48 to Kimberly and return.
- 7.1.1.2. Nomlengana (Senqu Rural) (Origin), Sterkspruit (Destination) ecbrcud110(320AKR3100K100047941)From Nomlengana to Dangershoek, Mabele, Makumsha, Bebeza Boemplaas, turn left to Pelandaba, Blinkana, then back to Majuba Tyinindini, turn left to Mfici back to Majuba, Mlamli, Kroomspruit, Sterkspruit and return.
- 7.1.1.3. Herschel AA (Senqu Rural) (Origin), Sterkspruit (Destination) ecbrcud113(32045C3100K100047945)From Herschel to Ntsimekweni, Manxeba, Silindeni, Sterkspruit and return
- 7.1.1.4. Rietfontein AA (Senqu Rural) (Origin), Sterkspruit (Destination) ecbrcud114(3202ZJ3100K100047946)From Reitfontein Majuba, Mlamli, Kroomspruit, via Voyizana, Ngquba, Lepotsa, Sterkspruit and return
- 7.1.1.5. Sterkspruit (Origin), JOHANNESBURG PARK CITY MAIN TAXI RANK (Destination) -ECBRCUD0115(3100K11001S010192454)From Sterkspruit Taxi Rank, join R726 towards Zastron, Wepenaar, Hobhouse, Ladybrand, turn left towards Marquard, Senekal, Arlington, Petrus Styn, Heilbron, Sasolburg, Vereeniging via Germiston, OR turn left and join R709 towards Tweespruit, Excelsior, Verkeedevlei, turn right and join N1 towards Winburg, Ventersburg, Kroonstad to Johannesburg and return either way.
- 7.1.1.6. Sterkspruit (Origin), Sterkspruit (Destination) ECBRCUD0116(3100K13100K100192458)From Musong, Qhoboshiyane, Tele Bridge, Hohobeng, Palmitfotein, Qhimirha, Rooiwal, St Terressa, Mbohili, Thabalisuba, turn left towards Makhethang OR from Nomlengana towards Dangershoed, Mabele, Makumsha, Bebeza, Boemplaas, turn left towards Pelandaba, Blinkana, turn back towards Majuba, Tyinindini, turn left towards Mfici, Mlamli, Kroomspruit, OR from Jozana towards Bensovale, Tienbank OR from Mdlokovana, Nkopane, Tabakoloi, Zava, Naledi, Mbonisweni, turn left towards Coville, Hercshel, turn right towards Lady Grey, Herschel Smith, Bluegums, May, Bamboespruit OR towards Ntsimekweni, Manxeba, Silindeni, OR from Reitfontein Majuba, Mlamli, Kroomspruit via Voyizana, Ngquba, Lepotsa to Sterkspruit and return either way.
- 7.1.1.7. Sterkspruit (Origin), Rustenburg Taxi Rank(Rustenburg) (Destination) ecbrcud0095(3100K16000YJ10193682)From Sterkspruit Taxi Rank to Rustenburg join R726 via Zastron, Wepenaar, Hobhouse, Ladybrand, turn left via Marquard, Senekal, Arlington, Petrus Styn, Heilbron, Sasolburg, Vereeniging, Germiston, or turn left and join R709 via Tweespruit, Excelsior, Verkeedevlei, turn right and join N1 via Winburg, Ventersburg, Kronstad, Koppies, Vredefort, Parys,

21

Vanderbjlpark, Foschville, Carletonville, Evaton, Nigel, Springs, Johannesburg, Krugersdorp, or join R726 via Dewetsdorp, join N8 via Bloemfontein (off loading) via Kimberly (off loading) or join N1 and take off-ramp via Brandfort, Theunissen, Virginia, Welkom, (off loading), Odendaalsrus, Bothaville, Wolmaranstad, Orkney, Klerksdorp, Stillfontein, Potchefstroon, ventersdorp, Koster, Derby to Rustenburg mines and return back either way.

- 7.1.1.8. Sterkspruit (Origin), Cape Town Taxi Rank(Cape Town) (Destination) ecbrcud0100(3100K14000WB10193688)From Sterkspruit to Cape Town, join R392 via Aliwal North, Burgersdorp, Venterstad, Colesberg, join N1 via Hanover, Richmond, Beaufort West or join R726 via Rouxville, Smithfield, Bethulie, or join N6 via Queenstown, Cathcart, Stutterheim, East London, or join R61 via Tarkastad, Steynsburg, Cradock, Cookhouse, Peterson, or join R58 via Barkley East, Elliot, Engcobo, join R61 via Mthatha, join N2 via Idutywa, Butterworth, join R63 via Komga, join N2 via King William's Town, Peddie, Grahamstown, Port Elizabeth, Humansdorp, Plettenburgbay, Knysna, George, or join R67 via Fort Beaufort, Adelaide, Somerset East, Graaf-Reinet, Aberdeen, Willmore, Jourbetina, Mosselbay, Riversdale, Swellendam, Somerset West, or via Laingsburg, Worcester, Wellington, Ceres, Boland Areas, Kraaifontein, Robertson, Paarl, Stellenbosch, Belville, Khayelitsha, Nyanga, Phillipi to Cape Town and return either way
- 1) AOECULB94220 2) N Z MGOGODLANA 8708165840083

4) not available New OL

6)

3) P.O. BOX 120, STERKSPRUIT, STERKSPRUIT, 9762 HERSCHEL UNITED TAXI ASSOCIATION
5) 1 x 14 (Seating)
Gazette Number: ukgn-new2/14 (29 Aug 2014)

- 7.1.) Proposed List of Routes
- 7.1.1.) Minibus taxi-type service
- 7.1.1.1. Nomlengana (Senqu Rural) (Origin), Sterkspruit (Destination) ecbrcud110(320AKR3100K100047941)From Nomlengana to Dangershoek, Mabele, Makumsha, Bebeza Boemplaas, turn left to Pelandaba, Blinkana, then back to Majuba Tyinindini, turn left to Mfici back to Majuba, Mlamli, Kroomspruit, Sterkspruit and return.
- 7.1.1.2. Jozana (Senqu Rural) (Origin), Sterkspruit (Destination) ecbrcud111(320AKS3100K100047942)From Jozana to Bensovale, Tienbank, Sterkspruit and return
- 7.1.1.3. Mdlokovana (Senqu Rural) (Origin), Bamboespruit (Senqu Rural) (Destination) ecbrcud112(320AKT320AKU00047943)From Mdlokovana, Nkopane, Tabakoloi, Zava, Naledi, Mbonisweni, turn left to Coville, Hercshel, turn right to Lady Grey, back to Herschel Smith, Bluegums, May, Bamboespruit abd return.
- 7.1.1.4. Herschel AA (Senqu Rural) (Origin), Sterkspruit (Destination) ecbrcud113(32045C3100K100047945)From Herschel to Ntsimekweni, Manxeba, Silindeni, Sterkspruit and return
- 7.1.1.5. Sterkspruit (Origin), JOHANNESBURG PARK CITY MAIN TAXI RANK (Destination) -ECBRCUD0115(3100K11001S010192454)From Sterkspruit Taxi Rank, join R726 towards Zastron, Wepenaar, Hobhouse, Ladybrand, turn left towards Marquard, Senekal, Arlington, Petrus Styn, Heilbron, Sasolburg, Vereeniging via Germiston, OR turn left and join R709 towards Tweespruit, Excelsior, Verkeedevlei, turn right and join N1 towards Winburg, Ventersburg, Kroonstad to Johannesburg and return either way.
- 7.1.1.6. Sterkspruit (Origin), Sterkspruit (Destination) ECBRCUD0116(3100K13100K100192458)From Musong, Qhoboshiyane, Tele Bridge, Hohobeng, Palmitfotein, Qhimirha, Rooiwal, St Terressa, Mbohili, Thabalisuba, turn left towards Makhethang OR from Nomlengana towards Dangershoed, Mabele, Makumsha, Bebeza, Boemplaas, turn left towards Pelandaba, Blinkana, turn back towards Majuba, Tyinindini, turn left towards Mfici, Mlamli, Kroomspruit, OR from Jozana towards Bensovale, Tienbank OR from Mdlokovana, Nkopane, Tabakoloi, Zava, Naledi, Mbonisweni, turn left towards Coville, Hercshel, turn right towards Lady Grey, Herschel Smith, Bluegums, May, Bamboespruit OR towards Ntsimekweni, Manxeba, Silindeni, OR from Reitfontein Majuba, Mlamli, Kroomspruit via Voyizana, Ngquba, Lepotsa to Sterkspruit and return either way.
- 7.1.1.7. Sterkspruit (Origin), Rustenburg Taxi Rank(Rustenburg) (Destination) ecbrcud0095(3100K16000YJ10193682)From Sterkspruit Taxi Rank to Rustenburg join R726 via Zastron, Wepenaar, Hobhouse, Ladybrand, turn left via Marquard, Senekal, Arlington, Petrus Styn, Heilbron, Sasolburg, Vereeniging, Germiston, or turn left and join R709 via Tweespruit, Excelsior, Verkeedevlei, turn right and join N1 via Winburg, Ventersburg, Kronstad, Koppies, Vredefort, Parys, Vanderbjlpark, Foschville, Carletonville, Evaton, Nigel, Springs, Johannesburg, Krugersdorp, or join R726 via Dewetsdorp, join N8 via Bloemfontein (off loading) via Kimberly (off loading) or join N1 and take off-ramp via Brandfort, Theunissen, Virginia, Welkom, (off loading), Odendaalsrus, Bothaville, Wolmaranstad, Orkney, Klerksdorp, Stillfontein, Potchefstroon, ventersdorp, Koster, Derby to Rustenburg mines and return back either way.
- 7.1.1.8. Sterkspruit (Origin), Cape Town Taxi Rank(Cape Town) (Destination) ecbrcud0100(3100K14000WB10193688)From Sterkspruit to Cape Town, join R392 via Aliwal North, Burgersdorp, Venterstad, Colesberg, join N1 via Hanover, Richmond, Beaufort West or join R726 via Rouxville, Smithfield, Bethulie, or join N6 via Queenstown, Cathcart, Stutterheim, East London, or join R61 via Tarkastad, Steynsburg, Cradock, Cookhouse, Peterson, or join R58 via Barkley East, Elliot, Engcobo, join R61 via Mthatha, join N2 via Idutywa, Butterworth, join R63 via Komga, join N2 via King William's Town, Peddie, Grahamstown, Port Elizabeth, Humansdorp, Plettenburgbay, Knysna, George, or join R67 via Fort Beaufort, Adelaide, Somerset East, Graaf-Reinet, Aberdeen, Willmore, Jourbetina, Mosselbay, Riversdale,

Swellendam, Somerset West, or via Laingsburg, Worcester, Wellington, Ceres, Boland Areas, Kraaifontein, Robertson, Paarl, Stellenbosch, Belville, Khayelitsha, Nyanga, Phillipi to Cape Town and return either way

1)	AOECULB94222	2) PUMEZA, DOROTHY NOMBEVU
		6402140189087

4) not available New OL

6)

3) P.O Box 1275, Maclear, Maclear, 5480 Maclear Taxi Association
5) 1 x 15 (Seating)
Gazette Number: ukgn-new2/14 (29 Aug 2014)

7.1.) Proposed List of Routes

- 7.1.1.) Minibus taxi-type service
- 7.1.1.1. Maclear (Origin), Maclear (Destination) ecbrcud049(3100CE3100CE00046331)From Maclear Rank, along unmarked gravel roads to Tsitsana, Ramatiya, Goji, Mdeni, Ngqayi and Mdakana Villages and return.
- 7.1.1.2. Maclear (Origin), Ugie (Destination) ecbrcud050(3100CE3100L800046332)From Maclear Rank, along R396, join R56 to Ugie Rank and return.
- 7.1.1.3. Maclear (Origin), Mount Fletcher (Destination) ecbrcud051(3100CE3100EH00046333)From Maclear Rank, along R396, join R56 to Mount Fletcher and return.
- 7.1.1.4. Maclear (Origin), Elliot (Destination) ecbrcud052(3100CE31005410046334)From Maclear Rank, along R396, join R56 to Elliot Rank and return.
- 7.1.1.5. Maclear (Origin), Tsolo (Destination) ecbrcud053(3100CE3100L010046336)From Maclear Rank, along R396 to Tsolo and return.
- 7.1.1.6. Maclear (Origin), Cape Town CBD (City of Cape Town) (Destination) ecbrcud054(3100CE4209SS10046337)From Maclear Rank, along R396, along R56 via Molteno, join N9 to Aberdeen, along R61 to Beaufort West, along N1 via Laingsburg to authorized Cape Town Rank and return.
- 7.1.1.7. Maclear (Origin), Cape Town CBD (City of Cape Town) (Destination) ecbrcud055(3100CE4209SS10046338)From Maclear Rank, along R396, along R56 via Molteno, join via Aberdeen and Willowmore, join N12 to George, along N2 via Mossel Bay and Somerset West to authorized Cape Town Rank and return.
- 7.1.1.8. Maclear (Origin), Cape Town CBD (City of Cape Town) (Destination) ecbrcud056(3100CE4209SS10046339)From Maclear Rank, along R396 via Tsolo, join N2 via Butterworth to East London, along R72 via Port Alfred, join N2 via Port Elizabeth and Somerset West to authorized Cape Town Rank and return.
- 7.1.1.9. Maclear (Origin), Welkom (Destination) ecbrcud057(3100CE7100MF10046340)From Maclear Rank, along R396, along R56 to Elliot, along R58 via Lady Grey to Aliwal North, along N6, join N1 bypassing Bloemfontein, join R73 to Virginia, along R30 to authorized Welkom Rank and return.
- 7.1.1.1 Maclear (Origin), Johannesburg Other (Johannesburg South) (Destination) ecbrcud058(3100CE12059J10046342)From Maclear Rank, along R396, along R56 to Elliot, along R58 via Lady Grey to Aliwal North, along N6, join N1 bypassing Bloemfontein, join R73 to Virginia, along R30 via Welkom to Klerksdorp, along N12 via Potchefstroom to authorized Johannesburg Rank and return.
- 7.1.1.1 Maclear (Origin), Johannesburg Other (Johannesburg South) (Destination) ecbrcud059(3100CE12059J10046343)From Maclear Rank, along R396, along R56 to Elliot, along R58 via Lady Grey to Aliwal North, along N6, join N1 bypassing Bloemfontein, join R73 to Virginia, along R30 to Welkom, along R34 to Kroonstad, along N1 to authorized Johannesburg Rank and return.
- 7.1.1.1 Maclear (Origin), Durban Metro (Destination) ecbrcud060(3100CE21004R10046344)From Maclear Rank, along R396 via Tsolo, join N2 via Umtata and Port Shepstone to authorized Durban Rank and return.
- 1) AOECULB94223 2) CN BEJE 4204125589089

3) PHELENDABA VILLAGE, STERKSPRUIT, STERKSPRUIT, 9762 HERSCHEL UNITED TAXI ASSOCIATION
5) 1 x 13 (Seating) Gazette Number: ukgn-new2/14 (29 Aug 2014)

- 4) not available New OL6)
- 7.1.) Proposed List of Routes
- 7.1.1.) Minibus taxi-type service
- 7.1.1.1. Nomlengana (Senqu Rural) (Origin), Sterkspruit (Destination) ecbrcud110(320AKR3100K100047941)From Nomlengana to Dangershoek, Mabele, Makumsha, Bebeza Boemplaas, turn left to Pelandaba, Blinkana, then back to Majuba

Tyinindini, turn left to Mfici back to Majuba, Mlamli, Kroomspruit, Sterkspruit and return.

- 7.1.1.2. Jozana (Senqu Rural) (Origin), Sterkspruit (Destination) ecbrcud111(320AKS3100K100047942)From Jozana to Bensovale, Tienbank, Sterkspruit and return
- 7.1.1.3. Mdlokovana (Senqu Rural) (Origin), Bamboespruit (Senqu Rural) (Destination) ecbrcud112(320AKT320AKU00047943)From Mdlokovana, Nkopane, Tabakoloi, Zava, Naledi, Mbonisweni, turn left to Coville, Hercshel, turn right to Lady Grey, back to Herschel Smith, Bluegums, May, Bamboespruit abd return.
- 7.1.1.4. Herschel AA (Senqu Rural) (Origin), Sterkspruit (Destination) ecbrcud113(32045C3100K100047945)From Herschel to Ntsimekweni, Manxeba, Silindeni, Sterkspruit and return
- 7.1.1.5. Sterkspruit (Origin), JOHANNESBURG PARK CITY MAIN TAXI RANK (Destination) -ECBRCUD0115(3100K11001S010192454)From Sterkspruit Taxi Rank, join R726 towards Zastron, Wepenaar, Hobhouse, Ladybrand, turn left towards Marquard, Senekal, Arlington, Petrus Styn, Heilbron, Sasolburg, Vereeniging via Germiston, OR turn left and join R709 towards Tweespruit, Excelsior, Verkeedevlei, turn right and join N1 towards Winburg, Ventersburg, Kroonstad to Johannesburg and return either way.
- 7.1.1.6. Sterkspruit (Origin), Sterkspruit (Destination) ECBRCUD0116(3100K13100K100192458)From Musong, Qhoboshiyane, Tele Bridge, Hohobeng, Palmitfotein, Qhimirha, Rooiwal, St Terressa, Mbohili, Thabalisuba, turn left towards Makhethang OR from Nomlengana towards Dangershoed, Mabele, Makumsha, Bebeza, Boemplaas, turn left towards Pelandaba, Blinkana, turn back towards Majuba, Tyinindini, turn left towards Mfici, Mlamli, Kroomspruit, OR from Jozana towards Bensovale, Tienbank OR from Mdlokovana, Nkopane, Tabakoloi, Zava, Naledi, Mbonisweni, turn left towards Coville, Hercshel, turn right towards Lady Grey, Herschel Smith, Bluegums, May, Bamboespruit OR towards Ntsimekweni, Manxeba, Silindeni, OR from Reitfontein Majuba, Mlamli, Kroomspruit via Voyizana, Ngquba, Lepotsa to Sterkspruit and return either way.
- 7.1.1.7. Sterkspruit (Origin), Rustenburg Taxi Rank(Rustenburg) (Destination) ecbrcud0095(3100K16000YJ10193682)From Sterkspruit Taxi Rank to Rustenburg join R726 via Zastron, Wepenaar, Hobhouse, Ladybrand, turn left via Marquard, Senekal, Arlington, Petrus Styn, Heilbron, Sasolburg, Vereeniging, Germiston, or turn left and join R709 via Tweespruit, Excelsior, Verkeedevlei, turn right and join N1 via Winburg, Ventersburg, Kronstad, Koppies, Vredefort, Parys, Vanderbjlpark, Foschville, Carletonville, Evaton, Nigel, Springs, Johannesburg, Krugersdorp, or join R726 via Dewetsdorp, join N8 via Bloemfontein (off loading) via Kimberly (off loading) or join N1 and take off-ramp via Brandfort, Theunissen, Virginia, Welkom, (off loading), Odendaalsrus, Bothaville, Wolmaranstad, Orkney, Klerksdorp, Stillfontein, Potchefstroon, ventersdorp, Koster, Derby to Rustenburg mines and return back either way.
- 7.1.1.8. Sterkspruit (Origin), Cape Town Taxi Rank(Cape Town) (Destination) ecbrcud0100(3100K14000WB10193688)From Sterkspruit to Cape Town, join R392 via Aliwal North, Burgersdorp, Venterstad, Colesberg, join N1 via Hanover, Richmond, Beaufort West or join R726 via Rouxville, Smithfield, Bethulie, or join N6 via Queenstown, Cathcart, Stutterheim, East London, or join R61 via Tarkastad, Steynsburg, Cradock, Cookhouse, Peterson, or join R58 via Barkley East, Elliot, Engcobo, join R61 via Mthatha, join N2 via Idutywa, Butterworth, join R63 via Komga, join N2 via King William's Town, Peddie, Grahamstown, Port Elizabeth, Humansdorp, Plettenburgbay, Knysna, George, or join R67 via Fort Beaufort, Adelaide, Somerset East, Graaf-Reinet, Aberdeen, Willmore, Jourbetina, Mosselbay, Riversdale, Swellendam, Somerset West, or via Laingsburg, Worcester, Wellington, Ceres, Boland Areas, Kraaifontein, Robertson, Paarl, Stellenbosch, Belville, Khayelitsha, Nyanga, Phillipi to Cape Town and return either way
- 1) AOECULB94295 2) T E MANQANQA 7701245567082

4) not available New OL

6)

7.1.) Proposed List of Routes

- 7.1.1.) Minibus taxi-type service
- 7.1.1.1. Nomlengana (Senqu Rural) (Origin), Sterkspruit (Destination) ecbrcud110(320AKR3100K100047941)From Nomlengana to Dangershoek, Mabele, Makumsha, Bebeza Boemplaas, turn left to Pelandaba, Blinkana, then back to Majuba Tyinindini, turn left to Mfici back to Majuba, Mlamli, Kroomspruit, Sterkspruit and return.

5) 1 x 15 (Seating)

Gazette Number:

3) P.O. BOX 120, STERKSPRUIT, STERKSPRUIT, 9762 HERSCHEL UNITED TAXI ASSOCIATION

ukgn-new2/14 (29 Aug 2014)

- 7.1.1.2. Jozana (Senqu Rural) (Origin), Sterkspruit (Destination) ecbrcud111(320AKS3100K100047942)From Jozana to Bensovale, Tienbank, Sterkspruit and return
- 7.1.1.3. Mdlokovana (Senqu Rural) (Origin), Bamboespruit (Senqu Rural) (Destination) ecbrcud112(320AKT320AKU00047943)From Mdlokovana, Nkopane, Tabakoloi, Zava, Naledi, Mbonisweni, turn left to Coville, Hercshel, turn right to Lady Grey, back to Herschel Smith, Bluegums, May, Bamboespruit abd return.
- 7.1.1.4. Herschel AA (Senqu Rural) (Origin), Sterkspruit (Destination) ecbrcud113(32045C3100K100047945)From Herschel to Ntsimekweni, Manxeba, Silindeni, Sterkspruit and return

- 7.1.1.5. Sterkspruit (Origin), JOHANNESBURG PARK CITY MAIN TAXI RANK (Destination) -ECBRCUD0115(3100K11001S010192454)From Sterkspruit Taxi Rank, join R726 towards Zastron, Wepenaar, Hobhouse, Ladybrand, turn left towards Marquard, Senekal, Arlington, Petrus Styn, Heilbron, Sasolburg, Vereeniging via Germiston, OR turn left and join R709 towards Tweespruit, Excelsior, Verkeedevlei, turn right and join N1 towards Winburg, Ventersburg, Kroonstad to Johannesburg and return either way.
- 7.1.1.6. Sterkspruit (Origin), Sterkspruit (Destination) ECBRCUD0116(3100K13100K100192458)From Musong, Qhoboshiyane, Tele Bridge, Hohobeng, Palmitfotein, Qhimirha, Rooiwal, St Terressa, Mbohili, Thabalisuba, turn left towards Makhethang OR from Nomlengana towards Dangershoed, Mabele, Makumsha, Bebeza, Boemplaas, turn left towards Pelandaba, Blinkana, turn back towards Majuba, Tyinindini, turn left towards Mfici, Mlamli, Kroomspruit, OR from Jozana towards Bensovale, Tienbank OR from Mdlokovana, Nkopane, Tabakoloi, Zava, Naledi, Mbonisweni, turn left towards Coville, Hercshel, turn right towards Lady Grey, Herschel Smith, Bluegums, May, Bamboespruit OR towards Ntsimekweni, Manxeba, Silindeni, OR from Reitfontein Majuba, Mlamli, Kroomspruit via Voyizana, Ngquba, Lepotsa to Sterkspruit and return either way.
- 7.1.1.7. Sterkspruit (Origin), Rustenburg Taxi Rank(Rustenburg) (Destination) ecbrcud0095(3100K16000YJ10193682)From Sterkspruit Taxi Rank to Rustenburg join R726 via Zastron, Wepenaar, Hobhouse, Ladybrand, turn left via Marquard, Senekal, Arlington, Petrus Styn, Heilbron, Sasolburg, Vereeniging, Germiston, or turn left and join R709 via Tweespruit, Excelsior, Verkeedevlei, turn right and join N1 via Winburg, Ventersburg, Kronstad, Koppies, Vredefort, Parys, Vanderbjlpark, Foschville, Carletonville, Evaton, Nigel, Springs, Johannesburg, Krugersdorp, or join R726 via Dewetsdorp, join N8 via Bloemfontein (off loading) via Kimberly (off loading) or join N1 and take off-ramp via Brandfort, Theunissen, Virginia, Welkom, (off loading), Odendaalsrus, Bothaville, Wolmaranstad, Orkney, Klerksdorp, Stillfontein, Potchefstroon, ventersdorp, Koster, Derby to Rustenburg mines and return back either way.
- 7.1.1.8. Sterkspruit (Origin), Cape Town Taxi Rank(Cape Town) (Destination) ecbrcud0100(3100K14000WB10193688)From Sterkspruit to Cape Town, join R392 via Aliwal North, Burgersdorp, Venterstad, Colesberg, join N1 via Hanover, Richmond, Beaufort West or join R726 via Rouxville, Smithfield, Bethulie, or join N6 via Queenstown, Cathcart, Stutterheim, East London, or join R61 via Tarkastad, Steynsburg, Cradock, Cookhouse, Peterson, or join R58 via Barkley East, Elliot, Engcobo, join R61 via Mthatha, join N2 via Idutywa, Butterworth, join R63 via Komga, join N2 via King William's Town, Peddie, Grahamstown, Port Elizabeth, Humansdorp, Plettenburgbay, Knysna, George, or join R67 via Fort Beaufort, Adelaide, Somerset East, Graaf-Reinet, Aberdeen, Willmore, Jourbetina, Mosselbay, Riversdale, Swellendam, Somerset West, or via Laingsburg, Worcester, Wellington, Ceres, Boland Areas, Kraaifontein, Robertson, Paarl, Stellenbosch, Belville, Khayelitsha, Nyanga, Phillipi to Cape Town and return either way
- 1) AOECULB94307 2) L BEJE 8706105745081
- 4) not available New OL
- 6)
- 7.1.) Proposed List of Routes

7.1.1.) Minibus taxi-type service

7.1.1.1. Nomlengana (Senqu Rural) (Origin), Sterkspruit (Destination) - ecbrcud110(320AKR3100K100047941)From Nomlengana to Dangershoek, Mabele, Makumsha, Bebeza Boemplaas, turn left to Pelandaba, Blinkana, then back to Majuba Tyinindini, turn left to Mfici back to Majuba, Mlamli, Kroomspruit, Sterkspruit and return.

5) 1 x 13 (Seating) Gazette Number:

3) P.O. BOX 120, STERKSPRUIT, STERKSPRUIT, 9762

ukgn-new2/14 (29 Aug 2014)

HERSCHEL UNITED TAXI ASSOCIATION

- 7.1.1.2. Jozana (Senqu Rural) (Origin), Sterkspruit (Destination) ecbrcud111(320AKS3100K100047942)From Jozana to Bensovale, Tienbank, Sterkspruit and return
- 7.1.1.3. Mdlokovana (Senqu Rural) (Origin), Bamboespruit (Senqu Rural) (Destination) ecbrcud112(320AKT320AKU00047943)From Mdlokovana, Nkopane, Tabakoloi, Zava, Naledi, Mbonisweni, turn left to Coville, Hercshel, turn right to Lady Grey, back to Herschel Smith, Bluegums, May, Bamboespruit abd return.
- 7.1.1.4. Herschel AA (Senqu Rural) (Origin), Sterkspruit (Destination) ecbrcud113(32045C3100K100047945)From Herschel to Ntsimekweni, Manxeba, Silindeni, Sterkspruit and return
- 7.1.1.5. Sterkspruit (Origin), JOHANNESBURG PARK CITY MAIN TAXI RANK (Destination) -ECBRCUD0115(3100K11001S010192454)From Sterkspruit Taxi Rank, join R726 towards Zastron, Wepenaar, Hobhouse, Ladybrand, turn left towards Marquard, Senekal, Arlington, Petrus Styn, Heilbron, Sasolburg, Vereeniging via Germiston, OR turn left and join R709 towards Tweespruit, Excelsior, Verkeedevlei, turn right and join N1 towards Winburg, Ventersburg, Kroonstad to Johannesburg and return either way.
- 7.1.1.6. Sterkspruit (Origin), Sterkspruit (Destination) ECBRCUD0116(3100K13100K100192458)From Musong, Qhoboshiyane, Tele Bridge, Hohobeng, Palmitfotein, Qhimirha, Rooiwal, St Terressa, Mbohili, Thabalisuba, turn left towards Makhethang OR from Nomlengana towards Dangershoed, Mabele, Makumsha, Bebeza, Boemplaas, turn left towards Pelandaba, Blinkana, turn back towards Majuba, Tyinindini, turn left towards Mfici, Mlamli, Kroomspruit, OR from Jozana towards Bensovale, Tienbank OR from Mdlokovana, Nkopane, Tabakoloi, Zava, Naledi, Mbonisweni, turn left towards Coville, Hercshel, turn right towards Lady Grey, Herschel Smith, Bluegums, May, Bamboespruit OR towards Ntsimekweni,

Manxeba, Silindeni, OR from Reitfontein Majuba, Mlamli, Kroomspruit via Voyizana, Ngquba, Lepotsa to Sterkspruit and return either way.

- 7.1.1.7. Sterkspruit (Origin), Rustenburg Taxi Rank(Rustenburg) (Destination) ecbrcud0095(3100K16000YJ10193682)From Sterkspruit Taxi Rank to Rustenburg join R726 via Zastron, Wepenaar, Hobhouse, Ladybrand, turn left via Marquard, Senekal, Arlington, Petrus Styn, Heilbron, Sasolburg, Vereeniging, Germiston, or turn left and join R709 via Tweespruit, Excelsior, Verkeedevlei, turn right and join N1 via Winburg, Ventersburg, Kronstad, Koppies, Vredefort, Parys, Vanderbjlpark, Foschville, Carletonville, Evaton, Nigel, Springs, Johannesburg, Krugersdorp, or join R726 via Dewetsdorp, join N8 via Bloemfontein (off loading) via Kimberly (off loading) or join N1 and take off-ramp via Brandfort, Theunissen, Virginia, Welkom, (off loading), Odendaalsrus, Bothaville, Wolmaranstad, Orkney, Klerksdorp, Stillfontein, Potchefstroon, ventersdorp, Koster, Derby to Rustenburg mines and return back either way.
- 7.1.1.8. Sterkspruit (Origin), Cape Town Taxi Rank(Cape Town) (Destination) ecbrcud0100(3100K14000WB10193688)From Sterkspruit to Cape Town, join R392 via Aliwal North, Burgersdorp, Venterstad, Colesberg, join N1 via Hanover, Richmond, Beaufort West or join R726 via Rouxville, Smithfield, Bethulie, or join N6 via Queenstown, Cathcart, Stutterheim, East London, or join R61 via Tarkastad, Steynsburg, Cradock, Cookhouse, Peterson, or join R58 via Barkley East, Elliot, Engcobo, join R61 via Mthatha, join N2 via Idutywa, Butterworth, join R63 via Komga, join N2 via King William's Town, Peddie, Grahamstown, Port Elizabeth, Humansdorp, Plettenburgbay, Knysna, George, or join R67 via Fort Beaufort, Adelaide, Somerset East, Graaf-Reinet, Aberdeen, Willmore, Jourbetina, Mosselbay, Riversdale, Swellendam, Somerset West, or via Laingsburg, Worcester, Wellington, Ceres, Boland Areas, Kraaifontein, Robertson, Paarl, Stellenbosch, Belville, Khayelitsha, Nyanga, Phillipi to Cape Town and return either way

1) AOECULB94330	2) NOMBULELO FAITH QONGO 7906061157088	3) 2260 STUMLEN LOCATION, ZASTRON, ZASTRON, 9950 HERSCHEL UNITED TAXI ASSOCIATION
4) not available 6)	New OL	5) 1 x 14 (Seating) Gazette Number: ukgn-new2/14 (29 Aug 2014)

7.1.) Proposed List of Routes

- 7.1.1.) Minibus taxi-type service
- 7.1.1.1. Nomlengana (Senqu Rural) (Origin), Sterkspruit (Destination) ecbrcud110(320AKR3100K100047941)From Nomlengana to Dangershoek, Mabele, Makumsha, Bebeza Boemplaas, turn left to Pelandaba, Blinkana, then back to Majuba Tyinindini, turn left to Mfici back to Majuba, Mlamli, Kroomspruit, Sterkspruit and return.
- 7.1.1.2. Jozana (Senqu Rural) (Origin), Sterkspruit (Destination) ecbrcud111(320AKS3100K100047942)From Jozana to Bensovale, Tienbank, Sterkspruit and return
- 7.1.1.3. Mdlokovana (Senqu Rural) (Origin), Bamboespruit (Senqu Rural) (Destination) ecbrcud112(320AKT320AKU00047943)From Mdlokovana, Nkopane, Tabakoloi, Zava, Naledi, Mbonisweni, turn left to Coville, Hercshel, turn right to Lady Grey, back to Herschel Smith, Bluegums, May, Bamboespruit abd return.
- 7.1.1.4. Herschel AA (Senqu Rural) (Origin), Sterkspruit (Destination) ecbrcud113(32045C3100K100047945)From Herschel to Ntsimekweni, Manxeba, Silindeni, Sterkspruit and return
- 7.1.1.5. Sterkspruit (Origin), JOHANNESBURG PARK CITY MAIN TAXI RANK (Destination) -ECBRCUD0115(3100K11001S010192454)From Sterkspruit Taxi Rank, join R726 towards Zastron, Wepenaar, Hobhouse, Ladybrand, turn left towards Marquard, Senekal, Arlington, Petrus Styn, Heilbron, Sasolburg, Vereeniging via Germiston, OR turn left and join R709 towards Tweespruit, Excelsior, Verkeedevlei, turn right and join N1 towards Winburg, Ventersburg, Kroonstad to Johannesburg and return either way.
- 7.1.1.6. Sterkspruit (Origin), Sterkspruit (Destination) ECBRCUD0116(3100K13100K100192458)From Musong, Qhoboshiyane, Tele Bridge, Hohobeng, Palmitfotein, Qhimirha, Rooiwal, St Terressa, Mbohili, Thabalisuba, turn left towards Makhethang OR from Nomlengana towards Dangershoed, Mabele, Makumsha, Bebeza, Boemplaas, turn left towards Pelandaba, Blinkana, turn back towards Majuba, Tyinindini, turn left towards Mfici, Mlamli, Kroomspruit, OR from Jozana towards Bensovale, Tienbank OR from Mdlokovana, Nkopane, Tabakoloi, Zava, Naledi, Mbonisweni, turn left towards Coville, Hercshel, turn right towards Lady Grey, Herschel Smith, Bluegums, May, Bamboespruit OR towards Ntsimekweni, Manxeba, Silindeni, OR from Reitfontein Majuba, Mlamli, Kroomspruit via Voyizana, Ngquba, Lepotsa to Sterkspruit and return either way.
- 7.1.1.7. Sterkspruit (Origin), Rustenburg Taxi Rank(Rustenburg) (Destination) ecbrcud0095(3100K16000YJ10193682)From Sterkspruit Taxi Rank to Rustenburg join R726 via Zastron, Wepenaar, Hobhouse, Ladybrand, turn left via Marquard, Senekal, Arlington, Petrus Styn, Heilbron, Sasolburg, Vereeniging, Germiston, or turn left and join R709 via Tweespruit, Excelsior, Verkeedevlei, turn right and join N1 via Winburg, Ventersburg, Kronstad, Koppies, Vredefort, Parys, Vanderbjlpark, Foschville, Carletonville, Evaton, Nigel, Springs, Johannesburg, Krugersdorp, or join R726 via Dewetsdorp, join N8 via Bloemfontein (off loading) via Kimberly (off loading) or join N1 and take off-ramp via Brandfort, Theunissen, Virginia, Welkom, (off loading), Odendaalsrus, Bothaville, Wolmaranstad, Orkney, Klerksdorp, Stillfontein, Potchefstroon, ventersdorp, Koster, Derby to Rustenburg mines and return back either way.

7.1.1.8. Sterkspruit (Origin), Cape Town Taxi Rank(Cape Town) (Destination) - ecbrcud0100(3100K14000WB10193688)From Sterkspruit to Cape Town, join R392 via Aliwal North, Burgersdorp, Venterstad, Colesberg, join N1 via Hanover, Richmond, Beaufort West or join R726 via Rouxville, Smithfield, Bethulie, or join N6 via Queenstown, Cathcart, Stutterheim, East London, or join R61 via Tarkastad, Steynsburg, Cradock, Cookhouse, Peterson, or join R58 via Barkley East, Elliot, Engcobo, join R61 via Mthatha, join N2 via Idutywa, Butterworth, join R63 via Komga, join N2 via King William's Town, Peddie, Grahamstown, Port Elizabeth, Humansdorp, Plettenburgbay, Knysna, George, or join R67 via Fort Beaufort, Adelaide, Somerset East, Graaf-Reinet, Aberdeen, Willmore, Jourbetina, Mosselbay, Riversdale, Swellendam, Somerset West, or via Laingsburg, Worcester, Wellington, Ceres, Boland Areas, Kraaifontein, Robertson, Paarl, Stellenbosch, Belville, Khayelitsha, Nyanga, Phillipi to Cape Town and return either way

### 1) AOECULB94492 2) WILLIAM MOEKETSI MOAHLULI 7209145753083

4) not available New OL

3) PO BOX 563, STERKSPRUIT, STERKSPRUIT, 9762 HERSCHEL UNITED TAXI ASSOCIATION
5) 1 x 13 (Seating)
Gazette Number: ukgn-new2/14 (29 Aug 2014)

- 4) not
   6)
- 7.1.) Proposed List of Routes
- 7.1.1.) Minibus taxi-type service
- 7.1.1.1. Jozana (Senqu Rural) (Origin), Sterkspruit (Destination) ecbrcud111(320AKS3100K100047942)From Jozana to Bensovale, Tienbank, Sterkspruit and return
- 7.1.1.2. Mdlokovana (Senqu Rural) (Origin), Bamboespruit (Senqu Rural) (Destination) ecbrcud112(320AKT320AKU00047943)From Mdlokovana, Nkopane, Tabakoloi, Zava, Naledi, Mbonisweni, turn left to Coville, Hercshel, turn right to Lady Grey, back to Herschel Smith, Bluegums, May, Bamboespruit abd return.
- 7.1.1.3. Sterkspruit (Origin), Sterkspruit (Destination) ECBRCUD0116(3100K13100K100192458)From Musong, Qhoboshiyane, Tele Bridge, Hohobeng, Palmitfotein, Qhimirha, Rooiwal, St Terressa, Mbohili, Thabalisuba, turn left towards Makhethang OR from Nomlengana towards Dangershoed, Mabele, Makumsha, Bebeza, Boemplaas, turn left towards Pelandaba, Blinkana, turn back towards Majuba, Tyinindini, turn left towards Mfici, Mlamli, Kroomspruit, OR from Jozana towards Bensovale, Tienbank OR from Mdlokovana, Nkopane, Tabakoloi, Zava, Naledi, Mbonisweni, turn left towards Coville, Hercshel, turn right towards Lady Grey, Herschel Smith, Bluegums, May, Bamboespruit OR towards Ntsimekweni, Manxeba, Silindeni, OR from Reitfontein Majuba, Mlamli, Kroomspruit via Voyizana, Ngquba, Lepotsa to Sterkspruit and return either way.
- 7.1.1.4. Sterkspruit (Origin), Cape Town Taxi Rank(Cape Town) (Destination) ecbrcud0100(3100K14000WB10193688)From Sterkspruit to Cape Town, join R392 via Aliwal North, Burgersdorp, Venterstad, Colesberg, join N1 via Hanover, Richmond, Beaufort West or join R726 via Rouxville, Smithfield, Bethulie, or join N6 via Queenstown, Cathcart, Stutterheim, East London, or join R61 via Tarkastad, Steynsburg, Cradock, Cookhouse, Peterson, or join R58 via Barkley East, Elliot, Engcobo, join R61 via Mthatha, join N2 via Idutywa, Butterworth, join R63 via Komga, join N2 via King William's Town, Peddie, Grahamstown, Port Elizabeth, Humansdorp, Plettenburgbay, Knysna, George, or join R67 via Fort Beaufort, Adelaide, Somerset East, Graaf-Reinet, Aberdeen, Willmore, Jourbetina, Mosselbay, Riversdale, Swellendam, Somerset West, or via Laingsburg, Worcester, Wellington, Ceres, Boland Areas, Kraaifontein, Robertson, Paarl, Stellenbosch, Belville, Khayelitsha, Nyanga, Phillipi to Cape Town and return either way
- 7.1.1.5. Sterkspruit (Origin), Cape Town Taxi Rank(Cape Town) (Destination) ecbrcud0120(3100K14000WB10201485)From Sterkspruit join R392 via Aliwal North, Burgersdorp, Venterstad, Colesberg, join N1 via Hanover, Richmond, Beaufort West, or join R726 via Rouxville, Smithfield, Bethuli, or join N6 via Queenstown, Cathcart, Stutterheim, East London, or join R61 via Tarkastad, Steynsburg, Cradock, Cookhouse, Peterson, or join R58 via Barkly East, Elliot, Engcobo, join R61 via Mthatha, join N2 via Idutywa, Butterworth, join R63 via Komga, join N2 via King William's Town, Peddie, Grahamstown, Port Elizabeth, Humansdorp, Plettenbergbay, Knysna, George, or join R67 via Fort Beaufort, Adelaide, Somerset East, Graaff-Reinet, Aberdeen, Wilmore, Jourbetina, Mosselbay, Riversdale, Swellendam, Somerset West, or via Laingsburg, Worcester, Wellington, Ceres, Boland Areas, Kraaifontein, Robertson, Paarl, Stellenbosch, Bellville, Khayelitsha, Nyanga, Phillipi or join R31 via Barkly West, Danieskuil, Postmasburg, join N14 towards Upington, (off-loading), or join N12 towards Hopetown, Britstown, De Aar, join N10 towards Kakamas, Pofadder, Springbok, join N7 towards Garies, Klawer, Vredendal, Clanwilliam, Citrusdal, Calvinia, Southland, Williston, Carnavon to Cape Town and return either way.
- 7.1.1.6. Sterkspruit (Origin), Johannesburg Taxi Rank (Destination) ecbrcud0121(3100K11000Z310201486)From Sterkspruit Taxi Rank join R726 towards Zastron, Wepener, Hobhouse, Ladybrand, turn left towards Marquard, Senekal, Arlington, Petrus Styn, Heilbron, Sasolburg, Vereeniging, via Germiston, or turn left and join R709 towards Tweespruit, Excelsior, Verkeerdevlei, turn right and join N1 towards Winburg, Ventersburg, Kroonstad, Johannesburg, or join R726 towards Ficksburg, Fouriesburg, Bethlehem, Warden, Standerton, Secunda, join N17 via Springs or join R392 via Lady Grey, join R58 via Elliot, turn left and join R56 via Maclear, Tsolo, join N2 via Qumbu, Mount Frere, Mount Ayliff or join R726 via Kerstell, Qwaqwa, Harrismith, join N3 via Escourt, Pietermaritzburg, Pinetown, or join R56 via Mount Fletcher, Matatiele, Kokstad join N2 via Durban and join N3 to Johannesburg and return either way.
- 7.1.1.7. Sterkspruit (Origin), Rustenburg (Destination) ecbrcud01122(3100K16100IN10201487)From Sterkspruit Taxi Rank join R726 via Zastron, Wepener, Hobhouse, Ladybrand, turn left via Marquard, Senekal, Arlington, Petrus Styn, Heilbron,

Sasolburg, Vereeniging, Germiston, or turn left and join R709 via Tweespruit, Excelsior, Verkeerdevlei, turn right and join N1 via Winburg, Ventersburg, Kroonstad, Koppies, Vredefort, Parys, Vanderbeilpark, Foschville, Carletonville, Evaton, Nigel, Springs, Johannesburg, Krugersdorp, or join R726 via Dewetsdorp, join N8 via Bloemfontein, (off loading), via Kimberly, (off loading), or join N1 and off-ramp and via Brandfort, Theunissen, Virginia, Welkom, (off-loading), Odendaalsrus, Bothaville, Wolmaranstad, Orkney, Klerksdorp, Stilfontein, Potchefstroom, Ventersdorp, Koster, Derby to Rustenburg mines, Ziniaville, Northem and return back either way

- 7.1.1.8. Nomlengana (Senqu Rural) (Origin), Sterkspruit (Destination) ecbrcud110(320AKR3100K100047941)From Nomlengana to Dangershoek, Mabele, Makumsha, Bebeza Boemplaas, turn left to Pelandaba, Blinkana, then back to Majuba Tyinindini, turn left to Mfici back to Majuba, Mlamli, Kroomspruit, Sterkspruit and return.
- 7.1.1.9. Herschel AA (Senqu Rural) (Origin), Sterkspruit (Destination) ecbrcud113(32045C3100K100047945)From Herschel to Ntsimekweni, Manxeba, Silindeni, Sterkspruit and return

1) AOECULB94493	2) JIMMY VUSUMZI MBANGULA	3) P.O BOX 86, STERKSPRUIT, STREKSPRUIT, 9762
4) not available	6508045838089 New OL	5) 1 x 14 (Seating)
6)		Gazette Number: ukgn-new2/14 (29 Aug 2014)

7.1.) Proposed List of Routes

7.1.1.) Charter service

7.1.1.1. Sterkspruit (Origin), Sterkspruit (Destination) - ecbrcudchar0004(3100K13100K100131364)The conveyence of persons and their personal effects on pre-arranged trips from Sterkspruit to points within the boundaries of South Africa and return

1) AOECULB94496	2) Archibold L	_ulamile Juleka 76030457870863)	Dulcie's Nek Store, PO BOX 5036, Sterkspruit, 9762
		HE	ERSCHEL UNITED TAXI ASSOCIATION
<ol><li>not available</li></ol>	New OL	. 5)1>	< 15 (Seating)
6)		Gaze	tte Number: ukgn-new2/14 (29 Aug 2014)

7.1.) Proposed List of Routes

- 7.1.1.) Minibus taxi-type service
- 7.1.1.1. Nomlengana (Senqu Rural) (Origin), Sterkspruit (Destination) ecbrcud110(320AKR3100K100047941)From Nomlengana to Dangershoek, Mabele, Makumsha, Bebeza Boemplaas, turn left to Pelandaba, Blinkana, then back to Majuba Tyinindini, turn left to Mfici back to Majuba, Mlamli, Kroomspruit, Sterkspruit and return.
- 7.1.1.2. Jozana (Senqu Rural) (Origin), Sterkspruit (Destination) ecbrcud111(320AKS3100K100047942)From Jozana to Bensovale, Tienbank, Sterkspruit and return
- 7.1.1.3. Mdlokovana (Senqu Rural) (Origin), Bamboespruit (Senqu Rural) (Destination) ecbrcud112(320AKT320AKU00047943)From Mdlokovana, Nkopane, Tabakoloi, Zava, Naledi, Mbonisweni, turn left to Coville, Hercshel, turn right to Lady Grey, back to Herschel Smith, Bluegums, May, Bamboespruit abd return.
- 7.1.1.4. Herschel AA (Senqu Rural) (Origin), Sterkspruit (Destination) ecbrcud113(32045C3100K100047945)From Herschel to Ntsimekweni, Manxeba, Silindeni, Sterkspruit and return
- 7.1.1.5. Sterkspruit (Origin), Sterkspruit (Destination) ECBRCUD0116(3100K13100K100192458)From Musong, Qhoboshiyane, Tele Bridge, Hohobeng, Palmitfotein, Qhimirha, Rooiwal, St Terressa, Mbohili, Thabalisuba, turn left towards Makhethang OR from Nomlengana towards Dangershoed, Mabele, Makumsha, Bebeza, Boemplaas, turn left towards Pelandaba, Blinkana, turn back towards Majuba, Tyinindini, turn left towards Mfici, Mlamli, Kroomspruit, OR from Jozana towards Bensovale, Tienbank OR from Mdlokovana, Nkopane, Tabakoloi, Zava, Naledi, Mbonisweni, turn left towards Coville, Hercshel, turn right towards Lady Grey, Herschel Smith, Bluegums, May, Bamboespruit OR towards Ntsimekweni, Manxeba, Silindeni, OR from Reitfontein Majuba, Mlamli, Kroomspruit via Voyizana, Ngquba, Lepotsa to Sterkspruit and return either way.
- 7.1.1.6. Sterkspruit (Origin), Rustenburg Taxi Rank(Rustenburg) (Destination) ecbrcud0095(3100K16000YJ10193682)From Sterkspruit Taxi Rank to Rustenburg join R726 via Zastron, Wepenaar, Hobhouse, Ladybrand, turn left via Marquard, Senekal, Arlington, Petrus Styn, Heilbron, Sasolburg, Vereeniging, Germiston, or turn left and join R709 via Tweespruit, Excelsior, Verkeedevlei, turn right and join N1 via Winburg, Ventersburg, Kronstad, Koppies, Vredefort, Parys, Vanderbjlpark, Foschville, Carletonville, Evaton, Nigel, Springs, Johannesburg, Krugersdorp, or join R726 via Dewetsdorp, join N8 via Bloemfontein (off loading) via Kimberly (off loading) or join N1 and take off-ramp via Brandfort, Theunissen, Virginia, Welkom, (off loading), Odendaalsrus, Bothaville, Wolmaranstad, Orkney, Klerksdorp, Stillfontein, Potchefstroon, ventersdorp, Koster, Derby to Rustenburg mines and return back either way.

- 7.1.1.7. Sterkspruit (Origin), Cape Town Taxi Rank(Cape Town) (Destination) ecbrcud0100(3100K14000WB10193688)From Sterkspruit to Cape Town, join R392 via Aliwal North, Burgersdorp, Venterstad, Colesberg, join N1 via Hanover, Richmond, Beaufort West or join R726 via Rouxville, Smithfield, Bethulie, or join N6 via Queenstown, Cathcart, Stutterheim, East London, or join R61 via Tarkastad, Steynsburg, Cradock, Cookhouse, Peterson, or join R58 via Barkley East, Elliot, Engcobo, join R61 via Mthatha, join N2 via Idutywa, Butterworth, join R63 via Komga, join N2 via King William's Town, Peddie, Grahamstown, Port Elizabeth, Humansdorp, Plettenburgbay, Knysna, George, or join R67 via Fort Beaufort, Adelaide, Somerset East, Graaf-Reinet, Aberdeen, Willmore, Jourbetina, Mosselbay, Riversdale, Swellendam, Somerset West, or via Laingsburg, Worcester, Wellington, Ceres, Boland Areas, Kraaifontein, Robertson, Paarl, Stellenbosch, Belville, Khayelitsha, Nyanga, Phillipi to Cape Town and return either way
- 7.1.1.8. Sterkspruit (Origin), Johannesburg Taxi Rank (Destination) ecbrcud0121(3100K11000Z310201486)From Sterkspruit Taxi Rank join R726 towards Zastron, Wepener, Hobhouse, Ladybrand, turn left towards Marquard, Senekal, Arlington, Petrus Styn, Heilbron, Sasolburg, Vereeniging, via Germiston, or turn left and join R709 towards Tweespruit, Excelsior, Verkeerdevlei, turn right and join N1 towards Winburg, Ventersburg, Kroonstad, Johannesburg, or join R726 towards Ficksburg, Fouriesburg, Bethlehem, Warden, Standerton, Secunda, join N17 via Springs or join R392 via Lady Grey, join R58 via Elliot, turn left and join R56 via Maclear, Tsolo, join N2 via Qumbu, Mount Frere, Mount Ayliff or join R726 via Kerstell, Qwaqwa, Harrismith, join N3 via Escourt, Pietermaritzburg, Pinetown, or join R56 via Mount Fletcher, Matatiele, Kokstad join N2 via Durban and join N3 to Johannesburg and return either way.

1) AOECULB94624	2) L MOSALA 8205045850085	3) P.O. BOX 413, STERKSPRUIT, STERKSPRUIT, 9762 HERSCHEL UNITED TAXI ASSOCIATION		
<ol> <li>4) not available</li> <li>6)</li> </ol>	New OL	5) 1 x 13 (Seating) Gazette Number: ukgn-new2/14 (29 Aug 2014)		

- 7.1.) Proposed List of Routes
- 7.1.1.) Minibus taxi-type service
- 7.1.1.1. Nomlengana (Senqu Rural) (Origin), Sterkspruit (Destination) ecbrcud110(320AKR3100K100047941)From Nomlengana to Dangershoek, Mabele, Makumsha, Bebeza Boemplaas, turn left to Pelandaba, Blinkana, then back to Majuba Tyinindini, turn left to Mfici back to Majuba, Mlamli, Kroomspruit, Sterkspruit and return.
- 7.1.1.2. Jozana (Senqu Rural) (Origin), Sterkspruit (Destination) ecbrcud111(320AKS3100K100047942)From Jozana to Bensovale, Tienbank, Sterkspruit and return
- 7.1.1.3. Mdlokovana (Senqu Rural) (Origin), Bamboespruit (Senqu Rural) (Destination) ecbrcud112(320AKT320AKU00047943)From Mdlokovana, Nkopane, Tabakoloi, Zava, Naledi, Mbonisweni, turn left to Coville, Hercshel, turn right to Lady Grey, back to Herschel Smith, Bluegums, May, Bamboespruit abd return.
- 7.1.1.4. Herschel AA (Senqu Rural) (Origin), Sterkspruit (Destination) ecbrcud113(32045C3100K100047945)From Herschel to Ntsimekweni, Manxeba, Silindeni, Sterkspruit and return
- 7.1.1.5. Sterkspruit (Origin), Sterkspruit (Destination) ECBRCUD0116(3100K13100K100192458)From Musong, Qhoboshiyane, Tele Bridge, Hohobeng, Palmitfotein, Qhimirha, Rooiwal, St Terressa, Mbohili, Thabalisuba, turn left towards Makhethang OR from Nomlengana towards Dangershoed, Mabele, Makumsha, Bebeza, Boemplaas, turn left towards Pelandaba, Blinkana, turn back towards Majuba, Tyinindini, turn left towards Mfici, Mlamli, Kroomspruit, OR from Jozana towards Bensovale, Tienbank OR from Mdlokovana, Nkopane, Tabakoloi, Zava, Naledi, Mbonisweni, turn left towards Coville, Hercshel, turn right towards Lady Grey, Herschel Smith, Bluegums, May, Bamboespruit OR towards Ntsimekweni, Manxeba, Silindeni, OR from Reitfontein Majuba, Mlamli, Kroomspruit via Voyizana, Ngquba, Lepotsa to Sterkspruit and return either way.
- 7.1.1.6. Sterkspruit (Origin), Rustenburg Taxi Rank(Rustenburg) (Destination) ecbrcud0095(3100K16000YJ10193682)From Sterkspruit Taxi Rank to Rustenburg join R726 via Zastron, Wepenaar, Hobhouse, Ladybrand, turn left via Marquard, Senekal, Arlington, Petrus Styn, Heilbron, Sasolburg, Vereeniging, Germiston, or turn left and join R709 via Tweespruit, Excelsior, Verkeedevlei, turn right and join N1 via Winburg, Ventersburg, Kronstad, Koppies, Vredefort, Parys, Vanderbjlpark, Foschville, Carletonville, Evaton, Nigel, Springs, Johannesburg, Krugersdorp, or join R726 via Dewetsdorp, join N8 via Bloemfontein (off loading) via Kimberly (off loading) or join N1 and take off-ramp via Brandfort, Theunissen, Virginia, Welkom, (off loading), Odendaalsrus, Bothaville, Wolmaranstad, Orkney, Klerksdorp, Stillfontein, Potchefstroon, ventersdorp, Koster, Derby to Rustenburg mines and return back either way.
- 7.1.1.7. Sterkspruit (Origin), Cape Town Taxi Rank(Cape Town) (Destination) ecbrcud0100(3100K14000WB10193688)From Sterkspruit to Cape Town, join R392 via Aliwal North, Burgersdorp, Venterstad, Colesberg, join N1 via Hanover, Richmond, Beaufort West or join R726 via Rouxville, Smithfield, Bethulie, or join N6 via Queenstown, Cathcart, Stutterheim, East London, or join R61 via Tarkastad, Steynsburg, Cradock, Cookhouse, Peterson, or join R58 via Barkley East, Elliot, Engcobo, join R61 via Mthatha, join N2 via Idutywa, Butterworth, join R63 via Komga, join N2 via King William's Town, Peddie, Grahamstown, Port Elizabeth, Humansdorp, Plettenburgbay, Knysna, George, or join R67 via Fort Beaufort, Adelaide, Somerset East, Graaf-Reinet, Aberdeen, Willmore, Jourbetina, Mosselbay, Riversdale, Swellendam, Somerset West, or via Laingsburg, Worcester, Wellington, Ceres, Boland Areas, Kraaifontein, Robertson,

Paarl, Stellenbosch, Belville, Khayelitsha, Nyanga, Phillipi to Cape Town and return either way

7.1.1.8. Sterkspruit (Origin), Johannesburg Taxi Rank (Destination) - ecbrcud0121(3100K11000Z310201486)From Sterkspruit Taxi Rank join R726 towards Zastron, Wepener, Hobhouse, Ladybrand, turn left towards Marquard, Senekal, Arlington, Petrus Styn, Heilbron, Sasolburg, Vereeniging, via Germiston, or turn left and join R709 towards Tweespruit, Excelsior, Verkeerdevlei, turn right and join N1 towards Winburg, Ventersburg, Kroonstad, Johannesburg, or join R726 towards Ficksburg, Fouriesburg, Bethlehem, Warden, Standerton, Secunda, join N17 via Springs or join R392 via Lady Grey, join R58 via Elliot, turn left and join R56 via Maclear, Tsolo, join N2 via Qumbu, Mount Frere, Mount Ayliff or join R726 via Kerstell, Qwaqwa, Harrismith, join N3 via Escourt, Pietermaritzburg, Pinetown, or join R56 via Mount Fletcher, Matatiele, Kokstad join N2 via Durban and join N3 to Johannesburg and return either way.

### 1) AOECULB94781 2) T Mabandla 4809295629083

3) P O BOX 27, MACLEAR, MACLEAR, 5470 Maclear Taxi Association
5) 1 x 13 (Seating)
Gazette Number: ukgn-new2/14 (29 Aug 2014)

- 4) LECULB25442 Transfer of OL6)
- 7.1.) Proposed List of Routes
- 7.1.1.) Minibus taxi-type service
- 7.1.1.1. Maclear (Origin), Maclear (Destination) ecbrcud049(3100CE3100CE00046331)From Maclear Rank, along unmarked gravel roads to Tsitsana, Ramatiya, Goji, Mdeni, Ngqayi and Mdakana Villages and return.
- 7.1.1.2. Maclear (Origin), Ugie (Destination) ecbrcud050(3100CE3100L800046332)From Maclear Rank, along R396, join R56 to Ugie Rank and return.
- 7.1.1.3. Maclear (Origin), Mount Fletcher (Destination) ecbrcud051(3100CE3100EH00046333)From Maclear Rank, along R396, join R56 to Mount Fletcher and return.
- 7.1.1.4. Maclear (Origin), Elliot (Destination) ecbrcud052(3100CE31005410046334)From Maclear Rank, along R396, join R56 to Elliot Rank and return.
- 7.1.1.5. Maclear (Origin), Tsolo (Destination) ecbrcud053(3100CE3100L010046336)From Maclear Rank, along R396 to Tsolo and return.
- 7.1.1.6. Maclear (Origin), Cape Town CBD (City of Cape Town) (Destination) ecbrcud054(3100CE4209SS10046337)From Maclear Rank, along R396, along R56 via Molteno, join N9 to Aberdeen, along R61 to Beaufort West, along N1 via Laingsburg to authorized Cape Town Rank and return.
- 7.1.1.7. Maclear (Origin), Cape Town CBD (City of Cape Town) (Destination) ecbrcud055(3100CE4209SS10046338)From Maclear Rank, along R396, along R56 via Molteno, join via Aberdeen and Willowmore, join N12 to George, along N2 via Mossel Bay and Somerset West to authorized Cape Town Rank and return.
- 7.1.1.8. Maclear (Origin), Cape Town CBD (City of Cape Town) (Destination) ecbrcud056(3100CE4209SS10046339)From Maclear Rank, along R396 via Tsolo, join N2 via Butterworth to East London, along R72 via Port Alfred, join N2 via Port Elizabeth and Somerset West to authorized Cape Town Rank and return.
- 7.1.1.9. Maclear (Origin), Welkom (Destination) ecbrcud057(3100CE7100MF10046340)From Maclear Rank, along R396, along R56 to Elliot, along R58 via Lady Grey to Aliwal North, along N6, join N1 bypassing Bloemfontein, join R73 to Virginia, along R30 to authorized Welkom Rank and return.
- 7.1.1.1 Maclear (Origin), Johannesburg Other (Johannesburg South) (Destination) ecbrcud058(3100CE12059J10046342)From Maclear Rank, along R396, along R56 to Elliot, along R58 via Lady Grey to Aliwal North, along N6, join N1 bypassing Bloemfontein, join R73 to Virginia, along R30 via Welkom to Klerksdorp, along N12 via Potchefstroom to authorized Johannesburg Rank and return.
- 7.1.1.1 Maclear (Origin), Johannesburg Other (Johannesburg South) (Destination) ecbrcud059(3100CE12059J10046343)From Maclear Rank, along R396, along R56 to Elliot, along R58 via Lady Grey to Aliwal North, along N6, join N1 bypassing Bloemfontein, join R73 to Virginia, along R30 to Welkom, along R34 to Kroonstad, along N1 to authorized Johannesburg Rank and return.
- 7.1.1.1 Maclear (Origin), Durban Metro (Destination) ecbrcud060(3100CE21004R10046344)From Maclear Rank, along R396 via Tsolo, join N2 via Umtata and Port Shepstone to authorized Durban Rank and return.

1) AOECULB95432 2) N MACINGANE 7511025429084

3) P.O. BOX 120, STERKSPRUIT, STERKSPRUIT, 9762 HERSCHEL UNITED TAXI ASSOCIATION 5) 1 x 14 (Seating)

30

4) not available New OL

Gazette Number: ukgn-new2/14 (29 Aug 2014)

7.1.) Proposed List of Routes

- 7.1.1.) Minibus taxi-type service
- 7.1.1.1. Nomlengana (Senqu Rural) (Origin), Sterkspruit (Destination) ecbrcud110(320AKR3100K100047941)From Nomlengana to Dangershoek, Mabele, Makumsha, Bebeza Boemplaas, turn left to Pelandaba, Blinkana, then back to Majuba Tyinindini, turn left to Mfici back to Majuba, Mlamli, Kroomspruit, Sterkspruit and return.
- 7.1.1.2. Jozana (Senqu Rural) (Origin), Sterkspruit (Destination) ecbrcud111(320AKS3100K100047942)From Jozana to Bensovale, Tienbank, Sterkspruit and return
- 7.1.1.3. Mdlokovana (Senqu Rural) (Origin), Bamboespruit (Senqu Rural) (Destination) ecbrcud112(320AKT320AKU00047943)From Mdlokovana, Nkopane, Tabakoloi, Zava, Naledi, Mbonisweni, turn left to Coville, Hercshel, turn right to Lady Grey, back to Herschel Smith, Bluegums, May, Bamboespruit abd return.
- 7.1.1.4. Herschel AA (Senqu Rural) (Origin), Sterkspruit (Destination) ecbrcud113(32045C3100K100047945)From Herschel to Ntsimekweni, Manxeba, Silindeni, Sterkspruit and return
- 7.1.1.5. Sterkspruit (Origin), Sterkspruit (Destination) ECBRCUD0116(3100K13100K100192458)From Musong, Qhoboshiyane, Tele Bridge, Hohobeng, Palmitfotein, Qhimirha, Rooiwal, St Terressa, Mbohili, Thabalisuba, turn left towards Makhethang OR from Nomlengana towards Dangershoed, Mabele, Makumsha, Bebeza, Boemplaas, turn left towards Pelandaba, Blinkana, turn back towards Majuba, Tyinindini, turn left towards Mfici, Mlamli, Kroomspruit, OR from Jozana towards Bensovale, Tienbank OR from Mdlokovana, Nkopane, Tabakoloi, Zava, Naledi, Mbonisweni, turn left towards Coville, Hercshel, turn right towards Lady Grey, Herschel Smith, Bluegums, May, Bamboespruit OR towards Ntsimekweni, Manxeba, Silindeni, OR from Reitfontein Majuba, Mlamli, Kroomspruit via Voyizana, Ngquba, Lepotsa to Sterkspruit and return either way.
- 7.1.1.6. Sterkspruit (Origin), Rustenburg Taxi Rank(Rustenburg) (Destination) ecbrcud0095(3100K16000YJ10193682)From Sterkspruit Taxi Rank to Rustenburg join R726 via Zastron, Wepenaar, Hobhouse, Ladybrand, turn left via Marquard, Senekal, Arlington, Petrus Styn, Heilbron, Sasolburg, Vereeniging, Germiston, or turn left and join R709 via Tweespruit, Excelsior, Verkeedevlei, turn right and join N1 via Winburg, Ventersburg, Kronstad, Koppies, Vredefort, Parys, Vanderbjlpark, Foschville, Carletonville, Evaton, Nigel, Springs, Johannesburg, Krugersdorp, or join R726 via Dewetsdorp, join N8 via Bloemfontein (off loading) via Kimberly (off loading) or join N1 and take off-ramp via Brandfort, Theunissen, Virginia, Welkom, (off loading), Odendaalsrus, Bothaville, Wolmaranstad, Orkney, Klerksdorp, Stillfontein, Potchefstroon, ventersdorp, Koster, Derby to Rustenburg mines and return back either way.
- 7.1.1.7. Sterkspruit (Origin), Cape Town Taxi Rank(Cape Town) (Destination) ecbrcud0120(3100K14000WB10201485)From Sterkspruit join R392 via Aliwal North, Burgersdorp, Venterstad, Colesberg, join N1 via Hanover, Richmond, Beaufort West, or join R726 via Rouxville, Smithfield, Bethuli, or join N6 via Queenstown, Cathcart, Stutterheim, East London, or join R61 via Tarkastad, Steynsburg, Cradock, Cookhouse, Peterson, or join R58 via Barkly East, Elliot, Engcobo, join R61 via Mthatha, join N2 via Idutywa, Butterworth, join R63 via Komga, join N2 via King William's Town, Peddie, Grahamstown, Port Elizabeth, Humansdorp, Plettenbergbay, Knysna, George, or join R67 via Fort Beaufort, Adelaide, Somerset East, Graaff-Reinet, Aberdeen, Wilmore, Jourbetina, Mosselbay, Riversdale, Swellendam, Somerset West, or via Laingsburg, Worcester, Wellington, Ceres, Boland Areas, Kraaifontein, Robertson, Paarl, Stellenbosch, Bellville, Khayelitsha, Nyanga, Phillipi or join R31 via Barkly West, Danieskuil, Postmasburg, join N14 towards Upington, (off-loading), or join N12 towards Hopetown, Britstown, De Aar, join N10 towards Kakamas, Pofadder, Springbok, join N7 towards Garies, Klawer, Vredendal, Clanwilliam, Citrusdal, Calvinia, Southland, Williston, Carnavon to Cape Town and return either way.
- 7.1.1.8. Sterkspruit (Origin), Johannesburg Taxi Rank (Destination) ecbrcud0121(3100K11000Z310201486)From Sterkspruit Taxi Rank join R726 towards Zastron, Wepener, Hobhouse, Ladybrand, turn left towards Marquard, Senekal, Arlington, Petrus Styn, Heilbron, Sasolburg, Vereeniging, via Germiston, or turn left and join R709 towards Tweespruit, Excelsior, Verkeerdevlei, turn right and join N1 towards Winburg, Ventersburg, Kroonstad, Johannesburg, or join R726 towards Ficksburg, Fouriesburg, Bethlehem, Warden, Standerton, Secunda, join N17 via Springs or join R392 via Lady Grey, join R58 via Elliot, turn left and join R56 via Maclear, Tsolo, join N2 via Qumbu, Mount Frere, Mount Ayliff or join R726 via Kerstell, Qwaqwa, Harrismith, join N3 via Escourt, Pietermaritzburg, Pinetown, or join R56 via Mount Fletcher, Matatiele, Kokstad join N2 via Durban and join N3 to Johannesburg and return either way.

1) AOECULB95434	2) VUYISILE SYDNEY DINGILIZWE 6305056153080	3) PO BOX 540, STERKSPRUIT, STERKSPRUIT, 9762 HERSCHEL UNITED TAXI ASSOCIATION
4) LECCHLB12906 6)	Amendment of Route	5) 1 x 18 (Seating) Gazette Number: ukgn-new2/14 (29 Aug 2014)

7.1.) Proposed List of Routes

7.1.1.) Minibus taxi-type service

7.1.1.1. Sterkspruit (Origin), Port Elizabeth (Destination) - ecbrcud107(3100K13100NP10046997) From Sterkspruit taxi rank join

31

6)

R392 to Aliwal North join N6 to Queenstown join R67 to Grahamstown join N2 to Port Elizabeth and return.

- 7.1.1.2. Sterkspruit (Origin), Kimberley (Destination) ecbrcud108(3100K191009M10046998)From Sterkspruit taxi rank, join R726 to Zastron, Bloemfontein; join R64 or R48 to Kimberly and return.
- 7.1.1.3. Sterkspruit (Origin), Sterkspruit (Destination) ecbrcud109(3100K13100K100046999)From Musong, Qhoboshiyane, Tele Bridge, Hohobeng, Palmitfotein, Qhimirha, Rooiwal, St Terressa, Mbohili, Thabalisuba, turn left to Makhethang, Sterkspruit and return.
- 7.1.1.4. Nomlengana (Senqu Rural) (Origin), Sterkspruit (Destination) ecbrcud110(320AKR3100K100047941)From Nomlengana to Dangershoek, Mabele, Makumsha, Bebeza Boemplaas, turn left to Pelandaba, Blinkana, then back to Majuba Tyinindini, turn left to Mfici back to Majuba, Mlamli, Kroomspruit, Sterkspruit and return.
- 7.1.1.5. Jozana (Senqu Rural) (Origin), Sterkspruit (Destination) ecbrcud111(320AKS3100K100047942)From Jozana to Bensovale, Tienbank, Sterkspruit and return
- 7.1.1.6. Sterkspruit (Origin), Durban CBD (Durban Metro) (Destination) ecbrcud100(3100K12206LS10046987)From Sterkspruit taxi rank join R392 turn left join R58 to Durban via Barkley East, Elliot, Ngcobo, join R61 towards Mthatha and returning the same route off-loading but without loading en-route
- 7.1.1.7. Sterkspruit (Origin), Johannesburg Other (Johannesburg South) (Destination) ecbrcud101(3100K112059J10046988)From Sterkspruit taxi rank join R726 to Johannesburg via Zastron, Wepenaar, turn left join R709 towards Tweespruit, Verteerdevlei turn right and join N1 towards Ventersburg and Kroonstad, and returning the same route off-loading but without loading en-route both directions.
- 7.1.1.8. Sterkspruit (Origin), Rustenburg Taxi Rank(Rustenburg) (Destination) ecbrcud097(3100K16100IN10046990)From Sterkspruit taxi rank join R726 to Rustenburg via Dewetsdorp, Bloemfontein join N1 and take off-ramp towards Brandford, Theunissen, Welkom, Odendalsrus, Bothaville, Klerksdorp, Ventersdorp and Derby, and returning the same route off-loading but without loading en-route to both directions.
- 7.1.1.9. Sterkspruit (Origin), Phillipi Station (Ngulube Road) (Destination) ecbrcud098(3100K14200OG10046991)From Sterkspruit taxi rank join R392 to Capetown via Aliwal North, Burgersdorp, Venterstad, Colesburg, join N1 towards Hanover, Richmond, Beaufort West, Worcester, Wellington, Ceres, Boland areas and returning the same route off-loading but without loading en-route to both directions.
- 7.1.1.1 Sterkspruit (Origin), Mossel Bay Taxi Rank (Destination) ecbrcud102(3100K14100EE10046992)From Sterkspruit taxi rank join R392 to Mossebaai via Aliwal North, Burgersdorp, Steynsburg, Graafreinet, Aberdeen, Willowmore, Joubertina, George, and return the same route off-loading but without loading en-route to both directions.
- 7.1.1.1 Sterkspruit (Origin), Standerton (Destination) ecbrcud096(3100K18100JS10046985)From Sterkspruit Taxi Rank join R726 to SEcunda via zastron, wepenaar, hobhouse, ladybrand, Clocolan, Ficksburg, Fourieburg, Bethlehem, Warden and Standon returning the same route
- 7.1.1.1 Sterkspruit (Origin), Durban Metro (Destination) ecbrcud104(3100K121004R10046994)From Sterkspruit taxi rank join R392 to Lady Grey, join R58 to Elliot turn left join R56 to Maclear join R56 to Tsolo, join N2 to Durban and return.
- 7.1.1.1 Mdlokovana (Senqu Rural) (Origin), Bamboespruit (Senqu Rural) (Destination) ecbrcud112(320AKT320AKU00047943)From Mdlokovana, Nkopane, Tabakoloi, Zava, Naledi, Mbonisweni, turn left to Coville, Hercshel, turn right to Lady Grey, back to Herschel Smith, Bluegums, May, Bamboespruit abd return.
- 7.1.1.1 Herschel AA (Senqu Rural) (Origin), Sterkspruit (Destination) ecbrcud113(32045C3100K100047945)From Herschel to Ntsimekweni, Manxeba, Silindeni, Sterkspruit and return
- 7.1.1.1 Rietfontein AA (Senqu Rural) (Origin), Sterkspruit (Destination) ecbrcud114(3202ZJ3100K100047946)From Reitfontein Majuba, Mlamli, Kroomspruit, via Voyizana, Ngquba, Lepotsa, Sterkspruit and return
- 7.1.1.1 Sterkspruit (Origin), Johannesburg Other (Johannesburg South) (Destination) ecbrcud095(3100K112059J10046983)Taxi passengers and their personnal effects from Sterkspruit Taxi Rank join R726 to Johannesburg via Zastron, Wepenaar, Hobehouse, Ladybrand, Clocolan,turn right towards Marquard via Senekall, Alington, Petrus Styn,Heibron and Vereeniging returning on the same route
- 7.1.1.1 Sterkspruit (Origin), East London (Destination) ecbrcud099(3100K131004U10046986)From Sterkspruit taxi rank join R392 to East London without loading en-route via Aliwal North, join N6 towards Jamestown, Queenstown, King William's town, and return the same route off-loading but without loading en-route.
- 7.1.1.1 Sterkspruit (Origin), Durban Metro (Destination) ecbrcud103(3100K121004R10046993)From Sterkspruit taxi rank join R726 to Zastron, join R26 to Wepenaar, Ladybrand, to Durban and return.
- 7.1.1.1 Sterkspruit (Origin), East London (Destination) ecbrcud105(3100K131004U10046995)From Sterkspruit taxi rank join

R392 turn left join R58 to Elliot, Ngcobo join R61 to Umthatha join N2 to Idutywa, Butterworth, East London and return

- 7.1.1.2 Sterkspruit (Origin), Port Elizabeth (Destination) ecbrcud106(3100K13100NP10046996)From Sterkspruit taxi rank join R392 to Aliwal North, Burgersdorp, Steynsburg, join R390 to Cradock, join R32 to Peterson, join N2 to Port Elizabeth and back
- 7.1.1.2 Sterkspruit (Origin), JOHANNESBURG PARK CITY MAIN TAXI RANK (Destination) -ECBRCUD0115(3100K11001S010192454)From Sterkspruit Taxi Rank, join R726 towards Zastron, Wepenaar, Hobhouse, Ladybrand, turn left towards Marquard, Senekal, Arlington, Petrus Styn, Heilbron, Sasolburg, Vereeniging via Germiston, OR turn left and join R709 towards Tweespruit, Excelsior, Verkeedevlei, turn right and join N1 towards Winburg, Ventersburg, Kroonstad to Johannesburg and return either way.
- 7.1.1.2 Sterkspruit (Origin), Sterkspruit (Destination) ECBRCUD0116(3100K13100K100192458)From Musong, Qhoboshiyane, Tele Bridge, Hohobeng, Palmitfotein, Qhimirha, Rooiwal, St Terressa, Mbohili, Thabalisuba, turn left towards Makhethang OR from Nomlengana towards Dangershoed, Mabele, Makumsha, Bebeza, Boemplaas, turn left towards Pelandaba, Blinkana, turn back towards Majuba, Tyinindini, turn left towards Mfici, Mlamli, Kroomspruit, OR from Jozana towards Bensovale, Tienbank OR from Mdlokovana, Nkopane, Tabakoloi, Zava, Naledi, Mbonisweni, turn left towards Coville, Hercshel, turn right towards Lady Grey, Herschel Smith, Bluegums, May, Bamboespruit OR towards Ntsimekweni, Manxeba, Silindeni, OR from Reitfontein Majuba, Mlamli, Kroomspruit via Voyizana, Ngquba, Lepotsa to Sterkspruit and return either way.
- 7.1.1.2 Sterkspruit (Origin), Cape Town Taxi Rank(Cape Town) (Destination) ECBRCUD0117(3100K14000WB10192459)From Sterkspruit Taxi Rank, join R392 towards Aliwal North, Burgersdorp, Venterstad, Colesburg, join N1 towards Hanover, Richmond, Beautfort Eest, Worcester, Wellington, Ceres, Bond Areas OR join N1 towards Kraaifontein to Cape Town and return either way.
- 7.1.1.2 Sterkspruit (Origin), Standerton (Destination) ECBRCUD0118(3100K18100JS10192545)From Sterkspruit Taxi Rank, join R726 towards Ficksburg, Fourisburg, Bethlehem, Warden, Vrede, Standerton to Secunda and return the same route
- 7.1.1.2 Sterkspruit (Origin), Rustenburg Taxi Rank(Rustenburg) (Destination) ecbrcud0095(3100K16000YJ10193682)From Sterkspruit Taxi Rank to Rustenburg join R726 via Zastron, Wepenaar, Hobhouse, Ladybrand, turn left via Marquard, Senekal, Arlington, Petrus Styn, Heilbron, Sasolburg, Vereeniging, Germiston, or turn left and join R709 via Tweespruit, Excelsior, Verkeedevlei, turn.right and join N1 via Winburg, Ventersburg, Kronstad, Koppies, Vredefort, Parys, Vanderbjlpark, Foschville, Carletonville, Evaton, Nigel, Springs, Johannesburg, Krugersdorp, or join R726 via Dewetsdorp, join N8 via Bloemfontein (off loading) via Kimberly (off loading) or join N1 and take off-ramp via Brandfort, Theunissen, Virginia, Welkom, (off loading), Odendaalsrus, Bothaville, Wolmaranstad, Orkney, Klerksdorp, Stillfontein, Potchefstroon, ventersdorp, Koster, Derby to Rustenburg mines and return back either way.
- 7.1.1.2 Sterkspruit (Origin), Durban Taxi Rank (Destination) ecbrcud0099(3100K120018410193687)From Sterkspruit Taxi Rank, join R392 via Lady Grey, join R58 via Elliot, turn left and join R56 via Maclear, Tsolo,join N2 via Qumbu, Mount Frere, Mount Ayliff OR join R726 via Fourisburg,Harrismith,join N3 via Escort, Pietermaritzburg, Pinetown OR join R56, via Mouth Fletcher,Matatiele, Kokstad, join N2 to Durban and return either way
- 7.1.1.2 Sterkspruit (Origin), Cape Town Taxi Rank(Cape Town) (Destination) ecbrcud0100(3100K14000WB10193688)From Sterkspruit to Cape Town, join R392 via Aliwal North, Burgersdorp, Venterstad, Colesberg, join N1 via Hanover, Richmond, Beaufort West or join R726 via Rouxville, Smithfield, Bethulie, or join N6 via Queenstown, Cathcart, Stutterheim, East London, or join R61 via Tarkastad, Steynsburg, Cradock, Cookhouse, Peterson, or join R58 via Barkley East, Elliot, Engcobo, join R61 via Mthatha, join N2 via Idutywa, Butterworth, join R63 via Komga, join N2 via King William's Town, Peddie, Grahamstown, Port Elizabeth, Humansdorp, Plettenburgbay, Knysna, George, or join R67 via Fort Beaufort, Adelaide, Somerset East, Graaf-Reinet, Aberdeen, Willmore, Jourbetina, Mosselbay, Riversdale, Swellendam, Somerset West, or via Laingsburg, Worcester, Wellington, Ceres, Boland Areas, Kraaifontein, Robertson, Paarl, Stellenbosch, Belville, Khayelitsha, Nyanga, Phillipi to Cape Town and return either way
- 7.1.1.2 Sterkspruit (Origin), Cape Town Taxi Rank(Cape Town) (Destination) ecbrcud0120(3100K14000WB10201485)From Sterkspruit join R392 via Aliwal North, Burgersdorp, Venterstad, Colesberg, join N1 via Hanover, Richmond, Beaufort West, or join R726 via Rouxville, Smithfield, Bethuli, or join N6 via Queenstown, Cathcart, Stutterheim, East London, or join R61 via Tarkastad, Steynsburg, Cradock, Cookhouse, Peterson, or join R58 via Barkly East, Elliot, Engcobo, join R61 via Mthatha, join N2 via Idutywa, Butterworth, join R63 via Komga, join N2 via King William's Town, Peddie, Grahamstown, Port Elizabeth, Humansdorp, Plettenbergbay, Knysna, George, or join R67 via Fort Beaufort, Adelaide, Somerset East, Graaff-Reinet, Aberdeen, Wilmore, Jourbetina, Mosselbay, Riversdale, Swellendam, Somerset West, or via Laingsburg, Worcester, Wellington, Ceres, Boland Areas, Kraaifontein, Robertson, Paarl, Stellenbosch, Bellville, Khayelitsha, Nyanga, Phillipi or join R31 via Barkly West, Danieskuil, Postmasburg, join N14 towards Upington, (off-loading), or join N12 towards Hopetown, Britstown, De Aar, join N10 towards Kakamas, Pofadder, Springbok, join N7 towards Garies, Klawer, Vredendal, Clanwilliam, Citrusdal, Calvinia, Southland, Williston, Carnavon to Cape Town and return either way.
- 7.1.1.2 Sterkspruit (Origin), Johannesburg Taxi Rank (Destination) ecbrcud0121(3100K11000Z310201486)From Sterkspruit Taxi Rank join R726 towards Zastron, Wepener, Hobhouse, Ladybrand, turn left towards Marquard, Senekal, Arlington, Petrus Styn, Heilbron, Sasolburg, Vereeniging, via Germiston, or turn left and join R709 towards Tweespruit, Excelsior,

Verkeerdevlei, turn right and join N1 towards Winburg, Ventersburg, Kroonstad, Johannesburg, or join R726 towards Ficksburg, Fouriesburg, Bethlehem, Warden, Standerton, Secunda, join N17 via Springs or join R392 via Lady Grey, join R58 via Elliot, turn left and join R56 via Maclear, Tsolo, join N2 via Qumbu, Mount Frere, Mount Ayliff or join R726 via Kerstell, Qwaqwa, Harrismith, join N3 via Escourt, Pietermaritzburg, Pinetown, or join R56 via Mount Fletcher, Matatiele, Kokstad join N2 via Durban and join N3 to Johannesburg and return either way.

- 7.1.1.3 Sterkspruit (Origin), Rustenburg (Destination) ecbrcud01122(3100K16100IN10201487)From Sterkspruit Taxi Rank join R726 via Zastron, Wepener, Hobhouse, Ladybrand, turn left via Marquard, Senekal, Arlington, Petrus Styn, Heilbron, Sasolburg, Vereeniging, Germiston, or turn left and join R709 via Tweespruit, Excelsior, Verkeerdevlei, turn right and join N1 via Winburg, Ventersburg, Kroonstad, Koppies, Vredefort, Parys, Vanderbeilpark, Foschville, Carletonville, Evaton, Nigel, Springs, Johannesburg, Krugersdorp, or join R726 via Dewetsdorp, join N8 via Bloemfontein, (off loading), via Kimberly, (off loading), or join N1 and off-ramp and via Brandfort, Theunissen, Virginia, Welkom, (off-loading), Odendaalsrus, Bothaville, Wolmaranstad, Orkney, Klerksdorp, Stilfontein, Potchefstroom, Ventersdorp, Koster, Derby to Rustenburg mines, Ziniaville, Northem and return back either way
- 7.2.) Current List of Routes
- 7.2.1.) Minibus taxi-type service
- 7.2.1.1. Sterkspruit (Origin), Port Elizabeth (Destination) ecbrcud107(3100K13100NP10046997)From Sterkspruit taxi rank join R392 to Aliwal North join N6 to Queenstown join R67 to Grahamstown join N2 to Port Elizabeth and return.
- 7.2.1.2. Sterkspruit (Origin), Kimberley (Destination) ecbrcud108(3100K191009M10046998)From Sterkspruit taxi rank, join R726 to Zastron, Bloemfontein; join R64 or R48 to Kimberly and return.
- 7.2.1.3. Sterkspruit (Origin), Sterkspruit (Destination) ecbrcud109(3100K13100K100046999)From Musong, Qhoboshiyane, Tele Bridge, Hohobeng, Palmitfotein, Qhimirha, Rooiwal, St Terressa, Mbohili, Thabalisuba, turn left to Makhethang, Sterkspruit and return.
- 7.2.1.4. Nomlengana (Senqu Rural) (Origin), Sterkspruit (Destination) ecbrcud110(320AKR3100K100047941)From Nomlengana to Dangershoek, Mabele, Makumsha, Bebeza Boemplaas, turn left to Pelandaba, Blinkana, then back to Majuba Tyinindini, turn left to Mfici back to Majuba, Mlamli, Kroomspruit, Sterkspruit and return.
- 7.2.1.5. Jozana (Senqu Rural) (Origin), Sterkspruit (Destination) ecbrcud111(320AKS3100K100047942)From Jozana to Bensovale, Tienbank, Sterkspruit and return
- 7.2.1.6. Sterkspruit (Origin), Durban CBD (Durban Metro) (Destination) ecbrcud100(3100K12206LS10046987)From Sterkspruit taxi rank join R392 turn left join R58 to Durban via Barkley East, Elliot, Ngcobo, join R61 towards Mthatha and returning the same route off-loading but without loading en-route
- 7.2.1.7. Sterkspruit (Origin), Johannesburg Other (Johannesburg South) (Destination) ecbrcud101(3100K112059J10046988)From Sterkspruit taxi rank join R726 to Johannesburg via Zastron, Wepenaar, turn left join R709 towards Tweespruit, Verteerdevlei turn right and join N1 towards Ventersburg and Kroonstad, and returning the same route off-loading but without loading en-route both directions.
- 7.2.1.8. Sterkspruit (Origin), Rustenburg Taxi Rank(Rustenburg) (Destination) ecbrcud097(3100K16100IN10046990)From Sterkspruit taxi rank join R726 to Rustenburg via Dewetsdorp, Bloemfontein join N1 and take off-ramp towards Brandford, Theunissen, Welkom, Odendalsrus, Bothaville, Klerksdorp, Ventersdorp and Derby, and returning the same route off-loading but without loading en-route to both directions.
- 7.2.1.9. Sterkspruit (Origin), Phillipi Station (Ngulube Road) (Destination) ecbrcud098(3100K14200OG10046991)From Sterkspruit taxi rank join R392 to Capetown via Aliwal North, Burgersdorp, Venterstad, Colesburg, join N1 towards Hanover, Richmond, Beaufort West, Worcester, Wellington, Ceres, Boland areas and returning the same route off-loading but without loading en-route to both directions.
- 7.2.1.1 Sterkspruit (Origin), Mossel Bay Taxi Rank (Destination) ecbrcud102(3100K14100EE10046992)From Sterkspruit taxi rank join R392 to Mossebaai via Aliwal North, Burgersdorp, Steynsburg, Graafreinet, Aberdeen, Willowmore, Joubertina, George, and return the same route off-loading but without loading en-route to both directions.
- 7.2.1.1 Sterkspruit (Origin), Standerton (Destination) ecbrcud096(3100K18100JS10046985)From Sterkspruit Taxi Rank join R726 to SEcunda via zastron, wepenaar, hobhouse, ladybrand, Clocolan, Ficksburg, Fourieburg, Bethlehem, Warden and Standon returning the same route
- 7.2.1.1 Sterkspruit (Origin), Durban Metro (Destination) ecbrcud104(3100K121004R10046994)From Sterkspruit taxi rank join R392 to Lady Grey, join R58 to Elliot turn left join R56 to Maclear join R56 to Tsolo, join N2 to Durban and return.
- 7.2.1.1 Mdlokovana (Senqu Rural) (Origin), Bamboespruit (Senqu Rural) (Destination) ecbrcud112(320AKT320AKU00047943)From Mdlokovana, Nkopane, Tabakoloi, Zava, Naledi, Mbonisweni, turn left to Coville, Hercshel, turn right to Lady Grey, back to Herschel Smith, Bluegums, May, Bamboespruit abd return.

- 7.2.1.1 Herschel AA (Senqu Rural) (Origin), Sterkspruit (Destination) ecbrcud113(32045C3100K100047945)From Herschel to Ntsimekweni, Manxeba, Silindeni, Sterkspruit and return
- 7.2.1.1 Rietfontein AA (Senqu Rural) (Origin), Sterkspruit (Destination) ecbrcud114(3202ZJ3100K100047946)From Reitfontein Majuba, Mlamli, Kroomspruit, via Voyizana, Ngquba, Lepotsa, Sterkspruit and return
- 7.2.1.1 Sterkspruit (Origin), Johannesburg Other (Johannesburg South) (Destination) ecbrcud095(3100K112059J10046983)Taxi passengers and their personnal effects from Sterkspruit Taxi Rank join R726 to Johannesburg via Zastron, Wepenaar, Hobehouse, Ladybrand, Clocolan,turn right towards Marquard via Senekall, Alington, Petrus Styn,Heibron and Vereeniging returning on the same route
- 7.2.1.1 Sterkspruit (Origin), East London (Destination) ecbrcud099(3100K131004U10046986)From Sterkspruit taxi rank join R392 to East London without loading en-route via Aliwal North, join N6 towards Jamestown, Queenstown, King William's town, and return the same route off-loading but without loading en-route.
- 7.2.1.1 Sterkspruit (Origin), Durban Metro (Destination) ecbrcud103(3100K121004R10046993)From Sterkspruit taxi rank join R726 to Zastron, join R26 to Wepenaar, Ladybrand, to Durban and return.
- 7.2.1.1 Sterkspruit (Origin), East London (Destination) ecbrcud105(3100K131004U10046995)From Sterkspruit taxi rank join R392 turn left join R58 to Elliot, Ngcobo join R61 to Umthatha join N2 to Idutywa, Butterworth, East London and return
- 7.2.1.2 Sterkspruit (Origin), Port Elizabeth (Destination) ecbrcud106(3100K13100NP10046996)From Sterkspruit taxi rank join R392 to Aliwal North, Burgersdorp, Steynsburg, join R390 to Cradock, join R32 to Peterson, join N2 to Port Elizabeth and back

1) AOECULB95437	2) TANDUXOLO GLADWELL NTELEZI	3) BOX 27, MACLEAR, MACLEAR, 5480 Maclear Taxi
	6202085241087	Association
<ol><li>not available</li></ol>	New OL	5) 1 x 15 (Seating)
6)		Gazette Number: ukgn-new2/14 (29 Aug 2014)

7.1.) Proposed List of Routes

- 7.1.1.) Minibus taxi-type service
- 7.1.1.1. Maclear (Origin), Mount Fletcher (Destination) ecbrcud051(3100CE3100EH00046333)From Maclear Rank, along R396, join R56 to Mount Fletcher and return.
- 7.1.1.2. Maclear (Origin), Elliot (Destination) ecbrcud052(3100CE31005410046334)From Maclear Rank, along R396, join R56 to Elliot Rank and return.
- 7.1.1.3. Maclear (Origin), Tsolo (Destination) ecbrcud053(3100CE3100L010046336)From Maclear Rank, along R396 to Tsolo and return.
- 7.1.1.4. Maclear (Origin), Durban Metro (Destination) ecbrcud060(3100CE21004R10046344)From Maclear Rank, along R396 via Tsolo, join N2 via Umtata and Port Shepstone to authorized Durban Rank and return.
- 7.1.1.5. Maclear Taxi Rank (Origin), Johannesburg Taxi Rank (Destination) ecbrcud0061(30014C1000Z310201471)From Maclear Taxi Rank join R56 via Ugie, Elliot, Barkly East, Lady Grey, Aliwal North, join N6 via Smithfield, Redersburg, join N1 via Bloemfontein, Ventersdorp, Kroonstad, Vereeniging, or via Sterkspruit, Zastron, Wepener, join R26 via Hobhouse, Lady-Brand, Clocolan, Winburg, Senekal, Lindley, join R57 via Hilbrow, join R34 via Frankfort, join N3 via Villiers, Meyerton, or via Brandfort, join R30 via Theunissen, Virginia, Welkom, Odendaalsrus, Bothaville, Orkney, Klerksdorp, Potchefstroom, Fochville, Carletonville, Rustenburg, join R510 via Thabazimbi, Makopane, Polokwane, join N1 or via Mount Fletcher, Matatiele, Kokstad, Franklin, Underberg, Bulwer, join N3 via Howick, Mooi River, Escourt, Harrismith, Warden, Cornelia to Johannesburg Taxi Rank and return either way on the same route.
- 7.1.1.6. Maclear Taxi Rank (Origin), Cape Town Taxi Rank(Cape Town) (Destination) ecbrcud0062(30014C4000WB10201474)From Maclear Taxi Rank join R56 via Ugie, Elliot, Dordrecht, Molteno, Steynsburg, Middleburg, Hanover, join N1 via Richmond, Three-Sisters, or via Cala, Lady-Frere, Queenstown, Tarkastad, Cradock, join N10 towards Graaff-Reinet, Aberdeen, Beaufort-West, join N1 via Prince Albert, Laingsburg, Touws-River, Ceres, Worcester, Paarl, Bellville, Strand, or via Engcobo, join R61 via Tsomo, Ngqamakwe, or via Tsolo, join N2 via Mthatha, Idutywa, Butterworth, join R63 via Komga, take N2 via King William's Town, Alice, Fort Beaufort, Adelaide, Bedford, Cookhouse, Somerset-East, Pearston, or join N2 via Ndabakazi, East London, join R72 via Port Alfred, Alexandria, join N2 via Port Elizabeth, Humansdorp, Plettenbergbay, Knysna, George, Mosselbay, Albertina, Riversdale, Heideberg, Swellendam, Riversonderend, Caledon, Boitriver, Grabouw, Somerset West, Khayelitsha, or via Hermanus along R320 along N2 join R60 via Ashton, Robertson to Cape Town Taxi Rank and return either way on the same route.
- 7.1.1.7. Maclear Taxi Rank (Origin), Durban Taxi Rank (Destination) ecbrcud0063(30014C20018410201475)From Maclear Taxi Rank, via Tsolo join N2 via Qumbu, Mount Frere, Mount Ayliff, Kokstad, Harding, Port-Shepstone, Umzinto, Amanzimtoti,

Isipingo, or join R56 via Umzimkhulu, Ixopo, Richmond, Pietermaritzburg, Greytown, Dundee, Vryheid, join R34 via Empangeni to Durban Taxi Rank and return either way on the same route.

7.1.1.8. Maclear (Origin), Maclear (Destination) - ecbrcud0064(3100CE3100CE00201477)From Maclear Taxi Rank via Mdeni, Hlankomo, Tsitsana, Koloni, Magedla, Katkop, Chavy Chase, Kete-kete, Ngxaxha, Goekge, or from Maclear via Drayini, Ramatiya, Ngqayi, Diphini, Nyango, Maladini, Hlangalane, Upper Khohlopo, or from Maclear via Ntokozweni, Ugie Location, New Rest, Robern Island, Dunuda, Bhekela, Takalane, Bholeni, Ngcembu, Gqaqhala, Mbidlane, or from Maclear via Hopedale, Ngcele, Ntywenka, Somerville, St Augustine, Mncwangele, Mbonisweni and return either way on the same route.

1) AOECULB95438	2) NGANGELIZWE JIYA 3304125315088	3) P.O. BOX 27, MACLEAR, MACLEAR, 5480 Maclear
		Taxi Association
<ol><li>not available</li></ol>	New OL	5) 1 x 14 (Seating)
6)		Gazette Number: ukgn-new2/14 (29 Aug 2014)

- 7.1.) Proposed List of Routes
- 7.1.1.) Minibus taxi-type service
- 7.1.1.1. Maclear (Origin), Maclear (Destination) ecbrcud0064(3100CE3100CE00201477)From Maclear Taxi Rank via Mdeni, Hlankomo, Tsitsana, Koloni, Magedla, Katkop, Chavy Chase, Kete-kete, Ngxaxha, Goekge, or from Maclear via Drayini, Ramatiya, Ngqayi, Diphini, Nyango, Maladini, Hlangalane, Upper Khohlopo, or from Maclear via Ntokozweni, Ugie Location, New Rest, Robern Island, Dunuda, Bhekela, Takalane, Bholeni, Ngcembu, Gqaqhala, Mbidlane, or from Maclear via Hopedale, Ngcele, Ntywenka, Somerville, St Augustine, Mncwangele, Mbonisweni and return either way on the same route.
- 7.1.1.2. Maclear (Origin), Maclear (Destination) ecbrcud049(3100CE3100CE00046331)From Maclear Rank, along unmarked gravel roads to Tsitsana, Ramatiya, Goji, Mdeni, Ngqayi and Mdakana Villages and return.
- 7.1.1.3. Maclear Taxi Rank (Origin), Durban Taxi Rank (Destination) ecbrcud0063(30014C20018410201475)From Maclear Taxi Rank, via Tsolo join N2 via Qumbu, Mount Frere, Mount Ayliff, Kokstad, Harding, Port-Shepstone, Umzinto, Amanzimtoti, Isipingo, or join R56 via Umzimkhulu, Ixopo, Richmond, Pietermaritzburg, Greytown, Dundee, Vryheid, join R34 via Empangeni to Durban Taxi Rank and return either way on the same route.
- 7.1.1.4. Maclear Taxi Rank (Origin), Cape Town Taxi Rank(Cape Town) (Destination) ecbrcud0062(30014C4000WB10201474)From Maclear Taxi Rank join R56 via Ugie, Elliot, Dordrecht, Molteno, Steynsburg, Middleburg, Hanover, join N1 via Richmond, Three-Sisters, or via Cala, Lady-Frere, Queenstown, Tarkastad, Cradock, join N10 towards Graaff-Reinet, Aberdeen, Beaufort-West, join N1 via Prince Albert, Laingsburg, Touws-River, Ceres, Worcester, Paarl, Bellville, Strand, or via Engcobo, join R61 via Tsomo, Ngqamakwe, or via Tsolo, join N2 via Mthatha, Idutywa, Butterworth, join R63 via Komga, take N2 via King William's Town, Alice, Fort Beaufort, Adelaide, Bedford, Cookhouse, Somerset-East, Pearston, or join N2 via Ndabakazi, East London, join R72 via Port Alfred, Alexandria, join N2 via Port Elizabeth, Humansdorp, Plettenbergbay, Knysna, George, Mosselbay, Albertina, Riversdale, Heideberg, Swellendam, Riversonderend, Caledon, Boitriver, Grabouw, Somerset West, Khayelitsha, or via Hermanus along R320 along N2 join R60 via Ashton, Robertson to Cape Town Taxi Rank and return either way on the same route.
- 7.1.1.5. Maclear Taxi Rank (Origin), Johannesburg Taxi Rank (Destination) ecbrcud0061(30014C1000Z310201471)From Maclear Taxi Rank join R56 via Ugie, Elliot, Barkly East, Lady Grey, Aliwal North, join N6 via Smithfield, Redersburg, join N1 via Bloemfontein, Ventersdorp, Kroonstad, Vereeniging, or via Sterkspruit, Zastron, Wepener, join R26 via Hobhouse, Lady-Brand, Clocolan, Winburg, Senekal, Lindley, join R57 via Hilbrow, join R34 via Frankfort, join N3 via Villiers, Meyerton, or via Brandfort, join R30 via Theunissen, Virginia, Welkom, Odendaalsrus, Bothaville, Orkney, Klerksdorp, Potchefstroom, Fochville, Carletonville, Rustenburg, join R510 via Thabazimbi, Makopane, Polokwane, join N1 or via Mount Fletcher, Matatiele, Kokstad, Franklin, Underberg, Bulwer, join N3 via Howick, Mooi River, Escourt, Harrismith, Warden, Cornelia to Johannesburg Taxi Rank and return either way on the same route.
- 7.1.1.6. Maclear (Origin), Tsolo (Destination) ecbrcud053(3100CE3100L010046336)From Maclear Rank, along R396 to Tsolo and return.
- 7.1.1.7. Maclear (Origin), Elliot (Destination) ecbrcud052(3100CE31005410046334)From Maclear Rank, along R396, join R56 to Elliot Rank and return.
- 7.1.1.8. Maclear (Origin), Mount Fletcher (Destination) ecbrcud051(3100CE3100EH00046333)From Maclear Rank, along R396, join R56 to Mount Fletcher and return.

1)	AOECULB95439	2) ELIAS MTENGWANE 6202026929089	3) P.O. BOX 27, MACLEAR, MACLEAR, 5480 Maclear	
			Taxi Association	
4)	not available	New OL	5) 1 x 13 (Seating)	
6)			Gazette Number: ukgn-new2/14 (29 Aug 2014)	
				36

- 7.1.) Proposed List of Routes
- 7.1.1.) Minibus taxi-type service
- 7.1.1.1. Maclear (Origin), Mount Fletcher (Destination) ecbrcud051(3100CE3100EH00046333)From Maclear Rank, along R396, join R56 to Mount Fletcher and return.
- 7.1.1.2. Maclear (Origin), Elliot (Destination) ecbrcud052(3100CE31005410046334)From Maclear Rank, along R396, join R56 to Elliot Rank and return.
- 7.1.1.3. Maclear (Origin), Tsolo (Destination) ecbrcud053(3100CE3100L010046336)From Maclear Rank, along R396 to Tsolo and return.
- 7.1.1.4. Maclear Taxi Rank (Origin), Johannesburg Taxi Rank (Destination) ecbrcud0061(30014C1000Z310201471)From Maclear Taxi Rank join R56 via Ugie, Elliot, Barkly East, Lady Grey, Aliwal North, join N6 via Smithfield, Redersburg, join N1 via Bloemfontein, Ventersdorp, Kroonstad, Vereeniging, or via Sterkspruit, Zastron, Wepener, join R26 via Hobhouse, Lady-Brand, Clocolan, Winburg, Senekal, Lindley, join R57 via Hilbrow, join R34 via Frankfort, join N3 via Villiers, Meyerton, or via Brandfort, join R30 via Theunissen, Virginia, Welkom, Odendaalsrus, Bothaville, Orkney, Klerksdorp, Potchefstroom, Fochville, Carletonville, Rustenburg, join R510 via Thabazimbi, Makopane, Polokwane, join N1 or via Mount Fletcher, Matatiele, Kokstad, Franklin, Underberg, Bulwer, join N3 via Howick, Mooi River, Escourt, Harrismith, Warden, Cornelia to Johannesburg Taxi Rank and return either way on the same route.
- 7.1.1.5. Maclear Taxi Rank (Origin), Cape Town Taxi Rank(Cape Town) (Destination) ecbrcud0062(30014C4000WB10201474)From Maclear Taxi Rank join R56 via Ugie, Elliot, Dordrecht, Molteno, Steynsburg, Middleburg, Hanover, join N1 via Richmond, Three-Sisters, or via Cala, Lady-Frere, Queenstown, Tarkastad, Cradock, join N10 towards Graaff-Reinet, Aberdeen, Beaufort-West, join N1 via Prince Albert, Laingsburg, Touws-River, Ceres, Worcester, Paarl, Bellville, Strand, or via Engcobo, join R61 via Tsomo, Ngqamakwe, or via Tsolo, join N2 via Mthatha, Idutywa, Butterworth, join R63 via Komga, take N2 via King William's Town, Alice, Fort Beaufort, Adelaide, Bedford, Cookhouse, Somerset-East, Pearston, or join N2 via Ndabakazi, East London, join R72 via Port Alfred, Alexandria, join N2 via Port Elizabeth, Humansdorp, Plettenbergbay, Knysna, George, Mosselbay, Albertina, Riversdale, Heideberg, Swellendam, Riversonderend, Caledon, Boitriver, Grabouw, Somerset West, Khayelitsha, or via Hermanus along R320 along N2 join R60 via Ashton, Robertson to Cape Town Taxi Rank and return either way on the same route.
- 7.1.1.6. Maclear Taxi Rank (Origin), Durban Taxi Rank (Destination) ecbrcud0063(30014C20018410201475)From Maclear Taxi Rank, via Tsolo join N2 via Qumbu, Mount Frere, Mount Ayliff, Kokstad, Harding, Port-Shepstone, Umzinto, Amanzimtoti, Isipingo, or join R56 via Umzimkhulu, Ixopo, Richmond, Pietermaritzburg, Greytown, Dundee, Vryheid, join R34 via Empangeni to Durban Taxi Rank and return either way on the same route.
- 7.1.1.7. Maclear (Origin), Maclear (Destination) ecbrcud049(3100CE3100CE00046331)From Maclear Rank, along unmarked gravel roads to Tsitsana, Ramatiya, Goji, Mdeni, Ngqayi and Mdakana Villages and return.
- 7.1.1.8. Maclear (Origin), Maclear (Destination) ecbrcud0064(3100CE3100CE00201477)From Maclear Taxi Rank via Mdeni, Hlankomo, Tsitsana, Koloni, Magedla, Katkop, Chavy Chase, Kete-kete, Ngxaxha, Goekge, or from Maclear via Drayini, Ramatiya, Ngqayi, Diphini, Nyango, Maladini, Hlangalane, Upper Khohlopo, or from Maclear via Ntokozweni, Ugie Location, New Rest, Robern Island, Dunuda, Bhekela, Takalane, Bholeni, Ngcembu, Gqaqhala, Mbidlane, or from Maclear via Hopedale, Ngcele, Ntywenka, Somerville, St Augustine, Mncwangele, Mbonisweni and return either way on the same route.

1) AOECULB95441	2) FLORENCE BULELWA MAJANGAZA	3) P.O. BOX 27, MACLEAR, MACLEAR, 5480 Maclear
	5809190193085	Taxi Association
<ol><li>not available</li></ol>	New OL	5) 1 x 15 (Seating)
6)		Gazette Number: ukgn-new2/14 (29 Aug 2014)

- 7.1.) Proposed List of Routes
- 7.1.1.) Minibus taxi-type service
- 7.1.1.1. Maclear (Origin), Maclear (Destination) ecbrcud0064(3100CE3100CE00201477)From Maclear Taxi Rank via Mdeni, Hlankomo, Tsitsana, Koloni, Magedla, Katkop, Chavy Chase, Kete-kete, Ngxaxha, Goekge, or from Maclear via Drayini, Ramatiya, Ngqayi, Diphini, Nyango, Maladini, Hlangalane, Upper Khohlopo, or from Maclear via Ntokozweni, Ugie Location, New Rest, Robern Island, Dunuda, Bhekela, Takalane, Bholeni, Ngcembu, Gqaqhala, Mbidlane, or from Maclear via Hopedale, Ngcele, Ntywenka, Somerville, St Augustine, Mncwangele, Mbonisweni and return either way on the same route.
- 7.1.1.2. Maclear Taxi Rank (Origin), Durban Taxi Rank (Destination) ecbrcud0063(30014C20018410201475)From Maclear Taxi Rank, via Tsolo join N2 via Qumbu, Mount Frere, Mount Ayliff, Kokstad, Harding, Port-Shepstone, Umzinto, Amanzimtoti, Isipingo, or join R56 via Umzimkhulu, Ixopo, Richmond, Pietermaritzburg, Greytown, Dundee, Vryheid, join R34 via Empangeni to Durban Taxi Rank and return either way on the same route.

258 No. 37983

7.1.1.3. Maclear Taxi Rank (Origin), Cape Town Taxi Rank(Cape Town) (Destination) -

ecbrcud0062(30014C4000WB10201474)From Maclear Taxi Rank join R56 via Ugie, Elliot, Dordrecht, Molteno, Steynsburg, Middleburg, Hanover, join N1 via Richmond, Three-Sisters, or via Cala, Lady-Frere, Queenstown, Tarkastad, Cradock, join N10 towards Graaff-Reinet, Aberdeen, Beaufort-West, join N1 via Prince Albert, Laingsburg, Touws-River, Ceres, Worcester, Paarl, Bellville, Strand, or via Engcobo, join R61 via Tsomo, Ngqamakwe, or via Tsolo, join N2 via Mthatha, Idutywa, Butterworth, join R63 via Komga, take N2 via King William's Town, Alice, Fort Beaufort, Adelaide, Bedford, Cookhouse, Somerset-East, Pearston, or join N2 via Ndabakazi, East London, join R72 via Port Alfred, Alexandria, join N2 via Port Elizabeth, Humansdorp, Plettenbergbay, Knysna, George, Mosselbay, Albertina, Riversdale, Heideberg, Swellendam, Riversonderend, Caledon, Boitriver, Grabouw, Somerset West, Khayelitsha, or via Hermanus along R320 along N2 join R60 via Ashton, Robertson to Cape Town Taxi Rank and return either way on the same route.

7.1.1.4. Maclear Taxi Rank (Origin), Johannesburg Taxi Rank (Destination) - ecbrcud0061(30014C1000Z310201471)From Maclear Taxi Rank join R56 via Ugie, Elliot, Barkly East, Lady Grey, Aliwal North, join N6 via Smithfield, Redersburg, join N1 via Bloemfontein, Ventersdorp, Kroonstad, Vereeniging, or via Sterkspruit, Zastron, Wepener, join R26 via Hobhouse, Lady-Brand, Clocolan, Winburg, Senekal, Lindley, join R57 via Hilbrow, join R34 via Frankfort, join N3 via Villiers, Meyerton, or via Brandfort, join R30 via Theunissen, Virginia, Welkom, Odendaalsrus, Bothaville, Orkney, Klerksdorp, Potchefstroom, Fochville, Carletonville, Rustenburg, join R510 via Thabazimbi, Makopane, Polokwane, join N1 or via Mount Fletcher, Matatiele, Kokstad, Franklin, Underberg, Bulwer, join N3 via Howick, Mooi River, Escourt, Harrismith, Warden, Cornelia to Johannesburg Taxi Rank and return either way on the same route.

- 7.1.1.5. Maclear (Origin), Durban Metro (Destination) ecbrcud060(3100CE21004R10046344)From Maclear Rank, along R396 via Tsolo, join N2 via Umtata and Port Shepstone to authorized Durban Rank and return.
- 7.1.1.6. Maclear (Origin), Mount Fletcher (Destination) ecbrcud051(3100CE3100EH00046333)From Maclear Rank, along R396, join R56 to Mount Fletcher and return.
- 7.1.1.7. Maclear (Origin), Maclear (Destination) ecbrcud049(3100CE3100CE00046331)From Maclear Rank, along unmarked gravel roads to Tsitsana, Ramatiya, Goji, Mdeni, Ngqayi and Mdakana Villages and return.
- 7.1.1.8. Maclear (Origin), Elliot (Destination) ecbrcud052(3100CE31005410046334)From Maclear Rank, along R396, join R56 to Elliot Rank and return.

1) AOECULB95442	2) KHOLEKA PRISCILLA MBAKAZA
	5406260730084
<ol><li>not available</li></ol>	New OL
6)	

3) P.O. BOX 27, MACLEAR, MACLEAR, 5480 Maclear Taxi Association
5) 1 x 14 (Seating) Gazette Number: ukgn-new2/14 (29 Aug 2014)

7.1.) Proposed List of Routes

- 7.1.1.) Minibus taxi-type service
- 7.1.1.1. Maclear (Origin), Mount Fletcher (Destination) ecbrcud051(3100CE3100EH00046333)From Maclear Rank, along R396, join R56 to Mount Fletcher and return.
- 7.1.1.2. Maclear (Origin), Tsolo (Destination) ecbrcud053(3100CE3100L010046336)From Maclear Rank, along R396 to Tsolo and return.
- 7.1.1.3. Maclear (Origin), Elliot (Destination) ecbrcud052(3100CE31005410046334)From Maclear Rank, along R396, join R56 to Elliot Rank and return.
- 7.1.1.4. Maclear Taxi Rank (Origin), Johannesburg Taxi Rank (Destination) ecbrcud0061(30014C1000Z310201471)From Maclear Taxi Rank join R56 via Ugie, Elliot, Barkly East, Lady Grey, Aliwal North, join N6 via Smithfield, Redersburg, join N1 via Bloemfontein, Ventersdorp, Kroonstad, Vereeniging, or via Sterkspruit, Zastron, Wepener, join R26 via Hobhouse, Lady-Brand, Clocolan, Winburg, Senekal, Lindley, join R57 via Hilbrow, join R34 via Frankfort, join N3 via Villiers, Meyerton, or via Brandfort, join R30 via Theunissen, Virginia, Welkom, Odendaalsrus, Bothaville, Orkney, Klerksdorp, Potchefstroom, Fochville, Carletonville, Rustenburg, join R510 via Thabazimbi, Makopane, Polokwane, join N1 or via Mount Fletcher, Matatiele, Kokstad, Franklin, Underberg, Bulwer, join N3 via Howick, Mooi River, Escourt, Harrismith, Warden, Cornelia to Johannesburg Taxi Rank and return either way on the same route.

## 7.1.1.5. Maclear Taxi Rank (Origin), Cape Town Taxi Rank(Cape Town) (Destination) -

ecbrcud0062(30014C4000WB10201474)From Maclear Taxi Rank join R56 via Ugie, Elliot, Dordrecht, Molteno, Steynsburg, Middleburg, Hanover, join N1 via Richmond, Three-Sisters, or via Cala, Lady-Frere, Queenstown, Tarkastad, Cradock, join N10 towards Graaff-Reinet, Aberdeen, Beaufort-West, join N1 via Prince Albert, Laingsburg, Touws-River, Ceres, Worcester, Paarl, Bellville, Strand, or via Engcobo, join R61 via Tsomo, Ngqamakwe, or via Tsolo, join N2 via Mthatha, Idutywa, Butterworth, join R63 via Komga, take N2 via King William's Town, Alice, Fort Beaufort, Adelaide, Bedford, Cookhouse, Somerset-East, Pearston, or join N2 via Ndabakazi, East London, join R72 via Port Alfred, Alexandria, join N2 via Port Elizabeth, Humansdorp, Plettenbergbay, Knysna, George, Mosselbay, Albertina, Riversdale, Heideberg, Swellendam, Riversonderend, Caledon, Boitriver, Grabouw, Somerset West, Khayelitsha, or via Hermanus along R320 along N2 join R60 via Ashton, Robertson to Cape Town Taxi Rank and return either way on the same route.

- 7.1.1.6. Maclear Taxi Rank (Origin), Durban Taxi Rank (Destination) ecbrcud0063(30014C20018410201475)From Maclear Taxi Rank, via Tsolo join N2 via Qumbu, Mount Frere, Mount Ayliff, Kokstad, Harding, Port-Shepstone, Umzinto, Amanzimtoti, Isipingo, or join R56 via Umzimkhulu, Ixopo, Richmond, Pietermaritzburg, Greytown, Dundee, Vryheid, join R34 via Empangeni to Durban Taxi Rank and return either way on the same route.
- 7.1.1.7. Maclear (Origin), Maclear (Destination) ecbrcud0064(3100CE3100CE00201477)From Maclear Taxi Rank via Mdeni, Hlankomo, Tsitsana, Koloni, Magedla, Katkop, Chavy Chase, Kete-kete, Ngxaxha, Goekge, or from Maclear via Drayini, Ramatiya, Ngqayi, Diphini, Nyango, Maladini, Hlangalane, Upper Khohlopo, or from Maclear via Ntokozweni, Ugie Location, New Rest, Robern Island, Dunuda, Bhekela, Takalane, Bholeni, Ngcembu, Gqaqhala, Mbidlane, or from Maclear via Hopedale, Ngcele, Ntywenka, Somerville, St Augustine, Mncwangele, Mbonisweni and return either way on the same route.
- 7.1.1.8. Maclear (Origin), Maclear (Destination) ecbrcud049(3100CE3100CE00046331)From Maclear Rank, along unmarked gravel roads to Tsitsana, Ramatiya, Goji, Mdeni, Ngqayi and Mdakana Villages and return.

1) AOECULB95443	2) MBUYISELO TAMELO 59030159150853	B) P.O. BOX 67, MACLEAR, MACLEAR, 5480 Maclear
		Taxi Association
<ol><li>not available</li></ol>	New OL	5) 1 x 13 (Seating)
6)		Gazette Number: ukgn-new2/14 (29 Aug 2014)

- 7.1.) Proposed List of Routes
- 7.1.1.) Minibus taxi-type service
- 7.1.1.1. Maclear Taxi Rank (Origin), Durban Taxi Rank (Destination) ecbrcud0063(30014C20018410201475)From Maclear Taxi Rank, via Tsolo join N2 via Qumbu, Mount Frere, Mount Ayliff, Kokstad, Harding, Port-Shepstone, Umzinto, Amanzimtoti, Isipingo, or join R56 via Umzimkhulu, Ixopo, Richmond, Pietermaritzburg, Greytown, Dundee, Vryheid, join R34 via Empangeni to Durban Taxi Rank and return either way on the same route.
- 7.1.1.2. Maclear (Origin), Maclear (Destination) ecbrcud0064(3100CE3100CE00201477)From Maclear Taxi Rank via Mdeni, Hlankomo, Tsitsana, Koloni, Magedla, Katkop, Chavy Chase, Kete-kete, Ngxaxha, Goekge, or from Maclear via Drayini, Ramatiya, Ngqayi, Diphini, Nyango, Maladini, Hlangalane, Upper Khohlopo, or from Maclear via Ntokozweni, Ugie Location, New Rest, Robern Island, Dunuda, Bhekela, Takalane, Bholeni, Ngcembu, Gqaqhala, Mbidlane, or from Maclear via Hopedale, Ngcele, Ntywenka, Somerville, St Augustine, Mncwangele, Mbonisweni and return either way on the same route.
- 7.1.1.3. Maclear Taxi Rank (Origin), Cape Town Taxi Rank(Cape Town) (Destination) ecbrcud0062(30014C4000WB10201474)From Maclear Taxi Rank join R56 via Ugie, Elliot, Dordrecht, Molteno, Steynsburg, Middleburg, Hanover, join N1 via Richmond, Three-Sisters, or via Cala, Lady-Frere, Queenstown, Tarkastad, Cradock, join N10 towards Graaff-Reinet, Aberdeen, Beaufort-West, join N1 via Prince Albert, Laingsburg, Touws-River, Ceres, Worcester, Paarl, Bellville, Strand, or via Engcobo, join R61 via Tsomo, Ngqamakwe, or via Tsolo, join N2 via Mthatha, Idutywa, Butterworth, join R63 via Komga, take N2 via King William's Town, Alice, Fort Beaufort, Adelaide, Bedford, Cookhouse, Somerset-East, Pearston, or join N2 via Ndabakazi, East London, join R72 via Port Alfred, Alexandria, join N2 via Port Elizabeth, Humansdorp, Plettenbergbay, Knysna, George, Mosselbay, Albertina, Riversdale, Heideberg, Swellendam, Riversonderend, Caledon, Boitriver, Grabouw, Somerset West, Khayelitsha, or via Hermanus along R320 along N2 join R60 via Ashton, Robertson to Cape Town Taxi Rank and return either way on the same route.
- 7.1.1.4. Maclear Taxi Rank (Origin), Johannesburg Taxi Rank (Destination) ecbrcud0061(30014C1000Z310201471)From Maclear Taxi Rank join R56 via Ugie, Elliot, Barkly East, Lady Grey, Aliwal North, join N6 via Smithfield, Redersburg, join N1 via Bloemfontein, Ventersdorp, Kroonstad, Vereeniging, or via Sterkspruit, Zastron, Wepener, join R26 via Hobhouse, Lady-Brand, Clocolan, Winburg, Senekal, Lindley, join R57 via Hilbrow, join R34 via Frankfort, join N3 via Villiers, Meyerton, or via Brandfort, join R30 via Theunissen, Virginia, Welkom, Odendaalsrus, Bothaville, Orkney, Klerksdorp, Potchefstroom, Fochville, Carletonville, Rustenburg, join R510 via Thabazimbi, Makopane, Polokwane, join N1 or via Mount Fletcher, Matatiele, Kokstad, Franklin, Underberg, Bulwer, join N3 via Howick, Mooi River, Escourt, Harrismith, Warden, Cornelia to Johannesburg Taxi Rank and return either way on the same route.
- 7.1.1.5. Maclear (Origin), Tsolo (Destination) ecbrcud053(3100CE3100L010046336)From Maclear Rank, along R396 to Tsolo and return.
- 7.1.1.6. Maclear (Origin), Maclear (Destination) ecbrcud049(3100CE3100CE00046331)From Maclear Rank, along unmarked gravel roads to Tsitsana, Ramatiya, Goji, Mdeni, Ngqayi and Mdakana Villages and return.
- 7.1.1.7. Maclear (Origin), Ugie (Destination) ecbrcud050(3100CE3100L800046332)From Maclear Rank, along R396, join R56 to Ugie Rank and return.
- 7.1.1.8. Maclear (Origin), Mount Fletcher (Destination) ecbrcud051(3100CE3100EH00046333)From Maclear Rank, along R396, join R56 to Mount Fletcher and return.

1) AOECULB95895 2) K VICANI 7201265832086

4) LECULB62300 Amendment of Route

3) P O BOX 273, STERKSPRUIT, STERKSPRUIT, 9762 HERSCHEL UNITED TAXI ASSOCIATION
5) 1 x 15 (Seating)
Gazette Number: ukgn-new2/14 (29 Aug 2014)

6)

7.1.) Proposed List of Routes

- 7.1.1.) Minibus taxi-type service
- 7.1.1.1. Sterkspruit (Origin), Standerton (Destination) ecbrcud096(3100K18100JS10046985)From Sterkspruit Taxi Rank join R726 to SEcunda via zastron, wepenaar, hobhouse, ladybrand, Clocolan, Ficksburg, Fourieburg, Bethlehem, Warden and Standon returning the same route
- 7.1.1.2. Sterkspruit (Origin), East London (Destination) ecbrcud099(3100K131004U10046986)From Sterkspruit taxi rank join R392 to East London without loading en-route via Aliwal North, join N6 towards Jamestown, Queenstown, King William's town, and return the same route off-loading but without loading en-route.
- 7.1.1.3. Sterkspruit (Origin), Durban CBD (Durban Metro) (Destination) ecbrcud100(3100K12206LS10046987)From Sterkspruit taxi rank join R392 turn left join R58 to Durban via Barkley East, Elliot, Ngcobo, join R61 towards Mthatha and returning the same route off-loading but without loading en-route
- 7.1.1.4. Sterkspruit (Origin), Johannesburg Other (Johannesburg South) (Destination) ecbrcud101(3100K112059J10046988)From Sterkspruit taxi rank join R726 to Johannesburg via Zastron, Wepenaar, turn left join R709 towards Tweespruit, Verteerdevlei turn right and join N1 towards Ventersburg and Kroonstad, and returning the same route off-loading but without loading en-route both directions.
- 7.1.1.5. Sterkspruit (Origin), Rustenburg Taxi Rank(Rustenburg) (Destination) ecbrcud097(3100K16100IN10046990)From Sterkspruit taxi rank join R726 to Rustenburg via Dewetsdorp, Bloemfontein join N1 and take off-ramp towards Brandford, Theunissen, Welkom, Odendalsrus, Bothaville, Klerksdorp, Ventersdorp and Derby, and returning the same route off-loading but without loading en-route to both directions.
- 7.1.1.6. Sterkspruit (Origin), Mossel Bay Taxi Rank (Destination) ecbrcud102(3100K14100EE10046992)From Sterkspruit taxi rank join R392 to Mossebaai via Aliwal North, Burgersdorp, Steynsburg, Graafreinet, Aberdeen, Willowmore, Joubertina, George, and return the same route off-loading but without loading en-route to both directions.
- 7.1.1.7. Sterkspruit (Origin), Durban Metro (Destination) ecbrcud103(3100K121004R10046993)From Sterkspruit taxi rank join R726 to Zastron, join R26 to Wepenaar, Ladybrand, to Durban and return.
- 7.1.1.8. Sterkspruit (Origin), Durban Metro (Destination) ecbrcud104(3100K121004R10046994)From Sterkspruit taxi rank join R392 to Lady Grey, join R58 to Elliot turn left join R56 to Maclear join R56 to Tsolo, join N2 to Durban and return.
- 7.1.1.9. Sterkspruit (Origin), East London (Destination) ecbrcud105(3100K131004U10046995)From Sterkspruit taxi rank join R392 turn left join R58 to Elliot, Ngcobo join R61 to Umthatha join N2 to Idutywa, Butterworth, East London and return
- 7.1.1.1 Sterkspruit (Origin), Port Elizabeth (Destination) ecbrcud106(3100K13100NP10046996)From Sterkspruit taxi rank join R392 to Aliwal North, Burgersdorp, Steynsburg, join R390 to Cradock, join R32 to Peterson, join N2 to Port Elizabeth and back
- 7.1.1.1 Sterkspruit (Origin), Port Elizabeth (Destination) ecbrcud107(3100K13100NP10046997)From Sterkspruit taxi rank join R392 to Aliwal North join N6 to Queenstown join R67 to Grahamstown join N2 to Port Elizabeth and return.
- 7.1.1.1 Sterkspruit (Origin), Kimberley (Destination) ecbrcud108(3100K191009M10046998)From Sterkspruit taxi rank, join R726 to Zastron, Bloemfontein; join R64 or R48 to Kimberly and return.
- 7.1.1.1 Sterkspruit (Origin), Sterkspruit (Destination) ecbrcud109(3100K13100K100046999)From Musong, Qhoboshiyane, Tele Bridge, Hohobeng, Palmitfotein, Qhimirha, Rooiwal, St Terressa, Mbohili, Thabalisuba, turn left to Makhethang, Sterkspruit and return.
- 7.1.1.1 Nomlengana (Senqu Rural) (Origin), Sterkspruit (Destination) ecbrcud110(320AKR3100K100047941)From Nomlengana to Dangershoek, Mabele, Makumsha, Bebeza Boemplaas, turn left to Pelandaba, Blinkana, then back to Majuba Tyinindini, turn left to Mfici back to Majuba, Mlamli, Kroomspruit, Sterkspruit and return.
- 7.1.1.1 Jozana (Senqu Rural) (Origin), Sterkspruit (Destination) ecbrcud111(320AKS3100K100047942)From Jozana to Bensovale, Tienbank, Sterkspruit and return
- 7.1.1.1 Mdlokovana (Senqu Rural) (Origin), Bamboespruit (Senqu Rural) (Destination) ecbrcud112(320AKT320AKU00047943)From Mdlokovana, Nkopane, Tabakoloi, Zava, Naledi, Mbonisweni, turn left to Coville, Hercshel, turn right to Lady Grey, back to Herschel Smith, Bluegums, May, Bamboespruit abd return.

- 7.1.1.1 Herschel AA (Senqu Rural) (Origin), Sterkspruit (Destination) ecbrcud113(32045C3100K100047945)From Herschel to Ntsimekweni, Manxeba, Silindeni, Sterkspruit and return
- 7.1.1.1 Rietfontein AA (Senqu Rural) (Origin), Sterkspruit (Destination) ecbrcud114(3202ZJ3100K100047946)From Reitfontein Majuba, Mlamli, Kroomspruit, via Voyizana, Ngquba, Lepotsa, Sterkspruit and return
- 7.1.1.1 Sterkspruit (Origin), JOHANNESBURG PARK CITY MAIN TAXI RANK (Destination) -ECBRCUD0115(3100K11001S010192454)From Sterkspruit Taxi Rank, join R726 towards Zastron, Wepenaar, Hobhouse, Ladybrand, turn left towards Marquard, Senekal, Arlington, Petrus Styn, Heilbron, Sasolburg, Vereeniging via Germiston, OR turn left and join R709 towards Tweespruit, Excelsior, Verkeedevlei, turn right and join N1 towards Winburg, Ventersburg, Kroonstad to Johannesburg and return either way.
- 7.1.1.2 Sterkspruit (Origin), Cape Town Taxi Rank(Cape Town) (Destination) ECBRCUD0117(3100K14000WB10192459)From Sterkspruit Taxi Rank, join R392 towards Aliwal North, Burgersdorp, Venterstad, Colesburg, join N1 towards Hanover, Richmond, Beautfort Eest, Worcester, Wellington, Ceres, Bond Areas OR join N1 towards Kraaifontein to Cape Town and return either way.
- 7.1.1.2 Sterkspruit (Origin), Johannesburg Other (Johannesburg South) (Destination) ecbrcud095(3100K112059J10046983)Taxi passengers and their personnal effects from Sterkspruit Taxi Rank join R726 to Johannesburg via Zastron, Wepenaar, Hobehouse, Ladybrand, Clocolan,turn right towards Marquard via Senekall, Alington, Petrus Styn,Heibron and Vereeniging returning on the same route
- 7.1.1.2 Sterkspruit (Origin), Phillipi Station (Ngulube Road) (Destination) ecbrcud098(3100K14200OG10046991)From Sterkspruit taxi rank join R392 to Capetown via Aliwal North, Burgersdorp, Venterstad, Colesburg, join N1 towards Hanover, Richmond, Beaufort West, Worcester, Wellington, Ceres, Boland areas and returning the same route off-loading but without loading en-route to both directions.
- 7.1.1.2 Sterkspruit (Origin), Sterkspruit (Destination) ECBRCUD0116(3100K13100K100192458)From Musong, Qhoboshiyane, Tele Bridge, Hohobeng, Palmitfotein, Qhimirha, Rooiwal, St Terressa, Mbohili, Thabalisuba, turn left towards Makhethang OR from Nomlengana towards Dangershoed, Mabele, Makumsha, Bebeza, Boemplaas, turn left towards Pelandaba, Blinkana, turn back towards Majuba, Tyinindini, turn left towards Mfici, Mlamli, Kroomspruit, OR from Jozana towards Bensovale, Tienbank OR from Mdlokovana, Nkopane, Tabakoloi, Zava, Naledi, Mbonisweni, turn left towards Coville, Hercshel, turn right towards Lady Grey, Herschel Smith, Bluegums, May, Bamboespruit OR towards Ntsimekweni, Manxeba, Silindeni, OR from Reitfontein Majuba, Mlamli, Kroomspruit via Voyizana, Ngquba, Lepotsa to Sterkspruit and return either way.
- 7.1.1.2 Sterkspruit (Origin), Standerton (Destination) ECBRCUD0118(3100K18100JS10192545)From Sterkspruit Taxi Rank, join R726 towards Ficksburg, Fourisburg, Bethlehem, Warden, Vrede, Standerton to Secunda and return the same route
- 7.1.1.2 Sterkspruit (Origin), Rustenburg Taxi Rank(Rustenburg) (Destination) ecbrcud0095(3100K16000YJ10193682)From Sterkspruit Taxi Rank to Rustenburg join R726 via Zastron, Wepenaar, Hobhouse, Ladybrand, turn left via Marquard, Senekal, Arlington, Petrus Styn, Heilbron, Sasolburg, Vereeniging, Germiston, or turn left and join R709 via Tweespruit, Excelsior, Verkeedevlei, turn right and join N1 via Winburg, Ventersburg, Kronstad, Koppies, Vredefort, Parys, Vanderbjlpark, Foschville, Carletonville, Evaton, Nigel, Springs, Johannesburg, Krugersdorp, or join R726 via Dewetsdorp, join N8 via Bloemfontein (off loading) via Kimberly (off loading) or join N1 and take off-ramp via Brandfort, Theunissen, Virginia, Welkom, (off loading), Odendaalsrus, Bothaville, Wolmaranstad, Orkney, Klerksdorp, Stillfontein, Potchefstroon, ventersdorp, Koster, Derby to Rustenburg mines and return back either way.
- 7.1.1.2 Sterkspruit (Origin), Durban Taxi Rank (Destination) ecbrcud0099(3100K120018410193687)From Sterkspruit Taxi Rank, join R392 via Lady Grey, join R58 via Elliot, turn left and join R56 via Maclear, Tsolo,join N2 via Qumbu, Mount Frere, Mount Ayliff OR join R726 via Fourisburg,Harrismith,join N3 via Escort, Pietermaritzburg, Pinetown OR join R56, via Mouth Fletcher,Matatiele, Kokstad, join N2 to Durban and return either way
- 7.1.1.2 Sterkspruit (Origin), Cape Town Taxi Rank(Cape Town) (Destination) ecbrcud0100(3100K14000WB10193688)From Sterkspruit to Cape Town, join R392 via Aliwal North, Burgersdorp, Venterstad, Colesberg, join N1 via Hanover, Richmond, Beaufort West or join R726 via Rouxville, Smithfield, Bethulie, or join N6 via Queenstown, Cathcart, Stutterheim, East London, or join R61 via Tarkastad, Steynsburg, Cradock, Cookhouse, Peterson, or join R58 via Barkley East, Elliot, Engcobo, join R61 via Mthatha, join N2 via Idutywa, Butterworth, join R63 via Komga, join N2 via King William's Town, Peddie, Grahamstown, Port Elizabeth, Humansdorp, Plettenburgbay, Knysna, George, or join R67 via Fort Beaufort, Adelaide, Somerset East, Graaf-Reinet, Aberdeen, Willmore, Jourbetina, Mosselbay, Riversdale, Swellendam, Somerset West, or via Laingsburg, Worcester, Wellington, Ceres, Boland Areas, Kraaifontein, Robertson, Paarl, Stellenbosch, Belville, Khayelitsha, Nyanga, Phillipi to Cape Town and return either way
- 7.1.1.2 Sterkspruit (Origin), Cape Town Taxi Rank(Cape Town) (Destination) ecbrcud0120(3100K14000WB10201485)From Sterkspruit join R392 via Aliwal North, Burgersdorp, Venterstad, Colesberg, join N1 via Hanover, Richmond, Beaufort West, or join R726 via Rouxville, Smithfield, Bethuli, or join N6 via Queenstown, Cathcart, Stutterheim, East London, or join R61 via Tarkastad, Steynsburg, Cradock, Cookhouse, Peterson, or join R58 via Barkly East, Elliot, Engcobo, join R61 via Mthatha, join N2 via Idutywa, Butterworth, join R63 via Komga, join N2 via King William's Town, Peddie, Grahamstown, Port Elizabeth, Humansdorp, Plettenbergbay, Knysna, George, or join R67 via Fort Beaufort, Adelaide,

Somerset East, Graaff-Reinet, Aberdeen, Wilmore, Jourbetina, Mosselbay, Riversdale, Swellendam, Somerset West, or via Laingsburg, Worcester, Wellington, Ceres, Boland Areas, Kraaifontein, Robertson, Paarl, Stellenbosch, Bellville, Khayelitsha, Nyanga, Phillipi or join R31 via Barkly West, Danieskuil, Postmasburg, join N14 towards Upington, (off-loading), or join N12 towards Hopetown, Britstown, De Aar, join N10 towards Kakamas, Pofadder, Springbok, join N7 towards Garies, Klawer, Vredendal, Clanwilliam, Citrusdal, Calvinia, Southland, Williston, Carnavon to Cape Town and return either way.

- 7.1.1.2 Sterkspruit (Origin), Johannesburg Taxi Rank (Destination) ecbrcud0121(3100K11000Z310201486)From Sterkspruit Taxi Rank join R726 towards Zastron, Wepener, Hobhouse, Ladybrand, turn left towards Marquard, Senekal, Arlington, Petrus Styn, Heilbron, Sasolburg, Vereeniging, via Germiston, or turn left and join R709 towards Tweespruit, Excelsior, Verkeerdevlei, turn right and join N1 towards Winburg, Ventersburg, Kroonstad, Johannesburg, or join R726 towards Ficksburg, Fouriesburg, Bethlehem, Warden, Standerton, Secunda, join N17 via Springs or join R392 via Lady Grey, join R58 via Elliot, turn left and join R56 via Maclear, Tsolo, join N2 via Qumbu, Mount Frere, Mount Ayliff or join R726 via Kerstell, Qwaqwa, Harrismith, join N3 via Escourt, Pietermaritzburg, Pinetown, or join R56 via Mount Fletcher, Matatiele, Kokstad join N2 via Durban and join N3 to Johannesburg and return either way.
- 7.1.1.3 Sterkspruit (Origin), Rustenburg (Destination) ecbrcud01122(3100K16100IN10201487)From Sterkspruit Taxi Rank join R726 via Zastron, Wepener, Hobhouse, Ladybrand, turn left via Marquard, Senekal, Arlington, Petrus Styn, Heilbron, Sasolburg, Vereeniging, Germiston, or turn left and join R709 via Tweespruit, Excelsior, Verkeerdevlei, turn right and join N1 via Winburg, Ventersburg, Kroonstad, Koppies, Vredefort, Parys, Vanderbeilpark, Foschville, Carletonville, Evaton, Nigel, Springs, Johannesburg, Krugersdorp, or join R726 via Dewetsdorp, join N8 via Bloemfontein, (off loading), via Kimberly, (off loading), or join N1 and off-ramp and via Brandfort, Theunissen, Virginia, Welkom, (off-loading), Odendaalsrus, Bothaville, Wolmaranstad, Orkney, Klerksdorp, Stilfontein, Potchefstroom, Ventersdorp, Koster, Derby to Rustenburg mines, Ziniaville, Northem and return back either way
- 7.2.) Current List of Routes
- 7.2.1.) Minibus taxi-type service
- 7.2.1.1. Sterkspruit (Origin), Standerton (Destination) ecbrcud096(3100K18100JS10046985)From Sterkspruit Taxi Rank join R726 to SEcunda via zastron, wepenaar, hobhouse, ladybrand, Clocolan, Ficksburg, Fourieburg, Bethlehem, Warden and Standon returning the same route
- 7.2.1.2. Sterkspruit (Origin), East London (Destination) ecbrcud099(3100K131004U10046986)From Sterkspruit taxi rank join R392 to East London without loading en-route via Aliwal North, join N6 towards Jamestown, Queenstown, King William's town, and return the same route off-loading but without loading en-route.
- 7.2.1.3. Sterkspruit (Origin), Durban CBD (Durban Metro) (Destination) ecbrcud100(3100K12206LS10046987)From Sterkspruit taxi rank join R392 turn left join R58 to Durban via Barkley East, Elliot, Ngcobo, join R61 towards Mthatha and returning the same route off-loading but without loading en-route
- 7.2.1.4. Sterkspruit (Origin), Johannesburg Other (Johannesburg South) (Destination) ecbrcud101(3100K112059J10046988)From Sterkspruit taxi rank join R726 to Johannesburg via Zastron, Wepenaar, turn left join R709 towards Tweespruit, Verteerdevlei turn right and join N1 towards Ventersburg and Kroonstad, and returning the same route off-loading but without loading en-route both directions.
- 7.2.1.5. Sterkspruit (Origin), Rustenburg Taxi Rank(Rustenburg) (Destination) ecbrcud097(3100K16100IN10046990)From Sterkspruit taxi rank join R726 to Rustenburg via Dewetsdorp, Bloemfontein join N1 and take off-ramp towards Brandford, Theunissen, Welkom, Odendalsrus, Bothaville, Klerksdorp, Ventersdorp and Derby, and returning the same route off-loading but without loading en-route to both directions.
- 7.2.1.6. Sterkspruit (Origin), Mossel Bay Taxi Rank (Destination) ecbrcud102(3100K14100EE10046992)From Sterkspruit taxi rank join R392 to Mossebaai via Aliwal North, Burgersdorp, Steynsburg, Graafreinet, Aberdeen, Willowmore, Joubertina, George, and return the same route off-loading but without loading en-route to both directions.
- 7.2.1.7. Sterkspruit (Origin), Durban Metro (Destination) ecbrcud103(3100K121004R10046993)From Sterkspruit taxi rank join R726 to Zastron, join R26 to Wepenaar, Ladybrand, to Durban and return.
- 7.2.1.8. Sterkspruit (Origin), Durban Metro (Destination) ecbrcud104(3100K121004R10046994)From Sterkspruit taxi rank join R392 to Lady Grey, join R58 to Elliot turn left join R56 to Maclear join R56 to Tsolo, join N2 to Durban and return.
- 7.2.1.9. Sterkspruit (Origin), East London (Destination) ecbrcud105(3100K131004U10046995)From Sterkspruit taxi rank join R392 turn left join R58 to Elliot, Ngcobo join R61 to Umthatha join N2 to Idutywa, Butterworth, East London and return
- 7.2.1.1 Sterkspruit (Origin), Port Elizabeth (Destination) ecbrcud106(3100K13100NP10046996)From Sterkspruit taxi rank join R392 to Aliwal North, Burgersdorp, Steynsburg, join R390 to Cradock, join R32 to Peterson, join N2 to Port Elizabeth and back
- 7.2.1.1 Sterkspruit (Origin), Port Elizabeth (Destination) ecbrcud107(3100K13100NP10046997) From Sterkspruit taxi rank join

R392 to Aliwal North join N6 to Queenstown join R67 to Grahamstown join N2 to Port Elizabeth and return.

- 7.2.1.1 Sterkspruit (Origin), Kimberley (Destination) ecbrcud108(3100K191009M10046998)From Sterkspruit taxi rank, join R726 to Zastron, Bloemfontein; join R64 or R48 to Kimberly and return.
- 7.2.1.1 Sterkspruit (Origin), Sterkspruit (Destination) ecbrcud109(3100K13100K100046999)From Musong, Qhoboshiyane, Tele Bridge, Hohobeng, Palmitfotein, Qhimirha, Rooiwal, St Terressa, Mbohili, Thabalisuba, turn left to Makhethang, Sterkspruit and return.
- 7.2.1.1 Nomlengana (Senqu Rural) (Origin), Sterkspruit (Destination) ecbrcud110(320AKR3100K100047941)From Nomlengana to Dangershoek, Mabele, Makumsha, Bebeza Boemplaas, turn left to Pelandaba, Blinkana, then back to Majuba Tyinindini, turn left to Mfici back to Majuba, Mlamli, Kroomspruit, Sterkspruit and return.
- 7.2.1.1 Jozana (Senqu Rural) (Origin), Sterkspruit (Destination) ecbrcud111(320AKS3100K100047942)From Jozana to Bensovale, Tienbank, Sterkspruit and return
- 7.2.1.1 Mdlokovana (Senqu Rural) (Origin), Bamboespruit (Senqu Rural) (Destination) ecbrcud112(320AKT320AKU00047943)From Mdlokovana, Nkopane, Tabakoloi, Zava, Naledi, Mbonisweni, turn left to Coville, Hercshel, turn right to Lady Grey, back to Herschel Smith, Bluegums, May, Bamboespruit abd return.
- 7.2.1.1 Herschel AA (Senqu Rural) (Origin), Sterkspruit (Destination) ecbrcud113(32045C3100K100047945)From Herschel to Ntsimekweni, Manxeba, Silindeni, Sterkspruit and return
- 7.2.1.1 Rietfontein AA (Senqu Rural) (Origin), Sterkspruit (Destination) ecbrcud114(3202ZJ3100K100047946)From Reitfontein Majuba, Mlamli, Kroomspruit, via Voyizana, Ngquba, Lepotsa, Sterkspruit and return
- 7.2.1.1 Sterkspruit (Origin), JOHANNESBURG PARK CITY MAIN TAXI RANK (Destination) -ECBRCUD0115(3100K11001S010192454)From Sterkspruit Taxi Rank, join R726 towards Zastron, Wepenaar, Hobhouse, Ladybrand, turn left towards Marquard, Senekal, Arlington, Petrus Styn, Heilbron, Sasolburg, Vereeniging via Germiston, OR turn left and join R709 towards Tweespruit, Excelsior, Verkeedevlei, turn right and join N1 towards Winburg, Ventersburg, Kroonstad to Johannesburg and return either way.
- 7.2.1.2 Sterkspruit (Origin), Cape Town Taxi Rank(Cape Town) (Destination) ECBRCUD0117(3100K14000WB10192459)From Sterkspruit Taxi Rank, join R392 towards Aliwal North, Burgersdorp, Venterstad, Colesburg, join N1 towards Hanover, Richmond, Beautfort Eest, Worcester, Wellington, Ceres, Bond Areas OR join N1 towards Kraaifontein to Cape Town and return either way.
- 1) AOECULB95897 2) FD Gebenga 4801015630087
- 4) not available New OL

6)

3) PO Box 510, Maclear, Maclear, 5480 Maclear Taxi Association
5) 1 x 15 (Seating)
Gazette Number: ukgn-new2/14 (29 Aug 2014)

- 7.1.) Proposed List of Routes
- 7.1.1.) Minibus taxi-type service
- 7.1.1.1. Maclear (Origin), Mount Fletcher (Destination) ecbrcud051(3100CE3100EH00046333)From Maclear Rank, along R396, join R56 to Mount Fletcher and return.
- 7.1.1.2. Maclear (Origin), Maclear (Destination) ecbrcud049(3100CE3100CE00046331)From Maclear Rank, along unmarked gravel roads to Tsitsana, Ramatiya, Goji, Mdeni, Ngqayi and Mdakana Villages and return.
- 7.1.1.3. Maclear (Origin), Ugie (Destination) ecbrcud050(3100CE3100L800046332)From Maclear Rank, along R396, join R56 to Ugie Rank and return.
- 7.1.1.4. Maclear (Origin), Elliot (Destination) ecbrcud052(3100CE31005410046334)From Maclear Rank, along R396, join R56 to Elliot Rank and return.
- 7.1.1.5. Maclear (Origin), Tsolo (Destination) ecbrcud053(3100CE3100L010046336)From Maclear Rank, along R396 to Tsolo and return.
- 7.1.1.6. Maclear Taxi Rank (Origin), Johannesburg Taxi Rank (Destination) ecbrcud0061(30014C1000Z310201471)From Maclear Taxi Rank join R56 via Ugie, Elliot, Barkly East, Lady Grey, Aliwal North, join N6 via Smithfield, Redersburg, join N1 via Bloemfontein, Ventersdorp, Kroonstad, Vereeniging, or via Sterkspruit, Zastron, Wepener, join R26 via Hobhouse, Lady-Brand, Clocolan, Winburg, Senekal, Lindley, join R57 via Hilbrow, join R34 via Frankfort, join N3 via Villiers, Meyerton, or via Brandfort, join R30 via Theunissen, Virginia, Welkom, Odendaalsrus, Bothaville, Orkney, Klerksdorp, Potchefstroom, Fochville, Carletonville, Rustenburg, join R510 via Thabazimbi, Makopane, Polokwane, join N1 or via Mount Fletcher, Matatiele, Kokstad, Franklin, Underberg, Bulwer, join N3 via Howick, Mooi River, Escourt, Harrismith,

Warden, Cornelia to Johannesburg Taxi Rank and return either way on the same route.

7.1.1.7. Maclear Taxi Rank (Origin), Cape Town Taxi Rank(Cape Town) (Destination) -

- ecbrcud0062(30014C4000WB10201474)From Maclear Taxi Rank join R56 via Ugie, Elliot, Dordrecht, Molteno, Steynsburg, Middleburg, Hanover, join N1 via Richmond, Three-Sisters, or via Cala, Lady-Frere, Queenstown, Tarkastad, Cradock, join N10 towards Graaff-Reinet, Aberdeen, Beaufort-West, join N1 via Prince Albert, Laingsburg, Touws-River, Ceres, Worcester, Paarl, Bellville, Strand, or via Engcobo, join R61 via Tsomo, Ngqamakwe, or via Tsolo, join N2 via Mthatha, Idutywa, Butterworth, join R63 via Komga, take N2 via King William's Town, Alice, Fort Beaufort, Adelaide, Bedford, Cookhouse, Somerset-East, Pearston, or join N2 via Ndabakazi, East London, join R72 via Port Alfred, Alexandria, join N2 via Port Elizabeth, Humansdorp, Plettenbergbay, Knysna, George, Mosselbay, Albertina, Riversdale, Heideberg, Swellendam, Riversonderend, Caledon, Boitriver, Grabouw, Somerset West, Khayelitsha, or via Hermanus along R320 along N2 join R60 via Ashton, Robertson to Cape Town Taxi Rank and return either way on the same route.
- 7.1.1.8. Maclear Taxi Rank (Origin), Durban Taxi Rank (Destination) ecbrcud0063(30014C20018410201475)From Maclear Taxi Rank, via Tsolo join N2 via Qumbu, Mount Frere, Mount Ayliff, Kokstad, Harding, Port-Shepstone, Umzinto, Amanzimtoti, Isipingo, or join R56 via Umzimkhulu, Ixopo, Richmond, Pietermaritzburg, Greytown, Dundee, Vryheid, join R34 via Empangeni to Durban Taxi Rank and return either way on the same route.
- 7.1.1.9. Maclear (Origin), Maclear (Destination) ecbrcud0064(3100CE3100CE00201477)From Maclear Taxi Rank via Mdeni, Hlankomo, Tsitsana, Koloni, Magedla, Katkop, Chavy Chase, Kete-kete, Ngxaxha, Goekge, or from Maclear via Drayini, Ramatiya, Ngqayi, Diphini, Nyango, Maladini, Hlangalane, Upper Khohlopo, or from Maclear via Ntokozweni, Ugie Location, New Rest, Robern Island, Dunuda, Bhekela, Takalane, Bholeni, Ngcembu, Gqaqhala, Mbidlane, or from Maclear via Hopedale, Ngcele, Ntywenka, Somerville, St Augustine, Mncwangele, Mbonisweni and return either way on the same route.

1) AOECULB95898	2) A MBOBO 7810155438083	3) P.O.
4) not available	New OL	HER: 5) 1 x 1
6)		Gazette

3) P.O. BOX 120, STERKSPRUIT, STERKSPRUIT, 9762 HERSCHEL UNITED TAXI ASSOCIATION
5) 1 x 15 (Seating)
Gazette Number: ukgn-new2/14 (29 Aug 2014)

- 7.1.) Proposed List of Routes
- 7.1.1.) Minibus taxi-type service
- 7.1.1.1. Jozana (Senqu Rural) (Origin), Sterkspruit (Destination) ecbrcud111(320AKS3100K100047942)From Jozana to Bensovale, Tienbank, Sterkspruit and return
- 7.1.1.2. Mdlokovana (Senqu Rural) (Origin), Bamboespruit (Senqu Rural) (Destination) ecbrcud112(320AKT320AKU00047943)From Mdlokovana, Nkopane, Tabakoloi, Zava, Naledi, Mbonisweni, turn left to Coville, Hercshel, turn right to Lady Grey, back to Herschel Smith, Bluegums, May, Bamboespruit abd return.
- 7.1.1.3. Herschel AA (Senqu Rural) (Origin), Sterkspruit (Destination) ecbrcud113(32045C3100K100047945)From Herschel to Ntsimekweni, Manxeba, Silindeni, Sterkspruit and return
- 7.1.1.4. Sterkspruit (Origin), Sterkspruit (Destination) ECBRCUD0116(3100K13100K100192458)From Musong, Qhoboshiyane, Tele Bridge, Hohobeng, Palmitfotein, Qhimirha, Rooiwal, St Terressa, Mbohili, Thabalisuba, turn left towards Makhethang OR from Nomlengana towards Dangershoed, Mabele, Makumsha, Bebeza, Boemplaas, turn left towards Pelandaba, Blinkana, turn back towards Majuba, Tyinindini, turn left towards Mfici, Mlamli, Kroomspruit, OR from Jozana towards Bensovale, Tienbank OR from Mdlokovana, Nkopane, Tabakoloi, Zava, Naledi, Mbonisweni, turn left towards Coville, Hercshel, turn right towards Lady Grey, Herschel Smith, Bluegums, May, Bamboespruit OR towards Ntsimekweni, Manxeba, Silindeni, OR from Reitfontein Majuba, Mlamli, Kroomspruit via Voyizana, Ngquba, Lepotsa to Sterkspruit and return either way.
- 7.1.1.5. Sterkspruit (Origin), Rustenburg Taxi Rank(Rustenburg) (Destination) ecbrcud0095(3100K16000YJ10193682)From Sterkspruit Taxi Rank to Rustenburg join R726 via Zastron, Wepenaar, Hobhouse, Ladybrand, turn left via Marquard, Senekal, Arlington, Petrus Styn, Heilbron, Sasolburg, Vereeniging, Germiston, or turn left and join R709 via Tweespruit, Excelsior, Verkeedevlei, turn right and join N1 via Winburg, Ventersburg, Kronstad, Koppies, Vredefort, Parys, Vanderbjlpark, Foschville, Carletonville, Evaton, Nigel, Springs, Johannesburg, Krugersdorp, or join R726 via Dewetsdorp, join N8 via Bloemfontein (off loading) via Kimberly (off loading) or join N1 and take off-ramp via Brandfort, Theunissen, Virginia, Welkom, (off loading), Odendaalsrus, Bothaville, Wolmaranstad, Orkney, Klerksdorp, Stillfontein, Potchefstroon, ventersdorp, Koster, Derby to Rustenburg mines and return back either way.
- 7.1.1.6. Sterkspruit (Origin), Cape Town Taxi Rank(Cape Town) (Destination) ecbrcud0100(3100K14000WB10193688)From Sterkspruit to Cape Town, join R392 via Aliwal North, Burgersdorp, Venterstad, Colesberg, join N1 via Hanover, Richmond, Beaufort West or join R726 via Rouxville, Smithfield, Bethulie, or join N6 via Queenstown, Cathcart, Stutterheim, East London, or join R61 via Tarkastad, Steynsburg, Cradock, Cookhouse, Peterson, or join R58 via Barkley East, Elliot, Engcobo, join R61 via Mthatha, join N2 via Idutywa, Butterworth, join R63 via Komga, join N2 via King William's Town, Peddie, Grahamstown, Port Elizabeth, Humansdorp, Plettenburgbay, Knysna, George, or join R67 via Fort Beaufort, Adelaide, Somerset East, Graaf-Reinet, Aberdeen, Willmore, Jourbetina, Mosselbay, Riversdale,

Swellendam, Somerset West, or via Laingsburg, Worcester, Wellington, Ceres, Boland Areas, Kraaifontein, Robertson, Paarl, Stellenbosch, Belville, Khayelitsha, Nyanga, Phillipi to Cape Town and return either way

- 7.1.1.7. Sterkspruit (Origin), Johannesburg Taxi Rank (Destination) ecbrcud0121(3100K11000Z310201486)From Sterkspruit Taxi Rank join R726 towards Zastron, Wepener, Hobhouse, Ladybrand, turn left towards Marquard, Senekal, Arlington, Petrus Styn, Heilbron, Sasolburg, Vereeniging, via Germiston, or turn left and join R709 towards Tweespruit, Excelsior, Verkeerdevlei, turn right and join N1 towards Winburg, Ventersburg, Kroonstad, Johannesburg, or join R726 towards Ficksburg, Fouriesburg, Bethlehem, Warden, Standerton, Secunda, join N17 via Springs or join R392 via Lady Grey, join R58 via Elliot, turn left and join R56 via Maclear, Tsolo, join N2 via Qumbu, Mount Frere, Mount Ayliff or join R726 via Kerstell, Qwaqwa, Harrismith, join N3 via Escourt, Pietermaritzburg, Pinetown, or join R56 via Mount Fletcher, Matatiele, Kokstad join N2 via Durban and join N3 to Johannesburg and return either way.
- 1) AOECULB95899 2) SM MADLANGA 5504075682084

4) not available New OL

6)

3) P O BOX 96, STERKSPRUIT, STERKSPRUIT, 9762 HERSCHEL UNITED TAXI ASSOCIATION
5) 1 x 15 (Seating)
Gazette Number: ukgn-new2/14 (29 Aug 2014)

- 7.1.) Proposed List of Routes
- 7.1.1.) Minibus taxi-type service
- 7.1.1.1. Nomlengana (Senqu Rural) (Origin), Sterkspruit (Destination) ecbrcud110(320AKR3100K100047941)From Nomlengana to Dangershoek, Mabele, Makumsha, Bebeza Boemplaas, turn left to Pelandaba, Blinkana, then back to Majuba Tyinindini, turn left to Mfici back to Majuba, Mlamli, Kroomspruit, Sterkspruit and return.
- 7.1.1.2. Jozana (Senqu Rural) (Origin), Sterkspruit (Destination) ecbrcud111(320AKS3100K100047942)From Jozana to Bensovale, Tienbank, Sterkspruit and return
- 7.1.1.3. Mdlokovana (Senqu Rural) (Origin), Bamboespruit (Senqu Rural) (Destination) ecbrcud112(320AKT320AKU00047943)From Mdlokovana, Nkopane, Tabakoloi, Zava, Naledi, Mbonisweni, turn left to Coville, Hercshel, turn right to Lady Grey, back to Herschel Smith, Bluegums, May, Bamboespruit abd return.
- 7.1.1.4. Herschel AA (Senqu Rural) (Origin), Sterkspruit (Destination) ecbrcud113(32045C3100K100047945)From Herschel to Ntsimekweni, Manxeba, Silindeni, Sterkspruit and return
- 7.1.1.5. Sterkspruit (Origin), Sterkspruit (Destination) ECBRCUD0116(3100K13100K100192458)From Musong, Qhoboshiyane, Tele Bridge, Hohobeng, Palmitfotein, Qhimirha, Rooiwal, St Terressa, Mbohili, Thabalisuba, turn left towards Makhethang OR from Nomlengana towards Dangershoed, Mabele, Makumsha, Bebeza, Boemplaas, turn left towards Pelandaba, Blinkana, turn back towards Majuba, Tyinindini, turn left towards Mfici, Mlamli, Kroomspruit, OR from Jozana towards Bensovale, Tienbank OR from Mdlokovana, Nkopane, Tabakoloi, Zava, Naledi, Mbonisweni, turn left towards Coville, Hercshel, turn right towards Lady Grey, Herschel Smith, Bluegums, May, Bamboespruit OR towards Ntsimekweni, Manxeba, Silindeni, OR from Reitfontein Majuba, Mlamli, Kroomspruit via Voyizana, Ngquba, Lepotsa to Sterkspruit and return either way.
- 7.1.1.6. Sterkspruit (Origin), Rustenburg Taxi Rank(Rustenburg) (Destination) ecbrcud0095(3100K16000YJ10193682)From Sterkspruit Taxi Rank to Rustenburg join R726 via Zastron, Wepenaar, Hobhouse, Ladybrand, turn left via Marquard, Senekal, Arlington, Petrus Styn, Heilbron, Sasolburg, Vereeniging, Germiston, or turn left and join R709 via Tweespruit, Excelsior, Verkeedevlei, turn right and join N1 via Winburg, Ventersburg, Kronstad, Koppies, Vredefort, Parys, Vanderbjlpark, Foschville, Carletonville, Evaton, Nigel, Springs, Johannesburg, Krugersdorp, or join R726 via Dewetsdorp, join N8 via Bloemfontein (off loading) via Kimberly (off loading) or join N1 and take off-ramp via Brandfort, Theunissen, Virginia, Welkom, (off loading), Odendaalsrus, Bothaville, Wolmaranstad, Orkney, Klerksdorp, Stillfontein, Potchefstroon, ventersdorp, Koster, Derby to Rustenburg mines and return back either way.
- 7.1.1.7. Sterkspruit (Origin), Cape Town Taxi Rank(Cape Town) (Destination) ecbrcud0100(3100K14000WB10193688)From Sterkspruit to Cape Town, join R392 via Aliwal North, Burgersdorp, Venterstad, Colesberg, join N1 via Hanover, Richmond, Beaufort West or join R726 via Rouxville, Smithfield, Bethulie, or join N6 via Queenstown, Cathcart, Stutterheim, East London, or join R61 via Tarkastad, Steynsburg, Cradock, Cookhouse, Peterson, or join R58 via Barkley East, Elliot, Engcobo, join R61 via Mthatha, join N2 via Idutywa, Butterworth, join R63 via Komga, join N2 via King William's Town, Peddie, Grahamstown, Port Elizabeth, Humansdorp, Plettenburgbay, Knysna, George, or join R67 via Fort Beaufort, Adelaide, Somerset East, Graaf-Reinet, Aberdeen, Willmore, Jourbetina, Mosselbay, Riversdale, Swellendam, Somerset West, or via Laingsburg, Worcester, Wellington, Ceres, Boland Areas, Kraaifontein, Robertson, Paarl, Stellenbosch, Belville, Khayelitsha, Nyanga, Phillipi to Cape Town and return either way
- 7.1.1.8. Sterkspruit (Origin), Johannesburg Taxi Rank (Destination) ecbrcud0121(3100K11000Z310201486)From Sterkspruit Taxi Rank join R726 towards Zastron, Wepener, Hobhouse, Ladybrand, turn left towards Marquard, Senekal, Arlington, Petrus Styn, Heilbron, Sasolburg, Vereeniging, via Germiston, or turn left and join R709 towards Tweespruit, Excelsior, Verkeerdevlei, turn right and join N1 towards Winburg, Ventersburg, Kroonstad, Johannesburg, or join R726 towards Ficksburg, Fouriesburg, Bethlehem, Warden, Standerton, Secunda, join N17 via Springs or join R392 via Lady Grey, join R58 via Elliot, turn left and join R56 via Maclear, Tsolo, join N2 via Qumbu, Mount Frere, Mount Ayliff or join R726 via

Kerstell, Qwaqwa, Harrismith, join N3 via Escourt, Pietermaritzburg, Pinetown, or join R56 via Mount Fletcher, Matatiele, Kokstad join N2 via Durban and join N3 to Johannesburg and return either way.

1) AOECULB96119 2) Methi Freddie Buda 5401255400082

4) not available New OL

6)

3) 556 Ngongqwana Street, Nomzamo, Steynsburg, 5920 STEYNSBURG TAXI ASSOCIATION
5) 1 x 13 (Seating)
Gazette Number: ukgn-new2/14 (29 Aug 2014)

.

- 7.1.) Proposed List of Routes
- 7.1.1.) Minibus taxi-type service
- 7.1.1.1. Steynsburg (Origin) ecbrcud061(3100K33100K300046346)From authorized Steynsburg Rank to any point within Steynsburg and return.
- 7.1.1.2. Steynsburg (Origin), Steynsburg (Destination) ecbrcud062(3100K33100K300046347)From authorized Steynsburg Rank to local locations within 15 kilometres and return.
- 7.1.1.3. Steynsburg (Origin), Burgersdorp (Destination) ecbrcud063(3100K331002C00046348)From authorized Steynsburg Rank, along R56, along R58 to authorized Burgersdorp Rank and return.
- 7.1.1.4. Steynsburg (Origin), Venterstad (Destination) ecbrcud064(3100K33100AO00046356)From authorized Steynsburg Rank, along R390, join R58 to authorized Venterstad Rank and return.
- 7.1.1.5. Steynsburg (Origin), Queenstown (Destination) ecbrcud065(3100K33100HT10046357)From authorized Steynsburg Rank, along R56, along R397 via Sterkstroom, join N6 to authorized Queenstown Rank and return.
- 7.1.1.6. Steynsburg (Origin), Whittlesea/Sada (Destination) ecbrcud066(3100K33100MO10046359)From authorized Steynsburg Rank, along R56, along R397 via Sterkstroom, join N6 to Queenstown, along R61, join R67 to Whittlesea Rank and return.
- 7.1.1.7. Steynsburg (Origin), Aliwal North (Destination) ecbrcud067(3100K331000D10046360)From authorized Steynsburg Rank, along R56, along R58 to authorized Aliwal North Rank and return.
- 7.1.1.8. Steynsburg (Origin), Sterkspruit (Destination) ecbrcud068(3100K33100K110046361)From authorized Steynsburg Rank, along R56, along R58 via Aliwal North, join R392 to authorized Sterkspruit Rank and return.
- 7.1.1.9. Steynsburg (Origin), Colesberg (Destination) ecbrcud069(3100K391003B10046362)From authorized Steynsburg Rank, along R390, join R58 to authorized Colesberg Rank and return.
- 7.1.1.1 Steynsburg (Origin), Molteno (Destination) ecbrcud070(3100K33100E510046363)From authorized Steynsburg Rank, along R56 to authorized Molteno Rank and return.
- 7.1.1.1 Steynsburg (Origin), Sterkstroom (Destination) ecbrcud071(3100K33100K210046364)From authorized Steynsburg Rank, along R56, join R397 to authorized Sterkstroom Rank and return.
- 7.1.1.1 Steynsburg (Origin), King Williams Town (Destination) ecbrcud074(3100K331009P10046367)From authorized Steynsburg Rank, along R56, join N6 to Stutterheim, along R346 to authorized King Williams Town Rank and return.
- 7.1.1.1 Steynsburg (Origin), Mdantsane (East London) (Destination) ecbrcud075(3100K33204IW10046368)From authorized Steynsburg Rank, along R56, join N6 to Stutterheim, along R346 to King Williams Town Rank, along N2 to Fort Jackson turn-off, along Mdantsane Access Road to authorized Mdantsane Rank and return.
- 7.1.1.1 Steynsburg (Origin), Grahamstown (Destination) ecbrcud078(3100K331006E10046372)From authorized Steynsburg Rank, along R56, along R390 to Cradock, along N10 to Addo, along N2 to authorized Grahamstown Rank and return.
- 7.1.1.1 Steynsburg (Origin), Port Elizabeth (Destination) ecbrcud079(3100K33100NP10046373)From authorized Steynsburg Rank, along R56, along R390 to Cradock, along N10 to Addo, along N2 to authorized Port Elizabeth Rank and return.
- 7.1.1.1 Steynsburg (Origin), George (Destination) ecbrcud081(3100K341006410046375)From authorized Steynsburg Rank, along R56, join N9 via Graaff-Reinet and Uniondale, join N12 to authorized George Rank and return.
- 7.1.1.1 Steynsburg (Origin), Mosselbay (Destination) ecbrcud082(3100K34100EE10046376)From authorized Steynsburg Rank, along R56, join N9 via Graaff-Reinet and Uniondale, join N12 to George, along N2, join R328 to authorized Mossel Bay Rank and return.
- 7.1.1.1 Steynsburg (Origin), Cape Town CBD (City of Cape Town) (Destination) ecbrcud083(3100K34209SS10046377)From authorized Steynsburg Rank, along R56, join R56 via Steynsburg, join N9 to Aberdeen, along R61 to Beaufort West,

along N1 to Paarl, join R300 to authorized Cape Town Rank and return.

- 7.1.1.1 Steynsburg (Origin), Rustenburg (Destination) ecbrcud087(3100K36100IN10046381)From authorized Steynsburg Rank, along R390, join road past Gariep Dam to N1, along N1, bypass Bloemfontein, along R30 via Welkom, Klerksdorp and Ventersdorp to authorized Rustenburg Rank and return.
- 7.1.1.2 Steynsburg (Origin), Johannesburg Other (Johannesburg South) (Destination) ecbrcud088(3100K312059J10046382)From authorized Steynsburg Rank, along R390, join road past Gariep Dam to N1, along N1, bypassing Bloemfontein via Kroonstad to authorized Johannesburg Rank and return.
- 7.1.1.2 Steynsburg (Origin), Umtata (Destination) ecbrcud089(3100K33100L110046383)From authorized Steynsburg Rank, along R56, join N6 via Queenstown, join R61, along Tsomo and Nqamakwe Road to N2, along N2 to authorized Umtata Rank and return.

1) AOECULB96120	2) MZOLISI CONNING ZINGANI	3) 612 BLOCK A, DUKATHOLE, ALIWAL NORTH, 9750
	5008015778085	Aliwal North Taxi Association
<ol> <li>4) LECCHLB12260</li> </ol>	Amendment of Route	5) 1 x 15 (Seating)
6)		Gazette Number: ukgn-new2/14 (29 Aug 2014)

- 7.1.) Proposed List of Routes
- 7.1.1.) Minibus taxi-type service
- 7.1.1.1. Aliwal North (Origin), Rustenburg (Destination) ecbrcud00091(31000D6100IN10198597)From Aliwal North Taxi Rank join R726 via Zastron, Wepener, Hobhouse, Lady-Brand, turn left via Marquad, Senekal, Pietrust Styn, Heilbron, Sasolburg, Vereniging, Germiston or turn left and join R709 via Tweedspruit, Excelsior, Verkeedevlei, turn right and join N1 via Winburg, Ventersburg, Kroonstad, Koppies, Vredefort, Parys, Vanderbylpark, Foschville, Carlletonville via Evaton, Nigel, Springs, Johannesburg, Krugersdorp or join R726 via Dewetsdorp join N8 via Bloemfontein, via Kimberly or join N1 and take off-ramp via Brandfort, Theunissen, Virginia, Welkom, Odendaalsrus, Bothalville, Wolmaranstad, Orkney, Klerksdorp, Stilfontein, Potchefstroon, Ventersdorp, Korster, Derby, to Rustenburg Mines and return back either way.
- 7.1.1.2. Aliwal North (Origin), Cape Town Taxi Rank(Cape Town) (Destination) ecbrcud00092(31000D4000WB10198600)From Aliwal North taxi rank join R392 via Burgersdorp, Venterstad, Colesburg join N1 via Hanover, Richmont, Beautfortwest or join R726 via Rouxville, Smithfield, Bethulie or join N6 via Queenstown, Cathcart, Stutterheim, East London or join R6 via Tarkastad, Steynsburg, Cradock, Cookhouse, Peterston or join R58 via Barkley East, Elliot, Engcobo join R61 via, Mthatha join N2 via Idutywa, Butterworth, join R63 via Komga join N2 via King William's Town, Peddie, Somer, Grahamstown, Port Elizabeth, Humansdorp, Plettenbergbay, Knysna, George or join R67 via Fort Beautfort, Adelaide, Somerset East, Graaff-Reinet, Aberdeen, Willmore, Jourbetina, Mosselbay, Riversdale, Swellendam, Somerset West or via Lainsburg, Worcester, Wellington, Ceres, Boland Areas, Kraaaifontein, Robertson, Paarl, Stellenbosch, Bellville, Khayelitsha, Nyanga, Phillipi to Cape Town and return back either way.
- 7.1.1.3. Aliwal North (Origin), Durban Taxi Rank (Warwick Avenue) (Destination) ecbrcud00093(31000D20019810198602)From Aliwal North Taxi Rank join R392 via Lady-Grey join R58 via Elliot turn left and join R56 via Maclear, Tsolo, join N2 via Qumba, Mount Ayliff or join R726 via Fourisburg, Harrismith join N3 via Escourt, Pietermaritzburg, Pineton or join R56 via Mount Fletcher, Matatiele, Kokstad join N2 to Durban and return back either way.
- 7.1.1.4. Aliwal-North (Aliwal North) (Origin), Aliwal North (Destination) ecbrcud00094(32044T31000D00198607)From Area 13, Dukathole, Hilton, Hongerbelt, Hot Sprins, Upper View, Joe Gqabi to Aliwal North Taxi Rank and return back
- 7.1.1.5. Aliwal North (Origin), Aliwal North (Destination) ecbrcud001(31000D31000D00046267)From authorized Aliwal North Rank to Hilton, Dukathole, Radio Hot Springs and Abaview and return.
- 7.1.1.6. Aliwal North (Origin), Sterkspruit (Destination) ecbrcud002(31000D3100K110046268)From authorized Aliwal North Rank, along R58, join R392 to authorized Sterkspruit Rank and return.
- 7.1.1.7. Aliwal North (Origin), Elliot (Destination) ecbrcud003(31000D31005410046270)From authorized Aliwal North Rank, along R58 to Elliot Rank and return.
- 7.1.1.8. Aliwal North (Origin), Queenstown (Destination) ecbrcud004(31000D3100HT10046271)From authorized Aliwal North Rank, along N6 to authorized Queenstown Rank and return.
- 7.1.1.9. Aliwal North (Origin), Burgersdorp (Destination) ecbrcud005(31000D31002C10046272)From authorized Aliwal North Rank, along R58 to authorized Burgersdorp Rank and return.
- 7.1.1.1 Aliwal North (Origin), Cape Town CBD (City of Cape Town) (Destination) ecbrcud006(31000D4209SS10046273)From authorized Aliwal North Rank, along R58 via Venterstad to Colesberg, join N1 via Beaufort West and Paarl to authorized Cape Town Rank and return.

- 7.1.1.1 Aliwal North (Origin), Bloemfontein (Destination) ecbrcud007(31000D71001G10046274)From authorized Aliwal North Rank via Jamestown to authorized Bloemfontein Rank and return.
- 7.1.1.1 Aliwal North (Origin), Johannesburg Other (Johannesburg South) (Destination) ecbrcud008(31000D12059J10046275)From authorized Aliwal North Rank, along N6 via Smithfield, join the N1 and bypass Bloemfontein, along N1 via Kroonstad and the Kroonval Toll Gate to authorized Johannesburg Rank and return.
- 7.1.1.1 Aliwal North (Origin), Durban Metro (Destination) ecbrcud009(31000D21004R10046276)From authorized Aliwal North Rank, along R58 via Barkley East to Elliot, along R56 to Maclear, join R396 to Tsolo, along N2 via Port Shepstone to authorized Durban Rank and return.
- 7.2.) Current List of Routes
- 7.2.1.) Minibus taxi-type service
- 7.2.1.1. Aliwal North (Origin), Aliwal North (Destination) ecbrcud001(31000D31000D00046267)From authorized Aliwal North Rank to Hilton, Dukathole, Radio Hot Springs and Abaview and return.
- 7.2.1.2. Aliwal North (Origin), Sterkspruit (Destination) ecbrcud002(31000D3100K110046268)From authorized Aliwal North Rank, along R58, join R392 to authorized Sterkspruit Rank and return.
- 7.2.1.3. Aliwal North (Origin), Elliot (Destination) ecbrcud003(31000D31005410046270)From authorized Aliwal North Rank, along R58 to Elliot Rank and return.
- 7.2.1.4. Aliwal North (Origin), Queenstown (Destination) ecbrcud004(31000D3100HT10046271)From authorized Aliwal North Rank, along N6 to authorized Queenstown Rank and return.
- 7.2.1.5. Aliwal North (Origin), Burgersdorp (Destination) ecbrcud005(31000D31002C10046272)From authorized Aliwal North Rank, along R58 to authorized Burgersdorp Rank and return.
- 7.2.1.6. Aliwal North (Origin), Cape Town CBD (City of Cape Town) (Destination) ecbrcud006(31000D4209SS10046273)From authorized Aliwal North Rank, along R58 via Venterstad to Colesberg, join N1 via Beaufort West and Paarl to authorized Cape Town Rank and return.
- 7.2.1.7. Aliwal North (Origin), Bloemfontein (Destination) ecbrcud007(31000D71001G10046274)From authorized Aliwal North Rank via Jamestown to authorized Bloemfontein Rank and return.
- 7.2.1.8. Aliwal North (Origin), Johannesburg Other (Johannesburg South) (Destination) ecbrcud008(31000D12059J10046275)From authorized Aliwal North Rank, along N6 via Smithfield, join the N1 and bypass Bloemfontein, along N1 via Kroonstad and the Kroonval Toll Gate to authorized Johannesburg Rank and return.
- 7.2.1.9. Aliwal North (Origin), Durban Metro (Destination) ecbrcud009(31000D21004R10046276)From authorized Aliwal North Rank, along R58 via Barkley East to Elliot, along R56 to Maclear, join R396 to Tsolo, along N2 via Port Shepstone to authorized Durban Rank and return.
- AOECULB96121 2) MZOLISI CONNING ZINGANI 5008015778085
   LECCHLB12261 Amendment of Route
- 3) 612 BLOCK A, DUKATHOLE, ALIWAL NORTH, 9750 Aliwal North Taxi Association
  5) 1 x 13 (Seating) Gazette Number: ukgn-new2/14 (29 Aug 2014)

- 6)
- 7.1.) Proposed List of Routes
- 7.1.1.) Minibus taxi-type service
- 7.1.1.1. Aliwal North (Origin), Rustenburg (Destination) ecbrcud00091(31000D6100IN10198597)From Aliwal North Taxi Rank join R726 via Zastron, Wepener, Hobhouse, Lady-Brand, turn left via Marquad, Senekal, Pietrust Styn, Heilbron, Sasolburg, Vereniging, Germiston or turn left and join R709 via Tweedspruit, Excelsior, Verkeedevlei, turn right and join N1 via Winburg, Ventersburg, Kroonstad, Koppies, Vredefort, Parys, Vanderbylpark, Foschville, Carlletonville via Evaton, Nigel, Springs, Johannesburg, Krugersdorp or join R726 via Dewetsdorp join N8 via Bloemfontein, via Kimberly or join N1 and take off-ramp via Brandfort, Theunissen, Virginia, Welkom, Odendaalsrus, Bothalville, Wolmaranstad, Orkney, Klerksdorp, Stilfontein, Potchefstroon, Ventersdorp, Korster, Derby, to Rustenburg Mines and return back either way.
- 7.1.1.2. Aliwal North (Origin), Cape Town Taxi Rank(Cape Town) (Destination) ecbrcud00092(31000D4000WB10198600)From Aliwal North taxi rank join R392 via Burgersdorp, Venterstad, Colesburg join N1 via Hanover, Richmont, Beautfortwest or join R726 via Rouxville, Smithfield, Bethulie or join N6 via Queenstown, Cathcart, Stutterheim, East London or join R6 via Tarkastad, Steynsburg, Cradock, Cookhouse, Peterston or join R58 via Barkley East, Elliot, Engcobo join R61 via, Mthatha join N2 via Idutywa, Butterworth, join R63 via Komga join N2 via King William's Town, Peddie, Somer, Grahamstown, Port Elizabeth, Humansdorp, Plettenbergbay, Knysna, George or join R67 via Fort Beautfort, Adelaide,

Somerset East, Graaff-Reinet, Aberdeen, Willmore, Jourbetina, Mosselbay, Riversdale, Swellendam, Somerset West or via Lainsburg, Worcester, Wellington, Ceres, Boland Areas, Kraaaifontein, Robertson, Paarl, Stellenbosch, Bellville, Khayelitsha, Nyanga, Phillipi to Cape Town and return back either way.

- 7.1.1.3. Aliwal North (Origin), Durban Taxi Rank (Warwick Avenue) (Destination) ecbrcud00093(31000D20019810198602)From Aliwal North Taxi Rank join R392 via Lady-Grey join R58 via Elliot turn left and join R56 via Maclear, Tsolo, join N2 via Qumba, Mount Ayliff or join R726 via Fourisburg, Harrismith join N3 via Escourt, Pietermaritzburg, Pineton or join R56 via Mount Fletcher, Matatiele, Kokstad join N2 to Durban and return back either way.
- 7.1.1.4. Aliwal-North (Aliwal North) (Origin), Aliwal North (Destination) ecbrcud00094(32044T31000D00198607)From Area 13, Dukathole, Hilton, Hongerbelt, Hot Sprins, Upper View, Joe Gqabi to Aliwal North Taxi Rank and return back
- 7.1.1.5. Aliwal North (Origin), Aliwal North (Destination) ecbrcud001(31000D31000D00046267)From authorized Aliwal North Rank to Hilton, Dukathole, Radio Hot Springs and Abaview and return.
- 7.1.1.6. Aliwal North (Origin), Sterkspruit (Destination) ecbrcud002(31000D3100K110046268)From authorized Aliwal North Rank, along R58, join R392 to authorized Sterkspruit Rank and return.
- 7.1.1.7. Aliwal North (Origin), Elliot (Destination) ecbrcud003(31000D31005410046270)From authorized Aliwal North Rank, along R58 to Elliot Rank and return.
- 7.1.1.8. Aliwal North (Origin), Queenstown (Destination) ecbrcud004(31000D3100HT10046271)From authorized Aliwal North Rank, along N6 to authorized Queenstown Rank and return.
- 7.1.1.9. Aliwal North (Origin), Burgersdorp (Destination) ecbrcud005(31000D31002C10046272)From authorized Aliwal North Rank, along R58 to authorized Burgersdorp Rank and return.
- 7.1.1.1 Aliwal North (Origin), Cape Town CBD (City of Cape Town) (Destination) ecbrcud006(31000D4209SS10046273)From authorized Aliwal North Rank, along R58 via Venterstad to Colesberg, join N1 via Beaufort West and Paarl to authorized Cape Town Rank and return.
- 7.1.1.1 Aliwal North (Origin), Bloemfontein (Destination) ecbrcud007(31000D71001G10046274)From authorized Aliwal North Rank via Jamestown to authorized Bloemfontein Rank and return.
- 7.1.1.1 Aliwal North (Origin), Johannesburg Other (Johannesburg South) (Destination) ecbrcud008(31000D12059J10046275)From authorized Aliwal North Rank, along N6 via Smithfield, join the N1 and bypass Bloemfontein, along N1 via Kroonstad and the Kroonval Toll Gate to authorized Johannesburg Rank and return.
- 7.1.1.1 Aliwal North (Origin), Durban Metro (Destination) ecbrcud009(31000D21004R10046276)From authorized Aliwal North Rank, along R58 via Barkley East to Elliot, along R56 to Maclear, join R396 to Tsolo, along N2 via Port Shepstone to authorized Durban Rank and return.
- 7.2.) Current List of Routes
- 7.2.1.) Minibus taxi-type service
- 7.2.1.1. Aliwal North (Origin), Aliwal North (Destination) ecbrcud001(31000D31000D00046267)From authorized Aliwal North Rank to Hilton, Dukathole, Radio Hot Springs and Abaview and return.
- 7.2.1.2. Aliwal North (Origin), Sterkspruit (Destination) ecbrcud002(31000D3100K110046268)From authorized Aliwal North Rank, along R58, join R392 to authorized Sterkspruit Rank and return.
- 7.2.1.3. Aliwal North (Origin), Elliot (Destination) ecbrcud003(31000D31005410046270)From authorized Aliwal North Rank, along R58 to Elliot Rank and return.
- 7.2.1.4. Aliwal North (Origin), Queenstown (Destination) ecbrcud004(31000D3100HT10046271)From authorized Aliwal North Rank, along N6 to authorized Queenstown Rank and return.
- 7.2.1.5. Aliwal North (Origin), Burgersdorp (Destination) ecbrcud005(31000D31002C10046272)From authorized Aliwal North Rank, along R58 to authorized Burgersdorp Rank and return.
- 7.2.1.6. Aliwal North (Origin), Cape Town CBD (City of Cape Town) (Destination) ecbrcud006(31000D4209SS10046273)From authorized Aliwal North Rank, along R58 via Venterstad to Colesberg, join N1 via Beaufort West and Paarl to authorized Cape Town Rank and return.
- 7.2.1.7. Aliwal North (Origin), Bloemfontein (Destination) ecbrcud007(31000D71001G10046274)From authorized Aliwal North Rank via Jamestown to authorized Bloemfontein Rank and return.
- 7.2.1.8. Aliwal North (Origin), Johannesburg Other (Johannesburg South) (Destination) -

ecbrcud008(31000D12059J10046275)From authorized Aliwal North Rank, along N6 via Smithfield, join the N1 and bypass Bloemfontein, along N1 via Kroonstad and the Kroonval Toll Gate to authorized Johannesburg Rank and return.

7.2.1.9. Aliwal North (Origin), Durban Metro (Destination) - ecbrcud009(31000D21004R10046276)From authorized Aliwal North Rank, along R58 via Barkley East to Elliot, along R56 to Maclear, join R396 to Tsolo, along N2 via Port Shepstone to authorized Durban Rank and return.

## 1) AOECULB96126 2) MVUZO GUBUZA 6309185207080

4) not available New OL

6)

3) 6 A Sauer Street, Aliwal North, Aliwal North, 9750 Aliwal North Taxi Association
5) 1 x 13 (Seating)
Gazette Number: ukgn-new2/14 (29 Aug 2014)

- 7.1.) Proposed List of Routes
- 7.1.1.) Minibus taxi-type service
- 7.1.1.1. Aliwal North (Origin), Aliwal North (Destination) ecbrcud001(31000D31000D00046267)From authorized Aliwal North Rank to Hilton, Dukathole, Radio Hot Springs and Abaview and return.
- 7.1.1.2. Aliwal North (Origin), Sterkspruit (Destination) ecbrcud002(31000D3100K110046268)From authorized Aliwal North Rank, along R58, join R392 to authorized Sterkspruit Rank and return.
- 7.1.1.3. Aliwal North (Origin), Queenstown (Destination) ecbrcud004(31000D3100HT10046271)From authorized Aliwal North Rank, along N6 to authorized Queenstown Rank and return.
- 7.1.1.4. Aliwal North (Origin), Bloemfontein (Destination) ecbrcud007(31000D71001G10046274)From authorized Aliwal North Rank via Jamestown to authorized Bloemfontein Rank and return.
- 7.1.1.5. Aliwal North (Origin), Johannesburg Other (Johannesburg South) (Destination) ecbrcud008(31000D12059J10046275)From authorized Aliwal North Rank, along N6 via Smithfield, join the N1 and bypass Bloemfontein, along N1 via Kroonstad and the Kroonval Toll Gate to authorized Johannesburg Rank and return.
- 7.1.1.6. Aliwal North (Origin), Rustenburg (Destination) ecbrcud00091(31000D6100IN10198597)From Aliwal North Taxi Rank join R726 via Zastron, Wepener, Hobhouse, Lady-Brand, turn left via Marquad, Senekal, Pietrust Styn, Heilbron, Sasolburg, Vereniging, Germiston or turn left and join R709 via Tweedspruit, Excelsior, Verkeedevlei, turn right and join N1 via Winburg, Ventersburg, Kroonstad, Koppies, Vredefort, Parys, Vanderbylpark, Foschville, Carlletonville via Evaton, Nigel, Springs, Johannesburg, Krugersdorp or join R726 via Dewetsdorp join N8 via Bloemfontein, via Kimberly or join N1 and take off-ramp via Brandfort, Theunissen, Virginia, Welkom, Odendaalsrus, Bothalville, Wolmaranstad, Orkney, Klerksdorp, Stilfontein, Potchefstroon, Ventersdorp, Korster, Derby, to Rustenburg Mines and return back either way.
- 7.1.1.7. Aliwal North (Origin), Cape Town Taxi Rank(Cape Town) (Destination) ecbrcud00092(31000D4000WB10198600)From Aliwal North taxi rank join R392 via Burgersdorp, Venterstad, Colesburg join N1 via Hanover, Richmont, Beautfortwest or join R726 via Rouxville, Smithfield, Bethulie or join N6 via Queenstown, Cathcart, Stutterheim, East London or join R6 via Tarkastad, Steynsburg, Cradock, Cookhouse, Peterston or join R58 via Barkley East, Elliot, Engcobo join R61 via, Mthatha join N2 via Idutywa, Butterworth, join R63 via Komga join N2 via King William's Town, Peddie, Somer, Grahamstown, Port Elizabeth, Humansdorp, Plettenbergbay, Knysna, George or join R67 via Fort Beautfort, Adelaide, Somerset East, Graaff-Reinet, Aberdeen, Willmore, Jourbetina, Mosselbay, Riversdale, Swellendam, Somerset West or via Lainsburg, Worcester, Wellington, Ceres, Boland Areas, Kraaaifontein, Robertson, Paarl, Stellenbosch, Bellville, Khayelitsha, Nyanga, Phillipi to Cape Town and return back either way.
- 7.1.1.8. Aliwal-North (Aliwal North) (Origin), Aliwal North (Destination) ecbrcud00094(32044T31000D00198607)From Area 13, Dukathole, Hilton, Hongerbelt, Hot Sprins, Upper View, Joe Gqabi to Aliwal North Taxi Rank and return back

1)	AOECULB96127	2) MC SANI 5201115875089	3) PRIVATE BAG X5011, STERKSPRUIT, STERKSPRUIT, 9762 HERSCHEL UNITED TAXI
			ASSOCIATION
4)	not available	New OL	5) 1 x 15 (Seating)
6)			Gazette Number: ukgn-new2/14 (29 Aug 2014)

- 7.1.) Proposed List of Routes
- 7.1.1.) Minibus taxi-type service
- 7.1.1.1. Herschel AA (Senqu Rural) (Origin), Sterkspruit (Destination) ecbrcud113(32045C3100K100047945)From Herschel to Ntsimekweni, Manxeba, Silindeni, Sterkspruit and return
- 7.1.1.2. Sterkspruit (Origin), Sterkspruit (Destination) ECBRCUD0116(3100K13100K100192458)From Musong, Qhoboshiyane, Tele Bridge, Hohobeng, Palmitfotein, Qhimirha, Rooiwal, St Terressa, Mbohili, Thabalisuba, turn left towards Makhethang

OR from Nomlengana towards Dangershoed, Mabele, Makumsha, Bebeza, Boemplaas, turn left towards Pelandaba, Blinkana, turn back towards Majuba, Tyinindini, turn left towards Mfici, Mlamli, Kroomspruit, OR from Jozana towards Bensovale, Tienbank OR from Mdlokovana, Nkopane, Tabakoloi, Zava, Naledi, Mbonisweni, turn left towards Coville, Hercshel, turn right towards Lady Grey, Herschel Smith, Bluegums, May, Bamboespruit OR towards Ntsimekweni, Manxeba, Silindeni, OR from Reitfontein Majuba, Mlamli, Kroomspruit via Voyizana, Ngquba, Lepotsa to Sterkspruit and return either way.

- 7.1.1.3. Sterkspruit (Origin), Cape Town Taxi Rank(Cape Town) (Destination) ecbrcud0120(3100K14000WB10201485)From Sterkspruit join R392 via Aliwal North, Burgersdorp, Venterstad, Colesberg, join N1 via Hanover, Richmond, Beaufort West, or join R726 via Rouxville, Smithfield, Bethuli, or join N6 via Queenstown, Cathcart, Stutterheim, East London, or join R61 via Tarkastad, Steynsburg, Cradock, Cookhouse, Peterson, or join R58 via Barkly East, Elliot, Engcobo, join R61 via Mthatha, join N2 via Idutywa, Butterworth, join R63 via Komga, join N2 via King William's Town, Peddie, Grahamstown, Port Elizabeth, Humansdorp, Plettenbergbay, Knysna, George, or join R67 via Fort Beaufort, Adelaide, Somerset East, Graaff-Reinet, Aberdeen, Wilmore, Jourbetina, Mosselbay, Riversdale, Swellendam, Somerset West, or via Laingsburg, Worcester, Wellington, Ceres, Boland Areas, Kraaifontein, Robertson, Paarl, Stellenbosch, Bellville, Khayelitsha, Nyanga, Phillipi or join R31 via Barkly West, Danieskuil, Postmasburg, join N14 towards Upington, (off-loading), or join N12 towards Hopetown, Britstown, De Aar, join N10 towards Kakamas, Pofadder, Springbok, join N7 towards Garies, Klawer, Vredendal, Clanwilliam, Citrusdal, Calvinia, Southland, Williston, Carnavon to Cape Town and return either way.
- 7.1.1.4. Sterkspruit (Origin), Johannesburg Taxi Rank (Destination) ecbrcud0121(3100K11000Z310201486)From Sterkspruit Taxi Rank join R726 towards Zastron, Wepener, Hobhouse, Ladybrand, turn left towards Marquard, Senekal, Arlington, Petrus Styn, Heilbron, Sasolburg, Vereeniging, via Germiston, or turn left and join R709 towards Tweespruit, Excelsior, Verkeerdevlei, turn right and join N1 towards Winburg, Ventersburg, Kroonstad, Johannesburg, or join R726 towards Ficksburg, Fouriesburg, Bethlehem, Warden, Standerton, Secunda, join N17 via Springs or join R392 via Lady Grey, join R58 via Elliot, turn left and join R56 via Maclear, Tsolo, join N2 via Qumbu, Mount Frere, Mount Ayliff or join R726 via Kerstell, Qwaqwa, Harrismith, join N3 via Escourt, Pietermaritzburg, Pinetown, or join R56 via Mount Fletcher, Matatiele, Kokstad join N2 via Durban and join N3 to Johannesburg and return either way.
- 7.1.1.5. Sterkspruit (Origin), Rustenburg (Destination) ecbrcud01122(3100K16100IN10201487)From Sterkspruit Taxi Rank join R726 via Zastron, Wepener, Hobhouse, Ladybrand, turn left via Marquard, Senekal, Arlington, Petrus Styn, Heilbron, Sasolburg, Vereeniging, Germiston, or turn left and join R709 via Tweespruit, Excelsior, Verkeerdevlei, turn right and join N1 via Winburg, Ventersburg, Kroonstad, Koppies, Vredefort, Parys, Vanderbeilpark, Foschville, Carletonville, Evaton, Nigel, Springs, Johannesburg, Krugersdorp, or join R726 via Dewetsdorp, join N8 via Bloemfontein, (off loading), via Kimberly, (off loading), or join N1 and off-ramp and via Brandfort, Theunissen, Virginia, Welkom, (off-loading), Odendaalsrus, Bothaville, Wolmaranstad, Orkney, Klerksdorp, Stilfontein, Potchefstroom, Ventersdorp, Koster, Derby to Rustenburg mines, Ziniaville, Northem and return back either way
- 7.1.1.6. Sterkspruit (Origin), Sterkspruit (Destination) ecbrcud109(3100K13100K100046999)From Musong, Qhoboshiyane, Tele Bridge, Hohobeng, Palmitfotein, Qhimirha, Rooiwal, St Terressa, Mbohili, Thabalisuba, turn left to Makhethang, Sterkspruit and return.
- 7.1.1.7. Nomlengana (Senqu Rural) (Origin), Sterkspruit (Destination) ecbrcud110(320AKR3100K100047941)From Nomlengana to Dangershoek, Mabele, Makumsha, Bebeza Boemplaas, turn left to Pelandaba, Blinkana, then back to Majuba Tyinindini, turn left to Mfici back to Majuba, Mlamli, Kroomspruit, Sterkspruit and return.
- 7.1.1.8. Jozana (Senqu Rural) (Origin), Sterkspruit (Destination) ecbrcud111(320AKS3100K100047942)From Jozana to Bensovale, Tienbank, Sterkspruit and return

1) AOECULB96128	, .	3) 18 THOMPSON STREET, MACLEAR, MACLEAR,
	6404090890086	5480 Maclear Taxi Association
<ol><li>not available</li></ol>	New OL	5) 1 x 14 (Seating)
6)		Gazette Number: ukgn-new2/14 (29 Aug 2014)

- 7.1.) Proposed List of Routes
- 7.1.1.) Minibus taxi-type service
- 7.1.1.1. Maclear (Origin), Maclear (Destination) ecbrcud0064(3100CE3100CE00201477)From Maclear Taxi Rank via Mdeni, Hlankomo, Tsitsana, Koloni, Magedla, Katkop, Chavy Chase, Kete-kete, Ngxaxha, Goekge, or from Maclear via Drayini, Ramatiya, Ngqayi, Diphini, Nyango, Maladini, Hlangalane, Upper Khohlopo, or from Maclear via Ntokozweni, Ugie Location, New Rest, Robern Island, Dunuda, Bhekela, Takalane, Bholeni, Ngcembu, Gqaqhala, Mbidlane, or from Maclear via Hopedale, Ngcele, Ntywenka, Somerville, St Augustine, Mncwangele, Mbonisweni and return either way on the same route.
- 7.1.1.2. Maclear Taxi Rank (Origin), Durban Taxi Rank (Destination) ecbrcud0063(30014C20018410201475)From Maclear Taxi Rank, via Tsolo join N2 via Qumbu, Mount Frere, Mount Ayliff, Kokstad, Harding, Port-Shepstone, Umzinto, Amanzimtoti, Isipingo, or join R56 via Umzimkhulu, Ixopo, Richmond, Pietermaritzburg, Greytown, Dundee, Vryheid, join R34 via Empangeni to Durban Taxi Rank and return either way on the same route.

- 7.1.1.3. Maclear Taxi Rank (Origin), Johannesburg Taxi Rank (Destination) ecbrcud0061(30014C1000Z310201471)From Maclear Taxi Rank join R56 via Ugie, Elliot, Barkly East, Lady Grey, Aliwal North, join N6 via Smithfield, Redersburg, join N1 via Bloemfontein, Ventersdorp, Kroonstad, Vereeniging, or via Sterkspruit, Zastron, Wepener, join R26 via Hobhouse, Lady-Brand, Clocolan, Winburg, Senekal, Lindley, join R57 via Hilbrow, join R34 via Frankfort, join N3 via Villiers, Meyerton, or via Brandfort, join R30 via Theunissen, Virginia, Welkom, Odendaalsrus, Bothaville, Orkney, Klerksdorp, Potchefstroom, Fochville, Carletonville, Rustenburg, join R510 via Thabazimbi, Makopane, Polokwane, join N1 or via Mount Fletcher, Matatiele, Kokstad, Franklin, Underberg, Bulwer, join N3 via Howick, Mooi River, Escourt, Harrismith, Warden, Cornelia to Johannesburg Taxi Rank and return either way on the same route.
- 7.1.1.4. Maclear Taxi Rank (Origin), Cape Town Taxi Rank(Cape Town) (Destination) ecbrcud0062(30014C4000WB10201474)From Maclear Taxi Rank join R56 via Ugie, Elliot, Dordrecht, Molteno, Steynsburg, Middleburg, Hanover, join N1 via Richmond, Three-Sisters, or via Cala, Lady-Frere, Queenstown, Tarkastad, Cradeak, jein N10 toward, Crade Daint, Abardean, Beaufort West, jein N1 via Richard, January Tawar, Tawar, Tawar, Tarkastad,

Cradock, join N10 towards Graaff-Reinet, Aberdeen, Beaufort-West, join N1 via Prince Albert, Laingsburg, Touws-River, Ceres, Worcester, Paarl, Bellville, Strand, or via Engcobo, join R61 via Tsomo, Ngqamakwe, or via Tsolo, join N2 via Mthatha, Idutywa, Butterworth, join R63 via Komga, take N2 via King William's Town, Alice, Fort Beaufort, Adelaide, Bedford, Cookhouse, Somerset-East, Pearston, or join N2 via Ndabakazi, East London, join R72 via Port Alfred, Alexandria, join N2 via Port Elizabeth, Humansdorp, Plettenbergbay, Knysna, George, Mosselbay, Albertina, Riversdale, Heideberg, Swellendam, Riversonderend, Caledon, Boitriver, Grabouw, Somerset West, Khayelitsha, or via Hermanus along R320 along N2 join R60 via Ashton, Robertson to Cape Town Taxi Rank and return either way on the same route.

- 7.1.1.5. Maclear (Origin), Elliot (Destination) ecbrcud052(3100CE31005410046334)From Maclear Rank, along R396, join R56 to Elliot Rank and return.
- 7.1.1.6. Maclear (Origin), Tsolo (Destination) ecbrcud053(3100CE3100L010046336)From Maclear Rank, along R396 to Tsolo and return.
- 7.1.1.7. Maclear (Origin), Maclear (Destination) ecbrcud049(3100CE3100CE00046331)From Maclear Rank, along unmarked gravel roads to Tsitsana, Ramatiya, Goji, Mdeni, Ngqayi and Mdakana Villages and return.
- 7.1.1.8. Maclear (Origin), Mount Fletcher (Destination) ecbrcud051(3100CE3100EH00046333)From Maclear Rank, along R396, join R56 to Mount Fletcher and return.
- 1) AOECULB96133 2) A.J. Duka 7803145583084
- 4) not available New OL

6)

3) 694 Chancele, Mzamomhle, Burgersdorp, 9744 Burgersdorp Taxi Association
5) 1 x 15 (Seating) Gazette Number: ukgn-new2/14 (29 Aug 2014)

- 7.1.) Proposed List of Routes
- 7.1.1.) Minibus taxi-type service
- 7.1.1.1. Burgersdorp (Origin), Venterstad (Destination) ecbrcud018(31002C3100AO00046287)From authorized Burgersdorp Rank, along R58 to Venterstad and return.
- 7.1.1.2. Burgersdorp (Origin), Steynsburg (Destination) ecbrcud019(31002C3100K300046288)From authorized Burgersdorp Rank, along R58, join R56 to authorized Steynsburg Rank and return.
- 7.1.1.3. Burgersdorp (Origin), Aliwal North (Destination) ecbrcud020(31002C31000D10046289)From authorized Burgersdorp Rank, along R58 to authorized Aliwal North Rank and return.
- 7.1.1.4. Burgersdorp (Origin), Bethulie (Destination) ecbrcud021(31002C71001C10046290)From authorized Burgersdorp Rank, along R58, join R391 to Bethulie and return.
- 7.1.1.5. Burgersdorp (Origin), Molteno (Destination) ecbrcud022(31002C3100E510046291)From authorized Burgersdorp Rank, along R58, join R56 to Molteno and return.
- 7.1.1.6. Burgersdorp (Origin), Cape Town CBD (City of Cape Town) (Destination) ecbrcud027(31002C4209SS10046297)From authorized Burgersdorp Rank, along R58, join R56, join N9 then N10 via Cradock and Paterson, join N2 via Port Elizabeth and Somerset West to authorized Cape Town Rank and return.
- 7.1.1.7. Burgersdorp (Origin), Bloemfontein (Destination) ecbrcud028(31002C71001G10046298)From authorized Burgersdorp Rank, along R58 to Aliwal North, along N6 via Jamestown to authorized Bloemfontein Rank and return.
- 7.1.1.8. Burgersdorp (Origin), Umtata (Destination) ecbrcud034(31002C3100L110046308)From authorized Burgersdorp Rank, along R58, join R56 via Molteno to Elliot, along R396, turn-off via Cala Pass to Engcobo, along R61 to authorized Umtata Rank and return.

1) AOECULB96137 2) T.M GAPETSI 6809285975080

4) not available New OL

3) 4195 Area 13, Dukathole, Aliwal North, 9750 Aliwal North Taxi Association
5) 1 x 15 (Seating)
Gazette Number: ukgn-new2/14 (29 Aug 2014)

6)

7.1.) Proposed List of Routes

- 7.1.1.) Minibus taxi-type service
- 7.1.1.1. Aliwal North (Origin), Aliwal North (Destination) ecbrcud001(31000D31000D00046267)From authorized Aliwal North Rank to Hilton, Dukathole, Radio Hot Springs and Abaview and return.
- 7.1.1.2. Aliwal North (Origin), Sterkspruit (Destination) ecbrcud002(31000D3100K110046268)From authorized Aliwal North Rank, along R58, join R392 to authorized Sterkspruit Rank and return.
- 7.1.1.3. Aliwal North (Origin), Queenstown (Destination) ecbrcud004(31000D3100HT10046271)From authorized Aliwal North Rank, along N6 to authorized Queenstown Rank and return.
- 7.1.1.4. Aliwal North (Origin), Bloemfontein (Destination) ecbrcud007(31000D71001G10046274)From authorized Aliwal North Rank via Jamestown to authorized Bloemfontein Rank and return.
- 7.1.1.5. Aliwal North (Origin), Johannesburg Other (Johannesburg South) (Destination) ecbrcud008(31000D12059J10046275)From authorized Aliwal North Rank, along N6 via Smithfield, join the N1 and bypass Bloemfontein, along N1 via Kroonstad and the Kroonval Toll Gate to authorized Johannesburg Rank and return.
- 7.1.1.6. Aliwal North (Origin), Rustenburg (Destination) ecbrcud00091(31000D6100IN10198597)From Aliwal North Taxi Rank join R726 via Zastron, Wepener, Hobhouse, Lady-Brand, turn left via Marquad, Senekal, Pietrust Styn, Heilbron, Sasolburg, Vereniging, Germiston or turn left and join R709 via Tweedspruit, Excelsior, Verkeedevlei, turn right and join N1 via Winburg, Ventersburg, Kroonstad, Koppies, Vredefort, Parys, Vanderbylpark, Foschville, Carlletonville via Evaton, Nigel, Springs, Johannesburg, Krugersdorp or join R726 via Dewetsdorp join N8 via Bloemfontein, via Kimberly or join N1 and take off-ramp via Brandfort, Theunissen, Virginia, Welkom, Odendaalsrus, Bothalville, Wolmaranstad, Orkney, Klerksdorp, Stilfontein, Potchefstroon, Ventersdorp, Korster, Derby, to Rustenburg Mines and return back either way.
- 7.1.1.7. Aliwal North (Origin), Cape Town Taxi Rank(Cape Town) (Destination) ecbrcud00092(31000D4000WB10198600)From Aliwal North taxi rank join R392 via Burgersdorp, Venterstad, Colesburg join N1 via Hanover, Richmont, Beautfortwest or join R726 via Rouxville, Smithfield, Bethulie or join N6 via Queenstown, Cathcart, Stutterheim, East London or join R6 via Tarkastad, Steynsburg, Cradock, Cookhouse, Peterston or join R58 via Barkley East, Elliot, Engcobo join R61 via, Mthatha join N2 via Idutywa, Butterworth, join R63 via Komga join N2 via King William's Town, Peddie, Somer, Grahamstown, Port Elizabeth, Humansdorp, Plettenbergbay, Knysna, George or join R67 via Fort Beautfort, Adelaide, Somerset East, Graaff-Reinet, Aberdeen, Willmore, Jourbetina, Mosselbay, Riversdale, Swellendam, Somerset West or via Lainsburg, Worcester, Wellington, Ceres, Boland Areas, Kraaaifontein, Robertson, Paarl, Stellenbosch, Bellville, Khayelitsha, Nyanga, Phillipi to Cape Town and return back either way.
- 7.1.1.8. Aliwal-North (Aliwal North) (Origin), Aliwal North (Destination) ecbrcud00094(32044T31000D00198607)From Area 13, Dukathole, Hilton, Hongerbelt, Hot Sprins, Upper View, Joe Gqabi to Aliwal North Taxi Rank and return back

1) AOECULB98389	2) SANDILE DANIEL GCINISA	3) 4057 JOE GQABI, ALIWAL NORTH, ALIWAL NORTH,
	7111085300083	9750 Aliwal North Taxi Association
<ol><li>not available</li></ol>	New OL	5) 1 x 15 (Seating)
6)		Gazette Number: ukgn-new2/14 (29 Aug 2014)

- 7.1.) Proposed List of Routes
- 7.1.1.) Minibus taxi-type service
- 7.1.1.1. Aliwal North (Origin), Aliwal North (Destination) ecbrcud001(31000D31000D00046267)From authorized Aliwal North Rank to Hilton, Dukathole, Radio Hot Springs and Abaview and return.
- 7.1.1.2. Aliwal North (Origin), Sterkspruit (Destination) ecbrcud002(31000D3100K110046268)From authorized Aliwal North Rank, along R58, join R392 to authorized Sterkspruit Rank and return.
- 7.1.1.3. Aliwal North (Origin), Queenstown (Destination) ecbrcud004(31000D3100HT10046271)From authorized Aliwal North Rank, along N6 to authorized Queenstown Rank and return.
- 7.1.1.4. Aliwal North (Origin), Bloemfontein (Destination) ecbrcud007(31000D71001G10046274)From authorized Aliwal North Rank via Jamestown to authorized Bloemfontein Rank and return.
- 7.1.1.5. Aliwal North (Origin), Johannesburg Other (Johannesburg South) (Destination) ecbrcud008(31000D12059J10046275)From authorized Aliwal North Rank, along N6 via Smithfield, join the N1 and

bypass Bloemfontein, along N1 via Kroonstad and the Kroonval Toll Gate to authorized Johannesburg Rank and return.

- 7.1.1.6. Aliwal North (Origin), Rustenburg (Destination) ecbrcud00091(31000D6100IN10198597)From Aliwal North Taxi Rank join R726 via Zastron, Wepener, Hobhouse, Lady-Brand, turn left via Marquad, Senekal, Pietrust Styn, Heilbron, Sasolburg, Vereniging, Germiston or turn left and join R709 via Tweedspruit, Excelsior, Verkeedevlei, turn right and join N1 via Winburg, Ventersburg, Kroonstad, Koppies, Vredefort, Parys, Vanderbylpark, Foschville, Carlletonville via Evaton, Nigel, Springs, Johannesburg, Krugersdorp or join R726 via Dewetsdorp join N8 via Bloemfontein, via Kimberly or join N1 and take off-ramp via Brandfort, Theunissen, Virginia, Welkom, Odendaalsrus, Bothalville, Wolmaranstad, Orkney, Klerksdorp, Stilfontein, Potchefstroon, Ventersdorp, Korster, Derby, to Rustenburg Mines and return back either way.
- 7.1.1.7. Aliwal North (Origin), Cape Town Taxi Rank(Cape Town) (Destination) ecbrcud00092(31000D4000WB10198600)From Aliwal North taxi rank join R392 via Burgersdorp, Venterstad, Colesburg join N1 via Hanover, Richmont, Beautfortwest or join R726 via Rouxville, Smithfield, Bethulie or join N6 via Queenstown, Cathcart, Stutterheim, East London or join R6 via Tarkastad, Steynsburg, Cradock, Cookhouse, Peterston or join R58 via Barkley East, Elliot, Engcobo join R61 via, Mthatha join N2 via Idutywa, Butterworth, join R63 via Komga join N2 via King William's Town, Peddie, Somer, Grahamstown, Port Elizabeth, Humansdorp, Plettenbergbay, Knysna, George or join R67 via Fort Beautfort, Adelaide, Somerset East, Graaff-Reinet, Aberdeen, Willmore, Jourbetina, Mosselbay, Riversdale, Swellendam, Somerset West or via Lainsburg, Worcester, Wellington, Ceres, Boland Areas, Kraaaifontein, Robertson, Paarl, Stellenbosch, Bellville, Khayelitsha, Nyanga, Phillipi to Cape Town and return back either way.
- 7.1.1.8. Aliwal-North (Aliwal North) (Origin), Aliwal North (Destination) ecbrcud00094(32044T31000D00198607)From Area 13, Dukathole, Hilton, Hongerbelt, Hot Sprins, Upper View, Joe Gqabi to Aliwal North Taxi Rank and return back

1) AOECULB98396 2)	NF CIVATHA 7405052031089	, ,	STERKSPRUIT, STERKSPRUIT, 9762 ITED TAXI ASSOCIATION
4) not available Ner 6)	w OL	5) 1 x 15 (Seating)	
7.1.) Proposed List of Re			

- 7.1.1.) Minibus taxi-type service
- 7.1.1.1. Sterkspruit (Origin), Sterkspruit (Destination) ecbrcud109(3100K13100K100046999)From Musong, Qhoboshiyane, Tele Bridge, Hohobeng, Palmitfotein, Qhimirha, Rooiwal, St Terressa, Mbohili, Thabalisuba, turn left to Makhethang, Sterkspruit and return.
- 7.1.1.2. Jozana (Senqu Rural) (Origin), Sterkspruit (Destination) ecbrcud111(320AKS3100K100047942)From Jozana to Bensovale, Tienbank, Sterkspruit and return
- 7.1.1.3. Mdlokovana (Senqu Rural) (Origin), Bamboespruit (Senqu Rural) (Destination) ecbrcud112(320AKT320AKU00047943)From Mdlokovana, Nkopane, Tabakoloi, Zava, Naledi, Mbonisweni, turn left to Coville, Hercshel, turn right to Lady Grey, back to Herschel Smith, Bluegums, May, Bamboespruit abd return.
- 7.1.1.4. Rietfontein AA (Senqu Rural) (Origin), Sterkspruit (Destination) ecbrcud114(3202ZJ3100K100047946)From Reitfontein Majuba, Mlamli, Kroomspruit, via Voyizana, Ngquba, Lepotsa, Sterkspruit and return
- 7.1.1.5. Sterkspruit (Origin), Sterkspruit (Destination) ECBRCUD0116(3100K13100K100192458)From Musong, Qhoboshiyane, Tele Bridge, Hohobeng, Palmitfotein, Qhimirha, Rooiwal, St Terressa, Mbohili, Thabalisuba, turn left towards Makhethang OR from Nomlengana towards Dangershoed, Mabele, Makumsha, Bebeza, Boemplaas, turn left towards Pelandaba, Blinkana, turn back towards Majuba, Tyinindini, turn left towards Mfici, Mlamli, Kroomspruit, OR from Jozana towards Bensovale, Tienbank OR from Mdlokovana, Nkopane, Tabakoloi, Zava, Naledi, Mbonisweni, turn left towards Coville, Hercshel, turn right towards Lady Grey, Herschel Smith, Bluegums, May, Bamboespruit OR towards Ntsimekweni, Manxeba, Silindeni, OR from Reitfontein Majuba, Mlamli, Kroomspruit via Voyizana, Ngquba, Lepotsa to Sterkspruit and return either way.
- 7.1.1.6. Sterkspruit (Origin), Rustenburg Taxi Rank(Rustenburg) (Destination) ecbrcud0095(3100K16000YJ10193682)From Sterkspruit Taxi Rank to Rustenburg join R726 via Zastron, Wepenaar, Hobhouse, Ladybrand, turn left via Marquard, Senekal, Arlington, Petrus Styn, Heilbron, Sasolburg, Vereeniging, Germiston, or turn left and join R709 via Tweespruit, Excelsior, Verkeedevlei, turn right and join N1 via Winburg, Ventersburg, Kronstad, Koppies, Vredefort, Parys, Vanderbjlpark, Foschville, Carletonville, Evaton, Nigel, Springs, Johannesburg, Krugersdorp, or join R726 via Dewetsdorp, join N8 via Bloemfontein (off loading) via Kimberly (off loading) or join N1 and take off-ramp via Brandfort, Theunissen, Virginia, Welkom, (off loading), Odendaalsrus, Bothaville, Wolmaranstad, Orkney, Klerksdorp, Stillfontein, Potchefstroon, ventersdorp, Koster, Derby to Rustenburg mines and return back either way.
- 7.1.1.7. Sterkspruit (Origin), Cape Town Taxi Rank(Cape Town) (Destination) ecbrcud0120(3100K14000WB10201485)From Sterkspruit join R392 via Aliwal North, Burgersdorp, Venterstad, Colesberg, join N1 via Hanover, Richmond, Beaufort West, or join R726 via Rouxville, Smithfield, Bethuli, or join N6 via Queenstown, Cathcart, Stutterheim, East London, or join R61 via Tarkastad, Steynsburg, Cradock, Cookhouse, Peterson, or join R58 via Barkly East, Elliot, Engcobo, join R61 via Mthatha, join N2 via Idutywa, Butterworth, join R63 via Komga, join N2 via King William's Town, Peddie,

Grahamstown, Port Elizabeth, Humansdorp, Plettenbergbay, Knysna, George, or join R67 via Fort Beaufort, Adelaide, Somerset East, Graaff-Reinet, Aberdeen, Wilmore, Jourbetina, Mosselbay, Riversdale, Swellendam, Somerset West, or via Laingsburg, Worcester, Wellington, Ceres, Boland Areas, Kraaifontein, Robertson, Paarl, Stellenbosch, Bellville, Khayelitsha, Nyanga, Phillipi or join R31 via Barkly West, Danieskuil, Postmasburg, join N14 towards Upington, (off-loading), or join N12 towards Hopetown, Britstown, De Aar, join N10 towards Kakamas, Pofadder, Springbok, join N7 towards Garies, Klawer, Vredendal, Clanwilliam, Citrusdal, Calvinia, Southland, Williston, Carnavon to Cape Town and return either way.

7.1.1.8. Sterkspruit (Origin), Johannesburg Taxi Rank (Destination) - ecbrcud0121(3100K11000Z310201486)From Sterkspruit Taxi Rank join R726 towards Zastron, Wepener, Hobhouse, Ladybrand, turn left towards Marquard, Senekal, Arlington, Petrus Styn, Heilbron, Sasolburg, Vereeniging, via Germiston, or turn left and join R709 towards Tweespruit, Excelsior, Verkeerdevlei, turn right and join N1 towards Winburg, Ventersburg, Kroonstad, Johannesburg, or join R726 towards Ficksburg, Fouriesburg, Bethlehem, Warden, Standerton, Secunda, join N17 via Springs or join R392 via Lady Grey, join R58 via Elliot, turn left and join R56 via Maclear, Tsolo, join N2 via Qumbu, Mount Frere, Mount Ayliff or join R726 via Kerstell, Qwaqwa, Harrismith, join N3 via Escourt, Pietermaritzburg, Pinetown, or join R56 via Mount Fletcher, Matatiele, Kokstad join N2 via Durban and join N3 to Johannesburg and return either way.

1) AOECULB98397	2) Mzwandile David Sawule 57121258490	B83) P.O. BOX 228, STERKSPRUIT, STERKSPRUIT, 9762
		HERSCHEL UNITED TAXI ASSOCIATION
<ol><li>not available</li></ol>	New OL	5) 1 x 14 (Seating)
6)		Gazette Number: ukgn-new2/14 (29 Aug 2014)

7.1.) Proposed List of Routes

- 7.1.1.) Minibus taxi-type service
- 7.1.1.1. Nomlengana (Sengu Rural) (Origin), Sterkspruit (Destination) ecbrcud110(320AKR3100K100047941)From Nomlengana to Dangershoek, Mabele, Makumsha, Bebeza Boemplaas, turn left to Pelandaba, Blinkana, then back to Majuba Tyinindini, turn left to Mfici back to Majuba, Mlamli, Kroomspruit, Sterkspruit and return.
- 7.1.1.2. Jozana (Senqu Rural) (Origin), Sterkspruit (Destination) ecbrcud111(320AKS3100K100047942)From Jozana to Bensovale, Tienbank, Sterkspruit and return
- 7.1.1.3. Mdlokovana (Senqu Rural) (Origin), Bamboespruit (Senqu Rural) (Destination) ecbrcud112(320AKT320AKU00047943)From Mdlokovana, Nkopane, Tabakoloi, Zava, Naledi, Mbonisweni, turn left to Coville, Hercshel, turn right to Lady Grey, back to Herschel Smith, Bluegums, May, Bamboespruit abd return.
- 7.1.1.4. Rietfontein AA (Sengu Rural) (Origin), Sterkspruit (Destination) ecbrcud114(3202ZJ3100K100047946)From Reitfontein Majuba, Mlamli, Kroomspruit, via Voyizana, Ngquba, Lepotsa, Sterkspruit and return
- 7.1.1.5. Sterkspruit (Origin), Sterkspruit (Destination) ECBRCUD0116(3100K13100K100192458)From Musong, Qhoboshiyane, Tele Bridge, Hohobeng, Palmitfotein, Qhimirha, Rooiwal, St Terressa, Mbohili, Thabalisuba, turn left towards Makhethang OR from Nomlengana towards Dangershoed, Mabele, Makumsha, Bebeza, Boemplaas, turn left towards Pelandaba, Blinkana, turn back towards Majuba, Tyinindini, turn left towards Mfici, Mlamli, Kroomspruit, OR from Jozana towards Bensovale, Tienbank OR from Mdlokovana, Nkopane, Tabakoloi, Zava, Naledi, Mbonisweni, turn left towards Coville, Hercshel, turn right towards Lady Grey, Herschel Smith, Bluegums, May, Bamboespruit OR towards Ntsimekweni, Manxeba, Silindeni, OR from Reitfontein Majuba, Mlamli, Kroomspruit via Voyizana, Ngquba, Lepotsa to Sterkspruit and return either way.
- 7.1.1.6. Sterkspruit (Origin), Rustenburg Taxi Rank(Rustenburg) (Destination) ecbrcud0095(3100K16000YJ10193682)From Sterkspruit Taxi Rank to Rustenburg join R726 via Zastron, Wepenaar, Hobhouse, Ladybrand, turn left via Marquard, Senekal, Arlington, Petrus Styn, Heilbron, Sasolburg, Vereeniging, Germiston, or turn left and join R709 via Tweespruit, Excelsior, Verkeedevlei, turn right and join N1 via Winburg, Ventersburg, Kronstad, Koppies, Vredefort, Parys, Vanderbilpark, Foschville, Carletonville, Evaton, Nigel, Springs, Johannesburg, Krugersdorp, or join R726 via Dewetsdorp, join N8 via Bloemfontein (off loading) via Kimberly (off loading) or join N1 and take off-ramp via Brandfort, Theunissen, Virginia, Welkom, (off loading), Odendaalsrus, Bothaville, Wolmaranstad, Orkney, Klerksdorp, Stillfontein, Potchefstroon, ventersdorp, Koster, Derby to Rustenburg mines and return back either way.
- 7.1.1.7. Sterkspruit (Origin), Cape Town Taxi Rank(Cape Town) (Destination) ecbrcud0120(3100K14000WB10201485)From Sterkspruit join R392 via Aliwal North, Burgersdorp, Venterstad, Colesberg, join N1 via Hanover, Richmond, Beaufort West, or join R726 via Rouxville, Smithfield, Bethuli, or join N6 via Queenstown, Cathcart, Stutterheim, East London, or join R61 via Tarkastad, Steynsburg, Cradock, Cookhouse, Peterson, or join R58 via Barkly East, Elliot, Engcobo, join R61 via Mthatha, join N2 via Idutywa, Butterworth, join R63 via Komga, join N2 via King William's Town, Peddie, Grahamstown, Port Elizabeth, Humansdorp, Plettenbergbay, Knysna, George, or join R67 via Fort Beaufort, Adelaide, Somerset East, Graaff-Reinet, Aberdeen, Wilmore, Jourbetina, Mosselbay, Riversdale, Swellendam, Somerset West, or via Laingsburg, Worcester, Wellington, Ceres, Boland Areas, Kraaifontein, Robertson, Paarl, Stellenbosch, Bellville, Khayelitsha, Nyanga, Phillipi or join R31 via Barkly West, Danieskuil, Postmasburg, join N14 towards Upington, (off-loading), or join N12 towards Hopetown, Britstown, De Aar, join N10 towards Kakamas, Pofadder, Springbok, join N7 towards Garies, Klawer, Vredendal, Clanwilliam, Citrusdal, Calvinia, Southland, Williston, Carnavon to Cape Town and

return either way.

- 7.1.1.8. Sterkspruit (Origin), Johannesburg Taxi Rank (Destination) ecbrcud0121(3100K11000Z310201486)From Sterkspruit Taxi Rank join R726 towards Zastron, Wepener, Hobhouse, Ladybrand, turn left towards Marquard, Senekal, Arlington, Petrus Styn, Heilbron, Sasolburg, Vereeniging, via Germiston, or turn left and join R709 towards Tweespruit, Excelsior, Verkeerdevlei, turn right and join N1 towards Winburg, Ventersburg, Kroonstad, Johannesburg, or join R726 towards Ficksburg, Fouriesburg, Bethlehem, Warden, Standerton, Secunda, join N17 via Springs or join R392 via Lady Grey, join R58 via Elliot, turn left and join R56 via Maclear, Tsolo, join N2 via Qumbu, Mount Frere, Mount Ayliff or join R726 via Kerstell, Qwaqwa, Harrismith, join N3 via Escourt, Pietermaritzburg, Pinetown, or join R56 via Mount Fletcher, Matatiele, Kokstad join N2 via Durban and join N3 to Johannesburg and return either way.
- 1) AOECULB98398 2) M NDZINGI 4509215491081
- 4) not available New OL

3) 195 BLOCK G, DUKATHOLE, ALIWAL NORTH, 9750 HERSCHEL UNITED TAXI ASSOCIATION
5) 1 x 18 (Seating)
Gazette Number: ukgn-new2/14 (29 Aug 2014)

7.1.) Proposed List of Routes

6)

- 7.1.1.) Minibus taxi-type service
- 7.1.1.1. Sterkspruit (Origin), Sterkspruit (Destination) ecbrcud109(3100K13100K100046999)From Musong, Qhoboshiyane, Tele Bridge, Hohobeng, Palmitfotein, Qhimirha, Rooiwal, St Terressa, Mbohili, Thabalisuba, turn left to Makhethang, Sterkspruit and return.
- 7.1.1.2. Nomlengana (Senqu Rural) (Origin), Sterkspruit (Destination) ecbrcud110(320AKR3100K100047941)From Nomlengana to Dangershoek, Mabele, Makumsha, Bebeza Boemplaas, turn left to Pelandaba, Blinkana, then back to Majuba Tyinindini, turn left to Mfici back to Majuba, Mlamli, Kroomspruit, Sterkspruit and return.
- 7.1.1.3. Jozana (Senqu Rural) (Origin), Sterkspruit (Destination) ecbrcud111(320AKS3100K100047942)From Jozana to Bensovale, Tienbank, Sterkspruit and return
- 7.1.1.4. Mdlokovana (Senqu Rural) (Origin), Bamboespruit (Senqu Rural) (Destination) ecbrcud112(320AKT320AKU00047943)From Mdlokovana, Nkopane, Tabakoloi, Zava, Naledi, Mbonisweni, turn left to Coville, Hercshel, turn right to Lady Grey, back to Herschel Smith, Bluegums, May, Bamboespruit abd return.
- 7.1.1.5. Sterkspruit (Origin), Sterkspruit (Destination) ECBRCUD0116(3100K13100K100192458)From Musong, Qhoboshiyane, Tele Bridge, Hohobeng, Palmitfotein, Qhimirha, Rooiwal, St Terressa, Mbohili, Thabalisuba, turn left towards Makhethang OR from Nomlengana towards Dangershoed, Mabele, Makumsha, Bebeza, Boemplaas, turn left towards Pelandaba, Blinkana, turn back towards Majuba, Tyinindini, turn left towards Mfici, Mlamli, Kroomspruit, OR from Jozana towards Bensovale, Tienbank OR from Mdlokovana, Nkopane, Tabakoloi, Zava, Naledi, Mbonisweni, turn left towards Coville, Hercshel, turn right towards Lady Grey, Herschel Smith, Bluegums, May, Bamboespruit OR towards Ntsimekweni, Manxeba, Silindeni, OR from Reitfontein Majuba, Mlamli, Kroomspruit via Voyizana, Ngquba, Lepotsa to Sterkspruit and return either way.
- 7.1.1.6. Sterkspruit (Origin), Cape Town Taxi Rank(Cape Town) (Destination) ecbrcud0120(3100K14000WB10201485)From Sterkspruit join R392 via Aliwal North, Burgersdorp, Venterstad, Colesberg, join N1 via Hanover, Richmond, Beaufort West, or join R726 via Rouxville, Smithfield, Bethuli, or join N6 via Queenstown, Cathcart, Stutterheim, East London, or join R61 via Tarkastad, Steynsburg, Cradock, Cookhouse, Peterson, or join R58 via Barkly East, Elliot, Engcobo, join R61 via Mthatha, join N2 via Idutywa, Butterworth, join R63 via Komga, join N2 via King William's Town, Peddie, Grahamstown, Port Elizabeth, Humansdorp, Plettenbergbay, Knysna, George, or join R67 via Fort Beaufort, Adelaide, Somerset East, Graaff-Reinet, Aberdeen, Wilmore, Jourbetina, Mosselbay, Riversdale, Swellendam, Somerset West, or via Laingsburg, Worcester, Wellington, Ceres, Boland Areas, Kraaifontein, Robertson, Paarl, Stellenbosch, Bellville, Khayelitsha, Nyanga, Phillipi or join R31 via Barkly West, Danieskuil, Postmasburg, join N14 towards Upington, (off-loading), or join N12 towards Hopetown, Britstown, De Aar, join N10 towards Kakamas, Pofadder, Springbok, join N7 towards Garies, Klawer, Vredendal, Clanwilliam, Citrusdal, Calvinia, Southland, Williston, Carnavon to Cape Town and return either way.
- 7.1.1.7. Sterkspruit (Origin), Johannesburg Taxi Rank (Destination) ecbrcud0121(3100K11000Z310201486)From Sterkspruit Taxi Rank join R726 towards Zastron, Wepener, Hobhouse, Ladybrand, turn left towards Marquard, Senekal, Arlington, Petrus Styn, Heilbron, Sasolburg, Vereeniging, via Germiston, or turn left and join R709 towards Tweespruit, Excelsior, Verkeerdevlei, turn right and join N1 towards Winburg, Ventersburg, Kroonstad, Johannesburg, or join R726 towards Ficksburg, Fouriesburg, Bethlehem, Warden, Standerton, Secunda, join N17 via Springs or join R392 via Lady Grey, join R58 via Elliot, turn left and join R56 via Maclear, Tsolo, join N2 via Qumbu, Mount Frere, Mount Ayliff or join R726 via Kerstell, Qwaqwa, Harrismith, join N3 via Escourt, Pietermaritzburg, Pinetown, or join R56 via Mount Fletcher, Matatiele, Kokstad join N2 via Durban and join N3 to Johannesburg and return either way.
- 7.1.1.8. Sterkspruit (Origin), Rustenburg (Destination) ecbrcud01122(3100K16100IN10201487)From Sterkspruit Taxi Rank join R726 via Zastron, Wepener, Hobhouse, Ladybrand, turn left via Marquard, Senekal, Arlington, Petrus Styn, Heilbron, Sasolburg, Vereeniging, Germiston, or turn left and join R709 via Tweespruit, Excelsior, Verkeerdevlei, turn right and join

N1 via Winburg, Ventersburg, Kroonstad, Koppies, Vredefort, Parys, Vanderbeilpark, Foschville, Carletonville, Evaton, Nigel, Springs, Johannesburg, Krugersdorp, or join R726 via Dewetsdorp, join N8 via Bloemfontein, (off loading), via Kimberly, (off loading), or join N1 and off-ramp and via Brandfort, Theunissen, Virginia, Welkom, (off-loading), Odendaalsrus, Bothaville, Wolmaranstad, Orkney, Klerksdorp, Stilfontein, Potchefstroom, Ventersdorp, Koster, Derby to Rustenburg mines, Ziniaville, Northem and return back either way

1)	AOECULB98400		, ,	STERKSPRUIT, STERKSPRUIT, 9762 ITED TAXI ASSOCIATION
		6709295533087		
4)	not available	New OL	5) 1 x 13 (Seating)	
6)			Gazette Number:	ukgn-new2/14 (29 Aug 2014)

- 7.1.) Proposed List of Routes
- 7.1.1.) Minibus taxi-type service
- 7.1.1.1. Nomlengana (Senqu Rural) (Origin), Sterkspruit (Destination) ecbrcud110(320AKR3100K100047941)From Nomlengana to Dangershoek, Mabele, Makumsha, Bebeza Boemplaas, turn left to Pelandaba, Blinkana, then back to Majuba Tyinindini, turn left to Mfici back to Majuba, Mlamli, Kroomspruit, Sterkspruit and return.
- 7.1.1.2. Jozana (Senqu Rural) (Origin), Sterkspruit (Destination) ecbrcud111(320AKS3100K100047942)From Jozana to Bensovale, Tienbank, Sterkspruit and return
- 7.1.1.3. Mdlokovana (Senqu Rural) (Origin), Bamboespruit (Senqu Rural) (Destination) ecbrcud112(320AKT320AKU00047943)From Mdlokovana, Nkopane, Tabakoloi, Zava, Naledi, Mbonisweni, turn left to Coville, Hercshel, turn right to Lady Grey, back to Herschel Smith, Bluegums, May, Bamboespruit abd return.
- 7.1.1.4. Rietfontein AA (Senqu Rural) (Origin), Sterkspruit (Destination) ecbrcud114(3202ZJ3100K100047946)From Reitfontein Majuba, Mlamli, Kroomspruit, via Voyizana, Ngquba, Lepotsa, Sterkspruit and return
- 7.1.1.5. Sterkspruit (Origin), Sterkspruit (Destination) ECBRCUD0116(3100K13100K100192458)From Musong, Qhoboshiyane, Tele Bridge, Hohobeng, Palmitfotein, Qhimirha, Rooiwal, St Terressa, Mbohili, Thabalisuba, turn left towards Makhethang OR from Nomlengana towards Dangershoed, Mabele, Makumsha, Bebeza, Boemplaas, turn left towards Pelandaba, Blinkana, turn back towards Majuba, Tyinindini, turn left towards Mfici, Mlamli, Kroomspruit, OR from Jozana towards Bensovale, Tienbank OR from Mdlokovana, Nkopane, Tabakoloi, Zava, Naledi, Mbonisweni, turn left towards Coville, Hercshel, turn right towards Lady Grey, Herschel Smith, Bluegums, May, Bamboespruit OR towards Ntsimekweni, Manxeba, Silindeni, OR from Reitfontein Majuba, Mlamli, Kroomspruit via Voyizana, Ngquba, Lepotsa to Sterkspruit and return either way.
- 7.1.1.6. Sterkspruit (Origin), Rustenburg Taxi Rank(Rustenburg) (Destination) ecbrcud0095(3100K16000YJ10193682)From Sterkspruit Taxi Rank to Rustenburg join R726 via Zastron, Wepenaar, Hobhouse, Ladybrand, turn left via Marquard, Senekal, Arlington, Petrus Styn, Heilbron, Sasolburg, Vereeniging, Germiston, or turn left and join R709 via Tweespruit, Excelsior, Verkeedevlei, turn right and join N1 via Winburg, Ventersburg, Kronstad, Koppies, Vredefort, Parys, Vanderbjlpark, Foschville, Carletonville, Evaton, Nigel, Springs, Johannesburg, Krugersdorp, or join R726 via Dewetsdorp, join N8 via Bloemfontein (off loading) via Kimberly (off loading) or join N1 and take off-ramp via Brandfort, Theunissen, Virginia, Welkom, (off loading), Odendaalsrus, Bothaville, Wolmaranstad, Orkney, Klerksdorp, Stillfontein, Potchefstroon, ventersdorp, Koster, Derby to Rustenburg mines and return back either way.
- 7.1.1.7. Sterkspruit (Origin), Cape Town Taxi Rank(Cape Town) (Destination) ecbrcud0120(3100K14000WB10201485)From Sterkspruit join R392 via Aliwal North, Burgersdorp, Venterstad, Colesberg, join N1 via Hanover, Richmond, Beaufort West, or join R726 via Rouxville, Smithfield, Bethuli, or join N6 via Queenstown, Cathcart, Stutterheim, East London, or join R61 via Tarkastad, Steynsburg, Cradock, Cookhouse, Peterson, or join R58 via Barkly East, Elliot, Engcobo, join R61 via Mthatha, join N2 via Idutywa, Butterworth, join R63 via Komga, join N2 via King William's Town, Peddie, Grahamstown, Port Elizabeth, Humansdorp, Plettenbergbay, Knysna, George, or join R67 via Fort Beaufort, Adelaide, Somerset East, Graaff-Reinet, Aberdeen, Wilmore, Jourbetina, Mosselbay, Riversdale, Swellendam, Somerset West, or via Laingsburg, Worcester, Wellington, Ceres, Boland Areas, Kraaifontein, Robertson, Paarl, Stellenbosch, Bellville, Khayelitsha, Nyanga, Phillipi or join R31 via Barkly West, Danieskuil, Postmasburg, join N14 towards Upington, (off-loading), or join N12 towards Hopetown, Britstown, De Aar, join N10 towards Kakamas, Pofadder, Springbok, join N7 towards Garies, Klawer, Vredendal, Clanwilliam, Citrusdal, Calvinia, Southland, Williston, Carnavon to Cape Town and return either way.
- 7.1.1.8. Sterkspruit (Origin), Johannesburg Taxi Rank (Destination) ecbrcud0121(3100K11000Z310201486)From Sterkspruit Taxi Rank join R726 towards Zastron, Wepener, Hobhouse, Ladybrand, turn left towards Marquard, Senekal, Arlington, Petrus Styn, Heilbron, Sasolburg, Vereeniging, via Germiston, or turn left and join R709 towards Tweespruit, Excelsior, Verkeerdevlei, turn right and join N1 towards Winburg, Ventersburg, Kroonstad, Johannesburg, or join R726 towards Ficksburg, Fouriesburg, Bethlehem, Warden, Standerton, Secunda, join N17 via Springs or join R392 via Lady Grey, join R58 via Elliot, turn left and join R56 via Maclear, Tsolo, join N2 via Qumbu, Mount Frere, Mount Ayliff or join R726 via Kerstell, Qwaqwa, Harrismith, join N3 via Escourt, Pietermaritzburg, Pinetown, or join R56 via Mount Fletcher, Matatiele, Kokstad join N2 via Durban and join N3 to Johannesburg and return either way.

1) AOECULB98412 2) KINKIE MPUMELELO SAMUEL

4) LECCHLB9228 Amendment of Route

6)

3) 1047 BLOCK G, ALIWAL NORTH, ALIWAL NORTH, 9750 Aliwal North Taxi Association
5) 1 x 13 (Seating) Gazette Number: ukgn-new2/14 (29 Aug 2014)

7.1.) Proposed List of Routes

7.1.1.) Minibus taxi-type service

- 7.1.1.1. Aliwal North (Origin), Aliwal North (Destination) ecbrcud001(31000D31000D00046267)From authorized Aliwal North Rank to Hilton, Dukathole, Radio Hot Springs and Abaview and return.
- 7.1.1.2. Aliwal North (Origin), Sterkspruit (Destination) ecbrcud002(31000D3100K110046268)From authorized Aliwal North Rank, along R58, join R392 to authorized Sterkspruit Rank and return.
- 7.1.1.3. Aliwal North (Origin), Elliot (Destination) ecbrcud003(31000D31005410046270)From authorized Aliwal North Rank, along R58 to Elliot Rank and return.
- 7.1.1.4. Aliwal North (Origin), Queenstown (Destination) ecbrcud004(31000D3100HT10046271)From authorized Aliwal North Rank, along N6 to authorized Queenstown Rank and return.
- 7.1.1.5. Aliwal North (Origin), Burgersdorp (Destination) ecbrcud005(31000D31002C10046272)From authorized Aliwal North Rank, along R58 to authorized Burgersdorp Rank and return.
- 7.1.1.6. Aliwal North (Origin), Cape Town CBD (City of Cape Town) (Destination) ecbrcud006(31000D4209SS10046273)From authorized Aliwal North Rank, along R58 via Venterstad to Colesberg, join N1 via Beaufort West and Paarl to authorized Cape Town Rank and return.
- 7.1.1.7. Aliwal North (Origin), Bloemfontein (Destination) ecbrcud007(31000D71001G10046274)From authorized Aliwal North Rank via Jamestown to authorized Bloemfontein Rank and return.
- 7.1.1.8. Aliwal North (Origin), Johannesburg Other (Johannesburg South) (Destination) ecbrcud008(31000D12059J10046275)From authorized Aliwal North Rank, along N6 via Smithfield, join the N1 and bypass Bloemfontein, along N1 via Kroonstad and the Kroonval Toll Gate to authorized Johannesburg Rank and return.
- 7.1.1.9. Aliwal North (Origin), Durban Metro (Destination) ecbrcud009(31000D21004R10046276)From authorized Aliwal North Rank, along R58 via Barkley East to Elliot, along R56 to Maclear, join R396 to Tsolo, along N2 via Port Shepstone to authorized Durban Rank and return.
- 7.1.1.1 Aliwal North (Origin), Rustenburg (Destination) ecbrcud00091(31000D6100IN10198597)From Aliwal North Taxi Rank join R726 via Zastron, Wepener, Hobhouse, Lady-Brand, turn left via Marquad, Senekal, Pietrust Styn, Heilbron, Sasolburg, Vereniging, Germiston or turn left and join R709 via Tweedspruit, Excelsior, Verkeedevlei, turn right and join N1 via Winburg, Ventersburg, Kroonstad, Koppies, Vredefort, Parys, Vanderbylpark, Foschville, Carlletonville via Evaton, Nigel, Springs, Johannesburg, Krugersdorp or join R726 via Dewetsdorp join N8 via Bloemfontein, via Kimberly or join N1 and take off-ramp via Brandfort, Theunissen, Virginia, Welkom, Odendaalsrus, Bothalville, Wolmaranstad, Orkney, Klerksdorp, Stilfontein, Potchefstroon, Ventersdorp, Korster, Derby, to Rustenburg Mines and return back either way.
- 7.1.1.1 Aliwal North (Origin), Cape Town Taxi Rank(Cape Town) (Destination) ecbrcud00092(31000D4000WB10198600)From Aliwal North taxi rank join R392 via Burgersdorp, Venterstad, Colesburg join N1 via Hanover, Richmont, Beautfortwest or join R726 via Rouxville, Smithfield, Bethulie or join N6 via Queenstown, Cathcart, Stutterheim, East London or join R6 via Tarkastad, Steynsburg, Cradock, Cookhouse, Peterston or join R58 via Barkley East, Elliot, Engcobo join R61 via, Mthatha join N2 via Idutywa, Butterworth, join R63 via Komga join N2 via King William's Town, Peddie, Somer, Grahamstown, Port Elizabeth, Humansdorp, Plettenbergbay, Knysna, George or join R67 via Fort Beautfort, Adelaide, Somerset East, Graaff-Reinet, Aberdeen, Willmore, Jourbetina, Mosselbay, Riversdale, Swellendam, Somerset West or via Lainsburg, Worcester, Wellington, Ceres, Boland Areas, Kraaaifontein, Robertson, Paarl, Stellenbosch, Bellville, Khayelitsha, Nyanga, Phillipi to Cape Town and return back either way.
- 7.1.1.1 Aliwal North (Origin), Durban Taxi Rank (Warwick Avenue) (Destination) ecbrcud00093(31000D20019810198602)From Aliwal North Taxi Rank join R392 via Lady-Grey join R58 via Elliot turn left and join R56 via Maclear, Tsolo, join N2 via Qumba, Mount Ayliff or join R726 via Fourisburg, Harrismith join N3 via Escourt, Pietermaritzburg, Pineton or join R56 via Mount Fletcher, Matatiele, Kokstad join N2 to Durban and return back either way.
- 7.1.1.1 Aliwal-North (Aliwal North) (Origin), Aliwal North (Destination) ecbrcud00094(32044T31000D00198607)From Area 13, Dukathole, Hilton, Hongerbelt, Hot Sprins, Upper View, Joe Gqabi to Aliwal North Taxi Rank and return back
- 7.2.) Current List of Routes

7.2.1.) Minibus taxi-type service

- 7.2.1.1. Aliwal North (Origin), Aliwal North (Destination) ecbrcud001(31000D31000D00046267)From authorized Aliwal North Rank to Hilton, Dukathole, Radio Hot Springs and Abaview and return.
- 7.2.1.2. Aliwal North (Origin), Sterkspruit (Destination) ecbrcud002(31000D3100K110046268)From authorized Aliwal North Rank, along R58, join R392 to authorized Sterkspruit Rank and return.
- 7.2.1.3. Aliwal North (Origin), Elliot (Destination) ecbrcud003(31000D31005410046270)From authorized Aliwal North Rank, along R58 to Elliot Rank and return.
- 7.2.1.4. Aliwal North (Origin), Queenstown (Destination) ecbrcud004(31000D3100HT10046271)From authorized Aliwal North Rank, along N6 to authorized Queenstown Rank and return.
- 7.2.1.5. Aliwal North (Origin), Burgersdorp (Destination) ecbrcud005(31000D31002C10046272)From authorized Aliwal North Rank, along R58 to authorized Burgersdorp Rank and return.
- 7.2.1.6. Aliwal North (Origin), Cape Town CBD (City of Cape Town) (Destination) ecbrcud006(31000D4209SS10046273)From authorized Aliwal North Rank, along R58 via Venterstad to Colesberg, join N1 via Beaufort West and Paarl to authorized Cape Town Rank and return.
- 7.2.1.7. Aliwal North (Origin), Bloemfontein (Destination) ecbrcud007(31000D71001G10046274)From authorized Aliwal North Rank via Jamestown to authorized Bloemfontein Rank and return.
- 7.2.1.8. Aliwal North (Origin), Johannesburg Other (Johannesburg South) (Destination) ecbrcud008(31000D12059J10046275)From authorized Aliwal North Rank, along N6 via Smithfield, join the N1 and bypass Bloemfontein, along N1 via Kroonstad and the Kroonval Toll Gate to authorized Johannesburg Rank and return.
- 7.2.1.9. Aliwal North (Origin), Durban Metro (Destination) ecbrcud009(31000D21004R10046276)From authorized Aliwal North Rank, along R58 via Barkley East to Elliot, along R56 to Maclear, join R396 to Tsolo, along N2 via Port Shepstone to authorized Durban Rank and return.
- 1) AOECULB98417 2) KINKIE MPUMELELO SAMUEL

5210255733081

4) not available New OL6)

3) 1047 BLOCK G, ALIWAL NORTH, ALIWAL NORTH, 9750 Aliwal North Taxi Association
5) 1 x 13 (Seating)
Gazette Number: ukgn-new2/14 (29 Aug 2014)

- 7.1.) Proposed List of Routes
- 7.1.1.) Minibus taxi-type service
- 7.1.1.1. Aliwal North (Origin), Aliwal North (Destination) ecbrcud001(31000D31000D00046267)From authorized Aliwal North Rank to Hilton, Dukathole, Radio Hot Springs and Abaview and return.
- 7.1.1.2. Aliwal North (Origin), Sterkspruit (Destination) ecbrcud002(31000D3100K110046268)From authorized Aliwal North Rank, along R58, join R392 to authorized Sterkspruit Rank and return.
- 7.1.1.3. Aliwal North (Origin), Queenstown (Destination) ecbrcud004(31000D3100HT10046271)From authorized Aliwal North Rank, along N6 to authorized Queenstown Rank and return.
- 7.1.1.4. Aliwal North (Origin), Bloemfontein (Destination) ecbrcud007(31000D71001G10046274)From authorized Aliwal North Rank via Jamestown to authorized Bloemfontein Rank and return.
- 7.1.1.5. Aliwal North (Origin), Johannesburg Other (Johannesburg South) (Destination) ecbrcud008(31000D12059J10046275)From authorized Aliwal North Rank, along N6 via Smithfield, join the N1 and bypass Bloemfontein, along N1 via Kroonstad and the Kroonval Toll Gate to authorized Johannesburg Rank and return.
- 7.1.1.6. Aliwal North (Origin), Rustenburg (Destination) ecbrcud00091(31000D6100IN10198597)From Aliwal North Taxi Rank join R726 via Zastron, Wepener, Hobhouse, Lady-Brand, turn left via Marquad, Senekal, Pietrust Styn, Heilbron, Sasolburg, Vereniging, Germiston or turn left and join R709 via Tweedspruit, Excelsior, Verkeedevlei, turn right and join N1 via Winburg, Ventersburg, Kroonstad, Koppies, Vredefort, Parys, Vanderbylpark, Foschville, Carlletonville via Evaton, Nigel, Springs, Johannesburg, Krugersdorp or join R726 via Dewetsdorp join N8 via Bloemfontein, via Kimberly or join N1 and take off-ramp via Brandfort, Theunissen, Virginia, Welkom, Odendaalsrus, Bothalville, Wolmaranstad, Orkney, Klerksdorp, Stilfontein, Potchefstroon, Ventersdorp, Korster, Derby, to Rustenburg Mines and return back either way.
- 7.1.1.7. Aliwal North (Origin), Cape Town Taxi Rank(Cape Town) (Destination) ecbrcud00092(31000D4000WB10198600)From Aliwal North taxi rank join R392 via Burgersdorp, Venterstad, Colesburg join N1 via Hanover, Richmont, Beautfortwest or join R726 via Rouxville, Smithfield, Bethulie or join N6 via Queenstown, Cathcart, Stutterheim, East London or join R6 via Tarkastad, Steynsburg, Cradock, Cookhouse, Peterston or join R58 via Barkley East, Elliot, Engcobo join R61 via, Mthatha join N2 via Idutywa, Butterworth, join R63 via Komga join N2 via King William's Town, Peddie, Somer,

Grahamstown, Port Elizabeth, Humansdorp, Plettenbergbay, Knysna, George or join R67 via Fort Beautfort, Adelaide, Somerset East, Graaff-Reinet, Aberdeen, Willmore, Jourbetina, Mosselbay, Riversdale, Swellendam, Somerset West or via Lainsburg, Worcester, Wellington, Ceres, Boland Areas, Kraaaifontein, Robertson, Paarl, Stellenbosch, Bellville, Khayelitsha, Nyanga, Phillipi to Cape Town and return back either way.

7.1.1.8. Aliwal-North (Aliwal North) (Origin), Aliwal North (Destination) - ecbrcud00094(32044T31000D00198607)From Area 13, Dukathole, Hilton, Hongerbelt, Hot Sprins, Upper View, Joe Gqabi to Aliwal North Taxi Rank and return back

1)	AOECULB98690	2) SANDILE DANIEL GCINISA	3) 4057 JOE GQABI, ALIWAL NORTH, ALIWAL NORTH,
		7111085300083	9750 Aliwal North Taxi Association
4)	not available	New OL	5) 1 x 15 (Seating)
6)			Gazette Number: ukgn-new2/14 (29 Aug 2014)

7.1.) Proposed List of Routes

7.1.1.) Minibus taxi-type service

- 7.1.1.1. Aliwal North (Origin), Aliwal North (Destination) ecbrcud001(31000D31000D00046267)From authorized Aliwal North Rank to Hilton, Dukathole, Radio Hot Springs and Abaview and return.
- 7.1.1.2. Aliwal North (Origin), Sterkspruit (Destination) ecbrcud002(31000D3100K110046268)From authorized Aliwal North Rank, along R58, join R392 to authorized Sterkspruit Rank and return.
- 7.1.1.3. Aliwal North (Origin), Queenstown (Destination) ecbrcud004(31000D3100HT10046271)From authorized Aliwal North Rank, along N6 to authorized Queenstown Rank and return.
- 7.1.1.4. Aliwal North (Origin), Bloemfontein (Destination) ecbrcud007(31000D71001G10046274)From authorized Aliwal North Rank via Jamestown to authorized Bloemfontein Rank and return.
- 7.1.1.5. Aliwal North (Origin), Johannesburg Other (Johannesburg South) (Destination) ecbrcud008(31000D12059J10046275)From authorized Aliwal North Rank, along N6 via Smithfield, join the N1 and bypass Bloemfontein, along N1 via Kroonstad and the Kroonval Toll Gate to authorized Johannesburg Rank and return.
- 7.1.1.6. Aliwal North (Origin), Rustenburg (Destination) ecbrcud00091(31000D6100IN10198597)From Aliwal North Taxi Rank join R726 via Zastron, Wepener, Hobhouse, Lady-Brand, turn left via Marquad, Senekal, Pietrust Styn, Heilbron, Sasolburg, Vereniging, Germiston or turn left and join R709 via Tweedspruit, Excelsior, Verkeedevlei, turn right and join N1 via Winburg, Ventersburg, Kroonstad, Koppies, Vredefort, Parys, Vanderbylpark, Foschville, Carlletonville via Evaton, Nigel, Springs, Johannesburg, Krugersdorp or join R726 via Dewetsdorp join N8 via Bloemfontein, via Kimberly or join N1 and take off-ramp via Brandfort, Theunissen, Virginia, Welkom, Odendaalsrus, Bothalville, Wolmaranstad, Orkney, Klerksdorp, Stilfontein, Potchefstroon, Ventersdorp, Korster, Derby, to Rustenburg Mines and return back either way.
- 7.1.1.7. Aliwal North (Origin), Cape Town Taxi Rank(Cape Town) (Destination) ecbrcud00092(31000D4000WB10198600)From Aliwal North taxi rank join R392 via Burgersdorp, Venterstad, Colesburg join N1 via Hanover, Richmont, Beautfortwest or join R726 via Rouxville, Smithfield, Bethulie or join N6 via Queenstown, Cathcart, Stutterheim, East London or join R6 via Tarkastad, Steynsburg, Cradock, Cookhouse, Peterston or join R58 via Barkley East, Elliot, Engcobo join R61 via, Mthatha join N2 via Idutywa, Butterworth, join R63 via Komga join N2 via King William's Town, Peddie, Somer, Grahamstown, Port Elizabeth, Humansdorp, Plettenbergbay, Knysna, George or join R67 via Fort Beautfort, Adelaide, Somerset East, Graaff-Reinet, Aberdeen, Willmore, Jourbetina, Mosselbay, Riversdale, Swellendam, Somerset West or via Lainsburg, Worcester, Wellington, Ceres, Boland Areas, Kraaaifontein, Robertson, Paarl, Stellenbosch, Bellville, Khayelitsha, Nyanga, Phillipi to Cape Town and return back either way.
- 7.1.1.8. Aliwal-North (Aliwal North) (Origin), Aliwal North (Destination) ecbrcud00094(32044T31000D00198607)From Area 13, Dukathole, Hilton, Hongerbelt, Hot Sprins, Upper View, Joe Gqabi to Aliwal North Taxi Rank and return back

1) AOECULB98695	2) MJ Siphofane 6909065355089
<ol> <li>4) not available</li> <li>6)</li> </ol>	New OL

3) 3016 Block H1, Aliwal North, Aliwal North, 9750 Aliwal North Taxi Association
5) 1 x 14 (Seating)
Gazette Number: ukgn-new2/14 (29 Aug 2014)

- 7.1.) Proposed List of Routes
- 7.1.1.) Minibus taxi-type service
- 7.1.1.1. Aliwal North (Origin), Aliwal North (Destination) ecbrcud001(31000D31000D00046267)From authorized Aliwal North Rank to Hilton, Dukathole, Radio Hot Springs and Abaview and return.
- 7.1.1.2. Aliwal North (Origin), Sterkspruit (Destination) ecbrcud002(31000D3100K110046268)From authorized Aliwal North Rank, along R58, join R392 to authorized Sterkspruit Rank and return.

- 7.1.1.3. Aliwal North (Origin), Queenstown (Destination) ecbrcud004(31000D3100HT10046271)From authorized Aliwal North Rank, along N6 to authorized Queenstown Rank and return.
- 7.1.1.4. Aliwal North (Origin), Burgersdorp (Destination) ecbrcud005(31000D31002C10046272)From authorized Aliwal North Rank, along R58 to authorized Burgersdorp Rank and return.
- 7.1.1.5. Aliwal North (Origin), Johannesburg Other (Johannesburg South) (Destination) ecbrcud008(31000D12059J10046275)From authorized Aliwal North Rank, along N6 via Smithfield, join the N1 and bypass Bloemfontein, along N1 via Kroonstad and the Kroonval Toll Gate to authorized Johannesburg Rank and return.
- 7.1.1.6. Aliwal North (Origin), Rustenburg (Destination) ecbrcud00091(31000D6100IN10198597)From Aliwal North Taxi Rank join R726 via Zastron, Wepener, Hobhouse, Lady-Brand, turn left via Marquad, Senekal, Pietrust Styn, Heilbron, Sasolburg, Vereniging, Germiston or turn left and join R709 via Tweedspruit, Excelsior, Verkeedevlei, turn right and join N1 via Winburg, Ventersburg, Kroonstad, Koppies, Vredefort, Parys, Vanderbylpark, Foschville, Carlletonville via Evaton, Nigel, Springs, Johannesburg, Krugersdorp or join R726 via Dewetsdorp join N8 via Bloemfontein, via Kimberly or join N1 and take off-ramp via Brandfort, Theunissen, Virginia, Welkom, Odendaalsrus, Bothalville, Wolmaranstad, Orkney, Klerksdorp, Stilfontein, Potchefstroon, Ventersdorp, Korster, Derby, to Rustenburg Mines and return back either way.
- 7.1.1.7. Aliwal North (Origin), Cape Town Taxi Rank(Cape Town) (Destination) ecbrcud00092(31000D4000WB10198600)From Aliwal North taxi rank join R392 via Burgersdorp, Venterstad, Colesburg join N1 via Hanover, Richmont, Beautfortwest or join R726 via Rouxville, Smithfield, Bethulie or join N6 via Queenstown, Cathcart, Stutterheim, East London or join R6 via Tarkastad, Steynsburg, Cradock, Cookhouse, Peterston or join R58 via Barkley East, Elliot, Engcobo join R61 via, Mthatha join N2 via Idutywa, Butterworth, join R63 via Komga join N2 via King William's Town, Peddie, Somer, Grahamstown, Port Elizabeth, Humansdorp, Plettenbergbay, Knysna, George or join R67 via Fort Beautfort, Adelaide, Somerset East, Graaff-Reinet, Aberdeen, Willmore, Jourbetina, Mosselbay, Riversdale, Swellendam, Somerset West or via Lainsburg, Worcester, Wellington, Ceres, Boland Areas, Kraaaifontein, Robertson, Paarl, Stellenbosch, Bellville, Khayelitsha, Nyanga, Phillipi to Cape Town and return back either way.
- 7.1.1.8. Aliwal-North (Aliwal North) (Origin), Aliwal North (Destination) ecbrcud00094(32044T31000D00198607)From Area 13, Dukathole, Hilton, Hongerbelt, Hot Sprins, Upper View, Joe Gqabi to Aliwal North Taxi Rank and return back

1) AOECULB98696	2) KA NOMBULA 5404145909080	3) P O BOX 14, PALMIETFONTEIN LOCATION, STERKSPRUIT, 9762 HERSCHEL UNITED TAXI
		ASSOCIATION
<ol> <li>4) LECULB26971</li> </ol>	Amendment of Route	5) 1 x 14 (Seating)
6)		Gazette Number: ukgn-new2/14 (29 Aug 2014)

7.1.) Proposed List of Routes

- 7.1.1.) Minibus taxi-type service
- 7.1.1.1. Mdlokovana (Senqu Rural) (Origin), Bamboespruit (Senqu Rural) (Destination) ecbrcud112(320AKT320AKU00047943)From Mdlokovana, Nkopane, Tabakoloi, Zava, Naledi, Mbonisweni, turn left to Coville, Hercshel, turn right to Lady Grey, back to Herschel Smith, Bluegums, May, Bamboespruit abd return.
- 7.1.1.2. Herschel AA (Senqu Rural) (Origin), Sterkspruit (Destination) ecbrcud113(32045C3100K100047945)From Herschel to Ntsimekweni, Manxeba, Silindeni, Sterkspruit and return
- 7.1.1.3. Rietfontein AA (Senqu Rural) (Origin), Sterkspruit (Destination) ecbrcud114(3202ZJ3100K100047946)From Reitfontein Majuba, Mlamli, Kroomspruit, via Voyizana, Ngquba, Lepotsa, Sterkspruit and return
- 7.1.1.4. Sterkspruit (Origin), Johannesburg Other (Johannesburg South) (Destination) ecbrcud095(3100K112059J10046983)Taxi passengers and their personnal effects from Sterkspruit Taxi Rank join R726 to Johannesburg via Zastron, Wepenaar, Hobehouse, Ladybrand, Clocolan,turn right towards Marquard via Senekall, Alington, Petrus Styn,Heibron and Vereeniging returning on the same route
- 7.1.1.5. Sterkspruit (Origin), Standerton (Destination) ecbrcud096(3100K18100JS10046985)From Sterkspruit Taxi Rank join R726 to SEcunda via zastron, wepenaar, hobhouse, ladybrand, Clocolan, Ficksburg, Fourieburg, Bethlehem, Warden and Standon returning the same route
- 7.1.1.6. Sterkspruit (Origin), East London (Destination) ecbrcud099(3100K131004U10046986)From Sterkspruit taxi rank join R392 to East London without loading en-route via Aliwal North, join N6 towards Jamestown, Queenstown, King William's town, and return the same route off-loading but without loading en-route.
- 7.1.1.7. Sterkspruit (Origin), Johannesburg Other (Johannesburg South) (Destination) ecbrcud101(3100K112059J10046988)From Sterkspruit taxi rank join R726 to Johannesburg via Zastron, Wepenaar, turn left join R709 towards Tweespruit, Verteerdevlei turn right and join N1 towards Ventersburg and Kroonstad, and returning the same route off-loading but without loading en-route both directions.

- 7.1.1.8. Sterkspruit (Origin), Rustenburg Taxi Rank(Rustenburg) (Destination) ecbrcud097(3100K16100IN10046990)From Sterkspruit taxi rank join R726 to Rustenburg via Dewetsdorp, Bloemfontein join N1 and take off-ramp towards Brandford, Theunissen, Welkom, Odendalsrus, Bothaville, Klerksdorp, Ventersdorp and Derby, and returning the same route off-loading but without loading en-route to both directions.
- 7.1.1.9. Sterkspruit (Origin), Phillipi Station (Ngulube Road) (Destination) ecbrcud098(3100K14200OG10046991)From Sterkspruit taxi rank join R392 to Capetown via Aliwal North, Burgersdorp, Venterstad, Colesburg, join N1 towards Hanover, Richmond, Beaufort West, Worcester, Wellington, Ceres, Boland areas and returning the same route off-loading but without loading en-route to both directions.
- 7.1.1.1 Sterkspruit (Origin), Mossel Bay Taxi Rank (Destination) ecbrcud102(3100K14100EE10046992)From Sterkspruit taxi rank join R392 to Mossebaai via Aliwal North, Burgersdorp, Steynsburg, Graafreinet, Aberdeen, Willowmore, Joubertina, George, and return the same route off-loading but without loading en-route to both directions.
- 7.1.1.1 Sterkspruit (Origin), East London (Destination) ecbrcud105(3100K131004U10046995)From Sterkspruit taxi rank join R392 turn left join R58 to Elliot, Ngcobo join R61 to Umthatha join N2 to Idutywa, Butterworth, East London and return
- 7.1.1.1 Nomlengana (Senqu Rural) (Origin), Sterkspruit (Destination) ecbrcud110(320AKR3100K100047941)From Nomlengana to Dangershoek, Mabele, Makumsha, Bebeza Boemplaas, turn left to Pelandaba, Blinkana, then back to Majuba Tyinindini, turn left to Mfici back to Majuba, Mlamli, Kroomspruit, Sterkspruit and return.
- 7.1.1.1 Jozana (Senqu Rural) (Origin), Sterkspruit (Destination) ecbrcud111(320AKS3100K100047942)From Jozana to Bensovale, Tienbank, Sterkspruit and return
- 7.1.1.1 Sterkspruit (Origin), Durban CBD (Durban Metro) (Destination) ecbrcud100(3100K12206LS10046987)From Sterkspruit taxi rank join R392 turn left join R58 to Durban via Barkley East, Elliot, Ngcobo, join R61 towards Mthatha and returning the same route off-loading but without loading en-route
- 7.1.1.1 Sterkspruit (Origin), Durban Metro (Destination) ecbrcud103(3100K121004R10046993)From Sterkspruit taxi rank join R726 to Zastron, join R26 to Wepenaar, Ladybrand, to Durban and return.
- 7.1.1.1 Sterkspruit (Origin), Durban Metro (Destination) ecbrcud104(3100K121004R10046994)From Sterkspruit taxi rank join R392 to Lady Grey, join R58 to Elliot turn left join R56 to Maclear join R56 to Tsolo, join N2 to Durban and return.
- 7.1.1.1 Sterkspruit (Origin), Port Elizabeth (Destination) ecbrcud106(3100K13100NP10046996)From Sterkspruit taxi rank join R392 to Aliwal North, Burgersdorp, Steynsburg, join R390 to Cradock, join R32 to Peterson, join N2 to Port Elizabeth and back
- 7.1.1.1 Sterkspruit (Origin), Port Elizabeth (Destination) ecbrcud107(3100K13100NP10046997)From Sterkspruit taxi rank join R392 to Aliwal North join N6 to Queenstown join R67 to Grahamstown join N2 to Port Elizabeth and return.
- 7.1.1.1 Sterkspruit (Origin), Kimberley (Destination) ecbrcud108(3100K191009M10046998)From Sterkspruit taxi rank, join R726 to Zastron, Bloemfontein; join R64 or R48 to Kimberly and return.
- 7.1.1.2 Sterkspruit (Origin), Sterkspruit (Destination) ecbrcud109(3100K13100K100046999)From Musong, Qhoboshiyane, Tele Bridge, Hohobeng, Palmitfotein, Qhimirha, Rooiwal, St Terressa, Mbohili, Thabalisuba, turn left to Makhethang, Sterkspruit and return.
- 7.1.1.2 Sterkspruit (Origin), JOHANNESBURG PARK CITY MAIN TAXI RANK (Destination) -ECBRCUD0115(3100K11001S010192454)From Sterkspruit Taxi Rank, join R726 towards Zastron, Wepenaar, Hobhouse, Ladybrand, turn left towards Marquard, Senekal, Arlington, Petrus Styn, Heilbron, Sasolburg, Vereeniging via Germiston, OR turn left and join R709 towards Tweespruit, Excelsior, Verkeedevlei, turn right and join N1 towards Winburg, Ventersburg, Kroonstad to Johannesburg and return either way.
- 7.1.1.2 Sterkspruit (Origin), Sterkspruit (Destination) ECBRCUD0116(3100K13100K100192458)From Musong, Qhoboshiyane, Tele Bridge, Hohobeng, Palmitfotein, Qhimirha, Rooiwal, St Terressa, Mbohili, Thabalisuba, turn left towards Makhethang OR from Nomlengana towards Dangershoed, Mabele, Makumsha, Bebeza, Boemplaas, turn left towards Pelandaba, Blinkana, turn back towards Majuba, Tyinindini, turn left towards Mfici, Mlamli, Kroomspruit, OR from Jozana towards Bensovale, Tienbank OR from Mdlokovana, Nkopane, Tabakoloi, Zava, Naledi, Mbonisweni, turn left towards Coville, Hercshel, turn right towards Lady Grey, Herschel Smith, Bluegums, May, Bamboespruit OR towards Ntsimekweni, Manxeba, Silindeni, OR from Reitfontein Majuba, Mlamli, Kroomspruit via Voyizana, Ngquba, Lepotsa to Sterkspruit and return either way.
- 7.1.1.2 Sterkspruit (Origin), Cape Town Taxi Rank(Cape Town) (Destination) ECBRCUD0117(3100K14000WB10192459)From Sterkspruit Taxi Rank, join R392 towards Aliwal North, Burgersdorp, Venterstad, Colesburg, join N1 towards Hanover, Richmond, Beautfort Eest, Worcester, Wellington, Ceres, Bond Areas OR join N1 towards Kraaifontein to Cape Town and return either way.

- 7.1.1.2 Sterkspruit (Origin), Standerton (Destination) ECBRCUD0118(3100K18100JS10192545)From Sterkspruit Taxi Rank, join R726 towards Ficksburg, Fourisburg, Bethlehem, Warden, Vrede, Standerton to Secunda and return the same route
- 7.1.1.2 Sterkspruit (Origin), Rustenburg Taxi Rank(Rustenburg) (Destination) ecbrcud0095(3100K16000YJ10193682)From Sterkspruit Taxi Rank to Rustenburg join R726 via Zastron, Wepenaar, Hobhouse, Ladybrand, turn left via Marquard, Senekal, Arlington, Petrus Styn, Heilbron, Sasolburg, Vereeniging, Germiston, or turn left and join R709 via Tweespruit, Excelsior, Verkeedevlei, turn right and join N1 via Winburg, Ventersburg, Kronstad, Koppies, Vredefort, Parys, Vanderbjlpark, Foschville, Carletonville, Evaton, Nigel, Springs, Johannesburg, Krugersdorp, or join R726 via Dewetsdorp, join N8 via Bloemfontein (off loading) via Kimberly (off loading) or join N1 and take off-ramp via Brandfort, Theunissen, Virginia, Welkom, (off loading), Odendaalsrus, Bothaville, Wolmaranstad, Orkney, Klerksdorp, Stillfontein, Potchefstroon, ventersdorp, Koster, Derby to Rustenburg mines and return back either way.
- 7.1.1.2 Sterkspruit (Origin), Durban Taxi Rank (Destination) ecbrcud0099(3100K120018410193687)From Sterkspruit Taxi Rank, join R392 via Lady Grey, join R58 via Elliot, turn left and join R56 via Maclear, Tsolo,join N2 via Qumbu, Mount Frere, Mount Ayliff OR join R726 via Fourisburg,Harrismith,join N3 via Escort, Pietermaritzburg, Pinetown OR join R56, via Mouth Fletcher,Matatiele, Kokstad, join N2 to Durban and return either way
- 7.1.1.2 Sterkspruit (Origin), Cape Town Taxi Rank(Cape Town) (Destination) ecbrcud0120(3100K14000WB10201485)From Sterkspruit join R392 via Aliwal North, Burgersdorp, Venterstad, Colesberg, join N1 via Hanover, Richmond, Beaufort West, or join R726 via Rouxville, Smithfield, Bethuli, or join N6 via Queenstown, Cathcart, Stutterheim, East London, or join R61 via Tarkastad, Steynsburg, Cradock, Cookhouse, Peterson, or join R58 via Barkly East, Elliot, Engcobo, join R61 via Mthatha, join N2 via Idutywa, Butterworth, join R63 via Komga, join N2 via King William's Town, Peddie, Grahamstown, Port Elizabeth, Humansdorp, Plettenbergbay, Knysna, George, or join R67 via Fort Beaufort, Adelaide, Somerset East, Graaff-Reinet, Aberdeen, Wilmore, Jourbetina, Mosselbay, Riversdale, Swellendam, Somerset West, or via Laingsburg, Worcester, Wellington, Ceres, Boland Areas, Kraaifontein, Robertson, Paarl, Stellenbosch, Bellville, Khayelitsha, Nyanga, Phillipi or join R31 via Barkly West, Danieskuil, Postmasburg, join N14 towards Upington, (off-loading), or join N12 towards Hopetown, Britstown, De Aar, join N10 towards Kakamas, Pofadder, Springbok, join N7 towards Garies, Klawer, Vredendal, Clanwilliam, Citrusdal, Calvinia, Southland, Williston, Carnavon to Cape Town and return either way.
- 7.1.1.2 Sterkspruit (Origin), Johannesburg Taxi Rank (Destination) ecbrcud0121(3100K11000Z310201486)From Sterkspruit Taxi Rank join R726 towards Zastron, Wepener, Hobhouse, Ladybrand, turn left towards Marquard, Senekal, Arlington, Petrus Styn, Heilbron, Sasolburg, Vereeniging, via Germiston, or turn left and join R709 towards Tweespruit, Excelsior, Verkeerdevlei, turn right and join N1 towards Winburg, Ventersburg, Kroonstad, Johannesburg, or join R726 towards Ficksburg, Fouriesburg, Bethlehem, Warden, Standerton, Secunda, join N17 via Springs or join R392 via Lady Grey, join R58 via Elliot, turn left and join R56 via Maclear, Tsolo, join N2 via Qumbu, Mount Frere, Mount Ayliff or join R726 via Kerstell, Qwaqwa, Harrismith, join N3 via Escourt, Pietermaritzburg, Pinetown, or join R56 via Mount Fletcher, Matatiele, Kokstad join N2 via Durban and join N3 to Johannesburg and return either way.
- 7.2.) Current List of Routes
- 7.2.1.) Minibus taxi-type service
- 7.2.1.1. Sterkspruit (Origin), Johannesburg Other (Johannesburg South) (Destination) ecbrcud095(3100K112059J10046983)Taxi passengers and their personnal effects from Sterkspruit Taxi Rank join R726 to Johannesburg via Zastron, Wepenaar, Hobehouse, Ladybrand, Clocolan,turn right towards Marquard via Senekall, Alington, Petrus Styn,Heibron and Vereeniging returning on the same route
- 7.2.1.2. Sterkspruit (Origin), Standerton (Destination) ecbrcud096(3100K18100JS10046985)From Sterkspruit Taxi Rank join R726 to SEcunda via zastron, wepenaar, hobhouse, ladybrand, Clocolan, Ficksburg, Fourieburg, Bethlehem, Warden and Standon returning the same route
- 7.2.1.3. Sterkspruit (Origin), East London (Destination) ecbrcud099(3100K131004U10046986)From Sterkspruit taxi rank join R392 to East London without loading en-route via Aliwal North, join N6 towards Jamestown, Queenstown, King William's town, and return the same route off-loading but without loading en-route.
- 7.2.1.4. Sterkspruit (Origin), Johannesburg Other (Johannesburg South) (Destination) ecbrcud101(3100K112059J10046988)From Sterkspruit taxi rank join R726 to Johannesburg via Zastron, Wepenaar, turn left join R709 towards Tweespruit, Verteerdevlei turn right and join N1 towards Ventersburg and Kroonstad, and returning the same route off-loading but without loading en-route both directions.
- 7.2.1.5. Sterkspruit (Origin), Rustenburg Taxi Rank(Rustenburg) (Destination) ecbrcud097(3100K16100IN10046990)From Sterkspruit taxi rank join R726 to Rustenburg via Dewetsdorp, Bloemfontein join N1 and take off-ramp towards Brandford, Theunissen, Welkom, Odendalsrus, Bothaville, Klerksdorp, Ventersdorp and Derby, and returning the same route off-loading but without loading en-route to both directions.
- 7.2.1.6. Sterkspruit (Origin), Phillipi Station (Ngulube Road) (Destination) ecbrcud098(3100K14200OG10046991)From Sterkspruit taxi rank join R392 to Capetown via Aliwal North, Burgersdorp, Venterstad, Colesburg, join N1 towards Hanover, Richmond, Beaufort West, Worcester, Wellington, Ceres, Boland areas and returning the same route

off-loading but without loading en-route to both directions.

- 7.2.1.7. Sterkspruit (Origin), Mossel Bay Taxi Rank (Destination) ecbrcud102(3100K14100EE10046992)From Sterkspruit taxi rank join R392 to Mossebaai via Aliwal North, Burgersdorp, Steynsburg, Graafreinet, Aberdeen, Willowmore, Joubertina, George, and return the same route off-loading but without loading en-route to both directions.
- 7.2.1.8. Sterkspruit (Origin), East London (Destination) ecbrcud105(3100K131004U10046995)From Sterkspruit taxi rank join R392 turn left join R58 to Elliot, Ngcobo join R61 to Umthatha join N2 to Idutywa, Butterworth, East London and return
- 7.2.1.9. Nomlengana (Senqu Rural) (Origin), Sterkspruit (Destination) ecbrcud110(320AKR3100K100047941)From Nomlengana to Dangershoek, Mabele, Makumsha, Bebeza Boemplaas, turn left to Pelandaba, Blinkana, then back to Majuba Tyinindini, turn left to Mfici back to Majuba, Mlamli, Kroomspruit, Sterkspruit and return.
- 7.2.1.1 Jozana (Senqu Rural) (Origin), Sterkspruit (Destination) ecbrcud111(320AKS3100K100047942)From Jozana to Bensovale, Tienbank, Sterkspruit and return
- 7.2.1.1 Mdlokovana (Senqu Rural) (Origin), Bamboespruit (Senqu Rural) (Destination) ecbrcud112(320AKT320AKU00047943)From Mdlokovana, Nkopane, Tabakoloi, Zava, Naledi, Mbonisweni, turn left to Coville, Hercshel, turn right to Lady Grey, back to Herschel Smith, Bluegums, May, Bamboespruit abd return.
- 7.2.1.1 Herschel AA (Senqu Rural) (Origin), Sterkspruit (Destination) ecbrcud113(32045C3100K100047945)From Herschel to Ntsimekweni, Manxeba, Silindeni, Sterkspruit and return
- 7.2.1.1 Rietfontein AA (Senqu Rural) (Origin), Sterkspruit (Destination) ecbrcud114(3202ZJ3100K100047946)From Reitfontein Majuba, Mlamli, Kroomspruit, via Voyizana, Ngquba, Lepotsa, Sterkspruit and return

9767

5) 1 x 21 (Seating)

1) AOECULB98697	2) LENTSOE CLIFFORD NYELIMANE
5208175833080	

4) not available New OL

6)

7.1.) Proposed List of Routes

7.1.1.) Scheduled service

7.1.1.1. Senqu Rural (Origin), Cape Town CBD (City of Cape Town) (Destination) ecbrcudbusr0046(3100JA4209SS10150593)Persons and their personal effects on a particular bus route from from Telle bridge (Senqu) to Sterkspruit bus rank, from Sterkspruit join R58 to Aliwal North, Burgersdorp turn right to Venterstad, Novelsport straight to Colesburg join N1 to Hanover, Richmond, Three Sisters, Paarl straight N1 turn left to join R300 staight to Stock road bus rank in Cape Town and return via the same route.

7.1.2.) Charter service

- 7.1.2.1. Sterkspruit (Origin), Sterkspruit (Destination) ecbrcudchar0004(3100K13100K100131364)The conveyence of persons and their personal effects on pre-arranged trips from Sterkspruit to points within the boundaries of South Africa and return
- 1) AOECULB98698 2) Vusisizwe Nombeu 7108065817086

4) not available New OL6)

3) PO BOX 44, STERKSPRUIT, STERKSPRUIT, 9762 5) 1 x 21 (Seating) Gazette Number: ukgn-new2/14 (29 Aug 2014)

3) P.O BOX 68, PALMIETFONTTEIN, STERKSPRUIT,

Gazette Number: ukgn-new2/14 (29 Aug 2014)

- -,
- 7.1.) Proposed List of Routes

7.1.1.) Scheduled service

- 7.1.1.1. Senqu Rural (Origin), Cape Town CBD (City of Cape Town) (Destination) ecbrcudbusr0046(3100JA4209SS10150593)Persons and their personal effects on a particular bus route from from Telle bridge (Senqu) to Sterkspruit bus rank, from Sterkspruit join R58 to Aliwal North, Burgersdorp turn right to Venterstad, Novelsport straight to Colesburg join N1 to Hanover, Richmond, Three Sisters, Paarl straight N1 turn left to join R300 staight to Stock road bus rank in Cape Town and return via the same route.
- 7.1.2.) Charter service
- 7.1.2.1. Sterkspruit (Origin), Sterkspruit (Destination) ecbrcudchar0004(3100K13100K100131364)The conveyence of persons and their personal effects on pre-arranged trips from Sterkspruit to points within the boundaries of South Africa and return

- 1) AOECULB98701 2) SIPHO JOLINGANA 5811235828089
- 4) not available New OL

3) P.O. BOX 120, STERKSPRUIT, STERKSPRUIT, 9762 HERSCHEL UNITED TAXI ASSOCIATION 5) 1 x 13 (Seating) Gazette Number: ukgn-new2/14 (29 Aug 2014)

- 6)
- 7.1.) Proposed List of Routes
- 7.1.1.) Minibus taxi-type service
- 7.1.1.1. Sterkspruit (Origin), Johannesburg Taxi Rank (Destination) ecbrcud0121(3100K11000Z310201486)From Sterkspruit Taxi Rank join R726 towards Zastron, Wepener, Hobhouse, Ladybrand, turn left towards Marquard, Senekal, Arlington, Petrus Styn, Heilbron, Sasolburg, Vereeniging, via Germiston, or turn left and join R709 towards Tweespruit, Excelsior, Verkeerdevlei, turn right and join N1 towards Winburg, Ventersburg, Kroonstad, Johannesburg, or join R726 towards Ficksburg, Fouriesburg, Bethlehem, Warden, Standerton, Secunda, join N17 via Springs or join R392 via Lady Grey, join R58 via Elliot, turn left and join R56 via Maclear, Tsolo, join N2 via Qumbu, Mount Frere, Mount Ayliff or join R726 via Kerstell, Qwaqwa, Harrismith, join N3 via Escourt, Pietermaritzburg, Pinetown, or join R56 via Mount Fletcher, Matatiele, Kokstad join N2 via Durban and join N3 to Johannesburg and return either way.
- 7.1.1.2. Sterkspruit (Origin), Rustenburg (Destination) ecbrcud01122(3100K16100IN10201487)From Sterkspruit Taxi Rank join R726 via Zastron, Wepener, Hobhouse, Ladybrand, turn left via Marquard, Senekal, Arlington, Petrus Styn, Heilbron, Sasolburg, Vereeniging, Germiston, or turn left and join R709 via Tweespruit, Excelsior, Verkeerdevlei, turn right and join N1 via Winburg, Ventersburg, Kroonstad, Koppies, Vredefort, Parys, Vanderbeilpark, Foschville, Carletonville, Evaton, Nigel, Springs, Johannesburg, Krugersdorp, or join R726 via Dewetsdorp, join N8 via Bloemfontein, (off loading), via Kimberly, (off loading), or join N1 and off-ramp and via Brandfort, Theunissen, Virginia, Welkom, (off-loading), Odendaalsrus, Bothaville, Wolmaranstad, Orkney, Klerksdorp, Stilfontein, Potchefstroom, Ventersdorp, Koster, Derby to Rustenburg mines, Ziniaville, Northem and return back either way
- 7.1.1.3. Sterkspruit (Origin), Sterkspruit (Destination) ecbrcud109(3100K13100K100046999)From Musong, Qhoboshiyane, Tele Bridge, Hohobeng, Palmitfotein, Qhimirha, Rooiwal, St Terressa, Mbohili, Thabalisuba, turn left to Makhethang, Sterkspruit and return.
- 7.1.1.4. Nomlengana (Senqu Rural) (Origin), Sterkspruit (Destination) ecbrcud110(320AKR3100K100047941)From Nomlengana to Dangershoek, Mabele, Makumsha, Bebeza Boemplaas, turn left to Pelandaba, Blinkana, then back to Majuba Tyinindini, turn left to Mfici back to Majuba, Mlamli, Kroomspruit, Sterkspruit and return.
- 7.1.1.5. Jozana (Senqu Rural) (Origin), Sterkspruit (Destination) ecbrcud111(320AKS3100K100047942)From Jozana to Bensovale, Tienbank, Sterkspruit and return
- 7.1.1.6. Mdlokovana (Senqu Rural) (Origin), Bamboespruit (Senqu Rural) (Destination) ecbrcud112(320AKT320AKU00047943)From Mdlokovana, Nkopane, Tabakoloi, Zava, Naledi, Mbonisweni, turn left to Coville, Hercshel, turn right to Lady Grey, back to Herschel Smith, Bluegums, May, Bamboespruit abd return.
- 7.1.1.7. Sterkspruit (Origin), Sterkspruit (Destination) ECBRCUD0116(3100K13100K100192458)From Musong, Qhoboshiyane, Tele Bridge, Hohobeng, Palmitfotein, Qhimirha, Rooiwal, St Terressa, Mbohili, Thabalisuba, turn left towards Makhethang OR from Nomlengana towards Dangershoed, Mabele, Makumsha, Bebeza, Boemplaas, turn left towards Pelandaba, Blinkana, turn back towards Majuba, Tyinindini, turn left towards Mfici, Mlamli, Kroomspruit, OR from Jozana towards Bensovale, Tienbank OR from Mdlokovana, Nkopane, Tabakoloi, Zava, Naledi, Mbonisweni, turn left towards Coville, Hercshel, turn right towards Lady Grey, Herschel Smith, Bluegums, May, Bamboespruit OR towards Ntsimekweni, Manxeba, Silindeni, OR from Reitfontein Majuba, Mlamli, Kroomspruit via Voyizana, Ngquba, Lepotsa to Sterkspruit and return either way.
- 7.1.1.8. Sterkspruit (Origin), Cape Town Taxi Rank(Cape Town) (Destination) ecbrcud0120(3100K14000WB10201485)From Sterkspruit join R392 via Aliwal North, Burgersdorp, Venterstad, Colesberg, join N1 via Hanover, Richmond, Beaufort West, or join R726 via Rouxville, Smithfield, Bethuli, or join N6 via Queenstown, Cathcart, Stutterheim, East London, or join R61 via Tarkastad, Steynsburg, Cradock, Cookhouse, Peterson, or join R58 via Barkly East, Elliot, Engcobo, join R61 via Mthatha, join N2 via Idutywa, Butterworth, join R63 via Komga, join N2 via King William's Town, Peddie, Grahamstown, Port Elizabeth, Humansdorp, Plettenbergbay, Knysna, George, or join R67 via Fort Beaufort, Adelaide, Somerset East, Graaff-Reinet, Aberdeen, Wilmore, Jourbetina, Mosselbay, Riversdale, Swellendam, Somerset West, or via Laingsburg, Worcester, Wellington, Ceres, Boland Areas, Kraaifontein, Robertson, Paarl, Stellenbosch, Bellville, Khayelitsha, Nyanga, Phillipi or join R31 via Barkly West, Danieskuil, Postmasburg, join N14 towards Upington, (off-loading), or join N12 towards Hopetown, Britstown, De Aar, join N10 towards Kakamas, Pofadder, Springbok, join N7 towards Garies, Klawer, Vredendal, Clanwilliam, Citrusdal, Calvinia, Southland, Williston, Carnavon to Cape Town and return either way.

1) AOECULB98702 2) KGAUTA EDWARD MOSALA

3) PRIVATE BAG X5036, STERKSPRUIT,

5807215772081

4) not available New OL

STERKSPRUIT, 9763 HERSCHEL UNITED TAXI ASSOCIATION 5) 1 x 15 (Seating) Gazette Number: ukgn-new2/14 (29 Aug 2014)

6)

7.1.) Proposed List of Routes

- 7.1.1.) Minibus taxi-type service
- 7.1.1.1. Sterkspruit (Origin), Sterkspruit (Destination) ecbrcud109(3100K13100K100046999)From Musong, Qhoboshiyane, Tele Bridge, Hohobeng, Palmitfotein, Qhimirha, Rooiwal, St Terressa, Mbohili, Thabalisuba, turn left to Makhethang, Sterkspruit and return.
- 7.1.1.2. Nomlengana (Senqu Rural) (Origin), Sterkspruit (Destination) ecbrcud110(320AKR3100K100047941)From Nomlengana to Dangershoek, Mabele, Makumsha, Bebeza Boemplaas, turn left to Pelandaba, Blinkana, then back to Majuba Tyinindini, turn left to Mfici back to Majuba, Mlamli, Kroomspruit, Sterkspruit and return.
- 7.1.1.3. Jozana (Senqu Rural) (Origin), Sterkspruit (Destination) ecbrcud111(320AKS3100K100047942)From Jozana to Bensovale, Tienbank, Sterkspruit and return
- 7.1.1.4. Mdlokovana (Senqu Rural) (Origin), Bamboespruit (Senqu Rural) (Destination) ecbrcud112(320AKT320AKU00047943)From Mdlokovana, Nkopane, Tabakoloi, Zava, Naledi, Mbonisweni, turn left to Coville, Hercshel, turn right to Lady Grey, back to Herschel Smith, Bluegums, May, Bamboespruit abd return.
- 7.1.1.5. Sterkspruit (Origin), Sterkspruit (Destination) ECBRCUD0116(3100K13100K100192458)From Musong, Qhoboshiyane, Tele Bridge, Hohobeng, Palmitfotein, Qhimirha, Rooiwal, St Terressa, Mbohili, Thabalisuba, turn left towards Makhethang OR from Nomlengana towards Dangershoed, Mabele, Makumsha, Bebeza, Boemplaas, turn left towards Pelandaba, Blinkana, turn back towards Majuba, Tyinindini, turn left towards Mfici, Mlamli, Kroomspruit, OR from Jozana towards Bensovale, Tienbank OR from Mdlokovana, Nkopane, Tabakoloi, Zava, Naledi, Mbonisweni, turn left towards Coville, Hercshel, turn right towards Lady Grey, Herschel Smith, Bluegums, May, Bamboespruit OR towards Ntsimekweni, Manxeba, Silindeni, OR from Reitfontein Majuba, Mlamli, Kroomspruit via Voyizana, Ngquba, Lepotsa to Sterkspruit and return either way.
- 7.1.1.6. Sterkspruit (Origin), Rustenburg Taxi Rank(Rustenburg) (Destination) ecbrcud0095(3100K16000YJ10193682)From Sterkspruit Taxi Rank to Rustenburg join R726 via Zastron, Wepenaar, Hobhouse, Ladybrand, turn left via Marquard, Senekal, Arlington, Petrus Styn, Heilbron, Sasolburg, Vereeniging, Germiston, or turn left and join R709 via Tweespruit, Excelsior, Verkeedevlei, turn right and join N1 via Winburg, Ventersburg, Kronstad, Koppies, Vredefort, Parys, Vanderbjlpark, Foschville, Carletonville, Evaton, Nigel, Springs, Johannesburg, Krugersdorp, or join R726 via Dewetsdorp, join N8 via Bloemfontein (off loading) via Kimberly (off loading) or join N1 and take off-ramp via Brandfort, Theunissen, Virginia, Welkom, (off loading), Odendaalsrus, Bothaville, Wolmaranstad, Orkney, Klerksdorp, Stillfontein, Potchefstroon, ventersdorp, Koster, Derby to Rustenburg mines and return back either way.
- 7.1.1.7. Sterkspruit (Origin), Cape Town Taxi Rank(Cape Town) (Destination) ecbrcud0120(3100K14000WB10201485)From Sterkspruit join R392 via Aliwal North, Burgersdorp, Venterstad, Colesberg, join N1 via Hanover, Richmond, Beaufort West, or join R726 via Rouxville, Smithfield, Bethuli, or join N6 via Queenstown, Cathcart, Stutterheim, East London, or join R61 via Tarkastad, Steynsburg, Cradock, Cookhouse, Peterson, or join R58 via Barkly East, Elliot, Engcobo, join R61 via Mthatha, join N2 via Idutywa, Butterworth, join R63 via Komga, join N2 via King William's Town, Peddie, Grahamstown, Port Elizabeth, Humansdorp, Plettenbergbay, Knysna, George, or join R67 via Fort Beaufort, Adelaide, Somerset East, Graaff-Reinet, Aberdeen, Wilmore, Jourbetina, Mosselbay, Riversdale, Swellendam, Somerset West, or via Laingsburg, Worcester, Wellington, Ceres, Boland Areas, Kraaifontein, Robertson, Paarl, Stellenbosch, Bellville, Khayelitsha, Nyanga, Phillipi or join R31 via Barkly West, Danieskuil, Postmasburg, join N14 towards Upington, (off-loading), or join N12 towards Hopetown, Britstown, De Aar, join N10 towards Kakamas, Pofadder, Springbok, join N7 towards Garies, Klawer, Vredendal, Clanwilliam, Citrusdal, Calvinia, Southland, Williston, Carnavon to Cape Town and return either way.
- 7.1.1.8. Sterkspruit (Origin), Johannesburg Taxi Rank (Destination) ecbrcud0121(3100K11000Z310201486)From Sterkspruit Taxi Rank join R726 towards Zastron, Wepener, Hobhouse, Ladybrand, turn left towards Marquard, Senekal, Arlington, Petrus Styn, Heilbron, Sasolburg, Vereeniging, via Germiston, or turn left and join R709 towards Tweespruit, Excelsior, Verkeerdevlei, turn right and join N1 towards Winburg, Ventersburg, Kroonstad, Johannesburg, or join R726 towards Ficksburg, Fouriesburg, Bethlehem, Warden, Standerton, Secunda, join N17 via Springs or join R392 via Lady Grey, join R58 via Elliot, turn left and join R56 via Maclear, Tsolo, join N2 via Qumbu, Mount Frere, Mount Ayliff or join R726 via Kerstell, Qwaqwa, Harrismith, join N3 via Escourt, Pietermaritzburg, Pinetown, or join R56 via Mount Fletcher, Matatiele, Kokstad join N2 via Durban and join N3 to Johannesburg and return either way.
- 1) AOECULB98704 2) PD MBOBO 8110105809080
- 4) not available New OL

6)

3) P.O. BOX 15, HERSCHEL, HERSCHEL, 9756 HERSCHEL UNITED TAXI ASSOCIATION
5) 1 x 13 (Seating)
Gazette Number: ukgn-new2/14 (29 Aug 2014) 7.1.) Proposed List of Routes

- 7.1.1.) Minibus taxi-type service
- 7.1.1.1. Sterkspruit (Origin), Sterkspruit (Destination) ecbrcud109(3100K13100K100046999)From Musong, Qhoboshiyane, Tele Bridge, Hohobeng, Palmitfotein, Qhimirha, Rooiwal, St Terressa, Mbohili, Thabalisuba, turn left to Makhethang, Sterkspruit and return.
- 7.1.1.2. Nomlengana (Senqu Rural) (Origin), Sterkspruit (Destination) ecbrcud110(320AKR3100K100047941)From Nomlengana to Dangershoek, Mabele, Makumsha, Bebeza Boemplaas, turn left to Pelandaba, Blinkana, then back to Majuba Tyinindini, turn left to Mfici back to Majuba, Mlamli, Kroomspruit, Sterkspruit and return.
- 7.1.1.3. Jozana (Senqu Rural) (Origin), Sterkspruit (Destination) ecbrcud111(320AKS3100K100047942)From Jozana to Bensovale, Tienbank, Sterkspruit and return
- 7.1.1.4. Mdlokovana (Senqu Rural) (Origin), Bamboespruit (Senqu Rural) (Destination) ecbrcud112(320AKT320AKU00047943)From Mdlokovana, Nkopane, Tabakoloi, Zava, Naledi, Mbonisweni, turn left to Coville, Hercshel, turn right to Lady Grey, back to Herschel Smith, Bluegums, May, Bamboespruit abd return.
- 7.1.1.5. Sterkspruit (Origin), Sterkspruit (Destination) ECBRCUD0116(3100K13100K100192458)From Musong, Qhoboshiyane, Tele Bridge, Hohobeng, Palmitfotein, Qhimirha, Rooiwal, St Terressa, Mbohili, Thabalisuba, turn left towards Makhethang OR from Nomlengana towards Dangershoed, Mabele, Makumsha, Bebeza, Boemplaas, turn left towards Pelandaba, Blinkana, turn back towards Majuba, Tyinindini, turn left towards Mfici, Mlamli, Kroomspruit, OR from Jozana towards Bensovale, Tienbank OR from Mdlokovana, Nkopane, Tabakoloi, Zava, Naledi, Mbonisweni, turn left towards Coville, Hercshel, turn right towards Lady Grey, Herschel Smith, Bluegums, May, Bamboespruit OR towards Ntsimekweni, Manxeba, Silindeni, OR from Reitfontein Majuba, Mlamli, Kroomspruit via Voyizana, Ngquba, Lepotsa to Sterkspruit and return either way.
- 7.1.1.6. Sterkspruit (Origin), Rustenburg Taxi Rank(Rustenburg) (Destination) ecbrcud0095(3100K16000YJ10193682)From Sterkspruit Taxi Rank to Rustenburg join R726 via Zastron, Wepenaar, Hobhouse, Ladybrand, turn left via Marquard, Senekal, Arlington, Petrus Styn, Heilbron, Sasolburg, Vereeniging, Germiston, or turn left and join R709 via Tweespruit, Excelsior, Verkeedevlei, turn right and join N1 via Winburg, Ventersburg, Kronstad, Koppies, Vredefort, Parys, Vanderbjlpark, Foschville, Carletonville, Evaton, Nigel, Springs, Johannesburg, Krugersdorp, or join R726 via Dewetsdorp, join N8 via Bloemfontein (off loading) via Kimberly (off loading) or join N1 and take off-ramp via Brandfort, Theunissen, Virginia, Welkom, (off loading), Odendaalsrus, Bothaville, Wolmaranstad, Orkney, Klerksdorp, Stillfontein, Potchefstroon, ventersdorp, Koster, Derby to Rustenburg mines and return back either way.
- 7.1.1.7. Sterkspruit (Origin), Cape Town Taxi Rank(Cape Town) (Destination) ecbrcud0120(3100K14000WB10201485)From Sterkspruit join R392 via Aliwal North, Burgersdorp, Venterstad, Colesberg, join N1 via Hanover, Richmond, Beaufort West, or join R726 via Rouxville, Smithfield, Bethuli, or join N6 via Queenstown, Cathcart, Stutterheim, East London, or join R61 via Tarkastad, Steynsburg, Cradock, Cookhouse, Peterson, or join R58 via Barkly East, Elliot, Engcobo, join R61 via Mthatha, join N2 via Idutywa, Butterworth, join R63 via Komga, join N2 via King William's Town, Peddie, Grahamstown, Port Elizabeth, Humansdorp, Plettenbergbay, Knysna, George, or join R67 via Fort Beaufort, Adelaide, Somerset East, Graaff-Reinet, Aberdeen, Wilmore, Jourbetina, Mosselbay, Riversdale, Swellendam, Somerset West, or via Laingsburg, Worcester, Wellington, Ceres, Boland Areas, Kraaifontein, Robertson, Paarl, Stellenbosch, Bellville, Khayelitsha, Nyanga, Phillipi or join R31 via Barkly West, Danieskuil, Postmasburg, join N14 towards Upington, (off-loading), or join N12 towards Hopetown, Britstown, De Aar, join N10 towards Kakamas, Pofadder, Springbok, join N7 towards Garies, Klawer, Vredendal, Clanwilliam, Citrusdal, Calvinia, Southland, Williston, Carnavon to Cape Town and return either way.
- 7.1.1.8. Sterkspruit (Origin), Johannesburg Taxi Rank (Destination) ecbrcud0121(3100K11000Z310201486)From Sterkspruit Taxi Rank join R726 towards Zastron, Wepener, Hobhouse, Ladybrand, turn left towards Marquard, Senekal, Arlington, Petrus Styn, Heilbron, Sasolburg, Vereeniging, via Germiston, or turn left and join R709 towards Tweespruit, Excelsior, Verkeerdevlei, turn right and join N1 towards Winburg, Ventersburg, Kroonstad, Johannesburg, or join R726 towards Ficksburg, Fouriesburg, Bethlehem, Warden, Standerton, Secunda, join N17 via Springs or join R392 via Lady Grey, join R58 via Elliot, turn left and join R56 via Maclear, Tsolo, join N2 via Qumbu, Mount Frere, Mount Ayliff or join R726 via Kerstell, Qwaqwa, Harrismith, join N3 via Escourt, Pietermaritzburg, Pinetown, or join R56 via Mount Fletcher, Matatiele, Kokstad join N2 via Durban and join N3 to Johannesburg and return either way.
- 1) AOECULB98706 2) M.B. Mabaso 7911175710087

4) not available New OL

6)

7.1.) Proposed List of Routes

- 7.1.1.) Minibus taxi-type service
- 7.1.1.1. Burgersdorp (Origin), Venterstad (Destination) ecbrcud018(31002C3100AO00046287)From authorized Burgersdorp Rank, along R58 to Venterstad and return.

67

3) 2517 Thembisa, Thembisa Location, Burgersdorp, 9744

ukgn-new2/14 (29 Aug 2014)

Burgersdorp Taxi Association

5) 1 x 15 (Seating) Gazette Number:

- 7.1.1.2. Burgersdorp (Origin), Steynsburg (Destination) ecbrcud019(31002C3100K300046288)From authorized Burgersdorp Rank, along R58, join R56 to authorized Steynsburg Rank and return.
- 7.1.1.3. Burgersdorp (Origin), Aliwal North (Destination) ecbrcud020(31002C31000D10046289)From authorized Burgersdorp Rank, along R58 to authorized Aliwal North Rank and return.
- 7.1.1.4. Burgersdorp (Origin), Bethulie (Destination) ecbrcud021(31002C71001C10046290)From authorized Burgersdorp Rank, along R58, join R391 to Bethulie and return.
- 7.1.1.5. Burgersdorp (Origin), Molteno (Destination) ecbrcud022(31002C3100E510046291)From authorized Burgersdorp Rank, along R58, join R56 to Molteno and return.
- 7.1.1.6. Burgersdorp (Origin), Cape Town CBD (City of Cape Town) (Destination) ecbrcud026(31002C4209SS10046296)From authorized Burgersdorp Rank, along R58 via Venterstad to Colesberg, join N1 via Beaufort West and Paarl to authorized Cape Town Rank and return.
- 7.1.1.7. Burgersdorp (Origin), Pretoria (Destination) ecbrcud032(31002C1100HM10046306)From authorized Burgersdorp Rank, along R58 to Aliwal North, along N6 via Smithfield, join the N1 and bypass Bloemfontein, along N1 via Kroonstad to Johannesburg, along N1 to authorized Pretoria Rank and return.
- 7.1.1.8. Burgersdorp (Origin), Umtata (Destination) ecbrcud034(31002C3100L110046308)From authorized Burgersdorp Rank, along R58, join R56 via Molteno to Elliot, along R396, turn-off via Cala Pass to Engcobo, along R61 to authorized Umtata Rank and return.
- 1) AOECULB98708 2) BS Bafazini 5704085789081
- 4) not available New OL6)

3) P.O. Box 540, Sterkspruit, Sterkspruit, 9762 HERSCHEL UNITED TAXI ASSOCIATION
5) 1 x 15 (Seating)
Gazette Number: ukgn-new2/14 (29 Aug 2014)

- 7.1.) Proposed List of Routes
- 7.1.1.) Minibus taxi-type service
- 7.1.1.1. Sterkspruit (Origin), Sterkspruit (Destination) ecbrcud109(3100K13100K100046999)From Musong, Qhoboshiyane, Tele Bridge, Hohobeng, Palmitfotein, Qhimirha, Rooiwal, St Terressa, Mbohili, Thabalisuba, turn left to Makhethang, Sterkspruit and return.
- 7.1.1.2. Nomlengana (Senqu Rural) (Origin), Sterkspruit (Destination) ecbrcud110(320AKR3100K100047941)From Nomlengana to Dangershoek, Mabele, Makumsha, Bebeza Boemplaas, turn left to Pelandaba, Blinkana, then back to Majuba Tyinindini, turn left to Mfici back to Majuba, Mlamli, Kroomspruit, Sterkspruit and return.
- 7.1.1.3. Jozana (Senqu Rural) (Origin), Sterkspruit (Destination) ecbrcud111(320AKS3100K100047942)From Jozana to Bensovale, Tienbank, Sterkspruit and return
- 7.1.1.4. Mdlokovana (Senqu Rural) (Origin), Bamboespruit (Senqu Rural) (Destination) ecbrcud112(320AKT320AKU00047943)From Mdlokovana, Nkopane, Tabakoloi, Zava, Naledi, Mbonisweni, turn left to Coville, Hercshel, turn right to Lady Grey, back to Herschel Smith, Bluegums, May, Bamboespruit abd return.
- 7.1.1.5. Sterkspruit (Origin), Sterkspruit (Destination) ECBRCUD0116(3100K13100K100192458)From Musong, Qhoboshiyane, Tele Bridge, Hohobeng, Palmitfotein, Qhimirha, Rooiwal, St Terressa, Mbohili, Thabalisuba, turn left towards Makhethang OR from Nomlengana towards Dangershoed, Mabele, Makumsha, Bebeza, Boemplaas, turn left towards Pelandaba, Blinkana, turn back towards Majuba, Tyinindini, turn left towards Mfici, Mlamli, Kroomspruit, OR from Jozana towards Bensovale, Tienbank OR from Mdlokovana, Nkopane, Tabakoloi, Zava, Naledi, Mbonisweni, turn left towards Coville, Hercshel, turn right towards Lady Grey, Herschel Smith, Bluegums, May, Bamboespruit OR towards Ntsimekweni, Manxeba, Silindeni, OR from Reitfontein Majuba, Mlamli, Kroomspruit via Voyizana, Ngquba, Lepotsa to Sterkspruit and return either way.
- 7.1.1.6. Sterkspruit (Origin), Rustenburg Taxi Rank(Rustenburg) (Destination) ecbrcud0095(3100K16000YJ10193682)From Sterkspruit Taxi Rank to Rustenburg join R726 via Zastron, Wepenaar, Hobhouse, Ladybrand, turn left via Marquard, Senekal, Arlington, Petrus Styn, Heilbron, Sasolburg, Vereeniging, Germiston, or turn left and join R709 via Tweespruit, Excelsior, Verkeedevlei, turn right and join N1 via Winburg, Ventersburg, Kronstad, Koppies, Vredefort, Parys, Vanderbjlpark, Foschville, Carletonville, Evaton, Nigel, Springs, Johannesburg, Krugersdorp, or join R726 via Dewetsdorp, join N8 via Bloemfontein (off loading) via Kimberly (off loading) or join N1 and take off-ramp via Brandfort, Theunissen, Virginia, Welkom, (off loading), Odendaalsrus, Bothaville, Wolmaranstad, Orkney, Klerksdorp, Stillfontein, Potchefstroon, ventersdorp, Koster, Derby to Rustenburg mines and return back either way.
- 7.1.1.7. Sterkspruit (Origin), Cape Town Taxi Rank(Cape Town) (Destination) ecbrcud0120(3100K14000WB10201485)From

Sterkspruit join R392 via Aliwal North, Burgersdorp, Venterstad, Colesberg, join N1 via Hanover, Richmond, Beaufort West, or join R726 via Rouxville, Smithfield, Bethuli, or join N6 via Queenstown, Cathcart, Stutterheim, East London, or join R61 via Tarkastad, Steynsburg, Cradock, Cookhouse, Peterson, or join R58 via Barkly East, Elliot, Engcobo, join R61 via Mthatha, join N2 via Idutywa, Butterworth, join R63 via Komga, join N2 via King William's Town, Peddie, Grahamstown, Port Elizabeth, Humansdorp, Plettenbergbay, Knysna, George, or join R67 via Fort Beaufort, Adelaide, Somerset East, Graaff-Reinet, Aberdeen, Wilmore, Jourbetina, Mosselbay, Riversdale, Swellendam, Somerset West, or via Laingsburg, Worcester, Wellington, Ceres, Boland Areas, Kraaifontein, Robertson, Paarl, Stellenbosch, Bellville, Khayelitsha, Nyanga, Phillipi or join R31 via Barkly West, Danieskuil, Postmasburg, join N14 towards Upington, (off-loading), or join N12 towards Hopetown, Britstown, De Aar, join N10 towards Kakamas, Pofadder, Springbok, join N7 towards Garies, Klawer, Vredendal, Clanwilliam, Citrusdal, Calvinia, Southland, Williston, Carnavon to Cape Town and return either way.

7.1.1.8. Sterkspruit (Origin), Johannesburg Taxi Rank (Destination) - ecbrcud0121(3100K11000Z310201486)From Sterkspruit Taxi Rank join R726 towards Zastron, Wepener, Hobhouse, Ladybrand, turn left towards Marquard, Senekal, Arlington, Petrus Styn, Heilbron, Sasolburg, Vereeniging, via Germiston, or turn left and join R709 towards Tweespruit, Excelsior, Verkeerdevlei, turn right and join N1 towards Winburg, Ventersburg, Kroonstad, Johannesburg, or join R726 towards Ficksburg, Fouriesburg, Bethlehem, Warden, Standerton, Secunda, join N17 via Springs or join R392 via Lady Grey, join R58 via Elliot, turn left and join R56 via Maclear, Tsolo, join N2 via Qumbu, Mount Frere, Mount Ayliff or join R726 via Kerstell, Qwaqwa, Harrismith, join N3 via Escourt, Pietermaritzburg, Pinetown, or join R56 via Mount Fletcher, Matatiele, Kokstad join N2 via Durban and join N3 to Johannesburg and return either way.

1)	AOECULB98710	2) ALFRED MATANZIMA MFINCANE	3) P.O. BOX 120, STERKSPRUIT, STERKSPRUIT, 976
		6709295533087	HERSCHEL UNITED TAXI ASSOCIATION
4)	not available	New OL	5) 1 x 13 (Seating)
6)			Gazette Number: ukgn-new2/14 (29 Aug 2014)

- 7.1.) Proposed List of Routes
- 7.1.1.) Minibus taxi-type service
- 7.1.1.1. Sterkspruit (Origin), Sterkspruit (Destination) ecbrcud109(3100K13100K100046999)From Musong, Qhoboshiyane, Tele Bridge, Hohobeng, Palmitfotein, Qhimirha, Rooiwal, St Terressa, Mbohili, Thabalisuba, turn left to Makhethang, Sterkspruit and return.
- 7.1.1.2. Nomlengana (Senqu Rural) (Origin), Sterkspruit (Destination) ecbrcud110(320AKR3100K100047941)From Nomlengana to Dangershoek, Mabele, Makumsha, Bebeza Boemplaas, turn left to Pelandaba, Blinkana, then back to Majuba Tyinindini, turn left to Mfici back to Majuba, Mlamli, Kroomspruit, Sterkspruit and return.
- 7.1.1.3. Jozana (Senqu Rural) (Origin), Sterkspruit (Destination) ecbrcud111(320AKS3100K100047942)From Jozana to Bensovale, Tienbank, Sterkspruit and return
- 7.1.1.4. Mdlokovana (Senqu Rural) (Origin), Bamboespruit (Senqu Rural) (Destination) ecbrcud112(320AKT320AKU00047943)From Mdlokovana, Nkopane, Tabakoloi, Zava, Naledi, Mbonisweni, turn left to Coville, Hercshel, turn right to Lady Grey, back to Herschel Smith, Bluegums, May, Bamboespruit abd return.
- 7.1.1.5. Sterkspruit (Origin), Sterkspruit (Destination) ECBRCUD0116(3100K13100K100192458)From Musong, Qhoboshiyane, Tele Bridge, Hohobeng, Palmitfotein, Qhimirha, Rooiwal, St Terressa, Mbohili, Thabalisuba, turn left towards Makhethang OR from Nomlengana towards Dangershoed, Mabele, Makumsha, Bebeza, Boemplaas, turn left towards Pelandaba, Blinkana, turn back towards Majuba, Tyinindini, turn left towards Mfici, Mlamli, Kroomspruit, OR from Jozana towards Bensovale, Tienbank OR from Mdlokovana, Nkopane, Tabakoloi, Zava, Naledi, Mbonisweni, turn left towards Coville, Hercshel, turn right towards Lady Grey, Herschel Smith, Bluegums, May, Bamboespruit OR towards Ntsimekweni, Manxeba, Silindeni, OR from Reitfontein Majuba, Mlamli, Kroomspruit via Voyizana, Ngquba, Lepotsa to Sterkspruit and return either way.
- 7.1.1.6. Sterkspruit (Origin), Rustenburg Taxi Rank(Rustenburg) (Destination) ecbrcud0095(3100K16000YJ10193682)From Sterkspruit Taxi Rank to Rustenburg join R726 via Zastron, Wepenaar, Hobhouse, Ladybrand, turn left via Marquard, Senekal, Arlington, Petrus Styn, Heilbron, Sasolburg, Vereeniging, Germiston, or turn left and join R709 via Tweespruit, Excelsior, Verkeedevlei, turn right and join N1 via Winburg, Ventersburg, Kronstad, Koppies, Vredefort, Parys, Vanderbilpark, Foschville, Carletonville, Evaton, Nigel, Springs, Johannesburg, Krugersdorp, or join R726 via Dewetsdorp, join N8 via Bloemfontein (off loading) via Kimberly (off loading) or join N1 and take off-ramp via Brandfort, Theunissen, Virginia, Welkom, (off loading), Odendaalsrus, Bothaville, Wolmaranstad, Orkney, Klerksdorp, Stillfontein, Potchefstroon, ventersdorp, Koster, Derby to Rustenburg mines and return back either way.
- 7.1.1.7. Sterkspruit (Origin), Cape Town Taxi Rank(Cape Town) (Destination) ecbrcud0120(3100K14000WB10201485)From Sterkspruit join R392 via Aliwal North, Burgersdorp, Venterstad, Colesberg, join N1 via Hanover, Richmond, Beaufort West, or join R726 via Rouxville, Smithfield, Bethuli, or join N6 via Queenstown, Cathcart, Stutterheim, East London, or join R61 via Tarkastad, Steynsburg, Cradock, Cookhouse, Peterson, or join R58 via Barkly East, Elliot, Engcobo, join R61 via Mthatha, join N2 via Idutywa, Butterworth, join R63 via Komga, join N2 via King William's Town, Peddie, Grahamstown, Port Elizabeth, Humansdorp, Plettenbergbay, Knysna, George, or join R67 via Fort Beaufort, Adelaide,

Somerset East, Graaff-Reinet, Aberdeen, Wilmore, Jourbetina, Mosselbay, Riversdale, Swellendam, Somerset West, or via Laingsburg, Worcester, Wellington, Ceres, Boland Areas, Kraaifontein, Robertson, Paarl, Stellenbosch, Bellville, Khayelitsha, Nyanga, Phillipi or join R31 via Barkly West, Danieskuil, Postmasburg, join N14 towards Upington, (off-loading), or join N12 towards Hopetown, Britstown, De Aar, join N10 towards Kakamas, Pofadder, Springbok, join N7 towards Garies, Klawer, Vredendal, Clanwilliam, Citrusdal, Calvinia, Southland, Williston, Carnavon to Cape Town and return either way.

7.1.1.8. Sterkspruit (Origin), Johannesburg Taxi Rank (Destination) - ecbrcud0121(3100K11000Z310201486)From Sterkspruit Taxi Rank join R726 towards Zastron, Wepener, Hobhouse, Ladybrand, turn left towards Marquard, Senekal, Arlington, Petrus Styn, Heilbron, Sasolburg, Vereeniging, via Germiston, or turn left and join R709 towards Tweespruit, Excelsior, Verkeerdevlei, turn right and join N1 towards Winburg, Ventersburg, Kroonstad, Johannesburg, or join R726 towards Ficksburg, Fouriesburg, Bethlehem, Warden, Standerton, Secunda, join N17 via Springs or join R392 via Lady Grey, join R58 via Elliot, turn left and join R56 via Maclear, Tsolo, join N2 via Qumbu, Mount Frere, Mount Ayliff or join R726 via Kerstell, Qwaqwa, Harrismith, join N3 via Escourt, Pietermaritzburg, Pinetown, or join R56 via Mount Fletcher, Matatiele, Kokstad join N2 via Durban and join N3 to Johannesburg and return either way.

1) AOECULB98711	2) SE MBHOBHO 5006085237081	3) P O BOX 261, STERKSPRUIT, STERKSPRUIT, 9762
		HERSCHEL UNITED TAXI ASSOCIATION
<ol><li>not available</li></ol>	New OL	5) 1 x 15 (Seating)
6)		Gazette Number: ukgn-new2/14 (29 Aug 2014)

- 7.1.) Proposed List of Routes
- 7.1.1.) Minibus taxi-type service
- 7.1.1.1. Sterkspruit (Origin), Sterkspruit (Destination) ecbrcud109(3100K13100K100046999)From Musong, Qhoboshiyane, Tele Bridge, Hohobeng, Palmitfotein, Qhimirha, Rooiwal, St Terressa, Mbohili, Thabalisuba, turn left to Makhethang, Sterkspruit and return.
- 7.1.1.2. Nomlengana (Senqu Rural) (Origin), Sterkspruit (Destination) ecbrcud110(320AKR3100K100047941)From Nomlengana to Dangershoek, Mabele, Makumsha, Bebeza Boemplaas, turn left to Pelandaba, Blinkana, then back to Majuba Tyinindini, turn left to Mfici back to Majuba, Mlamli, Kroomspruit, Sterkspruit and return.
- 7.1.1.3. Jozana (Senqu Rural) (Origin), Sterkspruit (Destination) ecbrcud111(320AKS3100K100047942)From Jozana to Bensovale, Tienbank, Sterkspruit and return
- 7.1.1.4. Mdlokovana (Senqu Rural) (Origin), Bamboespruit (Senqu Rural) (Destination) ecbrcud112(320AKT320AKU00047943)From Mdlokovana, Nkopane, Tabakoloi, Zava, Naledi, Mbonisweni, turn left to Coville, Hercshel, turn right to Lady Grey, back to Herschel Smith, Bluegums, May, Bamboespruit abd return.
- 7.1.1.5. Sterkspruit (Origin), Sterkspruit (Destination) ECBRCUD0116(3100K13100K100192458)From Musong, Qhoboshiyane, Tele Bridge, Hohobeng, Palmitfotein, Qhimirha, Rooiwal, St Terressa, Mbohili, Thabalisuba, turn left towards Makhethang OR from Nomlengana towards Dangershoed, Mabele, Makumsha, Bebeza, Boemplaas, turn left towards Pelandaba, Blinkana, turn back towards Majuba, Tyinindini, turn left towards Mfici, Mlamli, Kroomspruit, OR from Jozana towards Bensovale, Tienbank OR from Mdlokovana, Nkopane, Tabakoloi, Zava, Naledi, Mbonisweni, turn left towards Coville, Hercshel, turn right towards Lady Grey, Herschel Smith, Bluegums, May, Bamboespruit OR towards Ntsimekweni, Manxeba, Silindeni, OR from Reitfontein Majuba, Mlamli, Kroomspruit via Voyizana, Ngquba, Lepotsa to Sterkspruit and return either way.
- 7.1.1.6. Sterkspruit (Origin), Rustenburg Taxi Rank(Rustenburg) (Destination) ecbrcud0095(3100K16000YJ10193682)From Sterkspruit Taxi Rank to Rustenburg join R726 via Zastron, Wepenaar, Hobhouse, Ladybrand, turn left via Marquard, Senekal, Arlington, Petrus Styn, Heilbron, Sasolburg, Vereeniging, Germiston, or turn left and join R709 via Tweespruit, Excelsior, Verkeedevlei, turn right and join N1 via Winburg, Ventersburg, Kronstad, Koppies, Vredefort, Parys, Vanderbjlpark, Foschville, Carletonville, Evaton, Nigel, Springs, Johannesburg, Krugersdorp, or join R726 via Dewetsdorp, join N8 via Bloemfontein (off loading) via Kimberly (off loading) or join N1 and take off-ramp via Brandfort, Theunissen, Virginia, Welkom, (off loading), Odendaalsrus, Bothaville, Wolmaranstad, Orkney, Klerksdorp, Stillfontein, Potchefstroon, ventersdorp, Koster, Derby to Rustenburg mines and return back either way.
- 7.1.1.7. Sterkspruit (Origin), Cape Town Taxi Rank(Cape Town) (Destination) ecbrcud0120(3100K14000WB10201485)From Sterkspruit join R392 via Aliwal North, Burgersdorp, Venterstad, Colesberg, join N1 via Hanover, Richmond, Beaufort West, or join R726 via Rouxville, Smithfield, Bethuli, or join N6 via Queenstown, Cathcart, Stutterheim, East London, or join R61 via Tarkastad, Steynsburg, Cradock, Cookhouse, Peterson, or join R58 via Barkly East, Elliot, Engcobo, join R61 via Mthatha, join N2 via Idutywa, Butterworth, join R63 via Komga, join N2 via King William's Town, Peddie, Grahamstown, Port Elizabeth, Humansdorp, Plettenbergbay, Knysna, George, or join R67 via Fort Beaufort, Adelaide, Somerset East, Graaff-Reinet, Aberdeen, Wilmore, Jourbetina, Mosselbay, Riversdale, Swellendam, Somerset West, or via Laingsburg, Worcester, Wellington, Ceres, Boland Areas, Kraaifontein, Robertson, Paarl, Stellenbosch, Bellville, Khayelitsha, Nyanga, Phillipi or join R31 via Barkly West, Danieskuil, Postmasburg, join N14 towards Upington, (off-loading), or join N12 towards Hopetown, Britstown, De Aar, join N10 towards Kakamas, Pofadder, Springbok, join N7 towards Garies, Klawer, Vredendal, Clanwilliam, Citrusdal, Calvinia, Southland, Williston, Carnavon to Cape Town and

return either way.

7.1.1.8. Sterkspruit (Origin), Johannesburg Taxi Rank (Destination) - ecbrcud0121(3100K11000Z310201486)From Sterkspruit Taxi Rank join R726 towards Zastron, Wepener, Hobhouse, Ladybrand, turn left towards Marquard, Senekal, Arlington, Petrus Styn, Heilbron, Sasolburg, Vereeniging, via Germiston, or turn left and join R709 towards Tweespruit, Excelsior, Verkeerdevlei, turn right and join N1 towards Winburg, Ventersburg, Kroonstad, Johannesburg, or join R726 towards Ficksburg, Fouriesburg, Bethlehem, Warden, Standerton, Secunda, join N17 via Springs or join R392 via Lady Grey, join R58 via Elliot, turn left and join R56 via Maclear, Tsolo, join N2 via Qumbu, Mount Frere, Mount Ayliff or join R726 via Kerstell, Qwaqwa, Harrismith, join N3 via Escourt, Pietermaritzburg, Pinetown, or join R56 via Mount Fletcher, Matatiele, Kokstad join N2 via Durban and join N3 to Johannesburg and return either way.

## 1) AOECULB98712 2) MPHO BLOSSOM WILLIAMS 6908060378088

4) not available New OL

6)

7.1.) Proposed List of Routes

- 7.1.1.) Scholar Transport
- 7.1.1.1. Aliwal North (Origin), Aliwal North (Destination) ecbrcudle119(31000D31000D0165650)Conveyance of learners and educators and their personal effects from Vergenoeg location, via Dukathole location, via Area thirteen, via Hilton to Aliwal North(Pelomosa primary School,Egqili Secondary School, Alheit van der Merwe primary school and Aliwal North Primary School and return via the same route and back as per attached contract/s.

5) 1 x 14 (Seating)

- 7.1.2.) Charter service
- 7.1.2.1. Aliwal North (Origin), Aliwal North (Destination) ecbrcudchar0001(31000D31000D00128165)The conveyence of persons and their personal effect on pre-arranged trips from Aliwal North to points situated within the Republic of South Africa and return with the same persons, subject to specified conditions.

1) AOECULB98716	2) SILIBALO STEPHEN MPUTHI
	6401035388085
<ol><li>not available</li></ol>	New OL
6)	

.

3) P.O. BOX 120, STERKSPRUIT, STERKSPRUIT, 9762 HERSCHEL UNITED TAXI ASSOCIATION
5) 1 x 15 (Seating)
Gazette Number: ukgn-new2/14 (29 Aug 2014)

3) 442 BLOCK C, DUKATHOLE, ALIWAL NORTH, 9750

Gazette Number: ukgn-new2/14 (29 Aug 2014)

7.1.) Proposed List of Routes

- 7.1.1.) Minibus taxi-type service
- 7.1.1.1. Sterkspruit (Origin), Sterkspruit (Destination) ecbrcud109(3100K13100K100046999)From Musong, Qhoboshiyane, Tele Bridge, Hohobeng, Palmitfotein, Qhimirha, Rooiwal, St Terressa, Mbohili, Thabalisuba, turn left to Makhethang, Sterkspruit and return.
- 7.1.1.2. Nomlengana (Senqu Rural) (Origin), Sterkspruit (Destination) ecbrcud110(320AKR3100K100047941)From Nomlengana to Dangershoek, Mabele, Makumsha, Bebeza Boemplaas, turn left to Pelandaba, Blinkana, then back to Majuba Tyinindini, turn left to Mfici back to Majuba, Mlamli, Kroomspruit, Sterkspruit and return.
- 7.1.1.3. Jozana (Senqu Rural) (Origin), Sterkspruit (Destination) ecbrcud111(320AKS3100K100047942)From Jozana to Bensovale, Tienbank, Sterkspruit and return
- 7.1.1.4. Mdlokovana (Senqu Rural) (Origin), Bamboespruit (Senqu Rural) (Destination) ecbrcud112(320AKT320AKU00047943)From Mdlokovana, Nkopane, Tabakoloi, Zava, Naledi, Mbonisweni, turn left to Coville, Hercshel, turn right to Lady Grey, back to Herschel Smith, Bluegums, May, Bamboespruit abd return.
- 7.1.1.5. Sterkspruit (Origin), Sterkspruit (Destination) ECBRCUD0116(3100K13100K100192458)From Musong, Qhoboshiyane, Tele Bridge, Hohobeng, Palmitfotein, Qhimirha, Rooiwal, St Terressa, Mbohili, Thabalisuba, turn left towards Makhethang OR from Nomlengana towards Dangershoed, Mabele, Makumsha, Bebeza, Boemplaas, turn left towards Pelandaba, Blinkana, turn back towards Majuba, Tyinindini, turn left towards Mfici, Mlamli, Kroomspruit, OR from Jozana towards Bensovale, Tienbank OR from Mdlokovana, Nkopane, Tabakoloi, Zava, Naledi, Mbonisweni, turn left towards Coville, Hercshel, turn right towards Lady Grey, Herschel Smith, Bluegums, May, Bamboespruit OR towards Ntsimekweni, Manxeba, Silindeni, OR from Reitfontein Majuba, Mlamli, Kroomspruit via Voyizana, Ngquba, Lepotsa to Sterkspruit and return either way.
- 7.1.1.6. Sterkspruit (Origin), Rustenburg Taxi Rank(Rustenburg) (Destination) ecbrcud0095(3100K16000YJ10193682)From Sterkspruit Taxi Rank to Rustenburg join R726 via Zastron, Wepenaar, Hobhouse, Ladybrand, turn left via Marquard, Senekal, Arlington, Petrus Styn, Heilbron, Sasolburg, Vereeniging, Germiston, or turn left and join R709 via Tweespruit,

Excelsior, Verkeedevlei, turn right and join N1 via Winburg, Ventersburg, Kronstad, Koppies, Vredefort, Parys, Vanderbilpark, Foschville, Carletonville, Evaton, Nigel, Springs, Johannesburg, Krugersdorp, or join R726 via Dewetsdorp, join N8 via Bloemfontein (off loading) via Kimberly (off loading) or join N1 and take off-ramp via Brandfort, Theunissen, Virginia, Welkom, (off loading), Odendaalsrus, Bothaville, Wolmaranstad, Orkney, Klerksdorp, Stillfontein, Potchefstroon, ventersdorp, Koster, Derby to Rustenburg mines and return back either way.

- 7.1.1.7. Sterkspruit (Origin), Cape Town Taxi Rank(Cape Town) (Destination) ecbrcud0120(3100K14000WB10201485)From Sterkspruit join R392 via Aliwal North, Burgersdorp, Venterstad, Colesberg, join N1 via Hanover, Richmond, Beaufort West, or join R726 via Rouxville, Smithfield, Bethuli, or join N6 via Queenstown, Cathcart, Stutterheim, East London, or join R61 via Tarkastad, Steynsburg, Cradock, Cookhouse, Peterson, or join R58 via Barkly East, Elliot, Engcobo, join R61 via Mthatha, join N2 via Idutywa, Butterworth, join R63 via Komga, join N2 via King William's Town, Peddie, Grahamstown, Port Elizabeth, Humansdorp, Plettenbergbay, Knysna, George, or join R67 via Fort Beaufort, Adelaide, Somerset East, Graaff-Reinet, Aberdeen, Wilmore, Jourbetina, Mosselbay, Riversdale, Swellendam, Somerset West, or via Laingsburg, Worcester, Wellington, Ceres, Boland Areas, Kraaifontein, Robertson, Paarl, Stellenbosch, Bellville, Khayelitsha, Nyanga, Phillipi or join R31 via Barkly West, Danieskuil, Postmasburg, join N14 towards Upington, (off-loading), or join N12 towards Hopetown, Britstown, De Aar, join N10 towards Kakamas, Pofadder, Springbok, join N7 towards Garies, Klawer, Vredendal, Clanwilliam, Citrusdal, Calvinia, Southland, Williston, Carnavon to Cape Town and return either way.
- 7.1.1.8. Sterkspruit (Origin), Johannesburg Taxi Rank (Destination) ecbrcud0121(3100K11000Z310201486)From Sterkspruit Taxi Rank join R726 towards Zastron, Wepener, Hobhouse, Ladybrand, turn left towards Marguard, Senekal, Arlington, Petrus Styn, Heilbron, Sasolburg, Vereeniging, via Germiston, or turn left and join R709 towards Tweespruit, Excelsior, Verkeerdevlei, turn right and join N1 towards Winburg, Ventersburg, Kroonstad, Johannesburg, or join R726 towards Ficksburg, Fouriesburg, Bethlehem, Warden, Standerton, Secunda, join N17 via Springs or join R392 via Lady Grey, join R58 via Elliot, turn left and join R56 via Maclear, Tsolo, join N2 via Qumbu, Mount Frere, Mount Ayliff or join R726 via Kerstell, Qwaqwa, Harrismith, join N3 via Escourt, Pietermaritzburg, Pinetown, or join R56 via Mount Fletcher, Matatiele, Kokstad join N2 via Durban and join N3 to Johannesburg and return either way.

1)	AOECULB98782	2) Vusisizwe Nombeu 7108065817086
4)	not available	New OL

6)

7.1.) Proposed List of Routes

7.1.1.) Scheduled service

7.1.1.1. Senqu Rural (Origin), Cape Town CBD (City of Cape Town) (Destination) ecbrcudbusr0046(3100JA4209SS10150593)Persons and their personal effects on a particular bus route from from Telle bridge (Senqu) to Sterkspruit bus rank, from Sterkspruit join R58 to Aliwal North, Burgersdorp turn right to Venterstad, Novelsport straight to Colesburg join N1 to Hanover, Richmond, Three Sisters, Paarl straight N1 turn left to join R300 staight to Stock road bus rank in Cape Town and return via the same route.

5) 1 x 65 (Seating)

Gazette Number:

7.1.2.) Charter service

7.1.2.1. Sterkspruit (Origin), Sterkspruit (Destination) - ecbrcudchar0004(3100K13100K100131364)The conveyence of persons and their personal effects on pre-arranged trips from Sterkspruit to points within the boundaries of South Africa and return

1) AOECULB98783	2) MASSIMILIANO MANUEL ROBERTS	3) P.O BOX 837, A	ALIWAL NORTH, ALIWAL NOR
	9402195155089	9750	
<ol><li>not available</li></ol>	New OL	5) 1 x 4 (Seating)	
6)		Gazette Number:	ukgn-new2/14 (29 Aug 2014)

7.1.) Proposed List of Routes

7.1.1.) Metered taxi

7.1.1.1. Area of Operation - Conveyance of persons and their personal effects on a call out in a Meter taxi from Maletswai local municipality (Aliwal - North)to points within Maletswai local municipality.

- ecbrcudmtaxi04(ECecbrcudmtax0199118)Conveyance of persons and their personal effects on a call out in a Meter taxi from Maletswai local municipality (Aliwal - North)to points within Maletswai local municipality.

1) AOECULB98785 2) S P Ngonelo 5611145584081

3) MANXEBA JSS SCHOOL, PRIVATE BAG X1006, HERSCHEL, 9762 HERSCHEL UNITED TAXI ASSOCIATION

3) PO BOX 44, STERKSPRUIT, STERKSPRUIT, 9762

ukgn-new2/14 (29 Aug 2014)

72

NORTH,

- 4) not available New OL
- 6)

5) 1 x 21 (Seating) Gazette Number: ukgn-new2/14 (29 Aug 2014)

- 7.1.) Proposed List of Routes
- 7.1.1.) Minibus taxi-type service
- 7.1.1.1. Sterkspruit (Origin), Cape Town Taxi Rank(Cape Town) (Destination) ecbrcud0120(3100K14000WB10201485)From Sterkspruit join R392 via Aliwal North, Burgersdorp, Venterstad, Colesberg, join N1 via Hanover, Richmond, Beaufort West, or join R726 via Rouxville, Smithfield, Bethuli, or join N6 via Queenstown, Cathcart, Stutterheim, East London, or join R61 via Tarkastad, Steynsburg, Cradock, Cookhouse, Peterson, or join R58 via Barkly East, Elliot, Engcobo, join R61 via Mthatha, join N2 via Idutywa, Butterworth, join R63 via Komga, join N2 via King William's Town, Peddie, Grahamstown, Port Elizabeth, Humansdorp, Plettenbergbay, Knysna, George, or join R67 via Fort Beaufort, Adelaide, Somerset East, Graaff-Reinet, Aberdeen, Wilmore, Jourbetina, Mosselbay, Riversdale, Swellendam, Somerset West, or via Laingsburg, Worcester, Wellington, Ceres, Boland Areas, Kraaifontein, Robertson, Paarl, Stellenbosch, Bellville, Khayelitsha, Nyanga, Phillipi or join R31 via Barkly West, Danieskuil, Postmasburg, join N14 towards Upington, (off-loading), or join N12 towards Hopetown, Britstown, De Aar, join N10 towards Kakamas, Pofadder, Springbok, join N7 towards Garies, Klawer, Vredendal, Clanwilliam, Citrusdal, Calvinia, Southland, Williston, Carnavon to Cape Town and return either way.
- 7.1.1.2. Sterkspruit (Origin), Johannesburg Taxi Rank (Destination) ecbrcud0121(3100K11000Z310201486)From Sterkspruit Taxi Rank join R726 towards Zastron, Wepener, Hobhouse, Ladybrand, turn left towards Marquard, Senekal, Arlington, Petrus Styn, Heilbron, Sasolburg, Vereeniging, via Germiston, or turn left and join R709 towards Tweespruit, Excelsior, Verkeerdevlei, turn right and join N1 towards Winburg, Ventersburg, Kroonstad, Johannesburg, or join R726 towards Ficksburg, Fouriesburg, Bethlehem, Warden, Standerton, Secunda, join N17 via Springs or join R392 via Lady Grey, join R58 via Elliot, turn left and join R56 via Maclear, Tsolo, join N2 via Qumbu, Mount Frere, Mount Ayliff or join R726 via Kerstell, Qwaqwa, Harrismith, join N3 via Escourt, Pietermaritzburg, Pinetown, or join R56 via Mount Fletcher, Matatiele, Kokstad join N2 via Durban and join N3 to Johannesburg and return either way.
- 7.1.1.3. Sterkspruit (Origin), Sterkspruit (Destination) ECBRCUD0116(3100K13100K100192458)From Musong, Qhoboshiyane, Tele Bridge, Hohobeng, Palmitfotein, Qhimirha, Rooiwal, St Terressa, Mbohili, Thabalisuba, turn left towards Makhethang OR from Nomlengana towards Dangershoed, Mabele, Makumsha, Bebeza, Boemplaas, turn left towards Pelandaba, Blinkana, turn back towards Majuba, Tyinindini, turn left towards Mfici, Mlamli, Kroomspruit, OR from Jozana towards Bensovale, Tienbank OR from Mdlokovana, Nkopane, Tabakoloi, Zava, Naledi, Mbonisweni, turn left towards Coville, Hercshel, turn right towards Lady Grey, Herschel Smith, Bluegums, May, Bamboespruit OR towards Ntsimekweni, Manxeba, Silindeni, OR from Reitfontein Majuba, Mlamli, Kroomspruit via Voyizana, Ngquba, Lepotsa to Sterkspruit and return either way.
- 7.1.1.4. Sterkspruit (Origin), Rustenburg Taxi Rank(Rustenburg) (Destination) ecbrcud0095(3100K16000YJ10193682)From Sterkspruit Taxi Rank to Rustenburg join R726 via Zastron, Wepenaar, Hobhouse, Ladybrand, turn left via Marquard, Senekal, Arlington, Petrus Styn, Heilbron, Sasolburg, Vereeniging, Germiston, or turn left and join R709 via Tweespruit, Excelsior, Verkeedevlei, turn right and join N1 via Winburg, Ventersburg, Kronstad, Koppies, Vredefort, Parys, Vanderbjlpark, Foschville, Carletonville, Evaton, Nigel, Springs, Johannesburg, Krugersdorp, or join R726 via Dewetsdorp, join N8 via Bloemfontein (off loading) via Kimberly (off loading) or join N1 and take off-ramp via Brandfort, Theunissen, Virginia, Welkom, (off loading), Odendaalsrus, Bothaville, Wolmaranstad, Orkney, Klerksdorp, Stillfontein, Potchefstroon, ventersdorp, Koster, Derby to Rustenburg mines and return back either way.
- 7.1.1.5. Rietfontein AA (Senqu Rural) (Origin), Sterkspruit (Destination) ecbrcud114(3202ZJ3100K100047946)From Reitfontein Majuba, Mlamli, Kroomspruit, via Voyizana, Ngquba, Lepotsa, Sterkspruit and return
- 7.1.1.6. Mdlokovana (Senqu Rural) (Origin), Bamboespruit (Senqu Rural) (Destination) ecbrcud112(320AKT320AKU00047943)From Mdlokovana, Nkopane, Tabakoloi, Zava, Naledi, Mbonisweni, turn left to Coville, Hercshel, turn right to Lady Grey, back to Herschel Smith, Bluegums, May, Bamboespruit abd return.
- 7.1.1.7. Nomlengana (Senqu Rural) (Origin), Sterkspruit (Destination) ecbrcud110(320AKR3100K100047941)From Nomlengana to Dangershoek, Mabele, Makumsha, Bebeza Boemplaas, turn left to Pelandaba, Blinkana, then back to Majuba Tyinindini, turn left to Mfici back to Majuba, Mlamli, Kroomspruit, Sterkspruit and return.
- 7.1.1.8. Jozana (Senqu Rural) (Origin), Sterkspruit (Destination) ecbrcud111(320AKS3100K100047942)From Jozana to Bensovale, Tienbank, Sterkspruit and return
- 1) AOECULB98791 2) NN GWAGWA 4901200766082

4) LECULB43922 Transfer of OL6)

7.1.) Proposed List of Routes

7.1.1.) Minibus taxi-type service

3) P.O. BOX 120, HERSCHEL, HERSCHEL, 9762 HERSCHEL UNITED TAXI ASSOCIATION
5) 1 x 15 (Seating)
Gazette Number: ukgn-new2/14 (29 Aug 2014)

- 7.1.1.1. Jozana (Senqu Rural) (Origin), Sterkspruit (Destination) ecbrcud111(320AKS3100K100047942)From Jozana to Bensovale, Tienbank, Sterkspruit and return
- 7.1.1.2. Mdlokovana (Senqu Rural) (Origin), Bamboespruit (Senqu Rural) (Destination) ecbrcud112(320AKT320AKU00047943)From Mdlokovana, Nkopane, Tabakoloi, Zava, Naledi, Mbonisweni, turn left to Coville, Hercshel, turn right to Lady Grey, back to Herschel Smith, Bluegums, May, Bamboespruit abd return.
- 7.1.1.3. Sterkspruit (Origin), Port Elizabeth (Destination) ecbrcud107(3100K13100NP10046997)From Sterkspruit taxi rank join R392 to Aliwal North join N6 to Queenstown join R67 to Grahamstown join N2 to Port Elizabeth and return.
- 7.1.1.4. Sterkspruit (Origin), Kimberley (Destination) ecbrcud108(3100K191009M10046998)From Sterkspruit taxi rank, join R726 to Zastron, Bloemfontein; join R64 or R48 to Kimberly and return.
- 7.1.1.5. Sterkspruit (Origin), Sterkspruit (Destination) ecbrcud109(3100K13100K100046999)From Musong, Qhoboshiyane, Tele Bridge, Hohobeng, Palmitfotein, Qhimirha, Rooiwal, St Terressa, Mbohili, Thabalisuba, turn left to Makhethang, Sterkspruit and return.
- 7.1.1.6. Nomlengana (Senqu Rural) (Origin), Sterkspruit (Destination) ecbrcud110(320AKR3100K100047941)From Nomlengana to Dangershoek, Mabele, Makumsha, Bebeza Boemplaas, turn left to Pelandaba, Blinkana, then back to Majuba Tyinindini, turn left to Mfici back to Majuba, Mlamli, Kroomspruit, Sterkspruit and return.
- 7.1.1.7. Sterkspruit (Origin), Johannesburg Other (Johannesburg South) (Destination) ecbrcud095(3100K112059J10046983)Taxi passengers and their personnal effects from Sterkspruit Taxi Rank join R726 to Johannesburg via Zastron, Wepenaar, Hobehouse, Ladybrand, Clocolan,turn right towards Marquard via Senekall, Alington, Petrus Styn,Heibron and Vereeniging returning on the same route
- 7.1.1.8. Sterkspruit (Origin), Standerton (Destination) ecbrcud096(3100K18100JS10046985)From Sterkspruit Taxi Rank join R726 to SEcunda via zastron, wepenaar, hobhouse, ladybrand, Clocolan, Ficksburg, Fourieburg, Bethlehem, Warden and Standon returning the same route
- 7.1.1.9. Sterkspruit (Origin), East London (Destination) ecbrcud099(3100K131004U10046986)From Sterkspruit taxi rank join R392 to East London without loading en-route via Aliwal North, join N6 towards Jamestown, Queenstown, King William's town, and return the same route off-loading but without loading en-route.
- 7.1.1.1 Sterkspruit (Origin), Durban CBD (Durban Metro) (Destination) ecbrcud100(3100K12206LS10046987)From Sterkspruit taxi rank join R392 turn left join R58 to Durban via Barkley East, Elliot, Ngcobo, join R61 towards Mthatha and returning the same route off-loading but without loading en-route
- 7.1.1.1 Sterkspruit (Origin), Johannesburg Other (Johannesburg South) (Destination) ecbrcud101(3100K112059J10046988)From Sterkspruit taxi rank join R726 to Johannesburg via Zastron, Wepenaar, turn left join R709 towards Tweespruit, Verteerdevlei turn right and join N1 towards Ventersburg and Kroonstad, and returning the same route off-loading but without loading en-route both directions.
- 7.1.1.1 Sterkspruit (Origin), Rustenburg Taxi Rank(Rustenburg) (Destination) ecbrcud097(3100K16100IN10046990)From Sterkspruit taxi rank join R726 to Rustenburg via Dewetsdorp, Bloemfontein join N1 and take off-ramp towards Brandford, Theunissen, Welkom, Odendalsrus, Bothaville, Klerksdorp, Ventersdorp and Derby, and returning the same route off-loading but without loading en-route to both directions.
- 7.1.1.1 Sterkspruit (Origin), Phillipi Station (Ngulube Road) (Destination) ecbrcud098(3100K14200OG10046991)From Sterkspruit taxi rank join R392 to Capetown via Aliwal North, Burgersdorp, Venterstad, Colesburg, join N1 towards Hanover, Richmond, Beaufort West, Worcester, Wellington, Ceres, Boland areas and returning the same route off-loading but without loading en-route to both directions.
- 7.1.1.1 Sterkspruit (Origin), Mossel Bay Taxi Rank (Destination) ecbrcud102(3100K14100EE10046992)From Sterkspruit taxi rank join R392 to Mossebaai via Aliwal North, Burgersdorp, Steynsburg, Graafreinet, Aberdeen, Willowmore, Joubertina, George, and return the same route off-loading but without loading en-route to both directions.
- 7.1.1.1 Sterkspruit (Origin), Durban Metro (Destination) ecbrcud103(3100K121004R10046993)From Sterkspruit taxi rank join R726 to Zastron, join R26 to Wepenaar, Ladybrand, to Durban and return.
- 7.1.1.1 Sterkspruit (Origin), Durban Metro (Destination) ecbrcud104(3100K121004R10046994)From Sterkspruit taxi rank join R392 to Lady Grey, join R58 to Elliot turn left join R56 to Maclear join R56 to Tsolo, join N2 to Durban and return.
- 7.1.1.1 Sterkspruit (Origin), East London (Destination) ecbrcud105(3100K131004U10046995)From Sterkspruit taxi rank join R392 turn left join R58 to Elliot, Ngcobo join R61 to Umthatha join N2 to Idutywa, Butterworth, East London and return
- 7.1.1.1 Sterkspruit (Origin), Port Elizabeth (Destination) ecbrcud106(3100K13100NP10046996)From Sterkspruit taxi rank join R392 to Aliwal North, Burgersdorp, Steynsburg, join R390 to Cradock, join R32 to Peterson, join N2 to Port Elizabeth and back

- 7.1.1.1 Herschel AA (Senqu Rural) (Origin), Sterkspruit (Destination) ecbrcud113(32045C3100K100047945)From Herschel to Ntsimekweni, Manxeba, Silindeni, Sterkspruit and return
- 7.1.1.2 Rietfontein AA (Senqu Rural) (Origin), Sterkspruit (Destination) ecbrcud114(3202ZJ3100K100047946)From Reitfontein Majuba, Mlamli, Kroomspruit, via Voyizana, Ngquba, Lepotsa, Sterkspruit and return

1) AOECULB98792	2) Buhlungu Wilson Ncaphayi	3) P O BOX 40, MAHED JS SCHOOL,
	5707185533085	PALMIETFONTEIN, 9767 HERSCHEL UNITED TAXI ASSOCIATION
<ol> <li>4) not available</li> <li>6)</li> </ol>	New OL	5) 1 x 18 (Seating) Gazette Number: ukan-new2/14 (29 Aug 2014)
0)		Gazelle Number. ukgirnewz/14 (29 Aug 2014)

7.1.) Proposed List of Routes

7.1.1.) Minibus taxi-type service

- 7.1.1.1. Herschel AA (Senqu Rural) (Origin), Sterkspruit (Destination) ecbrcud113(32045C3100K100047945)From Herschel to Ntsimekweni, Manxeba, Silindeni, Sterkspruit and return
- 7.1.1.2. Nomlengana (Senqu Rural) (Origin), Sterkspruit (Destination) ecbrcud110(320AKR3100K100047941)From Nomlengana to Dangershoek, Mabele, Makumsha, Bebeza Boemplaas, turn left to Pelandaba, Blinkana, then back to Majuba Tyinindini, turn left to Mfici back to Majuba, Mlamli, Kroomspruit, Sterkspruit and return.
- 7.1.1.3. Mdlokovana (Senqu Rural) (Origin), Bamboespruit (Senqu Rural) (Destination) ecbrcud112(320AKT320AKU00047943)From Mdlokovana, Nkopane, Tabakoloi, Zava, Naledi, Mbonisweni, turn left to Coville, Hercshel, turn right to Lady Grey, back to Herschel Smith, Bluegums, May, Bamboespruit abd return.
- 7.1.1.4. Jozana (Senqu Rural) (Origin), Sterkspruit (Destination) ecbrcud111(320AKS3100K100047942)From Jozana to Bensovale, Tienbank, Sterkspruit and return
- 7.1.1.5. Sterkspruit (Origin), Rustenburg Taxi Rank(Rustenburg) (Destination) ecbrcud0095(3100K16000YJ10193682)From Sterkspruit Taxi Rank to Rustenburg join R726 via Zastron, Wepenaar, Hobhouse, Ladybrand, turn left via Marquard, Senekal, Arlington, Petrus Styn, Heilbron, Sasolburg, Vereeniging, Germiston, or turn left and join R709 via Tweespruit, Excelsior, Verkeedevlei, turn right and join N1 via Winburg, Ventersburg, Kronstad, Koppies, Vredefort, Parys, Vanderbjlpark, Foschville, Carletonville, Evaton, Nigel, Springs, Johannesburg, Krugersdorp, or join R726 via Dewetsdorp, join N8 via Bloemfontein (off loading) via Kimberly (off loading) or join N1 and take off-ramp via Brandfort, Theunissen, Virginia, Welkom, (off loading), Odendaalsrus, Bothaville, Wolmaranstad, Orkney, Klerksdorp, Stillfontein, Potchefstroon, ventersdorp, Koster, Derby to Rustenburg mines and return back either way.
- 7.1.1.6. Sterkspruit (Origin), Sterkspruit (Destination) ECBRCUD0116(3100K13100K100192458)From Musong, Qhoboshiyane, Tele Bridge, Hohobeng, Palmitfotein, Qhimirha, Rooiwal, St Terressa, Mbohili, Thabalisuba, turn left towards Makhethang OR from Nomlengana towards Dangershoed, Mabele, Makumsha, Bebeza, Boemplaas, turn left towards Pelandaba, Blinkana, turn back towards Majuba, Tyinindini, turn left towards Mfici, Mlamli, Kroomspruit, OR from Jozana towards Bensovale, Tienbank OR from Mdlokovana, Nkopane, Tabakoloi, Zava, Naledi, Mbonisweni, turn left towards Coville, Hercshel, turn right towards Lady Grey, Herschel Smith, Bluegums, May, Bamboespruit OR towards Ntsimekweni, Manxeba, Silindeni, OR from Reitfontein Majuba, Mlamli, Kroomspruit via Voyizana, Ngquba, Lepotsa to Sterkspruit and return either way.
- 7.1.1.7. Sterkspruit (Origin), Cape Town Taxi Rank(Cape Town) (Destination) ecbrcud0120(3100K14000WB10201485)From Sterkspruit join R392 via Aliwal North, Burgersdorp, Venterstad, Colesberg, join N1 via Hanover, Richmond, Beaufort West, or join R726 via Rouxville, Smithfield, Bethuli, or join N6 via Queenstown, Cathcart, Stutterheim, East London, or join R61 via Tarkastad, Steynsburg, Cradock, Cookhouse, Peterson, or join R58 via Barkly East, Elliot, Engcobo, join R61 via Mthatha, join N2 via Idutywa, Butterworth, join R63 via Komga, join N2 via King William's Town, Peddie, Grahamstown, Port Elizabeth, Humansdorp, Plettenbergbay, Knysna, George, or join R67 via Fort Beaufort, Adelaide, Somerset East, Graaff-Reinet, Aberdeen, Wilmore, Jourbetina, Mosselbay, Riversdale, Swellendam, Somerset West, or via Laingsburg, Worcester, Wellington, Ceres, Boland Areas, Kraaifontein, Robertson, Paarl, Stellenbosch, Bellville, Khayelitsha, Nyanga, Phillipi or join R31 via Barkly West, Danieskuil, Postmasburg, join N14 towards Upington, (off-loading), or join N12 towards Hopetown, Britstown, De Aar, join N10 towards Kakamas, Pofadder, Springbok, join N7 towards Garies, Klawer, Vredendal, Clanwilliam, Citrusdal, Calvinia, Southland, Williston, Carnavon to Cape Town and return either way.
- 7.1.1.8. Sterkspruit (Origin), Johannesburg Taxi Rank (Destination) ecbrcud0121(3100K11000Z310201486)From Sterkspruit Taxi Rank join R726 towards Zastron, Wepener, Hobhouse, Ladybrand, turn left towards Marquard, Senekal, Arlington, Petrus Styn, Heilbron, Sasolburg, Vereeniging, via Germiston, or turn left and join R709 towards Tweespruit, Excelsior, Verkeerdevlei, turn right and join N1 towards Winburg, Ventersburg, Kroonstad, Johannesburg, or join R726 towards Ficksburg, Fouriesburg, Bethlehem, Warden, Standerton, Secunda, join N17 via Springs or join R392 via Lady Grey, join R58 via Elliot, turn left and join R56 via Maclear, Tsolo, join N2 via Qumbu, Mount Frere, Mount Ayliff or join R726 via Kerstell, Qwaqwa, Harrismith, join N3 via Escourt, Pietermaritzburg, Pinetown, or join R56 via Mount Fletcher, Matatiele,

3) P O BOX 46, HERSCHEL, STERKSPRUIT, 9762 HERSCHEL UNITED TAXI ASSOCIATION

Gazette Number: ukgn-new2/14 (29 Aug 2014)

Kokstad join N2 via Durban and join N3 to Johannesburg and return either way.

- 1) AOECULB98803 2) LA HLAHATSI 6502145779087
- 4) not available New OL

6)

- 7.1.) Proposed List of Routes
- 7.1.1.) Minibus taxi-type service
- 7.1.1.1. Sterkspruit (Origin), Johannesburg Taxi Rank (Destination) ecbrcud0121(3100K11000Z310201486)From Sterkspruit Taxi Rank join R726 towards Zastron, Wepener, Hobhouse, Ladybrand, turn left towards Marquard, Senekal, Arlington, Petrus Styn, Heilbron, Sasolburg, Vereeniging, via Germiston, or turn left and join R709 towards Tweespruit, Excelsior, Verkeerdevlei, turn right and join N1 towards Winburg, Ventersburg, Kroonstad, Johannesburg, or join R726 towards Ficksburg, Fouriesburg, Bethlehem, Warden, Standerton, Secunda, join N17 via Springs or join R392 via Lady Grey, join R58 via Elliot, turn left and join R56 via Maclear, Tsolo, join N2 via Qumbu, Mount Frere, Mount Ayliff or join R726 via Kerstell, Qwaqwa, Harrismith, join N3 via Escourt, Pietermaritzburg, Pinetown, or join R56 via Mount Fletcher, Matatiele, Kokstad join N2 via Durban and join N3 to Johannesburg and return either way.

5) 1 x 21 (Seating)

- 7.1.1.2. Sterkspruit (Origin), Sterkspruit (Destination) ECBRCUD0116(3100K13100K100192458)From Musong, Qhoboshiyane, Tele Bridge, Hohobeng, Palmitfotein, Qhimirha, Rooiwal, St Terressa, Mbohili, Thabalisuba, turn left towards Makhethang OR from Nomlengana towards Dangershoed, Mabele, Makumsha, Bebeza, Boemplaas, turn left towards Pelandaba, Blinkana, turn back towards Majuba, Tyinindini, turn left towards Mfici, Mlamli, Kroomspruit, OR from Jozana towards Bensovale, Tienbank OR from Mdlokovana, Nkopane, Tabakoloi, Zava, Naledi, Mbonisweni, turn left towards Coville, Hercshel, turn right towards Lady Grey, Herschel Smith, Bluegums, May, Bamboespruit OR towards Ntsimekweni, Manxeba, Silindeni, OR from Reitfontein Majuba, Mlamli, Kroomspruit via Voyizana, Ngquba, Lepotsa to Sterkspruit and return either way.
- 7.1.1.3. Sterkspruit (Origin), Cape Town Taxi Rank(Cape Town) (Destination) ecbrcud0120(3100K14000WB10201485)From Sterkspruit join R392 via Aliwal North, Burgersdorp, Venterstad, Colesberg, join N1 via Hanover, Richmond, Beaufort West, or join R726 via Rouxville, Smithfield, Bethuli, or join N6 via Queenstown, Cathcart, Stutterheim, East London, or join R61 via Tarkastad, Steynsburg, Cradock, Cookhouse, Peterson, or join R58 via Barkly East, Elliot, Engcobo, join R61 via Mthatha, join N2 via Idutywa, Butterworth, join R63 via Komga, join N2 via King William's Town, Peddie, Grahamstown, Port Elizabeth, Humansdorp, Plettenbergbay, Knysna, George, or join R67 via Fort Beaufort, Adelaide, Somerset East, Graaff-Reinet, Aberdeen, Wilmore, Jourbetina, Mosselbay, Riversdale, Swellendam, Somerset West, or via Laingsburg, Worcester, Wellington, Ceres, Boland Areas, Kraaifontein, Robertson, Paarl, Stellenbosch, Bellville, Khayelitsha, Nyanga, Phillipi or join R31 via Barkly West, Danieskuil, Postmasburg, join N14 towards Upington, (off-loading), or join N12 towards Hopetown, Britstown, De Aar, join N10 towards Kakamas, Pofadder, Springbok, join N7 towards Garies, Klawer, Vredendal, Clanwilliam, Citrusdal, Calvinia, Southland, Williston, Carnavon to Cape Town and return either way.
- 7.1.1.4. Nomlengana (Senqu Rural) (Origin), Sterkspruit (Destination) ecbrcud110(320AKR3100K100047941)From Nomlengana to Dangershoek, Mabele, Makumsha, Bebeza Boemplaas, turn left to Pelandaba, Blinkana, then back to Majuba Tyinindini, turn left to Mfici back to Majuba, Mlamli, Kroomspruit, Sterkspruit and return.
- 7.1.1.5. Jozana (Senqu Rural) (Origin), Sterkspruit (Destination) ecbrcud111(320AKS3100K100047942)From Jozana to Bensovale, Tienbank, Sterkspruit and return
- 7.1.1.6. Sterkspruit (Origin), Rustenburg Taxi Rank(Rustenburg) (Destination) ecbrcud0095(3100K16000YJ10193682)From Sterkspruit Taxi Rank to Rustenburg join R726 via Zastron, Wepenaar, Hobhouse, Ladybrand, turn left via Marquard, Senekal, Arlington, Petrus Styn, Heilbron, Sasolburg, Vereeniging, Germiston, or turn left and join R709 via Tweespruit, Excelsior, Verkeedevlei, turn right and join N1 via Winburg, Ventersburg, Kronstad, Koppies, Vredefort, Parys, Vanderbjlpark, Foschville, Carletonville, Evaton, Nigel, Springs, Johannesburg, Krugersdorp, or join R726 via Dewetsdorp, join N8 via Bloemfontein (off loading) via Kimberly (off loading) or join N1 and take off-ramp via Brandfort, Theunissen, Virginia, Welkom, (off loading), Odendaalsrus, Bothaville, Wolmaranstad, Orkney, Klerksdorp, Stillfontein, Potchefstroon, ventersdorp, Koster, Derby to Rustenburg mines and return back either way.
- 7.1.1.7. Herschel AA (Senqu Rural) (Origin), Sterkspruit (Destination) ecbrcud113(32045C3100K100047945)From Herschel to Ntsimekweni, Manxeba, Silindeni, Sterkspruit and return
- 7.1.1.8. Rietfontein AA (Senqu Rural) (Origin), Sterkspruit (Destination) ecbrcud114(3202ZJ3100K100047946)From Reitfontein Majuba, Mlamli, Kroomspruit, via Voyizana, Ngquba, Lepotsa, Sterkspruit and return
- 1) AOECULB98808 2) TI KOBA 4501305360086

3) 86 NEW LOCATION, LADY GREY, LADY GREY, 9755 HERSCHEL UNITED TAXI ASSOCIATION 5) 1 x 21 (Seating)

4) not available New OL

## Gazette Number: ukgn-new2/14 (29 Aug 2014)

7.1.) Proposed List of Routes

6)

- 7.1.1.) Minibus taxi-type service
- 7.1.1.1. Herschel AA (Senqu Rural) (Origin), Sterkspruit (Destination) ecbrcud113(32045C3100K100047945)From Herschel to Ntsimekweni, Manxeba, Silindeni, Sterkspruit and return
- 7.1.1.2. Rietfontein AA (Senqu Rural) (Origin), Sterkspruit (Destination) ecbrcud114(3202ZJ3100K100047946)From Reitfontein Majuba, Mlamli, Kroomspruit, via Voyizana, Ngquba, Lepotsa, Sterkspruit and return
- 7.1.1.3. Jozana (Senqu Rural) (Origin), Sterkspruit (Destination) ecbrcud111(320AKS3100K100047942)From Jozana to Bensovale, Tienbank, Sterkspruit and return
- 7.1.1.4. Nomlengana (Senqu Rural) (Origin), Sterkspruit (Destination) ecbrcud110(320AKR3100K100047941)From Nomlengana to Dangershoek, Mabele, Makumsha, Bebeza Boemplaas, turn left to Pelandaba, Blinkana, then back to Majuba Tyinindini, turn left to Mfici back to Majuba, Mlamli, Kroomspruit, Sterkspruit and return.
- 7.1.1.5. Sterkspruit (Origin), Sterkspruit (Destination) ECBRCUD0116(3100K13100K100192458)From Musong, Qhoboshiyane, Tele Bridge, Hohobeng, Palmitfotein, Qhimirha, Rooiwal, St Terressa, Mbohili, Thabalisuba, turn left towards Makhethang OR from Nomlengana towards Dangershoed, Mabele, Makumsha, Bebeza, Boemplaas, turn left towards Pelandaba, Blinkana, turn back towards Majuba, Tyinindini, turn left towards Mfici, Mlamli, Kroomspruit, OR from Jozana towards Bensovale, Tienbank OR from Mdlokovana, Nkopane, Tabakoloi, Zava, Naledi, Mbonisweni, turn left towards Coville, Hercshel, turn right towards Lady Grey, Herschel Smith, Bluegums, May, Bamboespruit OR towards Ntsimekweni, Manxeba, Silindeni, OR from Reitfontein Majuba, Mlamli, Kroomspruit via Voyizana, Ngquba, Lepotsa to Sterkspruit and return either way.
- 7.1.1.6. Sterkspruit (Origin), Rustenburg Taxi Rank(Rustenburg) (Destination) ecbrcud0095(3100K16000YJ10193682)From Sterkspruit Taxi Rank to Rustenburg join R726 via Zastron, Wepenaar, Hobhouse, Ladybrand, turn left via Marquard, Senekal, Arlington, Petrus Styn, Heilbron, Sasolburg, Vereeniging, Germiston, or turn left and join R709 via Tweespruit, Excelsior, Verkeedevlei, turn right and join N1 via Winburg, Ventersburg, Kronstad, Koppies, Vredefort, Parys, Vanderbjlpark, Foschville, Carletonville, Evaton, Nigel, Springs, Johannesburg, Krugersdorp, or join R726 via Dewetsdorp, join N8 via Bloemfontein (off loading) via Kimberly (off loading) or join N1 and take off-ramp via Brandfort, Theunissen, Virginia, Welkom, (off loading), Odendaalsrus, Bothaville, Wolmaranstad, Orkney, Klerksdorp, Stillfontein, Potchefstroon, ventersdorp, Koster, Derby to Rustenburg mines and return back either way.
- 7.1.1.7. Sterkspruit (Origin), Cape Town Taxi Rank(Cape Town) (Destination) ecbrcud0120(3100K14000WB10201485)From Sterkspruit join R392 via Aliwal North, Burgersdorp, Venterstad, Colesberg, join N1 via Hanover, Richmond, Beaufort West, or join R726 via Rouxville, Smithfield, Bethuli, or join N6 via Queenstown, Cathcart, Stutterheim, East London, or join R61 via Tarkastad, Steynsburg, Cradock, Cookhouse, Peterson, or join R58 via Barkly East, Elliot, Engcobo, join R61 via Mthatha, join N2 via Idutywa, Butterworth, join R63 via Komga, join N2 via King William's Town, Peddie, Grahamstown, Port Elizabeth, Humansdorp, Plettenbergbay, Knysna, George, or join R67 via Fort Beaufort, Adelaide, Somerset East, Graaff-Reinet, Aberdeen, Wilmore, Jourbetina, Mosselbay, Riversdale, Swellendam, Somerset West, or via Laingsburg, Worcester, Wellington, Ceres, Boland Areas, Kraaifontein, Robertson, Paarl, Stellenbosch, Bellville, Khayelitsha, Nyanga, Phillipi or join R31 via Barkly West, Danieskuil, Postmasburg, join N14 towards Upington, (off-loading), or join N12 towards Hopetown, Britstown, De Aar, join N10 towards Kakamas, Pofadder, Springbok, join N7 towards Garies, Klawer, Vredendal, Clanwilliam, Citrusdal, Calvinia, Southland, Williston, Carnavon to Cape Town and return either way.
- 7.1.1.8. Sterkspruit (Origin), Johannesburg Taxi Rank (Destination) ecbrcud0121(3100K11000Z310201486)From Sterkspruit Taxi Rank join R726 towards Zastron, Wepener, Hobhouse, Ladybrand, turn left towards Marquard, Senekal, Arlington, Petrus Styn, Heilbron, Sasolburg, Vereeniging, via Germiston, or turn left and join R709 towards Tweespruit, Excelsior, Verkeerdevlei, turn right and join N1 towards Winburg, Ventersburg, Kroonstad, Johannesburg, or join R726 towards Ficksburg, Fouriesburg, Bethlehem, Warden, Standerton, Secunda, join N17 via Springs or join R392 via Lady Grey, join R58 via Elliot, turn left and join R56 via Maclear, Tsolo, join N2 via Qumbu, Mount Frere, Mount Ayliff or join R726 via Kerstell, Qwaqwa, Harrismith, join N3 via Escourt, Pietermaritzburg, Pinetown, or join R56 via Mount Fletcher, Matatiele, Kokstad join N2 via Durban and join N3 to Johannesburg and return either way.
- 1) AOECULB98809 2) BL JIKA 5701015806084

4) not available New OL

6)

- 7.1.) Proposed List of Routes
- 7.1.1.) Minibus taxi-type service
- 7.1.1.1. Sterkspruit (Origin), Johannesburg Taxi Rank (Destination) ecbrcud0121(3100K11000Z310201486)From Sterkspruit Taxi Rank join R726 towards Zastron, Wepener, Hobhouse, Ladybrand, turn left towards Marquard, Senekal, Arlington,

5) 1 x 13 (Seating)

Gazette Number:

77

3) P.O. BOX 120, STERKSPRUIT, STERKSPRUIT, 9762

ukgn-new2/14 (29 Aug 2014)

HERSCHEL UNITED TAXI ASSOCIATION

Petrus Styn, Heilbron, Sasolburg, Vereeniging, via Germiston, or turn left and join R709 towards Tweespruit, Excelsior, Verkeerdevlei, turn right and join N1 towards Winburg, Ventersburg, Kroonstad, Johannesburg, or join R726 towards Ficksburg, Fouriesburg, Bethlehem, Warden, Standerton, Secunda, join N17 via Springs or join R392 via Lady Grey, join R58 via Elliot, turn left and join R56 via Maclear, Tsolo, join N2 via Qumbu, Mount Frere, Mount Ayliff or join R726 via Kerstell, Qwaqwa, Harrismith, join N3 via Escourt, Pietermaritzburg, Pinetown, or join R56 via Mount Fletcher, Matatiele, Kokstad join N2 via Durban and join N3 to Johannesburg and return either way.

- 7.1.1.2. Sterkspruit (Origin), Cape Town Taxi Rank(Cape Town) (Destination) ecbrcud0120(3100K14000WB10201485)From Sterkspruit join R392 via Aliwal North, Burgersdorp, Venterstad, Colesberg, join N1 via Hanover, Richmond, Beaufort West, or join R726 via Rouxville, Smithfield, Bethuli, or join N6 via Queenstown, Cathcart, Stutterheim, East London, or join R61 via Tarkastad, Steynsburg, Cradock, Cookhouse, Peterson, or join R58 via Barkly East, Elliot, Engcobo, join R61 via Mthatha, join N2 via Idutywa, Butterworth, join R63 via Komga, join N2 via King William's Town, Peddie, Grahamstown, Port Elizabeth, Humansdorp, Plettenbergbay, Knysna, George, or join R67 via Fort Beaufort, Adelaide, Somerset East, Graaff-Reinet, Aberdeen, Wilmore, Jourbetina, Mosselbay, Riversdale, Swellendam, Somerset West, or via Laingsburg, Worcester, Wellington, Ceres, Boland Areas, Kraaifontein, Robertson, Paarl, Stellenbosch, Bellville, Khayelitsha, Nyanga, Phillipi or join R31 via Barkly West, Danieskuil, Postmasburg, join N14 towards Upington, (off-loading), or join N12 towards Hopetown, Britstown, De Aar, join N10 towards Kakamas, Pofadder, Springbok, join N7 towards Garies, Klawer, Vredendal, Clanwilliam, Citrusdal, Calvinia, Southland, Williston, Carnavon to Cape Town and return either way.
- 7.1.1.3. Sterkspruit (Origin), Rustenburg (Destination) ecbrcud01122(3100K16100IN10201487)From Sterkspruit Taxi Rank join R726 via Zastron, Wepener, Hobhouse, Ladybrand, turn left via Marquard, Senekal, Arlington, Petrus Styn, Heilbron, Sasolburg, Vereeniging, Germiston, or turn left and join R709 via Tweespruit, Excelsior, Verkeerdevlei, turn right and join N1 via Winburg, Ventersburg, Kroonstad, Koppies, Vredefort, Parys, Vanderbeilpark, Foschville, Carletonville, Evaton, Nigel, Springs, Johannesburg, Krugersdorp, or join R726 via Dewetsdorp, join N8 via Bloemfontein, (off loading), via Kimberly, (off loading), or join N1 and off-ramp and via Brandfort, Theunissen, Virginia, Welkom, (off-loading), Odendaalsrus, Bothaville, Wolmaranstad, Orkney, Klerksdorp, Stilfontein, Potchefstroom, Ventersdorp, Koster, Derby to Rustenburg mines, Ziniaville, Northem and return back either way
- 7.1.1.4. Sterkspruit (Origin), Sterkspruit (Destination) ECBRCUD0116(3100K13100K100192458)From Musong, Qhoboshiyane, Tele Bridge, Hohobeng, Palmitfotein, Qhimirha, Rooiwal, St Terressa, Mbohili, Thabalisuba, turn left towards Makhethang OR from Nomlengana towards Dangershoed, Mabele, Makumsha, Bebeza, Boemplaas, turn left towards Pelandaba, Blinkana, turn back towards Majuba, Tyinindini, turn left towards Mfici, Mlamli, Kroomspruit, OR from Jozana towards Bensovale, Tienbank OR from Mdlokovana, Nkopane, Tabakoloi, Zava, Naledi, Mbonisweni, turn left towards Coville, Hercshel, turn right towards Lady Grey, Herschel Smith, Bluegums, May, Bamboespruit OR towards Ntsimekweni, Manxeba, Silindeni, OR from Reitfontein Majuba, Mlamli, Kroomspruit via Voyizana, Ngquba, Lepotsa to Sterkspruit and return either way.
- 7.1.1.5. Nomlengana (Senqu Rural) (Origin), Sterkspruit (Destination) ecbrcud110(320AKR3100K100047941)From Nomlengana to Dangershoek, Mabele, Makumsha, Bebeza Boemplaas, turn left to Pelandaba, Blinkana, then back to Majuba Tyinindini, turn left to Mfici back to Majuba, Mlamli, Kroomspruit, Sterkspruit and return.
- 7.1.1.6. Jozana (Senqu Rural) (Origin), Sterkspruit (Destination) ecbrcud111(320AKS3100K100047942)From Jozana to Bensovale, Tienbank, Sterkspruit and return
- 7.1.1.7. Rietfontein AA (Senqu Rural) (Origin), Sterkspruit (Destination) ecbrcud114(3202ZJ3100K100047946)From Reitfontein Majuba, Mlamli, Kroomspruit, via Voyizana, Ngquba, Lepotsa, Sterkspruit and return
- 7.1.1.8. Herschel AA (Senqu Rural) (Origin), Sterkspruit (Destination) ecbrcud113(32045C3100K100047945)From Herschel to Ntsimekweni, Manxeba, Silindeni, Sterkspruit and return

1) AOECULB98812	2) Z R NJUMBUXA 7211075635082	3) P O BOX 120, STERKSPRUIT, STERKSPRUIT, 9762
		HERSCHEL UNITED TAXI ASSOCIATION
<ol><li>not available</li></ol>	New OL	5) 1 x 21 (Seating)
6)		Gazette Number: ukgn-new2/14 (29 Aug 2014)

7.1.) Proposed List of Routes

- 7.1.1.) Minibus taxi-type service
- 7.1.1.1. Herschel AA (Senqu Rural) (Origin), Sterkspruit (Destination) ecbrcud113(32045C3100K100047945)From Herschel to Ntsimekweni, Manxeba, Silindeni, Sterkspruit and return
- 7.1.1.2. Rietfontein AA (Senqu Rural) (Origin), Sterkspruit (Destination) ecbrcud114(3202ZJ3100K100047946)From Reitfontein Majuba, Mlamli, Kroomspruit, via Voyizana, Ngquba, Lepotsa, Sterkspruit and return
- 7.1.1.3. Jozana (Senqu Rural) (Origin), Sterkspruit (Destination) ecbrcud111(320AKS3100K100047942)From Jozana to Bensovale, Tienbank, Sterkspruit and return

- 7.1.1.4. Nomlengana (Senqu Rural) (Origin), Sterkspruit (Destination) ecbrcud110(320AKR3100K100047941)From Nomlengana to Dangershoek, Mabele, Makumsha, Bebeza Boemplaas, turn left to Pelandaba, Blinkana, then back to Majuba Tyinindini, turn left to Mfici back to Majuba, Mlamli, Kroomspruit, Sterkspruit and return.
- 7.1.1.5. Sterkspruit (Origin), Sterkspruit (Destination) ECBRCUD0116(3100K13100K100192458)From Musong, Qhoboshiyane, Tele Bridge, Hohobeng, Palmitfotein, Qhimirha, Rooiwal, St Terressa, Mbohili, Thabalisuba, turn left towards Makhethang OR from Nomlengana towards Dangershoed, Mabele, Makumsha, Bebeza, Boemplaas, turn left towards Pelandaba, Blinkana, turn back towards Majuba, Tyinindini, turn left towards Mfici, Mlamli, Kroomspruit, OR from Jozana towards Bensovale, Tienbank OR from Mdlokovana, Nkopane, Tabakoloi, Zava, Naledi, Mbonisweni, turn left towards Coville, Hercshel, turn right towards Lady Grey, Herschel Smith, Bluegums, May, Bamboespruit OR towards Ntsimekweni, Manxeba, Silindeni, OR from Reitfontein Majuba, Mlamli, Kroomspruit via Voyizana, Ngquba, Lepotsa to Sterkspruit and return either way.
- 7.1.1.6. Sterkspruit (Origin), Rustenburg Taxi Rank(Rustenburg) (Destination) ecbrcud0095(3100K16000YJ10193682)From Sterkspruit Taxi Rank to Rustenburg join R726 via Zastron, Wepenaar, Hobhouse, Ladybrand, turn left via Marquard, Senekal, Arlington, Petrus Styn, Heilbron, Sasolburg, Vereeniging, Germiston, or turn left and join R709 via Tweespruit, Excelsior, Verkeedevlei, turn right and join N1 via Winburg, Ventersburg, Kronstad, Koppies, Vredefort, Parys, Vanderbjlpark, Foschville, Carletonville, Evaton, Nigel, Springs, Johannesburg, Krugersdorp, or join R726 via Dewetsdorp, join N8 via Bloemfontein (off loading) via Kimberly (off loading) or join N1 and take off-ramp via Brandfort, Theunissen, Virginia, Welkom, (off loading), Odendaalsrus, Bothaville, Wolmaranstad, Orkney, Klerksdorp, Stillfontein, Potchefstroon, ventersdorp, Koster, Derby to Rustenburg mines and return back either way.
- 7.1.1.7. Sterkspruit (Origin), Johannesburg Taxi Rank (Destination) ecbrcud0121(3100K11000Z310201486)From Sterkspruit Taxi Rank join R726 towards Zastron, Wepener, Hobhouse, Ladybrand, turn left towards Marquard, Senekal, Arlington, Petrus Styn, Heilbron, Sasolburg, Vereeniging, via Germiston, or turn left and join R709 towards Tweespruit, Excelsior, Verkeerdevlei, turn right and join N1 towards Winburg, Ventersburg, Kroonstad, Johannesburg, or join R726 towards Ficksburg, Fouriesburg, Bethlehem, Warden, Standerton, Secunda, join N17 via Springs or join R392 via Lady Grey, join R58 via Elliot, turn left and join R56 via Maclear, Tsolo, join N2 via Qumbu, Mount Frere, Mount Ayliff or join R726 via Kerstell, Qwaqwa, Harrismith, join N3 via Escourt, Pietermaritzburg, Pinetown, or join R56 via Mount Fletcher, Matatiele, Kokstad join N2 via Durban and join N3 to Johannesburg and return either way.
- 7.1.1.8. Sterkspruit (Origin), Cape Town Taxi Rank(Cape Town) (Destination) ecbrcud0120(3100K14000WB10201485)From Sterkspruit join R392 via Aliwal North, Burgersdorp, Venterstad, Colesberg, join N1 via Hanover, Richmond, Beaufort West, or join R726 via Rouxville, Smithfield, Bethuli, or join N6 via Queenstown, Cathcart, Stutterheim, East London, or join R61 via Tarkastad, Steynsburg, Cradock, Cookhouse, Peterson, or join R58 via Barkly East, Elliot, Engcobo, join R61 via Mthatha, join N2 via Idutywa, Butterworth, join R63 via Komga, join N2 via King William's Town, Peddie, Grahamstown, Port Elizabeth, Humansdorp, Plettenbergbay, Knysna, George, or join R67 via Fort Beaufort, Adelaide, Somerset East, Graaff-Reinet, Aberdeen, Wilmore, Jourbetina, Mosselbay, Riversdale, Swellendam, Somerset West, or via Laingsburg, Worcester, Wellington, Ceres, Boland Areas, Kraaifontein, Robertson, Paarl, Stellenbosch, Bellville, Khayelitsha, Nyanga, Phillipi or join R31 via Barkly West, Danieskuil, Postmasburg, join N14 towards Upington, (off-loading), or join N12 towards Hopetown, Britstown, De Aar, join N10 towards Kakamas, Pofadder, Springbok, join N7 towards Garies, Klawer, Vredendal, Clanwilliam, Citrusdal, Calvinia, Southland, Williston, Carnavon to Cape Town and return either way.

3) PO Box 27, Maclear, Maclear, 5480 Maclear Taxi

Gazette Number: ukgn-new2/14 (29 Aug 2014)

1) AOECULB98824 2) EN Moyo 6110245816088

4) not available New OL

6)

7.1.) Proposed List of Routes

- 7.1.1.) Minibus taxi-type service
- 7.1.1.1. Maclear (Origin), Maclear (Destination) ecbrcud049(3100CE3100CE00046331)From Maclear Rank, along unmarked gravel roads to Tsitsana, Ramatiya, Goji, Mdeni, Ngqayi and Mdakana Villages and return.

Association 5) 1 x 15 (Seating)

- 7.1.1.2. Maclear (Origin), Mount Fletcher (Destination) ecbrcud051(3100CE3100EH00046333)From Maclear Rank, along R396, join R56 to Mount Fletcher and return.
- 7.1.1.3. Maclear (Origin), Elliot (Destination) ecbrcud052(3100CE31005410046334)From Maclear Rank, along R396, join R56 to Elliot Rank and return.
- 7.1.1.4. Maclear (Origin), Tsolo (Destination) ecbrcud053(3100CE3100L010046336)From Maclear Rank, along R396 to Tsolo and return.
- 7.1.1.5. Maclear Taxi Rank (Origin), Cape Town Taxi Rank(Cape Town) (Destination) ecbrcud0062(30014C4000WB10201474)From Maclear Taxi Rank join R56 via Ugie, Elliot, Dordrecht, Molteno, Steynsburg, Middleburg, Hanover, join N1 via Richmond, Three-Sisters, or via Cala, Lady-Frere, Queenstown, Tarkastad, Cradock, join N10 towards Graaff-Reinet, Aberdeen, Beaufort-West, join N1 via Prince Albert, Laingsburg, Touws-River,

Ceres, Worcester, Paarl, Bellville, Strand, or via Engcobo, join R61 via Tsomo, Ngqamakwe, or via Tsolo, join N2 via Mthatha, Idutywa, Butterworth, join R63 via Komga, take N2 via King William's Town, Alice, Fort Beaufort, Adelaide, Bedford, Cookhouse, Somerset-East, Pearston, or join N2 via Ndabakazi, East London, join R72 via Port Alfred, Alexandria, join N2 via Port Elizabeth, Humansdorp, Plettenbergbay, Knysna, George, Mosselbay, Albertina, Riversdale, Heideberg, Swellendam, Riversonderend, Caledon, Boitriver, Grabouw, Somerset West, Khayelitsha, or via Hermanus along R320 along N2 join R60 via Ashton, Robertson to Cape Town Taxi Rank and return either way on the same route.

- 7.1.1.6. Maclear Taxi Rank (Origin), Johannesburg Taxi Rank (Destination) ecbrcud0061(30014C1000Z310201471)From Maclear Taxi Rank join R56 via Ugie, Elliot, Barkly East, Lady Grey, Aliwal North, join N6 via Smithfield, Redersburg, join N1 via Bloemfontein, Ventersdorp, Kroonstad, Vereeniging, or via Sterkspruit, Zastron, Wepener, join R26 via Hobhouse, Lady-Brand, Clocolan, Winburg, Senekal, Lindley, join R57 via Hilbrow, join R34 via Frankfort, join N3 via Villiers, Meverton, or via Brandfort, join R30 via Theunissen, Virginia, Welkom, Odendaalsrus, Bothaville, Orkney, Klerksdorp, Potchefstroom, Fochville, Carletonville, Rustenburg, join R510 via Thabazimbi, Makopane, Polokwane, join N1 or via Mount Fletcher, Matatiele, Kokstad, Franklin, Underberg, Bulwer, join N3 via Howick, Mooi River, Escourt, Harrismith, Warden, Cornelia to Johannesburg Taxi Rank and return either way on the same route.
- 7.1.1.7. Maclear Taxi Rank (Origin), Durban Taxi Rank (Destination) ecbrcud0063(30014C20018410201475) From Maclear Taxi Rank, via Tsolo join N2 via Qumbu, Mount Frere, Mount Ayliff, Kokstad, Harding, Port-Shepstone, Umzinto, Amanzimtoti, Isipingo, or join R56 via Umzimkhulu, Ixopo, Richmond, Pietermaritzburg, Greytown, Dundee, Vryheid, join R34 via Empangeni to Durban Taxi Rank and return either way on the same route.
- 7.1.1.8. Maclear (Origin), Maclear (Destination) ecbrcud0064(3100CE3100CE00201477)From Maclear Taxi Rank via Mdeni, Hlankomo, Tsitsana, Koloni, Magedla, Katkop, Chavy Chase, Kete-kete, Ngxaxha, Goekge, or from Maclear via Drayini, Ramatiya, Ngqayi, Diphini, Nyango, Maladini, Hlangalane, Upper Khohlopo, or from Maclear via Ntokozweni, Ugie Location, New Rest, Robern Island, Dunuda, Bhekela, Takalane, Bholeni, Ngcembu, Gqaqhala, Mbidlane, or from Maclear via Hopedale, Ngcele, Ntywenka, Somerville, St Augustine, Mncwangele, Mbonisweni and return either way on the same route.

1) AOECULB98827	2) BONGINKOSI THESHWA 74090260080	823) P.O BOX 27, MACLEAR, MACLEAR, 5480 Maclear
		Taxi Association
<ol><li>not available</li></ol>	New OL	5) 1 x 15 (Seating)
6)		Gazette Number: ukgn-new2/14 (29 Aug 2014)

7.1.) Proposed List of Routes

- 7.1.1.) Minibus taxi-type service
- 7.1.1.1. Maclear (Origin), Maclear (Destination) ecbrcud0064(3100CE3100CE00201477)From Maclear Taxi Rank via Mdeni, Hlankomo, Tsitsana, Koloni, Magedla, Katkop, Chavy Chase, Kete-kete, Ngxaxha, Goekge, or from Maclear via Drayini, Ramatiya, Ngqayi, Diphini, Nyango, Maladini, Hlangalane, Upper Khohlopo, or from Maclear via Ntokozweni, Ugie Location, New Rest, Robern Island, Dunuda, Bhekela, Takalane, Bholeni, Ngcembu, Gqaqhala, Mbidlane, or from Maclear via Hopedale, Ngcele, Ntywenka, Somerville, St Augustine, Mncwangele, Mbonisweni and return either way on the same route.
- 7.1.1.2. Maclear Taxi Rank (Origin), Durban Taxi Rank (Destination) ecbrcud0063(30014C20018410201475) From Maclear Taxi Rank, via Tsolo join N2 via Qumbu, Mount Frere, Mount Ayliff, Kokstad, Harding, Port-Shepstone, Umzinto, Amanzimtoti, Isipingo, or join R56 via Umzimkhulu, Ixopo, Richmond, Pietermaritzburg, Greytown, Dundee, Vryheid, join R34 via Empangeni to Durban Taxi Rank and return either way on the same route.
- 7.1.1.3. Maclear Taxi Rank (Origin), Johannesburg Taxi Rank (Destination) ecbrcud0061(30014C1000Z310201471)From Maclear Taxi Rank join R56 via Ugie, Elliot, Barkly East, Lady Grey, Aliwal North, join N6 via Smithfield, Redersburg, join N1 via Bloemfontein, Ventersdorp, Kroonstad, Vereeniging, or via Sterkspruit, Zastron, Wepener, join R26 via Hobhouse, Lady-Brand, Clocolan, Winburg, Senekal, Lindley, join R57 via Hilbrow, join R34 via Frankfort, join N3 via Villiers, Meyerton, or via Brandfort, join R30 via Theunissen, Virginia, Welkom, Odendaalsrus, Bothaville, Orkney, Klerksdorp, Potchefstroom, Fochville, Carletonville, Rustenburg, join R510 via Thabazimbi, Makopane, Polokwane, join N1 or via Mount Fletcher, Matatiele, Kokstad, Franklin, Underberg, Bulwer, join N3 via Howick, Mooi River, Escourt, Harrismith, Warden, Cornelia to Johannesburg Taxi Rank and return either way on the same route.
- 7.1.1.4. Maclear Taxi Rank (Origin), Cape Town Taxi Rank(Cape Town) (Destination)
  - ecbrcud0062(30014C4000WB10201474)From Maclear Taxi Rank join R56 via Ugie, Elliot, Dordrecht, Molteno, Steynsburg, Middleburg, Hanover, join N1 via Richmond, Three-Sisters, or via Cala, Lady-Frere, Queenstown, Tarkastad, Cradock, join N10 towards Graaff-Reinet, Aberdeen, Beaufort-West, join N1 via Prince Albert, Laingsburg, Touws-River, Ceres, Worcester, Paarl, Bellville, Strand, or via Engcobo, join R61 via Tsomo, Ngqamakwe, or via Tsolo, join N2 via Mthatha, Idutywa, Butterworth, join R63 via Komga, take N2 via King William's Town, Alice, Fort Beaufort, Adelaide, Bedford, Cookhouse, Somerset-East, Pearston, or join N2 via Ndabakazi, East London, join R72 via Port Alfred, Alexandria, join N2 via Port Elizabeth, Humansdorp, Plettenbergbay, Knysna, George, Mosselbay, Albertina, Riversdale, Heideberg, Swellendam, Riversonderend, Caledon, Boitriver, Grabouw, Somerset West, Khayelitsha, or via Hermanus along R320 along N2 join R60 via Ashton, Robertson to Cape Town Taxi Rank and return either way on the same route.

- 7.1.1.5. Maclear (Origin), Tsolo (Destination) ecbrcud053(3100CE3100L010046336)From Maclear Rank, along R396 to Tsolo and return.
- 7.1.1.6. Maclear (Origin), Mount Fletcher (Destination) ecbrcud051(3100CE3100EH00046333)From Maclear Rank, along R396, join R56 to Mount Fletcher and return.
- 7.1.1.7. Maclear (Origin), Elliot (Destination) ecbrcud052(3100CE31005410046334)From Maclear Rank, along R396, join R56 to Elliot Rank and return.
- 7.1.1.8. Maclear (Origin), Maclear (Destination) ecbrcud049(3100CE3100CE00046331)From Maclear Rank, along unmarked gravel roads to Tsitsana, Ramatiya, Goji, Mdeni, Ngqayi and Mdakana Villages and return.

1)	AOECULB98836	2) T.J. Mbatali 7311035935083	3) P.O. Box 27, Maclear, Maclear, 5480 Maclear Tax
			Association
4)	not available	New OL	5) 1 x 15 (Seating)
6)			Gazette Number: ukgn-new2/14 (29 Aug 2014)

7.1.) Proposed List of Routes

- 7.1.1.) Minibus taxi-type service
- 7.1.1.1. Maclear (Origin), Maclear (Destination) ecbrcud049(3100CE3100CE00046331)From Maclear Rank, along unmarked gravel roads to Tsitsana, Ramatiya, Goji, Mdeni, Ngqayi and Mdakana Villages and return.
- 7.1.1.2. Maclear (Origin), Elliot (Destination) ecbrcud052(3100CE31005410046334)From Maclear Rank, along R396, join R56 to Elliot Rank and return.
- 7.1.1.3. Maclear (Origin), Mount Fletcher (Destination) ecbrcud051(3100CE3100EH00046333)From Maclear Rank, along R396, join R56 to Mount Fletcher and return.
- 7.1.1.4. Maclear (Origin), Tsolo (Destination) ecbrcud053(3100CE3100L010046336)From Maclear Rank, along R396 to Tsolo and return.
- 7.1.1.5. Maclear Taxi Rank (Origin), Cape Town Taxi Rank(Cape Town) (Destination) ecbrcud0062(30014C4000WB10201474)From Maclear Taxi Rank join R56 via Ugie, Elliot, Dordrecht, Molteno, Steynsburg, Middleburg, Hanover, join N1 via Richmond, Three-Sisters, or via Cala, Lady-Frere, Queenstown, Tarkastad, Cradock, join N10 towards Graaff-Reinet, Aberdeen, Beaufort-West, join N1 via Prince Albert, Laingsburg, Touws-River, Ceres, Worcester, Paarl, Bellville, Strand, or via Engcobo, join R61 via Tsomo, Ngqamakwe, or via Tsolo, join N2 via Mthatha, Idutywa, Butterworth, join R63 via Komga, take N2 via King William's Town, Alice, Fort Beaufort, Adelaide, Bedford, Cookhouse, Somerset-East, Pearston, or join N2 via Ndabakazi, East London, join R72 via Port Alfred, Alexandria, join N2 via Port Elizabeth, Humansdorp, Plettenbergbay, Knysna, George, Mosselbay, Albertina, Riversdale, Heideberg, Swellendam, Riversonderend, Caledon, Boitriver, Grabouw, Somerset West, Khayelitsha, or via Hermanus along R320 along N2 join R60 via Ashton, Robertson to Cape Town Taxi Rank and return either way on the same route.
- 7.1.1.6. Maclear Taxi Rank (Origin), Johannesburg Taxi Rank (Destination) ecbrcud0061(30014C1000Z310201471)From Maclear Taxi Rank join R56 via Ugie, Elliot, Barkly East, Lady Grey, Aliwal North, join N6 via Smithfield, Redersburg, join N1 via Bloemfontein, Ventersdorp, Kroonstad, Vereeniging, or via Sterkspruit, Zastron, Wepener, join R26 via Hobhouse, Lady-Brand, Clocolan, Winburg, Senekal, Lindley, join R57 via Hilbrow, join R34 via Frankfort, join N3 via Villiers, Meyerton, or via Brandfort, join R30 via Theunissen, Virginia, Welkom, Odendaalsrus, Bothaville, Orkney, Klerksdorp, Potchefstroom, Fochville, Carletonville, Rustenburg, join R510 via Thabazimbi, Makopane, Polokwane, join N1 or via Mount Fletcher, Matatiele, Kokstad, Franklin, Underberg, Bulwer, join N3 via Howick, Mooi River, Escourt, Harrismith, Warden, Cornelia to Johannesburg Taxi Rank and return either way on the same route.
- 7.1.1.7. Maclear Taxi Rank (Origin), Durban Taxi Rank (Destination) ecbrcud0063(30014C20018410201475)From Maclear Taxi Rank, via Tsolo join N2 via Qumbu, Mount Frere, Mount Ayliff, Kokstad, Harding, Port-Shepstone, Umzinto, Amanzimtoti, Isipingo, or join R56 via Umzimkhulu, Ixopo, Richmond, Pietermaritzburg, Greytown, Dundee, Vryheid, join R34 via Empangeni to Durban Taxi Rank and return either way on the same route.
- 7.1.1.8. Maclear (Origin), Maclear (Destination) ecbrcud0064(3100CE3100CE00201477)From Maclear Taxi Rank via Mdeni, Hlankomo, Tsitsana, Koloni, Magedla, Katkop, Chavy Chase, Kete-kete, Ngxaxha, Goekge, or from Maclear via Drayini, Ramatiya, Ngqayi, Diphini, Nyango, Maladini, Hlangalane, Upper Khohlopo, or from Maclear via Ntokozweni, Ugie Location, New Rest, Robern Island, Dunuda, Bhekela, Takalane, Bholeni, Ngcembu, Gqaqhala, Mbidlane, or from Maclear via Hopedale, Ngcele, Ntywenka, Somerville, St Augustine, Mncwangele, Mbonisweni and return either way on the same route.

1) AOECULB98839 2) A.N. NYIBA 6807205932082

3) P.O. BOX 27, MACLEAR, MACLEAR, 5480 Maclear Taxi Association

4) not available New OL

6)

5) 1 x 15 (Seating) Gazette Number: ukgn-new2/14 (29 Aug 2014)

7.1.) Proposed List of Routes

7.1.1.) Minibus taxi-type service

- 7.1.1.1. Maclear (Origin), Maclear (Destination) ecbrcud0064(3100CE3100CE00201477)From Maclear Taxi Rank via Mdeni, Hlankomo, Tsitsana, Koloni, Magedla, Katkop, Chavy Chase, Kete-kete, Ngxaxha, Goekge, or from Maclear via Drayini, Ramatiya, Ngqayi, Diphini, Nyango, Maladini, Hlangalane, Upper Khohlopo, or from Maclear via Ntokozweni, Ugie Location, New Rest, Robern Island, Dunuda, Bhekela, Takalane, Bholeni, Ngcembu, Gqaqhala, Mbidlane, or from Maclear via Hopedale, Ngcele, Ntywenka, Somerville, St Augustine, Mncwangele, Mbonisweni and return either way on the same route.
- 7.1.1.2. Maclear Taxi Rank (Origin), Durban Taxi Rank (Destination) ecbrcud0063(30014C20018410201475)From Maclear Taxi Rank, via Tsolo join N2 via Qumbu, Mount Frere, Mount Ayliff, Kokstad, Harding, Port-Shepstone, Umzinto, Amanzimtoti, Isipingo, or join R56 via Umzimkhulu, Ixopo, Richmond, Pietermaritzburg, Greytown, Dundee, Vryheid, join R34 via Empangeni to Durban Taxi Rank and return either way on the same route.
- 7.1.1.3. Maclear Taxi Rank (Origin), Johannesburg Taxi Rank (Destination) ecbrcud0061(30014C1000Z310201471)From Maclear Taxi Rank join R56 via Ugie, Elliot, Barkly East, Lady Grey, Aliwal North, join N6 via Smithfield, Redersburg, join N1 via Bloemfontein, Ventersdorp, Kroonstad, Vereeniging, or via Sterkspruit, Zastron, Wepener, join R26 via Hobhouse, Lady-Brand, Clocolan, Winburg, Senekal, Lindley, join R57 via Hilbrow, join R34 via Frankfort, join N3 via Villiers, Meyerton, or via Brandfort, join R30 via Theunissen, Virginia, Welkom, Odendaalsrus, Bothaville, Orkney, Klerksdorp, Potchefstroom, Fochville, Carletonville, Rustenburg, join R510 via Thabazimbi, Makopane, Polokwane, join N1 or via Mount Fletcher, Matatiele, Kokstad, Franklin, Underberg, Bulwer, join N3 via Howick, Mooi River, Escourt, Harrismith, Warden, Cornelia to Johannesburg Taxi Rank and return either way on the same route.
- 7.1.1.4. Maclear Taxi Rank (Origin), Cape Town Taxi Rank(Cape Town) (Destination) ecbrcud0062(30014C4000WB10201474)From Maclear Taxi Rank join R56 via Ugie, Elliot, Dordrecht, Molteno, Steynsburg, Middleburg, Hanover, join N1 via Richmond, Three-Sisters, or via Cala, Lady-Frere, Queenstown, Tarkastad, Cradock, join N10 towards Graaff-Reinet, Aberdeen, Beaufort-West, join N1 via Prince Albert, Laingsburg, Touws-River, Ceres, Worcester, Paarl, Bellville, Strand, or via Engcobo, join R61 via Tsomo, Ngqamakwe, or via Tsolo, join N2 via Mthatha, Idutywa, Butterworth, join R63 via Komga, take N2 via King William's Town, Alice, Fort Beaufort, Adelaide, Bedford, Cookhouse, Somerset-East, Pearston, or join N2 via Ndabakazi, East London, join R72 via Port Alfred, Alexandria, join N2 via Port Elizabeth, Humansdorp, Plettenbergbay, Knysna, George, Mosselbay, Albertina, Riversdale, Heideberg, Swellendam, Riversonderend, Caledon, Boitriver, Grabouw, Somerset West, Khayelitsha, or via Hermanus along R320 along N2 join R60 via Ashton, Robertson to Cape Town Taxi Rank and return either way on the same route.
- 7.1.1.5. Maclear (Origin), Elliot (Destination) ecbrcud052(3100CE31005410046334)From Maclear Rank, along R396, join R56 to Elliot Rank and return.
- 7.1.1.6. Maclear (Origin), Tsolo (Destination) ecbrcud053(3100CE3100L010046336)From Maclear Rank, along R396 to Tsolo and return.
- 7.1.1.7. Maclear (Origin), Mount Fletcher (Destination) ecbrcud051(3100CE3100EH00046333)From Maclear Rank, along R396, join R56 to Mount Fletcher and return.
- 7.1.1.8. Maclear (Origin), Maclear (Destination) ecbrcud049(3100CE3100CE00046331)From Maclear Rank, along unmarked gravel roads to Tsitsana, Ramatiya, Goji, Mdeni, Ngqayi and Mdakana Villages and return.

1) AOECULB98842	2) NN GWAGWA 4901200766082	3) P.O. BOX 120, HERSCHEL, HERSCHEL, 9762 HERSCHEL UNITED TAXI ASSOCIATION	
4) not available 6)	New OL	5) 1 x 13 (Seating) Gazette Number: ukgn-new2/14 (29 Aug 2014)	
7.1.) Proposed List of Routes			

- 7.1.1.) Minibus taxi-type service
- 7.1.1.1. Sterkspruit (Origin), Cape Town Taxi Rank(Cape Town) (Destination) ecbrcud0120(3100K14000WB10201485)From Sterkspruit join R392 via Aliwal North, Burgersdorp, Venterstad, Colesberg, join N1 via Hanover, Richmond, Beaufort West, or join R726 via Rouxville, Smithfield, Bethuli, or join N6 via Queenstown, Cathcart, Stutterheim, East London, or join R61 via Tarkastad, Steynsburg, Cradock, Cookhouse, Peterson, or join R58 via Barkly East, Elliot, Engcobo, join R61 via Mthatha, join N2 via Idutywa, Butterworth, join R63 via Komga, join N2 via King William's Town, Peddie, Grahamstown, Port Elizabeth, Humansdorp, Plettenbergbay, Knysna, George, or join R67 via Fort Beaufort, Adelaide, Somerset East, Graaff-Reinet, Aberdeen, Wilmore, Jourbetina, Mosselbay, Riversdale, Swellendam, Somerset West, or via Laingsburg, Worcester, Wellington, Ceres, Boland Areas, Kraaifontein, Robertson, Paarl, Stellenbosch, Bellville, Khayelitsha, Nyanga, Phillipi or join R31 via Barkly West, Danieskuil, Postmasburg, join N14 towards Upington, (off-loading), or join N12 towards Hopetown, Britstown, De Aar, join N10 towards Kakamas, Pofadder, Springbok, join N7

towards Garies, Klawer, Vredendal, Clanwilliam, Citrusdal, Calvinia, Southland, Williston, Carnavon to Cape Town and return either way.

- 7.1.1.2. Sterkspruit (Origin), Johannesburg Taxi Rank (Destination) ecbrcud0121(3100K11000Z310201486)From Sterkspruit Taxi Rank join R726 towards Zastron, Wepener, Hobhouse, Ladybrand, turn left towards Marquard, Senekal, Arlington, Petrus Styn, Heilbron, Sasolburg, Vereeniging, via Germiston, or turn left and join R709 towards Tweespruit, Excelsior, Verkeerdevlei, turn right and join N1 towards Winburg, Ventersburg, Kroonstad, Johannesburg, or join R726 towards Ficksburg, Fouriesburg, Bethlehem, Warden, Standerton, Secunda, join N17 via Springs or join R392 via Lady Grey, join R58 via Elliot, turn left and join R56 via Maclear, Tsolo, join N2 via Qumbu, Mount Frere, Mount Ayliff or join R726 via Kerstell, Qwaqwa, Harrismith, join N3 via Escourt, Pietermaritzburg, Pinetown, or join R56 via Mount Fletcher, Matatiele, Kokstad join N2 via Durban and join N3 to Johannesburg and return either way.
- 7.1.1.3. Sterkspruit (Origin), Rustenburg Taxi Rank(Rustenburg) (Destination) ecbrcud0095(3100K16000YJ10193682)From Sterkspruit Taxi Rank to Rustenburg join R726 via Zastron, Wepenaar, Hobhouse, Ladybrand, turn left via Marquard, Senekal, Arlington, Petrus Styn, Heilbron, Sasolburg, Vereeniging, Germiston, or turn left and join R709 via Tweespruit, Excelsior, Verkeedevlei, turn right and join N1 via Winburg, Ventersburg, Kronstad, Koppies, Vredefort, Parys, Vanderbilpark, Foschville, Carletonville, Evaton, Nigel, Springs, Johannesburg, Krugersdorp, or join R726 via Dewetsdorp, join N8 via Bloemfontein (off loading) via Kimberly (off loading) or join N1 and take off-ramp via Brandfort, Theunissen, Virginia, Welkom, (off loading), Odendaalsrus, Bothaville, Wolmaranstad, Orkney, Klerksdorp, Stillfontein, Potchefstroon, ventersdorp, Koster, Derby to Rustenburg mines and return back either way.
- 7.1.1.4. Sterkspruit (Origin), Sterkspruit (Destination) ECBRCUD0116(3100K13100K100192458)From Musong, Qhoboshiyane, Tele Bridge, Hohobeng, Palmitfotein, Qhimirha, Rooiwal, St Terressa, Mbohili, Thabalisuba, turn left towards Makhethang OR from Nomlengana towards Dangershoed, Mabele, Makumsha, Bebeza, Boemplaas, turn left towards Pelandaba, Blinkana, turn back towards Majuba, Tyinindini, turn left towards Mfici, Mlamli, Kroomspruit, OR from Jozana towards Bensovale, Tienbank OR from Mdlokovana, Nkopane, Tabakoloi, Zava, Naledi, Mbonisweni, turn left towards Coville, Hercshel, turn right towards Lady Grey, Herschel Smith, Bluegums, May, Bamboespruit OR towards Ntsimekweni, Manxeba, Silindeni, OR from Reitfontein Majuba, Mlamli, Kroomspruit via Voyizana, Ngquba, Lepotsa to Sterkspruit and return either way.
- 7.1.1.5. Nomlengana (Senqu Rural) (Origin), Sterkspruit (Destination) ecbrcud110(320AKR3100K100047941)From Nomlengana to Dangershoek, Mabele, Makumsha, Bebeza Boemplaas, turn left to Pelandaba, Blinkana, then back to Majuba Tyinindini, turn left to Mfici back to Majuba, Mlamli, Kroomspruit, Sterkspruit and return.
- 7.1.1.6. Jozana (Senqu Rural) (Origin), Sterkspruit (Destination) ecbrcud111(320AKS3100K100047942)From Jozana to Bensovale, Tienbank, Sterkspruit and return
- 7.1.1.7. Herschel AA (Senqu Rural) (Origin), Sterkspruit (Destination) ecbrcud113(32045C3100K100047945)From Herschel to Ntsimekweni, Manxeba, Silindeni, Sterkspruit and return
- 7.1.1.8. Rietfontein AA (Senqu Rural) (Origin), Sterkspruit (Destination) ecbrcud114(3202ZJ3100K100047946)From Reitfontein Majuba, Mlamli, Kroomspruit, via Voyizana, Ngguba, Lepotsa, Sterkspruit and return

1) AOECULB98844	2) MSIMELELO MDANDALAZA

	8112255711082	
not available	New OL	

4) not available

6)

7.1.) Proposed List of Routes

7.1.1.) Charter service

- 7.1.1.1. Sterkspruit (Origin), Sterkspruit (Destination) ecbrcudchar0004(3100K13100K100131364)The conveyence of persons and their personal effects on pre-arranged trips from Sterkspruit to points within the boundaries of South Africa and return
- 1) AOECULB98845 2) M.G. Gojo 7812045482081

4) not available New OL 6)

3) P.O. Box 226, Maclear, Maclear, 5480 Maclear Taxi Association 5) 1 x 15 (Seating) Gazette Number: ukgn-new2/14 (29 Aug 2014)

3) MOKHESI LOCATION, STERKSPRUIT,

Gazette Number: ukgn-new2/14 (29 Aug 2014)

STERKSPRUIT, 9762 5) 1 x 15 (Seating)

7.1.) Proposed List of Routes

7.1.1.) Minibus taxi-type service

7.1.1.1. Maclear Taxi Rank (Origin), Cape Town Taxi Rank(Cape Town) (Destination) ecbrcud0062(30014C4000WB10201474)From Maclear Taxi Rank join R56 via Ugie, Elliot, Dordrecht, Molteno,

Steynsburg, Middleburg, Hanover, join N1 via Richmond, Three-Sisters, or via Cala, Lady-Frere, Queenstown, Tarkastad, Cradock, join N10 towards Graaff-Reinet, Aberdeen, Beaufort-West, join N1 via Prince Albert, Laingsburg, Touws-River, Ceres, Worcester, Paarl, Bellville, Strand, or via Engcobo, join R61 via Tsomo, Ngqamakwe, or via Tsolo, join N2 via Mthatha, Idutywa, Butterworth, join R63 via Komga, take N2 via King William's Town, Alice, Fort Beaufort, Adelaide, Bedford, Cookhouse, Somerset-East, Pearston, or join N2 via Ndabakazi, East London, join R72 via Port Alfred, Alexandria, join N2 via Port Elizabeth, Humansdorp, Plettenbergbay, Knysna, George, Mosselbay, Albertina, Riversdale, Heideberg, Swellendam, Riversonderend, Caledon, Boitriver, Grabouw, Somerset West, Khayelitsha, or via Hermanus along R320 along N2 join R60 via Ashton, Robertson to Cape Town Taxi Rank and return either way on the same route.

- 7.1.1.2. Maclear Taxi Rank (Origin), Johannesburg Taxi Rank (Destination) ecbrcud0061(30014C1000Z310201471)From Maclear Taxi Rank join R56 via Ugie, Elliot, Barkly East, Lady Grey, Aliwal North, join N6 via Smithfield, Redersburg, join N1 via Bloemfontein, Ventersdorp, Kroonstad, Vereeniging, or via Sterkspruit, Zastron, Wepener, join R26 via Hobhouse, Lady-Brand, Clocolan, Winburg, Senekal, Lindley, join R57 via Hilbrow, join R34 via Frankfort, join N3 via Villiers, Meyerton, or via Brandfort, join R30 via Theunissen, Virginia, Welkom, Odendaalsrus, Bothaville, Orkney, Klerksdorp, Potchefstroom, Fochville, Carletonville, Rustenburg, join R510 via Thabazimbi, Makopane, Polokwane, join N1 or via Mount Fletcher, Matatiele, Kokstad, Franklin, Underberg, Bulwer, join N3 via Howick, Mooi River, Escourt, Harrismith, Warden, Cornelia to Johannesburg Taxi Rank and return either way on the same route.
- 7.1.1.3. Maclear Taxi Rank (Origin), Durban Taxi Rank (Destination) ecbrcud0063(30014C20018410201475)From Maclear Taxi Rank, via Tsolo join N2 via Qumbu, Mount Frere, Mount Ayliff, Kokstad, Harding, Port-Shepstone, Umzinto, Amanzimtoti, Isipingo, or join R56 via Umzimkhulu, Ixopo, Richmond, Pietermaritzburg, Greytown, Dundee, Vryheid, join R34 via Empangeni to Durban Taxi Rank and return either way on the same route.
- 7.1.1.4. Maclear (Origin), Maclear (Destination) ecbrcud0064(3100CE3100CE00201477)From Maclear Taxi Rank via Mdeni, Hlankomo, Tsitsana, Koloni, Magedla, Katkop, Chavy Chase, Kete-kete, Ngxaxha, Goekge, or from Maclear via Drayini, Ramatiya, Ngqayi, Diphini, Nyango, Maladini, Hlangalane, Upper Khohlopo, or from Maclear via Ntokozweni, Ugie Location, New Rest, Robern Island, Dunuda, Bhekela, Takalane, Bholeni, Ngcembu, Gqaqhala, Mbidlane, or from Maclear via Hopedale, Ngcele, Ntywenka, Somerville, St Augustine, Mncwangele, Mbonisweni and return either way on the same route.
- 7.1.1.5. Maclear (Origin), Maclear (Destination) ecbrcud049(3100CE3100CE00046331)From Maclear Rank, along unmarked gravel roads to Tsitsana, Ramatiya, Goji, Mdeni, Ngqayi and Mdakana Villages and return.
- 7.1.1.6. Maclear (Origin), Mount Fletcher (Destination) ecbrcud051(3100CE3100EH00046333)From Maclear Rank, along R396, join R56 to Mount Fletcher and return.
- 7.1.1.7. Maclear (Origin), Elliot (Destination) ecbrcud052(3100CE31005410046334)From Maclear Rank, along R396, join R56 to Elliot Rank and return.
- 7.1.1.8. Maclear (Origin), Tsolo (Destination) ecbrcud053(3100CE3100L010046336)From Maclear Rank, along R396 to Tsolo and return.

Association 5) 1 x 15 (Seating)

3) P.O. Box 27, Maclear, Maclear, 5480 Maclear Taxi

Gazette Number: ukgn-new2/14 (29 Aug 2014)

1) AOECULB98846 2) B. Magwagwa 6006066849085

4) not available New OL

6)

- 7.1.) Proposed List of Routes
- 7.1.1.) Minibus taxi-type service
- 7.1.1.1. Maclear (Origin), Tsolo (Destination) ecbrcud053(3100CE3100L010046336)From Maclear Rank, along R396 to Tsolo and return.
- 7.1.1.2. Maclear (Origin), Elliot (Destination) ecbrcud052(3100CE31005410046334)From Maclear Rank, along R396, join R56 to Elliot Rank and return.
- 7.1.1.3. Maclear (Origin), Mount Fletcher (Destination) ecbrcud051(3100CE3100EH00046333)From Maclear Rank, along R396, join R56 to Mount Fletcher and return.
- 7.1.1.4. Maclear (Origin), Maclear (Destination) ecbrcud0064(3100CE3100CE00201477)From Maclear Taxi Rank via Mdeni, Hlankomo, Tsitsana, Koloni, Magedla, Katkop, Chavy Chase, Kete-kete, Ngxaxha, Goekge, or from Maclear via Drayini, Ramatiya, Ngqayi, Diphini, Nyango, Maladini, Hlangalane, Upper Khohlopo, or from Maclear via Ntokozweni, Ugie Location, New Rest, Robern Island, Dunuda, Bhekela, Takalane, Bholeni, Ngcembu, Gqaqhala, Mbidlane, or from Maclear via Hopedale, Ngcele, Ntywenka, Somerville, St Augustine, Mncwangele, Mbonisweni and return either way on the same route.
- 7.1.1.5. Maclear (Origin), Maclear (Destination) ecbrcud049(3100CE3100CE00046331)From Maclear Rank, along unmarked gravel roads to Tsitsana, Ramatiya, Goji, Mdeni, Ngqayi and Mdakana Villages and return.

- 7.1.1.6. Maclear Taxi Rank (Origin), Durban Taxi Rank (Destination) ecbrcud0063(30014C20018410201475)From Maclear Taxi Rank, via Tsolo join N2 via Qumbu, Mount Frere, Mount Ayliff, Kokstad, Harding, Port-Shepstone, Umzinto, Amanzimtoti, Isipingo, or join R56 via Umzimkhulu, Ixopo, Richmond, Pietermaritzburg, Greytown, Dundee, Vryheid, join R34 via Empangeni to Durban Taxi Rank and return either way on the same route.
- 7.1.1.7. Maclear Taxi Rank (Origin), Johannesburg Taxi Rank (Destination) ecbrcud0061(30014C1000Z310201471)From Maclear Taxi Rank join R56 via Ugie, Elliot, Barkly East, Lady Grey, Aliwal North, join N6 via Smithfield, Redersburg, join N1 via Bloemfontein, Ventersdorp, Kroonstad, Vereeniging, or via Sterkspruit, Zastron, Wepener, join R26 via Hobhouse, Lady-Brand, Clocolan, Winburg, Senekal, Lindley, join R57 via Hilbrow, join R34 via Frankfort, join N3 via Villiers, Meyerton, or via Brandfort, join R30 via Theunissen, Virginia, Welkom, Odendaalsrus, Bothaville, Orkney, Klerksdorp, Potchefstroom, Fochville, Carletonville, Rustenburg, join R510 via Thabazimbi, Makopane, Polokwane, join N1 or via Mount Fletcher, Matatiele, Kokstad, Franklin, Underberg, Bulwer, join N3 via Howick, Mooi River, Escourt, Harrismith, Warden, Cornelia to Johannesburg Taxi Rank and return either way on the same route.
- 7.1.1.8. Maclear Taxi Rank (Origin), Cape Town Taxi Rank(Cape Town) (Destination) -

ecbrcud0062(30014C4000WB10201474)From Maclear Taxi Rank join R56 via Ugie, Elliot, Dordrecht, Molteno, Steynsburg, Middleburg, Hanover, join N1 via Richmond, Three-Sisters, or via Cala, Lady-Frere, Queenstown, Tarkastad, Cradock, join N10 towards Graaff-Reinet, Aberdeen, Beaufort-West, join N1 via Prince Albert, Laingsburg, Touws-River, Ceres, Worcester, Paarl, Bellville, Strand, or via Engcobo, join R61 via Tsomo, Ngqamakwe, or via Tsolo, join N2 via Mthatha, Idutywa, Butterworth, join R63 via Komga, take N2 via King William's Town, Alice, Fort Beaufort, Adelaide, Bedford, Cookhouse, Somerset-East, Pearston, or join N2 via Ndabakazi, East London, join R72 via Port Alfred, Alexandria, join N2 via Port Elizabeth, Humansdorp, Plettenbergbay, Knysna, George, Mosselbay, Albertina, Riversdale, Heideberg, Swellendam, Riversonderend, Caledon, Boitriver, Grabouw, Somerset West, Khayelitsha, or via Hermanus along R320 along N2 join R60 via Ashton, Robertson to Cape Town Taxi Rank and return either way on the same route.

1) AOECULB98850	2) DAVID kHOLISILE LUBENGU
	6703195624088

4) not available New OL6)

3) P.O. BOX 120, STERKSPRUIT, STERKSPRUIT, 9762 HERSCHEL UNITED TAXI ASSOCIATION
5) 1 x 15 (Seating)
Gazette Number: ukgn-new2/14 (29 Aug 2014)

- 7.1.) Proposed List of Routes
- 7.1.1.) Minibus taxi-type service
- 7.1.1.1. Sterkspruit (Origin), Sterkspruit (Destination) ECBRCUD0116(3100K13100K100192458)From Musong, Qhoboshiyane, Tele Bridge, Hohobeng, Palmitfotein, Qhimirha, Rooiwal, St Terressa, Mbohili, Thabalisuba, turn left towards Makhethang OR from Nomlengana towards Dangershoed, Mabele, Makumsha, Bebeza, Boemplaas, turn left towards Pelandaba, Blinkana, turn back towards Majuba, Tyinindini, turn left towards Mfici, Mlamli, Kroomspruit, OR from Jozana towards Bensovale, Tienbank OR from Mdlokovana, Nkopane, Tabakoloi, Zava, Naledi, Mbonisweni, turn left towards Coville, Hercshel, turn right towards Lady Grey, Herschel Smith, Bluegums, May, Bamboespruit OR towards Ntsimekweni, Manxeba, Silindeni, OR from Reitfontein Majuba, Mlamli, Kroomspruit via Voyizana, Ngquba, Lepotsa to Sterkspruit and return either way.
- 7.1.1.2. Sterkspruit (Origin), Rustenburg Taxi Rank(Rustenburg) (Destination) ecbrcud0095(3100K16000YJ10193682)From Sterkspruit Taxi Rank to Rustenburg join R726 via Zastron, Wepenaar, Hobhouse, Ladybrand, turn left via Marquard, Senekal, Arlington, Petrus Styn, Heilbron, Sasolburg, Vereeniging, Germiston, or turn left and join R709 via Tweespruit, Excelsior, Verkeedevlei, turn right and join N1 via Winburg, Ventersburg, Kronstad, Koppies, Vredefort, Parys, Vanderbjlpark, Foschville, Carletonville, Evaton, Nigel, Springs, Johannesburg, Krugersdorp, or join R726 via Dewetsdorp, join N8 via Bloemfontein (off loading) via Kimberly (off loading) or join N1 and take off-ramp via Brandfort, Theunissen, Virginia, Welkom, (off loading), Odendaalsrus, Bothaville, Wolmaranstad, Orkney, Klerksdorp, Stillfontein, Potchefstroon, ventersdorp, Koster, Derby to Rustenburg mines and return back either way.
- 7.1.1.3. Sterkspruit (Origin), Johannesburg Taxi Rank (Destination) ecbrcud0121(3100K11000Z310201486)From Sterkspruit Taxi Rank join R726 towards Zastron, Wepener, Hobhouse, Ladybrand, turn left towards Marquard, Senekal, Arlington, Petrus Styn, Heilbron, Sasolburg, Vereeniging, via Germiston, or turn left and join R709 towards Tweespruit, Excelsior, Verkeerdevlei, turn right and join N1 towards Winburg, Ventersburg, Kroonstad, Johannesburg, or join R726 towards Ficksburg, Fouriesburg, Bethlehem, Warden, Standerton, Secunda, join N17 via Springs or join R392 via Lady Grey, join R58 via Elliot, turn left and join R56 via Maclear, Tsolo, join N2 via Qumbu, Mount Frere, Mount Ayliff or join R726 via Kerstell, Qwaqwa, Harrismith, join N3 via Escourt, Pietermaritzburg, Pinetown, or join R56 via Mount Fletcher, Matatiele, Kokstad join N2 via Durban and join N3 to Johannesburg and return either way.
- 7.1.1.4. Sterkspruit (Origin), Cape Town Taxi Rank(Cape Town) (Destination) ecbrcud0120(3100K14000WB10201485)From Sterkspruit join R392 via Aliwal North, Burgersdorp, Venterstad, Colesberg, join N1 via Hanover, Richmond, Beaufort West, or join R726 via Rouxville, Smithfield, Bethuli, or join N6 via Queenstown, Cathcart, Stutterheim, East London, or join R61 via Tarkastad, Steynsburg, Cradock, Cookhouse, Peterson, or join R58 via Barkly East, Elliot, Engcobo, join R61 via Mthatha, join N2 via Idutywa, Butterworth, join R63 via Komga, join N2 via King William's Town, Peddie, Grahamstown, Port Elizabeth, Humansdorp, Plettenbergbay, Knysna, George, or join R67 via Fort Beaufort, Adelaide, Somerset East, Graaff-Reinet, Aberdeen, Wilmore, Jourbetina, Mosselbay, Riversdale, Swellendam, Somerset Part

via Laingsburg, Worcester, Wellington, Ceres, Boland Areas, Kraaifontein, Robertson, Paarl, Stellenbosch, Bellville, Khayelitsha, Nyanga, Phillipi or join R31 via Barkly West, Danieskuil, Postmasburg, join N14 towards Upington, (off-loading), or join N12 towards Hopetown, Britstown, De Aar, join N10 towards Kakamas, Pofadder, Springbok, join N7 towards Garies, Klawer, Vredendal, Clanwilliam, Citrusdal, Calvinia, Southland, Williston, Carnavon to Cape Town and return either way.

- 7.1.1.5. Herschel AA (Senqu Rural) (Origin), Sterkspruit (Destination) ecbrcud113(32045C3100K100047945)From Herschel to Ntsimekweni, Manxeba, Silindeni, Sterkspruit and return
- 7.1.1.6. Jozana (Senqu Rural) (Origin), Sterkspruit (Destination) ecbrcud111(320AKS3100K100047942)From Jozana to Bensovale, Tienbank, Sterkspruit and return
- 7.1.1.7. Rietfontein AA (Senqu Rural) (Origin), Sterkspruit (Destination) ecbrcud114(3202ZJ3100K100047946)From Reitfontein Majuba, Mlamli, Kroomspruit, via Voyizana, Ngquba, Lepotsa, Sterkspruit and return
- 7.1.1.8. Nomlengana (Senqu Rural) (Origin), Sterkspruit (Destination) ecbrcud110(320AKR3100K100047941)From Nomlengana to Dangershoek, Mabele, Makumsha, Bebeza Boemplaas, turn left to Pelandaba, Blinkana, then back to Majuba Tyinindini, turn left to Mfici back to Majuba, Mlamli, Kroomspruit, Sterkspruit and return.

1) AOECULB98852	2) DAVID kHOLISILE LUBENGU	3) P.O. BOX 120, STERKSPRUIT, STERKSPRUIT, 9762
	6703195624088	HERSCHEL UNITED TAXI ASSOCIATION
<ol> <li>4) LECULB63882</li> </ol>	Amendment of Route	5) 1 x 15 (Seating)
6)		Gazette Number: ukgn-new2/14 (29 Aug 2014)

- 7.1.) Proposed List of Routes
- 7.1.1.) Minibus taxi-type service
- 7.1.1.1. Nomlengana (Senqu Rural) (Origin), Sterkspruit (Destination) ecbrcud110(320AKR3100K100047941)From Nomlengana to Dangershoek, Mabele, Makumsha, Bebeza Boemplaas, turn left to Pelandaba, Blinkana, then back to Majuba Tyinindini, turn left to Mfici back to Majuba, Mlamli, Kroomspruit, Sterkspruit and return.
- 7.1.1.2. Sterkspruit (Origin), Kimberley (Destination) ecbrcud108(3100K191009M10046998)From Sterkspruit taxi rank, join R726 to Zastron, Bloemfontein; join R64 or R48 to Kimberly and return.
- 7.1.1.3. Sterkspruit (Origin), Sterkspruit (Destination) ecbrcud109(3100K13100K100046999)From Musong, Qhoboshiyane, Tele Bridge, Hohobeng, Palmitfotein, Qhimirha, Rooiwal, St Terressa, Mbohili, Thabalisuba, turn left to Makhethang, Sterkspruit and return.
- 7.1.1.4. Sterkspruit (Origin), Port Elizabeth (Destination) ecbrcud106(3100K13100NP10046996)From Sterkspruit taxi rank join R392 to Aliwal North, Burgersdorp, Steynsburg, join R390 to Cradock, join R32 to Peterson, join N2 to Port Elizabeth and back
- 7.1.1.5. Sterkspruit (Origin), Port Elizabeth (Destination) ecbrcud107(3100K13100NP10046997)From Sterkspruit taxi rank join R392 to Aliwal North join N6 to Queenstown join R67 to Grahamstown join N2 to Port Elizabeth and return.
- 7.1.1.6. Sterkspruit (Origin), Mossel Bay Taxi Rank (Destination) ecbrcud102(3100K14100EE10046992)From Sterkspruit taxi rank join R392 to Mossebaai via Aliwal North, Burgersdorp, Steynsburg, Graafreinet, Aberdeen, Willowmore, Joubertina, George, and return the same route off-loading but without loading en-route to both directions.
- 7.1.1.7. Sterkspruit (Origin), Standerton (Destination) ecbrcud096(3100K18100JS10046985)From Sterkspruit Taxi Rank join R726 to SEcunda via zastron, wepenaar, hobhouse, ladybrand, Clocolan, Ficksburg, Fourieburg, Bethlehem, Warden and Standon returning the same route
- 7.1.1.8. Sterkspruit (Origin), East London (Destination) ecbrcud099(3100K131004U10046986)From Sterkspruit taxi rank join R392 to East London without loading en-route via Aliwal North, join N6 towards Jamestown, Queenstown, King William's town, and return the same route off-loading but without loading en-route.
- 7.1.1.9. Jozana (Senqu Rural) (Origin), Sterkspruit (Destination) ecbrcud111(320AKS3100K100047942)From Jozana to Bensovale, Tienbank, Sterkspruit and return
- 7.1.1.1 Sterkspruit (Origin), Durban Taxi Rank (Destination) ecbrcud0099(3100K120018410193687)From Sterkspruit Taxi Rank, join R392 via Lady Grey, join R58 via Elliot, turn left and join R56 via Maclear, Tsolo,join N2 via Qumbu, Mount Frere, Mount Ayliff OR join R726 via Fourisburg,Harrismith,join N3 via Escort, Pietermaritzburg, Pinetown OR join R56, via Mouth Fletcher,Matatiele, Kokstad, join N2 to Durban and return either way
- 7.1.1.1 Sterkspruit (Origin), Cape Town Taxi Rank(Cape Town) (Destination) ecbrcud0100(3100K14000WB10193688)From Sterkspruit to Cape Town, join R392 via Aliwal North, Burgersdorp, Venterstad, Colesberg, join N1 via Hanover,

Richmond, Beaufort West or join R726 via Rouxville, Smithfield, Bethulie, or join N6 via Queenstown, Cathcart, Stutterheim, East London, or join R61 via Tarkastad, Steynsburg, Cradock, Cookhouse, Peterson, or join R58 via Barkley East, Elliot, Engcobo, join R61 via Mthatha, join N2 via Idutywa, Butterworth, join R63 via Komga, join N2 via King William's Town, Peddie, Grahamstown, Port Elizabeth, Humansdorp, Plettenburgbay, Knysna, George, or join R67 via Fort Beaufort, Adelaide, Somerset East, Graaf-Reinet, Aberdeen, Willmore, Jourbetina, Mosselbay, Riversdale, Swellendam, Somerset West, or via Laingsburg, Worcester, Wellington, Ceres, Boland Areas, Kraaifontein, Robertson, Paarl, Stellenbosch, Belville, Khayelitsha, Nyanga, Phillipi to Cape Town and return either way

- 7.1.1.1 Herschel AA (Senqu Rural) (Origin), Sterkspruit (Destination) ecbrcud113(32045C3100K100047945)From Herschel to Ntsimekweni, Manxeba, Silindeni, Sterkspruit and return
- 7.1.1.1 Mdlokovana (Senqu Rural) (Origin), Bamboespruit (Senqu Rural) (Destination) ecbrcud112(320AKT320AKU00047943)From Mdlokovana, Nkopane, Tabakoloi, Zava, Naledi, Mbonisweni, turn left to Coville, Hercshel, turn right to Lady Grey, back to Herschel Smith, Bluegums, May, Bamboespruit abd return.
- 7.1.1.1 Rietfontein AA (Senqu Rural) (Origin), Sterkspruit (Destination) ecbrcud114(3202ZJ3100K100047946)From Reitfontein Majuba, Mlamli, Kroomspruit, via Voyizana, Ngquba, Lepotsa, Sterkspruit and return
- 7.1.1.1 Sterkspruit (Origin), Johannesburg Taxi Rank (Destination) ecbrcud0121(3100K11000Z310201486)From Sterkspruit Taxi Rank join R726 towards Zastron, Wepener, Hobhouse, Ladybrand, turn left towards Marquard, Senekal, Arlington, Petrus Styn, Heilbron, Sasolburg, Vereeniging, via Germiston, or turn left and join R709 towards Tweespruit, Excelsior, Verkeerdevlei, turn right and join N1 towards Winburg, Ventersburg, Kroonstad, Johannesburg, or join R726 towards Ficksburg, Fouriesburg, Bethlehem, Warden, Standerton, Secunda, join N17 via Springs or join R392 via Lady Grey, join R58 via Elliot, turn left and join R56 via Maclear, Tsolo, join N2 via Qumbu, Mount Frere, Mount Ayliff or join R726 via Kerstell, Qwaqwa, Harrismith, join N3 via Escourt, Pietermaritzburg, Pinetown, or join R56 via Mount Fletcher, Matatiele, Kokstad join N2 via Durban and join N3 to Johannesburg and return either way.
- 7.1.1.1 Sterkspruit (Origin), JOHANNESBURG PARK CITY MAIN TAXI RANK (Destination) -ECBRCUD0115(3100K11001S010192454)From Sterkspruit Taxi Rank, join R726 towards Zastron, Wepenaar, Hobhouse, Ladybrand, turn left towards Marquard, Senekal, Arlington, Petrus Styn, Heilbron, Sasolburg, Vereeniging via Germiston, OR turn left and join R709 towards Tweespruit, Excelsior, Verkeedevlei, turn right and join N1 towards Winburg, Ventersburg, Kroonstad to Johannesburg and return either way.
- 7.1.1.1 Sterkspruit (Origin), Sterkspruit (Destination) ECBRCUD0116(3100K13100K100192458)From Musong, Qhoboshiyane, Tele Bridge, Hohobeng, Palmitfotein, Qhimirha, Rooiwal, St Terressa, Mbohili, Thabalisuba, turn left towards Makhethang OR from Nomlengana towards Dangershoed, Mabele, Makumsha, Bebeza, Boemplaas, turn left towards Pelandaba, Blinkana, turn back towards Majuba, Tyinindini, turn left towards Mfici, Mlamli, Kroomspruit, OR from Jozana towards Bensovale, Tienbank OR from Mdlokovana, Nkopane, Tabakoloi, Zava, Naledi, Mbonisweni, turn left towards Coville, Hercshel, turn right towards Lady Grey, Herschel Smith, Bluegums, May, Bamboespruit OR towards Ntsimekweni, Manxeba, Silindeni, OR from Reitfontein Majuba, Mlamli, Kroomspruit via Voyizana, Ngquba, Lepotsa to Sterkspruit and return either way.
- 7.1.1.1 Sterkspruit (Origin), Cape Town Taxi Rank(Cape Town) (Destination) ECBRCUD0117(3100K14000WB10192459)From Sterkspruit Taxi Rank, join R392 towards Aliwal North, Burgersdorp, Venterstad, Colesburg, join N1 towards Hanover, Richmond, Beautfort Eest, Worcester, Wellington, Ceres, Bond Areas OR join N1 towards Kraaifontein to Cape Town and return either way.
- 7.1.1.1 Sterkspruit (Origin), Standerton (Destination) ECBRCUD0118(3100K18100JS10192545)From Sterkspruit Taxi Rank, join R726 towards Ficksburg, Fourisburg, Bethlehem, Warden, Vrede, Standerton to Secunda and return the same route
- 7.1.1.2 Sterkspruit (Origin), Rustenburg Taxi Rank(Rustenburg) (Destination) ecbrcud0095(3100K16000YJ10193682)From Sterkspruit Taxi Rank to Rustenburg join R726 via Zastron, Wepenaar, Hobhouse, Ladybrand, turn left via Marquard, Senekal, Arlington, Petrus Styn, Heilbron, Sasolburg, Vereeniging, Germiston, or turn left and join R709 via Tweespruit, Excelsior, Verkeedevlei, turn right and join N1 via Winburg, Ventersburg, Kronstad, Koppies, Vredefort, Parys, Vanderbjlpark, Foschville, Carletonville, Evaton, Nigel, Springs, Johannesburg, Krugersdorp, or join R726 via Dewetsdorp, join N8 via Bloemfontein (off loading) via Kimberly (off loading) or join N1 and take off-ramp via Brandfort, Theunissen, Virginia, Welkom, (off loading), Odendaalsrus, Bothaville, Wolmaranstad, Orkney, Klerksdorp, Stillfontein, Potchefstroon, ventersdorp, Koster, Derby to Rustenburg mines and return back either way.
- 7.1.1.2 Sterkspruit (Origin), Cape Town Taxi Rank(Cape Town) (Destination) ecbrcud0120(3100K14000WB10201485)From Sterkspruit join R392 via Aliwal North, Burgersdorp, Venterstad, Colesberg, join N1 via Hanover, Richmond, Beaufort West, or join R726 via Rouxville, Smithfield, Bethuli, or join N6 via Queenstown, Cathcart, Stutterheim, East London, or join R61 via Tarkastad, Steynsburg, Cradock, Cookhouse, Peterson, or join R58 via Barkly East, Elliot, Engcobo, join R61 via Mthatha, join N2 via Idutywa, Butterworth, join R63 via Komga, join N2 via King William's Town, Peddie, Grahamstown, Port Elizabeth, Humansdorp, Plettenbergbay, Knysna, George, or join R67 via Fort Beaufort, Adelaide, Somerset East, Graaff-Reinet, Aberdeen, Wilmore, Jourbetina, Mosselbay, Riversdale, Swellendam, Somerset West, or via Laingsburg, Worcester, Wellington, Ceres, Boland Areas, Kraaifontein, Robertson, Paarl, Stellenbosch, Bellville, Khayelitsha, Nyanga, Phillipi or join R31 via Barkly West, Danieskuil, Postmasburg, join N14 towards Upington, (off-loading), or join N12 towards Hopetown, Britstown, De Aar, join N10 towards Kakamas, Pofadder, Springbok, join N7

towards Garies, Klawer, Vredendal, Clanwilliam, Citrusdal, Calvinia, Southland, Williston, Carnavon to Cape Town and return either way.

- 7.2.) Current List of Routes
- 7.2.1.) Minibus taxi-type service
- 7.2.1.1. Nomlengana (Senqu Rural) (Origin), Sterkspruit (Destination) ecbrcud110(320AKR3100K100047941)From Nomlengana to Dangershoek, Mabele, Makumsha, Bebeza Boemplaas, turn left to Pelandaba, Blinkana, then back to Majuba Tyinindini, turn left to Mfici back to Majuba, Mlamli, Kroomspruit, Sterkspruit and return.
- 7.2.1.2. Jozana (Senqu Rural) (Origin), Sterkspruit (Destination) ecbrcud111(320AKS3100K100047942)From Jozana to Bensovale, Tienbank, Sterkspruit and return
- 7.2.1.3. Mdlokovana (Senqu Rural) (Origin), Bamboespruit (Senqu Rural) (Destination) ecbrcud112(320AKT320AKU00047943)From Mdlokovana, Nkopane, Tabakoloi, Zava, Naledi, Mbonisweni, turn left to Coville, Hercshel, turn right to Lady Grey, back to Herschel Smith, Bluegums, May, Bamboespruit abd return.
- 7.2.1.4. Herschel AA (Senqu Rural) (Origin), Sterkspruit (Destination) ecbrcud113(32045C3100K100047945)From Herschel to Ntsimekweni, Manxeba, Silindeni, Sterkspruit and return
- 7.2.1.5. Sterkspruit (Origin), JOHANNESBURG PARK CITY MAIN TAXI RANK (Destination) -ECBRCUD0115(3100K11001S010192454)From Sterkspruit Taxi Rank, join R726 towards Zastron, Wepenaar, Hobhouse, Ladybrand, turn left towards Marquard, Senekal, Arlington, Petrus Styn, Heilbron, Sasolburg, Vereeniging via Germiston, OR turn left and join R709 towards Tweespruit, Excelsior, Verkeedevlei, turn right and join N1 towards Winburg, Ventersburg, Kroonstad to Johannesburg and return either way.
- 7.2.1.6. Sterkspruit (Origin), Sterkspruit (Destination) ECBRCUD0116(3100K13100K100192458)From Musong, Qhoboshiyane, Tele Bridge, Hohobeng, Palmitfotein, Qhimirha, Rooiwal, St Terressa, Mbohili, Thabalisuba, turn left towards Makhethang OR from Nomlengana towards Dangershoed, Mabele, Makumsha, Bebeza, Boemplaas, turn left towards Pelandaba, Blinkana, turn back towards Majuba, Tyinindini, turn left towards Mfici, Mlamli, Kroomspruit, OR from Jozana towards Bensovale, Tienbank OR from Mdlokovana, Nkopane, Tabakoloi, Zava, Naledi, Mbonisweni, turn left towards Coville, Hercshel, turn right towards Lady Grey, Herschel Smith, Bluegums, May, Bamboespruit OR towards Ntsimekweni, Manxeba, Silindeni, OR from Reitfontein Majuba, Mlamli, Kroomspruit via Voyizana, Ngquba, Lepotsa to Sterkspruit and return either way.
- 7.2.1.7. Sterkspruit (Origin), Rustenburg Taxi Rank(Rustenburg) (Destination) ecbrcud0095(3100K16000YJ10193682)From Sterkspruit Taxi Rank to Rustenburg join R726 via Zastron, Wepenaar, Hobhouse, Ladybrand, turn left via Marquard, Senekal, Arlington, Petrus Styn, Heilbron, Sasolburg, Vereeniging, Germiston, or turn left and join R709 via Tweespruit, Excelsior, Verkeedevlei, turn right and join N1 via Winburg, Ventersburg, Kronstad, Koppies, Vredefort, Parys, Vanderbjlpark, Foschville, Carletonville, Evaton, Nigel, Springs, Johannesburg, Krugersdorp, or join R726 via Dewetsdorp, join N8 via Bloemfontein (off loading) via Kimberly (off loading) or join N1 and take off-ramp via Brandfort, Theunissen, Virginia, Welkom, (off loading), Odendaalsrus, Bothaville, Wolmaranstad, Orkney, Klerksdorp, Stillfontein, Potchefstroon, ventersdorp, Koster, Derby to Rustenburg mines and return back either way.
- 7.2.1.8. Sterkspruit (Origin), Cape Town Taxi Rank(Cape Town) (Destination) ecbrcud0100(3100K14000WB10193688)From Sterkspruit to Cape Town, join R392 via Aliwal North, Burgersdorp, Venterstad, Colesberg, join N1 via Hanover, Richmond, Beaufort West or join R726 via Rouxville, Smithfield, Bethulie, or join N6 via Queenstown, Cathcart, Stutterheim, East London, or join R61 via Tarkastad, Steynsburg, Cradock, Cookhouse, Peterson, or join R58 via Barkley East, Elliot, Engcobo, join R61 via Mthatha, join N2 via Idutywa, Butterworth, join R63 via Komga, join N2 via King William's Town, Peddie, Grahamstown, Port Elizabeth, Humansdorp, Plettenburgbay, Knysna, George, or join R67 via Fort Beaufort, Adelaide, Somerset East, Graaf-Reinet, Aberdeen, Willmore, Jourbetina, Mosselbay, Riversdale, Swellendam, Somerset West, or via Laingsburg, Worcester, Wellington, Ceres, Boland Areas, Kraaifontein, Robertson, Paarl, Stellenbosch, Belville, Khayelitsha, Nyanga, Phillipi to Cape Town and return either way

1) AOECULB98969	2) MZUNANI SHADRACK MATHIMBA	3) 4059 JOE GQABI
	7205065581082	9750 Aliwal North
<ol><li>not available</li></ol>	New OL	5) 1 x 21 (Seating)
6)		Gazette Number: u

 4059 JOE GQABI, DUKATHOLE, ALIWAL NORTH, 9750 Aliwal North Taxi Association
 1 x 21 (Seating) Gazette Number: ukgn-new2/14 (29 Aug 2014)

- 7.1.) Proposed List of Routes
- 7.1.1.) Minibus taxi-type service
- 7.1.1.1. Aliwal North (Origin), Sterkspruit (Destination) ecbrcud002(31000D3100K110046268)From authorized Aliwal North Rank, along R58, join R392 to authorized Sterkspruit Rank and return.
- 7.1.1.2. Aliwal-North (Aliwal North) (Origin), Aliwal North (Destination) ecbrcud00094(32044T31000D00198607)From Area 13,

Dukathole, Hilton, Hongerbelt, Hot Sprins, Upper View, Joe Gqabi to Aliwal North Taxi Rank and return back

- 7.1.1.3. Aliwal North (Origin), Cape Town Taxi Rank(Cape Town) (Destination) ecbrcud00092(31000D4000WB10198600)From Aliwal North taxi rank join R392 via Burgersdorp, Venterstad, Colesburg join N1 via Hanover, Richmont, Beautfortwest or join R726 via Rouxville, Smithfield, Bethulie or join N6 via Queenstown, Cathcart, Stutterheim, East London or join R6 via Tarkastad, Steynsburg, Cradock, Cookhouse, Peterston or join R58 via Barkley East, Elliot, Engcobo join R61 via, Mthatha join N2 via Idutywa, Butterworth, join R63 via Komga join N2 via King William's Town, Peddie, Somer, Grahamstown, Port Elizabeth, Humansdorp, Plettenbergbay, Knysna, George or join R67 via Fort Beautfort, Adelaide, Somerset East, Graaff-Reinet, Aberdeen, Willmore, Jourbetina, Mosselbay, Riversdale, Swellendam, Somerset West or via Lainsburg, Worcester, Wellington, Ceres, Boland Areas, Kraaaifontein, Robertson, Paarl, Stellenbosch, Bellville, Khayelitsha, Nyanga, Phillipi to Cape Town and return back either way.
- 7.1.1.4. Aliwal North (Origin), Rustenburg (Destination) ecbrcud00091(31000D6100IN10198597)From Aliwal North Taxi Rank join R726 via Zastron, Wepener, Hobhouse, Lady-Brand, turn left via Marquad, Senekal, Pietrust Styn, Heilbron, Sasolburg, Vereniging, Germiston or turn left and join R709 via Tweedspruit, Excelsior, Verkeedevlei, turn right and join N1 via Winburg, Ventersburg, Kroonstad, Koppies, Vredefort, Parys, Vanderbylpark, Foschville, Carlletonville via Evaton, Nigel, Springs, Johannesburg, Krugersdorp or join R726 via Dewetsdorp join N8 via Bloemfontein, via Kimberly or join N1 and take off-ramp via Brandfort, Theunissen, Virginia, Welkom, Odendaalsrus, Bothalville, Wolmaranstad, Orkney, Klerksdorp, Stilfontein, Potchefstroon, Ventersdorp, Korster, Derby, to Rustenburg Mines and return back either way.
- 7.1.1.5. Aliwal North (Origin), Bloemfontein (Destination) ecbrcud007(31000D71001G10046274)From authorized Aliwal North Rank via Jamestown to authorized Bloemfontein Rank and return.
- 7.1.1.6. Aliwal North (Origin), Johannesburg Other (Johannesburg South) (Destination) ecbrcud008(31000D12059J10046275)From authorized Aliwal North Rank, along N6 via Smithfield, join the N1 and bypass Bloemfontein, along N1 via Kroonstad and the Kroonval Toll Gate to authorized Johannesburg Rank and return.
- 7.1.1.7. Aliwal North (Origin), Queenstown (Destination) ecbrcud004(31000D3100HT10046271)From authorized Aliwal North Rank, along N6 to authorized Queenstown Rank and return.
- 7.1.1.8. Aliwal North (Origin), Burgersdorp (Destination) ecbrcud005(31000D31002C10046272)From authorized Aliwal North Rank, along R58 to authorized Burgersdorp Rank and return.

3) P.O. BOX 120, STERKSPRUIT, STERKSPRUIT, 9762

HERSCHEL UNITED TAXI ASSOCIATION

Gazette Number: ukgn-new2/14 (29 Aug 2014)

5) 1 x 21 (Seating)

1) AOECULB98970 2) BL JIKA 5701015806084

4) not available New OL

6)

- 7.1.) Proposed List of Routes
- 7.1.1.) Minibus taxi-type service
- 7.1.1.1. Sterkspruit (Origin), Cape Town Taxi Rank(Cape Town) (Destination) ecbrcud0120(3100K14000WB10201485)From Sterkspruit join R392 via Aliwal North, Burgersdorp, Venterstad, Colesberg, join N1 via Hanover, Richmond, Beaufort West, or join R726 via Rouxville, Smithfield, Bethuli, or join N6 via Queenstown, Cathcart, Stutterheim, East London, or join R61 via Tarkastad, Steynsburg, Cradock, Cookhouse, Peterson, or join R58 via Barkly East, Elliot, Engcobo, join R61 via Mthatha, join N2 via Idutywa, Butterworth, join R63 via Komga, join N2 via King William's Town, Peddie, Grahamstown, Port Elizabeth, Humansdorp, Plettenbergbay, Knysna, George, or join R67 via Fort Beaufort, Adelaide, Somerset East, Graaff-Reinet, Aberdeen, Wilmore, Jourbetina, Mosselbay, Riversdale, Swellendam, Somerset West, or via Laingsburg, Worcester, Wellington, Ceres, Boland Areas, Kraaifontein, Robertson, Paarl, Stellenbosch, Bellville, Khayelitsha, Nyanga, Phillipi or join R31 via Barkly West, Danieskuil, Postmasburg, join N14 towards Upington, (off-loading), or join N12 towards Hopetown, Britstown, De Aar, join N10 towards Kakamas, Pofadder, Springbok, join N7 towards Garies, Klawer, Vredendal, Clanwilliam, Citrusdal, Calvinia, Southland, Williston, Carnavon to Cape Town and return either way.
- 7.1.1.2. Sterkspruit (Origin), Sterkspruit (Destination) ECBRCUD0116(3100K13100K100192458)From Musong, Qhoboshiyane, Tele Bridge, Hohobeng, Palmitfotein, Qhimirha, Rooiwal, St Terressa, Mbohili, Thabalisuba, turn left towards Makhethang OR from Nomlengana towards Dangershoed, Mabele, Makumsha, Bebeza, Boemplaas, turn left towards Pelandaba, Blinkana, turn back towards Majuba, Tyinindini, turn left towards Mfici, Mlamli, Kroomspruit, OR from Jozana towards Bensovale, Tienbank OR from Mdlokovana, Nkopane, Tabakoloi, Zava, Naledi, Mbonisweni, turn left towards Coville, Hercshel, turn right towards Lady Grey, Herschel Smith, Bluegums, May, Bamboespruit OR towards Ntsimekweni, Manxeba, Silindeni, OR from Reitfontein Majuba, Mlamli, Kroomspruit via Voyizana, Ngquba, Lepotsa to Sterkspruit and return either way.
- 7.1.1.3. Sterkspruit (Origin), Johannesburg Taxi Rank (Destination) ecbrcud0121(3100K11000Z310201486)From Sterkspruit Taxi Rank join R726 towards Zastron, Wepener, Hobhouse, Ladybrand, turn left towards Marquard, Senekal, Arlington, Petrus Styn, Heilbron, Sasolburg, Vereeniging, via Germiston, or turn left and join R709 towards Tweespruit, Excelsior, Verkeerdevlei, turn right and join N1 towards Winburg, Ventersburg, Kroonstad, Johannesburg, or join R726 towards Ficksburg, Fouriesburg, Bethlehem, Warden, Standerton, Secunda, join N17 via Springs or join R392 via Lady Grey, join

R58 via Elliot, turn left and join R56 via Maclear, Tsolo, join N2 via Qumbu, Mount Frere, Mount Ayliff or join R726 via Kerstell, Qwaqwa, Harrismith, join N3 via Escourt, Pietermaritzburg, Pinetown, or join R56 via Mount Fletcher, Matatiele, Kokstad join N2 via Durban and join N3 to Johannesburg and return either way.

- 7.1.1.4. Rietfontein AA (Senqu Rural) (Origin), Sterkspruit (Destination) ecbrcud114(3202ZJ3100K100047946)From Reitfontein Majuba, Mlamli, Kroomspruit, via Voyizana, Ngquba, Lepotsa, Sterkspruit and return
- 7.1.1.5. Herschel AA (Senqu Rural) (Origin), Sterkspruit (Destination) ecbrcud113(32045C3100K100047945)From Herschel to Ntsimekweni, Manxeba, Silindeni, Sterkspruit and return
- 7.1.1.6. Sterkspruit (Origin), Rustenburg Taxi Rank(Rustenburg) (Destination) ecbrcud0095(3100K16000YJ10193682)From Sterkspruit Taxi Rank to Rustenburg join R726 via Zastron, Wepenaar, Hobhouse, Ladybrand, turn left via Marquard, Senekal, Arlington, Petrus Styn, Heilbron, Sasolburg, Vereeniging, Germiston, or turn left and join R709 via Tweespruit, Excelsior, Verkeedevlei, turn right and join N1 via Winburg, Ventersburg, Kronstad, Koppies, Vredefort, Parys, Vanderbjlpark, Foschville, Carletonville, Evaton, Nigel, Springs, Johannesburg, Krugersdorp, or join R726 via Dewetsdorp, join N8 via Bloemfontein (off loading) via Kimberly (off loading) or join N1 and take off-ramp via Brandfort, Theunissen, Virginia, Welkom, (off loading), Odendaalsrus, Bothaville, Wolmaranstad, Orkney, Klerksdorp, Stillfontein, Potchefstroon, ventersdorp, Koster, Derby to Rustenburg mines and return back either way.
- 7.1.1.7. Nomlengana (Senqu Rural) (Origin), Sterkspruit (Destination) ecbrcud110(320AKR3100K100047941)From Nomlengana to Dangershoek, Mabele, Makumsha, Bebeza Boemplaas, turn left to Pelandaba, Blinkana, then back to Majuba Tyinindini, turn left to Mfici back to Majuba, Mlamli, Kroomspruit, Sterkspruit and return.

3) THAB LESOBA VILLAGE, STERKSPRUIT, STERKSPRUIT, 9762 HERSCHEL UNITED TAXI

ukgn-new2/14 (29 Aug 2014)

ASSOCIATION

5) 1 x 18 (Seating) Gazette Number:

- 7.1.1.8. Jozana (Senqu Rural) (Origin), Sterkspruit (Destination) ecbrcud111(320AKS3100K100047942)From Jozana to Bensovale, Tienbank, Sterkspruit and return
- 1) AOECULB98973 2) LN KHWATSHA 4901110146086
- not available New OL
- 6)
- 7.1.) Proposed List of Routes
- 7.1.1.) Minibus taxi-type service
- 7.1.1.1. Jozana (Senqu Rural) (Origin), Sterkspruit (Destination) ecbrcud111(320AKS3100K100047942)From Jozana to Bensovale, Tienbank, Sterkspruit and return
- 7.1.1.2. Nomlengana (Senqu Rural) (Origin), Sterkspruit (Destination) ecbrcud110(320AKR3100K100047941)From Nomlengana to Dangershoek, Mabele, Makumsha, Bebeza Boemplaas, turn left to Pelandaba, Blinkana, then back to Majuba Tyinindini, turn left to Mfici back to Majuba, Mlamli, Kroomspruit, Sterkspruit and return.
- 7.1.1.3. Rietfontein AA (Senqu Rural) (Origin), Sterkspruit (Destination) ecbrcud114(3202ZJ3100K100047946)From Reitfontein Majuba, Mlamli, Kroomspruit, via Voyizana, Ngquba, Lepotsa, Sterkspruit and return
- 7.1.1.4. Herschel AA (Senqu Rural) (Origin), Sterkspruit (Destination) ecbrcud113(32045C3100K100047945)From Herschel to Ntsimekweni, Manxeba, Silindeni, Sterkspruit and return
- 7.1.1.5. Sterkspruit (Origin), Rustenburg (Destination) ecbrcud01122(3100K16100IN10201487)From Sterkspruit Taxi Rank join R726 via Zastron, Wepener, Hobhouse, Ladybrand, turn left via Marquard, Senekal, Arlington, Petrus Styn, Heilbron, Sasolburg, Vereeniging, Germiston, or turn left and join R709 via Tweespruit, Excelsior, Verkeerdevlei, turn right and join N1 via Winburg, Ventersburg, Kroonstad, Koppies, Vredefort, Parys, Vanderbeilpark, Foschville, Carletonville, Evaton, Nigel, Springs, Johannesburg, Krugersdorp, or join R726 via Dewetsdorp, join N8 via Bloemfontein, (off loading), via Kimberly, (off loading), or join N1 and off-ramp and via Brandfort, Theunissen, Virginia, Welkom, (off-loading), Odendaalsrus, Bothaville, Wolmaranstad, Orkney, Klerksdorp, Stilfontein, Potchefstroom, Ventersdorp, Koster, Derby to Rustenburg mines, Ziniaville, Northem and return back either way
- 7.1.1.6. Sterkspruit (Origin), Johannesburg Taxi Rank (Destination) ecbrcud0121(3100K11000Z310201486)From Sterkspruit Taxi Rank join R726 towards Zastron, Wepener, Hobhouse, Ladybrand, turn left towards Marquard, Senekal, Arlington, Petrus Styn, Heilbron, Sasolburg, Vereeniging, via Germiston, or turn left and join R709 towards Tweespruit, Excelsior, Verkeerdevlei, turn right and join N1 towards Winburg, Ventersburg, Kroonstad, Johannesburg, or join R726 towards Ficksburg, Fouriesburg, Bethlehem, Warden, Standerton, Secunda, join N17 via Springs or join R392 via Lady Grey, join R58 via Elliot, turn left and join R56 via Maclear, Tsolo, join N2 via Qumbu, Mount Frere, Mount Ayliff or join R726 via Kerstell, Qwaqwa, Harrismith, join N3 via Escourt, Pietermaritzburg, Pinetown, or join R56 via Mount Fletcher, Matatiele, Kokstad join N2 via Durban and join N3 to Johannesburg and return either way.
- 7.1.1.7. Sterkspruit (Origin), Sterkspruit (Destination) ECBRCUD0116(3100K13100K100192458)From Musong, Qhoboshiyane, Tele Bridge, Hohobeng, Palmitfotein, Qhimirha, Rooiwal, St Terressa, Mbohili, Thabalisuba, turn left towards Makhethang

OR from Nomlengana towards Dangershoed, Mabele, Makumsha, Bebeza, Boemplaas, turn left towards Pelandaba, Blinkana, turn back towards Majuba, Tyinindini, turn left towards Mfici, Mlamli, Kroomspruit, OR from Jozana towards Bensovale, Tienbank OR from Mdlokovana, Nkopane, Tabakoloi, Zava, Naledi, Mbonisweni, turn left towards Coville, Hercshel, turn right towards Lady Grey, Herschel Smith, Bluegums, May, Bamboespruit OR towards Ntsimekweni, Manxeba, Silindeni, OR from Reitfontein Majuba, Mlamli, Kroomspruit via Voyizana, Ngquba, Lepotsa to Sterkspruit and return either way.

7.1.1.8. Sterkspruit (Origin), Cape Town Taxi Rank(Cape Town) (Destination) - ecbrcud0120(3100K14000WB10201485)From Sterkspruit join R392 via Aliwal North, Burgersdorp, Venterstad, Colesberg, join N1 via Hanover, Richmond, Beaufort West, or join R726 via Rouxville, Smithfield, Bethuli, or join N6 via Queenstown, Cathcart, Stutterheim, East London, or join R61 via Tarkastad, Steynsburg, Cradock, Cookhouse, Peterson, or join R58 via Barkly East, Elliot, Engcobo, join R61 via Mthatha, join N2 via Idutywa, Butterworth, join R63 via Komga, join N2 via King William's Town, Peddie, Grahamstown, Port Elizabeth, Humansdorp, Plettenbergbay, Knysna, George, or join R67 via Fort Beaufort, Adelaide, Somerset East, Graaff-Reinet, Aberdeen, Wilmore, Jourbetina, Mosselbay, Riversdale, Swellendam, Somerset West, or via Laingsburg, Worcester, Wellington, Ceres, Boland Areas, Kraaifontein, Robertson, Paarl, Stellenbosch, Bellville, Khayelitsha, Nyanga, Phillipi or join R31 via Barkly West, Danieskuil, Postmasburg, join N14 towards Upington, (off-loading), or join N12 towards Hopetown, Britstown, De Aar, join N10 towards Kakamas, Pofadder, Springbok, join N7 towards Garies, Klawer, Vredendal, Clanwilliam, Citrusdal, Calvinia, Southland, Williston, Carnavon to Cape Town and return either way.

1) AOECULB98975	2) NF CIVATHA 7405052031089	3) P.O. BOX 120, STERKSPRUIT, STERKSPRUIT, 9762 HERSCHEL UNITED TAXI ASSOCIATION
4) not available 6)	New OL	5) 1 x 18 (Seating) Gazette Number: ukgn-new2/14 (29 Aug 2014)

- 7.1.) Proposed List of Routes
- 7.1.1.) Minibus taxi-type service
- 7.1.1.1. Sterkspruit (Origin), Cape Town Taxi Rank(Cape Town) (Destination) ecbrcud0120(3100K14000WB10201485)From Sterkspruit join R392 via Aliwal North, Burgersdorp, Venterstad, Colesberg, join N1 via Hanover, Richmond, Beaufort West, or join R726 via Rouxville, Smithfield, Bethuli, or join N6 via Queenstown, Cathcart, Stutterheim, East London, or join R61 via Tarkastad, Steynsburg, Cradock, Cookhouse, Peterson, or join R58 via Barkly East, Elliot, Engcobo, join R61 via Mthatha, join N2 via Idutywa, Butterworth, join R63 via Komga, join N2 via King William's Town, Peddie, Grahamstown, Port Elizabeth, Humansdorp, Plettenbergbay, Knysna, George, or join R67 via Fort Beaufort, Adelaide, Somerset East, Graaff-Reinet, Aberdeen, Wilmore, Jourbetina, Mosselbay, Riversdale, Swellendam, Somerset West, or via Laingsburg, Worcester, Wellington, Ceres, Boland Areas, Kraaifontein, Robertson, Paarl, Stellenbosch, Bellville, Khayelitsha, Nyanga, Phillipi or join R31 via Barkly West, Danieskuil, Postmasburg, join N14 towards Upington, (off-loading), or join N12 towards Hopetown, Britstown, De Aar, join N10 towards Kakamas, Pofadder, Springbok, join N7 towards Garies, Klawer, Vredendal, Clanwilliam, Citrusdal, Calvinia, Southland, Williston, Carnavon to Cape Town and return either way.
- 7.1.1.2. Sterkspruit (Origin), Rustenburg Taxi Rank(Rustenburg) (Destination) ecbrcud0095(3100K16000YJ10193682)From Sterkspruit Taxi Rank to Rustenburg join R726 via Zastron, Wepenaar, Hobhouse, Ladybrand, turn left via Marquard, Senekal, Arlington, Petrus Styn, Heilbron, Sasolburg, Vereeniging, Germiston, or turn left and join R709 via Tweespruit, Excelsior, Verkeedevlei, turn right and join N1 via Winburg, Ventersburg, Kronstad, Koppies, Vredefort, Parys, Vanderbjlpark, Foschville, Carletonville, Evaton, Nigel, Springs, Johannesburg, Krugersdorp, or join R726 via Dewetsdorp, join N8 via Bloemfontein (off loading) via Kimberly (off loading) or join N1 and take off-ramp via Brandfort, Theunissen, Virginia, Welkom, (off loading), Odendaalsrus, Bothaville, Wolmaranstad, Orkney, Klerksdorp, Stillfontein, Potchefstroon, ventersdorp, Koster, Derby to Rustenburg mines and return back either way.
- 7.1.1.3. Sterkspruit (Origin), Sterkspruit (Destination) ECBRCUD0116(3100K13100K100192458)From Musong, Qhoboshiyane, Tele Bridge, Hohobeng, Palmitfotein, Qhimirha, Rooiwal, St Terressa, Mbohili, Thabalisuba, turn left towards Makhethang OR from Nomlengana towards Dangershoed, Mabele, Makumsha, Bebeza, Boemplaas, turn left towards Pelandaba, Blinkana, turn back towards Majuba, Tyinindini, turn left towards Mfici, Mlamli, Kroomspruit, OR from Jozana towards Bensovale, Tienbank OR from Mdlokovana, Nkopane, Tabakoloi, Zava, Naledi, Mbonisweni, turn left towards Coville, Hercshel, turn right towards Lady Grey, Herschel Smith, Bluegums, May, Bamboespruit OR towards Ntsimekweni, Manxeba, Silindeni, OR from Reitfontein Majuba, Mlamli, Kroomspruit via Voyizana, Ngquba, Lepotsa to Sterkspruit and return either way.
- 7.1.1.4. Sterkspruit (Origin), Johannesburg Taxi Rank (Destination) ecbrcud0121(3100K11000Z310201486)From Sterkspruit Taxi Rank join R726 towards Zastron, Wepener, Hobhouse, Ladybrand, turn left towards Marquard, Senekal, Arlington, Petrus Styn, Heilbron, Sasolburg, Vereeniging, via Germiston, or turn left and join R709 towards Tweespruit, Excelsior, Verkeerdevlei, turn right and join N1 towards Winburg, Ventersburg, Kroonstad, Johannesburg, or join R726 towards Ficksburg, Fouriesburg, Bethlehem, Warden, Standerton, Secunda, join N17 via Springs or join R392 via Lady Grey, join R58 via Elliot, turn left and join R56 via Maclear, Tsolo, join N2 via Qumbu, Mount Frere, Mount Ayliff or join R726 via Kerstell, Qwaqwa, Harrismith, join N3 via Escourt, Pietermaritzburg, Pinetown, or join R56 via Mount Fletcher, Matatiele, Kokstad join N2 via Durban and join N3 to Johannesburg and return either way.

- 7.1.1.5. Rietfontein AA (Senqu Rural) (Origin), Sterkspruit (Destination) ecbrcud114(3202ZJ3100K100047946)From Reitfontein Majuba, Mlamli, Kroomspruit, via Voyizana, Ngquba, Lepotsa, Sterkspruit and return
- 7.1.1.6. Herschel AA (Senqu Rural) (Origin), Sterkspruit (Destination) ecbrcud113(32045C3100K100047945)From Herschel to Ntsimekweni, Manxeba, Silindeni, Sterkspruit and return
- 7.1.1.7. Jozana (Senqu Rural) (Origin), Sterkspruit (Destination) ecbrcud111(320AKS3100K100047942)From Jozana to Bensovale, Tienbank, Sterkspruit and return
- AOECULB98977 2) BONGINKOSI THESHWA 74090260080823) P.O BOX 27, MACLEAR, MACLEAR, 5480 Maclear Taxi Association
   LECULB61479 Amendment of Route 5) 1 x 14 (Seating)
   Gazette Number: ukgn-new2/14 (29 Aug 2014)

## 7.1.) Proposed List of Routes

- 7.1.1.) Minibus taxi-type service
- 7.1.1.1. Maclear (Origin), Cape Town CBD (City of Cape Town) (Destination) ecbrcud054(3100CE4209SS10046337)From Maclear Rank, along R396, along R56 via Molteno, join N9 to Aberdeen, along R61 to Beaufort West, along N1 via Laingsburg to authorized Cape Town Rank and return.
- 7.1.1.2. Maclear (Origin), Cape Town CBD (City of Cape Town) (Destination) ecbrcud055(3100CE4209SS10046338)From Maclear Rank, along R396, along R56 via Molteno, join via Aberdeen and Willowmore, join N12 to George, along N2 via Mossel Bay and Somerset West to authorized Cape Town Rank and return.
- 7.1.1.3. Maclear (Origin), Cape Town CBD (City of Cape Town) (Destination) ecbrcud056(3100CE4209SS10046339)From Maclear Rank, along R396 via Tsolo, join N2 via Butterworth to East London, along R72 via Port Alfred, join N2 via Port Elizabeth and Somerset West to authorized Cape Town Rank and return.
- 7.1.1.4. Maclear (Origin), Welkom (Destination) ecbrcud057(3100CE7100MF10046340)From Maclear Rank, along R396, along R56 to Elliot, along R58 via Lady Grey to Aliwal North, along N6, join N1 bypassing Bloemfontein, join R73 to Virginia, along R30 to authorized Welkom Rank and return.
- 7.1.1.5. Maclear (Origin), Johannesburg Other (Johannesburg South) (Destination) ecbrcud058(3100CE12059J10046342)From Maclear Rank, along R396, along R56 to Elliot, along R58 via Lady Grey to Aliwal North, along N6, join N1 bypassing Bloemfontein, join R73 to Virginia, along R30 via Welkom to Klerksdorp, along N12 via Potchefstroom to authorized Johannesburg Rank and return.
- 7.1.1.6. Maclear (Origin), Johannesburg Other (Johannesburg South) (Destination) ecbrcud059(3100CE12059J10046343)From Maclear Rank, along R396, along R56 to Elliot, along R58 via Lady Grey to Aliwal North, along N6, join N1 bypassing Bloemfontein, join R73 to Virginia, along R30 to Welkom, along R34 to Kroonstad, along N1 to authorized Johannesburg Rank and return.
- 7.1.1.7. Maclear (Origin), Durban Metro (Destination) ecbrcud060(3100CE21004R10046344)From Maclear Rank, along R396 via Tsolo, join N2 via Umtata and Port Shepstone to authorized Durban Rank and return.
- 7.1.1.8. Maclear (Origin), Mount Fletcher (Destination) ecbrcud051(3100CE3100EH00046333)From Maclear Rank, along R396, join R56 to Mount Fletcher and return.
- 7.1.1.9. Maclear (Origin), Maclear (Destination) ecbrcud049(3100CE3100CE00046331)From Maclear Rank, along unmarked gravel roads to Tsitsana, Ramatiya, Goji, Mdeni, Ngqayi and Mdakana Villages and return.
- 7.1.1.1 Maclear (Origin), Ugie (Destination) ecbrcud050(3100CE3100L800046332)From Maclear Rank, along R396, join R56 to Ugie Rank and return.
- 7.1.1.1 Maclear (Origin), Elliot (Destination) ecbrcud052(3100CE31005410046334)From Maclear Rank, along R396, join R56 to Elliot Rank and return.
- 7.1.1.1 Maclear (Origin), Tsolo (Destination) ecbrcud053(3100CE3100L010046336)From Maclear Rank, along R396 to Tsolo and return.
- 7.1.1.1 Maclear Taxi Rank (Origin), Cape Town Taxi Rank(Cape Town) (Destination) ecbrcud0062(30014C4000WB10201474)From Maclear Taxi Rank join R56 via Ugie, Elliot, Dordrecht, Molteno, Steynsburg, Middleburg, Hanover, join N1 via Richmond, Three-Sisters, or via Cala, Lady-Frere, Queenstown, Tarkastad, Cradock, join N10 towards Graaff-Reinet, Aberdeen, Beaufort-West, join N1 via Prince Albert, Laingsburg, Touws-River, Ceres, Worcester, Paarl, Bellville, Strand, or via Engcobo, join R61 via Tsomo, Ngqamakwe, or via Tsolo, join N2 via Mthatha, Idutywa, Butterworth, join R63 via Komga, take N2 via King William's Town, Alice, Fort Beaufort, Adelaide,

Bedford, Cookhouse, Somerset-East, Pearston, or join N2 via Ndabakazi, East London, join R72 via Port Alfred, Alexandria, join N2 via Port Elizabeth, Humansdorp, Plettenbergbay, Knysna, George, Mosselbay, Albertina, Riversdale, Heideberg, Swellendam, Riversonderend, Caledon, Boitriver, Grabouw, Somerset West, Khayelitsha, or via Hermanus along R320 along N2 join R60 via Ashton, Robertson to Cape Town Taxi Rank and return either way on the same route.

- 7.1.1.1 Maclear Taxi Rank (Origin), Durban Taxi Rank (Destination) ecbrcud0063(30014C20018410201475)From Maclear Taxi Rank, via Tsolo join N2 via Qumbu, Mount Frere, Mount Ayliff, Kokstad, Harding, Port-Shepstone, Umzinto, Amanzimtoti, Isipingo, or join R56 via Umzimkhulu, Ixopo, Richmond, Pietermaritzburg, Greytown, Dundee, Vryheid, join R34 via Empangeni to Durban Taxi Rank and return either way on the same route.
- 7.1.1.1 Maclear Taxi Rank (Origin), Johannesburg Taxi Rank (Destination) ecbrcud0061(30014C1000Z310201471)From Maclear Taxi Rank join R56 via Ugie, Elliot, Barkly East, Lady Grey, Aliwal North, join N6 via Smithfield, Redersburg, join N1 via Bloemfontein, Ventersdorp, Kroonstad, Vereeniging, or via Sterkspruit, Zastron, Wepener, join R26 via Hobhouse, Lady-Brand, Clocolan, Winburg, Senekal, Lindley, join R57 via Hilbrow, join R34 via Frankfort, join N3 via Villiers, Meyerton, or via Brandfort, join R30 via Theunissen, Virginia, Welkom, Odendaalsrus, Bothaville, Orkney, Klerksdorp, Potchefstroom, Fochville, Carletonville, Rustenburg, join R510 via Thabazimbi, Makopane, Polokwane, join N1 or via Mount Fletcher, Matatiele, Kokstad, Franklin, Underberg, Bulwer, join N3 via Howick, Mooi River, Escourt, Harrismith, Warden, Cornelia to Johannesburg Taxi Rank and return either way on the same route.
- 7.1.1.1 Maclear (Origin), Maclear (Destination) ecbrcud0064(3100CE3100CE00201477)From Maclear Taxi Rank via Mdeni, Hlankomo, Tsitsana, Koloni, Magedla, Katkop, Chavy Chase, Kete-kete, Ngxaxha, Goekge, or from Maclear via Drayini, Ramatiya, Ngqayi, Diphini, Nyango, Maladini, Hlangalane, Upper Khohlopo, or from Maclear via Ntokozweni, Ugie Location, New Rest, Robern Island, Dunuda, Bhekela, Takalane, Bholeni, Ngcembu, Gqaqhala, Mbidlane, or from Maclear via Hopedale, Ngcele, Ntywenka, Somerville, St Augustine, Mncwangele, Mbonisweni and return either way on the same route.
- 7.2.) Current List of Routes
- 7.2.1.) Minibus taxi-type service
- 7.2.1.1. Maclear (Origin), Maclear (Destination) ecbrcud049(3100CE3100CE00046331)From Maclear Rank, along unmarked gravel roads to Tsitsana, Ramatiya, Goji, Mdeni, Ngqayi and Mdakana Villages and return.
- 7.2.1.2. Maclear (Origin), Ugie (Destination) ecbrcud050(3100CE3100L800046332)From Maclear Rank, along R396, join R56 to Ugie Rank and return.
- 7.2.1.3. Maclear (Origin), Mount Fletcher (Destination) ecbrcud051(3100CE3100EH00046333)From Maclear Rank, along R396, join R56 to Mount Fletcher and return.
- 7.2.1.4. Maclear (Origin), Elliot (Destination) ecbrcud052(3100CE31005410046334)From Maclear Rank, along R396, join R56 to Elliot Rank and return.
- 7.2.1.5. Maclear (Origin), Tsolo (Destination) ecbrcud053(3100CE3100L010046336)From Maclear Rank, along R396 to Tsolo and return.
- 7.2.1.6. Maclear (Origin), Cape Town CBD (City of Cape Town) (Destination) ecbrcud055(3100CE4209SS10046338)From Maclear Rank, along R396, along R56 via Molteno, join via Aberdeen and Willowmore, join N12 to George, along N2 via Mossel Bay and Somerset West to authorized Cape Town Rank and return.
- 7.2.1.7. Maclear (Origin), Johannesburg Other (Johannesburg South) (Destination) ecbrcud059(3100CE12059J10046343)From Maclear Rank, along R396, along R56 to Elliot, along R58 via Lady Grey to Aliwal North, along N6, join N1 bypassing Bloemfontein, join R73 to Virginia, along R30 to Welkom, along R34 to Kroonstad, along N1 to authorized Johannesburg Rank and return.
- 7.2.1.8. Maclear (Origin), Durban Metro (Destination) ecbrcud060(3100CE21004R10046344)From Maclear Rank, along R396 via Tsolo, join N2 via Umtata and Port Shepstone to authorized Durban Rank and return.

1) AOECULB98984	2) PHINDILE MTHUTHUZELI NTOYI
	7604085554089
<ol><li>not available</li></ol>	New OL
6)	

3) PO.BOX 399, STERKSPRUIT, STERKSPRUIT, 9762

5) 1 x 21 (Seating) Gazette Number: ukgn-new2/14 (29 Aug 2014)

7.1.) Proposed List of Routes

7.1.1.) Charter service

7.1.1.1. Sterkspruit (Origin), Sterkspruit (Destination) - ecbrcudchar0004(3100K13100K100131364)The conveyence of persons and their personal effects on pre-arranged trips from Sterkspruit to points within the boundaries of South Africa and return

3) PO.BOX 399, STERKSPRUIT, STERKSPRUIT, 9762

Gazette Number: ukgn-new2/14 (29 Aug 2014)

- 1) AOECULB98985 2) PHINDILE MTHUTHUZELI NTOYI 7604085554089
- 4) not available New OL

6)

7.1.) Proposed List of Routes

7.1.1.) Charter service

7.1.1.1. Sterkspruit (Origin), Sterkspruit (Destination) - ecbrcudchar0004(3100K13100K100131364)The conveyence of persons and their personal effects on pre-arranged trips from Sterkspruit to points within the boundaries of South Africa and return

5) 1 x 21 (Seating)

1) AOECULB98986	2) THEMBINKOSI SKOMOLO	3) QUIMERA STORE, PALMIETFONTEIN,
	8108076020083	STERKSPRUIT, 9762 HERSCHEL UNITED TAXI
		ASSOCIATION
<ol><li>not available</li></ol>	New OL	5) 1 x 15 (Seating)
6)		Gazette Number: ukgn-new2/14 (29 Aug 2014)

- 7.1.) Proposed List of Routes
- 7.1.1.) Minibus taxi-type service
- 7.1.1.1. Sterkspruit (Origin), Cape Town Taxi Rank(Cape Town) (Destination) ecbrcud0120(3100K14000WB10201485)From Sterkspruit join R392 via Aliwal North, Burgersdorp, Venterstad, Colesberg, join N1 via Hanover, Richmond, Beaufort West, or join R726 via Rouxville, Smithfield, Bethuli, or join N6 via Queenstown, Cathcart, Stutterheim, East London, or join R61 via Tarkastad, Steynsburg, Cradock, Cookhouse, Peterson, or join R58 via Barkly East, Elliot, Engcobo, join R61 via Mthatha, join N2 via Idutywa, Butterworth, join R63 via Komga, join N2 via King William's Town, Peddie, Grahamstown, Port Elizabeth, Humansdorp, Plettenbergbay, Knysna, George, or join R67 via Fort Beaufort, Adelaide, Somerset East, Graaff-Reinet, Aberdeen, Wilmore, Jourbetina, Mosselbay, Riversdale, Swellendam, Somerset West, or via Laingsburg, Worcester, Wellington, Ceres, Boland Areas, Kraaifontein, Robertson, Paarl, Stellenbosch, Bellville, Khayelitsha, Nyanga, Phillipi or join R31 via Barkly West, Danieskuil, Postmasburg, join N14 towards Upington, (off-loading), or join N12 towards Hopetown, Britstown, De Aar, join N10 towards Kakamas, Pofadder, Springbok, join N7 towards Garies, Klawer, Vredendal, Clanwilliam, Citrusdal, Calvinia, Southland, Williston, Carnavon to Cape Town and return either way.
- 7.1.1.2. Sterkspruit (Origin), Sterkspruit (Destination) ECBRCUD0116(3100K13100K100192458)From Musong, Qhoboshiyane, Tele Bridge, Hohobeng, Palmitfotein, Qhimirha, Rooiwal, St Terressa, Mbohili, Thabalisuba, turn left towards Makhethang OR from Nomlengana towards Dangershoed, Mabele, Makumsha, Bebeza, Boemplaas, turn left towards Pelandaba, Blinkana, turn back towards Majuba, Tyinindini, turn left towards Mfici, Mlamli, Kroomspruit, OR from Jozana towards Bensovale, Tienbank OR from Mdlokovana, Nkopane, Tabakoloi, Zava, Naledi, Mbonisweni, turn left towards Coville, Hercshel, turn right towards Lady Grey, Herschel Smith, Bluegums, May, Bamboespruit OR towards Ntsimekweni, Manxeba, Silindeni, OR from Reitfontein Majuba, Mlamli, Kroomspruit via Voyizana, Ngquba, Lepotsa to Sterkspruit and return either way.
- 7.1.1.3. Sterkspruit (Origin), Johannesburg Taxi Rank (Destination) ecbrcud0121(3100K11000Z310201486)From Sterkspruit Taxi Rank join R726 towards Zastron, Wepener, Hobhouse, Ladybrand, turn left towards Marquard, Senekal, Arlington, Petrus Styn, Heilbron, Sasolburg, Vereeniging, via Germiston, or turn left and join R709 towards Tweespruit, Excelsior, Verkeerdevlei, turn right and join N1 towards Winburg, Ventersburg, Kroonstad, Johannesburg, or join R726 towards Ficksburg, Fouriesburg, Bethlehem, Warden, Standerton, Secunda, join N17 via Springs or join R392 via Lady Grey, join R58 via Elliot, turn left and join R56 via Maclear, Tsolo, join N2 via Qumbu, Mount Frere, Mount Ayliff or join R726 via Kerstell, Qwaqwa, Harrismith, join N3 via Escourt, Pietermaritzburg, Pinetown, or join R56 via Mount Fletcher, Matatiele, Kokstad join N2 via Durban and join N3 to Johannesburg and return either way.
- 7.1.1.4. Sterkspruit (Origin), Rustenburg Taxi Rank(Rustenburg) (Destination) ecbrcud0095(3100K16000YJ10193682)From Sterkspruit Taxi Rank to Rustenburg join R726 via Zastron, Wepenaar, Hobhouse, Ladybrand, turn left via Marquard, Senekal, Arlington, Petrus Styn, Heilbron, Sasolburg, Vereeniging, Germiston, or turn left and join R709 via Tweespruit, Excelsior, Verkeedevlei, turn right and join N1 via Winburg, Ventersburg, Kronstad, Koppies, Vredefort, Parys, Vanderbjlpark, Foschville, Carletonville, Evaton, Nigel, Springs, Johannesburg, Krugersdorp, or join R726 via Dewetsdorp, join N8 via Bloemfontein (off loading) via Kimberly (off loading) or join N1 and take off-ramp via Brandfort, Theunissen, Virginia, Welkom, (off loading), Odendaalsrus, Bothaville, Wolmaranstad, Orkney, Klerksdorp, Stillfontein, Potchefstroon, ventersdorp, Koster, Derby to Rustenburg mines and return back either way.
- 7.1.1.5. Jozana (Senqu Rural) (Origin), Sterkspruit (Destination) ecbrcud111(320AKS3100K100047942)From Jozana to

Bensovale, Tienbank, Sterkspruit and return

- 7.1.1.6. Mdlokovana (Senqu Rural) (Origin), Bamboespruit (Senqu Rural) (Destination) ecbrcud112(320AKT320AKU00047943)From Mdlokovana, Nkopane, Tabakoloi, Zava, Naledi, Mbonisweni, turn left to Coville, Hercshel, turn right to Lady Grey, back to Herschel Smith, Bluegums, May, Bamboespruit abd return.
- 7.1.1.7. Herschel AA (Senqu Rural) (Origin), Sterkspruit (Destination) ecbrcud113(32045C3100K100047945)From Herschel to Ntsimekweni, Manxeba, Silindeni, Sterkspruit and return
- 7.1.1.8. Rietfontein AA (Senqu Rural) (Origin), Sterkspruit (Destination) ecbrcud114(3202ZJ3100K100047946)From Reitfontein Majuba, Mlamli, Kroomspruit, via Voyizana, Ngquba, Lepotsa, Sterkspruit and return

5) 1 x 13 (Seating)

Gazette Number:

3) P.O. BOX 120, ESILINDILI, STERKSPRUIT, 9762

ukgn-new2/14 (29 Aug 2014)

HERSCHEL UNITED TAXI ASSOCIATION

1) AOECULB98987 2) SIYABULELA MBAYIMBAYI

8112025557088 t available New Ol

4) not available New

6)

7.1.) Proposed List of Routes

7.1.1.) Minibus taxi-type service

- 7.1.1.1. Herschel AA (Senqu Rural) (Origin), Sterkspruit (Destination) ecbrcud113(32045C3100K100047945)From Herschel to Ntsimekweni, Manxeba, Silindeni, Sterkspruit and return
- 7.1.1.2. Jozana (Senqu Rural) (Origin), Sterkspruit (Destination) ecbrcud111(320AKS3100K100047942)From Jozana to Bensovale, Tienbank, Sterkspruit and return
- 7.1.1.3. Nomlengana (Senqu Rural) (Origin), Sterkspruit (Destination) ecbrcud110(320AKR3100K100047941)From Nomlengana to Dangershoek, Mabele, Makumsha, Bebeza Boemplaas, turn left to Pelandaba, Blinkana, then back to Majuba Tyinindini, turn left to Mfici back to Majuba, Mlamli, Kroomspruit, Sterkspruit and return.
- 7.1.1.4. Rietfontein AA (Senqu Rural) (Origin), Sterkspruit (Destination) ecbrcud114(3202ZJ3100K100047946)From Reitfontein Majuba, Mlamli, Kroomspruit, via Voyizana, Ngquba, Lepotsa, Sterkspruit and return
- 7.1.1.5. Sterkspruit (Origin), Johannesburg Taxi Rank (Destination) ecbrcud0121(3100K11000Z310201486)From Sterkspruit Taxi Rank join R726 towards Zastron, Wepener, Hobhouse, Ladybrand, turn left towards Marquard, Senekal, Arlington, Petrus Styn, Heilbron, Sasolburg, Vereeniging, via Germiston, or turn left and join R709 towards Tweespruit, Excelsior, Verkeerdevlei, turn right and join N1 towards Winburg, Ventersburg, Kroonstad, Johannesburg, or join R726 towards Ficksburg, Fouriesburg, Bethlehem, Warden, Standerton, Secunda, join N17 via Springs or join R392 via Lady Grey, join R58 via Elliot, turn left and join R56 via Maclear, Tsolo, join N2 via Qumbu, Mount Frere, Mount Ayliff or join R726 via Kerstell, Qwaqwa, Harrismith, join N3 via Escourt, Pietermaritzburg, Pinetown, or join R56 via Mount Fletcher, Matatiele, Kokstad join N2 via Durban and join N3 to Johannesburg and return either way.
- 7.1.1.6. Sterkspruit (Origin), Sterkspruit (Destination) ECBRCUD0116(3100K13100K100192458)From Musong, Qhoboshiyane, Tele Bridge, Hohobeng, Palmitfotein, Qhimirha, Rooiwal, St Terressa, Mbohili, Thabalisuba, turn left towards Makhethang OR from Nomlengana towards Dangershoed, Mabele, Makumsha, Bebeza, Boemplaas, turn left towards Pelandaba, Blinkana, turn back towards Majuba, Tyinindini, turn left towards Mfici, Mlamli, Kroomspruit, OR from Jozana towards Bensovale, Tienbank OR from Mdlokovana, Nkopane, Tabakoloi, Zava, Naledi, Mbonisweni, turn left towards Coville, Hercshel, turn right towards Lady Grey, Herschel Smith, Bluegums, May, Bamboespruit OR towards Ntsimekweni, Manxeba, Silindeni, OR from Reitfontein Majuba, Mlamli, Kroomspruit via Voyizana, Ngquba, Lepotsa to Sterkspruit and return either way.
- 7.1.1.7. Sterkspruit (Origin), Rustenburg (Destination) ecbrcud01122(3100K16100IN10201487)From Sterkspruit Taxi Rank join R726 via Zastron, Wepener, Hobhouse, Ladybrand, turn left via Marquard, Senekal, Arlington, Petrus Styn, Heilbron, Sasolburg, Vereeniging, Germiston, or turn left and join R709 via Tweespruit, Excelsior, Verkeerdevlei, turn right and join N1 via Winburg, Ventersburg, Kroonstad, Koppies, Vredefort, Parys, Vanderbeilpark, Foschville, Carletonville, Evaton, Nigel, Springs, Johannesburg, Krugersdorp, or join R726 via Dewetsdorp, join N8 via Bloemfontein, (off loading), via Kimberly, (off loading), or join N1 and off-ramp and via Brandfort, Theunissen, Virginia, Welkom, (off-loading), Odendaalsrus, Bothaville, Wolmaranstad, Orkney, Klerksdorp, Stilfontein, Potchefstroom, Ventersdorp, Koster, Derby to Rustenburg mines, Ziniaville, Northem and return back either way
- 7.1.1.8. Sterkspruit (Origin), Cape Town Taxi Rank(Cape Town) (Destination) ecbrcud0120(3100K14000WB10201485)From Sterkspruit join R392 via Aliwal North, Burgersdorp, Venterstad, Colesberg, join N1 via Hanover, Richmond, Beaufort West, or join R726 via Rouxville, Smithfield, Bethuli, or join N6 via Queenstown, Cathcart, Stutterheim, East London, or join R61 via Tarkastad, Steynsburg, Cradock, Cookhouse, Peterson, or join R58 via Barkly East, Elliot, Engcobo, join R61 via Mthatha, join N2 via Idutywa, Butterworth, join R63 via Komga, join N2 via King William's Town, Peddie, Grahamstown, Port Elizabeth, Humansdorp, Plettenbergbay, Knysna, George, or join R67 via Fort Beaufort, Adelaide, Somerset East, Graaff-Reinet, Aberdeen, Wilmore, Jourbetina, Mosselbay, Riversdale, Swellendam, Somerset West, or via Laingsburg, Worcester, Wellington, Ceres, Boland Areas, Kraaifontein, Robertson, Paarl, Stellenbosch, Bellville,

Khayelitsha, Nyanga, Phillipi or join R31 via Barkly West, Danieskuil, Postmasburg, join N14 towards Upington, (off-loading), or join N12 towards Hopetown, Britstown, De Aar, join N10 towards Kakamas, Pofadder, Springbok, join N7 towards Garies, Klawer, Vredendal, Clanwilliam, Citrusdal, Calvinia, Southland, Williston, Carnavon to Cape Town and return either way.

5) 1 x 13 (Seating)

Gazette Number:

3) P.O. BOX 322, STERKSPRUIT, STERKSPRUIT, 9762 HERSCHEL UNITED TAXI ASSOCIATION

ukgn-new2/14 (29 Aug 2014)

1) AOECULB98988 2) L.C. MAKAMBA 7301080890085

4) not availableNew OL6)

7.1.) Proposed List of Routes

- 7.1.1.) Minibus taxi-type service
- 7.1.1.1. Sterkspruit (Origin), Cape Town Taxi Rank(Cape Town) (Destination) ecbrcud0120(3100K14000WB10201485)From Sterkspruit join R392 via Aliwal North, Burgersdorp, Venterstad, Colesberg, join N1 via Hanover, Richmond, Beaufort West, or join R726 via Rouxville, Smithfield, Bethuli, or join N6 via Queenstown, Cathcart, Stutterheim, East London, or join R61 via Tarkastad, Steynsburg, Cradock, Cookhouse, Peterson, or join R58 via Barkly East, Elliot, Engcobo, join R61 via Mthatha, join N2 via Idutywa, Butterworth, join R63 via Komga, join N2 via King William's Town, Peddie, Grahamstown, Port Elizabeth, Humansdorp, Plettenbergbay, Knysna, George, or join R67 via Fort Beaufort, Adelaide, Somerset East, Graaff-Reinet, Aberdeen, Wilmore, Jourbetina, Mosselbay, Riversdale, Swellendam, Somerset West, or via Laingsburg, Worcester, Wellington, Ceres, Boland Areas, Kraaifontein, Robertson, Paarl, Stellenbosch, Bellville, Khayelitsha, Nyanga, Phillipi or join R31 via Barkly West, Danieskuil, Postmasburg, join N14 towards Upington, (off-loading), or join N12 towards Hopetown, Britstown, De Aar, join N10 towards Kakamas, Pofadder, Springbok, join N7 towards Garies, Klawer, Vredendal, Clanwilliam, Citrusdal, Calvinia, Southland, Williston, Carnavon to Cape Town and return either way.
- 7.1.1.2. Sterkspruit (Origin), Sterkspruit (Destination) ECBRCUD0116(3100K13100K100192458)From Musong, Qhoboshiyane, Tele Bridge, Hohobeng, Palmitfotein, Qhimirha, Rooiwal, St Terressa, Mbohili, Thabalisuba, turn left towards Makhethang OR from Nomlengana towards Dangershoed, Mabele, Makumsha, Bebeza, Boemplaas, turn left towards Pelandaba, Blinkana, turn back towards Majuba, Tyinindini, turn left towards Mfici, Mlamli, Kroomspruit, OR from Jozana towards Bensovale, Tienbank OR from Mdlokovana, Nkopane, Tabakoloi, Zava, Naledi, Mbonisweni, turn left towards Coville, Hercshel, turn right towards Lady Grey, Herschel Smith, Bluegums, May, Bamboespruit OR towards Ntsimekweni, Manxeba, Silindeni, OR from Reitfontein Majuba, Mlamli, Kroomspruit via Voyizana, Ngquba, Lepotsa to Sterkspruit and return either way.
- 7.1.1.3. Sterkspruit (Origin), Johannesburg Taxi Rank (Destination) ecbrcud0121(3100K11000Z310201486)From Sterkspruit Taxi Rank join R726 towards Zastron, Wepener, Hobhouse, Ladybrand, turn left towards Marquard, Senekal, Arlington, Petrus Styn, Heilbron, Sasolburg, Vereeniging, via Germiston, or turn left and join R709 towards Tweespruit, Excelsior, Verkeerdevlei, turn right and join N1 towards Winburg, Ventersburg, Kroonstad, Johannesburg, or join R726 towards Ficksburg, Fouriesburg, Bethlehem, Warden, Standerton, Secunda, join N17 via Springs or join R392 via Lady Grey, join R58 via Elliot, turn left and join R56 via Maclear, Tsolo, join N2 via Qumbu, Mount Frere, Mount Ayliff or join R726 via Kerstell, Qwaqwa, Harrismith, join N3 via Escourt, Pietermaritzburg, Pinetown, or join R56 via Mount Fletcher, Matatiele, Kokstad join N2 via Durban and join N3 to Johannesburg and return either way.
- 7.1.1.4. Sterkspruit (Origin), Rustenburg Taxi Rank (Rustenburg) (Destination) ecbrcud0095(3100K16000YJ10193682)From Sterkspruit Taxi Rank to Rustenburg join R726 via Zastron, Wepenaar, Hobhouse, Ladybrand, turn left via Marquard, Senekal, Arlington, Petrus Styn, Heilbron, Sasolburg, Vereeniging, Germiston, or turn left and join R709 via Tweespruit, Excelsior, Verkeedevlei, turn right and join N1 via Winburg, Ventersburg, Kronstad, Koppies, Vredefort, Parys, Vanderbjlpark, Foschville, Carletonville, Evaton, Nigel, Springs, Johannesburg, Krugersdorp, or join R726 via Dewetsdorp, join N8 via Bloemfontein (off loading) via Kimberly (off loading) or join N1 and take off-ramp via Brandfort, Theunissen, Virginia, Welkom, (off loading), Odendaalsrus, Bothaville, Wolmaranstad, Orkney, Klerksdorp, Stillfontein, Potchefstroon, ventersdorp, Koster, Derby to Rustenburg mines and return back either way.
- 7.1.1.5. Rietfontein AA (Senqu Rural) (Origin), Sterkspruit (Destination) ecbrcud114(3202ZJ3100K100047946)From Reitfontein Majuba, Mlamli, Kroomspruit, via Voyizana, Ngquba, Lepotsa, Sterkspruit and return
- 7.1.1.6. Mdlokovana (Senqu Rural) (Origin), Bamboespruit (Senqu Rural) (Destination) ecbrcud112(320AKT320AKU00047943)From Mdlokovana, Nkopane, Tabakoloi, Zava, Naledi, Mbonisweni, turn left to Coville, Hercshel, turn right to Lady Grey, back to Herschel Smith, Bluegums, May, Bamboespruit abd return.
- 7.1.1.7. Jozana (Senqu Rural) (Origin), Sterkspruit (Destination) ecbrcud111(320AKS3100K100047942)From Jozana to Bensovale, Tienbank, Sterkspruit and return
- 7.1.1.8. Herschel AA (Senqu Rural) (Origin), Sterkspruit (Destination) ecbrcud113(32045C3100K100047945)From Herschel to Ntsimekweni, Manxeba, Silindeni, Sterkspruit and return

9767

5) 1 x 64 (Seating) Gazette Number:

3) P.O BOX 68, PALMIETFONTTEIN, STERKSPRUIT,

ukgn-new2/14 (29 Aug 2014)

1) AOECULB98989	2) LENTSOE CLIFFORD NYELIMANE
	5208175833080

4) not available New OL

6)

- 7.1.) Proposed List of Routes

7.1.1.) Scheduled service

7.1.1.1. Senqu Rural (Origin), Cape Town CBD (City of Cape Town) (Destination) ecbrcudbusr0046(3100JA4209SS10150593)Persons and their personal effects on a particular bus route from from Telle bridge (Senqu) to Sterkspruit bus rank, from Sterkspruit join R58 to Aliwal North, Burgersdorp turn right to Venterstad, Novelsport straight to Colesburg join N1 to Hanover, Richmond, Three Sisters, Paarl straight N1 turn left to join R300 staight to Stock road bus rank in Cape Town and return via the same route.

- 7.1.2.) Charter service
- 7.1.2.1. Sterkspruit (Origin), Sterkspruit (Destination) ecbrcudchar0004(3100K13100K100131364)The conveyence of persons and their personal effects on pre-arranged trips from Sterkspruit to points within the boundaries of South Africa and return

1) AOECULB98991	2) NKITI SAMUEL MASHIYA	3) 442 BLOCK C, MOLOISANE STREET, ALIWAL
	5812285863083	NORTH, 9750
<ol><li>not available</li></ol>	New OL	5) 1 x 14 (Seating)
6)		Gazette Number: ukgn-new2/14 (29 Aug 2014)

7.1.) Proposed List of Routes

7.1.1.) Scholar Transport

7.1.1.1. Aliwal North (Origin), Aliwal North (Destination) - ecbrcudle119(31000D31000D0165650)Conveyance of learners and educators and their personal effects from Vergenoeg location, via Dukathole location, via Area thirteen, via Hilton to Aliwal – North(Pelomosa primary School,Egqili Secondary School, Alheit van der Merwe primary school and Aliwal – North Primary School and return via the same route and back as per attached contract/s.

- 7.1.2.) Charter service
- 7.1.2.1. Aliwal North (Origin), Aliwal North (Destination) ecbrcudchar0001(31000D31000D00128165)The conveyence of persons and their personal effect on pre-arranged trips from Aliwal North to points situated within the Republic of South Africa and return with the same persons, subject to specified conditions.

1) AOECULB98995	2) Phumelela Bonifacious Taitai	3) Mkhunyazo Village, P.O. Blikana, Sterkspruit, 9762
	7707125373087	HERSCHEL UNITED TAXI ASSOCIATION
<ol><li>not available</li></ol>	New OL	5) 1 x 21 (Seating)
6)		Gazette Number: ukgn-new2/14 (29 Aug 2014)

7.1.) Proposed List of Routes

- 7.1.1.) Minibus taxi-type service
- 7.1.1.1. Sterkspruit (Origin), Rustenburg Taxi Rank(Rustenburg) (Destination) ecbrcud0095(3100K16000YJ10193682)From Sterkspruit Taxi Rank to Rustenburg join R726 via Zastron, Wepenaar, Hobhouse, Ladybrand, turn left via Marquard, Senekal, Arlington, Petrus Styn, Heilbron, Sasolburg, Vereeniging, Germiston, or turn left and join R709 via Tweespruit, Excelsior, Verkeedevlei, turn right and join N1 via Winburg, Ventersburg, Kronstad, Koppies, Vredefort, Parys, Vanderbjlpark, Foschville, Carletonville, Evaton, Nigel, Springs, Johannesburg, Krugersdorp, or join R726 via Dewetsdorp, join N8 via Bloemfontein (off loading) via Kimberly (off loading) or join N1 and take off-ramp via Brandfort, Theunissen, Virginia, Welkom, (off loading), Odendaalsrus, Bothaville, Wolmaranstad, Orkney, Klerksdorp, Stillfontein, Potchefstroon, ventersdorp, Koster, Derby to Rustenburg mines and return back either way.
- 7.1.1.2. Sterkspruit (Origin), Sterkspruit (Destination) ECBRCUD0116(3100K13100K100192458)From Musong, Qhoboshiyane, Tele Bridge, Hohobeng, Palmitfotein, Qhimirha, Rooiwal, St Terressa, Mbohili, Thabalisuba, turn left towards Makhethang OR from Nomlengana towards Dangershoed, Mabele, Makumsha, Bebeza, Boemplaas, turn left towards Pelandaba, Blinkana, turn back towards Majuba, Tyinindini, turn left towards Mfici, Mlamli, Kroomspruit, OR from Jozana towards Bensovale, Tienbank OR from Mdlokovana, Nkopane, Tabakoloi, Zava, Naledi, Mbonisweni, turn left towards Coville, Hercshel, turn right towards Lady Grey, Herschel Smith, Bluegums, May, Bamboespruit OR towards Ntsimekweni, Manxeba, Silindeni, OR from Reitfontein Majuba, Mlamli, Kroomspruit via Voyizana, Ngquba, Lepotsa to Sterkspruit and return either way.

- 7.1.1.3. Sterkspruit (Origin), Johannesburg Taxi Rank (Destination) ecbrcud0121(3100K11000Z310201486)From Sterkspruit Taxi Rank join R726 towards Zastron, Wepener, Hobhouse, Ladybrand, turn left towards Marquard, Senekal, Arlington, Petrus Styn, Heilbron, Sasolburg, Vereeniging, via Germiston, or turn left and join R709 towards Tweespruit, Excelsior, Verkeerdevlei, turn right and join N1 towards Winburg, Ventersburg, Kroonstad, Johannesburg, or join R726 towards Ficksburg, Fouriesburg, Bethlehem, Warden, Standerton, Secunda, join N17 via Springs or join R392 via Lady Grey, join R58 via Elliot, turn left and join R56 via Maclear, Tsolo, join N2 via Qumbu, Mount Frere, Mount Ayliff or join R726 via Kerstell, Qwaqwa, Harrismith, join N3 via Escourt, Pietermaritzburg, Pinetown, or join R56 via Mount Fletcher, Matatiele, Kokstad join N2 via Durban and join N3 to Johannesburg and return either way.
- 7.1.1.4. Sterkspruit (Origin), Cape Town Taxi Rank(Cape Town) (Destination) ecbrcud0120(3100K14000WB10201485)From Sterkspruit join R392 via Aliwal North, Burgersdorp, Venterstad, Colesberg, join N1 via Hanover, Richmond, Beaufort West, or join R726 via Rouxville, Smithfield, Bethuli, or join N6 via Queenstown, Cathcart, Stutterheim, East London, or join R61 via Tarkastad, Steynsburg, Cradock, Cookhouse, Peterson, or join R58 via Barkly East, Elliot, Engcobo, join R61 via Mthatha, join N2 via Idutywa, Butterworth, join R63 via Komga, join N2 via King William's Town, Peddie, Grahamstown, Port Elizabeth, Humansdorp, Plettenbergbay, Knysna, George, or join R67 via Fort Beaufort, Adelaide, Somerset East, Graaff-Reinet, Aberdeen, Wilmore, Jourbetina, Mosselbay, Riversdale, Swellendam, Somerset West, or via Laingsburg, Worcester, Wellington, Ceres, Boland Areas, Kraaifontein, Robertson, Paarl, Stellenbosch, Bellville, Khayelitsha, Nyanga, Phillipi or join R31 via Barkly West, Danieskuil, Postmasburg, join N14 towards Upington, (off-loading), or join N12 towards Hopetown, Britstown, De Aar, join N10 towards Kakamas, Pofadder, Springbok, join N7 towards Garies, Klawer, Vredendal, Clanwilliam, Citrusdal, Calvinia, Southland, Williston, Carnavon to Cape Town and return either way.
- 7.1.1.5. Jozana (Senqu Rural) (Origin), Sterkspruit (Destination) ecbrcud111(320AKS3100K100047942)From Jozana to Bensovale, Tienbank, Sterkspruit and return
- 7.1.1.6. Nomlengana (Senqu Rural) (Origin), Sterkspruit (Destination) ecbrcud110(320AKR3100K100047941)From Nomlengana to Dangershoek, Mabele, Makumsha, Bebeza Boemplaas, turn left to Pelandaba, Blinkana, then back to Majuba Tyinindini, turn left to Mfici back to Majuba, Mlamli, Kroomspruit, Sterkspruit and return.
- 7.1.1.7. Herschel AA (Senqu Rural) (Origin), Sterkspruit (Destination) ecbrcud113(32045C3100K100047945)From Herschel to Ntsimekweni, Manxeba, Silindeni, Sterkspruit and return
- 7.1.1.8. Rietfontein AA (Senqu Rural) (Origin), Sterkspruit (Destination) ecbrcud114(3202ZJ3100K100047946)From Reitfontein Majuba, Mlamli, Kroomspruit, via Voyizana, Ngquba, Lepotsa, Sterkspruit and return

1) AOECULB99003	2) Noka Elizabeth Jevu 5702130575083	3) P.O. Box 27, Maclear, Maclear, 54	80 Maclear Taxi
		Association	
<ol><li>not available</li></ol>	New OL	5) 1 x 9 (Seating)	
6)		Gazette Number: ukgn-new2/14 (2	9 Aug 2014)

7.1.) Proposed List of Routes

7.1.1.) Minibus taxi-type service

- 7.1.1.1. Maclear (Origin), Tsolo (Destination) ecbrcud053(3100CE3100L010046336)From Maclear Rank, along R396 to Tsolo and return.
- 7.1.1.2. Maclear (Origin), Elliot (Destination) ecbrcud052(3100CE31005410046334)From Maclear Rank, along R396, join R56 to Elliot Rank and return.
- 7.1.1.3. Maclear (Origin), Maclear (Destination) ecbrcud049(3100CE3100CE00046331)From Maclear Rank, along unmarked gravel roads to Tsitsana, Ramatiya, Goji, Mdeni, Ngqayi and Mdakana Villages and return.
- 7.1.1.4. Maclear (Origin), Mount Fletcher (Destination) ecbrcud051(3100CE3100EH00046333)From Maclear Rank, along R396, join R56 to Mount Fletcher and return.
- 7.1.1.5. Maclear (Origin), Maclear (Destination) ecbrcud0064(3100CE3100CE00201477)From Maclear Taxi Rank via Mdeni, Hlankomo, Tsitsana, Koloni, Magedla, Katkop, Chavy Chase, Kete-kete, Ngxaxha, Goekge, or from Maclear via Drayini, Ramatiya, Ngqayi, Diphini, Nyango, Maladini, Hlangalane, Upper Khohlopo, or from Maclear via Ntokozweni, Ugie Location, New Rest, Robern Island, Dunuda, Bhekela, Takalane, Bholeni, Ngcembu, Gqaqhala, Mbidlane, or from Maclear via Hopedale, Ngcele, Ntywenka, Somerville, St Augustine, Mncwangele, Mbonisweni and return either way on the same route.
- 7.1.1.6. Maclear Taxi Rank (Origin), Johannesburg Taxi Rank (Destination) ecbrcud0061(30014C1000Z310201471)From Maclear Taxi Rank join R56 via Ugie, Elliot, Barkly East, Lady Grey, Aliwal North, join N6 via Smithfield, Redersburg, join N1 via Bloemfontein, Ventersdorp, Kroonstad, Vereeniging, or via Sterkspruit, Zastron, Wepener, join R26 via Hobhouse, Lady-Brand, Clocolan, Winburg, Senekal, Lindley, join R57 via Hilbrow, join R34 via Frankfort, join N3 via Villiers, Meyerton, or via Brandfort, join R30 via Theunissen, Virginia, Welkom, Odendaalsrus, Bothaville, Orkney, Klerksdorp,

Potchefstroom, Fochville, Carletonville, Rustenburg, join R510 via Thabazimbi, Makopane, Polokwane, join N1 or via Mount Fletcher, Matatiele, Kokstad, Franklin, Underberg, Bulwer, join N3 via Howick, Mooi River, Escourt, Harrismith, Warden, Cornelia to Johannesburg Taxi Rank and return either way on the same route.

- 7.1.1.7. Maclear Taxi Rank (Origin), Durban Taxi Rank (Destination) ecbrcud0063(30014C20018410201475)From Maclear Taxi Rank, via Tsolo join N2 via Qumbu, Mount Frere, Mount Ayliff, Kokstad, Harding, Port-Shepstone, Umzinto, Amanzimtoti, Isipingo, or join R56 via Umzimkhulu, Ixopo, Richmond, Pietermaritzburg, Greytown, Dundee, Vryheid, join R34 via Empangeni to Durban Taxi Rank and return either way on the same route.
- 7.1.1.8. Maclear Taxi Rank (Origin), Cape Town Taxi Rank(Cape Town) (Destination) -

ecbrcud0062(30014C4000WB10201474)From Maclear Taxi Rank join R56 via Ugie, Elliot, Dordrecht, Molteno, Steynsburg, Middleburg, Hanover, join N1 via Richmond, Three-Sisters, or via Cala, Lady-Frere, Queenstown, Tarkastad, Cradock, join N10 towards Graaff-Reinet, Aberdeen, Beaufort-West, join N1 via Prince Albert, Laingsburg, Touws-River, Ceres, Worcester, Paarl, Bellville, Strand, or via Engcobo, join R61 via Tsomo, Ngqamakwe, or via Tsolo, join N2 via Mthatha, Idutywa, Butterworth, join R63 via Komga, take N2 via King William's Town, Alice, Fort Beaufort, Adelaide, Bedford, Cookhouse, Somerset-East, Pearston, or join N2 via Ndabakazi, East London, join R72 via Port Alfred, Alexandria, join N2 via Port Elizabeth, Humansdorp, Plettenbergbay, Knysna, George, Mosselbay, Albertina, Riversdale, Heideberg, Swellendam, Riversonderend, Caledon, Boitriver, Grabouw, Somerset West, Khayelitsha, or via Hermanus along R320 along N2 join R60 via Ashton, Robertson to Cape Town Taxi Rank and return either way on the same route.

1)	AOECULB99124	2) PHINDILE MTHUTHUZELI NTOYI 7604085554089	3) PO.BOX 399, STERKSPRUIT, STERKSPRUIT, 9762
4) 6)	not available		5) 1 x 21 (Seating) Gazette Number: ukgn-new2/14 (29 Aug 2014)

7.1.) Proposed List of Routes

7.1.1.) Charter service

7.1.1.1. Sterkspruit (Origin), Sterkspruit (Destination) - ecbrcudchar0004(3100K13100K100131364)The conveyence of persons and their personal effects on pre-arranged trips from Sterkspruit to points within the boundaries of South Africa and return

1) AOECULB99137 2) MT Magaga 8707145636082

4) not available New OL6)

3) Makalakaleng Village, Palmietfontein, Sterkspruit, 9762 HERSCHEL UNITED TAXI ASSOCIATION
5) 1 x 21 (Seating)
Gazette Number: ukgn-new2/14 (29 Aug 2014)

- 7.1.) Proposed List of Routes
- 7.1.1.) Minibus taxi-type service
- 7.1.1.1. Sterkspruit (Origin), Cape Town Taxi Rank(Cape Town) (Destination) ecbrcud0120(3100K14000WB10201485)From Sterkspruit join R392 via Aliwal North, Burgersdorp, Venterstad, Colesberg, join N1 via Hanover, Richmond, Beaufort West, or join R726 via Rouxville, Smithfield, Bethuli, or join N6 via Queenstown, Cathcart, Stutterheim, East London, or join R61 via Tarkastad, Steynsburg, Cradock, Cookhouse, Peterson, or join R58 via Barkly East, Elliot, Engcobo, join R61 via Mthatha, join N2 via Idutywa, Butterworth, join R63 via Komga, join N2 via King William's Town, Peddie, Grahamstown, Port Elizabeth, Humansdorp, Plettenbergbay, Knysna, George, or join R67 via Fort Beaufort, Adelaide, Somerset East, Graaff-Reinet, Aberdeen, Wilmore, Jourbetina, Mosselbay, Riversdale, Swellendam, Somerset West, or via Laingsburg, Worcester, Wellington, Ceres, Boland Areas, Kraaifontein, Robertson, Paarl, Stellenbosch, Bellville, Khayelitsha, Nyanga, Phillipi or join R31 via Barkly West, Danieskuil, Postmasburg, join N14 towards Upington, (off-loading), or join N12 towards Hopetown, Britstown, De Aar, join N10 towards Kakamas, Pofadder, Springbok, join N7 towards Garies, Klawer, Vredendal, Clanwilliam, Citrusdal, Calvinia, Southland, Williston, Carnavon to Cape Town and return either way.
- 7.1.1.2. Sterkspruit (Origin), Johannesburg Taxi Rank (Destination) ecbrcud0121(3100K11000Z310201486)From Sterkspruit Taxi Rank join R726 towards Zastron, Wepener, Hobhouse, Ladybrand, turn left towards Marquard, Senekal, Arlington, Petrus Styn, Heilbron, Sasolburg, Vereeniging, via Germiston, or turn left and join R709 towards Tweespruit, Excelsior, Verkeerdevlei, turn right and join N1 towards Winburg, Ventersburg, Kroonstad, Johannesburg, or join R726 towards Ficksburg, Fouriesburg, Bethlehem, Warden, Standerton, Secunda, join N17 via Springs or join R392 via Lady Grey, join R58 via Elliot, turn left and join R56 via Maclear, Tsolo, join N2 via Qumbu, Mount Frere, Mount Ayliff or join R726 via Kerstell, Qwaqwa, Harrismith, join N3 via Escourt, Pietermaritzburg, Pinetown, or join R56 via Mount Fletcher, Matatiele, Kokstad join N2 via Durban and join N3 to Johannesburg and return either way.
- 7.1.1.3. Sterkspruit (Origin), Sterkspruit (Destination) ECBRCUD0116(3100K13100K100192458)From Musong, Qhoboshiyane, Tele Bridge, Hohobeng, Palmitfotein, Qhimirha, Rooiwal, St Terressa, Mbohili, Thabalisuba, turn left towards Makhethang OR from Nomlengana towards Dangershoed, Mabele, Makumsha, Bebeza, Boemplaas, turn left towards Pelandaba,

Blinkana, turn back towards Majuba, Tyinindini, turn left towards Mfici, Mlamli, Kroomspruit, OR from Jozana towards Bensovale, Tienbank OR from Mdlokovana, Nkopane, Tabakoloi, Zava, Naledi, Mbonisweni, turn left towards Coville, Hercshel, turn right towards Lady Grey, Herschel Smith, Bluegums, May, Bamboespruit OR towards Ntsimekweni, Manxeba, Silindeni, OR from Reitfontein Majuba, Mlamli, Kroomspruit via Voyizana, Ngquba, Lepotsa to Sterkspruit and return either way.

- 7.1.1.4. Sterkspruit (Origin), Rustenburg Taxi Rank(Rustenburg) (Destination) ecbrcud0095(3100K16000YJ10193682)From Sterkspruit Taxi Rank to Rustenburg join R726 via Zastron, Wepenaar, Hobhouse, Ladybrand, turn left via Marquard, Senekal, Arlington, Petrus Styn, Heilbron, Sasolburg, Vereeniging, Germiston, or turn left and join R709 via Tweespruit, Excelsior, Verkeedevlei, turn right and join N1 via Winburg, Ventersburg, Kronstad, Koppies, Vredefort, Parys, Vanderbjlpark, Foschville, Carletonville, Evaton, Nigel, Springs, Johannesburg, Krugersdorp, or join R726 via Dewetsdorp, join N8 via Bloemfontein (off loading) via Kimberly (off loading) or join N1 and take off-ramp via Brandfort, Theunissen, Virginia, Welkom, (off loading), Odendaalsrus, Bothaville, Wolmaranstad, Orkney, Klerksdorp, Stillfontein, Potchefstroon, ventersdorp, Koster, Derby to Rustenburg mines and return back either way.
- 7.1.1.5. Herschel AA (Senqu Rural) (Origin), Sterkspruit (Destination) ecbrcud113(32045C3100K100047945)From Herschel to Ntsimekweni, Manxeba, Silindeni, Sterkspruit and return
- 7.1.1.6. Rietfontein AA (Senqu Rural) (Origin), Sterkspruit (Destination) ecbrcud114(3202ZJ3100K100047946)From Reitfontein Majuba, Mlamli, Kroomspruit, via Voyizana, Ngquba, Lepotsa, Sterkspruit and return
- 7.1.1.7. Nomlengana (Senqu Rural) (Origin), Sterkspruit (Destination) ecbrcud110(320AKR3100K100047941)From Nomlengana to Dangershoek, Mabele, Makumsha, Bebeza Boemplaas, turn left to Pelandaba, Blinkana, then back to Majuba Tyinindini, turn left to Mfici back to Majuba, Mlamli, Kroomspruit, Sterkspruit and return.

3) P O BOX 52, STERKSPRUIT VILLAGE,

ASSOCIATION

5) 1 x 21 (Seating)

Gazette Number:

STERKSPRUIT, 9762 HERSCHEL UNITED TAXI


ukgn-new2/14 (29 Aug 2014)

- 7.1.1.8. Jozana (Senqu Rural) (Origin), Sterkspruit (Destination) ecbrcud111(320AKS3100K100047942)From Jozana to Bensovale, Tienbank, Sterkspruit and return
- 1) AOECULB99141 2) EM NTEZANE 5603275710081
- 4) not available New OL
- 6)

## 7.1.) Proposed List of Routes

- 7.1.1.) Minibus taxi-type service
- 7.1.1.1. Jozana (Senqu Rural) (Origin), Sterkspruit (Destination) ecbrcud111(320AKS3100K100047942)From Jozana to Bensovale, Tienbank, Sterkspruit and return
- 7.1.1.2. Nomlengana (Senqu Rural) (Origin), Sterkspruit (Destination) ecbrcud110(320AKR3100K100047941)From Nomlengana to Dangershoek, Mabele, Makumsha, Bebeza Boemplaas, turn left to Pelandaba, Blinkana, then back to Majuba Tyinindini, turn left to Mfici back to Majuba, Mlamli, Kroomspruit, Sterkspruit and return.
- 7.1.1.3. Sterkspruit (Origin), Rustenburg Taxi Rank(Rustenburg) (Destination) ecbrcud0095(3100K16000YJ10193682)From Sterkspruit Taxi Rank to Rustenburg join R726 via Zastron, Wepenaar, Hobhouse, Ladybrand, turn left via Marquard, Senekal, Arlington, Petrus Styn, Heilbron, Sasolburg, Vereeniging, Germiston, or turn left and join R709 via Tweespruit, Excelsior, Verkeedevlei, turn right and join N1 via Winburg, Ventersburg, Kronstad, Koppies, Vredefort, Parys, Vanderbjlpark, Foschville, Carletonville, Evaton, Nigel, Springs, Johannesburg, Krugersdorp, or join R726 via Dewetsdorp, join N8 via Bloemfontein (off loading) via Kimberly (off loading) or join N1 and take off-ramp via Brandfort, Theunissen, Virginia, Welkom, (off loading), Odendaalsrus, Bothaville, Wolmaranstad, Orkney, Klerksdorp, Stillfontein, Potchefstroon, ventersdorp, Koster, Derby to Rustenburg mines and return back either way.
- 7.1.1.4. Rietfontein AA (Senqu Rural) (Origin), Sterkspruit (Destination) ecbrcud114(3202ZJ3100K100047946)From Reitfontein Majuba, Mlamli, Kroomspruit, via Voyizana, Ngquba, Lepotsa, Sterkspruit and return
- 7.1.1.5. Herschel AA (Senqu Rural) (Origin), Sterkspruit (Destination) ecbrcud113(32045C3100K100047945)From Herschel to Ntsimekweni, Manxeba, Silindeni, Sterkspruit and return
- 7.1.1.6. Sterkspruit (Origin), Sterkspruit (Destination) ECBRCUD0116(3100K13100K100192458)From Musong, Qhoboshiyane, Tele Bridge, Hohobeng, Palmitfotein, Qhimirha, Rooiwal, St Terressa, Mbohili, Thabalisuba, turn left towards Makhethang OR from Nomlengana towards Dangershoed, Mabele, Makumsha, Bebeza, Boemplaas, turn left towards Pelandaba, Blinkana, turn back towards Majuba, Tyinindini, turn left towards Mfici, Mlamli, Kroomspruit, OR from Jozana towards Bensovale, Tienbank OR from Mdlokovana, Nkopane, Tabakoloi, Zava, Naledi, Mbonisweni, turn left towards Coville, Hercshel, turn right towards Lady Grey, Herschel Smith, Bluegums, May, Bamboespruit OR towards Ntsimekweni, Manxeba, Silindeni, OR from Reitfontein Majuba, Mlamli, Kroomspruit via Voyizana, Ngquba, Lepotsa to Sterkspruit and return either way.

CONTINUES ON PAGE 322—PART 3
------------------------------



- 7.1.1.7. Sterkspruit (Origin), Johannesburg Taxi Rank (Destination) ecbrcud0121(3100K11000Z310201486)From Sterkspruit Taxi Rank join R726 towards Zastron, Wepener, Hobhouse, Ladybrand, turn left towards Marquard, Senekal, Arlington, Petrus Styn, Heilbron, Sasolburg, Vereeniging, via Germiston, or turn left and join R709 towards Tweespruit, Excelsior, Verkeerdevlei, turn right and join N1 towards Winburg, Ventersburg, Kroonstad, Johannesburg, or join R726 towards Ficksburg, Fouriesburg, Bethlehem, Warden, Standerton, Secunda, join N17 via Springs or join R392 via Lady Grey, join R58 via Elliot, turn left and join R56 via Maclear, Tsolo, join N2 via Qumbu, Mount Frere, Mount Ayliff or join R726 via Kerstell, Qwaqwa, Harrismith, join N3 via Escourt, Pietermaritzburg, Pinetown, or join R56 via Mount Fletcher, Matatiele, Kokstad join N2 via Durban and join N3 to Johannesburg and return either way.
- 7.1.1.8. Sterkspruit (Origin), Cape Town Taxi Rank(Cape Town) (Destination) ecbrcud0120(3100K14000WB10201485)From Sterkspruit join R392 via Aliwal North, Burgersdorp, Venterstad, Colesberg, join N1 via Hanover, Richmond, Beaufort West, or join R726 via Rouxville, Smithfield, Bethuli, or join N6 via Queenstown, Cathcart, Stutterheim, East London, or join R61 via Tarkastad, Steynsburg, Cradock, Cookhouse, Peterson, or join R58 via Barkly East, Elliot, Engcobo, join R61 via Mthatha, join N2 via Idutywa, Butterworth, join R63 via Komga, join N2 via King William's Town, Peddie, Grahamstown, Port Elizabeth, Humansdorp, Plettenbergbay, Knysna, George, or join R67 via Fort Beaufort, Adelaide, Somerset East, Graaff-Reinet, Aberdeen, Wilmore, Jourbetina, Mosselbay, Riversdale, Swellendam, Somerset West, or via Laingsburg, Worcester, Wellington, Ceres, Boland Areas, Kraaifontein, Robertson, Paarl, Stellenbosch, Bellville, Khayelitsha, Nyanga, Phillipi or join R31 via Barkly West, Danieskuil, Postmasburg, join N14 towards Upington, (off-loading), or join N12 towards Hopetown, Britstown, De Aar, join N10 towards Kakamas, Pofadder, Springbok, join N7 towards Garies, Klawer, Vredendal, Clanwilliam, Citrusdal, Calvinia, Southland, Williston, Carnavon to Cape Town and return either way.

1) AOECULB99143	2) MBULELO CHARLES ZINGANI 5307115754081	3) P. O BOX 838, A	LIWA NORTH, ALIWAL NORTH, 9750
4) not available 6)	New OL	5) 1 x 13 (Seating) Gazette Number:	ukgn-new2/14 (29 Aug 2014)
7.1.) Proposed List 7.1.1.) Scholar Tran			
7.1.1.1. Aliwal North	(Origin), Aliwal North (Destination) - ecb	rcudie119(31000D31000	D00165650)Conveyance of learners and

- 7.1.1.1. Aliwal North (Origin), Aliwal North (Destination) ecbrcudle119(31000D31000D00165650)Conveyance of learners and educators and their personal effects from Vergenoeg location, via Dukathole location, via Area thirteen, via Hilton to Aliwal North(Pelomosa primary School,Egqili Secondary School, Alheit van der Merwe primary school and Aliwal North Primary School and return via the same route and back as per attached contract/s.
- 7.1.2.) Charter service
- 7.1.2.1. Aliwal North (Origin), Aliwal North (Destination) ecbrcudchar0001(31000D31000D00128165)The conveyence of persons and their personal effect on pre-arranged trips from Aliwal North to points situated within the Republic of South Africa and return with the same persons, subject to specified conditions.

1) AOECULB99153	2) PATRICK PHOMOLO MOHOBO	3) P.O. BOX 3754, SECUNDA, SECUNDA, 2308		
	8212255923081	HERSCHEL UNITED TAXI ASSOCIATION		
4) not available	New OL	5) 1 x 15 (Seating)		
6)		Gazette Number: ukgn-new2/14 (29 Aug 2014)		

- -----
- 7.1.) Proposed List of Routes 7.1.1.) Minibus taxi-type service
- 7.1.1.) Winibus taxi-type service
- 7.1.1.1 Sterkspruit (Origin), Cape Town Taxi Rank(Cape Town) (Destination) ecbrcud0120(3100K14000WB10201485)From Sterkspruit join R392 via Aliwal North, Burgersdorp, Venterstad, Colesberg, join N1 via Hanover, Richmond, Beaufort West, or join R726 via Rouxville, Smithfield, Bethuli, or join N6 via Queenstown, Cathcart, Stutterheim, East London, or join R61 via Tarkastad, Steynsburg, Cradock, Cookhouse, Peterson, or join R58 via Barkly East, Elliot, Engcobo, join R61 via Mthatha, join N2 via Idutywa, Butterworth, join R63 via Komga, join N2 via King William's Town, Peddie, Grahamstown, Port Elizabeth, Humansdorp, Plettenbergbay, Knysna, George, or join R67 via Fort Beaufort, Adelaide, Somerset East, Graaff-Reinet, Aberdeen, Wilmore, Jourbetina, Mosselbay, Riversdale, Swellendam, Somerset West, or via Laingsburg, Worcester, Wellington, Ceres, Boland Areas, Kraaifontein, Robertson, Paarl, Stellenbosch, Bellville, Khayelitsha, Nyanga, Phillipi or join R31 via Barkly West, Danieskuil, Postmasburg, join N14 towards Upington, (off-loading), or join N12 towards Hopetown, Britstown, De Aar, join N10 towards Kakamas, Pofadder, Springbok, join N7 towards Garies, Klawer, Vredendal, Clanwilliam, Citrusdal, Calvinia, Southland, Williston, Carnavon to Cape Town and return either way.
- 7.1.1.2. Sterkspruit (Origin), Johannesburg Taxi Rank (Destination) ecbrcud0121(3100K11000Z310201486)From Sterkspruit Taxi Rank join R726 towards Zastron, Wepener, Hobhouse, Ladybrand, turn left towards Marquard, Senekal, Arlington, Petrus Styn, Heilbron, Sasolburg, Vereeniging, via Germiston, or turn left and join R709 towards Tweespruit, Excelsior, Verkeerdevlei, turn right and join N1 towards Winburg, Ventersburg, Kroonstad, Johannesburg, or join R726 towards 101

Ficksburg, Fouriesburg, Bethlehem, Warden, Standerton, Secunda, join N17 via Springs or join R392 via Lady Grey, join R58 via Elliot, turn left and join R56 via Maclear, Tsolo, join N2 via Qumbu, Mount Frere, Mount Ayliff or join R726 via Kerstell, Qwaqwa, Harrismith, join N3 via Escourt, Pietermaritzburg, Pinetown, or join R56 via Mount Fletcher, Matatiele, Kokstad join N2 via Durban and join N3 to Johannesburg and return either way.

- 7.1.1.3. Sterkspruit (Origin), Sterkspruit (Destination) ECBRCUD0116(3100K13100K100192458)From Musong, Qhoboshiyane, Tele Bridge, Hohobeng, Palmitfotein, Qhimirha, Rooiwal, St Terressa, Mbohili, Thabalisuba, turn left towards Makhethang OR from Nomlengana towards Dangershoed, Mabele, Makumsha, Bebeza, Boemplaas, turn left towards Pelandaba, Blinkana, turn back towards Majuba, Tyinindini, turn left towards Mfici, Mlamli, Kroomspruit, OR from Jozana towards Bensovale, Tienbank OR from Mdlokovana, Nkopane, Tabakoloi, Zava, Naledi, Mbonisweni, turn left towards Coville, Hercshel, turn right towards Lady Grey, Herschel Smith, Bluegums, May, Bamboespruit OR towards Ntsimekweni, Manxeba, Silindeni, OR from Reitfontein Majuba, Mlamli, Kroomspruit via Voyizana, Ngquba, Lepotsa to Sterkspruit and return either way.
- 7.1.1.4. Herschel AA (Senqu Rural) (Origin), Sterkspruit (Destination) ecbrcud113(32045C3100K100047945)From Herschel to Ntsimekweni, Manxeba, Silindeni, Sterkspruit and return
- 7.1.1.5. Rietfontein AA (Senqu Rural) (Origin), Sterkspruit (Destination) ecbrcud114(3202ZJ3100K100047946)From Reitfontein Majuba, Mlamli, Kroomspruit, via Voyizana, Ngquba, Lepotsa, Sterkspruit and return
- 7.1.1.6. Sterkspruit (Origin), Rustenburg Taxi Rank(Rustenburg) (Destination) ecbrcud0095(3100K16000YJ10193682)From Sterkspruit Taxi Rank to Rustenburg join R726 via Zastron, Wepenaar, Hobhouse, Ladybrand, turn left via Marquard, Senekal, Arlington, Petrus Styn, Heilbron, Sasolburg, Vereeniging, Germiston, or turn left and join R709 via Tweespruit, Excelsior, Verkeedevlei, turn right and join N1 via Winburg, Ventersburg, Kronstad, Koppies, Vredefort, Parys, Vanderbjlpark, Foschville, Carletonville, Evaton, Nigel, Springs, Johannesburg, Krugersdorp, or join R726 via Dewetsdorp, join N8 via Bloemfontein (off loading) via Kimberly (off loading) or join N1 and take off-ramp via Brandfort, Theunissen, Virginia, Welkom, (off loading), Odendaalsrus, Bothaville, Wolmaranstad, Orkney, Klerksdorp, Stillfontein, Potchefstroon, ventersdorp, Koster, Derby to Rustenburg mines and return back either way.
- 7.1.1.7. Nomlengana (Senqu Rural) (Origin), Sterkspruit (Destination) ecbrcud110(320AKR3100K100047941)From Nomlengana to Dangershoek, Mabele, Makumsha, Bebeza Boemplaas, turn left to Pelandaba, Blinkana, then back to Majuba Tyinindini, turn left to Mfici back to Majuba, Mlamli, Kroomspruit, Sterkspruit and return.
- 7.1.1.8. Jozana (Senqu Rural) (Origin), Sterkspruit (Destination) ecbrcud111(320AKS3100K100047942)From Jozana to Bensovale, Tienbank, Sterkspruit and return

1) AOECULB99156	2) SONYUTHU SIMON JACOB	3) 1572 BLOCK H	, DUKATHOLE, ALIWAL NORTH, 9750
	6302035404080	Aliwal North Tax	ki Association
<ol><li>not available</li></ol>	New OL	5) 1 x 15 (Seating)	1
6)		Gazette Number:	ukgn-new2/14 (29 Aug 2014)

- 7.1.) Proposed List of Routes
- 7.1.1.) Minibus taxi-type service
- 7.1.1.1. Aliwal North (Origin), Rustenburg (Destination) ecbrcud00091(31000D6100IN10198597)From Aliwal North Taxi Rank join R726 via Zastron, Wepener, Hobhouse, Lady-Brand, turn left via Marquad, Senekal, Pietrust Styn, Heilbron, Sasolburg, Vereniging, Germiston or turn left and join R709 via Tweedspruit, Excelsior, Verkeedevlei, turn right and join N1 via Winburg, Ventersburg, Kroonstad, Koppies, Vredefort, Parys, Vanderbylpark, Foschville, Carlletonville via Evaton, Nigel, Springs, Johannesburg, Krugersdorp or join R726 via Dewetsdorp join N8 via Bloemfontein, via Kimberly or join N1 and take off-ramp via Brandfort, Theunissen, Virginia, Welkom, Odendaalsrus, Bothalville, Wolmaranstad, Orkney, Klerksdorp, Stilfontein, Potchefstroon, Ventersdorp, Korster, Derby, to Rustenburg Mines and return back either way.
- 7.1.1.2. Aliwal North (Origin), Cape Town Taxi Rank(Cape Town) (Destination) ecbrcud00092(31000D4000WB10198600)From Aliwal North taxi rank join R392 via Burgersdorp, Venterstad, Colesburg join N1 via Hanover, Richmont, Beautfortwest or join R726 via Rouxville, Smithfield, Bethulie or join N6 via Queenstown, Cathcart, Stutterheim, East London or join R6 via Tarkastad, Steynsburg, Cradock, Cookhouse, Peterston or join R58 via Barkley East, Elliot, Engcobo join R61 via, Mthatha join N2 via Idutywa, Butterworth, join R63 via Komga join N2 via King William's Town, Peddie, Somer, Grahamstown, Port Elizabeth, Humansdorp, Plettenbergbay, Knysna, George or join R67 via Fort Beautfort, Adelaide, Somerset East, Graaff-Reinet, Aberdeen, Willmore, Jourbetina, Mosselbay, Riversdale, Swellendam, Somerset West or via Lainsburg, Worcester, Wellington, Ceres, Boland Areas, Kraaaifontein, Robertson, Paarl, Stellenbosch, Bellville, Khayelitsha, Nyanga, Phillipi to Cape Town and return back either way.
- 7.1.1.3. Aliwal-North (Aliwal North) (Origin), Aliwal North (Destination) ecbrcud00094(32044T31000D00198607)From Area 13, Dukathole, Hilton, Hongerbelt, Hot Sprins, Upper View, Joe Gqabi to Aliwal North Taxi Rank and return back
- 7.1.1.4. Aliwal North (Origin), Sterkspruit (Destination) ecbrcud002(31000D3100K110046268)From authorized Aliwal North Rank, along R58, join R392 to authorized Sterkspruit Rank and return.

- 7.1.1.5. Aliwal North (Origin), Queenstown (Destination) ecbrcud004(31000D3100HT10046271)From authorized Aliwal North Rank, along N6 to authorized Queenstown Rank and return.
- 7.1.1.6. Aliwal North (Origin), Burgersdorp (Destination) ecbrcud005(31000D31002C10046272)From authorized Aliwal North Rank, along R58 to authorized Burgersdorp Rank and return.
- 7.1.1.7. Aliwal North (Origin), Bloemfontein (Destination) ecbrcud007(31000D71001G10046274)From authorized Aliwal North Rank via Jamestown to authorized Bloemfontein Rank and return.
- 7.1.1.8. Aliwal North (Origin), Johannesburg Other (Johannesburg South) (Destination) ecbrcud008(31000D12059J10046275)From authorized Aliwal North Rank, along N6 via Smithfield, join the N1 and bypass Bloemfontein, along N1 via Kroonstad and the Kroonval Toll Gate to authorized Johannesburg Rank and return.

3) 1414 OLD LOCATION, UGIE, UGIE, 5470

Gazette Number: ukgn-new2/14 (29 Aug 2014)

5) 1 x 13 (Seating)

- 1) AOECULB99158 2) JACKIE SULANI 5809235441085
- 4) not available New OL

6)

7.1.) Proposed List of Routes

7.1.1.) Charter service

7.1.1.1. Ugie (Origin), Ugie (Destination) - ecbrcudchar0039(3100L83100L800149409)The conveyance of persons and their personal effects on a pre-arranged trip from from Ugie to points within the RSA and return with the same persons via same route, subject to specified conditions.

1) AOECULB99159	2) M Kula 7305015349083	3) P O BOX 27, MACLEAR, MACLEAR, 5480 Maclear	
		Taxi Association	
<ol><li>not available</li></ol>	New OL	5) 1 x 15 (Seating)	
6)		Gazette Number: ukgn-new2/14 (29 Aug 2014)	

7.1.) Proposed List of Routes

- 7.1.1.) Minibus taxi-type service
- 7.1.1.1. Maclear Taxi Rank (Origin), Cape Town Taxi Rank(Cape Town) (Destination) ecbrcud0062(30014C4000WB10201474)From Maclear Taxi Rank join R56 via Ugie, Elliot, Dordrecht, Molteno, Steynsburg, Middleburg, Hanover, join N1 via Richmond, Three-Sisters, or via Cala, Lady-Frere, Queenstown, Tarkastad, Cradock, join N10 towards Graaff-Reinet, Aberdeen, Beaufort-West, join N1 via Prince Albert, Laingsburg, Touws-River, Ceres, Worcester, Paarl, Bellville, Strand, or via Engcobo, join R61 via Tsomo, Ngqamakwe, or via Tsolo, join N2 via Mthatha, Idutywa, Butterworth, join R63 via Komga, take N2 via King William's Town, Alice, Fort Beaufort, Adelaide, Bedford, Cookhouse, Somerset-East, Pearston, or join N2 via Ndabakazi, East London, join R72 via Port Alfred, Alexandria, join N2 via Port Elizabeth, Humansdorp, Plettenbergbay, Knysna, George, Mosselbay, Albertina, Riversdale, Heideberg, Swellendam, Riversonderend, Caledon, Boitriver, Grabouw, Somerset West, Khayelitsha, or via Hermanus along R320 along N2 join R60 via Ashton, Robertson to Cape Town Taxi Rank and return either way on the same route.
- 7.1.1.2. Maclear Taxi Rank (Origin), Durban Taxi Rank (Destination) ecbrcud0063(30014C20018410201475)From Maclear Taxi Rank, via Tsolo join N2 via Qumbu, Mount Frere, Mount Ayliff, Kokstad, Harding, Port-Shepstone, Umzinto, Amanzimtoti, Isipingo, or join R56 via Umzimkhulu, Ixopo, Richmond, Pietermaritzburg, Greytown, Dundee, Vryheid, join R34 via Empangeni to Durban Taxi Rank and return either way on the same route.
- 7.1.1.3. Maclear (Origin), Maclear (Destination) ecbrcud0064(3100CE3100CE00201477)From Maclear Taxi Rank via Mdeni, Hlankomo, Tsitsana, Koloni, Magedla, Katkop, Chavy Chase, Kete-kete, Ngxaxha, Goekge, or from Maclear via Drayini, Ramatiya, Ngqayi, Diphini, Nyango, Maladini, Hlangalane, Upper Khohlopo, or from Maclear via Ntokozweni, Ugie Location, New Rest, Robern Island, Dunuda, Bhekela, Takalane, Bholeni, Ngcembu, Gqaqhala, Mbidlane, or from Maclear via Hopedale, Ngcele, Ntywenka, Somerville, St Augustine, Mncwangele, Mbonisweni and return either way on the same route.
- 7.1.1.4. Maclear Taxi Rank (Origin), Johannesburg Taxi Rank (Destination) ecbrcud0061(30014C1000Z310201471)From Maclear Taxi Rank join R56 via Ugie, Elliot, Barkly East, Lady Grey, Aliwal North, join N6 via Smithfield, Redersburg, join N1 via Bloemfontein, Ventersdorp, Kroonstad, Vereeniging, or via Sterkspruit, Zastron, Wepener, join R26 via Hobhouse, Lady-Brand, Clocolan, Winburg, Senekal, Lindley, join R57 via Hilbrow, join R34 via Frankfort, join N3 via Villiers, Meyerton, or via Brandfort, join R30 via Theunissen, Virginia, Welkom, Odendaalsrus, Bothaville, Orkney, Klerksdorp, Potchefstroom, Fochville, Carletonville, Rustenburg, join R510 via Thabazimbi, Makopane, Polokwane, join N1 or via Mount Fletcher, Matatiele, Kokstad, Franklin, Underberg, Bulwer, join N3 via Howick, Mooi River, Escourt, Harrismith, Warden, Cornelia to Johannesburg Taxi Rank and return either way on the same route.
- 7.1.1.5. Maclear (Origin), Mount Fletcher (Destination) ecbrcud051(3100CE3100EH00046333)From Maclear Rank, along R396, join R56 to Mount Fletcher and return.

- 7.1.1.6. Maclear (Origin), Elliot (Destination) ecbrcud052(3100CE31005410046334)From Maclear Rank, along R396, join R56 to Elliot Rank and return.
- 7.1.1.7. Maclear (Origin), Maclear (Destination) ecbrcud049(3100CE3100CE00046331)From Maclear Rank, along unmarked gravel roads to Tsitsana, Ramatiya, Goji, Mdeni, Ngqayi and Mdakana Villages and return.
- 7.1.1.8. Maclear (Origin), Tsolo (Destination) ecbrcud053(3100CE3100L010046336)From Maclear Rank, along R396 to Tsolo and return.

1) AOECULB99160 2) AA SIKO 8001018276089

4) not availableNew OL6)

3) P.O. BOX 120, STERKSPRUIT, STERKSPRUIT, 9762 HERSCHEL UNITED TAXI ASSOCIATION
5) 1 x 13 (Seating)
Gazette Number: ukgn-new2/14 (29 Aug 2014)

- 7.1.) Proposed List of Routes7.1.1.) Minibus taxi-type service
- 7.1.1.1. Sterkspruit (Origin), Rustenburg (Destination) ecbrcud01122(3100K16100IN10201487)From Sterkspruit Taxi Rank join R726 via Zastron, Wepener, Hobhouse, Ladybrand, turn left via Marquard, Senekal, Arlington, Petrus Styn, Heilbron, Sasolburg, Vereeniging, Germiston, or turn left and join R709 via Tweespruit, Excelsior, Verkeerdevlei, turn right and join N1 via Winburg, Ventersburg, Kroonstad, Koppies, Vredefort, Parys, Vanderbeilpark, Foschville, Carletonville, Evaton, Nigel, Springs, Johannesburg, Krugersdorp, or join R726 via Dewetsdorp, join N8 via Bloemfontein, (off loading), via Kimberly, (off loading), or join N1 and off-ramp and via Brandfort, Theunissen, Virginia, Welkom, (off-loading), Odendaalsrus, Bothaville, Wolmaranstad, Orkney, Klerksdorp, Stilfontein, Potchefstroom, Ventersdorp, Koster, Derby to Rustenburg mines, Ziniaville, Northem and return back either way
- 7.1.1.2. Sterkspruit (Origin), Sterkspruit (Destination) ECBRCUD0116(3100K13100K100192458)From Musong, Qhoboshiyane, Tele Bridge, Hohobeng, Palmitfotein, Qhimirha, Rooiwal, St Terressa, Mbohili, Thabalisuba, turn left towards Makhethang OR from Nomlengana towards Dangershoed, Mabele, Makumsha, Bebeza, Boemplaas, turn left towards Pelandaba, Blinkana, turn back towards Majuba, Tyinindini, turn left towards Mfici, Mlamli, Kroomspruit, OR from Jozana towards Bensovale, Tienbank OR from Mdlokovana, Nkopane, Tabakoloi, Zava, Naledi, Mbonisweni, turn left towards Coville, Hercshel, turn right towards Lady Grey, Herschel Smith, Bluegums, May, Bamboespruit OR towards Ntsimekweni, Manxeba, Silindeni, OR from Reitfontein Majuba, Mlamli, Kroomspruit via Voyizana, Ngquba, Lepotsa to Sterkspruit and return either way.
- 7.1.1.3. Sterkspruit (Origin), Johannesburg Taxi Rank (Destination) ecbrcud0121(3100K11000Z310201486)From Sterkspruit Taxi Rank join R726 towards Zastron, Wepener, Hobhouse, Ladybrand, turn left towards Marquard, Senekal, Arlington, Petrus Styn, Heilbron, Sasolburg, Vereeniging, via Germiston, or turn left and join R709 towards Tweespruit, Excelsior, Verkeerdevlei, turn right and join N1 towards Winburg, Ventersburg, Kroonstad, Johannesburg, or join R726 towards Ficksburg, Fouriesburg, Bethlehem, Warden, Standerton, Secunda, join N17 via Springs or join R392 via Lady Grey, join R58 via Elliot, turn left and join R56 via Maclear, Tsolo, join N2 via Qumbu, Mount Frere, Mount Ayliff or join R726 via Kerstell, Qwaqwa, Harrismith, join N3 via Escourt, Pietermaritzburg, Pinetown, or join R56 via Mount Fletcher, Matatiele, Kokstad join N2 via Durban and join N3 to Johannesburg and return either way.
- 7.1.1.4. Sterkspruit (Origin), Cape Town Taxi Rank(Cape Town) (Destination) ecbrcud0120(3100K14000WB10201485)From Sterkspruit join R392 via Aliwal North, Burgersdorp, Venterstad, Colesberg, join N1 via Hanover, Richmond, Beaufort West, or join R726 via Rouxville, Smithfield, Bethuli, or join N6 via Queenstown, Cathcart, Stutterheim, East London, or join R61 via Tarkastad, Steynsburg, Cradock, Cookhouse, Peterson, or join R58 via Barkly East, Elliot, Engcobo, join R61 via Mthatha, join N2 via Idutywa, Butterworth, join R63 via Komga, join N2 via King William's Town, Peddie, Grahamstown, Port Elizabeth, Humansdorp, Plettenbergbay, Knysna, George, or join R67 via Fort Beaufort, Adelaide, Somerset East, Graaff-Reinet, Aberdeen, Wilmore, Jourbetina, Mosselbay, Riversdale, Swellendam, Somerset West, or via Laingsburg, Worcester, Wellington, Ceres, Boland Areas, Kraaifontein, Robertson, Paarl, Stellenbosch, Bellville, Khayelitsha, Nyanga, Phillipi or join R31 via Barkly West, Danieskuil, Postmasburg, join N14 towards Upington, (off-loading), or join N12 towards Hopetown, Britstown, De Aar, join N10 towards Kakamas, Pofadder, Springbok, join N7 towards Garies, Klawer, Vredendal, Clanwilliam, Citrusdal, Calvinia, Southland, Williston, Carnavon to Cape Town and return either way.
- 7.1.1.5. Jozana (Senqu Rural) (Origin), Sterkspruit (Destination) ecbrcud111(320AKS3100K100047942)From Jozana to Bensovale, Tienbank, Sterkspruit and return
- 7.1.1.6. Nomlengana (Senqu Rural) (Origin), Sterkspruit (Destination) ecbrcud110(320AKR3100K100047941)From Nomlengana to Dangershoek, Mabele, Makumsha, Bebeza Boemplaas, turn left to Pelandaba, Blinkana, then back to Majuba Tyinindini, turn left to Mfici back to Majuba, Mlamli, Kroomspruit, Sterkspruit and return.
- 7.1.1.7. Rietfontein AA (Senqu Rural) (Origin), Sterkspruit (Destination) ecbrcud114(3202ZJ3100K100047946)From Reitfontein Majuba, Mlamli, Kroomspruit, via Voyizana, Ngquba, Lepotsa, Sterkspruit and return

7.1.1.8. Herschel AA (Senqu Rural) (Origin), Sterkspruit (Destination) - ecbrcud113(32045C3100K100047945)From Herschel to Ntsimekweni, Manxeba, Silindeni, Sterkspruit and return

1) AOECULB99161 2) AA SIKO 8001018276089

4) not available New OL

6)

3) P.O. BOX 120, STERKSPRUIT, STERKSPRUIT, 9762 HERSCHEL UNITED TAXI ASSOCIATION
5) 1 x 18 (Seating)
Gazette Number: ukgn-new2/14 (29 Aug 2014)

7.1.) Proposed List of Routes

- 7.1.1.) Minibus taxi-type service
- 7.1.1.1. Herschel AA (Senqu Rural) (Origin), Sterkspruit (Destination) ecbrcud113(32045C3100K100047945)From Herschel to Ntsimekweni, Manxeba, Silindeni, Sterkspruit and return
- 7.1.1.2. Rietfontein AA (Senqu Rural) (Origin), Sterkspruit (Destination) ecbrcud114(3202ZJ3100K100047946)From Reitfontein Majuba, Mlamli, Kroomspruit, via Voyizana, Ngquba, Lepotsa, Sterkspruit and return
- 7.1.1.3. Nomlengana (Senqu Rural) (Origin), Sterkspruit (Destination) ecbrcud110(320AKR3100K100047941)From Nomlengana to Dangershoek, Mabele, Makumsha, Bebeza Boemplaas, turn left to Pelandaba, Blinkana, then back to Majuba Tyinindini, turn left to Mfici back to Majuba, Mlamli, Kroomspruit, Sterkspruit and return.
- 7.1.1.4. Jozana (Senqu Rural) (Origin), Sterkspruit (Destination) ecbrcud111(320AKS3100K100047942)From Jozana to Bensovale, Tienbank, Sterkspruit and return
- 7.1.1.5. Sterkspruit (Origin), Rustenburg Taxi Rank(Rustenburg) (Destination) ecbrcud0095(3100K16000YJ10193682)From Sterkspruit Taxi Rank to Rustenburg join R726 via Zastron, Wepenaar, Hobhouse, Ladybrand, turn left via Marquard, Senekal, Arlington, Petrus Styn, Heilbron, Sasolburg, Vereeniging, Germiston, or turn left and join R709 via Tweespruit, Excelsior, Verkeedevlei, turn right and join N1 via Winburg, Ventersburg, Kronstad, Koppies, Vredefort, Parys, Vanderbjlpark, Foschville, Carletonville, Evaton, Nigel, Springs, Johannesburg, Krugersdorp, or join R726 via Dewetsdorp, join N8 via Bloemfontein (off loading) via Kimberly (off loading) or join N1 and take off-ramp via Brandfort, Theunissen, Virginia, Welkom, (off loading), Odendaalsrus, Bothaville, Wolmaranstad, Orkney, Klerksdorp, Stillfontein, Potchefstroon, ventersdorp, Koster, Derby to Rustenburg mines and return back either way.
- 7.1.1.6. Sterkspruit (Origin), Cape Town Taxi Rank(Cape Town) (Destination) ecbrcud0120(3100K14000WB10201485)From Sterkspruit join R392 via Aliwal North, Burgersdorp, Venterstad, Colesberg, join N1 via Hanover, Richmond, Beaufort West, or join R726 via Rouxville, Smithfield, Bethuli, or join N6 via Queenstown, Cathcart, Stutterheim, East London, or join R61 via Tarkastad, Steynsburg, Cradock, Cookhouse, Peterson, or join R58 via Barkly East, Elliot, Engcobo, join R61 via Mthatha, join N2 via Idutywa, Butterworth, join R63 via Komga, join N2 via King William's Town, Peddie, Grahamstown, Port Elizabeth, Humansdorp, Plettenbergbay, Knysna, George, or join R67 via Fort Beaufort, Adelaide, Somerset East, Graaff-Reinet, Aberdeen, Wilmore, Jourbetina, Mosselbay, Riversdale, Swellendam, Somerset West, or via Laingsburg, Worcester, Wellington, Ceres, Boland Areas, Kraaifontein, Robertson, Paarl, Stellenbosch, Bellville, Khayelitsha, Nyanga, Phillipi or join R31 via Barkly West, Danieskuil, Postmasburg, join N14 towards Upington, (off-loading), or join N12 towards Hopetown, Britstown, De Aar, join N10 towards Kakamas, Pofadder, Springbok, join N7 towards Garies, Klawer, Vredendal, Clanwilliam, Citrusdal, Calvinia, Southland, Williston, Carnavon to Cape Town and return either way.
- 7.1.1.7. Sterkspruit (Origin), Johannesburg Taxi Rank (Destination) ecbrcud0121(3100K11000Z310201486)From Sterkspruit Taxi Rank join R726 towards Zastron, Wepener, Hobhouse, Ladybrand, turn left towards Marquard, Senekal, Arlington, Petrus Styn, Heilbron, Sasolburg, Vereeniging, via Germiston, or turn left and join R709 towards Tweespruit, Excelsior, Verkeerdevlei, turn right and join N1 towards Winburg, Ventersburg, Kroonstad, Johannesburg, or join R726 towards Ficksburg, Fouriesburg, Bethlehem, Warden, Standerton, Secunda, join N17 via Springs or join R392 via Lady Grey, join R58 via Elliot, turn left and join R56 via Maclear, Tsolo, join N2 via Qumbu, Mount Frere, Mount Ayliff or join R726 via Kerstell, Qwaqwa, Harrismith, join N3 via Escourt, Pietermaritzburg, Pinetown, or join R56 via Mount Fletcher, Matatiele, Kokstad join N2 via Durban and join N3 to Johannesburg and return either way.
- 7.1.1.8. Sterkspruit (Origin), Sterkspruit (Destination) ECBRCUD0116(3100K13100K100192458)From Musong, Qhoboshiyane, Tele Bridge, Hohobeng, Palmitfotein, Qhimirha, Rooiwal, St Terressa, Mbohili, Thabalisuba, turn left towards Makhethang OR from Nomlengana towards Dangershoed, Mabele, Makumsha, Bebeza, Boemplaas, turn left towards Pelandaba, Blinkana, turn back towards Majuba, Tyinindini, turn left towards Mfici, Mlamli, Kroomspruit, OR from Jozana towards Bensovale, Tienbank OR from Mdlokovana, Nkopane, Tabakoloi, Zava, Naledi, Mbonisweni, turn left towards Coville, Hercshel, turn right towards Lady Grey, Herschel Smith, Bluegums, May, Bamboespruit OR towards Ntsimekweni, Manxeba, Silindeni, OR from Reitfontein Majuba, Mlamli, Kroomspruit via Voyizana, Ngquba, Lepotsa to Sterkspruit and return either way.

1) AOECULB99197 2) TMS MANGCIPU 6609175776089

3) P.O. BOX 120, STERKSPRUIT, STERKSPRUIT, 9762 HERSCHEL UNITED TAXI ASSOCIATION

105

- 4) not available New OL
- 6)

5) 1 x 15 (Seating) Gazette Number: ukgn-new2/14 (29 Aug 2014)

7.1.) Proposed List of Routes

- 7.1.1.) Minibus taxi-type service
- 7.1.1.1. Sterkspruit (Origin), Sterkspruit (Destination) ECBRCUD0116(3100K13100K100192458)From Musong, Qhoboshiyane, Tele Bridge, Hohobeng, Palmitfotein, Qhimirha, Rooiwal, St Terressa, Mbohili, Thabalisuba, turn left towards Makhethang OR from Nomlengana towards Dangershoed, Mabele, Makumsha, Bebeza, Boemplaas, turn left towards Pelandaba, Blinkana, turn back towards Majuba, Tyinindini, turn left towards Mfici, Mlamli, Kroomspruit, OR from Jozana towards Bensovale, Tienbank OR from Mdlokovana, Nkopane, Tabakoloi, Zava, Naledi, Mbonisweni, turn left towards Coville, Hercshel, turn right towards Lady Grey, Herschel Smith, Bluegums, May, Bamboespruit OR towards Ntsimekweni, Manxeba, Silindeni, OR from Reitfontein Majuba, Mlamli, Kroomspruit via Voyizana, Ngquba, Lepotsa to Sterkspruit and return either way.
- 7.1.1.2. Sterkspruit (Origin), Johannesburg Taxi Rank (Destination) ecbrcud0121(3100K11000Z310201486)From Sterkspruit Taxi Rank join R726 towards Zastron, Wepener, Hobhouse, Ladybrand, turn left towards Marquard, Senekal, Arlington, Petrus Styn, Heilbron, Sasolburg, Vereeniging, via Germiston, or turn left and join R709 towards Tweespruit, Excelsior, Verkeerdevlei, turn right and join N1 towards Winburg, Ventersburg, Kroonstad, Johannesburg, or join R726 towards Ficksburg, Fouriesburg, Bethlehem, Warden, Standerton, Secunda, join N17 via Springs or join R392 via Lady Grey, join R58 via Elliot, turn left and join R56 via Maclear, Tsolo, join N2 via Qumbu, Mount Frere, Mount Ayliff or join R726 via Kerstell, Qwaqwa, Harrismith, join N3 via Escourt, Pietermaritzburg, Pinetown, or join R56 via Mount Fletcher, Matatiele, Kokstad join N2 via Durban and join N3 to Johannesburg and return either way.
- 7.1.1.3. Sterkspruit (Origin), Cape Town Taxi Rank(Cape Town) (Destination) ecbrcud0120(3100K14000WB10201485)From Sterkspruit join R392 via Aliwal North, Burgersdorp, Venterstad, Colesberg, join N1 via Hanover, Richmond, Beaufort West, or join R726 via Rouxville, Smithfield, Bethuli, or join N6 via Queenstown, Cathcart, Stutterheim, East London, or join R61 via Tarkastad, Steynsburg, Cradock, Cookhouse, Peterson, or join R58 via Barkly East, Elliot, Engcobo, join R61 via Mthatha, join N2 via Idutywa, Butterworth, join R63 via Komga, join N2 via King William's Town, Peddie, Grahamstown, Port Elizabeth, Humansdorp, Plettenbergbay, Knysna, George, or join R67 via Fort Beaufort, Adelaide, Somerset East, Graaff-Reinet, Aberdeen, Wilmore, Jourbetina, Mosselbay, Riversdale, Swellendam, Somerset West, or via Laingsburg, Worcester, Wellington, Ceres, Boland Areas, Kraaifontein, Robertson, Paarl, Stellenbosch, Bellville, Khayelitsha, Nyanga, Phillipi or join R31 via Barkly West, Danieskuil, Postmasburg, join N14 towards Upington, (off-loading), or join N12 towards Hopetown, Britstown, De Aar, join N10 towards Kakamas, Pofadder, Springbok, join N7 towards Garies, Klawer, Vredendal, Clanwilliam, Citrusdal, Calvinia, Southland, Williston, Carnavon to Cape Town and return either way.
- 7.1.1.4. Sterkspruit (Origin), Rustenburg Taxi Rank(Rustenburg) (Destination) ecbrcud0095(3100K16000YJ10193682)From Sterkspruit Taxi Rank to Rustenburg join R726 via Zastron, Wepenaar, Hobhouse, Ladybrand, turn left via Marquard, Senekal, Arlington, Petrus Styn, Heilbron, Sasolburg, Vereeniging, Germiston, or turn left and join R709 via Tweespruit, Excelsior, Verkeedevlei, turn right and join N1 via Winburg, Ventersburg, Kronstad, Koppies, Vredefort, Parys, Vanderbjlpark, Foschville, Carletonville, Evaton, Nigel, Springs, Johannesburg, Krugersdorp, or join R726 via Dewetsdorp, join N8 via Bloemfontein (off loading) via Kimberly (off loading) or join N1 and take off-ramp via Brandfort, Theunissen, Virginia, Welkom, (off loading), Odendaalsrus, Bothaville, Wolmaranstad, Orkney, Klerksdorp, Stillfontein, Potchefstroon, ventersdorp, Koster, Derby to Rustenburg mines and return back either way.
- 7.1.1.5. Jozana (Senqu Rural) (Origin), Sterkspruit (Destination) ecbrcud111(320AKS3100K100047942)From Jozana to Bensovale, Tienbank, Sterkspruit and return
- 7.1.1.6. Nomlengana (Senqu Rural) (Origin), Sterkspruit (Destination) ecbrcud110(320AKR3100K100047941)From Nomlengana to Dangershoek, Mabele, Makumsha, Bebeza Boemplaas, turn left to Pelandaba, Blinkana, then back to Majuba Tyinindini, turn left to Mfici back to Majuba, Mlamli, Kroomspruit, Sterkspruit and return.
- 7.1.1.7. Rietfontein AA (Senqu Rural) (Origin), Sterkspruit (Destination) ecbrcud114(3202ZJ3100K100047946)From Reitfontein Majuba, Mlamli, Kroomspruit, via Voyizana, Ngquba, Lepotsa, Sterkspruit and return
- 7.1.1.8. Herschel AA (Senqu Rural) (Origin), Sterkspruit (Destination) ecbrcud113(32045C3100K100047945)From Herschel to Ntsimekweni, Manxeba, Silindeni, Sterkspruit and return

1) AOECULB99200		3) P.O BOX 56, PALMIETFONTEIN, STERKSPRUIT
	7203126378085	9762
<ol><li>not available</li></ol>	New OL	5) 1 x 32 (Seating)
6)		Gazette Number: ukgn-new2/14 (29 Aug 2014)

7.1.) Proposed List of Routes

7.1.1.) Scheduled service

7.1.1.1. Sterkspruit (Origin), Rustenburg (Destination) - ecbrcudbusr0027(3100K16100IN10141006)Persons and their personal

106

effects on a particular bus route from Persons and their personal effects on a particular bus route from Sterkspruit Bus rank, join R726 to Zastron, Wepener, Dewetsdorp, Bloemfontein, join N1, join R30 Brandfort, Theunissen, Welkom, Odendaalsrus, Bothaville, Orkney, Klerksdorp, Ventersdorp, Derby, Rustenburg, Ziniaville Buss Rank and return

7.1.1.2. Sterkspruit (Origin), Germiston (Destination) - ecbrcudbusr0028(3100K111006610141008)Persons and their personal effects on a particular bus route from Sterkspruit bus rank, join R726 to Zastron, turn right to R26 to Wepener, turn right to Hobhouse, Ladybrand, Clocolaan, Marquard, Senekal, Arlington, Lindly, Petrus Steyn, Heilbron, Sasolburg, Vereeniging P&D, turn left R82, left R59, left R22, left M2, Left Jack Park road to Germiston Station Bus rand and return.

7.1.2.) Charter service

7.1.2.1. Sterkspruit (Origin), Sterkspruit (Destination) - ecbrcudchar0004(3100K13100K100131364)The conveyence of persons and their personal effects on pre-arranged trips from Sterkspruit to points within the boundaries of South Africa and return

## **MTHATHA**

Address to which representations must be submitted: The Secretary: Local Road Transportation Board, Private Bag X5036, Mthatha, 5099, and the respective applicant.

Adres waarheen vertoë gerig moet word: Die Sekretaris, Plaaslike Padvervoerraad, Privaat Sak X5036, Mthatha, 5099, en die betrokke applikant.

The detailed route description is available at the Transportation Board Offices in Mthatha.

1) AOECORTL80905 2) Phiwokhule Nqandanani 840515582908 B) Main Street, Flagstaff, Flagstaff, 4810 FLAGSTAFF

4) not available New OL

UNCEDO SERVICE TAXI ASSOCIATION 5) 1 x 16 (Seating) Gazette Number: ORT064NAT (06 Oct 2014)

6)

7.1.) Proposed List of Routes

- 7.1.1.) Minibus taxi-type service
- 7.1.1.1. Flagstaff (Origin), Umtata (Destination) ecbrcortd341(31005O3100LI10047936)From Flagstaff main taxi rank to Umtata and return. (No passengers to be picked up en route.)
- 7.1.1.2. Flagstaff (Origin), Lusikisiki (Destination) ecbrcortd331(31005O3100C900047916)From Flagstaff taxi rank along R61 to Lusikisiki, drop off and pick up and return via the same route. No passengers to be picked up en route.
- 7.1.1.3. Flagstaff (Origin), Bizana (Destination) ecbrcortd330(31005O31001F10047915)From Flagstaff along R61, turn right at Magusheni and join N2 to Bizana taxi rank, drop off and pick up and return via the same route. No passengers to be picked up en route.
- 7.1.1.4. Flagstaff (Origin), Flagstaff (Destination) ecbrcortd325(31005O31005O300047884)From Flagstaff Taxi rank to any point within Flagstaff and drop off and pock up and back to flagstaff taxi rank.
- 7.1.1.5. Flagstaff (Origin), Nkozo (Ingquza Rural) (Destination) ecbrcortd339(31005O320AKQ00047931)From Flagstaff taxi rank to Msikaba, Mpuku, Mamjoli, Ngozi, Mavuka, Maflethini, Plangeni, Clondon, Bukazi, Boundary, Nkozo and return.
- 7.1.1.6. Flagstaff Taxi Rank (Origin), Rustenburg Taxi Rank(Rustenburg) (Destination) ecbrcan0327(3001E96000YJ10186181)From Flagstaff taxi rank along R61 via Phakade, along N2 via Mount Ayliff, Mount Frere, Qumbu, Mthatha, join R61 via Ngcobo, Cala, Elliot, Barkley East, Aliwal North, Rouxville, Weppenaar, Hobhouse, Ladybrandt, Fouriesburg, Clocholan, Bethlehem or via Smithfield, Redersburg, Bloemfontein, Brandfort, Theunnesen, Virginia, Welkom, Kleksdorp, Heinnemann, Vredefort, Parys or along N1 via Kroonstad, Sasolburg, Vereeniging, Carltonville, Potchefstroom, Johannesburg, Boksburg, Watville, Springs, Orkney, Nigel, Delmas, De Villiers, Lesly, along R39 via Ventersdorp or along N2 via Kokstad, Mzimkulu, Ixopo, Richmond, Pietermaritzburg, join N3 via Hiddelburg, Standerton, Secunda Nigel, Pietersburg, Brits, Northern, Tabazimbi to Rustenburg and return either way on the same routes.
- 7.1.1.7. Flagstaff Taxi Rank (Origin), Durban Taxi Rank (Warwick Avenue) (Destination) ecbrcan(3001E920019810186180)From Flagstaff taxi rank along R61 via Magusheni, Bizana, mzamba, Margate, Port Edward or via Kokstad, Harding, Port Shepstone, Amanzimtoti, Scottsburough, Tongaat, Stanger to Durban Wemmer taxi rank and return either way on the same routes.
- 7.1.1.8. Flagstaff Taxi Rank (Origin), Cape Town Taxi Rank(Cape Town) (Destination) ecbrcan0325(3001E94000WB10186179)From Flagstaff Taxi Rank along R61 via Lusikisiki, Port St. Johns, Libode, Mthatha, Ngcobo, Cofimvaba, Queenstown, Tarkastad, Cradock, Graaff-Reinet, Beaufort West, Laingsburg, Wocerter, Touwsriver, Paarl, Belville or via Dutywa, Butterworth, Komga, King William's Town, Alice, Fort Beautfort, Adelaide, Bedford, Somerset East, Aberdeen or via East London, Port Alfred or via Peddie, Grahamstown, Port Elizabeth, Jeffreys Bay, Storms River, Plattenberg Bay, Knysna, George, Mossel Bay, Riversdale, Swellendam, Somerset West, Strand, Khayelitsha, Phillipi, or via Kokstad, Cedarville, Matatiele, Mount Fletcher, Maclear, Ugie, Elliot, Dordrecht, Molteno, Stynsburg, Hoffmeyer, Nyanga, Langa to Cape Town and return either way on the same routes.

1) AOECORTL98073 2) M. Mzaca 6508215048089	3) 61 Jubilee Square, Umtata, Umtata, 5100 UMTATA TAXI OWNERS ASSOCIATION
4) not available New OL	5) 1 x 15 (Seating)
6)	Gazette Number: ORT064NAT (06 Oct 2014)

7.1.) Proposed List of Routes

7.1.1.) Minibus taxi-type service

- 7.1.1.1. Siwalala Taxi Rank (Origin), Pietermaritzburg (PMB/Msunduzi) (Destination) ecbrcortd016(30014l22068T10046672)From Umtata Taxi Rank along N2 to join Umzimkhulu route at Weza Junction to Pietermaritzburg and return
- 7.1.1.2. Siwalala Taxi Rank (Origin), Cape Town CBD (City of Cape Town) (Destination) ecbrcortd017(30014l4209SS10046673)From Umtata Taxi Rank along N2 join R63 Komga, King William's Town, join N2 Peddie, Grahamstown to Port Elizabeth, Humansdorp, Plettenberg Bay, Knysna, George, Mossel Bay, Riversdale, Swellendam, Strank to Cape Town and return
- 7.1.1.3. Siwalala Taxi Rank (Origin), Cape Town CBD (City of Cape Town) (Destination) ecbrcortd018(30014l4209SS10046674)From Umtata Taxi Rank join R61 to Engcobo, Cofimvaba, Queenstown turn left

join R61 to Tarkastad, Cradock, Graaff Reinet, via Aberdeen, Beaufort West turn left join in Lower Ramra, Laingsburg, Touws River, Worcester, Paarl to Cape Town and return

- 7.1.1.4. Siwalala Taxi Rank (Origin), Umtata NU (King Sabata Dalindyebo Rural) (Destination) ecbrcortd023(30014l3202US00046706)From Umtata main Taxi Rank to locations along N2 to Sibangweni, Maqanyeni, Gotyibeni, Lurasini, Bafazi, Mhlakulo, Tankini and Jojweni and back to Umtata main Taxi Rank
- 7.1.1.5. Siwalala Taxi Rank (Origin), Siwalala Taxi Rank (Destination) ecbrcortd022(30014I30014I00046705)From Umtata Main Taxi Rank to any point within Umtata and return back to main rank
- 7.1.1.6. Umtata (Origin), Umtata (Destination) ecbrcortd343(3100Ll3100Ll00048024)From Mamela Taxi Rank join R61 to Police Camp, Central, Fort Gale, Nelson Mandela Hospital and pick up and drop passengers back to town.
- 7.1.1.7. Umtata (Origin), Umtata (Destination) ecbrcortd345(3100Ll3100Ll00048026)From Mamela Taxi Rank join R61 to Slovo Park drop: Ematyeni stop, Slovo Gate, Mtheleli stop, Koyana stop, Mjulwa stop, Maqondana stop, Circle stop back to town (pick up passengers)
- 7.1.1.8. Umtata (Origin), Umtata (Destination) ecbrcortd344(3100Ll3100Ll00048025)From Mamela Taxi Rank join R61 to to Mandela Park, start to drop to the following stops: Ezinkunini, Ezigusheni, turn left to Mandela, JJ stop, Funda stop, Paraffin, Emagqirheni stop, Fix Stop, Datyana Stop, Circle and back to town (pick up passengers)
- 7.1.1.9. Umtata (Origin), Umtata (Destination) ecbrcortd346(3100Ll3100Ll3100Ll00048027)From Mamela Taxi Rank join R61 to Chris Hani stop at No 6 turn up to Ultra City junction stop, Zibaya, Lusanda, Lindile back to join R61 turn left to Bedford Hospital, pick Drop passengers and back to town with passengers
- 7.1.1.1 Umtata (Origin), Umtata (Destination) ecbrcortd372(3100Ll3100Ll00048028)From Circus Triangle Taxi rank, join R61 to Buntingville and turn right to join T30 and start drop off and pick up to the following stops: Two Trees, Mhlana, MaMpondo, Ndamase S.S.S. and return back at Nimhi stop via the same route.
- 7.1.1.1 Umtata (Origin), Umtata (Destination) ecbrcortd370(3100Ll3100Ll00048029)From Circus Triangle Taxi rank, join R61 to Corana and start to drop off and pick up to the following stops: Ntloko, Joyce, Vuma, Ngebulana, Ntongana, Ndlelembini and return back to Ngqeleni junction via the same route.
- 7.1.1.1 Umtata (Origin), Umtata (Destination) ecbrcortd371(3100Ll3100Ll00048030)From Circus Triangle Taxi rank, join R61 to Misty Mount and start to drop off and pick up to the following stops: Lubobeni, Morrisson, St Patricks, Nkawukazi, Mazetsheni, Songqengqa, Nkosazan, Wholesale and return back via the same route.
- 7.1.1.1 Umtata (Origin), Umtata (Destination) ecbrcortd374(3100Ll3100Ll00048032)From Circus Triangle Taxi rank, join R61 to Ngqeleni and then turn right to T30 before Buntingville bridge, turn right to Mandlovini and start to drop off and pick up the following: Ndindimeni, Mandlovini and turn back to town in kwaNtsaka via the same route.
- 7.1.1.1 Umtata (Origin), Umtata (Destination) ecbrcortd373(3100Ll3100Ll00048031)From Circus Triangle Taxi rank, join R61 to Ngobozi and turn right across the bridge and pick up to the following stops: Tankini, Makalini, Mbulelo and Ntaphane via the same route.
- 7.1.1.1 Umtata (Origin), Umtata (Destination) ecbrcortd382(3100Ll3100Ll00048034)From Golden Egg Taxi rank join N2 proceed to Bityi, Mqekezweni, to Julukuqu to Tyelebana, turn left to Malindi, drop off and pick up return via same route.
- 7.1.1.1 Umtata (Origin), Umtata (Destination) ecbrcortd381(3100Ll3100Ll3100Ll30048033)From Golden Egg Taxi rank join N2 proceed straight, turn left to Ngweni, Sakhela to Madondile, turn left to Joko, to Mvezo, drop off and pick up via the same route.
- 7.1.1.1 Umtata (Origin), Umtata (Destination) ecbrcortd384(3100Ll3100Ll00048035)From Golden Egg Taxi rank join N2 proceed to Mthentu, turn right to Ndibela, Krune, drop off and pick up via the same route.
- 7.1.1.1 Umtata (Origin), Umtata (Destination) ecbrcortd375(3100Ll3100Ll00048036)From Golden Egg Taxi rank join N2 to Holiday Inn, Enkulukweni, Ultra City, South Ridge (Turn left to South ridge), Sidwadwa, College, Amendu, Manpower, turn right to Upper Zimbane, Mpukwedlada, Bam Ekoneni, Eskolweni, turn right to Dalubuhle, Tip Top, Eskolweni, Eposini, Tripple Six, Emangcwabeni, turn right to Cash Build, ZamaZama to Capital, Enkontyweni, drop off and pick up, return via same route.
- 7.1.1.1 Umtata (Origin), Umtata (Destination) ecbrcortd386(3100Ll3100Ll00048037)From Golden Egg Taxi rank join N2 to Maweleni, turn left to Mandlovini, to Emaholweni, drop off and pick up via the same route.
- 7.1.1.2 Umtata (Origin), Umtata (Destination) ecbrcortd380(3100Ll3100Ll00048038)From Golden Egg Taxi rank join N2 to Qweqwe, Payne, proceed to Maweleni, New Town to Upper Qweqwe, proceed to Centuli, turn back to Mthentu, Mzinya, Mbashe drop off and pick up via the same route.
- 7.1.1.2 Umtata (Origin), Umtata (Destination) ecbrcortd385(3100Ll3100Ll00048039)From Golden Egg Taxi rank join N2 to

Xugxwala, turn right to Mqekezweni, turn left to Julukuqu, Mpikwana, Gxwalubomvu, turn left to Msana, drop off and pick up via the same route.

- 7.1.1.2 Umtata (Origin), Umtata (Destination) ecbrcortd383(3100Ll3100Ll00048040)From Golden Egg Taxi rank join N2, proceed to Ematyeni Enggina to Lukhwethu, China, Mkhweza to Daligugu, drop off and pick up via same route.
- 7.1.1.2 Umtata (Origin), Umtata (Destination) ecbrcortd379(3100Ll3100Ll00048041)From Golden Egg Taxi rank join N2, turn left at first robots to Southern wood, proceed to Weirs Cash and Carry junction to Metro, turn to Ostrich, proceed to Kuyasa, turn left to Vulindlela Heights, Pick and Pay, Falcon Street, Distillers to King Fish, turn to Flamingo drive, to Ntsasa, drop off and pick up via same route.
- 7.1.1.2 Umtata (Origin), Umtata (Destination) ecbrcortd377(3100Ll3100Ll00048042)From Golden Egg Taxi rank join N2, turn left to Southern Wood, proceed to Ezintsimbini to main circle, drop off and pickk up via the same route.
- 7.1.1.2 Umtata (Origin), Umtata (Destination) ecbrcortd378(3100Ll3100Ll3100Ll30048043)From Golden Egg Taxi rank join Nto Mthatha General Hospital, proceed to Fort Gale, straight to Sissons Street to Nelson Mandela Hospital back to Myezo and Unitra, drop off and pick up via same route.
- 7.1.1.2 Umtata (Origin), Umtata (Destination) ecbrcortd376(3100Ll3100Ll00048044)From Golden Egg Taxi rank join Qokolweni road, turn right to Tesco drive in Emasoka, turn to Emergency via Sun City proceed to Jam Alley, Jejane, Elityeni, turn right to Sopia, drop off and pick up via the same route.
- 7.1.1.2 Umtata (Origin), Umtata (Destination) ecbrcortd353(3100Ll3100Ll3100Ll00048045)From Mamela Taxi Rank join R61 Efata start to drop to following stops: Cicira, KwaSimango, Noluthando, KwaDosi, Emajonini, Ross, Erangeni, Ngcenganestop, Gqabata and back to town (pick the passengers)
- 7.1.1.2 Umtata (Origin), Umtata (Destination) ecbrcortd352(3100Ll3100Ll00048046)From Mamela Taxi Rank join R61 to Baziya start to drop to the following stops: Ngqunge stop, Mampingeni, Sigubudu, Makaula, Biziya Mission, Jungqe, Choghlan and back to town (pick passengers)
- 7.1.1.2 Umtata (Origin), Umtata (Destination) ecbrcortd355(3100Ll3100Ll00048047)From Mamela Taxi Rank join R61 to Kambi start to drop to the following stops: Ezihagwini, Lusaka, Noluthando, Matshongwe stop, and back to town (pick the passengers)
- 7.1.1.3 Umtata (Origin), Umtata (Destination) ecbrcortd350(3100Ll3100Ll00048048)From Mamela Taxi Rank join R61 to Kwarini, Xongora, Ntilini, Tungwana, Makamba, Dwaleni, Konqeni, Sabe stop and pick and drop passengers to town.
- 7.1.1.3 Umtata (Origin), Umtata (Destination) ecbrcortd351(3100Ll3100Ll3100Ll30048049)From Mamela Taxi Rank join R61 to Langeni start to drop to the following stops Tabase, Venkileni, Nombewu, Skrobeni, Lwandlana stop, Gqogqorha, Mpafane and back to town (pick the passengers)
- 7.1.1.3 Umtata (Origin), Umtata (Destination) ecbrcortd347(3100Ll3100Ll00048050)From Mamela Taxi Rank join R61 to Maranisini Clinic, Radebe stop, Mavis, Komkhulu, Joyi, Mangisa, Matankini, Passage, Emangcwabeni, Siphambuka, and pick and drop passengers back to town.
- 7.1.1.3 Umtata (Origin), Umtata (Destination) ecbrcortd356(3100Ll3100Ll00048051)From Mamela Taxi Rank join R61 to Mbozisa start to drop to the following stops: Ntlanzi, Sigangeni, kwaNdungwana, Baziya forest and Mbozisa and back to town (pick the passengers).
- 7.1.1.3 Umtata (Origin), Umtata (Destination) ecbrcortd354(3100Ll3100Ll00048052)From Mamela Taxi Rank join R61 to Mpeko start to drop the following stops: Kaplan, Tshemese, KwaNcokazi, kwaMadosini, eClinic, kuGontyo, eBuntu, Centuli and back to town (pick the passengers)
- 7.1.1.3 Umtata (Origin), Umtata (Destination) ecbrcortd348(3100Ll3100Ll00048053)From Mamela Taxi Rank join R61 to Ntshangase, Nkotana stop and pick and drop passengers back to town.
- 7.1.1.3 Umtata (Origin), Umtata (Destination) ecbrcortd349(3100Ll3100Ll00048054)From Mamela Taxi Rank join R61 to Sgubudu stop, KwaLufefeni, Ezimeyileni, Xaba, Mcothi, Cimela, Pumalishwa, KwaMajezi, Ntsebebacile, kuG, Emajola, Mpandela and pick and drop passengers to town.
- 7.1.1.3 Umtata (Origin), Umtata (Destination) ecbrcortd366(3100Ll3100Ll00048055)From Mthatha CBD area, turn left into N2, proceed straight by N2 road, left turn by the N2 traffic lights, join John Beer drive, proceed until you reach Gladys King Junior Secondary School, come back with the same route back to the traffic lights and join N2 back to Mthatha.
- 7.1.1.3 Umtata (Origin), Umtata (Destination) ecbrcortd367(3100Ll3100Ll00048056)From Mthatha CBD area, turn left into N2, proceed straight by N2 road, right turn by the N2 traffic lights, join Gerald Hawke's street, go straight and pass Hill Crest, join Mnyamanzi Street at Hillcrest Extenion, proceed straight to Maydene Farm and come back using the same route, join N2 to Mthatha.

- 7.1.1.3 Umtata (Origin), Umtata (Destination) ecbrcortd368(3100Ll3100Ll00048057)From Mthatha CBD area, turn left into N2, proceed straight by N2 road, turn left after bridge mtors, proceed straight to Fifth Avenue and you join N2 from Durban coming back to Umthatha
- 7.1.1.4 Umtata (Origin), Umtata (Destination) ecbrcortd369(3100Ll3100Ll00048058)From Mthatha North Crest rank, turn left at the Kentucky robots, join N2 from Durban pass robots on the N2, turn left after robots join Nqadu road, go straight to Phase 1, Phase 2, Phase 3 and come back again to join the John Beer Drive to the robots, join N2 from Durban back to town.
- 7.1.1.4 Umtata (Origin), Umtata (Destination) ecbrcortd357(3100Ll3100Ll00048059)From Ngangelizwe, Ikwezi, Waterfall taxi sub-rank with passengers to any point within Umtata dropping down and picking passengers, dropping down and picking up passengers on the way back.
- 7.1.1.4 Umtata (Origin), Umtata (Destination) ecbrcortd358(3100Ll3100Ll00048060)From Ngangelizwe, Ikwezi, Waterfall taxi sub-rank with passengers to locations along N2, dropping down and picking up passengers at Southernwood, Zimbane Valley, Eskom, Unitra, Hospital and Transkei college and return back with passengers, dropping down and picking up passengers on the way to the sub-rank.
- 7.1.1.4 Siwalala Taxi Rank (Origin), Siwalala Taxi Rank (Destination) ecbrcortd359(30014l30014l00048061)From Umtata main rank up to York Road, turn right Nelson Mandela Drive, Pass Umtata General Hospital, Myezo, Holiday Inn, Old Nkululekwani and drive through Ultra City to Lindile area and back to Umtata Taxi Rank (dropping off and picking up the same route).
- 7.1.1.4 Siwalala Taxi Rank (Origin), Umtata (Destination) ecbrcortd361(30014l3100Ll00048062)From Umtata main rank up to York Road, turn right Nelson Mandela Drive, Pass Umtata General Hospital, Myezo, Holiday Inn, Old Nkululekwani and drive through Ultra City and turn to Old Payne (drop off and pick up)
- 7.1.1.4 Siwalala Taxi Rank (Origin), Umtata (Destination) ecbrcortd364(30014I3100LI00048063)From Umtata main rank up to York Road, turn right Nelson Mandela Drive, Pass Umtata General Hospital, Myezo, Holiday Inn, Old Nkululekwani, pass Ultra City, Payne to Qweqwe, turn right to Luthuthu and return with the same route (drop off and pick up)
- 7.1.1.4 Siwalala Taxi Rank (Origin), Umtata (Destination) ecbrcortd363(30014I3100LI00048064)From Umtata main rank up to York Road, turn right Nelson Mandela Drive, Pass Umtata General Hospital, Myezo, Holiday Inn, Old Nkululekwani. Pass Umtata city and turn right to Old Payne (drop off and return with the same route)
- 7.1.1.4 Siwalala Taxi Rank (Origin), Umtata (Destination) ecbrcortd360(30014l3100Ll00048067)From Umtata main rank up to York Road, turn right Nelson Mandela Drive, to Ultra City, turn left, pass Eastern Cape Technikon after facility turn right to New Payne (drop off and pick up)
- 7.1.1.4 Siwalala Taxi Rank (Origin), Umtata (Destination) ecbrcortd365(30014l3100Ll00048065)From Umtata main rank up to York Road, turn right Nelson Mandela Drive, Pass Umtata General Hospital, Myezo, Holiday Inn, Qewqwe and turn left at Maweleni bus stop to Ntshele Location and turn back o the same route (drop off and pick up).
- 7.1.1.4 Siwalala Taxi Rank (Origin), Umtata (Destination) ecbrcortd362(30014l3100Ll00048066)From Umtata main rank up to York Road, turn right Nelson Mandela Drive, Pass Umtata General Hospital, through Myezo, Holiday Inn, new Payne, Ngxubevange, (drop off and pick up) turn back on the same route.
- 7.1.1.5 Siwalala Taxi Rank (Origin), Mqanduli (Destination) ecbrcortd024(30014l3100EK00046708)From Umtata main taxi rank along N2 to Idutywa and turn left at Viedgesville to Mqanduli and return
- 7.1.1.5 Umtata (Origin), Libode (Destination) ecbrcortd025(3100Ll3100BW10046709)From Umtata Circus Triangle rank along R61 to Libode and Ntlaza Hospital and return
- 7.1.1.5 Siwalala Taxi Rank (Origin), Idutywa (Destination) ecbrcortd027(30014l31008B10046715)From Umtata Main Taxi Rank along N2 to Idutywa and return. (no passengers to be picked up en route)
- 7.1.1.5 Umtata (Origin), Port St Johns (Destination) ecbrcortd026(3100Ll3100HF10046714)From Umtata Circus Triangle Rank along R61 to Port St. Johns and return
- 7.1.1.5 Siwalala Taxi Rank (Origin), Butterworth (Destination) ecbrcortd028(30014l31002F10046716)From Umtata Main Taxi Rank along N2 to Butterworth and return (no passengers to be picked up en route)
- 7.1.1.5 Siwalala Taxi Rank (Origin), Engcobo (Destination) ecbrcortd029(30014l31005D10046718)From Umtata Main Taxi Rank to Engcobo Taxi Rank and return (no passengers to be picked up en route)
- 7.1.1.5 Siwalala Taxi Rank (Origin), Bizana (Destination) ecbrcortd031(30014l31001F10046720)From Umtata main taxi rank along N2 turn right at Phakade Junction towards Magusheni and turn left at Magusheni to Bizana and return (no passengers to be picked up en route)

- 7.1.1.5 Siwalala Taxi Rank (Origin), Mount Frere (Destination) ecbrcortd030(30014l3100O310046719)From Umtata main taxi rank along Nr to Mount Frere and return (no passengers to be picked up en route)
- 7.1.1.5 Siwalala Taxi Rank (Origin), Matatiele (Destination) ecbrcortd032(30014l2100D510046721)From Umtata main taxi rank along N2 and turn left to join R56 to Matatiele and return (no passengers to be picked up en route)
- 7.1.1.5 Siwalala Taxi Rank (Origin), Umzimkulu (Destination) ecbrcortd033(30014l3100LL10046722)From Umtata main taxi rank along N2 and turn left at Weza to Umzimkhulu and return (no passengers to be picked up en route)
- 7.1.1.6 Siwalala Taxi Rank (Origin), Rustenburg (Destination) ecbrcortd035(30014I12059J10046724)From Umtata main taxi rank along R61 to Engcobo join the route to Elliot, Barkley East, Aliwal North bypass Bloemfontein join N1 and later R30 to Rustenburg (no passengers to be picked up en route)
- 7.1.1.6 Siwalala Taxi Rank (Origin), Johannesburg Other (Johannesburg South) (Destination) ecbrcortd034(30014I12059J10046723)From Umtata main taxi rank along R61 to Engcobo, Queenstown, Aliwal North, via Bloemfontein, join N1 to Johannesburg. (no passengers to be picked up en route)
- 7.1.1.6 Siwalala Taxi Rank (Origin), Johannesburg Other (Johannesburg South) (Destination) ecbrcortd036(30014I12059J10046726)From Umtata main taxi rank along N2 and join route to Umzimkhulu at Weza junction via Pietermaritzburg to Johannesburg and return (no passengers to be picked up en route)
- 7.1.1.6 Siwalala Taxi Rank (Origin), Rustenburg (Destination) ecbrcortd037(30014I6100IN10046727)From Umtata main taxi rank along N2 and join route to Kokstad and pass through Kokstad and Bulwa to join N3 and go via Johannesburg to Rustenburg and return (no passengers to be picked up en route)
- 7.1.1.6 Siwalala Taxi Rank (Origin), Durban Metro (Destination) ecbrcortd039(30014l21004R10046729)From Umtata main taxi rank along N2 to join a route to Pietermaritzburg at Weza junction to Durban via Pietermaritzburg and return
- 7.1.1.6 Siwalala Taxi Rank (Origin), Durban CBD (Durban Metro) (Destination) ecbrcortd038(30014l2206LS10046728)From Umtata main taxi rank along N2 to Durban (South Coast route) and return
- 1) AOECORTL98074 2) SS Pikashe 6404185245089
   3) 857 Xhosana Street, Ngangelizwe Location, Umtata, 5100 UMTATA TAXI OWNERS ASSOCIATION

   4) not available
   New OL
   5) 1 x 15 (Seating)

   6)
   Gazette Number:
   ORT064NAT (06 Oct 2014)
- 7.1.) Proposed List of Routes
- 7.1.1.) Minibus taxi-type service
- 7.1.1.1. Siwalala Taxi Rank (Origin), Durban Metro (Destination) ecbrcortd039(30014I21004R10046729)From Umtata main taxi rank along N2 to join a route to Pietermaritzburg at Weza junction to Durban via Pietermaritzburg and return
- 7.1.1.2. Siwalala Taxi Rank (Origin), Rustenburg (Destination) ecbrcortd037(30014I6100IN10046727)From Umtata main taxi rank along N2 and join route to Kokstad and pass through Kokstad and Bulwa to join N3 and go via Johannesburg to Rustenburg and return (no passengers to be picked up en route)
- 7.1.1.3. Siwalala Taxi Rank (Origin), Durban CBD (Durban Metro) (Destination) ecbrcortd038(30014l2206LS10046728)From Umtata main taxi rank along N2 to Durban (South Coast route) and return
- 7.1.1.4. Siwalala Taxi Rank (Origin), Johannesburg Other (Johannesburg South) (Destination) ecbrcortd036(30014I12059J10046726)From Umtata main taxi rank along N2 and join route to Umzimkhulu at Weza junction via Pietermaritzburg to Johannesburg and return (no passengers to be picked up en route)
- 7.1.1.5. Siwalala Taxi Rank (Origin), Rustenburg (Destination) ecbrcortd035(30014I12059J10046724)From Umtata main taxi rank along R61 to Engcobo join the route to Elliot, Barkley East, Aliwal North bypass Bloemfontein join N1 and later R30 to Rustenburg (no passengers to be picked up en route)
- 7.1.1.6. Siwalala Taxi Rank (Origin), Johannesburg Other (Johannesburg South) (Destination) ecbrcortd034(30014I12059J10046723)From Umtata main taxi rank along R61 to Engcobo, Queenstown, Aliwal North, via Bloemfontein, join N1 to Johannesburg. (no passengers to be picked up en route)
- 7.1.1.7. Siwalala Taxi Rank (Origin), Umzimkulu (Destination) ecbrcortd033(30014l3100LL10046722)From Umtata main taxi rank along N2 and turn left at Weza to Umzimkhulu and return (no passengers to be picked up en route)
- 7.1.1.8. Siwalala Taxi Rank (Origin), Matatiele (Destination) ecbrcortd032(30014l2100D510046721)From Umtata main taxi rank along N2 and turn left to join R56 to Matatiele and return (no passengers to be picked up en route)

- 7.1.1.9. Siwalala Taxi Rank (Origin), Bizana (Destination) ecbrcortd031(30014l31001F10046720)From Umtata main taxi rank along N2 turn right at Phakade Junction towards Magusheni and turn left at Magusheni to Bizana and return (no passengers to be picked up en route)
- 7.1.1.1 Siwalala Taxi Rank (Origin), Engcobo (Destination) ecbrcortd029(30014l31005D10046718)From Umtata Main Taxi Rank to Engcobo Taxi Rank and return (no passengers to be picked up en route)
- 7.1.1.1 Siwalala Taxi Rank (Origin), Mount Frere (Destination) ecbrcortd030(30014/31000310046719)From Umtata main taxi rank along Nr to Mount Frere and return (no passengers to be picked up en route)
- 7.1.1.1 Siwalala Taxi Rank (Origin), Butterworth (Destination) ecbrcortd028(30014l31002F10046716)From Umtata Main Taxi Rank along N2 to Butterworth and return (no passengers to be picked up en route)
- 7.1.1.1 Siwalala Taxi Rank (Origin), Idutywa (Destination) ecbrcortd027(30014l31008B10046715)From Umtata Main Taxi Rank along N2 to Idutywa and return. (no passengers to be picked up en route)
- 7.1.1.1 Umtata (Origin), Port St Johns (Destination) ecbrcortd026(3100Ll3100HF10046714)From Umtata Circus Triangle Rank along R61 to Port St. Johns and return
- 7.1.1.1 Umtata (Origin), Libode (Destination) ecbrcortd025(3100Ll3100BW10046709)From Umtata Circus Triangle rank along R61 to Libode and Ntlaza Hospital and return
- 7.1.1.1 Siwalala Taxi Rank (Origin), Mqanduli (Destination) ecbrcortd024(30014l3100EK00046708)From Umtata main taxi rank along N2 to Idutywa and turn left at Viedgesville to Mqanduli and return
- 7.1.1.1 Siwalala Taxi Rank (Origin), Umtata (Destination) ecbrcortd365(30014I3100LI00048065)From Umtata main rank up to York Road, turn right Nelson Mandela Drive, Pass Umtata General Hospital, Myezo, Holiday Inn, Qewqwe and turn left at Maweleni bus stop to Ntshele Location and turn back o the same route (drop off and pick up).
- 7.1.1.1 Siwalala Taxi Rank (Origin), Umtata (Destination) ecbrcortd362(30014l3100Ll00048066)From Umtata main rank up to York Road, turn right Nelson Mandela Drive, Pass Umtata General Hospital, through Myezo, Holiday Inn, new Payne, Ngxubevange, (drop off and pick up) turn back on the same route.
- 7.1.1.1 Siwalala Taxi Rank (Origin), Umtata (Destination) ecbrcortd360(30014l3100Ll00048067)From Umtata main rank up to York Road, turn right Nelson Mandela Drive, to Ultra City, turn left, pass Eastern Cape Technikon after facility turn right to New Payne (drop off and pick up)
- 7.1.1.2 Siwalala Taxi Rank (Origin), Umtata (Destination) ecbrcortd364(30014l3100Ll00048063)From Umtata main rank up to York Road, turn right Nelson Mandela Drive, Pass Umtata General Hospital, Myezo, Holiday Inn, Old Nkululekwani, pass Ultra City, Payne to Qweqwe, turn right to Luthuthu and return with the same route (drop off and pick up)
- 7.1.1.2 Siwalala Taxi Rank (Origin), Umtata (Destination) ecbrcortd363(30014I3100LI00048064)From Umtata main rank up to York Road, turn right Nelson Mandela Drive, Pass Umtata General Hospital, Myezo, Holiday Inn, Old Nkululekwani. Pass Umtata city and turn right to Old Payne (drop off and return with the same route)
- 7.1.1.2 Siwalala Taxi Rank (Origin), Siwalala Taxi Rank (Destination) ecbrcortd359(30014l30014l00048061)From Umtata main rank up to York Road, turn right Nelson Mandela Drive, Pass Umtata General Hospital, Myezo, Holiday Inn, Old Nkululekwani and drive through Ultra City to Lindile area and back to Umtata Taxi Rank (dropping off and picking up the same route).
- 7.1.1.2 Siwalala Taxi Rank (Origin), Umtata (Destination) ecbrcortd361(30014l3100Ll00048062)From Umtata main rank up to York Road, turn right Nelson Mandela Drive, Pass Umtata General Hospital, Myezo, Holiday Inn, Old Nkululekwani and drive through Ultra City and turn to Old Payne (drop off and pick up)
- 7.1.1.2 Umtata (Origin), Umtata (Destination) ecbrcortd357(3100Ll3100Ll00048059)From Ngangelizwe, Ikwezi, Waterfall taxi sub-rank with passengers to any point within Umtata dropping down and picking passengers, dropping down and picking up passengers on the way back.
- 7.1.1.2 Umtata (Origin), Umtata (Destination) ecbrcortd358(3100Ll3100Ll00048060)From Ngangelizwe, Ikwezi, Waterfall taxi sub-rank with passengers to locations along N2, dropping down and picking up passengers at Southernwood, Zimbane Valley, Eskom, Unitra, Hospital and Transkei college and return back with passengers, dropping down and picking up passengers on the way to the sub-rank.
- 7.1.1.2 Umtata (Origin), Umtata (Destination) ecbrcortd368(3100Ll3100Ll00048057)From Mthatha CBD area, turn left into N2, proceed straight by N2 road, turn left after bridge mtors, proceed straight to Fifth Avenue and you join N2 from Durban coming back to Umthatha
- 7.1.1.2 Umtata (Origin), Umtata (Destination) ecbrcortd369(3100Ll3100Ll00048058)From Mthatha North Crest rank, turn left at the Kentucky robots, join N2 from Durban pass robots on the N2, turn left after robots join Nqadu road, go straight to

Phase 1, Phase 2, Phase 3 and come back again to join the John Beer Drive to the robots, join N2 from Durban back to town.

- 7.1.1.2 Umtata (Origin), Umtata (Destination) ecbrcortd366(3100Ll3100Ll00048055)From Mthatha CBD area, turn left into N2, proceed straight by N2 road, left turn by the N2 traffic lights, join John Beer drive, proceed until you reach Gladys King Junior Secondary School, come back with the same route back to the traffic lights and join N2 back to Mthatha.
- 7.1.1.2 Umtata (Origin), Umtata (Destination) ecbrcortd367(3100Ll3100Ll00048056)From Mthatha CBD area, turn left into N2, proceed straight by N2 road, right turn by the N2 traffic lights, join Gerald Hawke's street, go straight and pass Hill Crest, join Mnyamanzi Street at Hillcrest Extenion, proceed straight to Maydene Farm and come back using the same route, join N2 to Mthatha.
- 7.1.1.3 Umtata (Origin), Umtata (Destination) ecbrcortd348(3100Ll3100Ll30048053)From Mamela Taxi Rank join R61 to Ntshangase, Nkotana stop and pick and drop passengers back to town.
- 7.1.1.3 Umtata (Origin), Umtata (Destination) ecbrcortd349(3100Ll3100Ll00048054)From Mamela Taxi Rank join R61 to Sgubudu stop, KwaLufefeni, Ezimeyileni, Xaba, Mcothi, Cimela, Pumalishwa, KwaMajezi, Ntsebebacile, kuG, Emajola, Mpandela and pick and drop passengers to town.
- 7.1.1.3 Umtata (Origin), Umtata (Destination) ecbrcortd356(3100Ll3100Ll00048051)From Mamela Taxi Rank join R61 to Mbozisa start to drop to the following stops: Ntlanzi, Sigangeni, kwaNdungwana, Baziya forest and Mbozisa and back to town (pick the passengers).
- 7.1.1.3 Umtata (Origin), Umtata (Destination) ecbrcortd354(3100Ll3100Ll00048052)From Mamela Taxi Rank join R61 to Mpeko start to drop the following stops: Kaplan, Tshemese, KwaNcokazi, kwaMadosini, eClinic, kuGontyo, eBuntu, Centuli and back to town (pick the passengers)
- 7.1.1.3 Umtata (Origin), Umtata (Destination) ecbrcortd351(3100Ll3100Ll3100Ll00048049)From Mamela Taxi Rank join R61 to Langeni start to drop to the following stops Tabase, Venkileni, Nombewu, Skrobeni, Lwandlana stop, Gqogqorha, Mpafane and back to town (pick the passengers)
- 7.1.1.3 Umtata (Origin), Umtata (Destination) ecbrcortd347(3100Ll3100Ll30048050)From Mamela Taxi Rank join R61 to Maranisini Clinic, Radebe stop, Mavis, Komkhulu, Joyi, Mangisa, Matankini, Passage, Emangcwabeni, Siphambuka, and pick and drop passengers back to town.
- 7.1.1.3 Umtata (Origin), Umtata (Destination) ecbrcortd355(3100Ll3100Ll00048047)From Mamela Taxi Rank join R61 to Kambi start to drop to the following stops: Ezihagwini, Lusaka, Noluthando, Matshongwe stop, and back to town (pick the passengers)
- 7.1.1.3 Umtata (Origin), Umtata (Destination) ecbrcortd350(3100Ll3100Ll00048048)From Mamela Taxi Rank join R61 to Kwarini, Xongora, Ntilini, Tungwana, Makamba, Dwaleni, Kongeni, Sabe stop and pick and drop passengers to town.
- 7.1.1.3 Umtata (Origin), Umtata (Destination) ecbrcortd353(3100Ll3100Ll3100Ll00048045)From Mamela Taxi Rank join R61 Efata start to drop to following stops: Cicira, KwaSimango, Noluthando, KwaDosi, Emajonini, Ross, Erangeni, Ngcenganestop, Gqabata and back to town (pick the passengers)
- 7.1.1.3 Umtata (Origin), Umtata (Destination) ecbrcortd352(3100Ll3100Ll00048046)From Mamela Taxi Rank join R61 to Baziya start to drop to the following stops: Ngqunge stop, Mampingeni, Sigubudu, Makaula, Biziya Mission, Jungqe, Choghlan and back to town (pick passengers)
- 7.1.1.4 Umtata (Origin), Umtata (Destination) ecbrcortd378(3100Ll3100Ll3100Ll30048043)From Golden Egg Taxi rank join Nto Mthatha General Hospital, proceed to Fort Gale, straight to Sissons Street to Nelson Mandela Hospital back to Myezo and Unitra, drop off and pick up via same route.
- 7.1.1.4 Umtata (Origin), Umtata (Destination) ecbrcortd376(3100Ll3100Ll00048044)From Golden Egg Taxi rank join Qokolweni road, turn right to Tesco drive in Emasoka, turn to Emergency via Sun City proceed to Jam Alley, Jejane, Elityeni, turn right to Sopia, drop off and pick up via the same route.
- 7.1.1.4 Umtata (Origin), Umtata (Destination) ecbrcortd379(3100Ll3100Ll00048041)From Golden Egg Taxi rank join N2, turn left at first robots to Southern wood, proceed to Weirs Cash and Carry junction to Metro, turn to Ostrich, proceed to Kuyasa, turn left to Vulindlela Heights, Pick and Pay, Falcon Street, Distillers to King Fish, turn to Flamingo drive, to Ntsasa, drop off and pick up via same route.
- 7.1.1.4 Umtata (Origin), Umtata (Destination) ecbrcortd377(3100Ll3100Ll00048042)From Golden Egg Taxi rank join N2, turn left to Southern Wood, proceed to Ezintsimbini to main circle, drop off and pickk up via the same route.
- 7.1.1.4 Umtata (Origin), Umtata (Destination) ecbrcortd385(3100Ll3100Ll00048039)From Golden Egg Taxi rank join N2 to Xugxwala, turn right to Mqekezweni, turn left to Julukuqu, Mpikwana, Gxwalubomvu, turn left to Msana, drop off and pick up via the same route.

- 7.1.1.4 Umtata (Origin), Umtata (Destination) ecbrcortd383(3100Ll3100Ll00048040)From Golden Egg Taxi rank join N2, proceed to Ematyeni Engqina to Lukhwethu, China, Mkhweza to Daligugu, drop off and pick up via same route.
- 7.1.1.4 Umtata (Origin), Umtata (Destination) ecbrcortd386(3100Ll3100Ll00048037)From Golden Egg Taxi rank join N2 to Maweleni, turn left to Mandlovini, to Emaholweni, drop off and pick up via the same route.
- 7.1.1.4 Umtata (Origin), Umtata (Destination) ecbrcortd380(3100Ll3100Ll3100Ll30048038)From Golden Egg Taxi rank join N2 to Qweqwe, Payne, proceed to Maweleni, New Town to Upper Qweqwe, proceed to Centuli, turn back to Mthentu, Mzinya, Mbashe drop off and pick up via the same route.
- 7.1.1.4 Umtata (Origin), Umtata (Destination) ecbrcortd384(3100Ll3100Ll00048035)From Golden Egg Taxi rank join N2 proceed to Mthentu, turn right to Ndibela, Krune, drop off and pick up via the same route.
- 7.1.1.4 Umtata (Origin), Umtata (Destination) ecbrcortd375(3100Ll3100Ll00048036)From Golden Egg Taxi rank join N2 to Holiday Inn, Enkulukweni, Ultra City, South Ridge (Turn left to South ridge), Sidwadwa, College, Amendu, Manpower, turn right to Upper Zimbane, Mpukwedlada, Bam Ekoneni, Eskolweni, turn right to Dalubuhle, Tip Top, Eskolweni, Eposini, Tripple Six, Emangcwabeni, turn right to Cash Build, ZamaZama to Capital, Enkontyweni, drop off and pick up, return via same route.
- 7.1.1.5 Umtata (Origin), Umtata (Destination) ecbrcortd381(3100Ll3100Ll3100Ll30048033)From Golden Egg Taxi rank join N2 proceed straight, turn left to Ngweni, Sakhela to Madondile, turn left to Joko, to Mvezo, drop off and pick up via the same route.
- 7.1.1.5 Umtata (Origin), Umtata (Destination) ecbrcortd382(3100Ll3100Ll00048034)From Golden Egg Taxi rank join N2 proceed to Bityi, Mqekezweni, to Julukuqu to Tyelebana, turn left to Malindi, drop off and pick up return via same route.
- 7.1.1.5 Umtata (Origin), Umtata (Destination) ecbrcortd373(3100Ll3100Ll00048031)From Circus Triangle Taxi rank, join R61 to Ngobozi and turn right across the bridge and pick up to the following stops: Tankini, Makalini, Mbulelo and Ntaphane via the same route.
- 7.1.1.5 Umtata (Origin), Umtata (Destination) ecbrcortd374(3100Ll3100Ll00048032)From Circus Triangle Taxi rank, join R61 to Ngqeleni and then turn right to T30 before Buntingville bridge, turn right to Mandlovini and start to drop off and pick up the following: Ndindimeni, Mandlovini and turn back to town in kwaNtsaka via the same route.
- 7.1.1.5 Umtata (Origin), Umtata (Destination) ecbrcortd370(3100Ll3100Ll00048029)From Circus Triangle Taxi rank, join R61 to Corana and start to drop off and pick up to the following stops: Ntloko, Joyce, Vuma, Ngebulana, Ntongana, Ndlelembini and return back to Nggeleni junction via the same route.
- 7.1.1.5 Umtata (Origin), Umtata (Destination) ecbrcortd371(3100Ll3100Ll00048030)From Circus Triangle Taxi rank, join R61 to Misty Mount and start to drop off and pick up to the following stops: Lubobeni, Morrisson, St Patricks, Nkawukazi, Mazetsheni, Songqengqa, Nkosazan, Wholesale and return back via the same route.
- 7.1.1.5 Umtata (Origin), Umtata (Destination) ecbrcortd346(3100Ll3100Ll00048027)From Mamela Taxi Rank join R61 to Chris Hani stop at No 6 turn up to Ultra City junction stop, Zibaya, Lusanda, Lindile back to join R61 turn left to Bedford Hospital, pick Drop passengers and back to town with passengers
- 7.1.1.5 Umtata (Origin), Umtata (Destination) ecbrcortd372(3100Ll3100Ll00048028)From Circus Triangle Taxi rank, join R61 to Buntingville and turn right to join T30 and start drop off and pick up to the following stops: Two Trees, Mhlana, MaMpondo, Ndamase S.S.S. and return back at Nimhi stop via the same route.
- 7.1.1.5 Umtata (Origin), Umtata (Destination) ecbrcortd344(3100Ll3100Ll3100Ll00048025)From Mamela Taxi Rank join R61 to to Mandela Park, start to drop to the following stops: Ezinkunini, Ezigusheni, turn left to Mandela, JJ stop, Funda stop, Paraffin, Emagqirheni stop, Fix Stop, Datyana Stop, Circle and back to town (pick up passengers)
- 7.1.1.5 Umtata (Origin), Umtata (Destination) ecbrcortd345(3100Ll3100Ll00048026)From Mamela Taxi Rank join R61 to Slovo Park drop: Ematyeni stop, Slovo Gate, Mtheleli stop, Koyana stop, Mjulwa stop, Maqondana stop, Circle stop back to town (pick up passengers)
- 7.1.1.6 Siwalala Taxi Rank (Origin), Siwalala Taxi Rank (Destination) ecbrcortd022(30014l30014l00046705)From Umtata Main Taxi Rank to any point within Umtata and return back to main rank
- 7.1.1.6 Umtata (Origin), Umtata (Destination) ecbrcortd343(3100Ll3100Ll00048024)From Mamela Taxi Rank join R61 to Police Camp, Central, Fort Gale, Nelson Mandela Hospital and pick up and drop passengers back to town.
- 7.1.1.6 Siwalala Taxi Rank (Origin), Umtata NU (King Sabata Dalindyebo Rural) (Destination) ecbrcortd023(30014I3202US00046706)From Umtata main Taxi Rank to locations along N2 to Sibangweni, Maqanyeni, Gotyibeni, Lurasini, Bafazi, Mhlakulo, Tankini and Jojweni and back to Umtata main Taxi Rank
- 7.1.1.6 Siwalala Taxi Rank (Origin), Cape Town CBD (City of Cape Town) (Destination) -

ecbrcortd018(30014l4209SS10046674)From Umtata Taxi Rank join R61 to Engcobo, Cofimvaba, Queenstown turn left join R61 to Tarkastad, Cradock, Graaff Reinet, via Aberdeen, Beaufort West turn left join in Lower Ramra, Laingsburg, Touws River, Worcester, Paarl to Cape Town and return

- 7.1.1.6 Siwalala Taxi Rank (Origin), Pietermaritzburg (PMB/Msunduzi) (Destination) ecbrcortd016(30014l22068T10046672)From Umtata Taxi Rank along N2 to join Umzimkhulu route at Weza Junction to Pietermaritzburg and return
- 7.1.1.6 Siwalala Taxi Rank (Origin), Cape Town CBD (City of Cape Town) (Destination) ecbrcortd017(30014l4209SS10046673)From Umtata Taxi Rank along N2 join R63 Komga, King William's Town, join N2 Peddie, Grahamstown to Port Elizabeth, Humansdorp, Plettenberg Bay, Knysna, George, Mossel Bay, Riversdale, Swellendam, Strank to Cape Town and return

1) AOECORTL98075 2) PZ SIGABA 7001235944080	3) MAZIZINI STORE, BOX 3, P O BITYI, 5103 UMTATA TAXI OWNERS ASSOCIATION		
4) not available New OL	5) 1 x 11 (Seating)		
6)	Gazette Number: ORT064NAT (06 Oct 2014)		

- 7.1.) Proposed List of Routes
- 7.1.1.) Minibus taxi-type service
- 7.1.1.1. Siwalala Taxi Rank (Origin), Pietermaritzburg (PMB/Msunduzi) (Destination) ecbrcortd016(30014l22068T10046672)From Umtata Taxi Rank along N2 to join Umzimkhulu route at Weza Junction to Pietermaritzburg and return
- 7.1.1.2. Siwalala Taxi Rank (Origin), Cape Town CBD (City of Cape Town) (Destination) ecbrcortd017(30014l4209SS10046673)From Umtata Taxi Rank along N2 join R63 Komga, King William's Town, join N2 Peddie, Grahamstown to Port Elizabeth, Humansdorp, Plettenberg Bay, Knysna, George, Mossel Bay, Riversdale, Swellendam, Strank to Cape Town and return
- 7.1.1.3. Siwalala Taxi Rank (Origin), Cape Town CBD (City of Cape Town) (Destination) ecbrcortd018(30014l4209SS10046674)From Umtata Taxi Rank join R61 to Engcobo, Cofimvaba, Queenstown turn left join R61 to Tarkastad, Cradock, Graaff Reinet, via Aberdeen, Beaufort West turn left join in Lower Ramra, Laingsburg, Touws River, Worcester, Paarl to Cape Town and return
- 7.1.1.4. Siwalala Taxi Rank (Origin), Siwalala Taxi Rank (Destination) ecbrcortd022(30014l30014l00046705)From Umtata Main Taxi Rank to any point within Umtata and return back to main rank
- 7.1.1.5. Siwalala Taxi Rank (Origin), Umtata NU (King Sabata Dalindyebo Rural) (Destination) ecbrcortd023(30014I3202US00046706)From Umtata main Taxi Rank to locations along N2 to Sibangweni, Maqanyeni, Gotyibeni, Lurasini, Bafazi, Mhlakulo, Tankini and Jojweni and back to Umtata main Taxi Rank
- 7.1.1.6. Umtata (Origin), Umtata (Destination) ecbrcortd343(3100Ll3100Ll00048024)From Mamela Taxi Rank join R61 to Police Camp, Central, Fort Gale, Nelson Mandela Hospital and pick up and drop passengers back to town.
- 7.1.1.7. Umtata (Origin), Umtata (Destination) ecbrcortd344(3100Ll3100Ll3100Ll00048025)From Mamela Taxi Rank join R61 to to Mandela Park, start to drop to the following stops: Ezinkunini, Ezigusheni, turn left to Mandela, JJ stop, Funda stop, Paraffin, Emaggirheni stop, Fix Stop, Datyana Stop, Circle and back to town (pick up passengers)
- 7.1.1.8. Umtata (Origin), Umtata (Destination) ecbrcortd345(3100Ll3100Ll30048026)From Mamela Taxi Rank join R61 to Slovo Park drop: Ematyeni stop, Slovo Gate, Mtheleli stop, Koyana stop, Mjulwa stop, Maqondana stop, Circle stop back to town (pick up passengers)
- 7.1.1.9. Umtata (Origin), Umtata (Destination) ecbrcortd346(3100Ll3100Ll300Ll00048027)From Mamela Taxi Rank join R61 to Chris Hani stop at No 6 turn up to Ultra City junction stop, Zibaya, Lusanda, Lindile back to join R61 turn left to Bedford Hospital, pick Drop passengers and back to town with passengers
- 7.1.1.1 Umtata (Origin), Umtata (Destination) ecbrcortd372(3100Ll3100Ll00048028)From Circus Triangle Taxi rank, join R61 to Buntingville and turn right to join T30 and start drop off and pick up to the following stops: Two Trees, Mhlana, MaMpondo, Ndamase S.S.S. and return back at Nimhi stop via the same route.
- 7.1.1.1 Umtata (Origin), Umtata (Destination) ecbrcortd371(3100Ll3100Ll00048030)From Circus Triangle Taxi rank, join R61 to Misty Mount and start to drop off and pick up to the following stops: Lubobeni, Morrisson, St Patricks, Nkawukazi, Mazetsheni, Songqengqa, Nkosazan, Wholesale and return back via the same route.
- 7.1.1.1 Umtata (Origin), Umtata (Destination) ecbrcortd374(3100Ll3100Ll00048032)From Circus Triangle Taxi rank, join R61 to Ngqeleni and then turn right to T30 before Buntingville bridge, turn right to Mandlovini and start to drop off and pick up the

following: Ndindimeni, Mandlovini and turn back to town in kwaNtsaka via the same route.

- 7.1.1.1 Umtata (Origin), Umtata (Destination) ecbrcortd370(3100Ll3100Ll00048029)From Circus Triangle Taxi rank, join R61 to Corana and start to drop off and pick up to the following stops: Ntloko, Joyce, Vuma, Ngebulana, Ntongana, Ndlelembini and return back to Ngqeleni junction via the same route.
- 7.1.1.1 Umtata (Origin), Umtata (Destination) ecbrcortd373(3100Ll3100Ll00048031)From Circus Triangle Taxi rank, join R61 to Ngobozi and turn right across the bridge and pick up to the following stops: Tankini, Makalini, Mbulelo and Ntaphane via the same route.
- 7.1.1.1 Umtata (Origin), Umtata (Destination) ecbrcortd382(3100Ll3100Ll00048034)From Golden Egg Taxi rank join N2 proceed to Bityi, Mqekezweni, to Julukuqu to Tyelebana, turn left to Malindi, drop off and pick up return via same route.
- 7.1.1.1 Umtata (Origin), Umtata (Destination) ecbrcortd381(3100Ll3100Ll3100Ll00048033)From Golden Egg Taxi rank join N2 proceed straight, turn left to Ngweni, Sakhela to Madondile, turn left to Joko, to Mvezo, drop off and pick up via the same route.
- 7.1.1.1 Umtata (Origin), Umtata (Destination) ecbrcortd384(3100Ll3100Ll00048035)From Golden Egg Taxi rank join N2 proceed to Mthentu, turn right to Ndibela, Krune, drop off and pick up via the same route.
- 7.1.1.1 Umtata (Origin), Umtata (Destination) ecbrcortd375(3100Ll3100Ll00048036)From Golden Egg Taxi rank join N2 to Holiday Inn, Enkulukweni, Ultra City, South Ridge (Turn left to South ridge), Sidwadwa, College, Amendu, Manpower, turn right to Upper Zimbane, Mpukwedlada, Bam Ekoneni, Eskolweni, turn right to Dalubuhle, Tip Top, Eskolweni, Eposini, Tripple Six, Emangcwabeni, turn right to Cash Build, ZamaZama to Capital, Enkontyweni, drop off and pick up, return via same route.
- 7.1.1.1 Umtata (Origin), Umtata (Destination) ecbrcortd380(3100Ll3100Ll00048038)From Golden Egg Taxi rank join N2 to Qweqwe, Payne, proceed to Maweleni, New Town to Upper Qweqwe, proceed to Centuli, turn back to Mthentu, Mzinya, Mbashe drop off and pick up via the same route.
- 7.1.1.2 Umtata (Origin), Umtata (Destination) ecbrcortd386(3100Ll3100Ll00048037)From Golden Egg Taxi rank join N2 to Maweleni, turn left to Mandlovini, to Emaholweni, drop off and pick up via the same route.
- 7.1.1.2 Umtata (Origin), Umtata (Destination) ecbrcortd385(3100Ll3100Ll00048039)From Golden Egg Taxi rank join N2 to Xugxwala, turn right to Mqekezweni, turn left to Julukuqu, Mpikwana, Gxwalubomvu, turn left to Msana, drop off and pick up via the same route.
- 7.1.1.2 Umtata (Origin), Umtata (Destination) ecbrcortd383(3100Ll3100Ll30048040)From Golden Egg Taxi rank join N2, proceed to Ematyeni Engqina to Lukhwethu, China, Mkhweza to Daligugu, drop off and pick up via same route.
- 7.1.1.2 Umtata (Origin), Umtata (Destination) ecbrcortd377(3100Ll3100Ll00048042)From Golden Egg Taxi rank join N2, turn left to Southern Wood, proceed to Ezintsimbini to main circle, drop off and pickk up via the same route.
- 7.1.1.2 Umtata (Origin), Umtata (Destination) ecbrcortd379(3100Ll3100Ll00048041)From Golden Egg Taxi rank join N2, turn left at first robots to Southern wood, proceed to Weirs Cash and Carry junction to Metro, turn to Ostrich, proceed to Kuyasa, turn left to Vulindlela Heights, Pick and Pay, Falcon Street, Distillers to King Fish, turn to Flamingo drive, to Ntsasa, drop off and pick up via same route.
- 7.1.1.2 Umtata (Origin), Umtata (Destination) ecbrcortd378(3100Ll3100Ll00048043)From Golden Egg Taxi rank join Nto Mthatha General Hospital, proceed to Fort Gale, straight to Sissons Street to Nelson Mandela Hospital back to Myezo and Unitra, drop off and pick up via same route.
- 7.1.1.2 Umtata (Origin), Umtata (Destination) ecbrcortd376(3100Ll3100Ll00048044)From Golden Egg Taxi rank join Qokolweni road, turn right to Tesco drive in Emasoka, turn to Emergency via Sun City proceed to Jam Alley, Jejane, Elityeni, turn right to Sopia, drop off and pick up via the same route.
- 7.1.1.2 Umtata (Origin), Umtata (Destination) ecbrcortd352(3100Ll3100Ll00048046)From Mamela Taxi Rank join R61 to Baziya start to drop to the following stops: Ngqunge stop, Mampingeni, Sigubudu, Makaula, Biziya Mission, Jungqe, Choghlan and back to town (pick passengers)
- 7.1.1.2 Umtata (Origin), Umtata (Destination) ecbrcortd350(3100Ll3100Ll00048048)From Mamela Taxi Rank join R61 to Kwarini, Xongora, Ntilini, Tungwana, Makamba, Dwaleni, Konqeni, Sabe stop and pick and drop passengers to town.
- 7.1.1.2 Umtata (Origin), Umtata (Destination) ecbrcortd353(3100Ll3100Ll00048045)From Mamela Taxi Rank join R61 Efata start to drop to following stops: Cicira, KwaSimango, Noluthando, KwaDosi, Emajonini, Ross, Erangeni, Ngcenganestop, Gqabata and back to town (pick the passengers)
- 7.1.1.3 Umtata (Origin), Umtata (Destination) ecbrcortd355(3100Ll3100Ll00048047)From Mamela Taxi Rank join R61 to Kambi start to drop to the following stops: Ezihagwini, Lusaka, Noluthando, Matshongwe stop, and back to town (pick the

## passengers)

- 7.1.1.3 Umtata (Origin), Umtata (Destination) ecbrcortd347(3100Ll3100Ll00048050)From Mamela Taxi Rank join R61 to Maranisini Clinic, Radebe stop, Mavis, Komkhulu, Joyi, Mangisa, Matankini, Passage, Emangcwabeni, Siphambuka, and pick and drop passengers back to town.
- 7.1.1.3 Umtata (Origin), Umtata (Destination) ecbrcortd351(3100Ll3100Ll3100Ll00048049)From Mamela Taxi Rank join R61 to Langeni start to drop to the following stops Tabase, Venkileni, Nombewu, Skrobeni, Lwandlana stop, Gqogqorha, Mpafane and back to town (pick the passengers)
- 7.1.1.3 Umtata (Origin), Umtata (Destination) ecbrcortd356(3100Ll3100Ll00048051)From Mamela Taxi Rank join R61 to Mbozisa start to drop to the following stops: Ntlanzi, Sigangeni, kwaNdungwana, Baziya forest and Mbozisa and back to town (pick the passengers).
- 7.1.1.3 Umtata (Origin), Umtata (Destination) ecbrcortd354(3100Ll3100Ll00048052)From Mamela Taxi Rank join R61 to Mpeko start to drop the following stops: Kaplan, Tshemese, KwaNcokazi, kwaMadosini, eClinic, kuGontyo, eBuntu, Centuli and back to town (pick the passengers)
- 7.1.1.3 Umtata (Origin), Umtata (Destination) ecbrcortd367(3100Ll3100Ll00048056)From Mthatha CBD area, turn left into N2, proceed straight by N2 road, right turn by the N2 traffic lights, join Gerald Hawke's street, go straight and pass Hill Crest, join Mnyamanzi Street at Hillcrest Extenion, proceed straight to Maydene Farm and come back using the same route, join N2 to Mthatha.
- 7.1.1.3 Umtata (Origin), Umtata (Destination) ecbrcortd349(3100Ll3100Ll00048054)From Mamela Taxi Rank join R61 to Sgubudu stop, KwaLufefeni, Ezimeyileni, Xaba, Mcothi, Cimela, Pumalishwa, KwaMajezi, Ntsebebacile, kuG, Emajola, Mpandela and pick and drop passengers to town.
- 7.1.1.3 Umtata (Origin), Umtata (Destination) ecbrcortd348(3100Ll3100Ll00048053)From Mamela Taxi Rank join R61 to Ntshangase, Nkotana stop and pick and drop passengers back to town.
- 7.1.1.3 Umtata (Origin), Umtata (Destination) ecbrcortd366(3100Ll3100Ll00048055)From Mthatha CBD area, turn left into N2, proceed straight by N2 road, left turn by the N2 traffic lights, join John Beer drive, proceed until you reach Gladys King Junior Secondary School, come back with the same route back to the traffic lights and join N2 back to Mthatha.
- 7.1.1.3 Umtata (Origin), Umtata (Destination) ecbrcortd369(3100Ll3100Ll00048058)From Mthatha North Crest rank, turn left at the Kentucky robots, join N2 from Durban pass robots on the N2, turn left after robots join Nqadu road, go straight to Phase 1, Phase 2, Phase 3 and come back again to join the John Beer Drive to the robots, join N2 from Durban back to town.
- 7.1.1.4 Umtata (Origin), Umtata (Destination) ecbrcortd368(3100Ll3100Ll00048057)From Mthatha CBD area, turn left into N2, proceed straight by N2 road, turn left after bridge mtors, proceed straight to Fifth Avenue and you join N2 from Durban coming back to Umthatha
- 7.1.1.4 Umtata (Origin), Umtata (Destination) ecbrcortd357(3100Ll3100Ll30048059)From Ngangelizwe, Ikwezi, Waterfall taxi sub-rank with passengers to any point within Umtata dropping down and picking passengers, dropping down and picking up passengers on the way back.
- 7.1.1.4 Umtata (Origin), Umtata (Destination) ecbrcortd358(3100Ll3100Ll00048060)From Ngangelizwe, Ikwezi, Waterfall taxi sub-rank with passengers to locations along N2, dropping down and picking up passengers at Southernwood, Zimbane Valley, Eskom, Unitra, Hospital and Transkei college and return back with passengers, dropping down and picking up passengers on the way to the sub-rank.
- 7.1.1.4 Siwalala Taxi Rank (Origin), Umtata (Destination) ecbrcortd361(30014I3100Ll00048062)From Umtata main rank up to York Road, turn right Nelson Mandela Drive, Pass Umtata General Hospital, Myezo, Holiday Inn, Old Nkululekwani and drive through Ultra City and turn to Old Payne (drop off and pick up)
- 7.1.1.4 Siwalala Taxi Rank (Origin), Umtata (Destination) ecbrcortd363(30014l3100Ll00048064)From Umtata main rank up to York Road, turn right Nelson Mandela Drive, Pass Umtata General Hospital, Myezo, Holiday Inn, Old Nkululekwani. Pass Umtata city and turn right to Old Payne (drop off and return with the same route)
- 7.1.1.4 Siwalala Taxi Rank (Origin), Siwalala Taxi Rank (Destination) ecbrcortd359(30014l30014l00048061)From Umtata main rank up to York Road, turn right Nelson Mandela Drive, Pass Umtata General Hospital, Myezo, Holiday Inn, Old Nkululekwani and drive through Ultra City to Lindile area and back to Umtata Taxi Rank (dropping off and picking up the same route).
- 7.1.1.4 Siwalala Taxi Rank (Origin), Umtata (Destination) ecbrcortd364(30014l3100Ll00048063)From Umtata main rank up to York Road, turn right Nelson Mandela Drive, Pass Umtata General Hospital, Myezo, Holiday Inn, Old Nkululekwani, pass Ultra City, Payne to Qweqwe, turn right to Luthuthu and return with the same route (drop off and pick up)

- 7.1.1.4 Siwalala Taxi Rank (Origin), Umtata (Destination) ecbrcortd362(30014l3100Ll00048066)From Umtata main rank up to York Road, turn right Nelson Mandela Drive, Pass Umtata General Hospital, through Myezo, Holiday Inn, new Payne, Ngxubevange, (drop off and pick up) turn back on the same route.
- 7.1.1.4 Siwalala Taxi Rank (Origin), Umtata (Destination) ecbrcortd365(30014I3100LI00048065)From Umtata main rank up to York Road, turn right Nelson Mandela Drive, Pass Umtata General Hospital, Myezo, Holiday Inn, Qewqwe and turn left at Maweleni bus stop to Ntshele Location and turn back o the same route (drop off and pick up).
- 7.1.1.4 Siwalala Taxi Rank (Origin), Umtata (Destination) ecbrcortd360(30014l3100Ll00048067)From Umtata main rank up to York Road, turn right Nelson Mandela Drive, to Ultra City, turn left, pass Eastern Cape Technikon after facility turn right to New Payne (drop off and pick up)
- 7.1.1.5 Siwalala Taxi Rank (Origin), Mqanduli (Destination) ecbrcortd024(30014l3100EK00046708)From Umtata main taxi rank along N2 to Idutywa and turn left at Viedgesville to Mqanduli and return
- 7.1.1.5 Umtata (Origin), Libode (Destination) ecbrcortd025(3100Ll3100BW10046709)From Umtata Circus Triangle rank along R61 to Libode and Ntlaza Hospital and return
- 7.1.1.5 Siwalala Taxi Rank (Origin), Butterworth (Destination) ecbrcortd028(30014l31002F10046716)From Umtata Main Taxi Rank along N2 to Butterworth and return (no passengers to be picked up en route)
- 7.1.1.5 Siwalala Taxi Rank (Origin), Engcobo (Destination) ecbrcortd029(30014l31005D10046718)From Umtata Main Taxi Rank to Engcobo Taxi Rank and return (no passengers to be picked up en route)
- 7.1.1.5 Umtata (Origin), Port St Johns (Destination) ecbrcortd026(3100LI3100HF10046714)From Umtata Circus Triangle Rank along R61 to Port St. Johns and return
- 7.1.1.5 Siwalala Taxi Rank (Origin), Idutywa (Destination) ecbrcortd027(30014l31008B10046715)From Umtata Main Taxi Rank along N2 to Idutywa and return. (no passengers to be picked up en route)
- 7.1.1.5 Siwalala Taxi Rank (Origin), Mount Frere (Destination) ecbrcortd030(30014l3100O310046719)From Umtata main taxi rank along Nr to Mount Frere and return (no passengers to be picked up en route)
- 7.1.1.5 Siwalala Taxi Rank (Origin), Bizana (Destination) ecbrcortd031(30014l31001F10046720)From Umtata main taxi rank along N2 turn right at Phakade Junction towards Magusheni and turn left at Magusheni to Bizana and return (no passengers to be picked up en route)
- 7.1.1.5 Siwalala Taxi Rank (Origin), Matatiele (Destination) ecbrcortd032(30014l2100D510046721)From Umtata main taxi rank along N2 and turn left to join R56 to Matatiele and return (no passengers to be picked up en route)
- 7.1.1.5 Siwalala Taxi Rank (Origin), Umzimkulu (Destination) ecbrcortd033(30014I3100LL10046722)From Umtata main taxi rank along N2 and turn left at Weza to Umzimkhulu and return (no passengers to be picked up en route)
- 7.1.1.6 Siwalala Taxi Rank (Origin), Johannesburg Other (Johannesburg South) (Destination) ecbrcortd036(30014I12059J10046726)From Umtata main taxi rank along N2 and join route to Umzimkhulu at Weza junction via Pietermaritzburg to Johannesburg and return (no passengers to be picked up en route)
- 7.1.1.6 Siwalala Taxi Rank (Origin), Rustenburg (Destination) ecbrcortd037(30014l6100lN10046727)From Umtata main taxi rank along N2 and join route to Kokstad and pass through Kokstad and Bulwa to join N3 and go via Johannesburg to Rustenburg and return (no passengers to be picked up en route)
- 7.1.1.6 Siwalala Taxi Rank (Origin), Johannesburg Other (Johannesburg South) (Destination) ecbrcortd034(30014I12059J10046723)From Umtata main taxi rank along R61 to Engcobo, Queenstown, Aliwal North, via Bloemfontein, join N1 to Johannesburg. (no passengers to be picked up en route)
- 7.1.1.6 Siwalala Taxi Rank (Origin), Rustenburg (Destination) ecbrcortd035(30014I12059J10046724)From Umtata main taxi rank along R61 to Engcobo join the route to Elliot, Barkley East, Aliwal North bypass Bloemfontein join N1 and later R30 to Rustenburg (no passengers to be picked up en route)
- 7.1.1.6 Siwalala Taxi Rank (Origin), Durban CBD (Durban Metro) (Destination) ecbrcortd038(30014l2206LS10046728)From Umtata main taxi rank along N2 to Durban (South Coast route) and return
- 7.1.1.6 Siwalala Taxi Rank (Origin), Durban Metro (Destination) ecbrcortd039(30014l21004R10046729)From Umtata main taxi rank along N2 to join a route to Pietermaritzburg at Weza junction to Durban via Pietermaritzburg and return

1) AOECORTL98077 2) CECILIA KOLIWE ROSE MYOLWA 3) BOX 75, LUSIKISIKI, EASTERN CAPE, 4820 5806250068082

4) not available New OL

6)

5) 1 x 22 (Seating) Gazette Number: ORT064NAT (06 Oct 2014)

7.1.) Proposed List of Routes

7.1.1.) Scheduled service

7.1.1.1. Gwexintaba (Ingquza Rural) (Origin), Durban Metro (Destination) - ecbrcortdbus004(320AYT21004R10129577)Personal and persona effects from Gwexintaba Bus stop to Sizabonke Location join R61 to Lusikisiki main street the proceed to Flagstaff then turn right to Magusheni via Bizana to Port Sezela, Mkhomanzi on N2 vie Isiphingo, proceed to Market Bus Rank, Durban.

1) AOECORTL98078 2) MAXON THABILE LUDIDI	3) P.O. BOX 227, QUMBU, QUMBU, 5180 QUMBU	
6603085633084	UNCEDO SERVICE TAXI ASSOCIATION	
4) not available New OL	5) 1 x 14 (Seating)	
6)	Gazette Number: ORT064NAT (06 Oct 2014)	

7.1.) Proposed List of Routes

7.1.1.) Minibus taxi-type service

7.1.1.1. Qumbu (Origin), Qumbu (Destination) - ecbrcortd248(3100NG3100NG00047354)From Qumbu Taxi rank to any point within Qumbu and return back to Qumbu rank

- 7.1.1.2. Qumbu (Origin), Umtata (Destination) ecbrcortd249(3100NG3100LI10047355)From Qumbu rank to Mvumelwano, Lower Roza, Tsitsa, Lotana, Mbokotwana, Tsolo junction, via Tsolo back to N2 to Sidwadweni to Mthatha drop off and pick up and return back to Qumbu rank.
- 7.1.1.3. Qumbu (Origin), Mount Fletcher (Destination) ecbrcortd250(3100NG3100EH10047356)From Qumbu rank join Caba road to Ntywenka via Balasi Chulunca Gabhele, join Maclear road to Mount Fletcher, drop off and pick up and back to Qumbu rank.
- 7.1.1.4. Qumbu (Origin), Tshikitsha (Mhlontlo Rural) (Destination) ecbrcortd251(3100NG320AJS00047357)From Qumbu rank to Katkop via Marambeni, Mahlungulu, Qanqu, Ntaboduli, Ngxaxha,Maladini, Sofonia, Kotlopong, Khubusi, Gqwesa, Mjikelweni, Mdabukweni, Etwa, Qutira, Ndakeni, Tshikitsha, drop off and pick up and back to Qumbu rank.
- 7.1.1.5. Qumbu (Origin), Buwa AA (Mhlontlo Rural) (Destination) ecbrcortd252(3100NG32035L00047360)From Qumbu rank to Nogaya via Shawbury road Tsita junction, Zimbileni, Shawbury, Tina Falls, Godini, Emampingeni, Ngwemnyama, Khwam, Mabaleni, Mdeni, Buhlungwana, Gabazi, Newstead, Skobeni, Dungu, Mjilana, Ngxakolo, Ngcolokini, Gqunu, Mangwaneni, Nqongo Buwa, drop off and pick up and back to Qumbu rank.
- 7.1.1.6. Qumbu (Origin), Port Elizabeth (Destination) ecbrcortd253(3100NG3100NP10047362)From Qumbu to Port Elizabeth, via Mvumelwano, Ndwane, Lower Roza, Tsitsa, Mbokotwana, Laleni, Lotana, Tsolo junction via Tsolo back to N2 to Mthatha via Sidwadweni, Mthatha join N2 to Idutywa, Butterworth via East London, Komga, Bhisho, King William's Town, Grahamstown, Peddie to Port Elizabeth, drop off and pick up and return to Qumbu rank.
- 7.1.1.7. Qumbu (Origin), Lusikisiki (Destination) ecbrcortd254(3100NG3100C910047364)From Qumbu rank to Lusikisiki via Mthatha, Ngqeleni, Libode, Port St Johns to Lusikisiki, drop off and pick up and return back to Qumbu rank.
- 7.1.1.8. Qumbu (Origin), Port Edward (Umtamvuma/Port Edward) (Destination) ecbrcortd255(3100NG2206FG10047366)From Qumbu rank to Port Edward via Bizana,Mount Frere via Ntabankulu to Mount Ayliff, Pakade, Flagstaff, Magusheni to Mzamba, drop off and ppick up and return back to Qumbu rank.
- 7.1.1.9. Qumbu (Origin), Pietermaritzburg (PMB/Msunduzi) (Destination) ecbrcortd256(3100NG22068T10047367)From Qumbu rank to Matatiele / Mzimkulu via Kokstad to Mount Fletcher and return back to Kokstad, join R56 Umzimkulu road via Weza to Ixopo, Richmond to Pietermaritzburg, drop off and pick up and return back to Qumbu rank.
- 7.1.1.1 Qumbu (Origin), Cala (Destination) ecbrcortd257(3100NG31002G10047368)From Qumbu rank to Mthatha via Engcobo to Cala, drop off and pick up and return back to Qumbu rank.
- 7.1.1.1 Qumbu (Origin), Carletonville (Destination) ecbrcortd258(3100NG11002P10047369)From Qumbu rank join N2 to Mthatha via Engcobo, Queenstown, Aliwal North, Bloemfontein, Welkom to Carltonville, drop off and pick up and return back to Qumbu rank.
- 7.1.1.1 Qumbu (Origin), Johannesburg Other (Johannesburg South) (Destination) ecbrcortd259(3100NG12059J10047370)Frm Qumbu rank join N2 to Tsolo, Maclear, Elliot, Barkley East, Lady Grey, Sterkspruit, Zastron, Hope House, Maseru, Clocolan to Johannesburg, drop off and pick up and return back to Qumbu rank.
- 7.1.1.1 Qumbu (Origin), Johannesburg Other (Johannesburg South) (Destination) -

ecbrcortd260(3100NG12059J10047371)From Qumbu rank join N2 to Kokstad, Franklin, Swartberg, Underberg, Bulwer, Howick join N3 via Springs, Secunda, Witbank back to N3 to Johannesburg, drop off and pick up and return back to Qumbu rank.

- 7.1.1.1 Qumbu (Origin), Pretoria (Destination) ecbrcortd261(3100NG1100HM10047372)From Qumbu rank join N2 to Durban via Harding, Port Shepstone via R56 to Umzimkulu, Ixopo, Richmond to Pietermaritzburg and join N3 to Pretoria via Rustenburg, drop off and pick up and return back to Qumbu rank.
- 7.1.1.1 Qumbu (Origin), Pretoria (Destination) ecbrcortd262(3100NG1100HM10047373)From Qumbu rank join N2 to Pretoria via Rustenburg, drop off and pick up and return back to Qumbu rank.
- 7.1.1.1 Qumbu (Origin), Rustenburg (Destination) ecbrcortd263(3100NG6100IN10047374)From Qumbu rank join N2 to Tembisa, Mount Frere, Mount Ayliff via Ntabankulu to Kokstad, R56 to Umzimkulu, Ixopo, Richmond, Pietermaritzburg and join N3 to Boksburg, Benoni, Voslorus, Thema, Germiston, Kempton Park, Midrand, Rustenburg, drop off and pick up and return to Qumbu rank.
- 7.1.1.1 Qumbu (Origin), Kimberley (Destination) ecbrcortd266(3100NG91009M10047377)From Qumbu to rank join N2 to Mthatha, Engcobo, Cofimvaba, Queenstown, Tarkastad, Cradock, Graaff Reinet, Aberdeen, join Beaufort West, Cape Town, Malmesbury, Black Mountain, Springbok, Upington, Kimberley, drop off and pick up and return back to Qumbu rank.
- 7.1.1.1 Qumbu (Origin), Cape Town CBD (City of Cape Town) (Destination) ecbrcortd264(3100NG4209SS10047375)From Qumbu rank join N2 to Tsolo, Maclear, Elliot, Indwe, Dordrecht, Molteno, Middleburg, Hanover, Three Sisters, Beaufort West, Laingsburg, Worcester, Paarl, Belville to Cape Town, Drop off and pick up and return back to Qumbu rank.
- 7.1.1.1 Qumbu (Origin), Cape Town CBD (City of Cape Town) (Destination) ecbrcortd265(3100NG4209SS10047376)From Qumbu join N2 to Mthatha, Idutywa, Komga, Butterworth, East London via King William's Town, Peddie, Grahamstown, Port Elizabeth, Knysna, Mossel Bay, George, Grabou, Sommerset East to Cape Town, drop off and pick up and return back to Qumbu rank

1) AOECORTL98080 2) MAXABISO JOJO 7905135357088	<ol> <li>307B City Centre Complex, York Road, Umtata, 5100 UMTATA UNCEDO SERVICE TAXI ASSOCIATION</li> </ol>	
4) not available New OL	5) 1 x 6 (Seating)	
6)	Gazette Number: ORT064NAT (06 Oct 2014)	

- 7.1.) Proposed List of Routes
- 7.1.1.) Minibus taxi-type service
- 7.1.1.1. Umtata (Origin), Qokolweni AA (King Sabata Dalindyebo Rural) (Destination) ecbrcortd267(3100Ll3202WL00047725)From Siwalala Taxi rank along locations to Qokolweni (drop off and pick up) and return via same route.
- 7.1.1.2. Umtata (Origin), Umtata (Destination) ecbrcortd006(3100Ll3100Ll00046660)From Siwalala Taxi rank to any point within Umtata and return to Siwalala taxi rank
- 7.1.1.3. Siwalala Taxi Rank (Origin), Kambi AA (King Sabata Dalindyebo Rural) (Destination) ecbrcortd009(30014I3202WH00046663)From Umtata Taxi rank join R61 to Matshongwe, Kambi and return
- 7.1.1.4. Siwalala Taxi Rank (Origin), Port Elizabeth (Destination) ecbrcortd010(30014l3100NP10046664)From Umtata Taxi rank join N2 to Mqanduli, Xhora, Idutywa, Butterworth, via East London, join R63 Komga, Bisho, King William's Town, join N2 Peddie, Grahamstown to Port Elizabeth and return
- 7.1.1.5. Siwalala Taxi Rank (Origin), Zastron (Destination) ecbrcortd011(30014I7100N410046666)From Umtata Taxi Rank join R61 to Engcobo, Cofimvaba, Queenstown, join R50 to Elliot, Barkly East, Sterkspruit, Zastron and return
- 7.1.1.6. Siwalala Taxi Rank (Origin), Port Edward (Umtamvuma/Port Edward) (Destination) ecbrcortd012(30014l2206FG10046667)From Umtata taxi Rank join R61 to Libode, Ngqeleni, Port St Johns, Lusikisiki, Flagstaff, Bizana, Mzamba, Port Edward and return
- 7.1.1.7. Umtata (Origin), Ixopo (Destination) ecbrcortd013(3100LI21008Q10046668)From Umtata join N2 to Qumbu, Mt Frere, Mt Ayliff via Kokstad to Umzimkulu, Ixopo and return
- 7.1.1.8. Siwalala Taxi Rank (Origin), Durban Metro (Destination) ecbrcortd015(30014I21004R10046671)From Umtata Taxi Rank join N2 via Kokstad, Harding, Margate, Port Shepstone, Hibberdene to Durban and return
- 7.1.1.9. Umtata (Origin), Kokstad (Destination) ecbrcortd014(3100Ll21009Z10046670)From Umtata join Nr to Tsolo, Maclear, via Ugie, Mt. Fletcher, Matatiele, Kokstad and return

- 7.1.1.1 Siwalala Taxi Rank (Origin), Johannesburg Other (Johannesburg South) (Destination) ecbrcortd247(30014I12059J10047353)From Umtata taxi rank, join N2 to Qumbu, Mount Frere, Mount Ayliff, Kokstad, Swartberg, Underberg, Bouloa, Join N3, Mooirivier, Escort, Ladysmith, Harrismith, Warden, Villiers, Heidelburg, Boksburg to Johannesburg (drop off and pick up) and return via the same route.
- 7.1.1.1 Siwalala Taxi Rank (Origin), Cape Town CBD (City of Cape Town) (Destination) ecbrcortd018(30014l4209SS10046674)From Umtata Taxi Rank join R61 to Engcobo, Cofimvaba, Queenstown turn left join R61 to Tarkastad, Cradock, Graaff Reinet, via Aberdeen, Beaufort West turn left join in Lower Ramra, Laingsburg, Touws River, Worcester, Paarl to Cape Town and return
- 7.1.1.1 Siwalala Taxi Rank (Origin), Umtata NU (King Sabata Dalindyebo Rural) (Destination) ecbrcortd023(30014I3202US00046706)From Umtata main Taxi Rank to locations along N2 to Sibangweni, Maqanyeni, Gotyibeni, Lurasini, Bafazi, Mhlakulo, Tankini and Jojweni and back to Umtata main Taxi Rank
- 7.1.1.1 Siwalala Taxi Rank (Origin), Johannesburg Other (Johannesburg South) (Destination) ecbrcortd019(30014I12059J10046675)From Umtata Taxi Rank join R61 to Engcobo, Cofimvaba, Queenstown, join N6 to Jamestown, Aliwal North, Rouxville, Smithfield, Redersburg, Bloemfontein, join N1 Ventersburg, Winburg, Kroonstad, Vereeniging to Johannesburg and return
- 7.1.1.1 Siwalala Taxi Rank (Origin), Johannesburg Other (Johannesburg South) (Destination) ecbrcortd021(30014I12059J10046677)From Umtata Taxi Rank join N2 to Qumbu, Mr Frere, Mt Ayliff, via Kokstad to Umzimkhulu, Ixopo, Richmond, Pietermaritzburg, join N3 to Mooirivier, Escort, Ladysmith, Harrismith, Warden, Villiers, Heidelburg, Boksburg to Johannesburg and return
- 7.1.1.1 Siwalala Taxi Rank (Origin), Cape Town CBD (City of Cape Town) (Destination) ecbrcortd017(30014l4209SS10046673)From Umtata Taxi Rank along N2 join R63 Komga, King William's Town, join N2 Peddie, Grahamstown to Port Elizabeth, Humansdorp, Plettenberg Bay, Knysna, George, Mossel Bay, Riversdale, Swellendam, Strank to Cape Town and return
- 7.1.1.1 Siwalala Taxi Rank (Origin), Rustenburg (Destination) ecbrcortd020(30014I6100IN10046676)From Umtata Taxi Rank join R61 to Engcobo join R50 to Elliot, Barkley East, Sterkspruit, Zastron, Wepenar, Dewetsdorp, Bloemfontein,Bramfort, Theunissen, Welkom, Odendaalsrus, Bothaville, Orkney, Klerksdorp, Ventersdorp, Derby, Rustenburg and return
- 7.1.1.1 Siwalala Taxi Rank (Origin), Pietermaritzburg (PMB/Msunduzi) (Destination) ecbrcortd016(30014l22068T10046672)From Umtata Taxi Rank along N2 to join Umzimkhulu route at Weza Junction to Pietermaritzburg and return

1) AOECORTL98081 2) Phindiswa Mirriam Zibandayo	<ol> <li>P.O. Box 54, Port St Johns, Port St Johns, 5120 PORT</li></ol>
6407040344088	ST JOHNS TAXI OWNERS ASSOCIATION
4) not available New OL	5) 1 x 9 (Seating)
6)	Gazette Number: ORT064NAT (06 Oct 2014)

- 7.1.1.) Minibus taxi-type service
- 7.1.1.1. Port St Johns (Origin), Johannesburg Other (Johannesburg South) (Destination) ecbrcortd295(3100HF12059J10047854)From Port St Johns join R61 to Engcobo, Queenstown, Aliwal North, via Bloemfontein, join N1 to Johannesburg and return (Drop off and pick up)
- 7.1.1.2. Port St Johns (Origin), Johannesburg Other (Johannesburg South) (Destination) ecbrcortd296(3100HF12059J10047855)From Port St Johns join R61 to Engcobo, join route to Elliot, Barkley East, Aliwal North via Bloemfontein, join N1 to Johannesburg and return (Drop off and pick up)
- 7.1.1.3. Port St Johns (Origin), Johannesburg Other (Johannesburg South) (Destination) ecbrcortd297(3100HF12059J10047856)From Port St Johns join R61 to Umtata, join N2 route to Umzimkulu, Wesa junction via Pietermaritzburg to Johannesburg and return (Drop off and pick up)
- 7.1.1.4. Port St Johns (Origin), Rustenburg (Destination) ecbrcortd298(3100HF6100IN10047857)From Port St Johns join R61 to Queenstown to join N1 and R30 to Rustenburg and return. (Drop off and pick up)
- 7.1.1.5. Port St Johns (Origin), Johannesburg Other (Johannesburg South) (Destination) ecbrcortd299(3100HF12059J10047858)From Port St Johns join R61 to Lusikisiki, Flagstaff, Bizana, Port Edward, Durban, join N3 to Johannesburg and return. (Drop off and pick up)
- 7.1.1.6. Port St Johns (Origin), Pietermaritzburg (PMB/Msunduzi) (Destination) ecbrcortd300(3100HF22068T10047859)From Port St Johns join R61 to Lusikisiki, Flagstaff, Bizana, Port Edward, along N2 to Durban (Wild Coast Route) join N3 to Pietermaritzburg and return. (Drop off and pick up)

- 7.1.1.7. Port St Johns (Origin), Durban Metro (Destination) ecbrcortd301(3100HF21004R10047860)From Port St Johns join R61 to to Lusikisiki, Flagstaff, Bizana, Port Edward along N2 to Durban (Wild Coast Route) and return. (Drop off and pick up)
- 7.1.1.8. Port St Johns (Origin), East London (Via Point 1), King Williams Town (Via Point 2), Grahamstown (Via Point 3), Port Elizabeth (Via Point 4), Cape Town CBD (City of Cape Town) (Destination) ecbrcortd302(3100HF4209SS10047861)From Port St Johns taxi rank join R61 to Umtata, join N2 to Idutywa, Butterworth, East London, King William's Town, Grahamstown, Port Elizabeth, Cape Town and return. (Drop off and pick up)
- 7.1.1.9. Port St Johns (Origin), Umtata (Via Point 1), Queenstown (Via Point 2), Graaff-Reinet (Via Point 3), Cape Town CBD (City of Cape Town) (Destination) ecbrcortd303(3100HF4209SS10047862)From Port St Johns taxi rank join R61 to Umtata to Queenstown, Graaff Reinet, join N1 to Beaufort West, Laingsburg, Worcester, Cape Town and return. (Drop off and pick up)
- 7.1.1.1 Port St Johns (Origin), Siwalala Taxi Rank (Destination) ecbrcortd304(3100HF30014I10047863)From Port St Johns Taxi Rank join R61 to Umtata (Drop off and Pick up)and return via the same route.
- 7.1.1.1 Port St Johns (Origin), Lusikisiki (Destination) ecbrcortd321(3100HF3100C910047880)From Port St Johns Taxi Rank join R61 to Lusikisiki (Drop off and Pick up)and return via the same route.
- 7.1.1.1 Port St Johns (Origin), Bizana (Destination) ecbrcortd322(3100HF31001F10047881)From Port St Johns Taxi Rank join R61 to Bizana(Drop off and Pick up)and return via the same route.
- 7.1.1.1 Port St Johns (Origin), Siwalala Taxi Rank (Destination) ecbrcortd323(3100HF30014I10047882)From Port St Johns taxi rank join R61 to Umtata Taxi rank (Drop off and pick up)return via the same route
- 7.1.1.1 Port St Johns (Origin), Kokstad (Destination) ecbrcortd324(3100HF21009Z10047883)From Port St Johns Taxi Rank join R61 to Bizana turn left at Magusheni junction, follow the route untill Phakade junction, turn right to Kokstad. (Drop off and Pick up)and return via the same route.
- 7.1.1.1 Port St Johns (Origin), Libode (Destination) ecbrcortd305(3100HF3100BW10047864)From Port St Johns taxi rank join R61 via Ntlaza to Libode (Drop off and pick up)return via the same route.
- 7.1.1.1 Port St Johns (Origin), Lusikišiki (Destination) ecbrcortd306(3100HF3100C910047865)From Port St Johns taxi rank join R61 turn right to Lusikisiki taxi rank (Drop off and pick up)return via the same route
- 7.1.1.1 Port St Johns (Origin), Lujazo (Port St. Johns Rural) (Destination) ecbrcortd307(3100HF3203H900047866)From Port St Johns taxi rank join R61 turn right to Mswakazi, Gemvale, Mtambalala, Luphoko, Lujazo (Drop off and pick up)return via the same route.
- 7.1.1.1 Port St Johns (Origin), Dedeni (Port St. Johns Rural) (Destination) ecbrcortd308(3100HF320AKE00047867)From Port St Johns taxi rank join R61 turn right to Agate, Terres, Noqhekwana, Dedeni (Drop off and pick up)return via the same route.
- 7.1.1.1 Port St Johns (Origin), Gqubeni AA (Port St. Johns Rural) (Destination) ecbrcortd309(3100HF3203GB00047868)From Port St Johns taxi rank join R61 turn right to Nomvalo, Ntafufu, Gqubeni (Drop off and pick up)return via the same route.
- 7.1.1.2 Port St Johns (Origin), Mateku (Port St. Johns Rural) (Destination) ecbrcortd310(3100HF3203HB00047869)From Port St Johns taxi rank join R61 turn right to Sandlulube, Ntongwana, Manteku. (Drop off and pick up)return via the same route.
- 7.1.1.2 Port St Johns (Origin), Kwanyathi (Port St. Johns Rural) (Destination) ecbrcortd311(3100HF320AKF00047870)From Port St Johns Taxi Rank join R61 turn right to Mzintlava, Bambisani, Luzupu, Lutshaya, Kwanyathi (Drop off and Pick up)and return via the same route
- 7.1.1.2 Port St Johns (Origin), Dingindawo (Port St. Johns Rural) (Destination) ecbrcortd312(3100HF3203H600047871)From Port St Johns Taxi Rank join R61 turn right to Mthimde, Kwangcoya, Kwadlelengana, Ntshamathe, Dingindawo (Drop off and Pick up)and return via the same route
- 7.1.1.2 Port St Johns (Origin), Mgwenyane (Port St. Johns Rural) (Destination) ecbrcortd313(3100HF320AKG00047872)From Port St Johns Taxi Rank join R61 turn right to Mkhanzini, Swazini, Khohlo, Luphaphasi, Ngxongweni, Tyityana, Qhukuswayo, Mbabalane, Machibi, Majola, Buje, Sipu-sipu, Mevana, Cibini Mgwenyane (Drop off and Pick up)and return via the same route.
- 7.1.1.2 Port St Johns (Origin), Vukandlule (Port St. Johns Rural) (Destination) ecbrcortd314(3100HF320AKH00047873)From Port St Johns Taxi Rank join R61 turn left to Caguba, Sicambeni, Vukandlule (Drop off and Pick up)and return via the same route
- 7.1.1.2 Port St Johns (Origin), Bomsi (Port St. Johns Rural) (Destination) ecbrcortd315(3100HF320AKI00047874)From Port St Johns Taxi Rank join R61 to Dumasi, Mfahla, Mgxabakazi, Tombo. Ntsimbini, Buthulo, Dangwana, Bomsi (Drop off and

Pick up)and return via the same route

- 7.1.1.2 Port St Johns (Origin), Cwebeni (Port St. Johns Rural) (Destination) ecbrcortd316(3100HF320AKJ00047875)From Port St Johns Taxi Rank join R61 to Bolani, Cwebeni (Drop off and Pick up)and return via the same route.
- 7.1.1.2 Port St Johns (Origin), Kwa-Gingqi (Port St. Johns Rural) (Destination) ecbrcortd317(3100HF3203H100047876)From Port St Johns Taxi Rank join R61 to Mthalala, Nkwilini, Gomolo, Qandu, Kwagingqi (Drop off and Pick up)and return via the same route.
- 7.1.1.2 Port St Johns (Origin), Mfadaleni (Port St. Johns Rural) (Destination) ecbrcortd318(3100HF320AKK00047877)From Port St Johns Taxi Rank join R61 to Buto, Mahlathini, Kwanyana, Ndimakude, Mfadeleni (Drop off and Pick up)and return via the same route.
- 7.1.1.2 Port St Johns (Origin), Mvume (Port St. Johns Rural) (Destination) ecbrcortd319(3100HF320AKL00047878)From Port St Johns Taxi Rank join R61 to Sikhalweni, Mantusini, Mvume (Drop off and Pick up)and return via the same route.
- 7.1.1.3 Port St Johns (Origin), Flagstaff (Destination) ecbrcortd320(3100HF31005O10047879)From Port St Johns Taxi Rank join R61 to Flagstaff (Drop off and Pick up)and return via the same route.

1) AOECORTL98083 2) T. Dlova 8310106798080	3) 307B City Centre Complex, York Road, Umtata, 5100 UMTATA UNCEDO SERVICE TAXI ASSOCIATION	
<ol> <li>4) not available</li> <li>New OL</li> <li>6)</li> </ol>	5) 1 x 13 (Seating) Gazette Number: ORT064NAT (06 Oct 2014)	

7.1.) Proposed List of Routes

- 7.1.1.1. Siwalala Taxi Rank (Origin), Pietermaritzburg (PMB/Msunduzi) (Destination) ecbrcortd016(30014l22068T10046672)From Umtata Taxi Rank along N2 to join Umzimkhulu route at Weza Junction to Pietermaritzburg and return
- 7.1.1.2. Siwalala Taxi Rank (Origin), Cape Town CBD (City of Cape Town) (Destination) ecbrcortd017(30014I4209SS10046673)From Umtata Taxi Rank along N2 join R63 Komga, King William's Town, join N2 Peddie, Grahamstown to Port Elizabeth, Humansdorp, Plettenberg Bay, Knysna, George, Mossel Bay, Riversdale, Swellendam, Strank to Cape Town and return
- 7.1.1.3. Siwalala Taxi Rank (Origin), Rustenburg (Destination) ecbrcortd020(30014I6100IN10046676)From Umtata Taxi Rank join R61 to Engcobo join R50 to Elliot, Barkley East, Sterkspruit, Zastron, Wepenar, Dewetsdorp, Bloemfontein,Bramfort, Theunissen, Welkom, Odendaalsrus, Bothaville, Orkney, Klerksdorp, Ventersdorp, Derby, Rustenburg and return
- 7.1.1.4. Siwalala Taxi Rank (Origin), Johannesburg Other (Johannesburg South) (Destination) ecbrcortd021(30014I12059J10046677)From Umtata Taxi Rank join N2 to Qumbu, Mr Frere, Mt Ayliff, via Kokstad to Umzimkhulu, Ixopo, Richmond, Pietermaritzburg, join N3 to Mooirivier, Escort, Ladysmith, Harrismith, Warden, Villiers, Heidelburg, Boksburg to Johannesburg and return
- 7.1.1.5. Siwalala Taxi Rank (Origin), Umtata NU (King Sabata Dalindyebo Rural) (Destination) ecbrcortd023(30014I3202US00046706)From Umtata main Taxi Rank to locations along N2 to Sibangweni, Maqanyeni, Gotyibeni, Lurasini, Bafazi, Mhlakulo, Tankini and Jojweni and back to Umtata main Taxi Rank
- 7.1.1.6. Siwalala Taxi Rank (Origin), Johannesburg Other (Johannesburg South) (Destination) ecbrcortd019(30014I12059J10046675)From Umtata Taxi Rank join R61 to Engcobo, Cofimvaba, Queenstown, join N6 to Jamestown, Aliwal North, Rouxville, Smithfield, Redersburg, Bloemfontein, join N1 Ventersburg, Winburg, Kroonstad, Vereeniging to Johannesburg and return
- 7.1.1.7. Siwalala Taxi Rank (Origin), Cape Town CBD (City of Cape Town) (Destination) ecbrcortd018(30014l4209SS10046674)From Umtata Taxi Rank join R61 to Engcobo, Cofimvaba, Queenstown turn left join R61 to Tarkastad, Cradock, Graaff Reinet, via Aberdeen, Beaufort West turn left join in Lower Ramra, Laingsburg, Touws River, Worcester, Paarl to Cape Town and return
- 7.1.1.8. Umtata (Origin), Qokolweni AA (King Sabata Dalindyebo Rural) (Destination) ecbrcortd267(3100Ll3202WL00047725)From Siwalala Taxi rank along locations to Qokolweni (drop off and pick up) and return via same route.
- 7.1.1.9. Siwalala Taxi Rank (Origin), Johannesburg Other (Johannesburg South) (Destination) ecbrcortd247(30014I12059J10047353)From Umtata taxi rank, join N2 to Qumbu, Mount Frere, Mount Ayliff, Kokstad, Swartberg, Underberg, Bouloa, Join N3, Mooirivier, Escort, Ladysmith, Harrismith, Warden, Villiers, Heidelburg, Boksburg to Johannesburg (drop off and pick up) and return via the same route.

<sup>7.1.1.)</sup> Minibus taxi-type service

- 7.1.1.1 Umtata (Origin), Kokstad (Destination) ecbrcortd014(3100Ll21009Z10046670)From Umtata join Nr to Tsolo, Maclear, via Ugie, Mt. Fletcher, Matatiele, Kokstad and return
- 7.1.1.1 Siwalala Taxi Rank (Origin), Durban Metro (Destination) ecbrcortd015(30014I21004R10046671)From Umtata Taxi Rank join N2 via Kokstad, Harding, Margate, Port Shepstone, Hibberdene to Durban and return
- 7.1.1.1 Siwalala Taxi Rank (Origin), Port Edward (Umtamvuma/Port Edward) (Destination) ecbrcortd012(30014l2206FG10046667)From Umtata taxi Rank join R61 to Libode, Ngqeleni, Port St Johns, Lusikisiki, Flagstaff, Bizana, Mzamba, Port Edward and return
- 7.1.1.1 Umtata (Origin), Ixopo (Destination) ecbrcortd013(3100Ll21008Q10046668)From Umtata join N2 to Qumbu, Mt Frere, Mt Ayliff via Kokstad to Umzimkulu, Ixopo and return
- 7.1.1.1 Siwalala Taxi Rank (Origin), Port Elizabeth (Destination) ecbrcortd010(30014l3100NP10046664)From Umtata Taxi rank join N2 to Mqanduli, Xhora, Idutywa, Butterworth, via East London, join R63 Komga, Bisho, King William's Town, join N2 Peddie, Grahamstown to Port Elizabeth and return
- 7.1.1.1 Siwalala Taxi Rank (Origin), Zastron (Destination) ecbrcortd011(30014I7100N41004666)From Umtata Taxi Rank join R61 to Engcobo, Cofimvaba, Queenstown, join R50 to Elliot, Barkly East, Sterkspruit, Zastron and return
- 7.1.1.1 Umtata (Origin), Umtata (Destination) ecbrcortd006(3100Ll3100Ll00046660)From Siwalala Taxi rank to any point within Umtata and return to Siwalala taxi rank
- 7.1.1.1 Siwalala Taxi Rank (Origin), Kambi AA (King Sabata Dalindyebo Rural) (Destination) ecbrcortd009(30014l3202WH00046663)From Umtata Taxi rank join R61 to Matshongwe, Kambi and return

1) AOECORTL98084 2) SIBONELELO MBAMBENI	<ol> <li>P.O BOX 676, MQANDULI, MQANDULI, 5080 Mqanduli</li></ol>		
8512276286081	Taxi Association		
4) not available New OL	5) 1 x 15 (Seating)		
6) .	Gazette Number: ORT064NAT (06 Oct 2014)		

7.1.1.) Minibus taxi-type service

- 7.1.1.1. Mqanduli (Origin), Johannesburg Other (Johannesburg South) (Destination) ecbrcortd294(3100EK12059J10047853)From Mqanduli Taxi rank, join N2 to Umzimkhulu via Pietermaritzburg to Johannesburg and return.
- 7.1.1.2. Mqanduli (Origin), Klerksdorp Taxi Rank(Klerksdorp) (Destination) ecbrcortd610(3100EK6000XZ10143105)From Mqanduli taxi rank to Rustenburg taking N2 towards Mthatha turn left near Ultra City join R61 towards Ngcobo, turn right towards Cala join R56 towards Elliot, join R58 towards Barkley East pass Lady Grey turn right join R392 towards Sterkspruit join R726 towards Zastron join R26 towards Weppenaar, Dewetsdorp, Winburg, Tenneyson, Welkom, Oddendal, Beggersdal, Carlton ville, Bothaville, Orkney, Klerksdorp, Derby ONLY off-loading WITHOUT loading passengers on designated areas or taxi/bus stops and return the same route backwards.
- 7.1.1.3. Mqanduli (Origin), Rustenburg (Rustenburg) (Destination) ecbrcortd656(3100EK6204YI10148140)From authorized Mqanduli Taxi Rank to Rustenburg, along R311 join N2 towards Mthatha, join R61 towards Ngcobo, turn right towards Cala join R56 towards Elliot, turn left join R58 towards Barkley East, Lady Grey, Alwal North, join N6 towards Rouxville, Smthfield, Reddersburg, towards Bloemfontein, join N1 take off-ramp towards Brandfort, Theunneyson, Viginia, Welkom, Oddendal, Bergersdal,Bothaville, Orkney, Klerksdorp, Derby, Swartklip to Rustenburg and return the same route (dropping without loading en-route, both directions)
- 7.1.1.4. Mqanduli Taxi Rank (Origin), Rustenburg Taxi Rank(Rustenburg) (Destination) ecbrcortd0656(3001EM6000YJ10192924)From Mqanduli taxi rank to Rustenburg, along R311 towards Mthatha join R61 towards Ngcobo, Cala join R56 towards Elliot, join R58 towards Barkley East, Lady Grey, Alwal North, Rouxville, Smithfield, Reddersburg, Bloemfontein, join N1 towards Kroonstad, Koppies, Heilbron, Vredefort, Parys, Sasolberg,Vanderbijlpark,Vereeniging, Foscherville, Carltonville, Evaton or take off-ramp towards Brandfort, Theunneyson, Virginia, Welkom, Oddendalsrus, Bergersdal, Bothaville, Orkney, Klerksdorp, or towards Sterkspruit, Zastron join R28 towards Wepenaar, Hobhouse, Ladybrandt, Ficksburg, Fouriesburg, Clokolan, Senekal, Bethlehem, Waden, Villiers, Vrede, Standerton, Secunda, Devon or Nigel, Heilbron, Koppies, Springs, Germiston, Johannesburg, Krugersdorp, Rustenburg mines to Rustenburg taxi rank and return either way.
- 7.1.1.5. Mqanduli (Origin), Coffee Bay (King Sabata Dalindyebo Rural) (Destination) ecbrcortd049(3100EK320AHS00046740)From Mqanduli Taxi Rank to Coffee Bay
- 7.1.1.6. Mqanduli (Origin), Hole in the Wall (King Sabata Dalindyebo Rural) (Destination) ecbrcortd050(3100EK320AHV00046744)From Mqanduli taxi rank to Hole in the Wall

- 7.1.1.7. Mqanduli (Origin), Mqanduli AA (Mqanduli) (Destination) ecbrcortd051(3100EK3202W700046745)From Mqanduli taxi rank to Zitulele Hospital
- 7.1.1.8. Mqanduli (Origin), Elliotdale AA (Mbhashe Rural) (Destination) ecbrcortd052(3100EK3202VS10046746)From Mqanduli Taxi rank to Elliotdale
- 7.1.1.9. Mqanduli (Origin), Umtata (Destination) ecbrcortd053(3100EK3100Ll00046748)From Mqanduli taxi rank to Mthatha
- 7.1.1.1 Mqanduli (Origin), Madondile (Mbhashe Rural) (Destination) ecbrcortd054(3100EK320AHW10046750)From Mqanduli taxi rank to Darabe and Madondile
- 7.1.1.1 Mqanduli (Origin), Mkhathazo AA (Mbhashe Rural) (Destination) ecbrcortd055(3100EK3204OE10046752)From Mqanduli taxi rank to Mpame and Mkathazo
- 7.1.1.1 Mqanduli (Origin), Umtata (Destination) ecbrcortd056(3100EK3100Ll00046753)From Mqanduli taxi rank to Mthatha via Qokolweni
- 7.1.1.1 Mqanduli (Origin), Empindweni (King Sabata Dalindyebo Rural) (Destination) ecbrcortd057(3100EK320AHX00046756)From Mqanduli taxi rank to Empindweni
- 7.1.1.1 Umtata (Origin), Mxambule (King Sabata Dalindyebo Rural) (Destination) ecbrcortd058(3100Ll320AHY00046759)From Mqanduli taxi rank to Mxambule
- 7.1.1.1 Mqanduli (Origin), Mqanduli (Destination) ecbrcortd059(3100EK3100EK00046760)From Mqanduli Taxi rank to Macosa Location
- 7.1.1.1 Mqanduli (Origin), Johannesburg Other (Johannesburg South) (Destination) ecbrcortd060(3100EK12059J10046761)From Mqanduli taxi rank, join N2 towards Mthatha turn left near Ultra City join R61 towards Engcobo, pass Cofimvaba towards Queenstown, Jamestown, Aliwal North, Rouxville, Smithfield, Reddersburg,Bloemfontein join N1 towards Kroonstad take off-ramp towards Brandford, Tennyson, Virginia, Welkom, Oddendaal, Beggersdal, Bothaville, Orkney, Klerksdorp, Derby, Carltonville to Johannesburg taxi rank ONLY off-loading WITHOUT loading enroute to destination and return the same route backwards.
- 7.1.1.1 Mqanduli (Origin), Durban CBD (Durban Metro) (Destination) ecbrcortd061(3100EK2206LS10046762)From Mqanduli taxi rank to Umtata, join N2 towards Umtata, Qumbu, Mt. Frere, Kokstad join R56 towards Mzimkhulu, pass Ixopo, Richmond,towards Pietermaritzburg, join N3 to Durban ONLY off-loading WITHOUT loading on designated areas or taxi/bus stops and return the same route backwards.
- 7.1.1.1 Mqanduli (Origin), Cape Town CBD (City of Cape Town) (Destination) ecbrcortd062(3100EK4209SS10046763)From Mqanduli taxi rank, join N2 towards Dutywa, Butterworth, join R63 towards Komga, Bisho, King William's Town,join N2 towards Peddie, Grahamstown, Port Elizabeth,Plattenberg Bay,Knaysna, George, Mossel Bay, Caledon, Grabow, Hermans to authorized rank in Cape Town ONLY dropping WITHOUT loading passengers on designated areas enrote to the destination and return the same route.
- 7.1.1.1 Mqanduli (Origin), Nyanga Junction (City of Cape Town) (Stopping Point 1), Nyanga Junction rank (Destination) ecbrcortd063(3100EK4000QU10046765)From Mqanduli taxi rank,join N2 towards Mthatha turn left near Ultra City garage join R61 towards Ngcobo, pass Cofimvaba towards Queenstown, Tarkastad, Cradock, Graaff Reinet, Beaufort West, Lainsburg, Tousrivier, pass Worcester, towards the tunnel, Paarl to Cape Town Nyanga Junction Rank, ONLY dropping on designated areas or taxi/bus stops WITHOUT loading,passengers enrote and return the same route backwards.

 1) AOECORTL98085 2) S. Mjiwu 8509295757084
 3) 31 Dakana Street, New Brighton, Umtata, 5099 UMTATA UNCEDO SERVICE TAXI ASSOCIATION

 4) not available
 New OL
 5) 1 x 15 (Seating)

 6)
 Gazette Number:
 ORT064NAT (06 Oct 2014)

7.1.) Proposed List of Routes

- 7.1.1.) Minibus taxi-type service
- 7.1.1.1. Umtata (Origin), Umtata (Destination) ecbrcortd006(3100Ll3100Ll00046660)From Siwalala Taxi rank to any point within Umtata and return to Siwalala taxi rank
- 7.1.1.2. Siwalala Taxi Rank (Origin), Kambi AA (King Sabata Dalindyebo Rural) (Destination) ecbrcortd009(30014I3202WH00046663)From Umtata Taxi rank join R61 to Matshongwe, Kambi and return
- 7.1.1.3. Siwalala Taxi Rank (Origin), Port Elizabeth (Destination) ecbrcortd010(30014l3100NP10046664)From Umtata Taxi rank join N2 to Mqanduli, Xhora, Idutywa, Butterworth, via East London, join R63 Komga, Bisho, King William's Town, join N2 Peddie, Grahamstown to Port Elizabeth and return

- 7.1.1.4. Siwalala Taxi Rank (Origin), Zastron (Destination) ecbrcortd011(30014l7100N410046666)From Umtata Taxi Rank join R61 to Engcobo, Cofimvaba, Queenstown, join R50 to Elliot, Barkly East, Sterkspruit, Zastron and return
- 7.1.1.5. Siwalala Taxi Rank (Origin), Port Edward (Umtamvuma/Port Edward) (Destination) ecbrcortd012(30014l2206FG10046667)From Umtata taxi Rank join R61 to Libode, Ngqeleni, Port St Johns, Lusikisiki, Flagstaff, Bizana, Mzamba, Port Edward and return
- 7.1.1.6. Umtata (Origin), Ixopo (Destination) ecbrcortd013(3100Ll21008Q10046668)From Umtata join N2 to Qumbu, Mt Frere, Mt Ayliff via Kokstad to Umzimkulu, Ixopo and return
- 7.1.1.7. Umtata (Origin), Kokstad (Destination) ecbrcortd014(3100Ll21009Z10046670)From Umtata join Nr to Tsolo, Maclear, via Ugie, Mt. Fletcher, Matatiele, Kokstad and return
- 7.1.1.8. Siwalala Taxi Rank (Origin), Durban Metro (Destination) ecbrcortd015(30014I21004R10046671)From Umtata Taxi Rank join N2 via Kokstad, Harding, Margate, Port Shepstone, Hibberdene to Durban and return
- 7.1.1.9. Siwalala Taxi Rank (Origin), Pietermaritzburg (PMB/Msunduzi) (Destination) ecbrcortd016(30014l22068T10046672)From Umtata Taxi Rank along N2 to join Umzimkhulu route at Weza Junction to Pietermaritzburg and return
- 7.1.1.1 Siwalala Taxi Rank (Origin), Johannesburg Other (Johannesburg South) (Destination) ecbrcortd247(30014l12059J10047353)From Umtata taxi rank, join N2 to Qumbu, Mount Frere, Mount Ayliff, Kokstad, Swartberg, Underberg, Bouloa, Join N3, Mooirivier, Escort, Ladysmith, Harrismith, Warden, Villiers, Heidelburg, Boksburg to Johannesburg (drop off and pick up) and return via the same route.
- 7.1.1.1 Umtata (Origin), Qokolweni AA (King Sabata Dalindyebo Rural) (Destination) ecbrcortd267(3100Ll3202WL00047725)From Siwalala Taxi rank along locations to Qokolweni (drop off and pick up) and return via same route.
- 7.1.1.1 Siwalala Taxi Rank (Origin), Umtata NU (King Sabata Dalindyebo Rural) (Destination) ecbrcortd023(30014l3202US00046706)From Umtata main Taxi Rank to locations along N2 to Sibangweni, Maqanyeni, Gotyibeni, Lurasini, Bafazi, Mhlakulo, Tankini and Jojweni and back to Umtata main Taxi Rank
- 7.1.1.1 Siwalala Taxi Rank (Origin), Johannesburg Other (Johannesburg South) (Destination) ecbrcortd019(30014I12059J10046675)From Umtata Taxi Rank join R61 to Engcobo, Cofimvaba, Queenstown, join N6 to Jamestown, Aliwal North, Rouxville, Smithfield, Redersburg, Bloemfontein, join N1 Ventersburg, Winburg, Kroonstad, Vereeniging to Johannesburg and return
- 7.1.1.1 Siwalala Taxi Rank (Origin), Rustenburg (Destination) ecbrcortd020(30014I6100IN10046676)From Umtata Taxi Rank join R61 to Engcobo join R50 to Elliot, Barkley East, Sterkspruit, Zastron, Wepenar, Dewetsdorp, Bloemfontein,Bramfort, Theunissen, Welkom, Odendaalsrus, Bothaville, Orkney, Klerksdorp, Ventersdorp, Derby, Rustenburg and return
- 7.1.1.1 Siwalala Taxi Rank (Origin), Johannesburg Other (Johannesburg South) (Destination) ecbrcortd021(30014I12059J10046677)From Umtata Taxi Rank join N2 to Qumbu, Mr Frere, Mt Ayliff, via Kokstad to Umzimkhulu, Ixopo, Richmond, Pietermaritzburg, join N3 to Mooirivier, Escort, Ladysmith, Harrismith, Warden, Villiers, Heidelburg, Boksburg to Johannesburg and return
- 7.1.1.1 Siwalala Taxi Rank (Origin), Cape Town CBD (City of Cape Town) (Destination) ecbrcortd017(30014l4209SS10046673)From Umtata Taxi Rank along N2 join R63 Komga, King William's Town, join N2 Peddie, Grahamstown to Port Elizabeth, Humansdorp, Plettenberg Bay, Knysna, George, Mossel Bay, Riversdale, Swellendam, Strank to Cape Town and return
- 7.1.1.1 Siwalala Taxi Rank (Origin), Cape Town CBD (City of Cape Town) (Destination) ecbrcortd018(30014l4209SS10046674)From Umtata Taxi Rank join R61 to Engcobo, Cofimvaba, Queenstown turn left join R61 to Tarkastad, Cradock, Graaff Reinet, via Aberdeen, Beaufort West turn left join in Lower Ramra, Laingsburg, Touws River, Worcester, Paarl to Cape Town and return

1) AOECORTL98086 2) BULELANI, TABO TSHAWUZA	<ol> <li>NOCOLLAGE STORE, MQANDULI, MQANDULI, 5080</li></ol>		
8602206171089	Mqanduli Taxi Association		
<ul><li>4) not available New OL</li><li>6)</li></ul>	5) 1 x 15 (Seating) Gazette Number: ORT064NAT (06 Oct 2014)		

7.1.1.) Minibus taxi-type service

7.1.1.1. Mqanduli (Origin), Rustenburg (Rustenburg) (Destination) - ecbrcortd656(3100EK6204YI10148140)From authorized Mqanduli Taxi Rank to Rustenburg, along R311 join N2 towards Mthatha, join R61 towards Ngcobo, turn right towards

20

Cala join R56 towards Elliot, turn left join R58 towards Barkley East, Lady Grey, Alwal North, join N6 towards Rouxville, Smthfield, Reddersburg, towards Bloemfontein, join N1 take off-ramp towards Brandfort, Theunneyson, Viginia, Welkom, Oddendal, Bergersdal, Bothaville, Orkney, Klerksdorp, Derby, Swartklip to Rustenburg and return the same route (dropping without loading en-route, both directions)

- 7.1.1.2. Mqanduli Taxi Rank (Origin), Rustenburg Taxi Rank(Rustenburg) (Destination) ecbrcortd0656(3001EM6000YJ10192924)From Mqanduli taxi rank to Rustenburg, along R311 towards Mthatha join R61 towards Ngcobo, Cala join R56 towards Elliot, join R58 towards Barkley East, Lady Grey, Alwal North, Rouxville, Smithfield, Reddersburg, Bloemfontein, join N1 towards Kroonstad, Koppies, Heilbron, Vredefort, Parys, Sasolberg,Vanderbijlpark,Vereeniging, Foscherville, Carltonville, Evaton or take off-ramp towards Brandfort, Theunneyson, Virginia, Welkom, Oddendalsrus, Bergersdal, Bothaville, Orkney, Klerksdorp, or towards Sterkspruit, Zastron join R28 towards Wepenaar, Hobhouse, Ladybrandt, Ficksburg, Fouriesburg, Clokolan, Senekal, Bethlehem, Waden, Villiers, Vrede, Standerton, Secunda, Devon or Nigel, Heilbron, Koppies, Springs, Germiston, Johannesburg, Krugersdorp, Rustenburg mines to Rustenburg taxi rank and return either way.
- 7.1.1.3. Mqanduli (Origin), Klerksdorp Taxi Rank(Klerksdorp) (Destination) ecbrcortd610(3100EK6000XZ10143105)From Mqanduli taxi rank to Rustenburg taking N2 towards Mthatha turn left near Ultra City join R61 towards Ngcobo, turn right towards Cala join R56 towards Elliot, join R58 towards Barkley East pass Lady Grey turn right join R392 towards Sterkspruit join R726 towards Zastron join R26 towards Weppenaar, Dewetsdorp, Winburg, Tenneyson, Welkom, Oddendal, Beggersdal, Carlton ville, Bothaville, Orkney, Klerksdorp, Derby ONLY off-loading WITHOUT loading passengers on designated areas or taxi/bus stops and return the same route backwards.
- 7.1.1.4. Mqanduli (Origin), Coffee Bay (King Sabata Dalindyebo Rural) (Destination) ecbrcortd049(3100EK320AHS00046740)From Mqanduli Taxi Rank to Coffee Bay
- 7.1.1.5. Mqanduli (Origin), Johannesburg Other (Johannesburg South) (Destination) ecbrcortd294(3100EK12059J10047853)From Mqanduli Taxi rank, join N2 to Umzimkhulu via Pietermaritzburg to Johannesburg and return.
- 7.1.1.6. Mqanduli (Origin), Cape Town CBD (City of Cape Town) (Destination) ecbrcortd062(3100EK4209SS10046763)From Mqanduli taxi rank, join N2 towards Dutywa, Butterworth, join R63 towards Komga, Bisho, King William's Town,join N2 towards Peddie, Grahamstown, Port Elizabeth,Plattenberg Bay,Knaysna, George, Mossel Bay, Caledon, Grabow, Hermans to authorized rank in Cape Town ONLY dropping WITHOUT loading passengers on designated areas enrote to the destination and return the same route.
- 7.1.1.7. Mqanduli (Origin), Nyanga Junction (City of Cape Town) (Stopping Point 1), Nyanga Junction rank (Destination) ecbrcortd063(3100EK4000QU10046765)From Mqanduli taxi rank,join N2 towards Mthatha turn left near Ultra City garage join R61 towards Ngcobo, pass Cofimvaba towards Queenstown, Tarkastad, Cradock, Graaff Reinet, Beaufort West, Lainsburg, Tousrivier, pass Worcester, towards the tunnel, Paarl to Cape Town Nyanga Junction Rank, ONLY dropping on designated areas or taxi/bus stops WITHOUT loading,passengers enrote and return the same route backwards.
- 7.1.1.8. Mqanduli (Origin), Johannesburg Other (Johannesburg South) (Destination) ecbrcortd060(3100EK12059J10046761)From Mqanduli taxi rank, join N2 towards Mthatha turn left near Ultra City join R61 towards Engcobo, pass Cofimvaba towards Queenstown, Jamestown, Aliwal North, Rouxville, Smithfield, Reddersburg,Bloemfontein join N1 towards Kroonstad take off-ramp towards Brandford, Tennyson, Virginia, Welkom, Oddendaal, Beggersdal, Bothaville, Orkney, Klerksdorp, Derby, Carltonville to Johannesburg taxi rank ONLY off-loading WITHOUT loading enroute to destination and return the same route backwards.
- 7.1.1.9. Mqanduli (Origin), Durban CBD (Durban Metro) (Destination) ecbrcortd061(3100EK2206LS10046762)From Mqanduli taxi rank to Umtata, join N2 towards Umtata, Qumbu, Mt. Frere, Kokstad join R56 towards Mzimkhulu, pass Ixopo, Richmond,towards Pietermaritzburg, join N3 to Durban ONLY off-loading WITHOUT loading on designated areas or taxi/bus stops and return the same route backwards.
- 7.1.1.1 Umtata (Origin), Mxambule (King Sabata Dalindyebo Rural) (Destination) ecbrcortd058(3100Ll320AHY00046759)From Mqanduli taxi rank to Mxambule
- 7.1.1.1 Mqanduli (Origin), Mqanduli (Destination) ecbrcortd059(3100EK3100EK00046760)From Mqanduli Taxi rank to Macosa Location
- 7.1.1.1 Mqanduli (Origin), Umtata (Destination) ecbrcortd056(3100EK3100Ll00046753)From Mqanduli taxi rank to Mthatha via Qokolweni
- 7.1.1.1 Mqanduli (Origin), Empindweni (King Sabata Dalindyebo Rural) (Destination) ecbrcortd057(3100EK320AHX00046756)From Mqanduli taxi rank to Empindweni
- 7.1.1.1 Mqanduli (Origin), Madondile (Mbhashe Rural) (Destination) ecbrcortd054(3100EK320AHW10046750)From Mqanduli taxi rank to Darabe and Madondile
- 7.1.1.1 Mqanduli (Origin), Mkhathazo AA (Mbhashe Rural) (Destination) ecbrcortd055(3100EK3204OE10046752)From

Mganduli taxi rank to Mpame and Mkathazo

- 7.1.1.1 Mqanduli (Origin), Elliotdale AA (Mbhashe Rural) (Destination) ecbrcortd052(3100EK3202VS10046746)From Mqanduli Taxi rank to Elliotdale
- 7.1.1.1 Mganduli (Origin), Umtata (Destination) ecbrcortd053(3100EK3100LI00046748)From Mganduli taxi rank to Mthatha
- 7.1.1.1 Mqanduli (Origin), Hole in the Wall (King Sabata Dalindyebo Rural) (Destination) ecbrcortd050(3100EK320AHV00046744)From Mqanduli taxi rank to Hole in the Wall
- 7.1.1.1 Mqanduli (Origin), Mqanduli AA (Mqanduli) (Destination) ecbrcortd051(3100EK3202W700046745)From Mqanduli taxi rank to Zitulele Hospital

1) AOECORTL98087 2) DB GWILIKA 5411225142086	<ol> <li>PO BOX 265, LUSIKISIKI, LUSIKISIKI, 4820 Lusikisiki Uncedo taxi service association</li> </ol>	
<ul><li>4) not available New OL</li><li>6)</li></ul>	5) 1 x 15 (Seating) Gazette Number: ORT064NAT (06 Oct 2014)	

7.1.) Proposed List of Routes

- 7.1.1.) Minibus taxi-type service
- 7.1.1.1. Lusikisiki (Origin), Lusikisiki (Destination) ecbrcortd194(3100C93100C900047714)From Lusikisiki uNcendo Taxi rank with passengers to any point within Lusikisiki dropping and picking up passengers and return back to the main Rank with passengers, dropping and picking up passengers on the way back
- 7.1.1.2. Lusikisiki (Origin), Kokstad (Destination) ecbrcortd202(3100C921009Z10047715)From Lusikisiki uNcedo main taxi rank with passengers along R61 and turn right to join N2 to Kokstad and return with passengers to Lusikisiki uNcedo main taxi rank
- 7.1.1.3. Lusikisiki (Origin), Port St. Johns Rural (Destination) ecbrcortd195(3100C93100HG10047712)From Lusikisiki uNcedo main Taxi Rank with passengers to location along the R61 to Port St Johns, dropping and picking passenders and Lusikisiki Uncedo taxi rank with passengers along the R61 to Port St Johns and turn left at Egoso Location and straight to Msikaba Area, dropping and picking passengers on the way and return back to Lusikisiki uNcedo main taxi rank with passengers on the way back.
- 7.1.1.4. Lusikisiki (Origin), Holy Cross (Ingquza Rural) (Destination) ecbrcortd197(3100C932021400047713)From Lusikisiki uNcedo taxi main rank with passengers aloing T52 to Holy Cross, turn right next to St Elizabeth Hospital and join route to Qaukeni Palace straight to Holy Cross, dropping and picking passengers on way back.
- 7.1.1.5. Lusikisiki (Origin), Bambisana (Ingquza Rural) (Destination) ecbrcortd198(3100C9320AJ700047294)From Lusikisiki uNcedo main taxi rank with passengers along R61 to Port St Johns and turn right at Ezimtakeni location along T54, dropping and picking passengers at Ngobozana, Mcwabantsasa, Jambeni, Sihiltho, Mabheleni, Bambisana,Nyazi, Mbokazi, and Nyathi, and return back with passengers, dropping and picking passengers on the way to the uNcedo main taxi rank.
- 7.1.1.6. Lusikisiki (Origin), Flagstaff (Destination) ecbrcortd199(3100C931005O00047295)From Lusikisiki uNcedo main Taxi Rank with passengers along R61 to Flagstaff passing to Holy Cross Taxi Rank and dropping and picking up passengers on the way back to Lusikisiki main taxi rank with passengers.
- 7.1.1.7. Lusikisiki (Origin), Bizana (Destination) ecbrcortd200(3100C931001F10047296)From Lusikisiki uNcedo with passangers along R61 to Bizana and turn right, join T61 to Mzamba and return back with passengers to Lusikisiki uNcedo main taxi rank with passengers.
- 7.1.1.8. Lusikisiki (Origin), Umtata (Destination) ecbrcortd201(3100C93100LI10047297)From Lusikisiki uNcedo Main Taxi rank with passengers to Umthatha uNcedo Taxi Rank and return back with passengers. (NB Passengers can be dropped en route but not picked up)
- 7.1.1.9. Lusikisiki (Origin), Umtata (Destination) ecbrcortd203(3100C93100L110047299)From Lusikisiki uNcedo main Taxi Rank with passengers along R61 to Port St Johns and across the Umzimvubu river and turn right to Umthatha via Ntlaza, pass Libode. Straight to Umthatha and return back with passengers to Lusikisiki uNcedo main taxi rank. (NB Passengers can be dropped en route but not picked up)
- 7.1.1.1 Lusikisiki (Origin), Rustenburg (Destination) ecbrcortd204(3100C96100IN10047300)From Lusikisiki uNcedo main taxi rank with passengers along R61 to Kokstad and turn right on R62 to Umzimkhulu and join route to Pietermaritzburg to Johannesburg and join N3 to Secunda, Daveton, and Cartonville to Rustenburg and return back with passengers to uNcedo main taxi rank.

- 7.1.1.1 Lusikisiki (Origin), Durban Metro (Destination) ecbrcortd205(3100C921004R10047301)From Lusikisiki uNcedo main taxi rank with passengers along R61 to Durban and turn right at Magusheni junction to Bizana straight to Mzamba and across Tugela an route at N2 straight to Durban and return back with passengers.
- 7.1.1.1 Lusikisiki (Origin), Durban Metro (Destination) ecbrcortd206(3100C921004R10047302)From Lusikisiki uNcedo main taxi rank with passengers along R61 to Bizana,join the route to Port Edward, Margate, Port Shepstone, straight to Durban and return back to Lusikisiki uNcedo main taxi rank
- 7.1.1.1 Lusikisiki (Origin), Port Shepstone (Destination) ecbrcortd207(3100C92100HE10047303)From Lusikisiki uNcedo taxi rank with passengers along R61 and turn right at Magusheni join R61 route to Bizana and join route to Port Edward at Margate junction via Margate, straight to Port Shepstone and return back to Lusikisiki uNcedo taxi rank.
- 7.1.1.1 Lusikisiki (Origin), Stanger (KwaDukuza/Stanger) (Destination) ecbrcortd208(3100C922027Q10047304)From Lusikisiki uNcedo main taxi rank with passengers along R61 to Tongaat and Stanger and turn right at Magusheni junction to pass Bisana straight to Mzamba across Tugela join N2 to Durban, Tongaat, Stanger and return back to Lusikisiki Uncedo main taxi rank with passengers can be dropped en route but have not to be picked up)
- 7.1.1.1 Lusikisiki (Origin), Lusikisiki (Lusikisiki) (Destination) ecbrcortd196(3100C93203IY00047711)From Lusikisiki uNcedo main taxi rank with passengers to Location aloing R61 dropping and picking at Ngobozana, Tshandatshe College, Mbila, Khoso, Mavovana, Ekhwezi, Dick, Maflethini, Mpungutye, Palmerton, Flagstaff 30, Six Trees, Egeyithini, Hill Side, NtabazeZalu, Zi Hagwini, Qebedu, Magwanbu, eCaweni, Thafalibanzi, Three Poles, Nkosini/Flagstaff 20, Maqanda, Nkozo, Gxelesha, Gusini, Boundary, Bukazi, eKhondayile, ePlanangeni, eMaflethiini and Bisi and return back with passengers, dropping and picking up passengers on the way back to the uNcedo main rank

1) AOECORTL98088	2) Kolekile W Sitshaka 6405185871089	3) 10 Genu Street, TAXI OWNERS	Northcrest, Mthatha, ASSOCIATION	5100 UMTATA
<ol><li>not available</li></ol>	New OL	5) 1 x 15 (Seating)		
6)		Gazette Number:	ORT064NAT (06 Oc	xt 2014)

7.1.1.) Minibus taxi-type service

- 7.1.1.1. Siwalala Taxi Rank (Origin), Pietermaritzburg (PMB/Msunduzi) (Destination) ecbrcortd016(30014l22068T10046672)From Umtata Taxi Rank along N2 to join Umzimkhulu route at Weza Junction to Pietermaritzburg and return
- 7.1.1.2. Siwalala Taxi Rank (Origin), Cape Town CBD (City of Cape Town) (Destination) ecbrcortd018(30014l4209SS10046674)From Umtata Taxi Rank join R61 to Engcobo, Cofimvaba, Queenstown turn left join R61 to Tarkastad, Cradock, Graaff Reinet, via Aberdeen, Beaufort West turn left join in Lower Ramra, Laingsburg, Touws River, Worcester, Paarl to Cape Town and return
- 7.1.1.3. Siwalala Taxi Rank (Origin), Siwalala Taxi Rank (Destination) ecbrcortd022(30014l30014l00046705)From Umtata Main Taxi Rank to any point within Umtata and return back to main rank
- 7.1.1.4. Siwalala Taxi Rank (Origin), Cape Town CBD (City of Cape Town) (Destination) ecbrcortd017(30014l4209SS10046673)From Umtata Taxi Rank along N2 join R63 Komga, King William's Town, join N2 Peddie, Grahamstown to Port Elizabeth, Humansdorp, Plettenberg Bay, Knysna, George, Mossel Bay, Riversdale, Swellendam, Strank to Cape Town and return
- 7.1.1.5. Umtata (Origin), Umtata (Destination) ecbrcortd350(3100Ll3100Ll00048048)From Mamela Taxi Rank join R61 to Kwarini, Xongora, Ntilini, Tungwana, Makamba, Dwaleni, Konqeni, Sabe stop and pick and drop passengers to town.
- 7.1.1.6. Umtata (Origin), Umtata (Destination) ecbrcortd351(3100Ll3100Ll3100Ll30048049)From Mamela Taxi Rank join R61 to Langeni start to drop to the following stops Tabase, Venkileni, Nombewu, Skrobeni, Lwandlana stop, Gqogqorha, Mpafane and back to town (pick the passengers)
- 7.1.1.7. Umtata (Origin), Umtata (Destination) ecbrcortd355(3100Ll3100Ll00048047)From Mamela Taxi Rank join R61 to Kambi start to drop to the following stops: Ezihagwini, Lusaka, Noluthando, Matshongwe stop, and back to town (pick the passengers)
- 7.1.1.8. Umtata (Origin), Umtata (Destination) ecbrcortd352(3100Ll3100Ll00048046)From Mamela Taxi Rank join R61 to Baziya start to drop to the following stops: Ngqunge stop, Mampingeni, Sigubudu, Makaula, Biziya Mission, Jungqe, Choghlan and back to town (pick passengers)
- 7.1.1.9. Umtata (Origin), Umtata (Destination) ecbrcortd353(3100Ll3100Ll3100Ll00048045)From Mamela Taxi Rank join R61 Efata start to drop to following stops: Cicira, KwaSimango, Noluthando, KwaDosi, Emajonini, Ross, Erangeni, Ngcenganestop, Gqabata and back to town (pick the passengers)

- 7.1.1.1 Umtata (Origin), Umtata (Destination) ecbrcortd376(3100Ll3100Ll00048044)From Golden Egg Taxi rank join Qokolweni road, turn right to Tesco drive in Emasoka, turn to Emergency via Sun City proceed to Jam Alley, Jejane, Elityeni, turn right to Sopia, drop off and pick up via the same route.
- 7.1.1.1 Umtata (Origin), Umtata (Destination) ecbrcortd377(3100Ll3100Ll00048042)From Golden Egg Taxi rank join N2, turn left to Southern Wood, proceed to Ezintsimbini to main circle, drop off and pickk up via the same route.
- 7.1.1.1 Umtata (Origin), Umtata (Destination) ecbrcortd378(3100Ll3100Ll30048043)From Golden Egg Taxi rank join Nto Mthatha General Hospital, proceed to Fort Gale, straight to Sissons Street to Nelson Mandela Hospital back to Myezo and Unitra, drop off and pick up via same route.
- 7.1.1.1 Umtata (Origin), Umtata (Destination) ecbrcortd383(3100Ll3100Ll30048040)From Golden Egg Taxi rank join N2, proceed to Ematyeni Enggina to Lukhwethu, China, Mkhweza to Daligugu, drop off and pick up via same route.
- 7.1.1.1 Umtata (Origin), Umtata (Destination) ecbrcortd379(3100Ll3100Ll00048041)From Golden Egg Taxi rank join N2, turn left at first robots to Southern wood, proceed to Weirs Cash and Carry junction to Metro, turn to Ostrich, proceed to Kuyasa, turn left to Vulindlela Heights, Pick and Pay, Falcon Street, Distillers to King Fish, turn to Flamingo drive, to Ntsasa, drop off and pick up via same route.
- 7.1.1.1 Umtata (Origin), Umtata (Destination) ecbrcortd385(3100Ll3100Ll00048039)From Golden Egg Taxi rank join N2 to Xugxwala, turn right to Mqekezweni, turn left to Julukuqu, Mpikwana, Gxwalubomvu, turn left to Msana, drop off and pick up via the same route.
- 7.1.1.1 Umtata (Origin), Umtata (Destination) ecbrcortd380(3100Ll3100Ll3100Ll30048038)From Golden Egg Taxi rank join N2 to Qweqwe, Payne, proceed to Maweleni, New Town to Upper Qweqwe, proceed to Centuli, turn back to Mthentu, Mzinya, Mbashe drop off and pick up via the same route.
- 7.1.1.1 Umtata (Origin), Umtata (Destination) ecbrcortd375(3100Ll3100Ll00048036)From Golden Egg Taxi rank join N2 to Holiday Inn, Enkulukweni, Ultra City, South Ridge (Turn left to South ridge), Sidwadwa, College, Amendu, Manpower, turn right to Upper Zimbane, Mpukwedlada, Bam Ekoneni, Eskolweni, turn right to Dalubuhle, Tip Top, Eskolweni, Eposini, Tripple Six, Emangcwabeni, turn right to Cash Build, ZamaZama to Capital, Enkontyweni, drop off and pick up, return via same route.
- 7.1.1.1 Umtata (Origin), Umtata (Destination) ecbrcortd386(3100Ll3100Ll00048037)From Golden Egg Taxi rank join N2 to Maweleni, turn left to Mandlovini, to Emaholweni, drop off and pick up via the same route.
- 7.1.1.1 Umtata (Origin), Umtata (Destination) ecbrcortd384(3100Ll3100Ll3100Ll00048035)From Golden Egg Taxi rank join N2 proceed to Mthentu, turn right to Ndibela, Krune, drop off and pick up via the same route.
- 7.1.1.2 Umtata (Origin), Umtata (Destination) ecbrcortd382(3100Ll3100Ll00048034)From Golden Egg Taxi rank join N2 proceed to Bityi, Mqekezweni, to Julukuqu to Tyelebana, turn left to Malindi, drop off and pick up return via same route.
- 7.1.1.2 Umtata (Origin), Umtata (Destination) ecbrcortd381(3100Ll3100Ll3100Ll30033)From Golden Egg Taxi rank join N2 proceed straight, turn left to Ngweni, Sakhela to Madondile, turn left to Joko, to Mvezo, drop off and pick up via the same route.
- 7.1.1.2 Umtata (Origin), Umtata (Destination) ecbrcortd373(3100Ll3100Ll00048031)From Circus Triangle Taxi rank, join R61 to Ngobozi and turn right across the bridge and pick up to the following stops: Tankini, Makalini, Mbulelo and Ntaphane via the same route.
- 7.1.1.2 Umtata (Origin), Umtata (Destination) ecbrcortd374(3100Ll3100Ll00048032)From Circus Triangle Taxi rank, join R61 to Ngqeleni and then turn right to T30 before Buntingville bridge, turn right to Mandlovini and start to drop off and pick up the following: Ndindimeni, Mandlovini and turn back to town in kwaNtsaka via the same route.
- 7.1.1.2 Umtata (Origin), Umtata (Destination) ecbrcortd371(3100Ll3100Ll00048030)From Circus Triangle Taxi rank, join R61 to Misty Mount and start to drop off and pick up to the following stops: Lubobeni, Morrisson, St Patricks, Nkawukazi, Mazetsheni, Songqengqa, Nkosazan, Wholesale and return back via the same route.
- 7.1.1.2 Umtata (Origin), Umtata (Destination) ecbrcortd370(3100Ll3100Ll00048029)From Circus Triangle Taxi rank, join R61 to Corana and start to drop off and pick up to the following stops: Ntloko, Joyce, Vuma, Ngebulana, Ntongana, Ndlelembini and return back to Nggeleni junction via the same route.
- 7.1.1.2 Umtata (Origin), Umtata (Destination) ecbrcortd372(3100Ll3100Ll00048028)From Circus Triangle Taxi rank, join R61 to Buntingville and turn right to join T30 and start drop off and pick up to the following stops: Two Trees, Mhlana, MaMpondo, Ndamase S.S.S. and return back at Nimhi stop via the same route.
- 7.1.1.2 Umtata (Origin), Umtata (Destination) ecbrcortd346(3100Ll3100Ll00048027)From Mamela Taxi Rank join R61 to Chris Hani stop at No 6 turn up to Ultra City junction stop, Zibaya, Lusanda, Lindile back to join R61 turn left to Bedford Hospital, pick Drop passengers and back to town with passengers

- 7.1.1.2 Umtata (Origin), Umtata (Destination) ecbrcortd345(3100Ll3100Ll00048026)From Mamela Taxi Rank join R61 to Slovo Park drop: Ematyeni stop, Slovo Gate, Mtheleli stop, Koyana stop, Mjulwa stop, Maqondana stop, Circle stop back to town (pick up passengers)
- 7.1.1.2 Umtata (Origin), Umtata (Destination) ecbrcortd343(3100Ll3100Ll00048024)From Mamela Taxi Rank join R61 to Police Camp, Central, Fort Gale, Nelson Mandela Hospital and pick up and drop passengers back to town.
- 7.1.1.3 Umtata (Origin), Umtata (Destination) ecbrcortd344(3100Ll3100Ll00048025)From Mamela Taxi Rank join R61 to to Mandela Park, start to drop to the following stops: Ezinkunini, Ezigusheni, turn left to Mandela, JJ stop, Funda stop, Paraffin, Emagqirheni stop, Fix Stop, Datyana Stop, Circle and back to town (pick up passengers)
- 7.1.1.3 Siwalala Taxi Rank (Origin), Umtata NU (King Sabata Dalindyebo Rural) (Destination) ecbrcortd023(30014l3202US00046706)From Umtata main Taxi Rank to locations along N2 to Sibangweni, Maqanyeni, Gotyibeni, Lurasini, Bafazi, Mhlakulo, Tankini and Jojweni and back to Umtata main Taxi Rank
- 7.1.1.3 Siwalala Taxi Rank (Origin), Durban Metro (Destination) ecbrcortd039(30014l21004R10046729)From Umtata main taxi rank along N2 to join a route to Pietermaritzburg at Weza junction to Durban via Pietermaritzburg and return
- 7.1.1.3 Siwalala Taxi Rank (Origin), Rustenburg (Destination) ecbrcortd037(30014I6100IN10046727)From Umtata main taxi rank along N2 and join route to Kokstad and pass through Kokstad and Bulwa to join N3 and go via Johannesburg to Rustenburg and return (no passengers to be picked up en route)
- 7.1.1.3 Siwalala Taxi Rank (Origin), Durban CBD (Durban Metro) (Destination) ecbrcortd038(30014I2206LS10046728)From Umtata main taxi rank along N2 to Durban (South Coast route) and return
- 7.1.1.3 Siwalala Taxi Rank (Origin), Rustenburg (Destination) ecbrcortd035(30014I12059J10046724)From Umtata main taxi rank along R61 to Engcobo join the route to Elliot, Barkley East, Aliwal North bypass Bloemfontein join N1 and later R30 to Rustenburg (no passengers to be picked up en route)
- 7.1.1.3 Siwalala Taxi Rank (Origin), Johannesburg Other (Johannesburg South) (Destination) ecbrcortd036(30014I12059J10046726)From Umtata main taxi rank along N2 and join route to Umzimkhulu at Weza junction via Pietermaritzburg to Johannesburg and return (no passengers to be picked up en route)
- 7.1.1.3 Siwalala Taxi Rank (Origin), Umzimkulu (Destination) ecbrcortd033(30014l3100LL10046722)From Umtata main taxi rank along N2 and turn left at Weza to Umzimkhulu and return (no passengers to be picked up en route)
- 7.1.1.3 Siwalala Taxi Rank (Origin), Johannesburg Other (Johannesburg South) (Destination) ecbrcortd034(30014I12059J10046723)From Umtata main taxi rank along R61 to Engcobo, Queenstown, Aliwal North, via Bloemfontein, join N1 to Johannesburg. (no passengers to be picked up en route)
- 7.1.1.3 Siwalala Taxi Rank (Origin), Bizana (Destination) ecbrcortd031(30014I31001F10046720)From Umtata main taxi rank along N2 turn right at Phakade Junction towards Magusheni and turn left at Magusheni to Bizana and return (no passengers to be picked up en route)
- 7.1.1.4 Siwalala Taxi Rank (Origin), Matatiele (Destination) ecbrcortd032(30014l2100D510046721)From Umtata main taxi rank along N2 and turn left to join R56 to Matatiele and return (no passengers to be picked up en route)
- 7.1.1.4 Siwalala Taxi Rank (Origin), Idutywa (Destination) ecbrcortd027(30014l31008B10046715)From Umtata Main Taxi Rank along N2 to Idutywa and return. (no passengers to be picked up en route)
- 7.1.1.4 Siwalala Taxi Rank (Origin), Butterworth (Destination) ecbrcortd028(30014l31002F10046716)From Umtata Main Taxi Rank along N2 to Butterworth and return (no passengers to be picked up en route)
- 7.1.1.4 Siwalala Taxi Rank (Origin), Engcobo (Destination) ecbrcortd029(30014l31005D10046718)From Umtata Main Taxi Rank to Engcobo Taxi Rank and return (no passengers to be picked up en route)
- 7.1.1.4 Siwalala Taxi Rank (Origin), Mount Frere (Destination) ecbrcortd030(30014l3100O310046719)From Umtata main taxi rank along Nr to Mount Frere and return (no passengers to be picked up en route)
- 7.1.1.4 Umtata (Origin), Libode (Destination) ecbrcortd025(3100Ll3100BW10046709)From Umtata Circus Triangle rank along R61 to Libode and Ntlaza Hospital and return
- 7.1.1.4 Umtata (Origin), Port St Johns (Destination) ecbrcortd026(3100Ll3100HF10046714)From Umtata Circus Triangle Rank along R61 to Port St. Johns and return
- 7.1.1.4 Siwalala Taxi Rank (Origin), Mqanduli (Destination) ecbrcortd024(30014l3100EK00046708)From Umtata main taxi rank along N2 to Idutywa and turn left at Viedgesville to Mqanduli and return
- 7.1.1.4 Siwalala Taxi Rank (Origin), Umtata (Destination) ecbrcortd362(30014l3100Ll00048066)From Umtata main rank up to

York Road, turn right Nelson Mandela Drive, Pass Umtata General Hospital, through Myezo, Holiday Inn, new Payne, Ngxubevange, (drop off and pick up) turn back on the same route.

- 7.1.1.4 Siwalala Taxi Rank (Origin), Umtata (Destination) ecbrcortd360(30014l3100Ll00048067)From Umtata main rank up to York Road, turn right Nelson Mandela Drive, to Ultra City, turn left, pass Eastern Cape Technikon after facility turn right to New Payne (drop off and pick up)
- 7.1.1.5 Siwalala Taxi Rank (Origin), Umtata (Destination) ecbrcortd363(30014l3100Ll00048064)From Umtata main rank up to York Road, turn right Nelson Mandela Drive, Pass Umtata General Hospital, Myezo, Holiday Inn, Old Nkululekwani. Pass Umtata city and turn right to Old Payne (drop off and return with the same route)
- 7.1.1.5 Siwalala Taxi Rank (Origin), Umtata (Destination) ecbrcortd365(30014l3100Ll00048065)From Umtata main rank up to York Road, turn right Nelson Mandela Drive, Pass Umtata General Hospital, Myezo, Holiday Inn, Qewqwe and turn left at Maweleni bus stop to Ntshele Location and turn back o the same route (drop off and pick up).
- 7.1.1.5 Siwalala Taxi Rank (Origin), Umtata (Destination) ecbrcortd364(30014l3100Ll00048063)From Umtata main rank up to York Road, turn right Nelson Mandela Drive, Pass Umtata General Hospital, Myezo, Holiday Inn, Old Nkululekwani, pass Ultra City, Payne to Qweqwe, turn right to Luthuthu and return with the same route (drop off and pick up)
- 7.1.1.5 Siwalala Taxi Rank (Origin), Umtata (Destination) ecbrcortd361(30014l3100Ll00048062)From Umtata main rank up to York Road, turn right Nelson Mandela Drive, Pass Umtata General Hospital, Myezo, Holiday Inn, Old Nkululekwani and drive through Ultra City and turn to Old Payne (drop off and pick up)
- 7.1.1.5 Siwalala Taxi Rank (Origin), Siwalala Taxi Rank (Destination) ecbrcortd359(30014I30014I00048061)From Umtata main rank up to York Road, turn right Nelson Mandela Drive, Pass Umtata General Hospital, Myezo, Holiday Inn, Old Nkululekwani and drive through Ultra City to Lindile area and back to Umtata Taxi Rank (dropping off and picking up the same route).
- 7.1.1.5 Umtata (Origin), Umtata (Destination) ecbrcortd358(3100Ll3100Ll00048060)From Ngangelizwe, Ikwezi, Waterfall taxi sub-rank with passengers to locations along N2, dropping down and picking up passengers at Southernwood, Zimbane Valley, Eskom, Unitra, Hospital and Transkei college and return back with passengers, dropping down and picking up passengers on the way to the sub-rank.
- 7.1.1.5 Umtata (Origin), Umtata (Destination) ecbrcortd369(3100Ll3100Ll00048058)From Mthatha North Crest rank, turn left at the Kentucky robots, join N2 from Durban pass robots on the N2, turn left after robots join Nqadu road, go straight to Phase 1, Phase 2, Phase 3 and come back again to join the John Beer Drive to the robots, join N2 from Durban back to town.
- 7.1.1.5 Umtata (Origin), Umtata (Destination) ecbrcortd357(3100Ll3100Ll00048059)From Ngangelizwe, Ikwezi, Waterfall taxi sub-rank with passengers to any point within Umtata dropping down and picking passengers, dropping down and picking up passengers on the way back.
- 7.1.1.5 Umtata (Origin), Umtata (Destination) ecbrcortd366(3100Ll3100Ll00048055)From Mthatha CBD area, turn left into N2, proceed straight by N2 road, left turn by the N2 traffic lights, join John Beer drive, proceed until you reach Gladys King Junior Secondary School, come back with the same route back to the traffic lights and join N2 back to Mthatha.
- 7.1.1.5 Umtata (Origin), Umtata (Destination) ecbrcortd349(3100Ll3100Ll00048054)From Mamela Taxi Rank join R61 to Sgubudu stop, KwaLufefeni, Ezimeyileni, Xaba, Mcothi, Cimela, Pumalishwa, KwaMajezi, Ntsebebacile, kuG, Emajola, Mpandela and pick and drop passengers to town.
- 7.1.1.6 Umtata (Origin), Umtata (Destination) ecbrcortd367(3100Ll3100Ll00048056)From Mthatha CBD area, turn left into N2, proceed straight by N2 road, right turn by the N2 traffic lights, join Gerald Hawke's street, go straight and pass Hill Crest, join Mnyamanzi Street at Hillcrest Extenion, proceed straight to Maydene Farm and come back using the same route, join N2 to Mthatha.
- 7.1.1.6 Umtata (Origin), Umtata (Destination) ecbrcortd368(3100Ll3100Ll00048057)From Mthatha CBD area, turn left into N2, proceed straight by N2 road, turn left after bridge mtors, proceed straight to Fifth Avenue and you join N2 from Durban coming back to Umthatha
- 7.1.1.6 Umtata (Origin), Umtata (Destination) ecbrcortd354(3100Ll3100Ll00048052)From Mamela Taxi Rank join R61 to Mpeko start to drop the following stops: Kaplan, Tshemese, KwaNcokazi, kwaMadosini, eClinic, kuGontyo, eBuntu, Centuli and back to town (pick the passengers)
- 7.1.1.6 Umtata (Origin), Umtata (Destination) ecbrcortd348(3100Ll3100Ll00048053)From Mamela Taxi Rank join R61 to Ntshangase, Nkotana stop and pick and drop passengers back to town.
- 7.1.1.6 Umtata (Origin), Umtata (Destination) ecbrcortd347(3100Ll3100Ll00048050)From Mamela Taxi Rank join R61 to Maranisini Clinic, Radebe stop, Mavis, Komkhulu, Joyi, Mangisa, Matankini, Passage, Emangcwabeni, Siphambuka, and pick and drop passengers back to town.

7.1.1.6 Umtata (Origin), Umtata (Destination) - ecbrcortd356(3100Ll3100Ll00048051)From Mamela Taxi Rank join R61 to Mbozisa start to drop to the following stops: Ntlanzi, Sigangeni, kwaNdungwana, Baziya forest and Mbozisa and back to town (pick the passengers).

1) AO	ECORTL98089	2) V Zamla 8203195606084	3) Box 280, Qumbi SERVICE TAXI	J, Qumbu, 5180 QUMBU UNCEDO ASSOCIATION
4) not	available	New OL	5) 1 x 15 (Seating)	
6)			Gazette Number:	ORT064NAT (06 Oct 2014)

7.1.) Proposed List of Routes

- 7.1.1.1. Qumbu (Origin), Qumbu (Destination) ecbrcortd248(3100NG3100NG00047354)From Qumbu Taxi rank to any point within Qumbu and return back to Qumbu rank
- 7.1.1.2. Qumbu (Origin), Rustenburg (Destination) ecbrcortd263(3100NG6100IN10047374)From Qumbu rank join N2 to Tembisa, Mount Frere, Mount Ayliff via Ntabankulu to Kokstad, R56 to Umzimkulu, Ixopo, Richmond, Pietermaritzburg and join N3 to Boksburg, Benoni, Voslorus, Thema, Germiston, Kempton Park, Midrand, Rustenburg, drop off and pick up and return to Qumbu rank.
- 7.1.1.3. Qumbu (Origin), Cape Town CBD (City of Cape Town) (Destination) ecbrcortd264(3100NG4209SS10047375)From Qumbu rank join N2 to Tsolo, Maclear, Elliot, Indwe, Dordrecht, Molteno, Middleburg, Hanover, Three Sisters, Beaufort West, Laingsburg, Worcester, Paarl, Belville to Cape Town, Drop off and pick up and return back to Qumbu rank.
- 7.1.1.4. Qumbu (Origin), Pretoria (Destination) ecbrcortd261(3100NG1100HM10047372)From Qumbu rank join N2 to Durban via Harding, Port Shepstone via R56 to Umzimkulu, Ixopo, Richmond to Pietermaritzburg and join N3 to Pretoria via Rustenburg, drop off and pick up and return back to Qumbu rank.
- 7.1.1.5. Qumbu (Origin), Pretoria (Destination) ecbrcortd262(3100NG1100HM10047373)From Qumbu rank join N2 to Pretoria via Rustenburg, drop off and pick up and return back to Qumbu rank.
- 7.1.1.6. Qumbu (Origin), Johannesburg Other (Johannesburg South) (Destination) ecbrcortd259(3100NG12059J10047370)Frm Qumbu rank join N2 to Tsolo, Maclear, Elliot, Barkley East, Lady Grey, Sterkspruit, Zastron, Hope House, Maseru, Clocolan to Johannesburg, drop off and pick up and return back to Qumbu rank.
- 7.1.1.7. Qumbu (Origin), Johannesburg Other (Johannesburg South) (Destination) ecbrcortd260(3100NG12059J10047371)From Qumbu rank join N2 to Kokstad, Franklin, Swartberg, Underberg, Bulwer, Howick join N3 via Springs, Secunda, Witbank back to N3 to Johannesburg, drop off and pick up and return back to Qumbu rank.
- 7.1.1.8. Qumbu (Origin), Cala (Destination) ecbrcortd257(3100NG31002G10047368)From Qumbu rank to Mthatha via Engcobo to Cala, drop off and pick up and return back to Qumbu rank.
- 7.1.1.9. Qumbu (Origin), Carletonville (Destination) ecbrcortd258(3100NG11002P10047369)From Qumbu rank join N2 to Mthatha via Engcobo, Queenstown, Aliwal North, Bloemfontein, Welkom to Carltonville, drop off and pick up and return back to Qumbu rank.
- 7.1.1.1 Qumbu (Origin), Port Edward (Umtamvuma/Port Edward) (Destination) ecbrcortd255(3100NG2206FG10047366)From Qumbu rank to Port Edward via Bizana,Mount Frere via Ntabankulu to Mount Ayliff, Pakade, Flagstaff, Magusheni to Mzamba, drop off and ppick up and return back to Qumbu rank.
- 7.1.1.1 Qumbu (Origin), Pietermaritzburg (PMB/Msunduzi) (Destination) ecbrcortd256(3100NG22068T10047367)From Qumbu rank to Matatiele / Mzimkulu via Kokstad to Mount Fletcher and return back to Kokstad, join R56 Umzimkulu road via Weza to Ixopo, Richmond to Pietermaritzburg, drop off and pick up and return back to Qumbu rank.
- 7.1.1.1 Qumbu (Origin), Port Elizabeth (Destination) ecbrcortd253(3100NG3100NP10047362)From Qumbu to Port Elizabeth, via Mvumelwano, Ndwane, Lower Roza, Tsitsa, Mbokotwana, Laleni, Lotana, Tsolo junction via Tsolo back to N2 to Mthatha via Sidwadweni, Mthatha join N2 to Idutywa, Butterworth via East London, Komga, Bhisho, King William's Town, Grahamstown, Peddie to Port Elizabeth, drop off and pick up and return to Qumbu rank.
- 7.1.1.1 Qumbu (Origin), Lusikisiki (Destination) ecbrcortd254(3100NG3100C910047364)From Qumbu rank to Lusikisiki via Mthatha, Ngqeleni, Libode, Port St Johns to Lusikisiki, drop off and pick up and return back to Qumbu rank.
- 7.1.1.1 Qumbu (Origin), Tshikitsha (Mhlontlo Rural) (Destination) ecbrcortd251(3100NG320AJS00047357)From Qumbu rank to Katkop via Marambeni, Mahlungulu, Qanqu, Ntaboduli, Ngxaxha,Maladini, Sofonia, Kotlopong, Khubusi, Gqwesa, Mjikelweni, Mdabukweni, Etwa, Qutira, Ndakeni, Tshikitsha, drop off and pick up and back to Qumbu rank.

<sup>7.1.1.)</sup> Minibus taxi-type service

- 7.1.1.1 Qumbu (Origin), Buwa AA (Mhlontlo Rural) (Destination) ecbrcortd252(3100NG32035L00047360)From Qumbu rank to Nogaya via Shawbury road Tsita junction, Zimbileni, Shawbury, Tina Falls, Godini, Emampingeni, Ngwemnyama, Khwam, Mabaleni, Mdeni, Buhlungwana, Gabazi, Newstead, Skobeni, Dungu, Mjilana, Ngxakolo, Ngcolokini, Gqunu, Mangwaneni, Nqongo Buwa, drop off and pick up and back to Qumbu rank.
- 7.1.1.1 Qumbu (Origin), Umtata (Destination) ecbrcortd249(3100NG3100LI10047355)From Qumbu rank to Mvumelwano, Lower Roza, Tsitsa, Lotana, Mbokotwana, Tsolo junction, via Tsolo back to N2 to Sidwadweni to Mthatha drop off and pick up and return back to Qumbu rank.
- 7.1.1.1 Qumbu (Origin), Mount Fletcher (Destination) ecbrcortd250(3100NG3100EH10047356)From Qumbu rank join Caba road to Ntywenka via Balasi Chulunca Gabhele, join Maclear road to Mount Fletcher, drop off and pick up and back to Qumbu rank.
- 7.1.1.1 Qumbu (Origin), Cape Town CBD (City of Cape Town) (Destination) ecbrcortd265(3100NG4209SS10047376)From Qumbu join N2 to Mthatha, Idutywa, Komga, Butterworth, East London via King William's Town, Peddie, Grahamstown, Port Elizabeth, Knysna, Mossel Bay, George, Grabou, Sommerset East to Cape Town, drop off and pick up and return back to Qumbu rank
- 7.1.1.1 Qumbu (Origin), Kimberley (Destination) ecbrcortd266(3100NG91009M10047377)From Qumbu to rank join N2 to Mthatha, Engcobo, Cofimvaba, Queenstown, Tarkastad, Cradock, Graaff Reinet, Aberdeen, join Beaufort West, Cape Town, Malmesbury, Black Mountain, Springbok, Upington, Kimberley, drop off and pick up and return back to Qumbu rank.

1) AOECORTL98090 2) Z. MFUNDA 7605105901	085 3) P.O.BOX 502, LUSIKISIKI, LUSIKISIKI, 4820 Lusikisiki Taxi Owners Association
4) not available New OL	5) 1 x 15 (Seating)
6)	Gazette Number: ORT064NAT (06 Oct 2014)

7.1.1.) Minibus taxi-type service

- 7.1.1.1. Lusikisiki (Origin), Lusikisiki (Destination) ecbrcortd154(3100C93100C900046881)From Lusikisiki taxi rank to any point within Lusikisiki and return.
- 7.1.1.2. Lusikisiki (Origin), Lusikisiki (Destination) ecbrcortd155(3100C93100C900046882)From Lusikisiki to locations aloing R61 to Mrudu, Mzintlava, Luqhoqhweni, Ntongwana, Ntafufu, Nomvalo, Gemvale and return.
- 7.1.1.3. Lusikisiki (Origin), Lusikisiki (Destination) ecbrcortd156(3100C93100C900046883)From Lusikisiki to Ntsimbini and turn right to Mcwabantsasa, Jambeni, Sihlito to Bambisada hospital and return.
- 7.1.1.4. Lusikisiki (Origin), Mantlaneni AA (Ingquza Rural) (Destination) ecbrcortd157(3100C932033C00046884)From Lusikisiki taxi rank to Tshandatshe location and turn left to Mthinmde, Lutshaya, Mantlaneni, Tembukazi and return.
- 7.1.1.5. Lusikisiki (Origin), Lusikisiki (Destination) ecbrcortd158(3100C93100C900046885)From Lusikisiki taxi rank to Tshandatshi, kwaDick, Pemerton, Qebedu, Nkozo, Bukazi, Nkozo to Plangeni and return.
- 7.1.1.6. Lusikisiki (Origin), Msikaba AA (Ingquza Rural) (Destination) ecbrcortd160(3100C93203JH00046887)From Lusikisiki to Nkunzimbini kwaRhole to Msikaba, turn right to Luphathana and return
- 7.1.1.7. Lusikisiki (Origin), Mbotyi AA (Ingquza Rural) (Destination) ecbrcortd161(3100C93203HE00046888)From Lusikisiki taxi rank to Hombe location, Magwa, Ntsubane to Mbotyi Location.
- 7.1.1.8. Lusikisiki (Origin), Flagstaff (Destination) ecbrcortd162(3100C931005O00046889)From Lusikisiki taxi rank along R61 to Flagstaff and return. (No passengers to be picked up enroute.)
- 7.1.1.9. Lusikisiki (Origin), Stanger Taxi Rank (Destination) ecbrcortd163(3100C931001F10046890)From Lusikisiki taxi rank to Stanger via Siphaqeni junction join N2 via Kokstad,Port Shepstone,Isipingo,Durban,Tongaat (Dop-off and No picking-up of passengers on via areas) to Stanger and return.
- 7.1.1.1 Lusikisiki (Origin), Kokstad (Destination) ecbrcortd164(3100C921009Z10046891)From Lusikisiki taxi rank along R61 and join N2 to Kokstad and return.
- 7.1.1.1 Lusikisiki (Origin), Port St Johns (Destination) ecbrcortd165(3100C93100HF10046892)From Lusikisiki taxi rank along R61 to Port St Johns and return (No passengers to be picked up enroute.)
- 7.1.1.1 Lusikisiki (Origin), Umtata (Destination) ecbrcortd166(3100C93100LI10046893)From Lusikisiki taxi rank along R61 to Umtata and return.

- 7.1.1.1 Lusikisiki (Origin), Port Shepstone (Destination) ecbrcortd167(3100C92100HE10046894)From Lusikisiki taxi rank along R61, join N2 to Port Shepstone and return.
- 7.1.1.1 Lusikisiki (Origin), Margate (Destination) ecbrcortd168(3100C92100CY10046895)From Lusikisiki taxi rank along R61, join N2 to Margate and return.
- 7.1.1.1 Lusikisiki (Origin), Durban Metro (Destination) ecbrcortd169(3100C921004R10046896)From Lusikisiki taxi rank along R61, join N2 to Durban and return.
- 7.1.1.1 Lusikisiki (Origin), Pinetown (Durban Metro) (Destination) ecbrcortd170(3100C92206RK10046897)From Lusikisiki taxi rank along R61, join N2 to Pinetown and return.
- 7.1.1.1 Lusikisiki (Origin), Pietermaritzburg (PMB/Msunduzi) (Destination) ecbrcortd171(3100C922068T10046898)From Lusikisiki taxi rank along R61, join N2 to Pietermaritzburg and return.
- 7.1.1.1 Lusikisiki (Origin), Isipingo (Durban Metro) (Destination) ecbrcortd172(3100C92209WC10046899)From Lusikisiki taxi rank along R61, join N2 to Durban, Isipingo and return.
- 7.1.1.1 Lusikisiki (Origin), Johannesburg Other (Johannesburg South) (Destination) ecbrcortd173(3100C912059J10046900)From Lusikisiki taxi rank along R61, join N2 and N3 to Johannesburg and return.
- 7.1.1.2 Lusikisiki (Origin), Rustenburg (Destination) ecbrcortd174(3100C96100IN10046901)From Lusikisiki taxi rank along R61, join N2 and N3 to Rustenburg and return.
- 7.1.1.2 Lusikisiki (Origin), Rustenburg (Destination) ecbrcortd175(3100C911002P10046902)From Lusikisiki taxi rank to Mkambati (Drop-off and Pick-up passengers) to Rustenburg taking R61, join N2 take R58 via Umzimkulu,Ixopo,Richmond, Pietermaritzburg,join N3 via Secunda, Daveyton,Johannesburg,Carletonville to Rustenburg (Drop-off but No picking up of passengers on via areas) and return.
- 7.1.1.2 Lusikisiki (Origin), Bloemfontein (Destination) ecbrcortd176(3100C971001G10046903)From Lusikisiki taxi rank along R61, join N2 and N3 to Welkom and Bloemfontein and return.
- 7.1.1.2 Lusikisiki (Origin), Cape Town CBD (City of Cape Town) (Destination) ecbrcortd177(3100C94209SS10046904)From Lusikisiki taxi rank along R61, join N2 to King William's Town, Peddie, Port ELizabeth Mosselbay to Cape Town and return.

1) AOECORTL98091 2) S MTHWESI 7207126087083	3) 1856 FAKUDE STREET, EXT 5, KWATHEMA, 1575 UMTATA TAXI OWNERS ASSOCIATION
4) not available New OL	5) 1 x 13 (Seating)
6)	Gazette Number: ORT064NAT (06 Oct 2014)

7.1.1.) Minibus taxi-type service

- 7.1.1.1. Siwalala Taxi Rank (Origin), Siwalala Taxi Rank (Destination) ecbrcortd022(30014l30014l00046705)From Umtata Main Taxi Rank to any point within Umtata and return back to main rank
- 7.1.1.2. Siwalala Taxi Rank (Origin), Cape Town CBD (City of Cape Town) (Destination) ecbrcortd017(30014l4209SS10046673)From Umtata Taxi Rank along N2 join R63 Komga, King William's Town, join N2 Peddie, Grahamstown to Port Elizabeth, Humansdorp, Plettenberg Bay, Knysna, George, Mossel Bay, Riversdale, Swellendam, Strank to Cape Town and return
- 7.1.1.3. Siwalala Taxi Rank (Origin), Cape Town CBD (City of Cape Town) (Destination) ecbrcortd018(30014l4209SS10046674)From Umtata Taxi Rank join R61 to Engcobo, Cofimvaba, Queenstown turn left join R61 to Tarkastad, Cradock, Graaff Reinet, via Aberdeen, Beaufort West turn left join in Lower Ramra, Laingsburg, Touws River, Worcester, Paarl to Cape Town and return
- 7.1.1.4. Siwalala Taxi Rank (Origin), Umtata NU (King Sabata Dalindyebo Rural) (Destination) ecbrcortd023(30014l3202US00046706)From Umtata main Taxi Rank to locations along N2 to Sibangweni, Maqanyeni, Gotyibeni, Lurasini, Bafazi, Mhlakulo, Tankini and Jojweni and back to Umtata main Taxi Rank
- 7.1.1.5. Siwalala Taxi Rank (Origin), Pietermaritzburg (PMB/Msunduzi) (Destination) ecbrcortd016(30014l22068T10046672)From Umtata Taxi Rank along N2 to join Umzimkhulu route at Weza Junction to Pietermaritzburg and return
- 7.1.1.6. Umtata (Origin), Umtata (Destination) ecbrcortd344(3100Ll3100Ll3100Ll00048025)From Mamela Taxi Rank join R61 to to Mandela Park, start to drop to the following stops: Ezinkunini, Ezigusheni, turn left to Mandela, JJ stop, Funda stop,

Paraffin, Emaggirheni stop, Fix Stop, Datyana Stop, Circle and back to town (pick up passengers)

- 7.1.1.7. Umtata (Origin), Umtata (Destination) ecbrcortd343(3100Ll3100Ll00048024)From Mamela Taxi Rank join R61 to Police Camp, Central, Fort Gale, Nelson Mandela Hospital and pick up and drop passengers back to town.
- 7.1.1.8. Umtata (Origin), Umtata (Destination) ecbrcortd345(3100Ll3100Ll3100Ll00048026)From Mamela Taxi Rank join R61 to Slovo Park drop: Ematyeni stop, Slovo Gate, Mtheleli stop, Koyana stop, Mjulwa stop, Maqondana stop, Circle stop back to town (pick up passengers)
- 7.1.1.9. Umtata (Origin), Umtata (Destination) ecbrcortd346(3100Ll3100Ll3100Ll00048027)From Mamela Taxi Rank join R61 to Chris Hani stop at No 6 turn up to Ultra City junction stop, Zibaya, Lusanda, Lindile back to join R61 turn left to Bedford Hospital, pick Drop passengers and back to town with passengers
- 7.1.1.1 Umtata (Origin), Umtata (Destination) ecbrcortd372(3100Ll3100Ll00048028)From Circus Triangle Taxi rank, join R61 to Buntingville and turn right to join T30 and start drop off and pick up to the following stops: Two Trees, Mhlana, MaMpondo, Ndamase S.S.S. and return back at Nimhi stop via the same route.
- 7.1.1.1 Umtata (Origin), Umtata (Destination) ecbrcortd370(3100Ll3100Ll00048029)From Circus Triangle Taxi rank, join R61 to Corana and start to drop off and pick up to the following stops: Ntloko, Joyce, Vuma, Ngebulana, Ntongana, Ndlelembini and return back to Nggeleni junction via the same route.
- 7.1.1.1 Umtata (Origin), Umtata (Destination) ecbrcortd371(3100Ll3100Ll00048030)From Circus Triangle Taxi rank, join R61 to Misty Mount and start to drop off and pick up to the following stops: Lubobeni, Morrisson, St Patricks, Nkawukazi, Mazetsheni, Songqengqa, Nkosazan, Wholesale and return back via the same route.
- 7.1.1.1 Umtata (Origin), Umtata (Destination) ecbrcortd374(3100Ll3100Ll00048032)From Circus Triangle Taxi rank, join R61 to Ngqeleni and then turn right to T30 before Buntingville bridge, turn right to Mandlovini and start to drop off and pick up the following: Ndindimeni, Mandlovini and turn back to town in kwaNtsaka via the same route.
- 7.1.1.1 Umtata (Origin), Umtata (Destination) ecbrcortd373(3100Ll3100Ll00048031)From Circus Triangle Taxi rank, join R61 to Ngobozi and turn right across the bridge and pick up to the following stops: Tankini, Makalini, Mbulelo and Ntaphane via the same route.
- 7.1.1.1 Umtata (Origin), Umtata (Destination) ecbrcortd381(3100Ll3100Ll00048033)From Golden Egg Taxi rank join N2 proceed straight, turn left to Ngweni, Sakhela to Madondile, turn left to Joko, to Mvezo, drop off and pick up via the same route.
- 7.1.1.1 Umtata (Origin), Umtata (Destination) ecbrcortd382(3100Ll3100Ll00048034)From Golden Egg Taxi rank join N2 proceed to Bityi, Mqekezweni, to Julukuqu to Tyelebana, turn left to Malindi, drop off and pick up return via same route.
- 7.1.1.1 Umtata (Origin), Umtata (Destination) ecbrcortd384(3100Ll3100Ll00048035)From Golden Egg Taxi rank join N2 proceed to Mthentu, turn right to Ndibela, Krune, drop off and pick up via the same route.
- 7.1.1.1 Umtata (Origin), Umtata (Destination) ecbrcortd386(3100Ll3100Ll00048037)From Golden Egg Taxi rank join N2 to Maweleni, turn left to Mandlovini, to Emaholweni, drop off and pick up via the same route.
- 7.1.1.1 Umtata (Origin), Umtata (Destination) ecbrcortd375(3100Ll3100Ll00048036)From Golden Egg Taxi rank join N2 to Holiday Inn, Enkulukweni, Ultra City, South Ridge (Turn left to South ridge), Sidwadwa, College, Amendu, Manpower, turn right to Upper Zimbane, Mpukwedlada, Bam Ekoneni, Eskolweni, turn right to Dalubuhle, Tip Top, Eskolweni, Eposini, Tripple Six, Emangcwabeni, turn right to Cash Build, ZamaZama to Capital, Enkontyweni, drop off and pick up, return via same route.
- 7.1.1.2 Umtata (Origin), Umtata (Destination) ecbrcortd380(3100Ll3100Ll00048038)From Golden Egg Taxi rank join N2 to Qweqwe, Payne, proceed to Maweleni, New Town to Upper Qweqwe, proceed to Centuli, turn back to Mthentu, Mzinya, Mbashe drop off and pick up via the same route.
- 7.1.1.2 Umtata (Origin), Umtata (Destination) ecbrcortd385(3100Ll3100Ll3100Ll00048039)From Golden Egg Taxi rank join N2 to Xugxwala, turn right to Mqekezweni, turn left to Julukuqu, Mpikwana, Gxwalubomvu, turn left to Msana, drop off and pick up via the same route.
- 7.1.1.2 Umtata (Origin), Umtata (Destination) ecbrcortd379(3100LI3100LI00048041)From Golden Egg Taxi rank join N2, turn left at first robots to Southern wood, proceed to Weirs Cash and Carry junction to Metro, turn to Ostrich, proceed to Kuyasa, turn left to Vulindlela Heights, Pick and Pay, Falcon Street, Distillers to King Fish, turn to Flamingo drive, to Ntsasa, drop off and pick up via same route.
- 7.1.1.2 Umtata (Origin), Umtata (Destination) ecbrcortd383(3100Ll3100Ll00048040)From Golden Egg Taxi rank join N2, proceed to Ematyeni Engqina to Lukhwethu, China, Mkhweza to Daligugu, drop off and pick up via same route.
- 7.1.1.2 Umtata (Origin), Umtata (Destination) ecbrcortd378(3100Ll3100Ll30048043) From Golden Egg Taxi rank join Nto

30

Mthatha General Hospital, proceed to Fort Gale, straight to Sissons Street to Nelson Mandela Hospital back to Myezo and Unitra, drop off and pick up via same route.

- 7.1.1.2 Umtata (Origin), Umtata (Destination) ecbrcortd377(3100Ll3100Ll00048042)From Golden Egg Taxi rank join N2, turn left to Southern Wood, proceed to Ezintsimbini to main circle, drop off and pickk up via the same route.
- 7.1.1.2 Umtata (Origin), Umtata (Destination) ecbrcortd376(3100Ll3100Ll00048044)From Golden Egg Taxi rank join Qokolweni road, turn right to Tesco drive in Emasoka, turn to Emergency via Sun City proceed to Jam Alley, Jejane, Elityeni, turn right to Sopia, drop off and pick up via the same route.
- 7.1.1.2 Umtata (Origin), Umtata (Destination) ecbrcortd353(3100Ll3100Ll3100Ll00048045)From Mamela Taxi Rank join R61 Efata start to drop to following stops: Cicira, KwaSimango, Noluthando, KwaDosi, Emajonini, Ross, Erangeni, Ngcenganestop, Gqabata and back to town (pick the passengers)
- 7.1.1.2 Umtata (Origin), Umtata (Destination) ecbrcortd352(3100Ll3100Ll00048046)From Mamela Taxi Rank join R61 to Baziya start to drop to the following stops: Ngqunge stop, Mampingeni, Sigubudu, Makaula, Biziya Mission, Jungqe, Choghlan and back to town (pick passengers)
- 7.1.1.2 Umtata (Origin), Umtata (Destination) ecbrcortd355(3100Ll3100Ll00048047)From Mamela Taxi Rank join R61 to Kambi start to drop to the following stops: Ezihagwini, Lusaka, Noluthando, Matshongwe stop, and back to town (pick the passengers)
- 7.1.1.3 Umtata (Origin), Umtata (Destination) ecbrcortd350(3100Ll3100Ll00048048)From Mamela Taxi Rank join R61 to Kwarini, Xongora, Ntilini, Tungwana, Makamba, Dwaleni, Konqeni, Sabe stop and pick and drop passengers to town.
- 7.1.1.3 Umtata (Origin), Umtata (Destination) ecbrcortd351(3100Ll3100Ll3100Ll00048049)From Mamela Taxi Rank join R61 to Langeni start to drop to the following stops Tabase, Venkileni, Nombewu, Skrobeni, Lwandlana stop, Gqogqorha, Mpafane and back to town (pick the passengers)
- 7.1.1.3 Umtata (Origin), Umtata (Destination) ecbrcortd347(3100Ll3100Ll00048050)From Mamela Taxi Rank join R61 to Maranisini Clinic, Radebe stop, Mavis, Komkhulu, Joyi, Mangisa, Matankini, Passage, Emangcwabeni, Siphambuka, and pick and drop passengers back to town.
- 7.1.1.3 Siwalala Taxi Rank (Origin), Durban Metro (Destination) ecbrcortd039(30014l21004R10046729)From Umtata main taxi rank along N2 to join a route to Pietermaritzburg at Weza junction to Durban via Pietermaritzburg and return
- 7.1.1.3 Siwalala Taxi Rank (Origin), Durban CBD (Durban Metro) (Destination) ecbrcortd038(30014l2206LS10046728)From Umtata main taxi rank along N2 to Durban (South Coast route) and return
- 7.1.1.3 Siwalala Taxi Rank (Origin), Rustenburg (Destination) ecbrcortd037(30014I6100IN10046727)From Umtata main taxi rank along N2 and join route to Kokstad and pass through Kokstad and Bulwa to join N3 and go via Johannesburg to Rustenburg and return (no passengers to be picked up en route)
- 7.1.1.3 Siwalala Taxi Rank (Origin), Johannesburg Other (Johannesburg South) (Destination) ecbrcortd034(30014I12059J10046723)From Umtata main taxi rank along R61 to Engcobo, Queenstown, Aliwal North, via Bloemfontein, join N1 to Johannesburg. (no passengers to be picked up en route)
- 7.1.1.3 Siwalala Taxi Rank (Origin), Rustenburg (Destination) ecbrcortd035(30014I12059J10046724)From Umtata main taxi rank along R61 to Engcobo join the route to Elliot, Barkley East, Aliwal North bypass Bloemfontein join N1 and later R30 to Rustenburg (no passengers to be picked up en route)
- 7.1.1.3 Siwalala Taxi Rank (Origin), Johannesburg Other (Johannesburg South) (Destination) ecbrcortd036(30014I12059J10046726)From Umtata main taxi rank along N2 and join route to Umzimkhulu at Weza junction via Pietermaritzburg to Johannesburg and return (no passengers to be picked up en route)
- 7.1.1.3 Siwalala Taxi Rank (Origin), Umtata (Destination) ecbrcortd365(30014l3100Ll00048065)From Umtata main rank up to York Road, turn right Nelson Mandela Drive, Pass Umtata General Hospital, Myezo, Holiday Inn, Qewqwe and turn left at Maweleni bus stop to Ntshele Location and turn back o the same route (drop off and pick up).
- 7.1.1.4 Siwalala Taxi Rank (Origin), Umtata (Destination) ecbrcortd362(30014l3100Ll00048066)From Umtata main rank up to York Road, turn right Nelson Mandela Drive, Pass Umtata General Hospital, through Myezo, Holiday Inn, new Payne, Ngxubevange, (drop off and pick up) turn back on the same route.
- 7.1.1.4 Siwalala Taxi Rank (Origin), Umtata (Destination) ecbrcortd360(30014l3100Ll00048067)From Umtata main rank up to York Road, turn right Nelson Mandela Drive, to Ultra City, turn left, pass Eastern Cape Technikon after facility turn right to New Payne (drop off and pick up)
- 7.1.1.4 Umtata (Origin), Port St Johns (Destination) ecbrcortd026(3100Ll3100HF10046714)From Umtata Circus Triangle Rank along R61 to Port St. Johns and return

- 7.1.1.4 Siwalala Taxi Rank (Origin), Idutywa (Destination) ecbrcortd027(30014l31008B10046715)From Umtata Main Taxi Rank along N2 to Idutywa and return. (no passengers to be picked up en route)
- 7.1.1.4 Siwalala Taxi Rank (Origin), Mqanduli (Destination) ecbrcortd024(30014l3100EK00046708)From Umtata main taxi rank along N2 to Idutywa and turn left at Viedgesville to Mqanduli and return
- 7.1.1.4 Umtata (Origin), Libode (Destination) ecbrcortd025(3100Ll3100BW10046709)From Umtata Circus Triangle rank along R61 to Libode and Ntlaza Hospital and return
- 7.1.1.4 Siwalala Taxi Rank (Origin), Mount Frere (Destination) ecbrcortd030(30014l3100O310046719)From Umtata main taxi rank along Nr to Mount Frere and return (no passengers to be picked up en route)
- 7.1.1.4 Siwalala Taxi Rank (Origin), Engcobo (Destination) ecbrcortd029(30014l31005D10046718)From Umtata Main Taxi Rank to Engcobo Taxi Rank and return (no passengers to be picked up en route)
- 7.1.1.4 Siwalala Taxi Rank (Origin), Butterworth (Destination) ecbrcortd028(30014l31002F10046716)From Umtata Main Taxi Rank along N2 to Butterworth and return (no passengers to be picked up en route)
- 7.1.1.4 Siwalala Taxi Rank (Origin), Bizana (Destination) ecbrcortd031(30014/31001F10046720)From Umtata main taxi rank along N2 turn right at Phakade Junction towards Magusheni and turn left at Magusheni to Bizana and return (no passengers to be picked up en route)
- 7.1.1.5 Siwalala Taxi Rank (Origin), Matatiele (Destination) ecbrcortd032(30014l2100D510046721)From Umtata main taxi rank along N2 and turn left to join R56 to Matatiele and return (no passengers to be picked up en route)
- 7.1.1.5 Siwalala Taxi Rank (Origin), Umzimkulu (Destination) ecbrcortd033(30014l3100LL10046722)From Umtata main taxi rank along N2 and turn left at Weza to Umzimkhulu and return (no passengers to be picked up en route)
- 7.1.1.5 Umtata (Origin), Umtata (Destination) ecbrcortd356(3100Ll3100Ll00048051)From Mamela Taxi Rank join R61 to Mbozisa start to drop to the following stops: Ntlanzi, Sigangeni, kwaNdungwana, Baziya forest and Mbozisa and back to town (pick the passengers).
- 7.1.1.5 Umtata (Origin), Umtata (Destination) ecbrcortd348(3100Ll3100Ll30048053)From Mamela Taxi Rank join R61 to Ntshangase, Nkotana stop and pick and drop passengers back to town.
- 7.1.1.5 Umtata (Origin), Umtata (Destination) ecbrcortd354(3100Ll3100Ll00048052)From Mamela Taxi Rank join R61 to Mpeko start to drop the following stops: Kaplan, Tshemese, KwaNcokazi, kwaMadosini, eClinic, kuGontyo, eBuntu, Centuli and back to town (pick the passengers)
- 7.1.1.5 Umtata (Origin), Umtata (Destination) ecbrcortd368(3100Ll3100Ll3100Ll00048057)From Mthatha CBD area, turn left into N2, proceed straight by N2 road, turn left after bridge mtors, proceed straight to Fifth Avenue and you join N2 from Durban coming back to Umthatha
- 7.1.1.5 Umtata (Origin), Umtata (Destination) ecbrcortd367(3100Ll3100Ll00048056)From Mthatha CBD area, turn left into N2, proceed straight by N2 road, right turn by the N2 traffic lights, join Gerald Hawke's street, go straight and pass Hill Crest, join Mnyamanzi Street at Hillcrest Extenion, proceed straight to Maydene Farm and come back using the same route, join N2 to Mthatha.
- 7.1.1.5 Umtata (Origin), Umtata (Destination) ecbrcortd349(3100Ll3100Ll00048054)From Mamela Taxi Rank join R61 to Sgubudu stop, KwaLufefeni, Ezimeyileni, Xaba, Mcothi, Cimela, Pumalishwa, KwaMajezi, Ntsebebacile, kuG, Emajola, Mpandela and pick and drop passengers to town.
- 7.1.1.5 Umtata (Origin), Umtata (Destination) ecbrcortd366(3100Ll3100Ll00048055)From Mthatha CBD area, turn left into N2, proceed straight by N2 road, left turn by the N2 traffic lights, join John Beer drive, proceed until you reach Gladys King Junior Secondary School, come back with the same route back to the traffic lights and join N2 back to Mthatha.
- 7.1.1.5 Umtata (Origin), Umtata (Destination) ecbrcortd357(3100Ll3100Ll00048059)From Ngangelizwe, Ikwezi, Waterfall taxi sub-rank with passengers to any point within Umtata dropping down and picking passengers, dropping down and picking up passengers on the way back.
- 7.1.1.6 Umtata (Origin), Umtata (Destination) ecbrcortd369(3100Ll3100Ll00048058)From Mthatha North Crest rank, turn left at the Kentucky robots, join N2 from Durban pass robots on the N2, turn left after robots join Nqadu road, go straight to Phase 1, Phase 2, Phase 3 and come back again to join the John Beer Drive to the robots, join N2 from Durban back to town.
- 7.1.1.6 Umtata (Origin), Umtata (Destination) ecbrcortd358(3100Ll3100Ll00048060)From Ngangelizwe, Ikwezi, Waterfall taxi sub-rank with passengers to locations along N2, dropping down and picking up passengers at Southernwood, Zimbane Valley, Eskom, Unitra, Hospital and Transkei college and return back with passengers, dropping down and picking up passengers on the way to the sub-rank.

- 7.1.1.6 Siwalala Taxi Rank (Origin), Siwalala Taxi Rank (Destination) ecbrcortd359(30014I30014I00048061)From Umtata main rank up to York Road, turn right Nelson Mandela Drive, Pass Umtata General Hospital, Myezo, Holiday Inn, Old Nkululekwani and drive through Ultra City to Lindile area and back to Umtata Taxi Rank (dropping off and picking up the same route).
- 7.1.1.6 Siwalala Taxi Rank (Origin), Umtata (Destination) ecbrcortd361(30014l3100Ll00048062)From Umtata main rank up to York Road, turn right Nelson Mandela Drive, Pass Umtata General Hospital, Myezo, Holiday Inn, Old Nkululekwani and drive through Ultra City and turn to Old Payne (drop off and pick up)
- 7.1.1.6 Siwalala Taxi Rank (Origin), Umtata (Destination) ecbrcortd364(30014l3100Ll00048063)From Umtata main rank up to York Road, turn right Nelson Mandela Drive, Pass Umtata General Hospital, Myezo, Holiday Inn, Old Nkululekwani, pass Ultra City, Payne to Qweqwe, turn right to Luthuthu and return with the same route (drop off and pick up)
- 7.1.1.6 Siwalala Taxi Rank (Origin), Umtata (Destination) ecbrcortd363(30014I3100LI00048064)From Umtata main rank up to York Road, turn right Nelson Mandela Drive, Pass Umtata General Hospital, Myezo, Holiday Inn, Old Nkululekwani. Pass Umtata city and turn right to Old Payne (drop off and return with the same route)

1) AOECORTL98092 2) S MTHWESI 7207126087083	3) 1856 FAKUDE STREET, EXT 5, KWATHEMA, 1575 UMTATA TAXI OWNERS ASSOCIATION
4) not available New OL	5) 1 x 13 (Seating)
6)	Gazette Number: ORT064NAT (06 Oct 2014)

- 7.1.1.) Minibus taxi-type service
- 7.1.1.1. Siwalala Taxi Rank (Origin), Umtata (Destination) ecbrcortd361(30014l3100Ll00048062)From Umtata main rank up to York Road, turn right Nelson Mandela Drive, Pass Umtata General Hospital, Myezo, Holiday Inn, Old Nkululekwani and drive through Ultra City and turn to Old Payne (drop off and pick up)
- 7.1.1.2. Siwalala Taxi Rank (Origin), Umtata (Destination) ecbrcortd364(30014l3100Ll00048063)From Umtata main rank up to York Road, turn right Nelson Mandela Drive, Pass Umtata General Hospital, Myezo, Holiday Inn, Old Nkululekwani, pass Ultra City, Payne to Qweqwe, turn right to Luthuthu and return with the same route (drop off and pick up)
- 7.1.1.3. Umtata (Origin), Umtata (Destination) ecbrcortd358(3100Ll3100Ll00048060)From Ngangelizwe, Ikwezi, Waterfall taxi sub-rank with passengers to locations along N2, dropping down and picking up passengers at Southernwood, Zimbane Valley, Eskom, Unitra, Hospital and Transkei college and return back with passengers, dropping down and picking up passengers on the way to the sub-rank.
- 7.1.1.4. Siwalala Taxi Rank (Origin), Siwalala Taxi Rank (Destination) ecbrcortd359(30014l30014l00048061)From Umtata main rank up to York Road, turn right Nelson Mandela Drive, Pass Umtata General Hospital, Myezo, Holiday Inn, Old Nkululekwani and drive through Ultra City to Lindile area and back to Umtata Taxi Rank (dropping off and picking up the same route).
- 7.1.1.5. Umtata (Origin), Umtata (Destination) ecbrcortd369(3100Ll3100Ll00048058)From Mthatha North Crest rank, turn left at the Kentucky robots, join N2 from Durban pass robots on the N2, turn left after robots join Nqadu road, go straight to Phase 1, Phase 2, Phase 3 and come back again to join the John Beer Drive to the robots, join N2 from Durban back to town.
- 7.1.1.6. Umtata (Origin), Umtata (Destination) ecbrcortd357(3100Ll3100Ll30048059)From Ngangelizwe, Ikwezi, Waterfall taxi sub-rank with passengers to any point within Umtata dropping down and picking passengers, dropping down and picking up passengers on the way back.
- 7.1.1.7. Umtata (Origin), Umtata (Destination) ecbrcortd349(3100Ll3100Ll00048054)From Mamela Taxi Rank join R61 to Sgubudu stop, KwaLufefeni, Ezimeyileni, Xaba, Mcothi, Cimela, Pumalishwa, KwaMajezi, Ntsebebacile, kuG, Emajola, Mpandela and pick and drop passengers to town.
- 7.1.1.8. Umtata (Origin), Umtata (Destination) ecbrcortd366(3100Ll3100Ll00048055)From Mthatha CBD area, turn left into N2, proceed straight by N2 road, left turn by the N2 traffic lights, join John Beer drive, proceed until you reach Gladys King Junior Secondary School, come back with the same route back to the traffic lights and join N2 back to Mthatha.
- 7.1.1.9. Umtata (Origin), Umtata (Destination) ecbrcortd367(3100Ll3100Ll00048056)From Mthatha CBD area, turn left into N2, proceed straight by N2 road, right turn by the N2 traffic lights, join Gerald Hawke's street, go straight and pass Hill Crest, join Mnyamanzi Street at Hillcrest Extenion, proceed straight to Maydene Farm and come back using the same route, join N2 to Mthatha.
- 7.1.1.1 Umtata (Origin), Umtata (Destination) ecbrcortd368(3100Ll3100Ll30048057)From Mthatha CBD area, turn left into N2, proceed straight by N2 road, turn left after bridge mtors, proceed straight to Fifth Avenue and you join N2 from Durban

coming back to Umthatha

- 7.1.1.1 Umtata (Origin), Umtata (Destination) ecbrcortd354(3100Ll3100Ll00048052)From Mamela Taxi Rank join R61 to Mpeko start to drop the following stops: Kaplan, Tshemese, KwaNcokazi, kwaMadosini, eClinic, kuGontyo, eBuntu, Centuli and back to town (pick the passengers)
- 7.1.1.1 Umtata (Origin), Umtata (Destination) ecbrcortd348(3100Ll3100Ll3100Ll30048053)From Mamela Taxi Rank join R61 to Ntshangase, Nkotana stop and pick and drop passengers back to town.
- 7.1.1.1 Umtata (Origin), Umtata (Destination) ecbrcortd347(3100Ll3100Ll30048050)From Mamela Taxi Rank join R61 to Maranisini Clinic, Radebe stop, Mavis, Komkhulu, Joyi, Mangisa, Matankini, Passage, Emangcwabeni, Siphambuka, and pick and drop passengers back to town.
- 7.1.1.1 Umtata (Origin), Umtata (Destination) ecbrcortd356(3100Ll3100Ll3100Ll30048051)From Mamela Taxi Rank join R61 to Mbozisa start to drop to the following stops: Ntlanzi, Sigangeni, kwaNdungwana, Baziya forest and Mbozisa and back to town (pick the passengers).
- 7.1.1.1 Siwalala Taxi Rank (Origin), Umzimkulu (Destination) ecbrcortd033(30014I3100LL10046722)From Umtata main taxi rank along N2 and turn left at Weza to Umzimkhulu and return (no passengers to be picked up en route)
- 7.1.1.1 Siwalala Taxi Rank (Origin), Bizana (Destination) ecbrcortd031(30014l31001F10046720)From Umtata main taxi rank along N2 turn right at Phakade Junction towards Magusheni and turn left at Magusheni to Bizana and return (no passengers to be picked up en route)
- 7.1.1.1 Siwalala Taxi Rank (Origin), Matatiele (Destination) ecbrcortd032(30014l2100D510046721)From Umtata main taxi rank along N2 and turn left to join R56 to Matatiele and return (no passengers to be picked up en route)
- 7.1.1.1 Siwalala Taxi Rank (Origin), Butterworth (Destination) ecbrcortd028(30014l31002F10046716)From Umtata Main Taxi Rank along N2 to Butterworth and return (no passengers to be picked up en route)
- 7.1.1.1 Siwalala Taxi Rank (Origin), Engcobo (Destination) ecbrcortd029(30014l31005D10046718)From Umtata Main Taxi Rank to Engcobo Taxi Rank and return (no passengers to be picked up en route)
- 7.1.1.2 Siwalala Taxi Rank (Origin), Mount Frere (Destination) ecbrcortd030(30014l3100O310046719)From Umtata main taxi rank along Nr to Mount Frere and return (no passengers to be picked up en route)
- 7.1.1.2 Umtata (Origin), Libode (Destination) ecbrcortd025(3100Ll3100BW10046709)From Umtata Circus Triangle rank along R61 to Libode and Ntlaza Hospital and return
- 7.1.1.2 Siwalala Taxi Rank (Origin), Idutywa (Destination) ecbrcortd027(30014l31008B10046715)From Umtata Main Taxi Rank along N2 to Idutywa and return. (no passengers to be picked up en route)
- 7.1.1.2 Umtata (Origin), Port St Johns (Destination) ecbrcortd026(3100Ll3100HF10046714)From Umtata Circus Triangle Rank along R61 to Port St. Johns and return
- 7.1.1.2 Siwalala Taxi Rank (Origin), Umtata (Destination) ecbrcortd362(30014l3100Ll00048066)From Umtata main rank up to York Road, turn right Nelson Mandela Drive, Pass Umtata General Hospital, through Myezo, Holiday Inn, new Payne, Ngxubevange, (drop off and pick up) turn back on the same route.
- 7.1.1.2 Siwalala Taxi Rank (Origin), Umtata (Destination) ecbrcortd360(30014l3100Ll00048067)From Umtata main rank up to York Road, turn right Nelson Mandela Drive, to Ultra City, turn left, pass Eastern Cape Technikon after facility turn right to New Payne (drop off and pick up)
- 7.1.1.2 Siwalala Taxi Rank (Origin), Mqanduli (Destination) ecbrcortd024(30014l3100EK00046708)From Umtata main taxi rank along N2 to Idutywa and turn left at Viedgesville to Mqanduli and return
- 7.1.1.2 Siwalala Taxi Rank (Origin), Umtata (Destination) ecbrcortd363(30014I3100Ll00048064)From Umtata main rank up to York Road, turn right Nelson Mandela Drive, Pass Umtata General Hospital, Myezo, Holiday Inn, Old Nkululekwani. Pass Umtata city and turn right to Old Payne (drop off and return with the same route)
- 7.1.1.2 Siwalala Taxi Rank (Origin), Umtata (Destination) ecbrcortd365(30014l3100Ll00048065)From Umtata main rank up to York Road, turn right Nelson Mandela Drive, Pass Umtata General Hospital, Myezo, Holiday Inn, Qewqwe and turn left at Maweleni bus stop to Ntshele Location and turn back o the same route (drop off and pick up).
- 7.1.1.2 Siwalala Taxi Rank (Origin), Johannesburg Other (Johannesburg South) (Destination) ecbrcortd036(30014I12059J10046726)From Umtata main taxi rank along N2 and join route to Umzimkhulu at Weza junction via Pietermaritzburg to Johannesburg and return (no passengers to be picked up en route)
- 7.1.1.3 Siwalala Taxi Rank (Origin), Rustenburg (Destination) ecbrcortd035(30014I12059J10046724)From Umtata main taxi

rank along R61 to Engcobo join the route to Elliot, Barkley East, Aliwal North bypass Bloemfontein join N1 and later R30 to Rustenburg (no passengers to be picked up en route)

- 7.1.1.3 Siwalala Taxi Rank (Origin), Johannesburg Other (Johannesburg South) (Destination) ecbrcortd034(30014I12059J10046723)From Umtata main taxi rank along R61 to Engcobo, Queenstown, Aliwal North, via Bloemfontein, join N1 to Johannesburg. (no passengers to be picked up en route)
- 7.1.1.3 Siwalala Taxi Rank (Origin), Rustenburg (Destination) ecbrcortd037(30014I6100IN10046727)From Umtata main taxi rank along N2 and join route to Kokstad and pass through Kokstad and Bulwa to join N3 and go via Johannesburg to Rustenburg and return (no passengers to be picked up en route)
- 7.1.1.3 Siwalala Taxi Rank (Origin), Durban CBD (Durban Metro) (Destination) ecbrcortd038(30014l2206LS10046728)From Umtata main taxi rank along N2 to Durban (South Coast route) and return
- 7.1.1.3 Siwalala Taxi Rank (Origin), Durban Metro (Destination) ecbrcortd039(30014l21004R10046729)From Umtata main taxi rank along N2 to join a route to Pietermaritzburg at Weza junction to Durban via Pietermaritzburg and return
- 7.1.1.3 Umtata (Origin), Umtata (Destination) ecbrcortd350(3100Ll3100Ll00048048)From Mamela Taxi Rank join R61 to Kwarini, Xongora, Ntilini, Tungwana, Makamba, Dwaleni, Konqeni, Sabe stop and pick and drop passengers to town.
- 7.1.1.3 Umtata (Origin), Umtata (Destination) ecbrcortd351(3100Ll3100Ll3100Ll30048049)From Mamela Taxi Rank join R61 to Langeni start to drop to the following stops Tabase, Venkileni, Nombewu, Skrobeni, Lwandlana stop, Gqogqorha, Mpafane and back to town (pick the passengers)
- 7.1.1.3 Umtata (Origin), Umtata (Destination) ecbrcortd352(3100Ll3100Ll00048046)From Mamela Taxi Rank join R61 to Baziya start to drop to the following stops: Ngqunge stop, Mampingeni, Sigubudu, Makaula, Biziya Mission, Jungqe, Choghlan and back to town (pick passengers)
- 7.1.1.3 Umtata (Origin), Umtata (Destination) ecbrcortd355(3100Ll3100Ll00048047)From Mamela Taxi Rank join R61 to Kambi start to drop to the following stops: Ezihagwini, Lusaka, Noluthando, Matshongwe stop, and back to town (pick the passengers)
- 7.1.1.3 Umtata (Origin), Umtata (Destination) ecbrcortd376(3100Ll3100Ll00048044)From Golden Egg Taxi rank join Qokolweni road, turn right to Tesco drive in Emasoka, turn to Emergency via Sun City proceed to Jam Alley, Jejane, Elityeni, turn right to Sopia, drop off and pick up via the same route.
- 7.1.1.4 Umtata (Origin), Umtata (Destination) ecbrcortd353(3100Ll3100Ll3100Ll00048045)From Mamela Taxi Rank join R61 Efata start to drop to following stops: Cicira, KwaSimango, Noluthando, KwaDosi, Emajonini, Ross, Erangeni, Ngcenganestop, Gqabata and back to town (pick the passengers)
- 7.1.1.4 Umtata (Origin), Umtata (Destination) ecbrcortd377(3100Ll3100Ll00048042)From Golden Egg Taxi rank join N2, turn left to Southern Wood, proceed to Ezintsimbini to main circle, drop off and pickk up via the same route.
- 7.1.1.4 Umtata (Origin), Umtata (Destination) ecbrcortd378(3100Ll3100Ll00048043)From Golden Egg Taxi rank join Nto Mthatha General Hospital, proceed to Fort Gale, straight to Sissons Street to Nelson Mandela Hospital back to Myezo and Unitra, drop off and pick up via same route.
- 7.1.1.4 Umtata (Origin), Umtata (Destination) ecbrcortd383(3100Ll3100Ll00048040)From Golden Egg Taxi rank join N2, proceed to Ematyeni Engqina to Lukhwethu, China, Mkhweza to Daligugu, drop off and pick up via same route.
- 7.1.1.4 Umtata (Origin), Umtata (Destination) ecbrcortd379(3100Ll3100Ll00048041)From Golden Egg Taxi rank join N2, turn left at first robots to Southern wood, proceed to Weirs Cash and Carry junction to Metro, turn to Ostrich, proceed to Kuyasa, turn left to Vulindlela Heights, Pick and Pay, Falcon Street, Distillers to King Fish, turn to Flamingo drive, to Ntsasa, drop off and pick up via same route.
- 7.1.1.4 Umtata (Origin), Umtata (Destination) ecbrcortd380(3100Ll3100Ll00048038)From Golden Egg Taxi rank join N2 to Qweqwe, Payne, proceed to Maweleni, New Town to Upper Qweqwe, proceed to Centuli, turn back to Mthentu, Mzinya, Mbashe drop off and pick up via the same route.
- 7.1.1.4 Umtata (Origin), Umtata (Destination) ecbrcortd385(3100Ll3100Ll00048039)From Golden Egg Taxi rank join N2 to Xugxwala, turn right to Mqekezweni, turn left to Julukuqu, Mpikwana, Gxwalubomvu, turn left to Msana, drop off and pick up via the same route.
- 7.1.1.4 Umtata (Origin), Umtata (Destination) ecbrcortd375(3100Ll3100Ll00048036)From Golden Egg Taxi rank join N2 to Holiday Inn, Enkulukweni, Ultra City, South Ridge (Turn left to South ridge), Sidwadwa, College, Amendu, Manpower, turn right to Upper Zimbane, Mpukwedlada, Bam Ekoneni, Eskolweni, turn right to Dalubuhle, Tip Top, Eskolweni, Eposini, Tripple Six, Emangcwabeni, turn right to Cash Build, ZamaZama to Capital, Enkontyweni, drop off and pick up, return via same route.

- 7.1.1.4 Umtata (Origin), Umtata (Destination) ecbrcortd386(3100Ll3100Ll00048037)From Golden Egg Taxi rank join N2 to Maweleni, turn left to Mandlovini, to Emaholweni, drop off and pick up via the same route.
- 7.1.1.4 Umtata (Origin), Umtata (Destination) ecbrcortd382(3100Ll3100Ll00048034)From Golden Egg Taxi rank join N2 proceed to Bityi, Mqekezweni, to Julukuqu to Tyelebana, turn left to Malindi, drop off and pick up return via same route.
- 7.1.1.5 Umtata (Origin), Umtata (Destination) ecbrcortd384(3100Ll3100Ll00048035)From Golden Egg Taxi rank join N2 proceed to Mthentu, turn right to Ndibela, Krune, drop off and pick up via the same route.
- 7.1.1.5 Umtata (Origin), Umtata (Destination) ecbrcortd374(3100Ll3100Ll00048032)From Circus Triangle Taxi rank, join R61 to Ngqeleni and then turn right to T30 before Buntingville bridge, turn right to Mandlovini and start to drop off and pick up the following: Ndindimeni, Mandlovini and turn back to town in kwaNtsaka via the same route.
- 7.1.1.5 Umtata (Origin), Umtata (Destination) ecbrcortd381(3100Ll3100Ll3100Ll00048033)From Golden Egg Taxi rank join N2 proceed straight, turn left to Ngweni, Sakhela to Madondile, turn left to Joko, to Mvezo, drop off and pick up via the same route.
- 7.1.1.5 Umtata (Origin), Umtata (Destination) ecbrcortd371(3100Ll3100Ll00048030)From Circus Triangle Taxi rank, join R61 to Misty Mount and start to drop off and pick up to the following stops: Lubobeni, Morrisson, St Patricks, Nkawukazi, Mazetsheni, Songqengqa, Nkosazan, Wholesale and return back via the same route.
- 7.1.1.5 Umtata (Origin), Umtata (Destination) ecbrcortd373(3100Ll3100Ll00048031)From Circus Triangle Taxi rank, join R61 to Ngobozi and turn right across the bridge and pick up to the following stops: Tankini, Makalini, Mbulelo and Ntaphane via the same route.
- 7.1.1.5 Umtata (Origin), Umtata (Destination) ecbrcortd372(3100Ll3100Ll00048028)From Circus Triangle Taxi rank, join R61 to Buntingville and turn right to join T30 and start drop off and pick up to the following stops: Two Trees, Mhlana, MaMpondo, Ndamase S.S.S. and return back at Nimhi stop via the same route.
- 7.1.1.5 Umtata (Origin), Umtata (Destination) ecbrcortd370(3100Ll3100Ll00048029)From Circus Triangle Taxi rank, join R61 to Corana and start to drop off and pick up to the following stops: Ntloko, Joyce, Vuma, Ngebulana, Ntongana, Ndlelembini and return back to Ngqeleni junction via the same route.
- 7.1.1.5 Umtata (Origin), Umtata (Destination) ecbrcortd345(3100Ll3100Ll00048026)From Mamela Taxi Rank join R61 to Slovo Park drop: Ematyeni stop, Slovo Gate, Mtheleli stop, Koyana stop, Mjulwa stop, Maqondana stop, Circle stop back to town (pick up passengers)
- 7.1.1.5 Umtata (Origin), Umtata (Destination) ecbrcortd346(3100Ll3100Ll00048027)From Mamela Taxi Rank join R61 to Chris Hani stop at No 6 turn up to Ultra City junction stop, Zibaya, Lusanda, Lindile back to join R61 turn left to Bedford Hospital, pick Drop passengers and back to town with passengers
- 7.1.1.5 Umtata (Origin), Umtata (Destination) ecbrcortd343(3100Ll3100Ll00048024)From Mamela Taxi Rank join R61 to Police Camp, Central, Fort Gale, Nelson Mandela Hospital and pick up and drop passengers back to town.
- 7.1.1.6 Umtata (Origin), Umtata (Destination) ecbrcortd344(3100Ll3100Ll3100Ll00048025)From Mamela Taxi Rank join R61 to to Mandela Park, start to drop to the following stops: Ezinkunini, Ezigusheni, turn left to Mandela, JJ stop, Funda stop, Paraffin, Emagqirheni stop, Fix Stop, Datyana Stop, Circle and back to town (pick up passengers)
- 7.1.1.6 Siwalala Taxi Rank (Origin), Pietermaritzburg (PMB/Msunduzi) (Destination) ecbrcortd016(30014l22068T10046672)From Umtata Taxi Rank along N2 to join Umzimkhulu route at Weza Junction to Pietermaritzburg and return
- 7.1.1.6 Siwalala Taxi Rank (Origin), Cape Town CBD (City of Cape Town) (Destination) ecbrcortd017(30014l4209SS10046673)From Umtata Taxi Rank along N2 join R63 Komga, King William's Town, join N2 Peddie, Grahamstown to Port Elizabeth, Humansdorp, Plettenberg Bay, Knysna, George, Mossel Bay, Riversdale, Swellendam, Strank to Cape Town and return
- 7.1.1.6 Siwalala Taxi Rank (Origin), Umtata NU (King Sabata Dalindyebo Rural) (Destination) ecbrcortd023(30014I3202US00046706)From Umtata main Taxi Rank to locations along N2 to Sibangweni, Maqanyeni, Gotyibeni, Lurasini, Bafazi, Mhlakulo, Tankini and Jojweni and back to Umtata main Taxi Rank
- 7.1.1.6 Siwalala Taxi Rank (Origin), Cape Town CBD (City of Cape Town) (Destination) ecbrcortd018(30014l4209SS10046674)From Umtata Taxi Rank join R61 to Engcobo, Cofimvaba, Queenstown turn left join R61 to Tarkastad, Cradock, Graaff Reinet, via Aberdeen, Beaufort West turn left join in Lower Ramra, Laingsburg, Touws River, Worcester, Paarl to Cape Town and return
- 7.1.1.6 Siwalala Taxi Rank (Origin), Siwalala Taxi Rank (Destination) ecbrcortd022(30014l30014l00046705)From Umtata Main Taxi Rank to any point within Umtata and return back to main rank

<ol> <li>ADECORTLB0082 J, MOUDUZI VINCENT GODLWANA GOOT 00680064</li> <li>ADECORTLB0082 J, MOUDUZI VINCENT GODLWANA SCIENCE (1990)</li> <li>Sta G (Seating)</li> <li>Sta G (Seating)</li> <li>Gazette Number: ORT064NAT (06 Oct 2014)</li> <li>Charler service</li> <li>ADECORTLB0094 J (Dott) Registiff (Destination) - echroartidonar004(11005031005000130143)The conveyence of persons and their personal effect on pre-arranged trips from Flagstaff Post Office to points within the Republic of South Africa and return with the same persons, subject to specified conditions.</li> <li>ADECORTLB0094 J 200CTOR ZIPUMEZE LUTULI 4) not available New OL 5) 1 x 21 (Seating)</li> <li>Charler service</li> <li>ADECORTLB0095 2) Bongant Ndabambi 7709025643080</li> <li>P.O.Box 62, Elliotdale, Elliotdale, S070 Elliotdale Taal Association</li> <li>ADECORTLB0095 2) Bongant Ndabambi 7709025643080</li> <li>P.O.Box 62, Elliotdale, Elliotdale, S070 Elliotdale Taal Association</li> <li>Anal available New OL 5) 1 x 13 (Seating)</li> <li>Gazette Number: ORT064NAT (06 Oct 2014)</li> <li>So 1 x 13 (Seating)</li> <li>Gazette Number: ORT064NAT (06 Oct 2014)</li> <li>So 1 x 13 (Seating)</li> <li>Gazette Number: ORT064NAT (06 Oct 2014)</li> <li>So P.O.Box 62, Elliotdale, Elliotdale, S070 Elliotdale Taal Association</li> <li>Association</li> <li>Association</li> <li>Association</li> <li>Association</li> <li>So Casting Million Charler Structure</li> <li>Million Structure</li> <li>Million Structure</li> <li>Million Structure</li> <li>Million Structure</li> <li>Million Structure</li> <li>Million S</li></ol>		
		3) NDIMAKUDE A/A, P.O. BOX 128, FLAGSTAFF, 4810
<ul> <li>7.1.) Proposed List of Routes</li> <li>7.1.1. Charter service</li> <li>7.1.1.1. Flagstaff (Origin), Flagstaff (Destination) - ecbroartdchart004(3100503100500130143)The conveyence of persons and their prevanal effect on pre-arranged trips from Flagstaff Peal Office to points within the Republic of South Africa and their prevanal effect on pre-arranged trips from Flagstaff Peal Office to points within the Republic of South Africa and their prevanal effect on pre-arranged trips from Flagstaff Peal Office to points within the Republic of South Africa and their proposed List of Routes</li> <li>7.1.1.1. Charter service</li> <li>7.1.1.1. Charter service</li> <li>7.1.1.1. Charter service</li> <li>7.1.1.1. Charter service</li> <li>7.1.1.1. Flagstaff (Destination) - ecbroartdchart004((100503100500130143)The conveyence of persons and their prevenue affect on per-arranged trips form Flagstaff Poal Office to points within the Republic of South Africa and return with the same persons, subject to specified conditions.</li> <li>7.1.1.1. Charter service</li> <li>7.1.1.2. Charter service</li> <li>7.1.3. Charter service</li> <li>7.1.4. Charter service</li> <li>7.1.5. Charter service</li> <li>7.1.6. Charter service</li> <li>7.1.7. Charter service</li> <li>7.1.8. Charter service</li> <li>7.1.9. Charter service</li> <li>7.1.1.9. Charter service</li> <li>7.1.1.9. Charter service</li> <li>7.1.1.1. Charter service</li> <li>7.1.1.1. Charter service</li> <li>7.1.1. Charter service</li> <li>7.1.1. Eliotdale A(Mbhashe Fural) (Origin), Swalal Taxi Rank (Destination) - ecbrcad125(3202VS30014110044891)From Eliotdale Rank, along unmarked road to N2, along N2 to ldutywa Rank and return.</li> <li>7.1.1.3. Eliotdale AA (Mbhashe Fural) (Origin), Swalal Taxi Rank (Destination) - ecbrcad125(3202VS30014110044891)From Eliotdale Rank, along unmarked road to N2, along N2 to Kornga, along Res to King Willings Torigin Si to King Alexa Parent Link Alexa Parent Link Rank (Destination) - ecbrcad125(3202VS30014110044891)From Eliotdale Rank, along unm</li></ul>	4) not available New OL	5) 1 x 36 (Seating)
<ul> <li>7.1.1.1. Charter service</li> <li>7.1.1.1. Flagstaff (Orgin), Flagstaff (Destination) - ebroardtdhart004(31005O31005O00130143)The conveyence of persons and their personal effect on pre-arranged trips from Flagstaff Post Office to points within the Republic of South Africa and return with the same persons, subject to specified conditions.</li> <li>1) AOECORTL38094 2) DOCTOR ZIPUMEZE LUTULI 3) PO.BDX235, FLAGSTAFF, FLAGSTAFF, 4810 4505145541086 5) 1 x 21 (Seating) 6) Gazette Number: ORT064NAT (06 Oct 2014)</li> <li>7.1.1.2. Charter service</li> <li>7.1.1.1. Charter service</li> <li>7.1.1.1. Charter service</li> <li>7.1.1.1. Charter service</li> <li>7.1.1.1. Flagstaff (Orgin), Flagstaff (Destination) - ectroartchart004(31005O31005O00130143)The conveyence of persons and their personal effect on pre-arranged trips from Flagstaff Post Office to points within the Republic of South Africa and return with the same persons, subject to specified conditions.</li> <li>1) AOECORTL98095 2) Bongani Ndabambi 7709025643080 3) P.O.Box 62, Elliotdale, Elliotdale, 5070 Elliotdale Taxi Association 6) Gazette Number: ORT064NAT (06 Oct 2014)</li> <li>7.1.1.2. Elliotdale AN (Whbashe Rural) (Origin), Idutywa (Destination) - ecbrcad124(3202VS31008B00044890)From Elliotdale Rank, along umarked road to N2, along N2 to Idutywa Rank and return.</li> <li>7.1.1.2. Elliotdale AA (Mbhashe Rural) (Origin), Idutywa (Destination) - ecbrcad125(3202VS30101410044891)From Elliotdale Rank, along umarked road to N2, along N2 to Idutywa Rank and return.</li> <li>7.1.1.4. Elliotdale AA (Mbhashe Rural) (Origin), Cape Town Taxi Rank(Cape Town) (Destination) - ecbrcad126(3202VS30104110044891)From Elliotdale Rank, along umarked road to N2, along N2 to Idutywa Rank and return.</li> <li>7.1.1.4. Elliotdale AA (Mbhashe Rural) (Origin), Cape Town Taxi Rank(Cape Town) (Destination) - ecbrcad126(3202VS30104110044891)From Elliotdale Rank, along ummarked road to N2, along N2 to Sutherworth, join Rwest Is authorized Umarked Tox41 to Xa, along N2 to Sutherworth,</li></ul>	6)	Gazette Number: ORT064NAT (06 Oct 2014)
<ul> <li>7.1.1.1. Flagstaff (Origin), Flagstaff (Destination) - ecbrcortdchart004(31005O010500130143)The conveyence of persons and their personal affect on pro-arranged trips from Flagstaff Post Office to points within the Republic of South Africa and return with the same persons, subject to specified conditions.</li> <li>1) AOECORTL98094 2) DOCTOR ZIPUMEZE LUTULI 4005012000 (2000) (2</li></ul>	7.1.) Proposed List of Routes	
their personal effect on pre-arranged trips from Flagstaff Post Office to points within the Republic of South Africa and return with the same persons, subject to specified conditions. 1) AOECORTL98094 2) DOCTOR ZIPUMEZE LUTULI 4505145541086 3) PO.BOX235, FLAGSTAFF, FLAGSTAFF, 4810 4505145541086 4) not available New OL 5) 1 x 21 (Seating) 6) Gazette Number: ORT064NAT (06 Oct 2014) 7.1.1) Charter service 7.1.1.1. Charter service 7.1.1.1. Charter service 7.1.1.1. Flagstaff (Origin), Flagstaff (Destination) - ecbroartichart004(31005O31005O00130143)The conveyence of persons and their personal effect on pre-arranged trips from Flagstaff Post Office to points within the Republic of South Africa and return with the same persons, subject to specified conditions. 1) AOECORTL98095 2) Bongani Ndabambi 77090256493080 3) P.O.Box 62, Elliotdale, Elliotdale, 5070 Elliotdale Taxi Association 4) not available New OL 5) 1 x 15 (Seating) 6) Gazette Number: ORT064NAT (06 Oct 2014) 7.1.1.2. Elliotdale A (Mbhashe Rural) (Origin), Idutywa (Destination) - ecbrcad124(3202VS31008B00044890)From Elliotdale Rank, along ummarked road to N2, along N2 to lutywa Rank and return. 7.1.1.2. Elliotdale AA (Mbhashe Rural) (Origin), Idutywa (Destination) - ecbrcad125(202VS30104B00044890)From Elliotdale Rank, along ummarked road to N2, along N2 to lutywared Umitata Rank and return. 7.1.1.2. Elliotdale AA (Mbhashe Rural) (Origin), Sivalala Taxi Rank (Destination) - ecbrcad125(202VS30014110044891)From Elliotdale Rank, along ummarked road to N2, along N2 to lutywared Cape Town (Destination) - ecbrcad125(202VS30014110044891)From Elliotdale Rank, along ummarked road to N2, along N2 to Kornga, along R63 to King Williams Town, along N2 via Port Elliotdale Rank, along ummarked road to N2, along N2 to Butterworth join R405 via Nganakwe, join R61 to Beaufort West, along N1 though R20 Pion Return Rank and return. 7.1.1.2. Elliotdale AA (Mbhashe Rur	7.1.1.) Charter service	
<ul> <li>4505145541086</li> <li>6) not available</li> <li>New OL</li> <li>6) not available</li> <li>New OL</li> <li>6) Gazette Number:</li> <li>ORT064NAT (06 Oct 2014)</li> </ul> 7.1.1) Proposed List of Routes 7.1.1). Charter service 7.1.1). Flagstaff (Doisin, Flagstaff (Doesination) - ecbroortdchart004(31005O31005O01030143)The conveyence of persons and their personal effect on pre-arranged trips from Flagstaff Post Office to points within the Republic of South Africa and return with the same persons, subject to specified conditions. 1) AOECORTL98095 2) Bongani Ndabambi 7709025643080 3) P.O.Box 62, Elliotdale, Elliotdale, 5070 Elliotdale Taxi Association 4) not available New OL 5) 1 x 15 (Seating) 6) Gazette Number: ORT064NAT (06 Oct 2014) 7.1.1.1 Elliotdale AA (Mbhashe Rural) (Origin), Idutywa (Destination) - ecbrcad124(3202VS31008B00044890)From Elliotdale Rark, along unmarked road to N2, along N2 to Idutywa Rank and return. 7.1.1.2. Elliotdale AA (Mbhashe Rural) (Origin), Sivalala Taxi Rank (Destination) - ecbrcad125(3202VS30014110044891)From Elliotdale Rank, along unmarked road to N2, along N2 to Idutywa Elliotdale Rank, along unmarked road to N2, along N2 to Idutywa Elliotdale Rank, along N2 to Komga, along R63 to King Williams Town, along N2 uia Port Elizabeth and Somerest West to authorized Cape Town Rank and return. 7.1.1.4 Elliotdale AA (Mbhashe Rural) (Origin), Cape Town Taxi Rank(Cape Town) (Destination) - ecbrcad125(3202VS30014110044891)From Elliotdale Rank, along unmarked road to N2, along N2 to Komga, along R63 to King Williams Town, along N2 via Port Elizabeth and Somerest West to authorized Cape Town Rank and return. 7.1.1.4 Elliotdale AA (Mbhashe Rural) (Origin), Cape Town Taxi Rank(Cape Town) (Destination) - ecbrcad125(3202VS1004890)From Elliotdale Rank, along unmarked road to N2,	their personal effect on pre-arranged trips from Flagsta	aff Post Office to points within the Republic of South Africa and
<ul> <li>6) Gazette Number: ORT064NAT (06 Oct 2014)</li> <li>7.1.1) Proposed List of Routes</li> <li>7.1.1) Charter service</li> <li>7.1.1) Charter service</li> <li>7.1.1) Charter service</li> <li>7.1.1) Figstaff (Origin), Flagstaff (Destination) - scbrcortdchart004(31005O31005O01030143)The conveyence of persons and their personal effect on pre-arranged trips from Flagstaff Post Office to points within the Republic of South Africa and return with the same persons, subject to specified conditions.</li> <li>9) AOECORTL98095 2) Bongani Ndabambi 7709025643080</li> <li>9) P.O.Box 62, Ellioldale, Ellioldale, 5070 Ellioldale Taxi Association</li> <li>4) not available New OL</li> <li>5) 1 x 15 (Seating)</li> <li>Gazette Number: ORT064NAT (06 Oct 2014)</li> <li>7.1.1) Proposed List of Routes</li> <li>7.1.1.1. Ellioldale AA (Mbhashe Rural) (Origin), Idutywa (Destination) - ecbrcad124(3202VS31008B00044890)From Ellioldale Rank, along unmarked road to N2, along N2 to loutywa Rank and return.</li> <li>7.1.1.2. Ellioldale AA (Mbhashe Rural) (Origin), Swalala Taxi Rank (Destination) - ecbrcad125(3202VS31008B00044890)From Ellioldale Rank, along unmarked road to N2, along N2 to loutywa Rank and return.</li> <li>7.1.1.2. Ellioldale AA (Mbhashe Rural) (Origin), Cape Town Taxi Rank(Cape Town) (Destination) - ecbrcad126(3202VS4000WB10044892)From Ellioldale Rank, along unmarked road to N2, along N2 to Komga, along R63 to King Williams Town, along N2 via Pott Elizabeth and Somerset West to authorized Cape Town Rank and return.</li> <li>7.1.1.4. Ellioldale AA (Mbhashe Rural) (Origin), Cape Town Taxi Rank(Cape Town) (Destination) - ecbrcad127(3202VS4000WB10044893)From Ellioldale Rank, along unmarked road to N2, along N2 via Dutywa Patieration - ecbrcad127(3202VS4000WB10044893)From Ellioldale Rank, along unmarked road to N2, along N2 via Dutywa Via Dutywa Via Buterworth, join R409 via Ngamakwe, join R61, along N6 to Queenstown, join R61 via Cradock, join N9 to Aberdeen, join R61 to Beaufort West, along N72 via 248490(From Ellioldale Rank</li></ul>		3) PO.BOX235, FLAGSTAFF, FLAGSTAFF, 4810
<ul> <li>7.1.) Proposed List of Routes</li> <li>7.1.1.) Charter service</li> <li>7.1.1.1. Flagstaff (Origin), Flagstaff (Destination) - ecbroortdohart004(3100503100500130143)The conveyence of persons and their personal effect on pre-arranged trips from Flagstaff Post Office to points within the Republic of South Africa and return with the same personal, subject to specified conditions.</li> <li>1) AOECORTL98095 2) Bongani Ndabambi 7709025643080</li> <li>a) P.O.Box 62, Elliotdale, Elliotdale, 5070 Elliotdale Taxi Association</li> <li>4) not available New OL</li> <li>5) 1 x 15 (Seating)</li> <li>6) Gazette Number: ORT064NAT (06 Oct 2014)</li> <li>7.1.1.) Minibus taxi-type service</li> <li>7.1.1.1. Elliotdale AA (Mbhashe Rural) (Origin), Idutywa (Destination) - ecbrcad124(3202VS31008B00044890)From Elliotdale Rank, along unmarked road to N2, along N2 to lautywa Rank and return.</li> <li>7.1.2. Elliotdale AA (Mbhashe Rural) (Origin), Swalala Taxi Rank (Destination) - ecbrcad125(3202VS30014110044891)From Elliotdale Rank, along unmarked road to N2, along N2 to lautywa Rank and return.</li> <li>7.1.1.2. Elliotdale AA (Mbhashe Rural) (Origin), Swalala Taxi Rank (Destination) - ecbrcad125(3202VS30014110044891)From Elliotdale Rank, along unmarked road to N2, along N2 to authorized Umtata Rank and return.</li> <li>7.1.1.2. Elliotdale AA (Mbhashe Rural) (Origin), Cape Town Taxi Rank(Cape Town) (Destination) - ecbrcad126(2022VS4000WB100444892)From Elliotdale Rank, along unmarked road to N2, along N2 to Komga, along R63 to King Williams Town, along N2 via Port Elizabeth and Somerset West to authorized Cape Town Rank and return.</li> <li>7.1.1.4. Elliotdale AA (Mbhashe Rural) (Origin), Cape Town Taxi Rank(Cape Town) (Destination) - ecbrcad127(3202VS4000WB10044894)From Elliotdale Rank, along unmarked road to N2, along N2 via ldutywa to Butterworth, along N2 via Juthorized Cape Town Rank and return.</li> <li>7.1.1.5. Elliotdale AA (Mbhashe Rural) (Origin), Villers (Devention, along R28 via Sterkspruit, along R726 via Zastron, al</li></ul>		
<ul> <li>7.1.1.) Charter service</li> <li>7.1.1.1 Flagstaff (Origin), Flagstaff (Destination) - ecbrcortdchart004(31005O31005O0130143)The conveyence of persons and their personal effect on pre-arranged trips from Flagstaff Post Office to points within the Republic of South Africa and return with the same persons, subject to specified conditions.</li> <li>1) AOECORTL98095 2) Bongani Ndabambi 7709025643080 3) P.O.Box 62, Elliotdale, Elliotdale, 5070 Elliotdale Taxi Association 5) 1 x 15 (Seating)</li> <li>6) Gazette Number: ORT064NAT (06 Oct 2014)</li> <li>7.1.1.9 Vinibus taxi-type service</li> <li>7.1.1.1 Elliotdale AA (Mbhashe Rural) (Origin), Idutywa (Destination) - ecbrcad124(3202VS31008B00044890)From Elliotdale Rank, along unmarked road to N2, along N2 to Idutywa Rank and return.</li> <li>7.1.1.2 Elliotdale AA (Mbhashe Rural) (Origin), Sualala Taxi Rank (Destination) - ecbrcad125(3202VS30014I10044891)From Elliotdale Rank, along unmarked road to N2, along N2 to authorized Umtata Rank and return.</li> <li>7.1.1.3 Elliotdale AA (Mbhashe Rural) (Origin), Cape Town Taxi Rank(Cape Town) (Destination) - ecbrcad126(3202VS30014I10044891)From Elliotdale Rank, along unmarked road to N2, along N2 to Komga, along R63 to King Williams Town, along N2 via Port Elizotdale Rank, along unmarked road to N2, along N2 to Komga, along R63 to King Williams Town, along N2 via Port Elizotdale Rank, along unmarked road to N2, along N2 to Komga, along R63 to King Williams Town, along N2 via Port Elizotdale Rank, along unmarked road to N2, along N2 to Komga, along R63 to King Williams Town, along N2 via Port Elizotdale Rank, along unmarked road to N2, along N2 to Butterworth, join R409 via Ngamakwe, join R61, along N61 o Queenstown, join R61 via Cradock, join N51 to Aberdeen, join R61 to Beaufort West, along N1 trough Laingsburg and Part to authorized Cape Town Rank and return.</li> <li>7.1.1.5 Elliotdale AA (Mbhashe Rural) (Origin), Villiers (Destination) - ecbrcad128(3202VS7100AX10044894)From Elliotdale Rank, along R1720 via Steynspru</li></ul>	6)	Gazette Number: ORT064NAT (06 Oct 2014)
<ul> <li>7.1.1.1. Flagstaff (Origin), Flagstaff (Destination) - ecbrcortdchart004(31005O31005O00130143)The conveyence of persons and their personal effect on pre-arranged trips from Flagstaff Post Office to points within the Republic of South Africa and return with the same persons, subject to specified conditions.</li> <li>1) AOECORTL98095 2) Bongani Ndabambi 7709025643080 <ol> <li>P.O.Box 62, Ellictdale, Ellictdale, 5070 Ellictdale Taxi Association</li> <li>Auto available</li> </ol> </li> <li>New OL <ol> <li>1 x 15 (Seating)</li> <li>Gazette Number: ORT064NAT (06 Oct 2014)</li> </ol> </li> <li>7.1.1.9. Minibus taxi-type service</li> <li>7.1.1.1. Elliotdale AA (Mbhashe Rural) (Origin), Idutywa (Destination) - ecbrcad124(3202VS31008B00044890)From Elliotdale Rank, along unmarked road to N2, along N2 to Idutywa Rank and return.</li> <li>7.1.1.2. Elliotdale AA (Mbhashe Rural) (Origin), Savalala Taxi Rank (Destination) - ecbrcad125(3202VS30014I10044891)From Elliotdale Rank, along unmarked road to N2, along N2 to authorized Umtata Rank and return.</li> <li>7.1.1.3. Elliotdale AA (Mbhashe Rural) (Origin), Cape Town Taxi Rank(Cape Town) (Destination) - ecbrcad126(3202VS4000WB10044892)From Elliotdale Rank, along unmarked road to N2, along N2 to Komga, along R63 to King Williams Town, along N2 via Prot Elizabeth and Somerset West to authorized Cape Town Rank and return.</li> <li>7.1.1.4. Elliotdale AA (Mbhashe Rural) (Origin), Cape Town Taxi Rank(Cape Town) (Destination) - ecbrcad127(3202VS4000WB10044893)From Elliotdale Rank, along unmarked road to N2, along N2 to Komga, along R63 to King Williams Town, along N2 via Prot Elizabeth and Somerset West to authorized Cape Town Rank and return.</li> <li>7.1.1.5. Elliotdale AA (Mbhashe Rural) (Origin), Villers (Destination) - ecbrcad128(3202VS7100AX10044894)From Elliotdale Rank, along unmarked road to N2, along N2 to Butterworth, join R409 via Ngamakwe, join R61 to Deaufort West, along N1 wia Kronostal to N2, along R2 via Sterkspruit, along R726 via Sterkspruit, along R726 via</li></ul>		
Association         4) not available       New OL       5) 1 x 15 (Seating) Gazette Number: ORT064NAT (06 Oct 2014)         7.1.)       Proposed List of Routes         7.1.1.)       Minibus taxi-type service         7.1.1.1.       Elliotdale AA (Mbhashe Rural) (Origin), Idutywa (Destination) - ecbrcad124(3202VS31008B00044890)From Elliotdale Rank, along unmarked road to N2, along N2 to ldutywa Rank and return.         7.1.1.2.       Elliotdale AA (Mbhashe Rural) (Origin), Siwalala Taxi Rank (Destination) - ecbrcad125(3202VS30014110044891)From Elliotdale Rank, along unmarked road to N2, along N2 to authorized Umata Rank and return.         7.1.1.3.       Elliotdale AA (Mbhashe Rural) (Origin), Cape Town Taxi Rank(Cape Town) (Destination) - ecbrcad126(3202VS4000WB10044892)From Elliotdale Rank, along unmarked road to N2, along N2 to Komga, along R63 to King Williams Town, along N2 via Port Elizabeth and Somerset West to authorized Cape Town Rank and return.         7.1.1.4.       Elliotdale AA (Mbhashe Rural) (Origin), Cape Town Taxi Rank(Cape Town) (Destination) - ecbrcad127(3202VS4000WB10044893)From Elliotdale Rank, along unmarked road to N2, along N2 to Butterworth, join R409 via Ngamakwe, join R61, along N6 to Queenstown, join R61 via Cradock, join N9 to Aberdeen, join R61 to Beaufort West, along N1 through Laingsburg and Paart to authorized Cape Town Rank and return.         7.1.1.5.       Elliotdale AA (Mbhashe Rural) (Origin), Villiers (Destination) - ecbrcad128(3202VS7100AX10044894)From Elliotdale Rank, along unmarked road to N2, along N2 via Idutywa to Butterworth, along Nqamakwe Road, right along R61 to Engobo, along road via Cala Pase to Elliot, along R56 via Bariky East and Lady Grey, alon	their personal effect on pre-arranged trips from Flagsta	aff Post Office to points within the Republic of South Africa and
<ul> <li>6) Gazette Number: ORT064NAT (06 Oct 2014)</li> <li>7.1.) Proposed List of Routes</li> <li>7.1.1. Minibus taxi-type service</li> <li>7.1.1.1. Elliotdale AA (Mbhashe Rural) (Origin), ldutywa (Destination) - ecbrcad124(3202VS31008B00044890)From Elliotdale Rank, along unmarked road to N2, along N2 to ldutywa Rank and return.</li> <li>7.1.1.2. Elliotdale AA (Mbhashe Rural) (Origin), Siwalala Taxi Rank (Destination) - ecbrcad125(3202VS30014I10044891)From Elliotdale Rank, along unmarked road to N2, along N2 to authorized Umtata Rank and return.</li> <li>7.1.1.3. Elliotdale AA (Mbhashe Rural) (Origin), Cape Town Taxi Rank(Cape Town) (Destination) - ecbrcad126(3202VS4000WB10044892)From Elliotdale Rank, along unmarked road to N2, along N2 to Komga, along R63 to King Williams Town, along N2 via Port Elizabeth and Somerset West to authorized Cape Town Rank and return.</li> <li>7.1.1.4. Elliotdale AA (Mbhashe Rural) (Origin), Cape Town Taxi Rank(Cape Town) (Destination) - ecbrcad127(3202VS4000WB10044893)From Elliotdale Rank, along unmarked road to N2, along N2 to Butterworth, join R409 via Nqamakwe, join R61, along N6 to Queenstown, join R61 via Cradock, join N9 to Aberdeen, join R61 to Beaufort West, along N1 through Laingsburg and Paart to authorized Cape Town Rank and return.</li> <li>7.1.1.5. Elliotdale AA (Mbhashe Rural) (Origin), Villiers (Destination) - ecbrcad128(3202VS7100AX10044894)From Elliotdale Rank, along unmarked road to N2, along N2 via ldutywa to Butterworth, along Ryamakwe Road, right along R61 to Engocbo, along road via Cala Pass to Elliot, along R58 via Barkly East and Lady Grey, along R780 to Marquard, along R707 to Senekal, along R720 via Steynsrus, along R24 via Idutywa to Butterworth, join R409 via Nqamakwe, along R61, along N6 to Bloemfontein, along R30 to authorized Welkom Rank and return.</li> <li>7.1.1.6. Elliotdale AA (Mbhashe Rural) (Origin), Welkom (Destination) - ecbrcad130(3202VS7100MF10044896)From Elliotdale Rank, along unmarked road to N2, along N2 via Idutywa to Butterworth, joi</li></ul>	1) AOECORTL98095 2) Bongani Ndabambi 7709025643080	•
<ul> <li>7.1.) Proposed List of Routes</li> <li>7.1.1) Minibus taxi-type service</li> <li>7.1.1. Elliotdale AA (Mbhashe Rural) (Origin), Idutywa (Destination) - ecbrcad124(3202VS31008B0044890)From Elliotdale Rank, along unmarked road to N2, along N2 to Idutywa Rank and return.</li> <li>7.1.1.2. Elliotdale AA (Mbhashe Rural) (Origin), Siwalala Taxi Rank (Destination) - ecbrcad125(3202VS30014110044891)From Elliotdale Rank, along unmarked road to N2, along N2 to authorized Umtata Rank and return.</li> <li>7.1.1.3. Elliotdale AA (Mbhashe Rural) (Origin), Cape Town Taxi Rank(Cape Town) (Destination) - ecbrcad126(3202VS4000WB10044892)From Elliotdale Rank, along unmarked road to N2, along N2 to Kornga, along R63 to King Williams Town, along N2 via Port Elizabeth and Somerset West to authorized Cape Town Rank and return.</li> <li>7.1.1.4. Elliotdale AA (Mbhashe Rural) (Origin), Cape Town Taxi Rank(Cape Town) (Destination) - ecbrcad127(3202VS4000WB10044893)From Elliotdale Rank, along unmarked road to N2, along N2 to Butterworth, join R409 via Nqamakwe, join R61, along N6 to Queenstown, join R61 via Cradock, join N9 to Aberdeen, join R61 to Beaufort West, along N1 through Laingsburg and Paarl to authorized Cape Town Rank and return.</li> <li>7.1.1.5. Elliotdale AA (Mbhashe Rural) (Origin), Villiers (Destination) - ecbrcad128(3202VS100AX10044894)From Elliotdale Rank, along unmarked road to N2, along N2 via Idutywa to Butterworth, along Nqamakwe Road, right along R61 to Engcobo, along road via Cala Pass to Elliot, along R58 via Barkly East and Lady Grey, along R392 via Sterkspruit, along R726 via Zastron, along R20 via Wepener, Hobhouse, Lady Brand to Clocolan, along R708 to Marquard, along R707 to Senekal, along unmarked road to N2, along N2 via Idutywa to Butterworth, join R409 via Nqamakwe, along R61, along N6 to Bloemfontein, along R30 to authorized Welkom Rank and return.</li> <li>7.1.1.6. Elliotdale AA (Mbhashe Rural) (Origin), Rustenburg (Destination) - ecbrcad130(3202VS6100IN10044898)From Elliotdale Rank, along unm</li></ul>	4) not available New OL	5) 1 x 15 (Seating)
<ul> <li>7.1.1.) Minibus taxi-type service</li> <li>7.1.1.1. Elliotdale AA (Mbhashe Rural) (Origin), Idutywa (Destination) - ecbrcad124(3202VS31008B00044890)From Elliotdale Rank, along unmarked road to N2, along N2 to Idutywa Rank and return.</li> <li>7.1.1.2. Elliotdale AA (Mbhashe Rural) (Origin), Siwalala Taxi Rank (Destination) - ecbrcad125(3202VS30014110044891)From Elliotdale Rank, along unmarked road to N2, along N2 to authorized Umtata Rank and return.</li> <li>7.1.1.3. Elliotdale AA (Mbhashe Rural) (Origin), Cape Town Taxi Rank(Cape Town) (Destination) - ecbrcad126(3202VS4000WB10044892)From Elliotdale Rank, along unmarked road to N2, along N2 to Komga, along R63 to King Williams Town, along N2 via Port Elizabeth and Somerset West to authorized Cape Town Rank and return.</li> <li>7.1.1.4. Elliotdale AA (Mbhashe Rural) (Origin), Cape Town Taxi Rank(Cape Town) (Destination) - ecbrcad127(3202VS4000WB10044893)From Elliotdale Rank, along unmarked road to N2, along N2 to Butterworth, join R409 via Nqamakwe, join R61, along N6 to Queenstown, join R61 via Cradock, join N9 to Aberdeen, join R61 to Beaufort West, along N1 through Laingsburg and Paarl to authorized Cape Town Rank and return.</li> <li>7.1.1.5. Elliotdale AA (Mbhashe Rural) (Origin), Villiers (Destination) - ecbrcad128(3202VS7100AX10044894)From Elliotdale Rank, along unmarked road to N2, along N2 via Idutywa to Butterworth, along Ngamakwe Road, right along R61 to Engobo, along road via Cala Pass to Elliot, along R50 to authorized Cape Town Rank and return.</li> <li>7.1.1.6. Elliotdale AA (Mbhashe Rural) (Origin), Welkom (Destination) - ecbrcad129(3202VS7100AX10044894)From Elliotdale Rank, along unmarked road to N2, along N2 via Idutywa to Butterworth, along R708 to Marquard, along R708 to Warquard, along R708 to Suarquard, along R708 to Aberdeen, along R61, along N6 to Bloemfontein, along R30 to authorized Welkom Rank and retur</li></ul>	6)	Gazette Number: ORT064NAT (06 Oct 2014)
<ul> <li>7.1.1.) Minibus taxi-type service</li> <li>7.1.1.1. Elliotdale AA (Mbhashe Rural) (Origin), Idutywa (Destination) - ecbrcad124(3202VS31008B00044890)From Elliotdale Rank, along unmarked road to N2, along N2 to Idutywa Rank and return.</li> <li>7.1.1.2. Elliotdale AA (Mbhashe Rural) (Origin), Siwalala Taxi Rank (Destination) - ecbrcad125(3202VS30014110044891)From Elliotdale Rank, along unmarked road to N2, along N2 to authorized Umtata Rank and return.</li> <li>7.1.1.3. Elliotdale AA (Mbhashe Rural) (Origin), Cape Town Taxi Rank(Cape Town) (Destination) - ecbrcad126(3202VS4000WB10044892)From Elliotdale Rank, along unmarked road to N2, along N2 to Komga, along R63 to King Williams Town, along N2 via Port Elizabeth and Somerset West to authorized Cape Town Rank and return.</li> <li>7.1.1.4. Elliotdale AA (Mbhashe Rural) (Origin), Cape Town Taxi Rank(Cape Town) (Destination) - ecbrcad127(3202VS4000WB10044893)From Elliotdale Rank, along unmarked road to N2, along N2 to Butterworth, join R409 via Nqamakwe, join R61, along N6 to Queenstown, join R61 via Cradock, join N9 to Aberdeen, join R61 to Beaufort West, along N1 through Laingsburg and Paarl to authorized Cape Town Rank and return.</li> <li>7.1.1.5. Elliotdale AA (Mbhashe Rural) (Origin), Villiers (Destination) - ecbrcad128(3202VS7100AX10044894)From Elliotdale Rank, along unmarked road to N2, along N2 via Idutywa to Butterworth, along Ngamakwe Road, right along R61 to Engobo, along road via Cala Pass to Elliot, along R50 to authorized Cape Town Rank and return.</li> <li>7.1.1.6. Elliotdale AA (Mbhashe Rural) (Origin), Welkom (Destination) - ecbrcad129(3202VS7100AX10044894)From Elliotdale Rank, along unmarked road to N2, along N2 via Idutywa to Butterworth, along R708 to Marquard, along R708 to Warquard, along R708 to Suarquard, along R708 to Aberdeen, along R61, along N6 to Bloemfontein, along R30 to authorized Welkom Rank and retur</li></ul>	7.1.) Proposed List of Routes	
<ul> <li>Rank, along unmarked road to N2, along N2 to Idutywa Rank and return.</li> <li>7.1.1.2. Elliotdale AA (Mbhashe Rural) (Origin), Siwalala Taxi Rank (Destination) - ecbrcad125(3202VS30014I10044891)From Elliotdale Rank, along unmarked road to N2, along N2 to authorized Umtata Rank and return.</li> <li>7.1.1.3. Elliotdale AA (Mbhashe Rural) (Origin), Cape Town Taxi Rank(Cape Town) (Destination) - ecbrcad126(3202VS4000WB10044892)From Elliotdale Rank, along unmarked road to N2, along N2 to Komga, along R63 to King Williams Town, along N2 via Port Elizabeth and Somerset West to authorized Cape Town Rank and return.</li> <li>7.1.1.4. Elliotdale AA (Mbhashe Rural) (Origin), Cape Town Taxi Rank(Cape Town) (Destination) - ecbrcad127(3202VS4000WB10044893)From Elliotdale Rank, along unmarked road to N2, along N2 to Butterworth, join R409 via Ngamakwe, join R61, along N6 to Queenstown, join R61 via Cradock, join N9 to Aberdeen, join R61 to Beaufort West, along N1 through Laingsburg and Paarl to authorized Cape Town Rank and return.</li> <li>7.1.1.5. Elliotdale AA (Mbhashe Rural) (Origin), Villiers (Destination) - ecbrcad128(3202VS7100AX10044894)From Elliotdale Rank, along unmarked road to N2, along N2 via Idutywa to Butterworth, along Ngamakwe Road, right along R61 to Engcobo, along road via Cala Pass to Elliot, along R58 via Barkly East and Lady Grey, along R392 via Sterkspruit, along R726 via Zastron, along R26 via Wepener, Hobhouse, Lady Brand to Clocolan, along R302 to Sterkspruit, along R726 via Zastron, along R26 via Unging N2 via Idutywa to Butterworth, join R409 via Ngamakwe, along R61, along N6 to Bloemfontein, along Ngamakwe, along R61, along N6 to Bloemfontein, along R30 to authorized Welkom Rank and return.</li> <li>7.1.1.6. Elliotdale AA (Mbhashe Rural) (Origin), Welkom (Destination) - ecbrcad129(3202VS7100MF10044896)From Elliotdale Rank, along unmarked road to N2, along N2 via Idutywa to Butterworth, join R409 via Ngamakwe, along R61, along N6 to Bloemfontein, along R30 to authorized Welkom Rank and re</li></ul>	, .	
<ul> <li>Elliotdale Rank, along unmarked road to N2, along N2 to authorized Umtata Rank and return.</li> <li>7.1.1.3. Elliotdale AA (Mbhashe Rural) (Origin), Cape Town Taxi Rank(Cape Town) (Destination) - ecbrcad126(3202VS4000WB10044892)From Elliotdale Rank, along unmarked road to N2, along N2 to Komga, along R63 to King Williams Town, along N2 via Port Elizabeth and Somerset West to authorized Cape Town Rank and return.</li> <li>7.1.1.4. Elliotdale AA (Mbhashe Rural) (Origin), Cape Town Taxi Rank(Cape Town) (Destination) - ecbrcad127(3202VS4000WB10044893)From Elliotdale Rank, along unmarked road to N2, along N2 to Butterworth, join R409 via Nqamakwe, join R61, along N6 to Queenstown, join R61 via Cradock, join N9 to Aberdeen, join R61 to Beaufort West, along N1 through Laingsburg and Paarl to authorized Cape Town Rank and return.</li> <li>7.1.1.5. Elliotdale AA (Mbhashe Rural) (Origin), Villiers (Destination) - ecbrcad128(3202VS7100AX10044894)From Elliotdale Rank, along unmarked road to N2, along N2 via Idutywa to Butterworth, along Nqamakwe Road, right along R61 to Engocbo, along road via Cala Pass to Elliot, along R58 via Barkly East and Lady Grey, along R392 via Sterkspruit, along R726 via Zastron, along R26 via Wepener, Hobhouse, Lady Brand to Clocolan, along R708 to Marquard, along R707 to Senekal, along unmarked road to N2, along N2 via Idutywa to Butterworth, join R409 via Nqamakwe, along R61, along N6 to Bloemfontein, along R30 to authorized Welkom Rank and return.</li> <li>7.1.1.6. Elliotdale AA (Mbhashe Rural) (Origin), Rustenburg (Destination) - ecbrcad130(3202VS7100IN10044896)From Elliotdale Rank, along unmarked road to N2, along N2 via Idutywa to Butterworth, join R409 via Nqamakwe, along R61, along N6 to Bloemfontein, along R30 to authorized Welkom Rank and return.</li> <li>7.1.1.7. Elliotdale AA (Mbhashe Rural) (Origin), Rustenburg (Destination) - ecbrcad130(3202VS6100IN10044898)From Elliotdale Rank, along unmarked road to N2, along N2 via Idutywa to Butterworth, join R409 via Nqamakwe, along R6</li></ul>		
<ul> <li>ecbrcad126(3202VS4000WB10044892)From Elliotdale Rank, along unmarked road to N2, along N2 to Komga, along R63 to King Williams Town, along N2 via Port Elizabeth and Somerset West to authorized Cape Town Rank and return.</li> <li>7.1.1.4. Elliotdale AA (Mbhashe Rural) (Origin), Cape Town Taxi Rank(Cape Town) (Destination) - ecbrcad127(3202VS4000WB10044893)From Elliotdale Rank, along unmarked road to N2, along N2 to Butterworth, join R409 via Nqamakwe, join R61, along N6 to Queenstown, join R61 via Cradock, join N9 to Aberdeen, join R61 to Beaufort West, along N1 through Laingsburg and Paarl to authorized Cape Town Rank and return.</li> <li>7.1.1.5. Elliotdale AA (Mbhashe Rural) (Origin), Villiers (Destination) - ecbrcad128(3202VS7100AX10044894)From Elliotdale Rank, along unmarked road to N2, along N2 via Idutywa to Butterworth, along Nqamakwe Road, right along R61 to Engcobo, along road via Cala Paas to Elliot, along R58 via Barkly East and Lady Grey, along R392 via Sterkspruit, along R726 via Zastron, along R26 via Wepener, Hobhouse, Lady Brand to Clocolan, along R708 to Marquard, along R707 to Senekal, along unmarked road to N2, along N2 via Idutywa to Butterworth, join R409 via Nqamakwe, along R61, along N6 to Bloemfontein, along R30 to authorized Welkom (Destination) - ecbrcad129(3202VS7100MF10044896)From Elliotdale Rank, along unmarked road to N2, along N2 via Idutywa to Butterworth, join R409 via Nqamakwe, along R61, along N6 to Bloemfontein, along R30 to authorized Welkom Rank and return.</li> <li>7.1.1.7. Elliotdale AA (Mbhashe Rural) (Origin), Rustenburg (Destination) - ecbrcad130(3202VS6100IN10044898)From Elliotdale Rank, along unmarked road to N2, along N2 via Idutywa to Butterworth, join R409 via Nqamakwe, along R61, along N6 to Bloemfontein, along R30 via Klerksdorp to authorized Rustenburg Rank and return.</li> <li>7.1.1.8. Elliotdale AA (Mbhashe Rural) (Origin), Johannesburg Taxi Rank (Destination) - ecbrcad1310(3202VS6100IN10044898)From Elliotdale Rank, along unmarked road to N2, along N</li></ul>		
<ul> <li>ecbrcad127(3202VS4000WB10044893)From Elliotdale Rank, along unmarked road to N2, along N2 to Butterworth, join R409 via Nqamakwe, join R61, along N6 to Queenstown, join R61 via Cradock, join N9 to Aberdeen, join R61 to Beaufort West, along N1 through Laingsburg and Paarl to authorized Cape Town Rank and return.</li> <li>7.1.1.5. Elliotdale AA (Mbhashe Rural) (Origin), Villiers (Destination) - ecbrcad128(3202VS7100AX10044894)From Elliotdale Rank, along unmarked road to N2, along N2 via Idutywa to Butterworth, along Nqamakwe Road, right along R61 to Engcobo, along road via Cala Pass to Elliot, along R58 via Barkly East and Lady Grey, along R392 via Sterkspruit, along R726 via Zastron, along R26 via Wepener, Hobhouse, Lady Brand to Clocolan, along R708 to Marquard, along R707 to Senekal, along R720 via Steynsrus, along R34 to Heilbron, along R26 via Frankfort to Villiers Rank and return.</li> <li>7.1.1.6. Elliotdale AA (Mbhashe Rural) (Origin), Welkom (Destination) - ecbrcad129(3202VS7100MF10044896)From Elliotdale Rank, along unmarked road to N2, along N2 via Idutywa to Butterworth, join R409 via Nqamakwe, along R61, along N6 to Bloemfontein, along R700 to authorized Welkom Rank and return.</li> <li>7.1.1.7. Elliotdale AA (Mbhashe Rural) (Origin), Rustenburg (Destination) - ecbrcad130(3202VS6100IN10044898)From Elliotdale Rank, along unmarked road to N2, along N2 via Idutywa to Butterworth, join R409 via Nqamakwe, along R61, along N6 to Bloemfontein, along R30 via Klerksdorp to authorized Rustenburg Rank and return.</li> <li>7.1.1.8. Elliotdale AA (Mbhashe Rural) (Origin), Johannesburg Taxi Rank (Destination) - ecbrcad130(3202VS6100IN10044898)From Elliotdale Rank, along unmarked road to N2, along N2 via Idutywa to Butterworth, join R409 via Nqamakwe, along R61, along N6 to Bloemfontein, along R30 via Klerksdorp to authorized Rustenburg Rank and return.</li> <li>7.1.1.8. Elliotdale AA (Mbhashe Rural) (Origin), Johannesburg Taxi Rank (Destination) - ecbrcad131(3202VS1000Z310044899)From Elliotdale Rank, along</li></ul>	ecbrcad126(3202VS4000WB10044892)From Elliotdale	e Rank, along unmarked road to N2, along N2 to Komga, along
<ul> <li>Rank, along unmarked road to N2, along N2 via Idutywa to Butterworth, along Nqamakwe Road, right along R61 to Engcobo, along road via Cala Pass to Elliot, along R58 via Barkly East and Lady Grey, along R392 via Sterkspruit, along R726 via Zastron, along R26 via Wepener, Hobhouse, Lady Brand to Clocolan, along R708 to Marquard, along R707 to Senekal, along R720 via Steynsrus, along R34 to Heilbron, along R26 via Frankfort to Villiers Rank and return.</li> <li>7.1.1.6. Elliotdale AA (Mbhashe Rural) (Origin), Welkom (Destination) - ecbrcad129(3202VS7100MF10044896)From Elliotdale Rank, along unmarked road to N2, along N2 via Idutywa to Butterworth, join R409 via Nqamakwe, along R61, along N6 to Bloemfontein, along R30 to authorized Welkom Rank and return.</li> <li>7.1.1.7. Elliotdale AA (Mbhashe Rural) (Origin), Rustenburg (Destination) - ecbrcad130(3202VS6100IN10044898)From Elliotdale Rank, along unmarked road to N2, along N2 via Idutywa to Butterworth, join R409 via Nqamakwe, along R61, along N6 to Bloemfontein, along R30 via Klerksdorp to authorized Rustenburg Rank and return.</li> <li>7.1.1.8. Elliotdale AA (Mbhashe Rural) (Origin), Johannesburg Taxi Rank (Destination) - ecbrcad131(3202VS1000Z310044899)From Elliotdale Rank, along unmarked road to N2, along N2 via Idutywa to Butterworth, join R409 via Nqamakwe, along N2 via Idutywa to Butterworth, join R409 via Nqamakwe, along N2 via Idutywa to Butterworth, join R409 via Nqamakwe, along N2 via Idutywa to Butterworth, join R409 via Nqamakwe, along N2 via Idutywa to Butterworth, join R409 via Nqamakwe, along N2 via Idutywa to Butterworth, join R409 via N2, along N2 via Idutywa to Butterworth, join R409 via Nqamakwe, along R61, along N6 to Bloemfontein, along N1 via Kroonstad to authorized Johannesburg Rank and return.</li> </ul>	ecbrcad127(3202VS4000WB10044893)From Elliotdale R409 via Nqamakwe, join R61, along N6 to Queenstov	e Rank, along unmarked road to N2, along N2 to Butterworth, join wn, join R61 via Cradock, join N9 to Aberdeen, join R61 to Beaufort
<ul> <li>Rank, along unmarked road to N2, along N2 via Idutywa to Butterworth, join R409 via Nqamakwe, along R61, along N6 to Bloemfontein, along R30 to authorized Welkom Rank and return.</li> <li>7.1.1.7. Elliotdale AA (Mbhashe Rural) (Origin), Rustenburg (Destination) - ecbrcad130(3202VS6100IN10044898)From Elliotdale Rank, along unmarked road to N2, along N2 via Idutywa to Butterworth, join R409 via Nqamakwe, along R61, along N6 to Bloemfontein, along R30 via Klerksdorp to authorized Rustenburg Rank and return.</li> <li>7.1.1.8. Elliotdale AA (Mbhashe Rural) (Origin), Johannesburg Taxi Rank (Destination) - ecbrcad131(3202VS1000Z310044899)From Elliotdale Rank, along unmarked road to N2, along N2 via Idutywa to Butterworth, join R409 via Nqamakwe, along R61, along N6 to Butterworth, join R409 via Nqamakwe, along R61, along N6 to Butterworth, join R409 via R409 via Idutywa to Butterworth, join R409 via Nqamakwe, along R61, along N6 to Bloemfontein, along N1 via Kroonstad to authorized Johannesburg Rank and return.</li> </ul>	Rank, along unmarked road to N2, along N2 via Idutyw Engcobo, along road via Cala Pass to Elliot, along R58 R726 via Zastron, along R26 via Wepener, Hobhouse,	va to Butterworth, along Nqamakwe Road, right along R61 to 8 via Barkly East and Lady Grey, along R392 via Sterkspruit, along 1 Lady Brand to Clocolan, along R708 to Marquard, along R707 to
<ul> <li>Rank, along unmarked road to N2, along N2 via Idutywa to Butterworth, join R409 via Nqamakwe, along R61, along N6 to Bloemfontein, along R30 via Klerksdorp to authorized Rustenburg Rank and return.</li> <li>7.1.1.8. Elliotdale AA (Mbhashe Rural) (Origin), Johannesburg Taxi Rank (Destination) - ecbrcad131(3202VS1000Z310044899)From Elliotdale Rank, along unmarked road to N2, along N2 via Idutywa to Butterworth, join R409 via Nqamakwe, along R61, along N6 to Bloemfontein, along N1 via Kroonstad to authorized Johannesburg Rank and return.</li> </ul>	Rank, along unmarked road to N2, along N2 via Idutyw	va to Butterworth, join R409 via Nqamakwe, along R61, along N6 to
ecbrcad131(3202VS1000Z310044899)From Elliotdale Rank, along unmarked road to N2, along N2 via Idutywa to Butterworth, join R409 via Nqamakwe, along R61, along N6 to Bloemfontein, along N1 via Kroonstad to authorized Johannesburg Rank and return.	Rank, along unmarked road to N2, along N2 via Idutyw	va to Butterworth, join R409 via Nqamakwe, along R61, along N6 to
	ecbrcad131(3202VS1000Z310044899)From Elliotdale Butterworth, join R409 via Nqamakwe, along R61, alor	Rank, along unmarked road to N2, along N2 via Idutywa to
		37

- 7.1.1.9. Elliotdale AA (Mbhashe Rural) (Origin), Johannesburg Taxi Rank (Destination) ecbrcad132(3202VS1000Z310044901)From Elliotdale Rank, along unmarked road to N2, along N2 via Idutywa to Butterworth, along Nqamakwe Road, right along R61 to Engcobo, along road via Cala Pass to Elliot, along R58 via Barkly East and Lady Grey, along R392 via Sterkspruit, along R726 via Zastron, along R26 via Wepener, Hobhouse, Lady Brand to Clocolan, along R708 to Marquard, along R707 to Senekal, along R720 via Steynsrus, along R34 to Heilbron, along R26 via Frankfort to N3, along N3 to authorized Johannesburg Rank and return.
- 7.1.1.1 Elliotdale (Origin), Pretorius & Van Der Waldt (Pretorius & Van Der Waldt) (Destination) ecbrcad133(3100551000L810044905)From Elliotdale Rank, along unmarked road to N2, along N2 to Butterworth, join R409 via Nqamakwe Road, along R61, along N6 to Bloemfontein, along N1 via Kroonstad and Johannesburg to authorized Pretoria Rank and return.
- 7.1.1.1 Elliotdale AA (Mbhashe Rural) (Origin), Mbhashe Rural (Destination) ecbrcad123a(3202VS3100DA00162780)From Elliotdale Rank to Locations within the Mbashe/King Sabata Dalindyebo Municipal area and return.
- 7.1.1.1 Elliotdale (Origin), Johannesburg Taxi Rank (Destination) ecbrcad1232(3100551000Z310201525)From Elliotdale Taxi Rank along unmarked road, join N2 via Umtata, Mount Frere, Kokstad, join R617 via Franklin, Underberg, Bulwer, join N3 via Howick, Mooi River, Escourt, Van Renen, Harrismith, Warden, Villiers, or join R393 towards Elliot via Barkly East, along R58 turn off R392 towards Sterkspruit, join R726 towards N1 join N5 via Winburg, Senekal or join R61 via Cofimvaba, Queenstown, join N6 via Jamestown, Aliwal North, Rouxville, Smithfield, Redersburg, Bloemfontein, join N1 via Kroonstad, or join R30 via Bradford, Theunissen, Virginia, Welkom, Odendaalsrus, Bothaville, Orkney, Klerksdorp, Ventersdorp, Derby, Rustenburg, join R510 towards Northam, join N12 or via Potchefstroom, join R26 via Zastron, Wepener, Hobhouse, join N8 towards Lady Brand, via Bethlehem, join R714 towards Warden along N3 join R103 towards Vrede join R546 via Standerton, Secunda to Johannesburg Taxi Rank and return either way.
- 7.1.1.1 Elliotdale (Origin), Cape Town Taxi Rank(Cape Town) (Destination) ecbrcad1231(3100554000WB10201524)From Elliotdale Taxi Rank along unmarked road join N2 via Idutywa, Butterworth, East London, join R72 via Port Alfred, Alexandria, or take R63 via Komga, Bisho, King William's Town, Peddie, Grahamstown, Port Elizabeth, Humansdortp, Plettenbergbay, Knysna, Wilderness, George, Mosselbay, Albertina, Riversdale, Heidelberg, Swellendam, Riversonderend, Caledon, Botrivier, Grabouw, Strand, Somerset West, Khayelitsha, or via Hermanus along R320 or along N2 join R60 via Ashton, Robertson, Worcester, or along R43 via Villersdorp, or towards Alice, Fort Beaufort, Adelaide, Bedford, Cookhouse, Somerset East, Pearston, Graaff-Reinet, join N9 via Aberdeen, join R61 via Beaufort West, Laingsburg, Touws River, Worcester, Paarl, Bellville, or towards Ndabakazi Junction, join R409 via Ngqamakwe, Tsomo, join R61 via Queenstown, Tarkastad, Cradock, join N10 take R61 and join N9 towards Graaff-Reinet to Cape Town and return either way on the same route.

1) AOECORTL98096	2) L. Mbebeza 7008220821082	, ,	usikisiki, Lusikisiki, 4820 Lusikisiki
4) not available	New OL	Uncedo taxi sen 5) 1 x 15 (Seating)	
6)		Gazelle Number:	ORT064NAT (06 Oct 2014)

7.1.1.) Minibus taxi-type service

- 7.1.1.1. Lusikisiki (Origin), Holy Cross (Ingquza Rural) (Destination) ecbrcortd197(3100C932021400047713)From Lusikisiki uNcedo taxi main rank with passengers aloing T52 to Holy Cross, turn right next to St Elizabeth Hospital and join route to Qaukeni Palace straight to Holy Cross, dropping and picking passengers on way back.
- 7.1.1.2. Lusikisiki (Origin), Lusikisiki (Destination) ecbrcortd194(3100C93100C900047714)From Lusikisiki uNcendo Taxi rank with passengers to any point within Lusikisiki dropping and picking up passengers and return back to the main Rank with passengers, dropping and picking up passengers on the way back
- 7.1.1.3. Lusikisiki (Origin), Kokstad (Destination) ecbrcortd202(3100C921009Z10047715)From Lusikisiki uNcedo main taxi rank with passengers along R61 and turn right to join N2 to Kokstad and return with passengers to Lusikisiki uNcedo main taxi rank
- 7.1.1.4. Lusikisiki (Origin), Lusikisiki (Lusikisiki) (Destination) ecbrcortd196(3100C93203IY00047711)From Lusikisiki uNcedo main taxi rank with passengers to Location aloing R61 dropping and picking at Ngobozana, Tshandatshe College, Mbila, Khoso, Mavovana, Ekhwezi, Dick, Maflethini, Mpungutye, Palmerton, Flagstaff 30, Six Trees, Egeyithini, Hill Side, NtabazeZalu, Zi Hagwini, Qebedu, Magwanbu, eCaweni, Thafalibanzi, Three Poles, Nkosini/Flagstaff 20, Maqanda, Nkozo, Gxelesha, Gusini, Boundary, Bukazi, eKhondayile, ePlanangeni, eMaflethiini and Bisi and return back with passengers, dropping and picking up passengers on the way back to the uNcedo main rank
- 7.1.1.5. Lusikisiki (Origin), Port St. Johns Rural (Destination) ecbrcortd195(3100C93100HG10047712)From Lusikisiki uNcedo main Taxi Rank with passengers to location along the R61 to Port St Johns, dropping and picking passenders and Lusikisiki Uncedo taxi rank with passengers along the R61 to Port St Johns and turn left at Egoso Location and straight to Msikaba Area, dropping and picking passengers on the way and return back to Lusikisiki uNcedo main taxi rank with

passengers, dropping and picking up passengers on the way back.

- 7.1.1.6. Lusikisiki (Origin), Port Shepstone (Destination) ecbrcortd207(3100C92100HE10047303)From Lusikisiki uNcedo taxi rank with passengers along R61 and turn right at Magusheni join R61 route to Bizana and join route to Port Edward at Margate junction via Margate, straight to Port Shepstone and return back to Lusikisiki uNcedo taxi rank.
- 7.1.1.7. Lusikisiki (Origin), Stanger (KwaDukuza/Stanger) (Destination) ecbrcortd208(3100C922027Q10047304)From Lusikisiki uNcedo main taxi rank with passengers along R61 to Tongaat and Stanger and turn right at Magusheni junction to pass Bisana straight to Mzamba across Tugela join N2 to Durban, Tongaat, Stanger and return back to Lusikisiki Uncedo main taxi rank with passengers. (NB Passengers can be dropped en route but have not to be picked up)
- 7.1.1.8. Lusikisiki (Origin), Durban Metro (Destination) ecbrcortd205(3100C921004R10047301)From Lusikisiki uNcedo main taxi rank with passengers along R61 to Durban and turn right at Magusheni junction to Bizana straight to Mzamba and across Tugela an route at N2 straight to Durban and return back with passengers.
- 7.1.1.9. Lusikisiki (Origin), Durban Metro (Destination) ecbrcortd206(3100C921004R10047302)From Lusikisiki uNcedo main taxi rank with passengers along R61 to Bizana,join the route to Port Edward, Margate, Port Shepstone, straight to Durban and return back to Lusikisiki uNcedo main taxi rank
- 7.1.1.1 Lusikisiki (Origin), Bambisana (Ingquza Rural) (Destination) ecbrcortd198(3100C9320AJ700047294)From Lusikisiki uNcedo main taxi rank with passengers along R61 to Port St Johns and turn right at Ezimtakeni location along T54, dropping and picking passengers at Ngobozana, Mcwabantsasa, Jambeni, Sihiltho, Mabheleni, Bambisana,Nyazi, Mbokazi, and Nyathi, and return back with passengers, dropping and picking passengers on the way to the uNcedo main taxi rank.
- 7.1.1.1 Lusikisiki (Origin), Flagstaff (Destination) ecbrcortd199(3100C931005O00047295)From Lusikisiki uNcedo main Taxi Rank with passengers along R61 to Flagstaff passing to Holy Cross Taxi Rank and dropping and picking up passengers on the way back to Lusikisiki main taxi rank with passengers.
- 7.1.1.1 Lusikisiki (Origin), Bizana (Destination) ecbrcortd200(3100C931001F10047296)From Lusikisiki uNcedo with passangers along R61 to Bizana and turn right, join T61 to Mzamba and return back with passengers to Lusikisiki uNcedo main taxi rank with passengers.
- 7.1.1.1 Lusikisiki (Origin), Umtata (Destination) ecbrcortd201(3100C93100Ll10047297)From Lusikisiki uNcedo Main Taxi rank with passengers to Umthatha uNcedo Taxi Rank and return back with passengers. (NB Passengers can be dropped en route but not picked up)
- 7.1.1.1 Lusikisiki (Origin), Umtata (Destination) ecbrcortd203(3100C93100L110047299)From Lusikisiki uNcedo main Taxi Rank with passengers along R61 to Port St Johns and across the Umzimvubu river and turn right to Umthatha via Ntlaza, pass Libode. Straight to Umthatha and return back with passengers to Lusikisiki uNcedo main taxi rank. (NB Passengers can be dropped en route but not picked up)
- 7.1.1.1 Lusikisiki (Origin), Rustenburg (Destination) ecbrcortd204(3100C96100IN10047300)From Lusikisiki uNcedo main taxi rank with passengers along R61 to Kokstad and turn right on R62 to Umzimkhulu and join route to Pietermaritzburg to Johannesburg and join N3 to Secunda, Daveton, and Cartonville to Rustenburg and return back with passengers to uNcedo main taxi rank.

 1) AOE0	CORTL98097	2) SAMUEL M	ARHELANA 85091161100	833)	ZINDINDI STOF Mganduli Taxi A	•		MQANDUL	_l, 5080	
4) not av	vailable	New OL		5)	1 x 15 (Seating)	)				
6)				G	azette Number:	OR	T064NAT (0	06 Oct 2014	4)	
7.1.) Pro	oposed List o	of Routes								
7.1.1.)	Minibus taxi-t	type service								
7.1.1.1.	• •	0 //	y (King Sabata Dalindyebo S00046740)From Mqandu		, , , ,		,			
7.1.1. <b>2.</b>			e Wall (King Sabata Dalind IV00046744)From Mqandu							
7.1.1.3.	Mqanduli (O rank to Zitule	0 // 1	AA (Mqanduli) (Destination	า) - (	ecbrcortd051(310	0EK3	202W7000	46745)Fror	n Mqanduli ta	xi
7.1.1.4.	Mqanduli (O Taxi rank to	0 //	AA (Mbhashe Rural) (Des	tinat	ion) - ecbrcortd05	52(31)	00EK3202V	/S10046746	6)From Mqano	duli

- 7.1.1.5. Mganduli (Origin), Umtata (Destination) ecbrcortd053(3100EK3100Ll00046748)From Mganduli taxi rank to Mthatha
- 7.1.1.6. Mqanduli (Origin), Madondile (Mbhashe Rural) (Destination) ecbrcortd054(3100EK320AHW10046750)From Mqanduli taxi rank to Darabe and Madondile
- 7.1.1.7. Mqanduli (Origin), Mkhathazo AA (Mbhashe Rural) (Destination) ecbrcortd055(3100EK3204OE10046752)From Mqanduli taxi rank to Mpame and Mkathazo
- 7.1.1.8. Mqanduli (Origin), Umtata (Destination) ecbrcortd056(3100EK3100Ll00046753)From Mqanduli taxi rank to Mthatha via Qokolweni
- 7.1.1.9. Mqanduli (Origin), Empindweni (King Sabata Dalindyebo Rural) (Destination) ecbrcortd057(3100EK320AHX00046756)From Mqanduli taxi rank to Empindweni
- 7.1.1.1 Umtata (Origin), Mxambule (King Sabata Dalindyebo Rural) (Destination) ecbrcortd058(3100Ll320AHY00046759)From Mqanduli taxi rank to Mxambule
- 7.1.1.1 Mqanduli (Origin), Mqanduli (Destination) ecbrcortd059(3100EK3100EK00046760)From Mqanduli Taxi rank to Macosa Location
- 7.1.1.1 Mqanduli (Origin), Johannesburg Other (Johannesburg South) (Destination) ecbrcortd060(3100EK12059J10046761)From Mqanduli taxi rank, join N2 towards Mthatha turn left near Ultra City join R61 towards Engcobo, pass Cofimvaba towards Queenstown, Jamestown, Aliwal North, Rouxville, Smithfield, Reddersburg,Bloemfontein join N1 towards Kroonstad take off-ramp towards Brandford, Tennyson, Virginia, Welkom, Oddendaal, Beggersdal, Bothaville, Orkney, Klerksdorp, Derby, Carltonville to Johannesburg taxi rank ONLY off-loading WITHOUT loading enroute to destination and return the same route backwards.
- 7.1.1.1 Mqanduli (Origin), Durban CBD (Durban Metro) (Destination) ecbrcortd061(3100EK2206LS10046762)From Mqanduli taxi rank to Umtata, join N2 towards Umtata, Qumbu, Mt. Frere, Kokstad join R56 towards Mzimkhulu, pass Ixopo, Richmond,towards Pietermaritzburg, join N3 to Durban ONLY off-loading WITHOUT loading on designated areas or taxi/bus stops and return the same route backwards.
- 7.1.1.1 Mqanduli (Origin), Cape Town CBD (City of Cape Town) (Destination) ecbrcortd062(3100EK4209SS10046763)From Mqanduli taxi rank, join N2 towards Dutywa, Butterworth, join R63 towards Komga, Bisho, King William's Town,join N2 towards Peddie, Grahamstown, Port Elizabeth,Plattenberg Bay,Knaysna, George, Mossel Bay, Caledon, Grabow, Hermans to authorized rank in Cape Town ONLY dropping WITHOUT loading passengers on designated areas enrote to the destination and return the same route.
- 7.1.1.1 Mqanduli (Origin), Nyanga Junction (City of Cape Town) (Stopping Point 1), Nyanga Junction rank (Destination) ecbrcortd063(3100EK4000QU10046765)From Mqanduli taxi rank,join N2 towards Mthatha turn left near Ultra City garage join R61 towards Ngcobo, pass Cofimvaba towards Queenstown, Tarkastad, Cradock, Graaff Reinet, Beaufort West, Lainsburg, Tousrivier, pass Worcester, towards the tunnel, Paarl to Cape Town Nyanga Junction Rank, ONLY dropping on designated areas or taxi/bus stops WITHOUT loading,passengers enrote and return the same route backwards.
- 7.1.1.1 Mqanduli (Origin), Johannesburg Other (Johannesburg South) (Destination) ecbrcortd294(3100EK12059J10047853)From Mqanduli Taxi rank, join N2 to Umzimkhulu via Pietermaritzburg to Johannesburg and return.
- 7.1.1.1 Mqanduli (Origin), Klerksdorp Taxi Rank(Klerksdorp) (Destination) ecbrcortd610(3100EK6000XZ10143105)From Mqanduli taxi rank to Rustenburg taking N2 towards Mthatha turn left near Ultra City join R61 towards Ngcobo, turn right towards Cala join R56 towards Elliot, join R58 towards Barkley East pass Lady Grey turn right join R392 towards Sterkspruit join R726 towards Zastron join R26 towards Weppenaar, Dewetsdorp, Winburg, Tenneyson, Welkom, Oddendal, Beggersdal, Carlton ville, Bothaville, Orkney, Klerksdorp, Derby ONLY off-loading WITHOUT loading passengers on designated areas or taxi/bus stops and return the same route backwards.
- 7.1.1.1 Mqanduli (Origin), Rustenburg (Rustenburg) (Destination) ecbrcortd656(3100EK6204YI10148140)From authorized Mqanduli Taxi Rank to Rustenburg, along R311 join N2 towards Mthatha, join R61 towards Ngcobo, turn right towards Cala join R56 towards Elliot, turn left join R58 towards Barkley East, Lady Grey, Alwal North, join N6 towards Rouxville, Smthfield, Reddersburg, towards Bloemfontein, join N1 take off-ramp towards Brandfort, Theunneyson, Viginia, Welkom, Oddendal, Bergersdal,Bothaville, Orkney, Klerksdorp, Derby, Swartklip to Rustenburg and return the same route (dropping without loading en-route, both directions)
- 7.1.1.1 Mqanduli Taxi Rank (Origin), Rustenburg Taxi Rank(Rustenburg) (Destination) ecbrcortd0656(3001EM6000YJ10192924)From Mqanduli taxi rank to Rustenburg, along R311 towards Mthatha join R61 towards Ngcobo, Cala join R56 towards Elliot, join R58 towards Barkley East, Lady Grey, Alwal North, Rouxville, Smithfield, Reddersburg, Bloemfontein, join N1 towards Kroonstad, Koppies, Heilbron, Vredefort, Parys, Sasolberg,Vanderbijlpark,Vereeniging, Foscherville, Carltonville, Evaton or take off-ramp towards Brandfort, Theunneyson, Virginia, Welkom, Oddendalsrus, Bergersdal, Bothaville, Orkney, Klerksdorp, or towards Sterkspruit, Zastron join R28 towards Wepenaar, Hobhouse, Ladybrandt, Ficksburg, Fouriesburg, Clokolan, Senekal, Bethlehem,

1) AOECORTL98134 2) J.N Ntsizi 4806215018082

Waden, Villiers, Vrede, Standerton, Secunda, Devon or Nigel, Heilbron, Koppies, Springs, Germiston, Johannesburg, Krugersdorp, Rustenburg mines to Rustenburg taxi rank and return either way.

Taxi Association

3) Lutubeni JSS, P.O. Mganduli, Mganduli, 5080 Mganduli

- 4) not available New OL 5) 1 x 15 (Seating) Gazette Number: ORT064NAT (06 Oct 2014) 6) 7.1.) Proposed List of Routes 7.1.1.) Minibus taxi-type service 7.1.1.1. Mqanduli (Origin), Coffee Bay (King Sabata Dalindyebo Rural) (Destination) ecbrcortd049(3100EK320AHS00046740)From Mganduli Taxi Rank to Coffee Bay 7.1.1.2. Mqanduli (Origin), Hole in the Wall (King Sabata Dalindyebo Rural) (Destination) ecbrcortd050(3100EK320AHV00046744)From Mganduli taxi rank to Hole in the Wall 7.1.1.3. Mganduli (Origin), Mganduli AA (Mganduli) (Destination) - ecbrcortd051(3100EK3202W700046745)From Mganduli taxi rank to Zitulele Hospital 7.1.1.4. Mqanduli (Origin), Elliotdale AA (Mbhashe Rural) (Destination) - ecbrcortd052(3100EK3202VS10046746)From Mqanduli Taxi rank to Elliotdale 7.1.1.5. Mqanduli (Origin), Umtata (Destination) - ecbrcortd053(3100EK3100Ll00046748)From Mqanduli taxi rank to Mthatha 7.1.1.6. Mqanduli (Origin), Madondile (Mbhashe Rural) (Destination) - ecbrcortd054(3100EK320AHW10046750)From Mqanduli taxi rank to Darabe and Madondile 7.1.1.7. Mqanduli (Origin), Mkhathazo AA (Mbhashe Rural) (Destination) - ecbrcortd055(3100EK3204OE10046752)From Mganduli taxi rank to Mpame and Mkathazo 7.1.1.8. Mqanduli (Origin), Umtata (Destination) - ecbrcortd056(3100EK3100Ll00046753) From Mqanduli taxi rank to Mthatha via Qokolweni 7.1.1.9. Mganduli (Origin), Empindweni (King Sabata Dalindyebo Rural) (Destination) ecbrcortd057(3100EK320AHX00046756)From Mganduli taxi rank to Empindweni Umtata (Origin), Mxambule (King Sabata Dalindyebo Rural) (Destination) - ecbrcortd058(3100Ll320AHY00046759)From 7.1.1.1 Mqanduli taxi rank to Mxambule Mqanduli (Origin), Mqanduli (Destination) - ecbrcortd059(3100EK3100EK00046760)From Mqanduli Taxi rank to Macosa 7.1.1.1 Location
- 7.1.1.1 Mqanduli (Origin), Johannesburg Other (Johannesburg South) (Destination) ecbrcortd060(3100EK12059J10046761)From Mqanduli taxi rank, join N2 towards Mthatha turn left near Ultra City join R61 towards Engcobo, pass Cofimvaba towards Queenstown, Jamestown, Aliwal North, Rouxville, Smithfield, Reddersburg,Bloemfontein join N1 towards Kroonstad take off-ramp towards Brandford, Tennyson, Virginia, Welkom, Oddendaal, Beggersdal, Bothaville, Orkney, Klerksdorp, Derby, Carltonville to Johannesburg taxi rank ONLY off-loading WITHOUT loading enroute to destination and return the same route backwards.
- 7.1.1.1 Mqanduli (Origin), Durban CBD (Durban Metro) (Destination) ecbrcortd061(3100EK2206LS10046762)From Mqanduli taxi rank to Umtata, join N2 towards Umtata, Qumbu, Mt. Frere, Kokstad join R56 towards Mzimkhulu, pass Ixopo, Richmond,towards Pietermaritzburg, join N3 to Durban ONLY off-loading WITHOUT loading on designated areas or taxi/bus stops and return the same route backwards.
- 7.1.1.1 Mqanduli (Origin), Cape Town CBD (City of Cape Town) (Destination) ecbrcortd062(3100EK4209SS10046763)From Mqanduli taxi rank, join N2 towards Dutywa, Butterworth, join R63 towards Komga, Bisho, King William's Town, join N2 towards Peddie, Grahamstown, Port Elizabeth,Plattenberg Bay,Knaysna, George, Mossel Bay, Caledon, Grabow, Hermans to authorized rank in Cape Town ONLY dropping WITHOUT loading passengers on designated areas enrote to the destination and return the same route.
- 7.1.1.1 Mqanduli (Origin), Rustenburg (Rustenburg) (Destination) ecbrcortd656(3100EK6204YI10148140)From authorized Mqanduli Taxi Rank to Rustenburg, along R311 join N2 towards Mthatha, join R61 towards Ngcobo, turn right towards Cala join R56 towards Elliot, turn left join R58 towards Barkley East, Lady Grey, Alwal North, join N6 towards Rouxville, Smthfield, Reddersburg, towards Bloemfontein, join N1 take off-ramp towards Brandfort, Theunneyson, Viginia, Welkom, Oddendal, Bergersdal, Bothaville, Orkney, Klerksdorp, Derby, Swartklip to Rustenburg and return the same route (dropping without loading en-route, both directions)

- 7.1.1.1 Mqanduli Taxi Rank (Origin), Rustenburg Taxi Rank(Rustenburg) (Destination) ecbrcortd0656(3001EM6000YJ10192924)From Mqanduli taxi rank to Rustenburg, along R311 towards Mthatha join R61 towards Ngcobo, Cala join R56 towards Elliot, join R58 towards Barkley East, Lady Grey, Alwal North, Rouxville, Smithfield, Reddersburg, Bloemfontein, join N1 towards Kroonstad, Koppies, Heilbron, Vredefort, Parys Sasolberg, Vanderbijlpark, Vereeniging, Foscherville, Carltonville, Evaton or take off-ramp towards Brandfort, Theunneyson, Virginia, Welkom, Oddendalsrus, Bergersdal, Bothaville, Orkney, Klerksdorp, or towards Sterkspruit, Zastron join R28 towards Wepenaar, Hobhouse, Ladybrandt, Ficksburg, Fouriesburg, Clokolan, Senekal, Bethlehem, Waden, Villiers, Vrede, Standerton, Secunda, Devon or Nigel, Heilbron, Koppies, Springs, Germiston, Johannesburg, Krugersdorp, Rustenburg mines to Rustenburg taxi rank and return either way.
- 7.1.1.1 Mganduli (Origin), Nyanga Junction (City of Cape Town) (Stopping Point 1), Nyanga Junction rank (Destination) ecbrcortd063(3100EK4000QU10046765)From Mqanduli taxi rank,join N2 towards Mthatha turn left near Ultra City garage join R61 towards Ngcobo, pass Cofimvaba towards Queenstown, Tarkastad, Cradock, Graaff Reinet, Beaufort West, Lainsburg, Tousrivier, pass Worcester, towards the tunnel, Paarl to Cape Town Nyanga Junction Rank, ONLY dropping on designated areas or taxi/bus stops WITHOUT loading passengers enrote and return the same route backwards.
- Mganduli (Origin), Johannesburg Other (Johannesburg South) (Destination) -7.1.1.1 ecbrcortd294(3100EK12059J10047853) From Mqanduli Taxi rank, join N2 to Umzimkhulu via Pietermaritzburg to Johannesburg and return.
- Mqanduli (Origin), Klerksdorp Taxi Rank(Klerksdorp) (Destination) ecbrcortd610(3100EK6000XZ10143105)From 7.1.1.1 Mganduli taxi rank to Rustenburg taking N2 towards Mthatha turn left near Ultra City join R61 towards Nacobo, turn right towards Cala join R56 towards Elliot, join R58 towards Barkley East pass Lady Grey turn right join R392 towards Sterkspruit join R726 towards Zastron join R26 towards Weppenaar, Dewetsdorp, Winburg, Tenneyson, Welkom, Oddendal, Beggersdal, Carlton ville, Bothaville, Orkney, Klerksdorp, Derby ONLY off-loading WITHOUT loading passengers on designated areas or taxi/bus stops and return the same route backwards.

1) AOECORTL98136	82) M. Ncoyini	5706266007084	, ,	O. Box 49, Port St Johns, 5120 PORT I OWNERS ASSOCIATION
4) not available	New OL	•	5) 1 x 14 (Seating)	
6)			Gazette Number:	ORT064NAT (06 Oct 2014)

- 7.1.) Proposed List of Routes
- 7.1.1.) Minibus taxi-type service
- 7.1.1.1. Port St Johns (Origin), Johannesburg Other (Johannesburg South) (Destination) ecbrcortd295(3100HF12059J10047854)From Port St Johns join R61 to Engcobo, Queenstown, Aliwal North, via Bloemfontein, join N1 to Johannesburg and return (Drop off and pick up)
- 7.1.1.2. Port St Johns (Origin), Siwalala Taxi Rank (Destination) ecbrcortd304(3100HF30014I10047863)From Port St Johns Taxi Rank join R61 to Umtata (Drop off and Pick up)and return via the same route.
- 7.1.1.3. Port St Johns (Origin), Libode (Destination) ecbrcortd305(3100HF3100BW10047864) From Port St Johns taxi rank join R61 via Ntlaza to Libode (Drop off and pick up)return via the same route.
- 7.1.1.4. Port St Johns (Origin), East London (Via Point 1), King Williams Town (Via Point 2), Grahamstown (Via Point 3), Port Elizabeth (Via Point 4), Cape Town CBD (City of Cape Town) (Destination) ecbrcortd302(3100HF4209SS10047861)From Port St Johns taxi rank join R61 to Umtata, join N2 to Idutywa, Butterworth, East London, King William's Town, Grahamstown, Port Elizabeth, Cape Town and return. (Drop off and pick up)
- 7.1.1.5. Port St Johns (Origin), Umtata (Via Point 1), Queenstown (Via Point 2), Graaff-Reinet (Via Point 3), Cape Town CBD (City of Cape Town) (Destination) ecbrcortd303(3100HF4209SS10047862)From Port St Johns taxi rank join R61 to Umtata to Queenstown, Graaff Reinet, join N1 to Beaufort West, Laingsburg, Worcester, Cape Town and return. (Drop off and pick up)
- 7.1.1.6. Port St Johns (Origin), Pietermaritzburg (PMB/Msunduzi) (Destination) ecbrcortd300(3100HF22068T10047859)From Port St Johns join R61 to Lusikisiki, Flagstaff, Bizana, Port Edward, along N2 to Durban (Wild Coast Route) join N3 to Pietermaritzburg and return. (Drop off and pick up)
- 7.1.1.7. Port St Johns (Origin), Durban Metro (Destination) ecbrcortd301(3100HF21004R10047860)From Port St Johns join R61 to to Lusikisiki, Flagstaff, Bizana, Port Edward along N2 to Durban (Wild Coast Route) and return. (Drop off and pick up)
- 7.1.1.8. Port St Johns (Origin), Rustenburg (Destination) ecbrcortd298(3100HF6100IN10047857) From Port St Johns join R61 to Queenstown to join N1 and R30 to Rustenburg and return. (Drop off and pick up)
- 7.1.1.9. Port St Johns (Origin), Johannesburg Other (Johannesburg South) (Destination) ecbrcortd299(3100HF12059J10047858)From Port St Johns join R61 to Lusikisiki, Flagstaff, Bizana, Port Edward,

Durban, join N3 to Johannesburg and return. (Drop off and pick up)

- 7.1.1.1 Port St Johns (Origin), Johannesburg Other (Johannesburg South) (Destination) ecbrcortd296(3100HF12059J10047855)From Port St Johns join R61 to Engcobo, join route to Elliot, Barkley East, Aliwal North via Bloemfontein, join N1 to Johannesburg and return (Drop off and pick up)
- 7.1.1.1 Port St Johns (Origin), Johannesburg Other (Johannesburg South) (Destination) ecbrcortd297(3100HF12059J10047856)From Port St Johns join R61 to Umtata, join N2 route to Umzimkulu, Wesa junction via Pietermaritzburg to Johannesburg and return (Drop off and pick up)
- 7.1.1.1 Port St Johns (Origin), Kokstad (Destination) ecbrcortd324(3100HF21009Z10047883)From Port St Johns Taxi Rank join R61 to Bizana turn left at Magusheni junction, follow the route untill Phakade junction, turn right to Kokstad. (Drop off and Pick up)and return via the same route.
- 7.1.1.1 Port St Johns (Origin), Bizana (Destination) ecbrcortd322(3100HF31001F10047881)From Port St Johns Taxi Rank join R61 to Bizana(Drop off and Pick up)and return via the same route.
- 7.1.1.1 Port St Johns (Origin), Siwalala Taxi Rank (Destination) ecbrcortd323(3100HF30014I10047882)From Port St Johns taxi rank join R61 to Umtata Taxi rank (Drop off and pick up)return via the same route
- 7.1.1.1 Port St Johns (Origin), Flagstaff (Destination) ecbrcortd320(3100HF31005O10047879)From Port St Johns Taxi Rank join R61 to Flagstaff (Drop off and Pick up)and return via the same route.
- 7.1.1.1 Port St Johns (Origin), Lusikisiki (Destination) ecbrcortd321(3100HF3100C910047880)From Port St Johns Taxi Rank join R61 to Lusikisiki (Drop off and Pick up)and return via the same route.
- 7.1.1.1 Port St Johns (Origin), Mfadaleni (Port St. Johns Rural) (Destination) ecbrcortd318(3100HF320AKK00047877)From Port St Johns Taxi Rank join R61 to Buto, Mahlathini, Kwanyana, Ndimakude, Mfadeleni (Drop off and Pick up)and return via the same route.
- 7.1.1.1 Port St Johns (Origin), Mvume (Port St. Johns Rural) (Destination) ecbrcortd319(3100HF320AKL00047878)From Port St Johns Taxi Rank join R61 to Sikhalweni, Mantusini, Mvume (Drop off and Pick up)and return via the same route.
- 7.1.1.1 Port St Johns (Origin), Cwebeni (Port St. Johns Rural) (Destination) ecbrcortd316(3100HF320AKJ00047875)From Port St Johns Taxi Rank join R61 to Bolani, Cwebeni (Drop off and Pick up)and return via the same route.
- 7.1.1.2 Port St Johns (Origin), Kwa-Gingqi (Port St. Johns Rural) (Destination) ecbrcortd317(3100HF3203H100047876)From Port St Johns Taxi Rank join R61 to Mthalala, Nkwilini, Gomolo, Qandu, Kwagingqi (Drop off and Pick up)and return via the same route.
- 7.1.1.2 Port St Johns (Origin), Vukandlule (Port St. Johns Rural) (Destination) ecbrcortd314(3100HF320AKH00047873)From Port St Johns Taxi Rank join R61 turn left to Caguba, Sicambeni, Vukandlule (Drop off and Pick up)and return via the same route
- 7.1.1.2 Port St Johns (Origin), Bomsi (Port St. Johns Rural) (Destination) ecbrcortd315(3100HF320AKI00047874)From Port St Johns Taxi Rank join R61 to Dumasi, Mfahla, Mgxabakazi, Tombo. Ntsimbini, Buthulo, Dangwana, Bomsi (Drop off and Pick up)and return via the same route
- 7.1.1.2 Port St Johns (Origin), Dingindawo (Port St. Johns Rural) (Destination) ecbrcortd312(3100HF3203H600047871)From Port St Johns Taxi Rank join R61 turn right to Mthimde, Kwangcoya, Kwadlelengana, Ntshamathe, Dingindawo (Drop off and Pick up)and return via the same route
- 7.1.1.2 Port St Johns (Origin), Mgwenyane (Port St. Johns Rural) (Destination) ecbrcortd313(3100HF320AKG00047872)From Port St Johns Taxi Rank join R61 turn right to Mkhanzini, Swazini, Khohlo, Luphaphasi, Ngxongweni, Tyityana, Qhukuswayo, Mbabalane, Machibi, Majola, Buje, Sipu-sipu, Mevana, Cibini Mgwenyane (Drop off and Pick up)and return via the same route.
- 7.1.1.2 Port St Johns (Origin), Mateku (Port St. Johns Rural) (Destination) ecbrcortd310(3100HF3203HB00047869)From Port St Johns taxi rank join R61 turn right to Sandlulube, Ntongwana, Manteku. (Drop off and pick up)return via the same route.
- 7.1.1.2 Port St Johns (Origin), Kwanyathi (Port St. Johns Rural) (Destination) ecbrcortd311(3100HF320AKF00047870)From Port St Johns Taxi Rank join R61 turn right to Mzintlava, Bambisani, Luzupu, Lutshaya, Kwanyathi (Drop off and Pick up)and return via the same route
- 7.1.1.2 Port St Johns (Origin), Dedeni (Port St. Johns Rural) (Destination) ecbrcortd308(3100HF320AKE00047867)From Port St Johns taxi rank join R61 turn right to Agate, Terres, Noqhekwana, Dedeni (Drop off and pick up)return via the same route.

- 7.1.1.2 Port St Johns (Origin), Gqubeni AA (Port St. Johns Rural) (Destination) ecbrcortd309(3100HF3203GB00047868)From Port St Johns taxi rank join R61 turn right to Nomvalo, Ntafufu, Gqubeni (Drop off and pick up)return via the same route.
- 7.1.1.2 Port St Johns (Origin), Lusikisiki (Destination) ecbrcortd306(3100HF3100C910047865)From Port St Johns taxi rank join R61 turn right to Lusikisiki taxi rank (Drop off and pick up)return via the same route
- 7.1.1.3 Port St Johns (Origin), Lujazo (Port St. Johns Rural) (Destination) ecbrcortd307(3100HF3203H900047866)From Port St Johns taxi rank join R61 turn right to Mswakazi, Gemvale, Mtambalala, Luphoko, Lujazo (Drop off and pick up)return via the same route.

1) AOECORTL98137 2) CHRIS SKENJANA 7212275876088	3) KWAIMAN STORE, P.O BOX 63, MQANDULI,
	MQANDULI, 5080 Mqanduli Taxi Association
4) not available New OL	5) 1 x 15 (Seating)
6)	Gazette Number: ORT064NAT (06 Oct 2014)

7.1.1.) Minibus taxi-type service

- 7.1.1.1. Mqanduli (Origin), Johannesburg Other (Johannesburg South) (Destination) ecbrcortd294(3100EK12059J10047853)From Mqanduli Taxi rank, join N2 to Umzimkhulu via Pietermaritzburg to Johannesburg and return.
- 7.1.1.2. Mqanduli (Origin), Klerksdorp Taxi Rank(Klerksdorp) (Destination) ecbrcortd610(3100EK6000XZ10143105)From Mqanduli taxi rank to Rustenburg taking N2 towards Mthatha turn left near Ultra City join R61 towards Ngcobo, turn right towards Cala join R56 towards Elliot, join R58 towards Barkley East pass Lady Grey turn right join R392 towards Sterkspruit join R726 towards Zastron join R26 towards Weppenaar, Dewetsdorp, Winburg, Tenneyson, Welkom, Oddendal, Beggersdal, Carlton ville, Bothaville, Orkney, Klerksdorp, Derby ONLY off-loading WITHOUT loading passengers on designated areas or taxi/bus stops and return the same route backwards.
- 7.1.1.3. Mqanduli (Origin), Rustenburg (Rustenburg) (Destination) ecbrcortd656(3100EK6204YI10148140)From authorized Mqanduli Taxi Rank to Rustenburg, along R311 join N2 towards Mthatha, join R61 towards Ngcobo, turn right towards Cala join R56 towards Elliot, turn left join R58 towards Barkley East, Lady Grey, Alwal North, join N6 towards Rouxville, Smthfield, Reddersburg, towards Bloemfontein, join N1 take off-ramp towards Brandfort, Theunneyson, Viginia, Welkom, Oddendal, Bergersdal,Bothaville, Orkney, Klerksdorp, Derby, Swartklip to Rustenburg and return the same route (dropping without loading en-route, both directions)
- 7.1.1.4. Mqanduli Taxi Rank (Origin), Rustenburg Taxi Rank(Rustenburg) (Destination) ecbrcortd0656(3001EM6000YJ10192924)From Mqanduli taxi rank to Rustenburg, along R311 towards Mthatha join R61 towards Ngcobo, Cala join R56 towards Elliot, join R58 towards Barkley East, Lady Grey, Alwal North, Rouxville, Smithfield, Reddersburg, Bloemfontein, join N1 towards Kroonstad, Koppies, Heilbron, Vredefort, Parys, Sasolberg,Vanderbijlpark,Vereeniging, Foscherville, Carltonville, Evaton or take off-ramp towards Brandfort, Theunneyson, Virginia, Welkom, Oddendalsrus, Bergersdal, Bothaville, Orkney, Klerksdorp, or towards Sterkspruit, Zastron join R28 towards Wepenaar, Hobhouse, Ladybrandt, Ficksburg, Fouriesburg, Clokolan, Senekal, Bethlehem, Waden, Villiers, Vrede, Standerton, Secunda, Devon or Nigel, Heilbron, Koppies, Springs, Germiston, Johannesburg, Krugersdorp, Rustenburg mines to Rustenburg taxi rank and return either way.
- 7.1.1.5. Mqanduli (Origin), Cape Town CBD (City of Cape Town) (Destination) ecbrcortd062(3100EK4209SS10046763)From Mqanduli taxi rank, join N2 towards Dutywa, Butterworth, join R63 towards Komga, Bisho, King William's Town,join N2 towards Peddie, Grahamstown, Port Elizabeth,Plattenberg Bay,Knaysna, George, Mossel Bay, Caledon, Grabow, Hermans to authorized rank in Cape Town ONLY dropping WITHOUT loading passengers on designated areas enrote to the destination and return the same route.
- 7.1.1.6. Mqanduli (Origin), Durban CBD (Durban Metro) (Destination) ecbrcortd061(3100EK2206LS10046762)From Mqanduli taxi rank to Umtata, join N2 towards Umtata, Qumbu, Mt. Frere, Kokstad join R56 towards Mzimkhulu, pass Ixopo, Richmond,towards Pietermaritzburg, join N3 to Durban ONLY off-loading WITHOUT loading on designated areas or taxi/bus stops and return the same route backwards.
- 7.1.1.7. Mqanduli (Origin), Nyanga Junction (City of Cape Town) (Stopping Point 1), Nyanga Junction rank (Destination) ecbrcortd063(3100EK4000QU10046765)From Mqanduli taxi rank,join N2 towards Mthatha turn left near Ultra City garage join R61 towards Ngcobo, pass Cofimvaba towards Queenstown, Tarkastad, Cradock, Graaff Reinet, Beaufort West, Lainsburg, Tousrivier, pass Worcester, towards the tunnel, Paarl to Cape Town Nyanga Junction Rank, ONLY dropping on designated areas or taxi/bus stops WITHOUT loading,passengers enrote and return the same route backwards.
- 7.1.1.8. Mqanduli (Origin), Johannesburg Other (Johannesburg South) (Destination) ecbrcortd060(3100EK12059J10046761)From Mqanduli taxi rank, join N2 towards Mthatha turn left near Ultra City join R61 towards Engcobo, pass Cofimvaba towards Queenstown, Jamestown, Aliwal North, Rouxville, Smithfield, Reddersburg,Bloemfontein join N1 towards Kroonstad take off-ramp towards Brandford, Tennyson, Virginia, Welkom, Oddendaal, Beggersdal, Bothaville, Orkney, Klerksdorp, Derby, Carltonville to Johannesburg taxi rank ONLY off-loading

WITHOUT loading enroute to destination and return the same route backwards.

- 7.1.1.9. Mqanduli (Origin), Mqanduli (Destination) ecbrcortd059(3100EK3100EK00046760)From Mqanduli Taxi rank to Macosa Location
- 7.1.1.1 Umtata (Origin), Mxambule (King Sabata Dalindyebo Rural) (Destination) ecbrcortd058(3100Ll320AHY00046759)From Mqanduli taxi rank to Mxambule
- 7.1.1.1 Mqanduli (Origin), Empindweni (King Sabata Dalindyebo Rural) (Destination) ecbrcortd057(3100EK320AHX00046756)From Mqanduli taxi rank to Empindweni
- 7.1.1.1 Mqanduli (Origin), Umtata (Destination) ecbrcortd056(3100EK3100Ll00046753)From Mqanduli taxi rank to Mthatha via Qokolweni
- 7.1.1.1 Mqanduli (Origin), Madondile (Mbhashe Rural) (Destination) ecbrcortd054(3100EK320AHW10046750)From Mqanduli taxi rank to Darabe and Madondile
- 7.1.1.1 Mqanduli (Origin), Umtata (Destination) ecbrcortd053(3100EK3100Ll00046748) From Mqanduli taxi rank to Mthatha
- 7.1.1.1 Mqanduli (Origin), Mkhathazo AA (Mbhashe Rural) (Destination) ecbrcortd055(3100EK3204OE10046752)From Mqanduli taxi rank to Mpame and Mkathazo
- 7.1.1.1 Mqanduli (Origin), Elliotdale AA (Mbhashe Rural) (Destination) ecbrcortd052(3100EK3202VS10046746)From Mqanduli Taxi rank to Elliotdale
- 7.1.1.1 Mqanduli (Origin), Mqanduli AA (Mqanduli) (Destination) ecbrcortd051(3100EK3202W700046745)From Mqanduli taxi rank to Zitulele Hospital
- 7.1.1.1 Mqanduli (Origin), Hole in the Wall (King Sabata Dalindyebo Rural) (Destination) ecbrcortd050(3100EK320AHV00046744)From Mqanduli taxi rank to Hole in the Wall
- 7.1.1.1 Mqanduli (Origin), Coffee Bay (King Sabata Dalindyebo Rural) (Destination) ecbrcortd049(3100EK320AHS00046740)From Mqanduli Taxi Rank to Coffee Bay

1) AOECORTL98178 2) NTWANIYO ELIAS MAYIME 5906205917084	<ol> <li>MXAMBULE STORE, MQANDULI, MQANDULI, 5080 Mqanduli Taxi Association</li> </ol>
4) not available New OL	5) 1 x 15 (Seating)
6)	Gazette Number: ORT064NAT (06 Oct 2014)
7.1.) Proposed List of Routes	

7.1.1.) Minibus taxi-type service

- 7.1.1.1. Mqanduli (Origin), Coffee Bay (King Sabata Dalindyebo Rural) (Destination) ecbrcortd049(3100EK320AHS00046740)From Mqanduli Taxi Rank to Coffee Bay
- 7.1.1.2. Mqanduli (Origin), Hole in the Wall (King Sabata Dalindyebo Rural) (Destination) ecbrcortd050(3100EK320AHV00046744)From Mqanduli taxi rank to Hole in the Wall
- 7.1.1.3. Mqanduli (Origin), Mqanduli AA (Mqanduli) (Destination) ecbrcortd051(3100EK3202W700046745)From Mqanduli taxi rank to Zitulele Hospital
- 7.1.1.4. Mqanduli (Origin), Elliotdale AA (Mbhashe Rural) (Destination) ecbrcortd052(3100EK3202VS10046746)From Mqanduli Taxi rank to Elliotdale
- 7.1.1.5. Mqanduli (Origin), Umtata (Destination) ecbrcortd053(3100EK3100Ll00046748) From Mqanduli taxi rank to Mthatha
- 7.1.1.6. Mqanduli (Origin), Madondile (Mbhashe Rural) (Destination) ecbrcortd054(3100EK320AHW10046750)From Mqanduli taxi rank to Darabe and Madondile
- 7.1.1.7. Mqanduli (Origin), Mkhathazo AA (Mbhashe Rural) (Destination) ecbrcortd055(3100EK3204OE10046752)From Mqanduli taxi rank to Mpame and Mkathazo
- 7.1.1.8. Mqanduli (Origin), Umtata (Destination) ecbrcortd056(3100EK3100Ll00046753)From Mqanduli taxi rank to Mthatha via Qokolweni
- 7.1.1.9. Mqanduli (Origin), Empindweni (King Sabata Dalindyebo Rural) (Destination) ecbrcortd057(3100EK320AHX00046756)From Mqanduli taxi rank to Empindweni

- 7.1.1.1 Umtata (Origin), Mxambule (King Sabata Dalindyebo Rural) (Destination) ecbrcortd058(3100Ll320AHY00046759)From Mqanduli taxi rank to Mxambule
- 7.1.1.1 Mqanduli (Origin), Mqanduli (Destination) ecbrcortd059(3100EK3100EK00046760)From Mqanduli Taxi rank to Macosa Location
- 7.1.1.1 Mqanduli (Origin), Johannesburg Other (Johannesburg South) (Destination) ecbrcortd060(3100EK12059J10046761)From Mqanduli taxi rank, join N2 towards Mthatha turn left near Ultra City join R61 towards Engcobo, pass Cofimvaba towards Queenstown, Jamestown, Aliwal North, Rouxville, Smithfield, Reddersburg,Bloemfontein join N1 towards Kroonstad take off-ramp towards Brandford, Tennyson, Virginia, Welkom, Oddendaal, Beggersdal, Bothaville, Orkney, Klerksdorp, Derby, Carltonville to Johannesburg taxi rank ONLY off-loading WITHOUT loading enroute to destination and return the same route backwards.
- 7.1.1.1 Mqanduli (Origin), Durban CBD (Durban Metro) (Destination) ecbrcortd061(3100EK2206LS10046762)From Mqanduli taxi rank to Umtata, join N2 towards Umtata, Qumbu, Mt. Frere, Kokstad join R56 towards Mzimkhulu, pass Ixopo, Richmond,towards Pietermaritzburg, join N3 to Durban ONLY off-loading WITHOUT loading on designated areas or taxi/bus stops and return the same route backwards.
- 7.1.1.1 Mqanduli (Origin), Cape Town CBD (City of Cape Town) (Destination) ecbrcortd062(3100EK4209SS10046763)From Mqanduli taxi rank, join N2 towards Dutywa, Butterworth, join R63 towards Komga, Bisho, King William's Town,join N2 towards Peddie, Grahamstown, Port Elizabeth,Plattenberg Bay,Knaysna, George, Mossel Bay, Caledon, Grabow, Hermans to authorized rank in Cape Town ONLY dropping WITHOUT loading passengers on designated areas enrote to the destination and return the same route.
- 7.1.1.1 Mqanduli (Origin), Nyanga Junction (City of Cape Town) (Stopping Point 1), Nyanga Junction rank (Destination) ecbrcortd063(3100EK4000QU10046765)From Mqanduli taxi rank,join N2 towards Mthatha turn left near Ultra City garage join R61 towards Ngcobo, pass Cofimvaba towards Queenstown, Tarkastad, Cradock, Graaff Reinet, Beaufort West, Lainsburg, Tousrivier, pass Worcester, towards the tunnel, Paarl to Cape Town Nyanga Junction Rank, ONLY dropping on designated areas or taxi/bus stops WITHOUT loading,passengers enrote and return the same route backwards.
- 7.1.1.1 Mqanduli (Origin), Johannesburg Other (Johannesburg South) (Destination) ecbrcortd294(3100EK12059J10047853)From Mqanduli Taxi rank, join N2 to Umzimkhulu via Pietermaritzburg to Johannesburg and return.
- 7.1.1.1 Mqanduli (Origin), Klerksdorp Taxi Rank(Klerksdorp) (Destination) ecbrcortd610(3100EK6000XZ10143105)From Mqanduli taxi rank to Rustenburg taking N2 towards Mthatha turn left near Ultra City join R61 towards Ngcobo, turn right towards Cala join R56 towards Elliot, join R58 towards Barkley East pass Lady Grey turn right join R392 towards Sterkspruit join R726 towards Zastron join R26 towards Weppenaar, Dewetsdorp, Winburg, Tenneyson, Welkom, Oddendal, Beggersdal, Carlton ville, Bothaville, Orkney, Klerksdorp, Derby ONLY off-loading WITHOUT loading passengers on designated areas or taxi/bus stops and return the same route backwards.
- 7.1.1.1 Mqanduli (Origin), Rustenburg (Rustenburg) (Destination) ecbrcortd656(3100EK6204YI10148140)From authorized Mqanduli Taxi Rank to Rustenburg, along R311 join N2 towards Mthatha, join R61 towards Ngcobo, turn right towards Cala join R56 towards Elliot, turn left join R58 towards Barkley East, Lady Grey, Alwal North, join N6 towards Rouxville, Smthfield, Reddersburg, towards Bloemfontein, join N1 take off-ramp towards Brandfort, Theunneyson, Viginia, Welkom, Oddendal, Bergersdal,Bothaville, Orkney, Klerksdorp, Derby, Swartklip to Rustenburg and return the same route (dropping without loading en-route, both directions)
- 7.1.1.1 Mqanduli Taxi Rank (Origin), Rustenburg Taxi Rank(Rustenburg) (Destination) ecbrcortd0656(3001EM6000YJ10192924)From Mqanduli taxi rank to Rustenburg, along R311 towards Mthatha join R61 towards Ngcobo, Cala join R56 towards Elliot, join R58 towards Barkley East, Lady Grey, Alwal North, Rouxville, Smithfield, Reddersburg, Bloemfontein, join N1 towards Kroonstad, Koppies, Heilbron, Vredefort, Parys, Sasolberg,Vanderbijlpark,Vereeniging, Foscherville, Carltonville, Evaton or take off-ramp towards Brandfort, Theunneyson, Virginia, Welkom, Oddendalsrus, Bergersdal, Bothaville, Orkney, Klerksdorp, or towards Sterkspruit, Zastron join R28 towards Wepenaar, Hobhouse, Ladybrandt, Ficksburg, Fouriesburg, Clokolan, Senekal, Bethlehem, Waden, Villiers, Vrede, Standerton, Secunda, Devon or Nigel, Heilbron, Koppies, Springs, Germiston, Johannesburg, Krugersdorp, Rustenburg mines to Rustenburg taxi rank and return either way.

1)	AOECORTL98198	2) NDODANA, C	CINGISILE NOMBANJANA 3)	COFFEE BAY, N	AQANDULI, MQANDULI, 5080
		55051957930	081	Mqanduli Taxi A	ssociation
4)	not available	New OL	5)	1 x 13 (Seating)	
6)			G	azette Number:	ORT064NAT (06 Oct 2014)

7.1.1.) Minibus taxi-type service

7.1.1.1. Mqanduli (Origin), Coffee Bay (King Sabata Dalindyebo Rural) (Destination) -

ecbrcortd049(3100EK320AHS00046740)From Mqanduli Taxi Rank to Coffee Bay

- 7.1.1.2. Mqanduli (Origin), Hole in the Wall (King Sabata Dalindyebo Rural) (Destination) ecbrcortd050(3100EK320AHV00046744)From Mqanduli taxi rank to Hole in the Wall
- 7.1.1.3. Mqanduli (Origin), Mqanduli AA (Mqanduli) (Destination) ecbrcortd051(3100EK3202W700046745)From Mqanduli taxi rank to Zitulele Hospital
- 7.1.1.4. Mqanduli (Origin), Elliotdale AA (Mbhashe Rural) (Destination) ecbrcortd052(3100EK3202VS10046746)From Mqanduli Taxi rank to Elliotdale
- 7.1.1.5. Mganduli (Origin), Umtata (Destination) ecbrcortd053(3100EK3100Ll00046748)From Mganduli taxi rank to Mthatha
- 7.1.1.6. Mqanduli (Origin), Madondile (Mbhashe Rural) (Destination) ecbrcortd054(3100EK320AHW10046750)From Mqanduli taxi rank to Darabe and Madondile
- 7.1.1.7. Mqanduli (Origin), Mkhathazo AA (Mbhashe Rural) (Destination) ecbrcortd055(3100EK3204OE10046752)From Mqanduli taxi rank to Mpame and Mkathazo
- 7.1.1.8. Mqanduli (Origin), Umtata (Destination) ecbrcortd056(3100EK3100Ll00046753)From Mqanduli taxi rank to Mthatha via Qokolweni
- 7.1.1.9. Mqanduli (Origin), Empindweni (King Sabata Dalindyebo Rural) (Destination) ecbrcortd057(3100EK320AHX00046756)From Mqanduli taxi rank to Empindweni
- 7.1.1.1 Umtata (Origin), Mxambule (King Sabata Dalindyebo Rural) (Destination) ecbrcortd058(3100Ll320AHY00046759)From Mqanduli taxi rank to Mxambule
- 7.1.1.1 Mqanduli (Origin), Mqanduli (Destination) ecbrcortd059(3100EK3100EK00046760)From Mqanduli Taxi rank to Macosa Location
- 7.1.1.1 Mqanduli (Origin), Johannesburg Other (Johannesburg South) (Destination) ecbrcortd060(3100EK12059J10046761)From Mqanduli taxi rank, join N2 towards Mthatha turn left near Ultra City join R61 towards Engcobo, pass Cofimvaba towards Queenstown, Jamestown, Aliwal North, Rouxville, Smithfield, Reddersburg,Bloemfontein join N1 towards Kroonstad take off-ramp towards Brandford, Tennyson, Virginia, Welkom, Oddendaal, Beggersdal, Bothaville, Orkney, Klerksdorp, Derby, Carltonville to Johannesburg taxi rank ONLY off-loading WITHOUT loading enroute to destination and return the same route backwards.
- 7.1.1.1 Mqanduli (Origin), Durban CBD (Durban Metro) (Destination) ecbrcortd061(3100EK2206LS10046762)From Mqanduli taxi rank to Umtata, join N2 towards Umtata, Qumbu, Mt. Frere, Kokstad join R56 towards Mzimkhulu, pass Ixopo, Richmond,towards Pietermaritzburg, join N3 to Durban ONLY off-loading WITHOUT loading on designated areas or taxi/bus stops and return the same route backwards.
- 7.1.1.1 Mqanduli (Origin), Cape Town CBD (City of Cape Town) (Destination) ecbrcortd062(3100EK4209SS10046763)From Mqanduli taxi rank, join N2 towards Dutywa, Butterworth, join R63 towards Komga, Bisho, King William's Town, join N2 towards Peddie, Grahamstown, Port Elizabeth, Plattenberg Bay, Knaysna, George, Mossel Bay, Caledon, Grabow, Hermans to authorized rank in Cape Town ONLY dropping WITHOUT loading passengers on designated areas enrote to the destination and return the same route.
- 7.1.1.1 Mqanduli (Origin), Nyanga Junction (City of Cape Town) (Stopping Point 1), Nyanga Junction rank (Destination) ecbrcortd063(3100EK4000QU10046765)From Mqanduli taxi rank,join N2 towards Mthatha turn left near Ultra City garage join R61 towards Ngcobo, pass Cofimvaba towards Queenstown, Tarkastad, Cradock, Graaff Reinet, Beaufort West, Lainsburg, Tousrivier, pass Worcester, towards the tunnel, Paarl to Cape Town Nyanga Junction Rank, ONLY dropping on designated areas or taxi/bus stops WITHOUT loading,passengers enrote and return the same route backwards.
- 7.1.1.1 Mqanduli (Origin), Johannesburg Other (Johannesburg South) (Destination) ecbrcortd294(3100EK12059J10047853)From Mqanduli Taxi rank, join N2 to Umzimkhulu via Pietermaritzburg to Johannesburg and return.
- 7.1.1.1 Mqanduli (Origin), Klerksdorp Taxi Rank(Klerksdorp) (Destination) ecbrcortd610(3100EK6000XZ10143105)From Mqanduli taxi rank to Rustenburg taking N2 towards Mthatha turn left near Ultra City join R61 towards Ngcobo, turn right towards Cala join R56 towards Elliot, join R58 towards Barkley East pass Lady Grey turn right join R392 towards Sterkspruit join R726 towards Zastron join R26 towards Weppenaar, Dewetsdorp, Winburg, Tenneyson, Welkom, Oddendal, Beggersdal, Carlton ville, Bothaville, Orkney, Klerksdorp, Derby ONLY off-loading WITHOUT loading passengers on designated areas or taxi/bus stops and return the same route backwards.
- 7.1.1.1 Mqanduli (Origin), Rustenburg (Rustenburg) (Destination) ecbrcortd656(3100EK6204YI10148140)From authorized Mqanduli Taxi Rank to Rustenburg, along R311 join N2 towards Mthatha, join R61 towards Ngcobo, turn right towards Cala join R56 towards Elliot, turn left join R58 towards Barkley East, Lady Grey, Alwal North, join N6 towards Rouxville,

Smthfield, Reddersburg, towards Bloemfontein, join N1 take off-ramp towards Brandfort, Theunneyson, Viginia, Welkom, Oddendal, Bergersdal, Bothaville, Orkney, Klerksdorp, Derby, Swartklip to Rustenburg and return the same route (dropping without loading en-route, both directions)

7.1.1.1 Mqanduli Taxi Rank (Origin), Rustenburg Taxi Rank(Rustenburg) (Destination) -

ecbrcortd0656(3001ÈM6000YJ10192924)From Mqanduli taxi rank to Rustenburg, along R311 towards Mthatha join R61 towards Ngcobo, Cala join R56 towards Elliot, join R58 towards Barkley East, Lady Grey, Alwal North, Rouxville, Smithfield, Reddersburg, Bloemfontein, join N1 towards Kroonstad, Koppies, Heilbron, Vredefort, Parys, Sasolberg,Vanderbijlpark,Vereeniging, Foscherville, Carltonville, Evaton or take off-ramp towards Brandfort, Theunneyson, Virginia, Welkom, Oddendalsrus, Bergersdal, Bothaville, Orkney, Klerksdorp, or towards Sterkspruit, Zastron join R28 towards Wepenaar, Hobhouse, Ladybrandt, Ficksburg, Fouriesburg, Clokolan, Senekal, Bethlehem, Waden, Villiers, Vrede, Standerton, Secunda, Devon or Nigel, Heilbron, Koppies, Springs, Germiston, Johannesburg, Krugersdorp, Rustenburg mines to Rustenburg taxi rank and return either way.

- 1) AOECORTL98199 2) SIMON LOLO MPUKWANA 5507105836083
- 4) not available New OL

 NGCWANGUBA A/A, MHLABENUI, MQANDULI, 5080 Mqanduli Taxi Association
 1 x 14 (Seating) Gazette Number: ORT064NAT (06 Oct 2014)

- 6)
- 7.1.) Proposed List of Routes
- 7.1.1.) Minibus taxi-type service
- 7.1.1.1. Mqanduli (Origin), Coffee Bay (King Sabata Dalindyebo Rural) (Destination) ecbrcortd049(3100EK320AHS00046740)From Mqanduli Taxi Rank to Coffee Bay
- 7.1.1.2. Mqanduli (Origin), Hole in the Wall (King Sabata Dalindyebo Rural) (Destination) ecbrcortd050(3100EK320AHV00046744)From Mqanduli taxi rank to Hole in the Wall
- 7.1.1.3. Mqanduli (Origin), Mqanduli AA (Mqanduli) (Destination) ecbrcortd051(3100EK3202W700046745)From Mqanduli taxi rank to Zitulele Hospital
- 7.1.1.4. Mqanduli (Origin), Elliotdale AA (Mbhashe Rural) (Destination) ecbrcortd052(3100EK3202VS10046746)From Mqanduli Taxi rank to Elliotdale
- 7.1.1.5. Mqanduli (Origin), Umtata (Destination) ecbrcortd053(3100EK3100LI00046748)From Mqanduli taxi rank to Mthatha
- 7.1.1.6. Mqanduli (Origin), Madondile (Mbhashe Rural) (Destination) ecbrcortd054(3100EK320AHW10046750)From Mqanduli taxi rank to Darabe and Madondile
- 7.1.1.7. Mqanduli (Origin), Mkhathazo AA (Mbhashe Rural) (Destination) ecbrcortd055(3100EK3204OE10046752)From Mqanduli taxi rank to Mpame and Mkathazo
- 7.1.1.8. Mqanduli (Origin), Umtata (Destination) ecbrcortd056(3100EK3100Ll00046753)From Mqanduli taxi rank to Mthatha via Qokolweni
- 7.1.1.9. Mqanduli (Origin), Empindweni (King Sabata Dalindyebo Rural) (Destination) ecbrcortd057(3100EK320AHX00046756)From Mqanduli taxi rank to Empindweni
- 7.1.1.1 Umtata (Origin), Mxambule (King Sabata Dalindyebo Rural) (Destination) ecbrcortd058(3100Ll320AHY00046759)From Mqanduli taxi rank to Mxambule
- 7.1.1.1 Mqanduli (Origin), Mqanduli (Destination) ecbrcortd059(3100EK3100EK00046760)From Mqanduli Taxi rank to Macosa Location
- 7.1.1.1 Mqanduli (Origin), Johannesburg Other (Johannesburg South) (Destination) ecbrcortd060(3100EK12059J10046761)From Mqanduli taxi rank, join N2 towards Mthatha turn left near Ultra City join R61 towards Engcobo, pass Cofimvaba towards Queenstown, Jamestown, Aliwal North, Rouxville, Smithfield, Reddersburg,Bloemfontein join N1 towards Kroonstad take off-ramp towards Brandford, Tennyson, Virginia, Welkom, Oddendaal, Beggersdal, Bothaville, Orkney, Klerksdorp, Derby, Carltonville to Johannesburg taxi rank ONLY off-loading WITHOUT loading enroute to destination and return the same route backwards.
- 7.1.1.1 Mqanduli (Origin), Durban CBD (Durban Metro) (Destination) ecbrcortd061(3100EK2206LS10046762)From Mqanduli taxi rank to Umtata, join N2 towards Umtata, Qumbu, Mt. Frere, Kokstad join R56 towards Mzimkhulu, pass Ixopo, Richmond,towards Pietermaritzburg, join N3 to Durban ONLY off-loading WITHOUT loading on designated areas or taxi/bus stops and return the same route backwards.
- 7.1.1.1 Mqanduli (Origin), Cape Town CBD (City of Cape Town) (Destination) ecbrcortd062(3100EK4209SS10046763)From

Mqanduli taxi rank, join N2 towards Dutywa, Butterworth, join R63 towards Komga, Bisho, King William's Town,join N2 towards Peddie, Grahamstown, Port Elizabeth,Plattenberg Bay,Knaysna, George, Mossel Bay, Caledon, Grabow, Hermans to authorized rank in Cape Town ONLY dropping WITHOUT loading passengers on designated areas enrote to the destination and return the same route.

- 7.1.1.1 Mqanduli (Origin), Nyanga Junction (City of Cape Town) (Stopping Point 1), Nyanga Junction rank (Destination) ecbrcortd063(3100EK4000QU10046765)From Mqanduli taxi rank,join N2 towards Mthatha turn left near Ultra City garage join R61 towards Ngcobo, pass Cofimvaba towards Queenstown, Tarkastad, Cradock, Graaff Reinet, Beaufort West, Lainsburg, Tousrivier, pass Worcester, towards the tunnel, Paarl to Cape Town Nyanga Junction Rank, ONLY dropping on designated areas or taxi/bus stops WITHOUT loading,passengers enrote and return the same route backwards.
- 7.1.1.1 Mqanduli (Origin), Johannesburg Other (Johannesburg South) (Destination) ecbrcortd294(3100EK12059J10047853)From Mqanduli Taxi rank, join N2 to Umzimkhulu via Pietermaritzburg to Johannesburg and return.
- 7.1.1.1 Mqanduli (Origin), Klerksdorp Taxi Rank(Klerksdorp) (Destination) ecbrcortd610(3100EK6000XZ10143105)From Mqanduli taxi rank to Rustenburg taking N2 towards Mthatha turn left near Ultra City join R61 towards Ngcobo, turn right towards Cala join R56 towards Elliot, join R58 towards Barkley East pass Lady Grey turn right join R392 towards Sterkspruit join R726 towards Zastron join R26 towards Weppenaar, Dewetsdorp, Winburg, Tenneyson, Welkom, Oddendal, Beggersdal, Carlton ville, Bothaville, Orkney, Klerksdorp, Derby ONLY off-loading WITHOUT loading passengers on designated areas or taxi/bus stops and return the same route backwards.
- 7.1.1.1 Mqanduli (Origin), Rustenburg (Rustenburg) (Destination) ecbrcortd656(3100EK6204YI10148140)From authorized Mqanduli Taxi Rank to Rustenburg, along R311 join N2 towards Mthatha, join R61 towards Ngcobo, turn right towards Cala join R56 towards Elliot, turn left join R58 towards Barkley East, Lady Grey, Alwal North, join N6 towards Rouxville, Smthfield, Reddersburg, towards Bloemfontein, join N1 take off-ramp towards Brandfort, Theunneyson, Viginia, Welkom, Oddendal, Bergersdal, Bothaville, Orkney, Klerksdorp, Derby, Swartklip to Rustenburg and return the same route (dropping without loading en-route, both directions)
- 7.1.1.1 Mqanduli Taxi Rank (Origin), Rustenburg Taxi Rank(Rustenburg) (Destination) ecbrcortd0656(3001EM6000YJ10192924)From Mqanduli taxi rank to Rustenburg, along R311 towards Mthatha join R61 towards Ngcobo, Cala join R56 towards Elliot, join R58 towards Barkley East, Lady Grey, Alwal North, Rouxville, Smithfield, Reddersburg, Bloemfontein, join N1 towards Kroonstad, Koppies, Heilbron, Vredefort, Parys, Sasolberg,Vanderbijlpark,Vereeniging, Foscherville, Carltonville, Evaton or take off-ramp towards Brandfort, Theunneyson, Virginia, Welkom, Oddendalsrus, Bergersdal, Bothaville, Orkney, Klerksdorp, or towards Sterkspruit, Zastron join R28 towards Wepenaar, Hobhouse, Ladybrandt, Ficksburg, Fouriesburg, Clokolan, Senekal, Bethlehem, Waden, Villiers, Vrede, Standerton, Secunda, Devon or Nigel, Heilbron, Koppies, Springs, Germiston, Johannesburg, Krugersdorp, Rustenburg mines to Rustenburg taxi rank and return either way.

1) AOECORTL98267 2) DISTANT STAR TRADING 463 1194000BZ0006	3) PRIVATE BAG X 1050, LUSIKISIKI, LUSIKISIKI, 4820		
4) LECORTL52235 Transfer of OL	5) 1 x 65 (Seating)		
6)	Gazette Number: ORT064NAT (06 Oct 2014)		
<ul><li>7.1.) Proposed List of Routes</li><li>7.1.1.) Charter service</li></ul>			
	hart013(3100C93100C900136478)The conveyence of persons and siki to points within the Republic of South Africa and return with the		
1) AOECORTL98277 2) LR Nyezi 7408225617081	<ol> <li>21 Poswa Place, Mbuqa Ext, Umtata, 5100 UMTATA TAXI OWNERS ASSOCIATION</li> </ol>		
4) not available New OL	5) 1 x 21 (Seating)		
6)	Gazette Number: ORT064NAT (06 Oct 2014)		
7.1.) Proposed List of Routes			
7.1.1.) Minibus taxi-type service			
7.1.1.1. Siwalala Taxi Rank (Origin), Pietermaritzburg (PMB/Msunduzi) (Destination) - ecbrcortd016(30014I22068T10046672)From Umtata Taxi Rank along N2 to join Umzimkhulu route at Weza Junction to Pietermaritzburg and return			
l ,	Cape Town) (Destination) - Taxi Rank along N2 join R63 Komga, King William's Town, join N2 , Plettenberg Bay, Knysna, George, Mossel Bay, Riversdale,		

Swellendam, Strank to Cape Town and return

- 7.1.1.3. Siwalala Taxi Rank (Origin), Cape Town CBD (City of Cape Town) (Destination) ecbrcortd018(30014l4209SS10046674)From Umtata Taxi Rank join R61 to Engcobo, Cofimvaba, Queenstown turn left join R61 to Tarkastad, Cradock, Graaff Reinet, via Aberdeen, Beaufort West turn left join in Lower Ramra, Laingsburg, Touws River, Worcester, Paarl to Cape Town and return
- 7.1.1.4. Siwalala Taxi Rank (Origin), Siwalala Taxi Rank (Destination) ecbrcortd022(30014l30014l00046705)From Umtata Main Taxi Rank to any point within Umtata and return back to main rank
- 7.1.1.5. Siwalala Taxi Rank (Origin), Umtata NU (King Sabata Dalindyebo Rural) (Destination) ecbrcortd023(30014I3202US00046706)From Umtata main Taxi Rank to locations along N2 to Sibangweni, Maqanyeni, Gotyibeni, Lurasini, Bafazi, Mhlakulo, Tankini and Jojweni and back to Umtata main Taxi Rank
- 7.1.1.6. Siwalala Taxi Rank (Origin), Mqanduli (Destination) ecbrcortd024(30014I3100EK00046708)From Umtata main taxi rank along N2 to Idutywa and turn left at Viedgesville to Mqanduli and return
- 7.1.1.7. Umtata (Origin), Libode (Destination) ecbrcortd025(3100Ll3100BW10046709)From Umtata Circus Triangle rank along R61 to Libode and Ntlaza Hospital and return
- 7.1.1.8. Umtata (Origin), Port St Johns (Destination) ecbrcortd026(3100Ll3100HF10046714)From Umtata Circus Triangle Rank along R61 to Port St. Johns and return
- 7.1.1.9. Siwalala Taxi Rank (Origin), Idutywa (Destination) ecbrcortd027(30014l31008B10046715)From Umtata Main Taxi Rank along N2 to Idutywa and return. (no passengers to be picked up en route)
- 7.1.1.1 Siwalala Taxi Rank (Origin), Butterworth (Destination) ecbrcortd028(30014l31002F10046716)From Umtata Main Taxi Rank along N2 to Butterworth and return (no passengers to be picked up en route)
- 7.1.1.1 Siwalala Taxi Rank (Origin), Engcobo (Destination) ecbrcortd029(30014l31005D10046718)From Umtata Main Taxi Rank to Engcobo Taxi Rank and return (no passengers to be picked up en route)
- 7.1.1.1 Siwalala Taxi Rank (Origin), Mount Frere (Destination) ecbrcortd030(30014l3100O310046719)From Umtata main taxi rank along Nr to Mount Frere and return (no passengers to be picked up en route)
- 7.1.1.1 Siwalala Taxi Rank (Origin), Bizana (Destination) ecbrcortd031(30014I31001F10046720)From Umtata main taxi rank along N2 turn right at Phakade Junction towards Magusheni and turn left at Magusheni to Bizana and return (no passengers to be picked up en route)
- 7.1.1.1 Siwalala Taxi Rank (Origin), Matatiele (Destination) ecbrcortd032(30014l2100D510046721)From Umtata main taxi rank along N2 and turn left to join R56 to Matatiele and return (no passengers to be picked up en route)
- 7.1.1.1 Siwalala Taxi Rank (Origin), Umzimkulu (Destination) ecbrcortd033(30014I3100LL10046722)From Umtata main taxi rank along N2 and turn left at Weza to Umzimkhulu and return (no passengers to be picked up en route)
- 7.1.1.1 Siwalala Taxi Rank (Origin), Johannesburg Other (Johannesburg South) (Destination) ecbrcortd034(30014I12059J10046723)From Umtata main taxi rank along R61 to Engcobo, Queenstown, Aliwal North, via Bloemfontein, join N1 to Johannesburg. (no passengers to be picked up en route)
- 7.1.1.1 Siwalala Taxi Rank (Origin), Rustenburg (Destination) ecbrcortd035(30014I12059J10046724)From Umtata main taxi rank along R61 to Engcobo join the route to Elliot, Barkley East, Aliwal North bypass Bloemfontein join N1 and later R30 to Rustenburg (no passengers to be picked up en route)
- 7.1.1.1 Siwalala Taxi Rank (Origin), Johannesburg Other (Johannesburg South) (Destination) ecbrcortd036(30014I12059J10046726)From Umtata main taxi rank along N2 and join route to Umzimkhulu at Weza junction via Pietermaritzburg to Johannesburg and return (no passengers to be picked up en route)
- 7.1.1.1 Siwalala Taxi Rank (Origin), Rustenburg (Destination) ecbrcortd037(30014I6100IN10046727)From Umtata main taxi rank along N2 and join route to Kokstad and pass through Kokstad and Bulwa to join N3 and go via Johannesburg to Rustenburg and return (no passengers to be picked up en route)
- 7.1.1.2 Siwalala Taxi Rank (Origin), Durban CBD (Durban Metro) (Destination) ecbrcortd038(30014l2206LS10046728)From Umtata main taxi rank along N2 to Durban (South Coast route) and return
- 7.1.1.2 Siwalala Taxi Rank (Origin), Durban Metro (Destination) ecbrcortd039(30014l21004R10046729)From Umtata main taxi rank along N2 to join a route to Pietermaritzburg at Weza junction to Durban via Pietermaritzburg and return
- 7.1.1.2 Umtata (Origin), Umtata (Destination) ecbrcortd343(3100Ll3100Ll00048024)From Mamela Taxi Rank join R61 to Police Camp, Central, Fort Gale, Nelson Mandela Hospital and pick up and drop passengers back to town.

- 7.1.1.2 Umtata (Origin), Umtata (Destination) ecbrcortd344(3100Ll3100Ll3100Ll30048025)From Mamela Taxi Rank join R61 to to Mandela Park, start to drop to the following stops: Ezinkunini, Ezigusheni, turn left to Mandela, JJ stop, Funda stop, Paraffin, Emaggirheni stop, Fix Stop, Datyana Stop, Circle and back to town (pick up passengers)
- 7.1.1.2 Umtata (Origin), Umtata (Destination) ecbrcortd345(3100Ll3100Ll00048026)From Mamela Taxi Rank join R61 to Slovo Park drop: Ematyeni stop, Slovo Gate, Mtheleli stop, Koyana stop, Mjulwa stop, Maqondana stop, Circle stop back to town (pick up passengers)
- 7.1.1.2 Umtata (Origin), Umtata (Destination) ecbrcortd346(3100Ll3100Ll3100Ll00048027)From Mamela Taxi Rank join R61 to Chris Hani stop at No 6 turn up to Ultra City junction stop, Zibaya, Lusanda, Lindile back to join R61 turn left to Bedford Hospital, pick Drop passengers and back to town with passengers
- 7.1.1.2 Umtata (Origin), Umtata (Destination) ecbrcortd372(3100Ll3100Ll00048028)From Circus Triangle Taxi rank, join R61 to Buntingville and turn right to join T30 and start drop off and pick up to the following stops: Two Trees, Mhlana, MaMpondo, Ndamase S.S.S. and return back at Nimhi stop via the same route.
- 7.1.1.2 Umtata (Origin), Umtata (Destination) ecbrcortd370(3100Ll3100Ll00048029)From Circus Triangle Taxi rank, join R61 to Corana and start to drop off and pick up to the following stops: Ntloko, Joyce, Vuma, Ngebulana, Ntongana, Ndlelembini and return back to Nggeleni junction via the same route.
- 7.1.1.2 Umtata (Origin), Umtata (Destination) ecbrcortd371(3100Ll3100Ll00048030)From Circus Triangle Taxi rank, join R61 to Misty Mount and start to drop off and pick up to the following stops: Lubobeni, Morrisson, St Patricks, Nkawukazi, Mazetsheni, Songqengqa, Nkosazan, Wholesale and return back via the same route.
- 7.1.1.2 Umtata (Origin), Umtata (Destination) ecbrcortd373(3100Ll3100Ll00048031)From Circus Triangle Taxi rank, join R61 to Ngobozi and turn right across the bridge and pick up to the following stops: Tankini, Makalini, Mbulelo and Ntaphane via the same route.
- 7.1.1.3 Umtata (Origin), Umtata (Destination) ecbrcortd374(3100Ll3100Ll00048032)From Circus Triangle Taxi rank, join R61 to Ngqeleni and then turn right to T30 before Buntingville bridge, turn right to Mandlovini and start to drop off and pick up the following: Ndindimeni, Mandlovini and turn back to town in kwaNtsaka via the same route.
- 7.1.1.3 Umtata (Origin), Umtata (Destination) ecbrcortd381(3100Ll3100Ll30048033)From Golden Egg Taxi rank join N2 proceed straight, turn left to Ngweni, Sakhela to Madondile, turn left to Joko, to Mvezo, drop off and pick up via the same route.
- 7.1.1.3 Umtata (Origin), Umtata (Destination) ecbrcortd382(3100Ll3100Ll00048034)From Golden Egg Taxi rank join N2 proceed to Bityi, Mqekezweni, to Julukuqu to Tyelebana, turn left to Malindi, drop off and pick up return via same route.
- 7.1.1.3 Umtata (Origin), Umtata (Destination) ecbrcortd384(3100Ll3100Ll00048035)From Golden Egg Taxi rank join N2 proceed to Mthentu, turn right to Ndibela, Krune, drop off and pick up via the same route.
- 7.1.1.3 Umtata (Origin), Umtata (Destination) ecbrcortd375(3100Ll3100Ll00048036)From Golden Egg Taxi rank join N2 to Holiday Inn, Enkulukweni, Ultra City, South Ridge (Turn left to South ridge), Sidwadwa, College, Amendu, Manpower, turn right to Upper Zimbane, Mpukwedlada, Bam Ekoneni, Eskolweni, turn right to Dalubuhle, Tip Top, Eskolweni, Eposini, Tripple Six, Emangcwabeni, turn right to Cash Build, ZamaZama to Capital, Enkontyweni, drop off and pick up, return via same route.
- 7.1.1.3 Umtata (Origin), Umtata (Destination) ecbrcortd386(3100Ll3100Ll00048037)From Golden Egg Taxi rank join N2 to Maweleni, turn left to Mandlovini, to Emaholweni, drop off and pick up via the same route.
- 7.1.1.3 Umtata (Origin), Umtata (Destination) ecbrcortd380(3100Ll3100Ll00048038)From Golden Egg Taxi rank join N2 to Qweqwe, Payne, proceed to Maweleni, New Town to Upper Qweqwe, proceed to Centuli, turn back to Mthentu, Mzinya, Mbashe drop off and pick up via the same route.
- 7.1.1.3 Umtata (Origin), Umtata (Destination) ecbrcortd385(3100Ll3100Ll00048039)From Golden Egg Taxi rank join N2 to Xugxwala, turn right to Mqekezweni, turn left to Julukuqu, Mpikwana, Gxwalubomvu, turn left to Msana, drop off and pick up via the same route.
- 7.1.1.3 Umtata (Origin), Umtata (Destination) ecbrcortd383(3100Ll3100Ll00048040)From Golden Egg Taxi rank join N2, proceed to Ematyeni Engqina to Lukhwethu, China, Mkhweza to Daligugu, drop off and pick up via same route.
- 7.1.1.3 Umtata (Origin), Umtata (Destination) ecbrcortd379(3100Ll3100Ll00048041)From Golden Egg Taxi rank join N2, turn left at first robots to Southern wood, proceed to Weirs Cash and Carry junction to Metro, turn to Ostrich, proceed to Kuyasa, turn left to Vulindlela Heights, Pick and Pay, Falcon Street, Distillers to King Fish, turn to Flamingo drive, to Ntsasa, drop off and pick up via same route.
- 7.1.1.4 Umtata (Origin), Umtata (Destination) ecbrcortd377(3100Ll3100Ll00048042)From Golden Egg Taxi rank join N2, turn left to Southern Wood, proceed to Ezintsimbini to main circle, drop off and pickk up via the same route.

- 7.1.1.4 Umtata (Origin), Umtata (Destination) ecbrcortd378(3100Ll3100Ll3100Ll30048043)From Golden Egg Taxi rank join Nto Mthatha General Hospital, proceed to Fort Gale, straight to Sissons Street to Nelson Mandela Hospital back to Myezo and Unitra, drop off and pick up via same route.
- 7.1.1.4 Umtata (Origin), Umtata (Destination) ecbrcortd376(3100Ll3100Ll00048044)From Golden Egg Taxi rank join Qokolweni road, turn right to Tesco drive in Emasoka, turn to Emergency via Sun City proceed to Jam Alley, Jejane, Elityeni, turn right to Sopia, drop off and pick up via the same route.
- 7.1.1.4 Umtata (Origin), Umtata (Destination) ecbrcortd353(3100Ll3100Ll3100Ll00048045)From Mamela Taxi Rank join R61 Efata start to drop to following stops: Cicira, KwaSimango, Noluthando, KwaDosi, Emajonini, Ross, Erangeni, Ngcenganestop, Gqabata and back to town (pick the passengers)
- 7.1.1.4 Umtata (Origin), Umtata (Destination) ecbrcortd352(3100Ll3100Ll00048046)From Mamela Taxi Rank join R61 to Baziya start to drop to the following stops: Ngqunge stop, Mampingeni, Sigubudu, Makaula, Biziya Mission, Jungqe, Choghlan and back to town (pick passengers)
- 7.1.1.4 Umtata (Origin), Umtata (Destination) ecbrcortd355(3100Ll3100Ll00048047)From Mamela Taxi Rank join R61 to Kambi start to drop to the following stops: Ezihagwini, Lusaka, Noluthando, Matshongwe stop, and back to town (pick the passengers)
- 7.1.1.4 Umtata (Origin), Umtata (Destination) ecbrcortd350(3100Ll3100Ll00048048)From Mamela Taxi Rank join R61 to Kwarini, Xongora, Ntilini, Tungwana, Makamba, Dwaleni, Konqeni, Sabe stop and pick and drop passengers to town.
- 7.1.1.4 Umtata (Origin), Umtata (Destination) ecbrcortd351(3100Ll3100Ll3100Ll30048049)From Mamela Taxi Rank join R61 to Langeni start to drop to the following stops Tabase, Venkileni, Nombewu, Skrobeni, Lwandlana stop, Gqogqorha, Mpafane and back to town (pick the passengers)
- 7.1.1.4 Umtata (Origin), Umtata (Destination) ecbrcortd347(3100Ll3100Ll00048050)From Mamela Taxi Rank join R61 to Maranisini Clinic, Radebe stop, Mavis, Komkhulu, Joyi, Mangisa, Matankini, Passage, Emangcwabeni, Siphambuka, and pick and drop passengers back to town.
- 7.1.1.4 Umtata (Origin), Umtata (Destination) ecbrcortd356(3100Ll3100Ll00048051)From Mamela Taxi Rank join R61 to Mbozisa start to drop to the following stops: Ntlanzi, Sigangeni, kwaNdungwana, Baziya forest and Mbozisa and back to town (pick the passengers).
- 7.1.1.5 Umtata (Origin), Umtata (Destination) ecbrcortd354(3100Ll3100Ll00048052)From Mamela Taxi Rank join R61 to Mpeko start to drop the following stops: Kaplan, Tshemese, KwaNcokazi, kwaMadosini, eClinic, kuGontyo, eBuntu, Centuli and back to town (pick the passengers)
- 7.1.1.5 Umtata (Origin), Umtata (Destination) ecbrcortd348(3100Ll3100Ll300Ll00048053)From Mamela Taxi Rank join R61 to Ntshangase, Nkotana stop and pick and drop passengers back to town.
- 7.1.1.5 Umtata (Origin), Umtata (Destination) ecbrcortd349(3100Ll3100Ll00048054)From Mamela Taxi Rank join R61 to Sgubudu stop, KwaLufefeni, Ezimeyileni, Xaba, Mcothi, Cimela, Pumalishwa, KwaMajezi, Ntsebebacile, kuG, Emajola, Mpandela and pick and drop passengers to town.
- 7.1.1.5 Umtata (Origin), Umtata (Destination) ecbrcortd366(3100Ll3100Ll00048055)From Mthatha CBD area, turn left into N2, proceed straight by N2 road, left turn by the N2 traffic lights, join John Beer drive, proceed until you reach Gladys King Junior Secondary School, come back with the same route back to the traffic lights and join N2 back to Mthatha.
- 7.1.1.5 Umtata (Origin), Umtata (Destination) ecbrcortd367(3100Ll3100Ll00048056)From Mthatha CBD area, turn left into N2, proceed straight by N2 road, right turn by the N2 traffic lights, join Gerald Hawke's street, go straight and pass Hill Crest, join Mnyamanzi Street at Hillcrest Extenion, proceed straight to Maydene Farm and come back using the same route, join N2 to Mthatha.
- 7.1.1.5 Umtata (Origin), Umtata (Destination) ecbrcortd368(3100Ll3100Ll00048057)From Mthatha CBD area, turn left into N2, proceed straight by N2 road, turn left after bridge mtors, proceed straight to Fifth Avenue and you join N2 from Durban coming back to Umthatha
- 7.1.1.5 Umtata (Origin), Umtata (Destination) ecbrcortd369(3100Ll3100Ll00048058)From Mthatha North Crest rank, turn left at the Kentucky robots, join N2 from Durban pass robots on the N2, turn left after robots join Nqadu road, go straight to Phase 1, Phase 2, Phase 3 and come back again to join the John Beer Drive to the robots, join N2 from Durban back to town.
- 7.1.1.5 Umtata (Origin), Umtata (Destination) ecbrcortd357(3100Ll3100Ll00048059)From Ngangelizwe, Ikwezi, Waterfall taxi sub-rank with passengers to any point within Umtata dropping down and picking passengers, dropping down and picking up passengers on the way back.
- 7.1.1.5 Umtata (Origin), Umtata (Destination) ecbrcortd358(3100Ll3100Ll00048060)From Ngangelizwe, Ikwezi, Waterfall taxi 52

sub-rank with passengers to locations along N2, dropping down and picking up passengers at Southernwood, Zimbane Valley, Eskom, Unitra, Hospital and Transkei college and return back with passengers, dropping down and picking up passengers on the way to the sub-rank.

- 7.1.1.5 Siwalala Taxi Rank (Origin), Siwalala Taxi Rank (Destination) ecbrcortd359(30014l30014l00048061)From Umtata main rank up to York Road, turn right Nelson Mandela Drive, Pass Umtata General Hospital, Myezo, Holiday Inn, Old Nkululekwani and drive through Ultra City to Lindile area and back to Umtata Taxi Rank (dropping off and picking up the same route).
- 7.1.1.6 Siwalala Taxi Rank (Origin), Umtata (Destination) ecbrcortd361(30014l3100Ll00048062)From Umtata main rank up to York Road, turn right Nelson Mandela Drive, Pass Umtata General Hospital, Myezo, Holiday Inn, Old Nkululekwani and drive through Ultra City and turn to Old Payne (drop off and pick up)
- 7.1.1.6 Siwalala Taxi Rank (Origin), Umtata (Destination) ecbrcortd364(30014I3100LI00048063)From Umtata main rank up to York Road, turn right Nelson Mandela Drive, Pass Umtata General Hospital, Myezo, Holiday Inn, Old Nkululekwani, pass Ultra City, Payne to Qweqwe, turn right to Luthuthu and return with the same route (drop off and pick up)
- 7.1.1.6 Siwalala Taxi Rank (Origin), Umtata (Destination) ecbrcortd363(30014l3100Ll00048064)From Umtata main rank up to York Road, turn right Nelson Mandela Drive, Pass Umtata General Hospital, Myezo, Holiday Inn, Old Nkululekwani. Pass Umtata city and turn right to Old Payne (drop off and return with the same route)
- 7.1.1.6 Siwalala Taxi Rank (Origin), Umtata (Destination) ecbrcortd365(30014l3100Ll00048065)From Umtata main rank up to York Road, turn right Nelson Mandela Drive, Pass Umtata General Hospital, Myezo, Holiday Inn, Qewqwe and turn left at Maweleni bus stop to Ntshele Location and turn back o the same route (drop off and pick up).
- 7.1.1.6 Siwalala Taxi Rank (Origin), Umtata (Destination) ecbrcortd362(30014I3100Ll00048066)From Umtata main rank up to York Road, turn right Nelson Mandela Drive, Pass Umtata General Hospital, through Myezo, Holiday Inn, new Payne, Ngxubevange, (drop off and pick up) turn back on the same route.
- 7.1.1.6 Siwalala Taxi Rank (Origin), Umtata (Destination) ecbrcortd360(30014l3100Ll00048067)From Umtata main rank up to York Road, turn right Nelson Mandela Drive, to Ultra City, turn left, pass Eastern Cape Technikon after facility turn right to New Payne (drop off and pick up)
- 1) AOECORTL98278 2) BALARANE TYALIBONGO 5206065758086
- 4) not available New OL

 NOMZI STORE, MQANDULI, MQANDULI, 5080 Mqanduli Taxi Association
 1 x 15 (Seating) Gazette Number: ORT064NAT (06 Oct 2014)

- 6)
- 7.1.) Proposed List of Routes
- 7.1.1.) Minibus taxi-type service
- 7.1.1.1. Mqanduli (Origin), Coffee Bay (King Sabata Dalindyebo Rural) (Destination) ecbrcortd049(3100EK320AHS00046740)From Mqanduli Taxi Rank to Coffee Bay
- 7.1.1.2. Mqanduli (Origin), Hole in the Wall (King Sabata Dalindyebo Rural) (Destination) ecbrcortd050(3100EK320AHV00046744)From Mqanduli taxi rank to Hole in the Wall
- 7.1.1.3. Mqanduli (Origin), Mqanduli AA (Mqanduli) (Destination) ecbrcortd051(3100EK3202W700046745)From Mqanduli taxi rank to Zitulele Hospital
- 7.1.1.4. Mqanduli (Origin), Elliotdale AA (Mbhashe Rural) (Destination) ecbrcortd052(3100EK3202VS10046746)From Mqanduli Taxi rank to Elliotdale
- 7.1.1.5. Mqanduli (Origin), Umtata (Destination) ecbrcortd053(3100EK3100Ll00046748)From Mqanduli taxi rank to Mthatha
- 7.1.1.6. Mqanduli (Origin), Madondile (Mbhashe Rural) (Destination) ecbrcortd054(3100EK320AHW10046750)From Mqanduli taxi rank to Darabe and Madondile
- 7.1.1.7. Mqanduli (Origin), Mkhathazo AA (Mbhashe Rural) (Destination) ecbrcortd055(3100EK3204OE10046752)From Mqanduli taxi rank to Mpame and Mkathazo
- 7.1.1.8. Mqanduli (Origin), Umtata (Destination) ecbrcortd056(3100EK3100Ll00046753)From Mqanduli taxi rank to Mthatha via Qokolweni
- 7.1.1.9. Mqanduli (Origin), Empindweni (King Sabata Dalindyebo Rural) (Destination) ecbrcortd057(3100EK320AHX00046756)From Mqanduli taxi rank to Empindweni

- 7.1.1.1 Umtata (Origin), Mxambule (King Sabata Dalindyebo Rural) (Destination) ecbrcortd058(3100Ll320AHY00046759)From Mqanduli taxi rank to Mxambule
- Mqanduli (Origin), Mqanduli (Destination) ecbrcortd059(3100EK3100EK00046760)From Mqanduli Taxi rank to Macosa 7.1.1.1 Location
- 7.1.1.1 Mganduli (Origin), Johannesburg Other (Johannesburg South) (Destination) ecbrcortd060(3100EK12059J10046761)From Mganduli taxi rank, join N2 towards Mthatha turn left near Ultra City join R61 towards Engcobo, pass Cofimvaba towards Queenstown, Jamestown, Aliwal North, Rouxville, Smithfield, Reddersburg, Bloemfontein join N1 towards Kroonstad take off-ramp towards Brandford, Tennyson, Virginia, Welkom, Oddendaal, Beggersdal, Bothaville, Orkney, Klerksdorp, Derby, Carltonville to Johannesburg taxi rank ONLY off-loading WITHOUT loading enroute to destination and return the same route backwards.
- 7.1.1.1 Mqanduli (Origin), Durban CBD (Durban Metro) (Destination) ecbrcortd061(3100EK2206LS10046762)From Mqanduli taxi rank to Umtata, join N2 towards Umtata, Qumbu, Mt. Frere, Kokstad join R56 towards Mzimkhulu, pass Ixopo, Richmond towards Pietermaritzburg, join N3 to Durban ONLY off-loading WITHOUT loading on designated areas or taxi/bus stops and return the same route backwards.
- Mqanduli (Origin), Cape Town CBD (City of Cape Town) (Destination) ecbrcortd062(3100EK4209SS10046763)From Mqanduli taxi rank, join N2 towards Dutywa, Butterworth, join R63 towards Komga, Bisho, King William's Town,join N2 7.1.1.1 towards Peddie, Grahamstown, Port Elizabeth, Plattenberg Bay, Knaysna, George, Mossel Bay, Caledon, Grabow, Hermans to authorized rank in Cape Town ONLY dropping WITHOUT loading passengers on designated areas enrote to the destination and return the same route.
- 7.1.1.1 Mqanduli (Origin), Nyanga Junction (City of Cape Town) (Stopping Point 1), Nyanga Junction rank (Destination) ecbrcortd063(3100EK4000QU10046765)From Mqanduli taxi rank, join N2 towards Mthatha turn left near Ultra City garage join R61 towards Ngcobo, pass Cofimvaba towards Queenstown, Tarkastad, Cradock, Graaff Reinet, Beaufort West, Lainsburg, Tousrivier, pass Worcester, towards the tunnel, Paarl to Cape Town Nyanga Junction Rank, ONLY dropping on designated areas or taxi/bus stops WITHOUT loading, passengers enrote and return the same route backwards.
- 7.1.1.1 Mqanduli (Origin), Johannesburg Other (Johannesburg South) (Destination) ecbrcortd294(3100EK12059J10047853)From Mqanduli Taxi rank, join N2 to Umzimkhulu via Pietermaritzburg to Johannesburg and return.
- Mganduli (Origin), Klerksdorp Taxi Rank(Klerksdorp) (Destination) ecbrcortd610(3100EK6000XZ10143105)From 7.1.1.1 Mqanduli taxi rank to Rustenburg taking N2 towards Mthatha turn left near Ultra City join R61 towards Ngcobo, turn right towards Cala join R56 towards Elliot, join R58 towards Barkley East pass Lady Grey turn right join R392 towards Sterkspruit join R726 towards Zastron join R26 towards Weppenaar, Dewetsdorp, Winburg, Tenneyson, Welkom, Oddendal, Beggersdal, Carlton ville, Bothaville, Orkney, Klerksdorp, Derby ONLY off-loading WITHOUT loading passengers on designated areas or taxi/bus stops and return the same route backwards.
- Mqanduli (Origin), Rustenburg (Rustenburg) (Destination) ecbrcortd656(3100EK6204YI10148140)From authorized 7.1.1.1 Mganduli Taxi Rank to Rustenburg, along R311 join N2 towards Mthatha, join R61 towards Ngcobo, turn right towards Cala join R56 towards Elliot, turn left join R58 towards Barkley East, Lady Grey, Alwal North, join N6 towards Rouxville, Smthfield, Reddersburg, towards Bloemfontein, join N1 take off-ramp towards Brandfort, Theunneyson, Viginia, Welkom, Oddendal, Bergersdal, Bothaville, Orkney, Klerksdorp, Derby, Swartklip to Rustenburg and return the same route (dropping without loading en-route, both directions)
- Mqanduli Taxi Rank (Origin), Rustenburg Taxi Rank (Rustenburg) (Destination) -7.1.1.1 ecbrcortd0656(3001EM6000YJ10192924)From Mqanduli taxi rank to Rustenburg, along R311 towards Mthatha join R61 towards Ngcobo, Cala join R56 towards Elliot, join R58 towards Barkley East, Lady Grey, Alwal North, Rouxville, Smithfield, Reddersburg, Bloemfontein, join N1 towards Kroonstad, Koppies, Heilbron, Vredefort, Parys, Sasolberg, Vanderbijlpark, Vereeniging, Foscherville, Carltonville, Evaton or take off-ramp towards Brandfort, Theunneyson, Virginia, Welkom, Oddendalsrus, Bergersdal, Bothaville, Orkney, Klerksdorp, or towards Sterkspruit, Zastron join R28 towards Wepenaar, Hobhouse, Ladybrandt, Ficksburg, Fouriesburg, Clokolan, Senekal, Bethlehem, Waden, Villiers, Vrede, Standerton, Secunda, Devon or Nigel, Heilbron, Koppies, Springs, Germiston, Johannesburg, Krugersdorp, Rustenburg mines to Rustenburg taxi rank and return either way.
- 3) P.OBOX 167, TSOLO, TSOLO, 5170 TSOLO UNCEDO 1) AOECORTL98297 2) MLULEKI NKWEBI 8312256484081 SERVICE TAXI ASSOCIATION 5) 1 x 15 (Seating) 4) not available New OL Gazette Number: ORT064NAT (06 Oct 2014)
- 6)

- 7.1.1.) Minibus taxi-type service
- 7.1.1.1. Tsolo (Origin), Tsolo (Destination) ecbrcortd064(3100L03100L000046766)From Tsolo taxi rank to point within Tsolo and return

- 7.1.1.2. Tsolo (Origin), Tsolo (Destination) ecbrcortd065(3100L03100L000046767)From Tsolo taxi rank to loacations along N2 to Jokweni, Tankini, Mhlakulo, Bafazi, Lurasini, Gotyibeni, Maqatyeni, Sibangweni and return.
- 7.1.1.3. Tsolo (Origin), Port St Johns (Destination) ecbrcortd066(3100L03100HF10046768)From Tsolo taxk rank join N2 to Umtata along R61 to Libode, Ntlaza, Port St. Johns and return.
- 7.1.1.4. Tsolo (Origin), Matyeba AA (Mhlontlo Rural) (Destination) ecbrcortd067(3100L03203V300046769)From Tsolo taxi rank to Tyeni, Xabane, Lower Mjika, Matyeba, Lucingweni, Mpindweni, Ncambedlana and return.
- 7.1.1.5. Tsolo (Origin), Umtata (Destination) ecbrcortd068(3100L03100LI10046770)From Tsolo Taxi rank to Nqambane, Nomhala, Lujecweni, Majaba, Mpoza, Ncembu, Langeni to Umtata and return.
- 7.1.1.6. Tsolo (Origin), Maclear (Destination) ecbrcortd069(3100L03100CE10046771)From Tsolo taxi rank to Bijolo, Manka, Nqambane, Bhobho, Somerville, St Augustines, Ntywenka, Junction Mthembu, Ladini, Ntlangeni, Adons, Mtshemla, Dlokweni, Malinge, Khwatsha, Emtini, Caweni, Nobuntu, Hopedale, Potjies, Mbidlana, Chebenca location, Maclear and return.
- 7.1.1.7. Tsolo (Origin), St Cathberts AA (Mhlontlo Rural) (Destination) ecbrcortd070(3100L03203US00046772)From Tsolo taxi rank to Bijolo, Gotsi, Mayaluleni, Beledale, Nomadolo, St Cuthbert's and return.
- 7.1.1.8. Tsolo (Origin), Kokstad (Destination) ecbrcortd071(3100L021009Z10046773)From Tsolo taxi rank join N2 to Qumba, Mount Frere, Mount Ayliff, Kokstad and return
- 7.1.1.9. Tsolo (Origin), Qumbu (Destination) ecbrcortd072(3100L03100NG00046774)From Tsolo taxi rank join N2 to Qanda, Haltini, Mbokothwana, Tsitsa, Ncalukeni, Mvumelwano, Qumbu and return.
- 7.1.1.1 Tsolo (Origin), Matatiele (Destination) ecbrcortd073(3100L02100D510046775)From Tsolo taxi rank, Maclear, Mount Fletcher, Matatiele and return.
- 7.1.1.1 Tsolo (Origin), East London (East London) (Destination) ecbrcortd074(3100L0320AEU10046776)From Tsolo taxi rank join N2 to Umtata, Idutywa, Butterworth, Nciba to East London and return.
- 7.1.1.1 Tsolo (Origin), Sterkspruit (Destination) ecbrcortd075(3100L03100K110046777)From Tsolo taxi rank to Maclear, Ugie, Elliot, Barkly East, Sterkspruit and return.
- 7.1.1.1 Tsolo (Origin), Johannesburg Other (Johannesburg South) (Destination) ecbrcortd076(3100L012059J10046778)From Tsolo taxi rank to Maclear, Barkly East, Aliwal North via Bloemfontein, join N1 to Johannesburg and return.
- 7.1.1.1 Tsolo (Origin), Johannesburg Other (Johannesburg South) (Destination) ecbrcortd077(3100L012059J10046779)From Tsolo taxi rank join N2 to Umzimkhulu at Weza junction via Pietermaritzburg to Johannesburg and return.
- 7.1.1.1 Tsolo (Origin), Rustenburg (Destination) ecbrcortd078(3100L06100IN10046780)From Tsolo taxi rank to join N1 and later R30 to Rustenburg and return
- 7.1.1.1 Tsolo (Origin), Durban Metro (Destination) ecbrcortd079(3100L021004R10046802)Ftom Tsolo taxi rank join N2 to Durban (South Coast Route) and return.
- 7.1.1.1 Tsolo (Origin), Pietermaritzburg (PMB/Msunduzi) (Destination) ecbrcortd080(3100L022068T10046803)From Tsolo taxi rank join N2 to Umzimkhulu route at Weza junction to Pietermaritzburg and return.
- 7.1.1.1 Tsolo (Origin), Cape Town CBD (City of Cape Town) (Destination) ecbrcortd081(3100L04209SS10046804)From Tsolo taxi rank, join N2 pass King William's Town, Peddie, Port Elizabeth, Mosselbay, Cape Town and return.
- 7.1.1.1 Tsolo (Origin), Cape Town CBD (City of Cape Town) (Destination) ecbrcortd082(3100L04209SS10046805)From Tsolo taxi rank along R61 to Queenstown, Graaff Reinet, Laingsburg, Cape Town and return.
- 7.1.1.2 Tsolo (Origin), Cape Town CBD (City of Cape Town) (Destination) ecbrcortd083(3100L04209SS10046806)From Tsolo taxi rank to Elliot, Indwe, Dordrecht, Molteno, Steynsburg, Middleburg Cape, Hanover, Three Sisters, Beaufort West to Cape Town and return.
- 7.1.1.2 Tsolo (Origin), Johannesburg Other (Johannesburg South) (Destination) ecbrcortd084(3100L012059J10046807)From Tsolo taxi rank to Sterkspruit, Wepenaar, Lady Brand, Senegal, Vereeniging to Johannesburg and return.

1) AOECORTL98299 2) M. Deyi 6201017462084

3) 307 B City Centre Complex, York Road, Umtata, 5100 UMTATA UNCEDO SERVICE TAXI ASSOCIATION
5) 1 x 15 (Seating)

4) not available New OL

## Gazette Number: ORT064NAT (06 Oct 2014)

7.1.) Proposed List of Routes

- 7.1.1.) Minibus taxi-type service
- 7.1.1.1. Umtata (Origin), Qokolweni AA (King Sabata Dalindyebo Rural) (Destination) ecbrcortd267(3100Ll3202WL00047725)From Siwalala Taxi rank along locations to Qokolweni (drop off and pick up) and return via same route.
- 7.1.1.2. Siwalala Taxi Rank (Origin), Johannesburg Other (Johannesburg South) (Destination) ecbrcortd247(30014I12059J10047353)From Umtata taxi rank, join N2 to Qumbu, Mount Frere, Mount Ayliff, Kokstad, Swartberg, Underberg, Bouloa, Join N3, Mooirivier, Escort, Ladysmith, Harrismith, Warden, Villiers, Heidelburg, Boksburg to Johannesburg (drop off and pick up) and return via the same route.
- 7.1.1.3. Siwalala Taxi Rank (Origin), Umtata NU (King Sabata Dalindyebo Rural) (Destination) ecbrcortd023(30014l3202US00046706)From Umtata main Taxi Rank to locations along N2 to Sibangweni, Maqanyeni, Gotyibeni, Lurasini, Bafazi, Mhlakulo, Tankini and Jojweni and back to Umtata main Taxi Rank
- 7.1.1.4. Siwalala Taxi Rank (Origin), Johannesburg Other (Johannesburg South) (Destination) ecbrcortd021(30014I12059J10046677)From Umtata Taxi Rank join N2 to Qumbu, Mr Frere, Mt Ayliff, via Kokstad to Umzimkhulu, Ixopo, Richmond, Pietermaritzburg, join N3 to Mooirivier, Escort, Ladysmith, Harrismith, Warden, Villiers, Heidelburg, Boksburg to Johannesburg and return
- 7.1.1.5. Siwalala Taxi Rank (Origin), Rustenburg (Destination) ecbrcortd020(30014I6100IN10046676)From Umtata Taxi Rank join R61 to Engcobo join R50 to Elliot, Barkley East, Sterkspruit, Zastron, Wepenar, Dewetsdorp, Bloemfontein,Bramfort, Theunissen, Welkom, Odendaalsrus, Bothaville, Orkney, Klerksdorp, Ventersdorp, Derby, Rustenburg and return
- 7.1.1.6. Siwalala Taxi Rank (Origin), Johannesburg Other (Johannesburg South) (Destination) ecbrcortd019(30014I12059J10046675)From Umtata Taxi Rank join R61 to Engcobo, Cofimvaba, Queenstown, join N6 to Jamestown, Aliwal North, Rouxville, Smithfield, Redersburg, Bloemfontein, join N1 Ventersburg, Winburg, Kroonstad, Vereeniging to Johannesburg and return
- 7.1.1.7. Siwalala Taxi Rank (Origin), Cape Town CBD (City of Cape Town) (Destination) ecbrcortd018(30014l4209SS10046674)From Umtata Taxi Rank join R61 to Engcobo, Cofimvaba, Queenstown turn left join R61 to Tarkastad, Cradock, Graaff Reinet, via Aberdeen, Beaufort West turn left join in Lower Ramra, Laingsburg, Touws River, Worcester, Paarl to Cape Town and return
- 7.1.1.8. Siwalala Taxi Rank (Origin), Cape Town CBD (City of Cape Town) (Destination) ecbrcortd017(30014l4209SS10046673)From Umtata Taxi Rank along N2 join R63 Komga, King William's Town, join N2 Peddie, Grahamstown to Port Elizabeth, Humansdorp, Plettenberg Bay, Knysna, George, Mossel Bay, Riversdale, Swellendam, Strank to Cape Town and return
- 7.1.1.9. Siwalala Taxi Rank (Origin), Pietermaritzburg (PMB/Msunduzi) (Destination) ecbrcortd016(30014l22068T10046672)From Umtata Taxi Rank along N2 to join Umzimkhulu route at Weza Junction to Pietermaritzburg and return
- 7.1.1.1 Siwalala Taxi Rank (Origin), Durban Metro (Destination) ecbrcortd015(30014I21004R10046671)From Umtata Taxi Rank join N2 via Kokstad, Harding, Margate, Port Shepstone, Hibberdene to Durban and return
- 7.1.1.1 Umtata (Origin), Kokstad (Destination) ecbrcortd014(3100Ll21009Z10046670)From Umtata join Nr to Tsolo, Maclear, via Ugie, Mt. Fletcher, Matatiele, Kokstad and return
- 7.1.1.1 Umtata (Origin), Ixopo (Destination) ecbrcortd013(3100Ll21008Q10046668)From Umtata join N2 to Qumbu, Mt Frere, Mt Ayliff via Kokstad to Umzimkulu, Ixopo and return
- 7.1.1.1 Siwalala Taxi Rank (Origin), Port Edward (Umtamvuma/Port Edward) (Destination) ecbrcortd012(30014l2206FG10046667)From Umtata taxi Rank join R61 to Libode, Ngqeleni, Port St Johns, Lusikisiki, Flagstaff, Bizana, Mzamba, Port Edward and return
- 7.1.1.1 Siwalala Taxi Rank (Origin), Zastron (Destination) ecbrcortd011(30014l7100N410046666)From Umtata Taxi Rank join R61 to Engcobo, Cofimvaba, Queenstown, join R50 to Elliot, Barkly East, Sterkspruit, Zastron and return
- 7.1.1.1 Siwalala Taxi Rank (Origin), Port Elizabeth (Destination) ecbrcortd010(30014l3100NP10046664)From Umtata Taxi rank join N2 to Mqanduli, Xhora, Idutywa, Butterworth, via East London, join R63 Komga, Bisho, King William's Town, join N2 Peddie, Grahamstown to Port Elizabeth and return
- 7.1.1.1 Siwalala Taxi Rank (Origin), Kambi AA (King Sabata Dalindyebo Rural) (Destination) ecbrcortd009(30014I3202WH00046663)From Umtata Taxi rank join R61 to Matshongwe, Kambi and return

## 6)

7.1.1.1 Umtata (Origin), Umtata (Destination) - ecbrcortd006(3100Ll3100Ll00046660)From Siwalala Taxi rank to any point within Umtata and return to Siwalala taxi rank

1) AOECORTL98301 2) MLULEKI NKWEBI 8312256484081	<ol> <li>P.OBOX 167, TSOLO, TSOLO, 5170 TSOLO UNCEDO SERVICE TAXI ASSOCIATION</li> </ol>
4) not available New OL	5) 1 x 15 (Seating)
6)	Gazette Number: ORT064NAT (06 Oct 2014)
7.1.) Proposed List of Routes	
7.1.1.) Minibus taxi-type service	
	Destination) - ecbrcortd083(3100L04209SS10046806)From Tsolo urg, Middleburg Cape, Hanover, Three Sisters, Beaufort West to
7.1.1.2. Tsolo (Origin), Johannesburg Other (Johannesburg So Tsolo taxi rank to Sterkspruit, Wepenaar, Lady Brand, S	uth) (Destination) - ecbrcortd084(3100L012059J10046807)From Senegal, Vereeniging to Johannesburg and return.
7.1.1.3. Tsolo (Origin), Tsolo (Destination) - ecbrcortd064(3100 return	0L03100L000046766)From Tsolo taxi rank to point within Tsolo and
7.1.1.4. Tsolo (Origin), Tsolo (Destination) - ecbrcortd065(3100 to Jokweni, Tankini, Mhlakulo, Bafazi, Lurasini, Gotyibe	0L03100L000046767)From Tsolo taxi rank to loacations along N2 eni, Maqatyeni, Sibangweni and return.
7.1.1.5. Tsolo (Origin), Port St Johns (Destination) - ecbrcortd0 Umtata along R61 to Libode, Ntlaza, Port St. Johns and	
7.1.1.6. Tsolo (Origin), Matyeba AA (Mhlontlo Rural) (Destination to Tyeni, Xabane, Lower Mjika, Matyeba, Lucingweni, I	on) - ecbrcortd067(3100L03203V300046769)From Tsolo taxi rank Mpindweni, Ncambedlana and return.
7.1.1.7. Tsolo (Origin), Umtata (Destination) - ecbrcortd068(310 Nomhala, Lujecweni, Majaba, Mpoza, Ncembu, Langer	, , , , , , , , , , , , , , , , , , , ,
	00L03100CE10046771)From Tsolo taxi rank to Bijolo, Manka, enka, Junction Mthembu, Ladini, Ntlangeni, Adons, Mtshemla, u, Hopedale, Potjies, Mbidlana, Chebenca location, Maclear and

- 7.1.1.9. Tsolo (Origin), St Cathberts AA (Mhlontlo Rural) (Destination) ecbrcortd070(3100L03203US00046772)From Tsolo taxi rank to Bijolo, Gotsi, Mayaluleni, Beledale, Nomadolo, St Cuthbert's and return.
- 7.1.1.1 Tsolo (Origin), Kokstad (Destination) ecbrcortd071(3100L021009Z10046773)From Tsolo taxi rank join N2 to Qumba, Mount Frere, Mount Ayliff, Kokstad and return
- 7.1.1.1 Tsolo (Origin), Qumbu (Destination) ecbrcortd072(3100L03100NG00046774)From Tsolo taxi rank join N2 to Qanda, Haltini, Mbokothwana, Tsitsa, Ncalukeni, Mvumelwano, Qumbu and return.
- 7.1.1.1 Tsolo (Origin), Matatiele (Destination) ecbrcortd073(3100L02100D510046775)From Tsolo taxi rank, Maclear, Mount Fletcher, Matatiele and return.
- 7.1.1.1 Tsolo (Origin), East London (East London) (Destination) ecbrcortd074(3100L0320AEU10046776)From Tsolo taxi rank join N2 to Umtata, Idutywa, Butterworth, Nciba to East London and return.
- 7.1.1.1 Tsolo (Origin), Sterkspruit (Destination) ecbrcortd075(3100L03100K110046777)From Tsolo taxi rank to Maclear, Ugie, Elliot, Barkly East, Sterkspruit and return.
- 7.1.1.1 Tsolo (Origin), Johannesburg Other (Johannesburg South) (Destination) ecbrcortd076(3100L012059J10046778)From Tsolo taxi rank to Maclear, Barkly East, Aliwal North via Bloemfontein, join N1 to Johannesburg and return.
- 7.1.1.1 Tsolo (Origin), Johannesburg Other (Johannesburg South) (Destination) ecbrcortd077(3100L012059J10046779)From Tsolo taxi rank join N2 to Umzimkhulu at Weza junction via Pietermaritzburg to Johannesburg and return.
- 7.1.1.1 Tsolo (Origin), Rustenburg (Destination) ecbrcortd078(3100L06100IN10046780)From Tsolo taxi rank to join N1 and later R30 to Rustenburg and return
- 7.1.1.1 Tsolo (Origin), Durban Metro (Destination) ecbrcortd079(3100L021004R10046802)Ftom Tsolo taxi rank join N2 to Durban (South Coast Route) and return.

- 7.1.1.1 Tsolo (Origin), Pietermaritzburg (PMB/Msunduzi) (Destination) ecbrcortd080(3100L022068T10046803)From Tsolo taxi rank join N2 to Umzimkhulu route at Weza junction to Pietermaritzburg and return.
- 7.1.1.2 Tsolo (Origin), Cape Town CBD (City of Cape Town) (Destination) ecbrcortd081(3100L04209SS10046804)From Tsolo taxi rank, join N2 pass King William's Town, Peddie, Port Elizabeth, Mosselbay, Cape Town and return.
- 7.1.1.2 Tsolo (Origin), Cape Town CBD (City of Cape Town) (Destination) ecbrcortd082(3100L04209SS10046805)From Tsolo taxi rank along R61 to Queenstown, Graaff Reinet, Laingsburg, Cape Town and return.

1) AOECORTL98303 2) Fundiswa Constance Milisi	3) Main Street, Tsolo, Tsolo, 5170 TSOLO UNCEDC
5710150182086	SERVICE TAXI ASSOCIATION
4) not available New OL	5) 1 x 15 (Seating)
6)	Gazette Number: ORT064NAT (06 Oct 2014)

7.1.1.) Minibus taxi-type service

- 7.1.1.1. Tsolo (Origin), Tsolo (Destination) ecbrcortd064(3100L03100L000046766)From Tsolo taxi rank to point within Tsolo and return
- 7.1.1.2. Tsolo (Origin), Kokstad (Destination) ecbrcortd071(3100L021009Z10046773)From Tsolo taxi rank join N2 to Qumba, Mount Frere, Mount Ayliff, Kokstad and return
- 7.1.1.3. Tsolo (Origin), Qumbu (Destination) ecbrcortd072(3100L03100NG00046774)From Tsolo taxi rank join N2 to Qanda, Haltini, Mbokothwana, Tsitsa, Ncalukeni, Mvumelwano, Qumbu and return.
- 7.1.1.4. Tsolo (Origin), Matatiele (Destination) ecbrcortd073(3100L02100D510046775)From Tsolo taxi rank, Maclear, Mount Fletcher, Matatiele and return.
- 7.1.1.5. Tsolo (Origin), East London (East London) (Destination) ecbrcortd074(3100L0320AEU10046776)From Tsolo taxi rank join N2 to Umtata, Idutywa, Butterworth, Nciba to East London and return.
- 7.1.1.6. Tsolo (Origin), Sterkspruit (Destination) ecbrcortd075(3100L03100K110046777)From Tsolo taxi rank to Maclear, Ugie, Elliot, Barkly East, Sterkspruit and return.
- 7.1.1.7. Tsolo (Origin), Johannesburg Other (Johannesburg South) (Destination) ecbrcortd076(3100L012059J10046778)From Tsolo taxi rank to Maclear, Barkly East, Aliwal North via Bloemfontein, join N1 to Johannesburg and return.
- 7.1.1.8. Tsolo (Origin), Johannesburg Other (Johannesburg South) (Destination) ecbrcortd077(3100L012059J10046779)From Tsolo taxi rank join N2 to Umzimkhulu at Weza junction via Pietermaritzburg to Johannesburg and return.
- 7.1.1.9. Tsolo (Origin), Rustenburg (Destination) ecbrcortd078(3100L06100IN10046780)From Tsolo taxi rank to join N1 and later R30 to Rustenburg and return
- 7.1.1.1 Tsolo (Origin), Durban Metro (Destination) ecbrcortd079(3100L021004R10046802)Ftom Tsolo taxi rank join N2 to Durban (South Coast Route) and return.
- 7.1.1.1 Tsolo (Origin), Pietermaritzburg (PMB/Msunduzi) (Destination) ecbrcortd080(3100L022068T10046803)From Tsolo taxi rank join N2 to Umzimkhulu route at Weza junction to Pietermaritzburg and return.
- 7.1.1.1 Tsolo (Origin), Cape Town CBD (City of Cape Town) (Destination) ecbrcortd081(3100L04209SS10046804)From Tsolo taxi rank, join N2 pass King William's Town, Peddie, Port Elizabeth, Mosselbay, Cape Town and return.
- 7.1.1.1 Tsolo (Origin), Cape Town CBD (City of Cape Town) (Destination) ecbrcortd082(3100L04209SS10046805)From Tsolo taxi rank along R61 to Queenstown, Graaff Reinet, Laingsburg, Cape Town and return.
- 7.1.1.1 Tsolo (Origin), Cape Town CBD (City of Cape Town) (Destination) ecbrcortd083(3100L04209SS10046806)From Tsolo taxi rank to Elliot, Indwe, Dordrecht, Molteno, Steynsburg, Middleburg Cape, Hanover, Three Sisters, Beaufort West to Cape Town and return.
- 7.1.1.1 Tsolo (Origin), Maclear (Destination) ecbrcortd069(3100L03100CE10046771)From Tsolo taxi rank to Bijolo, Manka, Nqambane, Bhobho, Somerville, St Augustines, Ntywenka, Junction Mthembu, Ladini, Ntlangeni, Adons, Mtshemla, Dlokweni, Malinge, Khwatsha, Emtini, Caweni, Nobuntu, Hopedale, Potjies, Mbidlana, Chebenca location, Maclear and return.
- 7.1.1.1 Tsolo (Origin), St Cathberts AA (Mhlontlo Rural) (Destination) ecbrcortd070(3100L03203US00046772)From Tsolo taxi rank to Bijolo, Gotsi, Mayaluleni, Beledale, Nomadolo, St Cuthbert's and return.

- 7.1.1.1 Tsolo (Origin), Johannesburg Other (Johannesburg South) (Destination) ecbrcortd084(3100L012059J10046807)From Tsolo taxi rank to Sterkspruit, Wepenaar, Lady Brand, Senegal, Vereeniging to Johannesburg and return.
- 7.1.1.1 Tsolo (Origin), Tsolo (Destination) ecbrcortd065(3100L03100L000046767)From Tsolo taxi rank to loacations along N2 to Jokweni, Tankini, Mhlakulo, Bafazi, Lurasini, Gotyibeni, Maqatyeni, Sibangweni and return.
- 7.1.1.1 Tsolo (Origin), Port St Johns (Destination) ecbrcortd066(3100L03100HF10046768)From Tsolo taxk rank join N2 to Umtata along R61 to Libode, Ntlaza, Port St. Johns and return.
- 7.1.1.2 Tsolo (Origin), Matyeba AA (Mhlontlo Rural) (Destination) ecbrcortd067(3100L03203V300046769)From Tsolo taxi rank to Tyeni, Xabane, Lower Mjika, Matyeba, Lucingweni, Mpindweni, Ncambedlana and return.
- 7.1.1.2 Tsolo (Origin), Umtata (Destination) ecbrcortd068(3100L03100L110046770)From Tsolo Taxi rank to Nqambane, Nomhala, Lujecweni, Majaba, Mpoza, Ncembu, Langeni to Umtata and return.

1) AOECORTL98304 2) Loyiso Nxele 7910135672080	<ol> <li>Shukushukuma Cafe, Box 857, Umtata, 5099 UMTATA TAXI OWNERS ASSOCIATION</li> </ol>
4) not available New OL	5) 1 x 9 (Seating)
6)	Gazette Number: ORT064NAT (06 Oct 2014)

- 7.1.1.) Minibus taxi-type service
- 7.1.1.1. Umtata (Origin), Umtata (Destination) ecbrcortd386(3100Ll3100Ll00048037)From Golden Egg Taxi rank join N2 to Maweleni, turn left to Mandlovini, to Emaholweni, drop off and pick up via the same route.
- 7.1.1.2. Umtata (Origin), Umtata (Destination) ecbrcortd380(3100Ll3100Ll00048038)From Golden Egg Taxi rank join N2 to Qweqwe, Payne, proceed to Maweleni, New Town to Upper Qweqwe, proceed to Centuli, turn back to Mthentu, Mzinya, Mbashe drop off and pick up via the same route.
- 7.1.1.3. Umtata (Origin), Umtata (Destination) ecbrcortd385(3100Ll3100Ll3100Ll00048039)From Golden Egg Taxi rank join N2 to Xugxwala, turn right to Mqekezweni, turn left to Julukuqu, Mpikwana, Gxwalubomvu, turn left to Msana, drop off and pick up via the same route.
- 7.1.1.4. Umtata (Origin), Umtata (Destination) ecbrcortd383(3100Ll3100Ll00048040)From Golden Egg Taxi rank join N2, proceed to Ematyeni Engqina to Lukhwethu, China, Mkhweza to Daligugu, drop off and pick up via same route.
- 7.1.1.5. Umtata (Origin), Umtata (Destination) ecbrcortd379(3100Ll3100Ll00048041)From Golden Egg Taxi rank join N2, turn left at first robots to Southern wood, proceed to Weirs Cash and Carry junction to Metro, turn to Ostrich, proceed to Kuyasa, turn left to Vulindlela Heights, Pick and Pay, Falcon Street, Distillers to King Fish, turn to Flamingo drive, to Ntsasa, drop off and pick up via same route.
- 7.1.1.6. Umtata (Origin), Umtata (Destination) ecbrcortd377(3100Ll3100Ll00048042)From Golden Egg Taxi rank join N2, turn left to Southern Wood, proceed to Ezintsimbini to main circle, drop off and pickk up via the same route.
- 7.1.1.7. Umtata (Origin), Umtata (Destination) ecbrcortd378(3100Ll3100Ll3100Ll00048043)From Golden Egg Taxi rank join Nto Mthatha General Hospital, proceed to Fort Gale, straight to Sissons Street to Nelson Mandela Hospital back to Myezo and Unitra, drop off and pick up via same route.
- 7.1.1.8. Umtata (Origin), Umtata (Destination) ecbrcortd376(3100Ll3100Ll00048044)From Golden Egg Taxi rank join Qokolweni road, turn right to Tesco drive in Emasoka, turn to Emergency via Sun City proceed to Jam Alley, Jejane, Elityeni, turn right to Sopia, drop off and pick up via the same route.
- 7.1.1.9. Umtata (Origin), Umtata (Destination) ecbrcortd353(3100Ll3100Ll3100Ll00048045)From Mamela Taxi Rank join R61 Efata start to drop to following stops: Cicira, KwaSimango, Noluthando, KwaDosi, Emajonini, Ross, Erangeni, Ngcenganestop, Gqabata and back to town (pick the passengers)
- 7.1.1.1 Umtata (Origin), Umtata (Destination) ecbrcortd352(3100Ll3100Ll00048046)From Mamela Taxi Rank join R61 to Baziya start to drop to the following stops: Ngqunge stop, Mampingeni, Sigubudu, Makaula, Biziya Mission, Jungqe, Choghlan and back to town (pick passengers)
- 7.1.1.1 Umtata (Origin), Umtata (Destination) ecbrcortd355(3100Ll3100Ll00048047)From Mamela Taxi Rank join R61 to Kambi start to drop to the following stops: Ezihagwini, Lusaka, Noluthando, Matshongwe stop, and back to town (pick the passengers)
- 7.1.1.1 Umtata (Origin), Umtata (Destination) ecbrcortd350(3100Ll3100Ll00048048)From Mamela Taxi Rank join R61 to Kwarini, Xongora, Ntilini, Tungwana, Makamba, Dwaleni, Konqeni, Sabe stop and pick and drop passengers to town.

- 7.1.1.1 Umtata (Origin), Umtata (Destination) ecbrcortd351(3100Ll3100Ll3100Ll30048049)From Mamela Taxi Rank join R61 to Langeni start to drop to the following stops Tabase, Venkileni, Nombewu, Skrobeni, Lwandlana stop, Gqogqorha, Mpafane and back to town (pick the passengers)
- 7.1.1.1 Umtata (Origin), Umtata (Destination) ecbrcortd347(3100Ll3100Ll3100Ll00048050)From Mamela Taxi Rank join R61 to Maranisini Clinic, Radebe stop, Mavis, Komkhulu, Joyi, Mangisa, Matankini, Passage, Emangcwabeni, Siphambuka, and pick and drop passengers back to town.
- 7.1.1.1 Umtata (Origin), Umtata (Destination) ecbrcortd356(3100Ll3100Ll00048051)From Mamela Taxi Rank join R61 to Mbozisa start to drop to the following stops: Ntlanzi, Sigangeni, kwaNdungwana, Baziya forest and Mbozisa and back to town (pick the passengers).
- 7.1.1.1 Umtata (Origin), Umtata (Destination) ecbrcortd366(3100Ll3100Ll00048055)From Mthatha CBD area, turn left into N2, proceed straight by N2 road, left turn by the N2 traffic lights, join John Beer drive, proceed until you reach Gladys King Junior Secondary School, come back with the same route back to the traffic lights and join N2 back to Mthatha.
- 7.1.1.1 Umtata (Origin), Umtata (Destination) ecbrcortd367(3100Ll3100Ll00048056)From Mthatha CBD area, turn left into N2, proceed straight by N2 road, right turn by the N2 traffic lights, join Gerald Hawke's street, go straight and pass Hill Crest, join Mnyamanzi Street at Hillcrest Extenion, proceed straight to Maydene Farm and come back using the same route, join N2 to Mthatha.
- 7.1.1.1 Umtata (Origin), Umtata (Destination) ecbrcortd368(3100Ll3100Ll00048057)From Mthatha CBD area, turn left into N2, proceed straight by N2 road, turn left after bridge mtors, proceed straight to Fifth Avenue and you join N2 from Durban coming back to Umthatha
- 7.1.1.1 Umtata (Origin), Umtata (Destination) ecbrcortd369(3100Ll3100Ll00048058)From Mthatha North Crest rank, turn left at the Kentucky robots, join N2 from Durban pass robots on the N2, turn left after robots join Nqadu road, go straight to Phase 1, Phase 2, Phase 3 and come back again to join the John Beer Drive to the robots, join N2 from Durban back to town.
- 7.1.1.2 Siwalala Taxi Rank (Origin), Mqanduli (Destination) ecbrcortd024(30014l3100EK00046708)From Umtata main taxi rank along N2 to Idutywa and turn'left at Viedgesville to Mqanduli and return
- 7.1.1.2 Umtata (Origin), Umtata (Destination) ecbrcortd346(3100Ll3100Ll00048027)From Mamela Taxi Rank join R61 to Chris Hani stop at No 6 turn up to Ultra City junction stop, Zibaya, Lusanda, Lindile back to join R61 turn left to Bedford Hospital, pick Drop passengers and back to town with passengers
- 7.1.1.2 Umtata (Origin), Umtata (Destination) ecbrcortd375(3100Ll3100Ll00048036)From Golden Egg Taxi rank join N2 to Holiday Inn, Enkulukweni, Ultra City, South Ridge (Turn left to South ridge), Sidwadwa, College, Amendu, Manpower, turn right to Upper Zimbane, Mpukwedlada, Bam Ekoneni, Eskolweni, turn right to Dalubuhle, Tip Top, Eskolweni, Eposini, Tripple Six, Emangcwabeni, turn right to Cash Build, ZamaZama to Capital, Enkontyweni, drop off and pick up, return via same route.
- 7.1.1.2 Umtata (Origin), Umtata (Destination) ecbrcortd382(3100Ll3100Ll00048034)From Golden Egg Taxi rank join N2 proceed to Bityi, Mqekezweni, to Julukuqu to Tyelebana, turn left to Malindi, drop off and pick up return via same route.
- 7.1.1.2 Umtata (Origin), Umtata (Destination) ecbrcortd381(3100Ll3100Ll30048033)From Golden Egg Taxi rank join N2 proceed straight, turn left to Ngweni, Sakhela to Madondile, turn left to Joko, to Mvezo, drop off and pick up via the same route.
- 7.1.1.2 Umtata (Origin), Umtata (Destination) ecbrcortd345(3100Ll3100Ll00048026)From Mamela Taxi Rank join R61 to Slovo Park drop: Ematyeni stop, Slovo Gate, Mtheleli stop, Koyana stop, Mjulwa stop, Maqondana stop, Circle stop back to town (pick up passengers)
- 7.1.1.2 Umtata (Origin), Umtata (Destination) ecbrcortd344(3100Ll3100Ll00048025)From Mamela Taxi Rank join R61 to to Mandela Park, start to drop to the following stops: Ezinkunini, Ezigusheni, turn left to Mandela, JJ stop, Funda stop, Paraffin, Emaggirheni stop, Fix Stop, Datyana Stop, Circle and back to town (pick up passengers)
- 7.1.1.2 Umtata (Origin), Umtata (Destination) ecbrcortd343(3100Ll3100Ll00048024)From Mamela Taxi Rank join R61 to Police Camp, Central, Fort Gale, Nelson Mandela Hospital and pick up and drop passengers back to town.
- 7.1.1.2 Umtata (Origin), Umtata (Destination) ecbrcortd374(3100Ll3100Ll00048032)From Circus Triangle Taxi rank, join R61 to Ngqeleni and then turn right to T30 before Buntingville bridge, turn right to Mandlovini and start to drop off and pick up the following: Ndindimeni, Mandlovini and turn back to town in kwaNtsaka via the same route.
- 7.1.1.2 Umtata (Origin), Umtata (Destination) ecbrcortd357(3100Ll3100Ll00048059)From Ngangelizwe, Ikwezi, Waterfall taxi sub-rank with passengers to any point within Umtata dropping down and picking passengers, dropping down and picking up passengers on the way back.

- 7.1.1.3 Umtata (Origin), Umtata (Destination) ecbrcortd358(3100Ll3100Ll00048060)From Ngangelizwe, Ikwezi, Waterfall taxi sub-rank with passengers to locations along N2, dropping down and picking up passengers at Southernwood, Zimbane Valley, Eskom, Unitra, Hospital and Transkei college and return back with passengers, dropping down and picking up passengers on the way to the sub-rank.
- 7.1.1.3 Siwalala Taxi Rank (Origin), Siwalala Taxi Rank (Destination) ecbrcortd359(30014l30014l00048061)From Umtata main rank up to York Road, turn right Nelson Mandela Drive, Pass Umtata General Hospital, Myezo, Holiday Inn, Old Nkululekwani and drive through Ultra City to Lindile area and back to Umtata Taxi Rank (dropping off and picking up the same route).
- 7.1.1.3 Siwalala Taxi Rank (Origin), Umtata (Destination) ecbrcortd361(30014l3100Ll00048062)From Umtata main rank up to York Road, turn right Nelson Mandela Drive, Pass Umtata General Hospital, Myezo, Holiday Inn, Old Nkululekwani and drive through Ultra City and turn to Old Payne (drop off and pick up)
- 7.1.1.3 Siwalala Taxi Rank (Origin), Umtata (Destination) ecbrcortd364(30014I3100LI00048063)From Umtata main rank up to York Road, turn right Nelson Mandela Drive, Pass Umtata General Hospital, Myezo, Holiday Inn, Old Nkululekwani, pass Ultra City, Payne to Qweqwe, turn right to Luthuthu and return with the same route (drop off and pick up)
- 7.1.1.3 Siwalala Taxi Rank (Origin), Umtata (Destination) ecbrcortd363(30014I3100Ll00048064)From Umtata main rank up to York Road, turn right Nelson Mandela Drive, Pass Umtata General Hospital, Myezo, Holiday Inn, Old Nkululekwani. Pass Umtata city and turn right to Old Payne (drop off and return with the same route)
- 7.1.1.3 Siwalala Taxi Rank (Origin), Umtata (Destination) ecbrcortd365(30014l3100Ll00048065)From Umtata main rank up to York Road, turn right Nelson Mandela Drive, Pass Umtata General Hospital, Myezo, Holiday Inn, Qewqwe and turn left at Maweleni bus stop to Ntshele Location and turn back o the same route (drop off and pick up).
- 7.1.1.3 Siwalala Taxi Rank (Origin), Umtata (Destination) ecbrcortd362(30014l3100Ll00048066)From Umtata main rank up to York Road, turn right Nelson Mandela Drive, Pass Umtata General Hospital, through Myezo, Holiday Inn, new Payne, Ngxubevange, (drop off and pick up) turn back on the same route.
- 7.1.1.3 Siwalala Taxi Rank (Origin), Umtata (Destination) ecbrcortd360(30014l3100Ll00048067)From Umtata main rank up to York Road, turn right Nelson Mandela Drive, to Ultra City, turn left, pass Eastern Cape Technikon after facility turn right to New Payne (drop off and pick up)
- 7.1.1.3 Siwalala Taxi Rank (Origin), Durban CBD (Durban Metro) (Destination) ecbrcortd038(30014l2206LS10046728)From Umtata main taxi rank along N2 to Durban (South Coast route) and return
- 7.1.1.3 Umtata (Origin), Umtata (Destination) ecbrcortd373(3100Ll3100Ll00048031)From Circus Triangle Taxi rank, join R61 to Ngobozi and turn right across the bridge and pick up to the following stops: Tankini, Makalini, Mbulelo and Ntaphane via the same route.
- 7.1.1.4 Umtata (Origin), Umtata (Destination) ecbrcortd371(3100Ll3100Ll00048030)From Circus Triangle Taxi rank, join R61 to Misty Mount and start to drop off and pick up to the following stops: Lubobeni, Morrisson, St Patricks, Nkawukazi, Mazetsheni, Songqengga, Nkosazan, Wholesale and return back via the same route.
- 7.1.1.4 Umtata (Origin), Umtata (Destination) ecbrcortd370(3100Ll3100Ll00048029)From Circus Triangle Taxi rank, join R61 to Corana and start to drop off and pick up to the following stops: Ntloko, Joyce, Vuma, Ngebulana, Ntongana, Ndlelembini and return back to Nggeleni junction via the same route.
- 7.1.1.4 Umtata (Origin), Umtata (Destination) ecbrcortd354(3100Ll3100Ll00048052)From Mamela Taxi Rank join R61 to Mpeko start to drop the following stops: Kaplan, Tshemese, KwaNcokazi, kwaMadosini, eClinic, kuGontyo, eBuntu, Centuli and back to town (pick the passengers)
- 7.1.1.4 Umtata (Origin), Umtata (Destination) ecbrcortd348(3100Ll3100Ll00048053)From Mamela Taxi Rank join R61 to Ntshangase, Nkotana stop and pick and drop passengers back to town.
- 7.1.1.4 Umtata (Origin), Umtata (Destination) ecbrcortd349(3100Ll3100Ll00048054)From Mamela Taxi Rank join R61 to Sgubudu stop, KwaLufefeni, Ezimeyileni, Xaba, Mcothi, Cimela, Pumalishwa, KwaMajezi, Ntsebebacile, kuG, Emajola, Mpandela and pick and drop passengers to town.
- 7.1.1.4 Siwalala Taxi Rank (Origin), Rustenburg (Destination) ecbrcortd037(30014l6100lN10046727)From Umtata main taxi rank along N2 and join route to Kokstad and pass through Kokstad and Bulwa to join N3 and go via Johannesburg to Rustenburg and return (no passengers to be picked up en route)
- 7.1.1.4 Siwalala Taxi Rank (Origin), Johannesburg Other (Johannesburg South) (Destination) ecbrcortd036(30014I12059J10046726)From Umtata main taxi rank along N2 and join route to Umzimkhulu at Weza junction via Pietermaritzburg to Johannesburg and return (no passengers to be picked up en route)
- 7.1.1.4 Siwalala Taxi Rank (Origin), Rustenburg (Destination) ecbrcortd035(30014I12059J10046724)From Umtata main taxi

rank along R61 to Engcobo join the route to Elliot, Barkley East, Aliwal North bypass Bloemfontein join N1 and later R30 to Rustenburg (no passengers to be picked up en route)

- 7.1.1.4 Siwalala Taxi Rank (Origin), Johannesburg Other (Johannesburg South) (Destination) ecbrcortd034(30014I12059J10046723)From Umtata main taxi rank along R61 to Engcobo, Queenstown, Aliwal North, via Bloemfontein, join N1 to Johannesburg. (no passengers to be picked up en route)
- 7.1.1.4 Siwalala Taxi Rank (Origin), Umzimkulu (Destination) ecbrcortd033(30014I3100LL10046722)From Umtata main taxi rank along N2 and turn left at Weza to Umzimkhulu and return (no passengers to be picked up en route)
- 7.1.1.5 Siwalala Taxi Rank (Origin), Matatiele (Destination) ecbrcortd032(30014l2100D510046721)From Umtata main taxi rank along N2 and turn left to join R56 to Matatiele and return (no passengers to be picked up en route)
- 7.1.1.5 Siwalala Taxi Rank (Origin), Bizana (Destination) ecbrcortd031(30014l31001F10046720)From Umtata main taxi rank along N2 turn right at Phakade Junction towards Magusheni and turn left at Magusheni to Bizana and return (no passengers to be picked up en route)
- 7.1.1.5 Siwalala Taxi Rank (Origin), Mount Frere (Destination) ecbrcortd030(30014l3100O310046719)From Umtata main taxi rank along Nr to Mount Frere and return (no passengers to be picked up en route)
- 7.1.1.5 Siwalala Taxi Rank (Origin), Umtata NU (King Sabata Dalindyebo Rural) (Destination) ecbrcortd023(30014l3202US00046706)From Umtata main Taxi Rank to locations along N2 to Sibangweni, Maqanyeni, Gotyibeni, Lurasini, Bafazi, Mhlakulo, Tankini and Jojweni and back to Umtata main Taxi Rank
- 7.1.1.5 Siwalala Taxi Rank (Origin), Siwalala Taxi Rank (Destination) ecbrcortd022(30014l30014l00046705)From Umtata Main Taxi Rank to any point within Umtata and return back to main rank
- 7.1.1.5 Siwalala Taxi Rank (Origin), Cape Town CBD (City of Cape Town) (Destination) ecbrcortd018(30014I4209SS10046674)From Umtata Taxi Rank join R61 to Engcobo, Cofimvaba, Queenstown turn left join R61 to Tarkastad, Cradock, Graaff Reinet, via Aberdeen, Beaufort West turn left join in Lower Ramra, Laingsburg, Touws River, Worcester, Paarl to Cape Town and return
- 7.1.1.5 Siwalala Taxi Rank (Origin), Cape Town CBD (City of Cape Town) (Destination) ecbrcortd017(30014l4209SS10046673)From Umtata Taxi Rank along N2 join R63 Komga, King William's Town, join N2 Peddie, Grahamstown to Port Elizabeth, Humansdorp, Plettenberg Bay, Knysna, George, Mossel Bay, Riversdale, Swellendam, Strank to Cape Town and return
- 7.1.1.5 Siwalala Taxi Rank (Origin), Pietermaritzburg (PMB/Msunduzi) (Destination) ecbrcortd016(30014l22068T10046672)From Umtata Taxi Rank along N2 to join Umzimkhulu route at Weza Junction to Pietermaritzburg and return
- 7.1.1.5 Umtata (Origin), Umtata (Destination) ecbrcortd372(3100Ll3100Ll00048028)From Circus Triangle Taxi rank, join R61 to Buntingville and turn right to join T30 and start drop off and pick up to the following stops: Two Trees, Mhlana, MaMpondo, Ndamase S.S.S. and return back at Nimhi stop via the same route.
- 7.1.1.5 Umtata (Origin), Umtata (Destination) ecbrcortd384(3100Ll3100Ll00048035)From Golden Egg Taxi rank join N2 proceed to Mthentu, turn right to Ndibela, Krune, drop off and pick up via the same route.
- 7.1.1.6 Siwalala Taxi Rank (Origin), Engcobo (Destination) ecbrcortd029(30014l31005D10046718)From Umtata Main Taxi Rank to Engcobo Taxi Rank and return (no passengers to be picked up en route)
- 7.1.1.6 Siwalala Taxi Rank (Origin), Butterworth (Destination) ecbrcortd028(30014l31002F10046716)From Umtata Main Taxi Rank along N2 to Butterworth and return (no passengers to be picked up en route)
- 7.1.1.6 Siwalala Taxi Rank (Origin), Idutywa (Destination) ecbrcortd027(30014I31008B10046715)From Umtata Main Taxi Rank along N2 to Idutywa and return. (no passengers to be picked up en route)
- 7.1.1.6 Umtata (Origin), Port St Johns (Destination) ecbrcortd026(3100Ll3100HF10046714)From Umtata Circus Triangle Rank along R61 to Port St. Johns and return
- 7.1.1.6 Umtata (Origin), Libode (Destination) ecbrcortd025(3100Ll3100BW10046709)From Umtata Circus Triangle rank along R61 to Libode and Ntlaza Hospital and return
- 7.1.1.6 Siwalala Taxi Rank (Origin), Durban Metro (Destination) ecbrcortd039(30014l21004R10046729)From Umtata main taxi rank along N2 to join a route to Pietermaritzburg at Weza junction to Durban via Pietermaritzburg and return

1) AOECORTL98305 2) L KHOHLI 6903256063081

3) 8 ELLIOT CWELE ST, SOUTHRIDGE PARK, UMTATA,

5100 UMTATA UNCEDO SERVICE TAXI ASSOCIATION 5) 1 x 13 (Seating) Gazette Number: ORT064NAT (06 Oct 2014)

4) not available New OL

6)

7.1.) Proposed List of Routes

- 7.1.1.) Minibus taxi-type service
- 7.1.1.1. Umtata (Origin), Qokolweni AA (King Sabata Dalindyebo Rural) (Destination) ecbrcortd267(3100Ll3202WL00047725)From Siwalala Taxi rank along locations to Qokolweni (drop off and pick up) and return via same route.
- 7.1.1.2. Siwalala Taxi Rank (Origin), Johannesburg Other (Johannesburg South) (Destination) ecbrcortd247(30014I12059J10047353)From Umtata taxi rank, join N2 to Qumbu, Mount Frere, Mount Ayliff, Kokstad, Swartberg, Underberg, Bouloa, Join N3, Mooirivier, Escort, Ladysmith, Harrismith, Warden, Villiers, Heidelburg, Boksburg to Johannesburg (drop off and pick up) and return via the same route.
- 7.1.1.3. Siwalala Taxi Rank (Origin), Umtata NU (King Sabata Dalindyebo Rural) (Destination) ecbrcortd023(30014I3202US00046706)From Umtata main Taxi Rank to locations along N2 to Sibangweni, Maqanyeni, Gotyibeni, Lurasini, Bafazi, Mhlakulo, Tankini and Jojweni and back to Umtata main Taxi Rank
- 7.1.1.4. Siwalala Taxi Rank (Origin), Johannesburg Other (Johannesburg South) (Destination) ecbrcortd021(30014I12059J10046677)From Umtata Taxi Rank join N2 to Qumbu, Mr Frere, Mt Ayliff, via Kokstad to Umzimkhulu, Ixopo, Richmond, Pietermaritzburg, join N3 to Mooirivier, Escort, Ladysmith, Harrismith, Warden, Villiers, Heidelburg, Boksburg to Johannesburg and return
- 7.1.1.5. Siwalala Taxi Rank (Origin), Rustenburg (Destination) ecbrcortd020(30014I6100IN10046676)From Umtata Taxi Rank join R61 to Engcobo join R50 to Elliot, Barkley East, Sterkspruit, Zastron, Wepenar, Dewetsdorp, Bloemfontein,Bramfort, Theunissen, Welkom, Odendaalsrus, Bothaville, Orkney, Klerksdorp, Ventersdorp, Derby, Rustenburg and return
- 7.1.1.6. Siwalala Taxi Rank (Origin), Johannesburg Other (Johannesburg South) (Destination) ecbrcortd019(30014I12059J10046675)From Umtata Taxi Rank join R61 to Engcobo, Cofimvaba, Queenstown, join N6 to Jamestown, Aliwal North, Rouxville, Smithfield, Redersburg, Bloemfontein, join N1 Ventersburg, Winburg, Kroonstad, Vereeniging to Johannesburg and return
- 7.1.1.7. Siwalala Taxi Rank (Origin), Cape Town CBD (City of Cape Town) (Destination) ecbrcortd018(30014I4209SS10046674)From Umtata Taxi Rank join R61 to Engcobo, Cofimvaba, Queenstown turn left join R61 to Tarkastad, Cradock, Graaff Reinet, via Aberdeen, Beaufort West turn left join in Lower Ramra, Laingsburg, Touws River, Worcester, Paarl to Cape Town and return
- 7.1.1.8. Siwalala Taxi Rank (Origin), Cape Town CBD (City of Cape Town) (Destination) ecbrcortd017(30014l4209SS10046673)From Umtata Taxi Rank along N2 join R63 Komga, King William's Town, join N2 Peddie, Grahamstown to Port Elizabeth, Humansdorp, Plettenberg Bay, Knysna, George, Mossel Bay, Riversdale, Swellendam, Strank to Cape Town and return
- 7.1.1.9. Siwalala Taxi Rank (Origin), Pietermaritzburg (PMB/Msunduzi) (Destination) ecbrcortd016(30014l22068T10046672)From Umtata Taxi Rank along N2 to join Umzimkhulu route at Weza Junction to Pietermaritzburg and return
- 7.1.1.1 Siwalala Taxi Rank (Origin), Durban Metro (Destination) ecbrcortd015(30014I21004R10046671)From Umtata Taxi Rank join N2 via Kokstad, Harding, Margate, Port Shepstone, Hibberdene to Durban and return
- 7.1.1.1 Umtata (Origin), Kokstad (Destination) ecbrcortd014(3100Ll21009Z10046670)From Umtata join Nr to Tsolo, Maclear, via Ugie, Mt. Fletcher, Matatiele, Kokstad and return
- 7.1.1.1 Umtata (Origin), Ixopo (Destination) ecbrcortd013(3100Ll21008Q10046668)From Umtata join N2 to Qumbu, Mt Frere, Mt Ayliff via Kokstad to Umzimkulu, Ixopo and return
- 7.1.1.1 Siwalala Taxi Rank (Origin), Port Edward (Umtamvuma/Port Edward) (Destination) ecbrcortd012(30014I2206FG10046667)From Umtata taxi Rank join R61 to Libode, Ngqeleni, Port St Johns, Lusikisiki, Flagstaff, Bizana, Mzamba, Port Edward and return
- 7.1.1.1 Siwalala Taxi Rank (Origin), Zastron (Destination) ecbrcortd011(30014I7100N410046666)From Umtata Taxi Rank join R61 to Engcobo, Cofimvaba, Queenstown, join R50 to Elliot, Barkly East, Sterkspruit, Zastron and return
- 7.1.1.1 Siwalala Taxi Rank (Origin), Port Elizabeth (Destination) ecbrcortd010(30014l3100NP10046664)From Umtata Taxi rank join N2 to Mqanduli, Xhora, Idutywa, Butterworth, via East London, join R63 Komga, Bisho, King William's Town, join N2 Peddie, Grahamstown to Port Elizabeth and return

- 7.1.1.1 Siwalala Taxi Rank (Origin), Kambi AA (King Sabata Dalindyebo Rural) (Destination) ecbrcortd009(30014I3202WH00046663)From Umtata Taxi rank join R61 to Matshongwe, Kambi and return
- 7.1.1.1 Umtata (Origin), Umtata (Destination) ecbrcortd006(3100Ll3100Ll00046660)From Siwalala Taxi rank to any point within Umtata and return to Siwalala taxi rank

1) AOECORTL98528 2) Mandlenkosi Njivaza 7503126024088	3) EMANDLENI STORE. PO. BOX 600, MQANDULI, MQANDULI, 5080 MDANTSANE UNCEDO SERVICE TAXI ASSOCIATION
4) not available New OL	5) 1 x 15 (Seating)
6)	Gazette Number: ORT064NAT (06 Oct 2014)

7.1.1.) Minibus taxi-type service

- 7.1.1.1. East London Taxi Rank (Origin), COMMERCIAL (Quigney) (Via Point 1), North East Expressway (East London) (Via Point 2), N2 (East London) (Via Point 3), Butterworth (Destination) ecbrcad013(30012M31002F10043027)From authorized East London Rank, along Commercial Road, join Northeast Expressway, along N2 to Butterworth Taxi Rank and return
- 7.1.1.2. East London Taxi Rank (Origin), Idutywa (Destination) ecbrcad015(30012M31008B10043030)From authorized East London Rank, along Commercial Road, join Northeast Expressway, along N2 to Butterworth to Idutywa Rank and return.
- 7.1.1.3. East London Taxi Rank (Origin), Queenstown Taxi Rank (Destination) ecbrcad016(30012M30012K10043031)From authorized East London Rank to Commercial Road, left onto the North East Expressway, left at the Traffic Circle, along the N6 to authorized Queenstown Rank and return.
- 7.1.1.4. East London Taxi Rank (Origin), Queenstown Taxi Rank (Destination) ecbrcad017(30012M30012K10043032)From authorized East London Rank to Western Ave, left into Grenville Road, right onto the N2 to King Williams Town, along R346 to join N6, continue via Stutterheim and Cathcart, turn left into R345 to Whittlesea, along R67 to authorized Queenstown Rank and return.
- 7.1.1.5. East London Taxi Rank (Origin), Queenstown Taxi Rank (Destination) ecbrcad018(30012M30012K10043033)From authorized East London Rank to Western Ave, left into Grenville Road, right onto the N2 to King Williams Town, along R346 to join N6, continue via Stutterheim and Cathcart to authorized Queenstown Rank and return.
- 7.1.1.6. East London Taxi Rank (Origin), Port Alfred (Destination) ecbrcad019(30012M3100HC10043034)From authorized East London Rank, along R72 to authorized Port Alfred Rank and return
- 7.1.1.7. East London Taxi Rank (Origin), Fort Beaufort (Destination) ecbrcad020(30012M31005Q10043041)From authorized East London Rank to Western Ave, left into Grenville Road, right onto the N2 to King Williams Town, join R63 to authorized Fort Beaufort Rank and return.
- 7.1.1.8. East London Taxi Rank (Origin), Peddie (Destination) ecbrcad021(30012M3100GP10043042)From authorized East London Rank, along N2 to Peddie Rank and return.
- 7.1.1.9. East London Taxi Rank (Origin), Grahamstown (Destination) ecbrcad023(30012M31006E10043044)From authorized East London Rank to Western Ave, left into Grenville Road, right onto the N2 to authorized Grahamstown Rank and return.
- 7.1.1.1 East London Taxi Rank (Origin), Port Elizabeth (Destination) ecbrcad024(30012M3100NP10043046)From authorized East London Rank, along R72 via Port Alfred, then along N2 to authorized Port Elizabeth Rank and return.
- 7.1.1.1 East London Taxi Rank (Origin), Port Elizabeth (Destination) ecbrcad025(30012M3100NP10043047)From authorized East London Rank to Western Ave, left into Grenville Road, right onto the N2 to authorized Port Elizabeth Rank and return.
- 7.1.1.1 East London Taxi Rank (Origin), Cape Town Taxi Rank(Cape Town) (Destination) ecbrcad028(30012M4000WB10043050)From authorized East London Rank to Western Ave, left into Grenville Road, right onto the N2 to King Williams Town, join R63 via Fort Beaufort and Somerset East to N9, along N9 to Aberdeen, along R61 to Beaufort West, along N1 through Laingsburg and Paarl to authorized Cape Town Rank and return.
- 7.1.1.1 East London Taxi Rank (Origin), Siwalala Taxi Rank (Destination) ecbrcad029(30012M30014I10043051)From authorized East London Rank to Commercial Road, left into North East Expressway, right onto the N2 to authorized Umtata Rank and return.
- 7.1.1.1 East London Taxi Rank (Origin), Durban Taxi Rank (Destination) ecbrcad030(30012M20018410043052)From

authorized East London Rank to Commercial Road, left into North East Expressway, right onto the N2 to authorized Durban Rank and return.

- 7.1.1.1 East London Taxi Rank (Origin), Bloemfontein (Destination) ecbrcad031(30012M71001G10043053)From authorized East London Rank to Commercial Road, left onto the North East Expressway, left at the Traffic Circle, along the N6 to authorized Bloemfontein Rank and return.
- 7.1.1.1 East London Taxi Rank (Origin), Bloemfontein (Destination) ecbrcad032(30012M71001G10043054)From authorized East London Rank to Western Ave, left into Grenville Road, right onto the N2 to King Williams Town, along R346 to join N6, continue via Stutterheim to authorized Bloemfontein Rank and return.
- 7.1.1.1 East London Taxi Rank (Origin), Welkom (Destination) ecbrcad033(30012M7100MF10043055)From authorized East London Rank to Commercial Road, left onto the North East Expressway, left at the Traffic Circle, along the N6 to Bloemfontein, join R30 through Theunissen to authorized Welkom Rank and return.
- 7.1.1.1 East London Taxi Rank (Origin), Johannesburg Taxi Rank (Destination) ecbrcad035(30012M1000Z310043057)From authorized East London Rank to Commercial Road, left onto the North East Expressway, left at the Traffic Circle, along the N6 to Bloemfontein, join R30 through Welkom to Klerksdorp, join N12 via Potchefstroom, turn right to Carletonville, then right to authorized Johannesburg Rank and return.
- 7.1.1.1 Mdantsane (East London) (Origin), Embekweni (King Williams Town) (Destination) ecbrcad245(3204IW320AFZ00045082)From Mdantsane Rank, along N2 to King Williams Town, join R63 to Embekweni and return.
- 7.1.1.2 Mdantsane (East London) (Origin), Mdantsane (East London) (Destination) ecbrcad246(3204IW3204IW00045083)From authorized Mdantsane Rank, along Mdantsane Access Road to any authorized Taxi Rank/Taxi Stop in East London and return.
- 7.1.1.2 Mdantsane (East London) (Origin), Ilitha Township (Buffalo City Rural) (Destination) ecbrcad256(3204IW3204K400045097)From authorized Mdantsane Rank, along R102 to Ilitha/Ndevana and return.
- 7.1.1.2 Mdantsane (East London) (Origin), Berlin (East London) (Destination) ecbrcad258(3204IW3204K500045100)From authorized Mdantsane Rank, along R102 to Berlin Rank/Border Technikon and return.
- 7.1.1.2 Mdantsane (East London) (Origin), King Williams Town (Destination) ecbrcad259(3204IW31009P00045101)From authorized Mdantsane Rank, along R102 and N2 to authorized Taxi Rank in King Williams Town and return.
- 7.1.1.2 East London (Origin), Cape Town CBD (City of Cape Town) (Destination) ecbrcad373(31004U4209SS10049924)From authorized East London Rank to Western Ave, left into Grenville Road, right onto the N2 via King Williams Town, Port Elizabeth, George, Riversdale and Somerset West to authorized Cape Town Rank and return.
- 7.1.1.2 East London (Origin), Cape Town CBD (City of Cape Town) (Destination) ecbrcad372(31004U4209SS10049923)From authorized East London Rank, along R72 via Port Alfred, then along N2 via Port Elizabeth, George, Riversdale and Somerset West to authorized Cape Town Rank and return.
- 7.1.1.2 Mdantsane (East London) (Origin), Fort Jackson (East London) (Destination) ecbrcad242(3204IW3204IS00045078)From Mdantsane Rank, along R102 and N2 to Fort Jackson and return.
- 7.1.1.2 Mdantsane (East London) (Origin), Potsdam (East London) (Destination) ecbrcad241(3204IW320AFC00045077)From Mdantsane Rank, along R102 to Potsdam and return.
- 7.1.1.2 Mdantsane (East London) (Origin), Mdantsane (East London) (Destination) ecbrcad239(3204IW3204IW00045075)From Mdantsane Rank to any location within 20 km, incl. Emncotsho, Noncedo, Liberty, Mount Ruth, Kewuti and Newlands.
- 7.1.1.2 Mdantsane (East London) (Origin), Mdantsane (East London) (Destination) ecbrcad238(3204IW3204IW00045073)From authorized Mdantsane Rank to any point within Mdantsane and return.

1) AOECORTL98560 2) STANFORD VUYANI MAGOXO	<ol> <li>PRIVATE BAG 550, MQANDULI, MQANDULI, 5080</li></ol>
4803165741086	Mqanduli Taxi Association
<ul><li>4) not available New OL</li><li>6)</li></ul>	5) 1 x 15 (Seating) Gazette Number: ORT064NAT (06 Oct 2014)

7.1.1.1. Mqanduli (Origin), Coffee Bay (King Sabata Dalindyebo Rural) (Destination) ecbrcortd049(3100EK320AHS00046740)From Mqanduli Taxi Rank to Coffee Bay

7.1.) Proposed List of Routes7.1.1.) Minibus taxi-type service

- 7.1.1.2. Mqanduli (Origin), Hole in the Wall (King Sabata Dalindyebo Rural) (Destination) ecbrcortd050(3100EK320AHV00046744)From Mqanduli taxi rank to Hole in the Wall
- 7.1.1.3. Mqanduli (Origin), Mqanduli AA (Mqanduli) (Destination) ecbrcortd051(3100EK3202W700046745)From Mqanduli taxi rank to Zitulele Hospital
- 7.1.1.4. Mqanduli (Origin), Elliotdale AA (Mbhashe Rural) (Destination) ecbrcortd052(3100EK3202VS10046746)From Mqanduli Taxi rank to Elliotdale
- 7.1.1.5. Mqanduli (Origin), Umtata (Destination) ecbrcortd053(3100EK3100Ll00046748)From Mqanduli taxi rank to Mthatha
- 7.1.1.6. Mqanduli (Origin), Madondile (Mbhashe Rural) (Destination) ecbrcortd054(3100EK320AHW10046750)From Mqanduli taxi rank to Darabe and Madondile
- 7.1.1.7. Mqanduli (Origin), Mkhathazo AA (Mbhashe Rural) (Destination) ecbrcortd055(3100EK3204OE10046752)From Mqanduli taxi rank to Mpame and Mkathazo
- 7.1.1.8. Mqanduli (Origin), Umtata (Destination) ecbrcortd056(3100EK3100Ll00046753)From Mqanduli taxi rank to Mthatha via Qokolweni
- 7.1.1.9. Mqanduli (Origin), Empindweni (King Sabata Dalindyebo Rural) (Destination) ecbrcortd057(3100EK320AHX00046756)From Mqanduli taxi rank to Empindweni
- 7.1.1.1 Umtata (Origin), Mxambule (King Sabata Dalindyebo Rural) (Destination) ecbrcortd058(3100Ll320AHY00046759)From Mqanduli taxi rank to Mxambule
- 7.1.1.1 Mqanduli (Origin), Mqanduli (Destination) ecbrcortd059(3100EK3100EK00046760)From Mqanduli Taxi rank to Macosa Location
- 7.1.1.1 Mqanduli (Origin), Johannesburg Other (Johannesburg South) (Destination) ecbrcortd060(3100EK12059J10046761)From Mqanduli taxi rank, join N2 towards Mthatha turn left near Ultra City join R61 towards Engcobo, pass Cofimvaba towards Queenstown, Jamestown, Aliwal North, Rouxville, Smithfield, Reddersburg,Bloemfontein join N1 towards Kroonstad take off-ramp towards Brandford, Tennyson, Virginia, Welkom, Oddendaal, Beggersdal, Bothaville, Orkney, Klerksdorp, Derby, Carltonville to Johannesburg taxi rank ONLY off-loading WITHOUT loading enroute to destination and return the same route backwards.
- 7.1.1.1 Mqanduli (Origin), Durban CBD (Durban Metro) (Destination) ecbrcortd061(3100EK2206LS10046762)From Mqanduli taxi rank to Umtata, join N2 towards Umtata, Qumbu, Mt. Frere, Kokstad join R56 towards Mzimkhulu, pass Ixopo, Richmond,towards Pietermaritzburg, join N3 to Durban ONLY off-loading WITHOUT loading on designated areas or taxi/bus stops and return the same route backwards.
- 7.1.1.1 Mqanduli (Origin), Cape Town CBD (City of Cape Town) (Destination) ecbrcortd062(3100EK4209SS10046763)From Mqanduli taxi rank, join N2 towards Dutywa, Butterworth, join R63 towards Komga, Bisho, King William's Town,join N2 towards Peddie, Grahamstown, Port Elizabeth,Plattenberg Bay,Knaysna, George, Mossel Bay, Caledon, Grabow, Hermans to authorized rank in Cape Town ONLY dropping WITHOUT loading passengers on designated areas enrote to the destination and return the same route.
- 7.1.1.1 Mqanduli (Origin), Nyanga Junction (City of Cape Town) (Stopping Point 1), Nyanga Junction rank (Destination) ecbrcortd063(3100EK4000QU10046765)From Mqanduli taxi rank,join N2 towards Mthatha turn left near Ultra City garage join R61 towards Ngcobo, pass Cofimvaba towards Queenstown, Tarkastad, Cradock, Graaff Reinet, Beaufort West, Lainsburg, Tousrivier, pass Worcester, towards the tunnel, Paarl to Cape Town Nyanga Junction Rank, ONLY dropping on designated areas or taxi/bus stops WITHOUT loading,passengers enrote and return the same route backwards.
- 7.1.1.1 Mqanduli (Origin), Johannesburg Other (Johannesburg South) (Destination) ecbrcortd294(3100EK12059J10047853)From Mqanduli Taxi rank, join N2 to Umzimkhulu via Pietermaritzburg to Johannesburg and return.
- 7.1.1.1 Mqanduli (Origin), Klerksdorp Taxi Rank(Klerksdorp) (Destination) ecbrcortd610(3100EK6000XZ10143105)From Mqanduli taxi rank to Rustenburg taking N2 towards Mthatha turn left near Ultra City join R61 towards Ngcobo, turn right towards Cala join R56 towards Elliot, join R58 towards Barkley East pass Lady Grey turn right join R392 towards Sterkspruit join R726 towards Zastron join R26 towards Weppenaar, Dewetsdorp, Winburg, Tenneyson, Welkom, Oddendal, Beggersdal, Carlton ville, Bothaville, Orkney, Klerksdorp, Derby ONLY off-loading WITHOUT loading passengers on designated areas or taxi/bus stops and return the same route backwards.
- 7.1.1.1 Mqanduli (Origin), Rustenburg (Rustenburg) (Destination) ecbrcortd656(3100EK6204YI10148140)From authorized Mqanduli Taxi Rank to Rustenburg, along R311 join N2 towards Mthatha, join R61 towards Ngcobo, turn right towards Cala join R56 towards Elliot, turn left join R58 towards Barkley East, Lady Grey, Alwal North, join N6 towards Rouxville, Smthfield, Reddersburg, towards Bloemfontein, join N1 take off-ramp towards Brandfort, Theunneyson, Viginia, Welkom, Oddendal, Bergersdal,Bothaville, Orkney, Klerksdorp, Derby, Swartklip to Rustenburg and return the same route

(dropping without loading en-route, both directions)

7.1.1.1 Mganduli Taxi Rank (Origin), Rustenburg Taxi Rank (Rustenburg) (Destination) -

ecbrcortd0656(3001EM6000YJ10192924)From Mqanduli taxi rank to Rustenburg, along R311 towards Mthatha join R61 towards Ngcobo, Cala join R56 towards Elliot, join R58 towards Barkley East, Lady Grey, Alwal North, Rouxville, Smithfield, Reddersburg, Bloemfontein, join N1 towards Kroonstad, Koppies, Heilbron, Vredefort, Parys, Sasolberg,Vanderbijlpark,Vereeniging, Foscherville, Carltonville, Evaton or take off-ramp towards Brandfort, Theunneyson, Virginia, Welkom, Oddendalsrus, Bergersdal, Bothaville, Orkney, Klerksdorp, or towards Sterkspruit, Zastron join R28 towards Wepenaar, Hobhouse, Ladybrandt, Ficksburg, Fouriesburg, Clokolan, Senekal, Bethlehem, Waden, Villiers, Vrede, Standerton, Secunda, Devon or Nigel, Heilbron, Koppies, Springs, Germiston, Johannesburg, Krugersdorp, Rustenburg mines to Rustenburg taxi rank and return either way.

1) AOECORTL99043 2) LINDILE QUZU 8209285899083	3) P.O BOX 735, LUCWABA LOCATION, FLAGSTAFF, 4810 FLAGSTAFF UNCEDO SERVICE TAXI ASSOCIATION
4) not available New OL	5) 1 x 15 (Seating)
6)	Gazette Number: ORT064NAT (06 Oct 2014)

- 7.1.) Proposed List of Routes
- 7.1.1.) Minibus taxi-type service
- 7.1.1.1. Flagstaff Taxi Rank (Origin), Cape Town Taxi Rank(Cape Town) (Destination)
  - ecbrcan0325(3001E94000WB10186179)From Flagstaff Taxi Rank along R61 via Lusikisiki, Port St. Johns, Libode, Mthatha, Ngcobo, Cofimvaba, Queenstown, Tarkastad, Cradock, Graaff-Reinet, Beaufort West, Laingsburg, Wocerter, Touwsriver, Paarl, Belville or via Dutywa, Butterworth, Komga, King William's Town, Alice, Fort Beautfort, Adelaide, Bedford, Somerset East, Aberdeen or via East London, Port Alfred or via Peddie, Grahamstown, Port Elizabeth, Jeffreys Bay, Storms River, Plattenberg Bay, Knysna, George, Mossel Bay, Riversdale, Swellendam, Somerset West, Strand, Khayelitsha, Phillipi, or via Kokstad, Cedarville, Matatiele, Mount Fletcher, Maclear, Ugie, Elliot, Dordrecht, Molteno, Stynsburg, Hoffmeyer, Nyanga, Langa to Cape Town and return either way on the same routes.
- 7.1.1.2. Flagstaff (Origin), Flagstaff (Destination) ecbrcortd325(31005O31005O00047884)From Flagstaff Taxi rank to any point within Flagstaff and drop off and pock up and back to flagstaff taxi rank.
- 7.1.1.3. Flagstaff (Origin), Kokstad (Destination) ecbrcortd329(31005O21009Z10047914)From Flagstaff along R61, turn left at Magusheni and join R56 at Pakade to Kokstad taxi rank, drop off and pick up and return via the same route.
- 7.1.1.4. Flagstaff (Origin), Nkozo (Ingquza Rural) (Destination) ecbrcortd339(31005O320AKQ00047931)From Flagstaff taxi rank to Msikaba, Mpuku, Mamjoli, Ngozi, Mavuka, Maflethini, Plangeni, Clondon, Bukazi, Boundary, Nkozo and return.
- 7.1.1.5. Flagstaff (Origin), Umtata (Destination) ecbrcortd341(31005O3100Ll10047936)From Flagstaff main taxi rank to Umtata and return. (No passengers to be picked up en route.)
- 7.1.1.6. Flagstaff (Origin), Bizana (Destination) ecbrcortd330(31005O31001F10047915)From Flagstaff along R61, turn right at Magusheni and join N2 to Bizana taxi rank, drop off and pick up and return via the same route. No passengers to be picked up en route.
- 7.1.1.7. Flagstaff (Origin), Lusikisiki (Destination) ecbrcortd331(31005O3100C900047916)From Flagstaff taxi rank along R61 to Lusikisiki, drop off and pick up and return via the same route. No passengers to be picked up en route.
- 7.1.1.8. Flagstaff (Origin), Bukuveni (Ingquza Rural) (Destination) ecbrcortd338(31005O320AKO00047924)From Flagstaff main Taxi Rank join R61 to Nomyayi, Mngeyani, Thell, Quate, Mnyamezeli, Sigcau, Ngcungeni, Marahsu, Xopozo, Bayi, Nonkonyana, Mafadobo, Ntlenzi, Via Mfundisweni, Bukuveni and return.
- 7.1.1.9. Flagstaff (Origin), Noncedile (Ingquza Rural) (Destination) ecbrcortd340(31005O320AKP00047929)From Flagstaff taxi rank along R61 and turn right at Sipaqeni, Thwazi, J.B., Mkhumle, Roscruge, Qubula, Nxanxade, via Holy Cross Hospital, Doseni, Vlei, Noncedile and return.
- 7.1.1.1 Flagstaff Taxi Rank (Origin), Durban Taxi Rank (Warwick Avenue) (Destination) ecbrcan(3001E920019810186180)From Flagstaff taxi rank along R61 via Magusheni, Bizana, mzamba, Margate, Port Edward or via Kokstad, Harding, Port Shepstone, Amanzimtoti, Scottsburough, Tongaat, Stanger to Durban Wemmer taxi rank and return either way on the same routes.
- 7.1.1.1 Flagstaff Taxi Rank (Origin), Rustenburg Taxi Rank (Rustenburg) (Destination) ecbrcan0327(3001E96000YJ10186181)From Flagstaff taxi rank along R61 via Phakade, along N2 via Mount Ayliff, Mount Frere, Qumbu, Mthatha, join R61 via Ngcobo, Cala, Elliot, Barkley East, Aliwal North, Rouxville, Weppenaar, Hobhouse, Ladybrandt, Fouriesburg, Clocholan, Bethlehem or via Smithfield, Redersburg, Bloemfontein, Brandfort, Theunnesen, Virginia, Welkom, Kleksdorp, Heinnemann, Vredefort, Parys or along N1 via Kroonstad, Sasolburg, Vereeniging, Carltonville, Potchefstroom, Johannesburg, Boksburg, Watville, Springs, Orkney, Nigel, Delmas, De Villiers,

Lesly, along R39 via Ventersdorp or along N2 via Kokstad, Mzimkulu, Ixopo, Richmond, Pietermaritzburg, join N3 via Hiddelburg, Standerton, Secunda Nigel, Pietersburg, Brits, Northern, Tabazimbi to Rustenburg and return either way on the same routes.

5) 1 x 15 (Seating)

3) P.O BOX 552, QASA LOCATION, FLAGSTAFF, 4810 FLAGSTAFF UNCEDO SERVICE TAXI ASSOCIATION

Gazette Number: ORT064NAT (06 Oct 2014)

7.1.1.1 Flagstaff (Origin), Durban CBD (Durban Metro) (Destination) - ecbrcortd342(31005O2206LS10047937)From Flagstaff main taxi rank join R61 to Kokstad, Umzimkulu, Port Edward via Margate to Port Shepstone, Durban, Tongaat, Stanger and return on the same route to Pietermaritzburg, at Weza junction proceed to Durban. No passengers to be picked up en route.

## 1) AOECORTL99046 2) L.H. MALANI 8309046278088

4) not available New OL

6)

7.1.) Proposed List of Routes

- 7.1.1.1. Flagstaff Taxi Rank (Origin), Rustenburg Taxi Rank(Rustenburg) (Destination)
  - ecbrcan0327(3001E96000YJ10186181)From Flagstaff taxi rank along R61 via Phakade, along N2 via Mount Ayliff, Mount Frere, Qumbu, Mthatha, join R61 via Ngcobo, Cala, Elliot, Barkley East, Aliwal North, Rouxville, Weppenaar, Hobhouse, Ladybrandt, Fouriesburg, Clocholan, Bethlehem or via Smithfield, Redersburg, Bloemfontein, Brandfort, Theunnesen, Virginia, Welkom, Kleksdorp, Heinnemann, Vredefort, Parys or along N1 via Kroonstad, Sasolburg, Vereeniging, Carltonville, Potchefstroom, Johannesburg, Boksburg, Watville, Springs, Orkney, Nigel, Delmas, De Villiers, Lesly, along R39 via Ventersdorp or along N2 via Kokstad, Mzimkulu, Ixopo, Richmond, Pietermaritzburg, join N3 via Hiddelburg, Standerton, Secunda Nigel, Pietersburg, Brits, Northern, Tabazimbi to Rustenburg and return either way on the same routes.
- 7.1.1.2. Flagstaff (Origin), Noncedile (Ingquza Rural) (Destination) ecbrcortd340(31005O320AKP00047929)From Flagstaff taxi rank along R61 and turn right at Sipaqeni, Thwazi, J.B., Mkhumle, Roscruge, Qubula, Nxanxade, via Holy Cross Hospital, Doseni, Vlei, Noncedile and return.
- 7.1.1.3. Flagstaff (Origin), Nkozo (Ingquza Rural) (Destination) ecbrcortd339(31005O320AKQ00047931)From Flagstaff taxi rank to Msikaba, Mpuku, Mamjoli, Ngozi, Mavuka, Maflethini, Plangeni, Clondon, Bukazi, Boundary, Nkozo and return.
- 7.1.1.4. Flagstaff (Origin), Lusikisiki (Destination) ecbrcortd331(31005O3100C900047916)From Flagstaff taxi rank along R61 to Lusikisiki, drop off and pick up and return via the same route. No passengers to be picked up en route.
- 7.1.1.5. Flagstaff (Origin), Bukuveni (Ingquza Rural) (Destination) ecbrcortd338(31005O320AKO00047924)From Flagstaff main Taxi Rank join R61 to Nomyayi, Mngeyani, Thell, Quate, Mnyamezeli, Sigcau, Ngcungeni, Marahsu, Xopozo, Bayi, Nonkonyana, Mafadobo, Ntlenzi, Via Mfundisweni, Bukuveni and return.
- 7.1.1.6. Flagstaff (Origin), Umtata (Destination) ecbrcortd341(31005O3100LI10047936)From Flagstaff main taxi rank to Umtata and return. (No passengers to be picked up en route.)
- 7.1.1.7. Flagstaff (Origin), Durban CBD (Durban Metro) (Destination) ecbrcortd342(31005O2206LS10047937)From Flagstaff main taxi rank join R61 to Kokstad, Umzimkulu, Port Edward via Margate to Port Shepstone, Durban, Tongaat, Stanger and return on the same route to Pietermaritzburg, at Weza junction proceed to Durban. No passengers to be picked up en route.
- 7.1.1.8. Flagstaff (Origin), Kokstad (Destination) ecbrcortd329(31005O21009Z10047914)From Flagstaff along R61, turn left at Magusheni and join R56 at Pakade to Kokstad taxi rank, drop off and pick up and return via the same route.
- 7.1.1.9. Flagstaff (Origin), Bizana (Destination) ecbrcortd330(31005O31001F10047915)From Flagstaff along R61, turn right at Magusheni and join N2 to Bizana taxi rank, drop off and pick up and return via the same route. No passengers to be picked up en route.
- 7.1.1.1 Flagstaff (Origin), Flagstaff (Destination) ecbrcortd325(31005O31005O00047884)From Flagstaff Taxi rank to any point within Flagstaff and drop off and pock up and back to flagstaff taxi rank.
- 7.1.1.1 Flagstaff Taxi Rank (Origin), Cape Town Taxi Rank(Cape Town) (Destination) ecbrcan0325(3001E94000WB10186179)From Flagstaff Taxi Rank along R61 via Lusikisiki, Port St. Johns, Libode, Mthatha, Ngcobo, Cofimvaba, Queenstown, Tarkastad, Cradock, Graaff-Reinet, Beaufort West, Laingsburg, Wocerter, Touwsriver, Paarl, Belville or via Dutywa, Butterworth, Komga, King William's Town, Alice, Fort Beautfort, Adelaide, Bedford, Somerset East, Aberdeen or via East London, Port Alfred or via Peddie, Grahamstown, Port Elizabeth, Jeffreys Bay, Storms River, Plattenberg Bay, Knysna, George, Mossel Bay, Riversdale, Swellendam, Somerset West, Strand, Khayelitsha, Phillipi, or via Kokstad, Cedarville, Matatiele, Mount Fletcher, Maclear, Ugie, Elliot, Dordrecht, Molteno, Stynsburg, Hoffmeyer, Nyanga, Langa to Cape Town and return either way on the same routes.

7.1.1.1 Flagstaff Taxi Rank (Origin), Durban Taxi Rank (Warwick Avenue) (Destination) ecbrcan(3001E920019810186180)From Flagstaff taxi rank along R61 via Magusheni, Bizana, mzamba, Margate, Port Edward or via Kokstad, Harding, Port Shepstone, Amanzimtoti, Scottsburough, Tongaat, Stanger to Durban Wemmer taxi rank and return either way on the same routes.

.

69

- 1) AOECORTL98564 2) MC NYOSI 6006095177086
- 3) 203 CHURCH STREET, NGANGELIZWE LOC., UMTATA, 5100 UMTATA TAXI OWNERS ASSOCIATION
  5) 1 x 15 (Seating)

Gazette Number: ORT064NAT (06 Oct 2014)

- 4) not available New OL
- 6)

7.1.) Proposed List of Routes

- 7.1.1.) Minibus taxi-type service
- 7.1.1.1. Siwalala Taxi Rank (Origin), Pietermaritzburg (PMB/Msunduzi) (Destination) ecbrcortd016(30014l22068T10046672)From Umtata Taxi Rank along N2 to join Umzimkhulu route at Weza Junction to Pietermaritzburg and return
- 7.1.1.2. Siwalala Taxi Rank (Origin), Cape Town CBD (City of Cape Town) (Destination) ecbrcortd017(30014l4209SS10046673)From Umtata Taxi Rank along N2 join R63 Komga, King William's Town, join N2 Peddie, Grahamstown to Port Elizabeth, Humansdorp, Plettenberg Bay, Knysna, George, Mossel Bay, Riversdale, Swellendam, Strank to Cape Town and return
- 7.1.1.3. Siwalala Taxi Rank (Origin), Cape Town CBD (City of Cape Town) (Destination) ecbrcortd018(30014l4209SS10046674)From Umtata Taxi Rank join R61 to Engcobo, Cofimvaba, Queenstown turn left join R61 to Tarkastad, Cradock, Graaff Reinet, via Aberdeen, Beaufort West turn left join in Lower Ramra, Laingsburg, Touws River, Worcester, Paarl to Cape Town and return
- 7.1.1.4. Siwalala Taxi Rank (Origin), Siwalala Taxi Rank (Destination) ecbrcortd022(30014I30014I00046705)From Umtata Main Taxi Rank to any point within Umtata and return back to main rank
- 7.1.1.5. Siwalala Taxi Rank (Origin), Umtata NU (King Sabata Dalindyebo Rural) (Destination) ecbrcortd023(30014I3202US00046706)From Umtata main Taxi Rank to locations along N2 to Sibangweni, Maqanyeni, Gotyibeni, Lurasini, Bafazi, Mhlakulo, Tankini and Jojweni and back to Umtata main Taxi Rank
- 7.1.1.6. Siwalala Taxi Rank (Origin), Mqanduli (Destination) ecbrcortd024(30014l3100EK00046708)From Umtata main taxi rank along N2 to Idutywa and turn left at Viedgesville to Mqanduli and return
- 7.1.1.7. Umtata (Origin), Libode (Destination) ecbrcortd025(3100Ll3100BW10046709)From Umtata Circus Triangle rank along R61 to Libode and Ntlaza Hospital and return
- 7.1.1.8. Umtata (Origin), Port St Johns (Destination) ecbrcortd026(3100Ll3100HF10046714)From Umtata Circus Triangle Rank along R61 to Port St. Johns and return
- 7.1.1.9. Siwalala Taxi Rank (Origin), Idutywa (Destination) ecbrcortd027(30014l31008B10046715)From Umtata Main Taxi Rank along N2 to Idutywa and return. (no passengers to be picked up en route)
- 7.1.1.1 Siwalala Taxi Rank (Origin), Butterworth (Destination) ecbrcortd028(30014l31002F10046716)From Umtata Main Taxi Rank along N2 to Butterworth and return (no passengers to be picked up en route)
- 7.1.1.1 Siwalala Taxi Rank (Origin), Engcobo (Destination) ecbrcortd029(30014l31005D10046718)From Umtata Main Taxi Rank to Engcobo Taxi Rank and return (no passengers to be picked up en route)
- 7.1.1.1 Siwalala Taxi Rank (Origin), Mount Frere (Destination) ecbrcortd030(30014l3100O310046719)From Umtata main taxi rank along Nr to Mount Frere and return (no passengers to be picked up en route)
- 7.1.1.1 Siwalala Taxi Rank (Origin), Bizana (Destination) ecbrcortd031(30014I31001F10046720)From Umtata main taxi rank along N2 turn right at Phakade Junction towards Magusheni and turn left at Magusheni to Bizana and return (no passengers to be picked up en route)
- 7.1.1.1 Siwalala Taxi Rank (Origin), Matatiele (Destination) ecbrcortd032(30014l2100D510046721)From Umtata main taxi rank along N2 and turn left to join R56 to Matatiele and return (no passengers to be picked up en route)
- 7.1.1.1 Siwalala Taxi Rank (Origin), Umzimkulu (Destination) ecbrcortd033(30014l3100LL10046722)From Umtata main taxi rank along N2 and turn left at Weza to Umzimkhulu and return (no passengers to be picked up en route)
- 7.1.1.1 Siwalala Taxi Rank (Origin), Johannesburg Other (Johannesburg South) (Destination) ecbrcortd034(30014I12059J10046723)From Umtata main taxi rank along R61 to Engcobo, Queenstown, Aliwal North, via Bloemfontein, join N1 to Johannesburg. (no passengers to be picked up en route)
- 7.1.1.1 Siwalala Taxi Rank (Origin), Rustenburg (Destination) ecbrcortd035(30014I12059J10046724)From Umtata main taxi rank along R61 to Engcobo join the route to Elliot, Barkley East, Aliwal North bypass Bloemfontein join N1 and later R30 to Rustenburg (no passengers to be picked up en route)

1

- 7.1.1.1 Siwalala Taxi Rank (Origin), Johannesburg Other (Johannesburg South) (Destination) ecbrcortd036(30014I12059J10046726)From Umtata main taxi rank along N2 and join route to Umzimkhulu at Weza junction via Pietermaritzburg to Johannesburg and return (no passengers to be picked up en route)
- 7.1.1.1 Siwalala Taxi Rank (Origin), Rustenburg (Destination) ecbrcortd037(30014I6100IN10046727)From Umtata main taxi rank along N2 and join route to Kokstad and pass through Kokstad and Bulwa to join N3 and go via Johannesburg to Rustenburg and return (no passengers to be picked up en route)
- 7.1.1.2 Siwalala Taxi Rank (Origin), Durban CBD (Durban Metro) (Destination) ecbrcortd038(30014l2206LS10046728)From Umtata main taxi rank along N2 to Durban (South Coast route) and return
- 7.1.1.2 Siwalala Taxi Rank (Origin), Durban Metro (Destination) ecbrcortd039(30014l21004R10046729)From Umtata main taxi rank along N2 to join a route to Pietermaritzburg at Weza junction to Durban via Pietermaritzburg and return
- 7.1.1.2 Umtata (Origin), Umtata (Destination) ecbrcortd343(3100Ll3100Ll00048024)From Mamela Taxi Rank join R61 to Police Camp, Central, Fort Gale, Nelson Mandela Hospital and pick up and drop passengers back to town.
- 7.1.1.2 Umtata (Origin), Umtata (Destination) ecbrcortd344(3100Ll3100Ll00048025)From Mamela Taxi Rank join R61 to to Mandela Park, start to drop to the following stops: Ezinkunini, Ezigusheni, turn left to Mandela, JJ stop, Funda stop, Paraffin, Emagqirheni stop, Fix Stop, Datyana Stop, Circle and back to town (pick up passengers)
- 7.1.1.2 Umtata (Origin), Umtata (Destination) ecbrcortd345(3100Ll3100Ll00048026)From Mamela Taxi Rank join R61 to Slovo Park drop: Ematyeni stop, Slovo Gate, Mtheleli stop, Koyana stop, Mjulwa stop, Maqondana stop, Circle stop back to town (pick up passengers)
- 7.1.1.2 Umtata (Origin), Umtata (Destination) ecbrcortd346(3100Ll3100Ll3100Ll00048027)From Mamela Taxi Rank join R61 to Chris Hani stop at No 6 turn up to Ultra City junction stop, Zibaya, Lusanda, Lindile back to join R61 turn left to Bedford Hospital, pick Drop passengers and back to town with passengers
- 7.1.1.2 Umtata (Origin), Umtata (Destination) ecbrcortd372(3100Ll3100Ll00048028)From Circus Triangle Taxi rank, join R61 to Buntingville and turn right to join T30 and start drop off and pick up to the following stops: Two Trees, Mhlana, MaMpondo, Ndamase S.S.S. and return back at Nimhi stop via the same route.
- 7.1.1.2 Umtata (Origin), Umtata (Destination) ecbrcortd370(3100Ll3100Ll00048029)From Circus Triangle Taxi rank, join R61 to Corana and start to drop off and pick up to the following stops: Ntloko, Joyce, Vuma, Ngebulana, Ntongana, Ndlelembini and return back to Ngqeleni junction via the same route.
- 7.1.1.2 Umtata (Origin), Umtata (Destination) ecbrcortd371(3100Ll3100Ll00048030)From Circus Triangle Taxi rank, join R61 to Misty Mount and start to drop off and pick up to the following stops: Lubobeni, Morrisson, St Patricks, Nkawukazi, Mazetsheni, Songqengqa, Nkosazan, Wholesale and return back via the same route.
- 7.1.1.2 Umtata (Origin), Umtata (Destination) ecbrcortd373(3100Ll3100Ll00048031)From Circus Triangle Taxi rank, join R61 to Ngobozi and turn right across the bridge and pick up to the following stops: Tankini, Makalini, Mbulelo and Ntaphane via the same route.
- 7.1.1.3 Umtata (Origin), Umtata (Destination) ecbrcortd374(3100Ll3100Ll00048032)From Circus Triangle Taxi rank, join R61 to Ngqeleni and then turn right to T30 before Buntingville bridge, turn right to Mandlovini and start to drop off and pick up the following: Ndindimeni, Mandlovini and turn back to town in kwaNtsaka via the same route.
- 7.1.1.3 Umtata (Origin), Umtata (Destination) ecbrcortd381(3100Ll3100Ll3100Ll30048033)From Golden Egg Taxi rank join N2 proceed straight, turn left to Ngweni, Sakhela to Madondile, turn left to Joko, to Mvezo, drop off and pick up via the same route.
- 7.1.1.3 Umtata (Origin), Umtata (Destination) ecbrcortd382(3100Ll3100Ll00048034)From Golden Egg Taxi rank join N2 proceed to Bityi, Mqekezweni, to Julukuqu to Tyelebana, turn left to Malindi, drop off and pick up return via same route.
- 7.1.1.3 Umtata (Origin), Umtata (Destination) ecbrcortd384(3100Ll3100Ll00048035)From Golden Egg Taxi rank join N2 proceed to Mthentu, turn right to Ndibela, Krune, drop off and pick up via the same route.
- 7.1.1.3 Umtata (Origin), Umtata (Destination) ecbrcortd375(3100Ll3100Ll00048036)From Golden Egg Taxi rank join N2 to Holiday Inn, Enkulukweni, Ultra City, South Ridge (Turn left to South ridge), Sidwadwa, College, Amendu, Manpower, turn right to Upper Zimbane, Mpukwedlada, Bam Ekoneni, Eskolweni, turn right to Dalubuhle, Tip Top, Eskolweni, Eposini, Tripple Six, Emangcwabeni, turn right to Cash Build, ZamaZama to Capital, Enkontyweni, drop off and pick up, return via same route.
- 7.1.1.3 Umtata (Origin), Umtata (Destination) ecbrcortd386(3100Ll3100Ll00048037)From Golden Egg Taxi rank join N2 to Maweleni, turn left to Mandlovini, to Emaholweni, drop off and pick up via the same route.
- 7.1.1.3 Umtata (Origin), Umtata (Destination) ecbrcortd380(3100Ll3100Ll00048038)From Golden Egg Taxi rank join N2 to

Qweqwe, Payne, proceed to Maweleni, New Town to Upper Qweqwe, proceed to Centuli, turn back to Mthentu, Mzinya, Mbashe drop off and pick up via the same route.

- 7.1.1.3 Umtata (Origin), Umtata (Destination) ecbrcortd385(3100Ll3100Ll30048039)From Golden Egg Taxi rank join N2 to Xugxwala, turn right to Mqekezweni, turn left to Julukuqu, Mpikwana, Gxwalubomvu, turn left to Msana, drop off and pick up via the same route.
- 7.1.1.3 Umtata (Origin), Umtata (Destination) ecbrcortd383(3100Ll3100Ll00048040)From Golden Egg Taxi rank join N2, proceed to Ematyeni Engqina to Lukhwethu, China, Mkhweza to Daligugu, drop off and pick up via same route.
- 7.1.1.3 Umtata (Origin), Umtata (Destination) ecbrcortd379(3100Ll3100Ll00048041)From Golden Egg Taxi rank join N2, turn left at first robots to Southern wood, proceed to Weirs Cash and Carry junction to Metro, turn to Ostrich, proceed to Kuyasa, turn left to Vulindlela Heights, Pick and Pay, Falcon Street, Distillers to King Fish, turn to Flamingo drive, to Ntsasa, drop off and pick up via same route.
- 7.1.1.4 Umtata (Origin), Umtata (Destination) ecbrcortd377(3100Ll3100Ll00048042)From Golden Egg Taxi rank join N2, turn left to Southern Wood, proceed to Ezintsimbini to main circle, drop off and pickk up via the same route.
- 7.1.1.4 Umtata (Origin), Umtata (Destination) ecbrcortd378(3100Ll3100Ll00048043)From Golden Egg Taxi rank join Nto Mthatha General Hospital, proceed to Fort Gale, straight to Sissons Street to Nelson Mandela Hospital back to Myezo and Unitra, drop off and pick up via same route.
- 7.1.1.4 Umtata (Origin), Umtata (Destination) ecbrcortd376(3100Ll3100Ll00048044)From Golden Egg Taxi rank join Qokolweni road, turn right to Tesco drive in Emasoka, turn to Emergency via Sun City proceed to Jam Alley, Jejane, Elityeni, turn right to Sopia, drop off and pick up via the same route.
- 7.1.1.4 Umtata (Origin), Umtata (Destination) ecbrcortd353(3100Ll3100Ll00048045)From Mamela Taxi Rank join R61 Efata start to drop to following stops: Cicira, KwaSimango, Noluthando, KwaDosi, Emajonini, Ross, Erangeni, Ngcenganestop, Gqabata and back to town (pick the passengers)
- 7.1.1.4 Umtata (Origin), Umtata (Destination) ecbrcortd352(3100Ll3100Ll00048046)From Mamela Taxi Rank join R61 to Baziya start to drop to the following stops: Ngqunge stop, Mampingeni, Sigubudu, Makaula, Biziya Mission, Jungqe, Choghlan and back to town (pick passengers)
- 7.1.1.4 Umtata (Origin), Umtata (Destination) ecbrcortd355(3100Ll3100Ll00048047)From Mamela Taxi Rank join R61 to Kambi start to drop to the following stops: Ezihagwini, Lusaka, Noluthando, Matshongwe stop, and back to town (pick the passengers)
- 7.1.1.4 Umtata (Origin), Umtata (Destination) ecbrcortd350(3100Ll3100Ll00048048)From Mamela Taxi Rank join R61 to Kwarini, Xongora, Ntilini, Tungwana, Makamba, Dwaleni, Konqeni, Sabe stop and pick and drop passengers to town.
- 7.1.1.4 Umtata (Origin), Umtata (Destination) ecbrcortd351(3100Ll3100Ll00048049)From Mamela Taxi Rank join R61 to Langeni start to drop to the following stops Tabase, Venkileni, Nombewu, Skrobeni, Lwandlana stop, Gqogqorha, Mpafane and back to town (pick the passengers)
- 7.1.1.4 Umtata (Origin), Umtata (Destination) ecbrcortd347(3100Ll3100Ll00048050)From Mamela Taxi Rank join R61 to Maranisini Clinic, Radebe stop, Mavis, Komkhulu, Joyi, Mangisa, Matankini, Passage, Emangcwabeni, Siphambuka, and pick and drop passengers back to town.
- 7.1.1.4 Umtata (Origin), Umtata (Destination) ecbrcortd356(3100Ll3100Ll00048051)From Mamela Taxi Rank join R61 to Mbozisa start to drop to the following stops: Ntlanzi, Sigangeni, kwaNdungwana, Baziya forest and Mbozisa and back to town (pick the passengers).
- 7.1.1.5 Umtata (Origin), Umtata (Destination) ecbrcortd354(3100Ll3100Ll00048052)From Mamela Taxi Rank join R61 to Mpeko start to drop the following stops: Kaplan, Tshemese, KwaNcokazi, kwaMadosini, eClinic, kuGontyo, eBuntu, Centuli and back to town (pick the passengers)
- 7.1.1.5 Umtata (Origin), Umtata (Destination) ecbrcortd348(3100Ll3100Ll00048053)From Mamela Taxi Rank join R61 to Ntshangase, Nkotana stop and pick and drop passengers back to town.
- 7.1.1.5 Umtata (Origin), Umtata (Destination) ecbrcortd349(3100Ll3100Ll00048054)From Mamela Taxi Rank join R61 to Sgubudu stop, KwaLufefeni, Ezimeyileni, Xaba, Mcothi, Cimela, Pumalishwa, KwaMajezi, Ntsebebacile, kuG, Emajola, Mpandela and pick and drop passengers to town.
- 7.1.1.5 Umtata (Origin), Umtata (Destination) ecbrcortd366(3100Ll3100Ll00048055)From Mthatha CBD area, turn left into N2, proceed straight by N2 road, left turn by the N2 traffic lights, join John Beer drive, proceed until you reach Gladys King Junior Secondary School, come back with the same route back to the traffic lights and join N2 back to Mthatha.
- 7.1.1.5 Umtata (Origin), Umtata (Destination) ecbrcortd367(3100Ll3100Ll00048056)From Mthatha CBD area, turn left into N2,

proceed straight by N2 road, right turn by the N2 traffic lights, join Gerald Hawke's street, go straight and pass Hill Crest, join Mnyamanzi Street at Hillcrest Extenion, proceed straight to Maydene Farm and come back using the same route, join N2 to Mthatha.

- 7.1.1.5 Umtata (Origin), Umtata (Destination) ecbrcortd368(3100Ll3100Ll00048057)From Mthatha CBD area, turn left into N2, proceed straight by N2 road, turn left after bridge mtors, proceed straight to Fifth Avenue and you join N2 from Durban coming back to Umthatha
- 7.1.1.5 Umtata (Origin), Umtata (Destination) ecbrcortd369(3100Ll3100Ll00048058)From Mthatha North Crest rank, turn left at the Kentucky robots, join N2 from Durban pass robots on the N2, turn left after robots join Nqadu road, go straight to Phase 1, Phase 2, Phase 3 and come back again to join the John Beer Drive to the robots, join N2 from Durban back to town.
- 7.1.1.5 Umtata (Origin), Umtata (Destination) ecbrcortd357(3100Ll3100Ll3100Ll3009)From Ngangelizwe, Ikwezi, Waterfall taxi sub-rank with passengers to any point within Umtata dropping down and picking passengers, dropping down and picking up passengers on the way back.
- 7.1.1.5 Umtata (Origin), Umtata (Destination) ecbrcortd358(3100Ll3100Ll00048060)From Ngangelizwe, Ikwezi, Waterfall taxi sub-rank with passengers to locations along N2, dropping down and picking up passengers at Southernwood, Zimbane Valley, Eskom, Unitra, Hospital and Transkei college and return back with passengers, dropping down and picking up passengers on the way to the sub-rank.
- 7.1.1.5 Siwalala Taxi Rank (Origin), Siwalala Taxi Rank (Destination) ecbrcortd359(30014l30014l00048061)From Umtata main rank up to York Road, turn right Nelson Mandela Drive, Pass Umtata General Hospital, Myezo, Holiday Inn, Old Nkululekwani and drive through Ultra City to Lindile area and back to Umtata Taxi Rank (dropping off and picking up the same route).
- 7.1.1.6 Siwalala Taxi Rank (Origin), Umtata (Destination) ecbrcortd361(30014l3100Ll00048062)From Umtata main rank up to York Road, turn right Nelson Mandela Drive, Pass Umtata General Hospital, Myezo, Holiday Inn, Old Nkululekwani and drive through Ultra City and turn to Old Payne (drop off and pick up)
- 7.1.1.6 Siwalala Taxi Rank (Origin), Umtata (Destination) ecbrcortd364(30014I3100LI00048063)From Umtata main rank up to York Road, turn right Nelson Mandela Drive, Pass Umtata General Hospital, Myezo, Holiday Inn, Old Nkululekwani, pass Ultra City, Payne to Qweqwe, turn right to Luthuthu and return with the same route (drop off and pick up)
- 7.1.1.6 Siwalala Taxi Rank (Origin), Umtata (Destination) ecbrcortd363(30014l3100Ll00048064)From Umtata main rank up to York Road, turn right Nelson Mandela Drive, Pass Umtata General Hospital, Myezo, Holiday Inn, Old Nkululekwani. Pass Umtata city and turn right to Old Payne (drop off and return with the same route)
- 7.1.1.6 Siwalala Taxi Rank (Origin), Umtata (Destination) ecbrcortd365(30014l3100Ll00048065)From Umtata main rank up to York Road, turn right Nelson Mandela Drive, Pass Umtata General Hospital, Myezo, Holiday Inn, Qewqwe and turn left at Maweleni bus stop to Ntshele Location and turn back o the same route (drop off and pick up).
- 7.1.1.6 Siwalala Taxi Rank (Origin), Umtata (Destination) ecbrcortd362(30014l3100Ll00048066)From Umtata main rank up to York Road, turn right Nelson Mandela Drive, Pass Umtata General Hospital, through Myezo, Holiday Inn, new Payne, Ngxubevange, (drop off and pick up) turn back on the same route.
- 7.1.1.6 Siwalala Taxi Rank (Origin), Umtata (Destination) ecbrcortd360(30014l3100Ll00048067)From Umtata main rank up to York Road, turn right Nelson Mandela Drive, to Ultra City, turn left, pass Eastern Cape Technikon after facility turn right to New Payne (drop off and pick up)

1) AOECORTL98565 2) MC NYOSI 6006095177086	3) 203 CHURCH STREET, NGANGELIZWE LOC., UMTATA, 5100 UMTATA TAXI OWNERS ASSOCIATION	
4) not available New OL	5) 1 x 15 (Seating)	
6)	Gazette Number: ORT064NAT (06 Oct 2014)	
7.1.) Proposed List of Routes		

7.1.1.) Minibus taxi-type service

7.1.1.1. Siwalala Taxi Rank (Origin), Pietermaritzburg (PMB/Msunduzi) (Destination) ecbrcortd016(30014l22068T10046672)From Umtata Taxi Rank along N2 to join Umzimkhulu route at Weza Junction to Pietermaritzburg and return

7.1.1.2. Siwalala Taxi Rank (Origin), Cape Town CBD (City of Cape Town) (Destination) ecbrcortd017(30014l4209SS10046673)From Umtata Taxi Rank along N2 join R63 Komga, King William's Town, join N2 Peddie, Grahamstown to Port Elizabeth, Humansdorp, Plettenberg Bay, Knysna, George, Mossel Bay, Riversdale, Swellendam, Strank to Cape Town and return

- 7.1.1.3. Siwalala Taxi Rank (Origin), Cape Town CBD (City of Cape Town) (Destination) ecbrcortd018(30014l4209SS10046674)From Umtata Taxi Rank join R61 to Engcobo, Cofimvaba, Queenstown turn left join R61 to Tarkastad, Cradock, Graaff Reinet, via Aberdeen, Beaufort West turn left join in Lower Ramra, Laingsburg, Touws River, Worcester, Paarl to Cape Town and return
- 7.1.1.4. Siwalala Taxi Rank (Origin), Siwalala Taxi Rank (Destination) ecbrcortd022(30014I30014I00046705)From Umtata Main Taxi Rank to any point within Umtata and return back to main rank
- 7.1.1.5. Siwalala Taxi Rank (Origin), Umtata NU (King Sabata Dalindyebo Rural) (Destination) ecbrcortd023(30014l3202US00046706)From Umtata main Taxi Rank to locations along N2 to Sibangweni, Maqanyeni, Gotyibeni, Lurasini, Bafazi, Mhlakulo, Tankini and Jojweni and back to Umtata main Taxi Rank
- 7.1.1.6. Siwalala Taxi Rank (Origin), Mqanduli (Destination) ecbrcortd024(30014l3100EK00046708)From Umtata main taxi rank along N2 to Idutywa and turn left at Viedgesville to Mqanduli and return
- 7.1.1.7. Umtata (Origin), Libode (Destination) ecbrcortd025(3100Ll3100BW10046709)From Umtata Circus Triangle rank along R61 to Libode and Ntlaza Hospital and return
- 7.1.1.8. Umtata (Origin), Port St Johns (Destination) ecbrcortd026(3100Ll3100HF10046714)From Umtata Circus Triangle Rank along R61 to Port St. Johns and return
- 7.1.1.9. Siwalala Taxi Rank (Origin), Idutywa (Destination) ecbrcortd027(30014I31008B10046715)From Umtata Main Taxi Rank along N2 to Idutywa and return. (no passengers to be picked up en route)
- 7.1.1.1 Siwalala Taxi Rank (Origin), Butterworth (Destination) ecbrcortd028(30014l31002F10046716)From Umtata Main Taxi Rank along N2 to Butterworth and return (no passengers to be picked up en route)
- 7.1.1.1 Siwalala Taxi Rank (Origin), Engcobo (Destination) ecbrcortd029(30014l31005D10046718)From Umtata Main Taxi Rank to Engcobo Taxi Rank and return (no passengers to be picked up en route)
- 7.1.1.1 Siwalala Taxi Rank (Origin), Mount Frere (Destination) ecbrcortd030(30014l3100O310046719)From Umtata main taxi rank along Nr to Mount Frere and return (no passengers to be picked up en route)
- 7.1.1.1 Siwalala Taxi Rank (Origin), Bizana (Destination) ecbrcortd031(30014l31001F10046720)From Umtata main taxi rank along N2 turn right at Phakade Junction towards Magusheni and turn left at Magusheni to Bizana and return (no passengers to be picked up en route)
- 7.1.1.1 Siwalala Taxi Rank (Origin), Matatiele (Destination) ecbrcortd032(30014l2100D510046721)From Umtata main taxi rank along N2 and turn left to join R56 to Matatiele and return (no passengers to be picked up en route)
- 7.1.1.1 Siwalala Taxi Rank (Origin), Umzimkulu (Destination) ecbrcortd033(30014I3100LL10046722)From Umtata main taxi rank along N2 and turn left at Weza to Umzimkhulu and return (no passengers to be picked up en route)
- 7.1.1.1 Siwalala Taxi Rank (Origin), Johannesburg Other (Johannesburg South) (Destination) ecbrcortd034(30014l12059J10046723)From Umtata main taxi rank along R61 to Engcobo, Queenstown, Aliwal North, via Bloemfontein, join N1 to Johannesburg. (no passengers to be picked up en route)
- 7.1.1.1 Siwalala Taxi Rank (Origin), Rustenburg (Destination) ecbrcortd035(30014I12059J10046724)From Umtata main taxi rank along R61 to Engcobo join the route to Elliot, Barkley East, Aliwal North bypass Bloemfontein join N1 and later R30 to Rustenburg (no passengers to be picked up en route)
- 7.1.1.1 Siwalala Taxi Rank (Origin), Johannesburg Other (Johannesburg South) (Destination) ecbrcortd036(30014I12059J10046726)From Umtata main taxi rank along N2 and join route to Umzimkhulu at Weza junction via Pietermaritzburg to Johannesburg and return (no passengers to be picked up en route)
- 7.1.1.1 Siwalala Taxi Rank (Origin), Rustenburg (Destination) ecbrcortd037(30014I6100IN10046727)From Umtata main taxi rank along N2 and join route to Kokstad and pass through Kokstad and Bulwa to join N3 and go via Johannesburg to Rustenburg and return (no passengers to be picked up en route)
- 7.1.1.2 Siwalala Taxi Rank (Origin), Durban CBD (Durban Metro) (Destination) ecbrcortd038(30014l2206LS10046728)From Umtata main taxi rank along N2 to Durban (South Coast route) and return
- 7.1.1.2 Siwalala Taxi Rank (Origin), Durban Metro (Destination) ecbrcortd039(30014I21004R10046729)From Umtata main taxi rank along N2 to join a route to Pietermaritzburg at Weza junction to Durban via Pietermaritzburg and return
- 7.1.1.2 Umtata (Origin), Umtata (Destination) ecbrcortd343(3100Ll3100Ll00048024)From Mamela Taxi Rank join R61 to Police Camp, Central, Fort Gale, Nelson Mandela Hospital and pick up and drop passengers back to town.

- 7.1.1.2 Umtata (Origin), Umtata (Destination) ecbrcortd344(3100Ll3100Ll00048025)From Mamela Taxi Rank join R61 to to Mandela Park, start to drop to the following stops: Ezinkunini, Ezigusheni, turn left to Mandela, JJ stop, Funda stop, Paraffin, Emaggirheni stop, Fix Stop, Datyana Stop, Circle and back to town (pick up passengers)
- 7.1.1.2 Umtata (Origin), Umtata (Destination) ecbrcortd345(3100Ll3100Ll00048026)From Mamela Taxi Rank join R61 to Slovo Park drop: Ematyeni stop, Slovo Gate, Mtheleli stop, Koyana stop, Mjulwa stop, Maqondana stop, Circle stop back to town (pick up passengers)
- 7.1.1.2 Umtata (Origin), Umtata (Destination) ecbrcortd346(3100Ll3100Ll3100Ll00048027)From Mamela Taxi Rank join R61 to Chris Hani stop at No 6 turn up to Ultra City junction stop, Zibaya, Lusanda, Lindile back to join R61 turn left to Bedford Hospital, pick Drop passengers and back to town with passengers
- 7.1.1.2 Umtata (Origin), Umtata (Destination) ecbrcortd372(3100Ll3100Ll00048028)From Circus Triangle Taxi rank, join R61 to Buntingville and turn right to join T30 and start drop off and pick up to the following stops: Two Trees, Mhlana, MaMpondo, Ndamase S.S.S. and return back at Nimhi stop via the same route.
- 7.1.1.2 Umtata (Origin), Umtata (Destination) ecbrcortd370(3100Ll3100Ll00048029)From Circus Triangle Taxi rank, join R61 to Corana and start to drop off and pick up to the following stops: Ntloko, Joyce, Vuma, Ngebulana, Ntongana, Ndlelembini and return back to Nggeleni junction via the same route.
- 7.1.1.2 Umtata (Origin), Umtata (Destination) ecbrcortd371(3100Ll3100Ll00048030)From Circus Triangle Taxi rank, join R61 to Misty Mount and start to drop off and pick up to the following stops: Lubobeni, Morrisson, St Patricks, Nkawukazi, Mazetsheni, Songqengqa, Nkosazan, Wholesale and return back via the same route.
- 7.1.1.2 Umtata (Origin), Umtata (Destination) ecbrcortd373(3100Ll3100Ll00048031)From Circus Triangle Taxi rank, join R61 to Ngobozi and turn right across the bridge and pick up to the following stops: Tankini, Makalini, Mbulelo and Ntaphane via the same route.
- 7.1.1.3 Umtata (Origin), Umtata (Destination) ecbrcortd374(3100Ll3100Ll00048032)From Circus Triangle Taxi rank, join R61 to Ngqeleni and then turn right to T30 before Buntingville bridge, turn right to Mandlovini and start to drop off and pick up the following: Ndindimeni, Mandlovini and turn back to town in kwaNtsaka via the same route.
- 7.1.1.3 Umtata (Origin), Umtata (Destination) ecbrcortd381(3100Ll3100Ll3100Ll00048033)From Golden Egg Taxi rank join N2 proceed straight, turn left to Ngweni, Sakhela to Madondile, turn left to Joko, to Mvezo, drop off and pick up via the same route.
- 7.1.1.3 Umtata (Origin), Umtata (Destination) ecbrcortd382(3100Ll3100Ll00048034)From Golden Egg Taxi rank join N2 proceed to Bityi, Mqekezweni, to Julukuqu to Tyelebana, turn left to Malindi, drop off and pick up return via same route.
- 7.1.1.3 Umtata (Origin), Umtata (Destination) ecbrcortd384(3100Ll3100Ll00048035)From Golden Egg Taxi rank join N2 proceed to Mthentu, turn right to Ndibela, Krune, drop off and pick up via the same route.
- 7.1.1.3 Umtata (Origin), Umtata (Destination) ecbrcortd375(3100Ll3100Ll00048036)From Golden Egg Taxi rank join N2 to Holiday Inn, Enkulukweni, Ultra City, South Ridge (Turn left to South ridge), Sidwadwa, College, Amendu, Manpower, turn right to Upper Zimbane, Mpukwedlada, Bam Ekoneni, Eskolweni, turn right to Dalubuhle, Tip Top, Eskolweni, Eposini, Tripple Six, Emangcwabeni, turn right to Cash Build, ZamaZama to Capital, Enkontyweni, drop off and pick up, return via same route.
- 7.1.1.3 Umtata (Origin), Umtata (Destination) ecbrcortd386(3100Ll3100Ll00048037)From Golden Egg Taxi rank join N2 to Maweleni, turn left to Mandlovini, to Emaholweni, drop off and pick up via the same route.
- 7.1.1.3 Umtata (Origin), Umtata (Destination) ecbrcortd380(3100Ll3100Ll00048038)From Golden Egg Taxi rank join N2 to Qweqwe, Payne, proceed to Maweleni, New Town to Upper Qweqwe, proceed to Centuli, turn back to Mthentu, Mzinya, Mbashe drop off and pick up via the same route.
- 7.1.1.3 Umtata (Origin), Umtata (Destination) ecbrcortd385(3100Ll3100Ll00048039)From Golden Egg Taxi rank join N2 to Xugxwala, turn right to Mqekezweni, turn left to Julukuqu, Mpikwana, Gxwalubomvu, turn left to Msana, drop off and pick up via the same route.
- 7.1.1.3 Umtata (Origin), Umtata (Destination) ecbrcortd383(3100Ll3100Ll00048040)From Golden Egg Taxi rank join N2, proceed to Ematyeni Engqina to Lukhwethu, China, Mkhweza to Daligugu, drop off and pick up via same route.
- 7.1.1.3 Umtata (Origin), Umtata (Destination) ecbrcortd379(3100Ll3100Ll00048041)From Golden Egg Taxi rank join N2, turn left at first robots to Southern wood, proceed to Weirs Cash and Carry junction to Metro, turn to Ostrich, proceed to Kuyasa, turn left to Vulindlela Heights, Pick and Pay, Falcon Street, Distillers to King Fish, turn to Flamingo drive, to Ntsasa, drop off and pick up via same route.
- 7.1.1.4 Umtata (Origin), Umtata (Destination) ecbrcortd377(3100Ll3100Ll00048042)From Golden Egg Taxi rank join N2, turn left to Southern Wood, proceed to Ezintsimbini to main circle, drop off and pickk up via the same route.

- 7.1.1.4 Umtata (Origin), Umtata (Destination) ecbrcortd378(3100Ll3100Ll30048043)From Golden Egg Taxi rank join Nto Mthatha General Hospital, proceed to Fort Gale, straight to Sissons Street to Nelson Mandela Hospital back to Myezo and Unitra, drop off and pick up via same route.
- 7.1.1.4 Umtata (Origin), Umtata (Destination) ecbrcortd376(3100Ll3100Ll00048044)From Golden Egg Taxi rank join Qokolweni road, turn right to Tesco drive in Emasoka, turn to Emergency via Sun City proceed to Jam Alley, Jejane, Elityeni, turn right to Sopia, drop off and pick up via the same route.
- 7.1.1.4 Umtata (Origin), Umtata (Destination) ecbrcortd353(3100Ll3100Ll3100Ll00048045)From Mamela Taxi Rank join R61 Efata start to drop to following stops: Cicira, KwaSimango, Noluthando, KwaDosi, Emajonini, Ross, Erangeni, Ngcenganestop, Gqabata and back to town (pick the passengers)
- 7.1.1.4 Umtata (Origin), Umtata (Destination) ecbrcortd352(3100Ll3100Ll00048046)From Mamela Taxi Rank join R61 to Baziya start to drop to the following stops: Ngqunge stop, Mampingeni, Sigubudu, Makaula, Biziya Mission, Jungqe, Choghlan and back to town (pick passengers)
- 7.1.1.4 Umtata (Origin), Umtata (Destination) ecbrcortd355(3100Ll3100Ll00048047)From Mamela Taxi Rank join R61 to Kambi start to drop to the following stops: Ezihagwini, Lusaka, Noluthando, Matshongwe stop, and back to town (pick the passengers)
- 7.1.1.4 Umtata (Origin), Umtata (Destination) ecbrcortd350(3100Ll3100Ll00048048)From Mamela Taxi Rank join R61 to Kwarini, Xongora, Ntilini, Tungwana, Makamba, Dwaleni, Konqeni, Sabe stop and pick and drop passengers to town.
- 7.1.1.4 Umtata (Origin), Umtata (Destination) ecbrcortd351(3100Ll3100Ll3100Ll30048049)From Mamela Taxi Rank join R61 to Langeni start to drop to the following stops Tabase, Venkileni, Nombewu, Skrobeni, Lwandlana stop, Gqogqorha, Mpafane and back to town (pick the passengers)
- 7.1.1.4 Umtata (Origin), Umtata (Destination) ecbrcortd347(3100Ll3100Ll00048050)From Mamela Taxi Rank join R61 to Maranisini Clinic, Radebe stop, Mavis, Komkhulu, Joyi, Mangisa, Matankini, Passage, Emangcwabeni, Siphambuka, and pick and drop passengers back to town.
- 7.1.1.4 Umtata (Origin), Umtata (Destination) ecbrcortd356(3100Ll3100Ll00048051)From Mamela Taxi Rank join R61 to Mbozisa start to drop to the following stops: Ntlanzi, Sigangeni, kwaNdungwana, Baziya forest and Mbozisa and back to town (pick the passengers).
- 7.1.1.5 Umtata (Origin), Umtata (Destination) ecbrcortd354(3100Ll3100Ll00048052)From Mamela Taxi Rank join R61 to Mpeko start to drop the following stops: Kaplan, Tshemese, KwaNcokazi, kwaMadosini, eClinic, kuGontyo, eBuntu, Centuli and back to town (pick the passengers)
- 7.1.1.5 Umtata (Origin), Umtata (Destination) ecbrcortd348(3100Ll3100Ll30048053)From Mamela Taxi Rank join R61 to Ntshangase, Nkotana stop and pick and drop passengers back to town.
- 7.1.1.5 Umtata (Origin), Umtata (Destination) ecbrcortd349(3100Ll3100Ll00048054)From Mamela Taxi Rank join R61 to Sgubudu stop, KwaLufefeni, Ezimeyileni, Xaba, Mcothi, Cimela, Pumalishwa, KwaMajezi, Ntsebebacile, kuG, Emajola, Mpandela and pick and drop passengers to town.
- 7.1.1.5 Umtata (Origin), Umtata (Destination) ecbrcortd366(3100Ll3100Ll00048055)From Mthatha CBD area, turn left into N2, proceed straight by N2 road, left turn by the N2 traffic lights, join John Beer drive, proceed until you reach Gladys King Junior Secondary School, come back with the same route back to the traffic lights and join N2 back to Mthatha.
- 7.1.1.5 Umtata (Origin), Umtata (Destination) ecbrcortd367(3100Ll3100Ll00048056)From Mthatha CBD area, turn left into N2, proceed straight by N2 road, right turn by the N2 traffic lights, join Gerald Hawke's street, go straight and pass Hill Crest, join Mnyamanzi Street at Hillcrest Extenion, proceed straight to Maydene Farm and come back using the same route, join N2 to Mthatha.
- 7.1.1.5 Umtata (Origin), Umtata (Destination) ecbrcortd368(3100Ll3100Ll00048057)From Mthatha CBD area, turn left into N2, proceed straight by N2 road, turn left after bridge mtors, proceed straight to Fifth Avenue and you join N2 from Durban coming back to Umthatha
- 7.1.1.5 Umtata (Origin), Umtata (Destination) ecbrcortd369(3100Ll3100Ll00048058)From Mthatha North Crest rank, turn left at the Kentucky robots, join N2 from Durban pass robots on the N2, turn left after robots join Nqadu road, go straight to Phase 1, Phase 2, Phase 3 and come back again to join the John Beer Drive to the robots, join N2 from Durban back to town.
- 7.1.1.5 Umtata (Origin), Umtata (Destination) ecbrcortd357(3100Ll3100Ll00048059)From Ngangelizwe, Ikwezi, Waterfall taxi sub-rank with passengers to any point within Umtata dropping down and picking passengers, dropping down and picking up passengers on the way back.
- 7.1.1.5 Umtata (Origin), Umtata (Destination) ecbrcortd358(3100Ll3100Ll00048060)From Ngangelizwe, Ikwezi, Waterfall taxi

sub-rank with passengers to locations along N2, dropping down and picking up passengers at Southernwood, Zimbane Valley, Eskom, Unitra, Hospital and Transkei college and return back with passengers, dropping down and picking up passengers on the way to the sub-rank.

- 7.1.1.5 Siwalala Taxi Rank (Origin), Siwalala Taxi Rank (Destination) ecbrcortd359(30014l30014l00048061)From Umtata main rank up to York Road, turn right Nelson Mandela Drive, Pass Umtata General Hospital, Myezo, Holiday Inn, Old Nkululekwani and drive through Ultra City to Lindile area and back to Umtata Taxi Rank (dropping off and picking up the same route).
- 7.1.1.6 Siwalala Taxi Rank (Origin), Umtata (Destination) ecbrcortd361(30014l3100Ll00048062)From Umtata main rank up to York Road, turn right Nelson Mandela Drive, Pass Umtata General Hospital, Myezo, Holiday Inn, Old Nkululekwani and drive through Ultra City and turn to Old Payne (drop off and pick up)
- 7.1.1.6 Siwalala Taxi Rank (Origin), Umtata (Destination) ecbrcortd364(30014l3100Ll00048063)From Umtata main rank up to York Road, turn right Nelson Mandela Drive, Pass Umtata General Hospital, Myezo, Holiday Inn, Old Nkululekwani, pass Ultra City, Payne to Qweqwe, turn right to Luthuthu and return with the same route (drop off and pick up)
- 7.1.1.6 Siwalala Taxi Rank (Origin), Umtata (Destination) ecbrcortd363(30014I3100LI00048064)From Umtata main rank up to York Road, turn right Nelson Mandela Drive, Pass Umtata General Hospital, Myezo, Holiday Inn, Old Nkululekwani. Pass Umtata city and turn right to Old Payne (drop off and return with the same route)
- 7.1.1.6 Siwalala Taxi Rank (Origin), Umtata (Destination) ecbrcortd365(30014l3100Ll00048065)From Umtata main rank up to York Road, turn right Nelson Mandela Drive, Pass Umtata General Hospital, Myezo, Holiday Inn, Qewqwe and turn left at Maweleni bus stop to Ntshele Location and turn back o the same route (drop off and pick up).
- 7.1.1.6 Siwalala Taxi Rank (Origin), Umtata (Destination) ecbrcortd362(30014I3100Ll00048066)From Umtata main rank up to York Road, turn right Nelson Mandela Drive, Pass Umtata General Hospital, through Myezo, Holiday Inn, new Payne, Ngxubevange, (drop off and pick up) turn back on the same route.
- 7.1.1.6 Siwalala Taxi Rank (Origin), Umtata (Destination) ecbrcortd360(30014l3100Ll00048067)From Umtata main rank up to York Road, turn right Nelson Mandela Drive, to Ultra City, turn left, pass Eastern Cape Technikon after facility turn right to New Payne (drop off and pick up)

1) AOECORTL98572 2) BONGILE LUNGEPHI 8408195829087		, .,	
		5080 Mqandu	li Taxi Association
<ol><li>not available</li></ol>	New OL	5) 1 x 13 (Seatin	g)
6)		Gazette Number:	ORT064NAT (06 Oct 2014)

- 7.1.) Proposed List of Routes
- 7.1.1.) Minibus taxi-type service
- 7.1.1.1. Mqanduli Taxi Rank (Origin), Rustenburg Taxi Rank(Rustenburg) (Destination) ecbrcortd0656(3001EM6000YJ10192924)From Mqanduli taxi rank to Rustenburg, along R311 towards Mthatha join R61 towards Ngcobo, Cala join R56 towards Elliot, join R58 towards Barkley East, Lady Grey, Alwal North, Rouxville, Smithfield, Reddersburg, Bloemfontein, join N1 towards Kroonstad, Koppies, Heilbron, Vredefort, Parys, Sasolberg,Vanderbijlpark,Vereeniging, Foscherville, Carltonville, Evaton or take off-ramp towards Brandfort, Theunneyson, Virginia, Welkom, Oddendalsrus, Bergersdal, Bothaville, Orkney, Klerksdorp, or towards Sterkspruit, Zastron join R28 towards Wepenaar, Hobhouse, Ladybrandt, Ficksburg, Fouriesburg, Clokolan, Senekal, Bethlehem, Waden, Villiers, Vrede, Standerton, Secunda, Devon or Nigel, Heilbron, Koppies, Springs, Germiston, Johannesburg, Krugersdorp, Rustenburg mines to Rustenburg taxi rank and return either way.
- 7.1.1.2. Mqanduli (Origin), Johannesburg Other (Johannesburg South) (Destination) ecbrcortd294(3100EK12059J10047853)From Mqanduli Taxi rank, join N2 to Umzimkhulu via Pietermaritzburg to Johannesburg and return.
- 7.1.1.3. Mqanduli (Origin), Klerksdorp Taxi Rank(Klerksdorp) (Destination) ecbrcortd610(3100EK6000XZ10143105)From Mqanduli taxi rank to Rustenburg taking N2 towards Mthatha turn left near Ultra City join R61 towards Ngcobo, turn right towards Cala join R56 towards Elliot, join R58 towards Barkley East pass Lady Grey turn right join R392 towards Sterkspruit join R726 towards Zastron join R26 towards Weppenaar, Dewetsdorp, Winburg, Tenneyson, Welkom, Oddendal, Beggersdal, Carlton ville, Bothaville, Orkney, Klerksdorp, Derby ONLY off-loading WITHOUT loading passengers on designated areas or taxi/bus stops and return the same route backwards.
- 7.1.1.4. Mqanduli (Origin), Rustenburg (Rustenburg) (Destination) ecbrcortd656(3100EK6204YI10148140)From authorized Mqanduli Taxi Rank to Rustenburg, along R311 join N2 towards Mthatha, join R61 towards Ngcobo, turn right towards Cala join R56 towards Elliot, turn left join R58 towards Barkley East, Lady Grey, Alwal North, join N6 towards Rouxville, Smthfield, Reddersburg, towards Bloemfontein, join N1 take off-ramp towards Brandfort, Theunneyson, Viginia, Welkom, Oddendal, Bergersdal,Bothaville, Orkney, Klerksdorp, Derby, Swartklip to Rustenburg and return the same route (dropping without loading en-route, both directions)

- 7.1.1.5. Mqanduli (Origin), Coffee Bay (King Sabata Dalindyebo Rural) (Destination) ecbrcortd049(3100EK320AHS00046740)From Mqanduli Taxi Rank to Coffee Bay
- 7.1.1.6. Mqanduli (Origin), Hole in the Wall (King Sabata Dalindyebo Rural) (Destination) ecbrcortd050(3100EK320AHV00046744)From Mqanduli taxi rank to Hole in the Wall
- 7.1.1.7. Mqanduli (Origin), Mqanduli AA (Mqanduli) (Destination) ecbrcortd051(3100EK3202W700046745)From Mqanduli taxi rank to Zitulele Hospital
- 7.1.1.8. Mqanduli (Origin), Elliotdale AA (Mbhashe Rural) (Destination) ecbrcortd052(3100EK3202VS10046746)From Mqanduli Taxi rank to Elliotdale
- 7.1.1.9. Mqanduli (Origin), Umtata (Destination) ecbrcortd053(3100EK3100Ll00046748)From Mqanduli taxi rank to Mthatha
- 7.1.1.1 Mqanduli (Origin), Madondile (Mbhashe Rural) (Destination) ecbrcortd054(3100EK320AHW10046750)From Mqanduli taxi rank to Darabe and Madondile
- 7.1.1.1 Mqanduli (Origin), Mkhathazo AA (Mbhashe Rural) (Destination) ecbrcortd055(3100EK3204OE10046752)From Mqanduli taxi rank to Mpame and Mkathazo
- 7.1.1.1 Mqanduli (Origin), Umtata (Destination) ecbrcortd056(3100EK3100LI00046753)From Mqanduli taxi rank to Mthatha via Qokolweni
- 7.1.1.1 Mqanduli (Origin), Empindweni (King Sabata Dalindyebo Rural) (Destination) ecbrcortd057(3100EK320AHX00046756)From Mqanduli taxi rank to Empindweni
- 7.1.1.1 Umtata (Origin), Mxambule (King Sabata Dalindyebo Rural) (Destination) ecbrcortd058(3100Ll320AHY00046759)From Mqanduli taxi rank to Mxambule
- 7.1.1.1 Mqanduli (Origin), Mqanduli (Destination) ecbrcortd059(3100EK3100EK00046760)From Mqanduli Taxi rank to Macosa Location
- 7.1.1.1 Mqanduli (Origin), Johannesburg Other (Johannesburg South) (Destination) ecbrcortd060(3100EK12059J10046761)From Mqanduli taxi rank, join N2 towards Mthatha turn left near Ultra City join R61 towards Engcobo, pass Cofimvaba towards Queenstown, Jamestown, Aliwal North, Rouxville, Smithfield, Reddersburg,Bloemfontein join N1 towards Kroonstad take off-ramp towards Brandford, Tennyson, Virginia, Welkom, Oddendaal, Beggersdal, Bothaville, Orkney, Klerksdorp, Derby, Carltonville to Johannesburg taxi rank ONLY off-loading WITHOUT loading enroute to destination and return the same route backwards.
- 7.1.1.1 Mqanduli (Origin), Durban CBD (Durban Metro) (Destination) ecbrcortd061(3100EK2206LS10046762)From Mqanduli taxi rank to Umtata, join N2 towards Umtata, Qumbu, Mt. Frere, Kokstad join R56 towards Mzimkhulu, pass Ixopo, Richmond,towards Pietermaritzburg, join N3 to Durban ONLY off-loading WITHOUT loading on designated areas or taxi/bus stops and return the same route backwards.
- 7.1.1.1 Mqanduli (Origin), Cape Town CBD (City of Cape Town) (Destination) ecbrcortd062(3100EK4209SS10046763)From Mqanduli taxi rank, join N2 towards Dutywa, Butterworth, join R63 towards Komga, Bisho, King William's Town,join N2 towards Peddie, Grahamstown, Port Elizabeth,Plattenberg Bay,Knaysna, George, Mossel Bay, Caledon, Grabow, Hermans to authorized rank in Cape Town ONLY dropping WITHOUT loading passengers on designated areas enrote to the destination and return the same route.
- 7.1.1.1 Mqanduli (Origin), Nyanga Junction (City of Cape Town) (Stopping Point 1), Nyanga Junction rank (Destination) ecbrcortd063(3100EK4000QU10046765)From Mqanduli taxi rank,join N2 towards Mthatha turn left near Ultra City garage join R61 towards Ngcobo, pass Cofimvaba towards Queenstown, Tarkastad, Cradock, Graaff Reinet, Beaufort West, Lainsburg, Tousrivier, pass Worcester, towards the tunnel, Paarl to Cape Town Nyanga Junction Rank, ONLY dropping on designated areas or taxi/bus stops WITHOUT loading,passengers enrote and return the same route backwards.

3) 11 SECOND FALLS, WATERFALL, UMTATA, 5099

UMTATA TAXI OWNERS ASSOCIATION

Gazette Number: ORT064NAT (06 Oct 2014)

```
1) AOECORTL98610 2) B. NKUMANE 8105245905087
```

4) not available New OL

6)

7.1.) Proposed List of Routes

7.1.1.) Minibus taxi-type service

7.1.1.1. Umtata (Origin), Umtata (Destination) - ecbrcortd357(3100Ll3100Ll30048059)From Ngangelizwe, Ikwezi, Waterfall taxi sub-rank with passengers to any point within Umtata dropping down and picking passengers, dropping down and picking

5) 1 x 13 (Seating)

9

up passengers on the way back.

- 7.1.1.2. Umtata (Origin), Umtata (Destination) ecbrcortd358(3100Ll3100Ll00048060)From Ngangelizwe, Ikwezi, Waterfall taxi sub-rank with passengers to locations along N2, dropping down and picking up passengers at Southernwood, Zimbane Valley, Eskom, Unitra, Hospital and Transkei college and return back with passengers, dropping down and picking up passengers on the way to the sub-rank.
- 7.1.1.3. Siwalala Taxi Rank (Origin), Siwalala Taxi Rank (Destination) ecbrcortd359(30014I30014I00048061)From Umtata main rank up to York Road, turn right Nelson Mandela Drive, Pass Umtata General Hospital, Myezo, Holiday Inn, Old Nkululekwani and drive through Ultra City to Lindile area and back to Umtata Taxi Rank (dropping off and picking up the same route).
- 7.1.1.4. Siwalala Taxi Rank (Origin), Umtata (Destination) ecbrcortd361(30014l3100Ll00048062)From Umtata main rank up to York Road, turn right Nelson Mandela Drive, Pass Umtata General Hospital, Myezo, Holiday Inn, Old Nkululekwani and drive through Ultra City and turn to Old Payne (drop off and pick up)
- 7.1.1.5. Siwalala Taxi Rank (Origin), Umtata (Destination) ecbrcortd364(30014l3100Ll00048063)From Umtata main rank up to York Road, turn right Nelson Mandela Drive, Pass Umtata General Hospital, Myezo, Holiday Inn, Old Nkululekwani, pass Ultra City, Payne to Qweqwe, turn right to Luthuthu and return with the same route (drop off and pick up)
- 7.1.1.6. Siwalala Taxi Rank (Origin), Umtata (Destination) ecbrcortd363(30014l3100Ll00048064)From Umtata main rank up to York Road, turn right Nelson Mandela Drive, Pass Umtata General Hospital, Myezo, Holiday Inn, Old Nkululekwani. Pass Umtata city and turn right to Old Payne (drop off and return with the same route)
- 7.1.1.7. Siwalala Taxi Rank (Origin), Umtata (Destination) ecbrcortd365(30014l3100Ll00048065)From Umtata main rank up to York Road, turn right Nelson Mandela Drive, Pass Umtata General Hospital, Myezo, Holiday Inn, Qewqwe and turn left at Maweleni bus stop to Ntshele Location and turn back o the same route (drop off and pick up).
- 7.1.1.8. Siwalala Taxi Rank (Origin), Umtata (Destination) ecbrcortd362(30014l3100Ll00048066)From Umtata main rank up to York Road, turn right Nelson Mandela Drive, Pass Umtata General Hospital, through Myezo, Holiday Inn, new Payne, Ngxubevange, (drop off and pick up) turn back on the same route.
- 7.1.1.9. Siwalala Taxi Rank (Origin), Umtata (Destination) ecbrcortd360(30014l3100Ll00048067)From Umtata main rank up to York Road, turn right Nelson Mandela Drive, to Ultra City, turn left, pass Eastern Cape Technikon after facility turn right to New Payne (drop off and pick up)
- 7.1.1.1 Siwalala Taxi Rank (Origin), Pietermaritzburg (PMB/Msunduzi) (Destination) ecbrcortd016(30014l22068T10046672)From Umtata Taxi Rank along N2 to join Umzimkhulu route at Weza Junction to Pietermaritzburg and return
- 7.1.1.1 Siwalala Taxi Rank (Origin), Cape Town CBD (City of Cape Town) (Destination) ecbrcortd017(30014l4209SS10046673)From Umtata Taxi Rank along N2 join R63 Komga, King William's Town, join N2 Peddie, Grahamstown to Port Elizabeth, Humansdorp, Plettenberg Bay, Knysna, George, Mossel Bay, Riversdale, Swellendam, Strank to Cape Town and return
- 7.1.1.1 Siwalala Taxi Rank (Origin), Cape Town CBD (City of Cape Town) (Destination) ecbrcortd018(30014l4209SS10046674)From Umtata Taxi Rank join R61 to Engcobo, Cofimvaba, Queenstown turn left join R61 to Tarkastad, Cradock, Graaff Reinet, via Aberdeen, Beaufort West turn left join in Lower Ramra, Laingsburg, Touws River, Worcester, Paarl to Cape Town and return
- 7.1.1.1 Siwalala Taxi Rank (Origin), Siwalala Taxi Rank (Destination) ecbrcortd022(30014I30014I00046705)From Umtata Main Taxi Rank to any point within Umtata and return back to main rank
- 7.1.1.1 Siwalala Taxi Rank (Origin), Umtata NU (King Sabata Dalindyebo Rural) (Destination) ecbrcortd023(30014l3202US00046706)From Umtata main Taxi Rank to locations along N2 to Sibangweni, Maqanyeni, Gotyibeni, Lurasini, Bafazi, Mhlakulo, Tankini and Jojweni and back to Umtata main Taxi Rank
- 7.1.1.1 Siwalala Taxi Rank (Origin), Mqanduli (Destination) ecbrcortd024(30014l3100EK00046708)From Umtata main taxi rank along N2 to Idutywa and turn left at Viedgesville to Mqanduli and return
- 7.1.1.1 Umtata (Origin), Libode (Destination) ecbrcortd025(3100Ll3100BW10046709)From Umtata Circus Triangle rank along R61 to Libode and Ntlaza Hospital and return
- 7.1.1.1 Umtata (Origin), Port St Johns (Destination) ecbrcortd026(3100Ll3100HF10046714)From Umtata Circus Triangle Rank along R61 to Port St. Johns and return
- 7.1.1.1 Siwalala Taxi Rank (Origin), Idutywa (Destination) ecbrcortd027(30014I31008B10046715)From Umtata Main Taxi Rank along N2 to Idutywa and return. (no passengers to be picked up en route)

- 7.1.1.1 Siwalala Taxi Rank (Origin), Butterworth (Destination) ecbrcortd028(30014l31002F10046716)From Umtata Main Taxi Rank along N2 to Butterworth and return (no passengers to be picked up en route)
- 7.1.1.2 Siwalala Taxi Rank (Origin), Engcobo (Destination) ecbrcortd029(30014l31005D10046718)From Umtata Main Taxi Rank to Engcobo Taxi Rank and return (no passengers to be picked up en route)
- 7.1.1.2 Siwalala Taxi Rank (Origin), Mount Frere (Destination) ecbrcortd030(30014I3100O310046719)From Umtata main taxi rank along Nr to Mount Frere and return (no passengers to be picked up en route)
- 7.1.1.2 Siwalala Taxi Rank (Origin), Bizana (Destination) ecbrcortd031(30014l31001F10046720)From Umtata main taxi rank along N2 turn right at Phakade Junction towards Magusheni and turn left at Magusheni to Bizana and return (no passengers to be picked up en route)
- 7.1.1.2 Siwalala Taxi Rank (Origin), Matatiele (Destination) ecbrcortd032(30014l2100D510046721)From Umtata main taxi rank along N2 and turn left to join R56 to Matatiele and return (no passengers to be picked up en route)
- 7.1.1.2 Siwalala Taxi Rank (Origin), Umzimkulu (Destination) ecbrcortd033(30014I3100LL10046722)From Umtata main taxi rank along N2 and turn left at Weza to Umzimkhulu and return (no passengers to be picked up en route)
- 7.1.1.2 Siwalala Taxi Rank (Origin), Johannesburg Other (Johannesburg South) (Destination) ecbrcortd034(30014I12059J10046723)From Umtata main taxi rank along R61 to Engcobo, Queenstown, Aliwal North, via Bloemfontein, join N1 to Johannesburg. (no passengers to be picked up en route)
- 7.1.1.2 Siwalala Taxi Rank (Origin), Rustenburg (Destination) ecbrcortd035(30014I12059J10046724)From Umtata main taxi rank along R61 to Engcobo join the route to Elliot, Barkley East, Aliwal North bypass Bloemfontein join N1 and later R30 to Rustenburg (no passengers to be picked up en route)
- 7.1.1.2 Siwalala Taxi Rank (Origin), Johannesburg Other (Johannesburg South) (Destination) ecbrcortd036(30014I12059J10046726)From Umtata main taxi rank along N2 and join route to Umzimkhulu at Weza junction via Pietermaritzburg to Johannesburg and return (no passengers to be picked up en route)
- 7.1.1.2 Siwalala Taxi Rank (Origin), Rustenburg (Destination) ecbrcortd037(30014I6100IN10046727)From Umtata main taxi rank along N2 and join route to Kokstad and pass through Kokstad and Bulwa to join N3 and go via Johannesburg to Rustenburg and return (no passengers to be picked up en route)
- 7.1.1.2 Siwalala Taxi Rank (Origin), Durban CBD (Durban Metro) (Destination) ecbrcortd038(30014l2206LS10046728)From Umtata main taxi rank along N2 to Durban (South Coast route) and return
- 7.1.1.3 Siwalala Taxi Rank (Origin), Durban Metro (Destination) ecbrcortd039(30014l21004R10046729)From Umtata main taxi rank along N2 to join a route to Pietermaritzburg at Weza junction to Durban via Pietermaritzburg and return
- 7.1.1.3 Umtata (Origin), Umtata (Destination) ecbrcortd343(3100Ll3100Ll00048024)From Mamela Taxi Rank join R61 to Police Camp, Central, Fort Gale, Nelson Mandela Hospital and pick up and drop passengers back to town.
- 7.1.1.3 Umtata (Origin), Umtata (Destination) ecbrcortd344(3100Ll3100Ll00048025)From Mamela Taxi Rank join R61 to to Mandela Park, start to drop to the following stops: Ezinkunini, Ezigusheni, turn left to Mandela, JJ stop, Funda stop, Paraffin, Emaggirheni stop, Fix Stop, Datyana Stop, Circle and back to town (pick up passengers)
- 7.1.1.3 Umtata (Origin), Umtata (Destination) ecbrcortd345(3100Ll3100Ll00048026)From Mamela Taxi Rank join R61 to Slovo Park drop: Ematyeni stop, Slovo Gate, Mtheleli stop, Koyana stop, Mjulwa stop, Maqondana stop, Circle stop back to town (pick up passengers)
- 7.1.1.3 Umtata (Origin), Umtata (Destination) ecbrcortd346(3100Ll3100Ll3100Ll00048027)From Mamela Taxi Rank join R61 to Chris Hani stop at No 6 turn up to Ultra City junction stop, Zibaya, Lusanda, Lindile back to join R61 turn left to Bedford Hospital, pick Drop passengers and back to town with passengers
- 7.1.1.3 Umtata (Origin), Umtata (Destination) ecbrcortd372(3100Ll3100Ll00048028)From Circus Triangle Taxi rank, join R61 to Buntingville and turn right to join T30 and start drop off and pick up to the following stops: Two Trees, Mhlana, MaMpondo, Ndamase S.S.S. and return back at Nimhi stop via the same route.
- 7.1.1.3 Umtata (Origin), Umtata (Destination) ecbrcortd370(3100Ll3100Ll00048029)From Circus Triangle Taxi rank, join R61 to Corana and start to drop off and pick up to the following stops: Ntloko, Joyce, Vuma, Ngebulana, Ntongana, Ndlelembini and return back to Ngqeleni junction via the same route.
- 7.1.1.3 Umtata (Origin), Umtata (Destination) ecbrcortd371(3100Ll3100Ll00048030)From Circus Triangle Taxi rank, join R61 to Misty Mount and start to drop off and pick up to the following stops: Lubobeni, Morrisson, St Patricks, Nkawukazi, Mazetsheni, Songqengqa, Nkosazan, Wholesale and return back via the same route.
- 7.1.1.3 Umtata (Origin), Umtata (Destination) ecbrcortd373(3100Ll3100Ll00048031)From Circus Triangle Taxi rank, join R61 to

Ngobozi and turn right across the bridge and pick up to the following stops: Tankini, Makalini, Mbulelo and Ntaphane via the same route.

- 7.1.1.3 Umtata (Origin), Umtata (Destination) ecbrcortd374(3100Ll3100Ll00048032)From Circus Triangle Taxi rank, join R61 to Ngqeleni and then turn right to T30 before Buntingville bridge, turn right to Mandlovini and start to drop off and pick up the following: Ndindimeni, Mandlovini and turn back to town in kwaNtsaka via the same route.
- 7.1.1.4 Umtata (Origin), Umtata (Destination) ecbrcortd381(3100Ll3100Ll3100Ll00048033)From Golden Egg Taxi rank join N2 proceed straight, turn left to Ngweni, Sakhela to Madondile, turn left to Joko, to Mvezo, drop off and pick up via the same route.
- 7.1.1.4 Umtata (Origin), Umtata (Destination) ecbrcortd382(3100Ll3100Ll00048034)From Golden Egg Taxi rank join N2 proceed to Bityi, Mgekezweni, to Julukugu to Tyelebana, turn left to Malindi, drop off and pick up return via same route.
- 7.1.1.4 Umtata (Origin), Umtata (Destination) ecbrcortd384(3100Ll3100Ll00048035)From Golden Egg Taxi rank join N2 proceed to Mthentu, turn right to Ndibela, Krune, drop off and pick up via the same route.
- 7.1.1.4 Umtata (Origin), Umtata (Destination) ecbrcortd375(3100Ll3100Ll00048036)From Golden Egg Taxi rank join N2 to Holiday Inn, Enkulukweni, Ultra City, South Ridge (Turn left to South ridge), Sidwadwa, College, Amendu, Manpower, turn right to Upper Zimbane, Mpukwedlada, Bam Ekoneni, Eskolweni, turn right to Dalubuhle, Tip Top, Eskolweni, Eposini, Tripple Six, Emangcwabeni, turn right to Cash Build, ZamaZama to Capital, Enkontyweni, drop off and pick up, return via same route.
- 7.1.1.4 Umtata (Origin), Umtata (Destination) ecbrcortd386(3100Ll3100Ll00048037)From Golden Egg Taxi rank join N2 to Maweleni, turn left to Mandlovini, to Emaholweni, drop off and pick up via the same route.
- 7.1.1.4 Umtata (Origin), Umtata (Destination) ecbrcortd380(3100Ll3100Ll00048038)From Golden Egg Taxi rank join N2 to Qweqwe, Payne, proceed to Maweleni, New Town to Upper Qweqwe, proceed to Centuli, turn back to Mthentu, Mzinya, Mbashe drop off and pick up via the same route.
- 7.1.1.4 Umtata (Origin), Umtata (Destination) ecbrcortd385(3100Ll3100Ll00048039)From Golden Egg Taxi rank join N2 to Xugxwala, turn right to Mqekezweni, turn left to Julukuqu, Mpikwana, Gxwalubomvu, turn left to Msana, drop off and pick up via the same route.
- 7.1.1.4 Umtata (Origin), Umtata (Destination) ecbrcortd383(3100Ll3100Ll00048040)From Golden Egg Taxi rank join N2, proceed to Ematyeni Enggina to Lukhwethu, China, Mkhweza to Daligugu, drop off and pick up via same route.
- 7.1.1.4 Umtata (Origin), Umtata (Destination) ecbrcortd379(3100Ll3100Ll00048041)From Golden Egg Taxi rank join N2, turn left at first robots to Southern wood, proceed to Weirs Cash and Carry junction to Metro, turn to Ostrich, proceed to Kuyasa, turn left to Vulindlela Heights, Pick and Pay, Falcon Street, Distillers to King Fish, turn to Flamingo drive, to Ntsasa, drop off and pick up via same route.
- 7.1.1.4 Umtata (Origin), Umtata (Destination) ecbrcortd377(3100Ll3100Ll00048042)From Golden Egg Taxi rank join N2, turn left to Southern Wood, proceed to Ezintsimbini to main circle, drop off and pickk up via the same route.
- 7.1.1.5 Umtata (Origin), Umtata (Destination) ecbrcortd378(3100Ll3100Ll00048043)From Golden Egg Taxi rank join Nto Mthatha General Hospital, proceed to Fort Gale, straight to Sissons Street to Nelson Mandela Hospital back to Myezo and Unitra, drop off and pick up via same route.
- 7.1.1.5 Umtata (Origin), Umtata (Destination) ecbrcortd376(3100Ll3100Ll00048044)From Golden Egg Taxi rank join Qokolweni road, turn right to Tesco drive in Emasoka, turn to Emergency via Sun City proceed to Jam Alley, Jejane, Elityeni, turn right to Sopia, drop off and pick up via the same route.
- 7.1.1.5 Umtata (Origin), Umtata (Destination) ecbrcortd353(3100Ll3100Ll3100Ll00048045)From Mamela Taxi Rank join R61 Efata start to drop to following stops: Cicira, KwaSimango, Noluthando, KwaDosi, Emajonini, Ross, Erangeni, Ngcenganestop, Gqabata and back to town (pick the passengers)
- 7.1.1.5 Umtata (Origin), Umtata (Destination) ecbrcortd352(3100Ll3100Ll00048046)From Mamela Taxi Rank join R61 to Baziya start to drop to the following stops: Ngqunge stop, Mampingeni, Sigubudu, Makaula, Biziya Mission, Jungqe, Choghlan and back to town (pick passengers)
- 7.1.1.5 Umtata (Origin), Umtata (Destination) ecbrcortd355(3100Ll3100Ll00048047)From Mamela Taxi Rank join R61 to Kambi start to drop to the following stops: Ezihagwini, Lusaka, Noluthando, Matshongwe stop, and back to town (pick the passengers)
- 7.1.1.5 Umtata (Origin), Umtata (Destination) ecbrcortd350(3100Ll3100Ll00048048)From Mamela Taxi Rank join R61 to Kwarini, Xongora, Ntilini, Tungwana, Makamba, Dwaleni, Kongeni, Sabe stop and pick and drop passengers to town.
- 7.1.1.5 Umtata (Origin), Umtata (Destination) ecbrcortd351(3100Ll3100Ll00048049)From Mamela Taxi Rank join R61 to

Langeni start to drop to the following stops Tabase, Venkileni, Nombewu, Skrobeni, Lwandlana stop, Gqogqorha, Mpafane and back to town (pick the passengers)

- 7.1.1.5 Umtata (Origin), Umtata (Destination) ecbrcortd347(3100Ll3100Ll00048050)From Mamela Taxi Rank join R61 to Maranisini Clinic, Radebe stop, Mavis, Komkhulu, Joyi, Mangisa, Matankini, Passage, Emangcwabeni, Siphambuka, and pick and drop passengers back to town.
- 7.1.1.5 Umtata (Origin), Umtata (Destination) ecbrcortd356(3100Ll3100Ll300Ll00048051)From Mamela Taxi Rank join R61 to Mbozisa start to drop to the following stops: Ntlanzi, Sigangeni, kwaNdungwana, Baziya forest and Mbozisa and back to town (pick the passengers).
- 7.1.1.5 Umtata (Origin), Umtata (Destination) ecbrcortd354(3100Ll3100Ll00048052)From Mamela Taxi Rank join R61 to Mpeko start to drop the following stops: Kaplan, Tshemese, KwaNcokazi, kwaMadosini, eClinic, kuGontyo, eBuntu, Centuli and back to town (pick the passengers)
- 7.1.1.6 Umtata (Origin), Umtata (Destination) ecbrcortd348(3100Ll3100Ll00048053)From Mamela Taxi Rank join R61 to Ntshangase, Nkotana stop and pick and drop passengers back to town.
- 7.1.1.6 Umtata (Origin), Umtata (Destination) ecbrcortd349(3100Ll3100Ll00048054)From Mamela Taxi Rank join R61 to Sgubudu stop, KwaLufefeni, Ezimeyileni, Xaba, Mcothi, Cimela, Pumalishwa, KwaMajezi, Ntsebebacile, kuG, Emajola, Mpandela and pick and drop passengers to town.
- 7.1.1.6 Umtata (Origin), Umtata (Destination) ecbrcortd366(3100Ll3100Ll00048055)From Mthatha CBD area, turn left into N2, proceed straight by N2 road, left turn by the N2 traffic lights, join John Beer drive, proceed until you reach Gladys King Junior Secondary School, come back with the same route back to the traffic lights and join N2 back to Mthatha.
- 7.1.1.6 Umtata (Origin), Umtata (Destination) ecbrcortd367(3100Ll3100Ll00048056)From Mthatha CBD area, turn left into N2, proceed straight by N2 road, right turn by the N2 traffic lights, join Gerald Hawke's street, go straight and pass Hill Crest, join Mnyamanzi Street at Hillcrest Extenion, proceed straight to Maydene Farm and come back using the same route, join N2 to Mthatha.
- 7.1.1.6 Umtata (Origin), Umtata (Destination) ecbrcortd368(3100Ll3100Ll00048057)From Mthatha CBD area, turn left into N2, proceed straight by N2 road, turn left after bridge mtors, proceed straight to Fifth Avenue and you join N2 from Durban coming back to Umthatha
- 7.1.1.6 Umtata (Origin), Umtata (Destination) ecbrcortd369(3100Ll3100Ll00048058)From Mthatha North Crest rank, turn left at the Kentucky robots, join N2 from Durban pass robots on the N2, turn left after robots join Nqadu road, go straight to Phase 1, Phase 2, Phase 3 and come back again to join the John Beer Drive to the robots, join N2 from Durban back to town.

## 1) AOECORTL98612 2) B. NKUMANE 8105245905087

4) not available New OL

6)

 3) 11 SECOND FALLS, WATERFALL, UMTATA, 5099 UMTATA TAXI OWNERS ASSOCIATION
 5) 1 x 13 (Seating)
 Gazette Number: ORT064NAT (06 Oct 2014)

7.1.) Proposed List of Routes

- 7.1.1.1. Siwalala Taxi Rank (Origin), Pietermaritzburg (PMB/Msunduzi) (Destination) ecbrcortd016(30014l22068T10046672)From Umtata Taxi Rank along N2 to join Umzimkhulu route at Weza Junction to Pietermaritzburg and return
- 7.1.1.2. Siwalala Taxi Rank (Origin), Cape Town CBD (City of Cape Town) (Destination) ecbrcortd017(30014l4209SS10046673)From Umtata Taxi Rank along N2 join R63 Komga, King William's Town, join N2 Peddie, Grahamstown to Port Elizabeth, Humansdorp, Plettenberg Bay, Knysna, George, Mossel Bay, Riversdale, Swellendam, Strank to Cape Town and return
- 7.1.1.3. Siwalala Taxi Rank (Origin), Cape Town CBD (City of Cape Town) (Destination) ecbrcortd018(30014l4209SS10046674)From Umtata Taxi Rank join R61 to Engcobo, Cofimvaba, Queenstown turn left join R61 to Tarkastad, Cradock, Graaff Reinet, via Aberdeen, Beaufort West turn left join in Lower Ramra, Laingsburg, Touws River, Worcester, Paarl to Cape Town and return
- 7.1.1.4. Siwalala Taxi Rank (Origin), Siwalala Taxi Rank (Destination) ecbrcortd022(30014l30014l00046705)From Umtata Main Taxi Rank to any point within Umtata and return back to main rank
- 7.1.1.5. Siwalala Taxi Rank (Origin), Umtata NU (King Sabata Dalindyebo Rural) (Destination) ecbrcortd023(30014l3202US00046706)From Umtata main Taxi Rank to locations along N2 to Sibangweni, Maqanyeni,

Gotyibeni, Lurasini, Bafazi, Mhlakulo, Tankini and Jojweni and back to Umtata main Taxi Rank

- 7.1.1.6. Siwalala Taxi Rank (Origin), Mqanduli (Destination) ecbrcortd024(30014I3100EK00046708)From Umtata main taxi rank along N2 to Idutywa and turn left at Viedgesville to Mqanduli and return
- 7.1.1.7. Umtata (Origin), Libode (Destination) ecbrcortd025(3100LI3100BW10046709)From Umtata Circus Triangle rank along R61 to Libode and Ntlaza Hospital and return
- 7.1.1.8. Umtata (Origin), Port St Johns (Destination) ecbrcortd026(3100Ll3100HF10046714)From Umtata Circus Triangle Rank along R61 to Port St. Johns and return
- 7.1.1.9. Siwalala Taxi Rank (Origin), Idutywa (Destination) ecbrcortd027(30014I31008B10046715)From Umtata Main Taxi Rank along N2 to Idutywa and return. (no passengers to be picked up en route)
- 7.1.1.1 Siwalala Taxi Rank (Origin), Butterworth (Destination) ecbrcortd028(30014l31002F10046716)From Umtata Main Taxi Rank along N2 to Butterworth and return (no passengers to be picked up en route)
- 7.1.1.1 Siwalala Taxi Rank (Origin), Engcobo (Destination) ecbrcortd029(30014l31005D10046718)From Umtata Main Taxi Rank to Engcobo Taxi Rank and return (no passengers to be picked up en route)
- 7.1.1.1 Siwalala Taxi Rank (Origin), Mount Frere (Destination) ecbrcortd030(30014l3100O310046719)From Umtata main taxi rank along Nr to Mount Frere and return (no passengers to be picked up en route)
- 7.1.1.1 Siwalala Taxi Rank (Origin), Bizana (Destination) ecbrcortd031(30014l31001F10046720)From Umtata main taxi rank along N2 turn right at Phakade Junction towards Magusheni and turn left at Magusheni to Bizana and return (no passengers to be picked up en route)
- 7.1.1.1 Siwalala Taxi Rank (Origin), Matatiele (Destination) ecbrcortd032(30014l2100D510046721)From Umtata main taxi rank along N2 and turn left to join R56 to Matatiele and return (no passengers to be picked up en route)
- 7.1.1.1 Siwalala Taxi Rank (Origin), Umzimkulu (Destination) ecbrcortd033(30014l3100LL10046722)From Umtata main taxi rank along N2 and turn left at Weza to Umzimkhulu and return (no passengers to be picked up en route)
- 7.1.1.1 Siwalala Taxi Rank (Origin), Johannesburg Other (Johannesburg South) (Destination) ecbrcortd034(30014I12059J10046723)From Umtata main taxi rank along R61 to Engcobo, Queenstown, Aliwal North, via Bloemfontein, join N1 to Johannesburg. (no passengers to be picked up en route)
- 7.1.1.1 Siwalala Taxi Rank (Origin), Rustenburg (Destination) ecbrcortd035(30014I12059J10046724)From Umtata main taxi rank along R61 to Engcobo join the route to Elliot, Barkley East, Aliwal North bypass Bloemfontein join N1 and later R30 to Rustenburg (no passengers to be picked up en route)
- 7.1.1.1 Siwalala Taxi Rank (Origin), Johannesburg Other (Johannesburg South) (Destination) ecbrcortd036(30014I12059J10046726)From Umtata main taxi rank along N2 and join route to Umzimkhulu at Weza junction via Pietermaritzburg to Johannesburg and return (no passengers to be picked up en route)
- 7.1.1.1 Siwalala Taxi Rank (Origin), Rustenburg (Destination) ecbrcortd037(30014I6100IN10046727)From Umtata main taxi rank along N2 and join route to Kokstad and pass through Kokstad and Bulwa to join N3 and go via Johannesburg to Rustenburg and return (no passengers to be picked up en route)
- 7.1.1.2 Siwalala Taxi Rank (Origin), Durban CBD (Durban Metro) (Destination) ecbrcortd038(30014l2206LS10046728)From Umtata main taxi rank along N2 to Durban (South Coast route) and return
- 7.1.1.2 Siwalala Taxi Rank (Origin), Durban Metro (Destination) ecbrcortd039(30014l21004R10046729)From Umtata main taxi rank along N2 to join a route to Pietermaritzburg at Weza junction to Durban via Pietermaritzburg and return
- 7.1.1.2 Umtata (Origin), Umtata (Destination) ecbrcortd343(3100Ll3100Ll00048024)From Mamela Taxi Rank join R61 to Police Camp, Central, Fort Gale, Nelson Mandela Hospital and pick up and drop passengers back to town.
- 7.1.1.2 Umtata (Origin), Umtata (Destination) ecbrcortd344(3100Ll3100Ll00048025)From Mamela Taxi Rank join R61 to to Mandela Park, start to drop to the following stops: Ezinkunini, Ezigusheni, turn left to Mandela, JJ stop, Funda stop, Paraffin, Emagqirheni stop, Fix Stop, Datyana Stop, Circle and back to town (pick up passengers)
- 7.1.1.2 Umtata (Origin), Umtata (Destination) ecbrcortd345(3100Ll3100Ll00048026)From Mamela Taxi Rank join R61 to Slovo Park drop: Ematyeni stop, Slovo Gate, Mtheleli stop, Koyana stop, Mjulwa stop, Maqondana stop, Circle stop back to town (pick up passengers)
- 7.1.1.2 Umtata (Origin), Umtata (Destination) ecbrcortd346(3100Ll3100Ll30048027)From Mamela Taxi Rank join R61 to Chris Hani stop at No 6 turn up to Ultra City junction stop, Zibaya, Lusanda, Lindile back to join R61 turn left to Bedford Hospital, pick Drop passengers and back to town with passengers

- 7.1.1.2 Siwalala Taxi Rank (Origin), Umtata (Destination) ecbrcortd362(30014l3100Ll00048066)From Umtata main rank up to York Road, turn right Nelson Mandela Drive, Pass Umtata General Hospital, through Myezo, Holiday Inn, new Payne, Ngxubevange, (drop off and pick up) turn back on the same route.
- 7.1.1.2 Siwalala Taxi Rank (Origin), Umtata (Destination) ecbrcortd360(30014l3100Ll00048067)From Umtata main rank up to York Road, turn right Nelson Mandela Drive, to Ultra City, turn left, pass Eastern Cape Technikon after facility turn right to New Payne (drop off and pick up)
- 7.1.1.2 Siwalala Taxi Rank (Origin), Umtata (Destination) ecbrcortd363(30014I3100LI00048064)From Umtata main rank up to York Road, turn right Nelson Mandela Drive, Pass Umtata General Hospital, Myezo, Holiday Inn, Old Nkululekwani. Pass Umtata city and turn right to Old Payne (drop off and return with the same route)
- 7.1.1.2 Siwalala Taxi Rank (Origin), Umtata (Destination) ecbrcortd365(30014l3100Ll00048065)From Umtata main rank up to York Road, turn right Nelson Mandela Drive, Pass Umtata General Hospital, Myezo, Holiday Inn, Qewqwe and turn left at Maweleni bus stop to Ntshele Location and turn back o the same route (drop off and pick up).
- 7.1.1.3 Siwalala Taxi Rank (Origin), Umtata (Destination) ecbrcortd361(30014l3100Ll00048062)From Umtata main rank up to York Road, turn right Nelson Mandela Drive, Pass Umtata General Hospital, Myezo, Holiday Inn, Old Nkululekwani and drive through Ultra City and turn to Old Payne (drop off and pick up)
- 7.1.1.3 Siwalala Taxi Rank (Origin), Umtata (Destination) ecbrcortd364(30014l3100Ll00048063)From Umtata main rank up to York Road, turn right Nelson Mandela Drive, Pass Umtata General Hospital, Myezo, Holiday Inn, Old Nkululekwani, pass Ultra City, Payne to Qweqwe, turn right to Luthuthu and return with the same route (drop off and pick up)
- 7.1.1.3 Umtata (Origin), Umtata (Destination) ecbrcortd358(3100Ll3100Ll00048060)From Ngangelizwe, Ikwezi, Waterfall taxi sub-rank with passengers to locations along N2, dropping down and picking up passengers at Southernwood, Zimbane Valley, Eskom, Unitra, Hospital and Transkei college and return back with passengers, dropping down and picking up passengers on the way to the sub-rank.
- 7.1.1.3 Siwalala Taxi Rank (Origin), Siwalala Taxi Rank (Destination) ecbrcortd359(30014l30014l00048061)From Umtata main rank up to York Road, turn right Nelson Mandela Drive, Pass Umtata General Hospital, Myezo, Holiday Inn, Old Nkululekwani and drive through Ultra City to Lindile area and back to Umtata Taxi Rank (dropping off and picking up the same route).
- 7.1.1.3 Umtata (Origin), Umtata (Destination) ecbrcortd369(3100Ll3100Ll00048058)From Mthatha North Crest rank, turn left at the Kentucky robots, join N2 from Durban pass robots on the N2, turn left after robots join Nqadu road, go straight to Phase 1, Phase 2, Phase 3 and come back again to join the John Beer Drive to the robots, join N2 from Durban back to town.
- 7.1.1.3 Umtata (Origin), Umtata (Destination) ecbrcortd357(3100Ll3100Ll30048059)From Ngangelizwe, Ikwezi, Waterfall taxi sub-rank with passengers to any point within Umtata dropping down and picking passengers, dropping down and picking up passengers on the way back.
- 7.1.1.3 Umtata (Origin), Umtata (Destination) ecbrcortd367(3100Ll3100Ll00048056)From Mthatha CBD area, turn left into N2, proceed straight by N2 road, right turn by the N2 traffic lights, join Gerald Hawke's street, go straight and pass Hill Crest, join Mnyamanzi Street at Hillcrest Extenion, proceed straight to Maydene Farm and come back using the same route, join N2 to Mthatha.
- 7.1.1.3 Umtata (Origin), Umtata (Destination) ecbrcortd368(3100Ll3100Ll00048057)From Mthatha CBD area, turn left into N2, proceed straight by N2 road, turn left after bridge mtors, proceed straight to Fifth Avenue and you join N2 from Durban coming back to Umthatha
- 7.1.1.3 Umtata (Origin), Umtata (Destination) ecbrcortd372(3100Ll3100Ll00048028)From Circus Triangle Taxi rank, join R61 to Buntingville and turn right to join T30 and start drop off and pick up to the following stops: Two Trees, Mhlana, MaMpondo, Ndamase S.S.S. and return back at Nimhi stop via the same route.
- 7.1.1.3 Umtata (Origin), Umtata (Destination) ecbrcortd370(3100Ll3100Ll00048029)From Circus Triangle Taxi rank, join R61 to Corana and start to drop off and pick up to the following stops: Ntloko, Joyce, Vuma, Ngebulana, Ntongana, Ndlelembini and return back to Nggeleni junction via the same route.
- 7.1.1.4 Umtata (Origin), Umtata (Destination) ecbrcortd371(3100Ll3100Ll00048030)From Circus Triangle Taxi rank, join R61 to Misty Mount and start to drop off and pick up to the following stops: Lubobeni, Morrisson, St Patricks, Nkawukazi, Mazetsheni, Songqengqa, Nkosazan, Wholesale and return back via the same route.
- 7.1.1.4 Umtata (Origin), Umtata (Destination) ecbrcortd373(3100Ll3100Ll00048031)From Circus Triangle Taxi rank, join R61 to Ngobozi and turn right across the bridge and pick up to the following stops: Tankini, Makalini, Mbulelo and Ntaphane via the same route.
- 7.1.1.4 Umtata (Origin), Umtata (Destination) ecbrcortd374(3100Ll3100Ll00048032)From Circus Triangle Taxi rank, join R61 to

Ngqeleni and then turn right to T30 before Buntingville bridge, turn right to Mandlovini and start to drop off and pick up the following: Ndindimeni, Mandlovini and turn back to town in kwaNtsaka via the same route.

- 7.1.1.4 Umtata (Origin), Umtata (Destination) ecbrcortd381(3100Ll3100Ll3100Ll30048033)From Golden Egg Taxi rank join N2 proceed straight, turn left to Ngweni, Sakhela to Madondile, turn left to Joko, to Mvezo, drop off and pick up via the same route.
- 7.1.1.4 Umtata (Origin), Umtata (Destination) ecbrcortd382(3100Ll3100Ll00048034)From Golden Egg Taxi rank join N2 proceed to Bityi, Mqekezweni, to Julukuqu to Tyelebana, turn left to Malindi, drop off and pick up return via same route.
- 7.1.1.4 Umtata (Origin), Umtata (Destination) ecbrcortd384(3100Ll3100Ll00048035)From Golden Egg Taxi rank join N2 proceed to Mthentu, turn right to Ndibela, Krune, drop off and pick up via the same route.
- 7.1.1.4 Umtata (Origin), Umtata (Destination) ecbrcortd375(3100Ll3100Ll00048036)From Golden Egg Taxi rank join N2 to Holiday Inn, Enkulukweni, Ultra City, South Ridge (Turn left to South ridge), Sidwadwa, College, Amendu, Manpower, turn right to Upper Zimbane, Mpukwedlada, Bam Ekoneni, Eskolweni, turn right to Dalubuhle, Tip Top, Eskolweni, Eposini, Tripple Six, Emangcwabeni, turn right to Cash Build, ZamaZama to Capital, Enkontyweni, drop off and pick up, return via same route.
- 7.1.1.4 Umtata (Origin), Umtata (Destination) ecbrcortd386(3100Ll3100Ll00048037)From Golden Egg Taxi rank join N2 to Maweleni, turn left to Mandlovini, to Emaholweni, drop off and pick up via the same route.
- 7.1.1.4 Umtata (Origin), Umtata (Destination) ecbrcortd380(3100Ll3100Ll00048038)From Golden Egg Taxi rank join N2 to Qweqwe, Payne, proceed to Maweleni, New Town to Upper Qweqwe, proceed to Centuli, turn back to Mthentu, Mzinya, Mbashe drop off and pick up via the same route.
- 7.1.1.4 Umtata (Origin), Umtata (Destination) ecbrcortd385(3100Ll3100Ll3100Ll00048039)From Golden Egg Taxi rank join N2 to Xugxwala, turn right to Mqekezweni, turn left to Julukuqu, Mpikwana, Gxwalubomvu, turn left to Msana, drop off and pick up via the same route.
- 7.1.1.5 Umtata (Origin), Umtata (Destination) ecbrcortd383(3100Ll3100Ll00048040)From Golden Egg Taxi rank join N2, proceed to Ematyeni Enggina to Lukhwethu, China, Mkhweza to Daligugu, drop off and pick up via same route.
- 7.1.1.5 Umtata (Origin), Umtata (Destination) ecbrcortd379(3100Ll3100Ll00048041)From Golden Egg Taxi rank join N2, turn left at first robots to Southern wood, proceed to Weirs Cash and Carry junction to Metro, turn to Ostrich, proceed to Kuyasa, turn left to Vulindlela Heights, Pick and Pay, Falcon Street, Distillers to King Fish, turn to Flamingo drive, to Ntsasa, drop off and pick up via same route.
- 7.1.1.5 Umtata (Origin), Umtata (Destination) ecbrcortd377(3100Ll3100Ll00048042)From Golden Egg Taxi rank join N2, turn left to Southern Wood, proceed to Ezintsimbini to main circle, drop off and pickk up via the same route.
- 7.1.1.5 Umtata (Origin), Umtata (Destination) ecbrcortd378(3100Ll3100Ll30048043)From Golden Egg Taxi rank join Nto Mthatha General Hospital, proceed to Fort Gale, straight to Sissons Street to Nelson Mandela Hospital back to Myezo and Unitra, drop off and pick up via same route.
- 7.1.1.5 Umtata (Origin), Umtata (Destination) ecbrcortd376(3100Ll3100Ll00048044)From Golden Egg Taxi rank join Qokolweni road, turn right to Tesco drive in Emasoka, turn to Emergency via Sun City proceed to Jam Alley, Jejane, Elityeni, turn right to Sopia, drop off and pick up via the same route.
- 7.1.1.5 Umtata (Origin), Umtata (Destination) ecbrcortd353(3100Ll3100Ll3100Ll00048045)From Mamela Taxi Rank join R61 Efata start to drop to following stops: Cicira, KwaSimango, Noluthando, KwaDosi, Emajonini, Ross, Erangeni, Ngcenganestop, Gqabata and back to town (pick the passengers)
- 7.1.1.5 Umtata (Origin), Umtata (Destination) ecbrcortd352(3100Ll3100Ll00048046)From Mamela Taxi Rank join R61 to Baziya start to drop to the following stops: Ngqunge stop, Mampingeni, Sigubudu, Makaula, Biziya Mission, Jungqe, Choghlan and back to town (pick passengers)
- 7.1.1.5 Umtata (Origin), Umtata (Destination) ecbrcortd355(3100Ll3100Ll00048047)From Mamela Taxi Rank join R61 to Kambi start to drop to the following stops: Ezihagwini, Lusaka, Noluthando, Matshongwe stop, and back to town (pick the passengers)
- 7.1.1.5 Umtata (Origin), Umtata (Destination) ecbrcortd350(3100Ll3100Ll00048048)From Mamela Taxi Rank join R61 to Kwarini, Xongora, Ntilini, Tungwana, Makamba, Dwaleni, Konqeni, Sabe stop and pick and drop passengers to town.
- 7.1.1.5 Umtata (Origin), Umtata (Destination) ecbrcortd351(3100Ll3100Ll3100Ll00048049)From Mamela Taxi Rank join R61 to Langeni start to drop to the following stops Tabase, Venkileni, Nombewu, Skrobeni, Lwandlana stop, Gqogqorha, Mpafane and back to town (pick the passengers)
- 7.1.1.6 Umtata (Origin), Umtata (Destination) ecbrcortd347(3100Ll3100Ll30048050)From Mamela Taxi Rank join R61 to

Maranisini Clinic, Radebe stop, Mavis, Komkhulu, Joyi, Mangisa, Matankini, Passage, Emangcwabeni, Siphambuka, and pick and drop passengers back to town.

- 7.1.1.6 Umtata (Origin), Umtata (Destination) ecbrcortd356(3100Ll3100Ll00048051)From Mamela Taxi Rank join R61 to Mbozisa start to drop to the following stops: Ntlanzi, Sigangeni, kwaNdungwana, Baziya forest and Mbozisa and back to town (pick the passengers).
- 7.1.1.6 Umtata (Origin), Umtata (Destination) ecbrcortd354(3100Ll3100Ll00048052)From Mamela Taxi Rank join R61 to Mpeko start to drop the following stops: Kaplan, Tshemese, KwaNcokazi, kwaMadosini, eClinic, kuGontyo, eBuntu, Centuli and back to town (pick the passengers)
- 7.1.1.6 Umtata (Origin), Umtata (Destination) ecbrcortd348(3100Ll3100Ll300Ll00048053)From Mamela Taxi Rank join R61 to Ntshangase, Nkotana stop and pick and drop passengers back to town.
- 7.1.1.6 Umtata (Origin), Umtata (Destination) ecbrcortd349(3100Ll3100Ll00048054)From Mamela Taxi Rank join R61 to Sgubudu stop, KwaLufefeni, Ezimeyileni, Xaba, Mcothi, Cimela, Pumalishwa, KwaMajezi, Ntsebebacile, kuG, Emajola, Mpandela and pick and drop passengers to town.
- 7.1.1.6 Umtata (Origin), Umtata (Destination) ecbrcortd366(3100Ll3100Ll00048055)From Mthatha CBD area, turn left into N2, proceed straight by N2 road, left turn by the N2 traffic lights, join John Beer drive, proceed until you reach Gladys King Junior Secondary School, come back with the same route back to the traffic lights and join N2 back to Mthatha.

1) AOECORTL98613 2) SIYABULELA MAFANYA 76110857370833) P.O BOX 676, MQANDULI, MQANDULI, 5080 Mqanduli				
		Taxi Association		
<ol><li>not available</li></ol>	New OL	5) 1 x 15 (Seating)		
6)		Gazette Number: ORT064NAT (06 Oct 2014)		

7.1.) Proposed List of Routes

- 7.1.1.1. Mqanduli (Origin), Madondile (Mbhashe Rural) (Destination) ecbrcortd054(3100EK320AHW10046750)From Mqanduli taxi rank to Darabe and Madondile
- 7.1.1.2. Mqanduli (Origin), Umtata (Destination) ecbrcortd053(3100EK3100Ll00046748)From Mqanduli taxi rank to Mthatha
- 7.1.1.3. Mqanduli (Origin), Elliotdale AA (Mbhashe Rural) (Destination) ecbrcortd052(3100EK3202VS10046746)From Mqanduli Taxi rank to Elliotdale
- 7.1.1.4. Mqanduli (Origin), Mqanduli AA (Mqanduli) (Destination) ecbrcortd051(3100EK3202W700046745)From Mqanduli taxi rank to Zitulele Hospital
- 7.1.1.5. Mqanduli (Origin), Coffee Bay (King Sabata Dalindyebo Rural) (Destination) ecbrcortd049(3100EK320AHS00046740)From Mqanduli Taxi Rank to Coffee Bay
- 7.1.1.6. Mqanduli (Origin), Hole in the Wall (King Sabata Dalindyebo Rural) (Destination) ecbrcortd050(3100EK320AHV00046744)From Mqanduli taxi rank to Hole in the Wall
- 7.1.1.7. Mqanduli (Origin), Rustenburg (Rustenburg) (Destination) ecbrcortd656(3100EK6204YI10148140)From authorized Mqanduli Taxi Rank to Rustenburg, along R311 join N2 towards Mthatha, join R61 towards Ngcobo, turn right towards Cala join R56 towards Elliot, turn left join R58 towards Barkley East, Lady Grey, Alwal North, join N6 towards Rouxville, Smthfield, Reddersburg, towards Bloemfontein, join N1 take off-ramp towards Brandfort, Theunneyson, Viginia, Welkom, Oddendal, Bergersdal,Bothaville, Orkney, Klerksdorp, Derby, Swartklip to Rustenburg and return the same route (dropping without loading en-route, both directions)
- 7.1.1.8. Mqanduli (Origin), Klerksdorp Taxi Rank(Klerksdorp) (Destination) ecbrcortd610(3100EK6000XZ10143105)From Mqanduli taxi rank to Rustenburg taking N2 towards Mthatha turn left near Ultra City join R61 towards Ngcobo, turn right towards Cala join R56 towards Elliot, join R58 towards Barkley East pass Lady Grey turn right join R392 towards Sterkspruit join R726 towards Zastron join R26 towards Weppenaar, Dewetsdorp, Winburg, Tenneyson, Welkom, Oddendal, Beggersdal, Carlton ville, Bothaville, Orkney, Klerksdorp, Derby ONLY off-loading WITHOUT loading passengers on designated areas or taxi/bus stops and return the same route backwards.
- 7.1.1.9. Mqanduli (Origin), Johannesburg Other (Johannesburg South) (Destination) ecbrcortd294(3100EK12059J10047853)From Mqanduli Taxi rank, join N2 to Umzimkhulu via Pietermaritzburg to Johannesburg and return.
- 7.1.1.1 Mqanduli Taxi Rank (Origin), Rustenburg Taxi Rank (Rustenburg) (Destination) ecbrcortd0656(3001EM6000YJ10192924)From Mqanduli taxi rank to Rustenburg, along R311 towards Mthatha join R61

towards Ngcobo, Cala join R56 towards Elliot, join R58 towards Barkley East, Lady Grey, Alwal North, Rouxville, Smithfield, Reddersburg, Bloemfontein, join N1 towards Kroonstad, Koppies, Heilbron, Vredefort, Parys, Sasolberg,Vanderbijlpark,Vereeniging, Foscherville, Carltonville, Evaton or take off-ramp towards Brandfort, Theunneyson, Virginia, Welkom, Oddendalsrus, Bergersdal, Bothaville, Orkney, Klerksdorp, or towards Sterkspruit, Zastron join R28 towards Wepenaar, Hobhouse, Ladybrandt, Ficksburg, Fouriesburg, Clokolan, Senekal, Bethlehem, Waden, Villiers, Vrede, Standerton, Secunda, Devon or Nigel, Heilbron, Koppies, Springs, Germiston, Johannesburg, Krugersdorp, Rustenburg mines to Rustenburg taxi rank and return either way.

- 7.1.1.1 Mqanduli (Origin), Nyanga Junction (City of Cape Town) (Stopping Point 1), Nyanga Junction rank (Destination) ecbrcortd063(3100EK4000QU10046765)From Mqanduli taxi rank,join N2 towards Mthatha turn left near Ultra City garage join R61 towards Ngcobo, pass Cofimvaba towards Queenstown, Tarkastad, Cradock, Graaff Reinet, Beaufort West, Lainsburg, Tousrivier, pass Worcester, towards the tunnel, Paarl to Cape Town Nyanga Junction Rank, ONLY dropping on designated areas or taxi/bus stops WITHOUT loading,passengers enrote and return the same route backwards.
- 7.1.1.1 Mqanduli (Origin), Cape Town CBD (City of Cape Town) (Destination) ecbrcortd062(3100EK4209SS10046763)From Mqanduli taxi rank, join N2 towards Dutywa, Butterworth, join R63 towards Komga, Bisho, King William's Town,join N2 towards Peddie, Grahamstown, Port Elizabeth,Plattenberg Bay,Knaysna, George, Mossel Bay, Caledon, Grabow, Hermans to authorized rank in Cape Town ONLY dropping WITHOUT loading passengers on designated areas enrote to the destination and return the same route.
- 7.1.1.1 Mqanduli (Origin), Durban CBD (Durban Metro) (Destination) ecbrcortd061(3100EK2206LS10046762)From Mqanduli taxi rank to Umtata, join N2 towards Umtata, Qumbu, Mt. Frere, Kokstad join R56 towards Mzimkhulu, pass Ixopo, Richmond,towards Pietermaritzburg, join N3 to Durban ONLY off-loading WITHOUT loading on designated areas or taxi/bus stops and return the same route backwards.
- 7.1.1.1 Mqanduli (Origin), Johannesburg Other (Johannesburg South) (Destination) ecbrcortd060(3100EK12059J10046761)From Mqanduli taxi rank, join N2 towards Mthatha turn left near Ultra City join R61 towards Engcobo, pass Cofimvaba towards Queenstown, Jamestown, Aliwal North, Rouxville, Smithfield, Reddersburg,Bloemfontein join N1 towards Kroonstad take off-ramp towards Brandford, Tennyson, Virginia, Welkom, Oddendaal, Beggersdal, Bothaville, Orkney, Klerksdorp, Derby, Carltonville to Johannesburg taxi rank ONLY off-loading WITHOUT loading enroute to destination and return the same route backwards.
- 7.1.1.1 Mqanduli (Origin), Mqanduli (Destination) ecbrcortd059(3100EK3100EK00046760)From Mqanduli Taxi rank to Macosa Location
- 7.1.1.1 Umtata (Origin), Mxambule (King Sabata Dalindyebo Rural) (Destination) ecbrcortd058(3100Ll320AHY00046759)From Mqanduli taxi rank to Mxambule
- 7.1.1.1 Mqanduli (Origin), Empindweni (King Sabata Dalindyebo Rural) (Destination) ecbrcortd057(3100EK320AHX00046756)From Mqanduli taxi rank to Empindweni
- 7.1.1.1 Mqanduli (Origin), Umtata (Destination) ecbrcortd056(3100EK3100Ll00046753)From Mqanduli taxi rank to Mthatha via Qokolweni
- 7.1.1.1 Mqanduli (Origin), Mkhathazo AA (Mbhashe Rural) (Destination) ecbrcortd055(3100EK3204OE10046752)From Mqanduli taxi rank to Mpame and Mkathazo

1) AOECORTL98615 2) TS Sifanele 8003195682089	<ol> <li>Ngolo Loc, Ncambedlana, Umtata, 5100 UMTATA TAXI OWNERS ASSOCIATION</li> </ol>
4) not available New OL	5) 1 x 15 (Seating)
6)	Gazette Number: ORT064NAT (06 Oct 2014)

7.1.) Proposed List of Routes

- 7.1.1.1. Siwalala Taxi Rank (Origin), Pietermaritzburg (PMB/Msunduzi) (Destination) ecbrcortd016(30014l22068T10046672)From Umtata Taxi Rank along N2 to join Umzimkhulu route at Weza Junction to Pietermaritzburg and return
- 7.1.1.2. Siwalala Taxi Rank (Origin), Cape Town CBD (City of Cape Town) (Destination) ecbrcortd017(30014l4209SS10046673)From Umtata Taxi Rank along N2 join R63 Komga, King William's Town, join N2 Peddie, Grahamstown to Port Elizabeth, Humansdorp, Plettenberg Bay, Knysna, George, Mossel Bay, Riversdale, Swellendam, Strank to Cape Town and return
- 7.1.1.3. Siwalala Taxi Rank (Origin), Cape Town CBD (City of Cape Town) (Destination) ecbrcortd018(30014l4209SS10046674)From Umtata Taxi Rank join R61 to Engcobo, Cofimvaba, Queenstown turn left join R61 to Tarkastad, Cradock, Graaff Reinet, via Aberdeen, Beaufort West turn left join in Lower Ramra, Laingsburg, Touws River, Worcester, Paarl to Cape Town and return

- 7.1.1.4. Siwalala Taxi Rank (Origin), Siwalala Taxi Rank (Destination) ecbrcortd022(30014I30014I00046705)From Umtata Main Taxi Rank to any point within Umtata and return back to main rank
- 7.1.1.5. Siwalala Taxi Rank (Origin), Umtata NU (King Sabata Dalindyebo Rural) (Destination) ecbrcortd023(30014I3202US00046706)From Umtata main Taxi Rank to locations along N2 to Sibangweni, Maqanyeni, Gotyibeni, Lurasini, Bafazi, Mhlakulo, Tankini and Jojweni and back to Umtata main Taxi Rank
- 7.1.1.6. Siwalala Taxi Rank (Origin), Mqanduli (Destination) ecbrcortd024(30014l3100EK00046708)From Umtata main taxi rank along N2 to Idutywa and turn left at Viedgesville to Mqanduli and return
- 7.1.1.7. Umtata (Origin), Libode (Destination) ecbrcortd025(3100Ll3100BW10046709)From Umtata Circus Triangle rank along R61 to Libode and Ntlaza Hospital and return
- 7.1.1.8. Umtata (Origin), Port St Johns (Destination) ecbrcortd026(3100Ll3100HF10046714)From Umtata Circus Triangle Rank along R61 to Port St. Johns and return
- 7.1.1.9. Siwalala Taxi Rank (Origin), Idutywa (Destination) ecbrcortd027(30014l31008B10046715)From Umtata Main Taxi Rank along N2 to Idutywa and return. (no passengers to be picked up en route)
- 7.1.1.1 Siwalala Taxi Rank (Origin), Butterworth (Destination) ecbrcortd028(30014l31002F10046716)From Umtata Main Taxi Rank along N2 to Butterworth and return (no passengers to be picked up en route)
- 7.1.1.1 Siwalala Taxi Rank (Origin), Engcobo (Destination) ecbrcortd029(30014l31005D10046718)From Umtata Main Taxi Rank to Engcobo Taxi Rank and return (no passengers to be picked up en route)
- 7.1.1.1 Siwalala Taxi Rank (Origin), Mount Frere (Destination) ecbrcortd030(30014l3100O310046719)From Umtata main taxi rank along Nr to Mount Frere and return (no passengers to be picked up en route)
- 7.1.1.1 Siwalala Taxi Rank (Origin), Bizana (Destination) ecbrcortd031(30014l31001F10046720)From Umtata main taxi rank along N2 turn right at Phakade Junction towards Magusheni and turn left at Magusheni to Bizana and return (no passengers to be picked up en route)
- 7.1.1.1 Siwalala Taxi Rank (Origin), Matatiele (Destination) ecbrcortd032(30014l2100D510046721)From Umtata main taxi rank along N2 and turn left to join R56 to Matatiele and return (no passengers to be picked up en route)
- 7.1.1.1 Siwalala Taxi Rank (Origin), Umzimkulu (Destination) ecbrcortd033(30014I3100LL10046722)From Umtata main taxi rank along N2 and turn left at Weza to Umzimkhulu and return (no passengers to be picked up en route)
- 7.1.1.1 Siwalala Taxi Rank (Origin), Johannesburg Other (Johannesburg South) (Destination) ecbrcortd034(30014I12059J10046723)From Umtata main taxi rank along R61 to Engcobo, Queenstown, Aliwal North, via Bloemfontein, join N1 to Johannesburg. (no passengers to be picked up en route)
- 7.1.1.1 Siwalala Taxi Rank (Origin), Rustenburg (Destination) ecbrcortd035(30014I12059J10046724)From Umtata main taxi rank along R61 to Engcobo join the route to Elliot, Barkley East, Aliwal North bypass Bloemfontein join N1 and later R30 to Rustenburg (no passengers to be picked up en route)
- 7.1.1.1 Siwalala Taxi Rank (Origin), Johannesburg Other (Johannesburg South) (Destination) ecbrcortd036(30014I12059J10046726)From Umtata main taxi rank along N2 and join route to Umzimkhulu at Weza junction via Pietermaritzburg to Johannesburg and return (no passengers to be picked up en route)
- 7.1.1.1 Siwalala Taxi Rank (Origin), Rustenburg (Destination) ecbrcortd037(30014I6100IN10046727)From Umtata main taxi rank along N2 and join route to Kokstad and pass through Kokstad and Bulwa to join N3 and go via Johannesburg to Rustenburg and return (no passengers to be picked up en route)
- 7.1.1.2 Siwalala Taxi Rank (Origin), Durban CBD (Durban Metro) (Destination) ecbrcortd038(30014l2206LS10046728)From Umtata main taxi rank along N2 to Durban (South Coast route) and return
- 7.1.1.2 Siwalala Taxi Rank (Origin), Durban Metro (Destination) ecbrcortd039(30014l21004R10046729)From Umtata main taxi rank along N2 to join a route to Pietermaritzburg at Weza junction to Durban via Pietermaritzburg and return
- 7.1.1.2 Umtata (Origin), Umtata (Destination) ecbrcortd343(3100Ll3100Ll00048024)From Mamela Taxi Rank join R61 to Police Camp, Central, Fort Gale, Nelson Mandela Hospital and pick up and drop passengers back to town.
- 7.1.1.2 Umtata (Origin), Umtata (Destination) ecbrcortd344(3100Ll3100Ll30048025)From Mamela Taxi Rank join R61 to to Mandela Park, start to drop to the following stops: Ezinkunini, Ezigusheni, turn left to Mandela, JJ stop, Funda stop, Paraffin, Emagqirheni stop, Fix Stop, Datyana Stop, Circle and back to town (pick up passengers)
- 7.1.1.2 Umtata (Origin), Umtata (Destination) ecbrcortd345(3100LI3100LI00048026)From Mamela Taxi Rank join R61 to Slovo

Park drop: Ematyeni stop, Slovo Gate, Mtheleli stop, Koyana stop, Mjulwa stop, Maqondana stop, Circle stop back to town (pick up passengers)

- 7.1.1.2 Umtata (Origin), Umtata (Destination) ecbrcortd346(3100Ll3100Ll3100Ll00048027)From Mamela Taxi Rank join R61 to Chris Hani stop at No 6 turn up to Ultra City junction stop, Zibaya, Lusanda, Lindile back to join R61 turn left to Bedford Hospital, pick Drop passengers and back to town with passengers
- 7.1.1.2 Umtata (Origin), Umtata (Destination) ecbrcortd372(3100Ll3100Ll00048028)From Circus Triangle Taxi rank, join R61 to Buntingville and turn right to join T30 and start drop off and pick up to the following stops: Two Trees, Mhlana, MaMpondo, Ndamase S.S.S. and return back at Nimhi stop via the same route.
- 7.1.1.2 Umtata (Origin), Umtata (Destination) ecbrcortd370(3100Ll3100Ll00048029)From Circus Triangle Taxi rank, join R61 to Corana and start to drop off and pick up to the following stops: Ntloko, Joyce, Vuma, Ngebulana, Ntongana, Ndlelembini and return back to Ngqeleni junction via the same route.
- 7.1.1.2 Umtata (Origin), Umtata (Destination) ecbrcortd371(3100Ll3100Ll00048030)From Circus Triangle Taxi rank, join R61 to Misty Mount and start to drop off and pick up to the following stops: Lubobeni, Morrisson, St Patricks, Nkawukazi, Mazetsheni, Songqengqa, Nkosazan, Wholesale and return back via the same route.
- 7.1.1.2 Umtata (Origin), Umtata (Destination) ecbrcortd373(3100Ll3100Ll00048031)From Circus Triangle Taxi rank, join R61 to Ngobozi and turn right across the bridge and pick up to the following stops: Tankini, Makalini, Mbulelo and Ntaphane via the same route.
- 7.1.1.3 Umtata (Origin), Umtata (Destination) ecbrcortd374(3100Ll3100Ll00048032)From Circus Triangle Taxi rank, join R61 to Ngqeleni and then turn right to T30 before Buntingville bridge, turn right to Mandlovini and start to drop off and pick up the following: Ndindimeni, Mandlovini and turn back to town in kwaNtsaka via the same route.
- 7.1.1.3 Umtata (Origin), Umtata (Destination) ecbrcortd381(3100Ll3100Ll3100Ll30048033)From Golden Egg Taxi rank join N2 proceed straight, turn left to Ngweni, Sakhela to Madondile, turn left to Joko, to Mvezo, drop off and pick up via the same route.
- 7.1.1.3 Umtata (Origin), Umtata (Destination) ecbrcortd382(3100Ll3100Ll00048034)From Golden Egg Taxi rank join N2 proceed to Bityi, Mqekezweni, to Julukuqu to Tyelebana, turn left to Malindi, drop off and pick up return via same route.
- 7.1.1.3 Umtata (Origin), Umtata (Destination) ecbrcortd384(3100Ll3100Ll3100Ll00048035)From Golden Egg Taxi rank join N2 proceed to Mthentu, turn right to Ndibela, Krune, drop off and pick up via the same route.
- 7.1.1.3 Umtata (Origin), Umtata (Destination) ecbrcortd375(3100Ll3100Ll00048036)From Golden Egg Taxi rank join N2 to Holiday Inn, Enkulukweni, Ultra City, South Ridge (Turn left to South ridge), Sidwadwa, College, Amendu, Manpower, turn right to Upper Zimbane, Mpukwedlada, Bam Ekoneni, Eskolweni, turn right to Dalubuhle, Tip Top, Eskolweni, Eposini, Tripple Six, Emangcwabeni, turn right to Cash Build, ZamaZama to Capital, Enkontyweni, drop off and pick up, return via same route.
- 7.1.1.3 Umtata (Origin), Umtata (Destination) ecbrcortd386(3100Ll3100Ll00048037)From Golden Egg Taxi rank join N2 to Maweleni, turn left to Mandlovini, to Emaholweni, drop off and pick up via the same route.
- 7.1.1.3 Umtata (Origin), Umtata (Destination) ecbrcortd380(3100Ll3100Ll00048038)From Golden Egg Taxi rank join N2 to Qweqwe, Payne, proceed to Maweleni, New Town to Upper Qweqwe, proceed to Centuli, turn back to Mthentu, Mzinya, Mbashe drop off and pick up via the same route.
- 7.1.1.3 Umtata (Origin), Umtata (Destination) ecbrcortd385(3100Ll3100Ll00048039)From Golden Egg Taxi rank join N2 to Xugxwala, turn right to Mqekezweni, turn left to Julukuqu, Mpikwana, Gxwalubomvu, turn left to Msana, drop off and pick up via the same route.
- 7.1.1.3 Umtata (Origin), Umtata (Destination) ecbrcortd383(3100Ll3100Ll00048040)From Golden Egg Taxi rank join N2, proceed to Ematyeni Enggina to Lukhwethu, China, Mkhweza to Daligugu, drop off and pick up via same route.
- 7.1.1.3 Umtata (Origin), Umtata (Destination) ecbrcortd379(3100Ll3100Ll00048041)From Golden Egg Taxi rank join N2, turn left at first robots to Southern wood, proceed to Weirs Cash and Carry junction to Metro, turn to Ostrich, proceed to Kuyasa, turn left to Vulindlela Heights, Pick and Pay, Falcon Street, Distillers to King Fish, turn to Flamingo drive, to Ntsasa, drop off and pick up via same route.
- 7.1.1.4 Umtata (Origin), Umtata (Destination) ecbrcortd377(3100Ll3100Ll00048042)From Golden Egg Taxi rank join N2, turn left to Southern Wood, proceed to Ezintsimbini to main circle, drop off and pickk up via the same route.
- 7.1.1.4 Umtata (Origin), Umtata (Destination) ecbrcortd378(3100Ll3100Ll00048043)From Golden Egg Taxi rank join Nto Mthatha General Hospital, proceed to Fort Gale, straight to Sissons Street to Nelson Mandela Hospital back to Myezo and Unitra, drop off and pick up via same route.

- 7.1.1.4 Umtata (Origin), Umtata (Destination) ecbrcortd376(3100Ll3100Ll00048044)From Golden Egg Taxi rank join Qokolweni road, turn right to Tesco drive in Emasoka, turn to Emergency via Sun City proceed to Jam Alley, Jejane, Elityeni, turn right to Sopia, drop off and pick up via the same route.
- 7.1.1.4 Umtata (Origin), Umtata (Destination) ecbrcortd353(3100Ll3100Ll3100Ll00048045)From Mamela Taxi Rank join R61 Efata start to drop to following stops: Cicira, KwaSimango, Noluthando, KwaDosi, Emajonini, Ross, Erangeni, Ngcenganestop, Gqabata and back to town (pick the passengers)
- 7.1.1.4 Umtata (Origin), Umtata (Destination) ecbrcortd352(3100Ll3100Ll00048046)From Mamela Taxi Rank join R61 to Baziya start to drop to the following stops: Ngqunge stop, Mampingeni, Sigubudu, Makaula, Biziya Mission, Jungqe, Choghlan and back to town (pick passengers)
- 7.1.1.4 Umtata (Origin), Umtata (Destination) ecbrcortd355(3100Ll3100Ll00048047)From Mamela Taxi Rank join R61 to Kambi start to drop to the following stops: Ezihagwini, Lusaka, Noluthando, Matshongwe stop, and back to town (pick the passengers)
- 7.1.1.4 Umtata (Origin), Umtata (Destination) ecbrcortd350(3100Ll3100Ll00048048)From Mamela Taxi Rank join R61 to Kwarini, Xongora, Ntilini, Tungwana, Makamba, Dwaleni, Konqeni, Sabe stop and pick and drop passengers to town.
- 7.1.1.4 Umtata (Origin), Umtata (Destination) ecbrcortd351(3100Ll3100Ll3100Ll30048049)From Mamela Taxi Rank join R61 to Langeni start to drop to the following stops Tabase, Venkileni, Nombewu, Skrobeni, Lwandlana stop, Gqogqorha, Mpafane and back to town (pick the passengers)
- 7.1.1.4 Umtata (Origin), Umtata (Destination) ecbrcortd347(3100Ll3100Ll00048050)From Mamela Taxi Rank join R61 to Maranisini Clinic, Radebe stop, Mavis, Komkhulu, Joyi, Mangisa, Matankini, Passage, Emangcwabeni, Siphambuka, and pick and drop passengers back to town.
- 7.1.1.4 Umtata (Origin), Umtata (Destination) ecbrcortd356(3100Ll3100Ll00048051)From Mamela Taxi Rank join R61 to Mbozisa start to drop to the following stops: Ntlanzi, Sigangeni, kwaNdungwana, Baziya forest and Mbozisa and back to town (pick the passengers).
- 7.1.1.5 Umtata (Origin), Umtata (Destination) ecbrcortd354(3100Ll3100Ll00048052)From Mamela Taxi Rank join R61 to Mpeko start to drop the following stops: Kaplan, Tshemese, KwaNcokazi, kwaMadosini, eClinic, kuGontyo, eBuntu, Centuli and back to town (pick the passengers)
- 7.1.1.5 Umtata (Origin), Umtata (Destination) ecbrcortd348(3100Ll3100Ll30048053)From Mamela Taxi Rank join R61 to Ntshangase, Nkotana stop and pick and drop passengers back to town.
- 7.1.1.5 Umtata (Origin), Umtata (Destination) ecbrcortd349(3100Ll3100Ll00048054)From Mamela Taxi Rank join R61 to Sgubudu stop, KwaLufefeni, Ezimeyileni, Xaba, Mcothi, Cimela, Pumalishwa, KwaMajezi, Ntsebebacile, kuG, Emajola, Mpandela and pick and drop passengers to town.
- 7.1.1.5 Umtata (Origin), Umtata (Destination) ecbrcortd366(3100Ll3100Ll00048055)From Mthatha CBD area, turn left into N2, proceed straight by N2 road, left turn by the N2 traffic lights, join John Beer drive, proceed until you reach Gladys King Junior Secondary School, come back with the same route back to the traffic lights and join N2 back to Mthatha.
- 7.1.1.5 Umtata (Origin), Umtata (Destination) ecbrcortd367(3100Ll3100Ll00048056)From Mthatha CBD area, turn left into N2, proceed straight by N2 road, right turn by the N2 traffic lights, join Gerald Hawke's street, go straight and pass Hill Crest, join Mnyamanzi Street at Hillcrest Extenion, proceed straight to Maydene Farm and come back using the same route, join N2 to Mthatha.
- 7.1.1.5 Umtata (Origin), Umtata (Destination) ecbrcortd368(3100Ll3100Ll00048057)From Mthatha CBD area, turn left into N2, proceed straight by N2 road, turn left after bridge mtors, proceed straight to Fifth Avenue and you join N2 from Durban coming back to Umthatha
- 7.1.1.5 Umtata (Origin), Umtata (Destination) ecbrcortd369(3100Ll3100Ll00048058)From Mthatha North Crest rank, turn left at the Kentucky robots, join N2 from Durban pass robots on the N2, turn left after robots join Nqadu road, go straight to Phase 1, Phase 2, Phase 3 and come back again to join the John Beer Drive to the robots, join N2 from Durban back to town.
- 7.1.1.5 Umtata (Origin), Umtata (Destination) ecbrcortd357(3100Ll3100Ll30048059)From Ngangelizwe, Ikwezi, Waterfall taxi sub-rank with passengers to any point within Umtata dropping down and picking passengers, dropping down and picking up passengers on the way back.
- 7.1.1.5 Umtata (Origin), Umtata (Destination) ecbrcortd358(3100Ll3100Ll00048060)From Ngangelizwe, Ikwezi, Waterfall taxi sub-rank with passengers to locations along N2, dropping down and picking up passengers at Southernwood, Zimbane Valley, Eskom, Unitra, Hospital and Transkei college and return back with passengers, dropping down and picking up passengers on the way to the sub-rank.

- 7.1.1.5 Siwalala Taxi Rank (Origin), Siwalala Taxi Rank (Destination) ecbrcortd359(30014l30014l00048061)From Umtata main rank up to York Road, turn right Nelson Mandela Drive, Pass Umtata General Hospital, Myezo, Holiday Inn, Old Nkululekwani and drive through Ultra City to Lindile area and back to Umtata Taxi Rank (dropping off and picking up the same route).
- 7.1.1.6 Siwalala Taxi Rank (Origin), Umtata (Destination) ecbrcortd361(30014l3100Ll00048062)From Umtata main rank up to York Road, turn right Nelson Mandela Drive, Pass Umtata General Hospital, Myezo, Holiday Inn, Old Nkululekwani and drive through Ultra City and turn to Old Payne (drop off and pick up)
- 7.1.1.6 Siwalala Taxi Rank (Origin), Umtata (Destination) ecbrcortd364(30014l3100Ll00048063)From Umtata main rank up to York Road, turn right Nelson Mandela Drive, Pass Umtata General Hospital, Myezo, Holiday Inn, Old Nkululekwani, pass Ultra City, Payne to Qweqwe, turn right to Luthuthu and return with the same route (drop off and pick up)
- 7.1.1.6 Siwalala Taxi Rank (Origin), Umtata (Destination) ecbrcortd363(30014I3100LI00048064)From Umtata main rank up to York Road, turn right Nelson Mandela Drive, Pass Umtata General Hospital, Myezo, Holiday Inn, Old Nkululekwani. Pass Umtata city and turn right to Old Payne (drop off and return with the same route)
- 7.1.1.6 Siwalala Taxi Rank (Origin), Umtata (Destination) ecbrcortd365(30014l3100Ll00048065)From Umtata main rank up to York Road, turn right Nelson Mandela Drive, Pass Umtata General Hospital, Myezo, Holiday Inn, Qewqwe and turn left at Maweleni bus stop to Ntshele Location and turn back o the same route (drop off and pick up).
- 7.1.1.6 Siwalala Taxi Rank (Origin), Umtata (Destination) ecbrcortd362(30014l3100Ll00048066)From Umtata main rank up to York Road, turn right Nelson Mandela Drive, Pass Umtata General Hospital, through Myezo, Holiday Inn, new Payne, Ngxubevange, (drop off and pick up) turn back on the same route.
- 7.1.1.6 Siwalala Taxi Rank (Origin), Umtata (Destination) ecbrcortd360(30014l3100Ll00048067)From Umtata main rank up to York Road, turn right Nelson Mandela Drive, to Ultra City, turn left, pass Eastern Cape Technikon after facility turn right to New Payne (drop off and pick up)

1) AOECORTL986	162) MANELISI ZII	NDLOVU 74032852610863) KWAIMAN STORE, MQANDULI, MQANDULI, 5080
·	•	Mqanduli Taxi Association
<ol><li>not available</li></ol>	New OL	5) 1 x 15 (Seating)
6)		Gazette Number: ORT064NAT (06 Oct 2014)

- 7.1.) Proposed List of Routes
- 7.1.1.) Minibus taxi-type service
- 7.1.1.1. Mqanduli Taxi Rank (Origin), Rustenburg Taxi Rank(Rustenburg) (Destination) ecbrcortd0656(3001EM6000YJ10192924)From Mqanduli taxi rank to Rustenburg, along R311 towards Mthatha join R61 towards Ngcobo, Cala join R56 towards Elliot, join R58 towards Barkley East, Lady Grey, Alwal North, Rouxville, Smithfield, Reddersburg, Bloemfontein, join N1 towards Kroonstad, Koppies, Heilbron, Vredefort, Parys, Sasolberg,Vanderbijlpark,Vereeniging, Foscherville, Carltonville, Evaton or take off-ramp towards Brandfort, Theunneyson, Virginia, Welkom, Oddendalsrus, Bergersdal, Bothaville, Orkney, Klerksdorp, or towards Sterkspruit, Zastron join R28 towards Wepenaar, Hobhouse, Ladybrandt, Ficksburg, Fouriesburg, Clokolan, Senekal, Bethlehem, Waden, Villiers, Vrede, Standerton, Secunda, Devon or Nigel, Heilbron, Koppies, Springs, Germiston, Johannesburg, Krugersdorp, Rustenburg mines to Rustenburg taxi rank and return either way.
- 7.1.1.2. Mqanduli (Origin), Johannesburg Other (Johannesburg South) (Destination) ecbrcortd294(3100EK12059J10047853)From Mqanduli Taxi rank, join N2 to Umzimkhulu via Pietermaritzburg to Johannesburg and return.
- 7.1.1.3. Mqanduli (Origin), Klerksdorp Taxi Rank(Klerksdorp) (Destination) ecbrcortd610(3100EK6000XZ10143105)From Mqanduli taxi rank to Rustenburg taking N2 towards Mthatha turn left near Ultra City join R61 towards Ngcobo, turn right towards Cala join R56 towards Elliot, join R58 towards Barkley East pass Lady Grey turn right join R392 towards Sterkspruit join R726 towards Zastron join R26 towards Weppenaar, Dewetsdorp, Winburg, Tenneyson, Welkom, Oddendal, Beggersdal, Carlton ville, Bothaville, Orkney, Klerksdorp, Derby ONLY off-loading WITHOUT loading passengers on designated areas or taxi/bus stops and return the same route backwards.
- 7.1.1.4. Mqanduli (Origin), Rustenburg (Rustenburg) (Destination) ecbrcortd656(3100EK6204YI10148140)From authorized Mqanduli Taxi Rank to Rustenburg, along R311 join N2 towards Mthatha, join R61 towards Ngcobo, turn right towards Cala join R56 towards Elliot, turn left join R58 towards Barkley East, Lady Grey, Alwal North, join N6 towards Rouxville, Smthfield, Reddersburg, towards Bloemfontein, join N1 take off-ramp towards Brandfort, Theunneyson, Viginia, Welkom, Oddendal, Bergersdal,Bothaville, Orkney, Klerksdorp, Derby, Swartklip to Rustenburg and return the same route (dropping without loading en-route, both directions)
- 7.1.1.5. Mqanduli (Origin), Coffee Bay (King Sabata Dalindyebo Rural) (Destination) ecbrcortd049(3100EK320AHS00046740)From Mqanduli Taxi Rank to Coffee Bay

- 7.1.1.6. Mqanduli (Origin), Hole in the Wall (King Sabata Dalindyebo Rural) (Destination) ecbrcortd050(3100EK320AHV00046744)From Mqanduli taxi rank to Hole in the Wall
- 7.1.1.7. Mqanduli (Origin), Mqanduli AA (Mqanduli) (Destination) ecbrcortd051(3100EK3202W700046745)From Mqanduli taxi rank to Zitulele Hospital
- 7.1.1.8. Mqanduli (Origin), Elliotdale AA (Mbhashe Rural) (Destination) ecbrcortd052(3100EK3202VS10046746)From Mqanduli Taxi rank to Elliotdale
- 7.1.1.9. Mqanduli (Origin), Umtata (Destination) ecbrcortd053(3100EK3100LI00046748)From Mqanduli taxi rank to Mthatha
- 7.1.1.1 Mqanduli (Origin), Madondile (Mbhashe Rural) (Destination) ecbrcortd054(3100EK320AHW10046750)From Mqanduli taxi rank to Darabe and Madondile
- 7.1.1.1 Mqanduli (Origin), Mkhathazo AA (Mbhashe Rural) (Destination) ecbrcortd055(3100EK3204OE10046752)From Mqanduli taxi rank to Mpame and Mkathazo
- 7.1.1.1 Mqanduli (Origin), Umtata (Destination) ecbrcortd056(3100EK3100Ll00046753)From Mqanduli taxi rank to Mthatha via Qokolweni
- 7.1.1.1 Mqanduli (Origin), Empindweni (King Sabata Dalindyebo Rural) (Destination) ecbrcortd057(3100EK320AHX00046756)From Mqanduli taxi rank to Empindweni
- 7.1.1.1 Umtata (Origin), Mxambule (King Sabata Dalindyebo Rural) (Destination) ecbrcortd058(3100Ll320AHY00046759)From Mqanduli taxi rank to Mxambule
- 7.1.1.1 Mqanduli (Origin), Mqanduli (Destination) ecbrcortd059(3100EK3100EK00046760)From Mqanduli Taxi rank to Macosa Location
- 7.1.1.1 Mqanduli (Origin), Johannesburg Other (Johannesburg South) (Destination) ecbrcortd060(3100EK12059J10046761)From Mqanduli taxi rank, join N2 towards Mthatha turn left near Ultra City join R61 towards Engcobo, pass Cofimvaba towards Queenstown, Jamestown, Aliwal North, Rouxville, Smithfield, Reddersburg,Bloemfontein join N1 towards Kroonstad take off-ramp towards Brandford, Tennyson, Virginia, Welkom, Oddendaal, Beggersdal, Bothaville, Orkney, Klerksdorp, Derby, Carltonville to Johannesburg taxi rank ONLY off-loading WITHOUT loading enroute to destination and return the same route backwards.
- 7.1.1.1 Mqanduli (Origin), Durban CBD (Durban Metro) (Destination) ecbrcortd061(3100EK2206LS10046762)From Mqanduli taxi rank to Umtata, join N2 towards Umtata, Qumbu, Mt. Frere, Kokstad join R56 towards Mzimkhulu, pass Ixopo, Richmond,towards Pietermaritzburg, join N3 to Durban ONLY off-loading WITHOUT loading on designated areas or taxi/bus stops and return the same route backwards.
- 7.1.1.1 Mqanduli (Origin), Cape Town CBD (City of Cape Town) (Destination) ecbrcortd062(3100EK4209SS10046763)From Mqanduli taxi rank, join N2 towards Dutywa, Butterworth, join R63 towards Komga, Bisho, King William's Town, join N2 towards Peddie, Grahamstown, Port Elizabeth, Plattenberg Bay, Knaysna, George, Mossel Bay, Caledon, Grabow, Hermans to authorized rank in Cape Town ONLY dropping WITHOUT loading passengers on designated areas enrote to the destination and return the same route.
- 7.1.1.1 Mqanduli (Origin), Nyanga Junction (City of Cape Town) (Stopping Point 1), Nyanga Junction rank (Destination) ecbrcortd063(3100EK4000QU10046765)From Mqanduli taxi rank,join N2 towards Mthatha turn left near Ultra City garage join R61 towards Ngcobo, pass Cofimvaba towards Queenstown, Tarkastad, Cradock, Graaff Reinet, Beaufort West, Lainsburg, Tousrivier, pass Worcester, towards the tunnel, Paarl to Cape Town Nyanga Junction Rank, ONLY dropping on designated areas or taxi/bus stops WITHOUT loading,passengers enrote and return the same route backwards.

1) AOECORTL9861	7 2) MAWANDE DLIWAKO 851231554808	,	1009, PORT ST JOHNS, PORT ST PORT ST JOHNS TAXI OWNERS
		,	
		ASSOCIATION	
<ol><li>not available</li></ol>	New OL	5) 1 x 15 (Seating	)
6)		Gazette Number:	ORT064NAT (06 Oct 2014)
-,			

7.1.) Proposed List of Routes

- 7.1.1.1. Port St Johns (Origin), Johannesburg Other (Johannesburg South) (Destination) ecbrcortd295(3100HF12059J10047854)From Port St Johns join R61 to Engcobo, Queenstown, Aliwal North, via Bloemfontein, join N1 to Johannesburg and return (Drop off and pick up)
- 7.1.1.2. Port St Johns (Origin), Johannesburg Other (Johannesburg South) (Destination) -

ecbrcortd296(3100HF12059J10047855)From Port St Johns join R61 to Engcobo, join route to Elliot, Barkley East, Aliwal North via Bloemfontein, join N1 to Johannesburg and return (Drop off and pick up)

- 7.1.1.3. Port St Johns (Origin), Johannesburg Other (Johannesburg South) (Destination) ecbrcortd297(3100HF12059J10047856)From Port St Johns join R61 to Umtata, join N2 route to Umzimkulu, Wesa junction via Pietermaritzburg to Johannesburg and return (Drop off and pick up)
- 7.1.1.4. Port St Johns (Origin), Rustenburg (Destination) ecbrcortd298(3100HF6100IN10047857)From Port St Johns join R61 to Queenstown to join N1 and R30 to Rustenburg and return. (Drop off and pick up)
- 7.1.1.5. Port St Johns (Origin), Johannesburg Other (Johannesburg South) (Destination) ecbrcortd299(3100HF12059J10047858)From Port St Johns join R61 to Lusikisiki, Flagstaff, Bizana, Port Edward, Durban, join N3 to Johannesburg and return. (Drop off and pick up)
- 7.1.1.6. Port St Johns (Origin), Pietermaritzburg (PMB/Msunduzi) (Destination) ecbrcortd300(3100HF22068T10047859)From Port St Johns join R61 to Lusikisiki, Flagstaff, Bizana, Port Edward, along N2 to Durban (Wild Coast Route) join N3 to Pietermaritzburg and return. (Drop off and pick up)
- 7.1.1.7. Port St Johns (Origin), Durban Metro (Destination) ecbrcortd301(3100HF21004R10047860)From Port St Johns join R61 to to Lusikisiki, Flagstaff, Bizana, Port Edward along N2 to Durban (Wild Coast Route) and return. (Drop off and pick up)
- 7.1.1.8. Port St Johns (Origin), East London (Via Point 1), King Williams Town (Via Point 2), Grahamstown (Via Point 3), Port Elizabeth (Via Point 4), Cape Town CBD (City of Cape Town) (Destination) ecbrcortd302(3100HF4209SS10047861)From Port St Johns taxi rank join R61 to Umtata, join N2 to Idutywa, Butterworth, East London, King William's Town, Grahamstown, Port Elizabeth, Cape Town and return. (Drop off and pick up)
- 7.1.1.9. Port St Johns (Origin), Umtata (Via Point 1), Queenstown (Via Point 2), Graaff-Reinet (Via Point 3), Cape Town CBD (City of Cape Town) (Destination) ecbrcortd303(3100HF4209SS10047862)From Port St Johns taxi rank join R61 to Umtata to Queenstown, Graaff Reinet, join N1 to Beaufort West, Laingsburg, Worcester, Cape Town and return. (Drop off and pick up)
- 7.1.1.1 Port St Johns (Origin), Siwalala Taxi Rank (Destination) ecbrcortd304(3100HF30014I10047863)From Port St Johns Taxi Rank join R61 to Umtata (Drop off and Pick up)and return via the same route.
- 7.1.1.1 Port St Johns (Origin), Libode (Destination) ecbrcortd305(3100HF3100BW10047864)From Port St Johns taxi rank join R61 via Ntlaza to Libode (Drop off and pick up)return via the same route.
- 7.1.1.1 Port St Johns (Origin), Lusikisiki (Destination) ecbrcortd306(3100HF3100C910047865)From Port St Johns taxi rank join R61 turn right to Lusikisiki taxi rank (Drop off and pick up)return via the same route
- 7.1.1.1 Port St Johns (Origin), Lujazo (Port St. Johns Rural) (Destination) ecbrcortd307(3100HF3203H900047866)From Port St Johns taxi rank join R61 turn right to Mswakazi, Gemvale, Mtambalala, Luphoko, Lujazo (Drop off and pick up)return via the same route.
- 7.1.1.1 Port St Johns (Origin), Dedeni (Port St. Johns Rural) (Destination) ecbrcortd308(3100HF320AKE00047867)From Port St Johns taxi rank join R61 turn right to Agate, Terres, Noqhekwana, Dedeni (Drop off and pick up)return via the same route.
- 7.1.1.1 Port St Johns (Origin), Gqubeni AA (Port St. Johns Rural) (Destination) ecbrcortd309(3100HF3203GB00047868)From Port St Johns taxi rank join R61 turn right to Nomvalo, Ntafufu, Gqubeni (Drop off and pick up)return via the same route.
- 7.1.1.1 Port St Johns (Origin), Mateku (Port St. Johns Rural) (Destination) ecbrcortd310(3100HF3203HB00047869)From Port St Johns taxi rank join R61 turn right to Sandlulube, Ntongwana, Manteku. (Drop off and pick up)return via the same route.
- 7.1.1.1 Port St Johns (Origin), Kwanyathi (Port St. Johns Rural) (Destination) ecbrcortd311(3100HF320AKF00047870)From Port St Johns Taxi Rank join R61 turn right to Mzintlava, Bambisani, Luzupu, Lutshaya, Kwanyathi (Drop off and Pick up)and return via the same route
- 7.1.1.1 Port St Johns (Origin), Dingindawo (Port St. Johns Rural) (Destination) ecbrcortd312(3100HF3203H600047871)From Port St Johns Taxi Rank join R61 turn right to Mthimde, Kwangcoya, Kwadlelengana, Ntshamathe, Dingindawo (Drop off and Pick up)and return via the same route
- 7.1.1.1 Port St Johns (Origin), Mgwenyane (Port St. Johns Rural) (Destination) ecbrcortd313(3100HF320AKG00047872)From Port St Johns Taxi Rank join R61 turn right to Mkhanzini, Swazini, Khohlo, Luphaphasi, Ngxongweni, Tyityana, Qhukuswayo, Mbabalane, Machibi, Majola, Buje, Sipu-sipu, Mevana, Cibini Mgwenyane (Drop off and Pick up)and return via the same route.
- 7.1.1.2 Port St Johns (Origin), Vukandlule (Port St. Johns Rural) (Destination) ecbrcortd314(3100HF320AKH00047873)From

Port St Johns Taxi Rank join R61 turn left to Caguba, Sicambeni, Vukandlule (Drop off and Pick up)and return via the same route

- 7.1.1.2 Port St Johns (Origin), Bomsi (Port St. Johns Rural) (Destination) ecbrcortd315(3100HF320AKI00047874)From Port St Johns Taxi Rank join R61 to Dumasi, Mfahla, Mgxabakazi, Tombo. Ntsimbini, Buthulo, Dangwana, Bomsi (Drop off and Pick up)and return via the same route
- 7.1.1.2 Port St Johns (Origin), Cwebeni (Port St. Johns Rural) (Destination) ecbrcortd316(3100HF320AKJ00047875)From Port St Johns Taxi Rank join R61 to Bolani, Cwebeni (Drop off and Pick up)and return via the same route.
- 7.1.1.2 Port St Johns (Origin), Kwa-Gingqi (Port St. Johns Rural) (Destination) ecbrcortd317(3100HF3203H100047876)From Port St Johns Taxi Rank join R61 to Mthalala, Nkwilini, Gomolo, Qandu, Kwagingqi (Drop off and Pick up)and return via the same route.
- 7.1.1.2 Port St Johns (Origin), Mfadaleni (Port St. Johns Rural) (Destination) ecbrcortd318(3100HF320AKK00047877)From Port St Johns Taxi Rank join R61 to Buto, Mahlathini, Kwanyana, Ndimakude, Mfadeleni (Drop off and Pick up)and return via the same route.
- 7.1.1.2 Port St Johns (Origin), Mvume (Port St. Johns Rural) (Destination) ecbrcortd319(3100HF320AKL00047878)From Port St Johns Taxi Rank join R61 to Sikhalweni, Mantusini, Mvume (Drop off and Pick up)and return via the same route.
- 7.1.1.2 Port St Johns (Origin), Flagstaff (Destination) ecbrcortd320(3100HF31005O10047879)From Port St Johns Taxi Rank join R61 to Flagstaff (Drop off and Pick up)and return via the same route.
- 7.1.1.2 Port St Johns (Origin), Lusikisiki (Destination) ecbrcortd321(3100HF3100C910047880)From Port St Johns Taxi Rank join R61 to Lusikisiki (Drop off and Pick up)and return via the same route.
- 7.1.1.2 Port St Johns (Origin), Bizana (Destination) ecbrcortd322(3100HF31001F10047881)From Port St Johns Taxi Rank join R61 to Bizana(Drop off and Pick up)and return via the same route.
- 7.1.1.2 Port St Johns (Origin), Siwalala Taxi Rank (Destination) ecbrcortd323(3100HF30014I10047882)From Port St Johns taxi rank join R61 to Umtata Taxi rank (Drop off and pick up)return via the same route
- 7.1.1.3 Port St Johns (Origin), Kokstad (Destination) ecbrcortd324(3100HF21009Z10047883)From Port St Johns Taxi Rank join R61 to Bizana turn left at Magusheni junction, follow the route untill Phakade junction, turn right to Kokstad. (Drop off and Pick up)and return via the same route.

1) AOECORTL98618 2) V. NONDONGA 7607230589082	<ol> <li>P.O. BOX 193, LIBODE, LIBODE, 5160 Libode Taxi Owner Owners Association</li> </ol>	
4) not available New OL	5) 1 x 15 (Seating)	
6)	Gazette Number: ORT064NAT (06 Oct 2014)	

7.1.) Proposed List of Routes

- 7.1.1.1. Libode (Origin), Johannesburg Other (Johannesburg South) (Destination) ecbrcortd268(3100BW12059J10047821)From Libode Taxi Rank join R61 to Engcobo, Queenstown, Aliwal North, via Bloemfontein, join N1 to Johannesburg and return. (Drop off and pick up)
- 7.1.1.2. Libode (Origin), Johannesburg Other (Johannesburg South) (Destination) ecbrcortd269(3100BW12059J10047822)From Libode Taxi Rank join R61 to Engcobo, join route to Elliot, Barkley East, Aliwal North via Bloemfontein, join N1 to Johannesburg and return (Drop off and pick up)
- 7.1.1.3. Libode (Origin), Johannesburg Other (Johannesburg South) (Destination) ecbrcortd270(3100BW12059J10047823)From Libode Taxi Rank join R61 to Umtata along N2 and join route to Umzimkhulu Weza junction via Pietermaritzburg to Johannesburg and return (Drop off and pick up)
- 7.1.1.4. Libode (Origin), Rustenburg (Destination) ecbrcortd271(3100BW6100IN10047824)From Libode Taxi Rank join R61 to Queenstown to join N1 and R30 to Rustenberg and return to Libode Taxi rank (Drop off and pick up)
- 7.1.1.5. Libode (Origin), Durban Metro (Destination) ecbrcortd272(3100BW21004R10047825)From Libode Taxi Rank join R61 to Umtata along N2 to Durban (Wild Coast Route) and return. (Drop off and pick up)
- 7.1.1.6. Libode (Origin), Pietermaritzburg (PMB/Msunduzi) (Destination) ecbrcortd273(3100BW22068T10047826)From Libode Taxi Rank join R61 to Umtata to join N2 to Pietermaritzburg and return (Drop off and pick up)
- 7.1.1.7. Libode (Origin), King Williams Town (Via Point 1), Port Elizabeth (Via Point 2), Cape Town CBD (City of Cape Town)

<sup>7.1.1.)</sup> Minibus taxi-type service

(Destination) - ecbrcortd274(3100BW4209SS10047827)From Libode Taxi Rank join R61 to Umtata, join N2 to King William's Town, Peddie, Port Elizabeth, Mossel Bay, Cape Town and return (Drop off and pick up)

- 7.1.1.8. Libode (Origin), Queenstown (Via Point 1), Graaff-Reinet (Via Point 2), Cape Town CBD (City of Cape Town) (Destination) - ecbrcortd275(3100BW4209SS10047829)From Libode Taxi Rank join R61 to Umtata to Queenstown, Graaff Reinet, Laingsburg, Cape Town and return (Drop off and pick up)
- 7.1.1.9. Libode (Origin), Siwalala Taxi Rank (Destination) ecbrcortd276(3100BW30014I10047830)From Libode Taxi Rank join R61 to Umtata taxi rank (Drop off and pick up) return via the same route.
- 7.1.1.1 Libode (Origin), Lusikisiki (Destination) ecbrcortd277(3100BW3100C910047834)From Libode Taxi Rank via Ntlaza to Port St Johns, Lusikisiki (Drop off and pick up) return via the same route.
- 7.1.1.1 Libode (Origin), Maqingeni AA (Nyandeni Rural) (Destination) ecbrcortd278(3100BW3202YT00047835)From Libode Taxi Rank to Mkhunjazi, turn left to Maqhingeni (drop of and pick up) return via the same route.
- 7.1.1.1 Libode (Origin), Mkhankatho (Nyandeni Rural) (Destination) ecbrcortd279(3100BW320AKD00047836)From Libode taxi rank via Goshill to Mkhankatho (drop off and pick up) return via the same route.
- 7.1.1.1 Libode (Origin), Mevana AA (Nyandeni Rural) (Destination) ecbrcortd280(3100BW3202Z400047837)From Libode taxi rank join R61 to Mgwenyabe, Cibeni, Rautini and Mevana(drop off and pick up) return via the same route.
- 7.1.1.1 Libode (Origin), Mangcwanguleni (Nyandeni Rural) (Destination) ecbrcortd281(3100BW320AKA00047838)From Libode taxi rank to Tyara, Marubeni, Mtombe, Mangcwanguleni (drop off and pick up) return via the same route.
- 7.1.1.1 Libode (Origin), Lukhulu (Nyandeni Rural) (Destination) ecbrcortd282(3100BW320AKB00047839)From Libode taxi rank to Mbobeleni, Nkanga, Zibungu, Lukhulu via Zele (drop off and pick up) return via the same route.
- 7.1.1.1 Libode (Origin), Luthubeni (Nyandeni Rural) (Destination) ecbrcortd283(3100BW320AKC00047840)From Libode taxi rank via Makhotyana to Mhlanganisweni, Dokodela, Ngavungavu, Coza, Mjobeni, Sqikini, Zandukwana, Luthubeni (drop off and pick up) return via the same route.
- 7.1.1.1 Libode (Origin), Sibangweni AA (Nyandeni Rural) (Destination) ecbrcortd284(3100BW3202WU00047841)From Libode taxi rank Nyandeni, Rainy, Ntabantezi, Sibangweni (drop off and pick up) return via the same route.
- 7.1.1.1 Libode (Origin), Nogaya AA (Nyandeni Rural) (Destination) ecbrcortd285(3100BW32031Y00047842)From Libode taxi rank to Mbalisweni join N2 and cross Tsitsa Bridge, turn right via Shawbarry to Mbalisweni / Nogaya (drop off and pick up) return via the same route.
- 7.1.1.1 Libode (Origin), Masameni AA (Nyandeni Rural) (Destination) ecbrcortd286(3100BW3202Y500047843)From Libode taxi rank to Mngamnye, Mfabantu, Mchonco, Masameni and return. (drop off and pick up)
- 7.1.1.2 Libode (Origin), Corana AA (Nyandeni Rural) (Destination) ecbrcortd287(3100BW3202XT00047844)From Libode taxi rank to Lutshini, Misty mount, Dininkosi, Mdlankomo, Gxulu, Corana (drop off and pick up) return via the same route.
- 7.1.1.2 Libode (Origin), Idutywa (Destination) ecbrcortd288(3100BW31008B10047845)From Libode taxi rank join R61 to Umtata, join N2 to Dutywa and return (Drop off and pick up)
- 7.1.1.2 Libode (Origin), Butterworth (Destination) ecbrcortd289(3100BW31002F10047846)From Libode taxi rank along N2 to Butterworth (Drop off and pick up) Return via the same route.
- 7.1.1.2 Libode (Origin), Engcobo (Destination) ecbrcortd290(3100BW31005D10047847)From Libode taxi rank join R61 to Engcobo and return. (Drop off and pick up)
- 7.1.1.2 Libode (Origin), Bizana (Destination) ecbrcortd291(3100BW31001F10047848)From Libode taxi rank join R61 to Umtata along N2 to Mount Frere, Mount Ayliff, turn right at Phakade junction towards Magusheni and turn left at Magusheni to Bhizana and return.(Drop off and pick up)
- 7.1.1.2 Libode (Origin), Matatiele (Destination) ecbrcortd292(3100BW2100D510047849)From Libode taxi rank to Umtata along N2 and turn left to join R51 to Matatiele and return. (Drop off and pick up)
- 7.1.1.2 Libode (Origin), Umzimkulu (Destination) ecbrcortd293(3100BW3100LL10047850)From Libode taxi rank join R61 to Umtata along N2 and turn left at Weza to Umzimkhulu and return. (Drop off and pick up)

1) AOECORTL986192) A. Zide 8107285492083

3) Box 461, Flagstaff, Flagstaff, 4810 Flagstaff Taxi Owners Association
5) 1 x 15 (Seating)

not available New OL

26

## Gazette Number: ORT064NAT (06 Oct 2014)

7.1.) Proposed List of Routes

- 7.1.1.) Minibus taxi-type service
- 7.1.1.1. Flagstaff (Origin), Lusikisiki (Destination) ecbrcortd331(31005O3100C900047916)From Flagstaff taxi rank along R61 to Lusikisiki, drop off and pick up and return via the same route. No passengers to be picked up en route.
- 7.1.1.2. Flagstaff (Origin), Bizana (Destination) ecbrcortd330(31005O31001F10047915)From Flagstaff along R61, turn right at Magusheni and join N2 to Bizana taxi rank, drop off and pick up and return via the same route. No passengers to be picked up en route.
- 7.1.1.3. Flagstaff (Origin), Kokstad (Destination) ecbrcortd329(31005O21009Z10047914)From Flagstaff along R61, turn left at Magusheni and join R56 at Pakade to Kokstad taxi rank, drop off and pick up and return via the same route.
- 7.1.1.4. Flagstaff (Origin), Sikitini (Ingquza Rural) (Destination) ecbrcortd328(31005O320AKN00047913)From Flagstaff taxi rank along R61 to Plangeni, Nkozo and turn right at Nkozo to Mcelu, Mneketshe, Sikitini and return. Drop off and pick up and return via the same route.
- 7.1.1.5. Flagstaff (Origin), Kimbili (Ingquza Rural) (Destination) ecbrcortd327(31005O320AKM00047886)From Flagstaff Taxi rank to locations along T21 and turn right at JB to Mangquza, Sicwenza and Kimbili, drop off and pick up and return via the same route.
- 7.1.1.6. Flagstaff (Origin), Mkambathi AA (Ingquza Rural) (Destination) ecbrcortd326(31005O3206F700047885)From Flagstaff taxi rank to locations along T21 to Holy Cross hospital and Mkambati.
- 7.1.1.7. Flagstaff (Origin), Flagstaff (Destination) ecbrcortd325(31005O31005O00047884)From Flagstaff Taxi rank to any point within Flagstaff and drop off and pock up and back to flagstaff taxi rank.
- 7.1.1.8. Flagstaff (Origin), Port St Johns (Destination) ecbrcortd332(31005O3100HF10047917)From Flagstaff taxi rank along R61 and pass Lusikisiki to Port St Johns taxi rank. Drop off and pick up and return via the same route.
- 7.1.1.9. Flagstaff (Origin), Cape Town CBD (City of Cape Town) (Destination) ecbrcortd333(31005O4209SS10047918)From Flagstaff taxi rank along R61 and join R56 to Brooksnek and join N2 to Mount Ayliff, Mount Frere, Qumbu, Umtata, Gcuwa, East London, King William's Town, Grahamstown, Port Elizabeth, Mossel Bay to Cape Town taxi rank and return.
- 7.1.1.1 Flagstaff (Origin), Cape Town CBD (City of Cape Town) (Destination) ecbrcortd334(31005O4209SS10047919)From Flagstaff taxi rank along R61 via Lusikisiki, Port St Johns, Umtata, Ngcobo, Cofimvaba, Queenstown, Beaufort West and join N1 to Cape Town. Drop off and pick up and return via the same route.
- 7.1.1.1 Flagstaff (Origin), Orkney (Destination) ecbrcortd335(31005O6100G710047920)From Flagstaff along R61, join N2 at Pakade to Kokstad, Umzimkulu, Ixopo, Richmond, join N3 to Howick, Escourt, van Reenen, Harrismith, Warden, Villiers, Messina. Join R17 to Boksburg, Watville, Springs, Nigel, Delmas, Delville to Lesley. Join N3 to Johannesburg and R511 to Rustenberg, Brends, Northern Taxi Rank and proceed to Tabazimbi and join R76 to Wings, Carletonville and join MR 409 to Vereeniging, N2 to Potchestroom, Klerksdorp and join R30 to Orkney taxi rank, turn back at Orkney taxi rank to Flagstaff rank.
- 7.1.1.1 Flagstaff (Origin), Springs (Springs) (Destination) ecbrcortd336(31005O1203D510047921)From Flagstaff rank along R61 join N2 to Kokstad, Umzimkulu, Pietermaritzburg and join N3 to Escourt, Johannesburg, Rustenburg, Standton, Secunda, Witbank, Middelburg, Springs Taxi rank, drop off and pick up and return via the same route.
- 7.1.1.1 Flagstaff (Origin), Stanger (KwaDukuza/Stanger) (Destination) ecbrcortd337(31005O22027Q10047922)From Flagstaff taxi rank along R61 to Port Shepstone (South Coast Route) join N2 to Durban, Tongaat, Stanger taxi rank, drop off and pick up and return via the same route.

1) AOECORTL98620 2)	N. Mkize 7201013447088
---------------------	------------------------

4) not available New OL

6)

 Box 461, Flagstaff, Flagstaff, 4810 Flagstaff Taxi Owners Association
 1 x 15 (Seating)
 Gazette Number: ORT064NAT (06 Oct 2014)

7.1.) Proposed List of Routes

- 7.1.1.) Minibus taxi-type service
- 7.1.1.1. Flagstaff (Origin), Flagstaff (Destination) ecbrcortd325(31005O31005O00047884)From Flagstaff Taxi rank to any point within Flagstaff and drop off and pock up and back to flagstaff taxi rank.
- 7.1.1.2. Flagstaff (Origin), Mkambathi AA (Ingquza Rural) (Destination) ecbrcortd326(31005O3206F700047885)From Flagstaff

## 6)

taxi rank to locations along T21 to Holy Cross hospital and Mkambati.

- 7.1.1.3. Flagstaff (Origin), Kimbili (Ingquza Rural) (Destination) ecbrcortd327(31005O320AKM00047886)From Flagstaff Taxi rank to locations along T21 and turn right at JB to Mangquza, Sicwenza and Kimbili, drop off and pick up and return via the same route.
- 7.1.1.4. Flagstaff (Origin), Sikitini (Ingquza Rural) (Destination) ecbrcortd328(31005O320AKN00047913)From Flagstaff taxi rank along R61 to Plangeni, Nkozo and turn right at Nkozo to Mcelu, Mneketshe, Sikitini and return. Drop off and pick up and return via the same route.
- 7.1.1.5. Flagstaff (Origin), Kokstad (Destination) ecbrcortd329(31005O21009Z10047914) From Flagstaff along R61, turn left at Magusheni and join R56 at Pakade to Kokstad taxi rank, drop off and pick up and return via the same route.
- 7.1.1.6. Flagstaff (Origin), Bizana (Destination) ecbrcortd330(31005O31001F10047915)From Flagstaff along R61, turn right at Magusheni and join N2 to Bizana taxi rank, drop off and pick up and return via the same route. No passengers to be picked up en route.
- 7.1.1.7. Flagstaff (Origin), Lusikisiki (Destination) ecbrcortd331(31005O3100C900047916)From Flagstaff taxi rank along R61 to Lusikisiki, drop off and pick up and return via the same route. No passengers to be picked up en route.
- 7.1.1.8. Flagstaff (Origin), Port St Johns (Destination) ecbrcortd332(31005O3100HF10047917)From Flagstaff taxi rank along R61 and pass Lusikisiki to Port St Johns taxi rank. Drop off and pick up and return via the same route.
- 7.1.1.9. Flagstaff (Origin), Cape Town CBD (City of Cape Town) (Destination) ecbrcortd333(31005O4209SS10047918)From Flagstaff taxi rank along R61 and join R56 to Brooksnek and join N2 to Mount Ayliff, Mount Frere, Qumbu, Umtata, Gcuwa, East London, King William's Town, Grahamstown, Port Elizabeth, Mossel Bay to Cape Town taxi rank and return.
- Flagstaff (Origin), Cape Town CBD (City of Cape Town) (Destination) ecbrcortd334(31005O4209SS10047919)From 7.1.1.1 Flagstaff taxi rank along R61 via Lusikisiki, Port St Johns, Umtata, Ngcobo, Cofimvaba, Queenstown, Beaufort West and join N1 to Cape Town. Drop off and pick up and return via the same route.
- Flagstaff (Origin), Orkney (Destination) ecbrcortd335(31005O6100G710047920)From Flagstaff along R61, join N2 at 7.1.1.1 Pakade to Kokstad, Umzimkulu, Ixopo, Richmond, join N3 to Howick, Escourt, van Reenen, Harrismith, Warden, Villiers, Messina. Join R17 to Boksburg, Watville, Springs, Nigel, Delmas, Delville to Lesley. Join N3 to Johannesburg and R511 to Rustenberg, Brends, Northern Taxi Rank and proceed to Tabazimbi and join R76 to Wings, Carletonville and join MR 409 to Vereeniging, N2 to Potchestroom, Klerksdorp and join R30 to Orkney taxi rank, turn back at Orkney taxi rank to Flagstaff rank.
- Flagstaff (Origin), Springs (Springs) (Destination) ecbrcortd336(31005O1203D510047921)From Flagstaff rank along 7.1.1.1 R61 join N2 to Kokstad, Umzimkulu, Pietermaritzburg and join N3 to Escourt, Johannesburg, Rustenburg, Standton, Secunda, Witbank, Middelburg, Springs Taxi rank, drop off and pick up and return via the same route.
- Flagstaff (Origin), Stanger (KwaDukuza/Stanger) (Destination) ecbrcortd337(31005O22027Q10047922)From Flagstaff 7.1.1.1 taxi rank along R61 to Port Shepstone (South Coast Route) join N2 to Durban, Tongaat, Stanger taxi rank, drop off and pick up and return via the same route.
- 3) Box 461, Flagstaff, Flagstaff, 4810 Flagstaff Taxi 1) AOECORTL98658 2) N.A. Maboza 6505051999086 **Owners Association** 5) 1 x 15 (Seating) 4) not available New OL Gazette Number: ORT064NAT (06 Oct 2014)

6)

- 7.1.) Proposed List of Routes
- 7.1.1.) Minibus taxi-type service
- 7.1.1.1. Flagstaff (Origin), Flagstaff (Destination) ecbrcortd325(31005O31005O00047884)From Flagstaff Taxi rank to any point within Flagstaff and drop off and pock up and back to flagstaff taxi rank.
- 7.1.1.2. Flagstaff (Origin), Mkambathi AA (Ingquza Rural) (Destination) ecbrcortd326(31005O3206F700047885)From Flagstaff taxi rank to locations along T21 to Holy Cross hospital and Mkambati.
- 7.1.1.3. Flagstaff (Origin), Kimbili (Ingquza Rural) (Destination) ecbrcortd327(31005O320AKM00047886)From Flagstaff Taxi rank to locations along T21 and turn right at JB to Mangquza, Sicwenza and Kimbili, drop off and pick up and return via the same route.
- 7.1.1.4. Flagstaff (Origin), Sikitini (Ingguza Rural) (Destination) ecbrcortd328(31005O320AKN00047913)From Flagstaff taxi rank along R61 to Plangeni, Nkozo and turn right at Nkozo to Mcelu, Mneketshe, Sikitini and return. Drop off and pick up and return via the same route.

- 7.1.1.5. Flagstaff (Origin), Kokstad (Destination) ecbrcortd329(31005O21009Z10047914)From Flagstaff along R61, turn left at Magusheni and join R56 at Pakade to Kokstad taxi rank, drop off and pick up and return via the same route.
- 7.1.1.6. Flagstaff (Origin), Bizana (Destination) ecbrcortd330(31005O31001F10047915)From Flagstaff along R61, turn right at Magusheni and join N2 to Bizana taxi rank, drop off and pick up and return via the same route. No passengers to be picked up en route.
- 7.1.1.7. Flagstaff (Origin), Lusikisiki (Destination) ecbrcortd331(31005O3100C900047916)From Flagstaff taxi rank along R61 to Lusikisiki, drop off and pick up and return via the same route. No passengers to be picked up en route.
- 7.1.1.8. Flagstaff (Origin), Port St Johns (Destination) ecbrcortd332(31005O3100HF10047917)From Flagstaff taxi rank along R61 and pass Lusikisiki to Port St Johns taxi rank. Drop off and pick up and return via the same route.
- 7.1.1.9. Flagstaff (Origin), Cape Town CBD (City of Cape Town) (Destination) ecbrcortd333(31005O4209SS10047918)From Flagstaff taxi rank along R61 and join R56 to Brooksnek and join N2 to Mount Ayliff, Mount Frere, Qumbu, Umtata, Gcuwa, East London, King William's Town, Grahamstown, Port Elizabeth, Mossel Bay to Cape Town taxi rank and return.
- 7.1.1.1 Flagstaff (Origin), Cape Town CBD (City of Cape Town) (Destination) ecbrcortd334(31005O4209SS10047919)From Flagstaff taxi rank along R61 via Lusikisiki, Port St Johns, Umtata, Ngcobo, Cofimvaba, Queenstown, Beaufort West and join N1 to Cape Town. Drop off and pick up and return via the same route.
- 7.1.1.1 Flagstaff (Origin), Orkney (Destination) ecbrcortd335(31005O6100G710047920)From Flagstaff along R61, join N2 at Pakade to Kokstad, Umzimkulu, Ixopo, Richmond, join N3 to Howick, Escourt, van Reenen, Harrismith, Warden, Villiers, Messina. Join R17 to Boksburg, Watville, Springs, Nigel, Delmas, Delville to Lesley. Join N3 to Johannesburg and R511 to Rustenberg, Brends, Northern Taxi Rank and proceed to Tabazimbi and join R76 to Wings, Carletonville and join MR 409 to Vereeniging, N2 to Potchestroom, Klerksdorp and join R30 to Orkney taxi rank, turn back at Orkney taxi rank to Flagstaff rank.
- 7.1.1.1 Flagstaff (Origin), Springs (Springs) (Destination) ecbrcortd336(31005O1203D510047921)From Flagstaff rank along R61 join N2 to Kokstad, Umzimkulu, Pietermaritzburg and join N3 to Escourt, Johannesburg, Rustenburg, Standton, Secunda, Witbank, Middelburg, Springs Taxi rank, drop off and pick up and return via the same route.
- 7.1.1.1 Flagstaff (Origin), Stanger (KwaDukuza/Stanger) (Destination) ecbrcortd337(31005O22027Q10047922)From Flagstaff taxi rank along R61 to Port Shepstone (South Coast Route) join N2 to Durban, Tongaat, Stanger taxi rank, drop off and pick up and return via the same route.

1) AOECORTL98683 2) SILULAMI TSAWE 6803026560087	3) 73 ALEXANDRA ROAD, UMTATA, UMTATA, 5100 UMTATA TAXI OWNERS ASSOCIATION
<ul><li>4) LECORTL67299 Amendment of Route</li><li>6)</li></ul>	5) 1 x 15 (Seating) Gazette Number: ORT064NAT (06 Oct 2014)

7.1.) Proposed List of Routes

- 7.1.1.1. Siwalala Taxi Rank (Origin), Pietermaritzburg (PMB/Msunduzi) (Destination) ecbrcortd016(30014l22068T10046672)From Umtata Taxi Rank along N2 to join Umzimkhulu route at Weza Junction to Pietermaritzburg and return
- 7.1.1.2. Siwalala Taxi Rank (Origin), Cape Town CBD (City of Cape Town) (Destination) ecbrcortd017(30014l4209SS10046673)From Umtata Taxi Rank along N2 join R63 Komga, King William's Town, join N2 Peddie, Grahamstown to Port Elizabeth, Humansdorp, Plettenberg Bay, Knysna, George, Mossel Bay, Riversdale, Swellendam, Strank to Cape Town and return
- 7.1.1.3. Siwalala Taxi Rank (Origin), Cape Town CBD (City of Cape Town) (Destination) ecbrcortd018(30014I4209SS10046674)From Umtata Taxi Rank join R61 to Engcobo, Cofimvaba, Queenstown turn left join R61 to Tarkastad, Cradock, Graaff Reinet, via Aberdeen, Beaufort West turn left join in Lower Ramra, Laingsburg, Touws River, Worcester, Paarl to Cape Town and return
- 7.1.1.4. Siwalala Taxi Rank (Origin), Siwalala Taxi Rank (Destination) ecbrcortd022(30014l30014l00046705)From Umtata Main Taxi Rank to any point within Umtata and return back to main rank
- 7.1.1.5. Siwalala Taxi Rank (Origin), Engcobo (Destination) ecbrcortd029(30014l31005D10046718)From Umtata Main Taxi Rank to Engcobo Taxi Rank and return (no passengers to be picked up en route)
- 7.1.1.6. Siwalala Taxi Rank (Origin), Mount Frere (Destination) ecbrcortd030(30014l3100O310046719)From Umtata main taxi rank along Nr to Mount Frere and return (no passengers to be picked up en route)

- 7.1.1.7. Siwalala Taxi Rank (Origin), Idutywa (Destination) ecbrcortd027(30014I31008B10046715)From Umtata Main Taxi Rank along N2 to Idutywa and return. (no passengers to be picked up en route)
- 7.1.1.8. Siwalala Taxi Rank (Origin), Butterworth (Destination) ecbrcortd028(30014l31002F10046716)From Umtata Main Taxi Rank along N2 to Butterworth and return (no passengers to be picked up en route)
- 7.1.1.9. Umtata (Origin), Libode (Destination) ecbrcortd025(3100Ll3100BW10046709)From Umtata Circus Triangle rank along R61 to Libode and Ntlaza Hospital and return
- 7.1.1.1 Umtata (Origin), Port St Johns (Destination) ecbrcortd026(3100Ll3100HF10046714)From Umtata Circus Triangle Rank along R61 to Port St. Johns and return
- 7.1.1.1 Siwalala Taxi Rank (Origin), Umtata NU (King Sabata Dalindyebo Rural) (Destination) ecbrcortd023(30014I3202US00046706)From Umtata main Taxi Rank to locations along N2 to Sibangweni, Maqanyeni, Gotyibeni, Lurasini, Bafazi, Mhlakulo, Tankini and Jojweni and back to Umtata main Taxi Rank
- 7.1.1.1 Siwalala Taxi Rank (Origin), Mqanduli (Destination) ecbrcortd024(30014l3100EK00046708)From Umtata main taxi rank along N2 to Idutywa and turn left at Viedgesville to Mganduli and return
- 7.1.1.1 Umtata (Origin), Umtata (Destination) ecbrcortd344(3100Ll3100Ll00048025)From Mamela Taxi Rank join R61 to to Mandela Park, start to drop to the following stops: Ezinkunini, Ezigusheni, turn left to Mandela, JJ stop, Funda stop, Paraffin, Emagqirheni stop, Fix Stop, Datyana Stop, Circle and back to town (pick up passengers)
- 7.1.1.1 Umtata (Origin), Umtata (Destination) ecbrcortd345(3100Ll3100Ll00048026)From Mamela Taxi Rank join R61 to Slovo Park drop: Ematyeni stop, Slovo Gate, Mtheleli stop, Koyana stop, Mjulwa stop, Maqondana stop, Circle stop back to town (pick up passengers)
- 7.1.1.1 Siwalala Taxi Rank (Origin), Durban Metro (Destination) ecbrcortd039(30014l21004R10046729)From Umtata main taxi rank along N2 to join a route to Pietermaritzburg at Weza junction to Durban via Pietermaritzburg and return
- 7.1.1.1 Umtata (Origin), Umtata (Destination) ecbrcortd343(3100Ll3100Ll00048024)From Mamela Taxi Rank join R61 to Police Camp, Central, Fort Gale, Nelson Mandela Hospital and pick up and drop passengers back to town.
- 7.1.1.1 Siwalala Taxi Rank (Origin), Rustenburg (Destination) ecbrcortd037(30014I6100IN10046727)From Umtata main taxi rank along N2 and join route to Kokstad and pass through Kokstad and Bulwa to join N3 and go via Johannesburg to Rustenburg and return (no passengers to be picked up en route)
- 7.1.1.1 Siwalala Taxi Rank (Origin), Durban CBD (Durban Metro) (Destination) ecbrcortd038(30014l2206LS10046728)From Umtata main taxi rank along N2 to Durban (South Coast route) and return
- 7.1.1.1 Siwalala Taxi Rank (Origin), Rustenburg (Destination) ecbrcortd035(30014I12059J10046724)From Umtata main taxi rank along R61 to Engcobo join the route to Elliot, Barkley East, Aliwal North bypass Bloemfontein join N1 and later R30 to Rustenburg (no passengers to be picked up en route)
- 7.1.1.2 Siwalala Taxi Rank (Origin), Johannesburg Other (Johannesburg South) (Destination) ecbrcortd036(30014I12059J10046726)From Umtata main taxi rank along N2 and join route to Umzimkhulu at Weza junction via Pietermaritzburg to Johannesburg and return (no passengers to be picked up en route)
- 7.1.1.2 Siwalala Taxi Rank (Origin), Umzimkulu (Destination) ecbrcortd033(30014l3100LL10046722)From Umtata main taxi rank along N2 and turn left at Weza to Umzimkhulu and return (no passengers to be picked up en route)
- 7.1.1.2 Siwalala Taxi Rank (Origin), Johannesburg Other (Johannesburg South) (Destination) ecbrcortd034(30014I12059J10046723)From Umtata main taxi rank along R61 to Engcobo, Queenstown, Aliwal North, via Bloemfontein, join N1 to Johannesburg. (no passengers to be picked up en route)
- 7.1.1.2 Siwalala Taxi Rank (Origin), Bizana (Destination) ecbrcortd031(30014l31001F10046720)From Umtata main taxi rank along N2 turn right at Phakade Junction towards Magusheni and turn left at Magusheni to Bizana and return (no passengers to be picked up en route)
- 7.1.1.2 Siwalala Taxi Rank (Origin), Matatiele (Destination) ecbrcortd032(30014l2100D510046721)From Umtata main taxi rank along N2 and turn left to join R56 to Matatiele and return (no passengers to be picked up en route)
- 7.1.1.2 Umtata (Origin), Umtata (Destination) ecbrcortd366(3100Ll3100Ll00048055)From Mthatha CBD area, turn left into N2, proceed straight by N2 road, left turn by the N2 traffic lights, join John Beer drive, proceed until you reach Gladys King Junior Secondary School, come back with the same route back to the traffic lights and join N2 back to Mthatha.
- 7.1.1.2 Umtata (Origin), Umtata (Destination) ecbrcortd367(3100Ll3100Ll00048056)From Mthatha CBD area, turn left into N2, proceed straight by N2 road, right turn by the N2 traffic lights, join Gerald Hawke's street, go straight and pass Hill Crest, join Mnyamanzi Street at Hillcrest Extenion, proceed straight to Maydene Farm and come back using the same route, join

N2 to Mthatha.

- 7.1.1.2 Umtata (Origin), Umtata (Destination) ecbrcortd368(3100Ll3100Ll00048057)From Mthatha CBD area, turn left into N2, proceed straight by N2 road, turn left after bridge mtors, proceed straight to Fifth Avenue and you join N2 from Durban coming back to Umthatha
- 7.1.1.2 Umtata (Origin), Umtata (Destination) ecbrcortd369(3100Ll3100Ll00048058)From Mthatha North Crest rank, turn left at the Kentucky robots, join N2 from Durban pass robots on the N2, turn left after robots join Nqadu road, go straight to Phase 1, Phase 2, Phase 3 and come back again to join the John Beer Drive to the robots, join N2 from Durban back to town.
- 7.1.1.2 Umtata (Origin), Umtata (Destination) ecbrcortd357(3100Ll3100Ll00048059)From Ngangelizwe, Ikwezi, Waterfall taxi sub-rank with passengers to any point within Umtata dropping down and picking passengers, dropping down and picking up passengers on the way back.
- 7.1.1.3 Umtata (Origin), Umtata (Destination) ecbrcortd358(3100Ll3100Ll00048060)From Ngangelizwe, Ikwezi, Waterfall taxi sub-rank with passengers to locations along N2, dropping down and picking up passengers at Southernwood, Zimbane Valley, Eskom, Unitra, Hospital and Transkei college and return back with passengers, dropping down and picking up passengers on the way to the sub-rank.
- 7.1.1.3 Siwalala Taxi Rank (Origin), Siwalala Taxi Rank (Destination) ecbrcortd359(30014l30014l00048061)From Umtata main rank up to York Road, turn right Nelson Mandela Drive, Pass Umtata General Hospital, Myezo, Holiday Inn, Old Nkululekwani and drive through Ultra City to Lindile area and back to Umtata Taxi Rank (dropping off and picking up the same route).
- 7.1.1.3 Siwalala Taxi Rank (Origin), Umtata (Destination) ecbrcortd361(30014l3100Ll00048062)From Umtata main rank up to York Road, turn right Nelson Mandela Drive, Pass Umtata General Hospital, Myezo, Holiday Inn, Old Nkululekwani and drive through Ultra City and turn to Old Payne (drop off and pick up)
- 7.1.1.3 Siwalala Taxi Rank (Origin), Umtata (Destination) ecbrcortd364(30014I3100LI00048063)From Umtata main rank up to York Road, turn right Nelson Mandela Drive, Pass Umtata General Hospital, Myezo, Holiday Inn, Old Nkululekwani, pass Ultra City, Payne to Qweqwe, turn right to Luthuthu and return with the same route (drop off and pick up)
- 7.1.1.3 Siwalala Taxi Rank (Origin), Umtata (Destination) ecbrcortd363(30014l3100Ll00048064)From Umtata main rank up to York Road, turn right Nelson Mandela Drive, Pass Umtata General Hospital, Myezo, Holiday Inn, Old Nkululekwani. Pass Umtata city and turn right to Old Payne (drop off and return with the same route)
- 7.1.1.3 Siwalala Taxi Rank (Origin), Umtata (Destination) ecbrcortd360(30014l3100Ll00048067)From Umtata main rank up to York Road, turn right Nelson Mandela Drive, to Ultra City, turn left, pass Eastern Cape Technikon after facility turn right to New Payne (drop off and pick up)
- 7.1.1.3 Siwalala Taxi Rank (Origin), Umtata (Destination) ecbrcortd365(30014l3100Ll00048065)From Umtata main rank up to York Road, turn right Nelson Mandela Drive, Pass Umtata General Hospital, Myezo, Holiday Inn, Qewqwe and turn left at Maweleni bus stop to Ntshele Location and turn back o the same route (drop off and pick up).
- 7.1.1.3 Siwalala Taxi Rank (Origin), Umtata (Destination) ecbrcortd362(30014l3100Ll00048066)From Umtata main rank up to York Road, turn right Nelson Mandela Drive, Pass Umtata General Hospital, through Myezo, Holiday Inn, new Payne, Ngxubevange, (drop off and pick up) turn back on the same route.
- 7.1.1.3 Umtata (Origin), Umtata (Destination) ecbrcortd348(3100Ll3100Ll30048053)From Mamela Taxi Rank join R61 to Ntshangase, Nkotana stop and pick and drop passengers back to town.
- 7.1.1.3 Umtata (Origin), Umtata (Destination) ecbrcortd349(3100Ll3100Ll00048054)From Mamela Taxi Rank join R61 to Sgubudu stop, KwaLufefeni, Ezimeyileni, Xaba, Mcothi, Cimela, Pumalishwa, KwaMajezi, Ntsebebacile, kuG, Emajola, Mpandela and pick and drop passengers to town.
- 7.1.1.4 Umtata (Origin), Umtata (Destination) ecbrcortd356(3100Ll3100Ll00048051)From Mamela Taxi Rank join R61 to Mbozisa start to drop to the following stops: Ntlanzi, Sigangeni, kwaNdungwana, Baziya forest and Mbozisa and back to town (pick the passengers).
- 7.1.1.4 Umtata (Origin), Umtata (Destination) ecbrcortd354(3100Ll3100Ll00048052)From Mamela Taxi Rank join R61 to Mpeko start to drop the following stops: Kaplan, Tshemese, KwaNcokazi, kwaMadosini, eClinic, kuGontyo, eBuntu, Centuli and back to town (pick the passengers)
- 7.1.1.4 Umtata (Origin), Umtata (Destination) ecbrcortd351(3100Ll3100Ll3100Ll00048049)From Mamela Taxi Rank join R61 to Langeni start to drop to the following stops Tabase, Venkileni, Nombewu, Skrobeni, Lwandlana stop, Gqogqorha, Mpafane and back to town (pick the passengers)
- 7.1.1.4 Umtata (Origin), Umtata (Destination) ecbrcortd347(3100Ll3100Ll30048050)From Mamela Taxi Rank join R61 to

Maranisini Clinic, Radebe stop, Mavis, Komkhulu, Joyi, Mangisa, Matankini, Passage, Emangcwabeni, Siphambuka, and pick and drop passengers back to town.

- 7.1.1.4 Umtata (Origin), Umtata (Destination) ecbrcortd355(3100Ll3100Ll00048047)From Mamela Taxi Rank join R61 to Kambi start to drop to the following stops: Ezihagwini, Lusaka, Noluthando, Matshongwe stop, and back to town (pick the passengers)
- 7.1.1.4 Umtata (Origin), Umtata (Destination) ecbrcortd350(3100Ll3100Ll00048048)From Mamela Taxi Rank join R61 to Kwarini, Xongora, Ntilini, Tungwana, Makamba, Dwaleni, Konqeni, Sabe stop and pick and drop passengers to town.
- 7.1.1.4 Umtata (Origin), Umtata (Destination) ecbrcortd353(3100Ll3100Ll3100Ll00048045)From Mamela Taxi Rank join R61 Efata start to drop to following stops: Cicira, KwaSimango, Noluthando, KwaDosi, Emajonini, Ross, Erangeni, Ngcenganestop, Gqabata and back to town (pick the passengers)
- 7.1.1.4 Umtata (Origin), Umtata (Destination) ecbrcortd352(3100Ll3100Ll00048046)From Mamela Taxi Rank join R61 to Baziya start to drop to the following stops: Ngqunge stop, Mampingeni, Sigubudu, Makaula, Biziya Mission, Jungqe, Choghlan and back to town (pick passengers)
- 7.1.1.4 Umtata (Origin), Umtata (Destination) ecbrcortd379(3100Ll3100Ll00048041)From Golden Egg Taxi rank join N2, turn left at first robots to Southern wood, proceed to Weirs Cash and Carry junction to Metro, turn to Ostrich, proceed to Kuyasa, turn left to Vulindlela Heights, Pick and Pay, Falcon Street, Distillers to King Fish, turn to Flamingo drive, to Ntsasa, drop off and pick up via same route.
- 7.1.1.4 Umtata (Origin), Umtata (Destination) ecbrcortd377(3100Ll3100Ll00048042)From Golden Egg Taxi rank join N2, turn left to Southern Wood, proceed to Ezintsimbini to main circle, drop off and pickk up via the same route.
- 7.1.1.5 Umtata (Origin), Umtata (Destination) ecbrcortd378(3100Ll3100Ll00048043)From Golden Egg Taxi rank join Nto Mthatha General Hospital, proceed to Fort Gale, straight to Sissons Street to Nelson Mandela Hospital back to Myezo and Unitra, drop off and pick up via same route.
- 7.1.1.5 Umtata (Origin), Umtata (Destination) ecbrcortd376(3100Ll3100Ll00048044)From Golden Egg Taxi rank join Qokolweni road, turn right to Tesco drive in Emasoka, turn to Emergency via Sun City proceed to Jam Alley, Jejane, Elityeni, turn right to Sopia, drop off and pick up via the same route.
- 7.1.1.5 Umtata (Origin), Umtata (Destination) ecbrcortd385(3100Ll3100Ll00048039)From Golden Egg Taxi rank join N2 to Xugxwala, turn right to Mqekezweni, turn left to Julukuqu, Mpikwana, Gxwalubomvu, turn left to Msana, drop off and pick up via the same route.
- 7.1.1.5 Umtata (Origin), Umtata (Destination) ecbrcortd383(3100Ll3100Ll00048040)From Golden Egg Taxi rank join N2, proceed to Ematyeni Engqina to Lukhwethu, China, Mkhweza to Daligugu, drop off and pick up via same route.
- 7.1.1.5 Umtata (Origin), Umtata (Destination) ecbrcortd386(3100Ll3100Ll00048037)From Golden Egg Taxi rank join N2 to Maweleni, turn left to Mandlovini, to Emaholweni, drop off and pick up via the same route.
- 7.1.1.5 Umtata (Origin), Umtata (Destination) ecbrcortd380(3100Ll3100Ll00048038)From Golden Egg Taxi rank join N2 to Qweqwe, Payne, proceed to Maweleni, New Town to Upper Qweqwe, proceed to Centuli, turn back to Mthentu, Mzinya, Mbashe drop off and pick up via the same route.
- 7.1.1.5 Umtata (Origin), Umtata (Destination) ecbrcortd384(3100Ll3100Ll00048035)From Golden Egg Taxi rank join N2 proceed to Mthentu, turn right to Ndibela, Krune, drop off and pick up via the same route.
- 7.1.1.5 Umtata (Origin), Umtata (Destination) ecbrcortd375(3100Ll3100Ll00048036)From Golden Egg Taxi rank join N2 to Holiday Inn, Enkulukweni, Ultra City, South Ridge (Turn left to South ridge), Sidwadwa, College, Amendu, Manpower, turn right to Upper Zimbane, Mpukwedlada, Bam Ekoneni, Eskolweni, turn right to Dalubuhle, Tip Top, Eskolweni, Eposini, Tripple Six, Emangcwabeni, turn right to Cash Build, ZamaZama to Capital, Enkontyweni, drop off and pick up, return via same route.
- 7.1.1.5 Umtata (Origin), Umtata (Destination) ecbrcortd381(3100Ll3100Ll3100Ll30048033)From Golden Egg Taxi rank join N2 proceed straight, turn left to Ngweni, Sakhela to Madondile, turn left to Joko, to Mvezo, drop off and pick up via the same route.
- 7.1.1.5 Umtata (Origin), Umtata (Destination) ecbrcortd382(3100Ll3100Ll00048034)From Golden Egg Taxi rank join N2 proceed to Bityi, Mqekezweni, to Julukuqu to Tyelebana, turn left to Malindi, drop off and pick up return via same route.
- 7.1.1.6 Umtata (Origin), Umtata (Destination) ecbrcortd373(3100Ll3100Ll00048031)From Circus Triangle Taxi rank, join R61 to Ngobozi and turn right across the bridge and pick up to the following stops: Tankini, Makalini, Mbulelo and Ntaphane via the same route.
- 7.1.1.6 Umtata (Origin), Umtata (Destination) ecbrcortd374(3100Ll3100Ll00048032)From Circus Triangle Taxi rank, join R61 to

Ngqeleni and then turn right to T30 before Buntingville bridge, turn right to Mandlovini and start to drop off and pick up the following: Ndindimeni, Mandlovini and turn back to town in kwaNtsaka via the same route.

- 7.1.1.6 Umtata (Origin), Umtata (Destination) ecbrcortd370(3100Ll3100Ll00048029)From Circus Triangle Taxi rank, join R61 to Corana and start to drop off and pick up to the following stops: Ntloko, Joyce, Vuma, Ngebulana, Ntongana, Ndlelembini and return back to Ngqeleni junction via the same route.
- 7.1.1.6 Umtata (Origin), Umtata (Destination) ecbrcortd371(3100Ll3100Ll00048030)From Circus Triangle Taxi rank, join R61 to Misty Mount and start to drop off and pick up to the following stops: Lubobeni, Morrisson, St Patricks, Nkawukazi, Mazetsheni, Songqengqa, Nkosazan, Wholesale and return back via the same route.
- 7.1.1.6 Umtata (Origin), Umtata (Destination) ecbrcortd346(3100Ll3100Ll00048027)From Mamela Taxi Rank join R61 to Chris Hani stop at No 6 turn up to Ultra City junction stop, Zibaya, Lusanda, Lindile back to join R61 turn left to Bedford Hospital, pick Drop passengers and back to town with passengers
- 7.1.1.6 Umtata (Origin), Umtata (Destination) ecbrcortd372(3100Ll3100Ll00048028)From Circus Triangle Taxi rank, join R61 to Buntingville and turn right to join T30 and start drop off and pick up to the following stops: Two Trees, Mhlana, MaMpondo, Ndamase S.S.S. and return back at Nimhi stop via the same route.
- 7.2.) Current List of Routes
- 7.2.1.) Minibus taxi-type service
- 7.2.1.1. Umtata (Origin), Umtata (Destination) ecbrcortd372(3100Ll3100Ll00048028)From Circus Triangle Taxi rank, join R61 to Buntingville and turn right to join T30 and start drop off and pick up to the following stops: Two Trees, Mhlana, MaMpondo, Ndamase S.S.S. and return back at Nimhi stop via the same route.
- 7.2.1.2. Umtata (Origin), Umtata (Destination) ecbrcortd368(3100Ll3100Ll00048057)From Mthatha CBD area, turn left into N2, proceed straight by N2 road, turn left after bridge mtors, proceed straight to Fifth Avenue and you join N2 from Durban coming back to Umthatha
- 7.2.1.3. Umtata (Origin), Umtata (Destination) ecbrcortd369(3100Ll3100Ll00048058)From Mthatha North Crest rank, turn left at the Kentucky robots, join N2 from Durban pass robots on the N2, turn left after robots join Nqadu road, go straight to Phase 1, Phase 2, Phase 3 and come back again to join the John Beer Drive to the robots, join N2 from Durban back to town.
- 7.2.1.4. Siwalala Taxi Rank (Origin), Bizana (Destination) ecbrcortd031(30014l31001F10046720)From Umtata main taxi rank along N2 turn right at Phakade Junction towards Magusheni and turn left at Magusheni to Bizana and return (no passengers to be picked up en route)
- 7.2.1.5. Siwalala Taxi Rank (Origin), Johannesburg Other (Johannesburg South) (Destination) ecbrcortd034(30014I12059J10046723)From Umtata main taxi rank along R61 to Engcobo, Queenstown, Aliwal North, via Bloemfontein, join N1 to Johannesburg. (no passengers to be picked up en route)
- 7.2.1.6. Siwalala Taxi Rank (Origin), Johannesburg Other (Johannesburg South) (Destination) ecbrcortd036(30014I12059J10046726)From Umtata main taxi rank along N2 and join route to Umzimkhulu at Weza junction via Pietermaritzburg to Johannesburg and return (no passengers to be picked up en route)
- 7.2.1.7. Siwalala Taxi Rank (Origin), Durban CBD (Durban Metro) (Destination) ecbrcortd038(30014I2206LS10046728)From Umtata main taxi rank along N2 to Durban (South Coast route) and return
- 7.2.1.8. Siwalala Taxi Rank (Origin), Mqanduli (Destination) ecbrcortd024(30014l3100EK00046708)From Umtata main taxi rank along N2 to Idutywa and turn left at Viedgesville to Mqanduli and return
- 7.2.1.9. Umtata (Origin), Port St Johns (Destination) ecbrcortd026(3100Ll3100HF10046714)From Umtata Circus Triangle Rank along R61 to Port St. Johns and return
- 7.2.1.1 Siwalala Taxi Rank (Origin), Siwalala Taxi Rank (Destination) ecbrcortd022(30014I30014I00046705)From Umtata Main Taxi Rank to any point within Umtata and return back to main rank
- 7.2.1.1 Siwalala Taxi Rank (Origin), Cape Town CBD (City of Cape Town) (Destination) ecbrcortd018(30014l4209SS10046674)From Umtata Taxi Rank join R61 to Engcobo, Cofimvaba, Queenstown turn left join R61 to Tarkastad, Cradock, Graaff Reinet, via Aberdeen, Beaufort West turn left join in Lower Ramra, Laingsburg, Touws River, Worcester, Paarl to Cape Town and return
- 7.2.1.1 Siwalala Taxi Rank (Origin), Cape Town CBD (City of Cape Town) (Destination) ecbrcortd017(30014l4209SS10046673)From Umtata Taxi Rank along N2 join R63 Komga, King William's Town, join N2 Peddie, Grahamstown to Port Elizabeth, Humansdorp, Plettenberg Bay, Knysna, George, Mossel Bay, Riversdale, Swellendam, Strank to Cape Town and return

1) AOE	CORTL9868	9 2) S.H ZULU 6108235131088	3) 86 OSBORNE R TAXI OWNERS	IOAD, BISLEY, BISLEY, 3201 UMTATA	
4) not a 6)	not available New OL		5) 1 x 15 (Seating) Gazette Number: ORT064NAT (06 Oct 2014)		
,	oposed List o Minibus taxi-				
	Siwalala Ta ecbrcortd01	xi Rank (Origin), Pietermaritzburg (PMB/Ms 6(30014I22068T10046672)From Umtata Ta burg and return			
7.1.1.2.		xi Rank (Origin), Siwalala Taxi Rank (Destir o any point within Umtata and return back to		(30014I30014I00046705)From Umtata Main	
7.1.1.3.	ecbrcortd01 join R61 to	xi Rank (Origin), Cape Town CBD (City of C 8(30014I4209SS10046674)From Umtata Ta Tarkastad, Cradock, Graaff Reinet, via Aber r, Worcester, Paarl to Cape Town and retur	axi Rank join R61 to I deen, Beaufort West	Engcobo, Cofimvaba, Queenstown turn left	
7.1.1.4.	ecbrcortd01 Peddie, Gra	xi Rank (Origin), Cape Town CBD (City of C 7(30014I4209SS10046673)From Umtata Ta hamstown to Port Elizabeth, Humansdorp, n, Strank to Cape Town and return	axi Rank along N2 joi	n R63 Komga, King William's Town, join N2	
7.1.1.5.		gin), Libode (Destination) - ecbrcortd025(31 de and Ntlaza Hospital and return	00LI3100BW1004670	09)From Umtata Circus Triangle rank along	
7.1.1.6.	ecbrcortd02	xi Rank (Origin), Umtata NU (King Sabata D 23(30014I3202US00046706)From Umtata m Jurasini, Bafazi, Mhlakulo, Tankini and Jojwe	ain Taxi Rank to loca	tions along N2 to Sibangweni, Maqanyeni,	
7.1.1.7.		xi Rank (Origin), Mqanduli (Destination) - ec Idutywa and turn left at Viedgesville to Mqa		00EK00046708)From Umtata main taxi rank	
7.1.1.8.		xi Rank (Origin), Idutywa (Destination) - ect Idutywa and return. (no passengers to be p		08B10046715)From Umtata Main Taxi Rank	
7.1.1.9.		gin), Port St Johns (Destination) - ecbrcortd o Port St. Johns and return	026(3100LI3100HF10	0046714)From Umtata Circus Triangle Rank	
7.1.1.1		xi Rank (Origin), Butterworth (Destination) - N2 to Butterworth and return (no passenge			
7.1.1.1		xi Rank (Origin), Engcobo (Destination) - ec gcobo Taxi Rank and return (no passengers			
7.1.1.1	rank along l	xi Rank (Origin), Rustenburg (Destination) - N2 and join route to Kokstad and pass throu and return (no passengers to be picked up	gh Kokstad and Bulw		
7.1.1.1	ecbrcortd03	xi Rank (Origin), Johannesburg Other (Joha 66(30014112059J10046726)From Umtata ma Pietermaritzburg to Johannesburg and retu	ain taxi rank along N2	and join route to Umzimkhulu at Weza	
7.1.1.1		xi Rank (Origin), Durban Metro (Destination N2 to join a route to Pietermaritzburg at We		4I21004R10046729)From Umtata main taxi via Pietermaritzburg and return	
7.1.1.1		xi Rank (Origin), Durban CBD (Durban Metr n taxi rank along N2 to Durban (South Coas		rcortd038(30014I2206LS10046728)From	
7.1.1.1		igin), Umtata (Destination) - ecbrcortd343(3 tral, Fort Gale, Nelson Mandela Hospital and		4)From Mamela Taxi Rank join R61 to Police issengers back to town.	
7.1.1.1	Mandela Pa	igin), Umtata (Destination) - ecbrcortd344(3 ark, start to drop to the following stops: Ezin nagqirheni stop, Fix Stop, Datyana Stop, Cir	kunini, Ezigusheni, tu	irn left to Mandela, JJ stop, Funda stop,	

34

- 7.1.1.1 Umtata (Origin), Umtata (Destination) ecbrcortd345(3100Ll3100Ll3100Ll00048026)From Mamela Taxi Rank join R61 to Slovo Park drop: Ematyeni stop, Slovo Gate, Mtheleli stop, Koyana stop, Mjulwa stop, Maqondana stop, Circle stop back to town (pick up passengers)
- 7.1.1.1 Siwalala Taxi Rank (Origin), Rustenburg (Destination) ecbrcortd035(30014I12059J10046724)From Umtata main taxi rank along R61 to Engcobo join the route to Elliot, Barkley East, Aliwal North bypass Bloemfontein join N1 and later R30 to Rustenburg (no passengers to be picked up en route)
- 7.1.1.2 Siwalala Taxi Rank (Origin), Umzimkulu (Destination) ecbrcortd033(30014l3100LL10046722)From Umtata main taxi rank along N2 and turn left at Weza to Umzimkhulu and return (no passengers to be picked up en route)
- 7.1.1.2 Siwalala Taxi Rank (Origin), Johannesburg Other (Johannesburg South) (Destination) ecbrcortd034(30014I12059J10046723)From Umtata main taxi rank along R61 to Engcobo, Queenstown, Aliwal North, via Bloemfontein, join N1 to Johannesburg. (no passengers to be picked up en route)
- 7.1.1.2 Siwalala Taxi Rank (Origin), Matatiele (Destination) ecbrcortd032(30014l2100D510046721)From Umtata main taxi rank along N2 and turn left to join R56 to Matatiele and return (no passengers to be picked up en route)
- 7.1.1.2 Siwalala Taxi Rank (Origin), Bizana (Destination) ecbrcortd031(30014l31001F10046720)From Umtata main taxi rank along N2 turn right at Phakade Junction towards Magusheni and turn left at Magusheni to Bizana and return (no passengers to be picked up en route)
- 7.1.1.2 Siwalala Taxi Rank (Origin), Mount Frere (Destination) ecbrcortd030(30014l3100O310046719)From Umtata main taxi rank along Nr to Mount Frere and return (no passengers to be picked up en route)
- 7.1.1.2 Umtata (Origin), Umtata (Destination) ecbrcortd368(3100Ll3100Ll00048057)From Mthatha CBD area, turn left into N2, proceed straight by N2 road, turn left after bridge mtors, proceed straight to Fifth Avenue and you join N2 from Durban coming back to Umthatha
- 7.1.1.2 Umtata (Origin), Umtata (Destination) ecbrcortd369(3100Ll3100Ll00048058)From Mthatha North Crest rank, turn left at the Kentucky robots, join N2 from Durban pass robots on the N2, turn left after robots join Nqadu road, go straight to Phase 1, Phase 2, Phase 3 and come back again to join the John Beer Drive to the robots, join N2 from Durban back to town.
- 7.1.1.2 Umtata (Origin), Umtata (Destination) ecbrcortd367(3100Ll3100Ll00048056)From Mthatha CBD area, turn left into N2, proceed straight by N2 road, right turn by the N2 traffic lights, join Gerald Hawke's street, go straight and pass Hill Crest, join Mnyamanzi Street at Hillcrest Extenion, proceed straight to Maydene Farm and come back using the same route, join N2 to Mthatha.
- 7.1.1.2 Siwalala Taxi Rank (Origin), Siwalala Taxi Rank (Destination) ecbrcortd359(30014I30014I00048061)From Umtata main rank up to York Road, turn right Nelson Mandela Drive, Pass Umtata General Hospital, Myezo, Holiday Inn, Old Nkululekwani and drive through Ultra City to Lindile area and back to Umtata Taxi Rank (dropping off and picking up the same route).
- 7.1.1.2 Umtata (Origin), Umtata (Destination) ecbrcortd358(3100Ll3100Ll00048060)From Ngangelizwe, Ikwezi, Waterfall taxi sub-rank with passengers to locations along N2, dropping down and picking up passengers at Southernwood, Zimbane Valley, Eskom, Unitra, Hospital and Transkei college and return back with passengers, dropping down and picking up passengers on the way to the sub-rank.
- 7.1.1.3 Umtata (Origin), Umtata (Destination) ecbrcortd357(3100Ll3100Ll00048059)From Ngangelizwe, Ikwezi, Waterfall taxi sub-rank with passengers to any point within Umtata dropping down and picking passengers, dropping down and picking up passengers on the way back.
- 7.1.1.3 Siwalala Taxi Rank (Origin), Umtata (Destination) ecbrcortd365(30014l3100Ll00048065)From Umtata main rank up to York Road, turn right Nelson Mandela Drive, Pass Umtata General Hospital, Myezo, Holiday Inn, Qewqwe and turn left at Maweleni bus stop to Ntshele Location and turn back o the same route (drop off and pick up).
- 7.1.1.3 Siwalala Taxi Rank (Origin), Umtata (Destination) ecbrcortd362(30014l3100Ll00048066)From Umtata main rank up to York Road, turn right Nelson Mandela Drive, Pass Umtata General Hospital, through Myezo, Holiday Inn, new Payne, Ngxubevange, (drop off and pick up) turn back on the same route.
- 7.1.1.3 Siwalala Taxi Rank (Origin), Umtata (Destination) ecbrcortd360(30014l3100Ll00048067)From Umtata main rank up to York Road, turn right Nelson Mandela Drive, to Ultra City, turn left, pass Eastern Cape Technikon after facility turn right to New Payne (drop off and pick up)
- 7.1.1.3 Siwalala Taxi Rank (Origin), Umtata (Destination) ecbrcortd363(30014l3100Ll00048064)From Umtata main rank up to York Road, turn right Nelson Mandela Drive, Pass Umtata General Hospital, Myezo, Holiday Inn, Old Nkululekwani. Pass Umtata city and turn right to Old Payne (drop off and return with the same route)

- 7.1.1.3 Siwalala Taxi Rank (Origin), Umtata (Destination) ecbrcortd364(30014I3100LI00048063)From Umtata main rank up to York Road, turn right Nelson Mandela Drive, Pass Umtata General Hospital, Myezo, Holiday Inn, Old Nkululekwani, pass Ultra City, Payne to Qweqwe, turn right to Luthuthu and return with the same route (drop off and pick up)
- 7.1.1.3 Siwalala Taxi Rank (Origin), Umtata (Destination) ecbrcortd361(30014l3100Ll00048062)From Umtata main rank up to York Road, turn right Nelson Mandela Drive, Pass Umtata General Hospital, Myezo, Holiday Inn, Old Nkululekwani and drive through Ultra City and turn to Old Payne (drop off and pick up)
- 7.1.1.3 Umtata (Origin), Umtata (Destination) ecbrcortd346(3100Ll3100Ll3100Ll00048027)From Mamela Taxi Rank join R61 to Chris Hani stop at No 6 turn up to Ultra City junction stop, Zibaya, Lusanda, Lindile back to join R61 turn left to Bedford Hospital, pick Drop passengers and back to town with passengers
- 7.1.1.3 Umtata (Origin), Umtata (Destination) ecbrcortd372(3100Ll3100Ll00048028)From Circus Triangle Taxi rank, join R61 to Buntingville and turn right to join T30 and start drop off and pick up to the following stops: Two Trees, Mhlana, MaMpondo, Ndamase S.S.S. and return back at Nimhi stop via the same route.
- 7.1.1.3 Umtata (Origin), Umtata (Destination) ecbrcortd371(3100Ll3100Ll00048030)From Circus Triangle Taxi rank, join R61 to Misty Mount and start to drop off and pick up to the following stops: Lubobeni, Morrisson, St Patricks, Nkawukazi, Mazetsheni, Songqengga, Nkosazan, Wholesale and return back via the same route.
- 7.1.1.4 Umtata (Origin), Umtata (Destination) ecbrcortd370(3100Ll3100Ll00048029)From Circus Triangle Taxi rank, join R61 to Corana and start to drop off and pick up to the following stops: Ntloko, Joyce, Vuma, Ngebulana, Ntongana, Ndlelembini and return back to Ngqeleni junction via the same route.
- 7.1.1.4 Umtata (Origin), Umtata (Destination) ecbrcortd373(3100Ll3100Ll00048031)From Circus Triangle Taxi rank, join R61 to Ngobozi and turn right across the bridge and pick up to the following stops: Tankini, Makalini, Mbulelo and Ntaphane via the same route.
- 7.1.1.4 Umtata (Origin), Umtata (Destination) ecbrcortd381(3100Ll3100Ll00048033)From Golden Egg Taxi rank join N2 proceed straight, turn left to Ngweni, Sakhela to Madondile, turn left to Joko, to Mvezo, drop off and pick up via the same route.
- 7.1.1.4 Umtata (Origin), Umtata (Destination) ecbrcortd374(3100Ll3100Ll00048032)From Circus Triangle Taxi rank, join R61 to Ngqeleni and then turn right to T30 before Buntingville bridge, turn right to Mandlovini and start to drop off and pick up the following: Ndindimeni, Mandlovini and turn back to town in kwaNtsaka via the same route.
- 7.1.1.4 Umtata (Origin), Umtata (Destination) ecbrcortd384(3100Ll3100Ll00048035)From Golden Egg Taxi rank join N2 proceed to Mthentu, turn right to Ndibela, Krune, drop off and pick up via the same route.
- 7.1.1.4 Umtata (Origin), Umtata (Destination) ecbrcortd382(3100Ll3100Ll00048034)From Golden Egg Taxi rank join N2 proceed to Bityi, Mgekezweni, to Julukugu to Tyelebana, turn left to Malindi, drop off and pick up return via same route.
- 7.1.1.4 Umtata (Origin), Umtata (Destination) ecbrcortd386(3100Ll3100Ll00048037)From Golden Egg Taxi rank join N2 to Maweleni, turn left to Mandlovini, to Emaholweni, drop off and pick up via the same route.
- 7.1.1.4 Umtata (Origin), Umtata (Destination) ecbrcortd375(3100Ll3100Ll00048036)From Golden Egg Taxi rank join N2 to Holiday Inn, Enkulukweni, Ultra City, South Ridge (Turn left to South ridge), Sidwadwa, College, Amendu, Manpower, turn right to Upper Zimbane, Mpukwedlada, Bam Ekoneni, Eskolweni, turn right to Dalubuhle, Tip Top, Eskolweni, Eposini, Tripple Six, Emangcwabeni, turn right to Cash Build, ZamaZama to Capital, Enkontyweni, drop off and pick up, return via same route.
- 7.1.1.4 Umtata (Origin), Umtata (Destination) ecbrcortd380(3100Ll3100Ll00048038)From Golden Egg Taxi rank join N2 to Qweqwe, Payne, proceed to Maweleni, New Town to Upper Qweqwe, proceed to Centuli, turn back to Mthentu, Mzinya, Mbashe drop off and pick up via the same route.
- 7.1.1.4 Umtata (Origin), Umtata (Destination) ecbrcortd385(3100Ll3100Ll00048039)From Golden Egg Taxi rank join N2 to Xugxwala, turn right to Mqekezweni, turn left to Julukuqu, Mpikwana, Gxwalubomvu, turn left to Msana, drop off and pick up via the same route.
- 7.1.1.5 Umtata (Origin), Umtata (Destination) ecbrcortd383(3100Ll3100Ll30048040)From Golden Egg Taxi rank join N2, proceed to Ematyeni Engqina to Lukhwethu, China, Mkhweza to Daligugu, drop off and pick up via same route.
- 7.1.1.5 Umtata (Origin), Umtata (Destination) ecbrcortd378(3100Ll3100Ll30048043)From Golden Egg Taxi rank join Nto Mthatha General Hospital, proceed to Fort Gale, straight to Sissons Street to Nelson Mandela Hospital back to Myezo and Unitra, drop off and pick up via same route.
- 7.1.1.5 Umtata (Origin), Umtata (Destination) ecbrcortd376(3100Ll3100Ll00048044)From Golden Egg Taxi rank join Qokolweni road, turn right to Tesco drive in Emasoka, turn to Emergency via Sun City proceed to Jam Alley, Jejane, Elityeni, turn right to Sopia, drop off and pick up via the same route.

- 7.1.1.5 Umtata (Origin), Umtata (Destination) ecbrcortd379(3100Ll3100Ll00048041)From Golden Egg Taxi rank join N2, turn left at first robots to Southern wood, proceed to Weirs Cash and Carry junction to Metro, turn to Ostrich, proceed to Kuyasa, turn left to Vulindlela Heights, Pick and Pay, Falcon Street, Distillers to King Fish, turn to Flamingo drive, to Ntsasa, drop off and pick up via same route.
- 7.1.1.5 Umtata (Origin), Umtata (Destination) ecbrcortd377(3100Ll3100Ll00048042)From Golden Egg Taxi rank join N2, turn left to Southern Wood, proceed to Ezintsimbini to main circle, drop off and pickk up via the same route.
- 7.1.1.5 Umtata (Origin), Umtata (Destination) ecbrcortd352(3100Ll3100Ll00048046)From Mamela Taxi Rank join R61 to Baziya start to drop to the following stops: Ngqunge stop, Mampingeni, Sigubudu, Makaula, Biziya Mission, Jungqe, Choghlan and back to town (pick passengers)
- 7.1.1.5 Umtata (Origin), Umtata (Destination) ecbrcortd353(3100Ll3100Ll00048045)From Mamela Taxi Rank join R61 Efata start to drop to following stops: Cicira, KwaSimango, Noluthando, KwaDosi, Emajonini, Ross, Erangeni, Ngcenganestop, Gqabata and back to town (pick the passengers)
- 7.1.1.5 Umtata (Origin), Umtata (Destination) ecbrcortd355(3100LI3100LI00048047)From Mamela Taxi Rank join R61 to Kambi start to drop to the following stops: Ezihagwini, Lusaka, Noluthando, Matshongwe stop, and back to town (pick the passengers)
- 7.1.1.5 Umtata (Origin), Umtata (Destination) ecbrcortd351(3100Ll3100Ll3100Ll30048049)From Mamela Taxi Rank join R61 to Langeni start to drop to the following stops Tabase, Venkileni, Nombewu, Skrobeni, Lwandlana stop, Gqogqorha, Mpafane and back to town (pick the passengers)
- 7.1.1.5 Umtata (Origin), Umtata (Destination) ecbrcortd350(3100Ll3100Ll00048048)From Mamela Taxi Rank join R61 to Kwarini, Xongora, Ntilini, Tungwana, Makamba, Dwaleni, Konqeni, Sabe stop and pick and drop passengers to town.
- 7.1.1.6 Umtata (Origin), Umtata (Destination) ecbrcortd356(3100Ll3100Ll00048051)From Mamela Taxi Rank join R61 to Mbozisa start to drop to the following stops: Ntlanzi, Sigangeni, kwaNdungwana, Baziya forest and Mbozisa and back to town (pick the passengers).
- 7.1.1.6 Umtata (Origin), Umtata (Destination) ecbrcortd347(3100Ll3100Ll00048050)From Mamela Taxi Rank join R61 to Maranisini Clinic, Radebe stop, Mavis, Komkhulu, Joyi, Mangisa, Matankini, Passage, Emangcwabeni, Siphambuka, and pick and drop passengers back to town.
- 7.1.1.6 Umtata (Origin), Umtata (Destination) ecbrcortd349(3100Ll3100Ll00048054)From Mamela Taxi Rank join R61 to Sgubudu stop, KwaLufefeni, Ezimeyileni, Xaba, Mcothi, Cimela, Pumalishwa, KwaMajezi, Ntsebebacile, kuG, Emajola, Mpandela and pick and drop passengers to town.
- 7.1.1.6 Umtata (Origin), Umtata (Destination) ecbrcortd366(3100Ll3100Ll00048055)From Mthatha CBD area, turn left into N2, proceed straight by N2 road, left turn by the N2 traffic lights, join John Beer drive, proceed until you reach Gladys King Junior Secondary School, come back with the same route back to the traffic lights and join N2 back to Mthatha.
- 7.1.1.6 Umtata (Origin), Umtata (Destination) ecbrcortd348(3100Ll3100Ll30048053)From Mamela Taxi Rank join R61 to Ntshangase, Nkotana stop and pick and drop passengers back to town.
- 7.1.1.6 Umtata (Origin), Umtata (Destination) ecbrcortd354(3100Ll3100Ll00048052)From Mamela Taxi Rank join R61 to Mpeko start to drop the following stops: Kaplan, Tshemese, KwaNcokazi, kwaMadosini, eClinic, kuGontyo, eBuntu, Centuli and back to town (pick the passengers)

, , ,	6 OSBORNE ROAD, BISLEY, BISLEY, 3201 UMTATA AXI OWNERS ASSOCIATION
, , , , , , , , , , , , , , , , , , , ,	x 15 (Seating) atte Number: ORT064NAT (06 Oct 2014)

- 7.1.1.1. Umtata (Origin), Umtata (Destination) ecbrcortd354(3100Ll3100Ll00048052)From Mamela Taxi Rank join R61 to Mpeko start to drop the following stops: Kaplan, Tshemese, KwaNcokazi, kwaMadosini, eClinic, kuGontyo, eBuntu, Centuli and back to town (pick the passengers)
- 7.1.1.2. Umtata (Origin), Umtata (Destination) ecbrcortd348(3100Ll3100Ll3100Ll30053)From Mamela Taxi Rank join R61 to Ntshangase, Nkotana stop and pick and drop passengers back to town.
- 7.1.1.3. Umtata (Origin), Umtata (Destination) ecbrcortd366(3100Ll3100Ll300048055)From Mthatha CBD area, turn left into N2, proceed straight by N2 road, left turn by the N2 traffic lights, join John Beer drive, proceed until you reach Gladys King

Junior Secondary School, come back with the same route back to the traffic lights and join N2 back to Mthatha.

- 7.1.1.4. Umtata (Origin), Umtata (Destination) ecbrcortd356(3100Ll3100Ll00048051)From Mamela Taxi Rank join R61 to Mbozisa start to drop to the following stops: Ntlanzi, Sigangeni, kwaNdungwana, Baziya forest and Mbozisa and back to town (pick the passengers).
- 7.1.1.5. Umtata (Origin), Umtata (Destination) ecbrcortd347(3100Ll3100Ll300048050)From Mamela Taxi Rank join R61 to Maranisini Clinic, Radebe stop, Mavis, Komkhulu, Joyi, Mangisa, Matankini, Passage, Emangcwabeni, Siphambuka, and pick and drop passengers back to town.
- 7.1.1.6. Umtata (Origin), Umtata (Destination) ecbrcortd350(3100Ll3100Ll00048048)From Mamela Taxi Rank join R61 to Kwarini, Xongora, Ntilini, Tungwana, Makamba, Dwaleni, Konqeni, Sabe stop and pick and drop passengers to town.
- 7.1.1.7. Umtata (Origin), Umtata (Destination) ecbrcortd351(3100Ll3100Ll3100Ll30048049)From Mamela Taxi Rank join R61 to Langeni start to drop to the following stops Tabase, Venkileni, Nombewu, Skrobeni, Lwandlana stop, Gqogqorha, Mpafane and back to town (pick the passengers)
- 7.1.1.8. Umtata (Origin), Umtata (Destination) ecbrcortd355(3100Ll3100Ll00048047)From Mamela Taxi Rank join R61 to Kambi start to drop to the following stops: Ezihagwini, Lusaka, Noluthando, Matshongwe stop, and back to town (pick the passengers)
- 7.1.1.9. Umtata (Origin), Umtata (Destination) ecbrcortd352(3100Ll3100Ll00048046)From Mamela Taxi Rank join R61 to Baziya start to drop to the following stops: Ngqunge stop, Mampingeni, Sigubudu, Makaula, Biziya Mission, Jungqe, Choghlan and back to town (pick passengers)
- 7.1.1.1 Umtata (Origin), Umtata (Destination) ecbrcortd353(3100Ll3100Ll3100Ll00048045)From Mamela Taxi Rank join R61 Efata start to drop to following stops: Cicira, KwaSimango, Noluthando, KwaDosi, Emajonini, Ross, Erangeni, Ngcenganestop, Gqabata and back to town (pick the passengers)
- 7.1.1.1 Umtata (Origin), Umtata (Destination) ecbrcortd379(3100Ll3100Ll00048041)From Golden Egg Taxi rank join N2, turn left at first robots to Southern wood, proceed to Weirs Cash and Carry junction to Metro, turn to Ostrich, proceed to Kuyasa, turn left to Vulindlela Heights, Pick and Pay, Falcon Street, Distillers to King Fish, turn to Flamingo drive, to Ntsasa, drop off and pick up via same route.
- 7.1.1.1 Umtata (Origin), Umtata (Destination) ecbrcortd376(3100Ll3100Ll00048044)From Golden Egg Taxi rank join Qokolweni road, turn right to Tesco drive in Emasoka, turn to Emergency via Sun City proceed to Jam Alley, Jejane, Elityeni, turn right to Sopia, drop off and pick up via the same route.
- 7.1.1.1 Umtata (Origin), Umtata (Destination) ecbrcortd378(3100Ll3100Ll3100Ll30048043)From Golden Egg Taxi rank join Nto Mthatha General Hospital, proceed to Fort Gale, straight to Sissons Street to Nelson Mandela Hospital back to Myezo and Unitra, drop off and pick up via same route.
- 7.1.1.1 Umtata (Origin), Umtata (Destination) ecbrcortd377(3100Ll3100Ll00048042)From Golden Egg Taxi rank join N2, turn left to Southern Wood, proceed to Ezintsimbini to main circle, drop off and pickk up via the same route.
- 7.1.1.1 Umtata (Origin), Umtata (Destination) ecbrcortd383(3100Ll3100Ll00048040)From Golden Egg Taxi rank join N2, proceed to Ematyeni Enggina to Lukhwethu, China, Mkhweza to Daligugu, drop off and pick up via same route.
- 7.1.1.1 Umtata (Origin), Umtata (Destination) ecbrcortd380(3100Ll3100Ll00048038)From Golden Egg Taxi rank join N2 to Qweqwe, Payne, proceed to Maweleni, New Town to Upper Qweqwe, proceed to Centuli, turn back to Mthentu, Mzinya, Mbashe drop off and pick up via the same route.
- 7.1.1.1 Umtata (Origin), Umtata (Destination) ecbrcortd385(3100Ll3100Ll3100Ll00048039)From Golden Egg Taxi rank join N2 to Xugxwala, turn right to Mqekezweni, turn left to Julukuqu, Mpikwana, Gxwalubomvu, turn left to Msana, drop off and pick up via the same route.
- 7.1.1.1 Umtata (Origin), Umtata (Destination) ecbrcortd375(3100Ll3100Ll00048036)From Golden Egg Taxi rank join N2 to Holiday Inn, Enkulukweni, Ultra City, South Ridge (Turn left to South ridge), Sidwadwa, College, Amendu, Manpower, turn right to Upper Zimbane, Mpukwedlada, Bam Ekoneni, Eskolweni, turn right to Dalubuhle, Tip Top, Eskolweni, Eposini, Tripple Six, Emangcwabeni, turn right to Cash Build, ZamaZama to Capital, Enkontyweni, drop off and pick up, return via same route.
- 7.1.1.1 Umtata (Origin), Umtata (Destination) ecbrcortd386(3100Ll3100Ll00048037)From Golden Egg Taxi rank join N2 to Maweleni, turn left to Mandlovini, to Emaholweni, drop off and pick up via the same route.
- 7.1.1.2 Umtata (Origin), Umtata (Destination) ecbrcortd384(3100Ll3100Ll00048035)From Golden Egg Taxi rank join N2 proceed to Mthentu, turn right to Ndibela, Krune, drop off and pick up via the same route.
- 7.1.1.2 Umtata (Origin), Umtata (Destination) ecbrcortd382(3100Ll3100Ll00048034)From Golden Egg Taxi rank join N2

proceed to Bityi, Mgekezweni, to Julukugu to Tyelebana, turn left to Malindi, drop off and pick up return via same route.

- 7.1.1.2 Umtata (Origin), Umtata (Destination) ecbrcortd374(3100Ll3100Ll00048032)From Circus Triangle Taxi rank, join R61 to Ngqeleni and then turn right to T30 before Buntingville bridge, turn right to Mandlovini and start to drop off and pick up the following: Ndindimeni, Mandlovini and turn back to town in kwaNtsaka via the same route.
- 7.1.1.2 Umtata (Origin), Umtata (Destination) ecbrcortd381(3100Ll3100Ll00048033)From Golden Egg Taxi rank join N2 proceed straight, turn left to Ngweni, Sakhela to Madondile, turn left to Joko, to Mvezo, drop off and pick up via the same route.
- 7.1.1.2 Umtata (Origin), Umtata (Destination) ecbrcortd373(3100Ll3100Ll00048031)From Circus Triangle Taxi rank, join R61 to Ngobozi and turn right across the bridge and pick up to the following stops: Tankini, Makalini, Mbulelo and Ntaphane via the same route.
- 7.1.1.2 Umtata (Origin), Umtata (Destination) ecbrcortd371(3100Ll3100Ll00048030)From Circus Triangle Taxi rank, join R61 to Misty Mount and start to drop off and pick up to the following stops: Lubobeni, Morrisson, St Patricks, Nkawukazi, Mazetsheni, Songqengqa, Nkosazan, Wholesale and return back via the same route.
- 7.1.1.2 Umtata (Origin), Umtata (Destination) ecbrcortd370(3100Ll3100Ll00048029)From Circus Triangle Taxi rank, join R61 to Corana and start to drop off and pick up to the following stops: Ntloko, Joyce, Vuma, Ngebulana, Ntongana, Ndlelembini and return back to Nggeleni junction via the same route.
- 7.1.1.2 Umtata (Origin), Umtata (Destination) ecbrcortd372(3100Ll3100Ll00048028)From Circus Triangle Taxi rank, join R61 to Buntingville and turn right to join T30 and start drop off and pick up to the following stops: Two Trees, Mhlana, MaMpondo, Ndamase S.S.S. and return back at Nimhi stop via the same route.
- 7.1.1.2 Umtata (Origin), Umtata (Destination) ecbrcortd346(3100Ll3100Ll00048027)From Mamela Taxi Rank join R61 to Chris Hani stop at No 6 turn up to Ultra City junction stop, Zibaya, Lusanda, Lindile back to join R61 turn left to Bedford Hospital, pick Drop passengers and back to town with passengers
- 7.1.1.2 Siwalala Taxi Rank (Origin), Umtata (Destination) ecbrcortd361(30014l3100Ll00048062)From Umtata main rank up to York Road, turn right Nelson Mandela Drive, Pass Umtata General Hospital, Myezo, Holiday Inn, Old Nkululekwani and drive through Ultra City and turn to Old Payne (drop off and pick up)
- 7.1.1.3 Siwalala Taxi Rank (Origin), Umtata (Destination) ecbrcortd364(30014l3100Ll00048063)From Umtata main rank up to York Road, turn right Nelson Mandela Drive, Pass Umtata General Hospital, Myezo, Holiday Inn, Old Nkululekwani, pass Ultra City, Payne to Qweqwe, turn right to Luthuthu and return with the same route (drop off and pick up)
- 7.1.1.3 Siwalala Taxi Rank (Origin), Umtata (Destination) ecbrcortd363(30014l3100Ll00048064)From Umtata main rank up to York Road, turn right Nelson Mandela Drive, Pass Umtata General Hospital, Myezo, Holiday Inn, Old Nkululekwani. Pass Umtata city and turn right to Old Payne (drop off and return with the same route)
- 7.1.1.3 Siwalala Taxi Rank (Origin), Umtata (Destination) ecbrcortd360(30014l3100Ll00048067)From Umtata main rank up to York Road, turn right Nelson Mandela Drive, to Ultra City, turn left, pass Eastern Cape Technikon after facility turn right to New Payne (drop off and pick up)
- 7.1.1.3 Siwalala Taxi Rank (Origin), Umtata (Destination) ecbrcortd362(30014l3100Ll00048066)From Umtata main rank up to York Road, turn right Nelson Mandela Drive, Pass Umtata General Hospital, through Myezo, Holiday Inn, new Payne, Ngxubevange, (drop off and pick up) turn back on the same route.
- 7.1.1.3 Siwalala Taxi Rank (Origin), Umtata (Destination) ecbrcortd365(30014l3100Ll00048065)From Umtata main rank up to York Road, turn right Nelson Mandela Drive, Pass Umtata General Hospital, Myezo, Holiday Inn, Qewqwe and turn left at Maweleni bus stop to Ntshele Location and turn back o the same route (drop off and pick up).
- 7.1.1.3 Umtata (Origin), Umtata (Destination) ecbrcortd357(3100Ll3100Ll00048059)From Ngangelizwe, Ikwezi, Waterfall taxi sub-rank with passengers to any point within Umtata dropping down and picking passengers, dropping down and picking up passengers on the way back.
- 7.1.1.3 Umtata (Origin), Umtata (Destination) ecbrcortd358(3100Ll3100Ll00048060)From Ngangelizwe, Ikwezi, Waterfall taxi sub-rank with passengers to locations along N2, dropping down and picking up passengers at Southernwood, Zimbane Valley, Eskom, Unitra, Hospital and Transkei college and return back with passengers, dropping down and picking up passengers on the way to the sub-rank.
- 7.1.1.3 Siwalala Taxi Rank (Origin), Siwalala Taxi Rank (Destination) ecbrcortd359(30014l30014l00048061)From Umtata main rank up to York Road, turn right Nelson Mandela Drive, Pass Umtata General Hospital, Myezo, Holiday Inn, Old Nkululekwani and drive through Ultra City to Lindile area and back to Umtata Taxi Rank (dropping off and picking up the same route).
- 7.1.1.3 Umtata (Origin), Umtata (Destination) ecbrcortd367(3100Ll3100Ll00048056)From Mthatha CBD area, turn left into N2,

proceed straight by N2 road, right turn by the N2 traffic lights, join Gerald Hawke's street, go straight and pass Hill Crest, join Mnyamanzi Street at Hillcrest Extenion, proceed straight to Maydene Farm and come back using the same route, join N2 to Mthatha.

- 7.1.1.3 Umtata (Origin), Umtata (Destination) ecbrcortd349(3100Ll3100Ll00048054)From Mamela Taxi Rank join R61 to Sgubudu stop, KwaLufefeni, Ezimeyileni, Xaba, Mcothi, Cimela, Pumalishwa, KwaMajezi, Ntsebebacile, kuG, Emajola, Mpandela and pick and drop passengers to town.
- 7.1.1.4 Umtata (Origin), Umtata (Destination) ecbrcortd369(3100Ll3100Ll00048058)From Mthatha North Crest rank, turn left at the Kentucky robots, join N2 from Durban pass robots on the N2, turn left after robots join Nqadu road, go straight to Phase 1, Phase 2, Phase 3 and come back again to join the John Beer Drive to the robots, join N2 from Durban back to town.
- 7.1.1.4 Umtata (Origin), Umtata (Destination) ecbrcortd368(3100Ll3100Ll00048057)From Mthatha CBD area, turn left into N2, proceed straight by N2 road, turn left after bridge mtors, proceed straight to Fifth Avenue and you join N2 from Durban coming back to Umthatha
- 7.1.1.4 Siwalala Taxi Rank (Origin), Mount Frere (Destination) ecbrcortd030(30014l3100O310046719)From Umtata main taxi rank along Nr to Mount Frere and return (no passengers to be picked up en route)
- 7.1.1.4 Siwalala Taxi Rank (Origin), Bizana (Destination) ecbrcortd031(30014l31001F10046720)From Umtata main taxi rank along N2 turn right at Phakade Junction towards Magusheni and turn left at Magusheni to Bizana and return (no passengers to be picked up en route)
- 7.1.1.4 Siwalala Taxi Rank (Origin), Matatiele (Destination) ecbrcortd032(30014l2100D510046721)From Umtata main taxi rank along N2 and turn left to join R56 to Matatiele and return (no passengers to be picked up en route)
- 7.1.1.4 Siwalala Taxi Rank (Origin), Johannesburg Other (Johannesburg South) (Destination) ecbrcortd034(30014I12059J10046723)From Umtata main taxi rank along R61 to Engcobo, Queenstown, Aliwal North, via Bloemfontein, join N1 to Johannesburg. (no passengers to be picked up en route)
- 7.1.1.4 Siwalala Taxi Rank (Origin), Umzimkulu (Destination) ecbrcortd033(30014l3100LL10046722)From Umtata main taxi rank along N2 and turn left at Weza to Umzimkhulu and return (no passengers to be picked up en route)
- 7.1.1.4 Siwalala Taxi Rank (Origin), Rustenburg (Destination) ecbrcortd035(30014I12059J10046724)From Umtata main taxi rank along R61 to Engcobo join the route to Elliot, Barkley East, Aliwal North bypass Bloemfontein join N1 and later R30 to Rustenburg (no passengers to be picked up en route)
- 7.1.1.4 Umtata (Origin), Umtata (Destination) ecbrcortd345(3100Ll3100Ll00048026)From Mamela Taxi Rank join R61 to Slovo Park drop: Ematyeni stop, Slovo Gate, Mtheleli stop, Koyana stop, Mjulwa stop, Maqondana stop, Circle stop back to town (pick up passengers)
- 7.1.1.4 Umtata (Origin), Umtata (Destination) ecbrcortd343(3100Ll3100Ll00048024)From Mamela Taxi Rank join R61 to Police Camp, Central, Fort Gale, Nelson Mandela Hospital and pick up and drop passengers back to town.
- 7.1.1.5 Umtata (Origin), Umtata (Destination) ecbrcortd344(3100Ll3100Ll00048025)From Mamela Taxi Rank join R61 to to Mandela Park, start to drop to the following stops: Ezinkunini, Ezigusheni, turn left to Mandela, JJ stop, Funda stop, Paraffin, Emagqirheni stop, Fix Stop, Datyana Stop, Circle and back to town (pick up passengers)
- 7.1.1.5 Siwalala Taxi Rank (Origin), Durban CBD (Durban Metro) (Destination) ecbrcortd038(30014l2206LS10046728)From Umtata main taxi rank along N2 to Durban (South Coast route) and return
- 7.1.1.5 Siwalala Taxi Rank (Origin), Durban Metro (Destination) ecbrcortd039(30014l21004R10046729)From Umtata main taxi rank along N2 to join a route to Pietermaritzburg at Weza junction to Durban via Pietermaritzburg and return
- 7.1.1.5 Siwalala Taxi Rank (Origin), Johannesburg Other (Johannesburg South) (Destination) ecbrcortd036(30014I12059J10046726)From Umtata main taxi rank along N2 and join route to Umzimkhulu at Weza junction via Pietermaritzburg to Johannesburg and return (no passengers to be picked up en route)
- 7.1.1.5 Siwalala Taxi Rank (Origin), Rustenburg (Destination) ecbrcortd037(30014l6100lN10046727)From Umtata main taxi rank along N2 and join route to Kokstad and pass through Kokstad and Bulwa to join N3 and go via Johannesburg to Rustenburg and return (no passengers to be picked up en route)
- 7.1.1.5 Siwalala Taxi Rank (Origin), Engcobo (Destination) ecbrcortd029(30014l31005D10046718)From Umtata Main Taxi Rank to Engcobo Taxi Rank and return (no passengers to be picked up en route)
- 7.1.1.5 Siwalala Taxi Rank (Origin), Butterworth (Destination) ecbrcortd028(30014l31002F10046716)From Umtata Main Taxi Rank along N2 to Butterworth and return (no passengers to be picked up en route)

- 7.1.1.5 Umtata (Origin), Port St Johns (Destination) ecbrcortd026(3100Ll3100HF10046714)From Umtata Circus Triangle Rank along R61 to Port St. Johns and return
- 7.1.1.5 Siwalala Taxi Rank (Origin), Idutywa (Destination) ecbrcortd027(30014l31008B10046715)From Umtata Main Taxi Rank along N2 to Idutywa and return. (no passengers to be picked up en route)
- 7.1.1.5 Siwalala Taxi Rank (Origin), Mqanduli (Destination) ecbrcortd024(30014l3100EK00046708)From Umtata main taxi rank along N2 to Idutywa and turn left at Viedgesville to Mqanduli and return
- 7.1.1.6 Siwalala Taxi Rank (Origin), Umtata NU (King Sabata Dalindyebo Rural) (Destination) ecbrcortd023(30014I3202US00046706)From Umtata main Taxi Rank to locations along N2 to Sibangweni, Maqanyeni, Gotyibeni, Lurasini, Bafazi, Mhlakulo, Tankini and Jojweni and back to Umtata main Taxi Rank
- 7.1.1.6 Umtata (Origin), Libode (Destination) ecbrcortd025(3100Ll3100BW10046709)From Umtata Circus Triangle rank along R61 to Libode and Ntlaza Hospital and return
- 7.1.1.6 Siwalala Taxi Rank (Origin), Cape Town CBD (City of Cape Town) (Destination) ecbrcortd017(30014l4209SS10046673)From Umtata Taxi Rank along N2 join R63 Komga, King William's Town, join N2 Peddie, Grahamstown to Port Elizabeth, Humansdorp, Plettenberg Bay, Knysna, George, Mossel Bay, Riversdale, Swellendam, Strank to Cape Town and return
- 7.1.1.6 Siwalala Taxi Rank (Origin), Cape Town CBD (City of Cape Town) (Destination) ecbrcortd018(30014I4209SS10046674)From Umtata Taxi Rank join R61 to Engcobo, Cofimvaba, Queenstown turn left join R61 to Tarkastad, Cradock, Graaff Reinet, via Aberdeen, Beaufort West turn left join in Lower Ramra, Laingsburg, Touws River, Worcester, Paarl to Cape Town and return
- 7.1.1.6 Siwalala Taxi Rank (Origin), Siwalala Taxi Rank (Destination) ecbrcortd022(30014l30014l00046705)From Umtata Main Taxi Rank to any point within Umtata and return back to main rank
- 7.1.1.6 Siwalala Taxi Rank (Origin), Pietermaritzburg (PMB/Msunduzi) (Destination) ecbrcortd016(30014l22068T10046672)From Umtata Taxi Rank along N2 to join Umzimkhulu route at Weza Junction to Pietermaritzburg and return ·
- 1) AOECORTL98693 2) S.H ZULU 6108235131088
- 4) not available New OL

6)

 3) 86 OSBORNE ROAD, BISLEY, BISLEY, 3201 UMTATA TAXI OWNERS ASSOCIATION
 5) 1 x 13 (Seating)
 Gazette Number: ORT064NAT (06 Oct 2014)

- 7.1.) Proposed List of Routes
- 7.1.1.) Minibus taxi-type service
- 7.1.1.1. Siwalala Taxi Rank (Origin), Pietermaritzburg (PMB/Msunduzi) (Destination) ecbrcortd016(30014l22068T10046672)From Umtata Taxi Rank along N2 to join Umzimkhulu route at Weza Junction to Pietermaritzburg and return
- 7.1.1.2. Siwalala Taxi Rank (Origin), Siwalala Taxi Rank (Destination) ecbrcortd022(30014l30014l00046705)From Umtata Main Taxi Rank to any point within Umtata and return back to main rank
- 7.1.1.3. Siwalala Taxi Rank (Origin), Cape Town CBD (City of Cape Town) (Destination) ecbrcortd018(30014I4209SS10046674)From Umtata Taxi Rank join R61 to Engcobo, Cofimvaba, Queenstown turn left join R61 to Tarkastad, Cradock, Graaff Reinet, via Aberdeen, Beaufort West turn left join in Lower Ramra, Laingsburg, Touws River, Worcester, Paarl to Cape Town and return
- 7.1.1.4. Siwalala Taxi Rank (Origin), Cape Town CBD (City of Cape Town) (Destination) ecbrcortd017(30014I4209SS10046673)From Umtata Taxi Rank along N2 join R63 Komga, King William's Town, join N2 Peddie, Grahamstown to Port Elizabeth, Humansdorp, Plettenberg Bay, Knysna, George, Mossel Bay, Riversdale, Swellendam, Strank to Cape Town and return
- 7.1.1.5. Umtata (Origin), Libode (Destination) ecbrcortd025(3100Ll3100BW10046709)From Umtata Circus Triangle rank along R61 to Libode and Ntlaza Hospital and return
- 7.1.1.6. Siwalala Taxi Rank (Origin), Umtata NU (King Sabata Dalindyebo Rural) (Destination) ecbrcortd023(30014l3202US00046706)From Umtata main Taxi Rank to locations along N2 to Sibangweni, Maqanyeni, Gotyibeni, Lurasini, Bafazi, Mhlakulo, Tankini and Jojweni and back to Umtata main Taxi Rank
- 7.1.1.7. Siwalala Taxi Rank (Origin), Mqanduli (Destination) ecbrcortd024(30014l3100EK00046708)From Umtata main taxi rank along N2 to Idutywa and turn left at Viedgesville to Mqanduli and return

- 7.1.1.8. Siwalala Taxi Rank (Origin), Idutywa (Destination) ecbrcortd027(30014l31008B10046715)From Umtata Main Taxi Rank along N2 to Idutywa and return. (no passengers to be picked up en route)
- 7.1.1.9. Umtata (Origin), Port St Johns (Destination) ecbrcortd026(3100Ll3100HF10046714)From Umtata Circus Triangle Rank along R61 to Port St. Johns and return
- 7.1.1.1 Siwalala Taxi Rank (Origin), Butterworth (Destination) ecbrcortd028(30014l31002F10046716)From Umtata Main Taxi Rank along N2 to Butterworth and return (no passengers to be picked up en route)
- 7.1.1.1 Siwalala Taxi Rank (Origin), Engcobo (Destination) ecbrcortd029(30014l31005D10046718)From Umtata Main Taxi Rank to Engcobo Taxi Rank and return (no passengers to be picked up en route)
- 7.1.1.1 Siwalala Taxi Rank (Origin), Rustenburg (Destination) ecbrcortd037(30014I6100IN10046727)From Umtata main taxi rank along N2 and join route to Kokstad and pass through Kokstad and Bulwa to join N3 and go via Johannesburg to Rustenburg and return (no passengers to be picked up en route)
- 7.1.1.1 Siwalala Taxi Rank (Origin), Durban Metro (Destination) ecbrcortd039(30014l21004R10046729)From Umtata main taxi rank along N2 to join a route to Pietermaritzburg at Weza junction to Durban via Pietermaritzburg and return
- 7.1.1.1 Siwalala Taxi Rank (Origin), Durban CBD (Durban Metro) (Destination) ecbrcortd038(30014l2206LS10046728)From Umtata main taxi rank along N2 to Durban (South Coast route) and return
- 7.1.1.1 Umtata (Origin), Umtata (Destination) ecbrcortd344(3100Ll3100Ll00048025)From Mamela Taxi Rank join R61 to to Mandela Park, start to drop to the following stops: Ezinkunini, Ezigusheni, turn left to Mandela, JJ stop, Funda stop, Paraffin, Emagqirheni stop, Fix Stop, Datyana Stop, Circle and back to town (pick up passengers)
- 7.1.1.1 Umtata (Origin), Umtata (Destination) ecbrcortd343(3100Ll3100Ll00048024)From Mamela Taxi Rank join R61 to Police Camp, Central, Fort Gale, Nelson Mandela Hospital and pick up and drop passengers back to town.
- 7.1.1.1 Umtata (Origin), Umtata (Destination) ecbrcortd345(3100Ll3100Ll00048026)From Mamela Taxi Rank join R61 to Slovo Park drop: Ematyeni stop, Slovo Gate, Mtheleli stop, Koyana stop, Mjulwa stop, Maqondana stop, Circle stop back to town (pick up passengers)
- 7.1.1.1 Siwalala Taxi Rank (Origin), Rustenburg (Destination) ecbrcortd035(30014I12059J10046724)From Umtata main taxi rank along R61 to Engcobo join the route to Elliot, Barkley East, Aliwal North bypass Bloemfontein join N1 and later R30 to Rustenburg (no passengers to be picked up en route)
- 7.1.1.1 Siwalala Taxi Rank (Origin), Johannesburg Other (Johannesburg South) (Destination) ecbrcortd036(30014l12059J10046726)From Umtata main taxi rank along N2 and join route to Umzimkhulu at Weza junction via Pietermaritzburg to Johannesburg and return (no passengers to be picked up en route)
- 7.1.1.2 Siwalala Taxi Rank (Origin), Umzimkulu (Destination) ecbrcortd033(30014l3100LL10046722)From Umtata main taxi rank along N2 and turn left at Weza to Umzimkhulu and return (no passengers to be picked up en route)
- 7.1.1.2 Siwalala Taxi Rank (Origin), Johannesburg Other (Johannesburg South) (Destination) ecbrcortd034(30014I12059J10046723)From Umtata main taxi rank along R61 to Engcobo, Queenstown, Aliwal North, via Bloemfontein, join N1 to Johannesburg. (no passengers to be picked up en route)
- 7.1.1.2 Siwalala Taxi Rank (Origin), Matatiele (Destination) ecbrcortd032(30014l2100D510046721)From Umtata main taxi rank along N2 and turn left to join R56 to Matatiele and return (no passengers to be picked up en route)
- 7.1.1.2 Siwalala Taxi Rank (Origin), Bizana (Destination) ecbrcortd031(30014l31001F10046720)From Umtata main taxi rank along N2 turn right at Phakade Junction towards Magusheni and turn left at Magusheni to Bizana and return (no passengers to be picked up en route)
- 7.1.1.2 Siwalala Taxi Rank (Origin), Mount Frere (Destination) ecbrcortd030(30014l3100O310046719)From Umtata main taxi rank along Nr to Mount Frere and return (no passengers to be picked up en route)
- 7.1.1.2 Umtata (Origin), Umtata (Destination) ecbrcortd368(3100Ll3100Ll00048057)From Mthatha CBD area, turn left into N2, proceed straight by N2 road, turn left after bridge mtors, proceed straight to Fifth Avenue and you join N2 from Durban coming back to Umthatha
- 7.1.1.2 Umtata (Origin), Umtata (Destination) ecbrcortd369(3100Ll3100Ll00048058)From Mthatha North Crest rank, turn left at the Kentucky robots, join N2 from Durban pass robots on the N2, turn left after robots join Nqadu road, go straight to Phase 1, Phase 2, Phase 3 and come back again to join the John Beer Drive to the robots, join N2 from Durban back to town.
- 7.1.1.2 Umtata (Origin), Umtata (Destination) ecbrcortd367(3100Ll3100Ll3100Ll00048056)From Mthatha CBD area, turn left into N2, proceed straight by N2 road, right turn by the N2 traffic lights, join Gerald Hawke's street, go straight and pass Hill Crest,

join Mnyamanzi Street at Hillcrest Extenion, proceed straight to Maydene Farm and come back using the same route, join N2 to Mthatha.

- 7.1.1.2 Siwalala Taxi Rank (Origin), Siwalala Taxi Rank (Destination) ecbrcortd359(30014l30014l00048061)From Umtata main rank up to York Road, turn right Nelson Mandela Drive, Pass Umtata General Hospital, Myezo, Holiday Inn, Old Nkululekwani and drive through Ultra City to Lindile area and back to Umtata Taxi Rank (dropping off and picking up the same route).
- 7.1.1.2 Umtata (Origin), Umtata (Destination) ecbrcortd357(3100Ll3100Ll30048059)From Ngangelizwe, Ikwezi, Waterfall taxi sub-rank with passengers to any point within Umtata dropping down and picking passengers, dropping down and picking up passengers on the way back.
- 7.1.1.3 Umtata (Origin), Umtata (Destination) ecbrcortd358(3100Ll3100Ll00048060)From Ngangelizwe, Ikwezi, Waterfall taxi sub-rank with passengers to locations along N2, dropping down and picking up passengers at Southernwood, Zimbane Valley, Eskom, Unitra, Hospital and Transkei college and return back with passengers, dropping down and picking up passengers on the way to the sub-rank.
- 7.1.1.3 Siwalala Taxi Rank (Origin), Umtata (Destination) ecbrcortd365(30014l3100Ll00048065)From Umtata main rank up to York Road, turn right Nelson Mandela Drive, Pass Umtata General Hospital, Myezo, Holiday Inn, Qewqwe and turn left at Maweleni bus stop to Ntshele Location and turn back o the same route (drop off and pick up).
- 7.1.1.3 Siwalala Taxi Rank (Origin), Umtata (Destination) ecbrcortd362(30014l3100Ll00048066)From Umtata main rank up to York Road, turn right Nelson Mandela Drive, Pass Umtata General Hospital, through Myezo, Holiday Inn, new Payne, Ngxubevange, (drop off and pick up) turn back on the same route.
- 7.1.1.3 Siwalala Taxi Rank (Origin), Umtata (Destination) ecbrcortd360(30014l3100Ll00048067)From Umtata main rank up to York Road, turn right Nelson Mandela Drive, to Ultra City, turn left, pass Eastern Cape Technikon after facility turn right to New Payne (drop off and pick up)
- 7.1.1.3 Siwalala Taxi Rank (Origin), Umtata (Destination) ecbrcortd363(30014I3100LI00048064)From Umtata main rank up to York Road, turn right Nelson Mandela Drive, Pass Umtata General Hospital, Myezo, Holiday Inn, Old Nkululekwani. Pass Umtata city and turn right to Old Payne (drop off and return with the same route)
- 7.1.1.3 Siwalala Taxi Rank (Origin), Umtata (Destination) ecbrcortd364(30014l3100Ll00048063)From Umtata main rank up to York Road, turn right Nelson Mandela Drive, Pass Umtata General Hospital, Myezo, Holiday Inn, Old Nkululekwani, pass Ultra City, Payne to Qweqwe, turn right to Luthuthu and return with the same route (drop off and pick up)
- 7.1.1.3 Siwalala Taxi Rank (Origin), Umtata (Destination) ecbrcortd361(30014l3100Ll00048062)From Umtata main rank up to York Road, turn right Nelson Mandela Drive, Pass Umtata General Hospital, Myezo, Holiday Inn, Old Nkululekwani and drive through Ultra City and turn to Old Payne (drop off and pick up)
- 7.1.1.3 Umtata (Origin), Umtata (Destination) ecbrcortd346(3100Ll3100Ll00048027)From Mamela Taxi Rank join R61 to Chris Hani stop at No 6 turn up to Ultra City junction stop, Zibaya, Lusanda, Lindile back to join R61 turn left to Bedford Hospital, pick Drop passengers and back to town with passengers
- 7.1.1.3 Umtata (Origin), Umtata (Destination) ecbrcortd372(3100Ll3100Ll00048028)From Circus Triangle Taxi rank, join R61 to Buntingville and turn right to join T30 and start drop off and pick up to the following stops: Two Trees, Mhlana, MaMpondo, Ndamase S.S.S. and return back at Nimhi stop via the same route.
- 7.1.1.3 Umtata (Origin), Umtata (Destination) ecbrcortd370(3100Ll3100Ll00048029)From Circus Triangle Taxi rank, join R61 to Corana and start to drop off and pick up to the following stops: Ntloko, Joyce, Vuma, Ngebulana, Ntongana, Ndlelembini and return back to Ngqeleni junction via the same route.
- 7.1.1.4 Umtata (Origin), Umtata (Destination) ecbrcortd371(3100Ll3100Ll00048030)From Circus Triangle Taxi rank, join R61 to Misty Mount and start to drop off and pick up to the following stops: Lubobeni, Morrisson, St Patricks, Nkawukazi, Mazetsheni, Songqengqa, Nkosazan, Wholesale and return back via the same route.
- 7.1.1.4 Umtata (Origin), Umtata (Destination) ecbrcortd374(3100Ll3100Ll00048032)From Circus Triangle Taxi rank, join R61 to Ngqeleni and then turn right to T30 before Buntingville bridge, turn right to Mandlovini and start to drop off and pick up the following: Ndindimeni, Mandlovini and turn back to town in kwaNtsaka via the same route.
- 7.1.1.4 Umtata (Origin), Umtata (Destination) ecbrcortd373(3100Ll3100Ll00048031)From Circus Triangle Taxi rank, join R61 to Ngobozi and turn right across the bridge and pick up to the following stops: Tankini, Makalini, Mbulelo and Ntaphane via the same route.
- 7.1.1.4 Umtata (Origin), Umtata (Destination) ecbrcortd381(3100Ll3100Ll30048033)From Golden Egg Taxi rank join N2 proceed straight, turn left to Ngweni, Sakhela to Madondile, turn left to Joko, to Mvezo, drop off and pick up via the same route.

- 7.1.1.4 Umtata (Origin), Umtata (Destination) ecbrcortd384(3100Ll3100Ll00048035)From Golden Egg Taxi rank join N2 proceed to Mthentu, turn right to Ndibela, Krune, drop off and pick up via the same route.
- 7.1.1.4 Umtata (Origin), Umtata (Destination) ecbrcortd382(3100Ll3100Ll00048034)From Golden Egg Taxi rank join N2 proceed to Bityi, Mqekezweni, to Julukuqu to Tyelebana, turn left to Malindi, drop off and pick up return via same route.
- 7.1.1.4 Umtata (Origin), Umtata (Destination) ecbrcortd386(3100Ll3100Ll00048037)From Golden Egg Taxi rank join N2 to Maweleni, turn left to Mandlovini, to Emaholweni, drop off and pick up via the same route.
- 7.1.1.4 Umtata (Origin), Umtata (Destination) ecbrcortd375(3100Ll3100Ll00048036)From Golden Egg Taxi rank join N2 to Holiday Inn, Enkulukweni, Ultra City, South Ridge (Turn left to South ridge), Sidwadwa, College, Amendu, Manpower, turn right to Upper Zimbane, Mpukwedlada, Bam Ekoneni, Eskolweni, turn right to Dalubuhle, Tip Top, Eskolweni, Eposini, Tripple Six, Emangcwabeni, turn right to Cash Build, ZamaZama to Capital, Enkontyweni, drop off and pick up, return via same route.
- 7.1.1.4 Umtata (Origin), Umtata (Destination) ecbrcortd385(3100Ll3100Ll3100Ll00048039)From Golden Egg Taxi rank join N2 to Xugxwala, turn right to Mqekezweni, turn left to Julukuqu, Mpikwana, Gxwalubomvu, turn left to Msana, drop off and pick up via the same route.
- 7.1.1.4 Umtata (Origin), Umtata (Destination) ecbrcortd380(3100Ll3100Ll00048038)From Golden Egg Taxi rank join N2 to Qweqwe, Payne, proceed to Maweleni, New Town to Upper Qweqwe, proceed to Centuli, turn back to Mthentu, Mzinya, Mbashe drop off and pick up via the same route.
- 7.1.1.5 Umtata (Origin), Umtata (Destination) ecbrcortd383(3100Ll3100Ll00048040)From Golden Egg Taxi rank join N2, proceed to Ematyeni Engqina to Lukhwethu, China, Mkhweza to Daligugu, drop off and pick up via same route.
- 7.1.1.5 Umtata (Origin), Umtata (Destination) ecbrcortd378(3100Ll3100Ll3100Ll30048043)From Golden Egg Taxi rank join Nto Mthatha General Hospital, proceed to Fort Gale, straight to Sissons Street to Nelson Mandela Hospital back to Myezo and Unitra, drop off and pick up via same route.
- 7.1.1.5 Umtata (Origin), Umtata (Destination) ecbrcortd376(3100Ll3100Ll00048044)From Golden Egg Taxi rank join Qokolweni road, turn right to Tesco drive in Emasoka, turn to Emergency via Sun City proceed to Jam Alley, Jejane, Elityeni, turn right to Sopia, drop off and pick up via the same route.
- 7.1.1.5 Umtata (Origin), Umtata (Destination) ecbrcortd379(3100Ll3100Ll00048041)From Golden Egg Taxi rank join N2, turn left at first robots to Southern wood, proceed to Weirs Cash and Carry junction to Metro, turn to Ostrich, proceed to Kuyasa, turn left to Vulindlela Heights, Pick and Pay, Falcon Street, Distillers to King Fish, turn to Flamingo drive, to Ntsasa, drop off and pick up via same route.
- 7.1.1.5 Umtata (Origin), Umtata (Destination) ecbrcortd377(3100Ll3100Ll00048042)From Golden Egg Taxi rank join N2, turn left to Southern Wood, proceed to Ezintsimbini to main circle, drop off and pickk up via the same route.
- 7.1.1.5 Umtata (Origin), Umtata (Destination) ecbrcortd353(3100Ll3100Ll30048045)From Mamela Taxi Rank join R61 Efata start to drop to following stops: Cicira, KwaSimango, Noluthando, KwaDosi, Emajonini, Ross, Erangeni, Ngcenganestop, Gqabata and back to town (pick the passengers)
- 7.1.1.5 Umtata (Origin), Umtata (Destination) ecbrcortd352(3100Ll3100Ll00048046)From Mamela Taxi Rank join R61 to Baziya start to drop to the following stops: Ngqunge stop, Mampingeni, Sigubudu, Makaula, Biziya Mission, Jungqe, Choghlan and back to town (pick passengers)
- 7.1.1.5 Umtata (Origin), Umtata (Destination) ecbrcortd350(3100Ll3100Ll00048048)From Mamela Taxi Rank join R61 to Kwarini, Xongora, Ntilini, Tungwana, Makamba, Dwaleni, Konqeni, Sabe stop and pick and drop passengers to town.
- 7.1.1.5 Umtata (Origin), Umtata (Destination) ecbrcortd355(3100Ll3100Ll00048047)From Mamela Taxi Rank join R61 to Kambi start to drop to the following stops: Ezihagwini, Lusaka, Noluthando, Matshongwe stop, and back to town (pick the passengers)
- 7.1.1.5 Umtata (Origin), Umtata (Destination) ecbrcortd351(3100Ll3100Ll3100Ll30048049)From Mamela Taxi Rank join R61 to Langeni start to drop to the following stops Tabase, Venkileni, Nombewu, Skrobeni, Lwandlana stop, Gqogqorha, Mpafane and back to town (pick the passengers)
- 7.1.1.6 Umtata (Origin), Umtata (Destination) ecbrcortd356(3100Ll3100Ll00048051)From Mamela Taxi Rank join R61 to Mbozisa start to drop to the following stops: Ntlanzi, Sigangeni, kwaNdungwana, Baziya forest and Mbozisa and back to town (pick the passengers).
- 7.1.1.6 Umtata (Origin), Umtata (Destination) ecbrcortd347(3100Ll3100Ll00048050)From Mamela Taxi Rank join R61 to Maranisini Clinic, Radebe stop, Mavis, Komkhulu, Joyi, Mangisa, Matankini, Passage, Emangcwabeni, Siphambuka, and pick and drop passengers back to town.

- 7.1.1.6 Umtata (Origin), Umtata (Destination) ecbrcortd366(3100Ll3100Ll00048055)From Mthatha CBD area, turn left into N2, proceed straight by N2 road, left turn by the N2 traffic lights, join John Beer drive, proceed until you reach Gladys King Junior Secondary School, come back with the same route back to the traffic lights and join N2 back to Mthatha.
- 7.1.1.6 Umtata (Origin), Umtata (Destination) ecbrcortd349(3100Ll3100Ll00048054)From Mamela Taxi Rank join R61 to Sgubudu stop, KwaLufefeni, Ezimeyileni, Xaba, Mcothi, Cimela, Pumalishwa, KwaMajezi, Ntsebebacile, kuG, Emajola, Mpandela and pick and drop passengers to town.
- 7.1.1.6 Umtata (Origin), Umtata (Destination) ecbrcortd348(3100Ll3100Ll30048053)From Mamela Taxi Rank join R61 to Ntshangase, Nkotana stop and pick and drop passengers back to town.
- 7.1.1.6 Umtata (Origin), Umtata (Destination) ecbrcortd354(3100Ll3100Ll00048052)From Mamela Taxi Rank join R61 to Mpeko start to drop the following stops: Kaplan, Tshemese, KwaNcokazi, kwaMadosini, eClinic, kuGontyo, eBuntu, Centuli and back to town (pick the passengers)

1) AOECORTL987192) S.B. Qalaba 8508235650086	<ol> <li>Box 461, Flagstaff, Flagstaff, 4810 Flagstaff Taxi Owners Association</li> </ol>
4) not available New OL	5) 1 x 15 (Seating)
6)	Gazette Number: ORT064NAT (06 Oct 2014)

- 7.1.1.) Minibus taxi-type service
- 7.1.1.1. Flagstaff (Origin), Flagstaff (Destination) ecbrcortd325(31005O31005O00047884)From Flagstaff Taxi rank to any point within Flagstaff and drop off and pock up and back to flagstaff taxi rank.
- 7.1.1.2. Flagstaff (Origin), Mkambathi AA (Ingquza Rural) (Destination) ecbrcortd326(31005O3206F700047885)From Flagstaff taxi rank to locations along T21 to Holy Cross hospital and Mkambati.
- 7.1.1.3. Flagstaff (Origin), Kimbili (Ingquza Rural) (Destination) ecbrcortd327(31005O320AKM00047886)From Flagstaff Taxi rank to locations along T21 and turn right at JB to Mangquza, Sicwenza and Kimbili, drop off and pick up and return via the same route.
- 7.1.1.4. Flagstaff (Origin), Sikitini (Ingquza Rural) (Destination) ecbrcortd328(31005O320AKN00047913)From Flagstaff taxi rank along R61 to Plangeni, Nkozo and turn right at Nkozo to Mcelu, Mneketshe, Sikitini and return. Drop off and pick up and return via the same route.
- 7.1.1.5. Flagstaff (Origin), Kokstad (Destination) ecbrcortd329(31005O21009Z10047914)From Flagstaff along R61, turn left at Magusheni and join R56 at Pakade to Kokstad taxi rank, drop off and pick up and return via the same route.
- 7.1.1.6. Flagstaff (Origin), Bizana (Destination) ecbrcortd330(31005O31001F10047915)From Flagstaff along R61, turn right at Magusheni and join N2 to Bizana taxi rank, drop off and pick up and return via the same route. No passengers to be picked up en route.
- 7.1.1.7. Flagstaff (Origin), Lusikisiki (Destination) ecbrcortd331(31005O3100C900047916)From Flagstaff taxi rank along R61 to Lusikisiki, drop off and pick up and return via the same route. No passengers to be picked up en route.
- 7.1.1.8. Flagstaff (Origin), Port St Johns (Destination) ecbrcortd332(31005O3100HF10047917)From Flagstaff taxi rank along R61 and pass Lusikisiki to Port St Johns taxi rank. Drop off and pick up and return via the same route.
- 7.1.1.9. Flagstaff (Origin), Cape Town CBD (City of Cape Town) (Destination) ecbrcortd333(31005O4209SS10047918)From Flagstaff taxi rank along R61 and join R56 to Brooksnek and join N2 to Mount Ayliff, Mount Frere, Qumbu, Umtata, Gcuwa, East London, King William's Town, Grahamstown, Port Elizabeth, Mossel Bay to Cape Town taxi rank and return.
- 7.1.1.1 Flagstaff (Origin), Cape Town CBD (City of Cape Town) (Destination) ecbrcortd334(31005O4209SS10047919)From Flagstaff taxi rank along R61 via Lusikisiki, Port St Johns, Umtata, Ngcobo, Cofimvaba, Queenstown, Beaufort West and join N1 to Cape Town. Drop off and pick up and return via the same route.
- 7.1.1.1 Flagstaff (Origin), Orkney (Destination) ecbrcortd335(31005O6100G710047920)From Flagstaff along R61, join N2 at Pakade to Kokstad, Umzimkulu, Ixopo, Richmond, join N3 to Howick, Escourt, van Reenen, Harrismith, Warden, Villiers, Messina. Join R17 to Boksburg, Watville, Springs, Nigel, Delmas, Delville to Lesley. Join N3 to Johannesburg and R511 to Rustenberg, Brends, Northern Taxi Rank and proceed to Tabazimbi and join R76 to Wings, Carletonville and join MR 409 to Vereeniging, N2 to Potchestroom, Klerksdorp and join R30 to Orkney taxi rank, turn back at Orkney taxi rank to Flagstaff rank.
- 7.1.1.1 Flagstaff (Origin), Springs (Springs) (Destination) ecbrcortd336(31005O1203D510047921)From Flagstaff rank along R61 join N2 to Kokstad, Umzimkulu, Pietermaritzburg and join N3 to Escourt, Johannesburg, Rustenburg, Standton,

Secunda, Witbank, Middelburg, Springs Taxi rank, drop off and pick up and return via the same route.

7.1.1.1 Flagstaff (Origin), Stanger (KwaDukuza/Stanger) (Destination) - ecbrcortd337(31005O22027Q10047922)From Flagstaff taxi rank along R61 to Port Shepstone (South Coast Route) join N2 to Durban, Tongaat, Stanger taxi rank, drop off and pick up and return via the same route.

1) AOECORTL98818	2) J NDIBONGO 5810195624082	3) COFFEE BAY, Mqanduli Taxi A	MQANDULI, MQANDULI, 5080 ssociation
<ol> <li>not available</li> <li>6)</li> </ol>	New OL	5) 1 x 14 (Seating) Gazette Number:	ORT064NAT (06 Oct 2014)

7.1.) Proposed List of Routes

- 7.1.1.1. Mqanduli (Origin), Elliotdale AA (Mbhashe Rural) (Destination) ecbrcortd052(3100EK3202VS10046746)From Mqanduli Taxi rank to Elliotdale
- 7.1.1.2. Mganduli (Origin), Umtata (Destination) ecbrcortd053(3100EK3100LI00046748)From Mganduli taxi rank to Mthatha
- 7.1.1.3. Mqanduli (Origin), Hole in the Wall (King Sabata Dalindyebo Rural) (Destination) ecbrcortd050(3100EK320AHV00046744)From Mqanduli taxi rank to Hole in the Wall
- 7.1.1.4. Mqanduli (Origin), Mqanduli AA (Mqanduli) (Destination) ecbrcortd051(3100EK3202W700046745)From Mqanduli taxi rank to Zitulele Hospital
- 7.1.1.5. Mqanduli (Origin), Coffee Bay (King Sabata Dalindyebo Rural) (Destination) ecbrcortd049(3100EK320AHS00046740)From Mqanduli Taxi Rank to Coffee Bay
- 7.1.1.6. Mqanduli (Origin), Rustenburg (Rustenburg) (Destination) ecbrcortd656(3100EK6204YI10148140)From authorized Mqanduli Taxi Rank to Rustenburg, along R311 join N2 towards Mthatha, join R61 towards Ngcobo, turn right towards Cala join R56 towards Elliot, turn left join R58 towards Barkley East, Lady Grey, Alwal North, join N6 towards Rouxville, Smthfield, Reddersburg, towards Bloemfontein, join N1 take off-ramp towards Brandfort, Theunneyson, Viginia, Welkom, Oddendal, Bergersdal,Bothaville, Orkney, Klerksdorp, Derby, Swartklip to Rustenburg and return the same route (dropping without loading en-route, both directions)
- 7.1.1.7. Mqanduli Taxi Rank (Origin), Rustenburg Taxi Rank(Rustenburg) (Destination) ecbrcortd0656(3001EM6000YJ10192924)From Mqanduli taxi rank to Rustenburg, along R311 towards Mthatha join R61 towards Ngcobo, Cala join R56 towards Elliot, join R58 towards Barkley East, Lady Grey, Alwal North, Rouxville, Smithfield, Reddersburg, Bloemfontein, join N1 towards Kroonstad, Koppies, Heilbron, Vredefort, Parys, Sasolberg,Vanderbijlpark,Vereeniging, Foscherville, Carltonville, Evaton or take off-ramp towards Brandfort, Theunneyson, Virginia, Welkom, Oddendalsrus, Bergersdal, Bothaville, Orkney, Klerksdorp, or towards Sterkspruit, Zastron join R28 towards Wepenaar, Hobhouse, Ladybrandt, Ficksburg, Fouriesburg, Clokolan, Senekal, Bethlehem, Waden, Villiers, Vrede, Standerton, Secunda, Devon or Nigel, Heilbron, Koppies, Springs, Germiston, Johannesburg, Krugersdorp, Rustenburg mines to Rustenburg taxi rank and return either way.
- 7.1.1.8. Mqanduli (Origin), Johannesburg Other (Johannesburg South) (Destination) ecbrcortd294(3100EK12059J10047853)From Mqanduli Taxi rank, join N2 to Umzimkhulu via Pietermaritzburg to Johannesburg and return.
- 7.1.1.9. Mqanduli (Origin), Klerksdorp Taxi Rank(Klerksdorp) (Destination) ecbrcortd610(3100EK6000XZ10143105)From Mqanduli taxi rank to Rustenburg taking N2 towards Mthatha turn left near Ultra City join R61 towards Ngcobo, turn right towards Cala join R56 towards Elliot, join R58 towards Barkley East pass Lady Grey turn right join R392 towards Sterkspruit join R726 towards Zastron join R26 towards Weppenaar, Dewetsdorp, Winburg, Tenneyson, Welkom, Oddendal, Beggersdal, Carlton ville, Bothaville, Orkney, Klerksdorp, Derby ONLY off-loading WITHOUT loading passengers on designated areas or taxi/bus stops and return the same route backwards.
- 7.1.1.1 Mqanduli (Origin), Nyanga Junction (City of Cape Town) (Stopping Point 1), Nyanga Junction rank (Destination) ecbrcortd063(3100EK4000QU10046765)From Mqanduli taxi rank,join N2 towards Mthatha turn left near Ultra City garage join R61 towards Ngcobo, pass Cofimvaba towards Queenstown, Tarkastad, Cradock, Graaff Reinet, Beaufort West, Lainsburg, Tousrivier, pass Worcester, towards the tunnel, Paarl to Cape Town Nyanga Junction Rank, ONLY dropping on designated areas or taxi/bus stops WITHOUT loading,passengers enrote and return the same route backwards.
- 7.1.1.1 Mqanduli (Origin), Durban CBD (Durban Metro) (Destination) ecbrcortd061(3100EK2206LS10046762)From Mqanduli taxi rank to Umtata, join N2 towards Umtata, Qumbu, Mt. Frere, Kokstad join R56 towards Mzimkhulu, pass Ixopo, Richmond,towards Pietermaritzburg, join N3 to Durban ONLY off-loading WITHOUT loading on designated areas or taxi/bus stops and return the same route backwards.

- 7.1.1.1 Mqanduli (Origin), Cape Town CBD (City of Cape Town) (Destination) ecbrcortd062(3100EK4209SS10046763)From Mqanduli taxi rank, join N2 towards Dutywa, Butterworth, join R63 towards Komga, Bisho, King William's Town,join N2 towards Peddie, Grahamstown, Port Elizabeth,Plattenberg Bay,Knaysna, George, Mossel Bay, Caledon, Grabow, Hermans to authorized rank in Cape Town ONLY dropping WITHOUT loading passengers on designated areas enrote to the destination and return the same route.
- 7.1.1.1 Mqanduli (Origin), Mqanduli (Destination) ecbrcortd059(3100EK3100EK00046760)From Mqanduli Taxi rank to Macosa Location
- 7.1.1.1 Mqanduli (Origin), Johannesburg Other (Johannesburg South) (Destination) ecbrcortd060(3100EK12059J10046761)From Mqanduli taxi rank, join N2 towards Mthatha turn left near Ultra City join R61 towards Engcobo, pass Cofimvaba towards Queenstown, Jamestown, Aliwal North, Rouxville, Smithfield, Reddersburg,Bloemfontein join N1 towards Kroonstad take off-ramp towards Brandford, Tennyson, Virginia, Welkom, Oddendaal, Beggersdal, Bothaville, Orkney, Klerksdorp, Derby, Carltonville to Johannesburg taxi rank ONLY off-loading WITHOUT loading enroute to destination and return the same route backwards.
- 7.1.1.1 Mqanduli (Origin), Umtata (Destination) ecbrcortd056(3100EK3100Ll00046753)From Mqanduli taxi rank to Mthatha via Qokolweni
- 7.1.1.1 Umtata (Origin), Mxambule (King Sabata Dalindyebo Rural) (Destination) ecbrcortd058(3100Ll320AHY00046759)From Mqanduli taxi rank to Mxambule
- 7.1.1.1 Mqanduli (Origin), Empindweni (King Sabata Dalindyebo Rural) (Destination) ecbrcortd057(3100EK320AHX00046756)From Mqanduli taxi rank to Empindweni
- 7.1.1.1 Mqanduli (Origin), Madondile (Mbhashe Rural) (Destination) ecbrcortd054(3100EK320AHW10046750)From Mqanduli taxi rank to Darabe and Madondile
- 7.1.1.1 Mqanduli (Origin), Mkhathazo AA (Mbhashe Rural) (Destination) ecbrcortd055(3100EK3204OE10046752)From Mqanduli taxi rank to Mpame and Mkathazo

1) AOECORTL98822 2) Phumlile Welcome Madinga 6505155063086	<ol> <li>P.O. Box 117, Tabankulu, Tabankulu, 5130 Tabankulu Taxi Owners Association</li> </ol>
4) not available New OL	5) 1 x 22 (Seating)
6)	Gazette Number: ORT064NAT (06 Oct 2014)

- 7.1.1.) Minibus taxi-type service
- 7.1.1.1. Tabankulu (Origin), Mbangweni AA (Ntabankulu Rural) (Destination) ecbrcortd106(3100Kl32035A00046830)From Ntabankulu main rank to Mbangweni location and return.
- 7.1.1.2. Tabankulu (Origin), Tabankulu (Destination) ecbrcortd107(3100Kl3100Kl00046831)From Ntabankulu main rank to Hlankomo location and return.
- 7.1.1.3. Tabankulu (Origin), Tabankulu (Destination) ecbrcortd108(3100Kl3100Kl00046832)From Ntabankulu main rank to Mowa location and return.
- 7.1.1.4. Tabankulu (Origin), Tabankulu (Destination) ecbrcortd109(3100Kl3100Kl00046833)From Ntabankulu main rank to Dambeni location and return.
- 7.1.1.5. Tabankulu (Origin), Tabankulu (Destination) ecbrcortd110(3100Kl3100Kl00046834)From Ntabankulu main rank to Ngqwashu location and return.
- 7.1.1.6. Tabankulu (Origin), Tabankulu (Destination) ecbrcortd111(3100Kl3100Kl00046835)From Ntabankulu main rank to Mvenyane location via Nozolisa and return.
- 7.1.1.7. Tabankulu (Origin), Tabankulu (Destination) ecbrcortd112(3100Kl3100Kl00046836)From Ntabankulu main rank to Mzalwaneni location and return.
- 7.1.1.8. Tabankulu (Origin), Tabankulu (Destination) ecbrcortd113(3100Kl3100Kl00046837)From Ntabankulu main rank to Mnceba location and return.
- 7.1.1.9. Tabankulu (Origin), Flagstaff (Destination) ecbrcortd114(3100Kl31005O10046838)From Ntabankulu main rank via Bomvini, Ludeke, Sikhululweni turn left at Plangeni to Flagstaff and return.
- 7.1.1.1 Tabankulu (Origin), Sipetu AA (Ntabankulu Rural) (Destination) ecbrcortd115(3100Kl32023M00046839)From

Ntabankulu main rank to Sipetu and return.

- 7.1.1.1 Tabankulu (Origin), Caba AA (Ntabankulu Rural) (Destination) ecbrcortd116(3100Kl32034B00046840)From Ntabankulu main rank to Caba location and return.
- 7.1.1.1 Tabankulu (Origin), Tabankulu (Destination) ecbrcortd117(3100Kl3100Kl00046841)From Ntabankulu main rank to Lubala location and return.
- 7.1.1.1 Tabankulu (Origin), Tabankulu (Destination) ecbrcortd118(3100Kl3100Kl00046842)From Ntabankulu main rank to Mthonjeni location and return.
- 7.1.1.1 Tabankulu (Origin), Nowalala AA (Ntabankulu Rural) (Destination) ecbrcortd119(3100Kl32034G00046843)From Ntabankulu main rank to Nowalala location and return.
- 7.1.1.1 Tabankulu (Origin), Ludeke AA (Ntabankulu Rural) (Destination) ecbrcortd120(3100KI3203J800046844)From Ntabankulu main rank to Ludeke location and return.
- 7.1.1.1 Tabankulu (Origin), Tabankulu (Destination) ecbrcortd121(3100Kl3100Kl00046845)From Ntabankulu main rank to Ndakeni location and return.
- 7.1.1.1 Tabankulu (Origin), Matshona AA (Ntabankulu Rural) (Destination) ecbrcortd122(3100Kl32034X00046846)From Ntabankulu main rank to Matshona location and return.
- 7.1.1.1 Tabankulu (Origin), Mount Frere (Destination) ecbrcortd123(3100Kl3100O300046847)From Ntabankulu main rank via Nozolisa, Mvenyane, Mnceba junction, Caba, Tsita, Bagqozini, Cacadu, Lufafa, Mjila junction and join N2 to Mount Frere and return.
- 7.1.1.1 Tabankulu (Origin), Mount Frere (Destination) ecbrcortd124(3100Kl3100O300046848)From Ntabankulu main rank to Sipetu, Shinta, join N2 turn right to Mount Frere taxi ran and return same route with passengers.
- 7.1.1.2 Tabankulu (Origin), Mount Ayliff (Destination) ecbrcortd125(3100Kl2100EG10046849)From Ntabankulu taxi rank join T19 to Puti junction turn right to join N2 to Mount Ayliff taxi rank and return same route with passengers. Pick up and drop off.
- 7.1.1.2 Tabankulu (Origin), Mount Frere (Destination) ecbrcortd126(3100Kl3100O300046850)From Ntabankulu taxi rank on T19 to Puti junction, turn left join N2 to Mount Frere taxi rank, return same route with passengers. Pick up and drop off.
- 7.1.1.2 Tabankulu (Origin), Kokstad Taxi Rank (Destination) ecbrcortd127(3100KI20018910046851)From Ntabankulu taxi rank join T19 to Puti junction and join N2 to Kokstad taxi rank and return with passengers on same route.
- 7.1.1.2 Tabankulu (Origin), Bizana Taxi Rank(Bizana) (Destination) ecbrcortd128(3100KI3000W810046852)From Ntabankulu taxi rank join T19 to Puti junction turn right to join N2 via Pakade, turn left at Magusheni to Bizana taxi rank and return with passengers on same route.
- 7.1.1.2 Tabankulu (Origin), Lusikisiki (Destination) ecbrcortd129(3100Kl3100C910046853)From Ntabankulu taxi rank join T19 to Puti junction, turn right to join N2 via Pakade, turn right at Magushani pass through Flagstaff to Lusikisiki taxi rank and return with passengers on the same route.
- 7.1.1.2 Tabankulu (Origin), Siwalala Taxi Rank (Destination) ecbrcortd130(3100Kl30014l10046854)From Ntabankulu taxi rank, turn right to join T19 to Puti junction, turn left to join N2 to Mount Frere, Qumbu, Tsolo junction to Mthatha taxi rank and return with passengers on same route.
- 7.1.1.2 Tabankulu (Origin), Siwalala Taxi Rank (Destination) ecbrcortd131(3100Kl30014l10046855)From Ntabankulu taxi rank to Sipetu via Shinta, turn left to join N2 to Mthatha rank and return.
- 7.1.1.2 Tabankulu (Origin), Johannesburg Other (Johannesburg South) (Destination) ecbrcortd132(3100KI12059J10046856)From Ntabankulu taxi rank, turn right to join T19 to Puti junction and right to join N2 to Umzimkhulu, Richmond vie Pietermaritzburg and join Howick Mooi Rivier via Harrismith, Warden, Villiers, Heidelburg, Germiston, Alberton to Johannesburg, Rodepoort, Randfontein, Krugersdorp, Bekkersdal, Carletonville, Vereeninging, Benoni, Boksburg, Springs and return.
- 7.1.1.2 Tabankulu (Origin), Middelburg MP (Destination) ecbrcortd133(3100Kl8100DN10046857)From Ntabankulu to Kokstad, Swartburg, Underburg, Bulwer, Howick, Secunda to Witbank and Middleburg, return same route.
- 7.1.1.2 Tabankulu (Origin), Kimberley (Destination) ecbrcortd134(3100Kl91009M10046858)From Ntabankulu taxi rank turn to join T19 to Puti junction, turn to join N2 via Maclear, Ugie, Elliot, Barkly East, Bloemfontein, Kimberley and return with passengers on same route.
- 7.1.1.3 Tabankulu (Origin), Port Elizabeth (Destination) ecbrcortd135(3100KI3100NP10046859)Nrom Ntabankulu taxi rank turn

right to join T19 to N2 to Mthatha, Gcuwa, Ngcobo, Queenstown, King William's Town to Port Elizabeth and return with passengers on same route.

- 7.1.1.3 Tabankulu (Origin), Cape Town CBD (City of Cape Town) (Destination) ecbrcortd136(3100KI4209SS10046860)From Ntabankulu taxi rank turn right to join T19 to Puti junction, join N2 to Mthatha, Queenstown, Graaff-Reinet, Laingsberg, Peddie,Port Elizabeth, Mosselbay, Cape Town and return.
- 7.1.1.3 Tabankulu (Origin), East London (Destination) ecbrcortd137(3100Kl31004U10046861)From Ntabankulu taxi rank, turn right to join T19 to Puti junction join N2 on left to Mthatha, Idutywa, Butterworth to East London.
- 7.1.1.3 Tabankulu (Origin), Klerksdorp (Destination) ecbrcortd138(3100Kl61009S10046865)From Ntabankulu taxi rank turn right to join T19 to Puti junction, join N2 to Mzimkhulu, Ixopo, Richmond vie Pietermaritzburg, join N3 via Harrismith to Bethlehem, Paul Roux, Senekal to Virginia to Welkom, Odendalsrus, Bothaville to Klerksdorp.
- 7.1.1.3 Tabankulu (Origin), Pietersburg (Destination) ecbrcortd139(3100Kl5100H410046866)From Ntabankulu taxi rank turn right to join T19 to N2 to Kokstad, via Umzimkhulu, Ixopo, Richmond to Pietermaritzburg and join N3 to Howick, Escourt, Harrismith, Warden via Vrede, Standton, Kinross, Secunda, Kriel, Witbank, Verena and turn right to Groblesdal, Marblehall, Rotand, Zebediel, Lebowa kgomo ultra city, Pietersburg to Moria city and return.
- 7.1.1.3 Tabankulu (Origin), Pietersburg (Destination) ecbrcortd140(3100KI5100H410046867)From Ntabankulu to Kokstad via Umzimkhulu, Ixopo, Richmond to Pietersburg and join N3 to Howick, Mooi river, Excourt, Harrismith, Warden, Villiers, Heidelburg via Johannesburg, join N1 to Potgietersrus to Pietersburg, Moria city and return.
- 7.1.1.3 Tabankulu (Origin), Durban Metro (Destination) ecbrcortd141(3100Kl21004R10046868)From Ntabankulu taxi rank turn right to join T19 to Puti junction via Pakade Magusheni, Bizana, Port Edward along south coast to Durban Taxi rank, drop off paddengers and pick up passengers, return with passengers same route.
- 7.1.1.3 Tabankulu (Origin), Durban Metro (Destination) ecbrcortd178(3100Kl21004R10047096)From Tabankulu taxi rank turn left to join T19 to Puti junction turn right to join N2 to Mt. Ayliff, via Kokstad, Harding, Izingolweni, Port Shepstone, Scotsburgh, Isiphingo through St Andrew's street to Durban, of-load and pick up and return.
- 1) AOECORTL98826 2) T. Bambusiba 7405165843081

.

4) not available New OL

6)

 Box 461, Flagstaff, Flafstaff, 4810 Flagstaff Taxi Owners Association
 1 x 15 (Seating)
 Gazette Number: ORT064NAT (06 Oct 2014)

- 7.1.) Proposed List of Routes
- 7.1.1.) Minibus taxi-type service
- 7.1.1.1. Flagstaff (Origin), Stanger (KwaDukuza/Stanger) (Destination) ecbrcortd337(31005O22027Q10047922)From Flagstaff taxi rank along R61 to Port Shepstone (South Coast Route) join N2 to Durban, Tongaat, Stanger taxi rank, drop off and pick up and return via the same route.
- 7.1.1.2. Flagstaff (Origin), Springs (Springs) (Destination) ecbrcortd336(31005O1203D510047921)From Flagstaff rank along R61 join N2 to Kokstad, Umzimkulu, Pietermaritzburg and join N3 to Escourt, Johannesburg, Rustenburg, Standton, Secunda, Witbank, Middelburg, Springs Taxi rank, drop off and pick up and return via the same route.
- 7.1.1.3. Flagstaff (Origin), Orkney (Destination) ecbrcortd335(31005O6100G710047920)From Flagstaff along R61, join N2 at Pakade to Kokstad, Umzimkulu, Ixopo, Richmond, join N3 to Howick, Escourt, van Reenen, Harrismith, Warden, Villiers, Messina. Join R17 to Boksburg, Watville, Springs, Nigel, Delmas, Delville to Lesley. Join N3 to Johannesburg and R511 to Rustenberg, Brends, Northern Taxi Rank and proceed to Tabazimbi and join R76 to Wings, Carletonville and join MR 409 to Vereeniging, N2 to Potchestroom, Klerksdorp and join R30 to Orkney taxi rank, turn back at Orkney taxi rank to Flagstaff rank.
- 7.1.1.4. Flagstaff (Origin), Cape Town CBD (City of Cape Town) (Destination) ecbrcortd334(31005O4209SS10047919)From Flagstaff taxi rank along R61 via Lusikisiki, Port St Johns, Umtata, Ngcobo, Cofimvaba, Queenstown, Beaufort West and join N1 to Cape Town. Drop off and pick up and return via the same route.
- 7.1.1.5. Flagstaff (Origin), Cape Town CBD (City of Cape Town) (Destination) ecbrcortd333(31005O4209SS10047918)From Flagstaff taxi rank along R61 and join R56 to Brooksnek and join N2 to Mount Ayliff, Mount Frere, Qumbu, Umtata, Gcuwa, East London, King William's Town, Grahamstown, Port Elizabeth, Mossel Bay to Cape Town taxi rank and return.
- 7.1.1.6. Flagstaff (Origin), Port St Johns (Destination) ecbrcortd332(31005O3100HF10047917)From Flagstaff taxi rank along R61 and pass Lusikisiki to Port St Johns taxi rank. Drop off and pick up and return via the same route.
- 7.1.1.7. Flagstaff (Origin), Lusikisiki (Destination) ecbrcortd331(31005O3100C900047916)From Flagstaff taxi rank along R61 to Lusikisiki, drop off and pick up and return via the same route. No passengers to be picked up en route.

- 7.1.1.8. Flagstaff (Origin), Bizana (Destination) ecbrcortd330(31005O31001F10047915)From Flagstaff along R61, turn right at Magusheni and join N2 to Bizana taxi rank, drop off and pick up and return via the same route. No passengers to be picked up en route.
- 7.1.1.9. Flagstaff (Origin), Kokstad (Destination) ecbrcortd329(31005O21009Z10047914)From Flagstaff along R61, turn left at Magusheni and join R56 at Pakade to Kokstad taxi rank, drop off and pick up and return via the same route.
- 7.1.1.1 Flagstaff (Origin), Sikitini (Ingquza Rural) (Destination) ecbrcortd328(31005O320AKN00047913)From Flagstaff taxi rank along R61 to Plangeni, Nkozo and turn right at Nkozo to Mcelu, Mneketshe, Sikitini and return. Drop off and pick up and return via the same route.
- 7.1.1.1 Flagstaff (Origin), Kimbili (Ingquza Rural) (Destination) ecbrcortd327(31005O320AKM00047886)From Flagstaff Taxi rank to locations along T21 and turn right at JB to Mangquza, Sicwenza and Kimbili, drop off and pick up and return via the same route.
- 7.1.1.1 Flagstaff (Origin), Mkambathi AA (Ingquza Rural) (Destination) ecbrcortd326(31005O3206F700047885)From Flagstaff taxi rank to locations along T21 to Holy Cross hospital and Mkambati.
- 7.1.1.1 Flagstaff (Origin), Flagstaff (Destination) ecbrcortd325(31005O31005O00047884)From Flagstaff Taxi rank to any point within Flagstaff and drop off and pock up and back to flagstaff taxi rank.

1) AOECORTL98828 2) NN Diliza 6007120129084	3) Kwanobuhle SSS, P.O. Box 52945, Umtata, 5099 UMTATA TAXI OWNERS ASSOCIATION
<ul><li>4) not available New OL</li><li>6)</li></ul>	5) 1 x 15 (Seating) Gazette Number: ORT064NAT (06 Oct 2014)

- 7.1.1.1. Siwalala Taxi Rank (Origin), Çape Town CBD (City of Cape Town) (Destination) ecbrcortd017(30014l4209SS10046673)From Umtata Taxi Rank along N2 join R63 Komga, King William's Town, join N2 Peddie, Grahamstown to Port Elizabeth, Humansdorp, Plettenberg Bay, Knysna, George, Mossel Bay, Riversdale, Swellendam, Strank to Cape Town and return
- 7.1.1.2. Siwalala Taxi Rank (Origin), Cape Town CBD (City of Cape Town) (Destination) ecbrcortd018(30014l4209SS10046674)From Umtata Taxi Rank join R61 to Engcobo, Cofimvaba, Queenstown turn left join R61 to Tarkastad, Cradock, Graaff Reinet, via Aberdeen, Beaufort West turn left join in Lower Ramra, Laingsburg, Touws River, Worcester, Paarl to Cape Town and return
- 7.1.1.3. Siwalala Taxi Rank (Origin), Umtata NU (King Sabata Dalindyebo Rural) (Destination) ecbrcortd023(30014l3202US00046706)From Umtata main Taxi Rank to locations along N2 to Sibangweni, Maqanyeni, Gotyibeni, Lurasini, Bafazi, Mhlakulo, Tankini and Jojweni and back to Umtata main Taxi Rank
- 7.1.1.4. Siwalala Taxi Rank (Origin), Engcobo (Destination) ecbrcortd029(30014l31005D10046718)From Umtata Main Taxi Rank to Engcobo Taxi Rank and return (no passengers to be picked up en route)
- 7.1.1.5. Siwalala Taxi Rank (Origin), Idutywa (Destination) ecbrcortd027(30014l31008B10046715)From Umtata Main Taxi Rank along N2 to Idutywa and return. (no passengers to be picked up en route)
- 7.1.1.6. Umtata (Origin), Port St Johns (Destination) ecbrcortd026(3100Ll3100HF10046714)From Umtata Circus Triangle Rank along R61 to Port St. Johns and return
- 7.1.1.7. Siwalala Taxi Rank (Origin), Siwalala Taxi Rank (Destination) ecbrcortd022(30014l30014l00046705)From Umtata Main Taxi Rank to any point within Umtata and return back to main rank
- 7.1.1.8. Umtata (Origin), Libode (Destination) ecbrcortd025(3100Ll3100BW10046709)From Umtata Circus Triangle rank along R61 to Libode and Ntlaza Hospital and return
- 7.1.1.9. Siwalala Taxi Rank (Origin), Mqanduli (Destination) ecbrcortd024(30014l3100EK00046708)From Umtata main taxi rank along N2 to Idutywa and turn left at Viedgesville to Mqanduli and return
- 7.1.1.1 Siwalala Taxi Rank (Origin), Butterworth (Destination) ecbrcortd028(30014l31002F10046716)From Umtata Main Taxi Rank along N2 to Butterworth and return (no passengers to be picked up en route)
- 7.1.1.1 Siwalala Taxi Rank (Origin), Bizana (Destination) ecbrcortd031(30014l31001F10046720)From Umtata main taxi rank along N2 turn right at Phakade Junction towards Magusheni and turn left at Magusheni to Bizana and return (no passengers to be picked up en route)

- 7.1.1.1 Siwalala Taxi Rank (Origin), Mount Frere (Destination) ecbrcortd030(30014l3100O310046719)From Umtata main taxi rank along Nr to Mount Frere and return (no passengers to be picked up en route)
- 7.1.1.1 Siwalala Taxi Rank (Origin), Matatiele (Destination) ecbrcortd032(30014l2100D510046721)From Umtata main taxi rank along N2 and turn left to join R56 to Matatiele and return (no passengers to be picked up en route)
- 7.1.1.1 Siwalala Taxi Rank (Origin), Umzimkulu (Destination) ecbrcortd033(30014l3100LL10046722)From Umtata main taxi rank along N2 and turn left at Weza to Umzimkhulu and return (no passengers to be picked up en route)
- 7.1.1.1 Siwalala Taxi Rank (Origin), Johannesburg Other (Johannesburg South) (Destination) ecbrcortd034(30014I12059J10046723)From Umtata main taxi rank along R61 to Engcobo, Queenstown, Aliwal North, via Bloemfontein, join N1 to Johannesburg. (no passengers to be picked up en route)
- 7.1.1.1 Siwalala Taxi Rank (Origin), Rustenburg (Destination) ecbrcortd035(30014I12059J10046724)From Umtata main taxi rank along R61 to Engcobo join the route to Elliot, Barkley East, Aliwal North bypass Bloemfontein join N1 and later R30 to Rustenburg (no passengers to be picked up en route)
- 7.1.1.1 Umtata (Origin), Umtata (Destination) ecbrcortd343(3100Ll3100Ll00048024)From Mamela Taxi Rank join R61 to Police Camp, Central, Fort Gale, Nelson Mandela Hospital and pick up and drop passengers back to town.
- 7.1.1.1 Umtata (Origin), Umtata (Destination) ecbrcortd345(3100Ll3100Ll00048026)From Mamela Taxi Rank join R61 to Slovo Park drop: Ematyeni stop, Slovo Gate, Mtheleli stop, Koyana stop, Mjulwa stop, Maqondana stop, Circle stop back to town (pick up passengers)
- 7.1.1.1 Umtata (Origin), Umtata (Destination) ecbrcortd346(3100Ll3100Ll00048027)From Mamela Taxi Rank join R61 to Chris Hani stop at No 6 turn up to Ultra City junction stop, Zibaya, Lusanda, Lindile back to join R61 turn left to Bedford Hospital, pick Drop passengers and back to town with passengers
- 7.1.1.2 Umtata (Origin), Umtata (Destination) ecbrcortd344(3100Ll3100Ll3100Ll00048025)From Mamela Taxi Rank join R61 to to Mandela Park, start to drop to the following stops: Ezinkunini, Ezigusheni, turn left to Mandela, JJ stop, Funda stop, Paraffin, Emagqirheni stop, Fix Stop, Datyana Stop, Circle and back to town (pick up passengers)
- 7.1.1.2 Siwalala Taxi Rank (Origin), Durban CBD (Durban Metro) (Destination) ecbrcortd038(30014l2206LS10046728)From Umtata main taxi rank along N2 to Durban (South Coast route) and return
- 7.1.1.2 Siwalala Taxi Rank (Origin), Durban Metro (Destination) ecbrcortd039(30014l21004R10046729)From Umtata main taxi rank along N2 to join a route to Pietermaritzburg at Weza junction to Durban via Pietermaritzburg and return
- 7.1.1.2 Siwalala Taxi Rank (Origin), Johannesburg Other (Johannesburg South) (Destination) ecbrcortd036(30014I12059J10046726)From Umtata main taxi rank along N2 and join route to Umzimkhulu at Weza junction via Pietermaritzburg to Johannesburg and return (no passengers to be picked up en route)
- 7.1.1.2 Siwalala Taxi Rank (Origin), Rustenburg (Destination) ecbrcortd037(30014l6100lN10046727)From Umtata main taxi rank along N2 and join route to Kokstad and pass through Kokstad and Bulwa to join N3 and go via Johannesburg to Rustenburg and return (no passengers to be picked up en route)
- 7.1.1.2 Siwalala Taxi Rank (Origin), Pietermaritzburg (PMB/Msunduzi) (Destination) ecbrcortd016(30014l22068T10046672)From Umtata Taxi Rank along N2 to join Umzimkhulu route at Weza Junction to Pietermaritzburg and return
- 7.1.1.2 Siwalala Taxi Rank (Origin), Umtata (Destination) ecbrcortd361(30014l3100Ll00048062)From Umtata main rank up to York Road, turn right Nelson Mandela Drive, Pass Umtata General Hospital, Myezo, Holiday Inn, Old Nkululekwani and drive through Ultra City and turn to Old Payne (drop off and pick up)
- 7.1.1.2 Siwalala Taxi Rank (Origin), Umtata (Destination) ecbrcortd364(30014l3100Ll00048063)From Umtata main rank up to York Road, turn right Nelson Mandela Drive, Pass Umtata General Hospital, Myezo, Holiday Inn, Old Nkululekwani, pass Ultra City, Payne to Qweqwe, turn right to Luthuthu and return with the same route (drop off and pick up)
- 7.1.1.2 Siwalala Taxi Rank (Origin), Umtata (Destination) ecbrcortd363(30014I3100LI00048064)From Umtata main rank up to York Road, turn right Nelson Mandela Drive, Pass Umtata General Hospital, Myezo, Holiday Inn, Old Nkululekwani. Pass Umtata city and turn right to Old Payne (drop off and return with the same route)
- 7.1.1.2 Siwalala Taxi Rank (Origin), Umtata (Destination) ecbrcortd365(30014l3100Ll00048065)From Umtata main rank up to York Road, turn right Nelson Mandela Drive, Pass Umtata General Hospital, Myezo, Holiday Inn, Qewqwe and turn left at Maweleni bus stop to Ntshele Location and turn back o the same route (drop off and pick up).
- 7.1.1.3 Siwalala Taxi Rank (Origin), Umtata (Destination) ecbrcortd360(30014l3100Ll00048067)From Umtata main rank up to York Road, turn right Nelson Mandela Drive, to Ultra City, turn left, pass Eastern Cape Technikon after facility turn right to New Payne (drop off and pick up)

- 7.1.1.3 Siwalala Taxi Rank (Origin), Umtata (Destination) ecbrcortd362(30014l3100Ll00048066)From Umtata main rank up to York Road, turn right Nelson Mandela Drive, Pass Umtata General Hospital, through Myezo, Holiday Inn, new Payne, Ngxubevange, (drop off and pick up) turn back on the same route.
- 7.1.1.3 Umtata (Origin), Umtata (Destination) ecbrcortd357(3100Ll3100Ll3100Ll30048059)From Ngangelizwe, Ikwezi, Waterfall taxi sub-rank with passengers to any point within Umtata dropping down and picking passengers, dropping down and picking up passengers on the way back.
- 7.1.1.3 Umtata (Origin), Umtata (Destination) ecbrcortd358(3100Ll3100Ll00048060)From Ngangelizwe, Ikwezi, Waterfall taxi sub-rank with passengers to locations along N2, dropping down and picking up passengers at Southernwood, Zimbane Valley, Eskom, Unitra, Hospital and Transkei college and return back with passengers, dropping down and picking up passengers on the way to the sub-rank.
- 7.1.1.3 Siwalala Taxi Rank (Origin), Siwalala Taxi Rank (Destination) ecbrcortd359(30014l30014l00048061)From Umtata main rank up to York Road, turn right Nelson Mandela Drive, Pass Umtata General Hospital, Myezo, Holiday Inn, Old Nkululekwani and drive through Ultra City to Lindile area and back to Umtata Taxi Rank (dropping off and picking up the same route).
- 7.1.1.3 Umtata (Origin), Umtata (Destination) ecbrcortd349(3100Ll3100Ll00048054)From Mamela Taxi Rank join R61 to Sgubudu stop, KwaLufefeni, Ezimeyileni, Xaba, Mcothi, Cimela, Pumalishwa, KwaMajezi, Ntsebebacile, kuG, Emajola, Mpandela and pick and drop passengers to town.
- 7.1.1.3 Umtata (Origin), Umtata (Destination) ecbrcortd367(3100Ll3100Ll00048056)From Mthatha CBD area, turn left into N2, proceed straight by N2 road, right turn by the N2 traffic lights, join Gerald Hawke's street, go straight and pass Hill Crest, join Mnyamanzi Street at Hillcrest Extenion, proceed straight to Maydene Farm and come back using the same route, join N2 to Mthatha.
- 7.1.1.3 Umtata (Origin), Umtata (Destination) ecbrcortd368(3100Ll3100Ll00048057)From Mthatha CBD area, turn left into N2, proceed straight by N2 road, turn left after bridge mtors, proceed straight to Fifth Avenue and you join N2 from Durban coming back to Umthatha
- 7.1.1.3 Umtata (Origin), Umtata (Destination) ecbrcortd369(3100Ll3100Ll00048058)From Mthatha North Crest rank, turn left at the Kentucky robots, join N2 from Durban pass robots on the N2, turn left after robots join Nqadu road, go straight to Phase 1, Phase 2, Phase 3 and come back again to join the John Beer Drive to the robots, join N2 from Durban back to town.
- 7.1.1.3 Umtata (Origin), Umtata (Destination) ecbrcortd354(3100Ll3100Ll00048052)From Mamela Taxi Rank join R61 to Mpeko start to drop the following stops: Kaplan, Tshemese, KwaNcokazi, kwaMadosini, eClinic, kuGontyo, eBuntu, Centuli and back to town (pick the passengers)
- 7.1.1.4 Umtata (Origin), Umtata (Destination) ecbrcortd348(3100Ll3100Ll3100Ll00048053)From Mamela Taxi Rank join R61 to Ntshangase, Nkotana stop and pick and drop passengers back to town.
- 7.1.1.4 Umtata (Origin), Umtata (Destination) ecbrcortd366(3100Ll3100Ll00048055)From Mthatha CBD area, turn left into N2, proceed straight by N2 road, left turn by the N2 traffic lights, join John Beer drive, proceed until you reach Gladys King Junior Secondary School, come back with the same route back to the traffic lights and join N2 back to Mthatha.
- 7.1.1.4 Umtata (Origin), Umtata (Destination) ecbrcortd356(3100Ll3100Ll00048051)From Mamela Taxi Rank join R61 to Mbozisa start to drop to the following stops: Ntlanzi, Sigangeni, kwaNdungwana, Baziya forest and Mbozisa and back to town (pick the passengers).
- 7.1.1.4 Umtata (Origin), Umtata (Destination) ecbrcortd347(3100Ll3100Ll00048050)From Mamela Taxi Rank join R61 to Maranisini Clinic, Radebe stop, Mavis, Komkhulu, Joyi, Mangisa, Matankini, Passage, Emangcwabeni, Siphambuka, and pick and drop passengers back to town.
- 7.1.1.4 Umtata (Origin), Umtata (Destination) ecbrcortd350(3100Ll3100Ll00048048)From Mamela Taxi Rank join R61 to Kwarini, Xongora, Ntilini, Tungwana, Makamba, Dwaleni, Konqeni, Sabe stop and pick and drop passengers to town.
- 7.1.1.4 Umtata (Origin), Umtata (Destination) ecbrcortd351(3100Ll3100Ll3100Ll30048049)From Mamela Taxi Rank join R61 to Langeni start to drop to the following stops Tabase, Venkileni, Nombewu, Skrobeni, Lwandlana stop, Gqogqorha, Mpafane and back to town (pick the passengers)
- 7.1.1.4 Umtata (Origin), Umtata (Destination) ecbrcortd355(3100Ll3100Ll00048047)From Mamela Taxi Rank join R61 to Kambi start to drop to the following stops: Ezihagwini, Lusaka, Noluthando, Matshongwe stop, and back to town (pick the passengers)
- 7.1.1.4 Umtata (Origin), Umtata (Destination) ecbrcortd352(3100Ll3100Ll00048046)From Mamela Taxi Rank join R61 to Baziya start to drop to the following stops: Ngqunge stop, Mampingeni, Sigubudu, Makaula, Biziya Mission, Jungqe, Choghlan and back to town (pick passengers)

52

- 7.1.1.4 Umtata (Origin), Umtata (Destination) ecbrcortd353(3100Ll3100Ll3100Ll00048045)From Mamela Taxi Rank join R61 Efata start to drop to following stops: Cicira, KwaSimango, Noluthando, KwaDosi, Emajonini, Ross, Erangeni, Ngcenganestop, Gqabata and back to town (pick the passengers)
- 7.1.1.4 Umtata (Origin), Umtata (Destination) ecbrcortd378(3100Ll3100Ll30048043)From Golden Egg Taxi rank join Nto Mthatha General Hospital, proceed to Fort Gale, straight to Sissons Street to Nelson Mandela Hospital back to Myezo and Unitra, drop off and pick up via same route.
- 7.1.1.5 Umtata (Origin), Umtata (Destination) ecbrcortd376(3100Ll3100Ll00048044)From Golden Egg Taxi rank join Qokolweni road, turn right to Tesco drive in Emasoka, turn to Emergency via Sun City proceed to Jam Alley, Jejane, Elityeni, turn right to Sopia, drop off and pick up via the same route.
- 7.1.1.5 Umtata (Origin), Umtata (Destination) ecbrcortd377(3100Ll3100Ll00048042)From Golden Egg Taxi rank join N2, turn left to Southern Wood, proceed to Ezintsimbini to main circle, drop off and pickk up via the same route.
- 7.1.1.5 Umtata (Origin), Umtata (Destination) ecbrcortd380(3100Ll3100Ll00048038)From Golden Egg Taxi rank join N2 to Qweqwe, Payne, proceed to Maweleni, New Town to Upper Qweqwe, proceed to Centuli, turn back to Mthentu, Mzinya, Mbashe drop off and pick up via the same route.
- 7.1.1.5 Umtata (Origin), Umtata (Destination) ecbrcortd383(3100Ll3100Ll00048040)From Golden Egg Taxi rank join N2, proceed to Ematyeni Engqina to Lukhwethu, China, Mkhweza to Daligugu, drop off and pick up via same route.
- 7.1.1.5 Umtata (Origin), Umtata (Destination) ecbrcortd379(3100Ll3100Ll00048041)From Golden Egg Taxi rank join N2, turn left at first robots to Southern wood, proceed to Weirs Cash and Carry junction to Metro, turn to Ostrich, proceed to Kuyasa, turn left to Vulindlela Heights, Pick and Pay, Falcon Street, Distillers to King Fish, turn to Flamingo drive, to Ntsasa, drop off and pick up via same route.
- 7.1.1.5 Umtata (Origin), Umtata (Destination) ecbrcortd385(3100Ll3100Ll00048039)From Golden Egg Taxi rank join N2 to Xugxwala, turn right to Mqekezweni, turn left to Julukuqu, Mpikwana, Gxwalubomvu, turn left to Msana, drop off and pick up via the same route.
- 7.1.1.5 Umtata (Origin), Umtata (Destination) ecbrcortd375(3100Ll3100Ll00048036)From Golden Egg Taxi rank join N2 to Holiday Inn, Enkulukweni, Ultra City, South Ridge (Turn left to South ridge), Sidwadwa, College, Amendu, Manpower, turn right to Upper Zimbane, Mpukwedlada, Bam Ekoneni, Eskolweni, turn right to Dalubuhle, Tip Top, Eskolweni, Eposini, Tripple Six, Emangcwabeni, turn right to Cash Build, ZamaZama to Capital, Enkontyweni, drop off and pick up, return via same route.
- 7.1.1.5 Umtata (Origin), Umtata (Destination) ecbrcortd386(3100Ll3100Ll00048037)From Golden Egg Taxi rank join N2 to Maweleni, turn left to Mandlovini, to Emaholweni, drop off and pick up via the same route.
- 7.1.1.5 Umtata (Origin), Umtata (Destination) ecbrcortd384(3100Ll3100Ll00048035)From Golden Egg Taxi rank join N2 proceed to Mthentu, turn right to Ndibela, Krune, drop off and pick up via the same route.
- 7.1.1.5 Umtata (Origin), Umtata (Destination) ecbrcortd382(3100Ll3100Ll00048034)From Golden Egg Taxi rank join N2 proceed to Bityi, Mqekezweni, to Julukuqu to Tyelebana, turn left to Malindi, drop off and pick up return via same route.
- 7.1.1.6 Umtata (Origin), Umtata (Destination) ecbrcortd374(3100Ll3100Ll00048032)From Circus Triangle Taxi rank, join R61 to Ngqeleni and then turn right to T30 before Buntingville bridge, turn right to Mandlovini and start to drop off and pick up the following: Ndindimeni, Mandlovini and turn back to town in kwaNtsaka via the same route.
- 7.1.1.6 Umtata (Origin), Umtata (Destination) ecbrcortd381(3100Ll3100Ll3100Ll00048033)From Golden Egg Taxi rank join N2 proceed straight, turn left to Ngweni, Sakhela to Madondile, turn left to Joko, to Mvezo, drop off and pick up via the same route.
- 7.1.1.6 Umtata (Origin), Umtata (Destination) ecbrcortd373(3100Ll3100Ll00048031)From Circus Triangle Taxi rank, join R61 to Ngobozi and turn right across the bridge and pick up to the following stops: Tankini, Makalini, Mbulelo and Ntaphane via the same route.
- 7.1.1.6 Umtata (Origin), Umtata (Destination) ecbrcortd371(3100Ll3100Ll00048030)From Circus Triangle Taxi rank, join R61 to Misty Mount and start to drop off and pick up to the following stops: Lubobeni, Morrisson, St Patricks, Nkawukazi, Mazetsheni, Songqengqa, Nkosazan, Wholesale and return back via the same route.
- 7.1.1.6 Umtata (Origin), Umtata (Destination) ecbrcortd370(3100Ll3100Ll00048029)From Circus Triangle Taxi rank, join R61 to Corana and start to drop off and pick up to the following stops: Ntloko, Joyce, Vuma, Ngebulana, Ntongana, Ndlelembini and return back to Ngqeleni junction via the same route.
- 7.1.1.6 Umtata (Origin), Umtata (Destination) ecbrcortd372(3100Ll3100Ll00048028)From Circus Triangle Taxi rank, join R61 to Buntingville and turn right to join T30 and start drop off and pick up to the following stops: Two Trees, Mhlana,

MaMpondo, Ndamase S.S.S. and return back at Nimhi stop via the same route.

1) AOECORTL98829 2) VIVIEN, NOZIPHO NOTSHOKOVU	3) P.O BOX 676, MQANDULI, MQANDULI, 5080 Mqanduli
8110101208089	Taxi Association
4) not available New OL	5) 1 x 15 (Seating)
6)	Gazette Number: ORT064NAT (06 Oct 2014)

- 7.1.1.) Minibus taxi-type service
- 7.1.1.1. Mqanduli (Origin), Klerksdorp Taxi Rank(Klerksdorp) (Destination) ecbrcortd610(3100EK6000XZ10143105)From Mqanduli taxi rank to Rustenburg taking N2 towards Mthatha turn left near Ultra City join R61 towards Ngcobo, turn right towards Cala join R56 towards Elliot, join R58 towards Barkley East pass Lady Grey turn right join R392 towards Sterkspruit join R726 towards Zastron join R26 towards Weppenaar, Dewetsdorp, Winburg, Tenneyson, Welkom, Oddendal, Beggersdal, Carlton ville, Bothaville, Orkney, Klerksdorp, Derby ONLY off-loading WITHOUT loading passengers on designated areas or taxi/bus stops and return the same route backwards.
- 7.1.1.2. Mqanduli (Origin), Johannesburg Other (Johannesburg South) (Destination) ecbrcortd294(3100EK12059J10047853)From Mqanduli Taxi rank, join N2 to Umzimkhulu via Pietermaritzburg to Johannesburg and return.
- 7.1.1.3. Mqanduli Taxi Rank (Origin), Rustenburg Taxi Rank(Rustenburg) (Destination) ecbrcortd0656(3001EM6000YJ10192924)From Mqanduli taxi rank to Rustenburg, along R311 towards Mthatha join R61 towards Ngcobo, Cala join R56 towards Elliot, join R58 towards Barkley East, Lady Grey, Alwal North, Rouxville, Smithfield, Reddersburg, Bloemfontein, join N1 towards Kroonstad, Koppies, Heilbron, Vredefort, Parys, Sasolberg,Vanderbijlpark,Vereeniging, Foscherville, Carltonville, Evaton or take off-ramp towards Brandfort, Theunneyson, Virginia, Welkom, Oddendalsrus, Bergersdal, Bothaville, Orkney, Klerksdorp, or towards Sterkspruit, Zastron join R28 towards Wepenaar, Hobhouse, Ladybrandt, Ficksburg, Fouriesburg, Clokolan, Senekal, Bethlehem, Waden, Villiers, Vrede, Standerton, Secunda, Devon or Nigel, Heilbron, Koppies, Springs, Germiston, Johannesburg, Krugersdorp, Rustenburg mines to Rustenburg taxi rank and return either way.
- 7.1.1.4. Mqanduli (Origin), Rustenburg (Rustenburg) (Destination) ecbrcortd656(3100EK6204YI10148140)From authorized Mqanduli Taxi Rank to Rustenburg, along R311 join N2 towards Mthatha, join R61 towards Ngcobo, turn right towards Cala join R56 towards Elliot, turn left join R58 towards Barkley East, Lady Grey, Alwal North, join N6 towards Rouxville, Smthfield, Reddersburg, towards Bloemfontein, join N1 take off-ramp towards Brandfort, Theunneyson, Viginia, Welkom, Oddendal, Bergersdal,Bothaville, Orkney, Klerksdorp, Derby, Swartklip to Rustenburg and return the same route (dropping without loading en-route, both directions)
- 7.1.1.5. Mqanduli (Origin), Coffee Bay (King Sabata Dalindyebo Rural) (Destination) ecbrcortd049(3100EK320AHS00046740)From Mqanduli Taxi Rank to Coffee Bay
- 7.1.1.6. Mqanduli (Origin), Mqanduli AA (Mqanduli) (Destination) ecbrcortd051(3100EK3202W700046745)From Mqanduli taxi rank to Zitulele Hospital
- 7.1.1.7. Mqanduli (Origin), Hole in the Wall (King Sabata Dalindyebo Rural) (Destination) ecbrcortd050(3100EK320AHV00046744)From Mqanduli taxi rank to Hole in the Wall
- 7.1.1.8. Mganduli (Origin), Umtata (Destination) ecbrcortd053(3100EK3100Ll00046748)From Mganduli taxi rank to Mthatha
- 7.1.1.9. Mqanduli (Origin), Elliotdale AA (Mbhashe Rural) (Destination) ecbrcortd052(3100EK3202VS10046746)From Mqanduli Taxi rank to Elliotdale
- 7.1.1.1 Mqanduli (Origin), Mkhathazo AA (Mbhashe Rural) (Destination) ecbrcortd055(3100EK3204OE10046752)From Mqanduli taxi rank to Mpame and Mkathazo
- 7.1.1.1 Mqanduli (Origin), Madondile (Mbhashe Rural) (Destination) ecbrcortd054(3100EK320AHW10046750)From Mqanduli taxi rank to Darabe and Madondile
- 7.1.1.1 Mqanduli (Origin), Empindweni (King Sabata Dalindyebo Rural) (Destination) ecbrcortd057(3100EK320AHX00046756)From Mqanduli taxi rank to Empindweni
- 7.1.1.1 Mqanduli (Origin), Umtata (Destination) ecbrcortd056(3100EK3100Ll00046753)From Mqanduli taxi rank to Mthatha via Qokolweni
- 7.1.1.1 Mqanduli (Origin), Johannesburg Other (Johannesburg South) (Destination) ecbrcortd060(3100EK12059J10046761)From Mqanduli taxi rank, join N2 towards Mthatha turn left near Ultra City join
   R61 towards Engcobo, pass Cofimvaba towards Queenstown, Jamestown, Aliwal North, Rouxville, Smithfield,

Reddersburg,Bloemfontein join N1 towards Kroonstad take off-ramp towards Brandford, Tennyson, Virginia, Welkom, Oddendaal, Beggersdal, Bothaville, Orkney, Klerksdorp, Derby, Carltonville to Johannesburg taxi rank ONLY off-loading WITHOUT loading enroute to destination and return the same route backwards.

- 7.1.1.1 Mqanduli (Origin), Mqanduli (Destination) ecbrcortd059(3100EK3100EK00046760)From Mqanduli Taxi rank to Macosa Location
- 7.1.1.1 Umtata (Origin), Mxambule (King Sabata Dalindyebo Rural) (Destination) ecbrcortd058(3100Ll320AHY00046759)From Mqanduli taxi rank to Mxambule
- 7.1.1.1 Mqanduli (Origin), Cape Town CBD (City of Cape Town) (Destination) ecbrcortd062(3100EK4209SS10046763)From Mqanduli taxi rank, join N2 towards Dutywa, Butterworth, join R63 towards Komga, Bisho, King William's Town, join N2 towards Peddie, Grahamstown, Port Elizabeth, Plattenberg Bay, Knaysna, George, Mossel Bay, Caledon, Grabow, Hermans to authorized rank in Cape Town ONLY dropping WITHOUT loading passengers on designated areas enrote to the destination and return the same route.
- 7.1.1.1 Mqanduli (Origin), Durban CBD (Durban Metro) (Destination) ecbrcortd061(3100EK2206LS10046762)From Mqanduli taxi rank to Umtata, join N2 towards Umtata, Qumbu, Mt. Frere, Kokstad join R56 towards Mzimkhulu, pass Ixopo, Richmond,towards Pietermaritzburg, join N3 to Durban ONLY off-loading WITHOUT loading on designated areas or taxi/bus stops and return the same route backwards.
- 7.1.1.1 Mqanduli (Origin), Nyanga Junction (City of Cape Town) (Stopping Point 1), Nyanga Junction rank (Destination) ecbrcortd063(3100EK4000QU10046765)From Mqanduli taxi rank,join N2 towards Mthatha turn left near Ultra City garage join R61 towards Ngcobo, pass Cofimvaba towards Queenstown, Tarkastad, Cradock, Graaff Reinet, Beaufort West, Lainsburg, Tousrivier, pass Worcester, towards the tunnel, Paarl to Cape Town Nyanga Junction Rank, ONLY dropping on designated areas or taxi/bus stops WITHOUT loading,passengers enrote and return the same route backwards.

1) AOECORTL98830 2) XOLILE GRULULU 7705275497086	3) P.O BOX 676, MQANDULI, MQANDULI, 5080 Mqanduli
	Taxi Association
4) not available New OL	5) 1 x 15 (Seating)
6)	Gazette Number: ORT064NAT (06 Oct 2014)

- 7.1.) Proposed List of Routes
- 7.1.1.) Minibus taxi-type service
- 7.1.1.1. Mqanduli (Origin), Nyanga Junction (City of Cape Town) (Stopping Point 1), Nyanga Junction rank (Destination) ecbrcortd063(3100EK4000QU10046765)From Mqanduli taxi rank,join N2 towards Mthatha turn left near Ultra City garage join R61 towards Ngcobo, pass Cofimvaba towards Queenstown, Tarkastad, Cradock, Graaff Reinet, Beaufort West, Lainsburg, Tousrivier, pass Worcester, towards the tunnel, Paarl to Cape Town Nyanga Junction Rank, ONLY dropping on designated areas or taxi/bus stops WITHOUT loading,passengers enrote and return the same route backwards.
- 7.1.1.2. Mqanduli (Origin), Durban CBD (Durban Metro) (Destination) ecbrcortd061(3100EK2206LS10046762)From Mqanduli taxi rank to Umtata, join N2 towards Umtata, Qumbu, Mt. Frere, Kokstad join R56 towards Mzimkhulu, pass Ixopo, Richmond,towards Pietermaritzburg, join N3 to Durban ONLY off-loading WITHOUT loading on designated areas or taxi/bus stops and return the same route backwards.
- 7.1.1.3. Mqanduli (Origin), Cape Town CBD (City of Cape Town) (Destination) ecbrcortd062(3100EK4209SS10046763)From Mqanduli taxi rank, join N2 towards Dutywa, Butterworth, join R63 towards Komga, Bisho, King William's Town,join N2 towards Peddie, Grahamstown, Port Elizabeth,Plattenberg Bay,Knaysna, George, Mossel Bay, Caledon, Grabow, Hermans to authorized rank in Cape Town ONLY dropping WITHOUT loading passengers on designated areas enrote to the destination and return the same route.
- 7.1.1.4. Mqanduli (Origin), Mqanduli (Destination) ecbrcortd059(3100EK3100EK00046760)From Mqanduli Taxi rank to Macosa Location
- 7.1.1.5. Mqanduli (Origin), Johannesburg Other (Johannesburg South) (Destination) ecbrcortd060(3100EK12059J10046761)From Mqanduli taxi rank, join N2 towards Mthatha turn left near Ultra City join R61 towards Engcobo, pass Cofimvaba towards Queenstown, Jamestown, Aliwal North, Rouxville, Smithfield, Reddersburg,Bloemfontein join N1 towards Kroonstad take off-ramp towards Brandford, Tennyson, Virginia, Welkom, Oddendaal, Beggersdal, Bothaville, Orkney, Klerksdorp, Derby, Carltonville to Johannesburg taxi rank ONLY off-loading WITHOUT loading enroute to destination and return the same route backwards.
- 7.1.1.6. Mqanduli (Origin), Empindweni (King Sabata Dalindyebo Rural) (Destination) ecbrcortd057(3100EK320AHX00046756)From Mqanduli taxi rank to Empindweni
- 7.1.1.7. Umtata (Origin), Mxambule (King Sabata Dalindyebo Rural) (Destination) ecbrcortd058(3100Ll320AHY00046759)From Mqanduli taxi rank to Mxambule

- 7.1.1.8. Mqanduli (Origin), Madondile (Mbhashe Rural) (Destination) ecbrcortd054(3100EK320AHW10046750)From Mqanduli taxi rank to Darabe and Madondile
- 7.1.1.9. Mqanduli (Origin), Mkhathazo AA (Mbhashe Rural) (Destination) ecbrcortd055(3100EK3204OE10046752)From Mqanduli taxi rank to Mpame and Mkathazo
- 7.1.1.1 Mqanduli (Origin), Umtata (Destination) ecbrcortd056(3100EK3100LI00046753)From Mqanduli taxi rank to Mthatha via Qokolweni
- 7.1.1.1 Mqanduli (Origin), Elliotdale AA (Mbhashe Rural) (Destination) ecbrcortd052(3100EK3202VS10046746)From Mqanduli Taxi rank to Elliotdale
- 7.1.1.1 Mqanduli (Origin), Umtata (Destination) ecbrcortd053(3100EK3100Ll00046748)From Mqanduli taxi rank to Mthatha
- 7.1.1.1 Mqanduli (Origin), Hole in the Wall (King Sabata Dalindyebo Rural) (Destination) ecbrcortd050(3100EK320AHV00046744)From Mqanduli taxi rank to Hole in the Wall
- 7.1.1.1 Mqanduli (Origin), Mqanduli AA (Mqanduli) (Destination) ecbrcortd051(3100EK3202W700046745)From Mqanduli taxi rank to Zitulele Hospital
- 7.1.1.1 Mqanduli (Origin), Coffee Bay (King Sabata Dalindyebo Rural) (Destination) ecbrcortd049(3100EK320AHS00046740)From Mqanduli Taxi Rank to Coffee Bay
- 7.1.1.1 Mqanduli (Origin), Rustenburg (Rustenburg) (Destination) ecbrcortd656(3100EK6204YI10148140)From authorized Mqanduli Taxi Rank to Rustenburg, along R311 join N2 towards Mthatha, join R61 towards Ngcobo, turn right towards Cala join R56 towards Elliot, turn left join R58 towards Barkley East, Lady Grey, Alwal North, join N6 towards Rouxville, Smthfield, Reddersburg, towards Bloemfontein, join N1 take off-ramp towards Brandfort, Theunneyson, Viginia, Welkom, Oddendal, Bergersdal, Bothaville, Orkney, Klerksdorp, Derby, Swartklip to Rustenburg and return the same route (dropping without loading en-route, both directions)
- 7.1.1.1 Mqanduli Taxi Rank (Origin), Rustenburg Taxi Rank(Rustenburg) (Destination) ecbrcortd0656(3001EM6000YJ10192924)From Mqanduli taxi rank to Rustenburg, along R311 towards Mthatha join R61 towards Ngcobo, Cala join R56 towards Elliot, join R58 towards Barkley East, Lady Grey, Alwal North, Rouxville, Smithfield, Reddersburg, Bloemfontein, join N1 towards Kroonstad, Koppies, Heilbron, Vredefort, Parys, Sasolberg,Vanderbijlpark,Vereeniging, Foscherville, Carltonville, Evaton or take off-ramp towards Brandfort, Theunneyson, Virginia, Welkom, Oddendalsrus, Bergersdal, Bothaville, Orkney, Klerksdorp, or towards Sterkspruit, Zastron join R28 towards Wepenaar, Hobhouse, Ladybrandt, Ficksburg, Fouriesburg, Clokolan, Senekal, Bethlehem, Waden, Villiers, Vrede, Standerton, Secunda, Devon or Nigel, Heilbron, Koppies, Springs, Germiston, Johannesburg, Krugersdorp, Rustenburg mines to Rustenburg taxi rank and return either way.
- 7.1.1.1 Mqanduli (Origin), Johannesburg Other (Johannesburg South) (Destination) ecbrcortd294(3100EK12059J10047853)From Mqanduli Taxi rank, join N2 to Umzimkhulu via Pietermaritzburg to Johannesburg and return.
- 7.1.1.1 Mqanduli (Origin), Klerksdorp Taxi Rank(Klerksdorp) (Destination) ecbrcortd610(3100EK6000XZ10143105)From Mqanduli taxi rank to Rustenburg taking N2 towards Mthatha turn left near Ultra City join R61 towards Ngcobo, turn right towards Cala join R56 towards Elliot, join R58 towards Barkley East pass Lady Grey turn right join R392 towards Sterkspruit join R726 towards Zastron join R26 towards Weppenaar, Dewetsdorp, Winburg, Tenneyson, Welkom, Oddendal, Beggersdal, Carlton ville, Bothaville, Orkney, Klerksdorp, Derby ONLY off-loading WITHOUT loading passengers on designated areas or taxi/bus stops and return the same route backwards.

1) AOECORTL98831 2) SITHEMBISO NGQONGQO	3) TWALIKHULU LOCATION, MQANDULI, MQANDULI,
8012155792085	5080 Mqanduli Taxi Association
4) not available New OL	5) 1 x 15 (Seating)
6)	Gazette Number: ORT064NAT (06 Oct 2014)

- 7.1.1.) Minibus taxi-type service
- 7.1.1.1. Mqanduli (Origin), Klerksdorp Taxi Rank(Klerksdorp) (Destination) ecbrcortd610(3100EK6000XZ10143105)From Mqanduli taxi rank to Rustenburg taking N2 towards Mthatha turn left near Ultra City join R61 towards Ngcobo, turn right towards Cala join R56 towards Elliot, join R58 towards Barkley East pass Lady Grey turn right join R392 towards Sterkspruit join R726 towards Zastron join R26 towards Weppenaar, Dewetsdorp, Winburg, Tenneyson, Welkom, Oddendal, Beggersdal, Carlton ville, Bothaville, Orkney, Klerksdorp, Derby ONLY off-loading WITHOUT loading passengers on designated areas or taxi/bus stops and return the same route backwards.
- 7.1.1.2. Mganduli (Origin), Johannesburg Other (Johannesburg South) (Destination) -

ecbrcortd294(3100EK12059J10047853)From Mqanduli Taxi rank, join N2 to Umzimkhulu via Pietermaritzburg to Johannesburg and return.

- 7.1.1.3. Mqanduli Taxi Rank (Origin), Rustenburg Taxi Rank(Rustenburg) (Destination) ecbrcortd0656(3001EM6000YJ10192924)From Mqanduli taxi rank to Rustenburg, along R311 towards Mthatha join R61 towards Ngcobo, Cala join R56 towards Elliot, join R58 towards Barkley East, Lady Grey, Alwal North, Rouxville, Smithfield, Reddersburg, Bloemfontein, join N1 towards Kroonstad, Koppies, Heilbron, Vredefort, Parys, Sasolberg,Vanderbijlpark,Vereeniging, Foscherville, Carltonville, Evaton or take off-ramp towards Brandfort, Theunneyson, Virginia, Welkom, Oddendalsrus, Bergersdal, Bothaville, Orkney, Klerksdorp, or towards Sterkspruit, Zastron join R28 towards Wepenaar, Hobhouse, Ladybrandt, Ficksburg, Fouriesburg, Clokolan, Senekal, Bethlehem, Waden, Villiers, Vrede, Standerton, Secunda, Devon or Nigel, Heilbron, Koppies, Springs, Germiston, Johannesburg, Krugersdorp, Rustenburg mines to Rustenburg taxi rank and return either way.
- 7.1.1.4. Mqanduli (Origin), Rustenburg (Rustenburg) (Destination) ecbrcortd656(3100EK6204YI10148140)From authorized Mqanduli Taxi Rank to Rustenburg, along R311 join N2 towards Mthatha, join R61 towards Ngcobo, turn right towards Cala join R56 towards Elliot, turn left join R58 towards Barkley East, Lady Grey, Alwal North, join N6 towards Rouxville, Smthfield, Reddersburg, towards Bloemfontein, join N1 take off-ramp towards Brandfort, Theunneyson, Viginia, Welkom, Oddendal, Bergersdal, Bothaville, Orkney, Klerksdorp, Derby, Swartklip to Rustenburg and return the same route (dropping without loading en-route, both directions)
- 7.1.1.5. Mqanduli (Origin), Coffee Bay (King Sabata Dalindyebo Rural) (Destination) ecbrcortd049(3100EK320AHS00046740)From Mqanduli Taxi Rank to Coffee Bay
- 7.1.1.6. Mqanduli (Origin), Mqanduli AA (Mqanduli) (Destination) ecbrcortd051(3100EK3202W700046745)From Mqanduli taxi rank to Zitulele Hospital
- 7.1.1.7. Mqanduli (Origin), Hole in the Wall (King Sabata Dalindyebo Rural) (Destination) ecbrcortd050(3100EK320AHV00046744)From Mqanduli taxi rank to Hole in the Wall
- 7.1.1.8. Mqanduli (Origin), Umtata (Destination) ecbrcortd053(3100EK3100Ll00046748)From Mqanduli taxi rank to Mthatha
- 7.1.1.9. Mqanduli (Origin), Elliotdale AA (Mbhashe Rural) (Destination) ecbrcortd052(3100EK3202VS10046746)From Mqanduli Taxi rank to Elliotdale
- 7.1.1.1 Mqanduli (Origin), Umtata (Destination) ecbrcortd056(3100EK3100LI00046753)From Mqanduli taxi rank to Mthatha via Qokolweni
- 7.1.1.1 Mqanduli (Origin), Mkhathazo AA (Mbhashe Rural) (Destination) ecbrcortd055(3100EK3204OE10046752)From Mqanduli taxi rank to Mpame and Mkathazo
- 7.1.1.1 Mqanduli (Origin), Madondile (Mbhashe Rural) (Destination) ecbrcortd054(3100EK320AHW10046750)From Mqanduli taxi rank to Darabe and Madondile
- 7.1.1.1 Umtata (Origin), Mxambule (King Sabata Dalindyebo Rural) (Destination) ecbrcortd058(3100Ll320AHY00046759)From Mqanduli taxi rank to Mxambule
- 7.1.1.1 Mqanduli (Origin), Empindweni (King Sabata Dalindyebo Rural) (Destination) ecbrcortd057(3100EK320AHX00046756)From Mqanduli taxi rank to Empindweni
- 7.1.1.1 Mqanduli (Origin), Johannesburg Other (Johannesburg South) (Destination) ecbrcortd060(3100EK12059J10046761)From Mqanduli taxi rank, join N2 towards Mthatha turn left near Ultra City join R61 towards Engcobo, pass Cofimvaba towards Queenstown, Jamestown, Aliwal North, Rouxville, Smithfield, Reddersburg,Bloemfontein join N1 towards Kroonstad take off-ramp towards Brandford, Tennyson, Virginia, Welkom, Oddendaal, Beggersdal, Bothaville, Orkney, Klerksdorp, Derby, Carltonville to Johannesburg taxi rank ONLY off-loading WITHOUT loading enroute to destination and return the same route backwards.
- 7.1.1.1 Mqanduli (Origin), Mqanduli (Destination) ecbrcortd059(3100EK3100EK00046760)From Mqanduli Taxi rank to Macosa Location
- 7.1.1.1 Mqanduli (Origin), Cape Town CBD (City of Cape Town) (Destination) ecbrcortd062(3100EK4209SS10046763)From Mqanduli taxi rank, join N2 towards Dutywa, Butterworth, join R63 towards Komga, Bisho, King William's Town, join N2 towards Peddie, Grahamstown, Port Elizabeth,Plattenberg Bay,Knaysna, George, Mossel Bay, Caledon, Grabow, Hermans to authorized rank in Cape Town ONLY dropping WITHOUT loading passengers on designated areas enrote to the destination and return the same route.
- 7.1.1.1 Mqanduli (Origin), Durban CBD (Durban Metro) (Destination) ecbrcortd061(3100EK2206LS10046762)From Mqanduli taxi rank to Umtata, join N2 towards Umtata, Qumbu, Mt. Frere, Kokstad join R56 towards Mzimkhulu, pass Ixopo, Richmond,towards Pietermaritzburg, join N3 to Durban ONLY off-loading WITHOUT loading on designated areas or taxi/bus stops and return the same route backwards.

7.1.1.1 Mqanduli (Origin), Nyanga Junction (City of Cape Town) (Stopping Point 1), Nyanga Junction rank (Destination) - ecbrcortd063(3100EK4000QU10046765)From Mqanduli taxi rank,join N2 towards Mthatha turn left near Ultra City garage join R61 towards Ngcobo, pass Cofimvaba towards Queenstown, Tarkastad, Cradock, Graaff Reinet, Beaufort West, Lainsburg, Tousrivier, pass Worcester, towards the tunnel, Paarl to Cape Town Nyanga Junction Rank, ONLY dropping on designated areas or taxi/bus stops WITHOUT loading,passengers enrote and return the same route backwards.

1) AOECORTL98833 2) ERIC MPITI THOBINKOSI	<ol> <li>TWALIKHULU LOC, P.O BOX 37, MQANDULI,</li></ol>
5801126080080	MQANDULI, 5080 Mganduli Taxi Association
<ol> <li>4) not available New OL</li> <li>6)</li> </ol>	5) 1 x 14 (Seating) Gazette Number: ORT064NAT (06 Oct 2014)

7.1.) Proposed List of Routes

- 7.1.1.1. Mqanduli (Origin), Nyanga Junction (City of Cape Town) (Stopping Point 1), Nyanga Junction rank (Destination) ecbrcortd063(3100EK4000QU10046765)From Mqanduli taxi rank,join N2 towards Mthatha turn left near Ultra City garage join R61 towards Ngcobo, pass Cofimvaba towards Queenstown, Tarkastad, Cradock, Graaff Reinet, Beaufort West, Lainsburg, Tousrivier, pass Worcester, towards the tunnel, Paarl to Cape Town Nyanga Junction Rank, ONLY dropping on designated areas or taxi/bus stops WITHOUT loading,passengers enrote and return the same route backwards.
- 7.1.1.2. Mqanduli (Origin), Durban CBD (Durban Metro) (Destination) ecbrcortd061(3100EK2206LS10046762)From Mqanduli taxi rank to Umtata, join N2 towards Umtata, Qumbu, Mt. Frere, Kokstad join R56 towards Mzimkhulu, pass Ixopo, Richmond,towards Pietermaritzburg, join N3 to Durban ONLY off-loading WITHOUT loading on designated areas or taxi/bus stops and return the same route backwards.
- 7.1.1.3. Mqanduli (Origin), Cape Town CBD (City of Cape Town) (Destination) ecbrcortd062(3100EK4209SS10046763)From Mqanduli taxi rank, join N2 towards Dutywa, Butterworth, join R63 towards Komga, Bisho, King William's Town, join N2 towards Peddie, Grahamstown, Port Elizabeth,Plattenberg Bay,Knaysna, George, Mossel Bay, Caledon, Grabow, Hermans to authorized rank in Cape Town ONLY dropping WITHOUT loading passengers on designated areas enrote to the destination and return the same route.
- 7.1.1.4. Mqanduli (Origin), Mqanduli (Destination) ecbrcortd059(3100EK3100EK00046760)From Mqanduli Taxi rank to Macosa Location
- 7.1.1.5. Mqanduli (Origin), Johannesburg Other (Johannesburg South) (Destination) ecbrcortd060(3100EK12059J10046761)From Mqanduli taxi rank, join N2 towards Mthatha turn left near Ultra City join R61 towards Engcobo, pass Cofimvaba towards Queenstown, Jamestown, Aliwal North, Rouxville, Smithfield, Reddersburg,Bloemfontein join N1 towards Kroonstad take off-ramp towards Brandford, Tennyson, Virginia, Welkom, Oddendaal, Beggersdal, Bothaville, Orkney, Klerksdorp, Derby, Carltonville to Johannesburg taxi rank ONLY off-loading WITHOUT loading enroute to destination and return the same route backwards.
- 7.1.1.6. Mqanduli (Origin), Empindweni (King Sabata Dalindyebo Rural) (Destination) ecbrcortd057(3100EK320AHX00046756)From Mqanduli taxi rank to Empindweni
- 7.1.1.7. Umtata (Origin), Mxambule (King Sabata Dalindyebo Rural) (Destination) ecbrcortd058(3100Ll320AHY00046759)From Mqanduli taxi rank to Mxambule
- 7.1.1.8. Mqanduli (Origin), Mkhathazo AA (Mbhashe Rural) (Destination) ecbrcortd055(3100EK3204OE10046752)From Mqanduli taxi rank to Mpame and Mkathazo
- 7.1.1.9. Mqanduli (Origin), Umtata (Destination) ecbrcortd056(3100EK3100Ll00046753)From Mqanduli taxi rank to Mthatha via Qokolweni
- 7.1.1.1 Mqanduli (Origin), Elliotdale AA (Mbhashe Rural) (Destination) ecbrcortd052(3100EK3202VS10046746)From Mqanduli Taxi rank to Elliotdale
- 7.1.1.1 Mqanduli (Origin), Umtata (Destination) ecbrcortd053(3100EK3100Ll00046748)From Mqanduli taxi rank to Mthatha
- 7.1.1.1 Mqanduli (Origin), Madondile (Mbhashe Rural) (Destination) ecbrcortd054(3100EK320AHW10046750)From Mqanduli taxi rank to Darabe and Madondile
- 7.1.1.1 Mqanduli (Origin), Hole in the Wall (King Sabata Dalindyebo Rural) (Destination) ecbrcortd050(3100EK320AHV00046744)From Mqanduli taxi rank to Hole in the Wall
- 7.1.1.1 Mqanduli (Origin), Mqanduli AA (Mqanduli) (Destination) ecbrcortd051(3100EK3202W700046745)From Mqanduli taxi rank to Zitulele Hospital

7.1.1.1 Mqanduli (Origin), Coffee Bay (King Sabata Dalindyebo Rural) (Destination) ecbrcortd049(3100EK320AHS00046740)From Mqanduli Taxi Rank to Coffee Bay

.

- 7.1.1.1 Mqanduli (Origin), Rustenburg (Rustenburg) (Destination) ecbrcortd656(3100EK6204YI10148140)From authorized Mqanduli Taxi Rank to Rustenburg, along R311 join N2 towards Mthatha, join R61 towards Ngcobo, turn right towards Cala join R56 towards Elliot, turn left join R58 towards Barkley East, Lady Grey, Alwal North, join N6 towards Rouxville, Smthfield, Reddersburg, towards Bloemfontein, join N1 take off-ramp towards Brandfort, Theunneyson, Viginia, Welkom, Oddendal, Bergersdal,Bothaville, Orkney, Klerksdorp, Derby, Swartklip to Rustenburg and return the same route (dropping without loading en-route, both directions)
- 7.1.1.1 Mqanduli Taxi Rank (Origin), Rustenburg Taxi Rank(Rustenburg) (Destination) ecbrcortd0656(3001EM6000YJ10192924)From Mqanduli taxi rank to Rustenburg, along R311 towards Mthatha join R61 towards Ngcobo, Cala join R56 towards Elliot, join R58 towards Barkley East, Lady Grey, Alwal North, Rouxville, Smithfield, Reddersburg, Bloemfontein, join N1 towards Kroonstad, Koppies, Heilbron, Vredefort, Parys, Sasolberg,Vanderbijlpark,Vereeniging, Foscherville, Carltonville, Evaton or take off-ramp towards Brandfort, Theunneyson, Virginia, Welkom, Oddendalsrus, Bergersdal, Bothaville, Orkney, Klerksdorp, or towards Sterkspruit, Zastron join R28 towards Wepenaar, Hobhouse, Ladybrandt, Ficksburg, Fouriesburg, Clokolan, Senekal, Bethlehem, Waden, Villiers, Vrede, Standerton, Secunda, Devon or Nigel, Heilbron, Koppies, Springs, Germiston, Johannesburg, Krugersdorp, Rustenburg mines to Rustenburg taxi rank and return either way.
- 7.1.1.1 Mqanduli (Origin), Johannesburg Other (Johannesburg South) (Destination) ecbrcortd294(3100EK12059J10047853)From Mqanduli Taxi rank, join N2 to Umzimkhulu via Pietermaritzburg to Johannesburg and return.
- 7.1.1.1 Mqanduli (Origin), Klerksdorp Taxi Rank(Klerksdorp) (Destination) ecbrcortd610(3100EK6000XZ10143105)From Mqanduli taxi rank to Rustenburg taking N2 towards Mthatha turn left near Ultra City join R61 towards Ngcobo, turn right towards Cala join R56 towards Elliot, join R58 towards Barkley East pass Lady Grey turn right join R392 towards Sterkspruit join R726 towards Zastron join R26 towards Weppenaar, Dewetsdorp, Winburg, Tenneyson, Welkom, Oddendal, Beggersdal, Carlton ville, Bothaville, Orkney, Klerksdorp, Derby ONLY off-loading WITHOUT loading passengers on designated areas or taxi/bus stops and return the same route backwards.

1) AOECORTL98834 2) ERIC MPITI THOBINKOSI	3) TWALIKHULU LOC, P.O BOX 37, MQANDULI,
5801126080080	MQANDULI, 5080 Mqanduli Taxi Association
4) not available New OL	5) 1 x 15 (Seating)
6)	Gazette Number: ORT064NAT (06 Oct 2014)

- 7.1.1.) Minibus taxi-type service
- 7.1.1.1. Mqanduli (Origin), Klerksdorp Taxi Rank(Klerksdorp) (Destination) ecbrcortd610(3100EK6000XZ10143105)From Mqanduli taxi rank to Rustenburg taking N2 towards Mthatha turn left near Ultra City join R61 towards Ngcobo, turn right towards Cala join R56 towards Elliot, join R58 towards Barkley East pass Lady Grey turn right join R392 towards Sterkspruit join R726 towards Zastron join R26 towards Weppenaar, Dewetsdorp, Winburg, Tenneyson, Welkom, Oddendal, Beggersdal, Carlton ville, Bothaville, Orkney, Klerksdorp, Derby ONLY off-loading WITHOUT loading passengers on designated areas or taxi/bus stops and return the same route backwards.
- 7.1.1.2. Mqanduli (Origin), Johannesburg Other (Johannesburg South) (Destination) ecbrcortd294(3100EK12059J10047853)From Mqanduli Taxi rank, join N2 to Umzimkhulu via Pietermaritzburg to Johannesburg and return.
- 7.1.1.3. Mqanduli Taxi Rank (Origin), Rustenburg Taxi Rank(Rustenburg) (Destination) ecbrcortd0656(3001EM6000YJ10192924)From Mqanduli taxi rank to Rustenburg, along R311 towards Mthatha join R61 towards Ngcobo, Cala join R56 towards Elliot, join R58 towards Barkley East, Lady Grey, Alwal North, Rouxville, Smithfield, Reddersburg, Bloemfontein, join N1 towards Kroonstad, Koppies, Heilbron, Vredefort, Parys, Sasolberg,Vanderbijlpark,Vereeniging, Foscherville, Carltonville, Evaton or take off-ramp towards Brandfort, Theunneyson, Virginia, Welkom, Oddendalsrus, Bergersdal, Bothaville, Orkney, Klerksdorp, or towards Sterkspruit, Zastron join R28 towards Wepenaar, Hobhouse, Ladybrandt, Ficksburg, Fouriesburg, Clokolan, Senekal, Bethlehem, Waden, Villiers, Vrede, Standerton, Secunda, Devon or Nigel, Heilbron, Koppies, Springs, Germiston, Johannesburg, Krugersdorp, Rustenburg mines to Rustenburg taxi rank and return either way.
- 7.1.1.4. Mqanduli (Origin), Rustenburg (Rustenburg) (Destination) ecbrcortd656(3100EK6204YI10148140)From authorized Mqanduli Taxi Rank to Rustenburg, along R311 join N2 towards Mthatha, join R61 towards Ngcobo, turn right towards Cala join R56 towards Elliot, turn left join R58 towards Barkley East, Lady Grey, Alwal North, join N6 towards Rouxville, Smthfield, Reddersburg, towards Bloemfontein, join N1 take off-ramp towards Brandfort, Theunneyson, Viginia, Welkom, Oddendal, Bergersdal,Bothaville, Orkney, Klerksdorp, Derby, Swartklip to Rustenburg and return the same route (dropping without loading en-route, both directions)
- 7.1.1.5. Mqanduli (Origin), Coffee Bay (King Sabata Dalindyebo Rural) (Destination) -

ecbrcortd049(3100EK320AHS00046740)From Mganduli Taxi Rank to Coffee Bay

- 7.1.1.6. Mganduli (Origin), Mganduli AA (Mganduli) (Destination) ecbrcortd051(3100EK3202W700046745)From Mganduli taxi rank to Zitulele Hospital
- 7.1.1.7. Mqanduli (Origin), Hole in the Wall (King Sabata Dalindyebo Rural) (Destination) ecbrcortd050(3100EK320AHV00046744)From Mganduli taxi rank to Hole in the Wall
- 7.1.1.8. Mqanduli (Origin), Madondile (Mbhashe Rural) (Destination) ecbrcortd054(3100EK320AHW10046750)From Mqanduli taxi rank to Darabe and Madondile
- 7.1.1.9. Mganduli (Origin), Umtata (Destination) ecbrcortd053(3100EK3100LI00046748)From Mganduli taxi rank to Mthatha
- 7.1.1.1 Mganduli (Origin), Elliotdale AA (Mbhashe Rural) (Destination) ecbrcortd052(3100EK3202VS10046746)From Mganduli Taxi rank to Elliotdale
- 7.1.1.1 Mqanduli (Origin), Umtata (Destination) ecbrcortd056(3100EK3100Ll00046753) From Mqanduli taxi rank to Mthatha via Qokolweni
- Mganduli (Origin), Mkhathazo AA (Mbhashe Rural) (Destination) ecbrcortd055(3100EK3204OE10046752)From 7.1.1.1 Mganduli taxi rank to Mpame and Mkathazo
- Umtata (Origin), Mxambule (King Sabata Dalindyebo Rural) (Destination) ecbrcortd058(3100Ll320AHY00046759)From 7.1.1.1 Mganduli taxi rank to Mxambule
- Mqanduli (Origin), Empindweni (King Sabata Dalindyebo Rural) (Destination) -7.1.1.1 ecbrcortd057(3100EK320AHX00046756)From Mqanduli taxi rank to Empindweni
- Mqanduli (Origin), Johannesburg Other (Johannesburg South) (Destination) -7.1.1.1 ecbrcortd060(3100EK12059J10046761)From Mganduli taxi rank, join N2 towards Mthatha turn left near Ultra City join R61 towards Engcobo, pass Cofimvaba towards Queenstown, Jamestown, Aliwal North, Rouxville, Smithfield, Reddersburg, Bloemfontein join N1 towards Kroonstad take off-ramp towards Brandford, Tennyson, Virginia, Welkom, Oddendaal, Beggersdal, Bothaville, Orkney, Klerksdorp, Derby, Carltonville to Johannesburg taxi rank ONLY off-loading WITHOUT loading enroute to destination and return the same route backwards.
- Mganduli (Origin), Mganduli (Destination) ecbrcortd059(3100EK3100EK00046760)From Mganduli Taxi rank to Macosa 7.1.1.1 Location
- Mqanduli (Origin), Cape Town CBD (City of Cape Town) (Destination) ecbrcortd062(3100EK4209SS10046763)From 7.1.1.1 Mqanduli taxi rank, join N2 towards Dutywa, Butterworth, join R63 towards Komga, Bisho, King William's Town, join N2 towards Peddie, Grahamstown, Port Elizabeth, Plattenberg Bay, Knaysna, George, Mossel Bay, Caledon, Grabow, Hermans to authorized rank in Cape Town ONLY dropping WITHOUT loading passengers on designated areas enrote to the destination and return the same route.
- 7.1.1.1 Mqanduli (Origin), Durban CBD (Durban Metro) (Destination) ecbrcortd061(3100EK2206LS10046762)From Mqanduli taxi rank to Umtata, join N2 towards Umtata, Qumbu, Mt. Frere, Kokstad join R56 towards Mzimkhulu, pass Ixopo, Richmond, towards Pietermaritzburg, join N3 to Durban ONLY off-loading WITHOUT loading on designated areas or taxi/bus stops and return the same route backwards.
- Mqanduli (Origin), Nyanga Junction (City of Cape Town) (Stopping Point 1), Nyanga Junction rank (Destination) -7.1.1.1 ecbrcortd063(3100EK4000QU10046765)From Mqanduli taxi rank, join N2 towards Mthatha turn left near Ultra City garage join R61 towards Ngcobo, pass Cofimvaba towards Queenstown, Tarkastad, Cradock, Graaff Reinet, Beaufort West, Lainsburg, Tousrivier, pass Worcester, towards the tunnel, Paarl to Cape Town Nyanga Junction Rank, ONLY dropping on designated areas or taxi/bus stops WITHOUT loading, passengers enrote and return the same route backwards.

1) AOECORTL9883	8 2) MKHANYISELI, STANELY DUDUMAYO	D3) PRIVATE BAG X502, MQANDULI, MQANDULI, 5080
	7809225857082	Mqanduli Taxi Association
<ol><li>not available</li></ol>	New OL	5) 1 x 14 (Seating)
6)		Gazette Number: ORT064NAT (06 Oct 2014)

6)

7.1.) Proposed List of Routes

7.1.1.) Minibus taxi-type service

7.1.1.1. Mqanduli (Origin), Nyanga Junction (City of Cape Town) (Stopping Point 1), Nyanga Junction rank (Destination) ecbrcortd063(3100EK4000QU10046765)From Mqanduli taxi rank, join N2 towards Mthatha turn left near Ultra City garage join R61 towards Ngcobo, pass Cofimvaba towards Queenstown, Tarkastad, Cradock, Graaff Reinet, Beaufort West, Lainsburg, Tousrivier, pass Worcester, towards the tunnel, Paarl to Cape Town Nyanga Junction Rank, ONLY dropping

60

on designated areas or taxi/bus stops WITHOUT loading, passengers enrote and return the same route backwards.

- 7.1.1.2. Mqanduli (Origin), Durban CBD (Durban Metro) (Destination) ecbrcortd061(3100EK2206LS10046762)From Mqanduli taxi rank to Umtata, join N2 towards Umtata, Qumbu, Mt. Frere, Kokstad join R56 towards Mzimkhulu, pass Ixopo, Richmond,towards Pietermaritzburg, join N3 to Durban ONLY off-loading WITHOUT loading on designated areas or taxi/bus stops and return the same route backwards.
- 7.1.1.3. Mqanduli (Origin), Cape Town CBD (City of Cape Town) (Destination) ecbrcortd062(3100EK4209SS10046763)From Mqanduli taxi rank, join N2 towards Dutywa, Butterworth, join R63 towards Komga, Bisho, King William's Town, join N2 towards Peddie, Grahamstown, Port Elizabeth,Plattenberg Bay,Knaysna, George, Mossel Bay, Caledon, Grabow, Hermans to authorized rank in Cape Town ONLY dropping WITHOUT loading passengers on designated areas enrote to the destination and return the same route.
- 7.1.1.4. Mqanduli (Origin), Mqanduli (Destination) ecbrcortd059(3100EK3100EK00046760)From Mqanduli Taxi rank to Macosa Location
- 7.1.1.5. Mqanduli (Origin), Johannesburg Other (Johannesburg South) (Destination) ecbrcortd060(3100EK12059J10046761)From Mqanduli taxi rank, join N2 towards Mthatha turn left near Ultra City join R61 towards Engcobo, pass Cofimvaba towards Queenstown, Jamestown, Aliwal North, Rouxville, Smithfield, Reddersburg,Bloemfontein join N1 towards Kroonstad take off-ramp towards Brandford, Tennyson, Virginia, Welkom, Oddendaal, Beggersdal, Bothaville, Orkney, Klerksdorp, Derby, Carltonville to Johannesburg taxi rank ONLY off-loading WITHOUT loading enroute to destination and return the same route backwards.
- 7.1.1.6. Mqanduli (Origin), Empindweni (King Sabata Dalindyebo Rural) (Destination) ecbrcortd057(3100EK320AHX00046756)From Mqanduli taxi rank to Empindweni
- 7.1.1.7. Umtata (Origin), Mxambule (King Sabata Dalindyebo Rural) (Destination) ecbrcortd058(3100Ll320AHY00046759)From Mqanduli taxi rank to Mxambule
- 7.1.1.8. Mqanduli (Origin), Mkhathazo AA (Mbhashe Rural) (Destination) ecbrcortd055(3100EK3204OE10046752)From Mqanduli taxi rank to Mpame and Mkathazo
- 7.1.1.9. Mqanduli (Origin), Umtata (Destination) ecbrcortd056(3100EK3100Ll00046753)From Mqanduli taxi rank to Mthatha via Qokolweni
- 7.1.1.1 Mqanduli (Origin), Umtata (Destination) ecbrcortd053(3100EK3100Ll00046748) From Mqanduli taxi rank to Mthatha
- 7.1.1.1 Mqanduli (Origin), Madondile (Mbhashe Rural) (Destination) ecbrcortd054(3100EK320AHW10046750)From Mqanduli taxi rank to Darabe and Madondile
- 7.1.1.1 Mqanduli (Origin), Mqanduli AA (Mqanduli) (Destination) ecbrcortd051(3100EK3202W700046745)From Mqanduli taxi rank to Zitulele Hospital
- 7.1.1.1 Mqanduli (Origin), Elliotdale AA (Mbhashe Rural) (Destination) ecbrcortd052(3100EK3202VS10046746)From Mqanduli Taxi rank to Elliotdale
- 7.1.1.1 Mqanduli (Origin), Coffee Bay (King Sabata Dalindyebo Rural) (Destination) ecbrcortd049(3100EK320AHS00046740)From Mqanduli Taxi Rank to Coffee Bay
- 7.1.1.1 Mqanduli (Origin), Hole in the Wall (King Sabata Dalindyebo Rural) (Destination) ecbrcortd050(3100EK320AHV00046744)From Mqanduli taxi rank to Hole in the Wall
- 7.1.1.1 Mqanduli (Origin), Rustenburg (Rustenburg) (Destination) ecbrcortd656(3100EK6204YI10148140)From authorized Mqanduli Taxi Rank to Rustenburg, along R311 join N2 towards Mthatha, join R61 towards Ngcobo, turn right towards Cala join R56 towards Elliot, turn left join R58 towards Barkley East, Lady Grey, Alwal North, join N6 towards Rouxville, Smthfield, Reddersburg, towards Bloemfontein, join N1 take off-ramp towards Brandfort, Theunneyson, Viginia, Welkom, Oddendal, Bergersdal, Bothaville, Orkney, Klerksdorp, Derby, Swartklip to Rustenburg and return the same route (dropping without loading en-route, both directions)
- 7.1.1.1 Mqanduli Taxi Rank (Origin), Rustenburg Taxi Rank(Rustenburg) (Destination) ecbrcortd0656(3001EM6000YJ10192924)From Mqanduli taxi rank to Rustenburg, along R311 towards Mthatha join R61 towards Ngcobo, Cala join R56 towards Elliot, join R58 towards Barkley East, Lady Grey, Alwal North, Rouxville, Smithfield, Reddersburg, Bloemfontein, join N1 towards Kroonstad, Koppies, Heilbron, Vredefort, Parys, Sasolberg,Vanderbijlpark,Vereeniging, Foscherville, Carltonville, Evaton or take off-ramp towards Brandfort, Theunneyson, Virginia, Welkom, Oddendalsrus, Bergersdal, Bothaville, Orkney, Klerksdorp, or towards Sterkspruit, Zastron join R28 towards Wepenaar, Hobhouse, Ladybrandt, Ficksburg, Fouriesburg, Clokolan, Senekal, Bethlehem, Waden, Villiers, Vrede, Standerton, Secunda, Devon or Nigel, Heilbron, Koppies, Springs, Germiston, Johannesburg, Krugersdorp, Rustenburg mines to Rustenburg taxi rank and return either way.

- 7.1.1.1 Mqanduli (Origin), Johannesburg Other (Johannesburg South) (Destination) ecbrcortd294(3100EK12059J10047853)From Mqanduli Taxi rank, join N2 to Umzimkhulu via Pietermaritzburg to Johannesburg and return.
- 7.1.1.1 Mqanduli (Origin), Klerksdorp Taxi Rank(Klerksdorp) (Destination) ecbrcortd610(3100EK6000XZ10143105)From Mqanduli taxi rank to Rustenburg taking N2 towards Mthatha turn left near Ultra City join R61 towards Ngcobo, turn right towards Cala join R56 towards Elliot, join R58 towards Barkley East pass Lady Grey turn right join R392 towards Sterkspruit join R726 towards Zastron join R26 towards Weppenaar, Dewetsdorp, Winburg, Tenneyson, Welkom, Oddendal, Beggersdal, Carlton ville, Bothaville, Orkney, Klerksdorp, Derby ONLY off-loading WITHOUT loading passengers on designated areas or taxi/bus stops and return the same route backwards.

1) AOECORTL98840 2) BUKILE WILFRED MOMOZA 7706066508081	3) 1ST FLOOR BMX BUILDING, NO.47 EAGLE STREET, MTHATHA, 5099 UMTATA UNCEDO SERVICE TAXI ASSOCIATION
<ol> <li>not available New OL</li> <li>6)</li> </ol>	5) 1 x 15 (Seating) Gazette Number: ORT064NAT (06 Oct 2014)

- 7.1.1.) Minibus taxi-type service
- 7.1.1.1. Siwalala Taxi Rank (Origin), Johannesburg Other (Johannesburg South) (Destination) ecbrcortd247(30014l12059J10047353)From Umtata taxi rank, join N2 to Qumbu, Mount Frere, Mount Ayliff, Kokstad, Swartberg, Underberg, Bouloa, Join N3, Mooirivier, Escort, Ladysmith, Harrismith, Warden, Villiers, Heidelburg, Boksburg to Johannesburg (drop off and pick up) and return via the same route.
- 7.1.1.2. Umtata (Origin), Qokolweni AA (King Sabata Dalindyebo Rural) (Destination) ecbrcortd267(3100Ll3202WL00047725)From Siwalala Taxi rank along locations to Qokolweni (drop off and pick up) and return via same route.
- 7.1.1.3. Umtata (Origin), Umtata (Destination) ecbrcortd006(3100Ll3100Ll00046660)From Siwalala Taxi rank to any point within Umtata and return to Siwalala taxi rank
- 7.1.1.4. Siwalala Taxi Rank (Origin), Kambi AA (King Sabata Dalindyebo Rural) (Destination) ecbrcortd009(30014I3202WH00046663)From Umtata Taxi rank join R61 to Matshongwe, Kambi and return
- 7.1.1.5. Siwalala Taxi Rank (Origin), Port Elizabeth (Destination) ecbrcortd010(30014l3100NP10046664)From Umtata Taxi rank join N2 to Mqanduli, Xhora, Idutywa, Butterworth, via East London, join R63 Komga, Bisho, King William's Town, join N2 Peddie, Grahamstown to Port Elizabeth and return
- 7.1.1.6. Siwalala Taxi Rank (Origin), Zastron (Destination) ecbrcortd011(30014I7100N410046666)From Umtata Taxi Rank join R61 to Engcobo, Cofimvaba, Queenstown, join R50 to Elliot, Barkly East, Sterkspruit, Zastron and return
- 7.1.1.7. Siwalala Taxi Rank (Origin), Port Edward (Umtamvuma/Port Edward) (Destination) ecbrcortd012(30014l2206FG10046667)From Umtata taxi Rank join R61 to Libode, Ngqeleni, Port St Johns, Lusikisiki, Flagstaff, Bizana, Mzamba, Port Edward and return
- 7.1.1.8. Umtata (Origin), Ixopo (Destination) ecbrcortd013(3100Ll21008Q10046668)From Umtata join N2 to Qumbu, Mt Frere, Mt Ayliff via Kokstad to Umzimkulu, Ixopo and return
- 7.1.1.9. Umtata (Origin), Kokstad (Destination) ecbrcortd014(3100Ll21009Z10046670)From Umtata join Nr to Tsolo, Maclear, via Ugie, Mt. Fletcher, Matatiele, Kokstad and return
- 7.1.1.1 Siwalala Taxi Rank (Origin), Durban Metro (Destination) ecbrcortd015(30014l21004R10046671)From Umtata Taxi Rank join N2 via Kokstad, Harding, Margate, Port Shepstone, Hibberdene to Durban and return
- 7.1.1.1 Siwalala Taxi Rank (Origin), Pietermaritzburg (PMB/Msunduzi) (Destination) ecbrcortd016(30014l22068T10046672)From Umtata Taxi Rank along N2 to join Umzimkhulu route at Weza Junction to Pietermaritzburg and return
- 7.1.1.1 Siwalala Taxi Rank (Origin), Cape Town CBD (City of Cape Town) (Destination) ecbrcortd017(30014l4209SS10046673)From Umtata Taxi Rank along N2 join R63 Komga, King William's Town, join N2
   Peddie, Grahamstown to Port Elizabeth, Humansdorp, Plettenberg Bay, Knysna, George, Mossel Bay, Riversdale,
   Swellendam, Strank to Cape Town and return
- 7.1.1.1 Siwalala Taxi Rank (Origin), Cape Town CBD (City of Cape Town) (Destination) ecbrcortd018(30014l4209SS10046674)From Umtata Taxi Rank join R61 to Engcobo, Cofimvaba, Queenstown turn left join R61 to Tarkastad, Cradock, Graaff Reinet, via Aberdeen, Beaufort West turn left join in Lower Ramra, Laingsburg,

Touws River, Worcester, Paarl to Cape Town and return

- 7.1.1.1 Siwalala Taxi Rank (Origin), Johannesburg Other (Johannesburg South) (Destination) ecbrcortd019(30014I12059J10046675)From Umtata Taxi Rank join R61 to Engcobo, Cofimvaba, Queenstown, join N6 to Jamestown, Aliwal North, Rouxville, Smithfield, Redersburg, Bloemfontein, join N1 Ventersburg, Winburg, Kroonstad, Vereeniging to Johannesburg and return
- 7.1.1.1 Siwalala Taxi Rank (Origin), Rustenburg (Destination) ecbrcortd020(30014I6100IN10046676)From Umtata Taxi Rank join R61 to Engcobo join R50 to Elliot, Barkley East, Sterkspruit, Zastron, Wepenar, Dewetsdorp, Bloemfontein,Bramfort, Theunissen, Welkom, Odendaalsrus, Bothaville, Orkney, Klerksdorp, Ventersdorp, Derby, Rustenburg and return
- 7.1.1.1 Siwalala Taxi Rank (Origin), Johannesburg Other (Johannesburg South) (Destination) ecbrcortd021(30014I12059J10046677)From Umtata Taxi Rank join N2 to Qumbu, Mr Frere, Mt Ayliff, via Kokstad to Umzimkhulu, Ixopo, Richmond, Pietermaritzburg, join N3 to Mooirivier, Escort, Ladysmith, Harrismith, Warden, Villiers, Heidelburg, Boksburg to Johannesburg and return
- 7.1.1.1 Siwalala Taxi Rank (Origin), Umtata NU (King Sabata Dalindyebo Rural) (Destination) ecbrcortd023(30014l3202US00046706)From Umtata main Taxi Rank to locations along N2 to Sibangweni, Maqanyeni, Gotyibeni, Lurasini, Bafazi, Mhlakulo, Tankini and Jojweni and back to Umtata main Taxi Rank

1) AOECORTL98843 2) S.N THUSWA 6208305881081		3) CORANA A/A, UMTATA, UMTATA, 5100 UMTATA UNCEDO SERVICE TAXI ASSOCIATION	
4) not available 6)	New OL	5) 1 x 15 (Seating) Gazette Number:	ORT064NAT (06 Oct 2014)

7.1.) Proposed List of Routes

- 7.1.1.1. Siwalala Taxi Rank (Origin), Umtata NU (King Sabata Dalindyebo Rural) (Destination) ecbrcortd023(30014l3202US00046706)From Umtata main Taxi Rank to locations along N2 to Sibangweni, Maqanyeni, Gotyibeni, Lurasini, Bafazi, Mhlakulo, Tankini and Jojweni and back to Umtata main Taxi Rank
- 7.1.1.2. Siwalala Taxi Rank (Origin), Rustenburg (Destination) ecbrcortd020(30014I6100IN10046676)From Umtata Taxi Rank join R61 to Engcobo join R50 to Elliot, Barkley East, Sterkspruit, Zastron, Wepenar, Dewetsdorp, Bloemfontein,Bramfort, Theunissen, Welkom, Odendaalsrus, Bothaville, Orkney, Klerksdorp, Ventersdorp, Derby, Rustenburg and return
- 7.1.1.3. Siwalala Taxi Rank (Origin), Johannesburg Other (Johannesburg South) (Destination) ecbrcortd021(30014I12059J10046677)From Umtata Taxi Rank join N2 to Qumbu, Mr Frere, Mt Ayliff, via Kokstad to Umzimkhulu, Ixopo, Richmond, Pietermaritzburg, join N3 to Mooirivier, Escort, Ladysmith, Harrismith, Warden, Villiers, Heidelburg, Boksburg to Johannesburg and return
- 7.1.1.4. Siwalala Taxi Rank (Origin), Cape Town CBD (City of Cape Town) (Destination) ecbrcortd018(30014l4209SS10046674)From Umtata Taxi Rank join R61 to Engcobo, Cofimvaba, Queenstown turn left join R61 to Tarkastad, Cradock, Graaff Reinet, via Aberdeen, Beaufort West turn left join in Lower Ramra, Laingsburg, Touws River, Worcester, Paarl to Cape Town and return
- 7.1.1.5. Siwalala Taxi Rank (Origin), Johannesburg Other (Johannesburg South) (Destination) ecbrcortd019(30014I12059J10046675)From Umtata Taxi Rank join R61 to Engcobo, Cofimvaba, Queenstown, join N6 to Jamestown, Aliwal North, Rouxville, Smithfield, Redersburg, Bloemfontein, join N1 Ventersburg, Winburg, Kroonstad, Vereeniging to Johannesburg and return
- 7.1.1.6. Siwalala Taxi Rank (Origin), Pietermaritzburg (PMB/Msunduzi) (Destination) ecbrcortd016(30014l22068T10046672)From Umtata Taxi Rank along N2 to join Umzimkhulu route at Weza Junction to Pietermaritzburg and return
- 7.1.1.7. Siwalala Taxi Rank (Origin), Cape Town CBD (City of Cape Town) (Destination) ecbrcortd017(30014l4209SS10046673)From Umtata Taxi Rank along N2 join R63 Komga, King William's Town, join N2 Peddie, Grahamstown to Port Elizabeth, Humansdorp, Plettenberg Bay, Knysna, George, Mossel Bay, Riversdale, Swellendam, Strank to Cape Town and return
- 7.1.1.8. Umtata (Origin), Kokstad (Destination) ecbrcortd014(3100Ll21009Z10046670)From Umtata join Nr to Tsolo, Maclear, via Ugie, Mt. Fletcher, Matatiele, Kokstad and return
- 7.1.1.9. Siwalala Taxi Rank (Origin), Durban Metro (Destination) ecbrcortd015(30014I21004R10046671)From Umtata Taxi Rank join N2 via Kokstad, Harding, Margate, Port Shepstone, Hibberdene to Durban and return
- 7.1.1.1 Siwalala Taxi Rank (Origin), Port Edward (Umtamvuma/Port Edward) (Destination) -

ecbrcortd012(30014I2206FG10046667)From Umtata taxi Rank join R61 to Libode, Ngqeleni, Port St Johns, Lusikisiki, Flagstaff, Bizana, Mzamba, Port Edward and return

- 7.1.1.1 Umtata (Origin), Ixopo (Destination) ecbrcortd013(3100Ll21008Q10046668)From Umtata join N2 to Qumbu, Mt Frere, Mt Ayliff via Kokstad to Umzimkulu, Ixopo and return
- 7.1.1.1 Siwalala Taxi Rank (Origin), Port Elizabeth (Destination) ecbrcortd010(30014l3100NP10046664)From Umtata Taxi rank join N2 to Mqanduli, Xhora, Idutywa, Butterworth, via East London, join R63 Komga, Bisho, King William's Town, join N2 Peddie, Grahamstown to Port Elizabeth and return
- 7.1.1.1 Siwalala Taxi Rank (Origin), Zastron (Destination) ecbrcortd011(30014I7100N410046666)From Umtata Taxi Rank join R61 to Engcobo, Cofimvaba, Queenstown, join R50 to Elliot, Barkly East, Sterkspruit, Zastron and return
- 7.1.1.1 Umtata (Origin), Umtata (Destination) ecbrcortd006(3100Ll3100Ll00046660)From Siwalala Taxi rank to any point within Umtata and return to Siwalala taxi rank
- 7.1.1.1 Siwalala Taxi Rank (Origin), Kambi AA (King Sabata Dalindyebo Rural) (Destination) ecbrcortd009(30014I3202WH00046663)From Umtata Taxi rank join R61 to Matshongwe, Kambi and return
- 7.1.1.1 Siwalala Taxi Rank (Origin), Johannesburg Other (Johannesburg South) (Destination) ecbrcortd247(30014I12059J10047353)From Umtata taxi rank, join N2 to Qumbu, Mount Frere, Mount Ayliff, Kokstad, Swartberg, Underberg, Bouloa, Join N3, Mooirivier, Escort, Ladysmith, Harrismith, Warden, Villiers, Heidelburg, Boksburg to Johannesburg (drop off and pick up) and return via the same route.
- 7.1.1.1 Umtata (Origin), Qokolweni AA (King Sabata Dalindyebo Rural) (Destination) ecbrcortd267(3100Ll3202WL00047725)From Siwalala Taxi rank along locations to Qokolweni (drop off and pick up) and return via same route.

1) AOECORTL98847 2) N. CIMA 7712205810081	3) BUWA J.S.S., P.O. BOX 56813, QUNU, 5099 UMTATA TAXI OWNERS ASSOCIATION
4) not available New OL	5) 1 x 14 (Seating)
6)	Gazette Number: ORT064NAT (06 Oct 2014)

- 7.1.1.) Minibus taxi-type service
- 7.1.1.1. Umtata (Origin), Umtata (Destination) ecbrcortd369(3100Ll3100Ll00048058)From Mthatha North Crest rank, turn left at the Kentucky robots, join N2 from Durban pass robots on the N2, turn left after robots join Nqadu road, go straight to Phase 1, Phase 2, Phase 3 and come back again to join the John Beer Drive to the robots, join N2 from Durban back to town.
- 7.1.1.2. Umtata (Origin), Umtata (Destination) ecbrcortd368(3100Ll3100Ll00048057)From Mthatha CBD area, turn left into N2, proceed straight by N2 road, turn left after bridge mtors, proceed straight to Fifth Avenue and you join N2 from Durban coming back to Umthatha
- 7.1.1.3. Umtata (Origin), Umtata (Destination) ecbrcortd367(3100Ll3100Ll00048056)From Mthatha CBD area, turn left into N2, proceed straight by N2 road, right turn by the N2 traffic lights, join Gerald Hawke's street, go straight and pass Hill Crest, join Mnyamanzi Street at Hillcrest Extenion, proceed straight to Maydene Farm and come back using the same route, join N2 to Mthatha.
- 7.1.1.4. Siwalala Taxi Rank (Origin), Siwalala Taxi Rank (Destination) ecbrcortd359(30014l30014l00048061)From Umtata main rank up to York Road, turn right Nelson Mandela Drive, Pass Umtata General Hospital, Myezo, Holiday Inn, Old Nkululekwani and drive through Ultra City to Lindile area and back to Umtata Taxi Rank (dropping off and picking up the same route).
- 7.1.1.5. Umtata (Origin), Umtata (Destination) ecbrcortd358(3100Ll3100Ll00048060)From Ngangelizwe, Ikwezi, Waterfall taxi sub-rank with passengers to locations along N2, dropping down and picking up passengers at Southernwood, Zimbane Valley, Eskom, Unitra, Hospital and Transkei college and return back with passengers, dropping down and picking up passengers on the way to the sub-rank.
- 7.1.1.6. Umtata (Origin), Umtata (Destination) ecbrcortd357(3100Ll3100Ll3100Ll30048059)From Ngangelizwe, Ikwezi, Waterfall taxi sub-rank with passengers to any point within Umtata dropping down and picking passengers, dropping down and picking up passengers on the way back.
- 7.1.1.7. Siwalala Taxi Rank (Origin), Umtata (Destination) ecbrcortd362(30014l3100Ll00048066)From Umtata main rank up to York Road, turn right Nelson Mandela Drive, Pass Umtata General Hospital, through Myezo, Holiday Inn, new Payne, Ngxubevange, (drop off and pick up) turn back on the same route.

- 7.1.1.8. Siwalala Taxi Rank (Origin), Umtata (Destination) ecbrcortd360(30014l3100Ll00048067)From Umtata main rank up to York Road, turn right Nelson Mandela Drive, to Ultra City, turn left, pass Eastern Cape Technikon after facility turn right to New Payne (drop off and pick up)
- 7.1.1.9. Siwalala Taxi Rank (Origin), Umtata (Destination) ecbrcortd365(30014l3100Ll00048065)From Umtata main rank up to York Road, turn right Nelson Mandela Drive, Pass Umtata General Hospital, Myezo, Holiday Inn, Qewqwe and turn left at Maweleni bus stop to Ntshele Location and turn back o the same route (drop off and pick up).
- 7.1.1.1 Siwalala Taxi Rank (Origin), Umtata (Destination) ecbrcortd363(30014l3100Ll00048064)From Umtata main rank up to York Road, turn right Nelson Mandela Drive, Pass Umtata General Hospital, Myezo, Holiday Inn, Old Nkululekwani. Pass Umtata city and turn right to Old Payne (drop off and return with the same route)
- 7.1.1.1 Siwalala Taxi Rank (Origin), Umtata (Destination) ecbrcortd364(30014I3100LI00048063)From Umtata main rank up to York Road, turn right Nelson Mandela Drive, Pass Umtata General Hospital, Myezo, Holiday Inn, Old Nkululekwani, pass Ultra City, Payne to Qweqwe, turn right to Luthuthu and return with the same route (drop off and pick up)
- 7.1.1.1 Siwalala Taxi Rank (Origin), Umtata (Destination) ecbrcortd361(30014l3100Ll00048062)From Umtata main rank up to York Road, turn right Nelson Mandela Drive, Pass Umtata General Hospital, Myezo, Holiday Inn, Old Nkululekwani and drive through Ultra City and turn to Old Payne (drop off and pick up)
- 7.1.1.1 Umtata (Origin), Umtata (Destination) ecbrcortd372(3100Ll3100Ll00048028)From Circus Triangle Taxi rank, join R61 to Buntingville and turn right to join T30 and start drop off and pick up to the following stops: Two Trees, Mhlana, MaMpondo, Ndamase S.S.S. and return back at Nimhi stop via the same route.
- 7.1.1.1 Umtata (Origin), Umtata (Destination) ecbrcortd370(3100Ll3100Ll00048029)From Circus Triangle Taxi rank, join R61 to Corana and start to drop off and pick up to the following stops: Ntloko, Joyce, Vuma, Ngebulana, Ntongana, Ndlelembini and return back to Ngqeleni junction via the same route.
- 7.1.1.1 Umtata (Origin), Umtata (Destination) ecbrcortd371(3100Ll3100Ll00048030)From Circus Triangle Taxi rank, join R61 to Misty Mount and start to drop off and pick up to the following stops: Lubobeni, Morrisson, St Patricks, Nkawukazi, Mazetsheni, Songqengqa, Nkosazan, Wholesale and return back via the same route.
- 7.1.1.1 Umtata (Origin), Umtata (Destination) ecbrcortd373(3100Ll3100Ll00048031)From Circus Triangle Taxi rank, join R61 to Ngobozi and turn right across the bridge and pick up to the following stops: Tankini, Makalini, Mbulelo and Ntaphane via the same route.
- 7.1.1.1 Umtata (Origin), Umtata (Destination) ecbrcortd381(3100Ll3100Ll30048033)From Golden Egg Taxi rank join N2 proceed straight, turn left to Ngweni, Sakhela to Madondile, turn left to Joko, to Mvezo, drop off and pick up via the same route.
- 7.1.1.1 Umtata (Origin), Umtata (Destination) ecbrcortd374(3100Ll3100Ll00048032)From Circus Triangle Taxi rank, join R61 to Ngqeleni and then turn right to T30 before Buntingville bridge, turn right to Mandlovini and start to drop off and pick up the following: Ndindimeni, Mandlovini and turn back to town in kwaNtsaka via the same route.
- 7.1.1.1 Umtata (Origin), Umtata (Destination) ecbrcortd384(3100Ll3100Ll3100Ll30048035)From Golden Egg Taxi rank join N2 proceed to Mthentu, turn right to Ndibela, Krune, drop off and pick up via the same route.
- 7.1.1.2 Umtata (Origin), Umtata (Destination) ecbrcortd382(3100Ll3100Ll00048034)From Golden Egg Taxi rank join N2 proceed to Bityi, Mqekezweni, to Julukuqu to Tyelebana, turn left to Malindi, drop off and pick up return via same route.
- 7.1.1.2 Umtata (Origin), Umtata (Destination) ecbrcortd386(3100Ll3100Ll00048037)From Golden Egg Taxi rank join N2 to Maweleni, turn left to Mandlovini, to Emaholweni, drop off and pick up via the same route.
- 7.1.1.2 Umtata (Origin), Umtata (Destination) ecbrcortd375(3100Ll3100Ll00048036)From Golden Egg Taxi rank join N2 to Holiday Inn, Enkulukweni, Ultra City, South Ridge (Turn left to South ridge), Sidwadwa, College, Amendu, Manpower, turn right to Upper Zimbane, Mpukwedlada, Bam Ekoneni, Eskolweni, turn right to Dalubuhle, Tip Top, Eskolweni, Eposini, Tripple Six, Emangcwabeni, turn right to Cash Build, ZamaZama to Capital, Enkontyweni, drop off and pick up, return via same route.
- 7.1.1.2 Umtata (Origin), Umtata (Destination) ecbrcortd385(3100Ll3100Ll00048039)From Golden Egg Taxi rank join N2 to Xugxwala, turn right to Mqekezweni, turn left to Julukuqu, Mpikwana, Gxwalubomvu, turn left to Msana, drop off and pick up via the same route.
- 7.1.1.2 Umtata (Origin), Umtata (Destination) ecbrcortd380(3100Ll3100Ll00048038)From Golden Egg Taxi rank join N2 to Qweqwe, Payne, proceed to Maweleni, New Town to Upper Qweqwe, proceed to Centuli, turn back to Mthentu, Mzinya, Mbashe drop off and pick up via the same route.
- 7.1.1.2 Umtata (Origin), Umtata (Destination) ecbrcortd379(3100Ll3100Ll00048041)From Golden Egg Taxi rank join N2, turn left at first robots to Southern wood, proceed to Weirs Cash and Carry junction to Metro, turn to Ostrich, proceed to

Kuyasa, turn left to Vulindlela Heights, Pick and Pay, Falcon Street, Distillers to King Fish, turn to Flamingo drive, to Ntsasa, drop off and pick up via same route.

- 7.1.1.2 Umtata (Origin), Umtata (Destination) ecbrcortd383(3100Ll3100Ll00048040)From Golden Egg Taxi rank join N2, proceed to Ematyeni Enggina to Lukhwethu, China, Mkhweza to Daligugu, drop off and pick up via same route.
- 7.1.1.2 Umtata (Origin), Umtata (Destination) ecbrcortd376(3100Ll3100Ll00048044)From Golden Egg Taxi rank join Qokolweni road, turn right to Tesco drive in Emasoka, turn to Emergency via Sun City proceed to Jam Alley, Jejane, Elityeni, turn right to Sopia, drop off and pick up via the same route.
- 7.1.1.2 Umtata (Origin), Umtata (Destination) ecbrcortd378(3100Ll3100Ll3100Ll30048043)From Golden Egg Taxi rank join Nto Mthatha General Hospital, proceed to Fort Gale, straight to Sissons Street to Nelson Mandela Hospital back to Myezo and Unitra, drop off and pick up via same route.
- 7.1.1.2 Umtata (Origin), Umtata (Destination) ecbrcortd377(3100Ll3100Ll00048042)From Golden Egg Taxi rank join N2, turn left to Southern Wood, proceed to Ezintsimbini to main circle, drop off and pickk up via the same route.
- 7.1.1.3 Umtata (Origin), Umtata (Destination) ecbrcortd353(3100Ll3100Ll3100Ll00048045)From Mamela Taxi Rank join R61 Efata start to drop to following stops: Cicira, KwaSimango, Noluthando, KwaDosi, Emajonini, Ross, Erangeni, Ngcenganestop, Gqabata and back to town (pick the passengers)
- 7.1.1.3 Umtata (Origin), Umtata (Destination) ecbrcortd352(3100Ll3100Ll00048046)From Mamela Taxi Rank join R61 to Baziya start to drop to the following stops: Ngqunge stop, Mampingeni, Sigubudu, Makaula, Biziya Mission, Jungqe, Choghlan and back to town (pick passengers)
- 7.1.1.3 Umtata (Origin), Umtata (Destination) ecbrcortd355(3100Ll3100Ll00048047)From Mamela Taxi Rank join R61 to Kambi start to drop to the following stops: Ezihagwini, Lusaka, Noluthando, Matshongwe stop, and back to town (pick the passengers)
- 7.1.1.3 Umtata (Origin), Umtata (Destination) ecbrcortd351(3100Ll3100Ll3100Ll00048049)From Mamela Taxi Rank join R61 to Langeni start to drop to the following stops Tabase, Venkileni, Nombewu, Skrobeni, Lwandlana stop, Gqogqorha, Mpafane and back to town (pick the passengers)
- 7.1.1.3 Umtata (Origin), Umtata (Destination) ecbrcortd350(3100Ll3100Ll00048048)From Mamela Taxi Rank join R61 to Kwarini, Xongora, Ntilini, Tungwana, Makamba, Dwaleni, Konqeni, Sabe stop and pick and drop passengers to town.
- 7.1.1.3 Umtata (Origin), Umtata (Destination) ecbrcortd356(3100Ll3100Ll00048051)From Mamela Taxi Rank join R61 to Mbozisa start to drop to the following stops: Ntlanzi, Sigangeni, kwaNdungwana, Baziya forest and Mbozisa and back to town (pick the passengers).
- 7.1.1.3 Umtata (Origin), Umtata (Destination) ecbrcortd347(3100Ll3100Ll00048050)From Mamela Taxi Rank join R61 to Maranisini Clinic, Radebe stop, Mavis, Komkhulu, Joyi, Mangisa, Matankini, Passage, Emangcwabeni, Siphambuka, and pick and drop passengers back to town.
- 7.1.1.3 Umtata (Origin), Umtata (Destination) ecbrcortd366(3100Ll3100Ll00048055)From Mthatha CBD area, turn left into N2, proceed straight by N2 road, left turn by the N2 traffic lights, join John Beer drive, proceed until you reach Gladys King Junior Secondary School, come back with the same route back to the traffic lights and join N2 back to Mthatha.
- 7.1.1.3 Umtata (Origin), Umtata (Destination) ecbrcortd349(3100Ll3100Ll00048054)From Mamela Taxi Rank join R61 to Sgubudu stop, KwaLufefeni, Ezimeyileni, Xaba, Mcothi, Cimela, Pumalishwa, KwaMajezi, Ntsebebacile, kuG, Emajola, Mpandela and pick and drop passengers to town.
- 7.1.1.3 Umtata (Origin), Umtata (Destination) ecbrcortd348(3100Ll3100Ll3100Ll30048053)From Mamela Taxi Rank join R61 to Ntshangase, Nkotana stop and pick and drop passengers back to town.
- 7.1.1.4 Umtata (Origin), Umtata (Destination) ecbrcortd354(3100Ll3100Ll00048052)From Mamela Taxi Rank join R61 to Mpeko start to drop the following stops: Kaplan, Tshemese, KwaNcokazi, kwaMadosini, eClinic, kuGontyo, eBuntu, Centuli and back to town (pick the passengers)
- 7.1.1.4 Siwalala Taxi Rank (Origin), Pietermaritzburg (PMB/Msunduzi) (Destination) ecbrcortd016(30014l22068T10046672)From Umtata Taxi Rank along N2 to join Umzimkhulu route at Weza Junction to Pietermaritzburg and return
- 7.1.1.4 Siwalala Taxi Rank (Origin), Rustenburg (Destination) ecbrcortd037(30014I6100IN10046727)From Umtata main taxi rank along N2 and join route to Kokstad and pass through Kokstad and Bulwa to join N3 and go via Johannesburg to Rustenburg and return (no passengers to be picked up en route)
- 7.1.1.4 Siwalala Taxi Rank (Origin), Johannesburg Other (Johannesburg South) (Destination) ecbrcortd036(30014I12059J10046726)From Umtata main taxi rank along N2 and join route to Umzimkhulu at Weza

66

junction via Pietermaritzburg to Johannesburg and return (no passengers to be picked up en route)

- 7.1.1.4 Siwalala Taxi Rank (Origin), Durban Metro (Destination) ecbrcortd039(30014l21004R10046729)From Umtata main taxi rank along N2 to join a route to Pietermaritzburg at Weza junction to Durban via Pietermaritzburg and return
- 7.1.1.4 Siwalala Taxi Rank (Origin), Durban CBD (Durban Metro) (Destination) ecbrcortd038(30014l2206LS10046728)From Umtata main taxi rank along N2 to Durban (South Coast route) and return
- 7.1.1.4 Umtata (Origin), Umtata (Destination) ecbrcortd344(3100Ll3100Ll3100Ll30048025)From Mamela Taxi Rank join R61 to to Mandela Park, start to drop to the following stops: Ezinkunini, Ezigusheni, turn left to Mandela, JJ stop, Funda stop, Paraffin, Emagqirheni stop, Fix Stop, Datyana Stop, Circle and back to town (pick up passengers)
- 7.1.1.4 Umtata (Origin), Umtata (Destination) ecbrcortd343(3100Ll3100Ll00048024)From Mamela Taxi Rank join R61 to Police Camp, Central, Fort Gale, Nelson Mandela Hospital and pick up and drop passengers back to town.
- 7.1.1.4 Umtata (Origin), Umtata (Destination) ecbrcortd346(3100Ll3100Ll3100Ll00048027)From Mamela Taxi Rank join R61 to Chris Hani stop at No 6 turn up to Ultra City junction stop, Zibaya, Lusanda, Lindile back to join R61 turn left to Bedford Hospital, pick Drop passengers and back to town with passengers
- 7.1.1.4 Umtata (Origin), Umtata (Destination) ecbrcortd345(3100Ll3100Ll00048026)From Mamela Taxi Rank join R61 to Slovo Park drop: Ematyeni stop, Slovo Gate, Mtheleli stop, Koyana stop, Mjulwa stop, Maqondana stop, Circle stop back to town (pick up passengers)
- 7.1.1.5 Siwalala Taxi Rank (Origin), Rustenburg (Destination) ecbrcortd035(30014I12059J10046724)From Umtata main taxi rank along R61 to Engcobo join the route to Elliot, Barkley East, Aliwal North bypass Bloemfontein join N1 and later R30 to Rustenburg (no passengers to be picked up en route)
- 7.1.1.5 Siwalala Taxi Rank (Origin), Johannesburg Other (Johannesburg South) (Destination) ecbrcortd034(30014I12059J10046723)From Umtata main taxi rank along R61 to Engcobo, Queenstown, Aliwal North, via Bloemfontein, join N1 to Johannesburg. (no passengers to be picked up en route)
- 7.1.1.5 Siwalala Taxi Rank (Origin), Umzimkulu (Destination) ecbrcortd033(30014l3100LL10046722)From Umtata main taxi rank along N2 and turn left at Weza to Umzimkhulu and return (no passengers to be picked up en route)
- 7.1.1.5 Siwalala Taxi Rank (Origin), Matatiele (Destination) ecbrcortd032(30014l2100D510046721)From Umtata main taxi rank along N2 and turn left to join R56 to Matatiele and return (no passengers to be picked up en route)
- 7.1.1.5 Siwalala Taxi Rank (Origin), Bizana (Destination) ecbrcortd031(30014l31001F10046720)From Umtata main taxi rank along N2 turn right at Phakade Junction towards Magusheni and turn left at Magusheni to Bizana and return (no passengers to be picked up en route)
- 7.1.1.5 Siwalala Taxi Rank (Origin), Mount Frere (Destination) ecbrcortd030(30014l3100O310046719)From Umtata main taxi rank along Nr to Mount Frere and return (no passengers to be picked up en route)
- 7.1.1.5 Umtata (Origin), Libode (Destination) ecbrcortd025(3100Ll3100BW10046709)From Umtata Circus Triangle rank along R61 to Libode and Ntlaza Hospital and return
- 7.1.1.5 Siwalala Taxi Rank (Origin), Mqanduli (Destination) ecbrcortd024(30014l3100EK00046708)From Umtata main taxi rank along N2 to Idutywa and turn left at Viedgesville to Mqanduli and return
- 7.1.1.5 Siwalala Taxi Rank (Origin), Idutywa (Destination) ecbrcortd027(30014l31008B10046715)From Umtata Main Taxi Rank along N2 to Idutywa and return. (no passengers to be picked up en route)
- 7.1.1.5 Umtata (Origin), Port St Johns (Destination) ecbrcortd026(3100Ll3100HF10046714)From Umtata Circus Triangle Rank along R61 to Port St. Johns and return
- 7.1.1.6 Siwalala Taxi Rank (Origin), Engcobo (Destination) ecbrcortd029(30014l31005D10046718)From Umtata Main Taxi Rank to Engcobo Taxi Rank and return (no passengers to be picked up en route)
- 7.1.1.6 Siwalala Taxi Rank (Origin), Butterworth (Destination) ecbrcortd028(30014l31002F10046716)From Umtata Main Taxi Rank along N2 to Butterworth and return (no passengers to be picked up en route)
- 7.1.1.6 Siwalala Taxi Rank (Origin), Umtata NU (King Sabata Dalindyebo Rural) (Destination) ecbrcortd023(30014l3202US00046706)From Umtata main Taxi Rank to locations along N2 to Sibangweni, Maqanyeni, Gotyibeni, Lurasini, Bafazi, Mhlakulo, Tankini and Jojweni and back to Umtata main Taxi Rank
- 7.1.1.6 Siwalala Taxi Rank (Origin), Siwalala Taxi Rank (Destination) ecbrcortd022(30014l30014l00046705)From Umtata Main Taxi Rank to any point within Umtata and return back to main rank

- 7.1.1.6 Siwalala Taxi Rank (Origin), Cape Town CBD (City of Cape Town) (Destination) ecbrcortd018(30014I4209SS10046674)From Umtata Taxi Rank join R61 to Engcobo, Cofimvaba, Queenstown turn left join R61 to Tarkastad, Cradock, Graaff Reinet, via Aberdeen, Beaufort West turn left join in Lower Ramra, Laingsburg, Touws River, Worcester, Paarl to Cape Town and return
- 7.1.1.6 Siwalala Taxi Rank (Origin), Cape Town CBD (City of Cape Town) (Destination) ecbrcortd017(30014l4209SS10046673)From Umtata Taxi Rank along N2 join R63 Komga, King William's Town, join N2 Peddie, Grahamstown to Port Elizabeth, Humansdorp, Plettenberg Bay, Knysna, George, Mossel Bay, Riversdale, Swellendam, Strank to Cape Town and return

1) AOECORTL988	49 2) NOMVELWANO ROSEBELLA KAYISI	3) P.O BOX 676, MQANDULI, MQANDULI, 5080 Mqanduli
	6504010779085	Taxi Association
<ol><li>not available</li></ol>	New OL	5) 1 x 15 (Seating)
6)		Gazette Number: ORT064NAT (06 Oct 2014)

- 7.1.1.1. Mqanduli (Origin), Johannesburg Other (Johannesburg South) (Destination) ecbrcortd294(3100EK12059J10047853)From Mqanduli Taxi rank, join N2 to Umzimkhulu via Pietermaritzburg to Johannesburg and return.
- 7.1.1.2. Mqanduli Taxi Rank (Origin), Rustenburg Taxi Rank(Rustenburg) (Destination) ecbrcortd0656(3001EM6000YJ10192924)From Mqanduli taxi rank to Rustenburg, along R311 towards Mthatha join R61 towards Ngcobo, Cala join R56 towards Elliot, join R58 towards Barkley East, Lady Grey, Alwal North, Rouxville, Smithfield, Reddersburg, Bloemfontein, join N1 towards Kroonstad, Koppies, Heilbron, Vredefort, Parys, Sasolberg,Vanderbilpark,Vereeniging, Foscherville, Carltonville, Evaton or take off-ramp towards Brandfort, Theunneyson, Virginia, Welkom, Oddendalsrus, Bergersdal, Bothaville, Orkney, Klerksdorp, or towards Sterkspruit, Zastron join R28 towards Wepenaar, Hobhouse, Ladybrandt, Ficksburg, Fouriesburg, Clokolan, Senekal, Bethlehem, Waden, Villiers, Vrede, Standerton, Secunda, Devon or Nigel, Heilbron, Koppies, Springs, Germiston, Johannesburg, Krugersdorp, Rustenburg mines to Rustenburg taxi rank and return either way.
- 7.1.1.3. Mqanduli (Origin), Klerksdorp Taxi Rank(Klerksdorp) (Destination) ecbrcortd610(3100EK6000XZ10143105)From Mqanduli taxi rank to Rustenburg taking N2 towards Mthatha turn left near Ultra City join R61 towards Ngcobo, turn right towards Cala join R56 towards Elliot, join R58 towards Barkley East pass Lady Grey turn right join R392 towards Sterkspruit join R726 towards Zastron join R26 towards Weppenaar, Dewetsdorp, Winburg, Tenneyson, Welkom, Oddendal, Beggersdal, Carlton ville, Bothaville, Orkney, Klerksdorp, Derby ONLY off-loading WITHOUT loading passengers on designated areas or taxi/bus stops and return the same route backwards.
- 7.1.1.4. Mqanduli (Origin), Rustenburg (Rustenburg) (Destination) ecbrcortd656(3100EK6204YI10148140)From authorized Mqanduli Taxi Rank to Rustenburg, along R311 join N2 towards Mthatha, join R61 towards Ngcobo, turn right towards Cala join R56 towards Elliot, turn left join R58 towards Barkley East, Lady Grey, Alwal North, join N6 towards Rouxville, Smthfield, Reddersburg, towards Bloemfontein, join N1 take off-ramp towards Brandfort, Theunneyson, Viginia, Welkom, Oddendal, Bergersdal, Bothaville, Orkney, Klerksdorp, Derby, Swartklip to Rustenburg and return the same route (dropping without loading en-route, both directions)
- 7.1.1.5. Mqanduli (Origin), Mqanduli AA (Mqanduli) (Destination) ecbrcortd051(3100EK3202W700046745)From Mqanduli taxi rank to Zitulele Hospital
- 7.1.1.6. Mqanduli (Origin), Coffee Bay (King Sabata Dalindyebo Rural) (Destination) ecbrcortd049(3100EK320AHS00046740)From Mqanduli Taxi Rank to Coffee Bay
- 7.1.1.7. Mqanduli (Origin), Hole in the Wall (King Sabata Dalindyebo Rural) (Destination) ecbrcortd050(3100EK320AHV00046744)From Mqanduli taxi rank to Hole in the Wall
- 7.1.1.8. Mganduli (Origin), Umtata (Destination) ecbrcortd053(3100EK3100Ll00046748)From Mganduli taxi rank to Mthatha
- 7.1.1.9. Mqanduli (Origin), Elliotdale AA (Mbhashe Rural) (Destination) ecbrcortd052(3100EK3202VS10046746)From Mqanduli Taxi rank to Elliotdale
- 7.1.1.1 Mqanduli (Origin), Nyanga Junction (City of Cape Town) (Stopping Point 1), Nyanga Junction rank (Destination) ecbrcortd063(3100EK4000QU10046765)From Mqanduli taxi rank,join N2 towards Mthatha turn left near Ultra City garage join R61 towards Ngcobo, pass Cofimvaba towards Queenstown, Tarkastad, Cradock, Graaff Reinet, Beaufort West, Lainsburg, Tousrivier, pass Worcester, towards the tunnel, Paarl to Cape Town Nyanga Junction Rank, ONLY dropping on designated areas or taxi/bus stops WITHOUT loading,passengers enrote and return the same route backwards.
- 7.1.1.1 Mqanduli (Origin), Mkhathazo AA (Mbhashe Rural) (Destination) ecbrcortd055(3100EK3204OE10046752)From

Mganduli taxi rank to Mpame and Mkathazo

- 7.1.1.1 Mqanduli (Origin), Madondile (Mbhashe Rural) (Destination) ecbrcortd054(3100EK320AHW10046750)From Mqanduli taxi rank to Darabe and Madondile
- 7.1.1.1 Mqanduli (Origin), Empindweni (King Sabata Dalindyebo Rural) (Destination) ecbrcortd057(3100EK320AHX00046756)From Mqanduli taxi rank to Empindweni
- 7.1.1.1 Umtata (Origin), Mxambule (King Sabata Dalindyebo Rural) (Destination) ecbrcortd058(3100Ll320AHY00046759)From Mqanduli taxi rank to Mxambule
- 7.1.1.1 Mqanduli (Origin), Umtata (Destination) ecbrcortd056(3100EK3100Ll00046753)From Mqanduli taxi rank to Mthatha via Qokolweni
- 7.1.1.1 Mqanduli (Origin), Mqanduli (Destination) ecbrcortd059(3100EK3100EK00046760)From Mqanduli Taxi rank to Macosa Location
- 7.1.1.1 Mqanduli (Origin), Johannesburg Other (Johannesburg South) (Destination) ecbrcortd060(3100EK12059J10046761)From Mqanduli taxi rank, join N2 towards Mthatha turn left near Ultra City join R61 towards Engcobo, pass Cofimvaba towards Queenstown, Jamestown, Aliwal North, Rouxville, Smithfield, Reddersburg,Bloemfontein join N1 towards Kroonstad take off-ramp towards Brandford, Tennyson, Virginia, Welkom, Oddendaal, Beggersdal, Bothaville, Orkney, Klerksdorp, Derby, Carltonville to Johannesburg taxi rank ONLY off-loading WITHOUT loading enroute to destination and return the same route backwards.
- 7.1.1.1 Mqanduli (Origin), Durban CBD (Durban Metro) (Destination) ecbrcortd061(3100EK2206LS10046762)From Mqanduli taxi rank to Umtata, join N2 towards Umtata, Qumbu, Mt. Frere, Kokstad join R56 towards Mzimkhulu, pass Ixopo, Richmond,towards Pietermaritzburg, join N3 to Durban ONLY off-loading WITHOUT loading on designated areas or taxi/bus stops and return the same route backwards.
- 7.1.1.1 Mqanduli (Origin), Cape Town CBD (City of Cape Town) (Destination) ecbrcortd062(3100EK4209SS10046763)From Mqanduli taxi rank, join N2 towards Dutywa, Butterworth, join R63 towards Komga, Bisho, King William's Town,join N2 towards Peddie, Grahamstown, Port Elizabeth,Plattenberg Bay,Knaysna, George, Mossel Bay, Caledon, Grabow, Hermans to authorized rank in Cape Town ONLY dropping WITHOUT loading passengers on designated areas enrote to the destination and return the same route.

1) AOECORTL98855 2) ZILINDILE, WILLIAM XHOTYANA	3) P.O BOX 14, ELLIOTDALE, ELLIOTDALE, 5080
7103037218083	Elliotdale Taxi Association
4) not available New OL	5) 1 x 15 (Seating)
6)	Gazette Number: ORT064NAT (06 Oct 2014)

7.1.) Proposed List of Routes

- 7.1.1.1. Elliotdale AA (Mbhashe Rural) (Origin), Idutywa (Destination) ecbrcad124(3202VS31008B00044890)From Elliotdale Rank, along unmarked road to N2, along N2 to Idutywa Rank and return.
- 7.1.1.2. Elliotdale AA (Mbhashe Rural) (Origin), Siwalala Taxi Rank (Destination) ecbrcad125(3202VS30014I10044891)From Elliotdale Rank, along unmarked road to N2, along N2 to authorized Umtata Rank and return.
- 7.1.1.3. Elliotdale AA (Mbhashe Rural) (Origin), Cape Town Taxi Rank(Cape Town) (Destination) ecbrcad126(3202VS4000WB10044892)From Elliotdale Rank, along unmarked road to N2, along N2 to Komga, along R63 to King Williams Town, along N2 via Port Elizabeth and Somerset West to authorized Cape Town Rank and return.
- 7.1.1.4. Elliotdale AA (Mbhashe Rural) (Origin), Cape Town Taxi Rank(Cape Town) (Destination) ecbrcad127(3202VS4000WB10044893)From Elliotdale Rank, along unmarked road to N2, along N2 to Butterworth, join R409 via Nqamakwe, join R61, along N6 to Queenstown, join R61 via Cradock, join N9 to Aberdeen, join R61 to Beaufort West, along N1 through Laingsburg and Paarl to authorized Cape Town Rank and return.
- 7.1.1.5. Elliotdale AA (Mbhashe Rural) (Origin), Villiers (Destination) ecbrcad128(3202VS7100AX10044894)From Elliotdale Rank, along unmarked road to N2, along N2 via Idutywa to Butterworth, along Nqamakwe Road, right along R61 to Engcobo, along road via Cala Pass to Elliot, along R58 via Barkly East and Lady Grey, along R392 via Sterkspruit, along R726 via Zastron, along R26 via Wepener, Hobhouse, Lady Brand to Clocolan, along R708 to Marquard, along R707 to Senekal, along R720 via Steynsrus, along R34 to Heilbron, along R26 via Frankfort to Villiers Rank and return.
- 7.1.1.6. Elliotdale AA (Mbhashe Rural) (Origin), Welkom (Destination) ecbrcad129(3202VS7100MF10044896)From Elliotdale Rank, along unmarked road to N2, along N2 via Idutywa to Butterworth, join R409 via Nqamakwe, along R61, along N6 to Bloemfontein, along R30 to authorized Welkom Rank and return.

- 7.1.1.7. Elliotdale AA (Mbhashe Rural) (Origin), Rustenburg (Destination) ecbrcad130(3202VS6100IN10044898)From Elliotdale Rank, along unmarked road to N2, along N2 via Idutywa to Butterworth, join R409 via Ngamakwe, along R61, along N6 to Bloemfontein, along R30 via Klerksdorp to authorized Rustenburg Rank and return.
- 7.1.1.8. Elliotdale (Origin), Cape Town Taxi Rank(Cape Town) (Destination) ecbrcad1231(3100554000WB10201524)From Elliotdale Taxi Rank along unmarked road join N2 via Idutywa, Butterworth, East London, join R72 via Port Alfred, Alexandria, or take R63 via Komga, Bisho, King William's Town, Peddie, Grahamstown, Port Elizabeth, Humansdortp, Plettenbergbay, Knysna, Wilderness, George, Mosselbay, Albertina, Riversdale, Heidelberg, Swellendam, Riversonderend, Caledon, Botrivier, Grabouw, Strand, Somerset West, Khayelitsha, or via Hermanus along R320 or along N2 join R60 via Ashton, Robertson, Worcester, or along R43 via Villersdorp, or towards Alice, Fort Beaufort, Adelaide, Bedford, Cookhouse, Somerset East, Pearston, Graaff-Reinet, join N9 via Aberdeen, join R61 via Beaufort West, Laingsburg, Touws River, Worcester, Paarl, Bellville, or towards Ndabakazi Junction, join R409 via Ngqamakwe, Tsomo, join R61 via Queenstown, Tarkastad, Cradock, join N10 take R61 and join N9 towards Graaff-Reinet to Cape Town and return either way on the same route.
- 7.1.1.9. Elliotdale (Origin), Johannesburg Taxi Rank (Destination) ecbrcad1232(3100551000Z310201525)From Elliotdale Taxi Rank along unmarked road, join N2 via Umtata, Mount Frere, Kokstad, join R617 via Franklin, Underberg, Bulwer, join N3 via Howick, Mooi River, Escourt, Van Renen, Harrismith, Warden, Villiers, or join R393 towards Elliot via Barkly East, along R58 turn off R392 towards Sterkspruit, join R726 towards N1 join N5 via Winburg, Senekal or join R61 via Cofimvaba, Queenstown, join N6 via Jamestown, Aliwal North, Rouxville, Smithfield, Redersburg, Bloemfontein, join N1 via Kroonstad, or join R30 via Bradford, Theunissen, Virginia, Welkom, Odendaalsrus, Bothaville, Orkney, Klerksdorp, Ventersdorp, Derby, Rustenburg, join R510 towards Northam, join N12 or via Potchefstroom, join R26 via Zastron, Wepener, Hobhouse, join N8 towards Lady Brand, via Bethlehem, join R714 towards Warden along N3 join R103 towards Vrede join R546 via Standerton, Secunda to Johannesburg Taxi Rank and return either way.
- Elliotdale AA (Mbhashe Rural) (Origin), Johannesburg Taxi Rank (Destination) -7.1.1.1 ecbrcad131 (3202VS1000Z310044899) From Elliotdale Rank, along unmarked road to N2, along N2 via Idutywa to Butterworth, join R409 via Ngamakwe, along R61, along N6 to Bloemfontein, along N1 via Kroonstad to authorized Johannesburg Rank and return.
- 7.1.1.1 Elliotdale AA (Mbhashe Rural) (Origin), Johannesburg Taxi Rank (Destination) ecbrcad132(3202VS1000Z310044901)From Elliotdale Rank, along unmarked road to N2, along N2 via Idutywa to Butterworth, along Ngamakwe Road, right along R61 to Engcobo, along road via Cala Pass to Elliot, along R58 via Barkly East and Lady Grey, along R392 via Sterkspruit, along R726 via Zastron, along R26 via Wepener, Hobhouse, Lady Brand to Clocolan, along R708 to Marquard, along R707 to Senekal, along R720 via Steynsrus, along R34 to Heilbron, along R26 via Frankfort to N3, along N3 to authorized Johannesburg Rank and return.
- Elliotdale (Origin), Pretorius & Van Der Waldt (Pretorius & Van Der Waldt) (Destination) -7.1.1.1 ecbrcad133(3100551000L810044905)From Elliotdale Rank, along unmarked road to N2, along N2 to Butterworth, join R409 via Ngamakwe Road, along R61, along N6 to Bloemfontein, along N1 via Kroonstad and Johannesburg to authorized Pretoria Rank and return.
- Elliotdale AA (Mbhashe Rural) (Origin), Mbhashe Rural (Destination) ecbrcad123a(3202VS3100DA00162780)From 7.1.1.1 Elliotdale Rank to Locations within the Mbashe/King Sabata Dalindyebo Municipal area and return.

1) AOECORTL9885	56 2) MKHUS	LI XONYIWE 7801106375086 3) P.O BOX 37, MQANDULI, MQANDULI, 5080 Mqanduli
		Taxi Association
<ol><li>not available</li></ol>	New OL	5) 1 x 13 (Seating)

4) not available

6)

7.1.) Proposed List of Routes

- 7.1.1.) Minibus taxi-type service
- 7.1.1.1. Mqanduli (Origin), Nyanga Junction (City of Cape Town) (Stopping Point 1), Nyanga Junction rank (Destination) ecbrcortd063(3100EK4000QU10046765)From Mganduli taxi rank, join N2 towards Mthatha turn left near Ultra City garage join R61 towards Ngcobo, pass Cofimvaba towards Queenstown, Tarkastad, Cradock, Graaff Reinet, Beaufort West, Lainsburg, Tousrivier, pass Worcester, towards the tunnel, Paarl to Cape Town Nyanga Junction Rank, ONLY dropping on designated areas or taxi/bus stops WITHOUT loading, passengers enrote and return the same route backwards.

Gazette Number: ORT064NAT (06 Oct 2014)

- 7.1.1.2. Mqanduli (Origin), Cape Town CBD (City of Cape Town) (Destination) ecbrcortd062(3100EK4209SS10046763)From Mqanduli taxi rank, join N2 towards Dutywa, Butterworth, join R63 towards Komga, Bisho, King William's Town,join N2 towards Peddie, Grahamstown, Port Elizabeth, Plattenberg Bay, Knaysna, George, Mossel Bay, Caledon, Grabow, Hermans to authorized rank in Cape Town ONLY dropping WITHOUT loading passengers on designated areas enrote to the destination and return the same route.
- 7.1.1.3. Mqanduli (Origin), Durban CBD (Durban Metro) (Destination) ecbrcortd061(3100EK2206LS10046762)From Mqanduli taxi rank to Umtata, join N2 towards Umtata, Qumbu, Mt. Frere, Kokstad join R56 towards Mzimkhulu, pass Ixopo, Richmond, towards Pietermaritzburg, join N3 to Durban ONLY off-loading WITHOUT loading on designated areas or

70

taxi/bus stops and return the same route backwards.

- 7.1.1.4. Mganduli (Origin), Johannesburg Other (Johannesburg South) (Destination) -
- ecbrcortd060(3100EK12059J10046761) From Mqanduli taxi rank, join N2 towards Mthatha turn left near Ultra City join R61 towards Engcobo, pass Cofimvaba towards Queenstown, Jamestown, Aliwal North, Rouxville, Smithfield, Reddersburg,Bloemfontein join N1 towards Kroonstad take off-ramp towards Brandford, Tennyson, Virginia, Welkom, Oddendaal, Beggersdal, Bothaville, Orkney, Klerksdorp, Derby, Carltonville to Johannesburg taxi rank ONLY off-loading WITHOUT loading enroute to destination and return the same route backwards.
- 7.1.1.5. Mqanduli (Origin), Mqanduli (Destination) ecbrcortd059(3100EK3100EK00046760)From Mqanduli Taxi rank to Macosa Location
- 7.1.1.6. Umtata (Origin), Mxambule (King Sabata Dalindyebo Rural) (Destination) ecbrcortd058(3100Ll320AHY00046759)From Mqanduli taxi rank to Mxambule
- 7.1.1.7. Mqanduli (Origin), Umtata (Destination) ecbrcortd056(3100EK3100Ll00046753)From Mqanduli taxi rank to Mthatha via Qokolweni
- 7.1.1.8. Mqanduli (Origin), Empindweni (King Sabata Dalindyebo Rural) (Destination) ecbrcortd057(3100EK320AHX00046756)From Mqanduli taxi rank to Empindweni
- 7.1.1.9. Mqanduli (Origin), Madondile (Mbhashe Rural) (Destination) ecbrcortd054(3100EK320AHW10046750)From Mqanduli taxi rank to Darabe and Madondile
- 7.1.1.1 Mqanduli (Origin), Mkhathazo AA (Mbhashe Rural) (Destination) ecbrcortd055(3100EK3204OE10046752)From Mqanduli taxi rank to Mpame and Mkathazo
- 7.1.1.1 Mqanduli (Origin), Elliotdale AA (Mbhashe Rural) (Destination) ecbrcortd052(3100EK3202VS10046746)From Mqanduli Taxi rank to Elliotdale
- 7.1.1.1 Mqanduli (Origin), Umtata (Destination) ecbrcortd053(3100EK3100Ll00046748) From Mqanduli taxi rank to Mthatha
- 7.1.1.1 Mqanduli (Origin), Hole in the Wall (King Sabata Dalindyebo Rural) (Destination) ecbrcortd050(3100EK320AHV00046744)From Mqanduli taxi rank to Hole in the Wall
- 7.1.1.1 Mqanduli (Origin), Mqanduli AA (Mqanduli) (Destination) ecbrcortd051(3100EK3202W700046745)From Mqanduli taxi rank to Zitulele Hospital
- 7.1.1.1 Mqanduli (Origin), Rustenburg (Rustenburg) (Destination) ecbrcortd656(3100EK6204YI10148140)From authorized Mqanduli Taxi Rank to Rustenburg, along R311 join N2 towards Mthatha, join R61 towards Ngcobo, turn right towards Cala join R56 towards Elliot, turn left join R58 towards Barkley East, Lady Grey, Alwal North, join N6 towards Rouxville, Smthfield, Reddersburg, towards Bloemfontein, join N1 take off-ramp towards Brandfort, Theunneyson, Viginia, Welkom, Oddendal, Bergersdal, Bothaville, Orkney, Klerksdorp, Derby, Swartklip to Rustenburg and return the same route (dropping without loading en-route, both directions)
- 7.1.1.1 Mqanduli (Origin), Coffee Bay (King Sabata Dalindyebo Rural) (Destination) ecbrcortd049(3100EK320AHS00046740)From Mqanduli Taxi Rank to Coffee Bay
- 7.1.1.1 Mqanduli (Origin), Johannesburg Other (Johannesburg South) (Destination) ecbrcortd294(3100EK12059J10047853)From Mqanduli Taxi rank, join N2 to Umzimkhulu via Pietermaritzburg to Johannesburg and return.
- 7.1.1.1 Mqanduli (Origin), Klerksdorp Taxi Rank(Klerksdorp) (Destination) ecbrcortd610(3100EK6000XZ10143105)From Mqanduli taxi rank to Rustenburg taking N2 towards Mthatha turn left near Ultra City join R61 towards Ngcobo, turn right towards Cala join R56 towards Elliot, join R58 towards Barkley East pass Lady Grey turn right join R392 towards Sterkspruit join R726 towards Zastron join R26 towards Weppenaar, Dewetsdorp, Winburg, Tenneyson, Welkom, Oddendal, Beggersdal, Carlton ville, Bothaville, Orkney, Klerksdorp, Derby ONLY off-loading WITHOUT loading passengers on designated areas or taxi/bus stops and return the same route backwards.
- 7.1.1.1 Mqanduli Taxi Rank (Origin), Rustenburg Taxi Rank(Rustenburg) (Destination) ecbrcortd0656(3001EM6000YJ10192924)From Mqanduli taxi rank to Rustenburg, along R311 towards Mthatha join R61 towards Ngcobo, Cala join R56 towards Elliot, join R58 towards Barkley East, Lady Grey, Alwal North, Rouxville, Smithfield, Reddersburg, Bloemfontein, join N1 towards Kroonstad, Koppies, Heilbron, Vredefort, Parys, Sasolberg,Vanderbijlpark,Vereeniging, Foscherville, Carltonville, Evaton or take off-ramp towards Brandfort, Theunneyson, Virginia, Welkom, Oddendalsrus, Bergersdal, Bothaville, Orkney, Klerksdorp, or towards Sterkspruit, Zastron join R28 towards Wepenaar, Hobhouse, Ladybrandt, Ficksburg, Fouriesburg, Clokolan, Senekal, Bethlehem, Waden, Villiers, Vrede, Standerton, Secunda, Devon or Nigel, Heilbron, Koppies, Springs, Germiston, Johannesburg, Krugersdorp, Rustenburg mines to Rustenburg taxi rank and return either way.

1) AOECORTL98859 2) M. TWALIKULU 7112210676082	<ol> <li>P.O. BOX 37, MQANDULI, MQANDULI, 5080 Mqanduli Taxi Association</li> </ol>
<ul><li>4) not available New OL</li><li>6)</li></ul>	5) 1 x 15 (Seating) Gazette Number: ORT064NAT (06 Oct 2014)

7.1.1.) Minibus taxi-type service

- 7.1.1.1. Mqanduli Taxi Rank (Origin), Rustenburg Taxi Rank(Rustenburg) (Destination) ecbrcortd0656(3001EM6000YJ10192924)From Mqanduli taxi rank to Rustenburg, along R311 towards Mthatha join R61 towards Ngcobo, Cala join R56 towards Elliot, join R58 towards Barkley East, Lady Grey, Alwal North, Rouxville, Smithfield, Reddersburg, Bloemfontein, join N1 towards Kroonstad, Koppies, Heilbron, Vredefort, Parys, Sasolberg,Vanderbijlpark,Vereeniging, Foscherville, Carltonville, Evaton or take off-ramp towards Brandfort, Theunneyson, Virginia, Welkom, Oddendalsrus, Bergersdal, Bothaville, Orkney, Klerksdorp, or towards Sterkspruit, Zastron join R28 towards Wepenaar, Hobhouse, Ladybrandt, Ficksburg, Fouriesburg, Clokolan, Senekal, Bethlehem, Waden, Villiers, Vrede, Standerton, Secunda, Devon or Nigel, Heilbron, Koppies, Springs, Germiston, Johannesburg, Krugersdorp, Rustenburg mines to Rustenburg taxi rank and return either way.
- 7.1.1.2. Mqanduli (Origin), Klerksdorp Taxi Rank(Klerksdorp) (Destination) ecbrcortd610(3100EK6000XZ10143105)From Mqanduli taxi rank to Rustenburg taking N2 towards Mthatha turn left near Ultra City join R61 towards Ngcobo, turn right towards Cala join R56 towards Elliot, join R58 towards Barkley East pass Lady Grey turn right join R392 towards Sterkspruit join R726 towards Zastron join R26 towards Weppenaar, Dewetsdorp, Winburg, Tenneyson, Welkom, Oddendal, Beggersdal, Carlton ville, Bothaville, Orkney, Klerksdorp, Derby ONLY off-loading WITHOUT loading passengers on designated areas or taxi/bus stops and return the same route backwards.
- 7.1.1.3. Mqanduli (Origin), Coffee Bay (King Sabata Dalindyebo Rural) (Destination) ecbrcortd049(3100EK320AHS00046740)From Mqanduli Taxi Rank to Coffee Bay
- 7.1.1.4. Mqanduli (Origin), Rustenburg (Rustenburg) (Destination) ecbrcortd656(3100EK6204YI10148140)From authorized Mqanduli Taxi Rank to Rustenburg, along R311 join N2 towards Mthatha, join R61 towards Ngcobo, turn right towards Cala join R56 towards Elliot, turn left join R58 towards Barkley East, Lady Grey, Alwal North, join N6 towards Rouxville, Smthfield, Reddersburg, towards Bloemfontein, join N1 take off-ramp towards Brandfort, Theunneyson, Viginia, Welkom, Oddendal, Bergersdal,Bothaville, Orkney, Klerksdorp, Derby, Swartklip to Rustenburg and return the same route (dropping without loading en-route, both directions)
- 7.1.1.5. Mqanduli (Origin), Johannesburg Other (Johannesburg South) (Destination) ecbrcortd294(3100EK12059J10047853)From Mqanduli Taxi rank, join N2 to Umzimkhulu via Pietermaritzburg to Johannesburg and return.
- 7.1.1.6. Mqanduli (Origin), Mqanduli AA (Mqanduli) (Destination) ecbrcortd051(3100EK3202W700046745)From Mqanduli taxi rank to Zitulele Hospital
- 7.1.1.7. Mqanduli (Origin), Hole in the Wall (King Sabata Dalindyebo Rural) (Destination) ecbrcortd050(3100EK320AHV00046744)From Mqanduli taxi rank to Hole in the Wall
- 7.1.1.8. Mganduli (Origin), Umtata (Destination) ecbrcortd053(3100EK3100Ll00046748)From Mganduli taxi rank to Mthatha
- 7.1.1.9. Mqanduli (Origin), Elliotdale AA (Mbhashe Rural) (Destination) ecbrcortd052(3100EK3202VS10046746)From Mqanduli Taxi rank to Elliotdale
- 7.1.1.1 Mqanduli (Origin), Mkhathazo AA (Mbhashe Rural) (Destination) ecbrcortd055(3100EK3204OE10046752)From Mqanduli taxi rank to Mpame and Mkathazo
- 7.1.1.1 Mqanduli (Origin), Madondile (Mbhashe Rural) (Destination) ecbrcortd054(3100EK320AHW10046750)From Mqanduli taxi rank to Darabe and Madondile
- 7.1.1.1 Mqanduli (Origin), Empindweni (King Sabata Dalindyebo Rural) (Destination) ecbrcortd057(3100EK320AHX00046756)From Mqanduli taxi rank to Empindweni
- 7.1.1.1 Mqanduli (Origin), Umtata (Destination) ecbrcortd056(3100EK3100Ll00046753)From Mqanduli taxi rank to Mthatha via Qokolweni
- 7.1.1.1 Mqanduli (Origin), Mqanduli (Destination) ecbrcortd059(3100EK3100EK00046760)From Mqanduli Taxi rank to Macosa Location
- 7.1.1.1 Umtata (Origin), Mxambule (King Sabata Dalindyebo Rural) (Destination) ecbrcortd058(3100Ll320AHY00046759)From Mqanduli taxi rank to Mxambule

- 7.1.1.1 Mqanduli (Origin), Johannesburg Other (Johannesburg South) (Destination) ecbrcortd060(3100EK12059J10046761)From Mqanduli taxi rank, join N2 towards Mthatha turn left near Ultra City join R61 towards Engcobo, pass Cofimvaba towards Queenstown, Jamestown, Aliwal North, Rouxville, Smithfield, Reddersburg,Bloemfontein join N1 towards Kroonstad take off-ramp towards Brandford, Tennyson, Virginia, Welkom, Oddendaal, Beggersdal, Bothaville, Orkney, Klerksdorp, Derby, Carltonville to Johannesburg taxi rank ONLY off-loading WITHOUT loading enroute to destination and return the same route backwards.
- 7.1.1.1 Mqanduli (Origin), Durban CBD (Durban Metro) (Destination) ecbrcortd061(3100EK2206LS10046762)From Mqanduli taxi rank to Umtata, join N2 towards Umtata, Qumbu, Mt. Frere, Kokstad join R56 towards Mzimkhulu, pass Ixopo, Richmond,towards Pietermaritzburg, join N3 to Durban ONLY off-loading WITHOUT loading on designated areas or taxi/bus stops and return the same route backwards.
- 7.1.1.1 Mqanduli (Origin), Nyanga Junction (City of Cape Town) (Stopping Point 1), Nyanga Junction rank (Destination) ecbrcortd063(3100EK4000QU10046765)From Mqanduli taxi rank,join N2 towards Mthatha turn left near Ultra City garage join R61 towards Ngcobo, pass Cofimvaba towards Queenstown, Tarkastad, Cradock, Graaff Reinet, Beaufort West, Lainsburg, Tousrivier, pass Worcester, towards the tunnel, Paarl to Cape Town Nyanga Junction Rank, ONLY dropping on designated areas or taxi/bus stops WITHOUT loading,passengers enrote and return the same route backwards.
- 7.1.1.1 Mqanduli (Origin), Cape Town CBD (City of Cape Town) (Destination) ecbrcortd062(3100EK4209SS10046763)From Mqanduli taxi rank, join N2 towards Dutywa, Butterworth, join R63 towards Komga, Bisho, King William's Town,join N2 towards Peddie, Grahamstown, Port Elizabeth,Plattenberg Bay,Knaysna, George, Mossel Bay, Caledon, Grabow, Hermans to authorized rank in Cape Town ONLY dropping WITHOUT loading passengers on designated areas enrote to the destination and return the same route.

1) AOECORTL98860 2) FUZILE MHLABA 7912035632081	<ol> <li>MNCWASA F, P.O.BOX 74, MQANDULI, MQANDULI, 5080 Mganduli Taxi Association</li> </ol>
4) not available New OL	5) 1 x 15 (Seating)
6)	Gazette Number: ORT064NAT (06 Oct 2014)

- 7.1.1.1. Mqanduli (Origin), Nyanga Junction (City of Cape Town) (Stopping Point 1), Nyanga Junction rank (Destination) ecbrcortd063(3100EK4000QU10046765)From Mqanduli taxi rank,join N2 towards Mthatha turn left near Ultra City garage join R61 towards Ngcobo, pass Cofimvaba towards Queenstown, Tarkastad, Cradock, Graaff Reinet, Beaufort West, Lainsburg, Tousrivier, pass Worcester, towards the tunnel, Paarl to Cape Town Nyanga Junction Rank, ONLY dropping on designated areas or taxi/bus stops WITHOUT loading,passengers enrote and return the same route backwards.
- 7.1.1.2. Mqanduli (Origin), Durban CBD (Durban Metro) (Destination) ecbrcortd061(3100EK2206LS10046762)From Mqanduli taxi rank to Umtata, join N2 towards Umtata, Qumbu, Mt. Frere, Kokstad join R56 towards Mzimkhulu, pass Ixopo, Richmond,towards Pietermaritzburg, join N3 to Durban ONLY off-loading WITHOUT loading on designated areas or taxi/bus stops and return the same route backwards.
- 7.1.1.3. Mqanduli (Origin), Cape Town CBD (City of Cape Town) (Destination) ecbrcortd062(3100EK4209SS10046763)From Mqanduli taxi rank, join N2 towards Dutywa, Butterworth, join R63 towards Komga, Bisho, King William's Town,join N2 towards Peddie, Grahamstown, Port Elizabeth,Plattenberg Bay,Knaysna, George, Mossel Bay, Caledon, Grabow, Hermans to authorized rank in Cape Town ONLY dropping WITHOUT loading passengers on designated areas enrote to the destination and return the same route.
- 7.1.1.4. Mqanduli (Origin), Johannesburg Other (Johannesburg South) (Destination) ecbrcortd060(3100EK12059J10046761)From Mqanduli taxi rank, join N2 towards Mthatha turn left near Ultra City join R61 towards Engcobo, pass Cofimvaba towards Queenstown, Jamestown, Aliwal North, Rouxville, Smithfield, Reddersburg,Bloemfontein join N1 towards Kroonstad take off-ramp towards Brandford, Tennyson, Virginia, Welkom, Oddendaal, Beggersdal, Bothaville, Orkney, Klerksdorp, Derby, Carltonville to Johannesburg taxi rank ONLY off-loading WITHOUT loading enroute to destination and return the same route backwards.
- 7.1.1.5. Mqanduli (Origin), Mqanduli (Destination) ecbrcortd059(3100EK3100EK00046760)From Mqanduli Taxi rank to Macosa Location
- 7.1.1.6. Umtata (Origin), Mxambule (King Sabata Dalindyebo Rural) (Destination) ecbrcortd058(3100Ll320AHY00046759)From Mqanduli taxi rank to Mxambule
- 7.1.1.7. Mqanduli (Origin), Umtata (Destination) ecbrcortd056(3100EK3100Ll00046753)From Mqanduli taxi rank to Mthatha via Qokolweni
- 7.1.1.8. Mqanduli (Origin), Empindweni (King Sabata Dalindyebo Rural) (Destination) ecbrcortd057(3100EK320AHX00046756)From Mqanduli taxi rank to Empindweni

<sup>7.1.1.)</sup> Minibus taxi-type service

- 7.1.1.9. Mqanduli (Origin), Mkhathazo AA (Mbhashe Rural) (Destination) ecbrcortd055(3100EK3204OE10046752)From Mqanduli taxi rank to Mpame and Mkathazo
- 7.1.1.1 Mqanduli (Origin), Madondile (Mbhashe Rural) (Destination) ecbrcortd054(3100EK320AHW10046750)From Mqanduli taxi rank to Darabe and Madondile
- 7.1.1.1 Mqanduli (Origin), Elliotdale AA (Mbhashe Rural) (Destination) ecbrcortd052(3100EK3202VS10046746)From Mqanduli Taxi rank to Elliotdale
- 7.1.1.1 Mqanduli (Origin), Umtata (Destination) ecbrcortd053(3100EK3100Ll00046748) From Mqanduli taxi rank to Mthatha
- 7.1.1.1 Mqanduli (Origin), Hole in the Wall (King Sabata Dalindyebo Rural) (Destination) ecbrcortd050(3100EK320AHV00046744)From Mqanduli taxi rank to Hole in the Wall
- 7.1.1.1 Mqanduli (Origin), Mqanduli AA (Mqanduli) (Destination) ecbrcortd051(3100EK3202W700046745)From Mqanduli taxi rank to Zitulele Hospital
- 7.1.1.1 Mqanduli (Origin), Rustenburg (Rustenburg) (Destination) ecbrcortd656(3100EK6204YI10148140)From authorized Mqanduli Taxi Rank to Rustenburg, along R311 join N2 towards Mthatha, join R61 towards Ngcobo, turn right towards Cala join R56 towards Elliot, turn left join R58 towards Barkley East, Lady Grey, Alwal North, join N6 towards Rouxville, Smthfield, Reddersburg, towards Bloemfontein, join N1 take off-ramp towards Brandfort, Theunneyson, Viginia, Welkom, Oddendal, Bergersdal, Bothaville, Orkney, Klerksdorp, Derby, Swartklip to Rustenburg and return the same route (dropping without loading en-route, both directions)
- 7.1.1.1 Mqanduli (Origin), Coffee Bay (King Sabata Dalindyebo Rural) (Destination) ecbrcortd049(3100EK320AHS00046740)From Mqanduli Taxi Rank to Coffee Bay
- 7.1.1.1 Mqanduli (Origin), Klerksdorp Taxi Rank(Klerksdorp) (Destination) ecbrcortd610(3100EK6000XZ10143105)From Mqanduli taxi rank to Rustenburg taking N2 towards Mthatha turn left near Ultra City join R61 towards Ngcobo, turn right towards Cala join R56 towards Elliot, join R58 towards Barkley East pass Lady Grey turn right join R392 towards Sterkspruit join R726 towards Zastron join R26 towards Weppenaar, Dewetsdorp, Winburg, Tenneyson, Welkom, Oddendal, Beggersdal, Carlton ville, Bothaville, Orkney, Klerksdorp, Derby ONLY off-loading WITHOUT loading passengers on designated areas or taxi/bus stops and return the same route backwards.
- 7.1.1.1 Mqanduli (Origin), Johannesburg Other (Johannesburg South) (Destination) ecbrcortd294(3100EK12059J10047853)From Mqanduli Taxi rank, join N2 to Umzimkhulu via Pietermaritzburg to Johannesburg and return.
- 7.1.1.1 Mqanduli Taxi Rank (Origin), Rustenburg Taxi Rank(Rustenburg) (Destination) ecbrcortd0656(3001EM6000YJ10192924)From Mqanduli taxi rank to Rustenburg, along R311 towards Mthatha join R61 towards Ngcobo, Cala join R56 towards Elliot, join R58 towards Barkley East, Lady Grey, Alwal North, Rouxville, Smithfield, Reddersburg, Bloemfontein, join N1 towards Kroonstad, Koppies, Heilbron, Vredefort, Parys, Sasolberg,Vanderbijlpark,Vereeniging, Foscherville, Carltonville, Evaton or take off-ramp towards Brandfort, Theunneyson, Virginia, Welkom, Oddendalsrus, Bergersdal, Bothaville, Orkney, Klerksdorp, or towards Sterkspruit, Zastron join R28 towards Wepenaar, Hobhouse, Ladybrandt, Ficksburg, Fouriesburg, Clokolan, Senekal, Bethlehem, Waden, Villiers, Vrede, Standerton, Secunda, Devon or Nigel, Heilbron, Koppies, Springs, Germiston, Johannesburg, Krugersdorp, Rustenburg mines to Rustenburg taxi rank and return either way.

1) AOECORTL98862 2) GXETSEBANA ZWELIKHULU	<ol><li>THWALIMOFU STORE, PO.BOX 52, MQANDULI,</li></ol>
5510106515086	MQANDULI, 5080 Mqanduli Taxi Association
4) not available New OL	5) 1 x 14 (Seating)
6)	Gazette Number: ORT064NAT (06 Oct 2014)

7.1.1.) Minibus taxi-type service

7.1.1.1. Mqanduli Taxi Rank (Origin), Rustenburg Taxi Rank(Rustenburg) (Destination) -

ecbrcortd0656(3001EM6000YJ10192924)From Mqanduli taxi rank to Rustenburg, along R311 towards Mthatha join R61 towards Ngcobo, Cala join R56 towards Elliot, join R58 towards Barkley East, Lady Grey, Alwal North, Rouxville, Smithfield, Reddersburg, Bloemfontein, join N1 towards Kroonstad, Koppies, Heilbron, Vredefort, Parys, Sasolberg,Vanderbijlpark,Vereeniging, Foscherville, Carltonville, Evaton or take off-ramp towards Brandfort, Theunneyson, Virginia, Welkom, Oddendalsrus, Bergersdal, Bothaville, Orkney, Klerksdorp, or towards Sterkspruit, Zastron join R28 towards Wepenaar, Hobhouse, Ladybrandt, Ficksburg, Fouriesburg, Clokolan, Senekal, Bethlehem, Waden, Villiers, Vrede, Standerton, Secunda, Devon or Nigel, Heilbron, Koppies, Springs, Germiston, Johannesburg, Krugersdorp, Rustenburg mines to Rustenburg taxi rank and return either way.

7.1.1.2. Mqanduli (Origin), Johannesburg Other (Johannesburg South) (Destination) -

ecbrcortd294(3100EK12059J10047853)From Mqanduli Taxi rank, join N2 to Umzimkhulu via Pietermaritzburg to Johannesburg and return.

- 7.1.1.3. Mqanduli (Origin), Klerksdorp Taxi Rank(Klerksdorp) (Destination) ecbrcortd610(3100EK6000XZ10143105)From Mqanduli taxi rank to Rustenburg taking N2 towards Mthatha turn left near Ultra City join R61 towards Ngcobo, turn right towards Cala join R56 towards Elliot, join R58 towards Barkley East pass Lady Grey turn right join R392 towards Sterkspruit join R726 towards Zastron join R26 towards Weppenaar, Dewetsdorp, Winburg, Tenneyson, Welkom, Oddendal, Beggersdal, Carlton ville, Bothaville, Orkney, Klerksdorp, Derby ONLY off-loading WITHOUT loading passengers on designated areas or taxi/bus stops and return the same route backwards.
- 7.1.1.4. Mqanduli (Origin), Coffee Bay (King Sabata Dalindyebo Rural) (Destination) ecbrcortd049(3100EK320AHS00046740)From Mqanduli Taxi Rank to Coffee Bay
- 7.1.1.5. Mqanduli (Origin), Rustenburg (Rustenburg) (Destination) ecbrcortd656(3100EK6204YI10148140)From authorized Mqanduli Taxi Rank to Rustenburg, along R311 join N2 towards Mthatha, join R61 towards Ngcobo, turn right towards Cala join R56 towards Elliot, turn left join R58 towards Barkley East, Lady Grey, Alwal North, join N6 towards Rouxville, Smthfield, Reddersburg, towards Bloemfontein, join N1 take off-ramp towards Brandfort, Theunneyson, Viginia, Welkom, Oddendal, Bergersdal, Bothaville, Orkney, Klerksdorp, Derby, Swartklip to Rustenburg and return the same route (dropping without loading en-route, both directions)
- 7.1.1.6. Mqanduli (Origin), Mqanduli AA (Mqanduli) (Destination) ecbrcortd051(3100EK3202W700046745)From Mqanduli taxi rank to Zitulele Hospital
- 7.1.1.7. Mqanduli (Origin), Hole in the Wall (King Sabata Dalindyebo Rural) (Destination) ecbrcortd050(3100EK320AHV00046744)From Mqanduli taxi rank to Hole in the Wall
- 7.1.1.8. Mqanduli (Origin), Umtata (Destination) ecbrcortd053(3100EK3100Ll00046748)From Mqanduli taxi rank to Mthatha
- 7.1.1.9. Mqanduli (Origin), Elliotdale AA (Mbhashe Rural) (Destination) ecbrcortd052(3100EK3202VS10046746)From Mqanduli Taxi rank to Elliotdale
- 7.1.1.1 Mqanduli (Origin), Madondile (Mbhashe Rural) (Destination) ecbrcortd054(3100EK320AHW10046750)From Mqanduli taxi rank to Darabe and Madondile
- 7.1.1.1 Mqanduli (Origin), Mkhathazo AA (Mbhashe Rural) (Destination) ecbrcortd055(3100EK3204OE10046752)From Mqanduli taxi rank to Mpame and Mkathazo
- 7.1.1.1 Mqanduli (Origin), Empindweni (King Sabata Dalindyebo Rural) (Destination) ecbrcortd057(3100EK320AHX00046756)From Mqanduli taxi rank to Empindweni
- 7.1.1.1 Mqanduli (Origin), Umtata (Destination) ecbrcortd056(3100EK3100Ll00046753)From Mqanduli taxi rank to Mthatha via Qokolweni
- 7.1.1.1 Umtata (Origin), Mxambule (King Sabata Dalindyebo Rural) (Destination) ecbrcortd058(3100Ll320AHY00046759)From Mqanduli taxi rank to Mxambule
- 7.1.1.1 Mqanduli (Origin), Mqanduli (Destination) ecbrcortd059(3100EK3100EK00046760)From Mqanduli Taxi rank to Macosa Location
- 7.1.1.1 Mqanduli (Origin), Johannesburg Other (Johannesburg South) (Destination) ecbrcortd060(3100EK12059J10046761)From Mqanduli taxi rank, join N2 towards Mthatha turn left near Ultra City join R61 towards Engcobo, pass Cofimvaba towards Queenstown, Jamestown, Aliwal North, Rouxville, Smithfield, Reddersburg,Bloemfontein join N1 towards Kroonstad take off-ramp towards Brandford, Tennyson, Virginia, Welkom, Oddendaal, Beggersdal, Bothaville, Orkney, Klerksdorp, Derby, Carltonville to Johannesburg taxi rank ONLY off-loading WITHOUT loading enroute to destination and return the same route backwards.
- 7.1.1.1 Mqanduli (Origin), Cape Town CBD (City of Cape Town) (Destination) ecbrcortd062(3100EK4209SS10046763)From Mqanduli taxi rank, join N2 towards Dutywa, Butterworth, join R63 towards Komga, Bisho, King William's Town,join N2 towards Peddie, Grahamstown, Port Elizabeth,Plattenberg Bay,Knaysna, George, Mossel Bay, Caledon, Grabow, Hermans to authorized rank in Cape Town ONLY dropping WITHOUT loading passengers on designated areas enrote to the destination and return the same route.
- 7.1.1.1 Mqanduli (Origin), Durban CBD (Durban Metro) (Destination) ecbrcortd061(3100EK2206LS10046762)From Mqanduli taxi rank to Umtata, join N2 towards Umtata, Qumbu, Mt. Frere, Kokstad join R56 towards Mzimkhulu, pass Ixopo, Richmond,towards Pietermaritzburg, join N3 to Durban ONLY off-loading WITHOUT loading on designated areas or taxi/bus stops and return the same route backwards.
- 7.1.1.1 Mqanduli (Origin), Nyanga Junction (City of Cape Town) (Stopping Point 1), Nyanga Junction rank (Destination) ecbrcortd063(3100EK4000QU10046765)From Mqanduli taxi rank,join N2 towards Mthatha turn left near Ultra City garage

join R61 towards Ngcobo, pass Cofimvaba towards Queenstown, Tarkastad, Cradock, Graaff Reinet, Beaufort West, Lainsburg, Tousrivier, pass Worcester, towards the tunnel, Paarl to Cape Town Nyanga Junction Rank, ONLY dropping on designated areas or taxi/bus stops WITHOUT loading,passengers enrote and return the same route backwards.

1) AOE	CORTL98868 2) Melikhaya, Clare 8008235612087			Complex, York Road, Umtata, 5100
4) not a			) 1 x 15 (Seating)	
6)		,		ORT064NAT (06 Oct 2014)
,	oposed List of Routes Minibus taxi-type service			
,				
7.1.1.1. Siwalala Taxi Rank (Origin), Johannesburg Other (Johannesburg South) (Destination) - ecbrcortd247(30014I12059J10047353)From Umtata taxi rank, join N2 to Qumbu, Mount Frere, Mount Ayliff, Kokstad, Swartberg, Underberg, Bouloa, Join N3, Mooirivier, Escort, Ladysmith, Harrismith, Warden, Villiers, Heidelburg, Boksburg to Johannesburg (drop off and pick up) and return via the same route.			nbu, Mount Frere, Mount Ayliff, Kokstad,	
7.1.1.2.	1.2. Umtata (Origin), Qokolweni AA (King Sabata Dalindyebo Rural) (Destination) - ecbrcortd267(3100LI3202WL00047725)From Siwalala Taxi rank along locations to Qokolweni (drop off and pick up) and return via same route.			
7.1.1.3.	Umtata (Origin), Umtata (Destina Umtata and return to Siwalala tax		LI3100LI00046660	)From Siwalala Taxi rank to any point within
7.1.1.4.	Siwalala Taxi Rank (Origin), Kam ecbrcortd009(30014I3202WH000			
7.1.1.5.		wa, Butterworth, via East		4I3100NP10046664)From Umtata Taxi rank Komga, Bisho, King William's Town, join N2
7.1.1.6.	Umtata (Origin), Ixopo (Destination Mt Ayliff via Kokstad to Umzimku		21008Q10046668)	From Umtata join N2 to Qumbu, Mt Frere,
7.1.1.7.	Umtata (Origin), Kokstad (Destin via Ugie, Mt. Fletcher, Matatiele,		0LI21009Z1004667	70)From Umtata join Nr to Tsolo, Maclear,
7.1.1.8.	Siwalala Taxi Rank (Origin), Zast R61 to Engcobo, Cofimvaba, Qu			0N410046666)From Umtata Taxi Rank join rkspruit, Zastron and return
7.1.1.9.	Siwalala Taxi Rank (Origin), Port ecbrcortd012(30014l2206FG100 Flagstaff, Bizana, Mzamba, Port	46667)From Umtata taxi F	ort Edward) (Destin Rank join R61 to Li	ation) - bode, Ngqeleni, Port St Johns, Lusikisiki,
7.1.1.1	Siwalala Taxi Rank (Origin), Durl join N2 via Kokstad, Harding, Ma			4I21004R10046671)From Umtata Taxi Rank n and return
7.1.1.1	Siwalala Taxi Rank (Origin), Piet ecbrcortd016(30014I22068T1004 Pietermaritzburg and return			oin Umzimkhulu route at Weza Junction to
7.1.1.1		46673)From Umtata Taxi zabeth, Humansdorp, Ple	Rank along N2 joir	on) - n R63 Komga, King William's Town, join N2 sna, George, Mossel Bay, Riversdale,
7.1.1.1		46674)From Umtata Taxi Graaff Reinet, via Aberdee	Rank join R61 to E	on) - ingcobo, Cofimvaba, Queenstown turn left turn left join in Lower Ramra, Laingsburg,
7.1.1.1	N N	46675)From Umtata Taxi F ille, Smithfield, Redersburg	Rank join R61 to E	stination) - ngcobo, Cofimvaba, Queenstown, join N6 to in N1 Ventersburg, Winburg, Kroonstad,

7.1.1.1 Siwalala Taxi Rank (Origin), Rustenburg (Destination) - ecbrcortd020(30014I6100IN10046676)From Umtata Taxi Rank

join R61 to Engcobo join R50 to Elliot, Barkley East, Sterkspruit, Zastron, Wepenar, Dewetsdorp, Bloemfontein, Bramfort, Theunissen, Welkom, Odendaalsrus, Bothaville, Orkney, Klerksdorp, Ventersdorp, Derby, Rustenburg and return

- 7.1.1.1 Siwalala Taxi Rank (Origin), Johannesburg Other (Johannesburg South) (Destination) ecbrcortd021(30014I12059J10046677)From Umtata Taxi Rank join N2 to Qumbu, Mr Frere, Mt Ayliff, via Kokstad to Umzimkhulu, Ixopo, Richmond, Pietermaritzburg, join N3 to Mooirivier, Escort, Ladysmith, Harrismith, Warden, Villiers, Heidelburg, Boksburg to Johannesburg and return
- 7.1.1.1 Siwalala Taxi Rank (Origin), Umtata NU (King Sabata Dalindyebo Rural) (Destination) ecbrcortd023(30014l3202US00046706)From Umtata main Taxi Rank to locations along N2 to Sibangweni, Maqanyeni, Gotyibeni, Lurasini, Bafazi, Mhlakulo, Tankini and Jojweni and back to Umtata main Taxi Rank

1) AOECORTL98894 2) NCEDIWE BOOI 7106280927086	3) POSTNET X 5311, EXCECUTIVE SUIT 398 NGANGELIZWE, MTHATHA, 5099 UMTATA TAXI OWNERS ASSOCIATION
4) not available New OL	5) 1 x 15 (Seating)
6)	Gazette Number: ORT064NAT (06 Oct 2014)

- 7.1.) Proposed List of Routes
- 7.1.1.) Minibus taxi-type service
- 7.1.1.1. Siwalala Taxi Rank (Origin), Umtata (Destination) ecbrcortd360(30014l3100Ll00048067)From Umtata main rank up to York Road, turn right Nelson Mandela Drive, to Ultra City, turn left, pass Eastern Cape Technikon after facility turn right to New Payne (drop off and pick up)
- 7.1.1.2. Siwalala Taxi Rank (Origin), Umtata (Destination) ecbrcortd362(30014l3100Ll00048066)From Umtata main rank up to York Road, turn right Nelson Mandela Drive, Pass Umtata General Hospital, through Myezo, Holiday Inn, new Payne, Ngxubevange, (drop off and pick up) turn back on the same route.
- 7.1.1.3. Siwalala Taxi Rank (Origin), Umtata (Destination) ecbrcortd365(30014l3100Ll00048065)From Umtata main rank up to York Road, turn right Nelson Mandela Drive, Pass Umtata General Hospital, Myezo, Holiday Inn, Qewqwe and turn left at Maweleni bus stop to Ntshele Location and turn back o the same route (drop off and pick up).
- 7.1.1.4. Siwalala Taxi Rank (Origin), Umtata (Destination) ecbrcortd361(30014l3100Ll00048062)From Umtata main rank up to York Road, turn right Nelson Mandela Drive, Pass Umtata General Hospital, Myezo, Holiday Inn, Old Nkululekwani and drive through Ultra City and turn to Old Payne (drop off and pick up)
- 7.1.1.5. Siwalala Taxi Rank (Origin), Umtata (Destination) ecbrcortd364(30014l3100Ll00048063)From Umtata main rank up to York Road, turn right Nelson Mandela Drive, Pass Umtata General Hospital, Myezo, Holiday Inn, Old Nkululekwani, pass Ultra City, Payne to Qweqwe, turn right to Luthuthu and return with the same route (drop off and pick up)
- 7.1.1.6. Siwalala Taxi Rank (Origin), Umtata (Destination) ecbrcortd363(30014l3100Ll00048064)From Umtata main rank up to York Road, turn right Nelson Mandela Drive, Pass Umtata General Hospital, Myezo, Holiday Inn, Old Nkululekwani. Pass Umtata city and turn right to Old Payne (drop off and return with the same route)
- 7.1.1.7. Umtata (Origin), Umtata (Destination) ecbrcortd357(3100Ll3100Ll30048059)From Ngangelizwe, Ikwezi, Waterfall taxi sub-rank with passengers to any point within Umtata dropping down and picking passengers, dropping down and picking up passengers on the way back.
- 7.1.1.8. Umtata (Origin), Umtata (Destination) ecbrcortd358(3100Ll3100Ll00048060)From Ngangelizwe, Ikwezi, Waterfall taxi sub-rank with passengers to locations along N2, dropping down and picking up passengers at Southernwood, Zimbane Valley, Eskom, Unitra, Hospital and Transkei college and return back with passengers, dropping down and picking up passengers on the way to the sub-rank.
- 7.1.1.9. Siwalala Taxi Rank (Origin), Siwalala Taxi Rank (Destination) ecbrcortd359(30014I30014I00048061)From Umtata main rank up to York Road, turn right Nelson Mandela Drive, Pass Umtata General Hospital, Myezo, Holiday Inn, Old Nkululekwani and drive through Ultra City to Lindile area and back to Umtata Taxi Rank (dropping off and picking up the same route).
- 7.1.1.1 Umtata (Origin), Umtata (Destination) ecbrcortd367(3100LI3100LI00048056)From Mthatha CBD area, turn left into N2, proceed straight by N2 road, right turn by the N2 traffic lights, join Gerald Hawke's street, go straight and pass Hill Crest, join Mnyamanzi Street at Hillcrest Extenion, proceed straight to Maydene Farm and come back using the same route, join N2 to Mthatha.
- 7.1.1.1 Umtata (Origin), Umtata (Destination) ecbrcortd369(3100Ll3100Ll00048058)From Mthatha North Crest rank, turn left at the Kentucky robots, join N2 from Durban pass robots on the N2, turn left after robots join Nqadu road, go straight to Phase 1, Phase 2, Phase 3 and come back again to join the John Beer Drive to the robots, join N2 from Durban back to town.

- 7.1.1.1 Umtata (Origin), Umtata (Destination) ecbrcortd368(3100Ll3100Ll00048057)From Mthatha CBD area, turn left into N2, proceed straight by N2 road, turn left after bridge mtors, proceed straight to Fifth Avenue and you join N2 from Durban coming back to Umthatha
- 7.1.1.1 Umtata (Origin), Umtata (Destination) ecbrcortd354(3100Ll3100Ll00048052)From Mamela Taxi Rank join R61 to Mpeko start to drop the following stops: Kaplan, Tshemese, KwaNcokazi, kwaMadosini, eClinic, kuGontyo, eBuntu, Centuli and back to town (pick the passengers)
- 7.1.1.1 Umtata (Origin), Umtata (Destination) ecbrcortd348(3100Ll3100Ll3100Ll30053)From Mamela Taxi Rank join R61 to Ntshangase, Nkotana stop and pick and drop passengers back to town.
- 7.1.1.1 Umtata (Origin), Umtata (Destination) ecbrcortd349(3100Ll3100Ll00048054)From Mamela Taxi Rank join R61 to Sgubudu stop, KwaLufefeni, Ezimeyileni, Xaba, Mcothi, Cimela, Pumalishwa, KwaMajezi, Ntsebebacile, kuG, Emajola, Mpandela and pick and drop passengers to town.
- 7.1.1.1 Umtata (Origin), Umtata (Destination) ecbrcortd366(3100Ll3100Ll00048055)From Mthatha CBD area, turn left into N2, proceed straight by N2 road, left turn by the N2 traffic lights, join John Beer drive, proceed until you reach Gladys King Junior Secondary School, come back with the same route back to the traffic lights and join N2 back to Mthatha.
- 7.1.1.1 Umtata (Origin), Umtata (Destination) ecbrcortd347(3100Ll3100Ll00048050)From Mamela Taxi Rank join R61 to Maranisini Clinic, Radebe stop, Mavis, Komkhulu, Joyi, Mangisa, Matankini, Passage, Emangcwabeni, Siphambuka, and pick and drop passengers back to town.
- 7.1.1.1 Umtata (Origin), Umtata (Destination) ecbrcortd356(3100Ll3100Ll00048051)From Mamela Taxi Rank join R61 to Mbozisa start to drop to the following stops: Ntlanzi, Sigangeni, kwaNdungwana, Baziya forest and Mbozisa and back to town (pick the passengers).
- 7.1.1.1 Umtata (Origin), Umtata (Destination) ecbrcortd351(3100Ll3100Ll3100Ll30048049)From Mamela Taxi Rank join R61 to Langeni start to drop to the following stops Tabase, Venkileni, Nombewu, Skrobeni, Lwandlana stop, Gqogqorha, Mpafane and back to town (pick the passengers)
- 7.1.1.2 Umtata (Origin), Umtata (Destination) ecbrcortd355(3100Ll3100Ll00048047)From Mamela Taxi Rank join R61 to Kambi start to drop to the following stops: Ezihagwini, Lusaka, Noluthando, Matshongwe stop, and back to town (pick the passengers)
- 7.1.1.2 Umtata (Origin), Umtata (Destination) ecbrcortd350(3100Ll3100Ll00048048)From Mamela Taxi Rank join R61 to Kwarini, Xongora, Ntilini, Tungwana, Makamba, Dwaleni, Konqeni, Sabe stop and pick and drop passengers to town.
- 7.1.1.2 Umtata (Origin), Umtata (Destination) ecbrcortd352(3100Ll3100Ll00048046)From Mamela Taxi Rank join R61 to Baziya start to drop to the following stops: Ngqunge stop, Mampingeni, Sigubudu, Makaula, Biziya Mission, Jungqe, Choghlan and back to town (pick passengers)
- 7.1.1.2 Umtata (Origin), Umtata (Destination) ecbrcortd353(3100Ll3100Ll3100Ll00048045)From Mamela Taxi Rank join R61 Efata start to drop to following stops: Cicira, KwaSimango, Noluthando, KwaDosi, Emajonini, Ross, Erangeni, Ngcenganestop, Gqabata and back to town (pick the passengers)
- 7.1.1.2 Umtata (Origin), Umtata (Destination) ecbrcortd377(3100Ll3100Ll00048042)From Golden Egg Taxi rank join N2, turn left to Southern Wood, proceed to Ezintsimbini to main circle, drop off and pickk up via the same route.
- 7.1.1.2 Umtata (Origin), Umtata (Destination) ecbrcortd379(3100Ll3100Ll00048041)From Golden Egg Taxi rank join N2, turn left at first robots to Southern wood, proceed to Weirs Cash and Carry junction to Metro, turn to Ostrich, proceed to Kuyasa, turn left to Vulindlela Heights, Pick and Pay, Falcon Street, Distillers to King Fish, turn to Flamingo drive, to Ntsasa, drop off and pick up via same route.
- 7.1.1.2 Umtata (Origin), Umtata (Destination) ecbrcortd376(3100Ll3100Ll00048044)From Golden Egg Taxi rank join Qokolweni road, turn right to Tesco drive in Emasoka, turn to Emergency via Sun City proceed to Jam Alley, Jejane, Elityeni, turn right to Sopia, drop off and pick up via the same route.
- 7.1.1.2 Umtata (Origin), Umtata (Destination) ecbrcortd378(3100Ll3100Ll00048043)From Golden Egg Taxi rank join Nto Mthatha General Hospital, proceed to Fort Gale, straight to Sissons Street to Nelson Mandela Hospital back to Myezo and Unitra, drop off and pick up via same route.
- 7.1.1.2 Umtata (Origin), Umtata (Destination) ecbrcortd383(3100Ll3100Ll30048040)From Golden Egg Taxi rank join N2, proceed to Ematyeni Engqina to Lukhwethu, China, Mkhweza to Daligugu, drop off and pick up via same route.
- 7.1.1.2 Umtata (Origin), Umtata (Destination) ecbrcortd380(3100Ll3100Ll00048038)From Golden Egg Taxi rank join N2 to Qweqwe, Payne, proceed to Maweleni, New Town to Upper Qweqwe, proceed to Centuli, turn back to Mthentu, Mzinya, Mbashe drop off and pick up via the same route.

- 7.1.1.3 Umtata (Origin), Umtata (Destination) ecbrcortd385(3100Ll3100Ll30048039)From Golden Egg Taxi rank join N2 to Xugxwala, turn right to Mqekezweni, turn left to Julukuqu, Mpikwana, Gxwalubomvu, turn left to Msana, drop off and pick up via the same route.
- 7.1.1.3 Umtata (Origin), Umtata (Destination) ecbrcortd375(3100Ll3100Ll00048036)From Golden Egg Taxi rank join N2 to Holiday Inn, Enkulukweni, Ultra City, South Ridge (Turn left to South ridge), Sidwadwa, College, Amendu, Manpower, turn right to Upper Zimbane, Mpukwedlada, Bam Ekoneni, Eskolweni, turn right to Dalubuhle, Tip Top, Eskolweni, Eposini, Tripple Six, Emangcwabeni, turn right to Cash Build, ZamaZama to Capital, Enkontyweni, drop off and pick up, return via same route.
- 7.1.1.3 Umtata (Origin), Umtata (Destination) ecbrcortd386(3100Ll3100Ll00048037)From Golden Egg Taxi rank join N2 to Maweleni, turn left to Mandlovini, to Emaholweni, drop off and pick up via the same route.
- 7.1.1.3 Umtata (Origin), Umtata (Destination) ecbrcortd382(3100Ll3100Ll00048034)From Golden Egg Taxi rank join N2 proceed to Bityi, Mqekezweni, to Julukuqu to Tyelebana, turn left to Malindi, drop off and pick up return via same route.
- 7.1.1.3 Umtata (Origin), Umtata (Destination) ecbrcortd384(3100Ll3100Ll3100Ll30048035)From Golden Egg Taxi rank join N2 proceed to Mthentu, turn right to Ndibela, Krune, drop off and pick up via the same route.
- 7.1.1.3 Umtata (Origin), Umtata (Destination) ecbrcortd381(3100Ll3100Ll3100Ll00048033)From Golden Egg Taxi rank join N2 proceed straight, turn left to Ngweni, Sakhela to Madondile, turn left to Joko, to Mvezo, drop off and pick up via the same route.
- 7.1.1.3 Umtata (Origin), Umtata (Destination) ecbrcortd373(3100Ll3100Ll00048031)From Circus Triangle Taxi rank, join R61 to Ngobozi and turn right across the bridge and pick up to the following stops: Tankini, Makalini, Mbulelo and Ntaphane via the same route.
- 7.1.1.3 Umtata (Origin), Umtata (Destination) ecbrcortd374(3100Ll3100Ll00048032)From Circus Triangle Taxi rank, join R61 to Ngqeleni and then turn right to T30 before Buntingville bridge, turn right to Mandlovini and start to drop off and pick up the following: Ndindimeni, Mandlovini and turn back to town in kwaNtsaka via the same route.
- 7.1.1.3 Umtata (Origin), Umtata (Destination) ecbrcortd371(3100Ll3100Ll00048030)From Circus Triangle Taxi rank, join R61 to Misty Mount and start to drop off and pick up to the following stops: Lubobeni, Morrisson, St Patricks, Nkawukazi, Mazetsheni, Songqengqa, Nkosazan, Wholesale and return back via the same route.
- 7.1.1.3 Umtata (Origin), Umtata (Destination) ecbrcortd370(3100Ll3100Ll00048029)From Circus Triangle Taxi rank, join R61 to Corana and start to drop off and pick up to the following stops: Ntloko, Joyce, Vuma, Ngebulana, Ntongana, Ndlelembini and return back to Ngqeleni junction via the same route.
- 7.1.1.4 Umtata (Origin), Umtata (Destination) ecbrcortd372(3100Ll3100Ll00048028)From Circus Triangle Taxi rank, join R61 to Buntingville and turn right to join T30 and start drop off and pick up to the following stops: Two Trees, Mhlana, MaMpondo, Ndamase S.S.S. and return back at Nimhi stop via the same route.
- 7.1.1.4 Umtata (Origin), Umtata (Destination) ecbrcortd346(3100Ll3100Ll3100Ll00048027)From Mamela Taxi Rank join R61 to Chris Hani stop at No 6 turn up to Ultra City junction stop, Zibaya, Lusanda, Lindile back to join R61 turn left to Bedford Hospital, pick Drop passengers and back to town with passengers
- 7.1.1.4 Siwalala Taxi Rank (Origin), Cape Town CBD (City of Cape Town) (Destination) ecbrcortd017(30014l4209SS10046673)From Umtata Taxi Rank along N2 join R63 Komga, King William's Town, join N2 Peddie, Grahamstown to Port Elizabeth, Humansdorp, Plettenberg Bay, Knysna, George, Mossel Bay, Riversdale, Swellendam, Strank to Cape Town and return
- 7.1.1.4 Siwalala Taxi Rank (Origin), Cape Town CBD (City of Cape Town) (Destination) ecbrcortd018(30014l4209SS10046674)From Umtata Taxi Rank join R61 to Engcobo, Cofimvaba, Queenstown turn left join R61 to Tarkastad, Cradock, Graaff Reinet, via Aberdeen, Beaufort West turn left join in Lower Ramra, Laingsburg, Touws River, Worcester, Paarl to Cape Town and return
- 7.1.1.4 Siwalala Taxi Rank (Origin), Siwalala Taxi Rank (Destination) ecbrcortd022(30014l30014l00046705)From Umtata Main Taxi Rank to any point within Umtata and return back to main rank
- 7.1.1.4 Siwalala Taxi Rank (Origin), Pietermaritzburg (PMB/Msunduzi) (Destination) ecbrcortd016(30014l22068T10046672)From Umtata Taxi Rank along N2 to join Umzimkhulu route at Weza Junction to Pietermaritzburg and return
- 7.1.1.4 Siwalala Taxi Rank (Origin), Engcobo (Destination) ecbrcortd029(30014l31005D10046718)From Umtata Main Taxi Rank to Engcobo Taxi Rank and return (no passengers to be picked up en route)
- 7.1.1.4 Siwalala Taxi Rank (Origin), Butterworth (Destination) ecbrcortd028(30014l31002F10046716)From Umtata Main Taxi Rank along N2 to Butterworth and return (no passengers to be picked up en route)

- 7.1.1.4 Siwalala Taxi Rank (Origin), Idutywa (Destination) ecbrcortd027(30014l31008B10046715)From Umtata Main Taxi Rank along N2 to Idutywa and return. (no passengers to be picked up en route)
- 7.1.1.4 Siwalala Taxi Rank (Origin), Mqanduli (Destination) ecbrcortd024(30014l3100EK00046708)From Umtata main taxi rank along N2 to Idutywa and turn left at Viedgesville to Mqanduli and return
- 7.1.1.5 Siwalala Taxi Rank (Origin), Umtata NU (King Sabata Dalindyebo Rural) (Destination) ecbrcortd023(30014l3202US00046706)From Umtata main Taxi Rank to locations along N2 to Sibangweni, Maqanyeni, Gotyibeni, Lurasini, Bafazi, Mhlakulo, Tankini and Jojweni and back to Umtata main Taxi Rank
- 7.1.1.5 Umtata (Origin), Libode (Destination) ecbrcortd025(3100Ll3100BW10046709)From Umtata Circus Triangle rank along R61 to Libode and Ntlaza Hospital and return
- 7.1.1.5 Umtata (Origin), Port St Johns (Destination) ecbrcortd026(3100Ll3100HF10046714)From Umtata Circus Triangle Rank along R61 to Port St. Johns and return
- 7.1.1.5 Siwalala Taxi Rank (Origin), Mount Frere (Destination) ecbrcortd030(30014l3100O310046719)From Umtata main taxi rank along Nr to Mount Frere and return (no passengers to be picked up en route)
- 7.1.1.5 Siwalala Taxi Rank (Origin), Bizana (Destination) ecbrcortd031(30014l31001F10046720)From Umtata main taxi rank along N2 turn right at Phakade Junction towards Magusheni and turn left at Magusheni to Bizana and return (no passengers to be picked up en route)
- 7.1.1.5 Siwalala Taxi Rank (Origin), Matatiele (Destination) ecbrcortd032(30014l2100D510046721)From Umtata main taxi rank along N2 and turn left to join R56 to Matatiele and return (no passengers to be picked up en route)
- 7.1.1.5 Siwalala Taxi Rank (Origin), Johannesburg Other (Johannesburg South) (Destination) ecbrcortd034(30014I12059J10046723)From Umtata main taxi rank along R61 to Engcobo, Queenstown, Aliwal North, via Bloemfontein, join N1 to Johannesburg. (no passengers to be picked up en route)
- 7.1.1.5 Siwalala Taxi Rank (Origin), Umzimkulu (Destination) ecbrcortd033(30014l3100LL10046722)From Umtata main taxi rank along N2 and turn left at Weza to Umzimkhulu and return (no passengers to be picked up en route)
- 7.1.1.5 Siwalala Taxi Rank (Origin), Rustenburg (Destination) ecbrcortd035(30014I12059J10046724)From Umtata main taxi rank along R61 to Engcobo join the route to Elliot, Barkley East, Aliwal North bypass Bloemfontein join N1 and later R30 to Rustenburg (no passengers to be picked up en route)
- 7.1.1.5 Siwalala Taxi Rank (Origin), Johannesburg Other (Johannesburg South) (Destination) ecbrcortd036(30014l12059J10046726)From Umtata main taxi rank along N2 and join route to Umzimkhulu at Weza junction via Pietermaritzburg to Johannesburg and return (no passengers to be picked up en route)
- 7.1.1.6 Umtata (Origin), Umtata (Destination) ecbrcortd345(3100Ll3100Ll30048026)From Mamela Taxi Rank join R61 to Slovo Park drop: Ematyeni stop, Slovo Gate, Mtheleli stop, Koyana stop, Mjulwa stop, Maqondana stop, Circle stop back to town (pick up passengers)
- 7.1.1.6 Umtata (Origin), Umtata (Destination) ecbrcortd343(3100Ll3100Ll00048024)From Mamela Taxi Rank join R61 to Police Camp, Central, Fort Gale, Nelson Mandela Hospital and pick up and drop passengers back to town.
- 7.1.1.6 Umtata (Origin), Umtata (Destination) ecbrcortd344(3100Ll3100Ll3100Ll00048025)From Mamela Taxi Rank join R61 to to Mandela Park, start to drop to the following stops: Ezinkunini, Ezigusheni, turn left to Mandela, JJ stop, Funda stop, Paraffin, Emaggirheni stop, Fix Stop, Datyana Stop, Circle and back to town (pick up passengers)
- 7.1.1.6 Siwalala Taxi Rank (Origin), Durban CBD (Durban Metro) (Destination) ecbrcortd038(30014l2206LS10046728)From Umtata main taxi rank along N2 to Durban (South Coast route) and return
- 7.1.1.6 Siwalala Taxi Rank (Origin), Durban Metro (Destination) ecbrcortd039(30014l21004R10046729)From Umtata main taxi rank along N2 to join a route to Pietermaritzburg at Weza junction to Durban via Pietermaritzburg and return
- 7.1.1.6 Siwalala Taxi Rank (Origin), Rustenburg (Destination) ecbrcortd037(30014I6100IN10046727)From Umtata main taxi rank along N2 and join route to Kokstad and pass through Kokstad and Bulwa to join N3 and go via Johannesburg to Rustenburg and return (no passengers to be picked up en route)


1) AOECORTL98895	2) M Palaza 6702235369084	/	enue, Mbuqe Park, Umtata, 5100 OWNERS ASSOCIATION
4) not available	New OL	5) 1 x 15 (Seating)	
6)		Gazette Number:	ORT064NAT (06 Oct 2014)

- 7.1.) Proposed List of Routes
- 7.1.1.) Minibus taxi-type service
- 7.1.1.1. Siwalala Taxi Rank (Origin), Rustenburg (Destination) ecbrcortd037(30014I6100IN10046727)From Umtata main taxi rank along N2 and join route to Kokstad and pass through Kokstad and Bulwa to join N3 and go via Johannesburg to Rustenburg and return (no passengers to be picked up en route)
- 7.1.1.2. Siwalala Taxi Rank (Origin), Durban Metro (Destination) ecbrcortd039(30014l21004R10046729)From Umtata main taxi rank along N2 to join a route to Pietermaritzburg at Weza junction to Durban via Pietermaritzburg and return
- 7.1.1.3. Siwalala Taxi Rank (Origin), Durban CBD (Durban Metro) (Destination) ecbrcortd038(30014l2206LS10046728)From Umtata main taxi rank along N2 to Durban (South Coast route) and return
- 7.1.1.4. Umtata (Origin), Umtata (Destination) ecbrcortd344(3100Ll3100Ll3100Ll00048025)From Mamela Taxi Rank join R61 to to Mandela Park, start to drop to the following stops: Ezinkunini, Ezigusheni, turn left to Mandela, JJ stop, Funda stop, Paraffin, Emagqirheni stop, Fix Stop, Datyana Stop, Circle and back to town (pick up passengers)
- 7.1.1.5. Umtata (Origin), Umtata (Destination) ecbrcortd343(3100Ll3100Ll00048024)From Mamela Taxi Rank join R61 to Police Camp, Central, Fort Gale, Nelson Mandela Hospital and pick up and drop passengers back to town.
- 7.1.1.6. Umtata (Origin), Umtata (Destination) ecbrcortd345(3100Ll3100Ll00048026)From Mamela Taxi Rank join R61 to Slovo Park drop: Ematyeni stop, Slovo Gate, Mtheleli stop, Koyana stop, Mjulwa stop, Maqondana stop, Circle stop back to town (pick up passengers)
- 7.1.1.7. Siwalala Taxi Rank (Origin), Johannesburg Other (Johannesburg South) (Destination) ecbrcortd036(30014I12059J10046726)From Umtata main taxi rank along N2 and join route to Umzimkhulu at Weza junction via Pietermaritzburg to Johannesburg and return (no passengers to be picked up en route)
- 7.1.1.8. Siwalala Taxi Rank (Origin), Rustenburg (Destination) ecbrcortd035(30014I12059J10046724)From Umtata main taxi rank along R61 to Engcobo join the route to Elliot, Barkley East, Aliwal North bypass Bloemfontein join N1 and later R30 to Rustenburg (no passengers to be picked up en route)
- 7.1.1.9. Siwalala Taxi Rank (Origin), Umzimkulu (Destination) ecbrcortd033(30014l3100LL10046722)From Umtata main taxi rank along N2 and turn left at Weza to Umzimkhulu and return (no passengers to be picked up en route)
- 7.1.1.1 Siwalala Taxi Rank (Origin), Johannesburg Other (Johannesburg South) (Destination) ecbrcortd034(30014I12059J10046723)From Umtata main taxi rank along R61 to Engcobo, Queenstown, Aliwal North, via Bloemfontein, join N1 to Johannesburg. (no passengers to be picked up en route)
- 7.1.1.1 Siwalala Taxi Rank (Origin), Matatiele (Destination) ecbrcortd032(30014l2100D510046721)From Umtata main taxi rank along N2 and turn left to join R56 to Matatiele and return (no passengers to be picked up en route)
- 7.1.1.1 Siwalala Taxi Rank (Origin), Bizana (Destination) ecbrcortd031(30014l31001F10046720)From Umtata main taxi rank along N2 turn right at Phakade Junction towards Magusheni and turn left at Magusheni to Bizana and return (no passengers to be picked up en route)
- 7.1.1.1 Siwalala Taxi Rank (Origin), Mount Frere (Destination) ecbrcortd030(30014l3100O310046719)From Umtata main taxi rank along Nr to Mount Frere and return (no passengers to be picked up en route)
- 7.1.1.1 Umtata (Origin), Port St Johns (Destination) ecbrcortd026(3100Ll3100HF10046714)From Umtata Circus Triangle Rank along R61 to Port St. Johns and return
- 7.1.1.1 Umtata (Origin), Libode (Destination) ecbrcortd025(3100Ll3100BW10046709)From Umtata Circus Triangle rank along R61 to Libode and Ntlaza Hospital and return
- 7.1.1.1 Siwalala Taxi Rank (Origin), Umtata NU (King Sabata Dalindyebo Rural) (Destination) ecbrcortd023(30014I3202US00046706)From Umtata main Taxi Rank to locations along N2 to Sibangweni, Maqanyeni, Gotyibeni, Lurasini, Bafazi, Mhlakulo, Tankini and Jojweni and back to Umtata main Taxi Rank
- 7.1.1.1 Siwalala Taxi Rank (Origin), Mqanduli (Destination) ecbrcortd024(30014l3100EK00046708)From Umtata main taxi rank along N2 to Idutywa and turn left at Viedgesville to Mqanduli and return
- 7.1.1.1 Siwalala Taxi Rank (Origin), Idutywa (Destination) ecbrcortd027(30014l31008B10046715)From Umtata Main Taxi Rank along N2 to Idutywa and return. (no passengers to be picked up en route)
- 7.1.1.1 Siwalala Taxi Rank (Origin), Butterworth (Destination) ecbrcortd028(30014l31002F10046716)From Umtata Main Taxi Rank along N2 to Butterworth and return (no passengers to be picked up en route)
- 7.1.1.2 Siwalala Taxi Rank (Origin), Engcobo (Destination) ecbrcortd029(30014l31005D10046718)From Umtata Main Taxi

Rank to Engcobo Taxi Rank and return (no passengers to be picked up en route)

- 7.1.1.2 Siwalala Taxi Rank (Origin), Pietermaritzburg (PMB/Msunduzi) (Destination) ecbrcortd016(30014l22068T10046672)From Umtata Taxi Rank along N2 to join Umzimkhulu route at Weza Junction to Pietermaritzburg and return
- 7.1.1.2 Siwalala Taxi Rank (Origin), Siwalala Taxi Rank (Destination) ecbrcortd022(30014l30014l00046705)From Umtata Main Taxi Rank to any point within Umtata and return back to main rank
- 7.1.1.2 Siwalala Taxi Rank (Origin), Cape Town CBD (City of Cape Town) (Destination) ecbrcortd018(30014I4209SS10046674)From Umtata Taxi Rank join R61 to Engcobo, Cofimvaba, Queenstown turn left join R61 to Tarkastad, Cradock, Graaff Reinet, via Aberdeen, Beaufort West turn left join in Lower Ramra, Laingsburg, Touws River, Worcester, Paarl to Cape Town and return
- 7.1.1.2 Siwalala Taxi Rank (Origin), Cape Town CBD (City of Cape Town) (Destination) ecbrcortd017(30014l4209SS10046673)From Umtata Taxi Rank along N2 join R63 Komga, King William's Town, join N2 Peddie, Grahamstown to Port Elizabeth, Humansdorp, Plettenberg Bay, Knysna, George, Mossel Bay, Riversdale, Swellendam, Strank to Cape Town and return
- 7.1.1.2 Umtata (Origin), Umtata (Destination) ecbrcortd346(3100Ll3100Ll00048027)From Mamela Taxi Rank join R61 to Chris Hani stop at No 6 turn up to Ultra City junction stop, Zibaya, Lusanda, Lindile back to join R61 turn left to Bedford Hospital, pick Drop passengers and back to town with passengers
- 7.1.1.2 Umtata (Origin), Umtata (Destination) ecbrcortd372(3100Ll3100Ll00048028)From Circus Triangle Taxi rank, join R61 to Buntingville and turn right to join T30 and start drop off and pick up to the following stops: Two Trees, Mhlana, MaMpondo, Ndamase S.S.S. and return back at Nimhi stop via the same route.
- 7.1.1.2 Umtata (Origin), Umtata (Destination) ecbrcortd370(3100Ll3100Ll00048029)From Circus Triangle Taxi rank, join R61 to Corana and start to drop off and pick up to the following stops: Ntloko, Joyce, Vuma, Ngebulana, Ntongana, Ndlelembini and return back to Ngqeleni junction via the same route.
- 7.1.1.2 Umtata (Origin), Umtata (Destination) ecbrcortd371(3100Ll3100Ll00048030)From Circus Triangle Taxi rank, join R61 to Misty Mount and start to drop off and pick up to the following stops: Lubobeni, Morrisson, St Patricks, Nkawukazi, Mazetsheni, Songqengqa, Nkosazan, Wholesale and return back via the same route.
- 7.1.1.2 Umtata (Origin), Umtata (Destination) ecbrcortd374(3100Ll3100Ll00048032)From Circus Triangle Taxi rank, join R61 to Ngqeleni and then turn right to T30 before Buntingville bridge, turn right to Mandlovini and start to drop off and pick up the following: Ndindimeni, Mandlovini and turn back to town in kwaNtsaka via the same route.
- 7.1.1.3 Umtata (Origin), Umtata (Destination) ecbrcortd373(3100Ll3100Ll00048031)From Circus Triangle Taxi rank, join R61 to Ngobozi and turn right across the bridge and pick up to the following stops: Tankini, Makalini, Mbulelo and Ntaphane via the same route.
- 7.1.1.3 Umtata (Origin), Umtata (Destination) ecbrcortd381(3100Ll3100Ll30048033)From Golden Egg Taxi rank join N2 proceed straight, turn left to Ngweni, Sakhela to Madondile, turn left to Joko, to Mvezo, drop off and pick up via the same route.
- 7.1.1.3 Umtata (Origin), Umtata (Destination) ecbrcortd382(3100Ll3100Ll00048034)From Golden Egg Taxi rank join N2 proceed to Bityi, Mqekezweni, to Julukuqu to Tyelebana, turn left to Malindi, drop off and pick up return via same route.
- 7.1.1.3 Umtata (Origin), Umtata (Destination) ecbrcortd384(3100Ll3100Ll3100Ll30048035)From Golden Egg Taxi rank join N2 proceed to Mthentu, turn right to Ndibela, Krune, drop off and pick up via the same route.
- 7.1.1.3 Umtata (Origin), Umtata (Destination) ecbrcortd386(3100Ll3100Ll00048037)From Golden Egg Taxi rank join N2 to Maweleni, turn left to Mandlovini, to Emaholweni, drop off and pick up via the same route.
- 7.1.1.3 Umtata (Origin), Umtata (Destination) ecbrcortd375(3100Ll3100Ll00048036)From Golden Egg Taxi rank join N2 to Holiday Inn, Enkulukweni, Ultra City, South Ridge (Turn left to South ridge), Sidwadwa, College, Amendu, Manpower, turn right to Upper Zimbane, Mpukwedlada, Bam Ekoneni, Eskolweni, turn right to Dalubuhle, Tip Top, Eskolweni, Eposini, Tripple Six, Emangcwabeni, turn right to Cash Build, ZamaZama to Capital, Enkontyweni, drop off and pick up, return via same route.
- 7.1.1.3 Umtata (Origin), Umtata (Destination) ecbrcortd385(3100Ll3100Ll00048039)From Golden Egg Taxi rank join N2 to Xugxwala, turn right to Mqekezweni, turn left to Julukuqu, Mpikwana, Gxwalubomvu, turn left to Msana, drop off and pick up via the same route.
- 7.1.1.3 Umtata (Origin), Umtata (Destination) ecbrcortd380(3100Ll3100Ll00048038)From Golden Egg Taxi rank join N2 to Qweqwe, Payne, proceed to Maweleni, New Town to Upper Qweqwe, proceed to Centuli, turn back to Mthentu, Mzinya, Mbashe drop off and pick up via the same route.





- 7.1.1.3 Umtata (Origin), Umtata (Destination) ecbrcortd383(3100Ll3100Ll00048040)From Golden Egg Taxi rank join N2, proceed to Ematyeni Enggina to Lukhwethu, China, Mkhweza to Daligugu, drop off and pick up via same route.
- 7.1.1.3 Umtata (Origin), Umtata (Destination) ecbrcortd378(3100Ll3100Ll00048043)From Golden Egg Taxi rank join Nto Mthatha General Hospital, proceed to Fort Gale, straight to Sissons Street to Nelson Mandela Hospital back to Myezo and Unitra, drop off and pick up via same route.
- 7.1.1.4 Umtata (Origin), Umtata (Destination) ecbrcortd376(3100Ll3100Ll00048044)From Golden Egg Taxi rank join Qokolweni road, turn right to Tesco drive in Emasoka, turn to Emergency via Sun City proceed to Jam Alley, Jejane, Elityeni, turn right to Sopia, drop off and pick up via the same route.
- 7.1.1.4 Umtata (Origin), Umtata (Destination) ecbrcortd379(3100Ll3100Ll00048041)From Golden Egg Taxi rank join N2, turn left at first robots to Southern wood, proceed to Weirs Cash and Carry junction to Metro, turn to Ostrich, proceed to Kuyasa, turn left to Vulindlela Heights, Pick and Pay, Falcon Street, Distillers to King Fish, turn to Flamingo drive, to Ntsasa, drop off and pick up via same route.
- 7.1.1.4 Umtata (Origin), Umtata (Destination) ecbrcortd377(3100Ll3100Ll00048042)From Golden Egg Taxi rank join N2, turn left to Southern Wood, proceed to Ezintsimbini to main circle, drop off and pickk up via the same route.
- 7.1.1.4 Umtata (Origin), Umtata (Destination) ecbrcortd353(3100Ll3100Ll00048045)From Mamela Taxi Rank join R61 Efata start to drop to following stops: Cicira, KwaSimango, Noluthando, KwaDosi, Emajonini, Ross, Erangeni, Ngcenganestop, Gqabata and back to town (pick the passengers)
- 7.1.1.4 Umtata (Origin), Umtata (Destination) ecbrcortd352(3100Ll3100Ll00048046)From Mamela Taxi Rank join R61 to Baziya start to drop to the following stops: Ngqunge stop, Mampingeni, Sigubudu, Makaula, Biziya Mission, Jungqe, Choghlan and back to town (pick passengers)
- 7.1.1.4 Umtata (Origin), Umtata (Destination) ecbrcortd350(3100Ll3100Ll00048048)From Mamela Taxi Rank join R61 to Kwarini, Xongora, Ntilini, Tungwana, Makamba, Dwaleni, Konqeni, Sabe stop and pick and drop passengers to town.
- 7.1.1.4 Umtata (Origin), Umtata (Destination) ecbrcortd355(3100LI3100LI00048047)From Mamela Taxi Rank join R61 to Kambi start to drop to the following stops: Ezihagwini, Lusaka, Noluthando, Matshongwe stop, and back to town (pick the passengers)
- 7.1.1.4 Umtata (Origin), Umtata (Destination) ecbrcortd351(3100Ll3100Ll3100Ll30048049)From Mamela Taxi Rank join R61 to Langeni start to drop to the following stops Tabase, Venkileni, Nombewu, Skrobeni, Lwandlana stop, Gqogqorha, Mpafane and back to town (pick the passengers)
- 7.1.1.4 Umtata (Origin), Umtata (Destination) ecbrcortd347(3100Ll3100Ll00048050)From Mamela Taxi Rank join R61 to Maranisini Clinic, Radebe stop, Mavis, Komkhulu, Joyi, Mangisa, Matankini, Passage, Emangcwabeni, Siphambuka, and pick and drop passengers back to town.
- 7.1.1.4 Umtata (Origin), Umtata (Destination) ecbrcortd356(3100Ll3100Ll3100Ll30048051)From Mamela Taxi Rank join R61 to Mbozisa start to drop to the following stops: Ntlanzi, Sigangeni, kwaNdungwana, Baziya forest and Mbozisa and back to town (pick the passengers).
- 7.1.1.5 Umtata (Origin), Umtata (Destination) ecbrcortd366(3100Ll3100Ll00048055)From Mthatha CBD area, turn left into N2, proceed straight by N2 road, left turn by the N2 traffic lights, join John Beer drive, proceed until you reach Gladys King Junior Secondary School, come back with the same route back to the traffic lights and join N2 back to Mthatha.
- 7.1.1.5 Umtata (Origin), Umtata (Destination) ecbrcortd349(3100Ll3100Ll00048054)From Mamela Taxi Rank join R61 to Sgubudu stop, KwaLufefeni, Ezimeyileni, Xaba, Mcothi, Cimela, Pumalishwa, KwaMajezi, Ntsebebacile, kuG, Emajola, Mpandela and pick and drop passengers to town.
- 7.1.1.5 Umtata (Origin), Umtata (Destination) ecbrcortd348(3100Ll3100Ll00048053)From Mamela Taxi Rank join R61 to Ntshangase, Nkotana stop and pick and drop passengers back to town.
- 7.1.1.5 Umtata (Origin), Umtata (Destination) ecbrcortd354(3100Ll3100Ll00048052)From Mamela Taxi Rank join R61 to Mpeko start to drop the following stops: Kaplan, Tshemese, KwaNcokazi, kwaMadosini, eClinic, kuGontyo, eBuntu, Centuli and back to town (pick the passengers)
- 7.1.1.5 Umtata (Origin), Umtata (Destination) ecbrcortd368(3100Ll3100Ll00048057)From Mthatha CBD area, turn left into N2, proceed straight by N2 road, turn left after bridge mtors, proceed straight to Fifth Avenue and you join N2 from Durban coming back to Umthatha.
- 7.1.1.5 Umtata (Origin), Umtata (Destination) ecbrcortd369(3100Ll3100Ll00048058)From Mthatha North Crest rank, turn left at the Kentucky robots, join N2 from Durban pass robots on the N2, turn left after robots join Nqadu road, go straight to Phase 1, Phase 2, Phase 3 and come back again to join the John Beer Drive to the robots, join N2 from Durban back to town.

- 7.1.1.5 Umtata (Origin), Umtata (Destination) ecbrcortd367(3100Ll3100Ll00048056)From Mthatha CBD area, turn left into N2, proceed straight by N2 road, right turn by the N2 traffic lights, join Gerald Hawke's street, go straight and pass Hill Crest, join Mnyamanzi Street at Hillcrest Extenion, proceed straight to Maydene Farm and come back using the same route, join N2 to Mthatha.
- 7.1.1.5 Siwalala Taxi Rank (Origin), Siwalala Taxi Rank (Destination) ecbrcortd359(30014l30014l00048061)From Umtata main rank up to York Road, turn right Nelson Mandela Drive, Pass Umtata General Hospital, Myezo, Holiday Inn, Old Nkululekwani and drive through Ultra City to Lindile area and back to Umtata Taxi Rank (dropping off and picking up the same route).
- 7.1.1.5 Umtata (Origin), Umtata (Destination) ecbrcortd358(3100Ll3100Ll00048060)From Ngangelizwe, Ikwezi, Waterfall taxi sub-rank with passengers to locations along N2, dropping down and picking up passengers at Southernwood, Zimbane Valley, Eskom, Unitra, Hospital and Transkei college and return back with passengers, dropping down and picking up passengers on the way to the sub-rank.
- 7.1.1.5 Umtata (Origin), Umtata (Destination) ecbrcortd357(3100Ll3100Ll00048059)From Ngangelizwe, Ikwezi, Waterfall taxi sub-rank with passengers to any point within Umtata dropping down and picking passengers, dropping down and picking up passengers on the way back.
- 7.1.1.6 Siwalala Taxi Rank (Origin), Umtata (Destination) ecbrcortd363(30014I3100LI00048064)From Umtata main rank up to York Road, turn right Nelson Mandela Drive, Pass Umtata General Hospital, Myezo, Holiday Inn, Old Nkululekwani. Pass Umtata city and turn right to Old Payne (drop off and return with the same route)
- 7.1.1.6 Siwalala Taxi Rank (Origin), Umtata (Destination) ecbrcortd364(30014l3100Ll00048063)From Umtata main rank up to York Road, turn right Nelson Mandela Drive, Pass Umtata General Hospital, Myezo, Holiday Inn, Old Nkululekwani, pass Ultra City, Payne to Qweqwe, turn right to Luthuthu and return with the same route (drop off and pick up)
- 7.1.1.6 Siwalala Taxi Rank (Origin), Umtata (Destination) ecbrcortd361(30014l3100Ll00048062)From Umtata main rank up to York Road, turn right Nelson Mandela Drive, Pass Umtata General Hospital, Myezo, Holiday Inn, Old Nkululekwani and drive through Ultra City and turn to Old Payne (drop off and pick up)
- 7.1.1.6 Siwalala Taxi Rank (Origin), Umtata (Destination) ecbrcortd365(30014l3100Ll00048065)From Umtata main rank up to York Road, turn right Nelson Mandela Drive, Pass Umtata General Hospital, Myezo, Holiday Inn, Qewqwe and turn left at Maweleni bus stop to Ntshele Location and turn back o the same route (drop off and pick up).
- 7.1.1.6 Siwalala Taxi Rank (Origin), Umtata (Destination) ecbrcortd362(30014l3100Ll00048066)From Umtata main rank up to York Road, turn right Nelson Mandela Drive, Pass Umtata General Hospital, through Myezo, Holiday Inn, new Payne, Ngxubevange, (drop off and pick up) turn back on the same route.
- 7.1.1.6 Siwalala Taxi Rank (Origin), Umtata (Destination) ecbrcortd360(30014l3100Ll00048067)From Umtata main rank up to York Road, turn right Nelson Mandela Drive, to Ultra City, turn left, pass Eastern Cape Technikon after facility turn right to New Payne (drop off and pick up)

1) AOECORTL99070 2) NOTHANDEKILE YAMANI	3) P.O BOX 676, MQANDULI, MQANDULI, 5080
7101051458080	Mqanduli Taxi Association
4) not available New OL	5) 1 x 15 (Seating)
6)	Gazette Number: ORT064NAT (06 Oct 2014)

7.1.1.) Minibus taxi-type service

- 7.1.1.1. Mqanduli (Origin), Elliotdale AA (Mbhashe Rural) (Destination) ecbrcortd052(3100EK3202VS10046746)From Mqanduli Taxi rank to Elliotdale
- 7.1.1.2. Mqanduli (Origin), Umtata (Destination) ecbrcortd053(3100EK3100Ll00046748)From Mqanduli taxi rank to Mthatha
- 7.1.1.3. Mqanduli (Origin), Mqanduli AA (Mqanduli) (Destination) ecbrcortd051(3100EK3202W700046745)From Mqanduli taxi rank to Zitulele Hospital
- 7.1.1.4. Mqanduli (Origin), Rustenburg (Rustenburg) (Destination) ecbrcortd656(3100EK6204YI10148140)From authorized Mqanduli Taxi Rank to Rustenburg, along R311 join N2 towards Mthatha, join R61 towards Ngcobo, turn right towards Cala join R56 towards Elliot, turn left join R58 towards Barkley East, Lady Grey, Alwal North, join N6 towards Rouxville, Smthfield, Reddersburg, towards Bloemfontein, join N1 take off-ramp towards Brandfort, Theunneyson, Viginia, Welkom, Oddendal, Bergersdal,Bothaville, Orkney, Klerksdorp, Derby, Swartklip to Rustenburg and return the same route (dropping without loading en-route, both directions)
- 7.1.1.5. Mqanduli (Origin), Hole in the Wall (King Sabata Dalindyebo Rural) (Destination) -

ecbrcortd050(3100EK320AHV00046744)From Mqanduli taxi rank to Hole in the Wall

- 7.1.1.6. Mqanduli (Origin), Coffee Bay (King Sabata Dalindyebo Rural) (Destination) ecbrcortd049(3100EK320AHS00046740)From Mqanduli Taxi Rank to Coffee Bay
- 7.1.1.7. Mqanduli (Origin), Johannesburg Other (Johannesburg South) (Destination) ecbrcortd294(3100EK12059J10047853)From Mqanduli Taxi rank, join N2 to Umzimkhulu via Pietermaritzburg to Johannesburg and return.
- 7.1.1.8. Mqanduli (Origin), Klerksdorp Taxi Rank(Klerksdorp) (Destination) ecbrcortd610(3100EK6000XZ10143105)From Mqanduli taxi rank to Rustenburg taking N2 towards Mthatha turn left near Ultra City join R61 towards Ngcobo, turn right towards Cala join R56 towards Elliot, join R58 towards Barkley East pass Lady Grey turn right join R392 towards Sterkspruit join R726 towards Zastron join R26 towards Weppenaar, Dewetsdorp, Winburg, Tenneyson, Welkom, Oddendal, Beggersdal, Carlton ville, Bothaville, Orkney, Klerksdorp, Derby ONLY off-loading WITHOUT loading passengers on designated areas or taxi/bus stops and return the same route backwards.
- 7.1.1.9. Mqanduli Taxi Rank (Origin), Rustenburg Taxi Rank(Rustenburg) (Destination) ecbrcortd0656(3001EM6000YJ10192924)From Mqanduli taxi rank to Rustenburg, along R311 towards Mthatha join R61 towards Ngcobo, Cala join R56 towards Elliot, join R58 towards Barkley East, Lady Grey, Alwal North, Rouxville, Smithfield, Reddersburg, Bloemfontein, join N1 towards Kroonstad, Koppies, Heilbron, Vredefort, Parys, Sasolberg,Vanderbijlpark,Vereeniging, Foscherville, Carltonville, Evaton or take off-ramp towards Brandfort, Theunneyson, Virginia, Welkom, Oddendalsrus, Bergersdal, Bothaville, Orkney, Klerksdorp, or towards Sterkspruit, Zastron join R28 towards Wepenaar, Hobhouse, Ladybrandt, Ficksburg, Fouriesburg, Clokolan, Senekal, Bethlehem, Waden, Villiers, Vrede, Standerton, Secunda, Devon or Nigel, Heilbron, Koppies, Springs, Germiston, Johannesburg, Krugersdorp, Rustenburg mines to Rustenburg taxi rank and return either way.
- 7.1.1.1 Mqanduli (Origin), Nyanga Junction (City of Cape Town) (Stopping Point 1), Nyanga Junction rank (Destination) ecbrcortd063(3100EK4000QU10046765)From Mqanduli taxi rank,join N2 towards Mthatha turn left near Ultra City garage join R61 towards Ngcobo, pass Cofimvaba towards Queenstown, Tarkastad, Cradock, Graaff Reinet, Beaufort West, Lainsburg, Tousrivier, pass Worcester, towards the tunnel, Paarl to Cape Town Nyanga Junction Rank, ONLY dropping on designated areas or taxi/bus stops WITHOUT loading,passengers enrote and return the same route backwards.
- 7.1.1.1 Mqanduli (Origin), Cape Town CBD (City of Cape Town) (Destination) ecbrcortd062(3100EK4209SS10046763)From Mqanduli taxi rank, join N2 towards Dutywa, Butterworth, join R63 towards Komga, Bisho, King William's Town,join N2 towards Peddie, Grahamstown, Port Elizabeth,Plattenberg Bay,Knaysna, George, Mossel Bay, Caledon, Grabow, Hermans to authorized rank in Cape Town ONLY dropping WITHOUT loading passengers on designated areas enrote to the destination and return the same route.
- 7.1.1.1 Mqanduli (Origin), Johannesburg Other (Johannesburg South) (Destination) ecbrcortd060(3100EK12059J10046761)From Mqanduli taxi rank, join N2 towards Mthatha turn left near Ultra City join R61 towards Engcobo, pass Cofimvaba towards Queenstown, Jamestown, Aliwal North, Rouxville, Smithfield, Reddersburg,Bloemfontein join N1 towards Kroonstad take off-ramp towards Brandford, Tennyson, Virginia, Welkom, Oddendaal, Beggersdal, Bothaville, Orkney, Klerksdorp, Derby, Carltonville to Johannesburg taxi rank ONLY off-loading WITHOUT loading enroute to destination and return the same route backwards.
- 7.1.1.1 Mqanduli (Origin), Durban CBD (Durban Metro) (Destination) ecbrcortd061(3100EK2206LS10046762)From Mqanduli taxi rank to Umtata, join N2 towards Umtata, Qumbu, Mt. Frere, Kokstad join R56 towards Mzimkhulu, pass Ixopo, Richmond,towards Pietermaritzburg, join N3 to Durban ONLY off-loading WITHOUT loading on designated areas or taxi/bus stops and return the same route backwards.
- 7.1.1.1 Umtata (Origin), Mxambule (King Sabata Dalindyebo Rural) (Destination) ecbrcortd058(3100Ll320AHY00046759)From Mqanduli taxi rank to Mxambule
- 7.1.1.1 Mqanduli (Origin), Mqanduli (Destination) ecbrcortd059(3100EK3100EK00046760)From Mqanduli Taxi rank to Macosa Location
- 7.1.1.1 Mqanduli (Origin), Umtata (Destination) ecbrcortd056(3100EK3100Ll00046753)From Mqanduli taxi rank to Mthatha via Qokolweni
- 7.1.1.1 Mqanduli (Origin), Empindweni (King Sabata Dalindyebo Rural) (Destination) ecbrcortd057(3100EK320AHX00046756)From Mqanduli taxi rank to Empindweni
- 7.1.1.1 Mqanduli (Origin), Mkhathazo AA (Mbhashe Rural) (Destination) ecbrcortd055(3100EK3204OE10046752)From Mqanduli taxi rank to Mpame and Mkathazo
- 7.1.1.1 Mqanduli (Origin), Madondile (Mbhashe Rural) (Destination) ecbrcortd054(3100EK320AHW10046750)From Mqanduli taxi rank to Darabe and Madondile

1) AOECORTL99075 2) M. Tshingo 7312035930082	<ol> <li>307B City Centre Complex, York Road, Umtata, 5100 UMTATA UNCEDO SERVICE TAXI ASSOCIATION</li> </ol>
4) not available New OL	5) 1 x 15 (Seating)
6)	Gazette Number: ORT064NAT (06 Oct 2014)
<ul><li>7.1.) Proposed List of Routes</li><li>7.1.1.) Minibus taxi-type service</li></ul>	
7.1.1.1. Siwalala Taxi Rank (Origin), Port Elizabeth (Destination) - ecbrcortd010(30014l3100NP10046664)From Umtata Taxi rank join N2 to Mqanduli, Xhora, Idutywa, Butterworth, via East London, join R63 Komga, Bisho, King William's Town, join N2 Peddie, Grahamstown to Port Elizabeth and return	

- 7.1.1.2. Umtata (Origin), Umtata (Destination) ecbrcortd006(3100Ll3100Ll00046660)From Siwalala Taxi rank to any point within Umtata and return to Siwalala taxi rank
- 7.1.1.3. Siwalala Taxi Rank (Origin), Johannesburg Other (Johannesburg South) (Destination) ecbrcortd247(30014I12059J10047353)From Umtata taxi rank, join N2 to Qumbu, Mount Frere, Mount Ayliff, Kokstad, Swartberg, Underberg, Bouloa, Join N3, Mooirivier, Escort, Ladysmith, Harrismith, Warden, Villiers, Heidelburg, Boksburg to Johannesburg (drop off and pick up) and return via the same route.
- 7.1.1.4. Umtata (Origin), Qokolweni AA (King Sabata Dalindyebo Rural) (Destination) ecbrcortd267(3100Ll3202WL00047725)From Siwalala Taxi rank along locations to Qokolweni (drop off and pick up) and return via same route.
- 7.1.1.5. Siwalala Taxi Rank (Origin), Rustenburg (Destination) ecbrcortd020(30014I6100IN10046676)From Umtata Taxi Rank join R61 to Engcobo join R50 to Elliot, Barkley East, Sterkspruit, Zastron, Wepenar, Dewetsdorp, Bloemfontein,Bramfort, Theunissen, Welkom, Odendaalsrus, Bothaville, Orkney, Klerksdorp, Ventersdorp, Derby, Rustenburg and return
- 7.1.1.6. Siwalala Taxi Rank (Origin), Cape Town CBD (City of Cape Town) (Destination) ecbrcortd017(30014I4209SS10046673)From Umtata Taxi Rank along N2 join R63 Komga, King William's Town, join N2 Peddie, Grahamstown to Port Elizabeth, Humansdorp, Plettenberg Bay, Knysna, George, Mossel Bay, Riversdale, Swellendam, Strank to Cape Town and return
- 7.1.1.7. Siwalala Taxi Rank (Origin), Johannesburg Other (Johannesburg South) (Destination) ecbrcortd019(30014I12059J10046675)From Umtata Taxi Rank join R61 to Engcobo, Cofimvaba, Queenstown, join N6 to Jamestown, Aliwal North, Rouxville, Smithfield, Redersburg, Bloemfontein, join N1 Ventersburg, Winburg, Kroonstad, Vereeniging to Johannesburg and return
- 7.1.1.8. Siwalala Taxi Rank (Origin), Cape Town CBD (City of Cape Town) (Destination) ecbrcortd018(30014l4209SS10046674)From Umtata Taxi Rank join R61 to Engcobo, Cofimvaba, Queenstown turn left join R61 to Tarkastad, Cradock, Graaff Reinet, via Aberdeen, Beaufort West turn left join in Lower Ramra, Laingsburg, Touws River, Worcester, Paarl to Cape Town and return
- 7.1.1.9. Umtata (Origin), Ixopo (Destination) ecbrcortd013(3100Ll21008Q10046668)From Umtata join N2 to Qumbu, Mt Frere, Mt Ayliff via Kokstad to Umzimkulu, Ixopo and return
- 7.1.1.1 Siwalala Taxi Rank (Origin), Durban Metro (Destination) ecbrcortd015(30014I21004R10046671)From Umtata Taxi Rank join N2 via Kokstad, Harding, Margate, Port Shepstone, Hibberdene to Durban and return
- 7.1.1.1 Siwalala Taxi Rank (Origin), Pietermaritzburg (PMB/Msunduzi) (Destination) ecbrcortd016(30014l22068T10046672)From Umtata Taxi Rank along N2 to join Umzimkhulu route at Weza Junction to Pietermaritzburg and return
- 7.1.1.1 Siwalala Taxi Rank (Origin), Port Edward (Umtamvuma/Port Edward) (Destination) ecbrcortd012(30014l2206FG10046667)From Umtata taxi Rank join R61 to Libode, Ngqeleni, Port St Johns, Lusikisiki, Flagstaff, Bizana, Mzamba, Port Edward and return
- 7.1.1.1 Siwalala Taxi Rank (Origin), Kambi AA (King Sabata Dalindyebo Rural) (Destination) ecbrcortd009(30014I3202WH00046663)From Umtata Taxi rank join R61 to Matshongwe, Kambi and return
- 7.1.1.1 Siwalala Taxi Rank (Origin), Zastron (Destination) ecbrcortd011(30014I7100N410046666)From Umtata Taxi Rank join R61 to Engcobo, Cofimvaba, Queenstown, join R50 to Elliot, Barkly East, Sterkspruit, Zastron and return
- 7.1.1.1 Umtata (Origin), Kokstad (Destination) ecbrcortd014(3100Ll21009Z10046670)From Umtata join Nr to Tsolo, Maclear, via Ugie, Mt. Fletcher, Matatiele, Kokstad and return
- 7.1.1.1 Siwalala Taxi Rank (Origin), Umtata NU (King Sabata Dalindyebo Rural) (Destination) ecbrcortd023(30014l3202US00046706)From Umtata main Taxi Rank to locations along N2 to Sibangweni, Maqanyeni, Gotyibeni, Lurasini, Bafazi, Mhlakulo, Tankini and Jojweni and back to Umtata main Taxi Rank

7.1.1.1 Siwalala Taxi Rank (Origin), Johannesburg Other (Johannesburg South) (Destination) ecbrcortd021(30014I12059J10046677)From Umtata Taxi Rank join N2 to Qumbu, Mr Frere, Mt Ayliff, via Kokstad to Umzimkhulu, Ixopo, Richmond, Pietermaritzburg, join N3 to Mooirivier, Escort, Ladysmith, Harrismith, Warden, Villiers, Heidelburg, Boksburg to Johannesburg and return

1) AOECORTL99076 2) Zukisa Tuswa 7902175573088	<ol> <li>307 B City Centre Complex, York Road, Umtata, 5100 UMTATA UNCEDO SERVICE TAXI ASSOCIATION</li> </ol>
<ul><li>4) not available New OL</li><li>6)</li></ul>	5) 1 x 15 (Seating) Gazette Number: ORT064NAT (06 Oct 2014)

7.1.) Proposed List of Routes

7.1.1.) Minibus taxi-type service

7.1.1.1. Siwalala Taxi Rank (Origin), Umtata NU (King Sabata Dalindyebo Rural) (Destination) ecbrcortd023(30014I3202US00046706)From Umtata main Taxi Rank to locations along N2 to Sibangweni, Maqanyeni, Gotyibeni, Lurasini, Bafazi, Mhlakulo, Tankini and Jojweni and back to Umtata main Taxi Rank

- 7.1.1.2. Umtata (Origin), Kokstad (Destination) ecbrcortd014(3100Ll21009Z10046670)From Umtata join Nr to Tsolo, Maclear, via Ugie, Mt. Fletcher, Matatiele, Kokstad and return
- 7.1.1.3. Umtata (Origin), Ixopo (Destination) ecbrcortd013(3100Ll21008Q10046668)From Umtata join N2 to Qumbu, Mt Frere, Mt Ayliff via Kokstad to Umzimkulu, Ixopo and return
- 7.1.1.4. Siwalala Taxi Rank (Origin), Zastron (Destination) ecbrcortd011(30014I7100N410046666)From Umtata Taxi Rank join R61 to Engcobo, Cofimvaba, Queenstown, join R50 to Elliot, Barkly East, Sterkspruit, Zastron and return
- 7.1.1.5. Siwalala Taxi Rank (Origin), Port Edward (Umtamvuma/Port Edward) (Destination) ecbrcortd012(30014l2206FG10046667)From Umtata taxi Rank join R61 to Libode, Ngqeleni, Port St Johns, Lusikisiki, Flagstaff, Bizana, Mzamba, Port Edward and return
- 7.1.1.6. Siwalala Taxi Rank (Origin), Pietermaritzburg (PMB/Msunduzi) (Destination) ecbrcortd016(30014l22068T10046672)From Umtata Taxi Rank along N2 to join Umzimkhulu route at Weza Junction to Pietermaritzburg and return
- 7.1.1.7. Siwalala Taxi Rank (Origin), Durban Metro (Destination) ecbrcortd015(30014I21004R10046671)From Umtata Taxi Rank join N2 via Kokstad, Harding, Margate, Port Shepstone, Hibberdene to Durban and return
- 7.1.1.8. Siwalala Taxi Rank (Origin), Cape Town CBD (City of Cape Town) (Destination) ecbrcortd018(30014l4209SS10046674)From Umtata Taxi Rank join R61 to Engcobo, Cofimvaba, Queenstown turn left join R61 to Tarkastad, Cradock, Graaff Reinet, via Aberdeen, Beaufort West turn left join in Lower Ramra, Laingsburg, Touws River, Worcester, Paarl to Cape Town and return
- 7.1.1.9. Siwalala Taxi Rank (Origin), Johannesburg Other (Johannesburg South) (Destination) ecbrcortd019(30014I12059J10046675)From Umtata Taxi Rank join R61 to Engcobo, Cofimvaba, Queenstown, join N6 to Jamestown, Aliwal North, Rouxville, Smithfield, Redersburg, Bloemfontein, join N1 Ventersburg, Winburg, Kroonstad, Vereeniging to Johannesburg and return
- 7.1.1.1 Siwalala Taxi Rank (Origin), Cape Town CBD (City of Cape Town) (Destination) ecbrcortd017(30014l4209SS10046673)From Umtata Taxi Rank along N2 join R63 Komga, King William's Town, join N2 Peddie, Grahamstown to Port Elizabeth, Humansdorp, Plettenberg Bay, Knysna, George, Mossel Bay, Riversdale, Swellendam, Strank to Cape Town and return
- 7.1.1.1 Siwalala Taxi Rank (Origin), Rustenburg (Destination) ecbrcortd020(30014I6100IN10046676)From Umtata Taxi Rank join R61 to Engcobo join R50 to Elliot, Barkley East, Sterkspruit, Zastron, Wepenar, Dewetsdorp, Bloemfontein,Bramfort, Theunissen, Welkom, Odendaalsrus, Bothaville, Orkney, Klerksdorp, Ventersdorp, Derby, Rustenburg and return
- 7.1.1.1 Siwalala Taxi Rank (Origin), Johannesburg Other (Johannesburg South) (Destination) ecbrcortd021(30014I12059J10046677)From Umtata Taxi Rank join N2 to Qumbu, Mr Frere, Mt Ayliff, via Kokstad to Umzimkhulu, Ixopo, Richmond, Pietermaritzburg, join N3 to Mooirivier, Escort, Ladysmith, Harrismith, Warden, Villiers, Heidelburg, Boksburg to Johannesburg and return
- 7.1.1.1 Umtata (Origin), Qokolweni AA (King Sabata Dalindyebo Rural) (Destination) ecbrcortd267(3100LI3202WL00047725)From Siwalala Taxi rank along locations to Qokolweni (drop off and pick up) and return via same route.
- 7.1.1.1 Siwalala Taxi Rank (Origin), Johannesburg Other (Johannesburg South) (Destination) ecbrcortd247(30014I12059J10047353)From Umtata taxi rank, join N2 to Qumbu, Mount Frere, Mount Ayliff, Kokstad,

87

Swartberg, Underberg, Bouloa, Join N3, Mooirivier, Escort, Ladysmith, Harrismith, Warden, Villiers, Heidelburg, Boksburg to Johannesburg (drop off and pick up) and return via the same route.

- 7.1.1.1 Umtata (Origin), Umtata (Destination) ecbrcortd006(3100Ll3100Ll00046660)From Siwalala Taxi rank to any point within Umtata and return to Siwalala taxi rank
- 7.1.1.1 Siwalala Taxi Rank (Origin), Port Elizabeth (Destination) ecbrcortd010(30014l3100NP10046664)From Umtata Taxi rank join N2 to Mqanduli, Xhora, Idutywa, Butterworth, via East London, join R63 Komga, Bisho, King William's Town, join N2 Peddie, Grahamstown to Port Elizabeth and return
- 7.1.1.1 Siwalala Taxi Rank (Origin), Kambi AA (King Sabata Dalindyebo Rural) (Destination) ecbrcortd009(30014l3202WH00046663)From Umtata Taxi rank join R61 to Matshongwe, Kambi and return

1) AOECORTL99230 2) SL Malawana 6002026441089	<ol> <li>1539 Mazeka STreet, Ngalelizwe Location, Umtata, 5100 UMTATA TAXI OWNERS ASSOCIATION</li> </ol>
4) LECORTL23139 Transfer of OL	5) 1 x 21 (Seating)
6)	Gazette Number: ORT064NAT (06 Oct 2014)

7.1.) Proposed List of Routes

- 7.1.1.) Minibus taxi-type service
- 7.1.1.1. Siwalala Taxi Rank (Origin), Umtata (Destination) ecbrcortd360(30014l3100Ll00048067)From Umtata main rank up to York Road, turn right Nelson Mandela Drive, to Ultra City, turn left, pass Eastern Cape Technikon after facility turn right to New Payne (drop off and pick up)
- 7.1.1.2. Siwalala Taxi Rank (Origin), Umtata (Destination) ecbrcortd362(30014l3100Ll00048066)From Umtata main rank up to York Road, turn right Nelson Mandela Drive, Pass Umtata General Hospital, through Myezo, Holiday Inn, new Payne, Ngxubevange, (drop off and pick up) turn back on the same route.
- 7.1.1.3. Siwalala Taxi Rank (Origin), Umtata (Destination) ecbrcortd365(30014l3100Ll00048065)From Umtata main rank up to York Road, turn right Nelson Mandela Drive, Pass Umtata General Hospital, Myezo, Holiday Inn, Qewqwe and turn left at Maweleni bus stop to Ntshele Location and turn back o the same route (drop off and pick up).
- 7.1.1.4. Siwalala Taxi Rank (Origin), Umtata (Destination) ecbrcortd361(30014l3100Ll00048062)From Umtata main rank up to York Road, turn right Nelson Mandela Drive, Pass Umtata General Hospital, Myezo, Holiday Inn, Old Nkululekwani and drive through Ultra City and turn to Old Payne (drop off and pick up)
- 7.1.1.5. Siwalala Taxi Rank (Origin), Umtata (Destination) ecbrcortd364(30014l3100Ll00048063)From Umtata main rank up to York Road, turn right Nelson Mandela Drive, Pass Umtata General Hospital, Myezo, Holiday Inn, Old Nkululekwani, pass Ultra City, Payne to Qweqwe, turn right to Luthuthu and return with the same route (drop off and pick up)
- 7.1.1.6. Siwalala Taxi Rank (Origin), Umtata (Destination) ecbrcortd363(30014l3100Ll00048064)From Umtata main rank up to York Road, turn right Nelson Mandela Drive, Pass Umtata General Hospital, Myezo, Holiday Inn, Old Nkululekwani. Pass Umtata city and turn right to Old Payne (drop off and return with the same route)
- 7.1.1.7. Umtata (Origin), Umtata (Destination) ecbrcortd357(3100Ll3100Ll3100Ll30059)From Ngangelizwe, Ikwezi, Waterfall taxi sub-rank with passengers to any point within Umtata dropping down and picking passengers, dropping down and picking up passengers on the way back.
- 7.1.1.8. Umtata (Origin), Umtata (Destination) ecbrcortd358(3100Ll3100Ll00048060)From Ngangelizwe, Ikwezi, Waterfall taxi sub-rank with passengers to locations along N2, dropping down and picking up passengers at Southernwood, Zimbane Valley, Eskom, Unitra, Hospital and Transkei college and return back with passengers, dropping down and picking up passengers on the way to the sub-rank.
- 7.1.1.9. Siwalala Taxi Rank (Origin), Siwalala Taxi Rank (Destination) ecbrcortd359(30014l30014l00048061)From Umtata main rank up to York Road, turn right Nelson Mandela Drive, Pass Umtata General Hospital, Myezo, Holiday Inn, Old Nkululekwani and drive through Ultra City to Lindile area and back to Umtata Taxi Rank (dropping off and picking up the same route).
- 7.1.1.1 Umtata (Origin), Umtata (Destination) ecbrcortd367(3100Ll3100Ll00048056)From Mthatha CBD area, turn left into N2, proceed straight by N2 road, right turn by the N2 traffic lights, join Gerald Hawke's street, go straight and pass Hill Crest, join Mnyamanzi Street at Hillcrest Extenion, proceed straight to Maydene Farm and come back using the same route, join N2 to Mthatha.
- 7.1.1.1 Umtata (Origin), Umtata (Destination) ecbrcortd369(3100Ll3100Ll00048058)From Mthatha North Crest rank, turn left at the Kentucky robots, join N2 from Durban pass robots on the N2, turn left after robots join Nqadu road, go straight to Phase 1, Phase 2, Phase 3 and come back again to join the John Beer Drive to the robots, join N2 from Durban back to

town.

- 7.1.1.1 Umtata (Origin), Umtata (Destination) ecbrcortd368(3100Ll3100Ll00048057)From Mthatha CBD area, turn left into N2, proceed straight by N2 road, turn left after bridge mtors, proceed straight to Fifth Avenue and you join N2 from Durban coming back to Umthatha
- 7.1.1.1 Umtata (Origin), Umtata (Destination) ecbrcortd354(3100Ll3100Ll00048052)From Mamela Taxi Rank join R61 to Mpeko start to drop the following stops: Kaplan, Tshemese, KwaNcokazi, kwaMadosini, eClinic, kuGontyo, eBuntu, Centuli and back to town (pick the passengers)
- 7.1.1.1 Umtata (Origin), Umtata (Destination) ecbrcortd348(3100Ll3100Ll30048053)From Mamela Taxi Rank join R61 to Ntshangase, Nkotana stop and pick and drop passengers back to town.
- 7.1.1.1 Umtata (Origin), Umtata (Destination) ecbrcortd349(3100Ll3100Ll00048054)From Mamela Taxi Rank join R61 to Sgubudu stop, KwaLufefeni, Ezimeyileni, Xaba, Mcothi, Cimela, Pumalishwa, KwaMajezi, Ntsebebacile, kuG, Emajola, Mpandela and pick and drop passengers to town.
- 7.1.1.1 Umtata (Origin), Umtata (Destination) ecbrcortd366(3100Ll3100Ll00048055)From Mthatha CBD area, turn left into N2, proceed straight by N2 road, left turn by the N2 traffic lights, join John Beer drive, proceed until you reach Gladys King Junior Secondary School, come back with the same route back to the traffic lights and join N2 back to Mthatha.
- 7.1.1.1 Umtata (Origin), Umtata (Destination) ecbrcortd356(3100Ll3100Ll00048051)From Mamela Taxi Rank join R61 to Mbozisa start to drop to the following stops: Ntlanzi, Sigangeni, kwaNdungwana, Baziya forest and Mbozisa and back to town (pick the passengers).
- 7.1.1.1 Umtata (Origin), Umtata (Destination) ecbrcortd347(3100Ll3100Ll00048050)From Mamela Taxi Rank join R61 to Maranisini Clinic, Radebe stop, Mavis, Komkhulu, Joyi, Mangisa, Matankini, Passage, Emangcwabeni, Siphambuka, and pick and drop passengers back to town.
- 7.1.1.1 Umtata (Origin), Umtata (Destination) ecbrcortd351(3100Ll3100Ll3100Ll30048049)From Mamela Taxi Rank join R61 to Langeni start to drop to the following stops Tabase, Venkileni, Nombewu, Skrobeni, Lwandlana stop, Gqogqorha, Mpafane and back to town (pick the passengers)
- 7.1.1.2 Umtata (Origin), Umtata (Destination) ecbrcortd355(3100Ll3100Ll00048047)From Mamela Taxi Rank join R61 to Kambi start to drop to the following stops: Ezihagwini, Lusaka, Noluthando, Matshongwe stop, and back to town (pick the passengers)
- 7.1.1.2 Umtata (Origin), Umtata (Destination) ecbrcortd350(3100Ll3100Ll00048048)From Mamela Taxi Rank join R61 to Kwarini, Xongora, Ntilini, Tungwana, Makamba, Dwaleni, Konqeni, Sabe stop and pick and drop passengers to town.
- 7.1.1.2 Umtata (Origin), Umtata (Destination) ecbrcortd352(3100Ll3100Ll00048046)From Mamela Taxi Rank join R61 to Baziya start to drop to the following stops: Ngqunge stop, Mampingeni, Sigubudu, Makaula, Biziya Mission, Jungqe, Choghlan and back to town (pick passengers)
- 7.1.1.2 Umtata (Origin), Umtata (Destination) ecbrcortd353(3100Ll3100Ll3100Ll00048045)From Mamela Taxi Rank join R61 Efata start to drop to following stops: Cicira, KwaSimango, Noluthando, KwaDosi, Emajonini, Ross, Erangeni, Ngcenganestop, Gqabata and back to town (pick the passengers)
- 7.1.1.2 Umtata (Origin), Umtata (Destination) ecbrcortd377(3100Ll3100Ll00048042)From Golden Egg Taxi rank join N2, turn left to Southern Wood, proceed to Ezintsimbini to main circle, drop off and pickk up via the same route.
- 7.1.1.2 Umtata (Origin), Umtata (Destination) ecbrcortd379(3100Ll3100Ll00048041)From Golden Egg Taxi rank join N2, turn left at first robots to Southern wood, proceed to Weirs Cash and Carry junction to Metro, turn to Ostrich, proceed to Kuyasa, turn left to Vulindlela Heights, Pick and Pay, Falcon Street, Distillers to King Fish, turn to Flamingo drive, to Ntsasa, drop off and pick up via same route.
- 7.1.1.2 Umtata (Origin), Umtata (Destination) ecbrcortd376(3100Ll3100Ll00048044)From Golden Egg Taxi rank join Qokolweni road, turn right to Tesco drive in Emasoka, turn to Emergency via Sun City proceed to Jam Alley, Jejane, Elityeni, turn right to Sopia, drop off and pick up via the same route.
- 7.1.1.2 Umtata (Origin), Umtata (Destination) ecbrcortd378(3100Ll3100Ll00048043)From Golden Egg Taxi rank join Nto Mthatha General Hospital, proceed to Fort Gale, straight to Sissons Street to Nelson Mandela Hospital back to Myezo and Unitra, drop off and pick up via same route.
- 7.1.1.2 Umtata (Origin), Umtata (Destination) ecbrcortd383(3100Ll3100Ll00048040)From Golden Egg Taxi rank join N2, proceed to Ematyeni Enggina to Lukhwethu, China, Mkhweza to Daligugu, drop off and pick up via same route.
- 7.1.1.2 Umtata (Origin), Umtata (Destination) ecbrcortd380(3100Ll3100Ll00048038)From Golden Egg Taxi rank join N2 to Qweqwe, Payne, proceed to Maweleni, New Town to Upper Qweqwe, proceed to Centuli, turn back to Mthentu, Mzinya,

Mbashe drop off and pick up via the same route.

- 7.1.1.3 Umtata (Origin), Umtata (Destination) ecbrcortd385(3100Ll3100Ll00048039)From Golden Egg Taxi rank join N2 to Xugxwala, turn right to Mqekezweni, turn left to Julukuqu, Mpikwana, Gxwalubomvu, turn left to Msana, drop off and pick up via the same route.
- 7.1.1.3 Umtata (Origin), Umtata (Destination) ecbrcortd375(3100Ll3100Ll00048036)From Golden Egg Taxi rank join N2 to Holiday Inn, Enkulukweni, Ultra City, South Ridge (Turn left to South ridge), Sidwadwa, College, Amendu, Manpower, turn right to Upper Zimbane, Mpukwedlada, Bam Ekoneni, Eskolweni, turn right to Dalubuhle, Tip Top, Eskolweni, Eposini, Tripple Six, Emangcwabeni, turn right to Cash Build, ZamaZama to Capital, Enkontyweni, drop off and pick up, return via same route.
- 7.1.1.3 Umtata (Origin), Umtata (Destination) ecbrcortd386(3100Ll3100Ll00048037)From Golden Egg Taxi rank join N2 to Maweleni, turn left to Mandlovini, to Emaholweni, drop off and pick up via the same route.
- 7.1.1.3 Umtata (Origin), Umtata (Destination) ecbrcortd384(3100Ll3100Ll00048035)From Golden Egg Taxi rank join N2 proceed to Mthentu, turn right to Ndibela, Krune, drop off and pick up via the same route.
- 7.1.1.3 Umtata (Origin), Umtata (Destination) ecbrcortd382(3100Ll3100Ll00048034)From Golden Egg Taxi rank join N2 proceed to Bityi, Mqekezweni, to Julukuqu to Tyelebana, turn left to Malindi, drop off and pick up return via same route.
- 7.1.1.3 Umtata (Origin), Umtata (Destination) ecbrcortd381(3100Ll3100Ll00048033)From Golden Egg Taxi rank join N2 proceed straight, turn left to Ngweni, Sakhela to Madondile, turn left to Joko, to Mvezo, drop off and pick up via the same route.
- 7.1.1.3 Umtata (Origin), Umtata (Destination) ecbrcortd373(3100Ll3100Ll00048031)From Circus Triangle Taxi rank, join R61 to Ngobozi and turn right across the bridge and pick up to the following stops: Tankini, Makalini, Mbulelo and Ntaphane via the same route.
- 7.1.1.3 Umtata (Origin), Umtata (Destination) ecbrcortd374(3100Ll3100Ll00048032)From Circus Triangle Taxi rank, join R61 to Ngqeleni and then turn right to T30 before Buntingville bridge, turn right to Mandlovini and start to drop off and pick up the following: Ndindimeni, Mandlovini and turn back to town in kwaNtsaka via the same route.
- 7.1.1.3 Umtata (Origin), Umtata (Destination) ecbrcortd371(3100Ll3100Ll00048030)From Circus Triangle Taxi rank, join R61 to Misty Mount and start to drop off and pick up to the following stops: Lubobeni, Morrisson, St Patricks, Nkawukazi, Mazetsheni, Songqengqa, Nkosazan, Wholesale and return back via the same route.
- 7.1.1.3 Umtata (Origin), Umtata (Destination) ecbrcortd370(3100Ll3100Ll00048029)From Circus Triangle Taxi rank, join R61 to Corana and start to drop off and pick up to the following stops: Ntloko, Joyce, Vuma, Ngebulana, Ntongana, Ndlelembini and return back to Ngqeleni junction via the same route.
- 7.1.1.4 Umtata (Origin), Umtata (Destination) ecbrcortd372(3100Ll3100Ll00048028)From Circus Triangle Taxi rank, join R61 to Buntingville and turn right to join T30 and start drop off and pick up to the following stops: Two Trees, Mhlana, MaMpondo, Ndamase S.S.S. and return back at Nimhi stop via the same route.
- 7.1.1.4 Umtata (Origin), Umtata (Destination) ecbrcortd346(3100Ll3100Ll3100Ll00048027)From Mamela Taxi Rank join R61 to Chris Hani stop at No 6 turn up to Ultra City junction stop, Zibaya, Lusanda, Lindile back to join R61 turn left to Bedford Hospital, pick Drop passengers and back to town with passengers
- 7.1.1.4 Siwalala Taxi Rank (Origin), Cape Town CBD (City of Cape Town) (Destination) ecbrcortd017(30014l4209SS10046673)From Umtata Taxi Rank along N2 join R63 Komga, King William's Town, join N2 Peddie, Grahamstown to Port Elizabeth, Humansdorp, Plettenberg Bay, Knysna, George, Mossel Bay, Riversdale, Swellendam, Strank to Cape Town and return
- 7.1.1.4 Siwalala Taxi Rank (Origin), Cape Town CBD (City of Cape Town) (Destination) ecbrcortd018(30014l4209SS10046674)From Umtata Taxi Rank join R61 to Engcobo, Cofimvaba, Queenstown turn left join R61 to Tarkastad, Cradock, Graaff Reinet, via Aberdeen, Beaufort West turn left join in Lower Ramra, Laingsburg, Touws River, Worcester, Paarl to Cape Town and return
- 7.1.1.4 Siwalala Taxi Rank (Origin), Siwalala Taxi Rank (Destination) ecbrcortd022(30014l30014l00046705)From Umtata Main Taxi Rank to any point within Umtata and return back to main rank
- 7.1.1.4 Siwalala Taxi Rank (Origin), Pietermaritzburg (PMB/Msunduzi) (Destination) ecbrcortd016(30014l22068T10046672)From Umtata Taxi Rank along N2 to join Umzimkhulu route at Weza Junction to Pietermaritzburg and return
- 7.1.1.4 Siwalala Taxi Rank (Origin), Engcobo (Destination) ecbrcortd029(30014l31005D10046718)From Umtata Main Taxi Rank to Engcobo Taxi Rank and return (no passengers to be picked up en route)

- 7.1.1.4 Siwalala Taxi Rank (Origin), Idutywa (Destination) ecbrcortd027(30014l31008B10046715)From Umtata Main Taxi Rank along N2 to Idutywa and return. (no passengers to be picked up en route)
- 7.1.1.4 Siwalala Taxi Rank (Origin), Butterworth (Destination) ecbrcortd028(30014l31002F10046716)From Umtata Main Taxi Rank along N2 to Butterworth and return (no passengers to be picked up en route)
- 7.1.1.4 Siwalala Taxi Rank (Origin), Mqanduli (Destination) ecbrcortd024(30014l3100EK00046708)From Umtata main taxi rank along N2 to Idutywa and turn left at Viedgesville to Mqanduli and return
- 7.1.1.5 Siwalala Taxi Rank (Origin), Umtata NU (King Sabata Dalindyebo Rural) (Destination) ecbrcortd023(30014I3202US00046706)From Umtata main Taxi Rank to locations along N2 to Sibangweni, Maqanyeni, Gotyibeni, Lurasini, Bafazi, Mhlakulo, Tankini and Jojweni and back to Umtata main Taxi Rank
- 7.1.1.5 Umtata (Origin), Libode (Destination) ecbrcortd025(3100Ll3100BW10046709)From Umtata Circus Triangle rank along R61 to Libode and Ntlaza Hospital and return
- 7.1.1.5 Umtata (Origin), Port St Johns (Destination) ecbrcortd026(3100Ll3100HF10046714)From Umtata Circus Triangle Rank along R61 to Port St. Johns and return
- 7.1.1.5 Siwalala Taxi Rank (Origin), Mount Frere (Destination) ecbrcortd030(30014l3100O310046719)From Umtata main taxi rank along Nr to Mount Frere and return (no passengers to be picked up en route)
- 7.1.1.5 Siwalala Taxi Rank (Origin), Bizana (Destination) ecbrcortd031(30014l31001F10046720)From Umtata main taxi rank along N2 turn right at Phakade Junction towards Magusheni and turn left at Magusheni to Bizana and return (no passengers to be picked up en route)
- 7.1.1.5 Siwalala Taxi Rank (Origin), Matatiele (Destination) ecbrcortd032(30014l2100D510046721)From Umtata main taxi rank along N2 and turn left to join R56 to Matatiele and return (no passengers to be picked up en route)
- 7.1.1.5 Siwalala Taxi Rank (Origin), Johannesburg Other (Johannesburg South) (Destination) ecbrcortd034(30014I12059J10046723)From Umtata main taxi rank along R61 to Engcobo, Queenstown, Aliwal North, via Bloemfontein, join N1 to Johannesburg. (no passengers to be picked up en route)
- 7.1.1.5 Siwalala Taxi Rank (Origin), Umzimkulu (Destination) ecbrcortd033(30014l3100LL10046722)From Umtata main taxi rank along N2 and turn left at Weza to Umzimkhulu and return (no passengers to be picked up en route)
- 7.1.1.5 Siwalala Taxi Rank (Origin), Rustenburg (Destination) ecbrcortd035(30014I12059J10046724)From Umtata main taxi rank along R61 to Engcobo join the route to Elliot, Barkley East, Aliwal North bypass Bloemfontein join N1 and later R30 to Rustenburg (no passengers to be picked up en route)
- 7.1.1.5 Siwalala Taxi Rank (Origin), Johannesburg Other (Johannesburg South) (Destination) ecbrcortd036(30014I12059J10046726)From Umtata main taxi rank along N2 and join route to Umzimkhulu at Weza junction via Pietermaritzburg to Johannesburg and return (no passengers to be picked up en route)
- 7.1.1.6 Umtata (Origin), Umtata (Destination) ecbrcortd345(3100Ll3100Ll00048026)From Mamela Taxi Rank join R61 to Slovo Park drop: Ematyeni stop, Slovo Gate, Mtheleli stop, Koyana stop, Mjulwa stop, Maqondana stop, Circle stop back to town (pick up passengers)
- 7.1.1.6 Umtata (Origin), Umtata (Destination) ecbrcortd343(3100Ll3100Ll00048024)From Mamela Taxi Rank join R61 to Police Camp, Central, Fort Gale, Nelson Mandela Hospital and pick up and drop passengers back to town.
- 7.1.1.6 Umtata (Origin), Umtata (Destination) ecbrcortd344(3100Ll3100Ll00048025)From Mamela Taxi Rank join R61 to to Mandela Park, start to drop to the following stops: Ezinkunini, Ezigusheni, turn left to Mandela, JJ stop, Funda stop, Paraffin, Emagqirheni stop, Fix Stop, Datyana Stop, Circle and back to town (pick up passengers)
- 7.1.1.6 Siwalala Taxi Rank (Origin), Durban CBD (Durban Metro) (Destination) ecbrcortd038(30014l2206LS10046728)From Umtata main taxi rank along N2 to Durban (South Coast route) and return
- 7.1.1.6 Siwalala Taxi Rank (Origin), Durban Metro (Destination) ecbrcortd039(30014l21004R10046729)From Umtata main taxi rank along N2 to join a route to Pietermaritzburg at Weza junction to Durban via Pietermaritzburg and return
- 7.1.1.6 Siwalala Taxi Rank (Origin), Rustenburg (Destination) ecbrcortd037(30014I6100IN10046727)From Umtata main taxi rank along N2 and join route to Kokstad and pass through Kokstad and Bulwa to join N3 and go via Johannesburg to Rustenburg and return (no passengers to be picked up en route)

1) AOECORTL99237 2) KULULWA MBETHE 7711280592085 3) ASTERLAAN 69, NOORDHOEK, VELDDRIF, 7365 Elliotdale Taxi Association

- 4) not available New OL
- 6)

5) 1 x 15 (Seating) Gazette Number: ORT064NAT (06 Oct 2014)

- 7.1.) Proposed List of Routes
- 7.1.1.) Minibus taxi-type service
- 7.1.1.1. Elliotdale (Origin), Johannesburg Taxi Rank (Destination) ecbrcad1232(3100551000Z310201525)From Elliotdale Taxi Rank along unmarked road, join N2 via Umtata, Mount Frere, Kokstad, join R617 via Franklin, Underberg, Bulwer, join N3 via Howick, Mooi River, Escourt, Van Renen, Harrismith, Warden, Villiers, or join R393 towards Elliot via Barkly East, along R58 turn off R392 towards Sterkspruit, join R726 towards N1 join N5 via Winburg, Senekal or join R61 via Cofimvaba, Queenstown, join N6 via Jamestown, Aliwal North, Rouxville, Smithfield, Redersburg, Bloemfontein, join N1 via Kroonstad, or join R30 via Bradford, Theunissen, Virginia, Welkom, Odendaalsrus, Bothaville, Orkney, Klerksdorp, Ventersdorp, Derby, Rustenburg, join R510 towards Northam, join N12 or via Potchefstroom, join R26 via Zastron, Wepener, Hobhouse, join N8 towards Lady Brand, via Bethlehem, join R714 towards Warden along N3 join R103 towards Vrede join R546 via Standerton, Secunda to Johannesburg Taxi Rank and return either way.
- 7.1.1.2. Elliotdale AA (Mbhashe Rural) (Origin), Mbhashe Rural (Destination) ecbrcad123a(3202VS3100DA00162780)From Elliotdale Rank to Locations within the Mbashe/King Sabata Dalindyebo Municipal area and return.
- 7.1.1.3. Elliotdale (Origin), Cape Town Taxi Rank(Cape Town) (Destination) ecbrcad1231(3100554000WB10201524)From Elliotdale Taxi Rank along unmarked road join N2 via Idutywa, Butterworth, East London, join R72 via Port Alfred, Alexandria, or take R63 via Komga, Bisho, King William's Town, Peddie, Grahamstown, Port Elizabeth, Humansdortp, Plettenbergbay, Knysna, Wilderness, George, Mosselbay, Albertina, Riversdale, Heidelberg, Swellendam, Riversonderend, Caledon, Botrivier, Grabouw, Strand, Somerset West, Khayelitsha, or via Hermanus along R320 or along N2 join R60 via Ashton, Robertson, Worcester, or along R43 via Villersdorp, or towards Alice, Fort Beaufort, Adelaide, Bedford, Cookhouse, Somerset East, Pearston, Graaff-Reinet, join N9 via Aberdeen, join R61 via Beaufort West, Laingsburg, Touws River, Worcester, Paarl, Bellville, or towards Ndabakazi Junction, join R409 via Ngqamakwe, Tsomo, join R61 via Queenstown, Tarkastad, Cradock, join N10 take R61 and join N9 towards Graaff-Reinet to Cape Town and return either way on the same route.
- 7.1.1.4. Elliotdale AA (Mbhashe Rural) (Origin), Johannesburg Taxi Rank (Destination) ecbrcad132(3202VS1000Z310044901)From Elliotdale Rank, along unmarked road to N2, along N2 via Idutywa to Butterworth, along Nqamakwe Road, right along R61 to Engcobo, along road via Cala Pass to Elliot, along R58 via Barkly East and Lady Grey, along R392 via Sterkspruit, along R726 via Zastron, along R26 via Wepener, Hobhouse, Lady Brand to Clocolan, along R708 to Marquard, along R707 to Senekal, along R720 via Steynsrus, along R34 to Heilbron, along R26 via Frankfort to N3, along N3 to authorized Johannesburg Rank and return.
- 7.1.1.5. Elliotdale (Origin), Pretorius & Van Der Waldt (Pretorius & Van Der Waldt) (Destination) ecbrcad133(3100551000L810044905)From Elliotdale Rank, along unmarked road to N2, along N2 to Butterworth, join R409 via Nqamakwe Road, along R61, along N6 to Bloemfontein, along N1 via Kroonstad and Johannesburg to authorized Pretoria Rank and return.
- 7.1.1.6. Elliotdale AA (Mbhashe Rural) (Origin), Rustenburg (Destination) ecbrcad130(3202VS6100IN10044898)From Elliotdale Rank, along unmarked road to N2, along N2 via Idutywa to Butterworth, join R409 via Nqamakwe, along R61, along N6 to Bloemfontein, along R30 via Klerksdorp to authorized Rustenburg Rank and return.
- 7.1.1.7. Elliotdale AA (Mbhashe Rural) (Origin), Johannesburg Taxi Rank (Destination) ecbrcad131(3202VS1000Z310044899)From Elliotdale Rank, along unmarked road to N2, along N2 via Idutywa to Butterworth, join R409 via Nqamakwe, along R61, along N6 to Bloemfontein, along N1 via Kroonstad to authorized Johannesburg Rank and return.
- 7.1.1.8. Elliotdale AA (Mbhashe Rural) (Origin), Villiers (Destination) ecbrcad128(3202VS7100AX10044894)From Elliotdale Rank, along unmarked road to N2, along N2 via Idutywa to Butterworth, along Nqamakwe Road, right along R61 to Engcobo, along road via Cala Pass to Elliot, along R58 via Barkly East and Lady Grey, along R392 via Sterkspruit, along R726 via Zastron, along R26 via Wepener, Hobhouse, Lady Brand to Clocolan, along R708 to Marquard, along R707 to Senekal, along R720 via Steynsrus, along R34 to Heilbron, along R26 via Frankfort to Villiers Rank and return.
- 7.1.1.9. Elliotdale AA (Mbhashe Rural) (Origin), Welkom (Destination) ecbrcad129(3202VS7100MF10044896)From Elliotdale Rank, along unmarked road to N2, along N2 via Idutywa to Butterworth, join R409 via Nqamakwe, along R61, along N6 to Bloemfontein, along R30 to authorized Welkom Rank and return.
- 7.1.1.1 Elliotdale AA (Mbhashe Rural) (Origin), Cape Town Taxi Rank(Cape Town) (Destination) ecbrcad126(3202VS4000WB10044892)From Elliotdale Rank, along unmarked road to N2, along N2 to Komga, along R63 to King Williams Town, along N2 via Port Elizabeth and Somerset West to authorized Cape Town Rank and return.
- 7.1.1.1 Elliotdale AA (Mbhashe Rural) (Origin), Cape Town Taxi Rank(Cape Town) (Destination) ecbrcad127(3202VS4000WB10044893)From Elliotdale Rank, along unmarked road to N2, along N2 to Butterworth, join R409 via Nqamakwe, join R61, along N6 to Queenstown, join R61 via Cradock, join N9 to Aberdeen, join R61 to Beaufort West, along N1 through Laingsburg and Paarl to authorized Cape Town Rank and return.

- 7.1.1.1 Elliotdale AA (Mbhashe Rural) (Origin), Idutywa (Destination) ecbrcad124(3202VS31008B00044890)From Elliotdale Rank, along unmarked road to N2, along N2 to Idutywa Rank and return.
- 7.1.1.1 Elliotdale AA (Mbhashe Rural) (Origin), Siwalala Taxi Rank (Destination) ecbrcad125(3202VS30014I10044891)From Elliotdale Rank, along unmarked road to N2, along N2 to authorized Umtata Rank and return.

1) AOECORTL992	39 2) MASIBONE YIZANI 7809205879080	<ol> <li>COFFEE BAY, MQANDULI, MQANDULI, 5080 Mqanduli Taxi Association</li> </ol>	
<ol> <li>not available</li> <li>6)</li> </ol>	New OL	5) 1 x 15 (Seating) Gazette Number: ORT064NAT (06 Oct 2014)	

7.1.1.) Minibus taxi-type service

- 7.1.1.1. Mqanduli (Origin), Nyanga Junction (City of Cape Town) (Stopping Point 1), Nyanga Junction rank (Destination) ecbrcortd063(3100EK4000QU10046765)From Mqanduli taxi rank,join N2 towards Mthatha turn left near Ultra City garage join R61 towards Ngcobo, pass Cofimvaba towards Queenstown, Tarkastad, Cradock, Graaff Reinet, Beaufort West, Lainsburg, Tousrivier, pass Worcester, towards the tunnel, Paarl to Cape Town Nyanga Junction Rank, ONLY dropping on designated areas or taxi/bus stops WITHOUT loading,passengers enrote and return the same route backwards.
- 7.1.1.2. Mqanduli (Origin), Mkhathazo AA (Mbhashe Rural) (Destination) ecbrcortd055(3100EK3204OE10046752)From Mqanduli taxi rank to Mpame and Mkathazo
- 7.1.1.3. Mqanduli (Origin), Madondile (Mbhashe Rural) (Destination) ecbrcortd054(3100EK320AHW10046750)From Mqanduli taxi rank to Darabe and Madondile
- 7.1.1.4. Mqanduli (Origin), Empindweni (King Sabata Dalindyebo Rural) (Destination) ecbrcortd057(3100EK320AHX00046756)From Mqanduli taxi rank to Empindweni
- 7.1.1.5. Mqanduli (Origin), Umtata (Destination) ecbrcortd056(3100EK3100Ll00046753)From Mqanduli taxi rank to Mthatha via Qokolweni
- 7.1.1.6. Mqanduli (Origin), Mqanduli (Destination) ecbrcortd059(3100EK3100EK00046760)From Mqanduli Taxi rank to Macosa Location
- 7.1.1.7. Umtata (Origin), Mxambule (King Sabata Dalindyebo Rural) (Destination) ecbrcortd058(3100Ll320AHY00046759)From Mqanduli taxi rank to Mxambule
- 7.1.1.8. Mqanduli (Origin), Durban CBD (Durban Metro) (Destination) ecbrcortd061(3100EK2206LS10046762)From Mqanduli taxi rank to Umtata, join N2 towards Umtata, Qumbu, Mt. Frere, Kokstad join R56 towards Mzimkhulu, pass Ixopo, Richmond,towards Pietermaritzburg, join N3 to Durban ONLY off-loading WITHOUT loading on designated areas or taxi/bus stops and return the same route backwards.
- 7.1.1.9. Mqanduli (Origin), Johannesburg Other (Johannesburg South) (Destination) ecbrcortd060(3100EK12059J10046761)From Mqanduli taxi rank, join N2 towards Mthatha turn left near Ultra City join R61 towards Engcobo, pass Cofimvaba towards Queenstown, Jamestown, Aliwal North, Rouxville, Smithfield, Reddersburg,Bloemfontein join N1 towards Kroonstad take off-ramp towards Brandford, Tennyson, Virginia, Welkom, Oddendaal, Beggersdal, Bothaville, Orkney, Klerksdorp, Derby, Carltonville to Johannesburg taxi rank ONLY off-loading WITHOUT loading enroute to destination and return the same route backwards.
- 7.1.1.1 Mqanduli (Origin), Cape Town CBD (City of Cape Town) (Destination) ecbrcortd062(3100EK4209SS10046763)From Mqanduli taxi rank, join N2 towards Dutywa, Butterworth, join R63 towards Komga, Bisho, King William's Town,join N2 towards Peddie, Grahamstown, Port Elizabeth,Plattenberg Bay,Knaysna, George, Mossel Bay, Caledon, Grabow, Hermans to authorized rank in Cape Town ONLY dropping WITHOUT loading passengers on designated areas enrote to the destination and return the same route.
- 7.1.1.1 Mqanduli (Origin), Coffee Bay (King Sabata Dalindyebo Rural) (Destination) ecbrcortd049(3100EK320AHS00046740)From Mqanduli Taxi Rank to Coffee Bay
- 7.1.1.1 Mqanduli (Origin), Hole in the Wall (King Sabata Dalindyebo Rural) (Destination) ecbrcortd050(3100EK320AHV00046744)From Mqanduli taxi rank to Hole in the Wall
- 7.1.1.1 Mqanduli Taxi Rank (Origin), Rustenburg Taxi Rank(Rustenburg) (Destination) ecbrcortd0656(3001EM6000YJ10192924)From Mqanduli taxi rank to Rustenburg, along R311 towards Mthatha join R61 towards Ngcobo, Cala join R56 towards Elliot, join R58 towards Barkley East, Lady Grey, Alwal North, Rouxville, Smithfield, Reddersburg, Bloemfontein, join N1 towards Kroonstad, Koppies, Heilbron, Vredefort, Parys, Sasolberg,Vanderbijlpark,Vereeniging, Foscherville, Carltonville, Evaton or take off-ramp towards Brandfort,

Theunneyson, Virginia, Welkom, Oddendalsrus, Bergersdal, Bothaville, Orkney, Klerksdorp, or towards Sterkspruit, Zastron join R28 towards Wepenaar, Hobhouse, Ladybrandt, Ficksburg, Fouriesburg, Clokolan, Senekal, Bethlehem, Waden, Villiers, Vrede, Standerton, Secunda, Devon or Nigel, Heilbron, Koppies, Springs, Germiston, Johannesburg, Krugersdorp, Rustenburg mines to Rustenburg taxi rank and return either way.

- 7.1.1.1 Mqanduli (Origin), Klerksdorp Taxi Rank(Klerksdorp) (Destination) ecbrcortd610(3100EK6000XZ10143105)From Mqanduli taxi rank to Rustenburg taking N2 towards Mthatha turn left near Ultra City join R61 towards Ngcobo, turn right towards Cala join R56 towards Elliot, join R58 towards Barkley East pass Lady Grey turn right join R392 towards Sterkspruit join R726 towards Zastron join R26 towards Weppenaar, Dewetsdorp, Winburg, Tenneyson, Welkom, Oddendal, Beggersdal, Carlton ville, Bothaville, Orkney, Klerksdorp, Derby ONLY off-loading WITHOUT loading passengers on designated areas or taxi/bus stops and return the same route backwards.
- 7.1.1.1 Mqanduli (Origin), Johannesburg Other (Johannesburg South) (Destination) ecbrcortd294(3100EK12059J10047853)From Mqanduli Taxi rank, join N2 to Umzimkhulu via Pietermaritzburg to Johannesburg and return.
- 7.1.1.1 Mqanduli (Origin), Rustenburg (Rustenburg) (Destination) ecbrcortd656(3100EK6204YI10148140)From authorized Mqanduli Taxi Rank to Rustenburg, along R311 join N2 towards Mthatha, join R61 towards Ngcobo, turn right towards Cala join R56 towards Elliot, turn left join R58 towards Barkley East, Lady Grey, Alwal North, join N6 towards Rouxville, Smthfield, Reddersburg, towards Bloemfontein, join N1 take off-ramp towards Brandfort, Theunneyson, Viginia, Welkom, Oddendal, Bergersdal,Bothaville, Orkney, Klerksdorp, Derby, Swartklip to Rustenburg and return the same route (dropping without loading en-route, both directions)
- 7.1.1.1 Mqanduli (Origin), Mqanduli AA (Mqanduli) (Destination) ecbrcortd051(3100EK3202W700046745)From Mqanduli taxi rank to Zitulele Hospital
- 7.1.1.1 Mqanduli (Origin), Umtata (Destination) ecbrcortd053(3100EK3100LI00046748)From Mqanduli taxi rank to Mthatha
- 7.1.1.1 Mqanduli (Origin), Elliotdale AA (Mbhashe Rural) (Destination) ecbrcortd052(3100EK3202VS10046746)From Mqanduli Taxi rank to Elliotdale
- 1) AOECORTL99240 2) Tembile Mtyhuda 7504075920086
   3) Tyhalarha loc, Sitebe Admin. Area, Umtata, 5099 UMTATA TAXI OWNERS ASSOCIATION

   4) not available
   New OL
   5) 1 x 14 (Seating)

   6)
   Gazette Number:
   ORT064NAT (06 Oct 2014)
- 7.1.) Proposed List of Routes
- 7.1.1.) Minibus taxi-type service
- 7.1.1.1. Siwalala Taxi Rank (Origin), Umtata (Destination) ecbrcortd360(30014l3100Ll00048067)From Umtata main rank up to York Road, turn right Nelson Mandela Drive, to Ultra City, turn left, pass Eastern Cape Technikon after facility turn right to New Payne (drop off and pick up)
- 7.1.1.2. Siwalala Taxi Rank (Origin), Umtata (Destination) ecbrcortd365(30014l3100Ll00048065)From Umtata main rank up to York Road, turn right Nelson Mandela Drive, Pass Umtata General Hospital, Myezo, Holiday Inn, Qewqwe and turn left at Maweleni bus stop to Ntshele Location and turn back o the same route (drop off and pick up).
- 7.1.1.3. Siwalala Taxi Rank (Origin), Umtata (Destination) ecbrcortd362(30014l3100Ll00048066)From Umtata main rank up to York Road, turn right Nelson Mandela Drive, Pass Umtata General Hospital, through Myezo, Holiday Inn, new Payne, Ngxubevange, (drop off and pick up) turn back on the same route.
- 7.1.1.4. Siwalala Taxi Rank (Origin), Umtata (Destination) ecbrcortd363(30014l3100Ll00048064)From Umtata main rank up to York Road, turn right Nelson Mandela Drive, Pass Umtata General Hospital, Myezo, Holiday Inn, Old Nkululekwani. Pass Umtata city and turn right to Old Payne (drop off and return with the same route)
- 7.1.1.5. Siwalala Taxi Rank (Origin), Umtata (Destination) ecbrcortd364(30014l3100Ll00048063)From Umtata main rank up to York Road, turn right Nelson Mandela Drive, Pass Umtata General Hospital, Myezo, Holiday Inn, Old Nkululekwani, pass Ultra City, Payne to Qweqwe, turn right to Luthuthu and return with the same route (drop off and pick up)
- 7.1.1.6. Umtata (Origin), Umtata (Destination) ecbrcortd368(3100Ll3100Ll3100Ll00048057)From Mthatha CBD area, turn left into N2, proceed straight by N2 road, turn left after bridge mtors, proceed straight to Fifth Avenue and you join N2 from Durban coming back to Umthatha
- 7.1.1.7. Umtata (Origin), Umtata (Destination) ecbrcortd369(3100Ll3100Ll00048058)From Mthatha North Crest rank, turn left at the Kentucky robots, join N2 from Durban pass robots on the N2, turn left after robots join Nqadu road, go straight to Phase 1, Phase 2, Phase 3 and come back again to join the John Beer Drive to the robots, join N2 from Durban back to town.

- 7.1.1.8. Umtata (Origin), Umtata (Destination) ecbrcortd367(3100Ll3100Ll00048056)From Mthatha CBD area, turn left into N2, proceed straight by N2 road, right turn by the N2 traffic lights, join Gerald Hawke's street, go straight and pass Hill Crest, join Mnyamanzi Street at Hillcrest Extenion, proceed straight to Maydene Farm and come back using the same route, join N2 to Mthatha.
- 7.1.1.9. Siwalala Taxi Rank (Origin), Siwalala Taxi Rank (Destination) ecbrcortd359(30014l30014l00048061)From Umtata main rank up to York Road, turn right Nelson Mandela Drive, Pass Umtata General Hospital, Myezo, Holiday Inn, Old Nkululekwani and drive through Ultra City to Lindile area and back to Umtata Taxi Rank (dropping off and picking up the same route).
- 7.1.1.1 Siwalala Taxi Rank (Origin), Umtata (Destination) ecbrcortd361(30014l3100Ll00048062)From Umtata main rank up to York Road, turn right Nelson Mandela Drive, Pass Umtata General Hospital, Myezo, Holiday Inn, Old Nkululekwani and drive through Ultra City and turn to Old Payne (drop off and pick up)
- 7.1.1.1 Umtata (Origin), Umtata (Destination) ecbrcortd358(3100Ll3100Ll00048060)From Ngangelizwe, Ikwezi, Waterfall taxi sub-rank with passengers to locations along N2, dropping down and picking up passengers at Southernwood, Zimbane Valley, Eskom, Unitra, Hospital and Transkei college and return back with passengers, dropping down and picking up passengers on the way to the sub-rank.
- 7.1.1.1 Umtata (Origin), Umtata (Destination) ecbrcortd357(3100Ll3100Ll30048059)From Ngangelizwe, Ikwezi, Waterfall taxi sub-rank with passengers to any point within Umtata dropping down and picking passengers, dropping down and picking up passengers on the way back.
- 7.1.1.1 Umtata (Origin), Umtata (Destination) ecbrcortd346(3100Ll3100Ll3100Ll00048027)From Mamela Taxi Rank join R61 to Chris Hani stop at No 6 turn up to Ultra City junction stop, Zibaya, Lusanda, Lindile back to join R61 turn left to Bedford Hospital, pick Drop passengers and back to town with passengers
- 7.1.1.1 Umtata (Origin), Umtata (Destination) ecbrcortd372(3100Ll3100Ll00048028)From Circus Triangle Taxi rank, join R61 to Buntingville and turn right to join T30 and start drop off and pick up to the following stops: Two Trees, Mhlana, MaMpondo, Ndamase S.S.S. and return back at Nimhi stop via the same route.
- 7.1.1.1 Umtata (Origin), Umtata (Destination) ecbrcortd370(3100Ll3100Ll00048029)From Circus Triangle Taxi rank, join R61 to Corana and start to drop off and pick up to the following stops: Ntloko, Joyce, Vuma, Ngebulana, Ntongana, Ndlelembini and return back to Ngqeleni junction via the same route.
- 7.1.1.1 Umtata (Origin), Umtata (Destination) ecbrcortd371(3100Ll3100Ll00048030)From Circus Triangle Taxi rank, join R61 to Misty Mount and start to drop off and pick up to the following stops: Lubobeni, Morrisson, St Patricks, Nkawukazi, Mazetsheni, Songqengqa, Nkosazan, Wholesale and return back via the same route.
- 7.1.1.1 Umtata (Origin), Umtata (Destination) ecbrcortd374(3100Ll3100Ll00048032)From Circus Triangle Taxi rank, join R61 to Ngqeleni and then turn right to T30 before Buntingville bridge, turn right to Mandlovini and start to drop off and pick up the following: Ndindimeni, Mandlovini and turn back to town in kwaNtsaka via the same route.
- 7.1.1.1 Umtata (Origin), Umtata (Destination) ecbrcortd373(3100Ll3100Ll00048031)From Circus Triangle Taxi rank, join R61 to Ngobozi and turn right across the bridge and pick up to the following stops: Tankini, Makalini, Mbulelo and Ntaphane via the same route.
- 7.1.1.1 Umtata (Origin), Umtata (Destination) ecbrcortd381(3100Ll3100Ll00048033)From Golden Egg Taxi rank join N2 proceed straight, turn left to Ngweni, Sakhela to Madondile, turn left to Joko, to Mvezo, drop off and pick up via the same route.
- 7.1.1.2 Umtata (Origin), Umtata (Destination) ecbrcortd382(3100Ll3100Ll00048034)From Golden Egg Taxi rank join N2 proceed to Bityi, Mqekezweni, to Julukuqu to Tyelebana, turn left to Malindi, drop off and pick up return via same route.
- 7.1.1.2 Umtata (Origin), Umtata (Destination) ecbrcortd384(3100Ll3100Ll00048035)From Golden Egg Taxi rank join N2 proceed to Mthentu, turn right to Ndibela, Krune, drop off and pick up via the same route.
- 7.1.1.2 Umtata (Origin), Umtata (Destination) ecbrcortd375(3100Ll3100Ll00048036)From Golden Egg Taxi rank join N2 to Holiday Inn, Enkulukweni, Ultra City, South Ridge (Turn left to South ridge), Sidwadwa, College, Amendu, Manpower, turn right to Upper Zimbane, Mpukwedlada, Bam Ekoneni, Eskolweni, turn right to Dalubuhle, Tip Top, Eskolweni, Eposini, Tripple Six, Emangcwabeni, turn right to Cash Build, ZamaZama to Capital, Enkontyweni, drop off and pick up, return via same route.
- 7.1.1.2 Umtata (Origin), Umtata (Destination) ecbrcortd386(3100Ll3100Ll00048037)From Golden Egg Taxi rank join N2 to Maweleni, turn left to Mandlovini, to Emaholweni, drop off and pick up via the same route.
- 7.1.1.2 Umtata (Origin), Umtata (Destination) ecbrcortd385(3100Ll3100Ll3100Ll00048039)From Golden Egg Taxi rank join N2 to Xugxwala, turn right to Mqekezweni, turn left to Julukuqu, Mpikwana, Gxwalubomvu, turn left to Msana, drop off and pick up via the same route.

- 7.1.1.2 Umtata (Origin), Umtata (Destination) ecbrcortd380(3100Ll3100Ll00048038)From Golden Egg Taxi rank join N2 to Qweqwe, Payne, proceed to Maweleni, New Town to Upper Qweqwe, proceed to Centuli, turn back to Mthentu, Mzinya, Mbashe drop off and pick up via the same route.
- 7.1.1.2 Umtata (Origin), Umtata (Destination) ecbrcortd383(3100Ll3100Ll00048040)From Golden Egg Taxi rank join N2, proceed to Ematyeni Engqina to Lukhwethu, China, Mkhweza to Daligugu, drop off and pick up via same route.
- 7.1.1.2 Umtata (Origin), Umtata (Destination) ecbrcortd378(3100Ll3100Ll3100Ll30048043)From Golden Egg Taxi rank join Nto Mthatha General Hospital, proceed to Fort Gale, straight to Sissons Street to Nelson Mandela Hospital back to Myezo and Unitra, drop off and pick up via same route.
- 7.1.1.2 Umtata (Origin), Umtata (Destination) ecbrcortd376(3100Ll3100Ll00048044)From Golden Egg Taxi rank join Qokolweni road, turn right to Tesco drive in Emasoka, turn to Emergency via Sun City proceed to Jam Alley, Jejane, Elityeni, turn right to Sopia, drop off and pick up via the same route.
- 7.1.1.2 Umtata (Origin), Umtata (Destination) ecbrcortd379(3100Ll3100Ll00048041)From Golden Egg Taxi rank join N2, turn left at first robots to Southern wood, proceed to Weirs Cash and Carry junction to Metro, turn to Ostrich, proceed to Kuyasa, turn left to Vulindlela Heights, Pick and Pay, Falcon Street, Distillers to King Fish, turn to Flamingo drive, to Ntsasa, drop off and pick up via same route.
- 7.1.1.3 Umtata (Origin), Umtata (Destination) ecbrcortd377(3100Ll3100Ll00048042)From Golden Egg Taxi rank join N2, turn left to Southern Wood, proceed to Ezintsimbini to main circle, drop off and pickk up via the same route.
- 7.1.1.3 Umtata (Origin), Umtata (Destination) ecbrcortd353(3100Ll3100Ll3100Ll00048045)From Mamela Taxi Rank join R61 Efata start to drop to following stops: Cicira, KwaSimango, Noluthando, KwaDosi, Emajonini, Ross, Erangeni, Ngcenganestop, Gqabata and back to town (pick the passengers)
- 7.1.1.3 Umtata (Origin), Umtata (Destination) ecbrcortd352(3100Ll3100Ll00048046)From Mamela Taxi Rank join R61 to Baziya start to drop to the following stops: Ngqunge stop, Mampingeni, Sigubudu, Makaula, Biziya Mission, Jungqe, Choghlan and back to town (pick passengers)
- 7.1.1.3 Umtata (Origin), Umtata (Destination) ecbrcortd350(3100Ll3100Ll00048048)From Mamela Taxi Rank join R61 to Kwarini, Xongora, Ntilini, Tungwana, Makamba, Dwaleni, Konqeni, Sabe stop and pick and drop passengers to town.
- 7.1.1.3 Umtata (Origin), Umtata (Destination) ecbrcortd355(3100Ll3100Ll00048047)From Mamela Taxi Rank join R61 to Kambi start to drop to the following stops: Ezihagwini, Lusaka, Noluthando, Matshongwe stop, and back to town (pick the passengers)
- 7.1.1.3 Umtata (Origin), Umtata (Destination) ecbrcortd351(3100Ll3100Ll00048049)From Mamela Taxi Rank join R61 to Langeni start to drop to the following stops Tabase, Venkileni, Nombewu, Skrobeni, Lwandlana stop, Gqogqorha, Mpafane and back to town (pick the passengers)
- 7.1.1.3 Umtata (Origin), Umtata (Destination) ecbrcortd347(3100Ll3100Ll3100Ll00048050)From Mamela Taxi Rank join R61 to Maranisini Clinic, Radebe stop, Mavis, Komkhulu, Joyi, Mangisa, Matankini, Passage, Emangcwabeni, Siphambuka, and pick and drop passengers back to town.
- 7.1.1.3 Umtata (Origin), Umtata (Destination) ecbrcortd356(3100Ll3100Ll00048051)From Mamela Taxi Rank join R61 to Mbozisa start to drop to the following stops: Ntlanzi, Sigangeni, kwaNdungwana, Baziya forest and Mbozisa and back to town (pick the passengers).
- 7.1.1.3 Umtata (Origin), Umtata (Destination) ecbrcortd354(3100Ll3100Ll00048052)From Mamela Taxi Rank join R61 to Mpeko start to drop the following stops: Kaplan, Tshemese, KwaNcokazi, kwaMadosini, eClinic, kuGontyo, eBuntu, Centuli and back to town (pick the passengers)
- 7.1.1.3 Umtata (Origin), Umtata (Destination) ecbrcortd366(3100Ll3100Ll00048055)From Mthatha CBD area, turn left into N2, proceed straight by N2 road, left turn by the N2 traffic lights, join John Beer drive, proceed until you reach Gladys King Junior Secondary School, come back with the same route back to the traffic lights and join N2 back to Mthatha.
- 7.1.1.4 Umtata (Origin), Umtata (Destination) ecbrcortd349(3100Ll3100Ll00048054)From Mamela Taxi Rank join R61 to Sgubudu stop, KwaLufefeni, Ezimeyileni, Xaba, Mcothi, Cimela, Pumalishwa, KwaMajezi, Ntsebebacile, kuG, Emajola, Mpandela and pick and drop passengers to town.
- 7.1.1.4 Umtata (Origin), Umtata (Destination) ecbrcortd348(3100Ll3100Ll30048053)From Mamela Taxi Rank join R61 to Ntshangase, Nkotana stop and pick and drop passengers back to town.
- 7.1.1.4 Siwalala Taxi Rank (Origin), Rustenburg (Destination) ecbrcortd037(30014I6100IN10046727)From Umtata main taxi rank along N2 and join route to Kokstad and pass through Kokstad and Bulwa to join N3 and go via Johannesburg to Rustenburg and return (no passengers to be picked up en route)

- 7.1.1.4 Siwalala Taxi Rank (Origin), Durban CBD (Durban Metro) (Destination) ecbrcortd038(30014l2206LS10046728)From Umtata main taxi rank along N2 to Durban (South Coast route) and return
- 7.1.1.4 Siwalala Taxi Rank (Origin), Durban Metro (Destination) ecbrcortd039(30014l21004R10046729)From Umtata main taxi rank along N2 to join a route to Pietermaritzburg at Weza junction to Durban via Pietermaritzburg and return
- 7.1.1.4 Umtata (Origin), Umtata (Destination) ecbrcortd344(3100Ll3100Ll00048025)From Mamela Taxi Rank join R61 to to Mandela Park, start to drop to the following stops: Ezinkunini, Ezigusheni, turn left to Mandela, JJ stop, Funda stop, Paraffin, Emaggirheni stop, Fix Stop, Datyana Stop, Circle and back to town (pick up passengers)
- 7.1.1.4 Umtata (Origin), Umtata (Destination) ecbrcortd343(3100Ll3100Ll00048024)From Mamela Taxi Rank join R61 to Police Camp, Central, Fort Gale, Nelson Mandela Hospital and pick up and drop passengers back to town.
- 7.1.1.4 Umtata (Origin), Umtata (Destination) ecbrcortd345(3100Ll3100Ll00048026)From Mamela Taxi Rank join R61 to Slovo Park drop: Ematyeni stop, Slovo Gate, Mtheleli stop, Koyana stop, Mjulwa stop, Maqondana stop, Circle stop back to town (pick up passengers)
- 7.1.1.4 Siwalala Taxi Rank (Origin), Johannesburg Other (Johannesburg South) (Destination) ecbrcortd036(30014I12059J10046726)From Umtata main taxi rank along N2 and join route to Umzimkhulu at Weza junction via Pietermaritzburg to Johannesburg and return (no passengers to be picked up en route)
- 7.1.1.4 Siwalala Taxi Rank (Origin), Rustenburg (Destination) ecbrcortd035(30014I12059J10046724)From Umtata main taxi rank along R61 to Engcobo join the route to Elliot, Barkley East, Aliwal North bypass Bloemfontein join N1 and later R30 to Rustenburg (no passengers to be picked up en route)
- 7.1.1.5 Siwalala Taxi Rank (Origin), Umzimkulu (Destination) ecbrcortd033(30014l3100LL10046722)From Umtata main taxi rank along N2 and turn left at Weza to Umzimkhulu and return (no passengers to be picked up en route)
- 7.1.1.5 Siwalala Taxi Rank (Origin), Johannesburg Other (Johannesburg South) (Destination) ecbrcortd034(30014I12059J10046723)From Umtata main taxi rank along R61 to Engcobo, Queenstown, Aliwal North, via Bloemfontein, join N1 to Johannesburg. (no passengers to be picked up en route)
- 7.1.1.5 Siwalala Taxi Rank (Origin), Matatiele (Destination) ecbrcortd032(30014l2100D510046721)From Umtata main taxi rank along N2 and turn left to join R56 to Matatiele and return (no passengers to be picked up en route)
- 7.1.1.5 Siwalala Taxi Rank (Origin), Bizana (Destination) ecbrcortd031(30014l31001F10046720)From Umtata main taxi rank along N2 turn right at Phakade Junction towards Magusheni and turn left at Magusheni to Bizana and return (no passengers to be picked up en route)
- 7.1.1.5 Umtata (Origin), Port St Johns (Destination) ecbrcortd026(3100Ll3100HF10046714)From Umtata Circus Triangle Rank along R61 to Port St. Johns and return
- 7.1.1.5 Umtata (Origin), Libode (Destination) ecbrcortd025(3100Ll3100BW10046709)From Umtata Circus Triangle rank along R61 to Libode and Ntlaza Hospital and return
- 7.1.1.5 Siwalala Taxi Rank (Origin), Umtata NU (King Sabata Dalindyebo Rural) (Destination) ecbrcortd023(30014I3202US00046706)From Umtata main Taxi Rank to locations along N2 to Sibangweni, Maqanyeni, Gotyibeni, Lurasini, Bafazi, Mhlakulo, Tankini and Jojweni and back to Umtata main Taxi Rank
- 7.1.1.5 Siwalala Taxi Rank (Origin), Mqanduli (Destination) ecbrcortd024(30014l3100EK00046708)From Umtata main taxi rank along N2 to Idutywa and turn left at Viedgesville to Mqanduli and return
- 7.1.1.5 Siwalala Taxi Rank (Origin), Butterworth (Destination) ecbrcortd028(30014l31002F10046716)From Umtata Main Taxi Rank along N2 to Butterworth and return (no passengers to be picked up en route)
- 7.1.1.5 Siwalala Taxi Rank (Origin), Idutywa (Destination) ecbrcortd027(30014l31008B10046715)From Umtata Main Taxi Rank along N2 to Idutywa and return. (no passengers to be picked up en route)
- 7.1.1.6 Siwalala Taxi Rank (Origin), Engcobo (Destination) ecbrcortd029(30014l31005D10046718)From Umtata Main Taxi Rank to Engcobo Taxi Rank and return (no passengers to be picked up en route)
- 7.1.1.6 Siwalala Taxi Rank (Origin), Mount Frere (Destination) ecbrcortd030(30014l3100O310046719)From Umtata main taxi rank along Nr to Mount Frere and return (no passengers to be picked up en route)
- 7.1.1.6 Siwalala Taxi Rank (Origin), Pietermaritzburg (PMB/Msunduzi) (Destination) ecbrcortd016(30014I22068T10046672)From Umtata Taxi Rank along N2 to join Umzimkhulu route at Weza Junction to Pietermaritzburg and return
- 7.1.1.6 Siwalala Taxi Rank (Origin), Cape Town CBD (City of Cape Town) (Destination) -

ecbrcortd017(30014l4209SS10046673)From Umtata Taxi Rank along N2 join R63 Komga, King William's Town, join N2 Peddie, Grahamstown to Port Elizabeth, Humansdorp, Plettenberg Bay, Knysna, George, Mossel Bay, Riversdale, Swellendam, Strank to Cape Town and return

- 7.1.1.6 Siwalala Taxi Rank (Origin), Siwalala Taxi Rank (Destination) ecbrcortd022(30014I30014I00046705)From Umtata Main Taxi Rank to any point within Umtata and return back to main rank
- 7.1.1.6 Siwalala Taxi Rank (Origin), Cape Town CBD (City of Cape Town) (Destination) ecbrcortd018(30014I4209SS10046674)From Umtata Taxi Rank join R61 to Engcobo, Cofimvaba, Queenstown turn left join R61 to Tarkastad, Cradock, Graaff Reinet, via Aberdeen, Beaufort West turn left join in Lower Ramra, Laingsburg, Touws River, Worcester, Paarl to Cape Town and return

1) AOECORTL99241 2) A SIGOGO 6105115198088		3) MAYALULENI A/A, TSOLO, TSOLO, 5170 TSOLO UNCEDO SERVICE TAXI ASSOCIATION
<ol><li>not available</li></ol>	New OL	5) 1 x 9 (Seating)
6)		Gazette Number: ORT064NAT (06 Oct 2014)

7.1.) Proposed List of Routes

- 7.1.1.) Minibus taxi-type service
- 7.1.1.1. Tsolo (Origin), Tsolo (Destination) ecbrcortd064(3100L03100L000046766)From Tsolo taxi rank to point within Tsolo and return
- 7.1.1.2. Tsolo (Origin), Tsolo (Destination) ecbrcortd065(3100L03100L000046767)From Tsolo taxi rank to loacations along N2 to Jokweni, Tankini, Mhlakulo, Bafazi, Lurasini, Gotyibeni, Maqatyeni, Sibangweni and return.
- 7.1.1.3. Tsolo (Origin), Port St Johns (Destination) ecbrcortd066(3100L03100HF10046768)From Tsolo taxk rank join N2 to Umtata along R61 to Libode, Ntlaza, Port St. Johns and return.
- 7.1.1.4. Tsolo (Origin), Matyeba AA (Mhlontlo Rural) (Destination) ecbrcortd067(3100L03203V300046769)From Tsolo taxi rank to Tyeni, Xabane, Lower Mjika, Matyeba, Lucingweni, Mpindweni, Ncambedlana and return.
- 7.1.1.5. Tsolo (Origin), Umtata (Destination) ecbrcortd068(3100L03100Ll10046770)From Tsolo Taxi rank to Nqambane, Nomhala, Lujecweni, Majaba, Mpoza, Ncembu, Langeni to Umtata and return.
- 7.1.1.6. Tsolo (Origin), Maclear (Destination) ecbrcortd069(3100L03100CE10046771)From Tsolo taxi rank to Bijolo, Manka, Nqambane, Bhobho, Somerville, St Augustines, Ntywenka, Junction Mthembu, Ladini, Ntlangeni, Adons, Mtshemla, Dlokweni, Malinge, Khwatsha, Emtini, Caweni, Nobuntu, Hopedale, Potjies, Mbidlana, Chebenca location, Maclear and return.
- 7.1.1.7. Tsolo (Origin), St Cathberts AA (Mhlontlo Rural) (Destination) ecbrcortd070(3100L03203US00046772)From Tsolo taxi rank to Bijolo, Gotsi, Mayaluleni, Beledale, Nomadolo, St Cuthbert's and return.
- 7.1.1.8. Tsolo (Origin), Kokstad (Destination) ecbrcortd071(3100L021009Z10046773)From Tsolo taxi rank join N2 to Qumba, Mount Frere, Mount Ayliff, Kokstad and return
- 7.1.1.9. Tsolo (Origin), Qumbu (Destination) ecbrcortd072(3100L03100NG00046774)From Tsolo taxi rank join N2 to Qanda, Haltini, Mbokothwana, Tsitsa, Ncalukeni, Mvumelwano, Qumbu and return.
- 7.1.1.1 Tsolo (Origin), Matatiele (Destination) ecbrcortd073(3100L02100D510046775)From Tsolo taxi rank, Maclear, Mount Fletcher, Matatiele and return.
- 7.1.1.1 Tsolo (Origin), East London (East London) (Destination) ecbrcortd074(3100L0320AEU10046776)From Tsolo taxi rank join N2 to Umtata, Idutywa, Butterworth, Nciba to East London and return.
- 7.1.1.1 Tsolo (Origin), Sterkspruit (Destination) ecbrcortd075(3100L03100K110046777)From Tsolo taxi rank to Maclear, Ugie, Elliot, Barkly East, Sterkspruit and return.
- 7.1.1.1 Tsolo (Origin), Johannesburg Other (Johannesburg South) (Destination) ecbrcortd076(3100L012059J10046778)From Tsolo taxi rank to Maclear, Barkly East, Aliwal North via Bloemfontein, join N1 to Johannesburg and return.
- 7.1.1.1 Tsolo (Origin), Johannesburg Other (Johannesburg South) (Destination) ecbrcortd077(3100L012059J10046779)From Tsolo taxi rank join N2 to Umzimkhulu at Weza junction via Pietermaritzburg to Johannesburg and return.
- 7.1.1.1 Tsolo (Origin), Rustenburg (Destination) ecbrcortd078(3100L06100IN10046780)From Tsolo taxi rank to join N1 and later R30 to Rustenburg and return

- 7.1.1.1 Tsolo (Origin), Durban Metro (Destination) ecbrcortd079(3100L021004R10046802)Ftom Tsolo taxi rank join N2 to Durban (South Coast Route) and return.
- 7.1.1.1 Tsolo (Origin), Pietermaritzburg (PMB/Msunduzi) (Destination) ecbrcortd080(3100L022068T10046803)From Tsolo taxi rank join N2 to Umzimkhulu route at Weza junction to Pietermaritzburg and return.
- 7.1.1.1 Tsolo (Origin), Cape Town CBD (City of Cape Town) (Destination) ecbrcortd081(3100L04209SS10046804)From Tsolo taxi rank, join N2 pass King William's Town, Peddie, Port Elizabeth, Mosselbay, Cape Town and return.
- 7.1.1.1 Tsolo (Origin), Cape Town CBD (City of Cape Town) (Destination) ecbrcortd082(3100L04209SS10046805)From Tsolo taxi rank along R61 to Queenstown, Graaff Reinet, Laingsburg, Cape Town and return.
- 7.1.1.2 Tsolo (Origin), Cape Town CBD (City of Cape Town) (Destination) ecbrcortd083(3100L04209SS10046806)From Tsolo taxi rank to Elliot, Indwe, Dordrecht, Molteno, Steynsburg, Middleburg Cape, Hanover, Three Sisters, Beaufort West to Cape Town and return.
- 7.1.1.2 Tsolo (Origin), Johannesburg Other (Johannesburg South) (Destination) ecbrcortd084(3100L012059J10046807)From Tsolo taxi rank to Sterkspruit, Wepenaar, Lady Brand, Senegal, Vereeniging to Johannesburg and return.

1) AOECORTL99255	2) B. LOMI 7706266042089	,	, LUSIKISIKI, LUSIKISIKI, 4820 Dwners Association
<ol><li>not available</li></ol>	New OL	5) 1 x 15 (Seating	)
6)		Gazette Number:	ORT064NAT (06 Oct 2014)

7.1.1.) Minibus taxi-type service

- 7.1.1.1. Lusikisiki (Origin), Lusikisiki (Destination) ecbrcortd154(3100C93100C900046881)From Lusikisiki taxi rank to any point within Lusikisiki and return.
- 7.1.1.2. Lusikisiki (Origin), Lusikisiki (Destination) ecbrcortd155(3100C93100C900046882)From Lusikisiki to locations aloing R61 to Mrudu, Mzintlava, Luqhoqhweni, Ntongwana, Ntafufu, Nomvalo, Gemvale and return.
- 7.1.1.3. Lusikisiki (Origin), Lusikisiki (Destination) ecbrcortd156(3100C93100C900046883)From Lusikisiki to Ntsimbini and turn right to Mcwabantsasa, Jambeni, Sihlito to Bambisada hospital and return.
- 7.1.1.4. Lusikisiki (Origin), Mantlaneni AA (Ingquza Rural) (Destination) ecbrcortd157(3100C932033C00046884)From Lusikisiki taxi rank to Tshandatshe location and turn left to Mthinmde, Lutshaya, Mantlaneni, Tembukazi and return.
- 7.1.1.5. Lusikisiki (Origin), Lusikisiki (Destination) ecbrcortd158(3100C93100C900046885)From Lusikisiki taxi rank to Tshandatshi, kwaDick, Pemerton, Qebedu, Nkozo, Bukazi, Nkozo to Plangeni and return.
- 7.1.1.6. Lusikisiki (Origin), Msikaba AA (Ingquza Rural) (Destination) ecbrcortd160(3100C93203JH00046887)From Lusikisiki to Nkunzimbini kwaRhole to Msikaba, turn right to Luphathana and return
- 7.1.1.7. Lusikisiki (Origin), Mbotyi AA (Ingquza Rural) (Destination) ecbrcortd161(3100C93203HE00046888)From Lusikisiki taxi rank to Hombe location, Magwa, Ntsubane to Mbotyi Location.
- 7.1.1.8. Lusikisiki (Origin), Flagstaff (Destination) ecbrcortd162(3100C931005O00046889)From Lusikisiki taxi rank along R61 to Flagstaff and return. (No passengers to be picked up enroute.)
- 7.1.1.9. Lusikisiki (Origin), Stanger Taxi Rank (Destination) ecbrcortd163(3100C931001F10046890)From Lusikisiki taxi rank to Stanger via Siphaqeni junction join N2 via Kokstad,Port Shepstone,Isipingo,Durban,Tongaat (Dop-off and No picking-up of passengers on via areas) to Stanger and return.
- 7.1.1.1 Lusikisiki (Origin), Kokstad (Destination) ecbrcortd164(3100C921009Z10046891)From Lusikisiki taxi rank along R61 and join N2 to Kokstad and return.
- 7.1.1.1 Lusikisiki (Origin), Port St Johns (Destination) ecbrcortd165(3100C93100HF10046892)From Lusikisiki taxi rank along R61 to Port St Johns and return (No passengers to be picked up enroute.)
- 7.1.1.1 Lusikisiki (Origin), Umtata (Destination) ecbrcortd166(3100C93100Ll10046893)From Lusikisiki taxi rank along R61 to Umtata and return.
- 7.1.1.1 Lusikisiki (Origin), Port Shepstone (Destination) ecbrcortd167(3100C92100HE10046894)From Lusikisiki taxi rank along R61, join N2 to Port Shepstone and return.

- 7.1.1.1 Lusikisiki (Origin), Margate (Destination) ecbrcortd168(3100C92100CY10046895)From Lusikisiki taxi rank along R61, join N2 to Margate and return.
- 7.1.1.1 Lusikisiki (Origin), Durban Metro (Destination) ecbrcortd169(3100C921004R10046896)From Lusikisiki taxi rank along R61, join N2 to Durban and return.
- 7.1.1.1 Lusikisiki (Origin), Pinetown (Durban Metro) (Destination) ecbrcortd170(3100C92206RK10046897)From Lusikisiki taxi rank along R61, join N2 to Pinetown and return.
- 7.1.1.1 Lusikisiki (Origin), Pietermaritzburg (PMB/Msunduzi) (Destination) ecbrcortd171(3100C922068T10046898)From Lusikisiki taxi rank along R61, join N2 to Pietermaritzburg and return.
- 7.1.1.1 Lusikisiki (Origin), Isipingo (Durban Metro) (Destination) ecbrcortd172(3100C92209WC10046899)From Lusikisiki taxi rank along R61, join N2 to Durban, Isipingo and return.
- 7.1.1.1 Lusikisiki (Origin), Johannesburg Other (Johannesburg South) (Destination) ecbrcortd173(3100C912059J10046900)From Lusikisiki taxi rank along R61, join N2 and N3 to Johannesburg and return.
- 7.1.1.2 Lusikisiki (Origin), Rustenburg (Destination) ecbrcortd174(3100C96100IN10046901)From Lusikisiki taxi rank along R61, join N2 and N3 to Rustenburg and return.
- 7.1.1.2 Lusikisiki (Origin), Rustenburg (Destination) ecbrcortd175(3100C911002P10046902)From Lusikisiki taxi rank to Mkambati (Drop-off and Pick-up passengers) to Rustenburg taking R61, join N2 take R58 via Umzimkulu,Ixopo,Richmond, Pietermaritzburg,join N3 via Secunda, Daveyton,Johannesburg,Carletonville to Rustenburg (Drop-off but No picking up of passengers on via areas) and return.
- 7.1.1.2 Lusikisiki (Origin), Bloemfontein (Destination) ecbrcortd176(3100C971001G10046903)From Lusikisiki taxi rank along R61, join N2 and N3 to Welkom and Bloemfontein and return.
- 7.1.1.2 Lusikisiki (Origin), Cape Town CBD (City of Cape Town) (Destination) ecbrcortd177(3100C94209SS10046904)From Lusikisiki taxi rank along R61, join N2 to King William's Town, Peddie, Port ELizabeth Mosselbay to Cape Town and return.

## LIMPOPO/POLOKWANE

Address to which representations must be submitted: Department Roads and Transport, Private Bag X9491, Polokwane, 0700, and the respective applicants.

Full particulars in respect of each application are open to inspection at the Local Road Transportation Board's Office.

1

1) AOLPLOLB10033 2) Dibageng Nicholas Mabena 4 7911045509081	3) P.O Bpx 3333, SEPHAKU, Sekhukhune, 0410
<ul><li>4) not available New OL</li><li>6)</li></ul>	5) 1 x 22 (Seating) Gazette Number: GL001 (28 Aug 2014)
7.1.) Proposed List of Routes 7.1.1.) Scholar Transport	
7.1.1.1. Groblersdal (Groblersdal) (Origin), Groblersdal (Grob mabe01(5201NM5201NM00204967)CONVEYANCE RERURN THE SAME ROUTE IN REVERSE MORNING TRIP KAPAMADI 06H20 SEPHAKU 06H30 PHOMOLA 06H30 MOGAUNG 06H30 LUCKAU 06H55 RAMOGWERANE 07 AFTERNOON TRIP	OF LEARNERS FROM KGAPAMADI TO RAMOGWERANE AND 50 H30 5H25 15 100
1) AOLPLOLB10192 2) HLAMALANI AGNES MASHABA HA 8 7501130487085	3) 3270, PHAPHAZELA, VHEMBE, 0982
<ol> <li>4) not available</li> <li>New OL</li> <li>6)</li> </ol>	5) 1 x 14 (Seating) Gazette Number: GL001 (28 Aug 2014)
7.1.) Proposed List of Routes 7.1.1.) Organised group	
7.1.1.1. Phaphazela (NP343 Rural) (Origin), Phaphazela (NP3 HA(5208MU5208MU00205654)ORGANISED	343 Rural) (Destination) - MASHABA
CONVEYANCE OF ORGANISED GROUP FROM PH MALAMULELE TO PLACES WITHIN THE BOARDEF	
1) AOLPLOLB10550 2) Zwitanani Therah Phanguphangu 4 6409140319085	3) P.O. Box 519, THOHOYANDOU, VHEMBE, 0950
<ul><li>4) not available New OL</li><li>6)</li></ul>	5) 1 x 23 (Seating) Gazette Number: GL001 (28 Aug 2014)
7.1.) Proposed List of Routes 7.1.1.) Tourist service	
7.1.1.1. Thohoyandou (Thohayandou) (Origin), Thohoyandou PHANGUPHANGU(5209HL5209HL00205458)TOUR	
CONVEYANCE OF TOURING CLUBS AROUND LIN	
7.1.2.) Scholar Transport	
7.1.2.1. Thohoyandou (Thohayandou) (Origin), Thohoyandou 01(5100KU5100KU00201101)ROUTE 01 CONVEYA AND PROCEED TO KHWEVHA AND DIMANI SCHO	NCE OF SCHOLARS FROM THOHOYANDOU BLOCK F MANIINI
ROUTE 02 CONVEYANCE OF SCHOLARS FROM T	HOHOYANDOU TO SIBASA,MBILWI ,AND BERGFLAM SCHOOL.
<ol> <li>AOLPLOLB10589 2) Pfarelo Mathivha 8501120785083 0</li> <li>LLPLOLB5361 Transfer of OL</li> <li>Thohoyandou Taxi Association PO Box 4984, Thohoyandou Thohoyandou, 0950</li> </ol>	<ul> <li>3) Box 1138, Thohoyandou, Vhembe, 0950 Thohoyandou Taxi Association</li> <li>5) 1 x 15 (Seating)</li> <li>a, Gazette Number: GL001 (28 Aug 2014)</li> </ul>

- 7.1.) Proposed List of Routes
- 7.1.1.) Minibus taxi-type service
- 7.1.1.1. Tshikonelo (NP343 Rural) (Origin), Thohoyandou (Thohayandou) (Destination) brclp1037(5208NX5209HL00044871)ROUTE TWENTY-SIX

### FORWARD JOURNEY

LOADING AT TSHIKONELO TAXI RANK TO THOHOYANDOU TAXI RANK USING THE FOLLOWING ROUTES: LOADING AND OFFLOADING: BASANI, PROCEEED TO R524 PUNDA MALIA ROAD, TURN RIGHT TO HA MURAGA, TSHIANZWANE, MANGONDI, MAKHUVHA, DUMASI, TSHISELE, HOLLYWOOD, J.J. MOTORS THEN TURN RIGHT INTO MPHEPHU STREET, RIGHT INTOT SHINDUKO STREET, PROCEED TO MVUSULUDZO TAXI RANK.

RETURN JOURNEY.

LOADING AT THOHOYANDOU TAXI RANK TO TSHIKONELO TAXI RANK USING THE FOLLOWING ROUTES: LOADING AND OFFLOADING: TURN RIGHT, PROCEED AND TURN LEFT INTO MPHEPHU STREET TO J.J. MOTORS THEN LEFT INTO R524 PUNDA MALIA ROAD THEN PROCEED ALONG HOLLYWOOD MOTORS, TSHISELS, DUMASI, MAKHUVHA, MANGONDI, TSHIANZWANE, HA MURAGA, BASANI THEN TURN LEFT PROCEED TO TSHIKONELO TAXI RANK.

1)	AOLPLOLB10650 5	2) MUVHANGO FREDIRICK THOGA 7303038372083	3) BOX 2344, THO	HOYANDOU, VHEMBE, 0950
4) 6)	not available	New OL	5) 1 x 15 (Seating) Gazette Number:	GL001 (28 Aug 2014)
7.	1.) Proposed List o	fRoutes		

7.1.) Floposed List of Roules

7.1.1.) Scholar Transport

7.1.1.1. Ha-Ravele (Louis Trichardt) (Origin), Ha-Ravele (Louis Trichardt) (Destination) -THOGA(5208HH5208HH00205412)ROUTE -01

#### SCHOLAR

CONVEYANCE OF SCHOLARS FROM RAVELE VILLAGE TO EMMANUEL VIA FOLLOWING SCHOOLS:MAKHADO COMPREHENCIVE SCHOOL,LAER SCHOOL,EMMANUEL CHRISTIAN SCHOOL, AND ELTIVILUS SECONDARY SCHOOL.THE VEHICLE WILL DEPART FROM HA-RAVELE AND CONNECT D3715 AND PROCEED TOWARDS EAST VIA RAMANTSHA ,MANTSHA ,TSHIOZWI,MADOMBIDZHA AND AT INTERSECTION D959 AND D 3715 .THE VEHICLE WILL TURN LEFT AND PROCEED ALONG D TOWARDS MAKHADO TOWN. AT INTERSECTION D959 AND KROCH STREET,AND PROCEED TOWARDS.

ROUTE-02

ORGANISED

CONVEYANCE OF ORGANISED GROUP FROM TSHILWAVHUSIKU MAGISITERIAL DISTRICT TO AN AREA WITHIN THE BORDER OF REPUBLIC OF SOUTH AFRICA TRANSPORTING SCHOOL CHILDREN IN THEIR EDUCATIONAL TOURS AND SPORTING ACTIVITIES.

 1) AOLPLOLB10724 5	2) HLAMALANI AGNES MASHABA HA 7501130487085	3) 3270, PHAPHAZELA, VHEMBE, 0982
<ol><li>not available</li></ol>	New OL	5) 1 x 15 (Seating)
6)		Gazette Number: GL001 (28 Aug 2014)
7.1.) Proposed List o 7.1.1.) Scholar Tran		
•	(NP343 Rural) (Origin), Phaphazela (NP34 )8MU5208MU00205715)ROUTE	3 Rural) (Destination) -

# SCHOLAR

CONVEYANCE OF SCHOLARS FROM PHAPHAZELA NKHENSANI PRIMARY SCHOOL, PHAPHAZELA PRIMARY SCHOOL AT 07H00, GUWELA PRIMARY SCHOOL AT 07H20 AND PRE SCHOOL AT 08H00.

### AFTERNOON

FROM PHAPHAZELA SCHOOL AT 13H30 THEN PROCEED TO GUWELA SENIOR PRIMARY SCHOOL AT 14H30 AND THE LAST LOAD WILL BE CONVEYED AT PRE-SCHOOL AT 15H00 BACK TO PHAPHAZELA.

1) AOLPLOLB10733 2) MATOME JACK MAMABOLO 0 7304055673080	3) POSBUS 102, MOTETI, MOTETI, 0477
4) not available New OL	5) 1 x 14 (Seating)
6)	Gazette Number: GL001 (28 Aug 2014)
7.1.) Proposed List of Routes	
7.1.1.) Scholar Transport	
7.1.1.1. Groblersdal (Groblersdal) (Origin), Groblersdal (Groble MAMA01(5201NM5201NM00204966)CONVEYANCE SCHOOL AND RETURN THE SAME ROUTE MORNING TRIP MOTETI 06H00 THEJANE SECONDARY S KGOBOKWANE 07H00 THEJANE	OF LEARNERS FROM MOTETI TO THEJANE SECONDARY
AFTERNOON TRIP THEJANE 4H30 MOTETI 16H3	20
SUBJECT TO THE EXPRESS CONDITION THAT NO	
1) AOLPLOLB10769 2) Mulimisi Samson Mathobo 2 5412045577089	3) P.O Box 140, LWAMONDO, VHEMBE, 0985 VUWANI TAXI ASSOCIATION
4) LLPLOLB28179 Transfer of OL	5) 1 x 13 (Seating)
6)	Gazette Number: GL001 (28 Aug 2014)
7.1.) Proposed List of Routes	
7.1.1.) Minibus taxi-type service	
7.1.1.1. Diambele (Thohoyandou Rural) (Origin), sibasa (Thoha BRCLP1109(520AHB5209HT00046559)ROUTE 8 DIA	
MARKET TURN TO LEFT ON PUNDA MALIA ROAD I	ADING DENVIEW, TSHAKHUMA POST OFFICE, TSHAKHUMA LWAMONDO TSHILIDZINI HOSPITAL, J.J MOTORS TURN TO TAXI RANK, VENDA PLAZA TAXI RANK, MINISTERS HOUSE, ROUTES.
1) AOLPLOLB10815 2) Motsepe Joel Mongatane 7712065525 5	5089) 110 Lethule 9L, Seshego, Capricorn, 0742 Seshego/Polokwane Association
4) LLPLOLB51927 Transfer of OL	5) 1 x 14 (Seating)
<ul> <li>Seshego/Polokwane Association P O BOX 946, LEBOWAKGOMO, LEBOWAKGOMO, 0746</li> </ul>	Gazette Number: GL001 (28 Aug 2014)
<ul><li>7.1.) Proposed List of Routes</li><li>7.1.1.) Minibus taxi-type service</li></ul>	
7.1.1.1. seshego (Polokwane Rural) (Origin), polokwane pick `r BRCLP1300(520AJW520AJX00047705) SESHEGO/ POLOKWANE TAXI ASSOCIATION.	n pay taxi rank (Pietersburg) (Destination) -
ROUTE 1.	
FORWARD JOURNEY	
DISTRICT CAPRICORN VIA: HELEN JOSEPH STREE NGWAKO RAMALEPE, FREEDOM DRIVE, NEW ERA LEBOGA STREET, ALF MAKALENG STREET, MASH MANDELA DRIVE, CHRIS HANI DRIVE, SOLOMON M LEGAE LA BATHO, EXTENSION 44, DISTENENG, LU	IN TO POLOKWANE PICK 'N PAY TAXI RANK, POLOKWANE ET, RIVER CROSS STREET, HECTOR PETERSON STREET, A DRIVE, KHENSANI DRIVE, BRAAMFISCHER DRIVE,RE A IININI,DITLOU DRIVE,OLIVER TAMBO STREET, NELSON MAHLANGU STREET, SESHEGO HOSPITAL,MADIBA PARK, JTHULI PARK, EXTENSION 29, LESEDI PARK, R521, NNA, WITKLIP STREET, SCHOEMAN STREET, POLOKWANE

RING ROUTE, BODENSTEIN STREET, CHURCH STREET, POLOKWANE PICK 'N PAY TAXI RANK.

ROUTE 1.1.

FROM THE INDIAN SHOPPING COMPLEX TAXI RANK, POLOKWANE TO POLOKWANE INTERNATIONAL AIRPORT, SOUTH AFRICAN BREWERY VIA EXCELSIOR STREET, MARKET STREET, LANDDORS MAREE STREET, VELDSPRAAT STREET, OUTSPAN STREET, DE VILLIERS,LANE, DE WET DRIVE, GENERAL DE LA REY, GENERAL VILJOEN, POTGIETER STREET, DIAZ STREET,MAGAZYN STREET, PIETERSBURG STREET,VANDER STEL STREET, HOSPITAL STREET.

### ROUTE 1.2

FROM SESHEGO PLAZA SHOPPING COMPLEX TAXI RANK, DISTRICT CAPRICORN TO MMOTONG WA PEREKISI VILLAGE AT NKOTSANA SHOPPING COMPLEX TAXI RANK VIA NEW ERA ROAD.

RETURN JOURNEY: VIA THE SAME ROUTE IN REVERSE.

SUBJECT TO THE FOLLOWING CONDITIONS: PASSENGERS MAY BE LOADED AND OFFLOADED ALONG THE ENTIRE ROUTE.

	TAXI ASSOCIATION
4) LLPLOLB20911Transfer of OL5) 1 x 15 (Seating6)Gazette Number:	) GL001 (28 Aug 2014)

7.1.) Proposed List of Routes

- 7.1.1.) Minibus taxi-type service
- 7.1.1.1. Tsimanyane Taxi Rank (Marblehall) (Origin), Masemola Taxi Rank (Makhuduthamaga Rural) (Destination) -BRCLP07900(520AXJ520AXI10121914)ROUTE 1

TSIMANYANE TAXI RANK TO MASEMOLA TAXI RANK

From Tsimanyane Taxi Rank, Letebejane, turn right, Tompi Seleka, turn left, Dinamuneng cross, u-turn and turn left, Phetoane, Magalatsana, Kolokotela, Setlabosoane, Mphane, Mogoabe, Malope, Apel Cross. Loading and off loading along the way. Return in reverse

7.1.1.2. Mmotwaneng (Greater Marble Hall Rural) (Origin), Groblersdal (Destination) -BRCLP07901(52097881006V10121982)ROUTE 2

MMOTWANENG TAXI RANK TO GROBLERSDAL

From Mmotwaneng Taxi Rank, Mabitsi "A", Vaal Bank, Legolaneng, Luchau, turn right joining Nebo and Groblersdal road, proceed to Groblersdal Taxi Rank. Loading and offloading along the way. Return in reverse

7.1.1.3. Tsimanyane Taxi Rank (Marblehall) (Origin), Marblehall (Destination) - BRCLP07902(520AXJ5100CX00121983)ROUTE 3

TSIMANYANE TAXI RANK TO MARBLE HALL

From Tsimanyane Taxi Rank, Mmela, Rakgoadi, turn left, Goru, Makhutso, Pinyana, Manotoloaneng, Mathukuthela, Selebaneng, Mmotwaneng taxi rank, Mabitsi "A", Vaal Bank, Mabitsi "B" Makgatle, Ngwalemong, turn right, Puleng, Matilu, turn right, Mampokgo, turn left, Moganyaka, New Stand, Manapyane, Corner Leeufontein, Mapurukwane farm, turn right to Marble hall taxi rank. Loading and off loading along the way. Return in reverse.

7.1.1.4. Tsimanyane Taxi Rank (Marblehall) (Origin), Mogaladi (Greater Marble Hall Rural) (Destination) -BRCLP07903(520AXJ52095O00121985)ROUTE 4

TSIMANYANE TAXI RANK TO MOGALADI

From Tsimanyane Taxi Rank, turn left, Mohlotsi, Mogaladi. Loading and off loading along the way. Return in reverse.

7.1.1.5. Tsimanyane Taxi Rank (Marblehall) (Origin), Groblersdal (Destination) - BRCLP07904(520AXJ81006V10121989)ROUTE 5

TSIMANYANE TAXI RANK TO GROBLERSDAL TAXI RANK

From Tsimanyane Taxi Rank, turn left, Makgatle, Mamphokgo/Letamong taxki rank, manyapyane, turn left, Leeufontein

4

road, turn right, Groblersdal road, turn right Stoffberg Groblersdal road, turn left to Groblersdal taxi rank. Loading and offloading along the way. Return in reverse.

7.1.1.6. Rakgoadi Taxi Rank (Marblehall) (Origin), Groblersdal (Destination) - BRCLP07905(520AXK81006V10121992)ROUTE 6

RAKGOADI TAXI RANK TO GROBLERSDAL TAXI RANK

From Rakgoadi Taxi Rank, Majakaneng, turn right, Serithing, Mabitsi, Makgatle, Ngwalemong, turn right, Makaepea, Tafelkop, Motetema, Cornerston, turn right to Groblersdal Taxi Rank. Loading and off loading along the way. return in reverse.

7.1.1.7. Tsimanyane Taxi Rank (Marblehall) (Origin), Pretoria (Destination) - BRCLP07906(5100CX1100HM10121995)ROUTE 7

FROM TSIMANYANE TAXI RANK TO PRETORIA

Tsimanyane Taxi Rank, proceed straight to Leeufontein turn right towards Marble Hall and turn left to Kgobokoane, Moteti, Kwagafontein, Tweefontein, Kwa-Mhlanga, Moloto, Wardrif, Mamelodi, Eastlane, turn right, Weveley, (No loading and off loading along the way) turn left, Soutpansberg road, turn right to Prinsloo Taxi Rank. Offloading and loading. Return in reverse.

1) AOLPLOLB10907 2) THAMBEZA 9 6304046212	/	3, LEBOWAKGOMO, CAPRICORN, 0737 sociation
<ol> <li>4) LLPLOLB15691 Additional Auth</li> <li>6)</li> </ol>		ng) :      GL001 (28 Aug 2014)

7.1.) Proposed List of Routes

7.1.1.) Minibus taxi-type service

7.1.1.1. RSA SUPERMARKET (Pietersburg) (Origin), Johannesburg Other (Johannesburg South) (Destination) -BRCLP1305(520AK012059J10047728)ROUTE 1.

FROM THE RSA SUPERMARKET TAXI RANK, POLOKWANE DISTRICT CAPRICORN, LIMPOPO PROVINCE TO JOHANNESBURG PARK CITY TAXI RANK, GAUTENG PROVINCE VIA N1 SOUTH, MOKOPANE TOWN, MOOKGOPONG, KRANSKOP TOLL GATE, MANTSOLE WEIGH BRIDGE STATION, HAMMANSKRAAL, PETRO PORT, M1 JOHANNEBURG, OFFRAMP INTO SMITH STREET, HARRISON STREET, DE VILLIERS STREET, WANDERES STREET AND INTO JOHANNESBURG PARK CITY TAXI RANK.

RETURN JOURNEY: VIA THE FORWARD ROUTE IN REVERSE.

SUBJECT TO THE RESTRICTION THAT NO PASSENGERS BE LOADED AND OFFLOADED BETWEEN POLOKWANE AND JOHANNESBURG.

7.1.1.2. RSA SUPERMARKET (Pietersburg) (Origin), TIVEKA LODGE (Destination) -BRCLP06169(520AK05100R400194324)ROUTE 2

FORWARD JOURNEY

FROM RSA SUPERMARKET TAXI RANK(POLOKWANE) CAPRICORN DISTRICT TO TIVEKA LODGE, USING R101, EXTION 13, ROODEPOORT, ULTRA CITY, EERSTEGOUD, ALMADA, LUNDS MARABA, DINOKO LODGE, MOCKFORD FARM, THE RANGE HOTEL, EERSTELING MONUMENT, TIVEVEKA LODGE.

RETURN JOURNEY VIA THE SAME ROUTE IN REVERSE.

SUBJECT TO THE CONDITION THAT PASSENGERS MAY BE LOADED AND OFF-LOADFED ON THE FORWARD AND RETURN JOURNEY

7.1.1.3. RSA SUPERMARKET (Pietersburg) (Origin), JOHANNESBURG PARK CITY MAIN TAXI RANK (Destination) -BRCLP32076(520AK01001S010204879)ROUTE 1.

FROM THE RSA SUPERMARKET TAXI RANK, POLOKWANE DISTRICT CAPRICORN, LIMPOPO PROVINCE TO JOHANNESBURG PARK CITY TAXI RANK, GAUTENG PROVINCE VIA N1 SOUTH, MOKOPANE TOWN, MOOKGOPONG, KRANSKOP TOLL GATE, MANTSOLE WEIGH BRIDGE STATION, HAMMANSKRAAL, PETRO PORT, M1 JOHANNEBURG, OFFRAMP INTO SMITH STREET, HARRISON STREET, DE VILLIERS STREET, WANDERES STREET AND INTO JOHANNESBURG PARK CITY TAXI RANK.

RETURN JOURNEY: VIA THE FORWARD ROUTE IN REVERSE.

ALTERNATIVE.

FROM MOOKGOOPONG,MODIMOLLE,BELA-BELA,HAMMANSKRAAL INTO R101 ROAD AND OFF-RAMP AT WALMANSTHAL TO N1 SOUTH JOHANNESBURG, PETROPORT, M1 JOHANNESBURG OFF-RAMP INTO SMITH STREET,HARRISON STREET, DEVILLIER STREET, WANDERES STREET AND PROCEED TO JOHANNESBURG PARK CITY TAXI RANK.

RETURN JOURNEY VIA THE FORWARD ROUTE IN REVERSE.

SUBJECT TO THE RESTRICTION THAT NO PASSENGERS BE LOADED AND OFFLOADED BETWEEN POLOKWANE AND JOHANNESBURG.

- 7.2.) Current List of Routes
- 7.2.1.) Minibus taxi-type service
- 7.2.1.1. RSA SUPERMARKET (Pietersburg) (Origin), Johannesburg Other (Johannesburg South) (Destination) -BRCLP1305(520AK012059J10047728)ROUTE 1.

FROM THE RSA SUPERMARKET TAXI RANK, POLOKWANE DISTRICT CAPRICORN, LIMPOPO PROVINCE TO JOHANNESBURG PARK CITY TAXI RANK, GAUTENG PROVINCE VIA N1 SOUTH, MOKOPANE TOWN, MOOKGOPONG, KRANSKOP TOLL GATE, MANTSOLE WEIGH BRIDGE STATION, HAMMANSKRAAL, PETRO PORT, M1 JOHANNEBURG, OFFRAMP INTO SMITH STREET, HARRISON STREET, DE VILLIERS STREET, WANDERES STREET AND INTO JOHANNESBURG PARK CITY TAXI RANK.

RETURN JOURNEY: VIA THE FORWARD ROUTE IN REVERSE.

SUBJECT TO THE RESTRICTION THAT NO PASSENGERS BE LOADED AND OFFLOADED BETWEEN POLOKWANE AND JOHANNESBURG.

1) AOLPLOLB10908 2) LIGHT TRANSPORT DO LIGHT	3) P .O.BOX 1571, MALAMULELE, VHEMBE, 0982
3 TRANSPORT 2005/001832/07	
4) not available New OL	5) 2 x 22 (Seating)
6)	Gazette Number: GL001 (28 Aug 2014)

- 7.1.) Proposed List of Routes
- 7.1.1.) Organised group
- 7.1.1.1. Malamulele (NP343 Rural) (Origin), Malamulele (NP343 Rural) (Destination) DO LIGHT TRANSPORT(5208NQ5208NQ00204880)ORGANISED GROUP OF PASSENGERS AND THEIR PERSONAL EFFECTS FOR SPORTS,PICNIC,RELIGEOUS,EDUCATIONAL TOUR TO POINTS WITHIN THE RADIOUS OF 1220 KM FROM ANY POINT WITHIN THE REPUBLIC OF SOUTH AFRICA.SUBJECT TO CONDITION THAT PASSENGERS CONVEYED ON THE FOWARD JOURNEY ARE THE SAME ON RETURN AND THAT INTRMEDIATE PASSENGERS ARE PICKED UP ON THE WAY.
- 7.1.1.2. Malamulele (NP343 Rural) (Origin), Malamulele (NP343 Rural) (Destination) DO LIGHT TRANSPORT(5208NQ5208NQ00204880)ORGANISED GROUP OF PASSENGERS AND THEIR PERSONAL EFFECTS FOR SPORTS,PICNIC,RELIGEOUS,EDUCATIONAL TOUR TO POINTS WITHIN THE RADIOUS OF 1220 KM FROM ANY POINT WITHIN THE REPUBLIC OF SOUTH AFRICA.SUBJECT TO CONDITION THAT PASSENGERS CONVEYED ON THE FOWARD JOURNEY ARE THE SAME ON RETURN AND THAT INTRMEDIATE PASSENGERS ARE PICKED UP ON THE WAY.

4	2) MPHELANE JOHANNES MANGENA 7304125577089 Transfer of OL	Tzaneen Taxi A 5) 1 x 15 (Seating)	
7.1.) Proposed List o 7.1.1.) Minibus taxi-t			
7.1.1.1. Lenyenye (T	zaneen) (Origin), Tzaneen (Destination) - B	Irclp0750(5209A951	00L700048500)ROUTE ONE
FORWARD	JOURNEY		

FROM LENYENYE TOWNSHIP TAXI RANK MOPANI DISTRICT TO TZANEEN TAXI RANK MOPANI DISTRICT VIA: MOIME VILLAGE, LEPHEPHANE, KHUNJWANE VILLAGES, AND TZANEEN TAXI RANK.

RETURN JOURNEY VIA THE SAME ROUTE IN REVERSE.

SUBJECT TO THE CONDITIONS THAT PASSENGERS MAY BE LOADED AND OFFLOADED ALONG THE ENTIRE ROUTE.

7.1.1.2. Masoma (Greater Tzaneen Rural) (Origin), Tzaneen (Destination) - brclp0754(520ALK5100L700048505)ROUTE FIVE

FORWARD JOURNEY

FROM MASOMA TAXI RANK MOPANI DISTRICT TO TZANEEN TAXI RANK MOPANI DISTRICT VIA: MOGAPENG, SHILUVANE HOSPITAL, PARARE VILLAGE, CN PHATUDI HOSPITAL, MAAKE ROYAL KRAAL, SUNNYSIDE, TICKELINE, THLALAMPSA, RITA, LENYENYE TOWNSHIP, USING MOGOBOYA ROAD, LEOLO VILLAGE TO TZANEEN TAXI RANK.

RETURN JOURNEY VIA THE SAME ROUTE IN REVERSE.

SUBJECT TO THE CONDITIONS THAT PASSENGERS MAY BE LOADED AND OFFLOADED ALONG THE ENTIRE ROUTE.

5) 1 x 15 (Seating)

Gazette Number: GL001 (28 Aug 2014)

1) AOLPLOLB10908 2) Modjadji Florah Selowa 60042305910893) P.O. Box 3641, Ga-Seapole, Mopani, 0838 Bolobedu 8 United Taxi Association

4) LLPLOLB16143 Transfer of OL

6)

7.1.) Proposed List of Routes

7.1.1.) Minibus taxi-type service

7.1.1.1. Ga-Kgapane (Duiwelskloof) (Origin), Tzaneen (Destination) - Brclp090022(5208Q85100L710048927)ROUTE 21

FORWARD JOURNEY

FROM GA-KGAPANE TAXI RANK MOPANI DISTRICT TO TZANEEN PICK 'N PAY MOPANI DISTRICT, USING THE FOLLOWING ROUTES: LOADING AND OFFLOADING ; TURN LEFT LEFT AT DINOKO GARAGE, MODJADJI COLLEGE, GA RAPITSI, MAMPAKGATI, TRIANGLE, SEPOTLONE, DUIWELSKLOOF CROSS, SELOKWE RIVER, TURN LEFT TO JOIN MOTUPA TZANEEN ROAD, TURN RIGHT INTO PHALABORWA ROAD TURN LEFT AT DANIE JOUBERT STREET, TURN LEFT INTO AGATHA STREET, THEN TURN RIGHT INTO DINOKO GARAGE PROCEED TO GA-KGAPANE TAXI RANK.

RETURN JOURNEY VIA THE SAME ROUTE IN REVERSE.

SUBJECT TO THE CONDITIONS THAT PASSENGERS MAY BE LOADED AND OFFLOADED ALONG THE ENTIRE ROUTE.

7.1.1.2. Ramotshinyadi (Greater Letaba Rural) (Origin), Tzaneen (Tzaneen) (Destination) -Brclp090026(520AM25208Q010048931)ROUTE 25

FORWARD JOURNEY

FROM RAMOTSHINYADI TAXI RANK MOPANI DISTRICT TO TZANEEN PICK 'N PAY TAXI RANK MOPANI DISTRICT USING THE FOLLOWING ROUTES: LOADING AND OFFLOADING, TAULOME, SEKHULA, BLOCK 8, 9, 12 & 13, MOKGOATI MEREGOMA, LERULATLOU RIVER, LAPASITE, MONTROSE, RISAVA, NWANEZI RIVER, CONSTATIA, BUSHVALLEY, LETABA, TARENTAALRAND, MIELIESKLOOF, LUSHOF, MANORVLEI, SHOWGROUND, TURN LEFT AT TOTAL GARAGE, JOIN DANIE JOUBERT STREET AND TURN LEFT INTO INTO AGATHA STREET, TURN RIGHT ENTER TZANEEN PICK 'N PAY TAXI RANK.

RETURN JOURNEY VIA THE SAME ROUTE IN REVERSE.

SUBJECT TO THE CONDITIONS THAT PASSENGERS MAY BE LOADED AND OFFLOADED ALONG THE ENTIRE ROUTE.

1) AOLPLOLB10908 2) JDA SMITH 4041003630000

4) LLPLOLB22570 Transfer of OL

 P.O. BOX 479, PHALABORWA, MOPANI, 1390 Phalaborwa Taxi Transport
 1 x 14 (Seating) Gazette Number: GL001 (28 Aug 2014)

6)

q

7.1.) Proposed List of Routes

- 7.1.1.) Minibus taxi-type service
- 7.1.1.1. Mashishimale (Ba-Phalaborwa Rural) (Origin), Phalaborwa (Ba-Phalaborwa Rural) (Destination) brclp0755(520ALL5209WQ00048507)ROUTE ONE

FORWARD JOURNEY

FROM MASHISHIMALE TAXI RANK MOPANI DISTRICT TO PHALABORWA MOPANI DISTRICT VIA: NAMAKGALE, MAKUSHANE, MASEKE, PHALABORWA TAXI RANK.

RETURN JOURNEY VIA THE SAME ROUTE IN REVERSE.

SUBJECT TO THE CONDITIONS THAT PASSENGERS MAY BE LOADED AND OFFLOADED ALONG THE ENTIRE ROUTE.

7.1.1.2. Phalaborwa (Ba-Phalaborwa Rural) (Origin), Park Station Taxi Rank(Johannesburg) (Destination) -Brclp0760(5209WQ10010Z10048512)ROUTE SIX

FORWARD JOURNEY

FROM PHALABORWA TAXI RANK MOPANI DISTRICT TO PARK STATION TAXI RANK JOHANNESBURG, GAUTENG PROVINCE VIA: NAMAKGALE, MAKHUSHANE DAIRY, DE AOKS, DULLSTROOM AND BELFAST, WITBANK, SPRINGS, DAVYTON, PARK STATION TAXI RANK

### ALTERNATIVE ROUTE

FROM PHALABORWA TAXI RANK MOPANI DISTRICT TO NOORD STREET TAXI RANK JOHANNESBURG, GAUTENG PROVINCE VIA: NAMAKGALE, MAKHUSHANE DAIRY, DE AOKS, DULLSTROOM AND BELFAST, N4 FREEWAY, PRETORIA - BOSMAN STREET TAXI RANK

RETURN JOURNEY VIA THE SAME ROUTE IN REVERSE

SUBJECT TO THE CONDITIONS THAT PASSENGERS MAY BE LOADED AND OFFLOADED AT PHALABORWA, PRETORIA, AND JOHANNESBURG.

1) AOLPLOLB1091 4	1 2) Leshoka Salphina Sekgobela 5909120259087	<ol> <li>P O BOX 1103, Hoedspruit, Mopani, 1380 LETABA TAXI ASSOCIATION</li> </ol>
4) LLPLOLB7763	Transfer of OL	5) 1 x 15 (Seating)
6)		Gazette Number: GL001 (28 Aug 2014)

7.1.) Proposed List of Routes

7.1.1.) Minibus taxi-type service

7.1.1.1. Metz (Greater Tzaneen Rural) (Origin), Tzaneen (Tzaneen) (Destination) brclp70015(5209WZ5208Q000048302)ROUTE ONE

FORWARD JOURNEY

FROM METZ TAXI RANK TO TZANEEN SANLAM CENTER TAXI RANK MOPANI DISTRICT VIA: SEKORORO HOSPITAL, MADEIRA VILLAGE, SHOWGROUND, OPLIEDIG, CIRCUIT, TICKEYLINE, SOFIA VILLAGE, KANANA MOSHATE MASOKISI,LORRIANE, BALLOON, TRICHARDTSDAL, NATIONAL,THE DOWNS LEVEL CROSSING, AFCOLACO SHOPPING CENTER, JULESBURG, BURGERSDORP, TP MANKWENG VILLAGE, RITA SHOPPING CENTER, MOIME, LENYENYE SHOPPING CENTER, BRIGDEWAY, MOHLABA CROSS, KHUTSWANE CROSS, DAN VILLAGE, LETABA CROSS, MOKGOLOBOTHO VILLAGE, TZANEEN QUARRY, LEDZEE, MACKDONALD, INTO SANLAM TAXI RANK.

RETURN JOURNEY VIA THE SAME ROUTE IN REVERSE.

SUBJECT TO THE CONDITIONS THAT PASSENGERS MAY BE LOADED AND OFFLOADED ALONG THE ENTIRE ROUTE.

7.1.1.2. Lenyenye (Tzaneen) (Origin), Metz (Greater Tzaneen Rural) (Destination) -BRCLP0703(5209A95209WZ00048308)ROUTE THREE

FORWARD JOURNEY

FROM LENYENYE TAXI RANK TO METZ TAXI RANK MOPANI DISTRICT VIA: MOIME, NAPHUNO, METZ TAXI

RANK, SEKORORO HOSPITAL, SHOW GROUND, TIKELINE, SEBATANE BAR, LOUNGE, MOROLA RIVER, KANANA CAFÉ, MORULANENG GENERAL DEALER, MMOTONG, MASOKISI TAXI RANK, LORAINE (MOSEHLENG), LETAMONG, TRICHARDTDAL, THE DOWNS, OFCALACO SHOPPING CENTRE, ,MALABOSANE SCHOOL, RITA SUPERMARKET, LENYENYE SHOPPING CENTER

RETURN JOURNEY VIA THE SAME ROUTE IN REVERSE.

SUBJECT TO THE CONDITIONS THAT PASSENGERS MAY BE LOADED AND OFFLOADED ALONG THE ENTIRE ROUTE.

1) AOLPLOLB1091 8	1 2) KONAITI PROTECT THEM TRADING AND PROJECTS (PTY) LTD 201313251007	3) Po Box 73172, Bloodriver, Capricorn, 0742	
<ol> <li>4) not available</li> <li>6)</li> </ol>	New OL	5) 1 x 15 (Seating) Gazette Number: GL001 (28 Aug 2014)	
7.1.) Proposed List	of Routes		

7.1.1.) Organised group

7.1.1.1. polokwane (Origin), polokwane (Destination) - KONAITI 5577(5100P75100P700204914)Convey of staff from Moletjie at 05h00 am and 00h00 am via Seshego,Polokwane risiks street turn drop street to Silicon Smelters. Return trip from Silicon Smelters, via : The same routes to Moletjie at 16H00Pm and 2H30 Am.

1) AOLPLOLB10912 2) Leshoka Salphina Sekgobela	3) P O BOX 1103, Hoedspruit, Mopani, 1380 LETABA
4 5909120259087	TAXI ASSOCIATION
4) LLPLOLB17469 Transfer of OL	5) 1 x 15 (Seating)
6)	Gazette Number: GL001 (28 Aug 2014)

7.1.) Proposed List of Routes

7.1.1.) Minibus taxi-type service

7.1.1.1. Lenyenye (Tzaneen) (Origin), Metz (Greater Tzaneen Rural) (Destination) -BRCLP0703(5209A95209WZ00048308)ROUTE THREE

FORWARD JOURNEY

FROM LENYENYE TAXI RANK TO METZ TAXI RANK MOPANI DISTRICT VIA: MOIME, NAPHUNO, METZ TAXI RANK, SEKORORO HOSPITAL, SHOW GROUND, TIKELINE, SEBATANE BAR, LOUNGE, MOROLA RIVER, KANANA CAFÉ, MORULANENG GENERAL DEALER, MMOTONG, MASOKISI TAXI RANK, LORAINE (MOSEHLENG), LETAMONG, TRICHARDTDAL, THE DOWNS, OFCALACO SHOPPING CENTRE, ,MALABOSANE SCHOOL, RITA SUPERMARKET, LENYENYE SHOPPING CENTER

RETURN JOURNEY VIA THE SAME ROUTE IN REVERSE.

SUBJECT TO THE CONDITIONS THAT PASSENGERS MAY BE LOADED AND OFFLOADED ALONG THE ENTIRE ROUTE.

7.1.1.2. Metz (Greater Tzaneen Rural) (Origin), Tzaneen (Tzaneen) (Destination) brclp70015(5209WZ5208Q000048302)ROUTE ONE

FORWARD JOURNEY

FROM METZ TAXI RANK TO TZANEEN SANLAM CENTER TAXI RANK MOPANI DISTRICT VIA: SEKORORO HOSPITAL, MADEIRA VILLAGE, SHOWGROUND, OPLIEDIG, CIRCUIT, TICKEYLINE, SOFIA VILLAGE, KANANA MOSHATE MASOKISI,LORRIANE, BALLOON, TRICHARDTSDAL, NATIONAL,THE DOWNS LEVEL CROSSING, AFCOLACO SHOPPING CENTER, JULESBURG, BURGERSDORP, TP MANKWENG VILLAGE, RITA SHOPPING CENTER, MOIME, LENYENYE SHOPPING CENTER, BRIGDEWAY, MOHLABA CROSS, KHUTSWANE CROSS, DAN VILLAGE, LETABA CROSS, MOKGOLOBOTHO VILLAGE, TZANEEN QUARRY, LEDZEE, MACKDONALD, INTO SANLAM TAXI RANK.

RETURN JOURNEY VIA THE SAME ROUTE IN REVERSE.

SUBJECT TO THE CONDITIONS THAT PASSENGERS MAY BE LOADED AND OFFLOADED ALONG THE ENTIRE ROUTE.

7 7	PLOLB 10912	2) Rosy malesela molepo / 1120303	94080 3) Boiketlo Street No. 1882 Zone 3, SESHEGO, Capricorn, 0742
4) not a	vailable	New OL	5) 1 x 14 (Seating)
6)			Gazette Number: GL001 (28 Aug 2014)
'	oposed List o		
7.1.1.)	Educational	Transport	
7.1.1.1.	FROM SES AND ZONE ARROUND 44 AT ARRO SECONDAR	HEĞO ZONE 3 TO TAXILA,PICKING 8 06H10, PROCEED TO TAXILA SEC 06H30. RETURNING TO WESTERNE	
	PLOLB10913	2) PE MALEBE 5412105349080	3) P O BOX 905, DENNILTON, DENNILTON, 2230
3		Amondment of Doute	DENNILTON TAXI ASSOCIATION
4) LIVIPI 6)	PB17732	Amendment of Route	5) 1 x 15 (Seating) Gazette Number:  GL001 (28 Aug 2014)
~,			
,	oposed List o		
7.1.1.)	Minibus taxi-	type service	
7.1.1.1.		Greater Groblersdal Rural) (Origin), De 439(8200UX8200UX00042398)From I	nnilton (Greater Groblersdal Rural) (Destination) - Philadelphia to Makuleng.
7.1.1.2.		Greater Groblersdal Rural) (Origin), Mp 440(8200UX8203FM00042399)From	oheleng (Greater Groblersdal Rural) (Destination) - Philadelphia to Mpheleng.
7.1.1.3.	. Dennilton (Greater Groblersdal Rural) (Origin), Marble Hall (Marblehall) (Destination) - MPBRC000441(8200UX8201N610042400)From Kgobokwane to Marble hall		
7.1.1.4.	Dennilton (Greater Groblersdal Rural) (Origin), Dennilton (Greater Groblersdal Rural) (Destination) - MPBRC000442(8200UX8200UX00042401)From Dennilton to Makuleng.		
7.1.1.5.	Dennilton (Greater Groblersdal Rural) (Origin), Ntwane (Greater Groblersdal Rural) (Destination) - MPBRC000443(8200UX8203FT00042403)From Dennilton to Ntwane/Thabakhubedu.		
7.1.1.6.	Dennilton (Greater Groblersdal Rural) (Origin), Dennilton (Greater Groblersdal Rural) (Destination) - MPBRC000444(8200UX8200UX00042404)From Dennilton to Phooko.		
7.1.1.7.	Dennilton (Greater Groblersdal Rural) (Origin), Tembisa (Midrand/Rabie Ridge/Ivory Park) (Destination) - MPBRC000445(8200UX1205LZ10042405)From Moteti to Tembisa via Kalkfontein.		
7.1.1.8.	Moteti (Grea MPBRC000	ater Groblersdal Rural) (Origin), Tembi 446(8200UR1205LZ10042406)From N	sa (Midrand/Rabie Ridge/Ivory Park) (Destination) - Noteti to Tembisa via Pretoria
7.1.1.9.		Greater Groblersdal Rural) (Origin), Pa 222(5200UX10010Z10179521)ROUTE	rk Station Taxi Rank(Johannesburg) (Destination) - E 1
	FORWARD	JOURNEY	
		NILTON TAXI RANK TO BRONKHOF BURG PARK STATION TAXI RANK.	SPRUIT, TEMBISA, KAALFONTEIN, PRETORIA PROCEED TO
	ALTERNAT	IVE ROUTE.	
	FROM DEN RANK.	NILTON TAXI RANK TO PRETORIA,	SPRINGS, BENONI AND PROCEED TO JOHANNESBURG TAXI
	RETURN JO	OURNEY VIA THE SAME ROUTE IN F	REVERSE.
7.1.1.1	Dennilton (G 2	Greater Groblersdal Rural) (Origin), Wi	tbank (Destination) - BRCLP10220(5200UX8100MX10179522)ROUTE

FORWARD JOURNEY

FROM DENNILTON TAXI RANK TO MIDDELBURG AND PROCEED TO WITBANK TAXI RANK.

ALTERNATIVE ROUTE

FROM DENNILTON TAXI RANK TO LOSKOP, MIDDELBURG AND PROCEED TO WITBANK TAXI RANK.

RETURN JOURNEY VIA THE SAME ROUTE IN REVERSE

7.1.1.1 Dennilton (Greater Groblersdal Rural) (Origin), polokwane pick `n pay taxi rank (Pietersburg) (Destination) -BRCLP121040(5200UX520AJX10179523)ROUTE 3

FORWARD JOURNEY

FROM DENNILTON TAXI RANK TO POLOKWANE PICK & PAY TAXI RANK

RETURN JOURNEY VIA THE SAME ROUTE IN REVERSE.

7.1.1.1 Dennilton (Greater Groblersdal Rural) (Origin), Groblersdal (Destination) -BRCLP210091(5200UX51006V00179526)ROUTE 4

FORWARD JOURNEY

FROM DENNILTON TAXI RANK TO MAKULENG, NTWANA, THABAKHUBEDU, MARAPONG AND PROCEED TO GROBLERSDAL TAXI RANK.

RETURN JOURNEY VIA THE SAME ROUTE IN REVERSE.

7.1.1.1 Dennilton (Greater Groblersdal Rural) (Origin), Jane Furse (Makhuduthamaga Rural) (Destination) -BRCLP0110098(5200UX52095E10179527)ROUTE 8

FORWARD JOURNEY

FROM DENNILTON TAXI RANK TO GROBLERSDAL, MOTETEMA, MONSTERLUS AND PROCEED TO JANE-FURSE TAXI RANK.

RETURN JOURNEY VIA THE SAME ROUTE IN REVERSE

7.1.1.1 Dennilton (Greater Groblersdal Rural) (Origin), Groblersdal (Destination) -BRCLP220190(5200UX51006V00179528)ROUTE 5

FORWARD JOURNEY

FROM DENNILTON TAXI RANK TO PHILADELPHIA, MATSHIDING, SIYABUSWA, KGOBOKWANE, MARBLE-HALL AND PROCEED TO GROBLERSDAL TAXI RANK.

RETURN JOURNEY VIA THE SAME ROUTE IN REVERSE.

7.1.1.1 Dennilton (Greater Groblersdal Rural) (Origin), Moloto (Kwamahlanga) (Destination) -BRCLP220211(5200UX8201D310179530)ROUTE 7

FORWARD JOURNEY

FROM DENNILTON TAXI RANK TO MOTETI, BUNDU, VERENA, MATHYSENLOOP, KWA-MHLANGA AND PROCEED TO MOLOTO TAXI RANK.

RETURN JOURNEY VIA THE SAME ROUTE IN REVERSE.

7.1.1.1 Dennilton (Greater Groblersdal Rural) (Origin), Marble Hall (Marblehall) (Destination) -BRCLP09934(5200UX5201N610179531)ROUTE 6

FORWARD JOURNEY

FROM DENNILTON TAXI RANK TO MPHELENG, DA-MATLALA AND PROCEED TO MARBLE-HALL TAXI RANK.

RETURN JOURNEY VIA THE SAME ROUTE IN REVERSE.

7.1.1.1 Dennilton (Greater Groblersdal Rural) (Origin), Siyabuswa (Dr J S Moroka Rural) (Destination) -

- MPBRC000433(8200UX8201MS10042392)From Philadelphia to Siyabuswa.
- 7.1.1.1 Dennilton (Greater Groblersdal Rural) (Origin), Dennilton (Greater Groblersdal Rural) (Destination) -MPBRC000434(8200UX8200UX00042393)From Philadelphia to Kgobokwane.
- 7.1.1.1 Dennilton (Greater Groblersdal Rural) (Origin), Marble Hall (Marblehall) (Destination) -MPBRC000435(8200UX8201N610042394)From Philadelphia to Marble Hall.
- 7.1.1.2 Dennilton (Greater Groblersdal Rural) (Origin), Kwamhlanga (Kwamahlanga) (Destination) -MPBRC000436(8200UX8201D610042395)From Philadelphia to Verena.
- 7.1.1.2 Groblersdal (Groblersdal) (Origin), Groblersdal (Groblersdal) (Destination) -MPBRC000437(8201NM8201NM00042396)From Philadelphia to Groblersdal.
- 7.1.1.2 Dennilton (Greater Groblersdal Rural) (Origin), Loskop Dam (Greater Groblersdal Rural) (Destination) -MPBRC000438(8200UX8209VY00042397)From Philadelphia to Loskopdam.
- 7.2.) Current List of Routes
- 7.2.1.) Minibus taxi-type service
- 7.2.1.1. Dennilton (Greater Groblersdal Rural) (Origin), Siyabuswa (Dr J S Moroka Rural) (Destination) -MPBRC000433(8200UX8201MS10042392)From Philadelphia to Siyabuswa.
- 7.2.1.2. Dennilton (Greater Groblersdal Rural) (Origin), Dennilton (Greater Groblersdal Rural) (Destination) -MPBRC000434(8200UX8200UX00042393)From Philadelphia to Kgobokwane.
- 7.2.1.3. Dennilton (Greater Groblersdal Rural) (Origin), Marble Hall (Marblehall) (Destination) -MPBRC000435(8200UX8201N610042394)From Philadelphia to Marble Hall.
- 7.2.1.4. Dennilton (Greater Groblersdal Rural) (Origin), Kwamhlanga (Kwamahlanga) (Destination) -MPBRC000436(8200UX8201D610042395)From Philadelphia to Verena.
- 7.2.1.5. Groblersdal (Groblersdal) (Origin), Groblersdal (Groblersdal) (Destination) -MPBRC000437(8201NM8201NM00042396)From Philadelphia to Groblersdal.
- 7.2.1.6. Dennilton (Greater Groblersdal Rural) (Origin), Loskop Dam (Greater Groblersdal Rural) (Destination) -MPBRC000438(8200UX8209VY00042397)From Philadelphia to Loskopdam.
- 7.2.1.7. Dennilton (Greater Groblersdal Rural) (Origin), Dennilton (Greater Groblersdal Rural) (Destination) -MPBRC000439(8200UX8200UX00042398)From Philadelphia to Makuleng.
- 7.2.1.8. Dennilton (Greater Groblersdal Rural) (Origin), Mpheleng (Greater Groblersdal Rural) (Destination) -MPBRC000440(8200UX8203FM00042399)From Philadelphia to Mpheleng.
- 7.2.1.9. Dennilton (Greater Groblersdal Rural) (Origin), Marble Hall (Marblehall) (Destination) -MPBRC000441(8200UX8201N610042400)From Kgobokwane to Marble hall
- 7.2.1.1 Dennilton (Greater Groblersdal Rural) (Origin), Dennilton (Greater Groblersdal Rural) (Destination) -MPBRC000442(8200UX8200UX00042401)From Dennilton to Makuleng.
- 7.2.1.1 Dennilton (Greater Groblersdal Rural) (Origin), Ntwane (Greater Groblersdal Rural) (Destination) -MPBRC000443(8200UX8203FT00042403)From Dennilton to Ntwane/Thabakhubedu.
- 7.2.1.1 Dennilton (Greater Groblersdal Rural) (Origin), Dennilton (Greater Groblersdal Rural) (Destination) -MPBRC000444(8200UX8200UX00042404)From Dennilton to Phooko.
- 7.2.1.1 Dennilton (Greater Groblersdal Rural) (Origin), Tembisa (Midrand/Rabie Ridge/Ivory Park) (Destination) -MPBRC000445(8200UX1205LZ10042405)From Moteti to Tembisa via Kalkfontein.
- 7.2.1.1 Moteti (Greater Groblersdal Rural) (Origin), Tembisa (Midrand/Rabie Ridge/Ivory Park) (Destination) -MPBRC000446(8200UR1205LZ10042406)From Moteti to Tembisa via Pretoria

1) AOLPLOLB10914 1	2) MATHEBELE JOSEPH MAKWELA 5604095278085	<ol> <li>P O BOX 2424, TZANEEN, M Tzaneen Taxi Association</li> </ol>	MOPANI, 0857 Greater
4) LLPLOLB8641 6)	Amendment of Route	5) 1 x 13 (Seating) Gazette Number: GL001 (28	Aug 2014)

7.1.) Proposed List of Routes

- 7.1.1.) Minibus taxi-type service
- 7.1.1.1. Lenyenye (Tzaneen) (Origin), Metz (Greater Tzaneen Rural) (Destination) -BRCLP66900(5209A95209WZ00191272)ROUTE 2

### FORWARD JOURNEY

FROM LENYENYE TAXI RANK TO LETABA TAXI RANK AT METZ USING LYDENBURG ROAD VIA RITA, BURGERSDORP, OFCOLACO, TURN RGHT TO TRICHARDTSDAL, MASOKISI AND METZ TAXI RANK.

RETURN JOURNEY VIA THE SAME ROUTE IN REVERSE

7.1.1.2. Masoma (Greater Tzaneen Rural) (Origin), Tzaneen Crossing Taxi Rank (Destination) -BRCLP99100(520ALK5100QT00191271)ROUTE 1

### FORWARD JOURNEY

FROM MASOMA(TOURS)TAXI RANK, VIA THE FOLLOWING VILLAGES; HWEETJI, MOGAPENE, PHARARE VIA PULANENG, SHILUVANE, MAKHWIBIDUNG, SUNNYSIDE, MAJAKANENG, MOKOMOTJI, PULANENG, KHOPO, RITA TAXI RANK PROCEED TO LENYENYE TAXI RANK, LETABA HOSPITAL, THABINE, LEOLO, MPHAME, RASEBALANE, MAHLOGWE JOIN LETSITELE VELLEY TO LETABA CROSS, MOIME, MOTJETENG, RAMOKAKO, NEW-KHOPHO, MOGOBOYA, LEPHEPANE, KHUJWANE THEN ALL ROUTES PROCEED TO TZANEEN USING LYDENBURG ROAD LOADING AND OFF-LOADING INTO BRIDGEWAY, CHICKEN FARM, DAN, MOKGOLOBOTHO, LEDZEE, GA-MAWASHA, TZANEEN INDUSTRIAL IN PLANTATION ROAD AND IN TOWN USING SEPEKOE STREET, MORGAN STREET, AGATHA STREET, DANIE JOUBERT STREET PROCEED TO TZANEEN CROSSING TAXI RANK(SANLAM)

RETURN JOURNEY VIA THE SAME ROUTE IN REVERSE

- 7.2.) Current List of Routes
- 7.2.1.) Minibus taxi-type service
- 7.2.1.1. Lenyenye (Tzaneen) (Origin), Tzaneen (Destination) Brclp0750(5209A95100L700048500)ROUTE ONE

FORWARD JOURNEY

FROM LENYENYE TOWNSHIP TAXI RANK MOPANI DISTRICT TO TZANEEN TAXI RANK MOPANI DISTRICT VIA: MOIME VILLAGE, LEPHEPHANE, KHUNJWANE VILLAGES, AND TZANEEN TAXI RANK.

RETURN JOURNEY VIA THE SAME ROUTE IN REVERSE.

SUBJECT TO THE CONDITIONS THAT PASSENGERS MAY BE LOADED AND OFFLOADED ALONG THE ENTIRE ROUTE.

7.2.1.2. Lenyenye (Tzaneen) (Origin), Tzaneen (Destination) - Brclp0753(5209A95100L700048503)ROUTE FOUR

# FORWARD JOURNEY

FROM LENYENYE TOWNSHIP TAXI RANK MOPANI DISTRICT TO TZANEEN TAXI RANK MOPANI DISTRICT USING RAMOKAKO, BRIDGEWAY, LEPHEPHANE, KHUJWANE VILLAGES AND TO TZANEEN TAXI RANK.

RETURN JOURNEY VIA THE SAME ROUTE IN REVERSE.

SUBJECT TO THE CONDITIONS THAT PASSENGERS MAY BE LOADED AND OFFLOADED ALONG THE ENTIRE ROUTE.

1) AOLPLOLB10914	2)	DLAYANI MICHAEL TIVANI

4 6605295342083

4) not available New OL

6)

7.1.) Proposed List of Routes

3) P.O BOX 4934, GIYANI, MOPANI, 0826

5) 1 x 13 (Seating) Gazette Number: GL001 (28 Aug 2014)

13

# 7.1.1.) Scholar Transport

7.1.1.1. Giyani (Greater Giyani Rural) (Origin), Giyani (Greater Giyani Rural) (Destination) -TR554R4(5208KJ5208KJ00204939)CONVEYANCE OF SCHOLARS

FROM RISINGA VIEW IN GREATER GIYANI MUNICIPALITY LIMPOPO PROVINCE TO GIYANI COMPREHENSIVE PRIMARY SCHOOLL IN SECTION F AND HATSHAMA PRIMARY SCHOOL AT MAKOXA VILLAGE AND RETURN BACK VIA THE SAME ROUTE TO RISINGA VIEW.

3) P O BOX 376, DRIEKOP, Burgersfort, 1150 Eastern

GL001 (28 Aug 2014)

Leolo Taxi Association

5) 1 x 15 (Seating)

Gazette Number:

1) AOLPLOLB10914 2) Phedishi Johannes Makofane 9 5501095587087

- 4) LMPPB16068 Amendment of Route
- 6)

7.1.) Proposed List of Routes

7.1.1.) Minibus taxi-type service

7.1.1.1. Burgersfort (Greater Tubatse Rural) (Origin), Acornhoek (Bushbuckridge Rural) (Destination) -BRCLP54620(52093C8209C110177450)ROUTE 5

FROM BURGERSFORT TO ACORNHOEK

FORWARD JOURNEY

FROM BURGERSFORT TAXI RANK USING, MAEPA, LETLAPIROANE, LEBOENG, STRYDOM TUNNEL, KLASERIE AND PROCEED TO ACORNHOEK TAXI RANK.

RETURN JOURNEY VIA THE SAME ROUTE IN REVERSE

7.1.1.2. Burgersfort (Greater Tubatse Rural) (Origin), Phalaborwa (Ba-Phalaborwa Rural) (Destination) -BRCLP330022(52093C5209WQ10177443)ROUTE 4

BURGERSFORT TO PHALABORWA

FORWARD JOURNEY

FROM BURGERSFORT TAXI RANK USING, MAEPA, LETLAPIROANE, LEBOENG, STRYDOM TUNNEL, THE OAKS AND PROCEED TO PHALABORWA TAXI RANK.

RETURN JOURNEY VIA THE SAME ROUTE IN REVERSE.

SUBJECT TO THE CONDITION THAT NO PASSENGERS MAY BE LOADED BETWEEN BURGERSFORT AND PHALABORWA ON THE FORWARD AND RETURN JOURNEY BUT PASSENGERS MAY BE OFF-LOADED ALONG THE ROUTE.

7.1.1.3. Burgersfort (Greater Tubatse Rural) (Origin), Graskop (Destination) - BRCLP110022(52093C81006F10177423)ROUTE 3

BURGERSFORT TO GRASKOP

FORWARD JOURNEY

FROM BURGERSFORT TAXI RANK USING, MAEPA, LETLAPIROANE, MATIBIDI AND PROCEED TO GRASKOP TAXI RANK.

ALTERNATIVE ROUTE

FROM BURGESFORT TAXI RANK, MAEPA, OHRIGSTAD, PILGRIMSREST AND PROCEED TO GRASKOP TAXI RANK.

RETURN JOURNEY VIA THE SAME ROUTE IN REVERSE.

SUBJICT TO THE CONDITION THAT NO LOADING BETWEEN BURGERSFORT AND GRASKOP ON THE FORWARD AND RETURN JOURNEY BUT PASSENGERS MAY BE OFF-LOADED ALONG THE ROUTE.

7.1.1.4. Burgersfort (Greater Tubatse Rural) (Origin), The Oaks (Drakensberg Rural) (Destination) -BRCLP000111(52093C5208V910177410)ROUTE 1

FROM BURGERSFORT TO THE OAKS

FORWARD JOURNEY

FROM BURGERSFORT TAXI RANK USING, MAEPA, OHRIGSTAD, LEBOENG, TSWENYANE, MAKUPUNG, MANOTSHA AND PROCEED TO THE OAKS TAXI RANK.

RETURN JOURNEY VIA THE SAME ROUTE IN REVERSE.

7.1.1.5. Burgersfort (Greater Tubatse Rural) (Origin), Penge (Greater Tubatse Rural) (Destination) -BRCLP19560(52093C52090100203128)ROUTE 2

FROM BURGERSFORT TO PENGE

FORWARD JOURNEY

FROM BURGERSFORT TAXI RANK TO PENGE USING, BOTHASOEK, PRAKTESIER AND PROCEED TO PENGE TAXI RANK.

ALTERNATIVE ROUTE FROM BURGERSFORT TO PENGE(MANKELE) USING DRESDEN,MANOK,ALVERTON,MAHLASHI,MAFARAFARA,PRAKTISEER,GA-MOTODI,TAUNG,MABOCHA,MAKOFA NE,SEKOPUNG,MAAKUBU,SEGORONG,GA-MOTSHANA,GA-MALEPE,PENGE,GA-MOKGOTHO,MAMOGOLO,MANK ELE.

RETURN JOURNEY VIA THE SAME ROUTE IN REVERSE.

SUBJECT TO THE CONDITION THAT PASSENGERS BE LOADED AND OFF-LOADED ALONG THE ROUTE AND NOT PROCEED TO KGOPANENG.

- 7.1.1.6. Burgersfort (Greater Tubatse Rural) (Origin), Alverton (Greater Tubatse Rural) (Destination) -MPBRC0134(82093C8208ZR00038868)From Burgersfort to Alverton (Pretoria Farm).
- 7.1.1.7. Burgersfort (Greater Tubatse Rural) (Origin), Mafarafara (Greater Tubatse Rural) (Destination) -MPBRC0135(82093C8208TQ00038869)From Burgersfort to Mafarafara.
- 7.1.1.8. Burgersfort (Greater Tubatse Rural) (Origin), Ohrigstad (Steelpoort/Burgersfort) (Destination) -MPBRC0136(82093C8200XK00038870)From Burgersfort to Ohrigstad.
- 7.1.1.9. Burgersfort (Greater Tubatse Rural) (Origin), Sekopung (Greater Tubatse Rural) (Destination) -MPBRC0137(82093C8208Z500038872)From Burgersfort to Sekopung.
- 7.1.1.1 Burgersfort (Greater Tubatse Rural) (Origin), Burgersfort (Greater Tubatse Rural) (Destination) MPBRC00015(82093C82093C00041852)From Burgersfort to Gamotshana.
- 7.1.1.1 Burgersfort (Greater Tubatse Rural) (Origin), The Oaks (Drakensberg Rural) (Destination) -MPBRC00018(82093C5208V910041854)From Burgesfort to The Oaks via Spekboomrivier, Dresden, Ohrigstad, Califonia(Leboeng), Strydomtunnel.
- 7.1.1.1 Burgersfort (Greater Tubatse Rural) (Origin), Burgersfort (Greater Tubatse Rural) (Destination) -MPBRC00021(82093C82093C00041857)From Burgersfort to Praktiseer via Bothashoek, Ditabaneng, Ga-Motode village.
- 7.1.1.1 Burgersfort (Greater Tubatse Rural) (Origin), Burgersfort (Greater Tubatse Rural) (Destination) MPBRC00023(82093C82093C00041858)From Burgersfort to Kataung.
- 7.1.1.1 Burgersfort (Greater Tubatse Rural) (Origin), Penge (Greater Tubatse Rural) (Destination) -MPBRC00024(82093C82090100041859)From Burgersfort to Segorong,manoge,gamakofane, gamotodi, gamolepe, penge, maepa and back.
- 7.2.) Current List of Routes
- 7.2.1.) Minibus taxi-type service
- 7.2.1.1. Burgersfort (Greater Tubatse Rural) (Origin), Alverton (Greater Tubatse Rural) (Destination) MPBRC0134(82093C8208ZR00038868)From Burgersfort to Alverton (Pretoria Farm).
- 7.2.1.2. Burgersfort (Greater Tubatse Rural) (Origin), Mafarafara (Greater Tubatse Rural) (Destination) MPBRC0135(82093C8208TQ00038869)From Burgersfort to Mafarafara.
- 7.2.1.3. Burgersfort (Greater Tubatse Rural) (Origin), Ohrigstad (Steelpoort/Burgersfort) (Destination) -

MPBRC0136(82093C8200XK00038870)From Burgersfort to Ohrigstad.

- 7.2.1.4. Burgersfort (Greater Tubatse Rural) (Origin), Sekopung (Greater Tubatse Rural) (Destination) -MPBRC0137(82093C8208Z500038872)From Burgersfort to Sekopung.
- 7.2.1.5. Burgersfort (Greater Tubatse Rural) (Origin), Burgersfort (Greater Tubatse Rural) (Destination) -MPBRC00015(82093C82093C00041852)From Burgersfort to Gamotshana.
- 7.2.1.6. Burgersfort (Greater Tubatse Rural) (Origin), The Oaks (Drakensberg Rural) (Destination) -MPBRC00018(82093C5208V910041854)From Burgesfort to The Oaks via Spekboomrivier, Dresden, Ohrigstad, Califonia(Leboeng), Strydomtunnel.
- 7.2.1.7. Burgersfort (Greater Tubatse Rural) (Origin), Burgersfort (Greater Tubatse Rural) (Destination) -MPBRC00021(82093C82093C00041857)From Burgersfort to Praktiseer via Bothashoek, Ditabaneng, Ga-Motode village.
- 7.2.1.8. Burgersfort (Greater Tubatse Rural) (Origin), Burgersfort (Greater Tubatse Rural) (Destination) -MPBRC00023(82093C82093C00041858)From Burgersfort to Kataung.
- 7.2.1.9. Burgersfort (Greater Tubatse Rural) (Origin), Penge (Greater Tubatse Rural) (Destination) -MPBRC00024(82093C82090100041859)From Burgersfort to Segorong,manoge,gamakofane, gamotodi, gamolepe, penge, maepa and back.

1) AOLPLOLB10916 6	2) FREDERICK FULUFHELO THEMELI 8107065385085	3) POBOX 280, PH	IPHIDI, VHEMBE, 0994
<ol> <li>not available</li> </ol>	New OL	5) 1 x 16 (Seating)	
6)		, , , , , , , , , , , , , , , , , , , ,	GL001 (28 Aug 2014)
0)			62001 (207 kg 201 1)
7.1.) Proposed List c	f Routes		
7.1.1.) Scholar Tran	sport		
,			
ROUTE 01. SCHOLAR CONVEYAN SCHOOL,R. SCHOOL II TIME TABLI TARIFS WH MORNING 06H00 06H30 07H00 07H20 AFTERNOC 14H00 15H30 16H00 ROUTE 02 ORGANISE CONVEYAN	NCE OF SCHOLARS FROM THEIR RESPE ALSON TSHINANNE SECONDARY SCHO N VHEMBE DISTRICT AND RETURN TO E AS AGREED IEN REQUIRED	CTIVE HOME TO D OL,JOHN DOVHONI THEIR RESPECTIVE	ENGA TSHIVHASE SECONDARY PRIMARY SCHOOL,KONANANI PRIMARY E HOMES. TS FROM ANY POINTS WITIHN
AND RETU SUCH GRO JOURNEY SPORTS,W		SUBJECT TO THE CONVEYED IF THEY ENDING ONE OR MO	CONDITION THAT THE CONVEYANCE OF 7 TAKE FORWARD AND RETURN DRE OF THE FOLLOWING:

1) AOLP 8	LOLB10917 2	P) HUMBELANI VIOLET MANGALE 6207030732080	3) P.O.BOX 4698, 7	THOHOYANDOU, VHEMBE, 0950
4) not av 6)	ailable N		5) 2 x 40 (Seating) Gazette Number:	GL001 (28 Aug 2014)

7.1.) Proposed List of Routes

# 7.1.1.) Scholar Transport

7.1.1.1. Shayandima (Thohayandou) (Origin), Shayandima (Thohayandou) (Destination) - MANGALE H(520AFL520AFL00205005)ROUTE 01 SCHOLAR

CONVEYANCE OF SCHOLARS FROM SHAYANDIMA, TURN RIGHT TO PUNDAMARIA R524 TO THOYANDOU TOWN AND PROCEED TO BLOCK F, BLOCK

G,TSHISELE,DUMASI,MANGONDI,MURAGA,BASANI,TSHIKONELO,TSHIFUDI,GABA,TSHAULU,LAMBANI,GUNDA AND BACK TO SHAYANDIMA USING THE SAME ROUTE.

# ROUTE 02

ORGANISED

CONVEYANCE OF ORGANISED GROUP AND THIER PERSONAL EFFECTS FROM POINTS WITHIN VHEMBE DISTRICT TO PLACES WITHIN THE REPUBLIC OF SOUTH AFRICA AND RETURN TO WHERE THE PARTY WAS PICKED.SUBJECT TO THE CONDITION THAT SUCH GROUP SHALL BE CONVEYED PROVIDED THE SAME GROUP ARE CONVEYED AS A UNIT WITH SOLE MUTUAL PURPOSE OF ATTENDING THE EVENT.

7.1.1.2. Shayandima (Thohayandou) (Origin), Shayandima (Thohayandou) (Destination) - MANGALE H(520AFL520AFL00205005)ROUTE 01

SCHOLAR

CONVEYANCE OF SCHOLARS FROM SHAYANDIMA, TURN RIGHT TO PUNDAMARIA R524 TO THOYANDOU TOWN AND PROCEED TO BLOCK F, BLOCK

G,TSHISELE,DUMASI,MANGONDI,MURAGA,BASANI,TSHIKONELO,TSHIFUDI,GABA,TSHAULU,LAMBANI,GUNDA AND BACK TO SHAYANDIMA USING THE SAME ROUTE.

## ROUTE 02

ORGANISED

CONVEYANCE OF ORGANISED GROUP AND THIER PERSONAL EFFECTS FROM POINTS WITHIN VHEMBE DISTRICT TO PLACES WITHIN THE REPUBLIC OF SOUTH AFRICA AND RETURN TO WHERE THE PARTY WAS PICKED SUBJECT TO THE CONDITION THAT SUCH GROUP SHALL BE CONVEYED PROVIDED THE SAME GROUP ARE CONVEYED AS A UNIT WITH SOLE MUTUAL PURPOSE OF ATTENDING THE EVENT.

7.1.1.3. Shayandima (Thohayandou) (Origin), Shayandima (Thohayandou) (Destination) - MANGALE HV(520AFL520AFL00205002)ROUTE 01

SCHOLAR

CONVEYANCE OF SCHOLARS FROM SHAYANDIMA, TURN RIGHT TO PUNDAMARIA R524 TO THOYANDOU TOWN AND PROCEED TO BLOCK F, BLOCK

G.TSHISELE, DUMASI, MANGONDI, MURAGA, BASANI, TSHIKONELO, TSHIFUDI, GABA, TSHAULU, LAMBANI, GUNDA AND BACK TO SHAYANDIMA USING THE SAME ROUTE.

ROUTE 02

ORGANISED

CONVEYANCE OF ORGANISED GROUP AND THIER PERSONAL EFFECTS FROM POINTS WITHIN VHEMBE DISTRICT TO PLACES WITHIN THE REPUBLIC OF SOUTH AFRICA AND RETURN TO WHERE THE PARTY WAS PICKED.SUBJECT TO THE CONDITION THAT SUCH GROUP SHALL BE CONVEYED PROVIDED THE SAME GROUP ARE CONVEYED AS A UNIT WITH SOLE MUTUAL PURPOSE OF ATTENDING THE EVENT.

1) AOLPLOLB10918 2) HLAMALANI HAMILTO 0 8311235625087	N MAVUNDA 3) P.O.BOX 2770, GIYANI, MOPANI, 0826
4) not available New OL	5) 1 x 14 (Seating)
6)	Gazette Number: GL001 (28 Aug 2014)
7.1.) Proposed List of Routes	
7.1.1.) Scholar Transport	
7.1.1.1. Giyani (Greater Giyani Rural) (Origin), G HAMMY000(5208KJ5208KJ00205013)0 FROM HOUSE NO.703 SECTION F CO HIGH SCHOOL AND BAC TO THER RE MORNING TRIP. DEPARTURE: 05H30 UNTILL 08H00	CONVÈYANCE OF LEARNÉRS. DNVEYING LEARNERS FROM SECTION F, A, D2, DI, SECTION E TO GIYANI
	17

# BREAK AFTERNOON TRIPS. DEPATURE 12HOO UNTILL 18H00

# ADDITIONAL AUTHORITY

FROM HOUSE NO.703 SECTION F GIYANI, GREATER GIYANI MUNICIPALITY MOPANI DISTRICT TO POINTS WITHIN THE REPUBLIC OF SOUTH AFRICA AND BACK TO HOUSE NO.703 GIYANI SECTION F.MOPANI DISTRICT. SUBJECT TO THE CONDITION THAT NO INTERMIDIATE PASSENGERS BE LOADED OR OFFLOADED ALONG THE ROUTE AND THAT THE SAME PASSENGERS BE CONVEYED AS A UNIT AND THAT SUCH A GROUP WILL BE CONVEYED WITH THE SOLE MUTUAL PURPOSE OF ATTENDING:WEDDING, POLITICAL MEETINGS, EDUCATIONAL TOURS, RELIGIOUS GATHERING, SPORTS MEETINGS, PICNICS OR ANY SIMILAR KIND OF INTERTAINMENT.

1) AOLPLOLB10918	2) MAFUNZWAINI MICHAEL MPOLOSI	3) Box 747, Mokonde, Vhembe, 0984 SILOAM-SIBASA
2	7311255184081	TAXI ASSOCIATION
4) LLPLOLB5680	Transfer of OL	5) 1 x 14 (Seating)
6)		Gazette Number: GL001 (28 Aug 2014)

- 7.1.) Proposed List of Routes
- 7.1.1.) Minibus taxi-type service
- 7.1.1.1. SILOAM TAXI RANK (Origin), Thohoyandou (Thohayandou) (Destination) brclp1000(5001D95209HL00044732)ROUTE ONE

# FORWARD JOURNEY

LOADING AT SILOAM HOSPITAL TAXI RANK TO THOHOYANDOU TAXI RANK, USING THE FOLLOWING ROUTES: LOADING AND OFF LOADING: TSHIRENZEHENI, TSHIKOMBANI, MANDALA, FONDWE, KHALAVHA, MATONOLNI, DUTUNI, (MAPITAS), PHIPHIDI, NGULUMBI, MADAMALALA, NGOVELA, SOKOUTENDA, SIBASA TAXI RANK, TURN LEFT TO MPHEPHU STREET, AND PROCEED TO VENDA SUN TURN LEFT AND PROCEED TO VENA TAXI RANK (THOHOYANDOU).

### **RETURN JOURNEY**

LOADING AT VENDA TAXI RANK TO SILOAM HOSPITAL TAXI RANK, USING THE FOLLOWING ROUTES: LOADING AND OFFLOADING TURN RIGHT TO MPHEPHU STREET, SIBASA TAXI RANKS SOKOUTANDA, NGOVELA, MADAMALALA, NGULUMBI, PHIPHIDI, DUTUNI, MANTONDONI, KHALAVHA, FONDWE, MANDALA, TSHIKOMBANI, TSHIRENZEHENI AND PROCEED TO SILOAM HOSPITAL TAXI RANK.

1) AOLPLOLB10919 2) RISIMATI RICH MAVANGWA 4 6412205300081	3) STAND NO: 458, NWADZEKUDZEKU, MOPANI, 0826
4) not available New OL	5) 1 x 22 (Seating)
6)	Gazette Number: GL001 (28 Aug 2014)

7.1.) Proposed List of Routes

7.1.1.) Scholar Transport

7.1.1.1. Nwadzekudzeku (Greater Giyani Rural) (Origin), Nwadzekudzeku (Greater Giyani Rural) (Destination) -TR545(5208FQ5208FQ00205046)CONVEYANCE OF SCHOLARS

FROM NWADZEKUDZEKU DISTRICT MOPANI IN LIMPOPO PROVINCE TO KHETO NXUMAYO AGRICULTURAL AND NKWANGULATILO EDUCATION CENTRE IN GIYANI VIA:XIVULANI, MBATLO, BONGWANI, MAVALANI, XIKUKWANI,R81, KREMETART THEN PROCEED TO KHETO NXUMAYO AGRICULTURAL RETURN TO BENDSTORE TO PROCEED TO NKWANGULATILO EDUCATION CENTER AND RETURN BACK TO NWADZEKUDZEKU VIA THE SAME ROUTE.

- 7.1.2.) Charter service
- 7.1.2.1. Nwadzekudzeku (Greater Giyani Rural) (Origin), Nwadzekudzeku (Greater Giyani Rural) (Destination) -11343F(5208FQ5208FQ00205049)CONVEYANCE OF CHATER SERVICE

FROM NWADZEKUDZEKU IN MOPANI DISTRICT WITHIN LIMPOPO PROVINCE TO ALL PLACES OF INTEREST OF THE CONVEYED GROUP/INDIVIDUALS, AS LONG AS IT IS WITHIN THE BOUNDARIES OF THE REPUBLIC OF SOUTH AFRICA AND RETURN BACK TO NWADZEKUDZEKU, SUBJECT TO THE EXPRESS CONDITIONS THAT NO PASSENGERS BE LOADED AND OFFLOADED ALONG THE ENTIRE ROUTE AND SUCH GROUP MAY BE UNDERTAKEN FOR FORWARD AND RETURN JOURNEY AS A UNIT/GROUP WITH THE SOLE MUTUAL PURPOSE OF ATTENDING ONE OR MORE OF THE FOLLOWING: WEDDINGS, FUNERALS, CHURCH SERVICES, EDUCATIONAL TOURS, UNION GATHERINGS/MEETINGS, SPORTS ACTIVITIES & RECREATIONAL FACILITIES.

5) 1 x 15 (Seating)

Gazette Number: GL001 (28 Aug 2014)

1) AOLPLOLB10919 2) TSHILILO TSHIIFHANGO 8101026341089 BOX 15, SIBASA, VHEMBE, 0970

5

4) not available New OL

6)

7.1.) Proposed List of Routes

7.1.1.) Scholar Transport

7.1.1.1. Dzingahe (Thohayandou) (Origin), Dzingahe (Thohayandou) (Destination) - TSHIFHANGO T(5208MJ5208MJ00205048)ROUTE 01

SCHOLAR

CONVEYANCE OF SCHOLARS FROM THIER RESPECTIVE HOMES IN DZINGAHE AND NGUDZA VILLAGE TO THE LITTLE LAMBS KINDER GARTEN, DZIVHULUWANI DAY CARE CENTRE AND DZINGAHE COMMUNITY CRECHE IN VHEMBE DISTRICT AND RETURN TO THIER RESPECTIVE HOMES.

# ROUTE 02

## ORGANISED

CONVEYANCE OF ORGANISED GROUP AND THEIR PERSONAL EFFECTS FROM ANY POINT WITHIN THULAMELA MUNICIPALITY IN VHEMBE DISTRICT TO ANY PLACE WITHIN THE REPUBLIC OF SOUTH AFRICA AND RETURN TO WHERE THE PARTY WAS PICKED, SUBJECT TO THE CONDITION THAT THE CONVEYANCE OF SUCH GROUP OF PASSENGERS SHALL ONLY BE CONVEYED IF THEY TAKE FOWARD AND RETURN JOURNEY WITH SOLE MUTUAL PURPOSE OF ATTENDING ONE OR MORE OF THE FOLLOWING:SCHOOL TRIPS, MEETINGS AND ANY KIND OF ORGANISED ENTERTAINMENT RECREATION.

1) AOLPLOLB10920 2) BONGANI MICHAEL MLANGENI 8 8106285356082	3) P.O. BOX 187, NORTHAM, WATERBERG, 0360 NORTHAM TAXI ASSOCIATION
4) LLPLOLB14123 Amendment of Route	5) 1 x 14 (Seating)
6)	Gazette Number: GL001 (28 Aug 2014)

7.1.) Proposed List of Routes

7.1.1.) Minibus taxi-type service

7.1.1.1. Northam (Thabazimbi Rural) (Origin), Rustenburg (Rustenburg) (Destination) -Brclp11111(5201J86204YI10048935)FORWARD JOURNEY

ROUTE 1

FROM NORTHAM TAXI RANK, DISTRICT WATERBERG TO RUSTENBURG (NORTH WEST PROVINCE) VIA: JOIN R510 ROAD TO RUSTENBURG TAXI RANK.

RETURN JOURNEY: VIA THE SAME ROUTE IN REVERSE

7.1.1.2. Northam (Thabazimbi Rural) (Origin), Dichaba (Thabazimbi) (Destination) -Brclp11107(5201J8520AMB00049001)ROUTE 8

FORWARD JOURNEY

FROM NORTHAM TAXI RANK, DISTRICT WATERBERG TO DICHABA VIA: JOIN R510 ROAD, SMATCHBLOCK PLATINUM MINE, TURNLEFT AND LEFT AGAIN UNTIL MLANTJE HOSTEL, RETHABILE VILLAGE AND TO DICHABA.

RETURN JOURNEY: VIA THE SAME ROUTE IN REVERSE

7.1.1.3. Northam (Thabazimbi Rural) (Origin), Schilpadnest (Thabazimbi) (Destination) -

Brclp11106(5201J8520AMA00049000)ROUTE 7

FORWARD JOURNEY

FROM NORTHAM TAXI RANK, DISTRICT WATERBERG TO SCHILPADNEST VIA: JOIN R510 ROAD TO NORTH PASS CHROMITE, TURN RIGHT AND PROCEED TO SCHILPADNEST.

RETURN JOURNEY: VIA THE SAME ROUTE IN REVERSE

7.1.1.4. Northam (Thabazimbi Rural) (Origin), Northarm Platinum Mine (Thabazimbi) (Destination) -Brclp11105(5201J8520AMJ00048999)ROUTE 6

FORWARD JOURNEY

FROM NORTHAM TAXI RANK, DISTRICT WATERBERG TO NORTHAM PLATINUM MINE VIA: JOIN R510 ROAD, PROCEED AND TURN RIGHT AND LEFT TO THE HOSTEL AND TO THE TAXI RANK.

RETURN JOURNEY: VIA THE SAME ROUTE IN REVERSE

7.1.1.5. Northam (Thabazimbi Rural) (Origin), Timela (Thabazimbi) (Destination) - Brclp11104(5201J8520AM900048998)ROUTE 5

# FORWARD JOURNEY

FROM NORTHAM TAXI RANK, DISTRICT WATERBERG TO TIMELA MINE TAXI RANK VIA: R510 ROAD NORTH TO TIMELA MINE TAXI RANK.

RETURN JOURNEY: VIA THE SAME ROUTE IN REVERSE

7.1.1.6. Northam (Thabazimbi Rural) (Origin), Ramokokastad (Mankwe-Madikwe Rural) (Destination) -Brclp11103(5201J86201JD10048994) ROUTE 4

FORWARD JOURNEY

FROM NORTHAM TAXI RANK, DISTRICT WATERBERG TO RAMOKOKA STAD VIA: JOIN ROAD TO BRITZ, RAMOKOKA/ PHADI, TURN RIGHT, PROCEED TO MOGORONG VILLAGE, JOIN PHADI ROAD, TURN RIGHT TO ROMOKOKA STAD. RETURN JOURNEY: VIA THE SAME ROUTE IN REVERSE

7.1.1.7. Northam (Thabazimbi Rural) (Origin), Sefikile (Mankwe-Madikwe Rural) (Destination) -Brclp11102(5201J86201J610048993)ROUTE 3

FORWARD JOURNEY

FROM NORTHAM TAXI RANK, DISTRICT WATERBERG TO SEFIKLE TAXI RANK VIA: JOIN R510 ROAD, TURN RIGHT AND ENTER SEFIKILE TAXI RANK

RETURN JOURNEY: VIA THE SAME ROUTE IN REVERSE

7.1.1.8. Northam (Thabazimbi Rural) (Origin), Dikweipi (Mankwe-Madikwe Rural) (Destination) -Brclp11101(5201J862012P10048992)ROUTE 2

FORWARD JOURNEY

FROM NORTHAM TAXI RANK, DISTRICT WATERBERG TO DIKWEIPI VIA: R510 ROAD, CROSS RAILWAY LINE, SANDFONTEIN, WELGEVAL, LEROME TO DIKWEIPI .

RETURN JOURNEY : VIA THE SAME ROUTE IN REVERSE

7.1.1.9. Northam (Thabazimbi Rural) (Origin), PARK CITY MAIN TAXI RANK (Johannesburg) (Destination) -BRCLP767620(5201J81000Z710200028)ROUTE 9

FORWARD JOURNEY

FROM NORTHARM/PRETORIA/JOHANNESBURG

FROM NORTHAM TAXI RANK TURN RIGHT ALONG BOTHA STREET AND TURN RIGHT TO BRITS/NORTHAM

20

ROAD, PROCEED TO CROCODILE RIVER, JOIN R511 PROCEED TO BRITS TAXI RANK OFF-LOADING/LOADING,PROCEED WITH R511 JOIN R514 TO HERCULES,PROCEED TO BOSMAN TAXI RANK OFF-LOADING AND LOADING,TURN TO CHURCH STREET PASS ATTREDGEVILLE AND PROCEED UNTIL R511 PROCEED ON R511 TO DIEPSLOOT TURN LEFT AND PROCEED TO MIDRAND ROAD PROCEED ON AND TURN RIGHT TO N1,TURN LEFT TO M31 JOE SLOVO ROAD, TURN RIGHT INTO LOUIS BOTHA AVENUE, TURN LEFT INTO CLAIM STREET, TURN RIGHT INTO NOORD STREET, OFF-LOADING AND LOADING.

RETURN JOURNEY VIA THE SAME ROUTE IN REVERSE.

SUJECT TO THE CONDITION THAT PASSENGERS BE OFF-LOADED AND LOADED AT BOSMAN ONLY ON THE RETURN JOURNEY.

ALTERNATIVE ROUTE TURN LEFT FROM N1 TO R511 HARTEBEESPOORTDAM PROCEED TO SCHOEMANVILLE PROCEED WITH R511 TO NORTHAM.

- 7.2.) Current List of Routes
- 7.2.1.) Minibus taxi-type service
- 7.2.1.1. Northam (Thabazimbi Rural) (Origin), Rustenburg (Rustenburg) (Destination) -Brclp11111(5201J86204YI10048935)FORWARD JOURNEY

ROUTE 1

FROM NORTHAM TAXI RANK, DISTRICT WATERBERG TO RUSTENBURG (NORTH WEST PROVINCE) VIA: JOIN R510 ROAD TO RUSTENBURG TAXI RANK.

RETURN JOURNEY: VIA THE SAME ROUTE IN REVERSE

7.2.1.2. Northam (Thabazimbi Rural) (Origin), Dichaba (Thabazimbi) (Destination) -Brclp11107(5201J8520AMB00049001)ROUTE 8

FORWARD JOURNEY

FROM NORTHAM TAXI RANK, DISTRICT WATERBERG TO DICHABA VIA: JOIN R510 ROAD, SMATCHBLOCK PLATINUM MINE, TURNLEFT AND LEFT AGAIN UNTIL MLANTJE HOSTEL, RETHABILE VILLAGE AND TO DICHABA.

RETURN JOURNEY: VIA THE SAME ROUTE IN REVERSE

7.2.1.3. Northam (Thabazimbi Rural) (Origin), Schilpadnest (Thabazimbi) (Destination) -Brclp11106(5201J8520AMA00049000)ROUTE 7

FORWARD JOURNEY

FROM NORTHAM TAXI RANK, DISTRICT WATERBERG TO SCHILPADNEST VIA: JOIN R510 ROAD TO NORTH PASS CHROMITE, TURN RIGHT AND PROCEED TO SCHILPADNEST.

RETURN JOURNEY: VIA THE SAME ROUTE IN REVERSE

7.2.1.4. Northam (Thabazimbi Rural) (Origin), Northarm Platinum Mine (Thabazimbi) (Destination) -Brclp11105(5201J8520AMJ00048999)ROUTE 6

FORWARD JOURNEY

FROM NORTHAM TAXI RANK, DISTRICT WATERBERG TO NORTHAM PLATINUM MINE VIA: JOIN R510 ROAD, PROCEED AND TURN RIGHT AND LEFT TO THE HOSTEL AND TO THE TAXI RANK.

RETURN JOURNEY: VIA THE SAME ROUTE IN REVERSE

7.2.1.5. Northam (Thabazimbi Rural) (Origin), Timela (Thabazimbi) (Destination) - Brclp11104(5201J8520AM900048998)ROUTE 5

FORWARD JOURNEY

FROM NORTHAM TAXI RANK, DISTRICT WATERBERG TO TIMELA MINE TAXI RANK VIA: R510 ROAD NORTH TO TIMELA MINE TAXI RANK.

RETURN JOURNEY: VIA THE SAME ROUTE IN REVERSE

7.2.1.6. Northam (Thabazimbi Rural) (Origin), Ramokokastad (Mankwe-Madikwe Rural) (Destination) -Brclp11103(5201J86201JD10048994) ROUTE 4

FORWARD JOURNEY

FROM NORTHAM TAXI RANK, DISTRICT WATERBERG TO RAMOKOKA STAD VIA: JOIN ROAD TO BRITZ, RAMOKOKA/ PHADI, TURN RIGHT, PROCEED TO MOGORONG VILLAGE, JOIN PHADI ROAD, TURN RIGHT TO ROMOKOKA STAD. RETURN JOURNEY: VIA THE SAME ROUTE IN REVERSE

7.2.1.7. Northam (Thabazimbi Rural) (Origin), Sefikile (Mankwe-Madikwe Rural) (Destination) -Brclp11102(5201J86201J610048993)ROUTE 3

FORWARD JOURNEY

FROM NORTHAM TAXI RANK, DISTRICT WATERBERG TO SEFIKLE TAXI RANK VIA: JOIN R510 ROAD, TURN RIGHT AND ENTER SEFIKILE TAXI RANK

RETURN JOURNEY: VIA THE SAME ROUTE IN REVERSE

7.2.1.8. Northam (Thabazimbi Rural) (Origin), Dikweipi (Mankwe-Madikwe Rural) (Destination) -Brclp11101(5201J862012P10048992)ROUTE 2

FORWARD JOURNEY

FROM NORTHAM TAXI RANK, DISTRICT WATERBERG TO DIKWEIPI VIA: R510 ROAD, CROSS RAILWAY LINE, SANDFONTEIN, WELGEVAL, LEROME TO DIKWEIPI .

RETURN JOURNEY : VIA THE SAME ROUTE IN REVERSE

1) AOLPLOLB10921	2) SERITENG JOSEPH MOIMA	,	, NORTHAM, WATERBERG, 0360
1	6111015293086		(I ASSOCIATION
4) LLPLOLB14546 6)	Amendment of Route	5) 1 x 14 (Seating) Gazette Number:	GL001 (28 Aug 2014)

7.1.) Proposed List of Routes

7.1.1.) Minibus taxi-type service

7.1.1.1. Northam (Thabazimbi Rural) (Origin), Sefikile (Mankwe-Madikwe Rural) (Destination) -Brclp11102(5201J86201J610048993)ROUTE 3

FORWARD JOURNEY

FROM NORTHAM TAXI RANK, DISTRICT WATERBERG TO SEFIKLE TAXI RANK VIA: JOIN R510 ROAD, TURN RIGHT AND ENTER SEFIKILE TAXI RANK

RETURN JOURNEY: VIA THE SAME ROUTE IN REVERSE

7.1.1.2. Northam (Thabazimbi Rural) (Origin), Ramokokastad (Mankwe-Madikwe Rural) (Destination) -Brclp11103(5201J86201JD10048994) ROUTE 4

FORWARD JOURNEY

FROM NORTHAM TAXI RANK, DISTRICT WATERBERG TO RAMOKOKA STAD VIA: JOIN ROAD TO BRITZ, RAMOKOKA/ PHADI, TURN RIGHT, PROCEED TO MOGORONG VILLAGE, JOIN PHADI ROAD, TURN RIGHT TO ROMOKOKA STAD. RETURN JOURNEY: VIA THE SAME ROUTE IN REVERSE

7.1.1.3. Northam (Thabazimbi Rural) (Origin), Timela (Thabazimbi) (Destination) - Brclp11104(5201J8520AM900048998)ROUTE

5

FORWARD JOURNEY

FROM NORTHAM TAXI RANK, DISTRICT WATERBERG TO TIMELA MINE TAXI RANK VIA: R510 ROAD NORTH TO TIMELA MINE TAXI RANK.

RETURN JOURNEY: VIA THE SAME ROUTE IN REVERSE

7.1.1.4. Northam (Thabazimbi Rural) (Origin), Northarm Platinum Mine (Thabazimbi) (Destination) -Brclp11105(5201J8520AMJ00048999)ROUTE 6

FORWARD JOURNEY

FROM NORTHAM TAXI RANK, DISTRICT WATERBERG TO NORTHAM PLATINUM MINE VIA: JOIN R510 ROAD, PROCEED AND TURN RIGHT AND LEFT TO THE HOSTEL AND TO THE TAXI RANK.

RETURN JOURNEY: VIA THE SAME ROUTE IN REVERSE

7.1.1.5. Northam (Thabazimbi Rural) (Origin), Schilpadnest (Thabazimbi) (Destination) -Brclp11106(5201J8520AMA00049000)ROUTE 7

### FORWARD JOURNEY

FROM NORTHAM TAXI RANK, DISTRICT WATERBERG TO SCHILPADNEST VIA: JOIN R510 ROAD TO NORTH PASS CHROMITE, TURN RIGHT AND PROCEED TO SCHILPADNEST.

RETURN JOURNEY: VIA THE SAME ROUTE IN REVERSE

7.1.1.6. Northam (Thabazimbi Rural) (Origin), Dichaba (Thabazimbi) (Destination) -Brclp11107(5201J8520AMB00049001)ROUTE 8

FORWARD JOURNEY

FROM NORTHAM TAXI RANK, DISTRICT WATERBERG TO DICHABA VIA: JOIN R510 ROAD, SMATCHBLOCK PLATINUM MINE, TURNLEFT AND LEFT AGAIN UNTIL MLANTJE HOSTEL, RETHABILE VILLAGE AND TO DICHABA.

RETURN JOURNEY: VIA THE SAME ROUTE IN REVERSE

7.1.1.7. Northam (Thabazimbi Rural) (Origin), Rustenburg (Rustenburg) (Destination) -Brclp11111(5201J86204YI10048935)FORWARD JOURNEY

ROUTE 1

FROM NORTHAM TAXI RANK, DISTRICT WATERBERG TO RUSTENBURG (NORTH WEST PROVINCE) VIA: JOIN R510 ROAD TO RUSTENBURG TAXI RANK.

RETURN JOURNEY: VIA THE SAME ROUTE IN REVERSE

7.1.1.8. Northam (Thabazimbi Rural) (Origin), Dikweipi (Mankwe-Madikwe Rural) (Destination) -Brclp11101(5201J862012P10048992)ROUTE 2

FORWARD JOURNEY

FROM NORTHAM TAXI RANK, DISTRICT WATERBERG TO DIKWEIPI VIA: R510 ROAD, CROSS RAILWAY LINE, SANDFONTEIN, WELGEVAL, LEROME TO DIKWEIPI .

RETURN JOURNEY : VIA THE SAME ROUTE IN REVERSE

7.1.1.9. Northam (Thabazimbi Rural) (Origin), PARK CITY MAIN TAXI RANK (Johannesburg) (Destination) -BRCLP767620(5201J81000Z710200028)ROUTE 9

FORWARD JOURNEY

# FROM NORTHARM/PRETORIA/JOHANNESBURG

FROM NORTHAM TAXI RANK TURN RIGHT ALONG BOTHA STREET AND TURN RIGHT TO BRITS/NORTHAM ROAD, PROCEED TO CROCODILE RIVER, JOIN R511 PROCEED TO BRITS TAXI RANK OFF-LOADING/LOADING,PROCEED WITH R511 JOIN R514 TO HERCULES,PROCEED TO BOSMAN TAXI RANK OFF-LOADING AND LOADING,TURN TO CHURCH STREET PASS ATTREDGEVILLE AND PROCEED UNTIL R511 PROCEED ON R511 TO DIEPSLOOT TURN LEFT AND PROCEED TO MIDRAND ROAD PROCEED ON AND TURN RIGHT TO N1,TURN LEFT TO M31 JOE SLOVO ROAD, TURN RIGHT INTO LOUIS BOTHA AVENUE, TURN LEFT INTO CLAIM STREET, TURN RIGHT INTO NOORD STREET, OFF-LOADING AND LOADING.

RETURN JOURNEY VIA THE SAME ROUTE IN REVERSE.

SUJECT TO THE CONDITION THAT PASSENGERS BE OFF-LOADED AND LOADED AT BOSMAN ONLY ON THE RETURN JOURNEY.

ALTERNATIVE ROUTE TURN LEFT FROM N1 TO R511 HARTEBEESPOORTDAM PROCEED TO SCHOEMANVILLE PROCEED WITH R511 TO NORTHAM.

- 7.2.) Current List of Routes
- 7.2.1.) Minibus taxi-type service
- 7.2.1.1. Northam (Thabazimbi Rural) (Origin), Ramokokastad (Mankwe-Madikwe Rural) (Destination) -Brclp11103(5201J86201JD10048994) ROUTE 4

#### FORWARD JOURNEY

FROM NORTHAM TAXI RANK, DISTRICT WATERBERG TO RAMOKOKA STAD VIA: JOIN ROAD TO BRITZ, RAMOKOKA/ PHADI, TURN RIGHT, PROCEED TO MOGORONG VILLAGE, JOIN PHADI ROAD, TURN RIGHT TO ROMOKOKA STAD. RETURN JOURNEY: VIA THE SAME ROUTE IN REVERSE

7.2.1.2. Northam (Thabazimbi Rural) (Origin), Timela (Thabazimbi) (Destination) - Brclp11104(5201J8520AM900048998)ROUTE 5

## FORWARD JOURNEY

FROM NORTHAM TAXI RANK, DISTRICT WATERBERG TO TIMELA MINE TAXI RANK VIA: R510 ROAD NORTH TO TIMELA MINE TAXI RANK.

RETURN JOURNEY: VIA THE SAME ROUTE IN REVERSE

7.2.1.3. Northam (Thabazimbi Rural) (Origin), Northarm Platinum Mine (Thabazimbi) (Destination) -Brclp11105(5201J8520AMJ00048999)ROUTE 6

FORWARD JOURNEY

FROM NORTHAM TAXI RANK, DISTRICT WATERBERG TO NORTHAM PLATINUM MINE VIA: JOIN R510 ROAD, PROCEED AND TURN RIGHT AND LEFT TO THE HOSTEL AND TO THE TAXI RANK.

RETURN JOURNEY: VIA THE SAME ROUTE IN REVERSE

7.2.1.4. Northam (Thabazimbi Rural) (Origin), Schilpadnest (Thabazimbi) (Destination) -Brclp11106(5201J8520AMA00049000)ROUTE 7

# FORWARD JOURNEY

FROM NORTHAM TAXI RANK, DISTRICT WATERBERG TO SCHILPADNEST VIA: JOIN R510 ROAD TO NORTH PASS CHROMITE, TURN RIGHT AND PROCEED TO SCHILPADNEST.

RETURN JOURNEY: VIA THE SAME ROUTE IN REVERSE

7.2.1.5. Northam (Thabazimbi Rural) (Origin), Dichaba (Thabazimbi) (Destination) -Brclp11107(5201J8520AMB00049001)ROUTE 8

FORWARD JOURNEY

FROM NORTHAM TAXI RANK, DISTRICT WATERBERG TO DICHABA VIA: JOIN R510 ROAD, SMATCHBLOCK PLATINUM MINE, TURNLEFT AND LEFT AGAIN UNTIL MLANTJE HOSTEL, RETHABILE VILLAGE AND TO DICHABA.

RETURN JOURNEY: VIA THE SAME ROUTE IN REVERSE

7.2.1.6. Northam (Thabazimbi Rural) (Origin), Rustenburg (Rustenburg) (Destination) -Brclp11111(5201J86204YI10048935)FORWARD JOURNEY

**ROUTE 1** 

FROM NORTHAM TAXI RANK, DISTRICT WATERBERG TO RUSTENBURG (NORTH WEST PROVINCE) VIA: JOIN R510 ROAD TO RUSTENBURG TAXI RANK.

RETURN JOURNEY: VIA THE SAME ROUTE IN REVERSE

7.2.1.7. Northam (Thabazimbi Rural) (Origin), Dikweipi (Mankwe-Madikwe Rural) (Destination) -Brclp11101(5201J862012P10048992)ROUTE 2

# FORWARD JOURNEY

FROM NORTHAM TAXI RANK, DISTRICT WATERBERG TO DIKWEIPI VIA: R510 ROAD, CROSS RAILWAY LINE, SANDFONTEIN, WELGEVAL, LEROME TO DIKWEIPI .

RETURN JOURNEY : VIA THE SAME ROUTE IN REVERSE

7.2.1.8. Northam (Thabazimbi Rural) (Origin), Sefikile (Mankwe-Madikwe Rural) (Destination) -Brclp11102(5201J86201J610048993)ROUTE 3

FORWARD JOURNEY

FROM NORTHAM TAXI RANK, DISTRICT WATERBERG TO SEFIKLE TAXI RANK VIA: JOIN R510 ROAD, TURN RIGHT AND ENTER SEFIKILE TAXI RANK

RETURN JOURNEY: VIA THE SAME ROUTE IN REVERSE

1) AOLPLOLB10921 3	2) MATHEWS MASIPA 4508205256082	3) P.O.BOX 1314, MOGWASE, MOGWASE, 0314 NORTHAM TAXI ASSOCIATION
4) LLPLOLB52851	Amendment of Route	5) 1 x 14 (Seating)
6)		Gazette Number: GL001 (28 Aug 2014)

7.1.) Proposed List of Routes

- 7.1.1.) Minibus taxi-type service
- 7.1.1.1. Northam (Thabazimbi Rural) (Origin), Ramokokastad (Mankwe-Madikwe Rural) (Destination) -Brclp11103(5201J86201JD10048994) ROUTE 4

### FORWARD JOURNEY

FROM NORTHAM TAXI RANK, DISTRICT WATERBERG TO RAMOKOKA STAD VIA: JOIN ROAD TO BRITZ, RAMOKOKA/ PHADI, TURN RIGHT, PROCEED TO MOGORONG VILLAGE, JOIN PHADI ROAD, TURN RIGHT TO ROMOKOKA STAD. RETURN JOURNEY: VIA THE SAME ROUTE IN REVERSE

7.1.1.2. Northam (Thabazimbi Rural) (Origin), Rustenburg (Rustenburg) (Destination) -Brclp11111(5201J86204YI10048935)FORWARD JOURNEY

ROUTE 1

FROM NORTHAM TAXI RANK, DISTRICT WATERBERG TO RUSTENBURG (NORTH WEST PROVINCE) VIA: JOIN R510 ROAD TO RUSTENBURG TAXI RANK.

# RETURN JOURNEY: VIA THE SAME ROUTE IN REVERSE

7.1.1.3. Northam (Thabazimbi Rural) (Origin), Dikweipi (Mankwe-Madikwe Rural) (Destination) -Brclp11101(5201J862012P10048992)ROUTE 2

FORWARD JOURNEY

FROM NORTHAM TAXI RANK, DISTRICT WATERBERG TO DIKWEIPI VIA: R510 ROAD, CROSS RAILWAY LINE, SANDFONTEIN, WELGEVAL, LEROME TO DIKWEIPI .

RETURN JOURNEY : VIA THE SAME ROUTE IN REVERSE

7.1.1.4. Northam (Thabazimbi Rural) (Origin), PARK CITY MAIN TAXI RANK (Johannesburg) (Destination) -BRCLP767620(5201J81000Z710200028)ROUTE 9

#### FORWARD JOURNEY

FROM NORTHARM/PRETORIA/JOHANNESBURG

FROM NORTHAM TAXI RANK TURN RIGHT ALONG BOTHA STREET AND TURN RIGHT TO BRITS/NORTHAM ROAD, PROCEED TO CROCODILE RIVER, JOIN R511 PROCEED TO BRITS TAXI RANK OFF-LOADING/LOADING,PROCEED WITH R511 JOIN R514 TO HERCULES,PROCEED TO BOSMAN TAXI RANK OFF-LOADING AND LOADING,TURN TO CHURCH STREET PASS ATTREDGEVILLE AND PROCEED UNTIL R511 PROCEED ON R511 TO DIEPSLOOT TURN LEFT AND PROCEED TO MIDRAND ROAD PROCEED ON AND TURN RIGHT TO N1,TURN LEFT TO M31 JOE SLOVO ROAD, TURN RIGHT INTO LOUIS BOTHA AVENUE, TURN LEFT INTO CLAIM STREET, TURN RIGHT INTO NOORD STREET, OFF-LOADING AND LOADING.

RETURN JOURNEY VIA THE SAME ROUTE IN REVERSE.

SUJECT TO THE CONDITION THAT PASSENGERS BE OFF-LOADED AND LOADED AT BOSMAN ONLY ON THE RETURN JOURNEY.

ALTERNATIVE ROUTE TURN LEFT FROM N1 TO R511 HARTEBEESPOORTDAM PROCEED TO SCHOEMANVILLE PROCEED WITH R511 TO NORTHAM.

## 7.2.) Current List of Routes

7.2.1.) Minibus taxi-type service

7.2.1.1. Northam (Thabazimbi Rural) (Origin), Ramokokastad (Mankwe-Madikwe Rural) (Destination) -Brclp11103(5201J86201JD10048994) ROUTE 4

## FORWARD JOURNEY

FROM NORTHAM TAXI RANK, DISTRICT WATERBERG TO RAMOKOKA STAD VIA: JOIN ROAD TO BRITZ, RAMOKOKA/ PHADI, TURN RIGHT, PROCEED TO MOGORONG VILLAGE, JOIN PHADI ROAD, TURN RIGHT TO ROMOKOKA STAD. RETURN JOURNEY: VIA THE SAME ROUTE IN REVERSE

7.2.1.2. Northam (Thabazimbi Rural) (Origin), Dikweipi (Mankwe-Madikwe Rural) (Destination) -Brclp11101(5201J862012P10048992)ROUTE 2

FORWARD JOURNEY

FROM NORTHAM TAXI RANK, DISTRICT WATERBERG TO DIKWEIPI VIA: R510 ROAD, CROSS RAILWAY LINE, SANDFONTEIN, WELGEVAL, LEROME TO DIKWEIPI .

RETURN JOURNEY : VIA THE SAME ROUTE IN REVERSE

7.2.1.3. Northam (Thabazimbi Rural) (Origin), Rustenburg (Rustenburg) (Destination) -Brclp11111(5201J86204YI10048935)FORWARD JOURNEY

ROUTE 1

FROM NORTHAM TAXI RANK, DISTRICT WATERBERG TO RUSTENBURG (NORTH WEST PROVINCE) VIA: JOIN R510 ROAD TO RUSTENBURG TAXI RANK.

RETURN JOURNEY: VIA THE SAME ROUTE IN REVERSE

1) AOLPLOLB10921 4	2) MOSEKA BETHUEL MAKGAMATHA 6906166312084	, ,	ORTHAM, WATERBERG, 0360
4) LLPLOLB16833	Amendment of Route	5) 1 x 14 (Seating)	
6)		Gazette Number:	GL001 (28 Aug 2014)
7.1.) Proposed List c 7.1.1.) Minibus taxi-i			

7.1.1.1. Northam (Thabazimbi Rural) (Origin), Rustenburg (Rustenburg) (Destination) -Brclp11111(5201J86204YI10048935)FORWARD JOURNEY

ROUTE 1

FROM NORTHAM TAXI RANK, DISTRICT WATERBERG TO RUSTENBURG (NORTH WEST PROVINCE) VIA: JOIN R510 ROAD TO RUSTENBURG TAXI RANK.

RETURN JOURNEY: VIA THE SAME ROUTE IN REVERSE

7.1.1.2. Northam (Thabazimbi Rural) (Origin), Dikweipi (Mankwe-Madikwe Rural) (Destination) -Brclp11101(5201J862012P10048992)ROUTE 2

### FORWARD JOURNEY

FROM NORTHAM TAXI RANK, DISTRICT WATERBERG TO DIKWEIPI VIA: R510 ROAD, CROSS RAILWAY LINE, SANDFONTEIN, WELGEVAL, LEROME TO DIKWEIPI .

**RETURN JOURNEY : VIA THE SAME ROUTE IN REVERSE** 

7.1.1.3. Northam (Thabazimbi Rural) (Origin), Sefikile (Mankwe-Madikwe Rural) (Destination) -Brclp11102(5201J86201J610048993)ROUTE 3

FORWARD JOURNEY

FROM NORTHAM TAXI RANK, DISTRICT WATERBERG TO SEFIKLE TAXI RANK VIA: JOIN R510 ROAD, TURN RIGHT AND ENTER SEFIKILE TAXI RANK

RETURN JOURNEY: VIA THE SAME ROUTE IN REVERSE

7.1.1.4. Northam (Thabazimbi Rural) (Origin), Timela (Thabazimbi) (Destination) - Brclp11104(5201J8520AM900048998)ROUTE 5

FORWARD JOURNEY

FROM NORTHAM TAXI RANK, DISTRICT WATERBERG TO TIMELA MINE TAXI RANK VIA: R510 ROAD NORTH TO TIMELA MINE TAXI RANK.

RETURN JOURNEY: VIA THE SAME ROUTE IN REVERSE

7.1.1.5. Northam (Thabazimbi Rural) (Origin), Northarm Platinum Mine (Thabazimbi) (Destination) -Brclp11105(5201J8520AMJ00048999)ROUTE 6

FORWARD JOURNEY

FROM NORTHAM TAXI RANK, DISTRICT WATERBERG TO NORTHAM PLATINUM MINE VIA: JOIN R510 ROAD, PROCEED AND TURN RIGHT AND LEFT TO THE HOSTEL AND TO THE TAXI RANK.

RETURN JOURNEY: VIA THE SAME ROUTE IN REVERSE

7.1.1.6. Northam (Thabazimbi Rural) (Origin), Schilpadnest (Thabazimbi) (Destination) -Brclp11106(5201J8520AMA00049000)ROUTE 7

FORWARD JOURNEY

FROM NORTHAM TAXI RANK, DISTRICT WATERBERG TO SCHILPADNEST VIA: JOIN R510 ROAD TO NORTH PASS CHROMITE, TURN RIGHT AND PROCEED TO SCHILPADNEST.

RETURN JOURNEY: VIA THE SAME ROUTE IN REVERSE

7.1.1.7. Northam (Thabazimbi Rural) (Origin), Dichaba (Thabazimbi) (Destination) -Brclp11107(5201J8520AMB00049001)ROUTE 8

FORWARD JOURNEY

FROM NORTHAM TAXI RANK, DISTRICT WATERBERG TO DICHABA VIA: JOIN R510 ROAD, SMATCHBLOCK PLATINUM MINE, TURNLEFT AND LEFT AGAIN UNTIL MLANTJE HOSTEL, RETHABILE VILLAGE AND TO DICHABA.

RETURN JOURNEY: VIA THE SAME ROUTE IN REVERSE

7.1.1.8. Northam (Thabazimbi Rural) (Origin), PARK CITY MAIN TAXI RANK (Johannesburg) (Destination) -BRCLP767620(5201J81000Z710200028)ROUTE 9

## FORWARD JOURNEY

FROM NORTHARM/PRETORIA/JOHANNESBURG

FROM NORTHAM TAXI RANK TURN RIGHT ALONG BOTHA STREET AND TURN RIGHT TO BRITS/NORTHAM ROAD, PROCEED TO CROCODILE RIVER, JOIN R511 PROCEED TO BRITS TAXI RANK OFF-LOADING/LOADING,PROCEED WITH R511 JOIN R514 TO HERCULES,PROCEED TO BOSMAN TAXI RANK OFF-LOADING AND LOADING,TURN TO CHURCH STREET PASS ATTREDGEVILLE AND PROCEED UNTIL R511 PROCEED ON R511 TO DIEPSLOOT TURN LEFT AND PROCEED TO MIDRAND ROAD PROCEED ON AND TURN RIGHT TO N1,TURN LEFT TO M31 JOE SLOVO ROAD, TURN RIGHT INTO LOUIS BOTHA AVENUE, TURN LEFT INTO CLAIM STREET, TURN RIGHT INTO NOORD STREET, OFF-LOADING AND LOADING.

RETURN JOURNEY VIA THE SAME ROUTE IN REVERSE.

SUJECT TO THE CONDITION THAT PASSENGERS BE OFF-LOADED AND LOADED AT BOSMAN ONLY ON THE RETURN JOURNEY.

ALTERNATIVE ROUTE TURN LEFT FROM N1 TO R511 HARTEBEESPOORTDAM PROCEED TO SCHOEMANVILLE PROCEED WITH R511 TO NORTHAM.

- 7.2.) Current List of Routes
- 7.2.1.) Minibus taxi-type service
- 7.2.1.1. Northam (Thabazimbi Rural) (Origin), Rustenburg (Rustenburg) (Destination) -Brclp11111(5201J86204YI10048935)FORWARD JOURNEY

**ROUTE 1** 

FROM NORTHAM TAXI RANK, DISTRICT WATERBERG TO RUSTENBURG (NORTH WEST PROVINCE) VIA: JOIN R510 ROAD TO RUSTENBURG TAXI RANK.

RETURN JOURNEY: VIA THE SAME ROUTE IN REVERSE

7.2.1.2. Northam (Thabazimbi Rural) (Origin), Dikweipi (Mankwe-Madikwe Rural) (Destination) -Brclp11101(5201J862012P10048992)ROUTE 2

FORWARD JOURNEY

FROM NORTHAM TAXI RANK, DISTRICT WATERBERG TO DIKWEIPI VIA: R510 ROAD, CROSS RAILWAY LINE, SANDFONTEIN, WELGEVAL, LEROME TO DIKWEIPI .

RETURN JOURNEY : VIA THE SAME ROUTE IN REVERSE

7.2.1.3. Northam (Thabazimbi Rural) (Origin), Sefikile (Mankwe-Madikwe Rural) (Destination) -Brclp11102(5201J86201J610048993)ROUTE 3

FORWARD JOURNEY

FROM NORTHAM TAXI RANK, DISTRICT WATERBERG TO SEFIKLE TAXI RANK VIA: JOIN R510 ROAD, TURN RIGHT AND ENTER SEFIKILE TAXI RANK

RETURN JOURNEY: VIA THE SAME ROUTE IN REVERSE

7.2.1.4. Northam (Thabazimbi Rural) (Origin), Timela (Thabazimbi) (Destination) - Brclp11104(5201J8520AM900048998)ROUTE 5

FORWARD JOURNEY

FROM NORTHAM TAXI RANK, DISTRICT WATERBERG TO TIMELA MINE TAXI RANK VIA: R510 ROAD NORTH TO TIMELA MINE TAXI RANK.

RETURN JOURNEY: VIA THE SAME ROUTE IN REVERSE

7.2.1.5. Northam (Thabazimbi Rural) (Origin), Northarm Platinum Mine (Thabazimbi) (Destination) -Brclp11105(5201J8520AMJ00048999)ROUTE 6

FORWARD JOURNEY

FROM NORTHAM TAXI RANK, DISTRICT WATERBERG TO NORTHAM PLATINUM MINE VIA: JOIN R510 ROAD, PROCEED AND TURN RIGHT AND LEFT TO THE HOSTEL AND TO THE TAXI RANK.

RETURN JOURNEY: VIA THE SAME ROUTE IN REVERSE

7.2.1.6. Northam (Thabazimbi Rural) (Origin), Schilpadnest (Thabazimbi) (Destination) -Brclp11106(5201J8520AMA00049000)ROUTE 7

FORWARD JOURNEY

FROM NORTHAM TAXI RANK, DISTRICT WATERBERG TO SCHILPADNEST VIA: JOIN R510 ROAD TO NORTH PASS CHROMITE, TURN RIGHT AND PROCEED TO SCHILPADNEST.

RETURN JOURNEY: VIA THE SAME ROUTE IN REVERSE

7.2.1.7. Northam (Thabazimbi Rural) (Origin), Dichaba (Thabazimbi) (Destination) -Brclp11107(5201J8520AMB00049001)ROUTE 8

FORWARD JOURNEY

FROM NORTHAM TAXI RANK, DISTRICT WATERBERG TO DICHABA VIA: JOIN R510 ROAD, SMATCHBLOCK PLATINUM MINE, TURNLEFT AND LEFT AGAIN UNTIL MLANTJE HOSTEL, RETHABILE VILLAGE AND TO DICHABA.

RETURN JOURNEY: VIA THE SAME ROUTE IN REVERSE

1) AOLPLOLB10921 2) BOKI ABRAM NTSHEGAN	G 3) P.O. BOX 43, CHROMITE, WATERBERG, 0362
5 5501215597081	NORTHAM TAXI ASSOCIATION
<ul><li>4) LLPLOLB16861 Amendment of Route</li><li>6)</li></ul>	5) 1 x 15 (Seating) Gazette Number: GL001 (28 Aug 2014)

7.1.) Proposed List of Routes

7.1.1.) Minibus taxi-type service

7.1.1.1. Northam (Thabazimbi Rural) (Origin), Rustenburg (Rustenburg) (Destination) -

Brclp11111(5201J86204YI10048935)FORWARD JOURNEY

ROUTE 1

FROM NORTHAM TAXI RANK, DISTRICT WATERBERG TO RUSTENBURG (NORTH WEST PROVINCE) VIA: JOIN R510 ROAD TO RUSTENBURG TAXI RANK.

RETURN JOURNEY: VIA THE SAME ROUTE IN REVERSE

7.1.1.2. Northam (Thabazimbi Rural) (Origin), Dikweipi (Mankwe-Madikwe Rural) (Destination) -Brclp11101(5201J862012P10048992)ROUTE 2

FORWARD JOURNEY

FROM NORTHAM TAXI RANK, DISTRICT WATERBERG TO DIKWEIPI VIA: R510 ROAD, CROSS RAILWAY LINE, SANDFONTEIN, WELGEVAL, LEROME TO DIKWEIPI .

RETURN JOURNEY : VIA THE SAME ROUTE IN REVERSE

7.1.1.3. Northam (Thabazimbi Rural) (Origin), Sefikile (Mankwe-Madikwe Rural) (Destination) -Brclp11102(5201J86201J610048993)ROUTE 3

FORWARD JOURNEY

FROM NORTHAM TAXI RANK, DISTRICT WATERBERG TO SEFIKLE TAXI RANK VIA: JOIN R510 ROAD, TURN RIGHT AND ENTER SEFIKILE TAXI RANK

RETURN JOURNEY: VIA THE SAME ROUTE IN REVERSE

7.1.1.4. Northam (Thabazimbi Rural) (Origin), Ramokokastad (Mankwe-Madikwe Rural) (Destination) -Brclp11103(5201J86201JD10048994) ROUTE 4

### FORWARD JOURNEY

FROM NORTHAM TAXI RANK, DISTRICT WATERBERG TO RAMOKOKA STAD VIA: JOIN ROAD TO BRITZ, RAMOKOKA/ PHADI, TURN RIGHT, PROCEED TO MOGORONG VILLAGE, JOIN PHADI ROAD, TURN RIGHT TO ROMOKOKA STAD. RETURN JOURNEY: VIA THE SAME ROUTE IN REVERSE

7.1.1.5. Northam (Thabazimbi Rural) (Origin), Timela (Thabazimbi) (Destination) - Brclp11104(5201J8520AM900048998)ROUTE 5

FORWARD JOURNEY

FROM NORTHAM TAXI RANK, DISTRICT WATERBERG TO TIMELA MINE TAXI RANK VIA: R510 ROAD NORTH TO TIMELA MINE TAXI RANK.

RETURN JOURNEY: VIA THE SAME ROUTE IN REVERSE

7.1.1.6. Northam (Thabazimbi Rural) (Origin), Northarm Platinum Mine (Thabazimbi) (Destination) -Brclp11105(5201J8520AMJ00048999)ROUTE 6

FORWARD JOURNEY

FROM NORTHAM TAXI RANK, DISTRICT WATERBERG TO NORTHAM PLATINUM MINE VIA: JOIN R510 ROAD, PROCEED AND TURN RIGHT AND LEFT TO THE HOSTEL AND TO THE TAXI RANK.

RETURN JOURNEY: VIA THE SAME ROUTE IN REVERSE

7.1.1.7. Northam (Thabazimbi Rural) (Origin), Schilpadnest (Thabazimbi) (Destination) -Brclp11106(5201J8520AMA00049000)ROUTE 7

FORWARD JOURNEY

FROM NORTHAM TAXI RANK, DISTRICT WATERBERG TO SCHILPADNEST VIA: JOIN R510 ROAD TO NORTH

30

PASS CHROMITE, TURN RIGHT AND PROCEED TO SCHILPADNEST.

RETURN JOURNEY: VIA THE SAME ROUTE IN REVERSE

7.1.1.8. Northam (Thabazimbi Rural) (Origin), Dichaba (Thabazimbi) (Destination) -Brclp11107(5201J8520AMB00049001)ROUTE 8

FORWARD JOURNEY

FROM NORTHAM TAXI RANK, DISTRICT WATERBERG TO DICHABA VIA: JOIN R510 ROAD, SMATCHBLOCK PLATINUM MINE, TURNLEFT AND LEFT AGAIN UNTIL MLANTJE HOSTEL, RETHABILE VILLAGE AND TO DICHABA.

RETURN JOURNEY: VIA THE SAME ROUTE IN REVERSE

7.1.1.9. Northam (Thabazimbi Rural) (Origin), PARK CITY MAIN TAXI RANK (Johannesburg) (Destination) -BRCLP767620(5201J81000Z710200028)ROUTE 9

FORWARD JOURNEY

FROM NORTHARM/PRETORIA/JOHANNESBURG

FROM NORTHAM TAXI RANK TURN RIGHT ALONG BOTHA STREET AND TURN RIGHT TO BRITS/NORTHAM ROAD, PROCEED TO CROCODILE RIVER, JOIN R511 PROCEED TO BRITS TAXI RANK OFF-LOADING/LOADING,PROCEED WITH R511 JOIN R514 TO HERCULES,PROCEED TO BOSMAN TAXI RANK OFF-LOADING AND LOADING,TURN TO CHURCH STREET PASS ATTREDGEVILLE AND PROCEED UNTIL R511 PROCEED ON R511 TO DIEPSLOOT TURN LEFT AND PROCEED TO MIDRAND ROAD PROCEED ON AND TURN RIGHT TO N1,TURN LEFT TO M31 JOE SLOVO ROAD, TURN RIGHT INTO LOUIS BOTHA AVENUE, TURN LEFT INTO CLAIM STREET, TURN RIGHT INTO NOORD STREET, OFF-LOADING AND LOADING.

RETURN JOURNEY VIA THE SAME ROUTE IN REVERSE.

SUJECT TO THE CONDITION THAT PASSENGERS BE OFF-LOADED AND LOADED AT BOSMAN ONLY ON THE RETURN JOURNEY.

ALTERNATIVE ROUTE TURN LEFT FROM N1 TO R511 HARTEBEESPOORTDAM PROCEED TO SCHOEMANVILLE PROCEED WITH R511 TO NORTHAM.

- 7.2.) Current List of Routes
- 7.2.1.) Minibus taxi-type service
- 7.2.1.1. Northam (Thabazimbi Rural) (Origin), Rustenburg (Rustenburg) (Destination) -Brclp11111(5201J86204YI10048935)FORWARD JOURNEY

ROUTE 1

FROM NORTHAM TAXI RANK, DISTRICT WATERBERG TO RUSTENBURG (NORTH WEST PROVINCE) VIA: JOIN R510 ROAD TO RUSTENBURG TAXI RANK.

RETURN JOURNEY: VIA THE SAME ROUTE IN REVERSE

7.2.1.2. Northam (Thabazimbi Rural) (Origin), Dikweipi (Mankwe-Madikwe Rural) (Destination) -Brclp11101(5201J862012P10048992)ROUTE 2

FORWARD JOURNEY

FROM NORTHAM TAXI RANK, DISTRICT WATERBERG TO DIKWEIPI VIA: R510 ROAD, CROSS RAILWAY LINE, SANDFONTEIN, WELGEVAL, LEROME TO DIKWEIPI .

RETURN JOURNEY : VIA THE SAME ROUTE IN REVERSE

7.2.1.3. Northam (Thabazimbi Rural) (Origin), Sefikile (Mankwe-Madikwe Rural) (Destination) -Brclp11102(5201J86201J610048993)ROUTE 3

### FORWARD JOURNEY

FROM NORTHAM TAXI RANK, DISTRICT WATERBERG TO SEFIKLE TAXI RANK VIA: JOIN R510 ROAD, TURN RIGHT AND ENTER SEFIKILE TAXI RANK

RETURN JOURNEY: VIA THE SAME ROUTE IN REVERSE

7.2.1.4. Northam (Thabazimbi Rural) (Origin), Ramokokastad (Mankwe-Madikwe Rural) (Destination) -Brclp11103(5201J86201JD10048994) ROUTE 4

# FORWARD JOURNEY

FROM NORTHAM TAXI RANK, DISTRICT WATERBERG TO RAMOKOKA STAD VIA: JOIN ROAD TO BRITZ, RAMOKOKA/ PHADI, TURN RIGHT, PROCEED TO MOGORONG VILLAGE, JOIN PHADI ROAD, TURN RIGHT TO ROMOKOKA STAD. RETURN JOURNEY: VIA THE SAME ROUTE IN REVERSE

7.2.1.5. Northam (Thabazimbi Rural) (Origin), Timela (Thabazimbi) (Destination) - Brclp11104(5201J8520AM900048998)ROUTE 5

### FORWARD JOURNEY

FROM NORTHAM TAXI RANK, DISTRICT WATERBERG TO TIMELA MINE TAXI RANK VIA: R510 ROAD NORTH TO TIMELA MINE TAXI RANK.

RETURN JOURNEY: VIA THE SAME ROUTE IN REVERSE

7.2.1.6. Northam (Thabazimbi Rural) (Origin), Northarm Platinum Mine (Thabazimbi) (Destination) -Brclp11105(5201J8520AMJ00048999)ROUTE 6

FORWARD JOURNEY

FROM NORTHAM TAXI RANK, DISTRICT WATERBERG TO NORTHAM PLATINUM MINE VIA: JOIN R510 ROAD, PROCEED AND TURN RIGHT AND LEFT TO THE HOSTEL AND TO THE TAXI RANK.

RETURN JOURNEY: VIA THE SAME ROUTE IN REVERSE

7.2.1.7. Northam (Thabazimbi Rural) (Origin), Schilpadnest (Thabazimbi) (Destination) -Brclp11106(5201J8520AMA00049000)ROUTE 7

FORWARD JOURNEY

FROM NORTHAM TAXI RANK, DISTRICT WATERBERG TO SCHILPADNEST VIA: JOIN R510 ROAD TO NORTH PASS CHROMITE, TURN RIGHT AND PROCEED TO SCHILPADNEST.

RETURN JOURNEY: VIA THE SAME ROUTE IN REVERSE

7.2.1.8. Northam (Thabazimbi Rural) (Origin), Dichaba (Thabazimbi) (Destination) -Brclp11107(5201J8520AMB00049001)ROUTE 8

FORWARD JOURNEY

FROM NORTHAM TAXI RANK, DISTRICT WATERBERG TO DICHABA VIA: JOIN R510 ROAD, SMATCHBLOCK PLATINUM MINE, TURNLEFT AND LEFT AGAIN UNTIL MLANTJE HOSTEL, RETHABILE VILLAGE AND TO DICHABA.

RETURN JOURNEY: VIA THE SAME ROUTE IN REVERSE

1) AOLPLOLB10922 2) Tlou Godfrey Phitlhela 7901085314088 3) 48 Zone 8, Seshego, Capricorn, 0742 Seshego/Polokwage Association

4) LLPLOLB29540 Transfer of OL

6) Seshego/Polokwane Association P O BOX 946, LEBOWAKGOMO, LEBOWAKGOMO, 0746 Seshego/Polokwane Association 5) 1 x 14 (Seating) Gazette Number: GL001 (28 Aug 2014)

- 7.1.) Proposed List of Routes
- 7.1.1.) Minibus taxi-type service
- 7.1.1.1. seshego (Polokwane Rural) (Origin), polokwane pick `n pay taxi rank (Pietersburg) (Destination) -BRCLP1300(520AJW520AJX00047705) SESHEGO/ POLOKWANE TAXI ASSOCIATION.

ROUTE 1.

FORWARD JOURNEY

FROM SESHEGO TOWNSHIP DISTRICT CAPRICORN TO POLOKWANE PICK 'N PAY TAXI RANK, POLOKWANE DISTRICT CAPRICORN VIA: HELEN JOSEPH STREET, RIVER CROSS STREET, HECTOR PETERSON STREET, NGWAKO RAMALEPE, FREEDOM DRIVE, NEW ERA DRIVE, KHENSANI DRIVE, BRAAMFISCHER DRIVE, RE A LEBOGA STREET, ALF MAKALENG STREET, MASHININI,DITLOU DRIVE,OLIVER TAMBO STREET, NELSON MANDELA DRIVE, CHRIS HANI DRIVE, SOLOMON MAHLANGU STREET, SESHEGO HOSPITAL,MADIBA PARK, LEGAE LA BATHO, EXTENSION 44, DISTENENG, LUTHULI PARK, EXTENSION 29, LESEDI PARK, R521, POLOKWANE CITY, VERMUKULIET STREET, LADANNA, WITKLIP STREET, SCHOEMAN STREET, POLOKWANE RING ROUTE, BODENSTEIN STREET, CHURCH STREET, POLOKWANE PICK 'N PAY TAXI RANK.

### ROUTE 1.1.

FROM THE INDIAN SHOPPING COMPLEX TAXI RANK, POLOKWANE TO POLOKWANE INTERNATIONAL AIRPORT, SOUTH AFRICAN BREWERY VIA EXCELSIOR STREET, MARKET STREET, LANDDORS MAREE STREET, VELDSPRAAT STREET, OUTSPAN STREET, DE VILLIERS,LANE, DE WET DRIVE, GENERAL DE LA REY, GENERAL VILJOEN, POTGIETER STREET, DIAZ STREET,MAGAZYN STREET, PIETERSBURG STREET,VANDER STEL STREET, HOSPITAL STREET.

### ROUTE 1.2

FROM SESHEGO PLAZA SHOPPING COMPLEX TAXI RANK, DISTRICT CAPRICORN TO MMOTONG WA PEREKISI VILLAGE AT NKOTSANA SHOPPING COMPLEX TAXI RANK VIA NEW ERA ROAD.

RETURN JOURNEY: VIA THE SAME ROUTE IN REVERSE.

SUBJECT TO THE FOLLOWING CONDITIONS: PASSENGERS MAY BE LOADED AND OFFLOADED ALONG THE ENTIRE ROUTE.

1) AOLPLOLB10923 2) Frank Butinyana Nkoana 6802125661085) P O BOX 620, Driekop, Sekhukhune, 1129

4) not available	New OL	5) 1 x 14 (Seating	)
6)		Gazette Number:	GL001 (28 Aug 2014)

7.1.) Proposed List of Routes

7.1.1.) Scholar Transport

q

7.1.1.1. Burgersfort (Greater Tubatse Rural) (Origin), Burgersfort (Greater Tubatse Rural) (Destination) -NKOA03(52093C52093C00205110)THE CONVEYANCE OF LEARNERS FROM MASHAMOTHANE VILLAGE ZONE 08 IN GREATER TUBATSE MUNICIPALITY TO BURGERSFORT, THEN TO STEELPOORT AREA AND RETURN BACK THE SAME ROUTE MORNING TRIP MASHAMOTHANE ZONE 08 5H30 LION ROCK 5H50 LIONS ROCK 6H00 ELEPHANS HIL 6H15 **ELLEPHANS HIL** 6H30 MOGALE HIGH 6H40 MOGALE HIGH 6H50 ALOE RIDGE 7H00

STEELPOORT LAER 7H30 ALOE RIDGE 7H10 AFTERNOON TRIP THE TRANSPORT STARTS FROM STEELPOORT LAER SKOOL BACK TO BURGERSFORT RESIDENTIAL AREAS, AND BACK TO MASHAMOTHANE VILLAGE ZONE 08. STEELPOORT LAER 13H30 ALOE RIDGE 13H50 ALOE RIDGE 14H00 MOGALE HIGH 14H15 ELLEPHANS HILL MOGALE HIGH 14H30 14H45 ELLEPHANS HILL 15H00 LION ROCK 15H15 15H30 MOSHAMOTHANE VIL 15H50 LIONS ROCK SUBJECT TO THE EXPRESS CONDITION THAT NO LOADING AND OFFLOADING ALONG THE ROUTE

7.1.2.) Organised group

7.1.2.1. Burgersfort (Greater Tubatse Rural) (Origin), Burgersfort (Greater Tubatse Rural) (Destination) -NKOA02(52093C52093C00205102)CONVEYANCE OF GROUP OF PASSENGERS FROM ALOE-RIDGE WEST TUBATSE LOCAL MUNICIPALITY, LIMPOPO PROVINCE TO AREAS WITHIN THE REPUBLIC OF SOUTH AFRICA AND RETURN TO THE PLACE WHERE THE PARTY WAS PICKED UP WITHIN THE MUNICIPALITY.SUBJECT TO THE EXPRESS CONDITION THAT NO INTERMEDIATE PASSENGERS ARE LOADED AND OFFLOADED ALONG THE POINTS AND THAT THE SAME GROUP OF PASSENGERS BE CONVEYED WITH THE SOLE MUTUAL PURPOSE OF ATTENDING ONE OF THE FOLLOWING: FUNERAS, WEDDING, RELIGIOUS, GATHERING, SPORT ACTIVITIES OR ANY OTHER RELATED ACTIVITIES, SCHOLAR TRANSPORT ROUTE DESCRIPTION TRANSPORT LEARNERS: TRANSPORT STARTS TO COLLECT FROM MASHAMOTHANE VILLAGE ZONE 08 IN GREATER TUBATSE MUNICIPALITY TO BURGERSFORT, THEN TO STEELPOORT ARE AND RETURN BACK MORNING TRIP MASHAMOTHANE ZONE 08 5H30 LIONS ROCK 5H50 LIONS ROCK 6H00 ELEPHANS HIL 6H15 6H30 MOGALE HIGH 6H40 ELEEPHANS HIL MOGALE HIGH 6H50 ALOE RIDGE 7H00 7H10 STEELPOORT LAER 7H30 ALOE RIDGE AFTERNOON TRIP THE TRANSPORT STRATS FROM STEELPOORT LAER SKOOL BACK TO BURGERSFORT RESIDENTIAL AREAS, AND BACK TO MASHAMOTHANE VILLAGE ZONE 08 ALOE RIDGE STEELPOORT LAER 13H30 13H50 ALOE RIDGE 14H00 MOGALE HIHG 14H15 ELLEPHANS HILL 14H45 MOGALE HIGH 14H30 ELLEPHANS HILL 15H00 LIONS ROCK 15H15 MASHAMOTHANE VIL 15H50 LIONS ROCK 15H30 1) AOLPLOLB10924 2) KALETJI ABEL MOTHAPO 3) 109 Ndlovu complex commercial ext 9, Midrand, 0 8308175639086 polokwane, 1684 4) not available New OI 5) 1 x 15 (Seating) Gazette Number: GL001 (28 Aug 2014) 6) 7.1.) Proposed List of Routes 7.1.1.) Organised group 7.1.1.1. Polokwane Rural (Origin), Polokwane Rural (Destination) - BRC763(5100HA5100HA00161601)CONVEYANCE OF ORGANISED GROUP FROM POLOKWANE MUNICIPALITY TO PLACES WITHIN THE REPUBLIC OF SOUTH AFRICA AND RETURN TO THE PLACE WHERE THE PARTY WAS PICKED UP IN THE FIRST INSTANCE. SUBJECT TO THE CONDITION THAT THE CONVEYANCE OF SUCH A GROUP OF PASSENGERS SHALL ONLY BE CONVEYED PROVIDED THE SAME PARTY UNDERTAKES A FORWARD AND RETURN JOURNEYS AS A UNIT WITH THE SOLE MUTUAL PURPOSE OF ATTENDING ONE OR MORE OF THE FOLLOWING: A. A WEDDING **B. A FUNERAL** C. RELIGIOUS GATHERING **D. A SPORTS MEETING** E. A SCHOOL OR EDUCATIONAL TRIP F. A PICNIC OR ANY SIMILAR KIND OF ORGANISED ENTERTAINMENT OR RECREATION TIMETABLE AS AND WHEN REQUIRED TARIFF: AS PER AGREEMENT 1) AOLPLOLB10925 2) FET KIDS EDUCARE 2012/181356/07 3) P O BOX 1541, Burgersfort, Sekhukhune, 1150 0 4) not available New OL 5) 1 x 15 (Seating) 6) Gazette Number: GL001 (28 Aug 2014) 7.1.) Proposed List of Routes 7.1.1.) Scholar Transport 7.1.1.1. Burgersfort (Greater Tubatse Rural) (Origin), Burgersfort (Greater Tubatse Rural) (Destination) - FET 01(52093C52093C00205072)THE CONVEYENCE OFLEANERS FROM MASHIFANE PARK BURGERSFORT TO PRAKTISEER AND RETURN ON THE SAME ROUTE MORNING TRIP MASHIFANE PARK 06H15 MASHAMOTHANE 06H20 RIVER CROSS 06H30 DRIEKOP 06H35

FETKIDS EDU CARE MASHIFANE PARRK 07H10BURGESFORT TOWN 07H25BODERSHOCK07H35PRAKTISEER07H4507H45FETKIDS EDU CARE MASHIFANE PARRK 08H2008H20

AFTERNOON TRIP BURGESFORT TOWN 14H30 FETKIDS EDU CARE MASHIFANE PARRK 15H00 MASHIFANE PARK 16H15 MASHAMOTHANE 16H20 RIVER CROSS 16H30 DRIEKOP 16H35 FETKIDS EDU CARE MASHIFANE PARRK 17H10 BODERSHOK 17H25 PRAKTISEER 17H35 FETKIDS EDU CARE MASHIFANE PARRK 18H00

 AOLPLOLB10926 2) Muzamani John Baloyi 5805185869085 3) P.O.BOX 8, ITSANI, VHEMBE, 0950 Louis Trichardt Sibasa Taxi Association
 LLPLOLB11699 Transfer of OL 5) 1 x 15 (Seating)
 Gazette Number: GL001 (28 Aug 2014)

7.1.) Proposed List of Routes

7.1.1.) Minibus taxi-type service

7.1.1.1. Louis Trichardt (Louis Trichardt) (Origin), sibasa (Thohayandou) (Destination) brclp1043(5208105209VL10044884)ROUTE ONE: LOUISTRICHARDT TO SIBASA

### FORWARD JOURNEY

FROM LOUISTRUCHARDT O.K BAZAARS TAXI RANK LOADING TURN RIGH TINTO KRUGER STREET PROCEED AND TRUN LEFT INTO SONGOZWI STREET PROCEED AND TURN RIGHT INTO N1 SOUTH AND PROCEED AND TURN LEFT INTO RISSIK STREET PROCEED PASS AYOB MOTORS RISSIK STREET BECOMES FIRST STREET AND TURN LEFT PROCEDD INTO ELTIVILLAS TAXI RANK. LOADING

CONTINUE THE JOURNEY FROM ELTIVILLAS TAXI RANK PROCEED AND JOIN ORANJE STREET. PROCEED AND TURN RIGHT INTO R524 PUNDAMALIA ROAD TO EAST PLROCEED LOADING AND OFFLOADING ALONG THE FARMS AND VILLAGES : MARANDELA DAIRY, BARON CHICKENS FARM, PIESANGHOEK, LUONDE, ALBASIN, RATOMBO, BORDER MOTORS, CONTINUE THE JOURNEY WITHOUT LOADING ABUT OFFLOADING AT TSHAKHUMA, HAMUTSHA, LWAMONDO, TSHISAULU, SHAYNDIMA, MULEDANE, JJ MOTORS AND TURN LEFT JOIN MPHEPHU STREET PROCEED AND TURN RIGH TAT CALTEX GARAGE INTO SHANDUKO STREET PROCEED AND TURN LEFT INTO MVUSULUDZO TAXI RANK SITUATED AT THOHOYANDOU TOWN OFFLOADING.

CONTINUE THE JOURNEY FROM MVUSLUDZO TAXI RANK PROCEED AND JOIN TSHANDUKO STREET TURN RIGHT PROCEED AND OFFLOADING AT THOHOYANDOU BUS TERMINUS PROCEED INTO SHANDUKO STREET AND TURN LEFT AT OLD PHALAPHALA F.M. BUILDING PROCEED AND TURN LEFT INTO VENDA PLAZA TAXI RANK SITUATED AT THOHOYADOU OFFLOADING THEN PROCEED AND TURN LEFT NEXT TO THE ENTRANCE OF VENDA TAXK HOTEL AND PROCEED ANDD TURN RIGHT INTO MPHEPHU STREET PROCEED TO SIBASA TOWN THEN JOIN R523 WYLLIESPOORT ROAD TURN RIGHT AND SHORTLEFT PROCEED INTO SIBASA SHOPRITE TAXI RANK OFFLOADING

N.B. THE VEHICLE MUST NOT LOAD PASSENGERS FROM TSHAKHUMA TO SIBASA.

# RETURN JOURNEY

FROM SIBASA SHOPRITE TAXI RANK LOADING AND TURN RIGHT INTO R523 AND SHORT TURN LEFT INTO MPHEPHU STREET PROCEED TO VENDA TASK HOTEL AND TURN LEFT PROCEE DAND TURN RIGHT INTOVENDA PLAZA TAXI RANK LOADING, CONTINUE FROM VENDA PLAZA TAXI RANK TURN RIGHT PROCEED TO OLD PHALAPHALA F.M BUILDING TURN RIGHT INTO TSHANDUKO STREET PROCEED AND TURN RIGHT AT MVUSULUDZO TAXI RANK LOADING AND PROCEED AND TURN RIGHT INTO TSHANDUKO STREET PROCEED AND JOIN MPHEPHU STREET TURN LEFT PROCEED AND TURN RIGHT INTO TSHANDUKO STREET PROCEED AND JOIN MPHEPHU STREET TURN LEFT PROCEED TO JJ MOTORS AND TURN RIGHT INTO R523 PUNDMALIA ROAD WEST WITHOUT LOADING ALONG THE VILLAGES AND FARMS MULEDANE, SHAYANDIMA, TSHISAULU, LWAMONDO, HAMUTSHA, CONTINUE AND LOAD AT TSHAKHUMA, CONTINUE LOADING AND OFFLOADING AT BORDER MOTORS, HA RATOMBO, ALBASIN, LUONDE, PIESANGHOEK, BARON CHICKENS FARM, MARANDELA DAIRY AND LOUISTRICHARDT SHOW GROUND TURN LEFT INTO ORANJI STREET PROCEED INTO ELTIVILAS TAXI RANK SITUATED AT INDIAN SHOPPING COMPLEX AND FROM ELTIVILLAS TAXI RANK LOADING AND OFFLOADING PROCEED AND TURN RIGHT INTO FIRST STREET AYOB MOTORS FIRST STREET BECOMES RISSIT STREET PROCEED UNTIL KRUGER STREET TURN LEFT PROCEED STRAIGHT TO RAILWAY STATION OFFLOADING AND LOADING AND BACK BY KRUGER STREET PROCEED TO SONGOZWI STREET AND TURN RIGHT INTO BURGER STREET PROCEED AND TURN RIGHT INTO OK. BAZAARS TAXI RANKS OFFLOADING.

1) AOLPLOLB10927 1	2) NKOMBERI CONSTRUCTION SERVICES 2001/059719/23	3) P.O.BOX406, LETABA, MOPANI, 0870
<ol> <li>not available</li> <li>6)</li> </ol>	New OL	5) 1 x 15 (Seating) Gazette Number: GL001 (28 Aug 2014)
7.1.) Proposed List of 7.1.1.) Staff service	of Routes	
	va (Greater Tzaneen Rural) (Origin), Nkowa 208PU00205089)CONVEYANCE OF ESK0	nkowa (Greater Tzaneen Rural) (Destination) - nkomberi sec DM WORKERS
FROM HOL	JSE NO 1584 SECTION A NKOWANKOWA	TO PLACES WITHIN THE
BOUNDARI	ES OF LIMPOPO PROVINCE AND BACK	TO PLACE WHERE THEY
PICKED UF	N LIMPOPO PROVINCE	
SUBJECT 1	TO THE CONDITION THAT ONLY ESKOM	EMPLOEES WILL BE
CONVEYE	C	
,	2) MITLOTI JOYCE MALANGE	3) PO BOX 5050, MAUNGANI, VHEMBE, 0950
3 4) not available 6)	4905100266085 New OL	5) 1 x 15 (Seating) Gazette Number: GL001 (28 Aug 2014)
7.1.) Proposed List c 7.1.1.) Scholar Tran		
	Thohayandou) (Origin), Maungani (Thohaya 52085B00205088)ROUTE  01  - SCHOLAF	
		O MULEDANE AND THOHOYANDOU SCHOOLS: MVUDI AND LITTLE FLOWERS PRIMARY SCHOOL.
ROUTE 02	- ORGANISED	
	EMBE TO PLACES WITHIN THE BORDER	VEDDING, CHURCH TRIPS AND FUNERALS FROM ANY POINT OF SOUTH AFRICA AND RETURN TO WHERE THE PARTY
1) AOLPLOLB10927 5	2) STEPHEN MUVHANGO NDOU 8407245380083	3) PO BOX 5289, SIBASA, VHEMBE, 0920
4) not available 6)	New OL	5) 1 x 17 (Seating) Gazette Number:  GL001 (28 Aug 2014)
7.1.) Proposed List c	of Routes	
7.1.1.) Scholar Tran	sport	
7.1.1.) Scholar Tran 7.1.1.1. Tshikota (Lo	sport ouis Trichardt Rural) (Origin), Tshikota (Loui V5208KW00205096)ROUTE  O1  - SCHOL	
7.1.1.) Scholar Tran 7.1.1.1. Tshikota (Lc SM(5208KV CONVEYAN	ouis Trichardt Rural) (Origin), Tshikota (Loui V5208KW00205096)ROUTE  O1  - SCHOL	AR ELTIVILAS PRIMARY SCHOOL VIA NOORD AND JEPE

7.1.) Proposed List of Routes

- 7.1.1.) Scholar Transport
- 7.1.1.1. Thohoyandou (Thohayandou) (Origin), Thohoyandou (Thohayandou) (Destination) NETSHILAPHALA EC(5209HL5209HL00205271)ROUTE -01 SCHOLAR CONVEYANCE OF SCHOLARS FROM THOHOYANDOU SHOPING CENTER , VENDA SUN TO SIBASA,MAKWARELA,TSHIVHULANI,DZINGAHE,NGUDZA,VONDWE,TSHITEREKE,VHUFULI. MORNING FROM THOHOYANDOU AT 05H00 TO VHUFULI 06H30 RETURN FROM VHUFULI AT 06H30 TO THOHOYANDOU 08H00 **AFTERNOON** THOHOYANDOU 13H00 TO VHUFULI 14H00 RETURN VHUFULI 15H30 TO THOHOYANDOU 16H30 FROM THOHOYANDOU 16H30 TO VHUFULI 18H00 ROUTE -02 ORGANISED CONVEYANCE OF ORGANISED GROUP FROM ANY POINT WITHIN THULAMELA MUNICIPALITY IN VHEMBE DISTRICT IN LIMPOPO PROVINCE TO ANY PLACE WITHIN THE REPUBIC OF SOUTH AFRICA AND RETURN TO WHERE THE PARTY WAS PICKED, SUBJECT TO THE CONDITION THAT THE CONVEYANCE OF SUCH GROUP OF PASSENGERS SHALL ONLY BE CONVEYED IF THEY TAKE FOWARD AND RETURN JOURNEY WITH THE SOLE MUTUAL PURPOSE OF ATTENDING ONE OR MORE OF THE FOLLOWING:SPORTS,WEDDING,FUNERAL,SCHOOL TRIPS, MEETINGS AND ANY KIND OF ORGANISED ENTERTAINMENT RECREATION.

1) AOLPLOLB1092	8 2) DOVHANI OSMON NEMAKANGA	3) PO BOX 1590, NZHELELE, VHEMBE, 0993
5	7209295993083	
<ol><li>not available</li></ol>	New OL	5) 1 x 22 (Seating)
6)		Gazette Number: GL001 (28 Aug 2014)

7.1.) Proposed List of Routes

7.1.1.) Scholar Transport

7.1.1.1. Mudunungu (Thohavandou) (Origin), Mudunungu (Thohavandou) (Destination) - NEMAKANGA DO(520AF5520AF500205121)ROUTE 01 - SCHOLAR

CONVEYANCE OF SCHOLARS FROM MUDUNUNGU AT 05H45 AND PROCEED TO TSHIFHENA SECONDARY SCHOOL AT 06H10 - FONDWE PRIMARY SCHOOL AT 06H20 - SILOAM PRIMARY SCHOOL AT 06H35 - SILOAM CONFIDENT CARE CRECHE AT 06H45 - MUSHATHONI SECONDARY SCHOOL AT 07H00 - PATRIC RAMAANO SCHOOL AT 07H15 THEN NNGWENI SECONDARY SCHOOL.

RETURN JOURNEY - FROM NNGWENI SCHOOL AT 13H45 - PATRIC RAMAANO SCHOOL AT 14H10 -MUSHATHONI SCHOOL AT 14H30 - SILOAM PRIMARY SCHOOL AT 14H45 - SILOAM CONFIDENT CARE CRECHE AT 14H55 - TSHIFHENA SECONDARY SCHOOL AT 15H20 THEN FONDWE PRIMARY SCHOOL AT15H30.

ROUTE 02 - ORGANISED

CONVEYANCE OF ORGANISED GROUP AND THEIR PERSONAL EFFECTS FROM ANY POINTS WITHIN THULAMELA MUNICIPALITY TO ANY PLACE WITIHN THE BORDER OF THE REPUBLIC OF SOUTH AFRICA AND RETURN TO WHERE THE PARTY WAS PICKED.SUBJECT TO THE CONDITION THAT THE CONVEYANCE OF SUCH GROUP OF PASSENGER SHALL ONLY BE CONVEYED IF THEY TAKE FOWARD AND RETURN JOURNEY WITH SOLE MUTUAL PURPOSE OF ATTENDING ONE OR MORE OF THE FOLLOWING. SPORTS-WEDDING-CHURCHES-FUNERAL-SCHOOL TRIPS-MEETINGS-AND ANY KIND OF ORGANISED ENTERTAINMENT RECREATION.

1) AOLPLOLB10929 4	2) UNITRANS PASSENGER PTY (LTD) 1968/008699/07	<li>P O BOX 1682, SOUTHDALE, JOHANNESBURG, 2135</li>
<ol><li>nct available</li></ol>	New OL	5) 1 x 70 (Seating)
6)		Gazette Number: GL001 (28 Aug 2014)
7.1.) Proposed List o 7.1.1.) Bus-type-serv		
•	essina) (Origin), Vanetia Mine (Musina Rura 20856520BJY00205137)DEPARTURE OF E	

DEPARTURE FROM MUSINA VIA EXT 4 BERGVIEW E RETURN VIA THE SAME ROUTE IN REVERSE	XT 8 NANCEFIELD TO VANETIA MINE
TIME TABLE FORDWARD TRIP	
DEPARTURE ARRIVAL 04:15 MUSINA 06:00 VANETIA MINE	
RETURN TRIP	
DEPARTURE ARRIVAL 18:00 VANETIA 19:15 MUSINA	
,	<ul> <li>3) P O BOX 1682, SOUTHDALE, JOHANNESBURG, 2135</li> <li>5) 1 x 70 (Seating)</li> <li>Gazette Number: GL001 (28 Aug 2014)</li> </ul>
<ul><li>7.1.) Proposed List of Routes</li><li>7.1.1.) Bus-type-service</li></ul>	
<ul> <li>7.1.1.1. Messina (Messina) (Origin), Vanetia Mine (Musina Rural) unitran02(520856520BJY00205137)DEPARTURE OF B/</li> </ul>	
DEPARTURE FROM MUSINA VIA EXT 4 BERGVIEW E RETURN VIA THE SAME ROUTE IN REVERSE	XT 8 NANCEFIELD TO VANETIA MINE
TIME TABLE FORDWARD TRIP	
DEPARTURE ARRIVAL 04:15 MUSINA 06:00 VANETIA MINE	
RETURN TRIP	
DEPARTURE ARRIVAL 18:00 VANETIA 19:15 MUSINA	
1) AOLPLOLB10929 2) AZWINDINI OBERT PHASWANA 7 6303125053084	3) PO BOX 589, FONDWE, VHEMBE, 0969
	5) 1 x 14 (Seating) Gazette Number: GL001 (28 Aug 2014)
7.1.) Proposed List of Routes 7.1.1.) Organised group	
7.1.1.1. Tshivhilidulu (Thohoyandou Rural) (Origin), Tshivhilidulu AO(5208L55208L500205141)ORGANISED GROUP	(Thohoyandou Rural) (Destination) - PHASWANA
WITHIN THE REPUBLIC OF SOUTH AFRICA AND RET THE CONDITION THAT THE CONVEYANCE OF SUCH	POINTS WITHIN THULAMELA MUNICIPALITY TO PLACES 'URN TO WHERE THE PARTY WAS PICKED,SUBJECT TO GROUP OF PASSENGERS SHALL ONLY BE CONYEYED IF SOLE MUTUAL PURPOSE OF ATTENDING ONE OR MORE CHURCH-SCHOOL TRIPS-MEETINGS- AND ANY KIND
1) AOLPLOLB10930 2) LIVHUWANI NEMUTANZHELA 1 7609150816081	3) PO BOX 5, PHIPHIDI, VHEMBE, 0994
4) not available New OL	5) 1 x 22 (Seating) Gazette Number: GL001 (28 Aug 2014)

7.1.) Proposed List of Routes

7.1.1.) Scholar Transport

7.1.1.1. Phiphidi (Thohayandou) (Origin), Phiphidi (Thohayandou) (Destination) - NEMUTANZHELA L(5208M25208M200205148)ROUTE 01 - SCHOLAR

COVEYANCE OF SCHOLARS FROM PHIPHIDI TO SHAYANDIMA VIA MAKWARELA PRIMARY SCHOOL AND PROCEED TO PHASWANA SECONDARY SCHOOL - MPHAPHULI SCHOOL AND KHWEVHA COMMECIAL SCHOOL.

## **ROUTE 02 - ORGANISED**

CONVEYANCE OF ORGANISED GROUP FROM THOHOYANDOU IN VHEMBE DISTRICT TO PLACES WITHIN THE REPUBLIC OF SOUTH AFRICA AND RETURN TO WHERE THE PARTY WAS PICKED, SUBJECT TO THE RESTRICTION THAT THE CONVEYANCE OF SUCH GROUP OF PASSENGERS ARE ORGANISED WHITH SOLE MUTUAL PURPOSE OF ATTENDING MORE OF THE FOLLOWING.SPORTS- WEDDING - FUNERALS- CHURCHES -MEETINGS - SCHOOL TRIPS AND ANY KIND OF ORGANISED INTERTAINMENT.

1) AOLPLOLB10930 2) NGWAKO PHINEAS MONTSHA 7 6304185464088	3) P O BOX 146, MOOKETSI, MOPANI, 0825
4) not available New OL	5) 1 x 22 (Seating)
6)	Gazette Number: GL001 (28 Aug 2014)

7.1.) Proposed List of Routes

7.1.1.) Charter service

7.1.1.1. Ga-sekgopo (Greater Letaba Rural) (Origin), Ga-sekgopo (Greater Letaba Rural) (Destination) -YGHNF(520AM3520AM300205153)CONVEYANCE OF ORGANISED PARTY.

FROM GA-SEKGOPO, DISTRICT MOPANI TO PLACES WITHIN THE REPUBLIC OF SOUTH AFRICA AND RETURN TO WHERE THE PARTY PICKED UP IN THE FIRST INSTANCE.

SUBJECT TO THE CONDITION THAT THE CONVEYANCE OF SUCH A GROUP OF PASSENGERS SHALL ONLY BE CONVEYED PROVIDED THE SAME PARTY UNDERTAKES THE FORWARD JOURNEY AND RETURN JOURNEY AS A UNIT WITH THE SOLE MUTUAL PURPOSE OF THE FOLLOWING:WEDDING,FUNERAL,RELIGIOUS GATHERING,SPORT MEETINGS,EDUCATIONAL OR SCHOOL TRIPS,PICNIC OR ANY ORGANISED ENTERTAINMENT,

- AOLPLOLB10931 2) MAFIGISAPHI PETRUS MOTHA 1 5904055546087
   LLPLOLB63164 Amendment of Route
- 3) P O BOX 500, SEHLAKWANE, GROBLERSDAL, 1047 Groblersdal taxi Association

5) 1 x 15 (Seating)

Gazette Number: GL001 (28 Aug 2014)

7.1.) Proposed List of Routes

6)

7.1.1.1. Groblersdal (Groblersdal) (Origin), PARK CITY MAIN TAXI RANK (Johannesburg) (Destination) -BRCL010112(5201NM1000Z710179487)ROUTE 1

# FORWARD JOURNEY

FROM GROBLERSDAL TAXI RANK TO BENONI, OAKMORE, PRETORIA(BOSMAN STATION), AND PROCEED TO JOHANNESBURG PARK CITY TAXI RANK.

# ALTERNATIVE ROUTE

FROM GROBLERSDAL TAXI RANK, TO PRETORIA(BOSMAN STATION), AND PROCEED TO JOHANNESBURG PARK CITY TAXI RANK.

RETURN JOURNEY VIA THE SAME ROUTE IN REVERSE.

7.1.1.2. Groblersdal (Origin), Witbank (Destination) - BRCLP0010019(51006V8100MX10179488)ROUTE 2

FORWARD JOURNEY

FROM GROBLERSDAL TAXI RANK TO WITBANK TAXI RANK.

RETURN JOURNEY VIA THE SAME ROUTE IN REVERSE

<sup>7.1.1.)</sup> Minibus taxi-type service

7.1.1.3. Groblersdal (Origin), Kwaggafontein (Thembisile Rural) (Destination) - BRCLP909823(51006V8200UG10179489)ROUTE 10

FORWARD JOURNEY

FROM GROBLERSDAL TAXI RANK TO MATSHIDING, DENNILTON AND PROCEED TO KWAGGAFONTEIN TAXI RANK.

RETURN JOURNEY VIA THE SAME RPOUTE IN REVERSE

7.1.1.4. Groblersdal (Origin), Burgersfort (Greater Tubatse Rural) (Destination) -BRCLP10168804(51006V52093C10179491)ROUTE 11

FORWARD JOURNEY.

FROM GROBLERSDAL TAXI RANK TO STOFBERG, STEELPOORT, AND PROCEED TO BURGERSFORD TAXI RANK.

RETURN JOURNEY VIA THE SAME ROUTE IN REVERSE.

7.1.1.5. Groblersdal (Origin), Jane Furse (Makhuduthamaga Rural) (Destination) -BRCLP0050031(51006V52095E10179492)ROUTE 5

### FORWARD JOURNEY

FROM GROBLERSDAL TAXI RANK TO MOTETEMA, TAFELKOP, MONSTERLUS, JANE FURSE, VLEISBOOM, PHOKWANE, AND PROCEED TO JANE FURSE TAXI RANK.

RETURN JOURNEY VIA THE SAME ROUTE IN REVERSE

7.1.1.6. Groblersdal (Origin), Siyabuswa (Dr J S Moroka Rural) (Destination) - BRCLP099009(51006V8201MS10179493)ROUTE 9

### FORWARD JOURNEY

FROM GROBLERSDAL TAXI RANK TO MARBLE HALL AND PROCEED TO SEYABUSWA TAXI RANK.

RETURN JOURNEY VIA THE SAME ROUTE IN REVERSE.

7.1.1.7. Groblersdal (Origin), Middelburg (Middelburg - MP) (Destination) - BRCLP0020022(51006V82026810179494)ROUTE 3

FORWARD JOURNEY

FROM GROBLERSDAL TAXI RANK TO MIDDELBURG TAXI RANK.

RETURN JOURNEY VIA THE SAME ROUTE IN REVERSE.

7.1.1.8. Groblersdal (Origin), Tsimanyane (Greater Marble Hall Rural) (Destination) -BRCLP00778(51006V52097O10179500)ROUTE 7

FORWARD JOURNEY

FROM GROBLERSDAL TAXI RANK TO LEGOLANENG, TSIMANYANA, VAALBANK, MABITSI, MMOTWANENG AND PROCEED TO TSIMANYANE TAXI RANK.

ALTERNATIVE ROUTE.

FROM GROBLERSDAL TAXI RANK TO RAMOGWERANE, SERITHING, MOHLALAOTWANA AND PROCEED TO TSIMANYANE TAXI RANK.

RETURN JOURNEY VIA THE SAME ROUTE IN REVERSE.

7.1.1.9. Groblersdal (Origin), ZAAIPLAAS (Destination) - BRCLP0022440(51006V5100PH00179501)ROUTE 6

FORWARD JOURNEY

FRON GROBLERSDAL TAXI RANK TO MOTETEMA, MONSTERLUS, MAKHOPHENG, AND PROCEED TO ZAAIPLAAS TAXI RANK.

RETURN JOURNEY VIA THE SAME ROUTE IN REVERSE.

7.1.1.1 Groblersdal (Origin), Leeufontein (Greater Marble Hall Rural) (Destination) -BRCLP118184(51006V5201NT10179505)ROUTE 8

FORWARD JOURNEY

FROM GROBLERSDAL TAXI RANK TO MOGANYAKA, AND PROCEED TO LEEUFONTEIN TAXI RANK

RETURN JOURNEY VIA THE SAME ROUTE IN REVERSE

7.1.1.1 Groblersdal (Origin), Pick 'n Pay Taxi Rank (Destination) - BRCLP00400311(51006V5100PI10179512)ROUTE 4

### FORWARD JOURNEY

FROM GROBLERSDAL TAXI RANK TO LEEUWFONTEIN, APEL, LEBOWAKGOMO AND PROCEED TO POLOKWANE PICK'N PAY TAXI RANK.

RETURN JOURNEY VIA THE SAME ROUTE IN REVERSE.

SUBJECT TO THE CONDITION THAT NO PASSENGERS MAY BE LOADED AND OFF-LOADED ALONG THE ENTIRE ROUTE.

7.1.1.1 Groblersdal (Origin), Stofberg (Destination) - BRCLP1927261(51006V5100PJ00179513)ROUTE 12

# FORWARD JOURNEY

FROM GROBLERSDAL TAXI RANK TO MALEOSKOP, AND PROCEED TO STOFBERG TAXI RANK.

- 7.1.1.1 Groblersdal (Origin) mpbrc00129(81006V10039936)From Groblersdal to Stoffberg.
- 7.1.1.1 Groblersdal (Origin), Groblersdal (Destination) mpbrc00127(81006V81006V00039937) From Groblersdal to Maleoskop.
- 7.1.1.1 Groblersdal (Groblersdal) (Origin), Groblersdal (Groblersdal) (Destination) -MPBRC000241(8201NM8201NM00042101)From Groblersdal to Loskop Dam.
- 7.1.1.1 Groblersdal (Groblersdal) (Origin), Matshiding (Dr J S Moroka Rural) (Destination) -MPBRC000242(8201NM8200UO10042102)From Groblersdal to Matshiding
- 7.1.1.1 Groblersdal (Groblersdal) (Origin), Pietersburg Central (Pietersburg) (Destination) -MPBRC000243(8201NM52090G10042103)From Groblersdal to Polokwane
- 7.1.1.1 Groblersdal (Groblersdal) (Origin), Groblersdal (Groblersdal) (Destination) -MPBRC000244(8201NM8201NM00042104)From Groblersdal to Stoffberg.
- 7.1.1.1 Groblersdal (Groblersdal) (Origin), Groblersdal (Groblersdal) (Destination) -MPBRC000447(8201NM8201NM00042407)From Groblresdal to Monsterlus
- 7.2.) Current List of Routes
- 7.2.1.) Minibus taxi-type service
- 7.2.1.1. Groblersdal (Groblersdal) (Origin), Groblersdal (Groblersdal) (Destination) -MPBRC000447(8201NM8201NM00042407)From Groblresdal to Monsterlus
- 7.2.1.2. Groblersdal (Groblersdal) (Origin), Pietersburg Central (Pietersburg) (Destination) -MPBRC000243(8201NM52090G10042103)From Groblersdal to Polokwane
- 7.2.1.3. Groblersdal (Groblersdal) (Origin), Groblersdal (Groblersdal) (Destination) -MPBRC000244(8201NM8201NM00042104)From Groblersdal to Stoffberg.
- 7.2.1.4. Groblersdal (Groblersdal) (Origin), Matshiding (Dr J S Moroka Rural) (Destination) -MPBRC000242(8201NM8200UO10042102)From Groblersdal to Matshiding
- 7.2.1.5. Groblersdal (Groblersdal) (Origin), Groblersdal (Groblersdal) (Destination) -MPBRC000241(8201NM8201NM00042101)From Groblersdal to Loskop Dam.

7.2.1.6. Groblersdal (Origin), Groblersdal (Destination) - mpbrc00127(81006V81006V00039937)From Groblersdal to Maleoskop.

1) AOLPLOLB10931 2) THIFHELIMBILU PETRUS SHANDUKANN) PO BOX 749, LWAMONDO, VHEMBE, 0985

7.2.1.7. Groblersdal (Origin) - mpbrc00129(81006V10039936)From Groblersdal to Stoffberg.

2	7405125801088	
4) not availal 6)	ble New OL	5) 1 x 22 (Seating) Gazette Number: GL001 (28 Aug 2014)
7.1.) Propos 7.1.1.) Scho	ed List of Routes lar Transport	
	mondo (Thohoyandou Rural) (Origin), Lwamondo 5208LT5208LT00205154)ROUTE 01 - SCHOLAR	(Thohoyandou Rural) (Destination) - SHANDUKANI
SIB		AMONDO TO DIFFERENT SCHOOLS IN THOHOYANDOU AND THOHOYANDOU TECHNICAL HIGH SCHOOL,PROGRESIVE OL AND MBILWI SECONDARY SCHOOL.
ROL	JTE 02 - ORGANISED	
ANY PICI ONL ATT	PLACE WITHIN THE REPUBLIC OF SOUTH AF (ED,SUBJECT TO THE CONDITION THAT THE Y BE CONVEYED IF THEY TAKE FOWARD ANI	Y POINT WITHIN THULAMELA MUNICIPALITY IN VHEMBE TO RICA AND RETURN TO WHERE THE PARTY WAS CONVEYANCE OF SUCH GROUP OF PASSENGERS SHALL D RETURN JOURNEY WITH SOLE MUTUAL PURPOSE OF SPORTS-WEDDING-CHURCHES-FUNERALS-MEETING INTERTAINMENT RECREATION.
4	B10931 2) Mokgotlane Tshepo Manyaka 8406195553087 54679 Replacement of Vehicle	<ul> <li>3) P.O. Box 183, SEKHUKHUNE, SEKHUKHUNE, 1124 Jane Furse Middelburg Witbank Secunda T.A.</li> <li>5) 1 x 22 (Seating) Gazette Number: GL001 (28 Aug 2014)</li> </ul>
7.1.) Propose	ed List of Routes us taxi-type service	
	Furse (Makhuduthamaga Rural) (Origin), Middell 510001(52095E82026810048903)ROUTE ONE	ourg (Middelburg - MP) (Destination) -
VIA, PAF GAL MAN VAN	MOKWETE, RIVERSIDE, GA-MOLOI, GLE-COV K, VLEISCHBOOM, MPHUDULLE, MOSTERLUS ELEMPAAS, VAN RIEBECK, REX STREET, N4, IDLA POWER, KING ROSE, SECUNDA TAXI RA	PROVINCE LIMPOPO TO SECUNDA, WITBANK, MIDDLEBURG VIE HOSPITAL, MOCHADI, PHOKWANE, NEBO, MASERUMULA 6, MATHULASTENE, SEHLAKWANE, ZAAIPLAAS, SOFBURG, MIDDLEBURG, MINE, DUVHA, VAN DYK DRIFT, GRIEL POWER, NK, VIA LIGTEN, PLAAS, MAIN STREET, MIDDLEBURG TAXI, PLAAS, BLACK HILL, FIRST STREET BETTY STREET, REET AND PROCEED TO MIDDLEBURG TAXI.
RET	URN JOURNEY: VIA THE SAME ROUTE REVER	RSE
OFF PAS		
6 4) LLPLOLB2 6)	B10932 2) NAKAMPE PETER RAMAHOLA 7712125994080 20853 Amendment of Route ed List of Routes	<ul> <li>3) P.O BOX 1407, GA-KGAPANE, MOPANI, 0838 Bolobedu United Taxi Association</li> <li>5) 1 x 14 (Seating)</li> <li>Gazette Number: GL001 (28 Aug 2014)</li> </ul>
	us taxi-type service	
	sekgopo (Greater Letaba Rural) (Origin), MODJAE 947100(520AM3520B7X00176915)Route 8	UJISKLOOF (Duiwelskloof) (Destination) -
		42

# Sekgopo to Modjadji

## Forward Journey

From Sekgop Headkraal Taxi Rank, to Modjadji Taxi Rank using:Phaphathi Supermarket,Sekgopo,Mountain,Malatjie Garage,Raphete Supermarket,Seale Shopping Center,Fraizen Farm,Soekmekaar Cross,Mooketsi ZZ2 Market,Braanboontjies,Modjadji Cross,Modikoni,Leeudraai,Mooiplaas,Ga-Kgapane Taxi Rank,Chicken Farm,Charles Marble Street,Botha Street,Modjadji Town Area,Hospital and proceed to Modjadjijskloof Taxi Rank.

Return journey via the same route in reverse

Subject to the condition that Passengers be Loaded and Off-Loaded along the route on the Forward and Return Journey.

7.1.1.2. Shayameriri (Greater Letaba Rural) (Origin), Tzaneen (Destination) - brclp01230(5208XA5100L710176709)Route 1

Shayamoriri to Tzaneen

Forward Journey

From Shayamoriri Taxi Rank District Mopani to Tzaneen Pick 'n Pay Taxi Rank,Mopani District using the following:Mpepule,Jokong,Sekhiming, Kuranta,18 Pietson,17 Seapole,Mohokone

Mokwakwaila, Senopela, Polaseng, Mothobekgi, Mabulana, Kgotlabotse, Iketleng, Seshokolo, Madumane, Matswi, Madumelen g, Sehlakong, Mohlakamosom, Madibeng, Shotong, Motsinoni, Mamphakgathi, Kgapane Taxi Rank,

Moooiplaas,Leeudraai,Modikong,Modjadji Cross,chicken Farm,Charles Marble Street,Modjadjiskloof Taxi Rank, Menshie Store,Hospital,Van

Niekerk(Mokgoba), mmoleni, Westfalia, Polotsi, Greshoek, Taung, Merensky, Middlekop, Dinosing, BDF, Danie Joubert Street.

### Alternative Route

From Kgapane Taxi Rank, Dinoko Garage, Modjadji

College, Rapitsi, Mamphakgathi, Triangle, Makaba, Khetoni, Sepotlone, Modjadjiskloof Cross, Selokwe River, Deerpark road, Tzaneen road, Phalaborwa road, Danie Joubert Street, Agatha street, Maanorvlei, Fairview Lodge, Tzaneen Pick 'n Pay Taxi Rank.

Return Journey via the same route in reverse.

# 7.2.) Current List of Routes

- 7.2.1.) Minibus taxi-type service
- 7.2.1.1. Mokwakwaila (Greater Letaba Rural) (Origin), Ga-Kgapane (Duiwelskloof) (Destination) -Brclp09004(5209W95208Q800048911)ROUTE 4

FORWARD JOURNEY

FROM MOKWAKWAILA TAXI RANK MOPANI DISTRICT TO GA-KGAPANE TAXI RANK MOPANI DISTRICT USING THE FOLLOWING ROUTE: MOLOTOTSI, POSENG, POSENG, MOTHOBHEKI, MABULANE, GOTLABOTSE, BOSHAKA, MAHLAKONG, BODUPE, MAMPHAKGATI, GA-RAPITSI, MODJDJI COLLEGE, GA0KGAPANE HOSPITAL TURN RIGHT INTO DINOKO GARAGE ENTER GA-KGAPANE TAXI RANK.

RETURN JOURNEY VIA THE SAME ROUTE IN REVERSE.

SUBJECT TO THE CONDITIONS THAT PASSENGERS MAY BE LOADED AND OFFLOADED ALONG THE ENTIRE ROUTE.

7.2.1.2. Duiwelskloof (Duiwelskloof) (Origin), Tzaneen (Destination) - Brclp09007(52099L5100L710048914)ROUTE 7

#### FORWARD JOURNEY

FROM DUIWELSKLOOF TAXI RANK MOPANI DISTRICT TO TZANEEN PICK 'N PAY TAXI RANK MOPANI DISTRICT USING THE FOLLOWING ROUTES: CHARLES MARBLY TURN LEFT WITH BOTHA STREET, MUNSH'S STORE, VAN NIEKERK, MMOLENI, WEST PHALIA, POLITSI, TAUNG, MERENSKY, DINOSHING, BDF, TURN LEFT TO TOATAL GARAGE, TURN RIGHT DANIE JOUBERT STREET, TURN LEFT AGATHA STREET, RIGHT TO TZANEEN PICK 'N PAY.

RETURN JOURNEY VIA THE SAME ROUTE IN REVERSE.

SUBJECT TO THE CONDITIONS THAT PASSENGERS MAY BE LOADED AND OFFLOADED ALONG THE ENTIRE ROUTE.

3) P.O BOX 1407, GA-KGAPANE, MOPANI, 0838

Bolobedu United Taxi Association

Gazette Number: GL001 (28 Aug 2014)

5) 1 x 15 (Seating)

# 1) AOLPLOLB10932 2) NAKAMPE PETER RAMAHOLA 8 7712125994080

4) LLPLOLB24357 Amendment of Route

6)

7.1.) Proposed List of Routes

7.1.1.) Minibus taxi-type service

7.1.1.1. Block Five (Duiwelskloof) (Origin), Tzaneen (Destination) - brclp09182(520B7S5100L710176872)Route 4

Block Five to Tzaneen

# Forward Journey

From Block Five Taxi Rank to Tzaneen Pick 'n Pay Taxi Rank using;Block 6,Block 7,Morapalala,Madumane,Seshokholo,Mothomeng,Botludi,Morutjie,Sethone,Relela,Moleketla,Motupa,Kobjana,Deerpark, Kowokwe,Mieliekloof,Ending Farm Ton Farm,Naartjie and Turn right to Phalaborwa road,turn left into Agatha street,proceed to Tzaneen Pick 'n Pay Taxi Rank

# Alternative Route

Moruji,Mohlakong,Leretjeng,Bokhuta,Fobeng,Thapane,Ngwanetsi River,Deerpark Road,Modjadji headkraal,Sethone,Relela,Moleketla,Motupa,Marirone,Kobjana,Khetoni,Deerpark,Kowekwe,Mieliekloof,Edinton Farm,Nartjie,Phalaborwa Road,Danie Joubert Street,Agatha Street,Maanorvlei,Fairview Lodge and proceed to Tzaneen Pick 'n Pay Taxi Rank.

Return Journey via the the same route in reverse

Subject to the condition that Passengers be loaded and Offloaded along the Route on both forward and return Journey.

7.1.1.2. Shayameriri (Greater Letaba Rural) (Origin), Tzaneen (Destination) - brclp01230(5208XA5100L710176709)Route 1

# Shayamoriri to Tzaneen

# Forward Journey

From Shayamoriri Taxi Rank District Mopani to Tzaneen Pick 'n Pay Taxi Rank,Mopani District using the following:Mpepule,Jokong,Sekhiming, Kuranta,18 Pietson,17 Seapole,Mohokone

Mokwakwaila, Senopela, Polaseng, Mothobekgi, Mabulana, Kgotlabotse, Iketleng, Seshokolo, Madumane, Matswi, Madumelen g, Sehlakong, Mohlakamosom, Madibeng, Shotong, Motsinoni, Mamphakgathi, Kgapane Taxi Rank, Moooiplaas, Leeudraai, Modikong, Modjadji Cross, chicken Farm, Charles Marble Street, Modjadjiskloof Taxi Rank, Menshie

Store, Hospital, Van

Niekerk(Mokgoba),mmoleni,Westfalia,Polotsi,Greshoek,Taung,Merensky,Middlekop,Dinosing,BDF,Danie Joubert Street.

# Alternative Route

From Kgapane Taxi Rank, Dinoko Garage, Modjadji

College, Rapitsi, Mamphakgathi, Triangle, Makaba, Khetoni, Sepotlone, Modjadjiskloof Cross, Selokwe River, Deerpark road, Tzaneen road, Phalaborwa road, Danie Joubert Street, Agatha street, Maanorvlei, Fairview Lodge, Tzaneen Pick 'n Pay Taxi Rank.

Return Journey via the same route in reverse.

# 7.2.) Current List of Routes

# 7.2.1.) Minibus taxi-type service

7.2.1.1. Mokwakwaila (Greater Letaba Rural) (Origin), Ga-Kgapane (Duiwelskloof) (Destination) -Brclp09004(5209W95208Q800048911)ROUTE 4

# FORWARD JOURNEY

FROM MOKWAKWAILA TAXI RANK MOPANI DISTRICT TO GA-KGAPANE TAXI RANK MOPANI DISTRICT USING THE FOLLOWING ROUTE: MOLOTOTSI, POSENG, POSENG, MOTHOBHEKI, MABULANE, GOTLABOTSE, BOSHAKA, MAHLAKONG, BODUPE, MAMPHAKGATI, GA-RAPITSI, MODJDJI COLLEGE, GA0KGAPANE HOSPITAL TURN RIGHT INTO DINOKO GARAGE ENTER GA-KGAPANE TAXI RANK. RETURN JOURNEY VIA THE SAME ROUTE IN REVERSE.

SUBJECT TO THE CONDITIONS THAT PASSENGERS MAY BE LOADED AND OFFLOADED ALONG THE ENTIRE ROUTE.

7.2.1.2. Ga-Kgapane (Duiwelskloof) (Origin), Tzaneen (Destination) - Brclp090022(5208Q85100L710048927)ROUTE 21

FORWARD JOURNEY

FROM GA-KGAPANE TAXI RANK MOPANI DISTRICT TO TZANEEN PICK 'N PAY MOPANI DISTRICT, USING THE FOLLOWING ROUTES: LOADING AND OFFLOADING ; TURN LEFT LEFT AT DINOKO GARAGE, MODJADJI COLLEGE, GA RAPITSI, MAMPAKGATI, TRIANGLE, SEPOTLONE, DUIWELSKLOOF CROSS, SELOKWE RIVER, TURN LEFT TO JOIN MOTUPA TZANEEN ROAD, TURN RIGHT INTO PHALABORWA ROAD TURN LEFT AT DANIE JOUBERT STREET, TURN LEFT INTO AGATHA STREET, THEN TURN RIGHT INTO DINOKO GARAGE PROCEED TO GA-KGAPANE TAXI RANK.

RETURN JOURNEY VIA THE SAME ROUTE IN REVERSE.

SUBJECT TO THE CONDITIONS THAT PASSENGERS MAY BE LOADED AND OFFLOADED ALONG THE ENTIRE ROUTE.

1) AOLPLOLB10933 2	2) DAVID PAUL SIPHO SEALE 5811055879089	3) P.O BOX 156, N	MOOKETSI, MOPANI, 0825
<ol> <li>4) not available</li> <li>6)</li> </ol>	New OL	5) 1 x 22 (Seating) Gazette Number:	GL001 (28 Aug 2014)

7.1.) Proposed List of Routes

7.1.1.) Charter service

7.1.1.1. Ga-sekgopo (Greater Letaba Rural) (Origin), Ga-sekgopo (Greater Letaba Rural) (Destination) -TR21(520AM3520AM300205215)CONVEYANCE OF CHARTER SERVICE

FROM GA-SEKGOPO IN MOPANI DISTRICT WITHIN LIMPOPO PROVINCE TO ALL PLACES OF INTEREST OF THE CONVEYED GROUP/INDIVIDUALS, AS LONG AS IT IS WITHIN THE BOUNDARIES OF THE REPUBLIC OF SOUTH AFRICA AND RETURN BACK TO GA-SEKGOPO, SUBJECT TO THE CONDITION THAT THE CONVEYANCE OF SUCH A GROUP OF PASSENGERS SHALL ONLY BE CONVEYED PROVIDED THE SAME PARTY UNDERTAKES THE FORWARD JOURNEY AND RETURN JOURNEY AS A UNIT WITH THE SOLE MUTUAL PURPOSE OF ATTENDING ONE OR MORE OF THE FOLLOWING: WEDDINGS, FUNERALS, CHURCH SERVICES, EDUCATIONAL TOURS, UNION GATHERINGS/MEETINGS, SPORTS ACTIVITIES & RECREATIONAL FACILITIES OR ANY OTHER ORGANISED EVENT.

<sup>1)</sup> AOLPLOLB10933 2) NDITSHENI MUFAMADI 054/354/NPO 3) PO BOX 17, MAKUYA, VHEMBE, 0973 5 4) not available New OL 5) 1 x 14 (Seating) Gazette Number: GL001 (28 Aug 2014) 6) 7.1.) Proposed List of Routes 7.1.1.) Organised group 7.1.1.1. Vhurivhuri (NP343 Rural) (Origin), Vhurivhuri (NP343 Rural) (Destination) - KHAVHAMBE HBC(5209EM5209EM00205231)ROUTE ORGANISED CONVEYANCE OF NON PROFIT ORGANISED HOME BASED CARE GROUP FROM MAKUYA VHURIVHURI TO ANY PLACE WITHIN SOUTH AFRICA ATTENDING MEETINGS, CAMPAIGNS, COURSES AND OTHER RELATED MATTERS. 1) AOLPLOLB10933 2) BONGANI MICHAEL MLANGENI 3) P.O. BOX 187, NORTHAM, WATERBERG, 0360 8106285356082 NORTHAM TAXI ASSOCIATION 8 4) LLPLOLB14148 Amendment of Route 5) 1 x 13 (Seating) Gazette Number: GL001 (28 Aug 2014) 6)

<sup>7.1.)</sup> Proposed List of Routes

- 7.1.1.) Minibus taxi-type service
- 7.1.1.1. Northam (Thabazimbi Rural) (Origin), PARK CITY MAIN TAXI RANK (Johannesburg) (Destination) -BRCLP767620(5201J81000Z710200028)ROUTE 9

FORWARD JOURNEY

FROM NORTHARM/PRETORIA/JOHANNESBURG

FROM NORTHAM TAXI RANK TURN RIGHT ALONG BOTHA STREET AND TURN RIGHT TO BRITS/NORTHAM ROAD, PROCEED TO CROCODILE RIVER, JOIN R511 PROCEED TO BRITS TAXI RANK OFF-LOADING/LOADING,PROCEED WITH R511 JOIN R514 TO HERCULES,PROCEED TO BOSMAN TAXI RANK OFF-LOADING AND LOADING,TURN TO CHURCH STREET PASS ATTREDGEVILLE AND PROCEED UNTIL R511 PROCEED ON R511 TO DIEPSLOOT TURN LEFT AND PROCEED TO MIDRAND ROAD PROCEED ON AND TURN RIGHT TO N1,TURN LEFT TO M31 JOE SLOVO ROAD, TURN RIGHT INTO LOUIS BOTHA AVENUE, TURN LEFT INTO CLAIM STREET, TURN RIGHT INTO NOORD STREET, OFF-LOADING AND LOADING.

RETURN JOURNEY VIA THE SAME ROUTE IN REVERSE.

SUJECT TO THE CONDITION THAT PASSENGERS BE OFF-LOADED AND LOADED AT BOSMAN ONLY ON THE RETURN JOURNEY.

ALTERNATIVE ROUTE TURN LEFT FROM N1 TO R511 HARTEBEESPOORTDAM PROCEED TO SCHOEMANVILLE PROCEED WITH R511 TO NORTHAM.

7.1.1.2. Northam (Thabazimbi Rural) (Origin), Dichaba (Thabazimbi) (Destination) -Brclp11107(5201J8520AMB00049001)ROUTE 8

FORWARD JOURNEY

FROM NORTHAM TAXI RANK, DISTRICT WATERBERG TO DICHABA VIA: JOIN R510 ROAD, SMATCHBLOCK PLATINUM MINE, TURNLEFT AND LEFT AGAIN UNTIL MLANTJE HOSTEL, RETHABILE VILLAGE AND TO DICHABA.

RETURN JOURNEY: VIA THE SAME ROUTE IN REVERSE

7.1.1.3. Northam (Thabazimbi Rural) (Origin), Timela (Thabazimbi) (Destination) - Brclp11104(5201J8520AM900048998)ROUTE 5

FORWARD JOURNEY

FROM NORTHAM TAXI RANK, DISTRICT WATERBERG TO TIMELA MINE TAXI RANK VIA: R510 ROAD NORTH TO TIMELA MINE TAXI RANK.

RETURN JOURNEY: VIA THE SAME ROUTE IN REVERSE

7.1.1.4. Northam (Thabazimbi Rural) (Origin), Northarm Platinum Mine (Thabazimbi) (Destination) -Brclp11105(5201J8520AMJ00048999)ROUTE 6

FORWARD JOURNEY

FROM NORTHAM TAXI RANK, DISTRICT WATERBERG TO NORTHAM PLATINUM MINE VIA: JOIN R510 ROAD, PROCEED AND TURN RIGHT AND LEFT TO THE HOSTEL AND TO THE TAXI RANK.

RETURN JOURNEY: VIA THE SAME ROUTE IN REVERSE

7.1.1.5. Northam (Thabazimbi Rural) (Origin), Schilpadnest (Thabazimbi) (Destination) -Brclp11106(5201J8520AMA00049000)ROUTE 7

FORWARD JOURNEY

FROM NORTHAM TAXI RANK, DISTRICT WATERBERG TO SCHILPADNEST VIA: JOIN R510 ROAD TO NORTH PASS CHROMITE, TURN RIGHT AND PROCEED TO SCHILPADNEST.

RETURN JOURNEY: VIA THE SAME ROUTE IN REVERSE

7.1.1.6. Northam (Thabazimbi Rural) (Origin), Rustenburg (Rustenburg) (Destination) -

Brclp11111(5201J86204YI10048935)FORWARD JOURNEY

ROUTE 1

FROM NORTHAM TAXI RANK, DISTRICT WATERBERG TO RUSTENBURG (NORTH WEST PROVINCE) VIA: JOIN R510 ROAD TO RUSTENBURG TAXI RANK.

RETURN JOURNEY: VIA THE SAME ROUTE IN REVERSE

7.1.1.7. Northam (Thabazimbi Rural) (Origin), Dikweipi (Mankwe-Madikwe Rural) (Destination) -Brclp11101(5201J862012P10048992)ROUTE 2

FORWARD JOURNEY

FROM NORTHAM TAXI RANK, DISTRICT WATERBERG TO DIKWEIPI VIA: R510 ROAD, CROSS RAILWAY LINE, SANDFONTEIN, WELGEVAL, LEROME TO DIKWEIPI .

RETURN JOURNEY : VIA THE SAME ROUTE IN REVERSE

7.1.1.8. Northam (Thabazimbi Rural) (Origin), Sefikile (Mankwe-Madikwe Rural) (Destination) -Brclp11102(5201J86201J610048993)ROUTE 3

# FORWARD JOURNEY

FROM NORTHAM TAXI RANK, DISTRICT WATERBERG TO SEFIKLE TAXI RANK VIA: JOIN R510 ROAD, TURN RIGHT AND ENTER SEFIKILE TAXI RANK

RETURN JOURNEY: VIA THE SAME ROUTE IN REVERSE

7.1.1.9. Northam (Thabazimbi Rural) (Origin), Ramokokastad (Mankwe-Madikwe Rural) (Destination) -Brclp11103(5201J86201JD10048994) ROUTE 4

# FORWARD JOURNEY

FROM NORTHAM TAXI RANK, DISTRICT WATERBERG TO RAMOKOKA STAD VIA: JOIN ROAD TO BRITZ, RAMOKOKA/ PHADI, TURN RIGHT, PROCEED TO MOGORONG VILLAGE, JOIN PHADI ROAD, TURN RIGHT TO ROMOKOKA STAD. RETURN JOURNEY: VIA THE SAME ROUTE IN REVERSE

- 7.2.) Current List of Routes
- 7.2.1.) Minibus taxi-type service
- 7.2.1.1. Northam (Thabazimbi Rural) (Origin), Rustenburg (Rustenburg) (Destination) -Brclp11111(5201J86204YI10048935)FORWARD JOURNEY

# **ROUTE 1**

FROM NORTHAM TAXI RANK, DISTRICT WATERBERG TO RUSTENBURG (NORTH WEST PROVINCE) VIA: JOIN R510 ROAD TO RUSTENBURG TAXI RANK.

RETURN JOURNEY: VIA THE SAME ROUTE IN REVERSE

7.2.1.2. Northam (Thabazimbi Rural) (Origin), Schilpadnest (Thabazimbi) (Destination) -Brclp11106(5201J8520AMA00049000)ROUTE 7

FORWARD JOURNEY

FROM NORTHAM TAXI RANK, DISTRICT WATERBERG TO SCHILPADNEST VIA: JOIN R510 ROAD TO NORTH PASS CHROMITE, TURN RIGHT AND PROCEED TO SCHILPADNEST.

7.2.1.3. Northam (Thabazimbi Rural) (Origin), Dikweipi (Mankwe-Madikwe Rural) (Destination) -Brclp11101(5201J862012P10048992)ROUTE 2

FORWARD JOURNEY

FROM NORTHAM TAXI RANK, DISTRICT WATERBERG TO DIKWEIPI VIA: R510 ROAD, CROSS RAILWAY LINE, SANDFONTEIN, WELGEVAL, LEROME TO DIKWEIPI .

RETURN JOURNEY : VIA THE SAME ROUTE IN REVERSE

7.2.1.4. Northam (Thabazimbi Rural) (Origin), Sefikile (Mankwe-Madikwe Rural) (Destination) -Brclp11102(5201J86201J610048993)ROUTE 3

FORWARD JOURNEY

FROM NORTHAM TAXI RANK, DISTRICT WATERBERG TO SEFIKLE TAXI RANK VIA: JOIN R510 ROAD, TURN RIGHT AND ENTER SEFIKILE TAXI RANK

RETURN JOURNEY: VIA THE SAME ROUTE IN REVERSE

7.2.1.5. Northam (Thabazimbi Rural) (Origin), Ramokokastad (Mankwe-Madikwe Rural) (Destination) -Brclp11103(5201J86201JD10048994) ROUTE 4

FORWARD JOURNEY

FROM NORTHAM TAXI RANK, DISTRICT WATERBERG TO RAMOKOKA STAD VIA: JOIN ROAD TO BRITZ, RAMOKOKA/ PHADI, TURN RIGHT, PROCEED TO MOGORONG VILLAGE, JOIN PHADI ROAD, TURN RIGHT TO ROMOKOKA STAD. RETURN JOURNEY: VIA THE SAME ROUTE IN REVERSE

7.2.1.6. Northam (Thabazimbi Rural) (Origin), Timela (Thabazimbi) (Destination) - Brclp11104(5201J8520AM900048998)ROUTE 5

FORWARD JOURNEY

FROM NORTHAM TAXI RANK, DISTRICT WATERBERG TO TIMELA MINE TAXI RANK VIA: R510 ROAD NORTH TO TIMELA MINE TAXI RANK.

RETURN JOURNEY: VIA THE SAME ROUTE IN REVERSE

7.2.1.7. Northam (Thabazimbi Rural) (Origin), Dichaba (Thabazimbi) (Destination) -Brclp11107(5201J8520AMB00049001)ROUTE 8

FORWARD JOURNEY

FROM NORTHAM TAXI RANK, DISTRICT WATERBERG TO DICHABA VIA: JOIN R510 ROAD, SMATCHBLOCK PLATINUM MINE, TURNLEFT AND LEFT AGAIN UNTIL MLANTJE HOSTEL, RETHABILE VILLAGE AND TO DICHABA.

RETURN JOURNEY: VIA THE SAME ROUTE IN REVERSE

7.2.1.8. Northam (Thabazimbi Rural) (Origin), Northarm Platinum Mine (Thabazimbi) (Destination) -Brclp11105(5201J8520AMJ00048999)ROUTE 6

FORWARD JOURNEY

FROM NORTHAM TAXI RANK, DISTRICT WATERBERG TO NORTHAM PLATINUM MINE VIA: JOIN R510 ROAD, PROCEED AND TURN RIGHT AND LEFT TO THE HOSTEL AND TO THE TAXI RANK.

RETURN JOURNEY: VIA THE SAME ROUTE IN REVERSE

1) AOLPLOLB109342) TAKALANI ANDERSON MBAMBALE3) PO BOX 1885, SIBASA, VHEMBE, 0970172020463520895) 1 x 40 (Seating)

6)

7.1.) Proposed List of Routes

- 7.1.1.) Scholar Transport
- 7.1.1.1. Malavuwe (Thohayandou) (Origin), Malavuwe (Thohayandou) (Destination) MBAMBALE TD(5209GS5209GS00205234)ROUTE -01

SCHOLAR

CONVEYANCE OF SCHOLARS FROM MALAVUWE TO THOHOYANDOU VIA MANGOMANE,NWELI,TSHAMUTILIKWA,MBAHE,TSHITANINI,DZINGAHE,TSHIVHULANI,MAKWARELA,SIBASA,UNI VEN,THOHOYANDOU BLOCK G AND F LEADING TO TSHIKEVHA AND RETURN USING THE SAME ROUTE.

Gazette Number: GL001 (28 Aug 2014)

3) P O BOX 1051, GROBLERSDAL, GROBLERSDAL,

0470 Groblersdal taxi Association

Gazette Number: GL001 (28 Aug 2014)

ROUTE -02

ORGANISED

CONVEYANCE OF ORGANISED GROUP FROM ANY POINT WITHIN THULAMELA MUNICIPALITY IN VHEMBE TO PLACES WITHIN THE REPUBLIC OF SOUTH AFRICA AND RETURN TO WHERE THE PARTY WAS PICKED,SUBJECT TO CONDITION THAT THE CONVEYANCE OF SUCH GROUP OF PASSENGERS SHALL ONLY BE CONVEYED IF THEY UNDERTAKE FOWARD AND RETURN JOURNEY WITH SOLE MUTUAL PURPOSE OF ATTENDING ONE OR MORE OF THE FOLLOWING:FUNERALS,SPORS, MEETINGS,RELIGION, EDUCATION AND SCHOOL TRIPS,PICNIC OR ANY OTHER SIMILAR KIND OF ORGANISED GROUP OF INTERTAINMENT.

5) 1 x 21 (Seating)

1) AOLPLOLB10934 2) Essau MABENA 6204175438086

- 2
- 4) LMPPB17103 Amendment of Route
- 6)

# 7.1.) Proposed List of Routes

- 7.1.1.) Minibus taxi-type service
- 7.1.1.1. Groblersdal (Groblersdal) (Origin), PARK CITY MAIN TAXI RANK (Johannesburg) (Destination) -BRCL010112(5201NM1000Z710179487)ROUTE 1

# FORWARD JOURNEY

FROM GROBLERSDAL TAXI RANK TO BENONI, OAKMORE, PRETORIA(BOSMAN STATION), AND PROCEED TO JOHANNESBURG PARK CITY TAXI RANK.

ALTERNATIVE ROUTE

FROM GROBLERSDAL TAXI RANK, TO PRETORIA(BOSMAN STATION), AND PROCEED TO JOHANNESBURG PARK CITY TAXI RANK.

RETURN JOURNEY VIA THE SAME ROUTE IN REVERSE.

7.1.1.2. Groblersdal (Origin), Witbank (Destination) - BRCLP0010019(51006V8100MX10179488)ROUTE 2

FORWARD JOURNEY

FROM GROBLERSDAL TAXI RANK TO WITBANK TAXI RANK.

RETURN JOURNEY VIA THE SAME ROUTE IN REVERSE

7.1.1.3. Groblersdal (Origin), Kwaggafontein (Thembisile Rural) (Destination) - BRCLP909823(51006V8200UG10179489)ROUTE 10

FORWARD JOURNEY

FROM GROBLERSDAL TAXI RANK TO MATSHIDING, DENNILTON AND PROCEED TO KWAGGAFONTEIN TAXI RANK.

RETURN JOURNEY VIA THE SAME RPOUTE IN REVERSE

7.1.1.4. Groblersdal (Origin), Burgersfort (Greater Tubatse Rural) (Destination) -BRCLP10168804(51006V52093C10179491)ROUTE 11 FORWARD JOURNEY.

FROM GROBLERSDAL TAXI RANK TO STOFBERG, STEELPOORT, AND PROCEED TO BURGERSFORD TAXI RANK.

RETURN JOURNEY VIA THE SAME ROUTE IN REVERSE.

7.1.1.5. Groblersdal (Origin), Jane Furse (Makhuduthamaga Rural) (Destination) -BRCLP0050031(51006V52095E10179492)ROUTE 5

FORWARD JOURNEY

FROM GROBLERSDAL TAXI RANK TO MOTETEMA, TAFELKOP, MONSTERLUS, JANE FURSE, VLEISBOOM, PHOKWANE, AND PROCEED TO JANE FURSE TAXI RANK.

RETURN JOURNEY VIA THE SAME ROUTE IN REVERSE

7.1.1.6. Groblersdal (Origin), Siyabuswa (Dr J S Moroka Rural) (Destination) - BRCLP099009(51006V8201MS10179493)ROUTE 9

FORWARD JOURNEY

FROM GROBLERSDAL TAXI RANK TO MARBLE HALL AND PROCEED TO SEYABUSWA TAXI RANK.

RETURN JOURNEY VIA THE SAME ROUTE IN REVERSE.

7.1.1.7. Groblersdal (Origin), Middelburg (Middelburg - MP) (Destination) - BRCLP0020022(51006V82026810179494)ROUTE 3

FORWARD JOURNEY

FROM GROBLERSDAL TAXI RANK TO MIDDELBURG TAXI RANK.

RETURN JOURNEY VIA THE SAME ROUTE IN REVERSE.

7.1.1.8. Groblersdal (Origin), Tsimanyane (Greater Marble Hall Rural) (Destination) -BRCLP00778(51006V52097O10179500)ROUTE 7

FORWARD JOURNEY

FROM GROBLERSDAL TAXI RANK TO LEGOLANENG, TSIMANYANA, VAALBANK, MABITSI, MMOTWANENG AND PROCEED TO TSIMANYANE TAXI RANK.

ALTERNATIVE ROUTE.

FROM GROBLERSDAL TAXI RANK TO RAMOGWERANE, SERITHING, MOHLALAOTWANA AND PROCEED TO TSIMANYANE TAXI RANK.

RETURN JOURNEY VIA THE SAME ROUTE IN REVERSE.

7.1.1.9. Groblersdal (Origin), ZAAIPLAAS (Destination) - BRCLP0022440(51006V5100PH00179501)ROUTE 6

FORWARD JOURNEY

FRON GROBLERSDAL TAXI RANK TO MOTETEMA, MONSTERLUS, MAKHOPHENG, AND PROCEED TO ZAAIPLAAS TAXI RANK.

RETURN JOURNEY VIA THE SAME ROUTE IN REVERSE.

7.1.1.1 Groblersdal (Origin), Leeufontein (Greater Marble Hall Rural) (Destination) -BRCLP118184(51006V5201NT10179505)ROUTE 8

FORWARD JOURNEY

FROM GROBLERSDAL TAXI RANK TO MOGANYAKA, AND PROCEED TO LEEUFONTEIN TAXI RANK

RETURN JOURNEY VIA THE SAME ROUTE IN REVERSE

7.1.1.1 Groblersdal (Origin), Pick 'n Pay Taxi Rank (Destination) - BRCLP00400311(51006V5100PI10179512)ROUTE 4 FORWARD JOURNEY

50

FROM GROBLERSDAL TAXI RANK TO LEEUWFONTEIN, APEL, LEBOWAKGOMO AND PROCEED TO POLOKWANE PICK'N PAY TAXI RANK.

RETURN JOURNEY VIA THE SAME ROUTE IN REVERSE.

SUBJECT TO THE CONDITION THAT NO PASSENGERS MAY BE LOADED AND OFF-LOADED ALONG THE ENTIRE ROUTE.

7.1.1.1 Groblersdal (Origin), Stofberg (Destination) - BRCLP1927261(51006V5100PJ00179513)ROUTE 12

FORWARD JOURNEY

FROM GROBLERSDAL TAXI RANK TO MALEOSKOP, AND PROCEED TO STOFBERG TAXI RANK.

RETURN JOURNEY VIA THE SAME ROUTE IN REVERSE.

- 7.1.1.1 Groblersdal (Origin) mpbrc00129(81006V10039936)From Groblersdal to Stoffberg.
- 7.1.1.1 Groblersdal (Origin), Groblersdal (Destination) mpbrc00127(81006V81006V00039937) From Groblersdal to Maleoskop.
- 7.1.1.1 Groblersdal (Groblersdal) (Origin), Groblersdal (Groblersdal) (Destination) -MPBRC000241(8201NM8201NM00042101)From Groblersdal to Loskop Dam.
- 7.1.1.1 Groblersdal (Groblersdal) (Origin), Matshiding (Dr J S Moroka Rural) (Destination) -MPBRC000242(8201NM8200UO10042102)From Groblersdal to Matshiding
- 7.1.1.1 Groblersdal (Groblersdal) (Origin), Pietersburg Central (Pietersburg) (Destination) -MPBRC000243(8201NM52090G10042103)From Groblersdal to Polokwane
- 7.1.1.1 Groblersdal (Groblersdal) (Origin), Groblersdal (Groblersdal) (Destination) -MPBRC000244(8201NM8201NM00042104)From Groblersdal to Stoffberg.
- 7.1.1.1 Groblersdal (Groblersdal) (Origin), Groblersdal (Groblersdal) (Destination) -MPBRC000447(8201NM8201NM00042407)From Groblresdal to Monsterlus
- 7.2.) Current List of Routes
- 7.2.1.) Minibus taxi-type service
- 7.2.1.1. Groblersdal (Origin) mpbrc00129(81006V10039936)From Groblersdal to Stoffberg.
- 7.2.1.2. Groblersdal (Origin), Groblersdal (Destination) mpbrc00127(81006V81006V00039937)From Groblersdal to Maleoskop.
- 7.2.1.3. Groblersdal (Groblersdal) (Origin), Groblersdal (Groblersdal) (Destination) -MPBRC000241(8201NM8201NM00042101)From Groblersdal to Loskop Dam.
- 7.2.1.4. Groblersdal (Groblersdal) (Origin), Matshiding (Dr J S Moroka Rural) (Destination) -MPBRC000242(8201NM8200UO10042102)From Groblersdal to Matshiding
- 7.2.1.5. Groblersdal (Groblersdal) (Origin), Pietersburg Central (Pietersburg) (Destination) -MPBRC000243(8201NM52090G10042103)From Groblersdal to Polokwane
- 7.2.1.6. Groblersdal (Groblersdal) (Origin), Groblersdal (Groblersdal) (Destination) -MPBRC000244(8201NM8201NM00042104)From Groblersdal to Stoffberg.
- 7.2.1.7. Groblersdal (Groblersdal) (Origin), Groblersdal (Groblersdal) (Destination) -MPBRC000447(8201NM8201NM00042407)From Groblresdal to Monsterlus

1) AOLPLOLB10934	2) LEKEDI SOLOMON SHAI 5107245350	085 P O Box 1400, S	Shiluvane, MOPANI, 0873 Greater
3		Tzaneen Taxi A	ssociation
4) LLPLOLB8642	Amendment of Route	5) 1 x 13 (Seating)	
6)		Gazette Number:	GL001 (28 Aug 2014)
7.1.) Proposed List o	of Routes		

7.1.1.) Minibus taxi-type service

51

7.1.1.1. Masoma (Greater Tzaneen Rural) (Origin), Tzaneen Crossing Taxi Rank (Destination) -BRCLP99100(520ALK5100QT00191271)ROUTE 1

#### FORWARD JOURNEY

FROM MASOMA(TOURS)TAXI RANK, VIA THE FOLLOWING VILLAGES; HWEETJI, MOGAPENE, PHARARE VIA PULANENG, SHILUVANE, MAKHWIBIDUNG, SUNNYSIDE, MAJAKANENG, MOKOMOTJI, PULANENG, KHOPO, RITA TAXI RANK PROCEED TO LENYENYE TAXI RANK, LETABA HOSPITAL, THABINE, LEOLO, MPHAME, RASEBALANE, MAHLOGWE JOIN LETSITELE VELLEY TO LETABA CROSS, MOIME, MOTJETENG, RAMOKAKO, NEW-KHOPHO, MOGOBOYA, LEPHEPANE, KHUJWANE THEN ALL ROUTES PROCEED TO TZANEEN USING LYDENBURG ROAD LOADING AND OFF-LOADING INTO BRIDGEWAY, CHICKEN FARM, DAN, MOKGOLOBOTHO, LEDZEE, GA-MAWASHA, TZANEEN INDUSTRIAL IN PLANTATION ROAD AND IN TOWN USING SEPEKOE STREET, MORGAN STREET, AGATHA STREET, DANIE JOUBERT STREET PROCEED TO TZANEEN CROSSING TAXI RANK(SANLAM)

RETURN JOURNEY VIA THE SAME ROUTE IN REVERSE

7.1.1.2. Lenyenye (Tzaneen) (Origin), Metz (Greater Tzaneen Rural) (Destination) -BRCLP66900(5209A95209WZ00191272)ROUTE 2

### FORWARD JOURNEY

FROM LENYENYE TAXI RANK TO LETABA TAXI RANK AT METZ USING LYDENBURG ROAD VIA RITA, BURGERSDORP, OFCOLACO, TURN RGHT TO TRICHARDTSDAL, MASOKISI AND METZ TAXI RANK.

RETURN JOURNEY VIA THE SAME ROUTE IN REVERSE

- 7.2.) Current List of Routes
- 7.2.1.) Minibus taxi-type service
- 7.2.1.1. Lenyenye (Tzaneen) (Origin), Tzaneen (Destination) Brclp0750(5209A95100L700048500)ROUTE ONE

FORWARD JOURNEY

FROM LENYENYE TOWNSHIP TAXI RANK MOPANI DISTRICT TO TZANEEN TAXI RANK MOPANI DISTRICT VIA: MOIME VILLAGE, LEPHEPHANE, KHUNJWANE VILLAGES, AND TZANEEN TAXI RANK.

RETURN JOURNEY VIA THE SAME ROUTE IN REVERSE.

SUBJECT TO THE CONDITIONS THAT PASSENGERS MAY BE LOADED AND OFFLOADED ALONG THE ENTIRE ROUTE.

7.2.1.2. Lenyenye (Tzaneen) (Origin), Tzaneen (Destination) - Brclp0753(5209A95100L700048503)ROUTE FOUR

FORWARD JOURNEY

FROM LENYENYE TOWNSHIP TAXI RANK MOPANI DISTRICT TO TZANEEN TAXI RANK MOPANI DISTRICT USING RAMOKAKO, BRIDGEWAY, LEPHEPHANE, KHUJWANE VILLAGES AND TO TZANEEN TAXI RANK.

RETURN JOURNEY VIA THE SAME ROUTE IN REVERSE.

SUBJECT TO THE CONDITIONS THAT PASSENGERS MAY BE LOADED AND OFFLOADED ALONG THE ENTIRE ROUTE.

1) AOLPLOLB10934 2) Vusi Matsiane 8308285341086	<ol> <li>Box 287, SEKHUKHUNE, Sekhukhune, 1047</li></ol>
4	Groblersdal taxi Association
<ul><li>4) LMPPB110345 Amendment of Route</li><li>6)</li></ul>	5) 1 x 15 (Seating) Gazette Number: GL001 (28 Aug 2014)

7.1.) Proposed List of Routes

- 7.1.1.) Minibus taxi-type service
- 7.1.1.1. Groblersdal (Groblersdal) (Origin), PARK CITY MAIN TAXI RANK (Johannesburg) (Destination) -BRCL010112(5201NM1000Z710179487)ROUTE 1

FORWARD JOURNEY

FROM GROBLERSDAL TAXI RANK TO BENONI, OAKMORE, PRETORIA(BOSMAN STATION), AND PROCEED TO JOHANNESBURG PARK CITY tAXI RANK.

ALTERNATIVE ROUTE

FROM GROBLERSDAL TAXI RANK, TO PRETORIA(BOSMAN STATION), AND PROCEED TO JOHANNESBURG PARK CITY TAXI RANK.

RETURN JOURNEY VIA THE SAME ROUTE IN REVERSE.

7.1.1.2. Groblersdal (Origin), Witbank (Destination) - BRCLP0010019(51006V8100MX10179488)ROUTE 2

FORWARD JOURNEY

FROM GROBLERSDAL TAXI RANK TO WITBANK TAXI RANK.

RETURN JOURNEY VIA THE SAME ROUTE IN REVERSE

7.1.1.3. Groblersdal (Origin), Kwaggafontein (Thembisile Rural) (Destination) - BRCLP909823(51006V8200UG10179489)ROUTE 10

FORWARD JOURNEY

FROM GROBLERSDAL TAXI RANK TO MATSHIDING, DENNILTON AND PROCEED TO KWAGGAFONTEIN TAXI RANK.

RETURN JOURNEY VIA THE SAME RPOUTE IN REVERSE

7.1.1.4. Groblersdal (Origin), Burgersfort (Greater Tubatse Rural) (Destination) -BRCLP10168804(51006V52093C10179491)ROUTE 11

FORWARD JOURNEY.

FROM GROBLERSDAL TAXI RANK TO STOFBERG, STEELPOORT, AND PROCEED TO BURGERSFORD TAXI RANK.

RETURN JOURNEY VIA THE SAME ROUTE IN REVERSE.

- 7.1.1.5. Groblersdal (Origin) mpbrc00129(81006V10039936)From Groblersdal to Stoffberg.
- 7.1.1.6. Groblersdal (Origin), Groblersdal (Destination) mpbrc00127(81006V81006V00039937)From Groblersdal to Maleoskop.
- 7.1.1.7. Groblersdal (Groblersdal) (Origin), Groblersdal (Groblersdal) (Destination) -MPBRC000241(8201NM8201NM00042101)From Groblersdal to Loskop Dam.
- 7.1.1.8. Groblersdal (Groblersdal) (Origin), Matshiding (Dr J S Moroka Rural) (Destination) -MPBRC000242(8201NM8200UO10042102)From Groblersdal to Matshiding
- 7.1.1.9. Groblersdal (Groblersdal) (Origin), Pietersburg Central (Pietersburg) (Destination) -MPBRC000243(8201NM52090G10042103)From Groblersdal to Polokwane
- 7.1.1.1 Groblersdal (Groblersdal) (Origin), Groblersdal (Groblersdal) (Destination) -MPBRC000244(8201NM8201NM00042104)From Groblersdal to Stoffberg.
- 7.1.1.1 Groblersdal (Groblersdal) (Origin), Groblersdal (Groblersdal) (Destination) -MPBRC000447(8201NM8201NM00042407)From Groblresdal to Monsterlus
- 7.1.1.1 Groblersdal (Origin), Jane Furse (Makhuduthamaga Rural) (Destination) -BRCLP0050031(51006V52095E10179492)ROUTE 5

FORWARD JOURNEY

FROM GROBLERSDAL TAXI RANK TO MOTETEMA, TAFELKOP, MONSTERLUS, JANE FURSE, VLEISBOOM, PHOKWANE, AND PROCEED TO JANE FURSE TAXI RANK.

7.1.1.1 Groblersdal (Origin), Siyabuswa (Dr J S Moroka Rural) (Destination) - BRCLP099009(51006V8201MS10179493)ROUTE

FORWARD JOURNEY

FROM GROBLERSDAL TAXI RANK TO MARBLE HALL AND PROCEED TO SEYABUSWA TAXI RANK.

RETURN JOURNEY VIA THE SAME ROUTE IN REVERSE.

7.1.1.1 Groblersdal (Origin), Middelburg (Middelburg - MP) (Destination) - BRCLP0020022(51006V82026810179494)ROUTE 3

FORWARD JOURNEY

FROM GROBLERSDAL TAXI RANK TO MIDDELBURG TAXI RANK.

RETURN JOURNEY VIA THE SAME ROUTE IN REVERSE.

7.1.1.1 Groblersdal (Origin), Tsimanyane (Greater Marble Hall Rural) (Destination) -BRCLP00778(51006V52097O10179500)ROUTE 7

FORWARD JOURNEY

FROM GROBLERSDAL TAXI RANK TO LEGOLANENG, TSIMANYANA, VAALBANK, MABITSI, MMOTWANENG AND PROCEED TO TSIMANYANE TAXI RANK.

ALTERNATIVE ROUTE.

FROM GROBLERSDAL TAXI RANK TO RAMOGWERANE, SERITHING, MOHLALAOTWANA AND PROCEED TO TSIMANYANE TAXI RANK.

RETURN JOURNEY VIA THE SAME ROUTE IN REVERSE.

7.1.1.1 Groblersdal (Origin), ZAAIPLAAS (Destination) - BRCLP0022440(51006V5100PH00179501)ROUTE 6

FORWARD JOURNEY

FRON GROBLERSDAL TAXI RANK TO MOTETEMA, MONSTERLUS, MAKHOPHENG, AND PROCEED TO ZAAIPLAAS TAXI RANK.

RETURN JOURNEY VIA THE SAME ROUTE IN REVERSE.

7.1.1.1 Groblersdal (Origin), Leeufontein (Greater Marble Hall Rural) (Destination) -BRCLP118184(51006V5201NT10179505)ROUTE 8

FORWARD JOURNEY

FROM GROBLERSDAL TAXI RANK TO MOGANYAKA, AND PROCEED TO LEEUFONTEIN TAXI RANK

RETURN JOURNEY VIA THE SAME ROUTE IN REVERSE

7.1.1.1 Groblersdal (Origin), Pick 'n Pay Taxi Rank (Destination) - BRCLP00400311(51006V5100PI10179512)ROUTE 4

FORWARD JOURNEY

FROM GROBLERSDAL TAXI RANK TO LEEUWFONTEIN, APEL, LEBOWAKGOMO AND PROCEED TO POLOKWANE PICK'N PAY TAXI RANK.

RETURN JOURNEY VIA THE SAME ROUTE IN REVERSE.

SUBJECT TO THE CONDITION THAT NO PASSENGERS MAY BE LOADED AND OFF-LOADED ALONG THE ENTIRE ROUTE.

7.1.1.1 Groblersdal (Origin), Stofberg (Destination) - BRCLP1927261(51006V5100PJ00179513)ROUTE 12

FORWARD JOURNEY

FROM GROBLERSDAL TAXI RANK TO MALEOSKOP, AND PROCEED TO STOFBERG TAXI RANK.

7.2.) Current List of Routes

7.2.1.) Minibus taxi-type service

7.2.1.1. Groblersdal (Origin) - mpbrc00129(81006V10039936)From Groblersdal to Stoffberg.

7.2.1.2. Groblersdal (Origin), Groblersdal (Destination) - mpbrc00127(81006V81006V00039937) From Groblersdal to Maleoskop.

- 7.2.1.3. Groblersdal (Groblersdal) (Origin), Groblersdal (Groblersdal) (Destination) -MPBRC000241(8201NM8201NM00042101)From Groblersdal to Loskop Dam.
- 7.2.1.4. Groblersdal (Groblersdal) (Origin), Matshiding (Dr J S Moroka Rural) (Destination) -MPBRC000242(8201NM8200UO10042102)From Groblersdal to Matshiding
- 7.2.1.5. Groblersdal (Groblersdal) (Origin), Pietersburg Central (Pietersburg) (Destination) -MPBRC000243(8201NM52090G10042103)From Groblersdal to Polokwane
- 7.2.1.6. Groblersdal (Groblersdal) (Origin), Groblersdal (Groblersdal) (Destination) -MPBRC000244(8201NM8201NM00042104)From Groblersdal to Stoffberg.
- 7.2.1.7. Groblersdal (Groblersdal) (Origin), Groblersdal (Groblersdal) (Destination) -MPBRC000447(8201NM8201NM00042407)From Groblresdal to Monsterlus

1) AOLPLOLB10934 2) MATOME ALFRED MAWASHA 5 5411155535085	<ol> <li>P O BOX 2641, TZANEEN, MOPANI, 0850 Giyani Taxi Association</li> </ol>
4) LLPLOLB19198 Amendment of Route	5) 1 x 13 (Seating)
6)	Gazette Number: GL001 (28 Aug 2014)

7.1.) Proposed List of Routes

## 7.1.1.) Minibus taxi-type service

7.1.1.1. Giyani Taxi Rank (Greater Giyani Rural) (Origin), Tzaneen (Destination) -BRCLP09136(520AVA5100L710200378)ROUTE TWO

#### FORWARD JOURNEY

FROM GIYANI TAXI RANK MOPANI DISTRICT TO TZANEEN PICK AND PAY TAXI RANK MOPANI DISTRICT VIA: DZINGIDZINGI, N`WAMANKENA, MAPHALLE, DUIWELSKLOOF, TZANEEN PICK AND PAY TAXI RANK.

ON CONDITIONS THAT PASSENGERS BE OFLOADED ON THE FORWARD JOURNEY AND LOADING ON THE RETURN JOURNEY FROM DUIWELSKLOOF TAXI RAN.

## ALTERNATIVE ROUTE

FROM GIYANI TAXI RANK MOPANI DISTRICT TO TZANEEN PICK AND PAY TAXI RANK MOPANI DISTRICT VIA: SEKHUNYANI, DZUMERI, BUSH VALLEY, TARENTAALRAND, LETSITELE, NKOWANKOWA, TZANEEN PICK AND PAY TAXI RANK.

RETURN JOURNEY VIA THE SAME ROUTE IN REVERSE.

SUBJECT TO THE CONDITIONS THAT PASSENGERS MAY BE LOADED AND OFFLOADED ALONG THE ENTIRED ROUTE.

#### 7.2.) Current List of Routes

- 7.2.1.) Minibus taxi-type service
- 7.2.1.1. Giyani Taxi Rank (Greater Giyani Rural) (Origin), Sekhiming (Greater Giyani Rural) (Destination) -BRCL1111(520AVA5208X600058487)ROUTE EIGHT

FORWARD JOURNEY

FROM GIYANI TAXI RANK MOPANI DISTRICT TO SEKHIMING TAXI RANK MOPANI DISTRICT VIA: KREMETART, DZINGIDZINGI, TURN LEFT INTO DINGAMAZI VILLAGE, SHIMANGE, AND JOKONG AND INTO SEKHIMING TAXI RANK.

SUBJECT TO THE CONDITIONS THAT PASSENGERS MAY BE LOADED AND OFFLOADED ALONG THE ENTIRE ROUTE

- AOLPLOLB10934 2) MUGUNGUNDZA MAGDELINE
   6 MABUNDA 5808170265087
   4) LLPLOLB8110 Amendment of Route
- 6)

3) P O BOX 861, LETABA, MOPANI, 0870 Nkowakowa Taxi Association
5) 1 x 15 (Seating)
Gazette Number: GL001 (28 Aug 2014)

- 7.1.) Proposed List of Routes
- 7.1.1.) Minibus taxi-type service

7.1.1.1. Ofcolaco (Tzaneen) (Origin), Tzaneen (Destination) - BRCLP000123(520ALI5100L700179467)ROUTE 1

#### FORWARD JOURNEY

FROM OFCOLACO TAXI RANK MOPANI DISTRICT TO TZANEEN PICK & PAY AND SANLAM TAXI RANKS MOPANI DISTRICT: VIA, HOVENI, RHULANI, SOLANI,, NYANYUKANI, PHARARE, BURGERSDORP, MPHAGWENI, MOLOBOSANE, MAAKE JUNCTION, KHOPO JUNCTION, LENYENYE JUCTION, SHIKWAMBANE, KHULWANE, DAN, MOKGOLOBOTO, MOROKOLOTSI, LEDZEE, MAWASHA, AND PROCEED TO MACDONALD, METRO, TZANEEN TRAFFIC DEPARTMENT, SAPIKOE AND TO PICK & PAY AND SANLAAM TAXI RANK.

#### ALTERNATIVE ROUTE

FROM AFCOLACO, HOVENI, RHULANI, SOLANI, NYANYUKANI, PHARARE, BURGERSDORP, GAVAZA, SEDAN, MAFARANA, MULATI, LETSITELE, BERLYN, MARIVENI, NKOWAKOWA TAXI RANK, TEBA, TIVUMBENI, MADALA, STATION, LETABA HOSPITAL, BINDZULANI,LETABA CROSS, TURN RIGHT INTOMOKHOLOBOTO, MOROKOLOTSI, LEDZEE, MAWASHA, AND PROCEED TO MACDONALD, METRO, TZANEEN TRAFFIC DEPARTMENT, SAPIKOE AND TO PICK & PAY AND SANLAAM TAXI RANK.

RETURN JOURNEY VIA THE SAME ROUTE IN REVERSE

SUBJECT TO THE CONDITION THAT PASSENGERS MAY BE LOADED AND OFF-LOADED ALONG THE ENTIRE ROUTE.

7.1.1.2. Nkowankowa (Greater Tzaneen Rural) (Origin), Lulekani (Greater Tzaneen Rural) (Destination) -BRCLP0002211(5208PU5209WK00179484)ROUTE 3

## FORWARD JOURNEY

FROM NKOWAKOWA TAXI RANK, MARIVENI,, BERLYN, TURN LEFT AT THE "T" JUNCTION TO LETSITELE TAXI RANK PROCEED TO THE "T" JUNCTION AND TURN RIGHT ON TZANEEN PHALABORWA ROAD, PROCEED TO GRAVELOTTE AND TURN LEFT AT THE SIDE JUNCTION, JCI MINE, MASHISHIMANE, NAKGALE, MAJEJE, TURN LEFT AT THE SIDE JUNCTION TO LULEKANI TAXI RANK.

# ALTERNATIVE ROUTE

FROM NKOWAKOWA TAXI RANK, MARIVENI, BERLYN, TURN LEFT AT THE "T" JUNCTION TO LETSITELE TAXI RANK, PROCEED TO THE "T" JUNCTION AND TURN RIGHT ON TZANEEN PHALABORWA ROAD, TURN LEFT AT THE SIDE JUNCTION, LACORTE, EILAND, MAJEJE 2&3, SELWANA, PROCEED AND TURN LEFT AT THE "T" ON TZANEEN PHALABORWA ROAD, MASHISHIMANE, NAMAKGALE, MAJEJE, TURN LEFT AT THE SIDE JUNCTION TO LULEKANI TAXI RANK.

RETURN JOURNEY VIA THE SAME ROUTE IN REVERSE.

SUBJECT TO THE CONDITION THAT PASSENGERS MAY BE LOADED AND OFF-LOADED ALONG THE ENTIRE ROUTE.

- 7.2.) Current List of Routes
- 7.2.1.) Minibus taxi-type service
- 7.2.1.1. Nkowankowa (Greater Tzaneen Rural) (Origin), Letsitele (Greater Tzaneen Rural) (Destination) brclp0732(5208PU5209WJ00048438)ROUTE THREE

#### FORWARD JOURNEY

FROM NKOWANKOWA TAXI RANK MOPANI DISTRICT TO LETSITELE TAXI RANK MOPANI DISTRICT VIA: RITA,

56

BURGERSDORP GAVAZA, XIGOLOZA BOTTLESTORE, MAFARANA, MAFARANA STATION, BERLIN JOIN LYDENBURG ROAD AND PROCEED TO LETSITELE TAXI RANK.

RETURN JOURNEY VIA THE SAME ROUTE IN REVERSE.

SUBJECT TO THE CONDITIONS THAT PASSENGERS MAY BE LOADED AND OFFLOADED ALONG THE ENTIRE ROUTE.

ALTERNATIVE ROUTE

FORWARD JOURNEY

FROM NKOWANKOWA TAXI RANK MOPANI DISTRICT TO LETSITELE TAXI RANK MOPANI DISTRICT VIA: TELKOM POWER STATION, BEN FARM, NKOWANKOWA SECTION C, MARIVENI, BERLIN, LETSITELE JUNCTION AND PROCEED TO LETSITELE TAXI RANK.

RETURN JOURNEY VIA THE SAME ROUTE IN REVERSE.

SUBJECT TO THE CONDITIONS THAT PASSENGERS MAY BE LOADED AND OFFLOADED ALONG THE ENTIRE ROUTE.

7.2.1.2. Sedan (Greater Tzaneen Rural) (Origin), Letsitele (Greater Tzaneen Rural) (Destination) -Brclp0733(5208VH5209WJ00048439)ROUTE FOUR

FORWARD JOURNEY

FROM SEDAN TAXI RANK MOPANI DISTRICT TO LETSITELE TAXI RANK MOPANI DISTRICT VIA: NTSAKO, MULATI, MAFARANA, BERLIN AND PROCEED TO LETSITELE TAXI RANK.

RETURN JOURNEY VIA THE SAME ROUTE IN REVERSE.

SUBJECT TO THE CONDITIONS THAT PASSENGERS MAY BE LOADED AND OFFLOADED ALONG THE ENTIRE ROUTE.

1) AOLPLOLB10934 2) L MTHEMBU 6004175889084 7	3) P O BOX 1370, DENNILTON, DENNILTON, 1030 DENNILTON TAXI ASSOCIATION
4) LLPLOLB23719 Amendment of Route	5) 1 x 15 (Seating)
6)	Gazette Number: GL001 (28 Aug 2014)
7.1.) Proposed List of Routes	
7.1.1.) Minibus taxi-type service	
7.1.1.1. Dennilton (Greater Groblersdal Rural) (Origin), Denni MPBRC000439(8200UX8200UX00042398)From Phi	
7.1.1.2. Dennilton (Greater Groblersdal Rural) (Origin), Mphe MPBRC000440(8200UX8203FM00042399)From Phi	
7.1.1.3. Dennilton (Greater Groblersdal Rural) (Origin), Marbl MPBRC000441(8200UX8201N610042400)From Kgo	
7.1.1.4. Dennilton (Greater Groblersdal Rural) (Origin), Denni MPBRC000442(8200UX8200UX00042401)From Der	
7.1.1.5. Dennilton (Greater Groblersdal Rural) (Origin), Ntwar MPBRC000443(8200UX8203FT00042403)From Der	
7.1.1.6. Dennilton (Greater Groblersdal Rural) (Origin), Denni MPBRC000444(8200UX8200UX00042404)From Der	
7.1.1.7. Dennilton (Greater Groblersdal Rural) (Origin), Temb MPBRC000445(8200UX1205LZ10042405)From Mot	
7.1.1.8. Moteti (Greater Groblersdal Rural) (Origin), Tembisa MPBRC000446(8200UR1205LZ10042406)From Mot	
7.1.1.9. Dennilton (Greater Groblersdal Rural) (Origin), Siyab MPBRC000433(8200UX8201MS10042392)From Phi	· · · · · · · · · · · · · · · · · · ·

- 7.1.1.1 Dennilton (Greater Groblersdal Rural) (Origin), Dennilton (Greater Groblersdal Rural) (Destination) -MPBRC000434(8200UX8200UX00042393)From Philadelphia to Kgobokwane.
- 7.1.1.1 Dennilton (Greater Groblersdal Rural) (Origin), Marble Hall (Marblehall) (Destination) -MPBRC000435(8200UX8201N610042394)From Philadelphia to Marble Hall.
- 7.1.1.1 Dennilton (Greater Groblersdal Rural) (Origin), Kwamhlanga (Kwamahlanga) (Destination) -MPBRC000436(8200UX8201D610042395)From Philadelphia to Verena.
- 7.1.1.1 Groblersdal (Groblersdal) (Origin), Groblersdal (Groblersdal) (Destination) -MPBRC000437(8201NM8201NM00042396)From Philadelphia to Groblersdal.
- 7.1.1.1 Dennilton (Greater Groblersdal Rural) (Origin), Loskop Dam (Greater Groblersdal Rural) (Destination) -MPBRC000438(8200UX8209VY00042397)From Philadelphia to Loskopdam.
- 7.1.1.1 Dennilton (Greater Groblersdal Rural) (Origin), Park Station Taxi Rank(Johannesburg) (Destination) -BRCLP020222(5200UX10010Z10179521)ROUTE 1

FORWARD JOURNEY

FROM DENNILTON TAXI RANK TO BRONKHORSPRUIT, TEMBISA, KAALFONTEIN, PRETORIA PROCEED TO JOHANNESBURG PARK STATION TAXI RANK.

ALTERNATIVE ROUTE.

FROM DENNILTON TAXI RANK TO PRETORIA, SPRINGS, BENONI AND PROCEED TO JOHANNESBURG TAXI RANK.

RETURN JOURNEY VIA THE SAME ROUTE IN REVERSE.

7.1.1.1 Dennilton (Greater Groblersdal Rural) (Origin), Witbank (Destination) - BRCLP10220(5200UX8100MX10179522)ROUTE 2

FORWARD JOURNEY

FROM DENNILTON TAXI RANK TO MIDDELBURG AND PROCEED TO WITBANK TAXI RANK.

ALTERNATIVE ROUTE

FROM DENNILTON TAXI RANK TO LOSKOP, MIDDELBURG AND PROCEED TO WITBANK TAXI RANK.

RETURN JOURNEY VIA THE SAME ROUTE IN REVERSE

7.1.1.1 Dennilton (Greater Groblersdal Rural) (Origin), polokwane pick `n pay taxi rank (Pietersburg) (Destination) -BRCLP121040(5200UX520AJX10179523)ROUTE 3

FORWARD JOURNEY

FROM DENNILTON TAXI RANK TO POLOKWANE PICK & PAY TAXI RANK

RETURN JOURNEY VIA THE SAME ROUTE IN REVERSE.

7.1.1.1 Dennilton (Greater Groblersdal Rural) (Origin), Groblersdal (Destination) -BRCLP210091(5200UX51006V00179526)ROUTE 4

FORWARD JOURNEY

FROM DENNILTON TAXI RANK TO MAKULENG, NTWANA, THABAKHUBEDU, MARAPONG AND PROCEED TO GROBLERSDAL TAXI RANK.

RETURN JOURNEY VIA THE SAME ROUTE IN REVERSE.

7.1.1.1 Dennilton (Greater Groblersdal Rural) (Origin), Jane Furse (Makhuduthamaga Rural) (Destination) -BRCLP0110098(5200UX52095E10179527)ROUTE 8

FORWARD JOURNEY

FROM DENNILTON TAXI RANK TO GROBLERSDAL, MOTETEMA, MONSTERLUS AND PROCEED TO JANE-FURSE TAXI RANK.

RETURN JOURNEY VIA THE SAME ROUTE IN REVERSE

7.1.1.2 Dennilton (Greater Groblersdal Rural) (Origin), Groblersdal (Destination) -BRCLP220190(5200UX51006V00179528)ROUTE 5

## FORWARD JOURNEY

FROM DENNILTON TAXI RANK TO PHILADELPHIA, MATSHIDING, SIYABUSWA, KGOBOKWANE, MARBLE-HALL AND PROCEED TO GROBLERSDAL TAXI RANK.

RETURN JOURNEY VIA THE SAME ROUTE IN REVERSE.

7.1.1.2 Dennilton (Greater Groblersdal Rural) (Origin), Moloto (Kwamahlanga) (Destination) -BRCLP220211(5200UX8201D310179530)ROUTE 7

FORWARD JOURNEY

FROM DENNILTON TAXI RANK TO MOTETI, BUNDU, VERENA, MATHYSENLOOP, KWA-MHLANGA AND PROCEED TO MOLOTO TAXI RANK.

RETURN JOURNEY VIA THE SAME ROUTE IN REVERSE.

7.1.1.2 Dennilton (Greater Groblersdal Rural) (Origin), Marble Hall (Marblehall) (Destination) -BRCLP09934(5200UX5201N610179531)ROUTE 6

FORWARD JOURNEY

FROM DENNILTON TAXI RANK TO MPHELENG, DA-MATLALA AND PROCEED TO MARBLE-HALL TAXI RANK.

- 7.2.) Current List of Routes
- 7.2.1.) Minibus taxi-type service
- 7.2.1.1. Dennilton (Greater Groblersdal Rural) (Origin), Dennilton (Greater Groblersdal Rural) (Destination) -MPBRC000439(8200UX8200UX00042398)From Philadelphia to Makuleng.
- 7.2.1.2. Dennilton (Greater Groblersdal Rural) (Origin), Mpheleng (Greater Groblersdal Rural) (Destination) MPBRC000440(8200UX8203FM00042399)From Philadelphia to Mpheleng.
- 7.2.1.3. Dennilton (Greater Groblersdal Rural) (Origin), Marble Hall (Marblehall) (Destination) -MPBRC000441(8200UX8201N610042400)From Kgobokwane to Marble hall
- 7.2.1.4. Dennilton (Greater Groblersdal Rural) (Origin), Dennilton (Greater Groblersdal Rural) (Destination) -MPBRC000442(8200UX8200UX00042401)From Dennilton to Makuleng.
- 7.2.1.5. Dennilton (Greater Groblersdal Rural) (Origin), Ntwane (Greater Groblersdal Rural) (Destination) MPBRC000443(8200UX8203FT00042403)From Dennilton to Ntwane/Thabakhubedu.
- 7.2.1.6. Dennilton (Greater Groblersdal Rural) (Origin), Dennilton (Greater Groblersdal Rural) (Destination) -MPBRC000444(8200UX8200UX00042404)From Dennilton to Phooko.
- 7.2.1.7. Dennilton (Greater Groblersdal Rural) (Origin), Tembisa (Midrand/Rabie Ridge/Ivory Park) (Destination) -MPBRC000445(8200UX1205LZ10042405)From Moteti to Tembisa via Kalkfontein.
- 7.2.1.8. Moteti (Greater Groblersdal Rural) (Origin), Tembisa (Midrand/Rabie Ridge/Ivory Park) (Destination) -MPBRC000446(8200UR1205LZ10042406)From Moteti to Tembisa via Pretoria
- 7.2.1.9. Dennilton (Greater Groblersdal Rural) (Origin), Siyabuswa (Dr J S Moroka Rural) (Destination) -MPBRC000433(8200UX8201MS10042392)From Philadelphia to Siyabuswa.
- 7.2.1.1 Dennilton (Greater Groblersdal Rural) (Origin), Dennilton (Greater Groblersdal Rural) (Destination) -MPBRC000434(8200UX8200UX00042393)From Philadelphia to Kgobokwane.

- 7.2.1.1 Dennilton (Greater Groblersdal Rural) (Origin), Marble Hall (Marblehall) (Destination) -MPBRC000435(8200UX8201N610042394)From Philadelphia to Marble Hall.
- 7.2.1.1 Dennilton (Greater Groblersdal Rural) (Origin), Kwamhlanga (Kwamahlanga) (Destination) -MPBRC000436(8200UX8201D610042395)From Philadelphia to Verena.
- 7.2.1.1 Groblersdal (Groblersdal) (Origin), Groblersdal (Groblersdal) (Destination) -MPBRC000437(8201NM8201NM00042396)From Philadelphia to Groblersdal.
- 7.2.1.1 Dennilton (Greater Groblersdal Rural) (Origin), Loskop Dam (Greater Groblersdal Rural) (Destination) -MPBRC000438(8200UX8209VY00042397)From Philadelphia to Loskopdam.

1) AOLPLOLB10934 2) MUGUNGUNDZA MAGDELINE 8 MABUNDA 5808170265087	<ol> <li>P O BOX 861, LETABA, MOPANI, 0870 Nkowakowa Taxi Association</li> </ol>
4) LLPLOLB8412 Amendment of Route	5) 1 x 15 (Seating)
6)	Gazette Number: GL001 (28 Aug 2014)

7.1.) Proposed List of Routes

7.1.1.) Minibus taxi-type service

7.1.1.1. Ofcolaco (Tzaneen) (Origin), Tzaneen (Destination) - BRCLP000123(520ALI5100L700179467)ROUTE 1

# FORWARD JOURNEY

FROM OFCOLACO TAXI RANK MOPANI DISTRICT TO TZANEEN PICK & PAY AND SANLAM TAXI RANKS MOPANI DISTRICT: VIA, HOVENI, RHULANI, SOLANI,, NYANYUKANI, PHARARE, BURGERSDORP, MPHAGWENI, MOLOBOSANE, MAAKE JUNCTION, KHOPO JUNCTION, LENYENYE JUCTION, SHIKWAMBANE, KHULWANE, DAN, MOKGOLOBOTO, MOROKOLOTSI, LEDZEE, MAWASHA, AND PROCEED TO MACDONALD, METRO, TZANEEN TRAFFIC DEPARTMENT, SAPIKOE AND TO PICK & PAY AND SANLAAM TAXI RANK.

# ALTERNATIVE ROUTE

FROM AFCOLACO, HOVENI, RHULANI, SOLANI, NYANYUKANI, PHARARE, BURGERSDORP, GAVAZA, SEDAN, MAFARANA, MULATI, LETSITELE, BERLYN, MARIVENI, NKOWAKOWA TAXI RANK,TEBA, TIVUMBENI, MADALA, STATION, LETABA HOSPITAL, BINDZULANI,LETABA CROSS, TURN RIGHT INTOMOKHOLOBOTO, MOROKOLOTSI, LEDZEE, MAWASHA, AND PROCEED TO MACDONALD, METRO, TZANEEN TRAFFIC DEPARTMENT, SAPIKOE AND TO PICK & PAY AND SANLAAM TAXI RANK.

RETURN JOURNEY VIA THE SAME ROUTE IN REVERSE

SUBJECT TO THE CONDITION THAT PASSENGERS MAY BE LOADED AND OFF-LOADED ALONG THE ENTIRE ROUTE.

7.1.1.2. Nkowankowa (Greater Tzaneen Rural) (Origin), Lulekani (Greater Tzaneen Rural) (Destination) -BRCLP0002211(5208PU5209WK00179484)ROUTE 3

FORWARD JOURNEY

FROM NKOWAKOWA TAXI RANK, MARIVENI,, BERLYN, TURN LEFT AT THE "T" JUNCTION TO LETSITELE TAXI RANK PROCEED TO THE "T" JUNCTION AND TURN RIGHT ON TZANEEN PHALABORWA ROAD, PROCEED TO GRAVELOTTE AND TURN LEFT AT THE SIDE JUNCTION, JCI MINE, MASHISHIMANE, NAKGALE, MAJEJE, TURN LEFT AT THE SIDE JUNCTION TO LULEKANI TAXI RANK.

#### ALTERNATIVE ROUTE

FROM NKOWAKOWA TAXI RANK, MARIVENI, BERLYN, TURN LEFT AT THE "T" JUNCTION TO LETSITELE TAXI RANK, PROCEED TO THE "T" JUNCTION AND TURN RIGHT ON TZANEEN PHALABORWA ROAD, TURN LEFT AT THE SIDE JUNCTION, LACORTE, EILAND, MAJEJE 2&3, SELWANA, PROCEED AND TURN LEFT AT THE "T" ON TZANEEN PHALABORWA ROAD, MASHISHIMANE, NAMAKGALE, MAJEJE, TURN LEFT AT THE SIDE JUNCTION TO LULEKANI TAXI RANK.

RETURN JOURNEY VIA THE SAME ROUTE IN REVERSE.

SUBJECT TO THE CONDITION THAT PASSENGERS MAY BE LOADED AND OFF-LOADED ALONG THE ENTIRE ROUTE.

7.2.) Current List of Routes

- 7.2.1.) Minibus taxi-type service
- 7.2.1.1. Nkowankowa (Greater Tzaneen Rural) (Origin), Letsitele (Greater Tzaneen Rural) (Destination) brclp0732(5208PU5209WJ00048438)ROUTE THREE

FORWARD JOURNEY

FROM NKOWANKOWA TAXI RANK MOPANI DISTRICT TO LETSITELE TAXI RANK MOPANI DISTRICT VIA: RITA, BURGERSDORP GAVAZA, XIGOLOZA BOTTLESTORE, MAFARANA, MAFARANA STATION, BERLIN JOIN LYDENBURG ROAD AND PROCEED TO LETSITELE TAXI RANK.

RETURN JOURNEY VIA THE SAME ROUTE IN REVERSE.

SUBJECT TO THE CONDITIONS THAT PASSENGERS MAY BE LOADED AND OFFLOADED ALONG THE ENTIRE ROUTE.

ALTERNATIVE ROUTE

FORWARD JOURNEY

FROM NKOWANKOWA TAXI RANK MOPANI DISTRICT TO LETSITELE TAXI RANK MOPANI DISTRICT VIA: TELKOM POWER STATION, BEN FARM, NKOWANKOWA SECTION C, MARIVENI, BERLIN, LETSITELE JUNCTION AND PROCEED TO LETSITELE TAXI RANK.

RETURN JOURNEY VIA THE SAME ROUTE IN REVERSE.

SUBJECT TO THE CONDITIONS THAT PASSENGERS MAY BE LOADED AND OFFLOADED ALONG THE ENTIRE ROUTE.

7.2.1.2. Mafarana (Greater Tzaneen Rural) (Origin), Tzaneen (Destination) - brclp0738(5208PW5100L700048444)ROUTE NINE

FORWARD JOURNEY

FROM MAFARANA STATION TAXI RANK MOPANI DISTRICT TO TZANEEN SANLAM TAXI RANK MOPANI DISTRICT VIA: MULATI, BERLIN, LETSITELE TAXI RANK, INDUSTRIAL SITE, LETSITELE JUNCTION, LETSITELE GARAGE, CONSTANTIA JUNCTION, BUSHVALLEY, TAGANAS, HOEK JUNCTION, TARENTAAL FOUR WAY CROSS, ZABANA RESTAURANT, LUSHOF JUNCTION, LEDZEE JUNCTION, HILL TOP JUNCTION, OLD GRAVELOTTE ROAD, TZANEEN PICK AND PAY TAXI RANK OR TZANEEN SANLAM TAXI RANK.

RETURN JOURNEY VIA THE SAME ROUTE IN REVERSE.

SUBJECT TO THE CONDITIONS THAT PASSENGERS MAY BE LOADED AND OFFLOADED ALONG THE ENTIRE ROUTE.

1) AOLPLOLB10934	2) THIFHULUFHELWI	EWERT RABAMBI 3)	P.O. BOX 29, T	HOHOYANDOU, VHEMBE, 0950	l.
9	6806067606081		VUWANI TAXI /	ASSOCIATION	
4) LLPLOLB5658	Transfer of OL	5)	1 x 14 (Seating)		
6)		Ga	azette Number:	GL001 (28 Aug 2014)	

7.1.) Proposed List of Routes

7.1.1.) Minibus taxi-type service

7.1.1.1. Diambele (Thohoyandou Rural) (Origin), sibasa (Thohayandou) (Destination) -BRCLP1109(520AHB5209HT00046559)ROUTE 8 DIAMBELE TO SIBASA

VIA THE FOLOWING ROUTE LOADING AND OFFLOADING DENVIEW, TSHAKHUMA POST OFFICE, TSHAKHUMA MARKET TURN TO LEFT ON PUNDA MALIA ROAD LWAMONDO TSHILIDZINI HOSPITAL, J.J MOTORS TURN TO RIGHT ON PR MPHEPHU STREET, MVUSULUDZO TAXI RANK, VENDA PLAZA TAXI RANK, MINISTERS HOUSE, SIBASA TAXI RANK RETURN JOURNEY THE SAME ROUTES.

 1) AOLPLOLB10935
 2) ANDREW REKHONTSA 7409055301085)
 BOX 486, MOTETI, SEKHUKHUNE, 0477 DENNILTON TAXI ASSOCIATION

 4) LMPPB17291
 Amendment of Route
 5) 1 x 15 (Seating)

 6)
 Gazette Number:
 GL001 (28 Aug 2014)

61

- 7.1.) Proposed List of Routes
- 7.1.1.) Minibus taxi-type service
- 7.1.1.1. Dennilton (Greater Groblersdal Rural) (Origin), Siyabuswa (Dr J S Moroka Rural) (Destination) -MPBRC000433(8200UX8201MS10042392)From Philadelphia to Siyabuswa.
- 7.1.1.2. Dennilton (Greater Groblersdal Rural) (Origin), Dennilton (Greater Groblersdal Rural) (Destination) -MPBRC000434(8200UX8200UX00042393)From Philadelphia to Kgobokwane.
- 7.1.1.3. Dennilton (Greater Groblersdal Rural) (Origin), Marble Hall (Marblehall) (Destination) -MPBRC000435(8200UX8201N610042394)From Philadelphia to Marble Hall.
- 7.1.1.4. Dennilton (Greater Groblersdal Rural) (Origin), Kwamhlanga (Kwamahlanga) (Destination) -MPBRC000436(8200UX8201D610042395)From Philadelphia to Verena.
- 7.1.1.5. Groblersdal (Groblersdal) (Origin), Groblersdal (Groblersdal) (Destination) -MPBRC000437(8201NM8201NM00042396)From Philadelphia to Groblersdal.
- 7.1.1.6. Dennilton (Greater Groblersdal Rural) (Origin), Loskop Dam (Greater Groblersdal Rural) (Destination) -MPBRC000438(8200UX8209VY00042397)From Philadelphia to Loskopdam.
- 7.1.1.7. Dennilton (Greater Groblersdal Rural) (Origin), Dennilton (Greater Groblersdal Rural) (Destination) -MPBRC000439(8200UX8200UX00042398)From Philadelphia to Makuleng.
- 7.1.1.8. Dennilton (Greater Groblersdal Rural) (Origin), Mpheleng (Greater Groblersdal Rural) (Destination) -MPBRC000440(8200UX8203FM00042399)From Philadelphia to Mpheleng.
- 7.1.1.9. Dennilton (Greater Groblersdal Rural) (Origin), Marble Hall (Marblehall) (Destination) -MPBRC000441(8200UX8201N610042400)From Kgobokwane to Marble hall
- 7.1.1.1 Dennilton (Greater Groblersdal Rural) (Origin), Dennilton (Greater Groblersdal Rural) (Destination) -MPBRC000442(8200UX8200UX00042401)From Dennilton to Makuleng.
- 7.1.1.1 Dennilton (Greater Groblersdal Rural) (Origin), Ntwane (Greater Groblersdal Rural) (Destination) -MPBRC000443(8200UX8203FT00042403)From Dennilton to Ntwane/Thabakhubedu.
- 7.1.1.1 Dennilton (Greater Groblersdal Rural) (Origin), Dennilton (Greater Groblersdal Rural) (Destination) -MPBRC000444(8200UX8200UX00042404)From Dennilton to Phooko.
- 7.1.1.1 Dennilton (Greater Groblersdal Rural) (Origin), Tembisa (Midrand/Rabie Ridge/Ivory Park) (Destination) -MPBRC000445(8200UX1205LZ10042405)From Moteti to Tembisa via Kalkfontein.
- 7.1.1.1 Moteti (Greater Groblersdal Rural) (Origin), Tembisa (Midrand/Rabie Ridge/Ivory Park) (Destination) -MPBRC000446(8200UR1205LZ10042406)From Moteti to Tembisa via Pretoria
- 7.1.1.1 Dennilton (Greater Groblersdal Rural) (Origin), Park Station Taxi Rank(Johannesburg) (Destination) -BRCLP020222(5200UX10010Z10179521)ROUTE 1

FORWARD JOURNEY

FROM DENNILTON TAXI RANK TO BRONKHORSPRUIT, TEMBISA, KAALFONTEIN, PRETORIA PROCEED TO JOHANNESBURG PARK STATION TAXI RANK.

## ALTERNATIVE ROUTE.

FROM DENNILTON TAXI RANK TO PRETORIA, SPRINGS, BENONI AND PROCEED TO JOHANNESBURG TAXI RANK.

RETURN JOURNEY VIA THE SAME ROUTE IN REVERSE.

7.1.1.1 Dennilton (Greater Groblersdal Rural) (Origin), Witbank (Destination) - BRCLP10220(5200UX8100MX10179522)ROUTE 2

FORWARD JOURNEY

FROM DENNILTON TAXI RANK TO MIDDELBURG AND PROCEED TO WITBANK TAXI RANK.

ALTERNATIVE ROUTE

FROM DENNILTON TAXI RANK TO LOSKOP, MIDDELBURG AND PROCEED TO WITBANK TAXI RANK.

RETURN JOURNEY VIA THE SAME ROUTE IN REVERSE

7.1.1.1 Dennilton (Greater Groblersdal Rural) (Origin), polokwane pick `n pay taxi rank (Pietersburg) (Destination) -BRCLP121040(5200UX520AJX10179523)ROUTE 3

FORWARD JOURNEY

FROM DENNILTON TAXI RANK TO POLOKWANE PICK & PAY TAXI RANK

RETURN JOURNEY VIA THE SAME ROUTE IN REVERSE.

7.1.1.1 Dennilton (Greater Groblersdal Rural) (Origin), Groblersdal (Destination) -BRCLP210091(5200UX51006V00179526)ROUTE 4

FORWARD JOURNEY

FROM DENNILTON TAXI RANK TO MAKULENG, NTWANA, THABAKHUBEDU, MARAPONG AND PROCEED TO GROBLERSDAL TAXI RANK.

RETURN JOURNEY VIA THE SAME ROUTE IN REVERSE.

7.1.1.1 Dennilton (Greater Groblersdal Rural) (Origin), Jane Furse (Makhuduthamaga Rural) (Destination) -BRCLP0110098(5200UX52095E10179527)ROUTE 8

FORWARD JOURNEY

FROM DENNILTON TAXI RANK TO GROBLERSDAL, MOTETEMA, MONSTERLUS AND PROCEED TO JANE-FURSE TAXI RANK.

RETURN JOURNEY VIA THE SAME ROUTE IN REVERSE

7.1.1.2 Dennilton (Greater Groblersdal Rural) (Origin), Groblersdal (Destination) -BRCLP220190(5200UX51006V00179528)ROUTE 5

FORWARD JOURNEY

FROM DENNILTON TAXI RANK TO PHILADELPHIA, MATSHIDING, SIYABUSWA, KGOBOKWANE, MARBLE-HALL AND PROCEED TO GROBLERSDAL TAXI RANK.

RETURN JOURNEY VIA THE SAME ROUTE IN REVERSE.

7.1.1.2 Dennilton (Greater Groblersdal Rural) (Origin), Moloto (Kwamahlanga) (Destination) -BRCLP220211(5200UX8201D310179530)ROUTE 7

FORWARD JOURNEY

FROM DENNILTON TAXI RANK TO MOTETI, BUNDU, VERENA, MATHYSENLOOP, KWA-MHLANGA AND PROCEED TO MOLOTO TAXI RANK.

RETURN JOURNEY VIA THE SAME ROUTE IN REVERSE.

7.1.1.2 Dennilton (Greater Groblersdal Rural) (Origin), Marble Hall (Marblehall) (Destination) -BRCLP09934(5200UX5201N610179531)ROUTE 6

FORWARD JOURNEY

FROM DENNILTON TAXI RANK TO MPHELENG, DA-MATLALA AND PROCEED TO MARBLE-HALL TAXI RANK.

RETURN JOURNEY VIA THE SAME ROUTE IN REVERSE.

7.2.) Current List of Routes

7.2.1.) Minibus taxi-type service

- 7.2.1.1. Moteti (Greater Groblersdal Rural) (Origin), Tembisa (Midrand/Rabie Ridge/Ivory Park) (Destination) -MPBRC000446(8200UR1205LZ10042406)From Moteti to Tembisa via Pretoria
- 7.2.1.2. Dennilton (Greater Groblersdal Rural) (Origin), Tembisa (Midrand/Rabie Ridge/Ivory Park) (Destination) MPBRC000445(8200UX1205LZ10042405)From Moteti to Tembisa via Kalkfontein.
- 7.2.1.3. Dennilton (Greater Groblersdal Rural) (Origin), Dennilton (Greater Groblersdal Rural) (Destination) -MPBRC000444(8200UX8200UX00042404)From Dennilton to Phooko.
- 7.2.1.4. Dennilton (Greater Groblersdal Rural) (Origin), Ntwane (Greater Groblersdal Rural) (Destination) MPBRC000443(8200UX8203FT00042403)From Dennilton to Ntwane/Thabakhubedu.
- 7.2.1.5. Dennilton (Greater Groblersdal Rural) (Origin), Dennilton (Greater Groblersdal Rural) (Destination) -MPBRC000442(8200UX8200UX00042401)From Dennilton to Makuleng.
- 7.2.1.6. Dennilton (Greater Groblersdal Rural) (Origin), Marble Hall (Marblehall) (Destination) -MPBRC000441(8200UX8201N610042400)From Kgobokwane to Marble hall
- 7.2.1.7. Dennilton (Greater Groblersdal Rural) (Origin), Mpheleng (Greater Groblersdal Rural) (Destination) -MPBRC000440(8200UX8203FM00042399)From Philadelphia to Mpheleng.
- 7.2.1.8. Dennilton (Greater Groblersdal Rural) (Origin), Dennilton (Greater Groblersdal Rural) (Destination) -MPBRC000439(8200UX8200UX00042398)From Philadelphia to Makuleng.
- 7.2.1.9. Dennilton (Greater Groblersdal Rural) (Origin), Loskop Dam (Greater Groblersdal Rural) (Destination) -MPBRC000438(8200UX8209VY00042397)From Philadelphia to Loskopdam.
- 7.2.1.1 Groblersdal (Groblersdal) (Origin), Groblersdal (Groblersdal) (Destination) -MPBRC000437(8201NM8201NM00042396)From Philadelphia to Groblersdal.
- 7.2.1.1 Dennilton (Greater Groblersdal Rural) (Origin), Kwamhlanga (Kwamahlanga) (Destination) -MPBRC000436(8200UX8201D610042395)From Philadelphia to Verena.
- 7.2.1.1 Dennilton (Greater Groblersdal Rural) (Origin), Marble Hall (Marblehall) (Destination) -MPBRC000435(8200UX8201N610042394)From Philadelphia to Marble Hall.
- 7.2.1.1 Dennilton (Greater Groblersdal Rural) (Origin), Dennilton (Greater Groblersdal Rural) (Destination) -MPBRC000434(8200UX8200UX00042393)From Philadelphia to Kgobokwane.
- 7.2.1.1 Dennilton (Greater Groblersdal Rural) (Origin), Siyabuswa (Dr J S Moroka Rural) (Destination) -MPBRC000433(8200UX8201MS10042392)From Philadelphia to Siyabuswa.

1) AOLPLOLB10935 2) VM DIAMOND TRANSPORT (PTY) LTD) BOX6582, OBERHOLZER, MERAFONG, 2500 2007/006410/07

4) not available	New OL	5) 1 x 44 (Seating)	
6)		Gazette Number:	GL001 (28 Aug 2014)

#### 7.1.) Proposed List of Routes

7.1.1.) Scheduled service

7.1.1.1. Musina Rural (Origin), Musina Rural (Destination) - VM DIAMOND(5100EP5100EP00205238)VM DIAMOND TRANSPORT PTY LTD CONVEYANCE OF BONA FIDE EMPLOYEES OF DE BEERS CONSOLIDATED MINES LIMITED AND THEIR PERSONAL EFFECTS AND LUGGAGE. ROUTE DESCRIPTION: FORWARD JOURNEY- ROUTE 01 - MUSINA FROM THE TOWN AND TOWNSHIP AT MUSINA WITH ROADS APPROVED BY THE RELEVANT AUTHORITY TO THE NATIONAL ROAD N1 ON THE WAY TO BEIT BRIDGE . JUST OUTSIDE MUSINA TOWN TUNR LEFT ONTO ROAD R572, TURN AGAIN LEFT ONTO UNNUMBERED ROAD TO VENETIA MINE.FOLLOW THIS UNNUMBERED ROAD FOUR APPROXIMATELY 75 KILOMITERS UNTILL THE TURN OFF TO VENETIA MINE. TURN RIGHT ONTO THE VENETIA MINE PREMISES AND OFF LOAD THE PASSENGERS AT THE DESIGINATED TERMINUS OF VENETIAMINE RETURN JOURNEY AS PER THE FORWARD JOURNEY, BUT IN THE OPPOSITE DIRECTION FORWARD JOURNEY - ROUTE 02 - TAAIBOSCH VIA TOLWE ROAD FROM THE TOWNSHIP AT TAAIBOSCH (GA- MAMADI) WHITH UNNMBERED ROAD VIA GA KIBI VILLAGE TURN OFF, LOGDEN TURN OFF AND GROOTPAN TO THE TOLWE T-JUNCITION, TURN RIGHT ONTO THE

TOLWE ROAD AND CONTINUTE UNITS THE T-JUNCTION ON THE ROAD R572 TURN RIGHT ONTON ROAD R572 ON THE WAY TO ALLDAYS.IN ALLDAYS FOLLOW ROAD AS PER AGREEMENT WITH THE RELEVENT AUTHGIRITY TO PICK-UP AND SET DOWN PASSENGERS.CONTINUE FROM ALLDAYS ON THE ROAD R521 AND TURN ON THE VENETIA ROAD.FOLLOW UNNUMBERED ROAD UNTIL THE VENETIA MINE PREMISIES. TURN LEFT ON THE VENETIAN MINE PREMISES AND OFF LOAD THE PASSENGERS AT THE DESINATED TERMINUS OF VENETIA MINE.

RETURN JOURNEY.

AS PER THE FOWARD JOURNEY, BUT IN THE OPPOSITE DIRECTION

FORWARD JOURNEY- ROUTED 03- TAAIBOSCH VIA KROMHOEK

FROM THE TOWNSHIP OF TAAIDOSCH GA MAMADI WITH UNNMBERED ROAD ON THE WAY TO KROMHOEK FOLLOW THE ROAD VIA DE VREDE KROMHOEK TO THE T-JUNCITION TO VIVO FOLLOW THE ROAD TO THE 4 WAY JUNCITION AND TURN LEFT ON ROAD R521 TO ALLDAYS IN ALLDAYS FOLLOW THE ROAD AS PER AGREEMENT WITH RELEVENT AUTHORITIES TO PICK-UP AND SET DOWN PASSENGERS CONTINUE FROM ALLDAYS TON R521 AND COTINUE FURTHER AS PER ROUTE 02.

RETURN JOURNEY AS PER THE FORWARD JOURNEY, BUT IN THE OPPOSITE DIRECTION.

FORWARD JOURNEY - ROUTE 4

FROM THE TOWN AND TOWNSHIP AT MUSINA WHITH ROUTES AS APPROVED BY THE RELEVANT AUTHRITY TO ROAD N1.CONTINUE WHITH N2 VIA LOUIS TRICHARD AND BANDELIERSKOP.TURN LEFT ON THE R36 VIA SOEKMEKAAR MOOKETSI AND DUIWELSKOOF TO TZANEEN .FOLLOW THE ROUTES IN TZANNEN AS APROVED BY THE RELEVENT AUTHORITIES TO FOLLOW SCHOOL .HANS MERENSKY, BEN VOSTER, STANFORD LAKE COLLEGE.

### ROUTE 05

ORGANISED PARTIES – CONVEYANCE OF PASSENGERS AND THEIR PERSNAL EFFECTS WHO ORGANISED THEMSELVES AS A GROUP WITH A MUTUAL PURPOSE FROM ANY POINTS WITHIN A RADIOUS OF 50KM OF ANY OF THE APPROVED ROUTE OF THE COMPANY TO ANY PLACE WITHIN THE BORDER OF SOUTH AFRICA FOR THE PURPOSE OF:

- SIGHTSEEING
- FUNERALS
- SPORTS MEETINGS

• ATTENDING SCHOOLS IN OTHER TOWNS EITHER TO PARTICIPATE IN SPORTS ACTIVITIES OR FOR ACADEMIC REASONS

ATTENDING ENTERTAINMENT VENUES ON THE FOLLOWING CONDITIONS:

 NO REPETITIVE JOURNEY TO BE UNDERTAKEN.

 PAYMENT TO BE RECEIVED FROM A GROUP AND NO INDIVIDUAL TICKETS TO BE SOLD TO PASSENGERS.

 PASSENGERS LIABILITY INSURANCE OF 40 MILLION PER INCIDENT TO BE IN PLACE AT ALL TIMES.

TIME TABLE ON ALL ROUTES.

AS PER AGREED WITH THE MINE FROM TIME TO TIME.

TARIFS.

AS PER AGREED WITH THE MINE FROM TIME TO TIME.

CONDITIONS

BUSES TO BE ABLE TO SLEEP OVER WHERE LAST PASSENGER ALIGHTED OR AS PER AGREEDMENT
WITH THE MINE FROM TIME TO TIME.

DEVIATION FROM THE ROUTE IN CASE OF UNFORSEEN CIRCUMSTANCES LIKE RAINSTORMS etc.

1) AOLPLOLB10935	5 2) THIFHULUFHELWI E	WERT RABAMBI 3) P.O. BOX 29, THOHOYANDOU, VHEMBE, 0950
3	6806067606081	VUWANI TAXI ASSOCIATION
4) LLPLOLB6530	Transfer of OL	5) 1 x 14 (Seating)
6)		Gazette Number: GL001 (28 Aug 2014)

7.1.) Proposed List of Routes

7.1.1.) Minibus taxi-type service

7.1.1.1. Diambele (Thohoyandou Rural) (Origin), sibasa (Thohayandou) (Destination) -BRCLP1109(520AHB5209HT00046559)ROUTE 8 DIAMBELE TO SIBASA

> VIA THE FOLOWING ROUTE LOADING AND OFFLOADING DENVIEW, TSHAKHUMA POST OFFICE, TSHAKHUMA MARKET TURN TO LEFT ON PUNDA MALIA ROAD LWAMONDO TSHILIDZINI HOSPITAL, J.J MOTORS TURN TO RIGHT ON PR MPHEPHU STREET, MVUSULUDZO TAXI RANK, VENDA PLAZA TAXI RANK, MINISTERS HOUSE, SIBASA TAXI RANK RETURN JOURNEY THE SAME ROUTES.

- 1) AOLPLOLB10935 2) T.M Skhosana 6906115434088
- 3) P.O Box 60, STOFBERG, 1057 Groblersdal taxi Association
  5) 1 x 15 (Seating)
  Gazette Number: GL001 (28 Aug 2014)
- 4) LMPPB19598 Amendment of Route

6)

4

- 7.1.) Proposed List of Routes
- 7.1.1.) Minibus taxi-type service
- 7.1.1.1. Groblersdal (Origin) mpbrc00129(81006V10039936)From Groblersdal to Stoffberg.
- 7.1.1.2. Groblersdal (Origin), Groblersdal (Destination) mpbrc00127(81006V81006V00039937) From Groblersdal to Maleoskop.
- 7.1.1.3. Groblersdal (Groblersdal) (Origin), Groblersdal (Groblersdal) (Destination) -MPBRC000241(8201NM8201NM00042101)From Groblersdal to Loskop Dam.
- 7.1.1.4. Groblersdal (Groblersdal) (Origin), Matshiding (Dr J S Moroka Rural) (Destination) -MPBRC000242(8201NM8200UO10042102)From Groblersdal to Matshiding
- 7.1.1.5. Groblersdal (Groblersdal) (Origin), Pietersburg Central (Pietersburg) (Destination) -MPBRC000243(8201NM52090G10042103)From Groblersdal to Polokwane
- 7.1.1.6. Groblersdal (Groblersdal) (Origin), Groblersdal (Groblersdal) (Destination) -MPBRC000244(8201NM8201NM00042104)From Groblersdal to Stoffberg.
- 7.1.1.7. Groblersdal (Groblersdal) (Origin), Groblersdal (Groblersdal) (Destination) -MPBRC000447(8201NM8201NM00042407)From Groblresdal to Monsterlus
- 7.1.1.8. Groblersdal (Groblersdal) (Origin), PARK CITY MAIN TAXI RANK (Johannesburg) (Destination) -BRCL010112(5201NM1000Z710179487)ROUTE 1

## FORWARD JOURNEY

FROM GROBLERSDAL TAXI RANK TO BENONI, OAKMORE, PRETORIA(BOSMAN STATION), AND PROCEED TO JOHANNESBURG PARK CITY TAXI RANK.

# ALTERNATIVE ROUTE

FROM GROBLERSDAL TAXI RANK, TO PRETORIA(BOSMAN STATION), AND PROCEED TO JOHANNESBURG PARK CITY TAXI RANK.

RETURN JOURNEY VIA THE SAME ROUTE IN REVERSE.

7.1.1.9. Groblersdal (Origin), Witbank (Destination) - BRCLP0010019(51006V8100MX10179488)ROUTE 2

FORWARD JOURNEY

FROM GROBLERSDAL TAXI RANK TO WITBANK TAXI RANK.

RETURN JOURNEY VIA THE SAME ROUTE IN REVERSE

7.1.1.1 Groblersdal (Origin), Kwaggafontein (Thembisile Rural) (Destination) - BRCLP909823(51006V8200UG10179489)ROUTE 10

#### FORWARD JOURNEY

FROM GROBLERSDAL TAXI RANK TO MATSHIDING, DENNILTON AND PROCEED TO KWAGGAFONTEIN TAXI RANK.

RETURN JOURNEY VIA THE SAME RPOUTE IN REVERSE

7.1.1.1 Groblersdal (Origin), Burgersfort (Greater Tubatse Rural) (Destination) -BRCLP10168804(51006V52093C10179491)ROUTE 11

FORWARD JOURNEY.

FROM GROBLERSDAL TAXI RANK TO STOFBERG, STEELPOORT, AND PROCEED TO BURGERSFORD TAXI RANK.

7.1.1.1 Groblersdal (Origin), Jane Furse (Makhuduthamaga Rural) (Destination) -BRCLP0050031(51006V52095E10179492)ROUTE 5

FORWARD JOURNEY

FROM GROBLERSDAL TAXI RANK TO MOTETEMA, TAFELKOP, MONSTERLUS, JANE FURSE, VLEISBOOM, PHOKWANE, AND PROCEED TO JANE FURSE TAXI RANK.

RETURN JOURNEY VIA THE SAME ROUTE IN REVERSE

7.1.1.1 Groblersdal (Origin), Siyabuswa (Dr J S Moroka Rural) (Destination) - BRCLP099009(51006V8201MS10179493)ROUTE 9

FORWARD JOURNEY

FROM GROBLERSDAL TAXI RANK TO MARBLE HALL AND PROCEED TO SEYABUSWA TAXI RANK.

RETURN JOURNEY VIA THE SAME ROUTE IN REVERSE.

7.1.1.1 Groblersdal (Origin), Middelburg (Middelburg - MP) (Destination) - BRCLP0020022(51006V82026810179494)ROUTE 3

FORWARD JOURNEY

FROM GROBLERSDAL TAXI RANK TO MIDDELBURG TAXI RANK.

RETURN JOURNEY VIA THE SAME ROUTE IN REVERSE.

7.1.1.1 Groblersdal (Origin), Tsimanyane (Greater Marble Hall Rural) (Destination) -BRCLP00778(51006V52097O10179500)ROUTE 7

FORWARD JOURNEY

FROM GROBLERSDAL TAXI RANK TO LEGOLANENG, TSIMANYANA, VAALBANK, MABITSI, MMOTWANENG AND PROCEED TO TSIMANYANE TAXI RANK.

ALTERNATIVE ROUTE.

FROM GROBLERSDAL TAXI RANK TO RAMOGWERANE, SERITHING, MOHLALAOTWANA AND PROCEED TO TSIMANYANE TAXI RANK.

RETURN JOURNEY VIA THE SAME ROUTE IN REVERSE.

7.1.1.1 Groblersdal (Origin), ZAAIPLAAS (Destination) - BRCLP0022440(51006V5100PH00179501)ROUTE 6

FORWARD JOURNEY

FRON GROBLERSDAL TAXI RANK TO MOTETEMA, MONSTERLUS, MAKHOPHENG, AND PROCEED TO ZAAIPLAAS TAXI RANK.

RETURN JOURNEY VIA THE SAME ROUTE IN REVERSE.

7.1.1.1 Groblersdal (Origin), Leeufontein (Greater Marble Hall Rural) (Destination) -BRCLP118184(51006V5201NT10179505)ROUTE 8

FORWARD JOURNEY

FROM GROBLERSDAL TAXI RANK TO MOGANYAKA, AND PROCEED TO LEEUFONTEIN TAXI RANK

RETURN JOURNEY VIA THE SAME ROUTE IN REVERSE

7.1.1.1 Groblersdal (Origin), Pick 'n Pay Taxi Rank (Destination) - BRCLP00400311(51006V5100PI10179512)ROUTE 4

FORWARD JOURNEY

FROM GROBLERSDAL TAXI RANK TO LEEUWFONTEIN, APEL, LEBOWAKGOMO AND PROCEED TO POLOKWANE PICK'N PAY TAXI RANK.

SUBJECT TO THE CONDITION THAT NO PASSENGERS MAY BE LOADED AND OFF-LOADED ALONG THE ENTIRE ROUTE.

7.1.1.1 Groblersdal (Origin), Stofberg (Destination) - BRCLP1927261(51006V5100PJ00179513)ROUTE 12

FORWARD JOURNEY

FROM GROBLERSDAL TAXI RANK TO MALEOSKOP, AND PROCEED TO STOFBERG TAXI RANK.

RETURN JOURNEY VIA THE SAME ROUTE IN REVERSE.

- 7.2.) Current List of Routes
- 7.2.1.) Minibus taxi-type service
- 7.2.1.1. Groblersdal (Origin) mpbrc00129(81006V10039936)From Groblersdal to Stoffberg.
- 7.2.1.2. Groblersdal (Origin), Groblersdal (Destination) mpbrc00127(81006V81006V00039937) From Groblersdal to Maleoskop.
- 7.2.1.3. Groblersdal (Groblersdal) (Origin), Groblersdal (Groblersdal) (Destination) -MPBRC000241(8201NM8201NM00042101)From Groblersdal to Loskop Dam.
- 7.2.1.4. Groblersdal (Groblersdal) (Origin), Matshiding (Dr J S Moroka Rural) (Destination) -MPBRC000242(8201NM8200UO10042102)From Groblersdal to Matshiding
- 7.2.1.5. Groblersdal (Groblersdal) (Origin), Pietersburg Central (Pietersburg) (Destination) -MPBRC000243(8201NM52090G10042103)From Groblersdal to Polokwane
- 7.2.1.6. Groblersdal (Groblersdal) (Origin), Groblersdal (Groblersdal) (Destination) -MPBRC000244(8201NM8201NM00042104)From Groblersdal to Stoffberg.
- 7.2.1.7. Groblersdal (Groblersdal) (Origin), Groblersdal (Groblersdal) (Destination) -MPBRC000447(8201NM8201NM00042407)From Groblresdal to Monsterlus
- 7.2.1.8. Groblersdal (Groblersdal) (Origin), PARK CITY MAIN TAXI RANK (Johannesburg) (Destination) -BRCL010112(5201NM1000Z710179487)ROUTE 1

## FORWARD JOURNEY

FROM GROBLERSDAL TAXI RANK TO BENONI, OAKMORE, PRETORIA(BOSMAN STATION), AND PROCEED TO JOHANNESBURG PARK CITY tAXI RANK.

## ALTERNATIVE ROUTE

FROM GROBLERSDAL TAXI RANK, TO PRETORIA(BOSMAN STATION), AND PROCEED TO JOHANNESBURG PARK CITY TAXI RANK.

RETURN JOURNEY VIA THE SAME ROUTE IN REVERSE.

7.2.1.9. Groblersdal (Origin), Witbank (Destination) - BRCLP0010019(51006V8100MX10179488)ROUTE 2

FORWARD JOURNEY

FROM GROBLERSDAL TAXI RANK TO WITBANK TAXI RANK.

RETURN JOURNEY VIA THE SAME ROUTE IN REVERSE

7.2.1.1 Groblersdal (Origin), Kwaggafontein (Thembisile Rural) (Destination) - BRCLP909823(51006V8200UG10179489)ROUTE 10

FORWARD JOURNEY

FROM GROBLERSDAL TAXI RANK TO MATSHIDING, DENNILTON AND PROCEED TO KWAGGAFONTEIN TAXI RANK.

RETURN JOURNEY VIA THE SAME RPOUTE IN REVERSE

7.2.1.1 Groblersdal (Origin), Burgersfort (Greater Tubatse Rural) (Destination) -BRCLP10168804(51006V52093C10179491)ROUTE 11 FORWARD JOURNEY.

FROM GROBLERSDAL TAXI RANK TO STOFBERG, STEELPOORT, AND PROCEED TO BURGERSFORD TAXI RANK.

RETURN JOURNEY VIA THE SAME ROUTE IN REVERSE.

7.2.1.1 Groblersdal (Origin), Jane Furse (Makhuduthamaga Rural) (Destination) -BRCLP0050031(51006V52095E10179492)ROUTE 5

FORWARD JOURNEY

FROM GROBLERSDAL TAXI RANK TO MOTETEMA, TAFELKOP, MONSTERLUS, JANE FURSE, VLEISBOOM, PHOKWANE, AND PROCEED TO JANE FURSE TAXI RANK.

RETURN JOURNEY VIA THE SAME ROUTE IN REVERSE

7.2.1.1 Groblersdal (Origin), Siyabuswa (Dr J S Moroka Rural) (Destination) - BRCLP099009(51006V8201MS10179493)ROUTE 9

FORWARD JOURNEY

FROM GROBLERSDAL TAXI RANK TO MARBLE HALL AND PROCEED TO SEYABUSWA TAXI RANK.

RETURN JOURNEY VIA THE SAME ROUTE IN REVERSE.

7.2.1.1 Groblersdal (Origin), Middelburg (Middelburg - MP) (Destination) - BRCLP0020022(51006V82026810179494)ROUTE 3

FORWARD JOURNEY

FROM GROBLERSDAL TAX! RANK TO MIDDELBURG TAXI RANK.

RETURN JOURNEY VIA THE SAME ROUTE IN REVERSE.

7.2.1.1 Groblersdal (Origin), Tsimanyane (Greater Marble Hall Rural) (Destination) -BRCLP00778(51006V52097O10179500)ROUTE 7

FORWARD JOURNEY

FROM GROBLERSDAL TAXI RANK TO LEGOLANENG, TSIMANYANA, VAALBANK, MABITSI, MMOTWANENG AND PROCEED TO TSIMANYANE TAXI RANK.

ALTERNATIVE ROUTE.

FROM GROBLERSDAL TAXI RANK TO RAMOGWERANE, SERITHING, MOHLALAOTWANA AND PROCEED TO TSIMANYANE TAXI RANK.

RETURN JOURNEY VIA THE SAME ROUTE IN REVERSE.

7.2.1.1 Groblersdal (Origin), ZAAIPLAAS (Destination) - BRCLP0022440(51006V5100PH00179501)ROUTE 6

FORWARD JOURNEY

FRON GROBLERSDAL TAXI RANK TO MOTETEMA, MONSTERLUS, MAKHOPHENG, AND PROCEED TO ZAAIPLAAS TAXI RANK.

RETURN JOURNEY VIA THE SAME ROUTE IN REVERSE.

7.2.1.1 Groblersdal (Origin), Leeufontein (Greater Marble Hall Rural) (Destination) -BRCLP118184(51006V5201NT10179505)ROUTE 8

FORWARD JOURNEY

FROM GROBLERSDAL TAXI RANK TO MOGANYAKA, AND PROCEED TO LEEUFONTEIN TAXI RANK

RETURN JOURNEY VIA THE SAME ROUTE IN REVERSE

7.2.1.1 Groblersdal (Origin), Pick 'n Pay Taxi Rank (Destination) - BRCLP00400311(51006V5100PI10179512)ROUTE 4

---

FORWARD JOURNEY

FROM GROBLERSDAL TAXI RANK TO LEEUWFONTEIN, APEL, LEBOWAKGOMO AND PROCEED TO POLOKWANE PICK'N PAY TAXI RANK.

RETURN JOURNEY VIA THE SAME ROUTE IN REVERSE.

SUBJECT TO THE CONDITION THAT NO PASSENGERS MAY BE LOADED AND OFF-LOADED ALONG THE ENTIRE ROUTE.

7.2.1.1 Groblersdal (Origin), Stofberg (Destination) - BRCLP1927261(51006V5100PJ00179513)ROUTE 12

FORWARD JOURNEY

FROM GROBLERSDAL TAXI RANK TO MALEOSKOP, AND PROCEED TO STOFBERG TAXI RANK.

1) AOLPLOLB10935 2) JJ NDULI 8005155300081 5	<ol> <li>P O BOX 781, GROBLERSDAL, GROBLERSDAL, 0470 Groblersdal taxi Association</li> </ol>
4) LMPPB19832 Transfer of OL	5) 1 x 15 (Seating)
6)	Gazette Number: GL001 (28 Aug 2014)
<ul><li>7.1.) Proposed List of Routes</li><li>7.1.1.) Minibus taxi-type service</li></ul>	
7.1.1.1. Groblersdal (Origin) - mpbrc00129(81006V10039936)F	rom Groblersdal to Stoffberg.
7.1.1.2. Groblersdal (Origin), Groblersdal (Destination) - mpbrc	00127(81006V81006V00039937)From Groblersdal to Maleoskop.
7.1.1.3. Groblersdal (Groblersdal) (Örigin), Groblersdal (Grobler MPBRC000241(8201NM8201NM00042101)From Grob	
7.1.1.4. Groblersdal (Groblersdal) (Origin), Matshiding (Dr J S M MPBRC000242(8201NM8200UO10042102)From Grob	
7.1.1.5. Groblersdal (Groblersdal) (Origin), Pietersburg Central MPBRC000243(8201NM52090G10042103)From Grobl	
7.1.1.6. Groblersdal (Groblersdal) (Origin), Groblersdal (Grobler MPBRC000244(8201NM8201NM00042104)From Grob	
7.1.1.7. Groblersdal (Groblersdal) (Origin), Groblersdal (Grobler MPBRC000447(8201NM8201NM00042407)From Grob	
1) AOLPLOLB10935 2) MESELANE ISRAEL KGOHLWANE 6 7501035638089	3) P.O.BOX 281, BURGERSFORT, SEKHUKHUNE, 1150
4) not available New OL	5) 1 x 9 (Seating)
6)	Gazette Number: GL001 (28 Aug 2014)
7.1.) Proposed List of Routes 7.1.1.) Scholar Transport	
7.1.1.1. Burgersfort (Greater Tubatse Rural) (Origin), Burgersfor KGOHLWANE05(52093C52093C00205571)THE CON DISTRICT TO BURGERSFORT R37 IN LIMPOPO PRO MONDAY TO FRIDAY MORNING TRIP PRAKTISEER TOWNSHIP 6H20 BURGERSFORT AFTERNOON TRIP	/ÈYANCE OF LEARNERS FROM PRÁKTISEER SEKHUKHUNE DVINCE AND RETURN THE SAME ROUTE
1) AOLPLOLB10935 2) VUSI JACK MASOMBUKA	3) P O BOX 847, GROBLERSDAL, GROBLERSDAL, 70

7	8111155347088	0470 Groblersda	al taxi Association
4) LMPPB113	3583 Transfer of OL	5) 1 x 14 (Seating)	
6)		Gazette Number:	GL001 (28 Aug 2014)
71) Propose	d List of Routes		
, ,	us taxi-type service		
,	lersdal (Origin) - mpbrc00129(81006V1003	036) From Groblersdal to S	toffborg
7.1.1.1. Grob	iersdal (Ongin) - mpbrcoo 129(01000 v 1003		tonberg.
7.1.1.2. Grob	lersdal (Origin), Groblersdal (Destination) -	mpbrc00127(81006\/81006\	/00039937)From Groblersdal to Maleoskop.
	lersdal (Groblersdal) (Origin), Groblersdal ( RC000241(8201NM8201NM00042101)Fror		m.
	lersdal (Groblersdal) (Origin), Matshiding (D RC000242(8201NM8200UO10042102)Fror		ation) -
	lersdal (Groblersdal) (Origin), Pietersburg C RC000243(8201NM52090G10042103)From		ation) -
	lersdal (Groblersdal) (Origin), Groblersdal ( RC000244(8201NM8201NM00042104)Fror		
	lersdal (Groblersdal) (Origin), Groblersdal ( RC000447(8201NM8201NM00042407)Fror		
		7 2) D O DOY 200 1	
8	310935 2) BS SHABANGU 721227538208	Leolo Taxi Asso	Burgersfort, Burgersfort, 1150 Eastern ciation
4) LMPPB156	32 Amendment of Route	5) 1 x 13 (Seating)	
6)	•		GL001 (28 Aug 2014)
71) Proposo	d List of Routes		
<i>,</i> .	us taxi-type service		
,			
	ersfort (Greater Tubatse Rural) (Origin), Alvo RC0134(82093C8208ZR00038868)From Bu		
	ersfort (Greater Tubatse Rural) (Origin), Ma RC0135(82093C8208TQ00038869)From Bi		ural) (Destination) -
	ersfort (Greater Tubatse Rural) (Origin), Ohi RC0136(82093C8200XK00038870)From Bเ		ort) (Destination) -
7.1.1.4. Burge MPB	ersfort (Greater Tubatse Rural) (Origin), Sek RC0137(82093C8208Z500038872)From Bu	kopung (Greater Tubatse Ru Irgersfort to Sekopung.	ıral) (Destination) -
	ersfort (Greater Tubatse Rural) (Origin), Bur RC00015(82093C82093C00041852)From E		ural) (Destination) -
MPB	ersfort (Greater Tubatse Rural) (Origin), The RC00018(82093C5208V910041854)From E onia(Leboeng), Strydomtunnel.		
	ersfort (Greater Tubatse Rural) (Origin), Bur RC00021(82093C82093C00041857)From E		ural) (Destination) - Bothashoek, Ditabaneng, Ga-Motode village.
	ersfort (Greater Tubatse Rural) (Origin), Bur RC00023(82093C82093C00041858)From E		ural) (Destination) -
MPB	ersfort (Greater Tubatse Rural) (Origin), Per RC00024(82093C82090100041859)From B e, maepa and back.		
	ersfort (Greater Tubatse Rural) (Origin), The LP000111(52093C5208V910177410)ROUT		(Destination) -
FRO	M BURGERSFORT TO THE OAKS		
			74
			71

FORWARD JOURNEY

FROM BURGERSFORT TAXI RANK USING, MAEPA, OHRIGSTAD, LEBOENG, TSWENYANE, MAKUPUNG, MANOTSHA AND PROCEED TO THE OAKS TAXI RANK.

RETURN JOURNEY VIA THE SAME ROUTE IN REVERSE.

7.1.1.1 Burgersfort (Greater Tubatse Rural) (Origin), Graskop (Destination) - BRCLP110022(52093C81006F10177423)ROUTE 3

BURGERSFORT TO GRASKOP

FORWARD JOURNEY

FROM BURGERSFORT TAXI RANK USING, MAEPA, LETLAPIROANE, MATIBIDI AND PROCEED TO GRASKOP TAXI RANK.

ALTERNATIVE ROUTE

FROM BURGESFORT TAXI RANK, MAEPA, OHRIGSTAD, PILGRIMSREST AND PROCEED TO GRASKOP TAXI RANK.

RETURN JOURNEY VIA THE SAME ROUTE IN REVERSE.

SUBJICT TO THE CONDITION THAT NO LOADING BETWEEN BURGERSFORT AND GRASKOP ON THE FORWARD AND RETURN JOURNEY BUT PASSENGERS MAY BE OFF-LOADED ALONG THE ROUTE.

7.1.1.1 Burgersfort (Greater Tubatse Rural) (Origin), Phalaborwa (Ba-Phalaborwa Rural) (Destination) -BRCLP330022(52093C5209WQ10177443)ROUTE 4

BURGERSFORT TO PHALABORWA

FORWARD JOURNEY

FROM BURGERSFORT TAXI RANK USING, MAEPA, LETLAPIROANE, LEBOENG, STRYDOM TUNNEL, THE OAKS AND PROCEED TO PHALABORWA TAXI RANK.

RETURN JOURNEY VIA THE SAME ROUTE IN REVERSE.

SUBJECT TO THE CONDITION THAT NO PASSENGERS MAY BE LOADED BETWEEN BURGERSFORT AND PHALABORWA ON THE FORWARD AND RETURN JOURNEY BUT PASSENGERS MAY BE OFF-LOADED ALONG THE ROUTE.

7.1.1.1 Burgersfort (Greater Tubatse Rural) (Origin), Acornhoek (Bushbuckridge Rural) (Destination) -BRCLP54620(52093C8209C110177450)ROUTE 5

FROM BURGERSFORT TO ACORNHOEK

FORWARD JOURNEY

FROM BURGERSFORT TAXI RANK USING,MAEPA,LETLAPIROANE,LEBOENG,STRYDOM TUNNEL,KLASERIE AND PROCEED TO ACORNHOEK TAXI RANK.

RETURN JOURNEY VIA THE SAME ROUTE IN REVERSE

7.1.1.1 Burgersfort (Greater Tubatse Rural) (Origin), Penge (Greater Tubatse Rural) (Destination) -BRCLP19560(52093C52090100203128)ROUTE 2

FROM BURGERSFORT TO PENGE

FORWARD JOURNEY

FROM BURGERSFORT TAXI RANK TO PENGE USING, BOTHASOEK, PRAKTESIER AND PROCEED TO PENGE TAXI RANK.

ALTERNATIVE ROUTE FROM BURGERSFORT TO PENGE(MANKELE) USING DRESDEN,MANOK,ALVERTON,MAHLASHI,MAFARAFARA,PRAKTISEER,GA-MOTODI,TAUNG,MABOCHA,MAKOFA NE,SEKOPUNG,MAAKUBU,SEGORONG,GA-MOTSHANA,GA-MALEPE,PENGE,GA-MOKGOTHO,MAMOGOLO,MANK ELE. RETURN JOURNEY VIA THE SAME ROUTE IN REVERSE.

SUBJECT TO THE CONDITION THAT PASSENGERS BE LOADED AND OFF-LOADED ALONG THE ROUTE AND NOT PROCEED TO KGOPANENG.

- 7.2.) Current List of Routes
- 7.2.1.) Minibus taxi-type service
- 7.2.1.1. Burgersfort (Greater Tubatse Rural) (Origin), Alverton (Greater Tubatse Rural) (Destination) -MPBRC0134(82093C8208ZR00038868)From Burgersfort to Alverton (Pretoria Farm).
- 7.2.1.2. Burgersfort (Greater Tubatse Rural) (Origin), Mafarafara (Greater Tubatse Rural) (Destination) -MPBRC0135(82093C8208TQ00038869)From Burgersfort to Mafarafara.
- 7.2.1.3. Burgersfort (Greater Tubatse Rural) (Origin), Ohrigstad (Steelpoort/Burgersfort) (Destination) -MPBRC0136(82093C8200XK00038870)From Burgersfort to Ohrigstad.
- 7.2.1.4. Burgersfort (Greater Tubatse Rural) (Origin), Sekopung (Greater Tubatse Rural) (Destination) MPBRC0137(82093C8208Z500038872)From Burgersfort to Sekopung.
- 7.2.1.5. Burgersfort (Greater Tubatse Rural) (Origin), Penge (Greater Tubatse Rural) (Destination) -MPBRC00024(82093C82090100041859)From Burgersfort to Segorong,manoge,gamakofane, gamotodi, gamolepe, penge, maepa and back.
- 7.2.1.6. Burgersfort (Greater Tubatse Rural) (Origin), Burgersfort (Greater Tubatse Rural) (Destination) -MPBRC00023(82093C82093C00041858)From Burgersfort to Kataung.
- 7.2.1.7. Burgersfort (Greater Tubatse Rural) (Origin), Burgersfort (Greater Tubatse Rural) (Destination) -MPBRC00021(82093C82093C00041857)From Burgersfort to Praktiseer via Bothashoek, Ditabaneng, Ga-Motode village.
- 7.2.1.8. Burgersfort (Greater Tubatse Rural) (Origin), The Oaks (Drakensberg Rural) (Destination) -MPBRC00018(82093C5208V910041854)From Burgesfort to The Oaks via Spekboomrivier, Dresden, Ohrigstad, Califonia(Leboeng), Strydomtunnel.
- 7.2.1.9. Burgersfort (Greater Tubatse Rural) (Origin), Burgersfort (Greater Tubatse Rural) (Destination) -MPBRC00015(82093C82093C00041852)From Burgersfort to Gamotshana.

1) AOLPLOLB1093 9	5 2) TSHIFHIWA NETSHITANGANI 7910035467086	3) PO BOX 633, TSHITANDANI, VHEMBE, 0956
<ol><li>not available</li></ol>	New OL	5) 1 x 22 (Seating)
6)		Gazette Number: GL001 (28 Aug 2014)

# 7.1.) Proposed List of Routes

- 7.1.1.) Scholar Transport
- 7.1.1.1. Tshamulungu (Mutale Rural) (Origin), Tshamulungu (Mutale Rural) (Destination) -TSHITANDANI(52085252085200205246)ROUTE 01

# SCHOLAR

CONVEYANCE OF SCHOLARS FROM TSHAMULUNGWI AND THEN PROCEED TO MAFHOHONI, TSHITANDANI, GUYUNI, MABILA, TO THENGWE HIGH SCHOOL AND ST AUGUSTINE RESIDENTIAL SCHOOL.

# ROUTE 02

#### ORGANISED

CONVEYANCE OF ORGANISED GROUP AND THEIR PERSONAL EFFECTS FROM ANY POINTS WITHIN MUTALE MUNICIPALITY TO ANY PLACE WITHIN THE REPUBLIC OF SOUTH AFRICA AND RETURN TO WHERE THE PARTY WAS PICKED,SUBJECT TO THE CONDITION THAT THE CONVEYANCE OF SUCH GROUP OF PASSENGERS SHALL ONLY BE CONVEYED IF THEY TAKE FOWARD AND RETURN JOURNEY WITH THE SOLE MUTUAL PURPOSE OF ATTENDING ONE OR MORE OF THE FOLLOWING:SPORTS,WEDDING,CHURCH,FUNERAL,SCHOOL TRIPS, MEETINGS AND ANY KIND OF ORGANISED ENTERTAINMENT RECREATION.

1) AOLI 4	PLOLB10936 2) BASHIDELE THO 6512125442085	DMAS MTHOMBENI 3) P O BOX 102, KERSFONTEIN, SEKHUKHUNE, 0472 DENNILTON TAXI ASSOCIATION			
4) LMPPB18745 Amendment of Route		e 5) 1 x 15 (Seating)			
6)		Gazette Number: GL001 (28 Aug 2014)			
7.1.) Pr	oposed List of Routes				
7.1.1.)	Minibus taxi-type service				
7.1.1.1.	Dennilton (Greater Groblersdal Rural) (Origin), Siyabuswa (Dr J S Moroka Rural) (Destination) - MPBRC000433(8200UX8201MS10042392)From Philadelphia to Siyabuswa.				
7.1.1.2.		ural) (Origin), Dennilton (Greater Groblersdal Rural) (Destination) - 10042393)From Philadelphia to Kgobokwane.			
7.1.1.3.		ural) (Origin), Marble Hall (Marblehall) (Destination) - 0042394)From Philadelphia to Marble Hall.			
7.1.1.4.	Dennilton (Greater Groblersdal Rural) (Origin), Kwamhlanga (Kwamahlanga) (Destination) - MPBRC000436(8200UX8201D610042395)From Philadelphia to Verena.				
7.1.1.5.	Groblersdal (Groblersdal) (Origin), Groblersdal (Groblersdal) (Destination) - MPBRC000437(8201NM8201NM00042396)From Philadelphia to Groblersdal.				
7.1.1.6.	Dennilton (Greater Groblersdal Rural) (Origin), Loskop Dam (Greater Groblersdal Rural) (Destination) - MPBRC000438(8200UX8209VY00042397)From Philadelphia to Loskopdam.				
7.1.1.7.		ural) (Origin), Dennilton (Greater Groblersdal Rural) (Destination) - 0042398)From Philadelphia to Makuleng.			
7.1.1.8.	Dennilton (Greater Groblersdal Rural) (Origin), Mpheleng (Greater Groblersdal Rural) (Destination) - MPBRC000440(8200UX8203FM00042399)From Philadelphia to Mpheleng.				
7.1.1.9.	Dennilton (Greater Groblersdal Rural) (Origin), Marble Hall (Marblehall) (Destination) - MPBRC000441(8200UX8201N610042400)From Kgobokwane to Marble hall				
7.1.1.1	Dennilton (Greater Groblersdal Rural) (Origin), Dennilton (Greater Groblersdal Rural) (Destination) - MPBRC000442(8200UX8200UX00042401)From Dennilton to Makuleng.				
7.1.1.1	Dennilton (Greater Groblersdal Rural) (Origin), Ntwane (Greater Groblersdal Rural) (Destination) - MPBRC000443(8200UX8203FT00042403)From Dennilton to Ntwane/Thabakhubedu.				
7.1.1.1	Dennilton (Greater Groblersdal Rural) (Origin), Dennilton (Greater Groblersdal Rural) (Destination) - MPBRC000444(8200UX8200UX00042404)From Dennilton to Phooko.				
7.1.1.1	Dennilton (Greater Groblersdal Rural) (Origin), Tembisa (Midrand/Rabie Ridge/Ivory Park) (Destination) - MPBRC000445(8200UX1205LZ10042405)From Moteti to Tembisa via Kalkfontein.				
7.1.1.1	Moteti (Greater Groblersdal Rural) (Origin), Tembisa (Midrand/Rabie Ridge/Ivory Park) (Destination) - MPBRC000446(8200UR1205LZ10042406)From Moteti to Tembisa via Pretoria				
7.1.1.1	Dennilton (Greater Groblersdal Rural) (Origin), Park Station Taxi Rank(Johannesburg) (Destination) - BRCLP020222(5200UX10010Z10179521)ROUTE 1				
	FORWARD JOURNEY				
	FROM DENNILTON TAXI RANK T JOHANNESBURG PARK STATIOI	TO BRONKHORSPRUIT, TEMBISA, KAALFONTEIN, PRETORIA PROCEED TO NN TAXI RANK.			
	ALTERNATIVE ROUTE.				
	FROM DENNILTON TAXI RANK T RANK.	TO PRETORIA, SPRINGS, BENONI AND PROCEED TO JOHANNESBURG TAXI			
	RETURN JOURNEY VIA THE SAM	ME ROUTE IN REVERSE.			
7.1.1.1	Dennilton (Greater Groblersdal Rur	ural) (Origin), Witbank (Destination) - BRCLP10220(5200UX8100MX10179522)ROUT			

74

2

FORWARD JOURNEY

FROM DENNILTON TAXI RANK TO MIDDELBURG AND PROCEED TO WITBANK TAXI RANK.

ALTERNATIVE ROUTE

FROM DENNILTON TAXI RANK TO LOSKOP, MIDDELBURG AND PROCEED TO WITBANK TAXI RANK.

RETURN JOURNEY VIA THE SAME ROUTE IN REVERSE

7.1.1.1 Dennilton (Greater Groblersdal Rural) (Origin), polokwane pick `n pay taxi rank (Pietersburg) (Destination) -BRCLP121040(5200UX520AJX10179523)ROUTE 3

FORWARD JOURNEY

FROM DENNILTON TAXI RANK TO POLOKWANE PICK & PAY TAXI RANK

RETURN JOURNEY VIA THE SAME ROUTE IN REVERSE.

7.1.1.1 Dennilton (Greater Groblersdal Rural) (Origin), Groblersdal (Destination) -BRCLP210091(5200UX51006V00179526)ROUTE 4

FORWARD JOURNEY

FROM DENNILTON TAXI RANK TO MAKULENG, NTWANA, THABAKHUBEDU, MARAPONG AND PROCEED TO GROBLERSDAL TAXI RANK.

RETURN JOURNEY VIA THE SAME ROUTE IN REVERSE.

7.1.1.1 Dennilton (Greater Groblersdal Rural) (Origin), Jane Furse (Makhuduthamaga Rural) (Destination) -BRCLP0110098(5200UX52095E10179527)ROUTE 8

FORWARD JOURNEY

FROM DENNILTON TAXI RANK TO GROBLERSDAL, MOTETEMA, MONSTERLUS AND PROCEED TO JANE-FURSE TAXI RANK.

RETURN JOURNEY VIA THE SAME ROUTE IN REVERSE

7.1.1.2 Dennilton (Greater Groblersdal Rural) (Origin), Groblersdal (Destination) -BRCLP220190(5200UX51006V00179528)ROUTE 5

FORWARD JOURNEY

FROM DENNILTON TAXI RANK TO PHILADELPHIA, MATSHIDING, SIYABUSWA, KGOBOKWANE, MARBLE-HALL AND PROCEED TO GROBLERSDAL TAXI RANK.

RETURN JOURNEY VIA THE SAME ROUTE IN REVERSE.

7.1.1.2 Dennilton (Greater Groblersdal Rural) (Origin), Moloto (Kwamahlanga) (Destination) -BRCLP220211(5200UX8201D310179530)ROUTE 7

FORWARD JOURNEY

FROM DENNILTON TAXI RANK TO MOTETI, BUNDU, VERENA, MATHYSENLOOP, KWA-MHLANGA AND PROCEED TO MOLOTO TAXI RANK.

RETURN JOURNEY VIA THE SAME ROUTE IN REVERSE.

7.1.1.2 Dennilton (Greater Groblersdal Rural) (Origin), Marble Hall (Marblehall) (Destination) -BRCLP09934(5200UX5201N610179531)ROUTE 6

FORWARD JOURNEY

FROM DENNILTON TAXI RANK TO MPHELENG, DA-MATLALA AND PROCEED TO MARBLE-HALL TAXI RANK.

- 7.2.) Current List of Routes
- 7.2.1.) Minibus taxi-type service
- 7.2.1.1. Dennilton (Greater Groblersdal Rural) (Origin), Siyabuswa (Dr J S Moroka Rural) (Destination) -MPBRC000433(8200UX8201MS10042392)From Philadelphia to Siyabuswa.
- 7.2.1.2. Dennilton (Greater Groblersdal Rural) (Origin), Ntwane (Greater Groblersdal Rural) (Destination) MPBRC000443(8200UX8203FT00042403)From Dennilton to Ntwane/Thabakhubedu.
- 7.2.1.3. Dennilton (Greater Groblersdal Rural) (Origin), Dennilton (Greater Groblersdal Rural) (Destination) -MPBRC000442(8200UX8200UX00042401)From Dennilton to Makuleng.
- 7.2.1.4. Dennilton (Greater Groblersdal Rural) (Origin), Marble Hall (Marblehall) (Destination) -MPBRC000441(8200UX8201N610042400)From Kgobokwane to Marble hall
- 7.2.1.5. Dennilton (Greater Groblersdal Rural) (Origin), Mpheleng (Greater Groblersdal Rural) (Destination) -MPBRC000440(8200UX8203FM00042399)From Philadelphia to Mpheleng.
- 7.2.1.6. Dennilton (Greater Groblersdal Rural) (Origin), Dennilton (Greater Groblersdal Rural) (Destination) -MPBRC000439(8200UX8200UX00042398)From Philadelphia to Makuleng.
- 7.2.1.7. Moteti (Greater Groblersdal Rural) (Origin), Tembisa (Midrand/Rabie Ridge/Ivory Park) (Destination) -MPBRC000446(8200UR1205LZ10042406)From Moteti to Tembisa via Pretoria
- 7.2.1.8. Dennilton (Greater Groblersdal Rural) (Origin), Loskop Dam (Greater Groblersdal Rural) (Destination) -MPBRC000438(8200UX8209VY00042397)From Philadelphia to Loskopdam.
- 7.2.1.9. Groblersdal (Groblersdal) (Origin), Groblersdal (Groblersdal) (Destination) -MPBRC000437(8201NM8201NM00042396)From Philadelphia to Groblersdal.
- 7.2.1.1 Dennilton (Greater Groblersdal Rural) (Origin), Tembisa (Midrand/Rabie Ridge/Ivory Park) (Destination) -MPBRC000445(8200UX1205LZ10042405)From Moteti to Tembisa via Kalkfontein.
- 7.2.1.1 Dennilton (Greater Groblersdal Rural) (Origin), Kwamhlanga (Kwamahlanga) (Destination) -MPBRC000436(8200UX8201D610042395)From Philadelphia to Verena.
- 7.2.1.1 Dennilton (Greater Groblersdal Rural) (Origin), Dennilton (Greater Groblersdal Rural) (Destination) -MPBRC000444(8200UX8200UX00042404)From Dennilton to Phooko.
- 7.2.1.1 Dennilton (Greater Groblersdal Rural) (Origin), Marble Hall (Marblehall) (Destination) -MPBRC000435(8200UX8201N610042394)From Philadelphia to Marble Hall.
- 7.2.1.1 Dennilton (Greater Groblersdal Rural) (Origin), Dennilton (Greater Groblersdal Rural) (Destination) -MPBRC000434(8200UX8200UX00042393)From Philadelphia to Kgobokwane.

1) AOLPLOLB10936 2) TAVHANYANI RICHARD NENGWENAN3) PO BOX 640, SIBASA, VHEMBE, 0970 5 6410125894084

4) not available	New OL	5) 1 x 20 (Seating)	
6)		Gazette Number:	GL001 (28 Aug 2014)

7.1.) Proposed List of Routes

7.1.1.) Scholar Transport

7.1.1.1. Phiphidi (Thohayandou) (Origin), Phiphidi (Thohayandou) (Destination) -NENGWENANITR(5208M25208M200205258)ROUTE - SCHOLAR

FOWARD JOURNEY

CONVEYANCE OF SCHOLARS FROM PHIHPIDI MAPITASI ,NGULUMBI, MADAMALALA,NGOVHELA,SIBASA,HA-MAGIDI AND PROCEED TO TSHIKEVHA SCHOOL.

RETURN

FROM TSHIKEVHA SCHOOL TO MAGIDI, SIBASA, SOKOUTENDA, NGOVHELA, MADAMALALA, NGULUMBI, PHIPHIDI MAPITASI.

1) AOLPLOLB10 8		NENGWENANS) PO BOX 640, SIBASA, VHEMBE, 0970
4) not available		5) 1 x 20 (Seating)
6)		Gazette Number: GL001 (28 Aug 2014)
7.1.) Proposed L		
7.1.1.) Scholar <sup>-</sup>	•	
	i (Thohayandou) (Origin), Phiphidi 8M25208M200205256)ROUTE - S	(Thohayandou) (Destination) - NENGWENANI iCHOLAR
FOWAF	RD JOURNEY	
	YANCE OF SCHOLARS FROM P IALALA,NGOVHELA,SIBASA,HA-	HIHPIDI MAPITASI ,NGULUMBI, MAGIDI AND PROCEED TO TSHIKEVHA SCHOOL.
RETUR	N	
FROM <sup>-</sup> MAPITA		I,SIBASA,SOKOUTENDA,NGOVHELA,MADAMALALA,NGULUMBI,PHIPHIDI
· .	938 2) JD MOHLAMONYANE 38	03155316080 3) P O BOX 301, DENNILTON, SEKHUKHUNE, 1030 DENNILTON TAXI ASSOCIATION
9 4) LLPLOLB436	91 Amendment of Route	5) $1 \times 13$ (Seating)
6)		Gazette Number: GL001 (28 Aug 2014)
7.1.) Proposed L	ist of Routes	
7.1.1.) Minibus t	axi-type service	
	on (Greater Groblersdal Rural) (Ori 020222(5200UX10010Z10179521)	gin), Park Station Taxi Rank(Johannesburg) (Destination) - )ROUTE 1
FORWA	RD JOURNEY	
	DENNILTON TAXI RANK TO BRO NESBURG PARK STATION TAXI	NKHORSPRUIT, TEMBISA, KAALFONTEIN, PRETORIA PROCEED TO RANK.
ALTER	NATIVE ROUTE.	
FROM I RANK.	DENNILTON TAXI RANK TO PRE	TORIA, SPRINGS, BENONI AND PROCEED TO JOHANNESBURG TAXI
RETUR	N JOURNEY VIA THE SAME ROL	JTE IN REVERSE.
7.1.1.2. Dennilto 2	n (Greater Groblersdal Rural) (Ori	gin), Witbank (Destination) - BRCLP10220(5200UX8100MX10179522)ROUTE
FORWA	RD JOURNEY	
FROM [	DENNILTON TAXI RANK TO MIDE	DELBURG AND PROCEED TO WITBANK TAXI RANK.
ALTER	NATIVE ROUTE	
FROM [	DENNILTON TAXI RANK TO LOSI	KOP, MIDDELBURG AND PROCEED TO WITBANK TAXI RANK.
RETUR	N JOURNEY VIA THE SAME ROU	JTE IN REVERSE
7.1.1.3. Dennilto BRCLP	n (Greater Groblersdal Rural) (Ori 121040(5200UX520AJX10179523	gin), polokwane pick `n pay taxi rank (Pietersburg) (Destination) - )ROUTE 3
FORWA	RD JOURNEY	
FROM [	DENNILTON TAXI RANK TO POL	OKWANE PICK & PAY TAXI RANK

RETURN JOURNEY VIA THE SAME ROUTE IN REVERSE.

7.1.1.4. Dennilton (Greater Groblersdal Rural) (Origin), Groblersdal (Destination) -BRCLP210091(5200UX51006V00179526)ROUTE 4

FORWARD JOURNEY

FROM DENNILTON TAXI RANK TO MAKULENG, NTWANA, THABAKHUBEDU, MARAPONG AND PROCEED TO GROBLERSDAL TAXI RANK.

RETURN JOURNEY VIA THE SAME ROUTE IN REVERSE.

7.1.1.5. Dennilton (Greater Groblersdal Rural) (Origin), Jane Furse (Makhuduthamaga Rural) (Destination) -BRCLP0110098(5200UX52095E10179527)ROUTE 8

FORWARD JOURNEY

FROM DENNILTON TAXI RANK TO GROBLERSDAL, MOTETEMA, MONSTERLUS AND PROCEED TO JANE-FURSE TAXI RANK.

RETURN JOURNEY VIA THE SAME ROUTE IN REVERSE

7.1.1.6. Dennilton (Greater Groblersdal Rural) (Origin), Groblersdal (Destination) -BRCLP220190(5200UX51006V00179528)ROUTE 5

## FORWARD JOURNEY

FROM DENNILTON TAXI RANK TO PHILADELPHIA, MATSHIDING, SIYABUSWA, KGOBOKWANE, MARBLE-HALL AND PROCEED TO GROBLERSDAL TAXI RANK.

RETURN JOURNEY VIA THE SAME ROUTE IN REVERSE.

7.1.1.7. Dennilton (Greater Groblersdal Rural) (Origin), Moloto (Kwamahlanga) (Destination) -BRCLP220211(5200UX8201D310179530)ROUTE 7

FORWARD JOURNEY

FROM DENNILTON TAXI RANK TO MOTETI, BUNDU, VERENA, MATHYSENLOOP, KWA-MHLANGA AND PROCEED TO MOLOTO TAXI RANK.

RETURN JOURNEY VIA THE SAME ROUTE IN REVERSE.

7.1.1.8. Dennilton (Greater Groblersdal Rural) (Origin), Marble Hall (Marblehall) (Destination) -BRCLP09934(5200UX5201N610179531)ROUTE 6

FORWARD JOURNEY

FROM DENNILTON TAXI RANK TO MPHELENG, DA-MATLALA AND PROCEED TO MARBLE-HALL TAXI RANK.

RETURN JOURNEY VIA THE SAME ROUTE IN REVERSE.

- 7.1.1.9. Dennilton (Greater Groblersdal Rural) (Origin), Siyabuswa (Dr J S Moroka Rural) (Destination) -MPBRC000433(8200UX8201MS10042392)From Philadelphia to Siyabuswa.
- 7.1.1.1 Dennilton (Greater Groblersdal Rural) (Origin), Dennilton (Greater Groblersdal Rural) (Destination) -MPBRC000434(8200UX8200UX00042393)From Philadelphia to Kgobokwane.
- 7.1.1.1 Dennilton (Greater Groblersdal Rural) (Origin), Marble Hall (Marblehall) (Destination) -MPBRC000435(8200UX8201N610042394)From Philadelphia to Marble Hall.
- 7.1.1.1 Dennilton (Greater Groblersdal Rural) (Origin), Kwamhlanga (Kwamahlanga) (Destination) -MPBRC000436(8200UX8201D610042395)From Philadelphia to Verena.
- 7.1.1.1 Groblersdal (Groblersdal) (Origin), Groblersdal (Groblersdal) (Destination) -MPBRC000437(8201NM8201NM00042396)From Philadelphia to Groblersdal.
- 7.1.1.1 Dennilton (Greater Groblersdal Rural) (Origin), Loskop Dam (Greater Groblersdal Rural) (Destination) -MPBRC000438(8200UX8209VY00042397)From Philadelphia to Loskopdam.
- 7.1.1.1 Dennilton (Greater Groblersdal Rural) (Origin), Dennilton (Greater Groblersdal Rural) (Destination) -

MPBRC000439(8200UX8200UX00042398)From Philadelphia to Makuleng.

- 7.1.1.1 Dennilton (Greater Groblersdal Rural) (Origin), Mpheleng (Greater Groblersdal Rural) (Destination) MPBRC000440(8200UX8203FM00042399)From Philadelphia to Mpheleng.
- 7.1.1.1 Dennilton (Greater Groblersdal Rural) (Origin), Marble Hall (Marblehall) (Destination) -MPBRC000441(8200UX8201N610042400)From Kgobokwane to Marble hall
- 7.1.1.1 Dennilton (Greater Groblersdal Rural) (Origin), Dennilton (Greater Groblersdal Rural) (Destination) -MPBRC000442(8200UX8200UX00042401)From Dennilton to Makuleng.
- 7.1.1.1 Dennilton (Greater Groblersdal Rural) (Origin), Ntwane (Greater Groblersdal Rural) (Destination) MPBRC000443(8200UX8203FT00042403)From Dennilton to Ntwane/Thabakhubedu.
- 7.1.1.2 Dennilton (Greater Groblersdal Rural) (Origin), Dennilton (Greater Groblersdal Rural) (Destination) -MPBRC000444(8200UX8200UX00042404)From Dennilton to Phooko.
- 7.1.1.2 Dennilton (Greater Groblersdal Rural) (Origin), Tembisa (Midrand/Rabie Ridge/Ivory Park) (Destination) -MPBRC000445(8200UX1205LZ10042405)From Moteti to Tembisa via Kalkfontein.
- 7.1.1.2 Moteti (Greater Groblersdal Rural) (Origin), Tembisa (Midrand/Rabie Ridge/Ivory Park) (Destination) -MPBRC000446(8200UR1205LZ10042406)From Moteti to Tembisa via Pretoria
- 7.2.) Current List of Routes
- 7.2.1.) Minibus taxi-type service
- 7.2.1.1. Dennilton (Greater Groblersdal Rural) (Origin), Siyabuswa (Dr J S Moroka Rural) (Destination) -MPBRC000433(8200UX8201MS10042392)From Philadelphia to Siyabuswa.
- 7.2.1.2. Dennilton (Greater Groblersdal Rural) (Origin), Dennilton (Greater Groblersdal Rural) (Destination) -MPBRC000434(8200UX8200UX00042393)From Philadelphia to Kgobokwane.
- 7.2.1.3. Dennilton (Greater Groblersdal Rural) (Origin), Marble Hall (Marblehall) (Destination) -MPBRC000435(8200UX8201N610042394)From Philadelphia to Marble Hall.
- 7.2.1.4. Dennilton (Greater Groblersdal Rural) (Origin), Kwamhlanga (Kwamahlanga) (Destination) -MPBRC000436(8200UX8201D610042395)From Philadelphia to Verena.
- 7.2.1.5. Groblersdal (Groblersdal) (Origin), Groblersdal (Groblersdal) (Destination) -MPBRC000437(8201NM8201NM00042396)From Philadelphia to Groblersdal.
- 7.2.1.6. Dennilton (Greater Groblersdal Rural) (Origin), Loskop Dam (Greater Groblersdal Rural) (Destination) -MPBRC000438(8200UX8209VY00042397)From Philadelphia to Loskopdam.
- 7.2.1.7. Dennilton (Greater Groblersdal Rural) (Origin), Dennilton (Greater Groblersdal Rural) (Destination) -MPBRC000439(8200UX8200UX00042398)From Philadelphia to Makuleng.
- 7.2.1.8. Dennilton (Greater Groblersdal Rural) (Origin), Mpheleng (Greater Groblersdal Rural) (Destination) -MPBRC000440(8200UX8203FM00042399)From Philadelphia to Mpheleng.
- 7.2.1.9. Dennilton (Greater Groblersdal Rural) (Origin), Marble Hall (Marblehall) (Destination) -MPBRC000441(8200UX8201N610042400)From Kgobokwane to Marble hall
- 7.2.1.1 Dennilton (Greater Groblersdal Rural) (Origin), Dennilton (Greater Groblersdal Rural) (Destination) -MPBRC000442(8200UX8200UX00042401)From Dennilton to Makuleng.
- 7.2.1.1 Dennilton (Greater Groblersdal Rural) (Origin), Ntwane (Greater Groblersdal Rural) (Destination) -MPBRC000443(8200UX8203FT00042403)From Dennilton to Ntwane/Thabakhubedu.
- 7.2.1.1 Dennilton (Greater Groblersdal Rural) (Origin), Dennilton (Greater Groblersdal Rural) (Destination) -MPBRC000444(8200UX8200UX00042404)From Dennilton to Phooko.
- 7.2.1.1 Dennilton (Greater Groblersdal Rural) (Origin), Tembisa (Midrand/Rabie Ridge/Ivory Park) (Destination) -MPBRC000445(8200UX1205LZ10042405)From Moteti to Tembisa via Kalkfontein.
- 7.2.1.1 Moteti (Greater Groblersdal Rural) (Origin), Tembisa (Midrand/Rabie Ridge/Ivory Park) (Destination) -MPBRC000446(8200UR1205LZ10042406)From Moteti to Tembisa via Pretoria

1) AOLPLOLB10939	) 2) Nshimane Lu	cas Mokoma 7206225607080 P O Box 806, Mokopane, Waterberg, 0620
7		Mahwelereng Taxi Association
4) LLPLOLB6217	Transfer of OL	5) 1 x 15 (Seating)

6)

7.1.) Proposed List of Routes

7.1.1.) Minibus taxi-type service

7.1.1.1. Potgietersrus/Mokopane (Origin), Ga-Mashashane/Newlands (Polokwane Rural) (Destination) -BRCLP1323(5100OA52081W10047997)ROUTE 2.

FROM MOKOPANE SHOPRITE / CHECKERS SHOPPING COMPLEX TAXI RANK IN MOKOPANE TOWN DISTRICT WATERBERG TO GA MASHASHANE VILLAGE DISTRICT CAPRICORN VIA: NELSON MANDELA DRIVE, THABO MBEKI DRIVE, PERCY FYFE ROAD, PROCEED TO GA MATLAPA VILLAGE, BOETSE, MAPATENG, GA KGASHA, MAUNE UP TO MOSHATE GA MASHASHANE VILLAGE TRIBAL OFFICE.

Gazette Number: GL001 (28 Aug 2014)

RETURN JOURNEY: VIA THE FORWARD ROUTE IN REVERSE.

7.1.1.2. Ga-Madiba (Potgietersrus) (Origin), Potgietersrus/Mokopane (Destination) -BRCLP1325(5201NC5100OA00047998)ROUTE 1.

> FROM GA MADIBA VILLAGE TAXI RANK, MAHWELERENG ZONE 1 & 2, HOSPITAL VIEW, EXTENSION 17, NYLPARK DISTRICT WATERBERG TO MOKOPANE TOWN SHOPRITE / CHECKERS TAXI RANK DISTRICT WATERBERG VIA KGATABELA SCHOOL, NTATA, THEN JOIN N11, MAHWELERENG TOWNSHIP, MGM GARAGE, DUDU MADISHA DRIVE, NELSON MANDELA DRIVE, CALTEX GARAGE, SHOPRITE / CHECKERS SHOPPING COMPLEX TAXI RANK IN MOKOPANE TOWN. PROCEED TO RABE STREET, VAN RIEBEECK STREET, FIRST GATE IN THE INDUSTRIAL SITES, PASS THE RAILWAY LINE, TESTING STATION, AND BACK VIA VAN RIEBEECK STREET UP TO CALTEX GARAGE, SHOPRITE / SHOPPING CENTRE TAXI RANK.

RETURN JOURNEY: VIA THE FORWARD ROUTE IN REVERSE.

SUBJECT TO THE CONDITION THAT PASSENGERS MAY BE LOADED AND OFFLOADED ALONG THE ROUTE.

1) AOLPLOLB10940 2) GEORGE KGOBALALA THOBEJANE 5 6404045975081	3) P.O BOX 494, JANE FURSE, SEKHUKHUNE, 1085 KOPANANG TAXI ASSOCIATION
5 6404045975081	ROPANANG TAXI ASSOCIATION
4) LLPLOLB53743 Transfer of OL	5) 1 x 18 (Seating)
6)	Gazette Number: GL001 (28 Aug 2014)

7.1.) Proposed List of Routes

7.1.1.) Minibus taxi-type service

- 7.1.1.1. Marble Hall (Marblehall) (Origin), Tsimanyane (Greater Marble Hall Rural) (Destination) -MPBRC000642(8201N682097O00042932)From Marble Hall to Tsimanyane
- 7.1.1.2. Marble Hall (Marblehall) (Origin), Springs (Springs) (Destination) MPBRC000643(8201N61203D510042934)From Marble hall to Springs
- 7.1.1.3. Marble Hall (Marblehall) (Origin), Randburg (Sandton / Rosebank) (Destination) -MPBRC000644(8201N61205HG10042935)From Marble hall to Randburg
- 7.1.1.4. Marble Hall (Marblehall) (Origin), Witbank (Witbank) (Destination) MPBRC000641(8201N68203FF10042931)From Marble hall to Witbank
- 7.1.1.5. Marble Hall (Marblehall) (Origin), Pietersburg (Destination) MPBRC000640(8201N65100H410042930)From Marble hall to Pietersburg
- 7.1.1.6. Marble Hall (Marblehall) (Origin), Marble Hall (Marblehall) (Destination) MPBRC000639(8201N68201N600042929)From Marble hall to Pick 'n Pay rank
- 7.1.1.7. Marble Hall (Marblehall) (Origin), Marble Hall (Marblehall) (Destination) MPBRC000638(8201N68201N600042928)From Marble hall to Peperus
- 7.1.1.8. Marble Hall (Marblehall) (Origin), Johannesburg CBD (Central Region) (Destination) -MPBRC000637(8201N61205GJ10042927)From Marble hall to Oakmoor

- 7.1.1.9. Marble Hall (Marblehall) (Origin), Middelburg (Middelburg MP) (Destination) -MPBRC000636(8201N682026810042926)From Marble hall to Middelburg
- 7.1.1.1 Marble Hall (Marblehall) (Origin), Marabastad (Northern Pretoria) (Destination) -MPBRC000635(8201N61209ZP10042925)From Marble hall to Marabastad
- 7.1.1.1 Marble Hall (Marblehall) (Origin), Mamphokgo (Greater Marble Hall Rural) (Destination) -MPBRC000634(8201N68201NY00042924)From Marble hall to Mamphokgo
- 7.1.1.1 Marble Hall (Marblehall) (Origin), Johannesburg South (Destination) MPBRC000633(8201N611008Z10042923)From Marble hall to Johannesburg
- 7.1.1.1 Marble Hall (Marblehall) (Origin), Groblersdal (Groblersdal) (Destination) -MPBRC000632(8201N68201NM10042922)From Marble hall to Groblersdal
- 7.1.1.1 Marble Hall (Marblehall) (Origin), Germiston (Germiston) (Destination) MPBRC000631(8201N61205D010042921)From Marble hall to Germiston
- 7.1.1.1 Marble Hall (Marblehall) (Origin), Denneboom (Pretoria) (Destination) MPBRC000630(8201N61209ZO10042920)From Marble hall to Denneboom
- 7.1.1.1 Marble Hall (Marblehall) (Origin), Benoni (Benoni) (Destination) MPBRC000629(8201N61205LC10042919)From Marble hall to Benoni
- 7.1.1.1 Marble Hall (Marblehall) (Origin), Marble Hall (Marblehall) (Destination) MPBRC000628(8201N68201N600042918)From Marble hall to Alexander

1) AOLPLOLB10940 2) FRAWU CIVILS 2005/047193/23	<ol> <li>PRIVATE BAG 2449, MOKOPANE, WATERBERG,</li></ol>
8	0600
4) not available New OL <sup>·</sup>	5) 1 x 15 (Seating)
6)	Gazette Number: GL001 (28 Aug 2014)

7.1.) Proposed List of Routes

7.1.1.) Staff service

7.1.1.1. mokopane (Potgietersrus/Mokopane) (Origin), Lebowakgomo (Lepelle-Nkumpi Rural) (Destination) -WD234567888(520ALH52097V10205328)4.1. THE CONVEYANCE OF FRAWU CIVILS WORKERS FROM MOKOPANE TO LEBOWAKGOMO ,WATERBERG DISTRICT,LIMPOPO PROVINCE

SUBJECT TO THE CONDITION THAT NO INTERMEDIATE PASSENGERS WILL BE LOADED AND OFFLOADED ALONG THE ROUTE AND THAT THE SAME GROUP OF PASSENGERS BE CONVEYED AS A UNIT WITH THE SAME MUTUAL REASON OF GOING TO WORK.

AND RETURN VIA THE SAME ROUTE IN REVERSE

1) AOLPLOLB10943 2) MATHEBELE JOSEPH MAKWELA	<ol> <li>P O BOX 2424, TZANEEN, MOPANI, 0857 Greater</li></ol>
4 5604095278085	Tzaneen Taxi Association
<ul><li>4) LLPLOLB8503 Transfer of OL</li><li>6)</li></ul>	5) 1 x 15 (Seating) Gazette Number: GL001 (28 Aug 2014)

7.1.) Proposed List of Routes

7.1.1.) Minibus taxi-type service

7.1.1.1. Lenyenye (Tzaneen) (Origin), Tzaneen (Destination) - Brclp0750(5209A95100L700048500)ROUTE ONE

FORWARD JOURNEY

FROM LENYENYE TOWNSHIP TAXI RANK MOPANI DISTRICT TO TZANEEN TAXI RANK MOPANI DISTRICT VIA: MOIME VILLAGE, LEPHEPHANE, KHUNJWANE VILLAGES, AND TZANEEN TAXI RANK.

RETURN JOURNEY VIA THE SAME ROUTE IN REVERSE.

SUBJECT TO THE CONDITIONS THAT PASSENGERS MAY BE LOADED AND OFFLOADED ALONG THE ENTIRE ROUTE.

7.1.1.2. Lenyenye (Tzaneen) (Origin), Tzaneen (Destination) - Brclp0753(5209A95100L700048503)ROUTE FOUR

FORWARD JOURNEY

FROM LENYENYE TOWNSHIP TAXI RANK MOPANI DISTRICT TO TZANEEN TAXI RANK MOPANI DISTRICT USING RAMOKAKO, BRIDGEWAY, LEPHEPHANE, KHUJWANE VILLAGES AND TO TZANEEN TAXI RANK.

RETURN JOURNEY VIA THE SAME ROUTE IN REVERSE.

SUBJECT TO THE CONDITIONS THAT PASSENGERS MAY BE LOADED AND OFFLOADED ALONG THE ENTIRE ROUTE.

1) AOLPLOLB10945 2) PATRICK MAKHUBELA 7310225380 7	0849) P.O. BOX 1591, MALAMULELE, VHEMBE, 0982 MALAMULELE TAXI ASSOCIATION				
4) LLPLOLB5029 Transfer of OL	5) 1 x 13 (Seating)				
6)	Gazette Number: GL001 (28 Aug 2014)				
7.1.) Proposed List of Routes					
7.1.1.) Minibus taxi-type service					
7.1.1.1. Malamulele (NP343 Rural) (Origin), Giyani (Greater Giyani Rural) (Destination) - BRCLP14(5208NQ5208KJ10040135)ROUTE TEN					
FORWARD JOURNEY					

LOADING AT MALAMULELE TAXI RANK TO GIYANI TAXI RANK: USING THE FOLLOWING ROUTES: BOLTMAN 211, MALAMULELE MOTORS, MALAMULELE POLICE STATION, TURN RIGHT TO R81 ROAD THEN TURN LEFT TO SHITLHELANI, PROCEED TO SHITLHENI, MPHAMBO, MUSWANE JUNCTION, LOUIS MORE JUNCTION, XIKUKWANA JUNCTION, MASINGITA GARAGE, TURN LEFT TO F.N.B. THEN PROCEED TO GIYANI TAXI RANK.

## **RETURN JOURNEY**

LOADING AT GIYANI TAXI RANK TO MALAMULELE TAXI RANK, USING THE FOLLOWING ROUTES: TURN RIGHT TO F.N.B., MASINGITA GARAGE, XIKUKWANA JUNCTION, LOUISE MORE JUNCTION, MUSWANE JUNCTION, MPHAMBO, SHITLLHENI, TURN RIGHT SHITLLHELANI, JOIN TURN LEFT R81 ROAD, MALAMULELE POLICE STATION, MALAMULELE MOTORS, BOLTMAN 211 THEN PROCEED TO MALAMULELE TAXI RANK.

5) 1 x 24 (Seating)

5) 1 x 15 (Seating)

Gazette Number: GL001 (28 Aug 2014)

1) AOLPLOLB10945 2) THILINDELWI MUKHESA 2014/018650/07 PO BOX 5570, THOHOYANDOU, VHEMBE, 0950

4) not available New OL

6)

9

7.1.) Proposed List of Routes

7.1.1.) Scholar Transport

7.1.1.1. Thohoyandou (Thohayandou) (Origin), Thohoyandou (Thohayandou) (Destination) -MURATHA(5209HL5209HL00205365)FROM TSHILUVHI PRIMARY SCHOOL PROGRESIVE PRIMARY SCHOOL,LIIVHA COMBINED SCHOOL,TSHIKEVHA CHRISTIAN SCHOOL,LITTLE FLOWER LEARNING CENTER,TSHEDZA COMPREHENSIVE SCHOOL AND HILLMARY LEANING CENTER.

4) LLPLOLB9630 Transfer of OL

6) Bochum Taxi Association P.O. Box 1432, Bochum, Bochum, Gazette Number: GL001 (28 Aug 2014) 0790

7.1.) Proposed List of Routes

7.1.1.) Minibus taxi-type service

7.1.1.1. Bochum (Blouberg Rural) (Origin), Elandsfontein (Germiston) (Destination) - BRC0725(52085Z1205K610058192)ROUTE SIX

<sup>1)</sup> AOLPLOLB10946 2) MAITE MOSES MORATA 8109025424087 POSBUS 853, POLOKWANE, CAPRICORN, 0699 6 Bochum Taxi Association

FORWARD JOURNEY

LOADING FROM BOCHUM TAXI RANK DISTRICT CAPRICORN IN LIMPOPO PROVINCE TO ELANDSFONTEIN TAXI RANK IN PRETORIA GAUTENG PROVINCE USING THE FOLLOWING ROUTES: FROM BOCHUM TAXI RANK TURN RIGHT AT DENDRON CROSS ROAD INTO R521 TO POLOKWANE, JOIN N1 AT LADANA, PASS POLOKWANE, MOKOPANE, NABOOMSPRUIT, NYL TOLL PLAZA, THE CAROUSEL, PRETORIA JOINING R24 AT DELMAS OFF RAMP AND TO OR TAMBO INTERNATIONAL AIRPORT, PASS THE AIRPORT TO ELANDSFONTEIN TRAIN STATION TAXI RANK.

CONDITIONS: LOADING AND OFF LOADING ONLY AT BOCHUM AND ELANDSFONTEIN TAXI RANK AND NO LOADING AND OFF LOADING ALONG THE WAY.

RETURN JOURNEY: VIA THE SAME ROUTE IN REVERSE.

7.1.1.2. Bochum (Blouberg Rural) (Origin), polokwane pick `n pay taxi rank (Pietersburg) (Destination) brclp0724(52085Z520AJX10048386)ROUTE FIVE

FORWARD JOURNEY

FROM BOCHUM TAXI RANK, DISTRICT CAPRICORN TO POLOKWANE PICK N PAY TAXI RANK VIA: GA-MATIPANE, DENDRON TAXI RANK, JOIN R521 ROAD, KALKBANK, KALKFONTEIN WINKEL, GAHLAHLA GATE, GA SEMENYA GATE, MMAKGODU, LADANNA, WITKLIP STREET, LANDROS MARE STREET, EXCESIOR, STREET, KERK STREET AND ENTER POLOKWANE PICK N PAY TAXI RANK, DISTRICT CAPRICORN

RETURN JOURNEY: VIA THE SAME ROUTE IN REVERSE

SUBJECT TO THE RESTRICTION THAT PASSENGERS NOT TO BE LOADED BETWEEN MATEKERENG AND POLOKWANE ON THE FORWARD JOURNEY

7.1.1.3. Indermark/Dikgomong (Blouberg Rural) (Origin), Bochum (Blouberg Rural) (Destination) brclp0720(52087152085Z00048378)ROUTE ONE

FORWARD JOURNEY

FROM INDERMARK TAXI RANK, DISTRICT CAPRICORN TO BOCHUM TAXI RANK VIA: DE GLADE, DANSIG, SEPHEKA, GIDEION, MENZ, KANANA, NORMA, GA-SAKO TO BOCHUM TAXI RANK, DISTRICT CAPRICORN

RETURN JOURNEY: VIA THE SAME ROUTE IN REVERSE

1) AOLPLOLB10947 2) Lethiba Shadrack Makalela 1 7907155594087	<ol> <li>P O BOX 482, Mapela, waterberg, 0655 Mapela Taxi Association</li> </ol>
4) LLPLOLB19080 Transfer of OL	5) 1 x 13 (Seating)
6)	Gazette Number: GL001 (28 Aug 2014)

7.1.) Proposed List of Routes

7.1.1.) Minibus taxi-type service

7.1.1.1. Mapela (Mogalakwena Rural) (Origin), Mokopane (Potgietersrus/Mokopane) (Destination) -BRCLP6570(5208AQ520ANO00189649)ROUTE 1

FORWAD JOURNEY

FROM MAPELA TAXI RANK TO MOKOPANE TAXI RANK VIA; SEPHARANE,RAMORULANE,MABUELA,MAHLOGO MASOWE,KWAKWALATA,FOTHANE,MATOPA,GA-CHABA,MAGOPE,MAMAALA,PARAKISI,SKIMING,HANS,CHIGAN ENG,CHOKOE,SEEMA,MASHAHLENG,PILA,MASENYA,SANDSLOOT,MABUSELA,MALEPETLEKE,MOSESETJANE,J OIN R518 ROAD AND TURN LEFT INTO N11 TO MOSHATE CROSS ROADS AND PROCEED STRAIGHT OR TURN LEFT INTO DUDU MADISHA DRIVE TO MAHWELERENG,JOIN NELSON MANDELA DRIVE TO RUITER STREET AND TURN LEFT INTO SHOPRITE OK TAXI RANK.

RETURN JOURNEY VIA THE SAME ROUTE IN REVERSE.

SUBJECT TO THE CONDITION THAT PASSENGERS MAY BE OFF-LOADED BETWEEN MALEPETLEKE AND MOKOPANE ON THE FORWARD JOURNEY, BUT LOADED ON THE RETURN JOURNEY(NO LOADING BETWEEN MAHWELERENG AND MOKOPANE ON THE FORWARD AND RETURN JOURNEY)

FIRST ALTERNATIVE

FROM MAPELA TAXI RANK TO MOKOPANE USING LUXENBURG ROAD, MESOPOTAMIA, GA-MABUSELA, PHAFOLA, SUID HOLLAND (RAUWELE), MOHLOTLO JOIN N11 AND PROCEED TO TSHAMAHANSI, MOSHATE CROSS ROADS AND PROCEED STRAIGHT OR TURN LEFT INTO DUDU MADISHA DRIVE TO MAHWELERENG, JOIN NELSON MANDELA DRIVE TO RUITER STREET AND TURN INTO SHOPRITE OK TAXI RANK.

RETURN JOURNEY VIA THE SAME ROUTE IN REVERSE.

SUBJECT TO THE CONDITION THAT PASSENGERS BE LOADED BETWEEN SEKURUWE AND MOKOPANE.(NO LOADING BETWEEN MAHWELERENG AND MOKOPANE ON THE FORWARD AND RETURN JOURNEY)

SECOND ALTERNATIVE

FROM MAPELA TAXI RANK TO MOKOPANE USING LUXENBURG ROAD, MOHLOGO, TIN MINE, JOIN R518 TO GA-MATLOU, TONTY FARM AND PROCEED TO N11, TURN RIGHT TO MOSHATE CROSS ROADS AND PROCEED STRAIGHT OR TURN LEFT INTO DUDU MADISHA DRIVE TO MAHWELERENG, JOIN NELSON MANDELA DRIVE TO RUITER STREET AND TURN LEFT INTO SHOPRITE OK TAXI RANK.

RETURN JOURNEY VIA THE SAME ROUTE IN REVERSE.

SUBJECT TO THE CONDITION THAT PASSENGERS BE LOADED AND OFFLOADED BETWEEN MASODI AND MOKOPANE, BUT NO LOADING BETWEEN MAHWELERENG AND MOKOPONE ON THE FORWARD AND RETURN JOURNEY.

7.1.1.2. Sterkwater (Mogalakwena Rural) (Origin), Mokopane (Potgietersrus/Mokopane) (Destination) -BRCLP8901(52089G520ANO00189650)ROUTE 2

FORWARD JOURNEY

FROM STERKWATER TAXI RANK TO MOKOPANE SHOPRITE TAXI RANK USING THE R518 ROAD AT TONTY FARM AND PROCEED STRAIGHT INTO N11 AND TURN RIGHT TO MOSHATE CROSS ROADS AND PROCEED STRAIGHT OR TURN LEFT INTO DUDU MADISHA DRIVE TO MAHWELERENG, JOIN NELSON MANDELA DRIVE TO RUITER STREET AND TURN LEFT INTO SHOPRITE OK TAXI RANK.

RETURN JOURNEY VIA THE SAME ROUTE IN REVERSE.

SUBJECT TO THE CONDITION THAT NO PASSENGER BE LOADED BETWEEN MAHWELERENG AND MOKOPANE ON THE FORWARD AND RETURN JOURNEY.

7.1.1.3. Armoede (Potgietersrus) (Origin), Mokopane (Potgietersrus/Mokopane) (Destination) -BRCLP19280(520AYX520ANO00189651)ROUTE 3

FORWARD JOURNEY

FROM ARMOEDE ROOIBOK DISTRICT WATERBERG TO MOKOPANE USING SUIDHOLLAND, ARMOEDE TAXI RANK, PROCEED TO N11, TURN LEFT TO MOLEKANE, MATSHIKIRI PROCEED TO TSHAMAHANSI, MOSHATE CROSS ROADS AND TURN LEFT INTO MAHWELERENG, PROCEED ON VREDENBERG STREET AT CONER MGM GARAGE, TURN LEFT INTO MANDELA DRIVE PROCEED TO SHOPRITE OK TAXI RANK.

RETURN JOURNEY VIA THE SAME ROUTE IN REVERSE.

SUBJECT TO THE CONDITION THAT PASSENGERS BE OFF-LOADED BETWEEN ARMOEDE TAXI RANK AND MOKOPANE ON THE FORWARD JOUNEY, ON THE RETURN NO LOADING AND OFF-LOADING UNTIL ARMOEDE.

1) AOLPLOLB10947	7 2) ANDZANI NDALO TRADING	3) P.O. BOX 511,	MASINGITA, MOPANI, 0832
4	ENTERPRISE PTY LTD 2014/026574/	/07	
<ol><li>not available</li></ol>	New OL	5) 1 x 15 (Seating)	)
6)		Gazette Number:	GL001 (28 Aug 2014)
7.1.) Proposed List of Routes			

7.1.1.) Charter service

7.1.1.1. Bode (Greater Giyani Rural) (Origin), Bode (Greater Giyani Rural) (Destination) -BARRY00(5208XD5208XD00205384)FROM STAND NO.304 BODE VILLAGE GIYANI UNDER MOPANI DISTRICT LIMPOPO PROVINCE TO ALL PLACES WITHIN THE REPUBLIC OF SOUTH AFRICA. SUBJECT TO THE EXPRESS CONDITION THAT THE CONVEYANCE OF SUCH A GROUP UNDERTAKES THE FORWARD AND RETURN JOURNEY AS A UNIT WITH THE SOLE MUTUAL PURPOSE OF ATTEND ONE OF THE FOLLOWING: WEDDING RELIGIOUS GATHERING FUNERAL SPORTS ACTIVITIES PICNIC ORGANISED ENTERTANMENT OR RECREATION EDUCATIONAL TOURS

1) AOLPLOLB1094 1	8 2) LUBENGO SAMUEL NDOU 2003/003905/23	3) PO BOX 3045, MADOMBIDZHA, VHEMBE, 0920	
4) not available	New OL	5) 1 x 28 (Seating)	
6)		Gazette Number: GL001 (28 Aug 2014)	
7.1.) Proposed List 7.1.1.) Organised			
, .	zha (Louis Trichardt) (Origin), Madombidzha	(Louis Trishardt) (Destination)	
	08HM5208HM00205397)ROUTE	(Louis monardi) (Destination) -	
ORGANIS	ED GROUP		
TO POINT THE CON RETURN	S WITHIN THE REPUBLIC OF SOUTH AFF	NTS WITHIN THE SOUTPANSBERG MAGISTERIAL DISTRICT RICA AND BACK TO THE POINT OF DEPURTURE, SUBJECT TO ON THE FOWARD JOURNEY SHALL BE CONVEYED ON THE	
VEINGEE			
1) AOLPLOLB1094 2	8 2) MPFARISENI ERIC SINGO 5603285880080	3) PO BOX 5069, THOHOYANDOU, VHEMBE, 0950	
4) not available	New OL	5) 1 x 22 (Seating)	
6)		Gazette Number: GL001 (28 Aug 2014)	
7.1.) Proposed List	of Routes		
7.1.1.) Scholar Tra	nsport		
	na (Thohayandou) (Origin), Shayandima (Th L520AFL00205399)ROUTE	ohayandou) (Destination) - SINGO	
SCHOLAF	2		
SHAYANE SCHOOL,	NMA HIGH TO KHWEVHA COMMECIAL SO THOHOYANDOU SECONDARY,,MARUDE	A TO THOHOYANDOU AND SIBASA. STARTING FROM CHOOL THE PROCEED TO DIMANI AGRICULTURE SECONDARY SCHOOL,PHASWANA SECONDARY SEC.SCHOOL AND TSHIKEVHA CHRISTIAN SCHOOL.	
1) AOLPLOLB1094	8 2) MAREKA WILLIAM MAHOPO	3) BOX 496, SESHEGO, CAPRICORN, 0742 Moletjie Taxi	
9	5905035324081	Association	
4) LLPLOLB7881 6)	Replacement of Vehicle	5) 1 x 22 (Seating) Gazette Number: GL001 (28 Aug 2014)	
0)			
7.1.) Proposed List			
7.1.1.) Minibus tax	<i></i>		
7.1.1.1. moletjie (Aganang Rural) (Origin), Polokwane Rural (Destination) - BRCLP7000(520AL15100HA10048274)ROUTE 1			
FORWARI	) JOURNEY		
INDIAN PL LEOKANE GA-TIBU, GA-MARIE GA-RANK MASHOBO	NG, GA-MABITSELA, VERLIEN, GA-RAPIT GA-SAKO, GA-KGARE, LEOHLONG, SEKL BANA, GA-PHAUDI, FLORA, GA-PHAGO, LU UWE, MONYOANENG, GA-MASHAMAITE, DHLENG,GA-MATAMANYANE, GA-SEMEN	N TO POLOKWANE GWAL, SCHOONVELDT, MOHLAJENG, GA-MANHLODI, SI, KANANA, MASEHLONG, GA-KOLOPO, GA-MOKGEHLE, RUWE, MAKGALONG, MAROWE, MOLETJANA, ONSDALE, GA-RAMETLOANA, KNOBEL HOSPITAL, GA-PIET, MAKGODU-BOREKWA, GA-CHOKWE, GA-MASHITA, YA, MAKGODU, RAMONGOANA, DENDRON ROAD, KGABO HIGH SCHOOL, RALEMA TAXI RANK,	

MOLETJIE-MOSHATE, MABOKELELE, GILEAD ROAD, CERES, GA-SETSHABA, GA-RAMPURU, GA-MANAMELA,

MATSOANA, CORNELIA, GA-KGOROSHI, GA-THANTSHA, GA-SELEPE, GA-MPHELA, GA-MABILOANE, DITENGTENG, GA-RAMAKGAPHOLA, GA-MAMADILA, MATLALA ROAD, GA-MAKWEYA, CHEBENG, SENGATANE, GA-MOETI, KOMAPE MADIKOTI, MASEDIBU, GA-NGOASHENG, LEGODI, MABOTJA, GA-RAMPHELE, SESHEGO HIGH SCHOOL, MOKGOKONG, MMOTONG, SPOKO PARK, LETSOKOANE, MAKGOFE, KGOHLOANE, BLOODRIVER, ENTER SESHEGO TOWNSHIP THROUGH KHENSANI DRIVE, DITLOU STREET, NEW ERA DRIVE, SESHEGO PLAZA, MAGISTRATE'S OFFICE, SESHEGO POLICE STATION, MANDELA DRIVE, MOLETJIE STREET, POLOKWANE DRIVE, MOHLAKANENG, LUTHULI PARK, MADIBA PARK, LEGAE-LA-BATHO, LESEDI PARK, WITKLIP STREET, LANDROS MARE STREET, GREENSIDE, PASSING WESTERNBURG, DISTENING, RISSIK STREET, EXCELSIOR STREET, KERK STREET, PICK N' PAY, SHOPRITE, GENERAL JOUBERT STREET, DEVINISH STREET, BUITE STREET TO HOLDING BAY AND TO POLOKWANE INDIAN PLAZA TAXI RANK, DISTRICT CAPRICORN.

RETURN JOURNEY: VIA THE SAME ROTES IN RETURN

SUBJECT TO THE CONDITION THAT PASSENGERS MAY NOT BE LOADED ON A FORWARD JOURNEY AT SESHEGO TOWNSHIP, MMAKGODU AND RAMONGWANA.

NB. ALL OPERATORS IN THE ASSOCIATION MAY BE ALLOCATED THIS ONE MAIN ROUTE.

 1) AOLPL 1	_OLB10949	2) LESIBA WILLIAM RAPULANE 6109225768087	3) P.O.BOX 68, ATOK, CAPRIC	ORN, 0749
4) not ava 6)	ailable	New OL	5) 1 x 15 (Seating) Gazette Number: GL001 (28 A	ug 2014)
, ,	posed List o Irganised gr			
C F N	ORGANISE REPUBLIC MUNICIPAL	Rural (Origin), Polokwane Rural (Destinatio D PARTIES FROM PLACES WITHIN THE OF SOUTH AFRICA AND RETURN TO PL ITY OF POLOKWANE. SUBJECT TO THE UNIT WITH THE SOLE MUTUAL PURPOS	MUNICIPALITIES OF POLOKWAN ACES WHERE THE PARTY WAS CONDITION THAT THE SAME GI	IE TO POINTS WITHIN THE PICKED UP WITHIN THE ROUP UNDERTAKES THE
E C C	D. A SPOR			TION
 1) AOLPL 6	_OLB10949	2) HLEPHISHA LUCAS MOGASHOA 4603235522080	<ol> <li>BOX 1131, MARBLEHALL, CA Mehlareng Taxi Association</li> </ol>	APRICORN, 0450
	DLB14324		5) 1 x 15 (Seating) Gazette Number: GL001 (28 A	ug 2014)
	oosed List c linibus taxi-i	of Routes type service		
		(Lepelle-Nkumpi Rural) (Origin), Mamelodi ( 095S1205RN10048104)ROUTE 3	Pretoria) (Destination) -	
r C F L	DISTRICT F PHAAHLA, _YN, R514,	ILARENG VILLAGE TAXI RANK DISTRICT PRETORIA VIA R573, SIYABUSWA, KGOB MATLALA ARAMOSEBO, DIKGWALE MAF WONDERBOOM, CULLINAN, PRETORIA R. SAVAGE TAXI RANK, BOOM STREET,	OKWANE, MOTETI, KWAGGAFOI HOTHA, R115 BATTALLION, MOI PRINSLOO STREET, MARABAS	NTEIN, KWA-MHLANGA, GA LOTO, WAGENDRIFT, EAST TAD TAXI RANK, BLOED
F	RETURN JO	DURNEY: VIA THE SAME ROUTE IN REVI	RSE	
		O THE RESTRICTION NO. PASSENGERS DENNEBOOM TAXI RANK ON BOTH THE		
		illage (Lepelle-Nkumpi Rural) (Origin), Grob 0AKX81006V10048102)ROUTE I	ersdal (Destination) -	
-				

FROM MOLETLANE DISCO TAXI RANK DISTRICT CAPRICORN TO GROBLERSDAL TOWN TAXI RANK VIA NTAMATIES, MAGATLE, ZEBEDIELA HOSPITAL, MOLAPO, MEHLARENG, MAKGOPONG, BYLDRIFT, MALATANE,

86

SERULENG, KLEINBIBEL, KGWARIPE, DITSWEUNG, TSANTSABELA, ELANDKRAAL, ARABIE DAM, MARBLE HALL TAXI RANK, R11, MADIKOTI UP TO GROBLERSDAL TAXI RANK. ALTERNATIVE ROUTE: VIA KHURENG, MPUTSENG AND MORAPELA

RETURN JOURNEY: VIA THE FORWARD ROUTE IN REVERSE, ALTERNATIVE ROUTE VIA SCHOEMAN

SUBJECT TO THE CONDITION THAT PASSENGERS MAY BE LOADED AND OFFLOADED ANLONG THE ENTIRE ROUTE.

1) AOLPLOLB10950 2) Moloto Timothy Motimele 74052453600830) P.O Box 883, Sovenga, Capricon, 0727 Mankweng Taxi Association

- 4) LLPLOLB45447 Transfer of OL 5) 1 x 14 (Seating)
- 6) Mankweng Taxi Association PO Box 4268, Sovenga Location, Gazette Number: GL001 (28 Aug 2014) Sovenga Location, 0727

7.1.) Proposed List of Routes

7.1.1.) Minibus taxi-type service

7.1.1.1. Boyne (Polokwane Rural) (Origin), polokwane pick `n pay taxi rank (Pietersburg) (Destination) -Brclp0718(520997520AJX00048374)ROUTE TWO

FROM BOYNE VILLAGE TAXI RANK, DISTRICT CAPRICORN TO POLOKWANE PICK AND PAY TAXI RANK, POLOKWANE DISTRICT CAPRICORN VIA R71, VIKING, THABAKGONE, BADIMONG, MALESA, MENTZ, MAMABOLO VILLAGE, MOSHATE DISTRICTCAPRICORN VIA KOMANENG TAXI RANK MASELAPHALENG VILLAGE, TSWARE TAXI RANK, SELELENG, MAILULA MOROPO, MALAHLELA, KGWARA, MAMPHAKA, SPITSKOP, THUNE, MONGWARENG, MONYOANENG, KOMANENG, R71, MAKANYE CROSS, MANKWENG UNIVERSITY OF LIMPOPO, MOTHAPO VILLAGE, MAGOWA TAXI RANK, HORO, TJATJANENG, MOSHATE, PHUTI, PHOMOLONG, MAKGWARENG, NOKO, RAMOGALE, THOKA, TINTIS, SCORE SUPERMARKET TAXI RANK, HOUTBOSDORP, MANKWENG HOSPITAL, MAGISTRATE OFFICES, R71 VIA MAKANYE, NOBODYVILLAGE, MATHIBASKRAAL, RAMATHLODI PARK, DALMADA, PEPPS, SAVANNA, THABO MBEKI STREET, CHURCH STREET, POLOKWANE PIK AND PAY TAXI RANK

RETURN: JOURNEY: VIA THE FORWARD ROUTE IN REVERSE

CONDITIONS AND RESTRICTIONS: SUBJECT TO THE CONDITION THAT PASSENGERS MAY BE LOADED AND OFFLOADED ALONG THE ENTIRE ROUTE

7.1.1.2. Dikgale/Mantheding (Polokwane Rural) (Origin), Indian centre Polokwane (Pietersburg) (Destination) brclp0717(5208GA520AJY00048373)ROUTE ONE

FROM DIKGALE VILLAGETAXI RANK DISTRICT CAPRICORN TO POLOKWANE PICK N PAY TAXI RANK, POLOKWANE CITY DISTRICT CAPRICORN VIA MAROBALA TAXI RANK, MAKGOBA, ZZ2 GA-MAPONTO, TITIBE, DIKGOPHENG, KGWARENG, MOKGOPO, MASELAPHALENG, MANTHEDING, MADIGA, SEBAYENG TAXI RANK, SEBAYENG TOWN, SEGOPYE VILLAGE, POTSE TAXI RANK, MEHLAKONG, VAN VUURNEN, MOSHATE, NTSIMA, PHEPELE, SEFATENG, PHIRIKOLOBE, MAPHOTO, KGOKONG, RAMOSHAI, KANE TJALE, HOUTBOSDORP ROAD KAMA, MATSIE, MOTHOLO, MAMOTINTANE, SYFERKUIL, MANKWENG UNIT C, MANKWENG MAGISTRATE OFFICES, UNIVERSITY OF LIMPOPO AND RETUN VIA TURFLOOP, SOLOMONDALE, MANTHEDING MAPONDO, MMAROBALA AND PROCEED TO POLOKWANE VIA SOLOMONDALETAXI RANK, TURFLOOP/SOLOMONDALE ROAD R526, MAKOTOPONG GA MAMABOLO TAXI RANK, GA BABY, STASENG, MOKWANSHENG, MOTHIMAKO, GA-MALATJI, MAKGWARENG, GA-MOTHIBA, NOBODY: ALTERNATIVE: MAKOTOPONG T/JUNCTION, STREET, POLOKWANE PICK N PAY TAXI RANK, CHURCH STREET EXCELSIOR STREET, LANDROS MAREE STREET, LADANNA, VELDPAD STREET, SABC, SAB, POLOKWANE INTERNATIONAL AIRPORT AND RETURN VIA PLEIN STREET, POLOKWANE HOSPITAL, VAN DER STEL STREET, POTGIETER STREET, JORISSEN STREET BACK TO POLOKWANE PICK N PAY TAXI RANK.

RETURN JOURNEY: VIA THE FORWARD JOURNEY IN REVERSE

CONDITIONS AND RESTRICTIONS: SUBJECT TO THE CONDITIONS THAT PASSENGERS MAY BE LOADEDAND OFFLOADED ALONG THE ROUTE FROM DIKGALE TO POLOKWANE PICK N PAY TAXI RANK BUT SUBJECT TO THE RESTRICTION THAT NO PASSENGERS BE LOADED BETWEEN POLOKWANE PICK AND PAY TAXI AND POLOKWANE INTERNATIONAL AIRPORT, POLOKWANE PROVINCIAL HOSPITAL AND POLOKWANE PICK AND PAY TAXI RANK

1) AOLPLOLB10952 2) MAMOLATELO RAMPHIRI 0 5905050967087 3) P.O. BOX 5219, THABAZIMBI, WATERBERG, 0386 Regorogile Taxi Association 4) LLPLOLB17945 Amendment of Route

6)

7.1.) Proposed List of Routes

7.1.1.) Minibus taxi-type service

7.1.1.1. Thabazimbi (Thabazimbi) (Origin), Lephalale (Destination) - BRCLP0907060(5201JO5100PK00179558)ROUTE 4

FORWARD JOURNEY

FROM THABAZIMBI TAXI RANK TO SENTRUM, STEENBOKPAN, MATLABAS AND PROCEED TO LEPHALALE TAXI RANK.

5) 1 x 14 (Seating)

Gazette Number: GL001 (28 Aug 2014)

RETURN JOURNEY VIA THE SAME ROUTE IN REVERSE.

ALTERNATIVE ROUTE

FROM THABAZIMBI TAXI RANK TO STEENBOKPAN, SENTRUM AND PROCEED TO LEPHALALE TAXI RANK.

RETURN JOURNEY VIA THE SAME ROUTE IN REVERSE.

SUBJECT TO THE CONDITION THAT PASSENGERS MAY BE LOADED AND OFF-LOADED ALONG THE ROUTE.

7.1.1.2. Thabazimbi (Thabazimbi) (Origin), polokwane pick `n pay taxi rank (Pietersburg) (Destination) -BRCLP0032101(5201JO520AJX10179556)ROUTE 1

FORWARD JOURNEY

FROM THABAZIMBI TAXI RANK TO MARAKELE, LEBOTLOANE, VIA ROOIBERG, BELA-BELA, MODIMOLLE, MOOKGOPONG, MOKOPANE, AND PROCEED TO POLOKWANE PICK 'N PAY TAXI RANK.

RETURN JOURNEY VIA THE SAME ROUTE IN REVERSE

ALTERNATIVE ROUTE

FROM THABAZIMBI, MARAKELE, LEBOTLOANE, VIA ROOIBERG,BELA-BELA,NI FREE WAY VIA NYL PLAZA AND ZEBEDIELA PLAZA AND PROCEED TO POLOKWANE PICK 'N PAY TAXI RANK.

RETURN JOURNEY VIA THE SAME ROUTE IN REVERSE.

SUBJECT TO THE CONDITION THAT PASSENGERS MAY BE LOADED AND OFF-LOADED ALONG THE ROUTE.

7.1.1.3. Thabazimbi (Thabazimbi) (Origin), Holfontein (Thabazimbi) (Destination) -Brclp001335(5201JO520AMF00049642)ROUTE 3

FORWARD JOURNEY

FROM THABAZIMBI TAXI RANK, DISTRICT WATERBERG TO HOLFONTEIN VIA: KRAALHOEK, MOPYANE,, MMANTSERRE, SWARTKLIP TAXI RANK, R510 ROAD, TURN RIGHT D1649 AND TURN LEFT TO HOLFONTEIN.

RETURN JOURNEY: VIA THE SAME ROUTE IN REVERSE

SUBJECT TO THE CONDITION THAT PASSENGERS MAY BE LOADED AND OFF-LOADED ON THE FORWARD AND RETURN JOURNEY

7.1.1.4. Thabazimbi (Thabazimbi) (Origin), Brits (Brits) (Destination) - Brclp0013310(5201JO6205P710049647)ROUTE 9

FORWARD JOURNEY

FROM THABAZIMBI TAXI RANK, DISTRICT WATERBERG TO BRITZ TAXI RANK VIA:VAN DER BIJL STREET, TURN LEFT R510 ROAD, TURN LEFT R511 ROAD, TURN LEFT R511 AND PROCEED TO BRIT TAXI RANK..

RETURN JOURNEY: VIA THE SAME ROUTE IN RETURN

SUBJECT TO THE CONDITION THAT PASSENGERS MAY BE LOADED AND OFF-LOADED ON THE FORWARD AND RETURN JOURNEY.

7.1.1.5. Thabazimbi (Thabazimbi) (Origin), Swartklip (Thabazimbi) (Destination) -

Brclp0013313(5201JO520ANT00049650)ROUTE 12

FORWARD JOURNEY

FROM THABAZIMBI TAXI RANK, DISTRICT WATERBERG TO SWARTKLIP VIA: VAN DER BIJL STREET, TURL LEFT R510 AND TURN RIGHT D869 TO SWARTKLIP TAXI RANK.

RETURN JOURNEY: VIATHE SAME ROUTE IN REVERSE

SUBJECT TO THE CONDITION THAT PASSENGERS MAY BE LOADED AND OFF-LOADED ON THE FORWARD AND RETURN JOURNEY.

7.1.1.6. Thabazimbi (Thabazimbi) (Origin), Polokwane Rural (Destination) - Brclp0013316(5201JO5100HA10049653)ROUTE 15

FORWARD JOURNEY

FROM TAHABAZIMBI TAXI RANK, DISTRICT WATERBERG TO POLOKWANE, DISTRICT CAPRICORN VIA: VAN DER BIJL STREET, NYLSTROOM.

RETURN JOURNEY: VIA P16, P110, P1031, P928, P1-5 AND N1 THE SAME ROUTE IN REVERSE.

7.1.1.7. Thabazimbi (Thabazimbi) (Origin), Anglo Platinum Mine (Thabazimbi) (Destination) -Brclp0013317(5201JO520AUX00055910)ROUTE 11

FORWARD JOURNEY

FROM THABAZIMBI TAXI RANK, DISTRICT WATERBERG TO ANGLO PLATINUM MINE VIA: VAN DER BIJL STREET, R510 TURN LEFT INTO THE MINE AREA, TO MLANJE HOSTEL AND DICHABA HOSTEL, JOIN R510 TO TUMELA HOSTEL (ANGLO PLATINUM MINE).

RETURN JOURNEY: VIA THE SAME ROUTE IN REVERSE

SUBJECT TO THE CONDITION THAT PASSENGERS MAY BE LOADED AND OFF-LOADED ON THE FORWARD AND RETURN JOURNEY.

7.1.1.8. Thabazimbi (Thabazimbi) (Origin), Northam (Thabazimbi Rural) (Destination) -BRCLP00133018(5201JO520AW500058566)ROUTE 16

FROM THABAZIMBI TAXI RANK AT VANDERBILJ STREET TONORTHAM VIA SMASH-BLOCK ALONG THE FOLLOWING ROUTES: TURN LEFT R510, AND TURN RIGHT D1590 SMASHBLOCK AND TURN RIGHT R510 TO NORTHAM. LOAD AND OFFLOADING ALONG THE WAY AND BACK WITH THE SAME ROUTE IN REVERSE.

7.1.1.9. Thabazimbi (Thabazimbi) (Origin), Northam (Thabazimbi Rural) (Destination) -BRCLP00133019(5201JO5201J800058567)ROUTE 17

FORWARD ROUTE

FROM THABAZIMBI TAXI RANK AT VAN DER BIJL STREET TO NORTHAM. ALONG THE FOLLOWING ROUTES: TURN LEFT R510 AND PROCEED TO NORTHAM TAXI RANK. LOAD AND OFFLOAD ALONG THE WAY. OFFLOAD AND LOAD NORTHAM TAXI RANK: BACK WITH THE SAME ROUTES

- 7.2.) Current List of Routes
- 7.2.1.) Minibus taxi-type service
- 7.2.1.1. Thabazimbi (Thabazimbi) (Origin), Anglo Platinum Mine (Thabazimbi) (Destination) -Brclp0013317(5201JO520AUX00055910)ROUTE 11

FORWARD JOURNEY

FROM THABAZIMBI TAXI RANK, DISTRICT WATERBERG TO ANGLO PLATINUM MINE VIA: VAN DER BIJL STREET, R510 TURN LEFT INTO THE MINE AREA, TO MLANJE HOSTEL AND DICHABA HOSTEL, JOIN R510 TO TUMELA HOSTEL (ANGLO PLATINUM MINE).

RETURN JOURNEY: VIA THE SAME ROUTE IN REVERSE

SUBJECT TO THE CONDITION THAT PASSENGERS MAY BE LOADED AND OFF-LOADED ON THE FORWARD

AND RETURN JOURNEY.

7.2.1.2. Thabazimbi (Thabazimbi) (Origin), Polokwane Rural (Destination) - Brclp0013316(5201JO5100HA10049653)ROUTE 15

FORWARD JOURNEY

FROM TAHABAZIMBI TAXI RANK, DISTRICT WATERBERG TO POLOKWANE, DISTRICT CAPRICORN VIA: VAN DER BIJL STREET, NYLSTROOM.

RETURN JOURNEY: VIA P16, P110, P1031, P928, P1-5 AND N1 THE SAME ROUTE IN REVERSE.

7.2.1.3. Thabazimbi (Thabazimbi) (Origin), Swartklip (Thabazimbi) (Destination) -Brclp0013313(5201JO520ANT00049650)ROUTE 12

FORWARD JOURNEY

FROM THABAZIMBI TAXI RANK, DISTRICT WATERBERG TO SWARTKLIP VIA: VAN DER BIJL STREET, TURL LEFT R510 AND TURN RIGHT D869 TO SWARTKLIP TAXI RANK.

RETURN JOURNEY: VIATHE SAME ROUTE IN REVERSE

SUBJECT TO THE CONDITION THAT PASSENGERS MAY BE LOADED AND OFF-LOADED ON THE FORWARD AND RETURN JOURNEY.

7.2.1.4. Thabazimbi (Thabazimbi) (Origin), Brits (Brits) (Destination) - Brclp0013310(5201JO6205P710049647)ROUTE 9

#### FORWARD JOURNEY

FROM THABAZIMBI TAXI RANK, DISTRICT WATERBERG TO BRITZ TAXI RANK VIA:VAN DER BIJL STREET, TURN LEFT R510 ROAD, TURN LEFT R511 ROAD, TURN LEFT R511 AND PROCEED TO BRIT TAXI RANK..

RETURN JOURNEY: VIA THE SAME ROUTE IN RETURN

SUBJECT TO THE CONDITION THAT PASSENGERS MAY BE LOADED AND OFF-LOADED ON THE FORWARD AND RETURN JOURNEY.

7.2.1.5. Thabazimbi (Thabazimbi) (Origin), Holfontein (Thabazimbi) (Destination) -Brclp001335(5201JO520AMF00049642)ROUTE 3

FORWARD JOURNEY

FROM THABAZIMBI TAXI RANK, DISTRICT WATERBERG TO HOLFONTEIN VIA: KRAALHOEK, MOPYANE,, MMANTSERRE, SWARTKLIP TAXI RANK, R510 ROAD, TURN RIGHT D1649 AND TURN LEFT TO HOLFONTEIN.

RETURN JOURNEY: VIA THE SAME ROUTE IN REVERSE

SUBJECT TO THE CONDITION THAT PASSENGERS MAY BE LOADED AND OFF-LOADED ON THE FORWARD AND RETURN JOURNEY

7.2.1.6. Thabazimbi (Thabazimbi) (Origin), Northam (Thabazimbi Rural) (Destination) -BRCLP00133019(5201JO5201J800058567)ROUTE 17

FORWARD ROUTE

FROM THABAZIMBI TAXI RANK AT VAN DER BIJL STREET TO NORTHAM. ALONG THE FOLLOWING ROUTES: TURN LEFT R510 AND PROCEED TO NORTHAM TAXI RANK. LOAD AND OFFLOAD ALONG THE WAY. OFFLOAD AND LOAD NORTHAM TAXI RANK: BACK WITH THE SAME ROUTES

7.2.1.7. Thabazimbi (Thabazimbi) (Origin), Northam (Thabazimbi Rural) (Destination) -BRCLP00133018(5201JO520AW500058566)ROUTE 16

FROM THABAZIMBI TAXI RANK AT VANDERBILJ STREET TONORTHAM VIA SMASH-BLOCK ALONG THE FOLLOWING ROUTES: TURN LEFT R510, AND TURN RIGHT D1590 SMASHBLOCK AND TURN RIGHT R510 TO NORTHAM. LOAD AND OFFLOADING ALONG THE WAY AND BACK WITH THE SAME ROUTE IN REVERSE.

3) P.O. BOX 5219, THABAZIMBI, WATERBERG, 0386

Regorogile Taxi Association

Gazette Number: GL001 (28 Aug 2014)

5) 1 x 14 (Seating)

- 1) AOLPLOLB10952 2) MAMOLATELO RAMPHIRI
- 2 5905050967087
- 4) LLPLOLB17781 Amendment of Route
- 6)
- 7.1.) Proposed List of Routes
- 7.1.1.) Minibus taxi-type service
- 7.1.1.1. Thabazimbi (Thabazimbi) (Origin), Dwaalboom (Thabazimbi) (Destination) -Brclp001333(5201JO520AMD00049640)ROUTE 1

### FORWARD JOURNEY

FROM THABAZIMBI TAXI RANK, WATERBERG TO DWAALBOOM VIA: THABAZIMBI, TURN LEFT AT R510, TURN RIGHT AT D1649 TO DWAALBOOM.

RETURN JOURNEY: VIA THE SAME ROUTE IN REVERSE

SUBJECT TO THE CONDITION THAT PASSENGERS MAY LOADED AND OFF-LOADED ON A FORWARD AND RETURN JOUNEY

7.1.1.2. Thabazimbi (Thabazimbi) (Origin), Mokoppa (Thabazimbi) (Destination) -Brclp001334(5201JO520AME00049641)ROUTE 2

## FORWARD JOURNEY

FROM THABAZIMBI TAXI RANK, DISTRICT WATERBERG TO MOKOPPA VIA: TURN LEFT AT R510, TURN RIGHT AT D164, TURN RIGHT AT D727 AND DD115 TO MOKOPPA, DISTRICT WATERBERG.

RETURN JOURNEY: VIA THE SAME ROUTE IN REVERSE

SUBJECT TO THE CONDITION THAT PASSENGERS MAY BE LOADED AND OFF-LOADED ON THE FORWARD AND RETURN JOURNEY.

7.1.1.3. Thabazimbi (Thabazimbi) (Origin), Steenbokpan (Lephalale) (Destination) -Brclp001336(5201JO520ANS10049643)ROUTE 4

FORWARD JOURNEY

FROM THABAZIMBI TAXI RANK, DISTRICT WATERBERG TO STEENBOKPAN VIA: TURN LEFT AT R510 ROAD, PROCEED AT P162, AND TO STEENBOKPAN.

RETURN JOURNEY: VIA THE SAME ROUTE IN REVERSE

SUBJECT TO THE CONDITION THAT PASSENGERS MAY BE LOADED AND OFF-LOADED ON THE FORWARD AND RETURN JOURNEY.

7.1.1.4. Thabazimbi (Thabazimbi) (Origin), Rooibokskraal (Thabazimbi) (Destination) -Brclp001337(5201JO520AMG00049644)ROUTE 5

FORWARD JOURNEY

FROM THABAZIMBI TAXI RANK, DISTRICT WATERBERG TO ROOIBOKSKRAAL VIA: TURN LEFT AT D169 AND RIGHT AT D769, PROCEED ALONG THE ROAD TO ROOIBOKSKRAAL.

RETURN JOURNEY: VIA THE SAME ROUTE IN REVERSE

SUBJECT TO THE CONDITION THAT PASSENGERS MAY BE LOADED AND OFF-LOADED ON THE FORWARD AND RETURN JOURNEY

7.1.1.5. Thabazimbi (Thabazimbi) (Origin), Ellisras (Destination) - Brclp001338(5201JO51005610049645)ROUTE 6

FORWARD JOURNEY

FROM THABAZIMBI TAXI RANK, DISTRICT WATERBERG TO ELLISRAS VIA: VAN DER BIJL STREET, TURN LEFT R510 ROAD, FOLLOW R510 ROAD TO ELLISRAS (LEPHALALE). RETURN JOURNEY: VIA THE SAME ROUTE IN REVERSE 8

7.1.1.6. Thabazimbi (Thabazimbi) (Origin), Marakele (Thabazimbi) (Destination) - Brclp001339(5201JO520AMI00049646)ROUTE

FORWARD JOURNEY

FROM THABAZIMBI TAXI RANK, DISTRICT WATERBERG TO MARAKELE NATIONAL PARK VIA: VAN DER BIJL STREET, R510 ROAD, PROCEED TO D794 ON THE WAY TO MARAKELE NATIONAL PARK.

RETURN JOURNEY: VIA THE SAME ROUTE IN RETURN

SUBJECT TO THE CONDITION THAT PASSENGERS MAY BE LOADED AND OFF-LOADED ON THE FORWARD AND RETURN JOURNEY

7.1.1.7. Thabazimbi (Thabazimbi) (Origin), Warmbad (Warmbad) (Destination) -Brclp0013311(5201JO5201KC10049648)ROUTE 10

FORWARD JOURNEY

FROM THABAZIMBI TAXI RANK, DISTRICT WATERBERG TO WARMBATHS TAXI RANK VIA: VAN DER BIJL STREET, TURN LEFT TO R510, PROCEED AND TURN LEFT TO R511, TURN LEFT TO R516 AND PROCEED TO WARMBATHS TAXI RANK.

RETURN JOURNEY: VIA THE SAME ROUTE IN REVERSE

SUBJECT TO THE CONDITION THAT PASSENGERS MAY BE LOADED AND OFF-LOADED ON THE FORWARD AND RETURN JOURNEY.

7.1.1.8. Thabazimbi (Thabazimbi) (Origin), Rooiberg (Thabazimbi) (Destination) -Brclp001330(5201JO520AMH00049649)ROUTE 7

F ORWARD JOURNEY

FROM THABAZIMBI TAXI RANK, WATERBERG DISTRICT TO ROOIBERG VIA: VAN DERBIJL STREET, TURN RIGHT AT R510, TURN RIGHT AT D928, TURN LEFT VIA ZITHAMBI, TURN RIGHT TO D2450 TO ROOIBERG.

RETURN JOURNEY: VIA THE SAME ROUTE IN REVERSE

7.1.1.9. Thabazimbi (Thabazimbi) (Origin), Lebotloane (Moretele Rural) (Destination) -Brclp0013314(5201JO6201JV10049651)ROUTE 13

FORWARD JOURNEY

FROM THABAZIMBI TAXI RANK, DISTRICT WATERBERG TO LEBOTLOANE VIA: VAN DER BIJL STREET, TURN LEFT R510, TURN LEFT R511, TURN LEFT R516, TURN RIGHT 928 VIA HARTEBEESFONTEIN TO LEBOTLOANE.

RETURN JOURNEY: VIA THE SAME ROUTE IN REVERSE

SUBJECT TO THE CONDITION THAT PASSENGERS MAY LOADED AND OFF-LOADED ON THE FORWARD AND RETURN.

7.1.1.1 Thabazimbi (Thabazimbi) (Origin), Extension 2,3,4,5 (Thabazimbi) (Destination) -Brclp0013315(5201JO520ANU00049652)ROUTE 14

FORWARD JOURNEY

FROM THABAZIMBI TAXI RANK, DISTRICT WATERBERG TO EXTENSION 2, EXT. 3, EXT.4 AND EXT. 5 VIA: VAN DER BIJL STREET, TURN LEFT R510, TURN LEFT TO EXT 2, JOIN R510 ASIAN, TURN RIGHT TO EXT 1, 3, 4 AND 5.

RETURN JOURNEY: VIA THE SAME ROUTE IN REVERSE

SUBJECT TO THE CONDITION THAT PASSENGERS MAY BE LOADED AND OFF-LOADED ON THE FORWARD AND RETURN JOURNEY.

7.1.1.1 Thabazimbi (Thabazimbi) (Origin), Polokwane Rural (Destination) - Brclp0013316(5201JO5100HA10049653)ROUTE 15

92

FORWARD JOURNEY

FROM TAHABAZIMBI TAXI RANK, DISTRICT WATERBERG TO POLOKWANE, DISTRICT CAPRICORN VIA: VAN DER BIJL STREET, NYLSTROOM.

RETURN JOURNEY: VIA P16, P110, P1031, P928, P1-5 AND N1 THE SAME ROUTE IN REVERSE.

7.1.1.1 Thabazimbi (Thabazimbi) (Origin), Northam (Thabazimbi Rural) (Destination) -BRCLP77700(5201JO5201J800179555)ROUTE 3

FORWARD JOUNEY

FROM THABAZIMBI TAXI RANK TO AMANDEBUILT MINES, NORTHAM PLATS, SMASH BLOCK TO NORTHAN TAXI RANK USING R510 ROAD.

RETURN JOURNEY VIA THE SAME ROUTE IN REVERSE.

ALTERNATIVE ROUTE.

FROM THABAZIMBI TAXI RANK TO MOKOPA, HOLFONTEIN, KRAALHOEK, MOPYANE, MANTSERERE, SWARTKLIP, DWAALBOOM AND PROCEED TO NORTHAM TAXI RANK.

RETURN JOURNEY VIA THE SAME ROUTE IN REVERSE.

SUBJECT TO THE CONDITION THAT PASSENGERS MAY BE LOADED AND OFF-LOADED ALONG THE ROUTE.

7.1.1.1 Thabazimbi (Thabazimbi) (Origin), Brits (Destination) - BRCLP898901(5201JO61002510179557)RPOUTE 2

FORWARD JOURNEY

FROM THABAZIMBI TAXI RANK TO KOEDOESKOP PROCEED TO BRITZ TAXI RANK USING R511 ROAD.

RETURN JOURNEY VIA THE SAME ROAD IN REVERSE.

ALTERNATIVE ROUTE ON RETURN JOURNEY

FROM BRITZ TAXI RANK TO THABAZIMBI USING R511 AND JOIN D19 TO NORTHAM JOIN R510 AND PROCEED TO THABAZIMBI TAXI RANK.

SUBJECT TO THE CONDITION THAT PASSENGERS MAY BE LOADED AND OFF-LOADED ALONG THE WAY.

- 7.2.) Current List of Routes
- 7.2.1.) Minibus taxi-type service
- 7.2.1.1. Thabazimbi (Thabazimbi) (Origin), Polokwane Rural (Destination) Brclp0013316(5201JO5100HA10049653)ROUTE 15

FORWARD JOURNEY

FROM TAHABAZIMBI TAXI RANK, DISTRICT WATERBERG TO POLOKWANE, DISTRICT CAPRICORN VIA: VAN DER BIJL STREET, NYLSTROOM.

RETURN JOURNEY: VIA P16, P110, P1031, P928, P1-5 AND N1 THE SAME ROUTE IN REVERSE.

7.2.1.2. Thabazimbi (Thabazimbi) (Origin), Extension 2,3,4,5 (Thabazimbi) (Destination) -Brclp0013315(5201JO520ANU00049652)ROUTE 14

## FORWARD JOURNEY

FROM THABAZIMBI TAXI RANK, DISTRICT WATERBERG TO EXTENSION 2, EXT. 3, EXT.4 AND EXT. 5 VIA: VAN DER BIJL STREET, TURN LEFT R510, TURN LEFT TO EXT 2, JOIN R510 ASIAN, TURN RIGHT TO EXT 1, 3, 4 AND 5.

RETURN JOURNEY: VIA THE SAME ROUTE IN REVERSE

SUBJECT TO THE CONDITION THAT PASSENGERS MAY BE LOADED AND OFF-LOADED ON THE FORWARD

AND RETURN JOURNEY.

7.2.1.3. Thabazimbi (Thabazimbi) (Origin), Lebotloane (Moretele Rural) (Destination) -Brclp0013314(5201JO6201JV10049651)ROUTE 13

FORWARD JOURNEY

FROM THABAZIMBI TAXI RANK, DISTRICT WATERBERG TO LEBOTLOANE VIA: VAN DER BIJL STREET, TURN LEFT R510, TURN LEFT R511, TURN LEFT R516, TURN RIGHT 928 VIA HARTEBEESFONTEIN TO LEBOTLOANE.

RETURN JOURNEY: VIA THE SAME ROUTE IN REVERSE

SUBJECT TO THE CONDITION THAT PASSENGERS MAY LOADED AND OFF-LOADED ON THE FORWARD AND RETURN.

7.2.1.4. Thabazimbi (Thabazimbi) (Origin), Rooiberg (Thabazimbi) (Destination) -Brclp001330(5201JO520AMH00049649)ROUTE 7

F ORWARD JOURNEY

FROM THABAZIMBI TAXI RANK, WATERBERG DISTRICT TO ROOIBERG VIA: VAN DERBIJL STREET, TURN RIGHT AT R510, TURN RIGHT AT D928, TURN LEFT VIA ZITHAMBI, TURN RIGHT TO D2450 TO ROOIBERG.

RETURN JOURNEY: VIA THE SAME ROUTE IN REVERSE

7.2.1.5. Thabazimbi (Thabazimbi) (Origin), Warmbad (Warmbad) (Destination) -Brclp0013311(5201JO5201KC10049648)ROUTE 10

FORWARD JOURNEY

FROM THABAZIMBI TAXI RANK, DISTRICT WATERBERG TO WARMBATHS TAXI RANK VIA: VAN DER BIJL STREET, TURN LEFT TO R510, PROCEED AND TURN LEFT TO R511, TURN LEFT TO R516 AND PROCEED TO WARMBATHS TAXI RANK.

RETURN JOURNEY: VIA THE SAME ROUTE IN REVERSE

SUBJECT TO THE CONDITION THAT PASSENGERS MAY BE LOADED AND OFF-LOADED ON THE FORWARD AND RETURN JOURNEY.

7.2.1.6. Thabazimbi (Thabazimbi) (Origin), Marakele (Thabazimbi) (Destination) - Brclp001339(5201JO520AMI00049646)ROUTE

FORWARD JOURNEY

FROM THABAZIMBI TAXI RANK, DISTRICT WATERBERG TO MARAKELE NATIONAL PARK VIA: VAN DER BIJL STREET, R510 ROAD, PROCEED TO D794 ON THE WAY TO MARAKELE NATIONAL PARK.

RETURN JOURNEY: VIA THE SAME ROUTE IN RETURN

SUBJECT TO THE CONDITION THAT PASSENGERS MAY BE LOADED AND OFF-LOADED ON THE FORWARD AND RETURN JOURNEY

7.2.1.7. Thabazimbi (Thabazimbi) (Origin), Ellisras (Destination) - Brclp001338(5201JO51005610049645)ROUTE 6

FORWARD JOURNEY

FROM THABAZIMBI TAXI RANK, DISTRICT WATERBERG TO ELLISRAS VIA: VAN DER BIJL STREET, TURN LEFT R510 ROAD, FOLLOW R510 ROAD TO ELLISRAS (LEPHALALE). RETURN JOURNEY: VIA THE SAME ROUTE IN REVERSE

7.2.1.8. Thabazimbi (Thabazimbi) (Origin), Rooibokskraal (Thabazimbi) (Destination) -Brclp001337(5201JO520AMG00049644)ROUTE 5

FORWARD JOURNEY

FROM THABAZIMBI TAXI RANK, DISTRICT WATERBERG TO ROOIBOKSKRAAL VIA: TURN LEFT AT D169 AND

94

RIGHT AT D769, PROCEED ALONG THE ROAD TO ROOIBOKSKRAAL.

RETURN JOURNEY: VIA THE SAME ROUTE IN REVERSE

SUBJECT TO THE CONDITION THAT PASSENGERS MAY BE LOADED AND OFF-LOADED ON THE FORWARD AND RETURN JOURNEY

7.2.1.9. Thabazimbi (Thabazimbi) (Origin), Steenbokpan (Lephalale) (Destination) -Brclp001336(5201JO520ANS10049643)ROUTE 4

FORWARD JOURNEY

FROM THABAZIMBI TAXI RANK, DISTRICT WATERBERG TO STEENBOKPAN VIA: TURN LEFT AT R510 ROAD, PROCEED AT P162, AND TO STEENBOKPAN.

RETURN JOURNEY: VIA THE SAME ROUTE IN REVERSE

SUBJECT TO THE CONDITION THAT PASSENGERS MAY BE LOADED AND OFF-LOADED ON THE FORWARD AND RETURN JOURNEY.

7.2.1.1 Thabazimbi (Thabazimbi) (Origin), Mokoppa (Thabazimbi) (Destination) -Brclp001334(5201JO520AME00049641)ROUTE 2

# FORWARD JOURNEY

FROM THABAZIMBI TAXI RANK, DISTRICT WATERBERG TO MOKOPPA VIA: TURN LEFT AT R510, TURN RIGHT AT D164, TURN RIGHT AT D727 AND DD115 TO MOKOPPA, DISTRICT WATERBERG.

RETURN JOURNEY: VIA THE SAME ROUTE IN REVERSE

SUBJECT TO THE CONDITION THAT PASSENGERS MAY BE LOADED AND OFF-LOADED ON THE FORWARD AND RETURN JOURNEY.

7.2.1.1 Thabazimbi (Thabazimbi) (Origin), Dwaalboom (Thabazimbi) (Destination) -Brclp001333(5201JO520AMD00049640)ROUTE 1

# FORWARD JOURNEY

FROM THABAZIMBI TAXI RANK, WATERBERG TO DWAALBOOM VIA: THABAZIMBI, TURN LEFT AT R510, TURN RIGHT AT D1649 TO DWAALBOOM.

RETURN JOURNEY: VIA THE SAME ROUTE IN REVERSE

SUBJECT TO THE CONDITION THAT PASSENGERS MAY LOADED AND OFF-LOADED ON A FORWARD AND RETURN JOUNEY

1) AOLPLOLB10952	2) MAHLOMOLA ARIAM MABELANE	3) P O BOX 5795,	ONVERWACHT, WATERBERG, 0557
7 4) not available	6408175717080 New OL	5) 1 x 22 (Seating)	
6)		Gazette Number:	GL001 (28 Aug 2014)

# 7.1.) Proposed List of Routes

- 7.1.1.) Charter service
- 7.1.1.1. Ellisras (Ellisras) (Origin), Ellisras (Ellisras) (Destination) MAB342(5201KK5201KK00205416)THE CONVEYANCE CHARTERED SERVICES:

ROUTE 1. FROM HOUSE NUMBER 21 BLOEHOK STREET ONVERWACHT IN LEPHALALE DISTRICT WATERBERG IN LIMPOPO PROVINCE TO PLACES WITHIN THE BOUNDARIES OF SOUTH AFRICA AND RETURN VIA THE SAME ROUTE IN REVERSE.

SUBJECT TO THE EXPRESS CONDITION THAT NO INTERMEDIATE PASSENGERS BE LOADED OR OFF LOADED ALONG THE WAY.SUCH PARTIES OR GROUP OF PASSENGERS WILL BE CONVEYED AS A UNIT WITH THE SOLE MUTUAL PURPOSE OF ATTENDING ONE OR MORE OF THE FOLLOWING:

WEDDINGS, PICNICS, SPORTS, CHURCH GATHERINGS AND ALL OTHER KINDS OF ENTERTAINMENTS.

# ROUTE 2.

THE CONVEYANCE OF LEARNERS:

FROM HOUSE NUMBER 21 BLOEHOK STREET ONVERWACHT IN LEPHALALE DISTRICT WATERBERG IN LIMPOPO PROVINCE, CONVEYING LEARNERS TO LEPHALALE LAER SKOOL, VIA MARAPONG, LEPHALALE TOWN AND THEN PROCEED TO LAER SKOOL AND RETURN VIA THE SAME ROUTE IN REVERSE.

1) AOLPLOLB1095 7	3 2) MABU WILLIAM RAKGOALE 5002195663084	3) P O BOX 239, SHILUVANE, MOPANI, 0873
4) not available	Additional Vehicle	5) 2 x 22 (Seating)
6)		Gazette Number: GL001 (28 Aug 2014)
7.1.) Proposed List 7.1.1.) Organised		
	(Tzaneen) (Origin), Lenyenye (Tzaneen) (De e of organised parties.	stination) - NPB1922954(5209A95209A900192417)The
Subject to unit with th 1.Wedding	e sole mutual purpose of attending one of the	oup may only be undertaken the forward and return journey as a
	(Tzaneen) (Origin), Lenyenye (Tzaneen) (De e of organised parties.	stination) - NPB1922954(5209A95209A900192417)The
Subject to unit with th 1.Wedding	e sole mutual purpose of attending one of the	oup may only be undertaken the forward and return journey as a
1) AOLPLOLB1095 8	3 2) ARE MO DIRELENG TRADING&PROJECT 2011/046116/23	3) P O BOX 4991, ENKELBULT, WATERBERG, 0557
<ol> <li>not available</li> </ol>	New OL	5) 1 x 15 (Seating)
6)		Gazette Number: GL001 (28 Aug 2014)
7.1.) Proposed List 7.1.1.) Staff service		
EXXARO FROM LEI EXXARO,	GROOTGELUK EMPLOYEES: PHALALE TOWN DISTRICT WATERBERG I	) - ARE231(5201KK5201KK00205419)THE CONVEYANCE OF N LIMPOPO PROVINCE CONVEYING WORKERS TO N PROCEED TO EXXARO MINE AND RETURN VIA THE SAME
	CONDITIONS ARE: TO START OR END ON A TAXI RANK.	
1) AOLPLOLB1095 1 4) LLPLOLB29995	5 2) MOHALE PHILLIP RAMAWELA 7801016837084 Transfer of OL	<ul> <li>3) P O BOX 5646, GA-MOKGWATHI, MOPANI, 0861</li> <li>NWAMITWA TAXI ASSCOCIATION</li> <li>5) 1 x 15 (Seating)</li> </ul>
6)		Gazette Number: GL001 (28 Aug 2014)
7.1.) Proposed List 7.1.1.) Minibus tax		
		Destination) - BRCLP1(5209WI5100L700040309)ROUTE ONE
FORWARI	) JOURNEY	
	/AMITWA TAXI RANK MOPANI DISTRICT T LUSHOF, GRAMME, TZANEEN TAXI RANK	O TZANEEN PICK N PAY TAXI RANK MOPANI DISTRICT VIA:
		96

RETURN JOURNEY VIA THE SAME ROUTE IN REVERSE.

SUBJECT TO THE CONDITIONS THAT PASSENGERS MAY BE LOADED AND OFFLOADED ALONG THE ENTIRE ROUTE.

1) AOLI 2	PLOLB10955	2) MOHALE PHILLIP RAMAWELA 7801016837084		GA-MOKGWATHI, MOPANI, 0861 XI ASSCOCIATION
	OLB8568	Transfer of OL	5) 1 x 15 (Seating)	
6)			Gazette Number:	GL001 (28 Aug 2014)
,	oposed List o Minibus taxi-t			
7.1.1.1.		Greater Tzaneen Rural) (Origin), Nkowanko 09WI5208PU00040311)ROUTE THREE	wa (Greater Tzaneei	n Rural) (Destination) -
	FORWARD	JOURNEY		
	TAGANA RO	MITWA TAXI RANK MOPANI DISTRICT TO DAD, TARENTAALRANK, LETABA ESTATI DWA TAXI RANK.		
	RETURN JC	OURNEY VIA THE SAME ROUTE IN REVE	RSE.	
	SUBJECT T ROUTE	O THE CONDITIONS THAT PASSENGER	S MAY BE LOADED	AND OFFLOADED ALONG THE ENTIRE
1) AOLI 6	PLOLB10955	2) MOHLOKA CLEMENT MOLOTO 6006066587081		GA-KGAPANE, MOPANI, 0838 I Taxi Association
4) LLPL	OLB19099	Amendment of Route	5) 1 x 15 (Seating)	
6)			Gazette Number:	GL001 (28 Aug 2014)
7.1.) Pr	oposed List o	fRoutes		
, 7.1.1.)	Minibus taxi-t	ype service		
7.1.1.1.		adi (Greater Letaba Rural) (Origin), Noord S (520AM21000RM10180152)Route 10	treet Taxi Rank(Jout	pertpark) (Destination) -
	Ramotshinya	adi to Johannesburg		
	Forwra Journ	ney		
	Mokgwathi, I Bellevue, Le proceed to A	shinyadi Taxi Rank Mopani District,to Noord Lekgwareng, Boqa, Abel Mohlele, Romodur baka, Maphalle, Mooketse, Sekgopo, Dikga Jexandra Taxi Rand(PAN)Arkwrite(PAN) an Conner Noord and Quartz Street Taxi Rank i	no, Ga-Kuranta, Sek le, Polokwane, Join d turn to M1,N1,to Jo	himing, Botshabelo,Nakampe, Mamaila,
	Alternative R	Route		
	Farm,Manor R36 Modjadj Rank(Pan)A	vlei Tzaneen Taxi Rank, Selokwe, Mokwakv jiskloof,Mooketsi, Sekgopo, Dikgale, Polokw	vaila, Madumeleng,N /ane, Join N1 R10 to	orutji, Relela, Motupa, Deerpark, Addington /amphakathi,Kgapane Taxi Rank, Mooiplass, Pretoria and proceed to Alexandra Taxi left to Claim Street and turn to Corner Noord
	Return Journ	ney via the same route in reverse		
	JOURNEY a	e condition that No Passengers may be Loa nd No Passengers may be loaded between hinyadi on the RETURN JOURNEY.		until Johannesburg on the FORWARD otshinyadi but Off-Loaded from Ga-Sekgopo

7.1.1.2. Ga-Kgapane (Duiwelskloof) (Origin), Tzaneen (Destination) - Brclp090022(5208Q85100L710048927)ROUTE 21

FORWARD JOURNEY

FROM GA-KGAPANE TAXI RANK MOPANI DISTRICT TO TZANEEN PICK 'N PAY MOPANI DISTRICT, USING THE FOLLOWING ROUTES: LOADING AND OFFLOADING ; TURN LEFT LEFT AT DINOKO GARAGE, MODJADJI COLLEGE, GA RAPITSI, MAMPAKGATI, TRIANGLE, SEPOTLONE, DUIWELSKLOOF CROSS, SELOKWE RIVER, TURN LEFT TO JOIN MOTUPA TZANEEN ROAD, TURN RIGHT INTO PHALABORWA ROAD TURN LEFT AT DANIE JOUBERT STREET, TURN LEFT INTO AGATHA STREET, THEN TURN RIGHT INTO DINOKO GARAGE PROCEED TO GA-KGAPANE TAXI RANK.

RETURN JOURNEY VIA THE SAME ROUTE IN REVERSE.

SUBJECT TO THE CONDITIONS THAT PASSENGERS MAY BE LOADED AND OFFLOADED ALONG THE ENTIRE ROUTE.

7.1.1.3. Ramotshinyadi (Greater Letaba Rural) (Origin), Tzaneen (Tzaneen) (Destination) -Brclp090026(520AM25208Q010048931)ROUTE 25

FORWARD JOURNEY

FROM RAMOTSHINYADI TAXI RANK MOPANI DISTRICT TO TZANEEN PICK 'N PAY TAXI RANK MOPANI DISTRICT USING THE FOLLOWING ROUTES: LOADING AND OFFLOADING, TAULOME, SEKHULA, BLOCK 8, 9, 12 & 13, MOKGOATI MEREGOMA, LERULATLOU RIVER, LAPASITE, MONTROSE, RISAVA, NWANEZI RIVER, CONSTATIA, BUSHVALLEY, LETABA, TARENTAALRAND, MIELIESKLOOF, LUSHOF, MANORVLEI, SHOWGROUND, TURN LEFT AT TOTAL GARAGE, JOIN DANIE JOUBERT STREET AND TURN LEFT INTO INTO AGATHA STREET, TURN RIGHT ENTER TZANEEN PICK 'N PAY TAXI RANK.

RETURN JOURNEY VIA THE SAME ROUTE IN REVERSE.

SUBJECT TO THE CONDITIONS THAT PASSENGERS MAY BE LOADED AND OFFLOADED ALONG THE ENTIRE PROUTE.

7.2.) Current List of Routes

- 7.2.1.) Minibus taxi-type service
- 7.2.1.1. Ga-Kgapane (Duiwelskloof) (Origin), Tzaneen (Destination) Brclp090022(5208Q85100L710048927)ROUTE 21

#### FORWARD JOURNEY

FROM GA-KGAPANE TAXI RANK MOPANI DISTRICT TO TZANEEN PICK 'N PAY MOPANI DISTRICT, USING THE FOLLOWING ROUTES: LOADING AND OFFLOADING ; TURN LEFT LEFT AT DINOKO GARAGE, MODJADJI COLLEGE, GA RAPITSI, MAMPAKGATI, TRIANGLE, SEPOTLONE, DUIWELSKLOOF CROSS, SELOKWE RIVER, TURN LEFT TO JOIN MOTUPA TZANEEN ROAD, TURN RIGHT INTO PHALABORWA ROAD TURN LEFT AT DANIE JOUBERT STREET, TURN LEFT INTO AGATHA STREET, THEN TURN RIGHT INTO DINOKO GARAGE PROCEED TO GA-KGAPANE TAXI RANK.

RETURN JOURNEY VIA THE SAME ROUTE IN REVERSE.

SUBJECT TO THE CONDITIONS THAT PASSENGERS MAY BE LOADED AND OFFLOADED ALONG THE ENTIRE ROUTE.

7.2.1.2. Ramotshinyadi (Greater Letaba Rural) (Origin), Tzaneen (Tzaneen) (Destination) -Brclp090026(520AM25208Q010048931)ROUTE 25

FORWARD JOURNEY

FROM RAMOTSHINYADI TAXI RANK MOPANI DISTRICT TO TZANEEN PICK 'N PAY TAXI RANK MOPANI DISTRICT USING THE FOLLOWING ROUTES: LOADING AND OFFLOADING, TAULOME, SEKHULA, BLOCK 8, 9, 12 & 13, MOKGOATI MEREGOMA, LERULATLOU RIVER, LAPASITE, MONTROSE, RISAVA, NWANEZI RIVER, CONSTATIA, BUSHVALLEY, LETABA, TARENTAALRAND, MIELIESKLOOF, LUSHOF, MANORVLEI, SHOWGROUND, TURN LEFT AT TOTAL GARAGE, JOIN DANIE JOUBERT STREET AND TURN LEFT INTO INTO AGATHA STREET, TURN RIGHT ENTER TZANEEN PICK 'N PAY TAXI RANK.

RETURN JOURNEY VIA THE SAME ROUTE IN REVERSE.

SUBJECT TO THE CONDITIONS THAT PASSENGERS MAY BE LOADED AND OFFLOADED ALONG THE ENTIRE ROUTE.

1) AOLPLOLB10955 2) Nkele Rosina Phasha 7001210460086 3) P O BOX 5582, Giyani, Mopani, 0826 Bolobedu United 7 Taxi Association

5) 1 x 15 (Seating)

Gazette Number: GL001 (28 Aug 2014)

# 4) LLPLOLB10743 Transfer of OL

6)

7.1.) Proposed List of Routes

- 7.1.1.) Minibus taxi-type service
- 7.1.1.1. Mokwakwaila (Greater Letaba Rural) (Origin), Ga-Kgapane (Duiwelskloof) (Destination) -Brclp09004(5209W95208Q800048911)ROUTE 4

### FORWARD JOURNEY

FROM MOKWAKWAILA TAXI RANK MOPANI DISTRICT TO GA-KGAPANE TAXI RANK MOPANI DISTRICT USING THE FOLLOWING ROUTE: MOLOTOTSI, POSENG, POSENG, MOTHOBHEKI, MABULANE, GOTLABOTSE, BOSHAKA, MAHLAKONG, BODUPE, MAMPHAKGATI, GA-RAPITSI, MODJDJI COLLEGE, GA0KGAPANE HOSPITAL TURN RIGHT INTO DINOKO GARAGE ENTER GA-KGAPANE TAXI RANK.

RETURN JOURNEY VIA THE SAME ROUTE IN REVERSE.

SUBJECT TO THE CONDITIONS THAT PASSENGERS MAY BE LOADED AND OFFLOADED ALONG THE ENTIRE ROUTE.

7.1.1.2. Sepekoe Grenshoek (Greater Letaba Rural) (Origin), Duiwelskloof (Duiwelskloof) (Destination) -Brclp09005(520ALW52099L00048912)ROUTE 5

### FORWARD JOURNEY

FROM SEPEKOE GRENSHOEK MOPANI DISTRICT TO DUIWELSKLOOF TAXI RANK MOPANI DISTRICT USING THE OFFLOADING ROUTES: ROOIKOPPIES, WESTPHALIA, MARTIN FARM, JOKONG FARM, BELLE, TZANEEN, MMOLENI, VAN NIEKERK, MUNS'S STORE THEN TURN INTO BOTHA STREET, CHARLES MARBELY STREET, THEN ENTER DUIWELSKLOOF TAXI RANK.

RETURN JOURNEY VIA THE SAME ROUTE IN REVERSE.

SUBJECT TO THE CONDITIONS THAT PASSENGERS MAY BE LOADED AND OFFLOADED ALONG THE ENTIRE ROUTE.

7.1.1.3. Duiwelskloof (Duiwelskloof) (Origin), Louis Trichardt (Louis Trichardt) (Destination) -Brclp09006(52099L52081O10048913)ROUTE 6

# FORWARD JOURNEY

FROM DUIWELSKLOOF TAXI RANK MOPANI DISTRICT TO LOUIS TRICHARD TAXI RANK VHEMBE DISTRICT USING THE FOLLOWING ROUTE: CHICKEN FARM, MODJADJI CROSS, BRANDBOONJIES, MOOKETSI, SOEK MEKAAR, BASHOOF, JOPPA R473, SOUTH PAMBERG AND JOIN N1 VRYHEID 418, BANDELIERKOP 416, SMITS PLAATS, ZWARANDDJIE 337, BRAKSPRUIT 320, OOG VAN DOORN RIVIER 318, NAMPAK VIL 313, RONDEN BOSCH 287 THEN ENTER LOUIS TRICHARDT TAXI RANK.

RETURN JOURNEY VIA THE SAME ROUTE IN REVERSE.

SUBJECT TO THE CONDITIONS THAT PASSENGERS MAY BE LOADED AND OFFLOADED ALONG THE ENTIRE ROUTE.

7.1.1.4. Semakoe (Greater Letaba Rural) (Origin), Duiwelskloof (Destination) - Brclp09008(520ALX51004N00048915)ROUTE 8

#### FORWARD JOURNEY

FROM SEMAKOE MIDDELKOP TAXI RANK MOPANI DISTRICT TO DUIWELSKLOOF TAXI RANK MOPANI DISTRICT USING THE FOLLOWING ROUTES: MAGOEBASKLOOF ROAD, WHEELBARROW, MIELIES FARM, TAUNG, POLITSI, WEST PHALIA MMOLENE, VAN NIEKERK, MUNSH'S STORE TURN RIGHT TO CHARLES MARBLY STREET AND ENTER DUIWELSKLOOF TAXI RANK.

RETURN JOURNEY VIA THE SAME ROUTE IN REVERSE.

SUBJECT TO THE CONDITIONS THAT PASSENGERS MAY BE LOADED AND OFFLOADED ALONG THE ENTIRE ROUTE.

7.1.1.5. Mohlele (Greater Letaba Rural) (Origin), Mokhwathi (Greater Letaba Rural) (Destination) -Brclp090012(520ALZ520ALF00048918)ROUTE 11

FORWARD JOURNEY

FROM MOHLELE TAXI RANK MOPANI DISTRICT TO MOKGWATI TAXI RANK MOPANI DISTRICT USING THE FOLLOWING ROUTES, ABEL, BOQUA, LEKGOARENG ENTER MOKGWATI TAXI RANK.

RETURN JOURNEY VIA THE SAME ROUTE IN REVERSE.

SUBJECT TO THE CONDITIONS THAT PASSENGERS MAY BE LOADED AND OFFLOADED ALONG THE ENTIRE ROUTE.

7.1.1.6. Shayameriri (Greater Letaba Rural) (Origin), Mokwakwaila (Greater Letaba Rural) (Destination) -BRCLP090013(5208XA5209W900048919)ROUTE 12

FORWARD JOURNEY

FROM SHAYAMORIRI TAXI RANK MOPANI DISTRICT TO MOKWAKWAILA TAXI RANK MOPANI DISTRICT USING THE FOLLOWING ROUTES: MPEPULE, JOKONG, SEKHIMING, GA-KOERANTA BLOCK 19, PITISONI BLOCK 18, SEAPHOLE BLOCK 17, MOHOKONI, THEN ENTER MOKWAKWAILA TAXI RANK.

RETURN JOURNEY VIA THE SAME ROUTE IN REVERSE.

SUBJECT TO THE CONDITIONS THAT PASSENGERS MAY BE LOADED AND OFFLOADED ALONG THE ENTIRE ROUTE.

7.1.1.7. Ga-Kgapane (Duiwelskloof) (Origin), Tzaneen (Destination) - Brclp090022(5208Q85100L710048927)ROUTE 21

FORWARD JOURNEY

FROM GA-KGAPANE TAXI RANK MOPANI DISTRICT TO TZANEEN PICK 'N PAY MOPANI DISTRICT, USING THE FOLLOWING ROUTES: LOADING AND OFFLOADING ; TURN LEFT LEFT AT DINOKO GARAGE, MODJADJI COLLEGE, GA RAPITSI, MAMPAKGATI, TRIANGLE, SEPOTLONE, DUIWELSKLOOF CROSS, SELOKWE RIVER, TURN LEFT TO JOIN MOTUPA TZANEEN ROAD, TURN RIGHT INTO PHALABORWA ROAD TURN LEFT AT DANIE JOUBERT STREET, TURN LEFT INTO AGATHA STREET, THEN TURN RIGHT INTO DINOKO GARAGE PROCEED TO GA-KGAPANE TAXI RANK.

RETURN JOURNEY VIA THE SAME ROUTE IN REVERSE.

SUBJECT TO THE CONDITIONS THAT PASSENGERS MAY BE LOADED AND OFFLOADED ALONG THE ENTIRE ROUTE.

7.1.1.8. Sapekoe (Greater Letaba Rural) (Origin), Tzaneen (Tzaneen) (Destination) -Brclp090023(520AM45208Q010048928)ROUTE 22

FORWARD JOURNEY

FROM SAPEKOE TAXI RANK MOPANI DISTRICT TO TZANEEN PICK 'N PAY RANK MOPANI USING THE FOLLOWING ROUTES: LOADING AND OFFLOADING, TURN RIGHT WITH MAGOEBASKLOOF ROAD, WHEELBARRW, MIELIE FARM, TAUNG, POLITSI, WEST PHALIA MMOLENE, VAN NIEKERK, TURN RIGHT AT DANIE JOUBERT STREET AND TURN LEFT INTO AGATHA STREET AND ENTER TZANEEN , PICK 'N PAY TAXI RANK.

RETURN JOURNEY VIA THE SAME ROUTE IN REVERSE.

SUBJECT TO THE CONDITIONS THAT PASSENGERS MAY BE LOADED AND OFFLOADED ALONG THE ENTIRE ROUTE.

7.1.1.9. Duiwelskloof (Duiwelskloof) (Origin), Giyani (Greater Giyani Rural) (Destination) -Brclp090025(52099L5208KJ10048930)ROUTE 24

FORWARD JOURNEY

FROM DUIWELSKLOOF TAXI RANK MOPANI DISTRICT TAXI RANK TO GIYANI TAXI RANK MOPANI DISTRICT USING THE FOLLOWING ROUTES: TURN INTO CHARLES MARBLY STREET, TURN RIGHT INTO BOTHA STREET, CHICKEN FARM, MODJADJI CROSS, TURN RIGHT WITH JAAGPAD/ BRAANBOONTJIES, ZZ2 MARKET, MOOKETSI, TURN RIGHT AT MOOKETSI FILLING STATION MONTYPOL, JAAGPAD, MAPHALLE LEBAKA, BELLEVUE, MAMAILA, PASSING MAKGAKGAPATSANE NO LOADING AND OFFLOADING, MALENGA HIGH SCHOOL, GAZA BEEF, KREMETART AND TURN INTO GIYANI TAXI RANK.

RETURN JOURNEY VIA THE SAME ROUTE IN REVERSE.

SUBJECT TO THE CONDITIONS THAT PASSENGERS MAY BE LOADED AND OFFLOADED ALONG THE ROUTE 100

EXCEPT BETWEEN MAPHALLE AND GIYANI.

7.1.1.1 Tzaneen (Origin), Namakgale (Ba-Phalaborwa Rural) (Destination) - Brclp090024(5100L75209WS10048929)ROUTE 23

FORWARD JOURNEY

FROM TZANEEN PICK 'N PAY TAXI RANK MOPANI DISTRICT TO NAMAKGALE TAXI RANK MOPANI DISTRICT USING THE FOLLOWING ROUTES: LOADING AND OFFLOADING TURN LEFT TO DANIE JOUBRT STREET, THEN TURN RIGHT AT TOTAL GARAGE TO JOIN PHALABORWA ROAD, SHOWGROUND, MANORVLEI, LUSHOF, FAIR VIEW LODGE, MIELIESKLOOF, TARENTAALRAND, TSALEMA, LETSITELE, RUBBERVALLEY, GRAVELLOTTE, J.C.I, SELATI RIVER, SELOANE, MASHISHIMALE, ENTER INT NAMAKGALE TAXI RANK.

RETURN JOURNEY VIA THE SAME ROUTE IN REVERSE.

SUBJECT TO THE CONDITIONS THAT PASSENGERS MAY BE LOADED AND OFFLOADED ALONG THE ENTIRE ROUTE.

1) AOLPLOLB10957 2) NDWAMBI EDWARD SENGANI 2 2014/070702/07	3) PO BOX 5354, THOHOYANDOU, VHEMBE, 0950
4) not available New OL	5) 1 x 40 (Seating)
6)	Gazette Number: GL001 (28 Aug 2014)

7.1.) Proposed List of Routes

# 7.1.1.) Scholar Transport

7.1.1.1. Muledane (Thohoyandou Rural) (Origin), Muledane (Thohoyandou Rural) (Destination) - KHULISO(520AFN520AFN00205449)ROUTE - 01

#### SCHOLAR

CONVEYANCE OF SCHOLARS FROM MULEDANE TO THOHOYANDOU NAZAREEN SCHOOL, MARUDE SCHOOL, MVUDI SCHOOL, AWELANI SCHOOL AND PROCEED TO MBILWI SECONDARY IN SIBASA.

## TIME

05H30MULEDANE06H00THOHOYANDOU NAZAREEN06H30MARUDE06H15MBILWI06H40MVUDI06H45AWELANI

#### **RETURN JOURNEY**

RETURN VIA THE SAME SCHOOLS BACK TO MULEDANE.

- 14H00
   AWELANI

   14H30
   MVUDI

   15H00
   MBILWI

   15H30
   MARUDE

   16H00
   NAZAREEN

   16H30
   MULEDANE
- 7.1.2.) Organised group
- 7.1.2.1. Thohoyandou (Thohayandou) (Origin), Thohoyandou (Thohayandou) (Destination) -SENGANI(5209HL5209HL00205451)

ROUTE - 02

# ORGANISED

CONVEYANCE OF ORGANISED GROUP FROM ANY POINT WITHIN THULAMELA MUNICIPALITY IN VHEMBE DISTRICT TO PLACES WITHIN THE REPUBLIC OF SOUTH AFRICA AND RETURN TO WHERE THE PARTY WAS PICKED, SUBJECT TO THE CONDITION THAT THE CONVEYANCE OF SUCH GROUP OF PASSENGERS SHALL ONLY BE CONVEYED IF THEY TAKE FOWARD AND RETURN JOURNEY WITH SOLE MUTUAL PURPOSE OF

101

# ATTENDING ONE OR MORE OF THE FOLLOWING:WEDDING,FUNERALS,SPORTS,MEETING, AND ANY SIMMILAR KIND OF ORGANISED ENTERTAINMENT RECREATION.

1) AOLPLOLB10958 0	2) THINANDAVHA ALBERT MALATJIE 7103215427084	3) PO BOX 48, CHAVANI, VHEMBE, 0960	
<ol><li>not available</li></ol>	New OL	5) 1 x 13 (Seating)	
6)		Gazette Number: GL001 (28 Aug 2014)	
7.1.) Proposed List of			
7.1.1.) Organised gro	pup		
	ouis Trichardt Rural) (Origin), CHAVANI (Lo 520BCG00205432)ROUTE	ouis Trichardt Rural) (Destination) - MALATJIE	
ORGANISE	)		
		ND NO.4 CHAVANI PHANDHULA TO PLACES WITHIN TH PUMALANGA,DURBAN AND GAUTENG PROVINCE.	ΙE
1) AOLPLOLB10958 7	<ol> <li>Rudzani Pricilla Matzheketzheke 6710190052082</li> </ol>	3) P.O Box 399, Nzhelele, Vhembe, 0993 BEITBRIGDE TAXI ASSOCIATION	
4) LLPLOLB22830	Transfer of OL	5) 1 x 14 (Seating)	
6)		Gazette Number: GL001 (28 Aug 2014)	
7.1.) Proposed List of 7.1.1.) Minibus taxi-ty			
7.1.1.1. Beitbridge (N	1essina) (Origin), PARK CITY MAIN TAXI R	ANK (Johannesburg) (Destination) -	

#### FORWARD JOURNEY

LOADING AT BEITBRIDGE TAXI RANK TO PARK CITY TAXI RANK, USING THE FOLLOWING ROUTES: USING N1 ROAD,ENTER MUSINA TAXI RANK LOADING,PROCEED TO MAKHADO, POLOKWANE, MOKOPANE, MOOKGOPONG,JOIN N1 OR PROCEED VIA MODIMOLLE, BELA-BELA, PROCEED TO PRETORIA BOSMAN TAXI RANK (DROP-OFF), PROCEED JOIN BEN SCHOEMAN HIGHWAY, M1 SOUTH, TURN LEFT INTO SMITH STREET,TURN RIGHT TO HARRISON STREET,TURN LEFT TO DE VILLIERS STREET, TURN LEFT INTO WANDERERS STREET AND ENTER INTO PARK CITY TAXI RANK OFF-LOADING AND LOADING

#### ALTERNATIVE

FROM POLOKWANE PROCEED TO N1 PRETORIA INTO BOSMAN TAXI RANK(DROP-OFF) PROCEED JOIN BEN SCHOEMAN HIGHWAY, JOIN M1 SOUTH, TURN LEFT INTO SMITH STREET,TURN RIGHT TO HARRISON STREET,TURN LEFT TO DE VILLIERS STREET, TURN LEFT INTO WANDERERS STREET AND ENTER INTO PARK CITY TAXI RANK OFF-LOADING AND LOADING.

RETURN JOURNEY VIA THE SAME ROUTE IN REVERSE

BRCL004(520AEY1000Z710193056)ROUTE ONE

SUBJECT TO THE CONDITION THAT NO LOADING AND OFF-LOADING ALONG THE WAY FROM MUSINA TO PARK CITY AND PARK CITY TO MUSINA TAXI RANK, ONLY DROP OFF AT BOSMAN TAXI RANK ON THE FORWARD JOUREY.

7.1.1.2. beitbridge (Messina) (Origin), sibasa (Thohayandou) (Destination) - brclp04(53A4KS5209VL10040053)ROUTE FOUR

# FORWARD JOUNEY

LOADING AT BEITBRIDGE TAXI RANK TO SIBASA TAXI RANK, USING N1 ROAD PASSING MUSINA TOWN, MOPANI, WILLIESPOORT, TURN LEFT INTO THOHOYANDOU ROAD, THEN TURN INTO TSHIKUWI 724 MS, MPHEPU LOCATION 202 DZANANI, MPHEPU, LUVALANI, 717 MS, TSHIROLE 204, TSHITUNI, MAPILA 209, MPHEPU CHIEFS KRAAL, TSHAVHALOVHEDZI, SENDEZA 200, SILOAM HOSPITAL, TSHIKWAMBANE, TONONDO, VONDE, KHALAVH MADALA, THAHEVONDO FORESTRY, G.G. THOHOYANDOU, VHUTANDABOS, TSHIVHASE LOCATION 213, PHIPHIDI TSHIVHASE LOCATION 213 THOHOYANDOU 213, NGWENANI THEMELI TSHIVHASE LOCATION 213, NGOVHELA TSHIHASE LOCATION 213 THOHOYANDOU, SIBASA MPHAPHULI 278 THOHOYANDOU, ENTER SIBASA TAXI RANK.

## **RETURN JOURNEY**

LOADING AT SIBASA TAXI RANK TO BEITBRIDGE TAXI RANK, USING N1 ROAD PASSING MPHAPHUDI 278, TSHIVHASE 213, NGOVELA, NGOWENANI, PHIPHILI, VHUTHANDABOS, THATHEVONO FORESTRY, KHALAVHA MANDALA 197, VONDWE, TSHIKOMBANE, SILOAM HOSPITAL, SENDEZA, TSHAVHALUVHEZE, MPHEPHU CHIEFS KRAAL, HA RABALI, MAPILA, TSHITUNI, THIROLE, LUVALANI, TSHIKUVHI, TURN RIGHT INTO N1, WILLIESPOORT, MOPANI MUSINA THEN PROCEED TO BEITBRIDGE TAXI RANK.

7.1.1.3. Messina (Messina) (Origin), beitbridge (Messina) (Destination) - brclp03(52085653A4KS00040052)ROUTE THREE

#### FORWARD JOURNEY

LOADING AT MUSINA TAXI RANK TO BEITBRIDGE TAXI RANK, USIN N1 AND PROCEED TO BEITBRIDGE TAXI RANK.

## **RETURN JOURNEY**

LOADING AT BEITBRIDGE TAXI RANK TO MUSINA TAXI RANK USING THE FOLLOWING ROUTES: JOIN N1 AND PROCEED STRAIGHT TO MUSINA TAXI RANK.

7.1.1.4. Louis Trichardt (Louis Trichardt) (Origin), PARK CITY MAIN TAXI RANK (Johannesburg) (Destination) -BRCLP090(5208101000Z710193059)ROUTE TWO

### FORWARD JOURNEY

LOADING FROM ELTIVILLAS TAXI RANK TO PARK CITY TAXI RANK, USING THE FOLLOWING ROUTES: ENTER INTO N1 ROAD, VIA MATTOCKS, POLOKWANE, PROCEED AND JOIN N1, PROCEED TO PRETORIA BOSMAN TAXI RANK(DROP-OFF)TURN INTO BEN SCHOEMAN HIGHWAY, M1 SOUTH, TURN LEFT INTO SMITH STREET, TURN RIGHT INTO HARRISON STREET, TURN LEFT INTO DE VILLIERS STREET, TURN LEFT INTO WANDERERS STREET AND ENTER PARK CITY TAXI RANK.

## ALTERNATIVE

FROM POLOKWANE PROCEED TO N1, PROCEED, OFF RAMP INTO R101 TO MOKOPANE, MOOKGOPONG, PROCEED JOIN N1 OR PROCEED VIA MODIMOLLE, BELA-BELA PRETORIA INTO BOSMAN TAXI RANK(DROP-OFF) PROCEED TO JOIN BEN SCHOEMAN HIGHWAY, M1 SOUTH, TURN LEFT INTO SMITH STREET, TURN RIGHT TO HARRISON STREET, TURN LEFT TO DE VILLIERS STREET, TURN LEFT INTO WANDERERS STREET AND ENTER INTO PARK CITY TAXI RANK OFF-LOADING AND LOADING.

RETURN JOURNEY VIA THE SAME ROUTE IN REVERSE

SUBJECT TO THE CONDITION THAT NO LOADING AND OFF-LOADING ALONG THE WAY ON THE FORWARD AND RETURN JOURNEY

1) AOLPLOLB10958 2) THIATHU JOSEPH MAIMELA	3) P.O. BOX 429, MASHAMBA, VHEMBE, 0942
8 5901055980084	Zoutpansberg TA
4) LLPLOLB8199 Amendment of Route	5) 1 x 15 (Seating)
6)	Gazette Number: GL001 (28 Aug 2014)

7.1.) Proposed List of Routes

7.1.1.) Minibus taxi-type service

7.1.1.1. MASHAMBA (Louis Trichardt) (Origin), Louis Trichardt (Louis Trichardt) (Destination) -BRCLP13071(520AES52081000202364)ROUTE FOUR

MASHAMBA VILLAGE TO LOUISTRICHARDT

FORWARD JOURNEY

FROM MASHAMBA VILLAGE TAXI RANK PROCEED UNTIL R576 GIYANI ROAD TURN LEFT AND PROCEED ALONG THE FOLLOWING VILLAGES GHAVANI, MBOKOTA, SHIRLEY, WATERVAL PROCEED TO ELIM HOSPITAL TAXI RANK AND PROCEED TO MPHENI, BEJA PROCEED AND JOIN N1 NORTH TURN RIGHT PROCEED AND TURN RIGHT INTO FIRST STREET PROCEED AND JOIN N1 NORTH TURN RIGHT PROCEED AND TURN RIGHT INTO FIRST STREET PROCEED AND TURN LEFT INTO COMMERCIAL STREET PROCEED INTO ELTIVILLAS TAXI RANK PROCEED INTO ORANGE STREET PROCEED AND TURN LEFT INTO R524 PROCEED R524 BECOMES SONGOZWI STREET PROCEED INTO BURGHER STREET AND TURN RIGHT SHORT RIGHT INTO OK BAZAARS TAXI RANK LOADING AND OFF LOADING ALONG THE WAY.

## **RETURN JOURNEY**

FROM OK BAZAARS TAXI RANK TURN RIGHT PROCEED AND TURN LEFT INTO SONGOZWI STREET PROCEED SONGOZWI BECOMES R524 PROCEED AND TURN RIGHT INTO ORANGE STREET PROCEED TO ELTIVILLAS TAXI RANK PROCEED INTO COMMERCIAL STREET PROCEED AND TURN RIGHT INTO FIRST STREET AND TURN LEFT INTO N1 SOUTH PROCEED AND TURN LEFT INTO R576 ELIM ROAD ALONG THE FOLLOWING VILLAGES BEJA, MPHENI, ELIM TAXI RANK OFF-LOADING AND LOADING, PROCEED ALONG THE FOLLOWING VILLAGES, MPHENI BLOCK A AND B, MAKHAKHE WATERVAL, SHIRLEY, MBOKOTO TURN RIGHT PROCEED TO ZAMAZAMA, TSHIVHUYUNI, LADA, MUKONDENI, SERENI, MUFEBA AND MASAKONA VILLAGE (MASHAMBA VILLAGE).

7.1.1.2. Mashamba (Louis Trichardt Rural) (Origin), Louis Trichardt (Destination) - brclp1049(5208LH5100C300044902)ROUTE FOUR

MASHAMBA VILLAGE TO LOUISTRICHARDT

#### FORWARD JOURNEY

FROM MASHAMBA VILLAGE TAXI RANK PROCEED UNTIL R576 GIYANI ROAD TURN LEFT AND PROCEED ALONG THE FOLLOWING VILLAGES GHAVANI, MBOKOTA, SHIRLEY, WATERVAL PROCEED TO ELIM HOSPITAL TAXI RANK AND PROCEED TO MPHENI, BEJA PROCEED AND JOIN N1 NORTH TURN RIGHT PROCEED AND TURN RIGHT INTO FIRST STREET PROCEED AND JOIN N1 NORTH TURN RIGHT PROCEED AND TURN RIGHT INTO FIRST STREET PROCEED AND JOIN N1 NORTH TURN RIGHT PROCEED AND TURN RIGHT INTO FIRST STREET PROCEED AND TURN LEFT INTO COMMERCIAL STREET PROCEED INTO ELTIVILLAS TAXI RANK PROCEED INTO ORANGE STREET PROCEED AND TURN LEFT INTO R524 PROCEED R524 BECOMES SONGOZWI STREET PROCEED INTO BURGHER STREET AND TURN RIGHT SHORT RIGHT INTO OK BAZAARS TAXI RANK LOADING AND OFF LOADING ALONG THE WAY.

# **RETURN JOURNEY**

FROM OK BAZAARS TAXI RANK TURN RIGHT PROCEED AND TURN LEFT INTO SONGOZWI STREET PROCEED SONGOZWI BECOMES R524 PROCEED AND TURN RIGHT INTO ORANGE STREET PROCEED TO ELTIVILLAS TAXI RANK PROCEED INTO COMMERCIAL STREET PROCEED AND TURN RIGHT INTO FIRST STREET AND TURN LEFT INTO N1 SOUTH PROCEED AND TURN LEFT INTO R576 ELIM ROAD ALONG THE FOLLOWING VILLAGES BEJA, MPHENI, ELIM TAXI RANK LOADING

7.1.1.3. Elim-Njakanjaka (Louis Trichardt Rural) (Origin), Louis Trichardt (Destination) brclp1046(5208JD5100C300044895)ROUTE ONE

ELIM TO LOUISTRICHARDT

## FORWARD JOUNEY

FROM ELIM TAXI RANK PROCEED ALONG THE FOLLOWING VILLAGES AND FARMERS MPHENI, BEJA PROCEED AND JOIN N1 NORTH TURN RIGHT PROCEED TO MAKHADO LOCATION PROCEED AND TURN RIGHT INTO FIRST STREET AYOB MOTORS AND PROCEED AND TURN LEFT INTO COMMERCIAL STREET AND PROCEED INTO ELTIVILLAS TAXI RANK AND PROCEED INTO ORANGE STREET AND TURN LEFT INTO R524 PUNDA MARIA ROAD PROCEED AND R524 BECOMES SONGOZWEI STREET PROCEED UNTIL BURGER STREET TURN RIGHT AND SHORT RIGHT AGAIN INTO OK BAZAARS TAXI RANK LOADING AND OFFLOADING ALONG THE WAY

#### **RETURN JOURNEY**

FROM OK BAZAARS TAXI RANK PROCEED AND TURN RIGHT INTO KRUGER STREET PROCEED AND TURN LEFT INTO SONGOZWI STREET PROCEED AND SONGOZWI R524 PROCEED AND TURN RIGHT INTO ORANGE STREET PROCEED TO ELTIVILLAS TAXI RANK AND PROCEED INTO TURN LEFT PROCEED AND TURN LEFT INTO R576 ELIM ROAD PROCEED ALONG THE FOLLOWING VILLAGES AND FARMS BEJA, MPHENI PROCEED TO ELIM HOSPITAL TAXI RANK LOADING AND OFFLOADING ALONG THE WAY.

#### **RETURN JOURNEY**

FROM OK BAZAARS TAXI RANK PROCEED AND TURN RIGHT INTO KRUGER STREET PROCEED AND TURN LEFT INTO SONGOZWI STREET PROCEED AND SONGOZWI R524 PROCEED AND TURN RIGHT INTO ORANGE STREET PROCEED TO ELTIVILLAS TAXI RANK AND PROCEED INTO COMMERICIAL STREET AND TURN RIGHT INTO FIRST STREET PROCEED AND JOINING N1 SOUTH TURN LEFT PROCEED AND TURN LEFT INTO R576 ELIM ROAD PROCEED ALONG THE FOLLOWING VILLAGES AND FARMS BEJA, MPHENI PROCEED TO ELIM HOSPITAL TAXI RANK LOADING AND OFFLOADING ALONG THE WAY. 7.1.1.4. Elim-Njakanjaka (Louis Trichardt Rural) (Origin), Valdezia (Louis Trichardt Rural) (Destination) brclp1047(5208JD5208T800044897)ROUTE TWO

ELIM TAXI RANK TO VALDEZIA VILLAGE

FORWARD JOURNEY

ELIM HOSPITAL TAXI RANK TURN LEFT INTO R4 ROAD TO VUWANI ALONG THE FOLLOWING VILLAGES ALBASIN DAM PROCEED AND TURN LEFT INTO VALDEZIA MAMBEDI ROAD TO VELDEZIA MEMBEDI HEADMANSKRAAL IN VALDEZIA VILLAGE TAXI RANK LOADING AND OFFLOADING ALONG THE WAY.

#### **RETURN JOURNEY**

VALDEZIA VILLAGE TAXI RANK TO ELIM HOSPITAL TAXI RANK

FROM VELDEZIA VILLAGE TAXI RANK PROCEED TO MAMBEDI HEADMANSKRAAL PROCEED AND JOIN R4 VUWANI ROAD TURN RIGHT PROCEED TO ALBASIN DAM PROCEED TO ELIM HOSPITAL TAXI RANK TURN RIGHT INTO ELIM HOSPITAL TAXI RANK LOADING AND OFFLOADING ALONG THE WAY.

7.1.1.5. Elim-Njakanjaka (Louis Trichardt Rural) (Origin), Waterval (Louis Trichardt Rural) (Destination) brclp1048(5208JD5208JJ00044900)ROUTE THREE

ELIM TAXI RANK TO WATERVAL

#### FORWARD JOURNEY

ELIM TAXI RANK TURN INT R4 VUWANI ROAD PROCEED AND TURN RIGHT INTO D46 TO WATERWAL PROCEED STRAIGHT AND JOIN R576 TURN RIGHT TO ELIM HOSPITAL TAXI RANK LOADING AND OFF LOADING ALONG THE WAY.

- 7.2.) Current List of Routes
- 7.2.1.) Minibus taxi-type service
- 7.2.1.1. Mashamba (Louis Trichardt Rural) (Origin), Louis Trichardt (Destination) brclp1049(5208LH5100C300044902)ROUTE FOUR

MASHAMBA VILLAGE TO LOUISTRICHARDT

#### FORWARD JOURNEY

FROM MASHAMBA VILLAGE TAXI RANK PROCEED UNTIL R576 GIYANI ROAD TURN LEFT AND PROCEED ALONG THE FOLLOWING VILLAGES GHAVANI, MBOKOTA, SHIRLEY, WATERVAL PROCEED TO ELIM HOSPITAL TAXI RANK AND PROCEED TO MPHENI, BEJA PROCEED AND JOIN N1 NORTH TURN RIGHT PROCEED AND TURN RIGHT INTO FIRST STREET PROCEED AND JOIN N1 NORTH TURN RIGHT PROCEED AND TURN RIGHT INTO FIRST STREET PROCEED AND JOIN N1 NORTH TURN RIGHT PROCEED AND TURN RIGHT INTO FIRST STREET PROCEED AND TURN LEFT INTO COMMERCIAL STREET PROCEED INTO ELTIVILLAS TAXI RANK PROCEED INTO ORANGE STREET PROCEED AND TURN LEFT INTO R524 PROCEED R524 BECOMES SONGOZWI STREET PROCEED INTO BURGHER STREET AND TURN RIGHT SHORT RIGHT INTO OK BAZAARS TAXI RANK LOADING AND OFF LOADING ALONG THE WAY.

## **RETURN JOURNEY**

FROM OK BAZAARS TAXI RANK TURN RIGHT PROCEED AND TURN LEFT INTO SONGOZWI STREET PROCEED SONGOZWI BECOMES R524 PROCEED AND TURN RIGHT INTO ORANGE STREET PROCEED TO ELTIVILLAS TAXI RANK PROCEED INTO COMMERCIAL STREET PROCEED AND TURN RIGHT INTO FIRST STREET AND TURN LEFT INTO N1 SOUTH PROCEED AND TURN LEFT INTO R576 ELIM ROAD ALONG THE FOLLOWING VILLAGES BEJA, MPHENI, ELIM TAXI RANK LOADING

1) AOLPLOLB10959 1	2) HLAMALANI HAMILTON MAVUNDA 8311235625087	3) P.O.BOX 2770, GIYANI, MOPANI, 0826
4) not available 6)	New OL	5) 1 x 14 (Seating) Gazette Number: GL001 (28 Aug 2014)
7.1.) Broppood List o	f Bouton	

7.1.) Proposed List of Routes

7.1.1.) Scholar Transport

7.1.1.1. Giyani (Greater Giyani Rural) (Origin), Giyani (Greater Giyani Rural) (Destination) -

HA000(5208KJ5208KJ00205446)CONVEYANCE OF LEARNERS.

FROM HOUSE NO.703 SECTION F CONVEYING LEARNERS FROM SECTION F,A,D1,D2,SECTIONE TO GIYANI HIGH SCHOOL AND BACK TO THEIR RESPECTIVE HOMES AFTER SCHOOL. MORNING TRIPS. DEPART 05H30 UNTIL 08H00 BREAK AFTERNOON TRIPS FROM SCHOOL FROM 12H00 TO 18H00

- 7.1.2.) Charter service
- 7.1.2.1. Giyani (Greater Giyani Rural) (Origin), Giyani (Greater Giyani Rural) (Destination) -HA01(5208KJ5208KJ00205447)CONVEYANCE OF CHARTER SERVICE

FROM HOUSE NO.703 SECTION F GIYANI, GREATER GIYANI MUNICIPALITY MOPANI DISTRICT TO POINTS WITHIN THE REPUBLIC OF SOUTH AFRICA AND BACK TO HOUSE NO 703 GIYANI SECTION F GIYANI MOPANI DISTRICT.

SUBJECT TO THE CONDITION THAT THE NO INTERMIDIATE PASSENGERRS BE LOADED OR OFFLOADED ALONG THE ROUTE AND THAT THE SAME PASSENGERS BE CONVEYED AS A UNITAND THATSUCH A GROUP WILL BECONVEYED WITH THE SOLE MUTUAL PURPOSE OF ATTENDING WEDDING, POLITICAL MEETINGS, EDUCATIONAL TOURS, HAWKERS, RELIGIOUS CONFERENCES, PICNICS, SPORTS OR ANY SIMILAR KIND OF ENTERTAINMENTS

1) AOLPLOLB10960	2) HLAM DAV TRANSPORT	3) P O Box 1351, TZANEEN, MOPANI, 0850 Nkowakowa
1	2014/117786/07	Taxi Association
4) LLPLOLB29614	Transfer of OL	5) 1 x 14 (Seating)
6)	•	Gazette Number: GL001 (28 Aug 2014)

- 7.1.) Proposed List of Routes
- 7.1.1.) Minibus taxi-type service
- 7.1.1.1. Nkowankowa (Greater Tzaneen Rural) (Origin), Tzaneen (Destination) Brclp0730(5208PU5100L700048436)ROUTE ONE

FORWARD JOURNEY

FROM NKOWANKOWA TAXI RANK MOPANI DISTRICT TO TZANEEN SANLAM TAXI RANK MOPANI DISTRICT VIA: TEBA, TIVUMBENI, MDALA STATION, BINDZULANI, LETABA CROSS, MOKGOLOBOTO, MOROKOLOTSI, LEDZEE, MAWASHA, MACDONALD, METRO, TZANEEN TRAFFIC DEPARTMENT, SAPIKOE, PICK AND PAY TAXI RANK OR SANLAM TAXI RANK.

RETURN JOURNEY VIA THE SAME ROUTE IN REVERSE.

SUBJECT TO THE CONDITIONS THAT PASSENGERS MAY BE LOADED AND OFFLOADED ALONG THE ENTIRE ROUTE.

7.1.1.2. Nkowankowa (Greater Tzaneen Rural) (Origin), Ofcolaco (Tzaneen) (Destination) -Brclp0731(5208PU520ALI00048437)ROUTE TWO

FORWARD JOURNEY

FROM NKOWANKOWA TAXI RANK MOPANI DISTRICT TO OFCOLACO TAXI RANK MOPANI DISTRICT VIA: TEBA, TIVUMBENI, MADALA STATION, SHIKHWAMBANA, LENYENYE JUNCTION, KHOPO JUNCTION, MAAKE JUNCTION, RITA, MOLABOSANE, MHANGWENI, BURGERSDORP, PHARARE, NYANYUKANI, SOLANI, RHULANI, HOVENI, AND PROCEED TO OFCOLACO TAXI RANK.

RETURN JOURNEY VIA THE SAME ROUTE IN REVERSE.

SUBJECT TO THE CONDITIONS THAT PASSENGERS MAY BE LOADED AND OFFLOADED ALONG THE ENTIRE ROUTE.

1) AOLPLOLB10960 2) HLAM DAV TRANSPORT 2 2014/117786/07 3) P O Box 1351, TZANEEN, MOPANI, 0850 Nkowakowa Taxi Association

5) 1 x 14 (Seating)

Gazette Number: GL001 (28 Aug 2014)

# 4) LLPLOLB16219 Transfer of OL

6)

- 7.1.) Proposed List of Routes
- 7.1.1.) Minibus taxi-type service
- 7.1.1.1. Nkowankowa (Greater Tzaneen Rural) (Origin), Tzaneen (Destination) Brclp0730(5208PU5100L700048436)ROUTE ONE

FORWARD JOURNEY

FROM NKOWANKOWA TAXI RANK MOPANI DISTRICT TO TZANEEN SANLAM TAXI RANK MOPANI DISTRICT VIA: TEBA, TIVUMBENI, MDALA STATION, BINDZULANI, LETABA CROSS, MOKGOLOBOTO, MOROKOLOTSI, LEDZEE, MAWASHA, MACDONALD, METRO, TZANEEN TRAFFIC DEPARTMENT, SAPIKOE, PICK AND PAY TAXI RANK OR SANLAM TAXI RANK.

RETURN JOURNEY VIA THE SAME ROUTE IN REVERSE.

SUBJECT TO THE CONDITIONS THAT PASSENGERS MAY BE LOADED AND OFFLOADED ALONG THE ENTIRE ROUTE.

7.1.1.2. Nkowankowa (Greater Tzaneen Rural) (Origin), Letsitele (Greater Tzaneen Rural) (Destination) brclp0732(5208PU5209WJ00048438)ROUTE THREE

FORWARD JOURNEY

FROM NKOWANKOWA TAXI RANK MOPANI DISTRICT TO LETSITELE TAXI RANK MOPANI DISTRICT VIA: RITA, BURGERSDORP GAVAZA, XIGOLOZA BOTTLESTORE, MAFARANA, MAFARANA STATION, BERLIN JOIN LYDENBURG ROAD AND PROCEED TO LETSITELE TAXI RANK.

RETURN JOURNEY VIA THE SAME ROUTE IN REVERSE.

SUBJECT TO THE CONDITIONS THAT PASSENGERS MAY BE LOADED AND OFFLOADED ALONG THE ENTIRE ROUTE.

ALTERNATIVE ROUTE

FORWARD JOURNEY

FROM NKOWANKOWA TAXI RANK MOPANI DISTRICT TO LETSITELE TAXI RANK MOPANI DISTRICT VIA: TELKOM POWER STATION, BEN FARM, NKOWANKOWA SECTION C, MARIVENI, BERLIN, LETSITELE JUNCTION AND PROCEED TO LETSITELE TAXI RANK.

RETURN JOURNEY VIA THE SAME ROUTE IN REVERSE.

SUBJECT TO THE CONDITIONS THAT PASSENGERS MAY BE LOADED AND OFFLOADED ALONG THE ENTIRE ROUTE.

1) AOLPLOLB10960	2)	JABULANI HAPPY MATHEBULA
4		6506245814082

4) LLPLOLB23644 Amendment of Route

3) P O BOX 771, ELIM HOSPITAL, ELIM HOSPITAL, 0960 Hlanganani taxi association
5) 1 x 14 (Seating)

Gazette Number: GL001 (28 Aug 2014)

7.1.) Proposed List of Routes

6)

7.1.1.) Minibus taxi-type service

7.1.1.1. Tiyani (Louis Trichardt Rural) (Origin), Bungeni (Louis Trichardt Rural) (Destination) -BRCLP1059(520AG55208T500045142)ROUTE FOUR: TIYANI TO BUNGENI TAXI RANK

FORWARD JOURNEY

FROM TIYANI TAXI RANK TO BUNGENI TAXIR ANK LOADING AND OFF -LOADING

DEPARTURE FROM TIYANI TAXI RANK (D3150 ROAD) LOADING AND OFF-LOADING ALONG THE FOLLOWING VILLAGES : RIVUNGWANI, MAHATLANI, NJAKANJAKA INTO R576 – ELIM – GIYANI ROAD TURN LEFT PROCEED ALONG R576 – ELIM –GIYANI ROAD AND TURN RIGHT PROCEE D(D3733 ROAD) AND TURN LEFT TO BUNGENI TAXI RANK.

## **RETURN JOURNEY**

FROM BUNGENI TAXI RANK LOADING AND OFF-LOADING PROCEED ALONG D3733 ROAD, TURN RIGHT INTO R576 ELIM GIYANI ROAD AND TURN LEFT PROCEED ALONG R576 ELIM – GIYANI ROAD, TURN RIGHT AND PROCEE DALONG THE FOLLWONG VILLAGES NHAK-NJAKA, MAHATLANI, RIBUNGWANI PROCEED TO TIYANI TAXI RANK.

7.1.1.2. Tiyani (Louis Trichardt Rural) (Origin), Louis Trichardt (Destination) - BRCLP1062(520AG55100C300045145)ROUTE 7 ( SEVEN)

## FORWARD JOURNEY

## TIYANI TO LOUIS TRICHARDT

DEPARTURE FROM TIYANI TAXI RANK D3150 VIA MASAKOMA VILLAGE, LOADING AND OFF LOADING ALONG THE FOLLOWING VILLAGES.

FORWARD JOURNEY. DEPARTURE FROM TIYANI TAXI RANK, MASAKONA RDP LOCATION, MAHATLANI, D3829 WAYENI, MUFEBA, MASHAMBA, MBOKOTA INTO ELIM GIYANI ROAD. THEN TURN LEFT R576 PROCEED TO ELIM LOUIS TRICHARDT ROAD PROCCED TO MPHENI, BEJA INTO N1 PIETERSBURG LOUIS TRICHARDT ROAD, TURN RIGHT PROCEED TO RISSIK STREET, TURN RIGHT RISSIK S BECOMES 1ST STREET AYOB MOTORS PROCEED TO ELTIVILARS TAXI RANK AND PROCEED INTO ORANGE STREET, PROCEED AND JOIN R524 BECOMES SONGOZWI STREET PROCEED TO OK TAXI RANK. FROM OK TAXI RANK RIGHT INTO KRUGER STREET TURN RIGHT PROCEED TO OK TAXI RANK. FROM OF TAXI RANK TURN INTO KRUGER STREET PROCEED INTO SONGOZWI TURN LEFT THEN PROCEED BY THE SAME ROUTE TIYANI TAXI RANK. RESTRICTION FORM ELIM NO PASSENGERS WILL BE PICKED UP UNTIL LOUIS TRICHART.

NOTE WELL : THIS ROUTE IS ALSO INCLUDE RAILWAY STATION AS WELL , THAT IS PROCEEDING FROM OK TAXI RANK TURN RIGHT INTO KRUGER STREET PROCEEDING TO RAILWAY STATION AND COMING BACK.

THE SAME STREET INTO SONGOSWI, TURN LEFT THEN PROCEED AND TURN RIGHT TO BURGER STREET TURN RIGHT TO OK TAXI RANK.

## RETURN JOURNEY

RESTRICTION: FROM LOUIS TRICHARDT NO PASSENGERS WILL BE PICKED UP UNTIL ELIM. FROM SONGOZWI PROCEED TO KRUGER STREET TURN LEFT TO OK TAXI RANK. FROM OK TAXI RANK PROCEED TO R524 PROCEED TO 1ST STREET AYOB MOTORS TURN LEFT TO RISSIK STREET PROCEED TO N1 PIETERSBURG LOUIS TRICHARDT, BEJA, MPHENI, ELIM LOUIS TRICHARDT ROAD, R576, ELIM GIYANI ROAD, MBOKOTA, MASHAMBA, MOFEBA, D3829 WAYENI, MAHATLANI, MASAKONA RDP LOCATION, TIYANI TAXI RANK

- 7.2.) Current List of Routes
- 7.2.1.) Minibus taxi-type service
- 7.2.1.1. Tiyani (Louis Trichardt Rural) (Origin), Bungeni (Louis Trichardt Rural) (Destination) -BRCLP1059(520AG55208T500045142)ROUTE FOUR: TIYANI TO BUNGENI TAXI RANK

FORWARD JOURNEY

FROM TIYANI TAXI RANK TO BUNGENI TAXIR ANK LOADING AND OFF -LOADING

DEPARTURE FROM TIYANI TAXI RANK (D3150 ROAD) LOADING AND OFF-LOADING ALONG THE FOLLOWING VILLAGES : RIVUNGWANI, MAHATLANI, NJAKANJAKA INTO R576 – ELIM – GIYANI ROAD TURN LEFT PROCEED ALONG R576 – ELIM –GIYANI ROAD AND TURN RIGHT PROCEE D(D3733 ROAD) AND TURN LEFT TO BUNGENI TAXI RANK.

## **RETURN JOURNEY**

FROM BUNGENI TAXI RANK LOADING AND OFF-LOADING PROCEED ALONG D3733 ROAD, TURN RIGHT INTO R576 ELIM GIYANI ROAD AND TURN LEFT PROCEED ALONG R576 ELIM – GIYANI ROAD, TURN RIGHT AND PROCEE DALONG THE FOLLWONG VILLAGES NHAK-NJAKA, MAHATLANI, RIBUNGWANI PROCEED TO TIYANI TAXI RANK.

 AOLPLOLB10960 2) Mohwaloba Amon Tjabadi 740803590508) P.O. Box 503, NEBO, sekhukhune, 1059 NEBO TAXI S ASSOCIATION
 LLPLOLB9246 Transfer of OL 5) 1 x 15 (Seating)
 Gazette Number: GL001 (28 Aug 2014)

- 7.1.) Proposed List of Routes
- 7.1.1.) Minibus taxi-type service
- 7.1.1.1. Jane Furse (Makhuduthamaga Rural) (Origin), Groblersdal (Destination) brclp400(52095E81006V10040031)ROUTE ONE

FORWARD JOUNEY

LOADING FROM JANE FURSE TAXI RANK TO GROBLERSDAL TAXI RANK USING THE FOLLOWING ROUTES: LOADING AND OFFLOADING TURN LEFT TO JOIN NEBO ROAD, MOKWETE, RIVERSIDE, GA-MOLOI, GLEN COWIE, MOCHADI, BROOKLYN, OFFLOADING ONLY AT PHOKOANE, NEBO, MASERUMULE PARK, OFFLOADING ONLY AT VLEISCHBOOM, GATSHLA, MPUDULLE, OFFLOADING ONLY AT MONSTERLUS TAXI RANK, TURN RIGHT INTO MONSTERLUS, TURN LEFT TO JOIN GROBLERSDAL ROAD, NDEBELE CO-OPERATIVE JERUSALEMA, SEPHAKU, MOGAUNG, LUKAU, RAMOGWERANE, TAFELKOP, MOTETEMA, THEN TURN RIGHT INTO GROBLERSDAL TAXI RANK.

# **RETURN JOURNEY**

LOADING FROM GROBLERSDAL TAXI RANK TO JANE FURSE TAXI RANK USING THE FOLLOWING ROUTES: LOADING AND OFFLOADING TURN RIGHT TO JOIN GROBLERSDAL-STOFFBERG ROAD, JOIN ROAD, MOTETEMA, TAFELKOP, RAMOGWERANE, LUCHAU, MOGAUNG, SEPHAKU, JERUSALEM, NEBELE CO-OPERATIVE, TURN RIGHT TO MONSTERLUS TAXI RANK OFFLOADING ONLY, TURN LEFT TO JOIN NEBO-MIDDLEBURG ROAD, MPUDULLE, GA-TSHEHLA, VLEISCHBOOM, MASERUM PARK, NEBO, OFFLOADING ONLY AT PHOKWANE, BROOKLYN, GAMOLOI, RIVERSIDE, MOKWETE, AND PROCEED TO JANE FURSE TAXI RANK.

1) AOLPLOLB10962 2) FARECKS TRANSPORT SERVICES	3) P O Box 81, MASINGITA, MOPANI, 0826 Twananani
2 2011/092332/23	Taxi Association
4) LLPLOLB23829 Transfer of OL	5) 1 x 22 (Seating)
6)	Gazette Number: GL001 (28 Aug 2014)

- 7.1.) Proposed List of Routes
- 7.1.1.) Minibus taxi-type service
- 7.1.1.1. Phalaubeni (Greater Giyani Rural) (Origin), Giyani (Greater Giyani Rural) (Destination) -BRCLP0209(5208KJ5209WR10048381)ROUTE TWO

#### FORWARD JOURNEY

FROM PHALAWUBENI TAXI RANK MOPANI DISTRICT TO GIYANI TAXI RANK MOPANI DISTRICT VIA: MBAULA, MAKHUBA, MISHIYANI, KHEYI, GUWELA, SHIKHUMBA, SHAWELA, NKOMO A, B,C, , NGOVE, KREMETART, GIYANI TAXI RANK.

RETURN JOURNEY VIA THE SAME ROUTE IN REVERSE.

SUBJECT TO THE CONDITIONS THAT PASSENGERS MAY BE LOADED AND OFFLOADED ALONG THE ENTIRE ROUTE

7.1.1.2. Giyani (Greater Giyani Rural) (Origin), Lulekani (Ba-Phalaborwa Rural) (Destination) -BRCLP0202(5208KJ5209WR10048388)ROUTE THREE

## FORWARD JOURNEY

FROM GIYANI TAXI RANK MOPANI DISTRICT TO LULEKANI TAXI RANK MOPANI DISTRICT VIA: KREMETART, NGOBE, , NKOMO A, B, & C, SHAWELA, SHIKHUMBA, SAVULANI, MAKHUBA, MBAWULA, SILWANI, LETABA RANCH, NAMAKGALE, LULEKANI TAXI RANK.

RETURN JOURNEY VIA THE SAME ROUTE IN REVERSE.

SUBJECT TO THE CONDITIONS THAT PASSENGERS MAY BE LOADED OFFLOADED ALONG THE ENTIRE ROUTE.

1) AOLPLOLB10964	2) RONAH OUMA RAMBUDA
9	6911040570089
<ol> <li>not available</li> </ol>	New OL

3) PO BOX 739, MUSINA, VHEMBE, 0900

5) 1 x 4 (Seating)

6)

Gazette Number: GL001 (28 Aug 2014)

7.1.) Proposed List of Routes

7.1.1.) Metered taxi

7.1.1.1. Area of Operation - COVEYANCE OF PASSENGERS FROM MUSINA TO THE POINT WITHIN THE BOUNDRIES OF MUSINA MUNICIPALITY. - RAMBUDA(LP0000RAMBUDA0205506)COVEYANCE OF PASSENGERS FROM MUSINA TO THE POINT WITHIN THE BOUNDRIES OF MUSINA MUNICIPALITY.

1) AOLPLOLB10965	5 2) KULANI MONGWE 6801156235082	3) P.O BOX 3973, GIYANI, MOPANI, 0826	
<ul><li>4) not available</li><li>6)</li></ul>	New OL	5) 1 x 15 (Seating) Gazette Number: GL001 (28 Aug 2014)	

7.1.) Proposed List of Routes

7.1.1.) Scholar Transport

7.1.1.1. Giyani (Greater Giyani Rural) (Origin), Giyani (Greater Giyani Rural) (Destination) -M,V(5208KJ5208KJ00205509)CONVEYANCE OF SCHOLARS

> FROM HOUSE NO:1709 SECTION E GIYANI IN MOPANI DITRICT TO TLHARIHANI PREPARATION CENTRE (SEVENTH-DAY ADVENTIST CHURCH), STAND NO 1372 SECTION E GIYANI TOWNSHIP VIA: GIYANI SECTION A, GIYANI SECTION D, GIYANI SECTION F, RISINGA, MAKOSHA THEN PROCEED TO TLHARIHANI PREPARATION CENTRE AND RETURN BACK VIA THE SAME ROUTE.

- 7.1.2.) Charter service
- 7.1.2.1. Giyani (Greater Giyani Rural) (Origin), Giyani (Greater Giyani Rural) (Destination) -1WFG(5208KJ5208KJ00205517)CONVEYANCE OF CHARTER SERVICES

FROM HOUSE NO: 1709 SECTION E GIYANI IN THE DISTRICT OF MOPANI WITHIN LIMPOPO PROVINCE TO ALL PLACES WITHIN THE BOUNDERIES OF THE REPUBLIC OF SOUTH AFRICA AND RETURN, SUBJECT TO THE CONDITION THAT THE CONVEYANCE OF SUCH GROUP CAN ONLY BE UNDERTAKEN PROVIDED THE SAME GROUP UNDETAKES THE FORWARD AND RETURN JOURNEY AS A UNIT WITH THE SOLE MUTUAL PURPOSE OF ATTENDING ONE OR MORE OF THE FOLLOWING: 1.WEDDINGS 2.FUNERALS 3. MEETINGS 4. CHURCH SERVICES, EDUCATIONAL TOURS, POLITICAL GATHERINGS, FAMILY GATHERING OR ANY OTHER ORGANISED EVENT.

1) AOLPLOLB10965 3	2) REST MAEMU MANGOLO 7310255645083	3) P O BOX 739, I	MUSINA, VHEMBE, 0900
4) not available 6)	New OL	5) 1 x 4 (Seating) Gazette Number:	GL001 (28 Aug 2014)

7.1.) Proposed List of Routes

7.1.1.) Metered taxi

7.1.1.1. Area of Operation - COVEYANCE OF METERED TAXI PASSENGERS FROM MUSINA TOWN IN THE MUSINA MUNICIPALITY TO PLACES WITHIN THE BOUNDRIES OF MUSINA MUNICIPALITY. -MANGOLO(LP0000MANGOLO0205510)COVEYANCE OF METERED TAXI PASSENGERS FROM MUSINA TOWN IN THE MUSINA MUNICIPALITY TO PLACES WITHIN THE BOUNDRIES OF MUSINA MUNICIPALITY.

5) 1 x 4 (Seating)

Gazette Number:

GL001 (28 Aug 2014)

4) not available

6)

7.1.) Proposed List of Routes

New OL

7.1.1.) Metered taxi

7.1.1.1. Area of Operation - COVEYANCE OF METERED TAXI PASSENGERS FROM MUSINA TOWN IN THE MUSINA MUNICIPALITY TO PLACES WITHIN THE BOUNDRIES OF MUSINA MUNICIPALITY. -

110

<sup>1)</sup> AOLPLOLB10965 2) DZIEDZI PERCY SINGO 8405175721088) PO BOX 4084, THOHOYANDOU, VHEMBE, 0950

SINGO(LP000000SINGO0205516)COVEYANCE OF METERED TAXI PASSENGERS FROM MUSINA TOWN IN THE MUSINA MUNICIPALITY TO PLACES WITHIN THE BOUNDRIES OF MUSINA MUNICIPALITY.

1) AOLPLOLB10965 6	2) TSHIVHIDZO FREDDY MUDAU 7202027850085	3) PO BOX770, M	USINA, VHEMBE, 0900
4) not available 6)	New OL	5) 1 x 4 (Seating) Gazette Number:	GL001 (28 Aug 2014)
7.1.) Proposed List c 7.1.1.) Metered taxi	of Routes		
7.1.1.1. Area of Ope LOCATION - MUDAU 0	1(LP000MUDAU 010205521)COVEYANCE LD LOCATION,MATSWALE,MUSHONGO <sup>v</sup>	PBELL,SMG,116,HA	OM MUSINA TOWN TO NANCEFIELD PER AND RETURN VIA THE SAME ROUTE. I PASSENGERS FROM MUSINA TOWN TO L,SMG,116,HAPER AND RETURN VIA THE
1) AOLPLOLB10966 0	2) RUDZANI MICHAEL SIGEDA 8310225406086	3) PO BOX 2073,	THOHOYANDOU, VHEMBE, 0950
<ul><li>4) not available</li><li>6)</li></ul>	New OL	5) 1 x 4 (Seating) Gazette Number:	GL001 (28 Aug 2014)
7.1.) Proposed List c 7.1.1.) Metered taxi	of Routes		
7.1.1.1. Area of Ope COMPLEX, ROAD,MVU OF METER VENDA,MA	Pration - COVEYANCE OF METER TAXI PA UNIVERSITY OF VENDA,MAUNGANI,SHA ISULUSO,PLAZA COMPLEX,SIBASA AND TAXI PASSENGÈRS FROM MULEDANE UNGANI,SHAYANDIMA,MANIINI BLOCK F SIBASA AND VHUFULI.	YANDIMA,MANIINI VHUFULI SIGEDA TO THOHOYANDOL	BLOCK F,PHUNDAMARIA A(LP00000SIGEDA0205535)COVEYANCE J COMPLEX,UNIVERSITY OF
1) AOLPLOLB10967 4	2) STEVEN MASIDI SEBOLA 8105215358085	3) PO BOX 5327,	MUSINA, VHEMBE, 0900
4) not available 6)	New OL	5) 1 x 4 (Seating) Gazette Number:	GL001 (28 Aug 2014)
7.1.) Proposed List c 7.1.1.) Metered taxi	of Routes		
, 7.1.1.1. Area of Ope ITS EXTEN SEBOLA(LF NANCEFIEI	eration - CONVEYANCE OF METER TAXI F TIONS FROM 01 TO 08,TEMPLE HOF,TSF 200000SEBOLA0205536)CONVEYANCE C LD AND ITS EXTENTIONS FROM 01 TO 0 ISE,ALLDAYS,PONDRIFT,MOPANI,BOKM	HIPISE,ALLDAYS,PC DF METER TAXI PAS 8,TEMPLE	DNDRIFT,MOPANI,BOKMAKIER
1) AOLPLOLB10969 0	2) NTSHUMENI KENNETH NELUEMBEN 7005175081084	NI 3) BOX 863, SIBA Association	SA, SIBASE, 0970 Thohoyandou Taxi
4) LLPLOLB5549 6)	Transfer of OL	5) 1 x 13 (Seating) Gazette Number:	) GL001 (28 Aug 2014)
7.1.) Proposed List c 7.1.1.) Minibus taxi-			
	na (Thohayandou) (Origin), Thohoyandou ( 20AFT5209HL00044867)ROUTE TWENTY		nation) -
FORWARD	JOURNEY		
LOADING A		PROCEED TO BLOC	ANK USING THE FOLLOWING ROUTES: CK G LOCATION TURN LEFT TO BLOCK F THOHOYANDOU TELEPHONE EXCHANGE, 111

.....

THEN RIGHT TO THOHOYANDOU BUS TERMINUS THEN LEFT INTO TSHANDUKO STREET, PROCEED TO THOHOYANDOU, MVUSULUDZO TAXI RANK.

# **RETURN JOURNEY**

LOADING AT THOHOYANDOU TAXI RANK TO TSHIULUNGOMA TAXI RANK USING THE FOLLOWING ROUTES: LOADING AND OFFLOADING: TURN LEFT INTO TSHANDUKO STREET, TURN RIGHT AT THOHOYANDOU BUS TERMINUS THEN PROCEED, TURN LEFT AT THOHOYANDOU TELEPHONE EXCHANGE PROCEED TO GREEN VALLEY TURN RIGHT TO BLOCK G THEN RIGHT TO MANINI, BLOCK L & M AND PROCEED TO TSHIULUNGOMA TAXI RRANK.

1) AOLPLOLB10969 2) ROCKERROCK BUSSINES SOLUTIONS STAND NO.1038 THUTLA STREET EXT.1, 4 2012/148645/07 MARAPONG, WATERBERG, 0555	
<ol> <li>4) not available</li> <li>New OL</li> <li>6)</li> </ol>	5) 1 x 22 (Seating) Gazette Number:  GL001 (28 Aug 2014)
<ul><li>7.1.) Proposed List of Routes</li><li>7.1.1.) Staff service</li></ul>	
7.1.1.1. Ellisras (Ellisras) (Origin), Ellisras (Ellisras) (Destination) - ROCK232(5201KK5201KK00205545)THE CONVEYANCN OF MEDUPI POWER STATION EMPLOYEES: FROM MARAPONG TO MEDUPI POWER STATION, VIA ONVERWACHT, NELSON MANDELA DRIVE, LEDIBENG ECO ESTATE, EMBAZY, ELLOFF, LEPHALALE TOWN, CHURCH STREET, TPA AND SURROUNDING, AND THEN PROCEED TO MEDUPI POWER STATION AND RETURN VIA THE SAME ROUTE IN REVERSE.	
FURTHER CONDITIONS ARE: TRIP NOT TO START OR END ON A TAXI RANK.	
1) AOLPLOLB10969 2) FREEDOM FOREVER TRANSPORT 9 AND TOURISM (PTY) LTD 2012/139786/074	3) P O BOX 1149, MAHWELERENG, MOKOPANE, 0626
4) not available New OL 6)	5) 1 x 18 (Seating) Gazette Number:  GL001 (28 Aug 2014)
7.1.) Proposed List of Routes 7.1.1.) Charter service	
7.1.1.1. Potgietersrus (Potgietersrus) (Origin), Potgietersrus (Potgietersrus) (Destination) - WDO7894289(5201NE5201NE00205548)ROUTE 1. THE CONVEYENCE OF SCHOLARS FROM THEIR HOMES TO VARIOUS SCHOOLS IN WATERBERG DISTRICT FROM TSHAMAHANZI VIA: GA MAGONGWA, MOSESETJANE,MZOMBANE,MASODI,MOSHATE VILLAGES, MAHWELERENG, SEKGAKGAPENG EXT 19,14 & 20, SEKGAKGAPENG SCHOOLSMAHWELERENG SHOOLS, MOKOPANE TOWS SHOOLS. AND PROCEED VIA THE SAME ROUTE IN REVERSE	
ROUTE 2. CONVEYANCE OF AN ORGANISED GROUP OF PASSENGERS, FROM HOUSE NO 873 MOUNTAIN VIEW VILLAGE,MOKOPANE, DISTRICT WATERBERG IN LIMPOPO PROVINCE TO PLACES OF INTEREST WITHIN THE BOUNDARIES OF SOUTH AFRICA.	
SUBJECT TO THE CONDITION THAT NO INTERMEDIATE PASSENGERS WILL BE LOADED AND OFFLOADED ALONG THE ROUTE AND THAT THE SAME GROUP OF PASSENGERS BE CONVEYED AS A UNIT WITH THE SAME MUTUAL REASON OF ATTENDING WEDDINGS, PICNICS, FUNERALS, CHURCH SERVICES AND ALL OTHER KINDS OF ENTERTAINMENT	
1) AOLPLOLB10970 2) MAROPENE ALPHEUS NKOTOLANE 3) P.O.BOX 4, SEPHUKUBJE, SEPHUKUBJE, 0813	
3 5510185309088 4) LLPLOLB7061 Replacement of Vehicle	<ul> <li>3) P.O.BOX 4, SEPHUKUBJE, SEPHUKUBJE, 0813</li> <li>Sekgosese Taxi Association</li> <li>5) 1 x 21 (Seating)</li> </ul>
6)	Gazette Number: GL001 (28 Aug 2014)
<ul><li>7.1.) Proposed List of Routes</li><li>7.1.1.) Minibus taxi-type service</li></ul>	

7.1.1.1. Mamaila (Polokwane Rural) (Origin), ModjadjisklooF (Destination) - BRCLP1311(520AK25100O910047738)ROUTE 6.

112

FROM MAMAILA VILLAGE DISTRICT CAPRICORN TO MODJADJISKLOOF TAXI RANK DISTRICT MOPANI VIA SENWAMOKGOPE VILLAGE, LEMONDOKOP VILLAGE, BONGANI, R81, MOOKETSI, R36, BRANDBONTJIES, MODJADJISKLOOF BOTHA STREET, MODJADJISKLOOF TAXI RANK.

RETURN JOURNEY: VIA THE FORWARD ROUTE IN REVERSE.

7.1.1.2. Mamaila (Polokwane Rural) (Origin), Louis Trichardt (Louis Trichardt) (Destination) -BRCLP1310(520AK252081O10047737)ROUTE 5.

FROM MAMAILA VILLAGE DISTRICT CAPRICORN TO MAKHADO TOWN ELTIVILLAS SHOPPING COMPLEX TAXI RANK DISTRICT VHEMBE VIA SERENI VILLAGE, MASHAMBA VILLAGE, ELIM HOSPITAL, N1 SOUTH INTO MAKHADO TOWN, RISSIK STREET, ELTIVILLAS SHOPPING COMPLEX TAXI RANK.

RETURN JOURNEY: VIA THE FORWARD ROUTE IN REVERSE.

SUBJECT TO THE CONDITION THAT PASSENGERS MAY BE LOADED AND OFFLOADED ALONG THE ROUTE.

7.1.1.3. Soekmekaar (Polokwane Rural) (Origin), Louis Trichardt (Destination) - BRCLP1309(520AK15100C310047736)ROUTE 4.

FROM SOEKMEKAAR TAXI RANK DISTRICT CAPRICORN TO MAKHADO ELTIVILLAS SHOPPING COMPLEX TAXI RANK DISTRICT VHEMBE VIA ROAD R36, N1 NORTH, BANDELIERKOP, LALAPANZI HOTEL, ADAMS APPLE HOTEL, MAKHADO TOWN, RISSK STREET, ELTIVILLAS SHOPPING COMPLEX TAXI RANK.

RETURN JOURNEY: VIA THE FORWARD JOURNEY IN REVERSE.

SUBJECT TO THE CONDITION THAT PASSENGERS MAY BE LOADED AND OFFLOADED ALONG THE ROUTE.

7.1.1.4. Mamaila (Polokwane Rural) (Origin), Indian centre Polokwane (Pietersburg) (Destination) -BRCLP1308(520AK1520AJY00047735)ROUTE THREE FORWARD ROUTE

FROM MAMAILA WHOLESALERS TAXI RANK DISTRICT MOPANI TO POLOKWANE ORIENTAL PLAZA TAXI RANK DISTRICT CAPRICORN VIA CHABELANG VILLAGE, ITIRELENG VILLAGE, THAKGALANE VILLAGE, MAGISTRATE OFFICE, VIA SEKGOSESE, AND IN TO SOEKMEKAAR TAXI RANK, INTO R36, NTHABISENG, TURN LEFT TO MOKGANYA, MOKOMENE, RAMATJOWE, BOTLOKWA HEALTH CENTRE, TURN LEFT INTO N1 INTO LANDROS MARE, TURN RIGHT INTO EXCELSIOR, TURN RIGHT INTO ORIENTAL PLAZA. NO LOADING BETWEEN MACHAKA AND MOKOMENE VILLAGES

RETURN ROUTE

FROM ORIENTAL PLAZA TAXI RANK IN POLOKWANE TO MAMAILA WHOLESALERS TAXI RANK. TURN LEFT INTO EXCELSIOR STREET, TURN LEFT INTO MARKET, TURN RIGHT INTO N1, TURN RIGHT INTO MATO TO BOTLOKWA HEALTH CENTRE, THROUGH RAMATJOWE, MOKOMENE, MOKGANYA, TURN RIGHT TO NTHABISENG, TURN LEFT INTO R36, TURN RIGHT INTO SOEKMEKAAR TAXI RANK, SEKGOSESE, MAGISTRATE OFFICE, THAKGALANE VILLAGE, CHABELANG VILLAGE AND MAMAILA WHOLESALERS TAXI RANK. NO LOADING BETWEEN MACHAKA AND MOKOMENE VILLAGES

7.1.1.5. Mamaila (Polokwane Rural) (Origin), Soekmekaar (Polokwane Rural) (Destination) -BRCLP1307(520AK1520AK200047734)ROUTE 2.

FROM MAMAILA WHOLESALERS TAXI RANK DISTRICT CAPRICORN TO SOEKMEKAAR TAXI RANK DISTRICT CAPRICORN VIA CHABELANG VILLAGE, ITIRELENG VILLAGE, THAKGALANE VILLAGE, MAGISTRATE OFFICE, VIA SEKGOSESE, AND IN TO SOEKMEKAAR TAXI RANK.

RETURN JOURNEY: VIA THE SAME ROUTE IN REVERSE.

SUBJEC TO THE CONDITION THAT PASSENGERS MAY BE LOADED AND OFFLOADED ALONG THE ROUTE.

7.1.1.6. Soekmekaar (Polokwane Rural) (Origin), ModjadjisklooF (Destination) - BRCLP1306(520AK15100O910047733)ROUTE 1.

FROM SOEKMEKAAR TAXI RANK DISTRICT CAPRICORN TO MODJADJISKLOOF TAXI RANK DISTRICT MOPANI VIA R36, SOEKMEKAAR PROVINCIAL TRAFFIC STATION, GOUD PLAAS, MOOKETSI, BRAND BONTJIES, BOTHA STREET, AND LEFT INTO MODJADJISKLOOF TAXI RANK.

RETURN JOURNEY: VIA THE SAME ROUTE IN REVERSE.

SUBJECT TO THE CONDITION THAT PASSENGERS MAY BE LOADED AND OFFLOADED ALONG THE ROUTE.

1) AOLPLOLB10971	2) TSHILIDZI CHRISTINAH RAMBAU
5	5806130150084
()	

4) LLPLOLB13549 Transfer of OL

6)

- 7.1.) Proposed List of Routes
- 7.1.1.) Minibus taxi-type service
- 7.1.1.1. Mashamba (Louis Trichardt Rural) (Origin), Louis Trichardt (Destination) brclp1049(5208LH5100C300044902)ROUTE FOUR

MASHAMBA VILLAGE TO LOUISTRICHARDT

#### FORWARD JOURNEY

FROM MASHAMBA VILLAGE TAXI RANK PROCEED UNTIL R576 GIYANI ROAD TURN LEFT AND PROCEED ALONG THE FOLLOWING VILLAGES GHAVANI, MBOKOTA, SHIRLEY, WATERVAL PROCEED TO ELIM HOSPITAL TAXI RANK AND PROCEED TO MPHENI, BEJA PROCEED AND JOIN N1 NORTH TURN RIGHT PROCEED AND TURN RIGHT INTO FIRST STREET PROCEED AND JOIN N1 NORTH TURN RIGHT PROCEED AND TURN RIGHT INTO FIRST STREET PROCEED AND TURN LEFT INTO COMMERCIAL STREET PROCEED INTO ELTIVILLAS TAXI RANK PROCEED INTO ORANGE STREET PROCEED AND TURN LEFT INTO R524 PROCEED R524 BECOMES SONGOZWI STREET PROCEED INTO BURGHER STREET AND TURN RIGHT SHORT RIGHT INTO OK BAZAARS TAXI RANK LOADING AND OFF LOADING ALONG THE WAY.

#### **RETURN JOURNEY**

FROM OK BAZAARS TAXI RANK TURN RIGHT PROCEED AND TURN LEFT INTO SONGOZWI STREET PROCEED SONGOZWI BECOMES R524 PROCEED AND TURN RIGHT INTO ORANGE STREET PROCEED TO ELTIVILLAS TAXI RANK PROCEED INTO COMMERCIAL STREET PROCEED AND TURN RIGHT INTO FIRST STREET AND TURN LEFT INTO N1 SOUTH PROCEED AND TURN LEFT INTO R576 ELIM ROAD ALONG THE FOLLOWING VILLAGES BEJA, MPHENI, ELIM TAXI RANK LOADING

1) AOLPLOLB10971 2) THIATHU RICHARD TSHINTSHI 9 6204055987087

4) LLPLOLB5368 Transfer of OL6)

3) BOX1531, THOHOYANDOU, VHEMBE, 0950 Thohoyandou Taxi Association
5) 1 x 15 (Seating)
Gazette Number: GL001 (28 Aug 2014)

3) P.O.BOX 62, MASHAMBA, VHEMBE, 0942

GL001 (28 Aug 2014)

Zoutpansberg TA 5) 1 x 15 (Seating)

Gazette Number:

7.1.) Proposed List of Routes

7.1.1.) Minibus taxi-type service

7.1.1.1. Thohoyandou (Thohayandou) (Origin), Makwarela (Thohayandou) (Destination) brclp1031(5209HL5209HT00044861)ROUTE TWENTY

#### FORWARD JOURNEY

LOADING AT THOHOYANDOU TAXI RANK TO MAKWARELA TAXI RANK USING THE FOLLOWING ROUTES: LOADING AND OFFLOADING: TURN LEFT TO MPHEPHU STREET AT VENDA TUSK HOTEL, THEN RIGHT TO SIBASA TO JOIN R523 TO SIBASA SCORE TAXI RANK.TURN LEFT PROCEED TO MPHEPHU STREET TURN RIGHT TO NTHUME TURN RIGHT TO MAKWARELA ROAD, PROCEED TO TSHIKWETA INTO TSHIKWETA ROAD TO GOKOLO HEADMAN' SKRAAL BACK TSHIKWETA SAME ROUTE PROCEED TO MAKWARELA TURN LEFT INTO MAKWARELA ROAD, PROCEED TO MATHELEMUSA RESTAURANT, PROCEED TO GOVERNMENT BUILDINGS, PROCEED TO MPHAPHULI SECONDARY SCHOOL THEN LEFT TO HA MAGIDI HEADMAN' SKRAAL.LOADING AT HA MAGIDI HEADMAN' SKRAAL TO MULUWANI TRADING STORE, HA MUTSILA MOTEL PROCEED TO SIBASA SCORE , MAKWARELA TAXI RANK.

#### **RETURN JOURNEY**

LOADING AT MAKWARELA TAXI RANK TO THOHOYANDOU TAXI RANK USING THE FOLLOWING ROUTES: LOADING AND OFFLOADING: TURN LEFT PROCEED TO MPHEPHU STREET THEN LEFT AGAIN PROCEED STRAIGHT TO VENDA TUSK HOTEL THEN LEFT PROCEED AND TURN RIGHT INTO VENDA PLAZA. AT THOHOYANDOU TAXI RANK.

AOLPLOLB10972 2) LUGISANI GLADSTONE
 NEMUKOMBAME 7304066280081
 LLPLOLB6525 Transfer of OL

3) P O BOX 183, MUTALE, MUTALE, 0956 Nancefield Taxi Association
5) 1 x 15 (Seating)

Gazette Number: GL001 (28 Aug 2014)

7.1.) Proposed List of Routes

7.1.1.) Minibus taxi-type service

7.1.1.1. Messina (Origin), Nancefield (Messina) (Destination) - BRCLP200(5100DI52085700041875)Fom Messina Town to Nancefield. From Campbell Harper Married Quarters via Ext 4, 8 to 12 and stop at Nancefield Taxi Rank

1) AOLPLOLB10972	2) NNDANDULENI MASWIME	<ol> <li>P.O. BOX 24, SIBASA, VHEMBE, 0970 Thohoyandou</li></ol>
2	6806166978084	Taxi Association
4) LLPLOLB5864 6)	Transfer of OL	5) 1 x 15 (Seating) Gazette Number: GL001 (28 Aug 2014)

7.1.) Proposed List of Routes

7.1.1.) Minibus taxi-type service

7.1.1.1. Phiphidi (Thohayandou) (Origin), Thohoyandou (Thohayandou) (Destination) brclp1021(5208M25209HL00044823)ROUTE TEN

# FORWARD JOURNEY

LOADING AT PHIPHIDI MAPITAS COMPLEX TO THOHOYANDOU TAXI RANK, USING THE FOLLOWING ROUTES: LOADING AND OFFLOADING: PHIPHIDI,NGULUMBI, MADAMALALA, NGOVHELA, SOKOUTENDA, SIBASA SHOPRITE TAXI RANK, TURN LEFT PROCEED TO THOHOYANDOU VENDA TUSK HOTEL, TURN LEFT PROCEED AND TURN RIGHT INTO VENDA PLAZA TAXI RANK.

# **RETURN JOURNEY**

LOADING AT VENDA PLAZA TAXI RANK TO PHIPHIDI MAPITAS COMPLEX, USING THE FOLLOWING ROUTES: LOADING AND OFFLOADING: TURN LEFT TO MPHEPHU STREET TURN RIGHT INTO R523 TURN RIGHT PROCEED INTO SIBASA SHOPRITE TAXI RANK, TURN LEFT PROCEED TO MPHEPHU STREET TURN LEFT TO R523 TURN RIGHT ALONG THE VILLAGE SOKOUTENDA, NGOVHELA, MADAMALALA, NGULUMBI, PHIPHIDI MAPITAS COMPLEX.

 1) AOLPLOLB10972
 2) MBENGENI NETSHITUNI 7402106122089 BOX 3386, SIBASA, VHEMBE, 0970 Thohoyandou Taxi Association

 6)
 Taxi Association

 6)
 5) 1 x 15 (Seating)

 6)
 Gazette Number:

7.1.) Proposed List of Routes

7.1.1.) Minibus taxi-type service

7.1.1.1. Thohoyandou (Thohayandou) (Origin), Phaphazela (NP343 Rural) (Destination) brclp1032(5209HL5208MU00044862)ROUTE TWENTY ONE

# FORWARD JOURNEY

LOADING AT THOHOYANDOU TAXI RANK TO KAPHAPHAZELA TAXI RANK USING THE FOLLOWING ROUTES: LOADING AND OFFLOADING: TURN LEFT INTO TSHANDUKO STREET, PROCEED TO NEW BUS TERMINAS ,THEN RIGHT TO THOHOYANDOU TELEPHONE EXCHANGE THEN LEFT TO JOIN THOHOYANDOU BLOCK F ROAD, PROCEED TO GREEN VALLEY COMPLEX, TURN RIGHT PROCEED TO BLOCK G TURN RIGHT INTO MANINI ROAD PROCEED INTO R524 PUNDA MALIA ROAD TURN LEFT PROCEED TO HOLLYWOOD MOTORS, TURN RIGHT INTO DIDIDI ROAD TO THE FOLLOWING PLACES: MANINI, TSHISAULUNGOMA, DIDIDI, TSHITOMBONI, MAKOVHA, KAPHAPHAZELA TAXI RRANK.

# RETURN JOURNEY

LOADING AT KAPHAPHAZELATAXI RANK TO THOHOYANDOU TAXI RANK USING THE FOLLOWING ROUTES: LOADING AND OFFLOADING:MAKOVHA, TSHITOMBONI, DIDIDI,TSHISAULUNGOMA, MANINI AND PROCEED TO HOLLYWOOD MOTORS TURN LEFT INTO R524 PUNDA MALIA ROAD PROCEED TO BLOCK G TURN RIGHT THEN LEFT PROCEED TO GREEN VALLEY COMPLEX THEN TURN LEFT TO THOHOYANDOU TELEPHONE EXCHANGE TURN RIGHT TO THOHOYANDOU BUS TERMINUS THEN TURN LEFT INTO TSHANDUKO STREET, PROCEED TO THOHOYANDOU, MVUSULUDZO TAXI RANK

6)

Association

5) 1 x 15 (Seating)

3) BOX 15, MUTALE, VHEMBE, 0954 Mutale Taxi

Gazette Number: GL001 (28 Aug 2014)

1)	AOLPLOLB10973	2)	TSHIKONELO DAVID LAVHENGWA	

- 7204145758083 4 4) LLPLOLB7279
  - Transfer of OL

6)

- 7.1.) Proposed List of Routes
- 7.1.1.) Minibus taxi-type service
- 7.1.1.1. Gogobole (Louis Trichardt) (Origin), Thohoyandou (Thohayandou) (Destination) -BRCLP90(5208HK5209HL10040029)ROUTE ONE

#### FORWARD JOURNEY

LOADING AT GOGOGO TAXI RANK TO THOHOYANDOU TAXI RANK, USING THE FOLLOWING ROUTES: MAVHODE, TSHAMULUNGU, GUYUI, MABILA, MUFULWI, MATAVHELA, MUSWODI, MAFUKANI, TSHITHUTHUNI, TSHITONGOLOLWE, TSHILAMBA, TSHANDAMA, TSHIMAUDI, SHADANI, MAKONDE, KHUVHI, VONDWE, MATHATSHE PRISON, DZINGAHE, TSHIVHULANI, MAKWARELA, SIBASA, THEN PROCEED TO THOHOYANDOU TAXI RANK.

# **RETURN JOURNEY**

LOADING AT THOHOYANDOU TAXI RANK TO GOGOGO TAXI RANK USING THE FOLLOWING ROUTES: SIBASA, MAKWARELA, TSHIVHULANI, DZINGAHEMATHATSHE PRISON, VONDWE, KHUVHI, MAKONDE, SHADANI, MAFUKANI, MUSWODI, MATAVHELA, MUFULWI, MABILA, GUYUNI, TSHAMULUNGU, MAVHONDE, THEN PROCEED TO GOGOGO TAXI RANK.

1) AOLPLOLB10974	2) FREEDOM FOREVER TRANSPORT	3) P O BOX 1149,	MAHWELERENG, MOKOPANE, 0626
0	AND TOURISM 2012139786/07		
<ol><li>not available</li></ol>	New OL	5) 1 x 7 (Seating)	
6)		Gazette Number:	GL001 (28 Aug 2014)

7.1.) Proposed List of Routes

7.1.1.) Charter service

- 7.1.1.1. Potgietersrus/Mokopane (Origin), Potgietersrus/Mokopane (Destination) -
  - WDO12450124321(5100OA5100OA00205551)ROUTE 1. THE CONVEYANCE OF LEANERS FROM THEIR HOMES TO VARIOUS SCHOOL IN WATERBERG DISTRICT
    - VIA: TSHAMAHANSI, GA MAGONGOA, MOSESETJANE, MZOMBANE, MASODI, MOSHATE VILLAGES, MAHWELERENG, SEKGAKGAPENG, EXTENSION 19,14 AND 20, MOKOPANE TOWN THEN PROCEEDS TO MAHWELERENG SCHOOLS, MOSHTE SCHOOLS, MOKOPANE SCHOOLS, MASODI SCHOOLS AND SEKGAKGAPENG SCHOOLS

AND RETURN VIA THE SAME ROUTE IN REVERSE

ROUTE 2. CONVEYANCE OF AN ORGANISED GROUP OF PASSENGERS, FROM STAND NO.873 MOUNTAIN VIEW, MOKOPANE, DISTRICT WATERBERG IN LIMPOPO PROVINCE TO PLACES OF INTEREST WITHIN THE BOUNDARIES OF SOUTH AFRICA.

SUBJECT TO THE CONDITION THAT NO INTERMEDIATE PASSENGERS WILL BE LOADED AND OFFLOADED ALONG THE ROUTE AND THAT THE SAME GROUP OF PASSENGERS BE CONVEYED AS A UNIT WITH THE SAME MUTUAL REASON OF ATTENDING WEDDINGS, PICNICS, FUNERALS, CHURCH SERVICES AND ALL OTHER KINDS OF ENTERTAINMENT

1) AOLPLOLB10975 2) MARUBINI ALSON Musund 6 5506066522088	wa 3) P.O. BOX 396, THOHOYANDOU, VHEMBE, 0950 Venda Johannesburg Taxi Association
4) LLPLOLB10262 Replacement of Vehicle	5) 1 x 22 (Seating)
6)	Gazette Number: GL001 (28 Aug 2014)

7.1.) Proposed List of Routes

7.1.1.) Minibus taxi-type service

7.1.1.1. Eltivillas (Louis Trichardt) (Origin), Johannesburg CBD (Central Region) (Destination) -BRCLP0032(520AF91205GJ10048608)ROUTE TWO

# THE CONVEYANCE OF TAXI PASSENGER

FROM ELITIVILLAS TAXI RANK AT LOUIS TRICHADT TOWN ON THE FARM BERGVILIET 288 DISTRICT OF

SOUTPANSBERG DIRECT TO JOHANNESBURG TAXI RANK ALONG THE FOLLOWING ROUTE:

FORWARD JOURNEY: FROM ELITIVILLAS TAXI RANK, ENTRE N1 MAIN ROD TO POLOKWANE VIA LANDROS MARE STREET RIGHT INTO THABO MBEKI INTO M1 SOUTH, THEN R101, N1 POTGIETERSRUS, THABO MBEKI DRIVE N1 TO NABOOMSPRUIT NI PRETORIA, PROCEED ALONG THE TOLL GATE ROAD WHICH LATER BECOME BEN SCHOEMAN HIGHWAY-M1 SOUTH TO M10 SMITH STREET TURN RIGHT HARRISON STR LEFT INTO DEVILLIERS STREET INTO JOHANNESBURG TAXI RANK. RETURN JOURNEY: FROM THE JHB TAXI RANK VIA THE FOLLOWING POINT/ROAD/STREET: DEVILIERS STREET, TURN RIGHT INTO RISSIK STREET, LEFT INTO WOLMARANS STREET RIGHT INTO MIN PRETORIA, N1 POLOKWANE (ALTERNATIVE ROAD VIA NABOOMSPRUIT AND POTGIETERSRUST TO POLOKWANE) VIA GROBLAAR STREET, RIGHT INTO MARKET STREET, THEN N1 LOUIS TRICHADT TURN RIGHT ELITIVILLAS TAXI RANK. SUBJECT TO THE CONDITION THAT NO INTERMEDIATE PASSENGERS BE CONVEYED.

7.1.1.2. sibasa (Thohayandou) (Origin), Johannesburg CBD (Central Region) (Destination) -BRCLP0033(5209VL1205GJ10048648)ROUTE ONE

### FORWARD JOURNEY

FROM AMBI TRAIDING STORE AT SIBASA ON MPHAPHULI LOCATION 278 DISTRICTS OF THOHOYANDOU AND JOHANNESBURG TAXI RANK VIA THE FOLLOWING POINTS/ROADS/STREETS:-PRESIDENT PALACE MPHAPHULI LOCATION 278 DISTRICT T/NDOU TUST VENDA SUN HOTEL ON MPHAPHULI LOCATION DISTRICT T/NDOU TURN LEFT ON TSHANDUKO STREET INT MVUSULUDZO STREET TO VENDA BRIDGE GARAGE ON MPHAPHULI LOCATION 278 DISTRICT T/NDOU R524 TO LOUIS TRICHARDT, N1 TO POLOKWANE LANDROS MAREE STREET, TURN RIGHT TO THABO MBEKI STREET INTO N1 SOUTH THEN R101, N1 TO POTGETERSRUST, THABO MBEKI DRIVE N1 TO NABOOMSPRUIT N1 TO PRETORIA, TURN LEFT TO R513 RIGHT TO ZAMBEDZI DRVE LEFT ON LEVENDER ROAD R101 TO PRETORIA,N1 TO JHB VIA DF MALAN STR R28 TURN RIGHT TO SCHUBART STR INTO BEN SCHOEMAN HIGHWAY M1 JOHANNESBURG LEFT TO M60 MARLBORO, RIGHT IN PRETORIA MAIN ROAD, LEFT INTO CHARDWORTH STR TO 1ST AVENUE 3RD AVENUE WYNBERG, RIGHT IN WATT STREET INTO LOUIS BOTHA AVENUE, RIGHT INTO CORLETT DRIVE TO M1 SOUTH JHB TO M10 SMITH STREET THEN RIGHT IN HARRISON STREET, LEFT INTO DEVILIERS STREET TO JOHANNESBURG TAXI RANK.

# **RETURN JOURNEY:**

JOHANNESBURG TAXI RANK VIA FOLLOWING POINT/ROAD/STREETS: DEVILIERS STEEET TURN ROUND INTO MIN PRETORIA THEN N1 TO PIETERSBURG, R289 NABOOMSPRUIT ( ALTERNATIVE ROUTE IS N1 PIETERSBURG VIA N1 PLAZA) N1 TO MOKOPANE (POTGIETERSRUS) THABO MBEKI DRIVE N1 TO POLOKWANE. THEN INTO GROBELAAR STREET RIGHT INTO MARKET STREET THEN N1 LOUIS TRICHADT. RIGHT INTO R578 ( ELIM/GIYANI ROAD) LEFT INTO LEVUBU ROAD, PROCEED TO THOHOYANDOU VIA TSHAKHUMA RIGHT INTO R524 EAST, LEFT TO VENDA BRIDGE GARAGE ON MPHAPHULI LOCATION 278 DISRICT T/NDOU, LEFT TSHANDUKO STREET TO MVUSULUDZO TAXI RANK IN THOHOYANDOU, TURN RIGHT NORTH INTO MPHEPHU STREET VENDA SUN ALONG MPHEPHU STREET TO AMBI TRADING STORE.

#### **RISTRICTION:**

ON THE FORWARD JOURNEY TO JOHANNESBURG TAXI RANK (DEVILLIERS STR) NO PASSENGERS WILL BE PICKED UP OR SETDOWN AFTER LEAVING AMBI TRADING STORE AND MVUSUDZO TAXI RANK AND BEFORE ARRIVING AT ALEXANDRA AND JOHANNESBURG TAXI RANK.

5) 1 x 15 (Seating)

3) 2101 ZONE 5 G, SESHEGO, POLOKWANE, 0742

Seshego/Polokwane Association

Gazette Number: GL001 (28 Aug 2014)

#### 1) AOLPLOLB10976 2) MATHEWS MATWA SATHEKGE 6504095348087 1

# 4) LLPLOLB19369 Transfer of OL

6) Seshego/Polokwane Association P O BOX 946, LEBOWAKGOMO, LEBOWAKGOMO, 0746

7.1.) Proposed List of Routes

- 7.1.1.) Minibus taxi-type service
- 7.1.1.1. seshego (Polokwane Rural) (Origin), polokwane pick `n pay taxi rank (Pietersburg) (Destination) -BRCLP1300(520AJW520AJX00047705) SESHEGO/ POLOKWANE TAXI ASSOCIATION.

ROUTE 1.

### FORWARD JOURNEY

FROM SESHEGO TOWNSHIP DISTRICT CAPRICORN TO POLOKWANE PICK 'N PAY TAXI RANK, POLOKWANE DISTRICT CAPRICORN VIA: HELEN JOSEPH STREET, RIVER CROSS STREET, HECTOR PETERSON STREET,

NGWAKO RAMALEPE, FREEDOM DRIVE, NEW ERA DRIVE, KHENSANI DRIVE, BRAAMFISCHER DRIVE, RE A LEBOGA STREET, ALF MAKALENG STREET, MASHININI,DITLOU DRIVE,OLIVER TAMBO STREET, NELSON MANDELA DRIVE, CHRIS HANI DRIVE, SOLOMON MAHLANGU STREET, SESHEGO HOSPITAL,MADIBA PARK, LEGAE LA BATHO, EXTENSION 44, DISTENENG, LUTHULI PARK, EXTENSION 29, LESEDI PARK, R521, POLOKWANE CITY, VERMUKULIET STREET, LADANNA, WITKLIP STREET, SCHOEMAN STREET, POLOKWANE RING ROUTE, BODENSTEIN STREET, CHURCH STREET, POLOKWANE PICK 'N PAY TAXI RANK.

# ROUTE 1.1.

FROM THE INDIAN SHOPPING COMPLEX TAXI RANK, POLOKWANE TO POLOKWANE INTERNATIONAL AIRPORT, SOUTH AFRICAN BREWERY VIA EXCELSIOR STREET, MARKET STREET, LANDDORS MAREE STREET, VELDSPRAAT STREET, OUTSPAN STREET, DE VILLIERS,LANE, DE WET DRIVE, GENERAL DE LA REY, GENERAL VILJOEN, POTGIETER STREET, DIAZ STREET,MAGAZYN STREET, PIETERSBURG STREET,VANDER STEL STREET, HOSPITAL STREET.

# ROUTE 1.2

FROM SESHEGO PLAZA SHOPPING COMPLEX TAXI RANK, DISTRICT CAPRICORN TO MMOTONG WA PEREKISI VILLAGE AT NKOTSANA SHOPPING COMPLEX TAXI RANK VIA NEW ERA ROAD.

RETURN JOURNEY: VIA THE SAME ROUTE IN REVERSE.

SUBJECT TO THE FOLLOWING CONDITIONS: PASSENGERS MAY BE LOADED AND OFFLOADED ALONG THE ENTIRE ROUTE.

5) 2 x 22 (Seating)

Gazette Number:

GL001 (28 Aug 2014)

1) AOLPLOLB10976 2) RAISIBE AMANDA TEFU 7802140	3460833 NO. 113 DE VET STREET, POLOKWANE,
9	POLOKWANE, 0699

4) not available New OL

6)

7.1.) Proposed List of Routes

7.1.1.) Organised group

- 7.1.1.1. Polokwane Rural (Origin), Polokwane Rural (Destination) BRC785(5100HA5100HA00162389)CONVEYANCE OF ORGANISED PARTIES FROM PLACES WITHIN THE MUNICIPALITIES OF POLOKWANE TO POINTS WITHIN THE REPUBLIC OF SOUTH AFRICA AND RETURN TO PLACES WHERE THE PARTY WAS PICKED UP WITHIN THE MUNICIPALITY OF POLOKWANE. SUBJECT TO THE CONDITION THAT THE SAME GROUP UNDERTAKES THE TRIP AS A UNIT WITH THE SOLE MUTUAL PURPOSE OF ATTENDING ONE OR MORE OF THE FOLLOWING:
  - A. A WEDDING
  - **B. A FUNERAL**
  - C. A RELIGIOUS GATHERING
  - D. A SPORTS ACTIVITY AS A PARTICIPANTS OR SPECTATORS
  - E. A PICNIC OR ANY SIMILAR KIND OF ORGANISED ENTERTAINMNET OR RECREATION
- 7.1.1.2. Polokwane Rural (Origin), Polokwane Rural (Destination) BRC785(5100HA5100HA00162389)CONVEYANCE OF ORGANISED PARTIES FROM PLACES WITHIN THE MUNICIPALITIES OF POLOKWANE TO POINTS WITHIN THE REPUBLIC OF SOUTH AFRICA AND RETURN TO PLACES WHERE THE PARTY WAS PICKED UP WITHIN THE MUNICIPALITY OF POLOKWANE. SUBJECT TO THE CONDITION THAT THE SAME GROUP UNDERTAKES THE TRIP AS A UNIT WITH THE SOLE MUTUAL PURPOSE OF ATTENDING ONE OR MORE OF THE FOLLOWING:
  - A. A WEDDING
  - B. A FUNERAL
  - C. A RELIGIOUS GATHERING
  - D. A SPORTS ACTIVITY AS A PARTICIPANTS OR SPECTATORS
  - E. A PICNIC OR ANY SIMILAR KIND OF ORGANISED ENTERTAINMNET OR RECREATION

1) AOLPLOLB10979 2) Fanny	Given Mashego 5504155609080 3	3) P.O. Box 237, D	ENNILTON, SEKHUKHUNE, 1030
2		DENNILTON TA	XI ASSOCIATION
4) LLPLOLB44073 Transfer of	of OL 5	5) 1 x 13 (Seating)	
6)	C	Gazette Number:	GL001 (28 Aug 2014)

7.1.) Proposed List of Routes

7.1.1.) Minibus taxi-type service

7.1.1.1. Dennilton (Greater Groblersdal Rural) (Origin), Siyabuswa (Dr J S Moroka Rural) (Destination) -

MPBRC000433(8200UX8201MS10042392)From Philadelphia to Siyabuswa.

- 7.1.1.2. Dennilton (Greater Groblersdal Rural) (Origin), Dennilton (Greater Groblersdal Rural) (Destination) -MPBRC000434(8200UX8200UX00042393)From Philadelphia to Kgobokwane.
- 7.1.1.3. Dennilton (Greater Groblersdal Rural) (Origin), Marble Hall (Marblehall) (Destination) -MPBRC000435(8200UX8201N610042394)From Philadelphia to Marble Hall.
- 7.1.1.4. Dennilton (Greater Groblersdal Rural) (Origin), Kwamhlanga (Kwamahlanga) (Destination) -MPBRC000436(8200UX8201D610042395)From Philadelphia to Verena.
- 7.1.1.5. Groblersdal (Groblersdal) (Origin), Groblersdal (Groblersdal) (Destination) -MPBRC000437(8201NM8201NM00042396)From Philadelphia to Groblersdal.
- 7.1.1.6. Dennilton (Greater Groblersdal Rural) (Origin), Loskop Dam (Greater Groblersdal Rural) (Destination) -MPBRC000438(8200UX8209VY00042397)From Philadelphia to Loskopdam.
- 7.1.1.7. Dennilton (Greater Groblersdal Rural) (Origin), Dennilton (Greater Groblersdal Rural) (Destination) -MPBRC000439(8200UX8200UX00042398)From Philadelphia to Makuleng.
- 7.1.1.8. Dennilton (Greater Groblersdal Rural) (Origin), Mpheleng (Greater Groblersdal Rural) (Destination) -MPBRC000440(8200UX8203FM00042399)From Philadelphia to Mpheleng.
- 7.1.1.9. Dennilton (Greater Groblersdal Rural) (Origin), Marble Hall (Marblehall) (Destination) -MPBRC000441(8200UX8201N610042400)From Kgobokwane to Marble hall
- 7.1.1.1 Dennilton (Greater Groblersdal Rural) (Origin), Dennilton (Greater Groblersdal Rural) (Destination) -MPBRC000442(8200UX8200UX00042401)From Dennilton to Makuleng.
- 7.1.1.1 Dennilton (Greater Groblersdal Rural) (Origin), Ntwane (Greater Groblersdal Rural) (Destination) -MPBRC000443(8200UX8203FT00042403)From Dennilton to Ntwane/Thabakhubedu.
- 7.1.1.1 Dennilton (Greater Groblersdal Rural) (Origin), Dennilton (Greater Groblersdal Rural) (Destination) -MPBRC000444(8200UX8200UX00042404)From Dennilton to Phooko.
- 7.1.1.1 Dennilton (Greater Groblersdal Rural) (Origin), Tembisa (Midrand/Rabie Ridge/Ivory Park) (Destination) -MPBRC000445(8200UX1205LZ10042405)From Moteti to Tembisa via Kalkfontein.
- 7.1.1.1 Moteti (Greater Groblersdal Rural) (Origin), Tembisa (Midrand/Rabie Ridge/Ivory Park) (Destination) -MPBRC000446(8200UR1205LZ10042406)From Moteti to Tembisa via Pretoria

1) AOLPLOLB10979 2) FRANCIS MKHABELE 7205205443086 3) BOX 155, MUSINA, VHEMBE, 0900

5

4) not available

6)

5) 1 x 4 (Seating) Gazette Number: GL001 (28 Aug 2014)

7.1.) Proposed List of Routes

7.1.1.) Metered taxi

7.1.1.1. Area of Operation - ROUTE

New OL

CONVEYANCE OF PASSENGERS FROM MUSINA TOWN TO NANCEFIELD LOCATION,TSHIPISE,TEMPLEHOF,HAMPER,MAPUNGUBWE,AND CAMPBELL. - MKHAVELE F(LP0MKHAVELE F0205631)ROUTE

CONVEYANCE OF PASSENGERS FROM MUSINA TOWN TO NANCEFIELD LOCATION, TSHIPISE, TEMPLEHOF, HAMPER, MAPUNGUBWE, AND CAMPBELL.

1)	AOLPLOLB10979 9	2) MAHLOGONOLO EMANUEL PHIDA 8712175367087	3) PO BOX 1344, N	MUSINA, VHEMBE, 0900
4) 6)	not available	New OL	5) 1 x 4 (Seating) Gazette Number:	GL001 (28 Aug 2014)

7.1.) Proposed List of Routes

7.1.1.) Metered taxi

7.1.1.1. Area of Operation - ROUTE

COVEYANCE OF PASSENGERS FROM MUSINA TOWN TO NACEFIELD LOCATION, TSHIPISE, TEMPLEHOF, HARPER MINE AND CAMPBELL. - PHIDA ME(LP00PHIDA ME0205636) ROUTE

COVEYANCE OF PASSENGERS FROM MUSINA TOWN TO NACEFIELD LOCATION, TSHIPISE, TEMPLEHOF, HARPER MINE AND CAMPBELL.

1) AOLPLOLB1098	2) ANDRIES KGOPANA 6806035639081	3) P O BOX 20, M	USINA, VHEMBE, 0900	
4) not available	New OL	5) 1 x 4 (Seating)		
6)		Gazette Number:	GL001 (28 Aug 2014)	

7.1.) Proposed List of Routes

7.1.1.) Metered taxi

7.1.1.1. Area of Operation - ROUTE

CONVEYANCE OF PASSENGERS FROM MUSINA TOWN TO TSHIPISE AVENTURA BOKMAKIER, ALLDAYS, LINTON AND SUROUNDING FARMS. PROCEED TO PONDRIFT, MAPUNGUBWE AND SUROUNDING FARMS.TEMPELHOF AND SUROUNDING FARMS.CAMPELL,HAMPER MINE,NANCEFIELD AND AND ITS EXTENTION AND THE AREAS WITIHN THE BOUNDRIES OF MUSINA LOCAL MUNICIPALITY. -(LP00000000000205646)ROUTE

CONVEYANCE OF PASSENGERS FROM MUSINA TOWN TO TSHIPISE AVENTURA ,BOKMAKIER,ALLDAYS,LINTON AND SUROUNDING FARMS.PROCEED TO PONDRIFT,MAPUNGUBWE AND SUROUNDING FARMS.TEMPELHOF AND SUROUNDING FARMS.CAMPELL, HAMPER MINE, NANCEFIELD AND AND ITS EXTENTION AND THE AREAS WITIHN THE BOUNDRIES OF MUSINA LOCAL MUNICIPALITY.

Gazette Number: GL001 (28 Aug 2014)

1) AOLPLOLB10980 2) Michael James Shirindza 7006246125082) P O Box 4324, Letaba, Mopani, 0870 Nkowakowa Taxi 5 Association 4) LLPLOLB28964 Transfer of OL 5) 1 x 15 (Seating)

6)

7.1.) Proposed List of Routes

7.1.1.) Minibus taxi-type service

7.1.1.1. Nkowankowa (Greater Tzaneen Rural) (Origin), Letsitele (Greater Tzaneen Rural) (Destination) brclp0732(5208PU5209WJ00048438)ROUTE THREE

FORWARD JOURNEY

FROM NKOWANKOWA TAXI RANK MOPANI DISTRICT TO LETSITELE TAXI RANK MOPANI DISTRICT VIA: RITA, BURGERSDORP GAVAZA, XIGOLOZA BOTTLESTORE, MAFARANA, MAFARANA STATION, BERLIN JOIN LYDENBURG ROAD AND PROCEED TO LETSITELE TAXI RANK.

RETURN JOURNEY VIA THE SAME ROUTE IN REVERSE.

SUBJECT TO THE CONDITIONS THAT PASSENGERS MAY BE LOADED AND OFFLOADED ALONG THE ENTIRE ROUTE.

ALTERNATIVE ROUTE

FORWARD JOURNEY

FROM NKOWANKOWA TAXI RANK MOPANI DISTRICT TO LETSITELE TAXI RANK MOPANI DISTRICT VIA: TELKOM POWER STATION, BEN FARM, NKOWANKOWA SECTION C, MARIVENI, BERLIN, LETSITELE JUNCTION AND PROCEED TO LETSITELE TAXI RANK.

RETURN JOURNEY VIA THE SAME ROUTE IN REVERSE.

SUBJECT TO THE CONDITIONS THAT PASSENGERS MAY BE LOADED AND OFFLOADED ALONG THE ENTIRE

120

# ROUTE.

7.1.1.2. Sedan (Greater Tzaneen Rural) (Origin), Letsitele (Greater Tzaneen Rural) (Destination) -Brclp0733(5208VH5209WJ00048439)ROUTE FOUR

FORWARD JOURNEY

FROM SEDAN TAXI RANK MOPANI DISTRICT TO LETSITELE TAXI RANK MOPANI DISTRICT VIA: NTSAKO, MULATI, MAFARANA, BERLIN AND PROCEED TO LETSITELE TAXI RANK.

RETURN JOURNEY VIA THE SAME ROUTE IN REVERSE.

SUBJECT TO THE CONDITIONS THAT PASSENGERS MAY BE LOADED AND OFFLOADED ALONG THE ENTIRE ROUTE.

1) AOLPLOLB10981 2) MATLAPA WILLY 2 6506175450089	KGATLE         3) P O BOX 1876, LENYENYE, MOPANI, 0857 Greater           Tzaneen Taxi Association
<ol> <li>4) LLPLOLB9992 Amendment of Rout</li> <li>6)</li> </ol>	5) 1 x 15 (Seating) Gazette Number: GL001 (28 Aug 2014)

7.1.) Proposed List of Routes

- 7.1.1.) Minibus taxi-type service
- 7.1.1.1. Masoma (Greater Tzaneen Rural) (Origin), Tzaneen Crossing Taxi Rank (Destination) -BRCLP99100(520ALK5100QT00191271)ROUTE 1

### FORWARD JOURNEY

FROM MASOMA(TOURS)TAXI RANK, VIA THE FOLLOWING VILLAGES; HWEETJI, MOGAPENE, PHARARE VIA PULANENG, SHILUVANE, MAKHWIBIDUNG, SUNNYSIDE, MAJAKANENG, MOKOMOTJI, PULANENG, KHOPO, RITA TAXI RANK PROCEED TO LENYENYE TAXI RANK, LETABA HOSPITAL, THABINE, LEOLO, MPHAME, RASEBALANE, MAHLOGWE JOIN LETSITELE VELLEY TO LETABA CROSS, MOIME, MOTJETENG, RAMOKAKO, NEW-KHOPHO, MOGOBOYA, LEPHEPANE, KHUJWANE THEN ALL ROUTES PROCEED TO TZANEEN USING LYDENBURG ROAD LOADING AND OFF-LOADING INTO BRIDGEWAY, CHICKEN FARM, DAN, MOKGOLOBOTHO, LEDZEE, GA-MAWASHA, TZANEEN INDUSTRIAL IN PLANTATION ROAD AND IN TOWN USING SEPEKOE STREET, MORGAN STREET, AGATHA STREET, DANIE JOUBERT STREET PROCEED TO TZANEEN CROSSING TAXI RANK(SANLAM)

RETURN JOURNEY VIA THE SAME ROUTE IN REVERSE

7.1.1.2. Lenyenye (Tzaneen) (Origin), Metz (Greater Tzaneen Rural) (Destination) -BRCLP66900(5209A95209WZ00191272)ROUTE 2

FORWARD JOURNEY

FROM LENYENYE TAXI RANK TO LETABA TAXI RANK AT METZ USING LYDENBURG ROAD VIA RITA, BURGERSDORP, OFCOLACO, TURN RGHT TO TRICHARDTSDAL, MASOKISI AND METZ TAXI RANK.

RETURN JOURNEY VIA THE SAME ROUTE IN REVERSE

# 7.2.) Current List of Routes

7.2.1.) Minibus taxi-type service

7.2.1.1. Masoma (Greater Tzaneen Rural) (Origin), Tzaneen (Destination) - brclp0754(520ALK5100L700048505)ROUTE FIVE

#### FORWARD JOURNEY

FROM MASOMA TAXI RANK MOPANI DISTRICT TO TZANEEN TAXI RANK MOPANI DISTRICT VIA: MOGAPENG, SHILUVANE HOSPITAL, PARARE VILLAGE, CN PHATUDI HOSPITAL, MAAKE ROYAL KRAAL, SUNNYSIDE, TICKELINE, THLALAMPSA, RITA, LENYENYE TOWNSHIP, USING MOGOBOYA ROAD, LEOLO VILLAGE TO TZANEEN TAXI RANK.

RETURN JOURNEY VIA THE SAME ROUTE IN REVERSE.

SUBJECT TO THE CONDITIONS THAT PASSENGERS MAY BE LOADED AND OFFLOADED ALONG THE ENTIRE ROUTE.

7.2.1.2. Lenyenye (Tzaneen) (Origin), Metz (Greater Tzaneen Rural) (Destination) -BRCLP66900(5209A95209WZ00191272)ROUTE 2

FORWARD JOURNEY

FROM LENYENYE TAXI RANK TO LETABA TAXI RANK AT METZ USING LYDENBURG ROAD VIA RITA, BURGERSDORP, OFCOLACO, TURN RGHT TO TRICHARDTSDAL, MASOKISI AND METZ TAXI RANK.

RETURN JOURNEY VIA THE SAME ROUTE IN REVERSE

1) AOLPLOLB10981 3	2) MATLAPA WILLY KGATLE 6506175450089	<ol> <li>P O BOX 1876, LENYENYE, MOPANI, 0857 Greater Tzaneen Taxi Association</li> </ol>
4) LLPLOLB9991	Amendment of Route	5) 1 x 14 (Seating)
6)		Gazette Number: GL001 (28 Aug 2014)

7.1.) Proposed List of Routes

7.1.1.) Minibus taxi-type service

7.1.1.1. Masoma (Greater Tzaneen Rural) (Origin), Tzaneen Crossing Taxi Rank (Destination) -BRCLP99100(520ALK5100QT00191271)ROUTE 1

#### FORWARD JOURNEY

FROM MASOMA(TOURS)TAXI RANK, VIA THE FOLLOWING VILLAGES; HWEETJI, MOGAPENE, PHARARE VIA PULANENG, SHILUVANE, MAKHWIBIDUNG, SUNNYSIDE, MAJAKANENG, MOKOMOTJI, PULANENG, KHOPO, RITA TAXI RANK PROCEED TO LENYENYE TAXI RANK, LETABA HOSPITAL, THABINE, LEOLO, MPHAME, RASEBALANE, MAHLOGWE JOIN LETSITELE VELLEY TO LETABA CROSS, MOIME, MOTJETENG, RAMOKAKO, NEW-KHOPHO, MOGOBOYA, LEPHEPANE, KHUJWANE THEN ALL ROUTES PROCEED TO TZANEEN USING LYDENBURG ROAD LOADING AND OFF-LOADING INTO BRIDGEWAY, CHICKEN FARM, DAN, MOKGOLOBOTHO, LEDZEE, GA-MAWASHA, TZANEEN INDUSTRIAL IN PLANTATION ROAD AND IN TOWN USING SEPEKOE STREET, MORGAN STREET, AGATHA STREET, DANIE JOUBERT STREET PROCEED TO TZANEEN CROSSING TAXI RANK(SANLAM)

RETURN JOURNEY VIA THE SAME ROUTE IN REVERSE

7.1.1.2. Lenyenye (Tzaneen) (Origin), Metz (Greater Tzaneen Rural) (Destination) -BRCLP66900(5209A95209WZ00191272)ROUTE 2

FORWARD JOURNEY

FROM LENYENYE TAXI RANK TO LETABA TAXI RANK AT METZ USING LYDENBURG ROAD VIA RITA, BURGERSDORP, OFCOLACO, TURN RGHT TO TRICHARDTSDAL, MASOKISI AND METZ TAXI RANK.

RETURN JOURNEY VIA THE SAME ROUTE IN REVERSE

- 7.2.) Current List of Routes
- 7.2.1.) Minibus taxi-type service
- 7.2.1.1. Masoma (Greater Tzaneen Rural) (Origin), Tzaneen (Destination) brclp0754(520ALK5100L700048505)ROUTE FIVE

FORWARD JOURNEY

FROM MASOMA TAXI RANK MOPANI DISTRICT TO TZANEEN TAXI RANK MOPANI DISTRICT VIA: MOGAPENG, SHILUVANE HOSPITAL, PARARE VILLAGE, CN PHATUDI HOSPITAL, MAAKE ROYAL KRAAL, SUNNYSIDE, TICKELINE, THLALAMPSA, RITA, LENYENYE TOWNSHIP, USING MOGOBOYA ROAD, LEOLO VILLAGE TO TZANEEN TAXI RANK.

RETURN JOURNEY VIA THE SAME ROUTE IN REVERSE.

SUBJECT TO THE CONDITIONS THAT PASSENGERS MAY BE LOADED AND OFFLOADED ALONG THE ENTIRE ROUTE.

7.2.1.2. Lenyenye (Tzaneen) (Origin), Metz (Greater Tzaneen Rural) (Destination) -BRCLP66900(5209A95209WZ00191272)ROUTE 2 FORWARD JOURNEY

FROM LENYENYE TAXI RANK TO LETABA TAXI RANK AT METZ USING LYDENBURG ROAD VIA RITA, BURGERSDORP, OFCOLACO, TURN RGHT TO TRICHARDTSDAL, MASOKISI AND METZ TAXI RANK.

RETURN JOURNEY VIA THE SAME ROUTE IN REVERSE

1) AOLPLOLB10981 2) MOSA LODWICK MAKWELA 4 6704045292084	<ol> <li>P O BOX 179, LENYENYE, MOPANI, 0857 Greater Tzaneen Taxi Association</li> </ol>
4) LLPLOLB18571 Transfer of OL	5) 1 x 21 (Seating)
6)	Gazette Number: GL001 (28 Aug 2014)

7.1.) Proposed List of Routes

7.1.1.) Minibus taxi-type service

7.1.1.1. Lenyenye (Tzaneen) (Origin), Tzaneen (Destination) - Brclp0750(5209A95100L700048500)ROUTE ONE

FORWARD JOURNEY

FROM LENYENYE TOWNSHIP TAXI RANK MOPANI DISTRICT TO TZANEEN TAXI RANK MOPANI DISTRICT VIA: MOIME VILLAGE, LEPHEPHANE, KHUNJWANE VILLAGES, AND TZANEEN TAXI RANK.

RETURN JOURNEY VIA THE SAME ROUTE IN REVERSE.

SUBJECT TO THE CONDITIONS THAT PASSENGERS MAY BE LOADED AND OFFLOADED ALONG THE ENTIRE ROUTE.

7.1.1.2. Masoma (Greater Tzaneen Rural) (Origin), Tzaneen (Destination) - brclp0754(520ALK5100L700048505)ROUTE FIVE

FORWARD JOURNEY

FROM MASOMA TAXI RANK MOPANI DISTRICT TO TZANEEN TAXI RANK MOPANI DISTRICT VIA: MOGAPENG, SHILUVANE HOSPITAL, PARARE VILLAGE, CN PHATUDI HOSPITAL, MAAKE ROYAL KRAAL, SUNNYSIDE, TICKELINE, THLALAMPSA, RITA, LENYENYE TOWNSHIP, USING MOGOBOYA ROAD, LEOLO VILLAGE TO TZANEEN TAXI RANK.

RETURN JOURNEY VIA THE SAME ROUTE IN REVERSE.

SUBJECT TO THE CONDITIONS THAT PASSENGERS MAY BE LOADED AND OFFLOADED ALONG THE ENTIRE ROUTE.

1) AOLPLOLB10981 6	<ol> <li>Hlawulani Corrence Mkhabela 7912125961085</li> </ol>	<ol> <li>P O BOX 4556, Giyani, Mopani, 0826 Giyani Taxi Association</li> </ol>
4) LLPLOLB15546	Transfer of OL	5) 1 x 15 (Seating)
6)		Gazette Number: GL001 (28 Aug 2014)

- 7.1.) Proposed List of Routes
- 7.1.1.) Minibus taxi-type service
- 7.1.1.1. Giyani (Greater Giyani Rural) (Origin), Tzaneen (Destination) brclp0706(5208KJ5100L710048322)ROUTE TWO

FORWARD JOURNEY

FROM GIYANI TAXI RANK MOPANI DISTRICT TO TZANEEN PICK AND PAY TAXI RANK MOPANI DISTRICT VIA: DZINGIDZINGI, N`WAMANKENA, MAPHALLE, DUIWELSKLOOF, TZANEEN PICK AND PAY TAXI RANK.

ON CONDITIONS THAT PASSENGERS BE OFLOADED ON THE FORWARD JOURNEY AND LOADING ON THE RETURN JOURNEY FROM DUIWELSKLOOF TAXI RAN.

ALTERNATIVE ROUTE

FROM GIYANI TAXI RANK MOPANI DISTRICT TO TZANEEN PICK AND PAY TAXI RANK MOPANI DISTRICT VIA: SEKHUNYANI, DZUMERI, BUSH VALLEY, TARENTAALRAND, LETSITELE, NKOWANKOWA, TZANEEN PICK AND PAY TAXI RANK.

RETURN JOURNEY VIA THE SAME ROUTE IN REVERSE.

SUBJECT TO THE CONDITIONS THAT PASSENGERS MAY BE LOADED AND OFFLOADED ON THE A POINT AND B POINT.

0 4) LLPLOLB19680	2 2) Hlawulani Corrence Mkhabela 7912125961085 Transfer of OL	<ul> <li>3) P O BOX 4556, Giyani, Mopani, 08 Association</li> <li>5) 1 x 15 (Seating)</li> </ul>	
6)		Gazette Number: GL001 (28 Aug 2	:014)
<ul><li>7.1.) Proposed List of</li><li>7.1.1.) Minibus taxi-</li></ul>			
	ater Giyani Rural) (Origin), polokwane pick 5208KJ520AJX10048324)ROUTE FOUR	n pay taxi rank (Pietersburg) (Destinatio	on) -
FORWARD	JOURNEY		
VIA KREME MAKGAKG	ANI TAXI RANK MOPANI DISTRICT TO PO ETART, DZINGIDZINGI, MAGONYA, DING/ ABATSI, PHAPHADI, BELVIEW, JAMELA, SOLOMONDALE, MAKOTOPONG, POLOF	MAZI, N`WAMANKENA/BASANI, GAN /IAPHALLE. JAGHTPAD,MOOKETSI, \$	IDLANANI,
RETURN JO	OURNEY VIA THE SAME ROUTE IN REVE	RSE.	
	TO THE CONDITIONS THAT PASSENGER ON THE FORWARD JOUNEY AND OFFL		
	2 2) MATOME DANIEL KAPA 7503185424	888) P O BOX 857, LENYENYE, LENY	ENYE, 0857
1 4) not available 6)	New OL	5) 1 x 22 (Seating) Gazette Number: GL001 (28 Aug 2	014)
7.1.) Proposed List o 7.1.1.) Charter servi			
	Tzaneen) (Origin), Lenyenye (Tzaneen) (De ER SERVICES	tination) - KAPA2014(5209A95209A90	0205664)CONVEYANCE
	AND NO.5 SUNNYSIDE VILLAGE IN LENYI THIN THE BORDERS OF RSA AND BACK.	NYE, MOPANI DISTRICT OF LIMPOF	PO PROVINCE TO ALL
RETURN JO FOLLOWIN 1. FUNERA 2. MEETINO 3. PARTIES 4. POLITIC/ 5. FAMILY (	GS		
1) AOLPLOLB10982 8	2) TSHOVHONA JAMES MAMPHISWAN 5812245572089	A3) PO BOX 6363, THOHOYANDOU,	VHEMBE, 0950
4) not available 6)	New OL	5) 6 x 40 (Seating) Gazette Number: GL001 (28 Aug 2	014)
7.1.) Proposed List c 7.1.1.) Organised gr			
7.1.1.1. Thohoyando	ou (Thohayandou) (Origin), Thohoyandou (T 9HL5209HL00205668)ORGANISED GROU		
			124

COVEYANCE OF ORGANISED GROUP AND THEIR PERSONAL EFFECTS AND GOODS FROM ANY POINT WITHIN VHEMBE DISTRICT TO POINTS WITHIN THE REPUBLIC OF SOUTH AFRICA AND BACK, SUBJECT TO THE CONDITION THAT PASSENGERS CONVEYED ON THE RETURN JOURNEY AS SUCH.

7.1.1.2. Thohoyandou (Thohayandou) (Origin), Thohoyandou (Thohayandou) (Destination) - JAMES(5209HL5209HL00205668)ORGANISED GROUP

COVEYANCE OF ORGANISED GROUP AND THEIR PERSONAL EFFECTS AND GOODS FROM ANY POINT WITHIN VHEMBE DISTRICT TO POINTS WITHIN THE REPUBLIC OF SOUTH AFRICA AND BACK, SUBJECT TO THE CONDITION THAT PASSENGERS CONVEYED ON THE RETURN JOURNEY AS SUCH.

7.1.1.3. Thohoyandou (Thohayandou) (Origin), Thohoyandou (Thohayandou) (Destination) -JAMES(5209HL5209HL00205668)ORGANISED GROUP

COVEYANCE OF ORGANISED GROUP AND THEIR PERSONAL EFFECTS AND GOODS FROM ANY POINT WITHIN VHEMBE DISTRICT TO POINTS WITHIN THE REPUBLIC OF SOUTH AFRICA AND BACK, SUBJECT TO THE CONDITION THAT PASSENGERS CONVEYED ON THE RETURN JOURNEY AS SUCH.

7.1.1.4. Thohoyandou (Thohayandou) (Origin), Thohoyandou (Thohayandou) (Destination) - JAMES(5209HL5209HL00205668)ORGANISED GROUP

COVEYANCE OF ORGANISED GROUP AND THEIR PERSONAL EFFECTS AND GOODS FROM ANY POINT WITHIN VHEMBE DISTRICT TO POINTS WITHIN THE REPUBLIC OF SOUTH AFRICA AND BACK, SUBJECT TO THE CONDITION THAT PASSENGERS CONVEYED ON THE RETURN JOURNEY AS SUCH.

7.1.1.5. Thohoyandou (Thohayandou) (Origin), Thohoyandou (Thohayandou) (Destination) - JAMES(5209HL5209HL00205668)ORGANISED GROUP

COVEYANCE OF ORGANISED GROUP AND THEIR PERSONAL EFFECTS AND GOODS FROM ANY POINT WITHIN VHEMBE DISTRICT TO POINTS WITHIN THE REPUBLIC OF SOUTH AFRICA AND BACK, SUBJECT TO THE CONDITION THAT PASSENGERS CONVEYED ON THE RETURN JOURNEY AS SUCH.

7.1.1.6. Thohoyandou (Thohayandou) (Origin), Thohoyandou (Thohayandou) (Destination) - JAMES(5209HL5209HL00205668)ORGANISED GROUP

COVEYANCE OF ORGANISED GROUP AND THEIR PERSONAL EFFECTS AND GOODS FROM ANY POINT WITHIN VHEMBE DISTRICT TO POINTS WITHIN THE REPUBLIC OF SOUTH AFRICA AND BACK, SUBJECT TO THE CONDITION THAT PASSENGERS CONVEYED ON THE RETURN JOURNEY AS SUCH.

- 7.1.2.) Bus-type-service
- 7.1.2.1. Manini (Thohayandou) (Origin), Thohoyandou (Thohayandou) (Destination) -TSHOVHONA(5209HS5209HL00205667)ROUTE DESCRIPTION

CONVEYANCE OF PASSENGERS FROM TSHIKOVHA BLOCK L,THIVHILAELI SECONDARY SCHOOL,BLOCK L,BLOCK M,BLOCK K,LUTHERN CHURCH BLOCK M EAST,LUKOTO BUS DEPOT,HOLLIWOOD,FILLING STATION,BLOCK G,MAKWARELA STADIUM,MBALENI,MAKWARELA GOVERNMENT BUILDINGS,MAKWARELA CLINIC,VENDA TYRES,HAYANI HOSPITAL,TECHNIVEN,PUBLIC WORKS,SIBASA TRAFFIC OFFICE,VENDA PLAZA,THOHOYANDOU BUS TERMINAL,THOHOYANDOU BLOCK G,AND BACK VIA THE SAMWE ROUTE.

TIME TABLE

MANIINI 06H00 09H00 11H00 13H00 TSHIKOVHA BOCK L 06H05 09H05 11H20 THIVHILAELI SCHOOL 06H10 09H10 11H10 13H20 11H10 13H40 BLOCK M 06H15 09H15 11H15 13H40 BLOCK K 06H20 09H20 11H20 13H59 LUTHERN CHURCH 06H25 09H25 11H25 14H10 06H30 09H30 11H30 BLOCK M EAST 14H35 LUKOTO BUS DEPORT 06H35 09H35 11H35 14H55 06H40 09H40 HOLLIWOOD STATION 11H40 15H10 BLOCK G 06H45 09H45 11H45 15H40 MAKWARELA STADIUM 06H50 09H50 11H50 15H55 MBALENI 06H55 09H53 11H33 16H20 06H59 09H55 11H59 MAKWARELA GOV 16H55 07H05 09H59 12H05 MAKWARELA CLINIC 17H10 VENDA TYRE 07H05 10H05 12H10 17H20 HAYANI HOSPITAL 07H10 10H10 12H15 17H35 TECHNIVEN 07H15 10H05 12H20 17H45

 PUBLIC WORKS
 07H20
 10H10
 12H25
 17H55

 SIBASA TRAFFIC
 07H30
 10H15
 12H30
 17H59

 SIBASA BUS TERMINAL
 07H35
 10H20
 12H35
 18H00

 VENDA PLAZA
 07H40
 10H25
 12H40
 18H05

 T/NDOU BUS TERMINAL
 07H45
 10H30
 12H45
 18H15

#### 7.1.2.2. Manini (Thohayandou) (Origin), Thohoyandou (Thohayandou) (Destination) -TSHOVHONA(5209HS5209HL00205667)ROUTE DESCRIPTION

CONVEYANCE OF PASSENGERS FROM TSHIKOVHA BLOCK L,THIVHILAELI SECONDARY SCHOOL,BLOCK L,BLOCK M,BLOCK K,LUTHERN CHURCH BLOCK M EAST,LUKOTO BUS DEPOT,HOLLIWOOD,FILLING STATION,BLOCK G,MAKWARELA STADIUM,MBALENI,MAKWARELA GOVERNMENT BUILDINGS,MAKWARELA CLINIC,VENDA TYRES,HAYANI HOSPITAL,TECHNIVEN,PUBLIC WORKS,SIBASA TRAFFIC OFFICE,VENDA PLAZA,THOHOYANDOU BUS TERMINAL,THOHOYANDOU BLOCK G,AND BACK VIA THE SAMWE ROUTE.

TIME TABLE

MANIINI 06H00 09H00 11H00 13H00 TSHIKOVHA BOCK L 06H05 09H05 THIVHILAELI SCHOOL 06H10 09H10 11H20 13H20 11H10 13H40 13H40 BLOCK M 06H15 09H15 11H15 06H20 09H20 11H20 13H59 BLOCK K LUTHERN CHURCH 06H25 09H25 11H25 14H10 06H30 09H30 11H30 BLOCK M EAST 14H35 LUKOTO BUS DEPORT 06H35 09H35 11H35 14H55 11H40 HOLLIWOOD STATION 06H40 09H40 15H10 15H40 06H45 09H45 11H45 BLOCK G 06H50 09H50 MAKWARELA STADIUM 11H50 15H55 06H55 09H53 MBALENI 11H33 16H20 MAKWARELA GOV 06H59 09H55 11H59 16H55 07H05 09H59 12H05 MAKWARELA CLINIC 17H10 07H05 10H05 12H10 VENDA TYRE 17H20 07H10 10H10 12H15 HAYANI HOSPITAL 17H35 TECHNIVEN 07H15 10H05 12H20 17H45 PUBLIC WORKS 07H20 10H10 12H25 17H55 SIBASA TRAFFIC 07H30 10H15 12H30 17H59 SIBASA BUS TERMINAL 07H35 10H20 12H35 18H00 07H40 10H25 12H40 VENDA PLAZA 18H05 T/NDOU BUS TERMINAL 07H45 10H30 12H45 18H15

7.1.2.3. Manini (Thohayandou) (Origin), Thohoyandou (Thohayandou) (Destination) -TSHOVHONA(5209HS5209HL00205667)ROUTE DESCRIPTION

> CONVEYANCE OF PASSENGERS FROM TSHIKOVHA BLOCK L,THIVHILAELI SECONDARY SCHOOL,BLOCK L,BLOCK M,BLOCK K,LUTHERN CHURCH BLOCK M EAST,LUKOTO BUS DEPOT,HOLLIWOOD,FILLING STATION,BLOCK G,MAKWARELA STADIUM,MBALENI,MAKWARELA GOVERNMENT BUILDINGS,MAKWARELA CLINIC,VENDA TYRES,HAYANI HOSPITAL,TECHNIVEN,PUBLIC WORKS,SIBASA TRAFFIC OFFICE,VENDA PLAZA,THOHOYANDOU BUS TERMINAL,THOHOYANDOU BLOCK G,AND BACK VIA THE SAMWE ROUTE.

TIME TABLE

MANIINI 06H00 09H00 11H00 13H00 TSHIKOVHA BOCK L 06H05 09H05 THIVHILAELI SCHOOL 06H10 09H10 11H20 13H20 11H10 13H40 06H15 09H15 11H15 **BLOCK M** 13H40 BLOCK K 06H20 09H20 11H20 13H59 LUTHERN CHURCH 06H25 09H25 11H25 14H10 06H30 09H30 11H30 BLOCK M EAST 14H35 LUKOTO BUS DEPORT 06H35 09H35 HOLLIWOOD STATION 06H40 09H40 11H35 14H55 11H40 15H10 06H45 09H45 11H45 BLOCK G 15H40 11H50 MAKWARELA STADIUM 06H50 09H50 15H55 09H53 11H33 MBALENI 06H55 16H20 06H59 09H55 11H59 MAKWARELA GOV 16H55 MAKWARELA CLINIC 07H05 09H59 12H05 17H10 VENDA TYRE 07H05 10H05 12H10 17H20 HAYANI HOSPITAL 07H10 10H10 12H15 17H35 TECHNIVEN 07H15 10H05 12H20 17H45 PUBLIC WORKS 07H20 10H10 12H25 17H55 07H30 10H15 12H30 SIBASA TRAFFIC 17H59

SIBASA BUS TERMINAL 07H35 10H20 12H35 18H00 VENDA PLAZA 07H40 10H25 12H40 18H05 T/NDOU BUS TERMINAL 07H45 10H30 12H45 18H15

7.1.2.4. Manini (Thohayandou) (Origin), Thohoyandou (Thohayandou) (Destination) -TSHOVHONA(5209HS5209HL00205667)ROUTE DESCRIPTION

> CONVEYANCE OF PASSENGERS FROM TSHIKOVHA BLOCK L,THIVHILAELI SECONDARY SCHOOL,BLOCK L,BLOCK M,BLOCK K,LUTHERN CHURCH BLOCK M EAST,LUKOTO BUS DEPOT,HOLLIWOOD,FILLING STATION,BLOCK G,MAKWARELA STADIUM,MBALENI,MAKWARELA GOVERNMENT BUILDINGS,MAKWARELA CLINIC,VENDA TYRES,HAYANI HOSPITAL,TECHNIVEN,PUBLIC WORKS,SIBASA TRAFFIC OFFICE,VENDA PLAZA,THOHOYANDOU BUS TERMINAL,THOHOYANDOU BLOCK G,AND BACK VIA THE SAMWE ROUTE.

TIME TABLE

MANIINI 06H00 09H00 11H00 13H00 TSHIKOVHA BOCK L 06H05 09H05 11H20 13H20 11H10 THIVHILAELI SCHOOL 06H10 09H10 13H40 BLOCK M 06H15 09H15 11H15 13H40 06H20 09H20 BLOCK K 11H20 13H59 LUTHERN CHURCH 06H25 09H25 11H25 14H10 06H30 09H30 11H30 BLOCK M EAST 14H35 LUKOTO BUS DEPORT 06H35 09H35 11H35 14H55 HOLLIWOOD STATION 06H40 09H40 11H40 15H10 BLOCK G 06H45 09H45 11H45 15H40 MAKWARELA STADIUM 06H50 09H50 11H50 15H55 06H55 09H53 MBALENI 11H33 16H20 MAKWARELA GOV 06H59 09H55 11H59 16H55 07H05 09H59 MAKWARELA CLINIC 12H05 17H10 07H05 10H05 12H10 VENDA TYRE 17H20 HAYANI HOSPITAL 07H10 10H10 12H15 17H35 **TECHNIVEN** 07H15 10H05 12H20 17H45 07H20 10H10 12H25 PUBLIC WORKS 17H55 07H30 10H15 12H30 SIBASA TRAFFIC 17H59 SIBASA BUS TERMINAL 07H35 10H20 12H35 18H00 07H40 10H25 12H40 18H05 VENDA PLAZA T/NDOU BUS TERMINAL 07H45 10H30 12H45 18H15

7.1.2.5. Manini (Thohayandou) (Origin), Thohoyandou (Thohayandou) (Destination) -TSHOVHONA(5209HS5209HL00205667)ROUTE DESCRIPTION

> CONVEYANCE OF PASSENGERS FROM TSHIKOVHA BLOCK L,THIVHILAELI SECONDARY SCHOOL,BLOCK L,BLOCK M,BLOCK K,LUTHERN CHURCH BLOCK M EAST,LUKOTO BUS DEPOT,HOLLIWOOD,FILLING STATION,BLOCK G,MAKWARELA STADIUM,MBALENI,MAKWARELA GOVERNMENT BUILDINGS,MAKWARELA CLINIC,VENDA TYRES,HAYANI HOSPITAL,TECHNIVEN,PUBLIC WORKS,SIBASA TRAFFIC OFFICE,VENDA PLAZA,THOHOYANDOU BUS TERMINAL,THOHOYANDOU BLOCK G,AND BACK VIA THE SAMWE ROUTE.

TIME TABLE

MANIINI 06H00 09H00 11H00 13H00 TSHIKOVHA BOCK L 06H05 09H05 11H20 13H20 THIVHILAELI SCHOOL 06H10 09H10 11H10 13H40 06H15 09H15 11H15 06H20 09H20 11H20 BLOCK M 13H40 BLOCK K 13H59 06H25 09H25 11H25 LUTHERN CHURCH 14H10 BLOCK M EAST 06H30 09H30 11H30 14H35 LUKOTO BUS DEPORT 06H35 09H35 11H35 14H55 HOLLIWOOD STATION 06H40 09H40 11H40 15H10 BLOCK G 06H45 09H45 11H45 15H40 MAKWARELA STADIUM 06H50 09H50 11H50 15H55 MBALENI 06H55 09H53 11H33 16H20 MAKWARELA GOV 06H59 09H55 11H59 16H55 07H05 09H59 MAKWARELA CLINIC 12H05 17H10 07H05 10H05 12H10 VENDA TYRE 17H20 HAYANI HOSPITAL 07H10 10H10 12H15 17H35 **TECHNIVEN** 07H15 10H05 12H20 17H45 07H20 10H10 12H25 PUBLIC WORKS 17H55 SIBASA TRAFFIC 07H30 10H15 12H30 17H59 SIBASA BUS TERMINAL 07H35 10H20 12H35 18H00 VENDA PLAZA 07H40 10H25 12H40 18H05

127

T/NDOU BUS TERMINAL 07H45 10H30 12H45 18H15

7.1.2.6. Manini (Thohayandou) (Origin), Thohoyandou (Thohayandou) (Destination) -TSHOVHONA(5209HS5209HL00205667)ROUTE DESCRIPTION

> CONVEYANCE OF PASSENGERS FROM TSHIKOVHA BLOCK L,THIVHILAELI SECONDARY SCHOOL,BLOCK L,BLOCK M,BLOCK K,LUTHERN CHURCH BLOCK M EAST,LUKOTO BUS DEPOT,HOLLIWOOD,FILLING STATION,BLOCK G,MAKWARELA STADIUM,MBALENI,MAKWARELA GOVERNMENT BUILDINGS,MAKWARELA CLINIC,VENDA TYRES,HAYANI HOSPITAL,TECHNIVEN,PUBLIC WORKS,SIBASA TRAFFIC OFFICE,VENDA PLAZA,THOHOYANDOU BUS TERMINAL,THOHOYANDOU BLOCK G,AND BACK VIA THE SAMWE ROUTE.

TIME TABLE

06H00 09H00 11H00 13H00 MANIINI 
 TSHIKOVHA BOCK L
 06H05
 09H05
 11H20

 THIVHILAELI SCHOOL
 06H10
 09H10
 11H10
 13H20 11H10 13H40 06H15 09H15 11H15 BLOCK M 13H40 06H20 09H20 11H20 BLOCK K 13H59 LUTHERN CHURCH 06H25 09H25 11H25 14H10 BLOCK M EAST 06H30 09H30 11H30 14H35 LUKOTO BUS DEPORT 06H35 09H35 11H35 14H55 HOLLIWOOD STATION 06H40 09H40 11H40 15H10 BLOCK G 06H45 09H45 11H45 15H40 MAKWARELA STADIUM 06H50 09H50 11H50 15H55 MBALENI 06H55 09H53 11H33 16H20 06H59 09H55 11H59 07H05 09H59 12H05 MAKWARELA GOV 16H55 MAKWARELA CLINIC 17H10 07H05 10H05 12H10 VENDA TYRE 17H20 HAYANI HOSPITAL 07H10 10H10 12H15 17H35 TECHNIVEN 07H15 10H05 12H20 17H45 07H20 10H10 12H25 PUBLIC WORKS 17H55 SIBASA TRAFFIC 07H30 10H15 12H30 17H59 SIBASA BUS TERMINAL 07H35 10H20 12H35 18H00 VENDA PLAZA 07H40 10H25 12H40 18H05 T/NDOU BUS TERMINAL 07H45 10H30 12H45 18H15

1) AOLPLOLB10983	2) HLEKANI FREDDIE BALOYI	3) P. O. BOX 511, MASINGITA, MOPANI, 0832	
7	5110225191081		
<ol><li>not available</li></ol>	New OL	5) 1 x 23 (Seating)	
6)		Gazette Number: GL001 (28 Aug 2014)	

7.1.) Proposed List of Routes

7.1.1.) Charter service

7.1.1.1. Giyani (Greater Giyani Rural) (Origin), Giyani (Greater Giyani Rural) (Destination) -BAHFB1(5208KJ5208KJ00205674)CONVEYANCE OF ORGANISED PARTY.(CHARTER SERVICE) FROM STAND NO.304 BODE VILLAGE GIYANI, GREATER GIYANI MUNICIPALITY MOPANI DISTRICT,LIMPOPO PROVINCE TO PLACES WITHIN THE REPUBLIC OF SOUTH AFRICA AND BACK TO STAND NO.304 BODE VILLAGE GIYANI.
SUBJECT TO THE CONDITION THAT THE CONVEYANCE OF SUCH A GROUP OF PASSENGERS SHALL ONLY BE CONVEYED AS A UNIT WITH THE SOLE MUTUAL PURPOSE OF ATTENDING ONE OF THE FOLLOWING:CHURCH GATHERINGS,POLITICAL MEETINGS,FUNERALS,LABOUR UNION MEETINGS,SPORTS AS PARTICIPANT OR SPECTATOR EDUCATIONAL TOURS OR ANY ORGANISED ENTERTAINMENT OR RECREATION,CULTURAL ACTIVITIES,PICNICS.

 1) AOLPLOLB10984 1	2) TSHIMANGADZO ALFRED TSHIOMA 7306016192084	3) PO BOC 125, S	IBASA, VHEMBE, 0950
4) not available	New OL	5) 1 x 15 (Seating)	
6)		Gazette Number:	GL001 (28 Aug 2014)
7.1.) Proposed List o 7.1.1.) Scholar Trans			
7111 Makwarela (	Thobayandou) (Origin), Thoboyandou (Tho	havandou) (Destinati	on) -

7.1.1.1. Makwarela (Thohayandou) (Origin), Thohoyandou (Thohayandou) (Destination) -TSHIOM(5209HT5209HL00205678)ROUTE 01

# SCHOLAR

CONVEYANCE OF SCHOLARS FROM THEIR RESPECTIVE HOMES IN THULAMELA MUNICIPALITY TO MBALENI VIA GINDIKINDI SENIOR PRIMARY SCHOOL.TSHISHONGA SCHOOL,NAZARENE,MARUDE,LITTLE,FLOWER,LIIVHA COMBINED SCHOOL,TECHNICAL SCHOOL,TSHEDZA SCHOOL,FULUFHELO SCHOOL,WISDOM COMBINED SCHOOL AND HILLMARY LEARNING CENTRE.

7.1.1.2. Makwarela (Thohayandou) (Origin), Mbaleni (Thohayandou) (Destination) -TSHIOMA(5209HT5209HU00205676)ROUTE 01

SCHOLAR

CONVEYANCE OF SCHOLARS FROM THEIR RESPECTIVE HOMES IN THULAMELA MUNICIPALITY TO MBALENI VIA GINDIKINDI SENIOR PRIMARY SCHOOL.TSHISHONGA SCHOOL,NAZARENE,MARUDE,LITTLE,FLOWER,LIIVHA COMBINED SCHOOL,TECHNICAL SCHOOL,TSHEDZA SCHOOL,FULUFHELO SCHOOL,WISDOM COMBINED SCHOOL AND HILLMARY LEARNING CENTRE.

- 7.1.2.) Organised group
- 7.1.2.1. Thohoyandou (Thohayandou) (Origin), Thohoyandou (Thohayandou) (Destination) -TSHIMANGADZO(5209HL5209HL00205681)ORGANISED GROUP

CONVEYANCE OF ORGANISED GROUP FROM POINTS WITHIN THULAMELA MUNICIPALITY PLACES WITHIN THE RADIOUS OF 2000 KM WITHIN THE REPUBIC OF SOUTH AFRICA.SUBJECT TO THE CONDITION THAT THE RETURN JOURNEY WILL BE COMMENCED WITHIN 48 HOURS OF ARRIVAL WITH THE SAME GROUP OF PASSENGEERS CONVEYED

1) AOLPLOLB1098	4 2) AVHATHEMBEI	RODNEY MPHAPHULI3) P O BOX 2423, SIBASA, VHEMBE, 0970
5	7203256043087	
<b>4 1 1 1 1 1 1 1</b>	No. OI	

4) not available	New OL	b) IX Ib (Seaung)	)
6)		Gazette Number:	GL001 (28 Aug 2014)

7.1.) Proposed List of Routes

7.1.1.) Scholar Transport

7.1.1.1. MBILWI (Thohoyandou Rural) (Origin), Thohoyandou (Thohayandou) (Destination) - MPHAPHULI AR(520AID5209HL00205683)ROUTE

SCHOLAR - MORNING

CONVEYANCE OF SCHOLARS FROM MBILWI MUSANDA AT 06H00 AND TO MAKWARELA PRIMARY SCHOOL AT 06H30 AND PROCEED TO HILLMARY LEANING CENTRE.

MANIINI AT 06H40 AND RETURN BACK TO HILLMARY LEARNING CENTRE AND PROCEED TO TSHILUVHI PRIMARY SCHOOL.THE VEHICLE WILL BE PARKED AT SIBASA (07h40).

AFTERNOON

RETURN JOURNEY VIA THE SAME ROUTE STARTING FROM 13H00 AND END UP AT 15H00.

Ó O		<ul> <li>2) VINNAH GIRLY MONGWE</li> <li>6301090705084</li> <li>Amendment of Route</li> </ul>	Association 5) 1 x 15 (Seating)	GIYANI, MOPANI, 0826 Giyani Taxi ) GL001 (28 Aug 2014)
,	roposed List o Minibus taxi-t			
7.1.1.1.	•	ater Giyani Rural) (Origin), Ramodumo (Dui 208KJ520ALE10048321)ROUTE ONE	welskloof) (Destination	on) -
	FORWARD	JOURNEY		

FROM GIYANI TAXI RANK MOPANI DISTRICT TO RAMODUMO TAXI RANK MOPANI DISTRICT VIA: KREMETART, SEKHUNYANI, BAMBENI, MAGEVA, NDHAMBHI, DANIEL, LEGOARENG, RAMODUMO TAXI RANK.

RETURN JOURNEY VIA THE SAME ROUTE IN REVERSE.

SUBJECT TO THE CONDITIONS THAT PASSENGERS MAY BE LOADED AND OFFLOADED ALONG THE ENTIRE ROUTE

7.1.1.2. Giyani Taxi Rank (Greater Giyani Rural) (Origin), Witbank (Witbank) (Destination) -BRCLP11300(520AVA8203FF10202396)ROUTE ELEVEN

FROM SHOPRITE TAXI RANK IN GIYANI TURN LEFT ON R81, PROCEED VIA KREMETART AND TURN LEFT, JOIN R529/R71 ROAD, PROCEED VIA SIKHUNYANI, BAMBENI, MAGEVA, DZUMERI, PHAGANI, NKAMBAKO, PROCEED AND TURN LEFT ON R71 ROAD (TZANEEN/GRAVELOTTE), PROCEED TURN RIGHT, JOIN R529 ROAD, PROCEED VIA LETSITELE, MAFARANA, PROCEED, TURN LEFT ON R36 ROAD (TZANEEN/LYDENBURG), PROCEED ON R36 ROAD VIA AFCOLACO SHOPPING CENTRE, THE OAKS, PROCEED AND TURN RIGHT ON R527/R36 ROAD, PROCEED ON R36, VIA STRYDOM TUNNEL, TSWENYANI, LEBOENG, MORABA MAKGABANE, MOKGELANE, STRYIDFONTEIN, OHRISTAD, VLAKFONTEIN, MASHISHING, PROCEED TO LYDENBURG, PROCEED AND TURN LEFT, JOIN VOORTREKKER ROAD AND TURN RIGHT, JOIN VELJOEN STREET, PROCEED, TURN RIGHT TO DULLSTROOM ROAD R540, PROCEED TO BELFAST, PROCEED ON R33, PROCEED, JOIN N4 AND TURN LEFT, JOIN K105, PROCEED, TURN RIGHT, JOIN MANDELA DRIVE, PROCEED TO AND ENTER INTO WITBANK TAXI RAND (NEXT TO EDGARS AND K.F.C CONER ROSCHELAND AND EDDY STREET. OFFLOADING AND LOADING.

RETURN JOURNEY VIA THE SAME ROUTE IN REVERSE.

SUBJECT TO THE CONDITION THAT NO LOADING AND OFF-LOADING ON THE FORWARD JOURNEY, BUT PASSENGERS MAY BE OFFLOADED ONLY FROM LETSITELE TO GIYANE ON THE RETURN JOURNEY.

ALTERNATIVE

# FORWARD JOURNEY

FROM SHOPRITE TAXI RANK IN GIYANI TURN LEFT ON R81, PROCEED VIA KREMETART AND TURN LEFT, JOIN R529/R71 ROAD, PROCEED VIA SIKHUNYANI, BAMBENI, MAGEVA, DZUMERI, PHAGANI, NKAMBAKO, PROCEED AND TURN LEFT ON R71 ROAD (TZANEEN/GRAVELOTTE), PROCEED TURN RIGHT, JOIN R529 ROAD, PROCEED VIA LETSITELE, MAFARANA, PROCEED, TURN LEFT ON R36 ROAD (TZANEEN/LYDENBURG), PROCEED ON R36 ROAD VIA AFCOLACO SHOPPING CENTRE, THE OAKS, PROCEED AND TURN RIGHT ON R527/R36 ROAD, PROCEED ON R36, VIA STRYDOM TUNNEL, TSWENYANI, LEBOENG, MORABA MAKGABANE, MOKGELANE, STRYIDFONTEIN, OHRISTAD, VLAKFONTEIN, MASHISHING, PROCEED TO LYDENBURG, PROCEED AND TURN LEFT, JOIN VOORTREKKER ROAD AND TURN RIGHT, JOIN VELJOEN STREET, PROCEED, TURN RIGHT TO DULLSTROOM ROAD R540, PROCEED TO BELFAST, PROCEED ON R33, PROCEED TO SHOPRITE TAXI RANK(MIDDELBURG)PROCEED TO JOIN WALTER SISULU STREET R555 AND TURN LEFT TO WITBANK TAXI RANK.

RETURN JOURNEY VIA THE SAME ROUTE IN REVERSE.

SUBJECT TO THE CONDITION THAT PASSENGERS WILL BE LOADED AND OFF-LOADED IN MIDDELBURG AND WITBANK.

- 7.2.) Current List of Routes
- 7.2.1.) Minibus taxi-type service
- 7.2.1.1. Giyani Taxi Rank (Greater Giyani Rural) (Origin), Witbank (Destination) -BRCLP011734(520AVA8100MX10194356)ROUTE ELEVEN

FROM SHOPRITE TAXI RANK IN GIYANI TURN LEFT ON R81, PROCEED VIA KREMETART AND TURN LEFT, JOIN R529/R71 ROAD, PROCEED VIA SIKHUNYANI, BAMBENI, MAGEVA, DZUMERI, PHAGANI, NKAMBAKO, PROCEED AND TURN LEFT ON R71 ROAD (TZANEEN/GRAVELOTTE), PROCEED TURN RIGHT, JOIN R529 ROAD, PROCEED VIA LETSITELE, MAFARANA, PROCEED, TURN LEFT ON R36 ROAD (TZANEEN/LYDENBURG), PROCEED ON R36 ROAD VIA AFCOLACO SHOPPING CENTRE, THE OAKS, PROCEED AND TURN RIGHT ON R527/R36 ROAD, PROCEED ON R36, VIA STRYDOM TUNNEL, TSWENYANI, LEBOENG, MORABA MAKGABANE, MOKGELANE, STRYIDFONTEIN, OHRISTAD, VLAKFONTEIN, MASHISHING, PROCEED TO LYDENBURG, PROCEED AND TURN LEFT, JOIN VOORTREKKER ROAD AND TURN RIGHT, JOIN VELJOEN STREET, PROCEED, TURN RIGHT TO DULLSTROOM ROAD R540, PROCEED TO BELFAST, PROCEED ON R33, PROCEED, JOIN N4 AND TURN LEFT, JOIN R105, PROCEED, TURN RIGHT, JOIN MANDELA DRIVE, PROCEED TO AND ENTER INTO WITBANK TAXI RAND (NEXT TO EDGARS AND K.F.C CONER ROSCHELAND AND EDDY STREET. OFFLOADING AND LOADING.

RETURN JOURNEY VIA THE SAME ROUTE IN REVERSE.

SUBJECT TO THE CONDITION THAT NO LOADING AND OFF-LOADING ON THE FORWARD JOURNEY, BUT PASSENGERS MAY BE OFFLOADED ONLY FROM LETSITELE TO GIYANE ON THE RETURN JOURNEY.

7.2.1.2. Giyani (Greater Giyani Rural) (Origin), Ramodumo (Duiwelskloof) (Destination) brclp0705(5208KJ520ALE10048321)ROUTE ONE

FORWARD JOURNEY

FROM GIYANI TAXI RANK MOPANI DISTRICT TO RAMODUMO TAXI RANK MOPANI DISTRICT VIA: KREMETART, SEKHUNYANI, BAMBENI, MAGEVA, NDHAMBHI, DANIEL, LEGOARENG, RAMODUMO TAXI RANK.

RETURN JOURNEY VIA THE SAME ROUTE IN REVERSE.

SUBJECT TO THE CONDITIONS THAT PASSENGERS MAY BE LOADED AND OFFLOADED ALONG THE ENTIRE ROUTE

1) AOLPLOLB10985 2) RHABELA THOMPSON MACHEBE 2 3811285144082	<ol> <li>P.O BOX 1773, GIYANI, MOPANI, 0826 Giyani Taxi Association</li> </ol>
4) LLPLOLB8211 Amendment of Route	5) 1 x 15 (Seating)
6)	Gazette Number: GL001 (28 Aug 2014)

7.1.) Proposed List of Routes

7.1.1.) Minibus taxi-type service

7.1.1.1. Giyani Taxi Rank (Greater Giyani Rural) (Origin), Witbank (Witbank) (Destination) -BRCLP11300(520AVA8203FF10202396)ROUTE ELEVEN

FROM SHOPRITE TAXI RANK IN GIYANI TURN LEFT ON R81, PROCEED VIA KREMETART AND TURN LEFT, JOIN R529/R71 ROAD, PROCEED VIA SIKHUNYANI, BAMBENI, MAGEVA, DZUMERI, PHAGANI, NKAMBAKO, PROCEED AND TURN LEFT ON R71 ROAD (TZANEEN/GRAVELOTTE), PROCEED TURN RIGHT, JOIN R529 ROAD, PROCEED VIA LETSITELE, MAFARANA, PROCEED, TURN LEFT ON R36 ROAD(TZANEEN/LYDENBURG), PROCEED ON R36 ROAD VIA AFCOLACO SHOPPING CENTRE, THE OAKS, PROCEED AND TURN RIGHT ON R527/R36 ROAD, PROCEED ON R36, VIA STRYDOM TUNNEL, TSWENYANI, LEBOENG, MORABA MAKGABANE, MOKGELANE, STRYIDFONTEIN, OHRISTAD, VLAKFONTEIN, MASHISHING, PROCEED TO LYDENBURG, PROCEED AND TURN LEFT, JOIN VOORTREKKER ROAD AND TURN RIGHT, JOIN VELJOEN STREET, PROCEED, TURN RIGHT TO DULLSTROOM ROAD R540, PROCEED TO BELFAST, PROCEED ON R33, PROCEED, JOIN N4 AND TURN LEFT, JOIN R105, PROCEED, TURN RIGHT, JOIN MANDELA DRIVE, PROCEED TO AND ENTER INTO WITBANK TAXI RAND (NEXT TO EDGARS AND K.F.C CONER ROSCHELAND AND EDDY STREET. OFFLOADING AND LOADING.

RETURN JOURNEY VIA THE SAME ROUTE IN REVERSE.

SUBJECT TO THE CONDITION THAT NO LOADING AND OFF-LOADING ON THE FORWARD JOURNEY, BUT PASSENGERS MAY BE OFFLOADED ONLY FROM LETSITELE TO GIYANE ON THE RETURN JOURNEY.

# ALTERNATIVE

# FORWARD JOURNEY

FROM SHOPRITE TAXI RANK IN GIYANI TURN LEFT ON R81, PROCEED VIA KREMETART AND TURN LEFT, JOIN R529/R71 ROAD, PROCEED VIA SIKHUNYANI, BAMBENI, MAGEVA, DZUMERI, PHAGANI, NKAMBAKO, PROCEED AND TURN LEFT ON R71 ROAD (TZANEEN/GRAVELOTTE), PROCEED TURN RIGHT, JOIN R529 ROAD, PROCEED VIA LETSITELE, MAFARANA, PROCEED, TURN LEFT ON R36 ROAD (TZANEEN/LYDENBURG), PROCEED ON R36 ROAD VIA AFCOLACO SHOPPING CENTRE, THE OAKS, PROCEED AND TURN RIGHT ON R527/R36 ROAD, PROCEED ON R36, VIA STRYDOM TUNNEL, TSWENYANI, LEBOENG, MORABA MAKGABANE, MOKGELANE, STRYIDFONTEIN, OHRISTAD, VLAKFONTEIN, MASHISHING, PROCEED TO LYDENBURG, PROCEED AND TURN LEFT, JOIN VOORTREKKER ROAD AND TURN RIGHT, JOIN VELJOEN STREET, PROCEED, TURN RIGHT TO DULLSTROOM ROAD R540, PROCEED TO BELFAST, PROCEED ON R33, PROCEED TO SHOPRITE TAXI RANK(MIDDELBURG)PROCEED TO JOIN WALTER SISULU STREET R555 AND TURN LEFT TO WITBANK TAXI RANK.

RETURN JOURNEY VIA THE SAME ROUTE IN REVERSE.

SUBJECT TO THE CONDITION THAT PASSENGERS WILL BE LOADED AND OFF-LOADED IN MIDDELBURG AND WITBANK.

7.1.1.2. Giyani (Greater Giyani Rural) (Origin), Acornhoek (Bushbuckridge Rural) (Destination) -

brclp0712(5208KJ52099L10048329)ROUTE FIVE

FORWARD JOURNEY

FROM GIYANI SPAR TAXI RANK MOPANI DISTRICT TO ACORNHOEK TAXI RANK BOHLABELA DISTRICT VIA: EILAND ROAD, LETSITELE ROAD, GRAVELLOTE, PHALABORWA, MICA, HOEDSPRUIT, KLASERIE, ACORNHOEK PLAZA TAXI.

RETURN JOURNEY VIA THE SAME ROUTE IN REVERSE.

SUBJECT TO THE CONDITIONS THAT PASSENGERS MAY BE LOADED AND OFFLOADED ALONG THE ENTIRE ROUTE

- 7.2.) Current List of Routes
- 7.2.1.) Minibus taxi-type service
- 7.2.1.1. Giyani Taxi Rank (Greater Giyani Rural) (Origin), Witbank (Destination) -BRCLP011734(520AVA8100MX10194356)ROUTE ELEVEN

FROM SHOPRITE TAXI RANK IN GIYANI TURN LEFT ON R81, PROCEED VIA KREMETART AND TURN LEFT, JOIN R529/R71 ROAD, PROCEED VIA SIKHUNYANI, BAMBENI, MAGEVA, DZUMERI, PHAGANI, NKAMBAKO, PROCEED AND TURN LEFT ON R71 ROAD (TZANEEN/GRAVELOTTE), PROCEED TURN RIGHT, JOIN R529 ROAD, PROCEED VIA LETSITELE, MAFARANA, PROCEED, TURN LEFT ON R36 ROAD (TZANEEN/LYDENBURG), PROCEED ON R36 ROAD VIA AFCOLACO SHOPPING CENTRE, THE OAKS, PROCEED AND TURN RIGHT ON R527/R36 ROAD, PROCEED ON R36, VIA STRYDOM TUNNEL, TSWENYANI, LEBOENG, MORABA MAKGABANE, MOKGELANE, STRYIDFONTEIN, OHRISTAD, VLAKFONTEIN, MASHISHING, PROCEED TO LYDENBURG, PROCEED AND TURN LEFT, JOIN VOORTREKKER ROAD AND TURN RIGHT, JOIN VELJOEN STREET, PROCEED, TURN RIGHT TO DULLSTROOM ROAD R540, PROCEED TO BELFAST, PROCEED ON R33, PROCEED, JOIN N4 AND TURN LEFT, JOIN R105, PROCEED, TURN RIGHT, JOIN MANDELA DRIVE, PROCEED TO AND ENTER INTO WITBANK TAXI RAND (NEXT TO EDGARS AND K.F.C CONER ROSCHELAND AND EDDY STREET. OFFLOADING AND LOADING.

RETURN JOURNEY VIA THE SAME ROUTE IN REVERSE.

SUBJECT TO THE CONDITION THAT NO LOADING AND OFF-LOADING ON THE FORWARD JOURNEY, BUT PASSENGERS MAY BE OFFLOADED ONLY FROM LETSITELE TO GIYANE ON THE RETURN JOURNEY.

7.2.1.2. Giyani (Greater Giyani Rural) (Origin), Acornhoek (Bushbuckridge Rural) (Destination) brclp0712(5208KJ52099L10048329)ROUTE FIVE

FORWARD JOURNEY

FROM GIYANI SPAR TAXI RANK MOPANI DISTRICT TO ACORNHOEK TAXI RANK BOHLABELA DISTRICT VIA: EILAND ROAD, LETSITELE ROAD, GRAVELLOTE, PHALABORWA, MICA, HOEDSPRUIT, KLASERIE, ACORNHOEK PLAZA TAXI.

RETURN JOURNEY VIA THE SAME ROUTE IN REVERSE.

SUBJECT TO THE CONDITIONS THAT PASSENGERS MAY BE LOADED AND OFFLOADED ALONG THE ENTIRE ROUTE

1) AOLPLOLB10985	2) MAKALAPE CONSTANCE MASHUMU	3) P O BOX 25, TRICHARDSDAL, MOPANI, 08	390
4	6908140310085	LETABA TAXI ASSOCIATION	
4) LLPLOLB7777 6)	Amendment of Route	5) 1 x 14 (Seating) Gazette Number: GL001 (28 Aug 2014)	

7.1.) Proposed List of Routes

7.1.1.) Minibus taxi-type service

7.1.1.1. Metz (Greater Tzaneen Rural) (Origin), Tzaneen (Tzaneen) (Destination) brclp70015(5209WZ5208Q000048302)ROUTE ONE

FORWARD JOURNEY

FROM METZ TAXI RANK TO TZANEEN SANLAM CENTER TAXI RANK MOPANI DISTRICT VIA: SEKORORO HOSPITAL, MADEIRA VILLAGE, SHOWGROUND, OPLIEDIG, CIRCUIT, TICKEYLINE, SOFIA VILLAGE, KANANA MOSHATE MASOKISI,LORRIANE, BALLOON, TRICHARDTSDAL, NATIONAL,THE DOWNS LEVEL CROSSING, AFCOLACO SHOPPING CENTER, JULESBURG, BURGERSDORP, TP MANKWENG VILLAGE, RITA SHOPPING 132 CENTER, MOIME, LENYENYE SHOPPING CENTER, BRIGDEWAY, MOHLABA CROSS, KHUTSWANE CROSS, DAN VILLAGE, LETABA CROSS, MOKGOLOBOTHO VILLAGE, TZANEEN QUARRY, LEDZEE, MACKDONALD, INTO SANLAM TAXI RANK.

RETURN JOURNEY VIA THE SAME ROUTE IN REVERSE.

SUBJECT TO THE CONDITIONS THAT PASSENGERS MAY BE LOADED AND OFFLOADED ALONG THE ENTIRE ROUTE.

7.1.1.2. Metz (Greater Tzaneen Rural) (Origin), Phalaborwa (Ba-Phalaborwa Rural) (Destination) -BRCLP0702(5209WZ5209WQ10048306)ROUTE TWO

FORWARD JOURNEY

FROM METZ TAXI RANK MOPANI DISTRICT TO PHALABORWA KOEDOE TAXI RANK MOPANI DISTRICT VIA: LETSOALO, RAMATAUHIGH SCHOOL, MOATLADIMO POST OFFICE, HYPERAMA SUPERMARKET,BATANKANEPRIMARY SCHOOL, BISMARK VILLAGE, LISSATABA GAME RESERVE, PHOSA MOYA LODGE, SAMEY GARAGE, BUSHVELD TARVERN, POONA MOTEL, PHALABORWA KOEDOE TAXI RANK.

RETURN JOURNEY VIA THE SAME ROUTE IN REVERSE.

SUBJECT TO THE CONDITIONS THAT PASSENGERS MAY BE LOADED AND OFFLOADED ALONG THE ENTIRE ROUTE.

- 7.2.) Current List of Routes
- 7.2.1.) Minibus taxi-type service
- 7.2.1.1. Metz (Greater Tzaneen Rural) (Origin), Tzaneen (Tzaneen) (Destination) brclp70015(5209WZ5208Q000048302)ROUTE ONE

FORWARD JOURNEY

FROM METZ TAXI RANK TO TZANEEN SANLAM CENTER TAXI RANK MOPANI DISTRICT VIA: SEKORORO HOSPITAL, MADEIRA VILLAGE, SHOWGROUND, OPLIEDIG, CIRCUIT, TICKEYLINE, SOFIA VILLAGE, KANANA MOSHATE MASOKISI,LORRIANE, BALLOON, TRICHARDTSDAL, NATIONAL,THE DOWNS LEVEL CROSSING, AFCOLACO SHOPPING CENTER, JULESBURG, BURGERSDORP, TP MANKWENG VILLAGE, RITA SHOPPING CENTER, MOIME, LENYENYE SHOPPING CENTER, BRIGDEWAY, MOHLABA CROSS, KHUTSWANE CROSS, DAN VILLAGE, LETABA CROSS, MOKGOLOBOTHO VILLAGE, TZANEEN QUARRY, LEDZEE, MACKDONALD, INTO SANLAM TAXI RANK.

RETURN JOURNEY VIA THE SAME ROUTE IN REVERSE.

SUBJECT TO THE CONDITIONS THAT PASSENGERS MAY BE LOADED AND OFFLOADED ALONG THE ENTIRE ROUTE.

1) AOLPLOLB10986 3	2) MODIKOA RIGGA RASEHLOKA 5502230324089	3) 1206 ZONE 3, SESHEGO, CAPRICORN, 0742
<ul><li>4) not available</li><li>6)</li></ul>	New OL	5) 1 x 15 (Seating) Gazette Number: GL001 (28 Aug 2014)

- 7.1.) Proposed List of Routes
- 7.1.1.) Educational Transport
- 7.1.1.1. polokwane (Origin), polokwane (Destination) RASEHLOKA1245(5100P75100P700205701)conveyance of learners from bloodriver, picking up learner at around 05h30, kwena moloto bloodriver around 05h40, seshego zone 1 around around 05h50, lithuli 9L around 06h00, emdo around 06h10, ladanna around 06h20, arriving peter & heid at 06h25 in town jorrison str around 06h30 at mitchel house school arriving ay 06h40 at eagles,s nest arriving around 06h50, arriving florapark at around 07h05 to tom nuade high school arriving at 07h15

return journey: florapark comprehensive primary school learners around 13h30, via eagl's nest at around 15h00, the same route in return in the afternoon

1) AOLPLOLB10987	2) KALETJI ABEL MOTHAPO
2	8308175639086
<ol><li>not available</li></ol>	New OL

3) 109 Ndlovu complex commercial ext 9, Midrand, polokwane, 1684
5) 1 x 15 (Seating)

6)

6)

Gazette Number: GL001 (28 Aug 2014)

7.1.) Proposed List of Routes

7.1.1.) Organised group

7.1.1.1. Polokwane Rural (Origin), Polokwane Rural (Destination) - BRC775(5100HA5100HA00162352)CONVEYANCE OF ORGANISED GROUP FROM ANY POINT WITHIN THE MUNICIPALITY OF POLOKWANE TO PLACES WITHIN THE REPUBLIC OF SOUTH AFRICA AND RETURN TO THE PLACE WHERE THE GROUP WAS PICKED UP IN THE FIRST INSTANCE. SUBJECT TO THE CONDITION THAT THE CONVEYANCE OF SUCH A GROUP BE CONVEYED WITH THE SOLE MUTUAL PURPOSE OF ATTENDING ONE OR MORE OF THE FOLLOWING: A. A WEDDING

B. A FUNERAL

- C. A RELIGIOUS GATHERING
- D. A PICNIC OR ANY SIMILAR KIND OF ORGANISED ENTERTAINMENT OR RECREATION
- E. A SPORTING EVENT EITHER AS A PARTICIPANTS OR SPECTATORS

1) AOLPLOLB10987 2) WILLIAM SOZE MATHEBULA 8 5008115427088

4) LLPLOLB8046 Amendment of Route

3) P.O BOX 3940, GIYANI, MOPANI, 0826 Giyani Taxi Association
5) 1 x 14 (Seating)
Gazette Number: GL001 (28 Aug 2014)

7.1.) Proposed List of Routes

- 7.1.1.) Minibus taxi-type service
- 7.1.1.1. Giyani (Greater Giyani Rural) (Origin), Acornhoek (Bushbuckridge Rural) (Destination) brclp0712(5208KJ52099L10048329)ROUTE FIVE

FORWARD JOURNEY

FROM GIYANI SPAR TAXI RANK MOPANI DISTRICT TO ACORNHOEK TAXI RANK BOHLABELA DISTRICT VIA: EILAND ROAD, LETSITELE ROAD, GRAVELLOTE, PHALABORWA, MICA, HOEDSPRUIT, KLASERIE, ACORNHOEK PLAZA TAXI.

RETURN JOURNEY VIA THE SAME ROUTE IN REVERSE.

SUBJECT TO THE CONDITIONS THAT PASSENGERS MAY BE LOADED AND OFFLOADED ALONG THE ENTIRE ROUTE

7.1.1.2. Giyani Taxi Rank (Greater Giyani Rural) (Origin), Witbank (Witbank) (Destination) -BRCLP11300(520AVA8203FF10202396)ROUTE ELEVEN

FROM SHOPRITE TAXI RANK IN GIYANI TURN LEFT ON R81, PROCEED VIA KREMETART AND TURN LEFT, JOIN R529/R71 ROAD, PROCEED VIA SIKHUNYANI, BAMBENI, MAGEVA, DZUMERI, PHAGANI, NKAMBAKO, PROCEED AND TURN LEFT ON R71 ROAD (TZANEEN/GRAVELOTTE), PROCEED TURN RIGHT, JOIN R529 ROAD, PROCEED VIA LETSITELE, MAFARANA, PROCEED, TURN LEFT ON R36 ROAD(TZANEEN/LYDENBURG), PROCEED ON R36 ROAD VIA AFCOLACO SHOPPING CENTRE, THE OAKS, PROCEED AND TURN RIGHT ON R527/R36 ROAD, PROCEED ON R36, VIA STRYDOM TUNNEL, TSWENYANI, LEBOENG, MORABA MAKGABANE, MOKGELANE, STRYIDFONTEIN, OHRISTAD, VLAKFONTEIN, MASHISHING, PROCEED TO LYDENBURG, PROCEED AND TURN LEFT, JOIN VOORTREKKER ROAD AND TURN RIGHT, JOIN VELJOEN STREET, PROCEED, TURN RIGHT TO DULLSTROOM ROAD R540, PROCEED TO BELFAST, PROCEED ON R33, PROCEED, JOIN N4 AND TURN LEFT, JOIN R105, PROCEED, TURN RIGHT, JOIN MANDELA DRIVE, PROCEED TO AND ENTER INTO WITBANK TAXI RAND (NEXT TO EDGARS AND K.F.C CONER ROSCHELAND AND EDDY STREET. OFFLOADING AND LOADING.

RETURN JOURNEY VIA THE SAME ROUTE IN REVERSE.

SUBJECT TO THE CONDITION THAT NO LOADING AND OFF-LOADING ON THE FORWARD JOURNEY, BUT PASSENGERS MAY BE OFFLOADED ONLY FROM LETSITELE TO GIYANE ON THE RETURN JOURNEY.

# ALTERNATIVE

FORWARD JOURNEY

FROM SHOPRITE TAXI RANK IN GIYANI TURN LEFT ON R81, PROCEED VIA KREMETART AND TURN LEFT, JOIN R529/R71 ROAD, PROCEED VIA SIKHUNYANI, BAMBENI, MAGEVA, DZUMERI, PHAGANI, NKAMBAKO, PROCEED AND TURN LEFT ON R71 ROAD (TZANEEN/GRAVELOTTE), PROCEED TURN RIGHT, JOIN R529 ROAD, PROCEED VIA LETSITELE, MAFARANA, PROCEED, TURN LEFT ON R36 ROAD (TZANEEN/LYDENBURG), PROCEED ON R36 ROAD VIA AFCOLACO SHOPPING CENTRE, THE OAKS, PROCEED AND TURN RIGHT ON R527/R36 ROAD, PROCEED ON R36, VIA STRYDOM TUNNEL, TSWENYANI, LEBOENG, MORABA MAKGABANE, MOKGELANE,

STRYIDFONTEIN, OHRISTAD, VLAKFONTEIN, MASHISHING, PROCEED TO LYDENBURG, PROCEED AND TURN LEFT, JOIN VOORTREKKER ROAD AND TURN RIGHT, JOIN VELJOEN STREET, PROCEED, TURN RIGHT TO DULLSTROOM ROAD R540, PROCEED TO BELFAST, PROCEED ON R33, PROCEED TO SHOPRITE TAXI RANK(MIDDELBURG)PROCEED TO JOIN WALTER SISULU STREET R555 AND TURN LEFT TO WITBANK TAXI RANK.

RETURN JOURNEY VIA THE SAME ROUTE IN REVERSE.

SUBJECT TO THE CONDITION THAT PASSENGERS WILL BE LOADED AND OFF-LOADED IN MIDDELBURG AND WITBANK.

- 7.2.) Current List of Routes
- 7.2.1.) Minibus taxi-type service
- 7.2.1.1. Giyani (Greater Giyani Rural) (Origin), Acornhoek (Bushbuckridge Rural) (Destination) brclp0712(5208KJ52099L10048329)ROUTE FIVE

FORWARD JOURNEY

FROM GIYANI SPAR TAXI RANK MOPANI DISTRICT TO ACORNHOEK TAXI RANK BOHLABELA DISTRICT VIA: EILAND ROAD, LETSITELE ROAD, GRAVELLOTE, PHALABORWA, MICA, HOEDSPRUIT, KLASERIE, ACORNHOEK PLAZA TAXI.

RETURN JOURNEY VIA THE SAME ROUTE IN REVERSE.

SUBJECT TO THE CONDITIONS THAT PASSENGERS MAY BE LOADED AND OFFLOADED ALONG THE ENTIRE ROUTE

7.2.1.2. Giyani Taxi Rank (Greater Giyani Rural) (Origin), Witbank (Destination) -BRCLP011734(520AVA8100MX10194356)ROUTE ELEVEN

FROM SHOPRITE TAXI RANK IN GIYANI TURN LEFT ON R81, PROCEED VIA KREMETART AND TURN LEFT, JOIN R529/R71 ROAD, PROCEED VIA SIKHUNYANI, BAMBENI, MAGEVA, DZUMERI, PHAGANI, NKAMBAKO, PROCEED AND TURN LEFT ON R71 ROAD (TZANEEN/GRAVELOTTE), PROCEED TURN RIGHT, JOIN R529 ROAD, PROCEED VIA LETSITELE, MAFARANA, PROCEED, TURN LEFT ON R36 ROAD(TZANEEN/LYDENBURG), PROCEED ON R36 ROAD VIA AFCOLACO SHOPPING CENTRE, THE OAKS, PROCEED AND TURN RIGHT ON R527/R36 ROAD, PROCEED ON R36, VIA STRYDOM TUNNEL, TSWENYANI, LEBOENG, MORABA MAKGABANE, MOKGELANE, STRYIDFONTEIN, OHRISTAD, VLAKFONTEIN, MASHISHING, PROCEED TO LYDENBURG, PROCEED AND TURN LEFT, JOIN VOORTREKKER ROAD AND TURN RIGHT, JOIN VELJOEN STREET, PROCEED, TURN RIGHT TO DULLSTROOM ROAD R540, PROCEED TO BELFAST, PROCEED ON R33, PROCEED, JOIN N4 AND TURN LEFT, JOIN R105, PROCEED, TURN RIGHT, JOIN MANDELA DRIVE, PROCEED TO AND ENTER INTO WITBANK TAXI RAND (NEXT TO EDGARS AND K.F.C CONER ROSCHELAND AND EDDY STREET. OFFLOADING AND LOADING.

RETURN JOURNEY VIA THE SAME ROUTE IN REVERSE.

SUBJECT TO THE CONDITION THAT NO LOADING AND OFF-LOADING ON THE FORWARD JOURNEY, BUT PASSENGERS MAY BE OFFLOADED ONLY FROM LETSITELE TO GIYANE ON THE RETURN JOURNEY.

1) AOLPLOLB10987 2) MTHAVINI ESTER MAKHUVELE 9 5707170468081	<ol> <li>P.O Box 3623, GIYANI, MOPANI, 0826 Giyani Taxi Association</li> </ol>
4) LLPLOLB15089 Amendment of Route	5) 1 x 13 (Seating)
6)	Gazette Number: GL001 (28 Aug 2014)

7.1.) Proposed List of Routes

7.1.1.) Minibus taxi-type service

7.1.1.1. Giyani Taxi Rank (Greater Giyani Rural) (Origin), Witbank (Witbank) (Destination) -BRCLP11300(520AVA8203FF10202396)ROUTE ELEVEN

FROM SHOPRITE TAXI RANK IN GIYANI TURN LEFT ON R81, PROCEED VIA KREMETART AND TURN LEFT, JOIN R529/R71 ROAD, PROCEED VIA SIKHUNYANI, BAMBENI, MAGEVA, DZUMERI, PHAGANI, NKAMBAKO, PROCEED AND TURN LEFT ON R71 ROAD (TZANEEN/GRAVELOTTE), PROCEED TURN RIGHT, JOIN R529 ROAD, PROCEED VIA LETSITELE, MAFARANA, PROCEED, TURN LEFT ON R36 ROAD(TZANEEN/LYDENBURG), PROCEED ON R36 ROAD VIA AFCOLACO SHOPPING CENTRE, THE OAKS, PROCEED AND TURN RIGHT ON R527/R36 ROAD, PROCEED ON R36, VIA STRYDOM TUNNEL, TSWENYANI, LEBOENG, MORABA MAKGABANE, MOKGELANE, STRYIDFONTEIN, OHRISTAD, VLAKFONTEIN, MASHISHING, PROCEED TO LYDENBURG, PROCEED AND TURN 135 LEFT, JOIN VOORTREKKER ROAD AND TURN RIGHT, JOIN VELJOEN STREET, PROCEED, TURN RIGHT TO DULLSTROOM ROAD R540, PROCEED TO BELFAST, PROCEED ON R33, PROCEED, JOIN N4 AND TURN LEFT, JOIN R105, PROCEED, TURN RIGHT, JOIN MANDELA DRIVE, PROCEED TO AND ENTER INTO WITBANK TAXI RAND (NEXT TO EDGARS AND K.F.C CONER ROSCHELAND AND EDDY STREET. OFFLOADING AND LOADING.

RETURN JOURNEY VIA THE SAME ROUTE IN REVERSE.

SUBJECT TO THE CONDITION THAT NO LOADING AND OFF-LOADING ON THE FORWARD JOURNEY, BUT PASSENGERS MAY BE OFFLOADED ONLY FROM LETSITELE TO GIYANE ON THE RETURN JOURNEY.

### ALTERNATIVE

FORWARD JOURNEY

FROM SHOPRITE TAXI RANK IN GIYANI TURN LEFT ON R81, PROCEED VIA KREMETART AND TURN LEFT, JOIN R529/R71 ROAD, PROCEED VIA SIKHUNYANI, BAMBENI, MAGEVA, DZUMERI, PHAGANI, NKAMBAKO, PROCEED AND TURN LEFT ON R71 ROAD (TZANEEN/GRAVELOTTE), PROCEED TURN RIGHT, JOIN R529 ROAD, PROCEED VIA LETSITELE, MAFARANA, PROCEED, TURN LEFT ON R36 ROAD (TZANEEN/LYDENBURG), PROCEED ON R36 ROAD VIA AFCOLACO SHOPPING CENTRE, THE OAKS, PROCEED AND TURN RIGHT ON R527/R36 ROAD, PROCEED ON R36, VIA STRYDOM TUNNEL, TSWENYANI, LEBOENG, MORABA MAKGABANE, MOKGELANE, STRYIDFONTEIN, OHRISTAD, VLAKFONTEIN, MASHISHING, PROCEED TO LYDENBURG, PROCEED AND TURN LEFT, JOIN VOORTREKKER ROAD AND TURN RIGHT, JOIN VELJOEN STREET, PROCEED, TURN RIGHT TO DULLSTROOM ROAD R540, PROCEED TO BELFAST, PROCEED ON R33, PROCEED TO SHOPRITE TAXI RANK.

RETURN JOURNEY VIA THE SAME ROUTE IN REVERSE.

SUBJECT TO THE CONDITION THAT PASSENGERS WILL BE LOADED AND OFF-LOADED IN MIDDELBURG AND WITBANK.

7.1.1.2. Giyani (Greater Giyani Rural) (Origin), polokwane pick `n pay taxi rank (Pietersburg) (Destination) brclp0708(5208KJ520AJX10048324)ROUTE FOUR

#### FORWARD JOURNEY

FROM GIYANI TAXI RANK MOPANI DISTRICT TO POLOKWANE PICK AND PAY TAXI RANK CAPRICORN DISTRICT VIA KREMETART, DZINGIDZINGI, MAGONYA, DINGAMAZI, N`WAMANKENA/BASANI, GANDLANANI, MAKGAKGABATSI, PHAPHADI, BELVIEW, JAMELA, MAPHALLE. JAGHTPAD,MOOKETSI, SEKGOPO, MUNNIK, DIKGALE, SOLOMONDALE, MAKOTOPONG, POLOKWANE PICK AND PAY TAXI RANK.

RETURN JOURNEY VIA THE SAME ROUTE IN REVERSE.

SUBJECT TO THE CONDITIONS THAT PASSENGERS TO POLOKWANE MAY BE LOADED BETWEEN GIYANI AND MAPHALLE ON THE FORWARD JOUNEY AND OFFLOADED FROM MAPHALLE TO GIYANI ON THE RETURN JOURNEY.

### 7.2.) Current List of Routes

- 7.2.1.) Minibus taxi-type service
- 7.2.1.1. Giyani (Greater Giyani Rural) (Origin), polokwane pick `n pay taxi rank (Pietersburg) (Destination) brclp0708(5208KJ520AJX10048324)ROUTE FOUR

#### FORWARD JOURNEY

FROM GIYANI TAXI RANK MOPANI DISTRICT TO POLOKWANE PICK AND PAY TAXI RANK CAPRICORN DISTRICT VIA KREMETART, DZINGIDZINGI, MAGONYA, DINGAMAZI, N`WAMANKENA/BASANI, GANDLANANI, MAKGAKGABATSI, PHAPHADI, BELVIEW, JAMELA, MAPHALLE. JAGHTPAD,MOOKETSI, SEKGOPO, MUNNIK, DIKGALE, SOLOMONDALE, MAKOTOPONG, POLOKWANE PICK AND PAY TAXI RANK.

RETURN JOURNEY VIA THE SAME ROUTE IN REVERSE.

SUBJECT TO THE CONDITIONS THAT PASSENGERS TO POLOKWANE MAY BE LOADED BETWEEN GIYANI AND MAPHALLE ON THE FORWARD JOUNEY AND OFFLOADED FROM MAPHALLE TO GIYANI ON THE RETURN JOURNEY.

7.2.1.2. Giyani Taxi Rank (Greater Giyani Rural) (Origin), Witbank (Destination) -BRCLP011734(520AVA8100MX10194356)ROUTE ELEVEN FROM SHOPRITE TAXI RANK IN GIYANI TURN LEFT ON R81, PROCEED VIA KREMETART AND TURN LEFT, JOIN R529/R71 ROAD, PROCEED VIA SIKHUNYANI, BAMBENI, MAGEVA, DZUMERI, PHAGANI, NKAMBAKO, PROCEED AND TURN LEFT ON R71 ROAD (TZANEEN/GRAVELOTTE), PROCEED TURN RIGHT, JOIN R529 ROAD, PROCEED VIA LETSITELE, MAFARANA, PROCEED, TURN LEFT ON R36 ROAD(TZANEEN/LYDENBURG), PROCEED ON R36 ROAD VIA AFCOLACO SHOPPING CENTRE, THE OAKS, PROCEED AND TURN RIGHT ON R527/R36 ROAD, PROCEED ON R36, VIA STRYDOM TUNNEL, TSWENYANI, LEBOENG, MORABA MAKGABANE, MOKGELANE, STRYIDFONTEIN, OHRISTAD, VLAKFONTEIN, MASHISHING, PROCEED TO LYDENBURG, PROCEED AND TURN LEFT, JOIN VOORTREKKER ROAD AND TURN RIGHT, JOIN VELJOEN STREET, PROCEED, TURN RIGHT TO DULLSTROOM ROAD R540, PROCEED TO BELFAST, PROCEED ON R33, PROCEED, JOIN N4 AND TURN LEFT, JOIN R105, PROCEED, TURN RIGHT, JOIN MANDELA DRIVE, PROCEED TO AND ENTER INTO WITBANK TAXI RAND (NEXT TO EDGARS AND K.F.C CONER ROSCHELAND AND EDDY STREET. OFFLOADING AND LOADING.

RETURN JOURNEY VIA THE SAME ROUTE IN REVERSE.

SUBJECT TO THE CONDITION THAT NO LOADING AND OFF-LOADING ON THE FORWARD JOURNEY, BUT PASSENGERS MAY BE OFFLOADED ONLY FROM LETSITELE TO GIYANE ON THE RETURN JOURNEY.

1) AOLPLOLB10988 1	2) MTHAVINI ESTER MAKHUVELE 5707170468081	<ol> <li>P.O Box 3623, GIYANI, MOPANI, 0826 Giyani Taxi Association</li> </ol>
4) LLPLOLB7695 6)	Amendment of Route	5) 1 x 22 (Seating) Gazette Number: GL001 (28 Aug 2014)
0)		Gazette Number. GLOUT (20 Aug 2014)

7.1.) Proposed List of Routes

7.1.1.) Minibus taxi-type service

7.1.1.1. Giyani (Greater Giyani Rural) (Origin), Acornhoek (Bushbuckridge Rural) (Destination) -BRCLP710(5208KJ5209C110049241)ROUTE FIVE

FORWARD JOURNEY

FROM GIYANI SPAR TAXI RANK MOPANI DISTRICT TO ACORNHOEK TAXI RANK BOHLABELA DISTRICT VIA: EILAND ROAD, LETSITELE ROAD, GRAVELLOTE, PHALABORWA, MICA, HOEDSPRUIT, KLASERIE, ACORNHOEK PLAZA TAXI.

RETURN JOURNEY VIA THE SAME ROUTE IN REVERSE.

SUBJECT TO THE CONDITIONS THAT PASSENGERS MAY BE LOADED AND OFFLOADED ALONG THE ENTIRE ROUTE

7.1.1.2. Giyani Taxi Rank (Greater Giyani Rural) (Origin), Witbank (Witbank) (Destination) -BRCLP11300(520AVA8203FF10202396)ROUTE ELEVEN

FROM SHOPRITE TAXI RANK IN GIYANI TURN LEFT ON R81, PROCEED VIA KREMETART AND TURN LEFT, JOIN R529/R71 ROAD, PROCEED VIA SIKHUNYANI, BAMBENI, MAGEVA, DZUMERI, PHAGANI, NKAMBAKO, PROCEED AND TURN LEFT ON R71 ROAD (TZANEEN/GRAVELOTTE), PROCEED TURN RIGHT, JOIN R529 ROAD, PROCEED VIA LETSITELE, MAFARANA, PROCEED, TURN LEFT ON R36 ROAD(TZANEEN/LYDENBURG), PROCEED ON R36 ROAD VIA AFCOLACO SHOPPING CENTRE, THE OAKS, PROCEED AND TURN RIGHT ON R527/R36 ROAD, PROCEED ON R36, VIA STRYDOM TUNNEL, TSWENYANI, LEBOENG, MORABA MAKGABANE, MOKGELANE, STRYIDFONTEIN, OHRISTAD, VLAKFONTEIN, MASHISHING, PROCEED TO LYDENBURG, PROCEED AND TURN LEFT, JOIN VOORTREKKER ROAD AND TURN RIGHT, JOIN VELJOEN STREET, PROCEED, TURN RIGHT TO DULLSTROOM ROAD R540, PROCEED TO BELFAST, PROCEED ON R33, PROCEED, JOIN N4 AND TURN LEFT, JOIN R105, PROCEED, TURN RIGHT, JOIN MANDELA DRIVE, PROCEED TO AND ENTER INTO WITBANK TAXI RAND (NEXT TO EDGARS AND K.F.C CONER ROSCHELAND AND EDDY STREET. OFFLOADING AND LOADING.

RETURN JOURNEY VIA THE SAME ROUTE IN REVERSE.

SUBJECT TO THE CONDITION THAT NO LOADING AND OFF-LOADING ON THE FORWARD JOURNEY, BUT PASSENGERS MAY BE OFFLOADED ONLY FROM LETSITELE TO GIYANE ON THE RETURN JOURNEY.

# ALTERNATIVE

FORWARD JOURNEY

FROM SHOPRITE TAXI RANK IN GIYANI TURN LEFT ON R81, PROCEED VIA KREMETART AND TURN LEFT, JOIN R529/R71 ROAD, PROCEED VIA SIKHUNYANI, BAMBENI, MAGEVA, DZUMERI, PHAGANI, NKAMBAKO, PROCEED AND TURN LEFT ON R71 ROAD (TZANEEN/GRAVELOTTE), PROCEED TURN RIGHT, JOIN R529 ROAD, PROCEED VIA LETSITELE, MAFARANA, PROCEED, TURN LEFT ON R36 ROAD (TZANEEN/LYDENBURG), PROCEED ON R36

ROAD VIA AFCOLACO SHOPPING CENTRE, THE OAKS, PROCEED AND TURN RIGHT ON R527/R36 ROAD, PROCEED ON R36, VIA STRYDOM TUNNEL, TSWENYANI, LEBOENG,MORABA MAKGABANE, MOKGELANE, STRYIDFONTEIN, OHRISTAD, VLAKFONTEIN, MASHISHING, PROCEED TO LYDENBURG, PROCEED AND TURN LEFT. JOIN VOORTREKKER ROAD AND TURN RIGHT, JOIN VELJOEN STREET, PROCEED, TURN RIGHT TO DULLSTROOM ROAD R540, PROCEED TO BELFAST, PROCEED ON R33, PROCEED TO SHOPRITE TAXI RANK(MIDDELBURG)PROCEED TO JOIN WALTER SISULU STREET R555 AND TURN LEFT TO WITBANK TAXI RANK.

RETURN JOURNEY VIA THE SAME ROUTE IN REVERSE.

SUBJECT TO THE CONDITION THAT PASSENGERS WILL BE LOADED AND OFF-LOADED IN MIDDELBURG AND WITBANK.

- 7.2.) Current List of Routes
- 7.2.1.) Minibus taxi-type service
- 7.2.1.1. Givani Taxi Rank (Greater Givani Rural) (Origin), Witbank (Destination) -BRCLP011734(520AVA8100MX10194356)ROUTE ELEVEN

FROM SHOPRITE TAXI RANK IN GIYANI TURN LEFT ON R81, PROCEED VIA KREMETART AND TURN LEFT, JOIN R529/R71 ROAD, PROCEED VIA SIKHUNYANI, BAMBENI, MAGEVA, DZUMERI, PHAGANI, NKAMBAKO, PROCEED AND TURN LEFT ON R71 ROAD (TZANEEN/GRAVELOTTE), PROCEED TURN RIGHT, JOIN R529 ROAD, PROCEED VIA LETSITELE, MAFARANA, PROCEED, TURN LEFT ON R36 ROAD( TZANEEN/LYDENBURG), PROCEED ON R36 ROAD VIA AFCOLACO SHOPPING CENTRE, THE OAKS, PROCEED AND TURN RIGHT ON R527/R36 ROAD, PROCEED ON R36, VIA STRYDOM TUNNEL, TSWENYANI, LEBOENG, MORABA MAKGABANE, MOKGELANE STRYIDFONTEIN, OHRISTAD, VLAKFONTEIN, MASHISHING, PROCEED TO LYDENBURG, PROCEED AND TURN LEFT, JOIN VOORTREKKER ROAD AND TURN RIGHT, JOIN VELJOEN STREET, PROCEED, TURN RIGHT TO DULLSTROOM ROAD R540, PROCEED TO BELFAST, PROCEED ON R33, PROCEED, JOIN N4 AND TURN LEFT, JOIN R105, PROCEED, TURN RIGHT, JOIN MANDELA DRIVE, PROCEED TO AND ENTER INTO WITBANK TAXI RAND (NEXT TO EDGARS AND K.F.C CONER ROSCHELAND AND EDDY STREET. OFFLOADING AND LOADING.

RETURN JOURNEY VIA THE SAME ROUTE IN REVERSE.

SUBJECT TO THE CONDITION THAT NO LOADING AND OFF-LOADING ON THE FORWARD JOURNEY.BUT PASSENGERS MAY BE OFFLOADED ONLY FROM LETSITELE TO GIVANE ON THE RETURN JOURNEY.

7.2.1.2. Giyani (Greater Giyani Rural) (Origin), Acornhoek (Bushbuckridge Rural) (Destination) -BRCLP710(5208KJ5209C110049241)ROUTE FIVE

FORWARD JOURNEY

FROM GIYANI SPAR TAXI RANK MOPANI DISTRICT TO ACORNHOEK TAXI RANK BOHLABELA DISTRICT VIA: EILAND ROAD, LETSITELE ROAD, GRAVELLOTE, PHALABORWA, MICA, HOEDSPRUIT, KLASERIE, ACORNHOEK PI AZA TAXI

RETURN JOURNEY VIA THE SAME ROUTE IN REVERSE.

SUBJECT TO THE CONDITIONS THAT PASSENGERS MAY BE LOADED AND OFFLOADED ALONG THE ENTIRE ROUTE

1) AOLPLOLB10988 2) MOSUPULOGO ELVIS LEFOPHANA 3) P.O BOX 4826, GIYANI, MOPANI, 0826 Giyani Taxi 5904135375085 Association 4 4) LLPLOLB20212 Amendment of Route

6)

5) 1 x 13 (Seating) Gazette Number: GL001 (28 Aug 2014)

7.1.) Proposed List of Routes

7.1.1.) Minibus taxi-type service

7.1.1.1. Giyani Taxi Rank (Greater Giyani Rural) (Origin), Sekhiming (Greater Giyani Rural) (Destination) -BRCL1111(520AVA5208X600058487)ROUTE EIGHT

FORWARD JOURNEY

FROM GIYANI TAXI RANK MOPANI DISTRICT TO SEKHIMING TAXI RANK MOPANI DISTRICT VIA: KREMETART, DZINGIDZINGI, TURN LEFT INTO DINGAMAZI VILLAGE, SHIMANGE, AND JOKONG AND INTO SEKHIMING TAXI RANK

RETURN JOURNEY VIA THE SAME ROUTE IN REVERSE.

SUBJECT TO THE CONDITIONS THAT PASSENGERS MAY BE LOADED AND OFFLOADED ALONG THE ENTIRE ROUTE

7.2.) Current List of Routes

7.2.1.) Minibus taxi-type service

7.2.1.1. Giyani (Greater Giyani Rural) (Origin), Tzaneen (Destination) - brclp0706(5208KJ5100L710048322)ROUTE TWO

FORWARD JOURNEY

FROM GIYANI TAXI RANK MOPANI DISTRICT TO TZANEEN PICK AND PAY TAXI RANK MOPANI DISTRICT VIA: DZINGIDZINGI, N`WAMANKENA, MAPHALLE, DUIWELSKLOOF, TZANEEN PICK AND PAY TAXI RANK.

ON CONDITIONS THAT PASSENGERS BE OFLOADED ON THE FORWARD JOURNEY AND LOADING ON THE RETURN JOURNEY FROM DUIWELSKLOOF TAXI RAN.

ALTERNATIVE ROUTE

FROM GIYANI TAXI RANK MOPANI DISTRICT TO TZANEEN PICK AND PAY TAXI RANK MOPANI DISTRICT VIA: SEKHUNYANI, DZUMERI, BUSH VALLEY, TARENTAALRAND, LETSITELE, NKOWANKOWA, TZANEEN PICK AND PAY TAXI RANK.

RETURN JOURNEY VIA THE SAME ROUTE IN REVERSE.

SUBJECT TO THE CONDITIONS THAT PASSENGERS MAY BE LOADED AND OFFLOADED ON THE A POINT AND B POINT.

1) AOLPLOLB10988	3 2) QWETA ISHWELL MABUNDA	3) BOX 4472, Giyani, MOPANI, 0826 Giyani Taxi
5	4303125331086	Association
4) LLPLOLB7703	Amendment of Route	5) 1 x 15 (Seating)
6)		Gazette Number: GL001 (28 Aug 2014)

7.1.) Proposed List of Routes

7.1.1.) Minibus taxi-type service

7.1.1.1. Giyani Taxi Rank (Greater Giyani Rural) (Origin), Witbank (Witbank) (Destination) -BRCLP11300(520AVA8203FF10202396)ROUTE ELEVEN

FROM SHOPRITE TAXI RANK IN GIYANI TURN LEFT ON R81, PROCEED VIA KREMETART AND TURN LEFT, JOIN R529/R71 ROAD, PROCEED VIA SIKHUNYANI, BAMBENI, MAGEVA, DZUMERI, PHAGANI, NKAMBAKO, PROCEED AND TURN LEFT ON R71 ROAD (TZANEEN/GRAVELOTTE), PROCEED TURN RIGHT, JOIN R529 ROAD, PROCEED VIA LETSITELE, MAFARANA, PROCEED, TURN LEFT ON R36 ROAD(TZANEEN/LYDENBURG), PROCEED ON R36 ROAD VIA AFCOLACO SHOPPING CENTRE, THE OAKS, PROCEED AND TURN RIGHT ON R527/R36 ROAD, PROCEED ON R36, VIA STRYDOM TUNNEL, TSWENYANI, LEBOENG, MORABA MAKGABANE, MOKGELANE, STRYIDFONTEIN, OHRISTAD, VLAKFONTEIN, MASHISHING, PROCEED TO LYDENBURG, PROCEED AND TURN LEFT, JOIN VOORTREKKER ROAD AND TURN RIGHT, JOIN VELJOEN STREET, PROCEED, TURN RIGHT TO DULLSTROOM ROAD R540, PROCEED TO BELFAST, PROCEED ON R33, PROCEED, JOIN N4 AND TURN LEFT, JOIN R105, PROCEED, TURN RIGHT, JOIN MANDELA DRIVE, PROCEED TO AND ENTER INTO WITBANK TAXI RAND (NEXT TO EDGARS AND K.F.C CONER ROSCHELAND AND EDDY STREET. OFFLOADING AND LOADING.

RETURN JOURNEY VIA THE SAME ROUTE IN REVERSE.

SUBJECT TO THE CONDITION THAT NO LOADING AND OFF-LOADING ON THE FORWARD JOURNEY, BUT PASSENGERS MAY BE OFFLOADED ONLY FROM LETSITELE TO GIYANE ON THE RETURN JOURNEY.

### ALTERNATIVE

# FORWARD JOURNEY

FROM SHOPRITE TAXI RANK IN GIYANI TURN LEFT ON R81, PROCEED VIA KREMETART AND TURN LEFT, JOIN R529/R71 ROAD, PROCEED VIA SIKHUNYANI, BAMBENI, MAGEVA, DZUMERI, PHAGANI, NKAMBAKO, PROCEED AND TURN LEFT ON R71 ROAD (TZANEEN/GRAVELOTTE), PROCEED TURN RIGHT, JOIN R529 ROAD, PROCEED VIA LETSITELE, MAFARANA, PROCEED, TURN LEFT ON R36 ROAD (TZANEEN/LYDENBURG), PROCEED ON R36 ROAD VIA AFCOLACO SHOPPING CENTRE, THE OAKS, PROCEED AND TURN RIGHT ON R527/R36 ROAD.

139

PROCEED ON R36, VIA STRYDOM TUNNEL, TSWENYANI, LEBOENG,MORABA MAKGABANE, MOKGELANE, STRYIDFONTEIN, OHRISTAD, VLAKFONTEIN, MASHISHING, PROCEED TO LYDENBURG, PROCEED AND TURN LEFT, JOIN VOORTREKKER ROAD AND TURN RIGHT, JOIN VELJOEN STREET, PROCEED, TURN RIGHT TO DULLSTROOM ROAD R540, PROCEED TO BELFAST, PROCEED ON R33, PROCEED TO SHOPRITE TAXI RANK(MIDDELBURG)PROCEED TO JOIN WALTER SISULU STREET R555 AND TURN LEFT TO WITBANK TAXI RANK.

RETURN JOURNEY VIA THE SAME ROUTE IN REVERSE.

SUBJECT TO THE CONDITION THAT PASSENGERS WILL BE LOADED AND OFF-LOADED IN MIDDELBURG AND WITBANK.

7.1.1.2. Giyani (Greater Giyani Rural) (Origin), polokwane pick `n pay taxi rank (Pietersburg) (Destination) brclp0708(5208KJ520AJX10048324)ROUTE FOUR

FORWARD JOURNEY

FROM GIYANI TAXI RANK MOPANI DISTRICT TO POLOKWANE PICK AND PAY TAXI RANK CAPRICORN DISTRICT VIA KREMETART, DZINGIDZINGI, MAGONYA, DINGAMAZI, N`WAMANKENA/BASANI, GANDLANANI, MAKGAKGABATSI, PHAPHADI, BELVIEW, JAMELA, MAPHALLE. JAGHTPAD,MOOKETSI, SEKGOPO, MUNNIK, DIKGALE, SOLOMONDALE, MAKOTOPONG, POLOKWANE PICK AND PAY TAXI RANK.

RETURN JOURNEY VIA THE SAME ROUTE IN REVERSE.

SUBJECT TO THE CONDITIONS THAT PASSENGERS TO POLOKWANE MAY BE LOADED BETWEEN GIYANI AND MAPHALLE ON THE FORWARD JOUNEY AND OFFLOADED FROM MAPHALLE TO GIYANI ON THE RETURN JOURNEY.

- 7.2.) Current List of Routes
- 7.2.1.) Minibus taxi-type service
- 7.2.1.1. Giyani (Greater Giyani Rural) (Origin), polokwane pick `n pay taxi rank (Pietersburg) (Destination) brclp0708(5208KJ520AJX10048324)ROUTE FOUR

FORWARD JOURNEY

FROM GIYANI TAXI RANK MOPANI DISTRICT TO POLOKWANE PICK AND PAY TAXI RANK CAPRICORN DISTRICT VIA KREMETART, DZINGIDZINGI, MAGONYA, DINGAMAZI, N`WAMANKENA/BASANI, GANDLANANI, MAKGAKGABATSI, PHAPHADI, BELVIEW, JAMELA, MAPHALLE. JAGHTPAD,MOOKETSI, SEKGOPO, MUNNIK, DIKGALE, SOLOMONDALE, MAKOTOPONG, POLOKWANE PICK AND PAY TAXI RANK.

RETURN JOURNEY VIA THE SAME ROUTE IN REVERSE.

SUBJECT TO THE CONDITIONS THAT PASSENGERS TO POLOKWANE MAY BE LOADED BETWEEN GIYANI AND MAPHALLE ON THE FORWARD JOUNEY AND OFFLOADED FROM MAPHALLE TO GIYANI ON THE RETURN JOURNEY.

7.2.1.2. Giyani Taxi Rank (Greater Giyani Rural) (Origin), Witbank (Destination) -BRCLP011734(520AVA8100MX10194356)ROUTE ELEVEN


FROM SHOPRITE TAXI RANK IN GIYANI TURN LEFT ON R81, PROCEED VIA KREMETART AND TURN LEFT, JOIN R529/R71 ROAD, PROCEED VIA SIKHUNYANI, BAMBENI, MAGEVA, DZUMERI, PHAGANI, NKAMBAKO, PROCEED AND TURN LEFT ON R71 ROAD (TZANEEN/GRAVELOTTE), PROCEED TURN RIGHT, JOIN R529 ROAD, PROCEED VIA LETSITELE, MAFARANA, PROCEED, TURN LEFT ON R36 ROAD (TZANEEN/LYDENBURG), PROCEED ON R36 ROAD VIA AFCOLACO SHOPPING CENTRE, THE OAKS, PROCEED AND TURN RIGHT ON R527/R36 ROAD, PROCEED ON R36, VIA STRYDOM TUNNEL, TSWENYANI, LEBOENG, MORABA MAKGABANE, MOKGELANE, STRYIDFONTEIN, OHRISTAD, VLAKFONTEIN, MASHISHING, PROCEED TO LYDENBURG, PROCEED AND TURN LEFT, JOIN VOORTREKKER ROAD AND TURN RIGHT, JOIN VELJOEN STREET, PROCEED, TURN RIGHT TO DULLSTROOM ROAD R540, PROCEED TO BELFAST, PROCEED ON R33, PROCEED, JOIN N4 AND TURN LEFT, JOIN R105, PROCEED, TURN RIGHT, JOIN MANDELA DRIVE, PROCEED TO AND ENTER INTO WITBANK TAXI RAND (NEXT TO EDGARS AND K.F.C CONER ROSCHELAND AND EDDY STREET. OFFLOADING AND LOADING.

RETURN JOURNEY VIA THE SAME ROUTE IN REVERSE.

SUBJECT TO THE CONDITION THAT NO LOADING AND OFF-LOADING ON THE FORWARD JOURNEY, BUT PASSENGERS MAY BE OFFLOADED ONLY FROM LETSITELE TO GIYANE ON THE RETURN JOURNEY.

140

CONTINUES ON PAGE 6	642—Part 5
---------------------	------------



Taxi Association

5) 1 x 15 (Seating)

3) P.O. BOX 1003, LETSITELE, MOPANI, 0885 Giyani

Gazette Number: GL001 (28 Aug 2014)

- 1) AOLPLOLB10988 2) BUTANA RICHARD MABUZA 6 6105025445082
- 4) LLPLOLB7826 Amendment of Route
- 6)

7.1.) Proposed List of Routes

- 7.1.1.) Minibus taxi-type service
- 7.1.1.1. Giyani (Greater Giyani Rural) (Origin), polokwane pick `n pay taxi rank (Pietersburg) (Destination) brclp0708(5208KJ520AJX10048324)ROUTE FOUR

### FORWARD JOURNEY

FROM GIYANI TAXI RANK MOPANI DISTRICT TO POLOKWANE PICK AND PAY TAXI RANK CAPRICORN DISTRICT VIA KREMETART, DZINGIDZINGI, MAGONYA, DINGAMAZI, N`WAMANKENA/BASANI, GANDLANANI, MAKGAKGABATSI, PHAPHADI, BELVIEW, JAMELA, MAPHALLE. JAGHTPAD,MOOKETSI, SEKGOPO, MUNNIK, DIKGALE, SOLOMONDALE, MAKOTOPONG, POLOKWANE PICK AND PAY TAXI RANK.

RETURN JOURNEY VIA THE SAME ROUTE IN REVERSE.

SUBJECT TO THE CONDITIONS THAT PASSENGERS TO POLOKWANE MAY BE LOADED BETWEEN GIYANI AND MAPHALLE ON THE FORWARD JOUNEY AND OFFLOADED FROM MAPHALLE TO GIYANI ON THE RETURN JOURNEY.

7.1.1.2. Giyani Taxi Rank (Greater Giyani Rural) (Origin), Witbank (Witbank) (Destination) -BRCLP11300(520AVA8203FF10202396)ROUTE ELEVEN

FROM SHOPRITE TAXI RANK IN GIYANI TURN LEFT ON R81, PROCEED VIA KREMETART AND TURN LEFT, JOIN R529/R71 ROAD, PROCEED VIA SIKHUNYANI, BAMBENI, MAGEVA, DZUMERI, PHAGANI, NKAMBAKO, PROCEED AND TURN LEFT ON R71 ROAD (TZANEEN/GRAVELOTTE), PROCEED TURN RIGHT, JOIN R529 ROAD, PROCEED VIA LETSITELE, MAFARANA, PROCEED, TURN LEFT ON R36 ROAD(TZANEEN/LYDENBURG), PROCEED ON R36 ROAD VIA AFCOLACO SHOPPING CENTRE, THE OAKS, PROCEED AND TURN RIGHT ON R527/R36 ROAD, PROCEED ON R36, VIA STRYDOM TUNNEL, TSWENYANI, LEBOENG, MORABA MAKGABANE, MOKGELANE, STRYIDFONTEIN, OHRISTAD, VLAKFONTEIN, MASHISHING, PROCEED TO LYDENBURG, PROCEED AND TURN LEFT, JOIN VOORTREKKER ROAD AND TURN RIGHT, JOIN VELJOEN STREET, PROCEED, TURN RIGHT TO DULLSTROOM ROAD R540, PROCEED TO BELFAST, PROCEED ON R33, PROCEED, JOIN N4 AND TURN LEFT, JOIN R105, PROCEED, TURN RIGHT, JOIN MANDELA DRIVE, PROCEED TO AND ENTER INTO WITBANK TAXI RAND (NEXT TO EDGARS AND K.F.C CONER ROSCHELAND AND EDDY STREET. OFFLOADING AND LOADING.

RETURN JOURNEY VIA THE SAME ROUTE IN REVERSE.

SUBJECT TO THE CONDITION THAT NO LOADING AND OFF-LOADING ON THE FORWARD JOURNEY, BUT PASSENGERS MAY BE OFFLOADED ONLY FROM LETSITELE TO GIYANE ON THE RETURN JOURNEY.

ALTERNATIVE

#### FORWARD JOURNEY

FROM SHOPRITE TAXI RANK IN GIYANI TURN LEFT ON R81, PROCEED VIA KREMETART AND TURN LEFT, JOIN R529/R71 ROAD, PROCEED VIA SIKHUNYANI, BAMBENI, MAGEVA, DZUMERI, PHAGANI, NKAMBAKO, PROCEED AND TURN LEFT ON R71 ROAD (TZANEEN/GRAVELOTTE), PROCEED TURN RIGHT, JOIN R529 ROAD, PROCEED VIA LETSITELE, MAFARANA, PROCEED, TURN LEFT ON R36 ROAD (TZANEEN/LYDENBURG), PROCEED ON R36 ROAD VIA AFCOLACO SHOPPING CENTRE, THE OAKS, PROCEED AND TURN RIGHT ON R527/R36 ROAD, PROCEED ON R36, VIA STRYDOM TUNNEL, TSWENYANI, LEBOENG, MORABA MAKGABANE, MOKGELANE, STRYIDFONTEIN, OHRISTAD, VLAKFONTEIN, MASHISHING, PROCEED TO LYDENBURG, PROCEED AND TURN LEFT, JOIN VOORTREKKER ROAD AND TURN RIGHT, JOIN VELJOEN STREET, PROCEED, TURN RIGHT TO DULLSTROOM ROAD R540, PROCEED TO BELFAST, PROCEED ON R33, PROCEED TO SHOPRITE TAXI RANK(MIDDELBURG)PROCEED TO JOIN WALTER SISULU STREET R555 AND TURN LEFT TO WITBANK TAXI RANK.

RETURN JOURNEY VIA THE SAME ROUTE IN REVERSE.

SUBJECT TO THE CONDITION THAT PASSENGERS WILL BE LOADED AND OFF-LOADED IN MIDDELBURG AND WITBANK.

7.1.1.3. Giyani (Greater Giyani Rural) (Origin), Tzaneen (Destination) - brclp0706(5208KJ5100L710048322)ROUTE TWO

FORWARD JOURNEY

FROM GIYANI TAXI RANK MOPANI DISTRICT TO TZANEEN PICK AND PAY TAXI RANK MOPANI DISTRICT VIA: DZINGIDZINGI, N`WAMANKENA, MAPHALLE, DUIWELSKLOOF, TZANEEN PICK AND PAY TAXI RANK.

ON CONDITIONS THAT PASSENGERS BE OFLOADED ON THE FORWARD JOURNEY AND LOADING ON THE RETURN JOURNEY FROM DUIWELSKLOOF TAXI RAN.

# ALTERNATIVE ROUTE

FROM GIYANI TAXI RANK MOPANI DISTRICT TO TZANEEN PICK AND PAY TAXI RANK MOPANI DISTRICT VIA: SEKHUNYANI, DZUMERI, BUSH VALLEY, TARENTAALRAND, LETSITELE, NKOWANKOWA, TZANEEN PICK AND PAY TAXI RANK.

RETURN JOURNEY VIA THE SAME ROUTE IN REVERSE.

SUBJECT TO THE CONDITIONS THAT PASSENGERS MAY BE LOADED AND OFFLOADED ON THE A POINT AND B POINT.

- 7.2.) Current List of Routes
- 7.2.1.) Minibus taxi-type service
- 7.2.1.1. Giyani (Greater Giyani Rural) (Origin), Tzaneen (Destination) brclp0706(5208KJ5100L710048322)ROUTE TWO

# FORWARD JOURNEY

FROM GIYANI TAXI RANK MOPANI DISTRICT TO TZANEEN PICK AND PAY TAXI RANK MOPANI DISTRICT VIA: DZINGIDZINGI, N`WAMANKENA, MAPHALLE, DUIWELSKLOOF, TZANEEN PICK AND PAY TAXI RANK.

ON CONDITIONS THAT PASSENGERS BE OFLOADED ON THE FORWARD JOURNEY AND LOADING ON THE RETURN JOURNEY FROM DUIWELSKLOOF TAXI RAN.

# ALTERNATIVE ROUTE

FROM GIYANI TAXI RANK MOPANI DISTRICT TO TZANEEN PICK AND PAY TAXI RANK MOPANI DISTRICT VIA: SEKHUNYANI, DZUMERI, BUSH VALLEY, TARENTAALRAND, LETSITELE, NKOWANKOWA, TZANEEN PICK AND PAY TAXI RANK.

RETURN JOURNEY VIA THE SAME ROUTE IN REVERSE.

SUBJECT TO THE CONDITIONS THAT PASSENGERS MAY BE LOADED AND OFFLOADED ON THE A POINT AND B POINT.

7.2.1.2. Giyani (Greater Giyani Rural) (Origin), polokwane pick `n pay taxi rank (Pietersburg) (Destination) brclp0708(5208KJ520AJX10048324)ROUTE FOUR

FORWARD JOURNEY

FROM GIYANI TAXI RANK MOPANI DISTRICT TO POLOKWANE PICK AND PAY TAXI RANK CAPRICORN DISTRICT VIA KREMETART, DZINGIDZINGI, MAGONYA, DINGAMAZI, N`WAMANKENA/BASANI, GANDLANANI, MAKGAKGABATSI, PHAPHADI, BELVIEW, JAMELA, MAPHALLE. JAGHTPAD,MOOKETSI, SEKGOPO, MUNNIK, DIKGALE, SOLOMONDALE, MAKOTOPONG, POLOKWANE PICK AND PAY TAXI RANK.

RETURN JOURNEY VIA THE SAME ROUTE IN REVERSE.

SUBJECT TO THE CONDITIONS THAT PASSENGERS TO POLOKWANE MAY BE LOADED BETWEEN GIYANI AND MAPHALLE ON THE FORWARD JOUNEY AND OFFLOADED FROM MAPHALLE TO GIYANI ON THE RETURN JOURNEY.

1) AOLPLOLB10988	2) MANAYISI ISAAC Mbiza 530712566308	8) P.O BOX 5034, GIYANI, MOPANI, 0826 Giyani Taxi	
7		Association	
4) LLPLOLB31833	Amendment of Route	5) 1 x 13 (Seating)	
6)		Gazette Number: GL 001 (28 Aug 2014)	

7.1.) Proposed List of Routes

7.1.1.) Minibus taxi-type service

7.1.1.1. Giyani Taxi Rank (Greater Giyani Rural) (Origin), Witbank (Witbank) (Destination) -

# BRCLP11300(520AVA8203FF10202396)ROUTE ELEVEN

FROM SHOPRITE TAXI RANK IN GIYANI TURN LEFT ON R81, PROCEED VIA KREMETART AND TURN LEFT, JOIN R529/R71 ROAD, PROCEED VIA SIKHUNYANI, BAMBENI, MAGEVA, DZUMERI, PHAGANI, NKAMBAKO, PROCEED AND TURN LEFT ON R71 ROAD (TZANEEN/GRAVELOTTE), PROCEED TURN RIGHT, JOIN R529 ROAD, PROCEED VIA LETSITELE, MAFARANA, PROCEED, TURN LEFT ON R36 ROAD(TZANEEN/LYDENBURG), PROCEED ON R36 ROAD VIA AFCOLACO SHOPPING CENTRE, THE OAKS, PROCEED AND TURN RIGHT ON R527/R36 ROAD, PROCEED ON R36, VIA STRYDOM TUNNEL, TSWENYANI, LEBOENG, MORABA MAKGABANE, MOKGELANE, STRYIDFONTEIN, OHRISTAD, VLAKFONTEIN, MASHISHING, PROCEED TO LYDENBURG, PROCEED AND TURN LEFT, JOIN VOORTREKKER ROAD AND TURN RIGHT, JOIN VELJOEN STREET, PROCEED, TURN RIGHT TO DULLSTROOM ROAD R540, PROCEED TO BELFAST, PROCEED ON R33, PROCEED, JOIN N4 AND TURN LEFT, JOIN R105, PROCEED, TURN RIGHT, JOIN MANDELA DRIVE, PROCEED TO AND ENTER INTO WITBANK TAXI RAND (NEXT TO EDGARS AND K.F.C CONER ROSCHELAND AND EDDY STREET. OFFLOADING AND LOADING.

RETURN JOURNEY VIA THE SAME ROUTE IN REVERSE.

SUBJECT TO THE CONDITION THAT NO LOADING AND OFF-LOADING ON THE FORWARD JOURNEY, BUT PASSENGERS MAY BE OFFLOADED ONLY FROM LETSITELE TO GIYANE ON THE RETURN JOURNEY.

### ALTERNATIVE

### FORWARD JOURNEY

FROM SHOPRITE TAXI RANK IN GIYANI TURN LEFT ON R81, PROCEED VIA KREMETART AND TURN LEFT, JOIN R529/R71 ROAD, PROCEED VIA SIKHUNYANI, BAMBENI, MAGEVA, DZUMERI, PHAGANI, NKAMBAKO, PROCEED AND TURN LEFT ON R71 ROAD (TZANEEN/GRAVELOTTE), PROCEED TURN RIGHT, JOIN R529 ROAD, PROCEED VIA LETSITELE, MAFARANA, PROCEED, TURN LEFT ON R36 ROAD (TZANEEN/LYDENBURG), PROCEED ON R36 ROAD VIA AFCOLACO SHOPPING CENTRE, THE OAKS, PROCEED AND TURN RIGHT ON R527/R36 ROAD, PROCEED ON R36, VIA STRYDOM TUNNEL, TSWENYANI, LEBOENG, MORABA MAKGABANE, MOKGELANE, STRYIDFONTEIN, OHRISTAD, VLAKFONTEIN, MASHISHING, PROCEED TO LYDENBURG, PROCEED AND TURN LEFT, JOIN VOORTREKKER ROAD AND TURN RIGHT, JOIN VELJOEN STREET, PROCEED, TURN RIGHT TO DULLSTROOM ROAD R540, PROCEED TO BELFAST, PROCEED ON R33, PROCEED TO SHOPRITE TAXI RANK(MIDDELBURG)PROCEED TO JOIN WALTER SISULU STREET R555 AND TURN LEFT TO WITBANK TAXI RANK.

RETURN JOURNEY VIA THE SAME ROUTE IN REVERSE.

SUBJECT TO THE CONDITION THAT PASSENGERS WILL BE LOADED AND OFF-LOADED IN MIDDELBURG AND WITBANK.

7.1.1.2. Giyani (Greater Giyani Rural) (Origin), Tzaneen (Destination) - brclp0706(5208KJ5100L710048322)ROUTE TWO

#### FORWARD JOURNEY

FROM GIYANI TAXI RANK MOPANI DISTRICT TO TZANEEN PICK AND PAY TAXI RANK MOPANI DISTRICT VIA: DZINGIDZINGI, N'WAMANKENA, MAPHALLE, DUIWELSKLOOF, TZANEEN PICK AND PAY TAXI RANK.

ON CONDITIONS THAT PASSENGERS BE OFLOADED ON THE FORWARD JOURNEY AND LOADING ON THE RETURN JOURNEY FROM DUIWELSKLOOF TAXI RAN.

#### ALTERNATIVE ROUTE

FROM GIYANI TAXI RANK MOPANI DISTRICT TO TZANEEN PICK AND PAY TAXI RANK MOPANI DISTRICT VIA: SEKHUNYANI, DZUMERI, BUSH VALLEY, TARENTAALRAND, LETSITELE, NKOWANKOWA, TZANEEN PICK AND PAY TAXI RANK.

RETURN JOURNEY VIA THE SAME ROUTE IN REVERSE.

SUBJECT TO THE CONDITIONS THAT PASSENGERS MAY BE LOADED AND OFFLOADED ON THE A POINT AND B POINT.

- 7.2.) Current List of Routes
- 7.2.1.) Minibus taxi-type service
- 7.2.1.1. Giyani (Greater Giyani Rural) (Origin), Tzaneen (Destination) brclp0706(5208KJ5100L710048322)ROUTE TWO

FORWARD JOURNEY

FROM GIYANI TAXI RANK MOPANI DISTRICT TO TZANEEN PICK AND PAY TAXI RANK MOPANI DISTRICT VIA: DZINGIDZINGI, N`WAMANKENA, MAPHALLE, DUIWELSKLOOF, TZANEEN PICK AND PAY TAXI RANK.

ON CONDITIONS THAT PASSENGERS BE OFLOADED ON THE FORWARD JOURNEY AND LOADING ON THE RETURN JOURNEY FROM DUIWELSKLOOF TAXI RAN.

# ALTERNATIVE ROUTE

FROM GIYANI TAXI RANK MOPANI DISTRICT TO TZANEEN PICK AND PAY TAXI RANK MOPANI DISTRICT VIA: SEKHUNYANI, DZUMERI, BUSH VALLEY, TARENTAALRAND, LETSITELE, NKOWANKOWA, TZANEEN PICK AND PAY TAXI RANK.

RETURN JOURNEY VIA THE SAME ROUTE IN REVERSE.

SUBJECT TO THE CONDITIONS THAT PASSENGERS MAY BE LOADED AND OFFLOADED ON THE A POINT AND B POINT.

1) AOLPLOLB10988 2) BUTANA RICHARD MABUZA 3	<ol> <li>P.O. BOX 1003, LETSITELE, MOPANI, 0885 Giyani</li></ol>
9 6105025445082	Taxi Association
,	5) 1 x 22 (Seating) Gazette Number:  GL001 (28 Aug 2014)

7.1.) Proposed List of Routes

7.1.1.) Minibus taxi-type service

7.1.1.1. Giyani Taxi Rank (Greater Giyani Rural) (Origin), Witbank (Witbank) (Destination) -BRCLP11300(520AVA8203FF10202396)ROUTE ELEVEN

FROM SHOPRITE TAXI RANK IN GIYANI TURN LEFT ON R81, PROCEED VIA KREMETART AND TURN LEFT, JOIN R529/R71 ROAD, PROCEED VIA SIKHUNYANI, BAMBENI, MAGEVA, DZUMERI, PHAGANI, NKAMBAKO, PROCEED AND TURN LEFT ON R71 ROAD (TZANEEN/GRAVELOTTE), PROCEED TURN RIGHT, JOIN R529 ROAD, PROCEED VIA LETSITELE, MAFARANA, PROCEED, TURN LEFT ON R36 ROAD(TZANEEN/LYDENBURG), PROCEED ON R36 ROAD VIA AFCOLACO SHOPPING CENTRE, THE OAKS, PROCEED AND TURN RIGHT ON R527/R36 ROAD, PROCEED ON R36, VIA STRYDOM TUNNEL, TSWENYANI, LEBOENG, MORABA MAKGABANE, MOKGELANE, STRYIDFONTEIN, OHRISTAD, VLAKFONTEIN, MASHISHING, PROCEED TO LYDENBURG, PROCEED AND TURN LEFT, JOIN VOORTREKKER ROAD AND TURN RIGHT, JOIN VELJOEN STREET, PROCEED, TURN RIGHT TO DULLSTROOM ROAD R540, PROCEED TO BELFAST, PROCEED ON R33, PROCEED, JOIN N4 AND TURN LEFT, JOIN R105, PROCEED, TURN RIGHT, JOIN MANDELA DRIVE, PROCEED TO AND ENTER INTO WITBANK TAXI RAND (NEXT TO EDGARS AND K.F.C CONER ROSCHELAND AND EDDY STREET. OFFLOADING AND LOADING.

RETURN JOURNEY VIA THE SAME ROUTE IN REVERSE.

SUBJECT TO THE CONDITION THAT NO LOADING AND OFF-LOADING ON THE FORWARD JOURNEY, BUT PASSENGERS MAY BE OFFLOADED ONLY FROM LETSITELE TO GIYANE ON THE RETURN JOURNEY.

ALTERNATIVE

# FORWARD JOURNEY

FROM SHOPRITE TAXI RANK IN GIYANI TURN LEFT ON R81, PROCEED VIA KREMETART AND TURN LEFT, JOIN R529/R71 ROAD, PROCEED VIA SIKHUNYANI, BAMBENI, MAGEVA, DZUMERI, PHAGANI, NKAMBAKO, PROCEED AND TURN LEFT ON R71 ROAD (TZANEEN/GRAVELOTTE), PROCEED TURN RIGHT, JOIN R529 ROAD, PROCEED VIA LETSITELE, MAFARANA, PROCEED, TURN LEFT ON R36 ROAD (TZANEEN/LYDENBURG), PROCEED ON R36 ROAD VIA AFCOLACO SHOPPING CENTRE, THE OAKS, PROCEED AND TURN RIGHT ON R527/R36 ROAD, PROCEED ON R36, VIA STRYDOM TUNNEL, TSWENYANI, LEBOENG, MORABA MAKGABANE, MOKGELANE, STRYIDFONTEIN, OHRISTAD, VLAKFONTEIN, MASHISHING, PROCEED TO LYDENBURG, PROCEED AND TURN LEFT, JOIN VOORTREKKER ROAD AND TURN RIGHT, JOIN VELJOEN STREET, PROCEED, TURN RIGHT TO DULLSTROOM ROAD R540, PROCEED TO BELFAST, PROCEED ON R33, PROCEED TO SHOPRITE TAXI RANK(MIDDELBURG)PROCEED TO JOIN WALTER SISULU STREET R555 AND TURN LEFT TO WITBANK TAXI RANK.

RETURN JOURNEY VIA THE SAME ROUTE IN REVERSE.

SUBJECT TO THE CONDITION THAT PASSENGERS WILL BE LOADED AND OFF-LOADED IN MIDDELBURG AND WITBANK.

7.1.1.2. Giyani (Greater Giyani Rural) (Origin), Acornhoek (Bushbuckridge Rural) (Destination) -

BRCLP710(5208KJ5209C110049241)ROUTE FIVE

FORWARD JOURNEY

FROM GIYANI SPAR TAXI RANK MOPANI DISTRICT TO ACORNHOEK TAXI RANK BOHLABELA DISTRICT VIA: EILAND ROAD, LETSITELE ROAD, GRAVELLOTE, PHALABORWA, MICA, HOEDSPRUIT, KLASERIE, ACORNHOEK PLAZA TAXI.

RETURN JOURNEY VIA THE SAME ROUTE IN REVERSE.

SUBJECT TO THE CONDITIONS THAT PASSENGERS MAY BE LOADED AND OFFLOADED ALONG THE ENTIRE ROUTE

- 7.2.) Current List of Routes
- 7.2.1.) Minibus taxi-type service
- 7.2.1.1. Giyani Taxi Rank (Greater Giyani Rural) (Origin), Witbank (Destination) -BRCLP011734(520AVA8100MX10194356)ROUTE ELEVEN

FROM SHOPRITE TAXI RANK IN GIYANI TURN LEFT ON R81, PROCEED VIA KREMETART AND TURN LEFT, JOIN R529/R71 ROAD, PROCEED VIA SIKHUNYANI, BAMBENI, MAGEVA, DZUMERI, PHAGANI, NKAMBAKO, PROCEED AND TURN LEFT ON R71 ROAD (TZANEEN/GRAVELOTTE), PROCEED TURN RIGHT, JOIN R529 ROAD, PROCEED VIA LETSITELE, MAFARANA, PROCEED, TURN LEFT ON R36 ROAD (TZANEEN/LYDENBURG), PROCEED ON R36 ROAD VIA AFCOLACO SHOPPING CENTRE, THE OAKS, PROCEED AND TURN RIGHT ON R527/R36 ROAD, PROCEED ON R36, VIA STRYDOM TUNNEL, TSWENYANI, LEBOENG, MORABA MAKGABANE, MOKGELANE, STRYIDFONTEIN, OHRISTAD, VLAKFONTEIN, MASHISHING, PROCEED TO LYDENBURG, PROCEED AND TURN LEFT, JOIN VOORTREKKER ROAD AND TURN RIGHT, JOIN VELJOEN STREET, PROCEED, TURN RIGHT TO DULLSTROOM ROAD R540, PROCEED TO BELFAST, PROCEED ON R33, PROCEED, JOIN N4 AND TURN LEFT, JOIN R105, PROCEED, TURN RIGHT, JOIN MANDELA DRIVE, PROCEED TO AND ENTER INTO WITBANK TAXI RAND (NEXT TO EDGARS AND K.F.C CONER ROSCHELAND AND EDDY STREET. OFFLOADING AND LOADING.

RETURN JOURNEY VIA THE SAME ROUTE IN REVERSE.

SUBJECT TO THE CONDITION THAT NO LOADING AND OFF-LOADING ON THE FORWARD JOURNEY, BUT PASSENGERS MAY BE OFFLOADED ONLY FROM LETSITELE TO GIYANE ON THE RETURN JOURNEY.

7.2.1.2. Giyani (Greater Giyani Rural) (Origin), Acornhoek (Bushbuckridge Rural) (Destination) -BRCLP710(5208KJ5209C110049241)ROUTE FIVE

FORWARD JOURNEY

FROM GIYANI SPAR TAXI RANK MOPANI DISTRICT TO ACORNHOEK TAXI RANK BOHLABELA DISTRICT VIA: EILAND ROAD, LETSITELE ROAD, GRAVELLOTE, PHALABORWA, MICA, HOEDSPRUIT, KLASERIE, ACORNHOEK PLAZA TAXI.

RETURN JOURNEY VIA THE SAME ROUTE IN REVERSE.

SUBJECT TO THE CONDITIONS THAT PASSENGERS MAY BE LOADED AND OFFLOADED ALONG THE ENTIRE ROUTE

1) AOLPLOLB10989	2) MANAYISI ISAAC Mbiza			GIYANI, I	MOPANI,	0826 Giya	ni Taxi
0			Association				
4) LLPLOLB7725	Amendment of Route	5)	1 x 21 (Seating)	1			
6)		Ga	zette Number:	GL001 (	28 Aug 20	)14)	

7.1.) Proposed List of Routes

7.1.1.) Minibus taxi-type service

7.1.1.1. Giyani Taxi Rank (Greater Giyani Rural) (Origin), Witbank (Witbank) (Destination) -BRCLP11300(520AVA8203FF10202396)ROUTE ELEVEN

> FROM SHOPRITE TAXI RANK IN GIYANI TURN LEFT ON R81, PROCEED VIA KREMETART AND TURN LEFT, JOIN R529/R71 ROAD, PROCEED VIA SIKHUNYANI, BAMBENI, MAGEVA, DZUMERI, PHAGANI, NKAMBAKO, PROCEED AND TURN LEFT ON R71 ROAD (TZANEEN/GRAVELOTTE), PROCEED TURN RIGHT, JOIN R529 ROAD, PROCEED VIA LETSITELE, MAFARANA, PROCEED, TURN LEFT ON R36 ROAD (TZANEEN/LYDENBURG), PROCEED ON R36 ROAD VIA AFCOLACO SHOPPING CENTRE, THE OAKS, PROCEED AND TURN RIGHT ON R527/R36 ROAD, PROCEED ON R36, VIA STRYDOM TUNNEL, TSWENYANI, LEBOENG, MORABA MAKGABANE, MOKGELANE,

STRYIDFONTEIN, OHRISTAD, VLAKFONTEIN, MASHISHING, PROCEED TO LYDENBURG, PROCEED AND TURN LEFT, JOIN VOORTREKKER ROAD AND TURN RIGHT, JOIN VELJOEN STREET, PROCEED, TURN RIGHT TO DULLSTROOM ROAD R540, PROCEED TO BELFAST, PROCEED ON R33, PROCEED, JOIN N4 AND TURN LEFT, JOIN R105, PROCEED, TURN RIGHT, JOIN MANDELA DRIVE, PROCEED TO AND ENTER INTO WITBANK TAXI RAND (NEXT TO EDGARS AND K.F.C CONER ROSCHELAND AND EDDY STREET. OFFLOADING AND LOADING.

RETURN JOURNEY VIA THE SAME ROUTE IN REVERSE.

SUBJECT TO THE CONDITION THAT NO LOADING AND OFF-LOADING ON THE FORWARD JOURNEY, BUT PASSENGERS MAY BE OFFLOADED ONLY FROM LETSITELE TO GIYANE ON THE RETURN JOURNEY.

#### ALTERNATIVE

## FORWARD JOURNEY

FROM SHOPRITE TAXI RANK IN GIYANI TURN LEFT ON R81, PROCEED VIA KREMETART AND TURN LEFT, JOIN R529/R71 ROAD, PROCEED VIA SIKHUNYANI, BAMBENI, MAGEVA, DZUMERI, PHAGANI, NKAMBAKO, PROCEED AND TURN LEFT ON R71 ROAD (TZANEEN/GRAVELOTTE), PROCEED TURN RIGHT, JOIN R529 ROAD, PROCEED VIA LETSITELE, MAFARANA, PROCEED, TURN LEFT ON R36 ROAD (TZANEEN/LYDENBURG), PROCEED ON R36 ROAD VIA AFCOLACO SHOPPING CENTRE, THE OAKS, PROCEED AND TURN RIGHT ON R527/R36 ROAD, PROCEED ON R36, VIA STRYDOM TUNNEL, TSWENYANI, LEBOENG, MORABA MAKGABANE, MOKGELANE, STRYIDFONTEIN, OHRISTAD, VLAKFONTEIN, MASHISHING, PROCEED TO LYDENBURG, PROCEED AND TURN LEFT, JOIN VOORTREKKER ROAD AND TURN RIGHT, JOIN VELJOEN STREET, PROCEED, TURN RIGHT TO DULLSTROOM ROAD R540, PROCEED TO BELFAST, PROCEED ON R33, PROCEED TO SHOPRITE TAXI RANK(MIDDELBURG)PROCEED TO JOIN WALTER SISULU STREET R555 AND TURN LEFT TO WITBANK TAXI RANK.

RETURN JOURNEY VIA THE SAME ROUTE IN REVERSE.

SUBJECT TO THE CONDITION THAT PASSENGERS WILL BE LOADED AND OFF-LOADED IN MIDDELBURG AND WITBANK.

7.1.1.2. Giyani (Greater Giyani Rural) (Origin), Tzaneen (Destination) - brclp0706(5208KJ5100L710048322)ROUTE TWO

# FORWARD JOURNEY

FROM GIYANI TAXI RANK MOPANI DISTRICT TO TZANEEN PICK AND PAY TAXI RANK MOPANI DISTRICT VIA: DZINGIDZINGI, N`WAMANKENA, MAPHALLE, DUIWELSKLOOF, TZANEEN PICK AND PAY TAXI RANK.

ON CONDITIONS THAT PASSENGERS BE OFLOADED ON THE FORWARD JOURNEY AND LOADING ON THE RETURN JOURNEY FROM DUIWELSKLOOF TAXI RAN.

#### ALTERNATIVE ROUTE

FROM GIYANI TAXI RANK MOPANI DISTRICT TO TZANEEN PICK AND PAY TAXI RANK MOPANI DISTRICT VIA: SEKHUNYANI, DZUMERI, BUSH VALLEY, TARENTAALRAND, LETSITELE, NKOWANKOWA, TZANEEN PICK AND PAY TAXI RANK.

RETURN JOURNEY VIA THE SAME ROUTE IN REVERSE.

SUBJECT TO THE CONDITIONS THAT PASSENGERS MAY BE LOADED AND OFFLOADED ON THE A POINT AND B POINT.

# 7.2.) Current List of Routes

- 7.2.1.) Minibus taxi-type service
- 7.2.1.1. Giyani (Greater Giyani Rural) (Origin), Tzaneen (Destination) brclp0706(5208KJ5100L710048322)ROUTE TWO

# FORWARD JOURNEY

FROM GIYANI TAXI RANK MOPANI DISTRICT TO TZANEEN PICK AND PAY TAXI RANK MOPANI DISTRICT VIA: DZINGIDZINGI, N`WAMANKENA, MAPHALLE, DUIWELSKLOOF, TZANEEN PICK AND PAY TAXI RANK.

ON CONDITIONS THAT PASSENGERS BE OFLOADED ON THE FORWARD JOURNEY AND LOADING ON THE RETURN JOURNEY FROM DUIWELSKLOOF TAXI RAN.

# ALTERNATIVE ROUTE

FROM GIYANI TAXI RANK MOPANI DISTRICT TO TZANEEN PICK AND PAY TAXI RANK MOPANI DISTRICT VIA: SEKHUNYANI, DZUMERI, BUSH VALLEY, TARENTAALRAND, LETSITELE, NKOWANKOWA, TZANEEN PICK AND PAY TAXI RANK.

RETURN JOURNEY VIA THE SAME ROUTE IN REVERSE.

SUBJECT TO THE CONDITIONS THAT PASSENGERS MAY BE LOADED AND OFFLOADED ON THE A POINT AND B POINT.

7.2.1.2. Giyani Taxi Rank (Greater Giyani Rural) (Origin), Witbank (Destination) -BRCLP011734(520AVA8100MX10194356)ROUTE ELEVEN

FROM SHOPRITE TAXI RANK IN GIYANI TURN LEFT ON R81, PROCEED VIA KREMETART AND TURN LEFT, JOIN R529/R71 ROAD, PROCEED VIA SIKHUNYANI, BAMBENI, MAGEVA, DZUMERI, PHAGANI, NKAMBAKO, PROCEED AND TURN LEFT ON R71 ROAD (TZANEEN/GRAVELOTTE), PROCEED TURN RIGHT, JOIN R529 ROAD, PROCEED VIA LETSITELE, MAFARANA, PROCEED, TURN LEFT ON R36 ROAD(TZANEEN/LYDENBURG), PROCEED ON R36 ROAD VIA AFCOLACO SHOPPING CENTRE, THE OAKS, PROCEED AND TURN RIGHT ON R527/R36 ROAD, PROCEED ON R36, VIA STRYDOM TUNNEL, TSWENYANI, LEBOENG, MORABA MAKGABANE, MOKGELANE, STRYIDFONTEIN, OHRISTAD, VLAKFONTEIN, MASHISHING, PROCEED TO LYDENBURG, PROCEED AND TURN LEFT, JOIN VOORTREKKER ROAD AND TURN RIGHT, JOIN VELJOEN STREET, PROCEED, TURN RIGHT TO DULLSTROOM ROAD R540, PROCEED TO BELFAST, PROCEED ON R33, PROCEED, JOIN N4 AND TURN LEFT, JOIN R105, PROCEED, TURN RIGHT, JOIN MANDELA DRIVE, PROCEED TO AND ENTER INTO WITBANK TAXI RAND (NEXT TO EDGARS AND K.F.C CONER ROSCHELAND AND EDDY STREET. OFFLOADING AND LOADING.

RETURN JOURNEY VIA THE SAME ROUTE IN REVERSE.

SUBJECT TO THE CONDITION THAT NO LOADING AND OFF-LOADING ON THE FORWARD JOURNEY, BUT PASSENGERS MAY BE OFFLOADED ONLY FROM LETSITELE TO GIYANE ON THE RETURN JOURNEY.

1) AOLPLOLB10989	2) NTSANWISI THOMAS MALULEKE	<ol> <li>P.O BOX 2108, GIYANI, MOPANI, 0826 Giyani Taxi</li></ol>
1	6905115498085	Association
4) LLPLOLB7759 6)	Amendment of Route	5) 1 x 15 (Seating) Gazette Number: GL001 (28 Aug 2014)

- 7.1.) Proposed List of Routes
- 7.1.1.) Minibus taxi-type service
- 7.1.1.1. Giyani Taxi Rank (Greater Giyani Rural) (Origin), Witbank (Witbank) (Destination) -BRCLP11300(520AVA8203FF10202396)ROUTE ELEVEN

FROM SHOPRITE TAXI RANK IN GIYANI TURN LEFT ON R81, PROCEED VIA KREMETART AND TURN LEFT, JOIN R529/R71 ROAD, PROCEED VIA SIKHUNYANI, BAMBENI, MAGEVA, DZUMERI, PHAGANI, NKAMBAKO, PROCEED AND TURN LEFT ON R71 ROAD (TZANEEN/GRAVELOTTE), PROCEED TURN RIGHT, JOIN R529 ROAD, PROCEED VIA LETSITELE, MAFARANA, PROCEED, TURN LEFT ON R36 ROAD(TZANEEN/LYDENBURG), PROCEED ON R36 ROAD VIA AFCOLACO SHOPPING CENTRE, THE OAKS, PROCEED AND TURN RIGHT ON R527/R36 ROAD, PROCEED ON R36, VIA STRYDOM TUNNEL, TSWENYANI, LEBOENG, MORABA MAKGABANE, MOKGELANE, STRYIDFONTEIN, OHRISTAD, VLAKFONTEIN, MASHISHING, PROCEED TO LYDENBURG, PROCEED AND TURN LEFT, JOIN VOORTREKKER ROAD AND TURN RIGHT, JOIN VELJOEN STREET, PROCEED, TURN RIGHT TO DULLSTROOM ROAD R540, PROCEED TO BELFAST, PROCEED ON R33, PROCEED, JOIN N4 AND TURN LEFT, JOIN R105, PROCEED, TURN RIGHT, JOIN MANDELA DRIVE, PROCEED TO AND ENTER INTO WITBANK TAXI RAND (NEXT TO EDGARS AND K.F.C CONER ROSCHELAND AND EDDY STREET. OFFLOADING AND LOADING.

RETURN JOURNEY VIA THE SAME ROUTE IN REVERSE.

SUBJECT TO THE CONDITION THAT NO LOADING AND OFF-LOADING ON THE FORWARD JOURNEY, BUT PASSENGERS MAY BE OFFLOADED ONLY FROM LETSITELE TO GIYANE ON THE RETURN JOURNEY.

## ALTERNATIVE

#### FORWARD JOURNEY

FROM SHOPRITE TAXI RANK IN GIYANI TURN LEFT ON R81, PROCEED VIA KREMETART AND TURN LEFT, JOIN R529/R71 ROAD, PROCEED VIA SIKHUNYANI, BAMBENI, MAGEVA, DZUMERI, PHAGANI, NKAMBAKO, PROCEED AND TURN LEFT ON R71 ROAD (TZANEEN/GRAVELOTTE),PROCEED TURN RIGHT,JOIN R529 ROAD, PROCEED VIA LETSITELE, MAFARANA, PROCEED, TURN LEFT ON R36 ROAD (TZANEEN/LYDENBURG), PROCEED ON R36 ROAD VIA AFCOLACO SHOPPING CENTRE, THE OAKS, PROCEED AND TURN RIGHT ON R527/R36 ROAD, PROCEED ON R36, VIA STRYDOM TUNNEL, TSWENYANI, LEBOENG,MORABA MAKGABANE, MOKGELANE, STRYIDFONTEIN, OHRISTAD, VLAKFONTEIN, MASHISHING, PROCEED TO LYDENBURG, PROCEED AND TURN LEFT, JOIN VOORTREKKER ROAD AND TURN RIGHT, JOIN VELJOEN STREET, PROCEED, TURN RIGHT TO DULLSTROOM ROAD R540, PROCEED TO BELFAST, PROCEED ON R33, PROCEED TO SHOPRITE TAXI RANK(MIDDELBURG)PROCEED TO JOIN WALTER SISULU STREET R555 AND TURN LEFT TO WITBANK TAXI RANK.

RETURN JOURNEY VIA THE SAME ROUTE IN REVERSE.

SUBJECT TO THE CONDITION THAT PASSENGERS WILL BE LOADED AND OFF-LOADED IN MIDDELBURG AND WITBANK.

7.1.1.2. Giyani (Greater Giyani Rural) (Origin), Acornhoek (Bushbuckridge Rural) (Destination) brclp0712(5208KJ52099L10048329)ROUTE FIVE

FORWARD JOURNEY

FROM GIYANI SPAR TAXI RANK MOPANI DISTRICT TO ACORNHOEK TAXI RANK BOHLABELA DISTRICT VIA: EILAND ROAD, LETSITELE ROAD, GRAVELLOTE, PHALABORWA, MICA, HOEDSPRUIT, KLASERIE, ACORNHOEK PLAZA TAXI.

RETURN JOURNEY VIA THE SAME ROUTE IN REVERSE.

SUBJECT TO THE CONDITIONS THAT PASSENGERS MAY BE LOADED AND OFFLOADED ALONG THE ENTIRE ROUTE

- 7.2.) Current List of Routes
- 7.2.1.) Minibus taxi-type service
- 7.2.1.1. Giyani Taxi Rank (Greater Giyani Rural) (Origin), Witbank (Destination) -BRCLP011734(520AVA8100MX10194356)ROUTE ELEVEN

FROM SHOPRITE TAXI RANK IN GIYANI TURN LEFT ON R81, PROCEED VIA KREMETART AND TURN LEFT, JOIN R529/R71 ROAD, PROCEED VIA SIKHUNYANI, BAMBENI, MAGEVA, DZUMERI, PHAGANI, NKAMBAKO, PROCEED AND TURN LEFT ON R71 ROAD (TZANEEN/GRAVELOTTE), PROCEED TURN RIGHT, JOIN R529 ROAD, PROCEED VIA LETSITELE, MAFARANA, PROCEED, TURN LEFT ON R36 ROAD (TZANEEN/LYDENBURG), PROCEED ON R36 ROAD VIA AFCOLACO SHOPPING CENTRE, THE OAKS, PROCEED AND TURN RIGHT ON R527/R36 ROAD, PROCEED ON R36, VIA STRYDOM TUNNEL, TSWENYANI, LEBOENG, MORABA MAKGABANE, MOKGELANE, STRYIDFONTEIN, OHRISTAD, VLAKFONTEIN, MASHISHING, PROCEED TO LYDENBURG, PROCEED AND TURN LEFT, JOIN VOORTREKKER ROAD AND TURN RIGHT, JOIN VELJOEN STREET, PROCEED, TURN RIGHT TO DULLSTROOM ROAD R540, PROCEED TO BELFAST, PROCEED ON R33, PROCEED, JOIN N4 AND TURN LEFT, JOIN R105, PROCEED, TURN RIGHT, JOIN MANDELA DRIVE, PROCEED TO AND ENTER INTO WITBANK TAXI RAND (NEXT TO EDGARS AND K.F.C CONER ROSCHELAND AND EDDY STREET. OFFLOADING AND LOADING.

RETURN JOURNEY VIA THE SAME ROUTE IN REVERSE.

SUBJECT TO THE CONDITION THAT NO LOADING AND OFF-LOADING ON THE FORWARD JOURNEY, BUT PASSENGERS MAY BE OFFLOADED ONLY FROM LETSITELE TO GIYANE ON THE RETURN JOURNEY.

7.2.1.2. Giyani (Greater Giyani Rural) (Origin), Acornhoek (Bushbuckridge Rural) (Destination) brclp0712(5208KJ52099L10048329)ROUTE FIVE

FORWARD JOURNEY

FROM GIYANI SPAR TAXI RANK MOPANI DISTRICT TO ACORNHOEK TAXI RANK BOHLABELA DISTRICT VIA: EILAND ROAD, LETSITELE ROAD, GRAVELLOTE, PHALABORWA, MICA, HOEDSPRUIT, KLASERIE, ACORNHOEK PLAZA TAXI.

RETURN JOURNEY VIA THE SAME ROUTE IN REVERSE.

SUBJECT TO THE CONDITIONS THAT PASSENGERS MAY BE LOADED AND OFFLOADED ALONG THE ENTIRE ROUTE

1) AOLPLOLB10989         2) MUGUNGUNDZA MAGDELINE         3)           2         MABUNDA 5808170265087	P O BOX 861, LETABA, MOPANI, 0870 Nkowakowa Taxi Association
, , , , , , , , , , , , , , , , , , , ,	2 x 14 (Seating) azette Number: GL001 (28 Aug 2014)

- 7.1.) Proposed List of Routes
- 7.1.1.) Minibus taxi-type service
- 7.1.1.1. Nkowankowa (Greater Tzaneen Rural) (Origin), Giyani (Greater Giyani Rural) (Destination) -Brclp0740(5208PU5208KJ10048446)ROUTE ELEVEN

#### FORWARD JOURNEY

FROM NKOWANKOWA TAXI RANK MOPANI DISTRICT TO GIYANI TAXI RANK MOPANI DISTRICT VIA: HEALTH CENTRE, POWER STATION, MARIVENI, BERLIN, LETSITELE, RISABA, LAPA SIDE GARAGE, ORDEESIDEFARM CORNER EILAND, CONSTANTIA, MPHAGANE, DZUMERI, MAGEVA, SEKHUNYANE, GAZA BEEF, KREMETART, AND PROCEED TO GIYANI BENSTORE SHOPPING COMPLEX TAXI RANK.

#### RETURN JOURNEY VIA THE SAME ROUTE IN REVERSE.

SUBJECT TO THE CONDITIONS THAT PASSENGERS MAY BE LOADED AND OFFLOADED ALONG THE ENTIRE ROUTE.

7.1.1.2. Ofcolaco (Tzaneen) (Origin), Tzaneen (Destination) - BRCLP000123(520ALI5100L700179467)ROUTE 1

#### FORWARD JOURNEY

FROM OFCOLACO TAXI RANK MOPANI DISTRICT TO TZANEEN PICK & PAY AND SANLAM TAXI RANKS MOPANI DISTRICT: VIA, HOVENI, RHULANI, SOLANI,, NYANYUKANI, PHARARE, BURGERSDORP,MPHAGWENI, MOLOBOSANE, MAAKE JUNCTION, KHOPO JUNCTION, LENYENYE JUCTION, SHIKWAMBANE, KHULWANE, DAN, MOKGOLOBOTO, MOROKOLOTSI, LEDZEE, MAWASHA, AND PROCEED TO MACDONALD, METRO, TZANEEN TRAFFIC DEPARTMENT, SAPIKOE AND TO PICK & PAY AND SANLAAM TAXI RANK.

#### ALTERNATIVE ROUTE

FROM AFCOLACO, HOVENI, RHULANI, SOLANI, NYANYUKANI, PHARARE, BURGERSDORP, GAVAZA, SEDAN, MAFARANA, MULATI, LETSÍTELE, BERLYN, MARIVENI, NKOWAKOWA TAXI RANK, TEBA, TIVUMBENI, MADALA, STATION, LETABA HOSPITAL, BINDZULANI,LETABA CROSS, TURN RIGHT INTOMOKHOLOBOTO, MOROKOLOTSI, LEDZEE, MAWASHA, AND PROCEED TO MACDONALD, METRO, TZANEEN TRAFFIC DEPARTMENT, SAPIKOE AND TO PICK & PAY AND SANLAAM TAXI RANK.

RETURN JOURNEY VIA THE SAME ROUTE IN REVERSE

SUBJECT TO THE CONDITION THAT PASSENGERS MAY BE LOADED AND OFF-LOADED ALONG THE ENTIRE ROUTE.

7.1.1.3. Ofcolaco (Tzaneen) (Origin), Tzaneen (Destination) - BRCLP000123(520ALI5100L700179467)ROUTE 1

#### FORWARD JOURNEY

FROM OFCOLACO TAXI RANK MOPANI DISTRICT TO TZANEEN PICK & PAY AND SANLAM TAXI RANKS MOPANI DISTRICT: VIA, HOVENI, RHULANI, SOLANI,, NYANYUKANI, PHARARE, BURGERSDORP, MPHAGWENI, MOLOBOSANE, MAAKE JUNCTION, KHOPO JUNCTION, LENYENYE JUCTION, SHIKWAMBANE, KHULWANE, DAN, MOKGOLOBOTO, MOROKOLOTSI, LEDZEE, MAWASHA, AND PROCEED TO MACDONALD, METRO, TZANEEN TRAFFIC DEPARTMENT, SAPIKOE AND TO PICK & PAY AND SANLAAM TAXI RANK.

# ALTERNATIVE ROUTE

FROM AFCOLACO, HOVENI, RHULANI, SOLANI, NYANYUKANI, PHARARE, BURGERSDORP, GAVAZA, SEDAN, MAFARANA, MULATI, LETSITELE, BERLYN, MARIVENI, NKOWAKOWA TAXI RANK, TEBA, TIVUMBENI, MADALA, STATION, LETABA HOSPITAL, BINDZULANI, LETABA CROSS, TURN RIGHT INTOMOKHOLOBOTO, MOROKOLOTSI, LEDZEE, MAWASHA, AND PROCEED TO MACDONALD, METRO, TZANEEN TRAFFIC DEPARTMENT, SAPIKOE AND TO PICK & PAY AND SANLAAM TAXI RANK.

#### RETURN JOURNEY VIA THE SAME ROUTE IN REVERSE

SUBJECT TO THE CONDITION THAT PASSENGERS MAY BE LOADED AND OFF-LOADED ALONG THE ENTIRE ROUTE.

7.1.1.4. Nkowankowa (Greater Tzaneen Rural) (Origin), Giyani Taxi Rank (Greater Giyani Rural) (Destination) -BRCLP000634(5208PU520AVA10179483)ROUTE 2

FORWARD JOURNEY

FROM NKOWAKOWA TAXI RANK MOPANI DISTRICT TO GIYANI TAXI RANK MOPANI DISTRICT VIA: MARIVANI, BERLYN, LETSITELE, PROCEED TO THE "T" JUNCTION AND TURN LEFT PROCEED STRAIGHT AND TUN RIGHT AT THE SIDE JUCTION AND PROCEED TO RISABA, MPHAGANI, DZUMERI, MAGEVA, SEKHUNYANI, GAZA BEEF AND TURN RIGHT AT THE "T" JUNCTION AND PROCEED TO KREMETART AND TO GIYANI TAXI RANK.

# ALTERNATIVE ROUTE

FROM NKOWAKOWA TAXI RANK, MARIVENI, BERLYN, TURN LEFT AT THE "T" JUNCTION, TO LETSITELE TAXI RANK, PROCEED TO THE "T" JUNCTION AND TURN RIGHT ON TZANEEN PHALABORWA ROAD, TURN LEFT AT THE SIDE JUNCTION, LACORTE, EILAND TURN LEFT AT THE CROSS JUNCTION TURN RIGHT AT THE "T" JUNCTION PROCEED TO MPHAGANI, DZUMERI, MAGEVA, SEKHUNYANI, GAZA BEEF, TURN RIGHT AT "T" JUNCTION PROCEED TO KREMETART AND TO GIYANI TAXI RANK.

RETURN JOURNEY VIA THE SAME ROUTE IN REVERSE.

SUBJECT TO THE CONDITION THAT PASSENGERS MAY BE LOADED AND OFF-LOADED ALONG THE ENTIRE ROUTE.

7.1.1.5. Nkowankowa (Greater Tzaneen Rural) (Origin), Giyani Taxi Rank (Greater Giyani Rural) (Destination) -BRCLP000634(5208PU520AVA10179483)ROUTE 2

#### FORWARD JOURNEY

FROM NKOWAKOWA TAXI RANK MOPANI DISTRICT TO GIYANI TAXI RANK MOPANI DISTRICT VIA: MARIVANI, BERLYN, LETSITELE, PROCEED TO THE "T" JUNCTION AND TURN LEFT PROCEED STRAIGHT AND TUN RIGHT AT THE SIDE JUCTION AND PROCEED TO RISABA, MPHAGANI, DZUMERI, MAGEVA, SEKHUNYANI, GAZA BEEF AND TURN RIGHT AT THE "T" JUNCTION AND PROCEED TO KREMETART AND TO GIYANI TAXI RANK.

#### ALTERNATIVE ROUTE

FROM NKOWAKOWA TAXI RANK, MARIVENI, BERLYN, TURN LEFT AT THE "T" JUNCTION, TO LETSITELE TAXI RANK, PROCEED TO THE "T" JUNCTION AND TURN RIGHT ON TZANEEN PHALABORWA ROAD, TURN LEFT AT THE SIDE JUNCTION, LACORTE, EILAND TURN LEFT AT THE CROSS JUNCTION TURN RIGHT AT THE "T" JUNCTION PROCEED TO MPHAGANI, DZUMERI, MAGEVA, SEKHUNYANI, GAZA BEEF, TURN RIGHT AT "T" JUNCTION PROCEED TO KREMETART AND TO GIYANI TAXI RANK.

RETURN JOURNEY VIA THE SAME ROUTE IN REVERSE.

SUBJECT TO THE CONDITION THAT PASSENGERS MAY BE LOADED AND OFF-LOADED ALONG THE ENTIRE ROUTE.

- 7.2.) Current List of Routes
- 7.2.1.) Minibus taxi-type service
- 7.2.1.1. Nkowankowa (Greater Tzaneen Rural) (Origin), Giyani (Greater Giyani Rural) (Destination) -Brclp0740(5208PU5208KJ10048446)ROUTE ELEVEN

#### FORWARD JOURNEY

FROM NKOWANKOWA TAXI RANK MOPANI DISTRICT TO GIYANI TAXI RANK MOPANI DISTRICT VIA: HEALTH CENTRE, POWER STATION, MARIVENI, BERLIN, LETSITELE, RISABA, LAPA SIDE GARAGE, ORDEESIDEFARM CORNER EILAND, CONSTANTIA, MPHAGANE, DZUMERI, MAGEVA, SEKHUNYANE, GAZA BEEF, KREMETART, AND PROCEED TO GIYANI BENSTORE SHOPPING COMPLEX TAXI RANK.

RETURN JOURNEY VIA THE SAME ROUTE IN REVERSE.

SUBJECT TO THE CONDITIONS THAT PASSENGERS MAY BE LOADED AND OFFLOADED ALONG THE ENTIRE ROUTE.

7.2.1.2. Nkowankowa (Greater Tzaneen Rural) (Origin), Ofcolaco (Tzaneen) (Destination) -Brclp0731(5208PU520ALI00048437)ROUTE TWO

# FORWARD JOURNEY

FROM NKOWANKOWA TAXI RANK MOPANI DISTRICT TO OFCOLACO TAXI RANK MOPANI DISTRICT VIA: TEBA, TIVUMBENI, MADALA STATION, SHIKHWAMBANA, LENYENYE JUNCTION, KHOPO JUNCTION, MAAKE

150

JUNCTION, RITA, MOLABOSANE, MHANGWENI, BURGERSDORP, PHARARE, NYANYUKANI, SOLANI, RHULANI, HOVENI, AND PROCEED TO OFCOLACO TAXI RANK.

RETURN JOURNEY VIA THE SAME ROUTE IN REVERSE.

SUBJECT TO THE CONDITIONS THAT PASSENGERS MAY BE LOADED AND OFFLOADED ALONG THE ENTIRE ROUTE.

1) AOLPLOLB10989 2) KEN PETER LAW 7804155275082 5	3) BOX 2519, LEBOWAKGO, CAPRICORN, 0737
<ul><li>4) not available New OL</li><li>6)</li></ul>	5) 1 x 22 (Seating) Gazette Number: GL001 (28 Aug 2014)
7.1.) Proposed List of Routes	

7.1.1.) Organised group

7.1.1.1. polokwane (Origin), polokwane (Destination) - BRC00000018(5100P75100P700182204)CONVEYANCE OF ORGANISED PARTIES FROM PLACES WITHIN POLOKWANE MUNICIPALITY TO POINTS WITHIN THE REPUBLIC OF SOUTH AFRICA AND RETURN TO PLACES WHERE THE PARTY WAS PICKED UP WITHIN THE MUNICIPALITY. SUBJECT TO THE CONDITION THAT THE SAME GROUP UNDERTAKES THE TRIP AS A UNIT WITH THE SOLE MUTUAL PURPOSE OF ATTENDING ONE OR MORE OF THE FOLLOWING: A. A WEDDING

B. A FUNERAL

C. A RELIGIOUS GATHERING

D. A SPORTS ACTIVITY EITHER AS PARTICIPANTS OR SPECTATORS

E. A PICNIC OR ANY SIMILAR KIND OF ORGANISED ENTERTAINMENT OR RECREATION

1) AOLPLOLB	10989 2) MUGUNGUNDZA MAGDELINE	3) P O BOX 861,
7	MABUNDA 5808170265087	Taxi Associatio
		E) Out AE (Cashing

4) LLPLOLB13539 Amendment of Route 6)

3) P O BOX 861, LETABA, MOPANI, 0870 Nkowakowa Taxi Association
5) 2 x 15 (Seating)
Gazette Number: GL001 (28 Aug 2014)

7.1.) Proposed List of Routes

7.1.1.) Minibus taxi-type service

7.1.1.1. Nkowankowa (Greater Tzaneen Rural) (Origin), Giyani (Greater Giyani Rural) (Destination) -Brclp0740(5208PU5208KJ10048446)ROUTE ELEVEN

FORWARD JOURNEY

FROM NKOWANKOWA TAXI RANK MOPANI DISTRICT TO GIYANI TAXI RANK MOPANI DISTRICT VIA: HEALTH CENTRE, POWER STATION, MARIVENI, BERLIN, LETSITELE, RISABA, LAPA SIDE GARAGE, ORDEESIDEFARM CORNER EILAND, CONSTANTIA, MPHAGANE, DZUMERI, MAGEVA, SEKHUNYANE, GAZA BEEF, KREMETART, AND PROCEED TO GIYANI BENSTORE SHOPPING COMPLEX TAXI RANK.

RETURN JOURNEY VIA THE SAME ROUTE IN REVERSE.

SUBJECT TO THE CONDITIONS THAT PASSENGERS MAY BE LOADED AND OFFLOADED ALONG THE ENTIRE ROUTE.

7.1.1.2. Ofcolaco (Tzaneen) (Origin), Tzaneen (Destination) - BRCLP000123(520ALI5100L700179467)ROUTE 1

#### FORWARD JOURNEY

FROM OFCOLACO TAXI RANK MOPANI DISTRICT TO TZANEEN PICK & PAY AND SANLAM TAXI RANKS MOPANI DISTRICT: VIA, HOVENI, RHULANI, SOLANI,, NYANYUKANI, PHARARE, BURGERSDORP, MPHAGWENI, MOLOBOSANE, MAAKE JUNCTION, KHOPO JUNCTION, LENYENYE JUCTION, SHIKWAMBANE, KHULWANE, DAN, MOKGOLOBOTO, MOROKOLOTSI, LEDZEE, MAWASHA, AND PROCEED TO MACDONALD, METRO, TZANEEN TRAFFIC DEPARTMENT, SAPIKOE AND TO PICK & PAY AND SANLAAM TAXI RANK.

#### ALTERNATIVE ROUTE

FROM AFCOLACO, HOVENI, RHULANI, SOLANI, NYANYUKANI, PHARARE, BURGERSDORP, GAVAZA, SEDAN, MAFARANA, MULATI, LETSITELE, BERLYN, MARIVENI, NKOWAKOWA TAXI RANK, TEBA, TIVUMBENI, MADALA, STATION, LETABA HOSPITAL, BINDZULANI, LETABA CROSS, TURN RIGHT INTOMOKHOLOBOTO,

MOROKOLOTSI, LEDZEE, MAWASHA, AND PROCEED TO MACDONALD, METRO, TZANEEN TRAFFIC DEPARTMENT, SAPIKOE AND TO PICK & PAY AND SANLAAM TAXI RANK.

RETURN JOURNEY VIA THE SAME ROUTE IN REVERSE

SUBJECT TO THE CONDITION THAT PASSENGERS MAY BE LOADED AND OFF-LOADED ALONG THE ENTIRE ROUTE.

7.1.1.3. Ofcolaco (Tzaneen) (Origin), Tzaneen (Destination) - BRCLP000123(520ALI5100L700179467)ROUTE 1

FORWARD JOURNEY

FROM OFCOLACO TAXI RANK MOPANI DISTRICT TO TZANEEN PICK & PAY AND SANLAM TAXI RANKS MOPANI DISTRICT: VIA, HOVENI, RHULANI, SOLANI,, NYANYUKANI, PHARARE, BURGERSDORP, MPHAGWENI, MOLOBOSANE, MAAKE JUNCTION, KHOPO JUNCTION, LENYENYE JUCTION, SHIKWAMBANE, KHULWANE, DAN, MOKGOLOBOTO, MOROKOLOTSI, LEDZEE, MAWASHA, AND PROCEED TO MACDONALD, METRO, TZANEEN TRAFFIC DEPARTMENT, SAPIKOE AND TO PICK & PAY AND SANLAAM TAXI RANK.

#### ALTERNATIVE ROUTE

FROM AFCOLACO, HOVENI, RHULANI, SOLANI, NYANYUKANI, PHARARE, BURGERSDORP, GAVAZA, SEDAN, MAFARANA, MULATI, LETSITELE, BERLYN, MARIVENI, NKOWAKOWA TAXI RANK,TEBA, TIVUMBENI, MADALA, STATION, LETABA HOSPITAL, BINDZULANI,LETABA CROSS, TURN RIGHT INTOMOKHOLOBOTO, MOROKOLOTSI, LEDZEE, MAWASHA, AND PROCEED TO MACDONALD, METRO, TZANEEN TRAFFIC DEPARTMENT, SAPIKOE AND TO PICK & PAY AND SANLAAM TAXI RANK.

RETURN JOURNEY VIA THE SAME ROUTE IN REVERSE

SUBJECT TO THE CONDITION THAT PASSENGERS MAY BE LOADED AND OFF-LOADED ALONG THE ENTIRE ROUTE.

7.1.1.4. Burgersdorp (Greater Tzaneen Rural) (Origin), Tzaneen (Destination) - brclp0735(5208PD5100L700048441)ROUTE SIX

#### FORWARD JOURNEY

FROM BURGHERSDOPT TAXI RANK MOPANI DISTRICT TO TZANEEN SANLAM TAXI RANK MOPANI DISTRICT VIA: TEBA, TIVUMBENI, MDALA STATION, BINDZULANI, LETABA CROSS, MOKGOLOBOTO, MOROKOLOTSI, LEDZEE, MAWASHA, MACDONALD, METRO, TZANEEN TRAFFIC DEPARTMENT PROCEED WITH SAPIKOE, PICK AND PAY TAXI RANK OR SANLAM TAXI RANK.

RETURN JOURNEY VIA THE SAME ROUTE IN REVERSE.

SUBJECT TO THE CONDITIONS THAT PASSENGERS MAY BE LOADED AND OFFLOADED ALONG THE ENTIRE ROUTE.

7.1.1.5. Nkowankowa (Greater Tzaneen Rural) (Origin), Khujwana (Greater Tzaneen Rural) (Destination) -Brclp0737(5208PU5209A600048443)ROUTE EIGHT

FORWARD JOURNEY

FROM NKWANKOWA TAXI RANK MOPANI DISTRICT TO KHUJWANE TAXI RANK MOPANI DISTRICT VIA: TEBA, TIVUMBENI, BINDZULANI, DAN AND PROCEED TO KHUJWANE TAXI RANK.

RETURN JOURNEY VIA THE SAME ROUTE IN REVERSE.

SUBJECT TO THE CONDITIONS THAT PASSENGERS MAY BE LOADED AND OFFLOADED ALONG THE ENTIRE ROUTE.

7.1.1.6. Nkowankowa (Greater Tzaneen Rural) (Origin), Letsitele (Greater Tzaneen Rural) (Destination) brclp0732(5208PU5209WJ00048438)ROUTE THREE

FORWARD JOURNEY

FROM NKOWANKOWA TAXI RANK MOPANI DISTRICT TO LETSITELE TAXI RANK MOPANI DISTRICT VIA: RITA, BURGERSDORP GAVAZA, XIGOLOZA BOTTLESTORE, MAFARANA, MAFARANA STATION, BERLIN JOIN LYDENBURG ROAD AND PROCEED TO LETSITELE TAXI RANK.

RETURN JOURNEY VIA THE SAME ROUTE IN REVERSE.

SUBJECT TO THE CONDITIONS THAT PASSENGERS MAY BE LOADED AND OFFLOADED ALONG THE ENTIRE 152

#### ROUTE.

#### ALTERNATIVE ROUTE

FORWARD JOURNEY

FROM NKOWANKOWA TAXI RANK MOPANI DISTRICT TO LETSITELE TAXI RANK MOPANI DISTRICT VIA: TELKOM POWER STATION, BEN FARM, NKOWANKOWA SECTION C, MARIVENI, BERLIN, LETSITELE JUNCTION AND PROCEED TO LETSITELE TAXI RANK.

RETURN JOURNEY VIA THE SAME ROUTE IN REVERSE.

SUBJECT TO THE CONDITIONS THAT PASSENGERS MAY BE LOADED AND OFFLOADED ALONG THE ENTIRE ROUTE.

7.1.1.7. Nkowankowa (Greater Tzaneen Rural) (Origin), Giyani Taxi Rank (Greater Giyani Rural) (Destination) -BRCLP000634(5208PU520AVA10179483)ROUTE 2

#### FORWARD JOURNEY

FROM NKOWAKOWA TAXI RANK MOPANI DISTRICT TO GIYANI TAXI RANK MOPANI DISTRICT VIA: MARIVANI, BERLYN, LETSITELE, PROCEED TO THE "T" JUNCTION AND TURN LEFT PROCEED STRAIGHT AND TUN RIGHT AT THE SIDE JUCTION AND PROCEED TO RISABA, MPHAGANI, DZUMERI, MAGEVA, SEKHUNYANI, GAZA BEEF AND TURN RIGHT AT THE "T" JUNCTION AND PROCEED TO KREMETART AND TO GIYANI TAXI RANK.

#### ALTERNATIVE ROUTE

FROM NKOWAKOWA TAXI RANK, MARIVENI, BERLYN, TURN LEFT AT THE "T" JUNCTION, TO LETSITELE TAXI RANK, PROCEED TO THE "T" JUNCTION AND TURN RIGHT ON TZANEEN PHALABORWA ROAD, TURN LEFT AT THE SIDE JUNCTION, LACORTE, EILAND TURN LEFT AT THE CROSS JUNCTION TURN RIGHT AT THE "T" JUNCTION PROCEED TO MPHAGANI, DZUMERI, MAGEVA, SEKHUNYANI, GAZA BEEF, TURN RIGHT AT "T" JUNCTION PROCEED TO KREMETART AND TO GIYANI TAXI RANK.

RETURN JOURNEY VIA THE SAME ROUTE IN REVERSE.

SUBJECT TO THE CONDITION THAT PASSENGERS MAY BE LOADED AND OFF-LOADED ALONG THE ENTIRE ROUTE.

7.1.1.8. Nkowankowa (Greater Tzaneen Rural) (Origin), Giyani Taxi Rank (Greater Giyani Rural) (Destination) -BRCLP000634(5208PU520AVA10179483)ROUTE 2

#### FORWARD JOURNEY

FROM NKOWAKOWA TAXI RANK MOPANI DISTRICT TO GIYANI TAXI RANK MOPANI DISTRICT VIA: MARIVANI, BERLYN, LETSITELE, PROCEED TO THE "T" JUNCTION AND TURN LEFT PROCEED STRAIGHT AND TUN RIGHT AT THE SIDE JUCTION AND PROCEED TO RISABA, MPHAGANI, DZUMERI, MAGEVA, SEKHUNYANI, GAZA BEEF AND TURN RIGHT AT THE "T" JUNCTION AND PROCEED TO KREMETART AND TO GIYANI TAXI RANK.

#### ALTERNATIVE ROUTE

FROM NKOWAKOWA TAXI RANK, MARIVENI, BERLYN, TURN LEFT AT THE "T" JUNCTION, TO LETSITELE TAXI RANK, PROCEED TO THE "T" JUNCTION AND TURN RIGHT ON TZANEEN PHALABORWA ROAD, TURN LEFT AT THE SIDE JUNCTION, LACORTE, EILAND TURN LEFT AT THE CROSS JUNCTION TURN RIGHT AT THE "T" JUNCTION PROCEED TO MPHAGANI, DZUMERI, MAGEVA, SEKHUNYANI, GAZA BEEF, TURN RIGHT AT "T" JUNCTION PROCEED TO KREMETART AND TO GIYANI TAXI RANK.

RETURN JOURNEY VIA THE SAME ROUTE IN REVERSE.

SUBJECT TO THE CONDITION THAT PASSENGERS MAY BE LOADED AND OFF-LOADED ALONG THE ENTIRE ROUTE.

- 7.2.) Current List of Routes
- 7.2.1.) Minibus taxi-type service
- 7.2.1.1. Burgersdorp (Greater Tzaneen Rural) (Origin), Tzaneen (Destination) brclp0735(5208PD5100L700048441)ROUTE SIX

FORWARD JOURNEY

FROM BURGHERSDOPT TAXI RANK MOPANI DISTRICT TO TZANEEN SANLAM TAXI RANK MOPANI DISTRICT VIA: TEBA, TIVUMBENI, MDALA STATION, BINDZULANI, LETABA CROSS, MOKGOLOBOTO, MOROKOLOTSI, LEDZEE, MAWASHA, MACDONALD, METRO, TZANEEN TRAFFIC DEPARTMENT PROCEED WITH SAPIKOE, PICK AND PAY TAXI RANK OR SANLAM TAXI RANK.

RETURN JOURNEY VIA THE SAME ROUTE IN REVERSE.

SUBJECT TO THE CONDITIONS THAT PASSENGERS MAY BE LOADED AND OFFLOADED ALONG THE ENTIRE ROUTE.

7.2.1.2. Nkowankowa (Greater Tzaneen Rural) (Origin), Khujwana (Greater Tzaneen Rural) (Destination) -Brclp0737(5208PU5209A600048443)ROUTE EIGHT

FORWARD JOURNEY

FROM NKWANKOWA TAXI RANK MOPANI DISTRICT TO KHUJWANE TAXI RANK MOPANI DISTRICT VIA: TEBA, TIVUMBENI, BINDZULANI, DAN AND PROCEED TO KHUJWANE TAXI RANK.

RETURN JOURNEY VIA THE SAME ROUTE IN REVERSE.

SUBJECT TO THE CONDITIONS THAT PASSENGERS MAY BE LOADED AND OFFLOADED ALONG THE ENTIRE ROUTE.

7.2.1.3. Nkowankowa (Greater Tzaneen Rural) (Origin), Giyani (Greater Giyani Rural) (Destination) -Brclp0740(5208PU5208KJ10048446)ROUTE ELEVEN

FORWARD JOURNEY

FROM NKOWANKOWA TAXI RANK MOPANI DISTRICT TO GIYANI TAXI RANK MOPANI DISTRICT VIA: HEALTH CENTRE, POWER STATION, MARIVENI, BERLIN, LETSITELE, RISABA, LAPA SIDE GARAGE, ORDEESIDEFARM CORNER EILAND, CONSTANTIA, MPHAGANE, DZUMERI, MAGEVA, SEKHUNYANE, GAZA BEEF, KREMETART, AND PROCEED TO GIYANI BENSTORE SHOPPING COMPLEX TAXI RANK.

RETURN JOURNEY VIA THE SAME ROUTE IN REVERSE.

SUBJECT TO THE CONDITIONS THAT PASSENGERS MAY BE LOADED AND OFFLOADED ALONG THE ENTIRE ROUTE.

7.2.1.4. Nkowankowa (Greater Tzaneen Rural) (Origin), Letsitele (Greater Tzaneen Rural) (Destination) brclp0732(5208PU5209WJ00048438)ROUTE THREE

FORWARD JOURNEY

FROM NKOWANKOWA TAXI RANK MOPANI DISTRICT TO LETSITELE TAXI RANK MOPANI DISTRICT VIA: RITA, BURGERSDORP GAVAZA, XIGOLOZA BOTTLESTORE, MAFARANA, MAFARANA STATION, BERLIN JOIN LYDENBURG ROAD AND PROCEED TO LETSITELE TAXI RANK.

RETURN JOURNEY VIA THE SAME ROUTE IN REVERSE.

SUBJECT TO THE CONDITIONS THAT PASSENGERS MAY BE LOADED AND OFFLOADED ALONG THE ENTIRE ROUTE.

ALTERNATIVE ROUTE

FORWARD JOURNEY

FROM NKOWANKOWA TAXI RANK MOPANI DISTRICT TO LETSITELE TAXI RANK MOPANI DISTRICT VIA: TELKOM POWER STATION, BEN FARM, NKOWANKOWA SECTION C, MARIVENI, BERLIN, LETSITELE JUNCTION AND PROCEED TO LETSITELE TAXI RANK.

RETURN JOURNEY VIA THE SAME ROUTE IN REVERSE.

SUBJECT TO THE CONDITIONS THAT PASSENGERS MAY BE LOADED AND OFFLOADED ALONG THE ENTIRE ROUTE.

1) AOLPLOLB10989 2) KOMICI ISAAC MHLONGO

3) P O BOX 861, LETABA, MOPANI, 0872 Nkowakowa

154

Taxi Association

Gazette Number: GL001 (28 Aug 2014)

5) 1 x 13 (Seating)

9 8110025386086

4) LLPLOLB13670 Amendment of Route

6)

7.1.) Proposed List of Routes

7.1.1.) Minibus taxi-type service

7.1.1.1. Ofcolaco (Tzaneen) (Origin), Tzaneen (Destination) - BRCLP000123(520ALI5100L700179467)ROUTE 1

#### FORWARD JOURNEY

FROM OFCOLACO TAXI RANK MOPANI DISTRICT TO TZANEEN PICK & PAY AND SANLAM TAXI RANKS MOPANI DISTRICT: VIA, HOVENI, RHULANI, SOLANI, NYANYUKANI, PHARARE, BURGERSDORP, MPHAGWENI, MOLOBOSANE, MAAKE JUNCTION, KHOPO JUNCTION, LENYENYE JUCTION, SHIKWAMBANE, KHULWANE, DAN, MOKGOLOBOTO, MOROKOLOTSI, LEDZEE, MAWASHA, AND PROCEED TO MACDONALD, METRO, TZANEEN TRAFFIC DEPARTMENT, SAPIKOE AND TO PICK & PAY AND SANLAAM TAXI RANK.

#### ALTERNATIVE ROUTE

FROM AFCOLACO, HOVENI, RHULANI, SOLANI, NYANYUKANI, PHARARE, BURGERSDORP, GAVAZA, SEDAN, MAFARANA, MULATI, LETSITELE, BERLYN, MARIVENI, NKOWAKOWA TAXI RANK,TEBA, TIVUMBENI, MADALA, STATION, LETABA HOSPITAL, BINDZULANI,LETABA CROSS, TURN RIGHT INTOMOKHOLOBOTO, MOROKOLOTSI, LEDZEE, MAWASHA, AND PROCEED TO MACDONALD, METRO, TZANEEN TRAFFIC DEPARTMENT, SAPIKOE AND TO PICK & PAY AND SANLAAM TAXI RANK.

RETURN JOURNEY VIA THE SAME ROUTE IN REVERSE

SUBJECT TO THE CONDITION THAT PASSENGERS MAY BE LOADED AND OFF-LOADED ALONG THE ENTIRE ROUTE.

7.1.1.2. Nkowankowa (Greater Tzaneen Rural) (Origin), Giyani Taxi Rank (Greater Giyani Rural) (Destination) -BRCLP000634(5208PU520AVA10179483)ROUTE 2

#### FORWARD JOURNEY

FROM NKOWAKOWA TAXI RANK MOPANI DISTRICT TO GIYANI TAXI RANK MOPANI DISTRICT VIA: MARIVANI, BERLYN, LETSITELE, PROCEED TO THE "T" JUNCTION AND TURN LEFT PROCEED STRAIGHT AND TUN RIGHT AT THE SIDE JUCTION AND PROCEED TO RISABA, MPHAGANI, DZUMERI, MAGEVA, SEKHUNYANI, GAZA BEEF AND TURN RIGHT AT THE "T" JUNCTION AND PROCEED TO KREMETART AND TO GIYANI TAXI RANK.

#### ALTERNATIVE ROUTE

FROM NKOWAKOWA TAXI RANK, MARIVENI, BERLYN, TURN LEFT AT THE "T" JUNCTION, TO LETSITELE TAXI RANK, PROCEED TO THE "T" JUNCTION AND TURN RIGHT ON TZANEEN PHALABORWA ROAD, TURN LEFT AT THE SIDE JUNCTION, LACORTE, EILAND TURN LEFT AT THE CROSS JUNCTION TURN RIGHT AT THE "T" JUNCTION PROCEED TO MPHAGANI, DZUMERI, MAGEVA, SEKHUNYANI, GAZA BEEF, TURN RIGHT AT "T" JUNCTION PROCEED TO KREMETART AND TO GIYANI TAXI RANK.

RETURN JOURNEY VIA THE SAME ROUTE IN REVERSE.

SUBJECT TO THE CONDITION THAT PASSENGERS MAY BE LOADED AND OFF-LOADED ALONG THE ENTIRE ROUTE.

#### 7.2.) Current List of Routes

#### 7.2.1.) Minibus taxi-type service

7.2.1.1. Nkowankowa (Greater Tzaneen Rural) (Origin), Nwamitwa (Greater Tzaneen Rural) (Destination) -Brclp0734(5208PU5209WI00048440)ROUTE FIVE

#### FORWARD JOURNEY

FROM NKOWANKOWA TAXI RANK MOPANI DISTRICT TO NWAMITWA HEADKRAAL TAXI RANK MOPANI DISTRICT VIA: TEBA, TIVUMBENI, MADALA STATION, LETABA HOSPITAL, LETABA ESTATE, TARENTAALSRANK FOUR WAY CROSS, BUSH VALLEY FARM, PROCEED TO NWAMITWA HEADMAN KRAAL TAXI RANK.

RETURN JOURNEY VIA THE SAME ROUTE IN REVERSE.

SUBJECT TO THE CONDITIONS THAT PASSENGERS MAY BE LOADED AND OFFLOADED ALONG THE ENTIRE ROUTE.

7.2.1.2. Nkowankowa (Greater Tzaneen Rural) (Origin), Tzaneen (Destination) - Brclp0730(5208PU5100L700048436)ROUTE ONE

#### FORWARD JOURNEY

FROM NKOWANKOWA TAXI RANK MOPANI DISTRICT TO TZANEEN SANLAM TAXI RANK MOPANI DISTRICT VIA: TEBA, TIVUMBENI, MDALA STATION, BINDZULANI, LETABA CROSS, MOKGOLOBOTO, MOROKOLOTSI, LEDZEE, MAWASHA, MACDONALD, METRO, TZANEEN TRAFFIC DEPARTMENT, SAPIKOE, PICK AND PAY TAXI RANK OR SANLAM TAXI RANK.

RETURN JOURNEY VIA THE SAME ROUTE IN REVERSE.

SUBJECT TO THE CONDITIONS THAT PASSENGERS MAY BE LOADED AND OFFLOADED ALONG THE ENTIRE ROUTE.

1) AOLPLOLB10990	2) KHAZAMULA RICHARD NGOBENI
0	6208175309080
4) LL DL OL D 10211	Amondment of Douto

4) LLPLOLB12311 Amendment of Route6)

3) P O BOX 6353, GIYANI, MOPANI, 0826 Giyani Taxi Association
5) 1 x 14 (Seating)
Gazette Number: GL001 (28 Aug 2014)

7.1.) Proposed List of Routes

7.1.1.) Minibus taxi-type service

7.1.1.1. Giyani Taxi Rank (Greater Giyani Rural) (Origin), Witbank (Witbank) (Destination) -BRCLP11300(520AVA8203FF10202396)ROUTE ELEVEN

FROM SHOPRITE TAXI RANK IN GIYANI TURN LEFT ON R81, PROCEED VIA KREMETART AND TURN LEFT, JOIN R529/R71 ROAD, PROCEED VIA SIKHUNYANI, BAMBENI, MAGEVA, DZUMERI, PHAGANI, NKAMBAKO, PROCEED AND TURN LEFT ON R71 ROAD (TZANEEN/GRAVELOTTE), PROCEED TURN RIGHT, JOIN R529 ROAD, PROCEED VIA LETSITELE, MAFARANA, PROCEED, TURN LEFT ON R36 ROAD(TZANEEN/LYDENBURG), PROCEED ON R36 ROAD VIA AFCOLACO SHOPPING CENTRE, THE OAKS, PROCEED AND TURN RIGHT ON R527/R36 ROAD, PROCEED ON R36, VIA STRYDOM TUNNEL, TSWENYANI, LEBOENG, MORABA MAKGABANE, MOKGELANE, STRYIDFONTEIN, OHRISTAD, VLAKFONTEIN, MASHISHING, PROCEED TO LYDENBURG, PROCEED AND TURN LEFT, JOIN VOORTREKKER ROAD AND TURN RIGHT, JOIN VELJOEN STREET, PROCEED, TURN RIGHT TO DULLSTROOM ROAD R540, PROCEED TO BELFAST, PROCEED ON R33, PROCEED, JOIN N4 AND TURN LEFT, JOIN R105, PROCEED, TURN RIGHT, JOIN MANDELA DRIVE, PROCEED TO AND ENTER INTO WITBANK TAXI RAND (NEXT TO EDGARS AND K.F.C CONER ROSCHELAND AND EDDY STREET. OFFLOADING AND LOADING.

RETURN JOURNEY VIA THE SAME ROUTE IN REVERSE.

SUBJECT TO THE CONDITION THAT NO LOADING AND OFF-LOADING ON THE FORWARD JOURNEY, BUT PASSENGERS MAY BE OFFLOADED ONLY FROM LETSITELE TO GIYANE ON THE RETURN JOURNEY.

#### ALTERNATIVE

#### FORWARD JOURNEY

FROM SHOPRITE TAXI RANK IN GIYANI TURN LEFT ON R81, PROCEED VIA KREMETART AND TURN LEFT, JOIN R529/R71 ROAD, PROCEED VIA SIKHUNYANI, BAMBENI, MAGEVA, DZUMERI, PHAGANI, NKAMBAKO, PROCEED AND TURN LEFT ON R71 ROAD (TZANEEN/GRAVELOTTE), PROCEED TURN RIGHT, JOIN R529 ROAD, PROCEED VIA LETSITELE, MAFARANA, PROCEED, TURN LEFT ON R36 ROAD (TZANEEN/LYDENBURG), PROCEED ON R36 ROAD VIA AFCOLACO SHOPPING CENTRE, THE OAKS, PROCEED AND TURN RIGHT ON R527/R36 ROAD, PROCEED ON R36, VIA STRYDOM TUNNEL, TSWENYANI, LEBOENG, MORABA MAKGABANE, MOKGELANE, STRYIDFONTEIN, OHRISTAD, VLAKFONTEIN, MASHISHING, PROCEED TO LYDENBURG, PROCEED AND TURN LEFT, JOIN VOORTREKKER ROAD AND TURN RIGHT, JOIN VELJOEN STREET, PROCEED, TURN RIGHT TO DULLSTROOM ROAD R540, PROCEED TO BELFAST, PROCEED ON R33, PROCEED TO SHOPRITE TAXI RANK(MIDDELBURG)PROCEED TO JOIN WALTER SISULU STREET R555 AND TURN LEFT TO WITBANK TAXI RANK.

RETURN JOURNEY VIA THE SAME ROUTE IN REVERSE.

SUBJECT TO THE CONDITION THAT PASSENGERS WILL BE LOADED AND OFF-LOADED IN MIDDELBURG AND WITBANK.

7.1.1.2. Giyani (Greater Giyani Rural) (Origin), Tzaneen (Destination) - brclp0706(5208KJ5100L710048322)ROUTE TWO

#### FORWARD JOURNEY

FROM GIYANI TAXI RANK MOPANI DISTRICT TO TZANEEN PICK AND PAY TAXI RANK MOPANI DISTRICT VIA: DZINGIDZINGI, N`WAMANKENA, MAPHALLE, DUIWELSKLOOF, TZANEEN PICK AND PAY TAXI RANK.

ON CONDITIONS THAT PASSENGERS BE OFLOADED ON THE FORWARD JOURNEY AND LOADING ON THE RETURN JOURNEY FROM DUIWELSKLOOF TAXI RAN.

#### ALTERNATIVE ROUTE

FROM GIYANI TAXI RANK MOPANI DISTRICT TO TZANEEN PICK AND PAY TAXI RANK MOPANI DISTRICT VIA: SEKHUNYANI, DZUMERI, BUSH VALLEY, TARENTAALRAND, LETSITELE, NKOWANKOWA, TZANEEN PICK AND PAY TAXI RANK.

RETURN JOURNEY VIA THE SAME ROUTE IN REVERSE.

SUBJECT TO THE CONDITIONS THAT PASSENGERS MAY BE LOADED AND OFFLOADED ON THE A POINT AND B POINT.

7.1.1.3. Giyani (Greater Giyani Rural) (Origin), polokwane pick `n pay taxi rank (Pietersburg) (Destination) brclp0708(5208KJ520AJX10048324)ROUTE FOUR

#### FORWARD JOURNEY

FROM GIYANI TAXI RANK MOPANI DISTRICT TO POLOKWANE PICK AND PAY TAXI RANK CAPRICORN DISTRICT VIA KREMETART, DZINGIDZINGI, MAGONYA, DINGAMAZI, N`WAMANKENA/BASANI, GANDLANANI, MAKGAKGABATSI, PHAPHADI, BELVIEW, JAMELA, MAPHALLE. JAGHTPAD,MOOKETSI, SEKGOPO, MUNNIK, DIKGALE, SOLOMONDALE, MAKOTOPONG, POLOKWANE PICK AND PAY TAXI RANK.

RETURN JOURNEY VIA THE SAME ROUTE IN REVERSE.

SUBJECT TO THE CONDITIONS THAT PASSENGERS TO POLOKWANE MAY BE LOADED BETWEEN GIYANI AND MAPHALLE ON THE FORWARD JOUNEY AND OFFLOADED FROM MAPHALLE TO GIYANI ON THE RETURN JOURNEY.

#### 7.2.) Current List of Routes

- 7.2.1.) Minibus taxi-type service
- 7.2.1.1. Giyani (Greater Giyani Rural) (Origin), Tzaneen (Destination) brclp0706(5208KJ5100L710048322)ROUTE TWO

FORWARD JOURNEY

FROM GIYANI TAXI RANK MOPANI DISTRICT TO TZANEEN PICK AND PAY TAXI RANK MOPANI DISTRICT VIA: DZINGIDZINGI, N`WAMANKENA, MAPHALLE, DUIWELSKLOOF, TZANEEN PICK AND PAY TAXI RANK.

ON CONDITIONS THAT PASSENGERS BE OFLOADED ON THE FORWARD JOURNEY AND LOADING ON THE RETURN JOURNEY FROM DUIWELSKLOOF TAXI RAN.

#### ALTERNATIVE ROUTE

FROM GIYANI TAXI RANK MOPANI DISTRICT TO TZANEEN PICK AND PAY TAXI RANK MOPANI DISTRICT VIA: SEKHUNYANI, DZUMERI, BUSH VALLEY, TARENTAALRAND, LETSITELE, NKOWANKOWA, TZANEEN PICK AND PAY TAXI RANK.

RETURN JOURNEY VIA THE SAME ROUTE IN REVERSE.

SUBJECT TO THE CONDITIONS THAT PASSENGERS MAY BE LOADED AND OFFLOADED ON THE A POINT AND B POINT.

7.2.1.2. Giyani (Greater Giyani Rural) (Origin), polokwane pick `n pay taxi rank (Pietersburg) (Destination) brclp0708(5208KJ520AJX10048324)ROUTE FOUR

FORWARD JOURNEY

FROM GIYANI TAXI RANK MOPANI DISTRICT TO POLOKWANE PICK AND PAY TAXI RANK CAPRICORN DISTRICT VIA KREMETART, DZINGIDZINGI, MAGONYA, DINGAMAZI, N`WAMANKENA/BASANI, GANDLANANI, MAKGAKGABATSI, PHAPHADI, BELVIEW, JAMELA, MAPHALLE. JAGHTPAD,MOOKETSI, SEKGOPO, MUNNIK, 157 DIKGALE, SOLOMONDALE, MAKOTOPONG, POLOKWANE PICK AND PAY TAXI RANK.

RETURN JOURNEY VIA THE SAME ROUTE IN REVERSE.

SUBJECT TO THE CONDITIONS THAT PASSENGERS TO POLOKWANE MAY BE LOADED BETWEEN GIYANI AND MAPHALLE ON THE FORWARD JOUNEY AND OFFLOADED FROM MAPHALLE TO GIYANI ON THE RETURN JOURNEY.

7.2.1.3. Giyani Taxi Rank (Greater Giyani Rural) (Origin), Witbank (Destination) -BRCLP011734(520AVA8100MX10194356)ROUTE ELEVEN

FROM SHOPRITE TAXI RANK IN GIYANI TURN LEFT ON R81, PROCEED VIA KREMETART AND TURN LEFT, JOIN R529/R71 ROAD, PROCEED VIA SIKHUNYANI, BAMBENI, MAGEVA, DZUMERI, PHAGANI, NKAMBAKO, PROCEED AND TURN LEFT ON R71 ROAD (TZANEEN/GRAVELOTTE), PROCEED TURN RIGHT, JOIN R529 ROAD, PROCEED VIA LETSITELE, MAFARANA, PROCEED, TURN LEFT ON R36 ROAD (TZANEEN/LYDENBURG), PROCEED ON R36 ROAD VIA AFCOLACO SHOPPING CENTRE, THE OAKS, PROCEED AND TURN RIGHT ON R527/R36 ROAD, PROCEED ON R36, VIA STRYDOM TUNNEL, TSWENYANI, LEBOENG, MORABA MAKGABANE, MOKGELANE, STRYIDFONTEIN, OHRISTAD, VLAKFONTEIN, MASHISHING, PROCEED TO LYDENBURG, PROCEED AND TURN LEFT, JOIN VOORTREKKER ROAD AND TURN RIGHT, JOIN VELJOEN STREET, PROCEED, TURN RIGHT TO DULLSTROOM ROAD R540, PROCEED TO BELFAST, PROCEED ON R33, PROCEED, JOIN N4 AND TURN LEFT, JOIN R105, PROCEED, TURN RIGHT, JOIN MANDELA DRIVE, PROCEED TO AND ENTER INTO WITBANK TAXI RAND (NEXT TO EDGARS AND K.F.C CONER ROSCHELAND AND EDDY STREET. OFFLOADING AND LOADING.

RETURN JOURNEY VIA THE SAME ROUTE IN REVERSE.

SUBJECT TO THE CONDITION THAT NO LOADING AND OFF-LOADING ON THE FORWARD JOURNEY, BUT PASSENGERS MAY BE OFFLOADED ONLY FROM LETSITELE TO GIYANE ON THE RETURN JOURNEY.

1) AOLPLOLB10990 5	2) NGWAKO ALFRED SEKGOTA 5306125351086	<ol> <li>P.O Box 705, Giyani, MOPANI, 0826 Giyani Taxi Association</li> </ol>	
4) LLPLOLB20217	Amendment of Route	5) 1 x 13 (Seating)	
6)		Gazette Number: GL001 (28 Aug 2014)	

- 7.1.) Proposed List of Routes
- 7.1.1.) Minibus taxi-type service
- 7.1.1.1. Giyani Taxi Rank (Greater Giyani Rural) (Origin), Witbank (Witbank) (Destination) -BRCLP11300(520AVA8203FF10202396)ROUTE ELEVEN

FROM SHOPRITE TAXI RANK IN GIYANI TURN LEFT ON R81, PROCEED VIA KREMETART AND TURN LEFT, JOIN R529/R71 ROAD, PROCEED VIA SIKHUNYANI, BAMBENI, MAGEVA, DZUMERI, PHAGANI, NKAMBAKO, PROCEED AND TURN LEFT ON R71 ROAD (TZANEEN/GRAVELOTTE), PROCEED TURN RIGHT, JOIN R529 ROAD, PROCEED VIA LETSITELE, MAFARANA, PROCEED, TURN LEFT ON R36 ROAD (TZANEEN/LYDENBURG), PROCEED ON R36 ROAD VIA AFCOLACO SHOPPING CENTRE, THE OAKS, PROCEED AND TURN RIGHT ON R527/R36 ROAD, PROCEED ON R36, VIA STRYDOM TUNNEL, TSWENYANI, LEBOENG, MORABA MAKGABANE, MOKGELANE, STRYIDFONTEIN, OHRISTAD, VLAKFONTEIN, MASHISHING, PROCEED TO LYDENBURG, PROCEED AND TURN LEFT, JOIN VOORTREKKER ROAD AND TURN RIGHT, JOIN VELJOEN STREET, PROCEED, TURN RIGHT TO DULLSTROOM ROAD R540, PROCEED TO BELFAST, PROCEED ON R33, PROCEED, JOIN N4 AND TURN LEFT, JOIN R105, PROCEED, TURN RIGHT, JOIN MANDELA DRIVE, PROCEED TO AND ENTER INTO WITBANK TAXI RAND (NEXT TO EDGARS AND K.F.C CONER ROSCHELAND AND EDDY STREET. OFFLOADING AND LOADING.

RETURN JOURNEY VIA THE SAME ROUTE IN REVERSE.

SUBJECT TO THE CONDITION THAT NO LOADING AND OFF-LOADING ON THE FORWARD JOURNEY, BUT PASSENGERS MAY BE OFFLOADED ONLY FROM LETSITELE TO GIYANE ON THE RETURN JOURNEY.

ALTERNATIVE

FORWARD JOURNEY

FROM SHOPRITE TAXI RANK IN GIYANI TURN LEFT ON R81, PROCEED VIA KREMETART AND TURN LEFT, JOIN R529/R71 ROAD, PROCEED VIA SIKHUNYANI, BAMBENI, MAGEVA, DZUMERI, PHAGANI, NKAMBAKO, PROCEED AND TURN LEFT ON R71 ROAD (TZANEEN/GRAVELOTTE),PROCEED TURN RIGHT,JOIN R529 ROAD, PROCEED VIA LETSITELE, MAFARANA, PROCEED, TURN LEFT ON R36 ROAD (TZANEEN/LYDENBURG), PROCEED ON R36 ROAD VIA AFCOLACO SHOPPING CENTRE, THE OAKS, PROCEED AND TURN RIGHT ON R527/R36 ROAD, PROCEED ON R36, VIA STRYDOM TUNNEL, TSWENYANI, LEBOENG,MORABA MAKGABANE, MOKGELANE, STRYIDFONTEIN, OHRISTAD, VLAKFONTEIN, MASHISHING, PROCEED TO LYDENBURG, PROCEED AND TURN LEFT, JOIN VOORTREKKER ROAD AND TURN RIGHT, JOIN VELJOEN STREET, PROCEED, TURN RIGHT TO DULLSTROOM ROAD R540, PROCEED TO BELFAST, PROCEED ON R33, PROCEED TO SHOPRITE TAXI RANK(MIDDELBURG)PROCEED TO JOIN WALTER SISULU STREET R555 AND TURN LEFT TO WITBANK TAXI RANK.

RETURN JOURNEY VIA THE SAME ROUTE IN REVERSE.

SUBJECT TO THE CONDITION THAT PASSENGERS WILL BE LOADED AND OFF-LOADED IN MIDDELBURG AND WITBANK.

7.1.1.2. Giyani (Greater Giyani Rural) (Origin), polokwane pick `n pay taxi rank (Pietersburg) (Destination) brclp0708(5208KJ520AJX10048324)ROUTE FOUR

FORWARD JOURNEY

FROM GIYANI TAXI RANK MOPANI DISTRICT TO POLOKWANE PICK AND PAY TAXI RANK CAPRICORN DISTRICT VIA KREMETART, DZINGIDZINGI, MAGONYA, DINGAMAZI, N`WAMANKENA/BASANI, GANDLANANI, MAKGAKGABATSI, PHAPHADI, BELVIEW, JAMELA, MAPHALLE. JAGHTPAD,MOOKETSI, SEKGOPO, MUNNIK, DIKGALE, SOLOMONDALE, MAKOTOPONG, POLOKWANE PICK AND PAY TAXI RANK.

RETURN JOURNEY VIA THE SAME ROUTE IN REVERSE.

SUBJECT TO THE CONDITIONS THAT PASSENGERS TO POLOKWANE MAY BE LOADED BETWEEN GIYANI AND MAPHALLE ON THE FORWARD JOUNEY AND OFFLOADED FROM MAPHALLE TO GIYANI ON THE RETURN JOURNEY.

- 7.2.) Current List of Routes
- 7.2.1.) Minibus taxi-type service
- 7.2.1.1. Giyani Taxi Rank (Greater Giyani Rural) (Origin), Witbank (Destination) -BRCLP011734(520AVA8100MX10194356)ROUTE ELEVEN

FROM SHOPRITE TAXI RANK IN GIYANI TURN LEFT ON R81, PROCEED VIA KREMETART AND TURN LEFT, JOIN R529/R71 ROAD, PROCEED VIA SIKHUNYANI, BAMBENI, MAGEVA, DZUMERI, PHAGANI, NKAMBAKO, PROCEED AND TURN LEFT ON R71 ROAD (TZANEEN/GRAVELOTTE), PROCEED TURN RIGHT, JOIN R529 ROAD, PROCEED VIA LETSITELE, MAFARANA, PROCEED, TURN LEFT ON R36 ROAD(TZANEEN/LYDENBURG), PROCEED ON R36 ROAD VIA AFCOLACO SHOPPING CENTRE, THE OAKS, PROCEED AND TURN RIGHT ON R527/R36 ROAD, PROCEED ON R36, VIA STRYDOM TUNNEL, TSWENYANI, LEBOENG, MORABA MAKGABANE, MOKGELANE, STRYIDFONTEIN, OHRISTAD, VLAKFONTEIN, MASHISHING, PROCEED TO LYDENBURG, PROCEED AND TURN LEFT, JOIN VOORTREKKER ROAD AND TURN RIGHT, JOIN VELJOEN STREET, PROCEED, TURN RIGHT TO DULLSTROOM ROAD R540, PROCEED TO BELFAST, PROCEED ON R33, PROCEED, JOIN N4 AND TURN LEFT, JOIN R105, PROCEED, TURN RIGHT, JOIN MANDELA DRIVE, PROCEED TO AND ENTER INTO WITBANK TAXI RAND (NEXT TO EDGARS AND K.F.C CONER ROSCHELAND AND EDDY STREET. OFFLOADING AND LOADING.

RETURN JOURNEY VIA THE SAME ROUTE IN REVERSE.

SUBJECT TO THE CONDITION THAT NO LOADING AND OFF-LOADING ON THE FORWARD JOURNEY, BUT PASSENGERS MAY BE OFFLOADED ONLY FROM LETSITELE TO GIYANE ON THE RETURN JOURNEY.

7.2.1.2. Giyani (Greater Giyani Rural) (Origin), polokwane pick `n pay taxi rank (Pietersburg) (Destination) brclp0708(5208KJ520AJX10048324)ROUTE FOUR

FORWARD JOURNEY

FROM GIYANI TAXI RANK MOPANI DISTRICT TO POLOKWANE PICK AND PAY TAXI RANK CAPRICORN DISTRICT VIA KREMETART, DZINGIDZINGI, MAGONYA, DINGAMAZI, N`WAMANKENA/BASANI, GANDLANANI, MAKGAKGABATSI, PHAPHADI, BELVIEW, JAMELA, MAPHALLE. JAGHTPAD,MOOKETSI, SEKGOPO, MUNNIK, DIKGALE, SOLOMONDALE, MAKOTOPONG, POLOKWANE PICK AND PAY TAXI RANK.

RETURN JOURNEY VIA THE SAME ROUTE IN REVERSE.

SUBJECT TO THE CONDITIONS THAT PASSENGERS TO POLOKWANE MAY BE LOADED BETWEEN GIYANI AND MAPHALLE ON THE FORWARD JOUNEY AND OFFLOADED FROM MAPHALLE TO GIYANI ON THE RETURN JOURNEY.

1) AOLPLOLB10990 2) MOHALE FRANS RAMOLLO 6 6012135427085 3) P.O BOX 3438, GIYANI, MOPANI, 0826 Giyani Taxi Association

5) 1 x 15 (Seating)

Gazette Number: GL001 (28 Aug 2014)

#### 4) LLPLOLB7705 Amendment of Route

6)

7.1.) Proposed List of Routes

- 7.1.1.) Minibus taxi-type service
- 7.1.1.1. Giyani Taxi Rank (Greater Giyani Rural) (Origin), Witbank (Witbank) (Destination) -BRCLP11300(520AVA8203FF10202396)ROUTE ELEVEN

FROM SHOPRITE TAXI RANK IN GIYANI TURN LEFT ON R81, PROCEED VIA KREMETART AND TURN LEFT, JOIN R529/R71 ROAD, PROCEED VIA SIKHUNYANI, BAMBENI, MAGEVA, DZUMERI, PHAGANI, NKAMBAKO, PROCEED AND TURN LEFT ON R71 ROAD (TZANEEN/GRAVELOTTE), PROCEED TURN RIGHT, JOIN R529 ROAD, PROCEED VIA LETSITELE, MAFARANA, PROCEED, TURN LEFT ON R36 ROAD(TZANEEN/LYDENBURG), PROCEED ON R36 ROAD VIA AFCOLACO SHOPPING CENTRE, THE OAKS, PROCEED AND TURN RIGHT ON R527/R36 ROAD, PROCEED ON R36, VIA STRYDOM TUNNEL, TSWENYANI, LEBOENG, MORABA MAKGABANE, MOKGELANE, STRYIDFONTEIN, OHRISTAD, VLAKFONTEIN, MASHISHING, PROCEED TO LYDENBURG, PROCEED AND TURN LEFT, JOIN VOORTREKKER ROAD AND TURN RIGHT, JOIN VELJOEN STREET, PROCEED, TURN RIGHT TO DULLSTROOM ROAD R540, PROCEED TO BELFAST, PROCEED ON R33, PROCEED, JOIN N4 AND TURN LEFT, JOIN R105, PROCEED, TURN RIGHT, JOIN MANDELA DRIVE, PROCEED TO AND ENTER INTO WITBANK TAXI RAND (NEXT TO EDGARS AND K.F.C CONER ROSCHELAND AND EDDY STREET. OFFLOADING AND LOADING.

RETURN JOURNEY VIA THE SAME ROUTE IN REVERSE.

SUBJECT TO THE CONDITION THAT NO LOADING AND OFF-LOADING ON THE FORWARD JOURNEY, BUT PASSENGERS MAY BE OFFLOADED ONLY FROM LETSITELE TO GIYANE ON THE RETURN JOURNEY.

#### ALTERNATIVE

#### FORWARD JOURNEY

FROM SHOPRITE TAXI RANK IN GIYANI TURN LEFT ON R81, PROCEED VIA KREMETART AND TURN LEFT, JOIN R529/R71 ROAD, PROCEED VIA SIKHUNYANI, BAMBENI, MAGEVA, DZUMERI, PHAGANI, NKAMBAKO, PROCEED AND TURN LEFT ON R71 ROAD (TZANEEN/GRAVELOTTE), PROCEED TURN RIGHT, JOIN R529 ROAD, PROCEED VIA LETSITELE, MAFARANA, PROCEED, TURN LEFT ON R36 ROAD (TZANEEN/LYDENBURG), PROCEED ON R36 ROAD VIA AFCOLACO SHOPPING CENTRE, THE OAKS, PROCEED AND TURN RIGHT ON R527/R36 ROAD, PROCEED ON R36, VIA STRYDOM TUNNEL, TSWENYANI, LEBOENG, MORABA MAKGABANE, MOKGELANE, STRYIDFONTEIN, OHRISTAD, VLAKFONTEIN, MASHISHING, PROCEED TO LYDENBURG, PROCEED AND TURN LEFT, JOIN VOORTREKKER ROAD AND TURN RIGHT, JOIN VELJOEN STREET, PROCEED, TURN RIGHT TO DULLSTROOM ROAD R540, PROCEED TO BELFAST, PROCEED ON R33, PROCEED TO SHOPRITE TAXI RANK(MIDDELBURG)PROCEED TO JOIN WALTER SISULU STREET R555 AND TURN LEFT TO WITBANK TAXI RANK.

RETURN JOURNEY VIA THE SAME ROUTE IN REVERSE.

SUBJECT TO THE CONDITION THAT PASSENGERS WILL BE LOADED AND OFF-LOADED IN MIDDELBURG AND WITBANK.

7.1.1.2. Giyani (Greater Giyani Rural) (Origin), polokwane pick `n pay taxi rank (Pietersburg) (Destination) brclp0708(5208KJ520AJX10048324)ROUTE FOUR

#### FORWARD JOURNEY

FROM GIYANI TAXI RANK MOPANI DISTRICT TO POLOKWANE PICK AND PAY TAXI RANK CAPRICORN DISTRICT VIA KREMETART, DZINGIDZINGI, MAGONYA, DINGAMAZI, N`WAMANKENA/BASANI, GANDLANANI, MAKGAKGABATSI, PHAPHADI, BELVIEW, JAMELA, MAPHALLE. JAGHTPAD,MOOKETSI, SEKGOPO, MUNNIK, DIKGALE, SOLOMONDALE, MAKOTOPONG, POLOKWANE PICK AND PAY TAXI RANK.

RETURN JOURNEY VIA THE SAME ROUTE IN REVERSE.

SUBJECT TO THE CONDITIONS THAT PASSENGERS TO POLOKWANE MAY BE LOADED BETWEEN GIYANI AND MAPHALLE ON THE FORWARD JOUNEY AND OFFLOADED FROM MAPHALLE TO GIYANI ON THE RETURN JOURNEY.

7.2.) Current List of Routes

- 7.2.1.) Minibus taxi-type service
- 7.2.1.1. Giyani Taxi Rank (Greater Giyani Rural) (Origin), Witbank (Destination) -

# BRCLP011734(520AVA8100MX10194356)ROUTE ELEVEN

FROM SHOPRITE TAXI RANK IN GIYANI TURN LEFT ON R81, PROCEED VIA KREMETART AND TURN LEFT, JOIN R529/R71 ROAD, PROCEED VIA SIKHUNYANI, BAMBENI, MAGEVA, DZUMERI, PHAGANI, NKAMBAKO, PROCEED AND TURN LEFT ON R71 ROAD (TZANEEN/GRAVELOTTE), PROCEED TURN RIGHT, JOIN R529 ROAD, PROCEED VIA LETSITELE, MAFARANA, PROCEED, TURN LEFT ON R36 ROAD(TZANEEN/LYDENBURG), PROCEED ON R36 ROAD VIA AFCOLACO SHOPPING CENTRE, THE OAKS, PROCEED AND TURN RIGHT ON R527/R36 ROAD, PROCEED ON R36, VIA STRYDOM TUNNEL, TSWENYANI, LEBOENG, MORABA MAKGABANE, MOKGELANE, STRYIDFONTEIN, OHRISTAD, VLAKFONTEIN, MASHISHING, PROCEED TO LYDENBURG, PROCEED AND TURN LEFT, JOIN VOORTREKKER ROAD AND TURN RIGHT, JOIN VELJOEN STREET, PROCEED, TURN RIGHT TO DULLSTROOM ROAD R540, PROCEED TO BELFAST, PROCEED ON R33, PROCEED, JOIN N4 AND TURN LEFT, JOIN R105, PROCEED, TURN RIGHT, JOIN MANDELA DRIVE, PROCEED TO AND ENTER INTO WITBANK TAXI RAND (NEXT TO EDGARS AND K.F.C CONER ROSCHELAND AND EDDY STREET. OFFLOADING AND LOADING.

RETURN JOURNEY VIA THE SAME ROUTE IN REVERSE.

SUBJECT TO THE CONDITION THAT NO LOADING AND OFF-LOADING ON THE FORWARD JOURNEY, BUT PASSENGERS MAY BE OFFLOADED ONLY FROM LETSITELE TO GIYANE ON THE RETURN JOURNEY.

7.2.1.2. Giyani (Greater Giyani Rural) (Origin), polokwane pick `n pay taxi rank (Pietersburg) (Destination) brclp0708(5208KJ520AJX10048324)ROUTE FOUR

#### FORWARD JOURNEY

FROM GIYANI TAXI RANK MOPANI DISTRICT TO POLOKWANE PICK AND PAY TAXI RANK CAPRICORN DISTRICT VIA KREMETART, DZINGIDZINGI, MAGONYA, DINGAMAZI, N`WAMANKENA/BASANI, GANDLANANI, MAKGAKGABATSI, PHAPHADI, BELVIEW, JAMELA, MAPHALLE. JAGHTPAD,MOOKETSI, SEKGOPO, MUNNIK, DIKGALE, SOLOMONDALE, MAKOTOPONG, POLOKWANE PICK AND PAY TAXI RANK.

RETURN JOURNEY VIA THE SAME ROUTE IN REVERSE.

SUBJECT TO THE CONDITIONS THAT PASSENGERS TO POLOKWANE MAY BE LOADED BETWEEN GIYANI AND MAPHALLE ON THE FORWARD JOUNEY AND OFFLOADED FROM MAPHALLE TO GIYANI ON THE RETURN JOURNEY.

1) AOLPLOLB10990	2) MATOME MICHAEL RASEROPO
7	6407175438085
4) LLPLOLB7696	Amendment of Route
6)	

3) P O BOX 705, GIYANI, MOPANI, 0826 Giyani Taxi Association
5) 1 x 15 (Seating)
Gazette Number: GL001 (28 Aug 2014)

7.1.) Proposed List of Routes

7.1.1.) Minibus taxi-type service

7.1.1.1. Giyani Taxi Rank (Greater Giyani Rural) (Origin), Witbank (Witbank) (Destination) -BRCLP11300(520AVA8203FF10202396)ROUTE ELEVEN

FROM SHOPRITE TAXI RANK IN GIYANI TURN LEFT ON R81, PROCEED VIA KREMETART AND TURN LEFT, JOIN R529/R71 ROAD, PROCEED VIA SIKHUNYANI, BAMBENI, MAGEVA, DZUMERI, PHAGANI, NKAMBAKO, PROCEED AND TURN LEFT ON R71 ROAD (TZANEEN/GRAVELOTTE), PROCEED TURN RIGHT, JOIN R529 ROAD, PROCEED VIA LETSITELE, MAFARANA, PROCEED, TURN LEFT ON R36 ROAD (TZANEEN/LYDENBURG), PROCEED ON R36 ROAD VIA AFCOLACO SHOPPING CENTRE, THE OAKS, PROCEED AND TURN RIGHT ON R527/R36 ROAD, PROCEED ON R36, VIA STRYDOM TUNNEL, TSWENYANI, LEBOENG, MORABA MAKGABANE, MOKGELANE, STRYIDFONTEIN, OHRISTAD, VLAKFONTEIN, MASHISHING, PROCEED TO LYDENBURG, PROCEED AND TURN LEFT, JOIN VOORTREKKER ROAD AND TURN RIGHT, JOIN VELJOEN STREET, PROCEED, TURN RIGHT TO DULLSTROOM ROAD R540, PROCEED TO BELFAST, PROCEED ON R33, PROCEED, JOIN N4 AND TURN LEFT, JOIN K105, PROCEED, TURN RIGHT, JOIN MANDELA DRIVE, PROCEED TO AND ENTER INTO WITBANK TAXI RAND (NEXT TO EDGARS AND K.F.C CONER ROSCHELAND AND EDDY STREET. OFFLOADING AND LOADING.

RETURN JOURNEY VIA THE SAME ROUTE IN REVERSE.

SUBJECT TO THE CONDITION THAT NO LOADING AND OFF-LOADING ON THE FORWARD JOURNEY, BUT PASSENGERS MAY BE OFFLOADED ONLY FROM LETSITELE TO GIYANE ON THE RETURN JOURNEY.

ALTERNATIVE

FORWARD JOURNEY

FROM SHOPRITE TAXI RANK IN GIYANI TURN LEFT ON R81, PROCEED VIA KREMETART AND TURN LEFT, JOIN

161

R529/R71 ROAD, PROCEED VIA SIKHUNYANI, BAMBENI, MAGEVA, DZUMERI, PHAGANI, NKAMBAKO, PROCEED AND TURN LEFT ON R71 ROAD (TZANEEN/GRAVELOTTE), PROCEED TURN RIGHT, JOIN R529 ROAD, PROCEED VIA LETSITELE, MAFARANA, PROCEED, TURN LEFT ON R36 ROAD (TZANEEN/LYDENBURG), PROCEED ON R36 ROAD VIA AFCOLACO SHOPPING CENTRE, THE OAKS, PROCEED AND TURN RIGHT ON R527/R36 ROAD, PROCEED ON R36, VIA STRYDOM TUNNEL, TSWENYANI, LEBOENG, MORABA MAKGABANE, MOKGELANE, STRYIDFONTEIN, OHRISTAD, VLAKFONTEIN, MASHISHING, PROCEED TO LYDENBURG, PROCEED AND TURN LEFT, JOIN VOORTREKKER ROAD AND TURN RIGHT, JOIN VELJOEN STREET, PROCEED, TURN RIGHT TO DULLSTROOM ROAD R540, PROCEED TO BELFAST, PROCEED ON R33, PROCEED TO SHOPRITE TAXI RANK(MIDDELBURG)PROCEED TO JOIN WALTER SISULU STREET R555 AND TURN LEFT TO WITBANK TAXI RANK.

RETURN JOURNEY VIA THE SAME ROUTE IN REVERSE.

SUBJECT TO THE CONDITION THAT PASSENGERS WILL BE LOADED AND OFF-LOADED IN MIDDELBURG AND WITBANK.

7.1.1.2. Giyani (Greater Giyani Rural) (Origin), Tzaneen (Destination) - brclp0706(5208KJ5100L710048322)ROUTE TWO

#### FORWARD JOURNEY

FROM GIYANI TAXI RANK MOPANI DISTRICT TO TZANEEN PICK AND PAY TAXI RANK MOPANI DISTRICT VIA: DZINGIDZINGI, N`WAMANKENA, MAPHALLE, DUIWELSKLOOF, TZANEEN PICK AND PAY TAXI RANK.

ON CONDITIONS THAT PASSENGERS BE OFLOADED ON THE FORWARD JOURNEY AND LOADING ON THE RETURN JOURNEY FROM DUIWELSKLOOF TAXI RAN.

#### ALTERNATIVE ROUTE

FROM GIYANI TAXI RANK MOPANI DISTRICT TO TZANEEN PICK AND PAY TAXI RANK MOPANI DISTRICT VIA: SEKHUNYANI, DZUMERI, BUSH VALLEY, TARENTAALRAND, LETSITELE, NKOWANKOWA, TZANEEN PICK AND PAY TAXI RANK.

RETURN JOURNEY VIA THE SAME ROUTE IN REVERSE.

SUBJECT TO THE CONDITIONS THAT PASSENGERS MAY BE LOADED AND OFFLOADED ON THE A POINT AND B POINT.

7.1.1.3. Giyani (Greater Giyani Rural) (Origin), polokwane pick `n pay taxi rank (Pietersburg) (Destination) brclp0708(5208KJ520AJX10048324)ROUTE FOUR

FORWARD JOURNEY

FROM GIYANI TAXI RANK MOPANI DISTRICT TO POLOKWANE PICK AND PAY TAXI RANK CAPRICORN DISTRICT VIA KREMETART, DZINGIDZINGI, MAGONYA, DINGAMAZI, N`WAMANKENA/BASANI, GANDLANANI, MAKGAKGABATSI, PHAPHADI, BELVIEW, JAMELA, MAPHALLE. JAGHTPAD,MOOKETSI, SEKGOPO, MUNNIK, DIKGALE, SOLOMONDALE, MAKOTOPONG, POLOKWANE PICK AND PAY TAXI RANK.

RETURN JOURNEY VIA THE SAME ROUTE IN REVERSE.

SUBJECT TO THE CONDITIONS THAT PASSENGERS TO POLOKWANE MAY BE LOADED BETWEEN GIYANI AND MAPHALLE ON THE FORWARD JOUNEY AND OFFLOADED FROM MAPHALLE TO GIYANI ON THE RETURN JOURNEY.

#### 7.2.) Current List of Routes

- 7.2.1.) Minibus taxi-type service
- 7.2.1.1. Giyani (Greater Giyani Rural) (Origin), Tzaneen (Destination) brclp0706(5208KJ5100L710048322)ROUTE TWO

#### FORWARD JOURNEY

FROM GIYANI TAXI RANK MOPANI DISTRICT TO TZANEEN PICK AND PAY TAXI RANK MOPANI DISTRICT VIA: DZINGIDZINGI, N'WAMANKENA, MAPHALLE, DUIWELSKLOOF, TZANEEN PICK AND PAY TAXI RANK.

ON CONDITIONS THAT PASSENGERS BE OFLOADED ON THE FORWARD JOURNEY AND LOADING ON THE RETURN JOURNEY FROM DUIWELSKLOOF TAXI RAN.

## ALTERNATIVE ROUTE

FROM GIYANI TAXI RANK MOPANI DISTRICT TO TZANEEN PICK AND PAY TAXI RANK MOPANI DISTRICT VIA: SEKHUNYANI, DZUMERI, BUSH VALLEY, TARENTAALRAND, LETSITELE, NKOWANKOWA, TZANEEN PICK AND PAY TAXI RANK.

RETURN JOURNEY VIA THE SAME ROUTE IN REVERSE.

SUBJECT TO THE CONDITIONS THAT PASSENGERS MAY BE LOADED AND OFFLOADED ON THE A POINT AND B POINT.

7.2.1.2. Giyani (Greater Giyani Rural) (Origin), polokwane pick `n pay taxi rank (Pietersburg) (Destination) brclp0708(5208KJ520AJX10048324)ROUTE FOUR

FORWARD JOURNEY

FROM GIYANI TAXI RANK MOPANI DISTRICT TO POLOKWANE PICK AND PAY TAXI RANK CAPRICORN DISTRICT VIA KREMETART, DZINGIDZINGI, MAGONYA, DINGAMAZI, N`WAMANKENA/BASANI, GANDLANANI, MAKGAKGABATSI, PHAPHADI, BELVIEW, JAMELA, MAPHALLE. JAGHTPAD,MOOKETSI, SEKGOPO, MUNNIK, DIKGALE, SOLOMONDALE, MAKOTOPONG, POLOKWANE PICK AND PAY TAXI RANK.

RETURN JOURNEY VIA THE SAME ROUTE IN REVERSE.

SUBJECT TO THE CONDITIONS THAT PASSENGERS TO POLOKWANE MAY BE LOADED BETWEEN GIYANI AND MAPHALLE ON THE FORWARD JOUNEY AND OFFLOADED FROM MAPHALLE TO GIYANI ON THE RETURN JOURNEY.

7.2.1.3. Giyani Taxi Rank (Greater Giyani Rural) (Origin), Witbank (Destination) -BRCLP011734(520AVA8100MX10194356)ROUTE ELEVEN

FROM SHOPRITE TAXI RANK IN GIYANI TURN LEFT ON R81, PROCEED VIA KREMETART AND TURN LEFT, JOIN R529/R71 ROAD, PROCEED VIA SIKHUNYANI, BAMBENI, MAGEVA, DZUMERI, PHAGANI, NKAMBAKO, PROCEED AND TURN LEFT ON R71 ROAD (TZANEEN/GRAVELOTTE), PROCEED TURN RIGHT, JOIN R529 ROAD, PROCEED VIA LETSITELE, MAFARANA, PROCEED, TURN LEFT ON R36 ROAD(TZANEEN/LYDENBURG), PROCEED ON R36 ROAD VIA AFCOLACO SHOPPING CENTRE, THE OAKS, PROCEED AND TURN RIGHT ON R527/R36 ROAD, PROCEED ON R36, VIA STRYDOM TUNNEL, TSWENYANI, LEBOENG, MORABA MAKGABANE, MOKGELANE, STRYIDFONTEIN, OHRISTAD, VLAKFONTEIN, MASHISHING, PROCEED TO LYDENBURG, PROCEED AND TURN LEFT, JOIN VOORTREKKER ROAD AND TURN RIGHT, JOIN VELJOEN STREET, PROCEED, TURN RIGHT TO DULLSTROOM ROAD R540, PROCEED TO BELFAST, PROCEED ON R33, PROCEED, JOIN N4 AND TURN LEFT, JOIN R105, PROCEED, TURN RIGHT, JOIN MANDELA DRIVE, PROCEED TO AND ENTER INTO WITBANK TAXI RAND (NEXT TO EDGARS AND K.F.C CONER ROSCHELAND AND EDDY STREET. OFFLOADING AND LOADING.

RETURN JOURNEY VIA THE SAME ROUTE IN REVERSE.

SUBJECT TO THE CONDITION THAT NO LOADING AND OFF-LOADING ON THE FORWARD JOURNEY, BUT PASSENGERS MAY BE OFFLOADED ONLY FROM LETSITELE TO GIYANE ON THE RETURN JOURNEY.

1) AOLPLOLB10990 2) MANYIWA PATRICK MKANSI 9 8009175424087	<ol> <li>P.O BOX 961, MODJADJISKLOOF, MOPANI, 0835 Bolobedu United Taxi Association</li> </ol>
<ol> <li>LLPLOLB18382 Amendment of Route</li> <li>6)</li> </ol>	5) 1 x 13 (Seating) Gazette Number:     GL001 (28 Aug 2014)
-,	

7.1.) Proposed List of Routes

- 7.1.1.) Minibus taxi-type service
- 7.1.1.1. Shayameriri (Greater Letaba Rural) (Origin), Tzaneen (Destination) brclp01230(5208XA5100L710176709)Route 1

Shayamoriri to Tzaneen

Forward Journey

From Shayamoriri Taxi Rank District Mopani to Tzaneen Pick 'n Pay Taxi Rank, Mopani District using the following: Mpepule, Jokong, Sekhiming, Kuranta, 18 Pietson, 17 Seapole, Mohokone

Mokwakwaila,Senopela,Polaseng,Mothobekgi,Mabulana,Kgotlabotse,Iketleng,Seshokolo,Madumane,Matswi,Madumelen g,Sehlakong,Mohlakamosom,Madibeng,Shotong,Motsinoni,Mamphakgathi,Kgapane Taxi Rank,

Moooiplaas,Leeudraai,Modikong,Modjadji Cross,chicken Farm,Charles Marble Street,Modjadjiskloof Taxi Rank, Menshie Store,Hospital,Van

Niekerk(Mokgoba),mmoleni,Westfalia,Polotsi,Greshoek,Taung,Merensky,Middlekop,Dinosing,BDF,Danie Joubert Street.

Alternative Route

From Kgapane Taxi Rank, Dinoko Garage, Modjadji

College, Rapitsi, Mamphakgathi, Triangle, Makaba, Khetoni, Sepotlone, Modjadjiskloof Cross, Selokwe River, Deerpark road, Tzaneen road, Phalaborwa road, Danie Joubert Street, Agatha street, Maanorvlei, Fairview Lodge, Tzaneen Pick 'n Pay Taxi Rank.

Return Journey via the same route in reverse.

7.1.1.2. Block Five (Duiwelskloof) (Origin), Tzaneen (Destination) - brclp09182(520B7S5100L710176872)Route 4

Block Five to Tzaneen

Forward Journey

From Block Five Taxi Rank to Tzaneen Pick 'n Pay Taxi Rank using;Block 6,Block 7,Morapalala,Madumane,Seshokholo,Mothomeng,Botludi,Morutjie,Sethone,Relela,Moleketla,Motupa,Kobjana,Deerpark, Kowokwe,Mieliekloof,Ending Farm Ton Farm,Naartjie and Turn right to Phalaborwa road,turn left into Agatha street,proceed to Tzaneen Pick 'n Pay Taxi Rank

Alternative Route

Moruji,Mohlakong,Leretjeng,Bokhuta,Fobeng,Thapane,Ngwanetsi River,Deerpark Road,Modjadji headkraal,Sethone,Relela,Moleketla,Motupa,Marirone,Kobjana,Khetoni,Deerpark,Kowekwe,Mieliekloof,Edinton Farm,Nartjie,Phalaborwa Road,Danie Joubert Street,Agatha Street,Maanorvlei,Fairview Lodge and proceed to Tzaneen Pick 'n Pay Taxi Rank.

Return Journey via the the same route in reverse

Subject to the condition that Passengers be loaded and Offloaded along the Route on both forward and return Journey.

7.1.1.3. Ga-sekgopo (Greater Letaba Rural) (Origin), MODJADJISKLOOF (Duiwelskloof) (Destination) brclp47100(520AM3520B7X00176915)Route 8

Sekgopo to Modjadji

Forward Journey

From Sekgop Headkraal Taxi Rank, to Modjadji Taxi Rank using:Phaphathi Supermarket,Sekgopo,Mountain,Malatjie Garage,Raphete Supermarket,Seale Shopping Center,Fraizen Farm,Soekmekaar Cross,Mooketsi ZZ2 Market,Braanboontjies,Modjadji Cross,Modikoni,Leeudraai,Mooiplaas,Ga-Kgapane Taxi Rank,Chicken Farm,Charles Marble Street,Botha Street,Modjadji Town Area,Hospital and proceed to Modjadjijskloof Taxi Rank.

Return journey via the same route in reverse

Subject to the condition that Passengers be Loaded and Off-Loaded along the route on the Forward and Return Journey.

- 7.2.) Current List of Routes
- 7.2.1.) Minibus taxi-type service
- 7.2.1.1. Ga-Kgapane (Duiwelskloof) (Origin), Tzaneen (Destination) Brclp090022(5208Q85100L710048927)ROUTE 21

FORWARD JOURNEY

FROM GA-KGAPANE TAXI RANK MOPANI DISTRICT TO TZANEEN PICK 'N PAY MOPANI DISTRICT, USING THE FOLLOWING ROUTES: LOADING AND OFFLOADING ; TURN LEFT LEFT AT DINOKO GARAGE, MODJADJI COLLEGE, GA RAPITSI, MAMPAKGATI, TRIANGLE, SEPOTLONE, DUIWELSKLOOF CROSS, SELOKWE RIVER, TURN LEFT TO JOIN MOTUPA TZANEEN ROAD, TURN RIGHT INTO PHALABORWA ROAD TURN LEFT AT DANIE JOUBERT STREET, TURN LEFT INTO AGATHA STREET, THEN TURN RIGHT INTO DINOKO GARAGE PROCEED TO GA-KGAPANE TAXI RANK.

RETURN JOURNEY VIA THE SAME ROUTE IN REVERSE.

SUBJECT TO THE CONDITIONS THAT PASSENGERS MAY BE LOADED AND OFFLOADED ALONG THE ENTIRE ROUTE.

7.2.1.2. Mohlele (Greater Letaba Rural) (Origin), Mokhwathi (Greater Letaba Rural) (Destination) -Brclp090012(520ALZ520ALF00048918)ROUTE 11 FORWARD JOURNEY

FROM MOHLELE TAXI RANK MOPANI DISTRICT TO MOKGWATI TAXI RANK MOPANI DISTRICT USING THE FOLLOWING ROUTES, ABEL, BOQUA, LEKGOARENG ENTER MOKGWATI TAXI RANK.

RETURN JOURNEY VIA THE SAME ROUTE IN REVERSE.

SUBJECT TO THE CONDITIONS THAT PASSENGERS MAY BE LOADED AND OFFLOADED ALONG THE ENTIRE ROUTE.

1) AOLPLOLB10991 2) MANYIW	VA PATRICK MKANSI 3) P.O BOX 961	, MODJADJISKLOOF, MOPANI, 0835
0 8009175		ited Taxi Association
4) LLPLOLB10942 Amendmen	t of Route 5) 1 x 15 (Seatin	g)
6)	Gazette Number	: GL001 (28 Aug 2014)

7.1.) Proposed List of Routes

7.1.1.) Minibus taxi-type service

7.1.1.1. Ga-sekgopo (Greater Letaba Rural) (Origin), MODJADJISKLOOF (Duiwelskloof) (Destination) brclp47100(520AM3520B7X00176915)Route 8

Sekgopo to Modjadji

Forward Journey

From Sekgop Headkraal Taxi Rank, to Modjadji Taxi Rank using:Phaphathi Supermarket,Sekgopo,Mountain,Malatjie Garage,Raphete Supermarket,Seale Shopping Center,Fraizen Farm,Soekmekaar Cross,Mooketsi ZZ2 Market,Braanboontjies,Modjadji Cross,Modikoni,Leeudraai,Mooiplaas,Ga-Kgapane Taxi Rank,Chicken Farm,Charles Marble Street,Botha Street,Modjadji Town Area,Hospital and proceed to Modjadjiskloof Taxi Rank.

Return journey via the same route in reverse

Subject to the condition that Passengers be Loaded and Off-Loaded along the route on the Forward and Return Journey.

7.1.1.2. Shayameriri (Greater Letaba Rural) (Origin), Tzaneen (Destination) - brclp01230(5208XA5100L710176709)Route 1

Shayamoriri to Tzaneen

# Forward Journey

From Shayamoriri Taxi Rank District Mopani to Tzaneen Pick 'n Pay Taxi Rank,Mopani District using the following:Mpepule,Jokong,Sekhiming, Kuranta,18 Pietson,17 Seapole,Mohokone Mokwakwaila,Senopela,Polaseng,Mothobekgi,Mabulana,Kgotlabotse,Iketleng,Seshokolo,Madumane,Matswi,Madumelen g,Sehlakong,Mohlakamosom,Madibeng,Shotong,Motsinoni,Mamphakgathi,Kgapane Taxi Rank, Moooiplaas,Leeudraai,Modikong,Modjadji Cross,chicken Farm,Charles Marble Street,Modjadjiskloof Taxi Rank, Menshie Store,Hospital,Van Niekerk(Mokgoba),mmoleni,Westfalia,Polotsi,Greshoek,Taung,Merensky,Middlekop,Dinosing,BDF,Danie Joubert Street.

#### Alternative Route

From Kgapane Taxi Rank,Dinoko Garage,Modjadji College,Rapitsi,Mamphakgathi,Triangle,Makaba,Khetoni,Sepotlone,Modjadjiskloof Cross,Selokwe River,Deerpark road,Tzaneen road,Phalaborwa road,Danie Joubert Street,Agatha street,Maanorvlei,Fairview Lodge,Tzaneen Pick 'n Pay Taxi Rank.

Return Journey via the same route in reverse.

7.1.1.3. Block Five (Duiwelskloof) (Origin), Tzaneen (Destination) - brclp09182(520B7S5100L710176872)Route 4

Block Five to Tzaneen

Forward Journey

From Block Five Taxi Rank to Tzaneen Pick 'n Pay Taxi Rank using;Block 6,Block 7,Morapalala,Madumane,Seshokholo,Mothomeng,Botludi,Morutjie,Sethone,Relela,Moleketla,Motupa,Kobjana,Deerpark, Kowokwe,Mieliekloof,Ending Farm Ton Farm,Naartjie and Turn right to Phalaborwa road,turn left into Agatha street,proceed to Tzaneen Pick 'n Pay Taxi Rank

#### Alternative Route

Moruji,Mohlakong,Leretjeng,Bokhuta,Fobeng,Thapane,Ngwanetsi River,Deerpark Road,Modjadji headkraal,Sethone,Relela,Moleketla,Motupa,Marirone,Kobjana,Khetoni,Deerpark,Kowekwe,Mieliekloof,Edinton Farm,Nartjie,Phalaborwa Road,Danie Joubert Street,Agatha Street,Maanorvlei,Fairview Lodge and proceed to Tzaneen Pick 'n Pay Taxi Rank.

Return Journey via the the same route in reverse

Subject to the condition that Passengers be loaded and Offloaded along the Route on both forward and return Journey.

- 7.2.) Current List of Routes
- 7.2.1.) Minibus taxi-type service
- 7.2.1.1. Ga-Kgapane (Duiwelskloof) (Origin), Malematsa (Greater Letaba Rural) (Destination) -Brclp09002(5208Q85208R000048907)ROUTE 2

FORWARD JOURNEY

FROM GA-KGAPANE TAXI RANK MOPANI DISTRICT TO MALEMATJA TAXI RANK MOPANI DISTRICT USING THE FOLLOWING ROUTE: MODJADJI COLLEGE, GARAPITSI, MEIDINGEN, GA MARAKA AND PROCEED TO GA MALEMATJA TAXI RANK.

RETURN JOURNEY VIA THE SAME ROUTE IN REVERSE.

SUBJECT TO THE CONDITIONS THAT PASSENGERS MAY BE LOADED AND OFFLOADED ALONG THE ENTIRE ROUTE.

7.2.1.2. Sepekoe Grenshoek (Greater Letaba Rural) (Origin), Duiwelskloof (Duiwelskloof) (Destination) -Brclp09005(520ALW52099L00048912)ROUTE 5

FORWARD JOURNEY

FROM SEPEKOE GRENSHOEK MOPANI DISTRICT TO DUIWELSKLOOF TAXI RANK MOPANI DISTRICT USING THE OFFLOADING ROUTES: ROOIKOPPIES, WESTPHALIA, MARTIN FARM, JOKONG FARM, BELLE, TZANEEN, MMOLENI, VAN NIEKERK, MUNS'S STORE THEN TURN INTO BOTHA STREET, CHARLES MARBELY STREET, THEN ENTER DUIWELSKLOOF TAXI RANK.

RETURN JOURNEY VIA THE SAME ROUTE IN REVERSE.

SUBJECT TO THE CONDITIONS THAT PASSENGERS MAY BE LOADED AND OFFLOADED ALONG THE ENTIRE ROUTE.

7.2.1.3. Duiwelskloof (Duiwelskloof) (Origin), Tzaneen (Destination) - Brclp09007(52099L5100L710048914)ROUTE 7

FORWARD JOURNEY

FROM DUIWELSKLOOF TAXI RANK MOPANI DISTRICT TO TZANEEN PICK 'N PAY TAXI RANK MOPANI DISTRICT USING THE FOLLOWING ROUTES: CHARLES MARBLY TURN LEFT WITH BOTHA STREET, MUNSH'S STORE, VAN NIEKERK, MMOLENI, WEST PHALIA, POLITSI, TAUNG, MERENSKY, DINOSHING, BDF, TURN LEFT TO TOATAL GARAGE, TURN RIGHT DANIE JOUBERT STREET, TURN LEFT AGATHA STREET, RIGHT TO TZANEEN PICK 'N PAY.

RETURN JOURNEY VIA THE SAME ROUTE IN REVERSE.

SUBJECT TO THE CONDITIONS THAT PASSENGERS MAY BE LOADED AND OFFLOADED ALONG THE ENTIRE ROUTE.

7.2.1.4. Semakoe (Greater Letaba Rural) (Origin), Duiwelskloof (Destination) - Brclp09008(520ALX51004N00048915)ROUTE 8

# FORWARD JOURNEY

FROM SEMAKOE MIDDELKOP TAXI RANK MOPANI DISTRICT TO DUIWELSKLOOF TAXI RANK MOPANI DISTRICT USING THE FOLLOWING ROUTES: MAGOEBASKLOOF ROAD, WHEELBARROW, MIELIES FARM, TAUNG, POLITSI, WEST PHALIA MMOLENE, VAN NIEKERK, MUNSH'S STORE TURN RIGHT TO CHARLES MARBLY STREET AND ENTER DUIWELSKLOOF TAXI RANK.

RETURN JOURNEY VIA THE SAME ROUTE IN REVERSE.

SUBJECT TO THE CONDITIONS THAT PASSENGERS MAY BE LOADED AND OFFLOADED ALONG THE ENTIRE ROUTE.

7.2.1.5. Ga-Kgapane (Duiwelskloof) (Origin), Duiwelskloof (Duiwelskloof) (Destination) -Brclp090019(5208Q852099L00048924)ROUTE 18

#### FORWARD JOURNEY

FROM GA-KGAPANE TAXI RANK MOPANI DISTRICT TO DUIWELSKLOOG TAXI RANK MOPANI DISTRICT USING THE FOLLOWING ROUTES: LOADING AND OFFLOADING, TURN RIGHT AT DINOKO GARAGE, MOOIPLAAS, LEEUDRAAI, MODIKONI, TURN LEFT TO MODJADJI CROSS, CHICKEN FARM, CHARLES MARBY'S STREET, THEN ENTER INTO BOTHA STREET PROCEED TO DUIWELSKLOOF TAXI RANK.

RETURN JOURNEY VIA THE SAME ROUTE IN REVERSE.

SUBJECT TO THE CONDITIONS THAT PASSENGERS MAY BE LOADED AND OFFLOADED ALONG THE ENTIRE ROUTE.

7.2.1.6. Ga-Kgapane (Duiwelskloof) (Origin), Tzaneen (Destination) - Brclp090022(5208Q85100L710048927)ROUTE 21

FORWARD JOURNEY

FROM GA-KGAPANE TAXI RANK MOPANI DISTRICT TO TZANEEN PICK 'N PAY MOPANI DISTRICT, USING THE FOLLOWING ROUTES: LOADING AND OFFLOADING ; TURN LEFT LEFT AT DINOKO GARAGE, MODJADJI COLLEGE, GA RAPITSI, MAMPAKGATI, TRIANGLE, SEPOTLONE, DUIWELSKLOOF CROSS, SELOKWE RIVER, TURN LEFT TO JOIN MOTUPA TZANEEN ROAD, TURN RIGHT INTO PHALABORWA ROAD TURN LEFT AT DANIE JOUBERT STREET, TURN LEFT INTO AGATHA STREET, THEN TURN RIGHT INTO DINOKO GARAGE PROCEED TO GA-KGAPANE TAXI RANK.

RETURN JOURNEY VIA THE SAME ROUTE IN REVERSE.

SUBJECT TO THE CONDITIONS THAT PASSENGERS MAY BE LOADED AND OFFLOADED ALONG THE ENTIRE ROUTE.

7.2.1.7. Sapekoe (Greater Letaba Rural) (Origin), Tzaneen (Tzaneen) (Destination) -Brclp090023(520AM45208Q010048928)ROUTE 22

#### FORWARD JOURNEY

FROM SAPEKOE TAXI RANK MOPANI DISTRICT TO TZANEEN PICK 'N PAY RANK MOPANI USING THE FOLLOWING ROUTES: LOADING AND OFFLOADING, TURN RIGHT WITH MAGOEBASKLOOF ROAD, WHEELBARRW, MIELIE FARM, TAUNG, POLITSI, WEST PHALIA MMOLENE, VAN NIEKERK, TURN RIGHT AT DANIE JOUBERT STREET AND TURN LEFT INTO AGATHA STREET AND ENTER TZANEEN , PICK 'N PAY TAXI RANK.

RETURN JOURNEY VIA THE SAME ROUTE IN REVERSE.

SUBJECT TO THE CONDITIONS THAT PASSENGERS MAY BE LOADED AND OFFLOADED ALONG THE ENTIRE ROUTE.

1) AOLPLOLB10991 2) Lethabo Joyce Mapoma-Malau 9 6205300321089	<ol> <li>P.O Box 958, Marble Hall, Waterberg, 0450 Mahwelereng Taxi Association</li> </ol>
4) LLPLOLB6226 Transfer of OL	5) 1 x 13 (Seating)
6)	Gazette Number: GL001 (28 Aug 2014)

7.1.) Proposed List of Routes

7.1.1.) Minibus taxi-type service

7.1.1.1. Potgietersrus/Mokopane (Origin), Ga-Mashashane/Newlands (Polokwane Rural) (Destination) -BRCLP1323(5100OA52081W10047997)ROUTE 2.

FROM MOKOPANE SHOPRITE / CHECKERS SHOPPING COMPLEX TAXI RANK IN MOKOPANE TOWN DISTRICT WATERBERG TO GA MASHASHANE VILLAGE DISTRICT CAPRICORN VIA: NELSON MANDELA DRIVE, THABO MBEKI DRIVE, PERCY FYFE ROAD, PROCEED TO GA MATLAPA VILLAGE, BOETSE, MAPATENG, GA KGASHA, MAUNE UP TO MOSHATE GA MASHASHANE VIILAGE TRIBAL OFFICE.

RETURN JOURNEY: VIA THE FORWARD ROUTE IN REVERSE.

7.1.1.2. Ga-Madiba (Potgietersrus) (Origin), Potgietersrus/Mokopane (Destination) -BRCLP1325(5201NC5100OA00047998)ROUTE 1.

> FROM GA MADIBA VILLAGE TAXI RANK, MAHWELERENG ZONE 1 & 2, HOSPITAL VIEW, EXTENSION 17, NYLPARK DISTRICT WATERBERG TO MOKOPANE TOWN SHOPRITE / CHECKERS TAXI RANK DISTRICT WATERBERG VIA KGATABELA SCHOOL, NTATA, THEN JOIN N11, MAHWELERENG TOWNSHIP, MGM GARAGE, DUDU MADISHA DRIVE, NELSON MANDELA DRIVE, CALTEX GARAGE, SHOPRITE / CHECKERS SHOPPING COMPLEX TAXI RANK IN MOKOPANE TOWN. PROCEED TO RABE STREET, VAN RIEBEECK STREET, FIRST GATE IN THE INDUSTRIAL SITES, PASS THE RAILWAY LINE, TESTING STATION, AND BACK VIA VAN RIEBEECK STREET UP TO CALTEX GARAGE, SHOPRITE / SHOPPING CENTRE TAXI RANK.

RETURN JOURNEY: VIA THE FORWARD ROUTE IN REVERSE.

SUBJECT TO THE CONDITION THAT PASSENGERS MAY BE LOADED AND OFFLOADED ALONG THE ROUTE.

1) AOLPLOLB10993 2) TITI WILLIAM TJATJI 5101016099088	3) P O BOX 264, MAPELA, WATERBERG, 0610
0	Bakenberg Taxi Association
4) LLPLOLB20570 Amendment of Route	5) 1 x 13 (Seating)
6)	Gazette Number: GL001 (28 Aug 2014)

7.1.) Proposed List of Routes

- 7.1.1.) Minibus taxi-type service
- 7.1.1.1. Bakenberg (Mogalakwena Rural) (Origin), Polokwane Indian Centre Taxi rank (Destination) -BRCLP0001234(520AY850023G10163556)ROUTE 3

FORWARD JOURNEY

FROM BAKENBERG TAXI RANK DISTRICT WATERBERG PROCEED TO ROAD DE3537 PUDIYAKGOPA AND TURN LEFT INTO N11,STEILOOP ROAD AND TURN RIGHT INTO R521 ROAD(MATLALA-POLOKWANE ROAD),PROCEED AND PASS TIBANE VILLAGE,JOIN D19,PROCEED TO MATLALA,MOLETJI,PASS BLOOD RIVER,SESHEGO TOWNSHIP,USING KHENSANI DRIVE AND JOIN NELSON MANDELA DRIVE,PROCEED AND JOIN RISSIK STREET,PROCEED AND TURN LEFT AT BOK STREET AND PROCEED TO INDIAN CENTRE TAXI RANK IN POLOKWANE.

RETURN JOURNEY VIA THE SAME ROUTE IN REVERSE.

SUBJECT TO THE CONDITION THAT NO LOADING BETWEEN PUDIYAKGOPA AND POLOKWANE ON THE FORWARD JOURNEY, BUT PASSENGERS MAY BE OFF LOADED ALONG THE ROUTE.

NO LOADING AND OFF-LOADING BETWEEN POLOKWANE AND PUDIYAKGOPA ON THE RETURN JOURNEY.

7.1.1.2. Magabaneng (Mogalakwena Rural) (Origin), Potgietersrus/Mokopane (Destination) -BRCLP00124(5208F85100OA00159612)ROUTE 2

FORWARD JOURNEY

FROM MAGABANENG TAXI RANK, DISTRICT WATERBERG TO MOKOPANE SHOPRITE TAXI RANK VIA: MAGABANENG VILLAGE, BAKENBERG TAXI RANK, MATEBELENG VILLAGE, GA-MASIPA, MAHLAPA VILLAGE, PUDIAKGOPA VILLAGE, TAULOME VILLAGE, DITLOTSWANE VILLAGE, STEILOOP ROAD, MARKEN ROAD R518, MAHWELERENG, VREDENBERG STREET, NELSON MANDELA DRIVE, RUITER STREET AND TO MOKOPANE SHOPRITE TAXI RANK.

RETURN JOURNEY: VIA THE SAME ROUTE IN REVERSE

SUBJECT TO THE RESTRICTION THAT PASSENGERS NOT BE LOADED BETWEEN MAHWELERENG AND MOKOPANE SHOPRITE TAXI RANK

7.1.1.3. Nelly (Mogalakwena Rural) (Origin), Potgietersrus/Mokopane (Destination) -BRCLP00123(5208EY5100OA00159610)ROUTE 1

FORWARD JOURNEY

FROM NELLY TAXI RANK, DISTRICT WATERBERG TO MOKOPANE SHOPRITE TAXI RANK VIA: NELLY VILLAGE, PAULUS VILLAGE, KROMKLOOF VILLAGE, VAN WYKSPAN, BOKWIDI VILLAGE, MARULANENG

VILLAGE, GEORGE MASEBE TAXI RANK, KADITSWENE VILLAGE, GRANIE MINE, R518 ROAD, N11, MABULA, LYDEN VILLAGE, DTLHARE, HARMANSDAL, MOSHATE CROSS, MAHWELERENG, VREDENBURG STREET, NELSON MANDELA DRIVE, RUITER STREET AND SHOPRITE TAXI RANK.

RETURN JOURNEY: VIA THE SAME ROUTE IN RETURN

SUBJECT TO THE RESTRICTION THAT PASSENGERS NOT TO BE LOADED BETWEEN MAHWELERENG AND MOKOPANE.

7.2.) Current List of Routes

7.2.1.) Minibus taxi-type service

7.2.1.1. Nelly (Mogalakwena Rural) (Origin), Potgietersrus/Mokopane (Destination) -Brclp0013365(5208EY5100OA00049681)ROUTE 1

FORWARD JORNEY

FROM NELLY TAXI RANK, DISTRUCT WATERBERG TO MOKOPANE SHOPRITE TAXI RANK VIA: NELLY VILLAGE, PAULUS VILLAGE, KROMKLOOF VILLAGE, VAN WYKSPAN, BOKWIDI VILLAGE, MARULANENG VILLAGE, GEORGE MASEBE TAXI RANK, KADITSHWENE VILLAGE,GRANITE MINE, R518 ROAD, N11, MABULA, LEYDEN VILLAGE, DITLHARE, HARMANSDAL, MOSHATE CROSS, MAHWELERENG, VREDENBURG STREET, NELSON MANDELA DRIVE, RUITER STREET

RETURN JOURNEY: VIA THE SAME ROUTE IN RETURN

SUBJECT TO THE RESTRICTION THAT PASSENGERS NOT BE LOADED BETWEEN MAHWELERENG AND MOKOPANE

7.2.1.2. Magabaneng (Mogalakwena Rural) (Origin), Potgietersrus/Mokopane (Destination) -Brclp0013366(5208F85100OA00049682)ROUTE 2

FROM MAGABANENG TAXI RANK, DISTRICT WATERBERG TO MOKOPANE SHOPRITE TAXI RANK VIA: MOGABANENG, BAKENBERG TAXI RANK, MATEBELENG VILLAGE, GA-MASIPA, MAHLAPA VILLAGE, PUDIAKGOP, TAULOME VILLAGE, DITLOTSWANE VILLAGE, STEILOOP ROAD, MARKEN ROAD R518, MAHWELERENG, VREDENBERG STREET, NELSON MANDELA DRIVE, RUITER STREET AND MOKOPANE SHOPRITE TAXI RANK

RETURN JOURNEY: VIA THE SAME ROUTE IN REVERSE

SUBJECT TO THE CONDITION THAT PASSENGERS NOT BE LOADED BETWEEN MAHWELERENG AND POLOKWANE

3) BOX 812, THOHOYANDOU, VHEMBE, 0950

Thohoyandou Taxi Association

Gazette Number: GL001 (28 Aug 2014)

5) 1 x 15 (Seating)

1) AOLPLOLB10995	2)	MUTHUHATHONWI NELSON
0		TSHIKOVHI 5706045276083

4) LLPLOLB6922 Transfer of OL

6)

7.1.) Proposed List of Routes

- 7.1.1.) Minibus taxi-type service
- 7.1.1.1. Thohoyandou (Thohayandou) (Origin), Tshakhuma (Thohayandou) (Destination) brclp1025(5209HL520AFM00044841)ROUTE FOURTEEN

FORWARD JOURNEY

LOADING AT THOHOYANDOU TAXI RANK TO TSHAKHUMA HA MADZIVHANDILA TAXI RANK USING THE FOLLOWING ROUTES: LOADING AND OFFLOADING: TURN RIGHT TO PHALAPHALA F.M. BUILDING THEN RIGHT PROCEED TURN RIGHT INTO MVUSULUDZO TAXI RANK TURN RIGHT INTO TSHANDUKO STREET THEN JOIN MPHEPHU STREET, TURN LEFT PROCEED TO J.J. MOTORS, THEN JOIN R524 PUNDA MALIA ROAD, TURN RIGHT PROCEED ALONG, MULEDANE, SHAYANDIMA INDUSTRIAL SITE, TSHILIDZINI, TSHAULU, DZINDI, LWAMONDO, TSHIFULANI,KHUMBE,REMBANDER, HA MUTSHA, TSIANDA, ROMANS CATHOLIC, DZANANWA, GOODLUCK, TSHAKHUMA TAXI RANK THEN PROCEED STRAIGHT TO DIAMBELE TURN RIGHT TO TSHAKHUMA, HA MADZIVHANDILA HEADMANSKRAAL TAXI RANK

#### **RETURN JOURNEY**

LOADING AT TSHAKHUMA HA MADZIVHANDILA TAXI RANK TO THOHOYANDOU TAXI RANK USING THE

169

FOLLOWING ROUTES: LOADING AND OFFLOADING: PROCEED TO TSHAKHUMA LUVHALANI TAXI RANK THEN JOIN R524 TO GOODLUCK, DZANANWA, ROMANS CATHOLIC, TSIANDA, HAMUTSHA, REMBADER, KHUMBE, TSHIFULANANI, LWAMONDO, DZINDI TSHISAULU, TSHILIDZINI, SHAYANDIMA INDUSTRIAL SITE, MULEDANE, J.J. MOTORS, TURN LEFT INTO MPHEPHU STREET TO CALTEX GARAGE, TURN RIGHT INTO TSHANDUKO STREET TO MVUSULUDZO TAXI RANK THEN TURN LEFT INTO TSHANDUKO STREET PROCEED TO PHALAPHALA F.M. BUILDING, TURN LEFT INTO VENDA PLAZA TAXI RANK

5) 1 x 15 (Seating)

Gazette Number: GL001 (28 Aug 2014)

1) AOLPLOLB10995 2) Tshifhiwa James Bele 6703235074088 3) Box 1239, SIBASA, VHEMBE, 0970

4) LLPLOLB67167 Amendment of Route

6)

5

7.1.) Proposed List of Routes

7.1.1.) Scholar Transport

7.1.1.1. Milaboni (Thohoyandou Rural) (Origin), Milaboni (Thohoyandou Rural) (Destination) -BELE01(5208L75208L700201944)CONVEYANCE OF ORGANISED GROUP FROM ANY POINT WITHIN THE MUNICIPALITY OF THULAMELA IN VHEMBE DISTRICT TO ANY PLACE WITHIN THE REPUBLIC OF SOUTH AFRICA AND RETURN TO WHERE THE PARTY WAS PICKED.SUBJECT TO THE CONDITION THAT THE COVEYENCE OF SUCH GROUP OF PASSENGERS SHALL ONLY BE CONVEYED IF THEY TAKE FOWARD AND RETURN JOURNEY WITH SOUL MOTUAL PURPOSE OF ATTENDING ONE OR MORE OF THE FOLLOWING:SPORTS-WEDDING-FUNERAL-MEETINGS-SCHOOL TRIPS-AND ANY KIND OF ORGANISED ENTERTAINMENT RECREATION.

TIME TABLE ...... WHEN REQUIRED TARIFF.....AS AGREED

7.2.) Current List of Routes

7.2.1.) Scholar Transport

7.2.1.1. Milaboni (Thohoyandou Rural) (Origin), Milaboni (Thohoyandou Rural) (Destination) -BELE01(5208L75208L700201944)CONVEYANCE OF ORGANISED GROUP FROM ANY POINT WITHIN THE MUNICIPALITY OF THULAMELA IN VHEMBE DISTRICT TO ANY PLACE WITHIN THE REPUBLIC OF SOUTH AFRICA AND RETURN TO WHERE THE PARTY WAS PICKED.SUBJECT TO THE CONDITION THAT THE COVEYENCE OF SUCH GROUP OF PASSENGERS SHALL ONLY BE CONVEYED IF THEY TAKE FOWARD AND RETURN JOURNEY WITH SOUL MOTUAL PURPOSE OF ATTENDING ONE OR MORE OF THE FOLLOWING:SPORTS-WEDDING-FUNERAL-MEETINGS-SCHOOL TRIPS-AND ANY KIND OF ORGANISED ENTERTAINMENT RECREATION.

TIME TABLE ...... WHEN REQUIRED TARIFF.....AS AGREED

1) AOLPLOLB89738 2) TRADING AND PROJECTS MAKGOBOLANAGA 2007/022268/23	3) BOX 5509, SEKHUKHUNE, SEKHUKHUNE, 1124
4) not available New OL	5) 1 x 22 (Seating)
6)	Gazette Number: GL001 (28 Aug 2014)

7.1.) Proposed List of Routes

7.1.1.) Organised group

7.1.1.1. Apel (Fetakgomo Rural) (Origin), Apel (Fetakgomo Rural) (Destination) -RAT01(5208YE5208YE00205052)CONVEYANCE OF GROUP PASSENGERS FROM JANE FURSE MAKHUDUTHAMAGA LOCAL MUNICIPALITY, LIMPOPO PROVINCE TO AREA WITHIN THE REPUBLIC OF SOUTH AFRICA AND RETURN TO THE PLACE WHERE THE PARTY WAS PICKED UP WITHIN THE MUNICIPALITY, SUBJECT TO THE EXPRESS CONDITION THAT NO INTERMEDIATE PASSENGERS ARE LOADED AND OFFLOADED ALONG THE POINTS AND THAT THE SAME GROUP OF PASSENGERS BE CONVEYED WITH THE SOLE MUTUAL PURPOSR OF ATTENDING ONE OF THE FOLLOWING: FUNERALS, WEDDING, RELIGIOUS GATHERING, SPORT ACTIVITIES OR ANY OTHER RELATED ACTIVITIES.

1) AOLPLOLB96858 2) Ramadiga Maloka 8507255618080 Box 12125, Polokwane, Capricorn, 0700 LEBOWAKGOMO TAXI OWNERS ASSOCIATION 4) LLPLOLB17373 Transfer of OL 5) 1 x 16 (Seating) 6) LEBOWAKGOMO TAXI OWNERS ASSOCIATION TBC, TBC, Gazette Number: GL001 (28 Aug 2014) 170

#### TBC, 0000

7.1.) Proposed List of Routes

- 7.1.1.) Minibus taxi-type service
- 7.1.1.1. Lebowakgomo (Lepelle-Nkumpi Rural) (Origin), Mathibela/Groothoek (Lepelle-Nkumpi Rural) (Destination) -BRCLP1313(52097V5208A300047794)ROUTE 2.

#### FORWARD JOURNEY

FROM LEBOWAKGOMO UNIT A DISTRICT CAPRICORN TO MATHIBELA VILLAGE TAXI RANK AND GROOTHOEK HOSPITAL DISTRICT CAPRICORN VIA: PADI GARAGE, MOHLAPA GARAGE, LEBOWAKGOMO HOSPITAL, SPECON, LEBOWAKGOMO COMMERCIAL SCHOOL, SJ VAN DER MERWE TECHNICAL HIGH SCHOOL, LEBOWAKGOMO METROPOLITAN SHOPPING COMPLEX, LEBOWAKGOMO UNIT F & B, MAKOTSE VILLAGE, MOTANTANYANE VILLAGE, LEDWABA VILLAGE, DITENENG VILLAGE, MATOME VILLAGE, GA RAKGWATHA VILLAGE, MATHIBELA VILLAGE AND GROOTHOEK HOSPITAL.

RETURN JOURNEY: VIA THE FORWARD ROUTE IN REVERSE.

SUBJECT TO HE CONDITION THAT PASSENGERS MAY BE LOADED AND OFFLOADED ALONG THE ROUTE.

7.1.1.2. Lebowakgomo (Lepelle-Nkumpi Rural) (Origin), polokwane pick `n pay taxi rank (Pietersburg) (Destination) -BRCLP1312(52097V520AJX10047793)ROUTE 1.

#### FORWARD JOURNEY

FROM LEBOWAKGOMO UNIT A & B DISTRICT CAPRICORN TO POLOKWANE PICK 'N PAY TAXI RANK IN POLOKWANE DISTRICT CAPRICORN VIA PHUTI'S FUNERAL PARLOUR, BRAMLEY BRIDGE, METRO CASH & CARRY, POLOKWANE / BURGERSFORT ROAD, STAANPLAAS, (ALTERNATIVELY FROM LEBOWAKGOMO UNIT F VIA METROPOLITAN PLAZA SHOPPING CENTRE, JANE FURSE / POLOKWANE ROAD, CAPRICORN DISTRICT GOVERNMENT PREMISES, NPDC, MEC RESIDENCE, SEPANAPUDI VILLAGE, ) MANGLEMANG, CHUENESPOORT, GA CHUENE VILLAGE, THOGWANENG VILLAGE, FYNBOS, POLOKWANE CITY VIA CHURCH STREET, POLOKWANE PICK 'N PAY TAXI RANK.

RETURN JOURNEY: VIA THE FORWARD ROUTE IN REVERSE.

SUBJECT TO THE CONDITION THAT PASSENGERS MAY BE LOADED AND OFFLOADED ALONG THE ROUTE.

1) <i>A</i>	AOLPLOLB99105	2) SALUTE SHIMANE MANAME 5809085780087	3) P O BOX 181, C	HROMITE, WATERBERG, 0362
	not available	New OL	5) 1 x 27 (Seating)	
6)			Gazette Number:	GL001 (28 Aug 2014)
	<b>N</b>			

7.1.) Proposed List of Routes

7.1.1.) Organised group

7.1.1.1. Thabazimbi (Thabazimbi) (Origin), Thabazimbi (Thabazimbi) (Destination) - MA0011(5201JO5201JO00197243)THE CONVEYANCE OF ORGANISED PARTIES : FROM NO.2 RETHABILE VILLAGE IN CHROMITE DISTRICT WATERBERG IN LIMPOPO PROVINCE TO PLACES WITHIN THE BOUNDARIES OF SOUTH AFRICA AND RETURN VIA THE SAME ROUTE IN REVERSE. SUBJECT TO THE EXPRESS CONDITION THAT NO INTERMEDIATE PASSENGERS BE LOADED OR OFF-LOADED ALONG THE WAY.SUCH PARTIES OR GROUP OF PASSENGERS WILL BE CONVEYED AS A UNIT WITH THE SOLE MUTUAL PURPOSE OF ATTENDING ONE OF THE FOLLOWING:WEDDINGS,PICNICS,SPORTS,CHURCH GATHERINGS AND ALL OTHER KINDS OF ENTERTAINMENTS. FURTHER CONDITIONS ARE: TRIP NOT TO START OR END ON A TAXI RANK.

#### ADDITIONAL ROUTE AND AMENDMENT: N' WAMITWA TAXI ASSOCIATION

ROUTE DESCRIPTION

#### ROUTE 9: N' WAMITWA – GIYANI

FROM N' WAMITWA TRIBAL TAXI RANK TO GIYANI TAXI RANK VIA MSIPHANA, MAVELE, RUNNYMADE, RIKHOTSO, XIHOKO, BLOCK 7 WALLY BLOK 12, MOKHWATHI, DANIEL RABABALELA, DZUMERI, MAGEVA, BAMBENI, SEKHUNYANE, KREMETART, INTO GIYANI TAXI RANK NEXT TO OBC.

#### **RETURN TRIP**

RETURN VIA THE SAME ROUTE IN REVERSE.

RESTRICTIONS: NO PASSENGERS MAY BE PICKED UP AND DROPPED OFF BETWEEN SEKHUNYANI AND GIYANI BOTH ON FORWARD AND RETURN TRIP.

# THE FOLLOWING IS A LIST OF N' WAMITWA TAXI ASSOCIATION MEMBERS APPLYING FOR ROUTE AMENDMENT AND CHANGE OF STARTING POINT ON THE ORIGINAL ROUTE 9

ADDRESS : P O BOX 310

N' WAMITWA

0871

SURNAMES & NAMES	ID NUMBER	REG NUMBE	ER CONTACT NO
MONGWE KHETANE AMOS	510317 5389 086	BNN 052L	076 6437 481
MONYELA MTHADELO SOLOMON	620831 5528 086	CFH 906L	083 5099 211
ZITHA GAVAZA STAFF	680213 0396 081	CRH 396L	061 2795 797
NKUNA GEORGE SAMUEL	480101 5407 080	BVV 874L	083 7466 084
MOLOTO MOHALE JOSEPH	531010 5733 081	CDZ 485L	073 0886 767
MONGWE MUKHACANA GOLD	550513 5688 086	BYT 625L	083 7357 012
MACHUBENI MULIMIS EVANS	471011 5196 081	BSW 136L	073 4600 746
MHHLONGO JOSEPH JUDAS	650731 5284 081	CNG 258L	079 8611 327
MALATJIE LETSOKOTA ALBERT	750329 5402 081	BXH 794L	072 3075 012
BALOYI MPHEPU	530828 0235 088	CGF 017L	083 6853 898

# ADDITIONAL ROUTE: PHALABORWA TAXI ASSOCIATION

#### 1. PHALABORWA TAXI RANK TO ACORNHOEK TAXI RANK

FROM NAMAKGALE TAXI RANK PROCEED TO MAKHUSHANE FOUR WAY, MASEKE, MOPANI CUONTRY LODGE, GRIETJIES, MICA SAMMY GARAGE, D'OAKS, PROCEED TO HOEDSPRUIT, KLASERIE, PROCEED TO KRUGER OPEN GATE, PROCEED TO ACORNHOEK TAXI RANK (LOADING AND OFF-LOADING)

RETURN JOURNEY VIA THE SAME ROUTE IN REVERSE

#### 2. PHALABORWA TAXI RANK TO TZANEEN TAXI RANK

FROM NAMAKGALE TAXI RANK JOINING R71, PROCEED TO MASHISHIMALE, SELWANE, NGULUBE GAME LODGE, SELATI RIVER LODGE, JCI, GRAVELOTTE, RUBBERVALE, LETSITELE & EILAND CRSS, GIYANE & NWAMITWA CROSS, TARENTAAL CROSS, MILLIEKLOOF INTO TZANEEN PICK 'N PAY TAXI RANK. (LOADING AND OFF-LOADING).

RETURN JOURNEY VIA THE SAME ROUTE IN REVERSE.

# THE FOLLOWING IS A LIST OF MEMBERS OF PHALABORWA TAXI ASSOCIATION APPLYING FOR OMISSION OF THE ABOVE MENTIONED ROUTES

SURNAMES	INITIALS	CELL NO	ID NO.	
1. KOBENG	M.C	082 082 9894	720705 5655 082	P O Box 1064
2. LEDWABA	A.S	082 736 1526	741216 5310 087	PHALABORWA
3. MAENETJA	M.J	082 511 0956		1390
4. MAFANE	M.R	083 627 5992	720831 5330 086	do
5. MAFANE	T.B	083 477 5136	650105 6186 084	do
6. MAFANE	J.S	073 266 6808	530925 5578 080	do
7. MAGAKWE	M.P	083 333 3363	590121 5653 084	do
8. MAGAKWE	LEBO	082 799 7005	850205 5773 086	do
9. MAHLAKE	M.M	083 589 6700	660411 0375 089	do
10. MAHLAKE	M.J	078 695 5094	601017 5632 085	do
11. MAHLAKWANE	B.D	073 953 6096	600307 5476 083	do
12. MAKGAMATHE	K.J	074 164 8262	470424 5576 080	do
13. MALATJI	M.J	083 360 6006	520207 5483 082	do
14. MALATJI	S.M	072 952 3777	520104 5319 083	do
15. MALATJI	G.0	073 278 1883	821210 5773 082	do
16. MALESA	K.J	073 117 5238	720901 5395 080	do
17. MALUKA	S.M	074 707 4177	490319 0632 084	do

18. MAMETJA	M.E	082 341 2867	670121 5532 083	do
19. MANGENA	L.T	078 074 6632	640204 5842 087	do
20. MAPOGOLE	M.D	082 978 8469	440228 0401 088	do
21. MAROBANE	M.N	079 969 1650	801229 5714 080	do
22. MAROBELA	M.Z	082 518 6779	560702 5503 084	do
23. MASEDI	C.P	082 561 1561	620303 6268 088	do
24. MASEDI	S.P.R	082 224 1152	730601 5781 082	do
25. MASHEGO	1	078 177 3647	521228 5781 080	do
26. MASHILE	E.F	073 082 6330	760828 5327 089	do
27. MASHILE	T.L	082 439 5966	520731 5313 086	do
28. MATHEBULA	N.M	078 186 9271	640403 5367 083	do
29. MATSHABA	S	078 325 6532	580831 5545 088	do
30. MOAGI	LORD	073 841 4834	770107 5636 080	do
31. MOCHAKE	S	084 876 6897	741129 5357 083	do
32. MODIPANE	M.J	083 554 4773	540205 0737 082	do
33. MOHLAPE	L.Z	082 226 2912	550714 5356 084	do
34. MOGALE	M.S	078 414 7215	650915 5913 084	do
35. MOGALE	HENDRICK	082 854 2854	741018 5281 080	do
36. MOJELA	M.V	082 593 7213	541219 5670 080	do
37. MOKONE	M.G	071 869 6463	640403 5367 083	do
38. MONYELA	N.T	083 995 1787	640206 5311 088	do
39. MONARENG	M.E	082 963 8263	610911 5786 082	do
40. MONARENG	Р	071 704 0446		do
41. MMOTLA	M.M	078 255 5161	401106 0265 082	do
42. MORABA	0	076 871 5510	570915 5671 085	do
43. MOTSEO	M.F	073 262 5896	561115 0692 084	do
44. MOTUBATSE	R.K	083 760 3303	541224 5325 081	do
45. MHLONGO				do
46. MHELEMBE	M.M	083 341 7165	460603 0387 088	do
47. NONYANE	K.B.T	082 340 3793	720228 5441 080	do
48. NKUNA	E.S	072 573 3763	501128 5425 080	do
49. NKUNA	M.A	072 242 9466	741111 5317 085	do
50. NGOBENI	J		621007 5355 080	do

51. NTIMANE	M.E	073 507 4109	551106 5539 083	do
52. PILUSA	N.M	073 140 7442	530831 5352 080	do
53. PILUSA	M.T	083 630 9561	480311 5202 080	do
54. PILUSA	M.S	078 759 9812	791102 5386 088	do
55. PILUSA	S.N	083 684 0894	610415 5849 080	do
56. RAKOMA		073 326 1883		do
57. SAMBO	S	076 662 4666		do
58. SEBELA	M.A	083 718 7623	480512 5197 085	do
59. SELETE	M.G	082 351 0984	700101 6534 084	do
60. SELEPE	L.W	083 455 9212	600208 5734 085	do
61. SELEPE	S.I	082 589 6743	730715 5273 081	do
62. SENYOLO		082 882 5445	590824 5284 087	do
63. SEOKA	M.J	072 405 7101	531008 0550 088	do
64. SETAGANE	K.J	083 620 7384	470909 5368 082	do
65. SHIKWAMBANA	M.D	072 443 7447	581108 5260 086	do
66. SHIKWAMBANE	E	082 565 2433	560404 0308 086	do
67. SMITHY	J.D	076 064 7672	620320 5159 084	do
JDA SMITH TAXIS			404 100 3H3 0009	
SMITH JDA			404 100 363 0000	
68. MAENETSHA	S.H	083 471 5524	700803 5399 084	do
69. MOTSUMI		083 727 1623		do

# ADDITIONAL ROUTE: JANE FURSE PRETORIA TAXI ASSOCIATION

#### JANE FURSE PRETORIA TAXI RANK TO RUSTENBURG TAXI RANK

FROM JANE FURSE TAXI RANK TO RUSTENBURG TAXI RANK VIA GLEN COWIE,NEBO,MASERUMULE PARK, GREEN SIDE,MABINTANE, MABITSI CROSS, RAKGWADI TURN TO MOGANYAKA, GROBLERSDAL CROSS, TURN TO MARBLE HALL CROSS TURN TO SIYABUSWA TURN TO KAMMELREVIER TURN TO KWAMHLANGA VIA MOLOTO TO N1, TURN TO N4 VIA GARANKUA PROCEED TO BRITS TO RUSTENBURG TAXI RANK.

RETURN JOURNEY VIA THE SAME ROUTE IN REVERSE

# THE FOLLOWING IS A LIST OF JANE FURSE PRETORIA MEMBERS APPLYING FOR THE ABOVE MENTIONED ADDITIONAL ROUTE

# SURMAMES AND NAMES

# ID NUMBERS

CHUKUDU LEKGALAKE GEORGE	6207115622081
KABINE MQIBELO PETRUS	5208055428084
LEKALA JOSIUS EPHRAIM	5603015382084
LEKWATSIPA MAKOMA ANNA	5805260828089
LEKWATSIPA MOSOKWANE ABRAM	5404115672080
MADIMOLE TIRO THOMAS	6004065481083
MAILA MAKOKO PHILEMON	6108175316087
MAKHAFOLA TJAOKE LYDIA	7704041268087
MAKWENG MOTSWALEDI CHARLES	7607085358088
MALATJI PHOROGOHLO MICHAEL	5610095625084
MASEMOLA SEMANG JACOBUS	6510235362086
MATAU SEKGATHE PATRICK	6302035341084
MATHELELE MOLOANTWA MICHAEL	6108105776087
MATJOMANE NAMUDI MOSES	6606035683083
MATJOMANE PHOKO SAMUEL	8807135386084
MOGOSHI MOELA HENDRICK	5905025608089
MOKOANA KHULUMANGANYE MARIA	6207050406086
MOKOBAKI MABULENYANE DANIEL	6808185387081
MOKOBAKI TLAKALE ENNICA	7509020713080
MOKOTEDI NGWANATJALE ESTHER	6912090743089
MOKWANA KGETLE PAUL	5701115411082
MOKWENA MEITANA LETTIE	5801012215089
MOLOKO MAHLALELA SAM	5501095414084
MORENA MPYA DANIEL	5202065377084
MTHIMUNYE BAKHAMBAPHI BETTY	6201040255083
NKOSI KLASS OUPA	7602185445083
PHETLA KHULONG ABRAM	6406125649089
SEEPE CHOEU AMOS	6403215443086

# APPLICATION FOR ADDITIONAL ROUTE: LOLB

#### KUDU TAXI ASSOCIATION

# 1. LEPHALALE SHOPRITE TAXI RANK TO GIYANI TAXI RANK OLD SPAR TAXI RANK.

FROM LEPHALALE SHOPRITE TAXI RANK DISTRICT WATERBERG TO GIYANE TAXI RANK VIA SHOGOANE 01 TAXI RANK ON R518 MRKEN VIA STEILOOP ON D1711 THROUGH N11 TO SESHEGO CROSS TO TIBANEFONTEIN TAXI RANK TO SESHEGO VIA PLAZER STREET TO INDIAN CENTER TAXI RANK POLOKWANE, KOTISHING, DIKGALE, MUNIK, SEKGOPO MOOKETSI, LAND KOP CROSS, MPHAILE BELVIEW, PHAPHADI, NWAMAKENG, DZEKEDZINGI, KREMETART TO GIYANE OLD SPAR TAXI RANK. (LOADING AND OFF-LOADING).

# ALTERNATIVE

FROM TIBANE TAXI RANK VIA MATLALA D93, WESTENBERG, RISSIK STREET PROCEED STRAIGHT TO KOTISHING, DIKGALE, MUNIK, SEKGOPO MOOKETSI, LAND KOP CROSS, MPHAILE BELVIEW,PHAPHADI,NWAMAKENG,DZEKEDZINGI, KREMETART TO GIYANE OLD SPAR TAXI RANK.(LOADING AND OFF-LOADING).

#### RETURN JOURNEY VIA THE SAME ROUTE IN REVERSE

THE FOLLOWING IS A LIST OF MEMBERS OF THE ABOVE MENTIONED TAXI ASSOCIATION APPLTYING FOR ADDITIONAL ROUTE:

SURNAME AND NAMES	IDENTITY NUMBER	REGISTRATION NUMBER
MABOKA B.A .	490228 5201 086	CNB126L
MANTSHO M.E	590804 5345 088	BTY373L
NYAKA M.S	730104 5479 081	CBD197L
MORUMUDI R.J	601225 5382 086	CPS345L
MORUDU H.P	570323 5396 086	BXH642L
MOLWANTWA R.Z	570312 5424 089	DFM249L
MOLOANTOA M.M	621025 5366 098	CLK268L
MONYEKI M.L	610827 5306 087	DGR583L
THOBANE K.J	541117 5366 081	FKD326N
SHIKO M.J	520826 5410 088	CJS258L
SGABETLA F.L	490615 5765 088	BRR857L
MONANYANE M.A	600110 0896 085	DJX715N
MONANYANE D.O	670510 4040 608	

## APPLICATION FOR ADDITIONAL ROUTE: GIYANI TAXI ASSOCIATION

### 1. GIYANI TAXI RANK OLD SPAR TAXI RANK TO LEPHALALE SHOPRITE TAXI RANK

FROM GIYANE TAXI RANK TO LEPHALALE SHOPRITE TAXI RANK DISTRICT WATERBERG VIA KREMETART, DZINGIDZINGI, N'WA MANKENA, MAKGAKGAPATSE, PHAPHADI, BELEVIEW, MAPHALLE, LEMONDOKOP CROSS, MOOKETSI, SEKGOPO, MUNNIK, DIKGALE, KOTISHING, POLOKWANE, WESTERNBURG, TURN LEFT TO MATLALA ROAD N11, TURN RIGHT TO TIBANE ROAD, TURN LEFT STEILOOP AND TURN RIGHT MARKEN ROAD CROSS R518, SHONGOANE 0NE (1) TURN TO LEFT AND JOIN R510, GROBLER BRIDGE CROSS AND END AT LEPHALALE SHOPRITE TAXI RANK.

RETURN JOURNEY VIA THE SAME ROUTE IN REVERSE.

SUBJECT TO THE RESTRICTION THAT OFF-LOADING ALONG THE WAY ON FORWARD JOURNEY AND OFF-LOADING ONLY BETWEEN MOOKETSI AND GIYANI.

THE FOLLOWING IS A LIST OF MEMBERS OF THE ABOVE MENTIONED TAXI ASSOCIATION APPLTYING FOR ADDITIONAL ROUTE:

SURNAME AND NAMES		REGISTRATION NUMBER
MABUSA B.R	6105025445082	BMZ321L
MABUNDA Q I	4303125331086	BDL151L
MACHEBE R.T	3811285144082	BSC106L
MALULEKE N.T	6905115498085	001TMTL
MATETA M.J	5705280760082	BJX804L
MAKKHUBELE M.E	5707170468081	BDR535L
MATHEBULA S.W	5008115427088	FKF033N
MPALN.F	5003155653081	CTF732L
MOTHOMOHOLOR.D	6009075316088	CNW515L
NGOBENI C.cc	199705377923	BVLI723L
NGOBENI K.R	6208175309080	BIJ451L
BC TAXI'S CC NYATHI	2002/037323/23	BC707L
RAMOLLO M.F	6012135427085	CWD880L
SEKGOTA N.A	5306125351086	BTH243L
RAMOTHWALA P.J	5705275417086	CLX711L
MABUZA M.R	5503165573088	CFS266L
MABUNDA L.P	6707265341085	BKS450L
MBIZA M.I	5307125663082	CMT165L
MALULEKE M.O	5809275537081	ONE002L

#### APPLICATION FOR ADDITIONAL ROUTE: IKAGENG TAXI ASSOCIATION

# MATHABATHA/MAFEFE TAXI RANK TO LEBOWA-KGOMO ZONE F TAXI RANK.

FROM MAFEFE VILLAGE KAPPA TAXI RANK TO LEBOWA-KGOMO UNIT F TAXI RANK VIA DUBLIN, GA-MAMPA, GA-MADIBA, MAHLATJANE, RAMONWANE, MATHABATHA VILLAGES OF MPHANENG, LEKGWARENG, MADILELENG 1&2, AND GA-MAKGOBA, LEPOROGONG, SHUSHUMELA, MPOBANE STATION, HWELESHANENG, BOLOPA, SEROBANENG, SHOW-GROUND(OFF-LOADING) PROCEED TO LEBOWA-KGOMO HOSPITAL(OFF-LOADING), COMMERCIAL SCHOOL(OFF-LOADING) TO LEBOWAKGOMO UNIT F TAXI RANK.

RETURN JOURNEY VIA THE SAME ROUTE IN REVERSE (NB. NO RETURN TO LEBOWAKGOMO SHOWGROUND)

SUBJECT TO THE CONDITION THAT PASSENGERS MAY BE LOADED FROM UNIT A TAXI RANK ON THE RETURN JOURNEY AND NO PASSENGERS SHOULD BE LOADED ON THE FORWARD JOUNEY AT LEPORONG TAXI RANK.

THE FOLLOWING IS A LIST OF MEMBERS OF THE ABOVE MENTIONED TAXI ASSOCIATION APPLTYING FOR ADDITIONAL ROUTE:

SURNAME AND NAMES	IDENTITY NUMBER	REGISTRATION NUMBER
MONOTA S.S	BOX 25, MATHABATHA, 0733	BTF572L
MPHAFUDI M.P	BOX 25, MATHABATHA, 0733	BLC921L
PHOGOLE L.M	BOX 25, MATHABATHA, 0733	BNB639L
MAILULA S.M	BOX 25, MATHABATHA, 0733	BTB995L
PHASHA M	BOX 25, MATHABATHA, 0733	
KGASAGO L.T	BOX 25, MATHABATHA, 0733	BMX243L
MATHABATHA L.I	BOX 25, MATHABATHA, 0733	BRY744L
MOLEPO M.S	BOX 25, MATHABATHA, 0733	BXW657L
MOELA S.L	BOX 25, MATHABATHA, 0733	BWJ924L
TEKA M.W	BOX 25, MATHABATHA, 0733	CNV901L
MATABANE M.W	BOX 25, MATHABATHA, 0733	BVK129L
RAPULANE M.L	BOX 25, MATHABATHA, 0733	
MATHABATHA S.E	BOX 25, MATHABATHA, 0733	FJC065L
KGASAGO K.P	BOX 25, MATHABATHA, 0733	CCL975L
NYONI S.J	BOX 25, MATHABATHA, 0733	BFR608N
MATHABATHA T.V	BOX 25, MATHABATHA, 0733	
LEDWABA L.A	BOX 25, MATHABATHA, 0733	BMJ595L
MOSANA D.A	BOX 25, MATHABATHA, 0733	
MAAKE R.M	BOX 25, MATHABATHA, 0733	
MALUNGANE T.T	BOX 25, MATHABATHA, 0733	BDP087L
MOHLAHLUDI M.M	BOX 25, MATHABATHA, 0733	BGL114L
MATSIMELA S.M	BOX 25, MATHABATHA, 0733	
SEROKA S.S	BOX 25, MATHABATHA, 0733	
MATJOKOTJA P.S	BOX 25, MATHABATHA, 0733	BDY346L
NTSHEGELE M.J	BOX 25, MATHABATHA, 0733	
MALATJI K.D.E	BOX 25, MATHABATHA, 0733	CCG104L
BJANE M.A	BOX 25, MATHABATHA, 0733	
MOLEMA M.I	BOX 25, MATHABATHA, 0733	CJY899L
MOTHAPO M.W .	BOX 25, MATHABATHA, 0733	
MPAKETSANE L.S	BOX 25, MATHABATHA, 0733	BZP677L
MALATJI T.L	BOX 25, MATHABATHA, 0733	CDF663L
MMUTLE M.A	BOX 25, MATHABATHA, 0733	BDG495L
MAMPA B.P	BOX 25, MATHABATHA, 0733	
MOSEHLANE S.J	BOX 25, MATHABATHA, 0733	
MALEBATI T.R	BOX 25, MATHABATHA, 0733	
KGASAGO S.J	BOX 25,MATHABATHA,0733	BRW422L
MAKGAREETSA E.M	BOX 25, MATHABATHA, 0733	
MATHABATHA D.K	BOX 25, MATHABATHA, 0733	
MACHETE M.A	BOX 25, MATHABATHA, 0733	

# GOODWOOD

Address to which representations must be submitted: The Secretary, Local Road Transportation Board, Private Bag X8, Goodwood, 7460, and the respective applicant.

Adres waarheen vertoë gerig moet word: Die Sekretaris, Plaaslike Padvervoerraad, Privaat Sak X8, Goodwood, 7460, en die betrokke applikant.

Full particulars in respect of each application are open to inspection at the Local Road Transportation Board's Office, 5 Magnolia, Valencia Park, 1201.

Volle besonderhede ten opsigte van elke aansoek lê ter insae by die Plaaslike Padvervoerraad se Kantoor, Magnolia 5, Valencia Park, 1201.

FROM/VAN: 2014/09/12	TO/TOT: 2014/09/12
FROM/VAN: 2014/09/12	TO/TOT: 2014/09/12

OP.8291325. (2) DE KAT SAFARIS ID NO 200821224023. (3) DISTRICT: CAPE TOWN. POSTAL ADDRESS: 42 RIETBOK STREET, KRAAIFONTEIN, CAPE TOWN, 7570 C/O MR B I MISKEY 6 TIERHOUT STREET, BLOMMENDAL, BELLVILLE, 7530. (4) NEW APPLICATION. (5) 1 X 18 PASSENGERS. (6) THE CONVEYANCE OF OTHER. (7) AUTHORITY: TOURIST \_\_\_\_\_ FROM POINTS WITHIN A RADIUS OF 40 KILOMETERS FROM HOLDERS PLACE OF BUSINESS SITUATED AT 42 RIETBOK STREET, LANGEBERG RIDGE, CAPE TOWN TO POINTS SITUATED WITHIN THE REPUBLIC OF SOUTH AFRICA AND RETURN ALONG THE SAME ROUTE. OP.8291366. (2) PHEZA SIFANE ELLIOT SE ID NO 5503025375088. (3) DISTRICT: CERES. POSTAL ADDRESS: 156, MANJIYA STREET, NDULI, CERES, 6835. (4) NEW APPLICATION. (5) 1 X 13 PASSENGERS. (6) THE CONVEYANCE OF TAXI PASSENGERS. (7) AUTHORITY: MINIBUS TAXI SERVICE \_\_\_\_\_ 822 NDULI - CERES \_\_\_\_\_ FROM TAXI RANK AT CHRIS HANI DRIVE NDULI STRAIGHT INTO VOORTREKKER STREET RIGHT INTO OWEN STREET LEFT INTO RIVIERKANT STREET LEFT INTO HUGO STREET LEFT INTO 4TH AVE RIGHT INTO FAURE STREET LEFT INTO VOS STREET TILL CPP FACTORY TURN AROUND TO VOS STREET LEFT INTO JOUBERT STREET LEFT INTO CILLIER STREET RIGHT INTO RETIEF STREET LEFT INTO VOS STREET CERES AND RETURN ALONG THE SAME ROUTE 823 NDULI - CERES \_\_\_\_\_ FROM TAXI RANK AT CHRIS HANI DRIVE NDULI STRAIGHT INTO VOORTREKKER STREET TILL TAXI RANK AT CERES AND RETURN ALONG THE SAME ROUTE H16 NDULI - NIEWEDORP (CERES) \_\_\_\_\_ FROM TAXI RANK IN CHRIS HANI ROAD NDULI, LEFT VOORTREKKER, RIGHT VOS STREET INTO NIEUWEDORP TAXI RANK, CERES AND RETURN ALONG THE SAME ROUTE K1 NDULI - STERKSPRUIT \_\_\_\_\_ FROM NDULI TAXI RANK NDULI, TURN RIGHT INTO CHRIS HANI DRIVE, TURN LEFT INTO R46 THEN INTO VOORTREKKER ROAD, CERES, THEN INTO R46, TURN LEFT INTO R301, TURN LEFT INTO R43, TURN LEFT INTO N1 (NEAR WORCESTER), PROCEED WITH N1 THROUGH DE DOORNS, TOUWSRIVER, LAINGSBURG, PRINCE ALBERT, LEEU-GAMKA, VIA BEAUFORT WEST, TURN RIGHT INTO R61, TURN LEFT INTO N9 (NEAR ABERDEEN), PROCEED ON N9 VIA GRAAFF-REINET, PROCEED ON N9 VIA BETHESDAWEG, TURN RIGHT INTO R61 VIA CRADOCK, PROCEED ON R61 THROUGH TARKASTAD, PROCEED ON R61 VIA QUEENSTOWN, TURN LEFT INTO N6 VIA JAMESTOWN, ALIWAL NOORD, TURN RIGHT INTO R58 VIA LADY GREY, TURN LEFT INTO R392 TO STERKSPRUIT, RETURN WITH R392, RIGHT INTO R58 VIA ALIWAL NOORD, PROCEED ON R58 VIA BURGERSDORP, TURN RIGHT AND PROCEED ON R58 VIA VENTERSTAD, PROCEED ON R58 VIA COLESBERG, TURN LEFT ON N1 (NEAR COLESBERG), PROCEED ON N1 VIA HANOVER, RICHMOND, THREE SISTERS, BEAUFORT WEST, LEEU GAMKA, PRINCE ALBERT, LAINGSBURG, TOUWSRIVER, DE DOORNS, TURN RIGHT INTO R43 (NEAR WORCESTER), RIGHT INTO R301, RIGHT INTO R46 THROUGH VOORTREKKER ROAD, CERES, PROCEED ON R46, TURN RIGHT INTO CHRIS HANI DRIVE, NDULI TO THE NDULI TAXI RANK. M98 NDULI, CERES - STERKSPRUIT

FROM NDULI CERES TAXI RANK TO TOUWSRIVER, LAINSBURG, BEAUFORT WEST, AND THREE SISTERS, RICHMOND, HANOVER, COLESBERG, VENTERSTAD, BURGERSDORP, ALIWAL- NORTH, STERKSPRUIT, AND RETURN ALONG THE SAME ROUTE.

DETAILED ROUTES CAN BE VIEWED AT VANGATE SHARED SERVICE CENTRE, PROVINCIAL REGULATORY ENTITY, C/O BOSDUIF AND VOLSTRUIS ROADS, ATHLONE; GEORGE OFFICE RAANSBERG HOF NO.42, COURTESY STREET; PIKETBERG OFFICE 85 LONG STREET PIKETBERG.

This gazette is also available free online at **www.gpwonline.co.za** 

J85 CERES - STERKSPRUIT

\_\_\_\_\_ FROM CERES NDULI TAXI RANK, CHRIS HANI STREET, LEFT INTO CERES UNTIL WORCESTER TO N1, DE DOORNS, TOUWSRIVER, LAINGSBURG, LEEU GAMKA, BEAUFORT WEST, RIGHT INTO R61, ABERDEEN (N9), GRAAFF-REINET, BETHESDAWEG, ALONG R61 UNTIL QUEENSTOWN, LEFT INTO N6, ALONG N6 UNTIL ALIWAL NORTH, RIGHT INTO LADY GREY, LEFT TO STERKSPRUIT AND RETURN TO ALIWAL NORTH, RIGHT TO R58, ALONG R58 UNTIL COLESBERG, LEFT TO N1, BEAUFORT WEST AND RETURN. T93 CERES - ZASTRON \_\_\_\_\_ FROM NDULI TAXI RANK TURN RIGHT INTO CHRIS HANI DRIVE, TURN LEFT INTO R46 THEN INTO VOORTREKKER ROAD CERES, THEN INTO R46 TURN LEFT INTO R301, TURN LEFT INTO R43, TURN INTO N1 (NEAR WORCESTER) PROCEED WITH N1 THROUGH DE DOORNS, TOUWSRIVER, LAINGSBURG, PRINCE ALBERT, LEEU - GAMKA VIA BEAUFORT WEST TO THREE SISTERS, RICHMOND, HANOVER TO COLESBURG PROCEED TO VENTERSTAAT, BURGERSDORP TO ALIWAL NORTH CROSS ORANGE RIVER TO ROUXVILLE TO ZASTRON AND RETURN ALONG THE SAME ROUTE. CHARTER \_\_\_\_\_ FROM PICK UP POINTS WITHIN A RADIUS OF 150 KILOMETERS FROM PLACE OF BUSINESS WHICH IS SITUATED AT 156 MANJIYA STREET NDULI, CERES TO POINTS WITHIN THE REPUBLIC OF SOUTH AFRICA AND RETURN ALONG THE SAME ROUTE. OP.8291369. (2) MTONGANA ZOLILE JOSEPH ZJ ID NO 5408115295081. (3) DISTRICT: WYNBERG. POSTAL ADDRESS: 10 NDABENI STREET, LANGA, 7455. (4) NEW APPLICATION. (5) 1 X 15 PASSENGERS. (6) THE CONVEYANCE OF TAXI PASSENGERS. (7) AUTHORITY: 158 LANGA - ATHLONE FROM TAXI RANK AT LANGA OPPOSITE MUNICIPAL OFFICES, ALONG WASHINGTON DRIVE, LEFT INTO BHUNGA ROAD, RIGHT INTO N2, LEFT INTO JAN SMUTS DRIVE, ALONG JAN SMUTS DRIVE, ACROSS KLIPFONTEIN ROAD, RIGHT INTO ADEN ROAD TO ATHLONE RAILWAY STATION AND RETURN ALONG THE SAME ROUTE. OP.8291370. (2) SMITH ROWAN EDWARD RE ID NO 8404125178083. (3) DISTRICT: ROBERTSON. POSTAL ADDRESS: MALVA STRAAT 95, DORPSIG, ROBERTSON, 6705. (4) NEW APPLICATION. (5) 1 X 16 PASSENGERS. (6) THE CONVEYANCE OF OTHER. (7) AUTHORITY: SCHOLAR - - - - - - - -CONVEYANCE OF LEARNERS OF ROBERTSON PRIMARY SCHOOL DAGBREEK PRIMARY SCHOOL, VERGESIG PRIMARY SCHOOL AND DE VILLIERS PRIMARY SCHOOL FROM THEIR RESIDENCES TO THEIR RESPECTIVE SCHOOLS AND RETURN. TIME TABLE \_\_\_\_\_ MORNING 06:30 - -08:15 AFRTERNOON 12:33 - 14:30 CHARTER SERVICE \_\_\_\_\_ WITH A PICK UP RADIUS OF 20 KILOMETERS FROM PLACE OF BUSINESS AT NO 95 MALVA STREET, DORPSIG, ROBERTSON TO POINTS WITHIN THE REPUBLIC OF SOUTH AFRICA AND RETURN. STAFF CONVEYANCE OF STAFF IN THE EMPLOYMENT OF LANGEBERG AND ASHTON FOODS SITUATED IN ASHTON, FROM THEIR PLACE OF EMPLOYMENT TO THEIR PLACE OF EMPLOYMENT AS RETURN. DETAILED ROUTES CAN BE VIEWED AT VANGATE SHARED SERVICE CENTRE, PROVINCIAL REGULATORY ENTITY, C/O BOSDUIF AND VOLSTRUIS ROADS, ATHLONE; GEORGE OFFICE RAANSBERG HOF NO.42,

COURTESY STREET; PIKETBERG OFFICE 85 LONG STREET PIKETBERG.

TIME TABLE \_\_\_\_\_ MORNINGS 06H00 - 14H00 AFTERNOONS 14H00 - 22H00 EVENINGS 22H00 - 06H00 WINTER TIMES -----DAY SHIFT 06H00 - 16H00 NIGHT SHIFT 17H00 - 03H00 OP.8291375. (2) MATIWANE PALACIOUS THEMBENI ID NO 6803037687085. (3) DISTRICT: CERES. POSTAL ADDRESS: 14 THEMBALETHU STREET, NDULI, CERES, 6835. (4) NEW APPLICATION. (5) 1 X 22 PASSENGERS. (6) THE CONVEYANCE OF OTHER. (7) AUTHORITY: SCHEDULED BUS SERVICE \_\_\_\_\_ THE CONVEYANCE OF PASSENGERS ON A BUS ROUTE FROM CERES TO STERKSPRUIT AND RETURN. TIMETABLE \_\_\_\_\_ FORWARD JOURNEY \_\_\_\_\_ TUESDAY 10H00- CERES 11H10 - WORCESTER 12H00 - TOUWSRIVER 12H45 - LAINGSBURG 13H45 -BEAUFORT WEST 14H50 - THREE SISTERS 15H40 - RICHMOND 16H45 - HANOVER 17H30 - COLESBERG 19H30 - BURGERSDORP 21H30 - ALIWAL NORTH 22H40 - LADY GREY 00H00 - STERKSPRUIT RETURN JOURNEY \_\_\_\_\_ SUNDAY \_\_\_\_\_ 07H00 TO 10H00 - STERKSPRUIT 11H10 - LADY GREY 12H00 - ALIWAL NORTH 12H45 - BURGERSDORP 13H45 - EDIESBERG 14H50 - HANOVER 15H40 - RICHMOND 16H45 - THREE SISTERS 17H30 - BEAUFORT WEST 19H30 - LAINGSBURG 21H30 - TOUWSRIVER 22H40 - WORCESTER 00H00 - CERES

OP.8291425. (2) NGWEVELA MZIWAKHE LUCASI ML ID NO 5510225477085. (3) DISTRICT: CERES. POSTAL ADDRESS: 172 CHRIS HANI DRIVE, NDULI LOCATION,

DETAILED ROUTES CAN BE VIEWED AT VANGATE SHARED SERVICE CENTRE, PROVINCIAL REGULATORY ENTITY, C/O BOSDUIF AND VOLSTRUIS ROADS, ATHLONE; GEORGE OFFICE RAANSBERG HOF NO.42, COURTESY STREET; PIKETBERG OFFICE 85 LONG STREET PIKETBERG. CERES, 6835. (4) NEW APPLICATION. (5) 1 X 15 PASSENGERS. (6) THE CONVEYANCE OF TAXI PASSENGERS. (7) AUTHORITY: 822 NDULI - CERES \_\_\_\_\_ FROM TAXI RANK AT CHRIS HANI DRIVE NDULI STRAIGHT INTO VOORTREKKER STREET RIGHT INTO OWEN STREET LEFT INTO RIVIERKANT STREET LEFT INTO HUGO STREET LEFT INTO 4TH AVE RIGHT INTO FAURE STREET LEFT INTO VOS STREET TILL CPP FACTORY TURN AROUND TO VOS STREET LEFT INTO JOUBERT STREET LEFT INTO CILLIER STREET RIGHT INTO RETIEF STREET LEFT INTO VOS STREET CERES AND RETURN ALONG THE SAME ROUTE 823 NDULI - CERES FROM TAXI RANK AT CHRIS HANI DRIVE NDULI STRAIGHT INTO VOORTREKKER STREET TILL TAXI RANK AT CERES AND RETURN ALONG THE SAME ROUTE. H16 NDULI - NIEWEDORP (CERES) \_\_\_\_\_ FROM TAXI RANK IN CHRIS HANI ROAD NDULI, LEFT VOORTREKKER, RIGHT VOS STREET INTO NIEUWEDORP TAXI RANK, CERES AND RETURN ALONG THE SAME ROUTE. J85 CERES - STERKSPRUIT \_\_\_\_\_ FROM CERES NDULI TAXI RANK, CHRIS HANI STREET, LEFT INTO CERES UNTIL WORCESTER TO N1, DE DOORNS, TOUWSRIVER, LAINGSBURG, LEEU GAMKA, BEAUFORT WEST, RIGHT INTO R61, ABERDEEN (N9), GRAAFF-REINET, BETHESDAWEG, ALONG R61 UNTIL QUEENSTOWN, LEFT INTO N6, ALONG N6 UNTIL ALIWAL NORTH, RIGHT INTO LADY GREY, LEFT TO STERKSPRUIT AND RETURN TO ALIWAL NORTH, RIGHT TO R58, ALONG R58 UNTIL COLESBERG, LEFT TO N1, BEAUFORT WEST AND RETURN. T93 CERES - ZASTRON ------FROM NDULI TAXI RANK TURN RIGHT INTO CHRIS HANI DRIVE, TURN LEFT INTO R46 THEN INTO VOORTREKKER ROAD CERES, THEN INTO R46 TURN LEFT INTO R301, TURN LEFT INTO R43, TURN INTO N1 (NEAR WORCESTER) PROCEED WITH N1 THROUGH DE DOORNS, TOUWSRIVER, LAINGSBURG, PRINCE ALBERT, LEEU - GAMKA VIA BEAUFORT WEST TO THREE SISTERS, RICHMOND, HANOVER TO COLESBURG PROCEED TO VENTERSTAAT, BURGERSDORP TO ALIWAL NORTH CROSS ORANGE RIVER TO ROUXVILLE TO ZASTRON AND RETURN ALONG THE SAME ROUTE. M98 NDULI, CERES - STERKSPRUIT ------FROM NDULI CERES TAXI RANK TO TOUWSRIVER, LAINSBURG, BEAUFORT WEST, THREE SISTERS, RICHMOND, HANOVER, COLESBERG, VENTERSTAD, BURGERSDORP, ALIWAL-NORTH, STERKSPRUIT, AND RETURN ALONG THE SAME ROUTE. CHARTER \_\_\_\_\_ FROM PICK UP POINTS WITHIN A RADIUS OF 150 KILOMETERS FROM PLACE OF BUSINESS WHICH IS SITUATED AT CHRIS HANI 172 NDULI CERES TO POINTS WITHIN THE REPUBLIC OF SOUTH AFRICA AND RETURN ALONG THE SAME ROUTE. OP.8291429. (2) KALO ZAMEKILE Z ID NO 4912275436089. (3) DISTRICT: CERES. POSTAL ADDRESS: 7446 NKONJANE STREET, NDULI, CERES, 6835. (4) ADDITIONAL AUTHORITY, PERMIT NO. 521947/5 FROM KALO ZAMEKILE Z (15 X PASSENGERS, DISTRICT: CERES). (5) 1 X 15 PASSENGERS. (6) THE CONVEYANCE OF TAXI PASSENGERS. (7) AUTHORITY: Permit No. 521947/5 822 NDULI - CERES 823 NDULI - CERES \_\_\_\_\_ H16.NDULI - NIEWEDORP (CERES) DETAILED ROUTES CAN BE VIEWED AT VANGATE SHARED SERVICE CENTRE, PROVINCIAL REGULATORY ENTITY, C/O BOSDUIF AND VOLSTRUIS ROADS, ATHLONE; GEORGE OFFICE RAANSBERG HOF NO.42,

COURTESY STREET; PIKETBERG OFFICE 85 LONG STREET PIKETBERG.

------

ADDITIONAL AUTHORITY

T93.CERES - ZASTRON

------

FROM NDULI TAXI RANK TURN RIGHT INTO CHRIS HANI DRIVE, TURN LEFT INTO R46 THEN INTO VOORTREKKER ROAD CERES, THEN INTO R46 TURN LEFT INTO R301, TURN LEFT INTO R43, TURN INTO N1 (NEAR WORCESTER) PROCEED WITH N1 THROUGH DE DOORNS, TOUWSRIVER, LAINGSBURG, PRINCE ALBERT, LEEU - GAMKA VIA BEAUFORT WEST TO THREE SISTERS, RICHMOND, HANOVER TO COLESBURG PROCEED TO VENTERSTAAT, BURGERSDORP TO ALIWAL NORTH CROSS ORANGE RIVER TO ROUXVILLE TO ZASTRON AND RETURN ALONG THE SAME ROUTE. K1.NDULI - STERKSPRUIT

FROM NDULI TAXI RANK NDULI, TURN RIGHT INTO CHRIS HANI DRIVE, TURN LEFT INTO R46 THEN INTO VOORTREKKER ROAD, CERES, THEN INTO R46, TURN LEFT INTO R301, TURN LEFT INTO R43, TURN LEFT INTO N1 (NEAR WORCESTER), PROCEED WITH N1 THROUGH DE DOORNS, TOUWSRIVER, LAINGSBURG, PRINCE ALBERT, LEEU-GAMKA, VIA BEAUFORT WEST, TURN RIGHT INTO R61, TURN LEFT INTO N9 (NEAR ABERDEEN), PROCEED ON N9 VIA GRAAFF-REINET, PROCEED ON N9 VIA BETHESDAWEG, TURN RIGHT INTO R61 VIA CRADOCK, PROCEED ON R61 THROUGH TARKASTAD, PROCEED ON R61 VIA QUEENSTOWN, TURN LEFT INTO N6 VIA JAMESTOWN, ALIWAL NOORD, TURN RIGHT INTO R58 VIA LADY GREY, TURN LEFT INTO R392 TO STERKSPRUIT, RETURN WITH R392, RIGHT INTO R58 VIA ALIWAL NOORD, PROCEED ON R58 VIA BURGERSDORP, TURN RIGHT AND PROCEED ON R58 VIA BURGERSDORP, TURN RIGHT AND PROCEED ON R58 VIA VENTERSTAD, PROCEED ON R58 VIA COLESBERG, TURN LEFT ON N1 (NEAR COLESBERG), PROCEED ON N1 VIA HANOVER, RICHMOND, THREE SISTERS, BEAUFORT WEST, LEEU GAMKA, PRINCE ALBERT, LAINGSBURG, TOUWSRIVER, DE DOORNS, TURN RIGHT INTO R43 (NEAR WORCESTER), RIGHT INTO R301, RIGHT INTO R46 THROUGH VOORTREKKER ROAD, CERES, PROCEED ON R46, TURN RIGHT INTO CHRIS HANI DRIVE, NDULI TO THE NDULI TAXI RANK.

M98.NDULI, CERES - STERKSPRUIT

FROM NDULI CERES TAXI RANK TO TOUWSRIVER, LAINSBURG, BEAUFORT WEST, THREE SISTERS, RICHMOND, HANOVER, COLESBERG, VENTERSTAD, BURGERSDORP, ALIWAL-NORTH, STERKSPRUIT, AND RETURN ALONG THE SAME ROUTE. J85.CERES - STERKSPRUIT

------

FROM CERES NDULI TAXI RANK, CHRIS HANI STREET, LEFT INTO CERES PROCEED UNTIL WORCESTER ONTO N1, DE DOORNS, TOUWSRIVER, LAINGSBURG, LEEU GAMKA, BEAUFORT WEST, RIGHT ONTO R61, ABERDEEN (N9), GRAAFF-REINET, BETHESDA ROAD, PROCEED ALONG THE R61 UNTIL QUEENSTOWN, LEFT ONTO N6, ALONG N6 UNTIL ALIWAL NORTH, RIGHT INTO LADY GREY, LEFT TO STERKSPRUIT AND RETURN. CHARTER

FROM PICK UP POINTS WITHIN A RADIUS OF 150 KILOMETRES FROM PLACE OF BUSINESS SITUATED AT 7446 NKONJANE STREET ,NDULI,CERES TO POINTS WITHIN THE REPUBLIC OF SOUTH AFRICA AND RETURN.

OP.8291431. (2) MANJIYA NKULULEKO LIBERATOR NL ID NO 7309145674089. (3) DISTRICT: CERES. POSTAL ADDRESS: 29 THANDO STREET, NDULI, CERES, 6835. (4) NEW APPLICATION. (5) 1 X 15 PASSENGERS. (6) THE CONVEYANCE OF TAXI PASSENGERS. (7) AUTHORITY: 822 NDULI - CERES

\_\_\_\_\_

\_ \_ \_ \_ \_ \_

FROM TAXI RANK AT CHRIS HANI DRIVE NDULI STRAIGHT INTO VOORTREKKER STREET DETAILED ROUTES CAN BE VIEWED AT VANGATE SHARED SERVICE CENTRE, PROVINCIAL REGULATORY ENTITY, C/O BOSDUIF AND VOLSTRUIS ROADS, ATHLONE; GEORGE OFFICE RAANSBERG HOF NO.42, COURTESY STREET; PIKETBERG OFFICE 85 LONG STREET PIKETBERG. RIGHT INTO OWEN STREET LEFT INTO RIVIERKANT STREET LEFT INTO HUGO STREET LEFT INTO 4TH AVENUE RIGHT INTO FAURE STREET LEFT INTO VOS STREET TILL CPP FACTORY TURN AROUND TO VOS STREET LEFT INTO JOUBERT STREET LEFT INTO CILLIER STREET RIGHT INTO RETIEF STREET LEFT INTO VOS STREET CERES AND RETURN ALONG THE SAME ROUTE. 823 NDULI - CERES \_\_\_\_\_ FROM TAXI RANK AT CHRIS HANI DRIVE NDULI STRAIGHT INTO VOORTREKKER STREET TILL TAXI RANK AT CERES AND RETURN ALONG THE SAME ROUTE. H16 NDULI - NIEWEDORP (CERES) \_\_\_\_\_ FROM TAXI RANK IN CHRIS HANI ROAD NDULI, LEFT VOORTREKKER STREET, RIGHT VOS STREET INTO NIEUWEDORP TAXI RANK, CERES AND RETURN ALONG THE SAME ROUTE. T93 CERES - ZASTRON \_\_\_\_\_ FROM NDULI TAXI RANK TURN RIGHT INTO CHRIS HANI DRIVE, TURN LEFT INTO R46 THEN INTO VOORTREKKER ROAD CERES, THEN INTO R46 TURN LEFT INTO R301, TURN LEFT INTO R43, TURN INTO N1 (NEAR WORCESTER) PROCEED WITH N1 THROUGH DE DOORNS, TOUWSRIVER, LAINGSBURG, PRINCE ALBERT, LEEU - GAMKA VIA BEAUFORT WEST TO THREE SISTERS, RICHMOND, HANOVER TO COLESBURG PROCEED TO VENTERSTAAT, BURGERSDORP TO ALIWAL NORTH CROSS ORANGE RIVER TO ROUXVILLE TO ZASTRON AND RETURN ALONG THE SAME ROUTE. J85 CERES - STERKSPRUIT ------FROM CERES NDULI TAXI RANK, CHRIS HANI STREET, LEFT INTO CERES UNTIL WORCESTER TO N1, DE DOORNS, TOUWSRIVER, LAINGSBURG, LEEU GAMKA, BEAUFORT WEST, RIGHT INTO R61, ABERDEEN (N9), GRAAFF-REINET, BETHESDAWEG, ALONG R61 UNTIL QUEENSTOWN, LEFT INTO N6, ALONG N6 UNTIL ALIWAL NORTH, RIGHT INTO LADY GREY, LEFT TO STERKSPRUIT AND RETURN TO ALIWAL NORTH, RIGHT TO R58, ALONG R58 UNTIL COLESBERG, LEFT TO N1, BEAUFORT WEST AND RETURN. M98 NDULI, CERES - STERKSPRUIT \_\_\_\_\_ FROM NDULI CERES TAXI RANK TO TOUWSRIVER, LAINSBURG, BEAUFORT WEST, THREE SISTERS, RICHMOND, HANOVER, COLESBERG, VENTERSTAD, BURGERSDORP, ALIWAL-NORTH, STERKSPRUIT, AND RETURN ALONG THE SAME ROUTE. OP.8291434. (2) QHALAQA MVUYO M ID NO 6309235606083. (3) DISTRICT: CERES. POSTAL ADDRESS: P.O. BOX 5013, NDULI, CERES, 6835. (4) NEW APPLICATION. (5) 1 X 14 PASSENGERS. (6) THE CONVEYANCE OF TAXI PASSENGERS. (7) AUTHORITY: 822 NDULI - CERES \_\_\_\_\_ FROM TAXI RANK AT CHRIS HANI DRIVE NDULI STRAIGHT INTO VOORTREKKER STREET RIGHT INTO OWEN STREET LEFT INTO RIVIERKANT STREET LEFT INTO HUGO STREET LEFT INTO 4TH AVE RIGHT INTO FAURE STREET LEFT INTO VOS STREET TILL CPP FACTORY TURN AROUND TO VOS STREET LEFT INTO JOUBERT STREET LEFT INTO CILLIER STREET RIGHT INTO RETIEF STREET LEFT INTO VOS STREET CERES AND RETURN ALONG THE SAME ROUTE. 823 NDULI - CERES \_\_\_\_\_ FROM TAXI RANK AT CHRIS HANI DRIVE NDULI STRAIGHT INTO VOORTREKKER STREET TILL TAXI RANK AT CERES AND RETURN ALONG THE SAME ROUTE. H16 NDULI - NIEWEDORP (CERES) FROM TAXI RANK IN CHRIS HANI ROAD NDULI, LEFT VOORTREKKER, RIGHT VOS STREET INTO NIEUWEDORP TAXI RANK, CERES AND RETURN ALONG THE SAME ROUTE. DETAILED ROUTES CAN BE VIEWED AT VANGATE SHARED SERVICE CENTRE, PROVINCIAL REGULATORY ENTITY, C/O BOSDUIF AND VOLSTRUIS ROADS, ATHLONE; GEORGE OFFICE RAANSBERG HOF NO.42, COURTESY STREET; PIKETBERG OFFICE 85 LONG STREET PIKETBERG.

## K1 NDULI - STERKSPRUIT

------

FROM NDULI TAXI RANK NDULI, TURN RIGHT INTO CHRIS HANI DRIVE, TURN LEFT INTO R46 THEN INTO VOORTREKKER ROAD, CERES, THEN INTO R46, TURN LEFT INTO R301, TURN LEFT INTO R43, TURN LEFT INTO N1 (NEAR WORCESTER), PROCEED WITH N1 THROUGH DE DOORNS, TOUWSRIVER, LAINGSBURG, PRINCE ALBERT, LEEU-GAMKA, VIA BEAUFORT WEST, TURN RIGHT INTO R61, TURN LEFT INTO N9 (NEAR ABERDEEN), PROCEED ON N9 VIA GRAAFF-REINET, PROCEED ON N9 VIA BETHESDAWEG, TURN RIGHT INTO R61 VIA CRADOCK, PROCEED ON R61 THROUGH TARKASTAD, PROCEED ON R61 VIA QUEENSTOWN, TURN LEFT INTO N6 VIA JAMESTOWN, ALIWAL NOORD, TURN RIGHT INTO R58 VIA LADY GREY, TURN LEFT INTO R392 TO STERKSPRUIT, RETURN WITH R392, RIGHT INTO R58 VIA ALIWAL NOORD, PROCEED ON R58 VIA BURGERSDORP, TURN RIGHT AND PROCEED ON R58 VIA VENTERSTAD, PROCEED ON R58 VIA COLESBERG, TURN LEFT ON N1 (NEAR COLESBERG), PROCEED ON N1 VIA HANOVER, RICHMOND, THREE SISTERS, BEAUFORT WEST, LEEU GAMKA, PRINCE ALBERT, LAINGSBURG, TOUWSRIVER, DE DOORNS, TURN RIGHT INTO R43 (NEAR WORCESTER), RIGHT INTO R301, RIGHT INTO R46 THROUGH VOORTREKKER ROAD, CERES, PROCEED ON R46, TURN RIGHT INTO CHRIS HANI DRIVE, NDULI TO THE NDULI TAXI RANK. M98 NDULI, CERES - STERKSPRUIT

------

FROM NDULI CERES TAXI RANK TO TOUWSRIVER, LAINSBURG, BEAUFORT WEST, THREE SISTERS, RICHMOND, HANOVER, COLESBERG, VENTERSTAD, BURGERSDORP, ALIWAL-NORTH, STERKSPRUIT, AND RETURN ALONG THE SAME ROUTE.

J85 CERES - STERKSPRUIT

FROM CERES NDULI TAXI RANK, CHRIS HANI STREET, LEFT INTO CERES UNTIL WORCESTER TO N1, DE DOORNS, TOUWSRIVER, LAINGSBURG, LEEU GAMKA, BEAUFORT WEST, RIGHT INTO R61, ABERDEEN (N9), GRAAFF-REINET, BETHESDAWEG, ALONG R61 UNTIL QUEENSTOWN, LEFT INTO N6, ALONG N6 UNTIL ALIWAL NORTH, RIGHT INTO LADY GREY, LEFT TO STERKSPRUIT AND RETURN TO ALIWAL NORTH, RIGHT TO R58, ALONG R58 UNTIL COLESBERG, LEFT TO N1, BEAUFORT WEST AND RETURN. T93 CERES - ZASTRON

------

FROM NDULI TAXI RANK TURN RIGHT INTO CHRIS HANI DRIVE, TURN LEFT INTO R46 THEN INTO VOORTREKKER ROAD CERES, THEN INTO R46 TURN LEFT INTO R301, TURN LEFT INTO R43, TURN INTO N1 (NEAR WORCESTER) PROCEED WITH N1 THROUGH DE DOORNS, TOUWSRIVER, LAINGSBURG, PRINCE ALBERT, LEEU - GAMKA VIA BEAUFORT WEST TO THREE SISTERS, RICHMOND, HANOVER TO COLESBURG PROCEED TO VENTERSTAAT, BURGERSDORP TO ALIWAL NORTH CROSS ORANGE RIVER TO ROUXVILLE TO ZASTRON AND RETURN ALONG THE SAME ROUTE. CHARTER

\_\_\_\_\_

FROM PICK UP POINTS WITHIN A RADIUS OF 150 KILOMETERS FROM PLACE OF BUSINESS WHICH IS SITUATED AT MASIKHULE AVENUE 17 NDULI CERES TO POINTS WITHIN THE REPUBLIC OF SOUTH AFRICA AND RETURN ALONG THE SAME ROUTE.

OP.8291435. (2) MOKHUPHI ZENZELE Z ID NO 6804135996089. (3) DISTRICT: CERES. POSTAL ADDRESS: C198 POLLO CROSS, ELUXOLWENI STREET, CERES, 6835. (4) ADDITIONAL AUTHORITY, PERMIT NO. 1808751/0 FROM MOKHUPHI ZENZELE Z (22 X PASSENGERS, DISTRICT: CERES). (5) 1 X 22 PASSENGERS. (6) THE CONVEYANCE OF TAXI PASSENGERS. (7) AUTHORITY:

Permit No. 1808751/0 K1 NDULI - STERKSPRUIT

H16 NDULI - NIEWEDORP (CERES)

-----

FROM TAXI RANK IN CHRIS HANI ROAD NDULI, LEFT VOORTREKKER, RIGHT VOS STREET INTO NIEUWEDORP TAXI RANK, CERES AND RETURN ALONG THE SAME ROUTE. ADDITIONAL AUTHORITY ------M98.NDULI, CERES - STERKSPRUIT \_\_\_\_\_ J85.CERES - STERKSPRUIT T93.CERES - ZASTRON ------CHARTER \_ \_ \_ \_ \_ \_ \_ FROM PICK UP POINTS WITHIN A RADIUS OF 150 KILOMETRES FROM PLACE OF BUSINESS SITUATED AT C198 POLOCROSS, ELUXOLWENI STREET, NDULI, CERES TO POINTS WITHIN THE REPUBLIC OF SOUTH AFRICA AND RETURN. OP.8291436. (2) MATWA ZANEWONGA Z ID NO 7709235803086. (3) DISTRICT: CERES. POSTAL ADDRESS: 33 NKONJANE CRESCENT, NDULI LOCATION, CERES, 6835. (4) ADDITIONAL AUTHORITY, PERMIT NO. 1521404/11 FROM MATWA ZANEWONGA Z (14 X PASSENGERS, DISTRICT: CERES). (5) 1 X 14 PASSENGERS. (6) THE CONVEYANCE OF TAXI PASSENGERS. (7) AUTHORITY: Permit No. 1521404/11 822 NDULI - CERES ------823 NDULI - CERES \_\_\_\_\_ K1 NDULI - STERKSPRUIT \_\_\_\_\_ H16 NDULI - NIEWEDORP (CERES) ADDITIONAL AUTHORITY T93.CERES - ZASTRON \_\_\_\_\_ FROM NDULI TAXI RANK TURN RIGHT INTO CHRIS HANI DRIVE, TURN LEFT INTO R46 THEN INTO VOORTREKKER ROAD CERES, THEN INTO R46 TURN LEFT INTO R301, TURN LEFT INTO R43, TURN INTO N1 (NEAR WORCESTER) PROCEED WITH N1 THROUGH DE DOORNS, TOUWSRIVER, LAINGSBURG, PRINCE ALBERT, LEEU - GAMKA VIA BEAUFORT WEST TO THREE SISTERS, RICHMOND, HANOVER TO COLESBURG PROCEED TO VENTERSTAAT, BURGERSDORP TO ALIWAL NORTH CROSS ORANGE RIVER TO ROUXVILLE TO ZASTRON AND RETURN ALONG THE SAME ROUTE. M98.NDULI, CERES - STERKSPRUIT \_\_\_\_\_ FROM NDULI CERES TAXI RANK TO TOUWSRIVER, LAINSBURG, BEAUFORT WEST, THREE SISTERS, RICHMOND, HANOVER, COLESBERG, VENTERSTAD, BURGERSDORP, ALIWAL-NORTH, STERKSPRUIT, AND RETURN ALONG THE SAME ROUTE. CHARTER FROM PICK UP POINTS WITHIN A RADIUS OF 150 KILOMETRES FROM PLACE OF BUSINESS SITUATED AT 33 NKONJANE STREET ,NDULI,CERES TO POINTS WITHIN THE REPUBLIC OF SOUTH AFRICA AND RETURN. OP.8291437. (2) MATWA ZANEWONGA Z ID NO 7709235803086. (3) DISTRICT:

CERES. POSTAL ADDRESS: 33 NKONJANE CRESCENT, NDULI LOCATION, CERES, 6835. (4) ADDITIONAL AUTHORITY, PERMIT NO. 1748308/3 FROM MATWA ZANEWONGA Z (15

X PASSENGERS, DISTRICT: CERES). (5) 1 X 15 PASSENGERS. (6) THE CONVEYANCE OF TAXI PASSENGERS. (7) AUTHORITY: Permit No. 1748308/3 H16.NDULI - NIEWEDORP (CERES) \_\_\_\_\_ K1.NDULI - STERKSPRUIT ADDITIONAL AUTHORITY 822.NDULI - CERES FROM TAXI RANK AT CHRIS HANI DRIVE NDULI STRAIGHT INTO VOORTREKKER STREET RIGHT INTO OWEN STREET LEFT INTO RIVIERKANT STREET LEFT INTO HUGO STREET LEFT INTO 4TH AVENUE RIGHT INTO FAURE STREET LEFT INTO VOS STREET TILL CPP FACTORY TURN AROUND TO VOS STREET LEFT INTO JOUBERT STREET LEFT INTO CILLIER STREET RIGHT INTO RETIEF STREET LEFT INTO VOS STREET CERES AND RETURN ALONG THE SAME ROUTE 823.NDULI - CERES \_\_\_\_\_ FROM TAXI RANK AT CHRIS HANI DRIVE NDULI STRAIGHT INTO VOORTREKKER STREET TILL TAXI RANK AT CERES AND RETURN ALONG THE SAME ROUTE. M98.NDULI, CERES - STERKSPRUIT \_\_\_\_\_ FROM NDULI CERES TAXI RANK TO TOUWSRIVER, LAINSBURG, BEAUFORT WEST, THREE SISTERS, RICHMOND, HANOVER, COLESBERG, VENTERSTAD, BURGERSDORP, ALIWAL-NORTH, STERKSPRUIT, AND RETURN ALONG THE SAME ROUTE. T93.CERES - ZASTRON ------FROM NDULI TAXI RANK TURN RIGHT INTO CHRIS HANI DRIVE, TURN LEFT INTO R46 THEN INTO VOORTREKKER ROAD CERES, THEN INTO R46 TURN LEFT INTO R301, TURN LEFT INTO R43, TURN INTO N1 (NEAR WORCESTER) PROCEED WITH N1 THROUGH DE DOORNS, TOUWSRIVER, LAINGSBURG, PRINCE ALBERT, LEEU - GAMKA VIA BEAUFORT WEST TO THREE SISTERS, RICHMOND, HANOVER TO COLESBURG PROCEED TO VENTERSTAAT, BURGERSDORP TO ALIWAL NORTH CROSS ORANGE RIVER TO ROUXVILLE TO ZASTRON AND RETURN ALONG THE SAME ROUTE. CHARTER \_\_\_\_\_ FROM PICK UP POINTS WITHIN A RADIUS OF 150 KILOMETRES FROM PLACE OF BUSINESS SITUATED AT 33 NKONJANE AVENUE, NDULI, CERES TO POINTS WITHIN THE REPUBLIC OF SOUTH AFRICA AND RETURN. OP.8291438. (2) MQUNGQUTHU ZANDISILE FREDDY ZF ID NO 5803135853085. (3) DISTRICT: CERES. POSTAL ADDRESS: P O BOX 5203, NDULI, CERES, 6835. (4) ADDITIONAL AUTHORITY, PERMIT NO. 1782054/2 FROM MQUNGQUTHU ZANDISILE FREDDY ZF (15 X PASSENGERS, DISTRICT: CERES). (5) 1 X 15 PASSENGERS. (6) THE CONVEYANCE OF TAXI PASSENGERS. (7) AUTHORITY: Permit No. 1782054/2 822 NDULI - CERES \_\_\_\_\_ 823 NDULI - CERES \_\_\_\_\_ H16 NDULI - NIEWEDORP (CERES) K1 NDULI - STERKSPRUIT ------ADDITIONAL AUTHORITY

M98.NDULI, CERES - STERKSPRUIT -------FROM NDULI CERES TAXI RANK TO TOUWSRIVER, LAINSBURG, BEAUFORT WEST, THREE SISTERS, RICHMOND, HANOVER, COLESBERG, VENTERSTAD, BURGERSDORP, ALIWAL-NORTH, STERKSPRUIT, AND RETURN ALONG THE SAME ROUTE. T93.CERES - ZASTRON \_\_\_\_\_ FROM NDULI TAXI RANK TURN RIGHT INTO CHRIS HANI DRIVE, TURN LEFT INTO R46 THEN INTO VOORTREKKER ROAD CERES, THEN INTO R46 TURN LEFT INTO R301, TURN LEFT INTO R43, TURN INTO N1 (NEAR WORCESTER) PROCEED WITH N1 THROUGH DE DOORNS, TOUWSRIVER, LAINGSBURG, PRINCE ALBERT, LEEU - GAMKA VIA BEAUFORT WEST TO THREE SISTERS, RICHMOND, HANOVER TO COLESBURG PROCEED TO VENTERSTAAT, BURGERSDORP TO ALIWAL NORTH CROSS ORANGE RIVER TO ROUXVILLE TO ZASTRON AND RETURN ALONG THE SAME ROUTE. CHARTER \_\_\_\_\_ FROM PICK UP POINTS WITHIN A RADIUS OF 150 KILOMETRES FROM PLACE OF BUSINESS SITUATED AT 29 THANDO STREET, NDULI, CERES TO POINTS WITHIN THE REPUBLIC OF SOUTH AFRICA AND RETURN. OP.8291439. (2) MNGOMA BULELANI REUBEN BR ID NO 6506235767084. (3) DISTRICT: CERES. POSTAL ADDRESS: 19 MNANDI STREET, NDULI, CERES, 6835. (4) ADDITIONAL AUTHORITY, PERMIT NO. 1791889/2 FROM MNGOMA BULELANI REUBEN BR (14 X PASSENGERS, DISTRICT: CERES). (5) 1 X 14 PASSENGERS. (6) THE CONVEYANCE OF TAXI PASSENGERS. (7) AUTHORITY: Permit No. 1791889/2 822-NDULI - CERES ------823-NDULI - CERES \_\_\_\_\_ K1 NDULI - STERKSPRUIT ------M98 NDULI, CERES - STERKSPRUIT ------J85 CERES - STERKSPRUIT \_\_\_\_\_ ADDITIONAL AUTHORITY H16.NDULI - NIEWEDORP (CERES) FROM TAXI RANK IN CHRIS HANI ROAD NDULI, LEFT VOORTREKKER, RIGHT VOS STREET INTO NIEUWEDORP TAXI RANK, CERES AND RETURN ALONG THE SAME ROUTE. M98.NDULI, CERES - STERKSPRUIT ------FROM NDULI CERES TAXI RANK TO TOUWSRIVER, LAINSBURG, BEAUFORT WEST, THREE SISTERS, RICHMOND, HANOVER, COLESBERG, VENTERSTAD, BURGERSDORP, ALIWAL-NORTH, STERKSPRUIT, AND RETURN ALONG THE SAME ROUTE. T93.CERES - ZASTRON \_\_\_\_\_ FROM NDULI TAXI RANK TURN RIGHT INTO CHRIS HANI DRIVE, TURN LEFT INTO R46 THEN INTO VOORTREKKER ROAD CERES, THEN INTO R46 TURN LEFT INTO R301, TURN LEFT INTO R43, TURN INTO N1 (NEAR WORCESTER) PROCEED WITH N1 THROUGH DE DOORNS, TOUWSRIVER, LAINGSBURG, PRINCE ALBERT, LEEU - GAMKA VIA BEAUFORT WEST TO THREE SISTERS, RICHMOND, HANOVER TO COLESBURG PROCEED TO VENTERSTAAT, BURGERSDORP TO ALIWAL NORTH CROSS ORANGE RIVER TO ROUXVILLE TO ZASTRON AND RETURN ALONG THE SAME ROUTE. CHARTER

\_\_\_\_\_

FROM PICK UP POINTS WITHIN A RADIUS OF 150 KILOMETRES FROM PLACE OF BUSINESS SITUATED AT P5804 POLOCROSS ,NDULI,CERES TO POINTS WITHIN THE REPUBLIC OF SOUTH AFRICA AND RETURN.

OP.8291440. (2) MANJIYA NKULULEKO LIBERATOR NL ID NO 7309145674089. (3) DISTRICT: CERES. POSTAL ADDRESS: 29 THANDO STREET, NDULI, CERES, 6835. (4) ADDITIONAL AUTHORITY, PERMIT NO. 1526067/6 FROM MANJIYA NKULULEKO LIBERATOR NL (13 X PASSENGERS, DISTRICT: CERES). (5) 1 X 13 PASSENGERS. (6) THE CONVEYANCE OF TAXI PASSENGERS. (7) AUTHORITY:

Permit No. 1526067/6

822 NDULI - CERES

J85 CERES - STERKSPRUIT

------

ADDITIONAL AUTHORITY

H16.NDULI - NIEWEDORP (CERES)

-----

FROM TAXI RANK IN CHRIS HANI ROAD NDULI, LEFT VOORTREKKER, RIGHT VOS STREET INTO NIEUWEDORP TAXI RANK, CERES AND RETURN ALONG THE SAME ROUTE. M98.NDULI, CERES - STERKSPRUIT

-----

FROM NDULI CERES TAXI RANK TO TOUWSRIVER, LAINSBURG, BEAUFORT WEST, THREE SISTERS, RICHMOND, HANOVER, COLESBERG, VENTERSTAD, BURGERSDORP, ALIWAL-NORTH, STERKSPRUIT, AND RETURN ALONG THE SAME ROUTE. T93.CERES - ZASTRON

\_\_\_\_\_

FROM NDULI TAXI RANK TURN RIGHT INTO CHRIS HANI DRIVE, TURN LEFT INTO R46 THEN INTO VOORTREKKER ROAD CERES, THEN INTO R46 TURN LEFT INTO R301, TURN LEFT INTO R43, TURN INTO N1 (NEAR WORCESTER) PROCEED WITH N1 THROUGH DE DOORNS, TOUWSRIVER, LAINGSBURG, PRINCE ALBERT, LEEU - GAMKA VIA BEAUFORT WEST TO THREE SISTERS, RICHMOND, HANOVER TO COLESBURG PROCEED TO VENTERSTAAT, BURGERSDORP TO ALIWAL NORTH CROSS ORANGE RIVER TO ROUXVILLE TO ZASTRON AND RETURN ALONG THE SAME ROUTE. CHARTER

\_\_\_\_\_

FROM PICK UP POINTS WITHIN A RADIUS OF 150 KILOMETRES FROM PLACE OF BUSINESS SITUATED AT 29 THANDO STREET, NDULI, CERES TO POINTS WITHIN THE REPUBLIC OF SOUTH AFRICA AND RETURN.

OP.8291469. (2) MESHOA PIET ID NO 5609285202084. (3) DISTRICT: CAPE TOWN. POSTAL ADDRESS: 62 PAULSEN STREET, CALITZDORP, CALITZDORP, 6660. (4) NEW APPLICATION. (5) 1 X 15 PASSENGERS. (6) THE CONVEYANCE OF OTHER. (7) AUTHORITY: MINIBUS TAXI SERVICE

CALITZDORP - CALITZDORP

-----

FROM PAULSEN STREET WITH GRAVEL ROAD TO ST HELENA, WITHOEK, GAMKA OOS, WARMBAD, LANGVERWAGHT, RIETFONTEIN, KRUISRIVEIR, BUFFELSKLOOF AND GROENFONTEINTO CALITZDORP AND RETURN. CHARTER SERVICE

FROM PICK UP POINTS IN CALITZDORP TO PLACES SITUATED IN THE REPUBLIC OF SOUTH AFRICA AND RETURN.

OP.8291527. (2) MTELEKISO HOWARD MBUYISELI HM ID NO 5504215417086. (3) DISTRICT: KUILSRIVIER. POSTAL ADDRESS: V8 MQUBELANI STREET, MFULENI, BLACKHEATH, 7100. (4) NEW APPLICATION. (5) 1 X 16 PASSENGERS. (6) THE CONVEYANCE OF OTHER. (7) AUTHORITY: CHARTER \_\_\_\_\_ FROM PLACE OF BUSINESS WHICH IS SITUATED AT V8 NGUBELANI STREET, MFULENI WITH A PICK UP RADIUS OF 50 KILOMETERS TO POINTS WITHIN THE REPUBLIC OF SOUTH AFRICA AND RETURN ALONG THE SAME ROUTE. OP.8291579. (2) TSHAMBU MAKHOSANDILE CAVIS MC MC ID NO 6905135782088. (3) DISTRICT: CERES. POSTAL ADDRESS: 56 NKONJANI STR, NDULI, CERES, 6835. (4) ADDITIONAL AUTHORITY, PERMIT NO. 1818013/0 FROM TSHAMBU MAKHOSANDILE CAVIS MC MC (13 X PASSENGERS, DISTRICT: CERES). (5) 1 X 13 PASSENGERS. (6) THE CONVEYANCE OF TAXI PASSENGERS. (7) AUTHORITY: Permit No. 1818013/0 H16-NDULI - NIEWEDORP (CERES) -------K1-NDULI - STERKSPRUIT \_\_\_\_\_ ADDITIONAL AUTHORITY \_\_\_\_\_ M98 NDULI, CERES - STERKSPRUIT \_\_\_\_\_ FROM NDULI CERES TAXI RANK TO TOUWSRIVER, LAINSBURG, BEAUFORT WEST, THREE SISTERS, RICHMOND, HANOVER, COLESBERG, VENTERSTAD, BURGERSDORP, ALIWAL-NORTH, STERKSPRUIT, AND RETURN ALONG THE SAME ROUTE. J85 CERES - STERKSPRUIT FROM CERES NDULI TAXI RANK, CHRIS HANI STREET, LEFT INTO CERES UNTIL WORCESTER TO N1, DE DOORNS, TOUWSRIVER, LAINGSBURG, LEEU GAMKA, BEAUFORT WEST, RIGHT INTO R61, ABERDEEN (N9), GRAAFF-REINET, BETHESDAWEG, ALONG R61 UNTIL QUEENSTOWN, LEFT INTO N6, ALONG N6 UNTIL ALIWAL NORTH, RIGHT INTO LADY GREY, LEFT TO STERKSPRUIT AND RETURN TO ALIWAL NORTH, RIGHT TO R58, ALONG R58 UNTIL COLESBERG, LEFT TO N1, BEAUFORT WEST AND RETURN. T93 CERES - ZASTRON \_\_\_\_\_ FROM NDULI TAXI RANK TURN RIGHT INTO CHRIS HANI DRIVE, TURN LEFT INTO R46 THEN INTO VOORTREKKER ROAD CERES, THEN INTO R46 TURN LEFT INTO R301, TURN LEFT INTO R43, TURN INTO N1 (NEAR WORCESTER) PROCEED WITH N1 THROUGH DE DOORNS, TOUWSRIVER, LAINGSBURG, PRINCE ALBERT, LEEU - GAMKA VIA BEAUFORT WEST TO THREE SISTERS, RICHMOND, HANOVER TO COLESBURG PROCEED TO VENTERSTAAT, BURGERSDORP TO ALIWAL NORTH CROSS ORANGE RIVER TO ROUXVILLE TO ZASTRON AND RETURN ALONG THE SAME ROUTE. CHARTER \_\_\_\_\_ FROM PICK UP POINTS WITHIN A RADIUS OF 150 KILOMETERS FROM PLACE OF BUSINESS WHICH IS SITUATED AT NO 56 NKONJANE STREET, NDULI CERES TO POINTS WITHIN THE REPUBLIC OF SOUTH AFRICA AND RETURN ALONG THE SAME ROUTE. OP.8291728. (2) JULIUS NEIL N ID NO 7010075131088. (3) DISTRICT: GANYESA. POSTAL ADDRESS: 60 24TH AVENUE, ELSIES RIVER, ELSIES RIVER, 7490. (4) NEW APPLICATION. (5) 1 X 7 PASSENGERS. (6) THE CONVEYANCE OF OTHER. (7) AUTHORITY: CHARTER DETAILED ROUTES CAN BE VIEWED AT VANGATE SHARED SERVICE CENTRE, PROVINCIAL REGULATORY ENTITY, C/O BOSDUIF AND VOLSTRUIS ROADS, ATHLONE; GEORGE OFFICE RAANSBERG HOF NO.42,

COURTESY STREET; PIKETBERG OFFICE 85 LONG STREET PIKETBERG.

\_\_\_\_\_

WITH PICK-UP POINTS OF 35 KILOMETERS FROM PLACE OF BUSINESS TO POINTS WITHIN THE REPUBLIC OF SOUTH AFRICA AND RETURN.

OP.8291774. (2) SOLDATI XOLILE SIDNEY XS ID NO 7012115310086. (3) DISTRICT: SWELLENDAM. POSTAL ADDRESS: 79 DELPHINIUM STREET, SWELLENDAM, 6740. (4) NEW APPLICATION. (5) 1 X 13 PASSENGERS. (6) THE CONVEYANCE OF OTHER. (7) AUTHORITY: CHARTER

\_\_\_\_\_

FROM PICK UP POINTS WITHIN A RADIUS OF 30 KILOMETRES FROM PLACE OF BUSINESS SITUATED AT NO 79 DELPHINIUM STREET, SWELLENDAM TO POINTS WITHIN THE REPUBLIC OF SOUTH AFRICA AND RETURN.

OP.8291820. (2) OOSTERWYK CATHERINE IDA CI ID NO 5709260123089. (3) DISTRICT: WYNBERG. POSTAL ADDRESS: 24 BRIARD WAY, STRANDFONTEIN, 7798. (4) NEW APPLICATION. (5) 1 X 9 PASSENGERS. (6) THE CONVEYANCE OF OTHER. (7) AUTHORITY:

TOURIST

FROM PICK UP POINTS WITHIN A RADIUS OF 35 KILOMETRES FROM PLACE OF BUSINESS SITUATED AT NO 24 BRIARD WAY, STRANDFONTEIN TO POINTS WITHIN THE WESTERN CAPE AND RETURN.

OP.8291828. (2) MEVENI PHAZAMILE P ID NO 7009236067082. (3) DISTRICT: WYNBERG. POSTAL ADDRESS: 9045 ROAD 15, VIETNAM, PHILLIPI, 7785. (4) NEW APPLICATION. (5) 1 X 15 PASSENGERS. (6) THE CONVEYANCE OF TAXI PASSENGERS. (7) AUTHORITY:

T67 NYANGA - KHAYELITSHA (SITE B, MAKHAZA, TOWN 2)

FROM NYANGA CENTRAL MINIBUS TAXI TERMINUS SITUATED AT C/O EMMS DRIVE AND SITHANDATHU AVENUE, LEFT INTO EMMS DRIVE, RIGHT INTO GOVAN MBEKI ROAD, LEFT INTO WELTEVREDEN ROAD, LEFT INTO VANGUARD DRIVE, LEFT INTO OLIVER TAMBO DRIVE TO SAMORA MACHEL MINIBUS TAXI TERMINUS (DROP OFFS ONLY) PROCEED STRAIGHT ONTO OLIVER TAMBO DRIVE, LEFT INTO WHITE HART LANE, RIGHT INTO NEW EISLEBEN, LEFT INTO HIGHLANDS DRIVE, LEFT INTO SWARTKLIP ROAD, RIGHT INTO GOVAN MBEKI ROAD, LEFT INTO MAPHONGWANA AVENUE, RIGHT IN SOLOMON TSHUKU AVENUE TO KHAYELITSHA (NOLUNGILE STATION SITE C TRANSPORT INTERCHANGE) (DROP OFFS ONLY), LEFT INTO JAPHTA K MASEMOLA ROAD, RIGHT INTO MEW WAY, LEFT INTO PAMA ROAD, LEFT INTO BONGA DRIVE, LEFT INTO SULANI ROAD TO KHAYELI (NONQUBELA STATION SITE B TRANSPORT INTERCHANGE) (DROP OFFS ONLY) RIGHT INTO BONGA DRIVE LEFT PAMA ROAD, RIGHT JAPHTA K MASEMOLA ROAD, PROCEED STRAIGHT ALONG JAPHTA K MASEMOLA ROAD RIGHT INTO FUKUTHA ROAD, RIGHT INTO CEKEKE ROAD TO KHAYELITSHA (MAKHAZA PUBLIC TRANSPORT INTERCHANGE) (DROP OFFS ONLY) RIGHT FUKUTHA ROAD, RIGHT INTO WALTER SISULU ROAD, TO (KHAYELITSHA STATION TRANSPORT INTERCHANGE TOWN TWO) (DROP OFFS ONLY) PROCEED STRAIGHT ALONG WALTER SISULU, RIGHT INTO SPINE ROAD, RIGHT INTO JAPHTA K MASEMOLA ROAD PROCEED STRAIGHT ALONG JAPHTA K MASEMOLA ROAD, WHICH BECOMES GOVAN MBEKI ROAD PROCEED STRAIGHT ALONG GOVAN MBEKI ROAD, RIGHT INTO EMMS DRIVE, RIGHT INTO NYANGA CENTRAL MINIBUS TAXI TERMINUS.

T68 NYANGA - KHAYELITSHA (SITE C, HARARE)

FROM NYANGA CENTRAL MINIBUS TAXI TERMINUS SITUATED AT C/O EMMS DRIVE AND SITHANDATHU AVENUE, LEFT INTO EMMS DRIVE, LEFT INTO GOVAN MBEKI ROAD, PROCEED STRAIGHT ALONG GOVAN MBEKI ROAD, RIGHT INTO STOCK ROAD, LEFT INTO

DETAILED ROUTES CAN BE VIEWED AT VANGATE SHARED SERVICE CENTRE, PROVINCIAL REGULATORY ENTITY, C/O BOSDUIF AND VOLSTRUIS ROADS, ATHLONE; GEORGE OFFICE RAANSBERG HOF NO.42, COURTESY STREET; PIKETBERG OFFICE 85 LONG STREET PIKETBERG.

This gazette is also available free online at **www.gpwonline.co.za** 

MARKET STREET, WHICH BECOMES NGQWANGI DRIVE PROCEED STRAIGHT ALONG NGQWANGI DRIVE, LEFT INTO UMYEZO DRIVE, RIGHT INTO INDWE STREET, RIGHT INTO GOVAN MBEKI ROAD, LEFT INTO MAPHONGWANA AVENUE, RIGHT INTO SOLOMON TSHUKU AVENUE TO KHAYELITSHA (NOLUNGILE STATION SITE C TRANSPORT INTERCHANGE) (DROP OFFS ONLY), LEFT INTO JAPHTA K MASEMOLA ROAD, RIGHT INTO MEW WAY, LEFT INTO PAMA ROAD, RIGHT INTO KUSASA ROAD, RIGHT INTO MAKABENI ROAD, LEFT INTO SPINE ROAD, RIGHT INTO NTLAZANE ROAD, RIGHT JOBELA STREET, RIGHT MSOBOMVU DRIVE, LINTO NGCWALAZI DRIVE, STRAIGHT OVER STEVE BIKO ROAD INTO BUKWAYO ROAD, RIGHT INTO NCUMO ROAD, RIGHT INTO FUNZA STREET, RIGHT OSCAR MPETHA STREET, LEFT INTO MEW WAY PROCEED STRAIGHT ALONG MEW WAY, LEFT INTO GQABI STREET, PROCEED ALONG GQABI STREET STRAIGHT OVER NTALAZANE ROAD, INTO LINDELA ROAD, LEFT INTO JAPHTA K MASEMOLA ROAD, PROCEED STRAIGHT ALONG JAPTHTA K MASEMOLA ROAD, WHICH BECOMES GOVAN MBEKI ROAD, PROCEED STRAIGHT ALONG GOVAN MBEKI ROAD, RIGHT INTO EMMS DRIVE, RIGHT INTO NYANGA CENTRAL MINIBUS TAXI TERMINUS. OP.8291883. (2) SYNDERS JP ID NO 6206195204083. (3) DISTRICT: PIKETBERG. POSTAL ADDRESS: P O BOX 649, VELDRIF, VELDRIF, 7365. (4) NEW APPLICATION. (5) 1 X 10 PASSENGERS. (6) THE CONVEYANCE OF OTHER. (7) AUTHORITY: SCHOLAR SERVICE ------THE CONVEYANCE OF LEARNERS FROM THEIR RESIDENCE SITUATED IN VELDRIF TO THEIR RESPECTIVE SCHOOLS NAMLEY NOORDHOEK PRIMARY AND VELDRIFF HIGH AND RETURN TIME TABLE -----MORNING: PICK UP: 6H00AM DROP OFF: 8H00AM AFTERNOON: PICK UP: 14H00PM DROPP OFF: 17H00PM STAFF SERVICE \_\_\_\_\_ THE CONVEYANCE OF STAFF FROM THEIR PLACE OF RESIDENCE IN VELDRIFF TO THEIR PLACE OF EMPLOYMENT NAMELY I- GUARD SECURITY SERVICE WHICH IS SITUATED IN VELDRIFF AND RETURN. TIME TABLE \_\_\_\_\_ MORNING: PICK UP 5H00AM DROP OFF: 5H45AM EVENING: PICK UP 17H00PM DROP OFF: 21H00PM OP.8291884. (2) SYNDERS JP ID NO 6206195204083. (3) DISTRICT: PIKETBERG. POSTAL ADDRESS: P O BOX 649, VELDRIF, VELDRIF, 7365. (4) NEW APPLICATION. (5) 1 X 14 PASSENGERS. (6) THE CONVEYANCE OF OTHER. (7) AUTHORITY: SCHOLAR SERVICE \_\_\_\_\_ THE CONVEYANCE OF LEARNERS FROM THEIR RESIDENCE SITUATED IN VELDRIF TO THEIR RESPECTIVE SCHOOLS NAMLEY NOORDHOEK PRIMARY AND VELDRIFF HIGH AND RETURN

TIME TABLE

MORNING: PICK UP: 6H00AM DROP OFF: 8H00AM AFTERNOON:PICK UP: 14H00PM DROPP OFF:17H00PM STAFF SERVICE

THE CONVEYANCE OF STAFF FROM THEIR PLACE OF RESIDENCE IN VELDRIFF TO THEIR PLACE OF EMPLOYMENT NAMELY I- GUARD SECURITY SERVICE WHICH IS SITUATED IN VELDRIFF AND RETURN. TIME TABLE DETAILED ROUTES CAN BE VIEWED AT VANGATE SHARED SERVICE CENTRE, PROVINCIAL REGULATORY

ENTITY, C/O BOSDUIF AND VOLSTRUIS ROADS, ATHLONE; GEORGE OFFICE RAANSBERG HOF NO.42, COURTESY STREET; PIKETBERG OFFICE 85 LONG STREET PIKETBERG.

\_ \_ \_ \_ \_ \_ \_ \_ \_ \_ \_ MORNING: PICK UP 5H00AM DROP OFF: 5H45AM EVENING: PICK UP 17H00PM DROP OFF: 21H00PM OP.8291890. (2) MIBURO P ID NO 7805156184181. (3) DISTRICT: BELLVILLE. POSTAL ADDRESS: 34 AVONDALE ROAD, BELLVILE, BELLVILE, 7535. (4) NEW APPLICATION. (5) 1 X 5 PASSENGERS. (6) THE CONVEYANCE OF OTHER. (7) AUTHORITY: TOURIST SERVICE ------FROM PICK UP POINTS SITUATED WITHIN A RADIUS OF 35 KILOMETRES FROM PLACE OF BUSINESS WHICH IS SITUATED AT 34 AVONDALE ROAD, BELLVILLE TO POINT SITUATED WITHIN THE WESTERN CAPE AND RETURN ALONG THE SAME ROUTE OP.8291894. (2) SIYEYE POTOLOLO P ID NO 7401046289081. (3) DISTRICT: STRAND. POSTAL ADDRESS: P O BOX 1372, SOMERSET WEST, SOMERSET WEST, 7129. (4) NEW APPLICATION. (5) 1 X 15 PASSENGERS. (6) THE CONVEYANCE OF TAXI PASSENGERS. (7) AUTHORITY: MINIBUS TAXI SERVICE \_\_\_\_\_ \_\_\_\_\_ 41 LWANDLE - SOMERSET WEST FROM LWANDLE LEFT INTO N2, ALONG N2, RIGHT INTO VICTORIA ROAD, RIGHT INTO ANDRIES PRETORIUS STREET, LEFT INTO CHURCH STREET TO TAXI RANK AT OK BAZAARS SOMERSET WEST AND RETURN ALONG THE SAME ROUTE. 42 LWANDLE - GRABOUW \_\_\_\_\_ FROM LWANDLE RIGHT INTO N2, ALONG N2 TO GRABOUW, LEFT INTO OU KAAPSEWEG, INTO MAIN ROAD, LEFT INTO TAXI RANK AT THE PLAIN GRABOUW AND RETURN ALONG THE SAME ROUTE SUBJECT TO THE CONDITION THAT PASSENGERS ARE ONLY DROPPED-OFF IN GRABOUW. 43 LWANDLE - KHAYELITSHA ------FROM LWANDLE LEFT INTO N2, ALONG N2, RIGHT INTO VICTORIA STREET, RIGHT INTO ANDRIES PRETORIUS STREET, LEFT INTO CHURCH STREET TO OK BAZAARS SOMERSET WEST AND RETURN VIA THE SAME ROUTE TO THE N2, RIGHT INTO N2, LEFT INTO BADEN POWEL DRIVE, RIGHT INTO BONGO DRIVE TO KHAYELITSHA AND RETURN SUBJECT TO THE CONDITION THAT NO PASSENGERS ARE DROPPED-OFF IN BADEN POWELL DRIVE. 340 LWANDLE - GORDONS BAY \_\_\_\_\_ FROM TAXI RANK IN LWANDLE, LEFT INTO VULINDLELA STREET, RIGHT INTO BROADLANDS ROAD, LEFT INTO GORDONS BAY ROAD, ALONG GORDONS BAY ROAD TO FISHERIES GORDONS BAY AND RETURN AS FOLLOWS: LEFT INTO SIR LOWRY'S PASS ROAD, LEFT INTO N2, LEFT INTO VULINDLELA STREET TO LWANDLE TAXI RANK. 480 LWANDLE - STRAND FROM TAXI RANK IN LWANDLE RIGHT INTO BROADLANDS ROAD RIGHT INTO ELFDE STREET LEFT INTO ONVERWACHT STREET RIGHT INTO GORDONSBAAI ROAD RIGHT INTO MAIN ROAD STRAND TO RAILWAY STATION STRAND AND RETURN ALONG THE SAME ROUTE. F65 LWANDLE - SOMERSET WEST VIA MEDI CITY \_\_\_\_\_ FROM TAXI RANK AT LWANDLE LEFT ONTO N2 LEFT AT TURN OFF AT TOYOTA GARAGE LEFT INTO MAIN ROAD STRAND PASS MEDI CITY LEFT INTO ANDRIES PRETORIUS STREET RIGHT INTO KERK STREET TILL TAXI RANK AT SHOPRITE SOMERSET WEST AND RETURN ALONG THE SAME ROUTE.

OP.8291899. (2) SABA NTLANTLA JULIUS NJ ID NO 7307165701089. (3) DISTRICT: MALMESBURY. POSTAL ADDRESS: 707 AMANDELBLOM CRESENT, DARLING, 7345. (4) NEW APPLICATION. (5) 1 X 14 PASSENGERS. (6) THE CONVEYANCE OF OTHER. (7) AUTHORITY: CHARTER \_\_\_\_\_ FROM PICK UP POINTS WITHIN A RADIUS OF 20 KILOMETRES FROM PLACE OF BUSINESS SITUATED AT NO 707 AMANDEL BOOM SINGLE, DARLING TO POINTS WITHIN THE WESTERN CAPE AND RETURN. STAFF \_\_\_\_ THE CONVEYANCE OF WORKERS FROM THEIR RESIDENCES TO THEIR WORKPLACE IN YZERFONTEIN AND RETURN. TIME TABLE . \_ \_ \_ \_ \_ \_ \_ . MORNING 05H30 - 07H30 AFTERNOON 16H00 - 19H00 OP.8291904. (2) ADAMS ANDREW ADRIAN AA ID NO 6806095907089. (3) DISTRICT: EERSTE RIVER. POSTAL ADDRESS: 15 WINSLOW CRESCENT, STRATFORD GREEN, EERSTE RIVIER, 7100. (4) NEW APPLICATION. (5) 1 X 22 PASSENGERS. (6) THE CONVEYANCE OF OTHER. (7) AUTHORITY: SCHOLARS \_ \_ \_ \_ \_ \_ \_ \_ \_ THE CONVEYANCE OF LEARNERS FROM THEIR RESIDENCES SITUATED AT EERSTE RIVER TO THEIR RESPECTIVES SCHOOLS, THE HIGH SCHOOL DF MALAN, PRIMARY SCHOOL SAFFIER, PAROW EAST PRIMARY , PAROW VALLEY PREPARATORY SCHOOL AND LABIANCE PRIMARY SCHOOL AND RETURN ALONG THE SAME ROUTE. TIMETABLE \_\_\_\_\_ MORNING:06H00 - 08H00 AFTERNOON; 12H00 - 17H00 OP.8291912. (2) KEYSTER VICTOR JOHN VJ ID NO 5712195100081. (3) DISTRICT: BELLVILLE. POSTAL ADDRESS: 6 KIRKIA CLOSE, GREENLANDS, BELLVILLE SOUTH, 7530. (4) NEW APPLICATION. (5) 1 X 10 PASSENGERS. (6) THE CONVEYANCE OF OTHER. (7) AUTHORITY: SCHOLAR SERVICE \_\_\_\_\_ THE CONVEYANCE OF LEARNERS FROM THEIR RESPECTIVE RESIDENCES WITHIN BELLVILLE SOUTH TO BELLVILLE SOUTH PRIMARY, KASSELS VLEI PRIMARY AND GOEIE HOOP PRIMARY SCHOOLS AND RETURN. TIME TABLE \_\_\_\_\_ MORNING JOURNEYS BETWEEN 6:30AM AND 7:30AM AFTERNOON JOURNEYS BETWEEN 13:00PM AND 15:00PM. OP.8291978. (2) CAPE IMPRESSIONS CC ID NO 200305573323. (3) DISTRICT: WYNBERG. POSTAL ADDRESS: 1 FREDA'S LANE, DIEPRIVER, CAPE TOWN, 7824. (4) NEW APPLICATION. (5) 1 X 11 PASSENGERS. (6) THE CONVEYANCE OF OTHER. (7) AUTHORITY: TOURIST FROM PICK UP POINTS WITHIN 100 KILOMETER RADIUS FROM PLACE OF BUSINESS SITUATED AT 1 FREDAS LANE, DIEPRIVER TO POINTS WITHIN THE REPUBLIC OF SOUTH AFRICA AND RETURN INCLUDING ADDO AND KRUGER NATIONAL PARK. DETAILED ROUTES CAN BE VIEWED AT VANGATE SHARED SERVICE CENTRE, PROVINCIAL REGULATORY ENTITY, C/O BOSDUIF AND VOLSTRUIS ROADS, ATHLONE; GEORGE OFFICE RAANSBERG HOF NO.42,

COURTESY STREET; PIKETBERG OFFICE 85 LONG STREET PIKETBERG.

CHARTER FROM PICK UP POINTS WITHIN 100 KILOMETER RADIUS FROM PLACE OF BUSINESS SITUATED AT 1 FREDAS LANE, DIEPRIVER TO POINTS WITHIN THE REPUBLIC OF SOUTH AFRICA AND RETURN INCLUDING ADDO AND KRUGER NATIONAL PARK. OP.8291980. (2) EBRAHIM AND SONS REMOVALS AND TRANSPORT ID NO 200724795823. (3) DISTRICT: WYNBERG. POSTAL ADDRESS: 37 GANYMEDE STREET, WOODLAND, MITCHELL'S PLAIN, 7785. (4) NEW APPLICATION. (5) 1 X 15 PASSENGERS. (6) THE CONVEYANCE OF OTHER. (7) AUTHORITY: CHARTER FROM PICK UP POINTS WITHIN A RADIUS OF 50 KILOMETRES FROM PLACE OF BUSINESS SITUATED 37 GANYMEDE STREET, MITCHELL'S PLAIN TO POINTS WITHIN THE REPUBLIC OF SOUTH AFRICA AND RETURN. OP.8291981. (2) CAPE IMPRESSIONS CC ID NO 200305573323. (3) DISTRICT: WYNBERG. POSTAL ADDRESS: 1 FREDA'S LANE, DIEPRIVER, CAPE TOWN, 7824. (4) NEW APPLICATION. (5) 1 X 8 PASSENGERS. (6) THE CONVEYANCE OF OTHER. (7) AUTHORITY: TOURIST FROM PICK UP POINTS WITHIN 100 KILOMETER RADIUS FROM PLACE OF BUSINESS SITUATED AT 1 FREDAS LANE, DIEPRIVER TO POINTS WITHIN THE REPUBLIC OF SOUTH AFRICA AND RETURN INCLUDING ADDO AND KRUGER NATIONAL PARK. CHARTER \_\_\_\_ FROM PICK UP POINTS WITHIN 100 KILOMETER RADIUS FROM PLACE OF BUSINESS SITUATED AT 1 FREDAS LANE, DIEPRIVER TO POINTS WITHIN THE REPUBLIC OF SOUTH AFRICA AND RETURN INCLUDING ADDO AND KRUGER NATIONAL PARK. OP.8292003. (2) SMIT LOURENS ERASMUS LE ID NO 5606205009086. (3) DISTRICT: BELLVILLE. POSTAL ADDRESS: 3 BIRKENHEAD ROAD, BLOUBERGSTRAND, BLOUBERGSTRAND, 7436. (4) NEW APPLICATION. (5) 1 X 14 PASSENGERS. (6) THE CONVEYANCE OF OTHER. (7) AUTHORITY: CHARTER SERVICE \_\_\_\_\_ PICK UP WITHIN 50 KILOMETERS OF DEPARTURE POINT WHICH IS NUMBER 41, SYCOMORE STREET, CONTERMANSKLOOF, DURBANVILLE TO ANYWHERE IN THE REPUBLIC OF SOUTH AFRICA AND RETURN. TOURIST SERVICE \_\_\_\_\_ PICK UP WITHIN 50 KILOMETERS OF DEPARTURE POINT WHICH IS NUMBER 41, SYCOMORE STREET, CONTERMANSKLOOF, DURBANVILLE TO ANYWHERE IN THE REPUBLIC OF SOUTH AFRICA AND RETURN. OP.8292008. (2) SIKHUNI LD ID NO 5810260858086. (3) DISTRICT: WYNBERG. POSTAL ADDRESS: HOUSE NO 4 BLOCK 22, NYANGA, 7750. (4) NEW APPLICATION. (5) 1 X 16 PASSENGERS. (6) THE CONVEYANCE OF TAXI PASSENGERS. (7) AUTHORITY: 14 NYANGA - KILLARNEY \_\_\_\_\_ FROM TAXI RANK AT NYANGA, RIGHT INTO EMMS DRIVE, RIGHT INTO SITHANDATU STREET, LEFT INTO NTLANGANO STREET, INTO BORCHARDS QUARRY ROAD, LEFT ONTO N2, RIGHT INTO VANQUARD DRIVE, LEFT AT OFF-RAMP TO BOSMANSDAM ROAD, PROCEED ALONG BOSMANSDAM ROAD, RIGHT INTO MONTAGU DRIVE, RIGHT AT KOEBERG ROAD, LEFT INTO BLAAUWBERG ROAD, RIGHT INTO MARINE DRIVE TO BLUE PETER DETAILED ROUTES CAN BE VIEWED AT VANGATE SHARED SERVICE CENTRE, PROVINCIAL REGULATORY ENTITY, C/O BOSDUIF AND VOLSTRUIS ROADS, ATHLONE; GEORGE OFFICE RAANSBERG HOF NO.42,

COURTESY STREET; PIKETBERG OFFICE 85 LONG STREET PIKETBERG.

This gazette is also available free online at www.gpwonline.co.za

HOTEL BLAAUWBERG, PROCEED ALONG MARINE DRIVE TO MELKBOSSTRAND, PROCEED OVER THE R27, WEST COAST ROAD TO N7, RIGHT ONTO N7, ALONG N7 TO POTSDAM ROAD, RIGHT ONTO POTSDAM ROAD, ALONG POTSDAM ROAD TO TAXI RANK AT KILLARNEY AND RETURN ALONG THE SAME ROUTE. 16 NYANGA - MOWBRAY

FROM TAXI RANK AT NYANGA, RIGHT INTO EMMS DRIVE, LEFT INTO TERMINUS ROAD, RIGHT INTO NY78, LEFT INTO NY5, RIGHT INTO NY6, LEFT INTO NY108, INTO KLIPFONTEIN ROAD WHICH BECOMES DURBAN ROAD TO TAXI RANK AT THE EASTERN SIDE OF MOWBRAY RAILWAY STATION MOWBRAY AND RETURN ALONG THE SAME ROUTE. 17 NYANGA - CAPE TOWN

FROM TAXI RANK AT NYANGA, RIGHT INTO EMMS DRIVE, RIGHT INTO SITHANDATU STREET, LEFT INTO NTLANGANO STREET, INTO BORCHARDS QUARRY ROAD, LEFT ONTO N2, WHICH BECOMES SETTLERS WAY, EASTERN BOULEVARD, LEFT INTO OSWALD PIROW ROAD, RIGHT INTO TOP DECK CAPE TOWN RAILWAY STATION AND RETURN ALONG THE SAME ROUTE.

OP.8292009. (2) MJANGQEKA MAHLUBANDILE TORNADO MT ID NO 6409115687086. (3) DISTRICT: WYNBERG. POSTAL ADDRESS: 19237 BETTER LIFE, ROAD 60, PHILLIPPI PHASE 4, 7750. (4) NEW APPLICATION. (5) 1 X 13 PASSENGERS. (6) THE CONVEYANCE OF TAXI PASSENGERS. (7) AUTHORITY: T67 NYANGA - KHAYELITSHA (SITE B, MAKHAZA, TOWN 2)

FROM NYANGA CENTRAL MINIBUS TAXI TERMINUS SITUATED AT C/O EMMS DRIVE AND SITHANDATHU AVENUE, LEFT INTO EMMS DRIVE, RIGHT INTO GOVAN MBEKI ROAD, LEFT INTO WELTEVREDEN ROAD, LEFT INTO VANGUARD DRIVE, LEFT INTO OLIVER TAMBO DRIVE TO SAMORA MACHEL MINIBUS TAXI TERMINUS (DROP OFFS ONLY) PROCEED STRAIGHT ONTO OLIVER TAMBO DRIVE, LEFT INTO WHITE HART LANE, RIGHT INTO NEW EISLEBEN, LEFT INTO HIGHLANDS DRIVE, LEFT INTO SWARTKLIP ROAD, RIGHT INTO GOVAN MBEKI ROAD, LEFT INTO MAPHONGWANA AVENUE, RIGHT IN SOLOMON TSHUKU AVENUE TO KHAYELITSHA (NOLUNGILE STATION SITE C TRANSPORT INTERCHANGE) (DROP OFFS ONLY), LEFT INTO JAPHTA K MASEMOLA ROAD, RIGHT INTO MEW WAY, LEFT INTO PAMA ROAD, LEFT INTO BONGA DRIVE, LEFT INTO SULANI ROAD TO KHAYELI (NONQUBELA STATION SITE B TRANSPORT INTERCHANGE) (DROP OFFS ONLY) RIGHT INTO BONGA DRIVE LEFT PAMA ROAD, RIGHT JAPHTA K MASEMOLA ROAD, PROCEED STRAIGHT ALONG JAPHTA K MASEMOLA ROAD RIGHT INTO FUKUTHA ROAD, RIGHT INTO CEKEKE ROAD TO KHAYELITSHA (MAKHAZA PUBLIC TRANSPORT INTERCHANGE) (DROP OFFS ONLY) RIGHT FUKUTHA ROAD, RIGHT INTO WALTER SISULU ROAD, TO (KHAYELITSHA STATION TRANSPORT INTERCHANGE TOWN TWO) (DROP OFFS ONLY) PROCEED STRAIGHT ALONG WALTER SISULU, RIGHT INTO SPINE ROAD, RIGHT INTO JAPHTA K MASEMOLA ROAD PROCEED STRAIGHT ALONG JAPHTA K MASEMOLA ROAD, WHICH BECOMES GOVAN MBEKI ROAD PROCEED STRAIGHT ALONG GOVAN MBEKI ROAD, RIGHT INTO EMMS DRIVE, RIGHT INTO NYANGA CENTRAL MINIBUS TAXI TERMINUS.

T68 NYANGA - KHAYELITSHA (SITE C, HARARE)

FROM NYANGA CENTRAL MINIBUS TAXI TERMINUS SITUATED AT C/O EMMS DRIVE AND SITHANDATHU AVENUE, LEFT INTO EMMS DRIVE, LEFT INTO GOVAN MBEKI ROAD, PROCEED STRAIGHT ALONG GOVAN MBEKI ROAD, RIGHT INTO STOCK ROAD, LEFT INTO MARKET STREET, WHICH BECOMES NGQWANGI DRIVE PROCEED STRAIGHT ALONG NGQWANGI DRIVE, LEFT INTO UMYEZO DRIVE, RIGHT INTO INDWE STREET, RIGHT INTO GOVAN MBEKI ROAD, LEFT INTO MAPHONGWANA AVENUE, RIGHT INTO SOLOMON TSHUKU AVENUE TO KHAYELITSHA (NOLUNGILE STATION SITE C TRANSPORT INTERCHANGE) (DROP OFFS ONLY), LEFT INTO JAPHTA K MASEMOLA ROAD, RIGHT INTO MEW WAY, LEFT INTO PAMA ROAD, RIGHT INTO KUSASA ROAD, RIGHT INTO MAKABENI ROAD, LEFT INTO SPINE ROAD, RIGHT INTO NTLAZANE ROAD, RIGHT DETAILED ROUTES CAN BE VIEWED AT VANGATE SHARED SERVICE CENTRE, PROVINCIAL REGULATORY ENTITY, C/O BOSDUIF AND VOLSTRUIS ROADS, ATHLONE; GEORGE OFFICE RAANSBERG HOF NO.42, COURTESY STREET; PIKETBERG OFFICE 85 LONG STREET PIKETBERG. JOBELA STREET, RIGHT MSOBOMVU DRIVE, LINTO NGCWALAZI DRIVE, STRAIGHT OVER STEVE BIKO ROAD INTO BUKWAYO ROAD, RIGHT INTO NCUMO ROAD, RIGHT INTO FUNZA STREET, RIGHT OSCAR MPETHA STREET, LEFT INTO MEW WAY PROCEED STRAIGHT ALONG MEW WAY, LEFT INTO GQABI STREET, PROCEED ALONG GQABI STREET STRAIGHT OVER NTALAZANE ROAD, INTO LINDELA ROAD, LEFT INTO JAPHTA K MASEMOLA ROAD, PROCEED STRAIGHT ALONG JAPTHTA K MASEMOLA ROAD, WHICH BECOMES GOVAN MBEKI ROAD, PROCEED STRAIGHT ALONG GOVAN MBEKI ROAD, RIGHT INTO EMMS DRIVE, RIGHT INTO NYANGA CENTRAL MINIBUS TAXI TERMINUS.

OP.8292040. (2) SINGREW FMJ FMJ ID NO 5804295136089. (3) DISTRICT: GEORGE. POSTAL ADDRESS: KONDOR STRAAT 21, ROSEMORE, GEORGE, 6530. (4) ADDITIONAL AUTHORITY, PERMIT NO. 1797142/1 FROM SINGREW FMJ FMJ (14 X PASSENGERS, DISTRICT: GEORGE). (5) 1 X 14 PASSENGERS. (6) THE CONVEYANCE OF TAXI PASSENGERS. (7) AUTHORITY: Permit No. 1797142/1 EXISTING AUTHORITY ------948 PROTEA PARK GEORGE - GEORGE \_\_\_\_\_ S1 GEORGE - GARDEN ROUTE MALL ADDITIONAL AUTHORITY ------SCHOLAR SERVICE \_\_\_\_\_ THE CONVEYANCE OF LEANERS FROM THEIR RESIDENTIAL AREAS IN BORCHARDS, LAWAAIKAMP, CONVILLE, AND PARKDENE TO GEORGE SOUTH PRIMARY AND OUTENIQUA HIGH SCHOOL AND RETURN. TIME TABLE \_\_\_\_\_ MORNINGS: 06H00 - 08H00 AFTERNOONS: 14H00 - 15H00 OP.8292041. (2) SINGREW FMJ FMJ ID NO 5804295136089. (3) DISTRICT: GEORGE. POSTAL ADDRESS: KONDOR STRAAT 21, ROSEMORE, GEORGE, 6530. (4) ADDITIONAL AUTHORITY, PERMIT NO. 504280/11 FROM SINGREW FMJ FMJ (13 X PASSENGERS, DISTRICT: GEORGE). (5) 1 X 13 PASSENGERS. (6) THE CONVEYANCE OF TAXI PASSENGERS. (7) AUTHORITY: Permit No. 504280/11 EXISTING AUTHORITY \_\_\_\_\_ MINIBUS TAXI SERVICE \_\_\_\_\_ 885 BORCHARDS - GEORGE \_\_\_\_\_ 886 BORCHARDS - GEORGE 887 BORCHARDS - GEORGE ------ADDITIONAL AUTHORITY ------SCHOLAR SERVICE -----THE CONVEYANCE OF LEANERS FROM THEIR RESIDENTIAL AREAS IN BORCHARDS, LAWAAIKAMP, CONVILLE, AND PARKDENE TO GEORGE SOUTH PRIMARY SCHOOL AND OUTENIQUA AND RETURN. TIME TABLE DETAILED ROUTES CAN BE VIEWED AT VANGATE SHARED SERVICE CENTRE, PROVINCIAL REGULATORY ENTITY, C/O BOSDUIF AND VOLSTRUIS ROADS, ATHLONE; GEORGE OFFICE RAANSBERG HOF NO.42, COURTESY STREET; PIKETBERG OFFICE 85 LONG STREET PIKETBERG.

\_ \_ \_ \_ \_ \_ \_ \_ \_ \_ \_ MORNINGS: 06H00 -08H00 AFTERNOONS: 14H00 - 15H00 OP.8292044. (2) AREND NASHERA N ID NO 5808160152089. (3) DISTRICT: WYNBERG. POSTAL ADDRESS: 12 YORKSHIRE STREET, LANSDOWNE, 7780. (4) NEW APPLICATION. (5) 1 X 13 PASSENGERS. (6) THE CONVEYANCE OF OTHER. (7) AUTHORITY: SCHOLAR THE CONVEYANCE OF LEARNERS FROM THEIR RESIDENCES TO THEIR RESPECTIVE SCHOOLS NAMELY DARUL ISLAM HIGH AND AL-AZHAR INSTITUTE OF CAPE TOWN AND RETURN. TIME TABLE \_ \_ \_ \_ \_ \_ \_ \_ \_ \_ \_ \_ MORNING 06H30 - 08H00 AFTERNOON 14H00 - 16H30 OP.8292051. (2) PITA MFUNDO PM ID NO 7902286000088. (3) DISTRICT: WYNBERG. POSTAL ADDRESS: 59534 MOLEFE STREET, KUYASA, KUYASA, 7784. (4) NEW APPLICATION. (5) 1 X 16 PASSENGERS. (6) THE CONVEYANCE OF OTHER. (7) AUTHORITY: SCHOLARS \_\_\_\_\_ THE CONVEYANCE OF LEARNERS FROM THEIR PACE OF REIDENCES SITUAED AT KUYASA, SITE B, SITE C, MAKHAZA, KHAYELITSHA TO THEIR RESPECTIVE SCHOOLS NAMELY, WALMER ESTATE PRIMARY, HOLY CROSS PRIMARY, SEA POINT PRIMARY AND RETURN ALONG THE SAME ROUTE. TIMETABLE \_\_\_\_\_ MORNING:05H30 - 08H00 AFTERNOON: 13H00 - 16H00 OP.8292052. (2) PITA MFUNDO PM ID NO 7902286000088. (3) DISTRICT: WYNBERG. POSTAL ADDRESS: 59534 MOLEFE STREET, KUYASA, KUYASA, 7784. (4) NEW APPLICATION. (5) 1 X 16 PASSENGERS. (6) THE CONVEYANCE OF OTHER. (7) AUTHORITY: SCHOLARS \_\_\_\_\_ THE CONVEYANCE OF LEARNERS FROM THEIR PACE OF REIDENCES SITUAED AT KUYASA, SITE B, SITE C, MAKHAZA, KHAYELITSHA TO THEIR RESPECTIVE SCHOOLS NAMELY, WALMER ESTATE PRIMARY, HOLY CROSS PRIMARY, SEA POINT PRIMARY AND RETURN ALONG THE SAME ROUTE. TIMETABLE \_\_\_\_\_ MORNING:05H30 - 08H00 AFTERNOON: 13H00 - 16H00 OP.8292053. (2) MOGAMAT NADEEM NIEKERK MN ID NO 5909195054082. (3) DISTRICT: WYNBERG. POSTAL ADDRESS: 73 LAINSBURG ROAD, HEIDEVELD, HEIDEVELD, 7600. (4) NEW APPLICATION. (5) 1 X 14 PASSENGERS. (6) THE CONVEYANCE OF OTHER. (7) AUTHORITY: CHARTER \_\_\_\_\_ FROM PICK UP POINTS WITHIN A RADIUS OF 35 KILOMETRES FROM PLACE OF BUSINESS SITUATED AT NO 73 LAINGSBURG ROAD, HEIDEVELD TO POINTS WITHIN THE WESTERN CAPE AND RETURN. DETAILED ROUTES CAN BE VIEWED AT VANGATE SHARED SERVICE CENTRE, PROVINCIAL REGULATORY ENTITY, C/O BOSDUIF AND VOLSTRUIS ROADS, ATHLONE; GEORGE OFFICE RAANSBERG HOF NO.42, COURTESY STREET; PIKETBERG OFFICE 85 LONG STREET PIKETBERG.

SCHOLAR THE CONVEYANCE OF LEAERNERS FROM THEIR PLACE OF RESIDENCES TO THEIR RESPECTIVE SCHOOLS NAMELY TRAFALGAR HIGH AND DAGBREEK PRIMARY AND RETURN. TIME TABLE \_\_\_\_\_ MORNING 06H30 - 07H30 AFTERNOON 14H00 - 16H00 OP.8292056. (2) BAM MZUVUMILE THEOD MT ID NO 6709105813083. (3) DISTRICT: CALEDON. POSTAL ADDRESS: 62 MBEKA STREET, XOLA NALEDI, GRABOUW, 7160. (4) ADDITIONAL AUTHORITY, PERMIT NO. 1788280/1 FROM BAM MZUVUMILE THEOD MT (22 X PASSENGERS, DISTRICT: CALEDON). (5) 1 X 22 PASSENGERS. (6) THE CONVEYANCE OF TAXI PASSENGERS. (7) AUTHORITY: Permit No. 1788280/1 EXISTING AUTHORITY 697.GRABOUW - PINEVIEW \_\_\_\_\_ 699.GRABOUW - VILLIERSDORP \_\_\_\_\_ 700.GRABOUW - VILJOENSHOOP ROAD ------ADDITIONAL AUTHORITY 850.GRABOUW - MATATIELE FROM TAXI RANK IN GRABOUW, INTO MAIN ROAD, LEFT INTO R321, ALONG R321 THROUGH VILLIERSDORP, ALONG R43, RIGHT INTO N1, ALONG N1 TO BEAUFORT WEST, RIGHT INTO R61 THROUGH GRAAFF REINETTE, ALONG N9 TO MIDDLEBURG, ALONG R56 THROUGH STEYNSBURG, MOLTENO, DORDRECHT, INDWE, ELLIOT, UGIE, MACLEAR, MOUNT FLETCHER TO MATATIELE AND RETURN ALONG THE SAME ROUTE. D53.GRABOUW-WATERWORKS INFORMAL SETTLEMENT \_\_\_\_\_ FROM TAXI RANK AT GRABOUW LEFT INTO WORCESTER STREET RIGHT INTO MAIN STREET RIGHT INTO OU KAAPSE ROAD LEFT INTO GAFFLEY STREET TILL WATERWORKS INFORMAL SETTLEMENT GRABOUW AND RETURN ALONG THE SAME ROUTE. T22.GRABOUW - QUMBU FROM GRABOUW, VILLIERSDORP ALONG WORCESTER TO N1, TOUSRIVER ALONG BEAUFORT WEST TO GRAAF REINET, CRADOCK, QUEENSTOWN, NGCOBO, UMTATA, N2 QUMBU AND RETURN. 847.ROOIDAKKE CAMP GRABOUW - GRABOUW \_\_\_\_\_ FROM PARK STREET ROOIDAKKE CAMP GRABOUW INTO OU KAAPSE ROAD INTO MAIN STREET INTO WORCESTER TO THE PLAIN IN GRABOUW AND RETURN ALONG THE SAME ROUTE -D52.GRABOUW-RUSSELSTRAAT INFORMAL SETTLEMENT \_\_\_\_\_ FROM TAXI RANK AT GRABOUW LEFT INTO WORCESTER STREET RIGHT INTO MAIN STREET RIGHT INTO OU KAAPSE ROAD LEFT INTO GAFFLEY STREET RIGHT INTO BOS STREET TILL RUSSEL STREET INFORMAL SETTLEMENT GRABOUW AND RETURN ALONG THE SAME ROUTE. F66.ROOIDAKKE GRABOUW - GRABOUW

-----

FROM GRAVEL ROAD ROOIDAKKE SQUATTER CAMP GRABOUW, INTO STEENBRAS ROAD, RIGHT INTO OLD CAPE ROAD, INTO HILLSIDE MAIN ROAD, INTO MELROSE PLACE,

DETAILED ROUTES CAN BE VIEWED AT VANGATE SHARED SERVICE CENTRE, PROVINCIAL REGULATORY ENTITY, C/O BOSDUIF AND VOLSTRUIS ROADS, ATHLONE; GEORGE OFFICE RAANSBERG HOF NO.42, COURTESY STREET; PIKETBERG OFFICE 85 LONG STREET PIKETBERG.

This gazette is also available free online at **www.gpwonline.co.za** 

RIGHT INTO BOS STREET, LEFT INTO GAFFLEY STREET, RIGHT INTO OLD CAPE ROAD, LEFT INTO WORCESTER STREET TO TAXI RANK IN THE PLAIN GRABOUW AND RETURN ALONG THE SAME ROUTE. E92.MOLTENO PLAAS GRABOUW - GRABOUW

FROM MOLTENO CITY GRABOUW LEFT IN R321, RIGHT INTO MAIN STREET GRABOUW RIGHT INTO WORCESTER STREET, RIGHT IN TAXI RANK IN GRABOUW AND BACK ON THE SAME ROUTE.

F31.GRABOUW - GRABOUW

FROM MBEKI STREET GRABOUW RIGHT INTO DZUVHUHO STREET RIGHT INTO JAN VAN ECK STREET RIGHT INTO OU KAAPSE ROAD LEFT INTO MAIN ROAD LEFT INTO WORCESTER STREET RIGHT TILL THE SQUARE GRABOUW AND RETURN ALONG THE SAME ROUTE.

D49.GRABOUW - SLANGPARK INFORMAL SETTLEMENT

-----

FROM TAXI RANK AT GRABOUW LEFT INTO WORCESTER STREET RIGHT INTO MAIN STREET RIGHT INTO OU KAAPSE ROAD LEFT INTO GAFFLEY STREET RIGHT INTO BOS STREET LEFT INTO JAN VAN ECK STREET TILL SLANGPARK INFORMAL SETTLEMENT GRABOUW AND RETURN ALONG THE SAME ROUTE

D51.GRABOUW - BEVERLEY-HILLS INFORMAL SETTLEMENT

FROM TAXI RANK AT GRABOUW LEFT INTO WORCESTER STREET RIGHT INTO MAIN STREET RIGHT INTO OU KAAPSE ROAD LEFT INTO GAFFLEY STREET LEFT INTO MARINUS STREET TILL BEVERLY-HILLS INFORMAL SETTLEMENT GRABOUW AND RETURN ALONG THE SAME ROUTE.

D50.GRABOUW - LAASTE UITWEG INFORMAL SETTLEMENT

FROM TAXI RANK AT GRABOUW LEFT INTO WORCESTER STREET RIGHT INTO MAIN STREET RIGHT INTO OU KAAPSE ROAD RIGHT INTO PARK STREET TILL LAASTE UITWEG INFORMAL SETTLEMENT GRABOUW AND RETURN ALONG THE SAME ROUTE. 698.GRABOUW - HERMANUS

\_\_\_\_\_

\_\_\_\_\_

FROM TAXI RANK AT SHOPRITE GRABOUW LEFT INTO MAIN ROAD RIGHT ONTO N2 RIGHT TO HELDERFONTEIN RIGHT TO GLEM FRUIN FARM LEFT TO KROMCO FACTORY AND DE RUST FARM RETURN TO N2 LEFT INTO LEBANON RETURN TO N2 LEFT TO HOUWHOEK RETRUN TO N2 LEFT TO BOTRIVER RETURN TO N2 LEFT TO HERMANUS ROAD ALONG HERMANUS ROAD TILL HERMANUS AND RETURN ALONG THE SAME ROUTE. T52.GRABOUW - ELLIOTDALE

FROM GRABOUW TAXI RANK PROCEED TO VILLIERSDORP LEFT ONTO R321 ALONG R321 THROUGH VILLIERSDOPR ALONG R43 RIGHT ONTO N1, R61, LIANGSBURG, BEAUFORT WEST, GRAAF REINET, PEARSTON, SOMERSET EAST, BEDFORT, ADELAIDE, FORT BEAUFORT, ALICE, QONCE, QUMRHA, BUTTERWORTH, IDUTYWA, UMTATA, MQAUNDULI, ELLIOTDALE AND RETURN VIA THE SAME ROUTE.

E92.MOLTENO PLAAS GRABOUW - GRABOUW

-----

FROM MOLTENO CITY GRABOUW LEFT IN R321, RIGHT INTO MAIN STREET GRABOUW RIGHT INTO WORCESTER STREET, RIGHT IN TAXI RANK IN GRABOUW AND BACK ON THE SAME ROUTE.

D54.GRABOUW - ROOIDAKKE INFORMAL SETTLEMENT

FROM TAXI RANK AT GRABOUW LEFT INTO WORCESTER STREET RIGHT INTO MAIN STREET RIGHT INTO OU KAAPSE ROAD RIGHT INTO PARK STREET TILL ROOIDAKKE INFORMAL SETTLEMENT GRABOUW AND RETURN ALONG THE SAME ROUTE. D55.GRABOUW - ROOIDAKKE INFORMAL SETTLEMENT

-----

FROM TAXI RANK AT GRABOUW LEFT INTO WORCESTER STREET RIGHT INTO MAIN STREET RIGHT INTO OU KAAPSE ROAD RIGHT INTO INDUSTRIAL ROAD TILL ROOIDAKKE INFORMAL SETTLEMENT GRABOUW AND RETURN ALONG THE SAME ROUTE. D92.GRABOUW - CALEDON

FROM TAXI RANK ON THE PLAIN GRABOUW, LEFT INTO WORCESTER STREET, LEFT INTO MAIN ROAD, ALONG MAIN ROAD, LEFT ONTO N2, ALONG N2 TO CALEDON, RIGHT INTO HOOP STREET TURN-OFF, ALONG HOOP STREET TO POST OFFICE IN HOOP STREET CALEDON AND RETURN ALONG THE SAME ROUTE. 800.GRABOUW - HOUW HOEK

\_\_\_\_\_

\_\_\_\_\_

FROM TAXI RANK ON THE LEFT SIDE OF MAIN STREET GRABOUW, ALONG MAIN ROAD, LEFT AT THE ROBOT TO THE N2, LEFT ONTO N2, ALONG N2 TO THE TURN-OFF TO GLEN FRUIN, RIGHT TO GLEN FRUIN, TURN AROUND AT GLEN FRUIN AND RETURN TO N2, RIGHT ONTO N2, ALONG N2 TO PATRYSLAAGTE TURN-OFF, LEFT AT PATRYSLAAGTE, TO PATRYSLAAGTE AND RETURN TO N2, LEFT ONTO N2, ALONG N2 TO TURN-OFF TO THE VALLEY, RIGHT TO THE VALLEY AND RETURN TO N2, RIGHT INTO N2 TO HOUW HOEK FARM STALL HOUW HOEK AND RETURN ALONG THE SAME ROUTE. H12.GRABOUW - MQANDULI

FROM GRABOUW TAXI RANK, TURN LEFT TO MAIN ROAD AND THEN TURN LEFT TO N2 TO CALEDON, SWELLENDAM, RIVERSDALE, MOSSEL BAY, GEORGE, KNYSNA, PORT ELIZABETH, GRAHAMSTOWN, KING WILLIAMS TOWN, TO R63 KOMGA AND THEN TURN LEFT TO N2 TO BUTTEROWRTH, IDUTYWA THEN TURN RIGHT TO VIEDGESVILLE, ALONG THE MQANDULI AND RETURN.

G32.GRABOUW - MATATIELE

. \_ \_ \_ \_ \_ \_ \_ \_

-----

FROM TAXI RANK IN GRABOUW, INTO MAIN ROAD, ALONG MAIN ROAD, LEFT ONTO N2, ALONG N2 TO KOKSTAD, LEFT INTO R56 TO TAXI RANK IN MATATIELE AND RETURN ALONG THE SAME ROUTE.

D49.GRABOUW - SLANGPARK INFORMAL SETTLEMENT

\_\_\_\_\_

FROM TAXI RANK AT GRABOUW LEFT INTO WORCESTER STREET RIGHT INTO MAIN STREET RIGHT INTO OU KAAPSE ROAD LEFT INTO GAFFLEY STREET RIGHT INTO BOS STREET LEFT INTO JAN VAN ECK STREET TILL SLANGPARK INFORMAL SETTLEMENT GRABOUW AND RETURN ALONG THE SAME ROUTE. 627.GRABOUW - MOUNT FLETCHER

\_\_\_\_\_

FROM TAXI RANK IN GRABOUW, INTO MAIN ROAD, LEFT INTO R321, ALONG R321 THROUGH VILLIERSDORP, ALONG R43, RIGHT INTO N1, ALONG N1 TO BEAUFORT WEST, RIGHT INTO R61 THROUGH GRAAFF REINETTE, ALONG N9 TO MIDDLEBURG, ALONG R56 THROUGH STEYNSBURG, MOLTENO, DORDRECHT, INDWE, ELLIOT, UGIE, MACLEAR TO MOUNT FLETCHER AND RETURN ALONG THE SAME ROUTE. F32.GRABOUW-GRABOUW

\_\_\_\_\_

FROM SITE VIEW GRABOUW RIGHT INTO TEN BRINK STREET LEFT INTO STANLEY SHUMA STREET RIGHT INTO BOS STREET LEFT INTO GAFFLEY STREET RIGHT INTO OU KAAPSE ROAD LEFT INTO MAIN ROAD LEFT INTO WORCESTER STREET RIGHT TILL THE SQUARE GRABOUW AND RETURN ALONG THE SAME ROUTE.

981.GRABOUW - KLEINMOND

FROM TAXI RANK IN GRABOUW, LEFT INTO WORCESTER STREET, LEFT INTO MAIN ROAD, ONTO N2, LEFT AT GRAVENUEL ROAD AT BOTRIVER (R43), RIGHT INTO R44, ALONG R44 TO MAIN ROAD KLEINMOND, RIGHT INTO FYNBOS STREET TO SQUATTER CAMP AT KLEINMOND AND RETURN ALONG THE SAME ROUTE. F46.GRABOUW - BOTRIVER

DETAILED ROUTES CAN BE VIEWED AT VANGATE SHARED SERVICE CENTRE, PROVINCIAL REGULATORY ENTITY, C/O BOSDUIF AND VOLSTRUIS ROADS, ATHLONE; GEORGE OFFICE RAANSBERG HOF NO.42, COURTESY STREET; PIKETBERG OFFICE 85 LONG STREET PIKETBERG.

This gazette is also available free online at **www.gpwonline.co.za** 

FROM TAXI RANK ON THE PLAIN GRABOUW, LEFT INTO WORCESTER STREET, LEFT INTO MAIN ROAD, ALONG MAIN ROAD, LEFT ONTO N2, ALONG N2, LEFT AT TURN-OFF TO BOTRIVER INTO GRAVEL ROAD (R43), INTO PLANTATION ROAD, INTO RANKING FACILITY AT BOTRIVER AND RETURN ALONG THE SAME ROUTE. OP.8292071. (2) NDUDE MONWABISI M ID NO 6802125789084. (3) DISTRICT: WYNBERG. POSTAL ADDRESS: 3623 NGCIKIZA STREET, OLD CROSS ROADS, NYANGA, 7750. (4) NEW APPLICATION. (5) 1 X 15 PASSENGERS. (6) THE CONVEYANCE OF TAXI PASSENGERS. (7) AUTHORITY: 14 NYANGA - KILLARNEY \_\_\_\_\_ FROM TAXI RANK AT NYANGA, RIGHT INTO EMMS DRIVE, RIGHT INTO SITHANDATU STREET, LEFT INTO NTLANGANO STREET, INTO BORCHARDS QUARRY ROAD, LEFT ONTO N2, RIGHT INTO VANQUARD DRIVE, LEFT AT OFF-RAMP TO BOSMANSDAM ROAD, PROCEED ALONG BOSMANSDAM ROAD, RIGHT INTO MONTAGU DRIVE, RIGHT AT KOEBERG ROAD, LEFT INTO BLAAUWBERG ROAD, RIGHT INTO MARINE DRIVE TO BLUE PETER HOTEL BLAAUWBERG, PROCEED ALONG MARINE DRIVE TO MELKBOSSTRAND, PROCEED OVER THE R27, WEST COAST ROAD TO N7, RIGHT ONTO N7, ALONG N7 TO POTSDAM ROAD, RIGHT ONTO POTSDAM ROAD, ALONG POTSDAM ROAD TO TAXI RANK AT KILLARNEY AND RETURN ALONG THE SAME ROUTE. 17 NYANGA - CAPE TOWN \_\_\_\_\_ FROM TAXI RANK AT NYANGA, RIGHT INTO EMMS DRIVE, RIGHT INTO SITHANDATU STREET, LEFT INTO NTLANGANO STREET, INTO BORCHARDS QUARRY ROAD, LEFT ONTO N2, WHICH BECOMES SETTLERS WAY, EASTERN BOULEVARD, LEFT INTO OSWALD PIROW ROAD, RIGHT INTO TOP DECK CAPE TOWN RAILWAY STATION AND RETURN ALONG THE SAME ROUTE. OP.8292078. (2) SIMON PETER REVINGTON SP ID NO 8012105178088. (3) DISTRICT: KUILSRIVIER. POSTAL ADDRESS: 11 STELLEN VILLAS, KRONENDAL CRES, STELLENBERG, 7530. (4) NEW APPLICATION. (5) 1 X 12 PASSENGERS. (6) THE CONVEYANCE OF OTHER. (7) AUTHORITY: CHARTER \_\_\_\_\_ FROM PLACE OF BUSINESS WHICH IS SITUATED AT NO 11 STELLEN VILLAS, KRONENEDAL CRESENT, STELLENBERG WITH A PICK UP RADIUS OF 35 KILOMETERS WITHIN THE REPUBLIC OF SOUTH AFRICA AND RETURN ALONG THE SAME ROUTE. OP.8292079. (2) SIMON PETER REVINGTON SP ID NO 8012105178088. (3) DISTRICT: KUILSRIVIER. POSTAL ADDRESS: 11 STELLEN VILLAS, KRONENDAL CRES, STELLENBERG, 7530. (4) NEW APPLICATION. (5) 1 X 13 PASSENGERS. (6) THE CONVEYANCE OF OTHER. (7) AUTHORITY: CHARTER \_ \_ \_ \_ \_ \_ \_ \_ \_ \_ \_ FROM PLACE OF BUSINESS BEING NUMBER 11, STELLEN VILLAS, KRONENDAL CRESCENT, STELLENBERG WITH A PICK UP RADIUS OF 35 KILOMETERS WITHIN THE REPUBLIC OF SOUTH AFRICA AND RETURN ALONG THE SAME ROUTE. OP.8292080. (2) SIMON PETER REVINGTON SP ID NO 8012105178088. (3) DISTRICT: KUILSRIVIER. POSTAL ADDRESS: 11 STELLEN VILLAS, KRONENDAL CRES, STELLENBERG, 7530. (4) NEW APPLICATION. (5) 1 X 12 PASSENGERS. (6) THE CONVEYANCE OF OTHER. (7) AUTHORITY: CHARTER \_\_\_\_\_

PICK UP WITHIN 35 KILOMETER RADIUS FROM PLACE OF BUSINESS BEING NUMBER 11, STELLEN VILLAS, KRONENDAL CRESCENT, STELLENBERG TO ANYWHERE IN THE REPUBLIC OF SOUTH AFRICA AND RETURN ALONG THE SAME ROUTE. OP.8292083. (2) BORCHERDS HAROLD EDWARD HE ID NO 4301115049080. (3) DISTRICT: KNYSNA. POSTAL ADDRESS: CRESTSTRAAT 3, HORNLEE, KNYSNA, 6583. (4) ADDITIONAL AUTHORITY, PERMIT NO. 1817533/0 FROM BORCHERDS HAROLD EDWARD HE (15 X PASSENGERS, DISTRICT: KNYSNA). (5) 1 X 15 PASSENGERS. (6) THE CONVEYANCE OF OTHER. (7) AUTHORITY: Permit No. 1817533/0 EXISTING AUTHORITY SCHOLAR CONVEYANCE OF LEARNERS FROM THEIR PLACES OF RESIDENTS IN HORNLEE, KNYSNA TO THEIR RESPECTIVE CRECHES, BITOU ROUND TABLE CRECHES, HILDUR STREET CRECHE AND RETURN. TIME-TABLE \_\_\_\_\_ MORNING PICK-UP: 06:30 DROP OFF: 08H30 AFTERNOON: PICK-UP: 15H30 - DROP OFF:7H00 STAFF \_\_\_\_ CONVEYANCE OF STAFF FROM THEIR PLACE OF WORK AT PICK 'N PAY, KNYSNA TOWN, LONG STREET TO THEIR RESPECTIVE RESIDENTS IN HORNLEE, KNYSNA. PICK UP AND DROP OFFS PICK UP: 19H00 FROM PICK 'N PAY DROP OFF: 22H00 AT PLACES OF RESIDENCES IN HORNLEE, KNYSNA. ADDITIONAL AUTHORITY CHARTER SERVICE PICK UP POINTS IN KNYSNA TO POINTS WITHIN THE REPUBLIC OF SOUTH AFRICA AND RETURN. OP.8292086. (2) SANDAZA LINDIWE PATRICIA LP ID NO 6801010630080. (3) DISTRICT: BELLVILLE. POSTAL ADDRESS: 15201 KUPISO STREET, BLOEKOMBOS, KRAAIFONTEIN, 7570 C/O MR P MLOTYWA P O BOX 12, MAIN ROAD, MFULENI, 7100. (4) ADDITIONAL AUTHORITY, PERMIT NO. 1743812/2 FROM SANDAZA LINDIWE PATRICIA LP (15 X PASSENGERS, DISTRICT: BELLVILLE). (5) 1 X 15 PASSENGERS. (6) THE CONVEYANCE OF TAXI PASSENGERS. (7) AUTHORITY: Permit No. 1743812/2 1 BELLVILLE - DURBANVILLE \_\_\_\_\_ 2 BELLVILLE - NYANGA \_\_\_\_\_ 175 BELLVILLE - EVERSDAL \_\_\_\_\_ 602 BELLVILLE - WELGEMOED \_\_\_\_\_ ADDITIONAL AUTHORITY ------T3 BELLVILLE - MATATIELE 

FROM BELLVILLE STATION TRANSPORT INTERCHANGE OFF BELLRAIL ROAD, LEFT INTO BELLRAIL ROAD, RIGHT INTO CHARL MALAN STREET, LEFT INTO VOORTREKKER ROAD, DETAILED ROUTES CAN BE VIEWED AT VANGATE SHARED SERVICE CENTRE, PROVINCIAL REGULATORY ENTITY, C/O BOSDUIF AND VOLSTRUIS ROADS, ATHLONE; GEORGE OFFICE RAANSBERG HOF NO.42, COURTESY STREET; PIKETBERG OFFICE 85 LONG STREET PIKETBERG. RIGHT INTO DURBAN ROAD, (NO PICK UP AND DROP OFFS) RIGHT ONTO N1 OFF-RAMP ONTO THE N1 VIA PAARL, WORCESTER, LAINGSBURG, BEAUFORT WEST, ABERDEEN, GRAAFF REINET, MIDDELBURG, STEYNSBURG, MOLTENO, DORDRECHT, INDWE, ELLIOT, UGIE, MACLEAR, MOUNT FLETCHER TO MATATIELE AND RETURN ALONG THE SAME ROUTE.

T4 BELLVILLE - MATATIELE

FROM BELLVILLE STATION TRANSPORT INTERCHANGE OFF BELLRAIL ROAD, LEFT INTO BELLRAIL ROAD, RIGHT INTO CHARL MALAN STREET, LEFT INTO VOORTREKKER ROAD, RIGHT INTO DURBAN ROAD, (NO PICK UP AND DROP OFFS) RIGHT ONTO N1 OFF-RAMP ONTO THE N1, VIA PAARL, WORCESTER, LAINGSBURG, BEAUFORT WEST, ABERDEEN, GRAAFF REINET, CRADOCK, TARKASTAD, QUEENSTOWN, LADY FRERE, CALA, ELLIOT, UGIE, MACLEAR, MOUNT FLETCHER TO MATATIELE AND RETURN ALONG THE SAME ROUTE.

T5 T5 BELLVILLE - UMTATA

\_\_\_\_\_

FROM BELLVILLE STATION TRANSPORT INTERCHANGE OFF BELLRAIL ROAD, LEFT INTO BELLRAIL ROAD, RIGHT INTO CHARL MALAN STREET, LEFT INTO VOORTREKKER ROAD, RIGHT INTO DURBAN ROAD, ( NO PICK UP AND DROP OFFS) RIGHT ONTO N1 OFF-RAMP ONTO THE N1, VIA PAARL, WORCESTER, LAINGSBURG, BEAUFORT WEST, ABERDEEN, GRAAFF REINET, MIDDELBURG, STEYNSBURG, CRADOCK, SADA, QUEENSTOWN, LADY FRERE, COFIMVABA, TSOMO, ENGCOBO, DORDRECHT, INDWE, UGIE, MACLEAR, TSOLO, QUMBU, MOUNT FRERE, MOUNT FLETCHER, MATATIELE, KOKSTAD, PEARSTON, ADELAIDE, FORT BEAUFORT, ALICE, PEDDIE, KING WILLIAMSTOWN, EAST LONDON, BUTTERWORTH, CENTANE, IDUTYWA, WILLOWVALE TO UMTATA AND RETURN ALONG THE SAME ROUTE. T6 BELLVILLE - KING WILLIAMS TOWN

\_\_\_\_\_

FROM BELLVILLE STATION TRANSPORT INTERCHANGE OFF BELLRAIL ROAD, LEFT INTO BELLRAIL ROAD, RIGHT INTO CHARL MALAN STREET, LEFT INTO VOORTREKKER ROAD, RIGHT INTO DURBAN ROAD, ( NO PICK UP AND DROP OFFS) RIGHT ONTO N1 OFF-RAMP ONTO THE N1, VIA PAARL, WORCESTER, LAINGSBURG, BEAUFORT WEST, ABERDEEN, GRAAFF REINET, CRADOCK, TARKASTAD, QUEENSTOWN, CATHACART, STUTTERHEIM TO KING WILLIAMS TOWN AND RETURN ALONG THE SAME ROUTE. T7 BELLVILE - STERKSPRUIT

\_\_\_\_\_

FROM BELLVILLE STATION TRANSPORT INTERCHANGE OFF BELLRAIL ROAD, LEFT INTO BELLRAIL ROAD, RIGHT INTO CHARL MALAN STREET, LEFT INTO VOORTREKKER ROAD, RIGHT INTO DURBAN ROAD ( NO PICK UP AND DROP OFFS) RIGHT ONTO N1 OFF-RAMP ONTO THE N1, VIA PAARL, WORCESTER, LAINGSBURG, BEAUFORT WEST, THREE SISTERS, RICHMOND, HANOVER, VENTERSTAD, BURGERSDORP, ALIWAL NORTH TO STERKSPRUIT AND RETURN ALONG THE SAME ROUTE.

T8 BELLVILLE - LADY FRERE

FROM BELLVILLE SATION TRANSPORT INTERCHANGE OFF BELLRAIL ROAD, LEFT INTO BELLRAIL ROAD, RIGHT INTO CHARL MALAN STREET, LEFT INTO VOORTREKKER ROAD, RIGHT INTO DURBAN ROAD, (NO PICK UP AND DROP OFFS) RIGHT ONTO N1 OFF-RAMP ONTO THE N1, VIA PAARL, WORCESTER, LAINGSBURG, BEAUFORT WEST, ABERDEEN, GRAAFF REINET, CRADOCK, TARKASTAD, QUEENSTOWN TO LADY FRERE AND RETURN ALONG THE SAME ROUTE.

T10 BELLVILLE - IDUTYWA

FROM BELLVILLE STATION TRANSPORT INTERCHANGE OFF BELLRAIL ROAD, LEFT INTO BELLRAIL ROAD, RIGHT INTO CHARL MALAN STREET, LEFT INTO VOORTREKKER ROAD, RIGHT INTO DURBAN ROAD, ( NO PICK UP AND DROP OFFS ) RIGHT ONTO N1 OFF-RAMP ONTO THE N1, VIA PAARL, WORCESTER, LAINGSBURG, BEAUFORT WEST,

ABERDEEN, GRAAFF REINET, CRADOCK, TARKASTAD, QUEENSTOWN, COFIMVABA, TSOMO, NGQAMAKWE, BUTTERWORTH TO IDUTYWA AND RETURN ALONG THE SAME ROUTE. T11 BELLVILLE - MATATIELE

\_\_\_\_\_

FROM BELLVILLE STATION TRANSPORT INTERCHANGE OFF BELLRAIL ROAD, LEFT INTO BELLRAIL ROAD, RIGHT INTO CHARL MALAN STREET, LEFT INTO VOORTREKKER ROAD, RIGHT INTO DURBAN ROAD, ( NO PICK UP AND DROP OFFS) RIGHT ONTO N1 OFF-RAMP ONTO N1, VIA PAARL, WORCESTER, LAINGSBURG, BEAUFORT WEST, THREE SISTERS, RICHMOND, HANOVER, MIDDELBURG, STEYNSBURG, MOLTENO, DORDRECHT, ELLIOT, UGIE, MACLEAR, MOUNT FLETCHER TO MATATIELE AND RETURN ALONG THE SAME ROUTE.

T12 BELLVILLE - CALA

FROM BELLVILLE STATION TRANSPORT INTERCHANGE OFF BELLRAIL ROAD, LEFT INTO BELLRAIL ROAD, RIGHT INTO CHARL MALAN STREET, LEFT INTO VOORTREKKER ROAD, RIGHT INTO DURBAN ROAD, (NO PICK UP AND DROP OFFS) RIGHT ONTO N1 OFF-RAMP ONTO THE N1, VIA PAARL, WORCESTER, LAINGSBURG, BEAUFORT WEST, ABERDEEN, GRAAFF REINET, CRADOCK, TARKASTAD, QUEENSTOWN, LADY FRERE TO CALA AND RETURN ALONG THE SAME ROUTE.

T13 BELLVILLE - WILLOWVALE

FROM BELLVILLE STATIONTRANSPORT INTERCHANGE OFF BELLRAIL ROAD, LEFT INTO BELLRAIL ROAD, RIGHT INTO CHARL MALAN STREET, LEFT INTO VOORTREKKER ROAD, RIGHT INTO DURBAN ROAD, (NO PICK UP AND DROP OFFS) RIGHT ONTO N1 OFF-RAMP ONTO THE N1, VIA PAARL, WORCESTER, LAINGSBURG, BEAUFORT WEST, ABERDEEN, GRAAFF REINET, CRADOCK, TARKASTAD, QUEENSTOWN, COFIMVABA, TSOMO, NGQAMKWE, CENTANE TO WILLOWVALE AND RETURN ALONG THE SAME ROUTE. T14 BELLVILEE - UMTATA

FROM BELLVILLE STATION TRANSPORT INTERCHANG OFF BELLRAIL ROAD, LEFT INTO BELLRAIL ROAD, RIGHT INTO CHARL MALAN STREET, LEFT INTO VOORTREKKER ROAD, RIGHT INTO DURBAN ROAD, ( NO PICK UP AND DROP OFFS) RIGHT ONTO N1 OFF-RAMP ONTO THE N1, VIA PAARL, WORCESTER, LAINGSBURG, BEAUFORT WEST, ABERDEEN, GRAAFF REINET, CRADOCK, TARKASTAD, QUEENSTOWN, COFIMVABA, TSOMO, NGQAMAKWE, CENTANE, WILLOWVALE, IDUTYWA, ELLIOTDALE, MQANDULI TO UMTATA AND RETURN ALONG THE SAME ROUTE.

J23 BELLVILLE - EAST LONDON

FROM BELLVILLE TAXI RANK INTO CHARL MALAN, RIGHT VOORTREKKER ROAD, RIGHT R300, LEFT N2, PROCEED ON N2 PAST SOMERSET WEST, GRABOUW, CALEDON, RIVIERSONDEREND, RIVERSDAL, MOSSEL BAY, GEORGE, KNYSNA, PLETTENBERG BAY, HUMANSDORP, PORT ELIZABETH, GRAHAMSTOWN INTO R72, ALONG R72 TO TAXI RANK IN EAST LONDON AND RETURN ALONG THE SAME ROUTE.

G30 BELLVILLE - UMTATA

FROM TAXI RANK AT BELLVILLE, IN CHARL MALAN STREET, RIGHT INTO VOORTREKKER STREET, LEFT INTO R300, RIGHT IN N1, ALONG N1 TO BEAUFORT WEST, RIGHT IN R61, ALONG R61 TO ABERDEEN, LEFT IN R57 TO GRAAFF-REINET, RIGHT IN R62, IN R61 TO TAXI RANK IN UMTATA AND BACK ON THE SAME ROUTE. H56 BELLVILLE - HERMANUS

-----

FROM TAXI RANK AT BELLVILLE CHARL MALAN STREET RIGHT INTO VOORTREKKER STREET RIGHT INTO R300 LEFT INTO N2 ALONG N2 TO SOMERSET WEST, GRABOUW, BOTRIVER LEFT INTO HAWSTON, ZWELIHLENA HERMANUS TAXI RANK AND RETURN ALONG THE SAME ROUTE. H57 BELLVILLE - WORCESTER

\_\_\_\_\_

FROM TAXI RANK AT BELLVILLE LEFT INTO CHARL MALAN STREET RIGHT INTO VOORTREKKER STREET LEFT INTO R300 KUILSRIVER NATIONAL ROAD RIGHT N1 PASS PAARL TILL FIRST ROBOT TILL WORCESTER TURN RIGHT INTO BRANDWEG ROAD ALONG RABIE AVE LEFT INTO TULBACH STREET TILL TAXI RANK AT THE CORNER OF BARING AND TULBACH STREEET AT WORCESTER AND RETURN ALONG THE SAME ROUTE. 404 BELLVILLE - BLOEKOMBOS

\_\_\_\_\_

FROM BELLVILLE TAXI RANK BELLVILLE, INTO CHARL MALAN STREET, RIGHT INTO VOORTREKKER ROAD, LEFT INTO OLD PAARL ROAD, RIGHT INTO NORTHPINE DRIVE, INTO BUITENSINGEL, INTO PARK AVE, INTO BOESAK STREET, RIGHT INTO FIRST GATE TO WALLACEDENE, INTO SECOND GATE INTO BLOEKOMBOS AND RETURN ALONG THE SAME ROUTE.

405 BELLVILLE - BLOEKOMBOS

FROM BELLVILLE TAXI RANK BELLVILLE, INTO CHARL MALAN STREET, RIGHT INTO VOORTREKKER ROAD, LEFT INTO OLD PAARL ROAD, RIGHT INTO BOTFONTEIN ROAD, LEFT INTO BOESAK STREET, RIGHT INTO FIRST GATE AT WALLACEDENE, INTO SECOND GATE AT BLOEKOMBOS AND RETURN ALONG THE SAME ROUTE.

OP.8292087. (2) DALWAI MUJIEB AHMED MA ID NO 7508305174083. (3) DISTRICT: WYNBERG. POSTAL ADDRESS: 25 COMET ROAD, SURREY ESTATE, ATHLONE, 7764. (4) NEW APPLICATION. (5) 1 X 14 PASSENGERS. (6) THE CONVEYANCE OF TAXI PASSENGERS. (7) AUTHORITY: CHARTER

\_\_\_\_\_

FROM PICK UP POINTS WITHIN THE RADIUS OF 60 KILOMETRES FROM PLACE OF BUSINESS SITUATED AT 25 COMET ROAD, SURREY ESTATE, ATHLONE TO POINTS WITHIN THE WESTERN CAPE AND RETURN ALONG THE SAME ROUTE.

OP.8292089. (2) FUFU ZAMUXOLO HERBERT ZH ID NO 6204165943087. (3) DISTRICT: BELLVILLE. POSTAL ADDRESS: P.O. BOX 1038, KRAAIFONTEIN, 7570 C/O MR P MLOTYWA P O BOX 12, MAIN ROAD, MFULENI, 7100. (4) NEW APPLICATION. (5) 1 X 16 PASSENGERS. (6) THE CONVEYANCE OF TAXI PASSENGERS. (7) AUTHORITY: 1.BELLVILLE - DURBANVILLE

FROM TAXI RANK AT BELLVILLE, LEFT INTO STATION ROAD, RIGHT INTO DURBAN ROAD WHICH BECOMES WILLIE VAN SCHOOR ROAD, LEFT INTO BILL BEZUIDENHOUT ROAD, RIGHT INTO TYGER VALLEY CENTRE, RIGHT INTO OLD OAK ROAD, LEFT INTO DURBANVILLE ROAD, RIGHT INTO WELLINGTON ROAD, LEFT INTO NEW STREET, RIGHT INTO DURBANVILLE TAXI RANK AND RETURN ALONG THE SAME ROUTE. 2.BELLVILLE - NYANGA

\_\_\_\_\_

FROM TAXI RANK AT BELLVILLE, RIGHT INTO CHARL MALAN STREET, RIGHT INTO BELRAIL ROAD, RIGHT INTO MODDERDAM ROAD, LEFT INTO BORCHARDS QUARRY ROAD, RIGHT INTO NY 108, LEFT INTO OWEN ROAD, LEFT INTO MILLERS ROAD, RIGHT INTO ZWELITSHA DRIVE, RIGHT INTO SITHANDATHU ROAD TO NYANGA TAXI RANK AND RETURN ALONG THE SAME ROUTE.

4.BELLVILLE - MOWBRAY

FROM THE TAXI RANK AT BELLVILLE, RIGHT INTO CHARL MALAN STREET, RIGHT INTO BELRAIL ROAD, RIGHT INTO MODDERDAM ROAD WHICH BECOMES DUINEFONTEIN ROAD, RIGHT INTO KLIPFONTEIN ROAD, ALONG KLIPFONTEIN ROAD WHICH BECOMES DURBAN ROAD TO TAXI RANK AT MOWBRAY RAILWAY STATION AND RETURN ALONG THE SAME ROUTE.

40.BELLVILLE - WALLACEDENE

------

FROM TAXI RANK AT BELLVILLE RAILWAY STATION, RIGHT INTO CHARL MALAN STREET, RIGHT INTO VOORTREKKER ROAD, LEFT INTO OLD PAARL ROAD PAST BRACKENFELL, NORTHPINE, SCOTTSDENE TO WALLACEDENE TURN-OFF TO TAXI RANK WALLACEDENE AND RETURN ALONG THE SAME ROUTE. 175.BELLVILLE - EVERSDAL

\_\_\_\_\_

FROM TAXI RANK IN BELLVILLE, INTO CHARL MALAN STREET, RIGHT INTO VOORTREKKER ROAD, LEFT WITH OLD PAARL ROAD, LEFT INTO BILL BEZUDENHOUT AVE, RIGHT INTO SUIKERBOSSIE STREET, LEFT INTO OLD OAK ROAD, RIGHT INTO PANORAMA ROAD, LEFT INTO MOUNTAINVIEW, RIGHT INTO EDELWEIS STREET, RIGHT INTO KENDAL ROAD, RIGHT INTO SONDAL CROSS EVERSDAL ROAD INTO MOPANIE STREET, LEFT INTO BETHANIE STREET, RIGHT INTO VYEBOOM STREET, EVERSDAL AND RETURN AS FOLLOW: RIGHT INTO HEBRON STREET CROSS EVERSDAL ROAD, INTO CHANTELEUR CROSS MOUNTANVIEW INTO PANORAM ROAD CROSS OLD PAARL ROAD, INTO SONNEBLOM STREET, LEFT INTO BILL BEZUIDENHOUT, RIGHT INTO OLD PAARL ROAD, RIGHT INTO VOORTREKKER ROAD, LEFT INTO CHARL MALAN STREET TO TAXI RANK IN BELLVILLE RAILWAY STATION.

404.BELLVILLE - BLOEKOMBOS

------

FROM BELLVILLE TAXI RANK BELLVILLE, INTO CHARL MALAN STREET, RIGHT INTO VOORTREKKER ROAD, LEFT INTO OLD PAARL ROAD, RIGHT INTO NORTHPINE DRIVE, INTO BUITENSINGEL, INTO PARK AVE, INTO BOESAK STREET, RIGHT INTO FIRST GATE TO WALLACEDENE, INTO SECOND GATE INTO BLOEKOMBOS AND RETURN ALONG THE SAME ROUTE.

405.BELLVILLE - BLOEKOMBOS

FROM BELLVILLE TAXI RANK BELLVILLE, INTO CHARL MALAN STREET, RIGHT INTO VOORTREKKER ROAD, LEFT INTO OLD PAARL ROAD, RIGHT INTO BOTFONTEIN ROAD, LEFT INTO BOESAK STREET, RIGHT INTO FIRST GATE AT WALLACEDENE, INTO SECOND GATE AT BLOEKOMBOS AND RETURN ALONG THE SAME ROUTE. M42.BELLVILLE - EAST LONDON

\_\_\_\_\_

FROM BELLVILLE VIA PAARL, WORCESTER, TOUWSRIVER, LAINGSBURG, LEEU GAMKA, BEAUFORT WEST, ABERDEEN, PEARSTON, SOMERSET EAST, COOKHOUSE, ADELAIDE, FORT BEAUFORT, ALICE, MIDDELDRIFT, KEISKAMMAHOEK, KING WILLIAM'S TOWN, BISHO TO EAST LONDON AND RETURN ALONG THE SAME ROUTE.

G30.BELLVILLE - UMTATA

\_\_\_\_\_

FROM TAXI RANK AT BELLVILLE, IN CHARL MALAN STREET, RIGHT INTO VOORTREKKER STREET, LEFT INTO R300, RIGHT IN N1, ALONG N1 TO BEAUFORT WEST, RIGHT IN R61, ALONG R61 TO ABERDEEN, LEFT IN R57 TO GRAAFF-REINET, RIGHT IN R62, IN R61 TO TAXI RANK IN UMTATA AND BACK ON THE SAME ROUTE. H56.BELLVILLE - HERMANUS

FROM TAXI RANK AT BELLVILLE CHARL MALAN STREET RIGHT INTO VOORTREKKER STREET RIGHT INTO R300 LEFT INTO N2 ALONG N2 TO SOMERSET WEST, GRABOUW, BOTRIVER LEFT INTO HAWSTON, ZWELIHLENA HERMANUS TAXI RANK AND RETURN ALONG THE SAME ROUTE.

P54.BELLVILLE - CAPE GATE MALL

FROM BELLVILLE PUBLIC TRANSPORT INTERCHANGE, RIGHT INTO CHARL MALAN LEFT VOORTREKKER RIGHT INTO DURBAN ROAD, RIGHT INTO N1, LEFT INTO OKAVANGO ROAD, RIGHT INTO CAPE GATE CENTRE AND RETURN ALONG THE SAME ROUTE. F77.BELLVILLE - MITCHELLS PLAIN

-----

FROM TAXI RANK IN BELLVILLE, INTO CHARL MALAN STREET, RIGHT INTO VOORTREKKER ROAD, RIGHT INTO R300, ALONG R300, LEFT INTO AZ BERMAN ROAD, DETAILED ROUTES CAN BE VIEWED AT VANGATE SHARED SERVICE CENTRE, PROVINCIAL REGULATORY ENTITY, C/O BOSDUIF AND VOLSTRUIS ROADS, ATHLONE; GEORGE OFFICE RAANSBERG HOF NO.42, COURTESY STREET; PIKETBERG OFFICE 85 LONG STREET PIKETBERG.

This gazette is also available free online at **www.gpwonline.co.za** 

RIGHT INTO IMPERIAL ROAD, RIGHT INTO FIRST AVENUE TO MITCHELLS PLAIN TAXI RANK MITCHELLS PLAIN AND RETURN ALONG THE SAME ROUTE.

OP.8292090. (2) SANDAZA LINDIWE PATRICIA LP ID NO 6801010630080. (3) DISTRICT: BELLVILLE. POSTAL ADDRESS: 15201 KUPISO STREET, BLOEKOMBOS, KRAAIFONTEIN, 7570 C/O MR P MLOTYWA P O BOX 12, MAIN ROAD, MFULENI, 7100. (4) ADDITIONAL AUTHORITY, PERMIT NO. 1784209/1 FROM SANDAZA LINDIWE PATRICIA LP (15 X PASSENGERS, DISTRICT: BELLVILLE). (5) 1 X 15 PASSENGERS. (6) THE CONVEYANCE OF TAXI PASSENGERS. (7) AUTHORITY: Permit No. 1784209/1

F15 BLOEKOMBOS - BELLVILLE

\_\_\_\_\_

ADDITIONAL AUTHORITY

468 BLOEKOMBOS - DURBANVILLE

\_\_\_\_\_

\_\_\_\_\_

FROM TAXI RANK IN OLD PAARL ROAD BLOEKOMBOS, ALONG OLD PAARL ROAD, INTO VOORTREKKER ROAD, RIGHT INTO VAN RIEBEECK ROAD, INTO BRIGHTON ROAD, INTO LANGEBERG ROAD, LEFT INTO WELLINGTON ROAD TO TAXI RANK IN NUWE STREET DURBANVILLE AND RETURN ALONG THE SAME ROUTE SUBJECT TO THE CONDITION THAT PASSENGERS ARE ONLY DROPPED-OFF IN DURBANVILLE AND NOT PICKED-UP. G14 BLOEKOMBOS - DURBANVILLE

FROM TAXI RANK IN OLD PAARL ROAD BLOEKOMBOS, INTO OLD PAARL ROAD, ALONG OLD PAARL ROAD, RIGHT INTO VAN RIEBEECK ROAD, RIGHT ONTO N1, ALONG N1, LEFT AT JOOSTENBERG VLAKTE TURN-OFF, INTO KLIPHEUWEL ROAD, INTO FISANTEKRAAL FARM, LEFT INTO LICHTENBERG ROAD, LEFT INTO KLIPHEUWEL ROAD, ALONG KLIPHEUWEL ROAD WHICH BECOMES WELLINGTON ROAD, RIGHT INTO NEW STREET DURBANVILLE TO TAXI RANK AT DURBANVILLE AND RETURN ALONG THE SAME ROUTE.

N83 BLOEKOMBOS - CAPE GATE CENTRE

FROM BLOEKOMBOS PUBLIC TRANSPORT INTERCHANGE, RIGHT INTO BRIGHTON ROAD, LEFT INTO DARWIN STREET, TURN RIGHT INTO CAPE GATE CENTRE AND RETURN INTO DARWIN, RIGHT INTO OKAVANGO AND RETURN ALONG THE SAME ROUTE. N87 BLOEKOMBOS - CAPE GATE

\_\_\_\_\_

FROM BLOEKOMBOS PUBLIC TRANSPORT INTERCHANGE, LEFT INTO OLD PAARL, TURN RIGHT AT THE CIRCLE (M167), LEFT INTO N1, TURN OFF AT THE OKAVANGO ROAD, RIGHT INTO CAPE GATE CENTRE AND RETURN ALONG THE SAME ROUTE, INTO SAM NTOKOZELA ALONG THIS ROAD TO TAXI RANK.

G13 BLOEKOMBOS - KRAAIFONTEIN STATION KRAAIFONTEIN

-----

FROM TAXI RANK IN OLD PAARL ROAD BLOEKOMBOS, INTO OLD PAARL ROAD, INTO VOORTREKKER ROAD, RIGHT INTO STATION ROAD KRAAIFONTEIN , ALONG STATION ROAD TO KRAAIFONTEIN RAILWAY STATION KRAAIFONTEIN AND RETURN ALONG THE SAME ROUTE.

172 BLOEKOMBOS - WALLACEDENE - BELLVILLE

-----

FROM TAXI RANK IN BLOEKOMBOS IN OLD PAARL ROAD, RIGHT INTO VOORTREKKER ROAD, RIGHT INTO STATION STREET, LEFT INTO 12TH AVE TILL THE STATION, LEFT INTO MARK STREET TILL 9TH AVE, LEFT INTO KERK STREET, RIGHT INTO VOORTREKKER ROAD, LEFT INTO BOTFONTEIN ROAD, LEFT INTO BOESAK STREET, RIGHT INTO LABOHEME ROAD, RIGHT INTO BOTFONTEIN ROAD, INTO VAN RIEBEECK ROAD, BRIGHTON ROAD, LANGBERG ROAD TILLDURBANVILLE, LEFT INTO WELLINGTON TILL NUWE STREET, DURBANVILLE RETURN WITH WELLINGTON, RIGHT WITH LANGEBERG ROAD, BRIGHTON ROAD, VAN RIEBEECK ROAD, RIGHT INTO VAN DER **DETAILED ROUTES CAN BE VIEWED AT VANGATE SHARED SERVICE CENTRE, PROVINCIAL REGULATORY ENTITY, C/O BOSDUIF AND VOLSTRUIS ROADS, ATHLONE; GEORGE OFFICE RAANSBERG HOF NO.42, COURTESY STREET; PIKETBERG OFFICE 85 LONG STREET PIKETBERG.**  MERWE STREET, LEFT INTO PETUNIA STREET, RIGHT WITH AANBLOM STREET, LEFT INTO VAN DER MERWE STREET, RIGHT INTO REMBRANDT STREET, LEFT INTO MILTON ROAD, RIGHT INTO MILNER STREET, RIGHT INTO GRAAF STREET, RIGHT INTO VAN DER MERWE STRAIGHT INTO FRANS CONRADIE AVE, LEFT INTO OKAVANGO, RIGHT WITH OLD PAARL ROAD, BELLVILLE, RIGHT VOORTREKKER ROAD, LEFT INTO MODDERDAM ROAD, RIGHT INTO BELRAIL ROAD TILL TAXI RANK IN BELLVILLE RAILWAY STATION AND RETURN ALONG THE SAME ROUTE. 466 BLOEKOMBOS - WALLACEDENE

\_\_\_\_\_

FROM TAXI RANK IN OLD PAARL ROAD BLOEKOMBOS, INTO VOORTREKKER ROAD, RIGHT INTO STATION ROAD KRAAIFONTEIN, BACK INTO STATION ROAD, RIGHT INTO OLD PAARL ROAD, LEFT INTO BOTFONTEIN ROAD, LEFT INTO LABOHEME ROAD TO TAXI RANK IN BOESAK STREET WALLACEDENE AND RETURN ALONG THE SAME ROUTE. 467 BLOEKOMBOS - BELLVILLE

FROM TAXI RANK IN OLD PAARL ROAD BLOEKOMBOS, ALONG OLD PAARL ROAD, RIGHT INTO VOORTREKKER ROAD, LEFT INTO BELLRAIL STREET TO TAXI TERMINUS BELLVILLE AND RETURN AS FOLLOWS: INTO BELLRAIL STREET, RIGHT INTO VOORTREKKER ROAD, LEFT INTO OLD PAARL ROAD, INTO BRACKENFELL HYPERMARKET, BACK INTO OLD PAARL ROAD, RIGHT INTO NORTHPINE DRIVE, LEFT INTO EASTWOOD DRIVE, RIGHT INTO HOWARD DRIVE, RIGHT INTO CENTRAL DRIVE, LEFT INTO NORTHPINE DRIVE, INTO BUITEN CRESCENT, RIGHT INTO LABOHEME STREET TO TAXI IN BOESAK STREET WALLACEDENE, RIGHT INTO BOTFONTEIN ROAD, RIGHT INTO OLD PAARL ROAD TO TAXI RANK IN BLOEKOMBOS.

DETAILED ROUTES CAN BE VIEWED AT VANGATE SHARED SERVICE CENTRE, PROVINCIAL REGULATORY ENTITY, C/O BOSDUIF AND VOLSTRUIS ROADS, ATHLONE; GEORGE OFFICE RAANSBERG HOF NO.42, COURTESY STREET; PIKETBERG OFFICE 85 LONG STREET PIKETBERG.

Printed by and obtainable from the Government Printer, Bosman Street, Private Bag X85, Pretoria, 0001 Publications: Tel: (012) 748 6052, 748 6053, 748 6058 Advertisements: Tel: (012) 748 6205, 748 6208, 748 6209, 748 6210, 748 6211 Subscriptions: Tel: (012) 748 6054, 748 6055, 748 6057 Gedruk deur en verkrygbaar by die Staatsdrukker, Bosmanstraat, Privaatsak X85, Pretoria, 0001 Publikasies: Tel: (012) 748 6052, 748 6053, 748 6058 Advertensies: Tel: (012) 748 6205, 748 6209, 748 6210, 748 6211 Subskripsies: Tel: (012) 748 6054, 748 6055, 748 6209, 748 6210, 748 6211 Subskripsies: Tel: (012) 748 6054, 748 6055, 748 6057