

Government Gazette Staatskoerant

REPUBLIC OF SOUTH AFRICA REPUBLIEK VAN SUID AFRIKA

Vol. 601

24 July Julie 2015

No. 39026

PART 1 OF 4

N.B. The Government Printing Works will not be held responsible for the quality of "Hard Copies" or "Electronic Files" submitted for publication purposes



39026

AIDS HELPLINE: 0800-0123-22 Prevention is the cure

IMPORTANT

Information

from Government Printing Works

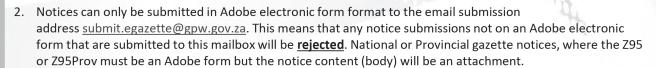
Dear Valued Customers,

Government Printing Works has implemented rules for completing and submitting the electronic Adobe Forms when you, the customer, submits your notice request.

Please take note of these guidelines when completing your form.

GPW Business Rules

1. No hand written notices will be accepted for processing, this includes Adobe forms which have been completed by hand.



- 3. Notices brought into GPW by "walk-in" customers on electronic media can only be submitted in Adobe electronic form format. This means that any notice submissions not on an Adobe electronic form that are submitted by the customer on electronic media will be <u>rejected</u>. National or Provincial gazette notices, where the Z95 or Z95Prov must be an Adobe form but the notice content (body) will be an attachment.
- 4. All customers who walk in to GPW that wish to submit a notice that is not on an electronic Adobe form will be routed to the Contact Centre where the customer will be taken through the completion of the form by a GPW representative. Where a customer walks into GPW with a stack of hard copy notices delivered by a messenger on behalf of a newspaper the messenger must be referred back to the sender as the submission does not adhere to the submission rules.
- 5. All notice submissions that do not comply with point 2 will be charged full price for the notice submission.
- 6. The current cut-off of all Gazette's remains unchanged for all channels. (Refer to the GPW website for submission deadlines www.gpwonline.co.za)
- 7. Incorrectly completed forms and notices submitted in the wrong format will be rejected to the customer to be corrected and resubmitted. Assistance will be available through the Contact Centre should help be required when completing the forms. (012-748 6200 or email info.egazette@gpw.gov.za)
- 8. All re-submissions by customers will be subject to the above cut-off times.
- 9. All submissions and re-submissions that miss the cut-off will be rejected to the customer to be submitted with a new publication date.
- 10. Information on forms will be taken as the primary source of the notice to be published. Any instructions that are on the email body or covering letter that contradicts the notice form content will be ignored.

You are therefore advised that effective from **Monday**, **18 May 2015** should you not comply with our new rules of engagement, all notice requests will be rejected by our new system.

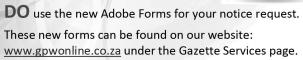
Furthermore, the fax number **012-748 6030** will also be <u>discontinued</u> from this date and customers will only be able to submit notice requests through the email address <u>submit.egazette@gpw.gov.za.</u>











DO attach documents separately in your email to GPW. (In other words, your email should have an Adobe Form plus proof of payment – 2 separate attachments – where notice content is applicable, it should also be a 3rd separate attachment)

DO specify your requested publication date.

DO send us the electronic Adobe form. (There is no need to print and scan it).



DON'T submit request as a single PDF containing all other documents, i.e. form, proof of payment & notice content, it will be **FAILED** by our new system.

DON'T print and scan the electronic Adobe form.

DON'T send queries or RFQ's to the submit.egazette mailbox.

DON'T send bad quality documents to GPW. (Check that documents are clear and can be read)

Form Completion Rules

No.	Rule Description	Explanation/example	
1.	All forms must be completed in the chosen	GPW does not take responsibility for translation of notice	
	language.	content.	
2.	All forms must be completed in sentence case, i.e. No fields should be completed in all uppercase.	e.g. "The company is called XYZ Production Works"	
3.	No single line text fields should end with any punctuation, unless the last word is an abbreviation.	e.g. "Pty Ltd.", e.g. Do not end an address field, company name, etc. with a period (.) comma (,) etc.	
4.	Multi line fields should not have additional hard returns at the end of lines or the field itself.	This causes unwanted line breaks in the final output, e.g. • <u>Do not</u> type as: 43 Bloubokrand Street Putsonderwater 1923 • <u>Text should be entered</u> as: 43 Bloubokrand Street, Putsonderwater, 1923	
5.	Grid fields (Used for dates, ID Numbers, Telephone No., etc.)	 Date fields are verified against format CCYY-MM-DD Time fields are verified against format HH:MM Telephone/Fax Numbers are not verified and allow for any of the following formats limited to 13 characters: including brackets, hyphens, and spaces 0123679089 (012) 367-9089 	
6.	Copy/Paste from other documents/text editors into the text blocks on forms.	 Avoid using this option as it carries the original formatting, i.e. font type, size, line spacing, etc. Do not include company letterheads, logos, headers, footers, etc. in text block fields. 	

important!







Font type should remain as Arial Font size should remain unchanged at 9pt Line spacing should remain at the default of 1.0 The following formatting is allowed: Bold Italic Underline Superscript Subscript Do not use tabs and bullets, or repeated spaces in lieu of tabs and indents Text justification is allowed: Left
 Right Center Full Do not use additional hard or soft returns at the end of line/paragraphs. The paragraph breaks are automatically applied by the output software Allow the text to wrap automatically to the next line only use single hard return to indicate the next paragraph Numbered lists are allowed, but no special formatting is applied. It maintain the standard paragraph styling of the gazette, i.e. first line is indented.



You can find the **new electronic**Adobe Forms on the website
www.gpwonline.co.za under the
Gazette Services page.

For any **queries** or **quotations**, please contact the **eGazette Contact Centre** on 012-748 6200 or email info.egazette@gpw.gov.za

Disclaimer

Government Printing Works does not accept responsibility for notice requests submitted through the discontinued channels as well as for the quality and accuracy of information, or incorrectly captured information and will not amend information supplied.

GPW will not be held responsible for notices not published due to non-compliance and/or late submission.







DISCLAIMER:

Government Printing Works reserves the right to apply the 25% discount to all Legal and Liquor notices that comply with the business rules for notice submissions for publication in gazettes.

National, Provincial, Road Carrier Permits and Tender notices will pay the price as published in the Government Gazettes.

For any information, please contact the eGazette Contact Centre on 012-748 6200 or email <u>info.egazette@gpw.gov.za</u>

Contents

	Gazette	Page
No.	No.	No.
Fransport, Department of		
Cross Border Road Transport Agency: Applications for permits	6	
Applications concerning Operating Licences	15	15
Goodwood		161
Johannesburg - NMBTSHW34		433
Johannesburg - NMBTSHW33		453

CROSS-BORDER ROAD TRANSPORT AGENCY

APPLICATIONS FOR PERMITS

Particulars in respect of applications for permits as submitted to the Cross-Border Road Transport Agency, indicating, firstly, the reference number, and then-

- (i) the name of the applicant and the name of the applicant's representative, if applicable;
- (ii) the country of departure, destination and, where applicable, transit;
- (iii) the applicant's postal address or, in the case of a representative applying on behalf of the applicant, the representative's postal address:
- (iv) the number and type of vehicles, including the carrying capacity of each vehicle; and
- (v) a full route description

Particulars concerning any existing authorization of the applicant must be available for scrutiny at the offices of the Agency.

In terms of the regulation 3 of the Cross-Border Road Transport Regulations, 1998, if any interested party wants to object to an application being granted, he or she has to do so by putting the reasons therefor in writing and handing over five copies thereof personally, or by posting them by registered post, to the Regulatory Committee, and so handing over or posting one copy thereof to the applicant or his or her representative, within 21 days of the publication in the Gazette.

MENLYN

Address to which representations must be submitted:

The Chief Executive Officer, PO Box 560, Menlyn, 0063 and the respective applicant.

Full particulars in respect of each applicant are open to inspection at the Regulatory Committee, Glen Manor Office Block, Building No 3, Frikkie de Beer Street, Menlyn, Pretoria, 0063.

O.P. 700122(2) MHLONGO O I.N. 6501245652087(3) Regions: Republic of South Africa/Zimbabwe (4) C/O JBZ TAXI ASSOCIATION PO BOX 763 BRAMLEY 2018 (5) New Permit - Amendment of Permit Re-Advertisement (6) 1 x 14 passenger Micro bus (7) Existing route: Taxi Passengers and their personal effects from Alexandra Pan Africa Taxi Rank, into 3rd Street, into old Pretoria Main . Road, into Marlboro Drive, onto the M1 North, onto the N1 pass Naboomspruit and Potgietersrus, onto the R35 pass Mahwereleng, Lebowa and Stellopbrug to the RSA/Botswana Border at Martin's Drift Border Post pass Selebi-Phikwe, Shashe and Francistown to the Botswana/Zimbabwe Border at Plumtree Border Post to Plumtree Taxi Rank. Return via the same route in reverse. Subject to the condition that on the forward journey passengers will only be picked up from Alexandra Pan Africa Taxi Rank and set down at Plumtree Taxi Rank and that on the return journey passengers will be picked up from Plumtree Taxi Rank and set down at Alexandra Pan Africa Taxi Rank. Amendment of Route: Taxi Passengers and their personal effects from Alexandra Pan Africa Taxi Rank, into 3rd Street, into old Pretoria Main Road, into Marlboro Drive, onto the M1 North, onto the N1 pass Polokwane, onto the N1 pass Musina to the RSA/Zimbabwe Border at Beit Bridge Border Post Pass West Nicholson, Gwanda and Bulawayo to Plumtree Taxi Rank. Return via the same route in reverse. Subject to the condition that on the forward journey passengers will only be picked up from Alexandra Pan Africa Taxi Rank and set down at Plumtree Taxi Rank and that on the return journey passengers will be picked up from Plumtree Taxi Rank and set down at Alexandra Pan Africa Taxi Rank. No intermediate passengers may be conveyed on the route.

O.P. 716944(2) INTERCAPE FERREIRA MAINLINER (PTY) LTD I.N. 199400575807 (3) Regions: Republic of South Africa/Botswana (4) PO BOX 44687 CLUBVIEW CENTURION 0046 (5) **New Permit - Amendment of Permit** (6) 3 x 50 passenger Bus (Single Deck) (7) **EXISTING ROUTE** Permit 981850/0) Passengers on a particular bus route and their personal effects from Centurion Depot, onto the R101 Old Pretoria/Johannesburg Road, onto Littleton Road, onto the Jean Avenue, onto the N14 South, onto the N1 South, onto M1 South, into Smith Street, into Biccard Street, into Leyds Street to Johannesburg Park Station, into Harrison Street, into Wolmarans Street, onto the M1 North, onto N1 North, onto the Ben Schoeman Highway to Midrand Egoli Caltex Star Stop, onto the N14 North to Pretoria, into Potgieter Street, into Jacob Mare Street, into Paul Kruger Street, into Scheiding Street to Pretoria Station, into Bosman Street, into Proes Street, onto DF Malan Drive, onto John Vorster Drive, onto the R80, onto the N4 Platinum Highway, pass Rustenburg, onto the R24 to Shell Ultra City, onto the R24, onto the N4 to Groot Marico, Platinum Filling Station, onto the N4, into Church Street, pass Zeerust, into President Street, onto the R47 to the RSA/Botswana border at Kopfontein/Tlokweng border post, onto Tlokweng Road, onto Kaunda Road, into Khama Crescent to Gaborone Bus Rank next to Shell Garage in Gaborone, Botswana. Return via the same route in reverse. Subject to the condition that on the forward journey passengers will only be picked up from Park Station, Johannesburg and Pretoria Station and set down at Kudu Service Station, Gaborone and that on the return journey passengers will only be picked up from Kudu Service Gaborone and set down at Pretoria Station and Park Station, Johannesburg. intermediate passengers may be conveyed on the route. Notwithstanding the time tables set out in this permit the holder hereof shall be entitled to depart from the departure and arrival times recorded in such time table by a period of up to 3 hours due to unforeseen circumstances beyond the holder's control, including delays at border pots, delays caused by road maintenance/construction en route and by accidents whereby the free flow of traffic is impeded. Forward Time Table Details GABORONE (315) DAILY Category Time Dist(km) Place Description

D	11H00	0	PRETORIA	DEPOT IN CENTURION LOADING
A	11H45	0	Johannesburg	Park City Transit Centre in Johannesburg Loading
D	12H00	0	JOHANNESBURG	Park City Transit Centre in Johannesburg
A	12H30	0	MIDRAND	CALTEX GARAGE
D	12H35	0	MIDRAND	CALTEX GARAGE
A	13H00	0	PRETORIA	PRETORIA STATION - LOADING/OFF LOADING
D	13H15	0	PRETORIA	PRETORIA STATION
A	14H45	0	RUSTENBURG	SHELL GARAGE
D	14H50	0	RUSTENBURG	SHELL GARAGE
A	15H50	0	GROOT MARICO	PLATINUM FILING STATION
D	16H10	0	GROOT MARICO	PLATINUM FILING STATION
A	18H00	0	KOPFONTEIN	BORDER POST
D	19H00	0	KOPFONTEIN	BORDER POST
A	19H30	0	GABORONE	KUDU SERVICE STATION OFF LOADING

SHELL GARAGE

SHELL GARAGE

Return Time Table Details (315) DAILY , riace Description GABORONE Category Time Dist(km) Place 06H30 0 07H00 0 D KUDU SERVICE STATION /LOADING KOPFONTEIN BORDER POST 08H00 0 09H45 0 10H05 0 11H15 0 D KOPFONTEIN BORDER POST GROOT MARICO PLATINUM FILING STATION D GROOT MARICO PLATINUM FILING STATION RUSTENBURG

RUSTENBURG

A	13H00	0	PRETORIA	STATION LOADING/OFF LOADING
D	13H05	0	PRETORIA	STATION
A	13H25	0	MIDRAND	CALTEX GARAGE
D	13H30	0	MIDRAND	CALTEX GARAGE
A	13H55	0	JOHANNESBURG	PARK STATION LOADING/OFF LOADING
D	14H05	0	JOHANNESBURG	PARK STATION
A	14H50	0	PRETORIA	DEPOT IN CENTURION - OFF LOADING

- O.P. 755077(2) MACHONGA M I.N. 7406076311085(3) Regions: Republic of South Africa/Mozambique (4) C/O NORTHAM TAXI ASSOCIATION P O BOX 187 NORTHAM 0360 (5) New Permit (6) 1 x 15 passenger Micro bus (7) Taxi Passengers and their personal effects from Northam Taxi Rank in Botha Street, onto the R11 pass Atlanta, Brits, onto the Bakwena Platinum Highway onto the N1, onto the N4 pass Bronkhorstspruit, Witbank, Middelburg, Waterval Boven, Ngodwana, Nelspruit, Kaapmuiden, Malelane, Hectorspruit and Komatipoort to the RSA/Mozambique border at Lebombo/Ressano Garcia border post, onto the EN4, pass Maputo, onto the EN1 pass Marraquene, Manhica, Palmeira, Macia, Xai-Xai, Nhamvila, Marombene, Madendere, Zandamela, Zavala, Chibuto, Inharrime, Nhaokovonko, Inhambane, Maxixe, Marombene to Massinga Taxi Rank in Mozambique. Subject to the condition that on the forward journey passengers may only be picked up from Northam Taxi Rank in Botha Street and set down at Massinga Taxi Rank in Mozambique and that on the return journey passengers may be picked up from Massinga Taxi Rank and set down at Northam Taxi Rank. No intermediate passengers may be conveyed on the route.
- O.P. 755219(2) NGOVENE MA I.N. 7604101074187(3) Regions: Republic of South Africa/Mozambique (4) C/O TSHWANE CROSS-BORDER TAXI ASSOCIATION PO BOX 576 DENNEBOOM 0160 (5) New Permit (6) 1 x 16 passenger Micro bus (7) Taxi Passengers and their personal effects from Belle-Ombre Taxi Rank into Boom Street, into Schubart Street, into Schoeman Street, onto the N4 Highway pass Bronkhorstspruit, Witbank, Middelburg, Belfast, Machadodorp, Nelspruit, Kaapmuiden, Malelane, Hectorspruit and Komatipoort to the RSA/Mozambique Border at Lebombo/Ressano Garcia Border Post pass Macia and Xai-Xai to Massinga Taxi Rank. Return via the same route in reverse. Subject to the condition that on the forward journey passengers may only be picked up from Belle Ombre Taxi Rank and set down at Massinga Taxi Rank in Mozambique and that on the return journey passengers may only be picked up from Massinga Taxi Rank in Mozambique and set down at Belle Ombre Taxi Rank. No intermediate passengers may be conveyed on the route.
- O.P. 755515(2) MASANGO R I.N. 6406015437182(3) Regions: Republic of South Africa/Zimbabwe (4) C/O TSHWANE CROSS-BORDER TAXI ASSOCIATION PO BOX 576 DENNEBOOM 0160 (5) New Permit (6) 2 x 16 passenger Micro bus (7) Taxi Passengers and their personal effects from Belle-Ombre Taxi Rank in Tshwane, into Boom Street, into Voortrekker Road, pass Gezina, into Fred Nicholson Street, into Michael Brink Street, into Stormvoël Road, onto the N1 North pass Polokwane, onto the N1 pass Makhado Tollgate and Musina to the RSA/Zimbabwe Border at Beit Bridge Border Post pass Beitbridge, Rutenga, Ngundu, Chivhu, Zvishabane, Mashava, Masvingo, onto the A10 pass Triangle, Chiredzi, Chisumbanje, Checheche, Tanganda to Chipinge Taxi Rank in Zimbabwe. Return via the same route in reverse. Subject to the condition that on the forward journey passengers may be picked up only from Belle-Ombre Taxi Rank in Tshwane and set down at Chipinge Taxi Rank in Zimbabwe and that on the return journey passengers may be picked up only from Chipinge Taxi Rank in Zimbabwe and set down at Belle-Ombre Taxi Rank in Tshwane. No intermediate passengers may be conveyed.
- O.P. 755529(2) MAGAKOE J I.N. 7103045741084(3) Regions: Republic of South Africa/Mozambique (4) C/O TSHWANE CROSS-BORDER TAXI ASSOCIATION PO BOX 576 DENNEBOOM 0160 (5) New Permit (6) 1 x 23 passenger Midi-Bus (7) Taxi Passengers and their personal effects from Belle-Ombre Taxi Rank into Boom Street, into Schubart Street, into Schoeman Street, onto the N4 Highway pass Bronkhorstspruit, Witbank, Middelburg, Belfast, Machadodorp, Nelspruit, Kaapmuiden, Malelane, Hectorspruit and Komatipoort to the RSA/Mozambique Border at Lebombo/Ressano Garcia Border Post pass Macia and Xai-Xai to Massinga Taxi Rank. Return via the same route in reverse. Subject to the condition that on the forward journey passengers may only be picked up from Belle Ombre Taxi Rank and set down at Massinga Taxi Rank in Mozambique and that on the return journey passengers may only be picked up from Massinga Taxi Rank in Mozambique and set down at Belle Ombre Taxi Rank. No intermediate passengers may be conveyed on the route.
- O.P. 755629(2) MUNGOMENI MS I.N. 5304145573086(3) Regions: Republic of South Africa/Zimbabwe (4) C/O BEITBRIDGE TAXI ASSOCIATION PO BOX 1138 MUSINA 0900 (5) New Permit (6) 1 x 22 passenger MidiBus 1 x 16 passenger Micro bus (7) Taxi Passengers and their personal effects from Sibasa Taxi Rank pass Phiphidi, Siloam and Nzhelele, onto the N1 North pass Musina to the RSA/Zimbabwe border at Beit Bridge border post, on the A4 Road pass Mwenezi and Rutenga, onto the A9 Road pass Masvingo and Mutambara, onto the A1 pass Nyazura to TM Rusape Taxi Rank in Zimbabwe. Return via the same route in reverse. Subject to the condition that on the forward journey passengers may only be picked up from Sibasa Taxi Rank and set down at TM Rusape Taxi Rank and that on the return journey passengers may only be picked up from TM Rusape Taxi Rank in Zimbabwe and set down at Sibasa Taxi Rank. No intermediate passengers may be conveyed on the route.

- O.P. 755783(2) MAFUICA MS I.N. 6603036519085(3) Regions: Republic of South Africa/Mozambique (4) C/O BOKSBURG CROSS BORDER TAXI ASSOCIATION KIMAX BUILDING 69 MARKET STREET 1ST FLOOR 2 BOKSBURG 1460 (5) New Permit (6) 1 x 16 passenger Micro bus (7) Taxi passengers and their personal effects from Market Street Taxi Rank in Boksburg, onto the R21, onto the N12 pass Benoni, Springs, Delmas, Ogies, onto the N4 pass Witbank, Middelburg, Belfast, Machadodorp, Waterval Boven, Ngodwana, Nelspruit, Kaapmuiden, Hectorspruit, Malelane and Komatipoort to the RSA/Mozambique border at Lebombo/Ressano Garcia border post pass Ressano Garcia, Matola, Maputo, Marraquene, Manhica, Chissano, Xai-Xai, Chidenguele, Madender, Zandamela, Quissico, Inharrime, Cumbana, Lundela, Inhambane, Maxixe, Marombene, Massinga, Inguana, Inhafenga, Mavenga Save, Nhachengue, Cheline, Mapinhane, Vilanculos, Pambara, Macovane, Mavanga, Chiboma, Inchope, Nhamatanda, Tica and Dondo to Beira Taxi Rank. Return via the same route in reverse. Subject to the condition that on the forward journey passengers may only be picked up from Market Street Taxi Rank and set down at Beira Taxi Rank and that on the return journey passengers may only be picked up from Beira Taxi Rank and set down at Market Street Taxi Rank. No intermediate passengers may be conveyed on the route.
- O.P. 755836(2) LEBEPE M P I.N. 7701090307089(3) Regions: Republic of South Africa/Zimbabwe (4) C/O MUSINA METER TAXI ASSOCIATION P O BOX 739 MUSINA 0900 (5) New Permit (6) 1 x 5 passenger Motorcar (7) Meter Taxi Passengers and their personal effects from Old Autozone Building in Limpopo Laan Street in Musina, onto the N1 to the RSA/Zimbabwe border at Beit Bridge border post to the Templehof Taxi Rank. Return via the same route in reverse. Subject to the condition that on the forward journey passengers may be picked up from Old Autozone Building in Limpopo Laan Street in Musina and set down at Templehof Taxi Rank and that on the return journey passengers will be picked up from Templehof Taxi Rank and set down at Old Autozone Building in Limpopo Laan Street in Musina. Templehof Taxi Rank must only be used as a drop off and pick up point. No intermediate passengers may be conveyed on the route.
- O.P. 755837(2) COLDFACT PROJECTS CC I.N. 200616982923 (3) Regions: Republic of South Africa/Namibia (4) PO BOX 7313 NOTHERN PAARL 7623 (5) New Permit (6) 1 x 9 passenger Micro bus (7) Members of the Coldfact Projects CC and their personal effects from 12 Triangle Street in Cape Town, Paarl, onto the N7 to the RSA/Namibia Border post at Noordoewer/Vioolsdrift to Windhoek and return via the same route in reverse.
- O.P. 755839(2) BUSAKWE S I.N. 8501105721087(3) Regions: Republic of South Africa/Namibia (4) C/O CENTRAL UNITY TAXI ASSOCIATION P O BOX 1600 CAPE TOWN 8000 (5) New Permit (6) 1 x 14 passenger Micro bus (7) Taxi Passengers and their personal effects from Cape Town Station Top Deck (old marine drive), onto the Christiana Barnard Road, onto the N1, pass Century City onto the N1, onto the N7 pass Malmesbury, Moreesburg, Piketberg, Citrusdal, Clanwilliam, Klawer, Van Rhynsdorp, Garies, Springbok and Steinskopf to the RSA/Namibia border at Vioolsdrift/Noordoewer border post, onto the B1 pass Grunau, Keetmanshoop, Mariental and Rehoboth to Rhino Park Taxi Rank in Rhino Street, Windhoek, Namibia and return via the same route. Subject to the condition that on the forward journey passengers may only be picked up from Cape Town Station Top Deck in Cape Town and set down at Rhino Park Taxi Rank in Rhino Street, Windhoek, Namibia and on the return journey passengers may be picked up from Rhino Park Taxi Rank in Rhino Street, Windhoek, Namibia and set down at Cape Town Station Top Deck in Cape Town. No intermediate passengers may be conveyed on the route.
- O.P. 755876(2) INDABA EXPLORATIONS (PTY) LTD I.N. 201301027007 (3) Regions: Republic of South Africa - Tourism (4) PO BOX 2135 DENNESIG STELLENBOSCH 7601 (5) New Permit (6) 1 x 18 passenger Midi-Bus (7) Tourists and their personal effects from: SOUTH AFRICA-SWAZILAND Tourists and their personal effects from points within South Africa to points within Swaziland through the RSA/Swaziland border at (see list below); and/or tourists from points within Swaziland to points within South Africa through the Swaziland/RSA border at (see border post list below): South Africa/Swaziland: Mananga Border Gate/Mananga Border Gate Jeppe's Reef/Matsamo Josefsdal/Bulembu Oshoek/Ngwenya Waverley/Lunatsi Nerston/Sandlane Houtkop Bothashoop/Gege Onverwacht/Salitje Mahamba /Mahamba Emahlathini/Sicunusa Golela/Lavumisa **SWAZILAND - MOZAMBIQUE** Tourists and their personal effects from points within Swaziland to points within Mozambique through the Swaziland/Mozambique border at border post (see list below); and/or tourists and their personal effects from points within Mozambique to points within Swaziland through the Mozambique/Swaziland border at (see border post list below): Swaziland/Mozambique: Lomahasha/Namaacha Mhlumeni/Goba Fronteira MOZAMBIQUE-MALAWI Tourists and their personal effects from points within Mozambique to points within Malawi through the Mozambique/Malawi border at (see border post list below); and/or tourists and their personal effects from points within Malawi to points within Mozambique through the Malawi/Mozambique border at (see border post list below); Mozambique/Malawi: Ulongwe/Dedza Zobue/Mwanza Milange/Mulanje Mandimba/Chiponde MOZAMBIQUE-ZIMBABWE Tourists and their personal effects from points within Mozambique to points within Zimbabwe through the Mozambique/Zimbabwe border at (see border post list below); and/or tourists and their personal effects from points within Zimbabwe to points within Mozambique through the Mozambique/Zimbabwe border at (see border post list below): Mozambique/Zimbabwe Chicualacuala/Sango Espungabera/Mount . Machipanda/Forbes-Mutare Rotanda/Cashel Cochemane/Nyamapanda Mukumbura/Mukumbura Zomba/Kanyemba SOUTH AFRICA-MOZAMBIQUE Tourists and their personal effects from points within South Africa to

points within Mozambique through the RSA/Mozambique border at (see border post list below); and/or tourists and their personal effects from points within Mozambique to points within South Africa through the Mozambique/RSA border at (see border post list below): South Africa/Mozambique Lebombo / Ressano Garcia Kosi Bay (Tourist use only) Giriyondo (Tourist use only) Pafuri (Tourist use only) SOUTH AFRICA-ZIMBABWE Tourists and their personal effects from points within South Africa to points within Zimbabwe through the RSA/Zimbabwe border at (see border post list below); and/or tourists and their personal effects from points within Zimbabwe to points within South Africa through the Zimbabwe/RSA border at (see border post list below): South Africa/Zimbabwe Beit Bridge/Beit Bridge ZIMBABWE-ZAMBIA Tourists and their personal effects from points within Zimbabwe to points within Zambia through the Zimbabwe/Zambia border at (see border post list below); and/or tourists and their personal effects from points within Zambia to points within Zimbabwe through the Zambia/Zimbabwe border at (see border post list below): Zimbabwe/Zambia Victoria Falls/Livingstone Kariba/Kariba Chirundu/Chirundu ZAMBIA-MALAWI Tourists and their personal effects from points within Zambia to points within Malawi through the Zambia/Malawi border at (see border post list below); and/or tourists and their personal effects from points within Malawi to points within Zambia through the Malawi/Zambia border at (see border post list below): Zambia/Malawi Chipata/Mchinga Chitipa;/Nyika Plateau **ZIMBABWE-BOTSWANA** Tourists and their personal effects from points within Zimbabwe to points within Botswana through the Zimbabwe/Botswana border at (see border post list below); and/or tourists and their personal effects from points within Botswana to points within Zimbabwe through the Botswana/ Zimbabwe border at (see border post list below): Zimbabwe/Botswana: Kazungula/Kazungula Road Pandamatenga/Pandamatenga Plumtree/Ramokgwebana SOUTH AFRICA-BOTSWANA Tourists and their personal effects from points within South Africa to points within Botswana through the RSA/Botswana border at (see border post list below); and/or tourists and their personal effects from points within Botswana to points within South Africa through the Botswana/RSA border at (see border post list below): South Africa/Botswana: Boshoek Bray Derdepoort/Sikwane Gemsbok Groblersbrug/Martin's Drift Kopfontein/Tlokweng Makgobistad McCarthysrust Middelputs Makopong Platjan/Baine's Drift Pontdrift/Mashatu Ramatlabama/Ramatlabama Skilpadshek/Pioneer Gate Stockpoort/Parr's Swartkoppiesfontein/Ramotswa Zanzibar BOTSWANA-ZAMBIA Tourists and their personal effects from points within Botswana to points within Zambia through the Botswana/Zambia border at (see border post list below); and/or tourists and their personal effects from points within Zambia to points within Botswana through the Mozambique/RSA border at (see border post list below): Botswana:/ Zambia: Kazungula Ferry/Kazungula Ferry BOTSWANA-NAMIBIA Tourists and their personal effects from points within Botswana to points within Namibia through the Botswana/Namibia border at (see border post list below); and/or tourists and their personal effects from points within Namibia to points within Botswana through the Namibia/Botswana border at (see border post list below): Botswana/Namibia: Ngoma Bridge/Ngoma Shakawe/Muhembo Buitepos/Mamuno **NAMIBIA-ZAMBIA** Tourists and their personal effects from points within Namibia to points within Zambia through the Namibia/Zambia border at (see border post list below); and/or tourists and their personal effects from points within Zambia to points within Namibia through the Zambia/Namibia border at (see border post list below): Namibia/Zambia: Katima Mulilo/Sesheke SOUTH AFRICA-NAMIBIA Tourists and their personal effects from points within South Africa to points within Namibia through the RSA/Namibia border at (see border post list below); and/or tourists and their personal effects from points within Namibia to points within South Africa through the Namibia/RSA border at (see border post list below): South Africa/Namibia Klein Menasse/Rietfontein Nakop/Ariamsvlei Noenieput Onseepkans/Velloorsdrift Vioolsdrift/Noordoewer (Tourist Mata-Mata only) Welverdiend Sendelingsdrif (Tourist use only)/Sendelingsdrif SOUTH AFRICA-LESOTHO Tourists and their personal effects from points within South Africa to points within Lesotho through the RSA/Lesotho border at (see border post list below); and/or tourists and their personal effects from points within Lesotho to points within South Africa through the Lesotho/RSA border at (see border post list below): South Africa/Lesotho: Caledonspoort/Caledonspoort Ficksburg Bridge/Maputsoe Makhaleen Bridge/Makhaleen Bridge Maseru Bridge/Maseru Bridge Monantsa's Pass/Monantsa's Pass Ongeluksnek/Ongeluksnek Peka Bridge/Peka Bridge Qacha's Nek/Qacha's Nek Ramatseliso's Gate/Ramatseliso's Gate Sani Pass Sepapu's Gate/Sepapu's Gate Bushman's Nek/Nkonkoana Tele Bridge/Tele Bridge Van Rooyen's Gate /Mafeteng General Conditions: Any tour conducted in terms of this permit and route description must start and/or end within the Republic of South Africa.

O.P. 755953(2) NKAMBULE R S I.N. 6901195579084(3) Regions: Republic of South Africa/Mozambique (4) C/O MBOMBELA CROSS-BORDER ASSOCIATION PO BOX 5736 NELSPRUIT 1200 (5) New Permit (6) 1 x 15 passenger Micro bus (7) Taxi Passengers and their personal effects from Nelspruit Plaza Taxi Rank into Henshall Street onto the N4 Highway pass Kaapmuiden, Malelane, Hectorspruit and Komatipoort to the RSA/Mozambique Border at the Lebombo Border Post onto the EN4 pass Maputo, onto the EN1 North pass Manhica, Macia and Chisumbanje to Xai-Xai Taxi Rank. Return via the same route in reverse. Subject to the condition that on the forward journey passengers will only be picked up from Nelspruit Plaza Taxi Rank and set down at Xai-Xai Taxi Rank and that on the return journey passengers will be picked up from Xai-Xai Taxi Rank and set down at Nelspruit Plaza Taxi Rank. No intermediate passengers may be conveyed on the route.

O.P. 755987(2) NE MALINGA I.N. 6602025659084(3) Regions: Republic of South Africa/Mozambique (4) C/O BOKSBURG CROSS BORDER TAXI ASSOCIATION KIMAX BUILDING 69 MARKET STREET 1ST FLOOR 2 BOKSBURG

- 1460 (5) New Permit (6) 1 x 15 passenger Midi-Bus (7) Taxi Passengers and their personal effects from the Market Street Taxi Rank, Boksburg, onto the R21, onto the N12 pass Benoni, Springs, Delmas, and Ogies, onto the N4 pass Witbank, Middelburg, Belfast, Machadodorp, Waterval-Boven, Ngodwana, Nelspruit, Kaapmuiden, Malelane, Hectorspruit and Komatipoort to the RSA/Mozambique Border at Lebombo/Ressano Garcia Border Post onto the EN4 pass Matola and Maputo, onto the EN1 pass Macia, Xai-Xai, Massinga, Inguana, Inhafenga, Mavenga, Cheline, Mapinhane, Vilanculos, Pambara, Mashungu, Nhamatanda, Dombe, Inchope and Dondo to Beira Taxi Rank in Mozambique. Return via the same route in reverse. Subject to the condition that on the forward journey passengers may be picked up only at Market Street Taxi Rank, Boksburg and set down at Beira Taxi Rank, Mozambique and that on the return journey passengers may be picked up from Beira Taxi Rank, Mozambique and set down at Market Street Taxi Rank, Boksburg. No intermediate passengers may be conveyed on the route.
- O.P. 756013(2) MODISE M J I.N. 6311160521089(3) Regions: Republic of South Africa/Botswana (4) C/O LENGANENG TAXI ASSOCIATION 526 CONSTANTIA BUILDING CNR ANDRIES AND SCHOEMAN STREE PRETORIA 0002 (5) New Permit (6) 1 x 23 passenger Midi-Bus (7) Taxi Passengers and their personal effects from Belle Ombre Taxi Rank, Pretoria into Boom Street, onto Soutpansbergweg, into CR Swart Street, onto Stormvoëlweg, onto the N1 North pass Kransfontein Toll Gate, onto the R33 pass Modimolle, Vaalwater and Ellisras to the RSA/Botswana Border at Martin's Drift/Stockpoort Border Post to Palapye Taxi Rank in Botswana. Return via the same route in reverse. Subject to the condition that on the forward journey passengers may only be picked up from Belle Ombre Taxi Rank and set down at Palapye Taxi Rank in Botswana and that on the return journey passengers may be picked up from Palapye Taxi Rank in Botswana and set down at Belle Ombre Taxi Rank, Pretoria. No intermediate passengers may be conveyed on the route.
- O.P. 756047(2) MADZHIVE TS I.N. 5002015892087(3) Regions: Republic of South Africa/Zimbabwe (4) C/O BEITBRIDGE TAXI ASSOCIATION PO BOX 1138 MUSINA 0900 (5) New Permit (6) 1 x 16 passenger Micro bus (7) Taxi passengers and their personal effects from Park City Taxi Rank in Johannesburg into Wanderers Street, into De Villiers Street, into Rissik Street, into Wolmarans Street, Smit Street, onto the M1 North, onto the N1 North pass Midrand, Pretoria, Hammanskraal, Bela-Bela, Modimolle, Mookgophong and Polokwane, onto the N1 pass Makhado and Musina to the RSA/Zimbabwe border at Beit Bridge border post to the Dulubadzimu Bus and Taxi Rank. Return via the same route in reverse. Subject to the condition that on the forward journey passengers will be picked up from Park City Taxi Rank in Johannesburg and set down at Dulubadzimu Bus and Taxi Rank and that down at Park City Taxi Rank Johannesburg. No intermediate passengers may be conveyed on route.
- O.P. 756052(2) NDEBELE P I.N. 7007276042080(3) Regions: Republic of South Africa/Zimbabwe (4) C/O BOKSBURG CROSS BORDER TAXI ASSOCIATION KIMAX BUILDING 69 MARKET STREET 1ST FLOOR 2 BOKSBURG 1460 (5) New Permit (6) 1 x 16 passenger Micro bus (7) Taxi Passengers and their personal effects from Market Street Taxi Rank in Boksburg, onto the R21, onto the N1 pass Pretoria, Hammanskraal, Modimolle, Mookgophong and Polokwane, onto the N1 pass Makhado and Musina to the RSA/Zimbabwe Border at Beit Bridge border post pass West Nicholson, Bawu, Gwanda, Gweru, Harare road, Mbembesi and Shangani to Kudzanayi Long distance Terminus in Gweru Zimbabwe. Return via the same route in reverse. Subject to the condition that on the forward journey passengers will only be picked up from Market Street Taxi Rank in Boksburg and set down at Kudzanayi Long distance Terminus in Gweru Zimbabwe and that on the return journey passengers will only be picked up from Kudzanayi Long distance Terminus in Gweru Zimbabwe and set down at Market Street Taxi Rank in Boksburg. No intermediate passengers may be conveyed on route.
- O.P. 756072(2) MUDZWIRI ND I.N. 5303145708080(3) Regions: Republic of South Africa/Zimbabwe (4) C/O BEITBRIDGE TAXI ASSOCIATION PO BOX 1138 MUSINA 0900 (5) New Permit (6) 1 x 11 passenger Micro bus (7) Taxi passengers and their personal effects from Park City Taxi Rank in Johannesburg into Wanderers Street, into De Villiers Street, into Rissik Street, into Wolmarans Street, Smit Street, onto the M1 North, onto the N1 North pass Midrand, Pretoria, Hammanskraal, Bela-Bela, Modimolle, Mookgophong and Polokwane, onto the N1 pass Makhado and Musina to the RSA/Zimbabwe border at Beit Bridge border post to the Dulubadzimu Bus and Taxi Rank. Return via the same route in reverse. Subject to the condition that on the forward journey passengers will be picked up from Park City Taxi Rank in Johannesburg and set down at Dulubadzimu Bus and Taxi Rank and that down at Park City Taxi Rank Johannesburg. No intermediate passengers may be conveyed on route.
- O.P. 756103(2) NHAMUAVE MA I.N. 4011011HL0009(3) Regions: Republic of South Africa/Mozambique (4) C/O SIZWE INTERNATIONAL TRANSPORT ASSOCIATION P O BOX 3440 BRITS 0250 (5) New Permit (6) 1 x 23 passenger Midi-Bus (7) Taxi Passengers and their personal effects from Brits Taxi Rank onto the N1, onto the N14/N4 pass Bronkhorstspruit, Witbank, Middelburg, Belfast, Machadodorp, Waterval Boven, Ngodwana, Nelspruit, Malelane, Kaapmuiden, Hectorspruit and Komatipoort to the RSA/Mozambique border at Lebombo/Ressano Garcia border post onto the EN4, onto the EN1 pass Marraquene, Manhica, Palmeira, Macia, Chibuto, Chokwe, Xai-Xai, Nhamavilla, Madendere, Zandamela, Sebhuka, Mavhila, Zavala, Inharrime, Nhaokovonko, Inhambane, Maxixe and Morrumbene to Massinga Taxi Rank in Mozambique. Return via the same route in reverse. Subject to the condition that on

the forward journey passengers may be picked up from Brits Taxi Rank and set down at Massinga Taxi Rank and that on the return journey passengers may be picked up from Massinga Taxi Rank and set down at Brits Taxi Rank. No intermediate passengers may be conveyed on the route.

- O.P. 756123(2) BUFFEL OJ I.N. 7007085936084(3) Regions: Republic of South Africa/Mozambique (4) C/O BOKSBURG CROSS BORDER TAXI ASSOCIATION KIMAX BUILDING 69 MARKET STREET 1ST FLOOR 2 BOKSBURG 1460 (5) New Permit (6) 1 x 16 passenger Micro bus (7) Taxi Passengers and their personal effects from the Market Street Taxi Rank, Boksburg, onto the R21, onto the N12 pass Benoni, Springs, Delmas, and Ogies, onto the N4 pass Witbank, Middelburg, Belfast, Machadodorp, Waterval-Boven, Ngodwana, Nelspruit, Kaapmuiden, Malelane, Hectorspruit and Komatipoort to the RSA/Mozambique Border at Lebombo/Ressano Garcia Border Post onto the EN4 pass Matola and Maputo, onto the EN1 pass Macia, Xai-Xai, Massinga, Inguana, Inhafenga, Mavenga, Cheline, Mapinhane, Vilanculos, Pambara, Mashungu, Nhamatanda, Dombe, Inchope and Dondo to Beira Taxi Rank in Mozambique. Return via the same route in reverse. Subject to the condition that on the forward journey passengers may be picked up only at Market Street Taxi Rank, Boksburg and set down at Beira Taxi Rank, Mozambique and that on the return journey passengers may be picked up from Beira Taxi Rank, Mozambique and set down at Market Street Taxi Rank, Boksburg. No intermediate passengers may be conveyed on the route.
- O.P. 756124(2) CHAUKE S I.N. 6501065690084(3) Regions: Republic of South Africa/Mozambique (4) C/O BOKSBURG CROSS BORDER TAXI ASSOCIATION KIMAX BUILDING 69 MARKET STREET 1ST FLOOR 2 BOKSBURG 1460 (5) New Permit (6) 1 x 16 passenger Micro bus (7) Taxi Passengers and their personal effects from the Market Street Taxi Rank, Boksburg, onto the R21, onto the N12 pass Benoni, Springs, Delmas, and Ogies, onto the N4 pass Witbank, Middelburg, Belfast, Machadodorp, Waterval-Boven, Ngodwana, Nelspruit, Kaapmuiden, Malelane, Hectorspruit and Komatipoort to the RSA/Mozambique Border at Lebombo/Ressano Garcia Border Post onto the EN4 pass Matola and Maputo, onto the EN1 pass Macia, Xai-Xai, Massinga, Inguana, Inhafenga, Mavenga, Cheline, Mapinhane, Vilanculos, Pambara, Mashungu, Nhamatanda, Dombe, Inchope and Dondo to Beira Taxi Rank in Mozambique. Return via the same route in reverse. Subject to the condition that on the forward journey passengers may be picked up only at Market Street Taxi Rank, Boksburg and set down at Beira Taxi Rank, Mozambique and that on the return journey passengers may be picked up from Beira Taxi Rank, Mozambique and set down at Market Street Taxi Rank, Boksburg. No intermediate passengers may be conveyed on the route.
- O.P. 756126(2) GA NDZOBANE I.N. 4010013CV0008(3) Regions: Republic of South Africa/Mozambique (4) C/O BOKSBURG CROSS BORDER TAXI ASSOCIATION KIMAX BUILDING 69 MARKET STREET 1ST FLOOR 2 BOKSBURG 1460 (5) New Permit (6) 1 x 14 passenger Micro bus (7) Taxi Passengers and their personal effects from the Market Street Taxi Rank in Boksburg onto the R21, onto the N4 pass Benoni, Springs Delmas, and Ogies, onto the N4 pass Witbank, Middelburg, Hectorspruit and Komatipoort to the RSA/Mozambique border at Lebombo/Ressano Garcia border post, onto the EN4 pass Ressano Garcia, Matola and Brigada Montada, onto the EN1 pass Macia, Chissano, 3rd Ferver, Cumbana to Xai-Xai Taxi Rank and return via the same route in reverse. Subject to the condition that on the forward journey passengers will be picked up from Market Street Taxi Rank in Boksburg and set down at Xai-Xai Taxi Rank and that on the return journey passengers will be picked up from Xai-Xai Taxi Rank and set down at Market Street Taxi Rank, Boksburg. No intermediate passengers may be conveyed on the route.
- O.P. 756338(2) INDABA EXPLORATIONS (PTY) LTD I.N. 201301027007 (3) Regions: Republic of South Africa - Tourism (4) PO BOX 2135 DENNESIG STELLENBOSCH 7601(5) New Permit (6) 1 x 18 passenger Midi-Bus (7) Tourists and their personal effects from: SOUTH AFRICA-SWAZILAND Tourists and their personal effects from points within South Africa to points within Swaziland through the RSA/Swaziland border at (see list below); and/or tourists from points within Swaziland to points within South Africa through the Swaziland/RSA border at (see border post list below): South Africa/Swaziland: Mananga Border Gate/Mananga Border Gate Jeppe's Reef/Matsamo Josefsdal/Bulembu Oshoek/Ngwenya Waverley/Lunatsi Nerston/Sandlane Houtkop Bothashoop/Gege Onverwacht/Salitje Mahamba /Mahamba Emahlathini/Sicunusa Golela/Lavumisa SWAZILAND - MOZAMBIQUE Tourists and their personal effects from points within Swaziland to points within Mozambique through the Swaziland/Mozambique border at border post (see list below); and/or tourists and their personal effects from points within Mozambique to points within Swaziland through the Mozambique/Swaziland border at (see border post list below): Swaziland/Mozambique: Lomahasha/Namaacha Mhlumeni/Goba Fronteira MOZAMBIQUE-MALAWI Tourists and their personal effects from points within Mozambique to points within Malawi through the Mozambique/Malawi border at (see border post list below); and/or tourists and their personal effects from points within Malawi to points within Mozambique through the Malawi/Mozambique border at (see border post list below); Mozambique/Malawi: Ulongwe/Dedza Zobue/Mwanza Milange/Mulanje Mandimba/Chiponde MOZAMBIQUE-ZIMBABWE Tourists and their personal effects from points within Mozambique to points within Zimbabwe through the Mozambique/Zimbabwe border at (see border post list below); and/or tourists and their personal effects from points within Zimbabwe to points within Mozambique through the Mozambique/Zimbabwe border at (see border post list below): Mozambique/Zimbabwe Chicualacuala/Sango Espungabera/Mount . Machipanda/Forbes-Mutare Rotanda/Cashel Cochemane/Nyamapanda Mukumbura/Mukumbura Zomba/Kanyemba SOUTH AFRICA-MOZAMBIQUE Tourists and their personal effects from points within South Africa to

points within Mozambique through the RSA/Mozambique border at (see border post list below); and/or tourists and their personal effects from points within Mozambique to points within South Africa through the Mozambique/RSA border at (see border post list below): South Africa/Mozambique Lebombo / Ressano Garcia Kosi Bay (Tourist use only) Giriyondo (Tourist use only) Pafuri (Tourist use only) SOUTH AFRICA-ZIMBABWE Tourists and their personal effects from points within South Africa to points within Zimbabwe through the RSA/Zimbabwe border at (see border post list below); and/or tourists and their personal effects from points within Zimbabwe to points within South Africa through the Zimbabwe/RSA border at (see border post list below): South Africa/Zimbabwe Beit Bridge/Beit Bridge ZIMBABWE-ZAMBIA Tourists and their personal effects from points within Zimbabwe to points within Zambia through the Zimbabwe/Zambia border at (see border post list below); and/or tourists and their personal effects from points within Zambia to points within Zimbabwe through the Zambia/Zimbabwe border at (see border post list below): Zimbabwe/Zambia Victoria Falls/Livingstone Kariba/Kariba Chirundu/Chirundu ZAMBIA-MALAWI Tourists and their personal effects from points within Zambia to points within Malawi through the Zambia/Malawi border at (see border post list below); and/or tourists and their personal effects from points within Malawi to points within Zambia through the Malawi/Zambia border at (see border post list below): Zambia/Malawi Chipata/Mchinga Chitipa;/Nyika Plateau ZIMBABWE-BOTSWANA Tourists and their personal effects from points within Zimbabwe to points within Botswana through the Zimbabwe/Botswana border at (see border post list below); and/or tourists and their personal effects from points within Botswana to points within Zimbabwe through the Botswana/ Zimbabwe border at (see border post list below): Zimbabwe/Botswana: Kazungula/Kazungula Road Pandamatenga/Pandamatenga Plumtree/Ramokgwebana SOUTH AFRICA-BOTSWANA Tourists and their personal effects from points within South Africa to points within Botswana through the RSA/Botswana border at (see border post list below); and/or tourists and their personal effects from points within Botswana to points within South Africa through the Botswana/RSA border at (see border post list below): South Africa/Botswana: Boshoek Bray Derdepoort/Sikwane Gemsbok Groblersbrug/Martin's Drift Kopfontein/Tlokweng Makgobistad McCarthysrust Middelputs Makopong Platjan/Baine's Drift Pontdrift/Mashatu Ramatlabama/Ramatlabama Skilpadshek/Pioneer Gate Stockpoort/Parr's Swartkoppiesfontein/Ramotswa Zanzibar **BOTSWANA-ZAMBIA** Tourists and their personal effects from points within Botswana to points within Zambia through the Botswana/Zambia border at (see border post list below); and/or tourists and their personal effects from points within Zambia to points within Botswana through the Mozambique/RSA border at (see border post list below): Botswana:/ Zambia: Kazungula Ferry/Kazungula Ferry BOTSWANA-NAMIBIA Tourists and their personal effects from points within Botswana to points within Namibia through the Botswana/Namibia border at (see border post list below); and/or tourists and their personal effects from points within Namibia to points within Botswana through the Namibia/Botswana border at (see border post list below): . Botswana/Namibia: Ngoma Bridge/Ngoma Shakawe/Muhembo Buitepos/Mamuno **NAMIBIA-ZAMBIA** Tourists and their personal effects from points within Namibia to points within Zambia through Namibia/Zambia border at (see border post list below); and/or tourists and their personal effects from points within Zambia to points within Namibia through the Zambia/Namibia border at (see border post list below): Namibia/Zambia: Katima Mulilo/Sesheke SOUTH AFRICA-NAMIBIA Tourists and their personal effects from points within South Africa to points within Namibia through the RSA/Namibia border at (see border post list below); and/or tourists and their personal effects from points within Namibia to points within South Africa through the Namibia/RSA border at (see border post list below): South Africa/Namibia Klein Menasse/Rietfontein Nakop/Ariamsvlei Onseepkans/Velloorsdrift Vioolsdrift/Noordoewer (Tourist Noenieput Mata-Mata only) Welverdiend Sendelingsdrif (Tourist use only)/Sendelingsdrif SOUTH AFRICA-LESOTHO Tourists and their personal effects from points within South Africa to points within Lesotho through the RSA/Lesotho border at (see border post list below); and/or tourists and their personal effects from points within Lesotho to points within South Africa through the Lesotho/RSA border at (see border post list below): South Africa/Lesotho: Caledonspoort/Caledonspoort Ficksburg Bridge/Maputsoe Makhaleen Bridge/Makhaleen Bridge Maseru Bridge/Maseru Bridge Monantsa's Pass/Monantsa's Pass Ongeluksnek/Ongeluksnek Peka Bridge/Peka Bridge Qacha's Nek/Qacha's Nek Ramatseliso's Gate/Ramatseliso's Gate Sani Pass Sepapu's Gate/Sepapu's Gate Bushman's Nek/Nkonkoana Tele Bridge/Tele Bridge Van Rooyen's Gate /Mafeteng General Conditions: Any tour conducted in terms of this permit and route description must start and/or end within the Republic of South Africa.

O.P. 756475(2) MAPHOSA NT I.N. 7705235794085(3) Regions: Republic of South Africa/Zimbabwe (4) C/O VAAL MAPUTO TAXI ASSOCIATION P O BOX 357 ZONE 11 SEBOKENG 1982 (5) New Permit (6) 1 x 16 passenger Micro bus (7) Taxi Passengers and their personal effects from Sebokeng Taxi Rank into Moshoeshoe Road, onto Potchefstroom road, onto the golden highway, onto the N12 pass Johannesburg, Midrand, Centurion and Pretoria, onto the N1 North pass Zambezi Toll Plaza, onto the N1 North, pass Bela-Bela, Mokopane, Polokwane, Makhado and Musina to the RSA/Zimbabwe border at Beit Bridge border post, onto the A4 pass Bubi Village, Lundi and Masvingo, onto the A9 pass Zvishavane, Mashava to Gweru and set down at Gweru Bus Taxi Rank in Zimbabwe. Return via same route in reverse. Subject to the condition that on the forward journey passengers may be picked up only from Sebokeng Taxi Rank and set down at Gweru Bus Taxi Rank in Zimbabwe and that on the return journey passengers may be picked up only from Gweru Bus Taxi Rank in Zimbabwe and set down at Sebokeng Taxi Rank. No intermediate passengers may be conveyed on the route.

- O.P. 756543(2) KHUMALO V I.N. 8108125826084(3) Regions: Republic of South Africa/Zimbabwe (4) C/O MOGALE CITY CROSS BORDER TRANSPORT P O BOX 9481 TOEKOMRUS 1739(5) New Permit (6) 1 x 16 passenger Micro bus (7) Route 1: Taxi Passengers and their personal effects from Mogale City Krugersdorp Station Taxi Rank into Market Street, into Luipaard Street, onto the R28, onto the N14, pass Muldersdrift, onto the N1, pass Pretoria, Naboomspruit, Potgietersrus, Pietersburg, Louis Trichardt and Musina to the RSA/ZIMBABWE Border at Beitbridge border post, onto the A4 pass Bubi, Rutenga, Ngundu and Masvingo, onto the A9 pass Nyika, Birchenough Bridge to Mutare at Muzviti Taxi Rank. Return via the same route in reverse. Subject to the condition that on the forward journey passengers may be picked up from Mogale City Krugersdorp Station Taxi Rank and set down at Muzviti Taxi Rank, Mutare in Zimbabwe and that on the return journey passengers may be picked up from Muzviti Taxi Rank, Mutare in Zimbabwe and set down at Mogale City Krugersdorp Station Taxi Rank into Market Street, into Luipaard Street, onto the R28, onto the N14, pass Muldersdrift, onto the N1, pass Pretoria, Naboomspruit, Potgietersrus, Pietersburg, Louis Trichardt and Musina to the RSA/ZIMBABWE Border at Beit Bridge border post, onto the A4 pass Bubi, Rutenga, Ngundu, Masvingo, Mvuma, Chivhu and Beatrice to Harare Taxi Rank. Return via the same route in reverse. Subject to the condition that on the forward journey passengers may be picked up from Mogale City Krugersdorp Station Taxi Rank and set down at Harare Taxi Rank, in Zimbabwe and that on the return journey passengers may be picked up from Mogale City Krugersdorp Station Taxi Rank Rank. No intermediate passengers may be conveyed on the route.
- O.P. 756631(2) PHIRI AA I.N. 6212035563084(3) Regions: Republic of South Africa/Zimbabwe (4) C/O NANCEFIELD TAXI ASSOCIATION BOX 499 MUSINA 0900 (5) New Permit (6) 1 x 16 passenger Micro bus(7) Taxi passengers and their personal effects from Musina Taxi Rank onto the N1, onto the R10, into Ralph Small Street, Elias Ramuthivheli Street, onto Pontdrift Road, onto the R572 to the ENSA/Zimbabwe border at Beit Bridge border post pass Makhado, West Nicholson and Gwanda to the Entumbane District Commercial Centre Bus Terminus in Bulawayo, Zimbabwe. Return via the same route in reverse. Subject to the condition that on the forward journey passengers may only be picked up from Musina Taxi Rank and set down at Entumbane District Commercial Centre Bus Terminus in Bulawayo, Zimbabwe and that on the return journey passengers may only be picked up from Entumbane District Commercial Centre Bus Terminus in Bulawayo, Zimbabwe and set down at the Musina Taxi Rank. No intermediate passengers may be conveyed on the route.
- O.P. 756772(2) NKOMO AM I.N. 6208165844088(3) Regions: Republic of South Africa/Mozambique (4) C/O BOKSBURG CROSS BORDER TAXI ASSOCIATION KIMAX BUILDING 69 MARKET STREET 1ST FLOOR 2 BOKSBURG 1460(5) New Permit (6) 1 x 14 passenger Micro bus (7) Taxi Passengers and their personal effects from the Market Street Taxi Rank in Boksburg onto the R21 pass Benoni, Springs, Delmas, Ogies, onto the N4 pass Witbank, Middelburg, Hectorspruit and Komatipoort to the RSA/Mozambique border at Lebombo/Ressano Garcia border post onto the EN4 pass Ressano Garcia, Matola, onto the Brigada Montada, onto the EN1 pass Macia and Xai-Xai to Massinga Taxi Rank. Return via the same route in reverse. Subject to the condition that on the forward journey passengers will be picked up from Market Street Taxi Rank and set down at Massinga Taxi Rank and that on the return journey passengers will be picked up from Massinga Taxi Rank and set down at Market Street. No intermediate passengers may be conveyed on the route.
- O.P. 756819(2) LIBISS A I.N. 7404176097183(3) Regions: Republic of South Africa/Mozambique (4) C/O GREATER KRUGERSDORP TAXI ASSOCIATION P O BOX 157 KAGISO 2 1754 (5) New Permit (6) 1 x 16 passenger Micro bus (7) Taxi Passengers and their personal effects from Mogale City Leratong Taxi Rank in Adcock Street, onto the R41, onto the M2, onto the N12 pass Benoni and Boksburg, onto the N4 pass Middelburg, Machadodorp, into Louis Trichardt Street, onto the N4 pass Kaapmuiden, Malelane, Hectorspruit, Komatipoort to the RSA/Mozambique Border at Lebombo Border Post, onto the EN4 pass Maputo, onto the EN1 pass Macia, Chokwe, Chibuto, Xai-Xai, Chissano to Massinga Taxi Rank. Return via the same route in reverse. Subject to the condition that on the forward journey passengers will only be picked up at Leratong Taxi Rank in Mogale City and set down at Massinga Taxi Rank and that on the return journey passengers will be picked up from Massinga Taxi Rank and set down at Leratong Taxi Rank in Mogale City. No intermediate passengers may be picked up on the route

JOHANNESBURG

Address to which representations must be submitted: The Secretary, Local Road Transportation Board, Private Bag X12, Johannesburg, 2000, and the respective applicant.

Adres waarheen vertoë gerig moet word: Die Sekretaris, Plaaslike Padvervoerraad, Privaat Sak X12, Johannesburg, 2000, en die betrokke applikant.

Full particulars in respect of each application are open to inspection at the Local Road Transportation Board's office.

Volle besonderhede ten opsigte van elke aansoek lê ter insae by die Plaaslike Padvervoerraad se kantoor.

GPGTSHW687

- 1) AOGPGP0116924 2) Zwelithini Daniel Buthelezi 7408205665084
- 4) LNWN/A23412 Amendment of Route

- 3) p.o.box89956, Heuweloord, CENTURION, 0173 Mabopane Winterveldt Klipgat Taxi Association
- 5) 1 x 14 (Seating)

Gazette Number: GPGTSHW 687 (07 Jul 2015)

- 7.1.) Proposed List of Routes
- 7.1.1.) Minibus taxi-type service
- 7.1.1.1. Mabopane railway Station Taxi Rank(Brits) (Origin), Mafikeng (Destination) BRCNWMAWIKTA07(6000ZC6100OI10054639)FROM MABOPANE RAILWAY STATION THROUGH M17, TURN LEFT INTO ROSSLYN ROAD AT GA RANKUWA T JÚNCTION, TURN RIGHT INTO BRITS ROAD, TURN LEFT INTO

HAARTEBEES ROAD TURN RIGHT INTO BAKWENA PLATINUM MINE HIGHWAY THROUGH RUSTERNBURG, SWARTRUGGENS, ZEERUST TO MAFIKENG TAXI RANK AND BACK.

ALTERNATIVE ROUTE

FROM MABOPANE RAILWAY STATION TRHOUGH M17 TURN LEFT INTO ROSSLYN ROAD AT GA-RANKUWA T JUNCTION,TURN RIGHT INTO BRITS ROAD,HARTEBEES ROAD,BAKWENA PLATINUM HIGHWAY,TURN LEFT INTO OLD RUSTERNBURG ROAD, REX ROADD, TURN LEFT INTO DERBY ROAD, RIGHT INTO KOSTER ROAD THROUGH LICHTERNBURG, ROOIGROND TO MAFIKENG TAXI RANK AND BACK.

7.1.1.2. Mabopane railway Station Taxi Rank(Brits) (Origin), Brits Taxi Rank (Destination) -

BRCNWMAWIKTA06(6000ZC6000Z800047428)From Mabopane Railway Station taxi rank through M17 Turn left into Rosslyn road turn right into Brits road to Brits taxi Rank.

ALTERNATIVE ROUTE

From Mabopane Railway station through Morula Sun, Hebron, Ga Rankuwa, through Zone 16, Ramogodi turn right into Brits road to Brits Taxi rank and back.

- 7.1.1.3. Mabopane railway Station Taxi Rank(Brits) (Origin), Rosslyn(Main Rank) (Piet Pretorius) (Destination) BRCNWMAWIKTA05(6000ZC1000MV10047306)From Mabopane Railway Station taxi rank through M17,turn left into Rosslyn road, to Rosslyn taxi rank and back.
- Mabopane railway Station Taxi Rank(Brits) (Origin), Klipgat (Brits Rural) (Destination) -

BRCNWMAWIKTA03(6000ZC62062N00047261)From Mabopane railway station taxi rank through Odi prison to Klipgat and back

ALTERNATIVE

From Mabopane railway station taxi rank through Ipeleng Multipurpose Centre, Morula Sun turn right to Odi hospital to Klipgat and back.

7.1.1.5. Mabopane railway Station Taxi Rank(Brits) (Origin), Winterveld (Destination) - BRCNEMAWIKTA02(6000ZC1100MW10047258)From Mabopane Railway Station Taxi Rank through Makgatho, Flats, Nkuna, Checkers to Makaunyane and back.

ALTERNATIVE 1

From Mabopane railway taxi rank through Manamelong School, Pinkies, Seloane, Mabitsela, Phalama, slovo and back.

ALTERNATIVE 2

From Mabopane ailway station taxi rank through Jakalas, Maloka, Nonyane and back

From Mabopane railway taxi rank through Cosmos, Boekenhout office, turn right at Anglican church straight toWinterveldt,Beirut,Slovo,Lebanon,Block U through Malatlheng to Terminus and back.

Mabopane railway Station Taxi Rank(Brits) (Origin), Ga-Rankuwa NU (Brits Rural) (Destination) -BRCNWMAWIKTA01(6000ZC6201FP00047255)

From Mabopane railway station taxi rank through Winterveld at Ipeleng,turn left into Mangope highway to Zone Morula Sun, Hebron, Zone 16, Ramogodi, Zone 1 to George Mokhari hospital and back.

ALTERNATIVE 1

From Mabopane railway station taxi rank through Odi prison, Extention U, oDI hospital turn right into Hebron road, Zone 15, Garankuwa shopping complex, Sakkies road, Zone 2 to George Mokhari hospital and back.

ALTERNATIVE 2

From Mabopane railway station taxi rank through Soshanguve, M17 at George Mokhari hospital and back.

7.1.1.7. Mabopane railway Station Taxi Rank(Brits) (Origin), Bloed Street Taxi Rank(Pretoria) (Destination) - BRCNWMAWIKTA08(6000ZC10010O10047802)From various parts of Winterveldt and Mabopane through Sun Valley,M17 into Ruth First into R80 Mabopane Highway, join Wellem street ,Claremont street to Moot street, DF Malan street, Schubart street, Vermeulen street, DU Toit street, Beatrix street, Bloed street to Bloed street taxi rank and back. ALTENATIVE 1

From Mabopane to Pretoria through Sun valley,M17 into Ruth First join Bremmer street into Wellem street connecting

Claremont street to Moot street,DF Malan street into Bloed street to Bloed street taxi rank and back.

ALTERNATIVE 2

From Mabopane through Onderstepoort, Pretoria North into DF Malan, Boom street, Andries street, Du Toit street into Bloed street to Bloed street taxi rank.

ALTERNATIVE 3

From Mabopane through Onderstepoort into DF Malan,Boom street,PAUL kruger street,Andries street,Du Toit street into Bloed street to Bloed street taxi rank and back.

ALTERNATIVE 4

Mabopane railway station taxi rank through M17, Ruth First turn right into Mabopane highway,turn left into N4 through N1 turn left into Atterbury turn left Menlyn Shopping Centre.

From Mabopane railway station rank through Sun Valley,M17,Ruth First turn right to Mabopane Highway, turn left into Witbank highway N4,N1,turn into Lyn East turn off into Stormvoel street,Denneboon railway station to Mamelodi and back

7.2.) Current List of Routes

7.2.1.) Minibus taxi-type service

7.2.1.1. Mabopane railway Station Taxi Rank(Brits) (Origin), Bloed Street Taxi Rank(Pretoria) (Destination) -BRCNWMAWIKTA08(6000ZC10010O10047802)From various parts of Winterveldt and Mabopane through Sun Valley,M17 into Ruth First into R80 Mabopane Highway, join Wellem street, Claremont street to Moot street, DF Malan street, Schubart street,Vermeulen street,DU Toit street,Beatrix street,Bloed street to Bloed street taxi rank and back. ALTENATIVE 1

From Mabopane to Pretoria through Sun valley,M17 into Ruth First join Bremmer street into Wellem street connecting Claremont street to Moot street,DF Malan street into Bloed street to Bloed street taxi rank and back.

ALTERNATIVE 2

From Mabopane through Onderstepoort, Pretoria North into DF Malan, Boom street, Andries street, Du Toit street into Bloed street to Bloed street taxi rank.

ALTERNATIVE 3

From Mabopane through Onderstepoort into DF Malan,Boom street,PAUL kruger street,Andries street,Du Toit street into Bloed street to Bloed street taxi rank and back.

ALTERNATIVE 4

Mabopane railway station taxi rank through M17, Ruth First turn right into Mabopane highway,turn left into N4 through N1 turn left into Atterbury turn left Menlyn Shopping Centre.

From Mabopane railway station rank through Sun Valley,M17,Ruth First turn right to Mabopane Highway, turn left into Witbank highway N4,N1,turn into Lyn East turn off into Stormvoel street,Denneboon railway station to Mamelodi and back.

1) AOGPGP0116995 2) B MAKWELA 6401085285082

3) 79 BLOCK K., SOSHANGUVE, TSHWANE, 0152 Soshanguve Taxi Owners Association

4) LGPGP0113153 Amendment of Route

of 19199 Amendment of Route

5) 1 x 13 (Seating)

Gazette Number: GPGTSHW 687 (07 Jul 2015)

7.1.) Proposed List of Routes

7.1.1.) Minibus taxi-type service

7.1.1.1. SOSHANGUVE RIETGAT MAIN TAXI RANK (Origin), WONDERPARK SHOPPING COMPLEX TAXI RANK (Destination) - GPTSH(SOTOA)3607.A1(10010K1001UM00055570)FROM SOSHANGUVE RIETGAT MAIN TAXI RANK, LOAD, TURN RIGHT INTO BUITEKANT STREET, PROCEED AND PASS COMMISSIONER STREET, PROCEED ALONG SIDE BLOCK M, OFFLOAD AND LOAD, PROCEED STAIGHT BETWENN BLOCK UU AND WW, OFFLOAD AND LOAD. TURN LEFT INTO M20, TURN RIGHT INTO BLOCK XX, PROCEED INTO BLOCK XX INFORMAL TAXI RANK, LOAD AND OFFLOAD, PROCEED AND TURN LEFT INTO M20, TURN LEFT INTO M20 BETWEEN EXT.4,5, AND 9, PROCEED STRAIGHT INTO TURN RIGHT INTO PIET PRETORIUS STREET, TURN RIGHT INTO ROSSLYN TAXI RANK, LOAD AND OFFLOAD, PROCEED AND TURN RIGHT INTO PIET PRETORIUS STREET, TURN LEFT INTO R566, TURN RIGHT INTO DOREEN STREET, OFFLOAD AND LOAD, TURN LEFT INTO FIRST ROAD, TURN RIGHT INTO HENDRICH STREET, PROCEED AND ENTER WONERPARK SHOPPING COMPLEX INFORMAL TAXI RANK. OFFLOAD AND LOAD.

RETURN USING SAME ROUTE

- 7.1.1.2. SOSHANGUVE RIETGAT MAIN TAXI RANK (Origin), ALL LOCAL OPERATIONS (Destination) -GPTSH(SOTOA)3608(1001OK1001UN00055571)FROM ALL SECTIONS OF SOSHNGUVE i.e. BLOCKS AA, BB, CC, DD, FF, GG, HH, JJ, KK, MM, NN, SS, TT, XX, UU, YY, WW, F, G, L, M, N, P, R, S, T, U, V, W, X, Y AND EXTENSIONS 1 – 13 AND ALL FUTURE EXTENSIONS AND RETURN.
- 7.1.1.3. SOSHANGUVE RIETGAT MAIN TAXI RANK (Origin), PRETORIA BLOED STREET MAIN TAXI RANK (Destination) -

GPTSHSOTOA3601A2(1000MW1001MX00051948)ALTERNATIVE ROUTE A2: FROM SOSHANGUVE RIETGAT MAIN TAXI RANK, LOAD, TURN RIGHT INTO BUITEKANT STREET, PROCEED AND PASS COMMISSIONER STREET, PROCEED ALONG SIDE BLOCK M, OFFLOAD AND LOAD, TURN RIGHT INTO RUTH FIRST, OFFLOAD AND LOAD, TURN LEFT INTO M17 CENTRAL HOUSE ROAD, OFF LOAD AND LOAD, PROCEEDAND TURN LEFT INTO M20 BETWEEN EXT.8 AND 3, PROCEED AND TURN RIGHT INTO M20, BETWEEN EXT.4,5, AND 9, PROCEED STRAIGHT INTO ROSSLYN, PASS R566 INTO DOREEN STREET, OFFLOAD AND LOAD, TURN LEFT INTO FIRST ROAD, TURN RIGHT INTO HENDRICH STREET, PROCEED AND ENTER WONERPARK SHOPPING COMPLEX, OFFLOAD AND LOAD, TURN LEFT INTO HENDRICH STREET, PROCEED AND TURN LEFT INTO R513, PROCEED STRAIGHT INTO PRETORIA NORTH, OFFLOAD AND LOAD, TURN LEF DAN DE WIT NEL, OFFLOAD AND LOAD, TURN RIGHT INTO GERT MARITZ STREET, LOAD AND OFFLOAD, TURN LEFT INTO EMILY HOPHOUSE STREET, TURN RIGHT PRETORIA NORTH SHOPRITE CHECKERS TEMPORARY ALLOCATED TAXI RANK, OFFLOAD AND LOAD, TURN LEFT INTO FERT MARITZ STREET, TURN RIGHT INTO KOOS DE LA REY STREET, OFFLOAD AND LOAD, TURN LEFT INTO RACHEL DE BEER, PROCEED STRAIGHT INTO WONDERBOOM INFORMAL TAXI RANK, DROP OFF AND LOAD, PROCEED INTO PAUL KRUGER STREET TURN LEFT INTO BOOM STREET, OFFLOAD ONLY, TURN RIGHT INTO ADRIES STREET, OFFLOAD ONLY, LEFT INTO VERMUELEN, OFFFLOAD ONLY, TURN LEFT INTO VAN DER WALT STREET, OFFLOAD ONLY, TURN RIGHT INTO BOOM STREET, OFFLOAD ONLY, TURN RIGHT INTO BLOED STREET, PROCEED AND TURN RIGHT INTO BLOED STREET TAXI RANK, OFFLOAD AND LOAD,

RETURN ROUTE

FROM BLOED STREET MAIN TAXI RANK, LOAD, TURN RIGHT INTO BLOED STREET, TURN RIGHT INTO PAUL KRUGER STREET, PROCEED ON SAME ROUTE AS TAKEN WHEN COMING, UP UNTIL SOSHANGUVE REITGAT MAIN TAXI RANK.

7.1.1.4. SOSHANGUVE RIETGAT MAIN TAXI RANK (Origin), PRETORIA BLOED STREET MAIN TAXI RANK (Destination) - GPTSHSOTOA3601A3(1000MW1001MX00051947)ALTERNATIVE ROUTE: A3
FROM SOSHANGUVE RIETGAT MAIN TAXI RANK, LOAD, TURN RIGHT INTO BUITEKANT STREET, PROCEED AND PASS COMMISSIONER STREET, TURN RIGHT INTO RUTH FIRST STREET, OFFLOAD AND LOAD, TURN LEFT INTO M17, OFFLOAD AND LOAD, PROCEED AND TURN LEFT INTO M20, PROCEED TO BLOCK XX, LOAD AND OFFLOAD, AND TURN LEFT INTO R80, PROCEED AND TURN LEFT INTO BREMMER STREET, OFFLOAD ONLY, TURN LEFT INTO WILHELEM STREET, OFFLOAD ONLY, TURN RIGHT INTO WILHELEM STREET, OFFLOAD, TURN RIGHT INTO D. TURN STREET, OFFLOAD, TURN RIGHT INTO BOOM STREET, OFFLOAD, TURN RIGHT INTO BOOM STREET, OFFLOAD AND LOAD, PROCEED AND TURN RIGHT INTO BLOE STREET, PROCEED AND TURN RIGHT INTO BLOE

RETURN ROUTE:

FORM PRETORIA BLOED STREET MAIN TAXI RANK, LOAD, TURN RIGHT INTO BLOED STREET, TURN RIGHT INTO D.F MALAN STREET,.....PROCEED ON THE SOME ROUTE AS TAKEN WHEN COMING, UP UNTIL SOSHANGUVE REITGAT MAIN TAXI RANK,

7.1.1.5. SOSHANGUVE RIETGAT MAIN TAXI RANK (Origin), PRETORIA BLOED STREET MAIN TAXI RANK (Destination) GPTSHSOTOA3601A4(1000MW1001MX00051945)FROM SOSHANGUVE REIGART MAIN TAXI RANK, LOAD, TÜRN LEFT INTO BUITEKANT STREET, PROCEED TO BLOCK BB, OFF LOAD AND LOAD, PROCEED TO BLOCK FF, LOAD AND OFF LOAD, PROCEED TO BLOCK NN, OFFLOAD AND LOAD, PROCEED TO BLOCK GG AND LL, OFFLOAD AND LOAD, PROCEED AND PASS MANGOPE HIGHWAY, PROCEED TO BLOCK JJ AND HH, LOAD AND OFFLOAD PROCEED STRAIGHT BETWEEN APLA AND BLOCK HH, OFFLOAD AND LOAD, PROCEED STRAIGHT ALONGSIDE BLOCK HH AND ACA JOE, OFFLOAD AND LOAD, PROCEED TO KOPANONG POLICE STATION, OFFLOAD AND LOAD, PROCEED STRAIGHT ALONG BLOCK GG, OFFLOAD AND LOAD, PROCEED ALONG BLOCK FF, OFFLOAD AND LOAD, PROCEED ALONG BLOCK BB AND BLOCK DD, OFFLOAD AND LOAD, PROCEED STRAIGHT BETWEEN BLOCK AA AND CC, OFFLOAD AND LOAD, PROCEED TO BLOCK G AND F, OFFLOAD AND LOAD, PROCEED BETWEEN BLOCK F ND H, OFFLOAD AND LOAD, TURN LEFT INTO TOTAL GARAGE, OFF LOAD AND LOAD, TURN LEFT INTO COMMISSIONER STREET, OFFLOAD AND LOAD, PROCEED TO TRANSFER TAXI RANK , OFFLOAD AND LOAD, TURN RIGHT INTO R80, PROCEED AND PASS WONDERPARK SHOPPING COMPLEX, PROCEED AND TURN RIGHT INTO D.F MALAN ROAD, LOAD AND OFFLOD, TURN LEFT INTO BOOM STREET LOAD AND OFFLOAD, PROCEED AND TURN RIGHT INTO SCHUBBART STREET, LOAD AND OFFLOAD, TURN LEFT INTO VERMUELEN STREET, OFFLOAD AND LOAD, PROCEED STRAIGHT AND TURN LEFT INTO BEATRICE STREET, OFFLOAD AND LOAD, TURN LEFT INTO SOUTSPANBERG ROAD, OFFLOAD AND LOAD, PROCEED INTO DR SALVAGE ROAD, TURN RIGHT INTO BLOED STREET, PROCEED AND TURN RIGHT INTO PRETORIA BLOED STREET MAIN TAXI RANK OFF LOAD AND LOAD.

RETURN ROUTE

FROM PRETORIA BLOED STREETMAIN TAXI RANK, LOAD, TURN RIGHT INTO BLOED STREET, PROCEED AND TURN RIGHT INTO DF MALAN DRIVE, PROCEED ON SAME ROUTE AS TAKEN WHEN COMING, UP TO RIETGAT TAXI RANK.

7.1.1.6. SOSHANGUVE RIETGAT MAIN TAXI RANK (Origin), PRETORIA BLOED STREET MAIN TAXI RANK (Destination) - GPTSHSOTOA3601(1000MW1001FJ00051943)FROM SOSHANGUVE RIETGART MAIN TAXI RANK, LOAD, TURN

RIGHT INTO BUITEKANT STREET, PROCEED AND TURN LEFT INTO COMMISSIONER STREET, LOAD, PROCEED INTO R80, PROCEED AND WONDERPARK SHOPPING COMPLEX, PROCEED AND TURN RIGHT INTO D.F MALAN ROAD, LOAD AND OFFLOD, TURN LEFT INTO BOOM STREET, LOAD AND OFFLOAD, PROCEED AND TURN RIGHT INTO SCHUBBART STREET, LOAD AND OFFLOAD, TURN LEFT INTO VERMUELEN STREET, OFFLOAD AND LOAD, TURN LEFT INTO DU TOIT STREET, OFFLOAD AND LOAD, TURN RIGHT INTO BLOED STREET MAIN TAXI RANK, DROP OFF AND LOAD.

RETURN ROUTE

FROM PRETORIA BLOED STREET MAIN TAXI RANK, LOAD, TURN RIGHT INTO BLOED STREET, RIGHT INTO D.F MALAN, PROCEED ON THE SAME ROUTE AS TAKEN ON FORWARD JOURNEY.

7.1.1.7. SOSHANGUVE RIETGAT MAIN TAXI RANK (Origin), GA-RANKUWA GEORGE MUKHARI HOSPITAL TAXI RANK (Destination) - GPTSHSOTOA3604(1000MW1000MP00051942)FROM SOSHANGUVE TRANSFER TAXI RANK, LOAD, TURN RIGHT INTO BUITEKANT STREET, TURN RIGHT INTO RUTH FIRST STREET, LEFT INTO M17, PROCEED STRAIGHT BETWEEN BLOCK TT AND EXT 1, PASS M20, PROCEED STRAIGHT BETWEEN EXT 8 AND 11, AND FUTURE EXT 15, OFFLOAD AND LOAD ALL THE WAY, TURN RIGHT INTO GA-RANKUWA/ GEORGE MUKHARI HOSPITAL TAXI RANK, OFFLOAD AND LOAD.

RETURN BACK THE SAME ROUTE... UP UNTIL SOSHANGUVE RIETGAT MAIN TAXI RANK.

7.1.1.8. SOSHANGUVE RIETGAT MAIN TAXI RANK (Origin), GA-RANKUWA GEORGE MUKHARI HOSPITAL TAXI RANK (Destination) - GPTSHSOTOA3603(1000MW1000MP00051941)FROM SOSHANGUVE TRANSFER TAXI RANK, LOAD, PROCEED INTO COMMISSIONER STREET, PASS BUITEKANT STREET, PROCEED AND TURN LEFT AT WALTER'S GARAGE, LOAD AND OFFLOAD ALL THE WAY, TURN LEFT INTO LOVEDAY STREET, TURN RIGHT IN BETWEEN BLOCK C AND UX, PROCEED AND TURN LEFT INTO LUCAS MANGOPE HIGHWAY, PROCEED STRAIGHT INTO ZONE 16, PROCEED AND TURN LEFT INTO ZONE 1, TURN LEFT INTO GA-RANKUWA GEORGE MUKHARI HOSPITAL TAXI RANK, OFFLOAD AND LOAD.

RETURN BACK USING THE SAME ROUTE......UP UNTIL SOSHANGUVE TRANSFER TEMPORARY TAXI RANK.

7.1.1.9. SOSHANGUVE TRANSFER TEMPORARY TAXI RANK (Origin), WINTERVELD CHECKERS SHOPPING CENTRE (Destination) - GPTSHSOTOA3602(10010M12056F00052053)FROM SOSHANGUVE TRANSFER TEMPORARY TAXI RANK, LOAD, PROCEED STRAIGHT INTO COMMISSIONER STREET, OFFLOAD AND LOAD, PROCEED TO WALTER, OFFLOAD AND LOAD, PROCEED ALONG BLOCK E AND LEWATE POLICE STATION, OFFLOAD AND LOAD, PROCEED TO MAGATOE, OFFLOAD AND LOAD, PROCEED INTO CHECKERS SHOPPING CENTRE, OFFLOAD AND LOAD.

RETURN BACK USING THE SAME ROUTE.

- 7.2.) Current List of Routes
- 7.2.1.) Minibus taxi-type service
- 7.2.1.1. SOSHANGUVE TRANSFER TEMPORARY TAXI RANK (Origin), WINTERVELD CHECKERS SHOPPING CENTRE (Destination) GPTSHSOTOA3602(10010M12056F00052053)FROM SOSHANGUVE TRANSFER TEMPORARY TAXI RANK, LOAD, PROCEED STRAIGHT INTO COMMISSIONER STREET, OFFLOAD AND LOAD, PROCEED TO WALTER, OFFLOAD AND LOAD, PROCEED ALONG BLOCK E AND LEWATE POLICE STATION, OFFLOAD AND LOAD, PROCEED TO MAGATOE, OFFLOAD AND LOAD, PROCEED INTO CHECKERS SHOPPING CENTRE, OFFLOAD AND LOAD.

RETURN BACK USING THE SAME ROUTE.

7.2.1.2. SOSHANGUVE RIETGAT MAIN TAXI RANK (Origin), GA-RANKUWA GEORGE MUKHARI HOSPITAL TAXI RANK (Destination) - GPTSHSOTOA3604(1000MW1000MP00051942)FROM SOSHANGUVE TRANSFER TAXI RANK, LOAD, TURN RIGHT INTO BUITEKANT STREET, TURN RIGHT INTO RUTH FIRST STREET, LEFT INTO M17, PROCEED STRAIGHT BETWEEN BLOCK TT AND EXT 1, PASS M20, PROCEED STRAIGHT BETWEEN EXT 8 AND 11, AND FUTURE EXT 15, OFFLOAD AND LOAD ALL THE WAY, TURN RIGHT INTO GA-RANKUWA/ GEORGE MUKHARI HOSPITAL TAXI RANK, OFFLOAD AND LOAD.

RETURN BACK THE SAME ROUTE... UP UNTIL SOSHANGUVE RIETGAT MAIN TAXI RANK.

7.2.1.3. SOSHANGUVE RIETGAT MAIN TAXI RANK (Origin), GA-RANKUWA GEORGE MUKHARI HOSPITAL TAXI RANK (Destination) - GPTSHSOTOA3603(1000MW1000MP00051941)FROM SOSHANGUVE TRANSFER TAXI RANK, LOAD, PROCEED INTO COMMISSIONER STREET, PASS BUITEKANT STREET, PROCEED AND TURN LEFT AT WALTER'S GARAGE, LOAD AND OFFLOAD ALL THE WAY, TURN LEFT INTO LOVEDAY STREET, TURN RIGHT IN BETWEEN BLOCK C AND UX, PROCEED AND TURN LEFT INTO LUCAS MANGOPE HIGHWAY, PROCEED STRAIGHT INTO ZONE 16, PROCEED AND TURN LEFT INTO ZONE 1, TURN LEFT INTO GA-RANKUWA GEORGE

MUKHARI HOSPITAL TAXI RANK, OFFLOAD AND LOAD.

RETURN BACK USING THE SAME ROUTE......UP UNTIL SOSHANGUVE TRANSFER TEMPORARY TAXI RANK.

- 1) AOGPGP0117067 2) GFM MAHLARE 6003230701086
- 3) 14453 MAMELODI EAST, MAMELODI, TSHWANE, 0122 MAMELODI AMALGAMATED TAXI ASSOCIATION
- 4) LGPGP0123678 Amendment of Route
- 5) 1 x 13 (Seating)

()

Gazette Number: GPGTSHW 687 (07 Jul 2015)

- 7.1.) Proposed List of Routes
- 7.1.1.) Minibus taxi-type service
- 7.1.1.1. DENNEBOOM/MAMELODI EAST TAXI RANK (Origin), MARABASTAD VIA GEZINA/SOUTPAN/CHAMBELIN (Destination) GPTSHMATA1903A2(1001MY1001IF00052045)FROM DENNEBOOM TAXI RANK, TURN RIGHT INTO TSAMAYA ROAD, PROCEED TO STORMVOEL ROAD, PROCEED TO MICHAEL BRINK, TURN LEFT INTO CHAMBERLIAN ROAD, PROCEED TURN RIGHT INTO SOUTPAN ROAD, PROCEED TO BLOED STREET, OFFLOAD ONLY, TURN RIGHT INTO JERUSALEM STREET, PROCEED AND ENTER JERUSALEM TAXI RANK, OFFLOAD AND LOAD ALL THE WAY.

RETURN ROUTE:

FROM JERUSALEM TAXI RANK, LOAD, TURN RIGHT INTO BOOM STREET, PROCEED TO DR SALVAGE, PROCEED TO SOUTPAN ROAD, PROCEED AND TURN LEFT INTO SOUTPAN, PROCEED TO STORMVOEL, PROCEED TO MASAKHANE ROAD, PROCEED AND TURN RIGHT INTO ZASM STREET, TURN RIGHT INTO MASAKHANE STREET, PROCEED AND ENTER DENNEBOOM TAXI RANK, OFFLOAD AND LOAD ALL THE WAY

7.1.1.2. DENNEBOOM/MAMELODI EAST TAXI RANK (Origin), MARABASTAD VIA GEZINA/SOUTPAN/CHAMBELIN (Destination) - GPTSHMATA1903A1(1001MY1001IF00052044)FROM DENNEBOOM TAXI RANK, LOAD, TURN LEFT INTO TSAMAYA ROAD, PROCEED TO STORMVOEL, PROCEED AND TURN LEFT INTO SOUTPAN ROAD, PROCEED TO BLOED STREET, OFFLOAD ONLY, TURN RIGHT INTO JERUSALEM STREET, PROCEED AND ENTER JERUSALEM TAXI RANK, OFFLOAD AND LOAD ALL THE WAY.

RETURN ROUTE:

FROM JERUSALEM TAXI RANK, LOAD, TURN RIGHT INTO BOOM STREET, PROCEED TO DR SALVAGE, PROCEED TO SOUTPAN ROAD, PROCEED AND TURN LEFT INTO SOUTPAN, PROCEED INTO MICHAEL BRINK, PROCEED TO STORMVOEL, PROCEED TO MASAKHANE ROAD, PROCEED AND TURN RIGHT INTO ZASM STREET, TURN RIGHT INTO MASAKHANE STREET, PROCEED AND ENTER DENNEBOOM TAXI RANK, OFFLOAD AND LOAD ALL THE WAY.

7.1.1.3. DENNEBOOM/MAMELODI EAST TAXI RANK (Origin), MARABASTAD VIA GEZINA/SOUTPAN/CHAMBELIN (Destination) - GPTSHMATA1903(1001MY1001IF00052042)(A)
FROM DENNEBOOM TAXI RANK, LOAD, TURN LEFT INTO TSAMAYA ROAD, PROCEED TO STORMVEOL ROAD, PROCEED TO MICHAEL BRINK STREET, TURN LEFT INTO D.F. MALAN, TURN RIGHT INTO H.F VERWOED DRIVE, PROCEED AND TURN RIGHT INTO DR SALVAGE ROAD, PROCEED TURN LEFT INTO BLOED STREET, PROCEED TURN RIGHT INTO JERUSALEM STREET, PROCEED AND ENTER JERUSALEM TAXI RANK, OFFLOAD AND LOAD ALL THE WAY.

RETURN ROUTE:

FROM JERUSALEM TAXI RANK, LOAD, PROCEED TO BOOM STREET, PROCEED AND TURN LEFT INTO DR SALVAGE STREET, PROCEED AND TURN LEFT INTO VOORTREKKER ROAD, PROCEED TURN RIGHT INTO FREDERIKA STREET, PROCEED AND STURN RIGHT INTO FRATES STREET, PROCED AND TURN LEFT INTO MICHAEL BRIK, PROCEED TO STORMVOEL ROAD, PROCEED AND TURN RIGHT INTO MASAKHANE ROAD, PROCEED AND TURN RIGHT INTO ZASM STREET, TURN RIGHT INTO MASAKHANE STREET, PROCEED AND ENTER DENNEBOOM TAXI RANK, OFFLOAD AND LOAD ALL THE WAY.

7.1.1.4. DENNEBOOM STATION MAIN TAXI RANK (Origin), BOSMAN STATION TAXI RANK (Destination) GPTSHMATA1902(1001MY1001K100052041)FROM DENNEBOOM STATION MAIN TAXI RANK, LOAD, PROCEED
STRAIGHT INTO MASAKHANE ROAD, PROCEED STRAIGHT INTO WATLOO ROAD, PROCEED STRAIGHT INTO
WATERMEYER ROAD, PROCEED AND TURN RIGHT INTO N4 WEST, PROCEED STRAIGHT INTO PRETORIUS
STREET, PROCEED AND TURN LEFT INTO GORDON ROAD, LOAD AND OFFLOAD, PROCEED AND TURN RIGHT
INTO DUNCAN STREET, OFFLOAD ONLY, PROCEED AND TURN RIGHT INTO LYNWOOD ROAD, LOAD AND
OFFLOAD, PROCEED AND TURN RIGHT INTO PARK STREET, OFFLOAD, PROCEED AND PASS LOFTUS
STADIUM, PROCEED AND TURN LEFT INTO ANDRIES STREET OFFLOAD PROCEED AND TURN RIGHT INTO
BOSMAN STATION MAIN TAXI RANK, LOAD AND OFFLOAD.

RETURN USING SAME ROUTE:

7.1.1.5. DENNEBOOM\MAMELODI MAIN TAXI RANK (Origin), PRETORIA CBD (Destination) GPTSHMATA1901A1(1001MY1001OL00052038)ALTERNATIVE 1.
FROM DENNEBOOM STATION MAIN TAXI RANK, PROCEED AND JOIN PRETORIUS STREET, COLBAYN,
PROCEED AND TURN LEFT INTO HEMILTON ROAD, TURN RIGHT IN EASLYN STREET, PROCEED TO
SUNNYSIDE, JOIN SKINNER STREET, TURN RIGHT VAN DER WALT STRET, PROCEED INTO BLOED STREET,
PROCEED TO BLOED STREET MAIN TAXI RANK, OFFLOAD ONLY,

RETURN ROUTE:

FROM BLOED STREET MAIN TAXI RANK, TURN RIGHT INTO BOOM STREET, TURN RIGHT INTO PRINSLOO STREET, LOAD, PROCEED AND TURN LEFT INTO SCHOEMAN STREET, PROCEED STRAIGHT INTO N4 EAST, TURN LEFT INTO WATERMEYER STREET, PROCEED STRAIGHT INTO WATLOO ROAD, PROCEED AND TURN LEFT INTO ZASM STREET, PROCEED AND TURN RIGHT INTO MASAKHANE STREET, PROCEED AND ENTER DENNEBOOM STATION MAIN TAXI RANK. OFFLOAD AND LOAD.

7.1.1.6. NELLMAPIUS TAXI RANK (Origin), MARABASTAD\JERUSELEM TAXI RANK (Destination) -GPTSHMATA1904(1000PO1001IF00052069)FROM NELLMAPIUS TOWNSHIP MAIN TAXI RANK, LOAD, PROCEED TO ALWYN STREET, TURN RIGHT INTO OLD PRETORIA STREET, TURN RIGHT INTO HANS STRYDOM, TURN RIGHT INTO N4 WEST, PROCEED TO PRETORIUS STREET, PROCEED AND TURN RIGHT INTO BOSMAN STREET, PROCEED TURN LEFT INTO BLOEDSTREET, PROCEED TURN RIGHT INTO JERUSALEM STREET, PROCEED AND ENTER JERUSALEM TAXI RANK, OFFLOAD AND LOAD.

RETURN ROUTE:

FROM JERUSALEM TAXI RANK, LOAD, PROCEED TO BOOM STREET, PROCEED AND TURN RIGHTY INTO ANDRIES STREET, PROCEED AND TUR NLEFT INTO SCHOEMAN STREET, PROCEED TO N2 EAST, PROCEED, TURN HANS STRYDOM STREET, PROCEED AND TURN LEFT INTO OLD PRETORIA ROAD, PROCEED AND TURN ALWYN STREET, PROCEED AND ENTER NELLMAPIUS TOWN, OFFLAOD AND LOAD ALL THE WAY.

7.1.1.7. NELLMAPIUS MAIN TAXI RANK (Origin), PRINSLOO TEMPORARY ALLOCATED TAXI RANK (Destination) GPTSHMATA1905(1000PN1000LT00052070)FROM NELLMAPIUS MAIN TAXI RANK, LOAD, PROCEED TO ALWYN
STREET, TURN RIGHT INTO OLD PRETORIA ROAD, PROCEED TO CHURCH STREET, PROCEED AND TUR
NLEFT IJNTO PRINSLOO STREET, TURN RIGHT INTO PRETORIA STREET, PROCEED AND TURN RIGHT INTO
VANDERWALT STREET, PROCEED TO BLOED TAXI RANK, OFFLOAD, PROCEED AND TURN RIGHT INTO BOOM
STREET, PROCEED INTO PRINSLOO STREET, AND ENTER PRINSLOO STREET TEMPORARY RANK, OFFLOAD
AND LOAD ALL THE WAY.

RETURN ROUTE:

FROM PRINSLOO STREET TEMPORARY TAXI RANK, LOAD, PROCEED AND TURN LEFT INTO CHURCH STREET, PROCEED TO OLD PRETORIA ROAD, PROCEED AND TURN LEFT INTO ALWYN STREET, AND ENTER NELLMAPIUS TAXI RANK, OFFLOAD AND LOAD ALL THE WAY.

7.1.1.8. DENNEBOOM STATION MAIN TAXI RANK (Origin), PRETORIA BLOED STREET MAIN TAXI RANK (Destination) GPTSHMATA1901(1001MY10010L00052037)FROM DENNEBOOM/MAMELODI EAST TAXI RANK, LOAD, TURN
LEFT INTO TSAMAYA ROAD, PROCEED TO WATLOO ROAD, TURN RIGHT INTO OLD PRETORIA ROAD,
PROCEED INTO CHURCH STREET, PROCEED AND TURN LEFT INTO PRINSLOO STREET, TURN RIGHT INTO
PRETORIUS STREET, TURN RIGHT INTO VANDER WALT STREET, PROCEED AND TURN RIGHT INTO BLOED
STREET TAXI RANK, OFFLOAD AND LOAD. OFFLOAD AND LOAD ALL THE WAY.

RETURN ROUTE:

FROM BLOED STREET MAIN TAXI RANK, LOAD, TURN RIGHT INTO PRINSLOO STREET, PROCEED AND TURN LEFT INTO VERMELEUN STREET, PROCEED INTO CHURCH STREET, PROCEED TO OLD PRETORIA ROAD, PROCEED AND TURN LEFT INTO WATLOO ROAD, TURN INTO ZASM STREET, TURN INTO MASAKHANE ROAD, PROCEED AND ENTER DENNEBOOM/ MAMELODI EAST TAXI RANK, OFFLOAD AND LOAD ALL THE WAY.

7.1.1.9. DENNEBOOM/MAMELODI EAST TAXI RANK (Origin), MARABASTAD VIA GEZINA/SOUTPAN/CHAMBELIN (Destination) - GPTSHMATA1903A3(1001MY1001IF00052051)FROM MAMELODI EAST TAXI RANK, LOAD, TURN LEFT INTO TSAMAYA ROAD, TURN RIGHT INTO CROSS ROAD, PROCEED INTO LEDWABA STREET, PROCEED INTO SIBANDA STREET, TURN RIGHT INTO TSAMAYA ROAD, PASS DENNEBOOM TAXI RANK, PROCEED TO STORMVEOL ROAD, PROCEED TO MICHAEL BRINK STREET, TURN LEFT INTO D.F. MALAN, TURN RIGHT INTO H.F. VERWOED DRIVE, PROCEED AND TURN RIGHT INTO DR SALVAGE ROAD, PROCEED TURN LEFT INTO BLOED STREET, PROCEED TURN RIGHT INTO JERUSALEM STREET, PROCEED AND ENTER JERUSALEM TAXI RANK, OFFLOAD AND LOAD ALL THE WAY.

RETURN ROUTE:

FROM JERUSALEM TAXI RANK, LOAD, PROCEED TO BOOM STREET, PROCEED AND TURN LEFT INTO DR SALVAGE STREET, PROCEED AND TURN LEFT INTO VOORTREKKER ROAD, PROCEED TURN RIGHT INTO FREDERIKA STREET, PROCEED AND TURN RIGHT INTO FRATES STREET, PROCEED AND TURN LEFT INTO MICHAEL BRINK, PROCEED TO STORMVOEL ROAD, PROCEED AND TURN RIGHT INTO MASAKHANE ROAD, PROCEED INTO TSAMAYA ROAD, TURN LEFT INTO SIBANDA STREET, TURN RIGHT INTO LEDWABA STREET, PROCEED INTO CROSS ROAD, PROCEED AND TURN LEFT INTO TSAMAYA ROAD, PROCEED AND ENTER MAMELODI EAST TAXI RANK, OFFLOAD AND ALL THE WAY.

7.1.1.1 DENNEBOOM/MAMELODI EAST TAXI RANK (Origin), MARABASTAD VIA GEZINA/SOUTPAN/CHAMBELIN (Destination) - GPTSHMATA1903A4(1001MY1001IF00052052)FROM MAMELODI EAST TAXI RANK, LOAD, TURN LEFT INTO TSAMAYA ROAD, TURN RIGHT INTO CROSS ROAD, PROCEED INTO LEDWABA STREET, PROCEED INTO SIBANDA STREET, TURN RIGHT INTO TSAMAYA ROAD, PASS DENNEBOOM TAXI RANK, PROCEED TO STORMVEOL ROAD, TURN LEFT INTO SOUTPAN ROAD, PROCEED TO DR SALVAGE ROAD, PROCEED STRAIGHT INTO BLOED STREET, OFFLOAD AND LOAD, PROCEED AND TURN RIGHT INTO JERUSALEM STREET, PROCEED AND ENTER MARABASTAD MAIN TAXI RANK, OFFLOAD AND LOAD.

RETURN USING SAME ROUTE

- 7.1.1.1 DENNEBOOM/MAMELODI EAST TAXI RANK (Origin), Cullinan (Oak Ave & R513) (Destination) GPTSH(MATA)1930(1001QA1000Q210120460)FROM DENNEBOOM/ MAMELODI EAST TAXI RANK LOAD, TURN
 RIGHT INTO TSAMAYA ROAD, PROCEED AND TURN LEFT INTO BAVIAAN ROAD, PROCEED AND RIGHT INTO
 CULLINAN ROAD, PROCEED STRAIGHT INTO CULLINAN SHOPPING CENTRE DROP OFF AND LOAD,AND
 RETURN BACK SAME ROUTE TO DENNEBOOM /MAMELODI EAST TAXI RANK.
- 7.1.1.1 DENNEBOOM\MAMELODI MAIN TAXI RANK (Origin), DE LA REY (Lyttleton Manor) (Destination) GPTSH(MATA)1938(1001P91372YD00170574)ALTERNATIVE

From Denneboom – Simon Ver Mooten turn left proceed – drop and load on corner Hans Strydom (M10) and R104 (Bronkhorstpruit) proceed straight drop and load into Mooiplaas A.H. proceed into Pienaarspoort A.H. area drop and load proceed and turn right on R515 (R25) Kempton park.

Proceed into Bapsfontein A.H. Road. Proceed drop & load in Donkerhoek A.H. area proceed drop/load in Boschkop A.H. area proceed drop/load in Kanana informal settlement area.

Proceed and turn left into R25 drop/load on Rietfontein A.H. area proceed drop/load in Dorstfontein A.H. area proceed drop/load in Vaalbank A.H. area. Proceed and turn left into Dela Ray street proceed turn right into Lamhan street informal taxi rank.

Return the same route drop off and load all the way.

RETURN ROUTE

From Onbekend informal taxi rank proceed straight on R25 Bronkhorstpruit Road proceed and pass corner M6 and R25 informal taxi rank proceed on R25 north and turn left into R515 (R25) proceed and turn left into R104 proceed and turn right into Hans Strydom proceed into Mamelodi East taxi rank drop off and load all the way.

7.1.1.1 Silverton (Old Pretoria Rd) (Origin), Silverton (Old Pretoria Rd) (Destination) GPTSH(MATA)1937(1000PH1000PH00170570)FROM SILVERTON RAILWAY STATION TO AROUND SILVERTON
AREA

From Silverton station on Moreleta street towards west proceed straight turn left into Cresswell street proceed turn right into Pretoria Road proceed straight turn left into Cussonia street proceed straight turn left into Onida street proceed join Fakkel street proceed straight turn left into Moreleta street to Silverton station load and off load. Drop off and load all the way.

B. From Silverton station on Moreleta street toward west into Dykor street proceed straight turn left into Pretoria street proceed and turn right into Fakkel street proceed and turn left into President street proceed straight turn left into Van wyk street proceed straight turn left into Jansmyn street proceed and turn right into Fountain street proceed turn left into Moreleta street. Proceed up to Silverton station informal taxi rank, drop off and load all the way.

- 7.1.1.1 MAMELODI EAST TEMPORARY ALLOCATED TAXI RANK (Origin), ROSSLYN MAIN TAXI RANK (Destination) GPTSH(MATA)1931A1(10024D1001Q600170903)From Mamelodi East informal Taxi Rank join Baviaan Road proceed and turn left into Zambezi/ cullinan Road proceed, drop and load at Baviaanspoort, kameeldrift, Zambezi Shopping mall, kolonade, Sinoville proceed and turn right into Lavender road, turn left into Onderstepoort, proceed and pass Akasia proceed and join Brits Road proceed and join Rosslyn road proceed and turn left into Rosslyn Shopping Centre proceed and turn left into Rosslyn Taxi Rank drop and load all the way.
- 7.1.1.1 DENNEBOOM/MAMELODI EAST TAXI RANK (Origin), SOSHANGUVE (SOSHANGUVE) (Destination) GPTSH(MATA)1936A(1001QA1000MW00170899)From Denneboom Taxi Rank in Mamelodi via Stormvoel Road into N1
 High way join to Bakwena Platinum Road- join Mabopane High Way (R80) join Commissioner Street- proceed and turn
 right into Buitekant Street proceed and turn left into Rietgat Taxi Rank and back to Mamelodi using the same route off
 loading only

From Rietgat Taxi rank in Soshanguve- turn right into Buitekant Street- proceed into Commissioner Street – join Mabopane High Way (R80) join Bakwena Platinum Road join N1 High Way into Stormvoel Road turn right into Denneboom Taxi rank off loading only and return back to Soshanguve using the same route.

From Denneboom Taxi Rank in Mamelodi turn left into Stormvoel road, proceed with Stormvoel road, turn right into N1 Pietersburg High Way proceed and turn left into Walmanstal R163 road proceed and turn right into Hammanskraal R101 road, turn right into Rooival R101 road proceed and turn right into Soutpans M35 road, proceed and turn left into Soshanguve road and turn right into Commissioner road proceed and turn right into Buitekant Street proceed and turn left into Rietgat Taxi Rank in Soshanguve and return using the same route(back to denneboom taxi rank) in Mamelodi.

Silverton (Old Pretoria Rd) (Origin), EASTLYN PLAZA MAIN TAXI RANK (Destination) -

GPTSH(MATA)1936(1000PH1001TZ00170565)From Silverton station on Moreleta street proceed straight towards west turn right into Dykor street proceed straight, turn left into Stormvoel street proceed straight turn right into Malgas road and turn left into East Lynn taxi rank. Drop off and load all the way.

B. From Silverton station on Moreleta street towards west proceed straight turn right into Cresswell street proceed turn left into koedoespoort street proceed straight into Baviaanspoort road and turn left into Malgas street and turn left into East Lynn taxi tank. Drop off and load all the way.

DENNEBOOM\MAMELODI MAIN TAXI RANK (Origin), CENTURION TAXI RANK (Destination) - GPTSH(MATA)1935(1001P91001KT00170561)ALTERNATIVE: From N1 turn left into Rigel Avenue, turn right into Rigel Avenue proceed straight and turn left into Nepture street proceed and turn left into Orion street and turn right into Muskejaad street proceed turn right into Cliff street proceed into Skilpal street proceed and turn left into Elephant street proceed and turn left into Cliff street.

Proceed and off rand into Delmas Road turn right into Hans strydom proceed and join M10 Sunderland Ridge turn left into Kruger Avenue turn right into Hofmeyer turn left into Botha Avenue proceed and turn right into M19 Cantonment

Proceed and join Rabie proceed and turn left into Jean Avenue proceed and turn right into Hendrick Verwoed Avenue. Proceed and turn left into Embarkment road proceed and turn right into Gordon Hood and turn left into Heuwel Avenue proceed and turn right into Mike Crawford street proceed into Centurion taxi rank.

RETURN ROUTE FROM CENTURION TO MAMELODI

Nellmapius to John Voster.

From Centurion main taxi rank proceed and turn right into South street proceed and turn right into Heuwel street proceed and turn left into John Voster proceed and turn left into Nellmapius road proceed straight pass R21 proceed and turn left into Delmas Road proceed and turn right into N1 north proceed and join N4 proceed and turn left into Water Meyer proceed and join Watloo Road proceed and turn right into Tsamaya Road, proceed and turn right into Denneboom main taxi rank.

- DENNEBOOM STATION MAIN TAXI RANK (Origin), Gapamadi (Greater Groblersdal Rural) (Destination) -GPSTH(MATA)1934 (1001MY52096L10170534)ĎENNEBOOM /MAMELODI EAST TAXÍ RANK. MAIN TÀXI RANK FROM DENNEBOOM/MAMÉLODI EAST TAXI RANK, LOAD, TURN LEFT INTO TSAMAYA ROAD, PROCEED STRAIGHT AND JOIN STORMVOEL ROAD, TURN RIGHT INTO N1 NORTH, OFFRAMP INTO TZANEEN ROAD, PROCEED AND PASS PIETERSBURG, TURN RIGHT INTO SOLOMON DALE ROAD, PROCEED AND PASS MOEKETSI RAILWAY STATION, JOIN DUIWELKLOOF ROAD, TURN LEFT INTO MODJADJI DRIVE, TURN LEFT INTO GA-KGAPANE MAIN TAXI RANK. OFF-LOAD AND LOAD. RETURN BACK SAME ROUTE TO DENNEBOOM /MAMELODI EAST TAXI RANK.
- DENNEBOOM STATION MAIN TAXI RANK (Origin), DENNILTON MAIN TAXI RANK* (Destination) GPSTH(MATA)1933 (1001MY10020G00170533)FROM DENNEBOOM/ MAMELODÍ EAST TAXÍ RANK LOAD, TURN RIGHT INTO TSAMAYA ROAD, PROCEED AND TURN LEFT INTO BAVIAAN ROAD, PROCEED STRAIGHT AND JOIN MOLOTO, PROCEED AND PASS MOLOTO VILLAGE, PROCEED AND TURN LEFT INTO KWAMHLANGA TAXI RANK, OFF LOAD AND RETURN BACK TO MOLOTO ROAD, PROCEED AND TURN RIGHT INTO DENNILTON ROAD, PROCEED AND OFFF LOAD AT MOTHETSI SHOPPING CENTER, PHILADELPHIA HOSPITAL, TURN RIGHT INTO VERINA ROAD, TURN LEFT INTO DENNILTON TAXI RANK, OFFLOAD AND LOAD.

RETURN BACK SAME ROUTE TO DENNEBOOM /MAMELODI EAST TAXI RANK.

NELLMAPIUS MAIN TAXI RANK (Origin), BOSMAN STATION TAXI RANK (Destination) -GPTSHMATA1906(1000PN10012J00052071)FROM NELLMAPIUS TAXI RANK, LOAD, PROCEED TO ALWYN STREET, TURN LEFT INTO LESEDI STREET, PROCEED TO OLD PRETORIA ROAD, TURN LEFT INTO SIMON VERMOTEN, PROCEED AND TURN RIGHT INTO N4, PROCEED TO PRETORIUS STREET, TURN LEFT INTO PAUL KRUGER STREET, TURN RIGHT INTO SCHIDING STREET, PROCEED TO BOSMAN STATION, OFFLOAD,

RETURN BY TURNING RIGHT INTO JACOB MAREE STREET, TURN RIGHT INTO SCHOEMAN STREET, BACK INTO N4 EAST, PROCEED TURN LEFT INTO SIMON VERMOTEN, PROCEED AND TURN RIGHT INTO OLD PRETORIA ROAD, PROCEED AND ENTER NELLMAPIUS TAXI RANK, OFFLOAD AND LOAD ALL THE WAY.

7.1.1.2 NELLMAPIUS MAIN TAXI RANK (Origin), PRETORIA BLOED STREET MAIN TAXI RANK (Destination) GPTSHMATA1907(1000PN1001OL00052072)FROM NELLMIPIUS TAXI RANK, LOAD, PROCEED INTO ALWYN STREET, TURN RIGHT INTO OLD PRETORIA ROAD, PROCEED AND TURN LEFT INTO WATERMEYER ROAD, PROCEED AND TURN RIGHT INTO N4 WEST, PROCEED TO PRETORIA STREET, PROCEED AND TURN RIGHT INTO BEATRICE STREET, PROCEEDAND TURN LEFT INTO DR SALVAGE ROAD, PROCEED TO BLOED STREET, OFFLOAD AND LOAD ALL THE WAY.

RETURN ROUTE:

FROM BLOED STREET, LOAD, TURN RIGHT INTO BOOM STREET, PROCEED AND TURN RIGHT INTO PRINSLOO STREET, PROCEED AND TURN RIGHT INTO PRINSLOO STREET, PROCEED AND TURN LEFT INTO WATERMEYER ROAD, PROCEED AND TURN RIGHT INTO PRETORIA ROAD, PROCEED AND TURN LEFT INTO ALWYN STREET, PROCEED AND ENTER NELLMAPIUS TAXI RANK, OFFLOAD AND LOAD ALL THE WAY.

7.1.1.2 NELLMAPIUS MAIN TAXI RANK (Origin), PRETORIA BLOED STREET MAIN TAXI RANK (Destination) GPTSHMATA1907A1(1000PN1001OL00052073)FROM NELLMIPIUS TAXI RANK, LOAD, PROCEED ALWYN STREET,
TURN RIGHT INTO OLD PRETORIA ROAD, PROCEED TRURN RIGHT INTO SILVERTON OAKLAND ROAD,
PROCEED TO STORMVOEL ROAD, PROCEED TO MICHAEL BRINK ROAD, PROCEED AND TURN LEFT INTO H.F.
VERWOED DRIVE, PROCEED AND TURN RIGHT INTO DOCTOR SAVAGE ROAD, PROCEDD TO BLOED STREET
RANK OFFLOAD AND LOAD ALL THE WAY.

RETURN ROUTE:

FROM BLOED STREET TAXI RANK, TURN RIGHT INTO BOOM STREET, PROCEED TO DR SALVAGE ROAD, TURN LEFT INOT VOORTREKKER ROAD, PROCEED TURN RIGHT INTO FREDERIKA STREET, PROCEED AND TURN RIGHT INTO FRATES DRIVE, TURN LEFT INTO MICHAEL BRINK STREET, PROCEED TO STORMVOEL ROAD, PROCEED AND TURN RIGHT INTO SILVERTON AUCKLAND ROAD, PROCEED AND TURN RIGHT INTO PRETORIA ROAD, PROCEED AND TURN LEFT INTO ALWYN ROAD, PROCEED AND ENTER NELLMAPIUS TAXI RANK, OFFLOAD AND LOAD ALL THE WAY.

7.1.1.2 DENNEBOOM STATION MAIN TAXI RANK (Origin), BUFFERZONE/IKAGENG/PHOMOLONG/MAMELODI EXTENSION 6 TEMPORARY ALLOCATED TAXI RANK (Destination) - GPTSHMATA1908(1001MY1000GX00052074)FROM DENNEBOOM STATION MAIN TAXI RANK, LOAD, TURN RIGHT INTO TSAMAYA ROAD PROCEED INTO SERAPENG STREET, PASS MAMELODI DAY HOSPITAL PROCEED ,TURN LEFT INTO MOTIMALENYORA STREET, DROP OFF AND LOAD,PROCEED AND TURN RIGHT INTO POLOMETSI STREET, DROP OFF AND LOAD,TURN RIGHT INTO MOLOKOLOKO STREET DROP OFF AND LOAD, PROCEED TURN RIGHT INTO HINTER LAND DRIVE,PROCEED AND PASS HANS STRYDOM ROAD, DROP OFF AND LOAD,PROCEED AND CHANGE INTO MOHWELERENG STREET PROCEED UP TO HANS STRYDOM ROAD DROP OFF AND LOAD.

RETURN BACK USING THE SAME ROUTES LOAD.

7.1.1.2 DENNEBOOM STATION MAIN TAXI RANK (Origin), SHELL GARAGE\PHOMOLONG\EXT 6 TEMPORARY ALLOCATED TAXI RANK (Destination) - GPTSHMATA1909(1001MY1000GX00052075)FROM DENNEBOOM STATION MAIN TAXI RANK, LOAD, TURN RIGHT INTO TSAMAYA ROAD PROCEED AND TURN RIGHT INTO HINTER LAND DRIVE PROCEED AND PASS HANS STRYDOM ROAD, DROP OFF AND LOAD, PROCEED AND CHANGE INTO MOHWELERENG STREET PROCEED UP TO HANS STRYDOM ROAD DROP OFF AND LOAD.

RETURN1

FROM MAHWELERENG TURN LEFT INTO HANS STRYDOM ROAD, PROCEED TURN RIGHT INTO HINTER LAND DRIVE, PROCEED TURN LEFT INTO TSAMAYA ROAD PROCEED TURN LEFT INTO DENNEBOOM MAIN TAXI RANK. DROP OFF AND LOAD.

- 7.1.1.2 DENNEBOOM STATION MAIN TAXI RANK (Origin), LION BRIDGE\MOTIMALENYORA\EXT 4 TEMPORARY ALLOCATED TAXI RANK (Destination) GPTSHMATA1910(1001MY1001MY00052076)FROM DENNEBOOM STATION MAIN TAXI RANK .TURN RIGHT INTO TSAMAYA ROAD PROCEED AND TURN RIGHT INTO PHIRI STREET PROCEED TURN LEFT INTO HINTER LAND DRIVE PROCEED AND TURN LEFT INTO BROADWAY DRIVE ,PROCEED AND JOIN PHATUDI STREET,PROCEED TURN LEFT INTO TSAMAYA ROAD ,PROCEED NAD TURN LEFT INTO THE DENNEBOOM MAIN TAXI RANK.DROP OFF AND LOAD.
- 7.1.1.2 DENNEBOOM STATION MAIN TAXI RANK (Origin), PHASE 5\RDP\LUSAKA\EXT11\EXT 5 TEMPORARY ALLOACTED TAXI RANK (Destination) GPTSHMATA1911(1001MY1205RN00052079)FROM DENNEBOOM STATION MAIN TAXI RANK .TURN RIGHT INTO TSAMAYA ROAD PROCEED AND TURN RIGHT INTO SHILOBANE STREET DROP OFF AND LOAD, PROCEED TURN LEFT INTO HANS STRYDOM ROAD, PROCEED AND TURN RIGHT INTO HECTOR PIETERSON DRIVE DROP OFF AND LOAD.

RETURN BACK USING THE SAME ROUTES.

7.1.1.2 DENNEBOOM STATION MAIN TAXI RANK (Origin), MAHUBE\EXT10\EXT17 TEMPORARY ALLOCATED TAXI RANK (Destination) - GPTSHMATA1912(1001MY1000NP00052081)FROM DENNEBOOM STATION MAIN TAXI RANK .TURN RIGHT INTO TSAMAYA ROAD PROCEED AND TURN RIGHT INTO MALULEKE STREET, JOIN HANS STRYDOM,TURN LEFT IN TSAMAYA ROAD PROCEED AND TURN LEFT INTO DENNEBOOM STATION MAIN TAXI

RANK.

7.1.1.2 DENNEBOOM STATION MAIN TAXI RANK (Origin), SANDS\MASEKO TEMPORARY ALLOCATED TAXI RANK (Destination) - GPTSHMATA1913(1001MY138EEQ00052086)FROM DENNEBOOM STATION MAIN TAXI RANK .TURN RIGHT INTO TSAMAYA ROAD PROCEED AND TURN LEFT INTO DR REBEIRO DRIVE, TURN RIGHT INTO SHABANGU STREET, AND PROCEED PASS MASEKO SHOPPING CENTRE, PROCEED AND JOIN TSOMO STREET, TURN LEFT INTO SIBANDA STREET, DROP OFF AND LOAD PROCEED TO WATERKLOOF STREET.THEN JOIN TSAMAYA ROAD, DROP OFF AND LOAD, THE PROCEED TO DENNEBOOM STATION MAIN TAXI RANK.

RETURN BACK USING THE SAME ROUTES.

7.1.1.2 DENNEBOOM STATION MAIN TAXI RANK (Origin), SANDS\KUBONE TEMPORARY ALLOCATED TAXI RANK (Destination) - GPTSHMATA1914(1001MY138AP600052094)FROM DENNEBOOM STATION MAIN TAXI RANK .TURN LEFT INTO TSAMAYA ROAD ,TURN RIGHT INTO MAKHUBELA STREET,DROP OFF AND LOAD ,JOIN KUBONE STREET,PROCEED INTO H.M PITJE STREET,TURN LEFT INTO TSOMO STREET DROP OFF AND LOAD,PROCEED TO BALEBOGENG CENTRE,DROP OFF AND LOAD.

RETURN BACK USING THE SAME ROUTES.

7.1.1.3 DENNEBOOM STATION MAIN TAXI RANK (Origin), NEW ROAD\B3 TEMPORARY ALLOCATED TAXI RANK (Destination) - GPTSHMATA1915(1001MY13743Y00052095)FROM DENNEBOOM STATION MAIN TAXI RANK LOAD, TURN LEFT INTO TSAMAYA ROAD, TURN RIGHT INTO MAKHUBELA STREET, DROP OFF AND LOAD, TURN LEFT INTO SHABANGU STREET, DROP OFF AND LOAD, TURN RIGHT INTO SIBANDA STREET, DROP OFF AND LOAD, PROCEED AND TURN RIGHT INTO MASEHLE STREET, DROP OFF AND LOAD, TURN RIGHT INTO KUBONE STREET, DROP OFF AND LOAD,

RETURN

FROM KUBONE STREET, PROCEED INTO MAKHUBELA STREET, DROP OFF AND LOAD, PROCEED AND TURN LEFT INTO TSAMAYA ROAD, DROP OFF AND LOAD, TURN RIGHT INTO DENNEBOOM STATION MAIN TAXI RANK.DROP OFF AND LOAD.

7.1.1.3 DENNEBOOM/MAMELODI EAST TAXI RANK (Origin), WATERKLOOF VIA HYPERAMA (INFORMALTAXI RANK) (Destination) - GPTSHMATA1917(1001MY1205O400052097)FROM DENNEBOOM/MAMELODI EAST TAXI RANK LOAD, PROCEED INTO MASAKHANE ROAD, DROP OFF AND LOAD PROCEED AND JOIN WATLOO ROAD, DROP OFF AND LOAD, PROCEED AND JOIN WATER MEYER STREET, DROP OFF AND LOAD, TURN LEFT INTO GLENWOOD ROAD, DROP OFF AND LOAD PROCEED AND TURN RIGHT INTO INGERSOL ROAD DROP OFF AND LOAD, PROCEED AND JOIN LOIS AVENUE DROP OFF AND LOAD, PROCEED STRAIGHT AND TURN RIGHT INTO HYPERAMA SHOPPING CENTRE DROP OFF AND LOAD.

RETURN BACK THE SAME ROUTE TO DENNEBOOM/ MAMELODI EAST TAXI RANK DROP OFF AND LOAD.

7.1.1.3 DENNEBOOM/MAMELODI EAST TAXI RANK (Origin), WATERKLOOF VIA LYNWOOD ROAD (BROOKLYN SHOPPING CENTRE) (Destination) - GPTSHMATA1918(1001MY1205O400052098)FROM DENNEBOOM/MAMELODI EAST TAXI RANK LOAD, PROCEED INTO MASAKHANE ROAD, PROCEED AND JOIN WATLOO ROAD, PROCEED AND JOIN WATLOO ROAD, PROCEED AND JOIN WATER MEYER ROAD DROP OFF AND LOAD, PROCEED AND JOIN LYNBURG STREET DROP OFF AND LOAD, PROCEED AND TURN LEFT INTO GLENWOOD ROAD DROP OFF AND LOAD, TURN RIGHT INTO LYNWOOD ROAD DROP OFF AND LOAD, PROCEED STRAIGHT AND TURN LEFT INTO DUNCAN ROAD DROP OFF AND LOAD, TURN LEFT INTO CROWN STREET DROP OFF AND LOAD, PROCEED AND TURN RIGHT INTO BROOKLYN SHOPPING CENTRE DROP OFF AND LOAD.

RETURN BACK THE SAME ROUTE, DROP OFF AND LOAD.

7.1.1.3 DENNEBOOM/MAMELODI EAST TAXI RANK (Origin), ERASMUS KLOOF TAXI RANK (Destination) GPTSHMATA1919(1001MY10011Q00052099)FROM DENNEBOOM/MAMELODI EAST TAXI RANK LOAD, PROCEED
INTO MASAKHANE ROAD, TURN LEFT INTO SIMON VER MOOTEN ROAD DROP OFF AND LOAD, PROCEED
STRAIGHT AND TURN LEFT INTO LYNWOOD ROAD DROP OFF AND LOAD, TURN RIGHT INTO HANS STRYDOM
ROAD DROP OFF AND LOAD, PROCEED AND TURN LEFT INTO DELFY STREET DROP OFF AND LOAD,
PROCEED AND TURN RIGHT INTO RUBEN STEIN ROAD DROP OFF AND LOAD, PROCEED STRAIGHT INTO
ERASMUS KLOOF TAXI RANK DROP OFF AND LOAD.

RETURN BACK THE SAME ROUTE, AND DROPPING OFF AND LOAD.

7.1.1.3 DENNEBOOM/MAMELODI EAST TAXI RANK (Origin), SILVERLAKE TEMORARY ALLOCATED TAXI RANK (Destination) - GPTSHMATA1920(1001MY1000MM00052112)FROM DENNEBOOM/MAMELODI EAST TAXI RANK LOAD, PROCEED AND JOIN MASAKHANE ROAD, PROCEED AND JOIN SIMON VER MOOTEN ROAD DROP OFF AND LOAD, PROCEED AND TURN LEFT INTO LYNWOOD ROAD DROP OFF AND LOAD, PROCEED AND PASS HANSDRIJDOM ROAD, PROCEED STRAIGHT INTO SILVERLAKE TEMPORARY ALLOCATED TAXI RANK DROP OFF AND LOAD.

RETURN

FROM SILVERLAKE TEMPORARY ALLOCATED TAXI RANK LOAD, PROCEED AND JOIN LYNWOOD ROAD, PROCEED STRAIGHT AND TURN RIGHT INTO SIMON VER MOOTEN ROAD DROP OFF AND LOAD, PROCEED AND JOIN ZASAM STREET DROP OFF AND LOAD, PROCEED AND TURN RIGHT INTO MASAKHANE ROAD, PROCEED INTO DENNEBOOM/MAMELODI EAST TAXI RANK.

7.1.1.3 DENNEBOOM/MAMELODI EAST TAXI RANK (Origin), SILVERLAKE TEMORARY ALLOCATED TAXI RANK (Destination) - GPTSHMATA1920A1(1001MY1000MM00052113)FROM DENNEBOOM/MAMELODI EAST TAXI RANK LOAD, PROCEED INTO MASAKHANE ROAD, PROCEED AND JOIN SIMON VER MOOTEN ROAD DROP OFF AND LOAD, PROCEED AND TURN LEFT INTO OLD PRETORIA ROAD DROP OFF AND LOAD, PROCEED AND TURN RIGHT INTO LIBERTAS ROAD DROP OFF AND LOAD, PROCEED AND PASS HANSDRIJDOM ROAD, PROCEED INTO TRADE CENTRE DROP OFF AND LOAD.

RETURN BACK THE SAME ROUTE, DROP OFF AND LOAD.

7.1.1.3 DENNEBOOM/MAMELODI EAST TAXI RANK (Origin), CONSTANTIA PARK TEMPORARY ALLOCATED TAXI RANK (Destination) - GPTSHMATA1921(1001MY12050E00052114)FROM DENNEBOOM/MAMELODI EAST TAXI RANK LOAD, PROCEED AND JOIN MASAKHANE ROAD, PROCEED AND JOIN SIMON VER MOOTEN ROAD DROP OFF AND LOAD, PROCEED AND TURN RIGHT INTO LYNWOOD ROAD DROP OFF AND LOAD, PROCEED AND TURN LEFT INTO GENERAL LOUIS BOTHA AVENUE DROP OFF AND LOAD, PROCEED STRAIGHT AND TURN LEFT INTO ATTER BURY ROAD DROP OFF AND LOAD, PROCEED TURN RIGHT INTO WINDSOR DRIVE DROP OFF AND LOAD, PROCEED AND TURN RIGHT INTO JAQUELINE STREET DROP OFF AND LOAD, PROCEED TURN LEFT INTO SERENE STREET DROP OFF AND LOAD, PROCEED AND TURN LEFT INTO SIZE SMUTS STREET DROP OFF AND LOAD, PROCEED AND TURN LEFT INTO STREET DROP OFF AND LOAD, PROCEED STRAIGHT INTO CONSTANTIA PARK TEMPORARY ALLOCATED TAXI RANK DROP OFF AND LOAD.

RETURN BACK THE SAME ROUTE, DROP OFF AND LOAD.

7.1.1.3 DENNEBOOM/MAMELODI EAST TAXI RANK (Origin), ELARDUSPARK VIA MORELETA PARK TEMPORARY ALLOCATED TAXI RANK (Destination) - GPTSHMATA1922(1001MY1205MT00052115)FROM DENNEBOOM/MAMELODI EAST TAXI RANK LOAD, PROCEED AND JOIN MASAKHANE ROAD, PROCEED AND JOIN WATLOO ROAD, PROCEED AND JOIN WATLOO ROAD, PROCEED AND TURN RIGHT INTO CUSSONIA STREET DROP OFF AND LOAD, PROCEED AND TURN LEFT INTO MEIRING NAUDE STREET DROP OFF AND LOAD, PROCEED AND CROSS LYNWOOD ROAD, PROCEED STRAIGHT INTO N1 SOUTH, PROCEED STRAIGHT AND TURN LEFT INTO DELMAS OFF RAMP, TURN RIGHT INTO ELARDUS PARK SHOPPING CENTRE DROP OFF AND LOAD.

RETURN BACK THE SAME ROUTE, DROP OFF AND LOAD.

7.1.1.3 DENNEBOOM/MAMELODI EAST TAXI RANK (Origin), WOODLOANDS/MORELETA EAST TEMPORARY ALLOCATED TAXI RANK (Destination) - GPTSHMATA1923(1001MY1205MW00052116)FROM DENNEBOOM/MAMELODI EAST TAXI RANK LOAD, PROCEED AND JOIN MASAKHANE ROAD, TURN LEFT INTO SIMON VER MOOTEN ROAD DROP OFF AND LOAD, PROCEED AND TURN LEFT INTO OLD PRETORIA ROAD DROP OFF AND LOAD, PROCEED TURN RIGHT INTO LIBERTAS ROAD DROP OFF AND LOAD, PROCEED TURN LEFT INTO STELLENBERG AVENUE DROP OFF AND LOAD, PROCEED AND TURN RIGHT INTO HANS STRYDOM ROAD DROP OFF AND LOAD, PROCEED AND TURN LEFT INTO OLYMPUS DRIVE DROP OFF AND LOAD, PROCEED AND JOIN DEVILLE BOIS MARVIL DRIVE DROP OFF AND LOAD, PROCEED AND TOADS BOULEVARD AND GOLF COURT DROP OFF AND LOAD, PROCEED STRAIGHT UPTO OLIVEWOOD CENTRE DROP OFF AND LOAD, PROCEED STRAIGHT UPTO ELARDUS PARK SHOPPING CENTRE DROP OFF AND LOAD.

RETURN BACK THE SAME ROUTE, DROP OFF AND LOAD.

7.1.1.3 DENNEBOOM/MAMELODI EAST TAXI RANK (Origin), ONBEKEND/WELBEKEND TEMPORARY ALLOCATED TAXI RANK (Destination) - GPTSHMATA1924(1001MY1205UD00052118)FROM DENNEBOOM/MAMELODI EAST TAXI RANK LOAD, PROCEED AND JOIN MASAKHANE ROAD, PROCEED AND JOIN SIMON VER MOOTEN ROAD DROP OFF AND LOAD, PROCEED AND TURN LEFT INTO LYWOOD ROAD DROP OFF AND LOAD, PROCEED AND TURN

RIGHT INTO HANS STRYDOM ROAD DROP OFF AND LOAD, PROCEED AND TURN LEFT INTO GARSFONTEIN ROAD DROP OFF AND LOAD, PROCEED AND PASS PRETORIA EAST HOSPITAL DROP OFF AND LOAD, PASS WOODLANDS BOULEVARD, MOOIKLOOF, RIETFONTIEN, GROOTFONTEIN, TIERPOORT, PROCEED AND TURN LEFT INTO R25 TO BRONKHORSPRUIT, PROCEED AND TURN LEFT INTO M6(LYNWOOD ROAD) DROP OFF AND LOAD

RETURN BACK THE SAME ROUTE. DROP OFF AND LOAD.

7.1.1.4 DENNEBOOM/MAMELODI EAST TAXI RANK (Origin), BROOKLYN TAXI RANK (Destination) -GPTSHMATA1925(1001MY1000L300052119)FROM DENNEBOOM/MAMELODI EAST TAXI RANK LOAD, PROCEED AND JOIN MASAKHANE ROAD, PROCEED AND JOIN SIMON VER MOOTEN ROAD DROP OFF AND LOAD, PROCEED AND TURN RIGHT INTO N4, TO PRETORIA, PROCEED AND TURN LEFT INTO GORDON ROAD DROP OFF AND LOAD, PROCEED AND JOIN DUNCAN ROAD DROP OFF AND LOAD, PROCEED UPTO BROOKLYN SHOPPING CENTRE TAXI RANK DROP OFF AND LOAD.

RETURN ROUTE:

FROM BROOKLYN SHOPPING CENTRE TAXI RANK LOAD, PROCEED INTO DUNCAN STREET, PROCEED AND TURN RIGHT INTO LYNWOOD ROAD DROP OFF AND LOAD, PROCEED AND TURN LEFT INTO LYNBURN ROAD DROP OFF AND LOAD, PROCEED TURN RIGHT INTO WATER MEYER STREET DROP OFF AND LOAD, PROCEED AND JOIN WATLOO ROAD, TURN LEFT INTO ZASM ROAD, PROCEED STRAIGHT INTO DENNEBOOM/MAMELODI EAST TAXI RANK.

7.1.1.4 DENNEBOOM/MAMELODI EAST TAXI RANK (Origin), CENTURION TAXI RANK (Destination) GPTSHMATA1926(1001MY1001KT00052120)FROM DENNEBOOM/MAMELODI EAST MAIN TAXI RANK, LOAD,
PROCEED INTO MASAKHANE ROAD, PROCEED INTO WATLOO ROAD, PROCEED INTO WATERMEYER ROAD,
PROCEED AND TURN RIGHT INTO N4 WEST, PROCEED AND TURN LEFT INTO N1 SOUTH, PROCEED AND
OFFRAMP LEFT INTO JOHN VOSTER DRIVE, PROCEED AND TURN RIGHT INTO LENCHEN AVENUE, TURN LEFT
INTO SOUTH STREET, TURN LEFT INTO CENTURION MAIN TAXI RANK, OFFLOAD AND LOAD.

RETURN TRIP

FROM CENTURION MAIN TAXI RANK, LOAD, TURN RIGHT INTO SOUTH STREET, PROCEED AND TURN RIGHT INTO HEUEEL STREET, PROCEED AND TURN LEFT INTO JOHN VOSTER DRIVE, PROCEED AND TURN LEFT INTO N1 NORTH, PROCEED AND TURN LEFT INTO N4 EAST, PROCEED AND TURN LEFT INTO WATERMEYER ROAD, PROCEED AINTO WATLOO ROAD, TURN LEFT INTO ZASM STREET, PROCEED AND TURN RIGHT INTO MASAKHANE ROAD, PROCEED AND ENTER DENNEBOOM STATION MAIN TAXI RANK, OFFLOAD AND LOAD,

7.1.1.4 DENNEBOOM/MAMELODI EAST TAXI RANK (Origin), MIDRAND/ALEXANDRA/SANDTON CITY (Destination) GPTSHMATA1927(1001MY1001KO10052121)FROM DENNEBOOM/MAMELODI EAST MAIN TAXI RANK, LOAD, PROCEED INTO MASAKHANE ROAD, PROCEED INTO WATLOO ROAD, PROCEED STRAIGHT INTO WATERMEYER ROAD, PROCEED AND TURN RIGHT INTO N4 WEST, PROCEED AND TURN LEFT N1 SOUTH, PROCEED AND PASS CENTURION, PROCEED TURN LEFT INTO OLD JOHANNESBURG ROAD, PROCEED AND TURN RIGHT INTO BRAKFONTEIN ROAD, PROCEED AND TURN LEFT INTO OLD JOHANNESBURG ROAD, PROCEED AND TURN RIGHT INTO R562 WEST, TURN LEFT INTO NOORDWYK LEYER ROAD, PLROCEED AND TURN LEFT INTO VODACOM BOULEVARD, OFFLOAD ONLY, TURN BACK INTO BOULEVARD ROAD, PROCEED AND TURN LEFT INTO NOORDWYK LEYER ROAD, PROCEED AND TURN LEFT INTO NEW ROAD AVENUE. PROCEED AND TURN RIGHT INTO OLD PRETORIA MAIN ROAD, PROCEED AND TURN LEFT INTO SUID STREET, PROCEED INTO MIDRAND TAXI RANK, OFFLOAD ONLY, TURN RIGHT INTO SUID STREET, TURN LEFT INTO OLD PRETORIA MAIN ROAD, PROCEED AND TURN RIGHT INTO ALLENDALE ROAD, TURN LEFT MI SOUTH PROCEED AND OFFRAMP LEFT INTO WOODMEAD ROAD, PROCEED AND TURN LEFT INTO WOODMEAD DRIVE, PROCEED AND TURN RIGHT INTO PRETORIA MAIN ROAD, PROCEED AND TURN LEFT INTO WATT AVENUE, PROCEED AND TURN LEFT INTO THIRD AVENUE, PROCEED INTO ALEXANDER MAIN TAXI RANK, OFFLOAD ONLY, PROCEED AND TURN RIGHT INTO THIRD AVENUE, PROCEED AND TURN LEFT INTO OLD PRETORIA MAIN ROAD, PROCEED AND TURN RIGHT INTO M85 (ARTRIGHT DRIVE), PROCEED AND TURN LEFT INTO KATHERINE AVENUE, TURN RIGHT SANDTON CITY MAIN TAXI RANK, OFFLOAD AND LOAD.

RETURN BACK USING SAME ROUTE.

7.1.1.4 DENNEBOOM/MAMELODI EAST TAXI RANK (Origin), HAMMANSKRAAL/KOPANONG MAIN TAXI RANK (Destination) - GPTSHMATA1928(1001MY1001N100052122)FROM DENNEBOOM STATION MAIN TAXI RANK, LOAD, TURN LEFT INTO TSAMAYA ROAD, PROCEED STRAIGHT INTO STORMVOEL STREET, PROCEED AND TURN RIGHT INTO N1 NORTH, PROCEED TURN LEFT AT WALLMANSTHAL OFF RAMP, TURN RIGHT INTO R101 NORTH, PROCEED AND CROSS DOUGLAS ROAD, PROCEED AND TURN LEFT INTO HAMMANSKRAAL/KOPANONG MAIN TAXI RANK.

FROM HAMMANSKRAAL KOPANONG MAIN TAXI RANK, LOAD, TURN RIGHT INTO HERMAN STREET, TURN

RIGHT INTO R101, TURN LEFT TOWARDS WALLMANSTHAL ROAD, PROCEED AND TURN RIGHT INTO N1 SOUTH, PROCEED AND TURN LEFT INTO STORMVOEL/MAMELODI OFF RAMP, PROCEED AND TURN LEFT STORMVOEL ROAD, PROCEED AND TURN RIGHT INTO MASAKHANE ROAD, TURN RIGHT INTO ZASM STREET, PROCEE INTO DENNEBOOM MAIN TAXI RANK. OFFLOAD AND LOAD

7.1.1.4 DENNEBOOM STATION MAIN TAXI RANK (Origin), EKANGALA TEMPORARY ALLOCATED TAXI RANK (Destination) - GPTSHMATA1929(1001MY1201D410052123)FROM DENNEBOOM STATION LOAD, TURN RIGHT INTO TSAMAYA ROAD, PROCEED AND TURN LEFT INTO BAVIAAN ROAD,PROCEED AND RIGHT INTO CULLINAN ROAD, PROCEED AND PASS CULLINAN SHOPPING CENTRE, PROCEED AND TURN LEFT INTO BRONKORSPRUIT ROAD, PROCEED AND TURN RIGHT INTO EKANGALA TAXI RANK, OFFLOAD AND LOAD.

RETURN SAME ROUTE

7.1.1.4 DENNEBOOM/MAMELODI EAST TAXI RANK (Origin), WONDERBOOM STATION/WONDERPARK/ROSSLYN (Destination) - GPTSHMATA1931(1001MY1000N800052124)FROM DENNEBOOM/MAMELODI EAST TAXI RANK LOAD, INTO TSAMAYA ROAD PROCEED AND JOIN STORMVOEL PROCEED TURN RIGHT INTO N1 TO PIETERSBURG PROCEED TURN LEFT INTO ZAMBESI DRIVE PROCEED PASS KOLONADE, SINOVILLE PROCEED AND TURN RIGHT INTO LAVENDER ROAD, TURN LEFT INTO ONDERSTEPOORT ROAD TURN LEFT INTO M1 TO PRETORIA PROCEED UPTO WONDERBOOM STATION DROP OFF AND LOAD, TURN RIGHT INTO RACHEL DE BEER STREET PROCEED PASS THERESA PARK DROP OFF, PROCEED ON RACHEL DE BEER, PROCEED AND JOIN BRITS ROAD, CROSS OVER (R80) MABOPANE HIGHWAY TURN RIGHT INTO HEINRICH AVENUE TURN RIGHT INTO WONDERPARK SHOPPING CENTRE TURN LEFT INTO HINRICH AVENUE TURN LEFT INTO BRITS ROAD PROCEED AND TURN LEFT INTO R80 MABOPANE HIGHWAY PROCEED UNTIL AT ROSSLYN OFF RAMP TURN LEFT INTO BRITS ROAD PROCEED AND JOIN ROSSLYN ROAD INTO ROSSLYN SHOPPING CENTRE DROP OFF AND LOAD.

RETURN BACK SAME ROUTE TO WONDERBOOM STATION, TURN RIGHT INTO ONDERSTEPOORT ROAD PROCEED AND TURN RIGHT INTO LAVENDER ROAD PROCEED AND TURN LEFT INTO ZAMBESI ROAD PROCEED, PASS SINOVILLE, PASS KOLONADE PROCEED AND TURN RIGHT INTO N1 SOUTH PROCEED AND TURN LEFT INTO STORNVOEL / MAMELODI OFF RAMP PROCEED AND TURN LEFT STORMVOEL ROAD TURN RIGHT INTO MASAKHANE ROAD TURN RIGHT INTO ZASM STREET, TURN RIGHT INTO DENNEBOOM STATION DROP OFF.

7.1.1.4 DENNEBOOM/MAMELODI EAST TAXI RANK (Origin), WONDERBOOM STATION/WONDERPARK/ROSSLYN (Destination) - GPTSHMATA1931A1(1001MY1000N900052125)FROM DENNEBOOM/MAMELODI EAST TAXI RANK LOAD, INTO TSAMAYA ROAD PROCEED AND JOIN STORMVOEL PROCEED TURN RIGHT INTO N1 TO PIETERSBURG PROCEED TURN LEFT INTO ZAMBESI DRIVE PROCEED PASS KOLONADE, SINOVILLE PROCEED AND TURN RIGHT INTO LAVENDER ROAD, TURN LEFT INTO ONDERSTEPOORT, PROCEED AND PASS AKASIA, PROCEED AND JOIN BRITS ROAD PROCEED AND JOIN ROSSELYN ROAD, PROCEED STRAIGHT INTO ROSSLYN TAXI RANK DROP OFF AND LOAD.

RETURN BACK THE SAME ROUTE. DROP OFF AND LOAD.

7.1.1.4 DENNEBOOM/MAMELODI EAST TAXI RANK (Origin), TEMBISA OAKMOOR TAXI RANK (Destination) GPTSHMATA1932(1001MY1001MK10052126)FROM DENNEBOOM/MAMELODI EAST TAXI RANK LOAD, PROCEED
AND JOIN MASAKHANE ROAD, PROCEED AND JOIN WATLOO ROAD, PROCEED AND JOIN WATER MEYER
ROAD, TURN RIGHT INTO N4 WEST, PROCEED AND TURN LEFT INTO N1 SOUTH, PROCEED TURN LEFT INTO
JAN SMUTS OFF RAMP (R21) PROCEED AND TURN LEFT INTO OLIFANTSFONTEIN OFF RAMP, TURN RIGHT
OLD KEMPTON PARK ROAD DROP OFF, PROCEED STRAIGHT AND TURN LEFT INTO OLD KEMPTON PARK
DROP OFF ROAD, TURN RIGHT INTO TEMBISA SOUTH ROAD DROP OFF, PROCEED AND TURN LEFT INTO
BRIAN MAZIBUKO STREET DROP OFF, PROCEED STRAIGHT INTO TEMBISA OAKMOOR TAXI RANK DROP OFF
AND LOAD.

RETURN BACK THE SAME ROUTE.

7.1.1.4 DENNEBOOM/MAMELODI EAST TAXI RANK (Origin), TEMBISA OAKMOOR TAXI RANK (Destination) GPTSHMATA1932A1(1001MY1001MK10052127)FROM DENNEBOOM/MAMELODI EAST TAXI RANK LOAD,
PROCEED AND JOIN MASAKHANE ROAD, PROCEED AND JOIN WATLOO ROAD, PROCEED AND JOIN WATER
MEYER ROAD, TURN RIGHT INTO N4 WEST, PROCEED AND TURN LEFT INTO N1 SOUTH, PROCEED TURN LEFT
INTO BOTHA AVENUE, DROP OFF AT IRENE STATION, PROCEED AND JOIN IRENE ROAD, PROCEED STRAIGHT
UNTIL AT OLIFANTS FONTEIN ROAD DROP OFF, PROCEED AND PASS TEMBISA HOSPITAL DROP OFF,
PROCEED AND JOIN BRIAN MAZIBUKO STREET, PROCEED STRAIGHT INTO TEMBISA OAKMOOR TAXI RANK
DROP OFF AND LOAD.

RETURN BACK THE SAME ROUTE.

7.1.1.4 DENNEBOOM STATION MAIN TAXI RANK (Origin), NELLMAPIUS\EXT1,2,3,4 (Destination) GPTSHMATA1916(1001MY1001PO00052312)FROM DENNEBOOM STATION MAIN TAXI RANK .TURN LEFT INTO
MASAKHANE ROAD,JOIN SIMON VERMOOTEN ROAD,DROP OFF AND LOAD,TURN LEFT INTO PRETORIA
ROAD,TURN LEFT INTO LOV DRIVE AVENUE INTO NELLMAPIUS. DROP OFF AND LOAD.

RETURN BACK THE SAME ROUTES.

- 7.2.) Current List of Routes
- 7.2.1.) Minibus taxi-type service
- 7.2.1.1. NELLMAPIUS MAIN TAXI RANK (Origin), PRETORIA BLOED STREET MAIN TAXI RANK (Destination) -GPTSHMATA1907(1000PN1001OL00052072)FROM NELLMIPIUS TAXI RANK, LOAD, PROCEED INTO ALWYN STREET, TURN RIGHT INTO OLD PRETORIA ROAD, PROCEED AND TURN LEFT INTO WATERMEYER ROAD, PROCEED AND TURN RIGHT INTO N4 WEST, PROCEED TO PRETORIA STREET, PROCEED AND TURN RIGHT INTO BEATRICE STREET, PROCEEDAND TURN LEFT INTO DR SALVAGE ROAD, PROCEED TO BLOED STREET, OFFLOAD AND LOAD ALL THE WAY.

RETURN ROUTE:

FROM BLOED STREET, LOAD, TURN RIGHT INTO BOOM STREET, PROCEED AND TURN RIGHT INTO PRINSLOO STREET, PROCEED AND TURN RIGHT INOT PRINSLOO STREET, PROCEED AND TURN LEFT INTO WATERMEYER ROAD, PROCEED AND TURN RIGHT INTO PRETORIA ROAD, PROCEED AND TURN LEFT INTO ALWYN STREET, PROCEED AND ENTER NELLMAPIUS TAXI RANK, OFFLOAD AND LOAD ALL THE WAY.

7.2.1.2. NELLMAPIUS MAIN TAXI RANK (Origin), PRETORIA BLOED STREET MAIN TAXI RANK (Destination) GPTSHMATA1907A1(1000PN10010L00052073)FROM NELLMIPIUS TAXI RANK, LOAD, PROCEED ALWYN STREET,
TURN RIGHT INTO OLD PRETORIA ROAD, PROCEED TRURN RIGHT INTO SILVERTON OAKLAND ROAD,
PROCEED TO STORMVOEL ROAD, PROCEED TO MICHAEL BRINK ROAD, PROCEED AND TURN LEFT INTO H.F.
VERWOED DRIVE, PROCEED AND TURN RIGHT INTO DOCTOR SAVAGE ROAD, PROCEDD TO BLOED STREET
RANK OFFLOAD AND LOAD ALL THE WAY.

RETURN ROUTE:

FROM BLOED STREET TAXI RANK, TURN RIGHT INTO BOOM STREET, PROCEED TO DR SALVAGE ROAD, TURN LEFT INOT VOORTREKKER ROAD, PROCEED TURN RIGHT INTO FREDERIKA STREET, PROCEED AND TURN RIGHT INTO FRATES DRIVE, TURN LEFT INTO MICHAEL BRINK STREET, PROCEED TO STORMVOEL ROAD, PROCEED AND TURN RIGHT INTO SILVERTON AUCKLAND ROAD, PROCEED AND TURN RIGHT INTO PRETORIA ROAD, PROCEED AND TURN LEFT INTO ALWYN ROAD, PROCEED AND ENTER NELLMAPIUS TAXI RANK, OFFLOAD AND LOAD ALL THE WAY.

7.2.1.3. NELLMAPIUS MAIN TAXI RANK (Origin), PRINSLOO TEMPORARY ALLOCATED TAXI RANK (Destination) GPTSHMATA1905(1000PN1000LT00052070)FROM NELLMAPIUS MAIN TAXI RANK, LOAD, PROCEED TO ALWYN
STREET, TURN RIGHT INTO OLD PRETORIA ROAD, PROCEED TO CHURCH STREET, PROCEED AND TUR
NLEFT IJNTO PRINSLOO STREET, TURN RIGHT INTO PRETORIA STREET, PROCEED AND TURN RIGHT INTO
VANDERWALT STREET, PROCEED TO BLOED TAXI RANK, OFFLOAD, PROCEED AND TURN RIGHT INTO BOOM
STREET, PROCEED INTO PRINSLOO STREET, AND ENTER PRINSLOO STREET TEMPORARY RANK, OFFLOAD
AND LOAD ALL THE WAY.

RETURN ROUTE

FROM PRINSLOO STREET TEMPORARY TAXI RANK, LOAD, PROCEED AND TURN LEFT INTO CHURCH STREET, PROCEED TO OLD PRETORIA ROAD, PROCEED AND TURN LEFT INTO ALWYN STREET, AND ENTER NELLMAPIUS TAXI RANK, OFFLOAD AND LOAD ALL THE WAY.

7.2.1.4. NELLMAPIUS MAIN TAXI RANK (Origin), BOSMAN STATION TAXI RANK (Destination) GPTSHMATA1906(1000PN10012J00052071)FROM NELLMAPIUS TAXI RANK, LOAD, PROCEED TO ALWYN
STREET, TURN LEFT INTO LESEDI STREET, PROCEED TO OLD PRETORIA ROAD, TURN LEFT INTO SIMON
VERMOTEN, PROCEED AND TURN RIGHT INTO N4, PROCEED TO PRETORIUS STREET, TURN LEFT INTO PAUL
KRUGER STREET.TURN RIGHT INTO SCHIDING STREET.PROCEED TO BOSMAN STATION. OFFLOAD.

RETURN BY TURNING RIGHT INTO JACOB MAREE STREET, TURN RIGHT INTO SCHOEMAN STREET, BACK INTO N4 EAST, PROCEED TURN LEFT INTO SIMON VERMOTEN, PROCEED AND TURN RIGHT INTO OLD PRETORIA ROAD, PROCEED AND ENTER NELLMAPIUS TAXI RANK, OFFLOAD AND LOAD ALL THE WAY.

- 1) AOGPGP0117160 2) ERIC MASINGITA HLUNGWANI 5 7809255893080
- 147 NYATSO STREET, LOTUS GARDENS, TSHWANE, 0008 Atteridgeville Saulsville Taxi Owners Association

- 4) LGPGP0166806 Transfer of OL
 - 25. 5. 6. 6. 66666
- 5) 1 x 15 (Seating)

Gazette Number: GPGTSHW 687 (07 Jul 2015)

- 7.1.) Proposed List of Routes
- 7.1.1.) Minibus taxi-type service
- 7.1.1.1. MPHALANE MAIN TAXI RANK (Origin), EXTENSION 6,7&17;RAZAVILLE;PHOMOLONG (Destination) GPTSHASTOA0209(1000K01000GX00052593)FROM MPHALANE MAIN TAXI RANK,TURN LEFT INTO MAUNDE
 STREET,PROCEED,PASS PHOMOLONG SECTION,DROP OFF AND LOAD,BRAZAVILLE,SUPERMARKET DROP
 OFF AND LOAD,TURN LEFT INTO MASUPA STREET,TURN RIGHT INTO RAMOKGOPA STREET DROP OFF AND
 LOAD,TURN LEFT INTO KOMANE STREET,TURN RIGHT INTO MORWE STREET,RETURN BACK SAME ROUTE TO
 MPHALANE MAIN TAXI RANK.
- 7.1.1.2. MPHALANE MAIN TAXI RANK (Origin), PRETORIA RETAIL PARK MAIN TAXI RANK (Destination) GPTSHASTOA0210(1000K01001MX00052594)FROM MPHALANE MAIN TAXI RANK,TURN LEFT INTO MASUPA
 STREET,TURN RIGHT INTO CHURCH STREET (R104),TURN LEFT INTO DF MALAN ROAD,TURN RIGHT INTO
 BOOM STREET,TURN LEFT INTO MARABASTARD MAIN TAXI RANK,DROP OFF ONLY,TURN RIGHT INTO
 ANDRIES STREET,TURN LEFT INTO VERMEULIN STREET,TURN LEFT INTO VANDER-WALT MAIN TAXI RANK.

RETURN

FROM WANDER- WALT MAIN TAXI RANK, LOAD, TURN LEFT INTO PROED STREET, RIGHT INTO DF MALAN ROAD, OFF-RAMP INTO T.U.T, TURN LEFT INTO VAN-DEMBERG STREET, TURN RIGHT INTO STAATSARTILLERIE STREET, TURN LEFT INTO DUPLESSI STREET, TURN LEFT INTO ALBERTINO STREET, TURN RIGHT INTO MOKEL STREET, TURN LEFT INTO SECHARACHANG STREET, TURN RIGHT INTO N4, OFFRAMP INTO ARCADIAN STREET, TURN LEFT INTO LAUTUS STREET, PROCEED TO LAUTUAS EXTENTION, TURN RIGHT JOIN R104, TURN LEFT INTO MASUPA STREET, TURN RIGHT INTO MAUNDE STREET, JOIN R511, TURN LEFT INTO R512, TURN LEFT INTO R104, PROCEED INTO BROEDERSTROOM TAXI RANK, DROP OFF AND LOAD, PROCEED AND TURN RIGHT INTO MPHALANE MAIN TAXI RANK.

7.1.1.3. MPHALANE MAIN TAXI RANK (Origin), BLOED STREET RETAIL PARK MAIN TAXI RANK (Destination) GPTSHASTOA0201A1(1000K01001Q500052574)ALTERNATIVE:A1
FROM MPHALANE MAIN TAXI RANK,LOAD,TURN RIGHT INTO R104,TURN LEFT INTO PAND ROAD,DROP OFF
AND LOAD,PROCEED TO LUITUS TURN RIGHT INTO ARCADIAN,OFFRAMP INTO N4 TO KWAGAA PLAZA,JOIN
VOM HAGEN STREET,TURN RIGHT DF MALN ,TURN LEFT INTO STRUBEN STREET,TURN RIGHT INTO SHURBAT
STREET,TURN LEFT INTO VERMEULIN STREET,TURN LEFT INTO DU-TOIT STREET,ENTER BLOED STREET
RETAIL PARK MAIN TAXI RANK.

RETURN:

FROM PRETORIA RETAIL PARK MAIN TAXI RANK,LOAD,TURN LEFT INTO BLOED STREET,TURN LEFT INTO DF MALAN ROAD,TURN LEFT INTO VOM-HAGEN STREET,JOIN N4,OFF-RAMP JOIN ARCADIAN STREET,PROCEED TURN LEFT INTO LAUTUS STREET,PASS LUITUS SECTION JOIN R104,DROP OFF,TURN LEFT INTO MASUPA STREET,ENTRE MPHALANE MAIN TAXI RANK.

7.1.1.4. MPHALANE MAIN TAXI RANK (Origin), VANDERWALT STREET TAXI RANK (Destination) GPTSHASTOA0202(1000K01000LC00052575)FROM MPHALANE MAIN TAXI RANK,LOAD,TURN RIGHT INTO
MAUNDE STREET,TURN LEFT INTO KWAGGA ROAD,TURN RIGHT INTO SOUTER STREET,DROP OFF AND
LOAD,JOIN SCHUMAN STREET,DROP OFF ONLY,PROCEED ,TURN LEFT INTO DU-TOIT STREET,DROP
OFF,TURN LEFT INTO PRETORIUS STREET,TURN RIGHT INTO WANDER-WALT STREET, WANDER WALT TAXI
RANK

RETURN:

FROM WANDER- WALT MAIN TAXI RANK, LOAD, TURN LEFT INTO PROES STREET, TURN LEFT INTO SCHURBAT STREET, TURN RIGHT INTO SKINNNER STREET, JOIN MICHEL STREET, DROP OFF AND LOAD, TURN LEFT INTO KWAGGA ROAD, DROP OFF AND LOAD, TURN RIHGT INTO MAUNDE STREET, ENTER MPHALANE MAIN TAXI RANK

ALTERNATIVE RETURN:

FROM WANDER- WALT MAIN TAXI RANK,LOAD,TURN LEFT INTO PROES STREET,RIGHT INTO DF MALAN ROAD TURN LEFT INTO VOM-HAGEN STREET,JOIN N4 PROCEED INTO KWAGGA PLAZAAR,OFF-RAMP AND JOIN ACADIAN STREET,PROCEED INTO KALAFONG HOSPITAL ,DROP OFF ONLY,TURN RIGHT INTO MORWE STREET,TURN LEFT INTO KOMANE STREET,TURN RIGHT INTO RAMUSHU STREET,DROP OFF ONLY,TURN LEFT INTO SEKHU STREET,TURN RIGHT INTO RAMOKGOPA STREET,ENTER MPHALANE MAIN TAXI RANK.

7.1.1.5. ATTERIDGEVILLE MPHALANE MAIN TAXI RANK (Origin), LAUDIUM MAIN TAXI RANK (Destination) GPTSHASTOA0203(1000JT1001QF00052576)FROM MPHALANE MAIN TAXI RANK,LOAD,TURN RIGHT INTO
MAUNDE STREET,PROCEED STRAIGHT INTO ISCOR TAXI RANK DROP ONLY,ALONG THE ROUTE OF DROP
OFF AND LOAD,TURN LEFT INTO KWAGA ROAD,TURN RIGHT INTO TRANSORANGE STREET,DROP OFF AND
LOAD,TURN LEFT INTO KWAGA ROAD,TURN RIGHT INTO JEWEL STREET,TURN RIGHT INTO TANGERINE
STREET,PROCEED STRAIGHT TO 9TH STREET,ENTER LAUDIUM MAIN TAXI RANK.

RFTURN:

FROM LAUDIUM MAIN TAXI RANK,LOAD,TURN LEFT INTO JEWEL STREET,PROCEED AND TURN LEFT INTO KWAGA ROAD,TURN LEFT INTO ISCOR TAXI RANK DROP OFF AND LOAD,TURN RIGHT INTO MAUNDE STREET,DROP OFF ONLY,PROCEED AND DROP OFF INTO BRAZAVILLE,EXTENTION 6,DROP OFF ONLY,EXTERNTION 17, ,PHOMOLONG DROP OFF ONLY,JOIN MAUNDE STREET, ENTER MPHALANE MAIN TAXI RANK.

- 7.1.1.6. MPHALANE MAIN TAXI RANK (Origin), ISCOR MAIN TAXI RANK (Destination) GPTSHASTOA0204(1000K01000K900052581)FROM MPHALANE MAIN TAXI RANK, TURN RIGHT INTO MAUNDE
 STREET, PROCEED STRAIGHT TURN LEFT INTO SEKHU STREET, TURN RIGHT INTO MORWE STREET, TURN
 LEFT INTO TLOU STREET, TURN RIGHT INTO R104, TURN LEFT INTO CITRON STREET, TURN LEFT INTO
 MAKHOSONKE STREET, TURN LEFT INTO RUTH FIRST, JOIN CITRON STREET, TURN LEFT INTO TLOU
 STREET, TURN RIGHT INTO MORWE STREET, TURN LEFT INTO SEKHU STREET, TURN LEFT INTO MAUNDE
 STREET, PROCEED STRAIGHT INTO ISCOR MAIN TAXI RANK,
 RETURN SAME ROUTE
- 7.1.1.7. ATTERIDGEVILLE MPHALANE MAIN TAXI RANK (Origin), SAUSVILLE STATION MAIN TAXI RANK (Destination) GPTSHASTOA0205(1000JT1000K100052583)FROM ATTRIDGEVILLE MAIN TAXI RANK,LOAD,TURN LEFT INTO
 MAUNDE STREET,TURN RIGHT INTO MASUPA STREET,PROCEED STRAIGHT,PASS SAULSVILLE
 STATION,DROP OFF AND LOAD,TURN RIGHT INTO SEKHU STREET,DROP OFF AND LOAD,TURN RIGHT INTO
 MAUNDE STREET,ENTRE MPHALANE MAIN TAXI RANK.RETURN BACK USING THE SAME ROUTE
- 7.1.1.8. ATTERIDGEVILLE MPHALANE MAIN TAXI RANK (Origin), SAUSVILLE STATION MAIN TAXI RANK (Destination) GPSHASTOA0205A1(1000JS1000K100052586)ALTERNATIVE:A1
 FROM MPHALANE MAIN TAXI RANK ,LOAD,TURN LEFT INTO MAUNDE STREET,PROCEED STRAIGHT INTO PHOMOLONG SECTION,DROP OFF AND LOAD ,BRAZAVILLE, DROP OFF AND LOAD MABUNDA SECTION,DROP OFF AND LOAD,EXTENTION 17,DROP OFF AND LOAD,SUPERMAKET DROP OFF AND LOAD,TURN LEFT INTO MOJAJI STREET,TURN LEFT INTO TLHAKOLE STREET,TURN RIGHT INTO CHAUKE STREET, PROCEED TURN LEFT INTO MASUPA STREET,PROCEED STRAIGHT INTO SAUSVILLE STATION.RETUN BACK SAME ROUTE. BACK TO MPHALANE MAIN TAXI RANK.
- 7.1.1.9. MPHALANE MAIN TAXI RANK (Origin), KALAFONG HOSPITAL TAXI RANK (Destination) GPTSHASTOA0206(1000K01000K300052588)FROM MPHALANE MAIN TAXI RANK, ,TURN LEFT INTO MAUNDE
 STREET,TURN LEFT INTO KHOZA STREET,DROP OFF AND LOAD,PROCEED STRAIGHT TO TECHNICAL,DROP
 OFF AND LOAD,TURN RIGHT INTO KALAFONG MAIN TAXI RANK,RETURN BACK SAME ROUTE TO MPHALANE
 MAIN TAXI RANK
- 7.1.1.1 MPHALANE MAIN TAXI RANK (Origin), KALAFONG HOSPITAL TAXI RANK (Destination) GPTSHASTOA0206A1(1000K01000K300052589)ALTERNATIVE A1:
 FROM MPHALANE MAIN TAXI RANK,LOAD,TURN RIGHT INTO MAUNDE STREET,DROP OFF AND LOAD,TURN
 LEFT INTO HLAHLA STREET,TURN RIGHT INTO MAREKA STREET,JOIN SEEISO STREET,DFROP OFF AND
 LOAD,TURN RIGHT INTO KALAFONG HOSPITAL,DROP OFF AND LOAD,RETURN BACK SAME ROUTE TO
 MPHALANE MAIN TAXI RANK
- 7.1.1.1 MPHALANE MAIN TAXI RANK (Origin), BLOED STREET RETAIL PARK MAIN TAXI RANK (Destination) GPTSHASTOA0201(1000K01001Q500052573)FROM MPHALANE MAIN TAXI RANK,LOAD,TURN INTO RIGHT INTO
 MAUNDE STREET,TURN LEFT INTO HLAHLA STREET,TURN RIGHT INTO MAREKA STREET,JOIN SEISO
 STREET,TURN RIGHT INTO R104, PROCEED ,DROP OFF AND LOAD,TURN LEFT INTO BOOM STREET,TURN
 LEFT INTO ANDRIES STREET,TURN RIGHT INTO VERMEULIN STREET,TURN LEFT INTO DU-TOIT STREET,
 FNTER BI OFD STREET RETAIL PARK MAIN TAXI RANK

RETURN:

FROM PRETORIA RETAIL PARK MAIN TAXI RANK, LOAD, TURN LEFT INTO BLOED STREET, TURN LEFT INTO DF MALAN ROAD, TURN RIGHT INTO R104, DROP OFF AND LOAD, PROCEED STRAIGHT, TURN LEFT INTO SEISO STREET, JOIN MAREKA STREET, TURN LEFT INTO HLAHLA STREET, TURN RIGHT MAUNDE STREET, DROP OFF AND LOAD, PROCEED INTO EXTENTION 6,7,17 DROP OFF ONLY, RETURN BACK TO MPHALANE MAIN TAXI RANK.

7.1.1.1 MPHALANE MAIN TAXI RANK (Origin), LAUDIUM MAIN TAXI RANK (Destination) - GPTSHASTOA0207(1000K01001QF00052590)FROM MPHALANE MAIN TAXI RANK,LOAD,TURN INTO RIGHT INTO

MAUNDE STREET, DROP OFF AND LOAD, TURN RIGHT INTO KWAGA ROAD, TURN RIGHT INTO SCHURINEBERG STREET, ENTRE LADIUM MAIN TAXI RANK

FROM LAUDIUM MAIN TAXI RANK, LOAD, TURN RIGHT INTO SCHURINEBERG STREET, TURN LEFT INTO KWAGA ROAD, TURN LEFT INTO MAUNDE STREET, DROP OFF AND LOAD, PROCEED INTO EXTENTION 6,7,17, DROP OFF AND LOAD, RETURN BACK TO MPHALANE MAIN TAXI RANK.

7.1.1.1 MPHALANE MAIN TAXI RANK (Origin), ATTERIDGEVILLE STATION TAXI RANK (Destination) -GPTSHASTOA0208(1000K01000JT00052592)FROM MPHALANE MAIN TAXI RANK,TURN RÍGHT INTO MAUNDE STREET, TURN RIGHT INTO HLAHLA STREER, PROCEED STRAIGHT TURN LEFT INTO LETSWALO STREET, TURN LEFT INTO MADIBA STREET, DROP OFF AND LOAD, TURN RIGHT INTO MAGOMBANE STREET, TURN LEFT INTO MAUNDE STREET, TURN RIGHT INTO HLAHLA STREET, PROCEED STRIAGHT INTO MORWE STREET, TURN RIGHT ENTER ATTRIDGEVILLE STATION, DROP OFF AND LOAD, RETURN BACK SAME ROUTE BACK TO MPHALANE MAIN TAXI RANK.

- 1) AOGPGP0117160 2) VP SILUMA 7610055636087
- 3) 18310 MAMELODI EAST, PO RETHABILE PRETORIA, 0122 MAMELODI AMALGAMATED TAXI ASSOCIATION
- 4) LGPGP0138971 Amendment of Route
- 5) 1 x 13 (Seating)

6)

Gazette Number: GPGTSHW 687 (07 Jul 2015)

- 7.1.) Proposed List of Routes
- 7.1.1.) Minibus taxi-type service
- 7.1.1.1. DENNEBOOM/MAMELODI EAST TAXI RANK (Origin), MARABASTAD VIA GEZINA/SOUTPAN/CHAMBELIN (Destination) - GPTSHMATA1903A2(1001MY1001lF00052045)FROM DENNEBOOM TAXI RANK, TURN RIGHT INTO TSAMAYA ROAD, PROCEED TO STORMVOEL ROAD, PROCEED TO MICHAEL BRINK, TURN LEFT INTO CHAMBERLIAN ROAD, PROCEED TURN RIGHT INTO SOUTPAN ROAD, PROCEED TO BLOED STREET, OFFLOAD ONLY, TURN RIGHT INTO JERUSALEM STREET, PROCEED AND ENTER JERUSALEM TAXI RANK, OFFLOAD AND LOAD ALL THE WAY.

RETURN ROUTE:

FROM JERUSALEM TAXI RANK, LOAD, TURN RIGHT INTO BOOM STREET, PROCEED TO DR SALVAGE, PROCEED TO SOUTPAN ROAD, PROCEED AND TURN LEFT INTO SOUTPAN, PROCEED TO STORMYOEL PROCEED TO MASAKHANE ROAD, PROCEED AND TURN RIGHT INTO ZASM STREET, TURN RIGHT INTO MASAKHANE STREET, PROCEED AND ENTER DENNEBOOM TAXI RANK, OFFLOAD AND LOAD ALL THE WAY

7.1.1.2. DENNEBOOM/MAMELODI EAST TAXI RANK (Origin), MARABASTAD VIA GEZINA/SOUTPAN/CHAMBELIN (Destination) - GPTSHMATA1903(1001MY1001IF00052042)(A)

(DESTINATION) - GPTSHIWATATSOS (TOUTINT TOUTIFOUGZO4Z)(A)
FROM DENNEBOOM TAXI RANK, LOAD, TURN LEFT INTO TSAMAYA ROAD, PROCEED TO STORMVEOL ROAD,
PROCEED TO MICHAEL BRINK STREET, TURN LEFT INTO D.F. MALAN, TURN RIGHT INTO H.F VERWOED
DRIVE, PROCEED AND TURN RIGHT INTO DR SALVAGE ROAD, PROCEED TURN LEFT INTO BLOED STREET,
PROCEED TURN RIGHT INTO JERUSALEM STREET, PROCEED AND ENTER JERUSALEM TAXI RANK, OFFLOAD AND LOAD ALL THE WAY.

RETURN ROUTE:

FROM JERUSALEM TAXI RANK, LOAD, PROCEED TO BOOM STREET, PROCEED AND TURN LEFT INTO DR SALVAGE STREET, PROCEED AND TURN LEFT INTO VOORTREKKER ROAD, PROCEED TURN RIGHT INTO FREDERIKA STREET, PROCEED AND STURN RIGHT INTO FRATES STREET, PROCED AND TURN LEFT INTO MICHAEL BRIK, PROCEED TO STORMVOEL ROAD, PROCEED AND TURN RIGHT INTO MASAKHANE ROAD, PROCEED AND TURN RIGHT INTO ZASM STREET, TURN RIGHT INTO MASAKHANE STREET, PROCEED AND ENTER DENNEBOOM TAXI RANK, OFFLOAD AND LOAD ALL THE WAY.

7.1.1.3. DENNEBOOM STATION MAIN TAXI RANK (Origin), BOSMAN STATION TAXI RANK (Destination) - GPTSHMATA1902(1001MY1001K100052041)FROM DENNEBOOM STATION MAIN TAXI RANK, LOAD, PROCEED STRAIGHT INTO MASAKHANE ROAD, PROĆEED STRAIGHT INTO WATLOO ROAD, PROCEED STRAIGHT INTO WATERMEYER ROAD, PROCEED AND TURN RIGHT INTO N4 WEST, PROCEED STRAIGHT INTO PRETORIUS STREET, PROCEED AND TURN LEFT INTO GORDON ROAD, LOAD AND OFFLOAD, PROCEED AND TURN RIGHT INTO DUNCAN STREET, OFFLOAD ONLY, PROCEED AND TURN RIGHT INTO LYNWOOD ROAD, LOAD AND OFFLOAD, PROCEED AND TURN RIGHT INTO PARK STREET, OFFLOAD, PROCEED AND PASS LOFTUS STADIUM, PROCEED AND TURN LEFT INTO ANDRIES STREET OFFLOAD PROCEED AND TURN RIGHT INTO BOSMAN STATION MAIN TAXI RANK, LOAD AND OFFLOAD.

RETURN USING SAME ROUTE:

7.1.1.4. NELLMAPIUS TAXI RANK (Origin), MARABASTAD\JERUSELEM TAXI RANK (Destination) GPTSHMATA1904(1000PO1001IF00052069)FROM NELLMAPIUS TOWNSHIP MAIN TAXI RANK, LOAD, PROCEED
TO ALWYN STREET, TURN RIGHT INTO OLD PRETORIA STREET,TURN RIGHT INTO HANS STRYDOM, TURN
RIGHT INTO N4 WEST, PROCEED TO PRETORIUS STREET, PROCEED AND TURN RIGHT INTO BOSMAN
STREET,PROCEED TURN LEFT INTO BLOEDSTREET, PROCEED TURN RIGHT INTO JERUSALEM STREET,
PROCEED AND ENTER JERUSALEM TAXI RANK, OFFLOAD AND LOAD.

RETURN ROUTE

FROM JERUSALEM TAXI RANK, LOAD, PROCEED TO BOOM STREET, PROCEED AND TURN RIGHTY INTO ANDRIES STREET, PROCEED AND TUR NLEFT INTO SCHOEMAN STREET, PROCEED TO N2 EAST, PROCEED, TURN HANS STRYDOM STREET, PROCEED AND TURN LEFT INTO OLD PRETORIA ROAD, PROCEED AND TURN ALWYN STREET, PROCEED AND ENTER NELLMAPIUS TOWN, OFFLAOD AND LOAD ALL THE WAY.

7.1.1.5. DENNEBOOM/MAMELODI EAST TAXI RANK (Origin), MARABASTAD VIA GEZINA/SOUTPAN/CHAMBELIN (Destination) - GPTSHMATA1903A1(1001MY1001IF00052044)FROM DENNEBOOM TAXI RANK, LOAD, TURN LEFT INTO TSAMAYA ROAD, PROCEED TO STORMVOEL, PROCEED AND TURN LEFT INTO SOUTPAN ROAD, PROCEED TO BLOED STREET, OFFLOAD ONLY, TURN RIGHT INTO JERUSALEM STREET, PROCEED AND ENTER JERUSALEM TAXI RANK, OFFLOAD AND LOAD ALL THE WAY.

RETURN ROUTE

FROM JERUSALEM TAXI RANK, LOAD, TURN RIGHT INTO BOOM STREET, PROCEED TO DR SALVAGE, PROCEED TO SOUTPAN ROAD, PROCEED AND TURN LEFT INTO SOUTPAN, PROCEED INTO MICHAEL BRINK, PROCEED TO STORMVOEL, PROCEED TO MASAKHANE ROAD, PROCEED AND TURN RIGHT INTO ZASM STREET, TURN RIGHT INTO MASAKHANE STREET, PROCEED AND ENTER DENNEBOOM TAXI RANK, OFFLOAD AND LOAD ALL THE WAY.

7.1.1.6. NELLMAPIUS MAIN TAXI RANK (Origin), PRINSLOO TEMPORARY ALLOCATED TAXI RANK (Destination) GPTSHMATA1905(1000PN1000LT00052070)FROM NELLMAPIUS MAIN TAXI RANK, LOAD, PROCEED TO ALWYN
STREET, TURN RIGHT INTO OLD PRETORIA ROAD, PROCEED TO CHURCH STREET, PROCEED AND TUR
NLEFT IJNTO PRINSLOO STREET, TURN RIGHT INTO PRETORIA STREET, PROCEED AND TURN RIGHT INTO
VANDERWALT STREET, PROCEED TO BLOED TAXI RANK, OFFLOAD, PROCEED AND TURN RIGHT INTO BOOM
STREET, PROCEED INTO PRINSLOO STREET, AND ENTER PRINSLOO STREET TEMPORARY RANK, OFFLOAD
AND LOAD ALL THE WAY.

RETURN ROUTE

FROM PRINSLOO STREET TEMPORARY TAXI RANK, LOAD, PROCEED AND TURN LEFT INTO CHURCH STREET,PROCEED TO OLD PRETORIA ROAD, PROCEED AND TURN LEFT INTO ALWYN STREET, AND ENTER NELLMAPIUS TAXI RANK, OFFLOAD AND LOAD ALL THE WAY.

7.1.1.7. DENNEBOOM\MAMELODI MAIN TAXI RANK (Origin), PRETORIA CBD (Destination) GPTSHMATA1901A1(1001MY1001OL00052038)ALTERNATIVE 1.
FROM DENNEBOOM STATION MAIN TAXI RANK, PROCEED AND JOIN PRETORIUS STREET, COLBAYN,
PROCEED AND TURN LEFT INTO HEMILTON ROAD, TURN RIGHT IN EASLYN STREET, PROCEED TO
SUNNYSIDE, JOIN SKINNER STREET, TURN RIGHT VAN DER WALT STRET, PROCEED INTO BLOED STREET,
PROCEED TO BLOED STREET MAIN TAXI RANK, OFFLOAD ONLY,

RETURN ROUTE:

FROM BLOED STREET MAIN TAXI RANK, TURN RIGHT INTO BOOM STREET, TURN RIGHT INTO PRINSLOO STREET, LOAD, PROCEED AND TURN LEFT INTO SCHOEMAN STREET, PROCEED STRAIGHT INTO N4 EAST, TURN LEFT INTO WATERMEYER STREET, PROCEED STRAIGHT INTO WATLOO ROAD, PROCEED AND TURN LEFT INTO ZASM STREET, PROCEED AND TURN RIGHT INTO MASAKHANE STREET, PROCEED AND ENTER DENNEBOOM STATION MAIN TAXI RANK. OFFLOAD AND LOAD.

7.1.1.8. DENNEBOOM STATION MAIN TAXI RANK (Origin), PRETORIA BLOED STREET MAIN TAXI RANK (Destination) - GPTSHMATA1901(1001MY10010L00052037)FROM DENNEBOOM/MAMELODI EAST TAXI RANK, LOAD, TURN LEFT INTO TSAMAYA ROAD, PROCEED TO WATLOO ROAD, TURN RIGHT INTO OLD PRETORIA ROAD, PROCEED INTO CHURCH STREET, PROCEED AND TURN LEFT INTO PRINSLOO STREET, TURN RIGHT INTO PRETORIUS STREET, TURN RIGHT INTO VANDER WALT STREET, PROCEED AND TURN RIGHT INTO BLOED STREET TAXI RANK, OFFLOAD AND LOAD. OFFLOAD AND LOAD ALL THE WAY.

RETURN ROUTE:

FROM BLOED STREET MAIN TAXI RANK, LOAD, TURN RIGHT INTO PRINSLOO STREET, PROCEED AND TURN LEFT INTO VERMELEUN STREET, PROCEED INTO CHURCH STREET, PROCEED TO OLD PRETORIA ROAD, PROCEED AND TURN LEFT INTO WATLOO ROAD, TURN INTO ZASM STREET, TURN INTO MASAKHANE ROAD, PROCEED AND ENTER DENNEBOOM/ MAMELODI EAST TAXI RANK, OFFLOAD AND LOAD ALL THE WAY.

7.1.1.9. DENNEBOOM/MAMELODI EAST TAXI RANK (Origin), MARABASTAD VIA GEZINA/SOUTPAN/CHAMBELIN (Destination) - GPTSHMATA1903A3(1001MY1001IF00052051)FROM MAMELODI EAST TAXI RANK, LOAD, TURN LEFT INTO TSAMAYA ROAD, TURN RIGHT INTO CROSS ROAD, PROCEED INTO LEDWABA STREET, PROCEED INTO SIBANDA STREET, TURN RIGHT INTO TSAMAYA ROAD, PASS DENNEBOOM TAXI RANK, PROCEED TO STORMVEOL ROAD, PROCEED TO MICHAEL BRINK STREET, TURN LEFT INTO D.F. MALAN, TURN RIGHT INTO H.F VERWOED DRIVE, PROCEED AND TURN RIGHT INTO DR SALVAGE ROAD, PROCEED TURN LEFT INTO BLOED STREET, PROCEED TURN RIGHT INTO JERUSALEM STREET, PROCEED AND ENTER JERUSALEM TAXI RANK, OFFLOAD AND LOAD ALL THE WAY.

RETURN ROUTE

FROM JERUSALEM TAXI RANK, LOAD, PROCEED TO BOOM STREET, PROCEED AND TURN LEFT INTO DR SALVAGE STREET, PROCEED AND TURN LEFT INTO VOORTREKKER ROAD, PROCEED TURN RIGHT INTO FREDERIKA STREET, PROCEED AND TURN RIGHT INTO FRATES STREET, PROCEED AND TURN LEFT INTO MICHAEL BRINK, PROCEED TO STORMVOEL ROAD, PROCEED AND TURN RIGHT INTO MASAKHANE ROAD, PROCEED INTO TSAMAYA ROAD, TURN LEFT INTO SIBANDA STREET, TURN RIGHT INTO LEDWABA STREET, PROCEED INTO CROSS ROAD, PROCEED AND TURN LEFT INTO TSAMAYA ROAD, PROCEED AND ENTER MAMELODI EAST TAXI RANK, OFFLOAD AND ALL THE WAY.

7.1.1.1 DENNEBOOM/MAMELODI EAST TAXI RANK (Origin), MARABASTAD VIA GEZINA/SOUTPAN/CHAMBELIN (Destination) - GPTSHMATA1903A4(1001MY1001IF00052052)FROM MAMELODI EAST TAXI RANK, LOAD, TURN LEFT INTO TSAMAYA ROAD, TURN RIGHT INTO CROSS ROAD, PROCEED INTO LEDWABA STREET, PROCEED INTO SIBANDA STREET, TURN RIGHT INTO TSAMAYA ROAD, PASS DENNEBOOM TAXI RANK, PROCEED TO STORMVEOL ROAD, TURN LEFT INTO SOUTPAN ROAD, PROCEED TO DR SALVAGE ROAD, PROCEED STRAIGHT INTO BLOED STREET, OFFLOAD AND LOAD, PROCEED AND TURN RIGHT INTO JERUSALEM STREET, PROCEED AND ENTER MARABASTAD MAIN TAXI RANK, OFFLOAD AND LOAD.

RETURN USING SAME ROUTE

7.1.1.1 NELLMAPIUS MAIN TAXI RANK (Origin), BOSMAN STATION TAXI RANK (Destination) GPTSHMATA1906(100PN10012J00052071)FROM NELLMAPIUS TAXI RANK, LOAD, PROCEED TO ALWYN
STREET, TURN LEFT INTO LESEDI STREET, PROCEED TO OLD PRETORIA ROAD, TURN LEFT INTO SIMON
VERMOTEN, PROCEED AND TURN RIGHT INTO N4, PROCEED TO PRETORIUS STREET, TURN LEFT INTO PAUL
KRUGER STREET, TURN RIGHT INTO SCHIDING STREET, PROCEED TO BOSMAN STATION, OFFLOAD,

RETURN BY TURNING RIGHT INTO JACOB MAREE STREET, TURN RIGHT INTO SCHOEMAN STREET, BACK INTO N4 EAST, PROCEED TURN LEFT INTO SIMON VERMOTEN, PROCEED AND TURN RIGHT INTO OLD PRETORIA ROAD, PROCEED AND ENTER NELLMAPIUS TAXI RANK, OFFLOAD AND LOAD ALL THE WAY.

- 7.1.1.1 Silverton (Old Pretoria Rd) (Origin), EASTLYN PLAZA MAIN TAXI RANK (Destination) -
 - GPTSH(MATA)1936(1000PH1001TZ00170565)From Silverton station on Moreleta street proceed straight towards west turn right into Dykor street proceed straight, turn left into Stormvoel street proceed straight turn right into Malgas road and turn left into East Lynn taxi rank. Drop off and load all the way.
 - B. From Silverton station on Moreleta street towards west proceed straight turn right into Cresswell street proceed turn left into koedoespoort street proceed straight into Baviaanspoort road and turn left into Malgas street and turn left into East Lynn taxi tank. Drop off and load all the way.
- 7.1.1.1 DENNEBOOM\MAMELODI MAIN TAXI RANK (Origin), CENTURION TAXI RANK (Destination) -GPTSH(MATA)1935(1001P91001KT00170561)ALTERNATIVE: From N1 turn left into Rigel Avenue, turn right into Rigel Avenue proceed straight and turn left into Nepture street proceed and turn left into Orion street and turn right into Muskejaad street proceed turn right into Cliff street proceed into Skilpal street proceed and turn left into Elephant street proceed and turn left into Cliff street.

Proceed and off rand into Delmas Road turn right into Hans strydom proceed and join M10 Sunderland Ridge turn left into Kruger Avenue turn right into Hofmeyer turn left into Botha Avenue proceed and turn right into M19 Cantonment Road.

Proceed and join Rabie proceed and turn left into Jean Avenue proceed and turn right into Hendrick Verwoed Avenue. Proceed and turn left into Embarkment road proceed and turn right into Gordon Hood and turn left into Heuwel Avenue proceed and turn right into Mike Crawford street proceed into Centurion taxi rank. RETURN ROUTE FROM CENTURION TO MAMELODI

Nellmapius to John Voster.

From Centurion main taxi rank proceed and turn right into South street proceed and turn right into Heuwel street proceed and turn left into John Voster proceed and turn left into Nellmapius road proceed straight pass R21 proceed and turn left into Delmas Road proceed and turn right into N1 north proceed and join N4 proceed and turn left into Water Meyer proceed and join Watloo Road proceed and turn right into Tsamaya Road, proceed and turn right into Denneboom main taxi rank.

- 7.1.1.1 DENNEBOOM STATION MAIN TAXI RANK (Origin), Gapamadi (Greater Groblersdal Rural) (Destination) -GPSTH(MATA)1934 (1001MY52096L10170534)ĎENNEBOOM /MAMELODI EAST TAXÍ RANK. GÁ-GAPAN MAIN TAXI RANK FROM DENNEBOOM/MAMELODI EAST TAXI RANK, LOAD, TURN LEFT INTO TSAMAYA ROAD, PROCEED STRAIGHT AND JOIN STORMVOEL ROAD, TURN RIGHT INTO N1 NORTH, OFFRAMP INTO TZANEEN ROAD, PROCEED AND PASS PIETERSBURG, TURN RIGHT INTO SOLOMON DALE ROAD, PROCEED AND PASS MOEKETSI RAILWAY STATION, JOIN DUIWELKLOOF ROAD, TURN LEFT INTO MODJADJI DRIVE , TURN LEFT INTO GA-KGAPANE MAIN TAXI RANK OFF-LOAD AND LOAD RETURN BACK SAME ROUTE TO DENNEBOOM /MAMELODI EAST TAXI RANK.
- 7.1.1.1 DENNEBOOM STATION MAIN TAXI RANK (Origin), DENNILTON MAIN TAXI RANK* (Destination) -GPSTH(MATA)1933 (1001MY10020G00170533)FROM DENNEBOOM/ MAMELODI EAST TAXI RANK LOAD, TURN RIGHT INTO TSAMAYA ROAD, PROCEED AND TURN LEFT INTO BAVIAAN ROAD, PROCEED STRAIGHT AND JOIN MOLOTO, PROCEED AND PASS MOLOTO VILLAGE, PROCEED AND TURN LEFT INTO KWAMHLANGA TAXI RANK, OFF LOAD AND RETURN BACK TO MOLOTO ROAD, PROCEED AND TURN RIGHT INTO DENNILTON ROAD, PROCEED AND OFFF LOAD AT MOTHETSI SHOPPING CENTER, PHILADELPHIA HOSPITAL, TURN RIGHT INTO VERINA ROAD, TURN LEFT INTO DENNILTON TAXI RANK, OFFLOAD AND LOAD RETURN BACK SAME ROUTE TO DENNEBOOM /MAMELODI EAST TAXI RANK.
- 7.1.1.1 MAMELODI EAST TEMPORARY ALLOCATED TAXI RANK (Origin), ROSSLYN MAIN TAXI RANK (Destination) -GPTSH(MATA)1931A1(10024D1001Q600170903)From Mamelodi East informal Taxi Rank join Baviaan Road proceed and turn left into Zambezi/ cullinan Road proceed, drop and load at Baviaanspoort, kameeldrift, Zambezi Shopping mall, kolonade, Sinoville proceed and turn right into Lavender road, turn left into Onderstepoort, proceed and pass Akasia proceed and join Brits Road proceed and join Rosslyn road proceed and turn left into Rosslyn Shopping Centre proceed and turn left into Rosslyn Taxi Rank drop and load all the way.
- 7.1.1.1 DENNEBOOM/MAMELODI EAST TAXI RANK (Origin), SOSHANGUVE (SOSHANGUVE) (Destination) -GPTSH(MATA)1936A(1001QA1000MW00170899)From Denneboom Taxi Rank in Mamelodi via Stormvoel Road into N1 High way join to Bakwena Platinum Road- join Mabopane High Way (R80) - join Commissioner Street- proceed and turn right into Buitekant Street - proceed and turn left into Rietgat Taxi Rank and back to Mamelodi using the same route off loading only.

From Rietgat Taxi rank in Soshanguve- turn right into Buitekant Street- proceed into Commissioner Street – join Mabopane High Way (R80) join Bakwena Platinum Road join N1 High Way into Stormvoel Road turn right into Denneboom Taxi rank off loading only and return back to Soshanguve using the same route. ALTERNATIVE ROUTE

From Denneboom Taxi Rank in Mamelodi turn left into Stormvoel road, proceed with Stormvoel road, turn right into N1 Pietersburg High Way proceed and turn left into Walmanstal R163 road proceed and turn right into Hammanskraal R101 road, turn right into Rooival R101 road proceed and turn right into Soutpans M35 road, proceed and turn left into Soshanguve road and turn right into Commissioner road proceed and turn right into Buitekant Street proceed and turn left into Rietgat Taxi Rank in Soshanguve and return using the same route(back to denneboom taxi rank) in Mamelodi.

Silverton (Old Pretoria Rd) (Origin), Silverton (Old Pretoria Rd) (Destination) -GPTSH(MATA)1937(1000PH1000PH00170570)FROM SILVERTON RAILWAY STATION TO AROUND SILVERTON ARFA

From Silverton station on Moreleta street towards west proceed straight turn left into Cresswell street proceed turn right into Pretoria Road proceed straight turn left into Cussonia street proceed straight turn left into Onida street proceed join Fakkel street proceed straight turn left into Moreleta street to Silverton station load and off load. Drop off and load all the

B. From Silverton station on Moreleta street toward west into Dykor street proceed straight turn left into Pretoria street proceed and turn right into Fakkel street proceed and turn left into President street proceed straight turn left into Van wyk street proceed straight turn left into Jansmyn street proceed and turn right into Fountain street proceed turn left into Moreleta street. Proceed up to Silverton station informal taxi rank, drop off and load all the way.

- DENNEBOOM/MAMELODI EAST TAXI RANK (Origin), Cullinan (Oak Ave & R513) (Destination) GPTSH(MATA)1930(1001QA1000Q210120460)FROM DENNEBOOM/ MAMELODI EAST TAXI RANK LOAD, TURN RIGHT INTO TSAMAYA ROAD, PROCEED AND TURN LEFT INTO BAVIAAN ROAD, PROCEED AND RIGHT INTO 7.1.1.1 CULLINAN ROAD, PROCEED STRAIGHT INTO CULLINAN SHOPPING CENTRE DROP OFF AND LOAD, AND RETURN BACK SAME ROUTE TO DENNEBOOM /MAMELODI EAST TAXI RANK.
- 7.1.1.2 DENNEBOOM\MAMELODI MAIN TAXI RANK (Origin), DE LA REY (Lyttleton Manor) (Destination) GPTSH(MATA)1938(1001P91372YD00170574)ALTERNATIVE

From Denneboom - Simon Ver Mooten turn left proceed - drop and load on corner Hans Strydom (M10) and R104 (Bronkhorstpruit) proceed straight drop and load into Mooiplaas A.H. proceed into Pienaarspoort A.H. area drop and load proceed and turn right on R515 (R25) Kempton park.

Proceed into Bapsfontein A.H. Road. Proceed drop & load in Donkerhoek A.H. area proceed drop/load in Boschkop A.H.

area proceed drop/load in Kanana informal settlement area.

Proceed and turn left into R25 drop/load on Rietfontein A.H. area proceed drop/load in Dorstfontein A.H. area proceed drop/load in Vaalbank A.H. area. Proceed and turn left into Dela Ray street proceed turn right into Lamhan street informal

taxi rank

Return the same route drop off and load all the way.

RETURN ROUTE

From Onbekend informal taxi rank proceed straight on R25 Bronkhorstpruit Road proceed and pass corner M6 and R25 informal taxi rank proceed on R25 north and turn left into R515 (R25) proceed and turn left into R104 proceed and turn right into Hans Strydom proceed into Mamelodi East taxi rank drop off and load all the way.

7.1.1.2 NELLMAPIUS MAIN TAXI RANK (Origin), PRETORIA BLOED STREET MAIN TAXI RANK (Destination) GPTSHMATA1907(1000PN1001OL00052072)FROM NELLMIPIUS TAXI RANK, LOAD, PROCEED INTO ALWYN
STREET, TURN RIGHT INTO OLD PRETORIA ROAD, PROCEED AND TURN LEFT INTO WATERMEYER ROAD,
PROCEED AND TURN RIGHT INTO N4 WEST, PROCEED TO PRETORIA STREET, PROCEED AND TURN RIGHT
INTO BEATRICE STREET, PROCEEDAND TURN LEFT INTO DR SALVAGE ROAD, PROCEED TO BLOED STREET,
OFFLOAD AND LOAD ALL THE WAY.

RETURN ROUTE:

FROM BLOED STREET, LOAD, TURN RIGHT INTO BOOM STREET, PROCEED AND TURN RIGHT INTO PRINSLOO STREET, PROCEED AND TURN RIGHT INTO PRINSLOO STREET, PROCEED AND TURN LEFT INTO WATERMEYER ROAD, PROCEED AND TURN RIGHT INTO PRETORIA ROAD, PROCEED AND TURN LEFT INTO ALWYN STREET, PROCEED AND ENTER NELLMAPIUS TAXI RANK, OFFLOAD AND LOAD ALL THE WAY.

7.1.1.2 NELLMAPIUS MAIN TAXI RANK (Origin), PRETORIA BLOED STREET MAIN TAXI RANK (Destination) GPTSHMATA1907A1(1000PN10010L00052073)FROM NELLMIPIUS TAXI RANK, LOAD, PROCEED ALWYN STREET,
TURN RIGHT INTO OLD PRETORIA ROAD, PROCEED TRURN RIGHT INTO SILVERTON OAKLAND ROAD,
PROCEED TO STORMVOEL ROAD, PROCEED TO MICHAEL BRINK ROAD, PROCEED AND TURN LEFT INTO H.F.
VERWOED DRIVE, PROCEED AND TURN RIGHT INTO DOCTOR SAVAGE ROAD, PROCEDD TO BLOED STREET
RANK OFFLOAD AND LOAD ALL THE WAY.

RETURN ROUTE

FROM BLOED STREET TAXI RANK, TURN RIGHT INTO BOOM STREET, PROCEED TO DR SALVAGE ROAD, TURN LEFT INOT VOORTREKKER ROAD, PROCEED TURN RIGHT INTO FREDERIKA STREET, PROCEED AND TURN RIGHT INTO FRATES DRIVE, TURN LEFT INTO MICHAEL BRINK STREET, PROCEED TO STORMVOEL ROAD, PROCEED AND TURN RIGHT INTO SILVERTON AUCKLAND ROAD, PROCEED AND TURN RIGHT INTO PRETORIA ROAD, PROCEED AND TURN LEFT INTO ALWYN ROAD, PROCEED AND ENTER NELLMAPIUS TAXI RANK, OFFLOAD AND LOAD ALL THE WAY.

- 7.1.1.2 DENNEBOOM STATION MAIN TAXI RANK (Origin), LION BRIDGE\MOTIMALENYORA\EXT 4 TEMPORARY ALLOCATED TAXI RANK (Destination) GPTSHMATA1910(1001MY1001MY00052076)FROM DENNEBOOM STATION MAIN TAXI RANK .TURN RIGHT INTO TSAMAYA ROAD PROCEED AND TURN RIGHT INTO PHIRI STREET PROCEED TURN LEFT INTO HINTER LAND DRIVE PROCEED AND TURN LEFT INTO BROADWAY DRIVE ,PROCEED AND JOIN PHATUDI STREET,PROCEED TURN LEFT INTO TSAMAYA ROAD ,PROCEED NAD TURN LEFT INTO THE DENNEBOOM MAIN TAXI RANK.DROP OFF AND LOAD.
- 7.1.1.2 DENNEBOOM STATION MAIN TAXI RANK (Origin), BUFFERZONE/IKAGENG/PHOMOLONG/MAMELODI EXTENSION 6 TEMPORARY ALLOCATED TAXI RANK (Destination) GPTSHMATA1908(1001MY1000GX00052074)FROM DENNEBOOM STATION MAIN TAXI RANK, LOAD, TURN RIGHT INTO TSAMAYA ROAD PROCEED INTO SERAPENG STREET, PASS MAMELODI DAY HOSPITAL PROCEED ,TURN LEFT INTO MOTIMALENYORA STREET, DROP OFF AND LOAD,PROCEED AND TURN RIGHT INTO POLOMETSI STREET, DROP OFF AND LOAD,TURN RIGHT INTO MOLOKOLOKO STREET DROP OFF AND LOAD ,PROCEED TURN RIGHT INTO HINTER LAND DRIVE,PROCEED AND PASS HANS STRYDOM ROAD, DROP OFF AND LOAD,PROCEED AND CHANGE INTO MOHWELERENG STREET PROCEED UP TO HANS STRYDOM ROAD DROP OFF AND LOAD.

RETURN BACK USING THE SAME ROUTES LOAD.

7.1.1.2 DENNEBOOM STATION MAIN TAXI RANK (Origin), SHELL GARAGE\PHOMOLONG\EXT 6 TEMPORARY ALLOCATED TAXI RANK (Destination) - GPTSHMATA1909(1001MY1000GX00052075)FROM DENNEBOOM STATION MAIN TAXI RANK, LOAD, TURN RIGHT INTO TSAMAYA ROAD PROCEED AND TURN RIGHT INTO HINTER LAND DRIVE PROCEED AND PASS HANS STRYDOM ROAD, DROP OFF AND LOAD, PROCEED AND CHANGE INTO MOHWELERENG STREET PROCEED UP TO HANS STRYDOM ROAD DROP OFF AND LOAD.

RETURN1:

FROM MAHWELERENG TURN LEFT INTO HANS STRYDOM ROAD, PROCEED TURN RIGHT INTO HINTER LAND DRIVE, PROCEED TURN LEFT INTO TSAMAYA ROAD PROCEED TURN LEFT INTO DENNEBOOM MAIN TAXI RANK. DROP OFF AND LOAD.

7.1.1.2 DENNEBOOM STATION MAIN TAXI RANK (Origin), NEW ROAD\B3 TEMPORARY ALLOCATED TAXI RANK (Destination) - GPTSHMATA1915(1001MY13743Y00052095)FROM DENNEBOOM STATION MAIN TAXI RANK LOAD, TURN LEFT INTO TSAMAYA ROAD, TURN RIGHT INTO MAKHUBELA STREET, DROP OFF AND LOAD, TURN RIGHT INTO SHABANGU STREET, DROP OFF AND LOAD, TURN RIGHT INTO SIBANDA STREET, DROP OFF AND LOAD, PROCEED AND TURN RIGHT INTO MASEHLE STREET, DROP OFF AND LOAD, TURN RIGHT INTO KUBONE STREET. DROP OFF AND LOAD.

RETURN

FROM KUBONE STREET, PROCEED INTO MAKHUBELA STREET, DROP OFF AND LOAD, PROCEED AND TURN LEFT INTO TSAMAYA ROAD, DROP OFF AND LOAD, TURN RIGHT INTO DENNEBOOM STATION MAIN TAXI RANK.DROP OFF AND LOAD.

7.1.1.2 DENNEBOOM STATION MAIN TAXI RANK (Origin), SANDS\KUBONE TEMPORARY ALLOCATED TAXI RANK (Destination) - GPTSHMATA1914(1001MY138AP600052094)FROM DENNEBOOM STATION MAIN TAXI RANK .TURN LEFT INTO TSAMAYA ROAD ,TURN RIGHT INTO MAKHUBELA STREET,DROP OFF AND LOAD ,JOIN KUBONE STREET,PROCEED INTO H.M PITJE STREET,TURN LEFT INTO TSOMO STREET DROP OFF AND LOAD,PROCEED TO BALEBOGENG CENTRE,DROP OFF AND LOAD.

RETURN BACK USING THE SAME ROUTES.

7.1.1.2 DENNEBOOM STATION MAIN TAXI RANK (Origin), PHASE 5\RDP\LUSAKA\EXT11\EXT 5 TEMPORARY ALLOACTED TAXI RANK (Destination) - GPTSHMATA1911(1001MY1205RN00052079)FROM DENNEBOOM STATION MAIN TAXI RANK .TURN RIGHT INTO TSAMAYA ROAD PROCEED AND TURN RIGHT INTO SHILOBANE STREET DROP OFF AND LOAD,PROCEED TURN LEFT INTO HANS STRYDOM ROAD,PROCEED AND TURN RIGHT INTO HECTOR PIETERSON DRIVE DROP OFF AND LOAD.

RETURN BACK USING THE SAME ROUTES.

- 7.1.1.2 DENNEBOOM STATION MAIN TAXI RANK (Origin), MAHUBE\EXT10\EXT17 TEMPORARY ALLOCATED TAXI RANK (Destination) GPTSHMATA1912(1001MY1000NP00052081)FROM DENNEBOOM STATION MAIN TAXI RANK .TURN RIGHT INTO TSAMAYA ROAD PROCEED AND TURN RIGHT INTO MALULEKE STREET, JOIN HANS STRYDOM,TURN LEFT IN TSAMAYA ROAD PROCEED AND TURN LEFT INTO DENNEBOOM STATION MAIN TAXI RANK.
- 7.1.1.3 DENNEBOOM STATION MAIN TAXI RANK (Origin), SANDS\MASEKO TEMPORARY ALLOCATED TAXI RANK (Destination) GPTSHMATA1913(1001MY138EEQ00052086)FROM DENNEBOOM STATION MAIN TAXI RANK .TURN RIGHT INTO TSAMAYA ROAD PROCEED AND TURN LEFT INTO DR REBEIRO DRIVE, TURN RIGHT INTO SHABANGU STREET, AND PROCEED PASS MASEKO SHOPPING CENTRE, PROCEED AND JOIN TSOMO STREET, TURN LEFT INTO SIBANDA STREET, DROP OFF AND LOAD PROCEED TO WATERKLOOF STREET.THEN JOIN TSAMAYA ROAD, DROP OFF AND LOAD, THE PROCEED TO DENNEBOOM STATION MAIN TAXI RANK.

RETURN BACK USING THE SAME ROUTES.

7.1.1.3 DENNEBOOM/MAMELODI EAST TAXI RANK (Origin), CENTURION TAXI RANK (Destination) GPTSHMATA1926(1001MY1001KT00052120)FROM DENNEBOOM/MAMELODI EAST MAIN TAXI RANK, LOAD,
PROCEED INTO MASAKHANE ROAD, PROCEED INTO WATLOO ROAD, PROCEED INTO WATERMEYER ROAD,
PROCEED AND TURN RIGHT INTO N4 WEST, PROCEED AND TURN LEFT INTO N1 SOUTH, PROCEED AND
OFFRAMP LEFT INTO JOHN VOSTER DRIVE, PROCEED AND TURN RIGHT INTO LENCHEN AVENUE, TURN LEFT
INTO SOUTH STREET, TURN LEFT INTO CENTURION MAIN TAXI RANK, OFFLOAD AND LOAD.

RETURN TRIP

FROM CENTURION MAIN TAXI RANK, LOAD, TURN RIGHT INTO SOUTH STREET, PROCEED AND TURN RIGHT INTO HEUEEL STREET, PROCEED AND TURN LEFT INTO JOHN VOSTER DRIVE, PROCEED AND TURN LEFT INTO N1 NORTH, PROCEED AND TURN LEFT INTO N4 EAST, PROCEED AND TURN LEFT INTO WATERMEYER ROAD, PROCEED AINTO WATLOO ROAD, TURN LEFT INTO ZASM STREET, PROCEED AND TURN RIGHT INTO MASAKHANE ROAD, PROCEED AND ENTER DENNEBOOM STATION MAIN TAXI RANK, OFFLOAD AND LOAD,

7.1.1.3 DENNEBOOM/MAMELODI EAST TAXI RANK (Origin), ONBEKEND/WELBEKEND TEMPORARY ALLOCATED TAXI RANK (Destination) - GPTSHMATA1924(1001MY1205UD00052118)FROM DENNEBOOM/MAMELODI EAST TAXI RANK LOAD, PROCEED AND JOIN MASAKHANE ROAD, PROCEED AND JOIN SIMON VER MOOTEN ROAD DROP

OFF AND LOAD, PROCEED AND TURN LEFT INTO LYWOOD ROAD DROP OFF AND LOAD, PROCEED AND TURN RIGHT INTO HANS STRYDOM ROAD DROP OFF AND LOAD, PROCEED AND TURN LEFT INTO GARSFONTEIN ROAD DROP OFF AND LOAD, PROCEED AND PASS PRETORIA EAST HOSPITAL DROP OFF AND LOAD, PASS WOODLANDS BOULEVARD, MOOIKLOOF, RIETFONTIEN, GROOTFONTEIN, TIERPOORT, PROCEED AND TURN LEFT INTO R25 TO BRONKHORSPRUIT, PROCEED AND TURN LEFT INTO M6(LYNWOOD ROAD) DROP OFF AND LOAD.

RETURN BACK THE SAME ROUTE, DROP OFF AND LOAD.

7.1.1.3 DENNEBOOM/MAMELODI EAST TAXI RANK (Origin), BROOKLYN TAXI RANK (Destination) GPTSHMATA1925(1001MY1000L300052119)FROM DENNEBOOM/MAMELODI EAST TAXI RANK LOAD, PROCEED
AND JOIN MASAKHANE ROAD, PROCEED AND JOIN SIMON VER MOOTEN ROAD DROP OFF AND LOAD,
PROCEED AND TURN RIGHT INTO N4, TO PRETORIA, PROCEED AND TURN LEFT INTO GORDON ROAD DROP
OFF AND LOAD, PROCEED AND JOIN DUNCAN ROAD DROP OFF AND LOAD, PROCEED UPTO BROOKLYN
SHOPPING CENTRE TAXI RANK DROP OFF AND LOAD.

RETURN ROUTE:

FROM BROOKLYN SHOPPING CENTRE TAXI RANK LOAD, PROCEED INTO DUNCAN STREET, PROCEED AND TURN RIGHT INTO LYNWOOD ROAD DROP OFF AND LOAD, PROCEED AND TURN LEFT INTO LYNBURN ROAD DROP OFF AND LOAD, PROCEED TURN RIGHT INTO WATER MEYER STREET DROP OFF AND LOAD, PROCEED AND JOIN WATLOO ROAD, TURN LEFT INTO ZASM ROAD, PROCEED STRAIGHT INTO DENNEBOOM/MAMELODI EAST TAXI RANK.

7.1.1.3 DENNEBOOM/MAMELODI EAST TAXI RANK (Origin), WOODLOANDS/MORELETA EAST TEMPORARY ALLOCATED TAXI RANK (Destination) - GPTSHMATA1923(1001MY1205MW00052116)FROM DENNEBOOM/MAMELODI EAST TAXI RANK (DAD, PROCEED AND JOIN MASAKHANE ROAD, TURN LEFT INTO SIMON VER MOOTEN ROAD DROP OFF AND LOAD, PROCEED TURN RIGHT INTO LIBERTAS ROAD DROP OFF AND LOAD, PROCEED TURN LEFT INTO STELLENBERG AVENUE DROP OFF AND LOAD, PROCEED AND TURN RIGHT INTO HANS STRYDOM ROAD DROP OFF AND LOAD, PROCEED AND TURN LEFT INTO OLYMPUS DRIVE DROP OFF AND LOAD, PROCEED AND JOIN DEVILLE BOIS MARVIL DRIVE DROP OFF AND LOAD, PROCEED AND PASS WOOD LANDS BOULEVARD AND GOLF COURT DROP OFF AND LOAD, PROCEED STRAIGHT UPTO OLIVEWOOD CENTRE DROP OFF AND LOAD, PROCEED STRAIGHT UPTO CENTRE DROP OFF AND LOAD.

RETURN BACK THE SAME ROUTE, DROP OFF AND LOAD.

7.1.1.3 DENNEBOOM/MAMELODI EAST TAXI RANK (Origin), ELARDUSPARK VIA MORELETA PARK TEMPORARY ALLOCATED TAXI RANK (Destination) - GPTSHMATA1922(1001MY1205MT00052115)FROM DENNEBOOM/MAMELODI EAST TAXI RANK LOAD, PROCEED AND JOIN MASAKHANE ROAD, PROCEED AND JOIN WATLOO ROAD, PROCEED AND JOIN WATLOO ROAD, PROCEED AND TURN RIGHT INTO CUSSONIA STREET DROP OFF AND LOAD, PROCEED AND TURN LEFT INTO MEIRING NAUDE STREET DROP OFF AND LOAD, PROCEED AND CROSS LYNWOOD ROAD, PROCEED STRAIGHT INTO N1 SOUTH, PROCEED STRIAGHT AND TURN LEFT INTO DELMAS OFF RAMP, TURN RIGHT INTO ELARDUS PARK SHOPPING CENTRE DROP OFF AND LOAD.

RETURN BACK THE SAME ROUTE, DROP OFF AND LOAD.

7.1.1.3 DENNEBOOM/MAMELODI EAST TAXI RANK (Origin), CONSTANTIA PARK TEMPORARY ALLOCATED TAXI RANK (Destination) - GPTSHMATA1921(1001MY12050E00052114)FROM DENNEBOOM/MAMELODI EAST TAXI RANK LOAD, PROCEED AND JOIN MASAKHANE ROAD, PROCEED AND JOIN SIMON VER MOOTEN ROAD DROP OFF AND LOAD, PROCEED AND TURN RIGHT INTO LYNWOOD ROAD DROP OFF AND LOAD, PROCEED AND TURN LEFT INTO GENERAL LOUIS BOTHA AVENUE DROP OFF AND LOAD, PROCEED STRAIGHT AND TURN LEFT INTO ATTER BURY ROAD DROP OFF AND LOAD, PROCEED TURN RIGHT INTO WINDSOR DRIVE DROP OFF AND LOAD, PROCEED AND TURN RIGHT INTO JAQUELINE STREET DROP OFF AND LOAD, PROCEED TURN LEFT INTO SERENE STREET DROP OFF AND LOAD, PROCEED AND TURN LEFT INTO SIZE SMUTS STREET DROP OFF AND LOAD, PROCEED AND TURN LEFT INTO DUVERNOY STREET DROP OFF AND LOAD, PROCEED STRAIGHT INTO CONSTANTIA PARK TEMPORARY ALLOCATED TAXI RANK DROP OFF AND LOAD.

RETURN BACK THE SAME ROUTE, DROP OFF AND LOAD.

7.1.1.3 DENNEBOOM/MAMELODI EAST TAXI RANK (Origin), SILVERLAKE TEMORARY ALLOCATED TAXI RANK (Destination) - GPTSHMATA1920(1001MY1000MM00052112)FROM DENNEBOOM/MAMELODI EAST TAXI RANK LOAD, PROCEED AND JOIN MASAKHANE ROAD, PROCEED AND JOIN SIMON VER MOOTEN ROAD DROP OFF AND LOAD, PROCEED AND TURN LEFT INTO LYNWOOD ROAD DROP OFF AND LOAD, PROCEED AND PASS HANSDRIJDOM ROAD, PROCEED STRAIGHT INTO SILVERLAKE TEMPORARY ALLOCATED TAXI RANK DROP OFF AND LOAD.

RETURN

FROM SILVERLAKE TEMPORARY ALLOCATED TAXI RANK LOAD, PROCEED AND JOIN LYNWOOD ROAD, PROCEED STRAIGHT AND TURN RIGHT INTO SIMON VER MOOTEN ROAD DROP OFF AND LOAD, PROCEED AND JOIN ZASAM STREET DROP OFF AND LOAD, PROCEED AND TURN RIGHT INTO MASAKHANE ROAD, PROCEED INTO DENNEBOOM/MAMELODI EAST TAXI RANK.

7.1.1.3 DENNEBOOM/MAMELODI EAST TAXI RANK (Origin), SILVERLAKE TEMORARY ALLOCATED TAXI RANK (Destination) - GPTSHMATA1920A1(1001MY1000MM00052113)FROM DENNEBOOM/MAMELODI EAST TAXI RANK LOAD, PROCEED INTO MASAKHANE ROAD, PROCEED AND JOIN SIMON VER MOOTEN ROAD DROP OFF AND LOAD, PROCEED AND TURN LEFT INTO OLD PRETORIA ROAD DROP OFF AND LOAD, PROCEED AND TURN RIGHT INTO LIBERTAS ROAD DROP OFF AND LOAD, PROCEED AND TURN LEFT INTO STELLENBERG ROAD DROP OFF AND LOAD, PROCEED AND PASS HANSDRIJDOM ROAD, PROCEED INTO TRADE CENTRE DROP OFF AND LOAD.

RETURN BACK THE SAME ROUTE, DROP OFF AND LOAD.

7.1.1.3 DENNEBOOM/MAMELODI EAST TAXI RANK (Origin), ERASMUS KLOOF TAXI RANK (Destination) GPTSHMATA1919(1001MY10011Q00052099)FROM DENNEBOOM/MAMELODI EAST TAXI RANK LOAD, PROCEED
INTO MASAKHANE ROAD, TURN LEFT INTO SIMON VER MOOTEN ROAD DROP OFF AND LOAD, PROCEED
STRAIGHT AND TURN LEFT INTO LYNWOOD ROAD DROP OFF AND LOAD, TURN RIGHT INTO HANS STRYDOM
ROAD DROP OFF AND LOAD, PROCEED AND TURN LEFT INTO DELFY STREET DROP OFF AND LOAD,
PROCEED AND TURN RIGHT INTO RUBEN STEIN ROAD DROP OFF AND LOAD, PROCEED STRAIGHT INTO
ERASMUS KLOOF TAXI RANK DROP OFF AND LOAD.

RETURN BACK THE SAME ROUTE, AND DROPPING OFF AND LOAD.

7.1.1.4 DENNEBOOM/MAMELODI EAST TAXI RANK (Origin), WATERKLOOF VIA HYPERAMA (INFORMALTAXI RANK) (Destination) - GPTSHMATA1917(1001MY1205O400052097)FROM DENNEBOOM/MAMELODI EAST TAXI RANK LOAD, PROCEED INTO MASAKHANE ROAD, DROP OFF AND LOAD PROCEED AND JOIN WATLOO ROAD, DROP OFF AND LOAD, PROCEED AND JOIN WATER MEYER STREET, DROP OFF AND LOAD, TURN LEFT INTO GLENWOOD ROAD, DROP OFF AND LOAD PROCEED AND TURN RIGHT INTO INGERSOL ROAD DROP OFF AND LOAD, PROCEED AND JOIN LOIS AVENUE DROP OFF AND LOAD, PROCEED STRAIGHT AND TURN RIGHT INTO HYPERAMA SHOPPING CENTRE DROP OFF AND LOAD.

RETURN BACK THE SAME ROUTE TO DENNEBOOM/ MAMELODI EAST TAXI RANK DROP OFF AND LOAD.

7.1.1.4 DENNEBOOM/MAMELODI EAST TAXI RANK (Origin), WATERKLOOF VIA LYNWOOD ROAD (BROOKLYN SHOPPING CENTRE) (Destination) - GPTSHMATA1918(1001MY1205O400052098)FROM DENNEBOOM/MAMELODI EAST TAXI RANK LOAD, PROCEED INTO MASAKHANE ROAD, PROCEED AND JOIN WATLOO ROAD, PROCEED AND JOIN WATER MEYER ROAD DROP OFF AND LOAD, PROCEED AND JOIN LYNBURG STREET DROP OFF AND LOAD, PROCEED AND TURN RIGHT INTO LYNWOOD ROAD DROP OFF AND LOAD, PROCEED STRAIGHT AND TURN LEFT INTO DUNCAN ROAD DROP OFF AND LOAD, TURN LEFT INTO CROWN STREET DROP OFF AND LOAD, PROCEED AND TURN RIGHT INTO BROOKLYN SHOPPING CENTRE DROP OFF AND LOAD.

RETURN BACK THE SAME ROUTE, DROP OFF AND LOAD.

7.1.1.4 DENNEBOOM STATION MAIN TAXI RANK (Origin), NELLMAPIUS\EXT1,2,3,4 (Destination) GPTSHMATA1916(1001MY1001PO00052312)FROM DENNEBOOM STATION MAIN TAXI RANK .TURN LEFT INTO
MASAKHANE ROAD,JOIN SIMON VERMOOTEN ROAD,DROP OFF AND LOAD,TURN LEFT INTO PRETORIA
ROAD,TURN LEFT INTO LOV DRIVE AVENUE INTO NELLMAPIUS. DROP OFF AND LOAD.

RETURN BACK THE SAME ROUTES.

7.1.1.4 DENNEBOOM/MAMELODI EAST TAXI RANK (Origin), TEMBISA OAKMOOR TAXI RANK (Destination) GPTSHMATA1932(1001MY1001MK10052126)FROM DENNEBOOM/MAMELODI EAST TAXI RANK LOAD, PROCEED
AND JOIN MASAKHANE ROAD, PROCEED AND JOIN WATLOO ROAD, PROCEED AND JOIN WATER MEYER
ROAD, TURN RIGHT INTO N4 WEST, PROCEED AND TURN LEFT INTO N1 SOUTH, PROCEED TURN LEFT INTO
JAN SMUTS OFF RAMP (R21) PROCEED AND TURN LEFT INTO OLIFANTSFONTEIN OFF RAMP, TURN RIGHT
OLD KEMPTON PARK ROAD DROP OFF, PROCEED STRAIGHT AND TURN LEFT INTO OLD KEMPTON PARK
DROP OFF ROAD, TURN RIGHT INTO TEMBISA SOUTH ROAD DROP OFF, PROCEED AND TURN LEFT INTO
BRIAN MAZIBUKO STREET DROP OFF, PROCEED STRAIGHT INTO TEMBISA OAKMOOR TAXI RANK DROP OFF
AND LOAD.

RETURN BACK THE SAME ROUTE.

7.1.1.4 DENNEBOOM/MAMELODI EAST TAXI RANK (Origin), TEMBISA OAKMOOR TAXI RANK (Destination) GPTSHMATA1932A1(1001MY1001MK10052127)FROM DENNEBOOM/MAMELODI EAST TAXI RANK LOAD,
PROCEED AND JOIN MASAKHANE ROAD, PROCEED AND JOIN WATLOO ROAD, PROCEED AND JOIN WATER
MEYER ROAD, TURN RIGHT INTO N4 WEST, PROCEED AND TURN LEFT INTO N1 SOUTH, PROCEED TURN LEFT
INTO BOTHA AVENUE, DROP OFF AT IRENE STATION, PROCEED AND JOIN IRENE ROAD, PROCEED STRAIGHT
UNTIL AT OLIFANTS FONTEIN ROAD DROP OFF, PROCEED AND PASS TEMBISA HOSPITAL DROP OFF,
PROCEED AND JOIN BRIAN MAZIBUKO STREET, PROCEED STRAIGHT INTO TEMBISA OAKMOOR TAXI RANK
DROP OFF AND LOAD.

RETURN BACK THE SAME ROUTE.

7.1.1.4 DENNEBOOM/MAMELODI EAST TAXI RANK (Origin), WONDERBOOM STATION/WONDERPARK/ROSSLYN (Destination) - GPTSHMATA1931A1(1001MY1000N900052125)FROM DENNEBOOM/MAMELODI EAST TAXI RANK LOAD, INTO TSAMAYA ROAD PROCEED AND JOIN STORMVOEL PROCEED TURN RIGHT INTO N1 TO PIETERSBURG PROCEED TURN LEFT INTO ZAMBESI DRIVE PROCEED PASS KOLONADE, SINOVILLE PROCEED AND TURN RIGHT INTO LAVENDER ROAD, TURN LEFT INTO ONDERSTEPOORT, PROCEED AND PASS AKASIA, PROCEED AND JOIN BRITS ROAD PROCEED AND JOIN ROSSELYN ROAD, PROCEED STRAIGHT INTO ROSSLYN TAXI RANK DROP OFF AND LOAD.

RETURN BACK THE SAME ROUTE. DROP OFF AND LOAD.

7.1.1.4 DENNEBOOM/MAMELODI EAST TAXI RANK (Origin), WONDERBOOM STATION/WONDERPARK/ROSSLYN (Destination) - GPTSHMATA1931(1001MY1000N800052124)FROM DENNEBOOM/MAMELODI EAST TAXI RANK LOAD, INTO TSAMAYA ROAD PROCEED AND JOIN STORMVOEL PROCEED TURN RIGHT INTO N1 TO PIETERSBURG PROCEED TURN LEFT INTO ZAMBESI DRIVE PROCEED PASS KOLONADE, SINOVILLE PROCEED AND TURN RIGHT INTO LAVENDER ROAD, TURN LEFT INTO ONDERSTEPOORT ROAD TURN LEFT INTO M1 TO PRETORIA PROCEED UPTO WONDERBOOM STATION DROP OFF AND LOAD, TURN RIGHT INTO RACHEL DE BEER STREET PROCEED PASS THERESA PARK DROP OFF, PROCEED ON RACHEL DE BEER, PROCEED AND JOIN BRITS ROAD, CROSS OVER (R80) MABOPANE HIGHWAY TURN RIGHT INTO HEINRICH AVENUE TURN RIGHT INTO WONDERPARK SHOPPING CENTRE DROP OFF AND LOAD, FROM WONDERPARK SHOPPING CENTRE TURN LEFT INTO HEINRICH AVENUE TURN LEFT INTO R80 MABOPANE HIGHWAY PROCEED UNTIL AT ROSSLYN OFF RAMP TURN LEFT INTO BRITS ROAD PROCEED AND JOIN ROSSLYN ROAD INTO ROSSLYN SHOPPING CENTRE DROP OFF AND LOAD,

RETURN BACK SAME ROUTE TO WONDERBOOM STATION, TURN RIGHT INTO ONDERSTEPOORT ROAD PROCEED AND TURN RIGHT INTO LAVENDER ROAD PROCEED AND TURN LEFT INTO ZAMBESI ROAD PROCEED, PASS SINOVILLE, PASS KOLONADE PROCEED AND TURN RIGHT INTO N1 SOUTH PROCEED AND TURN LEFT INTO STORNVOEL / MAMELODI OFF RAMP PROCEED AND TURN LEFT STORMVOEL ROAD TURN RIGHT INTO MASAKHANE ROAD TURN RIGHT INTO ZASM STREET, TURN RIGHT INTO DENNEBOOM STATION DROP OFF.

7.1.1.4 DENNEBOOM/MAMELODI EAST TAXI RANK (Origin), MIDRAND/ALEXANDRA/SANDTON CITY (Destination) GPTSHMATA1927(1001MY1001KO10052121)FROM DENNEBOOM/MAMELODI EAST MAIN TAXI RANK, LOAD, PROCEED INTO MASAKHANE ROAD, PROCEED INTO WATLOO ROAD, PROCEED STRAIGHT INTO WATERMEYER ROAD, PROCEED AND TURN RIGHT INTO N4 WEST, PROCEED AND TURN LEFT N1 SOUTH, PROCEED AND PASS CENTURION, PROCEED TURN LEFT INTO OLD JOHANNESBURG ROAD, PROCEED AND TURN RIGHT INTO BRAKFONTEIN ROAD, PROCEED AND TURN LEFT INTO OLD JOHANNESBURG ROAD, PROCEED AND TURN RIGHT INTO R562 WEST, TURN LEFT INTO NOORDWYK LEYER ROAD, PLROCEED AND TURN LEFT INTO VODACOM BOULEVARD, OFFLOAD ONLY, TURN BACK INTO BOULEVARD ROAD, PROCEED AND TURN LEFT INTO NOORDWYK LEYER ROAD, PROCEED AND TURN LEFT INTO NEW ROAD AVENUE. PROCEED AND TURN RIGHT INTO OLD PRETORIA MAIN ROAD, PROCEED AND TURN LEFT INTO SUID STREET, PROCEED INTO MIDRAND TAXI RANK, OFFLOAD ONLY, TURN RIGHT INTO SUID STREET, TURN LEFT INTO OLD PRETORIA MAIN ROAD, PROCEED AND TURN RIGHT INTO ALLENDALE ROAD, TURN LEFT MI SOUTH PROCEED AND OFFRAMP LEFT INTO WOODMEAD ROAD, PROCEED AND TURN LEFT INTO WOODMEAD DRIVE, PROCEED AND TURN RIGHT INTO PRETORIA MAIN ROAD, PROCEED AND TURN LEFT INTO WATT AVENUE, PROCEED AND TURN LEFT INTO THIRD AVENUE, PROCEED INTO ALEXANDER MAIN TAXI RANK, OFFLOAD ONLY, PROCEED AND TURN RIGHT INTO THIRD AVENUE, PROCEED AND TURN LEFT INTO OLD PRETORIA MAIN ROAD, PROCEED AND TURN RIGHT INTO M85 (ARTRIGHT DRIVE), PROCEED AND TURN LEFT INTO KATHERINE AVENUE, TURN RIGHT SANDTON CITY MAIN TAXI RANK, OFFLOAD AND LOAD.

RETURN BACK USING SAME ROUTE.

7.1.1.4 DENNEBOOM/MAMELODI EAST TAXI RANK (Origin), HAMMANSKRAAL/KOPANONG MAIN TAXI RANK (Destination) - GPTSHMATA1928(1001MY1001N100052122)FROM DENNEBOOM STATION MAIN TAXI RANK, LOAD, TURN LEFT INTO TSAMAYA ROAD, PROCEED STRAIGHT INTO STORMVOEL STREET, PROCEED AND TURN RIGHT INTO N1 NORTH, PROCEED TURN LEFT AT WALLMANSTHAL OFF RAMP, TURN RIGHT INTO R101 NORTH, PROCEED AND CROSS DOUGLAS ROAD, PROCEED AND TURN LEFT INTO HAMMANSKRAAL/KOPANONG MAIN TAXI RANK

FROM HAMMANSKRAAL KOPANONG MAIN TAXI RANK, LOAD, TURN RIGHT INTO HERMAN STREET, TURN RIGHT INTO R101, TURN LEFT TOWARDS WALLMANSTHAL ROAD, PROCEED AND TURN RIGHT INTO N1 SOUTH, PROCEED AND TURN LEFT INTO STORMVOEL/MAMELODI OFF RAMP, PROCEED AND TURN LEFT STORMVOEL ROAD, PROCEED AND TURN RIGHT INTO MASAKHANE ROAD, TURN RIGHT INTO ZASM STREET, PROCEE INTO DENNEBOOM MAIN TAXI RANK, OFFLOAD AND LOAD

7.1.1.4 DENNEBOOM STATION MAIN TAXI RANK (Origin), EKANGALA TEMPORARY ALLOCATED TAXI RANK (Destination) - GPTSHMATA1929(1001MY1201D410052123)FROM DENNEBOOM STATION LOAD, TURN RIGHT INTO TSAMAYA ROAD, PROCEED AND TURN LEFT INTO BAVIAAN ROAD,PROCEED AND RIGHT INTO CULLINAN ROAD, PROCEED AND PASS CULLINAN SHOPPING CENTRE, PROCEED AND TURN LEFT INTO BRONKORSPRUIT ROAD, PROCEED AND TURN RIGHT INTO EKANGALA TAXI RANK, OFFLOAD AND LOAD.

RETURN SAME ROUTE

- 7.2.) Current List of Routes
- 7.2.1.) Minibus taxi-type service
- 7.2.1.1. DENNEBOOM/MAMELODI EAST TAXI RANK (Origin), HAMMANSKRAAL/KOPANONG MAIN TAXI RANK (Destination) GPTSHMATA1928(1001MY1001N100052122)FROM DENNEBOOM STATION MAIN TAXI RANK, LOAD, TURN LEFT INTO TSAMAYA ROAD, PROCEED STRAIGHT INTO STORMVOEL STREET, PROCEED AND TURN RIGHT INTO N1 NORTH, PROCEED TURN LEFT AT WALLMANSTHAL OFF RAMP, TURN RIGHT INTO R101 NORTH, PROCEED AND CROSS DOUGLAS ROAD, PROCEED AND TURN LEFT INTO HAMMANSKRAAL/KOPANONG MAIN TAXI RANK.

FROM HAMMANSKRAAL KOPANONG MAIN TAXI RANK, LOAD, TURN RIGHT INTO HERMAN STREET, TURN RIGHT INTO R101, TURN LEFT TOWARDS WALLMANSTHAL ROAD, PROCEED AND TURN RIGHT INTO N1 SOUTH, PROCEED AND TURN LEFT INTO STORMVOEL/MAMELODI OFF RAMP, PROCEED AND TURN LEFT STORMVOEL ROAD, PROCEED AND TURN RIGHT INTO MASAKHANE ROAD, TURN RIGHT INTO ZASM STREET, PROCEE INTO DENNEBOOM MAIN TAXI RANK. OFFLOAD AND LOAD

7.2.1.2. DENNEBOOM/MAMELODI EAST TAXI RANK (Origin), CENTURION TAXI RANK (Destination) GPTSHMATA1926(1001MY1001KT00052120)FROM DENNEBOOM/MAMELODI EAST MAIN TAXI RANK, LOAD,
PROCEED INTO MASAKHANE ROAD, PROCEED INTO WATLOO ROAD, PROCEED INTO WATERMEYER ROAD,
PROCEED AND TURN RIGHT INTO N4 WEST, PROCEED ANDD TURN LEFT INTO N1 SOUTH, PROCEED AND
OFFRAMP LEFT INTO JOHN VOSTER DRIVE, PROCEED AND TURN RIGHT INTO LENCHEN AVENUE, TURN LEFT
INTO SOUTH STREET, TURN LEFT INTO CENTURION MAIN TAXI RANK, OFFLOAD AND LOAD.

RETURN TRIP.

FROM CENTURION MAIN TAXI RANK, LOAD, TURN RIGHT INTO SOUTH STREET, PROCEED AND TURN RIGHT INTO HEUEEL STREET, PROCEED AND TURN LEFT INTO JOHN VOSTER DRIVE, PROCEED AND TURN LEFT INTO N1 NORTH, PROCEED AND TURN LEFT INTO N4 EAST, PROCEED AND TURN LEFT INTO WATERMEYER ROAD, PROCEED AINTO WATLOO ROAD, TURN LEFT INTO ZASM STREET, PROCEED AND TURN RIGHT INTO MASAKHANE ROAD, PROCEED AND ENTER DENNEBOOM STATION MAIN TAXI RANK, OFFLOAD AND LOAD,

7.2.1.3. DENNEBOOM/MAMELODI EAST TAXI RANK (Origin), MIDRAND/ALEXANDRA/SANDTON CITY (Destination) - GPTSHMATA1927(1001MY1001KO10052121)FROM DENNEBOOM/MAMELODI EAST MAIN TAXI RANK, LOAD, PROCEED INTO MASAKHANE ROAD, PROCEED INTO WATLOO ROAD, PROCEED STRAIGHT INTO WATERMEYER ROAD, PROCEED AND TURN RIGHT INTO N4 WEST, PROCEED AND TURN LEFT N1 SOUTH, PROCEED AND PASS CENTURION, PROCEED TURN LEFT INTO OLD JOHANNESBURG ROAD, PROCEED AND TURN RIGHT INTO BRAKFONTEIN ROAD, PROCEED AND TURN LEFT INTO OLD JOHANNESBURG ROAD, PROCEED AND TURN RIGHT INTO RIGHT INTO R562 WEST, TURN LEFT INTO NOORDWYK LEYER ROAD, PLROCEED AND TURN LEFT INTO VODACOM BOULEVARD, OFFLOAD ONLY, TURN BACK INTO BOULEVARD ROAD, PROCEED AND TURN LEFT INTO NOORDWYK LEYER ROAD, PROCEED AND TURN LEFT INTO NEW ROAD AVENUE, PROCEED AND TURN RIGHT INTO OLD PRETORIA MAIN ROAD, PROCEED AND TURN LEFT INTO SUID STREET, PROCEED INTO MIDRAND TAXI RANK, OFFLOAD ONLY, TURN RIGHT INTO SUID STREET, TURN LEFT INTO OLD

PRETORIA MAIN ROAD, PROCEED AND TURN RIGHT INTO ALLENDALE ROAD, TURN LEFT MI SOUTH, PROCEED AND OFFRAMP LEFT INTO WOODMEAD ROAD, PROCEED AND TURN LEFT INTO WOODMEAD DRIVE, PROCEED AND TURN RIGHT INTO PRETORIA MAIN ROAD, PROCEED AND TURN LEFT INTO WATT AVENUE, PROCEED AND TURN LEFT INTO THIRD AVENUE, PROCEED INTO ALEXANDER MAIN TAXI RANK, OFFLOAD ONLY, PROCEED AND TURN RIGHT INTO THIRD AVENUE, PROCEED AND TURN LEFT INTO OLD PRETORIA MAIN ROAD, PROCEED AND TURN RIGHT INTO M85 (ARTRIGHT DRIVE), PROCEED AND TURN LEFT INTO KATHERINE AVENUE, TURN RIGHT SANDTON CITY MAIN TAXI RANK, OFFLOAD AND LOAD.

RETURN BACK USING SAME ROUTE.

7.2.1.4. DENNEBOOM STATION MAIN TAXI RANK (Origin), EKANGALA TEMPORARY ALLOCATED TAXI RANK (Destination) - GPTSHMATA1929(1001MY1201D410052123)FROM DENNEBOOM STATION LOAD, TURN RIGHT INTO TSAMAYA ROAD, PROCEED AND TURN LEFT INTO BAVIAAN ROAD, PROCEED AND PASS CULLINAN SHOPPING CENTRE, PROCEED AND TURN LEFT INTO BRONKORSPRUIT ROAD, PROCEED AND TURN RIGHT INTO EKANGALA TAXI RANK, OFFLOAD AND LOAD.

RETURN SAME ROUTE

7.2.1.5. DENNEBOOM/MAMELODI EAST TAXI RANK (Origin), WONDERBOOM STATION/WONDERPARK/ROSSLYN (Destination) - GPTSHMATA1931(1001MY1000N800052124)FROM DENNEBOOM/MAMELODI EAST TAXI RANK LOAD, INTO TSAMAYA ROAD PROCEED AND JOIN STORMVOEL PROCEED TURN RIGHT INTO N1 TO PIETERSBURG PROCEED TURN LEFT INTO ZAMBESI DRIVE PROCEED PASS KOLONADE, SINOVILLE PROCEED AND TURN RIGHT INTO LAVENDER ROAD, TURN LEFT INTO ONDERSTEPOORT ROAD TURN LEFT INTO M1 TO PRETORIA PROCEED UPTO WONDERBOOM STATION DROP OFF AND LOAD, TURN RIGHT INTO RACHEL DE BEER STREET PROCEED PASS THERESA PARK DROP OFF, PROCEED ON RACHEL DE BEER, PROCEED AND JOIN BRITS ROAD, CROSS OVER (R80) MABOPANE HIGHWAY TURN RIGHT INTO HEINRICH AVENUE TURN RIGHT INTO WONDERPARK SHOPPING CENTRE TURN LEFT INTO HEINRICH AVENUE TURN LEFT INTO HEINRICH AVENUE TURN LEFT INTO R80 MABOPANE HIGHWAY PROCEED UNTIL AT ROSSLYN OFF RAMP TURN LEFT INTO BRITS ROAD PROCEED AND JOIN ROSSLYN ROAD INTO ROSSLYN SHOPPING CENTRE DROP OFF AND LOAD,

RETURN BACK SAME ROUTE TO WONDERBOOM STATION, TURN RIGHT INTO ONDERSTEPOORT ROAD PROCEED AND TURN RIGHT INTO LAVENDER ROAD PROCEED AND TURN LEFT INTO ZAMBESI ROAD PROCEED, PASS SINOVILLE, PASS KOLONADE PROCEED AND TURN RIGHT INTO N1 SOUTH PROCEED AND TURN LEFT INTO STORNVOEL / MAMELODI OFF RAMP PROCEED AND TURN LEFT STORMVOEL ROAD TURN RIGHT INTO MASAKHANE ROAD TURN RIGHT INTO ZASM STREET, TURN RIGHT INTO DENNEBOOM STATION DROP OFF.

7.2.1.6. DENNEBOOM/MAMELODI EAST TAXI RANK (Origin), WONDERBOOM STATION/WONDERPARK/ROSSLYN (Destination) - GPTSHMATA1931A1(1001MY1000N900052125)FROM DENNEBOOM/MAMELODI EAST TAXI RANK LOAD, INTO TSAMAYA ROAD PROCEED AND JOIN STORMVOEL PROCEED TURN RIGHT INTO N1 TO PIETERSBURG PROCEED TURN LEFT INTO ZAMBESI DRIVE PROCEED PASS KOLONADE, SINOVILLE PROCEED AND TURN RIGHT INTO LAVENDER ROAD, TURN LEFT INTO ONDERSTEPOORT, PROCEED AND PASS AKASIA, PROCEED AND JOIN BRITS ROAD PROCEED AND JOIN ROSSELYN ROAD, PROCEED STRAIGHT INTO ROSSLYN TAXI RANK DROP OFF AND LOAD.

RETURN BACK THE SAME ROUTE. DROP OFF AND LOAD.

7.2.1.7. DENNEBOOM/MAMELODI EAST TAXI RANK (Origin), TEMBISA OAKMOOR TAXI RANK (Destination) GPTSHMATA1932(1001MY1001MK10052126)FROM DENNEBOOM/MAMELODI EAST TAXI RANK LOAD, PROCEED
AND JOIN MASAKHANE ROAD, PROCEED AND JOIN WATLOO ROAD, PROCEED AND JOIN WATER MEYER
ROAD, TURN RIGHT INTO N4 WEST, PROCEED AND TURN LEFT INTO N1 SOUTH, PROCEED TURN LEFT INTO
JAN SMUTS OFF RAMP (R21) PROCEED AND TURN LEFT INTO OLIFANTSFONTEIN OFF RAMP, TURN RIGHT
OLD KEMPTON PARK ROAD DROP OFF, PROCEED STRAIGHT AND TURN LEFT INTO OLD KEMPTON PARK
DROP OFF ROAD, TURN RIGHT INTO TEMBISA SOUTH ROAD DROP OFF, PROCEED AND TURN LEFT INTO
BRIAN MAZIBUKO STREET DROP OFF, PROCEED STRAIGHT INTO TEMBISA OAKMOOR TAXI RANK DROP OFF
AND LOAD.

RETURN BACK THE SAME ROUTE.

7.2.1.8. DENNEBOOM/MAMELODI EAST TAXI RANK (Origin), TEMBISA OAKMOOR TAXI RANK (Destination) GPTSHMATA1932A1(1001MY1001MK10052127)FROM DENNEBOOM/MAMELODI EAST TAXI RANK LOAD,
PROCEED AND JOIN MASAKHANE ROAD, PROCEED AND JOIN WATLOO ROAD, PROCEED AND JOIN WATER
MEYER ROAD, TURN RIGHT INTO N4 WEST, PROCEED AND TURN LEFT INTO N1 SOUTH, PROCEED TURN LEFT

INTO BOTHA AVENUE, DROP OFF AT IRENE STATION, PROCEED AND JOIN IRENE ROAD, PROCEED STRAIGHT UNTIL AT OLIFANTS FONTEIN ROAD DROP OFF, PROCEED AND PASS TEMBISA HOSPITAL DROP OFF, PROCEED AND JOIN BRIAN MAZIBUKO STREET, PROCEED STRAIGHT INTO TEMBISA OAKMOOR TAXI RANK DROP OFF AND LOAD.

RETURN BACK THE SAME ROUTE.

7.2.1.9. DENNEBOOM STATION MAIN TAXI RANK (Origin), NELLMAPIUS\EXT1,2,3,4 (Destination) GPTSHMATA1916(1001MY1001PO00052312)FROM DENNEBOOM STATION MAIN TAXI RANK .TURN LEFT INTO
MASAKHANE ROAD,JOIN SIMON VERMOOTEN ROAD,DROP OFF AND LOAD,TURN LEFT INTO PRETORIA
ROAD,TURN LEFT INTO LOV DRIVE AVENUE INTO NELLMAPIUS. DROP OFF AND LOAD.

RETURN BACK THE SAME ROUTES.

7.2.1.1 DENNEBOOM/MAMELODI EAST TAXI RANK (Origin), WATERKLOOF VIA HYPERAMA (INFORMALTAXI RANK) (Destination) - GPTSHMATA1917(1001MY1205O400052097)FROM DENNEBOOM/MAMELODI EAST TAXI RANK LOAD, PROCEED INTO MASAKHANE ROAD, DROP OFF AND LOAD PROCEED AND JOIN WATLOO ROAD, DROP OFF AND LOAD, PROCEED AND JOIN WATER MEYER STREET, DROP OFF AND LOAD, TURN LEFT INTO GLENWOOD ROAD, DROP OFF AND LOAD PROCEED AND TURN RIGHT INTO INGERSOL ROAD DROP OFF AND LOAD, PROCEED AND JOIN LOIS AVENUE DROP OFF AND LOAD, PROCEED STRAIGHT AND TURN RIGHT INTO HYPERAMA SHOPPING CENTRE DROP OFF AND LOAD.

RETURN BACK THE SAME ROUTE TO DENNEBOOM/ MAMELODI EAST TAXI RANK DROP OFF AND LOAD.

7.2.1.1 DENNEBOOM/MAMELODI EAST TAXI RANK (Origin), WATERKLOOF VIA LYNWOOD ROAD (BROOKLYN SHOPPING CENTRE) (Destination) - GPTSHMATA1918(1001MY1205O400052098)FROM DENNEBOOM/MAMELODI EAST TAXI RANK LOAD, PROCEED INTO MASAKHANE ROAD, PROCEED AND JOIN WATLOO ROAD, PROCEED AND JOIN WATLOO ROAD, PROCEED AND JOIN WATER MEYER ROAD DROP OFF AND LOAD, PROCEED AND JOIN LYNBURG STREET DROP OFF AND LOAD, PROCEED AND TURN LEFT INTO GLENWOOD ROAD DROP OFF AND LOAD, TURN RIGHT INTO LYNWOOD ROAD DROP OFF AND LOAD, TURN LEFT INTO CROWN STREET DROP OFF AND LOAD, PROCEED AND TURN RIGHT INTO BROOKLYN SHOPPING CENTRE DROP OFF AND LOAD.

RETURN BACK THE SAME ROUTE, DROP OFF AND LOAD.

7.2.1.1 DENNEBOOM/MAMELODI EAST TAXI RANK (Origin), SILVERLAKE TEMORARY ALLOCATED TAXI RANK (Destination) - GPTSHMATA1920A1(1001MY1000MM00052113)FROM DENNEBOOM/MAMELODI EAST TAXI RANK LOAD, PROCEED INTO MASAKHANE ROAD, PROCEED AND JOIN SIMON VER MOOTEN ROAD DROP OFF AND LOAD, PROCEED AND TURN LEFT INTO OLD PRETORIA ROAD DROP OFF AND LOAD, PROCEED AND TURN RIGHT INTO LIBERTAS ROAD DROP OFF AND LOAD, PROCEED AND TURN LEFT INTO STELLENBERG ROAD DROP OFF AND LOAD, PROCEED AND PASS HANSDRIJDOM ROAD, PROCEED INTO TRADE CENTRE DROP OFF AND LOAD.

RETURN BACK THE SAME ROUTE, DROP OFF AND LOAD.

7.2.1.1 DENNEBOOM/MAMELODI EAST TAXI RANK (Origin), CONSTANTIA PARK TEMPORARY ALLOCATED TAXI RANK (Destination) - GPTSHMATA1921(1001MY1205OE00052114)FROM DENNEBOOM/MAMELODI EAST TAXI RANK LOAD, PROCEED AND JOIN MASAKHANE ROAD, PROCEED AND JOIN SIMON VER MOOTEN ROAD DROP OFF AND LOAD, PROCEED AND TURN RIGHT INTO LYNWOOD ROAD DROP OFF AND LOAD, PROCEED AND TURN LEFT INTO GENERAL LOUIS BOTHA AVENUE DROP OFF AND LOAD, PROCEED STRAIGHT AND TURN LEFT INTO ATTER BURY ROAD DROP OFF AND LOAD, PROCEED TURN RIGHT INTO WINDSOR DRIVE DROP OFF AND LOAD, PROCEED AND TURN RIGHT INTO SERENE STREET DROP OFF AND LOAD, PROCEED TURN LEFT INTO SERENE STREET DROP OFF AND LOAD, PROCEED AND TURN LEFT INTO SIE SMUTS STREET DROP OFF AND LOAD, PROCEED AND TURN LEFT INTO STREET DROP OFF AND LOAD, PROCEED STRAIGHT INTO CONSTANTIA PARK TEMPORARY ALLOCATED TAXI RANK DROP OFF AND LOAD.

RETURN BACK THE SAME ROUTE, DROP OFF AND LOAD.

7.2.1.1 DENNEBOOM/MAMELODI EAST TAXI RANK (Origin), ERASMUS KLOOF TAXI RANK (Destination) -GPTSHMATA1919(1001MY10011Q00052099)FROM DENNEBOOM/MAMELODI EAST TAXI RANK LOAD, PROCEED INTO MASAKHANE ROAD, TURN LEFT INTO SIMON VER MOOTEN ROAD DROP OFF AND LOAD, PROCEED STRAIGHT AND TURN LEFT INTO LYNWOOD ROAD DROP OFF AND LOAD, TURN RIGHT INTO HANS STRYDOM ROAD DROP OFF AND LOAD, PROCEED AND TURN LEFT INTO DELFY STREET DROP OFF AND LOAD, PROCEED AND TURN RIGHT INTO RUBEN STEIN ROAD DROP OFF AND LOAD, PROCEED STRAIGHT INTO ERASMUS KLOOF TAXI RANK DROP OFF AND LOAD.

RETURN BACK THE SAME ROUTE, AND DROPPING OFF AND LOAD.

7.2.1.1 DENNEBOOM/MAMELODI EAST TAXI RANK (Origin), SILVERLAKE TEMORARY ALLOCATED TAXI RANK (Destination) - GPTSHMATA1920(1001MY1000MM00052112)FROM DENNEBOOM/MAMELODI EAST TAXI RANK LOAD, PROCEED AND JOIN MASAKHANE ROAD, PROCEED AND JOIN SIMON VER MOOTEN ROAD DROP OFF AND LOAD, PROCEED AND TURN LEFT INTO LYNWOOD ROAD DROP OFF AND LOAD, PROCEED AND PASS HANSDRIJDOM ROAD, PROCEED STRAIGHT INTO SILVERLAKE TEMPORARY ALLOCATED TAXI RANK DROP OFF AND LOAD.

RETURN

FROM SILVERLAKE TEMPORARY ALLOCATED TAXI RANK LOAD, PROCEED AND JOIN LYNWOOD ROAD, PROCEED STRAIGHT AND TURN RIGHT INTO SIMON VER MOOTEN ROAD DROP OFF AND LOAD, PROCEED AND JOIN ZASAM STREET DROP OFF AND LOAD, PROCEED AND TURN RIGHT INTO MASAKHANE ROAD, PROCEED INTO DENNEBOOM/MAMELODI EAST TAXI RANK.

7.2.1.1 DENNEBOOM/MAMELODI EAST TAXI RANK (Origin), ELARDUSPARK VIA MORELETA PARK TEMPORARY ALLOCATED TAXI RANK (Destination) - GPTSHMATA1922(1001MY1205MT00052115)FROM DENNEBOOM/MAMELODI EAST TAXI RANK LOAD, PROCEED AND JOIN MASAKHANE ROAD, PROCEED AND JOIN WATLOO ROAD, PROCEED AND JOIN WATLOO ROAD, PROCEED AND TURN RIGHT INTO CUSSONIA STREET DROP OFF AND LOAD, PROCEED AND TURN LEFT INTO MEIRING NAUDE STREET DROP OFF AND LOAD, PROCEED AND CROSS LYNWOOD ROAD, PROCEED STRAIGHT INTO N1 SOUTH, PROCEED STRIAGHT AND TURN LEFT INTO DELMAS OFF RAMP, TURN RIGHT INTO ELARDUS PARK SHOPPING CENTRE DROP OFF AND LOAD.

RETURN BACK THE SAME ROUTE, DROP OFF AND LOAD.

7.2.1.1 DENNEBOOM/MAMELODI EAST TAXI RANK (Origin), WOODLOANDS/MORELETA EAST TEMPORARY ALLOCATED TAXI RANK (Destination) - GPTSHMATA1923(1001MY1205MW00052116)FROM DENNEBOOM/MAMELODI EAST TAXI RANK LOAD, PROCEED AND JOIN MASAKHANE ROAD, TURN LEFT INTO SIMON VER MOOTEN ROAD DROP OFF AND LOAD, PROCEED TURN RIGHT INTO LIBERTAS ROAD DROP OFF AND LOAD, PROCEED TURN LEFT INTO STELLENBERG AVENUE DROP OFF AND LOAD, PROCEED AND TURN RIGHT INTO HANS STRYDOM ROAD DROP OFF AND LOAD, PROCEED AND TURN RIGHT INTO HANS STRYDOM ROAD DROP OFF AND LOAD, PROCEED AND JOIN DEVILLE BOIS MARVIL DRIVE DROP OFF AND LOAD, PROCEED AND PASS WOOD LANDS BOULEVARD AND GOLF COURT DROP OFF AND LOAD, PROCEED STRAIGHT UPTO OLIVEWOOD CENTRE DROP OFF AND LOAD, PROCEED STRAIGHT UPTO CENTRE DROP OFF AND LOAD.

RETURN BACK THE SAME ROUTE, DROP OFF AND LOAD.

7.2.1.1 DENNEBOOM/MAMELODI EAST TAXI RANK (Origin), ONBEKEND/WELBEKEND TEMPORARY ALLOCATED TAXI RANK (Destination) - GPTSHMATA1924(1001MY1205UD00052118)FROM DENNEBOOM/MAMELODI EAST TAXI RANK LOAD, PROCEED AND JOIN MASAKHANE ROAD, PROCEED AND JOIN SIMON VER MOOTEN ROAD DROP OFF AND LOAD, PROCEED AND TURN LEFT INTO LYWOOD ROAD DROP OFF AND LOAD, PROCEED AND TURN RIGHT INTO HANS STRYDOM ROAD DROP OFF AND LOAD, PROCEED AND TURN LEFT INTO GARSFONTEIN ROAD DROP OFF AND LOAD, PROCEED AND PASS PRETORIA EAST HOSPITAL DROP OFF AND LOAD, PASS WOODLANDS BOULEVARD, MOOIKLOOF, RIETFONTIEN, GROOTFONTEIN, TIERPOORT, PROCEED AND TURN LEFT INTO R25 TO BRONKHORSPRUIT, PROCEED AND TURN LEFT INTO M6(LYNWOOD ROAD) DROP OFF AND LOAD.

RETURN BACK THE SAME ROUTE, DROP OFF AND LOAD.

7.2.1.1 DENNEBOOM/MAMELODI EAST TAXI RANK (Origin), BROOKLYN TAXI RANK (Destination) GPTSHMATA1925(1001MY1000L300052119)FROM DENNEBOOM/MAMELODI EAST TAXI RANK LOAD, PROCEED
AND JOIN MASAKHANE ROAD, PROCEED AND JOIN SIMON VER MOOTEN ROAD DROP OFF AND LOAD,
PROCEED AND TURN RIGHT INTO N4, TO PRETORIA, PROCEED AND TURN LEFT INTO GORDON ROAD DROP
OFF AND LOAD, PROCEED AND JOIN DUNCAN ROAD DROP OFF AND LOAD, PROCEED UPTO BROOKLYN
SHOPPING CENTRE TAXI RANK DROP OFF AND LOAD.

RETURN ROUTE

FROM BROOKLYN SHOPPING CENTRE TAXI RANK LOAD, PROCEED INTO DUNCAN STREET, PROCEED AND TURN RIGHT INTO LYNWOOD ROAD DROP OFF AND LOAD, PROCEED AND TURN LEFT INTO LYNBURN ROAD DROP OFF AND LOAD, PROCEED TURN RIGHT INTO WATER MEYER STREET DROP OFF AND LOAD, PROCEED AND JOIN WATLOO ROAD, TURN LEFT INTO ZASM ROAD, PROCEED STRAIGHT INTO DENNEBOOM/MAMELODI EAST TAXI RANK.

- 7.2.1.2 DENNEBOOM STATION MAIN TAXI RANK (Origin), MAHUBE\(\text{EXT10\\)\(\text{EXT17\text{TEMPORARY\text{ALLOCATED\text{TAXI\text{RANK\text{(Destination)} GPTSHMATA1912(1001MY1000NP00052081)FROM DENNEBOOM STATION MAIN TAXI\text{RANK\text{.TURN\text{RIGHT\text{INTO\text{TSAMAYA\text{ROAD\text{PROCED\text{AND\text{TURN\text{RIGHT\text{INTO\text{DENNEBOOM\text{STREET\text{,}}}} JOIN\text{ HANS\text{STRYDOM\text{,TURN\text{LEFT\text{IN\text{IN\text{TIN\text{TIN\text{TIN\text{TIN\text{TI\text{RANK\text{}}}}}} }
- 7.2.1.2 DENNEBOOM STATION MAIN TAXI RANK (Origin), SANDS\MASEKO TEMPORARY ALLOCATED TAXI RANK (Destination) GPTSHMATA1913(1001MY138EEQ00052086)FROM DENNEBOOM STATION MAIN TAXI RANK .TURN RIGHT INTO TSAMAYA ROAD PROCEED AND TURN LEFT INTO DR REBEIRO DRIVE, TURN RIGHT INTO SHABANGU STREET, AND PROCEED PASS MASEKO SHOPPING CENTRE, PROCEED AND JOIN TSOMO STREET, TIRN LEFT INTO SIBANDA STREET, DROP OFF AND LOAD PROCEED TO WATERKLOOF STREET.THEN JOIN TSAMAYA ROAD, DROP OFF AND LOAD, THE PROCEED TO DENNEBOOM STATION MAIN TAXI RANK.

RETURN BACK USING THE SAME ROUTES.

7.2.1.2 DENNEBOOM STATION MAIN TAXI RANK (Origin), SANDS\KUBONE TEMPORARY ALLOCATED TAXI RANK (Destination) - GPTSHMATA1914(1001MY138AP600052094)FROM DENNEBOOM STATION MAIN TAXI RANK .TURN LEFT INTO TSAMAYA ROAD ,TURN RIGHT INTO MAKHUBELA STREET,DROP OFF AND LOAD ,JOIN KUBONE STREET,PROCEED INTO H.M PITJE STREET,TURN LEFT INTO TSOMO STREET DROP OFF AND LOAD,PROCEED TO BALEBOGENG CENTRE,DROP OFF AND LOAD.

RETURN BACK USING THE SAME ROUTES.

7.2.1.2 DENNEBOOM STATION MAIN TAXI RANK (Origin), NEW ROAD\B3 TEMPORARY ALLOCATED TAXI RANK (Destination) - GPTSHMATA1915(1001MY13743Y00052095)FROM DENNEBOOM STATION MAIN TAXI RANK LOAD, TURN LEFT INTO TSAMAYA ROAD, TURN RIGHT INTO MAKHUBELA STREET, DROP OFF AND LOAD, TURN RIGHT INTO SHABANGU STREET, DROP OFF AND LOAD, TURN RIGHT INTO SIBANDA STREET, DROP OFF AND LOAD, PROCEED AND TURN RIGHT INTO MASEHLE STREET, DROP OFF AND LOAD, TURN RIGHT INTO KUBONE STREET, DROP OFF AND LOAD.

RETURN

FROM KUBONE STREET, PROCEED INTO MAKHUBELA STREET, DROP OFF AND LOAD, PROCEED AND TURN LEFT INTO TSAMAYA ROAD, DROP OFF AND LOAD, TURN RIGHT INTO DENNEBOOM STATION MAIN TAXI RANK.DROP OFF AND LOAD.

7.2.1.2 DENNEBOOM STATION MAIN TAXI RANK (Origin), BUFFERZONE/IKAGENG/PHOMOLONG/MAMELODI EXTENSION 6 TEMPORARY ALLOCATED TAXI RANK (Destination) - GPTSHMATA1908(1001MY1000GX00052074)FROM DENNEBOOM STATION MAIN TAXI RANK, LOAD, TURN RIGHT INTO TSAMAYA ROAD PROCEED INTO SERAPENG STREET, PASS MAMELODI DAY HOSPITAL PROCEED ,TURN LEFT INTO MOTIMALENYORA STREET, DROP OFF AND LOAD,PROCEED AND TURN RIGHT INTO POLOMETSI STREET, DROP OFF AND LOAD,TURN RIGHT INTO MOLOKOLOKO STREET DROP OFF AND LOAD ,PROCEED TURN RIGHT INTO HINTER LAND DRIVE,PROCEED AND PASS HANS STRYDOM ROAD, DROP OFF AND LOAD,PROCEED AND CHANGE INTO MOHWELERENG STREET PROCEED UP TO HANS STRYDOM ROAD DROP OFF AND LOAD.

RETURN BACK USING THE SAME ROUTES LOAD.

7.2.1.2 DENNEBOOM STATION MAIN TAXI RANK (Origin), SHELL GARAGE\PHOMOLONG\EXT 6 TEMPORARY ALLOCATED TAXI RANK (Destination) - GPTSHMATA1909(1001MY1000GX00052075)FROM DENNEBOOM STATION MAIN TAXI RANK, LOAD, TURN RIGHT INTO TSAMAYA ROAD PROCEED AND TURN RIGHT INTO HINTER LAND DRIVE PROCEED AND PASS HANS STRYDOM ROAD, DROP OFF AND LOAD, PROCEED AND CHANGE INTO MOHWELERENG STREET PROCEED UP TO HANS STRYDOM ROAD DROP OFF AND LOAD.

RETURN1:

FROM MAHWELERENG TURN LEFT INTO HANS STRYDOM ROAD, PROCEED TURN RIGHT INTO HINTER LAND DRIVE, PROCEED TURN LEFT INTO TSAMAYA ROAD PROCEED TURN LEFT INTO DENNEBOOM MAIN TAXI RANK. DROP OFF AND LOAD.

7.2.1.2 DENNEBOOM STATION MAIN TAXI RANK (Origin), LION BRIDGE\MOTIMALENYORA\EXT 4 TEMPORARY ALLOCATED TAXI RANK (Destination) - GPTSHMATA1910(1001MY1001MY00052076)FROM DENNEBOOM STATION

31, 30 MAIN TAXI RANK .TURN RIGHT INTO TSAMAYA ROAD PROCEED AND TURN RIGHT INTO PHIRI STREET PROCEED TURN LEFT INTO HINTER LAND DRIVE PROCEED AND TURN LEFT INTO BROADWAY DRIVE ,PROCEED AND JOIN PHATUDI STREET,PROCEED TURN LEFT INTO TSAMAYA ROAD ,PROCEED NAD TURN LEFT INTO THE DENNEBOOM MAIN TAXI RANK.DROP OFF AND LOAD.

7.2.1.2 DENNEBOOM STATION MAIN TAXI RANK (Origin), PHASE 5\RDP\LUSAKA\EXT11\EXT 5 TEMPORARY ALLOACTED TAXI RANK (Destination) - GPTSHMATA1911(1001MY1205RN00052079)FROM DENNEBOOM STATION MAIN TAXI RANK .TURN RIGHT INTO TSAMAYA ROAD PROCEED AND TURN RIGHT INTO SHILOBANE STREET DROP OFF AND LOAD,PROCEED TURN LEFT INTO HANS STRYDOM ROAD,PROCEED AND TURN RIGHT INTO HECTOR PIETERSON DRIVE DROP OFF AND LOAD.

RETURN BACK USING THE SAME ROUTES.

7.2.1.2 NELLMAPIUS MAIN TAXI RANK (Origin), PRETORIA BLOED STREET MAIN TAXI RANK (Destination) GPTSHMATA1907(1000PN1001OL00052072)FROM NELLMIPIUS TAXI RANK, LOAD, PROCEED INTO ALWYN
STREET, TURN RIGHT INTO OLD PRETORIA ROAD, PROCEED AND TURN LEFT INTO WATERMEYER ROAD,
PROCEED AND TURN RIGHT INTO N4 WEST, PROCEED TO PRETORIA STREET, PROCEED AND TURN RIGHT
INTO BEATRICE STREET, PROCEEDAND TURN LEFT INTO DR SALVAGE ROAD, PROCEED TO BLOED STREET,
OFFLOAD AND LOAD ALL THE WAY.

RETURN ROUTE

FROM BLOED STREET, LOAD, TURN RIGHT INTO BOOM STREET, PROCEED AND TURN RIGHT INTO PRINSLOO STREET, PROCEED AND TURN RIGHT INTO PRINSLOO STREET, PROCEED AND TURN LEFT INTO WATERMEYER ROAD, PROCEED AND TURN RIGHT INTO PRETORIA ROAD, PROCEED AND TURN LEFT INTO ALWYN STREET, PROCEED AND ENTER NELLMAPIUS TAXI RANK, OFFLOAD AND LOAD ALL THE WAY.

7.2.1.2 NELLMAPIUS MAIN TAXI RANK (Origin), PRETORIA BLOED STREET MAIN TAXI RANK (Destination) GPTSHMATA1907A1(1000PN10010L00052073)FROM NELLMIPIUS TAXI RANK, LOAD, PROCEED ALWYN STREET,
TURN RIGHT INTO OLD PRETORIA ROAD, PROCEED TRURN RIGHT INTO SILVERTON OAKLAND ROAD,
PROCEED TO STORMVOEL ROAD, PROCEED TO MICHAEL BRINK ROAD, PROCEED AND TURN LEFT INTO H.F.
VERWOED DRIVE, PROCEED AND TURN RIGHT INTO DOCTOR SAVAGE ROAD, PROCEDD TO BLOED STREET
RANK OFFLOAD AND LOAD ALL THE WAY.

RETURN ROUTE:

FROM BLOED STREET TAXI RANK, TURN RIGHT INTO BOOM STREET, PROCEED TO DR SALVAGE ROAD, TURN LEFT INOT VOORTREKKER ROAD, PROCEED TURN RIGHT INTO FREDERIKA STREET, PROCEED AND TURN RIGHT INTO FRATES DRIVE, TURN LEFT INTO MICHAEL BRINK STREET, PROCEED TO STORMVOEL ROAD, PROCEED AND TURN RIGHT INTO SILVERTON AUCKLAND ROAD, PROCEED AND TURN RIGHT INTO PRETORIA ROAD, PROCEED AND TURN LEFT INTO ALWYN ROAD, PROCEED AND ENTER NELLMAPIUS TAXI RANK, OFFLOAD AND LOAD ALL THE WAY.

- 7.2.1.3 DENNEBOOM/MAMELODI EAST TAXI RANK (Origin), Cullinan (Oak Ave & R513) (Destination) -GPTSH(MATA)1930(1001QA1000Q210120460)FROM DENNEBOOM/ MAMELODI EAST TAXI RANK LOAD, TURN RIGHT INTO TSAMAYA ROAD, PROCEED AND TURN LEFT INTO BAVIAAN ROAD, PROCEED AND RIGHT INTO CULLINAN ROAD, PROCEED STRAIGHT INTO CULLINAN SHOPPING CENTRE DROP OFF AND LOAD,AND RETURN BACK SAME ROUTE TO DENNEBOOM /MAMELODI EAST TAXI RANK.
- 7.2.1.3 DENNEBOOM/MAMELODI EAST TAXI RANK (Origin), MARABASTAD VIA GEZINA/SOUTPAN/CHAMBELIN (Destination) GPTSHMATA1903A4(1001MY1001IF00052052)FROM MAMELODI EAST TAXI RANK, LOAD, TURN LEFT INTO TSAMAYA ROAD, TURN RIGHT INTO CROSS ROAD, PROCEED INTO LEDWABA STREET, PROCEED INTO SIBANDA STREET, TURN RIGHT INTO TSAMAYA ROAD, PASS DENNEBOOM TAXI RANK, PROCEED TO STORMVEOL ROAD, TURN LEFT INTO SOUTPAN ROAD, PROCEED TO DR SALVAGE ROAD, PROCEED STRAIGHT INTO BLOED STREET, OFFLOAD AND LOAD, PROCEED AND TURN RIGHT INTO JERUSALEM STREET, PROCEED AND ENTER MARABASTAD MAIN TAXI RANK, OFFLOAD AND LOAD.

RETURN USING SAME ROUTE

7.2.1.3 NELLMAPIUS TAXI RANK (Origin), MARABASTAD\JERUSELEM TAXI RANK (Destination) GPTSHMATA1904(1000PO1001IF00052069)FROM NELLMAPIUS TOWNSHIP MAIN TAXI RANK, LOAD, PROCEED
TO ALWYN STREET, TURN RIGHT INTO OLD PRETORIA STREET, TURN RIGHT INTO HANS STRYDOM, TURN
RIGHT INTO N4 WEST, PROCEED TO PRETORIUS STREET, PROCEED AND TURN RIGHT INTO BOSMAN
STREET, PROCEED TURN LEFT INTO BLOEDSTREET, PROCEED TURN RIGHT INTO JERUSALEM STREET,
PROCEED AND ENTER JERUSALEM TAXI RANK, OFFLOAD AND LOAD.

RETURN ROUTE:

FROM JERUSALEM TAXI RANK, LOAD, PROCEED TO BOOM STREET, PROCEED AND TURN RIGHTY INTO ANDRIES STREET, PROCEED AND TUR NLEFT INTO SCHOEMAN STREET, PROCEED TO N2 EAST, PROCEED, TURN HANS STRYDOM STREET, PROCEED AND TURN LEFT INTO OLD PRETORIA ROAD, PROCEED AND TURN ALWYN STREET, PROCEED AND ENTER NELLMAPIUS TOWN, OFFLAOD AND LOAD ALL THE WAY.

7.2.1.3 DENNEBOOM/MAMELODI EAST TAXI RANK (Origin), MARABASTAD VIA GEZINA/SOUTPAN/CHAMBELIN (Destination) - GPTSHMATA1903A3(1001MY1001IF00052051)FROM MAMELODI EAST TAXI RANK, LOAD, TURN LEFT INTO TSAMAYA ROAD, TURN RIGHT INTO CROSS ROAD, PROCEED INTO LEDWABA STREET, PROCEED INTO SIBANDA STREET, TURN RIGHT INTO TSAMAYA ROAD, PASS DENNEBOOM TAXI RANK, PROCEED TO STORMVEOL ROAD, PROCEED TO MICHAEL BRINK STREET, TURN LEFT INTO JF. MALAN, TURN RIGHT INTO H.F VERWOED DRIVE, PROCEED AND TURN RIGHT INTO DR SALVAGE ROAD, PROCEED TURN LEFT INTO BLOED STREET, PROCEED TURN RIGHT INTO JERUSALEM STREET, PROCEED AND ENTER JERUSALEM TAXI RANK, OFFLOAD AND LOAD ALL THE WAY.

RETURN ROUTE:

FROM JERUSALEM TAXI RANK, LOAD, PROCEED TO BOOM STREET, PROCEED AND TURN LEFT INTO DR SALVAGE STREET, PROCEED AND TURN LEFT INTO VOORTREKKER ROAD, PROCEED TURN RIGHT INTO FREDERIKA STREET, PROCEED AND TURN RIGHT INTO FRATES STREET, PROCEED AND TURN LEFT INTO MICHAEL BRINK, PROCEED TO STORMVOEL ROAD, PROCEED AND TURN RIGHT INTO MASAKHANE ROAD, PROCEED INTO TSAMAYA ROAD, TURN LEFT INTO SIBANDA STREET, TURN RIGHT INTO LEDWABA STREET, PROCEED INTO CROSS ROAD, PROCEED AND TURN LEFT INTO TSAMAYA ROAD, PROCEED AND ENTER MAMELODI EAST TAXI RANK, OFFLOAD AND ALL THE WAY.

7.2.1.3 DENNEBOOM STATION MAIN TAXI RANK (Origin), PRETORIA BLOED STREET MAIN TAXI RANK (Destination) GPTSHMATA1901(1001MY1001OL00052037)FROM DENNEBOOM/MAMELODI EAST TAXI RANK, LOAD, TURN
LEFT INTO TSAMAYA ROAD, PROCEED TO WATLOO ROAD, TURN RIGHT INTO OLD PRETORIA ROAD,
PROCEED INTO CHURCH STREET, PROCEED AND TURN LEFT INTO PRINSLOO STREET, TURN RIGHT INTO
PRETORIUS STREET, TURN RIGHT INTO VANDER WALT STREET, PROCEED AND TURN RIGHT INTO BLOED
STREET TAXI RANK, OFFLOAD AND LOAD. OFFLOAD AND LOAD ALL THE WAY.

RETURN ROUTE:

FROM BLOED STREET MAIN TAXI RANK, LOAD, TURN RIGHT INTO PRINSLOO STREET, PROCEED AND TURN LEFT INTO VERMELEUN STREET, PROCEED INTO CHURCH STREET, PROCEED TO OLD PRETORIA ROAD, PROCEED AND TURN LEFT INTO WATLOO ROAD, TURN INTO ZASM STREET, TURN INTO MASAKHANE ROAD, PROCEED AND ENTER DENNEBOOM/ MAMELODI EAST TAXI RANK, OFFLOAD AND LOAD ALL THE WAY.

7.2.1.3 NELLMAPIUS MAIN TAXI RANK (Origin), BOSMAN STATION TAXI RANK (Destination) GPTSHMATA1906(1000PN10012J00052071)FROM NELLMAPIUS TAXI RANK, LOAD, PROCEED TO ALWYN
STREET, TURN LEFT INTO LESDI STREET, PROCEED TO OLD PRETORIA ROAD, TURN LEFT INTO SIMON
VERMOTEN, PROCEED AND TURN RIGHT INTO NA, PROCEED TO PRETORIUS STREET, TURN LEFT INTO PAUL
KRUGER STREET, TURN RIGHT INTO SCHIDING STREET, PROCEED TO BOSMAN STATION, OFFLOAD,

RETURN BY TURNING RIGHT INTO JACOB MAREE STREET, TURN RIGHT INTO SCHOEMAN STREET, BACK INTO N4 EAST, PROCEED TURN LEFT INTO SIMON VERMOTEN, PROCEED AND TURN RIGHT INTO OLD PRETORIA ROAD, PROCEED AND ENTER NELLMAPIUS TAXI RANK, OFFLOAD AND LOAD ALL THE WAY.

7.2.1.3 DENNEBOOM\MAMELODI MAIN TAXI RANK (Origin), PRETORIA CBD (Destination) GPTSHMATA1901A1(1001MY10010L00052038)ALTERNATIVE 1.
FROM DENNEBOOM STATION MAIN TAXI RANK, PROCEED AND JOIN PRETORIUS STREET, COLBAYN,
PROCEED AND TURN LEFT INTO HEMILTON ROAD, TURN RIGHT IN EASLYN STREET, PROCEED TO
SUNNYSIDE, JOIN SKINNER STREET, TURN RIGHT VAN DER WALT STRET, PROCEED INTO BLOED STREET,
PROCEED TO BLOED STREET MAIN TAXI RANK, OFFLOAD ONLY,

RETURN ROUTE

FROM BLOED STREET MAIN TAXI RANK, TURN RIGHT INTO BOOM STREET, TURN RIGHT INTO PRINSLOO STREET, LOAD, PROCEED AND TURN LEFT INTO SCHOEMAN STREET, PROCEED STRAIGHT INTO N4 EAST, TURN LEFT INTO WATERMEYER STREET, PROCEED STRAIGHT INTO WATLOO ROAD, PROCEED AND TURN LEFT INTO ZASM STREET, PROCEED AND TURN RIGHT INTO MASAKHANE STREET, PROCEED AND ENTER DENNEBOOM STATION MAIN TAXI RANK. OFFLOAD AND LOAD.

7.2.1.3 NELLMAPIUS MAIN TAXI RANK (Origin), PRINSLOO TEMPORARY ALLOCATED TAXI RANK (Destination) GPTSHMATA1905(1000PN1000LT00052070)FROM NELLMAPIUS MAIN TAXI RANK, LOAD, PROCEED TO ALWYN
STREET, TURN RIGHT INTO OLD PRETORIA ROAD, PROCEED TO CHURCH STREET, PROCEED AND TUR
NLEFT IJNTO PRINSLOO STREET, TURN RIGHT INTO PRETORIA STREET, PROCEED AND TURN RIGHT INTO

VANDERWALT STREET, PROCEED TO BLOED TAXI RANK, OFFLOAD, PROCEED AND TURN RIGHT INTO BOOM STREET, PROCEED INTO PRINSLOO STREET, AND ENTER PRINSLOO STREET TEMPORARY RANK, OFFLOAD AND LOAD ALL THE WAY.

RETURN ROUTE:

FROM PRINSLOO STREET TEMPORARY TAXI RANK, LOAD, PROCEED AND TURN LEFT INTO CHURCH STREET, PROCEED TO OLD PRETORIA ROAD, PROCEED AND TURN LEFT INTO ALWYN STREET, AND ENTER NELLMAPIUS TAXI RANK, OFFLOAD AND LOAD ALL THE WAY.

7.2.1.3 DENNEBOOM STATION MAIN TAXI RANK (Origin), BOSMAN STATION TAXI RANK (Destination) GPTSHMATA1902(1001MY1001K100052041)FROM DENNEBOOM STATION MAIN TAXI RANK, LOAD, PROCEED
STRAIGHT INTO MASAKHANE ROAD, PROCEED STRAIGHT INTO WATLOO ROAD, PROCEED STRAIGHT INTO
WATERMEYER ROAD, PROCEED AND TURN RIGHT INTO N4 WEST, PROCEED STRAIGHT INTO PRETORIUS
STREET, PROCEED AND TURN LEFT INTO GORDON ROAD, LOAD AND OFFLOAD, PROCEED AND TURN RIGHT
INTO DUNCAN STREET, OFFLOAD ONLY, PROCEED AND TURN RIGHT INTO LYNWOOD ROAD, LOAD AND
OFFLOAD, PROCEED AND TURN RIGHT INTO PARK STREET, OFFLOAD, PROCEED AND PASS LOFTUS
STADIUM, PROCEED AND TURN LEFT INTO ANDRIES STREET OFFLOAD PROCEED AND TURN RIGHT INTO
BOSMAN STATION MAIN TAXI RANK, LOAD AND OFFLOAD.

RETURN USING SAME ROUTE:

7.2.1.3 DENNEBOOM/MAMELODI EAST TAXI RANK (Origin), MARABASTAD VIA GEZINA/SOUTPAN/CHAMBELIN (Destination) - GPTSHMATA1903(1001MY1001IF00052042)(A)
FROM DENNEBOOM TAXI RANK, LOAD, TURN LEFT INTO TSAMAYA ROAD, PROCEED TO STORMVEOL ROAD, PROCEED TO MICHAEL BRINK STREET, TURN LEFT INTO D.F. MALAN, TURN RIGHT INTO H.F VERWOED DRIVE, PROCEED AND TURN RIGHT INTO DR SALVAGE ROAD, PROCEED TURN LEFT INTO BLOED STREET, PROCEED TURN RIGHT INTO JERUSALEM STREET, PROCEED AND ENTER JERUSALEM TAXI RANK, OFFLOAD AND LOAD ALL THE WAY.

RETURN ROUTE:

FROM JERUSALEM TAXI RANK, LOAD, PROCEED TO BOOM STREET, PROCEED AND TURN LEFT INTO DR SALVAGE STREET, PROCEED AND TURN LEFT INTO VOORTREKKER ROAD, PROCEED TURN RIGHT INTO FREDERIKA STREET, PROCEED AND STURN RIGHT INTO FRATES STREET, PROCED AND TURN LEFT INTO MICHAEL BRIK, PROCEED TO STORMVOEL ROAD, PROCEED AND TURN RIGHT INTO MASAKHANE ROAD, PROCEED AND TURN RIGHT INTO ZASM STREET, TURN RIGHT INTO MASAKHANE STREET, PROCEED AND ENTER DENNEBOOM TAXI RANK, OFFLOAD AND LOAD ALL THE WAY.

7.2.1.4 DENNEBOOM/MAMELODI EAST TAXI RANK (Origin), MARABASTAD VIA GEZINA/SOUTPAN/CHAMBELIN (Destination) - GPTSHMATA1903A2(1001MY1001IF00052045)FROM DENNEBOOM TAXI RANK, TURN RIGHT INTO TSAMAYA ROAD, PROCEED TO STORMVOEL ROAD, PROCEED TO MICHAEL BRINK, TURN LEFT INTO CHAMBERLIAN ROAD, PROCEED TURN RIGHT INTO SOUTPAN ROAD, PROCEED TO BLOED STREET, OFFLOAD ONLY, TURN RIGHT INTO JERUSALEM STREET, PROCEED AND ENTER JERUSALEM TAXI RANK, OFFLOAD AND LOAD ALL THE WAY.

RETURN ROUTE:

FROM JERUSALEM TAXI RANK, LOAD, TURN RIGHT INTO BOOM STREET, PROCEED TO DR SALVAGE, PROCEED TO SOUTPAN ROAD, PROCEED AND TURN LEFT INTO SOUTPAN, PROCEED TO STORMVOEL, PROCEED TO MASAKHANE ROAD, PROCEED AND TURN RIGHT INTO ZASM STREET, TURN RIGHT INTO MASAKHANE STREET, PROCEED AND ENTER DENNEBOOM TAXI RANK, OFFLOAD AND LOAD ALL THE WAY

7.2.1.4 DENNEBOOM/MAMELODI EAST TAXI RANK (Origin), MARABASTAD VIA GEZINA/SOUTPAN/CHAMBELIN (Destination) - GPTSHMATA1903A1(1001MY1001IF00052044)FROM DENNEBOOM TAXI RANK, LOAD, TURN LEFT INTO TSAMAYA ROAD, PROCEED TO STORMVOEL, PROCEED AND TURN LEFT INTO SOUTPAN ROAD, PROCEED TO BLOED STREET, OFFLOAD ONLY, TURN RIGHT INTO JERUSALEM STREET, PROCEED AND ENTER JERUSALEM TAXI RANK, OFFLOAD AND LOAD ALL THE WAY.

RETURN ROUTE

FROM JERUSALEM TAXI RANK, LOAD, TURN RIGHT INTO BOOM STREET, PROCEED TO DR SALVAGE, PROCEED TO SOUTPAN ROAD, PROCEED AND TURN LEFT INTO SOUTPAN, PROCEED INTO MICHAEL BRINK, PROCEED TO STORMVOEL, PROCEED TO MASAKHANE ROAD, PROCEED AND TURN RIGHT INTO ZASM STREET, TURN RIGHT INTO MASAKHANE STREET, PROCEED AND ENTER DENNEBOOM TAXI RANK, OFFLOAD AND LOAD ALL THE WAY.

1) AOGPGP0117161 2) MXOLISI MICHAEL MTSHWENI

3) 36549 MASHISHI STREET EXT 22, MAMELODI EAST,

8301175856081

TSHWANE, 0122 Mamelodi Local Long Distance Taxi Association

4) LGPGP0136244 Transfer of OL

5) 1 x 15 (Seating)

Gazette Number: GPGTSHW 687 (07 Jul 2015) 6)

- 7.1.) Proposed List of Routes
- 7.1.1.) Minibus taxi-type service
- 7.1.1.1. DENNEBOOM STATION MAIN TAXI RANK (Origin), BELLE OMBRE MAIN TAXI RANK (Destination) -GPTSH(MALLDTA)2001(1001MY1001R900056743)FROM DENNEBOOM STATION MAIN TAXI RANK, LOAD, TURN LEFT INTO TSAMAYA ROAD, PROCEED INTO STORMVOEL ROAD, PROCEED TO WATLOO STATION, OFFLOAD AND LOAD, PROCEED TO EERSTERUS STATION, OFFLOAD AND LOAD, PROCEED TO EASTLY SHOPPING CENTER, OFFLOAD AND LOAD, PROCEED AND TURN LEFT INTO C.R SWART AVENUE, PROCEED TO KILNER PARK SHOPPING CENTER, OFFLOAD AND LOAD, PROCEED AND TURN RIGHT INTO SOUTPANSBERG ROAD, OFFLOAD AND LOAD, PROCEED TO QUEENSWOOD SHOPPING CENTER, OFFLOAD AND LOAD, PROCEED TO RIETEN DALE OLD AGE HOSPITAL, OFFLOAD AND LOAD, PROCEED STRAIGHT INTO DOCTOR SAVAGE ROAD. TURN RIGHT INTO BLOED STREET, PROCEED TO BLOED STREET TAXI RANK, OFFLOAD, PROCEED AND TURN RIGHT INTO JERUSALEM STREET, OFFLOAD, TURN RIGHT INTO BOOM STREET, OFFLOAD, PROCEED TO MARABASTAD/BELLE OMBRE MAIN TAXI RANK, OFFLOAD AND LOAD, RETURN BACK USING THE SAME ROUTE.
- 7.1.1.2. DENNEBOOM STATION MAIN TAXI RANK (Origin), BELLE OMBRE MAIN TAXI RANK (Destination) -GPTSH(MALLDTA)2001.A1(1001MY1001R900056746)FROM DENNEBOOM STATION MAIN TAXI RANK, LOAD, TURN LEFT INTO TSAMAYA ROAD, PROCEED INTO STORMVOEL ROAD, PROCEED TO WATLOO STATION, OFFLOAD AND LOAD, PROCEED TO EERSTERUS STATION, OFFLOAD AND LOAD, PROCEED TO EASTLY SHOPPING CENTER, OFFLOAD AND LOAD, PROCEED AND TURN LEFT INTO C.R SWART AVENUE, PROCEED INTO MICHEAL BRINK STREET, PROCEED TO VILLERIA, DROP OFF AN DLOAD, PROCEED TO GEZINA, DROP OFF AND LOAD, PROCEED AND TURN LEFT INTO HF VERWOERD 9TH AVENUE, DROP OFF AND LOAD, TURN RIGHT INTO DOCTOR SAVAGE ROAD, PROCEED TO HF VERWOERD HOSPITAL, DROP OFF AND LOAD PROCEED AND TURN RIGHT INTO BLOED STREET, PROCEED TO PRINSLOO TAXI RANK, OFFLOA, PROCEED AND TURN RIGHT INTO JERUSALEM STREET, PROCEED AND TURN RIGHT INTO BOOM STREET, OFFLOAD, PROCEED TO MARABASTAD/BELLE OMBRE MAIN TAXI RANK, OFFLOAD AND LOAD,

RETURN ROUTE:

FROM MARABASTAD/BELLE OMBRE MAIN TAXI RANK, LOAD, TURN LEFT INTO BOOM STREET, TURN LEFT INTO VOORTEKKER ROAD, PROCEED AND TURN RIGHT INTO FREDERIKA STREET, OFFLOAD AND LOAD, TURN RIGHT INTO FRATES STRET, PROCEED AND TURN LEFT INTO MICHAEL BRINK STREET, OFFLOAD AND LOAD,...CONTINUE USING SAME ROUTE AS TAKEN WHEN COMING TO BELLE OMBRE, ALL THE WAY BACK TO DENNEBOOM STATIO MAIN TAXI RANK.

7.1.1.3. DENNEBOOM STATION MAIN TAXI RANK (Origin), Pretorius & Van Der Waldt (Pretorius & Van Der Waldt) (Destination) - GPTSH(MALLDTA)2002(1001MY1000L800056748)FROM DENNEBOOM STATION MAIN TAXI RANK, LOAD, TURN LEFT INTO MASAKHANÈ ROAD, PROCEED STRÁIGHT INTO WATLOO ROAD, TURN RIGHT INTO PRETORIA STREET, PROCEED TO SILVERTON, OFFLOAD AND LOAD, PROCEED STRAIGHT INTO CHURCH STREET, OFFLOAD AND LOAD, PROCEED AND TURN RIGHT INTO VAN DER WALT STREET, OFFLOAD AND LOAD

RETURN ROUTE:

FROM PRETORIA VAN DER WALT STREET INFORMAL TAXI, LOAD, TURN RIGHT INTO BOOM STREET, TURN RIGHT INTO PRINSLOO STREET, PROCEED AND TURN LEFT INTO CHURCH STREET,...PROCEED USING THE SAME ROUTE BACK TO DENNEBOOM STATION MAIN TAXI RANK.

7.1.1.4. DENNEBOOM STATION MAIN TAXI RANK (Origin), MAMELODI DENNEBOOM TAXI RANK (Destination) GPTSH(MALLDTA)2003(1001MY1001KB00056749)FROM DENNEBOOM TAXI RANK LOAD AND PROCEED AND TURN RIGHT INTO TSAMAYA, PROCEED AND TURN RIGHT INTO BUFFERZONE SECTION, OFFLOAD AND LOAD, PROCEED TO IKAGENG SECTION, OFFLOAD AND LOAD, PROCEED TO EXTENTION 6, OFFLOAD AND LOAD ALL THE WAY, PROCEED TO EXTENTION 5, OFFLOAD AND LOAD.

RETURN ROUTE, FROM EXTENTION 5 TO DENNEBOOOM, FROM EXTENTION FIVE LOAD, RETURN USING THE SAME ROUTE, LOADING AND OFFLOADING ALL THE WAY.

7.1.1.5. DENNEBOOM STATION MAIN TAXI RANK (Origin), MAMELODI DENNEBOOM TAXI RANK (Destination) GPTSH(MALLDTA)2004(1001MY1001KB00056750)FROM DENNEBOOM TAXI RANK , LOAD AND TURN RIGHT INTO TSAMAYA ROAD , OFFLOAD AND LOAD , PROCEED TO MAHUBE VALLEY , TURN RIGHT INTO BOKAMOSO ROAD, OFFLOAD AND LOAD, PROCEED AND TURN RIGHT INTO HECTOR PETERSON STREET, OFFLOAD AND LOAD, PROCEED AND TURN LEFT INTO TSAMAYA ROAD, OFFLOADN AND LOAD ALONG THE WAY, AND

TURN LEFT INTO DENNEBOOM TAXI RANK, OFFLOAD AND LOAD.

RETURN USING SAME ROUTE

7.1.1.6. DENNEBOOM STATION MAIN TAXI RANK (Origin), MAMELODI DENNEBOOM TAXI RANK (Destination) GPTSH(MALLDTA)2005(1001MY1001KB00056751)FROM DENNEBOOM TAXI RANK TURN RIGHT INTO TSAMAYA
ROAD , PROCEED AND TURN RIGHT INTO SHILOVANE STREET , PROCEED AND TURN LEFT INTO HANS
STRYDOM STREET , PROCEED AND TURN RIGHT INTO HECTOR PETERSON , PROCEED AND PASS PHASE 5
SECTION , PROCEED TO SECTION 11 , OFFLOAD AND LOAD , PROCEED TO SECTION EXTENTION 22 ,
OFFLOAD AND LOAD AFTER TRAFFIC CIRCLE
MAKE A U-TURN INTO HECTOR PETERSON AND
RETURN USING THE SAME ROUTE.

1) AOGPGP0117163 2) Abram Sipho Monamudi 590111568908\$) Box 286, Temba, Temba, 0407 Temba Taxi Association

4) LNWN/A20827 Transfer of OL

5) 1 x 15 (Seating)

6)

Gazette Number: GPGTSHW 687 (07 Jul 2015)

7.1.) Proposed List of Routes

7.1.1.) Minibus taxi-type service

7.1.1.1. Kopanong Shopping Complex (Origin), Temba NU (Moretele Rural) (Destination) -BRCNWTEMBA01(6001DE6201GD00046613)KOPANONG TAXI RANK THROUGH MAJANENG, LEPHENGVILLE, TWEEFONTEIN, DILOPYE, DRYGIN, MAROKOLONG, RAMOTSE, RENSTOWN, BOSPLAAS EAST ANS WEST CAROUSEL BABELEGI, SEKAMPANG, THABOVILLE, MANDELA VILLAGE POSITION 12,9, KEKANA GARDEN, LEHWELERENG KANANA, PIENAARSRIVIER, OPPERMAN THULWE, PRIEKA POTONE TO TEMBA CITY AND BACK. THE CORRECT ROUTE IS.

1) AOGPGP0117164 2) MD MAHLANGU 4806015510080

3) 20499 BUFFER ZONE, MAMELODI EAST, PTA, 0122 MAMELODI AMALGAMATED TAXI ASSOCIATION

4) LGPGP019945 Transfer of OL

5) 1 x 15 (Seating)

6)

Gazette Number: GPGTSHW 687 (07 Jul 2015)

7.1.) Proposed List of Routes

7.1.1.) Minibus taxi-type service

7.1.1.1. DENNEBOOM/MAMELODI EAST TAXI RANK (Origin), MARABASTAD VIA GEZINA/SOUTPAN/CHAMBELIN (Destination) - GPTSHMATA1903(1001MY1001IF00052042)(A)
FROM DENNEBOOM TAXI RANK, LOAD, TURN LEFT INTO TSAMAYA ROAD, PROCEED TO STORMVEOL ROAD, PROCEED TO MICHAEL BRINK STREET, TURN LEFT INTO D.F. MALAN, TURN RIGHT INTO H.F VERWOED DRIVE, PROCEED AND TURN RIGHT INTO DR SALVAGE ROAD, PROCEED TURN LEFT INTO BLOED STREET, PROCEED TURN RIGHT INTO JERUSALEM STREET, PROCEED AND ENTER JERUSALEM TAXI RANK, OFFLOAD AND LOAD ALL THE WAY.

RETURN ROUTE:

FROM JERUSALEM TAXI RANK, LOAD, PROCEED TO BOOM STREET, PROCEED AND TURN LEFT INTO DR SALVAGE STREET, PROCEED AND TURN LEFT INTO VOORTREKKER ROAD, PROCEED TURN RIGHT INTO FRATES STREET, PROCEED AND STURN RIGHT INTO FRATES STREET, PROCED AND TURN LEFT INTO MICHAEL BRIK, PROCEED TO STORMVOEL ROAD, PROCEED AND TURN RIGHT INTO MASAKHANE ROAD, PROCEED AND TURN RIGHT INTO MASAKHANE STREET, PROCEED AND ENTER DENNEBOOM TAXI RANK, OFFLOAD AND LOAD ALL THE WAY.

7.1.1.2. DENNEBOOM/MAMELODI EAST TAXI RANK (Origin), MARABASTAD VIA GEZINA/SOUTPAN/CHAMBELIN (Destination) - GPTSHMATA1903A2(1001MY1001IF00052045)FROM DENNEBOOM TAXI RANK, TURN RIGHT INTO TSAMAYA ROAD, PROCEED TO STORMVOEL ROAD, PROCEED TO MICHAEL BRINK, TURN LEFT INTO CHAMBERLIAN ROAD, PROCEED TURN RIGHT INTO SOUTPAN ROAD, PROCEED TO BLOED STREET, OFFLOAD ONLY, TURN RIGHT INTO JERUSALEM STREET, PROCEED AND ENTER JERUSALEM TAXI RANK, OFFLOAD AND LOAD ALL THE WAY.

RETURN ROUTE:

FROM JERUSALEM TAXI RANK, LOAD, TURN RIGHT INTO BOOM STREET, PROCEED TO DR SALVAGE, PROCEED TO SOUTPAN ROAD, PROCEED AND TURN LEFT INTO SOUTPAN, PROCEED TO STORMVOEL, PROCEED TO MASAKHANE ROAD, PROCEED AND TURN RIGHT INTO ZASM STREET, TURN RIGHT INTO

MASAKHANE STREET, PROCEED AND ENTER DENNEBOOM TAXI RANK, OFFLOAD AND LOAD ALL THE WAY

7.1.1.3. NELLMAPIUS TAXI RANK (Origin), MARABASTAD\JERUSELEM TAXI RANK (Destination) GPTSHMATA1904(1000PO1001IF00052069)FROM NELLMAPIUS TOWNSHIP MAIN TAXI RANK, LOAD, PROCEED
TO ALWYN STREET, TURN RIGHT INTO OLD PRETORIA STREET, TURN RIGHT INTO HANS STRYDOM, TURN
RIGHT INTO N4 WEST, PROCEED TO PRETORIUS STREET, PROCEED AND TURN RIGHT INTO BOSMAN
STREET, PROCEED TURN LEFT INTO BLOEDSTREET, PROCEED TURN RIGHT INTO JERUSALEM STREET,
PROCEED AND ENTER JERUSALEM TAXI RANK, OFFLOAD AND LOAD.

RETURN ROUTE:

FROM JERUSALEM TAXI RANK, LOAD, PROCEED TO BOOM STREET, PROCEED AND TURN RIGHTY INTO ANDRIES STREET, PROCEED AND TUR NLEFT INTO SCHOEMAN STREET, PROCEED TO N2 EAST, PROCEED, TURN HANS STRYDOM STREET, PROCEED AND TURN LEFT INTO OLD PRETORIA ROAD, PROCEED AND TURN ALWYN STREET, PROCEED AND ENTER NELLMAPIUS TOWN, OFFLAOD AND LOAD ALL THE WAY.

7.1.1.4. DENNEBOOM/MAMELODI EAST TAXI RANK (Origin), MARABASTAD VIA GEZINA/SOUTPAN/CHAMBELIN (Destination) - GPTSHMATA1903A1(1001MY1001IF00052044)FROM DENNEBOOM TAXI RANK, LOAD, TURN LEFT INTO TSAMAYA ROAD, PROCEED TO STORMVOEL, PROCEED AND TURN LEFT INTO SOUTPAN ROAD, PROCEED TO BLOED STREET, OFFLOAD ONLY, TURN RIGHT INTO JERUSALEM STREET, PROCEED AND ENTER JERUSALEM TAXI RANK, OFFLOAD AND LOAD ALL THE WAY.

RETURN ROUTE:

FROM JERUSALEM TAXI RANK, LOAD, TURN RIGHT INTO BOOM STREET, PROCEED TO DR SALVAGE, PROCEED TO SOUTPAN ROAD, PROCEED AND TURN LEFT INTO SOUTPAN, PROCEED INTO MICHAEL BRINK, PROCEED TO STORMVOEL, PROCEED TO MASAKHANE ROAD, PROCEED AND TURN RIGHT INTO ZASM STREET, TURN RIGHT INTO MASAKHANE STREET, PROCEED AND ENTER DENNEBOOM TAXI RANK, OFFLOAD AND LOAD ALL THE WAY.

7.1.1.5. DENNEBOOM STATION MAIN TAXI RANK (Origin), BOSMAN STATION TAXI RANK (Destination) GPTSHMATA1902(1001MY1001K100052041)FROM DENNEBOOM STATION MAIN TAXI RANK, LOAD, PROCEED
STRAIGHT INTO MASAKHANE ROAD, PROCEED STRAIGHT INTO WATLOO ROAD, PROCEED STRAIGHT INTO
WATERMEYER ROAD, PROCEED AND TURN RIGHT INTO N4 WEST, PROCEED STRAIGHT INTO PRETORIUS
STREET, PROCEED AND TURN LEFT INTO GORDON ROAD, LOAD AND OFFLOAD, PROCEED AND TURN RIGHT
INTO DUNCAN STREET, OFFLOAD ONLY, PROCEED AND TURN RIGHT INTO LYNWOOD ROAD, LOAD AND
OFFLOAD, PROCEED AND TURN RIGHT INTO PARK STREET, OFFLOAD, PROCEED AND PASS LOFTUS
STADIUM, PROCEED AND TURN LEFT INTO ANDRIES STREET OFFLOAD PROCEED AND TURN RIGHT INTO
BOSMAN STATION MAIN TAXI RANK, LOAD AND OFFLOAD.

RETURN USING SAME ROUTE:

7.1.1.6. NELLMAPIUS MAIN TAXI RANK (Origin), PRINSLOO TEMPORARY ALLOCATED TAXI RANK (Destination) GPTSHMATA1905(1000PN1000LT00052070)FROM NELLMAPIUS MAIN TAXI RANK, LOAD, PROCEED TO ALWYN
STREET, TURN RIGHT INTO OLD PRETORIA ROAD, PROCEED TO CHURCH STREET, PROCEED AND TUR
NLEFT IJNTO PRINSLOO STREET, TURN RIGHT INTO PRETORIA STREET, PROCEED AND TURN RIGHT INTO
VANDERWALT STREET, PROCEED TO BLOED TAXI RANK, OFFLOAD, PROCEED AND TURN RIGHT INTO BOOM
STREET, PROCEED INTO PRINSLOO STREET, AND ENTER PRINSLOO STREET TEMPORARY RANK, OFFLOAD
AND LOAD ALL THE WAY.

RETURN ROUTE:

FROM PRINSLOO STREET TEMPORARY TAXI RANK, LOAD, PROCEED AND TURN LEFT INTO CHURCH STREET, PROCEED TO OLD PRETORIA ROAD, PROCEED AND TURN LEFT INTO ALWYN STREET, AND ENTER NELLMAPIUS TAXI RANK, OFFLOAD AND LOAD ALL THE WAY.

7.1.1.7. DENNEBOOMMAMELODI MAIN TAXI RANK (Origin), PRETORIA CBD (Destination) - GPTSHMATA1901A1(1001MY1001OL00052038)ALTERNATIVE 1.

FROM DENNEBOOM STATION MAIN TAXI RANK, PROCEED AND JOIN PRETORIUS STREET, COLBAYN, PROCEED AND TURN LEFT INTO HEMILTON ROAD, TURN RIGHT IN EASLYN STREET, PROCEED TO SUNNYSIDE, JOIN SKINNER STREET, TURN RIGHT VAN DER WALT STRET, PROCEED INTO BLOED STREET, PROCEED TO BLOED STREET MAIN TAXI RANK, OFFLOAD ONLY,

RETURN ROUTE:

FROM BLOED STREET MAIN TAXI RANK, TURN RIGHT INTO BOOM STREET, TURN RIGHT INTO PRINSLOO STREET, LOAD, PROCEED AND TURN LEFT INTO SCHOEMAN STREET, PROCEED STRAIGHT INTO N4 EAST, TURN LEFT INTO WATERMEYER STREET, PROCEED STRAIGHT INTO WATLOO ROAD, PROCEED AND TURN LEFT INTO ZASM STREET, PROCEED AND TURN RIGHT INTO MASAKHANE STREET, PROCEED AND ENTER DENNEBOOM STATION MAIN TAXI RANK. OFFLOAD AND LOAD.

7.1.1.8. DENNEBOOM STATION MAIN TAXI RANK (Origin), PRETORIA BLOED STREET MAIN TAXI RANK (Destination) GPTSHMATA1901(1001MY10010L00052037)FROM DENNEBOOM/MAMELODI EAST TAXI RANK, LOAD, TURN
LEFT INTO TSAMAYA ROAD, PROCEED TO WATLOO ROAD, TURN RIGHT INTO OLD PRETORIA ROAD,
PROCEED INTO CHURCH STREET, PROCEED AND TURN LEFT INTO PRINSLOO STREET, TURN RIGHT INTO
PRETORIUS STREET, TURN RIGHT INTO VANDER WALT STREET, PROCEED AND TURN RIGHT INTO BLOED
STREET TAXI RANK, OFFLOAD AND LOAD. OFFLOAD AND LOAD ALL THE WAY.

RETURN ROUTE:

FROM BLOED STREET MAIN TAXI RANK, LOAD, TURN RIGHT INTO PRINSLOO STREET, PROCEED AND TURN LEFT INTO VERMELEUN STREET, PROCEED INTO CHURCH STREET, PROCEED TO OLD PRETORIA ROAD, PROCEED AND TURN LEFT INTO WATLOO ROAD, TURN INTO ZASM STREET, TURN INTO MASAKHANE ROAD, PROCEED AND ENTER DENNEBOOM/ MAMELODI EAST TAXI RANK, OFFLOAD AND LOAD ALL THE WAY.

7.1.1.9. DENNEBOOM/MAMELODI EAST TAXI RANK (Origin), MARABASTAD VIA GEZINA/SOUTPAN/CHAMBELIN (Destination) - GPTSHMATA1903A3(1001MY1001IF00052051)FROM MAMELODI EAST TAXI RANK, LOAD, TURN LEFT INTO TSAMAYA ROAD, TURN RIGHT INTO CROSS ROAD, PROCEED INTO LEDWABA STREET, PROCEED INTO SIBANDA STREET, TURN RIGHT INTO TSAMAYA ROAD, PASS DENNEBOOM TAXI RANK, PROCEED TO STORMVEOL ROAD, PROCEED TO MICHAEL BRINK STREET, TURN LEFT INTO D.F. MALAN, TURN RIGHT INTO H.F VERWOED DRIVE, PROCEED AND TURN RIGHT INTO DR SALVAGE ROAD, PROCEED TURN LEFT INTO BLOED STREET, PROCEED TURN RIGHT INTO JERUSALEM STREET, PROCEED AND ENTER JERUSALEM TAXI RANK. OFFLOAD AND LOAD ALL THE WAY.

RETURN ROUTE:

FROM JERUSALEM TAXI RANK, LOAD, PROCEED TO BOOM STREET, PROCEED AND TURN LEFT INTO DR SALVAGE STREET, PROCEED AND TURN LEFT INTO VOORTREKKER ROAD, PROCEED TURN RIGHT INTO FREDERIKA STREET, PROCEED AND TURN RIGHT INTO FRATES STREET, PROCEED AND TURN LEFT INTO MICHAEL BRINK, PROCEED TO STORMVOEL ROAD, PROCEED AND TURN RIGHT INTO MASAKHANE ROAD, PROCEED INTO TSAMAYA ROAD, TURN LEFT INTO SIBANDA STREET, TURN RIGHT INTO LEDWABA STREET, PROCEED INTO CROSS ROAD, PROCEED AND TURN LEFT INTO TSAMAYA ROAD, PROCEED AND ENTER MAMELODI EAST TAXI RANK, OFFLOAD AND ALL THE WAY.

7.1.1.1 NELLMAPIUS MAIN TAXI RANK (Origin), BOSMAN STATION TAXI RANK (Destination) GPTSHMATA1906(1000PN10012J00052071)FROM NELLMAPIUS TAXI RANK, LOAD, PROCEED TO ALWYN
STREET, TURN LEFT INTO LESEDI STREET, PROCEED TO OLD PRETORIA ROAD, TURN LEFT INTO SIMON
VERMOTEN, PROCEED AND TURN RIGHT INTO N4, PROCEED TO PRETORIUS STREET, TURN LEFT INTO PAUL
KRUGER STREET,TURN RIGHT INTO SCHIDING STREET,PROCEED TO BOSMAN STATION, OFFLOAD,

RETURN BY TURNING RIGHT INTO JACOB MAREE STREET, TURN RIGHT INTO SCHOEMAN STREET, BACK INTO N4 EAST, PROCEED TURN LEFT INTO SIMON VERMOTEN, PROCEED AND TURN RIGHT INTO OLD PRETORIA ROAD, PROCEED AND ENTER NELLMAPIUS TAXI RANK, OFFLOAD AND LOAD ALL THE WAY.

7.1.1.1 DENNEBOOM/MAMELODI EAST TAXI RANK (Origin), MARABASTAD VIA GEZINA/SOUTPAN/CHAMBELIN (Destination) - GPTSHMATA1903A4(1001MY1001IF00052052)FROM MAMELODI EAST TAXI RANK, LOAD, TURN LEFT INTO TSAMAYA ROAD, TURN RIGHT INTO CROSS ROAD, PROCEED INTO LEDWABA STREET, PROCEED INTO SIBANDA STREET, TURN RIGHT INTO TSAMAYA ROAD, PASS DENNEBOOM TAXI RANK, PROCEED TO STORMVEOL ROAD, TURN LEFT INTO SOUTPAN ROAD, PROCEED TO DR SALVAGE ROAD, PROCEED STRAIGHT INTO BLOED STREET, OFFLOAD AND LOAD, PROCEED AND TURN RIGHT INTO JERUSALEM STREET, PROCEED AND ENTER MARABASTAD MAIN TAXI RANK, OFFLOAD AND LOAD.

RETURN USING SAME ROUTE

7.1.1.1 NELLMAPIUS MAIN TAXI RANK (Origin), PRETORIA BLOED STREET MAIN TAXI RANK (Destination) GPTSHMATA1907(1000PN1001OL00052072)FROM NELLMIPIUS TAXI RANK, LOAD, PROCEED INTO ALWYN
STREET, TURN RIGHT INTO OLD PRETORIA ROAD, PROCEED AND TURN LEFT INTO WATERMEYER ROAD,
PROCEED AND TURN RIGHT INTO N4 WEST, PROCEED TO PRETORIA STREET, PROCEED AND TURN RIGHT
INTO BEATRICE STREET, PROCEEDAND TURN LEFT INTO DR SALVAGE ROAD, PROCEED TO BLOED STREET,
OFFLOAD AND LOAD ALL THE WAY.

RETURN ROUTE:

FROM BLOED STREET, LOAD, TURN RIGHT INTO BOOM STREET, PROCEED AND TURN RIGHT INTO PRINSLOO STREET, PROCEED AND TURN RIGHT INTO PRINSLOO STREET, PROCEED AND TURN LEFT INTO WATERMEYER ROAD, PROCEED AND TURN RIGHT INTO PRETORIA ROAD, PROCEED AND TURN LEFT INTO ALWYN STREET, PROCEED AND ENTER NELLMAPIUS TAXI RANK, OFFLOAD AND LOAD ALL THE WAY.

7.1.1.1 NELLMAPIUS MAIN TAXI RANK (Origin), PRETORIA BLOED STREET MAIN TAXI RANK (Destination) -GPTSHMATA1907A1(1000PN1001OL00052073)FROM NELLMIPIUS TAXI RANK, LOAD, PROCEED ALWYN STREET, TURN RIGHT INTO OLD PRETORIA ROAD, PROCEED TRURN RIGHT INTO SILVERTON OAKLAND ROAD, PROCEED TO STORMVOEL ROAD, PROCEED TO MICHAEL BRINK ROAD, PROCEED AND TURN LEFT INTO H.F. VERWOED DRIVE, PROCEED AND TURN RIGHT INTO DOCTOR SAVAGE ROAD, PROCEDD TO BLOED STREET RANK OFFLOAD AND LOAD ALL THE WAY.

RETURN ROUTE:

FROM BLOED STREET TAXI RANK, TURN RIGHT INTO BOOM STREET, PROCEED TO DR SALVAGE ROAD, TURN LEFT INOT VOORTREKKER ROAD, PROCEED TURN RIGHT INTO FREDERIKA STREET, PROCEED AND TURN RIGHT INTO FRATES DRIVE, TURN LEFT INTO MICHAEL BRINK STREET, PROCEED TO STORMVOEL ROAD, PROCEED AND TURN RIGHT INTO SILVERTON AUCKLAND ROAD, PROCEED AND TURN RIGHT INTO PRETORIA ROAD, PROCEED AND TURN LEFT INTO ALWYN ROAD, PROCEED AND ENTER NELLMAPIUS TAXI RANK, OFFLOAD AND LOAD ALL THE WAY.

7.1.1.1 DENNEBOOM STATION MAIN TAXI RANK (Origin), BUFFERZONE/IKAGENG/PHOMOLONG/MAMELODI EXTENSION 6 TEMPORARY ALLOCATED TAXI RANK (Destination) GPTSHMATA1908(1001MY1000GX00052074)FROM DENNEBOOM STATION MAIN TAXI RANK, LOAD, TURN RIGHT INTO TSAMAYA ROAD PROCEED INTO SERAPENG STREET, PASS MAMELODI DAY HOSPITAL PROCEED ,TURN LEFT INTO MOTIMALENYORA STREET, DROP OFF AND LOAD,PROCEED AND TURN RIGHT INTO POLOMETSI STREET, DROP OFF AND LOAD,TURN RIGHT INTO MOLOKOLOKO STREET DROP OFF AND LOAD ,PROCEED TURN RIGHT INTO HINTER LAND DRIVE,PROCEED AND PASS HANS STRYDOM ROAD, DROP OFF AND LOAD,PROCEED AND CHANGE INTO MOHWELERENG STREET PROCEED UP TO HANS STRYDOM ROAD DROP OFF AND LOAD.

RETURN BACK USING THE SAME ROUTES LOAD.

- 7.1.1.1 DENNEBOOM STATION MAIN TAXI RANK (Origin), LION BRIDGE\MOTIMALENYORA\EXT 4 TEMPORARY ALLOCATED TAXI RANK (Destination) GPTSHMATA1910(1001MY1001MY00052076)FROM DENNEBOOM STATION MAIN TAXI RANK .TURN RIGHT INTO TSAMAYA ROAD PROCEED AND TURN RIGHT INTO PHIRI STREET PROCEED TURN LEFT INTO HINTER LAND DRIVE PROCEED AND TURN LEFT INTO BROADWAY DRIVE ,PROCEED AND JOIN PHATUDI STREET,PROCEED TURN LEFT INTO TSAMAYA ROAD ,PROCEED NAD TURN LEFT INTO THE DENNEBOOM MAIN TAXI RANK.DROP OFF AND LOAD.
- 7.1.1.1 DENNEBOOM STATION MAIN TAXI RANK (Origin), SHELL GARAGE\PHOMOLONG\EXT 6 TEMPORARY ALLOCATED TAXI RANK (Destination) GPTSHMATA1909(1001MY1000GX00052075)FROM DENNEBOOM STATION MAIN TAXI RANK, LOAD, TURN RIGHT INTO TSAMAYA ROAD PROCEED AND TURN RIGHT INTO HINTER LAND DRIVE PROCEED AND PASS HANS STRYDOM ROAD, DROP OFF AND LOAD,PROCEED AND CHANGE INTO MOHWELERENG STREET PROCEED UP TO HANS STRYDOM ROAD DROP OFF AND LOAD.

RETURN1:

FROM MAHWELERENG TURN LEFT INTO HANS STRYDOM ROAD, PROCEED TURN RIGHT INTO HINTER LAND DRIVE, PROCEED TURN LEFT INTO TSAMAYA ROAD PROCEED TURN LEFT INTO DENNEBOOM MAIN TAXI RANK, DROP OFF AND LOAD.

7.1.1.1 DENNEBOOM STATION MAIN TAXI RANK (Origin), NEW ROAD\B3 TEMPORARY ALLOCATED TAXI RANK (Destination) - GPTSHMATA1915(1001MY13743Y00052095)FROM DENNEBOOM STATION MAIN TAXI RANK LOAD, TURN LEFT INTO TSAMAYA ROAD, TURN RIGHT INTO MAKHUBELA STREET, DROP OFF AND LOAD, TURN RIGHT INTO SHABANGU STREET, DROP OFF AND LOAD, TURN RIGHT INTO SIBANDA STREET, DROP OFF AND LOAD, PROCEED AND TURN RIGHT INTO MASEHLE STREET, DROP OFF AND LOAD, TURN RIGHT INTO KUBONE STREET, DROP OFF AND LOAD,

RETURN

FROM KUBONE STREET, PROCEED INTO MAKHUBELA STREET, DROP OFF AND LOAD, PROCEED AND TURN LEFT INTO TSAMAYA ROAD, DROP OFF AND LOAD, TURN RIGHT INTO DENNEBOOM STATION MAIN TAXI RANK.DROP OFF AND LOAD.

7.1.1.1 DENNEBOOM STATION MAIN TAXI RANK (Origin), SANDS\KUBONE TEMPORARY ALLOCATED TAXI RANK (Destination) - GPTSHMATA1914(1001MY138AP600052094)FROM DENNEBOOM STATION MAIN TAXI RANK .TURN LEFT INTO TSAMAYA ROAD ,TURN RIGHT INTO MAKHUBELA STREET,DROP OFF AND LOAD ,JOIN KUBONE STREET,PROCEED INTO H.M PITJE STREET,TURN LEFT INTO TSOMO STREET DROP OFF AND LOAD,PROCEED TO BALEBOGENG CENTRE,DROP OFF AND LOAD.

RETURN BACK USING THE SAME ROUTES.

7.1.1.1 DENNEBOOM STATION MAIN TAXI RANK (Origin), SANDS\MASEKO TEMPORARY ALLOCATED TAXI RANK (Destination) - GPTSHMATA1913(1001MY138EEQ00052086)FROM DENNEBOOM STATION MAIN TAXI RANK .TURN RIGHT INTO TSAMAYA ROAD PROCEED AND TURN LEFT INTO DR REBEIRO DRIVE, TURN RIGHT INTO SHABANGU STREET, AND PROCEED PASS MASEKO SHOPPING CENTRE, PROCEED AND JOIN TSOMO STREET, TURN LEFT INTO SIBANDA STREET, DROP OFF AND LOAD PROCEED TO WATERKLOOF STREET.THEN JOIN TSAMAYA ROAD, DROP OFF AND LOAD, THE PROCEED TO DENNEBOOM STATION MAIN TAXI RANK.

RETURN BACK USING THE SAME ROUTES.

- 7.1.1.2 DENNEBOOM STATION MAIN TAXI RANK (Origin), MAHUBE\EXT10\EXT17 TEMPORARY ALLOCATED TAXI RANK (Destination) GPTSHMATA1912(1001MY1000NP00052081)FROM DENNEBOOM STATION MAIN TAXI RANK .TURN RIGHT INTO TSAMAYA ROAD PROCEED AND TURN RIGHT INTO MALULEKE STREET, JOIN HANS STRYDOM,TURN LEFT IN TSAMAYA ROAD PROCEED AND TURN LEFT INTO DENNEBOOM STATION MAIN TAXI RANK
- 7.1.1.2 DENNEBOOM STATION MAIN TAXI RANK (Origin), PHASE 5\RDP\LUSAKA\EXT11\EXT 5 TEMPORARY ALLOACTED TAXI RANK (Destination) GPTSHMATA1911(1001MY1205RN00052079)FROM DENNEBOOM STATION MAIN TAXI RANK .TURN RIGHT INTO TSAMAYA ROAD PROCEED AND TURN RIGHT INTO SHILOBANE STREET DROP OFF AND LOAD,PROCEED TURN LEFT INTO HANS STRYDOM ROAD,PROCEED AND TURN RIGHT INTO HECTOR PIETERSON DRIVE DROP OFF AND LOAD.

RETURN BACK USING THE SAME ROUTES.

7.1.1.2 DENNEBOOM/MAMELODI EAST TAXI RANK (Origin), ONBEKEND/WELBEKEND TEMPORARY ALLOCATED TAXI RANK (Destination) - GPTSHMATA1924(1001MY1205UD00052118)FROM DENNEBOOM/MAMELODI EAST TAXI RANK LOAD, PROCEED AND JOIN MASAKHANE ROAD, PROCEED AND JOIN SIMON VER MOOTEN ROAD DROP OFF AND LOAD, PROCEED AND TURN LEFT INTO LYWOOD ROAD DROP OFF AND LOAD, PROCEED AND TURN RIGHT INTO HANS STRYDOM ROAD DROP OFF AND LOAD, PROCEED AND TURN LEFT INTO GARSFONTEIN ROAD DROP OFF AND LOAD, PROCEED AND PASS PRETORIA EAST HOSPITAL DROP OFF AND LOAD, PASS WOODLANDS BOULEVARD, MOOIKLOOF, RIETFONTIEN, GROOTFONTEIN, TIERPOORT, PROCEED AND TURN LEFT INTO R25 TO BRONKHORSPRUIT, PROCEED AND TURN LEFT INTO M6(LYNWOOD ROAD) DROP OFF AND LOAD

RETURN BACK THE SAME ROUTE, DROP OFF AND LOAD.

7.1.1.2 DENNEBOOM/MAMELODI EAST TAXI RANK (Origin), BROOKLYN TAXI RANK (Destination) GPTSHMATA1925(1001MY1000L300052119)FROM DENNEBOOM/MAMELODI EAST TAXI RANK LOAD, PROCEED
AND JOIN MASAKHANE ROAD, PROCEED AND JOIN SIMON VER MOOTEN ROAD DROP OFF AND LOAD,
PROCEED AND TURN RIGHT INTO N4, TO PRETORIA, PROCEED AND TURN LEFT INTO GORDON ROAD DROP
OFF AND LOAD, PROCEED AND JOIN DUNCAN ROAD DROP OFF AND LOAD, PROCEED UPTO BROOKLYN
SHOPPING CENTRE TAXI RANK DROP OFF AND LOAD.

RETURN ROUTE:

FROM BROOKLYN SHOPPING CENTRE TAXI RANK LOAD, PROCEED INTO DUNCAN STREET, PROCEED AND TURN RIGHT INTO LYNWOOD ROAD DROP OFF AND LOAD, PROCEED AND TURN LEFT INTO LYNBURN ROAD DROP OFF AND LOAD, PROCEED TURN RIGHT INTO WATER MEYER STREET DROP OFF AND LOAD, PROCEED AND JOIN WATLOO ROAD, TURN LEFT INTO ZASM ROAD, PROCEED STRAIGHT INTO DENNEBOOM/MAMELODI EAST TAXI RANK.

7.1.1.2 DENNEBOOM/MAMELODI EAST TAXI RANK (Origin), ELARDUSPARK VIA MORELETA PARK TEMPORARY ALLOCATED TAXI RANK (Destination) - GPTSHMATA1922(1001MY1205MT00052115)FROM DENNEBOOM/MAMELODI EAST TAXI RANK LOAD, PROCEED AND JOIN MASAKHANE ROAD, PROCEED AND JOIN WATLOO ROAD, PROCEED AND JOIN WATLOO ROAD, PROCEED AND TURN RIGHT INTO CUSSONIA STREET DROP OFF AND LOAD, PROCEED AND TURN LEFT INTO MEIRING NAUDE STREET DROP OFF AND LOAD, PROCEED AND CROSS LYNWOOD ROAD, PROCEED STRAIGHT INTO N1 SOUTH, PROCEED STRIAGHT AND TURN LEFT INTO DELMAS OFF RAMP, TURN RIGHT INTO ELARDUS PARK SHOPPING CENTRE DROP OFF AND LOAD.

RETURN BACK THE SAME ROUTE, DROP OFF AND LOAD.

7.1.1.2 DENNEBOOM/MAMELODI EAST TAXI RANK (Origin), WOODLOANDS/MORELETA EAST TEMPORARY ALLOCATED

TAXI RANK (Destination) - GPTSHMATA1923(1001MY1205MW00052116)FROM DENNEBOOM/MAMELODI EAST TAXI RANK LOAD, PROCEED AND JOIN MASAKHANE ROAD, TURN LEFT INTO SIMON VER MOOTEN ROAD DROP OFF AND LOAD, PROCEED AND TURN LEFT INTO OLD PRETORIA ROAD DROP OFF AND LOAD, PROCEED TURN RIGHT INTO LIBERTAS ROAD DROP OFF AND LOAD, PROCEED TURN LEFT INTO STELLENBERG AVENUE DROP OFF AND LOAD, PROCEED AND TURN RIGHT INTO HANS STRYDOM ROAD DROP OFF AND LOAD, PROCEED AND TURN LEFT INTO OLYMPUS DRIVE DROP OFF AND LOAD, PROCEED AND JOIN DEVILLE BOIS MARVIL DRIVE DROP OFF AND LOAD, PROCEED AND PASS WOOD LANDS BOULEVARD AND GOLF COURT DROP OFF AND LOAD, PROCEED STRAIGHT UPTO OLIVEWOOD CENTRE DROP OFF AND LOAD, PROCEED STRAIGHT UPTO GENTRE DROP OFF AND LOAD.

RETURN BACK THE SAME ROUTE, DROP OFF AND LOAD.

7.1.1.2 DENNEBOOM/MAMELODI EAST TAXI RANK (Origin), CONSTANTIA PARK TEMPORARY ALLOCATED TAXI RANK (Destination) - GPTSHMATA1921(1001MY12050E00052114)FROM DENNEBOOM/MAMELODI EAST TAXI RANK LOAD, PROCEED AND JOIN MASAKHANE ROAD, PROCEED AND JOIN SIMON VER MOOTEN ROAD DROP OFF AND LOAD, PROCEED AND TURN RIGHT INTO LYNWOOD ROAD DROP OFF AND LOAD, PROCEED AND TURN LEFT INTO GENERAL LOUIS BOTHA AVENUE DROP OFF AND LOAD, PROCEED STRAIGHT AND TURN LEFT INTO ATTER BURY ROAD DROP OFF AND LOAD, PROCEED TURN RIGHT INTO WINDSOR DRIVE DROP OFF AND LOAD, PROCEED AND TURN RIGHT INTO JAQUELINE STREET DROP OFF AND LOAD, PROCEED TURN LEFT INTO SERENE STREET DROP OFF AND LOAD, PROCEED AND TURN LEFT INTO SERENE STREET DROP OFF AND LOAD, PROCEED STRAIGHT INTO CONSTANTIA PARK TEMPORARY ALLOCATED TAXI RANK DROP OFF AND LOAD.

RETURN BACK THE SAME ROUTE, DROP OFF AND LOAD.

7.1.1.2 DENNEBOOM/MAMELODI EAST TAXI RANK (Origin), SILVERLAKE TEMORARY ALLOCATED TAXI RANK (Destination) - GPTSHMATA1920(1001MY1000MM00052112)FROM DENNEBOOM/MAMELODI EAST TAXI RANK LOAD, PROCEED AND JOIN MASAKHANE ROAD, PROCEED AND JOIN SIMON VER MOOTEN ROAD DROP OFF AND LOAD, PROCEED AND TURN LEFT INTO LYNWOOD ROAD DROP OFF AND LOAD, PROCEED AND PASS HANSDRIJDOM ROAD, PROCEED STRAIGHT INTO SILVERLAKE TEMPORARY ALLOCATED TAXI RANK DROP OFF AND LOAD.

RETURN

FROM SILVERLAKE TEMPORARY ALLOCATED TAXI RANK LOAD, PROCEED AND JOIN LYNWOOD ROAD, PROCEED STRAIGHT AND TURN RIGHT INTO SIMON VER MOOTEN ROAD DROP OFF AND LOAD, PROCEED AND JOIN ZASAM STREET DROP OFF AND LOAD, PROCEED AND TURN RIGHT INTO MASAKHANE ROAD, PROCEED INTO DENNEBOOM/MAMELODI EAST TAXI RANK.

7.1.1.2 DENNEBOOM/MAMELODI EAST TAXI RANK (Origin), SILVERLAKE TEMORARY ALLOCATED TAXI RANK (Destination) - GPTSHMATA1920A1(1001MY1000MM00052113)FROM DENNEBOOM/MAMELODI EAST TAXI RANK LOAD, PROCEED INTO MASAKHANE ROAD, PROCEED AND JOIN SIMON VER MOOTEN ROAD DROP OFF AND LOAD, PROCEED AND TURN LEFT INTO OLD PRETORIA ROAD DROP OFF AND LOAD, PROCEED AND TURN RIGHT INTO LIBERTAS ROAD DROP OFF AND LOAD, PROCEED AND TURN LEFT INTO STELLENBERG ROAD DROP OFF AND LOAD, PROCEED AND PASS HANSDRIJDOM ROAD, PROCEED INTO TRADE CENTRE DROP OFF AND LOAD.

RETURN BACK THE SAME ROUTE, DROP OFF AND LOAD.

7.1.1.2 DENNEBOOM/MAMELODI EAST TAXI RANK (Origin), WATERKLOOF VIA HYPERAMA (INFORMALTAXI RANK) (Destination) - GPTSHMATA1917(1001MY1205O400052097)FROM DENNEBOOM/MAMELODI EAST TAXI RANK LOAD, PROCEED INTO MASAKHANE ROAD, DROP OFF AND LOAD PROCEED AND JOIN WATLOO ROAD, DROP OFF AND LOAD, PROCEED AND JOIN WATER MEYER STREET, DROP OFF AND LOAD, TURN LEFT INTO GLENWOOD ROAD, DROP OFF AND LOAD PROCEED AND TURN RIGHT INTO INGERSOL ROAD DROP OFF AND LOAD, PROCEED AND JOIN LOIS AVENUE DROP OFF AND LOAD, PROCEED STRAIGHT AND TURN RIGHT INTO HYPERAMA SHOPPING CENTRE DROP OFF AND LOAD.

RETURN BACK THE SAME ROUTE TO DENNEBOOM/ MAMELODI EAST TAXI RANK DROP OFF AND LOAD.

7.1.1.3 DENNEBOOM/MAMELODI EAST TAXI RANK (Origin), WATERKLOOF VIA LYNWOOD ROAD (BROOKLYN SHOPPING CENTRE) (Destination) - GPTSHMATA1918(1001MY1205O400052098)FROM DENNEBOOM/MAMELODI EAST TAXI RANK LOAD, PROCEED INTO MASAKHANE ROAD, PROCEED AND JOIN WATLOO ROAD, PROCEED AND JOIN WATER MEYER ROAD DROP OFF AND LOAD, PROCEED AND JOIN LYNBURG STREET DROP OFF AND LOAD, PROCEED AND TURN LEFT INTO GLENWOOD ROAD DROP OFF AND LOAD, TURN RIGHT INTO LYNWOOD ROAD DROP OFF AND LOAD, TURN LEFT INTO CROWN STREET DROP OFF AND LOAD, PROCEED AND TURN RIGHT INTO

BROOKLYN SHOPPING CENTRE DROP OFF AND LOAD.

RETURN BACK THE SAME ROUTE, DROP OFF AND LOAD.

7.1.1.3 DENNEBOOM/MAMELODI EAST TAXI RANK (Origin), ERASMUS KLOOF TAXI RANK (Destination) GPTSHMATA1919(1001MY10011Q00052099)FROM DENNEBOOM/MAMELODI EAST TAXI RANK LOAD, PROCEED
INTO MASAKHANE ROAD, TURN LEFT INTO SIMON VER MOOTEN ROAD DROP OFF AND LOAD, PROCEED
STRAIGHT AND TURN LEFT INTO LYNWOOD ROAD DROP OFF AND LOAD, TURN RIGHT INTO HANS STRYDOM
ROAD DROP OFF AND LOAD, PROCEED AND TURN LEFT INTO DELFY STREET DROP OFF AND LOAD,
PROCEED AND TURN RIGHT INTO RUBEN STEIN ROAD DROP OFF AND LOAD, PROCEED STRAIGHT INTO
ERASMUS KLOOF TAXI RANK DROP OFF AND LOAD.

RETURN BACK THE SAME ROUTE, AND DROPPING OFF AND LOAD.

7.1.1.3 DENNEBOOM STATION MAIN TAXI RANK (Origin), NELLMAPIUS\EXT1,2,3,4 (Destination) GPTSHMATA1916(1001MY1001PO00052312)FROM DENNEBOOM STATION MAIN TAXI RANK .TURN LEFT INTO
MASAKHANE ROAD,JOIN SIMON VERMOOTEN ROAD,DROP OFF AND LOAD,TURN LEFT INTO PRETORIA
ROAD,TURN LEFT INTO LOV DRIVE AVENUE INTO NELLMAPIUS. DROP OFF AND LOAD.

RETURN BACK THE SAME ROUTES.

7.1.1.3 DENNEBOOM/MAMELODI EAST TAXI RANK (Origin), TEMBISA OAKMOOR TAXI RANK (Destination) GPTSHMATA1932A1(1001MY1001MK10052127)FROM DENNEBOOM/MAMELODI EAST TAXI RANK LOAD,
PROCEED AND JOIN MASAKHANE ROAD, PROCEED AND JOIN WATLOO ROAD, PROCEED AND JOIN WATER
MEYER ROAD, TURN RIGHT INTO N4 WEST, PROCEED AND TURN LEFT INTO N1 SOUTH, PROCEED TURN LEFT
INTO BOTHA AVENUE, DROP OFF AT IRENE STATION, PROCEED AND JOIN IRENE ROAD, PROCEED STRAIGHT
UNTIL AT OLIFANTS FONTEIN ROAD DROP OFF, PROCEED AND PASS TEMBISA HOSPITAL DROP OFF,
PROCEED AND JOIN BRIAN MAZIBUKO STREET, PROCEED STRAIGHT INTO TEMBISA OAKMOOR TAXI RANK
DROP OFF AND LOAD.

RETURN BACK THE SAME ROUTE.

7.1.1.3 DENNEBOOM/MAMELODI EAST TAXI RANK (Origin), TEMBISA OAKMOOR TAXI RANK (Destination) GPTSHMATA1932(1001MY1001MK10052126)FROM DENNEBOOM/MAMELODI EAST TAXI RANK LOAD, PROCEED
AND JOIN MASAKHANE ROAD, PROCEED AND JOIN WATLOO ROAD, PROCEED AND JOIN WATER MEYER
ROAD, TURN RIGHT INTO N4 WEST, PROCEED AND TURN LEFT INTO N1 SOUTH, PROCEED TURN LEFT INTO
JAN SMUTS OFF RAMP (R21) PROCEED AND TURN LEFT INTO OLIFANTSFONTEIN OFF RAMP, TURN RIGHT
OLD KEMPTON PARK ROAD DROP OFF, PROCEED STRAIGHT AND TURN LEFT INTO OLD KEMPTON PARK
DROP OFF ROAD, TURN RIGHT INTO TEMBISA SOUTH ROAD DROP OFF, PROCEED AND TURN LEFT INTO
BRIAN MAZIBUKO STREET DROP OFF, PROCEED STRAIGHT INTO TEMBISA OAKMOOR TAXI RANK DROP OFF
AND LOAD.

RETURN BACK THE SAME ROUTE.

7.1.1.3 DENNEBOOM/MAMELODI EAST TAXI RANK (Origin), WONDERBOOM STATION/WONDERPARK/ROSSLYN (Destination) - GPTSHMATA1931(1001MY1000N800052124)FROM DENNEBOOM/MAMELODI EAST TAXI RANK LOAD, INTO TSAMAYA ROAD PROCEED AND JOIN STORMVOEL PROCEED TURN RIGHT INTO N1 TO PIETERSBURG PROCEED TURN LEFT INTO ZAMBESI DRIVE PROCEED PASS KOLONADE, SINOVILLE PROCEED AND TURN RIGHT INTO LAVENDER ROAD, TURN LEFT INTO ONDERSTEPOORT ROAD TURN LEFT INTO M1 TO PRETORIA PROCEED UPTO WONDERBOOM STATION DROP OFF AND LOAD, TURN RIGHT INTO RACHEL DE BEER STREET PROCEED PASS THERESA PARK DROP OFF, PROCEED ON RACHEL DE BEER, PROCEED AND JOIN BRITS ROAD, CROSS OVER (R80) MABOPANE HIGHWAY TURN RIGHT INTO HEINRICH AVENUE TURN RIGHT INTO WONDERPARK SHOPPING CENTRE DROP OFF AND LOAD, FROM WONDERPARK SHOPPING CENTRE TURN LEFT INTO HEINRICH AVENUE TURN LEFT INTO R80 MABOPANE HIGHWAY PROCEED UNTIL AT ROSSLYN OFF RAMP TURN LEFT INTO BRITS ROAD PROCEED AND JOIN ROSSLYN ROAD INTO ROSSLYN SHOPPING CENTRE DROP OFF AND LOAD,

RETURN BACK SAME ROUTE TO WONDERBOOM STATION, TURN RIGHT INTO ONDERSTEPOORT ROAD PROCEED AND TURN RIGHT INTO LAVENDER ROAD PROCEED AND TURN LEFT INTO ZAMBESI ROAD PROCEED, PASS SINOVILLE, PASS KOLONADE PROCEED AND TURN RIGHT INTO N1 SOUTH PROCEED AND TURN LEFT INTO STORNVOEL / MAMELODI OFF RAMP PROCEED AND TURN LEFT STORMVOEL ROAD TURN RIGHT INTO MASAKHANE ROAD TURN RIGHT INTO ZASM STREET, TURN RIGHT INTO DENNEBOOM STATION DROP OFF.

7.1.1.3 DENNEBOOM/MAMELODI EAST TAXI RANK (Origin), WONDERBOOM STATION/WONDERPARK/ROSSLYN (Destination) - GPTSHMATA1931A1(1001MY1000N900052125)FROM DENNEBOOM/MAMELODI EAST TAXI RANK LOAD, INTO TSAMAYA ROAD PROCEED AND JOIN STORMVOEL PROCEED TURN RIGHT INTO N1 TO PIETERSBURG PROCEED TURN LEFT INTO ZAMBESI DRIVE PROCEED PASS KOLONADE, SINOVILLE PROCEED AND TURN RIGHT INTO LAVENDER ROAD, TURN LEFT INTO ONDERSTEPOORT, PROCEED AND PASS AKASIA, PROCEED AND JOIN BRITS ROAD PROCEED AND JOIN ROSSELYN ROAD, PROCEED STRAIGHT INTO ROSSLYN TAXI RANK DROP OFF AND LOAD.

RETURN BACK THE SAME ROUTE, DROP OFF AND LOAD.

7.1.1.3 DENNEBOOM/MAMELODI EAST TAXI RANK (Origin), CENTURION TAXI RANK (Destination) GPTSHMATA1926(1001MY1001KT00052120)FROM DENNEBOOM/MAMELODI EAST MAIN TAXI RANK, LOAD,
PROCEED INTO MASAKHANE ROAD, PROCEED INTO WATLOO ROAD, PROCEED INTO WATERMEYER ROAD,
PROCEED AND TURN RIGHT INTO N4 WEST, PROCEED AND TURN LEFT INTO N1 SOUTH, PROCEED AND
OFFRAMP LEFT INTO JOHN VOSTER DRIVE, PROCEED AND TURN RIGHT INTO LENCHEN AVENUE, TURN LEFT
INTO SOUTH STREET, TURN LEFT INTO CENTURION MAIN TAXI RANK, OFFLOAD AND LOAD.

RETURN TRIP

FROM CENTURION MAIN TAXI RANK, LOAD, TURN RIGHT INTO SOUTH STREET, PROCEED AND TURN RIGHT INTO HEUEEL STREET, PROCEED AND TURN LEFT INTO JOHN VOSTER DRIVE, PROCEED AND TURN LEFT INTO N1 NORTH, PROCEED AND TURN LEFT INTO N4 EAST, PROCEED AND TURN LEFT INTO WATERMEYER ROAD, PROCEED AINTO WATLOO ROAD, TURN LEFT INTO ZASM STREET, PROCEED AND TURN RIGHT INTO MASAKHANE ROAD, PROCEED AND ENTER DENNEBOOM STATION MAIN TAXI RANK, OFFLOAD AND LOAD,

7.1.1.3 DENNEBOOM/MAMELODI EAST TAXI RANK (Origin), MIDRAND/ALEXANDRA/SANDTON CITY (Destination) - GPTSHMATA1927(1001MY1001KO10052121)FROM DENNEBOOM/MAMELODI EAST MAIN TAXI RANK, LOAD, PROCEED INTO MASAKHANE ROAD, PROCEED INTO WATLOO ROAD, PROCEED STRAIGHT INTO WATERMEYER ROAD, PROCEED AND TURN RIGHT INTO N4 WEST, PROCEED AND TURN LEFT N1 SOUTH, PROCEED AND PASS CENTURION, PROCEED TURN LEFT INTO OLD JOHANNESBURG ROAD, PROCEED AND TURN RIGHT INTO BRAKFONTEIN ROAD, PROCEED AND TURN LEFT INTO OLD JOHANNESBURG ROAD, PROCEED AND TURN RIGHT INTO RESEARCH ROAD, PROCEED AND TURN LEFT INTO VODACOM BOULEVARD, OFFLOAD ONLY, TURN BACK INTO BOULEVARD ROAD, PROCEED AND TURN LEFT INTO NOORDWYK LEYER ROAD, PROCEED AND TURN LEFT INTO NOORDWYK LEYER ROAD, PROCEED AND TURN LEFT INTO SUID STREET, PROCEED AND TURN RIGHT INTO OLD PRETORIA MAIN ROAD, PROCEED AND TURN LEFT INTO SUID STREET, PROCEED INTO MIDRAND TAXI RANK, OFFLOAD ONLY, TURN RIGHT INTO SUID STREET, TURN LEFT INTO OLD PRETORIA MAIN ROAD, PROCEED AND TURN RIGHT INTO WOODMEAD ROAD, PROCEED AND TURN LEFT INTO WOODMEAD DRIVE, PROCEED AND TURN RIGHT INTO WOODMEAD ROAD, PROCEED AND TURN LEFT INTO WATT AVENUE, PROCEED AND TURN RIGHT INTO THIRD AVENUE, PROCEED AND TURN LEFT INTO OLD PRETORIA MAIN ROAD, PROCEED AND TURN RIGHT INTO THIRD AVENUE, PROCEED AND TURN LEFT INTO OLD PRETORIA MAIN ROAD, PROCEED AND TURN LEFT INTO OLD PRETORIA MAIN ROAD, PROCEED AND TURN RIGHT INTO THIRD AVENUE, PROCEED AND TURN LEFT INTO OLD PRETORIA MAIN ROAD, PROCEED AND TURN RIGHT INTO THIRD AVENUE, PROCEED AND TURN LEFT INTO OLD PRETORIA MAIN ROAD, PROCEED AND TURN LEFT INTO DLD PRETORIA MAIN ROAD, PROCEED AND TURN RIGHT INTO THIRD AVENUE, PROCEED AND TURN LEFT INTO OLD PRETORIA MAIN ROAD, PROCEED AND TURN RIGHT INTO THIRD AVENUE, PROCEED AND TURN LEFT INTO CLE PRETORIA MAIN ROAD, PROCEED AND TURN RIGHT INTO THIRD AVENUE, PROCEED AND TURN LEFT INTO CLE PRETORIA MAIN ROAD, PROCEED AND TURN LEFT INTO CLE PRETORIA MAIN ROAD, PROCEED AND TURN LEFT INTO CLE PRETORIA MAIN ROAD, PROCEED AND TURN LEFT INTO C

RETURN BACK USING SAME ROUTE.

7.1.1.3 DENNEBOOM/MAMELODI EAST TAXI RANK (Origin), HAMMANSKRAAL/KOPANONG MAIN TAXI RANK (Destination) - GPTSHMATA1928(1001MY1001N100052122)FROM DENNEBOOM STATION MAIN TAXI RANK, LOAD, TURN LEFT INTO TSAMAYA ROAD, PROCEED STRAIGHT INTO STORMVOEL STREET, PROCEED AND TURN RIGHT INTO N1 NORTH, PROCEED TURN LEFT AT WALLMANSTHAL OFF RAMP, TURN RIGHT INTO R101 NORTH, PROCEED AND CROSS DOUGLAS ROAD, PROCEED AND TURN LEFT INTO HAMMANSKRAAL/KOPANONG MAIN TAXI RANK.

FROM HAMMANSKRAAL KOPANONG MAIN TAXI RANK, LOAD, TURN RIGHT INTO HERMAN STREET, TURN RIGHT INTO R101, TURN LEFT TOWARDS WALLMANSTHAL ROAD, PROCEED AND TURN RIGHT INTO N1 SOUTH, PROCEED AND TURN LEFT INTO STORMVOEL/MAMELODI OFF RAMP, PROCEED AND TURN LEFT STORMVOEL ROAD, PROCEED AND TURN RIGHT INTO MASAKHANE ROAD, TURN RIGHT INTO ZASM STREET, PROCEE INTO DENNEBOOM MAIN TAXI RANK. OFFLOAD AND LOAD

7.1.1.4 DENNEBOOM STATION MAIN TAXI RANK (Origin), EKANGALA TEMPORARY ALLOCATED TAXI RANK (Destination) - GPTSHMATA1929(1001MY1201D410052123)FROM DENNEBOOM STATION LOAD, TURN RIGHT INTO TSAMAYA ROAD, PROCEED AND TURN LEFT INTO BAVIAAN ROAD,PROCEED AND RIGHT INTO CULLINAN ROAD, PROCEED AND PASS CULLINAN SHOPPING CENTRE, PROCEED AND TURN LEFT INTO BRONKORSPRUIT ROAD, PROCEED AND TURN RIGHT INTO EKANGALA TAXI RANK, OFFLOAD AND LOAD.

RETURN SAME ROUTE

- 1) AOGPGP0117165 2) MD MAHLANGU 4806015510080
- 4) LGPGP019944 Transfer of OL
- 6)

- 3) 20499 BUFFER ZONE, MAMELODI EAST, PTA, 0122 MAMELODI AMALGAMATED TAXI ASSOCIATION
- 5) 1 x 15 (Seating)

Gazette Number: GPGTSHW 687 (07 Jul 2015)

- 7.1.) Proposed List of Routes
- 7.1.1.) Minibus taxi-type service
- 7.1.1.1. DENNEBOOM/MAMELODI EAST TAXI RANK (Origin), HAMMANSKRAAL/KOPANONG MAIN TAXI RANK (Destination) GPTSHMATA1928(1001MY1001N100052122)FROM DENNEBOOM STATION MAIN TAXI RANK, LOAD, TURN LEFT INTO TSAMAYA ROAD, PROCEED STRAIGHT INTO STORMVOEL STREET, PROCEED AND TURN RIGHT INTO N1 NORTH, PROCEED TURN LEFT AT WALLMANSTHAL OFF RAMP, TURN RIGHT INTO R101 NORTH, PROCEED AND CROSS DOUGLAS ROAD, PROCEED AND TURN LEFT INTO HAMMANSKRAAL/KOPANONG MAIN TAXI RANK.

FROM HAMMANSKRAAL KOPANONG MAIN TAXI RANK, LOAD, TURN RIGHT INTO HERMAN STREET, TURN RIGHT INTO R101, TURN LEFT TOWARDS WALLMANSTHAL ROAD, PROCEED AND TURN RIGHT INTO N1 SOUTH, PROCEED AND TURN LEFT INTO STORMVOEL/MAMELODI OFF RAMP, PROCEED AND TURN LEFT STORMVOEL ROAD, PROCEED AND TURN RIGHT INTO MASAKHANE ROAD, TURN RIGHT INTO ZASM STREET, PROCEE INTO DENNEBOOM MAIN TAXI RANK, OFFLOAD AND LOAD

7.1.1.2. DENNEBOOM/MAMELODI EAST TAXI RANK (Origin), MIDRAND/ALEXANDRA/SANDTON CITY (Destination) GPTSHMATA 1927(1001MY1001KO10052121)FROM DENNEBOOM/MAMELODI EAST MAIN TAXI RANK, LOAD,
PROCEED INTO MASAKHANE ROAD, PROCEED INTO WATLOO ROAD, PROCEED STRAIGHT INTO
WATERMEYER ROAD, PROCEED AND TURN RIGHT INTO N4 WEST, PROCEED AND TURN LEFT N1 SOUTH,
PROCEED AND PASS CENTURION, PROCEED TURN LEFT INTO OLD JOHANNESBURG ROAD, PROCEED AND
TURN RIGHT INTO BRAKFONTEIN ROAD, PROCEED AND TURN LEFT INTO OLD JOHANNESBURG ROAD,
PROCEED AND TURN RIGHT INTO R562 WEST, TURN LEFT INTO NOORDWYK LEYER ROAD, PLROCEED AND
TURN LEFT INTO VODACOM BOULEVARD, OFFLOAD ONLY, TURN BACK INTO BOULEVARD ROAD, PROCEED
AND TURN LEFT INTO NOORDWYK LEYER ROAD, PROCEED AND TURN LEFT INTO SUID STREET,
PROCEED AND TURN RIGHT INTO OLD PRETORIA MAIN ROAD, PROCEED AND TURN LEFT INTO SUID STREET,
PROCEED INTO MIDRAND TAXI RANK, OFFLOAD ONLY, TURN RIGHT INTO SUID STREET, TURN LEFT INTO OLD
PRETORIA MAIN ROAD, PROCEED AND TURN RIGHT INTO ALLENDALE ROAD, TURN LEFT INTO WOODMEAD DRIVE,
PROCEED AND OFFRAMP LEFT INTO WOODMEAD ROAD, PROCEED AND TURN LEFT INTO WOOTMEAD DRIVE,
PROCEED AND TURN RIGHT INTO PRETORIA MAIN ROAD, PROCEED AND TURN LEFT INTO WATT AVENUE,
PROCEED AND TURN RIGHT INTO THIRD AVENUE, PROCEED AND TURN LEFT INTO OLD PRETORIA
MAIN ROAD, PROCEED AND TURN RIGHT INTO THIRD AVENUE, PROCEED AND TURN LEFT INTO OLD PRETORIA
MAIN ROAD, PROCEED AND TURN RIGHT INTO THIRD AVENUE, PROCEED AND TURN LEFT INTO DLD PRETORIA
MAIN ROAD, PROCEED AND TURN RIGHT INTO THIRD AVENUE, PROCEED AND TURN LEFT INTO DLD PRETORIA
MAIN ROAD, PROCEED AND TURN RIGHT INTO THIRD AVENUE, PROCEED AND TURN LEFT INTO DLD PRETORIA
MAIN ROAD, PROCEED AND TURN RIGHT INTO THIRD AVENUE, PROCEED AND TURN LEFT INTO DLD PRETORIA
MAIN ROAD, PROCEED AND TURN RIGHT INTO THIRD AVENUE, PROCEED AND TURN LEFT INTO DLD PRETORIA
MAIN ROAD, PROCEED AND TURN RIGHT INTO THIRD AVENUE, PROCEED AND TURN LEFT INTO DLD PRETORIA
MAIN ROAD, PROCEED AND TURN RIGHT INTO THIRD AVENUE, PROCEED AND TURN LEFT INTO D

RETURN BACK USING SAME ROUTE.

7.1.1.3. DENNEBOOM/MAMELODI EAST TAXI RANK (Origin), WONDERBOOM STATION/WONDERPARK/ROSSLYN (Destination) - GPTSHMATA1931A1(1001MY1000N900052125)FROM DENNEBOOM/MAMELODI EAST TAXI RANK LOAD, INTO TSAMAYA ROAD PROCEED AND JOIN STORMVOEL PROCEED TURN RIGHT INTO N1 TO PIETERSBURG PROCEED TURN LEFT INTO ZAMBESI DRIVE PROCEED PASS KOLONADE, SINOVILLE PROCEED AND TURN RIGHT INTO LAVENDER ROAD, TURN LEFT INTO ONDERSTEPOORT, PROCEED AND PASS AKASIA, PROCEED AND JOIN BRITS ROAD PROCEED AND JOIN ROSSELYN ROAD, PROCEED STRAIGHT INTO ROSSLYN TAXI RANK DROP OFF AND LOAD.

RETURN BACK THE SAME ROUTE. DROP OFF AND LOAD.

7.1.1.4. DENNEBOOM/MAMELODI EAST TAXI RANK (Origin), WONDERBOOM STATION/WONDERPARK/ROSSLYN (Destination) - GPTSHMATA1931(1001MY1000N800052124)FROM DENNEBOOM/MAMELODI EAST TAXI RANK LOAD, INTO TSAMAYA ROAD PROCEED AND JOIN STORMVOEL PROCEED TURN RIGHT INTO N1 TO PIETERSBURG PROCEED TURN LEFT INTO ZAMBESI DRIVE PROCEED PASS KOLONADE, SINOVILLE PROCEED AND TURN RIGHT INTO LAVENDER ROAD, TURN LEFT INTO ONDERSTEPOORT ROAD TURN LEFT INTO M1 TO PRETORIA PROCEED UPTO WONDERBOOM STATION DROP OFF AND LOAD, TURN RIGHT INTO RACHEL DE BEER STREET PROCEED PASS THERESA PARK DROP OFF, PROCEED ON RACHEL DE BEER, PROCEED AND JOIN BRITS ROAD, CROSS OVER (R80) MABOPANE HIGHWAY TURN RIGHT INTO HEINRICH AVENUE TURN RIGHT INTO WONDERPARK SHOPPING CENTRE DROP OFF AND LOAD, FROM WONDERPARK SHOPPING

CENTRE TURN LEFT INTO HEINRICH AVENUE TURN LEFT INTO BRITS ROAD PROCEED AND TURN LEFT INTO R80 MABOPANE HIGHWAY PROCEED UNTIL AT ROSSLYN OFF RAMP TURN LEFT INTO BRITS ROAD PROCEED AND JOIN ROSSLYN ROAD INTO ROSSLYN SHOPPING CENTRE DROP OFF AND LOAD,

RETURN BACK SAME ROUTE TO WONDERBOOM STATION, TURN RIGHT INTO ONDERSTEPOORT ROAD PROCEED AND TURN RIGHT INTO LAVENDER ROAD PROCEED AND TURN LEFT INTO ZAMBESI ROAD PROCEED, PASS SINOVILLE, PASS KOLONADE PROCEED AND TURN RIGHT INTO N1 SOUTH PROCEED AND TURN LEFT INTO STORNVOEL / MAMELODI OFF RAMP PROCEED AND TURN LEFT STORMVOEL ROAD TURN RIGHT INTO MASAKHANE ROAD TURN RIGHT INTO ZASM STREET, TURN RIGHT INTO DENNEBOOM STATION DROP OFF.

7.1.1.5. DENNEBOOM STATION MAIN TAXI RANK (Origin), EKANGALA TEMPORARY ALLOCATED TAXI RANK (Destination) - GPTSHMATA1929(1001MY1201D410052123)FROM DENNEBOOM STATION LOAD, TURN RIGHT INTO TSAMAYA ROAD, PROCEED AND TURN LEFT INTO BAVIAAN ROAD, PROCEED AND RIGHT INTO CULLINAN ROAD, PROCEED AND PASS CULLINAN SHOPPING CENTRE, PROCEED AND TURN LEFT INTO BRONKORSPRUIT ROAD, PROCEED AND TURN RIGHT INTO EKANGALA TAXI RANK, OFFLOAD AND LOAD.

RETURN SAME ROUTE

7.1.1.6. DENNEBOOM/MAMELODI EAST TAXI RANK (Origin), TEMBISA OAKMOOR TAXI RANK (Destination) GPTSHMATA1932(1001MY1001MK10052126)FROM DENNEBOOM/MAMELODI EAST TAXI RANK LOAD, PROCEED
AND JOIN MASAKHANE ROAD, PROCEED AND JOIN WATLOO ROAD, PROCEED AND JOIN WATER MEYER
ROAD, TURN RIGHT INTO N4 WEST, PROCEED AND TURN LEFT INTO N1 SOUTH, PROCEED TURN LEFT INTO
JAN SMUTS OFF RAMP (R21) PROCEED AND TURN LEFT INTO OLIFANTSFONTEIN OFF RAMP, TURN RIGHT
OLD KEMPTON PARK ROAD DROP OFF, PROCEED STRAIGHT AND TURN LEFT INTO OLD KEMPTON PARK
DROP OFF ROAD, TURN RIGHT INTO TEMBISA SOUTH ROAD DROP OFF, PROCEED AND TURN LEFT INTO
BRIAN MAZIBUKO STREET DROP OFF, PROCEED STRAIGHT INTO TEMBISA OAKMOOR TAXI RANK DROP OFF
AND LOAD.

RETURN BACK THE SAME ROUTE.

7.1.1.7. DENNEBOOM STATION MAIN TAXI RANK (Origin), NELLMAPIUS\EXT1,2,3,4 (Destination) GPTSHMATA1916(1001MY1001PO00052312)FROM DENNEBOOM STATION MAIN TAXI RANK .TURN LEFT INTO
MASAKHANE ROAD,JOIN SIMON VERMOOTEN ROAD,DROP OFF AND LOAD,TURN LEFT INTO PRETORIA
ROAD,TURN LEFT INTO LOV DRIVE AVENUE INTO NELLMAPIUS. DROP OFF AND LOAD.

RETURN BACK THE SAME ROUTES.

7.1.1.8. DENNEBOOM/MAMELODI EAST TAXI RANK (Origin), TEMBISA OAKMOOR TAXI RANK (Destination) GPTSHMATA1932A1(1001MY1001MK10052127)FROM DENNEBOOM/MAMELODI EAST TAXI RANK LOAD,
PROCEED AND JOIN MASAKHANE ROAD, PROCEED AND JOIN WATLOO ROAD, PROCEED AND JOIN WATER
MEYER ROAD, TURN RIGHT INTO N4 WEST, PROCEED AND TURN LEFT INTO N1 SOUTH, PROCEED TURN LEFT
INTO BOTHA AVENUE, DROP OFF AT IRENE STATION, PROCEED AND JOIN IRENE ROAD, PROCEED STRAIGHT
UNTIL AT OLIFANTS FONTEIN ROAD DROP OFF, PROCEED AND PASS TEMBISA HOSPITAL DROP OFF,
PROCEED AND JOIN BRIAN MAZIBUKO STREET, PROCEED STRAIGHT INTO TEMBISA OAKMOOR TAXI RANK
DROP OFF AND LOAD.

RETURN BACK THE SAME ROUTE.

7.1.1.9. DENNEBOOM/MAMELODI EAST TAXI RANK (Origin), ERASMUS KLOOF TAXI RANK (Destination) -GPTSHMATA1919(1001MY10011Q00052099)FROM DENNEBOOM/MAMELODI EAST TAXI RANK LOAD, PROCEED INTO MASAKHANE ROAD, TURN LEFT INTO SIMON VER MOOTEN ROAD DROP OFF AND LOAD, PROCEED STRAIGHT AND TURN LEFT INTO LYNWOOD ROAD DROP OFF AND LOAD, TURN RIGHT INTO HANS STRYDOM ROAD DROP OFF AND LOAD, PROCEED AND TURN LEFT INTO DELFY STREET DROP OFF AND LOAD, PROCEED AND TURN RIGHT INTO RUBEN STEIN ROAD DROP OFF AND LOAD, PROCEED STRAIGHT INTO ERASMUS KLOOF TAXI RANK DROP OFF AND LOAD.

RETURN BACK THE SAME ROUTE, AND DROPPING OFF AND LOAD.

7.1.1.1 DENNEBOOM/MAMELODI EAST TAXI RANK (Origin), WATERKLOOF VIA LYNWOOD ROAD (BROOKLYN SHOPPING CENTRE) (Destination) - GPTSHMATA1918(1001MY1205O400052098)FROM DENNEBOOM/MAMELODI EAST TAXI RANK LOAD, PROCEED INTO MASAKHANE ROAD, PROCEED AND JOIN WATLOO ROAD, PROCEED AND JOIN WATER MEYER ROAD DROP OFF AND LOAD, PROCEED AND JOIN LYNBURG STREET DROP OFF

AND LOAD, PROCEED AND TURN LEFT INTO GLENWOOD ROAD DROP OFF AND LOAD, TURN RIGHT INTO LYNWOOD ROAD DROP OFF AND LOAD, PROCEED STRAIGHT AND TURN LEFT INTO DUNCAN ROAD DROP OFF AND LOAD, TURN LEFT INTO CROWN STREET DROP OFF AND LOAD, PROCEED AND TURN RIGHT INTO BROOKLYN SHOPPING CENTRE DROP OFF AND LOAD.

RETURN BACK THE SAME ROUTE. DROP OFF AND LOAD.

7.1.1.1 DENNEBOOM/MAMELODI EAST TAXI RANK (Origin), WATERKLOOF VIA HYPERAMA (INFORMALTAXI RANK) (Destination) - GPTSHMATA1917(1001MY1205O400052097)FROM DENNEBOOM/MAMELODI EAST TAXI RANK LOAD, PROCEED INTO MASAKHANE ROAD, DROP OFF AND LOAD PROCEED AND JOIN WATLOO ROAD, DROP OFF AND LOAD, PROCEED AND JOIN WATER MEYER STREET, DROP OFF AND LOAD, TURN LEFT INTO GLENWOOD ROAD, DROP OFF AND LOAD PROCEED AND TURN RIGHT INTO INGERSOL ROAD DROP OFF AND LOAD, PROCEED AND JOIN LOIS AVENUE DROP OFF AND LOAD, PROCEED STRAIGHT AND TURN RIGHT INTO HYPERAMA SHOPPING CENTRE DROP OFF AND LOAD.

RETURN BACK THE SAME ROUTE TO DENNEBOOM/ MAMELODI EAST TAXI RANK DROP OFF AND LOAD.

7.1.1.1 DENNEBOOM/MAMELODI EAST TAXI RANK (Origin), CONSTANTIA PARK TEMPORARY ALLOCATED TAXI RANK (Destination) - GPTSHMATA1921(1001MY12050E00052114)FROM DENNEBOOM/MAMELODI EAST TAXI RANK LOAD, PROCEED AND JOIN MASAKHANE ROAD, PROCEED AND JOIN SIMON VER MOOTEN ROAD DROP OFF AND LOAD, PROCEED AND TURN RIGHT INTO LYNWOOD ROAD DROP OFF AND LOAD, PROCEED AND TURN LEFT INTO GENERAL LOUIS BOTHA AVENUE DROP OFF AND LOAD, PROCEED STRAIGHT AND TURN LEFT INTO ATTER BURY ROAD DROP OFF AND LOAD, PROCEED TURN RIGHT INTO WINDSOR DRIVE DROP OFF AND LOAD, PROCEED AND TURN RIGHT INTO JAQUELINE STREET DROP OFF AND LOAD, PROCEED TURN LEFT INTO SERENE STREET DROP OFF AND LOAD, PROCEED AND TURN LEFT INTO SERENE STREET DROP OFF AND LOAD, PROCEED STRAIGHT INTO CONSTANTIA PARK TEMPORARY ALLOCATED TAXI RANK DROP OFF AND LOAD.

RETURN BACK THE SAME ROUTE, DROP OFF AND LOAD.

7.1.1.1 DENNEBOOM/MAMELODI EAST TAXI RANK (Origin), SILVERLAKE TEMORARY ALLOCATED TAXI RANK (Destination) - GPTSHMATA1920A1(1001MY1000MM00052113)FROM DENNEBOOM/MAMELODI EAST TAXI RANK LOAD, PROCEED INTO MASAKHANE ROAD, PROCEED AND JOIN SIMON VER MOOTEN ROAD DROP OFF AND LOAD, PROCEED AND TURN LEFT INTO OLD PRETORIA ROAD DROP OFF AND LOAD, PROCEED AND TURN RIGHT INTO LIBERTAS ROAD DROP OFF AND LOAD, PROCEED AND TURN LEFT INTO STELLENBERG ROAD DROP OFF AND LOAD, PROCEED AND PASS HANSDRIJDOM ROAD, PROCEED INTO TRADE CENTRE DROP OFF AND LOAD.

RETURN BACK THE SAME ROUTE, DROP OFF AND LOAD.

7.1.1.1 DENNEBOOM/MAMELODI EAST TAXI RANK (Origin), SILVERLAKE TEMORARY ALLOCATED TAXI RANK (Destination) - GPTSHMATA1920(1001MY1000MM00052112)FROM DENNEBOOM/MAMELODI EAST TAXI RANK LOAD, PROCEED AND JOIN MASAKHANE ROAD, PROCEED AND JOIN SIMON VER MOOTEN ROAD DROP OFF AND LOAD, PROCEED AND TURN LEFT INTO LYNWOOD ROAD DROP OFF AND LOAD, PROCEED AND PASS HANSDRIJDOM ROAD, PROCEED STRAIGHT INTO SILVERLAKE TEMPORARY ALLOCATED TAXI RANK DROP OFF AND LOAD.

RETURN

FROM SILVERLAKE TEMPORARY ALLOCATED TAXI RANK LOAD, PROCEED AND JOIN LYNWOOD ROAD, PROCEED STRAIGHT AND TURN RIGHT INTO SIMON VER MOOTEN ROAD DROP OFF AND LOAD, PROCEED AND JOIN ZASAM STREET DROP OFF AND LOAD, PROCEED AND TURN RIGHT INTO MASAKHANE ROAD, PROCEED INTO DENNEBOOM/MAMELODI EAST TAXI RANK.

7.1.1.1 DENNEBOOM/MAMELODI EAST TAXI RANK (Origin), ELARDUSPARK VIA MORELETA PARK TEMPORARY ALLOCATED TAXI RANK (Destination) - GPTSHMATA1922(1001MY1205MT00052115)FROM DENNEBOOM/MAMELODI EAST TAXI RANK LOAD, PROCEED AND JOIN MASAKHANE ROAD, PROCEED AND JOIN WATLOO ROAD, PROCEED AND JOIN WATLOO ROAD, PROCEED AND TURN RIGHT INTO CUSSONIA STREET DROP OFF AND LOAD, PROCEED AND TURN LEFT INTO MEIRING NAUDE STREET DROP OFF AND LOAD, PROCEED AND TURN LEFT INTO N1 SOUTH, PROCEED STRIAGHT AND TURN LEFT INTO DELMAS OFF RAMP, TURN RIGHT INTO ELARDUS PARK SHOPPING CENTRE DROP OFF AND LOAD.

RETURN BACK THE SAME ROUTE, DROP OFF AND LOAD.

- 7.1.1.1 DENNEBOOM/MAMELODI EAST TAXI RANK (Origin), ONBEKEND/WELBEKEND TEMPORARY ALLOCATED TAXI RANK (Destination) GPTSHMATA1924(1001MY1205UD00052118)FROM DENNEBOOM/MAMELODI EAST TAXI RANK LOAD, PROCEED AND JOIN MASAKHANE ROAD, PROCEED AND JOIN SIMON VER MOOTEN ROAD DROP OFF AND LOAD, PROCEED AND TURN LEFT INTO LYWOOD ROAD DROP OFF AND LOAD, PROCEED AND TURN RIGHT INTO HANS STRYDOM ROAD DROP OFF AND LOAD, PROCEED AND TURN LEFT INTO GARSFONTEIN ROAD DROP OFF AND LOAD, PROCEED AND PASS PRETORIA EAST HOSPITAL DROP OFF AND LOAD, PASS WOODLANDS BOULEVARD, MOOIKLOOF, RIETFONTIEN, GROOTFONTEIN, TIERPOORT, PROCEED AND TURN LEFT INTO R25 TO BRONKHORSPRUIT, PROCEED AND TURN LEFT INTO M6(LYNWOOD ROAD) DROP OFF AND LOAD.
 - RETURN BACK THE SAME ROUTE, DROP OFF AND LOAD.
- 7.1.1.1 DENNEBOOM/MAMELODI EAST TAXI RANK (Origin), WOODLOANDS/MORELETA EAST TEMPORARY ALLOCATED TAXI RANK (Destination) GPTSHMATA1923(1001MY1205MW00052116)FROM DENNEBOOM/MAMELODI EAST TAXI RANK LOAD, PROCEED AND JOIN MASAKHANE ROAD, TURN LEFT INTO SIMON VER MOOTEN ROAD DROP OFF AND LOAD, PROCEED TURN LEFT INTO OLD PRETORIA ROAD DROP OFF AND LOAD, PROCEED TURN RIGHT INTO LIBERTAS ROAD DROP OFF AND LOAD, PROCEED TURN LEFT INTO STELLENBERG AVENUE DROP OFF AND LOAD, PROCEED AND TURN RIGHT INTO HANS STRYDOM ROAD DROP OFF AND LOAD, PROCEED AND TURN LEFT INTO OLYMPUS DRIVE DROP OFF AND LOAD, PROCEED AND JOIN DEVILLE BOIS MARVIL DRIVE DROP OFF AND LOAD, PROCEED AND PASS WOOD LANDS BOULEVARD AND GOLF COURT DROP OFF AND LOAD, PROCEED STRAIGHT UPTO OLIVEWOOD CENTRE DROP OFF AND LOAD, PROCEED STRAIGHT UPTO BLARDUS PARK SHOPPING CENTRE DROP OFF AND LOAD.

RETURN BACK THE SAME ROUTE, DROP OFF AND LOAD.

7.1.1.1 DENNEBOOM/MAMELODI EAST TAXI RANK (Origin), CENTURION TAXI RANK (Destination) GPTSHMATA1926(1001MY1001KT00052120)FROM DENNEBOOM/MAMELODI EAST MAIN TAXI RANK, LOAD,
PROCEED INTO MASAKHANE ROAD, PROCEED INTO WATLOO ROAD, PROCEED INTO WATERMEYER ROAD,
PROCEED AND TURN RIGHT INTO N4 WEST, PROCEED AND TURN LEFT INTO N1 SOUTH, PROCEED AND
OFFRAMP LEFT INTO JOHN VOSTER DRIVE, PROCEED AND TURN RIGHT INTO LENCHEN AVENUE, TURN LEFT
INTO SOUTH STREET, TURN LEFT INTO CENTURION MAIN TAXI RANK, OFFLOAD AND LOAD.

RETURN TRIP

FROM CENTURION MAIN TAXI RANK, LOAD, TURN RIGHT INTO SOUTH STREET, PROCEED AND TURN RIGHT INTO HEUEL STREET, PROCEED AND TURN LEFT INTO JOHN VOSTER DRIVE, PROCEED AND TURN LEFT INTO N1 NORTH, PROCEED AND TURN LEFT INTO N4 EAST, PROCEED AND TURN LEFT INTO WATERMEYER ROAD, PROCEED AINTO WATLOO ROAD, TURN LEFT INTO ZASM STREET, PROCEED AND TURN RIGHT INTO MASAKHANE ROAD, PROCEED AND ENTER DENNEBOOM STATION MAIN TAXI RANK, OFFLOAD AND LOAD,

7.1.1.1 DENNEBOOM/MAMELODI EAST TAXI RANK (Origin), BROOKLYN TAXI RANK (Destination) -GPTSHMATA1925(1001MY1000L300052119)FROM DENNEBOOM/MAMELODI EAST TAXI RANK LOAD, PROCEED AND JOIN MASAKHANE ROAD, PROCEED AND JOIN SIMON VER MOOTEN ROAD DROP OFF AND LOAD, PROCEED AND TURN RIGHT INTO N4, TO PRETORIA, PROCEED AND TURN LEFT INTO GORDON ROAD DROP OFF AND LOAD, PROCEED AND JOIN DUNCAN ROAD DROP OFF AND LOAD, PROCEED UPTO BROOKLYN SHOPPING CENTRE TAXI RANK DROP OFF AND LOAD.

RETURN ROUTE:

FROM BROOKLYN SHOPPING CENTRE TAXI RANK LOAD, PROCEED INTO DUNCAN STREET, PROCEED AND TURN RIGHT INTO LYNWOOD ROAD DROP OFF AND LOAD, PROCEED AND TURN LEFT INTO LYNBURN ROAD DROP OFF AND LOAD, PROCEED TURN RIGHT INTO WATER MEYER STREET DROP OFF AND LOAD, PROCEED AND JOIN WATLOO ROAD, TURN LEFT INTO ZASM ROAD, PROCEED STRAIGHT INTO DENNEBOOM/MAMELODI EAST TAXI RANK.

7.1.1.2 DENNEBOOM STATION MAIN TAXI RANK (Origin), PHASE 5\RDP\LUSAKA\EXT11\EXT 5 TEMPORARY ALLOACTED TAXI RANK (Destination) - GPTSHMATA1911(1001MY1205RN00052079)FROM DENNEBOOM STATION MAIN TAXI RANK .TURN RIGHT INTO TSAMAYA ROAD PROCEED AND TURN RIGHT INTO SHILOBANE STREET DROP OFF AND LOAD,PROCEED TURN LEFT INTO HANS STRYDOM ROAD,PROCEED AND TURN RIGHT INTO HECTOR PIETERSON DRIVE DROP OFF AND LOAD.

RETURN BACK USING THE SAME ROUTES.

7.1.1.2 DENNEBOOM STATION MAIN TAXI RANK (Origin), SANDS\MASEKO TEMPORARY ALLOCATED TAXI RANK (Destination) - GPTSHMATA1913(1001MY138EEQ00052086)FROM DENNEBOOM STATION MAIN TAXI RANK .TURN RIGHT INTO TSAMAYA ROAD PROCEED AND TURN LEFT INTO DR REBEIRO DRIVE, TURN RIGHT INTO

SHABANGU STREET, AND PROCEED PASS MASEKO SHOPPING CENTRE, PROCEED AND JOIN TSOMO STREET, TURN LEFT INTO SIBANDA STREET, DROP OFF AND LOAD PROCEED TO WATERKLOOF STREET. THEN JOIN TSAMAYA ROAD, DROP OFF AND LOAD, THE PROCEED TO DENNEBOOM STATION MAIN TAXI RANK.

RETURN BACK USING THE SAME ROUTES.

- 7.1.1.2 DENNEBOOM STATION MAIN TAXI RANK (Origin), MAHUBE\EXT10\EXT17 TEMPORARY ALLOCATED TAXI RANK (Destination) GPTSHMATA1912(1001MY1000NP00052081)FROM DENNEBOOM STATION MAIN TAXI RANK .TURN RIGHT INTO TSAMAYA ROAD PROCEED AND TURN RIGHT INTO MALULEKE STREET, JOIN HANS STRYDOM,TURN LEFT IN TSAMAYA ROAD PROCEED AND TURN LEFT INTO DENNEBOOM STATION MAIN TAXI RANK.
- 7.1.1.2 DENNEBOOM STATION MAIN TAXI RANK (Origin), SANDS\KUBONE TEMPORARY ALLOCATED TAXI RANK (Destination) GPTSHMATA1914(1001MY138AP600052094)FROM DENNEBOOM STATION MAIN TAXI RANK .TURN LEFT INTO TSAMAYA ROAD ,TURN RIGHT INTO MAKHUBELA STREET,DROP OFF AND LOAD ,JOIN KUBONE STREET,PROCEED INTO H.M PITJE STREET,TURN LEFT INTO TSOMO STREET DROP OFF AND LOAD,PROCEED TO BALEBOGENG CENTRE,DROP OFF AND LOAD.

RETURN BACK USING THE SAME ROUTES.

7.1.1.2 DENNEBOOM STATION MAIN TAXI RANK (Origin), NEW ROAD\B3 TEMPORARY ALLOCATED TAXI RANK (Destination) - GPTSHMATA1915(1001MY13743Y00052095)FROM DENNEBOOM STATION MAIN TAXI RANK LOAD, TURN LEFT INTO TSAMAYA ROAD, TURN RIGHT INTO MAKHUBELA STREET, DROP OFF AND LOAD, TURN RIGHT INTO SHABANGU STREET, DROP OFF AND LOAD, TURN RIGHT INTO SIBANDA STREET, DROP OFF AND LOAD, PROCEED AND TURN RIGHT INTO MASEHLE STREET, DROP OFF AND LOAD, TURN RIGHT INTO KUBONE STREET, DROP OFF AND LOAD.

RETURN

FROM KUBONE STREET, PROCEED INTO MAKHUBELA STREET, DROP OFF AND LOAD, PROCEED AND TURN LEFT INTO TSAMAYA ROAD, DROP OFF AND LOAD, TURN RIGHT INTO DENNEBOOM STATION MAIN TAXI RANK,DROP OFF AND LOAD.

7.1.1.2 DENNEBOOM STATION MAIN TAXI RANK (Origin), SHELL GARAGE\PHOMOLONG\EXT 6 TEMPORARY ALLOCATED TAXI RANK (Destination) - GPTSHMATA1909(1001MY1000GX00052075)FROM DENNEBOOM STATION MAIN TAXI RANK, LOAD, TURN RIGHT INTO TSAMAYA ROAD PROCEED AND TURN RIGHT INTO HINTER LAND DRIVE PROCEED AND PASS HANS STRYDOM ROAD, DROP OFF AND LOAD, PROCEED AND CHANGE INTO MOHWELERENG STREET PROCEED UP TO HANS STRYDOM ROAD DROP OFF AND LOAD.

RETURN1:

FROM MAHWELERENG TURN LEFT INTO HANS STRYDOM ROAD, PROCEED TURN RIGHT INTO HINTER LAND DRIVE, PROCEED TURN LEFT INTO TSAMAYA ROAD PROCEED TURN LEFT INTO DENNEBOOM MAIN TAXI RANK, DROP OFF AND LOAD.

7.1.1.2 DENNEBOOM STATION MAIN TAXI RANK (Origin), BUFFERZONE/IKAGENG/PHOMOLONG/MAMELODI EXTENSION 6 TEMPORARY ALLOCATED TAXI RANK (Destination) GPTSHMATA1908(1001MY1000GX00052074)FROM DENNEBOOM STATION MAIN TAXI RANK, LOAD, TURN RIGHT INTO TSAMAYA ROAD PROCEED INTO SERAPENG STREET, PASS MAMELODI DAY HOSPITAL PROCEED ,TURN LEFT INTO MOTIMALENYORA STREET, DROP OFF AND LOAD,PROCEED AND TURN RIGHT INTO POLOMETSI STREET, DROP OFF AND LOAD,TURN RIGHT INTO MOLOKOLOKO STREET DROP OFF AND LOAD, PROCEED TURN RIGHT INTO HINTER LAND DRIVE,PROCEED AND PASS HANS STRYDOM ROAD, DROP OFF AND LOAD,PROCEED AND CHANGE INTO MOHWELERENG STREET PROCEED UP TO HANS STRYDOM ROAD DROP OFF AND LOAD.

RETURN BACK USING THE SAME ROUTES LOAD.

7.1.1.2 DENNEBOOM STATION MAIN TAXI RANK (Origin), LION BRIDGE\MOTIMALENYORA\EXT 4 TEMPORARY ALLOCATED TAXI RANK (Destination) - GPTSHMATA1910(1001MY1001MY00052076)FROM DENNEBOOM STATION MAIN TAXI RANK. TURN RIGHT INTO TSAMAYA ROAD PROCEED AND TURN RIGHT INTO PHIRI STREET PROCEED TURN LEFT INTO HINTER LAND DRIVE PROCEED AND TURN LEFT INTO BROADWAY DRIVE ,PROCEED AND JOIN PHATUDI STREET,PROCEED TURN LEFT INTO TSAMAYA ROAD ,PROCEED NAD TURN LEFT INTO THE DENNEBOOM MAIN TAXI RANK.DROP OFF AND LOAD.

7.1.1.2 NELLMAPIUS MAIN TAXI RANK (Origin), PRETORIA BLOED STREET MAIN TAXI RANK (Destination) GPTSHMATA1907(1000PN10010L00052072)FROM NELLMIPIUS TAXI RANK, LOAD, PROCEED INTO ALWYN
STREET, TURN RIGHT INTO OLD PRETORIA ROAD, PROCEED AND TURN LEFT INTO WATERMEYER ROAD,
PROCEED AND TURN RIGHT INTO N4 WEST, PROCEED TO PRETORIA STREET, PROCEED AND TURN RIGHT
INTO BEATRICE STREET, PROCEEDAND TURN LEFT INTO DR SALVAGE ROAD, PROCEED TO BLOED STREET,
OFFLOAD AND LOAD ALL THE WAY.

RETURN ROUTE:

FROM BLOED STREET, LOAD, TURN RIGHT INTO BOOM STREET, PROCEED AND TURN RIGHT INTO PRINSLOO STREET, PROCEED AND TURN RIGHT INTO PRINSLOO STREET, PROCEED AND TURN LEFT INTO WATERMEYER ROAD, PROCEED AND TURN RIGHT INTO PRETORIA ROAD, PROCEED AND TURN LEFT INTO ALWYN STREET. PROCEED AND ENTER NELLMAPIUS TAXI RANK, OFFLOAD AND LOAD ALL THE WAY.

7.1.1.2 NELLMAPIUS MAIN TAXI RANK (Origin), PRETORIA BLOED STREET MAIN TAXI RANK (Destination) -GPTSHMATA1907A1(1000PN10010L00052073)FROM NELLMIPIUS TAXI RANK, LOAD, PROCEED ALWYN STREET, TURN RIGHT INTO OLD PRETORIA ROAD, PROCEED TRURN RIGHT INTO SILVERTON OAKLAND ROAD, PROCEED TO STORMVOEL ROAD, PROCEED TO MICHAEL BRINK ROAD, PROCEED AND TURN LEFT INTO H.F. VERWOED DRIVE, PROCEED AND TURN RIGHT INTO DOCTOR SAVAGE ROAD, PROCEDD TO BLOED STREET RANK OFFLOAD AND LOAD ALL THE WAY.

RETURN ROUTE:

FROM BLOED STREET TAXI RANK, TURN RIGHT INTO BOOM STREET, PROCEED TO DR SALVAGE ROAD, TURN LEFT INOT VOORTREKKER ROAD, PROCEED TURN RIGHT INTO FREDERIKA STREET, PROCEED AND TURN RIGHT INTO FRATES DRIVE, TURN LEFT INTO MICHAEL BRINK STREET, PROCEED TO STORMVOEL ROAD, PROCEED AND TURN RIGHT INTO SILVERTON AUCKLAND ROAD, PROCEED AND TURN RIGHT INTO PRETORIA ROAD, PROCEED AND TURN LEFT INTO ALWYN ROAD, PROCEED AND ENTER NELLMAPIUS TAXI RANK, OFFLOAD AND LOAD ALL THE WAY.

7.1.1.3 NELLMAPIUS MAIN TAXI RANK (Origin), BOSMAN STATION TAXI RANK (Destination) GPTSHMATA1906(1000PN10012J00052071)FROM NELLMAPIUS TAXI RANK, LOAD, PROCEED TO ALWYN
STREET, TURN LEFT INTO LESEDI STREET, PROCEED TO OLD PRETORIA ROAD, TURN LEFT INTO SIMON
VERMOTEN, PROCEED AND TURN RIGHT INTO N4, PROCEED TO PRETORIUS STREET, TURN LEFT INTO PAUL
KRUGER STREET, TURN RIGHT INTO SCHIDING STREET, PROCEED TO BOSMAN STATION, OFFLOAD,

RETURN BY TURNING RIGHT INTO JACOB MAREE STREET, TURN RIGHT INTO SCHOEMAN STREET, BACK INTO N4 EAST, PROCEED TURN LEFT INTO SIMON VERMOTEN, PROCEED AND TURN RIGHT INTO OLD PRETORIA ROAD, PROCEED AND ENTER NELLMAPIUS TAXI RANK, OFFLOAD AND LOAD ALL THE WAY.

7.1.1.3 DENNEBOOM/MAMELODI EAST TAXI RANK (Origin), MARABASTAD VIA GEZINA/SOUTPAN/CHAMBELIN (Destination) - GPTSHMATA1903A3(1001MY1001IF00052051)FROM MAMELODI EAST TAXI RANK, LOAD, TURN LEFT INTO TSAMAYA ROAD, TURN RIGHT INTO CROSS ROAD, PROCEED INTO LEDWABA STREET, PROCEED INTO SIBANDA STREET, TURN RIGHT INTO TSAMAYA ROAD, PASS DENNEBOOM TAXI RANK, PROCEED TO STORMVEOL ROAD, PROCEED TO MICHAEL BRINK STREET, TURN LEFT INTO D.F. MALAN, TURN RIGHT INTO H.F VERWOED DRIVE, PROCEED AND TURN RIGHT INTO DR SALVAGE ROAD, PROCEED TURN LEFT INTO BLOED STREET, PROCEED TURN RIGHT INTO JERUSALEM STREET, PROCEED AND ENTER JERUSALEM TAXI RANK OFFI OAD AND LOAD ALL THE WAY

RETURN ROUTE:

FROM JERUSALEM TAXI RANK, LOAD, PROCEED TO BOOM STREET, PROCEED AND TURN LEFT INTO DR SALVAGE STREET, PROCEED AND TURN LEFT INTO VOORTREKKER ROAD, PROCEED TURN RIGHT INTO FREDERIKA STREET, PROCEED AND TURN RIGHT INTO FRATES STREET, PROCEED AND TURN LEFT INTO MICHAEL BRINK, PROCEED TO STORMVOEL ROAD, PROCEED AND TURN RIGHT INTO MASAKHANE ROAD, PROCEED INTO TSAMAYA ROAD, TURN LEFT INTO SIBANDA STREET, TURN RIGHT INTO LEDWABA STREET, PROCEED INTO CROSS ROAD, PROCEED AND TURN LEFT INTO TSAMAYA ROAD, PROCEED AND ENTER MAMELODI EAST TAXI RANK, OFFLOAD AND ALL THE WAY.

7.1.1.3 DENNEBOOM/MAMELODI EAST TAXI RANK (Origin), MARABASTAD VIA GEZINA/SOUTPAN/CHAMBELIN (Destination) - GPTSHMATA1903A4(1001MY1001IF00052052)FROM MAMELODI EAST TAXI RANK, LOAD, TURN LEFT INTO TSAMAYA ROAD, TURN RIGHT INTO CROSS ROAD, PROCEED INTO LEDWABA STREET, PROCEED INTO SIBANDA STREET, TURN RIGHT INTO TSAMAYA ROAD, PASS DENNEBOOM TAXI RANK, PROCEED TO STORMVEOL ROAD, TURN LEFT INTO SOUTPAN ROAD, PROCEED TO DR SALVAGE ROAD, PROCEED STRAIGHT INTO BLOED STREET, OFFLOAD AND LOAD, PROCEED AND TURN RIGHT INTO JERUSALEM STREET PROCEED AND ENTER MARABASTAD MAIN TAXI RANK OFFLOAD AND LOAD.

RETURN USING SAME ROUTE

7.1.1.3 DENNEBOOM STATION MAIN TAXI RANK (Origin), PRETORIA BLOED STREET MAIN TAXI RANK (Destination) GPTSHMATA1901(1001MY10010L00052037)FROM DENNEBOOM/MAMELODI EAST TAXI RANK, LOAD, TURN
LEFT INTO TSAMAYA ROAD, PROCEED TO WATLOO ROAD, TURN RIGHT INTO OLD PRETORIA ROAD,
PROCEED INTO CHURCH STREET, PROCEED AND TURN LEFT INTO PRINSLOO STREET, TURN RIGHT INTO
PRETORIUS STREET, TURN RIGHT INTO VANDER WALT STREET, PROCEED AND TURN RIGHT INTO BLOED
STREET TAXI RANK, OFFLOAD AND LOAD. OFFLOAD AND LOAD ALL THE WAY.

RETURN ROUTE:

FROM BLOED STREET MAIN TAXI RANK, LOAD, TURN RIGHT INTO PRINSLOO STREET, PROCEED AND TURN LEFT INTO VERMELEUN STREET, PROCEED INTO CHURCH STREET, PROCEED TO OLD PRETORIA ROAD, PROCEED AND TURN LEFT INTO WATLOO ROAD, TURN INTO ZASM STREET, TURN INTO MASAKHANE ROAD, PROCEED AND ENTER DENNEBOOM/ MAMELODI EAST TAXI RANK, OFFLOAD AND LOAD ALL THE WAY.

7.1.1.3 DENNEBOOM\MAMELODI MAIN TAXI RANK (Origin), PRETORIA CBD (Destination) - GPTSHMATA1901A1(1001MY1001OL00052038)ALTERNATIVE 1.

FROM DENNEBOOM STATION MAIN TAXI RANK, PROCEED AND JOIN PRETORIUS STREET, COLBAYN, PROCEED AND TURN LEFT INTO HEMILTON ROAD, TURN RIGHT IN EASLYN STREET, PROCEED TO SUNNYSIDE, JOIN SKINNER STREET, TURN RIGHT VAN DER WALT STRET, PROCEED INTO BLOED STREET, PROCEED TO BLOED STREET MAIN TAXI RANK, OFFLOAD ONLY,

RETURN ROUTE

FROM BLOED STREET MAIN TAXI RANK, TURN RIGHT INTO BOOM STREET, TURN RIGHT INTO PRINSLOO STREET, LOAD, PROCEED AND TURN LEFT INTO SCHOEMAN STREET, PROCEED STRAIGHT INTO N4 EAST, TURN LEFT INTO WATERMEYER STREET, PROCEED STRAIGHT INTO WATLOO ROAD, PROCEED AND TURN LEFT INTO ZASM STREET, PROCEED AND TURN RIGHT INTO MASAKHANE STREET, PROCEED AND ENTER DENNEBOOM STATION MAIN TAXI RANK. OFFLOAD AND LOAD.

7.1.1.3 NELLMAPIUS MAIN TAXI RANK (Origin), PRINSLOO TEMPORARY ALLOCATED TAXI RANK (Destination) GPTSHMATA1905(1000PN1000LT00052070)FROM NELLMAPIUS MAIN TAXI RANK, LOAD, PROCEED TO ALWYN
STREET, TURN RIGHT INTO OLD PRETORIA ROAD, PROCEED TO CHURCH STREET, PROCEED AND TUR
NLEFT IJNTO PRINSLOO STREET, TURN RIGHT INTO PRETORIA STREET, PROCEED AND TURN RIGHT INTO
VANDERWALT STREET, PROCEED TO BLOED TAXI RANK, OFFLOAD, PROCEED AND TURN RIGHT INTO BOOM
STREET, PROCEED INTO PRINSLOO STREET, AND ENTER PRINSLOO STREET TEMPORARY RANK, OFFLOAD
AND LOAD ALL THE WAY.

RETURN ROUTE:

FROM PRINSLOO STREET TEMPORARY TAXI RANK, LOAD, PROCEED AND TURN LEFT INTO CHURCH STREET, PROCEED TO OLD PRETORIA ROAD, PROCEED AND TURN LEFT INTO ALWYN STREET, AND ENTER NELLMAPIUS TAXI RANK, OFFLOAD AND LOAD ALL THE WAY.

7.1.1.3 DENNEBOOM/MAMELODI EAST TAXI RANK (Origin), MARABASTAD VIA GEZINA/SOUTPAN/CHAMBELIN (Destination) - GPTSHMATA1903A1(1001MY1001IF00052044)FROM DENNEBOOM TAXI RANK, LOAD, TURN LEFT INTO TSAMAYA ROAD, PROCEED TO STORMVOEL, PROCEED AND TURN LEFT INTO SOUTPAN ROAD, PROCEED TO BLOED STREET, OFFLOAD ONLY, TURN RIGHT INTO JERUSALEM STREET, PROCEED AND ENTER JERUSALEM TAXI RANK, OFFLOAD AND LOAD ALL THE WAY.

RETURN ROUTE

FROM JERUSALEM TAXI RANK, LOAD, TURN RIGHT INTO BOOM STREET, PROCEED TO DR SALVAGE, PROCEED TO SOUTPAN ROAD, PROCEED AND TURN LEFT INTO SOUTPAN, PROCEED INTO MICHAEL BRINK, PROCEED TO STORMVOEL, PROCEED TO MASAKHANE ROAD, PROCEED AND TURN RIGHT INTO ZASM STREET, TURN RIGHT INTO MASAKHANE STREET, PROCEED AND ENTER DENNEBOOM TAXI RANK, OFFLOAD AND LOAD ALL THE WAY.

7.1.1.3 NELLMAPIUS TAXI RANK (Origin), MARABASTAD\JERUSELEM TAXI RANK (Destination) GPTSHMATA1904(1000PO1001IF00052069)FROM NELLMAPIUS TOWNSHIP MAIN TAXI RANK, LOAD, PROCEED
TO ALWYN STREET, TURN RIGHT INTO OLD PRETORIA STREET, TURN RIGHT INTO HANS STRYDOM, TURN
RIGHT INTO N4 WEST, PROCEED TO PRETORIUS STREET, PROCEED AND TURN RIGHT INTO BOSMAN
STREET, PROCEED TURN LEFT INTO BLOEDSTREET, PROCEED TURN RIGHT INTO JERUSALEM STREET,
PROCEED AND ENTER JERUSALEM TAXI RANK, OFFLOAD AND LOAD.

RETURN ROUTE:

FROM JERUSALEM TAXI RANK, LOAD, PROCEED TO BOOM STREET, PROCEED AND TURN RIGHTY INTO ANDRIES STREET, PROCEED AND TURN NLEFT INTO SCHOEMAN STREET, PROCEED TO N2 EAST, PROCEED, TURN HANS STRYDOM STREET, PROCEED AND TURN LEFT INTO OLD PRETORIA ROAD, PROCEED AND

TURN ALWYN STREET, PROCEED AND ENTER NELLMAPIUS TOWN, OFFLAOD AND LOAD ALL THE WAY.

7.1.1.3 DENNEBOOM STATION MAIN TAXI RANK (Origin), BOSMAN STATION TAXI RANK (Destination) -GPTSHMATA1902(1001MY1001K100052041)FROM DENNEBOOM STATION MAIN TAXI RANK, LOAD, PROCEED STRAIGHT INTO MASAKHANE ROAD, PROCEED STRAIGHT INTO WATLOO ROAD, PROCEED STRAIGHT INTO WATERMEYER ROAD, PROCEED AND TURN RIGHT INTO N4 WEST, PROCEED STRAIGHT INTO PRETORIUS STREET, PROCEED AND TURN LEFT INTO GORDON ROAD, LOAD AND OFFLOAD, PROCEED AND TURN RIGHT INTO DUNCAN STREET, OFFLOAD ONLY, PROCEED AND TURN RIGHT INTO LYNWOOD ROAD, LOAD AND OFFLOAD, PROCEED AND TURN RIGHT INTO PARK STREET, OFFLOAD, PROCEED AND PASS LOFTUS STADIUM, PROCEED AND TURN LEFT INTO ANDRIES STREET OFFLOAD PROCEED AND TURN RIGHT INTO BOSMAN STATION MAIN TAXI RANK, LOAD AND OFFLOAD.

RETURN USING SAME ROUTE:

7.1.1.3 DENNEBOOM/MAMELODI EAST TAXI RANK (Origin), MARABASTAD VIA GEZINA/SOUTPAN/CHAMBELIN (Destination) - GPTSHMATA1903A2(1001MY1001IF00052045)FROM DENNEBOOM TAXI RANK, TURN RIGHT INTO TSAMAYA ROAD, PROCEED TO STORMVOEL ROAD, PROCEED TO MICHAEL BRINK, TURN LEFT INTO CHAMBERLIAN ROAD, PROCEED TURN RIGHT INTO SOUTPAN ROAD, PROCEED TO BLOED STREET, OFFLOAD ONLY, TURN RIGHT INTO JERUSALEM STREET, PROCEED AND ENTER JERUSALEM TAXI RANK, OFFLOAD AND LOAD ALL THE WAY.

FROM JERUSALEM TAXI RANK, LOAD, TURN RIGHT INTO BOOM STREET, PROCEED TO DR SALVAGE, PROCEED TO SOUTPAN ROAD, PROCEED AND TURN LEFT INTO SOUTPAN, PROCEED TO STORMVOEL, PROCEED TO MASAKHANE ROAD, PROCEED AND TURN RIGHT INTO ZASM STREET, TURN RIGHT INTO MASAKHANE STREET, PROCEED AND ENTER DENNEBOOM TAXI RANK, OFFLOAD AND LOAD ALL THE WAY

7.1.1.4 DENNEBOOM/MAMELODI EAST TAXI RANK (Origin), MARABASTAD VIA GEZINA/SOUTPAN/CHAMBELIN (Destination) - GPTSHMATA1903(1001MY1001IF00052042)(A) FROM DENNEBOOM TAXI RANK, LOAD, TURN LEFT INTÔ TSAMAYA ROAD, PROCEED TO STORMVEOL ROAD, PROCEED TO MICHAEL BRINK STREET, TURN LEFT INTO D.F. MALAN, TURN RIGHT INTO H.F VERWOED DRIVE, PROCEED AND TURN RIGHT INTO DR SALVAGE ROAD, PROCEED TURN LEFT INTO BLOED STREET PROCEED TURN RIGHT INTO JERUSALEM STREET, PROCEED AND ENTER JERUSALEM TAXI RANK, OFFLOAD AND LOAD ALL THE WAY.

RETURN ROUTE:

FROM JERUSALEM TAXI RANK, LOAD, PROCEED TO BOOM STREET, PROCEED AND TURN LEFT INTO DR SALVAGE STREET, PROCEED AND TURN LEFT INTO VOORTREKKER ROAD, PROCEED TURN RIGHT INTO FREDERIKA STREET, PROCEED AND STURN RIGHT INTO FRATES STREET, PROCED AND TURN LEFT INTO MICHAEL BRIK, PROCEED TO STORMVOEL ROAD, PROCEED AND TURN RIGHT INTO MASAKHANE ROAD, PROCEED AND TURN RIGHT INTO ZASM STREET, TURN RIGHT INTO MASAKHANE STREET, PROCEED AND ENTER DENNEBOOM TAXI RANK, OFFLOAD AND LOAD ALL THE WAY.

- 1) AOGPGP0117165 2) EMMANUEL SIPHO SHABANGU 8805056884087
- 3) 6288 MUJAPELO STREET, P O RETHABILE MAMELODI EAST, TSHWANE, 0122 MAMELODI AMALGAMATED TAXI ASSOCIATION

4) LGPGP019575 Transfer of OL

5) 1 x 15 (Seating)

7.1.) Proposed List of Routes

6)

Gazette Number: GPGTSHW 687 (07 Jul 2015)

- 7.1.1.) Minibus taxi-type service
- 7.1.1.1. DENNEBOOM/MAMELODI EAST TAXI RANK (Origin), MARABASTAD VIA GEZINA/SOUTPAN/CHAMBELIN (Destination) - GPTSHMATA1903A1(1001MY1001IF00052044)FROM DENNEBOOM TAXI RANK, LOAD, TURN LEFT INTO TSAMAYA ROAD, PROCEED TO STORMVOEL, PROCEED AND TURN LEFT INTO SOUTPAN ROAD. PROCEED TO BLOED STREET, OFFLOAD ONLY, TURN RIGHT INTO JERUSALEM STREET, PROCEED AND ENTER JERUSALEM TAXI RANK, OFFLOAD AND LOAD ALL THE WAY.

RETURN ROUTE:

FROM JERUSALEM TAXI RANK, LOAD, TURN RIGHT INTO BOOM STREET, PROCEED TO DR SALVAGE, PROCEED TO SOUTPAN ROAD, PROCEED AND TURN LEFT INTO SOUTPAN, PROCEED INTO MICHAEL BRINK, PROCEED TO STORMVOEL, PROCEED TO MASAKHANE ROAD, PROCEED AND TURN RIGHT INTO ZASM STREET, TURN RIGHT INTO MASAKHANE STREET, PROCEED AND ENTER DENNEBOOM TAXI RANK, OFFLOAD AND LOAD ALL THE WAY.

7.1.1.2. DENNEBOOM/MAMELODI EAST TAXI RANK (Origin), MARABASTAD VIA GEZINA/SOUTPAN/CHAMBELIN (Destination) - GPTSHMATA1903(1001MY1001IF00052042)(A)
FROM DENNEBOOM TAXI RANK, LOAD, TURN LEFT INTO TSAMAYA ROAD, PROCEED TO STORMVEOL ROAD, PROCEED TO MICHAEL BRINK STREET, TURN LEFT INTO D.F. MALAN, TURN RIGHT INTO H.F VERWOED DRIVE, PROCEED AND TURN RIGHT INTO DR SALVAGE ROAD, PROCEED TURN LEFT INTO BLOED STREET, PROCEED TURN RIGHT INTO JERUSALEM STREET, PROCEED AND ENTER JERUSALEM TAXI RANK, OFFLOAD AND LOAD ALL THE WAY

RETURN ROUTE:

FROM JERUSALEM TAXI RANK, LOAD, PROCEED TO BOOM STREET, PROCEED AND TURN LEFT INTO DR SALVAGE STREET, PROCEED AND TURN LEFT INTO VOORTREKKER ROAD, PROCEED TURN RIGHT INTO FREDERIKA STREET, PROCEED AND STURN RIGHT INTO FRATES STREET, PROCED AND TURN LEFT INTO MICHAEL BRIK, PROCEED TO STORMVOEL ROAD, PROCEED AND TURN RIGHT INTO MASAKHANE ROAD, PROCEED AND TURN RIGHT INTO ZASM STREET, TURN RIGHT INTO MASAKHANE STREET, PROCEED AND ENTER DENNEBOOM TAXI RANK, OFFLOAD AND LOAD ALL THE WAY.

7.1.1.3. DENNEBOOM/MAMELODI EAST TAXI RANK (Origin), MARABASTAD VIA GEZINA/SOUTPAN/CHAMBELIN (Destination) - GPTSHMATA1903A2(1001MY1001IF00052045)FROM DENNEBOOM TAXI RANK, TURN RIGHT INTO TSAMAYA ROAD, PROCEED TO STORMVOEL ROAD, PROCEED TO MICHAEL BRINK, TURN LEFT INTO CHAMBERLIAN ROAD, PROCEED TURN RIGHT INTO SOUTPAN ROAD, PROCEED TO BLOED STREET, OFFLOAD ONLY, TURN RIGHT INTO JERUSALEM STREET, PROCEED AND ENTER JERUSALEM TAXI RANK, OFFLOAD AND LOAD ALL THE WAY.

RETURN ROUTE

FROM JERUSALEM TAXI RANK, LOAD, TURN RIGHT INTO BOOM STREET, PROCEED TO DR SALVAGE, PROCEED TO SOUTPAN ROAD, PROCEED AND TURN LEFT INTO SOUTPAN, PROCEED TO STORMVOEL, PROCEED TO MASAKHANE ROAD, PROCEED AND TURN RIGHT INTO ZASM STREET, TURN RIGHT INTO MASAKHANE STREET, PROCEED AND ENTER DENNEBOOM TAXI RANK, OFFLOAD AND LOAD ALL THE WAY

7.1.1.4. NELLMAPIUS TAXI RANK (Origin), MARABASTAD\JERUSELEM TAXI RANK (Destination) GPTSHMATA1904(1000PO1001IF00052069)FROM NELLMAPIUS TOWNSHIP MAIN TAXI RANK, LOAD, PROCEED
TO ALWYN STREET, TURN RIGHT INTO OLD PRETORIA STREET, TURN RIGHT INTO HANS STRYDOM, TURN
RIGHT INTO N4 WEST, PROCEED TO PRETORIUS STREET, PROCEED AND TURN RIGHT INTO BOSMAN
STREET,PROCEED TURN LEFT INTO BLOEDSTREET, PROCEED TURN RIGHT INTO JERUSALEM STREET,
PROCEED AND ENTER JERUSALEM TAXI RANK, OFFLOAD AND LOAD.

RETURN ROUTE:

FROM JERUSALEM TAXI RANK, LOAD, PROCEED TO BOOM STREET, PROCEED AND TURN RIGHTY INTO ANDRIES STREET, PROCEED AND TUR NLEFT INTO SCHOEMAN STREET, PROCEED TO N2 EAST, PROCEED, TURN HANS STRYDOM STREET, PROCEED AND TURN LEFT INTO OLD PRETORIA ROAD, PROCEED AND TURN ALWYN STREET, PROCEED AND ENTER NELLMAPIUS TOWN, OFFLAOD AND LOAD ALL THE WAY.

7.1.1.5. DENNEBOOM STATION MAIN TAXI RANK (Origin), BOSMAN STATION TAXI RANK (Destination) GPTSHMATA1902(1001MY1001K100052041)FROM DENNEBOOM STATION MAIN TAXI RANK, LOAD, PROCEED
STRAIGHT INTO MASAKHANE ROAD, PROCEED STRAIGHT INTO WATLOO ROAD, PROCEED STRAIGHT INTO
WATERMEYER ROAD, PROCEED AND TURN RIGHT INTO N4 WEST, PROCEED STRAIGHT INTO PRETORIUS
STREET, PROCEED AND TURN LEFT INTO GORDON ROAD, LOAD AND OFFLOAD, PROCEED AND TURN RIGHT
INTO DUNCAN STREET, OFFLOAD ONLY, PROCEED AND TURN RIGHT INTO LYNWOOD ROAD, LOAD AND
OFFLOAD, PROCEED AND TURN RIGHT INTO PARK STREET, OFFLOAD, PROCEED AND PASS LOFTUS
STADIUM, PROCEED AND TURN LEFT INTO ANDRIES STREET OFFLOAD PROCEED AND TURN RIGHT INTO
BOSMAN STATION MAIN TAXI RANK, LOAD AND OFFLOAD.

RETURN USING SAME ROUTE:

7.1.1.6. NELLMAPIUS MAIN TAXI RANK (Origin), PRINSLOO TEMPORARY ALLOCATED TAXI RANK (Destination) GPTSHMATA1905(1000PN1000LT00052070)FROM NELLMAPIUS MAIN TAXI RANK, LOAD, PROCEED TO ALWYN
STREET, TURN RIGHT INTO OLD PRETORIA ROAD, PROCEED TO CHURCH STREET, PROCEED AND TUR
NLEFT IJNTO PRINSLOO STREET, TURN RIGHT INTO PRETORIA STREET, PROCEED AND TURN RIGHT INTO
VANDERWALT STREET, PROCEED TO BLOED TAXI RANK, OFFLOAD, PROCEED AND TURN RIGHT INTO BOOM
STREET, PROCEED INTO PRINSLOO STREET, AND ENTER PRINSLOO STREET TEMPORARY RANK, OFFLOAD
AND LOAD ALL THE WAY.

RETURN ROUTE:

FROM PRINSLOO STREET TEMPORARY TAXI RANK, LOAD, PROCEED AND TURN LEFT INTO CHURCH STREET, PROCEED TO OLD PRETORIA ROAD, PROCEED AND TURN LEFT INTO ALWYN STREET, AND ENTER NELLMAPIUS TAXI RANK, OFFLOAD AND LOAD ALL THE WAY.

7.1.1.7. DENNEBOOM\MAMELODI MAIN TAXI RANK (Origin), PRETORIA CBD (Destination) GPTSHMATA1901A1(1001MY10010L00052038)ALTERNATIVE 1.
FROM DENNEBOOM STATION MAIN TAXI RANK, PROCEED AND JOIN PRETORIUS STREET, COLBAYN,
PROCEED AND TURN LEFT INTO HEMILTON ROAD, TURN RIGHT IN EASLYN STREET, PROCEED TO
SUNNYSIDE, JOIN SKINNER STREET, TURN RIGHT VAN DER WALT STRET, PROCEED INTO BLOED STREET,
PROCEED TO BLOED STREET MAIN TAXI RANK, OFFLOAD ONLY,

RETURN ROUTE:

FROM BLOED STREET MAIN TAXI RANK, TURN RIGHT INTO BOOM STREET, TURN RIGHT INTO PRINSLOO STREET, LOAD, PROCEED AND TURN LEFT INTO SCHOEMAN STREET, PROCEED STRAIGHT INTO N4 EAST, TURN LEFT INTO WATERMEYER STREET, PROCEED STRAIGHT INTO WATLOO ROAD, PROCEED AND TURN LEFT INTO ZASM STREET, PROCEED AND TURN RIGHT INTO MASAKHANE STREET, PROCEED AND ENTER DENNEBOOM STATION MAIN TAXI RANK. OFFLOAD AND LOAD.

7.1.1.8. DENNEBOOM STATION MAIN TAXI RANK (Origin), PRETORIA BLOED STREET MAIN TAXI RANK (Destination) - GPTSHMATA1901(1001MY1001OL00052037)FROM DENNEBOOM/MAMELODI EAST TAXI RANK, LOAD, TURN LEFT INTO TSAMAYA ROAD, PROCEED TO WATLOO ROAD, TURN RIGHT INTO OLD PRETORIA ROAD, PROCEED INTO CHURCH STREET, PROCEED AND TURN LEFT INTO PRINSLOO STREET, TURN RIGHT INTO PRETORIUS STREET, TURN RIGHT INTO VANDER WALT STREET, PROCEED AND TURN RIGHT INTO BLOED STREET TAXI RANK, OFFLOAD AND LOAD. OFFLOAD AND LOAD ALL THE WAY.

RETURN ROUTE:

FROM BLOED STREET MAIN TAXI RANK, LOAD, TURN RIGHT INTO PRINSLOO STREET, PROCEED AND TURN LEFT INTO VERMELEUN STREET, PROCEED INTO CHURCH STREET, PROCEED TO OLD PRETORIA ROAD, PROCEED AND TURN LEFT INTO WATLOO ROAD, TURN INTO ZASM STREET, TURN INTO MASAKHANE ROAD, PROCEED AND ENTER DENNEBOOM/ MAMELODI EAST TAXI RANK, OFFLOAD AND LOAD ALL THE WAY.

7.1.1.9. DENNEBOOM/MAMELODI EAST TAXI RANK (Origin), MARABASTAD VIA GEZINA/SOUTPAN/CHAMBELIN (Destination) - GPTSHMATA1903A3(1001MY1001IF00052051)FROM MAMELODI EAST TAXI RANK, LOAD, TURN LEFT INTO TSAMAYA ROAD, TURN RIGHT INTO CROSS ROAD, PROCEED INTO LEDWABA STREET, PROCEED INTO SIBANDA STREET, TURN RIGHT INTO TSAMAYA ROAD, PASS DENNEBOOM TAXI RANK, PROCEED TO STORMVEOL ROAD, PROCEED TO MICHAEL BRINK STREET, TURN LEFT INTO JF. MALAN, TURN RIGHT INTO H.F VERWOED DRIVE, PROCEED AND TURN RIGHT INTO DR SALVAGE ROAD, PROCEED TURN LEFT INTO BLOED STREET, PROCEED TURN RIGHT INTO JERUSALEM STREET, PROCEED AND ENTER JERUSALEM TAXI RANK, OFFLOAD AND LOAD ALL THE WAY.

RETURN ROUTE:

FROM JERUSALEM TAXI RANK, LOAD, PROCEED TO BOOM STREET, PROCEED AND TURN LEFT INTO DR SALVAGE STREET, PROCEED AND TURN LEFT INTO VOORTREKKER ROAD, PROCEED TURN RIGHT INTO FREDERIKA STREET, PROCEED AND TURN RIGHT INTO FRATES STREET, PROCEED AND TURN LEFT INTO MICHAEL BRINK, PROCEED TO STORMVOEL ROAD, PROCEED AND TURN RIGHT INTO MASAKHANE ROAD, PROCEED INTO TSAMAYA ROAD, TURN LEFT INTO SIBANDA STREET, TURN RIGHT INTO LEDWABA STREET, PROCEED INTO CROSS ROAD, PROCEED AND TURN LEFT INTO TSAMAYA ROAD, PROCEED AND ENTER MAMELODI EAST TAXI RANK, OFFLOAD AND ALL THE WAY.

7.1.1.1 NELLMAPIUS MAIN TAXI RANK (Origin), BOSMAN STATION TAXI RANK (Destination) GPTSHMATA1906(1000PN10012J00052071)FROM NELLMAPIUS TAXI RANK, LOAD, PROCEED TO ALWYN
STREET, TURN LEFT INTO LESEDI STREET, PROCEED TO OLD PRETORIA ROAD, TURN LEFT INTO SIMON
VERMOTEN, PROCEED AND TURN RIGHT INTO N4, PROCEED TO PRETORIUS STREET, TURN LEFT INTO PAUL
KRUGER STREET,TURN RIGHT INTO SCHIDING STREET,PROCEED TO BOSMAN STATION, OFFLOAD,

RETURN BY TURNING RIGHT INTO JACOB MAREE STREET, TURN RIGHT INTO SCHOEMAN STREET, BACK INTO N4 EAST, PROCEED TURN LEFT INTO SIMON VERMOTEN, PROCEED AND TURN RIGHT INTO OLD PRETORIA ROAD, PROCEED AND ENTER NELLMAPIUS TAXI RANK, OFFLOAD AND LOAD ALL THE WAY.

7.1.1.1 DENNEBOOM/MAMELODI EAST TAXI RANK (Origin), MARABASTAD VIA GEZINA/SOUTPAN/CHAMBELIN (Destination) - GPTSHMATA1903A4(1001MY1001IF00052052)FROM MAMELODI EAST TAXI RANK, LOAD, TURN LEFT INTO TSAMAYA ROAD, TURN RIGHT INTO CROSS ROAD, PROCEED INTO LEDWABA STREET, PROCEED INTO SIBANDA STREET, TURN RIGHT INTO TSAMAYA ROAD, PASS DENNEBOOM TAXI RANK, PROCEED TO STORMVEOL ROAD, TURN LEFT INTO SOUTPAN ROAD, PROCEED TO DR SALVAGE ROAD, PROCEED STRAIGHT INTO BLOED STREET, OFFLOAD AND LOAD, PROCEED AND TURN RIGHT INTO JERUSALEM STREET, PROCEED AND ENTER MARABASTAD MAIN TAXI RANK, OFFLOAD AND LOAD.

RETURN USING SAME ROUTE

7.1.1.1 NELLMAPIUS MAIN TAXI RANK (Origin), PRETORIA BLOED STREET MAIN TAXI RANK (Destination) GPTSHMATA1907(1000PN1001OL00052072)FROM NELLMIPIUS TAXI RANK, LOAD, PROCEED INTO ALWYN
STREET, TURN RIGHT INTO OLD PRETORIA ROAD, PROCEED AND TURN LEFT INTO WATERMEYER ROAD,
PROCEED AND TURN RIGHT INTO N4 WEST, PROCEED TO PRETORIA STREET, PROCEED AND TURN RIGHT
INTO BEATRICE STREET, PROCEEDAND TURN LEFT INTO DR SALVAGE ROAD, PROCEED TO BLOED STREET,
OFFLOAD AND LOAD ALL THE WAY.

RETURN ROUTE:

FROM BLOED STREET, LOAD, TURN RIGHT INTO BOOM STREET, PROCEED AND TURN RIGHT INTO PRINSLOO STREET, PROCEED AND TURN RIGHT INTO PRINSLOO STREET, PROCEED AND TURN LEFT INTO WATERMEYER ROAD, PROCEED AND TURN RIGHT INTO PRETORIA ROAD, PROCEED AND TURN LEFT INTO ALWYN STREET, PROCEED AND ENTER NELLMAPIUS TAXI RANK, OFFLOAD AND LOAD ALL THE WAY.

7.1.1.1 DENNEBOOM STATION MAIN TAXI RANK (Origin), BUFFERZONE/IKAGENG/PHOMOLONG/MAMELODI EXTENSION 6 TEMPORARY ALLOCATED TAXI RANK (Destination) GPTSHMATA1908(1001MY1000GX00052074)FROM DENNEBOOM STATION MAIN TAXI RANK, LOAD, TURN RIGHT INTO TSAMAYA ROAD PROCEED INTO SERAPENG STREET, PASS MAMELODI DAY HOSPITAL PROCEED ,TURN LEFT INTO MOTIMALENYORA STREET, DROP OFF AND LOAD,PROCEED AND TURN RIGHT INTO POLOMETSI STREET, DROP OFF AND LOAD,TURN RIGHT INTO MOLOKOLOKO STREET DROP OFF AND LOAD ,PROCEED TURN RIGHT INTO HINTER LAND DRIVE,PROCEED AND PASS HANS STRYDOM ROAD, DROP OFF AND LOAD,PROCEED AND CHANGE INTO MOHWELERENG STREET PROCEED UP TO HANS STRYDOM ROAD DROP OFF AND LOAD.

RETURN BACK USING THE SAME ROUTES LOAD.

7.1.1.1 NELLMAPIUS MAIN TAXI RANK (Origin), PRETORIA BLOED STREET MAIN TAXI RANK (Destination) GPTSHMATA1907A1(1000PN1001OL00052073)FROM NELLMIPIUS TAXI RANK, LOAD, PROCEED ALWYN STREET,
TURN RIGHT INTO OLD PRETORIA ROAD, PROCEED TRURN RIGHT INTO SILVERTON OAKLAND ROAD,
PROCEED TO STORMVOEL ROAD, PROCEED TO MICHAEL BRINK ROAD, PROCEED AND TURN LEFT INTO H.F.
VERWOED DRIVE, PROCEED AND TURN RIGHT INTO DOCTOR SAVAGE ROAD, PROCEDD TO BLOED STREET
RANK OFFLOAD AND LOAD ALL THE WAY.

RETURN ROUTE:

FROM BLOED STREET TAXI RANK, TURN RIGHT INTO BOOM STREET, PROCEED TO DR SALVAGE ROAD, TURN LEFT INOT VOORTREKKER ROAD, PROCEED TURN RIGHT INTO FREDERIKA STREET, PROCEED AND TURN RIGHT INTO FRATES DRIVE, TURN LEFT INTO MICHAEL BRINK STREET, PROCEED TO STORMVOEL ROAD, PROCEED AND TURN RIGHT INTO SILVERTON AUCKLAND ROAD, PROCEED AND TURN RIGHT INTO PRETORIA ROAD, PROCEED AND TURN LEFT INTO ALWYN ROAD, PROCEED AND ENTER NELLMAPIUS TAXI RANK, OFFLOAD AND LOAD ALL THE WAY.

- 7.1.1.1 DENNEBOOM STATION MAIN TAXI RANK (Origin), LION BRIDGE\MOTIMALENYORA\EXT 4 TEMPORARY ALLOCATED TAXI RANK (Destination) GPTSHMATA1910(1001MY1001MY00052076)FROM DENNEBOOM STATION MAIN TAXI RANK. TURN RIGHT INTO TSAMAYA ROAD PROCEED AND TURN RIGHT INTO PHIRI STREET PROCEED TURN LEFT INTO HINTER LAND DRIVE PROCEED AND TURN LEFT INTO BROADWAY DRIVE ,PROCEED AND JOIN PHATUDI STREET,PROCEED TURN LEFT INTO TSAMAYA ROAD ,PROCEED NAD TURN LEFT INTO THE DENNEBOOM MAIN TAXI RANK.DROP OFF AND LOAD.
- 7.1.1.1 DENNEBOOM STATION MAIN TAXI RANK (Origin), SHELL GARAGE\PHOMOLONG\EXT 6 TEMPORARY ALLOCATED TAXI RANK (Destination) GPTSHMATA1909(1001MY1000GX00052075)FROM DENNEBOOM STATION MAIN TAXI RANK, LOAD, TURN RIGHT INTO TSAMAYA ROAD PROCEED AND TURN RIGHT INTO HINTER LAND DRIVE PROCEED AND PASS HANS STRYDOM ROAD, DROP OFF AND LOAD, PROCEED AND CHANGE INTO MOHWELERENG STREET PROCEED UP TO HANS STRYDOM ROAD DROP OFF AND LOAD.

RETURN1

FROM MAHWELERENG TURN LEFT INTO HANS STRYDOM ROAD, PROCEED TURN RIGHT INTO HINTER LAND DRIVE, PROCEED TURN LEFT INTO TSAMAYA ROAD PROCEED TURN LEFT INTO DENNEBOOM MAIN TAXI RANK, DROP OFF AND LOAD.

7.1.1.1 DENNEBOOM STATION MAIN TAXI RANK (Origin), NEW ROAD\B3 TEMPORARY ALLOCATED TAXI RANK (Destination) - GPTSHMATA1915(1001MY13743Y00052095)FROM DENNEBOOM STATION MAIN TAXI RANK LOAD, TURN LEFT INTO TSAMAYA ROAD, TURN RIGHT INTO MAKHUBELA STREET, DROP OFF AND LOAD, TURN RIGHT INTO SHABANGU STREET, DROP OFF AND LOAD, TURN RIGHT INTO SIBANDA STREET, DROP OFF AND LOAD, PROCEED AND TURN RIGHT INTO MASEHLE STREET, DROP OFF AND LOAD, TURN RIGHT INTO KUBONE

STREET, DROP OFF AND LOAD.

RETURN

FROM KUBONE STREET, PROCEED INTO MAKHUBELA STREET, DROP OFF AND LOAD, PROCEED AND TURN LEFT INTO TSAMAYA ROAD, DROP OFF AND LOAD, TURN RIGHT INTO DENNEBOOM STATION MAIN TAXI RANK.DROP OFF AND LOAD.

7.1.1.1 DENNEBOOM STATION MAIN TAXI RANK (Origin), SANDS\KUBONE TEMPORARY ALLOCATED TAXI RANK (Destination) - GPTSHMATA1914(1001MY138AP600052094)FROM DENNEBOOM STATION MAIN TAXI RANK .TURN LEFT INTO TSAMAYA ROAD ,TURN RIGHT INTO MAKHUBELA STREET,DROP OFF AND LOAD ,JOIN KUBONE STREET,PROCEED INTO H.M PITJE STREET,TURN LEFT INTO TSOMO STREET DROP OFF AND LOAD,PROCEED TO BALEBOGENG CENTRE,DROP OFF AND LOAD.

RETURN BACK USING THE SAME ROUTES.

- 7.1.1.1 DENNEBOOM STATION MAIN TAXI RANK (Origin), MAHUBE\EXT10\EXT17 TEMPORARY ALLOCATED TAXI RANK (Destination) GPTSHMATA1912(1001MY1000NP00052081)FROM DENNEBOOM STATION MAIN TAXI RANK .TURN RIGHT INTO TSAMAYA ROAD PROCEED AND TURN RIGHT INTO MALULEKE STREET, JOIN HANS STRYDOM,TURN LEFT IN TSAMAYA ROAD PROCEED AND TURN LEFT INTO DENNEBOOM STATION MAIN TAXI RANK.
- 7.1.1.2 DENNEBOOM STATION MAIN TAXI RANK (Origin), SANDS\MASEKO TEMPORARY ALLOCATED TAXI RANK (Destination) GPTSHMATA1913(1001MY138EEQ00052086)FROM DENNEBOOM STATION MAIN TAXI RANK .TURN RIGHT INTO TSAMAYA ROAD PROCEED AND TURN LEFT INTO DR REBEIRO DRIVE, TURN RIGHT INTO SHABANGU STREET, AND PROCEED PASS MASEKO SHOPPING CENTRE, PROCEED AND JOIN TSOMO STREET, TURN LEFT INTO SIBANDA STREET, DROP OFF AND LOAD PROCEED TO WATERKLOOF STREET.THEN JOIN TSAMAYA ROAD, DROP OFF AND LOAD, THE PROCEED TO DENNEBOOM STATION MAIN TAXI RANK.

RETURN BACK USING THE SAME ROUTES.

7.1.1.2 DENNEBOOM STATION MAIN TAXI RANK (Origin), PHASE 5\RDP\LUSAKA\EXT11\EXT 5 TEMPORARY ALLOACTED TAXI RANK (Destination) - GPTSHMATA1911(1001MY1205RN00052079)FROM DENNEBOOM STATION MAIN TAXI RANK .TURN RIGHT INTO TSAMAYA ROAD PROCEED AND TURN RIGHT INTO SHILOBANE STREET DROP OFF AND LOAD, PROCEED TURN LEFT INTO HANS STRYDOM ROAD, PROCEED AND TURN RIGHT INTO HECTOR PIETERSON DRIVE DROP OFF AND LOAD.

RETURN BACK USING THE SAME ROUTES.

7.1.1.2 DENNEBOOM/MAMELODI EAST TAXI RANK (Origin), CENTURION TAXI RANK (Destination) GPTSHMATA1926(1001MY1001KT00052120)FROM DENNEBOOM/MAMELODI EAST MAIN TAXI RANK, LOAD,
PROCEED INTO MASAKHANE ROAD, PROCEED INTO WATLOO ROAD, PROCEED INTO WATERMEYER ROAD,
PROCEED AND TURN RIGHT INTO N4 WEST, PROCEED AND TURN LEFT INTO N1 SOUTH, PROCEED AND
OFFRAMP LEFT INTO JOHN VOSTER DRIVE, PROCEED AND TURN RIGHT INTO LENCHEN AVENUE, TURN LEFT
INTO SOUTH STREET, TURN LEFT INTO CENTURION MAIN TAXI RANK, OFFLOAD AND LOAD.

RETURN TRIP

FROM CENTURION MAIN TAXI RANK, LOAD, TURN RIGHT INTO SOUTH STREET, PROCEED AND TURN RIGHT INTO HEUEEL STREET, PROCEED AND TURN LEFT INTO JOHN VOSTER DRIVE, PROCEED AND TURN LEFT INTO N1 NORTH, PROCEED AND TURN LEFT INTO N4 EAST, PROCEED AND TURN LEFT INTO WATERMEYER ROAD, PROCEED AINTO WATLOO ROAD, TURN LEFT INTO ZASM STREET, PROCEED AND TURN RIGHT INTO MASAKHANE ROAD, PROCEED AND ENTER DENNEBOOM STATION MAIN TAXI RANK, OFFLOAD AND LOAD,

7.1.1.2 DENNEBOOM/MAMELODI EAST TAXI RANK (Origin), ONBEKEND/WELBEKEND TEMPORARY ALLOCATED TAXI RANK (Destination) - GPTSHMATA1924(1001MY1205UD00052118)FROM DENNEBOOM/MAMELODI EAST TAXI RANK LOAD, PROCEED AND JOIN MASAKHANE ROAD, PROCEED AND JOIN SIMON VER MOOTEN ROAD DROP OFF AND LOAD, PROCEED AND TURN LEFT INTO LYWOOD ROAD DROP OFF AND LOAD, PROCEED AND TURN RIGHT INTO HANS STRYDOM ROAD DROP OFF AND LOAD, PROCEED AND TURN LEFT INTO GARSFONTEIN ROAD DROP OFF AND LOAD, PROCEED AND PASS PRETORIA EAST HOSPITAL DROP OFF AND LOAD, PASS WOODLANDS BOULEVARD, MOOIKLOOF, RIETFONTIEN, GROOTFONTEIN, TIERPOORT, PROCEED AND TURN LEFT INTO R25 TO BRONKHORSPRUIT, PROCEED AND TURN LEFT INTO M6(LYNWOOD ROAD) DROP OFF AND

LOAD.

RETURN BACK THE SAME ROUTE, DROP OFF AND LOAD.

7.1.1.2 DENNEBOOM/MAMELODI EAST TAXI RANK (Origin), BROOKLYN TAXI RANK (Destination) GPTSHMATA1925(1001MY1000L300052119)FROM DENNEBOOM/MAMELODI EAST TAXI RANK LOAD, PROCEED
AND JOIN MASAKHANE ROAD, PROCEED AND JOIN SIMON VER MOOTEN ROAD DROP OFF AND LOAD,
PROCEED AND TURN RIGHT INTO N4, TO PRETORIA, PROCEED AND TURN LEFT INTO GORDON ROAD DROP
OFF AND LOAD, PROCEED AND JOIN DUNCAN ROAD DROP OFF AND LOAD, PROCEED UPTO BROOKLYN
SHOPPING CENTRE TAXI RANK DROP OFF AND LOAD.

RETURN ROUTE

FROM BROOKLYN SHOPPING CENTRE TAXI RANK LOAD, PROCEED INTO DUNCAN STREET, PROCEED AND TURN RIGHT INTO LYNWOOD ROAD DROP OFF AND LOAD, PROCEED AND TURN LEFT INTO LYNBURN ROAD DROP OFF AND LOAD, PROCEED TURN RIGHT INTO WATER MEYER STREET DROP OFF AND LOAD, PROCEED AND JOIN WATLOO ROAD, TURN LEFT INTO ZASM ROAD, PROCEED STRAIGHT INTO DENNEBOOM/MAMELODI EAST TAXI RANK.

7.1.1.2 DENNEBOOM/MAMELODI EAST TAXI RANK (Origin), ELARDUSPARK VIA MORELETA PARK TEMPORARY ALLOCATED TAXI RANK (Destination) - GPTSHMATA1922(1001MY1205MT00052115)FROM DENNEBOOM/MAMELODI EAST TAXI RANK LOAD, PROCEED AND JOIN MASAKHANE ROAD, PROCEED AND JOIN WATLOO ROAD, PROCEED AND JOIN WATLOO ROAD, PROCEED AND TURN RIGHT INTO CUSSONIA STREET DROP OFF AND LOAD, PROCEED AND TURN LEFT INTO MEIRING NAUDE STREET DROP OFF AND LOAD, PROCEED AND CROSS LYNWOOD ROAD, PROCEED STRAIGHT INTO N1 SOUTH, PROCEED STRAIGHT AND TURN LEFT INTO DELMAS OFF RAMP, TURN RIGHT INTO ELARDUS PARK SHOPPING CENTRE DROP OFF AND LOAD.

RETURN BACK THE SAME ROUTE, DROP OFF AND LOAD.

7.1.1.2 DENNEBOOM/MAMELODI EAST TAXI RANK (Origin), CONSTANTIA PARK TEMPORARY ALLOCATED TAXI RANK (Destination) - GPTSHMATA1921(1001MY12050E00052114)FROM DENNEBOOM/MAMELODI EAST TAXI RANK LOAD, PROCEED AND JOIN MASAKHANE ROAD, PROCEED AND JOIN SIMON VER MOOTEN ROAD DROP OFF AND LOAD, PROCEED AND TURN RIGHT INTO LYNWOOD ROAD DROP OFF AND LOAD, PROCEED AND TURN LEFT INTO GENERAL LOUIS BOTHA AVENUE DROP OFF AND LOAD, PROCEED STRAIGHT AND TURN LEFT INTO ATTER BURY ROAD DROP OFF AND LOAD, PROCEED TURN RIGHT INTO WINDSOR DRIVE DROP OFF AND LOAD, PROCEED AND TURN RIGHT INTO JAQUELINE STREET DROP OFF AND LOAD, PROCEED TURN LEFT INTO SERENE STREET DROP OFF AND LOAD, PROCEED AND TURN LEFT INTO SERENE STREET DROP OFF AND LOAD, PROCEED STRAIGHT INTO CONSTANTIA PARK TEMPORARY ALLOCATED TAXI RANK DROP OFF AND LOAD.

RETURN BACK THE SAME ROUTE, DROP OFF AND LOAD.

7.1.1.2 DENNEBOOM/MAMELODI EAST TAXI RANK (Origin), WOODLOANDS/MORELETA EAST TEMPORARY ALLOCATED TAXI RANK (Destination) - GPTSHMATA1923(1001MY1205MW00052116)FROM DENNEBOOM/MAMELODI EAST TAXI RANK (DAD, PROCEED AND JOIN MASAKHANE ROAD, TURN LEFT INTO SIMON VER MOOTEN ROAD DROP OFF AND LOAD, PROCEED TURN RIGHT INTO LIBERTAS ROAD DROP OFF AND LOAD, PROCEED TURN LEFT INTO STELLENBERG AVENUE DROP OFF AND LOAD, PROCEED AND TURN RIGHT INTO HANS STRYDOM ROAD DROP OFF AND LOAD, PROCEED AND TURN LEFT INTO OLYMPUS DRIVE DROP OFF AND LOAD, PROCEED AND JOIN DEVILLE BOIS MARVIL DRIVE DROP OFF AND LOAD, PROCEED AND PASS WOOD LANDS BOULEVARD AND GOLF COURT DROP OFF AND LOAD, PROCEED STRAIGHT UPTO OLIVEWOOD CENTRE DROP OFF AND LOAD, PROCEED STRAIGHT UPTO BLARDUS PARK SHOPPING CENTRE DROP OFF AND LOAD.

RETURN BACK THE SAME ROUTE, DROP OFF AND LOAD.

7.1.1.2 DENNEBOOM/MAMELODI EAST TAXI RANK (Origin), SILVERLAKE TEMORARY ALLOCATED TAXI RANK (Destination) - GPTSHMATA1920A1(1001MY1000MM00052113)FROM DENNEBOOM/MAMELODI EAST TAXI RANK LOAD, PROCEED INTO MASAKHANE ROAD, PROCEED AND JOIN SIMON VER MOOTEN ROAD DROP OFF AND LOAD, PROCEED AND TURN LEFT INTO OLD PRETORIA ROAD DROP OFF AND LOAD, PROCEED AND TURN RIGHT INTO LIBERTAS ROAD DROP OFF AND LOAD, PROCEED AND TURN LEFT INTO STELLENBERG ROAD DROP OFF AND LOAD, PROCEED AND PASS HANSDRIJDOM ROAD, PROCEED INTO TRADE CENTRE DROP OFF AND LOAD.

RETURN BACK THE SAME ROUTE, DROP OFF AND LOAD.

7.1.1.2 DENNEBOOM/MAMELODI EAST TAXI RANK (Origin), SILVERLAKE TEMORARY ALLOCATED TAXI RANK (Destination) - GPTSHMATA1920(1001MY1000MM00052112)FROM DENNEBOOM/MAMELODI EAST TAXI RANK LOAD, PROCEED AND JOIN MASAKHANE ROAD, PROCEED AND JOIN SIMON VER MOOTEN ROAD DROP OFF AND LOAD, PROCEED AND TURN LEFT INTO LYNWOOD ROAD DROP OFF AND LOAD, PROCEED AND PASS HANSDRIJDOM ROAD, PROCEED STRAIGHT INTO SILVERLAKE TEMPORARY ALLOCATED TAXI RANK DROP OFF AND LOAD.

RETURN

FROM SILVERLAKE TEMPORARY ALLOCATED TAXI RANK LOAD, PROCEED AND JOIN LYNWOOD ROAD, PROCEED STRAIGHT AND TURN RIGHT INTO SIMON VER MOOTEN ROAD DROP OFF AND LOAD, PROCEED AND JOIN ZASAM STREET DROP OFF AND LOAD, PROCEED AND TURN RIGHT INTO MASAKHANE ROAD, PROCEED INTO DENNEBOOM/MAMELODI EAST TAXI RANK.

7.1.1.3 DENNEBOOM/MAMELODI EAST TAXI RANK (Origin), WATERKLOOF VIA HYPERAMA (INFORMALTAXI RANK) (Destination) - GPTSHMATA1917(1001MY1205O400052097)FROM DENNEBOOM/MAMELODI EAST TAXI RANK LOAD, PROCEED INTO MASAKHANE ROAD, DROP OFF AND LOAD PROCEED AND JOIN WATLOO ROAD, DROP OFF AND LOAD, PROCEED AND JOIN WATER MEYER STREET, DROP OFF AND LOAD, TURN LEFT INTO GLENWOOD ROAD, DROP OFF AND LOAD PROCEED AND TURN RIGHT INTO INGERSOL ROAD DROP OFF AND LOAD, PROCEED AND JOIN LOIS AVENUE DROP OFF AND LOAD, PROCEED STRAIGHT AND TURN RIGHT INTO HYPERAMA SHOPPING CENTRE DROP OFF AND LOAD.

RETURN BACK THE SAME ROUTE TO DENNEBOOM/ MAMELODI EAST TAXI RANK DROP OFF AND LOAD.

7.1.1.3 DENNEBOOM/MAMELODI EAST TAXI RANK (Origin), WATERKLOOF VIA LYNWOOD ROAD (BROOKLYN SHOPPING CENTRE) (Destination) - GPTSHMATA1918(1001MY1205O400052098)FROM DENNEBOOM/MAMELODI EAST TAXI RANK LOAD, PROCEED INTO MASAKHANE ROAD, PROCEED AND JOIN WATLOO ROAD, PROCEED AND JOIN WATLOO ROAD, PROCEED AND JOIN WATER MEYER ROAD DROP OFF AND LOAD, PROCEED AND JOIN LYNBURG STREET DROP OFF AND LOAD, PROCEED AND TURN LEFT INTO GLENWOOD ROAD DROP OFF AND LOAD, TURN RIGHT INTO LYNWOOD ROAD DROP OFF AND LOAD, PROCEED STRAIGHT AND TURN LEFT INTO DUNCAN ROAD DROP OFF AND LOAD, TURN LEFT INTO CROWN STREET DROP OFF AND LOAD, PROCEED AND TURN RIGHT INTO BROOKLYN SHOPPING CENTRE DROP OFF AND LOAD.

RETURN BACK THE SAME ROUTE, DROP OFF AND LOAD.

7.1.1.3 DENNEBOOM/MAMELODI EAST TAXI RANK (Origin), ERASMUS KLOOF TAXI RANK (Destination) GPTSHMATA1919(1001MY10011Q00052099)FROM DENNEBOOM/MAMELODI EAST TAXI RANK LOAD, PROCEED
INTO MASAKHANE ROAD, TURN LEFT INTO SIMON VER MOOTEN ROAD DROP OFF AND LOAD, PROCEED
STRAIGHT AND TURN LEFT INTO LYNWOOD ROAD DROP OFF AND LOAD, TURN RIGHT INTO HANS STRYDOM
ROAD DROP OFF AND LOAD, PROCEED AND TURN LEFT INTO DELFY STREET DROP OFF AND LOAD,
PROCEED AND TURN RIGHT INTO RUBEN STEIN ROAD DROP OFF AND LOAD, PROCEED STRAIGHT INTO
ERASMUS KLOOF TAXI RANK DROP OFF AND LOAD.

RETURN BACK THE SAME ROUTE, AND DROPPING OFF AND LOAD.

7.1.1.3 DENNEBOOM STATION MAIN TAXI RANK (Origin), NELLMAPIUS\EXT1,2,3,4 (Destination) GPTSHMATA1916(1001MY1001PO00052312)FROM DENNEBOOM STATION MAIN TAXI RANK .TURN LEFT INTO
MASAKHANE ROAD,JOIN SIMON VERMOOTEN ROAD,DROP OFF AND LOAD,TURN LEFT INTO PRETORIA
ROAD,TURN LEFT INTO LOV DRIVE AVENUE INTO NELLMAPIUS. DROP OFF AND LOAD.

RETURN BACK THE SAME ROUTES.

7.1.1.3 DENNEBOOM/MAMELODI EAST TAXI RANK (Origin), TEMBISA OAKMOOR TAXI RANK (Destination) GPTSHMATA1932(1001MY1001MK10052126)FROM DENNEBOOM/MAMELODI EAST TAXI RANK LOAD, PROCEED
AND JOIN MASAKHANE ROAD, PROCEED AND JOIN WATLOO ROAD, PROCEED AND JOIN WATER MEYER
ROAD, TURN RIGHT INTO N4 WEST, PROCEED AND TURN LEFT INTO N1 SOUTH, PROCEED TURN LEFT INTO
JAN SMUTS OFF RAMP (R21) PROCEED AND TURN LEFT INTO OLIFANTSFONTEIN OFF RAMP, TURN RIGHT
OLD KEMPTON PARK ROAD DROP OFF, PROCEED STRAIGHT AND TURN LEFT INTO OLD KEMPTON PARK
DROP OFF ROAD, TURN RIGHT INTO TEMBISA SOUTH ROAD DROP OFF, PROCEED AND TURN LEFT INTO
BRIAN MAZIBUKO STREET DROP OFF, PROCEED STRAIGHT INTO TEMBISA OAKMOOR TAXI RANK DROP OFF
AND LOAD.

RETURN BACK THE SAME ROUTE.

7.1.1.3 DENNEBOOM/MAMELODI EAST TAXI RANK (Origin), TEMBISA OAKMOOR TAXI RANK (Destination) GPTSHMATA1932A1(1001MY1001MK10052127)FROM DENNEBOOM/MAMELODI EAST TAXI RANK LOAD,
PROCEED AND JOIN MASAKHANE ROAD, PROCEED AND JOIN WATLOO ROAD, PROCEED AND JOIN WATER
MEYER ROAD, TURN RIGHT INTO N4 WEST, PROCEED AND TURN LEFT INTO N1 SOUTH, PROCEED TURN LEFT
INTO BOTHA AVENUE, DROP OFF AT IRENE STATION, PROCEED AND JOIN IRENE ROAD, PROCEED STRAIGHT
UNTIL AT OLIFANTS FONTEIN ROAD DROP OFF, PROCEED AND PASS TEMBISA HOSPITAL DROP OFF,
PROCEED AND JOIN BRIAN MAZIBUKO STREET, PROCEED STRAIGHT INTO TEMBISA OAKMOOR TAXI RANK
DROP OFF AND LOAD.

RETURN BACK THE SAME ROUTE.

7.1.1.3 DENNEBOOM/MAMELODI EAST TAXI RANK (Origin), WONDERBOOM STATION/WONDERPARK/ROSSLYN (Destination) - GPTSHMATA1931(1001MY1000N800052124)FROM DENNEBOOM/MAMELODI EAST TAXI RANK LOAD, INTO TSAMAYA ROAD PROCEED AND JOIN STORMVOEL PROCEED TURN RIGHT INTO N1 TO PIETERSBURG PROCEED TURN LEFT INTO ZAMBESI DRIVE PROCEED PASS KOLONADE, SINOVILLE PROCEED AND TURN RIGHT INTO LAVENDER ROAD, TURN LEFT INTO ONDERSTEPOORT ROAD TURN LEFT INTO M1 TO PRETORIA PROCEED UPTO WONDERBOOM STATION DROP OFF AND LOAD, TURN RIGHT INTO RACHEL DE BEER STREET PROCEED PASS THERESA PARK DROP OFF, PROCEED ON RACHEL DE BEER, PROCEED AND JOIN BRITS ROAD, CROSS OVER (R80) MABOPANE HIGHWAY TURN RIGHT INTO HEINRICH AVENUE TURN RIGHT INTO WONDERPARK SHOPPING CENTRE TURN LEFT INTO HEINRICH AVENUE TURN LEFT INTO HEINRICH AVENUE TURN LEFT INTO BRITS ROAD PROCEED AND TURN LEFT INTO R80 MABOPANE HIGHWAY PROCEED UNTIL AT ROSSLYN OFF RAMP TURN LEFT INTO BRITS ROAD PROCEED AND JOIN ROSSLYN ROAD INTO ROSSLYN SHOPPING CENTRE DROP OFF AND LOAD,

RETURN BACK SAME ROUTE TO WONDERBOOM STATION, TURN RIGHT INTO ONDERSTEPOORT ROAD PROCEED AND TURN RIGHT INTO LAVENDER ROAD PROCEED AND TURN LEFT INTO ZAMBESI ROAD PROCEED, PASS SINOVILLE, PASS KOLONADE PROCEED AND TURN RIGHT INTO N1 SOUTH PROCEED AND TURN LEFT STORMVOEL / MAMELODI OFF RAMP PROCEED AND TURN LEFT STORMVOEL ROAD TURN RIGHT INTO MASAKHANE ROAD TURN RIGHT INTO ZASM STREET, TURN RIGHT INTO DENNEBOOM STATION DROP OFF.

7.1.1.3 DENNEBOOM/MAMELODI EAST TAXI RANK (Origin), WONDERBOOM STATION/WONDERPARK/ROSSLYN (Destination) - GPTSHMATA1931A1(1001MY1000N900052125)FROM DENNEBOOM/MAMELODI EAST TAXI RANK LOAD, INTO TSAMAYA ROAD PROCEED AND JOIN STORMVOEL PROCEED TURN RIGHT INTO N1 TO PIETERSBURG PROCEED TURN LEFT INTO ZAMBESI DRIVE PROCEED PASS KOLONADE, SINOVILLE PROCEED AND TURN RIGHT INTO LAVENDER ROAD, TURN LEFT INTO ONDERSTEPOORT, PROCEED AND PASS AKASIA, PROCEED AND JOIN BRITS ROAD PROCEED AND JOIN ROSSELYN ROAD, PROCEED STRAIGHT INTO ROSSLYN TAXI RANK DROP OFF AND LOAD.

RETURN BACK THE SAME ROUTE. DROP OFF AND LOAD.

7.1.1.3 DENNEBOOM/MAMELODI EAST TAXI RANK (Origin), HAMMANSKRAAL/KOPANONG MAIN TAXI RANK (Destination) - GPTSHMATA1928(1001MY1001N100052122)FROM DENNEBOOM STATION MAIN TAXI RANK, LOAD, TURN LEFT INTO TSAMAYA ROAD, PROCEED STRAIGHT INTO STORMVOEL STREET, PROCEED AND TURN RIGHT INTO N1 NORTH, PROCEED TURN LEFT AT WALLMANSTHAL OFF RAMP, TURN RIGHT INTO R101 NORTH, PROCEED AND CROSS DOUGLAS ROAD, PROCEED AND TURN LEFT INTO HAMMANSKRAAL/KOPANONG MAIN TAXI RANK.

FROM HAMMANSKRAAL KOPANONG MAIN TAXI RANK, LOAD, TURN RIGHT INTO HERMAN STREET, TURN RIGHT INTO R101, TURN LEFT TOWARDS WALLMANSTHAL ROAD, PROCEED AND TURN RIGHT INTO N1 SOUTH, PROCEED AND TURN LEFT INTO STORMVOEL/MAMELODI OFF RAMP, PROCEED AND TURN LEFT STORMVOEL ROAD, PROCEED AND TURN RIGHT INTO MASAKHANE ROAD, TURN RIGHT INTO ZASM STREET, PROCEE INTO DENNEBOOM MAIN TAXI RANK. OFFLOAD AND LOAD

7.1.1.3 DENNEBOOM STATION MAIN TAXI RANK (Origin), EKANGALA TEMPORARY ALLOCATED TAXI RANK (Destination) - GPTSHMATA1929(1001MY1201D410052123)FROM DENNEBOOM STATION LOAD, TURN RIGHT INTO TSAMAYA ROAD, PROCEED AND TURN LEFT INTO BAVIAAN ROAD,PROCEED AND RIGHT INTO CULLINAN ROAD, PROCEED AND PASS CULLINAN SHOPPING CENTRE, PROCEED AND TURN LEFT INTO BRONKORSPRUIT ROAD, PROCEED AND TURN RIGHT INTO EKANGALA TAXI RANK, OFFLOAD AND LOAD.

RETURN SAME ROUTE

7.1.1.4 DENNEBOOM/MAMELODI EAST TAXI RANK (Origin), MIDRAND/ALEXANDRA/SANDTON CITY (Destination) - GPTSHMATA1927(1001MY1001KO10052121)FROM DENNEBOOM/MAMELODI EAST MAIN TAXI RANK, LOAD, PROCEED INTO MASAKHANE ROAD, PROCEED INTO WATLOO ROAD, PROCEED STRAIGHT INTO

WATERMEYER ROAD, PROCEED AND TURN RIGHT INTO N4 WEST, PROCEED AND TURN LEFT N1 SOUTH, PROCEED AND PASS CENTURION, PROCEED TURN LEFT INTO OLD JOHANNESBURG ROAD, PROCEED AND TURN RIGHT INTO BRAKFONTEIN ROAD, PROCEED AND TURN LEFT INTO OLD JOHANNESBURG ROAD, PROCEED AND TURN RIGHT INTO R562 WEST, TURN LEFT INTO NOORDWYK LEYER ROAD, PLROCEED AND TURN LEFT INTO VODACOM BOULEVARD, OFFLOAD ONLY, TURN BACK INTO BOULEVARD ROAD, PROCEED AND TURN LEFT INTO NOORDWYK LEYER ROAD, PROCEED AND TURN LEFT INTO NEW ROAD AVENUE. PROCEED AND TURN RIGHT INTO OLD PRETORIA MAIN ROAD, PROCEED AND TURN LEFT INTO SUID STREET, PROCEED INTO MIDRAND TAXI RANK, OFFLOAD ONLY, TURN RIGHT INTO SUID STREET, TURN LEFT INTO OLD PRETORIA MAIN ROAD, PROCEED AND TURN RIGHT INTO ALLENDALE ROAD, TURN LEFT MI SOUTH, PROCEED AND OFFRAMP LEFT INTO WOODMEAD ROAD, PROCEED AND TURN LEFT INTO WOODMEAD DRIVE, PROCEED AND TURN RIGHT INTO PRETORIA MAIN ROAD, PROCEED AND TURN LEFT INTO WATT AVENUE, PROCEED AND TURN LEFT INTO THIRD AVENUE, PROCEED INTO ALEXANDER MAIN TAXI RANK, OFFLOAD ONLY, PROCEED AND TURN RIGHT INTO THIRD AVENUE, PROCEED AND TURN LEFT INTO OLD PRETORIA MAIN ROAD, PROCEED AND TURN RIGHT INTO M85 (ARTRIGHT DRIVE), PROCEED AND TURN LEFT INTO KATHERINE AVENUE, TURN RIGHT SANDTON CITY MAIN TAXI RANK, OFFLOAD AND LOAD.

RETURN BACK USING SAME ROUTE.

- 1) AOGPGP0117174 2) Jane Mmaruba Tsele 5408281015081 3) 1693 Zone 1, Garankuwa, Garankuwa, 0208
 - Ga-Rankuwa United Taxi Association

4) LGPGP0180639 Transfer of OL

5) 1 x 14 (Seating)

Gazette Number: GPGTSHW 687 (07 Jul 2015)

7.1.) Proposed List of Routes

7.1.1.) Minibus taxi-type service

7.1.1.1. Ga-Rankuwa NU (Brits Rural) (Origin), Mabopane railway Station Taxi Rank(Brits) (Destination) - $BRCNWGUTA10 (6201FP6000ZC00047800) From \ Ga-rankuwa \ hospital \ taxir \ rank \ through \ Zones \ 1,2,3,4,5,6,7,8 \ and \ Sones \ Local \ From \ Ga-rankuwa \ hospital \ taxir \ rank \ through \ Zones \ Local \ From \ Ga-rankuwa \ hospital \ taxir \ rank \ through \ Zones \ Local \ From \ Ga-rankuwa \ hospital \ taxir \ rank \ through \ Zones \ Local \ From \ Ga-rankuwa \ hospital \ taxir \ rank \ through \ Zones \ Local \ From \ Ga-rankuwa \ hospital \ taxir \ rank \ through \ Zones \ Local \ From \ Ga-rankuwa \ hospital \ taxir \ rank \ through \ Zones \ Local \ From \ Ga-rankuwa \ hospital \ taxir \ rank \ through \ Zones \ Local \ From \ Ga-rankuwa \ hospital \ taxir \ rank \ through \ Zones \ Local \ From \ Ga-rankuwa \ hospital \ taxir \ rank \ through \ Zones \ Local \ From \ Ga-rankuwa \ hospital \ taxir \ rank \ through \ Zones \ Local \ From \ Ga-rankuwa \ hospital \ taxir \ rank \ through \ Zones \ Local \ From \ Ga-rankuwa \ hospital \ taxir \ rank \ through \ Zones \ Local \ From \ Ga-rankuwa \ hospital \ taxir \ rank \ through \ Zones \ Local \ From \ Ga-rankuwa \ hospital \ taxir \ rank \ through \ Zones \ Local \ From \ Ga-rankuwa \ hospital \ taxir \ rank \ through \ Zones \ Local \ L$ Ga-rankuwa Heights,Ga-rankuwa view (RDP)Hebron, Morula View,Block B through Lovedy street,Terminus to Walter Garage, Lebanon, Malatlheng, Manamelong School to Mabopane Railway Station taxi rank and back.

ALTERNATIVE

From Ga-rankuwa hospital taxi rank through M17, Soshanguve to Mabopane station taxi rank and back.

- 1) AOGPGP0117191 2) NA RAKOENA 6609040422083
- 3) 35086 MOKGOTE STREET, EXTENTION 6, MAMELODI EAST, 0122 MAMELODI AMALGAMATED TAXI ASSOCIATION

4) LGPGP0125164 Transfer of OL

5) 1 x 15 (Seating)

Gazette Number: GPGTSHW 687 (07 Jul 2015)

- 7.1.) Proposed List of Routes
- 7.1.1.) Minibus taxi-type service
- 7.1.1.1. DENNEBOOM/MAMELODI EAST TAXI RANK (Origin), MARABASTAD VIA GEZINA/SOUTPAN/CHAMBELIN (Destination) - GPTSHMATA1903A1(1001MY1001IF00052044)FROM DENNEBOOM TAXI RANK, LOAD, TURN LEFT INTO TSAMAYA ROAD, PROCEED TO STORMVOEL, PROCEED AND TURN LEFT INTO SOUTPAN ROAD, PROCEED TO BLOED STREET, OFFLOAD ONLY, TURN RIGHT INTO JERUSALEM STREET, PROCEED AND ENTER JERUSALEM TAXI RANK, OFFLOAD AND LOAD ALL THE WAY.

FROM JERUSALEM TAXI RANK, LOAD, TURN RIGHT INTO BOOM STREET, PROCEED TO DR SALVAGE, PROCEED TO SOUTPAN ROAD, PROCEED AND TURN LEFT INTO SOUTPAN, PROCEED INTO MICHAEL BRINK, PROCEED TO STORMVOEL, PROCEED TO MASAKHANE ROAD, PROCEED AND TURN RIGHT INTO ZASM STREET, TURN RIGHT INTO MASAKHANE STREET, PROCEED AND ENTER DENNEBOOM TAXI RANK, OFFLOAD AND LOAD ALL THE WAY.

7.1.1.2. DENNEBOOM STATION MAIN TAXI RANK (Origin), BOSMAN STATION TAXI RANK (Destination) -GPTSHMATA1902(1001MY1001K100052041)FROM DENNEBOOM STATION MAIN TAXI RANK, LOAD, PROCEED STRAIGHT INTO MASAKHANE ROAD, PROCEED STRAIGHT INTO WATLOO ROAD, PROCEED STRAIGHT INTO WATERMEYER ROAD, PROCEED AND TURN RIGHT INTO N4 WEST, PROCEED STRAIGHT INTO PRETORIUS STREET, PROCEED AND TURN LEFT INTO GORDON ROAD, LOAD AND OFFLOAD, PROCEED AND TURN RIGHT INTO DUNCAN STREET, OFFLOAD ONLY, PROCEED AND TURN RIGHT INTO LYNWOOD ROAD, LOAD AND OFFLOAD, PROCEED AND TURN RIGHT INTO PARK STREET, OFFLOAD, PROCEED AND PASS LOFTUS STADIUM, PROCEED AND TURN LEFT INTO ANDRIES STREET OFFLOAD PROCEED AND TURN RIGHT INTO

BOSMAN STATION MAIN TAXI RANK, LOAD AND OFFLOAD.

RETURN USING SAME ROUTE:

7.1.1.3. NELLMAPIUS TAXI RANK (Origin), MARABASTAD\JERUSELEM TAXI RANK (Destination) GPTSHMATA1904(1000PO1001IF00052069)FROM NELLMAPIUS TOWNSHIP MAIN TAXI RANK, LOAD, PROCEED
TO ALWYN STREET, TURN RIGHT INTO OLD PRETORIA STREET, TURN RIGHT INTO HANS STRYDOM, TURN
RIGHT INTO N4 WEST ,PROCEED TO PRETORIUS STREET, PROCEED AND TURN RIGHT INTO BOSMAN
STREET,PROCEED TURN LEFT INTO BLOEDSTREET, PROCEED TURN RIGHT INTO JERUSALEM STREET,
PROCEED AND ENTER JERUSALEM TAXI RANK, OFFLOAD AND LOAD.

RETURN ROUTE

FROM JERUSALEM TAXI RANK, LOAD, PROCEED TO BOOM STREET, PROCEED AND TURN RIGHTY INTO ANDRIES STREET, PROCEED AND TUR NLEFT INTO SCHOEMAN STREET, PROCEED TO N2 EAST, PROCEED, TURN HANS STRYDOM STREET, PROCEED AND TURN LEFT INTO OLD PRETORIA ROAD, PROCEED AND TURN ALWYN STREET, PROCEED AND ENTER NELLMAPIUS TOWN, OFFLAOD AND LOAD ALL THE WAY.

7.1.1.4. DENNEBOOM/MAMELODI EAST TAXI RANK (Origin), MARABASTAD VIA GEZINA/SOUTPAN/CHAMBELIN (Destination) - GPTSHMATA1903A2(1001MY1001IF00052045)FROM DENNEBOOM TAXI RANK, TURN RIGHT INTO TSAMAYA ROAD, PROCEED TO STORMVOEL ROAD, PROCEED TO MICHAEL BRINK, TURN LEFT INTO CHAMBERLIAN ROAD, PROCEED TURN RIGHT INTO SOUTPAN ROAD, PROCEED TO BLOED STREET, OFFLOAD ONLY, TURN RIGHT INTO JERUSALEM STREET, PROCEED AND ENTER JERUSALEM TAXI RANK, OFFLOAD AND LOAD ALL THE WAY.

RETURN ROUTE:

FROM JERUSALEM TAXI RANK, LOAD, TURN RIGHT INTO BOOM STREET, PROCEED TO DR SALVAGE, PROCEED TO SOUTPAN ROAD, PROCEED AND TURN LEFT INTO SOUTPAN, PROCEED TO STORMVOEL, PROCEED TO MASAKHANE ROAD, PROCEED AND TURN RIGHT INTO ZASM STREET, TURN RIGHT INTO MASAKHANE STREET, PROCEED AND ENTER DENNEBOOM TAXI RANK, OFFLOAD AND LOAD ALL THE WAY

7.1.1.5. DENNEBOOM/MAMELODI EAST TAXI RANK (Origin), MARABASTAD VIA GEZINA/SOUTPAN/CHAMBELIN (Destination) - GPTSHMATA1903(1001MY1001IF00052042)(A)
FROM DENNEBOOM TAXI RANK, LOAD, TURN LEFT INTO TSAMAYA ROAD, PROCEED TO STORMVEOL ROAD, PROCEED TO MICHAEL BRINK STREET, TURN LEFT INTO D.F. MALAN, TURN RIGHT INTO H.F VERWOED DRIVE, PROCEED AND TURN RIGHT INTO DR SALVAGE ROAD, PROCEED TURN LEFT INTO BLOED STREET, PROCEED TURN RIGHT INTO JERUSALEM STREET, PROCEED AND ENTER JERUSALEM TAXI RANK, OFFLOAD

RETURN ROUTE:

AND LOAD ALL THE WAY.

FROM JERUSALEM TAXI RANK, LOAD, PROCEED TO BOOM STREET, PROCEED AND TURN LEFT INTO DR SALVAGE STREET, PROCEED AND TURN LEFT INTO VOORTREKKER ROAD, PROCEED TURN RIGHT INTO FREDERIKA STREET, PROCEED AND STURN RIGHT INTO FRATES STREET, PROCED AND TURN LEFT INTO MICHAEL BRIK, PROCEED TO STORMVOEL ROAD, PROCEED AND TURN RIGHT INTO MASAKHANE ROAD, PROCEED AND TURN RIGHT INTO MASAKHANE STREET, PROCEED AND ENTER DENNEBOOM TAXI RANK, OFFLOAD AND LOAD ALL THE WAY.

7.1.1.6. DENNEBOOM\MAMELODI MAIN TAXI RANK (Origin), DE LA REY (Lyttleton Manor) (Destination) - GPTSH(MATA)1938(1001P91372YD00170574)ALTERNATIVE

From Denneboom – Simon Ver Mooten turn left proceed – drop and load on corner Hans Strydom (M10) and R104 (Bronkhorstpruit) proceed straight drop and load into Mooiplaas A.H. proceed into Pienaarspoort A.H. area drop and load proceed and turn right on R515 (R25) Kempton park.

Proceed into Bapsfontein A.H. Road. Proceed drop & load in Donkerhoek A.H. area proceed drop/load in Boschkop A.H. area proceed drop/load in Kanana informal settlement area.

Proceed and turn left into R25 drop/load on Rietfontein A.H. area proceed drop/load in Dorstfontein A.H. area proceed drop/load in Vaalbank A.H. area. Proceed and turn left into Dela Ray street proceed turn right into Lamhan street informal taxi rank.

Return the same route drop off and load all the way.

RETURN ROUTE

From Onbekend informal taxi rank proceed straight on R25 Bronkhorstpruit Road proceed and pass corner M6 and R25 informal taxi rank proceed on R25 north and turn left into R515 (R25) proceed and turn left into R104 proceed and turn right into Hans Strydom proceed into Mamelodi East taxi rank drop off and load all the way.

7.1.1.7. DENNEBOOM/MAMELODI EAST TAXI RANK (Origin), Cullinan (Oak Ave & R513) (Destination) -GPTSH(MATA)1930(1001QA1000QQ210120460)FROM DENNEBOOM/ MAMELODI EAST TAXI RANK LOAD, TURN RIGHT INTO TSAMAYA ROAD, PROCEED AND TURN LEFT INTO BAVIAAN ROAD, PROCEED AND RIGHT INTO CULLINAN ROAD, PROCEED STRAIGHT INTO CULLINAN SHOPPING CENTRE DROP OFF AND LOAD,AND RETURN BACK SAME ROUTE TO DENNEBOOM /MAMELODI EAST TAXI RANK.

7.1.1.8. Silverton (Old Pretoria Rd) (Origin), Silverton (Old Pretoria Rd) (Destination) GPTSH(MATA)1937(1000PH1000PH00170570)FROM SILVERTON RAILWAY STATION TO AROUND SILVERTON
AREA

From Silverton station on Moreleta street towards west proceed straight turn left into Cresswell street proceed turn right into Pretoria Road proceed straight turn left into Cussonia street proceed straight turn left into Onida street proceed join Fakkel street proceed straight turn left into Moreleta street to Silverton station load and off load. Drop off and load all the way.

B. From Silverton station on Moreleta street toward west into Dykor street proceed straight turn left into Pretoria street proceed and turn right into Fakkel street proceed and turn left into President street proceed straight turn left into Van wyk street proceed straight turn left into Jansmyn street proceed and turn right into Fountain street proceed turn left into Moreleta street. Proceed up to Silverton station informal taxi rank, drop off and load all the way.

- 7.1.1.9. MAMELODI EAST TEMPORARY ALLOCATED TAXI RANK (Origin), ROSSLYN MAIN TAXI RANK (Destination) GPTSH(MATA)1931A1(10024D1001Q600170903)From Mamelodi East informal Taxi Rank join Baviaan Road proceed and turn left into Zambezi/ cullinan Road proceed, drop and load at Baviaanspoort, kameeldrift, Zambezi Shopping mall, kolonade, Sinoville proceed and turn right into Lavender road, turn left into Onderstepoort, proceed and pass Akasia proceed and join Brits Road proceed and join Rosslyn road proceed and turn left into Rosslyn Shopping Centre proceed and turn left into Rosslyn Taxi Rank drop and load all the way.
- 7.1.1.1 DENNEBOOM/MAMELODI EAST TAXI RANK (Origin), SOSHANGUVE (SOSHANGUVE) (Destination) GPTSH(MATA)1936A(1001QA1000MW00170899)From Denneboom Taxi Rank in Mamelodi via Stormvoel Road into N1
 High way join to Bakwena Platinum Road- join Mabopane High Way (R80) join Commissioner Street- proceed and turn
 right into Buitekant Street proceed and turn left into Rietgat Taxi Rank and back to Mamelodi using the same route off
 loading only.

From Rietgat Taxi rank in Soshanguve- turn right into Buitekant Street- proceed into Commissioner Street – join Mabopane High Way (R80) join Bakwena Platinum Road join N1 High Way into Stormvoel Road turn right into Denneboom Taxi rank off loading only and return back to Soshanguve using the same route.

From Denneboom Taxi Rank in Mamelodi turn left into Stormvoel road, proceed with Stormvoel road, turn right into N1 Pietersburg High Way proceed and turn left into Walmanstal R163 road proceed and turn right into Hammanskraal R101 road, turn right into Rooival R101 road proceed and turn right into Soutpans M35 road, proceed and turn left into Soshanguve road and turn right into Commissioner road proceed and turn right into Buitekant Street proceed and turn left into Rietgat Taxi Rank in Soshanguve and return using the same route(back to denneboom taxi rank) in Mamelodi.

7.1.1.1 DENNEBOOM STATION MAIN TAXI RANK (Origin), DENNILTON MAIN TAXI RANK* (Destination) GPSTH(MATA)1933 (1001MY10020G00170533)FROM DENNEBOOM/ MAMELODI EAST TAXI RANK LOAD, TURN
RIGHT INTO TSAMAYA ROAD, PROCEED AND TURN LEFT INTO BAVIAAN ROAD, PROCEED STRAIGHT AND
JOIN MOLOTO, PROCEED AND PASS MOLOTO VILLAGE, PROCEED AND TURN LEFT INTO KWAMHLANGA
TAXI RANK, OFF LOAD AND RETURN BACK TO MOLOTO ROAD, PROCEED AND TURN RIGHT INTO
DENNILTON ROAD, PROCEED AND OFFF LOAD AT MOTHETSI SHOPPING CENTER, PHILADELPHIA
HOSPITAL, TURN RIGHT INTO VERINA ROAD, TURN LEFT INTO DENNILTON TAXI RANK, OFFLOAD AND
LOAD

RETURN BACK SAME ROUTE TO DENNEBOOM /MAMELODI EAST TAXI RANK.

- 7.1.1.1 DENNEBOOM STATION MAIN TAXI RANK (Origin), Gapamadi (Greater Groblersdal Rural) (Destination) GPSTH(MATA)1934 (1001MY52096L10170534)DENNEBOOM /MAMELODI EAST TAXI RANK. GA-GAPANE
 MAIN TAXI RANK FROM DENNEBOOM/MAMELODI EAST TAXI RANK, LOAD, TURN LEFT INTO TSAMAYA
 ROAD, PROCEED STRAIGHT AND JOIN STORMVOEL ROAD, TURN RIGHT INTO N1 NORTH, OFFRAMP INTO
 TZANEEN ROAD, PROCEED AND PASS PIETERSBURG, TURN RIGHT INTO SOLOMON DALE ROAD, PROCEED
 AND PASS MOEKETSI RAILWAY STATION, JOIN DUIWELKLOOF ROAD, TURN LEFT INTO MODJADJI DRIVE ,
 TURN LEFT INTO GA-KGAPANE MAIN TAXI RANK. OFF-LOAD AND LOAD.
 RETURN BACK SAME ROUTE TO DENNEBOOM /MAMELODI EAST TAXI RANK.
- 7.1.1.1 Silverton (Old Pretoria Rd) (Origin), EASTLYN PLAZA MAIN TAXI RANK (Destination) GPTSH(MATA)1936(1000PH1001TZ00170565)From Silverton station on Moreleta street proceed straight towards west turn right into Dykor street proceed straight, turn left into Stormvoel street proceed straight turn right into Malgas road and turn left into East Lynn taxi rank. Drop off and load all the way.
 B. From Silverton station on Moreleta street towards west proceed straight turn right into Cresswell street proceed turn left into koedoespoort street proceed straight into Baviaanspoort road and turn left into Malgas street and turn left into East Lynn taxi tank. Drop off and load all the way.
- 7.1.1.1 DENNEBOOM\MAMELODI MAIN TAXI RANK (Origin), CENTURION TAXI RANK (Destination) GPTSH(MATA)1935(1001P91001KT00170561)ALTERNATIVE: From N1 turn left into Rigel Avenue, turn right into Rigel
 Avenue proceed straight and turn left into Nepture street proceed and turn left into Orion street and turn right into
 Muskejaad street proceed turn right into Cliff street proceed into Skilpal street proceed and turn left into Elephant street
 proceed and turn left into Cliff street.

Proceed and off rand into Delmas Road turn right into Hans strydom proceed and join M10 Sunderland Ridge turn left into Kruger Avenue turn right into Hofmeyer turn left into Botha Avenue proceed and turn right into M19 Cantonment

Road.

Proceed and join Rabie proceed and turn left into Jean Avenue proceed and turn right into Hendrick Verwoed Avenue. Proceed and turn left into Embarkment road proceed and turn right into Gordon Hood and turn left into Heuwel Avenue proceed and turn right into Mike Crawford street proceed into Centurion taxi rank. RETURN ROUTE FROM CENTURION TO MAMELODI

Nellmapius to John Voster.

From Centurion main taxi rank proceed and turn right into South street proceed and turn right into Heuwel street proceed and turn left into John Voster proceed and turn left into Nellmapius road proceed straight pass R21 proceed and turn left into Delmas Road proceed and turn right into N1 north proceed and join N4 proceed and turn left into Water Meyer proceed and join Watloo Road proceed and turn right into Tsamaya Road, proceed and turn right into Denneboom main taxi rank

7.1.1.1 DENNEBOOM/MAMELODI EAST TAXI RANK (Origin), MARABASTAD VIA GEZINA/SOUTPAN/CHAMBELIN (Destination) - GPTSHMATA1903A3(1001MY1001IF00052051)FROM MAMELODI EAST TAXI RANK, LOAD, TURN LEFT INTO TSAMAYA ROAD, TURN RIGHT INTO CROSS ROAD, PROCEED INTO LEDWABA STREET, PROCEED INTO SIBANDA STREET, TURN RIGHT INTO TSAMAYA ROAD, PASS DENNEBOOM TAXI RANK, PROCEED TO STORMVEOL ROAD, PROCEED TO MICHAEL BRINK STREET, TURN LEFT INTO D.F. MALAN, TURN RIGHT INTO H.F VERWOED DRIVE, PROCEED AND TURN RIGHT INTO DR SALVAGE ROAD, PROCEED TURN LEFT INTO BLOED STREET, PROCEED TURN RIGHT INTO JERUSALEM STREET, PROCEED AND ENTER JERUSALEM TAXI RANK, OFFLOAD AND LOAD ALL THE WAY.

RETURN ROUTE:

FROM JERUSALEM TAXI RANK, LOAD, PROCEED TO BOOM STREET, PROCEED AND TURN LEFT INTO DR SALVAGE STREET, PROCEED AND TURN LEFT INTO VOORTREKKER ROAD, PROCEED TURN RIGHT INTO FREDERIKA STREET, PROCEED AND TURN RIGHT INTO FRATES STREET, PROCEED AND TURN LEFT INTO MICHAEL BRINK, PROCEED TO STORMVOEL ROAD, PROCEED AND TURN RIGHT INTO MASAKHANE ROAD, PROCEED INTO TSAMAYA ROAD, TURN LEFT INTO SIBANDA STREET, TURN RIGHT INTO LEDWABA STREET, PROCEED INTO CROSS ROAD, PROCEED AND TURN LEFT INTO TSAMAYA ROAD, PROCEED AND ENTER MAMELODI EAST TAXI RANK, OFFLOAD AND ALL THE WAY.

7.1.1.1 DENNEBOOM/MAMELODI EAST TAXI RANK (Origin), MARABASTAD VIA GEZINA/SOUTPAN/CHAMBELIN (Destination) - GPTSHMATA1903A4(1001MY1001IF00052052)FROM MAMELODI EAST TAXI RANK, LOAD, TURN LEFT INTO TSAMAYA ROAD, TURN RIGHT INTO CROSS ROAD, PROCEED INTO LEDWABA STREET, PROCEED INTO SIBANDA STREET, TURN RIGHT INTO TSAMAYA ROAD, PASS DENNEBOOM TAXI RANK, PROCEED TO STORMVEOL ROAD, TURN LEFT INTO SOUTPAN ROAD, PROCEED TO DR SALVAGE ROAD, PROCEED STRAIGHT INTO BLOED STREET, OFFLOAD AND LOAD, PROCEED AND TURN RIGHT INTO JERUSALEM STREET, PROCEED AND ENTER MARABASTAD MAIN TAXI RANK, OFFLOAD AND LOAD.

RETURN USING SAME ROUTE

7.1.1.1 DENNEBOOM STATION MAIN TAXI RANK (Origin), PRETORIA BLOED STREET MAIN TAXI RANK (Destination) - GPTSHMATA1901(1001MY10010L00052037)FROM DENNEBOOM/MAMELODI EAST TAXI RANK, LOAD, TURN LEFT INTO TSAMAYA ROAD, PROCEED TO WATLOO ROAD, TURN RIGHT INTO OLD PRETORIA ROAD, PROCEED INTO CHURCH STREET, PROCEED AND TURN LEFT INTO PRINSLOO STREET, TURN RIGHT INTO PRETORIUS STREET, TURN RIGHT INTO VANDER WALT STREET, PROCEED AND TURN RIGHT INTO BLOED STREET TAXI RANK, OFFLOAD AND LOAD. OFFLOAD AND LOAD ALL THE WAY.

RETURN ROUTE:

FROM BLOED STREET MAIN TAXI RANK, LOAD, TURN RIGHT INTO PRINSLOO STREET, PROCEED AND TURN LEFT INTO VERMELEUN STREET, PROCEED INTO CHURCH STREET, PROCEED TO OLD PRETORIA ROAD, PROCEED AND TURN LEFT INTO WATLOO ROAD, TURN INTO ZASM STREET, TURN INTO MASAKHANE ROAD, PROCEED AND ENTER DENNEBOOM/ MAMELODI EAST TAXI RANK, OFFLOAD AND LOAD ALL THE WAY.

7.1.1.1 NELLMAPIUS MAIN TAXI RANK (Origin), BOSMAN STATION TAXI RANK (Destination) GPTSHMATA1906(1000PN10012J00052071)FROM NELLMAPIUS TAXI RANK, LOAD, PROCEED TO ALWYN
STREET, TURN LEFT INTO LESEDI STREET, PROCEED TO OLD PRETORIA ROAD, TURN LEFT INTO SIMON
VERMOTEN, PROCEED AND TURN RIGHT INTO N4, PROCEED TO PRETORIUS STREET, TURN LEFT INTO PAUL
KRUGER STREET,TURN RIGHT INTO SCHIDING STREET,PROCEED TO BOSMAN STATION, OFFLOAD,

RETURN BY TURNING RIGHT INTO JACOB MAREE STREET, TURN RIGHT INTO SCHOEMAN STREET, BACK INTO N4 EAST, PROCEED TURN LEFT INTO SIMON VERMOTEN, PROCEED AND TURN RIGHT INTO OLD PRETORIA ROAD, PROCEED AND ENTER NELLMAPIUS TAXI RANK, OFFLOAD AND LOAD ALL THE WAY.

7.1.1.1 DENNEBOOM\MAMELODI MAIN TAXI RANK (Origin), PRETORIA CBD (Destination) - GPTSHMATA1901A1(1001MY1001OL00052038)ALTERNATIVE 1.

FROM DENNEBOOM STATION MAIN TAXI RANK, PROCEED AND JOIN PRETORIUS STREET, COLBAYN, PROCEED AND TURN LEFT INTO HEMILTON ROAD, TURN RIGHT IN EASLYN STREET, PROCEED TO SUNNYSIDE, JOIN SKINNER STREET, TURN RIGHT VAN DER WALT STRET, PROCEED INTO BLOED STREET, PROCEED TO BLOED STREET MAIN TAXI RANK, OFFLOAD ONLY,

RETURN ROUTE

FROM BLOED STREET MAIN TAXI RANK, TURN RIGHT INTO BOOM STREET, TURN RIGHT INTO PRINSLOO STREET, LOAD, PROCEED AND TURN LEFT INTO SCHOEMAN STREET, PROCEED STRAIGHT INTO N4 EAST, TURN LEFT INTO WATERMEYER STREET, PROCEED STRAIGHT INTO WATLOO ROAD, PROCEED AND TURN LEFT INTO ZASM STREET, PROCEED AND TURN RIGHT INTO MASAKHANE STREET, PROCEED AND ENTER DENNEBOOM STATION MAIN TAXI RANK. OFFLOAD AND LOAD.

7.1.1.2 NELLMAPIUS MAIN TAXI RANK (Origin), PRINSLOO TEMPORARY ALLOCATED TAXI RANK (Destination) GPTSHMATA1905(1000PN1000LT00052070)FROM NELLMAPIUS MAIN TAXI RANK, LOAD, PROCEED TO ALWYN
STREET, TURN RIGHT INTO OLD PRETORIA ROAD, PROCEED TO CHURCH STREET, PROCEED AND TUR
NLEFT IJNTO PRINSLOO STREET, TURN RIGHT INTO PRETORIA STREET, PROCEED AND TURN RIGHT INTO
VANDERWALT STREET, PROCEED TO BLOED TAXI RANK, OFFLOAD, PROCEED AND TURN RIGHT INTO BOOM
STREET, PROCEED INTO PRINSLOO STREET, AND ENTER PRINSLOO STREET TEMPORARY RANK, OFFLOAD
AND LOAD ALL THE WAY.

RETURN ROUTE:

FROM PRINSLOO STREET TEMPORARY TAXI RANK, LOAD, PROCEED AND TURN LEFT INTO CHURCH STREET, PROCEED TO OLD PRETORIA ROAD, PROCEED AND TURN LEFT INTO ALWYN STREET, AND ENTER NELLMAPIUS TAXI RANK, OFFLOAD AND LOAD ALL THE WAY.

7.1.1.2 DENNEBOOM/MAMELODI EAST TAXI RANK (Origin), WATERKLOOF VIA LYNWOOD ROAD (BROOKLYN SHOPPING CENTRE) (Destination) - GPTSHMATA1918(1001MY1205O400052098)FROM DENNEBOOM/MAMELODI EAST TAXI RANK LOAD, PROCEED INTO MASAKHANE ROAD, PROCEED AND JOIN WATLOO ROAD, PROCEED AND JOIN WATLOO ROAD, PROCEED AND JOIN WATER MEYER ROAD DROP OFF AND LOAD, PROCEED AND JOIN LYNBURG STREET DROP OFF AND LOAD, PROCEED AND TURN LEFT INTO GLENWOOD ROAD DROP OFF AND LOAD, TURN RIGHT INTO LYNWOOD ROAD DROP OFF AND LOAD, TURN LEFT INTO CROWN STREET DROP OFF AND LOAD, PROCEED AND TURN RIGHT INTO BROOKLYN SHOPPING CENTRE DROP OFF AND LOAD.

RETURN BACK THE SAME ROUTE, DROP OFF AND LOAD.

7.1.1.2 DENNEBOOM/MAMELODI EAST TAXI RANK (Origin), WATERKLOOF VIA HYPERAMA (INFORMALTAXI RANK) (Destination) - GPTSHMATA1917(1001MY1205O400052097)FROM DENNEBOOM/MAMELODI EAST TAXI RANK LOAD, PROCEED INTO MASAKHANE ROAD, DROP OFF AND LOAD PROCEED AND JOIN WATLOO ROAD, DROP OFF AND LOAD, PROCEED AND JOIN WATER MEYER STREET, DROP OFF AND LOAD, TURN LEFT INTO GLENWOOD ROAD, DROP OFF AND LOAD PROCEED AND TURN RIGHT INTO INGERSOL ROAD DROP OFF AND LOAD, PROCEED AND JOIN LOIS AVENUE DROP OFF AND LOAD, PROCEED STRAIGHT AND TURN RIGHT INTO HYPERAMA SHOPPING CENTRE DROP OFF AND LOAD.

RETURN BACK THE SAME ROUTE TO DENNEBOOM/ MAMELODI EAST TAXI RANK DROP OFF AND LOAD.

7.1.1.2 DENNEBOOM/MAMELODI EAST TAXI RANK (Origin), ERASMUS KLOOF TAXI RANK (Destination) GPTSHMATA1919(1001MY10011Q00052099)FROM DENNEBOOM/MAMELODI EAST TAXI RANK LOAD, PROCEED
INTO MASAKHANE ROAD, TURN LEFT INTO SIMON VER MOOTEN ROAD DROP OFF AND LOAD, PROCEED
STRAIGHT AND TURN LEFT INTO LYNWOOD ROAD DROP OFF AND LOAD, TURN RIGHT INTO HANS STRYDOM
ROAD DROP OFF AND LOAD, PROCEED AND TURN LEFT INTO DELFY STREET DROP OFF AND LOAD,
PROCEED AND TURN RIGHT INTO RUBEN STEIN ROAD DROP OFF AND LOAD, PROCEED STRAIGHT INTO
ERASMUS KLOOF TAXI RANK DROP OFF AND LOAD.

RETURN BACK THE SAME ROUTE, AND DROPPING OFF AND LOAD.

7.1.1.2 DENNEBOOM/MAMELODI EAST TAXI RANK (Origin), SILVERLAKE TEMORARY ALLOCATED TAXI RANK (Destination) - GPTSHMATA1920(1001MY1000MM00052112)FROM DENNEBOOM/MAMELODI EAST TAXI RANK LOAD, PROCEED AND JOIN MASAKHANE ROAD, PROCEED AND JOIN SIMON VER MOOTEN ROAD DROP OFF AND LOAD, PROCEED AND TURN LEFT INTO LYNWOOD ROAD DROP OFF AND LOAD, PROCEED AND PASS HANSDRIJDOM ROAD, PROCEED STRAIGHT INTO SILVERLAKE TEMPORARY ALLOCATED TAXI RANK DROP OFF AND LOAD.

RETURN

FROM SILVERLAKE TEMPORARY ALLOCATED TAXI RANK LOAD, PROCEED AND JOIN LYNWOOD ROAD, PROCEED STRAIGHT AND TURN RIGHT INTO SIMON VER MOOTEN ROAD DROP OFF AND LOAD, PROCEED

AND JOIN ZASAM STREET DROP OFF AND LOAD, PROCEED AND TURN RIGHT INTO MASAKHANE ROAD, PROCEED INTO DENNEBOOM/MAMELODI EAST TAXI RANK.

7.1.1.2 DENNEBOOM/MAMELODI EAST TAXI RANK (Origin), SILVERLAKE TEMORARY ALLOCATED TAXI RANK (Destination) - GPTSHMATA1920A1(1001MY1000MM00052113)FROM DENNEBOOM/MAMELODI EAST TAXI RANK LOAD, PROCEED INTO MASAKHANE ROAD, PROCEED AND JOIN SIMON VER MOOTEN ROAD DROP OFF AND LOAD, PROCEED AND TURN LEFT INTO OLD PRETORIA ROAD DROP OFF AND LOAD, PROCEED AND TURN RIGHT INTO LIBERTAS ROAD DROP OFF AND LOAD, PROCEED AND TURN LEFT INTO STELLENBERG ROAD DROP OFF AND LOAD, PROCEED AND PASS HANSDRIJDOM ROAD, PROCEED INTO TRADE CENTRE DROP OFF AND LOAD.

RETURN BACK THE SAME ROUTE, DROP OFF AND LOAD.

7.1.1.2 DENNEBOOM/MAMELODI EAST TAXI RANK (Origin), CONSTANTIA PARK TEMPORARY ALLOCATED TAXI RANK (Destination) - GPTSHMATA1921 (1001MY1205OE00052114)FROM DENNEBOOM/MAMELODI EAST TAXI RANK LOAD, PROCEED AND JOIN MASAKHANE ROAD, PROCEED AND JOIN SIMON VER MOOTEN ROAD DROP OFF AND LOAD, PROCEED AND TURN RIGHT INTO LYNWOOD ROAD DROP OFF AND LOAD, PROCEED AND TURN LEFT INTO GENERAL LOUIS BOTHA AVENUE DROP OFF AND LOAD, PROCEED STRAIGHT AND TURN LEFT INTO ATTER BURY ROAD DROP OFF AND LOAD, PROCEED TURN RIGHT INTO WINDSOR DRIVE DROP OFF AND LOAD, PROCEED AND TURN RIGHT INTO JOAD, PROCEED TURN LEFT INTO SERENE STREET DROP OFF AND LOAD, PROCEED AND TURN LEFT INTO SIE SMUTS STREET DROP OFF AND LOAD, PROCEED AND TURN LEFT INTO DUVERNOY STREET DROP OFF AND LOAD, PROCEED STRAIGHT INTO CONSTANTIA PARK TEMPORARY ALLOCATED TAXI RANK DROP OFF AND LOAD.

RETURN BACK THE SAME ROUTE, DROP OFF AND LOAD.

7.1.1.2 DENNEBOOM/MAMELODI EAST TAXI RANK (Origin), ELARDUSPARK VIA MORELETA PARK TEMPORARY ALLOCATED TAXI RANK (Destination) - GPTSHMATA1922(1001MY1205MT00052115)FROM DENNEBOOM/MAMELODI EAST TAXI RANK LOAD, PROCEED AND JOIN MASAKHANE ROAD, PROCEED AND JOIN WATLOO ROAD, PROCEED AND JOIN WATLOO ROAD, PROCEED AND TURN RIGHT INTO CUSSONIA STREET DROP OFF AND LOAD, PROCEED AND TURN LEFT INTO MEIRING NAUDE STREET DROP OFF AND LOAD, PROCEED AND CROSS LYNWOOD ROAD, PROCEED STRAIGHT INTO N1 SOUTH, PROCEED STRIAGHT AND TURN LEFT INTO DELMAS OFF RAMP, TURN RIGHT INTO ELARDUS PARK SHOPPING CENTRE DROP OFF AND LOAD.

RETURN BACK THE SAME ROUTE, DROP OFF AND LOAD.

7.1.1.2 DENNEBOOM/MAMELODI EAST TAXI RANK (Origin), WOODLOANDS/MORELETA EAST TEMPORARY ALLOCATED TAXI RANK (Destination) - GPTSHMATA1923(1001MY1205MW00052116)FROM DENNEBOOM/MAMELODI EAST TAXI RANK LOAD, PROCEED AND JOIN MASAKHANE ROAD, TURN LEFT INTO SIMON VER MOOTEN ROAD DROP OFF AND LOAD, PROCEED TURN RIGHT INTO LIBERTAS ROAD DROP OFF AND LOAD, PROCEED TURN LEFT INTO STELLENBERG AVENUE DROP OFF AND LOAD, PROCEED AND TURN RIGHT INTO HANS STRYDOM ROAD DROP OFF AND LOAD, PROCEED AND TURN LEFT INTO OLYMPUS DRIVE DROP OFF AND LOAD, PROCEED AND JOIN DEVILLE BOIS MARVIL DRIVE DROP OFF AND LOAD, PROCEED AND PASS WOOD LANDS BOULEVARD AND GOLF COURT DROP OFF AND LOAD, PROCEED STRAIGHT UPTO OLIVEWOOD CENTRE DROP OFF AND LOAD, PROCEED STRAIGHT UPTO CENTRE DROP OFF AND LOAD.

RETURN BACK THE SAME ROUTE, DROP OFF AND LOAD.

7.1.1.2 DENNEBOOM/MAMELODI EAST TAXI RANK (Origin), ONBEKEND/WELBEKEND TEMPORARY ALLOCATED TAXI RANK (Destination) - GPTSHMATA1924(1001MY1205UD00052118)FROM DENNEBOOM/MAMELODI EAST TAXI RANK LOAD, PROCEED AND JOIN MASAKHANE ROAD, PROCEED AND JOIN SIMON VER MOOTEN ROAD DROP OFF AND LOAD, PROCEED AND TURN LEFT INTO LYWOOD ROAD DROP OFF AND LOAD, PROCEED AND TURN RIGHT INTO HANS STRYDOM ROAD DROP OFF AND LOAD, PROCEED AND TURN LEFT INTO GARSFONTEIN ROAD DROP OFF AND LOAD, PROCEED AND PASS PRETORIA EAST HOSPITAL DROP OFF AND LOAD, PASS WOODLANDS BOULEVARD, MOOIKLOOF, RIETFONTIEN, GROOTFONTEIN, TIERPOORT, PROCEED AND TURN LEFT INTO R25 TO BRONKHORSPRUIT, PROCEED AND TURN LEFT INTO M6(LYNWOOD ROAD) DROP OFF AND LOAD.

RETURN BACK THE SAME ROUTE, DROP OFF AND LOAD.

7.1.1.3 DENNEBOOM/MAMELODI EAST TAXI RANK (Origin), BROOKLYN TAXI RANK (Destination) GPTSHMATA1925(1001MY1000L300052119)FROM DENNEBOOM/MAMELODI EAST TAXI RANK LOAD, PROCEED
AND JOIN MASAKHANE ROAD, PROCEED AND JOIN SIMON VER MOOTEN ROAD DROP OFF AND LOAD,

PROCEED AND TURN RIGHT INTO N4, TO PRETORIA, PROCEED AND TURN LEFT INTO GORDON ROAD DROP OFF AND LOAD, PROCEED AND JOIN DUNCAN ROAD DROP OFF AND LOAD, PROCEED UPTO BROOKLYN SHOPPING CENTRE TAXI RANK DROP OFF AND LOAD.

RETURN ROUTE:

FROM BROOKLYN SHOPPING CENTRE TAXI RANK LOAD, PROCEED INTO DUNCAN STREET, PROCEED AND TURN RIGHT INTO LYNWOOD ROAD DROP OFF AND LOAD, PROCEED AND TURN LEFT INTO LYNBURN ROAD DROP OFF AND LOAD, PROCEED TURN RIGHT INTO WATER MEYER STREET DROP OFF AND LOAD, PROCEED AND JOIN WATLOO ROAD, TURN LEFT INTO ZASM ROAD, PROCEED STRAIGHT INTO DENNEBOOM/MAMELODI EAST TAXI RANK.

7.1.1.3 DENNEBOOM STATION MAIN TAXI RANK (Origin), PHASE 5\RDP\LUSAKA\EXT11\EXT 5 TEMPORARY ALLOACTED TAXI RANK (Destination) - GPTSHMATA1911(1001MY1205RN00052079)FROM DENNEBOOM STATION MAIN TAXI RANK .TURN RIGHT INTO TSAMAYA ROAD PROCEED AND TURN RIGHT INTO SHILOBANE STREET DROP OFF AND LOAD,PROCEED TURN LEFT INTO HANS STRYDOM ROAD,PROCEED AND TURN RIGHT INTO HECTOR PIETERSON DRIVE DROP OFF AND LOAD.

RETURN BACK USING THE SAME ROUTES.

7.1.1.3 DENNEBOOM STATION MAIN TAXI RANK (Origin), SANDS\MASEKO TEMPORARY ALLOCATED TAXI RANK (Destination) - GPTSHMATA1913(1001MY138EEQ00052086)FROM DENNEBOOM STATION MAIN TAXI RANK .TURN RIGHT INTO TSAMAYA ROAD PROCEED AND TURN LEFT INTO DR REBEIRO DRIVE, TURN RIGHT INTO SHABANGU STREET, AND PROCEED PASS MASEKO SHOPPING CENTRE, PROCEED AND JOIN TSOMO STREET, TURN LEFT INTO SIBANDA STREET, DROP OFF AND LOAD PROCEED TO WATERKLOOF STREET.THEN JOIN TSAMAYA ROAD, DROP OFF AND LOAD, THE PROCEED TO DENNEBOOM STATION MAIN TAXI RANK,

RETURN BACK USING THE SAME ROUTES.

- 7.1.1.3 DENNEBOOM STATION MAIN TAXI RANK (Origin), MAHUBE\(\text{EXT10\\)\(\text{EXT17\temporary\}}\) ALLOCATED TAXI RANK (Destination) GPTSHMATA1912(1001MY1000NP00052081)FROM DENNEBOOM STATION MAIN TAXI RANK .TURN RIGHT INTO TSAMAYA ROAD PROCEED AND TURN RIGHT INTO MALULEKE STREET, JOIN HANS STRYDOM, TURN LEFT IN TSAMAYA ROAD PROCEED AND TURN LEFT INTO DENNEBOOM STATION MAIN TAXI RANK.
- 7.1.1.3 DENNEBOOM STATION MAIN TAXI RANK (Origin), SANDS\KUBONE TEMPORARY ALLOCATED TAXI RANK (Destination) GPTSHMATA1914(1001MY138AP600052094)FROM DENNEBOOM STATION MAIN TAXI RANK .TURN LEFT INTO TSAMAYA ROAD ,TURN RIGHT INTO MAKHUBELA STREET,DROP OFF AND LOAD ,JOIN KUBONE STREET,PROCEED INTO H.M PITJE STREET,TURN LEFT INTO TSOMO STREET DROP OFF AND LOAD.PROCEED TO BALEBOGENG CENTRE.DROP OFF AND LOAD.

RETURN BACK USING THE SAME ROUTES.

7.1.1.3 DENNEBOOM STATION MAIN TAXI RANK (Origin), NEW ROAD\B3 TEMPORARY ALLOCATED TAXI RANK (Destination) - GPTSHMATA1915(1001MY13743Y00052095)FROM DENNEBOOM STATION MAIN TAXI RANK LOAD, TURN LEFT INTO TSAMAYA ROAD, TURN RIGHT INTO MAKHUBELA STREET, DROP OFF AND LOAD, TURN LEFT INTO SHABANGU STREET, DROP OFF AND LOAD, TURN RIGHT INTO SIBANDA STREET, DROP OFF AND LOAD, PROCEED AND TURN RIGHT INTO MASEHLE STREET, DROP OFF AND LOAD, TURN RIGHT INTO KUBONE STREET, DROP OFF AND LOAD,

RETURN

FROM KUBONE STREET, PROCEED INTO MAKHUBELA STREET, DROP OFF AND LOAD, PROCEED AND TURN LEFT INTO TSAMAYA ROAD, DROP OFF AND LOAD, TURN RIGHT INTO DENNEBOOM STATION MAIN TAXI RANK.DROP OFF AND LOAD.

7.1.1.3 DENNEBOOM STATION MAIN TAXI RANK (Origin), SHELL GARAGE\PHOMOLONG\EXT 6 TEMPORARY ALLOCATED TAXI RANK (Destination) - GPTSHMATA1909(1001MY1000GX00052075)FROM DENNEBOOM STATION MAIN TAXI RANK, LOAD, TURN RIGHT INTO TSAMAYA ROAD PROCEED AND TURN RIGHT INTO HINTER LAND DRIVE PROCEED AND PASS HANS STRYDOM ROAD, DROP OFF AND LOAD, PROCEED AND CHANGE INTO MOHWELERENG STREET PROCEED UP TO HANS STRYDOM ROAD DROP OFF AND LOAD.

RETURN1:

FROM MAHWELERENG TURN LEFT INTO HANS STRYDOM ROAD, PROCEED TURN RIGHT INTO HINTER LAND

DRIVE, PROCEED TURN LEFT INTO TSAMAYA ROAD PROCEED TURN LEFT INTO DENNEBOOM MAIN TAXI RANK, DROP OFF AND LOAD.

7.1.1.3 DENNEBOOM STATION MAIN TAXI RANK (Origin), BUFFERZONE/IKAGENG/PHOMOLONG/MAMELODI EXTENSION 6 TEMPORARY ALLOCATED TAXI RANK (Destination) - GPTSHMATA1908(1001MY1000GX00052074)FROM DENNEBOOM STATION MAIN TAXI RANK, LOAD, TURN RIGHT INTO TSAMAYA ROAD PROCEED INTO SERAPENG STREET, PASS MAMELODI DAY HOSPITAL PROCEED ,TURN LEFT INTO MOTIMALENYORA STREET, DROP OFF AND LOAD,PROCEED AND TURN RIGHT INTO POLOMETSI STREET, DROP OFF AND LOAD,TURN RIGHT INTO MOLOKOLOKO STREET DROP OFF AND LOAD, PROCEED TURN RIGHT INTO HINTER LAND DRIVE,PROCEED AND PASS HANS STRYDOM ROAD, DROP OFF AND LOAD,PROCEED AND CHANGE INTO MOHWELERENG STREET PROCEED UP TO HANS STRYDOM ROAD DROP OFF AND LOAD.

RETURN BACK USING THE SAME ROUTES LOAD.

- 7.1.1.3 DENNEBOOM STATION MAIN TAXI RANK (Origin), LION BRIDGE\MOTIMALENYORA\EXT 4 TEMPORARY ALLOCATED TAXI RANK (Destination) GPTSHMATA1910(1001MY1001MY00052076)FROM DENNEBOOM STATION MAIN TAXI RANK .TURN RIGHT INTO TSAMAYA ROAD PROCEED AND TURN RIGHT INTO PHIRI STREET PROCEED TURN LEFT INTO HINTER LAND DRIVE PROCEED AND TURN LEFT INTO BROADWAY DRIVE ,PROCEED AND JOIN PHATUDI STREET,PROCEED TURN LEFT INTO TSAMAYA ROAD ,PROCEED NAD TURN LEFT INTO THE DENNEBOOM MAIN TAXI RANK.DROP OFF AND LOAD.
- 7.1.1.3 NELLMAPIUS MAIN TAXI RANK (Origin), PRETORIA BLOED STREET MAIN TAXI RANK (Destination) GPTSHMATA1907(1000PN1001OL00052072)FROM NELLMIPIUS TAXI RANK, LOAD, PROCEED INTO ALWYN
 STREET, TURN RIGHT INTO OLD PRETORIA ROAD, PROCEED AND TURN LEFT INTO WATERMEYER ROAD,
 PROCEED AND TURN RIGHT INTO N4 WEST, PROCEED TO PRETORIA STREET, PROCEED AND TURN RIGHT
 INTO BEATRICE STREET, PROCEEDAND TURN LEFT INTO DR SALVAGE ROAD, PROCEED TO BLOED STREET,
 OFFLOAD AND LOAD ALL THE WAY.

RETURN ROUTE

FROM BLOED STREET, LOAD, TURN RIGHT INTO BOOM STREET, PROCEED AND TURN RIGHT INTO PRINSLOO STREET, PROCEED AND TURN RIGHT INTO PRINSLOO STREET, PROCEED AND TURN LEFT INTO WATERMEYER ROAD, PROCEED AND TURN RIGHT INTO PRETORIA ROAD, PROCEED AND TURN LEFT INTO ALWYN STREET, PROCEED AND ENTER NELLMAPIUS TAXI RANK, OFFLOAD AND LOAD ALL THE WAY.

7.1.1.4 NELLMAPIUS MAIN TAXI RANK (Origin), PRETORIA BLOED STREET MAIN TAXI RANK (Destination) GPTSHMATA1907A1(1000PN1001OL00052073)FROM NELLMIPIUS TAXI RANK, LOAD, PROCEED ALWYN STREET,
TURN RIGHT INTO OLD PRETORIA ROAD, PROCEED TRURN RIGHT INTO SILVERTON OAKLAND ROAD,
PROCEED TO STORMVOEL ROAD, PROCEED TO MICHAEL BRINK ROAD, PROCEED AND TURN LEFT INTO H.F.
VERWOED DRIVE, PROCEED AND TURN RIGHT INTO DOCTOR SAVAGE ROAD, PROCEDD TO BLOED STREET
RANK OFFLOAD AND LOAD ALL THE WAY.

RETURN ROUTE:

FROM BLOED STREET TAXI RANK, TURN RIGHT INTO BOOM STREET, PROCEED TO DR SALVAGE ROAD, TURN LEFT INOT VOORTREKKER ROAD, PROCEED TURN RIGHT INTO FREDERIKA STREET, PROCEED AND TURN RIGHT INTO FRATES DRIVE, TURN LEFT INTO MICHAEL BRINK STREET, PROCEED TO STORMVOEL ROAD, PROCEED AND TURN RIGHT INTO SILVERTON AUCKLAND ROAD, PROCEED AND TURN RIGHT INTO PRETORIA ROAD, PROCEED AND TURN LEFT INTO ALWYN ROAD, PROCEED AND ENTER NELLMAPIUS TAXI RANK, OFFLOAD AND LOAD ALL THE WAY.

7.1.1.4 DENNEBOOM/MAMELODI EAST TAXI RANK (Origin), CENTURION TAXI RANK (Destination) GPTSHMATA1926(1001MY1001KT00052120)FROM DENNEBOOM/MAMELODI EAST MAIN TAXI RANK, LOAD,
PROCEED INTO MASAKHANE ROAD, PROCEED INTO WATLOO ROAD, PROCEED INTO WATERMEYER ROAD,
PROCEED AND TURN RIGHT INTO N4 WEST, PROCEED ANDD TURN LEFT INTO N1 SOUTH, PROCEED AND
OFFRAMP LEFT INTO JOHN VOSTER DRIVE, PROCEED AND TURN RIGHT INTO LENCHEN AVENUE, TURN LEFT
INTO SOUTH STREET, TURN LEFT INTO CENTURION MAIN TAXI RANK, OFFLOAD AND LOAD.

RETURN TRIP

FROM CENTURION MAIN TAXI RANK, LOAD, TURN RIGHT INTO SOUTH STREET, PROCEED AND TURN RIGHT INTO HEUEEL STREET, PROCEED AND TURN LEFT INTO JOHN VOSTER DRIVE, PROCEED AND TURN LEFT INTO N1 NORTH, PROCEED AND TURN LEFT INTO N4 EAST, PROCEED AND TURN LEFT INTO WATERMEYER ROAD, PROCEED AINTO WATLOO ROAD, TURN LEFT INTO ZASM STREET, PROCEED AND TURN RIGHT INTO MASAKHANE ROAD, PROCEED AND ENTER DENNEBOOM STATION MAIN TAXI RANK, OFFLOAD AND LOAD,

DENNEBOOM/MAMELODI EAST TAXI RANK (Origin), MIDRAND/ALEXANDRA/SANDTON CITY (Destination) GPTSHMATA1927(1001MY1001KO10052121)FROM DENNEBOOM/MAMELODI EAST MAIN TAXI RANK, LOAD, PROCEED INTO MASAKHANE ROAD, PROCEED INTO WATLOO ROAD, PROCEED STRAIGHT INTO WATERMEYER ROAD, PROCEED AND TURN RIGHT INTO N4 WEST, PROCEED AND TURN LEFT N1 SOUTH, PROCEED AND PASS CENTURION, PROCEED TURN LEFT INTO OLD JOHANNESBURG ROAD, PROCEED AND TURN RIGHT INTO BRAKFONTEIN ROAD, PROCEED AND TURN LEFT INTO OLD JOHANNESBURG ROAD, PROCEED AND TURN RIGHT INTO R562 WEST, TURN LEFT INTO NOORDWYK LEYER ROAD, PLROCEED AND TURN LEFT INTO VODACOM BOULEVARD, OFFLOAD ONLY, TURN BACK INTO BOULEVARD ROAD, PROCEED AND TURN LEFT INTO NOORDWYK LEYER ROAD, PROCEED AND TURN LEFT INTO NEW ROAD AVENUE, PROCEED AND TURN RIGHT INTO OLD PRETORIA MAIN ROAD, PROCEED AND TURN LEFT INTO SUID STREET, PROCEED INTO MIDRAND TAXI RANK, OFFLOAD ONLY, TURN RIGHT INTO SUID STREET, TURN LEFT INTO OLD PRETORIA MAIN ROAD, PROCEED AND TURN RIGHT INTO ALLENDALE ROAD, TURN LEFT MI SOUTH, PROCEED AND OFFRAMP LEFT INTO WOODMEAD ROAD, PROCEED AND TURN LEFT INTO WOODMEAD DRIVE, PROCEED AND TURN RIGHT INTO PRETORIA MAIN ROAD, PROCEED AND TURN LEFT INTO WATT AVENUE, PROCEED AND TURN LEFT INTO THIRD AVENUE, PROCEED INTO ALEXANDER MAIN TAXI RANK, OFFLOAD ONLY, PROCEED AND TURN RIGHT INTO THIRD AVENUE, PROCEED AND TURN LEFT INTO OLD PRETORIA MAIN ROAD, PROCEED AND TURN RIGHT INTO M85 (ARTRIGHT DRIVE), PROCEED AND TURN LEFT INTO KATHERINE AVENUE, TURN RIGHT SANDTON CITY MAIN TAXI RANK, OFFLOAD AND LOAD.

RETURN BACK USING SAME ROUTE.

7.1.1.4 DENNEBOOM/MAMELODI EAST TAXI RANK (Origin), HAMMANSKRAAL/KOPANONG MAIN TAXI RANK (Destination) - GPTSHMATA1928(1001MY1001N100052122)FROM DENNEBOOM STATION MAIN TAXI RANK, LOAD, TURN LEFT INTO TSAMAYA ROAD, PROCEED STRAIGHT INTO STORMVOEL STREET, PROCEED AND TURN RIGHT INTO N1 NORTH, PROCEED TURN LEFT AT WALLMANSTHAL OFF RAMP, TURN RIGHT INTO R101 NORTH, PROCEED AND CROSS DOUGLAS ROAD, PROCEED AND TURN LEFT INTO HAMMANSKRAAL/KOPANONG MAIN TAXI RANK.

FROM HAMMANSKRAAL KOPANONG MAIN TAXI RANK, LOAD, TURN RIGHT INTO HERMAN STREET, TURN RIGHT INTO R101, TURN LEFT TOWARDS WALLMANSTHAL ROAD, PROCEED AND TURN RIGHT INTO N1 SOUTH, PROCEED AND TURN LEFT INTO STORMVOEL/MAMELODI OFF RAMP, PROCEED AND TURN LEFT STORMVOEL ROAD, PROCEED AND TURN RIGHT INTO MASAKHANE ROAD, TURN RIGHT INTO ZASM STREET, PROCEE INTO DENNEBOOM MAIN TAXI RANK. OFFLOAD AND LOAD

7.1.1.4 DENNEBOOM/MAMELODI EAST TAXI RANK (Origin), WONDERBOOM STATION/WONDERPARK/ROSSLYN (Destination) - GPTSHMATA1931(1001MY1000N800052124)FROM DENNEBOOM/MAMELODI EAST TAXI RANK LOAD, INTO TSAMAYA ROAD PROCEED AND JOIN STORMVOEL PROCEED TURN RIGHT INTO N1 TO PIETERSBURG PROCEED TURN LEFT INTO ZAMBESI DRIVE PROCEED PASS KOLONADE, SINOVILLE PROCEED AND TURN RIGHT INTO LAVENDER ROAD, TURN LEFT INTO ONDERSTEPOORT ROAD TURN LEFT INTO M1 TO PRETORIA PROCEED UPTO WONDERBOOM STATION DROP OFF AND LOAD, TURN RIGHT INTO RACHEL DE BEER STREET PROCEED PASS THERESA PARK DROP OFF, PROCEED ON RACHEL DE BEER, PROCEED AND JOIN BRITS ROAD, CROSS OVER (R80) MABOPANE HIGHWAY TURN RIGHT INTO HEINRICH AVENUE TURN RIGHT INTO WONDERPARK SHOPPING CENTRE DROP OFF AND LOAD, FROM WONDERPARK SHOPPING CENTRE TURN LEFT INTO HEINRICH AVENUE TURN LEFT INTO BRITS ROAD PROCEED AND JOIN ROSSLYN ROAD INTO ROSSLYN SHOPPING CENTRE DROP OFF AND LOAD,

RETURN BACK SAME ROUTE TO WONDERBOOM STATION, TURN RIGHT INTO ONDERSTEPOORT ROAD PROCEED AND TURN RIGHT INTO LAVENDER ROAD PROCEED AND TURN LEFT INTO ZAMBESI ROAD PROCEED, PASS SINOVILLE, PASS KOLONADE PROCEED AND TURN RIGHT INTO N1 SOUTH PROCEED AND TURN LEFT INTO STORNVOEL / MAMELODI OFF RAMP PROCEED AND TURN LEFT STORMVOEL ROAD TURN RIGHT INTO MASAKHANE ROAD TURN RIGHT INTO ZASM STREET, TURN RIGHT INTO DENNEBOOM STATION DROP OFF.

7.1.1.4 DENNEBOOM/MAMELODI EAST TAXI RANK (Origin), WONDERBOOM STATION/WONDERPARK/ROSSLYN (Destination) - GPTSHMATA1931A1(1001MY1000N900052125)FROM DENNEBOOM/MAMELODI EAST TAXI RANK LOAD, INTO TSAMAYA ROAD PROCEED AND JOIN STORMVOEL PROCEED TURN RIGHT INTO N1 TO PIETERSBURG PROCEED TURN LEFT INTO ZAMBESI DRIVE PROCEED PASS KOLONADE, SINOVILLE PROCEED AND TURN RIGHT INTO LAVENDER ROAD, TURN LEFT INTO ONDERSTEPOORT, PROCEED AND PASS AKASIA, PROCEED AND JOIN BRITS ROAD PROCEED AND JOIN ROSSELYN ROAD, PROCEED STRAIGHT INTO ROSSLYN TAXI RANK DROP OFF AND LOAD.

RETURN BACK THE SAME ROUTE. DROP OFF AND LOAD.

7.1.1.4 DENNEBOOM STATION MAIN TAXI RANK (Origin), EKANGALA TEMPORARY ALLOCATED TAXI RANK (Destination) - GPTSHMATA1929(1001MY1201D410052123)FROM DENNEBOOM STATION LOAD, TURN RIGHT INTO TSAMAYA ROAD, PROCEED AND TURN LEFT INTO BAVIAAN ROAD, PROCEED AND RIGHT INTO CULLINAN ROAD, PROCEED AND PASS CULLINAN SHOPPING CENTRE, PROCEED AND TURN LEFT INTO BRONKORSPRUIT ROAD, PROCEED AND TURN RIGHT INTO EKANGALA TAXI RANK, OFFLOAD AND LOAD.

RETURN SAME ROUTE

7.1.1.4 DENNEBOOM/MAMELODI EAST TAXI RANK (Origin), TEMBISA OAKMOOR TAXI RANK (Destination) GPTSHMATA1932A1(1001MY1001MK10052127)FROM DENNEBOOM/MAMELODI EAST TAXI RANK LOAD,
PROCEED AND JOIN MASAKHANE ROAD, PROCEED AND JOIN WATLOO ROAD, PROCEED AND JOIN WATER
MEYER ROAD, TURN RIGHT INTO N4 WEST, PROCEED AND TURN LEFT INTO N1 SOUTH, PROCEED TURN LEFT
INTO BOTHA AVENUE, DROP OFF AT IRENE STATION, PROCEED AND JOIN IRENE ROAD, PROCEED STRAIGHT
UNTIL AT OLIFANTS FONTEIN ROAD DROP OFF, PROCEED AND PASS TEMBISA HOSPITAL DROP OFF,
PROCEED AND JOIN BRIAN MAZIBUKO STREET, PROCEED STRAIGHT INTO TEMBISA OAKMOOR TAXI RANK
DROP OFF AND LOAD.

RETURN BACK THE SAME ROUTE.

7.1.1.4 DENNEBOOM/MAMELODI EAST TAXI RANK (Origin), TEMBISA OAKMOOR TAXI RANK (Destination) GPTSHMATA1932(1001MY1001MK10052126)FROM DENNEBOOM/MAMELODI EAST TAXI RANK LOAD, PROCEED
AND JOIN MASAKHANE ROAD, PROCEED AND JOIN WATLOO ROAD, PROCEED AND JOIN WATER MEYER
ROAD, TURN RIGHT INTO N4 WEST, PROCEED AND TURN LEFT INTO N1 SOUTH, PROCEED TURN LEFT INTO
JAN SMUTS OFF RAMP (R21) PROCEED AND TURN LEFT INTO OLIFANTSFONTEIN OFF RAMP, TURN RIGHT
OLD KEMPTON PARK ROAD DROP OFF, PROCEED STRAIGHT AND TURN LEFT INTO OLD KEMPTON PARK
DROP OFF ROAD, TURN RIGHT INTO TEMBISA SOUTH ROAD DROP OFF, PROCEED AND TURN LEFT INTO
BRIAN MAZIBUKO STREET DROP OFF, PROCEED STRAIGHT INTO TEMBISA OAKMOOR TAXI RANK DROP OFF
AND LOAD.

RETURN BACK THE SAME ROUTE.

7.1.1.4 DENNEBOOM STATION MAIN TAXI RANK (Origin), NELLMAPIUS\EXT1,2,3,4 (Destination) GPTSHMATA1916(1001MY1001PO00052312)FROM DENNEBOOM STATION MAIN TAXI RANK .TURN LEFT INTO
MASAKHANE ROAD,JOIN SIMON VERMOOTEN ROAD,DROP OFF AND LOAD,TURN LEFT INTO PRETORIA
ROAD,TURN LEFT INTO LOV DRIVE AVENUE INTO NELLMAPIUS. DROP OFF AND LOAD.

RETURN BACK THE SAME ROUTES.

1) AOGPGP0117191 2) TC MPHELA 5701155784083

6

 14492 MAMELODI EAST, MAMELODI, PRETORIA, 0122 MAMELODI AMALGAMATED TAXI ASSOCIATION

4) LGPGP0135270 Transfer of OL

6)

5) 1 x 13 (Seating)

Gazette Number: GPGTSHW 687 (07 Jul 2015)

- 7.1.) Proposed List of Routes
- 7.1.1.) Minibus taxi-type service
- 7.1.1.1. DENNEBOOM STATION MAIN TAXI RANK (Origin), NELLMAPIUS\EXT1,2,3,4 (Destination) GPTSHMATA1916(1001MY1001PO00052312)FROM DENNEBOOM STATION MAIN TAXI RANK .TURN LEFT INTO
 MASAKHANE ROAD,JOIN SIMON VERMOOTEN ROAD,DROP OFF AND LOAD,TURN LEFT INTO PRETORIA
 ROAD,TURN LEFT INTO LOV DRIVE AVENUE INTO NELLMAPIUS. DROP OFF AND LOAD.

RETURN BACK THE SAME ROUTES.

7.1.1.2. DENNEBOOM/MAMELODI EAST TAXI RANK (Origin), TEMBISA OAKMOOR TAXI RANK (Destination) GPTSHMATA1932(1001MY1001MK10052126)FROM DENNEBOOM/MAMELODI EAST TAXI RANK LOAD, PROCEED
AND JOIN MASAKHANE ROAD, PROCEED AND JOIN WATLOO ROAD, PROCEED AND JOIN WATER MEYER
ROAD, TURN RIGHT INTO N4 WEST, PROCEED AND TURN LEFT INTO N1 SOUTH, PROCEED TURN LEFT INTO
JAN SMUTS OFF RAMP (R21) PROCEED AND TURN LEFT INTO OLIFANTSFONTEIN OFF RAMP, TURN RIGHT
OLD KEMPTON PARK ROAD DROP OFF, PROCEED STRAIGHT AND TURN LEFT INTO OLD KEMPTON PARK
DROP OFF ROAD, TURN RIGHT INTO TEMBISA SOUTH ROAD DROP OFF, PROCEED AND TURN LEFT INTO
BRIAN MAZIBUKO STREET DROP OFF, PROCEED STRAIGHT INTO TEMBISA OAKMOOR TAXI RANK DROP OFF

AND LOAD.

RETURN BACK THE SAME ROUTE.

7.1.1.3. DENNEBOOM/MAMELODI EAST TAXI RANK (Origin), TEMBISA OAKMOOR TAXI RANK (Destination) GPTSHMATA1932A1(1001MY1001MK10052127)FROM DENNEBOOM/MAMELODI EAST TAXI RANK LOAD,
PROCEED AND JOIN MASAKHANE ROAD, PROCEED AND JOIN WATLOO ROAD, PROCEED AND JOIN WATER
MEYER ROAD, TURN RIGHT INTO N4 WEST, PROCEED AND TURN LEFT INTO N1 SOUTH, PROCEED TURN LEFT
INTO BOTHA AVENUE, DROP OFF AT IRENE STATION, PROCEED AND JOIN IRENE ROAD, PROCEED STRAIGHT
UNTIL AT OLIFANTS FONTEIN ROAD DROP OFF, PROCEED AND PASS TEMBISA HOSPITAL DROP OFF,
PROCEED AND JOIN BRIAN MAZIBUKO STREET, PROCEED STRAIGHT INTO TEMBISA OAKMOOR TAXI RANK
DROP OFF AND LOAD.

RETURN BACK THE SAME ROUTE.

7.1.1.4. DENNEBOOM/MAMELODI EAST TAXI RANK (Origin), WONDERBOOM STATION/WONDERPARK/ROSSLYN (Destination) - GPTSHMATA1931(1001MY1000N800052124)FROM DENNEBOOM/MAMELODI EAST TAXI RANK LOAD, INTO TSAMAYA ROAD PROCEED AND JOIN STORMVOEL PROCEED TURN RIGHT INTO N1 TO PIETERSBURG PROCEED TURN LEFT INTO ZAMBESI DRIVE PROCEED PASS KOLONADE, SINOVILLE PROCEED AND TURN RIGHT INTO LAVENDER ROAD, TURN LEFT INTO ONDERSTEPOORT ROAD TURN LEFT INTO M1 TO PRETORIA PROCEED UPTO WONDERBOOM STATION DROP OFF AND LOAD, TURN RIGHT INTO RACHEL DE BEER STREET PROCEED PASS THERESA PARK DROP OFF, PROCEED ON RACHEL DE BEER, PROCEED AND JOIN BRITS ROAD, CROSS OVER (R80) MABOPANE HIGHWAY TURN RIGHT INTO HEINRICH AVENUE TURN RIGHT INTO WONDERPARK SHOPPING CENTRE TURN LEFT INTO HINRICH AVENUE TURN LEFT INTO BRITS ROAD PROCEED AND TURN LEFT INTO R80 MABOPANE HIGHWAY PROCEED UNTIL AT ROSSLYN OFF RAMP TURN LEFT INTO BRITS ROAD PROCEED AND JOIN ROSSLYN ROAD INTO ROSSLYN SHOPPING CENTRE DROP OFF AND LOAD,

RETURN BACK SAME ROUTE TO WONDERBOOM STATION, TURN RIGHT INTO ONDERSTEPOORT ROAD PROCEED AND TURN RIGHT INTO LAVENDER ROAD PROCEED AND TURN LEFT INTO ZAMBESI ROAD PROCEED, PASS SINOVILLE, PASS KOLONADE PROCEED AND TURN RIGHT INTO N1 SOUTH PROCEED AND TURN LEFT INTO STORNVOEL / MAMELODI OFF RAMP PROCEED AND TURN LEFT STORMVOEL ROAD TURN RIGHT INTO MASAKHANE ROAD TURN RIGHT INTO ZASM STREET, TURN RIGHT INTO DENNEBOOM STATION DROP OFF.

7.1.1.5. DENNEBOOM/MAMELODI EAST TAXI RANK (Origin), WONDERBOOM STATION/WONDERPARK/ROSSLYN (Destination) - GPTSHMATA1931A1(1001MY1000N900052125)FROM DENNEBOOM/MAMELODI EAST TAXI RANK LOAD, INTO TSAMAYA ROAD PROCEED AND JOIN STORMVOEL PROCEED TURN RIGHT INTO N1 TO PIETERSBURG PROCEED TURN LEFT INTO ZAMBESI DRIVE PROCEED PASS KOLONADE, SINOVILLE PROCEED AND TURN RIGHT INTO LAVENDER ROAD, TURN LEFT INTO ONDERSTEPOORT, PROCEED AND PASS AKASIA, PROCEED AND JOIN BRITS ROAD PROCEED AND JOIN ROSSELYN ROAD, PROCEED STRAIGHT INTO ROSSLYN TAXI RANK DROP OFF AND LOAD.

RETURN BACK THE SAME ROUTE. DROP OFF AND LOAD.

7.1.1.6. DENNEBOOM/MAMELODI EAST TAXI RANK (Origin), HAMMANSKRAAL/KOPANONG MAIN TAXI RANK (Destination) - GPTSHMATA1928(1001MY1001N100052122)FROM DENNEBOOM STATION MAIN TAXI RANK, LOAD, TURN LEFT INTO TSAMAYA ROAD, PROCEED STRAIGHT INTO STORMVOEL STREET, PROCEED AND TURN RIGHT INTO N1 NORTH, PROCEED TURN LEFT AT WALLMANSTHAL OFF RAMP, TURN RIGHT INTO R101 NORTH, PROCEED AND CROSS DOUGLAS ROAD, PROCEED AND TURN LEFT INTO HAMMANSKRAAL/KOPANONG MAIN TAXI RANK.

FROM HAMMANSKRAAL KOPANONG MAIN TAXI RANK, LOAD, TURN RIGHT INTO HERMAN STREET, TURN RIGHT INTO R101, TURN LEFT TOWARDS WALLMANSTHAL ROAD, PROCEED AND TURN RIGHT INTO N1 SOUTH, PROCEED AND TURN LEFT INTO STORMVOEL/MAMELODI OFF RAMP, PROCEED AND TURN LEFT STORMVOEL ROAD, PROCEED AND TURN RIGHT INTO MASAKHANE ROAD, TURN RIGHT INTO ZASM STREET, PROCEE INTO DENNEBOOM MAIN TAXI RANK. OFFLOAD AND LOAD

7.1.1.7. DENNEBOOM/MAMELODI EAST TAXI RANK (Origin), MIDRAND/ALEXANDRA/SANDTON CITY (Destination) GPTSHMATA1927(1001MY1001KO10052121)FROM DENNEBOOM/MAMELODI EAST MAIN TAXI RANK, LOAD,
PROCEED INTO MASAKHANE ROAD, PROCEED INTO WATLOO ROAD, PROCEED STRAIGHT INTO
WATERMEYER ROAD, PROCEED AND TURN RIGHT INTO NA WEST, PROCEED AND TURN LEFT N1 SOUTH,
PROCEED AND PASS CENTURION, PROCEED TURN LEFT INTO OLD JOHANNESBURG ROAD, PROCEED AND
TURN RIGHT INTO BRAKFONTEIN ROAD, PROCEED AND TURN LEFT INTO OLD JOHANNESBURG ROAD,

PROCEED AND TURN RIGHT INTO R562 WEST, TURN LEFT INTO NOORDWYK LEYER ROAD, PLROCEED AND TURN LEFT INTO VODACOM BOULEVARD, OFFLOAD ONLY, TURN BACK INTO BOULEVARD ROAD, PROCEED AND TURN LEFT INTO NOORDWYK LEYER ROAD, PROCEED AND TURN LEFT INTO NEW ROAD AVENUE, PROCEED AND TURN RIGHT INTO OLD PRETORIA MAIN ROAD, PROCEED AND TURN LEFT INTO SUID STREET, PROCEED INTO MIDRAND TAXI RANK, OFFLOAD ONLY, TURN RIGHT INTO SUID STREET, TURN LEFT INTO OLD PRETORIA MAIN ROAD, PROCEED AND TURN RIGHT INTO ALLENDALE ROAD, TURN LEFT IN SOUTH, PROCEED AND OFFRAMP LEFT INTO WOODMEAD ROAD, PROCEED AND TURN LEFT INTO WOODMEAD DRIVE, PROCEED AND TURN RIGHT INTO PRETORIA MAIN ROAD, PROCEED AND TURN LEFT INTO WATT AVENUE, PROCEED AND TURN LEFT INTO THIRD AVENUE, PROCEED AND TURN LEFT INTO OLD PRETORIA MAIN ROAD, PROCEED AND TURN LEFT INTO OLD PRETORIA MAIN ROAD, PROCEED AND TURN LEFT INTO OLD PRETORIA MAIN ROAD, PROCEED AND TURN LEFT INTO DLD PRETORIA MAIN ROAD, PROCEED AND TURN LEFT INTO DLD PRETORIA MAIN ROAD, PROCEED AND TURN LEFT INTO DLD PRETORIA MAIN ROAD, PROCEED AND TURN LEFT INTO DLD PRETORIA MAIN ROAD, PROCEED AND TURN LEFT INTO DLD PRETORIA MAIN ROAD, PROCEED AND TURN RIGHT INTO M85 (ARTRIGHT DRIVE), PROCEED AND TURN LEFT INTO KATHERINE AVENUE, TURN RIGHT SANDTON CITY MAIN TAXI RANK, OFFLOAD AND LOAD.

RETURN BACK USING SAME ROUTE.

7.1.1.8. NELLMAPIUS MAIN TAXI RANK (Origin), PRETORIA BLOED STREET MAIN TAXI RANK (Destination) GPTSHMATA1907A1(1000PN1001OL00052073)FROM NELLMIPIUS TAXI RANK, LOAD, PROCEED ALWYN STREET,
TURN RIGHT INTO OLD PRETORIA ROAD, PROCEED TRURN RIGHT INTO SILVERTON OAKLAND ROAD,
PROCEED TO STORMVOEL ROAD, PROCEED TO MICHAEL BRINK ROAD, PROCEED AND TURN LEFT INTO H.F.
VERWOED DRIVE, PROCEED AND TURN RIGHT INTO DOCTOR SAVAGE ROAD, PROCEDD TO BLOED STREET
RANK OFFLOAD AND LOAD ALL THE WAY.

RETURN ROUTE:

FROM BLOED STREET TAXI RANK, TURN RIGHT INTO BOOM STREET, PROCEED TO DR SALVAGE ROAD, TURN LEFT INOT VOORTREKKER ROAD, PROCEED TURN RIGHT INTO FREDERIKA STREET, PROCEED AND TURN RIGHT INTO FRATES DRIVE, TURN LEFT INTO MICHAEL BRINK STREET, PROCEED TO STORMVOEL ROAD, PROCEED AND TURN RIGHT INTO SILVERTON AUCKLAND ROAD, PROCEED AND TURN RIGHT INTO PRETORIA ROAD, PROCEED AND TURN LEFT INTO ALWYN ROAD, PROCEED AND ENTER NELLMAPIUS TAXI RANK, OFFLOAD AND LOAD ALL THE WAY.

7.1.1.9. NELLMAPIUS MAIN TAXI RANK (Origin), PRETORIA BLOED STREET MAIN TAXI RANK (Destination) GPTSHMATA1907(1000PN1001OL00052072)FROM NELLMIPIUS TAXI RANK, LOAD, PROCEED INTO ALWYN
STREET, TURN RIGHT INTO OLD PRETORIA ROAD, PROCEED AND TURN LEFT INTO WATERMEYER ROAD,
PROCEED AND TURN RIGHT INTO N4 WEST, PROCEED TO PRETORIA STREET, PROCEED AND TURN RIGHT
INTO BEATRICE STREET, PROCEEDAND TURN LEFT INTO DR SALVAGE ROAD, PROCEED TO BLOED STREET,
OFFLOAD AND LOAD ALL THE WAY.

RETURN ROUTE:

FROM BLOED STREET, LOAD, TURN RIGHT INTO BOOM STREET, PROCEED AND TURN RIGHT INTO PRINSLOO STREET, PROCEED AND TURN RIGHT INOT PRINSLOO STREET, PROCEED AND TURN LEFT INTO WATERMEYER ROAD, PROCEED AND TURN RIGHT INTO PRETORIA ROAD, PROCEED AND TURN LEFT INTO ALWYN STREET, PROCEED AND ENTER NELLMAPIUS TAXI RANK, OFFLOAD AND LOAD ALL THE WAY.

- 7.1.1.1 DENNEBOOM STATION MAIN TAXI RANK (Origin), LION BRIDGE\MOTIMALENYORA\EXT 4 TEMPORARY ALLOCATED TAXI RANK (Destination) GPTSHMATA1910(1001MY1001MY00052076)FROM DENNEBOOM STATION MAIN TAXI RANK .TURN RIGHT INTO TSAMAYA ROAD PROCEED AND TURN RIGHT INTO PHIRI STREET PROCEED TURN LEFT INTO HINTER LAND DRIVE PROCEED AND TURN LEFT INTO BROADWAY DRIVE ,PROCEED AND JOIN PHATUDI STREET,PROCEED TURN LEFT INTO TSAMAYA ROAD ,PROCEED NAD TURN LEFT INTO THE DENNEBOOM MAIN TAXI RANK.DROP OFF AND LOAD.
- 7.1.1.1 DENNEBOOM STATION MAIN TAXI RANK (Origin), BUFFERZONE/IKAGENG/PHOMOLONG/MAMELODI EXTENSION 6 TEMPORARY ALLOCATED TAXI RANK (Destination) GPTSHMATA1908(1001MY1000GX00052074)FROM DENNEBOOM STATION MAIN TAXI RANK, LOAD, TURN RIGHT INTO TSAMAYA ROAD PROCEED INTO SERAPENG STREET, PASS MAMELODI DAY HOSPITAL PROCEED ,TURN LEFT INTO MOTIMALENYORA STREET, DROP OFF AND LOAD,PROCEED AND TURN RIGHT INTO POLOMETSI STREET, DROP OFF AND LOAD,TURN RIGHT INTO MOLOKOLOKO STREET DROP OFF AND LOAD ,PROCEED TURN RIGHT INTO HINTER LAND DRIVE,PROCEED AND PASS HANS STRYDOM ROAD, DROP OFF AND LOAD,PROCEED AND CHANGE INTO MOHWELERENG STREET PROCEED UP TO HANS STRYDOM ROAD DROP OFF AND LOAD.

RETURN BACK USING THE SAME ROUTES LOAD.

7.1.1.1 DENNEBOOM STATION MAIN TAXI RANK (Origin), SHELL GARAGE\PHOMOLONG\EXT 6 TEMPORARY ALLOCATED TAXI RANK (Destination) - GPTSHMATA1909(1001MY1000GX00052075)FROM DENNEBOOM STATION MAIN TAXI RANK, LOAD, TURN RIGHT INTO TSAMAYA ROAD PROCEED AND TURN RIGHT INTO HINTER LAND

DRIVE PROCEED AND PASS HANS STRYDOM ROAD, DROP OFF AND LOAD, PROCEED AND CHANGE INTO MOHWELERENG STREET PROCEED UP TO HANS STRYDOM ROAD DROP OFF AND LOAD.

RETURN1:

FROM MAHWELERENG TURN LEFT INTO HANS STRYDOM ROAD, PROCEED TURN RIGHT INTO HINTER LAND DRIVE, PROCEED TURN LEFT INTO TSAMAYA ROAD PROCEED TURN LEFT INTO DENNEBOOM MAIN TAXI RANK, DROP OFF AND LOAD.

7.1.1.1 DENNEBOOM STATION MAIN TAXI RANK (Origin), NEW ROAD\B3 TEMPORARY ALLOCATED TAXI RANK (Destination) - GPTSHMATA1915(1001MY13743Y00052095)FROM DENNEBOOM STATION MAIN TAXI RANK LOAD, TURN LEFT INTO TSAMAYA ROAD, TURN RIGHT INTO MAKHUBELA STREET, DROP OFF AND LOAD, TURN LEFT INTO SHABANGU STREET, DROP OFF AND LOAD, TURN RIGHT INTO SIBANDA STREET, DROP OFF AND LOAD, PROCEED AND TURN RIGHT INTO MASEHLE STREET, DROP OFF AND LOAD, TURN RIGHT INTO KUBONE STREET, DROP OFF AND LOAD,

RETURN

FROM KUBONE STREET, PROCEED INTO MAKHUBELA STREET, DROP OFF AND LOAD, PROCEED AND TURN LEFT INTO TSAMAYA ROAD, DROP OFF AND LOAD, TURN RIGHT INTO DENNEBOOM STATION MAIN TAXI RANK.DROP OFF AND LOAD.

7.1.1.1 DENNEBOOM STATION MAIN TAXI RANK (Origin), SANDS\KUBONE TEMPORARY ALLOCATED TAXI RANK (Destination) - GPTSHMATA1914(1001MY138AP600052094)FROM DENNEBOOM STATION MAIN TAXI RANK .TURN LEFT INTO TSAMAYA ROAD ,TURN RIGHT INTO MAKHUBELA STREET,DROP OFF AND LOAD ,JOIN KUBONE STREET,PROCEED INTO H.M PITJE STREET,TURN LEFT INTO TSOMO STREET DROP OFF AND LOAD,PROCEED TO BALEBOGENG CENTRE,DROP OFF AND LOAD.

RETURN BACK USING THE SAME ROUTES.

- 7.1.1.1 DENNEBOOM STATION MAIN TAXI RANK (Origin), MAHUBE\(\text{EXT10\\)\(\text{EXT17\temporary\}}\) ALLOCATED TAXI RANK (Destination) GPTSHMATA1912(1001MY1000NP00052081)FROM DENNEBOOM STATION MAIN TAXI RANK .TURN RIGHT INTO TSAMAYA ROAD PROCEED AND TURN RIGHT INTO MALULEKE STREET, JOIN HANS STRYDOM, TURN LEFT IN TSAMAYA ROAD PROCEED AND TURN LEFT INTO DENNEBOOM STATION MAIN TAXI RANK.
- 7.1.1.1 DENNEBOOM STATION MAIN TAXI RANK (Origin), SANDS\MASEKO TEMPORARY ALLOCATED TAXI RANK (Destination) GPTSHMATA1913(1001MY138EEQ00052086)FROM DENNEBOOM STATION MAIN TAXI RANK .TURN RIGHT INTO TSAMAYA ROAD PROCEED AND TURN LEFT INTO DR REBEIRO DRIVE, TURN RIGHT INTO SHABANGU STREET, AND PROCEED PASS MASEKO SHOPPING CENTRE, PROCEED AND JOIN TSOMO STREET, TURN LEFT INTO SIBANDA STREET, DROP OFF AND LOAD PROCEED TO WATERKLOOF STREET.THEN JOIN TSAMAYA ROAD, DROP OFF AND LOAD, THE PROCEED TO DENNEBOOM STATION MAIN TAXI RANK,

RETURN BACK USING THE SAME ROUTES.

7.1.1.1 DENNEBOOM STATION MAIN TAXI RANK (Origin), PHASE 5\RDP\LUSAKA\EXT11\EXT 5 TEMPORARY ALLOACTED TAXI RANK (Destination) - GPTSHMATA1911(1001MY1205RN00052079)FROM DENNEBOOM STATION MAIN TAXI RANK .TURN RIGHT INTO TSAMAYA ROAD PROCEED AND TURN RIGHT INTO SHILOBANE STREET DROP OFF AND LOAD,PROCEED TURN LEFT INTO HANS STRYDOM ROAD,PROCEED AND TURN RIGHT INTO HECTOR PIETERSON DRIVE DROP OFF AND LOAD.

RETURN BACK USING THE SAME ROUTES.

7.1.1.1 DENNEBOOM/MAMELODI EAST TAXI RANK (Origin), BROOKLYN TAXI RANK (Destination) -GPTSHMATA1925(1001MY1000L300052119)FROM DENNEBOOM/MAMELODI EAST TAXI RANK LOAD, PROCEED AND JOIN MASAKHANE ROAD, PROCEED AND JOIN SIMON VER MOOTEN ROAD DROP OFF AND LOAD, PROCEED AND TURN RIGHT INTO N4, TO PRETORIA, PROCEED AND TURN LEFT INTO GORDON ROAD DROP OFF AND LOAD, PROCEED AND JOIN DUNCAN ROAD DROP OFF AND LOAD, PROCEED UPTO BROOKLYN SHOPPING CENTRE TAXI RANK DROP OFF AND LOAD.

RETURN ROUTE:

FROM BROOKLYN SHOPPING CENTRE TAXI RANK LOAD, PROCEED INTO DUNCAN STREET, PROCEED AND TURN RIGHT INTO LYNWOOD ROAD DROP OFF AND LOAD, PROCEED AND TURN LEFT INTO LYNBURN ROAD DROP OFF AND LOAD, PROCEED TURN RIGHT INTO WATER MEYER STREET DROP OFF AND LOAD, PROCEED

AND JOIN WATLOO ROAD, TURN LEFT INTO ZASM ROAD, PROCEED STRAIGHT INTO DENNEBOOM/MAMELODI EAST TAXI RANK.

7.1.1.1 DENNEBOOM/MAMELODI EAST TAXI RANK (Origin), CENTURION TAXI RANK (Destination) GPTSHMATA1926(1001MY1001KT00052120)FROM DENNEBOOM/MAMELODI EAST MAIN TAXI RANK, LOAD,
PROCEED INTO MASAKHANE ROAD, PROCEED INTO WATLOO ROAD, PROCEED INTO WATERMEYER ROAD,
PROCEED AND TURN RIGHT INTO N4 WEST, PROCEED AND TURN LEFT INTO N1 SOUTH, PROCEED AND
OFFRAMP LEFT INTO JOHN VOSTER DRIVE, PROCEED AND TURN RIGHT INTO LENCHEN AVENUE, TURN LEFT
INTO SOUTH STREET, TURN LEFT INTO CENTURION MAIN TAXI RANK, OFFLOAD AND LOAD.

RETURN TRIP

FROM CENTURION MAIN TAXI RANK, LOAD, TURN RIGHT INTO SOUTH STREET, PROCEED AND TURN RIGHT INTO HEUEEL STREET, PROCEED AND TURN LEFT INTO JOHN VOSTER DRIVE, PROCEED AND TURN LEFT INTO N1 NORTH, PROCEED AND TURN LEFT INTO N4 EAST, PROCEED AND TURN LEFT INTO WATERMEYER ROAD, PROCEED AINTO WATLOO ROAD, TURN LEFT INTO ZASM STREET, PROCEED AND TURN RIGHT INTO MASAKHANE ROAD, PROCEED AND ENTER DENNEBOOM STATION MAIN TAXI RANK, OFFLOAD AND LOAD,

- 7.1.1.2 DENNEBOOM/MAMELODI EAST TAXI RANK (Origin), ONBEKEND/WELBEKEND TEMPORARY ALLOCATED TAXI RANK (Destination) GPTSHMATA1924(1001MY1205UD00052118)FROM DENNEBOOM/MAMELODI EAST TAXI RANK LOAD, PROCEED AND JOIN MASAKHANE ROAD, PROCEED AND JOIN SIMON VER MOOTEN ROAD DROP OFF AND LOAD, PROCEED AND TURN LEFT INTO LYWOOD ROAD DROP OFF AND LOAD, PROCEED AND TURN RIGHT INTO HANS STRYDOM ROAD DROP OFF AND LOAD, PROCEED AND TURN LEFT INTO GARSFONTEIN ROAD DROP OFF AND LOAD, PROCEED AND PASS PRETORIA EAST HOSPITAL DROP OFF AND LOAD, PASS WOODLANDS BOULEVARD, MOOIKLOOF, RIETFONTIEN, GROOTFONTEIN, TIERPOORT, PROCEED AND TURN LEFT INTO R25 TO BRONKHORSPRUIT, PROCEED AND TURN LEFT INTO M6(LYNWOOD ROAD) DROP OFF AND LOAD.
 - RETURN BACK THE SAME ROUTE, DROP OFF AND LOAD.
- 7.1.1.2 DENNEBOOM/MAMELODI EAST TAXI RANK (Origin), WOODLOANDS/MORELETA EAST TEMPORARY ALLOCATED TAXI RANK (Destination) GPTSHMATA1923(1001MY1205MW00052116)FROM DENNEBOOM/MAMELODI EAST TAXI RANK (DAD, PROCEED AND JOIN MASAKHANE ROAD, TURN LEFT INTO SIMON VER MOOTEN ROAD DROP OFF AND LOAD, PROCEED TURN RIGHT INTO LIBERTAS ROAD DROP OFF AND LOAD, PROCEED TURN LEFT INTO STELLENBERG AVENUE DROP OFF AND LOAD, PROCEED AND TURN RIGHT INTO HANS STRYDOM ROAD DROP OFF AND LOAD, PROCEED AND TURN LEFT INTO OLYMPUS DRIVE DROP OFF AND LOAD, PROCEED AND JOIN DEVILLE BOIS MARVIL DRIVE DROP OFF AND LOAD, PROCEED AND PASS WOOD LANDS BOULEVARD AND GOLF COURT DROP OFF AND LOAD, PROCEED STRAIGHT UPTO OLIVEWOOD CENTRE DROP OFF AND LOAD, PROCEED STRAIGHT UPTO CENTRE DROP OFF AND LOAD.

RETURN BACK THE SAME ROUTE, DROP OFF AND LOAD.

7.1.1.2 DENNEBOOM/MAMELODI EAST TAXI RANK (Origin), ELARDUSPARK VIA MORELETA PARK TEMPORARY ALLOCATED TAXI RANK (Destination) - GPTSHMATA1922(1001MY1205MT00052115)FROM DENNEBOOM/MAMELODI EAST TAXI RANK LOAD, PROCEED AND JOIN MASAKHANE ROAD, PROCEED AND JOIN WATLOO ROAD, PROCEED AND TURN RIGHT INTO CUSSONIA STREET DROP OFF AND LOAD, PROCEED AND TURN LEFT INTO MEIRING NAUDE STREET DROP OFF AND LOAD, PROCEED AND TURN LEFT INTO N1 SOUTH, PROCEED STRAIGHT INTO LEFT INTO DELMAS OFF RAMP, TURN RIGHT INTO ELARDUS PARK SHOPPING CENTRE DROP OFF AND LOAD.

RETURN BACK THE SAME ROUTE, DROP OFF AND LOAD.

7.1.1.2 DENNEBOOM/MAMELODI EAST TAXI RANK (Origin), CONSTANTIA PARK TEMPORARY ALLOCATED TAXI RANK (Destination) - GPTSHMATA1921 (1001MY1205OE00052114)FROM DENNEBOOM/MAMELODI EAST TAXI RANK LOAD, PROCEED AND JOIN MASAKHANE ROAD, PROCEED AND JOIN SIMON VER MOOTEN ROAD DROP OFF AND LOAD, PROCEED AND TURN RIGHT INTO LYNWOOD ROAD DROP OFF AND LOAD, PROCEED AND TURN LEFT INTO GENERAL LOUIS BOTHA AVENUE DROP OFF AND LOAD, PROCEED STRAIGHT AND TURN LEFT INTO ATTER BURY ROAD DROP OFF AND LOAD, PROCEED TURN RIGHT INTO WINDSOR DRIVE DROP OFF AND LOAD, PROCEED AND TURN RIGHT INTO SERENE STREET DROP OFF AND LOAD, PROCEED TURN LEFT INTO SERENE STREET DROP OFF AND LOAD, PROCEED AND TURN LEFT INTO SERENE STREET DROP OFF AND LOAD, PROCEED STRAIGHT INTO CONSTANTIA PARK TEMPORARY ALLOCATED TAXI RANK DROP OFF AND LOAD.

RETURN BACK THE SAME ROUTE. DROP OFF AND LOAD.

7.1.1.2 DENNEBOOM/MAMELODI EAST TAXI RANK (Origin), SILVERLAKE TEMORARY ALLOCATED TAXI RANK (Destination) - GPTSHMATA1920A1(1001MY1000MM00052113)FROM DENNEBOOM/MAMELODI EAST TAXI RANK LOAD, PROCEED INTO MASAKHANE ROAD, PROCEED AND JOIN SIMON VER MOOTEN ROAD DROP OFF AND LOAD, PROCEED AND TURN LEFT INTO OLD PRETORIA ROAD DROP OFF AND LOAD, PROCEED AND TURN RIGHT INTO LIBERTAS ROAD DROP OFF AND LOAD, PROCEED AND TURN LEFT INTO STELLENBERG ROAD DROP OFF AND LOAD, PROCEED AND PASS HANSDRIJDOM ROAD, PROCEED INTO TRADE CENTRE DROP OFF AND LOAD.

RETURN BACK THE SAME ROUTE, DROP OFF AND LOAD.

7.1.1.2 DENNEBOOM/MAMELODI EAST TAXI RANK (Origin), SILVERLAKE TEMORARY ALLOCATED TAXI RANK (Destination) - GPTSHMATA1920(1001MY1000MM00052112)FROM DENNEBOOM/MAMELODI EAST TAXI RANK LOAD, PROCEED AND JOIN MASAKHANE ROAD, PROCEED AND JOIN SIMON VER MOOTEN ROAD DROP OFF AND LOAD, PROCEED AND TURN LEFT INTO LYNWOOD ROAD DROP OFF AND LOAD, PROCEED AND PASS HANSDRIJDOM ROAD, PROCEED STRAIGHT INTO SILVERLAKE TEMPORARY ALLOCATED TAXI RANK DROP OFF AND LOAD.

RETURN

FROM SILVERLAKE TEMPORARY ALLOCATED TAXI RANK LOAD, PROCEED AND JOIN LYNWOOD ROAD, PROCEED STRAIGHT AND TURN RIGHT INTO SIMON VER MOOTEN ROAD DROP OFF AND LOAD, PROCEED AND JOIN ZASAM STREET DROP OFF AND LOAD, PROCEED AND TURN RIGHT INTO MASAKHANE ROAD, PROCEED INTO DENNEBOOM/MAMELODI EAST TAXI RANK.

7.1.1.2 DENNEBOOM/MAMELODI EAST TAXI RANK (Origin), WATERKLOOF VIA HYPERAMA (INFORMALTAXI RANK) (Destination) - GPTSHMATA1917(1001MY1205O400052097)FROM DENNEBOOM/MAMELODI EAST TAXI RANK LOAD, PROCEED INTO MASAKHANE ROAD, DROP OFF AND LOAD PROCEED AND JOIN WATLOO ROAD, DROP OFF AND LOAD, PROCEED AND JOIN WATER MEYER STREET, DROP OFF AND LOAD, TURN LEFT INTO GLENWOOD ROAD, DROP OFF AND LOAD PROCEED AND TURN RIGHT INTO INGERSOL ROAD DROP OFF AND LOAD, PROCEED AND JOIN LOIS AVENUE DROP OFF AND LOAD, PROCEED STRAIGHT AND TURN RIGHT INTO HYPERAMA SHOPPING CENTRE DROP OFF AND LOAD.

RETURN BACK THE SAME ROUTE TO DENNEBOOM/ MAMELODI EAST TAXI RANK DROP OFF AND LOAD.

7.1.1.2 DENNEBOOM/MAMELODI EAST TAXI RANK (Origin), WATERKLOOF VIA LYNWOOD ROAD (BROOKLYN SHOPPING CENTRE) (Destination) - GPTSHMATA1918(1001MY1205O400052098)FROM DENNEBOOM/MAMELODI EAST TAXI RANK LOAD, PROCEED INTO MASAKHANE ROAD, PROCEED AND JOIN WATLOO ROAD, PROCEED AND JOIN WATLOO ROAD, PROCEED AND JOIN LYNBURG STREET DROP OFF AND LOAD, PROCEED AND TURN LEFT INTO GLENWOOD ROAD DROP OFF AND LOAD, TURN RIGHT INTO LYNWOOD ROAD DROP OFF AND LOAD, TURN LEFT INTO CROWN STREET DROP OFF AND LOAD, PROCEED AND TURN RIGHT INTO BROOKLYN SHOPPING CENTRE DROP OFF AND LOAD, PROCEED AND TURN RIGHT INTO BROOKLYN SHOPPING CENTRE DROP OFF AND LOAD.

RETURN BACK THE SAME ROUTE, DROP OFF AND LOAD.

7.1.1.2 DENNEBOOM/MAMELODI EAST TAXI RANK (Origin), ERASMUS KLOOF TAXI RANK (Destination) GPTSHMATA1919(1001MY10011Q00052099)FROM DENNEBOOM/MAMELODI EAST TAXI RANK LOAD, PROCEED
INTO MASAKHANE ROAD, TURN LEFT INTO SIMON VER MOOTEN ROAD DROP OFF AND LOAD, PROCEED
STRAIGHT AND TURN LEFT INTO LYNWOOD ROAD DROP OFF AND LOAD, TURN RIGHT INTO HANS STRYDOM
ROAD DROP OFF AND LOAD, PROCEED AND TURN LEFT INTO DELFY STREET DROP OFF AND LOAD,
PROCEED AND TURN RIGHT INTO RUBEN STEIN ROAD DROP OFF AND LOAD, PROCEED STRAIGHT INTO
ERASMUS KLOOF TAXI RANK DROP OFF AND LOAD.

RETURN BACK THE SAME ROUTE, AND DROPPING OFF AND LOAD.

7.1.1.2 NELLMAPIUS MAIN TAXI RANK (Origin), PRINSLOO TEMPORARY ALLOCATED TAXI RANK (Destination) GPTSHMATA1905(1000PN1000LT00052070)FROM NELLMAPIUS MAIN TAXI RANK, LOAD, PROCEED TO ALWYN
STREET, TURN RIGHT INTO OLD PRETORIA ROAD, PROCEED TO CHURCH STREET, PROCEED AND TUR
NLEFT IJNTO PRINSLOO STREET, TURN RIGHT INTO PRETORIA STREET, PROCEED AND TURN RIGHT INTO
VANDERWALT STREET, PROCEED TO BLOED TAXI RANK, OFFLOAD, PROCEED AND TURN RIGHT INTO BOOM
STREET, PROCEED INTO PRINSLOO STREET, AND ENTER PRINSLOO STREET TEMPORARY RANK, OFFLOAD
AND LOAD ALL THE WAY.

RETURN ROUTE:

FROM PRINSLOO STREET TEMPORARY TAXI RANK, LOAD, PROCEED AND TURN LEFT INTO CHURCH STREET, PROCEED TO OLD PRETORIA ROAD, PROCEED AND TURN LEFT INTO ALWYN STREET, AND ENTER NELLMAPIUS TAXI RANK, OFFLOAD AND LOAD ALL THE WAY.

7.1.1.3 DENNEBOOM\MAMELODI MAIN TAXI RANK (Origin), PRETORIA CBD (Destination) -GPTSHMATA1901A1(1001MY1001OL00052038)ALTERNATIVE 1.

FROM DENNEBOOM STATION MAIN TAXI RANK, PROCEED AND JOIN PRETORIUS STREET, COLBAYN, PROCEED AND TURN LEFT INTO HEMILTON ROAD, TURN RIGHT IN EASLYN STREET, PROCEED TO SUNNYSIDE, JOIN SKINNER STREET, TURN RIGHT VAN DER WALT STRET, PROCEED INTO BLOED STREET, PROCEED TO BLOED STREET MAIN TAXI RANK, OFFLOAD ONLY,

RETURN ROUTE:

FROM BLOED STREET MAIN TAXI RANK, TURN RIGHT INTO BOOM STREET, TURN RIGHT INTO PRINSLOO STREET, LOAD, PROCEED AND TURN LEFT INTO SCHOEMAN STREET, PROCEED STRAIGHT INTO N4 EAST, TURN LEFT INTO WATERMEYER STREET, PROCEED STRAIGHT INTO WATLOO ROAD, PROCEED AND TURN LEFT INTO ZASM STREET, PROCEED AND TURN RIGHT INTO MASAKHANE STREET, PROCEED AND ENTER DENNEBOOM STATION MAIN TAXI RANK. OFFLOAD AND LOAD.

7.1.1.3 NELLMAPIUS MAIN TAXI RANK (Origin), BOSMAN STATION TAXI RANK (Destination) GPTSHMATA1906(1000PN10012J00052071)FROM NELLMAPIUS TAXI RANK, LOAD, PROCEED TO ALWYN
STREET, TURN LEFT INTO LESEDI STREET, PROCEED TO OLD PRETORIA ROAD, TURN LEFT INTO SIMON
VERMOTEN, PROCEED AND TURN RIGHT INTO N4, PROCEED TO PRETORIUS STREET, TURN LEFT INTO PAUL
KRUGER STREET,TURN RIGHT INTO SCHIDING STREET,PROCEED TO BOSMAN STATION, OFFLOAD,

RETURN BY TURNING RIGHT INTO JACOB MAREE STREET, TURN RIGHT INTO SCHOEMAN STREET, BACK INTO N4 EAST, PROCEED TURN LEFT INTO SIMON VERMOTEN, PROCEED AND TURN RIGHT INTO OLD PRETORIA ROAD, PROCEED AND ENTER NELLMAPIUS TAXI RANK, OFFLOAD AND LOAD ALL THE WAY.

7.1.1.3 DENNEBOOM STATION MAIN TAXI RANK (Origin), PRETORIA BLOED STREET MAIN TAXI RANK (Destination) GPTSHMATA1901(1001MY10010L00052037)FROM DENNEBOOM/MAMELODI EAST TAXI RANK, LOAD, TURN
LEFT INTO TSAMAYA ROAD, PROCEED TO WATLOO ROAD, TURN RIGHT INTO OLD PRETORIA ROAD,
PROCEED INTO CHURCH STREET, PROCEED AND TURN LEFT INTO PRINSLOO STREET, TURN RIGHT INTO
PRETORIUS STREET, TURN RIGHT INTO VANDER WALT STREET, PROCEED AND TURN RIGHT INTO BLOED
STREET TAXI RANK, OFFLOAD AND LOAD. OFFLOAD AND LOAD ALL THE WAY.

RETURN ROUTE:

FROM BLOED STREET MAIN TAXI RANK, LOAD, TURN RIGHT INTO PRINSLOO STREET, PROCEED AND TURN LEFT INTO VERMELEUN STREET, PROCEED INTO CHURCH STREET, PROCEED TO OLD PRETORIA ROAD, PROCEED AND TURN LEFT INTO WATLOO ROAD, TURN INTO ZASM STREET, TURN INTO MASAKHANE ROAD, PROCEED AND ENTER DENNEBOOM/ MAMELODI EAST TAXI RANK, OFFLOAD AND LOAD ALL THE WAY.

7.1.1.3 DENNEBOOM/MAMELODI EAST TAXI RANK (Origin), MARABASTAD VIA GEZINA/SOUTPAN/CHAMBELIN (Destination) - GPTSHMATA1903A3(1001MY1001IF00052051)FROM MAMELODI EAST TAXI RANK, LOAD, TURN LEFT INTO TSAMAYA ROAD, TURN RIGHT INTO CROSS ROAD, PROCEED INTO LEDWABA STREET, PROCEED INTO SIBANDA STREET, TURN RIGHT INTO TSAMAYA ROAD, PASS DENNEBOOM TAXI RANK, PROCEED TO STORMVEOL ROAD, PROCEED TO MICHAEL BRINK STREET, TURN LEFT INTO D.F. MALAN, TURN RIGHT INTO H.F VERWOED DRIVE, PROCEED AND TURN RIGHT INTO DR SALVAGE ROAD, PROCEED TURN LEFT INTO BLOED STREET, PROCEED TURN RIGHT INTO JERUSALEM STREET, PROCEED AND ENTER JERUSALEM TAXI RANK, OFFLOAD AND LOAD ALL THE WAY.

RETURN ROUTE:

FROM JERUSALEM TAXI RANK, LOAD, PROCEED TO BOOM STREET, PROCEED AND TURN LEFT INTO DR SALVAGE STREET, PROCEED AND TURN LEFT INTO VOORTREKKER ROAD, PROCEED TURN RIGHT INTO FREDERIKA STREET, PROCEED AND TURN RIGHT INTO FRATES STREET, PROCEED AND TURN LEFT INTO MICHAEL BRINK, PROCEED TO STORMVOEL ROAD, PROCEED AND TURN RIGHT INTO MASAKHANE ROAD, PROCEED INTO TSAMAYA ROAD, TURN LEFT INTO SIBANDA STREET, TURN RIGHT INTO LEDWABA STREET, PROCEED INTO CROSS ROAD, PROCEED AND TURN LEFT INTO TSAMAYA ROAD, PROCEED AND ENTER MAMELODI EAST TAXI RANK, OFFLOAD AND ALL THE WAY.

7.1.1.3 DENNEBOOM/MAMELODI EAST TAXI RANK (Origin), MARABASTAD VIA GEZINA/SOUTPAN/CHAMBELIN (Destination) - GPTSHMATA1903A4(1001MY1001IF00052052)FROM MAMELODI EAST TAXI RANK, LOAD, TURN LEFT INTO TSAMAYA ROAD, TURN RIGHT INTO CROSS ROAD, PROCEED INTO LEDWABA STREET, PROCEED INTO SIBANDA STREET, TURN RIGHT INTO TSAMAYA ROAD, PASS DENNEBOOM TAXI RANK, PROCEED TO STORMVEOL ROAD, TURN LEFT INTO SOUTPAN ROAD, PROCEED TO DR SALVAGE ROAD, PROCEED

STRAIGHT INTO BLOED STREET, OFFLOAD AND LOAD, PROCEED AND TURN RIGHT INTO JERUSALEM STREET, PROCEED AND ENTER MARABASTAD MAIN TAXI RANK, OFFLOAD AND LOAD.

RETURN USING SAME ROUTE

- 7.1.1.3 DENNEBOOM/MAMELODI EAST TAXI RANK (Origin), Cullinan (Oak Ave & R513) (Destination) -GPTSH(MATA)1930(1001QA1000Q210120460)FROM DENNEBOOM/ MAMELODI EAST TAXI RANK LOAD, TURN RIGHT INTO TSAMAYA ROAD, PROCEED AND TURN LEFT INTO BAVIAAN ROAD, PROCEED AND RIGHT INTO CULLINAN ROAD, PROCEED STRAIGHT INTO CULLINAN SHOPPING CENTRE DROP OFF AND LOAD,AND RETURN BACK SAME ROUTE TO DENNEBOOM /MAMELODI EAST TAXI RANK.
- 7.1.1.3 DENNEBOOM/MAMELODI EAST TAXI RANK (Origin), MARABASTAD VIA GEZINA/SOUTPAN/CHAMBELIN (Destination) GPTSHMATA1903(1001MY1001IF00052042)(A)
 FROM DENNEBOOM TAXI RANK, LOAD, TURN LEFT INTO TSAMAYA ROAD, PROCEED TO STORMVEOL ROAD, PROCEED TO MICHAEL BRINK STREET, TURN LEFT INTO D.F. MALAN, TURN RIGHT INTO H.F VERWOED DRIVE, PROCEED AND TURN RIGHT INTO DR SALVAGE ROAD, PROCEED TURN LEFT INTO BLOED STREET, PROCEED TURN RIGHT INTO JERUSALEM STREET, PROCEED AND ENTER JERUSALEM TAXI RANK, OFFLOAD AND LOAD ALL THE WAY.

RETURN ROUTE:

FROM JERUSALEM TAXI RANK, LOAD, PROCEED TO BOOM STREET, PROCEED AND TURN LEFT INTO DR SALVAGE STREET, PROCEED AND TURN LEFT INTO VOORTREKKER ROAD, PROCEED TURN RIGHT INTO FREDERIKA STREET, PROCEED AND STURN RIGHT INTO FRATES STREET, PROCED AND TURN LEFT INTO MICHAEL BRIK, PROCEED AND STORMVOEL ROAD, PROCEED AND TURN RIGHT INTO MASAKHANE ROAD, PROCEED AND TURN RIGHT INTO MASAKHANE STREET, PROCEED AND ENTER DENNEBOOM TAXI RANK, OFFLOAD AND LOAD ALL THE WAY.

7.1.1.3 DENNEBOOM/MAMELODI EAST TAXI RANK (Origin), MARABASTAD VIA GEZINA/SOUTPAN/CHAMBELIN (Destination) - GPTSHMATA1903A2(1001MY1001IF00052045)FROM DENNEBOOM TAXI RANK, TURN RIGHT INTO TSAMAYA ROAD, PROCEED TO STORMVOEL ROAD, PROCEED TO MICHAEL BRINK, TURN LEFT INTO CHAMBERLIAN ROAD, PROCEED TURN RIGHT INTO SOUTPAN ROAD, PROCEED TO BLOED STREET, OFFLOAD ONLY, TURN RIGHT INTO JERUSALEM STREET, PROCEED AND ENTER JERUSALEM TAXI RANK, OFFLOAD AND LOAD ALL THE WAY.

RETURN ROUTE:

FROM JERUSALEM TAXI RANK, LOAD, TURN RIGHT INTO BOOM STREET, PROCEED TO DR SALVAGE, PROCEED TO SOUTPAN ROAD, PROCEED AND TURN LEFT INTO SOUTPAN, PROCEED TO STORMVOEL, PROCEED TO MASAKHANE ROAD, PROCEED AND TURN RIGHT INTO ZASM STREET, TURN RIGHT INTO MASAKHANE STREET, PROCEED AND ENTER DENNEBOOM TAXI RANK, OFFLOAD AND LOAD ALL THE WAY

7.1.1.3 NELLMAPIUS TAXI RANK (Origin), MARABASTAD\JERUSELEM TAXI RANK (Destination) GPTSHMATA1904(1000PO1001IF00052069)FROM NELLMAPIUS TOWNSHIP MAIN TAXI RANK, LOAD, PROCEED
TO ALWYN STREET, TURN RIGHT INTO OLD PRETORIA STREET, TURN RIGHT INTO HANS STRYDOM, TURN
RIGHT INTO N4 WEST, PROCEED TO PRETORIUS STREET, PROCEED AND TURN RIGHT INTO BOSMAN
STREET, PROCEED TURN LEFT INTO BLOEDSTREET, PROCEED TURN RIGHT INTO JERUSALEM STREET,
PROCEED AND ENTER JERUSALEM TAXI RANK, OFFLOAD AND LOAD.

RETURN ROUTE:

FROM JERUSALEM TAXI RANK, LOAD, PROCEED TO BOOM STREET, PROCEED AND TURN RIGHTY INTO ANDRIES STREET, PROCEED AND TUR NLEFT INTO SCHOEMAN STREET, PROCEED TO N2 EAST, PROCEED, TURN HANS STRYDOM STREET, PROCEED AND TURN LEFT INTO OLD PRETORIA ROAD, PROCEED AND TURN ALWYN STREET, PROCEED AND ENTER NELLMAPIUS TOWN, OFFLAOD AND LOAD ALL THE WAY.

7.1.1.3 DENNEBOOM STATION MAIN TAXI RANK (Origin), BOSMAN STATION TAXI RANK (Destination) GPTSHMATA1902(1001MY1001K100052041)FROM DENNEBOOM STATION MAIN TAXI RANK, LOAD, PROCEED
STRAIGHT INTO MASAKHANE ROAD, PROCEED STRAIGHT INTO WATLOO ROAD, PROCEED STRAIGHT INTO
WATERMEYER ROAD, PROCEED AND TURN RIGHT INTO N4 WEST, PROCEED STRAIGHT INTO PRETORIUS
STREET, PROCEED AND TURN LEFT INTO GORDON ROAD, LOAD AND OFFLOAD, PROCEED AND TURN RIGHT
INTO DUNCAN STREET, OFFLOAD ONLY, PROCEED AND TURN RIGHT INTO LYNWOOD ROAD, LOAD AND
OFFLOAD, PROCEED AND TURN RIGHT INTO PARK STREET, OFFLOAD, PROCEED AND TURN RIGHT INTO
STADIUM, PROCEED AND TURN LEFT INTO ANDRIES STREET OFFLOAD PROCEED AND TURN RIGHT INTO
BOSMAN STATION MAIN TAXI RANK, LOAD AND OFFLOAD.

RETURN USING SAME ROUTE:

7.1.1.4 DENNEBOOM/MAMELODI EAST TAXI RANK (Origin), MARABASTAD VIA GEZINA/SOUTPAN/CHAMBELIN (Destination) - GPTSHMATA1903A1(1001MY1001IF00052044)FROM DENNEBOOM TAXI RANK, LOAD, TURN LEFT INTO TSAMAYA ROAD, PROCEED TO STORMVOEL, PROCEED AND TURN LEFT INTO SOUTPAN ROAD, PROCEED TO BLOED STREET, OFFLOAD ONLY, TURN RIGHT INTO JERUSALEM STREET, PROCEED AND ENTER JERUSALEM TAXI RANK, OFFLOAD AND LOAD ALL THE WAY.

RETURN ROUTE

FROM JERUSALEM TAXI RANK, LOAD, TURN RIGHT INTO BOOM STREET, PROCEED TO DR SALVAGE, PROCEED TO SOUTPAN ROAD, PROCEED AND TURN LEFT INTO SOUTPAN, PROCEED INTO MICHAEL BRINK, PROCEED TO STORMVOEL, PROCEED TO MASAKHANE ROAD, PROCEED AND TURN RIGHT INTO ZASM STREET, TURN RIGHT INTO MASAKHANE STREET, PROCEED AND ENTER DENNEBOOM TAXI RANK, OFFLOAD AND LOAD ALL THE WAY.

- 1) AOGPGP0117193 2) JA MUTEMBA 8006295456189
- HOUSE 781, EXT21, PRETORIA, 0208 Ga-Rankuwa United Taxi Association

4) LGPGP0187871 Transfer of OL

5) 1 x 15 (Seating)

6)

Gazette Number: GPGTSHW 687 (07 Jul 2015)

- 7.1.) Proposed List of Routes
- 7.1.1.) Minibus taxi-type service
- 7.1.1.1. Ga-Rankuwa NU (Brits Rural) (Origin), Mafikeng Taxi Rank (Destination) GPTSH(GUTA)4001(1201FP6000YX10152885)FROM GA-RANKUWA TAXI RANK TURN LEFT INTO PILANE STREET.
 PROCEED STRAIHGT AND TURN LEFT INTO KGWARE ROAD (M21), TURN RIGHT INTO (OLD N4) ROAD,
 PROCEED TO SPOORWEG R566,TURN RIGHT HERWOED(R511),TURN LEFT PIENAAR STREET,TURN LEFT
 DEWITS STREET INTO BRITS TAXI RANK OFFLOAD/LOAD BACK INTO RUGTER STREET, TURN RIGHT INTO(N4)
 PROCEEDTHROUGH SHELL ULTRA CITY MARIKANA TOLL PLAZA OFF RAMP(R30), NELSON MANDELA
 DRIVE,TURN RIGHT BOSCH STREET,PROCEED TURN LEFT.PRESS MBEKI STREET STRAIGHT INTO
 RUSTERNBURG TAXI RANK OFFLOAD /LOAD AND BACK INTO WATSONIA STREET, BACK INTO RUSTERNBURG
 KLOOF(N4), PROCEED STRAIGHT MOGWASE (R566)HIGHWAY LOST CITY (R566) PROCEED STRAIGHT INTO
 SWARTRUGENS (N4), TURN INTO (R509) PROCEED STRAIGHT TO TAXI RANK OFFLOAD, PROCEED STRAIGHT
 INTO (N4) HIGHWAY MAIN STREET TO MAFIKENG TURN LEFT GERRIT MARITS, TURN LEFT TO SHIPPART
 STREET (R49) TURN RIGHT INTO RISSIK STREET INTO MAFIKENG TAXI RANK AND RETURN THE SAME THE
 SAME ROUTE.
- 7.1.1.2. Ga-Rankuwa NU (Brits Rural) (Origin), Mafikeng Taxi Rank (Destination) GPTSH(GUTA)4001A1(1201FP6000YX10152886)FROM GARANKUWA TAXI RANK THROUGH PILANE STREET
 TURN LEFT KGWARE ROAD ,JUMP OLD (N4) HIGHWAY ,DE WILD (R566) ROAD PROCEED STRAIGHT BRITS
 (R512) ROAD PROCEED STRAIGHT MARIKANA TOLL PLAZA ,PROCEED STRAIGHT RUSTERNBURG (R513) TURN
 LEFT KOSTER ROAD (R52) PROCEED STRAIGHT LICHTENBURG(R503) TURN RIGHT RISSIK STREET TURN
 RIGHT GERRIT MARITS(R18) DRIVE PROCEED STRAIGHT TURN LEFT ROOIGROUND (ITSOSENG)DRIVE TURN
 RIGHT BAKERVILLE (505) ROAD TURN RIGHT INTO SHIPPORT (R49) TURN LEFT INTO SLURRY ROAD INTO
 MAFIKENG TAXI RANK OFFLOAD/LOAD BACK INTO MOFOLO STREET LEFT INTO VALLEY STRAIGHT PROCEED
 TO MMABATHO TAXI RANK OFFLOAD/LOAD RETURN THE SAME ROUTE.
- 7.1.1.3. Ga-Rankuwa NU (Brits Rural) (Origin), Rustenburg Taxi Rank(Rustenburg) (Destination) GPTSH(GUTA)4002(1201FP6000YJ10152887)FROM GARANKUWA TAXI RANK TURN LEFT INTO PILANE STREET
 TURN LEFT INTO KGWARI ROAD (M21),TURN RIGHT INTO DE WILD (R566) ROAD PROCEED STRAIGHT
 BOKFONTEIN STREET TURN LEFT(R30) ROAD TURN RIGHT INTO (N4) FREEWAY NEXT TO SHELL GARAGE
 POROCEED STRAIGHT MOOI NOOI TOLL PLAZA,PROCEED INTO (N4) HIGHWAY INTO (R30) ROAD TURN LEFT
 ENGINE GARAGE ,LEFT INTO NELSON MANDELA DRIVE, STRAIGHT BETWEEN TWO BP GARAGE TURN
 LEFT,INTO MALAN STREET LEFT INTO RUSTERNBURG TAXI RANK OFFLOAD/LOAD AND RETURN THE SAME
 ROUTE.
- 7.1.1.4. Ga-Rankuwa NU (Brits Rural) (Origin), Rustenburg Taxi Rank(Rustenburg) (Destination) GPTSH(GUTA)4002A1(1201FP6000YJ10152888)FROM GARANKUWA TAXI RANK MOLOTLE STREET TURN LEFT
 PILANE STREET,TURN LEFT INTO KWARI ROAD(M21) PROCEED UP TO SKIETFONTEIN BUTCHERY TURN
 RIGHT INTO SILKAATSNEK STREET TURN LEFT XANADU ROAD(R512) PELINDABA TOLL PLAZA
 BROEDESTROOM ROAD(R512) TURN LEFT INTO (R512) TUNNEL PROCEED STRAIGHT NEXT TO IFAFA MALL
 TURN LEFT ECO-PARK STREET TURN RIGHT WESTLAKE STREET PROCEED STRAIGHT INTO
 RIETFONTEIN(CHARLES STREET) TURN RIGHT INTO BYEKOS STREET (R514) BEETHOVEN STREET (R511)
 TURN LEFT RUSTERNBURG ROAD THEN INTO SCOTT STREET HAKUNA MATATA TUNNEL NEXT TO ENGINE
 GARAGE PROCEED STRAIGHT(R512) ROAD TYHEN INTO MOOI NOOI ROAD(R104),BUFFELSFONTEIN STREET
 INTO MAJAKANENI STREET STRAIGHT INTO ELANDSDRIF ROAD (R104) AND PROCEED ALONG (R104) INTO
 (N4) FREEWAY OFFRAMP.TURN INTO VALENCIA STREET(R24) TURN RIGHT WATERVAL ROAD (R30) TURN
 LEFT MOLEM STREET INTO NELSON MANDELA DRIVE TURN RIGHT MALAN STREET LEFT INTO

RUSTERNBURG TAXI RANK OFFLOAD/LOAD RETURN THE SAME ROUTE.

- 7.1.1.5. Ga-Rankuwa NU (Brits Rural) (Origin), Brits Taxi Rank (Destination) GPTSH(GUTA)4004(1201FP1000Z800152889)FROM GOERGE MUKHARI HOSPITAL TAXI RANK LOAD,TURN RIGHT INTO PILANE STREET AND LEFT PROCEED STRAIGHT AND TURN LEFT INTO KGWARE ROAD PROCEED AND TURN RIGHT INTO (R566) PROCEED STRAIGHT INTO INDUSTRIAL SITE TURN RIGHT INTO KROKODIL DRIFT AVENUE PROCEED AND TURN RIGHT INTO PIET-PRETORIUS STREET PROCEED AND TURN LEFT INTO TARF STREET PROCEED AND TURN LEFT INTO MARTHINUS RUS STREET DROP OFF PROCEED TURN RIGHT INTO BRITS HENDRICK VERWOED AVENUE PROCEED STRAIGHT AND TURN RIGHT INTO BRITS MAIN TAXI RANK DROP OFF GO BACK AND JOIN CROCODILE,TURN RIGHT PROCEED,TURN LEFT INTO PIENAAR STREET BRITS C.B.D DROP OFF PROCEED AND TURN LEFT INTO BEHRENSSTREET PROCEED TURN RRIGHT INTO BEHRENS GARAGE, TAXI RANK DROP OFF/LOAD TURN RIGHT INTO BEHRENS STREET TURN LEFT INTO RAILWAY STREET PROCEED AND TURN RIGHT INTO RAILWAY LINE,TURN LEFT INTO CROCODILE STREET PROCEED,ROBOT TURN RIGHT INTO HENDRIK VERWOED AVENUE GO BACK TO GARANKUWA USING THE SAME ROLITE
- 7.1.1.6. Ga-Rankuwa NU (Brits Rural) (Origin), Mabopane railway Station Taxi Rank(Brits) (Destination) GPTSH(GUTA)4005(1201FP1000ŽC00152890)FROM GARANKUWA TAXI RANK, LOAD,TUŔN LEFT INTO MOLOTLEGI STREET, TURN RIGHT INTO GARANKUWA SHOPPING COMPLEX. DROPOFF/LOAD, TURN INTO Various ZONES (1,2,3,4,5,6,7,8,15RDP,16 & 20) TURN BACK INTO MOLOTLEGI STREET PROCEED AND TURN RIGHT INTO LUCAS MANGOPE DRIVÉ (M21) DROP OFF/LOAD PROCEED THROUGH TSUNAMI VILLAGE DROP OFF/LOAD PROCEED INTO UNIT 17 DROP OFF/LOAD PROCEED INTO GARANKUWA INDUSTRIAL SITE DOP OFF/LOAD.PROCEED INTO HEBRON DROP OFF/LOAD PROCEED INTO ODI HOSPITAL DROP OFF/LOAD. PROCEED STRAIGHT WITH ODINBURG ROAD, PROCEED TO KLIPGAT TAXI RAK OFFLOAD, BACK TO ODINBURG ROAD TURN LEFT TO ODI PRESON STREET, TURN BACK INTO LUCAS MANGOPE DRIVE PROCEED INTO MORULA SUN DROP OFF/LOAD, PROCEED INTO MABOPANE TOWNSHIP DROP OFF/LOAD PROCEED TURN LEFT INTO LUCAS MANGOPE ROAD DROP OFF/LOAD PROCEED TO LEBANON STREET. TURN RIGHT INTO NGAKA MASEKO HIGH SCHOOL, DROP OFF/LOAD PROCEED TURN RIGHT MATHLENG STREET ,DROP OFF/LOAD PROCEED INTO SIAMISANG PRIMARY SCHOOL DROP OFF/LOAD. PROCEED AND TURN RIGHT AND LEFT DROP OFF/LOAD PROCEED INTO MABOPANE SHOPPING COMPLEX DROP OFF. PROCEED AND TURN RIGHT INTO MABOPANE STATION TAXI RANK.DROP OFF/LOAD TURN BACK THE SAME ROUTE TO **GARANKUWA**
- 7.1.1.7. Ga-Rankuwa NU (Brits Rural) (Origin), BLOED STREET TAXI RANK (Destination) GPTSH(GUTA)4007(1201FP10010510152891)FROM GARANKUWA HOSPITAL TAXI RANK INTO PILANE PILANE
 STREET,TURN RIGHT INTO MOLOTLEGI,TURN RIGHT INTO (R566)ROSSLYN ROAD PROCEED STRAIGHT,TURN
 RIGHT INTO DOREEN ROAD(M20) SPAR COMPLEX.TURN LEFT TO DAAN DE WET NEL DRIVE INTO FIRST
 STREET TO PRETORIA NORTH INTO GERRIT MARITZ, TURN RIGHT KOOS DE LANEY DROP OFF/LOAD TURN
 LEFT PRESIDENT STEYN,TURN RIGHT TO RACHEL DE BEER STREET DROP OFF/LOAD,PAUL KRUGER TO
 WONDERBOOM DROP OFF/LOAD, DF MALAN(M1) DRIVE.TURN LEFT TO LAVENDER DRIVE,MAKRO TO LOUIS
 TRIECHARTT STREET, TO FRED NICHOLSON STREET, FRANCINAHSTREET, VOORTREKKER STREET,
 Y-JUNCTION,HF VERWOED STREET TO VOORTREKKER STREET(M5), DR SAVAGE STREET,SOUTPANSBERG
 STREET,BOOM STREET DROP OFF/LOAD AND TURN RIGHT INTO PRINSLOO STREET,TURN LEFT TO VAN DER
 WALDT STREET AND TO BLOED STREET TAXI RANK.
- 7.1.1.8. Ga-Rankuwa NU (Brits Rural) (Origin), Mothutlung Taxi Rank(Brits) (Destination) -GPTSH(GUTA)4003(1201FP10010C00152892)FROM GARANKUWA OK TAXI RANK,LOAD,TURN RIGHT AND LEFT INTO KGWARE ROAD PROCEED STRAIGHT INTO ZONE 16, JEALOUS DOWN TURN RIGHT PROCEED-STRAIGHT INTO MMAKAU DROP OFF AND LOAD,PROCEED STRAIGHT TO MOUMONG DROP OFF/LOAD TURN RIGHT INTO MOTHUTLUNG DROPOFF/LOAD,PROCEED TO ENGEN GARAGE TURN LEFT DROP OFF/LOAD. PROCEED STRAIGHT AND TURN RIGHT DROP OFF/LOAD,PROCEED STRAIGHT TO STOP SIGN,TURN RIGHT DROP OFF/LOAD.PROCEED STRAIGHT BACK TO GARANKUWA SAME ROUTE.
- 1) AOGPGP0117194 2) MT MASILELA 7206036339089

4) LGPGP0168144 Transfer of OL

6)

3) 850 SECTION C, MAMELODI WEST, TSHWANE, 0122 MAMELODI AMALGAMATED TAXI ASSOCIATION

5) 1 x 15 (Seating)

Gazette Number: GPGTSHW 687 (07 Jul 2015)

- 7.1.) Proposed List of Routes
- 7.1.1.) Minibus taxi-type service
- 7.1.1.1. DENNEBOOM STATION MAIN TAXI RANK (Origin), BOSMAN STATION TAXI RANK (Destination) GPTSHMATA1902(1001MY1001K100052041)FROM DENNEBOOM STATION MAIN TAXI RANK, LOAD, PROCEED
 STRAIGHT INTO MASAKHANE ROAD, PROCEED STRAIGHT INTO WATLOO ROAD, PROCEED STRAIGHT INTO
 WATERMEYER ROAD, PROCEED AND TURN RIGHT INTO N4 WEST, PROCEED STRAIGHT INTO PRETORIUS
 STREET, PROCEED AND TURN LEFT INTO GORDON ROAD, LOAD AND OFFLOAD, PROCEED AND TURN RIGHT

INTO DUNCAN STREET, OFFLOAD ONLY, PROCEED AND TURN RIGHT INTO LYNWOOD ROAD, LOAD AND OFFLOAD, PROCEED AND TURN RIGHT INTO PARK STREET, OFFLOAD, PROCEED AND PASS LOFTUS STADIUM, PROCEED AND TURN LEFT INTO ANDRIES STREET OFFLOAD PROCEED AND TURN RIGHT INTO BOSMAN STATION MAIN TAXI RANK, LOAD AND OFFLOAD.

RETURN USING SAME ROUTE:

7.1.1.2. NELLMAPIUS TAXI RANK (Origin), MARABASTAD\JERUSELEM TAXI RANK (Destination) GPTSHMATA1904(1000PO1001IF00052069)FROM NELLMAPIUS TOWNSHIP MAIN TAXI RANK, LOAD, PROCEED
TO ALWYN STREET, TURN RIGHT INTO OLD PRETORIA STREET, TURN RIGHT INTO HANS STRYDOM, TURN
RIGHT INTO N4 WEST, PROCEED TO PRETORIUS STREET, PROCEED AND TURN RIGHT INTO BOSMAN
STREET, PROCEED TURN LEFT INTO BLOEDSTREET, PROCEED TURN RIGHT INTO JERUSALEM STREET,
PROCEED AND ENTER JERUSALEM TAXI RANK, OFFLOAD AND LOAD.

RETURN ROUTE:

FROM JERUSALEM TAXI RANK, LOAD, PROCEED TO BOOM STREET, PROCEED AND TURN RIGHTY INTO ANDRIES STREET, PROCEED AND TUR NLEFT INTO SCHOEMAN STREET, PROCEED TO N2 EAST, PROCEED, TURN HANS STRYDOM STREET, PROCEED AND TURN LEFT INTO OLD PRETORIA ROAD, PROCEED AND TURN ALWYN STREET, PROCEED AND ENTER NELLMAPIUS TOWN, OFFLAOD AND LOAD ALL THE WAY.

7.1.1.3. DENNEBOOM/MAMELODI EAST TAXI RANK (Origin), MARABASTAD VIA GEZINA/SOUTPAN/CHAMBELIN (Destination) - GPTSHMATA1903A2(1001MY1001IF00052045)FROM DENNEBOOM TAXI RANK, TURN RIGHT INTO TSAMAYA ROAD, PROCEED TO STORMVOEL ROAD, PROCEED TO MICHAEL BRINK, TURN LEFT INTO CHAMBERLIAN ROAD, PROCEED TURN RIGHT INTO SOUTPAN ROAD, PROCEED TO BLOED STREET, OFFLOAD ONLY, TURN RIGHT INTO JERUSALEM STREET, PROCEED AND ENTER JERUSALEM TAXI RANK, OFFLOAD AND LOAD ALL THE WAY.

RETURN ROUTE:

FROM JERUSALEM TAXI RANK, LOAD, TURN RIGHT INTO BOOM STREET, PROCEED TO DR SALVAGE, PROCEED TO SOUTPAN ROAD, PROCEED AND TURN LEFT INTO SOUTPAN, PROCEED TO STORMVOEL, PROCEED TO MASAKHANE ROAD, PROCEED AND TURN RIGHT INTO ZASM STREET, TURN RIGHT INTO MASAKHANE STREET, PROCEED AND ENTER DENNEBOOM TAXI RANK, OFFLOAD AND LOAD ALL THE WAY

7.1.1.4. DENNEBOOM/MAMELODI EAST TAXI RANK (Origin), MARABASTAD VIA GEZINA/SOUTPAN/CHAMBELIN (Destination) - GPTSHMATA1903(1001MY1001IF00052042)(A)
FROM DENNEBOOM TAXI RANK, LOAD, TURN LEFT INTO TSAMAYA ROAD, PROCEED TO STORMVEOL ROAD, PROCEED TO MICHAEL BRINK STREET, TURN LEFT INTO D.F. MALAN, TURN RIGHT INTO H.F VERWOED DRIVE, PROCEED AND TURN RIGHT INTO DR SALVAGE ROAD, PROCEED TURN LEFT INTO BLOED STREET, PROCEED TURN RIGHT INTO JERUSALEM STREET, PROCEED AND ENTER JERUSALEM TAXI RANK, OFFLOAD AND LOAD ALL THE WAY.

RETURN ROUTE:

FROM JERUSALEM TAXI RANK, LOAD, PROCEED TO BOOM STREET, PROCEED AND TURN LEFT INTO DR SALVAGE STREET, PROCEED AND TURN LEFT INTO VOORTREKKER ROAD, PROCEED TURN RIGHT INTO FREDERIKA STREET, PROCEED AND STURN RIGHT INTO FRATES STREET, PROCED AND TURN LEFT INTO MICHAEL BRIK, PROCEED TO STORMVOEL ROAD, PROCEED AND TURN RIGHT INTO MASAKHANE ROAD, PROCEED AND TURN RIGHT INTO ZASM STREET, TURN RIGHT INTO MASAKHANE STREET, PROCEED AND ENTER DENNEBOOM TAXI RANK, OFFLOAD AND LOAD ALL THE WAY.

7.1.1.5. DENNEBOOM/MAMELODI EAST TAXI RANK (Origin), MARABASTAD VIA GEZINA/SOUTPAN/CHAMBELIN (Destination) - GPTSHMATA1903A1(1001MY1001IF00052044)FROM DENNEBOOM TAXI RANK, LOAD, TURN LEFT INTO TSAMAYA ROAD, PROCEED TO STORMVOEL, PROCEED AND TURN LEFT INTO SOUTPAN ROAD, PROCEED TO BLOED STREET, OFFLOAD ONLY, TURN RIGHT INTO JERUSALEM STREET, PROCEED AND ENTER JERUSALEM TAXI RANK, OFFLOAD AND LOAD ALL THE WAY.

RETURN ROUTE:

FROM JERUSALEM TAXI RANK, LOAD, TURN RIGHT INTO BOOM STREET, PROCEED TO DR SALVAGE, PROCEED TO SOUTPAN ROAD, PROCEED AND TURN LEFT INTO SOUTPAN, PROCEED INTO MICHAEL BRINK, PROCEED TO STORMVOEL, PROCEED TO MASAKHANE ROAD, PROCEED AND TURN RIGHT INTO ZASM STREET, TURN RIGHT INTO MASAKHANE STREET, PROCEED AND ENTER DENNEBOOM TAXI RANK, OFFLOAD AND LOAD ALL THE WAY.

7.1.1.6. DENNEBOOM/MAMELODI EAST TAXI RANK (Origin), Cullinan (Oak Ave & R513) (Destination) GPTSH(MATA)1930(1001QA1000Q210120460)FROM DENNEBOOM/ MAMELODI EAST TAXI RANK LOAD, TURN
RIGHT INTO TSAMAYA ROAD, PROCEED AND TURN LEFT INTO BAVIAAN ROAD, PROCEED AND RIGHT INTO
CULLINAN ROAD, PROCEED STRAIGHT INTO CULLINAN SHOPPING CENTRE DROP OFF AND LOAD,AND

RETURN BACK SAME ROUTE TO DENNEBOOM /MAMELODI EAST TAXI RANK.

7.1.1.7. DENNEBOOM/MAMELODI EAST TAXI RANK (Origin), MARABASTAD VIA GEZINA/SOUTPAN/CHAMBELIN (Destination) - GPTSHMATA1903A4(1001MY1001IF00052052)FROM MAMELODI EAST TAXI RANK, LOAD, TURN LEFT INTO TSAMAYA ROAD, TURN RIGHT INTO CROSS ROAD, PROCEED INTO LEDWABA STREET, PROCEED INTO SIBANDA STREET, TURN RIGHT INTO TSAMAYA ROAD, PASS DENNEBOOM TAXI RANK, PROCEED TO STORMVEOL ROAD, TURN LEFT INTO SOUTPAN ROAD, PROCEED TO DR SALVAGE ROAD, PROCEED STRAIGHT INTO BLOED STREET, OFFLOAD AND LOAD, PROCEED AND TURN RIGHT INTO JERUSALEM STREET, PROCEED AND ENTER MARABASTAD MAIN TAXI RANK, OFFLOAD AND LOAD.

RETURN USING SAME ROUTE

7.1.1.8. DENNEBOOM\MAMELODI MAIN TAXI RANK (Origin), DE LA REY (Lyttleton Manor) (Destination) -GPTSH(MATA)1938(1001P91372YD00170574)ALTERNATIVE

From Denneboom – Simon Ver Mooten turn left proceed – drop and load on corner Hans Strydom (M10) and R104 (Bronkhorstpruit) proceed straight drop and load into Mooiplaas A.H. proceed into Pienaarspoort A.H. area drop and load proceed and turn right on R515 (R25) Kempton park.

Proceed into Bapsfontein A.H. Road. Proceed drop & load in Donkerhoek A.H. area proceed drop/load in Boschkop A.H. area proceed drop/load in Kanana informal settlement area.

Proceed and turn left into R25 drop/load on Rietfontein A.H. area proceed drop/load in Dorstfontein A.H. area proceed drop/load in Vaalbank A.H. area. Proceed and turn left into Dela Ray street proceed turn right into Lamhan street informal taxi rank

Return the same route drop off and load all the way.

RETURN ROUTE

From Onbekend informal taxi rank proceed straight on R25 Bronkhorstpruit Road proceed and pass corner M6 and R25 informal taxi rank proceed on R25 north and turn left into R515 (R25) proceed and turn left into R104 proceed and turn right into Hans Strydom proceed into Mamelodi East taxi rank drop off and load all the way.

7.1.1.9. DENNEBOOM/MAMELODI EAST TAXI RANK (Origin), SOSHANGUVE (SOSHANGUVE) (Destination) GPTSH(MATA)1936A(1001QA1000MW00170899)From Denneboom Taxi Rank in Mamelodi via Stormvoel Road into N1
High way join to Bakwena Platinum Road- join Mabopane High Way (R80) – join Commissioner Street- proceed and turn
right into Buitekant Street – proceed and turn left into Rietgat Taxi Rank and back to Mamelodi using the same route off
loading only.

From Rietgat Taxi rank in Soshanguve- turn right into Buitekant Street- proceed into Commissioner Street – join Mabopane High Way (R80) join Bakwena Platinum Road join N1 High Way into Stormvoel Road turn right into Denneboom Taxi rank off loading only and return back to Soshanguve using the same route. ALTERNATIVE ROUTE

From Denneboom Taxi Rank in Mamelodi turn left into Stormvoel road, proceed with Stormvoel road, turn right into N1 Pietersburg High Way proceed and turn left into Walmanstal R163 road proceed and turn right into Hammanskraal R101 road, turn right into Rooival R101 road proceed and turn right into Soutpans M35 road, proceed and turn left into Soshanguve road and turn right into Commissioner road proceed and turn right into Buitekant Street proceed and turn left into Rietgat Taxi Rank in Soshanguve and return using the same route(back to denneboom taxi rank) in Mamelodi.

- 7.1.1.1 MAMELODI EAST TEMPORARY ALLOCATED TAXI RANK (Origin), ROSSLYN MAIN TAXI RANK (Destination) GPTSH(MATA)1931A1(10024D1001Q600170903)From Mamelodi East informal Taxi Rank join Baviaan Road proceed and turn left into Zambezi cullinan Road proceed, drop and load at Baviaanspoort, kameeldrift, Zambezi Shopping mall, kolonade, Sinoville proceed and turn right into Lavender road, turn left into Onderstepoort, proceed and pass Akasia proceed and join Brits Road proceed and join Rosslyn road proceed and turn left into Rosslyn Shopping Centre proceed and turn left into Rosslyn Taxi Rank drop and load all the way.
- 7.1.1.1 Silverton (Old Pretoria Rd) (Origin), Silverton (Old Pretoria Rd) (Destination) GPTSH(MATA)1937(1000PH1000PH00170570)FROM SILVERTON RAILWAY STATION TO AROUND SILVERTON
 AREA

From Silverton station on Moreleta street towards west proceed straight turn left into Cresswell street proceed turn right into Pretoria Road proceed straight turn left into Cussonia street proceed straight turn left into Onida street proceed join Fakkel street proceed straight turn left into Moreleta street to Silverton station load and off load. Drop off and load all the way.

B. From Silverton station on Moreleta street toward west into Dykor street proceed straight turn left into Pretoria street proceed and turn right into Fakkel street proceed and turn left into President street proceed straight turn left into Van wyk street proceed straight turn left into Jansmyn street proceed and turn right into Fountain street proceed turn left into Moreleta street. Proceed up to Silverton station informal taxi rank, drop off and load all the way.

7.1.1.1 DENNEBOOM\MAMELODI MAIN TAXI RANK (Origin), CENTURION TAXI RANK (Destination) -GPTSH(MATA)1935(1001P91001KT00170561)ALTERNATIVE: From N1 turn left into Rigel Avenue, turn right into Rigel Avenue proceed straight and turn left into Nepture street proceed and turn left into Orion street and turn right into Muskejaad street proceed turn right into Cliff street proceed into Skilpal street proceed and turn left into Elephant street proceed and turn left into Cliff street.

Proceed and off rand into Delmas Road turn right into Hans strydom proceed and join M10 Sunderland Ridge turn left

... 78 into Kruger Avenue turn right into Hofmeyer turn left into Botha Avenue proceed and turn right into M19 Cantonment

Proceed and join Rabie proceed and turn left into Jean Avenue proceed and turn right into Hendrick Verwoed Avenue. Proceed and turn left into Embarkment road proceed and turn right into Gordon Hood and turn left into Heuwel Avenue proceed and turn right into Mike Crawford street proceed into Centurion taxi rank.

RETURN ROUTE FROM CENTURION TO MAMELODI

Nellmapius to John Voster.

From Centurion main taxi rank proceed and turn right into South street proceed and turn right into Heuwel street proceed and turn left into John Voster proceed and turn left into Nellmapius road proceed straight pass R21 proceed and turn left into Delmas Road proceed and turn right into N1 north proceed and join N4 proceed and turn left into Water Meyer proceed and join Watloo Road proceed and turn right into Tsamaya Road, proceed and turn right into Denneboom main taxi rank.

- 7.1.1.1 Silverton (Old Pretoria Rd) (Origin), EASTLYN PLAZA MAIN TAXI RANK (Destination) GPTSH(MATA)1936(1000PH1001TZ00170565)From Silverton station on Moreleta street proceed straight towards west turn right into Dykor street proceed straight, turn left into Stormvoel street proceed straight turn right into Malgas road and turn left into East Lynn taxi rank. Drop off and load all the way.
 B. From Silverton station on Moreleta street towards west proceed straight turn right into Cresswell street proceed turn
 - B. From Silverton station on Moreleta street towards west proceed straight turn right into Cresswell street proceed turn left into koedoespoort street proceed straight into Baviaanspoort road and turn left into Malgas street and turn left into East Lynn taxi tank. Drop off and load all the way.
- 7.1.1.1 DENNEBOOM STATION MAIN TAXI RANK (Origin), Gapamadi (Greater Groblersdal Rural) (Destination) GPSTH(MATA)1934 (1001MY52096L10170534)DENNEBOOM /MAMELODI EAST TAXI RANK. GA-GAPANE
 MAIN TAXI RANK FROM DENNEBOOM/MAMELODI EAST TAXI RANK, LOAD, TURN LEFT INTO TSAMAYA
 ROAD, PROCEED STRAIGHT AND JOIN STORMVOEL ROAD, TURN RIGHT INTO N1 NORTH, OFFRAMP INTO
 TZANEEN ROAD, PROCEED AND PASS PIETERSBURG, TURN RIGHT INTO SOLOMON DALE ROAD, PROCEED
 AND PASS MOEKETSI RAILWAY STATION, JOIN DUIWELKLOOF ROAD, TURN LEFT INTO MODJADJI DRIVE ,
 TURN LEFT INTO GA-KGAPANE MAIN TAXI RANK. OFF-LOAD AND LOAD.
 RETURN BACK SAME ROUTE TO DENNEBOOM /MAMELODI EAST TAXI RANK.
- 7.1.1.1 DENNEBOOM STATION MAIN TAXI RANK (Origin), DENNILTON MAIN TAXI RANK* (Destination) GPSTH(MATA)1933 (1001MY10020G00170533)FROM DENNEBOOM/ MAMELODI EAST TAXI RANK LOAD, TURN
 RIGHT INTO TSAMAYA ROAD, PROCEED AND TURN LEFT INTO BAVIAAN ROAD, PROCEED STRAIGHT AND
 JOIN MOLOTO, PROCEED AND PASS MOLOTO VILLAGE, PROCEED AND TURN LEFT INTO KWAMHLANGA
 TAXI RANK, OFF LOAD AND RETURN BACK TO MOLOTO ROAD, PROCEED AND TURN RIGHT INTO
 DENNILTON ROAD, PROCEED AND OFFF LOAD AT MOTHETSI SHOPPING CENTER, PHILADELPHIA
 HOSPITAL, TURN RIGHT INTO VERINA ROAD, TURN LEFT INTO DENNILTON TAXI RANK, OFFLOAD AND
 LOAD

RETURN BACK SAME ROUTE TO DENNEBOOM /MAMELODI EAST TAXI RANK.

7.1.1.1 NELLMAPIUS MAIN TAXI RANK (Origin), BOSMAN STATION TAXI RANK (Destination) GPTSHMATA1906(1000PN10012J00052071)FROM NELLMAPIUS TAXI RANK, LOAD, PROCEED TO ALWYN
STREET, TURN LEFT INTO LESEDI STREET, PROCEED TO OLD PRETORIA ROAD, TURN LEFT INTO SIMON
VERMOTEN, PROCEED AND TURN RIGHT INTO N4, PROCEED TO PRETORIUS STREET, TURN LEFT INTO PAUL
KRUGER STREET,TURN RIGHT INTO SCHIDING STREET,PROCEED TO BOSMAN STATION, OFFLOAD,

RETURN BY TURNING RIGHT INTO JACOB MAREE STREET, TURN RIGHT INTO SCHOEMAN STREET, BACK INTO N4 EAST, PROCEED TURN LEFT INTO SIMON VERMOTEN, PROCEED AND TURN RIGHT INTO OLD PRETORIA ROAD, PROCEED AND ENTER NELLMAPIUS TAXI RANK, OFFLOAD AND LOAD ALL THE WAY.

7.1.1.1 DENNEBOOM/MAMELODI EAST TAXI RANK (Origin), MARABASTAD VIA GEZINA/SOUTPAN/CHAMBELIN (Destination) - GPTSHMATA1903A3(1001MY1001IF00052051)FROM MAMELODI EAST TAXI RANK, LOAD, TURN LEFT INTO TSAMAYA ROAD, TURN RIGHT INTO CROSS ROAD, PROCEED INTO LEDWABA STREET, PROCEED INTO SIBANDA STREET, TURN RIGHT INTO TSAMAYA ROAD, PASS DENNEBOOM TAXI RANK, PROCEED TO STORMVEOL ROAD, PROCEED TO MICHAEL BRINK STREET, TURN LEFT INTO D.F. MALAN, TURN RIGHT INTO H.F VERWOED DRIVE, PROCEED AND TURN RIGHT INTO DR SALVAGE ROAD, PROCEED TURN LEFT INTO BLOED STREET, PROCEED TURN RIGHT INTO JERUSALEM STREET, PROCEED AND ENTER JERUSALEM TAXI RANK, OFFLOAD AND LOAD ALL THE WAY.

RETURN ROUTE:

FROM JERUSALEM TAXI RANK, LOAD, PROCEED TO BOOM STREET, PROCEED AND TURN LEFT INTO DR SALVAGE STREET, PROCEED AND TURN LEFT INTO VOORTREKKER ROAD, PROCEED TURN RIGHT INTO FREDERIKA STREET, PROCEED AND TURN RIGHT INTO FRATES STREET, PROCEED AND TURN LEFT INTO MICHAEL BRINK, PROCEED TO STORMVOEL ROAD, PROCEED AND TURN RIGHT INTO MASAKHANE ROAD, PROCEED INTO TSAMAYA ROAD, TURN LEFT INTO SIBANDA STREET, TURN RIGHT INTO LEDWABA STREET, PROCEED INTO CROSS ROAD, PROCEED AND TURN LEFT INTO TSAMAYA ROAD, PROCEED AND ENTER MAMELODI EAST TAXI RANK, OFFLOAD AND ALL THE WAY.

7.1.1.1 DENNEBOOM STATION MAIN TAXI RANK (Origin), PRETORIA BLOED STREET MAIN TAXI RANK (Destination) GPTSHMATA1901(1001MY1001OL00052037)FROM DENNEBOOM/MAMELODI EAST TAXI RANK, LOAD, TURN
LEFT INTO TSAMAYA ROAD, PROCEED TO WATLOO ROAD, TURN RIGHT INTO OLD PRETORIA ROAD,
PROCEED INTO CHURCH STREET, PROCEED AND TURN LEFT INTO PRINSLOO STREET, TURN RIGHT INTO
PRETORIUS STREET, TURN RIGHT INTO VANDER WALT STREET, PROCEED AND TURN RIGHT INTO BLOED
STREET TAXI RANK, OFFLOAD AND LOAD. OFFLOAD AND LOAD ALL THE WAY.

RETURN ROUTE:

FROM BLOED STREET MAIN TAXI RANK, LOAD, TURN RIGHT INTO PRINSLOO STREET, PROCEED AND TURN LEFT INTO VERMELEUN STREET, PROCEED INTO CHURCH STREET, PROCEED TO OLD PRETORIA ROAD, PROCEED AND TURN LEFT INTO WATLOO ROAD, TURN INTO ZASM STREET, TURN INTO MASAKHANE ROAD, PROCEED AND ENTER DENNEBOOM/ MAMELODI EAST TAXI RANK, OFFLOAD AND LOAD ALL THE WAY.

7.1.1.1 DENNEBOOM\MAMELODI MAIN TAXI RANK (Origin), PRETORIA CBD (Destination) GPTSHMATA1901A1(1001MY10010L00052038)ALTERNATIVE 1.
FROM DENNEBOOM STATION MAIN TAXI RANK, PROCEED AND JOIN PRETORIUS STREET, COLBAYN,
PROCEED AND TURN LEFT INTO HEMILTON ROAD, TURN RIGHT IN EASLYN STREET, PROCEED TO
SUNNYSIDE, JOIN SKINNER STREET, TURN RIGHT VAN DER WALT STRET, PROCEED INTO BLOED STREET,
PROCEED TO BLOED STREET MAIN TAXI RANK, OFFLOAD ONLY,

RETURN ROUTE:

FROM BLOED STREET MAIN TAXI RANK, TURN RIGHT INTO BOOM STREET, TURN RIGHT INTO PRINSLOO STREET, LOAD, PROCEED AND TURN LEFT INTO SCHOEMAN STREET, PROCEED STRAIGHT INTO N4 EAST, TURN LEFT INTO WATERMEYER STREET, PROCEED STRAIGHT INTO WATLOO ROAD, PROCEED AND TURN LEFT INTO ZASM STREET, PROCEED AND TURN RIGHT INTO MASAKHANE STREET, PROCEED AND ENTER DENNEBOOM STATION MAIN TAXI RANK. OFFLOAD AND LOAD.

7.1.1.2 NELLMAPIUS MAIN TAXI RANK (Origin), PRINSLOO TEMPORARY ALLOCATED TAXI RANK (Destination) GPTSHMATA1905(1000PN1000LT00052070)FROM NELLMAPIUS MAIN TAXI RANK, LOAD, PROCEED TO ALWYN
STREET, TURN RIGHT INTO OLD PRETORIA ROAD, PROCEED TO CHURCH STREET, PROCEED AND TUR
NLEFT IJNTO PRINSLOO STREET, TURN RIGHT INTO PRETORIA STREET, PROCEED AND TURN RIGHT INTO
VANDERWALT STREET, PROCEED TO BLOED TAXI RANK, OFFLOAD, PROCEED AND TURN RIGHT INTO BOOM
STREET, PROCEED INTO PRINSLOO STREET, AND ENTER PRINSLOO STREET TEMPORARY RANK, OFFLOAD
AND LOAD ALL THE WAY.

RETURN ROUTE:

FROM PRINSLOO STREET TEMPORARY TAXI RANK, LOAD, PROCEED AND TURN LEFT INTO CHURCH STREET, PROCEED TO OLD PRETORIA ROAD, PROCEED AND TURN LEFT INTO ALWYN STREET, AND ENTER NELLMAPIUS TAXI RANK, OFFLOAD AND LOAD ALL THE WAY.

7.1.1.2 DENNEBOOM/MAMELODI EAST TAXI RANK (Origin), ERASMUS KLOOF TAXI RANK (Destination) GPTSHMATA1919(1001MY10011Q00052099)FROM DENNEBOOM/MAMELODI EAST TAXI RANK LOAD, PROCEED
INTO MASAKHANE ROAD, TURN LEFT INTO SIMON VER MOOTEN ROAD DROP OFF AND LOAD, PROCEED
STRAIGHT AND TURN LEFT INTO LYNWOOD ROAD DROP OFF AND LOAD, TURN RIGHT INTO HANS STRYDOM
ROAD DROP OFF AND LOAD, PROCEED AND TURN LEFT INTO DELFY STREET DROP OFF AND LOAD,
PROCEED AND TURN RIGHT INTO RUBEN STEIN ROAD DROP OFF AND LOAD, PROCEED STRAIGHT INTO
ERASMUS KLOOF TAXI RANK DROP OFF AND LOAD.

RETURN BACK THE SAME ROUTE. AND DROPPING OFF AND LOAD.

7.1.1.2 DENNEBOOM/MAMELODI EAST TAXI RANK (Origin), WATERKLOOF VIA LYNWOOD ROAD (BROOKLYN SHOPPING CENTRE) (Destination) - GPTSHMATA1918(1001MY1205O400052098)FROM DENNEBOOM/MAMELODI EAST TAXI RANK LOAD, PROCEED INTO MASAKHANE ROAD, PROCEED AND JOIN WATLOO ROAD, PROCEED AND JOIN WATER MEYER ROAD DROP OFF AND LOAD, PROCEED AND JOIN LYNBURG STREET DROP OFF AND LOAD, PROCEED AND TURN LEFT INTO GLENWOOD ROAD DROP OFF AND LOAD, TURN RIGHT INTO LYNWOOD ROAD DROP OFF AND LOAD, PROCEED STRAIGHT AND TURN LEFT INTO DUNCAN ROAD DROP OFF AND LOAD, TURN LEFT INTO CROWN STREET DROP OFF AND LOAD, PROCEED AND TURN RIGHT INTO BROOKLYN SHOPPING CENTRE DROP OFF AND LOAD.

RETURN BACK THE SAME ROUTE, DROP OFF AND LOAD.

7.1.1.2 DENNEBOOM/MAMELODI EAST TAXI RANK (Origin), WATERKLOOF VIA HYPERAMA (INFORMALTAXI RANK)
(Destination) - GPTSHMATA1917(1001MY1205O400052097)FROM DENNEBOOM/MAMELODI EAST TAXI RANK
LOAD, PROCEED INTO MASAKHANE ROAD, DROP OFF AND LOAD PROCEED AND JOIN WATLOO ROAD, DROP
OFF AND LOAD, PROCEED AND JOIN WATER MEYER STREET, DROP OFF AND LOAD, TURN LEFT INTO

GLENWOOD ROAD, DROP OFF AND LOAD PROCEED AND TURN RIGHT INTO INGERSOL ROAD DROP OFF AND LOAD, PROCEED AND JOIN LOIS AVENUE DROP OFF AND LOAD, PROCEED STRAIGHT AND TURN RIGHT INTO HYPERAMA SHOPPING CENTRE DROP OFF AND LOAD.

RETURN BACK THE SAME ROUTE TO DENNEBOOM/ MAMELODI EAST TAXI RANK DROP OFF AND LOAD.

7.1.1.2 DENNEBOOM/MAMELODI EAST TAXI RANK (Origin), SILVERLAKE TEMORARY ALLOCATED TAXI RANK (Destination) - GPTSHMATA1920(1001MY1000MM00052112)FROM DENNEBOOM/MAMELODI EAST TAXI RANK LOAD, PROCEED AND JOIN MASAKHANE ROAD, PROCEED AND JOIN SIMON VER MOOTEN ROAD DROP OFF AND LOAD, PROCEED AND TURN LEFT INTO LYNWOOD ROAD DROP OFF AND LOAD, PROCEED AND PASS HANSDRIJDOM ROAD, PROCEED STRAIGHT INTO SILVERLAKE TEMPORARY ALLOCATED TAXI RANK DROP OFF AND LOAD.

RETURN

FROM SILVERLAKE TEMPORARY ALLOCATED TAXI RANK LOAD, PROCEED AND JOIN LYNWOOD ROAD, PROCEED STRAIGHT AND TURN RIGHT INTO SIMON VER MOOTEN ROAD DROP OFF AND LOAD, PROCEED AND JOIN ZASAM STREET DROP OFF AND LOAD, PROCEED AND TURN RIGHT INTO MASAKHANE ROAD, PROCEED INTO DENNEBOOM/MAMELODI EAST TAXI RANK.

7.1.1.2 DENNEBOOM/MAMELODI EAST TAXI RANK (Origin), SILVERLAKE TEMORARY ALLOCATED TAXI RANK (Destination) - GPTSHMATA1920A1(1001MY1000MM00052113)FROM DENNEBOOM/MAMELODI EAST TAXI RANK LOAD, PROCEED INTO MASAKHANE ROAD, PROCEED AND JOIN SIMON VER MOOTEN ROAD DROP OFF AND LOAD, PROCEED AND TURN LEFT INTO OLD PRETORIA ROAD DROP OFF AND LOAD, PROCEED AND TURN RIGHT INTO LIBERTAS ROAD DROP OFF AND LOAD, PROCEED AND PROCEED AND TURN LEFT INTO STELLENBERG ROAD DROP OFF AND LOAD, PROCEED AND PASS HANSDRIJDOM ROAD, PROCEED INTO TRADE CENTRE DROP OFF AND LOAD.

RETURN BACK THE SAME ROUTE, DROP OFF AND LOAD.

7.1.1.2 DENNEBOOM/MAMELODI EAST TAXI RANK (Origin), ELARDUSPARK VIA MORELETA PARK TEMPORARY ALLOCATED TAXI RANK (Destination) - GPTSHMATA1922(1001MY1205MT00052115)FROM DENNEBOOM/MAMELODI EAST TAXI RANK LOAD, PROCEED AND JOIN MASAKHANE ROAD, PROCEED AND JOIN WATLOO ROAD, PROCEED AND JOIN WATLOO ROAD, PROCEED AND TURN RIGHT INTO CUSSONIA STREET DROP OFF AND LOAD, PROCEED AND TURN LEFT INTO MEIRING NAUDE STREET DROP OFF AND LOAD, PROCEED AND TURN LEFT INTO N1 SOUTH, PROCEED STRIAGHT AND TURN LEFT INTO DELMAS OFF RAMP, TURN RIGHT INTO ELARDUS PARK SHOPPING CENTRE DROP OFF AND LOAD.

RETURN BACK THE SAME ROUTE, DROP OFF AND LOAD.

7.1.1.2 DENNEBOOM/MAMELODI EAST TAXI RANK (Origin), CONSTANTIA PARK TEMPORARY ALLOCATED TAXI RANK (Destination) - GPTSHMATA1921(1001MY12050E00052114)FROM DENNEBOOM/MAMELODI EAST TAXI RANK LOAD, PROCEED AND JOIN MASAKHANE ROAD, PROCEED AND JOIN SIMON VER MOOTEN ROAD DROP OFF AND LOAD, PROCEED AND TURN RIGHT INTO LYNWOOD ROAD DROP OFF AND LOAD, PROCEED AND TURN LEFT INTO GENERAL LOUIS BOTHA AVENUE DROP OFF AND LOAD, PROCEED STRAIGHT AND TURN LEFT INTO ATTER BURY ROAD DROP OFF AND LOAD, PROCEED TURN RIGHT INTO WINDSOR DRIVE DROP OFF AND LOAD, PROCEED AND TURN RIGHT INTO JAQUELINE STREET DROP OFF AND LOAD, PROCEED TURN LEFT INTO SERENE STREET DROP OFF AND LOAD, PROCEED AND TURN LEFT INTO SERENE STREET DROP OFF AND LOAD, PROCEED STRAIGHT INTO CONSTANTIA PARK TEMPORARY ALLOCATED TAXI RANK DROP OFF AND LOAD.

RETURN BACK THE SAME ROUTE, DROP OFF AND LOAD.

7.1.1.2 DENNEBOOM/MAMELODI EAST TAXI RANK (Origin), WOODLOANDS/MORELETA EAST TEMPORARY ALLOCATED TAXI RANK (Destination) - GPTSHMATA1923(1001MY1205MW00052116)FROM DENNEBOOM/MAMELODI EAST TAXI RANK LOAD, PROCEED AND JOIN MASAKHANE ROAD, TURN LEFT INTO SIMON VER MOOTEN ROAD DROP OFF AND LOAD, PROCEED TURN RIGHT INTO LIBERTAS ROAD DROP OFF AND LOAD, PROCEED TURN LEFT INTO STELLENBERG AVENUE DROP OFF AND LOAD, PROCEED AND TURN RIGHT INTO HANS STRYDOM ROAD DROP OFF AND LOAD, PROCEED AND TURN LEFT INTO OLYMPUS DRIVE DROP OFF AND LOAD, PROCEED AND JOIN DEVILLE BOIS MARVIL DRIVE DROP OFF AND LOAD, PROCEED AND PASS WOOD LANDS BOULEVARD AND GOLF COURT DROP OFF AND LOAD, PROCEED STRAIGHT UPTO OLIVEWOOD CENTRE DROP OFF AND LOAD, PROCEED STRAIGHT UPTO BLARDUS PARK SHOPPING CENTRE DROP OFF AND LOAD.

RETURN BACK THE SAME ROUTE, DROP OFF AND LOAD.

7.1.1.2 DENNEBOOM/MAMELODI EAST TAXI RANK (Origin), ONBEKEND/WELBEKEND TEMPORARY ALLOCATED TAXI RANK (Destination) - GPTSHMATA1924(1001MY1205UD00052118)FROM DENNEBOOM/MAMELODI EAST TAXI RANK LOAD, PROCEED AND JOIN MASAKHANE ROAD, PROCEED AND JOIN SIMON VER MOOTEN ROAD DROP OFF AND LOAD, PROCEED AND TURN LEFT INTO LYWOOD ROAD DROP OFF AND LOAD, PROCEED AND TURN RIGHT INTO HANS STRYDOM ROAD DROP OFF AND LOAD, PROCEED AND TURN LEFT INTO GARSFONTEIN ROAD DROP OFF AND LOAD, PROCEED AND PASS PRETORIA EAST HOSPITAL DROP OFF AND LOAD, PASS WOODLANDS BOULEVARD, MOOIKLOOF, RIETFONTIEN, GROOTFONTEIN, TIERPOORT, PROCEED AND TURN LEFT INTO R25 TO BRONKHORSPRUIT, PROCEED AND TURN LEFT INTO M6(LYNWOOD ROAD) DROP OFF AND LOAD

RETURN BACK THE SAME ROUTE, DROP OFF AND LOAD.

7.1.1.3 DENNEBOOM/MAMELODI EAST TAXI RANK (Origin), BROOKLYN TAXI RANK (Destination) GPTSHMATA1925(1001MY1000L300052119)FROM DENNEBOOM/MAMELODI EAST TAXI RANK LOAD, PROCEED
AND JOIN MASAKHANE ROAD, PROCEED AND JOIN SIMON VER MOOTEN ROAD DROP OFF AND LOAD,
PROCEED AND TURN RIGHT INTO N4, TO PRETORIA, PROCEED AND TURN LEFT INTO GORDON ROAD DROP
OFF AND LOAD, PROCEED AND JOIN DUNCAN ROAD DROP OFF AND LOAD, PROCEED UPTO BROOKLYN
SHOPPING CENTRE TAXI RANK DROP OFF AND LOAD.

RETURN ROUTE:

FROM BROOKLYN SHOPPING CENTRE TAXI RANK LOAD, PROCEED INTO DUNCAN STREET, PROCEED AND TURN RIGHT INTO LYNWOOD ROAD DROP OFF AND LOAD, PROCEED AND TURN LEFT INTO LYNBURN ROAD DROP OFF AND LOAD, PROCEED TURN RIGHT INTO WATER MEYER STREET DROP OFF AND LOAD, PROCEED AND JOIN WATLOO ROAD, TURN LEFT INTO ZASM ROAD, PROCEED STRAIGHT INTO DENNEBOOM/MAMELODI EAST TAXI RANK.

7.1.1.3 DENNEBOOM/MAMELODI EAST TAXI RANK (Origin), CENTURION TAXI RANK (Destination) GPTSHMATA1926(1001MY1001KT00052120)FROM DENNEBOOM/MAMELODI EAST MAIN TAXI RANK, LOAD,
PROCEED INTO MASAKHANE ROAD, PROCEED INTO WATLOO ROAD, PROCEED INTO WATERMEYER ROAD,
PROCEED AND TURN RIGHT INTO N4 WEST, PROCEED AND TURN LEFT INTO N1 SOUTH, PROCEED AND
OFFRAMP LEFT INTO JOHN VOSTER DRIVE, PROCEED AND TURN RIGHT INTO LENCHEN AVENUE, TURN LEFT
INTO SOUTH STREET, TURN LEFT INTO CENTURION MAIN TAXI RANK, OFFLOAD AND LOAD.

RETURN TRIP

FROM CENTURION MAIN TAXI RANK, LOAD, TURN RIGHT INTO SOUTH STREET, PROCEED AND TURN RIGHT INTO HEUEL STREET, PROCEED AND TURN LEFT INTO JOHN VOSTER DRIVE, PROCEED AND TURN LEFT INTO N1 NORTH, PROCEED AND TURN LEFT INTO N4 EAST, PROCEED AND TURN LEFT INTO WATERMEYER ROAD, PROCEED AINTO WATLOO ROAD, TURN LEFT INTO ZASM STREET, PROCEED AND TURN RIGHT INTO MASAKHANE ROAD, PROCEED AND ENTER DENNEBOOM STATION MAIN TAXI RANK, OFFLOAD AND LOAD,

7.1.1.3 DENNEBOOM STATION MAIN TAXI RANK (Origin), PHASE 5\RDP\LUSAKA\EXT11\EXT 5 TEMPORARY ALLOACTED TAXI RANK (Destination) - GPTSHMATA1911(1001MY1205RN00052079)FROM DENNEBOOM STATION MAIN TAXI RANK .TURN RIGHT INTO TSAMAYA ROAD PROCEED AND TURN RIGHT INTO SHILOBANE STREET DROP OFF AND LOAD,PROCEED TURN LEFT INTO HANS STRYDOM ROAD,PROCEED AND TURN RIGHT INTO HECTOR PIETERSON DRIVE DROP OFF AND LOAD.

RETURN BACK USING THE SAME ROUTES.

7.1.1.3 DENNEBOOM STATION MAIN TAXI RANK (Origin), SANDS\MASEKO TEMPORARY ALLOCATED TAXI RANK (Destination) - GPTSHMATA1913(1001MY138EEQ00052086)FROM DENNEBOOM STATION MAIN TAXI RANK .TURN RIGHT INTO TSAMAYA ROAD PROCEED AND TURN LEFT INTO DR REBEIRO DRIVE, TURN RIGHT INTO SHABANGU STREET, AND PROCEED PASS MASEKO SHOPPING CENTRE, PROCEED AND JOIN TSOMO STREET, TURN LEFT INTO SIBANDA STREET, DROP OFF AND LOAD PROCEED TO WATERKLOOF STREET.THEN JOIN TSAMAYA ROAD, DROP OFF AND LOAD, THE PROCEED TO DENNEBOOM STATION MAIN TAXI RANK.

RETURN BACK USING THE SAME ROUTES.

7.1.1.3 DENNEBOOM STATION MAIN TAXI RANK (Origin), MAHUBE\EXT10\EXT17 TEMPORARY ALLOCATED TAXI RANK (Destination) - GPTSHMATA1912(1001MY1000NP00052081)FROM DENNEBOOM STATION MAIN TAXI RANK .TURN RIGHT INTO TSAMAYA ROAD PROCEED AND TURN RIGHT INTO MALULEKE STREET, JOIN HANS STRYDOM,TURN LEFT IN TSAMAYA ROAD PROCEED AND TURN LEFT INTO DENNEBOOM STATION MAIN TAXI

RANK.

7.1.1.3 DENNEBOOM STATION MAIN TAXI RANK (Origin), SANDS\KUBONE TEMPORARY ALLOCATED TAXI RANK (Destination) - GPTSHMATA1914(1001MY138AP600052094)FROM DENNEBOOM STATION MAIN TAXI RANK .TURN LEFT INTO TSAMAYA ROAD ,TURN RIGHT INTO MAKHUBELA STREET,DROP OFF AND LOAD ,JOIN KUBONE STREET,PROCEED INTO H.M PITJE STREET,TURN LEFT INTO TSOMO STREET DROP OFF AND LOAD,PROCEED TO BALEBOGENG CENTRE,DROP OFF AND LOAD.

RETURN BACK USING THE SAME ROUTES.

7.1.1.3 DENNEBOOM STATION MAIN TAXI RANK (Origin), NEW ROAD\B3 TEMPORARY ALLOCATED TAXI RANK (Destination) - GPTSHMATA1915(1001MY13743Y00052095)FROM DENNEBOOM STATION MAIN TAXI RANK LOAD, TURN LEFT INTO TSAMAYA ROAD, TURN RIGHT INTO MAKHUBELA STREET, DROP OFF AND LOAD, TURN RIGHT INTO SHABANGU STREET, DROP OFF AND LOAD, TURN RIGHT INTO SIBANDA STREET, DROP OFF AND LOAD, PROCEED AND TURN RIGHT INTO MASEHLE STREET, DROP OFF AND LOAD, TURN RIGHT INTO KUBONE STREET. DROP OFF AND LOAD.

RETURN

FROM KUBONE STREET, PROCEED INTO MAKHUBELA STREET, DROP OFF AND LOAD, PROCEED AND TURN LEFT INTO TSAMAYA ROAD, DROP OFF AND LOAD, TURN RIGHT INTO DENNEBOOM STATION MAIN TAXI RANK.DROP OFF AND LOAD.

7.1.1.3 DENNEBOOM STATION MAIN TAXI RANK (Origin), SHELL GARAGE\PHOMOLONG\EXT 6 TEMPORARY ALLOCATED TAXI RANK (Destination) - GPTSHMATA1909(1001MY1000GX00052075)FROM DENNEBOOM STATION MAIN TAXI RANK, LOAD, TURN RIGHT INTO TSAMAYA ROAD PROCEED AND TURN RIGHT INTO HINTER LAND DRIVE PROCEED AND PASS HANS STRYDOM ROAD, DROP OFF AND LOAD, PROCEED AND CHANGE INTO MOHWELERENG STREET PROCEED UP TO HANS STRYDOM ROAD DROP OFF AND LOAD.

RETURN1

FROM MAHWELERENG TURN LEFT INTO HANS STRYDOM ROAD, PROCEED TURN RIGHT INTO HINTER LAND DRIVE, PROCEED TURN LEFT INTO TSAMAYA ROAD PROCEED TURN LEFT INTO DENNEBOOM MAIN TAXI RANK, DROP OFF AND LOAD.

- 7.1.1.3 DENNEBOOM STATION MAIN TAXI RANK (Origin), LION BRIDGE\MOTIMALENYORA\EXT 4 TEMPORARY ALLOCATED TAXI RANK (Destination) GPTSHMATA1910(1001MY1001MY00052076)FROM DENNEBOOM STATION MAIN TAXI RANK .TURN RIGHT INTO TSAMAYA ROAD PROCEED AND TURN RIGHT INTO PHIRI STREET PROCEED TURN LEFT INTO HINTER LAND DRIVE PROCEED AND TURN LEFT INTO BROADWAY DRIVE ,PROCEED AND JOIN PHATUDI STREET,PROCEED TURN LEFT INTO TSAMAYA ROAD ,PROCEED NAD TURN LEFT INTO THE DENNEBOOM MAIN TAXI RANK.DROP OFF AND LOAD.
- 7.1.1.3 NELLMAPIUS MAIN TAXI RANK (Origin), PRETORIA BLOED STREET MAIN TAXI RANK (Destination) GPTSHMATA1907(1000PN1001OL00052072)FROM NELLMIPIUS TAXI RANK, LOAD, PROCEED INTO ALWYN
 STREET, TURN RIGHT INTO OLD PRETORIA ROAD, PROCEED AND TURN LEFT INTO WATERMEYER ROAD,
 PROCEED AND TURN RIGHT INTO N4 WEST, PROCEED TO PRETORIA STREET, PROCEED AND TURN RIGHT
 INTO BEATRICE STREET, PROCEEDAND TURN LEFT INTO DR SALVAGE ROAD, PROCEED TO BLOED STREET,
 OFFLOAD AND LOAD ALL THE WAY.

RETURN ROUTE:

FROM BLOED STREET, LOAD, TURN RIGHT INTO BOOM STREET, PROCEED AND TURN RIGHT INTO PRINSLOO STREET, PROCEED AND TURN RIGHT INTO PRINSLOO STREET, PROCEED AND TURN LEFT INTO WATERMEYER ROAD, PROCEED AND TURN RIGHT INTO PRETORIA ROAD, PROCEED AND TURN LEFT INTO ALWYN STREET, PROCEED AND ENTER NELLMAPIUS TAXI RANK, OFFLOAD AND LOAD ALL THE WAY.

7.1.1.4 DENNEBOOM STATION MAIN TAXI RANK (Origin), BUFFERZONE/IKAGENG/PHOMOLONG/MAMELODI EXTENSION 6 TEMPORARY ALLOCATED TAXI RANK (Destination) - GPTSHMATA1908(1001MY1000GX00052074)FROM DENNEBOOM STATION MAIN TAXI RANK, LOAD, TURN RIGHT INTO TSAMAYA ROAD PROCEED INTO SERAPENG STREET, PASS MAMELODI DAY HOSPITAL PROCEED ,TURN LEFT INTO MOTIMALENYORA STREET, DROP OFF AND LOAD,PROCEED AND TURN RIGHT INTO POLOMETSI STREET, DROP OFF AND LOAD,TURN RIGHT INTO MOLOKOLOKO STREET DROP OFF AND LOAD, PROCEED TURN RIGHT INTO HINTER LAND DRIVE,PROCEED AND PASS HANS STRYDOM ROAD, DROP OFF AND LOAD,PROCEED AND CHANGE INTO MOHWELERENG STREET PROCEED UP TO HANS STRYDOM ROAD DROP OFF AND LOAD.

RETURN BACK USING THE SAME ROUTES LOAD.

7.1.1.4 NELLMAPIUS MAIN TAXI RANK (Origin), PRETORIA BLOED STREET MAIN TAXI RANK (Destination) -GPTSHMATA1907A1(1000PN1001OL00052073)FROM NELLMIPIUS TAXI RANK, LOAD, PROCEED ALWYN STREET, TURN RIGHT INTO OLD PRETORIA ROAD, PROCEED TRURN RIGHT INTO SILVERTON OAKLAND ROAD, PROCEED TO STORMVOEL ROAD, PROCEED TO MICHAEL BRINK ROAD, PROCEED AND TURN LEFT INTO H.F. VERWOED DRIVE, PROCEED AND TURN RIGHT INTO DOCTOR SAVAGE ROAD, PROCEDD TO BLOED STREET RANK OFFLOAD AND LOAD ALL THE WAY.

RETURN ROUTE:

FROM BLOED STREET TAXI RANK, TURN RIGHT INTO BOOM STREET, PROCEED TO DR SALVAGE ROAD, TURN LEFT INOT VOORTREKKER ROAD, PROCEED TURN RIGHT INTO FREDERIKA STREET, PROCEED AND TURN RIGHT INTO FRATES DRIVE, TURN LEFT INTO MICHAEL BRINK STREET, PROCEED TO STORMVOEL ROAD, PROCEED AND TURN RIGHT INTO SILVERTON AUCKLAND ROAD, PROCEED AND TURN RIGHT INTO PRETORIA ROAD, PROCEED AND TURN LEFT INTO ALWYN ROAD, PROCEED AND ENTER NELLMAPIUS TAXI RANK, OFFLOAD AND LOAD ALL THE WAY.

7.1.1.4 DENNEBOOM/MAMELODI EAST TAXI RANK (Origin), MIDRAND/ALEXANDRA/SANDTON CITY (Destination) GPTSHMATA1927(1001MY1001KO10052121)FROM DENNEBOOM/MAMELODI EAST MAIN TAXI RANK, LOAD, PROCEED INTO MASAKHANE ROAD, PROCEED INTO WATLOO ROAD, PROCEED STRAIGHT INTO WATERMEYER ROAD, PROCEED AND TURN RIGHT INTO N4 WEST, PROCEED AND TURN LEFT N1 SOUTH, PROCEED AND PASS CENTURION, PROCEED TURN LEFT INTO OLD JOHANNESBURG ROAD, PROCEED AND TURN RIGHT INTO BRAKFONTEIN ROAD, PROCEED AND TURN LEFT INTO OLD JOHANNESBURG ROAD PROCEED AND TURN RIGHT INTO R562 WEST, TURN LEFT INTO NOORDWYK LEYER ROAD, PLROCEED AND TURN LEFT INTO VODACOM BOULEVARD, OFFLOAD ONLY, TURN BACK INTO BOULEVARD ROAD, PROCEED AND TURN LEFT INTO NOORDWYK LEYER ROAD, PROCEED AND TURN LEFT INTO NEW ROAD AVENUE, PROCEED AND TURN RIGHT INTO OLD PRETORIA MAIN ROAD, PROCEED AND TURN LEFT INTO SUID STREET, PROCEED INTO MIDRAND TAXI RANK, OFFLOAD ONLY, TURN RIGHT INTO SUID STREET, TURN LEFT INTO OLD PRETORIA MAIN ROAD, PROCEED AND TURN RIGHT INTO ALLENDALE ROAD, TURN LEFT MI SOUTH, PROCEED AND OFFRAMP LEFT INTO WOODMEAD ROAD, PROCEED AND TURN LEFT INTO WOODMEAD DRIVE, PROCEED AND TURN RIGHT INTO PRETORIA MAIN ROAD, PROCEED AND TURN LEFT INTO WATT AVENUE, PROCEED AND TURN LEFT INTO THIRD AVENUE, PROCEED INTO ALEXANDER MAIN TAXI RANK, OFFLOAD ONLY, PROCEED AND TURN RIGHT INTO THIRD AVENUE, PROCEED AND TURN LEFT INTO OLD PRETORIA MAIN ROAD, PROCEED AND TURN RIGHT INTO M85 (ARTRIGHT DRIVE), PROCEED AND TURN LEFT INTO KATHERINE AVENUE, TURN RIGHT SANDTON CITY MAIN TAXI RANK, OFFLOAD AND LOAD.

RETURN BACK USING SAME ROUTE.

7.1.1.4 DENNEBOOM/MAMELODI EAST TAXI RANK (Origin), HAMMANSKRAAL/KOPANONG MAIN TAXI RANK (Destination) - GPTSHMATA1928(1001MY1001N100052122)FROM DENNEBOOM STATION MAIN TAXI RANK, LOAD, TURN LEFT INTO TSAMAYA ROAD, PROCEED STRAIGHT INTO STORMVOEL STREET, PROCEED AND TURN RIGHT INTO N1 NORTH, PROCEED TURN LEFT AT WALLMANSTHAL OFF RAMP, TURN RIGHT INTO R101 NORTH, PROCEED AND CROSS DOUGLAS ROAD, PROCEED AND TURN LEFT INTO HAMMANSKRAAL/KOPANONG MAIN TAXI RANK.

FROM HAMMANSKRAAL KOPANONG MAIN TAXI RANK, LOAD, TURN RIGHT INTO HERMAN STREET, TURN RIGHT INTO R101, TURN LEFT TOWARDS WALLMANSTHAL ROAD, PROCEED AND TURN RIGHT INTO N1 SOUTH, PROCEED AND TURN LEFT INTO STORMVOEL/MAMELODI OFF RAMP, PROCEED AND TURN LEFT STORMVOEL ROAD, PROCEED AND TURN RIGHT INTO MASAKHANE ROAD, TURN RIGHT INTO ZASM STREET, PROCEE INTO DENNEBOOM MAIN TAXI RANK. OFFLOAD AND LOAD

7.1.1.4 DENNEBOOM STATION MAIN TAXI RANK (Origin), EKANGALA TEMPORARY ALLOCATED TAXI RANK (Destination) - GPTSHMATA1929(1001MY1201D410052123)FROM DENNEBOOM STATION LOAD, TURN RIGHT INTO TSAMAYA ROAD, PROCEED AND TURN LEFT INTO BAVIAAN ROAD,PROCEED AND RIGHT INTO CULLINAN ROAD, PROCEED AND PASS CULLINAN SHOPPING CENTRE, PROCEED AND TURN LEFT INTO BRONKORSPRUIT ROAD, PROCEED AND TURN RIGHT INTO EKANGALA TAXI RANK, OFFLOAD AND LOAD.

RETURN SAME ROUTE

7.1.1.4 DENNEBOOM/MAMELODI EAST TAXI RANK (Origin), WONDERBOOM STATION/WONDERPARK/ROSSLYN (Destination) - GPTSHMATA1931A1(1001MY1000N900052125)FROM DENNEBOOM/MAMELODI EAST TAXI RANK LOAD, INTO TSAMAYA ROAD PROCEED AND JOIN STORMVOEL PROCEED TURN RIGHT INTO N1 TO PIETERSBURG PROCEED TURN LEFT INTO ZAMBESI DRIVE PROCEED PASS KOLONADE, SINOVILLE PROCEED AND TURN RIGHT INTO LAVENDER ROAD, TURN LEFT INTO ONDERSTEPOORT, PROCEED AND PASS AKASIA, PROCEED AND JOIN BRITS ROAD PROCEED AND JOIN ROSSELYN ROAD, PROCEED STRAIGHT INTO

ROSSLYN TAXI RANK DROP OFF AND LOAD.

RETURN BACK THE SAME ROUTE. DROP OFF AND LOAD.

7.1.1.4 DENNEBOOM/MAMELODI EAST TAXI RANK (Origin), WONDERBOOM STATION/WONDERPARK/ROSSLYN (Destination) - GPTSHMATA1931(1001MY1000N800052124)FROM DENNEBOOM/MAMELODI EAST TAXI RANK LOAD, INTO TSAMAYA ROAD PROCEED AND JOIN STORMVOEL PROCEED TURN RIGHT INTO N1 TO PIETERSBURG PROCEED TURN LEFT INTO ZAMBESI DRIVE PROCEED PASS KOLONADE, SINOVILLE PROCEED AND TURN RIGHT INTO LAVENDER ROAD, TURN LEFT INTO ONDERSTEPOORT ROAD TURN LEFT INTO M1 TO PRETORIA PROCEED UPTO WONDERBOOM STATION DROP OFF AND LOAD, TURN RIGHT INTO RACHEL DE BEER STREET PROCEED PASS THERESA PARK DROP OFF, PROCEED ON RACHEL DE BEER, PROCEED AND JOIN BRITS ROAD, CROSS OVER (R80) MABOPANE HIGHWAY TURN RIGHT INTO HEINRICH AVENUE TURN RIGHT INTO WONDERPARK SHOPPING CENTRE DROP OFF AND LOAD, FROM WONDERPARK SHOPPING CENTRE TURN LEFT INTO HEINRICH AVENUE TURN LEFT INTO R80 MABOPANE HIGHWAY PROCEED UNTIL AT ROSSLYN OFF RAMP TURN LEFT INTO BRITS ROAD PROCEED AND JOIN ROSSLYN ROAD INTO ROSSLYN SHOPPING CENTRE DROP OFF AND LOAD,

RETURN BACK SAME ROUTE TO WONDERBOOM STATION, TURN RIGHT INTO ONDERSTEPOORT ROAD PROCEED AND TURN RIGHT INTO LAVENDER ROAD PROCEED AND TURN LEFT INTO ZAMBESI ROAD PROCEED, PASS SINOVILLE, PASS KOLONADE PROCEED AND TURN RIGHT INTO N1 SOUTH PROCEED AND TURN LEFT INTO STORNVOEL / MAMELODI OFF RAMP PROCEED AND TURN LEFT STORMVOEL ROAD TURN RIGHT INTO MASAKHANE ROAD TURN RIGHT INTO ZASM STREET, TURN RIGHT INTO DENNEBOOM STATION DROP OFF.

7.1.1.4 DENNEBOOM/MAMELODI EAST TAXI RANK (Origin), TEMBISA OAKMOOR TAXI RANK (Destination) GPTSHMATA1932A1(1001MY1001MK10052127)FROM DENNEBOOM/MAMELODI EAST TAXI RANK LOAD,
PROCEED AND JOIN MASAKHANE ROAD, PROCEED AND JOIN WATLOO ROAD, PROCEED AND JOIN WATER
MEYER ROAD, TURN RIGHT INTO N4 WEST, PROCEED AND TURN LEFT INTO N1 SOUTH, PROCEED TURN LEFT
INTO BOTHA AVENUE, DROP OFF AT IRENE STATION, PROCEED AND JOIN IRENE ROAD, PROCEED STRAIGHT
UNTIL AT OLIFANTS FONTEIN ROAD DROP OFF, PROCEED AND PASS TEMBISA HOSPITAL DROP OFF,
PROCEED AND JOIN BRIAN MAZIBUKO STREET, PROCEED STRAIGHT INTO TEMBISA OAKMOOR TAXI RANK
DROP OFF AND LOAD.

RETURN BACK THE SAME ROUTE.

7.1.1.4 DENNEBOOM/MAMELODI EAST TAXI RANK (Origin), TEMBISA OAKMOOR TAXI RANK (Destination) GPTSHMATA1932(1001MY1001MK10052126)FROM DENNEBOOM/MAMELODI EAST TAXI RANK LOAD, PROCEED
AND JOIN MASAKHANE ROAD, PROCEED AND JOIN WATLOO ROAD, PROCEED AND JOIN WATER MEYER
ROAD, TURN RIGHT INTO N4 WEST, PROCEED AND TURN LEFT INTO N1 SOUTH, PROCEED TURN LEFT INTO
JAN SMUTS OFF RAMP (R21) PROCEED AND TURN LEFT INTO OLIFANTSFONTEIN OFF RAMP, TURN RIGHT
OLD KEMPTON PARK ROAD DROP OFF, PROCEED STRAIGHT AND TURN LEFT INTO OLD KEMPTON PARK
DROP OFF ROAD, TURN RIGHT INTO TEMBISA SOUTH ROAD DROP OFF, PROCEED AND TURN LEFT INTO
BRIAN MAZIBUKO STREET DROP OFF, PROCEED STRAIGHT INTO TEMBISA OAKMOOR TAXI RANK DROP OFF
AND LOAD.

RETURN BACK THE SAME ROUTE.

7.1.1.4 DENNEBOOM STATION MAIN TAXI RANK (Origin), NELLMAPIUS\EXT1,2,3,4 (Destination) GPTSHMATA1916(1001MY1001PO00052312)FROM DENNEBOOM STATION MAIN TAXI RANK .TURN LEFT INTO
MASAKHANE ROAD,JOIN SIMON VERMOOTEN ROAD,DROP OFF AND LOAD,TURN LEFT INTO PRETORIA
ROAD,TURN LEFT INTO LOV DRIVE AVENUE INTO NELLMAPIUS. DROP OFF AND LOAD.

RETURN BACK THE SAME ROUTES.

- 1) AOGPGP0117196 2) EN KWINDA 7701011087083 5
- 4) LGPGP0113712 Transfer of OL

6)

7.1.) Proposed List of Routes7.1.1.) Minibus taxi-type service

- 3) 694 NICO SMITH, RIETFONTEIN, PRETORIA, 0084 Centurion Taxi Association
- 5) 1 x 15 (Seating)

Gazette Number: GPGTSHW 687 (07 Jul 2015)

- 7.1.1.1. CENTURION CBD MAIN TAXI RANK (Origin), PRETORIA BLOED STREET RETAIL PARK MAIN TAXI RANK (Destination) - GPTSH(CETA)0801(1001U91001MX00055073)FROM CENTURION CBD MAIN TAXI RANK, LOAD, TURN LEFT INTO SOUTH STREET, PROCEED AND TURN RIGHT INTO GEHARD STREET, OFFLOAD AND LAOD, PROCEED AND TUN LEFT INTO JEAN AVENUE, OFFLOAD AND LAOD, PROCEED AND TURN RIGHT INTO RABÍE STREET, OFFLOAD AND LAOD, PROCEED TO CANTONMENT, OFFLOAD AND LOAD, PROCEED AND TURN NLEFT INTO BOTHA AVENUE, OFFLOAD AND LAOD, PROCEED WITH M18 TO PRETORIA, OFFLOAD AND LOAD, PROCEED TO RAILWAY STREET, PROCEED AND TURN LEFT INTO SCHEIDING STREET, OFFLOAD AND LOAD, PROCEEDANND TUR NRIGHT INTO BOSMAN STREET, OFFFLOAD AND LOAD, PROCEED AND TURN LEFT INTO BLOED STREET, OFFLPOAD AND LOAD, PROCEEDAND TURN RIGHT INTO POTGIETER STREET OFFLOAD AND LAOD, TURN LEFT INTO BELLE OMBRE STATION, OFFLOAD, TURN LEFT INTO BOOM STREET, TURN LDFT INTO POTGIETER STREET, PROCEEDAND TURN RIGHT INTO BELLE OMBRE TAXI RANK, OFFLOAD AND LOAD, TURN LEFT INTO BOOM STREET, PROCEED AND TURN RIGHT INTO BLOED STREET RETAIL PARK TAXI RANK, OFFLOAD AND LOAD. RETURN BACK TO BLOED STREET, TURN LEFT INTO ANDRIES STREET, LOAD, PROCEED WITH ANDRIES STREET, TURN RIGHT INTO MINAAR, PROCEED AND TURN LEFT INTO PAUL KRUGER STREET, PROCEED TO SCHIEDING STREET, LOAD, PROCEED BACK TO CENTURION CBD MAIN TAXI RANK WITH THE SAME ROUTE. ROUTE 'A' WITHIN THE MUNICIPALITY BOUNDARIES OF CENTURION.
- 7.1.1.2. MARABASTAD/ BELLE OMBRE MAIN TAXI RANK (Origin), PIERRE VAN RYN SHOPPING CENTRE TAXI RANK (Destination) GPTSH (CETA)0802(1001UA1001UB00055076)FROM MARABASTAD/ BELLE OMBRE, LOAD, TURN LEFT INTO BOOM STREET, TURN LEFT INTO POTGIETER STREET, PROCEED AND TURN RIGHT INTO BELLE OMBRE TAXI RANK, OFFLOAD AND LOAD, TURN LEFT INTO BOOM STREET, PROCEED AND TURN RIGHT INTO BLOED STREET RETAIL PARK TAXI RANK, OFFLOAD AND LOAD. RETURN BACK TO BLOED STREET, TURN LEFT INTO ANDRIES STREET, LOAD, PROCEED WITH ANDRIES STREET, TURN RIGHT INTO MINAAR, PROCEED AND TURN LEFT INTO PAUL KRUGER STREET, PROCEED TO SCHIEDING STREET, PROCED TO ANDRIES STREET, PROCEED TO MONUMENT PARK, OFFLOAD AND LOAD, TURN LEFT INTO HANS STRIJDOM DRIVE, PROCEED AND TURN RIGHT INTO KIRRIE KLAPPER STREET, OFFLOAD AND LOAD, PROCEED TO PIERRE VAN RYNEVELDT SHOPPING CENTRE,OFFLOAD AND LOAD, PROCEED TO NELMAPIUS DRIVE AND BACK WITH RYNEVELD STREET, TURN RIGHT INTO DAN PIENAAR, OFFLOAD AND LOAD, AND TURN LEFT INTO KIRKNEST AND RETURN BACK TO MARABASTAD/ BELLE OMBRE TAXI RANK.
- 7.1.1.3. MARABASTAD/ BELLE OMBRE MAIN TAXI RANK (Origin), PINE DENE RAILWAY STATION TAXI RANK (Destination) GPTSH(CETA)0803(1001UA1001UC00055079)FROM MARABASTAD/ BELLE OMBRE TAXI RANK, LOAD, TUR NLEFT ITO BOOM STREET, PROCEED TO BLOED STREET RETAIL PARK TAXI RANK,OFFLOAD AND LOAD, PROCEED AND TURN LEFT INTO ANDRIES STREET TAXI RANK, OFFLOAD AND LAOD, PROCEED AND TURN RIGHT INTO MINAAR STEET, OFFLOAD AND LOAD, TURN LEFT INTO PAUL KRUGER STREET, OFFLOAD AND LOAD, PROCEED AND TURN RIGHT INTO ANDRIES STREET, TURN RIGHT INTO NELSON MANDELA DRIVE, OFFLOAD AND LOAD, PROCEED TO M18, OFFLOAD AT FOUNTAIN, PROCEED TO BOTHA AVENUE, OFFLOAD AND LOAD, PROCEED TO CENTURION STATION TAXI RANK, OFFLOAD AND LOAD, PROCEED TO DOREENKLOOF TAXI RANK, OFFLOAD AND LOAD, PROCEED AND ENTER PINEDENE RAILWAY STATION TAXI RANK, OFFLOAD AND LOAD. RETURN BACK TO MARABASTAD/ BELLE OMBRE TAXI RANK.
- 7.1.1.4. CENTURION CBD MAIN TAXI RANK (Origin), CENTURION STATION TAXI RANK (Destination) GPTSH(CETA)0804(1001U91001UD00055082)FROM CENTURION CBD MAIN TAXI RANK, LOAD, TURN LEFT INTO
 SOUTH STREET, TURN RIGHT INTO GEHARD STREET,OFFLOAD AND LAOD, PROCEED TO STATION
 ROAD,OFFLOAD AND LOAD, PROCEE AND ENTER CENTURION STATION TAXI RANK, OFFLOAD AND LOAD.

RETURN BACK WITH THE SAME ROUTE TO CENTURION CBD MAIN TAXI RANK.

7.1.1.5. CENTURION CBD MAIN TAXI RANK (Origin), CENTURION STATION TAXI RANK (Destination) GPTSH(CETA)0804-A1(1001U91001UD00055084)ALTERNATIVE A1:
FROM CENTURION STATION TAXI RANK, LOAD, TURN LEFT INTO LENCHEN STREET, PROCEED STRAIGHT
WITH LENCHEN STREET, OFFLOAD AND LOAD ALL THE WAY, TURN LEDT INTO CLIFTEN STREET, TURN RIGHT
INTO STATION ROAD, OFFLOAD AND LOAD, PROCEED STRAIGHT AND ENTER CENTURION STATION TAXI
RANK, OFFLOAD AND LOAD.

RETURN BACK WITH THE SAME ROUTE TO CENTURION CBD MAIN TAXI RANK.

7.1.1.6. CENTURION CBD MAIN TAXI RANK (Origin), R21 BUSINESS PARK (Destination) GPTSH(CETA)0805(1001U91001UE00055086)FROM CENTURION CBD MAIN TAXI RANK, LOAD, TURN RIGHT
INTO SOUTH STREET, LEFT INTO JOHN VORSTER DRIVE, OFFLOAD AND LOAD, PROCED AND TUR NLEFT
INTO NELMAPIUS ROAD, OFFFLOAD AND LOAD, PROCEED TO IRENE STATION TAXI RANK, OFFLOAD AND
LOAD, TURN LEFT INTO NELMAPIUS ROAD, PROCEED STRAIGHT WHILE OFFLOAD AND LOADING ONT THE

WAY, TURN LEFT INTO RYNEVELDT STREET, OFFLOAD AND LOAD, PROCEED TO RYNEVELDT SHOPPING CENTRE, OFFLOAD AND LOAD,

RETURN BACK BY TURNING LEFT INTO NELMAPIUS STREET, OFFLOADING AND LOADING ALL THE WAY BACK TO CENTURION CBD MAIN TAXI RANK

7.1.1.7. CENTURION CBD MAIN TAXI RANK (Origin), OLIVENHOUTBOSCH TAXI RANK (Destination) GPTSH(CETA)0806(1001U91001QK00055091)FROM CENTURION CBD MAIN TAXI RANK, LOAD, TURN LEFT INTO
SOUTH EAST STREET, TURN RIGHT INTO LENCHEN STREET, TUR NLEFT INTO JOHN VORSTER DRIVE, TURN
RIGHT INTO NI/KRUGERSDORP FREEWAY, TURN LEFT INTO R55, TURN RIGHT INTO OLIVENHOUTBOSCH EXT.
12 & 13, OFFLOAD AND LOAD, PROCEED AND ENTER OLIVENHOUTBOSCH TAXI RANK, OFFLOAD AND LOAD

RETURN BACK TO OLIVENHOUTBOSCH TAXI RANK WITH THE SAME ROUTE.

7.1.1.8. CENTURION CBD MAIN TAXI RANK (Origin), OLIVENHOUTBOSCH TAXI RANK (Destination) GPTSH(CETA)0806.A1(1001U91001QK00055092)ALTERNATIVE A1:
FROM CENTURION CBD MAIN TAXI RANK, LOAD, TURN LEFT INTO SOUTH EAST STREET, TURN LEFT INTO
HENDRICK VERWOED DRIVE, OFFLOAD AND LOAD, PROCEED AND TURN RIGHT INTO WILLEM BOTHA
STREET, OFFLOAD AND LOAD, PROCEED TURN LEFT INTO RUIMTE AND ROOIHUSKRAAL, OFFLOAD AND
LOAD, PROCEED AND TURN LEFT INTO R55, OFFLOAD AN LOAD, PROCEED TO OLIVENHOUTBOSCH EXT. 12 &
13, OFFLOAD AND LOAD, PROCEED AND ENTER OLIVENHOUTBOSCH TAXI RANK, OFFLOAD AND LOAD.

RETURN BACK TO OLIVENHOUTBOSCH TAXI RANK WITH THE SAME ROUTE.

7.1.1.9. IRENE RAILWAY STATION TAXI RANK (Origin), HIGHVELD /TEKNOPARK (Destination) GPTSH(CETA)0807(1000KT1001UF00055093)FROM IRENE RAILWAY STATION TAXI RANK, LOAD, TURN LEFT
INTO M18, TURN RIGHT INTO NELMAPIUS DRIVE, TURN RIHGT INTO JIHN VORSTER DRIVE, OFFLOAD AND
LOAD, TURN LEFT INTO OAK AVENUE, OFFLOAD AND LOAD, PROCEED TO 91 OAK AVENUE, OFFLOAD AND
LOAD, RETURN BACK WITH OAK AVENUE, TURN LEFT INTO WITCH HEZEL AVENUE, OFFLOAD AND LOAD,
PROCEED TO ECO SHOPPING COMPLEX, OFFLOAD AND LOAD.

RETURN WITH THE SAME ROUTE BACK TO IRENE RAILWAY STATION TAXI RANK.

7.1.1.1 IRENE RAILWAY STATION TAXI RANK (Origin), BRACKFONTEIN INFORMAL TAXI RANK (Destination) - GPTSH(CETA)0808(1000KT1001UG00055094)FROM IRENE RAILWAY STATION TAXI RANK, LOAD, TURN LEFT INTO M18, TURN RIGHT INTO NELMAPIUS DRIVE,OFFLOAD AND LOAD, PROCEED AND TURN LEFT INTO OLD JOHANNESBURG ROAD,OFFLOAD ND LOAD, TURN LEFT INTO BRACKFONTEIN, OFFLOAD AND LOAD, PROCEED AND TURN RIGHTOLIVENHOUTBOSCH M36, OFFLOAD AND LOAD, PROCEED TO CHECKERS WAREHOUSE, OFFLOAD AND LOAD.

RETURN BACK WITH THE SAME ROUTE, OLD JOHANNESBURG ROAD, PROCEED AND PASS NELMAPIUS, PROCEED TO GATEWAY INDUSTRIAL PARK, OFFLOAD AND LOAD, PROCEED STRAIGHT AND ENTER IRENE RAILWAY STATION TAXI RANK.

7.1.1.1 CENTURION CBD MAIN TAXI RANK (Origin), WIERDAPARK MAIN TAXI RANK (Destination) GPTSH(CETA)0809(1001U91001QL00055095)FROM CENTURION CBD MAIN TAXI RANK, LOAD, TURN LEFT INTO
SOUTH EAST STREET, TURN LEFT INTO HENDRICK VERWOED DRIVE, OFFLOAD AND LOAD, PROCEED AND
TURN RIGHT INTO WILLEM BOTHA STREET, OFFLOAD AND LOAD, PROCEED TURN LEFT INTO RUIMTE AND
ROOIHUSKRAAL, OFFLOAD AND LOAD, PROCEED AND ENTER WIERDA PARK TAXI RANK, OFFLOADA ND

RETURN BACK TO CENTURION CBD MAIN TAXI RANK USING THE SAME ROUTE.

- 1) AOGPGP0117196 2) LT DITSEGO 9212015775085
- 4) LGPGP0167819 Transfer of OL

6)

- 1269 ACES STREET, NEIIMAPHIUS, PRETORIA, 0012 Mamelodi Local Long Distance Taxi Association
- 5) 1 x 15 (Seating)

Gazette Number: GPGTSHW 687 (07 Jul 2015)

- 7.1.) Proposed List of Routes
- 7.1.1.) Minibus taxi-type service
- 7.1.1.1. DENNEBOOM STATION MAIN TAXI RANK (Origin), BELLE OMBRE MAIN TAXI RANK (Destination) GPTSH(MALLDTA)2001(1001MY1001R900056743)FROM DENNEBOOM STATION MAIN TAXI RANK, LOAD, TURN
 LEFT INTO TSAMAYA ROAD, PROCEED INTO STORMVOEL ROAD, PROCEED TO WATLOO STATION, OFFLOAD
 AND LOAD, PROCEED TO EERSTERUS STATION, OFFLOAD AND LOAD, PROCEED TO EASTLY SHOPPING

CENTER, OFFLOAD AND LOAD, PROCEED AND TURN LEFT INTO C.R SWART AVENUE, PROCEED TO KILNER PARK SHOPPING CENTER, OFFLOAD AND LOAD, PROCEED AND TURN RIGHT INTO SOUTPANSBERG ROAD, OFFLOAD AND LOAD, PROCEED TO QUEENSWOOD SHOPPING CENTER, OFFLOAD AND LOAD, PROCEED TO RIETEN DALE OLD AGE HOSPITAL, OFFLOAD AND LOAD, PROCEED STRAIGHT INTO DOCTOR SAVAGE ROAD, TURN RIGHT INTO BLOED STREET, PROCEED TO BLOED STREET TAXI RANK, OFFLOAD, PROCEED AND TURN RIGHT INTO JERUSALEM STREET, OFFLOAD, TURN RIGHT INTO BOOM STREET, OFFLOAD, PROCEED TO MARABASTAD/BELLE OMBRE MAIN TAXI RANK, OFFLOAD AND LOAD, RETURN BACK USING THE SAME ROUTE.

- 7.1.1.2. DENNEBOOM STATION MAIN TAXI RANK (Origin), Monsterioos (Greater Groblersdal Rural) (Destination) GPTSH(MALLDTA)2011(1001MY520B5S10170127)FROM DENNEBOOM TAXI RANK VIA TSAMAYA ROAD, TURN
 LEFT AT HANS STRYDJOM ROAD,
 PROCEED AND JOIN R573 ROAD, TURN RIGHT AT MOLOTO ROAD, PROCEED STRAIGHT PAST
 KWAMHLANGA, TURN RIGHT AT MOTETI ROAD PAST PHILADELPHIA HOSPITAL. TURN LEFT AT R25 ROAD,
 PROCEED RIGHT AT R33 ROAD AND PROCEED PAST GROBLERSOAL THROUGH JAN VAN
 RIEBECK STREET, TURN LEFT AT MOTETEMA ROAD, PROCEED PAST MOTETEMA, PROCEED PAST
 TAFELKOP, TURN RIGHT AT R759 ROAD PROCEED AND GET INTO MONSERLUS TAXI RANK,
 OFFLOAD AND LOAD RETURN BACK TO DENNEBOOM TAXI RANK USING THE SAME ROUTE.
- 7.1.1.3. DENNEBOOM STATION MAIN TAXI RANK (Origin), Pretorius & Van Der Waldt (Pretorius & Van Der Waldt) (Destination) GPTSH(MALLDTA)2002(1001MY1000L800056748)FROM DENNEBOOM STATION MAIN TAXI RANK, LOAD, TURN LEFT INTO MASAKHANE ROAD, PROCEED STRAIGHT INTO WATLOO ROAD, TURN RIGHT INTO PRETORIA STREET, PROCEED TO SILVERTON, OFFLOAD AND LOAD, PROCEED STRAIGHT INTO CHURCH STREET, OFFLOAD AND LOAD, PROCEED AND TURN RIGHT INTO VAN DER WALT STREET, OFFLOAD AND LOAD.

RETURN ROUTE:

FROM PRETORIA VAN DER WALT STREET INFORMAL TAXI, LOAD, TURN RIGHT INTO BOOM STREET, TURN RIGHT INTO PRINSLOO STREET, PROCEED AND TURN LEFT INTO CHURCH STREET,...PROCEED USING THE SAME ROUTE BACK TO DENNEBOOM STATION MAIN TAXI RANK.

7.1.1.4. MAMELODI DENNEBOOM TAXI RANK (Origin), Akasia (Northern Pretoria) (Destination) GPTSH(MALLDTA)2012(1001KB1201GG00170129)MAMELODI TO WONDERPARK
FROM MAMELODI EAST TAXI RANK(MAHUBE) TURN RIGHT INTO HANS STRYDJOM, TURN LEFT
INTO BAVIAANSPOORT WEG, PROCEED INTO ZAMBESI DRIVE, PROCEED PASS KOLONADE
SHOPPING COMPLEX OFFLOADING, PROCEED PASS SINOVILLE. OFFLOAD AND PROCEED PASS
WONDERBOOM STATION, OFFLOAD AND TURN LEFT INTO GERITZ MARITZ STREET, PROCEED AND TURN
LEFT INTO BRITS ROAD, PROCEED AND TURN RIGHT INTO WONDERPARK SHOPPING
CENTRE. OFFLOAD AND LOAD, RETURN BACK TO MAMELODI EAST (MAHUBE) TAXI RANK USING
THE SAME ROUTE.

7.1.1.5. DENNEBOOM STATION MAIN TAXI RANK (Origin), CENTURION CBD MAIN TAXI RANK (Destination)

- GPTSH(MALLDTA)2117(1001MY1001U900195637)From DenneboomTaxi rank turn left into Tsamaya Road proceed at Masakhane Bridge ¡V turn left into Watloo road proceed and join Watermeyer road, turn right into N4 highway proceed and turn left into N1 Johannesburg highway ¡V proceed until John Vorster Drive offramp ¡V proceed until Lenchen Avenue North ¡V turn right and turn left into Centurion Taxi Rank and return (Back to Denneboom) turn into South street and turn left into Hendrick Verwoed (R25)street change into John Vorster drive Witbank and proceed / turn left into Watermeyer road ¡V change into Watloo road and turn left into Zasm road into Denneboom Taxi Rank. fæ ALTENATIVE ROAD FROM DENNEBOOM TO CENTURION TAXI RANK
 From Denneboom Taxi rank turn left to Tsamaya road, proceed straight to Sternvoort Road ¡V turn left into Petrolium road, proceed, turn right to Watloo Road, turn left into Pretoria Road proceed and turn right into Hans Strydjom road ¡V proceed straight and join Delmas road join Littleton road ¡V turn right into Centurion Taxi rank ¡V offload and load turn right into Botha street, again go back to Denneboom Taxi Rank in Mamelodi using the same route. fæ ALTENATIVE ROAD FROM CENTURION TO DENNEBOOM TAXI RANK
 Turn left into Botha Ave, proceed turn right into M10, left into Sunderland Ridge, proceed to M10 Garsfontein, proceed pass R21, proceed pass M39 into Menlyn proceed pass M50 Delmas Road, proceed pass M33 into Lynwood Ridge, proceed pass M30 into Menlyn proceed pass Gildah Street proceed pass S. T. Barnard Road proceed pass M11
- Atterbury Road proceed pass M6 Onbekend Road, proceed pass Silverlake, proceed to Circle pass over N4 Witbank Highway turn into Pretoria Road, proceed turn left into Simon Vermoeten Road ¡V proceed into Watlooo Road and turn into right into Tsamaya Road into Denneboom Taxi Rank.

 7.1.1.6. Eerste Fabrieke (Eerste Fabrieke Station) (Origin), NELLMAPIUS MAIN TAXI RANK (Destination) GPTSH(MALLDTA)2116(1000PP1001Q900195635)EERSTE FABRIEKE TAXI RANK TO LUSAKA VIA NELLMAPUIS From Eerste Fabrieke Taxi rank proceed turn left into Alwyn Street load and offload proceed into Traffic circle load and offload turn left into Hanstrydom road load and offload proceed turn right into Hatherley road load and offload proceed

into Hatherley Cemetry and surrounding sections (Areas) load and offload turn and return back to Hanstrydom turn right proceed load and offload proceed turn right into Mohwelere Street load and offload proceed turn right to Hanstrydom

proceed load and offload into Mahube Valley Maxcity proceed to StoffelPark load and offload return using the same route

to Eerste Fabrieke Station.

- 7.1.1.7. DENNEBOOM/MAMELODI EAST TAXI RANK (Origin), DENNEBOOM/MAMELODI MAIN TAXI RANK (Destination) -GPTSH(MALLDTA)2115(1001QA1001P900195634)Dennboom into Tsamaya road and turn left and proceed into Stormvoel road proceed and pass Eersterus load and offload and proceed straight to East Lynn load and offload and proceed into Traffic Circle turn right into Fry Street proceed and turn left into Benswart Street proceed into Cordonia street offload and load proceed into Waverley Mall load and offload turn left into Heritzog proceed into Frates road and turn left load and offload proceed into Benswart Street turn right load and offload proceed into Voortrekker road load and offload proceed into Lavender road pass Wonderboom Junction load and offload proceed into D. F. Malan Drive proceed into Mayville mall load and offload using Van Rensberg road turn right Mansfield Ave proceed into Fred Nicholson Street load and offload proceed pass Eugen Marais Hospital load and offload proceed cross Voortrekker road load and offload turn right into Hendrick Verwoed Drive proceed and turn left into Benswart road load and offload proceed and turn left into Stormvoel road load and offload proceed pass EastLynn load and offload pass Eersterus load and offload proceed into
- 7.1.1.8. MAHUBE VALLEY (MAMELODI EAST) (Origin), Akasia (Northern Pretoria) (Destination) -GPTSH(MALLDTA)2012A1(1000PR1201GG00195633)From Mamelodi East Taxi Rank (Mahube) turn left into Tsamaya Drive proceed at Balebogeng turn right into Cross Street proceed turn left into Ledwaba street proceed turn left into Sibande street proceeed turn left into Tsomo Street proceed at the Traffic Circle turn left into Shabangu Street proceed at Maseko temporary allocated Taxi Rank load and turn right into Pitje Street proceed at Traffic Circle turn left into Sekhukhune Street proceed at Traffic Circle turn right into Kubone Street proceed at Traffic Circle turn left into Maphalla Street proceed at Traffic Circle load and turn left into Denneboom Drive proceed turn right at Stormvoel Road proceed turn right Jan Cotzee Street proceed at Spar Shopping Centre offload proceed at Baviaan Road turn right proceed turn left into Zambezi Drive using our original Road to Akasia and back.
- 7.1.1.9. MAHUBE VALLEY (MAMELODI EAST) (Origin), CENTURION CBD MAIN TAXI RANK (Destination) -GPTSH(MALLDTA)2114(1000PR1001Ú900195631)From Mahube Maxcity Taxi Rank turn left to Háns Strydjom Road proceed turn left into Hector Peterson Avenue proceed to Lusaka at Trafic Circle on Konyane Street offload and load and get back to Hector Peterson Road proceed into Hector Peterson Avenue proceed past Kgarara Avenue on the left proceed past Tepanyeko Avenue on the right proceed pick – up at corner at Tshukudu street next to Victory General Dealer proceed past Meetsee – A – Bophelo Primary School on the right proceed past Benjamin Seema street proceed past Maswanganye street proceed past Benjamin Seema street on the right proceed Shubane Street on the left past Napasadi Street on the right proceed past the clinic on the left past Ndwandwa Street on the right past Rev. Smith Street on the right turn left into Hans Strydjom proceed past Shilovane Street proceed past Mohwelere street / Hintercand Avenue and Vista University Campus on the right proceed past Hartherland Landfill Road on the left proceed past Nellmapuis on the right proceed past Alwyn street on the right proceed past Pretoria road (104) proceed and turn right into the N4 Pretoria highway past Gateway industrial park on the right proceed to Simon Vermooten drive off- ramp on the left past Rousseau road off - ramp on the left past Watermeyer street off -ramp on the left proceed past CSIR on the left and turn left into the (N1) Johannesburg proceed past the King highway bridge proceed past Meiring Nause (M6) off ramp on the laft proceed past Lynnwood road off- ramp on the left past Garsfontein road bridge (M10) proceed past Rigel Avenue off-ramp on the left proceed past OR Tambo International Airport (21) proceed at (M18) Botha Avenue. From (N1) Johannesburg South proceed on (M18) Botha Avenue and turn right into Alexandra roads proceed past Jean Avenue proceed past Agri company offices on the right offload and load proceed and turn left into john Vooster Drive (M17) proceed past the engine garage on the right proceed past the highveld Spar shopping centre on the right offload and load proceed past Golf Estate on the left offload and load proceed past Golf Estate on the left offload and load past Damelin College on the right on the right and proceed past Nellmapius Raod and turn right into South downs Mall drop off and load proceed and back with John Vooster Drive (M17) to the CBD Taxi Rank, Centurion Drop Off. RETURN JOURNEY

Pick- up from the CBD Taxi Rank in Centurion turn right into Lechen Avenue and turn right into South Street past Continental Tyres and Tiger Wheel and tyre and turn right into Heuwel Street proceed and turn left into John Vooster Drive 0(M17) proceed past the Centurion gate Mall and turn left into (N1) Polokwane Highway and proceed in the same route in reverse and drop - off Lusaka at the Traffic Circle on Kenyana street.

MAMELODI DENNEBOOM TAXI RANK (Origin), Daveyton Square (Daveyton Square) (Destination) -GPTSH(MALLDTA) 2113(1001KB1000P610195630)From Mahube Maxcity Taxi Rank turn left into M8 proceed to Hans Strydom (Solomon Mahlangu) M10 road load and offload, pass Vista University load and offload proceed to Nellmaphius load and offload proceed to Trade Centre Six Fountains load and offload , proceed turn left into Graham road M6 (Onbekend), proceed pass Silverlakes offload and turn into R25 load and offload, proceed pass Wellbekend Police Station load and offload, turn left into R50 Delmas road proceed and turn right into Hollfontein road proceed into Ethwathwa proceed into Esselen street load and offload, proceed into the Circle turn left and proceed into SquareTaxi Rank load and offload using the same route back to Mamelodi Maxcity Taxi Rank.

On return:From Square Mall Taxi Rank turn right into Esselen street straight to the Circle Jan Heald street proceed straight to Kingsway road and turn right into Pretoria R51, proceed straight into M44 Bronkhorspruit road and turn left into Pamona M32, proceed straight into R24 and turn right, proceed into R21 to N1 North, proceed into N4 East ramp, proceed into Watermeyer off ramp North, proceed straight into Watloo road over Masakhane Bridge into Tsamaya turn right into Denneboom Taxi Rank load and offload, proceed into Tsamaya turn right and proceed to Mahube Maxcity Taxi Rank, turn back using the same route to Daveyton Square Taxi Rank. Alternative Route

From Square Mall Taxi Rank turn right into Esselen street straight to the Circle Jan Heald street proceed straight to

Kingsway road and turn right straight to Springs road R51 turn right into M44 Bronkhorspruit road, turn left into M32 Pamona road, proceed into R23 and proceed into R21 to N1 North, proceed into Stormvoel offramp, proceed and turn right into Stormvoel road, proceed into baviaanspoort and turn left and proceed turn right into Eastlynn Satelite Taxi rank load and offload, proceed into Stormvoel road proceed load and offload pass Eersterust load and offload, proceed into Denlyn Satelite Taxi Rank load and offload, proceed into Tsamaya road turn right into Denneboom Taxi Rank load and offload, proceed into Tsamaya and turn right, proceed to Mahube Maxcity Taxi Rank.

7.1.1.1 DENNEBOOM STATION MAIN TAXI RANK (Origin), BELLE OMBRE MAIN TAXI RANK (Destination) GPTSH(MALLDTA)2001.A1(1001MY1001R900056746)FROM DENNEBOOM STATION MAIN TAXI RANK, LOAD,
TURN LEFT INTO TSAMAYA ROAD, PROCEED INTO STORMVOEL ROAD, PROCEED TO WATLOO STATION,
OFFLOAD AND LOAD, PROCEED TO EERSTERUS STATION, OFFLOAD AND LOAD, PROCEED TO EASTLY
SHOPPING CENTER, OFFLOAD AND LOAD, PROCEED AND TURN LEFT INTO C.R SWART AVENUE, PROCEED
INTO MICHEAL BRINK STREET, PROCEED TO VILLERIA, DROP OFF AN DLOAD, PROCEED TO GEZINA, DROP
OFF AND LOAD, PROCEED AND TURN LEFT INTO HF VERWOERD 9TH AVENUE, DROP OFF AND LOAD,
RIGHT INTO DOCTOR SAVAGE ROAD, PROCEED TO HF VERWOERD HOSPITAL, DROP OFF AND LOAD,
PROCEED AND TURN RIGHT INTO BLOED STREET, PROCEED TO PRINSLOO TAXI RANK, OFFLOA, PROCEED
AND TURN RIGHT INTO JERUSALEM STREET, PROCEED AND TURN RIGHT INTO BOOM STREET, OFFLOAD,
PROCEED TO MARABASTAD/BELLE OMBRE MAIN TAXI RANK, OFFLOAD AND LOAD.

RETURN ROUTE:

FROM MARABASTAD/BELLE OMBRE MAIN TAXI RANK, LOAD, TURN LEFT INTO BOOM STREET, TURN LEFT INTO VOORTEKKER ROAD, PROCEED AND TURN RIGHT INTO FREDERIKA STREET, OFFLOAD AND LOAD, TURN RIGHT INTO FRATES STRET, PROCEED AND TURN LEFT INTO MICHAEL BRINK STREET, OFFLOAD AND LOAD,...CONTINUE USING SAME ROUTE AS TAKEN WHEN COMING TO BELLE OMBRE, ALL THE WAY BACK TO DENNEBOOM STATIO MAIN TAXI RANK.

- 7.1.1.1 DENNEBOOM STATION MAIN TAXI RANK (Origin), MAMELODI DENNEBOOM TAXI RANK (Destination) GPTSH(MALLDTA)2005(1001MY1001KB00056751)FROM DENNEBOOM TAXI RANK TURN RIGHT INTO TSAMAYA
 ROAD , PROCEED AND TURN RIGHT INTO SHILOVANE STREET , PROCEED AND TURN LEFT INTO HANS
 STRYDOM STREET , PROCEED AND TURN RIGHT INTO HECTOR PETERSON , PROCEED AND PASS PHASE 5
 SECTION , PROCEED TO SECTION 11 ,OFFLOAD AND LOAD , PROCEED TO SECTION EXTENTION 22 ,
 OFFLOAD AND LOAD AFTER TRAFFIC CIRCLE
 MAKE A U-TURN INTO HECTOR PETERSON AND
 RETURN USING THE SAME ROUTE.
- 7.1.1.1 DENNEBOOM STATION MAIN TAXI RANK (Origin), MACHIDING MAIN TAXI RANK* (Destination) GPTSH(MALLDTA)2006.INP(1001MY10021Q00056755)FROM DENNEBOOM STATION MAIN TAXI RANK, LOAD,
 TURN RIGHT INTO TSAMAYA ROAD, TURN LEFT INTO HANS STRYDOM ROAD, PROCEED STRAIGHT INTO R573,
 PROCEED AND TURN RIGHT INTO MOLOTO ROAD, PROCEED AND PASS KWA MHLANGA, PROCEED AND TURN
 RIGHT INTO DENILTON TAXI RANK, OFFLOAD ONLY, PROCEED AND TURN RIGHT INTO MOLOTO ROAD,
 PROCEED AND TURN LEFT INTO MACHIDING ROAD, PROCEED AND TURN RIGHT INTO MACHIDING MAIN TAXI
 RANK, OFFLOAD AND LOAD.

RETURN BACK USING SAME ROUTE:

7.1.1.1 DENNEBOOM STATION MAIN TAXI RANK (Origin), KWANDEBELE – KWA MHLANGA MAIN TAXI RANK* (Destination) - GPTSH(MALLDTA)2007.INP(1001MY10021R00056758)FROM DENNEBOOM STATION MAIN TAXI RANK, LOAD, TURN RIGHT INTO TSAMAYA ROAD, PROCEED AND TURN LEFT INTO HANS STRYDOM ROAD, PROCEED STRAIGHT R573, PROCEED AND TURN RIGHT INTO MOLOTO ROAD, PROCEED AND TURN LEFT INTO KWA MHLANGA TAXI RANK, OFFLOAD AND LOAD.

RETURN BACK USING SAME ROUTE.

7.1.1.1 DENNEBOOM STATION MAIN TAXI RANK (Origin), FALBANK MAIN TAXI RANK* (Destination) -GPTSH(MALLDTA)2008.INP(1001MY10021S00056759)FROM DENNEBOOM STATION MAIN TAXI RANK, LOAD, TURN RIGHT INTO TSAMAYA ROAD, PROCEED AND TURN LEFT INTO HANS STRYDOM STREET, PROCEED STRAIGHT INTO R573, PROCEED AND TURN RIGHT INTO MOLOTO ROAD, PROCEED TO MOLOTO VILLAGE, OFFLOAD, PROCEED AND TURN INTO R568, PROCEED AND TURN LEFT INTO VALBANK ROAD, PROCEED AND TURN RIGHT INTO VALBANK MAIN TAXI RANK. OFFLOAD AND LOAD.

RETURN BACK USING SAME ROUTE

7.1.1.1 DENNEBOOM STATION MAIN TAXI RANK (Origin), BRONKHORSPRUIT MAIN TAXI RANK (Destination) - GPTSH(MALLDTA)2010.INP(1001MY10020800056761)FROM DENNEBOOM STATION MAIN TAXI RANK, LOAD,

TURN LEFT INTO MASAKHANE ROAD, PROCEED STRAIGHT INTO WATLOO ROAD, TURN LEFT INTO CHURCH STREET, PROCEED SILVERTON, PROCEED INTO PRETORIA STREET, LOAD, PROCEED AND TURN LEFT INTO KRUGER STREET, PROCEED AND TURN RIGHT INTO BRONKHOSPRUIT MAIN TAXI RANK, OFFLAOD AND LOAD,

RETURN USING THE SAME ROUTE.

7.1.1.1 DENNEBOOM STATION MAIN TAXI RANK (Origin), MAMELODI DENNEBOOM TAXI RANK (Destination) -GPTSH(MALLDTA)2003(1001MY1001KB00056749)FROM DENNEBOOM TAXI RANK LOAD AND PROCEED AND TURN RIGHT INTO TSAMAYA, PROCEED AND TURN RIGHT INTO BUFFERZONE SECTION, OFFLOAD AND LOAD, PROCEED TO IKAGENG SECTION, OFFLOAD AND LOAD, PROCEED TO EXTENTION 6, OFFLOAD AND LOAD ALL THE WAY, PROCEED TO EXTENTION 5, OFFLOAD AND LOAD.

RETURN ROUTE, FROM EXTENTION 5 TO DENNEBOOOM, FROM EXTENTION FIVE LOAD, RETURN USING THE SAME ROUTE, LOADING AND OFFLOADING ALL THE WAY.

7.1.1.1 DENNEBOOM STATION MAIN TAXI RANK (Origin), MAMELODI DENNEBOOM TAXI RANK (Destination) GPTSH(MALLDTA)2004(1001MY1001KB00056750)FROM DENNEBOOM TAXI RANK, LOAD AND TURN RIGHT INTO
TSAMAYA ROAD, OFFLOAD AND LOAD, PROCEED TO MAHUBE VALLEY, TURN RIGHT INTO BOKAMOSO
ROAD, OFFLOAD AND LOAD, PROCEED AND TURN RIGHT INTO HECTOR PETERSON STREET, OFFLOAD AND
LOAD, PROCEED AND TURN LEFT INTO TSAMAYA ROAD, OFFLOADN AND LOAD ALONG THE WAY, AND
TURN LEFT INTO DENNEBOOM TAXI RANK, OFFLOAD AND LOAD.

RETURN USING SAME ROUTE

- 1) AOGPGP0117199 2) TT PHOLOTHO 7002275608080
- 3) 33825 MOTLOMA STR, MAMELODI EAST, TSHWANE, 0122 MAMELODI AMALGAMATED TAXI ASSOCIATION
- 4) LGPGP0125773 Amendment of Route
- 5) 1 x 15 (Seating)

7.1.) Proposed List of Routes

6)

Gazette Number: GPGTSHW 687 (07 Jul 2015)

- 7.1.1.) Minibus taxi-type service
- 7.1.1.) Minibus taxi-type service
- 7.1.1.1. DENNEBOOM STATION MAIN TAXI RANK (Origin), NELLMAPIUS\EXT1,2,3,4 (Destination) GPTSHMATA1916(1001MY1001PO00052312)FROM DENNEBOOM STATION MAIN TAXI RANK .TURN LEFT INTO
 MASAKHANE ROAD,JOIN SIMON VERMOOTEN ROAD,DROP OFF AND LOAD,TURN LEFT INTO PRETORIA
 ROAD,TURN LEFT INTO LOV DRIVE AVENUE INTO NELLMAPIUS. DROP OFF AND LOAD.

RETURN BACK THE SAME ROUTES.

7.1.1.2. DENNEBOOM/MAMELODI EAST TAXI RANK (Origin), TEMBISA OAKMOOR TAXI RANK (Destination) GPTSHMATA1932A1(1001MY1001MK10052127)FROM DENNEBOOM/MAMELODI EAST TAXI RANK LOAD,
PROCEED AND JOIN MASAKHANE ROAD, PROCEED AND JOIN WATLOO ROAD, PROCEED AND JOIN WATER
MEYER ROAD, TURN RIGHT INTO N4 WEST, PROCEED AND TURN LEFT INTO N1 SOUTH, PROCEED TURN LEFT
INTO BOTHA AVENUE, DROP OFF AT IRENE STATION, PROCEED AND JOIN IRENE ROAD, PROCEED STRAIGHT
UNTIL AT OLIFANTS FONTEIN ROAD DROP OFF, PROCEED AND PASS TEMBISA HOSPITAL DROP OFF,
PROCEED AND JOIN BRIAN MAZIBUKO STREET, PROCEED STRAIGHT INTO TEMBISA OAKMOOR TAXI RANK
DROP OFF AND LOAD

RETURN BACK THE SAME ROUTE.

7.1.1.3. DENNEBOOM/MAMELODI EAST TAXI RANK (Origin), TEMBISA OAKMOOR TAXI RANK (Destination) GPTSHMATA1932(1001MY1001MK10052126)FROM DENNEBOOM/MAMELODI EAST TAXI RANK LOAD, PROCEED
AND JOIN MASAKHANE ROAD, PROCEED AND JOIN WATLOO ROAD, PROCEED AND JOIN WATER MEYER
ROAD, TURN RIGHT INTO N4 WEST, PROCEED AND TURN LEFT INTO N1 SOUTH, PROCEED TURN LEFT INTO
JAN SMUTS OFF RAMP (R21) PROCEED AND TURN LEFT INTO OLIFANTSFONTEIN OFF RAMP, TURN RIGHT
OLD KEMPTON PARK ROAD DROP OFF, PROCEED STRAIGHT AND TURN LEFT INTO OLD KEMPTON PARK
DROP OFF ROAD, TURN RIGHT INTO TEMBISA SOUTH ROAD DROP OFF, PROCEED AND TURN LEFT INTO
BRIAN MAZIBUKO STREET DROP OFF, PROCEED STRAIGHT INTO TEMBISA OAKMOOR TAXI RANK DROP OFF
AND LOAD.

RETURN BACK THE SAME ROUTE.

7.1.1.4. DENNEBOOM/MAMELODI EAST TAXI RANK (Origin), WONDERBOOM STATION/WONDERPARK/ROSSLYN (Destination) - GPTSHMATA1931(1001MY1000N800052124)FROM DENNEBOOM/MAMELODI EAST TAXI RANK LOAD, INTO TSAMAYA ROAD PROCEED AND JOIN STORMVOEL PROCEED TURN RIGHT INTO N1 TO PIETERSBURG PROCEED TURN LEFT INTO ZAMBESI DRIVE PROCEED PASS KOLONADE, SINOVILLE PROCEED AND TURN RIGHT INTO LAVENDER ROAD, TURN LEFT INTO ONDERSTEPOORT ROAD TURN LEFT INTO M1 TO PRETORIA PROCEED UPTO WONDERBOOM STATION DROP OFF AND LOAD, TURN RIGHT INTO RACHEL DE BEER STREET PROCEED PASS THERESA PARK DROP OFF, PROCEED ON RACHEL DE BEER, PROCEED AND JOIN BRITS ROAD, CROSS OVER (R80) MABOPANE HIGHWAY TURN RIGHT INTO HEINRICH AVENUE TURN RIGHT INTO WONDERPARK SHOPPING CENTRE TURN LEFT INTO HIGHWAY PROCEED UNTIL AT ROSSLYN OFF RAMP TURN LEFT INTO BRITS ROAD PROCEED AND JOIN ROSSLYN ROAD INTO ROSSLYN SHOPPING CENTRE DROP OFF AND LOAD.

RETURN BACK SAME ROUTE TO WONDERBOOM STATION, TURN RIGHT INTO ONDERSTEPOORT ROAD PROCEED AND TURN RIGHT INTO LAVENDER ROAD PROCEED AND TURN LEFT INTO ZAMBESI ROAD PROCEED, PASS SINOVILLE, PASS KOLONADE PROCEED AND TURN RIGHT INTO N1 SOUTH PROCEED AND TURN LEFT INTO STORNVOEL / MAMELODI OFF RAMP PROCEED AND TURN LEFT STORMVOEL ROAD TURN RIGHT INTO MASAKHANE ROAD TURN RIGHT INTO ZASM STREET, TURN RIGHT INTO DENNEBOOM STATION DROP OFF.

7.1.1.5. DENNEBOOM STATION MAIN TAXI RANK (Origin), EKANGALA TEMPORARY ALLOCATED TAXI RANK (Destination) - GPTSHMATA1929(1001MY1201D410052123)FROM DENNEBOOM STATION LOAD, TURN RIGHT INTO TSAMAYA ROAD, PROCEED AND TURN LEFT INTO BAVIAAN ROAD,PROCEED AND RIGHT INTO CULLINAN ROAD, PROCEED AND PASS CULLINAN SHOPPING CENTRE, PROCEED AND TURN LEFT INTO BRONKORSPRUIT ROAD, PROCEED AND TURN RIGHT INTO EKANGALA TAXI RANK, OFFLOAD AND LOAD.

RETURN SAME ROUTE

7.1.1.6. DENNEBOOM/MAMELODI EAST TAXI RANK (Origin), WONDERBOOM STATION/WONDERPARK/ROSSLYN (Destination) - GPTSHMATA1931A1(1001MY1000N900052125)FROM DENNEBOOM/MAMELODI EAST TAXI RANK LOAD, INTO TSAMAYA ROAD PROCEED AND JOIN STORMVOEL PROCEED TURN RIGHT INTO N1 TO PIETERSBURG PROCEED TURN LEFT INTO ZAMBESI DRIVE PROCEED PASS KOLONADE, SINOVILLE PROCEED AND TURN RIGHT INTO LAVENDER ROAD, TURN LEFT INTO ONDERSTEPOORT, PROCEED AND PASS AKASIA, PROCEED AND JOIN BRITS ROAD PROCEED AND JOIN ROSSELYN ROAD, PROCEED STRAIGHT INTO ROSSLYN TAXI RANK DROP OFF AND LOAD.

RETURN BACK THE SAME ROUTE. DROP OFF AND LOAD.

7.1.1.7. DENNEBOOM/MAMELODI EAST TAXI RANK (Origin), HAMMANSKRAAL/KOPANONG MAIN TAXI RANK (Destination) - GPTSHMATA1928(1001MY1001N100052122)FROM DENNEBOOM STATION MAIN TAXI RANK, LOAD, TURN LEFT INTO TSAMAYA ROAD, PROCEED STRAIGHT INTO STORMVOEL STREET, PROCEED AND TURN RIGHT INTO N1 NORTH, PROCEED TURN LEFT AT WALLMANSTHAL OFF RAMP, TURN RIGHT INTO R101 NORTH, PROCEED AND CROSS DOUGLAS ROAD, PROCEED AND TURN LEFT INTO HAMMANSKRAAL/KOPANONG MAIN TAXI RANK.

FROM HAMMANSKRAAL KOPANONG MAIN TAXI RANK, LOAD, TURN RIGHT INTO HERMAN STREET, TURN RIGHT INTO R101, TURN LEFT TOWARDS WALLMANSTHAL ROAD, PROCEED AND TURN RIGHT INTO N1 SOUTH, PROCEED AND TURN LEFT INTO STORMVOEL/MAMELODI OFF RAMP, PROCEED AND TURN LEFT STORMVOEL ROAD, PROCEED AND TURN RIGHT INTO MASAKHANE ROAD, TURN RIGHT INTO ZASM STREET, PROCEE INTO DENNEBOOM MAIN TAXI RANK. OFFLOAD AND LOAD

7.1.1.8. DENNEBOOM/MAMELODI EAST TAXI RANK (Origin), MIDRAND/ALEXANDRA/SANDTON CITY (Destination) GPTSHMATA1927(1001MY1001KO10052121)FROM DENNEBOOM/MAMELODI EAST MAIN TAXI RANK, LOAD,
PROCEED INTO MASAKHANE ROAD, PROCEED INTO WATLOO ROAD, PROCEED STRAIGHT INTO
WATERMEYER ROAD, PROCEED AND TURN RIGHT INTO NAY WEST, PROCEED AND TURN LEFT N1 SOUTH,
PROCEED AND PASS CENTURION, PROCEED TURN LEFT INTO OLD JOHANNESBURG ROAD, PROCEED AND
TURN RIGHT INTO BRAKFONTEIN ROAD, PROCEED AND TURN LEFT INTO OLD JOHANNESBURG ROAD,
PROCEED AND TURN RIGHT INTO R562 WEST, TURN LEFT INTO NOORDWYK LEYER ROAD, PLROCEED AND
TURN LEFT INTO VODACOM BOULEVARD, OFFLOAD ONLY, TURN BACK INTO BOULEVARD ROAD, PROCEED
AND TURN LEFT INTO NOORDWYK LEYER ROAD, PROCEED AND TURN LEFT INTO NEW ROAD AVENUE,
PROCEED AND TURN RIGHT INTO OLD PRETORIA MAIN ROAD, PROCEED AND TURN LEFT INTO SUID STREET,
PROCEED INTO MIDRAND TAXI RANK, OFFLOAD ONLY, TURN RIGHT INTO SUID STREET, TURN LEFT INTO OLD
PRETORIA MAIN ROAD, PROCEED AND TURN RIGHT INTO ALLENDALE ROAD, TURN LEFT MI SOUTH,
PROCEED AND OFFRAMP LEFT INTO WOODMEAD ROAD, PROCEED AND TURN LEFT INTO WOODMEAD DRIVE,
PROCEED AND TURN RIGHT INTO PRETORIA MAIN ROAD, PROCEED AND TURN LEFT INTO WOODMEAD DRIVE,
PROCEED AND TURN RIGHT INTO PRETORIA MAIN ROAD, PROCEED AND TURN LEFT INTO WOODMEAD DRIVE,
PROCEED AND TURN RIGHT INTO PRETORIA MAIN ROAD, PROCEED AND TURN LEFT INTO WATT AVENUE,

PROCEED AND TURN LEFT INTO THIRD AVENUE, PROCEED INTO ALEXANDER MAIN TAXI RANK, OFFLOAD ONLY, PROCEED AND TURN RIGHT INTO THIRD AVENUE, PROCEED AND TURN LEFT INTO OLD PRETORIA MAIN ROAD, PROCEED AND TURN RIGHT INTO M85 (ARTRIGHT DRIVE), PROCEED AND TURN LEFT INTO KATHERINE AVENUE, TURN RIGHT SANDTON CITY MAIN TAXI RANK, OFFLOAD AND LOAD.

RETURN BACK USING SAME ROUTE.

7.1.1.9. NELLMAPIUS MAIN TAXI RANK (Origin), PRETORIA BLOED STREET MAIN TAXI RANK (Destination) GPTSHMATA1907A1(1000PN10010L00052073)FROM NELLMIPIUS TAXI RANK, LOAD, PROCEED ALWYN STREET,
TURN RIGHT INTO OLD PRETORIA ROAD, PROCEED TRURN RIGHT INTO SILVERTON OAKLAND ROAD,
PROCEED TO STORMVOEL ROAD, PROCEED TO MICHAEL BRINK ROAD, PROCEED AND TURN LEFT INTO H.F.
VERWOED DRIVE, PROCEED AND TURN RIGHT INTO DOCTOR SAVAGE ROAD, PROCEDD TO BLOED STREET
RANK OFFLOAD AND LOAD ALL THE WAY.

RETURN ROUTE:

FROM BLOED STREET TAXI RANK, TURN RIGHT INTO BOOM STREET, PROCEED TO DR SALVAGE ROAD, TURN LEFT INOT VOORTREKKER ROAD, PROCEED TURN RIGHT INTO FREDERIKA STREET, PROCEED AND TURN RIGHT INTO FRATES DRIVE, TURN LEFT INTO MICHAEL BRINK STREET, PROCEED TO STORMVOEL ROAD, PROCEED AND TURN RIGHT INTO SILVERTON AUCKLAND ROAD, PROCEED AND TURN RIGHT INTO PRETORIA ROAD, PROCEED AND TURN LEFT INTO ALWYN ROAD, PROCEED AND ENTER NELLMAPIUS TAXI RANK, OFFLOAD AND LOAD ALL THE WAY.

7.1.1.1 DENNEBOOM STATION MAIN TAXI RANK (Origin), BUFFERZONE/IKAGENG/PHOMOLONG/MAMELODI EXTENSION 6 TEMPORARY ALLOCATED TAXI RANK (Destination) - GPTSHMATA1908(1001MY1000GX00052074)FROM DENNEBOOM STATION MAIN TAXI RANK, LOAD, TURN RIGHT INTO TSAMAYA ROAD PROCEED INTO SERAPENG STREET, PASS MAMELODI DAY HOSPITAL PROCEED ,TURN LEFT INTO MOTIMALENYORA STREET, DROP OFF AND LOAD,PROCEED AND TURN RIGHT INTO POLOMETSI STREET, DROP OFF AND LOAD,TURN RIGHT INTO MOLOKOLOKO STREET DROP OFF AND LOAD, PROCEED TURN RIGHT INTO HINTER LAND DRIVE,PROCEED AND PASS HANS STRYDOM ROAD, DROP OFF AND LOAD,PROCEED AND CHANGE INTO MOHWELERENG STREET PROCEED UP TO HANS STRYDOM ROAD DROP OFF AND LOAD.

RETURN BACK USING THE SAME ROUTES LOAD.

- 7.1.1.1 DENNEBOOM STATION MAIN TAXI RANK (Origin), LION BRIDGE\MOTIMALENYORA\EXT 4 TEMPORARY ALLOCATED TAXI RANK (Destination) GPTSHMATA1910(1001MY1001MY00052076)FROM DENNEBOOM STATION MAIN TAXI RANK .TURN RIGHT INTO TSAMAYA ROAD PROCEED AND TURN RIGHT INTO PHIRI STREET PROCEED TURN LEFT INTO HINTER LAND DRIVE PROCEED AND TURN LEFT INTO BROADWAY DRIVE ,PROCEED AND JOIN PHATUDI STREET,PROCEED TURN LEFT INTO TSAMAYA ROAD ,PROCEED NAD TURN LEFT INTO THE DENNEBOOM MAIN TAXI RANK.DROP OFF AND LOAD.
- 7.1.1.1 DENNEBOOM STATION MAIN TAXI RANK (Origin), SHELL GARAGE\PHOMOLONG\EXT 6 TEMPORARY ALLOCATED TAXI RANK (Destination) GPTSHMATA1909(1001MY1000GX00052075)FROM DENNEBOOM STATION MAIN TAXI RANK, LOAD, TURN RIGHT INTO TSAMAYA ROAD PROCEED AND TURN RIGHT INTO HINTER LAND DRIVE PROCEED AND PASS HANS STRYDOM ROAD, DROP OFF AND LOAD, PROCEED AND CHANGE INTO MOHWELERENG STREET PROCEED UP TO HANS STRYDOM ROAD DROP OFF AND LOAD.

RETURN1

FROM MAHWELERENG TURN LEFT INTO HANS STRYDOM ROAD, PROCEED TURN RIGHT INTO HINTER LAND DRIVE, PROCEED TURN LEFT INTO TSAMAYA ROAD PROCEED TURN LEFT INTO DENNEBOOM MAIN TAXI RANK, DROP OFF AND LOAD.

7.1.1.1 DENNEBOOM STATION MAIN TAXI RANK (Origin), NEW ROAD\B3 TEMPORARY ALLOCATED TAXI RANK (Destination) - GPTSHMATA1915(1001MY13743Y00052095)FROM DENNEBOOM STATION MAIN TAXI RANK LOAD, TURN LEFT INTO TSAMAYA ROAD, TURN RIGHT INTO MAKHUBELA STREET, DROP OFF AND LOAD, TURN LEFT INTO SHABANGU STREET, DROP OFF AND LOAD, TURN RIGHT INTO SIBANDA STREET, DROP OFF AND LOAD, PROCEED AND TURN RIGHT INTO MASEHLE STREET, DROP OFF AND LOAD, TURN RIGHT INTO KUBONE STREET, DROP OFF AND LOAD,

RETURN

FROM KUBONE STREET, PROCEED INTO MAKHUBELA STREET, DROP OFF AND LOAD, PROCEED AND TURN LEFT INTO TSAMAYA ROAD, DROP OFF AND LOAD, TURN RIGHT INTO DENNEBOOM STATION MAIN TAXI RANK.DROP OFF AND LOAD.

7.1.1.1 DENNEBOOM STATION MAIN TAXI RANK (Origin), SANDS\MASEKO TEMPORARY ALLOCATED TAXI RANK (Destination) - GPTSHMATA1913(1001MY138EEQ00052086)FROM DENNEBOOM STATION MAIN TAXI RANK .TURN RIGHT INTO TSAMAYA ROAD PROCEED AND TURN LEFT INTO DR REBEIRO DRIVE, TURN RIGHT INTO SHABANGU STREET, AND PROCEED PASS MASEKO SHOPPING CENTRE, PROCEED AND JOIN TSOMO STREET, TURN LEFT INTO SIBANDA STREET, DROP OFF AND LOAD PROCEED TO WATERKLOOF STREET.THEN JOIN TSAMAYA ROAD, DROP OFF AND LOAD, THE PROCEED TO DENNEBOOM STATION MAIN TAXI RANK.

RETURN BACK USING THE SAME ROUTES.

7.1.1.1 DENNEBOOM STATION MAIN TAXI RANK (Origin), SANDS\KUBONE TEMPORARY ALLOCATED TAXI RANK (Destination) - GPTSHMATA1914(1001MY138AP600052094)FROM DENNEBOOM STATION MAIN TAXI RANK .TURN LEFT INTO TSAMAYA ROAD ,TURN RIGHT INTO MAKHUBELA STREET,DROP OFF AND LOAD ,JOIN KUBONE STREET,PROCEED INTO H.M PITJE STREET,TURN LEFT INTO TSOMO STREET DROP OFF AND LOAD,PROCEED TO BALEBOGENG CENTRE,DROP OFF AND LOAD.

RETURN BACK USING THE SAME ROUTES.

7.1.1.1 DENNEBOOM STATION MAIN TAXI RANK (Origin), PHASE 5\RDP\LUSAKA\EXT11\EXT 5 TEMPORARY ALLOACTED TAXI RANK (Destination) - GPTSHMATA1911(1001MY1205RN00052079)FROM DENNEBOOM STATION MAIN TAXI RANK .TURN RIGHT INTO TSAMAYA ROAD PROCEED AND TURN RIGHT INTO SHILOBANE STREET DROP OFF AND LOAD, PROCEED TURN LEFT INTO HANS STRYDOM ROAD, PROCEED AND TURN RIGHT INTO HECTOR PIETERSON DRIVE DROP OFF AND LOAD

RETURN BACK USING THE SAME ROUTES.

- 7.1.1.1 DENNEBOOM STATION MAIN TAXI RANK (Origin), MAHUBE\EXT10\EXT17 TEMPORARY ALLOCATED TAXI RANK (Destination) GPTSHMATA1912(1001MY1000NP00052081)FROM DENNEBOOM STATION MAIN TAXI RANK .TURN RIGHT INTO TSAMAYA ROAD PROCEED AND TURN RIGHT INTO MALULEKE STREET, JOIN HANS STRYDOM,TURN LEFT IN TSAMAYA ROAD PROCEED AND TURN LEFT INTO DENNEBOOM STATION MAIN TAXI RANK
- 7.1.1.1 DENNEBOOM/MAMELODI EAST TAXI RANK (Origin), CENTURION TAXI RANK (Destination) -GPTSHMATA1926(1001MY1001KT00052120)FROM DENNEBOOM/MAMELODI EAST MAIN TAXI RANK, LOAD, PROCEED INTO MASAKHANE ROAD, PROCEED INTO WATLOO ROAD, PROCEED INTO WATERMEYER ROAD, PROCEED AND TURN RIGHT INTO N4 WEST, PROCEED ANDD TURN LEFT INTO N1 SOUTH, PROCEED AND OFFRAMP LEFT INTO JOHN VOSTER DRIVE, PROCEED AND TURN RIGHT INTO LENCHEN AVENUE, TURN LEFT INTO SOUTH STREET, TURN LEFT INTO CENTURION MAIN TAXI RANK, OFFLOAD AND LOAD.

RETURN TRIP.

FROM CENTURION MAIN TAXI RANK, LOAD, TURN RIGHT INTO SOUTH STREET, PROCEED AND TURN RIGHT INTO HEUEEL STREET, PROCEED AND TURN LEFT INTO JOHN VOSTER DRIVE, PROCEED AND TURN LEFT INTO N1 NORTH, PROCEED AND TURN LEFT INTO N4 EAST, PROCEED AND TURN LEFT INTO WATERMEYER ROAD, PROCEED AINTO WATLOO ROAD, TURN LEFT INTO ZASM STREET, PROCEED AND TURN RIGHT INTO MASAKHANE ROAD, PROCEED AND ENTER DENNEBOOM STATION MAIN TAXI RANK, OFFLOAD AND LOAD,

7.1.1.1 DENNEBOOM/MAMELODI EAST TAXI RANK (Origin), BROOKLYN TAXI RANK (Destination) -GPTSHMATA1925(1001MY1000L300052119)FROM DENNEBOOM/MAMELODI EAST TAXI RANK LOAD, PROCEED AND JOIN MASAKHANE ROAD, PROCEED AND JOIN SIMON VER MOOTEN ROAD DROP OFF AND LOAD, PROCEED AND TURN RIGHT INTO N4, TO PRETORIA, PROCEED AND TURN LEFT INTO GORDON ROAD DROP OFF AND LOAD, PROCEED AND JOIN DUNCAN ROAD DROP OFF AND LOAD, PROCEED UPTO BROOKLYN SHOPPING CENTRE TAXI RANK DROP OFF AND LOAD.

RETURN ROUTE:

FROM BROOKLYN SHOPPING CENTRE TAXI RANK LOAD, PROCEED INTO DUNCAN STREET, PROCEED AND TURN RIGHT INTO LYNWOOD ROAD DROP OFF AND LOAD, PROCEED AND TURN LEFT INTO LYNBURN ROAD DROP OFF AND LOAD, PROCEED TURN RIGHT INTO WATER MEYER STREET DROP OFF AND LOAD, PROCEED AND JOIN WATLOO ROAD, TURN LEFT INTO ZASM ROAD, PROCEED STRAIGHT INTO DENNEBOOM/MAMELODI EAST TAXI RANK.

7.1.1.2 DENNEBOOM/MAMELODI EAST TAXI RANK (Origin), ONBEKEND/WELBEKEND TEMPORARY ALLOCATED TAXI

RANK (Destination) - GPTSHMATA1924(1001MY1205UD00052118)FROM DENNEBOOM/MAMELODI EAST TAXI RANK LOAD, PROCEED AND JOIN MASAKHANE ROAD, PROCEED AND JOIN SIMON VER MOOTEN ROAD DROP OFF AND LOAD, PROCEED AND TURN LEFT INTO LYWOOD ROAD DROP OFF AND LOAD, PROCEED AND TURN RIGHT INTO HANS STRYDOM ROAD DROP OFF AND LOAD, PROCEED AND PROCEED AND TURN LEFT INTO GARSFONTEIN ROAD DROP OFF AND LOAD, PROCEED AND PASS PRETORIA EAST HOSPITAL DROP OFF AND LOAD, PASS WOODLANDS BOULEVARD, MOOIKLOOF, RIETFONTIEN, GROOTFONTEIN, TIERPOORT, PROCEED AND TURN LEFT INTO R25 TO BRONKHORSPRUIT, PROCEED AND TURN LEFT INTO M6(LYNWOOD ROAD) DROP OFF AND LOAD.

RETURN BACK THE SAME ROUTE, DROP OFF AND LOAD.

7.1.1.2 DENNEBOOM/MAMELODI EAST TAXI RANK (Origin), WOODLOANDS/MORELETA EAST TEMPORARY ALLOCATED TAXI RANK (Destination) - GPTSHMATA1923(1001MY1205MW00052116)FROM DENNEBOOM/MAMELODI EAST TAXI RANK (DAD, PROCEED AND JOIN MASAKHANE ROAD, TURN LEFT INTO SIMON VER MOOTEN ROAD DROP OFF AND LOAD, PROCEED TURN LEFT INTO OLD PRETORIA ROAD DROP OFF AND LOAD, PROCEED TURN RIGHT INTO LIBERTAS ROAD DROP OFF AND LOAD, PROCEED TURN LEFT INTO STELLENBERG AVENUE DROP OFF AND LOAD, PROCEED AND TURN RIGHT INTO HANS STRYDOM ROAD DROP OFF AND LOAD, PROCEED AND TURN LEFT INTO OLYMPUS DRIVE DROP OFF AND LOAD, PROCEED AND JOIN DEVILLE BOIS MARVIL DRIVE DROP OFF AND LOAD, PROCEED AND PASS WOOD LANDS BOULEVARD AND GOLF COURT DROP OFF AND LOAD, PROCEED STRAIGHT UPTO OLIVEWOOD CENTRE DROP OFF AND LOAD, PROCEED STRAIGHT UPTO BROP OFF AND LOAD.

RETURN BACK THE SAME ROUTE, DROP OFF AND LOAD.

7.1.1.2 DENNEBOOM/MAMELODI EAST TAXI RANK (Origin), CONSTANTIA PARK TEMPORARY ALLOCATED TAXI RANK (Destination) - GPTSHMATA1921 (1001MY1205OE00052114)FROM DENNEBOOM/MAMELODI EAST TAXI RANK LOAD, PROCEED AND JOIN MASAKHANE ROAD, PROCEED AND JOIN SIMON VER MOOTEN ROAD DROP OFF AND LOAD, PROCEED AND TURN RIGHT INTO LYNWOOD ROAD DROP OFF AND LOAD, PROCEED AND TURN LEFT INTO GENERAL LOUIS BOTHA AVENUE DROP OFF AND LOAD, PROCEED STRAIGHT AND TURN LEFT INTO ATTER BURY ROAD DROP OFF AND LOAD, PROCEED TURN RIGHT INTO WINDSOR DRIVE DROP OFF AND LOAD, PROCEED AND TURN RIGHT INTO SERENE STREET DROP OFF AND LOAD, PROCEED AND TURN LEFT INTO ISIE SMUTS STREET DROP OFF AND LOAD, PROCEED AND TURN LEFT INTO DUVERNOY STREET DROP OFF AND LOAD, PROCEED STRAIGHT INTO CONSTANTIA PARK TEMPORARY ALLOCATED TAXI RANK DROP OFF AND LOAD.

RETURN BACK THE SAME ROUTE, DROP OFF AND LOAD.

7.1.1.2 DENNEBOOM/MAMELODI EAST TAXI RANK (Origin), ELARDUSPARK VIA MORELETA PARK TEMPORARY ALLOCATED TAXI RANK (Destination) - GPTSHMATA1922(1001MY1205MT00052115)FROM DENNEBOOM/MAMELODI EAST TAXI RANK LOAD, PROCEED AND JOIN MASAKHANE ROAD, PROCEED AND JOIN WATLOO ROAD, PROCEED AND JOIN WATLOO ROAD, PROCEED AND TURN RIGHT INTO CUSSONIA STREET DROP OFF AND LOAD, PROCEED AND TURN LEFT INTO MEIRING NAUDE STREET DROP OFF AND LOAD, PROCEED AND CROSS LYNWOOD ROAD, PROCEED STRAIGHT INTO N1 SOUTH, PROCEED STRIAGHT AND TURN LEFT INTO DELMAS OFF RAMP, TURN RIGHT INTO ELARDUS PARK SHOPPING CENTRE DROP OFF AND LOAD.

RETURN BACK THE SAME ROUTE, DROP OFF AND LOAD.

7.1.1.2 DENNEBOOM/MAMELODI EAST TAXI RANK (Origin), SILVERLAKE TEMORARY ALLOCATED TAXI RANK (Destination) - GPTSHMATA1920A1(1001MY1000MM00052113)FROM DENNEBOOM/MAMELODI EAST TAXI RANK LOAD, PROCEED INTO MASAKHANE ROAD, PROCEED AND JOIN SIMON VER MOOTEN ROAD DROP OFF AND LOAD, PROCEED AND TURN LEFT INTO OLD PRETORIA ROAD DROP OFF AND LOAD, PROCEED AND TURN RIGHT INTO LIBERTAS ROAD DROP OFF AND LOAD, PROCEED AND TURN LEFT INTO STELLENBERG ROAD DROP OFF AND LOAD, PROCEED AND PASS HANSDRIJDOM ROAD, PROCEED INTO TRADE CENTRE DROP OFF AND LOAD.

RETURN BACK THE SAME ROUTE, DROP OFF AND LOAD.

7.1.1.2 DENNEBOOM/MAMELODI EAST TAXI RANK (Origin), SILVERLAKE TEMORARY ALLOCATED TAXI RANK (Destination) - GPTSHMATA1920(1001MY1000MM00052112)FROM DENNEBOOM/MAMELODI EAST TAXI RANK LOAD, PROCEED AND JOIN MASAKHANE ROAD, PROCEED AND JOIN SIMON VER MOOTEN ROAD DROP OFF AND LOAD, PROCEED AND TURN LEFT INTO LYNWOOD ROAD DROP OFF AND LOAD, PROCEED AND PASS HANSDRIJDOM ROAD, PROCEED STRAIGHT INTO SILVERLAKE TEMPORARY ALLOCATED TAXI RANK DROP OFF AND LOAD.

RETURN

FROM SILVERLAKE TEMPORARY ALLOCATED TAXI RANK LOAD, PROCEED AND JOIN LYNWOOD ROAD, PROCEED STRAIGHT AND TURN RIGHT INTO SIMON VER MOOTEN ROAD DROP OFF AND LOAD, PROCEED AND JOIN ZASAM STREET DROP OFF AND LOAD, PROCEED AND TURN RIGHT INTO MASAKHANE ROAD, PROCEED INTO DENNEBOOM/MAMELODI EAST TAXI RANK.

7.1.1.2 DENNEBOOM/MAMELODI EAST TAXI RANK (Origin), WATERKLOOF VIA HYPERAMA (INFORMALTAXI RANK) (Destination) - GPTSHMATA1917(1001MY1205O400052097)FROM DENNEBOOM/MAMELODI EAST TAXI RANK LOAD, PROCEED INTO MASAKHANE ROAD, DROP OFF AND LOAD PROCEED AND JOIN WATLOO ROAD, DROP OFF AND LOAD, PROCEED AND JOIN WATER MEYER STREET, DROP OFF AND LOAD, TURN LEFT INTO GLENWOOD ROAD, DROP OFF AND LOAD PROCEED AND TURN RIGHT INTO INGERSOL ROAD DROP OFF AND LOAD, PROCEED AND JOIN LOIS AVENUE DROP OFF AND LOAD, PROCEED STRAIGHT AND TURN RIGHT INTO HYPERAMA SHOPPING CENTRE DROP OFF AND LOAD.

RETURN BACK THE SAME ROUTE TO DENNEBOOM/ MAMELODI EAST TAXI RANK DROP OFF AND LOAD.

7.1.1.2 DENNEBOOM/MAMELODI EAST TAXI RANK (Origin), ERASMUS KLOOF TAXI RANK (Destination) -GPTSHMATA1919(1001MY10011Q00052099)FROM DENNEBOOM/MAMELODI EAST TAXI RANK LOAD, PROCEED INTO MASAKHANE ROAD, TURN LEFT INTO SIMON VER MOOTEN ROAD DROP OFF AND LOAD, PROCEED STRAIGHT AND TURN LEFT INTO LYNWOOD ROAD DROP OFF AND LOAD, TURN RIGHT INTO HANS STRYDOM ROAD DROP OFF AND LOAD, PROCEED AND TURN LEFT INTO DELFY STREET DROP OFF AND LOAD, PROCEED AND TURN RIGHT INTO RUBEN STEIN ROAD DROP OFF AND LOAD, PROCEED STRAIGHT INTO ERASMUS KLOOF TAXI RANK DROP OFF AND LOAD.

RETURN BACK THE SAME ROUTE, AND DROPPING OFF AND LOAD.

7.1.1.2 DENNEBOOM/MAMELODI EAST TAXI RANK (Origin), WATERKLOOF VIA LYNWOOD ROAD (BROOKLYN SHOPPING CENTRE) (Destination) - GPTSHMATA1918(1001MY1205O400052098)FROM DENNEBOOM/MAMELODI EAST TAXI RANK LOAD, PROCEED INTO MASAKHANE ROAD, PROCEED AND JOIN WATLOO ROAD, PROCEED AND JOIN WATER MEYER ROAD DROP OFF AND LOAD, PROCEED AND JOIN LYNBURG STREET DROP OFF AND LOAD, PROCEED AND TURN LEFT INTO GLENWOOD ROAD DROP OFF AND LOAD, TURN RIGHT INTO LYNWOOD ROAD DROP OFF AND LOAD, TURN RIGHT INTO DOFF AND LOAD, TURN LEFT INTO CROWN STREET DROP OFF AND LOAD, PROCEED AND TURN RIGHT INTO BROOKLYN SHOPPING CENTRE DROP OFF AND LOAD.

RETURN BACK THE SAME ROUTE, DROP OFF AND LOAD.

7.1.1.2 NELLMAPIUS MAIN TAXI RANK (Origin), PRINSLOO TEMPORARY ALLOCATED TAXI RANK (Destination) GPTSHMATA1905(1000PN1000LT00052070)FROM NELLMAPIUS MAIN TAXI RANK, LOAD, PROCEED TO ALWYN
STREET, TURN RIGHT INTO OLD PRETORIA ROAD, PROCEED TO CHURCH STREET, PROCEED AND TUR
NLEFT IJNTO PRINSLOO STREET, TURN RIGHT INTO PRETORIA STREET, PROCEED AND TURN RIGHT INTO
VANDERWALT STREET, PROCEED TO BLOED TAXI RANK, OFFLOAD, PROCEED AND TURN RIGHT INTO BOOM
STREET, PROCEED INTO PRINSLOO STREET, AND ENTER PRINSLOO STREET TEMPORARY RANK, OFFLOAD
AND LOAD ALL THE WAY.

RETURN ROUTE:

FROM PRINSLOO STREET TEMPORARY TAXI RANK, LOAD, PROCEED AND TURN LEFT INTO CHURCH STREET, PROCEED TO OLD PRETORIA ROAD, PROCEED AND TURN LEFT INTO ALWYN STREET, AND ENTER NELLMAPIUS TAXI RANK, OFFLOAD AND LOAD ALL THE WAY.

7.1.1.3 DENNEBOOM\MAMELODI MAIN TAXI RANK (Origin), PRETORIA CBD (Destination) GPTSHMATA1901A1(1001MY1001OL00052038)ALTERNATIVE 1.
FROM DENNEBOOM STATION MAIN TAXI RANK, PROCEED AND JOIN PRETORIUS STREET, COLBAYN,
PROCEED AND TURN LEFT INTO HEMILTON ROAD, TURN RIGHT IN EASLYN STREET, PROCEED TO
SUNNYSIDE, JOIN SKINNER STREET, TURN RIGHT VAN DER WALT STRET, PROCEED INTO BLOED STREET,
PROCEED TO BLOED STREET MAIN TAXI RANK, OFFLOAD ONLY,

RETURN ROUTE:

FROM BLOED STREET MAIN TAXI RANK, TURN RIGHT INTO BOOM STREET, TURN RIGHT INTO PRINSLOO STREET, LOAD, PROCEED AND TURN LEFT INTO SCHOEMAN STREET, PROCEED STRAIGHT INTO N4 EAST, TURN LEFT INTO WATERMEYER STREET, PROCEED STRAIGHT INTO WATLOO ROAD, PROCEED AND TURN LEFT INTO ZASM STREET, PROCEED AND TURN RIGHT INTO MASAKHANE STREET, PROCEED AND ENTER DENNEBOOM STATION MAIN TAXI RANK. OFFLOAD AND LOAD.

7.1.1.3 DENNEBOOM STATION MAIN TAXI RANK (Origin), PRETORIA BLOED STREET MAIN TAXI RANK (Destination) - GPTSHMATA1901(1001MY1001OL00052037)FROM DENNEBOOM/MAMELODI EAST TAXI RANK, LOAD, TURN

LEFT INTO TSAMAYA ROAD, PROCEED TO WATLOO ROAD, TURN RIGHT INTO OLD PRETORIA ROAD, PROCEED INTO CHURCH STREET, PROCEED AND TURN LEFT INTO PRINSLOO STREET, TURN RIGHT INTO PRETORIUS STREET, TURN RIGHT INTO VANDER WALT STREET, PROCEED AND TURN RIGHT INTO BLOED STREET TAXI RANK, OFFLOAD AND LOAD. OFFLOAD AND LOAD ALL THE WAY.

RETURN ROUTE

FROM BLOED STREET MAIN TAXI RANK, LOAD, TURN RIGHT INTO PRINSLOO STREET, PROCEED AND TURN LEFT INTO VERMELEUN STREET, PROCEED INTO CHURCH STREET, PROCEED TO OLD PRETORIA ROAD, PROCEED AND TURN LEFT INTO WATLOO ROAD, TURN INTO ZASM STREET, TURN INTO MASAKHANE ROAD, PROCEED AND ENTER DENNEBOOM/ MAMELODI EAST TAXI RANK, OFFLOAD AND LOAD ALL THE WAY.

7.1.1.3 DENNEBOOM/MAMELODI EAST TAXI RANK (Origin), MARABASTAD VIA GEZINA/SOUTPAN/CHAMBELIN (Destination) - GPTSHMATA1903A3(1001MY1001IF00052051)FROM MAMELODI EAST TAXI RANK, LOAD, TURN LEFT INTO TSAMAYA ROAD, TURN RIGHT INTO CROSS ROAD, PROCEED INTO LEDWABA STREET, PROCEED INTO SIBANDA STREET, TURN RIGHT INTO TSAMAYA ROAD, PASS DENNEBOOM TAXI RANK, PROCEED TO STORMVEOL ROAD, PROCEED TO MICHAEL BRINK STREET, TURN LEFT INTO D.F. MALAN, TURN RIGHT INTO H.F VERWOED DRIVE, PROCEED AND TURN RIGHT INTO DR SALVAGE ROAD, PROCEED TURN LEFT INTO BLOED STREET, PROCEED TURN RIGHT INTO JERUSALEM STREET, PROCEED AND ENTER JERUSALEM TAXI RANK, OFFLOAD AND LOAD ALL THE WAY.

RETURN ROUTE:

FROM JERUSALEM TAXI RANK, LOAD, PROCEED TO BOOM STREET, PROCEED AND TURN LEFT INTO DR SALVAGE STREET, PROCEED AND TURN LEFT INTO VOORTREKKER ROAD, PROCEED TURN RIGHT INTO FREDERIKA STREET, PROCEED AND TURN RIGHT INTO FRATES STREET, PROCEED AND TURN LEFT INTO MICHAEL BRINK, PROCEED TO STORMVOEL ROAD, PROCEED AND TURN RIGHT INTO MASAKHANE ROAD, PROCEED INTO TSAMAYA ROAD, TURN LEFT INTO SIBANDA STREET, TURN RIGHT INTO LEDWABA STREET, PROCEED INTO CROSS ROAD, PROCEED AND TURN LEFT INTO TSAMAYA ROAD, PROCEED AND ENTER MAMELODI EAST TAXI RANK, OFFLOAD AND ALL THE WAY.

7.1.1.3 DENNEBOOM/MAMELODI EAST TAXI RANK (Origin), MARABASTAD VIA GEZINA/SOUTPAN/CHAMBELIN (Destination) - GPTSHMATA1903A4(1001MY1001IF00052052)FROM MAMELODI EAST TAXI RANK, LOAD, TURN LEFT INTO TSAMAYA ROAD, TURN RIGHT INTO CROSS ROAD, PROCEED INTO LEDWABA STREET, PROCEED INTO SIBANDA STREET, TURN RIGHT INTO TSAMAYA ROAD, PASS DENNEBOOM TAXI RANK, PROCEED TO STORMVEOL ROAD, TURN LEFT INTO SOUTPAN ROAD, PROCEED TO DR SALVAGE ROAD, PROCEED STRAIGHT INTO BLOED STREET, OFFLOAD AND LOAD, PROCEED AND TURN RIGHT INTO JERUSALEM STREET, PROCEED AND ENTER MARABASTAD MAIN TAXI RANK, OFFLOAD AND LOAD.

RETURN USING SAME ROUTE

7.1.1.3 NELLMAPIUS MAIN TAXI RANK (Origin), BOSMAN STATION TAXI RANK (Destination) GPTSHMATA1906(1000PN10012J00052071)FROM NELLMAPIUS TAXI RANK, LOAD, PROCEED TO ALWYN
STREET, TURN LEFT INTO LESEDI STREET, PROCEED TO OLD PRETORIA ROAD, TURN LEFT INTO SIMON
VERMOTEN, PROCEED AND TURN RIGHT INTO N4, PROCEED TO PRETORIUS STREET, TURN LEFT INTO PAUL
KRUGER STREET,TURN RIGHT INTO SCHIDING STREET,PROCEED TO BOSMAN STATION, OFFLOAD,

RETURN BY TURNING RIGHT INTO JACOB MAREE STREET, TURN RIGHT INTO SCHOEMAN STREET, BACK INTO N4 EAST, PROCEED TURN LEFT INTO SIMON VERMOTEN, PROCEED AND TURN RIGHT INTO OLD PRETORIA ROAD, PROCEED AND ENTER NELLMAPIUS TAXI RANK, OFFLOAD AND LOAD ALL THE WAY.

7.1.1.3 NELLMAPIUS MAIN TAXI RANK (Origin), PRETORIA BLOED STREET MAIN TAXI RANK (Destination) GPTSHMATA1907(1000PN1001OL00052072)FROM NELLMIPIUS TAXI RANK, LOAD, PROCEED INTO ALWYN
STREET, TURN RIGHT INTO OLD PRETORIA ROAD, PROCEED AND TURN LEFT INTO WATERMEYER ROAD,
PROCEED AND TURN RIGHT INTO N4 WEST, PROCEED TO PRETORIA STREET, PROCEED AND TURN RIGHT
INTO BEATRICE STREET, PROCEEDAND TURN LEFT INTO DR SALVAGE ROAD, PROCEED TO BLOED STREET,
OFFLOAD AND LOAD ALL THE WAY.

RETURN ROUTE:

FROM BLOED STREET, LOAD, TURN RIGHT INTO BOOM STREET, PROCEED AND TURN RIGHT INTO PRINSLOO STREET, PROCEED AND TURN RIGHT INOT PRINSLOO STREET, PROCEED AND TURN LEFT INTO WATERMEYER ROAD, PROCEED AND TURN RIGHT INTO PRETORIA ROAD, PROCEED AND TURN LEFT INTO ALWYN STREET, PROCEED AND ENTER NELLMAPIUS TAXI RANK, OFFLOAD AND LOAD ALL THE WAY.

7.1.1.3 DENNEBOOM STATION MAIN TAXI RANK (Origin), DENNILTON MAIN TAXI RANK* (Destination) - GPSTH(MATA)1933 (1001MY10020G00170533)FROM DENNEBOOM/ MAMELODI EAST TAXI RANK LOAD, TURN

RIGHT INTO TSAMAYA ROAD, PROCEED AND TURN LEFT INTO BAVIAAN ROAD, PROCEED STRAIGHT AND JOIN MOLOTO, PROCEED AND PASS MOLOTO VILLAGE, PROCEED AND TURN LEFT INTO KWAMHLANGA TAXI RANK, OFF LOAD AND RETURN BACK TO MOLOTO ROAD, PROCEED AND TURN RIGHT INTO DENNILTON ROAD, PROCEED AND OFFF LOAD AT MOTHETSI SHOPPING CENTER, PHILADELPHIA HOSPITAL, TURN RIGHT INTO VERINA ROAD, TURN LEFT INTO DENNILTON TAXI RANK, OFFLOAD AND LOAD

RETURN BACK SAME ROUTE TO DENNEBOOM /MAMELODI EAST TAXI RANK.

7.1.1.3 DENNEBOOM\MAMELODI MAIN TAXI RANK (Origin), CENTURION TAXI RANK (Destination) -GPTSH(MATA)1935(1001P91001KT00170561)ALTERNATIVE: From N1 turn left into Rigel Avenue, turn right into Rigel Avenue proceed straight and turn left into Nepture street proceed and turn left into Orion street and turn right into Muskejaad street proceed turn right into Cliff street proceed into Skilpal street proceed and turn left into Elephant street proceed and turn left into Cliff street.

Proceed and off rand into Delmas Road turn right into Hans strydom proceed and join M10 Sunderland Ridge turn left into Kruger Avenue turn right into Hofmeyer turn left into Botha Avenue proceed and turn right into M19 Cantonment Road

Proceed and join Rabie proceed and turn left into Jean Avenue proceed and turn right into Hendrick Verwoed Avenue. Proceed and turn left into Embarkment road proceed and turn right into Gordon Hood and turn left into Heuwel Avenue proceed and turn right into Mike Crawford street proceed into Centurion taxi rank.

RETURN ROUTE FROM CENTURION TO MAMELODI

Nellmapius to John Voster.

From Centurion main taxi rank proceed and turn right into South street proceed and turn right into Heuwel street proceed and turn left into John Voster proceed and turn left into Nellmapius road proceed straight pass R21 proceed and turn left into Delmas Road proceed and turn right into N1 north proceed and join N4 proceed and turn left into Water Meyer proceed and join Watloo Road proceed and turn right into Tsamaya Road, proceed and turn right into Denneboom main taxi rank.

- 7.1.1.3 DENNEBOOM STATION MAIN TAXI RANK (Origin), Gapamadi (Greater Groblersdal Rural) (Destination) GPSTH(MATA)1934 (1001MY52096L10170534)DENNEBOOM /MAMELODI EAST TAXI RANK. GA-GAPANE
 MAIN TAXI RANK FROM DENNEBOOM/MAMELODI EAST TAXI RANK, LOAD, TURN LEFT INTO TSAMAYA
 ROAD, PROCEED STRAIGHT AND JOIN STORMVOEL ROAD, TURN RIGHT INTO N1 NORTH, OFFRAMP INTO
 TZANEEN ROAD, PROCEED AND PASS PIETERSBURG, TURN RIGHT INTO SOLOMON DALE ROAD, PROCEED
 AND PASS MOEKETSI RAILWAY STATION, JOIN DUIWELKLOOF ROAD, TURN LEFT INTO MODJADJI DRIVE ,
 TURN LEFT INTO GA-KGAPANE MAIN TAXI RANK. OFF-LOAD AND LOAD.
 RETURN BACK SAME ROUTE TO DENNEBOOM /MAMELODI EAST TAXI RANK.
- 7.1.1.3 Silverton (Old Pretoria Rd) (Origin), Silverton (Old Pretoria Rd) (Destination) GPTSH(MATA)1937(1000PH1000PH00170570)FROM SILVERTON RAILWAY STATION TO AROUND SILVERTON

From Silverton station on Moreleta street towards west proceed straight turn left into Cresswell street proceed turn right into Pretoria Road proceed straight turn left into Cussonia street proceed straight turn left into Onida street proceed join Fakkel street proceed straight turn left into Moreleta street to Silverton station load and off load. Drop off and load all the way.

B. From Silverton station on Moreleta street toward west into Dykor street proceed straight turn left into Pretoria street proceed and turn right into Fakkel street proceed and turn left into President street proceed straight turn left into Van wyk street proceed straight turn left into Jansmyn street proceed and turn right into Fountain street proceed turn left into Moreleta street. Proceed up to Silverton station informal taxi rank, drop off and load all the way.

- 7.1.1.4 MAMELODI EAST TEMPORARY ALLOCATED TAXI RANK (Origin), ROSSLYN MAIN TAXI RANK (Destination) GPTSH(MATA)1931A1(10024D1001Q600170903)From Mamelodi East informal Taxi Rank join Baviaan Road proceed and turn left into Zambezi cullinan Road proceed, drop and load at Baviaanspoort, kameeldrift, Zambezi Shopping mall, kolonade, Sinoville proceed and turn right into Lavender road, turn left into Onderstepoort, proceed and pass Akasia proceed and join Brits Road proceed and join Rosslyn road proceed and turn left into Rosslyn Shopping Centre proceed and turn left into Rosslyn Taxi Rank drop and load all the way.
- 7.1.1.4 DENNEBOOM/MAMELODI EAST TAXI RANK (Origin), SOSHANGUVE (SOSHANGUVE) (Destination) -GPTSH(MATA)1936A(1001QA1000MW00170899)From Denneboom Taxi Rank in Mamelodi via Stormvoel Road into N1 High way join to Bakwena Platinum Road- join Mabopane High Way (R80) – join Commissioner Street- proceed and turn right into Buitekant Street – proceed and turn left into Rietgat Taxi Rank and back to Mamelodi using the same route off loading only

From Rietgat Taxi rank in Soshanguve- turn right into Buitekant Street- proceed into Commissioner Street – join Mabopane High Way (R80) join Bakwena Platinum Road join N1 High Way into Stormvoel Road turn right into Denneboom Taxi rank off loading only and return back to Soshanguve using the same route. ALTERNATIVE ROUTE

From Denneboom Taxi Rank in Mamelodi turn left into Stormvoel road, proceed with Stormvoel road, turn right into N1 Pietersburg High Way proceed and turn left into Walmanstal R163 road proceed and turn right into Hammanskraal R101 road, turn right into Rooival R101 road proceed and turn right into Soutpans M35 road, proceed and turn left into Soshanguve road and turn right into Commissioner road proceed and turn right into Buitekant Street proceed and turn left into Rietgat Taxi Rank in Soshanguve and return using the same route(back to denneboom taxi rank) in Mamelodi.

7.1.1.4 Silverton (Old Pretoria Rd) (Origin), EASTLYN PLAZA MAIN TAXI RANK (Destination) -

GPTSH(MATA)1936(1000PH1001TZ00170565)From Silverton station on Moreleta street proceed straight towards west turn right into Dykor street proceed straight, turn left into Stormvoel street proceed straight turn right into Malgas road and turn left into East Lynn taxi rank. Drop off and load all the way.

B. From Silverton station on Moreleta street towards west proceed straight turn right into Cresswell street proceed turn left into koedoespoort street proceed straight into Baviaanspoort road and turn left into Malgas street and turn left into East Lynn taxi tank. Drop off and load all the way.

7.1.1.4 DENNEBOOM\MAMELODI MAIN TAXI RANK (Origin), DE LA REY (Lyttleton Manor) (Destination) - GPTSH(MATA)1938(1001P91372YD00170574)ALTERNATIVE

From Denneboom – Simon Ver Mooten turn left proceed – drop and load on corner Hans Strydom (M10) and R104 (Bronkhorstpruit) proceed straight drop and load into Mooiplaas A.H. proceed into Pienaarspoort A.H. area drop and load proceed and turn right on R515 (R25) Kempton park.

Proceed into Bapsfontein A.H. Road. Proceed drop & load in Donkerhoek A.H. area proceed drop/load in Boschkop A.H. area proceed drop/load in Kanana informal settlement area.

Proceed and turn left into R25 drop/load on Rietfontein A.H. area proceed drop/load in Dorstfontein A.H. area proceed drop/load in Vaalbank A.H. area. Proceed and turn left into Dela Ray street proceed turn right into Lamhan street informal taxi rank

Return the same route drop off and load all the way.

RETURN ROUTE

From Onbekend informal taxi rank proceed straight on R25 Bronkhorstpruit Road proceed and pass corner M6 and R25 informal taxi rank proceed on R25 north and turn left into R515 (R25) proceed and turn left into R104 proceed and turn right into Hans Strydom proceed into Mamelodi East taxi rank drop off and load all the way.

- 7.1.1.4 DENNEBOOM/MAMELODI EAST TAXI RANK (Origin), Cullinan (Oak Ave & R513) (Destination) GPTSH(MATA)1930(1001QA1000Q210120460)FROM DENNEBOOM/ MAMELODI EAST TAXI RANK LOAD, TURN
 RIGHT INTO TSAMAYA ROAD, PROCEED AND TURN LEFT INTO BAVIAAN ROAD, PROCEED AND RIGHT INTO
 CULLINAN ROAD, PROCEED STRAIGHT INTO CULLINAN SHOPPING CENTRE DROP OFF AND LOAD,AND
 RETURN BACK SAME ROUTE TO DENNEBOOM /MAMELODI EAST TAXI RANK.
- 7.1.1.4 DENNEBOOM/MAMELODI EAST TAXI RANK (Origin), MARABASTAD VIA GEZINA/SOUTPAN/CHAMBELIN (Destination) GPTSHMATA1903(1001MY1001IF00052042)(A)
 FROM DENNEBOOM TAXI RANK, LOAD, TURN LEFT INTO TSAMAYA ROAD, PROCEED TO STORMVEOL ROAD, PROCEED TO MICHAEL BRINK STREET, TURN LEFT INTO D.F. MALAN, TURN RIGHT INTO H.F VERWOED DRIVE, PROCEED AND TURN RIGHT INTO DR SALVAGE ROAD, PROCEED TURN LEFT INTO BLOED STREET, PROCEED TURN RIGHT INTO JERUSALEM STREET, PROCEED AND ENTER JERUSALEM TAXI RANK, OFFLOAD AND LOAD ALL THE WAY.

RETURN ROUTE:

FROM JERUSALEM TAXI RANK, LOAD, PROCEED TO BOOM STREET, PROCEED AND TURN LEFT INTO DR SALVAGE STREET, PROCEED AND TURN LEFT INTO VOORTREKKER ROAD, PROCEED TURN RIGHT INTO FREDERIKA STREET, PROCEED AND STURN RIGHT INTO FRATES STREET, PROCED AND TURN LEFT INTO MICHAEL BRIK, PROCEED TO STORMVOEL ROAD, PROCEED AND TURN RIGHT INTO MASAKHANE ROAD, PROCEED AND TURN RIGHT INTO ZASM STREET, TURN RIGHT INTO MASAKHANE STREET, PROCEED AND ENTER DENNEBOOM TAXI RANK, OFFLOAD AND LOAD ALL THE WAY.

7.1.1.4 NELLMAPIUS TAXI RANK (Origin), MARABASTAD\JERUSELEM TAXI RANK (Destination) GPTSHMATA1904(1000PO1001IF00052069)FROM NELLMAPIUS TOWNSHIP MAIN TAXI RANK, LOAD, PROCEED
TO ALWYN STREET, TURN RIGHT INTO OLD PRETORIA STREET, TURN RIGHT INTO HANS STRYDOM, TURN
RIGHT INTO N4 WEST, PROCEED TO PRETORIUS STREET, PROCEED AND TURN RIGHT INTO BOSMAN
STREET, PROCEED TURN LEFT INTO BLOEDSTREET, PROCEED TURN RIGHT INTO JERUSALEM STREET,
PROCEED AND ENTER JERUSALEM TAXI RANK, OFFLOAD AND LOAD.

RETURN ROUTE:

FROM JERUSALEM TAXI RANK, LOAD, PROCEED TO BOOM STREET, PROCEED AND TURN RIGHTY INTO ANDRIES STREET, PROCEED AND TUR NLEFT INTO SCHOEMAN STREET, PROCEED TO N2 EAST, PROCEED, TURN HANS STRYDOM STREET, PROCEED AND TURN LEFT INTO OLD PRETORIA ROAD, PROCEED AND TURN ALWYN STREET, PROCEED AND ENTER NELLMAPIUS TOWN, OFFLAOD AND LOAD ALL THE WAY.

7.1.1.4 DENNEBOOM STATION MAIN TAXI RANK (Origin), BOSMAN STATION TAXI RANK (Destination) GPTSHMATA1902(1001MY1001K100052041)FROM DENNEBOOM STATION MAIN TAXI RANK, LOAD, PROCEED
STRAIGHT INTO MASAKHANE ROAD, PROCEED STRAIGHT INTO WATLOO ROAD, PROCEED STRAIGHT INTO
WATERMEYER ROAD, PROCEED AND TURN RIGHT INTO N4 WEST, PROCEED STRAIGHT INTO PRETORIUS
STREET, PROCEED AND TURN LEFT INTO GORDON ROAD, LOAD AND OFFLOAD, PROCEED AND TURN RIGHT
INTO DUNCAN STREET, OFFLOAD ONLY, PROCEED AND TURN RIGHT INTO LYNWOOD ROAD, LOAD AND
OFFLOAD, PROCEED AND TURN RIGHT INTO PARK STREET, OFFLOAD, PROCEED AND TURN RIGHT INTO
STADIUM, PROCEED AND TURN LEFT INTO ANDRIES STREET OFFLOAD PROCEED AND TURN RIGHT INTO

BOSMAN STATION MAIN TAXI RANK, LOAD AND OFFLOAD.

RETURN USING SAME ROUTE:

7.1.1.4 DENNEBOOM/MAMELODI EAST TAXI RANK (Origin), MARABASTAD VIA GEZINA/SOUTPAN/CHAMBELIN (Destination) - GPTSHMATA1903A2(1001MY1001IF00052045)FROM DENNEBOOM TAXI RANK, TURN RIGHT INTO TSAMAYA ROAD, PROCEED TO STORMVOEL ROAD, PROCEED TO MICHAEL BRINK, TURN LEFT INTO CHAMBERLIAN ROAD, PROCEED TURN RIGHT INTO SOUTPAN ROAD, PROCEED TO BLOED STREET, OFFLOAD ONLY, TURN RIGHT INTO JERUSALEM STREET, PROCEED AND ENTER JERUSALEM TAXI RANK, OFFLOAD AND LOAD ALL THE WAY.

RETURN ROUTE

FROM JERUSALEM TAXI RANK, LOAD, TURN RIGHT INTO BOOM STREET, PROCEED TO DR SALVAGE, PROCEED TO SOUTPAN ROAD, PROCEED AND TURN LEFT INTO SOUTPAN, PROCEED TO STORMVOEL, PROCEED TO MASAKHANE ROAD, PROCEED AND TURN RIGHT INTO ZASM STREET, TURN RIGHT INTO MASAKHANE STREET, PROCEED AND ENTER DENNEBOOM TAXI RANK, OFFLOAD AND LOAD ALL THE WAY

7.1.1.4 DENNEBOOM/MAMELODI EAST TAXI RANK (Origin), MARABASTAD VIA GEZINA/SOUTPAN/CHAMBELIN (Destination) - GPTSHMATA1903A1(1001MY1001IF00052044)FROM DENNEBOOM TAXI RANK, LOAD, TURN LEFT INTO TSAMAYA ROAD, PROCEED TO STORMVOEL, PROCEED AND TURN LEFT INTO SOUTPAN ROAD, PROCEED TO BLOED STREET, OFFLOAD ONLY, TURN RIGHT INTO JERUSALEM STREET, PROCEED AND ENTER JERUSALEM TAXI RANK, OFFLOAD AND LOAD ALL THE WAY.

RETURN ROUTE

FROM JERUSALEM TAXI RANK, LOAD, TURN RIGHT INTO BOOM STREET, PROCEED TO DR SALVAGE, PROCEED TO SOUTPAN ROAD, PROCEED AND TURN LEFT INTO SOUTPAN, PROCEED INTO MICHAEL BRINK, PROCEED TO STORMVOEL, PROCEED TO MASAKHANE ROAD, PROCEED AND TURN RIGHT INTO ZASM STREET, TURN RIGHT INTO MASAKHANE STREET, PROCEED AND ENTER DENNEBOOM TAXI RANK, OFFLOAD AND LOAD ALL THE WAY.

- 7.2.) Current List of Routes
- 7.2.1.) Minibus taxi-type service
- 7.2.1.1. DENNEBOOM STATION MAIN TAXI RANK (Origin), BOSMAN STATION TAXI RANK (Destination) GPTSHMATA1902(1001MY1001K100052041)FROM DENNEBOOM STATION MAIN TAXI RANK, LOAD, PROCEED
 STRAIGHT INTO MASAKHANE ROAD, PROCEED STRAIGHT INTO WATLOO ROAD, PROCEED STRAIGHT INTO
 WATERMEYER ROAD, PROCEED AND TURN RIGHT INTO N4 WEST, PROCEED STRAIGHT INTO PRETORIUS
 STREET, PROCEED AND TURN LEFT INTO GORDON ROAD, LOAD AND OFFLOAD, PROCEED AND TURN RIGHT
 INTO DUNCAN STREET, OFFLOAD ONLY, PROCEED AND TURN RIGHT INTO LYNWOOD ROAD, LOAD AND
 OFFLOAD, PROCEED AND TURN RIGHT INTO PARK STREET, OFFLOAD, PROCEED AND PASS LOFTUS
 STADIUM, PROCEED AND TURN LEFT INTO ANDRIES STREET OFFLOAD PROCEED AND TURN RIGHT INTO
 BOSMAN STATION MAIN TAXI RANK, LOAD AND OFFLOAD.

RETURN USING SAME ROUTE:

7.2.1.2. DENNEBOOM/MAMELODI EAST TAXI RANK (Origin), MARABASTAD VIA GEZINA/SOUTPAN/CHAMBELIN (Destination) - GPTSHMATA1903(1001MY1001IF00052042)(A)
FROM DENNEBOOM TAXI RANK, LOAD, TURN LEFT INTO TSAMAYA ROAD, PROCEED TO STORMVEOL ROAD, PROCEED TO MICHAEL BRINK STREET, TURN LEFT INTO D.F. MALAN, TURN RIGHT INTO H.F VERWOED DRIVE, PROCEED AND TURN RIGHT INTO DR SALVAGE ROAD, PROCEED TURN LEFT INTO BLOED STREET, PROCEED TURN RIGHT INTO JERUSALEM STREET, PROCEED AND ENTER JERUSALEM TAXI RANK, OFFLOAD AND LOAD ALL THE WAY.

RETURN ROUTE:

FROM JERUSALEM TAXI RANK, LOAD, PROCEED TO BOOM STREET, PROCEED AND TURN LEFT INTO DR SALVAGE STREET, PROCEED AND TURN LEFT INTO VOORTREKKER ROAD, PROCEED TURN RIGHT INTO FREDERIKA STREET, PROCEED AND STURN RIGHT INTO FRATES STREET, PROCED AND TURN LEFT INTO MICHAEL BRIK, PROCEED TO STORMVOEL ROAD, PROCEED AND TURN RIGHT INTO MASAKHANE ROAD, PROCEED AND TURN RIGHT INTO ZASM STREET, TURN RIGHT INTO MASAKHANE STREET, PROCEED AND ENTER DENNEBOOM TAXI RANK, OFFLOAD AND LOAD ALL THE WAY.

7.2.1.3. DENNEBOOM/MAMELODI EAST TAXI RANK (Origin), MARABASTAD VIA GEZINA/SOUTPAN/CHAMBELIN (Destination) - GPTSHMATA1903A2(1001MY1001IF00052045)FROM DENNEBOOM TAXI RANK, TURN RIGHT INTO TSAMAYA ROAD, PROCEED TO STORMVOEL ROAD, PROCEED TO MICHAEL BRINK, TURN LEFT INTO CHAMBERLIAN ROAD, PROCEED TURN RIGHT INTO SOUTPAN ROAD, PROCEED TO BLOED STREET, OFFLOAD

ONLY, TURN RIGHT INTO JERUSALEM STREET, PROCEED AND ENTER JERUSALEM TAXI RANK, OFFLOAD AND LOAD ALL THE WAY.

RETURN ROUTE:

FROM JERUSALEM TAXI RANK, LOAD, TURN RIGHT INTO BOOM STREET, PROCEED TO DR SALVAGE, PROCEED TO SOUTPAN ROAD, PROCEED AND TURN LEFT INTO SOUTPAN, PROCEED TO STORMVOEL, PROCEED TO MASAKHANE ROAD, PROCEED AND TURN RIGHT INTO ZASM STREET, TURN RIGHT INTO MASAKHANE STREET, PROCEED AND ENTER DENNEBOOM TAXI RANK, OFFLOAD AND LOAD ALL THE WAY

7.2.1.4. DENNEBOOM/MAMELODI EAST TAXI RANK (Origin), MARABASTAD VIA GEZINA/SOUTPAN/CHAMBELIN (Destination) - GPTSHMATA1903A1(1001MY1001IF00052044)FROM DENNEBOOM TAXI RANK, LOAD, TURN LEFT INTO TSAMAYA ROAD, PROCEED TO STORMVOEL, PROCEED AND TURN LEFT INTO SOUTPAN ROAD, PROCEED TO BLOED STREET, OFFLOAD ONLY, TURN RIGHT INTO JERUSALEM STREET, PROCEED AND ENTER JERUSALEM TAXI RANK, OFFLOAD AND LOAD ALL THE WAY.

RETURN ROUTE

FROM JERUSALEM TAXI RANK, LOAD, TURN RIGHT INTO BOOM STREET, PROCEED TO DR SALVAGE, PROCEED TO SOUTPAN ROAD, PROCEED AND TURN LEFT INTO SOUTPAN, PROCEED INTO MICHAEL BRINK, PROCEED TO STORMVOEL, PROCEED TO MASAKHANE ROAD, PROCEED AND TURN RIGHT INTO ZASM STREET, TURN RIGHT INTO MASAKHANE STREET, PROCEED AND ENTER DENNEBOOM TAXI RANK, OFFLOAD AND LOAD ALL THE WAY.

- 7.2.1.5. DENNEBOOM/MAMELODI EAST TAXI RANK (Origin), Cullinan (Oak Ave & R513) (Destination) -GPTSH(MATA)1930(1001QA1000QQ210120460)FROM DENNEBOOM/ MAMELODI EAST TAXI RANK LOAD, TURN RIGHT INTO TSAMAYA ROAD, PROCEED AND TURN LEFT INTO BAVIAAN ROAD, PROCEED AND RIGHT INTO CULLINAN ROAD, PROCEED STRAIGHT INTO CULLINAN SHOPPING CENTRE DROP OFF AND LOAD,AND RETURN BACK SAME ROUTE TO DENNEBOOM /MAMELODI EAST TAXI RANK.
- 7.2.1.6. NELLMAPIUS TAXI RANK (Origin), MARABASTAD\JERUSELEM TAXI RANK (Destination) GPTSHMATA1904(1000PO1001IF00052069)FROM NELLMAPIUS TOWNSHIP MAIN TAXI RANK, LOAD, PROCEED
 TO ALWYN STREET, TURN RIGHT INTO OLD PRETORIA STREET, TURN RIGHT INTO HANS STRYDOM, TURN
 RIGHT INTO N4 WEST ,PROCEED TO PRETORIUS STREET, PROCEED AND TURN RIGHT INTO BOSMAN
 STREET,PROCEED TURN LEFT INTO BLOEDSTREET, PROCEED TURN RIGHT INTO JERUSALEM STREET,
 PROCEED AND ENTER JERUSALEM TAXI RANK, OFFLOAD AND LOAD.

RETURN ROUTE:

FROM JERUSALEM TAXI RANK, LOAD, PROCEED TO BOOM STREET, PROCEED AND TURN RIGHTY INTO ANDRIES STREET, PROCEED AND TUR NLEFT INTO SCHOEMAN STREET, PROCEED TO N2 EAST, PROCEED, TURN HANS STRYDOM STREET, PROCEED AND TURN LEFT INTO OLD PRETORIA ROAD, PROCEED AND TURN ALWYN STREET, PROCEED AND ENTER NELLMAPIUS TOWN, OFFLAOD AND LOAD ALL THE WAY.

7.2.1.7. DENNEBOOM/MAMELODI EAST TAXI RANK (Origin), MARABASTAD VIA GEZINA/SOUTPAN/CHAMBELIN (Destination) - GPTSHMATA1903A4(1001MY1001IF00052052)FROM MAMELODI EAST TAXI RANK, LOAD, TURN LEFT INTO TSAMAYA ROAD, TURN RIGHT INTO CROSS ROAD, PROCEED INTO LEDWABA STREET, PROCEED INTO SIBANDA STREET, TURN RIGHT INTO TSAMAYA ROAD, PASS DENNEBOOM TAXI RANK, PROCEED TO STORMVEOL ROAD, TURN LEFT INTO SOUTPAN ROAD, PROCEED TO DR SALVAGE ROAD, PROCEED STRAIGHT INTO BLOED STREET, OFFLOAD AND LOAD, PROCEED AND TURN RIGHT INTO JERUSALEM STREET, PROCEED AND ENTER MARABASTAD MAIN TAXI RANK, OFFLOAD AND LOAD.

RETURN USING SAME ROUTE

7.2.1.8. DENNEBOOM STATION MAIN TAXI RANK (Origin), PRETORIA BLOED STREET MAIN TAXI RANK (Destination) GPTSHMATA1901(1001MY1001OL00052037)FROM DENNEBOOM/MAMELODI EAST TAXI RANK, LOAD, TURN
LEFT INTO TSAMAYA ROAD, PROCEED TO WATLOO ROAD, TURN RIGHT INTO OLD PRETORIA ROAD,
PROCEED INTO CHURCH STREET, PROCEED AND TURN LEFT INTO PRINSLOO STREET, TURN RIGHT INTO
PRETORIUS STREET, TURN RIGHT INTO VANDER WALT STREET, PROCEED AND TURN RIGHT INTO BLOED
STREET TAXI RANK, OFFLOAD AND LOAD. OFFLOAD AND LOAD ALL THE WAY.

RETURN ROUTE:

FROM BLOED STREET MAIN TAXI RANK, LOAD, TURN RIGHT INTO PRINSLOO STREET, PROCEED AND TURN LEFT INTO VERMELEUN STREET, PROCEED INTO CHURCH STREET, PROCEED TO OLD PRETORIA ROAD, PROCEED AND TURN LEFT INTO WATLOO ROAD, TURN INTO ZASM STREET, TURN INTO MASAKHANE ROAD, PROCEED AND ENTER DENNEBOOM/ MAMELODI EAST TAXI RANK, OFFLOAD AND LOAD ALL THE WAY.

7.2.1.9. DENNEBOOM/MAMELODI EAST TAXI RANK (Origin), MARABASTAD VIA GEZINA/SOUTPAN/CHAMBELIN (Destination) - GPTSHMATA1903A3(1001MY1001IF00052051)FROM MAMELODI EAST TAXI RANK, LOAD, TURN LEFT INTO TSAMAYA ROAD, TURN RIGHT INTO CROSS ROAD, PROCEED INTO LEDWABA STREET, PROCEED INTO SIBANDA STREET, TURN RIGHT INTO TSAMAYA ROAD, PASS DENNEBOOM TAXI RANK, PROCEED TO STORMVEOL ROAD, PROCEED TO MICHAEL BRINK STREET, TURN LEFT INTO D.F. MALAN, TURN RIGHT INTO H.F. VERWOED DRIVE, PROCEED AND TURN RIGHT INTO DR SALVAGE ROAD, PROCEED TURN LEFT INTO BLOED STREET, PROCEED TURN RIGHT INTO JERUSALEM STREET, PROCEED AND ENTER JERUSALEM TAXI RANK, OFFLOAD AND LOAD ALL THE WAY.

RETURN ROUTE:

FROM JERUSALEM TAXI RANK, LOAD, PROCEED TO BOOM STREET, PROCEED AND TURN LEFT INTO DR SALVAGE STREET, PROCEED AND TURN LEFT INTO VOORTREKKER ROAD, PROCEED TURN RIGHT INTO FREDERIKA STREET, PROCEED AND TURN RIGHT INTO FRATES STREET, PROCEED AND TURN LEFT INTO MICHAEL BRINK, PROCEED TO STORMVOEL ROAD, PROCEED AND TURN RIGHT INTO MASAKHANE ROAD, PROCEED INTO TSAMAYA ROAD, TURN LEFT INTO SIBANDA STREET, TURN RIGHT INTO LEDWABA STREET, PROCEED INTO CROSS ROAD, PROCEED AND TURN LEFT INTO TSAMAYA ROAD, PROCEED AND ENTER MAMELODI EAST TAXI RANK, OFFLOAD AND ALL THE WAY.

7.2.1.1 DENNEBOOM\MAMELODI MAIN TAXI RANK (Origin), PRETORIA CBD (Destination) GPTSHMATA1901A1(1001MY10010L00052038)ALTERNATIVE 1.
FROM DENNEBOOM STATION MAIN TAXI RANK, PROCEED AND JOIN PRETORIUS STREET, COLBAYN,
PROCEED AND TURN LEFT INTO HEMILTON ROAD, TURN RIGHT IN EASLYN STREET, PROCEED TO
SUNNYSIDE, JOIN SKINNER STREET, TURN RIGHT VAN DER WALT STRET, PROCEED INTO BLOED STREET,
PROCEED TO BLOED STREET MAIN TAXI RANK, OFFLOAD ONLY,

RETURN ROUTE:

FROM BLOED STREET MAIN TAXI RANK, TURN RIGHT INTO BOOM STREET, TURN RIGHT INTO PRINSLOO STREET, LOAD, PROCEED AND TURN LEFT INTO SCHOEMAN STREET, PROCEED STRAIGHT INTO N4 EAST, TURN LEFT INTO WATERMEYER STREET, PROCEED STRAIGHT INTO WATLOO ROAD, PROCEED AND TURN LEFT INTO ZASM STREET, PROCEED AND TURN RIGHT INTO MASAKHANE STREET, PROCEED AND ENTER DENNEBOOM STATION MAIN TAXI RANK. OFFLOAD AND LOAD.

7.2.1.1 NELLMAPIUS MAIN TAXI RANK (Origin), PRINSLOO TEMPORARY ALLOCATED TAXI RANK (Destination) -GPTSHMATA1905(1000PN1000LT00052070)FROM NELLMAPIUS MAIN TAXI RANK, LOAD, PROCEED TO ALWYN STREET, TURN RIGHT INTO OLD PRETORIA ROAD, PROCEED TO CHURCH STREET, PROCEED AND TUR NLEFT IJNTO PRINSLOO STREET, TURN RIGHT INTO PRETORIA STREET, PROCEED AND TURN RIGHT INTO VANDERWALT STREET, PROCEED TO BLOED TAXI RANK, OFFLOAD, PROCEED AND TURN RIGHT INTO BOOM STREET, PROCEED INTO PRINSLOO STREET, AND ENTER PRINSLOO STREET TEMPORARY RANK, OFFLOAD AND LOAD ALL THE WAY.

RETURN ROUTE:

FROM PRINSLOO STREET TEMPORARY TAXI RANK, LOAD, PROCEED AND TURN LEFT INTO CHURCH STREET, PROCEED TO OLD PRETORIA ROAD, PROCEED AND TURN LEFT INTO ALWYN STREET, AND ENTER NELLMAPIUS TAXI RANK, OFFLOAD AND LOAD ALL THE WAY.

7.2.1.1 NELLMAPIUS MAIN TAXI RANK (Origin), BOSMAN STATION TAXI RANK (Destination) GPTSHMATA1906(1000PN10012J00052071)FROM NELLMAPIUS TAXI RANK, LOAD, PROCEED TO ALWYN
STREET, TURN LEFT INTO LESDI STREET, PROCEED TO OLD PRETORIA ROAD, TURN LEFT INTO SIMON
VERMOTEN, PROCEED AND TURN RIGHT INTO NA, PROCEED TO PRETORIUS STREET, TURN LEFT INTO PAUL
KRUGER STREET, TURN RIGHT INTO SCHIDING STREET, PROCEED TO BOSMAN STATION, OFFLOAD,

RETURN BY TURNING RIGHT INTO JACOB MAREE STREET, TURN RIGHT INTO SCHOEMAN STREET, BACK INTO N4 EAST, PROCEED TURN LEFT INTO SIMON VERMOTEN, PROCEED AND TURN RIGHT INTO OLD PRETORIA ROAD, PROCEED AND ENTER NELLMAPIUS TAXI RANK, OFFLOAD AND LOAD ALL THE WAY.

7.2.1.1 DENNEBOOM/MAMELODI EAST TAXI RANK (Origin), WATERKLOOF VIA HYPERAMA (INFORMALTAXI RANK) (Destination) - GPTSHMATA1917(1001MY1205O400052097)FROM DENNEBOOM/MAMELODI EAST TAXI RANK LOAD, PROCEED INTO MASAKHANE ROAD, DROP OFF AND LOAD PROCEED AND JOIN WATLOO ROAD, DROP OFF AND LOAD, PROCEED AND JOIN WATER MEYER STREET, DROP OFF AND LOAD, TURN LEFT INTO GLENWOOD ROAD, DROP OFF AND LOAD PROCEED AND TURN RIGHT INTO INGERSOL ROAD DROP OFF AND LOAD, PROCEED AND JOIN LOIS AVENUE DROP OFF AND LOAD, PROCEED STRAIGHT AND TURN RIGHT INTO HYPERAMA SHOPPING CENTRE DROP OFF AND LOAD.

RETURN BACK THE SAME ROUTE TO DENNEBOOM/ MAMELODI EAST TAXI RANK DROP OFF AND LOAD.

7.2.1.1 DENNEBOOM/MAMELODI EAST TAXI RANK (Origin), WATERKLOOF VIA LYNWOOD ROAD (BROOKLYN SHOPPING CENTRE) (Destination) - GPTSHMATA1918(1001MY1205O400052098)FROM DENNEBOOM/MAMELODI EAST TAXI RANK LOAD, PROCEED INTO MASAKHANE ROAD, PROCEED AND JOIN WATLOO ROAD, PROCEED AND JOIN WATER MEYER ROAD DROP OFF AND LOAD, PROCEED AND JOIN LYNBURG STREET DROP OFF AND LOAD, PROCEED AND TURN LEFT INTO GLENWOOD ROAD DROP OFF AND LOAD, TURN RIGHT INTO LYNWOOD ROAD DROP OFF AND LOAD, PROCEED STRAIGHT AND TURN LEFT INTO DUNCAN ROAD DROP OFF AND LOAD, TURN LEFT INTO CROWN STREET DROP OFF AND LOAD, PROCEED AND TURN RIGHT INTO BROOKLYN SHOPPING CENTRE DROP OFF AND LOAD.

RETURN BACK THE SAME ROUTE, DROP OFF AND LOAD.

7.2.1.1 DENNEBOOM/MAMELODI EAST TAXI RANK (Origin), ERASMUS KLOOF TAXI RANK (Destination) GPTSHMATA1919(1001MY10011Q00052099)FROM DENNEBOOM/MAMELODI EAST TAXI RANK LOAD, PROCEED
INTO MASAKHANE ROAD, TURN LEFT INTO SIMON VER MOOTEN ROAD DROP OFF AND LOAD, PROCEED
STRAIGHT AND TURN LEFT INTO LYNWOOD ROAD DROP OFF AND LOAD, TURN RIGHT INTO HANS STRYDOM
ROAD DROP OFF AND LOAD, PROCEED AND TURN LEFT INTO DELFY STREET DROP OFF AND LOAD,
PROCEED AND TURN RIGHT INTO RUBEN STEIN ROAD DROP OFF AND LOAD, PROCEED STRAIGHT INTO
ERASMUS KLOOF TAXI RANK DROP OFF AND LOAD.

RETURN BACK THE SAME ROUTE, AND DROPPING OFF AND LOAD.

7.2.1.1 DENNEBOOM/MAMELODI EAST TAXI RANK (Origin), SILVERLAKE TEMORARY ALLOCATED TAXI RANK (Destination) - GPTSHMATA1920(1001MY1000MM00052112)FROM DENNEBOOM/MAMELODI EAST TAXI RANK LOAD, PROCEED AND JOIN MASAKHANE ROAD, PROCEED AND JOIN SIMON VER MOOTEN ROAD DROP OFF AND LOAD, PROCEED AND TURN LEFT INTO LYNWOOD ROAD DROP OFF AND LOAD, PROCEED AND PASS HANSDRIJDOM ROAD, PROCEED STRAIGHT INTO SILVERLAKE TEMPORARY ALLOCATED TAXI RANK DROP OFF AND LOAD.

RETURN

FROM SILVERLAKE TEMPORARY ALLOCATED TAXI RANK LOAD, PROCEED AND JOIN LYNWOOD ROAD, PROCEED STRAIGHT AND TURN RIGHT INTO SIMON VER MOOTEN ROAD DROP OFF AND LOAD, PROCEED AND JOIN ZASAM STREET DROP OFF AND LOAD, PROCEED AND TURN RIGHT INTO MASAKHANE ROAD, PROCEED INTO DENNEBOOM/MAMELODI EAST TAXI RANK.

7.2.1.1 DENNEBOOM/MAMELODI EAST TAXI RANK (Origin), SILVERLAKE TEMORARY ALLOCATED TAXI RANK (Destination) - GPTSHMATA1920A1(1001MY1000MM00052113)FROM DENNEBOOM/MAMELODI EAST TAXI RANK LOAD, PROCEED INTO MASAKHANE ROAD, PROCEED AND JOIN SIMON VER MOOTEN ROAD DROP OFF AND LOAD, PROCEED AND TURN LEFT INTO OLD PRETORIA ROAD DROP OFF AND LOAD, PROCEED AND TURN RIGHT INTO LIBERTAS ROAD DROP OFF AND LOAD, PROCEED AND TURN LEFT INTO STELLENBERG ROAD DROP OFF AND LOAD, PROCEED AND PASS HANSDRIJDOM ROAD, PROCEED INTO TRADE CENTRE DROP OFF AND LOAD.

RETURN BACK THE SAME ROUTE, DROP OFF AND LOAD.

7.2.1.1 DENNEBOOM/MAMELODI EAST TAXI RANK (Origin), CONSTANTIA PARK TEMPORARY ALLOCATED TAXI RANK (Destination) - GPTSHMATA1921(1001MY12050E00052114)FROM DENNEBOOM/MAMELODI EAST TAXI RANK LOAD, PROCEED AND JOIN MASAKHANE ROAD, PROCEED AND JOIN SIMON VER MOOTEN ROAD DROP OFF AND LOAD, PROCEED AND TURN RIGHT INTO LYNWOOD ROAD DROP OFF AND LOAD, PROCEED AND TURN LEFT INTO GENERAL LOUIS BOTHA AVENUE DROP OFF AND LOAD, PROCEED STRAIGHT AND TURN LEFT INTO ATTER BURY ROAD DROP OFF AND LOAD, PROCEED TURN RIGHT INTO WINDSOR DRIVE DROP OFF AND LOAD, PROCEED AND TURN RIGHT INTO JAQUELINE STREET DROP OFF AND LOAD, PROCEED TURN LEFT INTO SERENE STREET DROP OFF AND LOAD, PROCEED AND TURN LEFT INTO SIZE SMUTS STREET DROP OFF AND LOAD, PROCEED AND TURN LEFT INTO DUVERNOY STREET DROP OFF AND LOAD, PROCEED STRAIGHT INTO CONSTANTIA PARK TEMPORARY ALLOCATED TAXI RANK DROP OFF AND LOAD.

RETURN BACK THE SAME ROUTE, DROP OFF AND LOAD.

7.2.1.1 DENNEBOOM/MAMELODI EAST TAXI RANK (Origin), ELARDUSPARK VIA MORELETA PARK TEMPORARY ALLOCATED TAXI RANK (Destination) - GPTSHMATA1922(1001MY1205MT00052115)FROM DENNEBOOM/MAMELODI EAST TAXI RANK LOAD, PROCEED AND JOIN MASAKHANE ROAD, PROCEED AND JOIN WATLOO ROAD, PROCEED AND JOIN WATLOO ROAD, PROCEED AND TURN RIGHT INTO CUSSONIA STREET DROP OFF AND LOAD, PROCEED AND TURN LEFT INTO MEIRING NAUDE STREET DROP OFF AND LOAD, PROCEED AND CROSS LYNWOOD ROAD, PROCEED STRAIGHT INTO N1 SOUTH, PROCEED STRAIGHT AND TURN LEFT INTO DELMAS OFF RAMP, TURN RIGHT INTO ELARDUS PARK SHOPPING CENTRE DROP OFF AND LOAD.

RETURN BACK THE SAME ROUTE, DROP OFF AND LOAD.

7.2.1.2 DENNEBOOM/MAMELODI EAST TAXI RANK (Origin), WOODLOANDS/MORELETA EAST TEMPORARY ALLOCATED TAXI RANK (Destination) - GPTSHMATA1923(1001MY1205MW00052116)FROM DENNEBOOM/MAMELODI EAST TAXI RANK LOAD, PROCEED AND JOIN MASAKHANE ROAD, TURN LEFT INTO SIMON VER MOOTEN ROAD DROP OFF AND LOAD, PROCEED AND TURN LEFT INTO OLD PRETORIA ROAD DROP OFF AND LOAD, PROCEED TURN RIGHT INTO LIBERTAS ROAD DROP OFF AND LOAD, PROCEED TURN LEFT INTO STELLENBERG AVENUE DROP OFF AND LOAD, PROCEED AND TURN RIGHT INTO HANS STRYDOM ROAD DROP OFF AND LOAD, PROCEED AND TURN LEFT INTO OLYMPUS DRIVE DROP OFF AND LOAD, PROCEED AND JOIN DEVILLE BOIS MARVIL DRIVE DROP OFF AND LOAD, PROCEED AND TURN LEFT INTO OLYMPUS DRIVE DROP OFF AND LOAD, PROCEED AND PASS WOOD LANDS BOULEVARD AND GOLF COURT DROP OFF AND LOAD, PROCEED STRAIGHT UPTO OLIVEWOOD CENTRE DROP OFF AND LOAD, PROCEED STRAIGHT UPTO BLORD OFF AND LOAD.

RETURN BACK THE SAME ROUTE, DROP OFF AND LOAD.

7.2.1.2 DENNEBOOM/MAMELODI EAST TAXI RANK (Origin), ONBEKEND/WELBEKEND TEMPORARY ALLOCATED TAXI RANK (Destination) - GPTSHMATA1924(1001MY1205UD00052118)FROM DENNEBOOM/MAMELODI EAST TAXI RANK LOAD, PROCEED AND JOIN MASAKHANE ROAD, PROCEED AND JOIN SIMON VER MOOTEN ROAD DROP OFF AND LOAD, PROCEED AND TURN LEFT INTO LYWOOD ROAD DROP OFF AND LOAD, PROCEED AND TURN RIGHT INTO HANS STRYDOM ROAD DROP OFF AND LOAD, PROCEED AND TURN LEFT INTO GARSFONTEIN ROAD DROP OFF AND LOAD, PROCEED AND PASS PRETORIA EAST HOSPITAL DROP OFF AND LOAD, PASS WOODLANDS BOULEVARD, MOOIKLOOF, RIETFONTIEN, GROOTFONTEIN, TIERPOORT, PROCEED AND TURN LEFT INTO R25 TO BRONKHORSPRUIT, PROCEED AND TURN LEFT INTO M6(LYNWOOD ROAD) DROP OFF AND LOAD.

RETURN BACK THE SAME ROUTE, DROP OFF AND LOAD.

7.2.1.2 DENNEBOOM/MAMELODI EAST TAXI RANK (Origin), BROOKLYN TAXI RANK (Destination) -GPTSHMATA1925(1001MY1000L300052119)FROM DENNEBOOM/MAMELODI EAST TAXI RANK LOAD, PROCEED AND JOIN MASAKHANE ROAD, PROCEED AND JOIN SIMON VER MOOTEN ROAD DROP OFF AND LOAD, PROCEED AND TURN RIGHT INTO N4, TO PRETORIA, PROCEED AND TURN LEFT INTO GORDON ROAD DROP OFF AND LOAD, PROCEED AND JOIN DUNCAN ROAD DROP OFF AND LOAD, PROCEED UPTO BROOKLYN SHOPPING CENTRE TAXI RANK DROP OFF AND LOAD.

RETURN ROUTE:

FROM BROOKLYN SHOPPING CENTRE TAXI RANK LOAD, PROCEED INTO DUNCAN STREET, PROCEED AND TURN RIGHT INTO LYNWOOD ROAD DROP OFF AND LOAD, PROCEED AND TURN LEFT INTO LYNBURN ROAD DROP OFF AND LOAD, PROCEED TURN RIGHT INTO WATER MEYER STREET DROP OFF AND LOAD, PROCEED AND JOIN WATLOO ROAD, TURN LEFT INTO ZASM ROAD, PROCEED STRAIGHT INTO DENNEBOOM/MAMELODI EAST TAXI RANK.

7.2.1.2 DENNEBOOM STATION MAIN TAXI RANK (Origin), SANDS\MASEKO TEMPORARY ALLOCATED TAXI RANK (Destination) - GPTSHMATA1913(1001MY138EEQ00052086)FROM DENNEBOOM STATION MAIN TAXI RANK .TURN RIGHT INTO TSAMAYA ROAD PROCEED AND TURN LEFT INTO DR REBEIRO DRIVE, TURN RIGHT INTO SHABANGU STREET, AND PROCEED PASS MASEKO SHOPPING CENTRE, PROCEED AND JOIN TSOMO STREET, TURN LEFT INTO SIBANDA STREET, DROP OFF AND LOAD PROCEED TO WATERKLOOF STREET.THEN JOIN TSAMAYA ROAD, DROP OFF AND LOAD, THE PROCEED TO DENNEBOOM STATION MAIN TAXI RANK,

RETURN BACK USING THE SAME ROUTES.

- 7.2.1.2 DENNEBOOM STATION MAIN TAXI RANK (Origin), MAHUBE\(\text{EXT10\\)\(\text{EXT17\temporary\}}\) ALLOCATED TAXI RANK (Destination) GPTSHMATA1912(1001MY1000NP00052081)FROM DENNEBOOM STATION MAIN TAXI RANK .TURN RIGHT INTO TSAMAYA ROAD PROCEED AND TURN RIGHT INTO MALULEKE STREET, JOIN HANS STRYDOM, TURN LEFT IN TSAMAYA ROAD PROCEED AND TURN LEFT INTO DENNEBOOM STATION MAIN TAXI RANK.
- 7.2.1.2 DENNEBOOM STATION MAIN TAXI RANK (Origin), SANDS\KUBONE TEMPORARY ALLOCATED TAXI RANK (Destination) GPTSHMATA1914(1001MY138AP600052094)FROM DENNEBOOM STATION MAIN TAXI RANK .TURN LEFT INTO TSAMAYA ROAD ,TURN RIGHT INTO MAKHUBELA STREET,DROP OFF AND LOAD ,JOIN KUBONE STREET,PROCEED INTO H.M PITJE STREET,TURN LEFT INTO TSOMO STREET DROP OFF AND LOAD,PROCEED TO BALEBOGENG CENTRE,DROP OFF AND LOAD.

RETURN BACK USING THE SAME ROUTES.

7.2.1.2 DENNEBOOM STATION MAIN TAXI RANK (Origin), NEW ROAD\B3 TEMPORARY ALLOCATED TAXI RANK (Destination) - GPTSHMATA1915(1001MY13743Y00052095)FROM DENNEBOOM STATION MAIN TAXI RANK LOAD, TURN LEFT INTO TSAMAYA ROAD, TURN RIGHT INTO MAKHUBELA STREET, DROP OFF AND LOAD, TURN LEFT INTO SHABANGU STREET, DROP OFF AND LOAD, TURN RIGHT INTO SIBANDA STREET, DROP OFF AND LOAD, PROCEED AND TURN RIGHT INTO MASEHLE STREET, DROP OFF AND LOAD, TURN RIGHT INTO KUBONE STREET, DROP OFF AND LOAD.

RETURN

FROM KUBONE STREET, PROCEED INTO MAKHUBELA STREET, DROP OFF AND LOAD, PROCEED AND TURN LEFT INTO TSAMAYA ROAD, DROP OFF AND LOAD, TURN RIGHT INTO DENNEBOOM STATION MAIN TAXI RANK DROP OFF AND LOAD.

7.2.1.2 DENNEBOOM STATION MAIN TAXI RANK (Origin), BUFFERZONE/IKAGENG/PHOMOLONG/MAMELODI EXTENSION 6 TEMPORARY ALLOCATED TAXI RANK (Destination) GPTSHMATA1908(1001MY1000GX00052074)FROM DENNEBOOM STATION MAIN TAXI RANK, LOAD, TURN RIGHT INTO TSAMAYA ROAD PROCEED INTO SERAPENG STREET, PASS MAMELODI DAY HOSPITAL PROCEED ,TURN LEFT INTO MOTIMALENYORA STREET, DROP OFF AND LOAD,PROCEED AND TURN RIGHT INTO POLOMETSI STREET, DROP OFF AND LOAD,TURN RIGHT INTO MOLOKOLOKO STREET DROP OFF AND LOAD ,PROCEED TURN RIGHT INTO HINTER LAND DRIVE,PROCEED AND PASS HANS STRYDOM ROAD, DROP OFF AND LOAD,PROCEED AND CHANGE INTO MOHWELERENG STREET PROCEED UP TO HANS STRYDOM ROAD DROP OFF AND LOAD.

RETURN BACK USING THE SAME ROUTES LOAD.

7.2.1.2 DENNEBOOM STATION MAIN TAXI RANK (Origin), SHELL GARAGE\PHOMOLONG\EXT 6 TEMPORARY ALLOCATED TAXI RANK (Destination) - GPTSHMATA1909(1001MY1000GX00052075)FROM DENNEBOOM STATION MAIN TAXI RANK, LOAD, TURN RIGHT INTO TSAMAYA ROAD PROCEED AND TURN RIGHT INTO HINTER LAND DRIVE PROCEED AND PASS HANS STRYDOM ROAD, DROP OFF AND LOAD,PROCEED AND CHANGE INTO MOHWELERENG STREET PROCEED UP TO HANS STRYDOM ROAD DROP OFF AND LOAD.

RETURN1

FROM MAHWELERENG TURN LEFT INTO HANS STRYDOM ROAD, PROCEED TURN RIGHT INTO HINTER LAND DRIVE, PROCEED TURN LEFT INTO TSAMAYA ROAD PROCEED TURN LEFT INTO DENNEBOOM MAIN TAXI RANK, DROP OFF AND LOAD.

7.2.1.2 DENNEBOOM STATION MAIN TAXI RANK (Origin), PHASE 5\RDP\LUSAKA\EXT11\EXT 5 TEMPORARY ALLOACTED TAXI RANK (Destination) - GPTSHMATA1911(1001MY1205RN00052079)FROM DENNEBOOM STATION MAIN TAXI RANK .TURN RIGHT INTO TSAMAYA ROAD PROCEED AND TURN RIGHT INTO SHILOBANE STREET DROP OFF AND LOAD,PROCEED TURN LEFT INTO HANS STRYDOM ROAD,PROCEED AND TURN RIGHT INTO HECTOR PIETERSON DRIVE DROP OFF AND LOAD.

RETURN BACK USING THE SAME ROUTES.

- 7.2.1.3 DENNEBOOM STATION MAIN TAXI RANK (Origin), LION BRIDGE\MOTIMALENYORA\EXT 4 TEMPORARY ALLOCATED TAXI RANK (Destination) GPTSHMATA1910(1001MY1001MY00052076)FROM DENNEBOOM STATION MAIN TAXI RANK .TURN RIGHT INTO TSAMAYA ROAD PROCEED AND TURN RIGHT INTO PHIRI STREET PROCEED TURN LEFT INTO HINTER LAND DRIVE PROCEED AND TURN LEFT INTO BROADWAY DRIVE ,PROCEED AND JOIN PHATUDI STREET,PROCEED TURN LEFT INTO TSAMAYA ROAD ,PROCEED NAD TURN LEFT INTO THE DENNEBOOM MAIN TAXI RANK.DROP OFF AND LOAD.
- 7.2.1.3 NELLMAPIUS MAIN TAXI RANK (Origin), PRETORIA BLOED STREET MAIN TAXI RANK (Destination) GPTSHMATA1907(1000PN1001OL00052072)FROM NELLMIPIUS TAXI RANK, LOAD, PROCEED INTO ALWYN
 STREET, TURN RIGHT INTO OLD PRETORIA ROAD, PROCEED AND TURN LEFT INTO WATERMEYER ROAD,
 PROCEED AND TURN RIGHT INTO N4 WEST, PROCEED TO PRETORIA STREET, PROCEED AND TURN RIGHT
 INTO BEATRICE STREET, PROCEEDAND TURN LEFT INTO DR SALVAGE ROAD, PROCEED TO BLOED STREET,
 OFFLOAD AND LOAD ALL THE WAY.

RETURN ROUTE:

FROM BLOED STREET, LOAD, TURN RIGHT INTO BOOM STREET, PROCEED AND TURN RIGHT INTO PRINSLOO STREET, PROCEED AND TURN RIGHT INTO PRINSLOO STREET, PROCEED AND TURN LEFT INTO WATERMEYER ROAD, PROCEED AND TURN RIGHT INTO PRETORIA ROAD, PROCEED AND TURN LEFT INTO ALWYN STREET, PROCEED AND ENTER NELLMAPIUS TAXI RANK, OFFLOAD AND LOAD ALL THE WAY.

7.2.1.3 NELLMAPIUS MAIN TAXI RANK (Origin), PRETORIA BLOED STREET MAIN TAXI RANK (Destination) GPTSHMATA1907A1(1000PN10010L00052073)FROM NELLMIPIUS TAXI RANK, LOAD, PROCEED ALWYN STREET,
TURN RIGHT INTO OLD PRETORIA ROAD, PROCEED TRURN RIGHT INTO SILVERTON OAKLAND ROAD,
PROCEED TO STORMVOEL ROAD, PROCEED TO MICHAEL BRINK ROAD, PROCEED AND TURN LEFT INTO H.F.
VERWOED DRIVE, PROCEED AND TURN RIGHT INTO DOCTOR SAVAGE ROAD, PROCEDD TO BLOED STREET
RANK OFFLOAD AND LOAD ALL THE WAY.

RETURN ROUTE:

FROM BLOED STREET TAXI RANK, TURN RIGHT INTO BOOM STREET, PROCEED TO DR SALVAGE ROAD, TURN LEFT INOT VOORTREKKER ROAD, PROCEED TURN RIGHT INTO FREDERIKA STREET, PROCEED AND TURN RIGHT INTO FRATES DRIVE, TURN LEFT INTO MICHAEL BRINK STREET, PROCEED TO STORMVOEL ROAD, PROCEED AND TURN RIGHT INTO SILVERTON AUCKLAND ROAD, PROCEED AND TURN RIGHT INTO PRETORIA ROAD, PROCEED AND TURN LEFT INTO ALWYN ROAD, PROCEED AND ENTER NELLMAPIUS TAXI RANK, OFFLOAD AND LOAD ALL THE WAY.

7.2.1.3 DENNEBOOM/MAMELODI EAST TAXI RANK (Origin), CENTURION TAXI RANK (Destination) GPTSHMATA1926(1001MY1001KT00052120)FROM DENNEBOOM/MAMELODI EAST MAIN TAXI RANK, LOAD,
PROCEED INTO MASAKHANE ROAD, PROCEED INTO WATLOO ROAD, PROCEED INTO WATERMEYER ROAD,
PROCEED AND TURN RIGHT INTO N4 WEST, PROCEED AND TURN LEFT INTO N1 SOUTH, PROCEED AND
OFFRAMP LEFT INTO JOHN VOSTER DRIVE, PROCEED AND TURN RIGHT INTO LENCHEN AVENUE, TURN LEFT
INTO SOUTH STREET, TURN LEFT INTO CENTURION MAIN TAXI RANK, OFFLOAD AND LOAD.

RETURN TRIP

FROM CENTURION MAIN TAXI RANK, LOAD, TURN RIGHT INTO SOUTH STREET, PROCEED AND TURN RIGHT INTO HEUEEL STREET, PROCEED AND TURN LEFT INTO JOHN VOSTER DRIVE, PROCEED AND TURN LEFT INTO N1 NORTH, PROCEED AND TURN LEFT INTO N4 EAST, PROCEED AND TURN LEFT INTO WATERMEYER ROAD, PROCEED AINTO WATLOO ROAD, TURN LEFT INTO ZASM STREET, PROCEED AND TURN RIGHT INTO MASAKHANE ROAD, PROCEED AND ENTER DENNEBOOM STATION MAIN TAXI RANK, OFFLOAD AND LOAD,

7.2.1.3 DENNEBOOM/MAMELODI EAST TAXI RANK (Origin), MIDRAND/ALEXANDRA/SANDTON CITY (Destination) GPTSHMATA1927(1001MY1001KO10052121)FRŎM DENNEBOOM/MAMELODI EAST MAIN TAXI RANK, LÓAD, PROCEED INTO MASAKHANE ROAD, PROCEED INTO WATLOO ROAD, PROCEED STRAIGHT INTO WATERMEYER ROAD, PROCEED AND TURN RIGHT INTO N4 WEST, PROCEED AND TURN LEFT N1 SOUTH, PROCEED AND PASS CENTURION, PROCEED TURN LEFT INTO OLD JOHANNESBURG ROAD, PROCEED AND TURN RIGHT INTO BRAKFONTEIN ROAD, PROCEED AND TURN LEFT INTO OLD JOHANNESBURG ROAD PROCEED AND TURN RIGHT INTO R562 WEST, TURN LEFT INTO NOORDWYK LEYER ROAD, PLROCEED AND TURN LEFT INTO VODACOM BOULEVARD, OFFLOAD ONLY, TURN BACK INTO BOULEVARD ROAD, PROCEED AND TURN LEFT INTO NOORDWYK LEYER ROAD, PROCEED AND TURN LEFT INTO NEW ROAD AVENUE, PROCEED AND TURN RIGHT INTO OLD PRETORIA MAIN ROAD, PROCEED AND TURN LEFT INTO SUID STREET, PROCEED INTO MIDRAND TAXI RANK, OFFLOAD ONLY, TURN RIGHT INTO SUID STREET, TURN LEFT INTO OLD PRETORIA MAIN ROAD, PROCEED AND TURN RIGHT INTO ALLENDALE ROAD, TURN LEFT MI SOUTH, PROCEED AND OFFRAMP LEFT INTO WOODMEAD ROAD, PROCEED AND TURN LEFT INTO WOODMEAD DRIVE, PROCEED AND TURN RIGHT INTO PRETORIA MAIN ROAD, PROCEED AND TURN LEFT INTO WATT AVENUE, PROCEED AND TURN LEFT INTO THIRD AVENUE, PROCEED INTO ALEXANDER MAIN TAXI RANK, OFFLOAD ONLY, PROCEED AND TURN RIGHT INTO THIRD AVENUE, PROCEED AND TURN LEFT INTO OLD PRETORIA MAIN ROAD, PROCEED AND TURN RIGHT INTO M85 (ARTRIGHT DRIVE), PROCEED AND TURN LEFT INTO KATHERINE AVENUE, TURN RIGHT SANDTON CITY MAIN TAXI RANK, OFFLOAD AND LOAD.

RETURN BACK USING SAME ROUTE.

7.2.1.3 DENNEBOOM/MAMELODI EAST TAXI RANK (Origin), HAMMANSKRAAL/KOPANONG MAIN TAXI RANK (Destination) - GPTSHMATA1928(1001MY1001N100052122)FROM DENNEBOOM STATION MAIN TAXI RANK, LOAD, TURN LEFT INTO TSAMAYA ROAD, PROCEED STRAIGHT INTO STORMVOEL STREET, PROCEED AND TURN RIGHT INTO N1 NORTH, PROCEED TURN LEFT AT WALLMANSTHAL OFF RAMP, TURN RIGHT INTO R101 NORTH, PROCEED AND CROSS DOUGLAS ROAD, PROCEED AND TURN LEFT INTO HAMMANSKRAAL/KOPANONG MAIN TAXI RANK.

FROM HAMMANSKRAAL KOPANONG MAIN TAXI RANK, LOAD, TURN RIGHT INTO HERMAN STREET, TURN RIGHT INTO R101, TURN LEFT TOWARDS WALLMANSTHAL ROAD, PROCEED AND TURN RIGHT INTO N1 SOUTH, PROCEED AND TURN LEFT INTO STORMVOEL/MAMELODI OFF RAMP, PROCEED AND TURN LEFT STORMVOEL ROAD, PROCEED AND TURN RIGHT INTO MASAKHANE ROAD, TURN RIGHT INTO ZASM STREET, PROCEE INTO DENNEBOOM MAIN TAXI RANK. OFFLOAD AND LOAD

7.2.1.3 DENNEBOOM STATION MAIN TAXI RANK (Origin), EKANGALA TEMPORARY ALLOCATED TAXI RANK (Destination) - GPTSHMATA1929(1001MY1201D410052123)FROM DENNEBOOM STATION LOAD, TURN RIGHT INTO TSAMAYA ROAD, PROCEED AND TURN LEFT INTO BAVIAAN ROAD,PROCEED AND RIGHT INTO CULLINAN ROAD, PROCEED AND PASS CULLINAN SHOPPING CENTRE, PROCEED AND TURN LEFT INTO BRONKORSPRUIT ROAD. PROCEED AND TURN RIGHT INTO EKANGALA TAXI RANK. OFFLOAD AND LOAD.

RETURN SAME ROUTE

7.2.1.3 DENNEBOOM/MAMELODI EAST TAXI RANK (Origin), WONDERBOOM STATION/WONDERPARK/ROSSLYN (Destination) - GPTSHMATA1931(1001MY1000N800052124)FROM DENNEBOOM/MAMELODI EAST TAXI RANK LOAD, INTO TSAMAYA ROAD PROCEED AND JOIN STORMVOEL PROCEED TURN RIGHT INTO N1 TO PIETERSBURG PROCEED TURN LEFT INTO ZAMBESI DRIVE PROCEED PASS KOLONADE, SINOVILLE PROCEED AND TURN RIGHT INTO LAVENDER ROAD, TURN LEFT INTO ONDERSTEPOORT ROAD TURN LEFT INTO M1 TO PRETORIA PROCEED UPTO WONDERBOOM STATION DROP OFF AND LOAD, TURN RIGHT INTO RACHEL DE BEER STREET PROCEED PASS THERESA PARK DROP OFF, PROCEED ON RACHEL DE BEER, PROCEED AND JOIN BRITS ROAD, CROSS OVER (R80) MABOPANE HIGHWAY TURN RIGHT INTO HEINRICH AVENUE TURN RIGHT INTO WONDERPARK SHOPPING CENTRE TURN LEFT INTO HEINRICH AVENUE TURN LEFT INTO R80 MABOPANE HIGHWAY PROCEED UNTIL AT ROSSLYN OFF RAMP TURN LEFT INTO BRITS ROAD PROCEED AND JOIN ROSSLYN ROAD INTO ROSSLYN SHOPPING CENTRE DROP OFF AND LOAD,

RETURN BACK SAME ROUTE TO WONDERBOOM STATION, TURN RIGHT INTO ONDERSTEPOORT ROAD PROCEED AND TURN RIGHT INTO LAVENDER ROAD PROCEED AND TURN LEFT INTO ZAMBESI ROAD PROCEED, PASS SINOVILLE, PASS KOLONADE PROCEED AND TURN RIGHT INTO N1 SOUTH PROCEED AND TURN LEFT INTO STORNVOEL / MAMELODI OFF RAMP PROCEED AND TURN LEFT STORMVOEL ROAD TURN RIGHT INTO MASAKHANE ROAD TURN RIGHT INTO ZASM STREET, TURN RIGHT INTO DENNEBOOM STATION DROP OFF.

7.2.1.3 DENNEBOOM/MAMELODI EAST TAXI RANK (Origin), WONDERBOOM STATION/WONDERPARK/ROSSLYN (Destination) - GPTSHMATA1931A1(1001MY1000N900052125)FROM DENNEBOOM/MAMELODI EAST TAXI RANK LOAD, INTO TSAMAYA ROAD PROCEED AND JOIN STORMVOEL PROCEED TURN RIGHT INTO N1 TO PIETERSBURG PROCEED TURN LEFT INTO ZAMBESI DRIVE PROCEED PASS KOLONADE, SINOVILLE PROCEED AND TURN RIGHT INTO LAVENDER ROAD, TURN LEFT INTO ONDERSTEPOORT, PROCEED AND PASS AKASIA, PROCEED AND JOIN BRITS ROAD PROCEED AND JOIN ROSSELYN ROAD, PROCEED STRAIGHT INTO ROSSLYN TAXI RANK DROP OFF AND LOAD.

RETURN BACK THE SAME ROUTE. DROP OFF AND LOAD.

7.2.1.3 DENNEBOOM/MAMELODI EAST TAXI RANK (Origin), TEMBISA OAKMOOR TAXI RANK (Destination) GPTSHMATA1932(1001MY1001MK10052126)FROM DENNEBOOM/MAMELODI EAST TAXI RANK LOAD, PROCEED
AND JOIN MASAKHANE ROAD, PROCEED AND JOIN WATLOO ROAD, PROCEED AND JOIN WATER MEYER
ROAD, TURN RIGHT INTO N4 WEST, PROCEED AND TURN LEFT INTO N1 SOUTH, PROCEED TURN LEFT INTO
JAN SMUTS OFF RAMP (R21) PROCEED AND TURN LEFT INTO OLIFANTSFONTEIN OFF RAMP, TURN RIGHT
OLD KEMPTON PARK ROAD DROP OFF, PROCEED STRAIGHT AND TURN LEFT INTO OLD KEMPTON PARK
DROP OFF ROAD, TURN RIGHT INTO TEMBISA SOUTH ROAD DROP OFF, PROCEED AND TURN LEFT INTO
BRIAN MAZIBUKO STREET DROP OFF, PROCEED STRAIGHT INTO TEMBISA OAKMOOR TAXI RANK DROP OFF
AND LOAD.

RETURN BACK THE SAME ROUTE.

7.2.1.4 DENNEBOOM/MAMELODI EAST TAXI RANK (Origin), TEMBISA OAKMOOR TAXI RANK (Destination) GPTSHMATA1932A1(1001MY1001MK10052127)FROM DENNEBOOM/MAMELODI EAST TAXI RANK LOAD,
PROCEED AND JOIN MASAKHANE ROAD, PROCEED AND JOIN WATLOO ROAD, PROCEED AND JOIN WATER
MEYER ROAD, TURN RIGHT INTO N4 WEST, PROCEED AND TURN LEFT INTO N1 SOUTH, PROCEED TURN LEFT
INTO BOTHA AVENUE, DROP OFF AT IRENE STATION, PROCEED AND JOIN IRENE ROAD, PROCEED STRAIGHT
UNTIL AT OLIFANTS FONTEIN ROAD DROP OFF, PROCEED AND PASS TEMBISA HOSPITAL DROP OFF,
PROCEED AND JOIN BRIAN MAZIBUKO STREET, PROCEED STRAIGHT INTO TEMBISA OAKMOOR TAXI RANK
DROP OFF AND LOAD.

RETURN BACK THE SAME ROUTE.

7.2.1.4 DENNEBOOM STATION MAIN TAXI RANK (Origin), NELLMAPIUS\EXT1,2,3,4 (Destination) GPTSHMATA1916(1001MY1001PO00052312)FROM DENNEBOOM STATION MAIN TAXI RANK .TURN LEFT INTO

MASAKHANE ROAD, JOIN SIMON VERMOOTEN ROAD, DROP OFF AND LOAD, TURN LEFT INTO PRETORIA ROAD, TURN LEFT INTO LOV DRIVE AVENUE INTO NELLMAPIUS. DROP OFF AND LOAD.

RETURN BACK THE SAME ROUTES.

1) AOGPGP0117205 2) LESIBA LUKAS NKHUMANE 2 6802025362081 3) 32304 EXTENSION 12, MAMELODI EAST, TSHWANE, 0122 MAMELODI AMALGAMATED TAXI

ASSOCIATION
5) 1 x 14 (Seating)

4) LGPGP0111135 Transfer of OL

Gazette Number: GPGTSHW 687 (07 Jul 2015)

7.1.) Proposed List of Routes

6)

- 7.1.1.) Minibus taxi-type service
- 7.1.1.1. DENNEBOOM STATION MAIN TAXI RANK (Origin), NELLMAPIUS\EXT1,2,3,4 (Destination) GPTSHMATA1916(1001MY1001PO00052312)FROM DENNEBOOM STATION MAIN TAXI RANK .TURN LEFT INTO
 MASAKHANE ROAD,JOIN SIMON VERMOOTEN ROAD,DROP OFF AND LOAD,TURN LEFT INTO PRETORIA
 ROAD,TURN LEFT INTO LOV DRIVE AVENUE INTO NELLMAPIUS. DROP OFF AND LOAD.

RETURN BACK THE SAME ROUTES.

7.1.1.2. DENNEBOOM/MAMELODI EAST TAXI RANK (Origin), TEMBISA OAKMOOR TAXI RANK (Destination) GPTSHMATA1932A1(1001MY1001MK10052127)FROM DENNEBOOM/MAMELODI EAST TAXI RANK LOAD,
PROCEED AND JOIN MASAKHANE ROAD, PROCEED AND JOIN WATLOO ROAD, PROCEED AND JOIN WATER
MEYER ROAD, TURN RIGHT INTO N4 WEST, PROCEED AND TURN LEFT INTO N1 SOUTH, PROCEED TURN LEFT
INTO BOTHA AVENUE, DROP OFF AT IRENE STATION, PROCEED AND JOIN IRENE ROAD, PROCEED STRAIGHT
UNTIL AT OLIFANTS FONTEIN ROAD DROP OFF, PROCEED AND PASS TEMBISA HOSPITAL DROP OFF,
PROCEED AND JOIN BRIAN MAZIBUKO STREET, PROCEED STRAIGHT INTO TEMBISA OAKMOOR TAXI RANK
DROP OFF AND LOAD.

RETURN BACK THE SAME ROUTE.

7.1.1.3. DENNEBOOM/MAMELODI EAST TAXI RANK (Origin), TEMBISA OAKMOOR TAXI RANK (Destination) - GPTSHMATA1932(1001MY1001MK10052126)FROM DENNEBOOM/MAMELODI EAST TAXI RANK LOAD, PROCEED AND JOIN MASAKHANE ROAD, PROCEED AND JOIN WATLOO ROAD, PROCEED AND JOIN WATER MEYER ROAD, TURN RIGHT INTO N4 WEST, PROCEED AND TURN LEFT INTO N1 SOUTH, PROCEED TURN LEFT INTO JAN SMUTS OFF RAMP (R21) PROCEED AND TURN LEFT INTO OLIFANTSFONTEIN OFF RAMP, TURN RIGHT OLD KEMPTON PARK ROAD DROP OFF, PROCEED STRAIGHT AND TURN LEFT INTO OLD KEMPTON PARK DROP OFF ROAD, TURN RIGHT INTO TEMBISA SOUTH ROAD DROP OFF, PROCEED AND TURN LEFT INTO BRIAN MAZIBUKO STREET DROP OFF, PROCEED STRAIGHT INTO TEMBISA OAKMOOR TAXI RANK DROP OFF AND I OAD

RETURN BACK THE SAME ROUTE.

7.1.1.4. DENNEBOOM/MAMELODI EAST TAXI RANK (Origin), WONDERBOOM STATION/WONDERPARK/ROSSLYN (Destination) - GPTSHMATA1931A1(1001MY1000N900052125)FROM DENNEBOOM/MAMELODI EAST TAXI RANK LOAD, INTO TSAMAYA ROAD PROCEED AND JOIN STORMVOEL PROCEED TURN RIGHT INTO N1 TO PIETERSBURG PROCEED TURN LEFT INTO ZAMBESI DRIVE PROCEED PASS KOLONADE, SINOVILLE PROCEED AND TURN RIGHT INTO LAVENDER ROAD, TURN LEFT INTO ONDERSTEPOORT, PROCEED AND PASS AKASIA, PROCEED AND JOIN BRITS ROAD PROCEED AND JOIN ROSSELYN ROAD, PROCEED STRAIGHT INTO ROSSLYN TAXI RANK DROP OFF AND LOAD.

RETURN BACK THE SAME ROUTE. DROP OFF AND LOAD.

7.1.1.5. DENNEBOOM/MAMELODI EAST TAXI RANK (Origin), WONDERBOOM STATION/WONDERPARK/ROSSLYN (Destination) - GPTSHMATA1931(1001MY1000N800052124)FROM DENNEBOOM/MAMELODI EAST TAXI RANK LOAD, INTO TSAMAYA ROAD PROCEED AND JOIN STORMVOEL PROCEED TURN RIGHT INTO N1 TO PIETERSBURG PROCEED TURN LEFT INTO ZAMBESI DRIVE PROCEED PASS KOLONADE, SINOVILLE PROCEED AND TURN RIGHT INTO LAVENDER ROAD, TURN LEFT INTO ONDERSTEPOORT ROAD TURN LEFT INTO M1 TO PRETORIA PROCEED UPTO WONDERBOOM STATION DROP OFF, AND LOAD, TURN RIGHT INTO RACHEL DE BEER STREET PROCEED PASS THERESA PARK DROP OFF, PROCEED ON RACHEL DE BEER, PROCEED AND JOIN BRITS ROAD, CROSS OVER (R80) MABOPANE HIGHWAY TURN RIGHT INTO HEINRICH AVENUE TURN

RIGHT INTO WONDERPARK SHOPPING CENTRE DROP OFF AND LOAD, FROM WONDERPARK SHOPPING CENTRE TURN LEFT INTO HEINRICH AVENUE TURN LEFT INTO BRITS ROAD PROCEED AND TURN LEFT INTO R80 MABOPANE HIGHWAY PROCEED UNTIL AT ROSSLYN OFF RAMP TURN LEFT INTO BRITS ROAD PROCEED AND JOIN ROSSLYN ROAD INTO ROSSLYN SHOPPING CENTRE DROP OFF AND LOAD,

RETURN BACK SAME ROUTE TO WONDERBOOM STATION, TURN RIGHT INTO ONDERSTEPOORT ROAD PROCEED AND TURN RIGHT INTO LAVENDER ROAD PROCEED AND TURN LEFT INTO ZAMBESI ROAD PROCEED, PASS SINOVILLE, PASS KOLONADE PROCEED AND TURN RIGHT INTO N1 SOUTH PROCEED AND TURN LEFT INTO STORNVOEL / MAMELODI OFF RAMP PROCEED AND TURN LEFT STORMVOEL ROAD TURN RIGHT INTO MASAKHANE ROAD TURN RIGHT INTO ZASM STREET, TURN RIGHT INTO DENNEBOOM STATION DROP OFF.

7.1.1.6. DENNEBOOM STATION MAIN TAXI RANK (Origin), EKANGALA TEMPORARY ALLOCATED TAXI RANK (Destination) - GPTSHMATA1929(1001MY1201D410052123)FROM DENNEBOOM STATION LOAD, TURN RIGHT INTO TSAMAYA ROAD, PROCEED AND TURN LEFT INTO BAVIAAN ROAD, PROCEED AND RIGHT INTO CULLINAN ROAD, PROCEED AND PASS CULLINAN SHOPPING CENTRE, PROCEED AND TURN LEFT INTO BRONKORSPRUIT ROAD, PROCEED AND TURN RIGHT INTO EKANGALA TAXI RANK, OFFLOAD AND LOAD.

RETURN SAME ROUTE

7.1.1.7. DENNEBOOM/MAMELODI EAST TAXI RANK (Origin), HAMMANSKRAAL/KOPANONG MAIN TAXI RANK (Destination)
- GPTSHMATA1928(1001MY1001N100052122)FROM DENNEBOOM STATION MAIN TAXI RANK, LOAD, TURN LEFT
INTO TSAMAYA ROAD, PROCEED STRAIGHT INTO STORMVOEL STREET, PROCEED AND TURN RIGHT INTO N1
NORTH, PROCEED TURN LEFT AT WALLMANSTHAL OFF RAMP, TURN RIGHT INTO R101 NORTH, PROCEED
AND CROSS DOUGLAS ROAD, PROCEED AND TURN LEFT INTO HAMMANSKRAAL/KOPANONG
MAIN TAXI RANK

FROM HAMMANSKRAAL KOPANONG MAIN TAXI RANK, LOAD, TURN RIGHT INTO HERMAN STREET, TURN RIGHT INTO R101, TURN LEFT TOWARDS WALLMANSTHAL ROAD, PROCEED AND TURN RIGHT INTO N1 SOUTH, PROCEED AND TURN LEFT INTO STORMVOEL/MAMELODI OFF RAMP, PROCEED AND TURN LEFT STORMVOEL ROAD, PROCEED AND TURN RIGHT INTO MASAKHANE ROAD, TURN RIGHT INTO ZASM STREET, PROCEE INTO DENNEBOOM MAIN TAXI RANK. OFFLOAD AND LOAD

7.1.1.8. DENNEBOOM/MAMELODI EAST TAXI RANK (Origin), MIDRAND/ALEXANDRA/SANDTON CITY (Destination) -GPTSHMATA1927(1001MY1001KO10052121)FROM DENNEBOOM/MAMELODI EAST MAIN TAXI RANK, LOAD, PROCEED INTO MASAKHANE ROAD, PROCEED INTO WATLOO ROAD, PROCEED STRAIGHT INTO WATERMEYER ROAD, PROCEED AND TURN RIGHT INTO N4 WEST, PROCEED AND TURN LEFT N1 SOUTH, PROCEED AND PASS CENTURION, PROCEED TURN LEFT INTO OLD JOHANNESBURG ROAD, PROCEED AND TURN RIGHT INTO BRAKFONTEIN ROAD, PROCEED AND TURN LEFT INTO OLD JOHANNESBURG ROAD, PROCEED AND TURN RIGHT INTO R562 WEST, TURN LEFT INTO NOORDWYK LEYER ROAD, PLROCEED AND TURN LEFT INTO VODACOM BOULEVARD, OFFLOAD ONLY, TURN BACK INTO BOULEVARD ROAD, PROCEED AND TURN LEFT INTO NOORDWYK LEYER ROAD, PROCEED AND TURN LEFT INTO NEW ROAD AVENUE. PROCEED AND TURN RIGHT INTO OLD PRETORIA MAIN ROAD, PROCEED AND TURN LEFT INTO SUID STREET PROCEED INTO MIDRAND TAXI RANK, OFFLOAD ONLY, TURN RIGHT INTO SUID STREET, TURN LEFT INTO OLD PRETORIA MAIN ROAD, PROCEED AND TURN RIGHT INTO ALLENDALE ROAD, TURN LEFT MI SOUTH, PROCEED AND OFFRAMP LEFT INTO WOODMEAD ROAD, PROCEED AND TURN LEFT INTO WOODMEAD DRIVE, PROCEED AND TURN RIGHT INTO PRETORIA MAIN ROAD, PROCEED AND TURN LEFT INTO WATT AVENUE, PROCEED AND TURN LEFT INTO THIRD AVENUE, PROCEED INTO ALEXANDER MAIN TAXI RANK, OFFLOAD ONLY, PROCEED AND TURN RIGHT INTO THIRD AVENUE, PROCEED AND TURN LEFT INTO OLD PRETORIA MAIN ROAD, PROCEED AND TURN RIGHT INTO M85 (ARTRIGHT DRIVE), PROCEED AND TURN LEFT INTO KATHERINE AVENUE, TURN RIGHT SANDTON CITY MAIN TAXI RANK, OFFLOAD AND LOAD.

RETURN BACK USING SAME ROUTE.

7.1.1.9. NELLMAPIUS MAIN TAXI RANK (Origin), PRETORIA BLOED STREET MAIN TAXI RANK (Destination) GPTSHMATA1907(1000PN1001OL00052072)FROM NELLMIPIUS TAXI RANK, LOAD, PROCEED INTO ALWYN
STREET, TURN RIGHT INTO OLD PRETORIA ROAD, PROCEED AND TURN LEFT INTO WATERMEYER ROAD,
PROCEED AND TURN RIGHT INTO N4 WEST, PROCEED TO PRETORIA STREET, PROCEED AND TURN RIGHT
INTO BEATRICE STREET, PROCEEDAND TURN LEFT INTO DR SALVAGE ROAD, PROCEED TO BLOED STREET,
OFFLOAD AND LOAD ALL THE WAY.

RETURN ROUTE:

FROM BLOED STREET, LOAD, TURN RIGHT INTO BOOM STREET, PROCEED AND TURN RIGHT INTO PRINSLOO STREET, PROCEED AND TURN RIGHT INTO PRINSLOO STREET, PROCEED AND TURN LEFT INTO WATERMEYER ROAD, PROCEED AND TURN RIGHT INTO PRETORIA ROAD, PROCEED AND TURN LEFT INTO ALWYN STREET, PROCEED AND ENTER NELLMAPIUS TAXI RANK, OFFLOAD AND LOAD ALL THE WAY.

7.1.1.1 DENNEBOOM STATION MAIN TAXI RANK (Origin), BUFFERZONE/IKAGENG/PHOMOLONG/MAMELODI EXTENSION 6 TEMPORARY ALLOCATED TAXI RANK (Destination) GPTSHMATA1908(1001MY1000GX00052074)FROM DENNEBOOM STATION MAIN TAXI RANK, LOAD, TURN RIGHT INTO TSAMAYA ROAD PROCEED INTO SERAPENG STREET, PASS MAMELODI DAY HOSPITAL PROCEED ,TURN LEFT INTO MOTIMALENYORA STREET, DROP OFF AND LOAD,PROCEED AND TURN RIGHT INTO POLOMETSI STREET, DROP OFF AND LOAD,TURN RIGHT INTO MOLOKOLOKO STREET DROP OFF AND LOAD ,PROCEED TURN RIGHT INTO HINTER LAND DRIVE,PROCEED AND PASS HANS STRYDOM ROAD, DROP OFF AND LOAD,PROCEED AND CHANGE INTO MOHWELERENG STREET PROCEED UP TO HANS STRYDOM ROAD DROP OFF AND LOAD.

RETURN BACK USING THE SAME ROUTES LOAD.

7.1.1.1 NELLMAPIUS MAIN TAXI RANK (Origin), PRETORIA BLOED STREET MAIN TAXI RANK (Destination) -GPTSHMATA1907A1(1000PN1001OL00052073)FROM NELLMIPIUS TAXI RANK, LOAD, PROCEED ALWYN STREET, TURN RIGHT INTO OLD PRETORIA ROAD, PROCEED TRURN RIGHT INTO SILVERTON OAKLAND ROAD, PROCEED TO STORMVOEL ROAD, PROCEED TO MICHAEL BRINK ROAD, PROCEED AND TURN LEFT INTO H.F. VERWOED DRIVE, PROCEED AND TURN RIGHT INTO DOCTOR SAVAGE ROAD, PROCEDD TO BLOED STREET RANK OFFLOAD AND LOAD ALL THE WAY.

RETURN ROUTE

FROM BLOED STREET TAXI RANK, TURN RIGHT INTO BOOM STREET, PROCEED TO DR SALVAGE ROAD, TURN LEFT INOT VOORTREKKER ROAD, PROCEED TURN RIGHT INTO FREDERIKA STREET, PROCEED AND TURN RIGHT INTO FRATES DRIVE, TURN LEFT INTO MICHAEL BRINK STREET, PROCEED TO STORMVOEL ROAD, PROCEED AND TURN RIGHT INTO SILVERTON AUCKLAND ROAD, PROCEED AND TURN RIGHT INTO PRETORIA ROAD, PROCEED AND TURN LEFT INTO ALWYN ROAD, PROCEED AND ENTER NELLMAPIUS TAXI RANK, OFFLOAD AND LOAD ALL THE WAY.

- 7.1.1.1 DENNEBOOM STATION MAIN TAXI RANK (Origin), LION BRIDGE\MOTIMALENYORA\EXT 4 TEMPORARY ALLOCATED TAXI RANK (Destination) GPTSHMATA1910(1001MY1001MY00052076)FROM DENNEBOOM STATION MAIN TAXI RANK .TURN RIGHT INTO TSAMAYA ROAD PROCEED AND TURN RIGHT INTO PHIRI STREET PROCEED TURN LEFT INTO HINTER LAND DRIVE PROCEED AND TURN LEFT INTO BROADWAY DRIVE ,PROCEED AND JOIN PHATUDI STREET,PROCEED TURN LEFT INTO TSAMAYA ROAD ,PROCEED NAD TURN LEFT INTO THE DENNEBOOM MAIN TAXI RANK.DROP OFF AND LOAD.
- 7.1.1.1 DENNEBOOM STATION MAIN TAXI RANK (Origin), SHELL GARAGE\PHOMOLONG\EXT 6 TEMPORARY ALLOCATED TAXI RANK (Destination) GPTSHMATA1909(1001MY1000GX00052075)FROM DENNEBOOM STATION MAIN TAXI RANK, LOAD, TURN RIGHT INTO TSAMAYA ROAD PROCEED AND TURN RIGHT INTO HINTER LAND DRIVE PROCEED AND PASS HANS STRYDOM ROAD, DROP OFF AND LOAD, PROCEED AND CHANGE INTO MOHWELERENG STREET PROCEED UP TO HANS STRYDOM ROAD DROP OFF AND LOAD.

RFTURN1:

FROM MAHWELERENG TURN LEFT INTO HANS STRYDOM ROAD, PROCEED TURN RIGHT INTO HINTER LAND DRIVE, PROCEED TURN LEFT INTO TSAMAYA ROAD PROCEED TURN LEFT INTO DENNEBOOM MAIN TAXI RANK, DROP OFF AND LOAD.

7.1.1.1 DENNEBOOM STATION MAIN TAXI RANK (Origin), NEW ROAD\B3 TEMPORARY ALLOCATED TAXI RANK (Destination) - GPTSHMATA1915(1001MY13743Y00052095)FROM DENNEBOOM STATION MAIN TAXI RANK LOAD, TURN LEFT INTO TSAMAYA ROAD, TURN RIGHT INTO MAKHUBELA STREET, DROP OFF AND LOAD, TURN LOAD, TURN SIBANGU STREET, DROP OFF AND LOAD, TURN RIGHT INTO SIBANDA STREET, DROP OFF AND LOAD, PROCEED AND TURN RIGHT INTO MASEHLE STREET, DROP OFF AND LOAD, TURN RIGHT INTO KUBONE STREET, DROP OFF AND LOAD,

RETURN

FROM KUBONE STREET, PROCEED INTO MAKHUBELA STREET, DROP OFF AND LOAD, PROCEED AND TURN LEFT INTO TSAMAYA ROAD, DROP OFF AND LOAD, TURN RIGHT INTO DENNEBOOM STATION MAIN TAXI RANK.DROP OFF AND LOAD.

7.1.1.1 DENNEBOOM STATION MAIN TAXI RANK (Origin), SANDS\KUBONE TEMPORARY ALLOCATED TAXI RANK (Destination) - GPTSHMATA1914(1001MY138AP600052094)FROM DENNEBOOM STATION MAIN TAXI RANK .TURN LEFT INTO TSAMAYA ROAD ,TURN RIGHT INTO MAKHUBELA STREET,DROP OFF AND LOAD ,JOIN KUBONE STREET,PROCEED INTO H.M PITJE STREET,TURN LEFT INTO TSOMO STREET DROP OFF AND LOAD,PROCEED TO BALEBOGENG CENTRE,DROP OFF AND LOAD.

RETURN BACK USING THE SAME ROUTES.

7.1.1.1 DENNEBOOM STATION MAIN TAXI RANK (Origin), SANDS\MASEKO TEMPORARY ALLOCATED TAXI RANK (Destination) - GPTSHMATA1913(1001MY138EEQ00052086)FROM DENNEBOOM STATION MAIN TAXI RANK .TURN RIGHT INTO TSAMAYA ROAD PROCEED AND TURN LEFT INTO DR REBEIRO DRIVE, TURN RIGHT INTO SHABANGU STREET, AND PROCEED PASS MASEKO SHOPPING CENTRE, PROCEED AND JOIN TSOMO STREET, TURN LEFT INTO SIBANDA STREET, DROP OFF AND LOAD PROCEED TO WATERKLOOF STREET.THEN JOIN TSAMAYA ROAD, DROP OFF AND LOAD, THE PROCEED TO DENNEBOOM STATION MAIN TAXI RANK.

RETURN BACK USING THE SAME ROUTES.

- 7.1.1.1 DENNEBOOM STATION MAIN TAXI RANK (Origin), MAHUBE\EXT10\EXT17 TEMPORARY ALLOCATED TAXI RANK (Destination) GPTSHMATA1912(1001MY1000NP00052081)FROM DENNEBOOM STATION MAIN TAXI RANK .TURN RIGHT INTO TSAMAYA ROAD PROCEED AND TURN RIGHT INTO MALULEKE STREET, JOIN HANS STRYDOM,TURN LEFT IN TSAMAYA ROAD PROCEED AND TURN LEFT INTO DENNEBOOM STATION MAIN TAXI RANK
- 7.1.1.1 DENNEBOOM STATION MAIN TAXI RANK (Origin), PHASE 5\RDP\LUSAKA\EXT11\EXT 5 TEMPORARY ALLOACTED TAXI RANK (Destination) GPTSHMATA1911(1001MY1205RN00052079)FROM DENNEBOOM STATION MAIN TAXI RANK .TURN RIGHT INTO TSAMAYA ROAD PROCEED AND TURN RIGHT INTO SHILOBANE STREET DROP OFF AND LOAD, PROCEED TURN LEFT INTO HANS STRYDOM ROAD, PROCEED AND TURN RIGHT INTO HECTOR PIETERSON DRIVE DROP OFF AND LOAD.

RETURN BACK USING THE SAME ROUTES.

7.1.1.1 DENNEBOOM/MAMELODI EAST TAXI RANK (Origin), BROOKLYN TAXI RANK (Destination) GPTSHMATA1925(1001MY1000L300052119)FROM DENNEBOOM/MAMELODI EAST TAXI RANK LOAD, PROCEED
AND JOIN MASAKHANE ROAD, PROCEED AND JOIN SIMON VER MOOTEN ROAD DROP OFF AND LOAD,
PROCEED AND TURN RIGHT INTO N4, TO PRETORIA, PROCEED AND TURN LEFT INTO GORDON ROAD DROP
OFF AND LOAD, PROCEED AND JOIN DUNCAN ROAD DROP OFF AND LOAD, PROCEED UPTO BROOKLYN
SHOPPING CENTRE TAXI RANK DROP OFF AND LOAD.

RETURN ROUTE:

FROM BROOKLYN SHOPPING CENTRE TAXI RANK LOAD, PROCEED INTO DUNCAN STREET, PROCEED AND TURN RIGHT INTO LYNWOOD ROAD DROP OFF AND LOAD, PROCEED AND TURN LEFT INTO LYNBURN ROAD DROP OFF AND LOAD, PROCEED TURN RIGHT INTO WATER MEYER STREET DROP OFF AND LOAD, PROCEED AND JOIN WATLOO ROAD, TURN LEFT INTO ZASM ROAD, PROCEED STRAIGHT INTO DENNEBOOM/MAMELODI EAST TAXI RANK.

7.1.1.2 DENNEBOOM/MAMELODI EAST TAXI RANK (Origin), ONBEKEND/WELBEKEND TEMPORARY ALLOCATED TAXI RANK (Destination) - GPTSHMATA1924(1001MY1205UD00052118)FROM DENNEBOOM/MAMELODI EAST TAXI RANK LOAD, PROCEED AND JOIN MASAKHANE ROAD, PROCEED AND JOIN SIMON VER MOOTEN ROAD DROP OFF AND LOAD, PROCEED AND TURN LEFT INTO LYWOOD ROAD DROP OFF AND LOAD, PROCEED AND TURN RIGHT INTO HANS STRYDOM ROAD DROP OFF AND LOAD, PROCEED AND TURN ROAD DROP OFF AND LOAD, PROCEED AND PASS PRETORIA EAST HOSPITAL DROP OFF AND LOAD, PASS WOODLANDS BOULEVARD, MOOIKLOOF, RIETFONTIEN, GROOTFONTEIN, TIERPOORT, PROCEED AND TURN LEFT INTO R25 TO BRONKHORSPRUIT, PROCEED AND TURN LEFT INTO M6(LYNWOOD ROAD) DROP OFF AND LOAD.

RETURN BACK THE SAME ROUTE, DROP OFF AND LOAD.

7.1.1.2 DENNEBOOM/MAMELODI EAST TAXI RANK (Origin), CENTURION TAXI RANK (Destination) GPTSHMATA1926(1001MY1001KT00052120)FROM DENNEBOOM/MAMELODI EAST MAIN TAXI RANK, LOAD,
PROCEED INTO MASAKHANE ROAD, PROCEED INTO WATLOO ROAD, PROCEED INTO WATERMEYER ROAD,
PROCEED AND TURN RIGHT INTO N4 WEST, PROCEED AND TURN LEFT INTO N1 SOUTH, PROCEED AND
OFFRAMP LEFT INTO JOHN VOSTER DRIVE, PROCEED AND TURN RIGHT INTO LENCHEN AVENUE, TURN LEFT
INTO SOUTH STREET, TURN LEFT INTO CENTURION MAIN TAXI RANK, OFFLOAD AND LOAD.

RETURN TRIP.

FROM CENTURION MAIN TAXI RANK, LOAD, TURN RIGHT INTO SOUTH STREET, PROCEED AND TURN RIGHT INTO HEUEEL STREET, PROCEED AND TURN LEFT INTO JOHN VOSTER DRIVE, PROCEED AND TURN LEFT INTO N1 NORTH, PROCEED AND TURN LEFT INTO N4 EAST, PROCEED AND TURN LEFT INTO WATERMEYER ROAD, PROCEED AINTO WATLOO ROAD, TURN LEFT INTO ZASM STREET, PROCEED AND TURN RIGHT INTO

MASAKHANE ROAD, PROCEED AND ENTER DENNEBOOM STATION MAIN TAXI RANK, OFFLOAD AND LOAD,

7.1.1.2 DENNEBOOM/MAMELODI EAST TAXI RANK (Origin), WOODLOANDS/MORELETA EAST TEMPORARY ALLOCATED TAXI RANK (Destination) - GPTSHMATA1923(1001MY1205MW00052116)FROM DENNEBOOM/MAMELODI EAST TAXI RANK LOAD, PROCEED AND JOIN MASAKHANE ROAD, TURN LEFT INTO SIMON VER MOOTEN ROAD DROP OFF AND LOAD, PROCEED TURN RIGHT INTO LIBERTAS ROAD DROP OFF AND LOAD, PROCEED TURN RIGHT INTO LIBERTAS ROAD DROP OFF AND LOAD, PROCEED TURN LEFT INTO STELLENBERG AVENUE DROP OFF AND LOAD, PROCEED AND TURN RIGHT INTO HANS STRYDOM ROAD DROP OFF AND LOAD, PROCEED AND TURN LEFT INTO OLYMPUS DRIVE DROP OFF AND LOAD, PROCEED AND JOIN DEVILLE BOIS MARVIL DRIVE DROP OFF AND LOAD, PROCEED AND PASS WOOD LANDS BOULEVARD AND GOLF COURT DROP OFF AND LOAD, PROCEED STRAIGHT UPTO OLIVEWOOD CENTRE DROP OFF AND LOAD, PROCEED STRAIGHT UPTO BLARDUS PARK SHOPPING CENTRE DROP OFF AND LOAD.

RETURN BACK THE SAME ROUTE, DROP OFF AND LOAD.

7.1.1.2 DENNEBOOM/MAMELODI EAST TAXI RANK (Origin), CONSTANTIA PARK TEMPORARY ALLOCATED TAXI RANK (Destination) - GPTSHMATA1921(1001MY12050E00052114)FROM DENNEBOOM/MAMELODI EAST TAXI RANK LOAD, PROCEED AND JOIN MASAKHANE ROAD, PROCEED AND JOIN SIMON VER MOOTEN ROAD DROP OFF AND LOAD, PROCEED AND TURN RIGHT INTO LYNWOOD ROAD DROP OFF AND LOAD, PROCEED AND TURN LEFT INTO GENERAL LOUIS BOTHA AVENUE DROP OFF AND LOAD, PROCEED STRAIGHT AND TURN LEFT INTO ATTER BURY ROAD DROP OFF AND LOAD, PROCEED TURN RIGHT INTO WINDSOR DRIVE DROP OFF AND LOAD, PROCEED AND TURN RIGHT INTO JAQUELINE STREET DROP OFF AND LOAD, PROCEED TURN LEFT INTO SERENE STREET DROP OFF AND LOAD, PROCEED AND TURN LEFT INTO ISIE SMUTS STREET DROP OFF AND LOAD, PROCEED AND TURN LEFT INTO ODVERNOY STREET DROP OFF AND LOAD, PROCEED STRAIGHT INTO CONSTANTIA PARK TEMPORARY ALLOCATED TAXI RANK DROP OFF AND LOAD.

RETURN BACK THE SAME ROUTE, DROP OFF AND LOAD.

7.1.1.2 DENNEBOOM/MAMELODI EAST TAXI RANK (Origin), ELARDUSPARK VIA MORELETA PARK TEMPORARY ALLOCATED TAXI RANK (Destination) - GPTSHMATA1922(1001MY1205MT00052115)FROM DENNEBOOM/MAMELODI EAST TAXI RANK LOAD, PROCEED AND JOIN MASAKHANE ROAD, PROCEED AND JOIN WATLOO ROAD, PROCEED AND JOIN WATLOO ROAD, PROCEED AND TURN RIGHT INTO CUSSONIA STREET DROP OFF AND LOAD, PROCEED AND TURN LEFT INTO MEIRING NAUDE STREET DROP OFF AND LOAD, PROCEED AND CROSS LYNWOOD ROAD, PROCEED STRAIGHT INTO N1 SOUTH, PROCEED STRIAGHT AND TURN LEFT INTO DELMAS OFF RAMP, TURN RIGHT INTO ELARDUS PARK SHOPPING CENTRE DROP OFF AND LOAD.

RETURN BACK THE SAME ROUTE, DROP OFF AND LOAD.

7.1.1.2 DENNEBOOM/MAMELODI EAST TAXI RANK (Origin), SILVERLAKE TEMORARY ALLOCATED TAXI RANK (Destination) - GPTSHMATA1920A1(1001MY1000MM00052113)FROM DENNEBOOM/MAMELODI EAST TAXI RANK LOAD, PROCEED INTO MASAKHANE ROAD, PROCEED AND JOIN SIMON VER MOOTEN ROAD DROP OFF AND LOAD, PROCEED AND TURN LEFT INTO OLD PRETORIA ROAD DROP OFF AND LOAD, PROCEED AND TURN RIGHT INTO LIBERTAS ROAD DROP OFF AND LOAD, PROCEED AND TURN LEFT INTO STELLENBERG ROAD DROP OFF AND LOAD, PROCEED AND PASS HANSDRIJDOM ROAD, PROCEED INTO TRADE CENTRE DROP OFF AND LOAD.

RETURN BACK THE SAME ROUTE, DROP OFF AND LOAD.

7.1.1.2 DENNEBOOM/MAMELODI EAST TAXI RANK (Origin), SILVERLAKE TEMORARY ALLOCATED TAXI RANK (Destination) - GPTSHMATA1920(1001MY1000MM00052112)FROM DENNEBOOM/MAMELODI EAST TAXI RANK LOAD, PROCEED AND JOIN MASAKHANE ROAD, PROCEED AND JOIN SIMON VER MOOTEN ROAD DROP OFF AND LOAD, PROCEED AND TURN LEFT INTO LYNWOOD ROAD DROP OFF AND LOAD, PROCEED AND PASS HANSDRIJDOM ROAD, PROCEED STRAIGHT INTO SILVERLAKE TEMPORARY ALLOCATED TAXI RANK DROP OFF AND LOAD.

RETURN

FROM SILVERLAKE TEMPORARY ALLOCATED TAXI RANK LOAD, PROCEED AND JOIN LYNWOOD ROAD, PROCEED STRAIGHT AND TURN RIGHT INTO SIMON VER MOOTEN ROAD DROP OFF AND LOAD, PROCEED AND JOIN ZASAM STREET DROP OFF AND LOAD, PROCEED AND TURN RIGHT INTO MASAKHANE ROAD, PROCEED INTO DENNEBOOM/MAMELODI EAST TAXI RANK.

CONTINUES ON PAGE 386 - PART 2



Government Gazette Staatskoerant

REPUBLIC OF SOUTH AFRICA REPUBLIEK VAN SUID AFRIKA

Vol. 601

24 July Julie 2015

No. 39026

PART 2 OF 4

N.B. The Government Printing Works will not be held responsible for the quality of "Hard Copies" or "Electronic Files" submitted for publication purposes ISSN 1682-5843





AIDS HELPLINE: 0800-0123-22 Prevention is the cure

7.1.1.2 DENNEBOOM/MAMELODI EAST TAXI RANK (Origin), WATERKLOOF VIA LYNWOOD ROAD (BROOKLYN SHOPPING CENTRE) (Destination) - GPTSHMATA1918(1001MY1205O400052098)FROM DENNEBOOM/MAMELODI EAST TAXI RANK LOAD, PROCEED INTO MASAKHANE ROAD, PROCEED AND JOIN WATLOO ROAD, PROCEED AND JOIN WATLOO ROAD, PROCEED AND JOIN WATER MEYER ROAD DROP OFF AND LOAD, PROCEED AND JOIN LYNBURG STREET DROP OFF AND LOAD, PROCEED AND TURN LEFT INTO GLENWOOD ROAD DROP OFF AND LOAD, TURN RIGHT INTO LYNWOOD ROAD DROP OFF AND LOAD, PROCEED STRAIGHT AND TURN LEFT INTO DUNCAN ROAD DROP OFF AND LOAD, TURN LEFT INTO CROWN STREET DROP OFF AND LOAD, PROCEED AND TURN RIGHT INTO BROOKLYN SHOPPING CENTRE DROP OFF AND LOAD.

RETURN BACK THE SAME ROUTE, DROP OFF AND LOAD.

7.1.1.2 DENNEBOOM/MAMELODI EAST TAXI RANK (Origin), WATERKLOOF VIA HYPERAMA (INFORMALTAXI RANK) (Destination) - GPTSHMATA1917(1001MY1205O400052097)FROM DENNEBOOM/MAMELODI EAST TAXI RANK LOAD, PROCEED INTO MASAKHANE ROAD, DROP OFF AND LOAD PROCEED AND JOIN WATER MEYER STREET, DROP OFF AND LOAD, TURN LEFT INTO GLENWOOD ROAD, DROP OFF AND LOAD PROCEED AND TURN RIGHT INTO INGERSOL ROAD DROP OFF AND LOAD, PROCEED AND JOIN LOIS AVENUE DROP OFF AND LOAD, PROCEED STRAIGHT AND TURN RIGHT INTO HYPERAMA SHOPPING CENTRE DROP OFF AND LOAD.

RETURN BACK THE SAME ROUTE TO DENNEBOOM/ MAMELODI EAST TAXI RANK DROP OFF AND LOAD.

7.1.1.2 DENNEBOOM/MAMELODI EAST TAXI RANK (Origin), ERASMUS KLOOF TAXI RANK (Destination) GPTSHMATA1919(1001MY10011Q00052099)FROM DENNEBOOM/MAMELODI EAST TAXI RANK LOAD, PROCEED
INTO MASAKHANE ROAD, TURN LEFT INTO SIMON VER MOOTEN ROAD DROP OFF AND LOAD, PROCEED
STRAIGHT AND TURN LEFT INTO LYNWOOD ROAD DROP OFF AND LOAD, TURN RIGHT INTO HANS STRYDOM
ROAD DROP OFF AND LOAD, PROCEED AND TURN LEFT INTO DELFY STREET DROP OFF AND LOAD,
PROCEED AND TURN RIGHT INTO RUBEN STEIN ROAD DROP OFF AND LOAD, PROCEED STRAIGHT INTO
ERASMUS KLOOF TAXI RANK DROP OFF AND LOAD.

RETURN BACK THE SAME ROUTE, AND DROPPING OFF AND LOAD.

7.1.1.3 NELLMAPIUS MAIN TAXI RANK (Origin), PRINSLOO TEMPORARY ALLOCATED TAXI RANK (Destination) GPTSHMATA1905(1000PN1000LT00052070)FROM NELLMAPIUS MAIN TAXI RANK, LOAD, PROCEED TO ALWYN
STREET, TURN RIGHT INTO OLD PRETORIA ROAD, PROCEED TO CHURCH STREET, PROCEED AND TUR
NLEFT IJNTO PRINSLOO STREET, TURN RIGHT INTO PRETORIA STREET, PROCEED AND TURN RIGHT INTO
VANDERWALT STREET, PROCEED TO BLOED TAXI RANK, OFFLOAD, PROCEED AND TURN RIGHT INTO BOOM
STREET, PROCEED INTO PRINSLOO STREET, AND ENTER PRINSLOO STREET TEMPORARY RANK, OFFLOAD
AND LOAD ALL THE WAY.

RETURN ROUTE:

FROM PRINSLOO STREET TEMPORARY TAXI RANK, LOAD, PROCEED AND TURN LEFT INTO CHURCH STREET, PROCEED TO OLD PRETORIA ROAD, PROCEED AND TURN LEFT INTO ALWYN STREET, AND ENTER NELLMAPIUS TAXI RANK, OFFLOAD AND LOAD ALL THE WAY.

7.1.1.3 DENNEBOOM\MAMELODI MAIN TAXI RANK (Origin), PRETORIA CBD (Destination) GPTSHMATA1901A1(1001MY1001OL00052038)ALTERNATIVE 1.
FROM DENNEBOOM STATION MAIN TAXI RANK, PROCEED AND JOIN PRETORIUS STREET, COLBAYN,
PROCEED AND TURN LEFT INTO HEMILTON ROAD, TURN RIGHT IN EASLYN STREET, PROCEED TO
SUNNYSIDE, JOIN SKINNER STREET, TURN RIGHT VAN DER WALT STRET, PROCEED INTO BLOED STREET,
PROCEED TO BLOED STREET MAIN TAXI RANK, OFFLOAD ONLY,

RETURN ROUTE:

FROM BLOED STREET MAIN TAXI RANK, TURN RIGHT INTO BOOM STREET, TURN RIGHT INTO PRINSLOO STREET, LOAD, PROCEED AND TURN LEFT INTO SCHOEMAN STREET, PROCEED STRAIGHT INTO N4 EAST, TURN LEFT INTO WATERMEYER STREET, PROCEED STRAIGHT INTO WATLOO ROAD, PROCEED AND TURN LEFT INTO ZASM STREET, PROCEED AND TURN RIGHT INTO MASAKHANE STREET, PROCEED AND ENTER DENNEBOOM STATION MAIN TAXI RANK. OFFLOAD AND LOAD.

7.1.1.3 DENNEBOOM STATION MAIN TAXI RANK (Origin), PRETORIA BLOED STREET MAIN TAXI RANK (Destination) GPTSHMATA1901(1001MY10010L00052037)FROM DENNEBOOM/MAMELODI EAST TAXI RANK, LOAD, TURN
LEFT INTO TSAMAYA ROAD, PROCEED TO WATLOO ROAD, TURN RIGHT INTO OLD PRETORIA ROAD,
PROCEED INTO CHURCH STREET, PROCEED AND TURN LEFT INTO PRINSLOO STREET, TURN RIGHT INTO
PRETORIUS STREET, TURN RIGHT INTO VANDER WALT STREET, PROCEED AND TURN RIGHT INTO BLOED
STREET TAXI RANK, OFFLOAD AND LOAD. OFFLOAD AND LOAD ALL THE WAY.

RETURN ROUTE:

FROM BLOED STREET MAIN TAXI RANK, LOAD, TURN RIGHT INTO PRINSLOO STREET, PROCEED AND TURN LEFT INTO VERMELEUN STREET, PROCEED INTO CHURCH STREET, PROCEED TO OLD PRETORIA ROAD, PROCEED AND TURN LEFT INTO WATLOO ROAD, TURN INTO ZASM STREET, TURN INTO MASAKHANE ROAD, PROCEED AND ENTER DENNEBOOM/ MAMELODI EAST TAXI RANK, OFFLOAD AND LOAD ALL THE WAY.

7.1.1.3 DENNEBOOM/MAMELODI EAST TAXI RANK (Origin), MARABASTAD VIA GEZINA/SOUTPAN/CHAMBELIN (Destination) - GPTSHMATA1903A4(1001MY1001IF00052052)FROM MAMELODI EAST TAXI RANK, LOAD, TURN LEFT INTO TSAMAYA ROAD, TURN RIGHT INTO CROSS ROAD, PROCEED INTO LEDWABA STREET, PROCEED INTO SIBANDA STREET, TURN RIGHT INTO TSAMAYA ROAD, PASS DENNEBOOM TAXI RANK, PROCEED TO STORMVEOL ROAD, TURN LEFT INTO SOUTPAN ROAD, PROCEED TO DR SALVAGE ROAD, PROCEED STRAIGHT INTO BLOED STREET, OFFLOAD AND LOAD, PROCEED AND TURN RIGHT INTO JERUSALEM STREET, PROCEED AND ENTER MARABASTAD MAIN TAXI RANK, OFFLOAD AND LOAD.

RETURN USING SAME ROUTE

7.1.1.3 DENNEBOOM/MAMELODI EAST TAXI RANK (Origin), MARABASTAD VIA GEZINA/SOUTPAN/CHAMBELIN (Destination) - GPTSHMATA1903A3(1001MY1001IF00052051)FROM MAMELODI EAST TAXI RANK, LOAD, TURN LEFT INTO TSAMAYA ROAD, TURN RIGHT INTO CROSS ROAD, PROCEED INTO LEDWABA STREET, PROCEED INTO SIBANDA STREET, TURN RIGHT INTO TSAMAYA ROAD, PASS DENNEBOOM TAXI RANK, PROCEED TO STORMVEOL ROAD, PROCEED TO MICHAEL BRINK STREET, TURN LEFT INTO D.F. MALAN, TURN RIGHT INTO H.F VERWOED DRIVE, PROCEED AND TURN RIGHT INTO DR SALVAGE ROAD, PROCEED TURN LEFT INTO BLOED STREET, PROCEED TURN RIGHT INTO JERUSALEM STREET, PROCEED AND ENTER JERUSALEM TAXI RANK, OFFLOAD AND LOAD ALL THE WAY.

RETURN ROUTE:

FROM JERUSALEM TAXI RANK, LOAD, PROCEED TO BOOM STREET, PROCEED AND TURN LEFT INTO DR SALVAGE STREET, PROCEED AND TURN LEFT INTO VOORTREKKER ROAD, PROCEED TURN RIGHT INTO FREDERIKA STREET, PROCEED AND TURN RIGHT INTO FRATES STREET, PROCEED AND TURN LEFT INTO MICHAEL BRINK, PROCEED TO STORMVOEL ROAD, PROCEED AND TURN RIGHT INTO MASAKHANE ROAD, PROCEED INTO TSAMAYA ROAD, TURN LEFT INTO SIBANDA STREET, TURN RIGHT INTO LEDWABA STREET, PROCEED INTO CROSS ROAD, PROCEED AND TURN LEFT INTO TSAMAYA ROAD, PROCEED AND ENTER MAMELODI EAST TAXI RANK, OFFLOAD AND ALL THE WAY.

7.1.1.3 NELLMAPIUS MAIN TAXI RANK (Origin), BOSMAN STATION TAXI RANK (Destination) -GPTSHMATA1906(1000PN10012J00052071)FROM NELLMAPIUS TAXI RANK, LOAD, PROCEED TO ALWYN STREET, TURN LEFT INTO LESDI STREET, PROCEED TO OLD PRETORIA ROAD, TURN LEFT INTO SIMON VERMOTEN, PROCEED AND TURN RIGHT INTO N4, PROCEED TO PRETORIUS STREET, TURN LEFT INTO PAUL KRUGER STREET, TURN RIGHT INTO SCHIDING STREET, PROCEED TO BOSMAN STATION, OFFLOAD,

RETURN BY TURNING RIGHT INTO JACOB MAREE STREET, TURN RIGHT INTO SCHOEMAN STREET, BACK INTO N4 EAST, PROCEED TURN LEFT INTO SIMON VERMOTEN, PROCEED AND TURN RIGHT INTO OLD PRETORIA ROAD, PROCEED AND ENTER NELLMAPIUS TAXI RANK, OFFLOAD AND LOAD ALL THE WAY.

7.1.1.3 DENNEBOOM/MAMELODI EAST TAXI RANK (Origin), MARABASTAD VIA GEZINA/SOUTPAN/CHAMBELIN (Destination) - GPTSHMATA1903A2(1001MY1001IF00052045)FROM DENNEBOOM TAXI RANK, TURN RIGHT INTO TSAMAYA ROAD, PROCEED TO STORMVOEL ROAD, PROCEED TO MICHAEL BRINK, TURN LEFT INTO CHAMBERLIAN ROAD, PROCEED TURN RIGHT INTO SOUTPAN ROAD, PROCEED TO BLOED STREET, OFFLOAD ONLY, TURN RIGHT INTO JERUSALEM STREET, PROCEED AND ENTER JERUSALEM TAXI RANK, OFFLOAD AND LOAD ALL THE WAY.

RETURN ROUTE:

FROM JERUSALEM TAXI RANK, LOAD, TURN RIGHT INTO BOOM STREET, PROCEED TO DR SALVAGE, PROCEED TO SOUTPAN ROAD, PROCEED AND TURN LEFT INTO SOUTPAN, PROCEED TO STORMVOEL, PROCEED TO MASAKHANE ROAD, PROCEED AND TURN RIGHT INTO ZASM STREET, TURN RIGHT INTO MASAKHANE STREET, PROCEED AND ENTER DENNEBOOM TAXI RANK, OFFLOAD AND LOAD ALL THE WAY

7.1.1.3 DENNEBOOM/MAMELODI EAST TAXI RANK (Origin), MARABASTAD VIA GEZINA/SOUTPAN/CHAMBELIN (Destination) - GPTSHMATA1903(1001MY1001IF00052042)(A)
FROM DENNEBOOM TAXI RANK, LOAD, TURN LEFT INTO TSAMAYA ROAD, PROCEED TO STORMVEOL ROAD,
PROCEED TO MICHAEL BRINK STREET, TURN LEFT INTO D.F. MALAN, TURN RIGHT INTO H.F VERWOED
DRIVE, PROCEED AND TURN RIGHT INTO DR SALVAGE ROAD, PROCEED TURN LEFT INTO BLOED STREET,
PROCEED TURN RIGHT INTO JERUSALEM STREET, PROCEED AND ENTER JERUSALEM TAXI RANK, OFFLOAD
AND LOAD ALL THE WAY.

RETURN ROUTE:

FROM JERUSALEM TAXI RANK, LOAD, PROCEED TO BOOM STREET, PROCEED AND TURN LEFT INTO DR SALVAGE STREET, PROCEED AND TURN LEFT INTO VOORTREKKER ROAD, PROCEED TURN RIGHT INTO FREDERIKA STREET, PROCEED AND STURN RIGHT INTO FRATES STREET, PROCED AND TURN LEFT INTO MICHAEL BRIK, PROCEED TO STORMVOEL ROAD, PROCEED AND TURN RIGHT INTO MASAKHANE ROAD, PROCEED AND TURN RIGHT INTO ZASM STREET, TURN RIGHT INTO MASAKHANE STREET, PROCEED AND ENTER DENNEBOOM TAXI RANK, OFFLOAD AND LOAD ALL THE WAY.

7.1.1.3 NELLMAPIUS TAXI RANK (Origin), MARABASTAD\JERUSELEM TAXI RANK (Destination) GPTSHMATA1904(1000PO1001IF00052069)FROM NELLMAPIUS TOWNSHIP MAIN TAXI RANK, LOAD, PROCEED
TO ALWYN STREET, TURN RIGHT INTO OLD PRETORIA STREET, TURN RIGHT INTO HANS STRYDOM, TURN
RIGHT INTO N4 WEST ,PROCEED TO PRETORIUS STREET, PROCEED AND TURN RIGHT INTO BOSMAN
STREET,PROCEED TURN LEFT INTO BLOEDSTREET, PROCEED TURN RIGHT INTO JERUSALEM STREET,
PROCEED AND ENTER JERUSALEM TAXI RANK, OFFLOAD AND LOAD.

RETURN ROUTE

FROM JERUSALEM TAXI RANK, LOAD, PROCEED TO BOOM STREET, PROCEED AND TURN RIGHTY INTO ANDRIES STREET, PROCEED AND TUR NLEFT INTO SCHOEMAN STREET, PROCEED TO N2 EAST, PROCEED, TURN HANS STRYDOM STREET, PROCEED AND TURN LEFT INTO OLD PRETORIA ROAD, PROCEED AND TURN ALWYN STREET, PROCEED AND ENTER NELLMAPIUS TOWN, OFFLAOD AND LOAD ALL THE WAY.

7.1.1.3 DENNEBOOM/MAMELODI EAST TAXI RANK (Origin), MARABASTAD VIA GEZINA/SOUTPAN/CHAMBELIN (Destination) - GPTSHMATA1903A1(1001MY1001IF00052044)FROM DENNEBOOM TAXI RANK, LOAD, TURN LEFT INTO TSAMAYA ROAD, PROCEED TO STORMVOEL, PROCEED AND TURN LEFT INTO SOUTPAN ROAD, PROCEED TO BLOED STREET, OFFLOAD ONLY, TURN RIGHT INTO JERUSALEM STREET, PROCEED AND ENTER JERUSALEM TAXI RANK, OFFLOAD AND LOAD ALL THE WAY.

RETURN ROUTE:

FROM JERUSALEM TAXI RANK, LOAD, TURN RIGHT INTO BOOM STREET, PROCEED TO DR SALVAGE, PROCEED TO SOUTPAN ROAD, PROCEED AND TURN LEFT INTO SOUTPAN, PROCEED INTO MICHAEL BRINK, PROCEED TO STORMVOEL, PROCEED TO MASAKHANE ROAD, PROCEED AND TURN RIGHT INTO ZASM STREET, TURN RIGHT INTO MASAKHANE STREET, PROCEED AND ENTER DENNEBOOM TAXI RANK, OFFLOAD AND LOAD ALL THE WAY.

7.1.1.4 DENNEBOOM STATION MAIN TAXI RANK (Origin), BOSMAN STATION TAXI RANK (Destination) GPTSHMATA1902(1001MY1001K100052041)FROM DENNEBOOM STATION MAIN TAXI RANK, LOAD, PROCEED
STRAIGHT INTO MASAKHANE ROAD, PROCEED STRAIGHT INTO WATLOO ROAD, PROCEED STRAIGHT INTO
WATERMEYER ROAD, PROCEED AND TURN RIGHT INTO N4 WEST, PROCEED STRAIGHT INTO PRETORIUS
STREET, PROCEED AND TURN LEFT INTO GORDON ROAD, LOAD AND OFFLOAD, PROCEED AND TURN RIGHT
INTO DUNCAN STREET, OFFLOAD ONLY, PROCEED AND TURN RIGHT INTO LYNWOOD ROAD, LOAD AND
OFFLOAD, PROCEED AND TURN RIGHT INTO PARK STREET, OFFLOAD, PROCEED AND PASS LOFTUS
STADIUM, PROCEED AND TURN LEFT INTO ANDRIES STREET OFFLOAD PROCEED AND TURN RIGHT INTO
BOSMAN STATION MAIN TAXI RANK, LOAD AND OFFLOAD.

RETURN USING SAME ROUTE:

- 1) AOGPGP0117205 2) JM MOKONE 6101185561081
 - 6
- 4) LGPGP0118800 Transfer of OL
- 6)

- 3) 28 CELLIERS STREET, SUNNYSIDE, TSHWANE, 0002 Tshwane Taxi Owners Association
- 5) 1 x 14 (Seating)

Gazette Number: GPGTSHW 687 (07 Jul 2015)

- 7.1.) Proposed List of Routes
- 7.1.1.) Minibus taxi-type service
- 7.1.1.1. BLOED STREET RETAIL PARK MAIN TAXI RANK (Origin), TECHNIKON MAIN TAXI RANK (Destination) GPTSHTTOA3602(1001Q51001EV00052910)FROM BLOED STREET RETAIL PARK MAIN TAXI RANK, LOAD,
 TURN RIGHT INTO BLEOD STREET, PROCEED AND TURN RIGHT INTO POTGIETER STREET, PROCEED AND
 ENTER BELLE OMBRE TAXI RANK, OFFLOAD AND LOAD, TURN LEFT INTO MOGEL STREET, OFFLOAD AND
 LOAD, PROCEED AND TURN RIGHT INTO JERUSALEM STREET, OFFLOAD AND LOAD, PROCEED AND TURN
 RIGHT INTO BLOED STREET, TURN RIGHT INTO D.F MALAN, PROCEED AND TURN LEFT INTO STAATIELRE
 ROAD, TURN LEFT INTO SYZT WIERDE, PROCEED AND TURN LEFT INTO MORKEL STREET,OFFLOAD AND
 LOAD, TURN LEFT INTO NORMAN ETTON, PROCEED AND TURN LEFT INTO STRACHEN, OFFLOAD AND LOAD,
 PROCEED AND ENTER TECHNIKON TAXI RANK, OFFLOAD AND LOAD.

RETURN TRIP:

FROM TECHNIKON TAXI RANK, LOAD, RETURN BACK WITH TECHNIKON AVENUE, PROCEED AND TURN LEFT INTO STATIELRE ROAD, TURN RIGHT AND JOIN D.F MALAN, TURN LEFT INO BOOM STREET, OFFLOAD AND LOAD, TURN RIGHT INTO SCHURBART STREET, TURN LEFT INTO VERMUELEN STREET, OFFLOAD AND LOAD, PROCEED AND TURN LEFT INTO DU TOIT STREET, TURN LEFT INTO BLOED STREET, PROCEED AND TURN RIGHT INTO BLEOD STREET AND ENTER BLOED STREET RETAIL PARK MAIN TAXI RANK, OFFLOAD AND LOAD.

7.1.1.2. BLOED STREET RETAIL PARK MAIN TAXI RANK (Origin), HERCULES/DE BEINES MAIN TAXI RANK (Destination) GPTSHTTOA3603(1001Q513724O00052911)FROM BLOED STREET RETAIL PARK MAIN TAXI RANK, LOAD, TURN RIGHT INTO BLOED STREET, PROCEED AND TURN RIGHT INTO POTGIETER STREET, PROCEED TO BELLE OMBRE TAXI RANK, OFFLOAD AND LOAD, PROCEED TO MOGEL STREET, OFFLOAD AND LOAD, PROCEED AND TURN LEFT INTO JERUSALEM STREET, OFFLOAD AND LOAD, PROCEED AND TURN RIGHT INTO GRAND STREET FORMAL RANK, OFFLOAD AND LOAD, TURN LEFT INTO SECOND STREET, TURN RIGHT INTO BLOED STREET, TURN RIGHT INTO D.F MALAN, OFFRAMP AT VADERHOFF, PROCEED AND TURN RIGHT INTO BENET STREET, PROCEED TO LUSSERN STREET, OFFLOAD AND LOAD, RETURN WITH BANADE STREET, TURN RIGHT VANDERHOFF, PROCEED AND TURN RIGHT INTO HENDRICK STREET, OFFLOAD A ND LOAD, PROCEED AND TURN RIGHT INTO KARREL TRICHARD ,PROCEED AND TURN LEFT INTO GROBBLER STREET, OFFLOAD AND LOAD, U-TURN TO KARREL TRIDCHARD, PROCEED AND TURN RIGHT INTO DORP STREET, OFFLOAD AND LOAD, PROCEED AND TURN LEFT INTO DENNYSEN STREET, OFFLOAD AND LOAD, PROCEED AND TURN LEFT INTO SARREL STREET, OFFLOAD AND LOAD, PROCEED AND TURN RIGHT BREMER STREET, PROCEED AND TURN LEFT INTO WILHELM STREET, OFFLOAD AND LOAD, PROCEED AND TURN LEFT CLAREMONT STREET OFFLOAD AND LOAD, PROCEED AND TURN RIGHT INTO MOOT STREET, OFFLOAD AND LOAD, PROCEED AND TURN RIGHT INTO HENDRICK STREET, OFFLOAD AND LOAD, PROCEED AND TURN RIGHT INTO VANDERHOFF ROAD, OFFLOAD AND LOAD, PROCEED AND TURN RIGHT INTO RICHARD BAY ROAD, OFFLOAD AND LOAD, PROCEED AND TURN RIGHT INTO SABRICKS ROAD, OFFLOAD AND LOAD, RETURN BACK TO RICHARD'S BAY ROAD, TURN RIGHT INTO RIETFONTEIN ROAD, OFFLOAD AND LOAD, PROCEED AND TURN LEFT INTO SWARTSPRUIT ROAD, OFFLOAD AND LOAD, PROCEED AND TURN RIGHT INTO R5114 AND R511, OFFLOAD AND LOAD, PROCEED AND TURN RIGHT TO AFSAAL PICNIC RESORT, OFFLOAD AND LOAD.

RETURN TRIP:

FROM AFSAAL PICNIC RESORT, LOAD, PROCEED TO R514, OFFLOAD AND LOAD, PROCEED AND TURN LEFT INTO BENET STREET, OFFLOAD AND LOAD, PROCEED TO LUSSERN STREET, OFFLAOD AND LOAD, RETURN BACK WITH BANADE STREET, PROCEED TO VANDER HOFF ROAD, PROCEED AND TURN RIGHT INTO D.F MALAN, PROCEED AND TURN LEFT INTO BOOM STREET, OFFLOAD AND LOAD, PROCEED AND TURN RIGHT INTO PRINSLOO STREET, PROCEED AND TURN RIGHT INTO BLOED STREET RETAIL PARK MAIN TAXI RANK, OFFLOAD AND LOAD.

7.1.1.3. BLOED STREET RETAIL PARK MAIN TAXI RANK (Origin), BOSMAN STATION MAIN TAXI RANK (Destination) -GPTSHTTOA3601(1001Q51001PF00052908)FROM BLOED STREET RETAIL PARK MAIN TAXI RANK,LOAD, TURN RIGHT INTO BLOED STREET, PROCEED AND TURN LEFT INTO ANDRIES STREET, OFFLOAD,PROCEED AND TURN RIGHT INTO SCHIEDING STREET, OFFLOAD AND LOAD, PROCEED TO BOSMAN STATION/DAIRYMALL TAXI RANK, OFFLOAD AND LOAD,

RETURN TRIP:

FROM BOSMAN STATION/DAIRYMALL TAXIRANK, LOAD, TURN LEFT INTO BOSMAN STREET,OFFLOAD AND LOAD, PROCEED AND TURN RIGHT INTO STRUBEN STREET,PROCEED AND TURN LEFT INTO DU TOIT STREET, PROCEED TO BLOED STREET, TURN RIGHT INTO BLOED STREET RETAIL PARK MAIN TAXI RANK.

7.1.1.4. BLOED STREET RETAIL PARK MAIN TAXI RANK (Origin), BOSMAN STATION MAIN TAXI RANK (Destination) GPTSHTTOA3601A1(1001Q51001PF00052909)ALTERNATIVE A1:
FROM BLOED STREET RETAIL PARK MAIN TAXI RANK, LOAD, TURN RIGHT INTO BLOED STREET, PROCEED
AND TURN RIGHT INTO VADER WALT STREET, TURN RIGHT INTO BOOM STREET, PROCEED STRAIGHT INTO
DU TOIT STREET, TURN RIGHT INTO PRETORIUS STREET, TURN LEFT INTO PRINSLOO STREET, TURN RIGHT
INTO REAN LANE, TURN RIGHT INTO SCHIEDING TURN LEFT INTO WALKER STREET, PROCEED AND TURN
RIGHT INTO SCHIEDING STREET, PROCEED TO BOSMAN STREET, OFFLOAD, PROCEED INTO BOSMAN
STATION/DAIRYMALL TAXI RANK, OFFLOAD AND LOAD.

RETURN TRIP:

FROM BOSMAN STATION/DAIRYMALL TAXI RANK, LOAD, TURN LEFT IJNTO BOSMAN STREET, TURN LEFT INTO VISAGIE STREET, PROCEED AND TURN RIGHT INTO POTGIETER STREET, OFFLOAD AND LOAD, PROCEED AND TURN RIGHT INTO BOOM STREET, OFFLOAD AND LAOD, PROCEED AND TURN RIGHT INTO PRINSLOO STREET, PROCEED AND TURN RIGHT INTO BLOED STREET RETAIL PARK MAIN TAXI RANK, OFFLOAD AND LOAD.

1) AOGPGP0117206 2) JM MOKONE 6101185561081

3) 28 CELLIERS STREET, SUNNYSIDE, TSHWANE,

0002 Tshwane Taxi Owners Association

4) LGPGP0119486 Transfer of OL 5) 1 x 15 (Seating)

Gazette Number: GPGTSHW 687 (07 Jul 2015)

7.1.) Proposed List of Routes

7.1.1.) Minibus taxi-type service

7.1.1.1. BLOED STREET RETAIL PARK MAIN TAXI RANK (Origin), BOSMAN STATION MAIN TAXI RANK (Destination) GPTSHTTOA3601A1(1001Q51001PF00052909)ALTERNATIVE A1:
FROM BLOED STREET RETAIL PARK MAIN TAXI RANK, LOAD, TURN RIGHT INTO BLOED STREET, PROCEED
AND TURN RIGHT INTO VADER WALT STREET, TURN RIGHT INTO BOOM STREET, PROCEED STRAIGHT INTO
DU TOIT STREET, TURN RIGHT INTO PRETORIUS STREET, TURN LEFT INTO PRINSLOO STREET, TURN RIGHT
INTO REAN LANE, TURN RIGHT INTO SCHIEDING TURN LEFT INTO WALKER STREET, PROCEED AND TURN
RIGHT INTO SCHIEDING STREET, PROCEED TO BOSMAN STREET, OFFLOAD, PROCEED INTO BOSMAN
STATION/DAIRYMALL TAXI RANK, OFFLOAD AND LOAD.

RETURN TRIP:

FROM BOSMAN STATION/DAIRYMALL TAXI RANK, LOAD, TURN LEFT IJNTO BOSMAN STREET, TURN LEFT INTO VISAGIE STREET, PROCEED AND TURN RIGHT INTO POTGIETER STREET, OFFLOAD AND LOAD, PROCEED AND TURN RIGHT INTO BOOM STREET, OFFLOAD AND LAOD, PROCEED AND TURN RIGHT INTO PRINSLOO STREET, PROCEED AND TURN RIGHT INTO BLOED STREET RETAIL PARK MAIN TAXI RANK, OFFLOAD AND LOAD

7.1.1.2. BLOED STREET RETAIL PARK MAIN TAXI RANK (Origin), TECHNIKON MAIN TAXI RANK (Destination) GPTSHTTOA3602(1001Q51001EV00052910)FROM BLOED STREET RETAIL PARK MAIN TAXI RANK, LOAD,
TURN RIGHT INTO BLEOD STREET, PROCEED AND TURN RIGHT INTO POTGIETER STREET, PROCEED AND
ENTER BELLE OMBRE TAXI RANK, OFFLOAD AND LOAD, TURN LEFT INTO MOGEL STREET, OFFLOAD AND
LOAD, PROCEED AND TURN RIGHT INTO JERUSALEM STREET, OFFLOAD AND LOAD, PROCEED AND TURN
RIGHT INTO BLOED STREET, TURN RIGHT INTO J.F MALAN, PROCEED AND TURN LEFT INTO STAATIELRE
ROAD, TURN LEFT INTO SYZT WIERDE, PROCEED AND TURN LEFT INTO MORKEL STREET, OFFLOAD AND
LOAD, TURN LEFT INTO NORMAN ETTON, PROCEED AND TURN LEFT INTO STRACHEN, OFFLOAD AND LOAD,
PROCEED AND ENTER TECHNIKON TAXI RANK, OFFLOAD AND LOAD.

RETURN TRIP:

FROM TECHNIKON TAXI RANK, LOAD, RETURN BACK WITH TECHNIKON AVENUE, PROCEED AND TURN LEFT INTO STATIELRE ROAD, TURN RIGHT AND JOIN D.F MALAN, TURN LEFT INO BOOM STREET, OFFLOAD AND LOAD, TURN RIGHT INTO SCHURBART STREET, TURN LEFT INTO VERMUELEN STREET, OFFLOAD AND LOAD, PROCEED AND TURN LEFT INTO DU TOIT STREET, TURN LEFT INTO BLOED STREET, PROCEED AND TURN RIGHT INTO BLEOD STREET AND ENTER BLOED STREET RETAIL PARK MAIN TAXI RANK, OFFLOAD AND LOAD.

7.1.1.3. BLOED STREET RETAIL PARK MAIN TAXI RANK (Origin), BOSMAN STATION MAIN TAXI RANK (Destination) -GPTSHTTOA3601(1001Q51001PF00052908)FROM BLOED STREET RETAIL PARK MAIN TAXI RANK,LOAD, TURN RIGHT INTO BLOED STREET, PROCEED AND TURN LEFT INTO ANDRIES STREET, OFFLOAD,PROCEED AND TURN RIGHT INTO SCHIEDING STREET, OFFLOAD AND LOAD, PROCEED TO BOSMAN STATION/DAIRYMALL TAXI RANK, OFFLOAD AND LOAD,

RETURN TRIP

FROM BOSMAN STATION/DAIRYMALL TAXIRANK, LOAD, TURN LEFT INTO BOSMAN STREET,OFFLOAD AND LOAD, PROCEED AND TURN RIGHT INTO STRUBEN STREET,PROCEED AND TURN LEFT INTO DU TOIT STREET, PROCEED TO BLOED STREET, TURN RIGHT INTO BLOED STREET RETAIL PARK MAIN TAXI RANK.

7.1.1.4. BLOED STREET RETAIL PARK MAIN TAXI RANK (Origin), HERCULES/DE BEINES MAIN TAXI RANK (Destination) GPTSHTTOA3603(1001Q513724O00052911)FROM BLOED STREET RETAIL PARK MAIN TAXI RANK, LOAD, TURN RIGHT INTO BLOED STREET, PROCEED AND TURN RIGHT INTO POTGIETER STREET, PROCEED TO BELLE OMBRE TAXI RANK, OFFLOAD AND LOAD, PROCEED TO MOGEL STREET, OFFLOAD AND LOAD, PROCEED AND TURN LEFT INTO JERUSALEM STREET, OFFLOAD AND LOAD, PROCEED AND TURN RIGHT INTO GRAND STREET FORMAL RANK, OFFLOAD AND LOAD, TURN LEFT INTO SECOND STREET, TURN RIGHT INTO BLOED STREET, TURN RIGHT INTO D.F MALAN, OFFRAMP AT VADERHOFF, PROCEED AND TURN RIGHT INTO BENET STREET, PROCEED TO LUSSERN STREET, OFFLOAD AND LOAD, RETURN WITH BANADE STREET, TURN RIGHT VANDERHOFF, PROCEED AND TURN RIGHT INTO HENDRICK STREET, OFFLOAD A ND LOAD, PROCEED AND TURN RIGHT INTO KARREL TRICHARD ,PROCEED AND TURN LEFT INTO GROBBLER STREET, OFFLOAD AND LOAD,U-TURN TO KARREL TRIDCHARD, PROCEED AND TURN RIGHT INTO DORP STREET, OFFLOAD AND LOAD, PROCEED AND TURN LEFT INTO DENNYSEN STREET, OFFLOAD AND LOAD, PROCEED AND TURN LEFT INTO SARREL STREET, OFFLOAD AND LOAD, PROCEED AND TURN RIGHT BREMER STREET, PROCEED AND TURN LEFT INTO WILHELM STREET, OFFLOAD AND LOAD, PROCEED AND TURN LEFT CLAREMONT STREET, OFFLOAD AND LOAD, PROCEED AND TURN RIGHT INTO MOOT STREET, OFFLOAD AND LOAD, PROCEED AND TURN RIGHT INTO HENDRICK STREET, OFFLOAD AND LOAD, PROCEED AND TURN RIGHT INTO VANDERHOFF

ROAD, OFFLOAD AND LOAD, PROCEED AND TURN RIGHT INTO RICHARD BAY ROAD, OFFLOAD AND LOAD, PROCEED AND TURN RIGHT INTO SABRICKS ROAD, OFFLOAD AND LOAD, RETURN BACK TO RICHARD'S BAY ROAD, TURN RIGHT INTO RIETFONTEIN ROAD, OFFLOAD AND LOAD, PROCEED AND TURN LEFT INTO SWARTSPRUIT ROAD, OFFLOAD AND LOAD, PROCEED AND TURN RIGHT INTO R5114 AND R511, OFFLOAD AND LOAD, PROCEED AND TURN RIGHT TO AFSAAL PICNIC RESORT, OFFLOAD AND LOAD.

FROM AFSAAL PICNIC RESORT, LOAD, PROCEED TO R514, OFFLOAD AND LOAD, PROCEED AND TURN LEFT INTO BENET STREET, OFFLOAD AND LOAD, PROCEED TO LUSSERN STREET, OFFLAOD AND LOAD, RETURN BACK WITH BANADE STREET, PROCEED TO VANDER HOFF ROAD, PROCEED AND TURN RIGHT INTO D.F. MALAN, PROCEED AND TURN LEFT INTO BOOM STREET, OFFLOAD AND LOAD, PROCEED AND TURN RIGHT INTO PRINSLOO STREET, PROCEED AND TURN RIGHT INTO BLOED STREET RETAIL PARK MAIN TAXI RANK, OFFLOAD AND LOAD.

1) AOGPGP0117209 2) WM MDLULI 7612135610082

3) 20653 EXT 10, SOSHANGUVE, TSHWANE, 0152 MABOPANE WINTERVELDT KLIPGAT TAXI ASSOCIATION

4) LGPGP0188230 Transfer of OL

6)

5) 1 x 9 (Seating)

Gazette Number: GPGTSHW 687 (07 Jul 2015)

7.1.) Proposed List of Routes

7.1.1.) Minibus taxi-type service

7.1.1.1. MABOPANE STATION MAIN TAXI RANK (Origin), Brits Taxi Rank (Destination) -

GPTSH(PSTA)4502(1001T91000Z810152754)From Mabopane Railway Station taxi rank through M17 Turn left into Rosslyn road turn right into Brits road to Brits taxi rank.

ALTERNATIVE ROUTE

From Mabopane railway station through Morula Sun, Hebron, Garankuwa through zone 16 Ramogodi turn right into Brits road to Brits Taxi rank and back.

7.1.1.2. MABOPANE STATION MAIN TAXI RANK (Origin), Mafikeng Taxi Rank (Destination) -

GPTSH(MAWIKTA)4504(1001T96000YX10152755)From Mabopane railway station through M17,turn left into Rosslyn road at Garankuwa T junction, turn right into brits road, turn left into haartebees road turn right into Bakwena Platinum Mine highway through Rusternburg, Swartruggens, Zeerust to Mafikeng taxi Rank and Back. ALTERNATIVE ROUTE

From Mabopane railway station through M17 turn left into rosslyn road at Garankuwa T junction, turn right into Brits road,hartebeest road,bakwena Platinum highway,turn left into old rusternburg road,rex road,turn left into derby road,right into koster road through lichternburg,rooigrond to Mafikeng taxi rank and back.

7.1.1.3. Mabopane railway Station Taxi Rank(Brits) (Origin), Klipgat (Brits Rural) (Destination) -

GPTSH(MAWIKTA)4503(1000ZC12062N00152893)Mabopane railway Station taxi rank(Brits) Klipgat(Brits rural) From Mabopane railway station taxi rank through Odi prison to klipgat and back.

AI TERNATIVE

From Mabopane railway station taxi rank through Ipeleng Multipurpose centre Morula sun turn right into Odi hospital to klipgat and back

Mabopane railway Station Taxi Rank(Brits) (Origin), Winterveldt Ward11 (Winterveld) (Destination) -

GPTSH(MAWIKTA)4505(1000ZC12056F10153016)From Mabopane railway taxi rank through Makgatho,Flats,Nkuna, Checkers to Makaunyane and back.

ALTERNATIVE 1

From Mabopane railway taxi rank through Manamelong School, Pinkies, Seloane, Mabitsela, Phalane, Slovo and back AI TERNATIVE 2

From Mabopane railway station taxi rank through Jakalas, Maloka, Nonyane and back

ALTERNATIVE 3

From Mabopane railway station taxi rank through Cosmos, Boekenhout office, turn right at Anglican church straight to winterveldt, Beirut, Slovo, Lebanon, Block U through malathleng to Terminus and back.

7.1.1.5. MABOPANE STATION TAXI RANK (Origin), BLOED STREET TAXI RANK (Destination)

GPTSH(MAWIKTA)4501(1001QI1001O500152753)Mabopane railway Station Taxi Rank(Brits) Bloed Street Taxi Rank(Pretoria) From various parts of Winterveldt and Mabopane through Sun valley,M17 into Ruth First into R80 Mabopane Highway joinWellen street, Claremont street to Moot street, DF Malan street, Schubart street, Vermuelen street.DU Toit street,Beatrix street,Bloed street to Bloed street taxi rank and back.

ALTERNATIVE 1

From Mabopane to Pretoria through Sun valley,M17 into Ruth First join Bremmer street into Wellen street connecting Claremont street to Moot street, DF Malan street into Bloed street to Bloed street Taxi Rank and back. AI TERNATIVE 2

From mabopane through onderstepoort Pretoria north into DF Malan, Boom street, andries street, du toit street into bloed

street to bloed street taxi rank.

ALTERNATIVE 3

From Mabopane through onderstepoort into DF Malan,Boom street, paul kruger street,andries street,du doit street into bloed street to bloed street taxi rank and back.

ALTERNATIVE 4

Mabopane railway station taxi rank through M17,Ruth First turn right into mabopane highway,turn left into N4 through N1 turn left into Atterbury turn left Menlyn Shopping Centre.

From Mabopane railway station rank through Sun valley,M17 Ruth first turn right to mabopane highway,turn left into Witbank highway N4,N1 turn into lyn east turn off into Stormvoel street,Denneboom railway station to mamelodi and back

1) AOGPGP0117220 2) MODIKWE WALTER DEBEILA 2 7310105788083

 121 JABULANI STREET, LOTUS GARDENS, EXTENTION 2, 0025 MAMELODI AMALGAMATED TAXI ASSOCIATION

4) not available New OL

5) 1 x 22 (Seating)

6)

Gazette Number: GPGTSHW 687 (07 Jul 2015)

- 7.1.) Proposed List of Routes
- 7.1.1.) Minibus taxi-type service
- 7.1.1.1. DENNEBOOM/MAMELODI EAST TAXI RANK (Origin), HAMMANSKRAAL/KOPANONG MAIN TAXI RANK (Destination) GPTSHMATA1928(1001MY1001N100052122)FROM DENNEBOOM STATION MAIN TAXI RANK, LOAD, TURN LEFT INTO TSAMAYA ROAD, PROCEED STRAIGHT INTO STORMVOEL STREET, PROCEED AND TURN RIGHT INTO N1 NORTH, PROCEED TURN LEFT AT WALLMANSTHAL OFF RAMP, TURN RIGHT INTO R101 NORTH, PROCEED AND CROSS DOUGLAS ROAD, PROCEED AND TURN LEFT INTO HAMMANSKRAAL/KOPANONG MAIN TAXI RANK.

FROM HAMMANSKRAAL KOPANONG MAIN TAXI RANK, LOAD, TURN RIGHT INTO HERMAN STREET, TURN RIGHT INTO R101, TURN LEFT TOWARDS WALLMANSTHAL ROAD, PROCEED AND TURN RIGHT INTO N1 SOUTH, PROCEED AND TURN LEFT INTO STORMVOEL/MAMELODI OFF RAMP, PROCEED AND TURN LEFT STORMVOEL ROAD, PROCEED AND TURN RIGHT INTO MASAKHANE ROAD, TURN RIGHT INTO ZASM STREET, PROCEF INTO DENNEROOM MAIN TAXI RANK, OFFI OAD AND I OAD.

7.1.1.2. DENNEBOOM/MAMELODI EAST TAXI RANK (Origin), MIDRAND/ALEXANDRA/SANDTON CITY (Destination) GPTSHMATA1927(1001MY1001KO10052121)FROM DENNEBOOM/MAMELODI EAST MAIN TAXI RANK, LOAD,
PROCEED INTO MASAKHANE ROAD, PROCEED INTO WATLOO ROAD, PROCEED STRAIGHT INTO
WATERMEYER ROAD, PROCEED AND TURN RIGHT INTO N4 WEST, PROCEED AND TURN LEFT N1 SOUTH,
PROCEED AND PASS CENTURION, PROCEED TURN LEFT INTO OLD JOHANNESBURG ROAD, PROCEED AND
TURN RIGHT INTO BRAKFONTEIN ROAD, PROCEED AND TURN LEFT INTO OLD JOHANNESBURG ROAD,
PROCEED AND TURN RIGHT INTO R562 WEST, TURN LEFT INTO NOORDWYK LEYER ROAD, PLROCEED AND
TURN LEFT INTO VODACOM BOULEVARD, OFFLOAD ONLY, TURN BACK INTO BOULEVARD ROAD, PROCEED
AND TURN LEFT INTO NOORDWYK LEYER ROAD, PROCEED AND TURN LEFT INTO NEW ROAD AVENUE,
PROCEED AND TURN RIGHT INTO OLD PRETORIA MAIN ROAD, PROCEED AND TURN LEFT INTO SUID STREET,
PROCEED INTO MIDRAND TAXI RANK, OFFLOAD ONLY, TURN RIGHT INTO SUID STREET, TURN LEFT INTO OLD
PRETORIA MAIN ROAD, PROCEED AND TURN RIGHT INTO ALLENDALE ROAD, TURN LEFT INTO WOODMEAD DRIVE,
PROCEED AND OFFRAMP LEFT INTO WOODMEAD ROAD, PROCEED AND TURN LEFT INTO WATT AVENUE,
PROCEED AND TURN RIGHT INTO PRETORIA MAIN ROAD, PROCEED AND TURN LEFT INTO WATT AVENUE,
PROCEED AND TURN RIGHT INTO THIRD AVENUE, PROCEED AND TURN LEFT INTO OLD PRETORIA
MAIN ROAD, PROCEED AND TURN RIGHT INTO THIRD AVENUE, PROCEED AND TURN LEFT INTO LOP PRETORIA
MAIN ROAD, PROCEED AND TURN RIGHT INTO THIRD AVENUE, PROCEED AND TURN LEFT INTO LOP PRETORIA
MAIN ROAD, PROCEED AND TURN RIGHT INTO THIRD AVENUE, PROCEED AND TURN LEFT INTO LOP PRETORIA
MAIN ROAD, PROCEED AND TURN RIGHT INTO THIRD AVENUE, PROCEED AND TURN LEFT INTO LEFT INTO
KATHERINE AVENUE, TURN RIGHT INTO MSS (ARTRIGHT DRIVE), PROCEED AND TURN LEFT INTO
KATHERINE AVENUE, TURN RIGHT SANDTON CITY MAIN TAXI RANK, OFFLOAD AND LOAD.

RETURN BACK USING SAME ROUTE.

7.1.1.3. DENNEBOOM STATION MAIN TAXI RANK (Origin), EKANGALA TEMPORARY ALLOCATED TAXI RANK (Destination) - GPTSHMATA1929(1001MY1201D410052123)FROM DENNEBOOM STATION LOAD, TURN RIGHT INTO TSAMAYA ROAD, PROCEED AND TURN LEFT INTO BAVIAAN ROAD,PROCEED AND RIGHT INTO CULLINAN ROAD, PROCEED AND PASS CULLINAN SHOPPING CENTRE, PROCEED AND TURN LEFT INTO BRONKORSPRUIT ROAD, PROCEED AND TURN RIGHT INTO EKANGALA TAXI RANK, OFFLOAD AND LOAD.

RETURN SAME ROUTE

7.1.1.4. DENNEBOOM/MAMELODI EAST TAXI RANK (Origin), WONDERBOOM STATION/WONDERPARK/ROSSLYN (Destination) - GPTSHMATA1931(1001MY1000N800052124)FROM DENNEBOOM/MAMELODI EAST TAXI RANK LOAD, INTO TSAMAYA ROAD PROCEED AND JOIN STORMVOEL PROCEED TURN RIGHT INTO N1 TO

PIETERSBURG PROCEED TURN LEFT INTO ZAMBESI DRIVE PROCEED PASS KOLONADE, SINOVILLE PROCEED AND TURN RIGHT INTO LAVENDER ROAD, TURN LEFT INTO ONDERSTEPOORT ROAD TURN LEFT INTO M1 TO PRETORIA PROCEED UPTO WONDERBOOM STATION DROP OFF AND LOAD, TURN RIGHT INTO RACHEL DE BEER STREET PROCEED PASS THERESA PARK DROP OFF, PROCEED ON RACHEL DE BEER, PROCEED AND JOIN BRITS ROAD, CROSS OVER (R80) MABOPANE HIGHWAY TURN RIGHT INTO HEINRICH AVENUE TURN RIGHT INTO WONDERPARK SHOPPING CENTRE DROP OFF AND LOAD, FROM WONDERPARK SHOPPING CENTRE TURN LEFT INTO HEINRICH AVENUE TURN LEFT INTO BRITS ROAD PROCEED AND TURN LEFT INTO R80 MABOPANE HIGHWAY PROCEED UNTIL AT ROSSLYN OFF RAMP TURN LEFT INTO BRITS ROAD PROCEED AND JOIN ROSSLYN ROAD INTO ROSSLYN SHOPPING CENTRE DROP OFF AND LOAD,

RETURN BACK SAME ROUTE TO WONDERBOOM STATION, TURN RIGHT INTO ONDERSTEPOORT ROAD PROCEED AND TURN RIGHT INTO LAVENDER ROAD PROCEED AND TURN LEFT INTO ZAMBESI ROAD PROCEED, PASS SINOVILLE, PASS KOLONADE PROCEED AND TURN RIGHT INTO N1 SOUTH PROCEED AND TURN LEFT INTO STORNVOEL / MAMELODI OFF RAMP PROCEED AND TURN LEFT STORMVOEL ROAD TURN RIGHT INTO MASAKHANE ROAD TURN RIGHT INTO ZASM STREET, TURN RIGHT INTO DENNEBOOM STATION DROP OFF.

7.1.1.5. DENNEBOOM/MAMELODI EAST TAXI RANK (Origin), TEMBISA OAKMOOR TAXI RANK (Destination) GPTSHMATA1932(1001MY1001MK10052126)FROM DENNEBOOM/MAMELODI EAST TAXI RANK LOAD, PROCEED
AND JOIN MASAKHANE ROAD, PROCEED AND JOIN WATLOO ROAD, PROCEED AND JOIN WATER MEYER
ROAD, TURN RIGHT INTO N4 WEST, PROCEED AND TURN LEFT INTO N1 SOUTH, PROCEED TURN LEFT INTO
JAN SMUTS OFF RAMP (R21) PROCEED AND TURN LEFT INTO OLIFANTSFONTEIN OFF RAMP, TURN RIGHT
OLD KEMPTON PARK ROAD DROP OFF, PROCEED STRAIGHT AND TURN LEFT INTO OLD KEMPTON PARK
DROP OFF ROAD, TURN RIGHT INTO TEMBISA SOUTH ROAD DROP OFF, PROCEED AND TURN LEFT INTO
BRIAN MAZIBUKO STREET DROP OFF, PROCEED STRAIGHT INTO TEMBISA OAKMOOR TAXI RANK DROP OFF
AND LOAD.

RETURN BACK THE SAME ROUTE.

7.1.1.6. DENNEBOOM STATION MAIN TAXI RANK (Origin), NELLMAPIUS\EXT1,2,3,4 (Destination) GPTSHMATA1916(1001MY1001PO00052312)FROM DENNEBOOM STATION MAIN TAXI RANK .TURN LEFT INTO
MASAKHANE ROAD,JOIN SIMON VERMOOTEN ROAD,DROP OFF AND LOAD,TURN LEFT INTO PRETORIA
ROAD,TURN LEFT INTO LOV DRIVE AVENUE INTO NELLMAPIUS. DROP OFF AND LOAD.

RETURN BACK THE SAME ROUTES.

7.1.1.7. DENNEBOOM/MAMELODI EAST TAXI RANK (Origin), TEMBISA OAKMOOR TAXI RANK (Destination) GPTSHMATA1932A1(1001MY1001MK10052127)FROM DENNEBOOM/MAMELODI EAST TAXI RANK LOAD,
PROCEED AND JOIN MASAKHANE ROAD, PROCEED AND JOIN WATLOO ROAD, PROCEED AND JOIN WATER
MEYER ROAD, TURN RIGHT INTO N4 WEST, PROCEED AND TURN LEFT INTO N1 SOUTH, PROCEED TURN LEFT
INTO BOTHA AVENUE, DROP OFF AT IRENE STATION, PROCEED AND JOIN IRENE ROAD, PROCEED STRAIGHT
UNTIL AT OLIFANTS FONTEIN ROAD DROP OFF, PROCEED AND PASS TEMBISA HOSPITAL DROP OFF,
PROCEED AND JOIN BRIAN MAZIBUKO STREET, PROCEED STRAIGHT INTO TEMBISA OAKMOOR TAXI RANK
DROP OFF AND LOAD.

RETURN BACK THE SAME ROUTE.

7.1.1.8. DENNEBOOM/MAMELODI EAST TAXI RANK (Origin), MARABASTAD VIA GEZINA/SOUTPAN/CHAMBELIN (Destination) - GPTSHMATA1903(1001MY1001IF00052042)(A)
FROM DENNEBOOM TAXI RANK, LOAD, TURN LEFT INTO TSAMAYA ROAD, PROCEED TO STORMVEOL ROAD, PROCEED TO MICHAEL BRINK STREET, TURN LEFT INTO D.F. MALAN, TURN RIGHT INTO H.F VERWOED DRIVE, PROCEED AND TURN RIGHT INTO DR SALVAGE ROAD, PROCEED TURN LEFT INTO BLOED STREET, PROCEED TURN RIGHT INTO JERUSALEM STREET, PROCEED AND ENTER JERUSALEM TAXI RANK, OFFLOAD AND LOAD ALL THE WAY.

RETURN ROUTE:

FROM JERUSALEM TAXI RANK, LOAD, PROCEED TO BOOM STREET, PROCEED AND TURN LEFT INTO DR SALVAGE STREET, PROCEED AND TURN LEFT INTO VOORTREKKER ROAD, PROCEED TURN RIGHT INTO FREDERIKA STREET, PROCEED AND STURN RIGHT INTO FRATES STREET, PROCED AND TURN LEFT INTO MICHAEL BRIK, PROCEED TO STORMVOEL ROAD, PROCEED AND TURN RIGHT INTO MASAKHANE ROAD, PROCEED AND TURN RIGHT INTO MASAKHANE STREET, PROCEED AND ENTER DENNEBOOM TAXI RANK, OFFLOAD AND LOAD ALL THE WAY.

7.1.1.9. DENNEBOOM STATION MAIN TAXI RANK (Origin), BOSMAN STATION TAXI RANK (Destination) -

GPTSHMATA1902(1001MY1001K100052041)FROM DENNEBOOM STATION MAIN TAXI RANK, LOAD, PROCEED STRAIGHT INTO MASAKHANE ROAD, PROCEED STRAIGHT INTO WATLOO ROAD, PROCEED STRAIGHT INTO WATERMEYER ROAD, PROCEED AND TURN RIGHT INTO N4 WEST, PROCEED STRAIGHT INTO PRETORIUS STREET, PROCEED AND TURN LEFT INTO GORDON ROAD, LOAD AND OFFLOAD, PROCEED AND TURN RIGHT INTO DUNCAN STREET, OFFLOAD ONLY, PROCEED AND TURN RIGHT INTO LYNWOOD ROAD, LOAD AND OFFLOAD, PROCEED AND TURN RIGHT INTO PARK STREET, OFFLOAD, PROCEED AND PASS LOFTUS STADIUM, PROCEED AND TURN LEFT INTO ANDRIES STREET OFFLOAD PROCEED AND TURN RIGHT INTO BOSMAN STATION MAIN TAXI RANK, LOAD AND OFFLOAD.

RETURN USING SAME ROUTE:

7.1.1.1 DENNEBOOM/MAMELODI EAST TAXI RANK (Origin), MARABASTAD VIA GEZINA/SOUTPAN/CHAMBELIN (Destination) - GPTSHMATA1903A2(1001MY1001IF00052045)FROM DENNEBOOM TAXI RANK, TURN RIGHT INTO TSAMAYA ROAD, PROCEED TO STORMVOEL ROAD, PROCEED TO MICHAEL BRINK, TURN LEFT INTO CHAMBERLIAN ROAD, PROCEED TURN RIGHT INTO SOUTPAN ROAD, PROCEED TO BLOED STREET, OFFLOAD ONLY, TURN RIGHT INTO JERUSALEM STREET, PROCEED AND ENTER JERUSALEM TAXI RANK, OFFLOAD AND LOAD ALL THE WAY.

RETURN ROUTE:

FROM JERUSALEM TAXI RANK, LOAD, TURN RIGHT INTO BOOM STREET, PROCEED TO DR SALVAGE, PROCEED TO SOUTPAN ROAD, PROCEED AND TURN LEFT INTO SOUTPAN, PROCEED TO STORMVOEL, PROCEED TO MASAKHANE ROAD, PROCEED AND TURN RIGHT INTO ZASM STREET, TURN RIGHT INTO MASAKHANE STREET, PROCEED AND ENTER DENNEBOOM TAXI RANK, OFFLOAD AND LOAD ALL THE WAY

7.1.1.1 DENNEBOOM/MAMELODI EAST TAXI RANK (Origin), MARABASTAD VIA GEZINA/SOUTPAN/CHAMBELIN (Destination) - GPTSHMATA1903A1(1001MY1001IF00052044)FROM DENNEBOOM TAXI RANK, LOAD, TURN LEFT INTO TSAMAYA ROAD, PROCEED TO STORMVOEL, PROCEED AND TURN LEFT INTO SOUTPAN ROAD, PROCEED TO BLOED STREET, OFFLOAD ONLY, TURN RIGHT INTO JERUSALEM STREET, PROCEED AND ENTER JERUSALEM TAXI RANK, OFFLOAD AND LOAD ALL THE WAY.

RETURN ROUTE:

FROM JERUSALEM TAXI RANK, LOAD, TURN RIGHT INTO BOOM STREET, PROCEED TO DR SALVAGE, PROCEED TO SOUTPAN ROAD, PROCEED AND TURN LEFT INTO SOUTPAN, PROCEED INTO MICHAEL BRINK, PROCEED TO STORMVOEL, PROCEED TO MASAKHANE ROAD, PROCEED AND TURN RIGHT INTO ZASM STREET, TURN RIGHT INTO MASAKHANE STREET, PROCEED AND ENTER DENNEBOOM TAXI RANK, OFFLOAD AND LOAD ALL THE WAY.

7.1.1.1 NELLMAPIUS TAXI RANK (Origin), MARABASTAD\JERUSELEM TAXI RANK (Destination) GPTSHMATA1904(1000PO1001IF00052069)FROM NELLMAPIUS TOWNSHIP MAIN TAXI RANK, LOAD, PROCEED
TO ALWYN STREET, TURN RIGHT INTO OLD PRETORIA STREET, TURN RIGHT INTO HANS STRYDOM, TURN
RIGHT INTO N4 WEST, PROCEED TO PRETORIUS STREET, PROCEED AND TURN RIGHT INTO BOSMAN
STREET, PROCEED TURN LEFT INTO BLOEDSTREET, PROCEED TURN RIGHT INTO JERUSALEM STREET,
PROCEED AND ENTER JERUSALEM TAXI RANK, OFFLOAD AND LOAD.

RETURN ROUTE:

FROM JERUSALEM TAXI RANK, LOAD, PROCEED TO BOOM STREET, PROCEED AND TURN RIGHTY INTO ANDRIES STREET, PROCEED AND TUR NLEFT INTO SCHOEMAN STREET, PROCEED TO N2 EAST, PROCEED, TURN HANS STRYDOM STREET, PROCEED AND TURN LEFT INTO OLD PRETORIA ROAD, PROCEED AND TURN ALWYN STREET, PROCEED AND ENTER NELLMAPIUS TOWN, OFFLAOD AND LOAD ALL THE WAY.

7.1.1.1 NELLMAPIUS MAIN TAXI RANK (Origin), BOSMAN STATION TAXI RANK (Destination) GPTSHMATA1906(1000PN10012J00052071)FROM NELLMAPIUS TAXI RANK, LOAD, PROCEED TO ALWYN
STREET, TURN LEFT INTO LESEDI STREET, PROCEED TO OLD PRETORIA ROAD, TURN LEFT INTO SIMON
VERMOTEN, PROCEED AND TURN RIGHT INTO N4, PROCEED TO PRETORIUS STREET, TURN LEFT INTO PAUL
KRUGER STREET,TURN RIGHT INTO SCHIDING STREET,PROCEED TO BOSMAN STATION, OFFLOAD,

RETURN BY TURNING RIGHT INTO JACOB MAREE STREET, TURN RIGHT INTO SCHOEMAN STREET, BACK INTO N4 EAST, PROCEED TURN LEFT INTO SIMON VERMOTEN, PROCEED AND TURN RIGHT INTO OLD PRETORIA ROAD, PROCEED AND ENTER NELLMAPIUS TAXI RANK, OFFLOAD AND LOAD ALL THE WAY.

7.1.1.1 NELLMAPIUS MAIN TAXI RANK (Origin), PRETORIA BLOED STREET MAIN TAXI RANK (Destination) GPTSHMATA1907(1000PN1001OL00052072)FROM NELLMIPIUS TAXI RANK, LOAD, PROCEED INTO ALWYN
STREET, TURN RIGHT INTO OLD PRETORIA ROAD, PROCEED AND TURN LEFT INTO WATERMEYER ROAD,
PROCEED AND TURN RIGHT INTO N4 WEST, PROCEED TO PRETORIA STREET, PROCEED AND TURN RIGHT
INTO BEATRICE STREET, PROCEEDAND TURN LEFT INTO DR SALVAGE ROAD, PROCEED TO BLOED STREET,
OFFLOAD AND LOAD ALL THE WAY.

RETURN ROUTE:

FROM BLOED STREET, LOAD, TURN RIGHT INTO BOOM STREET, PROCEED AND TURN RIGHT INTO PRINSLOO STREET, PROCEED AND TURN RIGHT INOT PRINSLOO STREET, PROCEED AND TURN LEFT INTO WATERMEYER ROAD, PROCEED AND TURN RIGHT INTO PRETORIA ROAD, PROCEED AND TURN LEFT INTO ALWYN STREET, PROCEED AND ENTER NELLMAPIUS TAXI RANK, OFFLOAD AND LOAD ALL THE WAY.

- 7.1.1.1 DENNEBOOM/MAMELODI EAST TAXI RANK (Origin), Cullinan (Oak Ave & R513) (Destination) GPTSH(MATA)1930(1001QA1000Q210120460)FROM DENNEBOOM/ MAMELODI EAST TAXI RANK LOAD, TURN
 RIGHT INTO TSAMAYA ROAD, PROCEED AND TURN LEFT INTO BAVIAAN ROAD, PROCEED AND RIGHT INTO
 CULLINAN ROAD, PROCEED STRAIGHT INTO CULLINAN SHOPPING CENTRE DROP OFF AND LOAD,AND
 RETURN BACK SAME ROUTE TO DENNEBOOM /MAMELODI EAST TAXI RANK.
- 7.1.1.1 MAMELODI EAST TEMPORARY ALLOCATED TAXI RANK (Origin), ROSSLYN MAIN TAXI RANK (Destination) GPTSH(MATA)1931A1(10024D1001Q600170903)From Mamelodi East informal Taxi Rank join Baviaan Road proceed and turn left into Zambezi/ cullinan Road proceed, drop and load at Baviaanspoort, kameeldrift, Zambezi Shopping mall, kolonade, Sinoville proceed and turn right into Lavender road, turn left into Onderstepoort, proceed and pass Akasia proceed and join Brits Road proceed and join Rosslyn road proceed and turn left into Rosslyn Shopping Centre proceed and turn left into Rosslyn Taxi Rank drop and load all the way.
- 7.1.1.1 DENNEBOOM/MAMELODI EAST TAXI RANK (Origin), MARABASTAD VIA GEZINA/SOUTPAN/CHAMBELIN (Destination) GPTSHMATA1903A3(1001MY1001IF00052051)FROM MAMELODI EAST TAXI RANK, LOAD, TURN LEFT INTO TSAMAYA ROAD, TURN RIGHT INTO CROSS ROAD, PROCEED INTO LEDWABA STREET, PROCEED INTO SIBANDA STREET, TURN RIGHT INTO TSAMAYA ROAD, PASS DENNEBOOM TAXI RANK, PROCEED TO STORMVEOL ROAD, PROCEED TO MICHAEL BRINK STREET, TURN LEFT INTO D.F. MALAN, TURN RIGHT INTO H.F VERWOED DRIVE, PROCEED AND TURN RIGHT INTO DR SALVAGE ROAD, PROCEED TURN LEFT INTO BLOED STREET, PROCEED TURN RIGHT INTO JERUSALEM STREET, PROCEED AND ENTER JERUSALEM TAXI RANK, OFFLOAD AND LOAD ALL THE WAY.

RETURN ROUTE:

FROM JERUSALEM TAXI RANK, LOAD, PROCEED TO BOOM STREET, PROCEED AND TURN LEFT INTO DR SALVAGE STREET, PROCEED AND TURN LEFT INTO VOORTREKKER ROAD, PROCEED TURN RIGHT INTO FREDERIKA STREET, PROCEED AND TURN RIGHT INTO FRATES STREET, PROCEED AND TURN LEFT INTO MICHAEL BRINK, PROCEED TO STORMVOEL ROAD, PROCEED AND TURN RIGHT INTO MASAKHANE ROAD, PROCEED INTO TSAMAYA ROAD, TURN LEFT INTO SIBANDA STREET, TURN RIGHT INTO LEDWABA STREET, PROCEED INTO CROSS ROAD, PROCEED AND TURN LEFT INTO TSAMAYA ROAD, PROCEED AND ENTER MAMELODI EAST TAXI RANK, OFFLOAD AND ALL THE WAY.

7.1.1.1 DENNEBOOM/MAMELODI EAST TAXI RANK (Origin), MARABASTAD VIA GEZINA/SOUTPAN/CHAMBELIN (Destination) - GPTSHMATA1903A4(1001MY1001IF00052052)FROM MAMELODI EAST TAXI RANK, LOAD, TURN LEFT INTO TSAMAYA ROAD, TURN RIGHT INTO CROSS ROAD, PROCEED INTO LEDWABA STREET, PROCEED INTO SIBANDA STREET, TURN RIGHT INTO TSAMAYA ROAD, PASS DENNEBOOM TAXI RANK, PROCEED TO STORMVEOL ROAD, TURN LEFT INTO SOUTPAN ROAD, PROCEED TO DR SALVAGE ROAD, PROCEED STRAIGHT INTO BLOED STREET, OFFLOAD AND LOAD, PROCEED AND TURN RIGHT INTO JERUSALEM STREET, PROCEED AND ENTER MARABASTAD MAIN TAXI RANK, OFFLOAD AND LOAD.

RETURN USING SAME ROUTE

7.1.1.1 DENNEBOOM\MAMELODI MAIN TAXI RANK (Origin), PRETORIA CBD (Destination) GPTSHMATA1901A1(1001MY1001OL00052038)ALTERNATIVE 1.
FROM DENNEBOOM STATION MAIN TAXI RANK, PROCEED AND JOIN PRETORIUS STREET, COLBAYN,
PROCEED AND TURN LEFT INTO HEMILTON ROAD, TURN RIGHT IN EASLYN STREET, PROCEED TO
SUNNYSIDE, JOIN SKINNER STREET, TURN RIGHT VAN DER WALT STRET, PROCEED INTO BLOED STREET,
PROCEED TO BLOED STREET MAIN TAXI RANK, OFFLOAD ONLY,

RETURN ROUTE:

FROM BLOED STREET MAIN TAXI RANK, TURN RIGHT INTO BOOM STREET, TURN RIGHT INTO PRINSLOO STREET, LOAD, PROCEED AND TURN LEFT INTO SCHOEMAN STREET, PROCEED STRAIGHT INTO N4 EAST, TURN LEFT INTO WATERMEYER STREET, PROCEED STRAIGHT INTO WATLOO ROAD, PROCEED AND TURN LEFT INTO ZASM STREET, PROCEED AND TURN RIGHT INTO MASAKHANE STREET, PROCEED AND ENTER DENNEBOOM STATION MAIN TAXI RANK. OFFLOAD AND LOAD.

7.1.1.2 DENNEBOOM STATION MAIN TAXI RANK (Origin), PRETORIA BLOED STREET MAIN TAXI RANK (Destination) -GPTSHMATA1901(1001MY10010L00052037)FROM DENNEBOOM/MAMELODI EAST TAXI RANK, LOAD, TURN LEFT INTO TSAMAYA ROAD, PROCEED TO WATLOO ROAD, TURN RIGHT INTO OLD PRETORIA ROAD,

PROCEED INTO CHURCH STREET, PROCEED AND TURN LEFT INTO PRINSLOO STREET, TURN RIGHT INTO PRETORIUS STREET, TURN RIGHT INTO VANDER WALT STREET, PROCEED AND TURN RIGHT INTO BLOED STREET TAXI RANK, OFFLOAD AND LOAD. OFFLOAD AND LOAD ALL THE WAY.

RETURN ROUTE:

FROM BLOED STREET MAIN TAXI RANK, LOAD, TURN RIGHT INTO PRINSLOO STREET, PROCEED AND TURN LEFT INTO VERMELEUN STREET, PROCEED INTO CHURCH STREET, PROCEED TO OLD PRETORIA ROAD, PROCEED AND TURN LEFT INTO WATLOO ROAD, TURN INTO ZASM STREET, TURN INTO MASAKHANE ROAD, PROCEED AND ENTER DENNEBOOM/ MAMELODI EAST TAXI RANK, OFFLOAD AND LOAD ALL THE WAY.

7.1.1.2 NELLMAPIUS MAIN TAXI RANK (Origin), PRINSLOO TEMPORARY ALLOCATED TAXI RANK (Destination) GPTSHMATA1905(1000PN1000LT00052070)FROM NELLMAPIUS MAIN TAXI RANK, LOAD, PROCEED TO ALWYN
STREET, TURN RIGHT INTO OLD PRETORIA ROAD, PROCEED TO CHURCH STREET, PROCEED AND TUR
NLEFT IJNTO PRINSLOO STREET, TURN RIGHT INTO PRETORIA STREET, PROCEED AND TURN RIGHT INTO
VANDERWALT STREET, PROCEED TO BLOED TAXI RANK, OFFLOAD, PROCEED AND TURN RIGHT INTO BOOM
STREET, PROCEED INTO PRINSLOO STREET, AND ENTER PRINSLOO STREET TEMPORARY RANK, OFFLOAD
AND LOAD ALL THE WAY.

RETURN ROUTE

FROM PRINSLOO STREET TEMPORARY TAXI RANK, LOAD, PROCEED AND TURN LEFT INTO CHURCH STREET, PROCEED TO OLD PRETORIA ROAD, PROCEED AND TURN LEFT INTO ALWYN STREET, AND ENTER NELLMAPIUS TAXI RANK, OFFLOAD AND LOAD ALL THE WAY.

7.1.1.2 DENNEBOOM/MAMELODI EAST TAXI RANK (Origin), WATERKLOOF VIA LYNWOOD ROAD (BROOKLYN SHOPPING CENTRE) (Destination) - GPTSHMATA1918(1001MY1205O400052098)FROM DENNEBOOM/MAMELODI EAST TAXI RANK LOAD, PROCEED INTO MASAKHANE ROAD, PROCEED AND JOIN WATLOO ROAD, PROCEED AND JOIN WATER MEYER ROAD DROP OFF AND LOAD, PROCEED AND JOIN LYNBURG STREET DROP OFF AND LOAD, PROCEED AND TURN LEFT INTO GLENWOOD ROAD DROP OFF AND LOAD, TURN RIGHT INTO LYNWOOD ROAD DROP OFF AND LOAD, TURN LEFT INTO CROWN STREET DROP OFF AND LOAD, PROCEED AND TURN RIGHT INTO BROOKLYN SHOPPING CENTRE DROP OFF AND LOAD.

RETURN BACK THE SAME ROUTE, DROP OFF AND LOAD.

7.1.1.2 DENNEBOOM/MAMELODI EAST TAXI RANK (Origin), ERASMUS KLOOF TAXI RANK (Destination) GPTSHMATA1919(1001MY10011Q00052099)FROM DENNEBOOM/MAMELODI EAST TAXI RANK LOAD, PROCEED
INTO MASAKHANE ROAD, TURN LEFT INTO SIMON VER MOOTEN ROAD DROP OFF AND LOAD, PROCEED
STRAIGHT AND TURN LEFT INTO LYNWOOD ROAD DROP OFF AND LOAD, TURN RIGHT INTO HANS STRYDOM
ROAD DROP OFF AND LOAD, PROCEED AND TURN LEFT INTO DELFY STREET DROP OFF AND LOAD,
PROCEED AND TURN RIGHT INTO RUBEN STEIN ROAD DROP OFF AND LOAD, PROCEED STRAIGHT INTO
ERASMUS KLOOF TAXI RANK DROP OFF AND LOAD.

RETURN BACK THE SAME ROUTE, AND DROPPING OFF AND LOAD.

7.1.1.2 DENNEBOOM/MAMELODI EAST TAXI RANK (Origin), SILVERLAKE TEMORARY ALLOCATED TAXI RANK (Destination) - GPTSHMATA1920A1(1001MY1000MM00052113)FROM DENNEBOOM/MAMELODI EAST TAXI RANK LOAD, PROCEED INTO MASAKHANE ROAD, PROCEED AND JOIN SIMON VER MOOTEN ROAD DROP OFF AND LOAD, PROCEED AND TURN LEFT INTO OLD PRETORIA ROAD DROP OFF AND LOAD, PROCEED AND TURN RIGHT INTO LIBERTAS ROAD DROP OFF AND LOAD, PROCEED AND TURN LEFT INTO STELLENBERG ROAD DROP OFF AND LOAD, PROCEED AND PASS HANSDRIJDOM ROAD, PROCEED INTO TRADE CENTRE DROP OFF AND LOAD.

RETURN BACK THE SAME ROUTE, DROP OFF AND LOAD.

7.1.1.2 DENNEBOOM/MAMELODI EAST TAXI RANK (Origin), SILVERLAKE TEMORARY ALLOCATED TAXI RANK (Destination) - GPTSHMATA1920(1001MY1000MM00052112)FROM DENNEBOOM/MAMELODI EAST TAXI RANK LOAD, PROCEED AND JOIN MASAKHANE ROAD, PROCEED AND JOIN SIMON VER MOOTEN ROAD DROP OFF AND LOAD, PROCEED AND TURN LEFT INTO LYNWOOD ROAD DROP OFF AND LOAD, PROCEED AND PASS HANSDRIJDOM ROAD, PROCEED STRAIGHT INTO SILVERLAKE TEMPORARY ALLOCATED TAXI RANK DROP OFF AND LOAD.

RETURN

FROM SILVERLAKE TEMPORARY ALLOCATED TAXI RANK LOAD, PROCEED AND JOIN LYNWOOD ROAD, PROCEED STRAIGHT AND TURN RIGHT INTO SIMON VER MOOTEN ROAD DROP OFF AND LOAD, PROCEED AND JOIN ZASAM STREET DROP OFF AND LOAD, PROCEED AND TURN RIGHT INTO MASAKHANE ROAD,

PROCEED INTO DENNEBOOM/MAMELODI EAST TAXI RANK.

7.1.1.2 DENNEBOOM/MAMELODI EAST TAXI RANK (Origin), ELARDUSPARK VIA MORELETA PARK TEMPORARY ALLOCATED TAXI RANK (Destination) - GPTSHMATA1922(1001MY1205MT00052115)FROM DENNEBOOM/MAMELODI EAST TAXI RANK LOAD, PROCEED AND JOIN MASAKHANE ROAD, PROCEED AND JOIN WATLOO ROAD, PROCEED AND JOIN WATLOO ROAD, PROCEED AND TURN RIGHT INTO CUSSONIA STREET DROP OFF AND LOAD, PROCEED AND TURN LEFT INTO MEIRING NAUDE STREET DROP OFF AND LOAD, PROCEED AND CROSS LYNWOOD ROAD, PROCEED STRAIGHT INTO N1 SOUTH, PROCEED STRIAGHT AND TURN LEFT INTO DELMAS OFF RAMP, TURN RIGHT INTO ELARDUS PARK SHOPPING CENTRE DROP OFF AND LOAD.

RETURN BACK THE SAME ROUTE, DROP OFF AND LOAD.

7.1.1.2 DENNEBOOM/MAMELODI EAST TAXI RANK (Origin), CONSTANTIA PARK TEMPORARY ALLOCATED TAXI RANK (Destination) - GPTSHMATA1921(1001MY1205OE00052114)FROM DENNEBOOM/MAMELODI EAST TAXI RANK LOAD, PROCEED AND JOIN MASAKHANE ROAD, PROCEED AND JOIN SIMON VER MOOTEN ROAD DROP OFF AND LOAD, PROCEED AND TURN RIGHT INTO LYNWOOD ROAD DROP OFF AND LOAD, PROCEED AND TURN LEFT INTO GENERAL LOUIS BOTHA AVENUE DROP OFF AND LOAD, PROCEED STRAIGHT AND TURN LEFT INTO ATTER BURY ROAD DROP OFF AND LOAD, PROCEED TURN RIGHT INTO WINDSOR DRIVE DROP OFF AND LOAD, PROCEED AND TURN RIGHT INTO SERENE STREET DROP OFF AND LOAD, PROCEED AND TURN LEFT INTO SERENE STREET DROP OFF AND LOAD, PROCEED AND TURN LEFT INTO DIVERNOY STREET DROP OFF AND LOAD, PROCEED STRAIGHT INTO CONSTANTIA PARK TEMPORARY ALLOCATED TAXI RANK DROP OFF AND LOAD.

RETURN BACK THE SAME ROUTE, DROP OFF AND LOAD.

7.1.1.2 DENNEBOOM/MAMELODI EAST TAXI RANK (Origin), ONBEKEND/WELBEKEND TEMPORARY ALLOCATED TAXI RANK (Destination) - GPTSHMATA1924(1001MY1205UD00052118)FROM DENNEBOOM/MAMELODI EAST TAXI RANK LOAD, PROCEED AND JOIN MASAKHANE ROAD, PROCEED AND JOIN SIMON VER MOOTEN ROAD DROP OFF AND LOAD, PROCEED AND TURN LEFT INTO LYWOOD ROAD DROP OFF AND LOAD, PROCEED AND TURN RIGHT INTO HANS STRYDOM ROAD DROP OFF AND LOAD, PROCEED AND TURN ROAD DROP OFF AND LOAD, PROCEED AND PASS PRETORIA EAST HOSPITAL DROP OFF AND LOAD, PASS WOODLANDS BOULEVARD, MOOIKLOOF, RIETFONTIEN, GROOTFONTEIN, TIERPOORT, PROCEED AND TURN LEFT INTO R25 TO BRONKHORSPRUIT, PROCEED AND TURN LEFT INTO M6(LYNWOOD ROAD) DROP OFF AND LOAD.

RETURN BACK THE SAME ROUTE, DROP OFF AND LOAD.

7.1.1.2 DENNEBOOM/MAMELODI EAST TAXI RANK (Origin), BROOKLYN TAXI RANK (Destination) -GPTSHMATA1925(1001MY1000L300052119)FROM DENNEBOOM/MAMELODI EAST TAXI RANK LOAD, PROCEED AND JOIN MASAKHANE ROAD, PROCEED AND JOIN SIMON VER MOOTEN ROAD DROP OFF AND LOAD, PROCEED AND TURN RIGHT INTO N4, TO PRETORIA, PROCEED AND TURN LEFT INTO GORDON ROAD DROP OFF AND LOAD, PROCEED AND JOIN DUNCAN ROAD DROP OFF AND LOAD, PROCEED UPTO BROOKLYN SHOPPING CENTRE TAXI RANK DROP OFF AND LOAD.

RETURN ROUTE:

FROM BROOKLYN SHOPPING CENTRE TAXI RANK LOAD, PROCEED INTO DUNCAN STREET, PROCEED AND TURN RIGHT INTO LYNWOOD ROAD DROP OFF AND LOAD, PROCEED AND TURN LEFT INTO LYNBURN ROAD DROP OFF AND LOAD, PROCEED TURN RIGHT INTO WATER MEYER STREET DROP OFF AND LOAD, PROCEED AND JOIN WATLOO ROAD, TURN LEFT INTO ZASM ROAD, PROCEED STRAIGHT INTO DENNEBOOM/MAMELODI EAST TAXI RANK.

7.1.1.3 DENNEBOOM/MAMELODI EAST TAXI RANK (Origin), CENTURION TAXI RANK (Destination) GPTSHMATA1926(1001MY1001KT00052120)FROM DENNEBOOM/MAMELODI EAST MAIN TAXI RANK, LOAD,
PROCEED INTO MASAKHANE ROAD, PROCEED INTO WATLOO ROAD, PROCEED INTO WATERMEYER ROAD,
PROCEED AND TURN RIGHT INTO N4 WEST, PROCEED AND TURN LEFT INTO N1 SOUTH, PROCEED AND
OFFRAMP LEFT INTO JOHN VOSTER DRIVE, PROCEED AND TURN RIGHT INTO LENCHEN AVENUE, TURN LEFT
INTO SOUTH STREET, TURN LEFT INTO CENTURION MAIN TAXI RANK, OFFLOAD AND LOAD.

RETURN TRIP

FROM CENTURION MAIN TAXI RANK, LOAD, TURN RIGHT INTO SOUTH STREET, PROCEED AND TURN RIGHT INTO HEUEEL STREET, PROCEED AND TURN LEFT INTO JOHN VOSTER DRIVE, PROCEED AND TURN LEFT INTO N1 NORTH, PROCEED AND TURN LEFT INTO N4 EAST, PROCEED AND TURN LEFT INTO WATERMEYER ROAD, PROCEED AINTO WATLOO ROAD, TURN LEFT INTO ZASM STREET, PROCEED AND TURN RIGHT INTO MASAKHANE ROAD, PROCEED AND ENTER DENNEBOOM STATION MAIN TAXI RANK, OFFLOAD AND LOAD,

7.1.1.3 DENNEBOOM/MAMELODI EAST TAXI RANK (Origin), WOODLOANDS/MORELETA EAST TEMPORARY ALLOCATED TAXI RANK (Destination) - GPTSHMATA1923(1001MY1205MW00052116)FROM DENNEBOOM/MAMELODI EAST TAXI RANK (DAD, PROCEED AND JOIN MASAKHANE ROAD, TURN LEFT INTO SIMON VER MOOTEN ROAD DROP OFF AND LOAD, PROCEED TURN RIGHT INTO LIBERTAS ROAD DROP OFF AND LOAD, PROCEED TURN LEFT INTO STELLENBERG AVENUE DROP OFF AND LOAD, PROCEED AND TURN RIGHT INTO HANS STRYDOM ROAD DROP OFF AND LOAD, PROCEED AND TURN LEFT INTO OLYMPUS DRIVE DROP OFF AND LOAD, PROCEED AND JOIN DEVILLE BOIS MARVIL DRIVE DROP OFF AND LOAD, PROCEED AND PASS WOOD LANDS BOULEVARD AND GOLF COURT DROP OFF AND LOAD, PROCEED STRAIGHT UPTO OLIVEWOOD CENTRE DROP OFF AND LOAD, PROCEED STRAIGHT UPTO CENTRE DROP OFF AND LOAD.

RETURN BACK THE SAME ROUTE, DROP OFF AND LOAD.

7.1.1.3 DENNEBOOM STATION MAIN TAXI RANK (Origin), PHASE 5\RDP\LUSAKA\EXT11\EXT 5 TEMPORARY ALLOACTED TAXI RANK (Destination) - GPTSHMATA1911(1001MY1205RN00052079)FROM DENNEBOOM STATION MAIN TAXI RANK .TURN RIGHT INTO TSAMAYA ROAD PROCEED AND TURN RIGHT INTO SHILOBANE STREET DROP OFF AND LOAD,PROCEED TURN LEFT INTO HANS STRYDOM ROAD,PROCEED AND TURN RIGHT INTO HECTOR PIETERSON DRIVE DROP OFF AND LOAD.

RETURN BACK USING THE SAME ROUTES.

- 7.1.1.3 DENNEBOOM STATION MAIN TAXI RANK (Origin), MAHUBE\EXT10\EXT17 TEMPORARY ALLOCATED TAXI RANK (Destination) GPTSHMATA1912(1001MY1000NP00052081)FROM DENNEBOOM STATION MAIN TAXI RANK .TURN RIGHT INTO TSAMAYA ROAD PROCEED AND TURN RIGHT INTO MALULEKE STREET, JOIN HANS STRYDOM,TURN LEFT IN TSAMAYA ROAD PROCEED AND TURN LEFT INTO DENNEBOOM STATION MAIN TAXI RANK.
- 7.1.1.3 DENNEBOOM STATION MAIN TAXI RANK (Origin), SANDS\KUBONE TEMPORARY ALLOCATED TAXI RANK (Destination) GPTSHMATA1914(1001MY138AP600052094)FROM DENNEBOOM STATION MAIN TAXI RANK .TURN LEFT INTO TSAMAYA ROAD ,TURN RIGHT INTO MAKHUBELA STREET,DROP OFF AND LOAD ,JOIN KUBONE STREET,PROCEED INTO H.M PITJE STREET,TURN LEFT INTO TSOMO STREET DROP OFF AND LOAD,PROCEED TO BALEBOGENG CENTRE,DROP OFF AND LOAD.

RETURN BACK USING THE SAME ROUTES.

7.1.1.3 DENNEBOOM STATION MAIN TAXI RANK (Origin), SANDS\MASEKO TEMPORARY ALLOCATED TAXI RANK (Destination) - GPTSHMATA1913(1001MY138EEQ00052086)FROM DENNEBOOM STATION MAIN TAXI RANK .TURN RIGHT INTO TSAMAYA ROAD PROCEED AND TURN LEFT INTO DR REBEIRO DRIVE, TURN RIGHT INTO SHABANGU STREET, AND PROCEED PASS MASEKO SHOPPING CENTRE, PROCEED AND JOIN TSOMO STREET, TURN LEFT INTO SIBANDA STREET, DROP OFF AND LOAD PROCEED TO WATERKLOOF STREET.THEN JOIN TSAMAYA ROAD, DROP OFF AND LOAD, THE PROCEED TO DENNEBOOM STATION MAIN TAXI RANK,

RETURN BACK USING THE SAME ROUTES.

7.1.1.3 DENNEBOOM STATION MAIN TAXI RANK (Origin), NEW ROAD\B3 TEMPORARY ALLOCATED TAXI RANK (Destination) - GPTSHMATA1915(1001MY13743Y00052095)FROM DENNEBOOM STATION MAIN TAXI RANK LOAD, TURN LEFT INTO TSAMAYA ROAD, TURN RIGHT INTO MAKHUBELA STREET, DROP OFF AND LOAD, TURN LEFT INTO SHABANGU STREET, DROP OFF AND LOAD, TURN RIGHT INTO SIBANDA STREET, DROP OFF AND LOAD, PROCEED AND TURN RIGHT INTO MASEHLE STREET, DROP OFF AND LOAD, TURN RIGHT INTO KUBONE STREET, DROP OFF AND LOAD,

RETURN

FROM KUBONE STREET, PROCEED INTO MAKHUBELA STREET, DROP OFF AND LOAD, PROCEED AND TURN LEFT INTO TSAMAYA ROAD, DROP OFF AND LOAD, TURN RIGHT INTO DENNEBOOM STATION MAIN TAXI RANK.DROP OFF AND LOAD.

7.1.1.3 DENNEBOOM/MAMELODI EAST TAXI RANK (Origin), WATERKLOOF VIA HYPERAMA (INFORMALTAXI RANK) (Destination) - GPTSHMATA1917(1001MY1205O400052097)FROM DENNEBOOM/MAMELODI EAST TAXI RANK LOAD, PROCEED INTO MASAKHANE ROAD, DROP OFF AND LOAD PROCEED AND JOIN WATLOO ROAD, DROP

OFF AND LOAD, PROCEED AND JOIN WATER MEYER STREET, DROP OFF AND LOAD, TURN LEFT INTO GLENWOOD ROAD, DROP OFF AND LOAD PROCEED AND TURN RIGHT INTO INGERSOL ROAD DROP OFF AND LOAD, PROCEED AND JOIN LOIS AVENUE DROP OFF AND LOAD, PROCEED STRAIGHT AND TURN RIGHT INTO HYPERAMA SHOPPING CENTRE DROP OFF AND LOAD.

RETURN BACK THE SAME ROUTE TO DENNEBOOM/ MAMELODI EAST TAXI RANK DROP OFF AND LOAD.

7.1.1.3 DENNEBOOM STATION MAIN TAXI RANK (Origin), SHELL GARAGE\PHOMOLONG\EXT 6 TEMPORARY ALLOCATED TAXI RANK (Destination) - GPTSHMATA1909(1001MY1000GX00052075)FROM DENNEBOOM STATION MAIN TAXI RANK, LOAD, TURN RIGHT INTO TSAMAYA ROAD PROCEED AND TURN RIGHT INTO HINTER LAND DRIVE PROCEED AND PASS HANS STRYDOM ROAD, DROP OFF AND LOAD, PROCEED AND CHANGE INTO MOHWELERENG STREET PROCEED UP TO HANS STRYDOM ROAD DROP OFF AND LOAD.

FROM MAHWELERENG TURN LEFT INTO HANS STRYDOM ROAD, PROCEED TURN RIGHT INTO HINTER LAND DRIVE, PROCEED TURN LEFT INTO TSAMAYA ROAD PROCEED TURN LEFT INTO DENNEBOOM MAIN TAXI RANK, DROP OFF AND LOAD.

- 7.1.1.3 DENNEBOOM STATION MAIN TAXI RANK (Origin), LION BRIDGE\MOTIMALENYORA\EXT 4 TEMPORARY ALLOCATED TAXI RANK (Destination) - GPTSHMATA1910(1001MY1001MY00052076)FROM DENNEBOOM STATION MAIN TAXI RANK .TURN RIGHT INTO TSAMAYA ROAD PROCEED AND TURN RIGHT INTO PHIRI STREET PROCEED TURN LEFT INTO HINTER LAND DRIVE PROCEED AND TURN LEFT INTO BROADWAY DRIVE PROCEED AND JOIN PHATUDI STREET, PROCEED TURN LEFT INTO TSAMAYA ROAD, PROCEED NAD TURN, LEFT INTO THE DENNEBOOM MAIN TAXI RANK.DROP OFF AND LOAD.
- 7.1.1.4 DENNEBOOM STATION MAIN TAXI RANK (Origin), BUFFERZONE/IKAGENG/PHOMOLONG/MAMELODI EXTENSION 6 TEMPORARY ALLOCATED TAXI RANK (Destination) GPTSHMATA1908(1001MY1000GX00052074)FROM DENNEBOOM STATION MAIN TAXI RANK, LOAD, TURN RIGHT INTO TSAMAYA ROAD PROCEED INTO SERAPENG STREET, PASS MAMELODI DAY HOSPITAL PROCEED ,TURN LEFT INTO MOTIMALENYORA STREET, DROP OFF AND LOAD, PROCEED AND TURN RIGHT INTO POLOMETSI STREET, DROP OFF AND LOAD, TURN RIGHT INTO MOLOKOLOKO STREET DROP OFF AND LOAD, PROCEED TURN RIGHT INTO HINTER LAND DRIVE, PROCEED AND PASS HANS STRYDOM ROAD, DROP OFF AND LOAD, PROCEED AND CHANGE INTO MOHWELERENG STREET PROCEED UP TO HANS STRYDOM ROAD DROP OFF AND LOAD.

RETURN BACK USING THE SAME ROUTES LOAD.

7.1.1.4 NELLMAPIUS MAIN TAXI RANK (Origin), PRETORIA BLOED STREET MAIN TAXI RANK (Destination) GPTSHMATA1907A1(1000PN10010L00052073)FROM NELLMIPIUS TAXI RANK, LOAD, PROCEED ALWYN STREET, TURN RIGHT INTO OLD PRETORIA ROAD, PROCEED TRURN RIGHT INTO SILVERTON OAKLAND ROAD, PROCEED TO STORMVOEL ROAD, PROCEED TO MICHAEL BRINK ROAD, PROCEED AND TURN LEFT INTO H.F. VERWOED DRIVE, PROCEED AND TURN RIGHT INTO DOCTOR SAVAGE ROAD, PROCEDD TO BLOED STREET RANK OFFLOAD AND LOAD ALL THE WAY.

FROM BLOED STREET TAXI RANK, TURN RIGHT INTO BOOM STREET, PROCEED TO DR SALVAGE ROAD, TURN LEFT INOT VOORTREKKER ROAD, PROCEED TURN RIGHT INTO FREDERIKA STREET, PROCEED AND TURN RIGHT INTO FRATES DRIVE, TURN LEFT INTO MICHAEL BRINK STREET, PROCEED TO STORMVOEL ROAD PROCEED AND TURN RIGHT INTO SILVERTON AUCKLAND ROAD, PROCEED AND TURN RIGHT INTO PRETORIA ROAD, PROCEED AND TURN LEFT INTO ALWYN ROAD, PROCEED AND ENTER NELLMAPIUS TAXI RANK, OFFLOAD AND LOAD ALL THE WAY.

- 1) AOGPGP0117238 2) SANDILE CYRIL MOLEFE 8409106437085
- 4) LGPGP0136407 Transfer of OL

- 3) P O BOX 1015, ATTERIDGEVILLE, TSHWANE, 0008 Atteridgeville Saulsville Taxi Owners Association
- 5) 1 x 13 (Seating)

Gazette Number: GPGTSHW 687 (07 Jul 2015)

- 7.1.) Proposed List of Routes
- 7.1.1.) Minibus taxi-type service
- 7.1.1.1. MPHALANE MAIN TAXI RANK (Origin), EXTENSION 6,7&17;RAZAVILLE;PHOMOLONG (Destination) -GPTSHASTOA0209(1000K01000GX00052593)FROM MPHALANE MAIN TAXI RANK,TURN LEFT INTO MAUNDE STREET, PROCEED, PASS PHOMOLONG SECTION, DROP OFF AND LOAD, BRAZAVILLE, SUPERMARKET DROP

OFF AND LOAD, TURN LEFT INTO MASUPA STREET, TURN RIGHT INTO RAMOKGOPA STREET DROP OFF AND LOAD, TURN LEFT INTO KOMANE STREET, TURN RIGHT INTO MORWE STREET, RETURN BACK SAME ROUTE TO MPHALANE MAIN TAXI RANK.

7.1.1.2. MPHALANE MAIN TAXI RANK (Origin), PRETORIA RETAIL PARK MAIN TAXI RANK (Destination) GPTSHASTOA0210(1000K01001MX00052594)FROM MPHALANE MAIN TAXI RANK,TURN LEFT INTO MASUPA
STREET,TURN RIGHT INTO CHURCH STREET (R104),TURN LEFT INTO DF MALAN ROAD,TURN RIGHT INTO
BOOM STREET,TURN LEFT INTO MARABASTARD MAIN TAXI RANK,DROP OFF ONLY,TURN RIGHT INTO
ANDRIES STREET,TURN LEFT INTO VERMEULIN STREET,TURN LEFT INTO VANDER-WALT MAIN TAXI RANK.

RETURN:

FROM WANDER- WALT MAIN TAXI RANK, LOAD, TURN LEFT INTO PROED STREET, RIGHT INTO DF MALAN ROAD, OFF-RAMP INTO T.U.T, TURN LEFT INTO VAN-DEMBERG STREET, TURN RIGHT INTO STAATSARTILLERIE STREET, TURN LEFT INTO DUPLESSI STREET, TURN LEFT INTO ALBERTINO STREET, TURN RIGHT INTO MOKEL STREET, TURN LEFT INTO SECHARACHANG STREET, TURN RIGHT INTO N4, OFFRAMP INTO ARCADIAN STREET, TURN LEFT INTO LAUTUS STREET, PROCEED TO LAUTUAS EXTENTION, TURN RIGHT JOIN R104, TURN LEFT INTO MASUPA STREET, TURN RIGHT INTO MAUNDE STREET, JOIN R511, TURN LEFT INTO R512, TURN LEFT INTO R104, PROCEED INTO BROEDERSTROOM TAXI RANK, DROP OFF AND LOAD, PROCEED AND TURN RIGHT INTO MPHALANE MAIN TAXI RANK.

7.1.1.3. ATTERIDGEVILLE MPHALANE MAIN TAXI RANK (Origin), LAUDIUM MAIN TAXI RANK (Destination) GPTSHASTOA0203(1000JT1001QF00052576)FROM MPHALANE MAIN TAXI RANK,LOAD,TURN RIGHT INTO
MAUNDE STREET,PROCEED STRAIGHT INTO ISCOR TAXI RANK DROP ONLY,ALONG THE ROUTE OF DROP
OFF AND LOAD,TURN LEFT INTO KWAGA ROAD,TURN RIGHT INTO TRANSORANGE STREET,DROP OFF AND
LOAD,TURN LEFT INTO KWAGA ROAD,TURN RIGHT INTO JEWEL STREET,TURN RIGHT INTO TANGERINE
STREET,PROCEED STRAIGHT TO 9TH STREET,ENTER LAUDIUM MAIN TAXI RANK.

RETURN

FROM LAUDIUM MAIN TAXI RANK,LOAD,TURN LEFT INTO JEWEL STREET,PROCEED AND TURN LEFT INTO KWAGA ROAD,TURN LEFT INTO ISCOR TAXI RANK DROP OFF AND LOAD,TURN RIGHT INTO MAUNDE STREET,DROP OFF ONLY,PROCEED AND DROP OFF INTO BRAZAVILLE,EXTENTION 6,DROP OFF ONLY,EXTERNTION 17, ,PHOMOLONG DROP OFF ONLY,JOIN MAUNDE STREET, ENTER MPHALANE MAIN TAXI RANK

7.1.1.4. MPHALANE MAIN TAXI RANK (Origin), VANDERWALT STREET TAXI RANK (Destination) GPTSHASTOA0202(1000K01000LC00052575)FROM MPHALANE MAIN TAXI RANK,LOAD,TURN RIGHT INTO
MAUNDE STREET,TURN LEFT INTO KWAGGA ROAD,TURN RIGHT INTO SOUTER STREET,DROP OFF AND
LOAD,JOIN SCHUMAN STREET,DROP OFF ONLY,PROCEED ,TURN LEFT INTO DU-TOIT STREET,DROP
OFF,TURN LEFT INTO PRETORIUS STREET,TURN RIGHT INTO WANDER-WALT STREET, WANDER WALT TAXI
RANK.

RETURN:

FROM WANDER- WALT MAIN TAXI RANK, LOAD, TURN LEFT INTO PROES STREET, TURN LEFT INTO SCHURBAT STREET, TURN RIGHT INTO SKINNNER STREET, JOIN MICHEL STREET, DROP OFF AND LOAD, TURN LEFT INTO KWAGGA ROAD, DROP OFF AND LOAD, TURN RIHGT INTO MAUNDE STREET, ENTER MPHALANE MAIN TAXI RANK.

ALTERNATIVE RETURN:

FROM WANDER- WALT MAIN TAXI RANK,LOAD,TURN LEFT INTO PROES STREET,RIGHT INTO DF MALAN ROAD TURN LEFT INTO VOM-HAGEN STREET,JOIN N4 PROCEED INTO KWAGGA PLAZAAR,OFF-RAMP AND JOIN ACADIAN STREET,PROCEED INTO KALAFONG HOSPITAL ,DROP OFF ONLY,TURN RIGHT INTO MORWE STREET,TURN LEFT INTO KOMANE STREET,TURN RIGHT INTO RAMUSHU STREET,DROP OFF ONLY,TURN LEFT INTO SEKHU STREET,TURN RIGHT INTO RAMOKGOPA STREET,ENTER MPHALANE MAIN TAXI RANK.

- 7.1.1.5. MPHALANE MAIN TAXI RANK (Origin), ATTERIDGEVILLE STATION TAXI RANK (Destination) GPTSHASTOA0208(1000K01000JT00052592)FROM MPHALANE MAIN TAXI RANK, TURN RIGHT INTO MAUNDE
 STREET, TURN RIGHT INTO HLAHLA STREER, PROCEED STRAIGHT TURN LEFT INTO LETSWALO STREET, TURN
 LEFT INTO MADIBA STREET, DROP OFF AND LOAD, TURN RIGHT INTO MAGOMBANE STREET, TURN LEFT INTO
 MAUNDE STREET, TURN RIGHT INTO HLAHLA STREET, PROCEED STRIAGHT INTO MORWE STREET, TURN
 RIGHT ENTER ATTRIDGEVILLE STATION, DROP OFF AND LOAD, RETURN BACK SAME ROUTE BACK TO
 MPHALANE MAIN TAXI RANK.
- 7.1.1.6. MPHALANE MAIN TAXI RANK (Origin), LAUDIUM MAIN TAXI RANK (Destination) GPTSHASTOA0207(1000K01001QF00052590)FROM MPHALANE MAIN TAXI RANK,LOAD,TURN INTO RIGHT INTO
 MAUNDE STREET,DROP OFF AND LOAD,TURN RIGHT INTO KWAGA ROAD,TURN RIGHT INTO SCHURINEBERG

STREET.ENTRE LADIUM MAIN TAXI RANK

RETURN:

FROM LAUDIUM MAIN TAXI RANK,LOAD,TURN RIGHT INTO SCHURINEBERG STREET,TURN LEFT INTO KWAGA ROAD,TURN LEFT INTO MAUNDE STREET,DROP OFF AND LOAD,PROCEED INTO EXTENTION 6,7,17,DROP OFF AND LOAD,RETURN BACK TO MPHALANE MAIN TAXI RANK.

7.1.1.7. MPHALANE MAIN TAXI RANK (Origin), BLOED STREET RETAIL PARK MAIN TAXI RANK (Destination) GPTSHASTOA0201A1(1000K01001Q500052574)ALTERNATIVE:A1
FROM MPHALANE MAIN TAXI RANK,LOAD,TURN RIGHT INTO R104,TURN LEFT INTO PAND ROAD,DROP OFF
AND LOAD,PROCEED TO LUITUS TURN RIGHT INTO ARCADIAN,OFFRAMP INTO N4 TO KWAGAA PLAZA,JOIN
VOM HAGEN STREET,TURN RIGHT DF MALN ,TURN LEFT INTO STRUBEN STREET,TURN RIGHT INTO SHURBAT
STREET,TURN LEFT INTO VERMEULIN STREET,TURN LEFT INTO DU-TOIT STREET,ENTER BLOED STREET
RETAIL PARK MAIN TAXI RANK.

RETURN:

FROM PRETORIA RETAIL PARK MAIN TAXI RANK,LOAD,TURN LEFT INTO BLOED STREET,TURN LEFT INTO DF MALAN ROAD,TURN LEFT INTO VOM-HAGEN STREET,JOIN N4,OFF-RAMP JOIN ARCADIAN STREET,PROCEED TURN LEFT INTO LAUTUS STREET,PASS LUITUS SECTION JOIN R104,DROP OFF,TURN LEFT INTO MASUPA STREET,ENTRE MPHALANE MAIN TAXI RANK.

7.1.1.8. MPHALANE MAIN TAXI RANK (Origin), BLOED STREET RETAIL PARK MAIN TAXI RANK (Destination) GPTSHASTOA0201(1000K01001Q500052573)FROM MPHALANE MAIN TAXI RANK,LOAD,TURN INTO RIGHT INTO
MAUNDE STREET,TURN LEFT INTO HLAHLA STREET,TURN RIGHT INTO MAREKA STREET,JOIN SEISO
STREET,TURN RIGHT INTO R104, PROCEED, DROP OFF AND LOAD,TURN LEFT INTO BOOM STREET,TURN
LEFT INTO ANDRIES STREET,TURN RIGHT INTO VERMEULIN STREET,TURN LEFT INTO DU-TOIT STREET,
ENTER BLOED STREET RETAIL PARK MAIN TAXI RANK.

RETURN:

FROM PRETORIA RETAIL PARK MAIN TAXI RANK,LOAD,TURN LEFT INTO BLOED STREET,TURN LEFT INTO DF MALAN ROAD,TURN RIGHT INTO R104, DROP OFF AND LOAD,PROCEED STRAIGHT,TURN LEFT INTO SEISO STREET,JOIN MAREKA STREET,TURN LEFT INTO HLAHLA STREET, TURN RIGHT MAUNDE STREET,DROP OFF AND LOAD,PROCEED INTO EXTENTION 6,7,17 DROP OFF ONLY,RETURN BACK TO MPHALANE MAIN TAXI RANK

- 7.1.1.9. ATTERIDGEVILLE MPHALANE MAIN TAXI RANK (Origin), SAUSVILLE STATION MAIN TAXI RANK (Destination) GPTSHASTOA0205(1000JT1000K100052583)FROM ATTRIDGEVILLE MAIN TAXI RANK,LOAD,TURN LEFT INTO
 MAUNDE STREET,TURN RIGHT INTO MASUPA STREET,PROCEED STRAIGHT,PASS SAULSVILLE
 STATION,DROP OFF AND LOAD,TURN RIGHT INTO SEKHU STREET,DROP OFF AND LOAD,TURN RIGHT INTO
 MAUNDE STREET,ENTRE MPHALANE MAIN TAXI RANK.RETURN BACK USING THE SAME ROUTE
- 7.1.1.1 MPHALANE MAIN TAXI RANK (Origin), KALAFONG HOSPITAL TAXI RANK (Destination) -GPTSHASTOA0206(1000K01000K300052588)FROM MPHALANE MAIN TAXI RANK, ,TURN LEFT INTO MAUNDE STREET,TURN LEFT INTO KHOZA STREET,DROP OFF AND LOAD,PROCEED STRAIGHT TO TECHNICAL,DROP OFF AND LOAD,TURN RIGHT INTO KALAFONG MAIN TAXI RANK,RETURN BACK SAME ROUTE TO MPHALANE MAIN TAXI RANK
- 7.1.1.1 MPHALANE MAIN TAXI RANK (Origin), KALAFONG HOSPITAL TAXI RANK (Destination) -GPTSHASTOA0206A1(1000K01000K300052589)ALTERNATIVE A1: FROM MPHALANE MAIN TAXI RANK,LOAD, TURN RIGHT INTO MAUNDE STREET,DROP OFF AND LOAD,TURN LEFT INTO HLAHLA STREET,TURN RIGHT INTO MAREKA STREET,JOIN SEEISO STREET,DFROP OFF AND LOAD,TURN RIGHT INTO KALAFONG HOSPITAL,DROP OFF AND LOAD,RETURN BACK SAME ROUTE TO MPHALANE MAIN TAXI RANK
- 7.1.1.1 ATTERIDGEVILLE MPHALANE MAIN TAXI RANK (Origin), SAUSVILLE STATION MAIN TAXI RANK (Destination) GPSHASTOA0205A1(1000JS1000K100052586)ALTERNATIVE:A1 FROM MPHALANE MAIN TAXI RANK, LOAD, TURN LEFT INTO MAUNDE STREET, PROCEED STRAIGHT INTO PHOMOLONG SECTION, DROP OFF AND LOAD, BRAZAVILLE, DROP OFF AND LOAD MABUNDA SECTION, DROP OFF AND LOAD, EXTENTION 17, DROP OFF AND LOAD, SUPERMAKET DROP OFF AND LOAD, TURN LEFT INTO MOJAJI STREET, TURN LEFT INTO TLHAKOLE STREET, TURN RIGHT INTO CHAUKE STREET, PROCEED TURN LEFT INTO MASUPA STREET, PROCEED STRAIGHT INTO SAUSVILLE STATION. RETUN BACK SAME ROUTE. BACK TO MPHALANE MAIN TAXI RANK.
- 7.1.1.1 MPHALANE MAIN TAXI RANK (Origin), ISCOR MAIN TAXI RANK (Destination) GPTSHASTOA0204(1000K01000K900052581)FROM MPHALANE MAIN TAXI RANK, TURN RIGHT INTO MAUNDE
 STREET, PROCEED STRAIGHT TURN LEFT INTO SEKHU STREET, TURN RIGHT INTO MORWE STREET, TURN
 LEFT INTO TLOU STREET, TURN RIGHT INTO R104, TURN LEFT INTO CITRON STREET, TURN LEFT INTO
 MAKHOSONKE STREET, TURN LEFT INTO RUTH FIRST, JOIN CITRON STREET, TURN LEFT INTO TLOU
 STREET, TURN RIGHT INTO MORWE STREET, TURN LEFT INTO SEKHU STREET, TURN LEFT INTO MAUNDE

STREET, PROCEED STRAIGHT INTO ISCOR MAIN TAXI RANK, RETURN SAME ROUTE

- AOGPGP0117242 2) K MAHLAKOANA 8907195882087
 6
- SITE 35405 EERSTE FABRIEK, MAMELODI EAST, TSHWANE, 0122 Mamelodi Local Long Distance Taxi Association

4) LGPGP0136080 Transfer of OL

5) 1 x 15 (Seating)

6)

Gazette Number: GPGTSHW 687 (07 Jul 2015)

- 7.1.) Proposed List of Routes
- 7.1.1.) Minibus taxi-type service
- 7.1.1.1. DENNEBOOM STATION MAIN TAXI RANK (Origin), Pretorius & Van Der Waldt (Pretorius & Van Der Waldt) (Destination) GPTSH(MALLDTA)2002(1001MY1000L800056748)FROM DENNEBOOM STATION MAIN TAXI RANK, LOAD, TURN LEFT INTO MASAKHANE ROAD, PROCEED STRAIGHT INTO WATLOO ROAD, TURN RIGHT INTO PRETORIA STREET, PROCEED TO SILVERTON, OFFLOAD AND LOAD, PROCEED STRAIGHT INTO CHURCH STREET, OFFLOAD AND LOAD, PROCEED AND TURN RIGHT INTO VAN DER WALT STREET, OFFLOAD AND LOAD.

RETURN ROUTE:

FROM PRETORIA VAN DER WALT STREET INFORMAL TAXI, LOAD, TURN RIGHT INTO BOOM STREET, TURN RIGHT INTO PRINSLOO STREET, PROCEED AND TURN LEFT INTO CHURCH STREET,...PROCEED USING THE SAME ROUTE BACK TO DENNEBOOM STATION MAIN TAXI RANK.

7.1.1.2. DENNEBOOM STATION MAIN TAXI RANK (Origin), MAMELODI DENNEBOOM TAXI RANK (Destination) GPTSH(MALLDTA)2003(1001MY1001KB00056749)FROM DENNEBOOM TAXI RANK LOAD AND PROCEED AND
TURN RIGHT INTO TSAMAYA, PROCEED AND TURN RIGHT INTO BUFFERZONE SECTION, OFFLOAD AND LOAD,
PROCEED TO IKAGENG SECTION, OFFLOAD AND LOAD, PROCEED TO EXTENTION 6, OFFLOAD AND LOAD ALL
THE WAY, PROCEED TO EXTENTION 5, OFFLOAD AND LOAD.

RETURN ROUTE, FROM EXTENTION 5 TO DENNEBOOOM, FROM EXTENTION FIVE LOAD, RETURN USING THE SAME ROUTE, LOADING AND OFFLOADING ALL THE WAY.

7.1.1.3. DENNEBOOM STATION MAIN TAXI RANK (Origin), BELLE OMBRE MAIN TAXI RANK (Destination) GPTSH(MALLDTA)2001.A1(1001MY1001R900056746)FROM DENNEBOOM STATION MAIN TAXI RANK, LOAD,
TURN LEFT INTO TSAMAYA ROAD, PROCEED INTO STORMVOEL ROAD, PROCEED TO WATLOO STATION,
OFFLOAD AND LOAD, PROCEED TO EERSTERUS STATION, OFFLOAD AND LOAD, PROCEED TO EASTLY
SHOPPING CENTER, OFFLOAD AND LOAD, PROCEED AND TURN LEFT INTO C.R SWART AVENUE, PROCEED
INTO MICHEAL BRINK STREET, PROCEED TO VILLERIA, DROP OFF AN DLOAD, PROCEED TO GEZINA, DROP
OFF AND LOAD, PROCEED AND TURN LEFT INTO HF VERWOERD 9TH AVENUE, DROP OFF AND LOAD,
RIGHT INTO DOCTOR SAVAGE ROAD, PROCEED TO HF VERWOERD HOSPITAL, DROP OFF AND LOAD,
PROCEED AND TURN RIGHT INTO BLOED STREET, PROCEED TO PRINSLOO TAXI RANK, OFFLOA, PROCEED
AND TURN RIGHT INTO JERUSALEM STREET, PROCEED AND TURN RIGHT INTO BOOM STREET, OFFLOAD,
PROCEED TO MARABASTAD/BELLE OMBRE MAIN TAXI RANK, OFFLOAD AND LOAD.

RETURN ROUTE:

FROM MARABASTAD/BELLE OMBRE MAIN TAXI RANK, LOAD, TURN LEFT INTO BOOM STREET, TURN LEFT INTO VOORTEKKER ROAD, PROCEED AND TURN RIGHT INTO FREDERIKA STREET, OFFLOAD AND LOAD, TURN RIGHT INTO FRATES STRET, PROCEED AND TURN LEFT INTO MICHAEL BRINK STREET, OFFLOAD AND LOAD,...CONTINUE USING SAME ROUTE AS TAKEN WHEN COMING TO BELLE OMBRE, ALL THE WAY BACK TO DENNEBOOM STATIO MAIN TAXI RANK.

7.1.1.4. DENNEBOOM STATION MAIN TAXI RANK (Origin), BELLE OMBRE MAIN TAXI RANK (Destination) GPTSH(MALLDTA)2001(1001MY1001R900056743)FROM DENNEBOOM STATION MAIN TAXI RANK, LOAD, TURN
LEFT INTO TSAMAYA ROAD, PROCEED INTO STORMVOEL ROAD, PROCEED TO WATLOO STATION, OFFLOAD
AND LOAD, PROCEED TO EERSTERUS STATION, OFFLOAD AND LOAD, PROCEED TO EASTLY SHOPPING
CENTER, OFFLOAD AND LOAD, PROCEED AND TURN LEFT INTO C.R SWART AVENUE, PROCEED TO KILNER
PARK SHOPPING CENTER, OFFLOAD AND LOAD, PROCEED AND TURN RIGHT INTO SOUTPANSBERG ROAD,
OFFLOAD AND LOAD, PROCEED TO QUEENSWOOD SHOPPING CENTER, OFFLOAD AND LOAD, PROCEED TO
RIETEN DALE OLD AGE HOSPITAL, OFFLOAD AND LOAD, PROCEED STRAIGHT INTO DOCTOR SAVAGE ROAD,
TURN RIGHT INTO BLOED STREET, PROCEED TO BLOED STREET TAXI RANK, OFFLOAD, PROCEED AND TURN
RIGHT INTO JERUSALEM STREET, OFFLOAD, TURN RIGHT INTO BOOM STREET, OFFLOAD, PROCEED TO
MARABASTAD/BELLE OMBRE MAIN TAXI RANK, OFFLOAD AND LOAD,
RETURN BACK USING THE SAME ROUTE.

7.1.1.5. DENNEBOOM STATION MAIN TAXI RANK (Origin), MAMELODI DENNEBOOM TAXI RANK (Destination) GPTSH(MALLDTA)2004(1001MY1001KB00056750)FROM DENNEBOOM TAXI RANK, LOAD AND TURN RIGHT INTO
TSAMAYA ROAD, OFFLOAD AND LOAD, PROCEED TO MAHUBE VALLEY, TURN RIGHT INTO BOKAMOSO
ROAD, OFFLOAD AND LOAD, PROCEED AND TURN RIGHT INTO HECTOR PETERSON STREET, OFFLOAD AND
LOAD, PROCEED AND TURN LEFT INTO TSAMAYA ROAD, OFFLOADN AND LOAD ALONG THE WAY, AND
TURN LEFT INTO DENNEBOOM TAXI RANK, OFFLOAD AND LOAD.

RETURN USING SAME ROUTE

7.1.1.6. DENNEBOOM STATION MAIN TAXI RANK (Origin), MAMELODI DENNEBOOM TAXI RANK (Destination) GPTSH(MALLDTA)2005(1001MY1001KB00056751)FROM DENNEBOOM TAXI RANK TURN RIGHT INTO TSAMAYA
ROAD , PROCEED AND TURN RIGHT INTO SHILOVANE STREET , PROCEED AND TURN LEFT INTO HANS
STRYDOM STREET , PROCEED AND TURN RIGHT INTO HECTOR PETERSON , PROCEED AND PASS PHASE 5
SECTION , PROCEED TO SECTION 11 ,OFFLOAD AND LOAD , PROCEED TO SECTION EXTENTION 22 ,
OFFLOAD AND LOAD AFTER TRAFFIC CIRCLE
MAKE A U-TURN INTO HECTOR PETERSON AND
RETURN USING THE SAME ROUTE.

- 1) AOGPGP0117242 2) MC MUNYAI 6402045931088
- 4) LGPGP0117350 Transfer of OL6)

- 3) 3620 COSMOS CITY, RANDBURG, JOHANNESBURG, 2194 PRETORIA RANDBURG SOSHANGUVE TAXI ASSOCIATION
- 5) 1 x 13 (Seating)

Gazette Number: GPGTSHW 687 (07 Jul 2015)

- 7.1.) Proposed List of Routes
- 7.1.1.) Minibus taxi-type service
- 7.1.1.1. PRETORIA BELLE OMBRE MAIN TAXI RANK (Origin), RANDBURG MAIN TAXI RANK (Destination) GPTSHPRSTA2901(1001N41001NU10052704)FROM PRETORIA BELLE OMBRE MAINTAXI RANK ,LOAD TURN
 LEFT INTO COWIE STREET,PROCEED STRAIGHT INTO CHURCH STREET TURN RIGHT INTO CHURCH
 STREET,TURN LEFT INTO QUAGGA ROAD, PROCEED STRAIGHT INTO JOIN R55, LOAD ONLY, PROCEED
 STRAIGHT TURN RIGHT INTO R511,DROP OF AND LOAD, PROCEED TO ERASMIA, OFFLOAD AND LOAD,
 PROCEED TO GEHARDSVILLE, OFFLOAD AND LOAD, PROCEED TO LAEZONIA, DROP OFF AND LOAD,
 PROCEED AND TURN INTO DIEPSLOOT MAIN TAXI RANK, OFFLOAD ONLY, RETURN AND TURN RIGHT INTO
 R511, PROCEED TO DIEPSLOOT EXTENTIONS 1, 2, 4, 5, 7, DROP OFF ONLY, PROCEED STRAIGHT TO
 FOURWAYS CROSSING, DROP OFF ONLY, PROCEED STRAIGHT INTO WILLIAM NICOL, DROP OFF ONLY, TURN
 RIGHT INTO HENDRIEK VERWOERD STREET, OFFLOAD ONLY, TURN RIGHT INTO BIG BEN MAIN TAXI RANK
 DROP OFF ONLY, PROCEED AND TURN LEFT INTO JAN SMUTS AVENUE, PROCEED AND TURN RIGHT INTO
 (HILL TOP TAXI RANK)RANDBURG MAIN TAXI RANK .DROP OFF AND LOAD.

RETURN:

FROM RANDBURG MAIN TAXI RANK, LOAD, TURN LEFT INTO JAN SMUTS AVENUE, TURN RIGHT INTO HENDRIEK VERWOERD STREET, PROCEED AND TURN LEFT INTO BIG BEN MAIN TAXI RANK, LOAD ONLY, PROCEED AND TURN LEFT INTO HENDRIEK VERWOERD STREET, PROCEED AND TURN LEFT INTO, WILLIAM NICOL STREET, PROCEED AND STRAIGHT AND JOIN R511, LOAD AT FOURWAYS CROSSING, TURN LEFT INTO DIEPSLOOT MAIN TAXI RANK, LOAD, PROCEED STRAIGHT INTO R511, PROCEED TO LAEZONIA, DROP OFF AND LOAD, PROCEED TO GEHARDSVILLE, DROP OFF AND LOAD, PROCEED STRAIGHT INTO M26, PROCEED TO ERASMIA, DROP OFF AND LOAD, TURN LEFT INTO R55, DROP OFF ONLY, PROCEED INTO LAUDIUM, DROP OFF ONLY, PROCEED TO ISCOR, DROP OFF ONLY, PROCEED STRAIGHT INTO, QUAGGA ROAD, TURN RIGHT INTO CHURCH STREET, DROP OFF ONLY, PROCEED AND TURN LEFT INTO POTGITER STREET, DROP OFF ONLY, TURN RIGHT INTO VERMEULEN, DROP OFF ONLY, TURN LEFT INTO DUTOIT STREET, DROP OFF, PROCEED STRAIGHT BLOED STREET, PROCEED TO BLOED STREET MAIN TAXI RANK, OFFLOAD AND LOAD, PROCEED AND TURN RIGHT INTO POTGITER STREET, OFFLOAD, PROCEED AND ENTER INTO BELLE OMBRE MAIN TAXI RANK, OFFLOAD AND LOAD.

7.1.1.2. BELLE OMBRE MAIN TAXI RANK (Origin), RANDBURG MAIN TAXI RANK (Destination) GPTSHPRSTA2901A1(1001R91001RB10052706)ALTERNATIVE:A1
FROM PRETORIA BELLE OMBRE MAIN TAXI RANK, LOAD, TURN LEFT INTO COWIE STREET, PROCEED AND
TURN RIGHT INTO CHURCH STREET, TURN LEFT INTO QUAGGA ROAD, PROCEED STRAIGHT INTO R55, LOAD
AT ISCOR, PROCEED TO LAUDIUM, LOAD, PROCEED AND TURN RIGHT INTO SUNDERLAND RIDGE ELIMAN
STREET INFORMAL TAXI RANK, DROP AND LOAD, PROCEED WITH R55, TURN RIGHT INTO MIMOSA ROAD,
PROCEED INTO MOOI PLAS INFORMAL SETTLEMENT, DROP OFF AND LOAD, MAKE A U-TURN ON MIMOSSA

ROAD, PROCEED AND TURN RIGHT INTO R55, PROCEED TO HEUWELOORD, DROP OFF AND LOAD, PROCEED INTO BLUEHILLS INFORMAL TAXI RANK, DROP ONLY, PROCEED AND TURN RIGHT INTO MAIN STREET, DROP OFF ONLY, PROCEED LEEUKOP CORRECTIONAL SERVICES, DROP ONLY, PROCEED STRAIGHT INTO HENDRIEK VERWOERD DRIVE, TURN RIGHT BIG BEN MAIN TAXI RANK, DROP OFF, PROCEED STRAIGHT INTO HENDRIEK VERWOERD DRIVE, TURN LEFT INTO JOIN JAN SMUTS AVENUE, PROCEED AND TURN RIGHT INTO RANDBURG MALL MAIN TAXI RANK, DROP OFF AND LOAD,

RETURN ROUTE:

FROM RANDBURG MAIN TAXI RANK, LOAD, TURN LEFT INTO JAN SMUTS AVENUE, TURN RIGHT INTO HENDRIEK VERWOERD STREET, PROCEED AND TURN LEFT INTO BIG BEN MAIN TAXI RANK, LOAD ONLY, PROCEED AND TURN LEFT INTO HENDRIEK VERWOERD STREET, PROCEED AND TURN LEFT INTO, WILLIAM NICOL STREET, PROCEED AND STRAIGHT AND JOIN R511, LOAD AT FOURWAYS CROSSING, TURN LEFT INTO DIEPSLOOT MAIN TAXI RANK, LOAD, PROCEED STRAIGHT INTO R511, PROCEED TO LAEZONIA, DROP OFF AND LOAD, PROCEED TO GEHARDSVILLE, DROP OFF AND LOAD, PROCEED STRAIGHT INTO M26, PROCEED TO ERASMIA, DROP OFF AND LOAD, TURN LEFT INTO R55, DROP OFF ONLY, PROCEED INTO LAUDIUM, DROP OFF ONLY, PROCEED TO ISCOR, DROP OFF ONLY, PROCEED STRAIGHT INTO, QUAGGA ROAD, TURN RIGHT INTO CHURCH STREET, DROP OFF ONLY, PROCEED AND TURN LEFT INTO POTGITER STREET, DROP OFF ONLY, TURN RIGHT INTO VERMEULEN, DROP OFF ONLY, TURN LEFT INTO DUTOIT STREET, DROP OFF, PROCEED STRAIGHT BLOED STREET, PROCEED TO BLOED STREET MAIN TAXI RANK, OFFLOAD AND LOAD, PROCEED AND TURN RIGHT INTO POTGITER STREET, OFFLOAD, PROCEED AND ENTER INTO BELLE OMBRE MAIN TAXI RANK, OFFLOAD AND LOAD.

7.1.1.3. BELLE OMBRE STATION MAIN TAXI RANK (Origin), MIDRAND BLUEHILLS TEMPORARY ALLOCATED TAXI RANK (Destination) - GPTSHPRSTA2902(1001RA1001RC10052707)FROM PRETORIA BELLE OMBRE MAIN TAXI RANK, LOAD, TURN LEFT INTO COWIE STREET, PROCEED AND TURN RIGHT INTO CHURCH STREET, TURN LEFT INTO QUAGGA ROAD, PROCEED STRAIGHT INTO R55, PROCEED TO ISCOR, LOAD, PROCEED TO LAUDIUM, LOAD, PROCEED AND TURN LEFT INTO WIERDER ROAD, LOAD AND OFFLOAD, PROCEED INTO ELDO GLEN DROP OFF AND LOAD, TURN RIGHT INTO WILLEM BOTHA STREET, DROP OFF AND LOAD, MAKE A U-TURN ON WILLEM BOTHA, PROCEED AND TURN LEFT INTO R55, OFFLOAD AND LOAD, PROCEED AND TURN RIGHT INTO SUNDERLAND RIDGE ELIMAN STREET INFORMAL TAXI RANK, DROP OFF AND LOAD, MAKE A U-TURN ON ELIMAN STREET, PROCEED AND TURN RIGHT INTO R55, PROCEED AND TURN RIGHT INTO MIMOSA STREET, PROCEED TO MOOI PLASS INFORMAL SETTLEMENT, DROP OFF AND LOAD, MAKE A U-TURN ON MIMOSA STREET, PROCEED AND TURN RIGHT INTO JOHAN STREET, DROP OFF AND LOAD, TURN LEFT INTO LOCHER ROAD, DROP OFF AND LOAD, TURN RIGHT INTO R55, DROP OFF AND LOAD, PROCEED TURN RIGHT INTO OLIVENHOUTBOSCH ROAD, PROCEED INTO OLIVENHOUTBOSCH EXTENSION 1 UP TO 26, DROP OFF AND LOAD, MAKE A U-TURN ON OLVENHOUTBOSCH ROAD, TURN RIGHT INTO R55, DROP OFF AND LOAD, PROCEED AND TURN RIGHT INTO BLUE HILLS INFORMAL TAXI RANK, LOAD AN OFFLOAD, PROCEED AND TURN LEFT INTO R55, PROCEED AND TURN LEFT INTO OLIVENHOUTBOSCH TEMPORARY ALLOCATED RANK, LOAD AND OFFLOAD, TURN RIGHT INTO R55, PROCEED AND TURN RIGHT INTO R114, OFFLOAD AND LOAD, TURN RIGHT INTO ALETA AVENUE, DROP OFF, TURN LEFT INTO LOUISE ROAD, DROP OFF AND LOAD, TURN RIGHT INTO ROOIHUISKRAAL ROAD, TURN LEFT INTO HENDRIEK VERWOERD ROAD, OFFLOAD AND LOAD, TURN LEFT INTO ESCOURT AVENUE, OFFLOAD AND LOAD, TURN RIGHT INTO R101 (OLD JOHANNESBURG ROAD) TURN LEFT INTO GATEWAY INFORMAL TAXI RANK, PROCEED WITH R101 AND TURN RIGHT INTO M31, TURN LEFT INTO ROOIHUISKRAAL ROAD, PROCEED AND ENTER THE REEDS PICK N PAY, OFFLOAD AND LOAD, TURN RIGHT INTO ROOIHUISKRAAL ROAD, TURN RIGHT INTO SAMRAND ROAD, PROCEED AND ENTER OLIVENHOUTBOSCH MAIN TAXI RANK, DROP OFF AND LOAD.

PROCEED BACK TO PRETORIA BELLE OMBRE MAIN TAXI RANK USING SAME ROUTE

7.1.1.4. BELLE OMBRE MAIN TAXI RANK (Origin), MIDRAND BLUEHILLS TEMPORARY ALLOCATED TAXI RANK (Destination) - GPTSHPRSTA2902A1(1001R91001RC10052708)ALTERNATIVE ROUTE:
FROM BELLE OMBRE MAIN TAXI RANK, LOAD, TURN LEFT INTO COWIE STREET, TURN LEFT INTO BOOM STREET, TURN RIGHT INTO SCHUBART STREET, PROCEED STRAIGHT INTO R28, PROCEED AND TURN LEFT INTO N14, TURN LEFT INTO R55, PROCEED AND TURN LEFT INTO OLIVENHOUTBOSCH INFORMAL TAXI RANK, OFFLOAD AND LOAD.

PROCEED BACK TO PRETORIA BELLE OMBRE MAIN TAXI RANK USING SAME ROUTE

RETURN ROUTE: (....TOUT....)

FROM OLIVENHOUTBOSCH INFORMAL TAXI RANK, TURN RIGHT INTO R55, TURN LEFT INTO N14, PROCEED AND TURN LEFT INTO N1 SOUTH, OFFRAMP AND TURN LEFT INTO OLD JOHANNESBURG ROAD, TURN LEFT INTO MIDSTREAM ROAD, PROCEED AND MAKE A U-TURN ON MIDSTREAM ROAD, OFFLOAD AND LOAD AT MIDTREAM INFORMAL TAXI RANK, PROCEED AND TURN RIGHT INTO OLD JOHANNESBURG ROAD, TURN RIGHT INTO N1 NORTH, PROCEED AND TURN LEFT INTO N14 WEST, PROCEED AND TURN LEFT INTO R55, TURN RIGHT INTO OLIVENHOUTBOSCH ROAD, LOAD AND OFFLOAD, PROCEED TO OLIVENHOUTBOSCH EXTENSION 1 – 26, MAKE A U-TURN ON OLIVENHOUTBOSCH ROAD, PROCEED AND ENTER OLIVEHOUTBOSCH INFORMAL TAXI RANK, OFFLOAD.

PROCEED AND RETURN BACK TO PRETORIA USING SAME ROUTE:

7.1.1.5. SOSHANGUVE RIETGAT MAIN TAXI RANK (Origin), RANDBURG MAIN TAXI RANK (Destination) - GPTSHPRSTA2903(10010K1001RB10052709)FROM SOSHANGUVE RIETGAT MAIN TAXI RANK, LOAD, TURN RIGHT INTO BUITEKANT STREET, TURN LEFT INTO COMMISIONER STREET, PROCEED INTO MABOPANE HIGH WAY (R80), TURN LEFT INTO DASPOORT TUNNEL ROAD, TURN LEFT INTO TRANSORANGE ROAD, TURN RIGHT INTO QUAGGA ROAD, PROCEED STRAIGHT INTO JOIN R55, LOAD ONLY, PROCEED STRAIGHT TURN RIGHT INTO R511,DROP OF AND LOAD, PROCEED TO ERASMIA, OFFLOAD AND LOAD, PROCEED TO GEHARDSVILLE, OFFLOAD AND LOAD, PROCEED TO LAEZONIA, DROP OFF AND LOAD, PROCEED AND TURN INTO DIEPSLOOT MAIN TAXI RANK, OFFLOAD ONLY, RETURN AND TURN RIGHT INTO R511, PROCEED TO DIEPSLLOT EXTENTIONS 1, 2, 4, 5, 7, DROP OFF ONLY, PROCEED STRAIGHT TO FOURWAYS CROSSING, DROP OFF ONLY, PROCEED STRAIGHT INTO WILLIAM NICOL, DROP OFF ONLY, TURN RIGHT INTO HENDRIEK VERWOERD STREET, OFFLOAD ONLY, TURN RIGHT INTO BIG BEN MAIN TAXI RANK DROP OFF ONLY, PROCEED AND TURN LEFT INTO JAN SMUTS AVENUE, PROCEED AND TURN RIGHT INTO (HILL TOP TAXI RANK)RANDBURG MAIN TAXI RANK. DROP OFF AND LOAD.

RETURN:

FROM RANDBURG MAIN TAXI RANK, LOAD, TURN LEFT INTO JAN SMUTS AVENUE, TURN RIGHT INTO HENDRIEK VERWOERD STREET, PROCEED AND TURN LEFT INTO BIG BEN MAIN TAXI RANK, LOAD ONLY, PROCEED AND TURN LEFT INTO HENDRIEK VERWOERD STREET, PROCEED AND TURN LEFT INTO, WILLIAM NICOL STREET, PROCEED AND STRAIGHT AND JOIN R511, LOAD AT FOURWAYS CROSSING, TURN LEFT INTO DIEPSLOOT MAIN TAXI RANK, LOAD, PROCEED STRAIGHT INTO R511, PROCEED TO LAEZONIA, DROP OFF AND LOAD, PROCEED TO GEHARDSVILLE, DROP OFF AND LOAD, PROCEED STRAIGHT INTO M26, PROCEED TO ERASMIA, DROP OFF AND LOAD, TURN LEFT INTO R55, DROP OFF ONLY, PROCEED INTO LAUDIUM, DROP OFF ONLY, PROCEED TO ISCOR, DROP OFF ONLY, PROCEED STRAIGHT INTO QUAGGA ROAD, TURN LEFT INTO TRANSORANGE ROAD, PROCEED STRAIGHT INTO DASPOORT TUNNEL ROAD, TURN RIGHT INTO R80 (MABOPANE HIGHWAY), PROCEED STRAIGHT INTO COMMISSIONER STREET, OFFLOAD, TURN RIGHT INTO BUITEKANT STREET, OFFLOAD, TURN LEFT INTO RIETGAT TAXI RANK, OFFLOAD AND LOAD,

7.1.1.6. BELLE OMBRE MAIN TAXI RANK (Origin), KOEDOE KAFFE INFORMAL TAXI RANK (Destination) GPTSHPRSTA2904(1001R91001RD10052710)FROM BELLE OMBRE MARABASTAD MAIN TAXI RANK, LOAD TURN
LEFT INTO COWIE STREET, PROCEED STRAIGHT INTO CHURCH STREET TURN RIGHTN INTO CHURCH
STREET, TURN LEFT INTO QUAGGA ROAD, PROCEED STRAIGHT INTO JOIN R55, LOAD ONLY, PROCEED
STRAIGHT TURN RIGHT INTO R511, DROP OF AND LOAD, PROCEED TO ERASMIA, OFFLOAD AND LOAD,
PROCEED TO GEHARDSVILLE, OFFLOAD AND LOAD, PROCEED TO LAEZONIA, DROP OFF AND LOAD, TURN
RIGHT INTO R114, PROCEED AND OFFLOAD ONLY, PROCEED AND TURN LEFT INTO BEYERS NAUDE ROAD,
PROCEED AND TURN LEFT INTO KOEDOE KAFFE (HONEYDEW)INFORMAL TAXI RANK, OFFLOAD AND LOAD,

RETURN BACK USING SAME ROUTE:

- 7.1.1.7. BELLE OMBRE MAIN TAXI RANK (Origin), DIEPSLOOT MAIN TAXI RANK (Destination) GPTSHPRSTA2905(1001RE1001RF00052711)FROM BELLE OMBRE MAIN TAXI RANK, LOAD, TURN LEFT INTO
 COWIE STREET, TURN LEFT INTO BOOM STREET, TURN RIGHT INTO SCHUBART STREET, PROCEED
 STRAIGHT INTO R28, PROCEED AND TURN LEFT INTO N14, TURN LEFT INTO R55, PROCEED AND TURN RIGHT
 INTO MIDRAND BLUE HILLS TAXI RANK, OFFLOAD AND LOAD, PROCEED AND TURN LEFT INTO OLD PRETORIA
 ROAD, PROCEED AND STRAIGHT INTO NEW ROAD, PROCEED AND PASS THORNTON SHOPPING CENTER,
 TURN LEFT INTO ARTHUR AVENUE, TURN RIGHT INTO R562, TURN LEFT INTO R55, TURN RIGHT INTO
 DIEPSLOOT EXTENTIONS, OFFLOAD, PROCEED TO DIEPSLOOT MAIN TAXI RANK, OFFLOAD AND LOAD.
- 7.1.1.8. DIEPSLOOT MAIN TAXI RANK (Origin), WIERDAPARK\CENTURION MAIN TAXI RANK (Destination) GPTSHPRSTA2906(1001RE1001RG10052712)FROM DIEPSLOOT MAIN TAXI RANK ,LOAD,TURN LEFT INTO
 R511,TURN RIGHT INTO R114,TURN LEFT INTO GARDNER ROSS WEST STREET DROP OFF AND LOAD,
 PROCEED STRAIGHT AND JOIN R114 DROP OFF AND LOAD, PROCEED STRAIGHT INTO KNOPPIESLAAGTE
 SECTION, ENTER WIERDEPARK MAIN TAXI RANK. DROP OFF AND LOAD,

RETURN BACK USING THE SAME ROUTE.

- 1) AOGPGP0117257 2) WINNIE NOMHLE MKHONZA 3 5502090593088
- 4) LGPGP0122803 Transfer of OL

4) LOI OI 0122000 Transier of OL

- 10 MASHABA STREET, ATTERIDGEVILLE, TSHWANE, 0008 Atteridgeville Saulsville Taxi Owners Association
- 5) 1 x 15 (Seating)

Gazette Number: GPGTSHW 687 (07 Jul 2015)

____...

7.1.) Proposed List of Routes

7.1.1.) Minibus taxi-type service

7.1.1.1. MPHALANE MAIN TAXI RANK (Origin), ISCOR MAIN TAXI RANK (Destination) GPTSHASTOA0204(1000K0100K900052581)FROM MPHALANE MAIN TAXI RANK, TURN RIGHT INTO MAUNDE
STREET, PROCEED STRAIGHT TURN LEFT INTO SEKHU STREET, TURN RIGHT INTO MORWE STREET, TURN
LEFT INTO TLOU STREET, TURN RIGHT INTO R104, TURN LEFT INTO CITRON STREET, TURN LEFT INTO
MAKHOSONKE STREET, TURN LEFT INTO RUTH FIRST, JOIN CITRON STREET, TURN LEFT INTO TLOU
STREET, TURN RIGHT INTO MORWE STREET, TURN LEFT INTO SEKHU STREET, TURN LEFT INTO MAUNDE
STREET, PROCEED STRAIGHT INTO ISCOR MAIN TAXI RANK,
RETURN SAME ROUTE

- 7.1.1.2. ATTERIDGEVILLE MPHALANE MAIN TAXI RANK (Origin), SAUSVILLE STATION MAIN TAXI RANK (Destination) GPTSHASTOA0205(1000JT1000K100052583)FROM ATTRIDGEVILLE MAIN TAXI RANK,LOAD,TURN LEFT INTO
 MAUNDE STREET,TURN RIGHT INTO MASUPA STREET,PROCEED STRAIGHT,PASS SAULSVILLE
 STATION,DROP OFF AND LOAD,TURN RIGHT INTO SEKHU STREET,DROP OFF AND LOAD,TURN RIGHT INTO
 MAUNDE STREET,ENTRE MPHALANE MAIN TAXI RANK.RETURN BACK USING THE SAME ROUTE
- 7.1.1.3. ATTERIDGEVILLE MPHALANE MAIN TAXI RANK (Origin), SAUSVILLE STATION MAIN TAXI RANK (Destination) GPSHASTOA0205A1(1000JS1000K100052586)ALTERNATIVE:A1 FROM MPHALANE MAIN TAXI RANK ,LOAD,TURN LEFT INTO MAUNDE STREET,PROCEED STRAIGHT INTO PHOMOLONG SECTION,DROP OFF AND LOAD ,BRAZAVILLE, DROP OFF AND LOAD MABUNDA SECTION,DROP OFF AND LOAD,EXTENTION 17,DROP OFF AND LOAD,SUPERMAKET DROP OFF AND LOAD,TURN LEFT INTO MOJAJI STREET,TURN LEFT INTO TLHAKOLE STREET,TURN RIGHT INTO CHAUKE STREET, PROCEED TURN LEFT INTO MASUPA STREET,PROCEED STRAIGHT INTO SAUSVILLE STATION.RETUN BACK SAME ROUTE. BACK TO MPHALANE MAIN TAXI RANK.
- 7.1.1.4. MPHALANE MAIN TAXI RANK (Origin), KALAFONG HOSPITAL TAXI RANK (Destination) GPTSHASTOA0206(1000K01000K300052588)FROM MPHALANE MAIN TAXI RANK, ,TURN LEFT INTO MAUNDE
 STREET,TURN LEFT INTO KHOZA STREET,DROP OFF AND LOAD,PROCEED STRAIGHT TO TECHNICAL,DROP
 OFF AND LOAD,TURN RIGHT INTO KALAFONG MAIN TAXI RANK,RETURN BACK SAME ROUTE TO MPHALANE
 MAIN TAXI RANK
- 7.1.1.5. MPHALANE MAIN TAXI RANK (Origin), KALAFONG HOSPITAL TAXI RANK (Destination) GPTSHASTOA0206A1(1000K01000K300052589)ALTERNATIVE A1:
 FROM MPHALANE MAIN TAXI RANK,LOAD, TURN RIGHT INTO MAUNDE STREET,DROP OFF AND LOAD,TURN
 LEFT INTO HLAHLA STREET,TURN RIGHT INTO MAREKA STREET,JOIN SEEISO STREET,DFROP OFF AND
 LOAD,TURN RIGHT INTO KALAFONG HOSPITAL,DROP OFF AND LOAD,RETURN BACK SAME ROUTE TO
 MPHALANE MAIN TAXI RANK
- 7.1.1.6. MPHALANE MAIN TAXI RANK (Origin), LAUDIUM MAIN TAXI RANK (Destination) GPTSHASTOA0207(1000K01001QF00052590)FROM MPHALANE MAIN TAXI RANK,LOAD,TURN INTO RIGHT INTO
 MAUNDE STREET,DROP OFF AND LOAD,TURN RIGHT INTO KWAGA ROAD,TURN RIGHT INTO SCHURINEBERG
 STREET,ENTRE LADIUM MAIN TAXI RANK

RETURN:

FROM LAUDIUM MAIN TAXI RANK,LOAD,TURN RIGHT INTO SCHURINEBERG STREET,TURN LEFT INTO KWAGA ROAD,TURN LEFT INTO MAUNDE STREET,DROP OFF AND LOAD,PROCEED INTO EXTENTION 6,7,17,DROP OFF AND LOAD,RETURN BACK TO MPHALANE MAIN TAXI RANK.

7.1.1.7. MPHALANE MAIN TAXI RANK (Origin), BLOED STREET RETAIL PARK MAIN TAXI RANK (Destination) GPTSHASTOA0201(1000K01001Q500052573)FROM MPHALANE MAIN TAXI RANK,LOAD,TURN INTO RIGHT INTO
MAUNDE STREET,TURN LEFT INTO HLAHLA STREET,TURN RIGHT INTO MAREKA STREET,JOIN SEISO
STREET,TURN RIGHT INTO R104, PROCEED ,DROP OFF AND LOAD,TURN LEFT INTO BOOM STREET,TURN
LEFT INTO ANDRIES STREET,TURN RIGHT INTO VERMEULIN STREET,TURN LEFT INTO DU-TOIT STREET,
ENTER BLOED STREET RETAIL PARK MAIN TAXI RANK.

RETURN:

FROM PRETORIA RETAIL PARK MAIN TAXI RANK,LOAD,TURN LEFT INTO BLOED STREET,TURN LEFT INTO DF MALAN ROAD,TURN RIGHT INTO R104, DROP OFF AND LOAD,PROCEED STRAIGHT ,TURN LEFT INTO SEISO STREET,JOIN MAREKA STREET,TURN LEFT INTO HLAHLA STREET, TURN RIGHT MAUNDE STREET,DROP OFF AND LOAD ,PROCEED INTO EXTENTION 6,7,17 DROP OFF ONLY,RETURN BACK TO MPHALANE MAIN TAXI RANK.

7.1.1.8. MPHALANE MAIN TAXI RANK (Origin), BLOED STREET RETAIL PARK MAIN TAXI RANK (Destination) GPTSHASTOA0201A1(1000K01001Q500052574)ALTERNATIVE:A1
FROM MPHALANE MAIN TAXI RANK,LOAD,TURN RIGHT INTO R104,TURN LEFT INTO PAND ROAD,DROP OFF
133

AND LOAD, PROCEED TO LUITUS TURN RIGHT INTO ARCADIAN, OFFRAMP INTO N4 TO KWAGAA PLAZA, JOIN VOM HAGEN STREET, TURN RIGHT DF MALN , TURN LEFT INTO STRUBEN STREET, TURN RIGHT INTO SHURBAT STREET, TURN LEFT INTO VERMEULIN STREET, TURN LEFT INTO DU-TOIT STREET, ENTER BLOED STREET RETAIL PARK MAIN TAXI RANK.

RETURN:

FROM PRETORIA RETAIL PARK MAIN TAXI RANK,LOAD,TURN LEFT INTO BLOED STREET,TURN LEFT INTO DF MALAN ROAD,TURN LEFT INTO VOM-HAGEN STREET,JOIN N4,OFF-RAMP JOIN ARCADIAN STREET,PROCEED TURN LEFT INTO LAUTUS STREET,PASS LUITUS SECTION JOIN R104,DROP OFF,TURN LEFT INTO MASUPA STREET,ENTRE MPHALANE MAIN TAXI RANK.

- 7.1.1.9. MPHALANE MAIN TAXI RANK (Origin), ATTERIDGEVILLE STATION TAXI RANK (Destination) GPTSHASTOA0208(1000K01000JT00052592)FROM MPHALANE MAIN TAXI RANK, TURN RIGHT INTO MAUNDE
 STREET, TURN RIGHT INTO HLAHLA STREER, PROCEED STRAIGHT TURN LEFT INTO LETSWALO STREET, TURN
 LEFT INTO MADIBA STREET, DROP OFF AND LOAD, TURN RIGHT INTO MAGOMBANE STREET, TURN LEFT INTO
 MAUNDE STREET, TURN RIGHT INTO HLAHLA STREET, PROCEED STRIAGHT INTO MORWE STREET, TURN
 RIGHT ENTER ATTRIDGEVILLE STATION, DROP OFF AND LOAD, RETURN BACK SAME ROUTE BACK TO
 MPHALANE MAIN TAXI RANK.
- 7.1.1.1 MPHALANE MAIN TAXI RANK (Origin), EXTENSION 6,7&17;RAZAVILLE;PHOMOLONG (Destination) GPTSHASTOA0209(1000K01000GX00052593)FROM MPHALANE MAIN TAXI RANK,TURN LEFT INTO MAUNDE
 STREET,PROCEED,PASS PHOMOLONG SECTION,DROP OFF AND LOAD,BRAZAVILLE,SUPERMARKET DROP
 OFF AND LOAD,TURN LEFT INTO MASUPA STREET,TURN RIGHT INTO RAMOKGOPA STREET DROP OFF AND
 LOAD,TURN LEFT INTO KOMANE STREET,TURN RIGHT INTO MORWE STREET,RETURN BACK SAME ROUTE TO
 MPHALANE MAIN TAXI RANK.
- 7.1.1.1 MPHALANE MAIN TAXI RANK (Origin), VANDERWALT STREET TAXI RANK (Destination) GPTSHASTOA0202(1000K01000LC00052575)FROM MPHALANE MAIN TAXI RANK,LOAD,TURN RIGHT INTO
 MAUNDE STREET,TURN LEFT INTO KWAGGA ROAD,TURN RIGHT INTO SOUTER STREET,DROP OFF AND
 LOAD,JOIN SCHUMAN STREET,DROP OFF ONLY,PROCEED ,TURN LEFT INTO DU-TOIT STREET,DROP
 OFF,TURN LEFT INTO PRETORIUS STREET,TURN RIGHT INTO WANDER-WALT STREET, WANDER WALT TAXI
 RANK.

RETURN:

FROM WANDER- WALT MAIN TAXI RANK, LOAD, TURN LEFT INTO PROES STREET, TURN LEFT INTO SCHURBAT STREET, TURN RIGHT INTO SKINNNER STREET, JOIN MICHEL STREET, DROP OFF AND LOAD, TURN LEFT INTO KWAGGA ROAD, DROP OFF AND LOAD, TURN RIHGT INTO MAUNDE STREET, ENTER MPHALANE MAIN TAXI

ALTERNATIVE RETURN:

FROM WANDER- WALT MAIN TAXI RANK,LOAD,TURN LEFT INTO PROES STREET,RIGHT INTO DF MALAN ROAD TURN LEFT INTO VOM-HAGEN STREET,JOIN N4 PROCEED INTO KWAGGA PLAZAAR,OFF-RAMP AND JOIN ACADIAN STREET,PROCEED INTO KALAFONG HOSPITAL ,DROP OFF ONLY,TURN RIGHT INTO MORWE STREET,TURN LEFT INTO KOMANE STREET,TURN RIGHT INTO RAMUSHU STREET,DROP OFF ONLY,TURN LEFT INTO SEKHU STREET,TURN RIGHT INTO RAMOKGOPA STREET,ENTER MPHALANE MAIN TAXI RANK.

7.1.1.1 ATTERIDGEVILLE MPHALANE MAIN TAXI RANK (Origin), LAUDIUM MAIN TAXI RANK (Destination) GPTSHASTOA0203(1000JT1001QF00052576)FROM MPHALANE MAIN TAXI RANK,LOAD,TURN RIGHT INTO
MAUNDE STREET,PROCEED STRAIGHT INTO ISCOR TAXI RANK DROP ONLY,ALONG THE ROUTE OF DROP
OFF AND LOAD,TURN LEFT INTO KWAGA ROAD,TURN RIGHT INTO TRANSORANGE STREET,DROP OFF AND
LOAD,TURN LEFT INTO KWAGA ROAD,TURN RIGHT INTO JEWEL STREET,TURN RIGHT INTO TANGERINE
STREET,PROCEED STRAIGHT TO 9TH STREET,ENTER LAUDIUM MAIN TAXI RANK.

RETURN.

FROM LAUDIUM MAIN TAXI RANK,LOAD,TURN LEFT INTO JEWEL STREET,PROCEED AND TURN LEFT INTO KWAGA ROAD,TURN LEFT INTO ISCOR TAXI RANK DROP OFF AND LOAD,TURN RIGHT INTO MAUNDE STREET,DROP OFF ONLY,PROCEED AND DROP OFF INTO BRAZAVILLE,EXTENTION 6,DROP OFF ONLY,EXTERNTION 17, PHOMOLONG DROP OFF ONLY,JOIN MAUNDE STREET, ENTER MPHALANE MAIN TAXI RANK.

7.1.1.1 MPHALANE MAIN TAXI RANK (Origin), PRETORIA RETAIL PARK MAIN TAXI RANK (Destination) GPTSHASTOA0210(1000K01001MX00052594)FROM MPHALANE MAIN TAXI RANK, TURN LEFT INTO MASUPA
STREET, TURN RIGHT INTO CHURCH STREET (R104), TURN LEFT INTO DF MALAN ROAD, TURN RIGHT INTO
BOOM STREET, TURN LEFT INTO MARABASTARD MAIN TAXI RANK, DROP OFF ONLY, TURN RIGHT INTO
ANDRIES STREET, TURN LEFT INTO VERMEULIN STREET, TURN LEFT INTO VANDER-WALT MAIN TAXI RANK.

RETURN:

FROM WANDER- WALT MAIN TAXI RANK, LOAD, TURN LEFT INTO PROED STREET, RIGHT INTO DF MALAN ROAD,OFF-RAMP INTO T.U.T,TURN LEFT INTO VAN-DEMBERG STREET,TURN RIGHT INTO STAATSARTILLERIE STREET, TURN LEFT INTO DUPLESSI STREET, TURN LEFT INTO ALBERTINO STREET, TURN RIGHT INTO MOKEL STREET, TURN LEFT INTO SECHARACHANG STREET, TURN RIGHT INTO N4, OFFRAMP INTO ARCADIAN STREET, TURN LEFT INTO LAUTUS STREET, PROCEED TO LAUTUAS EXTENTION, TURN RIGHT JOIN R104, TURN LEFT INTO MASUPA STREET, TURN RIGHT INTO MAUNDE STREET, JOIN R511, TURN LEFT INTO R512, TURN LEFT INTO R104, PROCEED INTO BROEDERSTROOM TAXI RANK, DROP OFF AND LOAD, PROCEED AND TURN RIGHT INTO MPHALANE MAIN TAXI RANK.

- 1) AOGPGP0117259 2) KS MANKGA 8101045452081
 - 5) 1 x 15 (Seating)
- 4) LGPGP0163170 Transfer of OL
- 7.1.) Proposed List of Routes

- 3) 144 LETSWALO STREET, TSHWANE, TSHWANE, 0008 Atteridgeville Saulsville Taxi Owners Association
- Gazette Number: GPGTSHW 687 (07 Jul 2015)

- 7.1.1.) Minibus taxi-type service
- 7.1.1.1. MPHALANE MAIN TAXI RANK (Origin), PRETORIA RETAIL PARK MAIN TAXI RANK (Destination) -GPTSHASTOA0210(1000K01001MX00052594)FROM MPHALANE MAIN TAXI RANK,TURN LEFT INTO MASUPA STREET, TURN RIGHT INTO CHURCH STREET (R104), TURN LEFT INTO DF MALAN ROAD, TURN RIGHT INTO BOOM STREET, TURN LEFT INTO MARABASTARD MAIN TAXI RANK, DROP OFF ONLY, TURN RIGHT INTO ANDRIES STREET, TURN LEFT INTO VERMEULIN STREET, TURN LEFT INTO VANDER-WALT MAIN TAXI RANK.

FROM WANDER- WALT MAIN TAXI RANK,LOAD,TURN LEFT INTO PROED STREET,RIGHT INTO DF MALAN ROAD,OFF-RAMP INTO T.U.T,TURN LEFT INTO VAN-DEMBERG STREET,TURN RIGHT INTO STAATSARTILLERIE STREET, TURN LEFT INTO DUPLESSI STREET, TURN LEFT INTO ALBERTINO STREET, TURN RIGHT INTO MOKEL STREET, TURN LEFT INTO SECHARACHANG STREET, TURN RIGHT INTO N4, OFFRAMP INTO ARCADIAN STREET, TURN LEFT INTO LAUTUS STREET, PROCEED TO LAUTUAS EXTENTION, TURN RIGHT JOIN R104, TURN LEFT INTO MASUPA STREET, TURN RIGHT INTO MAUNDE STREET, JOIN R511, TURN LEFT INTO R512, TURN LEFT INTO R104, PROCEED INTO BROEDERSTROOM TAXI RANK, DROP OFF AND LOAD, PROCEED AND TURN RIGHT INTO MPHALANE MAIN TAXI RANK.

7.1.1.2. ATTERIDGEVILLE MPHALANE MAIN TAXI RANK (Origin), LAUDIUM MAIN TAXI RANK (Destination) GPTSHASTOA0203(1000JT1001QF00052576)FROM MPHALANE MAIN TAXI RANK,LOAD,TURN RIGHT INTO MAUNDE STREET, PROCEED STRAIGHT INTO ISCOR TAXI RANK DROP ONLY, ALONG THE ROUTE OF DROP OFF AND LOAD, TURN LEFT INTO KWAGA ROAD, TURN RIGHT INTO TRANSORANGE STREET, DROP OFF AND LOAD, TURN LEFT INTO KWAGA ROAD, TURN RIGHT INTO JEWEL STREET, TURN RIGHT INTO TANGERINE STREET, PROCEED STRAIGHT TO 9TH STREET, ENTER LAUDIUM MAIN TAXI RANK.

RFTURN:

FROM LAUDIUM MAIN TAXI RANK, LOAD, TURN LEFT INTO JEWEL STREET, PROCEED AND TURN LEFT INTO KWAGA ROAD, TURN LEFT INTO ISCOR TAXI RANK DROP OFF AND LOAD, TURN RIGHT INTO MAUNDE STREET, DROP OFF ONLY, PROCEED AND DROP OFF INTO BRAZAVILLE, EXTENTION 6, DROP OFF ONLY, EXTERNTION 17, PHOMOLONG DROP OFF ONLY, JOIN MAUNDE STREET, ENTER MPHALANE MAIN TAXI RANK

7.1.1.3. MPHALANE MAIN TAXI RANK (Origin), VANDERWALT STREET TAXI RANK (Destination) -GPTSHASTOA0202(1000K01000LC00052575)FROM MPHALANE MAIN TAXI RANK,LOAD,TURN RIGHT INTO MAUNDE STREET. TURN LEFT INTO KWAGGA ROAD. TURN RIGHT INTO SOUTER STREET. DROP OFF AND LOAD, JOIN SCHUMAN STREET, DROP OFF ONLY, PROCEED, TURN LEFT INTO DU-TOIT STREET, DROP OFF, TURN LEFT INTO PRETORIUS STREET, TURN RIGHT INTO WANDER-WALT STREET, WANDER WALT TAXI RANK

RETURN:

FROM WANDER- WALT MAIN TAXI RANK, LOAD, TURN LEFT INTO PROES STREET, TURN LEFT INTO SCHURBAT STREET, TURN RIGHT INTO SKINNNER STREET, JOIN MICHEL STREET, DROP OFF AND LOAD, TURN LEFT INTO KWAGGA ROAD, DROP OFF AND LOAD, TURN RIHGT INTO MAUNDE STREET, ENTER MPHALANE MAIN TAXI RANK

ALTERNATIVE RETURN:

FROM WANDER- WALT MAIN TAXI RANK, LOAD, TURN LEFT INTO PROES STREET, RIGHT INTO DF MALAN ROAD TURN LEFT INTO VOM-HAGEN STREET, JOIN N4 PROCEED INTO KWAGGA PLAZAAR, OFF-RAMP AND JOIN ACADIAN STREET, PROCEED INTO KALAFONG HOSPITAL , DROP OFF ONLY, TURN RIGHT INTO MORWE

STREET,TURN LEFT INTO KOMANE STREET,TURN RIGHT INTO RAMUSHU STREET,DROP OFF ONLY,TURN LEFT INTO SEKHU STREET,TURN RIGHT INTO RAMOKGOPA STREET,ENTER MPHALANE MAIN TAXI RANK.

- 7.1.1.4. MPHALANE MAIN TAXI RANK (Origin), EXTENSION 6,7&17;RAZAVILLE;PHOMOLONG (Destination) GPTSHASTOA0209(1000K01000GX00052593)FROM MPHALANE MAIN TAXI RANK,TURN LEFT INTO MAUNDE
 STREET,PROCEED,PASS PHOMOLONG SECTION,DROP OFF AND LOAD,BRAZAVILLE,SUPERMARKET DROP
 OFF AND LOAD,TURN LEFT INTO MASUPA STREET,TURN RIGHT INTO RAMOKGOPA STREET DROP OFF AND
 LOAD,TURN LEFT INTO KOMANE STREET,TURN RIGHT INTO MORWE STREET,RETURN BACK SAME ROUTE TO
 MPHALANE MAIN TAXI RANK.
- 7.1.1.5. MPHALANE MAIN TAXI RANK (Origin), ATTERIDGEVILLE STATION TAXI RANK (Destination) GPTSHASTOA0208(1000K01000JT00052592)FROM MPHALANE MAIN TAXI RANK, TURN RIGHT INTO MAUNDE
 STREET, TURN RIGHT INTO HLAHLA STREER, PROCEED STRAIGHT TURN LEFT INTO LETSWALO STREET, TURN
 LEFT INTO MADIBA STREET, DROP OFF AND LOAD, TURN RIGHT INTO MAGOMBANE STREET, TURN LEFT INTO
 MAUNDE STREET, TURN RIGHT INTO HLAHLA STREET, PROCEED STRIAGHT INTO MORWE STREET, TURN
 RIGHT ENTER ATTRIDGEVILLE STATION, DROP OFF AND LOAD, RETURN BACK SAME ROUTE BACK TO
 MPHALANE MAIN TAXI RANK.
- 7.1.1.6. MPHALANE MAIN TAXI RANK (Origin), BLOED STREET RETAIL PARK MAIN TAXI RANK (Destination) GPTSHASTOA0201A1(1000K01001Q500052574)ALTERNATIVE:A1
 FROM MPHALANE MAIN TAXI RANK,LOAD,TURN RIGHT INTO R104,TURN LEFT INTO PAND ROAD,DROP OFF
 AND LOAD,PROCEED TO LUITUS TURN RIGHT INTO ARCADIAN,OFFRAMP INTO N4 TO KWAGAA PLAZA,JOIN
 VOM HAGEN STREET,TURN RIGHT DF MALN ,TURN LEFT INTO STRUBEN STREET,TURN RIGHT INTO SHURBAT
 STREET,TURN LEFT INTO VERMEULIN STREET,TURN LEFT INTO DU-TOIT STREET,ENTER BLOED STREET
 RETAIL PARK MAIN TAXI RANK.

RETURN

FROM PRETORIA RETAIL PARK MAIN TAXI RANK,LOAD,TURN LEFT INTO BLOED STREET,TURN LEFT INTO DF MALAN ROAD,TURN LEFT INTO VOM-HAGEN STREET,JOIN N4,OFF-RAMP JOIN ARCADIAN STREET,PROCEED TURN LEFT INTO LAUTUS STREET,PASS LUITUS SECTION JOIN R104,DROP OFF,TURN LEFT INTO MASUPA STREET,ENTRE MPHALANE MAIN TAXI RANK.

7.1.1.7. MPHALANE MAIN TAXI RANK (Origin), BLOED STREET RETAIL PARK MAIN TAXI RANK (Destination) GPTSHASTOA0201(1000K01001Q500052573)FROM MPHALANE MAIN TAXI RANK,LOAD,TURN INTO RIGHT INTO
MAUNDE STREET,TURN LEFT INTO HLAHLA STREET,TURN RIGHT INTO MAREKA STREET,JOIN SEISO
STREET,TURN RIGHT INTO R104, PROCEED ,DROP OFF AND LOAD,TURN LEFT INTO BOOM STREET,TURN
LEFT INTO ANDRIES STREET,TURN RIGHT INTO VERMEULIN STREET,TURN LEFT INTO DU-TOIT STREET,
ENTER BLOED STREET RETAIL PARK MAIN TAXI RANK.

RETURN:

FROM PRETORIA RETAIL PARK MAIN TAXI RANK,LOAD,TURN LEFT INTO BLOED STREET,TURN LEFT INTO DF MALAN ROAD,TURN RIGHT INTO R104, DROP OFF AND LOAD,PROCEED STRAIGHT ,TURN LEFT INTO SEISO STREET,JOIN MAREKA STREET,TURN LEFT INTO HLAHLA STREET, TURN RIGHT MAUNDE STREET,DROP OFF AND LOAD ,PROCEED INTO EXTENTION 6,7,17 DROP OFF ONLY,RETURN BACK TO MPHALANE MAIN TAXI RANK.

7.1.1.8. MPHALANE MAIN TAXI RANK (Origin), LAUDIUM MAIN TAXI RANK (Destination) GPTSHASTOA0207(1000K01001QF00052590)FROM MPHALANE MAIN TAXI RANK,LOAD,TURN INTO RIGHT INTO
MAUNDE STREET,DROP OFF AND LOAD,TURN RIGHT INTO KWAGA ROAD,TURN RIGHT INTO SCHURINEBERG
STREET.ENTRE LADIUM MAIN TAXI RANK

RETURN

FROM LAUDIUM MAIN TAXI RANK,LOAD,TURN RIGHT INTO SCHURINEBERG STREET,TURN LEFT INTO KWAGA ROAD,TURN LEFT INTO MAUNDE STREET,DROP OFF AND LOAD,PROCEED INTO EXTENTION 6,7,17,DROP OFF AND LOAD,RETURN BACK TO MPHALANE MAIN TAXI RANK.

- 7.1.1.9. MPHALANE MAIN TAXI RANK (Origin), KALAFONG HOSPITAL TAXI RANK (Destination) -GPTSHASTOA0206(1000K01000K300052588)FROM MPHALANE MAIN TAXI RANK, ,TURN LEFT INTO MAUNDE STREET,TURN LEFT INTO KHOZA STREET,DROP OFF AND LOAD,PROCEED STRAIGHT TO TECHNICAL,DROP OFF AND LOAD,TURN RIGHT INTO KALAFONG MAIN TAXI RANK,RETURN BACK SAME ROUTE TO MPHALANE MAIN TAXI RANK
- 7.1.1.1 ATTERIDGEVILLE MPHALANE MAIN TAXI RANK (Origin), SAUSVILLE STATION MAIN TAXI RANK (Destination) GPTSHASTOA0205(1000JT1000K100052583)FROM ATTRIDGEVILLE MAIN TAXI RANK, LOAD, TURN LEFT INTO MAUNDE STREET, TURN RIGHT INTO MASUPA STREET, PROCEED STRAIGHT, PASS SAULSVILLE STATION, DROP OFF AND LOAD, TURN RIGHT INTO SEKHU STREET, DROP OFF AND LOAD, TURN RIGHT INTO 136

MAUNDE STREET, ENTRE MPHALANE MAIN TAXI RANK. RETURN BACK USING THE SAME ROUTE

- 7.1.1.1 MPHALANE MAIN TAXI RANK (Origin), KALAFONG HOSPITAL TAXI RANK (Destination) GPTSHASTOA0206A1(1000K01000K300052589)ALTERNATIVE A1:
 FROM MPHALANE MAIN TAXI RANK,LOAD,TURN RIGHT INTO MAUNDE STREET,DROP OFF AND LOAD,TURN
 LEFT INTO HLAHLA STREET,TURN RIGHT INTO MAREKA STREET,JOIN SEEISO STREET,DFROP OFF AND
 LOAD,TURN RIGHT INTO KALAFONG HOSPITAL,DROP OFF AND LOAD,RETURN BACK SAME ROUTE TO
 MPHALANE MAIN TAXI RANK
- 7.1.1.1 MPHALANE MAIN TAXI RANK (Origin), ISCOR MAIN TAXI RANK (Destination) GPTSHASTOA0204(1000K01000K900052581)FROM MPHALANE MAIN TAXI RANK, TURN RIGHT INTO MAUNDE
 STREET, PROCEED STRAIGHT TURN LEFT INTO SEKHU STREET, TURN RIGHT INTO MORWE STREET, TURN
 LEFT INTO TLOU STREET, TURN RIGHT INTO R104, TURN LEFT INTO CITRON STREET, TURN LEFT INTO
 MAKHOSONKE STREET, TURN LEFT INTO RUTH FIRST, JOIN CITRON STREET, TURN LEFT INTO TLOU
 STREET, TURN RIGHT INTO MORWE STREET, TURN LEFT INTO SEKHU STREET, TURN LEFT INTO MAUNDE
 STREET, PROCEED STRAIGHT INTO ISCOR MAIN TAXI RANK,
 RETURN SAME ROUTE
- 7.1.1.1 ATTERIDGEVILLE MPHALANE MAIN TAXI RANK (Origin), SAUSVILLE STATION MAIN TAXI RANK (Destination) GPSHASTOA0205A1(1000JS1000K100052586)ALTERNATIVE:A1 FROM MPHALANE MAIN TAXI RANK ,LOAD,TURN LEFT INTO MAUNDE STREET,PROCEED STRAIGHT INTO PHOMOLONG SECTION,DROP OFF AND LOAD ,BRAZAVILLE, DROP OFF AND LOAD MABUNDA SECTION,DROP OFF AND LOAD,EXTENTION 17,DROP OFF AND LOAD,SUPERMAKET DROP OFF AND LOAD,TURN LEFT INTO MOJAJI STREET,TURN LEFT INTO TLHAKOLE STREET,TURN RIGHT INTO CHAUKE STREET, PROCEED TURN LEFT INTO MASUPA STREET,PROCEED STRAIGHT INTO SAUSVILLE STATION.RETUN BACK SAME ROUTE. BACK TO MPHALANE MAIN TAXI RANK.
- 1) AOGPGP0117260 2) MAPASA SIPHO NKGADIMA 0 8309175675088
- 3) 14 CHARLES STREET, MENLO PARK, TSHWANE, 0081 MAMELODI AMALGAMATED TAXI ASSOCIATION

4) LGPGP0114262 Transfer of OL

5) 1 x 15 (Seating)
Gazette Number: GPGTSHW 687 (07 Jul 2015)

6)

7.1.) Proposed List of Routes7.1.1.) Minibus taxi-type service

7.1.1.1. NELLMAPIUS TAXI RANK (Origin), MARABASTAD\JERUSELEM TAXI RANK (Destination) GPTSHMATA1904(1000PO1001IF00052069)FROM NELLMAPIUS TOWNSHIP MAIN TAXI RANK, LOAD, PROCEED
TO ALWYN STREET, TURN RIGHT INTO OLD PRETORIA STREET, TURN RIGHT INTO HANS STRYDOM, TURN
RIGHT INTO N4 WEST ,PROCEED TO PRETORIUS STREET, PROCEED AND TURN RIGHT INTO BOSMAN
STREET,PROCEED TURN LEFT INTO BLOEDSTREET, PROCEED TURN RIGHT INTO JERUSALEM STREET,
PROCEED AND ENTER JERUSALEM TAXI RANK, OFFLOAD AND LOAD.

RETURN ROUTE:

FROM JERUSALEM TAXI RANK, LOAD, PROCEED TO BOOM STREET, PROCEED AND TURN RIGHTY INTO ANDRIES STREET, PROCEED AND TUR NLEFT INTO SCHOEMAN STREET, PROCEED TO N2 EAST, PROCEED, TURN HANS STRYDOM STREET, PROCEED AND TURN LEFT INTO OLD PRETORIA ROAD, PROCEED AND TURN ALWYN STREET, PROCEED AND ENTER NELLMAPIUS TOWN, OFFLAOD AND LOAD ALL THE WAY.

7.1.1.2. DENNEBOOM/MAMELODI EAST TAXI RANK (Origin), MARABASTAD VIA GEZINA/SOUTPAN/CHAMBELIN (Destination) - GPTSHMATA1903A1(1001MY1001IF00052044)FROM DENNEBOOM TAXI RANK, LOAD, TURN LEFT INTO TSAMAYA ROAD, PROCEED TO STORMVOEL, PROCEED AND TURN LEFT INTO SOUTPAN ROAD, PROCEED TO BLOED STREET, OFFLOAD ONLY, TURN RIGHT INTO JERUSALEM STREET, PROCEED AND ENTER JERUSALEM TAXI RANK, OFFLOAD AND LOAD ALL THE WAY.

RETURN ROUTE:

FROM JERUSALEM TAXI RANK, LOAD, TURN RIGHT INTO BOOM STREET, PROCEED TO DR SALVAGE, PROCEED TO SOUTPAN ROAD, PROCEED AND TURN LEFT INTO SOUTPAN, PROCEED INTO MICHAEL BRINK, PROCEED TO STORMVOEL, PROCEED TO MASAKHANE ROAD, PROCEED AND TURN RIGHT INTO ZASM STREET, TURN RIGHT INTO MASAKHANE STREET, PROCEED AND ENTER DENNEBOOM TAXI RANK, OFFLOAD AND LOAD ALL THE WAY.

7.1.1.3. DENNEBOOM/MAMELODI EAST TAXI RANK (Origin), MARABASTAD VIA GEZINA/SOUTPAN/CHAMBELIN (Destination) - GPTSHMATA1903(1001MY1001IF00052042)(A) FROM DENNEBOOM TAXI RANK, LOAD, TURN LEFT INTO TSAMAYA ROAD, PROCEED TO STORMVEOL ROAD,

PROCEED TO MICHAEL BRINK STREET, TURN LEFT INTO D.F. MALAN, TURN RIGHT INTO H.F VERWOED DRIVE, PROCEED AND TURN RIGHT INTO DR SALVAGE ROAD, PROCEED TURN LEFT INTO BLOED STREET, PROCEED TURN RIGHT INTO JERUSALEM STREET, PROCEED AND ENTER JERUSALEM TAXI RANK, OFFLOAD AND LOAD ALL THE WAY.

RETURN ROUTE:

FROM JERUSALEM TAXI RANK, LOAD, PROCEED TO BOOM STREET, PROCEED AND TURN LEFT INTO DR SALVAGE STREET, PROCEED AND TURN LEFT INTO VOORTREKKER ROAD, PROCEED TURN RIGHT INTO FREDERIKA STREET, PROCEED AND STURN RIGHT INTO FRATES STREET, PROCED AND TURN LEFT INTO MICHAEL BRIK, PROCEED AND STORMVOEL ROAD, PROCEED AND TURN RIGHT INTO MASAKHANE ROAD, PROCEED AND TURN RIGHT INTO MASAKHANE STREET, PROCEED AND ENTER DENNEBOOM TAXI RANK, OFFLOAD AND LOAD ALL THE WAY.

7.1.1.4. DENNEBOOM/MAMELODI EAST TAXI RANK (Origin), MARABASTAD VIA GEZINA/SOUTPAN/CHAMBELIN (Destination) - GPTSHMATA1903A2(1001MY1001IF00052045)FROM DENNEBOOM TAXI RANK, TURN RIGHT INTO TSAMAYA ROAD, PROCEED TO STORMVOEL ROAD, PROCEED TO MICHAEL BRINK, TURN LEFT INTO CHAMBERLIAN ROAD, PROCEED TURN RIGHT INTO SOUTPAN ROAD, PROCEED TO BLOED STREET, OFFLOAD ONLY, TURN RIGHT INTO JERUSALEM STREET, PROCEED AND ENTER JERUSALEM TAXI RANK, OFFLOAD AND LOAD ALL THE WAY.

RETURN ROUTE:

FROM JERUSALEM TAXI RANK, LOAD, TURN RIGHT INTO BOOM STREET, PROCEED TO DR SALVAGE, PROCEED TO SOUTPAN ROAD, PROCEED AND TURN LEFT INTO SOUTPAN, PROCEED TO STORMVOEL, PROCEED TO MASAKHANE ROAD, PROCEED AND TURN RIGHT INTO ZASM STREET, TURN RIGHT INTO MASAKHANE STREET, PROCEED AND ENTER DENNEBOOM TAXI RANK, OFFLOAD AND LOAD ALL THE WAY

7.1.1.5. DENNEBOOM STATION MAIN TAXI RANK (Origin), BOSMAN STATION TAXI RANK (Destination) GPTSHMATA1902(1001MY1001K100052041)FROM DENNEBOOM STATION MAIN TAXI RANK, LOAD, PROCEED
STRAIGHT INTO MASAKHANE ROAD, PROCEED STRAIGHT INTO WATLOO ROAD, PROCEED STRAIGHT INTO
WATERMEYER ROAD, PROCEED AND TURN RIGHT INTO N4 WEST, PROCEED STRAIGHT INTO PRETORIUS
STREET, PROCEED AND TURN LEFT INTO GORDON ROAD, LOAD AND OFFLOAD, PROCEED AND TURN RIGHT
INTO DUNCAN STREET, OFFLOAD ONLY, PROCEED AND TURN RIGHT INTO LYNWOOD ROAD, LOAD AND
OFFLOAD, PROCEED AND TURN RIGHT INTO PARK STREET, OFFLOAD, PROCEED AND PASS LOFTUS
STADIUM, PROCEED AND TURN LEFT INTO ANDRIES STREET OFFLOAD PROCEED AND TURN RIGHT INTO
BOSMAN STATION MAIN TAXI RANK, LOAD AND OFFLOAD.

RETURN USING SAME ROUTE:

7.1.1.6. NELLMAPIUS MAIN TAXI RANK (Origin), PRINSLOO TEMPORARY ALLOCATED TAXI RANK (Destination) GPTSHMATA1905(1000PN1000LT00052070)FROM NELLMAPIUS MAIN TAXI RANK, LOAD, PROCEED TO ALWYN
STREET, TURN RIGHT INTO OLD PRETORIA ROAD, PROCEED TO CHURCH STREET, PROCEED AND TUR
NLEFT IJNTO PRINSLOO STREET, TURN RIGHT INTO PRETORIA STREET, PROCEED AND TURN RIGHT INTO
VANDERWALT STREET, PROCEED TO BLOED TAXI RANK, OFFLOAD, PROCEED AND TURN RIGHT INTO BOOM
STREET, PROCEED INTO PRINSLOO STREET, AND ENTER PRINSLOO STREET TEMPORARY RANK, OFFLOAD
AND LOAD ALL THE WAY.

RETURN ROUTE:

FROM PRINSLOO STREET TEMPORARY TAXI RANK, LOAD, PROCEED AND TURN LEFT INTO CHURCH STREET, PROCEED TO OLD PRETORIA ROAD, PROCEED AND TURN LEFT INTO ALWYN STREET, AND ENTER NELLMAPIUS TAXI RANK, OFFLOAD AND LOAD ALL THE WAY.

7.1.1.7. DENNEBOOM STATION MAIN TAXI RANK (Origin), PRETORIA BLOED STREET MAIN TAXI RANK (Destination) - GPTSHMATA1901(1001MY10010L00052037)FROM DENNEBOOM/MAMELODI EAST TAXI RANK, LOAD, TURN LEFT INTO TSAMAYA ROAD, PROCEED TO WATLOO ROAD, TURN RIGHT INTO OLD PRETORIA ROAD, PROCEED INTO CHURCH STREET, PROCEED AND TURN LEFT INTO PRINSLOO STREET, TURN RIGHT INTO PRETORIUS STREET, TURN RIGHT INTO VANDER WALT STREET, PROCEED AND TURN RIGHT INTO BLOED STREET TAXI RANK, OFFLOAD AND LOAD. OFFLOAD AND LOAD ALL THE WAY.

RETURN ROUTE:

FROM BLOED STREET MAIN TAXI RANK, LOAD, TURN RIGHT INTO PRINSLOO STREET, PROCEED AND TURN LEFT INTO VERMELEUN STREET, PROCEED INTO CHURCH STREET, PROCEED TO OLD PRETORIA ROAD, PROCEED AND TURN LEFT INTO WATLOO ROAD, TURN INTO ZASM STREET, TURN INTO MASAKHANE ROAD, PROCEED AND ENTER DENNEBOOM/ MAMELODI EAST TAXI RANK, OFFLOAD AND LOAD ALL THE WAY.

7.1.1.8. DENNEBOOM\MAMELODI MAIN TAXI RANK (Origin), PRETORIA CBD (Destination) - GPTSHMATA1901A1(1001MY1001OL00052038)ALTERNATIVE 1.

FROM DENNEBOOM STATION MAIN TAXI RANK, PROCEED AND JOIN PRETORIUS STREET, COLBAYN, PROCEED AND TURN LEFT INTO HEMILTON ROAD, TURN RIGHT IN EASLYN STREET, PROCEED TO SUNNYSIDE, JOIN SKINNER STREET, TURN RIGHT VAN DER WALT STRET, PROCEED INTO BLOED STREET, PROCEED TO BLOED STREET MAIN TAXI RANK, OFFLOAD ONLY,

RETURN ROUTE:

FROM BLOED STREET MAIN TAXI RANK, TURN RIGHT INTO BOOM STREET, TURN RIGHT INTO PRINSLOO STREET, LOAD, PROCEED AND TURN LEFT INTO SCHOEMAN STREET, PROCEED STRAIGHT INTO N4 EAST, TURN LEFT INTO WATERMEYER STREET, PROCEED STRAIGHT INTO WATLOO ROAD, PROCEED AND TURN LEFT INTO ZASM STREET, PROCEED AND TURN RIGHT INTO MASAKHANE STREET, PROCEED AND ENTER DENNEBOOM STATION MAIN TAXI RANK. OFFLOAD AND LOAD.

7.1.1.9. DENNEBOOM/MAMELODI EAST TAXI RANK (Origin), MARABASTAD VIA GEZINA/SOUTPAN/CHAMBELIN (Destination) - GPTSHMATA1903A4(1001MY1001IF00052052)FROM MAMELODI EAST TAXI RANK, LOAD, TURN LEFT INTO TSAMAYA ROAD, TURN RIGHT INTO CROSS ROAD, PROCEED INTO LEDWABA STREET, PROCEED INTO SIBANDA STREET, TURN RIGHT INTO TSAMAYA ROAD, PASS DENNEBOOM TAXI RANK, PROCEED TO STORMVEOL ROAD, TURN LEFT INTO SOUTPAN ROAD, PROCEED TO DR SALVAGE ROAD, PROCEED STRAIGHT INTO BLOED STREET, OFFLOAD AND LOAD, PROCEED AND TURN RIGHT INTO JERUSALEM STREET, PROCEED AND ENTER MARABASTAD MAIN TAXI RANK, OFFLOAD AND LOAD.

RETURN USING SAME ROUTE

7.1.1.1 DENNEBOOM/MAMELODI EAST TAXI RANK (Origin), MARABASTAD VIA GEZINA/SOUTPAN/CHAMBELIN (Destination) - GPTSHMATA1903A3(1001MY1001IF00052051)FROM MAMELODI EAST TAXI RANK, LOAD, TURN LEFT INTO TSAMAYA ROAD, TURN RIGHT INTO CROSS ROAD, PROCEED INTO LEDWABA STREET, PROCEED INTO SIBANDA STREET, TURN RIGHT INTO TSAMAYA ROAD, PASS DENNEBOOM TAXI RANK, PROCEED TO STORMVEOL ROAD, PROCEED TO MICHAEL BRINK STREET, TURN LEFT INTO D.F. MALAN, TURN RIGHT INTO H.F VERWOED DRIVE, PROCEED AND TURN RIGHT INTO DR SALVAGE ROAD, PROCEED TURN LEFT INTO BLOED STREET, PROCEED TURN RIGHT INTO JERUSALEM STREET, PROCEED AND ENTER JERUSALEM TAXI RANK, OFFLOAD AND LOAD ALL THE WAY.

RETURN ROUTE:

FROM JERUSALEM TAXI RANK, LOAD, PROCEED TO BOOM STREET, PROCEED AND TURN LEFT INTO DR SALVAGE STREET, PROCEED AND TURN LEFT INTO VOORTREKKER ROAD, PROCEED TURN RIGHT INTO FREDERIKA STREET, PROCEED AND TURN RIGHT INTO FRATES STREET, PROCEED AND TURN LEFT INTO MICHAEL BRINK, PROCEED TO STORMVOEL ROAD, PROCEED AND TURN RIGHT INTO MASAKHANE ROAD, PROCEED INTO TSAMAYA ROAD, TURN LEFT INTO SIBANDA STREET, TURN RIGHT INTO LEDWABA STREET, PROCEED INTO CROSS ROAD, PROCEED AND TURN LEFT INTO TSAMAYA ROAD, PROCEED AND ENTER MAMELODI EAST TAXI RANK, OFFLOAD AND ALL THE WAY.

7.1.1.1 NELLMAPIUS MAIN TAXI RANK (Origin), PRETORIA BLOED STREET MAIN TAXI RANK (Destination) GPTSHMATA1907(1000PN1001OL00052072)FROM NELLMIPIUS TAXI RANK, LOAD, PROCEED INTO ALWYN
STREET, TURN RIGHT INTO OLD PRETORIA ROAD, PROCEED AND TURN LEFT INTO WATERMEYER ROAD,
PROCEED AND TURN RIGHT INTO N4 WEST, PROCEED TO PRETORIA STREET, PROCEED AND TURN RIGHT
INTO BEATRICE STREET, PROCEEDAND TURN LEFT INTO DR SALVAGE ROAD, PROCEED TO BLOED STREET,
OFFLOAD AND LOAD ALL THE WAY.

RETURN ROUTE:

FROM BLOED STREET, LOAD, TURN RIGHT INTO BOOM STREET, PROCEED AND TURN RIGHT INTO PRINSLOO STREET, PROCEED AND TURN RIGHT INTO PRINSLOO STREET, PROCEED AND TURN LEFT INTO WATERMEYER ROAD, PROCEED AND TURN RIGHT INTO PRETORIA ROAD, PROCEED AND TURN LEFT INTO ALWYN STREET, PROCEED AND ENTER NELLMAPIUS TAXI RANK, OFFLOAD AND LOAD ALL THE WAY.

7.1.1.1 NELLMAPIUS MAIN TAXI RANK (Origin), BOSMAN STATION TAXI RANK (Destination) GPTSHMATA1906(1000PN10012J00052071)FROM NELLMAPIUS TAXI RANK, LOAD, PROCEED TO ALWYN
STREET, TURN LEFT INTO LESEDI STREET, PROCEED TO OLD PRETORIA ROAD, TURN LEFT INTO SIMON
VERMOTEN, PROCEED AND TURN RIGHT INTO N4, PROCEED TO PRETORIUS STREET, TURN LEFT INTO PAUL
KRUGER STREET,TURN RIGHT INTO SCHIDING STREET,PROCEED TO BOSMAN STATION, OFFLOAD,

RETURN BY TURNING RIGHT INTO JACOB MAREE STREET, TURN RIGHT INTO SCHOEMAN STREET, BACK INTO N4 EAST, PROCEED TURN LEFT INTO SIMON VERMOTEN, PROCEED AND TURN RIGHT INTO OLD PRETORIA ROAD, PROCEED AND ENTER NELLMAPIUS TAXI RANK, OFFLOAD AND LOAD ALL THE WAY.

7.1.1.1 NELLMAPIUS MAIN TAXI RANK (Origin), PRETORIA BLOED STREET MAIN TAXI RANK (Destination) - GPTSHMATA1907A1(1000PN1001OL00052073)FROM NELLMIPIUS TAXI RANK, LOAD, PROCEED ALWYN STREET,

TURN RIGHT INTO OLD PRETORIA ROAD, PROCEED TRURN RIGHT INTO SILVERTON OAKLAND ROAD, PROCEED TO STORMVOEL ROAD, PROCEED TO MICHAEL BRINK ROAD, PROCEED AND TURN LEFT INTO H.F. VERWOED DRIVE, PROCEED AND TURN RIGHT INTO DOCTOR SAVAGE ROAD, PROCEDD TO BLOED STREET RANK OFFLOAD AND LOAD ALL THE WAY.

RETURN ROUTE:

FROM BLOED STREET TAXI RANK, TURN RIGHT INTO BOOM STREET, PROCEED TO DR SALVAGE ROAD, TURN LEFT INOT VOORTREKKER ROAD, PROCEED TURN RIGHT INTO FREDERIKA STREET, PROCEED AND TURN RIGHT INTO FRATES DRIVE, TURN LEFT INTO MICHAEL BRINK STREET, PROCEED TO STORMVOEL ROAD, PROCEED AND TURN RIGHT INTO SILVERTON AUCKLAND ROAD, PROCEED AND TURN RIGHT INTO PRETORIA ROAD, PROCEED AND TURN LEFT INTO ALWYN ROAD, PROCEED AND ENTER NELLMAPIUS TAXI RANK, OFFLOAD AND LOAD ALL THE WAY.

7.1.1.1 DENNEBOOM STATION MAIN TAXI RANK (Origin), BUFFERZONE/IKAGENG/PHOMOLONG/MAMELODI EXTENSION 6 TEMPORARY ALLOCATED TAXI RANK (Destination) GPTSHMATA1908(1001MY1000GX00052074)FROM DENNEBOOM STATION MAIN TAXI RANK, LOAD, TURN RIGHT INTO TSAMAYA ROAD PROCEED INTO SERAPENG STREET, PASS MAMELODI DAY HOSPITAL PROCEED ,TURN LEFT INTO MOTIMALENYORA STREET, DROP OFF AND LOAD,PROCEED AND TURN RIGHT INTO POLOMETSI STREET, DROP OFF AND LOAD,TURN RIGHT INTO MOLOKOLOKO STREET DROP OFF AND LOAD ,PROCEED TURN RIGHT INTO HINTER LAND DRIVE,PROCEED AND PASS HANS STRYDOM ROAD, DROP OFF AND LOAD,PROCEED AND CHANGE INTO MOHWELERENG STREET PROCEED UP TO HANS STRYDOM ROAD DROP OFF AND LOAD.

RETURN BACK USING THE SAME ROUTES LOAD.

- 7.1.1.1 DENNEBOOM STATION MAIN TAXI RANK (Origin), LION BRIDGE\MOTIMALENYORA\EXT 4 TEMPORARY ALLOCATED TAXI RANK (Destination) GPTSHMATA1910(1001MY1001MY00052076)FROM DENNEBOOM STATION MAIN TAXI RANK .TURN RIGHT INTO TSAMAYA ROAD PROCEED AND TURN RIGHT INTO PHIRI STREET PROCEED TURN LEFT INTO HINTER LAND DRIVE PROCEED AND TURN LEFT INTO BROADWAY DRIVE ,PROCEED AND JOIN PHATUDI STREET,PROCEED TURN LEFT INTO TSAMAYA ROAD ,PROCEED NAD TURN LEFT INTO THE DENNEBOOM MAIN TAXI RANK.DROP OFF AND LOAD.
- 7.1.1.1 DENNEBOOM STATION MAIN TAXI RANK (Origin), SHELL GARAGE\PHOMOLONG\EXT 6 TEMPORARY ALLOCATED TAXI RANK (Destination) GPTSHMATA1909(1001MY1000GX00052075)FROM DENNEBOOM STATION MAIN TAXI RANK, LOAD, TURN RIGHT INTO TSAMAYA ROAD PROCEED AND TURN RIGHT INTO HINTER LAND DRIVE PROCEED AND PASS HANS STRYDOM ROAD, DROP OFF AND LOAD, PROCEED AND CHANGE INTO MOHWELERENG STREET PROCEED UP TO HANS STRYDOM ROAD DROP OFF AND LOAD.

RETURN1:

FROM MAHWELERENG TURN LEFT INTO HANS STRYDOM ROAD, PROCEED TURN RIGHT INTO HINTER LAND DRIVE, PROCEED TURN LEFT INTO TSAMAYA ROAD PROCEED TURN LEFT INTO DENNEBOOM MAIN TAXI RANK, DROP OFF AND LOAD.

7.1.1.1 DENNEBOOM/MAMELODI EAST TAXI RANK (Origin), WATERKLOOF VIA HYPERAMA (INFORMALTAXI RANK) (Destination) - GPTSHMATA1917(1001MY1205O400052097)FROM DENNEBOOM/MAMELODI EAST TAXI RANK LOAD, PROCEED INTO MASAKHANE ROAD, DROP OFF AND LOAD PROCEED AND JOIN WATLOO ROAD, DROP OFF AND LOAD, PROCEED AND JOIN WATER MEYER STREET, DROP OFF AND LOAD, TURN LEFT INTO GLENWOOD ROAD, DROP OFF AND LOAD PROCEED AND TURN RIGHT INTO INGERSOL ROAD DROP OFF AND LOAD, PROCEED AND JOIN LOIS AVENUE DROP OFF AND LOAD, PROCEED STRAIGHT AND TURN RIGHT INTO HYPERAMA SHOPPING CENTRE DROP OFF AND LOAD.

RETURN BACK THE SAME ROUTE TO DENNEBOOM/ MAMELODI EAST TAXI RANK DROP OFF AND LOAD.

7.1.1.1 DENNEBOOM STATION MAIN TAXI RANK (Origin), NEW ROAD\B3 TEMPORARY ALLOCATED TAXI RANK (Destination) - GPTSHMATA1915(1001MY13743Y00052095)FROM DENNEBOOM STATION MAIN TAXI RANK LOAD, TURN LEFT INTO TSAMAYA ROAD, TURN RIGHT INTO MAKHUBELA STREET, DROP OFF AND LOAD, TURN LEFT INTO SHABANGU STREET, DROP OFF AND LOAD, TURN RIGHT INTO SIBANDA STREET, DROP OFF AND LOAD, PROCEED AND TURN RIGHT INTO MASEHLE STREET, DROP OFF AND LOAD, TURN RIGHT INTO KUBONE STREET, DROP OFF AND LOAD,

RETURN

FROM KUBONE STREET, PROCEED INTO MAKHUBELA STREET, DROP OFF AND LOAD, PROCEED AND TURN LEFT INTO TSAMAYA ROAD, DROP OFF AND LOAD, TURN RIGHT INTO DENNEBOOM STATION MAIN TAXI RANK.DROP OFF AND LOAD.

7.1.1.1 DENNEBOOM STATION MAIN TAXI RANK (Origin), SANDS\KUBONE TEMPORARY ALLOCATED TAXI RANK (Destination) - GPTSHMATA1914(1001MY138AP600052094)FROM DENNEBOOM STATION MAIN TAXI RANK .TURN LEFT INTO TSAMAYA ROAD ,TURN RIGHT INTO MAKHUBELA STREET,DROP OFF AND LOAD ,JOIN KUBONE STREET,PROCEED INTO H.M PITJE STREET,TURN LEFT INTO TSOMO STREET DROP OFF AND LOAD,PROCEED TO BALEBOGENG CENTRE,DROP OFF AND LOAD.

RETURN BACK USING THE SAME ROUTES.

7.1.1.2 DENNEBOOM STATION MAIN TAXI RANK (Origin), SANDS\MASEKO TEMPORARY ALLOCATED TAXI RANK (Destination) - GPTSHMATA1913(1001MY138EEQ00052086)FROM DENNEBOOM STATION MAIN TAXI RANK .TURN RIGHT INTO TSAMAYA ROAD PROCEED AND TURN LEFT INTO DR REBEIRO DRIVE, TURN RIGHT INTO SHABANGU STREET, AND PROCEED PASS MASEKO SHOPPING CENTRE, PROCEED AND JOIN TSOMO STREET, TURN LEFT INTO SIBANDA STREET, DROP OFF AND LOAD PROCEED TO WATERKLOOF STREET.THEN JOIN TSAMAYA ROAD, DROP OFF AND LOAD, THE PROCEED TO DENNEBOOM STATION MAIN TAXI RANK

RETURN BACK USING THE SAME ROUTES.

- 7.1.1.2 DENNEBOOM STATION MAIN TAXI RANK (Origin), MAHUBE\EXT10\EXT17 TEMPORARY ALLOCATED TAXI RANK (Destination) GPTSHMATA1912(1001MY1000NP00052081)FROM DENNEBOOM STATION MAIN TAXI RANK .TURN RIGHT INTO TSAMAYA ROAD PROCEED AND TURN RIGHT INTO MALULEKE STREET, JOIN HANS STRYDOM,TURN LEFT IN TSAMAYA ROAD PROCEED AND TURN LEFT INTO DENNEBOOM STATION MAIN TAXI RANK
- 7.1.1.2 DENNEBOOM STATION MAIN TAXI RANK (Origin), PHASE 5\RDP\LUSAKA\EXT11\EXT 5 TEMPORARY ALLOACTED TAXI RANK (Destination) GPTSHMATA1911(1001MY1205RN00052079)FROM DENNEBOOM STATION MAIN TAXI RANK .TURN RIGHT INTO TSAMAYA ROAD PROCEED AND TURN RIGHT INTO SHILOBANE STREET DROP OFF AND LOAD,PROCEED TURN LEFT INTO HANS STRYDOM ROAD,PROCEED AND TURN RIGHT INTO HECTOR PIETERSON DRIVE DROP OFF AND LOAD.

RETURN BACK USING THE SAME ROUTES.

7.1.1.2 DENNEBOOM/MAMELODI EAST TAXI RANK (Origin), CENTURION TAXI RANK (Destination) -GPTSHMATA1926(1001MY1001KT00052120)FROM DENNEBOOM/MAMELODI EAST MAIN TAXI RANK, LOAD, PROCEED INTO MASAKHANE ROAD, PROCEED INTO WATLOO ROAD, PROCEED INTO WATERMEYER ROAD, PROCEED AND TURN RIGHT INTO N4 WEST, PROCEED ANDD TURN LEFT INTO N1 SOUTH, PROCEED AND OFFRAMP LEFT INTO JOHN VOSTER DRIVE, PROCEED AND TURN RIGHT INTO LENCHEN AVENUE, TURN LEFT INTO SOUTH STREET, TURN LEFT INTO CENTURION MAIN TAXI RANK, OFFLOAD AND LOAD.

RETURN TRIP

FROM CENTURION MAIN TAXI RANK, LOAD, TURN RIGHT INTO SOUTH STREET, PROCEED AND TURN RIGHT INTO HEUEEL STREET, PROCEED AND TURN LEFT INTO JOHN VOSTER DRIVE, PROCEED AND TURN LEFT INTO N1 NORTH, PROCEED AND TURN LEFT INTO N4 EAST, PROCEED AND TURN LEFT INTO WATERMEYER ROAD, PROCEED AINTO WATLOO ROAD, TURN LEFT INTO ZASM STREET, PROCEED AND TURN RIGHT INTO MASAKHANE ROAD, PROCEED AND ENTER DENNEBOOM STATION MAIN TAXI RANK, OFFLOAD AND LOAD,

7.1.1.2 DENNEBOOM/MAMELODI EAST TAXI RANK (Origin), BROOKLYN TAXI RANK (Destination) GPTSHMATA1925(1001MY1000L300052119)FROM DENNEBOOM/MAMELODI EAST TAXI RANK LOAD, PROCEED
AND JOIN MASAKHANE ROAD, PROCEED AND JOIN SIMON VER MOOTEN ROAD DROP OFF AND LOAD,
PROCEED AND TURN RIGHT INTO N4, TO PRETORIA, PROCEED AND TURN LEFT INTO GORDON ROAD DROP
OFF AND LOAD, PROCEED AND JOIN DUNCAN ROAD DROP OFF AND LOAD, PROCEED UPTO BROOKLYN
SHOPPING CENTRE TAXI RANK DROP OFF AND LOAD.

RETURN ROUTE:

FROM BROOKLYN SHOPPING CENTRE TAXI RANK LOAD, PROCEED INTO DUNCAN STREET, PROCEED AND TURN RIGHT INTO LYNWOOD ROAD DROP OFF AND LOAD, PROCEED AND TURN LEFT INTO LYNBURN ROAD DROP OFF AND LOAD, PROCEED TURN RIGHT INTO WATER MEYER STREET DROP OFF AND LOAD, PROCEED AND JOIN WATLOO ROAD, TURN LEFT INTO ZASM ROAD, PROCEED STRAIGHT INTO DENNEBOOM/MAMELODI EAST TAXI RANK.

- 7.1.1.2 DENNEBOOM/MAMELODI EAST TAXI RANK (Origin), ONBEKEND/WELBEKEND TEMPORARY ALLOCATED TAXI RANK (Destination) GPTSHMATA1924(1001MY1205UD00052118)FROM DENNEBOOM/MAMELODI EAST TAXI RANK LOAD, PROCEED AND JOIN MASAKHANE ROAD, PROCEED AND JOIN SIMON VER MOOTEN ROAD DROP OFF AND LOAD, PROCEED AND TURN LEFT INTO LYWOOD ROAD DROP OFF AND LOAD, PROCEED AND TURN RIGHT INTO HANS STRYDOM ROAD DROP OFF AND LOAD, PROCEED AND TURN LEFT INTO GARSFONTEIN ROAD DROP OFF AND LOAD, PROCEED AND PASS PRETORIA EAST HOSPITAL DROP OFF AND LOAD, PASS WOODLANDS BOULEVARD, MOOIKLOOF, RIETFONTIEN, GROOTFONTEIN, TIERPOORT, PROCEED AND TURN LEFT INTO R25 TO BRONKHORSPRUIT, PROCEED AND TURN LEFT INTO M6(LYNWOOD ROAD) DROP OFF AND LOAD.
 - RETURN BACK THE SAME ROUTE, DROP OFF AND LOAD.
- 7.1.1.2 DENNEBOOM/MAMELODI EAST TAXI RANK (Origin), WOODLOANDS/MORELETA EAST TEMPORARY ALLOCATED TAXI RANK (Destination) GPTSHMATA1923(1001MY1205MW00052116)FROM DENNEBOOM/MAMELODI EAST TAXI RANK LOAD, PROCEED AND JOIN MASAKHANE ROAD, TURN LEFT INTO SIMON VER MOOTEN ROAD DROP OFF AND LOAD, PROCEED AND TURN LEFT INTO OLD PRETORIA ROAD DROP OFF AND LOAD, PROCEED TURN RIGHT INTO LIBERTAS ROAD DROP OFF AND LOAD, PROCEED TURN LEFT INTO STELLENBERG AVENUE DROP OFF AND LOAD, PROCEED AND TURN RIGHT INTO HANS STRYDOM ROAD DROP OFF AND LOAD, PROCEED AND TURN LEFT INTO OLYMPUS DRIVE DROP OFF AND LOAD, PROCEED AND JOIN DEVILLE BOIS MARVIL DRIVE DROP OFF AND LOAD, PROCEED AND PASS WOOD LANDS BOULEVARD AND GOLF COURT DROP OFF AND LOAD, PROCEED STRAIGHT UPTO OLIVEWOOD CENTRE DROP OFF AND LOAD, PROCEED STRAIGHT UPTO BLARDUS PARK SHOPPING CENTRE DROP OFF AND LOAD.

RETURN BACK THE SAME ROUTE, DROP OFF AND LOAD.

7.1.1.2 DENNEBOOM/MAMELODI EAST TAXI RANK (Origin), CONSTANTIA PARK TEMPORARY ALLOCATED TAXI RANK (Destination) - GPTSHMATA1921(1001MY12050E00052114)FROM DENNEBOOM/MAMELODI EAST TAXI RANK LOAD, PROCEED AND JOIN MASAKHANE ROAD, PROCEED AND JOIN SIMON VER MOOTEN ROAD DROP OFF AND LOAD, PROCEED AND TURN RIGHT INTO LYNWOOD ROAD DROP OFF AND LOAD, PROCEED AND TURN LEFT INTO GENERAL LOUIS BOTHA AVENUE DROP OFF AND LOAD, PROCEED STRAIGHT AND TURN LEFT INTO ATTER BURY ROAD DROP OFF AND LOAD, PROCEED TURN RIGHT INTO WINDSOR DRIVE DROP OFF AND LOAD, PROCEED AND TURN RIGHT INTO JAQUELINE STREET DROP OFF AND LOAD, PROCEED TURN LEFT INTO SERENE STREET DROP OFF AND LOAD, PROCEED AND TURN LEFT INTO SERENE STREET DROP OFF AND LOAD, PROCEED STRAIGHT INTO CONSTANTIA PARK TEMPORARY ALLOCATED TAXI RANK DROP OFF AND LOAD.

RETURN BACK THE SAME ROUTE, DROP OFF AND LOAD.

7.1.1.2 DENNEBOOM/MAMELODI EAST TAXI RANK (Origin), ELARDUSPARK VIA MORELETA PARK TEMPORARY ALLOCATED TAXI RANK (Destination) - GPTSHMATA1922(1001MY1205MT00052115)FROM DENNEBOOM/MAMELODI EAST TAXI RANK LOAD, PROCEED AND JOIN MASAKHANE ROAD, PROCEED AND JOIN WATLOO ROAD, PROCEED AND JOIN WATLOO ROAD, PROCEED AND TURN RIGHT INTO CUSSONIA STREET DROP OFF AND LOAD, PROCEED AND TURN LEFT INTO MEIRING NAUDE STREET DROP OFF AND LOAD, PROCEED AND CROSS LYNWOOD ROAD, PROCEED STRAIGHT INTO N1 SOUTH, PROCEED STRIAGHT AND TURN LEFT INTO DELMAS OFF RAMP, TURN RIGHT INTO ELARDUS PARK SHOPPING CENTRE DROP OFF AND LOAD.

RETURN BACK THE SAME ROUTE. DROP OFF AND LOAD.

7.1.1.2 DENNEBOOM/MAMELODI EAST TAXI RANK (Origin), SILVERLAKE TEMORARY ALLOCATED TAXI RANK (Destination) - GPTSHMATA1920A1(1001MY1000MM00052113)FROM DENNEBOOM/MAMELODI EAST TAXI RANK LOAD, PROCEED INTO MASAKHANE ROAD, PROCEED AND JOIN SIMON VER MOOTEN ROAD DROP OFF AND LOAD, PROCEED AND TURN LEFT INTO OLD PRETORIA ROAD DROP OFF AND LOAD, PROCEED AND TURN RIGHT INTO LIBERTAS ROAD DROP OFF AND LOAD, PROCEED AND TURN LEFT INTO STELLENBERG ROAD DROP OFF AND LOAD, PROCEED AND PASS HANSDRIJDOM ROAD, PROCEED INTO TRADE CENTRE DROP OFF AND LOAD.

RETURN BACK THE SAME ROUTE, DROP OFF AND LOAD.

7.1.1.3 DENNEBOOM/MAMELODI EAST TAXI RANK (Origin), SILVERLAKE TEMORARY ALLOCATED TAXI RANK (Destination) - GPTSHMATA1920(1001MY1000MM00052112)FROM DENNEBOOM/MAMELODI EAST TAXI RANK LOAD, PROCEED AND JOIN MASAKHANE ROAD, PROCEED AND JOIN SIMON VER MOOTEN ROAD DROP OFF AND LOAD, PROCEED AND TURN LEFT INTO LYNWOOD ROAD DROP OFF AND LOAD, PROCEED AND PASS HANSDRIJDOM ROAD, PROCEED STRAIGHT INTO SILVERLAKE TEMPORARY ALLOCATED TAXI RANK DROP OFF AND LOAD.

RETURN

FROM SILVERLAKE TEMPORARY ALLOCATED TAXI RANK LOAD, PROCEED AND JOIN LYNWOOD ROAD, PROCEED STRAIGHT AND TURN RIGHT INTO SIMON VER MOOTEN ROAD DROP OFF AND LOAD, PROCEED AND JOIN ZASAM STREET DROP OFF AND LOAD, PROCEED AND TURN RIGHT INTO MASAKHANE ROAD, PROCEED INTO DENNEBOOM/MAMELODI EAST TAXI RANK.

7.1.1.3 DENNEBOOM/MAMELODI EAST TAXI RANK (Origin), ERASMUS KLOOF TAXI RANK (Destination) GPTSHMATA1919(1001MY10011Q00052099)FROM DENNEBOOM/MAMELODI EAST TAXI RANK LOAD, PROCEED
INTO MASAKHANE ROAD, TURN LEFT INTO SIMON VER MOOTEN ROAD DROP OFF AND LOAD, PROCEED
STRAIGHT AND TURN LEFT INTO LYNWOOD ROAD DROP OFF AND LOAD, TURN RIGHT INTO HANS STRYDOM
ROAD DROP OFF AND LOAD, PROCEED AND TURN LEFT INTO DELFY STREET DROP OFF AND LOAD,
PROCEED AND TURN RIGHT INTO RUBEN STEIN ROAD DROP OFF AND LOAD, PROCEED STRAIGHT INTO
ERASMUS KLOOF TAXI RANK DROP OFF AND LOAD.

RETURN BACK THE SAME ROUTE, AND DROPPING OFF AND LOAD.

7.1.1.3 DENNEBOOM/MAMELODI EAST TAXI RANK (Origin), WATERKLOOF VIA LYNWOOD ROAD (BROOKLYN SHOPPING CENTRE) (Destination) - GPTSHMATA1918(1001MY1205O400052098)FROM DENNEBOOM/MAMELODI EAST TAXI RANK LOAD, PROCEED INTO MASAKHANE ROAD, PROCEED AND JOIN WATLOO ROAD, PROCEED AND JOIN WATER MEYER ROAD DROP OFF AND LOAD, PROCEED AND JOIN LYNBURG STREET DROP OFF AND LOAD, PROCEED AND TURN LEFT INTO GLENWOOD ROAD DROP OFF AND LOAD, TURN RIGHT INTO LYNWOOD ROAD DROP OFF AND LOAD, PROCEED STRAIGHT AND TURN LEFT INTO DUNCAN ROAD DROP OFF AND LOAD, TURN LEFT INTO CROWN STREET DROP OFF AND LOAD, PROCEED AND TURN RIGHT INTO BROOKLYN SHOPPING CENTRE DROP OFF AND LOAD.

RETURN BACK THE SAME ROUTE, DROP OFF AND LOAD.

7.1.1.3 DENNEBOOM/MAMELODI EAST TAXI RANK (Origin), TEMBISA OAKMOOR TAXI RANK (Destination) GPTSHMATA1932A1(1001MY1001MK10052127)FROM DENNEBOOM/MAMELODI EAST TAXI RANK LOAD,
PROCEED AND JOIN MASAKHANE ROAD, PROCEED AND JOIN WATLOO ROAD, PROCEED AND JOIN WATER
MEYER ROAD, TURN RIGHT INTO N4 WEST, PROCEED AND TURN LEFT INTO N1 SOUTH, PROCEED TURN LEFT
INTO BOTHA AVENUE, DROP OFF AT IRENE STATION, PROCEED AND JOIN IRENE ROAD, PROCEED STRAIGHT
UNTIL AT OLIFANTS FONTEIN ROAD DROP OFF, PROCEED AND PASS TEMBISA HOSPITAL DROP OFF,
PROCEED AND JOIN BRIAN MAZIBUKO STREET, PROCEED STRAIGHT INTO TEMBISA OAKMOOR TAXI RANK
DROP OFF AND LOAD.

RETURN BACK THE SAME ROUTE.

7.1.1.3 DENNEBOOM STATION MAIN TAXI RANK (Origin), NELLMAPIUS\EXT1,2,3,4 (Destination) GPTSHMATA1916(1001MY1001PO00052312)FROM DENNEBOOM STATION MAIN TAXI RANK .TURN LEFT INTO
MASAKHANE ROAD,JOIN SIMON VERMOOTEN ROAD,DROP OFF AND LOAD,TURN LEFT INTO PRETORIA
ROAD,TURN LEFT INTO LOV DRIVE AVENUE INTO NELLMAPIUS. DROP OFF AND LOAD.

RETURN BACK THE SAME ROUTES.

7.1.1.3 DENNEBOOM/MAMELODI EAST TAXI RANK (Origin), TEMBISA OAKMOOR TAXI RANK (Destination) GPTSHMATA1932(1001MY1001MK10052126)FROM DENNEBOOM/MAMELODI EAST TAXI RANK LOAD, PROCEED
AND JOIN MASAKHANE ROAD, PROCEED AND JOIN WATLOO ROAD, PROCEED AND JOIN WATER MEYER
ROAD, TURN RIGHT INTO N4 WEST, PROCEED AND TURN LEFT INTO N1 SOUTH, PROCEED TURN LEFT INTO
JAN SMUTS OFF RAMP (R21) PROCEED AND TURN LEFT INTO OLIFANTSFONTEIN OFF RAMP, TURN RIGHT
OLD KEMPTON PARK ROAD DROP OFF, PROCEED STRAIGHT AND TURN LEFT INTO OLD KEMPTON PARK
DROP OFF ROAD, TURN RIGHT INTO TEMBISA SOUTH ROAD DROP OFF, PROCEED AND TURN LEFT INTO
BRIAN MAZIBUKO STREET DROP OFF, PROCEED STRAIGHT INTO TEMBISA OAKMOOR TAXI RANK DROP OFF
AND LOAD.

RETURN BACK THE SAME ROUTE.

7.1.1.3 DENNEBOOM/MAMELODI EAST TAXI RANK (Origin), WONDERBOOM STATION/WONDERPARK/ROSSLYN (Destination) - GPTSHMATA1931A1(1001MY1000N900052125)FROM DENNEBOOM/MAMELODI EAST TAXI RANK LOAD, INTO TSAMAYA ROAD PROCEED AND JOIN STORMVOEL PROCEED TURN RIGHT INTO N1 TO PIETERSBURG PROCEED TURN LEFT INTO ZAMBESI DRIVE PROCEED PASS KOLONADE, SINOVILLE PROCEED AND TURN RIGHT INTO LAVENDER ROAD, TURN LEFT INTO ONDERSTEPOORT, PROCEED AND PASS AKASIA, PROCEED AND JOIN BRITS ROAD PROCEED AND JOIN ROSSELYN ROAD, PROCEED STRAIGHT INTO

ROSSLYN TAXI RANK DROP OFF AND LOAD.

RETURN BACK THE SAME ROUTE. DROP OFF AND LOAD.

7.1.1.3 DENNEBOOM/MAMELODI EAST TAXI RANK (Origin), WONDERBOOM STATION/WONDERPARK/ROSSLYN (Destination) - GPTSHMATA1931(1001MY1000N800052124)FROM DENNEBOOM/MAMELODI EAST TAXI RANK LOAD, INTO TSAMAYA ROAD PROCEED AND JOIN STORMVOEL PROCEED TURN RIGHT INTO N1 TO PIETERSBURG PROCEED TURN LEFT INTO ZAMBESI DRIVE PROCEED PASS KOLONADE, SINOVILLE PROCEED AND TURN RIGHT INTO LAVENDER ROAD, TURN LEFT INTO ONDERSTEPOORT ROAD TURN LEFT INTO M1 TO PRETORIA PROCEED UPTO WONDERBOOM STATION DROP OFF AND LOAD, TURN RIGHT INTO RACHEL DE BEER STREET PROCEED PASS THERESA PARK DROP OFF, PROCEED ON RACHEL DE BEER, PROCEED AND JOIN BRITS ROAD, CROSS OVER (R80) MABOPANE HIGHWAY TURN RIGHT INTO HEINRICH AVENUE TURN RIGHT INTO WONDERPARK SHOPPING CENTRE DROP OFF AND LOAD, FROM WONDERPARK SHOPPING CENTRE TURN LEFT INTO HEINRICH AVENUE TURN LEFT INTO BRITS ROAD PROCEED AND JOIN ROSSLYN ROAD INTO ROSSLYN SHOPPING CENTRE DROP OFF AND LOAD,

RETURN BACK SAME ROUTE TO WONDERBOOM STATION, TURN RIGHT INTO ONDERSTEPOORT ROAD PROCEED AND TURN RIGHT INTO LAVENDER ROAD PROCEED AND TURN LEFT INTO ZAMBESI ROAD PROCEED, PASS SINOVILLE, PASS KOLONADE PROCEED AND TURN RIGHT INTO N1 SOUTH PROCEED AND TURN LEFT INTO STORNVOEL / MAMELODI OFF RAMP PROCEED AND TURN LEFT STORMVOEL ROAD TURN RIGHT INTO MASAKHANE ROAD TURN RIGHT INTO ZASM STREET, TURN RIGHT INTO DENNEBOOM STATION DROP OFF.

7.1.1.3 DENNEBOOM STATION MAIN TAXI RANK (Origin), EKANGALA TEMPORARY ALLOCATED TAXI RANK (Destination) - GPTSHMATA1929(1001MY1201D410052123)FROM DENNEBOOM STATION LOAD, TURN RIGHT INTO TSAMAYA ROAD, PROCEED AND TURN LEFT INTO BAVIAAN ROAD, PROCEED AND RIGHT INTO CULLINAN ROAD, PROCEED AND PASS CULLINAN SHOPPING CENTRE, PROCEED AND TURN LEFT INTO BRONKORSPRUIT ROAD, PROCEED AND TURN RIGHT INTO EKANGALA TAXI RANK, OFFLOAD AND LOAD.

RETURN SAME ROUTE

7.1.1.3 DENNEBOOM/MAMELODI EAST TAXI RANK (Origin), HAMMANSKRAAL/KOPANONG MAIN TAXI RANK (Destination) - GPTSHMATA1928(1001MY1001N100052122)FROM DENNEBOOM STATION MAIN TAXI RANK, LOAD, TURN LEFT INTO TSAMAYA ROAD, PROCEED STRAIGHT INTO STORMVOEL STREET, PROCEED AND TURN RIGHT INTO N1 NORTH, PROCEED TURN LEFT AT WALLMANSTHAL OFF RAMP, TURN RIGHT INTO R101 NORTH, PROCEED AND CROSS DOUGLAS ROAD, PROCEED AND TURN LEFT INTO HAMMANSKRAAL/KOPANONG MAIN TAXI RANK.

FROM HAMMANSKRAAL KOPANONG MAIN TAXI RANK, LOAD, TURN RIGHT INTO HERMAN STREET, TURN RIGHT INTO R101, TURN LEFT TOWARDS WALLMANSTHAL ROAD, PROCEED AND TURN RIGHT INTO N1 SOUTH, PROCEED AND TURN LEFT INTO STORMVOEL/MAMELODI OFF RAMP, PROCEED AND TURN LEFT STORMVOEL ROAD, PROCEED AND TURN RIGHT INTO MASAKHANE ROAD, TURN RIGHT INTO ZASM STREET, PROCEE INTO DENNEBOOM MAIN TAXI RANK. OFFLOAD AND LOAD

7.1.1.4 DENNEBOOM/MAMELODI EAST TAXI RANK (Origin), MIDRAND/ALEXANDRA/SANDTON CITY (Destination) GPTSHMATA1927(1001MY1001KO10052121)FROM DENNEBOOM/MAMELODI EAST MAIN TAXI RANK, LOAD, PROCEED INTO MASAKHANE ROAD, PROCEED INTO WATLOO ROAD, PROCEED STRAIGHT INTO WATERMEYER ROAD, PROCEED AND TURN RIGHT INTO N4 WEST, PROCEED AND TURN LEFT N1 SOUTH, PROCEED AND PASS CENTURION, PROCEED TURN LEFT INTO OLD JOHANNESBURG ROAD, PROCEED AND TURN RIGHT INTO BRAKFONTEIN ROAD, PROCEED AND TURN LEFT INTO OLD JOHANNESBURG ROAD, PROCEED AND TURN RIGHT INTO R562 WEST, TURN LEFT INTO NOORDWYK LEYER ROAD, PLROCEED AND TURN LEFT INTO VODACOM BOULEVARD, OFFLOAD ONLY, TURN BACK INTO BOULEVARD ROAD, PROCEED AND TURN LEFT INTO NOORDWYK LEYER ROAD, PROCEED AND TURN LEFT INTO NEW ROAD AVENUE, PROCEED AND TURN RIGHT INTO OLD PRETORIA MAIN ROAD, PROCEED AND TURN LEFT INTO SUID STREET, PROCEED INTO MIDRAND TAXI RANK, OFFLOAD ONLY, TURN RIGHT INTO SUID STREET, TURN LEFT INTO OLD PRETORIA MAIN ROAD, PROCEED AND TURN RIGHT INTO ALLENDALE ROAD, TURN LEFT MI SOUTH PROCEED AND OFFRAMP LEFT INTO WOODMEAD ROAD, PROCEED AND TURN LEFT INTO WOODMEAD DRIVE, PROCEED AND TURN RIGHT INTO PRETORIA MAIN ROAD, PROCEED AND TURN LEFT INTO WATT AVENUE, PROCEED AND TURN LEFT INTO THIRD AVENUE, PROCEED INTO ALEXANDER MAIN TAXI RANK, OFFLOAD ONLY, PROCEED AND TURN RIGHT INTO THIRD AVENUE, PROCEED AND TURN LEFT INTO OLD PRETORIA MAIN ROAD, PROCEED AND TURN RIGHT INTO M85 (ARTRIGHT DRIVE), PROCEED AND TURN LEFT INTO KATHERINE AVENUE, TURN RIGHT SANDTON CITY MAIN TAXI RANK, OFFLOAD AND LOAD.

RETURN BACK USING SAME ROUTE.

APPLICATIONS CONCERNING OPERATING LICENCES

Particulars in respect of applications concerning operating licences and permits (as submitted to the respective Provincial Regulatory Entities/Operating Licensing Boards or the National Public Transport Regulator) indicating, firstly, the reference number, and then—

- (a) the name of the applicant;
- (b) the place where the applicant conducts his/her/its business or wishes to conduct such business, as well as his/her/its postal address;
- (c) the nature of the application, that is whether it is an application for-
 - (i) the granting of an operating licence;
 - (ii) the granting of additional authority;
 - (iii) the amendment of a route;
 - (iv) the amendment of a time-table;
 - (v) the amendment of tariffs;
 - (vi) the transfer of an operating licence or permit;
 - (vii) the change of the name of the undertaking concerned;
 - (viii) an additional vehicle with existing authorisation; or,
 - the conversion of a permit to an operating licence (conversion from radius/area based permit to route specific operating licence in case of a minibus taxi-type or scheduled service);

as well as, in the case of an application contemplated in (ii) to (ix)-

- (x) the number of the operating licence or permit concerned.
- (d) the number and type of the vehicle or vehicles, including the passenger carrying capacity of the vehicle or vehicles involved in the application;
- (e) the nature of the public transport or proposed public transport; and
- (f) the points between or the route or routes along or the area or areas within which the public transport is conducted or the proposed public transport is to be conducted,

where any of (a) to (f) above are applicable, are published below in terms of section 59 of the National Land Transport Act, 2009 (Act No. 5 of 2009).

In terms of regulation 17 (4) of the National Land Transport Regulations, 2009, written representations supporting or opposing these applications must be lodged by hand with, or sent by registered post, electronic mail (e-mail) or fax to, the Provincial Regulatory Entity/Operating Licensing Board concerned/Public Transport Regulatory Entity, in quadruplicate and lodged by hand with, or sent by registered post, e-mail or fax to, the applicant at his/her/its advertised address [see (b) above], in single copy, within 21 (twenty-one) days from the date of this publication.

AANSOEKE AANGAANDE BEDRYFSLISENSIES

Besonderhede ten opsigte van aansoeke om bedryfslisensies en permitte (soos by die onderskeie Provinsiale Reguleringsentiteite/Bedryfslisensierade of die Nasionale Openbare Vervoerreguleerder), met aanduiding van, eerstens die verwysingsnommer, en dan—

- (a) die naam van die aansoeker;
- (b) die plek waar die aansoeker sy/haar besigheid dryf of wil dryf, asook sy/haar posadres;
- (c) die aard van die aansoek, dit wil sê of dit 'n aansoek is om-
 - (i) die toestaan van 'n bedryfslisensie;
 - (ii) die toestaan van bykomende magtiging;
 - (iii) die wysiging van 'n roete;
 - (iv) die wysiging van 'n tydtafel;
 - (v) die wysiging van tariewe;
 - (vi) die oordrag van 'n bedryfslisensie of permit;
 - (vii) die verandering van die naam van die betrokke onderneming;
 - (viii) 'n bykomende voertuig met bestaande magtiging; of
 - die omskakeling van 'n permit in 'n bedryfslisensie (omskakeling van radius/gebiedgebaseerde permit na roetespesifieke bedryfslisensie in die geval van 'n minibus taxitipe of geskeduleerde diens);

asook in die geval van 'n aansoek in (ii) tot (ix) bedoel-

- (x) die nommer van die betrokke bedryfslisensie of permit;
- (d) die getal en tipe voertuig of voertuie, met inbegrip van die passasierdravermoë van die voertuig of voertuie wat by die aansoek betrokke is;
- (e) die aard van die openbare vervoer of voorgenome openbare vervoer; en,
- (f) die punte waartussen, die roete of roetes waaroor, of die gebied of geiede waarbinne die openbare vervoer of voorgestelde openbare vervoer onderneem word of staan te word,

waar enige van (a) tot (f) hierbo van toepassing is, word ingevolge artikel 59 van die Wet op Nasionale Landvervoer, 2009 (Wet No. 5 van 2009), hieronder gepubliseer.

Ingevolge regulasie 17 (4) van die Nasionale Landvervoerregulasies, 2009, moet skriftelike vertoë ter ondersteuning of bestryding van hierdie aansoeke, binne 21 (een-en-twintig) dae vanaf die datum van hierdie publikasie, in viervoud, óf per hand ingedien word by, óf per geregistreerde pos gestuur word aan, die betrokke Provinsiale Reguleringsentiteit/Bedryfslisensieraad of die Nasionale Openbare Vervoerreguleerder en in enkelvoud óf per hand ingedien word óf per geregistreerde pos gestuur word aan die aansoeker by sy gepubliseerde adres [kyk (b) hierbo].

GOODWOOD

Address to which representations must be submitted: The Secretary, Local Road Transportation Board, Private Bag X8, Goodwood, 7460, and the respective applicant.

Adres waarheen vertoë gerig moet word: Die Sekretaris, Plaaslike Padvervoerraad, Privaat Sak X8, Goodwood, 7460, en die betrokke applikant.

Full particulars in respect of each application are open to inspection at the Local Road Transportation Board's Office, 5 Magnolia, Valencia Park, 1201.

Volle besonderhede ten opsigte van elke aansoek lê ter insae by die Plaaslike Padvervoerraad se Kantoor, Magnolia 5, Valencia Park, 1201.

FROM/VAN: 2015/07/24 TO/TOT: 2015/07/24 FROM/VAN: 2015/07/24 TO/TOT: 2015/07/24

OP.8312309. (2) MBANGAMTI HOWARD MVUYELWA HM ID No 6402225707084. (3) District: WYNBERG. Postal address: NO 13 BATHA STREET, EXTENTION 6, MFULENI, 7100 c/o MR P MLOTYWA P O BOX 12, MAIN ROAD, MFULENI, 7100. Additional Authority, Permit No. 1530587/5 from MBANGAMTI HOWARD MVUYELWA HM (15 x passengers, district: WYNBERG). (5) 1 x 15 passengers. (6) The conveyance of taxi passengers. (7) Authority:

Permit No. 1530587/5

I70 KHAYELITSHA - MFULENI

171 KHAYELITSHA - GRABOUW

183 KHAYELITSHA - EERSTE RIVER

184 - KHAYELITSHA - BLACKHEATH

185 - KHAYELITSHA - KUILS RIVER

186 KHAYELITSHA - LWANDLE

Additional Authority

S75 Khayelitsha - Umtata

From Khayelitsha, left into Lansdowne Road, left into Mew Way, left onto N2 off-ramp to the R300, onto N1 to Beaufort West into Donkin Street, right into Voortrekker Road into R61 along R61 to Aberdeen, left onto R57 to Graaff Reinet then along the R61 to Queenstown, Cofimvaba, Engcobo straight to Umtata and return.

060 Khayelitsha - Mdantsane

From Khayelitsha left into Mew Way, left onto R300, right onto N1 along N1 to Beaufort West right onto R61 to Aberdeen, right onto R63 to Keiskammahoek, proceed along R352 to Tandala, left onto N2 to King Williams Town, right into Wellington Street to taxi rank in King Williams Town, Mdantsane and return the same route.

061 Khayelitsha - Mdantsane

From Khayelitsha left into Mew Way, right onto N2, past Somerset West, Grabouw, Caledon, Swellendam, Riversdale, George, Knysna, Humansdorp, Port Elizabeth, Grahamstown to Fish River near Peddie and Ray to King Williams Town Mdantsane and return the same route.

E99 Khayelitsha - Mdantsane

From the Trek Garage in Lansdowne Road Khayelitsha, left into Mew Way, left onto N2, left onto R300, onto N1, along N1 to Beaufort West, right into R61, along R61 towards Graaff Reinette, turn right to Port Elizabeth, through Jansenville, Somerset East, Adelaide, Fort Beaufort, Madala, Alice, King Williams Town to Mdantsane and return along the same route subject to the condition that on the forward journey no passengers are picked -up after leaving Khayelitsha and on the return journey no passengers are dropped-off before reaching Khayelitsha.

M51 Khayelitsha - Matatiele

From taxi rank at the Trek Garage in Lansdowne Road Khayelitsha, left into Mew-Way, left onto R300, onto N1 along N1 to Beaufort West, into Donkin Street, right into Voortrekker Street, into R61 to Aberdeen, left

onto R57 to Graaf Reinet, left onto N10 to Middelburg, left onto R58 to Steynsburg, Molteno, Dordrecht, Elliot, Indwe, Maclaer, Mount Fletcher straight to Matatiele and return the same route.

S61 Khayelitsha - Tsolo

From Khayelitsha, left into Lansdowne Road, left into Mew Way, left onto N2 off-ramp to the R300, onto N1 to Beaufort West into Donkin Street, right into Voortrekker Road into R61 to Aberdeen, left onto R57 to Graaff Reinet left onto N10 to Middelburg, left onto R58 to Steynburg, Molteno, Dordrecht, Elliot, Indwe, Maclear, Tsolo and return along the same route. S74 Khayelitsha - Telle Bridge

From Khayelitsha, left into Lansdowne Road, left into Mew Way, left onto N2 off-ramp to the R300, onto the N1 proceed along the N1 to Beaufort West, Three Sisters, Richmond, Hanover, Colesburg, Venterstad, Burgersdorp, Aliwal North, Lady Grey, right onto R393 to Sterkspruit, Palmiet at Telle Bridge and return.

L80 Khayelitsha - Willowvale

From taxi rank at the Trek Garage in Lansdowne Road Khayelitsha, left into Mew Way, left onto R300, onto N1 along N1 to Beaufort West, into Donkin Street, right into Voortrekker Street, into R61, along R61 to Aberdeen, left onto R57 to Graaff Reinet, then along the R61 to Queenstown, Cofimvaba, Tsomo, Ngqamakhwe, Butterworth, Idutywa straight to Willowvale and return.

S37 Khayelitsha - East London

From Khayelitsha, left into Lansdowne Road, left into Mew Way, left onto N2 off-ramp to the R300, onto the N1 proceed along the N1 to Beaufort West, right into R61 towards Graaf Reinet, Pearson through Jansenville, Somerset East, Adelaide, Alice, Fort Beaufort, Madala, King Williams Town, Bisho, Mdantsane, East London and return along the same route. C38 Khayelitsha - Queenstown

From the taxi rank at the Trek Garage in Lansdowne Road Khayelitsha, left into Mew Way, left onto R300, onto N1, along N1 to Beaufort West, into Donkin Street, right into Voortrekker Street, into R61, along R61 to Aberdeen, left onto R57 to Graaff Reinet, then along the R61 to Queenstown, right into Robertson Road, right into Calderwood Street to taxi rank in Calderwood Street Queenstown and return along the same route.

064 Khayelitsha - East London

From Khayelitsha, left into Mew Way, right onto N2, past Somerset West, Grabouw, Caledon, Swellendam, Riversdale, George, Knysna, Humansdorp, Port Elizabeth, Grahamstown, Fort Beaufort, Alice, King Williams Town, Mdantsane to East London and return the same route.

F55 Khayelitsha - King Williamstown

From taxi rank at the Trek Garage in Khayelitsha, into Lansdowne Road, left into Mew Way, right onto N2, along N2 to King Williamstown and return along the same route.

L79 Khayelitsha - Lady Frere

From taxi rank at the Trek Garage in Lansdowne Road Khayelitsha, left into Mew Way, left onto R300, onto N1 along N1 to Beaufort West into

Donkin Street, right into Voortrekker Street, into R61, along R61 to Aberdeen, left onto R57 to Graaf Reinet, then along the R61 to Queenstown, straight to Lady Frere and return the same route. E9 Khayelitsha - East London

From taxi rank at the Trek Garage in Khayelitsha, into Lansdowne Road, left into Mew Way, right onto N2, along N2 to King Williams Town, along N2 to the Amalinda off-ramp in East London, proceed along the off-ramp to the stop street, turn right into Voortrekker Road and proceed along Voortrekker Road which becomes Amalinda Main Road to the Frere Hospital, turn right into Lennox Road and proceed to the 4 way stop at the Oriental Plaza, proceed along Milner Road to the stop street, turn right into St. John's Road to the robot, then turn left into North West Express Way, proceed along North West Express Way which becomes Buffalo Street, turn into East London taxi city rank and return.

OP.8312310. (2) HLOYI BONAKELE MICHAEL BN ID No 6203185872086. (3) District: WYNBERG. Postal address: NO 7 KHONZA STREET, MANDELA PARK, KHAYELITSHA, 7784 c/o MR P MLOTYWA P O BOX 12, MAIN ROAD, MFULENI, 7100. (4) Additional Authority, Permit No. 1841546/0 from HLOYI BONAKELE MICHAEL BN (15 x passengers, district: WYNBERG). (5) 1 x 15 passengers. (6) The conveyance of taxi passengers. (7) Authority:

Permit No. 1841546/0

I70 Khayelitsha - Mfuleni

I83 Khayelitsha - Eerste River

I84 Khayelitsha - Blackheath

I85 Khayelitsha - Kuils River

Additional Authority

S75 Khayelitsha - Umtata

From Khayelitsha, left into Lansdowne Road, left into Mew Way, left onto N2 off-ramp to the R300, onto N1 to Beaufort West into Donkin Street, right into Voortrekker Road into R61 along R61 to Aberdeen, left onto R57 to Graaff Reinet then along the R61 to Queenstown, Cofimvaba, Engcobo straight to Umtata and return.

060 Khayelitsha - Mdantsane

From Khayelitsha left into Mew Way, left onto R300, right onto N1 along N1 to Beaufort West right onto R61 to Aberdeen, right onto R63 to Keiskammahoek, proceed along R352 to Tandala, left onto N2 to King Williams Town, right into Wellington Street to taxi rank in King Williams Town, Mdantsane and return the same route.

061 Khayelitsha - Mdantsane

From Khayelitsha left into Mew Way, right onto N2, past Somerset West, Grabouw, Caledon, Swellendam, Riversdale, George, Knysna, Humansdorp, Port Elizabeth, Grahamstown to Fish River near Peddie and Ray to King Williams Town Mdantsane and return the same route.

E99 Khayelitsha - Mdantsane

From the Trek Garage in Lansdowne Road Khayelitsha, left into Mew Way, left onto N2, left onto R300, onto N1, along N1 to Beaufort West, right into R61, along R61 towards Graaff Reinette, turn right to Port Elizabeth, through Jansenville, Somerset East, Adelaide, Fort Beaufort, Madala, Alice, King Williams Town to Mdantsane and return along the same route subject to the condition that on the forward journey no passengers are picked -up after leaving Khayelitsha and on the return journey no passengers are dropped-off before reaching Khayelitsha.

M51 Khayelitsha - Matatiele

From taxi rank at the Trek Garage in Lansdowne Road Khayelitsha, left into Mew-Way, left onto R300, onto N1 along N1 to Beaufort West, into Donkin Street, right into Voortrekker Street, into R61 to Aberdeen, left onto R57 to Graaf Reinet, left onto N10 to Middelburg, left onto R58 to Steynsburg, Molteno, Dordrecht, Elliot, Indwe, Maclaer, Mount Fletcher straight to Matatiele and return the same route.

S61 Khayelitsha - Tsolo

From Khayelitsha, left into Lansdowne Road, left into Mew Way, left onto N2 off-ramp to the R300, onto N1 to Beaufort West into Donkin Street, right into Voortrekker Road into R61 to Aberdeen, left onto R57 to Graaff Reinet left onto N10 to Middelburg, left onto R58 to Steynburg, Molteno, Dordrecht, Elliot, Indwe, Maclear, Tsolo and return along the same route. S74 Khayelitsha - Telle Bridge

From Khayelitsha, left into Lansdowne Road, left into Mew Way, left onto N2 off-ramp to the R300, onto the N1 proceed along the N1 to Beaufort West, Three Sisters, Richmond, Hanover, Colesburg, Venterstad, Burgersdorp, Aliwal North, Lady Grey, right onto R393 to Sterkspruit, Palmiet at Telle Bridge and return.

L80 Khayelitsha - Willowvale

From taxi rank at the Trek Garage in Lansdowne Road Khayelitsha, left into Mew Way, left onto R300, onto N1 along N1 to Beaufort West, into Donkin Street, right into Voortrekker Street, into R61, along R61 to Aberdeen, left onto R57 to Graaff Reinet, then along the R61 to Queenstown, Cofimvaba, Tsomo, Ngqamakhwe, Butterworth, Idutywa straight to Willowvale and return.

S37 Khayelitsha - East London

From Khayelitsha, left into Lansdowne Road, left into Mew Way, left onto N2 off-ramp to the R300, onto the N1 proceed along the N1 to Beaufort West, right into R61 towards Graaf Reinet, Pearson through Jansenville, Somerset East, Adelaide, Alice, Fort Beaufort, Madala, King Williams Town, Bisho, Mdantsane, East London and return along the same route. C38 Khayelitsha - Queenstown

From the taxi rank at the Trek Garage in Lansdowne Road Khayelitsha, left into Mew Way, left onto R300, onto N1, along N1 to Beaufort West, into Donkin Street, right into Voortrekker Street, into R61, along R61 to Aberdeen left onto R57 to Graaff Reinet, then along the R61 to Queenstown, right into Robertson Road, right into Calderwood Street to taxi rank in Calderwood Street Queenstown and return along the same route.

064 Khayelitsha - East London

From Khayelitsha, left into Mew Way, right onto N2, past Somerset West, Grabouw, Caledon, Swellendam, Riversdale, George, Knysna, Humansdorp, Port Elizabeth, Grahamstown, Fort Beaufort, Alice, King Williams Town, Mdantsane to East London and return the same route.

F55 Khayelitsha - King Williamstown

From taxi rank at the Trek Garage in Khayelitsha, into Lansdowne Road, left into Mew Way, right onto N2, along N2 to King Williamstown and return along the same route.

L79 Khayelitsha - Lady Frere

From taxi rank at the Trek Garage in Lansdowne Road Khayelitsha, left into Mew Way, left onto R300, onto N1 along N1 to Beaufort West into Donkin Street, right into Voortrekker Street, into R61, along R61 to Aberdeen, left onto R57 to Graaf Reinet, then along the R61 to Queenstown, straight to Lady Frere and return the same route. E9 Khayelitsha - East London

From taxi rank at the Trek Garage in Khayelitsha, into Lansdowne Road, left into Mew Way, right onto N2, along N2 to King Williams Town, along N2 to the Amalinda off-ramp in East London, proceed along the off-ramp to the stop street, turn right into Voortrekker Road and proceed along Voortrekker Road which becomes Amalinda Main Road to the Frere Hospital, turn right into Lennox Road and proceed to the 4 way stop at the Oriental Plaza, proceed along Milner Road to the stop street, turn right into St. John's Road to the robot, then turn left into North West Express Way, proceed along North West Express Way which becomes Buffalo Street, turn into East London taxi city rank and return.

OP.8312367. (2) BULAWA NKOSINATI NELSON N ID No 5103155562082. (3) District: WYNBERG. Postal address: NO.1 QOBO STREET, LITHA PARK, KHAYELITSHA, 7784. (4) Additional Authority, Permit No. 1841687/0 from BULAWA NKOSINATI NELSON N (15 x passengers, district: WYNBERG). (5) 1 x 15 passengers. (6) The conveyance of taxi passengers. (7) Authority: Permit No. 1841687/0

I70 Khayelitsha - Mfuleni

I83 Khayelitsha - Eerste River

I84 Khayelitsha - Blackheath

I85 Khayelitsha - Kuils River

Additional Authority

C38 Khayelitsha - Queenstown

From the taxi rank at the Trek Garage in Lansdowne Road Khayelitsha, left into Mew Way, left onto R300, onto N1, along N1 to Beaufort West, into Donkin Street, right into Voortrekker Street, into R61, along R61 to Aberdeen left onto R57 to Graaff Reinet, then along the R61 to Queenstown, right into Robertson Road, right into Calderwood Street to taxi rank in Calderwood Street Queenstown and return along the same route.

F55 Khayelitsha - King Williamstown

From taxi rank at the Trek Garage in Khayelitsha, into Lansdowne Road, left into Mew Way, right onto N2, along N2 to King Williamstown and return along the same route.

L79 Khayelitsha - Lady Frere

From taxi rank at the Trek Garage in Lansdowne Road Khayelitsha, left into Mew Way, left onto R300, onto N1 along N1 to Beaufort West into Donkin Street, right into Voortrekker Street, into R61, along R61 to Aberdeen, left onto R57 to Graaf Reinet, then along the R61 to Queenstown, straight to Lady Frere and return the same route. E9 Khayelitsha - East London

Lo mayerreona Lase London

From taxi rank at the Trek Garage in Khayelitsha, into Lansdowne Road, left into Mew Way, right onto N2, along N2 to King Williams Town, along N2 to the Amalinda off-ramp in East London, proceed along the off-ramp to the stop street, turn right into Voortrekker Road and proceed along Voortrekker Road which becomes Amalinda Main Road to the Frere Hospital, turn right into Lennox Road and proceed to the 4 way stop at the Oriental Plaza, proceed along Milner Road to the stop street, turn right into St. John's Road to the robot, then turn left into North West Express Way, proceed along North West Express Way which becomes Buffalo Street, turn into East London taxi city rank and return.

E98 Khayelitsha - Umtata

From the taxi rank at the Trek Garage in Lansdowne Road Khayelitsha, left into Mew Way, left onto R300, onto N1, along N1 to Beaufort West, into Donkin Street, right into Voortrekker Street, into R61, along R61 to Aberdeen, left onto R57 to Graaff Reinet, then along the R61 to Queenstown, right into Robertson Road, right into Calderwood Street to taxi rank in Calderwood Street Queenstown, into R61 to taxi rank in Umtata and return along the same route.

O60 Khayelitsha - Mdantsane

From Khayelitsha left into Mew Way, left onto R300, right onto N1 along N1 to Beaufort West right onto R61 to Aberdeen, right onto R63 to Keiskammahoek, proceed along R352 to Tandala, left onto N2 to King Williams Town, right into Wellington Street to taxi rank in King Williams Town, Mdantsane and return the same route.

O61 Khayelitsha - Mdantsane

From Khayelitsha left into Mew Way, right onto N2, past Somerset West, Grabouw, Caledon, Swellendam, Riversdale, George, Knysna, Humansdorp, Port Elizabeth, Grahamstown to Fish River near Peddie and Ray to King Williams Town Mdantsane and return the same route.

E97 Khayelitsha - Mdantsane

From taxi rank at the Trek Garage in Khayelitsha, into Lansdowne Road, left into Mew Way, right onto N2, along N2 to Port Elizabeth, into R72, along R72 to taxi rank in Mdantsane and return along the same route subject to the condition that on the forward journey no passengers are picked -up after leaving Khayelitsha and on the return journey no passengers are dropped-off before reaching Khayelitsha.

M51 Khayelitsha - Matatiele

From taxi rank at the Trek Garage in Lansdowne Road Khayelitsha, left into Mew-Way, left onto R300, onto N1 along N1 to Beaufort West, into

Donkin Street, right into Voortrekker Street, into R61 to Aberdeen, left onto R57 to Graaf Reinet, left onto N10 to Middelburg, left onto R58 to Steynsburg, Molteno, Dordrecht, Elliot, Indwe, Maclaer, Mount Fletcher straight to Matatiele and return the same route. E20 Khayelitsha - Tsolo

From taxi rank at the Trek Garage Khayelitsha, into Lansdowne Road, left into Mew Way, left onto N2, along N2, left onto R300 towards N1, onto N1, along N1 to Richmond, right onto R398, along R398 to Middelburg, onto R56, along R56 to Indwe, right onto R396, along R396 to taxi rank at Tsolo and return along the same route.

F61 Khayelitsha - Telle Bridge

From taxi rank at Trek Garage in Lansdowne Road Khayelitsha, left into Mew Way, left onto N2, along N2 to R300, onto R300 to N1, onto N1 to Colesberg, right onto R58 to Lady Grey, right onto R393 to Sterkspruit onto Palmiet at Telle Bridge and return along the same route.

OP.8312989. (2) CEKISO RUBIN R ID No 6903175811081. (3) District: BELLVILLE. Postal address: 14139 MTSHAWU STREET, WALLACEDENE, KRAAIFONTEIN, 7570 c/o MR P MLOTYWA P O BOX 12, MAIN ROAD, MFULENI, 7100. (4) Additional authority, Permit No. 1592485/7 from CEKISO RUBIN R (14 \times passengers, district: BELLVILLE). (5) 1 x 14 passengers. (6) The conveyance of taxi passengers. (7) Authority: Permit No. 1592485/7

L89 Wallacedene - Bloekombos

G13 Bloekombos - Kraaifontein Station Kraaifontein

F16 Wallacedene - Bellville

E89 Wallacedene - Durbanville

Charter Service

From Wallacedene to points within the Republic of South Africa and return.

Additional authority

Long distance

Wallacedene - East London

From Wallacedene taxi rank, via N2, Somerset, Heidelberg, Grabouw, Caledon, Swellendam, Riviersonderend, Mosselbay, George, and Port Elizabeth, Port Alfred to East London and return along the same route. Wallacedene - East London

From Wallacedene taxi rank, via N1, Paarl, Worcester, Ashton, Robertson, Swellendam, Heidelberg, George, Kynsna, Plettenberg Bay, Port Elizabeth, Port Alfred to East London and return along the same route.

Wallacedene - Matatiele

From Wallacedene taxi rank, Join N1, Paarl, Worcester, Laingsburg, Beaufort West, Aberdeen, Graaf - Reinet, Middelburg, Steynburg, Molteno,

Dodrecht, Indwe, Elliot, Ugie, Maclear, Mount Fletcher to Matatiele and return along the same route.

Wallacedene - Matatiele

From Wallacedene taxi rank, Join N1, Paarl, Worcester, Laingsburg, Beaufort West, Aberdeen, Graaf-Reinet, Cradock, Tarkastad, Queenstown, Lady Frere, Cala, Elliot, Ugie, Maclear, Mount Fletcher to Matatiele and return along the same route.

Wallacedene - Keiskamahoek

From Wallacedene taxi rank, join N1, Paarl, Worcester, Laingsburg, Beaufort West, Aberdeen, Graaf-Reinet, Pearston, Cookhouse, Fort Beaufort, Alice, Peddie to Keiskamahoek and return along the same route.

Wallacedene - Cala

From Wallacedene taxi rank, join N1, Paarl, Worcester, Laingsburg, Beaufort West, Aberdeen, Graaf-Reinet, Cradock, Tarkastad, Queenstown, Lady Frere to Cala and return along the same route.

Wallacedene - Umtata

From Wallacedene taxi rank, join N1, Paarl, Worcester, Laingsburg, Beaufort West, Aberdeen, Graaf-Reinet, Cradock, Tarkastad, Queenstown, Cofimvaba, Tsomo, Ngqamakhwe, Butterworth, Centane, Idutywa, Elliotdale, Mqanduli to Umata and return along the same route.

Wallacedene - Willowvale

From Wallacedene, join N1, Paarl, Worcester, Laingsburg, Beaufort West, Aberdeen, Graaf-Reinet, Cradock, Tarkastad, Queenstown, Cofimvaba, Tsomo, Gcuwa, Ngqamakhwe, Centane to Willowvale and return along the same route. Wallacedene - Port Elizabeth

From Wallacedene taxi rank, via N2, Kleinmond, Hermanus, Gans Bay, Riviersondered, Swellendam, Heidelberg, Riversdale, George, Knysna, Plettenberg Bay, Humansdorp to Port Elizabeth and return along the same route.

Wallacedene - Kimberley

From Wallacedene taxi rank, via N1, Paarl, Worcester, Laingsburg, Beaufort West, Three Sisters, Victoria West, Britstown, Strydenburg, Hopetown to Kimberley and return along the same route.

Wallacedene - Umtata

From Wallacedene taxi rank, via N1, Paarl, Worcester, Laingsburg, Beaufort West, Aberdeen, Graaf-Reinet, Middelburg, Steynsburg, Three Sisters, Hanover, Colesburg, Burgersdorp, Aliwal North, Sterkspruit, Cradock, Sada, Queenstown, Lady Frere, Cofimvaba, Tsomo, Engcobo, Dodrecht, Indwe, Ugie, Maclear, Tsolo, Qumbu, Mount Frere, Mount Fletcher, Matatiele, Kokstad, Pearston, Adelaide, Fort Beaufort, Alice, Peddie, King William's Town, East London, Butterworth, Centane, Idutywa, Willowvale to Umtata and return along the same route.

Wallacedene - Sterkspruit

From Wallacedene taxi rank, via N1, Paarl, Worcester, Laingsburg, Beaufort West, Three Sisters, Richmond, Hanover, Colesburg, Venterstad, Burgersdorp, Aliwal North, Sterkspruit to Tele-Bridge and return along the same route.

Wallacedene - Stutterheim

From Wallacedene taxi rank, join N1, Paarl, Worcester, Laingsburg, Beaufort West, Aberdeen, Graaf-Reinet, Pearston, Somerset East, Cookhouse, Bedford, Adelaide, Fort Beaufort, Alice, King William's Town to Stutterheim and return along the same route.

Wallacedene - Port Elizabeth

From Wallacedene taxi rank, join N1, Paarl, Worcester, Ashton, Robertson, Grabouw, Hermanus, Riviersonderend, Swellendam, Heidelberg, Riversdale, George, Knysna, Plettenberg Bay to Port Elizabeth and return along the same route.

Wallacedene - Durban

From Wallacedene taxi rank, join N1, Paarl, Worcester, Laingsburg, Beaufort West, Aberdeen, Graaf-Reinet, Cradock, Tarkastad, Queenstown, Cofimvaba, Engcobo, Umtata, Qumbu, Mount Frere, Mount Ayliff, Brooks Nek, Harding, Port Shepstone to Durban and return along the same route. Wallacedene - Matatiele

From Wallacedene taxi rank, join N1, Paarl, Worcester, Laingsburg, Beaufort West, Three Sisters, Richmond, Hanover, Middelburg, Steynsburg, Molteno, Dodrecht, Elliot, Ugie, Maclear, Mount Fletcher to Matatiele and return along the same route.

Wallacedene - Johannesburg

From Wallacedene taxi rank, join N1, Paarl, Worcestrer, Laingsburg, Beaufort West, Colesburg, Bloemfontein, Kroonstad to Johannesburg and return along the same route.

Wallacedene - Worcester

From Wallacedene taxi rank, to N1, Paarl to Worcester taxi rank and return.

Wallacedene - Hermanus

From Wallacedene taxi rank, left Old Paarl Road, straight and left into Kuis Road, right Protea Road join Cecil Morgan Road, straight to Amandel Road, to Diedrikkie Road right to Langverwacht Road, right Van Riebeeck Road, straight to N2 Somerset, Strand, Grabouw to Hermanus taxi rank and return.

Wallacedene - George

From Wallacedene taxi rank, join N1, Paarl, Worcester, Robertson, Ashton, Swellendam, Heidelberg, Riversdale, Mossel Bay to George and return along the same route.

OP.8312993. (2) KAMTENI HLALILE WH ID No 5501195665080. (3) District: BELLVILLE. Postal address: E 68, MBONO STREET, KHAYELITSHA, 7784 c/o MR P MLOTYWA P O BOX 12, MAIN ROAD, MFULENI, 7100. (4) Additional authority, Permit No. 1817824/0 from KAMTENI HLALILE WH (15 x passengers, district: BELLVILLE). (5) 1 x 15 passengers. (6) The conveyance of taxi passengers. (7) Authority:

Permit No. 1817824/0

Minibus service

1 Bellville - Durbanville

2 Bellville - Nyanga

Bellville - Mowbray

40 Bellville - Wallacedene

175 Bellville - Eversdal

602 Bellville - Welgemoed ______

404 Bellville - Bloekombos

Additional Authority

Minibus Taxi Service

405 Bellville - Bloekombos

From Bellville taxi rank Bellville, into Charl Malan Street, right into Voortrekker Road, left into Old Paarl Road, right into Botfontein Road, left into Boesak Street, right into First Gate at Wallacedene, into Second Gate at Bloekombos and return along the same route.

601 Bellville - Welgemoed

From taxi rank at Bellville, into Station Road, right into Durban Road, left into AJ West Road, left into Market Street, right into Landros Street, left into Voortrekker Road, right into Lincoln Avenue, left into Frans Conradie Drive, right into Mike Pienaar Drive, left at Karl Bremer to drop-off and pick-up, left into Mike Pienaar, into Jip de Jager Drive, right into Van Riebeeckhof Road to Welgedacht, Welgemoed to drop-off and pick-up only and return along the same route.

F77 Bellville - Mitchells Plain

From taxi rank in Bellville, into Charl Malan Street, right into Voortrekker Road, right into R300, along R300, left into AZ Berman Road, right into Imperial Road, right into First Avenue to Mitchells Plain taxi rank Mitchells Plain and return along the same route. U59 Bellville - Moorreesburg

From Bellville taxi rank join Durban road, Pass Durbanville to N7, Malmesbury to Moorreesburg and return.

K92 Bellville - Stellenbosch

From Bellville Interchange left into Modderdam Road, right into Voortrekker Road, that becomes Strand Street, left into Labella Road, right into Bottelary Road, right into R304, joins Bird Road, to taxi rank and return along the same route.

K57 Bellville - Lower Cross roads

From taxi rank at Bellville right into Charl Malan Street right into Belrail Road right into Modderdam Road left into Borchards Quarry Road right into NY108 left into Owen Road left into M5 Drive proceed to Phillipi Ngulube Road left Symphony Road proceed right Stock Road left Ngwebeba Road and return the same route.

Q56 Bellville - Lower Cross Roads

From Bellville Interchange Modderdam Road left Stellenbosch Road right to M171 to Symphony Way turn left Nondlwana Road Ntloyiya Road right Qaqnzi Street left to Lower Cross Roads taxi rank.

P72 Bellville - Samora

From Bellville Interchange right into Bellrail Road, Modderdam Road, left into Borchards Quarry, right Miller N5, right NY 6, left NY 108, let NY 1, right Lansdowne left in Duinefontein Ext, left into Vanguard Drive, left into Oliver Tambo Drive to rank and return along the same route. P54 Bellville - Cape Gate Mall

From Bellville public transport interchange, right into Charl Malan left Voortrekker right into Durban Road, right into N1, left into Okavango Road, right into Cape Gate Centre and return along the same route. P55 Bellville - Tyger Valley Mall via Tyger Waterfront

From Bellville public transport interchange, left into Bellrail Road, right into Charl Malan, left Voortrekker Road, right into Durban Road, left into Bill Bezuidenhout, right into Frans Conradie, (drop off only at Woodbridge Shopping Centre and Tyger Waterfront area, right into Tyger Valley Mall and return along the same route.

P56 Bellville - Vredekloof

From Bellville public transport interchange, Bellrail Road, left Modderdam Road, right Voortrekker Road, left into Old Paarl, left into Bill Bezuidenhout, right into Suikerbossie Road, left into Old Oak, right into Eversdal/Stellenryk, right into De Bron, right into Vredekloof, left into Boulevard Road, right into De Bron Road and return along the same route

124 Bellville - Cape Town

From taxi rank in Suid Street Bellville, right into Charl Malan Street, left into Voortrekker Road, along Voortrekker Road through Parow, Goodwood, Maitland and Salt River, into Russel Street, right into Sir Lowry Road, right into Oswald Pirow Street to Top Deck Cape Town railway station Cape Town and return along the same route. (Drop-off only) J33 Bellville - Century City via N1

From Bellville taxi rank into South Street, right into Durban Road, left onto N1 Freeway, left into Sable Road, right into Ratanga Road and right into Century City taxi rank and return along the same route. F43 Bellville - Atlantis

From taxi rank at Bellville railway station Bellville, into South Road, right into Durban Road, along Durban Road which becomes Willie van Schoor Road, along Willie van Schoor Road which becomes Durbanville Road, along Durbanville Road, at circle in Durbanville into Koeberg Road, into AdderleyStreet, into R304, along R304 to Atlantis, left into Reygersdal Road, right into Wesfleur circle, left into taxi rank at Wesfleur Atlantis and return along the same route.

Q74 Bellville - Ceres

~

From Bellville taxi rank Charl Malan road, Voortrekker Road, R300, N1, Klapmuts road to Wellington road, R303 past Hermon, Tulbagh, Wolsely to Ceres and return along the same route. Drop off only.

N73 Bellville - Du Noon

From Bellville taxi rank into Charl Malan left into Voortrekker right into Durban Road into Frans Conradie into McIntyre, into Plattekloof Road into Potsdam into Du Noon taxi rank and return along the same route. R94 Bellville - Robertson

From Bellville station transport interchange off Bellrail Road, left into Bellrail Road, right into Charl Malan Street, left into Voortrekker Road, right into Durban Road (no pick up & drop offs) right onto N1 off-ramp onto the N1 via Hoog street, left into Hoog Street via Worcester via R60 right into Robertson taxi rank and return along the same route. H56 Bellville - Hermanus

From taxi rank at Bellville Charl Malan Street right into Voortrekker Street right into R300 left into N2 along N2 to Somerset West, Grabouw, Botriver left into Hawston, Zwelihlena Hermanus taxi rank and return along the same route.

H57 Bellville - Worcester

From taxi rank at Bellville left into Charl Malan Street right into Voortrekker Street left into R300 Kuilsriver National Road right N1 pass Paarl till first robot till Worcester turn right into Brandweg Road along Rabie Avenue left into Tulbach Street till taxi rank at the corner of Baring and Tulbach Street at Worcester and return along the same route. K91 Bellville - George

From Bellville interchange, right into Voortrekker Road, R300, N2, Somerset West, Grabouw, Caledon, Heidelberg, Mossel Bay to George taxi rank and return along the same route.

M42 Bellville - East London

From Bellville via Paarl, Worcester, Touwsriver, Laingsburg, Leeu Gamka, Beaufort West, Aberdeen, Pearston, Somerset East, Cookhouse, Adelaide, Fort Beaufort, Alice, Middeldrift, Keiskammahoek, King William's Town, Bisho to East London and return along the same route.

J23 Bellville - East London

From Bellville taxi rank into Charl Malan, right Voortrekker Road, right R300, left N2, proceed on N2 past Somerst West, Grabouw, Caledon, Riviersonderend, Riversdal, Mossel Bay, George, Knysna, Plettenberg Bay, Humansdorp, Port Elizabeth, Grahamstown into R72, along R72 to taxi rank in East London and return along the same route.

G30 Bellville - Umtata

From taxi rank at Bellville in Charl Malan Street right into Voortrekker Street left onto R300 right onto N1 along N1 proceed until Beaufort West right onto R61 along R61 and proceed until Aberdeen left onto R57 and proceed until Graaf-Reinet right onto R62 along R61 until taxi rank at Umtata and return along the same route.

T7 Bellvile - Sterkspruit

From Bellville Station Transport Interchange off Bellrail Road, left into Bellrail Road, right into Charl Malan Street, left into Voortrekker Road, right into Durban Road (No pick up and drop offs) right onto N1 off-ramp onto the N1, via Paarl, Worcester, Laingsburg, Beaufort West, Three

Sisters, Richmond, Hanover, Venterstad, Burgersdorp, Aliwal North to Sterkspruit and return along the same route.
T11 Bellville - Matatiele

111 2011/1110 1100001010

From Bellville Station Transport Interchange off Bellrail Road, left into Bellrail Road, right into Charl Malan Street, left into Voortrekker Road, right into Durban Road, (No pick up and drop offs) right onto n1 off-ramp onto N1, via Paarl, Worcester, Laingsburg, Beaufort West, Three Sisters, Richmond, Hanover, Middelburg, Steynsburg, Molteno, Dordrecht, Elliot, Ugie, Maclear, Mount Fletcher to Matatiele and return along the same route.

T12 Bellville - Cala

From Bellville Station Transport Interchange off Bellrail Road, left into Bellrail Road, right into Charl Malan Street, left into Voortrekker Road, right into Durban Road, (No pick up and drop offs) right onto N1 off-ramp onto the N1, via Paarl, Worcester, Laingsburg, Beaufort West, Aberdeen, Graaff Reinet, Cradock, Tarkastad, Queenstown, Lady Frere to Cala and return along the same route.

T13 Bellville - Willowvale

From Bellville StationTransport Interchange off Bellrail Road, left into Bellrail Road, right into Charl Malan Street, left into Voortrekker Road, right into Durban Road, (No pick up and drop offs) right onto N1 off-ramp onto the N1, via Paarl, Worcester, Laingsburg, Beaufort West, Aberdeen, Graaff Reinet, Cradock, Tarkastad, Queenstown, Cofimvaba, Tsomo, Ngqamkwe, Centane to Willowvale and return along the same route. T3 Bellville - Matatiele

From Bellville Station Transport Interchange off Bellrail Road, left into Bellrail Road, right into Charl Malan Street, left into Voortrekker Road, right into Durban Road, (No pick up and drop offs) right onto N1 off-ramp onto the N1 via Paarl, Worcester, Laingsburg, Beaufort West, Aberdeen, Graaff Reinet, Middelburg, Steynsburg, Molteno, Dordrecht, Indwe, Elliot, Ugie, Maclear, Mount Fletcher to Matatiele and return along the same route.

T4 Bellville - Matatiele

From Bellville Station Transport Interchange off Bellrail Road, left into Bellrail Road, right into Charl Malan Street, left into Voortrekker Road, right into Durban Road, (No pick up and drop offs) right onto N1 off-ramp onto the N1, via Paarl, Worcester, Laingsburg, Beaufort West, Aberdeen, Graaff Reinet, Cradock, Tarkastad, Queenstown, Lady Frere, Cala, Elliot, Ugie, Maclear, Mount Fletcher to Matatiele and return along the same route.

T5 Bellville - Umtata

From Bellville Station Transport Interchange off Bellrail Road, left into Bellrail Road, right into Charl Malan Street, left into Voortrekker Road, right into Durban Road, (No pick up and drop offs) right onto N1 offramp onto the N1, via Paarl, Worcester, Laingsburg, Beaufort West, Aberdeen, Graaff Reinet, Middelburg, Steynsburg, Cradock, Sada, Queenstown, Lady Frere, Cofimvaba, Tsomo, Engcobo, Dordrecht, Indwe, Ugie, Maclear, Tsolo, Qumbu, Mount Frere, Mount Fletcher, Matatiele, Kokstad, Pearston, Adelaide, Fort Beaufort, Alice, Peddie, King

Williamstown, East London, Butterworth, Centane, Idutywa, Willowvale to Umtata and return along the same route. T6 Bellville - King Williams Town

From Bellville Station Transport Interchange off Bellrail Road, left into Bellrail Road, right into Charl Malan Street, left into Voortrekker Road, right into Durban Road, (No pick up and drop offs) right onto N1 offramp onto the N1, via Paarl, Worcester, Laingsburg, Beaufort West, Aberdeen, Graaff Reinet, Cradock, Tarkastad, Queenstown, Cathacart, Stutterheim to King Williams Town and return along the same route. K90 Bellville - King William's Town

Bellville - Charl Malan (rt) Voortrekker Road (lt) R300 - (rt) N1 proceed over N1 past Paarl, Worcester, De Doorns, Touwsriver, Laingsburg, Beaufort West, (rt) into R61 past Aberdeen, Graaff Reinet, proceed past Bedford, Adelaide, Fort Beaufort, proceed over R63 turn - (lt) High Street to Alice taxi rank. (1t) R63 to Keiskammahoek taxi rank opposite post office, proceed with R352 to Tandala - (lt) N2. Proceed along N2 (rt) to Wellington Street to King William's town taxi rank and return along the same route.

T8 Bellville - Lady Frere

From Bellville Sation Transport Interchange off Bellrail Road, left into Bellrail Road, right into Charl Malan Street, left into Voortrekker Road, right into Durban Road, (No pick up and drop offs) right onto N1 off-ramp onto the N1, via Paarl, Worcester, Laingsburg, Beaufort West, Aberdeen, Graaff Reinet, Cradock, Tarkastad, Queenstown to Lady Frere and return along the same route.

T10 Bellville - Idutywa

From Bellville Station Transport Interchange off Bellrail Road, left into Bellrail Road, right into Charl Malan Street, left into Voortrekker Road, right into Durban Road, (No pick up and drop offs) right onto N1 offramp onto the N1, via Paarl, Worcester, Laingsburg, Beaufort West, Aberdeen, Graaff Reinet, Cradock, Tarkastad, Queenstown, Cofimvaba, Tsomo, Ngqamakwe, Butterworth to Idutywa and return along the same route. Bellville - Vredendal

From Bellville taxi rank join Durban road, pass Durbanville to N7, Malmesbury, Moorreesburg, Piketberg, Citrusdal, Clanwilliam, Klawer to Vredendal and return along the same route.

U61 Bellville - Bonnievale

From Bellville Station Transport, left into Bellrail Road, right Charl Malan, left into Voortrekker Road, right into Durban Road, right onto N1 Off - Ramp onto N1 proceed straight along the N1 to Paarl, Worcester, Robertson past Ashton turn right to Bonnievale and return along the same route.

U63 Bellville - Polokwane

From Bellville Station Transport, left into Bellrail Road, right Charl Malan, left into Voortrekker Road, right into Durban Road, right onto N1 Off - Ramp onto N1 proceed straight along the N1 to Paarl, Worcester, Laingsburg, Beaufort West, Three Sisters, Richmond, Hanover, Colesburg, Bloemfontein, Kroonstad, Johannesburg, Pretoria to Polokwane and return along the same route.

U64 Bellville - Durban

From Bellville Station Transport, left into Bellrail Road, right Charl Malan, left into Voortrekker Road, right into Durban Road, right onto N1 Off - Ramp onto N1 proceed straight along the N1 to Paarl, Worcester, Laingsburg, Beaufort West, Richmond, Hanover, Middelburg, Steynsburg, Molteno, Dodrecht, Indwe, Elliot, Ugie, Maclear, Mount Fletcher, Matatiele, Kokstad to Durban and return along the same route.

T16 Bellville - Port Elizabeth

From Bellville Station Transport Interchange off Bellrail Road, left into Bellrail Road, right into Charl Malan Street, left into Voortrekker Road, right into Durban Road, (No pick up and drop offs) right onto N1 off-ramp onto the N1, via Paarl, Worcester, Ashton, Swellendam, Heidelberg, George, Knysna, Plettenberg Bay to Port Elizabeth and return along the same route.

Bellville - East London

From Bellville Interchange into Charl Malan Street into Voortrekker Road, left into R300, into the N1 pass Paarl, Worcester, Laingsburg, Beaufort West to Graaf Reinet, right to Port Elizabeth through Jansenville, Somerset East, Adelaide Fort Beaufort, Madala, Alice, King Williams Town to East London and return along the same route R93 Bellville - Malmesbury

From Bellville Station Transport Interchange off Bellrail Road, left into Bellrail Road, right into Carl Malan Street left into Voortrekker Road, right into Durban Road (no pick and drop offs) left onto N1 off-ramp onto the N1 proceed along the N1 right onto N7 off-ramp proceed straight along the N7 towards Malmesbury taxi rank and return along the same route.

N88 Bellville - Worcester

From Bellville Interchange, Voortrekker, right durban road via n1, paarl, worcester, robertson, montague to ashton taxi rank and return along the same route.

U58 Bellville - Villiersdorp

From Bellville Station Transport, right into Bellrail Road, left into Robert Sobukwe Road, right into Voortrekker Road which becomes Strand Road, which becomes Van Riebeeck Road (R102) left onto the N2 proceed straight along the N2 to Grabouw to Villiersdorp and return along the same route.

P51 Bellville - Langa

From Bellville taxi rank, Charl Malan Street, left Voortrekker road, left Vanguard drive, right to Langa taxi rank and return along the same route.

OP.8312995. (2) MOKOENA NTAI DAVID ND ID No 6801156125085. (3) District: BELLVILLE. Postal address: P O BOX 690, EIKEFONTEIN, KRAAIFONTEIN, 7570 c/o MR P MLOTYWA P O BOX 12, MAIN ROAD, MFULENI, 7100. (4) Additional Authority, Permit No. 513689/6 from MOKOENA NTAI DAVID ND (13 x passengers, district: BELLVILLE). (5) 1 x 13 passengers. (6) The conveyance of taxi passengers. (7) Authority:

Permit No. 513689/6

317 NORTHPINE - BELLVILLE

336 NORTHPINE - DURBANVILLE

338 NORTHPINE - BLOEKOMBOS

535 NORTHPINE - SCOTTSVILLE

546 NORTHPINE - SCOTTSDENE

Additional Authority

Bloekombos - East London

From Bloekombos taxi rank, via N2, Somerset, Heidelberg, Grabouw, Caledon, Swellendam, Riviersonderend, Mosselbay, George, and Port Elizabeth, Port Alfred to East London and return along the same route. Bloekombos - East London

From Bloekombos taxi rank, via N1, Paarl, Worcester, Ashton, Robertson, Swellendam, Heidelberg, George, Kynsna, Plettenberg Bay, Port Elizabeth, Port Alfred to East London and return along the same route.

Bloekombos - Matatiele

From Bloekombos taxi rank, Join N1, Paarl, Worcester, Laingsburg, Beaufort West, Aberdeen, Graaf - Reinet, Middelburg, Steynburg, Molteno, Dodrecht, Indwe, Elliot, Ugie, Maclear, Mount Fletcher to Matatiele and return along the same route.

Bloekombos - Matatiele

From Bloekombos taxi rank, Join N1, Paarl, Worcester, Laingsburg, Beaufort West, Aberdeen, Graaf-Reinet, Cradock, Tarkastad, Queenstown, Lady Frere, Cala, Elliot, Ugie, Maclear, Mount Fletcher to Matatiele and return along the same route.

Bloekombos - Keiskamahoek

From Bloekombos taxi rank, join N1, Paarl, Worcester, Laingsburg, Beaufort West, Aberdeen, Graaf-Reinet, Pearston, Cookhouse, Fort Beaufort, Alice, Peddie to Keiskamahoek and return along the same route. Bloemkombos - Cala

From Bloekombos taxi rank, join N1, Paarl, Worcester, Laingsburg, Beaufort West, Aberdeen, Graaf-Reinet, Cradock, Tarkastad, Queenstown, Lady Frere to Cala and return along the same route.

Bloekombos - Umtata

From Bloekmbos taxi rank, join N1, Paarl, Worcester, Laingsburg, Beaufort West, Aberdeen, Graaf-Reinet, Cradock, Tarkastad, Queenstown, Cofimvaba, Tsomo, Ngqamakhwe, Butterworth, Centane, Idutywa, Elliotdale, Mqanduli to Umata and return along the same route.

Bloekombos - Willowvale

From Bloekombos, join N1, Paarl, Worcester, Laingsburg, Beaufort West, Aberdeen, Graaf-Reinet, Cradock, Tarkastad, Queenstown, Cofimvaba, Tsomo, Gcuwa, Ngqamakhwe, Centane to Willowvale and return along the same route. Bloekombos - Port Elizabeth

From Bloekombos taxi rank, via N2, Kleinmond, Hermanus, Gans Bay,

Riviersondered, Swellendam, Heidelberg, Riversdale, George, Knysna, Plettenberg Bay, Humansdorp to Port Elizabeth and return along the same route.

Bloekombos - Kimberley

From Bloekombos taxi rank, via N1, Paarl, Worcester, Laingsburg, Beaufort West, Three Sisters, Victoria West, Britstown, Strydenburg, Hopetown to Kimberley and return along the same route.

Bloekombos - Umtata

From Bloekombos taxi rank, via N1, Paarl, Worcester, Laingsburg, Beaufort West, Aberdeen, Graaf-Reinet, Middelburg, Steynsburg, Three Sisters, Hanover, Colesburg, Burgersdorp, Aliwal North, Sterkspruit, Cradock, Sada, Queenstown, Lady Frere, Cofimvaba, Tsomo, Engcobo, Dodrecht, Indwe, Ugie, Maclear, Tsolo, Qumbu, Mount Frere, Mount Fletcher, Matatiele, Kokstad, Pearston, Adelaide, Fort Beaufort, Alice, Peddie, King William's Town, East London, Butterworth, Centane, Idutywa, Willowvale to Umtata and return along the same route.

Bloekombos - Sterkspruit

From Bloekombos taxi rank, via N1, Paarl, Worcester, Laingsburg, Beaufort West, Three Sisters, Richmond, Hanover, Colesburg, Venterstad, Burgersdorp, Aliwal North, Sterkspruit to Tele-Bridge and return along the same route.

Bloekombos - Stutterheim

From Bloekombos taxi rank, join N1, Paarl, Worcester, Laingsburg, Beaufort West, Aberdeen, Graaf-Reinet, Pearston, Somerset East, Cookhouse, Bedford, Adelaide, Fort Beaufort, Alice, King William's Town to Stutterheim and return along the same route.

Bloekombos - Port Elizabeth

From Bloekombos taxi rank, join N1, Paarl, Worcester, Ashton, Robertson, Grabouw, Hermanus, Riviersonderend, Swellendam, Heidelberg, Riversdale, George, Knysna, Plettenberg Bay to Port Elizabeth and return along the same route.

Bloekombos - Durban

From Bloekombos taxi rank, join N1, Paarl, Worcester, Laingsburg, Beaufort West, Aberdeen, Graaf-Reinet, Cradock, Tarkastad, Queenstown, Cofimvaba, Engcobo, Umtata, Qumbu, Mount Frere, Mount Ayliff, Brooks Nek, Harding, Port Shepstone to Durban and return along the same route. Bloekombos - Matatiele

From Bloekombos taxi rank, join N1, Paarl, Worcester, Laingsburg, Beaufort West, Three Sisters, Richmond, Hanover, Middelburg, Steynsburg, Molteno, Dodrecht, Elliot, Ugie, Maclear, Mount Fletcher to Matatiele and return along the same route.

Bloekombos - Johannesburg

From Bloekombos taxi rank, join N1, Paarl, Worcestrer, Laingsburg, Beaufort West, Colesburg, Bloemfontein, Kroonstad to Johannesburg and return along the same route.

Bloekombos - Worcester

From Bloekombos taxi rank, to N1, Paarl to Worcester taxi rank and return.

Bloekombos - Hermanus

From Bloekombos taxi rank, left Old Paarl Road, straight and left into Kuis Road, right Protea Road join Cecil Morgan Road, straight to Amandel Road, to Diedrikkie Road right to Langverwacht Road, right Van Riebeeck Road, straight to N2 Somerset, Strand, Grabouw to Hermanus taxi rank and return.

Bloekombos - George

From Bloekombos taxi rank, join N1, Paarl, Worcester, Robertson, Ashton, Swellendam, Heidelberg, Riversdale, Mossel Bay to George and return along the same route.

OP.8312996. (2) JEZILE ZAMILE Z ID No 6410106255081. (3) District: BELLVILLE. Postal address: NY 63, ROOM 10, GUGULETU, 7750 c/o MR P MLOTYWA P O BOX 12, MAIN ROAD, MFULENI, 7100. (4) Additional Authority, Permit No. 1831843/2 from JEZILE ZAMILE Z (15 x passengers, district: BELLVILLE). (5) 1 x 15 passengers. (6) The conveyance of taxi passengers. (7) Authority:

Permit No. 1831843/2

2 Bellville - Nyanga

P54 Bellville - Cape Gate Mall

F77 Bellville - Mitchells Plain

175 Bellville - Eversdal

Additional Authority

1 Bellville - Durbanville

From taxi rank at Bellville, left into Station Road, right into Durban Road which becomes Willie van Schoor Road, left into Bill Bezuidenhout Road, right into Tyger Valley centre, right into Old Oak Road, left into Durbanville Road, right into Wellington Road, left into New Street, right into Durbanville taxi rank and return along the same route.

4 Bellville - Mowbray

From the taxi rank at Bellville, right into Charl Malan Street, right into Bellrail Road, right into Modderdam Road which becomes Duinefontein Road, right into Klipfontein Road, along Klipfontein Road which becomes Durban Road to taxi rank at Mowbray railway station and return along the same route.

40 Bellville - Wallacedene

From taxi rank at Bellville railway station, right into Charl Malan Street, right into Voortrekker Road, left into Old Paarl Road past Brackenfell, Northpine, Scottsdene to Wallacedene turn-off to taxi rank Wallacedene and return along the same route.

405 Bellville - Bloekombos

405 Beliville - Bloekombos

From Bellville taxi rank Bellville, into Charl Malan Street, right into Voortrekker Road, left into Old Paarl Road, right into Botfontein Road,

left into Boesak Street, right into First Gate at Wallacedene, into Second Gate at Bloekombos and return along the same route. 601 Bellville - Welgemoed

From taxi rank at Bellville, into Station Road, right into Durban Road, left into AJ West Road, left into Market Street, right into Landros Street, left into Voortrekker Road, right into Lincoln Avenue, left into Frans Conradie Drive, right into Mike Pienaar Drive, left at Karl Bremer to drop-off and pick-up, left into Mike Pienaar, into Jip de Jager Drive, right into Van Riebeeckhof Road to Welgedacht, Welgemoed to drop-off and pick-up only and return along the same route.

602 Bellville - Welgemoed

From taxi rank at Bellville, into Station Road, right into Durban Road, left into AJ West Road, left into Market Street, right into Landros Street, left into Voortrekker Road, right into Lincoln Avenue, left into Hendrik Vervoed Road, right into Jip de Jager Drive, right into van Riebeeckhof Road to Welgedacht, Welgemoed to drop-off and pick-up only and return along the same route.

U59 BELLVILLE - MOORREESBURG

From Bellville taxi rank join Durban Road, pass Durbanville to N7, Malmesbury to Moorreesburg and return along the same route K92 Bellville - Stellenbosch

From Bellville Interchange left into Modderdam Road, right into Voortrekker Road, that becomes Strand Street, left into Labella Road, right into Bottelary Road, right into R304, joins Bird Road, to taxi rank and return along the same route.

K57 Bellville - Lower Cross roads

From taxi rank at Bellville right into Charl Malan Street right into Belrail Road right into Modderdam Road left into Borchards Quarry Road right into NY108 left into Owen Road left into M5 Drive proceed to Phillipi Ngulube Road left Symphony Road proceed right Stock Road left Ngwebeba Road and return the same route.

Q56 Bellville - Lower Cross Roads

From Bellville Interchange Modderdam Road left Stellenbosch Road right to M171 to Symphony Way turn left Nondlwana Road Ntloyiya Road right Qaqnzi Street left to Lower Cross Roads taxi rank.

P72 Bellville - Samora

From Bellville Interchange right into Bellrail Road, Modderdam Road, left into Borchards Quarry, right Miller N5, right NY 6, left NY 108, let NY 1, right Lansdowne left in Duinefontein Ext, left into Vanguard Drive, left into Oliver Tambo Drive to rank and return along the same route. P56 Bellville - Vredekloof

From Bellville public transport interchange, Bellrail Road, left Modderdam Road, right Voortrekker Road, left into Old Paarl, left into Bill Bezuidenhout, right into Suikerbossie Road, left into Old Oak, right into Eversdal/Stellenryk, right into De Bron, right into Vredekloof, left into Boulevard Road, right into De Bron Road and return along the same route.

P55 Bellville - Tyger Valley Mall via Tyger Waterfront

From Bellville public transport interchange, left into Bellrail Road, right into Charl Malan, left Voortrekker Road, right into Durban Road, left into Bill Bezuidenhout, right into Frans Conradie, (drop off only at Woodbridge Shopping Centre and Tyger Waterfront area, right into Tyger Valley Mall and return along the same route.

124 Bellville - Cape Town

From taxi rank in Suid Street Bellville, right into Charl Malan Street, left into Voortrekker Road, along Voortrekker Road through Parow, Goodwood, Maitland and Salt River, into Russel Street, right into Sir Lowry Road, right into Oswald Pirow Street to Top Deck Cape Town railway station Cape Town and return along the same route. (drop-off only) J33 Bellville - Century City Via N1

From Bellville taxi rank into South Street, right into Durban Road, left onto N1 Freeway, left into Sable Road, right into Ratanga Road and right into Century City taxi rank and return along the same route. F43 Bellville - Atlantis

From taxi rank at Bellville railway station Bellville, into South Road, right into Durban Road, along Durban Road which becomes Willie van Schoor Road, along Willie van Schoor Road which becomes Durbanville Road, along Durbanville Road, at circle in Durbanville into Koeberg Road, into Adderley Street, into R304, along R304 to Atlantis, left into Reygersdal Road, right into Wesfleur circle, left into taxi rank at Wesfleur Atlantis and return

along the same route.

Q74 Bellville - Ceres

From Bellville taxi rank Charl Malan road, Voortrekker Road, R300, N1, Klapmuts road to Wellington road, R303 past Hermon, Tulbagh, Wolsely to Ceres and return along the same route. Drop off only.
R94 Bellville - Robertson

From Bellville station transport interchange off Bellrail Road, left into Bellrail Road, right into Charl Malan Street, left into Voortrekker Road, right into Durban Road (no pick up & drop offs) right onto N1 off-ramp onto the N1 via Hoog street, left into Hoog Street via Worcester via R60 right into Robertson taxi rank and return along the same route. N73 Bellville - Du Noon

From Bellville taxi rank into Charl Malan left into Voortrekker right into Durban Road into Frans Conradie into McIntyre, into Plattekloof Road into Potsdam into Du Noon taxi rank and return along the same route. H56 Bellville - Hermanus

From taxi rank at Bellville Charl Malan Street right into Voortrekker Street right into R300 left into N2 along N2 to Somerset West, Grabouw, Botriver left into Hawston, Zwelihlena Hermanus taxi rank and return along the same route.

H57 Bellville - Worcester

From taxi rank at Bellville left into Charl Malan Street right into Voortrekker Street left into R300 Kuilsriver National Road right N1 pass Paarl till first robot till Worcester turn right into Brandweg Road along

Rabie Avenue left into Tulbach Street till taxi rank at the corner of Baring and Tulbach Street at Worcester and return along the same route. K91 Bellville - George

From Bellville interchange, right into Voortrekker Road, R300, N2, Somerset West, Grabouw, Caledon, Heidelberg, Mossel Bay to George taxi rank and return along the same route.

M42 Bellville - East London

From Bellville via Paarl, Worcester, Touwsriver, Laingsburg, Leeu Gamka, Beaufort West, Aberdeen, Pearston, Somerset East, Cookhouse, Adelaide, Fort Beaufort, Alice, Middeldrift, Keiskammahoek, King William's Town, Bisho to East London and return along the same route.

J23 Bellville - East London

From Bellville taxi rank into Charl Malan, right Voortrekker Road, right R300, left N2, proceed on N2 past Somerst West, Grabouw, Caledon, Riviersonderend, Riversdal, Mossel Bay, George, Knysna, Plettenberg Bay, Humansdorp, Port Elizabeth, Grahamstown into R72, along R72 to taxi rank in East London and return along the same route.

G30 Bellville - Umtata

From taxi rank at Bellville in Charl Malan Street right into Voortrekker Street left onto R300 right onto N1 along N1 proceed until Beaufort West right onto R61 along R61 and proceed until Aberdeen left onto R57 and proceed until Graaf-Reinet right onto R62 along R61 until taxi rank at Umtata and return along the same route.

T7 Bellvile - Sterkspruit

From Bellville Station Transport Interchange off Bellrail Road, left into Bellrail Road, right into Charl Malan Street, left into Voortrekker Road, right into Durban Road (No pick up and drop offs) right onto N1 off-ramp onto the N1, via Paarl, Worcester, Laingsburg, Beaufort West, Three Sisters, Richmond, Hanover, Venterstad, Burgersdorp, Aliwal North to Sterkspruit and return along the same route.

T12 Bellville - Cala

From Bellville Station Transport Interchange off Bellrail Road, left into Bellrail Road, right into Charl Malan Street, left into Voortrekker Road, right into Durban Road, (No pick up and drop offs) right onto N1 off-ramp onto the N1, via Paarl, Worcester, Laingsburg, Beaufort West, Aberdeen, Graaff Reinet, Cradock, Tarkastad, Queenstown, Lady Frere to Cala and return along the same route.

T11 Bellville - Matatiele

From Bellville Station Transport Interchange off Bellrail Road, left into Bellrail Road, right into Charl Malan Street, left into Voortrekker Road, right into Durban Road, (No pick up and drop offs) right onto n1 offramp onto N1, via Paarl, Worcester, Laingsburg, Beaufort West, Three Sisters, Richmond, Hanover, Middelburg, Steynsburg, Molteno, Dordrecht, Elliot, Ugie, Maclear, Mount Fletcher to Matatiele and return along the same route.

T13 Bellville - Willowvale

From Bellville StationTransport Interchange off Bellrail Road, left into Bellrail Road, right into Charl Malan Street, left into Voortrekker Road,

right into Durban Road, (No pick up and drop offs) right onto N1 off-ramp onto the N1, via Paarl, Worcester, Laingsburg, Beaufort West, Aberdeen, Graaff Reinet, Cradock, Tarkastad, Queenstown, Cofimvaba, Tsomo, Ngqamkwe, Centane to Willowvale and return along the same route.

T3 Bellville - Matatiele

From Bellville Station Transport Interchange off Bellrail Road, left into Bellrail Road, right into Charl Malan Street, left into Voortrekker Road, right into Durban Road, (No pick up and drop offs) right onto N1 off-ramp onto the N1 via Paarl, Worcester, Laingsburg, Beaufort West, Aberdeen, Graaff Reinet, Middelburg, Steynsburg, Molteno, Dordrecht, Indwe, Elliot, Ugie, Maclear, Mount Fletcher to Matatiele and return along the same route.

T4 Bellville - Matatiele

From Bellville Station Transport Interchange off Bellrail Road, left into Bellrail Road, right into Charl Malan Street, left into Voortrekker Road, right into Durban Road, (No pick up and drop offs) right onto N1 off-ramp onto the N1, via Paarl, Worcester, Laingsburg, Beaufort West, Aberdeen, Graaff Reinet, Cradock, Tarkastad, Queenstown, Lady Frere, Cala, Elliot, Ugie, Maclear, Mount Fletcher to Matatiele and return along the same route.

T5 Bellville - Umtata

15 Deliville omcaca

From Bellville Station Transport Interchange off Bellrail Road, left into Bellrail Road, right into Charl Malan Street, left into Voortrekker Road, right into Durban Road, (No pick up and drop offs) right onto N1 offramp onto the N1, via Paarl, Worcester, Laingsburg, Beaufort West, Aberdeen, Graaff Reinet, Middelburg, Steynsburg, Cradock, Sada, Queenstown, Lady Frere, Cofimvaba, Tsomo, Engcobo, Dordrecht, Indwe, Ugie, Maclear, Tsolo, Qumbu, Mount Frere, Mount Fletcher, Matatiele, Kokstad, Pearston, Adelaide, Fort Beaufort, Alice, Peddie, King Williamstown, East London, Butterworth, Centane, Idutywa, Willowvale to Umtata and return along the same route.

T7 Bellvile - Sterkspruit

From Bellville Station Transport Interchange off Bellrail Road, left into Bellrail Road, right into Charl Malan Street, left into Voortrekker Road, right into Durban Road (No pick up and drop offs) right onto N1 off-ramp onto the N1, via Paarl, Worcester, Laingsburg, Beaufort West, Three Sisters, Richmond, Hanover, Venterstad, Burgersdorp, Aliwal North to Sterkspruit and return along the same route.

T6 Bellville - King Williams Town

From Bellville Station Transport Interchange off Bellrail Road, left into Bellrail Road, right into Charl Malan Street, left into Voortrekker Road, right into Durban Road, (No pick up and drop offs) right onto N1 off-ramp onto the N1, via Paarl, Worcester, Laingsburg, Beaufort West, Aberdeen, Graaff Reinet, Cradock, Tarkastad, Queenstown, Cathacart, Stutterheim to King Williams Town and return along the same route. K90 Bellville - King William's Town

Bellville - Charl Malan (rt) Voortrekker Road (lt) R300 - (rt) N1 proceed over N1 past Paarl, Worcester, De Doorns, Touwsriver, Laingsburg, Beaufort West, (rt) into R61 past Aberdeen, Graaff Reinet, proceed past Bedford, Adelaide, Fort Beaufort, proceed over R63 turn - (lt) High

Street to Alice taxi rank. (1t) R63 to Keiskammahoek taxi rank opposite post office, proceed with R352 to Tandala - (1t) N2. Proceed along N2 (rt) to Wellington Street to King William's town taxi rank and return along the same route.

T8 Bellville - Lady Frere

From Bellville Sation Transport Interchange off Bellrail Road, left into Bellrail Road, right into Charl Malan Street, left into Voortrekker Road, right into Durban Road, (No pick up and drop offs) right onto N1 off-ramp onto the N1, via Paarl, Worcester, Laingsburg, Beaufort West, Aberdeen, Graaff Reinet, Cradock, Tarkastad, Queenstown to Lady Frere and return along the same route.

T10 Bellville - Idutywa

From Bellville Station Transport Interchange off Bellrail Road, left into Bellrail Road, right into Charl Malan Street, left into Voortrekker Road, right into Durban Road, (No pick up and drop offs) right onto N1 offramp onto the N1, via Paarl, Worcester, Laingsburg, Beaufort West, Aberdeen, Graaff Reinet, Cradock, Tarkastad, Queenstown, Cofimvaba, Tsomo, Ngqamakwe, Butterworth to Idutywa and return along the same route. Bellville - Vredendal

From Bellville taxi rank join Durban road, pass Durbanville to N7, Malmesbury, Moorreesburg, Piketberg, Citrusdal, Clanwilliam, Klawer to Vredendal and return along the same route.

U61 Bellville - Bonnievale

From Bellville Station Transport, left into Bellrail Road, right Charl Malan, left into Voortrekker Road, right into Durban Road, right onto N1 Off - Ramp onto N1 proceed straight along the N1 to Paarl, Worcester, Robertson past Ashton turn right to Bonnievale and return along the same route.

U63 Bellville - Polokwane

From Bellville Station Transport, left into Bellrail Road, right Charl Malan, left into Voortrekker Road, right into Durban Road, right onto N1 Off - Ramp onto N1 proceed straight along the N1 to Paarl, Worcester, Laingsburg, Beaufort West, Three Sisters, Richmond, Hanover, Colesburg, Bloemfontein, Kroonstad, Johannesburg, Pretoria to Polokwane and return along the same route

U64 Bellville - Durban

From Bellville Station Transport, left into Bellrail Road, right Charl Malan, left into Voortrekker Road, right into Durban Road, right onto N1 Off - Ramp onto N1 proceed straight along the N1 to Paarl, Worcester, Laingsburg, Beaufort West, Richmond, Hanover, Middelburg, Steynsburg,

Molteno, Dodrecht, Indwe, Elliot, Ugie, Maclear, Mount Fletcher, Matatiele, Kokstad to Durban and return along the same route. T16 Bellville - Port Elizabeth

From Bellville Station Transport Interchange off Bellrail Road, left into Bellrail Road, right into Charl Malan Street, left into Voortrekker Road, right into Durban Road, (No pick up and drop offs) right onto N1 off-ramp onto the N1, via Paarl, Worcester, Ashton, Swellendam, Heidelberg, George, Knysna, Plettenberg Bay to Port Elizabeth and return along the same route.

Bellville - East London

From Bellville Interchange into Charl Malan Street into Voortrekker Road left into R300, into the N1 pass Paarl, Worcester, Laingsburg, Beaufort West to Graaf Reinet, right to Port Elizabeth through Jansenville, Somerset East, Adelaide Fort Beaufort, Madala , Alice, King Williams Town to East London and return along the same route R93 Bellville - Malmesbury

._____

From Bellville Station Transport Interchange off Bellrail Road, left into Bellrail Road, right into Carl Malan Street left into Voortrekker Road, right into Durban Road (no pick and drop offs) left onto N1 off-ramp onto the N1 proceed along the N1 right onto N7 off-ramp proceed straight along the N7 towards Malmesbury taxi rank and return along the same route. N88 Bellville - Worcester

From Bellville Interchange, Voortrekker, right durban road via n1, paarl, worcester, robertson, montague to ashton taxi rank and return along the same route.

U58 Bellville - Villiersdorp

From Bellville Station Transport, right into Bellrail Road, left into Robert Sobukwe Road, right into Voortrekker Road which becomes Strand Road, which becomes Van Riebeeck Road (R102) left onto the N2 proceed straight along the N2 to Grabouw to Villiersdorp and return along the same route.

P51 Bellville - Langa

From Bellville taxi rank, Charl Malan Street, left Voortrekker road, left Vanguard drive, right to Langa taxi rank and return along the same route. T14 Bellvilee - Umtata

From Bellville Station Transport INterchang off Bellrail Road, left into Bellrail Road, right into Charl Malan Street, left into Voortrekker Road, right into Durban Road, (No pick up and drop offs) right onto N1 offramp onto the N1, via Paarl, Worcester, Laingsburg, Beaufort West, Aberdeen, Graaff Reinet, Cradock, Tarkastad, Queenstown, Cofimvaba, Tsomo, Ngqamakwe, Centane, Willowvale, Idutywa, Elliotdale, Mqanduli to Umtata and return along the same route.

OP.8312997. (2) KAMTENI HLALILE WH ID No 5501195665080. (3) District: BELLVILLE. Postal address: E 68, MBONO STREET, KHAYELITSHA, 7784 c/o MR P MLOTYWA P O BOX 12, MAIN ROAD, MFULENI, 7100. (4) Additional Authority, Permit No. 506373/7 from KAMTENI HLALILE WH (14 x passengers, district: BELLVILLE). (5) 1 x 14 passengers. (6) The conveyance of taxi passengers. (7) Authority:

Permit No. 506373/7

4 - BELLVILLE - MOWBRAY

1 BELLVILLE - DURBANVILLE

2 BELLVILLE - NYANGA

175 BELLVILLE - EVERSDAL

______ 602 BELLVILLE - WELGEMOED

601 BELLVILLE - WELGEMOED

404 BELLVILLE - BLOEKOMBOS

405 BELLVILLE - BLOEKOMBOS

F77 BELLVILLE - MITCHELL'S PLAIN

Additional Authority

U59 BELLVILLE - MOORREESBURG

From Bellville taxi rank join Durban Road, pass Durbanville to N7, Malmesbury to Moorreesburg and return along the same route.

K92 Bellville - Stellenbosch

From Bellville Interchange left into Modderdam Road, right into Voortrekker Road, that becomes Strand Street, left into Labella Road, right into Bottelary Road, right into R304, joins Bird Road, to taxi rank and return along the same route.

K57 Bellville - Lower Cross roads

From taxi rank at Bellville right into Charl Malan Street right into Belrail Road right into Modderdam Road left into Borchards Quarry Road right into NY108 left into Owen Road left into M5 Drive proceed to Phillipi Ngulube Road left Symphony Road proceed right Stock Road left Ngwebeba Road and return the same route.

Q56 Bellville - Lower Cross Roads

From Bellville Interchange Modderdam Road left Stellenbosch Road right to M171 to Symphony Way turn left Nondlwana Road Ntloyiya Road right Qaqnzi Street left to Lower Cross Roads taxi rank.

P72 Bellville - Samora

From Bellville Interchange right into Bellrail Road, Modderdam Road, left into Borchards Quarry, right Miller N5, right NY 6, left NY 108, let NY 1, right Lansdowne left in Duinefontein Ext, left into Vanguard Drive, left into Oliver Tambo Drive to rank and return along the same route P54 Bellville - Cape Gate Mall

From Bellville public transport interchange, right into Charl Malan left Voortrekker right into Durban Road, right into N1, left into Okavango Road, right into Cape Gate Centre and return along the same route. P55 Bellville - Tyger Valley Mall via Tyger Waterfront

From Bellville public transport interchange, left into Bellrail Road, right into Charl Malan, left Voortrekker Road, right into Durban Road, left into Bill Bezuidenhout, right into Frans Conradie, (drop off only at Woodbridge Shopping Centre and Tyger Waterfront area, right into Tyger Valley Mall and return along the same route.

124 Bellville - Cape Town

From taxi rank in Suid Street Bellville, right into Charl Malan Street, left into Voortrekker Road, along Voortrekker Road through Parow, Goodwood, Maitland and Salt River, into Russel Street, right into Sir

Lowry Road, right into Oswald Pirow Street to Top Deck Cape Town railway station Cape Town and return along the same route. (drop-off only) J33 Bellville - Century City via N1

From bellville taxi rank into south street, right into durban road, left onto n1 freeway, left into sable road, right into ratanga road and right into century city taxi rank and return along the same route. F43 Bellville - Atlantis

From taxi rank at Bellville Railway Station Bellville, into South Road, right into Durban Road, along Durban Road which becomes Willie Van Schoor Road, along Willie Van Schoor Road which becomes Durbanville Road, along Durbanville Road, at circle in Durbanville into Koeberg Road, into Adderley Street, into R304, along R304 to Atlantis, left into Reygersdal Road, right into Wesfleur Circle, left into taxi rank at Wesfleur Atlantis and return along the same Route

Q74 Bellville - Ceres

From Bellville taxi rank Charl Malan road, Voortrekker Road, R300, n1, Klapmuts road to Wellington road, R303 past Hermon, Tulbagh, Wolsely to Ceres and return along the same route. Drop off only.

N73 Bellville - Du Noon

nvo bollvillo ba noon

From Bellville taxi rank into Charl Malan left into Voortrekker right into Durban Road into Frans Conradie into Mcintyre, into Plattekloof Road into Potsdam into Du Noon taxi rank and return along the same route. R94 Bellville - Robertson

From Bellville station transport interchange off Bellrail Road, left into Bellrail Road, right into Charl Malan Street, left into Voortrekker Road, right into Durban Road (no pick up & drop offs) right onto N1 off-ramp onto the N1 via Hoog street, left into Hoog Street via Worcester via R60 right into Robertson taxi rank and return along the same route. H56 Bellville - Hermanus

From taxi rank at Bellville Charl Malan Street right into Voortrekker Street right into R300 left into N2 along N2 to Somerset West, Grabouw, Botriver left into Hawston, Zwelihlena Hermanus taxi rank and return along the same route.

H57 Bellville - Worcester

From taxi rank at Bellville left into Charl Malan Street right into Voortrekker Street left into R300 Kuilsriver National Road right N1 pass Paarl till first robot till Worcester turn right into Brandweg Road along Rabie Avenue left into Tulbach Street till taxi rank at the corner of Baring and Tulbach Street at Worcester and return along the same route. K91 Bellville - George

From Bellville interchange, right into Voortrekker Road, R300, N2, Somerset West, Grabouw, Caledon, Heidelberg, Mossel Bay to George taxi rank and return along the same route.

M42 Bellville - East London

From Bellville via Paarl, Worcester, touwsriver, Laingsburg, leeu gamka,

beaufort west, Aberdeen, pearston, Somerset east, cookhouse, Adelaide, fort beaufort, Alice, middeldrift, keiskammahoek, king William's town, bisho to east London and return along the same route.

J23 Bellville - East London

From Bellville taxi rank into Charl Malan, right Voortrekker Road, right R300, left N2, proceed on N2 past Somerset West, Grabouw, Caledon, Riviersonderend, Riversdal, Mossel Bay, George, Knysna, Plettenberg Bay, Humansdorp, Port Elizabeth, Grahamstown into R72, along R72 to taxi rank in East London and return along the same route.

G30 Bellville - Umtata

From taxi rank at Bellville, in Charl Malan street, right into Voortrekker street, left into R300, right in N1, along N1 to Beaufort West, right in R61, along R61 to Aberdeen, left in R57 to Graaff-Reinet, right in R62, in R61 to taxi rank in Umtata and back on the same route. T7 Bellvile - Sterkspruit

From Bellville Station Transport Interchange off Bellrail Road, left into Bellrail Road, right into Charl Malan Street, left into Voortrekker Road, right into Durban Road (No pick up and drop offs) right onto N1 off-ramp onto the N1, via Paarl, Worcester, Laingsburg, Beaufort West, Three Sisters, Richmond, Hanover, Venterstad, Burgersdorp, Aliwal North to Sterkspruit and return along the same route.

iii beliville - Matatlele

From Bellville Station Transport Interchange off Bellrail Road, left into Bellrail Road, right into Charl Malan Street, left into Voortrekker Road, right into Durban Road, (No pick up and drop offs) right onto n1 offramp onto N1, via Paarl, Worcester, Laingsburg, Beaufort West, Three Sisters, Richmond, Hanover, Middelburg, Steynsburg, Molteno, Dordrecht, Elliot, Ugie, Maclear, Mount Fletcher to Matatiele and return along the same route.

OP.8312998. (2) KAMTENI HLALILE WH ID No 5501195665080. (3) District: BELLVILLE. Postal address: E 68, MBONO STREET, KHAYELITSHA, 7784 c/o MR P MLOTYWA P O BOX 12, MAIN ROAD, MFULENI, 7100. (4) Additional Authority, Permit No. 1529531/6 from KAMTENI HLALILE WH (15 x passengers, district: BELLVILLE). (5) 1 x 15 passengers. (6) The conveyance of taxi passengers. (7) Authority:

Permit No. 1529531/6

1 BELLVILLE - DURBANVILLE

602 BELLVILLE - WELGEMOED

319 BELLVILLE - EVERSDAL

40 BELLVILLE - WALLACEDENE

175 - BELLVILLE - EVERSDAL

404 - BELLVILLE - BLOEKOMBOS

2 - BELLVILLE - NYANGA

4 - BELLVILLE - MOWBRAY

P54 BELLVILLE - CAPE GATE

F77 BELLVILLE - MITCHELLS PLAIN

H57 BELLVILLE - WORCESTER

H56 BELLVILLE-HERMANUS

....

Additional Authority

2 Bellville - Nyanga

From taxi rank at Bellville, right into Charl Malan Street, right into Bellrail Road, right into Modderdam Road, left into Borchards Quarry Road, right into Ny 108, left into Owen Road, left into Millers Road, right into Zwelitsha Drive, right into Sithandathu Road to Nyanga taxi rank and return along the same route.

4 Bellville - Mowbray

From the taxi rank at Bellville, right into Charl Malan Street, right into Bellrail Road, right into Modderdam Road which becomes Duinefontein Road, right into Klipfontein Road, along Klipfontein Road which becomes Durban Road to taxi rank at Mowbray railway station and return along the same route.

405 Bellville - Bloekombos

From Bellville taxi rank Bellville, into Charl Malan Street, right into Voortrekker Road, left into Old Paarl Road, right into Botfontein Road, left into Boesak Street, right into First Gate at Wallacedene, into Second Gate at Bloekombos and return along the same route.

601 Bellville - Welgemoed

From taxi rank at Bellville, into Station Road, right into Durban Road, left into AJ West Road, left into Market Street, right into Landros Street, left into Voortrekker Road, right into Lincoln Avenue, left into Frans Conradie Drive, right into Mike Pienaar Drive, left at Karl Bremer to drop-off and pick-up, left into Mike Pienaar, into Jip de Jager Drive, right into Van Riebeeckhof Road to Welgedacht, Welgemoed to drop-off and pick-up only and return along the same route.

F77 Bellville - Mitchells Plain

From taxi rank in Bellville, into Charl Malan Street, right into Voortrekker Road, right into R300, along R300, left into AZ Berman Road, right into Imperial Road, right into First Avenue to Mitchells Plain taxi rank Mitchells Plain and return along the same route.

K92 Bellville - Stellenbosch

From taxi rank in Bellville, into Charl Malan Street, right into Voortrekker Road, right into R300, along R300, left into AZ Berman Road, right into Imperial Road, right into First Avenue to Mitchells Plain taxi rank Mitchells Plain and return along the same route.

K57 Bellville - Lower Cross Roads

From taxi rank at Bellville right into Charl Malan Street right into Belrail Road right into Modderdam Road left into Borchards Quarry Road

right into Ny108 left into Owen Road left into M5 Drive proceed to Phillipi Ngulube Road left Symphony Road proceed right Stock Road left Ngwebeba Road and return the same route.

Q56 Bellville - Lower Cross Roads

From Bellville interchange Modderdam Road left Stellenbosch Road right to M171 to Symphony Way turn left Nondlwana Road Ntloyiya Road right Qaqnzi Street left to Lower Cross Roads taxi rank.

P72 Bellville - Somara Machel

From Bellville interchange right into Bellrail Road, Modderdam Road, left into Borchards Quarry, right Miller N5, right into Ny 6, left into Ny 108, left into Ny 1, right Lansdowne left in Duinefontein Ext, left into Vanguard Drive, left into Oliver tambo drive to rank and return along the same route.

P54 Bellville - Cape Gate Mall

From Bellville public transport interchange, right into Charl Malan left Voortrekker right into Durban Road, right into N1, left into Okavango Road, right into Cape Gate Centre and return along the same route. P55 Bellville - Tyger Valley Mall via Tyger Waterfront

From Bellville public transport interchange, left into Bellrail Road, right into Charl Malan, left Voortrekker Road, right into Durban Road, left into Bill Bezuidenhout, right into Frans Conradie, (drop off only at Woodbridge Shopping Centre and Tyger Waterfront area, right into Tyger Valley Mall and return along the same route.

P56 Bellville - Vredekloof

From Bellville public transport interchange, Bellrail Road, left Modderdam Road, right Voortrekker Road, left into Old Paarl, left into Bill Bezuidenhout, right into Suikerbossie Road, left into Old Oak, right into Eversdal/Stellenryk, right into De Bron, right into Vredekloof, left into Boulevard Road, right into De Bron Road and return along the same route.

124 Bellville - Cape Town

From taxi rank in Suid Street Bellville, right into Charl Malan Street, left into Voortrekker Road, along Voortrekker Road through Parow, Goodwood, Maitland and Salt River, into Russel Street, right into Sir Lowry Road, right into Oswald Pirow Street to Top Deck Cape Town railway station Cape Town and return along the same route. (drop-off only) J33 Bellville - Century City Via N1

From Bellville taxi rank into South Street, right into Durban Road, left onto N1 Freeway, left into Sable Road, right into Ratanga Road and right into Century City taxi rank and return along the same route. F43 Bellville - Atlantis

From taxi rank at Bellville railway station Bellville, into South Road, right into Durban Road, along Durban Road which becomes Willie van Schoor Road, along Willie van Schoor Road which becomes Durbanville Road, along Durbanville Road, at circle in Durbanville into Koeberg Road, into Adderley Street, into R304, along R304 to Atlantis, left into Reygersdal Road, right into Wesfleur circle, left into taxi rank at Wesfleur Atlantis and return along the same route.

Q74 Bellville - Ceres

From Bellville taxi rank Charl Malan Road, Voortrekker Road, R300, N1, Klapmuts Road to Wellington Road, R303 past Hermon, Tulbagh, Wolsely to Ceres and return along the same route. Drop off only.
N73 Bellville - Du Noon

From Bellville taxi rank into Charl Malan left into Voortrekker right into Durban Road into Frans Conradie into McIntyre, into Plattekloof Road into Potsdam into Du Noon taxi rank and return along the same route. R94 Bellville - Robertson

From Bellville station transport interchange off Bellrail Road, left into Bellrail Road, right into Charl Malan Street, left into Voortrekker Road, right into Durban Road (no pick up & drop offs) right onto N1 off-ramp onto the N1 via Hoog street, left into Hoog Street via Worcester via R60 right into Robertson taxi rank and return along the same route. H56 Bellville - Hermanus

From taxi rank at Bellville Charl Malan Street right into Voortrekker Street right into R300 left into N2 along N2 to Somerset West, Grabouw, Botriver left into Hawston, Zwelihlena Hermanus taxi rank and return along the same route.

H57 Bellville - Worcester

From taxi rank at Bellville left into Charl Malan Street right into Voortrekker Street left into R300 Kuilsriver National Road right N1 pass Paarl till first robot till Worcester turn right into Brandweg Road along Rabie Avenue left into Tulbach Street till taxi rank at the corner of Baring and Tulbach Street at Worcester and return along the same route. K91 Bellville - George

From Bellville interchange, right into Voortrekker Road, R300, N2, Somerset West, Grabouw, Caledon, Heidelberg, Mossel Bay to George taxi rank and return along the same route.

M42 Bellville - East London

From Bellville interchange, right into Voortrekker Road, R300, N2, Somerset West, Grabouw, Caledon, Heidelberg, Mossel Bay to George taxi rank and return along the same route.

J23 Bellville - East London

From Bellville Station Transport Interchange off Bellrail Road, left into Bellrail Road, right into Charl Malan Street, left into Voortrekker Road, right into Durban Road, (No pick up and drop offs) right onto N1 off-ramp onto the N1, via Paarl, Worcester, Laingsburg, Beaufort West, Aberdeen, Graaff Reinet, Cradock, Tarkastad, Queenstown, Cofimvaba, Tsomo, Ngqamakwe, Centane, Willowvale, Idutywa, Elliotdale, Mqanduli to Umtata and return along the same route.

G30 Bellville - Umtata

From taxi rank at Bellville in Charl Malan Street right into Voortrekker Street left onto R300 right onto N1 along N1 proceed until Beaufort West right onto R61 along R61 and proceed until Aberdeen left onto R57 and proceed until graaf-Reinet right onto R62 along R61 until taxi rank at $\frac{1}{2}$

Umtata and return along the same route.

T7 Bellville - Sterkspruit

From Bellville Station Transport Interchange off Bellrail Road, left into Bellrail Road, right into Charl Malan Street, left into Voortrekker Road, right into Durban Road (No pick up and drop offs) right onto N1 off-ramp onto the N1, via Paarl, Worcester, Laingsburg, Beaufort West, Three Sisters, Richmond, Hanover, Venterstad, Burgersdorp, Aliwal North to Sterkspruit and return along the same route.

T11 Bellville - Matatiele

From Bellville Station Transport Interchange off Bellrail Road, left into Bellrail Road, right into Charl Malan Street, left into Voortrekker Road, right into Durban Road, (No pick up and drop offs) right onto n1 offramp onto N1, via Paarl, Worcester, Laingsburg, Beaufort West, Three Sisters, Richmond, Hanover, Middelburg, Steynsburg, Molteno, Dordrecht, Elliot, Ugie, Maclear, Mount Fletcher to Matatiele and return along the same route.

T12 Bellville - Cala

From Bellville Station Transport Interchange off Bellrail Road, left into Bellrail Road, right into Charl Malan Street, left into Voortrekker Road, right into Durban Road, (No pick up and drop offs) right onto N1 off-ramp onto the N1, via Paarl, Worcester, Laingsburg, Beaufort West, Aberdeen, Graaff Reinet, Cradock, Tarkastad, Queenstown, Lady Frere to Cala and return along the same route.

T13 Bellville - Willowvale

From Bellville StationTransport Interchange off Bellrail Road, left into Bellrail Road, right into Charl Malan Street, left into Voortrekker Road, right into Durban Road, (No pick up and drop offs) right onto N1 off-ramp onto the N1, via Paarl, Worcester, Laingsburg, Beaufort West, Aberdeen, Graaff Reinet, Cradock, Tarkastad, Queenstown, Cofimvaba, Tsomo, Ngqamkwe, Centane to Willowvale and return along the same route. T3 Bellville - Matatiele

From Bellville Station Transport Interchange off Bellrail Road, left into Bellrail Road, right into Charl Malan Street, left into Voortrekker Road, right into Durban Road, (No pick up and drop offs) right onto N1 off-ramp onto the N1 via Paarl, Worcester, Laingsburg, Beaufort West, Aberdeen, Graaff Reinet, Middelburg, Steynsburg, Molteno, Dordrecht, Indwe, Elliot, Ugie, Maclear, Mount Fletcher to Matatiele and return along the same route.

T4 Bellville - Matatiele

From Bellville Station Transport Interchange off Bellrail Road, left into Bellrail Road, right into Charl Malan Street, left into Voortrekker Road, right into Durban Road, (No pick up and drop offs) right onto N1 off-ramp onto the N1, via Paarl, Worcester, Laingsburg, Beaufort West, Aberdeen, Graaff Reinet, Cradock, Tarkastad, Queenstown, Lady Frere, Cala, Elliot, Ugie, Maclear, Mount Fletcher to Matatiele and return along the same route.

T5 Bellville - Umtata

From Bellville Station Transport Interchange off Bellrail Road, left into Bellrail Road, right into Charl Malan Street, left into Voortrekker Road,

right into Durban Road, (No pick up and drop offs) right onto N1 offramp onto the N1, via Paarl, Worcester, Laingsburg, Beaufort West, Aberdeen, Graaff Reinet, Middelburg, Steynsburg, Cradock, Sada, Queenstown, Lady Frere, Cofimvaba, Tsomo, Engcobo, Dordrecht, Indwe, Ugie, Maclear, Tsolo, Qumbu, Mount Frere, Mount Fletcher, Matatiele, Kokstad, Pearston, Adelaide, Fort Beaufort, Alice, Peddie, King Williamstown, East London, Butterworth, Centane, Idutywa, Willowvale to Umtata and return along the same route. T6 Bellville - King Williams Town

From Bellville Station Transport Interchange off Bellrail Road, left into Bellrail Road, right into Charl Malan Street, left into Voortrekker Road, right into Durban Road, (No pick up and drop offs) right onto N1 offramp onto the N1, via Paarl, Worcester, Laingsburg, Beaufort West, Aberdeen, Graaff Reinet, Cradock, Tarkastad, Queenstown, Cathacart, Stutterheim to King Williams Town and return along the same route. K90 Bellville - King William's Town

From Bellville - Interchange into Charl Malan (Rt) Voortrekker Road (Lt) R300 - (Rt) N1 proceed over N1 past Paarl, Worcester, De Doorns, Touwsriver, Laingsburg, Beaufort West, (Rt) into R61 past Aberdeen, Graaff Reinet, proceed past Bedford, Adelaide, Fort Beaufort, proceed over R63 turn - (Lt) High Street to Alice taxi rank. (Lt) R63 to Keiskammahoek taxi rank Opposite Post Office, Proceed with R352 to Tandala - (Lt) N2. Proceed along N2 (Rt) to Wellington Street to King William's Town taxi rank and return along the same route. T8 Bellville - Lady Frere

From Bellville Station Transport Interchange off Bellrail Road, left into Bellrail Road, right into Charl Malan Street, left into Voortrekker Road, right into Durban Road, (No pick up and drop offs) right onto N1 off-ramp onto the N1, via Paarl, Worcester, Laingsburg, Beaufort West, Aberdeen, Graaff Reinet, Cradock, Tarkastad, Queenstown to Lady Frere and return along the same route.

T10 Bellville - Idutywa

From Bellville Station Transport Interchange off Bellrail Road, left into Bellrail Road, right into Charl Malan Street, left into Voortrekker Road, right into Durban Road, (No pick up and drop offs) right onto N1 off-ramp onto the N1, via Paarl, Worcester, Laingsburg, Beaufort West, Aberdeen, Graaff Reinet, Cradock, Tarkastad, Queenstown, Cofimvaba, Tsomo, Ngqamakwe, Butterworth to Idutywa and return along the same route. U63 Bellville - Polokwane

From Bellville Station Transport, left into Bellrail Road, right Charl Malan, left into Voortrekker Road, right into Durban Road, right onto N1 Off - Ramp onto N1 proceed straight along the N1 to Paarl, Worcester, Laingsburg, Beaufort West, Three Sisters, Richmond, Hanover, Colesburg, Bloemfontein, Kroonstad, Johannesburg, Pretoria to Polokwane and return along the same route.

U64 Bellville - Durban

From Bellville Station Transport, left into Bellrail Road, right Charl Malan, left into Voortrekker Road, right into Durban Road, right onto N1 Off - Ramp onto N1 proceed straight along the N1 to Paarl, Worcester, Laingsburg, Beaufort West, Richmond, Hanover, Middelburg, Steynsburg,

Molteno, Dodrecht, Indwe, Elliot, Ugie, Maclear, Mount Fletcher, Matatiele, Kokstad to Durban and return along the same route. U61 Bellville - Bonnievale

From Bellville Station Transport, left into Bellrail Road, right Charl Malan, left into Voortrekker Road, right into Durban Road, right onto N1 Off - Ramp onto N1 proceed straight along the N1 to Paarl, Worcester, Robertson past Ashton turn right to Bonnievale and return along the same route.

T16 Bellville - Port Elizabeth

From Bellville Station Transport Interchange off Bellrail Road, left into Bellrail Road, right into Charl Malan Street, left into Voortrekker Road, right into Durban Road, (No pick up and drop offs) right onto N1 off-ramp onto the N1, via Paarl, Worcester, Ashton, Swellendam, Heidelberg, George, Knysna, Plettenberg Bay to Port Elizabeth and return along the same route.

R94 Bellville - Robertson

From Bellville station transport interchange off Bellrail Road, left into Bellrail Road, right into Charl Malan Street, left into Voortrekker Road, right into Durban Road (no pick up & drop offs) right onto N1 off-ramp onto the N1 via Hoog street, left into Hoog Street via Worcester via R60 right into Robertson taxi rank and return along the same route. R93 Bellville - Malmesbury

From Bellville taxi rank, Charl Malan Street, left Voortrekker Road, left Vanguard Drive, right to Langa taxi rank and return along the same route. U58 Bellville - Villiersdorp

From Bellville Station Transport, right into Bellrail Road, left into Robert Sobukwe Road, right into Voortrekker Road which becomes Strand Road, which becomes Van Riebeeck Road (R102) left onto the N2 proceed straight along the N2 to Grabouw to Villiersdorp and return along the same route.

P51 Bellville - Langa

From Bellville taxi rank, Charl Malan Street, left Voortrekker Road, left Vanguard Drive, right to Langa taxi rank and return along the same route. Bellville - Moorreesburg

From Bellville taxi rank join Durban Road, pass Durbanville to N7, Malmesbury to Moorreesburg and return

Bellville - East London

From Bellville Interchange into Charl Malan street into Voortrekker road ,left into R300, into the N1 pass Paarl, Worcester, Laingsburg, Beaufort West to Graaf Reinette, right to Port Elizabeth though Jansenville, Somerset East, Adelaide Fort Beaufort, Madala, Alice, King wiliams Town to East London and return along the same route Bellville - Vredendal

From Bellville taxi rank join Durban Road, pass Durbanville to N7, Malmesbury, Moorreesburg, Piketberg, Citrusdal, Clanwilliam, Klawer to Vredendal and return along the same route.

OP.8312999. (2) MOKOENA NTAI DAVID ND ID No 6801156125085. (3) District: BELLVILLE. Postal address: P O BOX 690, EIKEFONTEIN, KRAAIFONTEIN, 7570 c/o MR P MLOTYWA P O BOX 12, MAIN ROAD, MFULENI, 7100. (4) Additional Authority, Permit No. 1579962/4 from MOKOENA NTAI DAVID ND (15 x passengers, district: BELLVILLE). (5) 1 x 15 passengers. (6) The conveyance of taxi passengers. (7) Authority:

40 BELLVILLE - WALLACEDENE

Permit No. 1579962/4

175 - BELLVILLE - EVERSDAL

405 BELLVILLE - BLOEKOMBOS

602 - BELLVILLE - WELGEMOED

F77 BELLVILLE - MITCHELL'S PLAIN

124 BELLVILLE - CAPE TOWN

K92 BELLVILLE - STELLENBOSCH

Additional Authority

T4 Bellville - Matatiele

From Bellville Station Transport Interchange off Bellrail Road, left into Bellrail Road, right into Charl Malan Street, left into Voortrekker Road, right into Durban Road, (No pick up and drop offs) right onto N1 off-ramp onto the N1, via Paarl, Worcester, Laingsburg, Beaufort West, Aberdeen, Graaff Reinet, Cradock, Tarkastad, Queenstown, Lady Frere, Cala, Elliot, Ugie, Maclear, Mount Fletcher to Matatiele and return along the same route.

T5 Bellville - Umtata

From Bellville Station Transport Interchange off Bellrail Road, left into Bellrail Road, right into Charl Malan Street, left into Voortrekker Road, right into Durban Road, (No pick up and drop offs) right onto N1 offramp onto the N1, via Paarl, Worcester, Laingsburg, Beaufort West, Aberdeen, Graaff Reinet, Middelburg, Steynsburg, Cradock, Sada, Queenstown, Lady Frere, Cofimvaba, Tsomo, Engcobo, Dordrecht, Indwe, Ugie, Maclear, Tsolo, Qumbu, Mount Frere, Mount Fletcher, Matatiele, Kokstad, Pearston, Adelaide, Fort Beaufort, Alice, Peddie, King Williamstown, East London, Butterworth, Centane, Idutywa, Willowvale to Umtata and return along the same route.

T6 Bellville - King Williams Town

From Bellville Station Transport Interchange off Bellrail Road, left into Bellrail Road, right into Charl Malan Street, left into Voortrekker Road, right into Durban Road, (No pick up and drop offs) right onto N1 offramp onto the N1, via Paarl, Worcester, Laingsburg, Beaufort West, Aberdeen, Graaff Reinet, Cradock, Tarkastad, Queenstown, Cathacart, Stutterheim to King Williams Town and return along the same route. T7 Bellville - Sterkspruit

From Bellville Station Transport Interchange off Bellrail Road, left into Bellrail Road, right into Charl Malan Street, left into Voortrekker Road, right into Durban Road (No pick up and drop offs) right onto N1 off-ramp

onto the N1, via Paarl, Worcester, Laingsburg, Beaufort West, Three Sisters, Richmond, Hanover, Venterstad, Burgersdorp, Aliwal North to Sterkspruit and return along the same route.

T8 Bellville - Lady Frere

From Bellville Sation Transport Interchange off Bellrail Road, left into Bellrail Road, right into Charl Malan Street, left into Voortrekker Road, right into Durban Road, (No pick up and drop offs) right onto N1 off-ramp onto the N1, via Paarl, Worcester, Laingsburg, Beaufort West, Aberdeen, Graaff Reinet, Cradock, Tarkastad, Queenstown to Lady Frere and return along the same route.

T10 Bellville - Idutywa

From Bellville Station Transport Interchange off Bellrail Road, left into Bellrail Road, right into Charl Malan Street, left into Voortrekker Road, right into Durban Road, (No pick up and drop offs) right onto N1 off-ramp onto the N1, via Paarl, Worcester, Laingsburg, Beaufort West, Aberdeen, Graaff Reinet, Cradock, Tarkastad, Queenstown, Cofimvaba, Tsomo, Ngqamakwe, Butterworth to Idutywa and return along the same route. T11 Bellville - Matatiele

From Bellville Station Transport Interchange off Bellrail Road, left into Bellrail Road, right into Charl Malan Street, left into Voortrekker Road, right into Durban Road, (No pick up and drop offs) right onto n1 off-ramp onto N1, via Paarl, Worcester, Laingsburg, Beaufort West, Three Sisters, Richmond, Hanover, Middelburg, Steynsburg, Molteno, Dordrecht, Elliot, Ugie, Maclear, Mount Fletcher to Matatiele and return along the same route.

T3 Bellville - Matatiele

From Bellville Station Transport Interchange off Bellrail Road, left into Bellrail Road, right into Charl Malan Street, left into Voortrekker Road, right into Durban Road, (No pick up and drop offs) right onto N1 off-ramp onto the N1 via Paarl, Worcester, Laingsburg, Beaufort West, Aberdeen, Graaff Reinet, Middelburg, Steynsburg, Molteno, Dordrecht, Indwe, Elliot, Ugie, Maclear, Mount Fletcher to Matatiele and return along the same route.

T12 Bellville - Cala

From Bellville Station Transport Interchange off Bellrail Road, left into Bellrail Road, right into Charl Malan Street, left into Voortrekker Road, right into Durban Road, (No pick up and drop offs) right onto N1 off-ramp onto the N1, via Paarl, Worcester, Laingsburg, Beaufort West, Aberdeen, Graaff Reinet, Cradock, Tarkastad, Queenstown, Lady Frere to Cala and return along the same route.

T13 Bellville - Willowvale

From Bellville StationTransport Interchange off Bellrail Road, left into Bellrail Road, right into Charl Malan Street, left into Voortrekker Road, right into Durban Road, (No pick up and drop offs) right onto N1 off-ramp onto the N1, via Paarl, Worcester, Laingsburg, Beaufort West, Aberdeen, Graaff Reinet, Cradock, Tarkastad, Queenstown, Cofimvaba, Tsomo, Ngqamkwe, Centane to Willowvale and return along the same route. T14 Bellville - Umtata

From Bellville Station Transport Interchange off Bellrail Road, left into

Bellrail Road, right into Charl Malan Street, left into Voortrekker Road, right into Durban Road, (No pick up and drop offs) right onto N1 offramp onto the N1, via Paarl, Worcester, Laingsburg, Beaufort West, Aberdeen, Graaff Reinet, Cradock, Tarkastad, Queenstown, Cofimvaba, Tsomo, Ngqamakwe, Centane, Willowvale, Idutywa, Elliotdale, Mqanduli to Umtata and return along the same route.

J23 Bellville - East London ______

From Bellville Station Transport Interchange off Bellrail Road, left into Bellrail Road, right into Charl Malan Street, left into Voortrekker Road, right into Durban Road, (No pick up and drop offs) right onto N1 offramp onto the N1, via Paarl, Worcester, Laingsburg, Beaufort West, Aberdeen, Graaff Reinet, Cradock, Tarkastad, Queenstown, Cofimvaba,

Tsomo, Ngqamakwe, Centane, Willowvale, Idutywa, Elliotdale, Mqanduli to Umtata and return

along the same route.

G30 Bellville - Umtata

From taxi rank at Bellville in Charl Malan Street right into Voortrekker Street left onto R300 right onto N1 along N1 proceed until Beaufort West right onto R61 along R61 and proceed until Aberdeen left onto R57 and proceed unti graaf-Reinet right onto R62 along R61 until taxi rank at Umtata and return along the same route.

M42 Bellville - East London

From Bellville interchange, right into Voortrekker Road, R300, N2, Somerset West, Grabouw, Caledon, Heidelberg, Mossel Bay to George taxi rank and return along the same route.

Q74 Bellville - Ceres ______

From Bellville taxi rank Charl Malan road, Voortrekker Road, R300, N1, Klapmuts Road to Wellington Road, R303 past Hermon, Tulbagh, Wolsely to Ceres and return along the same route. Drop off only.

R94 Bellville - Robertson

From Bellville station transport interchange off Bellrail Road, left into Bellrail Road, right into Charl Malan Street, left into Voortrekker Road, right into Durban Road (no pick up & drop offs) right onto N1 off-ramp onto the N1 via Hoog street, left into Hoog Street via Worcester via R60 right into Robertson taxi rank and return along the same route.

H56 Bellville - Hermanus

From taxi rank at Bellville Charl Malan Street right into Voortrekker Street right into R300 left into N2 along N2 to Somerset West, Grabouw, Botriver left into Hawston, Zwelihlena Hermanus taxi rank and return along the same route.

K91 Bellville - George

From Bellville interchange, right into Voortrekker Road, R300, N2, Somerset West, Grabouw, Caledon, Heidelberg, Mossel Bay to George taxi rank and return along the same route.

U63 Bellville - Polokwane

From Bellville Station Transport, left into Bellrail Road, right Charl Malan, left into Voortrekker Road, right into Durban Road, right onto N1 Off - Ramp onto N1 proceed straight along the N1 to Paarl, Worcester,

Laingsburg, Beaufort West, Three Sisters, Richmond, Hanover, Colesburg, Bloemfontein, Kroonstad, Johannesburg, Pretoria to Polokwane and return along the same route.

U64 Bellville - Durban

From Bellville Station Transport, left into Bellrail Road, right Charl Malan, left into Voortrekker Road, right into Durban Road, right onto N1 Off - Ramp onto N1 proceed straight along the N1 to Paarl, Worcester, Laingsburg, Beaufort West, Richmond, Hanover, Middelburg, Steynsburg, Molteno, Dodrecht, Indwe, Elliot, Ugie, Maclear, Mount Fletcher, Matatiele, Kokstad to Durban and return along the same route.

OP.8313026. (2) FUDUMELE NOMAZA VICTORIA NV ID No 5907210681087. (3) District: WYNBERG. Postal address: 74 STEWART STREET, GOODWOOD, 7460. (4) NEW APPLICATION. (5) 1 x 16 passengers. (6) The conveyance of taxi passengers. (7) Authority:

28 Khayelitsha - Melkbosstrand - Killarney

From taxi rank at Site C Khayelitsha, left into Lansdowne Road towards Mew Way, left at traffic signals at Mew Way, left onto N2, proceed along N2, turning into Vanguard Drive, left into Bosmansdam Road, right into Koeberg Road, along Koeberg Road, left into Blaauwberg Road, right into Otto du Plessis Drive, into Blaauwberg, back into Otto du Plessis Drive, along Otto du Plessis through Melkbosstrand, into West Coast Road, left into Philladelphia turn off, along Philladelphia Road, right onto N7, along N7, right into Potsdam Road to Killarney and return along the same route.

E79 Kuwait - Harare

From taxi rank in Site C Kuwait, left into Solomon Tshuku Street, left into Maphongwana Avenue, right into Lansdowne Road, into Luzuko and Driftsand, into Old Faure Road, back into Lansdowne Road, right into Mew Way, left into Pama Road, right into Kusana Road, right into Makabeni Road, left into Spine Road, left into Ntlazane Road, right into Steve Biko Road, left into Bukwayo Road, right into Ncumo Road, right into Funza Street, into Kuyasa, into Walter Sisulu Road, into Makaya Oscar Mpetha, into Tambo Road, into Batandwa Ndondo Road to Harare and return along the same route.

E81 Kuwait - Macassar

From taxi rank in Site C Kuwait, right into Solomon Tshuku Street, left into Lansdowne Road, right into Mew Way, left into Pama Road, left into Bonga Drive (M45), into Sulani Drive, into Nyathi Avenue, into Lansdowne Road, right into Fukutha Road, into Cekecha Road to Macassar and return along the same route.

E80 Kuwait - Makaza

From taxi rank in Site C Kuwait, left into Solomon Tshuku Street, left into Maphongwana Avenue, right into Lansdowne Road, into Luzuko and Driftsand, into Old Faure Road, back into Lansdowne Road, right into Mew Way, left into Pama Road, right into Kusana Road, right into Makabeni Road, left into Spine Road, into Lwandle Drive, into Albertina Sisulu, into Mongezi Road, into Lawulo, right into Lansdowne Road, into Tutu Avenue, right into Lindela Road to Makaza and return along the same route.

E74 Khayelitsha - Table View

From taxi rank at Site C, Khayelitsha left into Lansdowne Road towards Mew Way, left at traffic signals at Mew Way, left onto N2, proceed along N2, turning into Vanguard Drive, left into Bosmansdam Road, right into Koeberg Road, along Koeberg Road, left into Blaauberg Road to taxi rank in Table View return along the same route.

M66 Khayelitsha - Blaauwberg

From taxi rank at Site C Khayelitsha, left into Lansdowne Road towards Mew Way, left at traffic signals at Mew Way, left onto N2, proceed along N2, turning into Vanguard Drive, left into Bosmansdam Road, right into Montague Drive and turn left into Race Course Road and turn right Otto du Plessis Drive and turn left into Ocean Drive and left into Bay Beach Avenue and left to Marine Drive and return same route left into Sir David Bird and turn left Otto du Plesis proceed straight into Melkbos and return same route into Blaauwberg Road to taxi rank in Table View return along the same route.

M36 Khayelitsha - Melkbos

From taxi rank at Site C Khayelitsha, left into Lansdowne Road towards Mew Way, left at traffic signals at Mew Way left onto N2 proceed along N2 turnning into Vanguard Drive left into Bosmansdam Road right into Montague Drive and turn left into Race Course Road and turn right into Otto Du Plessis Road rylaan and turn left into Ocean Drive and left into Beach Road Avenue and left into Marine Drive and return same route left to Otto Du Plessis proceed straight to Melkbos and return same route into Blaauwberg Road to Taxi rank in Table View return along the same route. M73 Khayelitsha - Killarney

From taxi rank at Site C Khayelitsha, left into Landsowne Road towards Mew Way, left at traffic signals at Mew Way, left onto N2 proceed along N2, turning into Vanguard along N7 and turn left Plattekloof Road and turn right Into Koeberg Road to Killarney taxi rank and return along the same route.

OP.8313313. (2) Goniwe Masibulele M ID No 8208205742084. (3) District: CALEDON. Postal address: Botzouez 7185, Rimbou Street, Rimbou Street, 0000. (4) Additional Authority, Permit No. 1583785/5 from Goniwe Masibulele M (15 x passengers, district: CALEDON). (5) 1 x 15 passengers. (6) The conveyance of taxi passengers. (7) Authority: Permit No. 1583785/5

L60 Botrivier - Grabouw

Charter Service

With pick up points within Botrivier to points within the Republic of South Africa and return.

Additional Authority

V31 Botrivier - Mqanduli

From Botrivier left onto N2, Caledon, Swellendam, Riversdal, Mossel Bay, George, Knysna, Port Elizabeth, Grahamstown, King Williamstown, R63, Komga, N2 to Mqanduli and return along the same route.

V32 Botrivier - Elliotdale

From Botrvier turn left to N2 right along turn left to R33, turn right to R321 in Villiersdorp along R321 thought Villiersdorp R43 right onto N1, R61, Laingsburg, Beaufort West, Graaff Reinet, Pearston, Somerset East, Bedford, Adelaide, Fort Beaufort, Alice, Qonce, Qumrha, Butterworth, Idutywa, Umtata, Mqanduli, Elliotdale and return along the same route. V33 Botrivier - Matatiele

From Botrvier turn left to N2 right along turn left to R33, turn right to R321 in Villiersdorp along R321 thought Villiersdorp R43 right onto N1, R61, Laingsburg, Beaufort West, Graaff Reinet along N9 to Middleburg along R56 through Steynsburg, Molteno, Dordrecht, Indwe, Elliot, Ugie, Maclear, Mount Fletcher to Matatiel and return along the same route. V34 Botrivier - Kleinmond

From Botrivier turn left to N2, along turn right to R43, Right onto R44 along R44 Main Road Kleinmond, right into Fynbos Street to Squatter Camp at Kleinmond and return along the same route.

V35 Botrivier - Umtata

From Botrvier turn left to N2 right along turn left to R33, turn right to R321 in Villiersdorp along R321 thought Villiersdorp R43 right onto N1, R61, Laingsburg, Beaufort West, turn right on R61 to Aberdeen left on R10 to graaff Reinet through to Craddock to tarkastad to Queenstown to Cofimvaba to Ngcobo to Umtata and rturn along the same route. V38 Botrivier - Qumbu

From Botrivier turn left to N2 right along turn left to R33, turn right to R321 in Villiersdorp along R321 through Villiersdorp R43 right onto N1, R61, Laingsburg, Beaufort West turn right on r61 to Aberdeen turn left on N10 to Graaf reinet through to Cradock, Tarkastad to Queenstown to Cofimvaba to Ngcobo to Umtata, N2 to Qumbu and return along the same route.

V37 Botrivier - Mount Fletcher

From Botrivier turn left to N2 right along turn left to R33 turn right to R321 in villiersdorp along R321 through Villiersdorp R43 right onto N1, R61, Laingsburg, Beaufort West, Graaff Reinet, along N9 to Middleburg along R56 through Steynsburg, Molteno, Dordrecht, Indwe, Elliotdale, Ugie, Maclear to Mount Fletcher and return.

V36 Botrivier - Tsolo

From Botrivier turn right onto the N2 to left R300 along joining N1 tollgate along to Worcester, De Doorns, Touwsrivier, Liangsburg, Prince Albert Road, Leeu-Gamka, Beaufort West turn right on r61 to Aberdeen left on N10 to Graaff reinet through to Cradock to Tarkastad to Queenstown to turn left to R396 along Lady Frere, Askeaton along R396 to Cala, Cala Pass R393 along to Elliot join R56 to Ugie right through to Maclear and turn right to R396 to Tsolo and return along the same route.

Botriver - Matatiele

From Botriver turn left into N2, along to Kokstad, left into R56 to taxi rank in Matatiele and return along the same route. Botriver - Hermanus

From Botriver turn left to N2, along turn left to the R43 through R43 to the Main Road in Hermanus and return along the same route.

Botriver - Stanford

From Botriver turn left onto the N2 along turn left to the R43 through R43 to the Main Road in Hermanus, through Hermanus to Stanford and return along the same route.

Botriver - Bredasdorp

From Botriver turn left to the N2 along turn right to Caledon through Caledon to R316 to Nappier through to Bredasdorp and return along the same route.

Botriver - Tesselaarsdal

From Botriver turn left to the N2 along turn to join R406 to Tesselaarsdal and return along the same route.

Botriver - Arabella

From Botriver turn left to N2, right along R43, right into R44 and turn left to Arabella and return along the same route.

OP.8313320. (2) MRULULU SICELO S ID No 7211095671083. (3) District: CALEDON. Postal address: GONIWE PARK, VILLIERSDORP, 6848. (4) NEW APPLICATION. (5) 1 x 15 passengers. (6) The conveyance of taxi passengers. (7) Authority:

K95 Goniwe Park Villiersdorp - Caledon

From taxi rank Villiersdorp along right side R43, left Theewaterskloofdam to N2 along N2 left side to Caledon taxi rank drop off and return along the same route to Villiersdorp.

965 Villiersdorp - Grabouw Via Vyeboom

From taxi rank in Villiersdorp along the Vyeboom Road to Vyeboom back along the Vyeboom Road to Grabouw and return along the same route. D74 Goniwe Park Villiersdorp - Matatiele

From Taxi rank in Goniwe Park Villiersdorp, into Taxi rank at Villiersdorp, left into R43, along R43 into Durban Street Worcester, into N1, along N1 to Beaufort West, right into R61, along R61 to Queenstown, left into R396 to Indwe, right into R56 to Maclear, right into R396 to Tsolo, into N2, along N2 to Kokstad, left into R56 to Taxi rank at Matatiele and return along the same route.

E18 Goniwe Park Villiersdorp - Somerset West

From taxi rank in Begonia Street Goniwe Park Villiersdorp, along Buitekant Street, right into R321, along R321 to Grabouw, right into Main Road Grabouw, along Main Road which becomes Ou Kaapse Road, right into N2, along N2, right into Victoria Road Somerset West, into Andries Pretorius Street, into Church Street to taxi rank at OK Bazaars Somerset West and return along the same route.

E38 Villiersdorp - High Noon

From Taxi rank in Main Road Villiersdorp, onto R43, along R43 to turn-off to High Noon, left at turn-off to Farm High Noon and return along the same route.

G29 Goniwe Park Villiersdorp - Worcester

From taxi rank at telephone booth at Goniwe Park Villiersdorp right into

Mamesilla Street left into Buitekant Street along Villiersdorp Road (R43) along Main Road 298 (Old Rawsonville Road along Durban Street right into Lesuer Street till taxi rank at Lesueur Street Worcester and return along the same route.

K94 Goniwe Park Villiersdorp - Worcester

From taxi rank at telephone booth at Goniwe Park Villiersdorp right into Mamesilla Street left into Buitekant Street along Villiersdorp Road (R43) along Main Road 298 (Old Rawsonville Road along Durban Street right into Lesuer Street till taxi rank at Lesueur Street Worcester and return along the same route.

N59 Villiersdorp - Hermanus and Kleinmond

From taxi rank right side into R43, turn left side to Caledon Road right to Hermanus in Zwelitsha drop off.

N60 Villiersdorp - Franshoek

From taxi rank right R43 turn right to Franshoek drop off and return to same Road Villiersdorp.

J47 Villiersdorp - Grabouw

From taxi rank in Main Road, Villiersdorp onto R43 to taxi rank in Grabouw and return along the same route.

OP.8313534. (2) SAGELA BUYISILE JOHN BJ ID No 6802045861088. (3) District: WYNBERG. Postal address: 2489 NUKA NUKA STREET, PHILLIPI, 7785 c/o CATA EYONA CORNER NY1 AND NY 135, GUGULETHU, 7785. (4) NEW APPLICATION. (5) 1 x 13 passengers. (6) The conveyance of taxi passengers. (7) Authority:

J80 Guguletu - Killarney via Melkbosstrand

From Eyona rank Guguletu, right into NY1, left into NY108, right into Duinefontein, left into N2, right into Vanguard Drive, left into Bosmansdam Road, right into Montague Drive, right into Koeberg Road, left into Blaauwberg Road, right into Marine Drive to Blue Peter Hotel, Blaauwberg proceed along Marine Drive which becomes Otto Du Plessis Drive to Melkbosstrand, proceed over the R27 West Coast Road to N7, turn right at N7 along N7 to Potsdam Road, right into Potsdam Road to taxi rank at Killarney and return along the same route.

M74 Guguletu - Mowbray

From taxi rank at Eyona, right into NY1, left into Klipfontein Road, along Klipfontein Road which becomes Durban Road into Peters Road at the Eastern Side of Mowbray and return.

P65 Guguletu - Athlone

From Guguletu Eyona taxi rank, right into NY1, left into NY108, which becomes Klipfontein Road, turn right into Dobson Street, into Athlone and return the same route.

D16 Guguletu - Cape Town

From taxi rank at Eyona Guguletu, right into Ny1, left into Klipfontein Road, into Durban Road, into St Peters Road, right into Main Road Mowbray, along Main Road which becomes Victoria Road, which becomes Sir Lowry Road, right into Oswald Pirow Street, left into Top Deck Cape Town railway station cape town and return along the same route.

C16 Guguletu - Cape Town

-

From Eyona taxi rank at Guguletu, right into Ny1, left into Klipfontein Road, right into Duinefontein Road, left into N2 which becomes Settlers Way, along Eastern Boulevard, left into Oswald Pirow Road, right to Top Deck Cape Town railway station and return along the same route.

K36 Guguletu - Killarney

From Eyona taxi rank, right into Ny1, left into Klipfontein Road, right into Duinefontein Road, left into N2, right into Vanguard Drive, right into Viking Way, left into Showground Avenue and drop-off, back to Showground Avenue, right into Viking Way, right into Vanguard Drive, join and continue with N7, left Bosmansdamweg, left into Century Avenue and drop-off at Ratanga Junction, return back to Century Avenue join and proceed with Montague Drive, right at Koeberg Road, left into Blaauwberg, proceed along Marine Drive to Melkbosstrand, proceed over the R27, West Coast Road to N7, right into N7, along N7 to POtsdam Road, right into Potsdam Road, along Potsdam Road to taxi rank at Killarney and return from Killarney right Koeberg Road, left Plattekloof Road, right N7 continue and join Vanguard Drive, left N2, left Duinefontein, right NY1, left NY108, right NY6, left NY5, right NY78, right into NY3a, right into NY1, right into Eyona rank.

Long distance

Point A-Eyona Taxi Rank - Butterworth

From Eyona rank Gugulethu, right into Steve Biko Street, left into Klipfontein Road, right into Duinefontein Road, right into N2 left onto R300, right into N1, Paarl, Worcester, Laingsburg, Prince Albert, Leeu Gamka, Beaufort West, Aberdeen, Graaff Reinet, Somerset East, Fort Beaufort, Alice, King William's Town, Bisho to Butterworth and return same route.

Eyona - East London

From Eyona rank Gugulethu, right into Steve Biko Street, left into Klipfontein Road, right into Duinefontein Road, right into N2 left onto R300, right into N1, Somerset, Heidelberg, Grabouw, Caledon, Swellendam, Riviersonderend, Mosselbay, George, Knysna, Port Elizabeth, Port Alfred, to East London and return along the same route.

Eyona - East London

From Eyona rank Gugulethu, right into Steve Biko Street, left into Klipfontien Road, right into Duinefontein Road, right into n2, left onto R300, right into N1, Paarl, Worcester, Ashton, Swellendam, Heidelberg, George, Knysna, Pletternberg bay, Port Elizabeth, Port Alfred to East London and return along the same route.

Eyona - Matatiele

From Eyona rank Gugulethu, right into Steve Biko Street, left into Klipfontein Road, right into Duinefontein Road, right into N2, left onto R300, right into N1, Worcester, Laingsburg, Beaufort West, Aberdeen, Graaff Reinet, Middelburg, Steynsburg, Molteno, Dordrecht, Indwe, Elliot, Ugie, Maclear, Mount Fletcher to Matatiele and return along the same route.

Eyona - Matatiele

From Eyona rank Gugulethu, right into Steve Biko Street, left into Klipfontein Road, right into Duinefontein Road, right into N2, left onto R300, right into N1, Paarl, Worcetser, Laingsburg, Beaufort West, Aberdeen, Graaff Reinet, Cradock, Tarkastad, Queenstown, Lady Frere, Cala, Elliot, Ugie, Maclear, Mount Fletcher to Matatiele and return along the same route.

Eyona - Keiskamahoek

From Eyona rank Gugulethu, right into Steve Biko Street, left into Klipfontein Road, right into Duinefontein Road, right into N2, left onto R300, right into N1, Paarl, Worcester, Laingsburg, Beaufort West, Aberdeen, Graaff Reinet, Pearston, Cookhouse, Fort Beaufort, Alice, Peddie to Keiskamahoek and return along the same route.

From Eyona rank Gugulethu, right into Steve Biko Street, left into Klipfontein Road, right into Duinefontein Road, right into N2, left onto R300, right into N1, Paarl, Worcester, Laingsburg, Beaufort West, Aberdeen, Graaff Reinet, Cradock, Tarkastad, Queenstown, Lady Frere to Cala and return the same route.

Eyona - Umtata

From Eyona rank Gugulethu, right into Steve Biko Street, left into Klipfontein Road, right into Duinefontein Road, right into N2, left onto R300, right into N1, Paarl, Worcester, Laingsburg, Beaufort west, Aberdeen, Graaff Reinet, Cradock, Tarkastad, Queenstown, Cofimvaba, Tsomo, Ngqamakhwe, Butterworth, Centane, Iduytwa, Elliotdale, Mqanduli to Umtata and return along the same route.

Eyona - Willowvale

From Eyona rank Gugulethu, right into Steve Biko Street, left into Klipfontein Road, right into Duinefontein Road, right into N2, left onto R300, right into N1, Paarl, Worcester, Laingsburg, Beaufort West, Aberdeen, Graaff Reinet, Cradock, Tarkastad, Queenstown, Cofimvaba, Tsomo, Ngqamakhwe, Butterworth, Centane to Willowvale and return along the same route.

Eyona - Port Elizabeth

From Eyona rank Gugulethu, right into Steve Biko Street, left into Klipfontein Road, right into Duinefontein Road, right into N2, left onto R300, right into N1, Kleinmond, Hermanus, Gansbay, Riviersonderend, Swellendam, Heidelberg, Riversdale, George, Knysna, Pletternberg bay, Humansdorp to Port Elizabeth and return along the same route.

Eyona - Kimberley

From Eyona rank Gugulethu, right into Steve Biko Street, left into Kipfontein Road, right into Duinefontein Road, right into N2, left onto R300, right into N1, Paarl, Worcester, Laingsburg, Beaufort West, Three Sisters, Victoria West, Bristown, Strydenburg, Hopetown to Kimberley and return along the same route.

Eyona - Umtata

From Eyona rank Gugulethu, right into Steve Biko Street, left into Klipfontein Road, right into Duinefontein Road, right into N2, left onto

R300, right into N1, Paarl, Worcester, Laingsburg, Beaufort West, Aberdeen, Graaff Reinet, Middelburg, Steynberg, Three Sisters, Hanover, Colesberg, Burgedorp, Aliwal North, Sterkspruit, Cradock, Sada, Queenstown, Lady Frere, Cofimvaba, Tsomo, Engcobo, Dordrecht, Indwe, Ugie, Maclear, Tsolo,

Qumbu, Mount Frere, Mount Fletcher, Matatiele, Kokstad, Pearston, Adelaide, Fort Beaufort, Alice, Peddie, King Williams town, East London, Butterworth, Centane, Idutywa, Willowvale to Umtata and return along the same route.

Eyona - Sterkspruit

From Eyona rank Gugulethu, right into Steve Biko Street, left into Klipfontein Road, right into Duinefontein Road, right into N2, left onto R300, right into N1, Paarl, Worcester, Laingsburg, Beaufort West, Three Sisters, Richmond, Hanover, Coleserg, Venter stand, Burgedorp, Aliwal North, Rockville, Bloemfontein, Kroonstad, Sterkspruit to Tele-Bridge and return along the same route.

Eyona - Stutterheim

From Eyona rank Gugulethu, right into Steve Biko Street, left into Klipfontein Road, right into Duinefontein Road, right into N2, left onto R300, right into N1, Paarl, Worcester, Laingsburg, Beaufort West, Aberdeen, Graaff Reinet, Pearston, Somerset East, Cookhouse, Bedford, Adelaide, Fort Beaufort, Alice, King Williams town to Stutterheim and return along the same route.

Eyona - Port Elizabeth

From Eyona rank Gugulethu, right into Steve Biko Street, left into Klipfontein Road, right into Duinefontein Road, right into N2, left onto R300, right into N1, Paarl, Worcester, Ashton, Robertson, Grabouw, Hermanus, Riviersonderend, Swellendam, Heidelberg, Riversdale, George, Knysna, Pletternberg bay to Port Elizabeth and return along the same route.

Eyona - Durban

From Eyona rank Gugulethu, right into Steve Biko Street, left into Kipfontein Road, right into Duinefontein Road, right into N2, left onto R300, right into N1, Paarl, Worcester, Laingsburg, Beaufort West, Aberdeen, Graaff Reinet, Cradock, Tarkastad, Queenstown, Cofimvaba, Engcobo, Umtata, Qumbu, Mount Frere, Mount Ayliff, Brooks Nek, Harding, Port Shepstone to Durban return along the same route.

Eyona - Robertson

From Eyona rank Gugulethu, right into Steve Biko Street, left into Klipfontein Road, right into Duinefontein Road, right into N2, left onto R300, right into N1, Paarl and Worcester and Robertson and return along the same route.

Eyona - Ashton

From Eyona rank Gugulethu, right into Steve Biko Street, left into Klipfontein Road, right into Duinefontein Road, right into N2, left onto R300, right into N1, Paarl , Worcester and Robertson to Ashton and return along the same route.

Eyona - Montagu

From Eyona rank Gugulethu, right into Steve Biko Street, left into

Klipfontein Road, right into Duinefontein Road, right into N2, left onto R300, right into N1, Paarl , Worcester and Robertson Pass by Ashton to Montagu and return along the same route.

Eyona - Worcester

From Eyona rank Gugulethu, right into Steve Biko Street, left into Klipfontein Road, right into Duinefontein Road, right into N2, left onto R300, right into N1, Paarl to Worcester and return.

Eyona - Hermanus

From Eyona rank Gugulethu, right into Steve Biko Street, left into Klipfontein Road, right into Duinefontein Road, right into N2, left onto R300, right into N1, Somerset West, Strand, Grabouw to Hermanus and return.

Eyona - George

From Eyona rank Gugulethu, right into Steve Biko Street, left into Klipfontein Road, right into Duinefontein Road, right into N2, left onto R300, right into N1, Paarl , Worcester and Robertson to Ashton , Swellendam, Heidelberg, Riversdale and Mosselbay to George along the same route.

Eyona - Johannesburg

From Eyona rank Gugulethu, right into Steve Biko Street, left into Klipfontein Road, right into Duinefontein Road, right into N2, left onto R300, right into N1, Paarl , Worcester, Laingsburg, Beaufort West, Three Sisters, Richmond, Hanover, Colesberg, Bloemfontein, Kroonstad, Germiston to Johannesburg and return same route.

Eyona - Bizzana

From Eyona rank Gugulethu, right into Steve Biko Street, left into Klipfontein Road, right into Duinefontein Road, right into N2, left onto R300, right into N1, Paarl , Worcester, Laingsburg, Beaufort West, turn right R61, Graaff Reinet, Cradock, Tarkastad, Queenstown, Cofimvaba, Engcobo, Umtata, Qumbu, Mount Frere, Mount Fletcher, Mount Ayliff to Bizana and return same route.

Eyona - Johannesburg via Sterkspruit

From Eyona rank Gugulethu, right into Steve Biko Street, left into Klipfontein Road, right into Duinefontein Road, right into N2, left onto R300, right into N1, Paarl, Worcester, Laingsburg, Beaufort West, Three Sisters, Richmond, Hanover, Colesberg, Venter stand, Burgedorp, Aliwal North, Rockville, Bloemfontein, Kroonstad, Sterkspruit to Tele-Bridge and return along the same route.

OP.8313820. (2) DONDOLO MZIWEZIZWE M ID No 4601105323084. (3) District: BELLVILLE. Postal address: 13384 WILLIAM STREET, WALLACEDENE, KRAAIFONTEIN, 7570 c/o MR P MLOTYWA P O BOX 12, MAIN ROAD, MFULENI, 7100. (4) Additional Authority, Permit No. 1662761/4 from DONDOLO MZIWEZIZWE M (15 x passengers, district: BELLVILLE). (5) 1 x 15 passengers. (6) The conveyance of taxi passengers. (7) Authority:

Permit No. 1662761/4

1 Bellville - Durbanville

175 Bellville - Eversdal

N88 Bellville - Worcester

H57 Bellville - Worcester

40 Bellville - Wallacedene

404 Bellville - Bloekombos

Additional Authority

F43 Bellville - Atlantis

1 10 Deliville Melanelo

From taxi rank at Bellville railway station Bellville, into South Road, right into Durban Road, along Durban Road which becomes Willie van Schoor Road, along Willie van Schoor Road which becomes Durbanville Road, along Durbanville Road, at circle in Durbanville into Koeberg Road, into Adderley Street, into R304, along R304 to Atlantis, left into Reygersdal Road, right into Wesfleur circle, left into taxi rank at Wesfleur Atlantis and return along the same route.

Q74 Bellville - Ceres

From Bellville taxi rank Charl Malan road, Voortrekker Road, R300, N1, Klapmuts road to Wellington road, R303 past Hermon, Tulbagh, Wolsely to Ceres and return along the same route. Drop off only. R94 Bellville - Robertson

From Bellville station transport interchange off Bellrail Road, left into Bellrail Road, right into Charl Malan Street, left into Voortrekker Road, right into Durban Road (no pick up & drop offs) right onto N1 off-ramp onto the N1 via Hoog street, left into Hoog Street via Worcester via R60 right into Robertson taxi rank and return along the same route. H56 Bellville - Hermanus

From taxi rank at Bellville Charl Malan Street right into Voortrekker Street right into R300 left into N2 along N2 to Somerset West, Grabouw, Botriver left into Hawston, Zwelihlena Hermanus taxi rank and return along the same route.

K91 Bellville - George

From Bellville interchange, right into Voortrekker Road, R300, N2, Somerset West, Grabouw, Caledon, Heidelberg, Mossel Bay to George taxi rank and return along the same route.

M42 Bellville - East London

From Bellville via Paarl, Worcester, Touwsriver, Laingsburg, Leeu Gamka, Beaufort West, Aberdeen, Pearston, Somerset East, Cookhouse, Adelaide, Fort Beaufort, Alice, Middeldrift, Keiskammahoek, King William's Town, Bisho to East London and return along the same route.

J23 Bellville - East London

From Bellville taxi rank into Charl Malan, right Voortrekker Road, right R300, left N2, proceed on N2 past Somerset West, Grabouw, Caledon, Riviersonderend, Riversdal, Mossel Bay, George, Knysna, Plettenberg Bay, Humansdorp, Port Elizabeth, Grahamstown into R72, along R72 to taxi rank in East London and return along the same route.

2 Bellville - Nyanga

From taxi rank at Bellville, right into Charl Malan Street, right into Belrail Road, right into Modderdam Road, left into Borchards Quarry Road, right into Ny 108, left into Owen Road, left into Millers Road, right into Zwelitsha Drive, right into Sithandathu Road to Nyanga taxi rank and return along the same route.

4 Bellville - Mowbray

From the taxi rank at Bellville, right into Charl Malan Street, right into Belrail Road, right into Modderdam Road which becomes Duinefontein Road, right into Klipfontein Road, along Klipfontein Road which becomes Durban Road to taxi rank at Mowbray railway station and return along the same route.

405 Bellville - Bloekombos

From Bellville taxi rank Bellville, into Charl Malan Street, right into Voortrekker Road, left into Old Paarl Road, right into Botfontein Road, left into Boesak Street, right into First Gate at Wallacedene, into Second Gate at Bloekombos and return along the same route. 601 Bellville - Welgemoed

From taxi rank at Bellville, into Station Road, right into Durban Road, left into AJ West Road, left into Market Street, right into Landros Street, left into Voortrekker Road, right into Lincoln Ave, left into Frans Conradie Drive, right into Mike Pienaar Drive, left at Karl Bremer to drop-off and pick-up, left into Mike Pienaar, into Jip de Jager Drive, right into Van Riebeeckhof Road to Welgedacht, Welgemoed to drop-off and pick-up only and return along the same route.

602 Bellville - Welgemoed _____

From taxi rank at Bellville, into Station Road, right into Durban Road, left into AJ West Road, left into Market Street, right into Landros Street, left into Voortrekker Road, right into Lincoln Ave, left into Hendrik Vervoed Road, right into Jip de Jager Drive, right into van Riebeeckhof Road to Welgedacht, Welgemoed to drop-off and pick-up only and return along the same route. F77 Bellville - Mitchells Plain

From taxi rank in Bellville, into Charl Malan Street, right into Voortrekker Road, right into R300, along R300, left into AZ Berman Road, right into Imperial Road, right into First Avenue to Mitchells Plain taxi rank Mitchells Plain and return along the same route. K92 Bellville - Stellenbosch

From Bellville Interchange left into Modderdam road, right into Voortrekker road, that becomes Strand Street, left into Labella road, right into Bottelary road, right into R304, joins Bird road, to taxi rank and return along the same route.

K57 Bellville - Lower Cross Roads

From taxi rank at Bellville right into Charl Malan Street right into Belrail road right into Modderdam road left into Borchards Quarry road right into Ny108 left into Owen road left into M5 Drive proceed to Phillipi Ngulube road left Symphony road proceed right Stock road left Ngwebeba road and return the same route.

Q56 Bellville - Lower Cross Roads

From Bellville Interchange Modderdam Road left Stellenbosch Road right to M171 to Symphony Way turn left Nondlwana Road Ntloyiya Road right Gaqnzi Street left to Lower Cross Roads taxi rank.

P72 Bellville - Samora

From Bellville interchange right into Bellrail road, Modderdam road, left into Borchards Quarry, right Miller N5, right Ny 6, left Ny 108, left Ny 1, right Lansdowne left in Duinefontein Ext, left into Vanguard Drive, left into Oliver Tambo Drive to rank and return along the same route. P54 Bellville - Cape Gate Mall

From Bellville public transport interchange, right into Charl Malan left Voortrekker right into Durban Road, right into N1, left into Okavango Road, right into Cape Gate Centre and return along the same route. P55 Bellville - Tyger Valley Mall Via Tyger Waterfront

From Bellville public transport interchange, left into Bellrail road, right into Charl Malan, left Voortrekker road, right into Durban road, left into Bill Bezuidenhout, right into Frans Conradie, (drop off only at Woodbridge Shopping Centre and Tyger Waterfront Area, right into Tyger valley Mall and return along the same route.

P56 Bellville - Vredekloof

From Bellville public transport interchange, Bellrail Road, left Modderdam Road, right Voortrekker Road, left into Old Paarl, left into Bill Bezuidenhout, right into Suikerbossie Road, left into Old Oak, right into Eversdal/Stellenryk, right into De Bron, right into Vredekloof, left into Boulevard Road, right into De Bron Road and return along the same route.

124 Bellville - Cape Town

From taxi rank in Suid Street Bellville, right into Charl Malan Street, left into Voortrekker Road, along Voortrekker Road through Parow, Goodwood, Maitland and Salt River, into Russel Street, right into Sir Lowry Road, right into Oswald Pirow Street to Top Deck Cape Town railway station Cape Town and return along the same route. (drop-off only) J33 Bellville - Century City via N1

From Bellville taxi rank into South Street, right into Durban Road, left onto N1 freeway, left into Sable Road, right into Ratanga Road and right into Century City taxi rank and return along the same route.
N73 Bellville - Du Noon

From Bellville taxi rank into Charl Malan left into Voortrekker right into Durban Road into Frans Conradie into Mcintyre, into Plattekloof Road into Potsdam into du noon taxi rank and return along the same route. G30 Bellville - Umtata

From taxi rank at Bellville, in Charl Malan street, right into Voortrekker street, left into R300, right in N1, along N1 to Beaufort West, right in R61, along R61 to Aberdeen, left in R57 to Graaff-Reinet, right in R62, in R61 to taxi rank in Umtata and back on the same route. T7 Bellvile - Sterkspruit

From Bellville Station Transport Interchange off Bellrail Road, left into

Bellrail Road, right into Charl Malan Street, left into Voortrekker Road, right into Durban Road (No pick up and drop offs) right onto N1 off-ramp onto the N1, via Paarl, Worcester, Laingsburg, Beaufort West, Three Sisters, Richmond, Hanover, Venterstad, Burgersdorp, Aliwal North to Sterkspruit and return along the same route.

T11 Bellville - Matatiele

From Bellville Station Transport Interchange off Bellrail Road, left into Bellrail Road, right into Charl Malan Street, left into Voortrekker Road, right into Durban Road, (No pick up and drop offs) right onto n1 off-ramp onto N1, via Paarl, Worcester, Laingsburg, Beaufort West, Three Sisters, Richmond, Hanover, Middelburg, Steynsburg, Molteno, Dordrecht, Elliot, Ugie, Maclear, Mount Fletcher to Matatiele and return along the same route.

T12 Bellville - Cala

From Bellville Station Transport Interchange off Bellrail Road, left into Bellrail Road, right into Charl Malan Street, left into Voortrekker Road, right into Durban Road, (No pick up and drop offs) right onto N1 off-ramp onto the N1, via Paarl, Worcester, Laingsburg, Beaufort West, Aberdeen, Graaf Reinet, Cradock, Tarkastad, Queenstown, Lady Frere to Cala and return along the same route.

T13 Bellville - Willowvale

From Bellville StationTransport Interchange off Bellrail Road, left into Bellrail Road, right into Charl Malan Street, left into Voortrekker Road, right into Durban Road, (No pick up and drop offs) right onto N1 off-ramp onto the N1, via Paarl, Worcester, Laingsburg, Beaufort West, Aberdeen, Graaff Reinet, Cradock, Tarkastad, Queenstown, Cofimvaba, Tsomo, Ngqamkwe, Centane to Willowvale and return along the same route.

T3 Bellville - Matatiele

From Bellville Station Transport Interchange off Bellrail Road, left into Bellrail Road, right into Charl Malan Street, left into Voortrekker Road, right into Durban Road, (No pick up and drop offs) right onto N1 off-ramp onto the N1 via Paarl, Worcester, Laingsburg, Beaufort West, Aberdeen, Graaff Reinet, Middelburg, Steynsburg, Molteno, Dordrecht, Indwe, Elliot, Ugie, Maclear, Mount Fletcher to Matatiele and return along the same route.

T4 Bellville - Matatiele

From Bellville Station Transport Interchange off Bellrail Road, left into Bellrail Road, right into Charl Malan Street, left into Voortrekker Road, right into Durban Road, (No pick up and drop offs) right onto N1 off-ramp onto the N1, via Paarl, Worcester, Laingsburg, Beaufort West, Aberdeen, Graaff Reinet, Cradock, Tarkastad, Queenstown, Lady Frere, Cala, Elliot, Ugie, Maclear, Mount Fletcher to Matatiele and return along the same route.

T5 Bellville - Umtata

15 Deliville Smeata

From Bellville Station Transport Interchange off Bellrail Road, left into Bellrail Road, right into Charl Malan Street, left into Voortrekker Road, right into Durban Road, (No pick up and drop offs) right onto N1 offramp onto the N1, via Paarl, Worcester, Laingsburg, Beaufort West, Aberdeen, Graaff Reinet, Middelburg, Steynsburg, Cradock, Sada, Queenstown, Lady Frere, Cofimvaba, Tsomo, Engcobo, Dordrecht, Indwe,

Ugie, Maclear, Tsolo, Qumbu, Mount Frere, Mount Fletcher, Matatiele, Kokstad, Pearston, Adelaide, Fort Beaufort, Alice, Peddie, King Williamstown, East London, Butterworth, Centane, Idutywa, Willowvale to Umtata and return along the same route.

T6 Bellville - King Williams Town

From Bellville Station Transport Interchange off Bellrail Road, left into Bellrail Road, right into Charl Malan Street, left into Voortrekker Road, right into Durban Road, (No pick up and drop offs) right onto N1 offramp onto the N1, via Paarl, Worcester, Laingsburg, Beaufort West, Aberdeen, Graaff Reinet, Cradock, Tarkastad, Queenstown, Cathacart, Stutterheim to King Williams Town and return along the same route. K90 Bellville - King William's Town

From Bellville - Interchange into Charl Malan (Rt) Voortrekker Road (Lt) R300 - (Rt) N1 proceed over N1 past Paarl, Worcester, De Doorns, Touwsriver, Laingsburg, Beaufort West, (Rt) into R61 past Aberdeen, Graaff Reinet, proceed past Bedford, Adelaide, Fort Beaufort, proceed over R63 turn - (Lt) High Street to Alice taxi rank. (Lt) R63 to Keiskammahoek taxi rank Opposite Post Office, Proceed With R352 To Tandala - (Lt) N2. Proceed Along N2 (Rt) to Wellington Street to King William's Town taxi rank and return along the same route. T8 Bellville - Lady Frere

From Bellville Sation Transport Interchange off Bellrail Road, left into Bellrail Road, right into Charl Malan Street, left into Voortrekker Road, right into Durban Road, (No pick up and drop offs) right onto N1 off-ramp onto the N1, via Paarl, Worcester, Laingsburg, Beaufort West, Aberdeen, Graaff Reinet, Cradock, Tarkastad, Queenstown to Lady Frere and return along the same route.

T10 Bellville - Idutywa

From Bellville Station Transport Interchange off Bellrail Road, left into Bellrail Road, right into Charl Malan Street, left into Voortrekker Road, right into Durban Road, (No pick up and drop offs) right onto N1 offramp onto the N1, via Paarl, Worcester, Laingsburg, Beaufort West, Aberdeen, Graaff Reinet, Cradock, Tarkastad, Queenstown, Cofimvaba, Tsomo, Ngqamakwe, Butterworth to Idutywa and return along the same route. R93 Bellville - Malmesbury

From Bellville station transport interchange off Bellrail road, left into Bellrail road, right into Carl Malan Street left into Voortrekker road, right into Durban road (no pick and drop offs) left onto n1 off-ramp onto the N1 proceed along the N1 right onto N7 off-ramp proceed straight alonh the N7 towards Malmesbury taxi rank and return along the same route. U61 Bellville - Bonnievale

From Bellville Station Transport, left into Bellrail Road, right Charl Malan, left into Voortrekker Road, right into Durban Road, right onto N1 Off - Ramp onto N1 proceed straight along the N1 to Paarl, Worcester, Robertson past Ashton turn right to Bonnievale and return along the same route.

U63 Bellville - Polokwane

From Bellville Station Transport, left into Bellrail Road, right Charl Malan, left into Voortrekker Road, right into Durban Road, right onto N1

Off - Ramp onto N1 proceed straight along the N1 to Paarl, Worcester, Laingsburg, Beaufort West, Three Sisters, Richmond, Hanover, Colesburg, Bloemfontein, Kroonstad, Johannesburg, Pretoria to Polokwane and return along the same route.

U64 Bellville - Durban

From Bellville Station Transport, left into Bellrail Road, right Charl Malan, left into Voortrekker Road, right into Durban Road, right onto N1 Off - Ramp onto N1 proceed straight along the N1 to Paarl, Worcester, Laingsburg, Beaufort West, Richmond, Hanover, Middelburg, Steynsburg, Molteno, Dodrecht, Indwe, Elliot, Ugie, Maclear, Mount Fletcher, Matatiele, Kokstad to Durban and return along the same route.

T16 Bellville - Port Elizabeth

From Bellville Station Transport Interchange off Bellrail Road, left into Bellrail Road, right into Charl Malan Street, left into Voortrekker Road, right into Durban Road, (No pick up and drop offs) right onto N1 off-ramp onto the N1, via Paarl, Worcester, Ashton, Swellendam, Heidelberg, George, Knysna, Plettenberg Bay to Port Elizabeth and return along the same route.

U58 Bellville - Villiersdorp

From Bellville Station Transport, right into Bellrail Road, left into Robert Sobukwe Road, right into Voortrekker Road which becomes Strand Road, which becomes Van Riebeeck Road (R102) left onto the N2 proceed straight along the N2 to Grabouw to Villiersdorp and return along the same route.

P51 Bellville - Langa

From Bellville taxi rank, Charl Malan street, left Voortrekker Road, left Vanguard Drive, right to Langa taxi rank and return along the same route. Bellville - Vredendal

From Bellville taxi rank join Durban Road, pass Durbanville to N7, Malmesbury, Moorreersburg, Piketberg, Citrusdal, Clanwilliam, Klawer to Vredendal and return along the same route.

Bellville - East London

From Bellville interchange into Charl Malan Street, into Voortrekker Road, left into R300, onto the N1, pass Paarl. Worcestor, Laingsburg, Beaufort West to Graaf Reinet, right to Port Elizabeth, through Jansenville, Somerset East, Adelaide, Fort Beaufort, Madala, Alice, King William's Town to East London and return along the same route.

OP.8313886. (2) KONI FUYIZIZWE ENOCH FE ID No 7009065738084. (3)
District: KUILSRIVIER. Postal address: 34 PUTNAM STREET, WESBANK,
KUILSRIVER, 7580. (4) Additional Authority, Permit No. 1796660/2 from
KONI FUYIZIZWE ENOCH FE (15 x passengers, district: KUILSRIVIER). (5) 1
x 15 passengers. (6) The conveyance of other. (7) Authority:

Permit No. 1796660/2

Charter service

From pick up points within a radius of 30 Kilometres from place of business no34 Putnam Street Westbank Kuilsriver to points within the Republic of South Africa and return.

F38 Wesbank - Bellville

 ${\tt Additional\ authority}$

Wesbank - Willowvale

Wesbank Main Road straight to Stellenbosch Arterial, right into R300 straight onto N1 to Beaufort West, into Donkin Street, right into Voortrekker Street, into R61 along to Aberdeen, left onto R57 to Graaff Reinette, then along the R61 to Queenstown, Cofimvaba, Tsomo, Ngqamakhwe, Butterworth, Idutywa straight to Willowvale and return.

Wesbank - East London

Wesbank Main road straight to Stellenbosch Arterial right into R300 straight onto N1 to Beaufort West, right into R61 towards Graaff Reinette, turn right to Port Elizabeth, Through Jansenville, Somerset East, Adelaid, Fort Beaufort, Madala, Alice, King Williams Town to East London and return along the same route.

Wesbank - Queenstown

Wesbank Main Road straight to Stellenbosch Arterial right into R300 straight onto N1 to Beaufort West, into Donkin Street, right into Voortrekker Street, into R61 Aberdeen, left onto R57 to Graaff Reinette, then along the R61 to Queenstown, right into Robertson Road, right into Calderwood Street to to taxi rank in Calderwood Street, Queenstown and return along the same route

Wesbank - King Williamstown

Wesbank Main Road straight to Stellenbosch Arterial left into R300 then left onto N2 along N2 to King Williamstown and return along the same route

Wesbank - East London

Wesbank main Road straight to Stellenbosch Arterial left into R300 then left onto N2 along N2 to the Amalinda offramp in East London, proceed along Voortrekker Road which becomes Amalinda Main Road to the Frere Hospital, Turn right into Lennox Road and proceed to Four way stop at the Oriental Plaza proceed along Milner Road to the stop Street, turn right into St Johns Raod to the robot , then turn left into North West express way, proceed along North West express way which becomes Buffalo Street, turn into East London taxi rank and return.

Wesbank - Umtata

Wesbank main road straight to Stellenbosch Arterial right into r300 straight onto N1 to Beaufort West, into Donkin Street, right into Voortrekker Street, into R61, Along R61 to Aberdeen, left into R57 to Graaf Reinette, then along the R61 to Queenstown, right into Robertson Road, right into Calderwood Street to Taxi rank in Calderwood Street, Queestown, into R61 to Taxi Rank in Umtata and return along the same route.

Wesbank - Mdantsane

Wesbank Main Road straight to Stellenbosch Arterial left into R300 then left onto N2 to Port Elizabeth, into R72, Along R72 to Taxi Rank in Mdantsane and return along the route.

Wesbank - Mdantsane

Wesbank Main Road straight to Stellenbosch Arterial left into R300 then left onto N2 to King Williamstown, along N2 to the Amalinda off ramp in East London, proceed along off - ramp to the stop street, turn right into Voortrekker Road and proceed along Voortrekker into Lennox Road and proceed to the four way stop at the Oriental Plaza, Proceed along Milner Road to the stop street, turn right into St. John's Road to the robot, then turn left into North West express way, proceed along North West express way which becomes Buffalo Street, turn into East London taxi rank and return.

Wesbank - Mdantsane

Wesbank Main Road straight to Stellenbosch arterial left into R300 then left onto N2 along N2, past Somerset West, Grabouw, Caledon, Swellendam, Riversdal, George, Khysna, Humansdorp, Port Elizabeth, Grahamstown, o Fish River near Peddie and Ray, to King Williams Town, Mdantsane and return along the same route

Wesbank - Matatiele

Wesbank Main Road straight to Stellenbosch Arterial right into R300 straight onto N1 to Beaufort West, into Donkin Street, right into Voortrekker Street, into R51 to Aberdeen, left onto R57 to Graaff Reinette, left onto N10 to Middleburg, left onto R58 to Steynburg, Molteno, Dordrecht, Elliot, Indwe, Maclear, Mout Fletcher straight to Matatiele and return along the same route.

Wesbank - Tsolo

Wesbank Main Road straight ti Stellenbosch Arterial left into R300 Then left onto N2 along N2, left onto R300 towards N1, onto N1 along N1 to Richmond, right onto R398, along, R398 to Middelburg, onto R56, along R56 to Indwe, right onto R396, along R396 to taxi rank at Tsolo and return along the same route.

Wesbank - Lady Frere

Wesbank Main Road straight to Stellenbosch Arterial right into R300 straight onto N1 to Beaufort West, into Donkin Street, right into Voortrekker Street, into R61 Aberdeen, left onto R57 to Graaff Reinette, then along the R61 to Queenstown, straight to Lady Frere and return same route.

OP.8313907. (2) MTSHAMBA PITA PETER PP ID No 4406145438086. (3) District: WYNBERG. Postal address: S 430, SITE B, KHAYELITSHA, 7784 c/o CODETA - KHAYELITSHA CODETA KUWAIT RANK; SOLOMON, TSHUKU AVE; TRUST FUND OFFICE, SITE C; KHAYELITSHA, 7784. (4) Additional Authority, Permit No. 517702/6 from MTSHAMBA PITA PETER PP (15 x passengers, district: WYNBERG). (5) 1 x 15 passengers. (6) The conveyance of taxi passengers. (7) Authority: Permit No. 517702/6

E79-KUWAIT-HARARE

E80-KUWAIT-MAKAYA

E81-KUWAIT-MACASSAR

Additional Authority

7 Khayelitsha - Wynberg

From Site C Khayelitsha via Lansdowne Road, into Wetton Road, left into Moron Road to taxi rank at Wynberg railway station and return as follows: into Church Street, right into Egham Road, right into Wetton Road, into Lansdowne Road to Site C Khayelitsha.

131 Khayelitsha - Claremont

From taxi rank at Khayelitsha, left into Lansdowne Road, along Lansdowne Road, right into Jan Smuts Drive, left into Turfhall Road, right into Prince Arthur Road, left into Lansdowne Road which becomes Stanhope Road, right into Station Road to taxi rank at Claremont railway station and return along the same route.

Khayelitsha - Fish Hoek

From site C, taxi rank turn left into Lansdowne Road right into Mew Way, right to Steve Biko Road left to Swartklip Road, right to Strandfontein Road, Baden Powell Drive around Traffic circle at Prince George drive into Royal Road into Beach Road into Atlantic Road Muizenberg left to Main Road Fish Hoek left into Survray into Beach Road left taxi rank at Fish Hoek Station right down to Simon's Town and return to Khayelitsha

OP.8313992. (2) Swanepoel Juan Renaldo O'Donovan JRO ID No 6808295131080. (3) District: ROBERTSON. Postal address: P O Box 4223, Montagu, 6720 c/o MR B I MISKEY 6 TIERHOUT STREET, BLOMMENDAL, BELLVILLE, 7530. (4) NEW APPLICATION. (5) 1 x 65 passengers. (6) The conveyance of other. (7) Authority:

Learners

The conveyance of learners from their residences situated at Kanetvlei, Sandhills, Kelkon kafee, Glen Avon, Jolette, Meerlust, Vreesniet, Welgemoed, Naudesia, Kanonbult, Vandutiekraal, Hexrivier Poskantoor, Gaatjie, De Pyp, The Pines, Mon Desir, Kragstasie, Witstoortjie, Sunnyside, Modderdrift, Westland, Lentelus, Moreson/Sonskyn, Concordia, De Dennen, Sandhoek, Vaatjie se draai, Emaweni, Glen Oak, Driehoek, Alex se draai, Non-Pareil to their respective schools namely Hexvallei Secondary School, FJ Conradie Primary School and Van Cutsem Combined School and return.

Time Table:

Mornings 06h45 - 07h45 Afternoons 13h45 - 15h30

OP.8313993. (2) AUNT MANDY'S TRAVELLING ID No 201114467207. (3) District: PAARL. Postal address: 30 HERITAGE STREET, GROENDAL, FRANSCHOEK, 7690 c/o MR B I MISKEY 6 TIERHOUT STREET, BLOMMENDAL, BELLVILLE, 7530. (4) NEW APPLICATION. (5) 1 x 6 passengers. (6) The conveyance of other. (7) Authority:

Learners

The conveyance of learners from their residences situated in Franschoek to their respective schools namely, Franschoek Community Learning Centre, Groendal Primary School, Honey - Bee Daycare, Khanyiso Educare Centre, West - Eind Primary School, and Groendal Secondary School and return along the same route.

Time Table

Morning 07h00 - 08h30

Afternoon 13h30 - 16h00

OP.8313994. (2) AUNT MANDY'S TRAVELLING ID No 201114467207. (3) District: PAARL. Postal address: 30 HERITAGE STREET, GROENDAL, FRANSCHOEK, 7690 c/o MR B I MISKEY 6 TIERHOUT STREET, BLOMMENDAL, BELLVILLE, 7530. (4) Additional Authority, Permit No. 1806222/0 from AUNT MANDY'S TRAVELLING (15 x passengers, district: PAARL). (5) 1 x 15 passengers. (6) The conveyance of other. (7) Authority: Permit No. 1806222/0

Conveyance of learners of Groendal Primary School, Sunbeam Creche, Honey-Bee Day Care, Khanyisa Educare Centre and Dalubuhle Primary School -From their residences to their respective schools and return.

Timetable:

Mornings between 7h30 and 8h00 afternoons between 13h30 and 15h45

Charter Service

From points situated within a radius of 40km from holders place of business situated at 30 Heritage Street, Groendal, Franschhoek to points situated within the boundaries of the Republic of South Africa and

Additional Authority

Learners

The conveyance of learners from their residences situated in Franschoek to their respective schools Franschoek Community Learning Centre, West Eind Primary School and Groendal Secondary School and return along the same route.

Time Table

Staff in the employment of La Bourgogne, from their residences situated within a radius of 25 kilometres from holders place of business situated at 30 Heritage Street Groendal Franschoek to La Bourgone Estate Franschoek and return along the same route.

Time Table

Monday - Friday

Depart Residences 06h15

Depart Estate 18h00

Staff

Staff in the employment of The Villas at Le Franschoek, from their residences sitauted within a raidus of 10 kilometres from holders place business situated at No 30 Heritage Street, groendal, Franschoek to The Villas at Le Franschoek and return along the same route.

Time Table

Mondays - Sundays: Depart residences 07h00

08h30

12h00

Depart The Villas at Le Franschoek 13h00 15h30 17h00 17h30

OP.8313995. (2) AUNT MANDY'S TRAVELLING ID No 201114467207. (3) District: PAARL. Postal address: 30 HERITAGE STREET, GROENDAL, FRANSCHOEK, 7690 c/o MR B I MISKEY 6 TIERHOUT STREET, BLOMMENDAL, BELLVILLE, 7530. (4) Additional Authority, Permit No. 1832561/0 from AUNT MANDY'S TRAVELLING (13 x passengers, district: PAARL). (5) 1 x 13 passengers. (6) The conveyance of other. (7) Authority:

Permit No. 1832561/0

Conveyance of Learners

From their residences to the following schools: Groendal Primary, Wes-Eind Primary, Groendal Secondary, Honey-Bee Daycare, Sunbeam Creche, Khanyisa Educare Centre and Dalubuhle Primary and return.

Time Table

Morning 05h00 - 08h00 Afternoon 13h00 - 17h00 Additional Authority

Learners

The conveyance of learners from their residences situated in Franschoek to their respective schools namely Franschoek Community Learning Centre and return along the same route.

Time Table

Morning 07h00 - 08h30 Afternoon 13h00 - 16h00

Staff

Staff in the employment of La Bourgogne, from their residences situated within a radius of 25 kilometres from holders place of business situated at No 30 heritage Street Groendal, Franschoek to La Bourgogne Estate Franschoek and return along the same route.

Time Table

Monday - Friday

Depart Residences 06h15 Depart Estate 18h00

Staff

Staff in the employment of the Villlas at Le Franschoek, from their residences situated within a radius of 10 kilometres from the holders place of business situated at No 30 Heritage Street, Groendal, Franschoek to the Villas at Le Franschoek and return along the same route.

Time Table

Mondays - Sundays

Depart residences 07h00 08h30

12h00

Depart the Villas at Le Franschoek 13h0

15h30 17h00 17h30

Charter

From points situated within a radius of 20 kilometres from holders place of business situated at No 30 Heritage Street, Groendal, Franschoek to points situated within the republic of South Africa and return along the same route.

OP.8314048. (2) NYAMFU MKHULULI MAXWELL MM ID No 6308065403082. (3) District: CALEDON. Postal address: P O BOX 424, BOT RIVER, 7185. (4) Additional Authority, Permit No. 1814957/1 from NYAMFU MKHULULI MAXWELL MM (15 x passengers, district: CALEDON). (5) 1 x 15 passengers. (6) The conveyance of taxi passengers. (7) Authority:

Permit No. 1814957/1

L60 Botrivier - Grabouw

J56 Botrivier - Dassiesfontein

J58 Botrivier - Caledon

Charter Services

With pick up points within Botrivier to points within The Republic of South Africa and return.

Additional Authority

V31 Botrivier - Mqanduli

From Botrivier left onto N2, Caledon, Swellendam, Riversdal, Mossel Bay, George, Knysna, Port Elizabeth, Grahamstown, King Williamstown, R63, Komga, N2 to Mqanduli and return along the same route.

V32 Botrivier - Elliotdale

From Botrvier turn left to N2 right along turn left to R33, turn right to R321 in Villiersdorp along R321 thought Villiersdorp R43 right onto N1, R61, Laingsburg, Beaufort West, Graaff Reinet, Pearston, Somerset East, Bedford, Adelaide, Fort Beaufort, Alice, Qonce, Qumrha, Butterworth, Idutywa, Umtata, Mqanduli, Elliotdale and return along the same route. V33 Botrivier - Matatiele

From Botrvier turn left to N2 right along turn left to R33, turn right to R321 in Villiersdorp along R321 thought Villiersdorp R43 right onto N1, R61, Laingsburg, Beaufort West, Graaff Reinet along N9 to Middleburg along R56 through Steynsburg, Molteno, Dordrecht, Indwe, Elliot, Ugie, Maclear, Mount Fletcher to Matatiel and return along the same route. V34 Botrivier - Kleinmond

From Botrivier turn left to N2, along turn right to R43, Right onto R44 along R44 Main Road Kleinmond, right into Fynbos Street to Squatter Camp at Kleinmond and return along the same route.

V35 Botrivier - Umtata

From Botrvier turn left to N2 right along turn left to R33, turn right to R321 in Villiersdorp along R321 thought Villiersdorp R43 right onto N1,

R61, Laingsburg, Beaufort West, turn right on R61 to Aberdeen left on R10 to graaff Reinet through to Craddock to tarkastad to Queenstown to Cofimvaba to Ngcobo to Umtata and rturn along the same route.

V36 Botrivier - Tsolo

VOO DOCTIVICI 10010

From Botrivier turn right onto the N2 to left R300 along joining N1 tollgate along to Worcester, De Doorns, Touwsrivier, Liangsburg, Prince Albert Road, Leeu-Gamka, Beaufort West turn right on r61 to Aberdeen left on N10 to Graaff reinet through to Cradock to Tarkastad to Queenstown to turn left to R396 along Lady Frere, Askeaton along R396 to Cala, Cala Pass R393 along to Elliot join R56 to Ugie right through to Maclear and turn right to R396 to Tsolo and return along the same route.

OP.8314053. (2) Tsholoti Fungile Simon FS ID No 7103145298084. (3) District: CALEDON. Postal address: P O BOX 91, Grabouw, 7160 c/o GRABOUW TAXI ASSOCIATION P.O. BOX 514, GRABOUW, 7160. (4) Additional Authority, Permit No. 1843237/0 from Tsholoti Fungile Simon FS (15 x passengers, district: CALEDON). (5) 1 x 15 passengers. (6) The conveyance of taxi passengers. (7) Authority:

Permit No. 1843237/0

847 Rooidakke Camp Grabouw - Grabouw

848 Rooidakke Camp Grabouw - Grabouw

700 Grabouw - Viljoenshoop Road

F8 Grabouw - Somerset West

Long Distance Services

850 Grabouw - Matatiele

Additional Authority

V23 Grabouw - Clanwilliam

From taxi rank at the Plain to Worcester Street into Main Road to the N2 proceed along the N2 to Somerset West then turn left onto the R44 to Stellenbosch along the R44 to Wellington, Malan, Soetendal, Hermon, Hale, Manshof, Porterville proceed along the R44 to the N7 then right to Citrusdal to Clan William and return same along the route.

E92 Molteno Plaas Grabouw - Grabouw

From Molteno Farm Grabouw, left into R321, right into Main Street Grabouw, right into Worcester Street, right into taxi rank in Grabouw and return along the same route.

698 Grabouw - Hermanus

From taxi rank at Shoprite Grabouw left into Main Road right onto N2 right to Helderfontein right to Glem Fruin Farm left to Kromco Factory and De Rust Farm return to N2 left into Lebanon return to N2 left to Houwhoek retrun to N2 left to Botriver return to N2 left to Hermanus Road along Hermanus Road till Hermanus and return along the same route. F66 Rooidakke Grabouw - Grabouw

From Gravel Road Rooidakke Squatter Camp Grabouw, into Steenbras Road, right into Old Cape Road, into Hillside Main Road, into Melrose Place, right into Bos Street, left into Gaffley Street, right into Old Cape Road, left into Worcester Street to taxi rank at the Plain Grabouw and return along the same route.

F32 Grabouw - Grabouw

From Site View Grabouw right into Ten Brink Street left into Stanley Shuma Street right into Bos Street left into Gaffley Street right into Ou Kaapse Road left into Main Road left into Worcester Street right till The Square Grabouw and return along the same route.

F46 Grabouw - Botriver

From Taxi rank on The Plain Grabouw, left into Worcester Street, left into Main Road, along Main Road, left onto N2, along N2, left at turn-off to Botriver into grAvenuel road (R43), into Plantation Road, into Ranking Facility at Botriver and return along the same route.

H71 Grabouw - Mqanduli

From Grabouw taxi rank, turn left to Main Road and then turn left to N2 to Caledon, Swellendam, Riversdal, Mossel Bay, George, Knysna, Port Elizabeth, Grahamstown, King Williamstown to R63 Komga, turn left to N2 to Butterworth, Indutywa then turn right Viedgesville, along Unknown Road to Mqanduli at taxi rank and return.

V24 Grabouw - Swellendam

From taxi rank in Grabouw into Main Road along Main Road onto the N2 proceed to Caledon, Riversonderend, to Swellendam then right to the Mall and return along the same route.

V25 Grabouw - Riversonderend

From taxi rank in Grabouw into Main Road left onto the N2 along the N2 to Caledon proceed to the Main Road in Riviersonderend and return along the same route.

N57 Grabouw - Umtata

From Grabouw taxi rank to Worcester Street, left to Main Road, left to R321 to Villiersdorp to Worcester and right on N1 to Beaufort West turn right on R61 to Abedeen left on N10 to Graaff-Reinet, through to Cradock to Tarkastad to Queenstown to Cofimvaba to Ngcobo to Umtata and return on the same route.

T22 Grabouw - Qumbu

From Grabouw, Villiersdorp along Worcester to N1, Tousriver along Beaufort West to Graaf Reinet, Cradock, Queenstown, Ngcobo, Umtata, N2 Qumbu and return.

T52 Grabouw - Elliotdale

From Grabouw proceed to Villiersdorp left onto R321 along R321 through Villiersdopr along r43 right onto N1, R61, Liangsburg, Beaufort West, Graaf reinet, Pearston, Somerset East, Bedfort, Adelaide, Fort Beaufort, Alice, Qonce, Qumrha, Butterworth, Idutywa, Umtata, Mqaunduli, Elliotdale and return via the same route.

D92 Grabouw - Caledon

From taxi rank on the Plain Grabouw, left into Worcester Street, left into Main Road, along Main Road, left onto N2, along N2 to Caledon, right into Hoop Street turn-off, along Hoop Street to post office in Hoop Street Caledon and return along the same route.

949 Grabouw - Villiersdorp

From taxi rank at Shoprite Grabouw, left into Main Road, left at Elgin Station, into Vyeboom Road, along Vyeboom Road to taxi rank in Villiersdorp and return along the same route.

V26 Grabouw - Tsolo

From taxi rank at the Plain Grabouw left into the Main Road, along the Main Road proceed to the N2 right onto the N2 then left at the R300 along joining the N1 toll gate along to Worcester, De Doorns, Touwsriver, Laingsburg, Prince Albert Road, Leeu Gamka, Beaufort West turn right onto the R621 to Aberdeen left onto the N9/10 to Graaff Reinet proceed to Cradock, Tarkastad, Queenstown turn left to R396 along to Lady Frere, Askeaton, Cala, Elliot join the R56 to Ugie proceed to Maclear and turn right to R396 to Tsolo and return along the same route.

From Taxi rank in Grabouw, into Main Road, along Main Road, left onto N2, along N2 to Kokstad, left into R56 to Taxi rank in Matatiele and return along the same route.

OP.8314057. (2) Neku Phumlani Patrick PP ID No 7209015576085. (3) District: WYNBERG. Postal address: P O Box 2982, Cape Town, Cape Town, 8000. (4) NEW APPLICATION. (5) 1 x 16 passengers. (6) The conveyance of taxi passengers. (7) Authority:

N95 Philippi - Vangate Mall Centre

From Philippi taxi rank into Ingulube Road, left into Sheffield Street, right into Monwood Road, left into Landsdowne Road, into link Road, into, into NY78, left into NY5, right into N76, left into NY108, along Klipfontein Road, right into Vanguard Drive, left into Vangate Mall and return along the same route.

N96 Nyanga - Vangate Mall Centre

From taxi rank at Nyanga, right into Emms Drive left into Terminus Road, right into NY78, left into NY5, right into NY6, left into NY108, into Klipfontein Road, right into Vanguard Drive left into Vangate Mall and return along the same route.

OP.8314066. (2) NOGOM PHUTHUMILE P ID No 7205125646081. (3) District: KNYSNA. Postal address: P O BOX 1070, KNYSNA, KNYSNA, 6570. (4) Additional Authority, Permit No. 1663657/7 from NOGOM PHUTHUMILE P (15 x passengers, district: KNYSNA). (5) 1 x 15 passengers. (6) The conveyance of taxi passengers. (7) Authority:

Permit No. 1663657/7

Existing Authority

Minibus Taxi Service

974 Knysna - Damsebos

996 Knysna - Hornlee

______ 997 Knysna - Nekkies 998 Knysna - Concordia (Knysna) P86 Knysna Sanlam Taxi rank - Port Elizabeth P83 Knysna Sanlam Taxi Rank - Queenstown ______ P85 Knysna Sanlam Taxi Rank - Umtata ______ P82 Knysna Sanlam Taxi Rank - Keiskamahoek P84 Knysna Sanlam Taxi Rank - Lusikisiki _____ P81 Knysna Sanlam Taxi Rank - East London ______ T88 Knysna Sanlam Taxi Rank - Khayelitsha, Site B -----Additional Authority

U46 Knysna Sanlam Taxi Rank - Matatiele

From Sanlam taxi rank in Knysna turn left join N2 pass Plettenberg Bay pass Humansdorp pass Jeffreys Bay pass Port Elizabeth pass Fort Beafort pass Seymour pass Whittlesea pass Queenstown pass Lady Frere pass Cala pass Elliot pass Ugie pass Maclear pass Mount Fletcher proceed to Matatiele drop off and pick up and return the same route. U47 Knysna Sanlam Taxi Rank - Qumbu

From Sanlam taxi rank in Knysna turn left join N2 pass Plettenberg Bay pas Humansdorp pass Jeffreys Bay pass Port Elizabeth pass Grahamstown pass Peddie pass King Williamstown pass Komga pass Butterworth pass Idutywa pass Umtata pass Tsolo proceed to Qumbu drop off and pick up and return.

U48 Knysna Sanlam Taxi Rank - Elliot

From Sanlam Taxi Rank in Knysna turn right join N2 via Wilderness pass George pass Uniondale pass Willowmore pass Aberdeen pass Graaff Reinet pass Cradock pass Tarkastad pass Queenstown pass Lady Frere pass Cala proceed to Elliot drop off and pick up and return.

N14 Knysna - King Williams Town

From the rank to Nelson Street, Turn right at the robot, turn right again out of town, on N2, via Plettenberg Bay, Humansdorp, Port Elizabeth, Grahamstown, Peddie and King Williamstown, drop off at the rank in King Williamstown, come back to Port Elizabeth, load at the rank and return to Knysna.

Knysna - Plettenberg Bay

From Knysna raxi rank along N2 to Plett turn off for Kwanokuthula, right to Sishuba , drop off in Kwanokuthula rank, right to N2 straight to Plettenberg Bay Main Rank drop off and pick up and return along the same route.

Knysna - Sedgefield

From taxi rank in Nelson Street, Knysna onto N2 to taxi rank in King Fischer Street, Sedgefield and return. Knysna - Johannesburg

From Sanlam taxi rank in Knysna turn right join N2 pass Wilderness pass Sedgefield pass George pass Mossel Bay pass Oudtshoorn pass De Rust pass Beaufort West pass Colesburg pass Bloemfontein pass Welkom pass Kroonstad to Johannesburg Park Station drop off and pick up and return along the same route.

T88 Knysna Sanlam Taxi Rank - Khayelitsha, Site B

From Sanlam Taxi Rank in Knysna turn left join N2 via Sedgefield via Wilderness via George via Mosselbay via Albertinia via Riversdale via Swellendam via Riviersonderend via Somerset West and proceed to Khayalitsha Taxi Rank, Site B, drop off and return.

OP.8314081. (2) SILULAMI JONAS ID No 8505136041084. (3) District: CAPE TOWN. Postal address: 41 KANON KOP NORTH, CONCORDIA, KNYSNA, 6570. (4) Additional Authority, Permit No. 1843208/0 from SILULAMI JONAS (7 x passengers, district: CAPE TOWN). (5) 1 x 7 passengers. (6) The conveyance of other. (7) Authority: Permit No. 1843208/0

Existing Authority

Minibus Taxi Services

867 Knysna - Knysna

Additional Authority

Knysna - Johannesburg

From Sanlam taxi rank in Knysna turn right join N2 pass Wilderness pass Sedgefield pass George pass Mossel Bay pass Oudtshoorn pass De Rust pass Beaufort West pass Colesburg pass Bloemfontein pass Welkom pass Kroonstad to Johannesburg Park Station drop off and pick up and return along the same route.

OP.8314083. (2) CAPE XTREME ADVENTURE TOURS ID No 200517391923. (3) District: GOODWOOD. Postal address: 13 STATION ROAD, MAITLAND, CAPE TOWN, 8000. (4) NEW APPLICATION. (5) 1 x 13 passengers. (6) The conveyance of other. (7) Authority: Tourist

From pick up points situated within a radius of 50 kilometres from place of business which is situated at No 13 Station Road, maitland to points within the Western Cape and Eastern Cape and return along the same route.

OP.8314084. (2) BUSHWANA MALUNGISA M ID No 8206055340082. (3) District: WORCESTER. Postal address: 797 KUTHWANA, ZWELETHEMBA, WORCESTER, 6850. (4) NEW APPLICATION. (5) 1 x 13 passengers. (6) The conveyance of taxi passengers. (7) Authority: H65 Rawsonville - Slanghoek

From Rawsonville Post Office into Riebeeck Street left onto the DR1398 route cross the old N1 to Slanghoek and return.

H66 Rawsonville - Voorsorg - Louwshoek

From Rawsonville Post Office cross into Riebeeck Street onto the R43 Worcester Road, right with DR1389 to Voorsorg and Louwshoek and return. H67 Rawsonville - Goudini

From Rawsonville Post Office cross into Riebeeck Street cross into old N1 till Main road 298 Goudini and return.

H68 Rawsonville - Worcester

From Rawsonville Post Office into Riebeeck Street to Worcester with R43 which becomes Durban Street right into grey Street to taxi rank at Munniks Engin Centre, Worcester and return.

972 Worcester - Worcester

From taxi rank at Munnikenjin Centre Worcester to Blochs into Durban Street to OK Bazaars into Main Street into Grey Street left into Allister Road straight into West Minister Street left into Excelsior Road right into Fischer Street right into Mark Street right into Daniel Street left into Springveld Street left Neetling Street left into Huysteen Street right into Viljoen Street left into Hoog Street and return to Munniksenjin Centre return into Durban Street down into Le Seuer Street right into Sampson Street into Villiersdorp Road right into Albatros Street left into Fisant Street right into Albatros Street left into Villiersdorp Road right into Munniksenjin Centre.

A87 Worcester - Bellville

From taxi rank at Tulbach Street Worcester into Trappe Street right into Trappe Street till N1 intersection left onto N1 along N1 through the tunnel till Bellville/Durbanville turn off left into into Durban Road along Durban Road left into Stasie Road till taxi rank at Bellville and return along the same route.

OP.8314117. (2) PARKER RIEDUWAAN GANIE RG ID No 7209225305085. (3) District: KUILSRIVIER. Postal address: 211 CHRISTIANS STREET, RAVENSMEAD, CAPE TOWN, 7493. (4) NEW APPLICATION. (5) 1 x 15 passengers. (6) The conveyance of taxi passengers. (7) Authority: E94 Delft South - Parow

From bus terminus in Mozart Road Delft, left into Mango Drive, right into Delft Main Road, right into voorbrug Avenue, right into Delft Main Road, over Stellenbosch Arterial Road, into Belhar Drive, left into Bloemendal Road, left into Batavia Street, right into De Mist Avenue, right into Anreith Avenue, right into Alabama Avenue, left into Batavia Road, left into Heerengracht Avenue, left into Belhar Drive, left into Chestnut Way, over Erica Road, into Akkerboom Road, into Modderdam Road, into De La Rey Road, right into Sanlam Centre Parow, left into de la rey road, right into mark street, right into connaught road to Parow railway station Parow and return along the same route.

E95 Delft South - Parow

From bus terminus in Mozart Road Delft, left into Mango Drive, right into Delft Main Road, right into Voorbrug Avenue, right into Delft Main Road, left into Stellenbosch Arterial Road, into Erica Road, into Akkerboom Road, across Modderdam Road, into De La Rey Road, along De La Rey Road,

right into Sanlam Centre, left into De La Rey Road, right into Mark Street, right into Connaught Road to Parow railway station Parow and return along the same route.

OP.8314127. (2) LT BLISS ID No 2015013048007. (3) District: GANYESA. Postal address: 32 ROOSENBOOM STREET, BOTHASIG, BOTHASIG, 7441. (4) NEW APPLICATION. (5) 1 x 4 passengers. (6) The conveyance of other. (7) Authority:

Charter

From pick up points within a radius of 50 kilometres from 32 Bothasig situated at Rooseboom Road to points within the Western Cape and return along the same route.

OP.8314128. (2) LT BLISS ID No 2015013048007. (3) District: GANYESA. Postal address: 32 ROOSENBOOM STREET, BOTHASIG, BOTHASIG, 7441. (4) NEW APPLICATION. (5) 1 x 4 passengers. (6) The conveyance of other. (7) Authority:

Charter

From pick up points within a radius of 50 kilmetres from 32 Bothasig situated at Rooseboom Road to points within the Western Cape and return along the same route.

OP.8314129. (2) SPONDO NELISILE N ID No 7710105924085. (3) District: BELLVILLE. Postal address: 8 GAZANIA STREET, MONTCLAIRE, MITCHEL'S PLAIN, 7785. (4) NEW APPLICATION. (5) 1 x 7 passengers. (6) The conveyance of other. (7) Authority:

Staff

The conveyance of staff from their residences situated in Mfuleni, Nyanga, Khayelitsha, Samora, Cross Roads and Gugulethu to their place of employment which is KFC Oakdale, Bellville and return along the same route.

Time Table:

Pick up 00h00 - 03h00

OP.8314135. (2) Dondashe Velile V ID No 6311115786084. (3) District: WYNBERG. Postal address: 124 Kliping Road, Mandalay, Mitchells Plain, 7785. (4) NEW APPLICATION. (5) 1 x 16 passengers. (6) The conveyance of taxi passengers. (7) Authority: 473 Khayelitsha - Sea Point

From taxi rank at Site C Khayelitsha, left into Lansdowne Road towards Mew Way, left at traffic signal at Mew Way, left onto N2, proceed along N2 which becomes Settlers Way, along Settlers Way, Eastern Boulevard, into Table Bay Boulevard, right into Western Boulevard, along Western Boulevard, left into Ashstead Road, right into Main Road to Regent Street, right into Queens Road Sea Point and return as follows: into Regent Street, into Main Road, along Main Road which becomes Somerset Road, left into Buitengracht Street, right into Hans Strijdom Avenue, left into Heerengracht, right into Hertzog Boulevard, right into Oswald Pirow Street, right into Top Deck Cape town railway station, left into Oswald Pirow Street, right into Eastern Boulevard, Settlers Way, N2, Mew Way, Lansdowne Road to Site C Khayelitsha. Subject to the following

condition: 1) that passengers are not picked up in Sea Point, 2) subject to the condition that passengers are only picked up at Top Deck Cape Town railway station on the return journey and 3) subject to the condition that no passengers are set down or picked-up on Western Boulevard.
607 Khayelitsha - Cape Town

From taxi rank at Site C, Khayelitsha, right into Hoza Street, left into Lansdowne Road towards Mew Way, left at traffic signal at Mew Way, left onto N2, proceed along N2 which becomes Settlers Way, along Settlers Way, into Eastern Boulevard, left into Oswald Pirow Street, right into Top Deck Cape Town railway Station Cape Town and return along the same route subject to the condition that on the forward journey no passengers are picked-up or set down after the vehicle has left Khayelitsha and only dropped-off at Top Deck Cape Town railway station and on the return journey no passengers be picked-up after leaving top deck cape town railway station and only dropped-off after reaching Khayelitsha.

D27 Khayelitsha - Sea Point

From taxi rank at Site C Khayelitsha, left into Lansdowne Road, left into Mew Way, left onto N2, proceed along N2 which becomes Settlers Way, along Settlers Way, into Eastern Boulevard, into Table Bay Boulevard, into Buitengracht Street, right into Somerset Road, along Main Road, into Regent Street Sea Point and return as follows: into Regent Street, into Main Road, into Somerset Road, left into Buitengracht Street, right into Hans Strijdom Avenue, left into Heerengracht Road, right into Hertzog Boulevard, right into Oswald Pirow Street, right into Top Deck Cape Town railway station Cape Town, left into Oswald Pirow Street, right into Eastern Boulevard, into Settlers Way, into Mew Way, into Lansdowne Road to taxi rank at Site C Khayelitsha subject to the following condition: 1) that passengers are not picked up in Sea Point, 2) subject to the condition that passengers are only picked up at Top Deck Cape Town railway station on the return journey and 3) subject to the condition that no passengers are set down or picked-up on Western Boulevard.

L80 Khayelitsha - Willowvale

From taxi rank at the Trek Garage in Lansdowne Road Khayelitsha, left into Mew Way, left onto R300, onto N1 along N1 to Beaufort West, into Donkin Street, right into Voortrekker Street, into R61, along R61 to Aberdeen, left onto R57 to Graaff Reinet, then along the R61 to Queenstown, Cofimvaba, Tsomo, Ngqamakhwe, Butterworth, Idutywa straight to Willowvale and return.

537 Khayelitsha - East London

From the Trek Garage in Lansdowne Road Khayelitsha, left into Mew Way, left onto N2, left onto R300, onto N1, along N1 until Beaufort West, right into R61, along R61 towards Graaff Reinette, turn right to Port Elizabeth, through Jansenville, Somerset East, Adelaide, Fort Beaufort, Madala, Alice, King Williams Town to East London and return along the same route.

C38 Khayelitsha - Queenstown

From the taxi rank at the Trek Garage in Lansdowne Road Khayelitsha, left into Mew Way, left onto R300, onto N1, along N1 to Beaufort West, into Donkin Street, right into Voortrekker Street, into R61, along R61 to

Aberdeen, left onto R57 to Graaff Reinet, then along the R61 to Queenstown, right into Robertson Road, right into Calderwood Street to taxi rank in Calderwood Street Queenstown and return along the same route.

F55 Khayelitsha - King Williamstown

From taxi rank at the Trek Garage in Khayelitsha, into Lansdowne Road, left into Mew Way, right onto N2, along N2 to King Williamstown and return along the same route.

L79 Khayelitsha - Lady Frere

From taxi rank at the Trek Garage in Lansdowne Road Khayelitsha, left into Mew Way, left onto R300, onto N1 along N1 to Beaufort West into Donkin Street, right into Voortrekker Street, into R61, along R61 to Aberdeen, left onto R57 to Graaf Reinet, then along the R61 to Queenstown, straight to Lady Frere and return the same route. E9 Khayelitsha - East London

From taxi rank at the Trek Garage in Khayelitsha, into Lansdowne Road, left into Mew Way, right onto N2, along N2 to King Williams Town, along N2 to the Amalinda off-ramp in East London, proceed along the off-ramp to the stop street, turn right into Voortrekker Road and proceed along Voortrekker Road which becomes Amalinda Main Road to the Frere Hospital, turn right into Lennox Road and proceed to the 4 way stop at the Oriental Plaza, proceed along Milner Road to the stop street, turn right into St. John's Road to the robot, then turn left into North West Express Way, proceed along North West Express Way which becomes Buffalo Street, turn into East London taxi city rank and return.

E98 Khayelitsha - Umtata

From the taxi rank at the Trek Garage in Lansdowne Road Khayelitsha, left into Mew Way, left onto R300, onto N1, along N1 to Beaufort West, into Donkin Street, right into Voortrekker Street, into R61, along R61 to Aberdeen, left onto R57 to Graaff Reinet, then along the R61 to Queenstown, right into Robertson Road, right into Calderwood Street to taxi rank in Calderwood Street Queenstown, into R61 to taxi rank in Umtata and return along the same route.

O60 Khayelitsha - Mdantsane

From Khayelitsha left into Mew Way, left onto R300, right onto N1 along N1 to Beaufort West right onto R61 to Aberdeen, right onto R63 to Keiskammahoek, proceed along R352 to Tandala, left onto N2 to King Williams Town, right into Wellington Street to taxi rank in King Williams Town, Mdantsane and return the same route.

061 Khayelitsha - Mdantsane

From Khayelitsha left into Mew Way, right onto N2, past Somerset West, Grabouw, Caledon, Swellendam, Riversdale, George, Knysna, Humansdorp, Port Elizabeth, Grahamstown to Fish River near Peddie and Ray to King Williams Town Mdantsane and return the same route.

E97 Khayelitsha - Mdantsane

From taxi rank at the Trek Garage in Khayelitsha, into Lansdowne Road, left into Mew Way, right onto N2, along N2 to Port Elizabeth, into R72, along R72 to taxi rank in Mdantsane and return along the same route subject to the condition that on the forward journey no passengers are

picked -up after leaving Khayelitsha and on the return journey no passengers are dropped-off before reaching Khayelitsha.

M51 Khayelitsha - Matatiele

From taxi rank at the Trek Garage in Lansdowne Road Khayelitsha, left into Mew-Way, left onto R300, onto N1 along N1 to Beaufort West, into Donkin Street, right into Voortrekker Street, into R61 to Aberdeen, left onto R57 to Graaf Reinet, left onto N10 to Middelburg, left onto R58 to Steynsburg, Molteno, Dordrecht, Elliot, Indwe, Maclaer, Mount Fletcher straight to Matatiele and return the same route.

From taxi rank at the Trek Garage Khayelitsha, into Lansdowne Road, left into Mew Way, left onto N2, along N2, left onto R300 towards N1, onto N1, along N1 to Richmond, right onto R398, along R398 to Middelburg, onto R56, along R56 to Indwe, right onto R396, along R396 to taxi rank at Tsolo and return along the same route.

F61 Khayelitsha - Telle Bridge

From taxi rank at Trek Garage in Lansdowne Road Khayelitsha, left into Mew Way, left onto N2, along N2 to R300, onto R300 to N1, onto N1 to Colesberg, right onto R58 to Lady Grey, right onto R393 to Sterkspruit onto Palmiet at Telle Bridge and return along the same route. S37 Khayelitsha - East London

From Khayelitsha , left into Lansdowne Road, left into Mew Way, left onto N2 off-ramp to the R300, onto the N1 proceed along the N1 to Beaufort West, right into R61 towards Graaf Reinet, Pearson through Jansenville, Somerset East, Adelaide, Alice, Fort Beaufort, Madala, King Williams Town, Bisho, Mdantsane, East London and return along the same route.

OP.8314136. (2) Dondashe Velile V ID No 6311115786084. (3) District: WYNBERG. Postal address: 124 Kliping Road, Mandalay, Mitchells Plain, 7785. (4) NEW APPLICATION. (5) 1 x 16 passengers. (6) The conveyance of taxi passengers. (7) Authority:

473 Khayelitsha - Sea Point

From taxi rank at Site C Khayelitsha, left into Lansdowne Road towards Mew Way, left at traffic signal at Mew Way, left onto N2, proceed along N2 which becomes Settlers Way, along Settlers Way, Eastern Boulevard, into Table Bay Boulevard, right into Western Boulevard, along Western Boulevard, left into Ashstead Road, right into Main Road to Regent Street, right into Queens Road Sea Point and return as follows: into Regent Street, into Main Road, along Main Road which becomes Somerset Road, left into Buitengracht Street, right into Hans Strijdom Avenue, left into Heerengracht, right into Hertzog Boulevard, right into Oswald Pirow Street, right into Top Deck Cape town railway station, left into Oswald Pirow Street, right into Eastern Boulevard, Settlers Way, N2, Mew Way, Lansdowne Road to Site C Khayelitsha. Subject to the following condition: 1) that passengers are not picked up in Sea Point, 2) subject to the condition that passengers are only picked up at Top Deck Cape Town railway station on the return journey and 3) subject to the condition that no passengers are set down or picked-up on Western Boulevard.

607 Khayelitsha - Cape Town

From taxi rank at Site C, Khayelitsha, right into Hoza Street, left into Lansdowne Road towards Mew Way, left at traffic signal at Mew Way, left onto N2, proceed along N2 which becomes Settlers Way, along Settlers Way, into Eastern Boulevard, left into Oswald Pirow Street, right into Top Deck Cape Town railway Station Cape Town and return along the same route subject to the condition that on the forward journey no passengers are picked-up or set down after the vehicle has left Khayelitsha and only dropped-off at Top Deck Cape Town railway station and on the return journey no passengers be picked-up after leaving top deck cape town railway station and only dropped-off after reaching Khayelitsha.

D27 Khayelitsha - Sea Point

From taxi rank at Site C Khayelitsha, left into Lansdowne Road, left into Mew Way, left onto N2, proceed along N2 which becomes Settlers Way, along Settlers Way, into Eastern Boulevard, into Table Bay Boulevard, into Buitengracht Street, right into Somerset Road, along Main Road, into Regent Street Sea Point and return as follows: into Regent Street, into Main Road, into Somerset Road, left into Buitengracht Street, right into Hans Strijdom Avenue, left into Heerengracht Road, right into Hertzog Boulevard, right into Oswald Pirow Street, right into Top Deck Cape Town railway station Cape Town, left into Oswald Pirow Street, right into Eastern Boulevard, into Settlers Way, into Mew Way, into Lansdowne Road to taxi rank at Site C Khayelitsha subject to the following condition: 1) that passengers are not picked up in Sea Point, 2) subject to the condition that passengers are only picked up at Top Deck Cape Town railway station on the return journey and 3) subject to the condition that no passengers are set down or picked-up on Western Boulevard. E79 Kuwait - Harare

From taxi rank in Site C Kuwait, left into Solomon Tshuku Street, left into

Maphongwana Avenue, right into Lansdowne Road, into Luzuko and Driftsand, into Old Faure Road, back into Lansdowne Road, right into Mew Way, left into Pama Road, right into Kusana Road, right into Makabeni Road, left into Spine Road, left into Ntlazane Road, right into Steve Biko Road, left into Bukwayo Road, right into Ncumo Road, right into Funza Street, into Kuyasa, into Walter Sisulu Road, into Makaya Oscar Mpetha, into Tambo Road, into Batandwa Ndondo Road to Harare and return along the same route.

E80 Kuwait - Makaza

From taxi rank in Site C Kuwait, left into Solomon Tshuku Street, left into Maphongwana Avenue, right into Lansdowne Road, into Luzuko and Driftsand, into Old Faure Road, back into Lansdowne Road, right into Mew Way, left into Pama Road, right into Kusana Road, right into Makabeni Road, left into Spine Road, into Lwandle Drive, into Albertina Sisulu, into Mongezi Road, into Lawulo, right into Lansdowne Road, into Tutu Avenue, right into Lindela Road to Makaza and return along the same route.

E81 Kuwait - Macassar

From taxi rank in Site C Kuwait, right into Solomon Tshuku Street, left into Lansdowne Road, right into Mew Way, left into Pama Road, left into Bonga Drive (M45), into Sulani Drive, into Nyathi Avenue, into Lansdowne Road, right into Fukutha Road, into Cekecha Road to Macassar and return along the same route.

```
OP.8314166. (2) PILLAY YUSUF Y ID No 7406015136080. (3) District: CAPE
TOWN. Postal address: 11 ARBA STREET, EXT 3 RYLANDS, ATHLONE, 7764. (4)
NEW APPLICATION. (5) 1 \times 4 passengers. (6) The conveyance of other. (7)
Authority:
Metered Taxi service
With a pick up radius of 35 kilometres from place of business situated at
No 2 Centre Point Corner of Industry & Perfecta Roads Unit 1, Paarden
Eiland to points within a radius of 100 kilometres and return along the
same route.
Tariffs
Start (Flag Fall).....R2, 00
Fpr each kilometre....R10, 00
Waiting time
For every hour waiting time....R48, 00
(Only to be charged when the hirer requested the taxi to wait
Luggage
For the first 25 kilogram .....no charge
For every extra 25 kilogram or part thereof ... R1, 00
OP.8314167. (2) PILLAY YUSUF Y ID No 7406015136080. (3) District:
GOODWOOD. Postal address: 11 ARBA STREET, EXT 3 RYLANDS, ATHLONE, 7764.
(4) NEW APPLICATION. (5) 1 \times 4 passengers. (6) The conveyance of other.
(7) Authority:
Metered Taxi service
With a pick up radius of 35 kilometres from place of business situated at
No 2 Centre Point Corner of Industry & Perfecta Roads Unit 1, Paarden
Eiland to points within a radius of 100 kilometres and return along the
same route.
Tariffs
Start (Flag Fall).....R2, 00
Fpr each kilometre....R10, 00
Waiting time
For every hour waiting time....R48, 00
(Only to be charged when the hirer requested the taxi to wait
Luggage
For the first 25 kilogram .....no charge
For every extra 25 kilogram or part thereof ... R1, 00
OP.8314168. (2) PILLAY YUSUF Y ID No 7406015136080. (3) District: CAPE
TOWN. Postal address: 11 ARBA STREET, EXT 3 RYLANDS, ATHLONE, 7764. (4)
NEW APPLICATION. (5) 1 x 4 passengers. (6) The conveyance of other. (7)
Authority:
Metered Taxi service
With a pick up radius of 35 kilometres from place of business situated at
No 2 Centre Point Corner of Industry & Perfecta Roads Unit 1, Paarden
Eiland to points within a radius of 100 kilometres and return along the
same route.
Tariffs
```

Start (Flag Fall).....R2, 00

Fpr each kilometre....R10, 00

Waiting time

For every hour waiting time....R48, 00

(Only to be charged when the hirer requested the taxi to wait

Luggage

For the first 25 kilogram $\ldots\ldots$ no charge

For every extra 25 kilogram or part thereof ... R1, 00

OP.8314205. (2) MQELE MZWANDILE AARON MA ID No 4506125552085. (3) District: BELLVILLE. Postal address: 15878 MQHWATO STREET, BLOEKOMBOS, KRAAIFONTEIN, 7570. (4) NEW APPLICATION. (5) 1 x 15 passengers. (6) The conveyance of taxi passengers. (7) Authority:

F15 Bloekombos - Bellville

From Taxi rank in Old Paarl Road Bloekombos, along Old Paarl Road, right into Voortrekker Road, left into Modderdam Road, right into Bellrail Street to Taxi Terminus Bellville and return as follows: into Bellrail Street, right into Voortrekker Road, left into Old Paarl Road, along Old Paarl Road to Taxi rank in Bloekombos.

468 Bloekombos - Durbanville

From taxi rank in Old Paarl Road Bloekombos, along Old Paarl Road, into Voortrekker Road, right into Van Riebeeck Road, into Brighton Road, into Langeberg Road, left into Wellington Road to taxi rank in Nuwe Street Durbanville and return along the same route subject to the condition that passengers are only dropped-off in Durbanville and not picked-up.

OP.8314222. (2) KHOE KHOEGOWAB PROJECTS ID No 201506781107. (3) District: GOODWOOD. Postal address: 4 EIKENDAL ROAD, PINELANDS, 7405. (4) NEW APPLICATION. (5) 1 x 4 passengers. (6) The conveyance of other. (7) Authority:

Charter

From pick up points within a radius of 150 kilometres from place of business which is situated in Pinelands to points within the Western cape and return along the same route.

Tourist

From pick up points within a radius of 150 kilometres from place of business which is situated in Pinelands to points within the Western Cape and return aling the same route.

OP.8314223. (2) KHOE KHOEGOWAB PROJECTS ID No 201506781107. (3) District: GOODWOOD. Postal address: 4 EIKENDAL ROAD, PINELANDS, 7405. (4) NEW APPLICATION. (5) 1 x 12 passengers. (6) The conveyance of other. (7) Authority:

Charter

from pick up points within a radius of 150 kilometres from place of business which is situated in Pinelands to points within the Western Cape and return along the same route.

Tourist

From pick up points within a radius of 150 Kilometres fro place of business which is situated in Pinelands to points within the Western Cape and return along the same route.

OP.8314249. (2) ALLIE REHANA R ID No 6503270004085. (3) District: WYNBERG. Postal address: GRASSY PARK, CAPE TOWN, CAPE TOWN, 7941. (4) NEW APPLICATION. (5) 1 \times 4 passengers. (6) The conveyance of other. (7) Authority:

Tourist

From pick up points within a radius of 50 kilometres from place of business which is situated at Rooikrans Avenue Grassy Park to points within the Western Cape and Eastern Cape and return along the same route.

OP.8314276. (2) WEDU TOBILE ELLIOT TE ID No 7705056654087. (3) District: PAARL. Postal address: W223 O BLOCK, MBEKWENI, PAARL, 7646. (4) NEW APPLICATION. (5) 1 x 15 passengers. (6) The conveyance of other. (7)Authority:

Charter

From pick up points within a radius of 2 kilometres from place of business which is situated at O Block W223, Mbekweni, Paarl to points within the Republic of South Africa and return along the same route.

OP.8314315. (2) Sogwagwa Nomveliso Prescious NP ID No 710608771080. (3) District: MALMESBURY. Postal address: 6051 Jakaranda Street, Ilingelethu, Malmesbury, 7300. (4) NEW APPLICATION. (5) 1 \times 16 passengers. (6) The conveyance of taxi passengers. (7) Authority: 790 Lingulethu Malmesbury - Malmesbury

From taxi rank at Bhiko Street Lingulethu Malmesbury left into Bhiko Street right into Holomisa Street left into Tswete Street left into Jakaranda Street right into Alfa Street left into Nobuhle turn around into Nobuhle Street left into Sivuyile Street left into Zolo Street return into Sivuyile Street left into Nobuhle Street right into Alfa Street right into Jakaranda Street right into Akasia Street left into Jasmyn Street right into Darling Street into Bokomo Road to taxi rank at Bokomo Road Malmesbury and return along the same route. 701 Malmesbury - Wesbank Malmesbury

-----From taxi rank at Tuin Street Malmesbury right into Bokomo Road left into Darling Road to points within the suburb of Wesbank in the Municipality of Malmesbury and return.

646 Malmesbury - Malmesbury

From taxi rank at Tuin Street Malmesbury, left into Bokomo Road right into Voortrekker Road left into Smut Street right into Prospect Street Malmesbury and return as follow into Prospect Street left into Smuts Street right into Voortrekker Road left into Bokomo Road right into taxi rank at Tuin Street Malmesbury.

647 Malmesbury - Vaal Farm dist Malmesbury -----

From taxi rank at Tuin Street Malmesbury left into Voortrekker Road to N7

along N7 till turn off to Moorreesburg into Moorreesburg into Main Road (N7) left into Hopefield (R45) into the Morester grAvenuel road in around Vaalkloof Farm dist Malmesbury and return along the same route.

648 Malmesbury - Russtasie

From taxi rank at Tuin Street malmesbuty left into Voortrekker Road to N7 left into Moorreesburg into Main Road right into Russtasie and return along the same route.

650 Malmesbury - Mamre

From taxi rank at Tuin Street Malmesbury into Bokomo Road into Darling Road till Elsana to Mamre Road Wynkelders Mamre and return as follows into Darling Road to Bokomo Road till taxi rank at Tuin Street Malmesbury.

651 Malmesbury - Le Rain dist Malmesbury

From taxi rank at Tuin Street Malmesbury into Voortrekker Road into Kerk Street right into Piet Retief Street onto the Paarl Road till Blomfontein in and around Jakalsfontein to Le Rain dist Malmesbury and return as follow into Paarl Road into Piet Retief to Kerk Street till taxi rank at Tuin Street Malmesbury.

652 Malmesbury - Kloof dist Malmesbury

From taxi rank at Tuin Street Malmesbury into Voortrekker Road into Kerk Street right into Piet Retief Street onto the Paarl road left to Hermon Road at Majuba in and return back to Perefontein in and around return to Riebeeck River till the Kloof dist Malmesbury and return as follow into Main Road return to the Paarl crossing into Piet Retief into Kerk Street till taxi rank at Tuin Street Malmesbury.

OP.8314502. (2) PETERSEN CALVYN EDWARD REGINALD CER ID No 8102255270080. (3) District: BELLVILLE. Postal address: PO BOX 867, EIKENFONTEIN, KRAAIFONTEIN, 7570 c/o MR P MLOTYWA P O BOX 12, MAIN ROAD, MFULENI, 7100. (4) Additional Authority, Permit No. 510045/13 from PETERSEN CALVYN EDWARD REGINALD CER (15 x passengers, district: BELLVILLE). (5) 1 x 15 passengers. (6) The conveyance of other. (7) Authority:

Permit No. 510045/13 335 Northpine - Bellville

337 Northpine - Bellville

F20 Northpine - Riemvasmaak

G22 Northpine - Upington

GZZ NOICHPINE - OPINGCON

Charter Service:

From pick up points situated within a radius of 20 km from place of business situated at no 11 Ravensmead Road, Ravensmead to points within a radius of 150 km and return along the same route. Additional Authority

J21 Eikenfontein - Carnarbon - Van Wyksvlei

From Eikenfontein, left into 8th Avenue, left into Van Riebeeck Street into Brighton Way, into Langeberg Way, into R302 via Malmesbury, onto the N7, left to Vanrhynsdorp, left into Troe-Troe Street, right into Resident Street, into R27 to Calvinia, right into Hope Street, left into Station Road, right into Hofmeyer Street, right into Paul Kruger Street which

becomes the R27, along the R27 which becomes the R63, along the R63 to Willston, right into Main Road, left into Berggesig Street, right inro Uys Street, Left into Sterrenberg Straat, back to the Main Road, right into R63 to Carnarvon, left into R361 and left again to Bonteheuwel and back to R361 and left again to Van Wyksvlei and return along the same route with the picking up and dropping of passangers in various addresses at Carnarvon and Van Wyksvlei and may not stop at any taxi rank in Carnarvon and Van Wyksvlei subject to the condition that: (1) On the forward journey no passangers may be picked up after Eikenfontein has been left; (2) On the return journey no passengers are to be picked up after Carnarvon and Van Wyksvlei has been left; (3) The same passengers are to undertake the forward journey are to undertake the return journey. Bellville - Ceres

From Bellville interchange, left Voortrekker Road, right Durban Road, left N1, right N57, Malmesbury, Piketberg to Ceres and reurn along the same route.

Bellville - Van Wyksvlei

-

From Bellville via R302, Klipheuwel, R312, N7, Malmesbury, Moeersburg, Piketberg, Vredendaal, Van Rhynsdorp, Calvania, Williston, Carnavan to Van Wyksvlei and return along the same route.

Bellville - Springbok

From Bellville, Malmesbury, N7, Van Rhynsdorp to Springbok and return along the same route.

Q74 Bellville - Ceres

From Bellville taxi rank Charl Malan road, Voortrekker Road, R300, N1, Klapmuts road to Wellington road, R303 past Hermon, Tulbagh, Wolsely to Ceres and return along the same route. Drop off only.

R94 Bellville - Robertson

From Bellville station transport interchange off Bellrail Road, left into Bellrail Road, right into Charl Malan Street, left into Voortrekker Road, right into Durban Road (no pick up & drop offs) right onto N1 off-ramp onto the N1 via Hoog street, left into Hoog Street via Worcester via R60 right into Robertson taxi rank and return along the same route.

K91 Bellville - George

From Bellville interchange, right into Voortrekker Road, R300, N2, Somerset West, Grabouw, Caledon, Heidelberg, Mossel Bay to George taxi rank and return along the same route.

H56 Bellville - Hermanus

From taxi rank at Bellville Charl Malan Street right into Voortrekker Street right into R300 left into N2 along N2 to Somerset West, Grabouw, Botriver left into Hawston, Zwelihlena Hermanus taxi rank and return along the same route.

U64 Bellville - Durban

From Bellville Station Transport, left into Bellrail Road, right Charl Malan, left into Voortrekker Road, right into Durban Road, right onto N1 Off - Ramp onto N1 proceed straight along the N1 to Paarl, Worcester, Laingsburg, Beaufort West, Richmond, Hanover, Middelburg, Steynsburg,

Molteno, Dodrecht, Indwe, Elliot, Ugie, Maclear, Mount Fletcher, Matatiele, Kokstad to Durban and return along the same route. U63 Bellville - Polokwane

From Bellville Station Transport, left into Bellrail Road, right Charl Malan, left into Voortrekker Road, right into Durban Road, right onto N1 Off - Ramp onto N1 proceed straight along the N1 to Paarl, Worcester, Laingsburg, Beaufort West, Three Sisters, Richmond, Hanover, Colesburg, Bloemfontein, Kroonstad, Johannesburg, Pretoria to Polokwane and return along the same route.

M42 Bellville - East London

From Bellville via Paarl, Worcester, touwsriver, Laingsburg, leeu gamka, beaufort west, Aberdeen, pearston, Somerset east, cookhouse, Adelaide, fort beaufort, Alice, middeldrift, keiskammahoek, king William's town, bisho to east London and return along the same route.

J23 Bellville - East London ______

From Bellville taxi rank into Charl Malan, right Voortrekker Road, right R300, left N2, proceed on N2 past Somerset West, Grabouw, Caledon, Riviersonderend, Riversdal, Mossel Bay, George, Knysna, Plettenberg Bay, Humansdorp, Port Elizabeth, Grahamstown into R72, along R72 to taxi rank in East London and return along the same route.

G30 Bellville - Umtata

From taxi rank at Bellville, in Charl Malan Street, right into Voortrekker Street, left into R300, right in N1, along N1 to Beaufort West, right in R61, along R61 to Aberdeen, left in R57 to Graaff-Reinet, right in R62, in R61 to taxi rank in Umtata and back on the same route. T3 Bellville - Matatiele

From Bellville Station Transport Interchange off Bellrail Road, left into Bellrail Road, right into Charl Malan Street, left into Voortrekker Road, right into Durban Road, (No pick up and drop offs) right onto N1 off-ramp onto the N1 via Paarl, Worcester, Laingsburg, Beaufort West, Aberdeen, Graaff Reinet, Middelburg, Steynsburg, Molteno, Dordrecht, Indwe, Elliot, Ugie, Maclear, Mount Fletcher to Matatiele and return along the same

T4 Bellville - Matatiele

From Bellville Station Transport Interchange off Bellrail Road, left into Bellrail Road, right into Charl Malan Street, left into Voortrekker Road, right into Durban Road, (No pick up and drop offs) right onto N1 off-ramp onto the N1, via Paarl, Worcester, Laingsburg, Beaufort West, Aberdeen, Graaff Reinet, Cradock, Tarkastad, Queenstown, Lady Frere, Cala, Elliot, Ugie, Maclear, Mount Fletcher to Matatiele and return along the same route.

T5 Bellville - Umtata

From Bellville Station Transport Interchange off Bellrail Road, left into Bellrail Road, right into Charl Malan Street, left into Voortrekker Road, right into Durban Road, (No pick up and drop offs) right onto N1 offramp onto the N1, via Paarl, Worcester, Laingsburg, Beaufort West, Aberdeen, Graaff Reinet, Middelburg, Steynsburg, Cradock, Sada, Queenstown, Lady Frere, Cofimvaba, Tsomo, Engcobo, Dordrecht, Indwe, Ugie, Maclear, Tsolo, Qumbu, Mount Frere, Mount Fletcher, Matatiele,

Kokstad, Pearston, Adelaide, Fort Beaufort, Alice, Peddie, King Williamstown, East London, Butterworth, Centane, Idutywa, Willowvale to Umtata and return along the same route.

T6 Bellville - King Williams Town

From Bellville Station Transport Interchange off Bellrail Road, left into Bellrail Road, right into Charl Malan Street, left into Voortrekker Road, right into Durban Road, (No pick up and drop offs) right onto N1 offramp onto the N1, via Paarl, Worcester, Laingsburg, Beaufort West, Aberdeen, Graaff Reinet, Cradock, Tarkastad, Queenstown, Cathacart, Stutterheim to King Williams Town and return along the same route. T7 Bellvile - Sterkspruit

From Bellville Station Transport Interchange off Bellrail Road, left into Bellrail Road, right into Charl Malan Street, left into Voortrekker Road, right into Durban Road (No pick up and drop offs) right onto N1 off-ramp onto the N1, via Paarl, Worcester, Laingsburg, Beaufort West, Three Sisters, Richmond, Hanover, Venterstad, Burgersdorp, Aliwal North to Sterkspruit and return along the same route.

T8 Bellville - Lady Frere

From Bellville Sation Transport Interchange off Bellrail Road, left into Bellrail Road, right into Charl Malan Street, left into Voortrekker Road, right into Durban Road, (No pick up and drop offs) right onto N1 off-ramp onto the N1, via Paarl, Worcester, Laingsburg, Beaufort West, Aberdeen, Graaff Reinet, Cradock, Tarkastad, Queenstown to Lady Frere and return along the same route.

T10 Bellville - Idutywa

From Bellville Station Transport Interchange off Bellrail Road, left into Bellrail Road, right into Charl Malan Street, left into Voortrekker Road, right into Durban Road, (No pick up and drop offs) right onto N1 offramp onto the N1, via Paarl, Worcester, Laingsburg, Beaufort West, Aberdeen, Graaff Reinet, Cradock, Tarkastad, Queenstown, Cofimvaba, Tsomo, Ngqamakwe, Butterworth to Idutywa and return along the same route. T11 Bellville - Matatiele

From Bellville Station Transport Interchange off Bellrail Road, left into Bellrail Road, right into Charl Malan Street, left into Voortrekker Road, right into Durban Road, (No pick up and drop offs) right onto n1 offramp onto N1, via Paarl, Worcester, Laingsburg, Beaufort West, Three Sisters, Richmond, Hanover, Middelburg, Steynsburg, Molteno, Dordrecht, Elliot, Ugie, Maclear, Mount Fletcher to Matatiele and return along the same route.

T12 Bellville - Cala

From Bellville Station Transport Interchange off Bellrail Road, left into Bellrail Road, right into Charl Malan Street, left into Voortrekker Road, right into Durban Road, (No pick up and drop offs) right onto N1 off-ramp onto the N1, via Paarl, Worcester, Laingsburg, Beaufort West, Aberdeen, Graaff Reinet, Cradock, Tarkastad, Queenstown, Lady Frere to Cala and return along the same route.

T13 Bellville - Willowvale _____

From Bellville StationTransport Interchange off Bellrail Road, left into Bellrail Road, right into Charl Malan Street, left into Voortrekker Road,

right into Durban Road, (No pick up and drop offs) right onto N1 off-ramp onto the N1, via Paarl, Worcester, Laingsburg, Beaufort West, Aberdeen, Graaff Reinet, Cradock, Tarkastad, Queenstown, Cofimvaba, Tsomo, Ngqamkwe, Centane to Willowvale and return along the same route. T14 Bellvilee - Umtata

From Bellville Station Transport INterchang off Bellrail Road, left into Bellrail Road, right into Charl Malan Street, left into Voortrekker Road, right into Durban Road, (No pick up and drop offs) right onto N1 offramp onto the N1, via Paarl, Worcester, Laingsburg, Beaufort West, Aberdeen, Graaff Reinet, Cradock, Tarkastad, Queenstown, Cofimvaba, Tsomo, Ngqamakwe, Centane, Willowvale, Idutywa, Elliotdale, Mqanduli to Umtata and return along the same route.

OP.8314503. (2) PETERSEN CALVYN EDWARD REGINALD CER ID No 8102255270080. (3) District: BELLVILLE. Postal address: PO BOX 867, EIKENFONTEIN, KRAAIFONTEIN, 7570 c/o MR P MLOTYWA P O BOX 12, MAIN ROAD, MFULENI, 7100. (4) Additional Authority, Permit No. 508857/3 from PETERSEN CALVYN EDWARD REGINALD CER (15 x passengers, district: BELLVILLE). (5) 1 x 15 passengers. (6) The conveyance of taxi passengers. (7) Authority: Permit No. 508857/3

172 Bloekombos - Wallacedene - Bellville

F15 Bloekombos - Bellville

466 Bloekombos - Wallacedene

467 Bloekombos - Bellville

468 Bloekombos - Durbanville

G14 Bloekombos - Durbanville _____

N83 Bloekombos - Cape Gate Centre

N87 Bloekombos - Cape Gate

G13 Bloekombos - Kraaifontein Station Kraaifontein

Additional Authority

Bellville - Ceres

From Bellville interchange, left Voortrekker Road, right Durban Road, left N1, right N57, Malmesbury, Piketberg to Ceres and reurn along the same route.

Bellville - Van Wyksvlei

From Bellville via R302, Klipheuwel, R312, N7, Malmesbury, Moeersburg, Piketberg, Vredendaal, Van Rhynsdorp, Calvania, Williston, Carnavan to Van Wyksvlei and return along the same route.

Bellville - Springbok

From Bellville, Malmesbury, N7, Van Rhynsdorp to Springbok and return along the same route.

Q74 Bellville - Ceres

From Bellville taxi rank Charl Malan road, Voortrekker Road, R300, N1, Klapmuts road to Wellington road, R303 past Hermon, Tulbagh, Wolsely to Ceres and return along the same route. Drop off only.

R94 Bellville - Robertson

From Bellville station transport interchange off Bellrail Road, left into Bellrail Road, right into Charl Malan Street, left into Voortrekker Road, right into Durban Road (no pick up & drop offs) right onto N1 off-ramp onto the N1 via Hoog street, left into Hoog Street via Worcester via R60 right into Robertson taxi rank and return along the same route. K91 Bellville - George

From Bellville interchange, right into Voortrekker Road, R300, N2, Somerset West, Grabouw, Caledon, Heidelberg, Mossel Bay to George taxi rank and return along the same route.

H56 Bellville - Hermanus

From taxi rank at Bellville Charl Malan Street right into Voortrekker Street right into R300 left into N2 along N2 to Somerset West, Grabouw, Botriver left into Hawston, Zwelihlena Hermanus taxi rank and return along the same route.

U64 Bellville - Durban

From Bellville Station Transport, left into Bellrail Road, right Charl Malan, left into Voortrekker Road, right into Durban Road, right onto N1 Off - Ramp onto N1 proceed straight along the N1 to Paarl, Worcester, Laingsburg, Beaufort West, Richmond, Hanover, Middelburg, Steynsburg, Molteno, Dodrecht, Indwe, Elliot, Ugie, Maclear, Mount Fletcher, Matatiele, Kokstad to Durban and return along the same route.

U63 Bellville - Polokwane

From Bellville Station Transport, left into Bellrail Road, right Charl Malan, left into Voortrekker Road, right into Durban Road, right onto N1 Off - Ramp onto N1 proceed straight along the N1 to Paarl, Worcester, Laingsburg, Beaufort West, Three Sisters, Richmond, Hanover, Colesburg, Bloemfontein, Kroonstad, Johannesburg, Pretoria to Polokwane and return along the same route.

M42 Bellville - East London

From Bellville via Paarl, Worcester, touwsriver, Laingsburg, leeu gamka, beaufort west, Aberdeen, pearston, Somerset east, cookhouse, Adelaide, fort beaufort, Alice, middeldrift, keiskammahoek, king William's town, bisho to east London and return along the same route.

J23 Bellville - East London

From Bellville taxi rank into Charl Malan, right Voortrekker Road, right R300, left N2, proceed on N2 past Somerset West, Grabouw, Caledon, Riviersonderend, Riversdal, Mossel Bay, George, Knysna, Plettenberg Bay, Humansdorp, Port Elizabeth, Grahamstown into R72, along R72 to taxi rank in East London and return along the same route.

G30 Bellville - Umtata

From taxi rank at Bellville, in Charl Malan Street, right into Voortrekker Street, left into R300, right in N1, along N1 to Beaufort

West, right in R61, along R61 to Aberdeen, left in R57 to Graaff-Reinet, right in R62, in R61 to taxi rank in Umtata and back on the same route. T3 Bellville - Matatiele

From Bellville Station Transport Interchange off Bellrail Road, left into Bellrail Road, right into Charl Malan Street, left into Voortrekker Road, right into Durban Road, (No pick up and drop offs) right onto N1 off-ramp onto the N1 via Paarl, Worcester, Laingsburg, Beaufort West, Aberdeen, Graaff Reinet, Middelburg, Steynsburg, Molteno, Dordrecht, Indwe, Elliot, Ugie, Maclear, Mount Fletcher to Matatiele and return along the same route.

T4 Bellville - Matatiele

From Bellville Station Transport Interchange off Bellrail Road, left into Bellrail Road, right into Charl Malan Street, left into Voortrekker Road, right into Durban Road, (No pick up and drop offs) right onto N1 off-ramp onto the N1, via Paarl, Worcester, Laingsburg, Beaufort West, Aberdeen, Graaff Reinet, Cradock, Tarkastad, Queenstown, Lady Frere, Cala, Elliot, Ugie, Maclear, Mount Fletcher to Matatiele and return along the same route.

T5 Bellville - Umtata

10 Deliville omeaea

From Bellville Station Transport Interchange off Bellrail Road, left into Bellrail Road, right into Charl Malan Street, left into Voortrekker Road, right into Durban Road, (No pick up and drop offs) right onto N1 offramp onto the N1, via Paarl, Worcester, Laingsburg, Beaufort West, Aberdeen, Graaff Reinet, Middelburg, Steynsburg, Cradock, Sada, Queenstown, Lady Frere, Cofimvaba, Tsomo, Engcobo, Dordrecht, Indwe, Ugie, Maclear, Tsolo, Qumbu, Mount Frere, Mount Fletcher, Matatiele, Kokstad, Pearston, Adelaide, Fort Beaufort, Alice, Peddie, King Williamstown, East London, Butterworth, Centane, Idutywa, Willowvale to Umtata and return along the same route.

T6 Bellville - King Williams Town

From Bellville Station Transport Interchange off Bellrail Road, left into Bellrail Road, right into Charl Malan Street, left into Voortrekker Road, right into Durban Road, (No pick up and drop offs) right onto N1 offramp onto the N1, via Paarl, Worcester, Laingsburg, Beaufort West, Aberdeen, Graaff Reinet, Cradock, Tarkastad, Queenstown, Cathacart, Stutterheim to King Williams Town and return along the same route. T7 Bellvile - Sterkspruit

From Bellville Station Transport Interchange off Bellrail Road, left into Bellrail Road, right into Charl Malan Street, left into Voortrekker Road, right into Durban Road (No pick up and drop offs) right onto N1 off-ramp onto the N1, via Paarl, Worcester, Laingsburg, Beaufort West, Three Sisters, Richmond, Hanover, Venterstad, Burgersdorp, Aliwal North to Sterkspruit and return along the same route.

T8 Bellville - Lady Frere

From Bellville Sation Transport Interchange off Bellrail Road, left into Bellrail Road, right into Charl Malan Street, left into Voortrekker Road, right into Durban Road, (No pick up and drop offs) right onto N1 off-ramp onto the N1, via Paarl, Worcester, Laingsburg, Beaufort West, Aberdeen, Graaff Reinet, Cradock, Tarkastad, Queenstown to Lady Frere and return along the same route.

T10 Bellville - Idutywa

From Bellville Station Transport Interchange off Bellrail Road, left into Bellrail Road, right into Charl Malan Street, left into Voortrekker Road, right into Durban Road, (No pick up and drop offs) right onto N1 offramp onto the N1, via Paarl, Worcester, Laingsburg, Beaufort West, Aberdeen, Graaff Reinet, Cradock, Tarkastad, Queenstown, Cofimvaba, Tsomo, Ngqamakwe, Butterworth to Idutywa and return along the same route. T11 Bellville - Matatiele

From Bellville Station Transport Interchange off Bellrail Road, left into Bellrail Road, right into Charl Malan Street, left into Voortrekker Road, right into Durban Road, (No pick up and drop offs) right onto n1 offramp onto N1, via Paarl, Worcester, Laingsburg, Beaufort West, Three Sisters, Richmond, Hanover, Middelburg, Steynsburg, Molteno, Dordrecht, Elliot, Ugie, Maclear, Mount Fletcher to Matatiele and return along the same route.

T12 Bellville - Cala

From Bellville Station Transport Interchange off Bellrail Road, left into Bellrail Road, right into Charl Malan Street, left into Voortrekker Road, right into Durban Road, (No pick up and drop offs) right onto N1 off-ramp onto the N1, via Paarl, Worcester, Laingsburg, Beaufort West, Aberdeen, Graaff Reinet, Cradock, Tarkastad, Queenstown, Lady Frere to Cala and return along the same route.

T13 Bellville - Willowvale

From Bellville StationTransport Interchange off Bellrail Road, left into Bellrail Road, right into Charl Malan Street, left into Voortrekker Road, right into Durban Road, (No pick up and drop offs) right onto N1 off-ramp onto the N1, via Paarl, Worcester, Laingsburg, Beaufort West, Aberdeen, Graaff Reinet, Cradock, Tarkastad, Queenstown, Cofimvaba, Tsomo, Ngqamkwe, Centane to Willowvale and return along the same route. T14 Bellvilee - Umtata

From Bellville Station Transport INterchang off Bellrail Road, left into Bellrail Road, right into Charl Malan Street, left into Voortrekker Road, right into Durban Road, (No pick up and drop offs) right onto N1 offramp onto the N1, via Paarl, Worcester, Laingsburg, Beaufort West, Aberdeen, Graaff Reinet, Cradock, Tarkastad, Queenstown, Cofimvaba, Tsomo, Ngqamakwe, Centane, Willowvale, Idutywa, Elliotdale, Mqanduli to Umtata and return along the same route.

J21 Eikenfontein - Carnarbon - Van Wyksvlei

Vanaf Eikenfontein, links in 8ste Laan, links Van Riebeeckweg, in Brightonweg, in Langebergweg, in R302 via Malmesbury, in N7, links na VanRhynsdorp, links in Van Riebeeckstraat, links in Troe- Troestraat, regs in Residentstraat, in R27 na Calvinia, regs in Hopestraat, links in Stasiestraat, regs in Hofmeyerstraat, res in Paul Krugerstraat, wat R27 word, langs R27 wat R63 word, langs R63 na Williston, regs in Hoofstraat, links in Bergsigstraat, regs in Uysstraat, links in Sterrenbergstraat, terug Hoofstraat, regs in R63 na Carnarvon, links met R361 en weer links na Bonteheuwel ent erug na R361 en weer links na Bonteheuwel en terug na R361 na Van Wyksvlei en terug op dieselfde reote met aflaai en oplaai van passasiers by verskillende woon adresse te Carnarvon en Van Wyksvlei en nie by enige taxi rank te Carncarvon en Van Wyksvlei nie op voorwaardes

dat: (a) op heenrit mag geen passasiers opgelaai word nadat Eikenfontein verlaat is nie; (b) op die terugrit mag geen passasiers opgelaai word nadat Carnarvon en Van Wyksvlei verlaat is nie; (c) dieselfde passasiers wat die heenrit onderneem moet ook die terugrit onderneem.

OP.8314504. (2) MNTUNA CAROL NTOMBANA CN ID No 6309300675088. (3) District: BELLVILLE. Postal address: PO BOX 33052, NYANGA EAST, NYANGA EAST, 7755 c/o MR P MLOTYWA P O BOX 12, MAIN ROAD, MFULENI, 7100. (4) Additional Authority, Permit No. 1830993/0 from MNTUNA CAROL NTOMBANA CN (12 x passengers, district: BELLVILLE). (5) 1 x 12 passengers. (6) The conveyance of taxi passengers. (7) Authority:

Permit No. 1830993/0

2.Bellville - Nyanga

Additional Authority

R93 Bellville - Malmesbury

From Bellville station transport interchange off Bellrail Road, left into Bellrail Road, right into Carl Malan Street left into Voortrekker Road, right into Durban Road (no pick and drop offs) left onto N1 off-ramp onto the N1 proceed along the N1 right onto N7 off-ramp proceed straight along the N7 towards Malmesbury taxi rank and return along the same route. N88 Bellville - Robertson via Ashton

From Bellville interchange, Voortrekker, right Durban Road via N1, Paarl, Worcester, Robertson, Montague to Ashton taxi rank and return along the same route.

U58 Bellville - Villiersdorp

From Bellville Station Transport, right into Bellrail Road, left into Robert Sobukwe Road, right into Voortrekker Road which becomes Strand Road, which becomes Van Riebeeck Road (R102) left onto the N2 proceed straight along the N2 to Grabouw to Villiersdorp and return along the same route.

P51 Bellville - Langa

From Bellville taxi rank, Charl Malan Street, left Voortrekker road, left Vanguard drive, right to Langa taxi rank and return along the same route. Bellville - East London

From Bellville Interchange into Charl Malan Street into Voortrekker Road , left into R300, into the N1 pass Paarl, Worcester, Laingsburg, Beaufort West to Graaf Reinet, right to Port Elizabeth through Jansenville, Somerset East, Adelaide Fort Beaufort, Madala , Alice, King Williams Town to East London and return along the same route.

Bellville - Port Elizabeth

From Bellville taxi rank into Charl Malan, right Voortrekker Road, right R300, left N2, proceed on N2 past Somerst West, Grabouw, Caledon, Riviersonderend, Riversdal, Mossel Bay, George, Knysna, Plettenberg Bay Humansdorp, Uitenhage to Port Elizabeth and return along the same route. Q74 Bellville - Ceres

From Bellville taxi rank Charl Malan road, Voortrekker Road, R300, N1, Klapmuts road to Wellington road, R303 past Hermon, Tulbagh, Wolsely to

Ceres and return along the same route. Drop off only. R94 Bellville - Robertson

From Bellville station transport interchange off Bellrail Road, left into Bellrail Road, right into Charl Malan Street, left into Voortrekker Road, right into Durban Road (no pick up & drop offs) right onto N1 off-ramp onto the N1 via Hoog street, left into Hoog Street via Worcester via R60 right into Robertson taxi rank and return along the same route. K91 Bellville - George

From Bellville interchange, right into Voortrekker Road, R300, N2, Somerset West, Grabouw, Caledon, Heidelberg, Mossel Bay to George taxi rank and return along the same route.

H56 Bellville - Hermanus

From taxi rank at Bellville Charl Malan Street right into Voortrekker Street right into R300 left into N2 along N2 to Somerset West, Grabouw, Botriver left into Hawston, Zwelihlena Hermanus taxi rank and return along the same route.

H57 Bellville - Worcester

From taxi rank at Bellville left into Charl Malan Street right into Voortrekker Street left into R300 Kuilsriver National Road right N1 pass Paarl till first robot till Worcester turn right into Brandweg Road along Rabie Avenue left into Tulbach Street till taxi rank at the corner of Baring and Tulbach Street at Worcester and return along the same route. M42 Bellville - East London

From Bellville via Paarl, Worcester, Touwsriver, Laingsburg, Leeu Gamka, Beaufort West, Aberdeen, Pearston, Somerset East, Cookhouse, Adelaide, Fort Beaufort, Alice, Middeldrift, Keiskammahoek, King William's Town, Bisho to East London and return along the same route.

J23 Bellville - East London

From Bellville taxi rank into Charl Malan, right Voortrekker Road, right R300, left N2, proceed on N2 past Somerst West, Grabouw, Caledon, Riviersonderend, Riversdal, Mossel Bay, George, Knysna, Plettenberg Bay, Humansdorp, Port Elizabeth, Grahamstown into R72, along R72 to taxi rank in East London and return along the same route.

G30 Bellville - Umtata

From taxi rank at Bellville in Charl Malan Street right into Voortrekker Street left onto R300 right onto N1 along N1 proceed until Beaufort West right onto R61 along R61 and proceed until Aberdeen left onto R57 and proceed unti graaf-Reinet right onto R62 along R61 until taxi rank at Umtata and return along the same route.

U64 Bellville - Durban

From Bellville Station Transport, left into Bellrail Road, right Charl Malan, left into Voortrekker Road, right into Durban Road, right onto N1 Off - Ramp onto N1 proceed straight along the N1 to Paarl, Worcester, Laingsburg, Beaufort West, Richmond, Hanover, Middelburg, Steynsburg, Molteno, Dodrecht, Indwe, Elliot, Ugie, Maclear, Mount Fletcher, Matatiele, Kokstad to Durban and return along the same route. U63 Bellville - Polokwane

From Bellville Station Transport, left into Bellrail Road, right Charl Malan, left into Voortrekker Road, right into Durban Road, right onto N1 Off - Ramp onto N1 proceed straight along the N1 to Paarl, Worcester, Laingsburg, Beaufort West, Three Sisters, Richmond, Hanover, Colesburg, Bloemfontein, Kroonstad, Johannesburg, Pretoria to Polokwane and return along the same route.

U61 Bellville - Bonnievale

From Bellville Station Transport, left into Bellrail Road, right Charl Malan, left into Voortrekker Road, right into Durban Road, right onto N1 Off - Ramp onto N1 proceed straight along the N1 to Paarl, Worcester, Robertson past Ashton turn right to Bonnievale and return along the same route.

Bellville - Vredendal

From Bellville taxi rank join Durban road, pass Durbanville to N7, Malmesbury, Moorreesburg, Piketberg, Citrusdal, Clanwilliam, Klawer to Vredendal and return along the same route.

K90 Bellville - King William's Town

Bellville - Charl Malan (RT) Voortrekker road (LT) R300 - (RT) N1 proceed over N1 past Paarl, Worcester, De Doorns, Touwsriver, Laingsburg, Beaufort West, (RT) into R61 past Aberdeen, Graaff Reinet, proceed past Bedford, Adelaide, Fort Beaufort, proceed over R63 turn - (LT) high street to Alice taxi rank. (LT) R63 to Keiskammahoek taxi rank opposite post office, proceed with R352 to Tandala - (LT) N2. Proceed along N2 (RT) to Wellington Street to King William's Town taxi rank and return along the same route.

T3 Bellville - Matatiele

From Bellville Station Transport Interchange off Bellrail Road, left into Bellrail Road, right into Charl Malan Street, left into Voortrekker Road, right into Durban Road, (No pick up and drop offs) right onto N1 off-ramp onto the N1 via Paarl, Worcester, Laingsburg, Beaufort West, Aberdeen, Graaff Reinet, Middelburg, Steynsburg, Molteno, Dordrecht, Indwe, Elliot, Ugie, Maclear, Mount Fletcher to Matatiele and return along the same route.

T4 Bellville - Matatiele

From Bellville Station Transport Interchange off Bellrail Road, left into Bellrail Road, right into Charl Malan Street, left into Voortrekker Road, right into Durban Road, (No pick up and drop offs) right onto N1 off-ramp onto the N1, via Paarl, Worcester, Laingsburg, Beaufort West, Aberdeen, Graaff Reinet, Cradock, Tarkastad, Queenstown, Lady Frere, Cala, Elliot, Ugie, Maclear, Mount Fletcher to Matatiele and return along the same route.

T5 Bellville - Umtata

From Bellville Station Transport Interchange off Bellrail Road, left into Bellrail Road, right into Charl Malan Street, left into Voortrekker Road, right into Durban Road, (No pick up and drop offs) right onto N1 offramp onto the N1, via Paarl, Worcester, Laingsburg, Beaufort West, Aberdeen, Graaff Reinet, Middelburg, Steynsburg, Cradock, Sada, Queenstown, Lady Frere, Cofimvaba, Tsomo, Engcobo, Dordrecht, Indwe, Ugie, Maclear, Tsolo, Qumbu, Mount Frere, Mount Fletcher, Matatiele, Kokstad, Pearston, Adelaide, Fort Beaufort, Alice, Peddie, King

Williamstown, East London, Butterworth, Centane, Idutywa, Willowvale to Umtata and return along the same route.

T6 Bellville - King Williams Town

From Bellville Station Transport Interchange off Bellrail Road, left into Bellrail Road, right into Charl Malan Street, left into Voortrekker Road, right into Durban Road, (No pick up and drop offs) right onto N1 offramp onto the N1, via Paarl, Worcester, Laingsburg, Beaufort West, Aberdeen, Graaff Reinet, Cradock, Tarkastad, Queenstown, Cathacart, Stutterheim to King Williams Town and return along the same route. T7 Bellvile - Sterkspruit

From Bellville Station Transport Interchange off Bellrail Road, left into Bellrail Road, right into Charl Malan Street, left into Voortrekker Road, right into Durban Road (No pick up and drop offs) right onto N1 off-ramp onto the N1, via Paarl, Worcester, Laingsburg, Beaufort West, Three Sisters, Richmond, Hanover, Venterstad, Burgersdorp, Aliwal North to Sterkspruit and return along the same route.

T8 Bellville - Lady Frere

From Bellville Sation Transport Interchange off Bellrail Road, left into Bellrail Road, right into Charl Malan Street, left into Voortrekker Road, right into Durban Road, (No pick up and drop offs) right onto N1 off-ramp onto the N1, via Paarl, Worcester, Laingsburg, Beaufort West, Aberdeen, Graaff Reinet, Cradock, Tarkastad, Queenstown to Lady Frere and return along the same route.

T10 Bellville - Idutywa

From Bellville Station Transport Interchange off Bellrail Road, left into Bellrail Road, right into Charl Malan Street, left into Voortrekker Road, right into Durban Road, (No pick up and drop offs) right onto N1 offramp onto the N1, via Paarl, Worcester, Laingsburg, Beaufort West, Aberdeen, Graaff Reinet, Cradock, Tarkastad, Queenstown, Cofimvaba, Tsomo, Ngqamakwe, Butterworth to Idutywa and return along the same route. T11 Bellville - Matatiele

From Bellville Station Transport Interchange off Bellrail Road, left into Bellrail Road, right into Charl Malan Street, left into Voortrekker Road, right into Durban Road, (No pick up and drop offs) right onto n1 off-ramp onto N1, via Paarl, Worcester, Laingsburg, Beaufort West, Three Sisters, Richmond, Hanover, Middelburg, Steynsburg, Molteno, Dordrecht, Elliot, Ugie, Maclear, Mount Fletcher to Matatiele and return along the same route.

T12 Bellville - Cala

From Bellville Station Transport Interchange off Bellrail Road, left into Bellrail Road, right into Charl Malan Street, left into Voortrekker Road, right into Durban Road, (No pick up and drop offs) right onto N1 off-ramp onto the N1, via Paarl, Worcester, Laingsburg, Beaufort West, Aberdeen, Graaff Reinet, Cradock, Tarkastad, Queenstown, Lady Frere to Cala and return along the same route.

T13 Bellville - Willowvale

From Bellville StationTransport Interchange off Bellrail Road, left into Bellrail Road, right into Charl Malan Street, left into Voortrekker Road, right into Durban Road, (No pick up and drop offs) right onto N1 off-ramp

onto the N1, via Paarl, Worcester, Laingsburg, Beaufort West, Aberdeen, Graaff Reinet, Cradock, Tarkastad, Queenstown, Cofimvaba, Tsomo, Ngqamkwe, Centane to Willowvale and return along the same route. T14 Bellvilee - Umtata

From Bellville Station Transport INterchang off Bellrail Road, left into Bellrail Road, right into Charl Malan Street, left into Voortrekker Road, right into Durban Road, (No pick up and drop offs) right onto N1 offramp onto the N1, via Paarl, Worcester, Laingsburg, Beaufort West, Aberdeen, Graaff Reinet, Cradock, Tarkastad, Queenstown, Cofimvaba, Tsomo, Ngqamakwe, Centane, Willowvale, Idutywa, Elliotdale, Mqanduli to Umtata and return along the same route.

OP.8314511. (2) MFAKADOLO WINKY ELBY WE ID No 6112095825086. (3) District: HANOVER PARK. Postal address: 2767 MITHANI STREET, OLD CROSS ROADS, NYANGA, 7750 c/o BELLVILLE TAXI ASSO-CATA NO 4 B HUGENOOT STREET, BELLVILLE, 7530. (4) Additional Authority, Permit No. 1785291/3 from MFAKADOLO WINKY ELBY WE (14 x passengers, district: HANOVER PARK). (5) 1 x 14 passengers. (6) The conveyance of taxi passengers. (7) Authority: Permit No. 1785291/3

1 Bellville - Durbanville

2 Bellville - Nyanga

4 Bellville - Mowbray

40 Bellville - Wallacedene

175 Bellville - Eversdal

405 Bellville - Bloekombos

602 Bellville - Welgemoed

F77 Bellville - Mitchells Plain

Q56 Bellville - Lower Cross Roads

K57 Bellville - Lower Cross Roads

H56 Bellville - Hermanus

H57 Bellville - Worcester

Additional Authority

Q74 Bellville - Ceres

From Bellville taxi rank Charl Malan road, Voortrekker Road, R300, N1, Klapmuts road to Wellington road, R303 past Hermon, Tulbagh, Wolsely to Ceres and return along the same route. Drop off only.

R94 Bellville - Robertson

From Bellville station transport interchange off Bellrail Road, left into Bellrail Road, right into Charl Malan Street, left into Voortrekker Road,

right into Durban Road (no pick up & drop offs) right onto N1 off-ramp onto the N1 via Hoog street, left into Hoog Street via Worcester via R60 right into Robertson taxi rank and return along the same route.

H56 Bellville - Hermanus

From taxi rank at Bellville Charl Malan Street right into Voortrekker Street right into R300 left into N2 along N2 to Somerset West, Grabouw, Botriver left into Hawston, Zwelihlena Hermanus taxi rank and return along the same route.

N73 Bellville - Du Noon

From Bellville taxi rank into Charl Malan left into Voortrekker right into Durban Road into Frans Conradie into McIntyre, into Plattekloof Road into Potsdam into Du Noon taxi rank and return along the same route.

R93 Bellville - Malmesbury

From Bellville station transport interchange off Bellrail Road, left into Bellrail Road, right into Carl Malan Street left into Voortrekker Road, right into Durban Road (no pick and drop offs) left onto N1 off-ramp onto the N1 proceed along the N1 right onto N7 off-ramp proceed straight along the N7 towards Malmesbury taxi rank and return along the same route. N88 Bellville - Robertson via Ashton

From Bellville interchange, Voortrekker, right Durban Road via N1, Paarl, Worcester, Robertson, Montague to Ashton taxi rank and return along the same route.

U58 Bellville - Villiersdorp

From Bellville Station Transport, right into Bellrail Road, left into Robert Sobukwe Road, right into Voortrekker Road which becomes Strand Road, which becomes Van Riebeeck Road (R102) left onto the N2 proceed straight along the N2 to Grabouw to Villiersdorp and return along the same route.

P51 Bellville - Langa

From Bellville taxi rank, Charl Malan Street, left Voortrekker road, left Vanguard drive, right to Langa taxi rank and return along the same route. Bellville - Vredendal

From Bellville taxi rank join Durban road, pass Durbanville to N7, Malmesbury, Moorreesburg, Piketberg, Citrusdal, Clanwilliam, Klawer to Vredendal and return along the same route.

K90 Bellville - King William's Town

Bellville - Charl Malan (RT) Voortrekker road (LT) R300 - (RT) N1 proceed over N1 past Paarl, Worcester, De Doorns, Touwsriver, Laingsburg, Beaufort West, (RT) into R61 past Aberdeen, Graaff Reinet, proceed past Bedford, Adelaide, Fort Beaufort, proceed over R63 turn - (LT) high street to Alice taxi rank. (LT) R63 to Keiskammahoek taxi rank opposite post office, proceed with R352 to Tandala - (LT) N2. Proceed along N2 (RT) to Wellington Street to King William's Town taxi rank and return along the same route.

U64 Bellville - Durban

From Bellville Station Transport, left into Bellrail Road, right Charl Malan, left into Voortrekker Road, right into Durban Road, right onto N1

Off - Ramp onto N1 proceed straight along the N1 to Paarl, Worcester, Laingsburg, Beaufort West, Richmond, Hanover, Middelburg, Steynsburg, Molteno, Dodrecht, Indwe, Elliot, Ugie, Maclear, Mount Fletcher, Matatiele, Kokstad to Durban and return along the same route.
U63 Bellville - Polokwane

From Bellville Station Transport, left into Bellrail Road, right Charl Malan, left into Voortrekker Road, right into Durban Road, right onto N1 Off - Ramp onto N1 proceed straight along the N1 to Paarl, Worcester, Laingsburg, Beaufort West, Three Sisters, Richmond, Hanover, Colesburg, Bloemfontein, Kroonstad, Johannesburg, Pretoria to Polokwane and return along the same route.

Bellville - East London

From Bellville Interchange into Charl Malan Street into Voortrekker Road , left into R300, into the N1 pass Paarl, Worcester, Laingsburg, Beaufort West to Graaf Reinet, right to Port Elizabeth through Jansenville, Somerset East, Adelaide Fort Beaufort, Madala , Alice, King Williams Town to East London and return along the same route Bellville - Port Elizabeth

From Bellville taxi rank into Charl Malan, right Voortrekker Road, right R300, left N2, proceed on N2 past Somerst West, Grabouw, Caledon, Riviersonderend, Riversdal, Mossel Bay, George, Knysna, Plettenberg Bay Humansdorp, Uitenhage to Port Elizabeth and return along the same route. K91 Bellville - George

From Bellville interchange, right into Voortrekker Road, R300, N2, Somerset West, Grabouw, Caledon, Heidelberg, Mossel Bay to George taxi rank and return along the same route.

M42 Bellville - East London

From Bellville via Paarl, Worcester, touwsriver, Laingsburg, leeu gamka, beaufort west, Aberdeen, pearston, Somerset east, cookhouse, Adelaide, fort beaufort, Alice, middeldrift, keiskammahoek, king William's town, bisho to east London and return along the same route.

J23 Bellville - East London

From Bellville taxi rank into Charl Malan, right Voortrekker Road, right R300, left N2, proceed on N2 past Somerset West, Grabouw, Caledon, Riviersonderend, Riversdal, Mossel Bay, George, Knysna, Plettenberg Bay, Humansdorp, Port Elizabeth, Grahamstown into R72, along R72 to taxi rank in East London and return along the same route.

G30 Bellville - Umtata

From taxi rank at Bellville, in Charl Malan Street, right into Voortrekker Street, left into R300, right in N1, along N1 to Beaufort West, right in R61, along R61 to Aberdeen, left in R57 to Graaff-Reinet, right in R62, in R61 to taxi rank in Umtata and back on the same route. T3 Bellville - Matatiele

From Bellville Station Transport Interchange off Bellrail Road, left into Bellrail Road, right into Charl Malan Street, left into Voortrekker Road, right into Durban Road, (No pick up and drop offs) right onto N1 off-ramp onto the N1 via Paarl, Worcester, Laingsburg, Beaufort West, Aberdeen, Graaff Reinet, Middelburg, Steynsburg, Molteno, Dordrecht, Indwe, Elliot,

Ugie, Maclear, Mount Fletcher to Matatiele and return along the same route.

T4 Bellville - Matatiele

From Bellville Station Transport Interchange off Bellrail Road, left into Bellrail Road, right into Charl Malan Street, left into Voortrekker Road, right into Durban Road, (No pick up and drop offs) right onto N1 off-ramp onto the N1, via Paarl, Worcester, Laingsburg, Beaufort West, Aberdeen, Graaff Reinet, Cradock, Tarkastad, Queenstown, Lady Frere, Cala, Elliot, Ugie, Maclear, Mount Fletcher to Matatiele and return along the same route.

T5 Bellville - Umtata

From Bellville Station Transport Interchange off Bellrail Road, left into Bellrail Road, right into Charl Malan Street, left into Voortrekker Road, right into Durban Road, (No pick up and drop offs) right onto N1 offramp onto the N1, via Paarl, Worcester, Laingsburg, Beaufort West, Aberdeen, Graaff Reinet, Middelburg, Steynsburg, Cradock, Sada, Queenstown, Lady Frere, Cofimvaba, Tsomo, Engcobo, Dordrecht, Indwe, Ugie, Maclear, Tsolo, Qumbu, Mount Frere, Mount Fletcher, Matatiele, Kokstad, Pearston, Adelaide, Fort Beaufort, Alice, Peddie, King Williamstown, East London, Butterworth, Centane, Idutywa, Willowvale to Umtata and return along the same route.

T6 Bellville - King Williams Town

From Bellville Station Transport Interchange off Bellrail Road, left into Bellrail Road, right into Charl Malan Street, left into Voortrekker Road, right into Durban Road, (No pick up and drop offs) right onto N1 off-ramp onto the N1, via Paarl, Worcester, Laingsburg, Beaufort West, Aberdeen, Graaff Reinet, Cradock, Tarkastad, Queenstown, Cathacart, Stutterheim to King Williams Town and return along the same route. T7 Bellvile - Sterkspruit

From Bellville Station Transport Interchange off Bellrail Road, left into Bellrail Road, right into Charl Malan Street, left into Voortrekker Road, right into Durban Road (No pick up and drop offs) right onto N1 off-ramp onto the N1, via Paarl, Worcester, Laingsburg, Beaufort West, Three Sisters, Richmond, Hanover, Venterstad, Burgersdorp, Aliwal North to Sterkspruit and return along the same route.

T8 Bellville - Lady Frere

From Bellville Sation Transport Interchange off Bellrail Road, left into Bellrail Road, right into Charl Malan Street, left into Voortrekker Road, right into Durban Road, (No pick up and drop offs) right onto N1 off-ramp onto the N1, via Paarl, Worcester, Laingsburg, Beaufort West, Aberdeen, Graaff Reinet, Cradock, Tarkastad, Queenstown to Lady Frere and return along the same route.

T10 Bellville - Idutywa

From Bellville Station Transport Interchange off Bellrail Road, left into Bellrail Road, right into Charl Malan Street, left into Voortrekker Road, right into Durban Road, (No pick up and drop offs) right onto N1 off-ramp onto the N1, via Paarl, Worcester, Laingsburg, Beaufort West, Aberdeen, Graaff Reinet, Cradock, Tarkastad, Queenstown, Cofimvaba, Tsomo, Ngqamakwe, Butterworth to Idutywa and return along the same route. T11 Bellville - Matatiele

From Bellville Station Transport Interchange off Bellrail Road, left into Bellrail Road, right into Charl Malan Street, left into Voortrekker Road, right into Durban Road, (No pick up and drop offs) right onto n1 offramp onto N1, via Paarl, Worcester, Laingsburg, Beaufort West, Three Sisters, Richmond, Hanover, Middelburg, Steynsburg, Molteno, Dordrecht, Elliot, Ugie, Maclear, Mount Fletcher to Matatiele and return along the same route.

T12 Bellville - Cala

112 2011/1110 001

From Bellville Station Transport Interchange off Bellrail Road, left into Bellrail Road, right into Charl Malan Street, left into Voortrekker Road, right into Durban Road, (No pick up and drop offs) right onto N1 off-ramp onto the N1, via Paarl, Worcester, Laingsburg, Beaufort West, Aberdeen, Graaff Reinet, Cradock, Tarkastad, Queenstown, Lady Frere to Cala and return along the same route.

T13 Bellville - Willowvale

From Bellville StationTransport Interchange off Bellrail Road, left into Bellrail Road, right into Charl Malan Street, left into Voortrekker Road, right into Durban Road, (No pick up and drop offs) right onto N1 off-ramp onto the N1, via Paarl, Worcester, Laingsburg, Beaufort West, Aberdeen, Graaff Reinet, Cradock, Tarkastad, Queenstown, Cofimvaba, Tsomo, Ngqamkwe, Centane to Willowvale and return along the same route. T14 Bellvilee - Umtata

From Bellville Station Transport INterchang off Bellrail Road, left into Bellrail Road, right into Charl Malan Street, left into Voortrekker Road, right into Durban Road, (No pick up and drop offs) right onto N1 offramp onto the N1, via Paarl, Worcester, Laingsburg, Beaufort West, Aberdeen, Graaff Reinet, Cradock, Tarkastad, Queenstown, Cofimvaba, Tsomo, Ngqamakwe, Centane, Willowvale, Idutywa, Elliotdale, Mqanduli to Umtata and return along the same route.

From pick up points within a radius of 20 kilometres from place of business situated in Bellville Transport Intechange to points within the Republic of South Africa and return.

OP.8314512. (2) Hermanus Mandlakapheli M ID No 7312085597088. (3)
District: BELLVILLE. Postal address: 7155 Pesika Rd, Lower Crossroad,
Phillipi, 7785 c/o BELLVILLE TAXI ASSO-CATA NO 4 B HUGENOOT STREET,
BELLVILLE, 7530. (4) Additional Authority, Permit No. 1753342/5 from
Hermanus Mandlakapheli M (14 x passengers, district: BELLVILLE). (5) 1 x
14 passengers. (6) The conveyance of taxi passengers. (7) Authority:
Permit No. 1753342/5

1 Bellville - Durbanville

2 Bellville - Nyanga

4 Delleville Merchant

4 Bellville - Mowbray

175 Bellville - Eversdal

404 Bellville - Bloekombos

405 Bellville - Bloekombos 601 Bellville - Welgemoed -----602 Bellville - Welgemoed _____ F77 Bellville - Mitchells Plain H56 Bellville - Hermanus H57 Bellville - Worcester -----K57 Bellville - Lower Cross Roads -----P54 Bellville - Cape Gate Mall ______ P72 Bellville - Somara ______ U59 Bellville - Moorreesburg ______

Additional Authority

K92 Bellville - Stellenbosch

From Bellville interchange left into Modderdam Road, right into Voortrekker Road, that becomes Strand Street, left into Labella Road, right into Bottelary Road, right into R304, joins Bird Road, to taxi rank and return along the same route.

F43 Bellville - Atlantis

From taxi rank at Bellville railway station Bellville, into South Road, right into Durban Road, along Durban Road which becomes Willie van Schoor Road, along Willie van Schoor Road which becomes Durbanville Road, along Durbanville Road, at circle in Durbanville into Koeberg Road, into Adderley Street, into R304, along R304 to Atlantis, left into Reygersdal Road, right into Wesfleur circle, left into taxi rank at Wesfleur Atlantis and return along the same route.

Q74 Bellville - Ceres

From Bellville taxi rank Charl Malan road, Voortrekker Road, R300, N1, Klapmuts road to Wellington road, R303 past Hermon, Tulbagh, Wolsely to Ceres and return along the same route. Drop off only.

R94 Bellville - Robertson

From Bellville station transport interchange off Bellrail Road, left into Bellrail Road, right into Charl Malan Street, left into Voortrekker Road, right into Durban Road (no pick up & drop offs) right onto N1 off-ramp onto the N1 via Hoog street, left into Hoog Street via Worcester via R60 right into Robertson taxi rank and return along the same route.

H56 Bellville - Hermanus

From taxi rank at Bellville Charl Malan Street right into Voortrekker Street right into R300 left into N2 along N2 to Somerset West, Grabouw, Botriver left into Hawston, Zwelihlena Hermanus taxi rank and return along the same route.

H57 Bellville - Worcester

From taxi rank at Bellville left into Charl Malan Street right into Voortrekker Street left into R300 Kuilsriver National Road right N1 pass Paarl till first robot till Worcester turn right into Brandweg Road along Rabie Avenue left into Tulbach Street till taxi rank at the corner of Baring and Tulbach Street at Worcester and return along the same route. K91 Bellville - George

From Bellville interchange, right into Voortrekker Road, R300, N2, Somerset West, Grabouw, Caledon, Heidelberg, Mossel Bay to George taxi rank and return along the same route.

M42 Bellville - East London

From Bellville via Paarl, Worcester, touwsriver, Laingsburg, leeu gamka, beaufort west, Aberdeen, pearston, Somerset east, cookhouse, Adelaide, fort beaufort, Alice, middeldrift, keiskammahoek, king William's town, bisho to east London and return aloxxng the same route.

J23 Bellville - East London

From Bellville taxi rank into Charl Malan, right Voortrekker Road, right R300, left N2, proceed on N2 past Somerset West, Grabouw, Caledon, Riviersonderend, Riversdal, Mossel Bay, George, Knysna, Plettenberg Bay, Humansdorp, Port Elizabeth, Grahamstown into R72, along R72 to taxi rank in East London and return along the same route.

G30 Bellville - Umtata

From taxi rank at Bellville, in Charl Malan Street, right into Voortrekk Street, left into R300, right in N1, along N1 to Beaufort West, right in R61, along R61 to Aberdeen, left in R57 to Graaff-Reinet, right in R62, in R61 to taxi rank in Umtata and back on the same route.

T7 Bellville - Sterkspruit

i/ beliville - Sterkspruit

From Bellville Station Transport Interchange off Bellrail Road, left into Bellrail Road, right into Charl Malan Street, left into Voortrekker Road, right into Durban Road, (No pick up and drop offs) right onto N1 off-ramp onto the N1, via Paarl, Worcester, Laingsburg, Beaufort West, Three Sisters, Richmond, Hanover, Venterstad, Burgersdorp, Aliwal North to Sterkspruit and return along the same route.

From Bellville Station Transport Interchange off Bellrail Road, left into Bellrail Road, right into Charl Malan Street, left into Voortrekker Road, right into Durban Road, (No pick up and drop offs) right onto N1 off-ramp onto the N1, via Paarl, Worcester, Laingsburg, Beaufort West, Three Sisters, Richmond, Hanover, Middelburg, Steynsburg, Molteno, Dordrecht, Elliot, Ugie, Maclear, Mount Fletcher to Matatiele and return along the same route.

T12 Bellville - Cala

From Bellville Station Transport Interchange off Bellrail Road, left into Bellrail Road, right into Charl Malan Street, left into Voortrekker Road, right into Durban Road, (No pick up and drop offs) right onto N1 off-ramp onto the N1, via Paarl, Worcester, Laingsburg, Beaufort West, Aberdeen, Graaf Reinet, Cradock, Tarkastad, Queenstown, Lady Frere to Cala and return along the same route.

T13 Bellville - Willowvale

From Bellville Station Transport Interchange off Bellrail Road, left into Bellrail Road, right into Charl Malan Street, left into Voortrekker Road, right into Durban Road, (No pick up and drop offs) right onto N1 off-ramp onto the N1, via Paarl, Worcester, Laingsburg, Beaufort West, Aberdeen, Graaf Reinet, Cradock, Tarkastad, Queenstown, Cofimvaba, Tsomo, Ngqamakwe, Centane to Willowvale and return along the same route. T3 Bellville - Matatiele

10 2011/1110 1140401010

From Bellville Station Transport Interchange off Bellrail Road, left into Bellrail Road, right into Charl Malan Street, left into Voortrekker Road, right into Durban Road, (No pick up and drop offs) right onto N1 off-ramp onto the N1 via Paarl, Worcester, Laingsburg, Beaufort West, Aberdeen, Graaff Reinet, Middelburg, Steynsburg, Molteno, Dordrecht, Indwe, Elliot, Ugie, Maclear, Mount Fletcher to Matatiele and return along the same route

T4 Bellville - Matatiele

From Bellville Station Transport Interchange off Bellrail Road, left into Bellrail Road, right into Charl Malan Street, left into Voortrekker Road, right into Durban Road, (No pick up and drop offs) right onto N1 off-ramp onto the N1, via Paarl, Worcester, Laingsburg, Beaufort West, Aberdeen, Graaff Reinet, Cradock, Tarkastad, Queenstown, Lady Frere, Cala, Elliot, Ugie, Maclear, Mount Fletcher to Matatiele and return along the same route.

T5 Bellville - Umtata

From Bellville Station Transport Interchange off Bellrail Road, left into Bellrail Road, right into Charl Malan Street, left into Voortrekker Road, right into Durban Road, (No pick up and drop offs) right onto N1 offramp onto the N1, via Paarl, Worcester, Laingsburg, Beaufort West, Aberdeen, Graaff Reinet, Middelburg, Steynsburg, Cradock, Sada, Queenstown, Lady Frere, Cofimvaba, Tsomo, Engcobo, Dordrecht, Indwe, Ugie, Maclear, Tsolo, Qumbu, Mount Frere, Mount Fletcher, Matatiele, Kokstad, Pearston, Adelaide, Fort Beaufort, Alice, Peddie, King Williamstown, East London, Butterworth, Centane, Idutywa, Willowvale to Umtata and return along the same route.

T6 Bellville - King Williams Town

From Bellville Station Transport Interchange off Bellrail Road, left into Bellrail Road, right into Charl Malan Street, left into Voortrekker Road, right into Durban Road, (No pick up and drop offs) right onto N1 off-ramp onto the N1, via Paarl, Worcester, Laingsburg, Beaufort West, Aberdeen, Graaff Reinet, Cradock, Tarkastad, Queenstown, Cathacart, Stutterheim to King Williams Town and return along the same route.

K90 Bellville - King William's Town

From Bellville - Interchange into Charl Malan (Rt) Voortrekker Road (Lt) R300 - (Rt) N1 proceed over N1 past Paarl, Worcester, De Doorns, Touwsriver, Laingsburg, Beaufort West, (Rt) into R61 past Aberdeen, Graaff Reinet, proceed past Bedford, Adelaide, Fort Beaufort, proceed over R63 turn - (Lt) High Street to Alice taxi rank. (Lt) R63 to Keiskammahoek taxi rank Opposite Post Office, Proceed with R352 to Tandala - (Lt) N2. Proceed along N2 (Rt) to Wellington Street to King William's Town taxi rank and return along the same route. T8 Bellville - Lady Frere

CONTINUES ON PAGE 386 - PART 3



Government Gazette Staatskoerant

REPUBLIC OF SOUTH AFRICA REPUBLIEK VAN SUID AFRIKA

Vol. 601

24 July Julie 2015

No. 39026

PART 3 OF 4

N.B. The Government Printing Works will not be held responsible for the quality of "Hard Copies" or "Electronic Files" submitted for publication purposes ISSN 1682-5843





AIDS HELPLINE: 0800-0123-22 Prevention is the cure

From Bellville Station Transport Interchange off Bellrail Road, left into Bellrail Road, right into Charl Malan Street, left into Voortrekker Road, right into Durban Road, (No pick up and drop offs) right onto N1 off-ramp onto the N1, via Paarl, Worcester, Laingsburg, Beaufort West, Aberdeen, Graaff Reinet, Cradock, Tarkastad, Queenstown to Lady Frere and return along the same route.

T10 Bellville - Idutywa

iio bollvillo laaoj...

From Bellville Station Transport Interchange off Bellrail Road, left into Bellrail Road, right into Charl Malan Street, left into Voortrekker Road, right into Durban Road, (No pick up and drop offs) right onto N1 off-ramp onto the N1, via Paarl, Worcester, Laingsburg, Beaufort West, Aberdeen, Graaff Reinet, Cradock, Tarkastad, Queenstown, Cofimvaba, Tsomo, Ngqamakwe, Butterworth to Idutywa and return along the same route. Bellville - Vredendal

From Bellville taxi rank join Durban road, pass Durbanville to N7, Malmesbury, Moorreesburg, Piketberg, Citrusdal, Clanwilliam, Klawer to Vredendal and return along the same route.

U61 Bellville - Bonnievale

From Bellville Station Transport, left into Bellrail Road, right Charl Malan, left into Voortrekker Road, right into Durban Road, right onto N1 Off - Ramp onto N1 proceed straight along the N1 to Paarl, Worcester, Robertson past Ashton turn right to Bonnievale and return along the same route

U63 Bellville - Polokwane

From Bellville Station Transport, left into Bellrail Road, right Charl Malan, left into Voortrekker Road, right into Durban Road, right onto N1 Off - Ramp onto N1 proceed straight along the N1 to Paarl, Worcester, Laingsburg, Beaufort West, Three Sisters, Richmond, Hanover, Colesburg, Bloemfontein, Kroonstad, Johannesburg, Pretoria to Polokwane and return along the same route.

U64 Bellville - Durban

From Bellville Station Transport, left into Bellrail Road, right Charl Malan, left into Voortrekker Road, right into Durban Road, right onto N1 Off - Ramp onto N1 proceed straight along the N1 to Paarl, Worcester, Laingsburg, Beaufort West, Richmond, Hanover, Middelburg, Steynsburg, Molteno, Dodrecht, Indwe, Elliot, Ugie, Maclear, Mount Fletcher, Matatiele, Kokstad to Durban and return along the same route. Bellville - East London

From Bellville Interchange into Charl Malan Street into Voortrekker Road, left into R300, into the N1 pass Paarl, Worcester, Laingsburg, Beaufort West to Graaf Reinet, right to Port Elizabeth through Jansenville, Somerset East, Adelaide Fort Beaufort, Madala, Alice, King Williams Town to East London and return along the same route.

Bellville - Port Elizabeth

From Bellville taxi rank into Charl Malan, right Voortrekker Road, right R300, left N2, proceed on N2 past Somerst West, Grabouw, Caledon, Riviersonderend, Riversdal, Mossel Bay, George, Knysna, Plettenberg Bay Humansdorp, Uitenhage to Port Elizabeth and return along the same route.

OP.8314519. (2) DEBESE MZUNZIMA M ID No 7007156224089. (3) District: WYNBERG. Postal address: 7415 SHARPVILLE, SAMORA MACHEL, 7785. (4) Additional Authority, Permit No. 1791853/1 from DEBESE MZUNZIMA M (15 x passengers, district: WYNBERG). (5) 1 x 15 passengers. (6) The conveyance of taxi passengers. (7) Authority:

Permit No. 1791853/1 E43 SAMORA MACHEL - CAPE TOWN

Additional Authority

Point A-Eyona Taxi Rank - Butterworth

From Eyona rank Gugulethu, right into Steve Biko Street, left into Klipfontein Road, right into Duinefontein Road, right into N2 left onto R300, right into N1, Paarl, Worcester, Laingsburg, Prince Albert, Leeu Gamka, Beaufort West, Aberdeen, Graaff Reinet, Somerset East, Fort Beaufort, Alice, King William's Town, Bisho to Butterworth and return same route.

Eyona - East London

From Eyona rank Gugulethu, right into Steve Biko Street, left into Klipfontein Road, right into Duinefontein Road, right into N2 left onto R300, right into N1, Somerset, Heidelberg, Grabouw, Caledon, Swellendam, Riviersonderend, Mosselbay, George, Knysna, Port Elizabeth, Port Alfred, to East London and return along the same route.

Eyona - East London

From Eyona rank Gugulethu, right into Steve Biko Street, left into Klipfontien Road, right into Duinefontein Road, right into n2, left onto R300, right into N1, Paarl, Worcester, Ashton, Swellendam, Heidelberg, George, Knysna, Pletternberg bay, Port Elizabeth, Port Alfred to East London and return along the same route.

Eyona - Matatiele

From Eyona rank Gugulethu, right into Steve Biko Street, left into Klipfontein Road, right into Duinefontein Road, right into N2, left onto R300, right into N1, Worcester, Laingsburg, Beaufort West, Aberdeen, Graaff

Reinet, Middelburg, Steynsburg, Molteno, Dordrecht, Indwe, Elliot, Ugie, Maclear, Mount Fletcher to Matatiele and return along the same route. Eyona - Matatiele

From Eyona rank Gugulethu, right into Steve Biko Street, left into Klipfontein Road, right into Duinefontein Road, right into N2, left onto R300, right into N1, Paarl, Worcetser, Laingsburg, Beaufort West, Aberdeen,

Graaff Reinet, Cradock, Tarkastad, Queenstown, Lady Frere, Cala, Elliot, Ugie, Maclear, Mount Fletcher to Matatiele and return along the same route.

Eyona - Keiskamahoek

From Eyona rank Gugulethu, right into Steve Biko Street, left into Klipfontein Road, right into Duinefontein Road, right into N2, left onto

R300, right into N1, Paarl, Worcester, Laingsburg, Beaufort West, Aberdeen, Graaff Reinet, Pearston, Cookhouse, Fort Beaufort, Alice , Peddie to Keiskamahoek and return along the same route.

Eyona - Cala

From Eyona rank Gugulethu, right into Steve Biko Street, left into Klipfontein Road, right into Duinefontein Road, right into N2, left onto R300, right into N1, Paarl, Worcester, Laingsburg, Beaufort West, Aberdeen, Graaff Reinet, Cradock, Tarkastad, Queenstown, Lady Frere to Cala and return the same route.

Eyona - Umtata

From Eyona rank Gugulethu, right into Steve Biko Street, left into Klipfontein Road, right into Duinefontein Road, right into N2, left onto R300, right into N1, Paarl, Worcester, Laingsburg, Beaufort west, Aberdeen, Graaff Reinet, Cradock, Tarkastad, Queenstown, Cofimvaba, Tsomo, Ngqamakhwe, Butterworth, Centane, Iduytwa, Elliotdale, Mqanduli to Umtata and return along the same route.

Eyona - Willowvale

From Eyona rank Gugulethu, right into Steve Biko Street, left into Klipfontein Road, right into Duinefontein Road, right into N2, left onto R300, right into N1, Paarl, Worcester, Laingsburg, Beaufort West, Aberdeen, Graaff Reinet, Cradock, Tarkastad, Queenstown, Cofimvaba, Tsomo, Ngqamakhwe, Butterworth, Centane to Willowvale and return along the same route.

Eyona - Port Elizabeth

From Eyona rank Gugulethu, right into Steve Biko Street, left into Klipfontein Road, right into Duinefontein Road, right into N2, left onto R300, right into N1, Kleinmond, Hermanus, Gansbay, Riviersonderend, Swellendam, Heidelberg, Riversdale, George, Knysna, Pletternberg bay, Humansdorp to Port Elizabeth and return along the same route. Eyona - Kimberley

From Eyona rank Gugulethu, right into Steve Biko Street, left into Kipfontein Road, right into Duinefontein Road, right into N2, left onto R300, right into N1, Paarl, Worcester, Laingsburg, Beaufort West, Three Sisters, Victoria West, Bristown, Strydenburg, Hopetown to Kimberley and return along the same route.

Eyona - Umtata

From Eyona rank Gugulethu, right into Steve Biko Street, left into Klipfontein Road, right into Duinefontein Road, right into N2, left onto R300, right into N1, Paarl, Worcester, Laingsburg, Beaufort West, Aberdeen, Graaff Reinet, Middelburg, Steynberg, Three Sisters, Hanover, Colesberg, Burgedorp, Aliwal North, Sterkspruit, Cradock, Sada, Queenstown, Lady Frere, Cofimvaba, Tsomo, Engcobo, Dordrecht, Indwe, Ugie, Maclear, Tsolo, Qumbu, Mount Frere, Mount Fletcher, Matatiele, Kokstad, Pearston, Adelaide, Fort Beaufort, Alice, Peddie, King Williams town, East London, Butterworth, Centane, Idutywa, Willowvale to Umtata and return along the same route.

Eyona - Sterkspruit

From Eyona rank Gugulethu, right into Steve Biko Street, left into Klipfontein Road, right into Duinefontein Road, right into N2, left onto

R300, right into N1, Paarl, Worcester, Laingsburg, Beaufort West, Three Sisters, Richmond, Hanover, Coleserg, Venter stand, Burgedorp, Aliwal North, Rockville, Bloemfontein, Kroonstad, Sterkspruit to Tele-Bridge and return along the same route.

Eyona - Stutterheim

From Eyona rank Gugulethu, right into Steve Biko Street, left into Klipfontein Road, right into Duinefontein Road, right into N2, left onto R300, right into N1, Paarl, Worcester, Laingsburg, Beaufort West, Aberdeen, Graaff Reinet, Pearston, Somerset East, Cookhouse, Bedford, Adelaide, Fort Beaufort, Alice, King Williams town to Stutterheim and return along the same route.

Eyona - Port Elizabeth

From Eyona rank Gugulethu, right into Steve Biko Street, left into Klipfontein Road, right into Duinefontein Road, right into N2, left onto R300, right into N1, Paarl, Worcester, Ashton, Robertson, Grabouw, Hermanus, Riviersonderend, Swellendam, Heidelberg, Riversdale, George, Knysna, Pletternberg bay to Port Elizabeth and return along the same route.

Eyona - Durban

From Eyona rank Gugulethu, right into Steve Biko Street, left into Kipfontein Road, right into Duinefontein Road, right into N2, left onto R300, right into N1, Paarl, Worcester, Laingsburg, Beaufort West, Aberdeen, Graaff Reinet, Cradock, Tarkastad, Queenstown, Cofimvaba, Engcobo, Umtata, Qumbu, Mount Frere, Mount Ayliff, Brooks Nek, Harding, Port Shepstone to Durban return along the same route.

Eyona - Robertson

From Eyona rank Gugulethu, right into Steve Biko Street, left into Klipfontein Road, right into Duinefontein Road, right into N2, left onto R300, right into N1, Paarl and Worcester and Robertson and return along the same route.

Eyona - Ashton

From Eyona rank Gugulethu, right into Steve Biko Street, left into Klipfontein Road, right into Duinefontein Road, right into N2, left onto R300, right into N1, Paarl, Worcester and Robertson to Ashton and return along the same route.

Eyona - Montagu

From Eyona rank Gugulethu, right into Steve Biko Street, left into Klipfontein Road, right into Duinefontein Road, right into N2, left onto R300, right into N1, Paarl, Worcester and Robertson Pass by Ashton to Montagu and return along the same route.

Eyona - Worcester

From Eyona rank Gugulethu, right into Steve Biko Street, left into Klipfontein Road, right into Duinefontein Road, right into N2, left onto R300, right into N1, Paarl, Worcester and return along the same route. Eyona - Hermanus

Eyona - Hermanus

From Eyona rank Gugulethu, right into Steve Biko Street, left into Klipfontein Road, right into Duinefontein Road, right into N2, left onto

R300, right into N1, Somerset West, Strand, Grabouw to Hermanus and return.

Eyona - George

From Eyona rank Gugulethu, right into Steve Biko Street, left into Klipfontein Road, right into Duinefontein Road, right into N2, left onto R300, right into N1, Paarl , Worcester and Robertson to Ashton , Swellendam, Heidelberg, Riversdale and Mosselbay to George along the same route.

Evona - Johannesburg

From Eyona rank Gugulethu, right into Steve Biko Street, left into Klipfontein Road, right into Duinefontein Road, right into N2, left onto R300, right into N1, Paarl , Worcester, Laingsburg, Beaufort West, Three Sisters, Richmond, Hanover, Colesberg, Bloemfontein, Kroonstad, Germiston to Johannesburg and return same route.

Eyona - Bizzana

From Eyona rank Gugulethu, right into Steve Biko Street, left into Klipfontein Road, right into Duinefontein Road, right into N2, left onto R300, right into N1, Paarl , Worcester, Laingsburg, Beaufort West, turn right R61, Graaff Reinet, Cradock, Tarkastad, Queenstown, Cofimvaba, Engcobo, Umtata, Qumbu, Mount Frere, Mount Fletcher, Mount Ayliff to Bizana and return same route.

Eyona - Johannesburg via Sterkspruit

From Eyona rank Gugulethu, right into Steve Biko Street, left into Klipfontein Road, right into Duinefontein Road, right into N2, left onto R300, right into N1, Paarl, Worcester, Laingsburg, Beaufort West, Three Sisters, Richmond, Hanover, Colesberg, Venter stand, Burgedorp, Aliwal North, Rockville, Bloemfontein, Kroonstad, Sterkspruit to Tele-Bridge and return along the same route.

OP.8314521. (2) HERCULES ABUBAKER A ID No 8212275288085. (3) District: HANOVER PARK. Postal address: 30 DANILE CRESCENT, GRASSY PARK, MANNENBERG, 7794. (4) Additional Authority, Permit No. 506385/6 from HERCULES ABUBAKER A (15 x passengers, district: HANOVER PARK). (5) 1 x 15 passengers. (6) The conveyance of other. (7) Authority:

Permit No. 506385/6

63 - HANOVER PARK - ATHLONE

189 - HANOVER PARK - LANSDOWNE

427 - HANOVER PARK - MANENBERG

CHARTER SERVICES

From points situated within Hanover park to points situated within the Republic of South Africa and return Additional Authority

61 Hanover Park - Retreat

From taxi rank in Surran Road Hanover Park, left into Hanover Park Avenue, right into Lansdowne Road, around Wetton circle, left into Old Strandfontein Road, left into New Ottery Road, right into Old Ottery Road

until Ottery Hypermarket, into Ottery Road, right into Strandfontein Road, right into 5th Avenue, into Retreat Road, right into Concert Boulevard, into Municipal taxi rank at the West Side of Retreat railway station and return as follows: into Concert Boulevard, left into Retreat Road, left into Prince George Drive, right into Klip Road, left into Strandfontein ,Roadleft into Old Ottery Road, at Ottery Hypermarket, into New Ottery Road left into Old Strandfontein Road, around Wetton circle, left into Lansdowne Road, right into Blomvlei Road, right into Hanover Park Avenue, left into Hanover Park Municipal taxi rank Hanover Park subject to the condition that no passengers shall be picked up along 5th Avenue, Retreat Road and Concert Boulevard.

OP.8314544. (2) DANIELS FAEEZ F ID No 5807205107082. (3) District: WYNBERG. Postal address: 30 SHELDON ROAD, CRAWFORD, 7780 c/o MR B I MISKEY 6 TIERHOUT STREET, BLOMMENDAL, BELLVILLE, 7530. (4) NEW APPLICATION. (5) 1 x 6 passengers. (6) The conveyance of other. (7) Authority:

Tourist.

From points situated within a radius of 45 kilometres from holders place of business situated at 30 Sheldon Road, Crawford to points situated within the boundaries of the Republic of South Africa and return.

OP.8314551. (2) Swanepoel Juan Renaldo O'Donovan JRO ID No 6808295131080. (3) District: CAPE TOWN. Postal address: P O Box 4223, Montagu, 6720 c/o MR B I MISKEY 6 TIERHOUT STREET, BLOMMENDAL, BELLVILLE, 7530. (4) Additional Authority, Permit No. 1791860/0 from Swanepoel Juan Renaldo O'Donovan JRO (50 x passengers, district: CAPE TOWN). (5) 1 x 50 passengers. (6) The conveyance of other. (7) Authority:

Permit No. 1791860/0

AOWC7460122202 - LWC746026743

Charter Service:

From pick up points within Magisterial Districts of Montagu to points within the Republic of South Africa and return.

Conveyance of Learners:

- In terms of WCED contract as applied $\,$
- From Olivedale (queen of Africa) Olivedale (P.J. Potgieter) Rotterdam, Du Toutsrus/church grounds, Rolandale and Prison Eensaamheid to Millersrus Primary School.
- 2. From Bon Vallon, Concordia and Wakkerstroom Rast to Ashton Secondary School.
- 3. From Platinum Koi Boesmansrivier, Oudekraal 11 Primary School, Boesmansrivier, Langverwacht 1 and from Maraisdal 1 and 11 Bo Langeverwacht. Langverwacht 11 and Drienensrivier Angoa 1 and AA Bonnievale Wine Cellar, Cheese Factory and Cheese Shop / Station to Primary School, Bonnievale
- From Treinspoort, church ground / Du Toitsrus turn of BJS shop BG garage and Buffelsjagsdam / Correctional Services to Secondary School, Swellendam.
- 5. From De Hoek (Die Sand), De Hoek (Jannie Malherbe and Rhebokskraal to Mcgregor Primary School
- From Safariland / Waterfliet / Langrust, La Paris, Larc D, Orleans Morelig, St Augustine and Wemmershoek Dam residential area to Wemmershoek Primary School.

7. From Goniwe taxi rank and Vyeboom to Umyezo Wana Apile Combined School.

Additional Authority

Scholar Services

Learners from Kanetvlei, Sandhills, Kelkon Cafee, Glen Avon, Jolette, Meerlust, Vreesniet, Welgemoed, Naudesia, kanonbult, Vandutiekraal, Hexrivier Post Office, Gaaitjie, De Pyp, The Pines, Mon Desir, Kragstasie, Witstoortjie, Sunnyside, Modderift, Westland, Lentelus, Moreson ? Sonskyn, concordia, De Dennen, Sandhoek, Vaatjie se Draai, emaweni, Glen Oak, Driehoek, alex se Draai, Non-Pareil to Hexvallei Secondary, FJ conradie Primary and Van Cutsem cobined School and return. Timetable

Morning 06H45 - 07H45 Afternoon 13H35 - 15H30

OP.8314552. (2) Swanepoel Juan Renaldo O'Donovan JRO ID No 6808295131080. (3) District: CAPE TOWN. Postal address: P O Box 4223, Montagu, 6720 c/o MR B I MISKEY 6 TIERHOUT STREET, BLOMMENDAL, BELLVILLE, 7530. (4) Additional Authority, Permit No. 1841014/0 from Swanepoel Juan Renaldo O'Donovan JRO (31 x passengers, district: CAPE TOWN). (5) 1 x 31 passengers. (6) The conveyance of other. (7) Authority:

Permit No. 1841014/0

Scholar transport:

Contract no. B/WCED 1770/11: ROUTE NO T274: Transportation of 243 learners over a return journey of 66.4 km from Platinum Koi, Mcdonalds/Oudekraal crossing to Boesmansrivier Primary School and from Boesmansriver Primary School/Pikkie, Langverwacht 1, Langverwacht 11, Langverwacht Wine Cellar, Bo Langverwacht, Maraisdal, Bakensoord, Angora 1/Drienesrivier, Angora 11 (Gerrit Joubert), Angora (Jan Hoppie), Bonnievale Wine Cellar, Cheese Factory/Uitsig and Cheese Factory/Station to Bonnievale Primary School.

--

Contract valid from the 1st School Quarter 2012 to the end of the 4th School quarter of 2016.

__

Additional Authority

Charter Services

From points situated within the magisterial district of Montague to points situated within the boundries of the Republic of South Africa and return.

OP.8314553. (2) Swanepoel Juan Renaldo O'Donovan JRO ID No 6808295131080. (3) District: CAPE TOWN. Postal address: P O Box 4223, Montagu, 6720 c/o MR B I MISKEY 6 TIERHOUT STREET, BLOMMENDAL, BELLVILLE, 7530. (4) Additional Authority, Permit No. 1837663/0 from Swanepoel Juan Renaldo O'Donovan JRO (81 x passengers, district: CAPE TOWN). (5) 1 x 81 passengers. (6) The conveyance of other. (7) Authority:

Permit No. 1837663/0

Scholar Service

WCED Contract:

Contract No B/WCED 1388/10

Route No: T582 Transportation of 53 learners over a return distance of 88KM from Goniwe taxi rank and Vyeboom to Umyezo Wama Apile Combined School and return.

Duration of the contract: till the end of the 4th school quarter 2015 Additional Authority

Charter Services

From points situated within the magisterial district of Montague to points situated within the boundaries of the Republic of South Africa and return.

OP.8314554. (2) Swanepoel Juan Renaldo O'Donovan JRO ID No 6808295131080. (3) District: MONTAGU. Postal address: P O Box 4223, Montagu, 6720 c/o MR B I MISKEY 6 TIERHOUT STREET, BLOMMENDAL, BELLVILLE, 7530. (4) Additional Authority, Permit No. 1816203/0 from Swanepoel Juan Renaldo O'Donovan JRO (70 x passengers, district: MONTAGU). (5) 1 x 70 passengers. (6) The conveyance of other. (7) Authority:

Permit No. 1816203/0

Scholar Service:

Contract No. B/WCED: 1388/10: Route No.T582: Transportatin of 53 Learners over a return distance of 88 kilometers from Goniwe Taxi Rank and Vyeboom to Umyezo Wama Apile combined school.

Additional Authority

Charter Services

From points situated within the magisterial district of Montague to points situated within the boundaries of the Republic of South Africa and return.

OP.8314564. (2) DOMINGO LESLIE L ID No 4511195082088. (3) District: WYNBERG. Postal address: 21 RUSSELL HARVEY ROAD, NEW WOODLANDS, MITCHELLS PLAIN, 7785. (4) NEW APPLICATION. (5) 1 x 12 passengers. (6) The conveyance of other. (7) Authority:

Scholar

The conveyance of learners from their residences situated in New Woodlands, Lentegeur, Westport and Westridge to their respective schools namely Parkhurst Primary, Springdale Primary and West End Primary and return.

Time Table

Morning 06h30 - 08h00 Afternoon 13h00 - 16h00

OP.8314566. (2) ADAMS ILHAAM I ID No 6903030287089. (3) District: WYNBERG. Postal address: 35 ERICA STREET, LENTEGEUR, MITCHELLS PLAIN, 7785. (4) NEW APPLICATION. (5) 1 x 10 passengers. (6) The conveyance of other. (7) Authority: Scholar

The conveyance of learners from their residences situated in Rocklands, Portlands, Lentegeur, Beaconvalley, Eastridge and Westridge to their respective schools namely Parkhurst Primary, 3 Bears Educare and Jireh Educare and return.

Time Table

Morning 05h00 - 08h30

Afternoon 13h00 - 18h00

OP.8314567. (2) LOTTERING MELANIE M ID No 6409190204088. (3) District: WYNBERG. Postal address: 15 SANDRA ROAD, COLORADO PARK, MITCHELLS PLAIN, 7785. (4) NEW APPLICATION. (5) 1 x 12 passengers. (6) The conveyance of other. (7) Authority:

Scholar

The conveyance of learners from their residences to their respective schools namely West End Primary, Princeton High and Caredell Primary and return.

Time Table

Morning 06h30 - 08h00 Afternoon 12h30 - 15h30

OP.8314568. (2) ADAMS EBRAHIMA E ID No 5310025111087. (3) District: WYNBERG. Postal address: 35 ERICA STREET, LENTEGEUR, MITCHELLS PLAIN, 7785. (4) NEW APPLICATION. (5) 1 x 10 passengers. (6) The conveyance of other. (7) Authority:

Scholar

The conveyance of learners from their residences situated in New Woodlands, Lentegeur, Eastridge and Beaconvalley to their respective schools namely Princeton High, Spine Road High and Three Bears Educare and return.

Time Table

Morning 06h30 - 08h15 Afternoon 13h00 - 15h30

OP.8314576. (2) Dunsdon Hercules John HJ ID No 7310115105088. (3) District: CALEDON. Postal address: 4 Bleubell Laan, Botrivier, 7185 c/o MENZI MHLATI 3 CARLIE CRESCENT, HUNTERS RETEAT, KUILSRIVER, 7580. (4) NEW APPLICATION. (5) 1 x 13 passengers. (6) The conveyance of other. (7) Authority:

Charter

From pick up points within a radius of 30 kilometres from place of business situated at No 7 Bleubell Laan, Botriver to points within the Republic of South Africa and return.

OP.8314584. (2) TRAUBNER HELMUT H ID No 4411145149188. (3) District: CAPE TOWN. Postal address: 403 ATLANTICA, LOXTON ROAD, MILNERTON, 7441. (4) NEW APPLICATION. (5) 1 \times 4 passengers. (6) The conveyance of other. (7) Authority:

Metered Taxi

From place of business situated at No 403 Atlantica, Loxton Road,

```
Milnerton
to points within 50 kilometres radius.
Tariffs
For each kilometre......R10,00
Waiting time: for every hour waiting time.......R48,00
(Only to be charged when the hirer request the taxi to wait)
Luggage: for the first 25 kilograms.....no charge
Every extra 25 kilograms or part thereof......30c
OP.8314598. (2) MULLER MOGAMAT ALOUDIEN MA ID No 7409165095080. (3)
District: WYNBERG. Postal address: 25 HAWYN CRESCENT, NEWFIELDS,
NEWFIELDS, 7780 c/o S AKOOJEE 15 BEVAN ROAD, GREENHAVEN, ATHLONE, 7764.
(4) NEW APPLICATION. (5) 1 \times 7 passengers. (6) The conveyance of other.
(7) Authority:
Tourist
From pick up points within a radius of 50 kilometres from place of
business situated at No 25 Hanlyn Crescent, New Fields to points within
the Republic of South Africa and return.
Charter
From pick up points within a radius of 50 kilometres from place of
business situated at No 25 Hanlyn Crescent, New Fields to points within
the Republic of South Africa and return.
OP.8314599. (2) BHESI GCOBANI G ID No 7610155531089. (3) District:
KNYSNA. Postal address: P.O. BOX 2028, KNYSNA, 6570. (4) Additional
Authority, Permit No. 1528353/8 from BHESI GCOBANI G (15 x passengers,
district: KNYSNA). (5) 1 x 15 passengers. (6) The conveyance of taxi
passengers. (7) Authority:
        Permit No. 1528353/8
Existing Authority
_____
Minibus Taxi Services
_____
974 Knysna - Damsebos
_____
996 Knysna - Hornlee
997 Knysna - Nekkies
-----
998 Knysna - Concordia (Knysna)
______
867 Knysna - Knysna
P81 Knysna Sanlam Taxi Rank - East London
_____
P86 Knysna Sanlam Taxi Rank - Port Elizabeth
______
P83 Knysna Sanlam Taxi Rank - Queenstown
______
P85 Knysna Sanlam Taxi Rank - Umtata
```

P82 Knysna Sanlam Taxi Rank - Keiskamahoek

P84 Knysna Sanlam Taxi Rank - Lusikisiki

T88 Knysna Sanlam Taxi Rank - Khayelitsha Site B

U46 Knysna Sanlam Taxi Rank - Matatiele

U47 Knysna Sanlam Taxi Rank - Qumbu

U49 Knysna Sanlam Taxi Rank - Lady Frere

Additional Authority

Knysna - Plettenberg Bay

From Knysna raxi rank along N2 to Plett turn off for Kwanokuthula, right to Sishuba, drop off in Kwanokuthula rank, right to N2 straight to Plettenberg Bay Main Rank drop off and pick up and return along the same route.

Knysna - Johannesburg

From Sanlam taxi rank in Knysna turn right join N2 pass Wilderness pass Sedgefield pass George pass Mossel Bay pass Oudtshoorn pass De Rust pass Beaufort West pass Colesburg pass Bloemfontein pass Welkom pass Kroonstad to Johannesburg Park Station drop off and pick up and return along the same

route.

OP.8314600. (2) MULLER MOGAMAT ALOUDIEN MA ID NO 7409165095080. (3) District: WYNBERG. Postal address: 25 HAWYN CRESCENT, NEWFIELDS, NEWFIELDS, 7780 c/o S AKOOJEE 15 BEVAN ROAD, GREENHAVEN, ATHLONE, 7764. (4) NEW APPLICATION. (5) 1 x 5 passengers. (6) The conveyance of other. (7) Authority:

Tourist

From pick up points within a radius of $50~\rm{kilometres}$ from place of business situated at No $25~\rm{Hanlyn}$ Crescent, New Fields to points within the Republic of South Africa and return.

Charter

From pick up points within a radius of 50 kilometres from place of business situated at No 25 Hanlyn Crescent, New Fields to points within the Republic of South Africa and return.

OP.8314610. (2) KLAAS MNCEDISI THEOPHILUS MT ID No 5409225768082. (3) District: WYNBERG. Postal address: 37828 GOTHA STREET, HARARE, KHAYELITSHA, 7784. (4) NEW APPLICATION. (5) 1 x 15 passengers. (6) The conveyance of taxi passengers. (7) Authority:

7 Khayelitsha - Wynberg

From Site C Khayelitsha via Lansdowne Road, into Wetton Road, left into Moron Road to taxi rank at Wynberg railway station and return as follows: into Church Street, right into Egham Road, right into Wetton Road, into Lansdowne Road to Site C Khayelitsha.

131 Khayelitsha - Claremont

From taxi rank at Khayelitsha, left into Lansdowne Road, along Lansdowne Road, right into Jan Smuts Drive, left into Turfhall Road, right into Prince Arthur Road, left into Lansdowne Road which becomes Stanhope Road, right into Station Road to taxi rank at Claremont railway station and return along the same route.

E79 Kuwait - Harare

From taxi rank in Site C Kuwait, left into Solomon Tshuku Street, left into Maphongwana Avenue, right into Lansdowne Road, into Luzuko and Driftsand, into Old Faure Road, back into Lansdowne Road, right into Mew Way, left into Pama Road, right into Kusana Road, right into Makabeni Road, left into Spine Road, left into Ntlazane Road, right into Steve Biko Road, left into Bukwayo Road, right into Ncumo Road, right into Funza Street, into Kuyasa, into Walter Sisulu Road, into Makaya Oscar Mpetha, into Tambo Road, into Batandwa Ndondo Road to Harare and return along the same route.

E80 Kuwait - Makaza

From taxi rank in Site C Kuwait, left into Solomon Tshuku Street, left into Maphongwana Avenue, right into Lansdowne Road, into Luzuko and Driftsand, into Old Faure Road, back into Lansdowne Road, right into Mew Way, left into Pama Road, right into Kusana Road, right into Makabeni Road, left into Spine Road, into Lwandle Drive, into Albertina Sisulu, into Mongezi Road, into Lawulo, right into Lansdowne Road, into Tutu Avenue, right into Lindela Road to Makaza and return along the same route.

E81 Kuwait - Macassar

From taxi rank in Site C Kuwait, right into Solomon Tshuku Street, left into Lansdowne Road, right into Mew Way, left into Pama Road, left into Bonga Drive (M45), into Sulani Drive, into Nyathi Avenue, into Lansdowne Road, right into Fukutha Road, into Cekecha Road to Macassar and return along the same route.

OP.8314642. (2) MTIYA NOSOMI AGNES NA ID No 5506120723086. (3) District: STELLENBOSCH. Postal address: D126 MONDE CRESENT, KHAYAMANDI, STELLENBOSCH, 7600. (4) NEW APPLICATION. (5) 1 \times 15 passengers. (6) The conveyance of persons on a particular bus route. (7) Authority: N12 Stellenbosch (Du Toit Station) - Bellville

From Du Toit Station, left into Bird Street, onto the Koelenhof Road, left into Bottelary Road, left into La Belle Road, right into Strand Road, straight into Voortrekker Road, after the Stikland Bridge, left and right into Rail Road to Bellville Taxi Rank, and back on the same route, except on the return journey on the Koelenhof Road, turn right by Costa Land to Kayamandi, and back into Bird Street to du toit station. This authority is subject to the following conditions: 1) no passengers shall embark at any other taxi rank in the wc024 Stellenbosch area. 2) no passengers shall embark or disembark with the forward and return journey except at du toit station. 3) with the return journey passengers will only disembark at Kayamandi.

OP.8314663. (2) Ken-Facta Holdings Pty Ltd ID No 201307135107. (3) District: GOODWOOD. Postal address: 147 Bunney Street, Kensington, 7405.

(4) NEW APPLICATION. (5) 1 x 11 passengers. (6) The conveyance of taxi passengers. (7) Authority: 87 Kensington - Cape Town

From taxi rank at Kensington Civic Centre Kensington, into 11th Avenue, left into Nyman Street, left into 12th Avenue, right into Dapper Street, left into 16th Avenue, left into Factreton Avenue, right into Vliegtuig Avenue, right into Typhoon Street, left into Lugmag Avenue, left into Sunderland Street, left into 10th Avenue, right into Bunney Street, right into 6th Avenue, left into 12th Street, left into 5th Avenue, right into Voortrekker Road, right into Albert Road, into New Market Street, left into Russel Street, right into Sir Lowry Road, right into Oswald Pirow Street, right into Top Deck Cape Town railway station Cape Town and return along the same route.

88 Kensington - Vasco

From taxi rank at Kensington Civic Centre Kensington, left into 11th Avenue, right into Sunderland Street, right into Lugmag Avenue, right into Typhoon Street, left into Vliegtuig Avenue, left into Facreton Avenue, right into 16th Avenue, left into Voortrekker Road, along Voortrekker Road until Vasco Railway Station and return along the same route.

89 Kensington - Mutual Station

From taxi rank at Kensington Civic Centre Kensington, into 11th Avenue, right into Sunderland Street, right into Lugmag Avenue, right into Typhoon Street, left into Vliegtuig Avenue, left into Facreton Avenue, right into 16th Avenue, right into Voortrekker Road, along Voortrekker Road, left into Crematorium Road to Mutual railway station drop-off only and return along the same route.

376 Kensington - Bellville

From 16th Avenue Kensington, left into Factreton Avenue, right into Vliegtuig Avenue, right into Typhoon Street, left into Lugmag Avenue, left into Sunderland Street, left into 10th Avenue, right into Bunny Street, left into 6th Avenue, right into 12th Street, left into 5th Avenue, left into Voortrekker Road, along Voortrekker Road, right into Charl Malan Street to Middestad Bellville (drop-off only) and return.

OP.8314664. (2) Ken-Facta Holdings Pty Ltd ID No 201307135107. (3) District: GOODWOOD. Postal address: 147 Bunney Street, Kensington, 7405. (4) NEW APPLICATION. (5) 1 \times 11 passengers. (6) The conveyance of taxi passengers. (7) Authority:

Please refer to application 8314663 for route

OP.8314665. (2) Ken-Facta Holdings Pty Ltd ID No 201307135107. (3) District: GOODWOOD. Postal address: 147 Bunney Street, Kensington, 7405. (4) NEW APPLICATION. (5) 1 \times 11 passengers. (6) The conveyance of taxi passengers. (7) Authority:

Please refer to application 8314663 for route

OP.8314666. (2) Ken-Facta Holdings Pty Ltd ID No 201307135107. (3) District: GOODWOOD. Postal address: 147 Bunney Street, Kensington, 7405.

(4) NEW APPLICATION. (5) 1 \times 11 passengers. (6) The conveyance of taxi passengers. (7) Authority: Please refer to Application 8314663 for route OP.8314671. (2) Booysen Peter William PW ID No 5806255134087. (3) District: LADISMITH KP. Postal address: 7 Service Street, Ladismith Kaap, 6655. (4) Additional Authority, Permit No. 1500985/6 from Booysen Peter William PW (15 x passengers, district: LADISMITH KP). (5) 1 x 15 passengers. (6) The conveyance of other. (7) Authority: Permit No. 1500985/6 Charter Service ***** From Ladismith to points within the Western Cape and return along the same route. Scholar transport _____ Contract No B/WCED 2234/14 - Route No T652: Transportation of 10 learners over a return distance of 47.8 km from Droekloof, Onverwacht, Goedemoed, Kwartelrivier, Nethercourt, Vrede en Leeukraal to Bloemenhof Primary School. and return. Contract period: 1/7/2014-30/6/2019 B/WCED 2181/13: Route no 623: Trasportation of 14 learners over a return distance of 20.2 km from Kerkplaas, Goggadouw, Rooibrug, Vaalbank Turn Off, Buffelsdrift and Winkelplaas to Dankoord Primary School. From 10-01-2014 to 31-12-2018 Additional Authority _____ From Ladismith to points within the Republic of South Africa and return along the same route. OP.8314672. (2) FUNO PHATHEKILE BETHWELL PB ID No 4406245437087. (3) District: BELLVILLE. Postal address: P O BOX 33052, NYANGA, 7755. (4) NEW APPLICATION. (5) 1 \times 15 passengers. (6) The conveyance of taxi passengers. (7) Authority: 2 Bellville - Nyanga From taxi rank at Bellville, right into Charl Malan Street, right into Bellrail Road, right into Modderdam Road, left into Borchards Quarry Road, right into NY 108, left into Owen Road, left into Millers Road, right into Zwelitsha Drive, right into Sithandathu Road to Nyanga taxi rank and return along the same route. OP.8314680. (2) Jooste Bertram Theodore BT ID No 8307205252084. (3) District: WYNBERG. Postal address: 4 Jordaan Street, Manenberg, Manenberg, 7764. (4) NEW APPLICATION. (5) 1 x 7 passengers. (6) The conveyance of other. (7) Authority: Metered Taxi From place of business situated at 4 Jordaan Street, Manenberg to points

(Only to be charged when the hirer request the taxi to wait) Luggage: for the first 25 kilograms.....no charge Every extra 25 kilograms or part thereof......30c

OP.8314702. (2) GEORGE ANDILE A ID No 6609285622082. (3) District: WYNBERG. Postal address: 109 WILLIAMS STREET, AVONDALE, PAROW, 7500. (4) Additional Authority, Permit No. 1785940/2 from GEORGE ANDILE A (14 \times passengers, district: WYNBERG). (5) 1×14 passengers. (6) The conveyance of taxi passengers. (7) Authority:

Permit No. 1785940/2

7 Khayelitsha - Wynberg

131 Khayelitsha - Claremont -----

J06 Khayelitsha - Fish Hoek

E79 Kuwait - Harare

E80 Kuwait - Makaza

E81 Kuwait - Macassar _____

Additional Authority

L80 Khayelitsha - Willowvale

From taxi rank at the trek garage in Lansdowne Road Khayelitsha, left into Mew Way, left onto R300, onto N1 along N1 to Beaufort West, into Donkin Street, right into Voortrekker Street, into R61, along R61 to Aberdeen, left onto R57 to Graaff Reinet, then along the R61 to Queenstown, Cofimvaba, Tsomo, Ngqamakhwe, Butterworth, Idutywa straight to Willowvale and return.

537 Khayelitsha - East London

From the Trek Garage in Lansdowne Road Khayelitsha, left into Mew Way, left onto N2, left onto R300, onto N1, along N1 until Beaufort West, right into R61, along R61 towards Graaff Reinette, turn right to Port Elizabeth, through Jansenville, Somerset East, Adelaide, Fort Beaufort, Madala, Alice, King Williams Town to East London and return along the same route.

C38 Khayelitsha - Queenstown

From the taxi rank at the trek garage in Lansdowne Road Khayelitsha, left into Mew Way, left onto R300, onto N1, along N1 to Beaufort West, into Donkin Street, right into Voortrekker Street, into R61, along R61 to Aberdeen, left onto R57 to Graaff Reinet, then along the R61 to Queenstown, right into Robertson Road, right into Calderwood Street to taxi rank in Calderwood Street Queenstown and return along the same route.

F55 Khayelitsha - King Williamstown

From taxi rank at the trek garage in Khayelitsha, into Lansdowne Road, left into Mew Way, right onto N2, along N2 to King Williamstown and return along the same route.

L79 Khayelitsha - Lady Frere

From taxi rank at the trek garage in Lansdowne Road Khayelitsha, left into Mew Way, left onto R300, onto N1 along N1 to Beaufort West into Donkin Street, right into Voortrekker Street, into R61, along R61 to Aberdeen, left onto R57 to Graaf Reinet, then along the R61 to Queenstown, straight to Lady Frere and return the same route. E9 Khayelitsha - East London

From taxi rank at the trek garage in Khayelitsha, into Lansdowne Road, left into Mew Way, right onto N2, along N2 to King Williamstown, along N2 to the Amalinda off-ramp in East London, proceed along the off-ramp to the Stop Street, turn right into Voortrekker Road and proceed along Voortrekker Road which becomes Amalinda Main Road to the Frere Hospital, turn right into Lennox Road and proceed to the 4 way stop at the Oriental Plaza, proceed along Milner Road to the Stop Street, turn right into St. John's Road to the robot, then turn left into North West Express Way, proceed along North West Express Way which becomes Buffalo Street, turn into East London taxi city rank and return.

E98 Khayelitsha - Umtata

From the taxi rank at the trek garage in Lansdowne Road Khayelitsha, left into Mew Way, left onto R300, onto N1, along N1 to Beaufort West, into Donkin Street, right into Voortrekker Street, into R61, along R61 to Aberdeen, left onto R57 to Graaff Reinet, then along the R61 to Queenstown, right into Robertson Road, right into Calderwood Street to taxi rank in Calderwood Street Queenstown, into R61 to taxi rank in Umtata and return along the same route.

O60 Khayelitsha - Mdantsane

From Khayelitsha left into Mew Way, left onto R300, right onto N1 along N1 to Beaufort West right onto R61 to Aberdeen, right onto R63 to Keiskammahoek, proceed along R352 to Tandala, left onto N2 to King Williams Town, right into Wellington Street to taxi rank in King Williams Town, Mdantsane and return the same route.

061 Khayelitsha - Mdantsane

From Khayelitsha left into Mew Way, right onto N2, past Somerset West, Grabouw, Caledon, Swellendam, Riversdale, George, Knysna, Humansdorp, Port Elizabeth, Grahamstown to Fish River near Peddie and Ray to King Williams Town Mdantsane and return the same route.

E97 Khayelitsha - Mdantsane

From taxi rank at the trek garage in Khayelitsha, into Lansdowne Road, left into Mew Way, right onto N2, along N2 to Port Elizabeth, into R72, along R72 to taxi rank in Mdantsane and return along the same route subject to the condition that on the forward journey no passengers are picked -up after leaving Khayelitsha and on the return journey no passengers are dropped-off before reaching Khayelitsha.

M51 Khayelitsha - Matatiele

From taxi rank at the trek garage in Lansdowne Road Khayelitsha, left into Mew-Way, left onto R300, onto N1 along N1 to Beaufort West, into Donkin Street, right into Voortrekker Street, into R61 to Aberdeen, left onto R57 to Graaf Reinet, left onto N10 to Middelburg, left onto R58 to Steynsburg, Molteno, Dordrecht, Elliot, Indwe, Maclaer, Mount Fletcher straight to Matatiele and return the same route.

From taxi rank at the trek garage Khayelitsha, into Lansdowne Road, left into Mew Way, left onto N2, along N2, left onto R300 towards N1, onto N1, along N1 to Richmond, right onto R398, along R398 to Middelburg, onto R56, along R56 to Indwe, right onto R396, along R396 to taxi rank at Tsolo and return along the same route.

F61 Khayelitsha - Telle Bridge

From taxi rank at trek garage in Lansdowne Road Khayelitsha, left into Mew Way, left onto N2, along N2 to R300, onto R300 to N1, onto N1 to Colesberg, right onto R58 to Lady Grey, right onto R393 to Sterkspruit onto Palmiet at Telle Bridge and return along the same route.

Khayelitsha - East London

From Khayelitsha, left onto R300, onto N1, along N1, to Beaufort West, right into R61 towards Graaf Reinet, Peaston, through Jansenville, Somerset, Bisho, Mdantsane, East London and return the same route.

OP.8314703. (2) GEORGE ANDILE A ID No 6609285622082. (3) District: WYNBERG. Postal address: 109 WILLIAMS STREET, AVONDALE, PAROW, 7500. (4) Additional Authority, Permit No. 1527827/6 from GEORGE ANDILE A (14 x passengers, district: WYNBERG). (5) 1 x 14 passengers. (6) The conveyance of taxi passengers. (7) Authority:

Permit No. 1527827/6

7 - Khayelitsha - Wynberg

131 Khayelitsha - Claremont

J06 Khayelitsha -Fish Hoek

Additional Authority

Eastern Cape Long Distance

S75 Khayelitsha - Umtata

From Khayelitsha, left into Lansdowne road, left into Mew Way, left onto N2 off-ramp to the R300, onto N1 to Beaufort West into Donkin Street, right into Voortrekker Road into R61 along R61 to Aberdeen, left onto R57 to Graaff Reinet then along the R61 to Queenstown, Cofimvaba, Engcobo straight to Umtata and return.o Robertson Road, right into Calderwood Street to taxi rank in Calderwood Street Queenstown, into R61 to taxi rank in Umtata and return along the same route.

060 Khayelitsha - Mdantsane

From Khayelitsha left into Mew Way, left onto R300, right onto N1 along N1 to Beaufort West right onto R61 to Aberdeen, right onto R63 to Keiskammahoek, proceed along R352 to Tandala, left onto N2 to King Williams Town, right into Wellington Street to taxi rank in King Williams Town, Mdantsane and return the same route.

061 Khayelitsha - Mdantsane

From Khayelitsha left into Mew Way, right onto N2, past Somerset West, Grabouw, Caledon, Swellendam, Riversdale, George, Knysna, Humansdorp, Port Elizabeth, Grahamstown to Fish River near Peddie and Ray to King Williams Town Mdantsane and return the same route.

E99 Khayelitsha - Mdantsane

From the Trek Garage in Lansdowne Road Khayelitsha, left into Mew Way, left onto N2, left onto R300, onto N1, along N1 to Beaufort West, right into R61, along R61 towards Graaff Reinette, turn right to Port Elizabeth, through Jansenville, Somerset East, Adelaide, Fort Beaufort, Madala, Alice, King Williams Town to Mdantsane and return along the same route subject to the condition that on the forward journey no passengers are picked -up after leaving Khayelitsha and on the return journey no passengers are dropped-off before reaching Khayelitsha.

M51 Khayelitsha - Matatiele

From taxi rank at the Trek Garage in Lansdowne Road Khayelitsha, left into Mew-Way, left onto R300, onto N1 along N1 to Beaufort West, into Donkin Street, right into Voortrekker Street, into R61 to Aberdeen, left onto R57 to Graaf Reinet, left onto N10 to Middelburg, left onto R58 to Steynsburg, Molteno, Dordrecht, Elliot, Indwe, Maclaer, Mount Fletcher straight to Matatiele and return the same route.

From Khayelitsha, left into Lansdowne Road, left into Mew Way, left onto N2 off-ramp to the R300, onto N1 to Beaufort West into Donkin Street, right into Voortrekker Road into R61 to Aberdeen, left onto R57 to Graaff Reinet left onto N10 to Middelburg, left onto R58 to Steynburg, Molteno, Dordrecht, Elliot, Indwe, Maclear, Tsolo and return along the same route. S74 Khayelitsha - Telle Bridge

From Khayelitsha, left into Lansdowne Road, left into Mew Way, left onto N2 off-ramp to the R300, onto the N1 proceed along the N1 to Beaufort West, Three Sisters, Richmond, Hanover, Colesburg, Venterstad, Burgersdorp, Aliwal North, Lady Grey, right onto R393 to Sterkspruit, Palmiet at Telle Bridge and return.

L80 Khayelitsha - Willowvale

From taxi rank at the Trek Garage in Lansdowne Road Khayelitsha, left into Mew Way, left onto R300, onto N1 along N1 to Beaufort West, into Donkin Street, right into Voortrekker Street, into R61, along R61 to Aberdeen, left onto R57 to Graaff Reinet, then along the R61 to Queenstown, Cofimvaba, Tsomo, Ngqamakhwe, Butterworth, Idutywa straight to Willowvale and return.

537 Khayelitsha - East London

From the Trek Garage in Lansdowne Road Khayelitsha, left into Mew Way, left onto N2, left onto R300, onto N1, along N1 until Beaufort West, right into R61, along R61 towards Graaff Reinette, turn right to Port Elizabeth, through Jansenville, Somerset East, Adelaide, Fort Beaufort, Madala, Alice, King Williams Town to East London and return along the same route.

C38 Khayelitsha - Queenstown

From the taxi rank at the Trek Garage in Lansdowne Road Khayelitsha, left into Mew Way, left onto R300, onto N1, along N1 to Beaufort West, into Donkin Street, right into Voortrekker Street, into R61, along R61 to Aberdeen, left onto R57 to Graaff Reinet, then along the R61 to Queenstown, right into Robertson Road, right into Calderwood Street to

taxi rank in Calderwood Street Queenstown and return along the same route.

064 Khayelitsha - East London

From Khayelitsha, left into Mew Way, right onto N2, past Somerset West, Grabouw, Caledon, Swellendam, Riversdale, George, Knysna, Humansdorp, Port Elizabeth, Grahamstown, Fort Beaufort, Alice, King Williams Town, Mdantsane to East London and return the same route.

F55 Khayelitsha - King Williamstown

133 Kilayettesila Kilig Wilitamseowii

From taxi rank at the Trek Garage in Khayelitsha, into Lansdowne Road, left into Mew Way, right onto N2, along N2 to King Williamstown and return along the same route.

L79 Khayelitsha - Lady Frere

From taxi rank at the Trek Garage in Lansdowne Road Khayelitsha, left into Mew Way, left onto R300, onto N1 along N1 to Beaufort West into Donkin Street, right into Voortrekker Street, into R61, along R61 to Aberdeen, left onto R57 to Graaf Reinet, then along the R61 to Queenstown, straight to Lady Frere and return the same route. E9 Khayelitsha - East London

From taxi rank at the Trek Garage in Khayelitsha, into Lansdowne Road, left into Mew Way, right onto N2, along N2 to King Williams Town, along N2 to the Amalinda off-ramp in East London, proceed along the off-ramp to the stop street, turn right into Voortrekker Road and proceed along Voortrekker Road which becomes Amalinda Main Road to the Frere Hospital, turn right into Lennox Road and proceed to the 4 way stop at the Oriental Plaza, proceed along Milner Road to the stop street, turn right into St. John's Road to the robot, then turn left into North West Express Way, proceed along North West Express Way which becomes Buffalo Street, turn into East London taxi city rank and return.

OP.8314706. (2) West F.D. FD ID No 7910025119085. (3) District: VREDENBURG. Postal address: 65 Duif Street, Vredenburg, Vredenburg, 7380. (4) NEW APPLICATION. (5) 1 x 14 passengers. (6) The conveyance of other. (7) Authority:

Staff

The conveyance of learners from their residences situated in Vredenburg and Langebaan to their workplace namely Clicks in Vredenburg and Langebaan and return.

Time Table

Morning 06h30 - 07h30

Afternoon 18h15 - 18h50

OP.8314730. (2) Wellburn Alan Brian AB ID No 7305175279088. (3) District: CAPE TOWN. Postal address: P.O. Box 51, Plumstead, 7800. (4) NEW APPLICATION. (5) 1 x 6 passengers. (6) The conveyance of other. (7) Authority:

Tourist

From pick up points situated within a radius of 35 kilometres from 4 Trinidad Close, Capri to points within the Western Cape and Eastern Cape and return along the same route.

OP.8314741. (2) SPRINGBOK ATLAS (PTY) LTD ID No 7207948070001. (3) District: CAPE TOWN. Postal address: PO BOX 819, CAPE TOWN, CAPE TOWN, 8000. (4) NEW APPLICATION. (5) 1 x 42 passengers. (6) The conveyance of other. (7) Authority:

Charter

From points to points within the Republic of South Africa and return along

the same route.

Tourist

From points to points within the Republic of South Africa and return along the same route.

OP.8314742. (2) MANDLENI NONTEMBISO N ID No 7301090641080. (3) District: WYNBERG. Postal address: 61413 NXALA STREET, KUYASA, KHAYELITSHA, 7784. (4) NEW APPLICATION. (5) 1 x 16 passengers. (6) The conveyance of other. (7) Authority:

Learners

The conveyance of learners from their residences situated in Khayelitsha to their respective school namely Wingfield Primary School and return along the same route.

Time Table

Morning 06h00 - 08h00 Afternoon 12h00 - 16h00

OP.8314750. (2) GEORGE ANDILE A ID No 6609285622082. (3) District: WYNBERG. Postal address: 109 WILLIAMS STREET, AVONDALE, PAROW, 7500. (4) Additional Authority, Permit No. 1503707/13 from GEORGE ANDILE A (15 x passengers, district: WYNBERG). (5) 1 x 15 passengers. (6) The conveyance of taxi passengers. (7) Authority:

Permit No. 1503707/13

7 Khayelitsha - Wynberg

131 Khayelitsha - Claremont

J06 Khayelitsha - Fish Hoek

Additional Authority

L80 Khayelitsha - Willowvale

From taxi rank at the trek garage in Lansdowne Road Khayelitsha, left into Mew Way, left onto R300, onto N1 along N1 to Beaufort West, into Donkin Street, right into Voortrekker Street, into R61, along R61 to Aberdeen, left onto R57 to Graaff Reinet, then along the R61 to Queenstown, Cofimvaba, Tsomo, Ngqamakhwe, Butterworth, Idutywa straight to Willowvale and return.

537 Khayelitsha - East London

From the Trek Garage in Lansdowne Road Khayelitsha, left into Mew Way, left

onto N2, left onto R300, onto N1, along N1 until Beaufort West, right into R61, along R61 towards Graaff Reinette, turn right to Port Elizabeth, through Jansenville, Somerset East, Adelaide, Fort Beaufort, Madala, Alice, King Williams Town to East London and return along the same route.

C38 Khayelitsha - Queenstown

2....

From the taxi rank at the trek garage in Lansdowne Road Khayelitsha, left into Mew Way, left onto R300, onto N1, along N1 to Beaufort West, into Donkin Street, right into Voortrekker Street, into R61, along R61 to Aberdeen, left onto R57 to Graaff Reinet, then along the R61 to Queenstown, right into Robertson Road, right into Calderwood Street to taxi rank in Calderwood Street Queenstown and return along the same route.

F55 Khayelitsha - King Williamstown

From taxi rank at the trek garage in Khayelitsha, into Lansdowne Road, left into Mew Way, right onto N2, along N2 to King Williamstown and return along the same route.

L79 Khayelitsha - Lady Frere

From taxi rank at the trek garage in Lansdowne Road Khayelitsha, left into Mew Way, left onto R300, onto N1 along N1 to Beaufort West into Donkin Street, right into Voortrekker Street, into R61, along R61 to Aberdeen, left onto R57 to Graaf Reinet, then along the R61 to Queenstown, straight to Lady Frere and return the same route. E9 Khayelitsha - East London

From taxi rank at the trek garage in Khayelitsha, into Lansdowne Road, left into Mew Way, right onto N2, along N2 to King Williamstown, along N2 to the Amalinda off-ramp in East London, proceed along the off-ramp to the Stop Street, turn right into Voortrekker Road and proceed along Voortrekker Road which becomes Amalinda Main Road to the Frere Hospital, turn right into Lennox Road and proceed to the 4 way stop at the Oriental Plaza, proceed along Milner Road to the Stop Street, turn right into St. John's Road to the robot, then turn left into North West Express Way, proceed along North West Express Way which becomes Buffalo Street, turn into East London taxi city rank and return.

E98 Khayelitsha - Umtata

From the taxi rank at the trek garage in Lansdowne Road Khayelitsha, left into Mew Way, left onto R300, onto N1, along N1 to Beaufort West, into Donkin Street, right into Voortrekker Street, into R61, along R61 to Aberdeen, left onto R57 to Graaff Reinet, then along the R61 to Queenstown, right into Robertson Road, right into Calderwood Street to taxi rank in Calderwood Street Queenstown, into R61 to taxi rank in Umtata and return along the same route.

O60 Khayelitsha - Mdantsane

From Khayelitsha left into Mew Way, left onto R300, right onto N1 along N1 to Beaufort West right onto R61 to Aberdeen, right onto R63 to Keiskammahoek, proceed along R352 to Tandala, left onto N2 to King Williams Town, right into Wellington Street to taxi rank in King Williams Town, Mdantsane and return the same route.

O61 Khayelitsha - Mdantsane

From Khayelitsha left into Mew Way, right onto N2, past Somerset West, Grabouw, Caledon, Swellendam, Riversdale, George, Knysna, Humansdorp, Port Elizabeth, Grahamstown to Fish River near Peddie and Ray to King Williams Town Mdantsane and return the same route.

E97 Khayelitsha - Mdantsane

From taxi rank at the trek garage in Khayelitsha, into Lansdowne Road, left into Mew Way, right onto N2, along N2 to Port Elizabeth, into R72, along R72 to taxi rank in Mdantsane and return along the same route subject to the condition that on the forward journey no passengers are picked -up after leaving Khayelitsha and on the return journey no passengers are dropped-off before reaching Khayelitsha.

M51 Khayelitsha - Matatiele

From taxi rank at the trek garage in Lansdowne Road Khayelitsha, left into

Mew-Way, left onto R300, onto N1 along N1 to Beaufort West, into Donkin Street, right into Voortrekker Street, into R61 to Aberdeen, left onto R57 to Graaf Reinet, left onto N10 to Middelburg, left onto R58 to Steynsburg, Molteno, Dordrecht, Elliot, Indwe, Maclaer, Mount Fletcher straight to Matatiele and return the same route.

E20 Khayelitsha - Tsolo

From taxi rank at the trek garage Khayelitsha, into Lansdowne Road, left into Mew Way, left onto N2, along N2, left onto R300 towards N1, onto N1, along N1 to Richmond, right onto R398, along R398 to Middelburg, onto R56, along R56 to Indwe, right onto R396, along R396 to taxi rank at Tsolo and return along the same route.

F61 Khayelitsha - Telle Bridge

From taxi rank at trek garage in Lansdowne Road Khayelitsha, left into Mew Way, left onto N2, along N2 to R300, onto R300 to N1, onto N1 to Colesberg, right onto R58 to Lady Grey, right onto R393 to Sterkspruit onto Palmiet at Telle Bridge and return along the same route. Khayelitsha – East London

From Khayelitsha, left onto R300, onto N1, along N1, to Beaufort West, right into R61 towards Graaf Reinet, Peaston, through Jansenville, Somerset, Bisho, Mdantsane, East London and return the same route.

OP.8314751. (2) GEORGE ANDILE A ID No 6609285622082. (3) District: WYNBERG. Postal address: 109 WILLIAMS STREET, AVONDALE, PAROW, 7500. (4) Additional Authority, Permit No. 1527826/9 from GEORGE ANDILE A (13 x passengers, district: WYNBERG). (5) 1 x 13 passengers. (6) The conveyance of taxi passengers. (7) Authority:

Permit No. 1527826/9

7 Khayelitsha - Wynberg

131 Khayelitsha - Claremont

J06 Khayelitsha - Fish Hoek

Additional Authority

Please refer to application 8314750

OP.8314764. (2) Mbuqe Banete Louise BL ID No 7006265665083. (3) District: CERES. Postal address: 5826 Pumla Avenue, Nduli Location, Ceres, 6835. (4) NEW APPLICATION. (5) 1 x 15 passengers. (6) The conveyance of taxi passengers. (7) Authority: U93 Ceres - Wellington

----- weilingeon

From the taxi rank in Voortrekker Street, Ceres, turn left into Voortrekker Street, proceed along Voortrekker Street onto the R46, and precede on the R46 passing the towns of Wolseley, Tulbagh, Gouda, Hermon, to Wellington Railway Station and return along the same route. Please note that this authority should not allow operators to deviate from the R46 to pick up passengers in the towns of Wolseley, Tulbagh, Gouda and Hermon. Thus operators must remain on R46 from Ceres to Wellington. J85 Ceres - Sterkspruit

From Ceres Nduli taxi rank, Chris Hani Street, left into Ceres proceed until Worcester onto N1, De Doorns, Touwsriver, Laingsburg, Leeu Gamka, Beaufort West, right onto R61, Aberdeen (N9), Graaff-Reinet, Bethesda Road, proceed along the R61 until Queenstown, left onto N6, along N6 until Aliwal North, right into Lady Grey, left to Sterkspruit and return. T93 Ceres - Zastron

From Nduli Taxi Rank turn right into Chris Hani Drive, turn left into R46 then into Voortrekker Road Ceres, then into R46 turn left into R301, turn left into R43, turn into N1(Near Worcester) proceed with N1 through De Doorns, Touwsriver, Laingsburg, Prince Albert, Leeu - Gamka via Beaufort West to Three Sisters, Richmond, Hanover to Colesburg proceed to Venterstaat, Burgersdorp to Aliwal North cross Orange River to Rouxville to Zastron and return along the same route.

M98 Nduli, Ceres - Sterkspruit

_____,

From Nduli Ceres taxi rank to Touwsriver, Lainsburg, Beaufort West, Three Sisters, Richmond, Hanover, Colesberg, Venterstad, Burgersdorp, Aliwal-North, Sterkspruit, and return along the same route.

K1 Nduli - Sterkspruit

From Nduli taxi rank Nduli, turn right into Chris Hani Drive, turn left into R46 then into Voortrekker Road, Ceres, then into R46, turn left into R301, turn left into R43, turn left into N1 (near Worcester), proceed with N1 through De Doorns, Touwsriver, Laingsburg, Prince Albert, Leeu-Gamka, via Beaufort West, turn right into R61, turn left into N9 (near Aberdeen), proceed on N9 via Graaff-Reinet, proceed on N9 via Bethesdaweg, turn right into R61 via Cradock, proceed on R61 through Tarkastad, proceed on R61 via Queenstown, turn left into N6 via Jamestown, Aliwal Noord, turn right into R58 via Lady Grey, turn left into R392 to Sterkspruit,

OP.8314775. (2) K2013181958(South Africa) (PTY) LTD ID No 201318195807. (3) District: CAPE TOWN. Postal address: Al02 Centreville, 22 Constitution Road, Cape Town, 8000. (4) NEW APPLICATION. (5) 1 x 4 passengers. (6) The conveyance of other. (7) Authority: Metered Taxi service

From pick up points situated at No 2 Centreville 22 Constitution Road, Cape Town to points within a radius of 50 kilometres and return along the same route.

```
Tariffs
Start (Flag Fall).....R2, 00
For each kilometre.....R10, 00
Waiting Time
For every hour waiting time....R48, 00
(Only to be charged when the hirer requested the taxi to wait)
Luggage
For the first 25 kilograms .....no charge
For every extra 25 kilograms or part thereof ... R1, 00
OP.8314782. (2) TWETISO TATISE T ID No 4805195585086. (3) District:
BELLVILLE. Postal address: NY 78 NO 1334, NEW CROSS ROADS, NYANGA, 7755.
(4) NEW APPLICATION. (5) 1 \times 16 passengers. (6) The conveyance of taxi
passengers. (7) Authority:
A76 Tygervalley Shopping Centre Bellville - Bellville
_____
From Tyger Valley shopping centre Bellville, into Bill Bezuidenhout
```

From Tyger Valley shopping centre Bellville, into Bill Bezuidenhout Avenue, right into Durban Road, left into Station Road to taxi facility at Bellville and return along the same route.

A79 Tygervalley Shopping Centre Bellville - Durbanville

From Tyger Valley shopping centre Bellville, left into Durban Road, right into Wellington Road to taxi rank at Durbanville and return along the same route.

OP.8314818. (2) De Costa Bahia B ID No 6802190200082. (3) District: GANYESA. Postal address: 147 Milton Road, Goodwood, Cape Town, 7700. (4) NEW APPLICATION. (5) 1 x 10 passengers. (6) The conveyance of other. (7) Authority:

Charter

From place of business situated at No $147~\mathrm{Milton}$ Road, Goodwood to points within a radius of $35~\mathrm{kilometres}$ in the Republic of South Africa and return along the same route.

OP.8314827. (2) ADOONS SIZWE S ID No 7906125540089. (3) District: CERES. Postal address: CHRIS HANI AVE 189, NDULI, CERES, 6835. (4) NEW APPLICATION. (5) 1 x 15 passengers. (6) The conveyance of other. (7) Authority:

J85 Ceres - Sterkspruit

From Ceres Nduli taxi rank, Chris Hani Street, left into Ceres proceed until Worcester onto N1, De Doorns, Touwsriver, Laingsburg, Leeu Gamka, Beaufort West, right onto R61, Aberdeen (N9), Graaff-Reinet, Bethesda Road, proceed along the R61 until Queenstown, left onto N6, along N6 until Aliwal North, right into Lady Grey, left to Sterkspruit and return. K1 Nduli - Sterkspruit

From Nduli taxi rank Nduli, turn right into Chris Hani Drive, turn left into R46 then into Voortrekker Road, Ceres, then into R46, turn left into R301, turn left into R43, turn left into N1 (near Worcester), proceed with N1 through De Doorns, Touwsriver, Laingsburg, Prince Albert, Leeu-Gamka, via Beaufort West, turn right into R61, turn left into N9 (near

Aberdeen), proceed on N9 via Graaff-Reinet, proceed on N9 via Bethesdaweg, turn right

into R61 via Cradock, proceed on R61 through Tarkastad, proceed on R61 via Queenstown, turn left into N6 via Jamestown, Aliwal Noord, turn left into R392 to Sterkspruit, return with R392, right into R58 via Aliwal Noord, proceed on R58 via Burgersdorp, turn right and proceed on R58 via Venterstad, proceed on R58 via Colesberg, turn left Burgersdorp, turn right and proceed on R58 via Venterstad, proceed on R58 via Colesberg, turn left on N1 (near Colesberg), proceed on N1 via Hanover, Richmond, Three Sisters, Beaufort West, Leeu Gamka, Prince Albert, Laingsburg, Touwsriver, De Doorns, turn right into R43 (near Worcester), right into R301, right into R46 through Voortrekker Road, Ceres, proceed on R46, turn right into Chris Hani Drive, Nduli to the Nduli taxi rank.

M98 Nduli, Ceres - Sterkspruit

From Nduli Ceres taxi rank to Touwsriver, Lainsburg, Beaufort West, Three Sisters, Richmond, Hanover, Colesberg, Venterstad, Burgersdorp, Aliwal-North, Sterkspruit and return along the same route.

T93 Ceres - Zastron

From Nduli Taxi Rank turn right into Chris Hani Drive, turn left into R46 then into Voortrekker Road Ceres, then into R46 turn left into R301, turn left into R43, turn into N1(Near Worcester) proceed with N1 through De Doorns, Touwsriver, Laingsburg, Prince Albert, Leeu - Gamka via Beaufort West to Three Sisters, Richmond, Hanover to Colesburg proceed Venterstaat, Burgersdorp to Aliwal North cross Orange River to Rouxville to Zastron and return along the same route.

From the taxi rank in Voortrekker Street, Ceres turn left into Voortrekker Street proceed along Voortrekker Stret onto the R46 proceed on the R46 passing the towns of Wolseley, Tulbagh, Gouda, Hermon to Wellington railway station and return along the same route. Please not that this authority should not allow operators to deviate from the R46 to pick up passengers in the towns of Wolseley, Tulbagh, Gouda and Hermon. Thus operators must remain on R46 from Ceres to Wellington. Charter Services

Pick up points within a radius of 60 kilometres from place of business situated at 189 Chris Hani Drive, Nduli, Ceres to points within the Republic of South Africa and return.

Staff Services

The conveyance of staff from their place of residences situated at Nduli, hamlet and Wolseley to their place of work namely Ceres Fruit Growers and return along the same route.

Timetable

Day Shift: 06H45 Day shift out: 08H20 Night shift: 18H00 Night shift out: 06H30

OP.8314828. (2) ADOONS SIZWE S ID No 7906125540089. (3) District: CERES. Postal address: CHRIS HANI AVE 189, NDULI, CERES, 6835. (4) NEW APPLICATION. (5) 1 x 22 passengers. (6) The conveyance of other. (7) Authority:

```
Please refer to application 8314827 for route details
OP.8314829. (2) ADOONS SIZWE S ID No 7906125540089. (3) District: CERES.
Postal address: CHRIS HANI AVE 189, NDULI, CERES, 6835. (4) NEW
APPLICATION. (5) 1 x 22 passengers. (6) The conveyance of other. (7)
Authority:
Please refer to application 8314827 for route details
OP.8314833. (2) MGWALI ZAMA ELVIS ZE ID No 5105235242080. (3) District:
SIMONSTAD. Postal address: 1569 MASEMOLA ROAD, MASIPHUMELELE, FISHHOEK,
7975. (4) Additional Authority, Permit No. 1712270/5 from MGWALI ZAMA
ELVIS ZE (15 x passengers, district: SIMONSTAD). (5) 1 x 15 passengers.
(6) The conveyance of taxi passengers. (7) Authority:
         Permit No. 1712270/5
L4 Masiphumelele - Noordhoek
_____
E14 Masiphumelele - Fish Hoek
______
J99 Masiphumelele - Simon's Town
_____
L56 Masiphumelele - Kommetjie
T35 Masiphumelele - Matatiele
T36 Masiphumelele - Telle Bridge
______
T37 Masiphumelele - Mdantsane
______
T38 Masiphumelele - Tsolo
T39 Masiphumelele - East London
T40 Masiphumelele - East London
T41 Masiphumelele - Umtata
_____
T42 Masiphumelele - Idutywa
______
Additional Authority
Masiphumelele - East London
From Masi taxi rank , Kommetjie Road, Fish Hoek, Muizenberg, via N2,
Somerset, Hedelberg, Grabouw, Caledon, Swellendam, Riviersonderend,
Mosselbay, George, Knysna, Port Elizabeth, Port Elizabeth, Port Alfred to
East London and return along the same route.
Masiphumelele - East London
From Masi taxi rank, Kommetjie Road, Fish Hoek, Muizenberg, via N1,
```

From Masi taxi rank, Kommetjie Road, Fish Hoek, Muizenberg, via N1, Paarl, Worcester, Ashton, Robertson, Swellendam, Heidelberg, George, Knysna, Plettenberg Bay, Port Elizabeth, Port Alfred to East London and return along the same route.

Masiphumelele - Matatiele

From Masi taxi rank, Kommetjie Road, Fish Hoek, Muizenberg, join N1, Paarl, Worcester, Laingsburg, Beaufort West, Aberdeen, Graaff Reinet, Middelburg, Steynsberg, Molteno, Dodrecht, Indwe, Elliot, Ugie, Maclear, Mount Fletcher to Matatiele and return along the same route.

Masiphumelele - Matatiele

From Masi taxi rank, Kommetjie Road, Fish Hoek, Muizenberg, join N1, Paarl, Worcester, Laingsburg, Beaufort West, Aberdeen, Graaff Reinet, Cradock, Tarkastad, Queenstown, Lady Frere, Cala, Elliot, Ugie, Maclear, Mount Fletcher to Matatiele and return along the same route.

Masiphumelele - Keiskamahoek

From Masi taxi rank, Kommetjie Road, Fish Hoek, Muizenberg, join N1, Paarl, Worcester, Laingsburg, Beaufort West, Aberdeen, Graaff Reinet, Cradock, Tarkastad, Queenstown, Lady Frere, Cala and return along the same route.

Masiphumelele - Cala

From Masi taxi rank, Kommetjie Road, Fish Hoek, Muizenberg, join N1, Paarl, Worcester, Laingsburg, Beaufort West, Aberdeen, Graaff Reinet, Cradock, Tarkastad, Queenstown, Lady Frere, Cala and return along the same route.

Masiphumelele - Umtata

From Masi taxi rank, Kommetjie Road, Fish Hoek, Muizenberg, join N1, Paarl, Worcester, Laingsburg, Beaufort West, Aberdeen, Graaff Reinet, Cradock, Tarkastad, Queenstown, Cofimvaba, Tsomo, Ngqunakhwe, Butterworth, Centane, Idutywa, Elliotdale, Mqandula to Umtata and return along the same route.

Masiphumelele - Willowvale

From Masi taxi rank, Kommetjie Road, Fish Hoek, Muizenberg, join N1, Paarl, Worcester, Laingsburg, Beaufort West, Aberdeen, Graaff Reinet, Cradock, Tarkastad, Queenstown, Cofimvaba, Tsomo, Gcuwa, Ngqunakhwe, Centane to Willowvale and return along the same route.

Masiphumelele- Port Elizabeth

From Masi taxi rank, Kommetjie Road, Fish Hoek, Muizenberg, via N2, Kleinmond, Hermanus, Gaansbaai, Riviersonderend, Swellendam, Heidelberg, Riversdale, George, Knysna, Pletteberg bay, Humansdorp to Port Elizabeth and return along the same route.

Masiphumelele- Kimberly

From Masi taxi rank, Kommetjie Road, Fish Hoek, Muizenberg, via N1, Paarl, Worcester, Laingsburg, Beaufort West, Three Sisters, Victoria West, Britstown, Strydenberg, Hopetown to Kimberly and return along the same route.

Masiphumelele - Umtata

From Masi taxi rank, Kommetjie Road, Fish Hoek, Muizenberg via N1, Paarl, Worcester, Laingsburg, Beaufort West, Aberdeen, Graaff Reinet, Middelburg, Steynberg, Three Sisters, Hanover, Colesberg, Burgerdorp, Aliwal North, Sterkspruit, Cradock, Sada, Queenstown, Lady Frere, Cofimvaba, Tsomo, Engcobo, Dodrecht, Indwe, Ugie, Maclear, Tsolo, Qumbu, Mount Frere, Mount Fletcher, Matatiele, Kokstad, Pearston, Adelaide, Fort

Beaufort, Alice, Peddie, King Williamstown, East London, Butterworth, Centane, Idutywa, Willowvale to Umtata and return along the same route. Masiphumelele- Sterkspruit

From Masi taxi rank, Kommetjie Road, Fish Hoek, Muizenberg, via N1, Paarl, Worcester, Laingsburg, Beaufort West, Three Sisters, Richmond, Hanover, Colesberg, Venterstad, Burgersdorp, Aliwal North, Sterkspruit to Tellebridge and return along the same route.

Masiphumelele- Stutterheim

From Masi taxi rank, Kommetjie Road, Fish Hoek, Muizenberg, join N1, Paarl, Worcester, Laingsburg, Beaufort West, Aberdeen, Graaff Reinet, Pearston, Somerset East, Cookhouse, Bedford, Adelaide, Fort Beaufort, Alice, King Williamstown to Stutterheim and return along the same route. Masiphumelele- Port Elizabeth

From Masi taxi rank, Kommetjie Road, Fish Hoek, Muizenberg, join N1, Paarl, Worcester, Ashton, Robertson, Grabouw, Hermanus, Riviersonderend, Swellendam, Heidelberg, Riversdale, George, Knysna, Plettenberg Bay to Port Elizabeth and return along the same route.

Masiphumelele- Durban

From Masi taxi rank, Kommetjie Road, Fish Hoek, Muizenberg join N1, Paarl, Worcester, Laingsburg, Beaufort West, Aberdeen, Graaff Reinet, Cradock, Tarkastad, Queenstown, Cofimvaba, Engcobo, Umtata, Qumbu, Mount Frere, Mount Ayliff, Brooks Nek, Harding, Port Shepston to Durban and return along the same route.

Masiphumelele- Matatiele

From Masi taxi rank, Kommetjie Road, Fish Hoek, Muizenberg, join N1, Paarl, Worcester, Laingsburg, Beaufort West, Three Sisters, Richmond, Hanover, Middelburg, Steynsberg, Molteno, Dodrecht, Elliot, Ugie, Maclear, Mount Fletcher to Matatiele and return along the same route. Masiphumelele- Johannesburg

From Masi taxi rank, Kommetjie Road, Fish Hoek, Muizenberg join N1, Paarl, Worcester, Lanigsburg, Beaufort West, Colesberg, Bloemfontein, Kroonstad to Johannesburg and return along the same route.

Masiphumelele - Worcester

From Masi taxi rank, Kommetjie Road, Fish Hoek, Muizenberg join N1, Paarl to Worcester taxi rank.

Masiphumelele - Hermanus

From Masi taxi rank, Kommetjie Road, Fish Hoek, Muizenberg, left Old Paarl Road, straight and left into Kuis Road, right Protea Road join Cecil Morgan Road, straight to Amandel Road to Diedrikkie Road, right to Langverwacht Road, right Van Riebeeck Road, straight to N2 Somerset, Strand, Grabouw to Hermanus taxi rank and return.

Masiphumelele- George

From Masi taxi rank, Kommetjie Road, Fish Hoek, Muizenberg join N1, Paarl, Worcester, Robertson, Ashton, Swellendam, Heidelberg, Riversdale, Mosselbay, to George and return along the same route. Charter

From pick up points within a radius of 50 kilometres from place of business which is situated at No 52 Skina Road, Masiphumelele, Fish Hoek, to points within the Republic of South Africa and return along the same route.

OP.8314834. (2) MGWALI ZAMA ELVIS ZE ID No 5105235242080. (3) District: SIMONSTAD. Postal address: 1569 MASEMOLA ROAD, MASIPHUMELELE, FISHHOEK, 7975. (4) Additional Authority, Permit No. 1806844/2 from MGWALI ZAMA ELVIS ZE (15 x passengers, district: SIMONSTAD). (5) 1 x 15 passengers. (6) The conveyance of taxi passengers. (7) Authority:

Permit No. 1806844/2

L4.Masiphumelele - Noordhoek

E14.Masiphumelele - Fish Hoek

J99.Masiphumelele - Simon's Town

L56.Masiphumelele - Kommetjie

F98.Masiphumelele - Fort Beaufort

J75.Masiphumelele - Cofimvaba

Q13.Masiphumelele - Idutywa

2.11...

Additional Authority

Charter

From pick up points within a radius of 50 kilometres from place of business which is situated at No 52 Skina Road, Masiphumelele, Fish Hoek, to points within the Republic of South Africa and return alog the same route.

Masiphumelele - East London

From Masi taxi rank , Kommetjie Road, Fish Hoek, Muizenberg, via N2, Somerset, Hedelberg, Grabouw, Caledon, Swellendam, Riviersonderend, Mosselbay, George, Knysna, Port Elizabeth, Port Elizabeth, Port Alfred to East London and return along the same route.

Masiphumelele - East London

From Masi taxi rank, Kommetjie Road, Fish Hoek, Muizenberg, via N1, Paarl, Worcester, Ashton, Robertson, Swellendam, Heidelberg, George, Knysna, Plettenberg Bay, Port Elizabeth, Port Alfred to East London and return along the same route.

Masiphumelele - Matatiele

From Masi taxi rank, Kommetjie Road, Fish Hoek, Muizenberg, join N1, Paarl, Worcester, Laingsburg, Beaufort West, Aberdeen, Graaff Reinet, Middelburg, Steynsberg, Molteno, Dodrecht, Indwe, Elliot, Ugie, Maclear, Mount Fletcher to Matatiele and return along the same route.

Masiphumelele - Matatiele

From Masi taxi rank, Kommetjie Road, Fish Hoek, Muizenberg, join N1, Paarl, Worcester, Laingsburg, Beaufort West, Aberdeen, Graaff Reinet, Cradock, Tarkastad, Queenstown, Lady Frere, Cala, Elliot, Ugie, Maclear, Mount Fletcher to Matatiele and return along the same route.

Masiphumelele - Keiskamahoek

From Masi taxi rank, Kommetjie Road, Fish Hoek, Muizenberg, join N1, Paarl, Worcester, Laingsburg, Beaufort West, Aberdeen, Graaff Reinet, Cradock, Tarkastad, Queenstown, Lady Frere, Cala and return along the same route.

Masiphumelele - Cala

From Masi taxi rank, Kommetjie Road, Fish Hoek, Muizenberg, join N1, Paarl, Worcester, Laingsburg, Beaufort West, Aberdeen, Graaff Reinet, Cradock, Tarkastad, Queenstown, Lady Frere, Cala and return along the same route.

Masiphumelele - Umtata

From Masi taxi rank, Kommetjie Road, Fish Hoek, Muizenberg, join N1, Paarl, Worcester, Laingsburg, Beaufort West, Aberdeen, Graaff Reinet, Cradock, Tarkastad, Queenstown, Cofimvaba, Tsomo, Ngqunakhwe, Butterworth, Centane, Idutywa, Elliotdale, Mqandula to Umtata and return along the same route.

Masiphumelele - Willowvale

From Masi taxi rank, Kommetjie Road, Fish Hoek, Muizenberg, join N1, Paarl, Worcester, Laingsburg, Beaufort West, Aberdeen, Graaff Reinet, Cradock, Tarkastad, Queenstown, Cofimvaba, Tsomo, Gcuwa, Ngqunakhwe, Centane to Willowvale and return along the same route.

Masiphumelele- Port Elizabeth

From Masi taxi rank, Kommetjie Road, Fish Hoek, Muizenberg, via N2, Kleinmond, Hermanus, Gaansbaai, Riviersonderend, Swellendam, Heidelberg, Riversdale, George, Knysna, Pletteberg bay, Humansdorp to Port Elizabeth and return along the same route.

Masiphumelele- Kimberly

From Masi taxi rank, Kommetjie Road, Fish Hoek, Muizenberg, via N1, Paarl, Worcester, Laingsburg, Beaufort West, Three Sisters, Victoria West, Britstown, Strydenberg, Hopetown to Kimberly and return along the same route.

Masiphumelele - Umtata

From Masi taxi rank, Kommetjie Road, Fish Hoek, Muizenberg via N1, Paarl, Worcester, Laingsburg, Beaufort West, Aberdeen, Graaff Reinet, Middelburg, Steynberg, Three Sisters, Hanover, Colesberg, Burgerdorp, Aliwal North, Sterkspruit, Cradock, Sada, Queenstown, Lady Frere, Cofimvaba, Tsomo, Engcobo, Dodrecht, Indwe, Ugie, Maclear, Tsolo, Qumbu, Mount Frere, Mount Fletcher, Matatiele, Kokstad, Pearston, Adelaide, Fort Beaufort, Alice, Peddie, King Williamstown, East London, Butterworth, Centane, Idutywa, Willowvale to Umtata and return along the same route. Masiphumelele- Sterkspruit

From Masi taxi rank, Kommetjie Road, Fish Hoek, Muizenberg, via N1, Paarl, Worcester, Laingsburg, Beaufort West, Three Sisters, Richmond, Hanover, Colesberg, Venterstad, Burgersdorp, Aliwal North, Sterkspruit to Tellebridge and return along the same route.

Masiphumelele- Stutterheim

From Masi taxi rank, Kommetjie Road, Fish Hoek, Muizenberg, join N1, Paarl, Worcester, Laingsburg, Beaufort West, Aberdeen, Graaff Reinet, Pearston, Somerset East, Cookhouse, Bedford, Adelaide, Fort Beaufort, Alice, King Williamstown to Stutterheim and return along the same route. Masiphumelele- Port Elizabeth

From Masi taxi rank, Kommetjie Road, Fish Hoek, Muizenberg, join N1, Paarl, Worcester, Ashton, Robertson, Grabouw, Hermanus, Riviersonderend, Swellendam, Heidelberg, Riversdale, George, Knysna, Plettenberg Bay to Port Elizabeth and return along the same route.

Masiphumelele- Durban

From Masi taxi rank, Kommetjie Road, Fish Hoek, Muizenberg join N1, Paarl, Worcester, Laingsburg, Beaufort West, Aberdeen, Graaff Reinet, Cradock, Tarkastad, Queenstown, Cofimvaba, Engcobo, Umtata, Qumbu, Mount Frere, Mount Ayliff, Brooks Nek, Harding, Port Shepston to Durban and return along the same route.

Masiphumelele- Matatiele

From Masi taxi rank, Kommetjie Road, Fish Hoek, Muizenberg, join N1, Paarl, Worcester, Laingsburg, Beaufort West, Three Sisters, Richmond, Hanover, Middelburg, Steynsberg, Molteno, Dodrecht, Elliot, Ugie, Maclear, Mount Fletcher to Matatiele and return along the same route. Masiphumelele- Johannesburg

From Masi taxi rank, Kommetjie Road, Fish Hoek, Muizenberg join N1, Paarl, Worcester, Lanigsburg, Beaufort West, Colesberg, Bloemfontein, Kroonstad to Johannesburg and return along the same route.

Masiphumelele - Worcester

From Masi taxi rank, Kommetjie Road, Fish Hoek, Muizenberg join N1, Paarl to Worcester taxi rank.

Masiphumelele - Hermanus

From Masi taxi rank, Kommetjie Road, Fish Hoek, Muizenberg, left Old Paarl Road, straight and left into Kuis Road, right Protea Road join Cecil Morgan Road, straight to Amandel Road to Diedrikkie Road, right to Langverwacht Road, right Van Riebeeck Road, straight to N2 Somerset, Strand, Grabouw to Hermanus taxi rank and return.

Masiphumelele- George

From Masi taxi rank, Kommetjie Road, Fish Hoek, Muizenberg join N1, Paarl, Worcester, Robertson, Ashton, Swellendam, Heidelberg, Riversdale, Mosselbay, to George and return along the same route.

OP.8314835. (2) MGWALI ZAMA ELVIS ZE ID No 5105235242080. (3) District: CAPE TOWN. Postal address: 1569 MASEMOLA ROAD, MASIPHUMELELE, FISHHOEK, 7975. (4) Additional Authority, Permit No. 1765005/5 from MGWALI ZAMA ELVIS ZE (15 x passengers, district: CAPE TOWN). (5) 1 x 15 passengers. (6) The conveyance of taxi passengers. (7) Authority:

Permit No. 1765005/5

E14 Masiphumelele - Fish Hoek

T35 Masiphumelele - Matatiele

T36 Masiphumelele - Telle Bridge

```
______
T37 Masiphumelele - Mdantsane
T38 Masiphumelele - Tsolo
T39 Masiphumelele - East London
T40 Masiphumelele - East London
T41 Masiphumelele - Umtata
_____
T42 Masiphumelele - Idutywa
Additional Authority
_____
Please refer to application 8314834 for Additional Routes
OP.8314838. (2) JACKSON IGHSAAN I ID No 8305235252082. (3) District:
WYNBERG. Postal address: 45 CARNLY ROAD, RYLANDS, 7780. (4) NEW
APPLICATION. (5) 1 \times 4 passengers. (6) The conveyance of other. (7)
Authority:
Metered taxi service
With a pick up radius of 10 kilometres from place of business situated at
32 York Road, Ottery to points situated within 50 kilometres and return.
Tariffs
Start(Flag Fall)
                                         R2.00
For each kilometre
                                         R10.00
Waiting time: for every hour waiting time R48.00
(Only to be charged when the hirer request the taxi to wait)
Luggage: for the first 25 kilograms...no charge
Every extra 25 kilograms or part thereof R1.00
OP.8314839. (2) JACKSON IGHSAAN I ID No 8305235252082. (3) District:
WYNBERG. Postal address: 45 CARNLY ROAD, RYLANDS, 7780. (4) NEW
APPLICATION. (5) 1 x 4 passengers. (6) The conveyance of other. (7)
Authority:
Metered taxi service
With a pick up radius of 10 kilometres from place of business situated at
32 York Road, Ottery to points situated within 50 kilometres and return.
Tariffs
Start(Flag Fall)
                                         R2.00
For each kilometre
                                         R10.00
Waiting time: for every hour waiting time R48.00
(Only to be charged when the hirer request the taxi to wait)
Luggage: for the first 25 kilograms...no charge
Every extra 25 kilograms or part thereof R1.00
OP.8314850. (2) MATOMELA ZUKO Z ID No 7911255722085. (3) District:
WYNBERG. Postal address: D344A, SITE C, KHAYELITSHA, 7784. (4) NEW
APPLICATION. (5) 1 x 16 passengers. (6) The conveyance of other. (7)
Authority:
Charter service
```

From pick up points within a radius of 50 kilometres from place of business situated at D344A Site C, Khayelitsha to points within the Republic of South Africa and return.

OP.8314857. (2) MBULA NONKULULEKO CHALOTTE NC ID No 6408070828081. (3) District: WYNBERG. Postal address: ERF 35332, T2 V2A LULAMA STREET, KHAYELITSHA, 7784. (4) NEW APPLICATION. (5) 1 x 15 passengers. (6) The conveyance of other. (7) Authority:

Charter service

From pick up points within a radius of 35 kilometres from place of business situated at 35332 Luma Road, Harare, Khayelitsha to points within the Republic of South Africa and return.

Staff service

The conveyance of staff from their places of residence being Khayelitsha, Durbanville, Bellville and Strand to their place of work namely Silulo Ulutho Technologies and return.

Timetable

Scholar service

The conveyance of learners from their place of residence being Khayelitsha to their respective school namely Ikhwezilesizwe Primary School and return.

Timetable

Morning 06h00am - 08h00am Afternoon 14h30pm - 17h30pm

OP.8314858. (2) Fredericks Karl Herman KH ID No 5002265085085. (3) District: KUILSRIVIER. Postal address: 14 Frederick Sellidon Street, Highbury, Kuilsriver, 7580. (4) NEW APPLICATION. (5) 1 x 9 passengers. (6) The conveyance of other. (7) Authority:

Tourist service

From pick up points situated within a radius of 50 kilometres from place of business situated at 14 Frederick Sellidon Street, Highbury, Kuilsriver to points within the Republic of South Africa and return. Charter service

From pick up points situated within a radius of 50 kilometres from place of business situated at 14 Frederick Sellidon Street, Highbury, Kuilsriver to points within the Republic of South Africa and return.

OP.8314860. (2) NEFU SIBUSISO S ID No 8602066178083. (3) District: WYNBERG. Postal address: 4897 CHRIS HANI STREET, BROWNS FARM, PHILLIPI, 7785. (4) NEW APPLICATION. (5) 1 x 14 passengers. (6) The conveyance of other. (7) Authority:

Charter service

From pick up points within a radius of 50 kilometres from place of business situated at 4879 Chris Hani Street, Phillipi to points within the Republic of South Africa and return.

Staff service

The conveyance of staff from their residences situated at Gugulethu, Nyanga, Phillipi, Khayelitsha, Eersteriver, Westbank, Langa, Goodwood, Delft, Brackenfell and Parow to their place of work Mcdonalds Observatory and return.

Timetable

22h00pm - 01h00am

OP.8314891. (2) Van Schalkwyk Amorette May AM ID No 6012090121087. (3) District: KUILSRIVIER. Postal address: 31 Omega Street, Brackenfell, 7560. (4) NEW APPLICATION. (5) 1 x 8 passengers. (6) The conveyance of other. (7) Authority:

Charter

From pick up points within a radius of 30 kilometres from place of business which is situated at No 31 Omega Street, Brackenfell to points within the Western Cape and retrn along the same route.

OP.8314893. (2) NKONDE MTHOZAMI INNOCENT MI ID No 7312155559083. (3) District: WYNBERG. Postal address: 10545 NOYAYI STREET, PHILLIPI, 7785. (4) NEW APPLICATION. (5) 1 x 7 passengers. (6) The conveyance of other. (7) Authority: Scholar

The conveyance of learners from their residences situated in Phillipi to their respective school namely Wespoort Primary and return. Time Table

11...0 10.010

Morning 05h30 - 08h00 Afternoon 13h00 - 16h00

OP.8314894. (2) Tokozwayo Sivuyile S ID No 7704245567086. (3) District: WYNBERG. Postal address: 7545 HINTSA CRESCENT, SAMORA MACHEL, M/PLAIN, 7785. (4) NEW APPLICATION. (5) 1 x 7 passengers. (6) The conveyance of other. (7) Authority:

Scholar service

The conveyance of learners from their residences to their respective schools namely Merrydale Primary, Northwood Primary, Springdale Primary and Yellowwood Primary and return.

Timetable

Morning 07h00 - 08h00 Afternoon 14h00 - 17h00

OP.8314899. (2) Adler Sylvia S ID No 5909050133088. (3) District: WORCESTER. Postal address: 24 Concordia Street, Hexpark, Worcester, 6850. (4) NEW APPLICATION. (5) 1 x 13 passengers. (6) The conveyance of taxi passengers. (7) Authority: H65 Rawsonville - Slanghoek

From Rawsonville Post Office into Riebeeck Street left onto the DR1398 route cross the old N1 to Slanghoek and return.

H66 Rawsonville - Voorsorg - Louwshoek

From Rawsonville Post Office cross into Riebeeck Street onto the R43 Worcester Road, right with DR1389 to Voorsorg and Louwshoek and return. 972 Worcester - Worcester

From taxi rank at Munnikenjin Centre Worcester to Blochs into Durban Street to OK Bazaars into Main Street into Grey Street left into Allister Road straight into West Minister Street left into Excelsior Road right into Fischer Street right into Mark Street right into Daniel Street left into Springveld Street left Neetling Street left into Huysteen Street right into Viljoen Street left into Hoog Street and return to Munniksenjin Centre return into Durban Street down into Le Seuer Street right into Sampson Street into Villiersdorp Road right into Albatros Street left into Fisant Street right into Albatros Street left into Villiersdorp Road right into Munniksenjin Centre.

A87 Worcester - Bellville

From taxi rank at Tulbach Street Worcester into Trappe Street right into Trappe Street till N1 intersection left onto N1 along N1 through the tunnel till Bellville/Durbanville turn off left into into Durban Road along Durban Road left into Stasie Road till taxi rank at Bellville and return along the same route.

Charter service

From pick up points within a radius of 50 kilometres from place of business situated at 24 Concordia Street, Hexpark, Worcester to points within the Republic of South Africa and return.

OP.8314900. (2) Adler Sylvia S ID No 5909050133088. (3) District: WORCESTER. Postal address: 24 Concordia Street, Hexpark, Worcester, 6850. (4) NEW APPLICATION. (5) 1 x 22 passengers. (6) The conveyance of taxi passengers. (7) Authority: H65 Rawsonville - Slanghoek

From Rawsonville Post Office into Riebeeck Street left onto the DR1398 route cross the old N1 to Slanghoek and return.

H66 Rawsonville - Voorsorg - Louwshoek

From Rawsonville Post Office cross into Riebeeck Street onto the R43 Worcester Road, right with DR1389 to Voorsorg and Louwshoek and return.

972 Worcester - Worcester

From taxi rank at Munnikenjin Centre Worcester to Blochs into Durban Street

to OK Bazaars into Main Street into Grey Street left into Allister Road straight into West Minister Street left into Excelsior Road right into Fischer Street right into Mark Street right into Daniel Street left into Springveld Street left Neetling Street left into Huysteen Street right into Viljoen Street left into Hoog Street and return to Munniksenjin Centre return into Durban Street down into Le Seuer Street right into Sampson Street into Villiersdorp Road right into Albatros Street left

into Fisant Street right into Albatros Street left into Villiersdorp Road right into Durban Street and return to Munniksenjin Centre.

A87 Worcester - Bellville

From taxi rank at Tulbach Street Worcester into Trappe Street right into Trappe Street till N1 intersection left onto N1 along N1 through the tunnel till Bellville/Durbanville turn off left into into Durban Road along Durban Road left into Stasie Road till taxi rank at Bellville and return along the same route.

Charter service

From pick up points within a radius of 50 kilometres from place of business situated at 24 Concordia Street, Hexpark, Worcester to points within the Republic of South Africa and return.

OP.8314901. (2) Adler Llewellyn Shenandoah LS ID No 8702245408086. (3) District: WORCESTER. Postal address: 24 Concordia, Hexpark, Worcester, 6850. (4) NEW APPLICATION. (5) 1 x 13 passengers. (6) The conveyance of taxi passengers. (7) Authority:

H65 Rawsonville - Slanghoek

From Rawsonville Post Office into Riebeeck Street left onto the DR1398 route cross the old N1 to Slanghoek and return.

H68 Rawsonville - Worcester

From Rawsonville Post Office into Riebeeck Street to Worcester with R43 which becomes Durban Street right into grey Street to taxi rank at Munniks Engin Centre, Worcester and return.

972 Worcester - Worcester

From taxi rank at Munnikenjin Centre Worcester to Blochs into Durban Street to OK Bazaars into Main Street into Grey Street left into Allister Road straight into West Minister Street left into Excelsior Road right into Fischer Street right into Mark Street right into Daniel Street left into Springveld Street left Neetling Street left into Huysteen Street right into Viljoen Street left into Hoog Street and return to Munniksenjin Centre return into Durban Street down into Le Seuer Street right into Sampson Street into Villiersdorp Road right into Albatros Street left into Fisant Street right into Albatros Street left into Villiersdorp Road right into Munniksenjin Centre.

A87 Worcester - Bellville

From taxi rank at Tulbach Street Worcester into Trappe Street right into Trappe Street till N1 intersection left onto N1 along N1 through the tunnel till Bellville/Durbanville turn off left into into Durban Road along Durban Road left into Stasie Road till taxi rank at Bellville and return along the same route.

Charter service

From pick up points within a radius of 50 kilometres from place of business situated at 24 Concordia Street, Hexpark, Worcester to points within the Republic of South Africa and return.

OP.8314917. (2) WILLIAMS ANTHONY JOHANNES AJ ID No 6102235195086. (3) District: WYNBERG. Postal address: 241 3RD AVENUE, LOTUS RIVER, 7945. (4)

NEW APPLICATION. (5) 1 x 15 passengers. (6) The conveyance of other. (7) Authority:

Charter

From pick up points within a radius of 35 kilometres from place of business situated at No 241 3rd Avenue, Lotus River to points within the Republic of South Africa and return.

OP.8314918. (2) Mathibe Austin Bantu AB ID No 5702125735080. (3) District: WYNBERG. Postal address: B575A, Site C, Khayelitsha, 7784 c/o CODETA - KHAYELITSHA CODETA KUWAIT RANK; SOLOMON, TSHUKU AVE; TRUST FUND OFFICE, SITE C; KHAYELITSHA, 7784. (4) Additional Authority, Permit No. 1712890/5 from Mathibe Austin Bantu AB (15 x passengers, district: WYNBERG). (5) 1 \times 15 passengers. (6) The conveyance of taxi passengers. (7) Authority:

Permit No. 1712890/5

N Khayelitsha - Wynberg

131 Khayelitsha - Claremont

J06 Kkayelitsha - Fish Hoek

E79 Kuwait - Harare

E80 Kuwait - Makaza

E81 Kuwait - Macassar

Additional Authority

S75 Khayelitsha - Umtata

From Khayelitsha, left into Lansdowne Road, left into Mew Way, left onto N2 off-ramp to the R300, onto N1 to Beaufort West into Donkin Street, right into Voortrekker Road into R61 along R61 to Aberdeen, left onto R57 to Graaff Reinet then along the R61 to Queenstown, Cofimvaba, Engcobo straight to Umtata and return.

060 Khayelitsha - Mdantsane

From Khayelitsha left into Mew Way, left onto R300, right onto N1 along N1 to Beaufort West right onto R61 to Aberdeen, right onto R63 to Keiskammahoek, proceed along R352 to Tandala, left onto N2 to King Williams Town, right into Wellington Street to taxi rank in King Williams Town, Mdantsane and return the same route.

061 Khayelitsha - Mdantsane

From Khayelitsha left into Mew Way, right onto N2, past Somerset West, Grabouw, Caledon, Swellendam, Riversdale, George, Knysna, Humansdorp, Port Elizabeth, Grahamstown to Fish River near Peddie and Ray to King Williams Town Mdantsane and return the same route.

E99 Khayelitsha - Mdantsane

From the Trek Garage in Lansdowne Road Khayelitsha, left into Mew Way, left onto N2, left onto R300, onto N1, along N1 to Beaufort West, right into R61, along R61 towards Graaff Reinette, turn right to Port Elizabeth, through Jansenville, Somerset East, Adelaide, Fort Beaufort,

Madala, Alice, King Williams Town to Mdantsane and return along the same route subject to the condition that on the forward journey no passengers are picked -up after leaving Khayelitsha and on the return journey no passengers are dropped-off before reaching Khayelitsha.

M51 Khayelitsha - Matatiele

From taxi rank at the Trek Garage in Lansdowne Road Khayelitsha, left into Mew-Way, left onto R300, onto N1 along N1 to Beaufort West, into Donkin Street, right into Voortrekker Street, into R61 to Aberdeen, left onto R57 to Graaf Reinet, left onto N10 to Middelburg, left onto R58 to Steynsburg, Molteno, Dordrecht, Elliot, Indwe, Maclaer, Mount Fletcher straight to Matatiele and return the same route.

S61 Khayelitsha - Tsolo

From Khayelitsha, left into Lansdowne Road, left into Mew Way, left onto N2 off-ramp to the R300, onto N1 to Beaufort West into Donkin Street, right into Voortrekker Road into R61 to Aberdeen, left onto R57 to Graaff Reinet left onto N10 to Middelburg, left onto R58 to Steynburg, Molteno, Dordrecht, Elliot, Indwe, Maclear, Tsolo and return along the same route. S74 Khayelitsha - Telle Bridge

From Khayelitsha, left into Lansdowne Road, left into Mew Way, left onto N2 off-ramp to the R300, onto the N1 proceed along the N1 to Beaufort West, Three Sisters, Richmond, Hanover, Colesburg, Venterstad, Burgersdorp, Aliwal North, Lady Grey, right onto R393 to Sterkspruit, Palmiet at Telle Bridge and return.

L80 Khayelitsha - Willowvale

From taxi rank at the Trek Garage in Lansdowne Road Khayelitsha, left into Mew Way, left onto R300, onto N1 along N1 to Beaufort West, into Donkin Street, right into Voortrekker Street, into R61, along R61 to Aberdeen, left onto R57 to Graaff Reinet, then along the R61 to Queenstown, Cofimvaba, Tsomo, Ngqamakhwe, Butterworth, Idutywa straight to Willowvale and return.

S37 Khayelitsha - East London

From Khayelitsha , left into Lansdowne Road, left into Mew Way, left onto N2 off-ramp to the R300, onto the N1 proceed along the N1 to Beaufort West, right into R61 towards Graaf Reinet, Pearston through Jansenville, Somerset East, Adelaide, Alice, Fort Beaufort, Madala, King Williams Town, Bisho, Mdantsane, East London and return along the same route. C38 Khayelitsha - Queenstown

From the taxi rank at the Trek Garage in Lansdowne Road Khayelitsha, left into Mew Way, left onto R300, onto N1, along N1 to Beaufort West, into Donkin Street, right into Voortrekker Street, into R61, along R61 to Aberdeen, left onto R57 to Graaff Reinet, then along the R61 to Queenstown, right into Robertson Road, right into Calderwood Street to taxi rank in Calderwood Street Queenstown and return along the same route.

064 Khayelitsha - East London

From Khayelitsha, left into Mew Way, right onto N2, past Somerset West, Grabouw, Caledon, Swellendam, Riversdale, George, Knysna, Humansdorp, Port Elizabeth, Grahamstown, Fort Beaufort, Alice, King Williams Town, Mdantsane to East London and return the same route.

F55 Khayelitsha - King Williamstown

From taxi rank at the Trek Garage in Khayelitsha, into Lansdowne Road, left into Mew Way, right onto N2, along N2 to King Williamstown and return along the same route.

L79 Khayelitsha - Lady Frere

From taxi rank at the Trek Garage in Lansdowne Road Khayelitsha, left into Mew Way, left onto R300, onto N1 along N1 to Beaufort West into Donkin Street, right into Voortrekker Street, into R61, along R61 to Aberdeen, left onto R57 to Graaf Reinet, then along the R61 to Queenstown, straight to Lady Frere and return the same route. E9 Khayelitsha - East London

From taxi rank at the Trek Garage in Khayelitsha, into Lansdowne Road, left into Mew Way, right onto N2, along N2 to King Williams Town, along N2 to the Amalinda off-ramp in East London, proceed along the off-ramp to the stop street, turn right into Voortrekker Road and proceed along Voortrekker Road which becomes Amalinda Main Road to the Frere Hospital, turn right into Lennox Road and proceed to the 4 way stop at the Oriental Plaza, proceed along Milner Road to the stop street, turn right into St. John's Road to the robot, then turn left into North West Express Way, proceed along North West Express Way which becomes Buffalo Street, turn into East London taxi city rank and return.

OP.8314919. (2) PRUSENTE MOSES M ID No 6903045967089. (3) District: WYNBERG. Postal address: 11 SUNBIRD STREET, ELECTRI CITY, EERSTE RIVIER, 7100 c/o CODETA - KHAYELITSHA CODETA KUWAIT RANK; SOLOMON, TSHUKU AVE; TRUST FUND OFFICE, SITE C; KHAYELITSHA, 7784. (4) Additional Authority, Permit No. 1811626/3 from PRUSENTE MOSES M (15 x passengers, district: WYNBERG). (5) 1 x 15 passengers. (6) The conveyance of taxi passengers. (7) Authority:

Permit No. 1811626/3

131 Khayelitsha - Claremont

E79 Kuwait - Harare

E80 Kuwait - Makaza

E81 Kuwait - Macassar

7 Khayelitsha - Wynberg

J6 Khayelitsha - Fish Hoek

Additional Authority

S75 Khayelitsha - Umtata

From Khayelitsha, left into Lansdowne Road, left into Mew Way, left onto N2 off-ramp to the R300, onto N1 to Beaufort West into Donkin Street, right into Voortrekker Road into R61 along R61 to Aberdeen, left onto R57 to Graaff Reinet then along the R61 to Queenstown, Cofimvaba, Engcobo straight to Umtata and return.

060 Khayelitsha - Mdantsane

From Khayelitsha left into Mew Way, left onto R300, right onto N1 along N1 to Beaufort West right onto R61 to Aberdeen, right onto R63 to Keiskammahoek, proceed along R352 to Tandala, left onto N2 to King Williams Town, right into Wellington Street to taxi rank in King Williams Town, Mdantsane and return the same route.

061 Khayelitsha - Mdantsane

From Khayelitsha left into Mew Way, right onto N2, past Somerset West, Grabouw, Caledon, Swellendam, Riversdale, George, Knysna, Humansdorp, Port Elizabeth, Grahamstown to Fish River near Peddie and Ray to King Williams Town Mdantsane and return the same route.

E99 Khayelitsha - Mdantsane

From the Trek Garage in Lansdowne Road Khayelitsha, left into Mew Way, left onto N2, left onto R300, onto N1, along N1 to Beaufort West, right into R61, along R61 towards Graaff Reinette, turn right to Port Elizabeth, through Jansenville, Somerset East, Adelaide, Fort Beaufort, Madala, Alice, King Williams Town to Mdantsane and return along the same route subject to the condition that on the forward journey no passengers are picked -up after leaving Khayelitsha and on the return journey no passengers are dropped-off before reaching Khayelitsha.

M51 Khayelitsha - Matatiele

From taxi rank at the Trek Garage in Lansdowne Road Khayelitsha, left into Mew-Way, left onto R300, onto N1 along N1 to Beaufort West, into Donkin Street, right into Voortrekker Street, into R61 to Aberdeen, left onto R57 to Graaf Reinet, left onto N10 to Middelburg, left onto R58 to Steynsburg, Molteno, Dordrecht, Elliot, Indwe, Maclaer, Mount Fletcher straight to Matatiele and return the same route. S61 Khayelitsha - Tsolo

From Khayelitsha, left into Lansdowne Road, left into Mew Way, left onto N2 off-ramp to the R300, onto N1 to Beaufort West into Donkin Street, right into Voortrekker Road into R61 to Aberdeen, left onto R57 to Graaff Reinet left onto N10 to Middelburg, left onto R58 to Steynburg, Molteno, Dordrecht, Elliot, Indwe, Maclear, Tsolo and return along the same route. S74 Khayelitsha - Telle Bridge

From Khayelitsha, left into Lansdowne Road, left into Mew Way, left onto N2 off-ramp to the R300, onto the N1 proceed along the N1 to Beaufort West, Three Sisters, Richmond, Hanover, Colesburg, Venterstad, Burgersdorp, Aliwal North, Lady Grey, right onto R393 to Sterkspruit, Palmiet at Telle Bridge and return.

L80 Khayelitsha - Willowvale

From taxi rank at the Trek Garage in Lansdowne Road Khayelitsha, left into Mew Way, left onto R300, onto N1 along N1 to Beaufort West, into Donkin Street, right into Voortrekker Street, into R61, along R61 to Aberdeen, left onto R57 to Graaff Reinet, then along the R61 to Queenstown, Cofimvaba, Tsomo, Ngqamakhwe, Butterworth, Idutywa straight to Willowvale and return.

S37 Khayelitsha - East London

From Khayelitsha , left into Lansdowne Road, left into Mew Way, left onto N2 off-ramp to the R300, onto the N1 proceed along the N1 to Beaufort West, right into R61 towards Graaf Reinet, Pearston through Jansenville,

Somerset East, Adelaide, Alice, Fort Beaufort, Madala, King Williams Town, Bisho, Mdantsane, East London and return along the same route. C38 Khayelitsha - Queenstown

From the taxi rank at the Trek Garage in Lansdowne Road Khayelitsha, left into Mew Way, left onto R300, onto N1, along N1 to Beaufort West, into Donkin Street, right into Voortrekker Street, into R61, along R61 to Aberdeen, left onto R57 to Graaff Reinet, then along the R61 to Queenstown, right into Robertson Road, right into Calderwood Street to taxi rank in Calderwood Street Queenstown and return along the same route.

064 Khayelitsha - East London

From Khayelitsha, left into Mew Way, right onto N2, past Somerset West, Grabouw, Caledon, Swellendam, Riversdale, George, Knysna, Humansdorp, Port Elizabeth, Grahamstown, Fort Beaufort, Alice, King Williams Town, Mdantsane to East London and return the same route.

F55 Khayelitsha - King Williamstown

From taxi rank at the Trek Garage in Khayelitsha, into Lansdowne Road, left into Mew Way, right onto N2, along N2 to King Williamstown and return along the same route.

L79 Khayelitsha - Lady Frere

From taxi rank at the Trek Garage in Lansdowne Road Khayelitsha, left into Mew Way, left onto R300, onto N1 along N1 to Beaufort West into Donkin Street, right into Voortrekker Street, into R61, along R61 to Aberdeen, left onto R57 to Graaf Reinet, then along the R61 to Queenstown, straight to Lady Frere and return the same route. E9 Khayelitsha - East London

From taxi rank at the Trek Garage in Khayelitsha, into Lansdowne Road, left into Mew Way, right onto N2, along N2 to King Williams Town, along N2 to the Amalinda off-ramp in East London, proceed along the off-ramp to the stop street, turn right into Voortrekker Road and proceed along Voortrekker Road which becomes Amalinda Main Road to the Frere Hospital, turn right into Lennox Road and proceed to the 4 way stop at the Oriental Plaza, proceed along Milner Road to the stop street, turn right into St. John's Road to the robot, then turn left into North West Express Way, proceed along North West Express Way which becomes Buffalo Street, turn into East London taxi city rank and return.

OP.8314923. (2) Mehlo Mzoxolo M ID No 7802035355082. (3) District: KUILSRIVIER. Postal address: 145 5th Avenue, Fisantekraal, Durbanville, 7550. (4) NEW APPLICATION. (5) 1 x 15 passengers. (6) The conveyance of other. (7) Authority:

Charter

From pick up points within a radius of 50 kilometres from place of business which is situated at No 145 5th Avenue, Fisantekraal, Durbanville to points within the Republic of South Africa and return along the same route.

OP.8314924. (2) Mkonko Mirriam Nontutuzelo MN ID No 8111010455084. (3) District: WYNBERG. Postal address: 42473 Vumbululu Street, Makhaza,

Khayelitsha, 7784. (4) NEW APPLICATION. (5) 1 \times 15 passengers. (6) The conveyance of other. (7) Authority: Charter

From pick up points within a radius of 45 kilometres from place of business which is situated at No 267 Qalo Street LTC to points within the Republic of South Africa and return along the same route.

OP.8314958. (2) Ntsonge Khonzubuntu K ID No 6505135681080. (3) District: WYNBERG. Postal address: 7159 Pesika Road, Lowercross Road, Phillipi East, 7785. (4) NEW APPLICATION. (5) 1 x 15 passengers. (6) The conveyance of other. (7) Authority:

Scholar service

The conveyance of learners from their residences situated in Khayelitsha to their respective school namely Schotsche Kloof Primary School and return.

Timetable

Morning 07h00 - 08h00 Afternoon 15h45 - 17h00

OP.8314987. (2) BUSHULA CHRISTOPHER KRANZO CK ID No 5404105646086. (3) District: PAARL. Postal address: V6 MPHAKALASI LOCATION, MBEKWENI, PAARL, 7626. (4) NEW APPLICATION. (5) 1 x 15 passengers. (6) The conveyance of taxi passengers. (7) Authority:

767 Mbekweni - Paarl

From taxi rank at Mbekweni into Mphakalasi Street into Phokeng Street left into Drommedaris Street right into Oosbosch Street left into Bergrivier

Boulevard right into Lady Grey Street left into Waterkant Street till pick-up point at Shoprite into Nuwe Street right into Breda Street left into Lady Grey Street right into Main Street right into Brug Street left into Bergrivier Boulevard left into Van der Lingen Street right to Shoprite pick-up point Paarl and return as follow left into Van der Lingen Street left into Bergrivier Boulevard right with Lady Grey Street left into Huguenot Verby Road left into Klein Drakenstein Road till Huguenot railway station left into Klein Drakenstein Road left with Huguenot Verby Road left with Jan van Riebeeck Road till Max Garage to Mbekweni taxi rank.

780 Mbekweni - Ambagsvallei Paarl

From taxi rank at Mbekweni into Mpaklasi Street into Phokeng Street right into R303 into Jan van Riebeeck Street right into Ambagsvallei Street till taxi rank in Ambagsvallei Street Paarl and return over the Huguenot Verby Road. From taxi rank at Unie Plein Oudtshoorn to points within the municipality area of Oudtshoorn and return subject to the following conditions that transport on this route may only occure during this times 1. Mondays to Thursdays between 08h30 and 12h00 and 2. 14h00 and 16h30 and 3. 17h30 and 07h30 and 4. Fridays 08h30 till Mondays 07h00 803 Mbekweni - Paarl

From taxi rank at Mbekweni into Mphakalasi Street into Phokeng street right

and again right into R303 into Jan van Riebeeck Road till Spilo Robot right into Oosbosch Street left into Bergrivier Boulevard right into Lady Grey Street left into Waterkant Street till pick-up point at Shoprite into Nuwe Street right into Breda Street left into Lady Grey Street right into Main Street right into Brug Street left into Bergrivier Boulevard left into Van der Lingen Street right to Shoprite pick-up point Paarl and return as follow left into Van der Lingen Street left into Bergrivier Boulevard right with Lady Grey Street left into Huguenot Verby Road left into Klein Drakenstein Road till Huguenot railway station left into Klein Drakenstein Road left with Huguenot Verby Road left with Jan van Riebeeck Road till Max Garage to Mbekweni.

C3 Mbekweni - Dandarach Farm Paarl

From taxi rank at Mbekweni left into Mphakalasi Street right into Phokeng Street left into Drommedaris Street right into Oosbosch Street left into Bergrivier Boulevard right into Lady Grey Street left into Waterkant Street to Shoprite pick up point right into Nuwe Street right into Breda Street left into Lady Grey Street right into Main Street till End of Paarl into Vryguns Road till Dandarach Farm Paarl and return along the same route till Oosbosch Street left into Oosbosch Street left into Jan van Riebeeck Street till Max Garage left into Sand Street right into Madikane Street left into Mafila Street left into Mphakalas Street till taxi rank at Mbekweni.

OP.8314998. (2) NTSANGANI SEMI GEORGE SG ID No 5203155736080. (3) District: WYNBERG. Postal address: L 535 SITE B, KHAYELITSHA, 7784. (4) Additional Authority, Permit No. 1795074/2 from NTSANGANI SEMI GEORGE SG (15 x passengers, district: WYNBERG). (5) 1 x 15 passengers. (6) The conveyance of taxi passengers. (7) Authority:

Permit No. 1795074/2

473 - KHAYELITSHA - SEA POINT

607 KHAYELITSHA - CAPE TOWN

D27 KHAYELITSHA - SEA POINT

Additional Authority

S75 Khayelitsha - Umtata

From Khayelitsha, left into Lansdowne Road, left into Mew Way, left onto N2 off-ramp to the R300, onto N1 to Beaufort West into Donkin Street, right into Voortrekker Road into R61 along R61 to Aberdeen, left onto R57 to Graaff Reinet then along the R61 to Queenstown, Cofimvaba, Engcobo straight to Umtata and return.

060 Khayelitsha - Mdantsane

From Khayelitsha left into Mew Way, left onto R300, right onto N1 along N1 to Beaufort West right onto R61 to Aberdeen, right onto R63 to Keiskammahoek, proceed along R352 to Tandala, left onto N2 to King Williams Town, right into Wellington Street to taxi rank in King Williams Town, Mdantsane and return the same route.

061 Khayelitsha - Mdantsane

From Khayelitsha left into Mew Way, right onto N2, past Somerset West,

Grabouw, Caledon, Swellendam, Riversdale, George, Knysna, Humansdorp, Port Elizabeth, Grahamstown to Fish River near Peddie and Ray to King Williams Town Mdantsane and return the same route.

E99 Khayelitsha - Mdantsane

From the Trek Garage in Lansdowne Road Khayelitsha, left into Mew Way, left onto N2, left onto R300, onto N1, along N1 to Beaufort West, right into R61, along R61 towards Graaff Reinette, turn right to Port Elizabeth, through Jansenville, Somerset East, Adelaide, Fort Beaufort, Madala, Alice, King Williams Town to Mdantsane and return along the same route subject to the condition that on the forward journey no passengers are picked -up after leaving Khayelitsha and on the return journey no passengers are dropped-off before reaching Khayelitsha. M51 Khayelitsha - Matatiele

From taxi rank at the Trek Garage in Lansdowne Road Khayelitsha, left into Mew-Way, left onto R300, onto N1 along N1 to Beaufort West, into Donkin Street, right into Voortrekker Street, into R61 to Aberdeen, left onto R57 to Graaf Reinet, left onto N10 to Middelburg, left onto R58 to Steynsburg, Molteno, Dordrecht, Elliot, Indwe, Maclaer, Mount Fletcher straight to Matatiele and return the same route. S61 Khayelitsha - Tsolo

From Khayelitsha, left into Lansdowne Road, left into Mew Way, left onto N2 off-ramp to the R300, onto N1 to Beaufort West into Donkin Street, right into Voortrekker Road into R61 to Aberdeen, left onto R57 to Graaff Reinet left onto N10 to Middelburg, left onot R58 to Steynburg, Molteno, Dordrecht, Elliot, Indwe, Maclear, Tsolo and return along the same route. S74 Khayelitsha - Telle Bridge

From Khayelitsha, left into Lansdowne Road, left into Mew Way, left onto N2 off-ramp to the R300, onto the N1 proceed along the N1 to Beaufort West, Three Sisters, Richmond, Hanover, Colesburg, Venterstad, Burgersdorp, Aliwal North, Lady Grey, right onto R393 to Sterkspruit, Palmiet at Telle Bridge and return.

L80 Khayelitsha - Willowvale

From taxi rank at the Trek Garage in Lansdowne Road Khayelitsha, left into Mew Way, left onto R300, onto N1 along N1 to Beaufort West, into Donkin Street, right into Voortrekker Street, into R61, along R61 to Aberdeen, left onto R57 to Graaff Reinet, then along the R61 to Queenstown, Cofimvaba, Tsomo, Ngqamakhwe, Butterworth, Idutywa straight to Willowvale and return.

S37 Khayelitsha - East London

From Khayelitsha , left into Lansdowne Road, left into Mew Way, left onto ${\tt N2}$ off-ramp to the R300, onto the N1 proceed along the N1 to Beaufort West, right into R61 towards Graaf Reinet, Pearston through Jansenville, Somerset East, Adelaide, Alice, Fort Beaufort, Madala, King Williams Town, Bisho, Mdantsane, East London and return along the same route. C38 Khayelitsha - Queenstown

From the taxi rank at the Trek Garage in Lansdowne Road Khayelitsha, left into Mew Way, left onto R300, onto N1, along N1 to Beaufort West, into Donkin Street, right into Voortrekker Street, into R61, along R61 to

Aberdeen, left onto R57 to Graaff Reinet, then along the R61 to Queenstown, right into Robertson Road, right into Calderwood Street to taxi rank in Calderwood Street Queenstown and return along the same route.

064 Khayelitsha - East London

From Khayelitsha, left into Mew Way, right onto N2, past Somerset West, Grabouw, Caledon, Swellendam, Riversdale, George, Knysna, Humansdorp, Port Elizabeth, Grahamstown, Fort Beaufort, Alice, King Williams Town, Mdantsane to East London and return the same route.

F55 Khayelitsha - King Williamstown

From taxi rank at the Trek Garage in Khayelitsha, into Lansdowne Road, left into Mew Way, right onto N2, along N2 to King Williamstown and return along the same route.

L79 Khayelitsha - Lady Frere

From taxi rank at the Trek Garage in Lansdowne Road Khayelitsha, left into Mew Way, left onto R300, onto N1 along N1 to Beaufort West into Donkin Street, right into Voortrekker Street, into R61, along R61 to Aberdeen, left onto R57 to Graaf Reinet, then along the R61 to Queenstown, straight to Lady Frere and return the same route. E9 Khayelitsha - East London

From taxi rank at the Trek Garage in Khayelitsha, into Lansdowne Road, left into Mew Way, right onto N2, along N2 to King Williams Town, along N2 to the Amalinda off-ramp in East London, proceed along the off-ramp to the stop street, turn right into Voortrekker Road and proceed along Voortrekker Road which becomes Amalinda Main Road to the Frere Hospital, turn right into Lennox Road and proceed to the 4 way stop at the Oriental Plaza, proceed along Milner Road to the stop street, turn right into St. John's Road to the robot, then turn left into North West Express Way, proceed along North West Express Way which becomes Buffalo Street, turn into East London taxi city rank and return.

OP.8315002. (2) LUSIZI COMENGTON MXOLISI CM ID No 5106065607087. (3) District: KUILSRIVIER. Postal address: 28 BOYCE STREET, DELFT SOUTH, 7100. (4) Additional Authority, Permit No. 1810038/0 from LUSIZI COMENGTON MXOLISI CM (15 x passengers, district: KUILSRIVIER). (5) 1 x 15 passengers. (6) The conveyance of taxi passengers. (7) Authority: Permit No. 1810038/0

E36 Delft South - Cape Town

50 Eindhoven Delft - Cape Town

Additional Authority

S75 Khayelitsha - Umtata

From Khayelitsha, left into Lansdowne Road, left into Mew Way, left onto N2 off-ramp to the R300, onto N1 to Beaufort West into Donkin Street, right into Voortrekker Road into R61 along R61 to Aberdeen, left onto R57 to Graaff Reinet then along the R61 to Queenstown, Cofimvaba, Engcobo straight to Umtata and return.

060 Khayelitsha - Mdantsane

From Khayelitsha left into Mew Way, left onto R300, right onto N1 along N1 to Beaufort West right onto R61 to Aberdeen, right onto R63 to Keiskammahoek, proceed along R352 to Tandala, left onto N2 to King Williams Town, right into Wellington Street to taxi rank in King Williams Town, Mdantsane and return the same route.

O61 Khayelitsha - Mdantsane

From Khayelitsha left into Mew Way, right onto N2, past Somerset West, Grabouw, Caledon, Swellendam, Riversdale, George, Knysna, Humansdorp, Port Elizabeth, Grahamstown to Fish River near Peddie and Ray to King Williams Town Mdantsane and return the same route.
E99 Khayelitsha - Mdantsane

From the Trek Garage in Lansdowne Road Khayelitsha, left into Mew Way, left onto N2, left onto R300, onto N1, along N1 to Beaufort West, right into R61, along R61 towards Graaff Reinette, turn right to Port Elizabeth, through Jansenville, Somerset East, Adelaide, Fort Beaufort, Madala, Alice, King Williams Town to Mdantsane and return along the same route subject to the condition that on the forward journey no passengers are picked -up after leaving Khayelitsha and on the return journey no passengers are dropped-off before reaching Khayelitsha.

M51 Khayelitsha - Matatiele

From taxi rank at the Trek Garage in Lansdowne Road Khayelitsha, left into Mew-Way, left onto R300, onto N1 along N1 to Beaufort West, into Donkin Street, right into Voortrekker Street, into R61 to Aberdeen, left onto R57 to Graaf Reinet, left onto N10 to Middelburg, left onto R58 to Steynsburg, Molteno, Dordrecht, Elliot, Indwe, Maclaer, Mount Fletcher straight to Matatiele and return the same route. S61 Khayelitsha - Tsolo

From Khayelitsha, left into Lansdowne Road, left into Mew Way, left onto N2 off-ramp to the R300, onto N1 to Beaufort West into Donkin Street, right into Voortrekker Road into R61 to Aberdeen, left onto R57 to Graaff Reinet left onto N10 to Middelburg, left onto R58 to Steynburg, Molteno, Dordrecht, Elliot, Indwe, Maclear, Tsolo and return along the same route. S74 Khayelitsha - Telle Bridge

From Khayelitsha, left into Lansdowne Road, left into Mew Way, left onto N2 off-ramp to the R300, onto the N1 proceed along the N1 to Beaufort West, Three Sisters, Richmond, Hanover, Colesburg, Venterstad, Burgersdorp, Aliwal North, Lady Grey, right onto R393 to Sterkspruit, Palmiet at Telle Bridge and return.

L80 Khayelitsha - Willowvale

From taxi rank at the Trek Garage in Lansdowne Road Khayelitsha, left into Mew Way, left onto R300, onto N1 along N1 to Beaufort West, into Donkin Street, right into Voortrekker Street, into R61, along R61 to Aberdeen, left onto R57 to Graaff Reinet, then along the R61 to Queenstown, Cofimvaba, Tsomo, Ngqamakhwe, Butterworth, Idutywa straight to Willowvale and return.

S37 Khayelitsha - East London

From Khayelitsha , left into Lansdowne Road, left into Mew Way, left onto N2 off-ramp to the R300, onto the N1 proceed along the N1 to Beaufort West,

right into R61 towards Graaf Reinet, Pearston through Jansenville, Somerset East, Adelaide, Alice, Fort Beaufort, Madala, King Williams Town, Bisho, Mdantsane, East London and return along the same route. C38 Khayelitsha - Queenstown

From the taxi rank at the Trek Garage in Lansdowne Road Khayelitsha, left into Mew Way, left onto R300, onto N1, along N1 to Beaufort West, into Donkin Street, right into Voortrekker Street, into R61, along R61 to Aberdeen, left onto R57 to Graaff Reinet, then along the R61 to Oueenstown, right into Robertson Road, right into Calderwood Street to taxi rank in Calderwood Street Queenstown and return along the same route.

064 Khayelitsha - East London

From Khayelitsha, left into Mew Way, right onto N2, past Somerset West, Grabouw, Caledon, Swellendam, Riversdale, George, Knysna, Humansdorp, Port Elizabeth, Grahamstown, Fort Beaufort, Alice, King Williams Town, Mdantsane to East London and return the same route. F55 Khayelitsha - King Williamstown

From taxi rank at the Trek Garage in Khayelitsha, into Lansdowne Road, left into Mew Way, right onto N2, along N2 to King Williamstown and return along the same route.

L79 Khayelitsha - Lady Frere

From taxi rank at the Trek Garage in Lansdowne Road Khayelitsha, left into Mew Way, left onto R300, onto N1 along N1 to Beaufort West into Donkin Street, right into Voortrekker Street, into R61, along R61 to Aberdeen, left onto R57 to Graaf Reinet, then along the R61 to Queenstown, straight to Lady Frere and return the same route. E9 Khayelitsha - East London

From taxi rank at the Trek Garage in Khayelitsha, into Lansdowne Road, left into Mew Way, right onto N2, along N2 to King Williams Town, along N2 to the Amalinda off-ramp in East London, proceed along the off-ramp to the stop street, turn right into Voortrekker Road and proceed along Voortrekker Road which becomes Amalinda Main Road to the Frere Hospital, turn right into Lennox Road and proceed to the 4 way stop at the Oriental Plaza, proceed along Milner Road to the stop street, turn right into St. John's Road to the robot, then turn left into North West Express Way, proceed along North West Express Way which becomes Buffalo Street, turn into East London taxi city rank and return.

OP.8315016. (2) Skotha Zukile Leanard ZL ID No 6407065525082. (3) District: PAARL. Postal address: D815 Mpakala Street, Mbekweni, Paarl, 7620. (4) NEW APPLICATION. (5) 1 x 22 passengers. (6) The conveyance of other. (7) Authority:

Charter service

From pick up points within a radius of 25 kilometres from place of business situated at D215 Mphakalasi Street, Mbekweni, Paarl to points within the Republic of South Africa and return.

OP.8315020. (2) Bhetani Nomzwebango Cynthia NC ID No 6309231148080. (3) District: PAARL. Postal address: B 89 Mphakalazi Street, Mbekweni, Paarl,

7655. (4) NEW APPLICATION. (5) 1 \times 15 passengers. (6) The conveyance of other. (7) Authority:

Charter

From pick up points within a radius of 25 kilometres from place of business situated at No B89 Mphakalas Street, Mbekweni, Paarl to points within Republic of South Africa and return.

OP.8315029. (2) VAN REENEN BRIAN VICTOR BV ID No 4610315129082. (3) District: WYNBERG. Postal address: 10 ALPHRONE WAY, TOKAI, TOKAI, 7945. (4) NEW APPLICATION. (5) 1 x 6 passengers. (6) The conveyance of other. (7) Authority:

Tourist

From pick up points within a radius of 50 kilometres from place of business situated at No 10 Alphonse Way, Tokai to points within the Western Cape and return.

OP.8315037. (2) DAMANE THANDILE JOSEPH TJ ID No 6003205739087. (3) District: WYNBERG. Postal address: 18 SATELITE STREET, KWEZI DRIVE, KHAYELITSHA, 7784. (4) NEW APPLICATION. (5) 1 x 15 passengers. (6) The conveyance of other. (7) Authority: 132 Khayelitsha - Bellville

From Taxi rank at Khayelitsha, left at traffic signal, left onto N2, proceed along N2, left at R300 off-ramp, along R300 towards Bellville, left at Kuilsriver / Bellville off-ramp, left into Strand Street, which becomes Voortrekker Road Bellville, left into Modderdam Road, right into Belrail Road to Bellville Taxi rank Bellville and return along the same route.

E79 Kuwait - Harare

From taxi rank in Site C Kuwait, left into Solomon Tshuku Street, left into Maphongwana Avenue, right into Lansdowne Road, into Luzuko and Driftsand, into Old Faure Road, back into Lansdowne Road, right into Mew Way, left into Pama Road, right into Kusana Road, right into Makabeni Road, left into Spine Road, left into Ntlazane Road, right into Steve Biko Road, left into Bukwayo Road, right into Ncumo Road, right into Funza Street, into Kuyasa, into Walter Sisulu Road, into Makaya Oscar Mpetha, into Tambo Road, into Batandwa Ndondo Road to Harare and return along the same route.

E80 Kuwait - Makaza

From taxi rank in Site C Kuwait, left into Solomon Tshuku Street, left into Maphongwana Avenue, right into Lansdowne Road, into Luzuko and Driftsand, into Old Faure Road, back into Lansdowne Road, right into Mew Way, left into Pama Road, right into Kusana Road, right into Makabeni Road, left into Spine Road, into Lwandle Drive, into Albertina Sisulu, into Mongezi Road, into Lawulo, right into Lansdowne Road, into Tutu Avenue, right into Lindela Road to Makaza and return along the same route.

E81 Kuwait - Macassar

From taxi rank in Site C Kuwait, right into Solomon Tshuku Street, left into Lansdowne Road, right into Mew Way, left into Pama Road, left into Bonga Drive (M45), into Sulani Drive, into Nyathi Avenue, into Lansdowne

Road, right into Fukutha Road, into Cekecha Road to Macassar and return along the same route.

OP.8315049. (2) Ncapayi Makaya M ID No 6707285652081. (3) District: STELLENBOSCH. Postal address: 85 7TH AVENUE, KAYAMNANDI, STELLENBOSCH, 7600. (4) NEW APPLICATION. (5) 1 x 16 passengers. (6) The conveyance of other. (7) Authority:

Scholar service

The conveyance of learners from their residences situated in Kayamandi to their respective school namely Weber Gedenk Primary School in Jamestown, Stellenbosch and return.

Timetable

Morning 06h00 - 07h00 Afternoon 14h00 - 1500

OP.8315057. (2) Wanana Midasi W ID No 7508036039084. (3) District: STELLENBOSCH. Postal address: Zone O, 487 Luyolo Street, Stellenbosch, 7600. (4) NEW APPLICATION. (5) 1 x 16 passengers. (6) The conveyance of other. (7) Authority:

Scholar service

The conveyance of learners from their residences to their respective school namely St Vincent R.C. Primary School and return.

Timetable

Morning 06h00 - 07h00 Afternoon 14h00 - 15h00

OP.8315061. (2) L AND S SHUTTLE SERVICE (PTY) LTD ID No 201416890607. (3) District: WYNBERG. Postal address: 11 Gxiya Street, Ilitha Park, Khayelitsha, 7784. (4) NEW APPLICATION. (5) 1 x 9 passengers. (6) The conveyance of other. (7) Authority: Charter

From pick up points within a radius of 30 kilometres from place of business which is situated at No 11 Gxiya Street, Ilitha Park Khayelitsha to points within the Western Cape and return along the same route.

OP.8315062. (2) L AND S SHUTTLE SERVICE (PTY) LTD ID No 201416890607. (3) District: WYNBERG. Postal address: 11 Gxiya Street, Ilitha Park, Khayelitsha, 7784. (4) NEW APPLICATION. (5) 1 x 7 passengers. (6) The conveyance of other. (7) Authority: Charter

Please refer to application 8315061 for route

OP.8315063. (2) L AND S SHUTTLE SERVICE (PTY) LTD ID No 201416890607. (3) District: WYNBERG. Postal address: 11 Gxiya Street, Ilitha Park, Khayelitsha, 7784. (4) NEW APPLICATION. (5) 1 x 14 passengers. (6) The conveyance of other. (7) Authority: Charter

Please refer to application 8315061 for route

```
OP.8315064. (2) CAPE XTREME ADVENTURE TOURS ID No 200517391923. (3)
District: GOODWOOD. Postal address: 13 STATION ROAD, MAITLAND, CAPE TOWN,
8000. (4) NEW APPLICATION. (5) 1 x 13 passengers. (6) The conveyance of
taxi passengers. (7) Authority:
Tourist Services
______
From pick up points within a radius of 50 kilometres from place of
business situated at 13 Station Road, Maitland to points within the
Western Cape and Eastern Cape and return.
OP.8315066. (2) MARINE TAXIS CC ID No CK921354723. (3) District: CAPE
TOWN. Postal address: P.O. BOX 12680, TYGERDAL, BELLVILLE, 7530. (4) NEW
APPLICATION. (5) 1 \times 5 passengers. (6) The conveyance of other. (7)
Authority:
Metered taxi service
From pick up points within a radius of 35 kilometres from place of
business situated at Woodstock to places within a 150 kilometres radius
and return along the same route.
Tariff
Waiting time: for every hour waiting time......R60,00
(Only to be charged when the hirer request the taxi to wait)
Every extra 25 kilograms or part thereof.......R1,00
OP.8315067. (2) MARINE TAXIS CC ID No CK921354723. (3) District: CAPE
TOWN. Postal address: P.O. BOX 12680, TYGERDAL, BELLVILLE, 7530. (4) NEW
APPLICATION. (5) 1 \times 5 passengers. (6) The conveyance of other. (7)
Authority:
Metered taxi service
Please refer to application 8315066 for route
OP.8315068. (2) MARINE TAXIS CC ID No CK921354723. (3) District: CAPE
TOWN. Postal address: P.O. BOX 12680, TYGERDAL, BELLVILLE, 7530. (4) NEW
APPLICATION. (5) 1 \times 5 passengers. (6) The conveyance of other. (7)
Authority:
Metered taxi service
Please refer to application 8315066 for route
OP.8315069. (2) MARINE TAXIS CC ID No CK921354723. (3) District: CAPE
TOWN. Postal address: P.O. BOX 12680, TYGERDAL, BELLVILLE, 7530. (4) NEW
APPLICATION. (5) 1 x 5 passengers. (6) The conveyance of other. (7)
Authority:
Metered taxi service
Please refer to application 8315066 for route
OP.8315070. (2) MARINE TAXIS CC ID No CK921354723. (3) District: CAPE
TOWN. Postal address: P.O. BOX 12680, TYGERDAL, BELLVILLE, 7530. (4) NEW
APPLICATION. (5) 1 \times 5 passengers. (6) The conveyance of other. (7)
Authority:
```

Metered taxi service

Please refer to application 8315066 for route

OP.8315073. (2) SIBANYE BUS SERVICES PTY LTD ID No 200001058807. (3) District: CAPE TOWN. Postal address: P O Box 2307, CAPE TOWN, 8000. (4) NEW APPLICATION. (5) 1 x 15 passengers. (6) The conveyance of other. (7) Authority:

Students and Staff and their personal effects of the University of Cape Town - $\,$

Route 1 Upper Campus - Claremont Transport Interchange

Todae I oppor odmpdo ozdzemono izanoporo zneoromango

From Claremont Station, north along Fir Street, left into Hawthorne Road, right into Main Road, north along Main Road left into Woolsack Drive up to Ring Road, (See 18h00 - 24h00.) Around Ring Road bearing right to Princess Anne Interchange. Down Princess Anne Avenue; 06h00 - 18h00: bearing left down onto Klipper Road; 18h00 - 24h00: bearing right onto Newlands Avenue down onto Klipper Road; 18h00 - 24h00: bearing right onto Newlands Avenue at the Tugwell Terminus. Right onto Main Road through Claremont turning left into Ralph Street to the transport interchange stop.

Route 2 Upper Campus - Dean Street Loop

From Ring Road West stop, around Ring Road bearing right to Princess Anne interchange. Down Princess Anne Avenue, right into Newlands Avenue, turn left down Dean Street, left onto Main Road, north along Main Road left into Woolsack Drive up to ring road west stop.

Route 3 Upper Campus - Sandown Road Parking

From Sandown Road right into Camp Ground Road left into Belmont Road, right onto and along Main Road, left into Woolsack Drive, around the Upper Campus via Ring Road bearing right to Princess Anne interchange. Down Princess Anne Avenue bearing left to Klipper Road. Left onto Main Road.Right into Belmont and right onto Camp Ground Road to Sandown Road. Route 4 Upper Campus - Lea Marquard & Tugwell Residences

From Tugwell Hall, along Baxter Road, right onto Woolsack. Up to stop at UCT Sports Centre. Sports Centre to University Avenue north stop; peak: north stop U - turn, down Ring Road to Woolsack Drive; off peak: along Ring Road to Ring Road west stop, to Ring Road south stop. South along Ring Road to Princess Anne interchange and left onto Rhodes Drive. Left to Woolsack Drive; down Woolsack Drive, left onto Main Road, left into Chapel Road, left into Baxter Road to Tugwell stop.

Route 5 Upper Campus - Forest Hill Residence

South from Forest Hill Residence at north end of Avenue Road, south along Avenue Road, left into Rhodes Avenue then right onto Main Road. Right onto Wolsack Drive. Up to stop at University Avenue north stop. Along Ring Road to Ring Road west stop. Along Ring Road to University Avenue south stop. South along Ring Road to Princess Anne interchange and left onto Rhodes Drive. Left into Woolsack Drive, left onto Main Road, left into Rhodes Avenue, right into Avenue Road to Forest Hill Residence. Route 6 Upper Campus - Clarinus Village Residence

Down Anzio Road from Claredon / Carinus Residences, right onto Rhodes Drive left off Rhodes to Woolsack, right onto Woolsack. Up to first stop at University Avenue north stop. Along Ring Road to Ring Road west stop. Along Ring Road to University Avenue south stop. South along Ring Road to Princess Anne interchange and left onto Rhodes Drive. Return to Claredon / Carinus via Rhodes Drive and Anzio Road. Alternative empty return route from university north stop onto Rhodes Drive and same route to Claredon / Carinus.

Route 7 Upper Campus - Rochester House Residence

From Rochester House, across Browning Road into Falmouth Road. Right into Anzio road. 06h00 to 18h00: Up Anzio Road and left onto Rhodes Drive south bound. 18h00 to 24h00: Up Anzio Road, bearing straight on up to Clarinus Village. Back down from Clarinus, bearing right onto Rhodes Drive south bound. Left of Rhodes Drive down to Woolsack Drive. Around Ring Road, bearing right down to Princess Anne interchange. Left onto rhodes drive north bound and bearing right off to Groote Schuur Hospital. 06h00 - 18h00: Bear right down Anzio Road. 18h00 - 24h00: bear left up to Clarinus. Back down to Anzio Road; left into Falmouth Road, across Browning Road and into Rochester House.

Route 8 Upper Campus - Mowbray Transport Interchange

Right out Mowbray Transport Interchange into Durban Road - St Peters Road. Left into Main Road, right into Woolsack Drive. Up University Avenue north stop. Along Ring Road to Ring Road west stop. Along Ring Road to University Avenue south stop. South along Ring Road to Princess Anne Interchange and left onto Rhodes Drive. Left into Woolsack, left onto Main Road. Right into St Peters Road - Durban Road, left into Mowbray Transport Interchange.

Route 9 Upper Campus - Liesbeek Gardens Residence

Right out of Liesbeek Gardens Residence into Selby Road. Left into Durban Road - St Peters Road. Left into Main Road: Dedicated services: right into Woolsack Drive. Shared service: right into chapel, left into Baxter to Tugwell Terminus. Right into Woolsack up to stop at University Avenue north stop. Along Ring Road to University Avenue south stop. South along Ring Road to Princess Anne interchange and left onto Rhodes Drive. Left into Woolsack Drive left onto Main Road. Right into St Peters Road - Durban Road right into Selby Road and left into Liesbeek Gardens Residence.

Route 10 Upper Campus - Hiddingh Hall, Cape Town

Left from Hiddingh Hall into Annadale - Mill - Jutland Street onto De Waal Drive - Rhodes Drive. Left off Rhodes to Woolsack, right onto Woolsack. Up to first stop at University Avenue north stop. Along Ring Road to Ring Road west stop. Along Ring Road to Ring Road avenue south stop. South along Ring Road to Princess Anne interchange and left onto Rhodes Drive. Return to Hiddingh Hall via Rhodes Drive, De Waal Drive, Jutland, Mill and Annandale Streets.

Timetable:

Services to be rendered daily from 06h00 to 24h00 at the frequencies stipulated in the timetables.

Tariffs:

As contracted between the holder of the operating licence and the $\operatorname{University}$ of $\operatorname{Cape}\ \operatorname{Town}$.

Validity: From 2015/01/01 to 2015/12/31

Subject to the following conditions:-

A.1. That no passengers are picked up or dropped off on main road between claremont and wynberg, save and except at the following uct properties/residences situated along the said main road:

- Groote Schuur
- Rondeberg
- T.B. Davie Court
- Baxter Theatre
- Escair
- Leo Marquard
- Tugwell
- -Klindini
- College House
- Glenres
- J.P. Duminy
- Shell Court
- Mill Court
- Forest Hill
- North Grange

b. Charter service of students and staff of the University of Cape Town, and their personal effects - from points within a radius of 20 km from the Jameson Hall, Upper Campus, University of Cape Town to points within the Republic of South Africa and return.

OP.8315082. (2) Mdlulwa Ntombentle Vivienne NV ID No 5702210713083. (3) District: WYNBERG. Postal address: 844 Velile Street, Khayelitsha, Khayelitsha, 7784. (4) NEW APPLICATION. (5) 1 x 22 passengers. (6) The conveyance of other. (7) Authority: Charter Services

From pick up points within a radius of 20 kilometres from place of business situated at A444 Velile Street, Khayelitsha to points within the Republic of South Africa and return.

OP.8315083. (2) Mdlulwa Ntombentle Vivienne NV ID No 5702210713083. (3) District: WYNBERG. Postal address: 844 Velile Street, Khayelitsha, Khayelitsha, 7784. (4) NEW APPLICATION. (5) 1 x 22 passengers. (6) The conveyance of other. (7) Authority:

Charter Services

Please refer to application 8315083 for route

OP.8315086. (2) G EDWARDS TRANSPORT CC ID No 200822415323. (3) District: BELLVILLE. Postal address: 13 8TH AVENUE, RONDEBOSCH EAST, 7764. (4) NEW APPLICATION. (5) 1 x 13 passengers. (6) The conveyance of taxi passengers. (7) Authority:

Minibus

4 Dollarillo M

4 Bellville - Mowbray

From the taxi rank at Bellville, right into Charl Malan Street, right into Bellrail Road, right into Modderdam Road which becomes Duinefontein Road, right into Klipfontein Road, along Klipfontein Road which becomes Durban Road to taxi rank at Mowbray railway station and return along the same route.

OP.8315088. (2) SONJANI MPUMELELO PATRIC MP ID No 7202115740081. (3) District: KNYSNA. Postal address: BOX 574 WHITE LOCATION, KNYSNA, KNYSNA, 6570. (4) Additional Authority, Permit No. 1741783/4 from SONJANI MPUMELELO PATRIC MP (14 x passengers, district: KNYSNA). (5) 1 x 14 passengers. (6) The conveyance of taxi passengers. (7) Authority: Permit No. 1741783/4 Existing Authority Minibus Taxi Service ______

996 Knysna - Hornlee 997 Knysna - Nekkies ______

998 Knysna - Concordia (Knysna)

999 Knysna - Keurhoek

P86 Knysna Sanlam Taxi rank - Port Elizabeth

P83 Knysna Sanlam Taxi Rank - Queenstown

P85 Knysna Sanlam Taxi Rank - Umtata -----

P82 Knysna Sanlam Taxi Rank - Keiskamahoek

P84 Knysna Sanlam Taxi Rank - Lusikisiki

P81 Knysna Sanlam Taxi Rank - East London

P80 Knysna Sanlam Taxi Rank - Khayelitsha (Cape Town)

Additional Authority

Knysna - Johannesburg

From Sanlam taxi rank in Knysna turn right join N2 pass Wilderness pass Sedgefield pass George pass Mossel Bay pass Oudtshoorn pass De Rust pass Beaufort West pass Colesburg pass Bloemfontein pass Welkom pass Kroonstad to Johannesburg Park Station drop off and pick up and return along the same route.

Knysna - Plettenberg Bay

From Knysna raxi rank along N2 to Plett turn off for Kwanokuthula, right to Sishuba , drop off in Kwanokuthula rank, right to N2 straight to Plettenberg Bay Main Rank drop off and pick up and return along the same route.

Knysna - Sedgefield

From taxi rank in Nelson Street, Knysna onto N2 to taxi rank in King Fischer Street, Sedgefield and return.

N14 Knysna - King Williams Town

From the rank to Nelson Street, Turn right at the robot, turn right again out of town, on N2, via Plettenberg Bay, Humansdorp, Port Elizabeth,

Grahamstown, Peddie and King Williamstown, drop off at the rank in King Williamstown, come back to Port Elizabeth, load at the rank and return to Knysna.

U46 Knysna Sanlam Taxi Rank - Matatiele

From Sanlam taxi rank in Knysna turn left join N2 pass Plettenberg Bay pass Humansdorp pass Jeffreys Bay pass Port Elizabeth pass Fort Beafort pass Seymour pass Whittlesea pass Queenstown pass Lady Frere pass Cala pass Elliot pass Ugie pass Maclear pass Mount Fletcher proceed to Matatiele drop off and pick up and return the same route.

U47 Knysna Sanlam Taxi Rank - Qumbu

From Sanlam taxi rank in Knysna turn left join N2 pass Plettenberg Bay pas Humansdorp pass Jeffreys Bay pass Port Elizabeth pass Grahamstown pass Peddie pass King Williamstown pass Komga pass Butterworth pass Idutywa pass Umtata pass Tsolo proceed to Qumbu drop off and pick up and return.

U48 Knysna Sanlam Taxi Rank - Elliot

From Sanlam Taxi Rank in Knysna turn right join N2 via Wilderness pass George pass Uniondale pass Willowmore pass Aberdeen pass Graaff Reinet pass Cradock pass Tarkastad pass Queenstown pass Lady Frere pass Cala proceed to Elliot drop off and pick up and return.

OP.8315092. (2) JEZILE ZAMILE Z ID No 6410106255081. (3) District: BELLVILLE. Postal address: NY 63, ROOM 10, GUGULETU, 7750 c/o MR KC RAMATLAKANE 37 PIET MY VROU STREET, KLEINVLEI, EERSTERIVER, 7100. (4) NEW APPLICATION. (5) 1 x 14 passengers. (6) The conveyance of taxi passengers. (7) Authority: Minibus

2 Bellville - Nyanga

From taxi rank at Bellville, right into Charl Malan Street, right into Bellrail Road, right into Modderdam Road, left into Borchards Quarry Road, right into Ny 108, left into Owen Road, left into Millers Road, right into Zwelitsha Drive, right into Sithandathu Road to Nyanga taxi rank and return along the same route.

P54 Bellville - Cape Gate Mall

From Bellville public transport interchange, right into Charl Malan left Voortrekker right into Durban Road, right into N1, left into Okavango Road, right into Cape Gate Centre and return along the same route. F77 Bellville - Mitchells Plain

From taxi rank in Bellville, into Charl Malan Street, right into Voortrekker Road, right into R300, along R300, left into AZ Berman Road, right into Imperial Road, right into First Avenue to Mitchells Plain taxi rank Mitchells Plain and return along the same route.

175 Bellville - Eversdal

From taxi rank in Bellville, into Charl Malan Street, right into Voortrekker Road, left with Old Paarl Road, left into Bill Bezudenhout Avenue, right into Suikerbossie Street, left into Old Oak Road, right into Panorama Road, left into Mountainview, right into Edelweis Street, right into Kendal Road, right into Sondal cross Eversdal Road into

Mopanie Street, left into Bethanie Street, right into Vyeboom Street, Eversdal and return as follow: right into Hebron Street cross Eversdal Road, into Chanteleur cross Mountanview into Panoram Road cross Old Paarl Road, into Sonneblom Street, left into Bill Bezuidenhout, right into Old Paarl Road, right into Voortrekker Road, left into Charl Malan Street to taxi rank in Bellville railway station.

OP.8315093. (2) MBAYIMBAYI MNTUYINDODA M ID No 4207105457086. (3) District: BELLVILLE. Postal address: 1602, NEW CROSS ROADS, NYANGA, 7755 c/o MR KC RAMATLAKANE 37 PIET MY VROU STREET, KLEINVLEI, EERSTERIVER, 7100. (4) NEW APPLICATION. (5) 1 x 15 passengers. (6) The conveyance of taxi passengers. (7) Authority:

Minibus

2 Bellville - Nyanga

From taxi rank at Bellville, right into Charl Malan Street, right into Bellrail Road, right into Modderdam Road, left into Borchards Quarry Road, right into Ny 108, left into Owen Road, left into Millers Road, right into Zwelitsha Drive, right into Sithandathu Road to Nyanga taxi rank and return along the same route.

OP.8315121. (2) WOW CAPETOWN TOURS CC W ID No 200510714623. (3) District: WYNBERG. Postal address: 54 SUNNYSIDE ROAD, RONDEBOSCH EAST, CAPETOWN, 7780. (4) NEW APPLICATION. (5) 1 x 7 passengers. (6) The conveyance of other. (7) Authority:

Tourist Service

From pick up points situated within a radius of 25 kilometres from place of business at 54 Sunnyside Road, Rondebosch East, Cape Town to points within the Republic of South Africa and return.

OP.8315122. (2) WOW CAPETOWN TOURS CC W ID No 200510714623. (3) District: WYNBERG. Postal address: 54 SUNNYSIDE ROAD, RONDEBOSCH EAST, CAPETOWN, 7780. (4) NEW APPLICATION. (5) 1 \times 4 passengers. (6) The conveyance of other. (7) Authority:

Tourist Service

Please refer to application 8315121 for route

OP.8315127. (2) Ngidi Ntuthuko Eric NE ID No 8111265500089. (3) District: KUILSRIVIER. Postal address: 1012 Chelsea Street, Unit 4 Dagbreek Ruwari, Brackenfell, 7560. (4) NEW APPLICATION. (5) 1 x 5 passengers. (6) The conveyance of other. (7) Authority:

Metered taxi

With pick up radius of 30-50 kilometres fromk place of business situated at 1012 Chelsea Street, Unit 4, Dagbreek Ruwari, Brackenfell and around that point.

Tariffs

Start(flagfall).....R2,00 for each kilometre....R10,00

for each kilometre....R10,00
Waiting time: for every hour waiting time....R48,00
(only to be charged when the hirer requested the taxi to wait)
Luggage: for the first 25 kilogramno charge

for every extra 25 kilogram or part thereof ... R1,00

OP.8315128. (2) Ngidi Ntuthuko Eric NE ID No 8111265500089. (3) District: KUILSRIVIER. Postal address: 1012 Chelsea Street, Unit 4 Dagbreek Ruwari, Brackenfell, 7560. (4) NEW APPLICATION. (5) 1×5 passengers. (6) The conveyance of other. (7) Authority:

Metered taxi

Please refer to application 8315127 for route

OP.8315147. (2) BOKWE THANDEKA CATHERINE TC ID No 5903260691084. (3) District: WYNBERG. Postal address: 1 Dove Street, Blue Downs, Electric City, 7100. (4) NEW APPLICATION. (5) 1 \times 16 passengers. (6) The conveyance of taxi passengers. (7) Authority: Minibus

F21 Khayelitsha - Nyanga

From taxi rank at Site C Khayelitsha, right into Solomon Tshuku Avenue, right into Lansdowne Road, into Luzuko Location, across Symphony Way, cross Eisleben Road, right into Emms Drive, right into taxi rank in Nyanga and return along the same route. Subject to the condition that passengers are only dropped-off in Nyanga and not picked-up. F22 Khayelitsha - Langa

From taxi rank at Site C Khayelitsha, right into Solomon Tshuku Avenue, right into Lansdowne Road, into Luzuko Location, across Symphony Way, cross Eisleben Road, cross Emms Drive, right into Ny1, into Valhalla Drive, left into Plakkies Road to Netreg railway station/ taxi rank, into Plakkies Road, left into Valhalla Drive, left into Jakkalsvlei Road, right into Bonteheuwel Avenue, cross Vanguard Drive to Langa, into Washington Street, to taxi rank in Washington Street, right into Sandile Avenue to Langa railway station and return along the same route subject to the condition that passengers are only dropped-off in Langa and not picked-up.

F23 Khayelitsha - Langa

From taxi rank at Site C Khayelitsha, right into Solomon Tshuku Avenue, left into Lansdowne Road, left into Mew Way, left onto N2, left into Bunga Avenue, right into Washington Street, pass Langa police station, left into Jungle Walk Avenue, via Langa railway station, right into Sandile Avenue, left into Washington Street to taxi rank in Langa and return along the same route. Subject to the condition that passengers are only dropped-off in Langa and not picked-up. E79 Kuwait - Harare

From taxi rank in Site C Kuwait, left into Solomon Tshuku Street, left into Maphongwana Avenue, right into Lansdowne Road, into Luzuko and Driftsand, into Old Faure Road, back into Lansdowne Road, right into Mew Way, left into Pama Road, right into Kusana Road, right into Makabeni Road, left into Spine Road, left into Ntlazane Road, right into Steve Biko Road, left into Bukwayo Road, right into Ncumo Road, right into Funza Street, into Kuyasa, into Walter Sisulu Road, into Makaya Oscar Mpetha, into Tambo Road, into

Batandwa Ndondo Road to Harare and return along the same route. E80 Kuwait - Makaza

From taxi rank in Site C Kuwait, left into Solomon Tshuku Street, left into Maphongwana Avenue, right into Lansdowne Road, into Luzuko and Driftsand, into Old Faure Road, back into Lansdowne Road, right into Mew Way, left into Pama Road, right into Kusana Road, right into Makabeni Road, left into Spine Road, into Lwandle Drive, into Albertina Sisulu, into Mongezi Road, into Lawulo, right into Lansdowne Road, into Tutu Avenue, right into Lindela Road to Makaza and return along the same route.

E81 Kuwait - Macassar

201 11411410 11404004

From taxi rank in Site C Kuwait, right into Solomon Tshuku Street, left into Lansdowne Road, right into Mew Way, left into Pama Road, left into Bonga Drive (M45), into Sulani Drive, into Nyathi Avenue, into Lansdowne Road, right into Fukutha Road, into Cekecha Road to Macassar and return along the same route.

E98 Khayelitsha - Umtata

From the taxi rank at the Trek Garage in Lansdowne Road Khayelitsha, left into Mew Way, left onto R300, onto N1, along N1 to Beaufort West, into Donkin Street, right into Voortrekker Street, into R61, along R61 to Aberdeen, left onto R57 to Graaff Reinet, then along the R61 to Queenstown, right into Robertson Road, right into Calderwood Street to taxi rank in Calderwood Street Queenstown, into R61 to taxi rank in Umtata and return along the same route.

From taxi rank at the Trek Garage in Lansdowne Road Khayelitsha, left into Mew Way, left onto R300, onto N1 along N1 to Beaufort West into Donkin Street, right into Voortrekker Street, into R61, along R61 to Aberdeen, left onto R57 to Graaf Reinet, then along the R61 to Queenstown, straight to Lady Frere and return the same route. O60 Khayelitsha - Mdantsane

From Khayelitsha left into Mew Way, left onto R300, right onto N1 along N1 to Beaufort West right onto R61 to Aberdeen, right onto R63 to Keiskammahoek, proceed along R352 to Tandala, left onto N2 to King Williams Town, right into Wellington Street to taxi rank in King Williams Town, Mdantsane and return the same route.

O61 Khayelitsha - Mdantsane

From Khayelitsha left into Mew Way, right onto N2, past Somerset West, Grabouw, Caledon, Swellendam, Riversdale, George, Knysna, Humansdorp, Port Elizabeth, Grahamstown to Fish River near Peddie and Ray to King Williams Town Mdantsane and return the same route.

M44 Khayelitsha - Matatiele

From the taxi rank at the Trek Garage in Lansdowne Road Khayelitsha, left into Mew Way, left onto R300, onto N1 along N1 to Beaufort West, into Donkin Street, right into Voortrekker Street, onto R61 to Aberdeen, left onto R57 to Graaf Reinett, left onto N10 to Middelburg, left onto R58 to Steynsburg, Molteno, Dordrecht, Elliot, Indwe, Maclear, Mount Fletcher straight to Matatiele and return the same route.

N89 Khayelitsha - Cala

From taxi rank at the Trek Garage in Lansdowne Road Khayelitsha left into Mew Way onto R300, Onto N1 along N1 via Beaufort West into Donkin Street,

right into Voortrekker Road Street, into R61 along R61 Via Aberdeen left onto R57 via Graaf Reinet, left onto N10 via Middleburg, left onto R58 via Steynsburg, Molteno, Dordrecht, Elliot, Indwe to Cala and return along the same route.

E20 Khayelitsha - Tsolo

From taxi rank at the Trek Garage Khayelitsha, into Lansdowne Road, left into Mew Way, left onto N2, along N2, left onto R300 towards N1, onto N1, along N1 to Richmond, right onto R398, along R398 to Middelburg, onto R56, along R56 to Indwe, right onto R396, along R396 to taxi rank at Tsolo and return along the same route.

F61 Khayelitsha - Telle Bridge

From taxi rank at Trek Garage in Lansdowne Road Khayelitsha, left into Mew Way, left onto N2, along N2 to R300, onto R300 to N1, onto N1 to Colesberg, right onto R58 to Lady Grey, right onto R393 to Sterkspruit onto Palmiet at Telle Bridge and return along the same route. L80 Khayelitsha - Willowvale

From taxi rank at the Trek Garage in Lansdowne Road Khayelitsha, left into Mew Way, left onto R300, onto N1 along N1 to Beaufort West, into Donkin Street, right into Voortrekker Street, into R61, along R61 to Aberdeen, left onto R57 to Graaff Reinet, then along the R61 to Queenstown, Cofimvaba, Tsomo, Ngqamakhwe, Butterworth, Idutywa straight to Willowvale and return.

M38 Khayelitsha - Umtata

From Khayelitsha to Umtata via Paarl, Worcester, Touwsriver, Leeu Gamka, Beaufort West, Aberdeen, Graaff Reinet, Cradock, Tarkastad, Queenstown and return subject to the condition that no persons may be picked up on the forward journey after leaving Khayelitsha and on the return journey no passengers may be picked up after leaving Umtata and not be set down before reaching Khayelitsha.

063 Khayelitsha - Queenstown

From Khayelitsha ,left onto R300 onto N1 ,along N1 to Beaufort West , right into R61 Towards Graaf Reinet, Pearston, through Jansenville, Somerset East, Adelaide, Fort Beaufort, turn left Seymour, Sada, Whittlesea, Cathcart , Queenstown and return the same route.

OP.8315155. (2) NDOKO TEMBISILE CLIFFORD TC ID No 5602135766085. (3) District: WYNBERG. Postal address: NY 126 NO.27, GUGULETU, 7750. (4) NEW APPLICATION. (5) 1 x 15 passengers. (6) The conveyance of taxi passengers. (7) Authority: Minibus

C16 Guguletu - Cape Town -----

From Eyona taxi rank at Guguletu, right into Nyl, left into Klipfontein Road, right into Duinefontein Road, left into N2 which becomes Settlers Way, along Eastern Boulevard, left into Oswald Pirow Road, right to Top Deck Cape Town railway station and return along the same route. D16 Guguletu - Cape Town

From taxi rank at Eyona Guguletu, right into Ny1, left into Klipfontein

Road, into Durban Road, into St Peters Road, right into Main Road Mowbray, along Main Road which becomes Victoria Road, which becomes Sir Lowry Road, right into Oswald Pirow Street, left into Top Deck Cape Town railway station cape town and return along the same route. M74 Guguletu - Mowbray

From taxi rank at Eyona, right into Ny1, left into Klipfontein Road, along Klipfontein Road which becomes Durban Road into Peters Road at the Eastern Side of Mowbray and return.

OP.8315156. (2) Khanyiwe Rex Mtuselele RM ID No 6212255993086. (3) District: WYNBERG. Postal address: 46 Ana Boom Street, Delft South, 7750. (4) Additional Authority, Permit No. 1843653/0 from Khanyiwe Rex Mtuselele RM (13 x passengers, district: WYNBERG). (5) 1×13 passengers. (6) The conveyance of taxi passengers. (7) Authority: Permit No. 1843653/0

E43 Samora Machel - Cape Town

I25 Samora Machel - Melkbosstrand - Killarney

Additional Authority

U74 Gugulethu - Umtata

From Gugulethu Eyona Public Interchange, right into Steve Biko Street, left into Klipfontein Road, right into Duinefontein Road, right into N2 along N2 to taxi rank Umtata and return along the same route. U75 Gugulethu - Queenstown

From Gugulethu Eyona Public Interchange, right into Steve Biko Street, left into Klipfontein Road, right into Duinefontein Road, right into N2 along N2, left onto R300 proceed straight along the R300, right into N1, along N1 to Beaufort West, right into R61 along R61 to Aberdeen, left onto R57 to Graaff - Reinet right to Queenstown, right onto R61 to Queenstown right into Robinson Street, right into Caldewood Street to taxi rank in Calderwood Street, Queenstown and return along the same route.

U76 Gugulethu - Tsolo

From Gugulethu Eyona Public Interchange, right into Steve Biko Street, left into Klipfontein Road, right into Duinefontein Road, right into N2 along N2 left onto R300 proceed straight along the R300 right into N1 along N1 to Beaufort West right into R61, left onto N9 to Graaff - Reinet along N9 to Middelburg right at R56 to Steynsburg along R56 to Indwe via Maclear along R56 to Tsolo and return along the same route. U77 Gugulethu - Tsolo

From Gugulethu Eyona Public Interchange, right into Steve Biko Street, left into Klipfontein Road, right into Duinefontein Road, right into N2 along N2 left onto R300 proceed straight along the R300 right into N1 $\,$ along N1 to Beaufort West right into R61, left onto N9 to Graaff - Reinet along N9 to Middelburg left into R56 to Steynburg into Molteno, into Dodrecht into Indwe into Ugie into Maclear to Tsolo and return along the same route.

U78 Gugulethu - Mount Fletcher

From Gugulethu Eyona Public Interchange, right into Steve Biko Street, left into Klipfontein Road, right into Duinefontein Road, right into N2 along N2 left onto R300 proceed straight along the R300 right into N1 along N1 to Beaufort West right into R61, left onto N9 to Graaff -Reinet, right into N10 to Cradock, left into R61 to Tarkastad, right into N6 to Queenstown, right into Robinson Street, right into Calderwood Street, into Lady Frere into Cala right into R56 to Elliot into Maclear, left to Mount Fletcher and return along the same route. U79 Gugulethu - King Williams Town

From Gugulethu Eyona Public Interchange, right into Steve Biko Street, left into Klipfontein Road, right into Duinefontein Road, right into N2 along N2 to King Williams Town and return along the same route. U80 Gugulethu - Lusikisiki

From Gugulethu Eyona Public Interchange, right into Steve Biko Street, left into Klipfontein Road, right into Duinefontein Road, right into N2 along N2 left onto R300 proceed straight along the R300 right into N1 along N1 to Beaufort West, right into R61, left onto N9 to Graaf-Reinet, right into N10 to Cradock, left into R61 to Tarkastad, right into N6 to Queenstwon into Cathcart right into Cofimvaba into Engcobo into Umtata left into N2 to Qumbu into Mount Ayliff, Mount Fletcher into Flagstaff to Lusikisiki and return along the same route.

U81 Gugulethu - Port St Johns

From Gugulethu Eyona Public Interchange, right into Steve Biko Street, left into Klipfontein Road, right into Duinefontein Road, right into N2 along N2 left onto R300 proceed straight along the R300 right into N1 along N1 to Beaufort West right into R61, left onto N9 to Graaff - Reinet right into N10 to Cradock from N10 right into R61 to Tarkastad right into N6 to Queenstown into Cathcart right into Cofimvaba into Engcobo into Umtata right into Bandingville into Libode via Ntlaza to Port St. John and return along the same route.

U82 Gugulethu - Coffi Bay

From Gugulethu Eyona Public Interchange, right into Steve Biko Street, left into Klipfontein Road, right into Duinefontein Road, right into N2 along N2 left onto R300 proceed straight along the R300 right into N1 along N1 to Beaufort West right into R61, left onto N9 to Graaff -Reinet, right into N10 to Cradock from N10 right into R61 to Tarkastad, right into N6 to Queenstown into Cathcart right into Cofimvaba into Engcobo into Umtata right into N2 left into Viedgersville Road to Coffi Bay and return along the same route.

U83 Gugulethu - Lady Frere

From Gugulethu Eyona Public Interchange, right into Steve Biko Street, left into Klipfontein Road, right into Duinefontein Road, right into N2 along N2 left onto R300 proceed straight along the R300 right into N1 along N1 to Beaufort West right into R61 to Aberdeen, left onto R57 to Graaf Reinet right onto R61 to Queenstown into Calderwood Street to taxi rank in Calderwood Street, Queenstown right into Cathcart Street along R61 to taxi rank in Lady Frere and return along the same route. U84 Gugulethu - Bhizana

From Gugulethu Eyona Public Interchange, right into Steve Biko Street, left

into Klipfontein Road, right into Duinefontein Road, right into N2 along N2 left onto R300 proceed straight along the R300 right into N1 along N1 to Beaufort West right into R61, left onto N9 to Graaff - Reinet right into N10 to Cradock from N10 right into R61 to Tarkastad right into N6 to Queenstown into Cathcart right into Cofimvaba into Engcobo into Umtata left into N2 to Mount Ayliff right into R61 to Bhizana and return along the same route.

U85 Gugulethu - Elliotdale (Xhorha)

From Gugulethu Eyona Public Interchange, right into Steve Biko Street, left into Klipfontein Road, right into Duinefontein Road, right into N2 along N2 left onto R300 proceed straight along the R300 right into N1 along N1 to Beaufort West right into R61, left onto N9 to Graaff - Reinet right into N10 to Cradock from N10 right into R61 to Tarkastad right into N6 to Queenstown into Cathcart right into R61 to Cofimvaba right to Tsomo into Ngqamakhwe to Ndabakazi left into N2 to Butterworth into Idutywa along N2 right into Viedgersville into Mqanduli to Elliotdale and return along the same route.

U86 Gugulethu - Mdantsane

From Gugulethu Eyona Public Interchange, right into Steve Biko Street, left into Klipfontein Road, right into Duinefontein Road, right into N2 along N2 to Mdantsane and return along the same route.

U87 Gugulethu - Mdantsane

From Gugulethu Eyona Public Interchange, right into Steve Biko Street, left into Klipfontein Road, right into Duinefontein Road, right into N2 along N2 left onto R300 proceed straight along the R300 right into N1 along N1 to Beaufort West right into R61, right into R61 to Aberdeen right onto R63 to Keiskammahoek proceed along R352 to Tandala left into N2 to King Williams Town, Mdantsane and return along the same route. U88 Gugulethu - Matatiele

From Gugulethu Eyona Public Interchange, right into Steve Biko Street, left into Klipfontein Road, right into Duinefontein Road, right into N2 along N2 left onto R300 proceed straight along the R300 right into N1 along N1 to Beaufort West right into R61, left onto N9 to Graaff - Reinet along N9 to Middelburg left into R56 to Steynburg into Molteno into dodrecht into Indwe into Ugie into Maclear left into R410 to Mount Fletcher to Matatiele and return along the same route.

U89 Gugulethu - Telle Bridge

From Gugulethu Eyona Public Interchange, right into Steve Biko Street, left into Klipfontein Road, right into Duinefontein Road, right into N2 along N2 left onto R300 proceed straight along the R300 right into N1 along N1 to Beaufort West, Three Sisters, Richmond, Colesberg, Venterstad, Burgersdorp, Aliwal North, Lady Grey right onto R393 to Sterkspruit, Palmiet to Telle Bridge and return along the same route.

U90 Gugulethu - Johannesburg

From Gugulethu Eyona Public Interchange, right into Steve Biko Street, left into Klipfontein Road, right into Duinefontein Road, right into N2 along N2 left onto R300 proceed straight along the R300 right into N1 along N1 to Beaufort West, Three Sisters left N12 Victoria West, Britstown, Hope Town, Kimberley, Warenton, Bloemhof, Ventersdorp,

Potchefstroom, Johannesburg straight to Pretoria and return along the same route.

U91 Gugulethu - Durban

From Gugulethu Eyona Public Interchange, right into Steve Biko Street, left into Klipfontein Road, right into Duinefontein Road, right into N2 along N2 left onto R300 proceed straight along the R300 right into N1 along N1 to Beaufort West into Colesburg to Bloemfontein into Kopies into Parys into Villiers into Springs into N3 into Harrismith along N3 to Pietermaritzburg into N3 via Ethekwini to Durban and return along the same route.

U92 Gugulethu - Durban

From Gugulethu Eyona Public Interchange, right into Steve Biko Street, left into Klipfontein Road, right into Duinefontein Road, right into N2 along N2 left onto R300 proceed straight along the R300 right into N1 along N1 to Beaufort West right into R61 along R61 to Umtata left into N2 to Kokstad into Port Shepstone along N2 via Xopo into Pietermaritzburg to Durban and return along the same route.

OP.8315159. (2) ATKINS BASIL CHARLES BC ID No 5404175174084. (3) District: WYNBERG. Postal address: P O BOX 51227, WATERFRONT, 8002. (4) NEW APPLICATION. (5) 1 x 4 passengers. (6) The conveyance of other. (7) Authority:

Metered Taxi Service

From pick up points situated within a radius of 50 kilometres from place of business situated at 1 Denver Close, Colorado, Mtichells Plain to points within the Western Cape and return.

OP.8315160. (2) ATKINS BASIL CHARLES BC ID No 5404175174084. (3) District: WYNBERG. Postal address: P O BOX 51227, WATERFRONT, 8002. (4) NEW APPLICATION. (5) 1 x 4 passengers. (6) The conveyance of other. (7) Authority:

Metered Taxi Service

Please refer to application 8315159 for route

OP.8315162. (2) Williams Esteven Cornelia EC ID No 6301280105087. (3) District: PAARL. Postal address: Hermitage Street 3, Franschhoek, Franschhoek, 7690. (4) ADDITIONAL AUTHORITY, Permit No. 1843859/0 from Williams Esteven Cornelia EC (6 x passengers, district: PAARL). (5) 1 x 6 passengers. (6) The conveyance of other. (7) Authority:

Permit No. 1843859/0

Tourist

From pick up points situated within a radius of 35 kilometres from place of business situated at 3 Hermitage Street, Franschhoek to points situated within the Western Cape and return.

Additional Authority

Charter Service

From pick up pooints istuated within a radius of 35 Kilometres from place of business which is situated at 3 Hermitaue Street, Fransch Hoekto points within the Republic of South Africa and return.

OP.8315172. (2) MALAN KEVIN PETER ID No 6010235190082. (3) District: HANOVER PARK. Postal address: 53 TUNNY CRESCENT, STRANDFONTEIN, 7798. (4) NEW APPLICATION. (5) 1 x 14 passengers. (6) The conveyance of taxi passengers. (7) Authority:

Minibus

61 Hanover park - Retreat

or nanover para recreat

From taxi rank in Surran Road Hanover Park, left into Hanover Park Avenue, right into Lansdowne Road, around Wetton circle, left into Old Strandfontein Road, left into New Ottery Road, right into Old Ottery Road until Ottery Hypermarket, into Ottery Road, right into Strandfontein Road, right into 5th Avenue, into Retreat Road, right into Concert Boulevard, into Municipal taxi rank at the West Side of Retreat railway station and return as follows: into Concert Boulevard, left into Retreat Road, left into Prince George Drive, right into Klip Road, left into Strandfontein Road, left into Old Ottery Road, at Ottery Hypermarket, into New Ottery Road, left into Old Strandfontein Road, around Wetton circle, left into Lansdowne Road, right into Blomvlei Road, right into Hanover Park Avenue, left into Hanover Park Municipal taxi rank Hanover Park subject to the condition that no passengers shall be picked up along 5th Avenue, Retreat Road and Concert Boulevard.

From taxi rank at Surran Road Hanover Park, right into Hanover Park Avenue, left into Turfhall Road, right into Belgravia Road, left into Klipfontein Road, left into Old Klipfontein Road to Athlone railway station and return along the same route.

189 Hanover Park - Lansdowne

From municipal taxi rank in Surran Road Hanover Park, right into Hanover Park Avenue, left into Blomvlei Road, right into Lansdowne Road which becomes Turfhall Service Road, left into Clive Road to Lansdowne railway station and return along the same route.

427 Hanover Park - Manenberg

From taxi rank in Surran Road Hanover Park, along Surran Road, right into Lodewyk Road, left into Newfields Avenue, right into Jan Smuts Drive, left into Orion Road, right into Ruimte Road, along Ruimte Road, right into Manenberg Avenue to taxi terminus in Manenberg and return along the same route.

OP.8315173. (2) VAN STAVEL BRIAN B ID No 5111085076081. (3) District: WYNBERG. Postal address: 133 KROMBOOM ROAD, CRAWFORD, 7764 c/o S AKOOJEE 15 BEVAN ROAD, GREENHAVEN, ATHLONE, 7764. (4) NEW APPLICATION. (5) 1 x 7 passengers. (6) The conveyance of other. (7) Authority: Charter Services

From pick up points within a radius of $50\ \text{kiloemtres}$ from place of business situated at $133\ \text{Kromboom}$ Road, Crawford to points within the Republic of South Africa and return.

Scholars Services

DETAILED ROUTES CAN BE VIEWED AT VANGATE SHARED SERVICE CENTRE, PROVINCIAL REGULATORY ENTITY, C/O BOSDUIF AND VOLSTRUIS ROADS, ATHLONE; GEORGE OFFICE RAANSBERG HOF NO.42,

COURTESY STREET; PIKETBERG OFFICE 85 LONG STREET PIKETBERG.

The conveyance of learners from their residence sin Crawford to their respectives school namely Sans Souci Girls High School situated in Newlands and return.

Timetable

Morning:05h00 - 08h00 Afternoon: 14h00 - 17h00

OP.8315182. (2) NDIKANDIKA NKOSIVUMILE N ID No 6806086074089. (3) District: CAPE TOWN. Postal address: 16 MTHATHI AVENUE, JOE SLOVO PARK, MILNERTON, 7441. (4) NEW APPLICATION. (5) 1 x 15 passengers. (6) The conveyance of taxi passengers. (7) Authority:

V4 Du Noon - Mthatha

From Du Noon taxi rank turn left to Potsdam Road via Koeberg Road to N1, Paarl, Worcester, Laingsburg, Beaufort West, Graaff Reinet, Cradock, Tarkastad, Queenstown, Lady Frere, Cala, Ngcobo, Cofimvaba, Tsomo, Ngqamakhwe, Butterworth, Centane, Willowvale V5 Du Noon - Ugie

From Du Noon taxi rank turn left to Potsdam Road via Koeberg Road to N1, Paarl, Worcester, Laingsburg, Beaufort West, Three Sisters, Richmond, Middleburg, Steynsburg, Molteno, Elliot, Ugie and return.

V6 Du Noon - Tsolo

From Du Noon taxi rank turn left to Potsdam Road via Koeberg Road to N1, Paarl, Worcester, Laingsburg, Beaufort West, Graaff Reinet, Cradock, Tarkastad, Queenstown, Lady Frere, Cala, Ngcobo, Elliot, Ugie, Maclear, Mthatha, Tsolo and return.

V7 Du Noon - Mount Fletcher

From Du Noon taxi rank turn left to Potsdam Road via Koeberg Road to N1, Paarl, Worcester, Laingsburg, Molteno, Indwe, Lady Frere, Cala, Elliot, Ugie, Mthatha, Tsolo, Maclear, Mount Fletcher and return.

V8 Du Noon - Port Elizabeth

From Du Noon taxi rank turn left to Potsdam Road via Koeberg Road to N2, Somerset West, Caledon, Riviersonderend, Swellendam, Mosselbay, George, Knysna, Plettenberg Bay, Port Elizabeth and return.

V9 Du Noon - King Williamstown

From Du Noon taxi rank turn left to Potsdam Road via Koeberg Road to N1, Paarl, Worcester, Laingsburg, Beaufort West, Cookhouse, Bedford, Adelaide, King

Williamstown and return.

V10 Du Noon - Willowvale

From Du Noon taxi rank turn left to Potsdam Road via Koeberg Road to N1, Paarl, Worcester, Laingsburg, Beaufort West, Graaff Reinet, Queenstown, Sada, Cookhouse, Bedford, Adelaide, King Williamstown, Peddie, Kei River Butterworth, Cofimvaba, Tsomo, Ngcobo, Idutywa, Willowvale and return. V11 Du Noon - Sterkspruit

From Du Noon taxi rank turn left to Potsdam Road via Koeberg Road to N1, Paarl, Laingsburg, Beaufort West, Richmond, Hanover, Colesburg, Venterstad, Burgerdorp, Aliwal North, Sterkspruit and return.

V12 Du Noon - Taung

From Du Noon taxi rank turn right to Potsdam Road to N7, Malmesbury, Morreesburg, Klawer, Van Rhynsdorp, Calvinia, Brandvlei, Keimos, Upington, Khathu, Kuruman, Vryburg, Taung and return.
V13 Du Noon - Pretoria

From Du Noon taxi rank turn left to Potsdam Road via Koeberg Road to N1, Paarl, Worcester, Laingsburg, Beaufort West, Richmond, Hanover, Colesburg, Winburg, Bloemfontein, Venterburg, Kroonstad, Vandabuyl Park, Sasolburg, Johannesburg, Pretoria and return.

OP.8315183. (2) NDIKANDIKA NKOSIVUMILE N ID No 6806086074089. (3) District: CAPE TOWN. Postal address: 16 MTHATHI AVENUE, JOE SLOVO PARK, MILNERTON, 7441. (4) NEW APPLICATION. (5) 1 x 16 passengers. (6) The conveyance of taxi passengers. (7) Authority:

Please refer to application 8315182 for route

OP.8315185. (2) Makubalo Lamla Makubalo LM ID No 7009146071083. (3) District: CAPE TOWN. Postal address: 33 Zeus Drive, Milnerton, Milnerton, 7441. (4) NEW APPLICATION. (5) 1 \times 8 passengers. (6) The conveyance of other. (7) Authority:

Metered Taxi

From place of business situated at 33 Zeus Drive, Milnerton to points within a radius of $30-50\,$ kilometres and return. Timetable

1111000010

Start(flagfall).....R2,00

for each kilometre....R10,00

Waiting time: for every hour waiting time.....R48,00 (only to be charged when the hirer requested the taxi to wait)

Luggage: for the first 25 kilogramno charge for every extra 25 kilogram or part thereof ... R1,00

OP.8315186. (2) Makubalo Lamla Makubalo LM ID No 7009146071083. (3) District: CAPE TOWN. Postal address: 33 Zeus Drive, Milnerton, Milnerton, 7441. (4) NEW APPLICATION. (5) 1 \times 8 passengers. (6) The conveyance of other. (7) Authority:

Metered Taxi

Please refer to application 8315185 for rorute

OP.8315189. (2) Malgasi Zonisele Prichard ZP ID No 5402105765088. (3) District: WYNBERG. Postal address: S179 Site B, Khayelitsha, 7784. (4) NEW APPLICATION. (5) 1 x 15 passengers. (6) The conveyance of taxi passengers. (7) Authority:

Minibus

132 Khayelitsha - Bellville

From Taxi rank at Khayelitsha, left at traffic signal, left onto N2, proceed along N2, left at R300 off-ramp, along R300 towards Bellville, left at Kuilsriver / Bellville off-ramp, left into Strand Street, which becomes Voortrekker Road Bellville, left into Modderdam Road, right into

Belrail Road to Bellville Taxi rank Bellville and return along the same route.

OP.8315197. (2) JOHNSON YASMIN Y ID No 5105150023085. (3) District: GANYESA. Postal address: 12 ARIXOMA ROAD, THORNTON, 7460. (4) NEW APPLICATION. (5) 1 x 4 passengers. (6) The conveyance of other. (7) Authority:

Tourist Service

1041100 001110

From pick up points within a radius of 30 kilometres from place of business situated at 12 Arixoma Road, Thornton to points within the Western Cape and return along the same route.

OP.8315198. (2) FHADIEL ABRAHAMS F ID No 7211155161082. (3) District: CAPE TOWN. Postal address: 32A Penguin Crescent, Lotus River, Lotus River, 7945. (4) NEW APPLICATION. (5) 1 x 4 passengers. (6) The conveyance of other. (7) Authority: Metered Taxi Service

From points within a radius of Newlands to points within a radius of 35 kilometres of Newlands and return.

Tariffs

Start (flag fall).....R2, 00 For each kilometre....R10, 00 Waiting time

warting time

For every hour waiting time.....R48, 00 (Only to be charged when the hirer requested the taxi to wait) Luggage

For the first 25 kilogramno charge For every extra 25 kilogram or part thereof ... R1, 00

OP.8315203. (2) NGEWU ZUKILE Z ID No 6505106013081. (3) District: CALEDON. Postal address: P.O. BOX 1038, GRABOUW, 7160. (4) NEW APPLICATION. (5) 1 x 16 passengers. (6) The conveyance of taxi passengers. (7) Authority:

Minibus Taxi Service

847 Rooidakke Camp Grabouw - Grabouw

From Park Street Rooidakke Camp Grabouw into Ou kaapse Road into Main Street into Worcester Street to the Plain in Grabouw and return along the same route.

OP.8315205. (2) Galant Adam Javan Paul AJP ID No 9105165037084. (3) District: WYNBERG. Postal address: 307, 6TH Avenue, Lotus River, 7945. (4) NEW APPLICATION. (5) 1 x 16 passengers. (6) The conveyance of other. (7) Authority: Charter Services

Charter Services

From pick up points within a radius of 30 kilometres from place of business situated at no.3 Aratha Road, Parkwood to popints within the Western Cape and return.

Staff Services

The conveyance of staff or employees from their residences in Mitchells Plain, Cape Towm, Khayelitsha, Goodwood, Malmesbury, Athlone, Claremont, Strand to their workplace Key Financial Solutions in Claremont, Grassy Park, Cape Town, Athlone and return.

Timetable

Pick up: 04h30 -09h00 Drop off: 17h00 - 02h00 Pick up: 12h00 - 13h00 Drop off: 17h00 - 22h00

OP.8315206. (2) Galant Adam Javan Paul AJP ID No 9105165037084. (3) District: WYNBERG. Postal address: 307, 6TH Avenue, Lotus River, 7945. (4) NEW APPLICATION. (5) 1 x 16 passengers. (6) The conveyance of other. (7) Authority:

Charter Services

From pick up points within a radius of 30 kilometres from place of business situated at no.3 Aratha Road, Parkwood to popints within the

Western Cape and return.

Staff Services

The conveyance of staff or employees from their residences in Mitchells Plain, Cape Towm, Khayelitsha, Goodwood, Malmesbury, Athlone, Claremont, Strand to their workplace Key Financial Solutions in Claremont, Grassy Park, Cape Town, Athlone and return.

Timetable

Pick up: 04h30 -09h00 Drop off: 17h00 - 02h00 Pick up: 12h00 - 13h00 Drop off: 17h00 - 22h00

OP.8315207. (2) Galant Adam Javan Paul AJP ID No 9105165037084. (3) District: WYNBERG. Postal address: 307, 6TH Avenue, Lotus River, 7945. (4) NEW APPLICATION. (5) 1 x 16 passengers. (6) The conveyance of other. (7) Authority:

Please refer to application 8315206 for route

OP.8315212. (2) DODA CHARLIE ZOLILE CZ ID No 5802286047083. (3) District: KUILSRIVIER. Postal address: H262, NOKWAZI SQUARE, KHAYELITSHA, 7784. (4) Additional Authority, Permit No. 1811199/1 from DODA CHARLIE ZOLILE CZ (14 x passengers, district: KUILSRIVIER). (5) 1 x 14 passengers. (6) The conveyance of taxi passengers. (7) Authority:

Permit No. 1811199/1

E36 Delft South - Cape Town

50 Eindhoven Delft - Cape Town

Additional Authority

S75 Khayelitsha - Umtata

From Khayelitsha, left into Lansdowne road, left into Mew Way, left onto N2 off-ramp to the R300, onto N1 to Beaufort West into Donkin Street, right into Voortrekker Road into R61 along R61 to Aberdeen, left onto R57 to Graaff Reinet then along the R61 to Queenstown, Cofimvaba, Engcobo straight to Umtata and return.

060 Khayelitsha - Mdantsane

From Khayelitsha left into Mew Way, left onto R300, right onto N1 along N1 to Beaufort West right onto R61 to Aberdeen, right onto R63 to Keiskammahoek, proceed along R352 to Tandala, left onto N2 to King Williams Town, right into Wellington Street to taxi rank in King Williams Town, Mdantsane and return the same route.

061 Khayelitsha - Mdantsane

From Khayelitsha left into Mew Way, right onto N2, past Somerset West, Grabouw, Caledon, Swellendam, Riversdale, George, Knysna, Humansdorp, Port Elizabeth, Grahamstown to Fish River near Peddie and Ray to King Williams Town Mdantsane and return the same route.
E99 Khayelitsha - Mdantsane

From the Trek Garage in Lansdowne Road Khayelitsha, left into Mew Way, left onto N2, left onto R300, onto N1, along N1 to Beaufort West, right into R61, along R61 towards Graaff Reinette, turn right to Port Elizabeth, through Jansenville, Somerset East, Adelaide, Fort Beaufort, Madala, Alice, King Williams Town to Mdantsane and return along the same route subject to the condition that on the forward journey no passengers are picked -up after leaving Khayelitsha and on the return journey no passengers are dropped-off before reaching Khayelitsha.

M51 Khayelitsha - Matatiele

From taxi rank at the Trek Garage in Lansdowne Road Khayelitsha, left into Mew-Way, left onto R300, onto N1 along N1 to Beaufort West, into Donkin Street, right into Voortrekker Street, into R61 to Aberdeen, left onto R57 to Graaf Reinet, left onto N10 to Middelburg, left onto R58 to Steynsburg, Molteno, Dordrecht, Elliot, Indwe, Maclaer, Mount Fletcher straight to Matatiele and return the same route.

From Khayelitsha, left into Lansdowne Road, left into Mew Way, left onto N2 off-ramp to the R300, onto N1 to Beaufort West into Donkin Street, right into Voortrekker Road into R61 to Aberdeen, left onto R57 to Graaff Reinet left onto N10 to Middelburg, left onto R58 to Steynburg, Molteno, Dordrecht, Elliot, Indwe, Maclear, Tsolo and return along the same route. S74 Khayelitsha - Telle Bridge

From Khayelitsha, left into Lansdowne Road, left into Mew Way, left onto N2 off-ramp to the R300, onto the N1 proceed along the N1 to Beaufort West, Three Sisters, Richmond, Hanover, Colesburg, Venterstad, Burgersdorp, Aliwal North, Lady Grey, right onto R393 to Sterkspruit, Palmiet at Telle Bridge and return.

L80 Khayelitsha - Willowvale

From taxi rank at the Trek Garage in Lansdowne Road Khayelitsha, left

into Mew Way, left onto R300, onto N1 along N1 to Beaufort West, into Donkin Street, right into Voortrekker Street, into R61, along R61 to Aberdeen, left onto R57 to Graaff Reinet, then along the R61 to

Queenstown, Cofimvaba, Tsomo, Ngqamakhwe, Butterworth, Idutywa straight to Willowvale and return.

S37 Khayelitsha - East London

From Khayelitsha , left into Lansdowne Road, left into Mew Way, left onto N2 off-ramp to the R300, onto the N1 proceed along the N1 to Beaufort West, right into R61 towards Graaf Reinet, Pearson through Jansenville, Somerset East, Adelaide, Alice, Fort Beaufort, Madala, King Williams

Town, Bisho, Mdantsane, East London and return along the same route.

C38 Khavelitsha - Oueenstown

~

From the taxi rank at the Trek Garage in Lansdowne Road Khayelitsha, left into Mew Way, left onto R300, onto N1, along N1 to Beaufort West, into Donkin Street, right into Voortrekker Street, into R61, along R61 to Aberdeen, left onto R57 to Graaff Reinet, then along the R61 to Queenstown, right into Robertson Road, right into Calderwood Street to taxi rank in Calderwood Street Queenstown and return along the same route.

064 Khayelitsha - East London

From Khayelitsha, left into Mew Way, right onto N2, past Somerset West, Grabouw, Caledon, Swellendam, Riversdale, George, Knysna, Humansdorp, Port Elizabeth, Grahamstown, Fort Beaufort, Alice, King Williams Town, Mdantsane to East London and return the same route.

F55 Khayelitsha - King Williamstown

From taxi rank at the Trek Garage in Khayelitsha, into Lansdowne Road, left into Mew Way, right onto N2, along N2 to King Williamstown and return along the same route.

L79 Khayelitsha - Lady Frere

From taxi rank at the Trek Garage in Lansdowne Road Khayelitsha, left into Mew Way, left onto R300, onto N1 along N1 to Beaufort West into Donkin Street, right into Voortrekker Street, into R61, along R61 to Aberdeen, left onto R57 to Graaf Reinet, then along the R61 to Queenstown, straight to Lady Frere and return the same route. E9 Khayelitsha - East London

From taxi rank at the Trek Garage in Khayelitsha, into Lansdowne Road, left into Mew Way, right onto N2, along N2 to King Williams Town, along N2 to the Amalinda off-ramp in East London, proceed along the off-ramp to the stop street, turn right into Voortrekker Road and proceed along Voortrekker Road which becomes Amalinda Main Road to the Frere Hospital, turn right into Lennox Road and proceed to the 4 way stop at the Oriental Plaza, proceed along Milner Road to the stop street, turn right into St. John's Road to the robot, then turn left into North West Express Way, proceed along North West Express Way which becomes Buffalo Street, turn into East London taxi city rank and return.

OP.8315213. (2) Gerbach Pamela Joy PJ ID No 5304210122082. (3) District: GANYESA. Postal address: 51 Durban Road, Bothasig, Bothasig, 7441. (4) NEW APPLICATION. (5) 1 x 7 passengers. (6) The conveyance of other. (7) Authority:

Scholar Service

The conveyance of learners from their residence situated ain Burgundy,

Richwood to their respective schools namley Wolraad primary, Bosmansdam Primary and Tafelberg School and return.

Time Table

Morning: 06h30 -07h30 Afternoon: 12h30 - 14h40

OP.8315215. (2) LAKAY PATRICK LOUIS PL ID No 5907235137081. (3) District: WYNBERG. Postal address: 57 JORDAAN STREET, MANENBERG, 7764. (4) NEW APPLICATION. (5) 1 x 15 passengers. (6) The conveyance of taxi passengers. (7) Authority:

Minibus Taxi Service

223 Manenberg - Mowbray

From the taxi rank at the Downs Manenberg, into the Downs Road, into Manenberg Avenue, left into Ruimte Avenue, right into Jordan Street, left into Duinefontein Road, along Duinefontein Road, left into Klipfontein Road, along Klipfontein Road, which becomes Durban Road to Mowbray taxi rank Mowbray and return along the same route.

224 Manenberg - Cape Town

From the taxi rank at the Downs Manenberg, into the Downs Road, into Manenberg Avenue, along Manenberg Avenue, left into Ruimte Avenue, right into Jordan Street, left into Duinefontein Street, along Duinefontein Street, left into Klipfontein Road, along Klipfontein Road which becomes Durban Road, Mowbray, right into Main Road which becomes Victoria Road, which becomes Sir Lowry Road, right into Oswald Pirow Road, left into Top Deck Cape Town railway station and return along the same route.

From taxi rank at The Downs Manenberg, into The Downs Road, into Manenberg Avenue, along Manenberg Avenue, left into Ruimte Avenue, right into Jordan Street, left into Duinefontein Street, along Duinefontein Street, left onto N2, along N2 which becomes Settlers Way, along Settlers Way into Eastern Boulevard, along Eastern Boulevard, left into Oswald Pirow Street, right into Top Deck Cape Town railway station Cape Town and return along the same route subject to the condition that no passengers are picked-up at Top Deck Cape Town railway station Cape Town. 531 Manenberg - Mowbray

From the Taxi rank at Nyanga Junction Manenberg, right into Manenberg Avenue, left into Ruimte Avenue, right into Jordan Street, left into Duinefontein Road, along Duinefontein Road, left into Klipfontein Road, along Klipfontein Road, which becomes Durban Road to Mowbray Taxi rank Mowbray and return along the same route subject to the condition that no passengers are picked up at Mowbray.

477 Manenberg - Claremont

From taxi rank at the Downs Manenberg, into the Downs Road, into Manenberg Avenue, left into Ruimte Road, left into Orion Road, right into Turfhall Road, right into Prince Arthur Road, left into Lansdowne Road which becomes Stanhope Road, right into Station Road to taxi rank at Claremont railway station Claremont and return along the same route.

OP.8315240. (2) Mbetheni Bukubuku B ID No 4604185346082. (3) District: WYNBERG. Postal address: 6506 Ncede Road, Lower Cross Road, Philippi, 7750. (4) NEW APPLICATION. (5) 1 x 15 passengers. (6) The conveyance of taxi passengers. (7) Authority:

Minibus Taxi Service

7 Khayelitsha - Wynberg

From Site C Khayelitsha via Lansdowne Road, into Wetton Road, left into Moron Road to taxi rank at Wynberg railway station and return as follows: into Church Street, right into Egham Road, right into Wetton Road, into

Lansdowne Road to Site C Khayelitsha 131 Khayelitsha - Claremont

From taxi rank at Khayelitsha, left into Lansdowne Road, along Lansdowne Road, right into Jan Smuts Drive, left into Turfhall Road, right into Prince Arthur Road, left into Lansdowne Road which becomes Stanhope Road, right into Station Road to taxi rank at Claremont railway station and return along the same route.

J6 Khayelitsha - Fish Hoek

From Site C taxi rank, turn left into Lansdowne Road, right into Steve Biko Road, left to Swartklip Road, right to Baden Powell Drive around traffic circle at Prince George Drive, into Royal Road, into Beach Road into Atlantic Road Muizenberg, left into Main Road to Fish Hoek Main Road, left into Surray, into Beach Road, left into taxi rank at Fish Hoek station and return from taxi rank Fish Hoek station, right into Station Road and right into Main Road to Khayelitsha trans versing the same route on the return journey subject to the following condition: no picking up of passengers after leaving the taxi rank on the forward and return journey and no ranking.

E79 Kuwait - Harare

From taxi rank in Site C Kuwait, left into Solomon Tshuku Street, left into Maphongwana Avenue, right into Lansdowne Road, into Luzuko and Driftsand, into Old Faure Road, back into Lansdowne Road, right into Mew Way, left into Pama Road, right into Kusana Road, right into Makabeni Road, left into Spine Road, left into Ntlazane Road, right into Steve Biko Road, left into Bukwayo Road, right into Ncumo Road, right into Funza Street, into Kuyasa, into Walter Sisulu Road, into Makaya Oscar Mpetha, into Tambo Road, into Batandwa Ndondo Road to Harare and return along the same route.

E80 Kuwait - Makaza

From taxi rank in Site C Kuwait, left into Solomon Tshuku Street, left into Maphongwana Avenue, right into Lansdowne Road, into Luzuko and Driftsand, into Old Faure Road, back into Lansdowne Road, right into Mew Way, left into Pama Road, right into Kusana Road, right into Makabeni Road, left into Spine Road, into Lwandle Drive, into Albertina Sisulu, into Mongezi Road, into Lawulo, right into Lansdowne Road, into Tutu Avenue, right into Lindela Road to Makaza and return along the same route.

E81 Kuwait - Macassar

From taxi rank in Site C Kuwait, right into Solomon Tshuku Street, left into Lansdowne Road, right into Mew Way, left into Pama Road, left into

Bonga Drive (M45), into Sulani Drive, into Nyathi Avenue, into Lansdowne Road, right into Fukutha Road, into Cekecha Road to Macassar and return along the same route.

E98 Khayelitsha - Umtata

From the taxi rank at the Trek Garage in Lansdowne Road Khayelitsha, left into Mew Way, left onto R300, onto N1, along N1 to Beaufort West, into Donkin Street, right into Voortrekker Street, into R61, along R61 to Aberdeen, left onto R57 to Graaff Reinet, then along the R61 to Queenstown, right into Robertson Road, right into Calderwood Street to taxi rank in Calderwood Street Queenstown, into R61 to taxi rank in Umtata and return along the same route.

060 Khayelitsha - Mdantsane

From Khayelitsha left into Mew Way, left onto R300, right onto N1 along N1 to Beaufort West right onto R61 to Aberdeen, right onto R63 to Keiskammahoek, proceed along R352 to Tandala, left onto N2 to King Williams Town, right into Wellington Street to taxi rank in King Williams Town, Mdantsane and return the same route.

E97 Khayelitsha - Mdantsane

From taxi rank at the trek garage in Khayelitsha, into Lansdowne Road, left into Mew Way, right onto N2, along N2 to Port Elizabeth, into R72, along R72 to taxi rank in Mdantsane and return along the same route subject to the condition that on the forward journey no passengers are picked -up after leaving Khayelitsha and on the return journey no passengers are dropped-off before reaching Khayelitsha.

E99 Khayelitsha - Mdantsane

From the Trek Garage in Lansdowne Road Khayelitsha, left into Mew Way, left onto N2, left onto R300, onto N1, along N1 to Beaufort West, right into R61, along R61 towards Graaff Reinette, turn right to Port Elizabeth, through Jansenville, Somerset East, Adelaide, Fort Beaufort, Madala, Alice, King Williams Town to Mdantsane and return along the same route subject to the condition that on the forward journey no passengers are picked -up after leaving Khayelitsha and on the return journey no passengers are dropped-off before reaching Khayelitsha M51 Khayelitsha - Matatiele

From taxi rank at the Trek Garage in Lansdowne Road Khayelitsha, left into Mew-Way, left onto R300, onto N1 along N1 to Beaufort West, into Donkin Street, right into Voortrekker Street, into R61 to Aberdeen, left onto R57 to Graaf Reinet, left onto N10 to Middelburg, left onto R58 to Steynsburg, Molteno, Dordrecht, Elliot, Indwe, Maclaer, Mount Fletcher straight to Matatiele and return the same route.

From taxi rank at the Trek Garage Khayelitsha, into Lansdowne Road, left into Mew Way, left onto N2, along N2, left onto R300 towards N1, onto N1, along N1 to Richmond, right onto R398, along R398 to Middelburg, onto R56, along R56 to Indwe, right onto R396, along R396 to taxi rank at Tsolo and return along the same route.

F61 Khayelitsha - Telle Bridge

From taxi rank at Trek Garage in Lansdowne Road Khayelitsha, left into Mew Way, left onto N2, along N2 to R300, onto R300 to N1, onto N1 to

Colesberg, right onto R58 to Lady Grey, right onto R393 to Sterkspruit onto Palmiet at Telle Bridge and return along the same route. L80 Khayelitsha - Willowvale

From taxi rank at the Trek Garage in Lansdowne Road Khayelitsha, left into Mew Way, left onto R300, onto N1 along N1 to Beaufort West, into Donkin Street, right into Voortrekker Street, into R61, along R61 to Aberdeen, left onto R57 to Graaff Reinet, then along the R61 to Queenstown, Cofimvaba, Tsomo, Ngqamakhwe, Butterworth, Idutywa straight to Willowvale and return.

Khayelitsha - East London

From Khayelitsha, left onto R300, onto N1, along N1, to Beaufort West, right into R61 towards Graaf Reinet, Peaston, through Jansenville, Somerset, Bisho, Mdantsane, East London and return the same route. C38 Khayelitsha - Queenstown

From the taxi rank at the trek garage in Lansdowne Road Khayelitsha, left into Mew Way, left onto R300, onto N1, along N1 to Beaufort West, into Donkin Street, right into Voortrekker Street, into R61, along R61 to Aberdeen, left onto R57 to Graaff Reinet, then along the R61 to Queenstown, right into Robertson Road, right into Calderwood Street to taxi rank in Calderwood Street Queenstown and return along the same route.

M39 Khayelitsha - East London

From Khayelitsha via Somerset West, Swellendam, Riversdale, George, Knysna, Humansdorp, Port Elizabeth, Grahamstown, Peddie, King William's Town to East London and return subject to the condition that no persons may be picked up on the forward journey after leaving Khayelitsha and on the return journey no persons to be picked up after leaving East London and not set down before reaching Khayelitsha.

F55 Khayelitsha - King Williamstown

From taxi rank at the Trek Garage in Khayelitsha, into Lansdowne Road, left into Mew Way, right onto N2, along N2 to King Williamstown and return along the same route.

L79 Khayelitsha - Lady Frere

From taxi rank at the Trek Garage in Lansdowne Road Khayelitsha, left into Mew Way, left onto R300, onto N1 along N1 to Beaufort West into Donkin Street, right into Voortrekker Street, into R61, along R61 to Aberdeen, left onto R57 to Graaf Reinet, then along the R61 to Queenstown, straight to Lady Frere and return the same route. E9 Khayelitsha - East London

From taxi rank at the Trek Garage in Khayelitsha, into Lansdowne Road, left into Mew Way, right onto N2, along N2 to King Williams Town, along N2 to the Amalinda off-ramp in East London, proceed along the off-ramp to the stop street, turn right into Voortrekker Road and proceed along Voortrekker Road which becomes Amalinda Main Road to the Frere Hospital, turn right into Lennox Road and proceed to the 4 way stop at the Oriental Plaza, proceed along Milner Road to the stop street, turn right into St. John's Road to the robot, then turn left into North West Express Way, proceed along North West Express Way which becomes Buffalo Street, turn into East London taxi city rank and return.

OP.8315244. (2) MOLWANA MANTOMBI MARGARET MM ID No 5506070396081. (3) District: BELLVILLE. Postal address: 793 WIMPY HOMES, OLD CROSS ROADS, NYANGA, 7750. (4) Additional Authority, Permit No. 1750577/3 from MOLWANA MANTOMBI MARGARET MM (15 x passengers, district: BELLVILLE). (5) 1 x 15 passengers. (6) The conveyance of taxi passengers. (7) Authority: Permit No. 1750577/3

2 Bellville - Nyanga

4 Bellville - Mowbray

1 Bellville - Durbanville

175 Bellville - Eversdal

602 Bellville - Welgemoed

P54 Bellville - Cape Gate Mall

Additional Authority

Minibus Taxi Service

M42 Bellville - East London

From Bellville via Paarl, Worcester, touwsriver, Laingsburg, leeu gamka, beaufort west, Aberdeen, pearston, Somerset east, cookhouse, Adelaide, fort beaufort, Alice, middeldrift, keiskammahoek, king William's town, bisho to east London and return along the same route.

J23 Bellville - East London

From Bellville taxi rank into Charl Malan, right Voortrekker Road, right R300, left N2, proceed on N2 past Somerset West, Grabouw, Caledon, Riviersonderend, Riversdal, Mossel Bay, George, Knysna, Plettenberg Bay, Humansdorp, Port Elizabeth, Grahamstown into R72, along R72 to taxi rank in East London and return along the same route.

G30 Bellville - Umtata

From taxi rank at Bellville, in Charl Malan Street, right into Voortrekker Street, left into R300, right in N1, along N1 to Beaufort West, right in R61, along R61 to Aberdeen, left in R57 to Graaff-Reinet, right in R62, in R61 to taxi rank in Umtata and back on the same route. T7 Bellville - Sterkspruit

From Bellville Station Transport Interchange off Bellrail Road, left into Bellrail Road, right into Charl Malan Street, left into Voortrekker Road, right into Durban Road, (No pick up and drop offs) right onto N1 off-ramp onto the N1, via Paarl, Worcester, Laingsburg, Beaufort West, Three Sisters, Richmond, Hanover, Venterstad, Burgersdorp, Aliwal North to Sterkspruit and return along the same route.

From Bellville Station Transport Interchange off Bellrail Road, left into Bellrail Road, right into Charl Malan Street, left into Voortrekker Road, right into Durban Road, (No pick up and drop offs) right onto N1 off-ramp onto the N1, via Paarl, Worcester, Laingsburg, Beaufort West, Three

Sisters, Richmond, Hanover, Middelburg, Steynsburg, Molteno, Dordrecht, Elliot, Ugie, Maclear, Mount Fletcher to Matatiele and return along the same route.

T12 Bellville - Cala

From Bellville Station Transport Interchange off Bellrail Road, left into Bellrail Road, right into Charl Malan Street, left into Voortrekker Road, right into Durban Road, (No pick up and drop offs) right onto N1 off-ramp onto the N1, via Paarl, Worcester, Laingsburg, Beaufort West, Aberdeen, Graaf Reinet, Cradock, Tarkastad, Queenstown, Lady Frere to Cala and return along the same route.

T13 Bellville - Willowvale

From Bellville Station Transport Interchange off Bellrail Road, left into Bellrail Road, right into Charl Malan Street, left into Voortrekker Road, right into Durban Road, (No pick up and drop offs) right onto N1 off-ramp onto the N1, via Paarl, Worcester, Laingsburg, Beaufort West, Aberdeen, Graaf Reinet, Cradock, Tarkastad, Queenstown, Cofimvaba, Tsomo, Ngqamakwe, Centane to Willowvale and return along the same route. T3 Bellville - Matatiele

From Bellville Station Transport Interchange off Bellrail Road, left into Bellrail Road, right into Charl Malan Street, left into Voortrekker Road, right into Durban Road, (No pick up and drop offs) right onto N1 off-ramp onto the N1 via Paarl, Worcester, Laingsburg, Beaufort West, Aberdeen, Graaff Reinet, Middelburg, Steynsburg, Molteno, Dordrecht, Indwe, Elliot, Ugie, Maclear, Mount Fletcher to Matatiele and return along the same route.

T4 Bellville - Matatiele

From Bellville Station Transport Interchange off Bellrail Road, left into Bellrail Road, right into Charl Malan Street, left into Voortrekker Road, right into Durban Road, (No pick up and drop offs) right onto N1 off-ramp onto the N1, via Paarl, Worcester, Laingsburg, Beaufort West, Aberdeen, Graaff Reinet, Cradock, Tarkastad, Queenstown, Lady Frere, Cala, Elliot, Ugie, Maclear, Mount Fletcher to Matatiele and return along the same route.

T8 Bellville - Lady Frere

From Bellville Station Transport Interchange off Bellrail Road, left into Bellrail Road, right into Charl Malan Street, left into Voortrekker Road, right into Durban Road, (No pick up and drop offs) right onto N1 off-ramp onto the N1, via Paarl, Worcester, Laingsburg, Beaufort West, Aberdeen, Graaff Reinet, Cradock, Tarkastad, Queenstown to Lady Frere and return along the same route.

T5 Bellville - Umtata

From Bellville Station Transport Interchange off Bellrail Road, left into Bellrail Road, right into Charl Malan Street, left into Voortrekker Road, right into Durban Road, (No pick up and drop offs) right onto N1 offramp onto the N1, via Paarl, Worcester, Laingsburg, Beaufort West, Aberdeen, Graaff Reinet, Middelburg, Steynsburg, Cradock, Sada, Queenstown, Lady Frere, Cofimvaba, Tsomo, Engcobo, Dordrecht, Indwe, Ugie, Maclear, Tsolo, Qumbu, Mount Frere, Mount Fletcher, Matatiele, Kokstad, Pearston, Adelaide, Fort Beaufort, Alice, Peddie, King

Williamstown, East London, Butterworth, Centane, Idutywa, Willowvale to Umtata and return along the same route. T6 Bellville - King Williams Town

From Bellville Station Transport Interchange off Bellrail Road, left into Bellrail Road, right into Charl Malan Street, left into Voortrekker Road, $\mbox{right into Durban Road, (No pick up and drop offs) right onto N1 off-ramp } \\$ onto the N1, via Paarl, Worcester, Laingsburg, Beaufort West, Aberdeen, Graaff Reinet, Cradock, Tarkastad, Queenstown, Cathacart, Stutterheim to King Williams Town and return along the same route. K90 Bellville - King William's Town

From Bellville - Interchange into Charl Malan (Rt) Voortrekker Road (Lt) R300 - (Rt) N1 proceed over N1 past Paarl, Worcester, De Doorns, Touwsriver, Laingsburg, Beaufort West, (Rt) into R61 past Aberdeen, Graaff Reinet, proceed past Bedford, Adelaide, Fort Beaufort, proceed over R63 turn - (Lt) High Street to Alice taxi rank. (Lt) R63 to Keiskammahoek taxi rank Opposite Post Office, Proceed with R352 to Tandala - (Lt) N2. Proceed along N2 (Rt) to Wellington Street to King William's Town taxi rank and return along the same route. T10 Bellville - Idutywa

From Bellville Station Transport Interchange off Bellrail Road, left into Bellrail Road, right into Charl Malan Street, left into Voortrekker Road, right into Durban Road, (No pick up and drop offs) right onto N1 off-ramp onto the N1, via Paarl, Worcester, Laingsburg, Beaufort West, Aberdeen, Graaff Reinet, Cradock, Tarkastad, Queenstown, Cofimvaba, Tsomo, Ngqamakwe, Butterworth to Idutywa and return along the same route. U63 Bellville - Polokwane

From Bellville Station Transport, left into Bellrail Road, right Charl Malan, left into Voortrekker Road, right into Durban Road, right onto N1 Off - Ramp onto N1 proceed straight along the N1 to Paarl, Worcester,

Laingsburg, Beaufort West, Three Sisters, Richmond, Hanover, Colesburg, Bloemfontein, Kroonstad, Johannesburg, Pretoria to Polokwane and return along the same route.

U64 Bellville - Durban

From Bellville Station Transport, left into Bellrail Road, right Charl Malan, left into Voortrekker Road, right into Durban Road, right onto N1 Off - Ramp onto N1 proceed straight along the N1 to Paarl, Worcester, Laingsburg, Beaufort West, Richmond, Hanover, Middelburg, Steynsburg, Molteno, Dodrecht, Indwe, Elliot, Ugie, Maclear, Mount Fletcher, Matatiele, Kokstad to Durban and return along the same route. T16 Bellville - Port Elizabeth

From Bellville Station Transport Interchange off Bellrail Road, left into

Bellrail Road, right into Charl Malan Street, left into Voortrekker Road, right into Durban Road, (No pick up and drop offs) right onto N1 off-ramp onto the N1, via Paarl, Worcester, Ashton, Swellendam, Heidelberg, George, Knysna, Plettenberg Bay to Port Elizabeth and return along the same route.

R94 Bellville - Robertson

From Bellville station transport interchange off Bellrail Road, left into Bellrail Road, right into Charl Malan Street, left into Voortrekker Road,

right into Durban Road (no pick up & drop offs) right onto N1 off-ramp onto the N1 via Hoog street, left into Hoog Street via Worcester via R60 right into Robertson taxi rank and return along the same route. H56 Bellville - Hermanus

From taxi rank at Bellville Charl Malan Street right into Voortrekker Street right into R300 left into N2 along N2 to Somerset West, Grabouw, Botriver left into Hawston, Zwelihlena Hermanus taxi rank and return along the same route.

H57 Bellville - Worcester

From taxi rank at Bellville left into Charl Malan Street right into Voortrekker Street left into R300 Kuilsriver National Road right N1 pass Paarl till first robot till Worcester turn right into Brandweg Road along Rabie Avenue left into Tulbach Street till taxi rank at the corner of Baring and Tulbach Street at Worcester and return along the same route. K91 Bellville - George

From Bellville interchange, right into Voortrekker Road, R300, N2, Somerset West, Grabouw, Caledon, Heidelberg, Mossel Bay to George taxi rank and return along the same route.

OP.8315247. (2) KOTYI PRINCESS NOMBELELO NP ID No 5611110736088. (3) District: WYNBERG. Postal address: Y880, SITE B, KHAYELITSHA, 7784. (4) NEW APPLICATION. (5) 1 x 22 passengers. (6) The conveyance of other. (7) Authority:

Scholar Service

The conveyance of learners from their residences situated in Gugulethu, Nayana and Khayelitsha to their respective schools namley Schotschekloof Primary, Prestwich Primary and Good Hope Seminary Junior school and return

Time Table

Morning: 05h00 - 08h00 Afternoon: 14h30 - 17h00

Charter Service

From pick up points situated within a radius of 2 kilometres from place of busines which is situated at Y880 Site B, Khayelitsha to points within the Republic of South Africa and return

OP.8315248. (2) MKHUSANE THANDISILE T ID No 6903235984084. (3) District: WYNBERG. Postal address: F 477, MANKAYI STREET, KHAYELITSHA, 7785 c/o CATA EYONA CORNER NY1 AND NY 135, GUGULETHU, 7785. (4) NEW APPLICATION. (5) 1 x 15 passengers. (6) The conveyance of other. (7) Authority: Charter Service

From points within a radius of 2 kilometres from place of business situated F 477 Mankayi Street, Khayelitsha to points within the Republic of South Africa and return.

OP.8315249. (2) MGEDEZI SIBUSISO S ID No 7506085994084. (3) District: WYNBERG. Postal address: NY 119 NO 18, DAIRY BELL SECTION, GUGULETU, 7750 c/o CATA EYONA CORNER NY1 AND NY 135, GUGULETHU, 7785. (4) Additional Authority, Permit No. 1753164/3 from MGEDEZI SIBUSISO S (15 x passengers,

```
district: WYNBERG). (5) 1 \times 15 passengers. (6) The conveyance of taxi
passengers. (7) Authority:
         Permit No. 1753164/3
P28 Guguletu - Century City
U74 Gugulethu - Umtata
U75 Gugulethu - Queenstown
U76 Gugulethu - Tsolo
U77 Gugulethu - Tsolo
U78 Gugulethu - Mount Fletcher
-----
U79 Gugulethu - King Williams Town
______
U80 Gugulethu - Lusikisiki
U81 Gugulethu - Port St. Johns
U82 Gugulethu - Coffi Bay
U83 Gugulethu - Lady Frere
._____
U84 Gugulethu - Bhizana
_____
U85 Gugulethu - Elliotdale (Xhorha)
U86 Gugulethu - Mdantsane
______
U87 Gugulethu - Mdantsane
______
U88 Gugulethu - Matatiele
U89 Gugulethu - Telle Bridge
U91 Gugulethu - Durban
U92 Gugulethu - Durban
_____
U90 Gugulethu - Johannesburg
_____
Additional Authority
Minibus Taxi Service
D16 Guguletu - Cape Town
From taxi rank at Eyona Guguletu, right into Ny1, left into Klipfontein
Road, into Durban Road, into St Peters Road, right into Main Road
Mowbray, along Main Road which becomes Victoria Road, which becomes Sir
Lowry Road, right into Oswald Pirow Street, left into Top Deck Cape Town
railway station cape town and return along the same route.
M74 Guguletu - Mowbray
```

From taxi rank at Eyona, right into NY1, left into Klipfontein Road, along Klipfontein Road which becomes Durban Road into Peters Road at the Eastern Side of Mowbray and return.

C16 Guguletu - Cape Town

From Eyona taxi rank at Guguletu, right into Ny1, left into Klipfontein Road, right into Duinefontein Road, left into N2 which becomes Settlers Way, along Eastern Boulevard, left into Oswald Pirow Road, right to Top Deck Cape Town railway station and return along the same route. J80 Guguletu - Killarney via Melkbosstrand

From Eyona rank Guguletu, right into NY1, left into NY108, right into Duinefontein, left into N2, right into Vanguard Drive, left into Bosmansdam Road, right into Montague Drive, right into Koeberg Road, left into Blaauwberg Road, right into Marine Drive to Blue Peter Hotel, Blaauwberg proceed along Marine Drive which becomes Otto Du Plessis Drive to Melkbosstrand, proceed over the R27 West Coast Road to N7, turn right at N7 along N7 to Potsdam Road, right into Potsdam Road to taxi rank at Killarney and return along the same route.

K36 Guguletu - Killarney

From Eyona taxi rank, right into Ny1, left into Klipfontein Road, right into Duinefontein Road, left into N2, right into Vanguard Drive, right into Viking Way, left into Showground Avenue and drop-off, back to Showground Avenue, right into Viking Way, right into Vanguard Drive, join and continue with N7, left Bosmansdamweg, left into Century Avenue and drop-off at Ratanga Junction, return back to Century Avenue join and proceed with Montague Drive, right at Koeberg Road, left into Blaauwberg, proceed along Marine Drive to Melkbosstrand, proceed over the R27, West Coast Road to N7, right into N7, along N7 to POtsdam Road, right into Potsdam Road, along Potsdam Road to taxi rank at Killarney and return from Killarney right Koeberg Road, left Plattekloof Road, right N7 continue and join Vanguard Drive, left N2, left Duinefontein, right NY1, left NY108, right NY6, left NY5, right NY78, right into NY3a, right into NY1, right into Eyona rank.

P65 Guguletu - Athlone

From Guguletu Eyona taxi rank, right into Ny1, left into Ny108, which becomes Klipfontein Road, turn right into Dobson Street, into Athlone and return the same route.

OP.8315255. (2) YAWA-MSUTWANA NTOMBENCINCI LILLIAN NL ID No 6707110618083. (3) District: KUILSRIVIER. Postal address: 40553 GQOBOKA STREET, MAKHAZA, KHAYELITSHA, 7785. (4) Additional Authority, Permit No. 1801638/2 from YAWA-MSUTWANA NTOMBENCINCI LILLIAN NL (15 x passengers, district: KUILSRIVIER). (5) 1 x 15 passengers. (6) The conveyance of taxi passengers. (7) Authority:

Permit No. 1801638/2

M24 MFULENI - CLAREMONT

K32 Mfuleni - Wynberg

D89 Mfuleni - East London

E55 Mfuleni - Umtata

E56 Mfuleni - Maclear

E57 Mfuleni - Port Elizabeth -----

M55 Mfuleni - East London Via King William's Town

P95 Mfuleni - Gatyana

Q79 Mfuleni - Gatyane Willowvalle

Q78 Mfuleni - Idutywa -----

Additional Authority

._____

Minibus Taxi Service

K28 Mfuleni - Athlone

From Mfuleni taxi rank, right into Main Road, right into Luyolo Street, left into School Street, right into Inciniba Street, left into Inqilo Street, right into Old Faure Road, left into Mew Way, right into N2, left into Vanguard Drive, right into Klipfontein Road, left into Old Klipfontein Road, right into Dobson Street to taxi rank Athlone and return along the same route.

K29 Mfuleni - Mowbray

From Mfuleni taxi rank, right into Main Road, right into Luyolo Street, left into School Street, right into Inciniba Drive, right into Old Faure Road, Delft into Mew Way, right onto N2, proceed along N2, left into Rapenberg/Forest Drive, right into Klipfontein Road which becomes Durban Road, along Durban Road into taxi rank at Mowbray and return along the same route.

P75 Mfuleni - Fish Hoek

From Mfuleni taxi rank right into Main Road into Luyolo Street left into School Street right into Inciniba Street left into Inqilo Street right into Old Faure Road onto Swartklip Road right into Baden Powell Drive around traffic circle at Prince George Drive into Royal Road into Beach Road into Atlantic Road Muizenberg left into Main Road to Fish Hoek Main Road left into Sunray into Beach Road left into taxi rank at Fish Hoek station and return via the same route.

OP.8315257. (2) Samuels Toyier ID No 7606045100085. (3) District: WYNBERG. Postal address: 4 Orchid Close, Ottery, Ottery, 7800. (4) NEW APPLICATION. (5) 1 x 14 passengers. (6) The conveyance of other. (7) Authority:

Tourist Service

From pick up points situated within a radius of 55 kilometres from place for business situated at 4 Orchid Close, Ottery to Western and Eastern Cape and return.

Scholar Service

The conveyance of Scholars from their place of residences situated at Ottery, Wetton, Lansdowne, Kenwyn, Grassy Park and Plumstead to their respective schools namley Wynberg Girls High, Wyneberg Girls Junior and

Boys School and return. Time Table

Morning: 06h30

Afternoon: 14h00 - 16h30

Staff Service

The conveyance of staff from their place of employment Pick n Pay situated

in Waterfront, Gardens and Maitland to their residence situated in the Southern Suburbs and return

Time Table

Pick up: 20h30 - 21h45 Drop off: 22h30 - 24h00

Charter Service

From pick up points situated within a radius of 35 kilometres from place of

business situated at 4 Orchid Close, Ottery to Points Within the Western Cape and return.

OP.8315258. (2) SINTSILI ZAKUTHINI Z Z ID No 5903035735083. (3) District: WYNBERG. Postal address: T 227 Site B, Cosa Street, Khayelitsha, 7784 c/o CODETA - KHAYELITSHA CODETA KUWAIT RANK; SOLOMON, TSHUKU AVE; TRUST FUND OFFICE, SITE C; KHAYELITSHA, 7784. (4) ADD AUTHORITY, Permit No. 1509753/11 from SINTSILI ZAKUTHINI Z Z (15 x passengers, district: WYNBERG). (5) 1 x 15 passengers. (6) The conveyance of taxi passengers. (7) Authority:

Permit No. 1509753/11

132 Khayelitsha - Bellville

From Taxi rank at Khayelitsha, left at traffic signal, left onto N2, proceed along N2, left at R300 off-ramp, along R300 towards Bellville, left

at Kuilsriver / Bellville off-ramp, left into Strand Street, which becomes

Voortrekker Road Bellville, left into Modderdam Road, right into Belrail Road to Bellville Taxi rank Bellville and return along the same route. Additional Authourity

Minibus Taxi Service

L80 Khayelitsha - Willowvale

From taxi rank at the trek garage in Lansdowne Road Khayelitsha, left into Mew Way, left onto R300, onto N1 along N1 to Beaufort West, into Donkin Street, right into Voortrekker Street, into R61, along R61 to Aberdeen, left onto R57 to Graaff Reinet, then along the R61 to Queenstown, Cofimvaba, Tsomo, Ngqamakhwe, Butterworth, Idutywa straight to Willowvale and return.

537 Khayelitsha - East London

From the Trek Garage in Lansdowne Road Khayelitsha, left into Mew Way, left onto N2, left onto R300, onto N1, along N1 until Beaufort West, right into R61, along R61 towards Graaff Reinette, turn right to Port

Elizabeth, through Jansenville, Somerset East, Adelaide, Fort Beaufort, Madala, Alice, King Williams Town to East London and return along the same route.

C38 Khayelitsha - Queenstown

From the taxi rank at the trek garage in Lansdowne Road Khayelitsha, left into Mew Way, left onto R300, onto N1, along N1 to Beaufort West, into Donkin Street, right into Voortrekker Street, into R61, along R61 to Aberdeen, left onto R57 to Graaff Reinet, then along the R61 to Queenstown, right into Robertson Road, right into Calderwood Street to taxi rank in Calderwood Street Queenstown and return along the same route.

F55 Khayelitsha - King Williamstown

From taxi rank at the trek garage in Khayelitsha, into Lansdowne Road, left into Mew Way, right onto N2, along N2 to King Williamstown and return along the same route.

L79 Khayelitsha - Lady Frere

From taxi rank at the trek garage in Lansdowne Road Khayelitsha, left into Mew Way, left onto R300, onto N1 along N1 to Beaufort West into Donkin Street, right into Voortrekker Street, into R61, along R61 to Aberdeen, left onto R57 to Graaf Reinet, then along the R61 to Queenstown, straight to Lady Frere and return the same route E9 Khayelitsha - East London

From taxi rank at the trek garage in Khayelitsha, into Lansdowne Road, left into Mew Way, right onto N2, along N2 to King Williamstown, along N2 to the Amalinda off-ramp in East London, proceed along the off-ramp to the Stop Street, turn right into Voortrekker Road and proceed along Voortrekker Road which becomes Amalinda Main Road to the Frere Hospital, turn right into Lennox Road and proceed to the 4 way stop at the Oriental Plaza, proceed along Milner Road to the Stop Street, turn right into St. John's Road to the robot, then turn left into North West Express Way, proceed along North West Express Way which becomes Buffalo Street, turn into East London taxi city rank and return. U98 Khayelitsha - Umtata

From the taxi rank at the trek garage in Lansdowne Road Khayelitsha, left into Mew Way, left onto R300, onto N1, along N1 to Beaufort West, into Donkin Street, right into Voortrekker Street, into R61, along R61 to Aberdeen, left onto R57 to Graaff Reinet, then along the R61 to Queenstown, right into Robertson Road, right into Calderwood Street to taxi rank in Calderwood Street Queenstown, into R61 to taxi rank in Umtata and return along the same route.

O60 Khayelitsha - Mdantsane

From Khayelitsha left into Mew Way, left onto R300, right onto N1 along N1 to Beaufort West right onto R61 to Aberdeen, right onto R63 to Keiskammahoek, proceed along R352 to Tandala, left onto N2 to King Williams Town, right into Wellington Street to taxi rank in King Williams Town, Mdantsane and return the same route.

O61 Khayelitsha - Mdantsane

From Khayelitsha left into Mew Way, right onto N2, past Somerset West,

Grabouw, Caledon, Swellendam, Riversdale, George, Knysna, Humansdorp, Port Elizabeth, Grahamstown to Fish River near Peddie and Ray to King Williams Town Mdantsane and return the same route.

E97 Khayelitsha - Mdantsane

From taxi rank at the trek garage in Khayelitsha, into Lansdowne Road, left into Mew Way, right onto N2, along N2 to Port Elizabeth, into R72, along R72 to taxi rank in Mdantsane and return along the same route subject to the condition that on the forward journey no passengers are picked -up after leaving Khayelitsha and on the return journey no passengers are dropped-off before reaching Khayelitsha.

M51 Khayelitsha - Matatiele

From taxi rank at the trek garage in Lansdowne Road Khayelitsha, left into Mew-Way, left onto R300, onto N1 along N1 to Beaufort West, into Donkin Street, right into Voortrekker Street, into R61 to Aberdeen, left onto R57 to Graaf Reinet, left onto N10 to Middelburg, left onto R58 to Steynsburg, Molteno, Dordrecht, Elliot, Indwe, Maclaer, Mount Fletcher straight to Matatiele and return the same route E20 Khayelitsha - Tsolo

From taxi rank at the trek garage Khayelitsha, into Lansdowne Road, left into Mew Way, left onto N2, along N2, left onto R300 towards N1, onto N1, along N1 to Richmond, right onto R398, along R398 to Middelburg, onto R56, along R56 to Indwe, right onto R396, along R396 to taxi rank at Tsolo and return along the same route.

F61 Khayelitsha - Telle Bridge

From taxi rank at trek garage in Lansdowne Road Khayelitsha, left into Mew Way, left onto N2, along N2 to R300, onto R300 to N1, onto N1 to Colesberg, right onto R58 to Lady Grey, right onto R393 to Sterkspruit onto Palmiet at Telle Bridge and return along the same route.

OP.8315259. (2) SINTSILI ZAKUTHINI Z Z ID No 5903035735083. (3) District: WYNBERG. Postal address: T 227 Site B, Cosa Street, Khayelitsha, 7784 c/o CODETA - KHAYELITSHA CODETA KUWAIT RANK; SOLOMON, TSHUKU AVE; TRUST FUND OFFICE, SITE C; KHAYELITSHA, 7784. (4) Additional Authority, Permit No. 1806744/3 from SINTSILI ZAKUTHINI Z Z (15 x passengers, district: WYNBERG). (5) 1 x 15 passengers. (6) The conveyance of taxi passengers. (7) Authority:

Permit No. 1806744/3

132.Khayelitsha - Bellville

H87.Khayelitsha - Mbekweni via Kayamandi

E79.Kuwait - Harare

E80.Kuwait - Makaya

E81.Kuwait - Macassar

E01.Nuwait - Macassai

Additional Authority

Minibus Taxi Service

L80 Khayelitsha - Willowvale

From taxi rank at the trek garage in Lansdowne Road Khayelitsha, left into Mew Way, left onto R300, onto N1 along N1 to Beaufort West, into Donkin Street, right into Voortrekker Street, into R61, along R61 to Aberdeen, left onto R57 to Graaff Reinet, then along the R61 to Queenstown, Cofimvaba, Tsomo, Ngqamakhwe, Butterworth, Idutywa straight to Willowvale and return.

537 Khayelitsha - East London

From the Trek Garage in Lansdowne Road Khayelitsha, left into Mew Way, left onto N2, left onto R300, onto N1, along N1 until Beaufort West, right into R61, along R61 towards Graaff Reinette, turn right to Port Elizabeth, through Jansenville, Somerset East, Adelaide, Fort Beaufort, Madala, Alice, King Williams Town to East London and return along the same route.

C38 Khayelitsha - Queenstown

From the taxi rank at the trek garage in Lansdowne Road Khayelitsha, left into Mew Way, left onto R300, onto N1, along N1 to Beaufort West, into Donkin Street, right into Voortrekker Street, into R61, along R61 to Aberdeen, left onto R57 to Graaff Reinet, then along the R61 to Queenstown, right into Robertson Road, right into Calderwood Street to taxi rank in Calderwood Street Queenstown and return along the same route.

F55 Khayelitsha - King Williamstown

From taxi rank at the trek garage in Khayelitsha, into Lansdowne Road, left into Mew Way, right onto N2, along N2 to King Williamstown and return along the same route.

L79 Khayelitsha - Lady Frere

From taxi rank at the trek garage in Lansdowne Road Khayelitsha, left into Mew Way, left onto R300, onto N1 along N1 to Beaufort West into Donkin Street, right into Voortrekker Street, into R61, along R61 to Aberdeen, left onto R57 to Graaf Reinet, then along the R61 to Queenstown, straight to Lady Frere and return the same route. E9 Khayelitsha - East London

From taxi rank at the trek garage in Khayelitsha, into Lansdowne Road, left into Mew Way, right onto N2, along N2 to King Williamstown, along N2 to the Amalinda off-ramp in East London, proceed along the off-ramp to the Stop Street, turn right into Voortrekker Road and proceed along Voortrekker Road which becomes Amalinda Main Road to the Frere Hospital, turn right into Lennox Road and proceed to the 4 way stop at the Oriental Plaza, proceed along Milner Road to the Stop Street, turn right into St. John's Road to the robot, then turn left into North West Express Way, proceed along North West Express Way which becomes Buffalo Street, turn into East London taxi city rank and return.

From the taxi rank at the trek garage in Lansdowne Road Khayelitsha, left into Mew Way, left onto R300, onto N1, along N1 to Beaufort West, into Donkin Street, right into Voortrekker Street, into R61, along R61 to Aberdeen, left onto R57 to Graaff Reinet, then along the R61 to Queenstown, right into Robertson Road, right into Calderwood Street to

taxi rank in Calderwood Street Queenstown, into R61 to taxi rank in Umtata and return along the same route.

O62 Khayelitsha - Mdantsane

From Khayelitsha left into Mew Way, left onto R300, right onto N1 along N1 to Beaufort West right onto R61 to Aberdeen, right onto R63 to Keiskammahoek, proceed along R352 to Tandala, left onto N2 to King Williams Town, right into Wellington Street to taxi rank in King Williams Town, Mdantsane and return the same route.

061 Khayelitsha - Mdantsane

From Khayelitsha left into Mew Way, right onto N2, past Somerset West, Grabouw, Caledon, Swellendam, Riversdale, George, Knysna, Humansdorp, Port Elizabeth, Grahamstown to Fish River near Peddie and Ray to King Williams Town Mdantsane and return the same route.

E97 Khayelitsha - Mdantsane

From taxi rank at the trek garage in Khayelitsha, into Lansdowne Road, left into Mew Way, right onto N2, along N2 to Port Elizabeth, into R72, along R72 to taxi rank in Mdantsane and return along the same route subject to the condition that on the forward journey no passengers are picked -up after leaving Khayelitsha and on the return journey no passengers are dropped-off before reaching Khayelitsha.

M51 Khayelitsha - Matatiele

From taxi rank at the trek garage in Lansdowne Road Khayelitsha, left into Mew-Way, left onto R300, onto N1 along N1 to Beaufort West, into Donkin Street, right into Voortrekker Street, into R61 to Aberdeen, left onto R57 to Graaf Reinet, left onto N10 to Middelburg, left onto R58 to Steynsburg, Molteno, Dordrecht, Elliot, Indwe, Maclaer, Mount Fletcher straight to Matatiele and return the same route.

From taxi rank at the trek garage Khayelitsha, into Lansdowne Road, left into Mew Way, left onto N2, along N2, left onto R300 towards N1, onto N1, along N1 to Richmond, right onto R398, along R398 to Middelburg, onto R56, along R56 to Indwe, right onto R396, along R396 to taxi rank at Tsolo and return along the same route.

F61 Khayelitsha - Telle Bridge

From taxi rank at trek garage in Lansdowne Road Khayelitsha, left into Mew Way, left onto N2, along N2 to R300, onto R300 to N1, onto N1 to Colesberg, right onto R58 to Lady Grey, right onto R393 to Sterkspruit onto Palmiet at Telle Bridge and return along the same route.

OP.8315263. (2) RONOTHI THULANI T ID No 7001155961080. (3) District: BELLVILLE. Postal address: 16213 ZANDILE STR., BLOEKOMBOS, KRAAIFONTEIN, 7570. (4) Additional Authority, Permit No. 1790158/1 from RONOTHI THULANI T (14 x passengers, district: BELLVILLE). (5) 1 x 14 passengers. (6) The conveyance of taxi passengers. (7) Authority:

Permit No. 1790158/1

468 Bloekombos - Durbanville

N83 Bloekombos - Cape Gate Centre

Additional Authority

Bloekombos - East London

DIOCKOMBOS Last London

From Bloekombos taxi rank, via N2, Somerset, Heidelberg, Grabouw, Caledon, Swellendam, Riviersonderend, Mosselbay, George, and Port Elizabeth, Port Alfred to East London and return along the same route. Bloekombos - East London

From Bloekombos taxi rank, via N1, Paarl, Worcester, Ashton, Robertson, Swellendam, Heidelberg, George, Kynsna, Plettenberg Bay, Port Elizabeth, Port Alfred to East London and return along the same route.

Bloekombos - Matatiele

From Bloekombos taxi rank, Join N1, Paarl, Worcester, Laingsburg, Beaufort West, Aberdeen, Graaf - Reinet, Middelburg, Steynburg, Molteno, Dodrecht, Indwe, Elliot, Ugie, Maclear, Mount Fletcher to Matatiele and return along the same route.

Bloekombos - Matatiele

From Bloekombos taxi rank, Join N1, Paarl, Worcester, Laingsburg, Beaufort West, Aberdeen, Graaf-Reinet, Cradock, Tarkastad, Queenstown, Lady Frere, Cala, Elliot, Ugie, Maclear, Mount Fletcher to Matatiele and return along the same route.

Bloekombos - Keiskamahoek

From Bloekombos taxi rank, join N1, Paarl, Worcester, Laingsburg, Beaufort West, Aberdeen, Graaf-Reinet, Pearston, Cookhouse, Fort Beaufort, Alice, Peddie to Keiskamahoek and return along the same route. Bloemkombos - Cala

From Bloekombos taxi rank, join N1, Paarl, Worcester, Laingsburg, Beaufort West, Aberdeen, Graaf-Reinet, Cradock, Tarkastad, Queenstown, Lady Frere to Cala and return along the same route. Bloekombos - Umtata

From Bloekmbos taxi rank, join N1, Paarl, Worcester, Laingsburg, Beaufort West, Aberdeen, Graaf-Reinet, Cradock, Tarkastad, Queenstown, Cofimvaba, Tsomo, Ngqamakhwe, Butterworth, Centane, Idutywa, Elliotdale, Mqanduli to Umata and return along the same route Bloekombos - Willowvale

From Bloekombos, join N1, Paarl, Worcester, Laingsburg, Beaufort West, Aberdeen, Graaf-Reinet, Cradock, Tarkastad, Queenstown, Cofimvaba, Tsomo, Gcuwa, Ngqamakhwe, Centane to Willowvale and return along the same route. Bloekombos - Port Elizabeth

From Bloekombos taxi rank, via N2, Kleinmond, Hermanus, Gans Bay, Riviersondered, Swellendam, Heidelberg, Riversdale, George, Knysna, Plettenberg Bay, Humansdorp to Port Elizabeth and return along the same route.

Bloekombos - Kimberley

From Bloekombos taxi rank, via N1, Paarl, Worcester, Laingsburg, Beaufort West, Three Sisters, Victoria West, Britstown, Strydenburg, Hopetown to Kimberley and return along the same route.

Bloekombos - Umtata

From Bloekombos taxi rank, via N1, Paarl, Worcester, Laingsburg, Beaufort West, Aberdeen, Graaf-Reinet, Middelburg, Steynsburg, Three Sisters, Hanover, Colesburg, Burgersdorp, Aliwal North, Sterkspruit, Cradock, Sada, Queenstown, Lady Frere, Cofimvaba, Tsomo, Engcobo, Dodrecht, Indwe, Ugie, Maclear, Tsolo, Qumbu, Mount Frere, Mount Fletcher, Matatiele, Kokstad, Pearston, Adelaide, Fort Beaufort, Alice, Peddie, King William's Town, East London, Butterworth, Centane, Idutywa, Willowvale to Umtata and return along the same route.

Bloekombos - Sterkspruit

From Bloekombos taxi rank, via N1, Paarl, Worcester, Laingsburg, Beaufort West, Three Sisters, Richmond, Hanover, Colesburg, Venterstad, Burgersdorp, Aliwal North, Sterkspruit to Tele-Bridge and return along the same route.

Bloekombos - Stutterheim

From Bloekombos taxi rank, join N1, Paarl, Worcester, Laingsburg, Beaufort West, Aberdeen, Graaf-Reinet, Pearston, Somerset East, Cookhouse, Bedford, Adelaide, Fort Beaufort, Alice, King William's Town to Stutterheim and return along the same route Bloekombos - Port Elizabeth

From Bloekombos taxi rank, join N1, Paarl, Worcester, Ashton, Robertson, Grabouw, Hermanus, Riviersonderend, Swellendam, Heidelberg, Riversdale, George, Knysna, Plettenberg Bay to Port Elizabeth and return along the same route.

Bloekombos - Durban

From Bloekombos taxi rank, join N1, Paarl, Worcester, Laingsburg, Beaufort West, Aberdeen, Graaf-Reinet, Cradock, Tarkastad, Queenstown, Cofimvaba, Engcobo, Umtata, Qumbu, Mount Frere, Mount Ayliff, Brooks Nek, Harding, Port Shepstone to Durban and return along the same route. Bloekombos - Matatiele

From Bloekombos taxi rank, join N1, Paarl, Worcester, Laingsburg, Beaufort West, Three Sisters, Richmond, Hanover, Middelburg, Steynsburg, Molteno, Dodrecht, Elliot, Ugie, Maclear, Mount Fletcher to Matatiele and return along the same route.

Bloekombos - Johannesburg

From Bloekombos taxi rank, join N1, Paarl, Worcestrer, Laingsburg, Beaufort West, Colesburg, Bloemfontein, Kroonstad to Johannesburg and return along the same route

Bloekombos - Worcester

From Bloekombos taxi rank, to N1, Paarl to Worcester taxi rank and return.

Bloekombos - Hermanus

From Bloekombos taxi rank, left Old Paarl Road, straight and left into Kuis Road, right Protea Road join Cecil Morgan Road, straight to Amandel Road, to Diedrikkie Road right to Langverwacht Road, right Van Riebeeck Road, straight to N2 Somerset, Strand, Grabouw to Hermanus taxi rank and return.

Bloekombos - George

From Bloekombos taxi rank, join N1, Paarl, Worcester, Robertson, Ashton, Swellendam, Heidelberg, Riversdale, Mossel Bay to George and return along the same route.

OP.8315264. (2) MDUMISO MCEBISI M ID No 6601065923087. (3) District: CAPE TOWN. Postal address: 22 EKUPUMLENI STREET, DUNOON, MILNERTON, 7441. (4) NEW APPLICATION. (5) 1 x 16 passengers. (6) The conveyance of taxi passengers. (7) Authority:

Minibus Taxi Service

V4 Du Noon - Mthatha

va bu Noon menaene

From Du Noon taxi rank turn left to Potsdam Road via Koeberg Road to N1, Paarl, Worcester, Laingsburg, Beaufort West, Graaff Reinet, Cradock, Tarkastad, Queenstown, Lady Frere, Cala, Nqgobo, Cofimvaba, Tsomo, Ngqamakhwe, Butterworth, Centane, Willowvale, Idutywa, Mthatha and return.

V5 Du Noon - Ugie

From Du Noon Taxi Rank Turn Left To Potsdam Road Via Koeberg Road To N1, Paarl, Worcester, Laingsburg, Beaufort West, Three Sisters, Richmond, Middleburg, Steynsburg, Molteno, Elliot, Ugie And Return.

V6 Du Noon - Tsolo

From Du Noon taxi rank turn left to Potsdam Road via Koeberg Road to N1, Paarl, Worcester, Laingsburg, Beaufort West, Graaff Reinet, Cradock, Tarkastad, Queenstown, Lady Frere, Cala, Nqgobo, Elliot, Ugie, Maclear, Mthatha, Tsolo and return.

V7 Du Noon - Mount Fletcher

From Du Noon taxi rank turn left to Potsdam Road via Koeberg Road to N1, Paarl, Worcester, Laingsburg, Molteno, Indwe, Lady Frere, Cala, Elliot, Ugie, Mthatha, Tsolo, Maclear, Mount Fletcher and return.

V8 Du Noon - Port Elizabeth

From Du Noon taxi rank turn left to Potsdam Road via Koeberg Road to N2, Somerset West, Caledon, Riviersonderend, Swellendam, Mosselbay, George, Knysna, Plettenberg Bay, Port Elizabeth and return.

V9 Du Noon - King Williamstown

From Du Noon taxi rank turn left to Potsdam Road via Koeberg Road to N1, Paarl, Worcester, Laingsburg, Beaufort West, Cookhouse, Bedford, Adelaide, King Williamstown and return.

V10 Du Noon - Willowvale

From Du Noon taxi rank turn left to Potsdam Road via Koeberg Road to N1, Paarl, Worcester, Laingsburg, Beaufort West, Graaff Reinet, Queenstown, Sada, Cookhouse, Bedford, Adelaide, King Williamstown, Peddie, Kei River, Butterworth, Cofimvaba, Tsomo, Ngcobo, Idutywa, Willowvale and return. V11 Du Noon - Sterkspruit

From Du Noon taxi rank turn left to Potsdam Road via Koeberg Road to N1, Paarl, Laingsburg, Beaufort West, Richmond, Hanover, Colesburg, Venterstad, Burgerdorp, Aliwal North, Sterkspruit and return.

V12 Du Noon - Taung

From Du Noon taxi rank turn right to Potsdam Road to N7, Malmesbury, Morreesburg, Klawer, Van Rhynsdorp, Calvinia, Brandvlei, Keimos, Upington, Khathu, Kuruman, Vryburg, Taung and return.

V13 Du Noon - Pretoria

From Du Noon taxi rank turn left to Potsdam Road via Koeberg Road to N1, Paarl, Worcester, Laingsburg, Beaufort West, Richmond, Hanover, Colesburg, Winburg, Bloemfontein, Venterburg, Kroonstad, Vandabuyl Park, Sasolburg, Johannesburg, Pretoria and return.

OP.8315266. (2) Manus Ivan Leslie IL ID No 5606225145084. (3) District: CERES. Postal address: Limpopo Street 2, Bella Vista, Ceres, 6837. (4) NEW APPLICATION. (5) 1 x 7 passengers. (6) The conveyance of other. (7) Authority:

Charter Service

From pick up points situated within a radius of 40 kilomettres from place of business situated at 2 Limpopo Street, Bella Vista, Ceres to points within the Western Cape and return

OP.8315354. (2) NGQANGALA DB DB ID No 7006016347080. (3) District: CAPE TOWN. Postal address: POSBUS 806, DAGAMASKOP, MOSSELBAY, 6501. (4) NEW APPLICATION. (5) 1 x 15 passengers. (6) The conveyance of taxi passengers. (7) Authority:

Minibus Taxi Services

858 Mossel Bay - Mossel Bay

From the taxi rank in Mossel Bay to points within the municipal area of Mossel Bay and return.

N1 Mossel Bay - Sterkspruit

From Mossel Bay taxi rank Mayixhale Street, Kwanonqaba rank, left in Louis Fourie Road, left into Link Road onto N2 off-ramp, George airport (MR347), join TR101 to Blanco and proceed with N9, Uniondale, Willowmore, Aberdeen, Graaff-Reinette, Middelburg, turn left join R61, to Steynburg, proceed straight and turn left, Burgersdorp, Aliwal North, turn left, Lady Grey, turn left to Sterkspruit and return, subject to the condition that no passengers are to be picked up after leaving Mossel Bay and on the return journey that no passengers are to be set down before reaching Mossel Bay.

N2 Mossel Bay - Umtata

From Mossel Bay taxi rank Mayixhale Street, Kwanonqaba rank, left in Louis Fourie Road, left into Link Road onto N2 off-ramp, via George airport (MR347), join TR101 to Blanco and proceed with N9, Uniondale, Willowmore, Aberdeen, Graaff-Reinette, turn right to Cradock, Tarkastad, Queenstown, Cofimvaba, Engcobo, Umtata and return subject to the condition that no passengers are to be picked up after leaving Mossel Bay and on the return journey that no passengers to be set down before reaching Mossel Bay.

N3 Mossel Bay - Vaalbank

From Mossel Bay taxi rank Mayixhale Street Kwanonqaba rank, left in Louis

Fourie Road, left in Link Road on N2 off-ramp, George airport (MR347), join TR101 to Blanco and proceed with N9 Uniondale, Willowmore, Aberdeen, Graaf-Reinette turn right to Cradock, Tarkastad, Queenstown to Vaalbank and return subject to the condition that no passengers are picked up after leaving Mossel Bay and on the return journey that no passengers to be set down before reaching Mossel Bay.

Charter Service

From pick up points within Mossel BAy to points within the Republic of South Africa and return.

OP.8315535. (2) XHALABILE MICHEAL SAWUVELA MS ID No 4310255234089. (3) District: WYNBERG. Postal address: 862 MZOMTSHA STREET, NEW CROSS ROADS, NYANGA, 7755. (4) NEW APPLICATION. (5) 1 x 16 passengers. (6) The conveyance of taxi passengers. (7) Authority: 14 Nyanga - Killarney

From taxi rank at Nyanga, right into Emms Drive, right into Sithandatu Street, left into Ntlangano Street, into Borchards Quarry Road, left onto N2, right into Vanquard Drive, left at off-ramp to Bosmansdam Road, proceed along Bosmansdam Road, right into Montagu Drive, right at Koeberg Road, left into Blaauwberg Road, right into Marine Drive to Blue Peter hotel Blaauwberg, proceed along Marine Drive to Melkbosstrand, proceed over the R27, West Coast Road to N7, right onto N7, along N7 to Potsdam Road, right onto Potsdam Road, along Potsdam Road to taxi rank at Killarney and return along the same route.

15 Nyanga - Athlone

From taxi rank at Nyanga, right into Emms Drive, left into Terminus Road, right into Ny78, left into Ny5, right into Ny6, left into Ny108, into Klipfontein Road, left into Old Klipfontein Road to taxi rank at Athlone railway station Athlone and return along the same route.

16 Nyanga - Mowbray

From taxi rank at Nyanga, right into Emms Drive, left into Terminus Road, right into Ny78, left into Ny5, right into Ny6, left into Ny108, into Klipfontein Road which becomes Durban Road to taxi rank at the eastern side of Mowbray railway station Mowbray and return along the same route. 17 Nyanga - Cape Town

From taxi rank at Nyanga, right into Emms Drive, right into Sithandatu Street, left into Ntlangano Street, into Borchards Quarry Road, left onto N2, which becomes Settlers Way, Eastern Boulevard, left into Oswald Pirow Road, right into Top Deck Cape Town railway station and return along the same route.

OP.8315562. (2) JOHNSON BERNADINE B ID No 8107310181081. (3) District: BEAUFORT WEST. Postal address: 56 Blyth Street, Lande, BEAUFORT WEST, 6970. (4) NEW APPLICATION. (5) 1 x 15 passengers. (6) The conveyance of other. (7) Authority:

Charter

From pick up points within a radius of 75 kilometres from place of business situated at No 56 Blyth Street, Lande, Beaufort West to points within the Republic of South Africa and return. Scholar

The conveyance of learners from their residences situated in Hillside, Hillside 2, Lande, Hooyvlalete New Town and Kwamandlenkosi to their respective schools namely John D Crawford Primary, Teske Memorial Primary, A.H. Barnard Primary, Bastiaanse Secondary and St Matthews Primary and return.

Time Table

Morning 06h00 - 08h00 Afternoon 12h00 - 16h00

OP.8315613. (2) KRIEL WILLEM CORNELIUS JACOBUS WCJ ID No 6602105089087. (3) District: VREDENDAL. Postal address: 31 MORGENSONSTRAAT, VREDENDAL-NOORD, 8160. (4) NEW APPLICATION. (5) 1 x 15 passengers. (6) The conveyance of other. (7) Authority:
Minibus Taxi Service

D84 Vredendal - Lutzville Road Vredendal

From taxi rank at Waterkant Street Vredendal,into Loop Street, left into Voortrekker Road, right into Kerk Street, along Kerk Street which becomes R363, along R363 to the farms to Baklei Farm situated on the Lutzville Road to Vredendal and return along the same route.

D87 Vredendal - Vredendal-North

From taxi rank at Waterkant Street Vredendal into Loop Street right into Voortrekker Street along Voortrekker Street which becomes R27 proceed along R27 left into Bult Road Vredendal North left into Hoog Street left into Buitekant Street left into Hoerskool Street left into Chreche Street Vredendal North and return along the same route.

OP.8315639. (2) NGQEKEZA NTSIKELELO N ID No 8302026454084. (3) District: KNYSNA. Postal address: 7122 PHASE 3, KWANOKUTHULA, PLETTENBERG BAY, 6600. (4) Additional Authority, Permit No. 1806676/1 from NGQEKEZA NTSIKELELO N (6 x passengers, district: KNYSNA). (5) 1 x 6 passengers. (6) The conveyance of taxi passengers. (7) Authority:

Existing Authority

N5 Plettenberg Bay - Market Square

Permit No. 1806676/1

826 Plettenberg Bay - Knysna

Additional Authority

Charter Service

From pick up points situated within a radius of 50km from place of business situated at 7122 Phase 3, Kwanokuthula, Plettenberg Bay to points within the Republic of South Africa and return.

OP.8315820. (2) MPHIKELELI LINGANI M ID No 8107165554085. (3) District: CAPE TOWN. Postal address: A4 NZONZA STREET, JOE SLOVO, MOSSEL BAY, 6506. (4) NEW APPLICATION. (5) 1 x 15 passengers. (6) The conveyance of taxi passengers. (7) Authority: Minibus Taxi Services

858 Mossel Bay - Mossel Bay

From the taxi rank in Mossel Bay to points within the municipal area of Mossel Bay and return.

OP.8315822. (2) SIKHONDO X ID No 8008026228085. (3) District: CERES. Postal address: 35 SLOVO STREET, NDULI, CERES, 6835. (4) Additional Authority, Permit No. 1841782/0 from SIKHONDO X (13 x passengers, district: CERES). (5) 1 x 13 passengers. (6) The conveyance of other. (7) Authority:

Permit No. 1841782/0

Staff Service

The conveyance of staff from their residence situated in Ceres, Woslseley and Tulbagh to their workplace Rhodes Food Group in Tulbagh and return.

Time Table

Morning: 06h00 - 14h00 Afternoon: 14h00 - 22h00 Evening: 22h00 - 00h00

Scholar Service

Morning: 07h00 - 08h00 Afternoon: 13h00 - 15h00 Additional Authority

Charter service

From pick up points within a radius of 35 kilometres from place of business situated at 35 Slovo Street, Nduli, Ceres to points within the Republic of South Africa and return.

OP.8315823. (2) CAREN ORTMAN ID No 7704240497081. (3) District: CAPE TOWN. Postal address: 4719 ADRIAANSRYLAAN, ASLA, MOSSEL BAY, 6506. (4) NEW APPLICATION. (5) 1 x 15 passengers. (6) The conveyance of taxi passengers. (7) Authority:

Minibus Taxi Service

T62 Mossel Bay - Khayelitsha Site C Long Distance

From Mossel Bay Taxi rank via N2 via Riversdale via Swellendam via Heidelberg via Riviersonderend via Caledon via Grabouw via Somerset West to Khayelitsha Long Distance Taxi Rank (Kuwait) and return on condition that no passengers should be loaded/off loaded after the vehicle has left Mossel Bay until the vehicle has reached its final destination.

OP.8315828. (2) Ndika Jonginkosi James JJ ID No 7602027895081. (3) District: BELLVILLE. Postal address: 15607 Jikizonto Street, Bloekombos, Kraaifontein, 7570. (4) NEW APPLICATION. (5) 1 x 14 passengers. (6) The conveyance of other. (7) Authority:

```
Charter service
From pick up points within a radius of 50 kilometres from place of
business situated at 15607 Jikizinto Street, Bloekombos, Kraaifontein to
points within the Republic of South Africa and return.
OP.8315831. (2) Joubert Anne A ID No 6111170043086. (3) District: STRAND.
Postal address: 27 Duiker Slot, Gordons Bay, 7140. (4) NEW APPLICATION.
(5) 1 x 14 passengers. (6) The conveyance of other. (7) Authority:
Scholar service
_____
The conveyance of learners from their residences situated in Gordonsbay
and Strand to their respective schools namely Nuwe Begin Kleuter Skool,
Temperance Town Primary School, West End Primary School and Madrasatur
Rajaa Kleuter Skool and return.
Timetable
_____
Morning 06h15 - 07h45
Afternoon 12h45 - 16h00
OP.8315835. (2) SCHOLARS ON THE GO (PTY)LTD ID No 201427443007. (3)
District: SIMONSTAD. Postal address: P O BOX 51078, WATERFRONT,
WATERFRONT, 8002. (4) NEW APPLICATION. (5) 1 \times 8 passengers. (6) The
conveyance of other. (7) Authority:
Metered taxi service
From place of business situated at 18 Hugo Avenue, Houtbay within a 30-50
kilometre radius to points within the City of Cape Town.
Tariffs
_____
Start(Flag Fall) R2.00
For each kilometre R10.00
Waiting time: for every hour waiting time R48.00
(Only to be charged when the hirer request the taxi to wait)
Luggage: for the first 25 kilograms...no charge
Every extra 25 kilograms or part thereof R1.00
OP.8315836. (2) Gwaza Zigcina Z ID No 7809205797084. (3) District:
CALEDON. Postal address: 15 Ella Street, Bevelhills, Grabouw, 7160. (4)
Additional Authority, Permit No. 1737290/5 from Gwaza Zigcina Z (15 \times
passengers, district: CALEDON). (5) 1 x 15 passengers. (6) The
conveyance of taxi passengers. (7) Authority:
         Permit No. 1737290/5
964 Grabouw - Khayelitsha
800 Grabouw - Houw Hoek
697 Grabouw - Pineview
______
698 Grabouw - Hermanus
_____
699 Grabouw - Villiersdorp
700 Grabouw - Viljoenshoop Road
-----
F8 Grabouw - Somerset West
```

D92 Grabouw - Caledon

Charter Service

From Grabouw to points in the Republic of South Africa and return. Additional Authority

V23 Grabouw - Clanwilliam

From taxi rank at the Plain to Worcester Street into Main Road to the N2 proceed along the N2 to Somerset West then turn left onto the R44 to Stellenbosch along the R44 to Wellington, Malan, Soetendal, Hermon, Hale, Manshof, Porterville proceed along the R44 to the N7 then right to Citrusdal to Clain William and return same along the route.

E92 Molteno Farm Grabouw - Grabouw

From Molteno Farm Grabouw , left onto R321, right into Main Road, Grabouw, right into Worcester Street, right into taxi rank at Grabouw and return along the same route.

F66 Rooidakke Grabouw - Grabouw

From Gravel Road Rooidakke Squatter Camp Grabouw, into Steenbras Road, right into Old Cape Road, into Hillside Main Road, into Melrose Place, right into Bos Street, left into Gaffley Street, right into Old Cape Road, left into Worcester Street to taxi rank at the Plain Grabouw and return along the same route.

F32 Grabouw - Grabouw

From Site View Grabouw right into Ten Brink Street left into Stanley Shuma Street right into Bos Street left into Gaffley Street right into Ou Kaapse Road left into Main Road left into Worcester Street right till The Square Grabouw and return along the same route.

F46 Grabouw - Botriver

From Taxi rank on The Plain Grabouw, left into Worcester Street, left into Main Road, along Main Road, left onto N2, along N2, left at turn-off to Botriver into grAvenuel road (R43), into Plantation Road, into Ranking Facility at Botriver and return along the same route.

850 Grabouw - Matatiele

From Taxi rank in Grabouw, into Main Road, left into R321, along R321 through Villiersdorp, along R43, right into N1, along N1 to Beaufort West, right into R61 through Graaff Reinette, along N9 to Middleburg, along R56 through Steynsburg, Molteno, Dordrecht, Indwe, Elliot, Ugie, Maclear, Mount Fletcher to Matatiele and return along the same route. V26 Grabouw - Tsolo

From taxi rank at the Plain Grabouw left into the Main Road, along the Main Road proceed to the N2 right onto the N2 then left at the R300 along joining the N1 toll gate along to Worcester, De Doorns, Touwsriver, Laingsburg, Prince Albert Road, Leeu Gamka, Beaufort West turn right onto the R621 to Aberdeen left onto the N9/10 to Graaff Reinet proceed to Cradock, Tarkastad, Queenstown turn left to R396 along to Lady Frere, Askeaton, Cala, Elliot join the R56 to Ugie proceed to Maclear and turn right to R396 to Tsolo and return along the same route.

G32 Grabouw - Matatiele

From Taxi rank in Grabouw, into Main Road, along Main Road, left onto N2, along N2 to Kokstad, left into R56 to Taxi rank in Matatiele and return along the same route.

H71 Grabouw - Mqanduli

1

From Grabouw taxi rank, turn left to Main Road and then turn left to N2 to Caledon, Swellendam, Riversdal, Mossel Bay, George, Knysna, Port Elizabeth, Grahamstown, King Williamstown to R63 Komga, turn left to N2 to Butterworth, Indutywa then turn right Viedgesville, along Unknown Road to Mqanduli at taxi rank and return.

V24 Grabouw - Swellendam

From taxi rank in Grabouw into Main Road along Main Road onto the N2 proceed to Caledon, Riversonderend, to Swellendam then right to the Mall and return along the same route.

V25 Grabouw - Riversonderend

From taxi rank in Grabouw into Main Road left onto the N2 along the N2 to Caledon proceed to the Main Road in Riviersonderend and return along the same route.

N57 Grabouw - Umtata

From Grabouw taxi rank to Worcester Street, left to Main Road, left to R321 to Villiersdorp to Worcester and right on N1 to Beaufort West turn right on R61 to Abedeen left on N10 to Graaff-Reinet, through to Cradock to Tarkastad to Queenstown to Cofimvaba to Ngcobo to Umtata and return on the same route.

T22 Grabouw - Qumbu

From Grabouw, Villiersdorp along Worcester to N1, Tousriver along Beaufort West to Graaf Reinet, Cradock, Queenstown, Ngcobo, Umtata, N2 Qumbu and return.

T52 Grabouw - Elliotdale

From Grabouw proceed to Villiersdorp left onto R321 along R321 through Villiersdopr along r43 right onto N1, R61, Liangsburg, Beaufort West, Graaf reinet, Pearston, Somerset East, Bedfort, Adelaide, Fort Beaufort, Alice, Qonce, Qumrha, Butterworth, Idutywa, Umtata, Mqaunduli, Elliotdale and return via the same route.

981 Grabouw - Kleinmond

From taxi rank in Grabouw, left into Worcester Street, left into Main Road, onto N2, left at Gravel Road at Botriver (R43), right onto R44, along R44 to Main Road Kleinmond, right into Fynbos Street to Squatter Camp at Kleinmond and return along the same route.

OP.8315837. (2) Makka Sharon Joan SJ ID No 7707220098084. (3) District: MALMESBURY. Postal address: 36 Edward Road, Avondale, Atlantis, 7349. (4) NEW APPLICATION. (5) 1 \times 13 passengers. (6) The conveyance of own employees. (7) Authority:

Staff service

The conveyance of staff from their residences situated in Avondale, Protea Park, Sherwood Park, Witsand, Mamre, Pella, Mamlmesbury,

Robinvale, Atlantis and Darling to their place of employment at Proyarns, HiSense and BP Garage Atlantis and return along the same route. Timetable

Morning 05h30 - 08h00 Afternoon 13h30 - 14h30 Night 17h00 - 24h00

OP.8315838. (2) Makka Sharon Joan SJ ID No 7707220098084. (3) District: MALMESBURY. Postal address: 36 Edward Road, Avondale, Atlantis, 7349. (4) NEW APPLICATION. (5) 1×13 passengers. (6) The conveyance of own employees. (7) Authority:

Staff service

Please refer to application 8315837 for route

OP.8315840. (2) Andrea Beierle ID No 5704270862180. (3) District: CAPE TOWN. Postal address: No 9 3rd Avenue, Klein Brakrivier, Klein Brakrivier, 6503. (4) NEW APPLICATION. (5) 1 x 5 passengers. (6) The conveyance of tourists. (7) Authority:

Tourist Service

From pick up points with a radius of 70 kilometres from place of business situated at Klein Brak River to points within the Garden Route and Oudtshoorn and return.

OP.8315844. (2) DU TOIT GODWIN RONALD GR ID No 8105165179085. (3) District: CAPE TOWN. Postal address: 54A LERIVIER WOOD DRIVE, PARKLANDS, TABLE VIEW, 7441. (4) NEW APPLICATION. (5) 1 x 12 passengers. (6) The conveyance of other. (7) Authority:

Scholar service

The conveyance of learners from their residences situated in Parklands, Tableview and Sunningdale to their respective schools namely ZooZoo Land Educare, Tableview Primary, West Riding Primary and Sunningdale Primary and return.

Timetable

Morning 06h00 - 09h00 Afternoon 12h30 - 18h00

OP.8315845. (2) Muchinapaya Abel A ID No BN782422. (3) District: GANYESA. Postal address: 89 Hamilton Street, Goodwood, Cape Town, 7460. (4) NEW APPLICATION. (5) 1 x 4 passengers. (6) The conveyance of other. (7) Authority:

Metered taxi service

With a pick up radius of 10 kilometres from residential address situated at 89 Hamilton Street, Goodwood to points within a 50 kilometre radius and return.

Tariffs

Start(Flag Fall) R2.00 For each kilometre R10.00

Waiting time: for every hour waiting time R48.00 (Only to be charged when the hirer request the taxi to wait)

Luggage: for the first 25 kilograms...no charge Every extra 25 kilograms or part thereof R1.00 OP.8315850. (2) DAMANE FANELE JOHN FJ ID No 6108295575083. (3) District: GEORGE. Postal address: P.O. BOX 9298, GEORGE, 6536. (4) Additional Authority, Permit No. 1785706/4 from DAMANE FANELE JOHN FJ (15 x passengers, district: GEORGE). (5) 1 x 15 passengers. (6) The conveyance of taxi passengers. (7) Authority: Permit No. 1785706/4 Existing Authority 752 Thembalethu - George P5 Thembalethu - Lady Frere _____ N44 Thembalethu - Oubaai Golf Club ______ N45 Thembalethu - Blanco N7 George - Wilderness Additional Authority O66 George to Cape Town / Bellville From Thembalethu taxi rank turn right onto Sandkraal Road, turn left on ${\tt N2}$, turn left, via Mosselbay, via Riversdale, via Swellendam, via Riviersonderend, via Grabouw, N2 along Andries Pretorius to Somerset West rank, drop off only, proceed along N2, turn into R300, turn left into Strand (Voortrekker Road) and proceed to rank to Bellville, drop off and pick up and return via the same route. OP.8315851. (2) DAMANE FANELE JOHN FJ ID No 6108295575083. (3) District: GEORGE. Postal address: P.O. BOX 9298, GEORGE, 6536. (4) Additional Authority, Permit No. 513338/10 from DAMANE FANELE JOHN FJ (15 x passengers, district: GEORGE). (5) 1 x 15 passengers. (6) The conveyance of taxi passengers. (7) Authority: Permit No. 513338/10 Existing Authority -----Minibus Taxi Service I88 George - Oudtshoorn 189 George - Mossel Bay -----190 George - Beaufort Wes M5 George - Whittlesea M2 George - Queenstown M3 George - Port Elizabeth _____ N61 George - Umtata

```
N62 George - Mqanduli
_____
N63 George - East London
______
P3 George - Elliotdale
______
P4 George - East London
P5 George - Lady Frere
S 57 George - Lusikisiki
Charter service
From Thembalethu to points within a radius of 800 kilometres and return.
Staff Service
_____
Conveyance of staff from their residencial areas in George namely,
Thembalethu, Parkdene, Rosemore, Pacaltsdorp, to their place of employment
at Butox Close Wilderness and return.
            Valid from 01 December 2014 - 31 March 2016
Time Table
Mornings: 06h00 - 08h30
Afternoons: 16h00 - 17h30
Staff Service
Conveyance of staff from their residential areas in George namely,
Thembalethu, Parkdene, Rosemore, Pacaltsdorp to their place of employment
at En Route 24 Shell Garage Kraaibosch and return.
              Valid 15 January 2015 - 15 January 2016
Time Table
06h00 - 09h00
18h00 - 20h30
21h00 - 22h00
Additional Authority
_____
O66 George to Cape Town / Bellville
_____
From Thembalethu taxi rank turn right onto Sandkraal Road, turn left on
N2, turn left, via Mosselbay, via Riversdale, via Swellendam, via
Riviersonderend, via Grabouw, N2 along Andries Pretorius to Somerset West
rank, drop off only, proceed along N2, turn into R300, turn left into
Strand (Voortrekker Road) and proceed to rank to Bellville, drop off and
pick up and return via the same route.
OP.8315852. (2) DAMANE FANELE JOHN FJ ID No 6108295575083. (3) District:
GEORGE. Postal address: P.O. BOX 9298, GEORGE, 6536. (4) Additional
Authority, Permit No. 502150/10 from DAMANE FANELE JOHN FJ (15 x
passengers, district: GEORGE). (5) 1 x 15 passengers. (6) The conveyance
of taxi passengers. (7) Authority:
          Permit No. 502150/10
Existing Authority
```

DETAILED ROUTES CAN BE VIEWED AT VANGATE SHARED SERVICE CENTRE, PROVINCIAL REGULATORY ENTITY, C/O BOSDUIF AND VOLSTRUIS ROADS, ATHLONE; GEORGE OFFICE RAANSBERG HOF NO.42, COURTESY STREET; PIKETBERG OFFICE 85 LONG STREET PIKETBERG.

I88 George - Oudtshoorn

189 George - Mosselbaai

190 George - Beaufort Wes

P4 Thembalethu - East London

14 Inemparecha East Donaon

P5 Thembalethu - Lady Frere

S57 George - Lusikisiki

M2 George - Queenstown

M3 George - Port Elizabeth

N61 George - Umtata

N62 George - Umqanduli

N63 George - East London

P3 Thembalethu -Elliotdale

M5 George - Whittlesea

Charter service

From points situated in Thembalethu to points situated within $800\ \mathrm{km}$ from Thembalethu and return.

Additional Authority

O66 George to Cape Town / Bellville

From Thembalethu taxi rank turn right onto Sandkraal Road, turn left on N2, turn left, via Mosselbay, via Riversdale, via Swellendam, via Riviersonderend, via Grabouw, N2 along Andries Pretorius to Somerset West rank, drop off only, proceed along N2, turn into R300, turn left into Strand (Voortrekker Road) and proceed to rank to Bellville, drop off and pick up and return via the same route.

OP.8315853. (2) LUDZIYA MAVIS NOBONGINKOSI MN ID No 7709040665084. (3) District: HERMANUS. Postal address: 1534 MELKHOUT STREET, STANFORD, STANFORD, 7210. (4) NEW APPLICATION. (5) 1 x 15 passengers. (6) The conveyance of taxi passengers. (7) Authority:

I10 Stanford - Bellville

From Queen Victoria Street Stanford left onto R43 Main Road proceed to Bellville direction right onto R300 Main Road left into Voortrekker Road (Bellville) to Bellville Station and return along the same route to Stanford.

D44 Stanford - Hermanus

From Dreyer Street left into Gibson Street left into Kannemeyer Street right into Skool Street right into Reguit Street left into Poole Street right into Kannemeyer Street left into Demper Street right into Dreyer Street left into Tolbos Street left into Melkhout Street left into Mundu

Street right into Dreyer Street into Metilda May Street left onto R43 into Main Road Hermanus into Lord Robert Street into Mitchell Street to taxi rank at Hermanus and return along the same route.

Charter service

From pick up points in Stanford, Hermanus to points within the Republic of South Africa and return.

OP.8315854. (2) MAMFENGU THEODORA PHUMLA TP ID No 7103290595086. (3) District: CAPE TOWN. Postal address: 44 SAJINI STREET, KWANOKUTHULA, PLETTENBERG BAY, 6600. (4) NEW APPLICATION. (5) 1 x 13 passengers. (6) The conveyance of taxi passengers. (7) Authority: 825 Plettenberg Bay - Kurland

Vanaf Taxi Staanplek te Plettenbergbaai, in Hoogstraat, regs in Marineweg, regs in N2, regs in Barjoustraat Kurland en terug oor dieselfde roete.

724 Plettenberg Bay - New Horizon

Vanaf Taxi Staanplek te Marine Rylaan Plettenbergbaai, in Marine Rylaan, links in N2, regs in Green Oak Rylaan, langs Green Oak Rylaan, in Saringastraat New Horizon en terug oor dieselfde roete.

777 Kwanonkuthula - Plettenberg Bay

From Taxi Rank at corner of Skosana and Sishubu Streets Kwanonkuthula, into Sishuba Street, right into N2, along N2, right into Marine Drive, left into Seawitch Ave to the Taxi Rank in Plettenberg Bay and return along the same route.

901 Kranshoek - Plettenberg Bay

Vanaf Taxi Staanplek te Voortrekkerweg Kranshoek, regs Robbergweg, regs Piesangvalleiweg, links Strandstraat, koppel aan Marine Rylaan, regs Hoogstraat, tot by Taxi Staanplek te Plettenbergbaai en terug oor dieselfde roete.

826 Plettenberg Bay - Knysna

Vanaf Taxi Staanplek te Plettenbergbaai, in Hoogstraat, regs in Marineweg, links in N2, koppel aan Hoofstraat Knysna, links in Greystraat, links in Nelsonstraat na Taxi Staanplek te Knysna en terug oor dieselfde roete.

OP.8315859. (2) MOWLANA ZUHEIR Z ID No 7605095127089. (3) District: WYNBERG. Postal address: 62 Rooi Hout Street, Bonteheuwel, Cape Town, 7764. (4) NEW APPLICATION. (5) 1 x 16 passengers. (6) The conveyance of other. (7) Authority: Staff service

The conveyance of staff from their residences situated in Malmesbury, Maitland, Blackheath, Du Noon, Summer Greens, Kuilsriver, Kensington, Retreat, Ruyterwacht, Khayelitsha, Gugulethu, Somerset West, Strandfontein, Mitchells Plain, Steenberg to their place of employment at Kerry situated in Montague Gardens and return. Timetable

Staff service

The conveyance of staff from their residences situated in Langa, Mamre, Manenberg, Mitchells Plain, Elsies River, Philippi, Bonteheuwel, Gugulethu, Samora Machel, Khayelitsha, Eersteriver, Grassy Park, Atlantis, Goodwood, Kraaifontein, Heideveld, Lower Crossroads to their place of employment at Vitafoam SA situated in Epping and return. Timetable

Through out the night from 19h00 - 06h00 Staff service

The conveyance of staff from their residences situated in Delft, Belhar, Bishop Lavis, Valhalla Park, Bonteheuwel, Kensington, Mitchells Plain, Manenberg, Heideveld, Strandfontein, Khayelitsha, Philippi to their place of employment at Keedo Kids situated in Paarden Eiland and return. Timetable

Morning drop off 06h00 Afternoon pick up 15h45 Overtime pick up 20h45 Charter service

From pick up points within a radius of 50 kilometres from place of business situated at 62 Rooihout Street, Bonteheuwel to points within the Western Cape and return.

OP.8315860. (2) MOWLANA ZUHEIR Z ID No 7605095127089. (3) District: WYNBERG. Postal address: 62 Rooi Hout Street, Bonteheuwel, Cape Town, 7764. (4) NEW APPLICATION. (5) 1 x 14 passengers. (6) The conveyance of other. (7) Authority:

Please refer to application 8315859 for route

OP.8315862. (2) MOWLANA ZUHEIR Z ID No 7605095127089. (3) District: WYNBERG. Postal address: 62 Rooi Hout Street, Bonteheuwel, Cape Town, 7764. (4) NEW APPLICATION. (5) 1 x 16 passengers. (6) The conveyance of other. (7) Authority:

Please refer to application 8315859 for route

OP.8315872. (2) Barloworld Motor (Pty) Ltd ID No 194602166107. (3) District: XALANGA. Postal address: P.O Box 340, Cape Town, Cape Town, 8000. (4) NEW APPLICATION. (5) 1 x 4 passengers. (6) The conveyance of other. (7) Authority:

Charter service

From points situated within the Western Cape Province to points within the Republic of South Africa and return.

Tourist service

From pick up points within the Western Cape Province to points within the Republic of South Africa and return.

OP.8315873. (2) Barloworld Motor (Pty) Ltd ID No 194602166107. (3) District: XALANGA. Postal address: P.O Box 340, Cape Town, Cape Town, 8000. (4) NEW APPLICATION. (5) 1 x 4 passengers. (6) The conveyance of other. (7) Authority:

Charter service

Pre-Booked business people and their personal effects by means of an air conditioned vehicle driven by a uniformed chauffeur - From points situated within the Western Cape Province to points within the Republic of South Africa and return.

Tourist service

From pick up points within the Western Cape Province to points within the Republic of South Africa and return.

OP.8315874. (2) Barloworld Motor (Pty) Ltd ID No 194602166107. (3) District: XALANGA. Postal address: P.O Box 340, Cape Town, Cape Town, 8000. (4) NEW APPLICATION. (5) 1 x 4 passengers. (6) The conveyance of other. (7) Authority:

Please refer to application 8315873 for route

OP.8315877. (2) Nyamazana Precious P ID No 8212281535180. (3) District: BELLVILLE. Postal address: Unite 4 Gems 10th, The Beryl Burgandy Estate, Plattekloof, 7441. (4) NEW APPLICATION. (5) 1 x 4 passengers. (6) The conveyance of other. (7) Authority:

Metered taxi service

With a pick up radius of 20 kilometres from place of business situated at Unit 4, Gems 10 Burgundy Estate, Plattekloof to points situated within a 50 kilometre radius and return.

Tariffs

Start(Flag Fall) R2.00 For each kilometre R10.00

Waiting time: for every hour waiting time R48.00

(Only to be charged when the hirer request the taxi to wait)

Luggage: for the first 25 kilograms...no charge Every extra 25 kilograms or part thereof R1.00

OP.8315878. (2) Nyamazana Precious P ID No 8212281535180. (3) District: BELLVILLE. Postal address: Unite 4 Gems 10th, The Beryl Burgandy Estate, Plattekloof, 7441. (4) NEW APPLICATION. (5) 1 x 4 passengers. (6) The conveyance of other. (7) Authority:

Please refer to application 8315877 for route

OP.8315888. (2) NGQOLEKA M M ID No 8208046003084. (3) District: WYNBERG. Postal address: AA 123 TOWN TWO, KHAYELITSHA, 7784. (4) NEW APPLICATION. (5) 1 x 14 passengers. (6) The conveyance of other. (7) Authority: Charter service

From pick up points situated from 2 kilometres from place of business at Town Two to points within the Republic of South Africa and return.

OP.8315905. (2) MGAQELWA MASIXOLE M ID No 9209236337083. (3) District: SIMONSTAD. Postal address: 1400 MASEMOLA ROAD, MASIPHUMELELE, FISH HOEK, 7975 c/o CATA WYNBERG/CLAREMONT BRANCH NYANGA TERMINUS, 06 SITHANDATHU AVENUE, NYANGA EAST, 7755. (4) NEW APPLICATION. (5) 1 x 15 passengers. (6) The conveyance of taxi passengers. (7) Authority:

L4 Masiphumelele - Noordhoek

From taxi rank in Masiphumelele into Pokela Road, left into Kommetjie Road, left at Ou Kaapse Way, left into Dulier Road at taxi rank Long Beach Mall via Noordhoek along Noordhoek Main Road to intersection of Main Road and Ou Kaapse Way, Noordhoek and return.

E14 Masiphumelele - Fish Hoek

From taxi rank in Masiphumelele, into Pokela Road, left into Kommetjie Road, left into Main Road Fish Hoek, right into De Waal Road, into taxi rank at Fish Hoek and return as follows: into Station Road, left into Main Road, right into Kommetjie Road, right into Pokela Road to taxi rank in Masiphumelele.

L56 Masiphumelele - Kommetjie

From taxi rank Masiphumelele, right into Kommetjie Road to Kommetjie Main Road, left into Kirsten Laan, right into Teubes Road join Kommetjie Main Road and return via Schabrough to Masiphumelele.

J99 Masiphumelele - Simon's Town

From Masiphumelele taxi rank, turn left Kommetjie Road robot right into Simon's Town Main Road, right into Glen Road join Dagama Park Road to Dagama Park, First Avenue Straight to 14th Avenue, return to Dagama Park Road, Glen Road, right into Simon's Town Main Road through to Simon's Town straight to Seaforth along Main Road into Ixia Crescent Murdock Valley, straight to Millerspoint Smith Winkels Bay and return via Red Hill back to Masiphumelele.

F98 Masiphumelele - Fort Beaufort

From taxi rank in Masiphumelele, into Pokala Road, left into Kommetjie Road, left into Main Road Fish Hoek, along Main Road to Muizenberg, right into R310, left into Prince George Drive, onto M5, right onto Ni. Along Ni to Beaufort West, right onto R61 to Aberdeen, onto N9 to Graaf-Reinet, right onto R63 to Main Road Fort Beaufort, left into taxi rank at Fort Beaufort and return along the same route.

J75 Masiphumelele - Cofimvaba

From Masiphumelele taxi rank in Pokela Road, left into Kommetjie Road, left into Main Road, Fish Hoek to Muizenberg Main Road, Right into R310, Muizenberg, left into Prince George Drive into M5, right into N1 to Beaufort West, right into R61 to Aberdeen to N9 to Graaff-Reinet, right into R61 to Cradock to Cofimvaba, left into taxi rank Cofimvaba and return via the same route

T30 Nyanga - Coffi Bay

From the taxi rank in Nyanga, into Sithandu Avenue, left into Ntlangano Crescent, into Borcherds Quarry Road, right into Settlers Way, left onto N2, left onto R300, right onto N1 along N1 to Beaufort West, right into R61 left onto N9 to Graaff - Reinet, right onto N10 to Cradock, from N10 right into R61 to Tarkastad right onto N6 to Queenstown into Cathcart Road, right into Cofimvaba, into Engcobo into Umtata left into n2 left into Viedgersville Road to Mquanduli to Coffi Bay and return along the same route.

Q13 Masiphumelele - Idutywa

From Masiphumelele taxi rank in Pokela Road, left into Kommetjie Road, left into Main Road, Fish Hoek to Muizenberg Main Road, Right onto R310, Muizenberg, left into Prince George Drive onto M5, right onto N1 to Beaufort West, right onto R61 to Aberdeen to N9 to Graaff-Reinet, right onto R61 to Cradock, Queenstown, left into taxi rank in Cofimvaba left to Tsomo into Ngqamakwe pass Gcuwa to the taxi rank at Idutywa and return via the same route.

T36 Masiphumelele - Telle Bridge

From Masiphumelele (site 5) Minibus Taxi Rank, situated c/o Kommetjie Road and Pokela Road, left into Kommetjie proceed along Kommetjie Road left into Main Road (M4) through Fish Hoek and Muizenberg right into Atlantic Road which becomes Beach Road which becomes Royal Road, left into Prince George Drive (M5) which becomes Kromboom Parkway which becomes Black River Parkway right onto N1 Off - Ramp onto the N1 proceed straight along the N1 to Colesburg right onto R58 to Lady Grey, right onto R393 to Skerkspruit onto Pelmet at Telle Bridge and return along the same route.

T37 Masiphumelele - Mdantsane

From Masiphumelele (site 5) minibus Taxi Rank, situated c/o Kommetjie Road and Pokela Road, left into Kommetjie Road proceed along Kommetjie Road, left into Main Road (M4) through Fish Hoek and Muizenberg right into Atlantic Road which becomes Beach Road which becomes Royal Road, left into Prince George Drive (M5) proceed straight along Prince George Drive (M5) which becomes Kromboom Parkway which becomes Black River Parkway right onto N1 Off-Ramp onto the N1 proceed straight along the N1 to Beaufort West right onto the R61 to Aberdeen, right onto R63 to Keiskammahoek proceed along R352 to Tandala, left onto N2 to King Williams Town right into Wellington Street to taxi rank in King Williams Town, Mdantsane and return along the same route.

From Masiphumelele (site 5) Minibus Taxi Rank, situated c/o Kommetjie Road and Pokela Road, left into Kommetjie Road, left into Main Road (M4) through Fish Hoek and Muizenberg right into Atlantic Road which becomes Beach Road which becomes Royal Road, left into Prince George Drive (M5) proceed straight along Prince George Drive (M5) which becomes Kromboom Parkway which becomes Black River Parkway right onto N1 Off-Ramp onto the N1 proceed straight along the N1 to Beaufort West and return along the same route.

T39 Masiphuimelele - East London

From Masiphumelele (site 5) Minibus Taxi Rank, situated c/o Kommetjie Road proceed along Kommetjie Road, left into Main Road (M4) through Fish Hoek and Muizenberg right into Atlantic Road which becomes Beach Road which Becomes Royal Road, left into Prince George Drive (M5) which becomes Kromboom Parkway which becomes black River Parkway right onto N1 Off-Ramp onto the N1 proceed straight along the N1 to Beaufort West, right onto R61 towards Graaf Reinet, Pearston, through Jansenville, Somerset East, Adelaide, Alice, Fort Beaufort, Mdala, king Williams Town, Bisho Mdantsane, East London and return along the same route. T40 Masiphumelele - East London

From Masiphumelele (Site 5) Minibus Taxi Rank, situated c/o Kommetjie Road and Pokela Road, left into Kommetjie Road proceed along Kommetjie

Road left into Main Road (M4) through Fish Hoek and Muizenberg right into Atlantic Road which becomes Beach Road, which becomes Royal Road, right then left to Sunrise Circle onto Baden Powell Drive (R310) proceed straight along Baden Powell (R310) right onto N2 Off-Ramp onto the N2 proceed straight along the N2 to Caledon, Swellendam, Mosselbay, George, Knysna, Tsitsikama, Humansdorp, Port Elizabeth, Grahamstown, Pedie, King Williams Town, to East London and return along the same route. T41 Masiphumelele - Umtata

From Masiphumelele (site5) Minibus Taxi Rank, situated c/o Kommetjie Road and Pokela Road, left into Kommetjie Road proceed along Kommetjie Road, left into Main Road (M4) through Fish Hoek and Muizenberg right into Atlantic Road which becomes Beach Road Road which becomes Royal Road, left into Prince George Drive (M5) proceed straight along Prince George (M5) which becomes Kromboom Parkway which becomes Black River Parkway right onto N1 Off-Ramp onto the N1 proceed straight along the N1 to Beaufort West, right into R61 to Abedeen to N9 Graaff-Reinett right to Cradock to Comfimvaba, Tsomo, Engcobo to Umtata and Return Along the same route.

T42 Masiphumelelo - Idytywa

From Masiphumelelo (Site 5) minibus taxi rank, situated coner of Kommetjie road and Pokela road, left into Kommetjie road proceed along Kommetjie road, left into Main road (M4) through Fish Hoek and Muizenberg right into Atlantic which becomes Beach road, wchich becomes Royal road, left into Prince George Drive (M5) proceed straight along Prince George Drive (M5) which becomes Kromboom Parkway which becomes Black River Parkway right onto N1 Off - Ramp onto N1 proceed straight along the N1to Beaufort West, right into R61 to Aberdeen to N9 Graaf - Reinet right into R63 to Main road Fort Beaufort to King Komga to N2 turn left to Butterworth to Idutywa and return along the same route.

OP.8315913. (2) SOGA LINDA L ID No 7601110409081. (3) District: WYNBERG. Postal address: 6 NOQANDULA STREET, LITHA PARK, KHAYELITSHA, 7855. (4) NEW APPLICATION. (5) 1 x 16 passengers. (6) The conveyance of own employees. (7) Authority: Staff service

The conveyance of staff from their residence situated in Maitland to their place of employment Food Lovers Company, Parklands and return along the same route.

Timetable

Morning 06h00am Night 19h00pm

OP.8315915. (2) TAWE MLUNGISI SIDWELL MS ID No 7601135370086. (3) District: WYNBERG. Postal address: U574 SITE B, KHAYELITSHA, 7784. (4) NEW APPLICATION. (5) 1 \times 16 passengers. (6) The conveyance of own employees. (7) Authority:

Staff service

The conveyance of staff from their residence situated in Maitland to their place of employment Food Lovers Company, Parklands and return along the same route.

Timetable

Morning 06h00am Night 19h00pm

OP.8315937. (2) MADIKANE NOMFESANE N ID No 8003170874081. (3) District: CAPE TOWN. Postal address: 4655 CALTZDORP STREET, ASLA PARK, MOSSELBAY, 6500. (4) NEW APPLICATION. (5) 1 x 15 passengers. (6) The conveyance of taxi passengers. (7) Authority:

Minibus Taxi Service

U52 Mossel Bay - Lusikisiki

From Mossel Bay Long Distance Rank via Blanco, Uniondale, Aberdeen, Graaff-Reinet, Cradock, Queenstown, Comfimvaba, Engobo, Umtata to Lusikisiki and return.

OP.8315944. (2) MADIKANE NOMFESANE N ID No 8003170874081. (3) District: CAPE TOWN. Postal address: 4655 CALTZDORP STREET, ASLA PARK, MOSSELBAY, 6500. (4) NEW APPLICATION. (5) 1 x 15 passengers. (6) The conveyance of taxi passengers. (7) Authority:

Minibus Taxi Service

T62 Mossel Bay - Khayelitsha Site C Long Distance

From Mossel Bay Taxi rank via N2 via Riversdale via Swellendam via Heidelberg via Riviersonderend via Caledon via Grabouw via Somerset West to Khayelitsha Long Distance Taxi Rank (Kuwait) and return on condition that no passengers should be loaded/off loaded after the vehicle has left

Mossel Bay until the vehicle has reached its final destination.

OP.8315952. (2) Barloworld Motor (Pty) Ltd ID No 194602166107. (3) District: XALANGA. Postal address: P.O Box 340, Cape Town, Cape Town, 8000. (4) NEW APPLICATION. (5) 1 x 4 passengers. (6) The conveyance of other. (7) Authority:

Please refer to application 8315873 for route

OP.8315953. (2) Barloworld Motor (Pty) Ltd ID No 194602166107. (3) District: XALANGA. Postal address: P.O Box 340, Cape Town, Cape Town, 8000. (4) NEW APPLICATION. (5) 1 x 4 passengers. (6) The conveyance of other. (7) Authority:

Please refer to application 8315873 for route

OP.8315954. (2) Barloworld Motor (Pty) Ltd ID No 194602166107. (3) District: XALANGA. Postal address: P.O Box 340, Cape Town, Cape Town, 8000. (4) NEW APPLICATION. (5) 1 x 4 passengers. (6) The conveyance of other. (7) Authority:

Please refer to application 8315873 for route

OP.8315973. (2) BETTA-RIDE NETWORK MANAGERIAL SERVICES ID No 200500932907. (3) District: WYNBERG. Postal address: PO BOX 39259, CAPRICORN SQUARE, CAPRICORN SQUARE, 7948 c/o RETREAT TAXI ASSOCIATION P.O. BOX 425, RETREAT, 7965. (4) NEW APPLICATION. (5) 1 x 16 passengers. (6) The conveyance of taxi passengers. (7) Authority:

C96 Retreat - Hanover Park

From taxi rank at Retreat Railway Station Retreat, left into Zwaans Road, into Concert Boulevard, left into Retreat Road, into 5th Avenue, left into Strandfontein Road, left into Ottery Road, right into Old Strandfontein Road, left into Ottery Road, into Ottery Hypermarket, right into Old Ottery Road, left into Old Strandfontein Road, into Lansdowne Road, right into Blomvlei Road, right into Hanover Park Avenue, left into Surran Road to Taxi in Hanover Park and return along the same route subject to the condition that passengers are only dropped-off at Hanover Park taxi rank and not picked-up at Hanover Park taxi rank.

OP.8315976. (2) BETTA-RIDE NETWORK MANAGERIAL SERVICES ID No 200500932907. (3) District: WYNBERG. Postal address: PO BOX 39259, CAPRICORN SQUARE, CAPRICORN SQUARE, 7948 c/o RETREAT TAXI ASSOCIATION P.O. BOX 425, RETREAT, 7965. (4) NEW APPLICATION. (5) 1 x 16 passengers. (6) The conveyance of taxi passengers. (7) Authority: C96 Retreat - Hanover Park

Please refer to application 8315973 for route

OP.8315978. (2) BETTA-RIDE NETWORK MANAGERIAL SERVICES ID No 200500932907. (3) District: WYNBERG. Postal address: PO BOX 39259, CAPRICORN SQUARE, CAPRICORN SQUARE, 7948 c/o RETREAT TAXI ASSOCIATION P.O. BOX 425, RETREAT, 7965. (4) NEW APPLICATION. (5) 1 x 16 passengers. (6) The conveyance of taxi passengers. (7) Authority: C96 Retreat - Hanover Park

Please refer to application 8315973 for route

OP.8315979. (2) BETTA-RIDE NETWORK MANAGERIAL SERVICES ID No 200500932907. (3) District: WYNBERG. Postal address: PO BOX 39259, CAPRICORN SQUARE, CAPRICORN SQUARE, 7948 c/o RETREAT TAXI ASSOCIATION P.O. BOX 425, RETREAT, 7965. (4) NEW APPLICATION. (5) 1 x 16 passengers. (6) The conveyance of taxi passengers. (7) Authority: C96 Retreat - Hanover Park

Please refer to application 8315973 for route

OP.8315982. (2) Citicure ID No 201006695623. (3) District: BELLVILLE. Postal address: 4 Marvela Close, Plattekloof 2, Parow, 7500. (4) NEW APPLICATION. (5) 1 x 4 passengers. (6) The conveyance of other. (7) Authority:

Metered taxi service

From pick up points within a radius of 30 kilometres from place of business situated at 4 Maroela Close, Plattekloof to points within a 35 kilometre radius and return.

Tariffs

Start(Flag Fall) R2.00
For each kilometre R10.00
Waiting time: for every hour waiting time R48.00
(Only to be charged when the hirer request the taxi to wait)
Luggage: for the first 25 kilograms...no charge
Every extra 25 kilograms or part thereof R1.00

Charter service

From pick up points within a radius of 30 kilometres from place of business situated at 4 Maroela Close, Plattekloof to points within the Western Cape and return.

OP.8315983. (2) Citicure ID No 201006695623. (3) District: BELLVILLE. Postal address: 4 Marvela Close, Plattekloof 2, Parow, 7500. (4) NEW APPLICATION. (5) 1 \times 4 passengers. (6) The conveyance of other. (7) Authority:

Please refer to application 8315982 for route

OP.8315986. (2) TAKAYI NOMVUMISO PATRICIA NP NP ID No 7207140587084. (3) District: WYNBERG. Postal address: 44 VENTER STREET, MANDALAY, MITCHELLS PLAIN, 7785. (4) NEW APPLICATION. (5) 1 x 7 passengers. (6) The conveyance of other. (7) Authority:

Scholar service

The conveyance of learners from their residences situated in Khayelitsha to their respective schools namely Heatherdale Primary School, Hazendal Primary School, Norma Road Primary School and Alicedale Primary School and return.

Timetable

Morning 06h00 - 07h10 Afternoon 13h00 - 15h10

OP.8316004. (2) Toppie Tours (PTY) LTD ID No 201424183007. (3) District: WYNBERG. Postal address: 18 Croft Road, Constantia, 7806. (4) NEW APPLICATION. (5) 1 x 16 passengers. (6) The conveyance of other. (7) Authority:

Charter Services

From pick up points within a radius of 50 kilometres from place of business situated at 18 Croft Road, Constantia to points within the Republic of South Africa and return.

Tourist Services

From pick up points within a radius of 50 kilometres from place of business situated at 18 Croft Road, constantia to points within the Republic of South Africa and return.

OP.8316010. (2) Yemane Gabriel G ID No 7001195902086. (3) District: KUILSRIVIER. Postal address: No 22 Ventnor Close, Highbury Park, Kuilsriver, 7580. (4) NEW APPLICATION. (5) 1 x 7 passengers. (6) The conveyance of own employees. (7) Authority:

Staff service

The conveyance of staff from their residences situated in Khayelitsha, Mitchells Plain, Philippi, Samora, Makhaza and Langa to their place of employment at Ellerman House and return.

Timetable

Evening 10h00am - 14h00pm Weekend 16h00pm - 06h30am

OP.8316011. (2) Appies Fabian Benedict FB ID No 7604065146088. (3) District: WORCESTER. Postal address: 2 Crane Street, Avian Park, Worcester, 6850. (4) NEW APPLICATION. (5) 1 x 15 passengers. (6) The conveyance of other. (7) Authority: Charter Services

From pick up points within a radius of 50 kilometres from place of business situated at 2 Crane Street, Avian Park, Worcester to points within the Western Cape and return.

Staff Services

The conveyance of staff or employees from their residence situated in Avian Park, Riverview, Worsecter to the place of employment Worcester Minerals, industrial area and return along the same route. Timetable

TIMECADI

Morning: 08h00 - 09h00 Afternoon: 15h00 - 18h00 Scholars Services

scholars services

The conveyance of learners from their places of residences in Avian Park, Riverview, Roodewal and Johnsons Park to their respective schools Worcester -East Primary, Worcester Preparatory, Montana High, Worcester - North Primary, Worcester Pre-primary, Victoria Park Primary, Breeriver High School and return.

Timetable

Morning: 06h35 - 08h00 Afternoon: 12h00 - 15h00

OP.8316012. (2) Appies Fabian Benedict FB ID No 7604065146088. (3) District: WORCESTER. Postal address: 2 Crane Street, Avian Park, Worcester, 6850. (4) NEW APPLICATION. (5) 1 x 15 passengers. (6) The conveyance of other. (7) Authority:

Please refer to application 8316011 for route

OP.8316014. (2) DYANI SINDISILE LIVINGSTONE SL ID NO 6405055354083. (3) District: BELLVILLE. Postal address: SITE B M845, KHAYELITSHA, 7784 c/o CATA WYNBERG/CLAREMONT BRANCH NYANGA TERMINUS, 06 SITHANDATHU AVENUE, NYANGA EAST, 7755. (4) NEW APPLICATION. (5) 1 x 15 passengers. (6) The conveyance of other. (7) Authority:

Charter service

From pick up points within a radius of 2 kilometres from place of business situated at 21 Sunni Street, Goedemoed, Durbanville to points within the Republic of South Africa and return.

OP.8316015. (2) Dyani Lonah Pearl LP ID No 9312051221083. (3) District: BELLVILLE. Postal address: 21 Sunni Cresent, Goedemoed, Durbanville, 7975 c/o CATA WYNBERG/CLAREMONT BRANCH NYANGA TERMINUS, 06 SITHANDATHU AVENUE, NYANGA EAST, 7755. (4) NEW APPLICATION. (5) 1 x 15 passengers. (6) The conveyance of other. (7) Authority:

Charter service

From pick up points within a radius of 50 kilometres from place of business situated at 21 Sunni Street, Goedemoed, Durbanville to points within the Republic of South Africa and return.

OP.8316017. (2) Appolis Joseph Jacobus JJ ID No 5504105051086. (3) District: KUILSRIVIER. Postal address: 69 Belchome Street, Highbury, Kuiksriver, 7580. (4) NEW APPLICATION. (5) 1 \times 16 passengers. (6) The conveyance of other. (7) Authority: Scholars Services

The conveyance of learners from their residence in Highbury, Stellenvale Summerville, Jagtershof to their respective school Rouxville Primary school and return.

Timetable

Morning: 06h00 - 08h00 Afternoon: 13h00 - 16h00

OP.8316018. (2) Appolis Joseph Jacobus JJ ID No 5504105051086. (3) District: KUILSRIVIER. Postal address: 69 Belchome Street, Highbury, Kuiksriver, 7580. (4) NEW APPLICATION. (5) 1 x 16 passengers. (6) The conveyance of other. (7) Authority: Please refer to application 8316018 for route

OP.8316019. (2) Hlazo Thembekile Eric ID No 5611115903089. (3) District: WORCESTER. Postal address: 26 MAYINJANA EVENUE, ZWELETHEMBA, ZWELETHEMBA, 6852. (4) NEW APPLICATION. (5) 1 x 15 passengers. (6) The conveyance of other. (7) Authority:

Minibus

A87 Worcester - Bellville

From taxi rank at Tulbach Street Worcester into Trappe Street right into Trappe Street till N1 intersection left onto N1 along N1 through the tunnel till Bellville/Durbanville turn off left into into Durban Road along Durban Road left into Stasie Road till taxi rank at Bellville and return along the same route.

Charter Services

From pick up radius of 50 kilometres from place of business situated at 24 Concordia Street, Hexpark, Worcester to points within the Republic of South Africa and return.

OP.8316020. (2) SIBIZO FANELE BENJAMIN F ID No 5211285576086. (3) District: WYNBERG. Postal address: NY 61 NO.71, GUGULETU, 7750. (4) NEW APPLICATION. (5) 1×15 passengers. (6) The conveyance of taxi passengers. (7) Authority: Minibus

E81 Kuwait - Macassar

From taxi rank in Site C Kuwait, right into Solomon Tshuku Street, left into Lansdowne Road, right into Mew Way, left into Pama Road, left into Bonga Drive (M45), into Sulani Drive, into Nyathi Avenue, into Lansdowne Road, right into Fukutha Road, into Cekecha Road to Macassar and return along the same route.

E80 Kuwait - Makaza

From taxi rank in Site C Kuwait, left into Solomon Tshuku Street, left into Maphongwana Avenue, right into Lansdowne Road, into Luzuko and Driftsand, into Old Faure Road, back into Lansdowne Road, right into Mew Way, left into Pama Road, right into Kusana Road, right into Makabeni Road, left into Spine Road, into Lwandle Drive, into Albertina Sisulu, into Mongezi Road, into Lawulo, right into Lansdowne Road, into Tutu Avenue, right into Lindela Road to Makaza and return along the same route.

C94 Khayelitsha - Mitchells Plain

From taxi rank in Khayelitsha, left into Spine Road, right into Swartklip Road, into Luzuko and Driftsand, into Swartklip Road, right into Imperial Road to Town Centre Mitchells Plain and return along the same route. E47 Kuwait Khayelitsha - Mitchells Plain

From taxi rank in Khayelitsha, left into Spine Road, right into Swartklip Road, into Luzuko and Driftsand, into Swartklip Road, right into Imperial Road to Town Centre Mitchells Plain and return along the same route. E48 Kuwait Khayelitsha - Mitchells Plain

From the taxi rank in Kuwait Khayelitsha, right into Solomon Tshuku Drive, left into Lansdowne Road, left into Swartklip Road, right into Highlands Road, left into A Z Berman Road, right into Imperial Road, left into 1st Avenue, left into taxi rank at Mitchells Plain and return along the same route.

E79 Kuwait - Harare

From taxi rank in Site C Kuwait, left into Solomon Tshuku Street, left into Maphongwana Avenue, right into Lansdowne Road, into Luzuko and Driftsand, into Old Faure Road, back into Lansdowne Road, right into Mew Way, left into Pama Road, right into Kusana Road, right into Makabeni Road, left into Spine Road, left into Ntlazane Road, right into Steve Biko Road, left into Bukwayo Road, right into Ncumo Road, right into Funza Street, into Kuyasa, into Walter Sisulu Road, into Makaya Oscar Mpetha, into Tambo Road, into Batandwa Ndondo Road to Harare and return along the same route.

OP.8316041. (2) HEYNS ABRAHAM CHARLES AC ID No 7503195098088. (3) District: PAARL. Postal address: RIVERSIDE STREET 54, RIVERSIDE, PAARL, 7646. (4) ADDITIONAL AUTHORITY, Permit No. 507212/10 from HEYNS ABRAHAM CHARLES AC (15 x passengers, district: PAARL). (5) 1 x 15 passengers. (6) The conveyance of taxi passengers. (7) Authority:

Permit No. 507212/10

907 Klein Drakenstein - Paarl

Additional authority

Charter Services

From pick up points within a radius of 50 kilometres from place of business situated at 54 Riverside Street, Riverside, Paarl to points within the Republic of south Africa and return along the same route.

OP.8316061. (2) BRIESIES KELVIN K ID No 6107095128085. (3) District: CAPE TOWN. Postal address: POSBUS 2037, MOSSELBAAI, 6500. (4) Additional Authority, Permit No. 1805340/2 from BRIESIES KELVIN K (28 x passengers, district: CAPE TOWN). (5) 1 x 28 passengers. (6) The conveyance of other. (7) Authority:

Permit No. 1805340/2

Existing Authority

Charter Service

From points situated within the magistrate of Mossel Bay to points situated within the boundaries of the Republic of South Africa and retun. Leaner Transport

Contract No. B/WCED 2179/13: Route No. 050: Transportation of 28 leaners over a return distance of $28.4~\rm km$ from Palmietrivier, Kouma, Hagelkraal and Skaapplaas to Ruiterbos Primary School and return.

Valid from 01 January 2014 - 31 December 2018

Scholar Service

The conveyance of leaners from the residential areas of Mossel Bay to their respective schools at Point High School, Park Primary, Milkwood Primary, Ridgeview Primary and Indwe Secondary School and return.

Time Table

Mornings: 07h00 - 08h00 Afternoons: 14h00 - 15h00 Additional Authority

V16 Mossel Bay - Mitchell's Plain Long Distance Taxi Rank

From Mikeva Louis Fourie Avenue, D'almeida Mossel Bay 6506, right into Bill Jeffrey Avenue, right into Mossel Street, left into Louis Fourie continue until N2 right into Stasie Street Albertinia Shell Garage left into Stasie Street, right onto N2, Riversdale right into Highway to Post Office and back to N2 right into Eksteen Street to BP Garage to Heidelberg right into Eksteen right into N2 left into Vleidam station to Slang Riverand left to N2 to High Way back to the Police Station, right onto N2, right to Swelllendam Rebel Hotel to Swellendam High Way and back to N2 left onto High Way Caledon Post Office and back onto N2 left to Botrivier High Way proceed to Mitchells Plain taxi rank, 7789 and back on the same route.

OP.8316063. (2) BRIESIES KELVIN K ID No 6107095128085. (3) District: CAPE TOWN. Postal address: POSBUS 2037, MOSSELBAAI, 6500. (4) Additional Authority, Permit No. 1792002/3 from BRIESIES KELVIN K (22 x passengers, district: CAPE TOWN). (5) 1 x 22 passengers. (6) The conveyance of other. (7) Authority:

Permit No. 1792002/3

Existing Authority

Charter Service

With pick up radius in the municipal area of Mossel Bay to points within the Western Cape, Eastern Cape, Northern Cape, Kwa - Zulu Natal and Gauteng Provinces and return.

```
Scholar Service
```

The conveyance of leaners from their residential areas in Mossel Bay to their respective schools at Ridgeview Primary, Milkwood Primary, Park Primary, Point High School and Indwe Secondary School and return.

Time Table

Morinings: 07h00 - 08h00 Afternoons: 14h00 - 15h00 Additional Authority

V16 Mossel Bay - Mitchell's Plain Long Distance Taxi Rank

Please refer to application 8316061 for route

OP.8316064. (2) BRIESIES KELVIN K ID No 6107095128085. (3) District: MOSSELBAAI. Postal address: POSBUS 2037, MOSSELBAAI, 6500. (4) Additional Authority, Permit No. 1817531/0 from BRIESIES KELVIN K (22 x passengers, district: MOSSELBAAI). (5) 1 x 22 passengers. (6) The conveyance of other. (7) Authority:

Permit No. 1817531/0

Existing Authority

Charter Service

With pick up radius in the Municipal area of Mossel Bay to points within the Republic of South Africa and return.

Additional Authority

V16 Mossel Bay - Mitchell's Plain Long Distance Taxi Rank

Please refer to application 8316061 for route

OP.8316065. (2) BRIESIES KELVIN K ID No 6107095128085. (3) District: CAPE TOWN. Postal address: POSBUS 2037, MOSSELBAAI, 6500. (4) Additional Authority, Permit No. 1817881/2 from BRIESIES KELVIN K (22 x passengers, district: CAPE TOWN). (5) 1 x 22 passengers. (6) The conveyance of other. (7) Authority:

Permit No. 1817881/2

Existing Authority

Charter Service

With a pick up radius in the municipal area of Mossel Bay to points within the Western Cape, Eastern Cape, Northern Cape, Kwa - Zulu Natal and Gauteng Provinces and return.

Leaner Transport

The Conveyance of 18 learners over a return distance of $60.4~\rm km$ from Goedehoop and Honeywood to De Waalville Primary and Kairos Secondary School and return.

Scholar Service

The conveyance of leaners from the residential areas of Mossel Bay to their respective schools at Point High School, Park Primary, Milkwood Primary, Ridgeview Primary and Indwe Secondary School and return.

Time Table

Mornings: 07h00 - 08h00

Afternoons: 14h00 - 15h00

Learner Transport

B/WCED 2179/13- Route no T050: Transportation of 35 learners over areturn distance of $47.6~\rm km$ from Kleinplaas, Palmietrivier, Kouma, Hagelkraal and Skaapplaas to Ruiterbos Primary School.

From 10-01-2014 to 31-12-2018

Additional Authority

V16 Mossel Bay - Mitchell's Plain Long Distance Taxi Rank

Please refer to application 8316061 for route

OP.8316066. (2) BRIESIES KELVIN K ID No 6107095128085. (3) District: MOSSELBAAI. Postal address: POSBUS 2037, MOSSELBAAI, 6500. (4) Additional Authority, Permit No. 1805143/1 from BRIESIES KELVIN K (19 x passengers, district: MOSSELBAAI). (5) 1 x 19 passengers. (6) The conveyance of other. (7) Authority:

Permit No. 1805143/1

Existing Authority

Charter Service

charter bervice

From points situated within the magisterial district of Mossel Bay to points situated within the boundaries of the Republic of South Africa and return.

Additional Authority

V16 Mossel Bay - Mitchell's Plain Long Distance Taxi Rank

Please refer to application 8316061 for route

OP.8316073. (2) Scott Marvin Keegan MK ID No 8407255248089. (3) District: WYNBERG. Postal address: 334 Upper Eastside, Brickfield Road, Woodstock, 7925. (4) NEW APPLICATION. (5) 1 x 5 passengers. (6) The conveyance of other. (7) Authority:

Metered Taxi

From place of business situated at 15 Le Grange Way, Grassy Park to points within 40 kilometres radius and return.

OP.8316081. (2) Gaidien Omar O ID No 6909215013083. (3) District: WYNBERG. Postal address: 118 Comet Road, Surrey Estate, Athlone, 7764. (4) NEW APPLICATION. (5) 1 x 4 passengers. (6) The conveyance of other. (7) Authority:

Metered Taxi

Within a radius of 30 - 50 kilometres from place of business situated at 118 Gomet Road, Surrey Estate around that point and return.

OP.8316083. (2) Blount Dane ID No 8604075174087. (3) District: WYNBERG. Postal address: 31 Crawford Road, Crawford, Crawford, 7780. (4) NEW APPLICATION. (5) 1 x 4 passengers. (6) The conveyance of other. (7) Authority:

```
Metered Taxi
Within a radius of 50 kiloemtres from place of business situated at 31
Crawford Road, Crawford and around that point and return.
OP.8316117. (2) ZIMEMA NOKANANTO RACHEL NR ID No 5902210744084. (3)
District: CAPE TOWN. Postal address: 149 GENTSWANA DRIVE, KWANONQABA,
MOSSELBAY, 6500. (4) NEW APPLICATION. (5) 1 x 15 passengers. (6) The
conveyance of taxi passengers. (7) Authority:
Minibus Taxi Service
_____
U52 Mossel Bay - Lusikisiki
From Mossel Bay Long Distance Rank via Blanco, Uniondale, Aberdeen,
Graaff-Reinet, Cradock, Queenstown, Comfimvaba, Engobo, Umtata to
Lusikisiki and return.
OP.8316119. (2) MASIZA ANDISWA A ID No 8005270509087. (3) District:
VANRHYNSDORP. Postal address: RIEMVASMAAK 1512, KLAWER, 8145. (4) NEW
APPLICATION. (5) 1 x 18 passengers. (6) The conveyance of other. (7)
Authority:
Staff Services
The conveyance of staff or employees from their residences situated at
Klawer to place of employment Qiniseka Security , Vredendal and return
along the same route.
Timetable
Morning: 05h00 - 09h00
Afternoon: 16h00 - 21h00
OP.8316120. (2) MASIZA ANDISWA A ID No 8005270509087. (3) District:
VANRHYNSDORP. Postal address: RIEMVASMAAK 1512, KLAWER, 8145. (4) NEW
APPLICATION. (5) 1 \times 13 passengers. (6) The conveyance of other. (7)
Authority:
Staff Services
The conveyance of staff or employees from their residences situated at
Klawer to place of employment Qiniseka Security , Vredendal and return
along the same route.
Timetable
Morning: 05h00 - 09h00
Afternoon: 16h00 - 21h00
OP.8316132. (2) NOBLE JAMES J ID No 6808225304088. (3) District:
SWELLENDAM. Postal address: P O Box 310, LOUISIANA, BONNIEVALE, 6730. (4)
Additional authority, Permit No. 1823337/1 from NOBLE JAMES J (65 x
passengers, district: SWELLENDAM). (5) 1 x 65 passengers. (6) The
conveyance of other. (7) Authority:
           Permit No. 1823337/1
Scholar Transport
WCED Contract
```

DETAILED ROUTES CAN BE VIEWED AT VANGATE SHARED SERVICE CENTRE, PROVINCIAL REGULATORY ENTITY, C/O BOSDUIF AND VOLSTRUIS ROADS, ATHLONE; GEORGE OFFICE RAANSBERG HOF NO.42, COURTESY STREET; PIKETBERG OFFICE 85 LONG STREET PIKETBERG.

Additional Authority

Charter Services

From pick up points within a radius of 35 kilometres from place of business situated at 12 Panaroma Street, Louisiana, Bonnievale to points within the Republic of South Africa and return along the same route.

OP.8316198. (2) KUTTA ADVOCATE MZWAWUPHELI AM ID No 6003065891085. (3) District: WYNBERG. Postal address: CC 49, NO 46 HLIKITHA STREET, TOWN TWO KHAYELITSHA, 7784 c/o CODETA - KHAYELITSHA CODETA KUWAIT RANK; SOLOMON, TSHUKU AVE; TRUST FUND OFFICE, SITE C; KHAYELITSHA, 7784. (4) Additional Authority, Permit No. 1617688/3 from KUTTA ADVOCATE MZWAWUPHELI AM (15 x passengers, district: WYNBERG). (5) 1 x 15 passengers. (6) The conveyance of taxi passengers. (7) Authority:

Permit No. 1617688/3

473 Khayelitsha - Sea Point

607 Khayelitsha - Cape Town

D27 Khayelitsha - Sea Point

E79 Kuwait -Harare

E 80 Kuwait - Makaya,

E81 Kuwait -Macassar

Additional Authority

Long Distance

S75 Khayelitsha - Umtata

From Khayelitsha, left into Lansdowne road, left into Mew Way, left onto N2 off-ramp to the R300, onto N1 to Beaufort West into Donkin Street, right into Voortrekker Road into R61 along R61 to Aberdeen, left onto R57 to Graaff Reinet then along the R61 to Queenstown, Cofimvaba, Engcobo straight to Umtata and return.

060 Khayelitsha - Mdantsane

From Khayelitsha left into Mew Way, left onto R300, right onto N1 along N1 to Beaufort West right onto R61 to Aberdeen, right onto R63 to Keiskammahoek, proceed along R352 to Tandala, left onto N2 to King Williams Town, right into Wellington Street to taxi rank in King Williams Town, Mdantsane and return the same route.

061 Khayelitsha - Mdantsane

From Khayelitsha left into Mew Way, right onto N2, past Somerset West, Grabouw, Caledon, Swellendam, Riversdale, George, Knysna, Humansdorp, Port Elizabeth, Grahamstown to Fish River near Peddie and Ray to King Williams Town Mdantsane and return the same route.

E99 Khayelitsha - Mdantsane

From the Trek Garage in Lansdowne Road Khayelitsha, left into Mew Way, left onto N2, left onto R300, onto N1, along N1 to Beaufort West, right into R61, along R61 towards Graaff Reinette, turn right to Port

Elizabeth, through Jansenville, Somerset East, Adelaide, Fort Beaufort, Madala, Alice, King Williams Town to Mdantsane and return along the same route subject to the condition that on the forward journey no passengers are picked -up after leaving Khayelitsha and on the return journey no passengers are dropped-off before reaching Khayelitsha.

M51 Khayelitsha - Matatiele

From taxi rank at the Trek Garage in Lansdowne Road Khayelitsha, left into Mew-Way, left onto R300, onto N1 along N1 to Beaufort West, into Donkin Street, right into Voortrekker Street, into R61 to Aberdeen, left onto R57 to Graaf Reinet, left onto N10 to Middelburg, left onto R58 to Steynsburg, Molteno, Dordrecht, Elliot, Indwe, Maclaer, Mount Fletcher straight to Matatiele and return the same route. S61 Khayelitsha - Tsolo

From Khayelitsha, left into Lansdowne Road, left into Mew Way, left onto N2 off-ramp to the R300, onto N1 to Beaufort West into Donkin Street, right into Voortrekker Road into R61 to Aberdeen, left onto R57 to Graaff Reinet left onto N10 to Middelburg, left onto R58 to Steynburg, Molteno, Dordrecht, Elliot, Indwe, Maclear, Tsolo and return along the same route. S74 Khayelitsha - Telle Bridge

From Khayelitsha, left into Lansdowne Road, left into Mew Way, left onto N2 off-ramp to the R300, onto the N1 proceed along the N1 to Beaufort West, Three Sisters, Richmond, Hanover, Colesburg, Venterstad, Burgersdorp, Aliwal North, Lady Grey, right onto R393 to Sterkspruit, Palmiet at Telle Bridge and return.

L80 Khayelitsha - Willowvale

From taxi rank at the Trek Garage in Lansdowne Road Khayelitsha, left into Mew Way, left onto R300, onto N1 along N1 to Beaufort West, into Donkin Street, right into Voortrekker Street, into R61, along R61 to Aberdeen, left onto R57 to Graaff Reinet, then along the R61 to Queenstown, Cofimvaba, Tsomo, Ngqamakhwe, Butterworth, Idutywa straight to Willowvale and return.

S37 Khayelitsha - East London

From Khayelitsha , left into Lansdowne Road, left into Mew Way, left onto N2 off-ramp to the R300, onto the N1 proceed along the N1 to Beaufort West, right into R61 towards Graaf Reinet, Pearson through Jansenville, Somerset East, Adelaide, Alice, Fort Beaufort, Madala, King Williams Town, Bisho, Mdantsane, East London and return along the same route. C38 Khayelitsha - Queenstown

From the taxi rank at the Trek Garage in Lansdowne Road Khayelitsha, left into Mew Way, left onto R300, onto N1, along N1 to Beaufort West, into Donkin Street, right into Voortrekker Street, into R61, along R61 to Aberdeen, left onto R57 to Graaff Reinet, then along the R61 to Queenstown, right into Robertson Road, right into Calderwood Street to taxi rank in Calderwood Street Queenstown and return along the same route.

064 Khayelitsha - East London

From Khayelitsha, left into Mew Way, right onto N2, past Somerset West,

Grabouw, Caledon, Swellendam, Riversdale, George, Knysna, Humansdorp, Port Elizabeth, Grahamstown, Fort Beaufort, Alice, King Williams Town, Mdantsane to East London and return the same route.

F55 Khayelitsha - King Williamstown

From taxi rank at the Trek Garage in Khayelitsha, into Lansdowne Road, left into Mew Way, right onto N2, along N2 to King Williamstown and return along the same route.

L79 Khayelitsha - Lady Frere

zys imajorrooma zaaj rrora

From taxi rank at the Trek Garage in Lansdowne Road Khayelitsha, left into Mew Way, left onto R300, onto N1 along N1 to Beaufort West into Donkin Street, right into Voortrekker Street, into R61, along R61 to Aberdeen, left onto R57 to Graaf Reinet, then along the R61 to Queenstown, straight to Lady Frere and return the same route. E9 Khayelitsha - East London

From taxi rank at the Trek Garage in Khayelitsha, into Lansdowne Road, left into Mew Way, right onto N2, along N2 to King Williams Town, along N2 to the Amalinda off-ramp in East London, proceed along the off-ramp to the stop street, turn right into Voortrekker Road and proceed along Voortrekker Road which becomes Amalinda Main Road to the Frere Hospital, turn right into Lennox Road and proceed to the 4 way stop at the Oriental Plaza, proceed along Milner Road to the stop street, turn right into St. John's Road to the robot, then turn left into North West Express Way, proceed along North West Express Way which becomes Buffalo Street, turn into East London taxi city rank and return.

OP.8316199. (2) JEZILE VATISWA CAROLINE VC ID No 6112251073083. (3) District: WYNBERG. Postal address: BUKWAYO STREET 38541, HARARE, KHAYELITSHA, 7784 c/o CODETA - KHAYELITSHA CODETA KUWAIT RANK; SOLOMON, TSHUKU AVE; TRUST FUND OFFICE, SITE C; KHAYELITSHA, 7784. (4) Additional Authority, Permit No. 1807548/1 from JEZILE VATISWA CAROLINE VC (15 x passengers, district: WYNBERG). (5) 1 x 15 passengers. (6) The conveyance of taxi passengers. (7) Authority:

Permit No. 1807548/1 132.Khayelitsha - Bellville

H87.Khayelitsha - Mbekweni via Kayamandi

E79.Kuwait - Harare

E80.Kuwait - Makaya

E81.Kuwait - Macassar

Additional Authority

Long Distance

Please refer to application 8316199 for routes

OP.8316200. (2) BAPHI NOKWEZI CAROLINE NC ID No 6511210719084. (3) District: WYNBERG. Postal address: NY 3 A NO 15, GUGULETHU, 7750 c/o CODETA - KHAYELITSHA CODETA KUWAIT RANK; SOLOMON, TSHUKU AVE; TRUST FUND OFFICE, SITE C; KHAYELITSHA, 7784. (4) Additional Authority, Permit No.

```
1835330/0 from BAPHI NOKWEZI CAROLINE NC (15 x passengers, district:
WYNBERG). (5) 1 \times 15 passengers. (6) The conveyance of taxi passengers.
(7) Authority:
         Permit No. 1835330/0
131 Khayelitsha - Claremont
______
E79 Kuwait - Harare
E80 Kuwait - Makaza
E81 Kuwait - Macassar
______
G28 Khayelitsha - Claremont via Wynberg
_____
Additional Authority
Long Distance
-----
Please refer to application 8316199 for routes
OP.8316201. (2) Noggala Lungephi L ID No 5606165550087. (3) District:
WYNBERG. Postal address: C282 Sarika Crescent, Khayelitsha, 7784 c/o
CODETA - KHAYELITSHA CODETA KUWAIT RANK; SOLOMON, TSHUKU AVE; TRUST FUND
OFFICE, SITE C; KHAYELITSHA, 7784. (4) Additional Authority, Permit No.
1835520/0 from Nogqala Lungephi L (15 x passengers, district: WYNBERG).
(5) 1 x 15 passengers. (6) The conveyance of taxi passengers. (7)
Authority:
          Permit No. 1835520/0
7 Khayelitsha - Wynberg
_____
131 Khayelitsha - Claremont
J6 Khayelitsha - Fish Hoek
E79 Kuwait - Harare
E80 Kuwait - Makaza
_____
E81 Kuwait - Macassar
Additional Authority
Long Distance
Please refer ro application 8316199 for routes
OP.8316202. (2) NGQOKOMA MKHONGOZELI ATTWELL MA ID No 6603036083082. (3)
District: WYNBERG. Postal address: NTSIKIZI STREET 1635, VILLAGE 3,
PHILIPPI, 7785 C/O CODETA - KHAYELITSHA CODETA KUWAIT RANK; SOLOMON,
TSHUKU AVE; TRUST FUND OFFICE, SITE C; KHAYELITSHA, 7784. (4) Additional
Authority, Permit No. 1783575/2 from NGQOKOMA MKHONGOZELI ATTWELL MA (15
x passengers, district: WYNBERG). (5) 1 x 15 passengers. (6) The
conveyance of taxi passengers. (7) Authority:
         Permit No. 1783575/2
7 KHAYELITSHA - WYNBERG
```

131 KHAYELITSHA - CLAREMONT

```
J06 KHAYELITSHA - FISH HOEK
   E79 KUWAIT - HARARE
_____
E80 KUWAIT - MAKAZA
E81 KUWAIT - MACASSAR
Additional Authority
------
Long Distance
Please refer to application 8316199 for routes
OP.8316203. (2) Nogqala Lungephi L ID No 5606165550087. (3) District:
WYNBERG. Postal address: C282 Sarika Crescent, Khayelitsha, 7784 c/o
CODETA - KHAYELITSHA CODETA KUWAIT RANK; SOLOMON, TSHUKU AVE; TRUST FUND
OFFICE, SITE C; KHAYELITSHA, 7784. (4) Additional Authority, Permit No.
1805093/1 from Nogqala Lungephi L (14 x passengers, district: WYNBERG).
(5) 1 x 14 passengers. (6) The conveyance of taxi passengers. (7)
Authority:
          Permit No. 1805093/1
7.Khayelitsha - Wynberg
131.Khayelitsha - Claremont
-----
J06.Khayelitsha - Fish Hoek
______
E79.Kuwait - Harare
E80.Kuwait - Makaza
E81.Kuwait - Macassar
Additional Authority
_____
Long Distance
______
Please refer to application 8316619 for routes
OP.8316204. (2) MAKAE GODFREY LEHLONONO GL ID No 6201145611081. (3)
District: WYNBERG. Postal address: ROOM 38003, 27 DISA STREET, HARARE,
KHAYELITSHA, 7784 c/o CODETA - KHAYELITSHA CODETA KUWAIT RANK; SOLOMON,
TSHUKU AVE; TRUST FUND OFFICE, SITE C; KHAYELITSHA, 7784. (4) Additional
Authority, Permit No. 1805282/4 from MAKAE GODFREY LEHLONONO GL (15 x
passengers, district: WYNBERG). (5) 1 x 15 passengers. (6) The
conveyance of taxi passengers. (7) Authority:
         Permit No. 1805282/4
132.Khayelitsha - Bellville
H87.Khayelitsha - Mbekweni via Kayamandi
______
E79.Kuwait - Harare
```

E80.Kuwait - Makaya

E81.Kuwait - Macassar

Additional Authority

Long Distance

S75 Khayelitsha - Umtata

2

From Khayelitsha, left into Lansdowne road, left into Mew Way, left onto N2 off-ramp to the R300, onto N1 to Beaufort West into Donkin Street, right into Voortrekker Road into R61 along R61 to Aberdeen, left onto R57 to Graaff Reinet then along the R61 to Queenstown, Cofimvaba, Engcobo straight to Umtata and return.

060 Khayelitsha - Mdantsane

From Khayelitsha left into Mew Way, left onto R300, right onto N1 along N1 to Beaufort West right onto R61 to Aberdeen, right onto R63 to Keiskammahoek, proceed along R352 to Tandala, left onto N2 to King Williams Town, right into Wellington Street to taxi rank in King Williams Town, Mdantsane and return the same route.

061 Khayelitsha - Mdantsane

From Khayelitsha left into Mew Way, right onto N2, past Somerset West, Grabouw, Caledon, Swellendam, Riversdale, George, Knysna, Humansdorp, Port Elizabeth, Grahamstown to Fish River near Peddie and Ray to King Williams Town Mdantsane and return the same route.

E99 Khayelitsha - Mdantsane

From the Trek Garage in Lansdowne Road Khayelitsha, left into Mew Way, left onto N2, left onto R300, onto N1, along N1 to Beaufort West, right into R61, along R61 towards Graaff Reinette, turn right to Port Elizabeth, through Jansenville, Somerset East, Adelaide, Fort Beaufort, Madala, Alice, King Williams Town to Mdantsane and return along the same route subject to the condition that on the forward journey no passengers are picked -up after leaving Khayelitsha and on the return journey no passengers are dropped-off before reaching Khayelitsha.

M51 Khayelitsha - Matatiele

From taxi rank at the Trek Garage in Lansdowne Road Khayelitsha, left into Mew-Way, left onto R300, onto N1 along N1 to Beaufort West, into Donkin Street, right into Voortrekker Street, into R61 to Aberdeen, left onto R57 to Graaf Reinet, left onto N10 to Middelburg, left onto R58 to Steynsburg, Molteno, Dordrecht, Elliot, Indwe, Maclaer, Mount Fletcher straight to Matatiele and return the same route.

From Khayelitsha, left into Lansdowne Road, left into Mew Way, left onto N2 off-ramp to the R300, onto N1 to Beaufort West into Donkin Street, right into Voortrekker Road into R61 to Aberdeen, left onto R57 to Graaff Reinet left onto N10 to Middelburg, left onot R58 to Steynburg, Molteno, Dordrecht, Elliot, Indwe, Maclear, Tsolo and return along the same route. S74 Khayelitsha - Telle Bridge

From Khayelitsha, left into Lansdowne Road, left into Mew Way, left onto N2 off-ramp to the R300, onto the N1 proceed along the N1 to Beaufort West, Three Sisters, Richmond, Hanover, Colesburg, Venterstad, Burgersdorp, Aliwal North, Lady Grey, right onto R393 to Sterkspruit, Palmiet at Telle Bridge and return.

L80 Khayelitsha - Willowvale

From taxi rank at the Trek Garage in Lansdowne Road Khayelitsha, left into Mew Way, left onto R300, onto N1 along N1 to Beaufort West, into Donkin Street, right into Voortrekker Street, into R61, along R61 to Aberdeen, left onto R57 to Graaff Reinet, then along the R61 to Queenstown, Cofimvaba, Tsomo, Ngqamakhwe, Butterworth, Idutywa straight to Willowvale and return.

S37 Khayelitsha - East London

From Khayelitsha , left into Lansdowne Road, left into Mew Way, left onto N2 off-ramp to the R300, onto the N1 proceed along the N1 to Beaufort West, right into R61 towards Graaf Reinet, Pearson through Jansenville, Somerset East, Adelaide, Alice, Fort Beaufort, Madala, King Williams Town, Bisho, Mdantsane, East London and return along the same route. C38 Khayelitsha - Queenstown

From the taxi rank at the Trek Garage in Lansdowne Road Khayelitsha, left into Mew Way, left onto R300, onto N1, along N1 to Beaufort West, into Donkin Street, right into Voortrekker Street, into R61, along R61 to Aberdeen, left onto R57 to Graaff Reinet, then along the R61 to Queenstown, right into Robertson Road, right into Calderwood Street to taxi rank in Calderwood Street Queenstown and return along the same route.

064 Khayelitsha - East London

From Khayelitsha, left into Mew Way, right onto N2, past Somerset West, Grabouw, Caledon, Swellendam, Riversdale, George, Knysna, Humansdorp, Port Elizabeth, Grahamstown, Fort Beaufort, Alice, King Williams Town, Mdantsane to East London and return the same route.

F55 Khayelitsha - King Williamstown

From taxi rank at the Trek Garage in Khayelitsha, into Lansdowne Road, left into Mew Way, right onto N2, along N2 to King Williamstown and return along the same route.

L79 Khayelitsha - Lady Frere

From taxi rank at the Trek Garage in Lansdowne Road Khayelitsha, left into Mew Way, left onto R300, onto N1 along N1 to Beaufort West into Donkin Street, right into Voortrekker Street, into R61, along R61 to Aberdeen, left onto R57 to Graaf Reinet, then along the R61 to Queenstown, straight to Lady Frere and return the same route. E9 Khayelitsha - East London

From taxi rank at the Trek Garage in Khayelitsha, into Lansdowne Road, left into Mew Way, right onto N2, along N2 to King Williams Town, along N2 to the Amalinda off-ramp in East London, proceed along the off-ramp to the stop street, turn right into Voortrekker Road and proceed along Voortrekker Road which becomes Amalinda Main Road to the Frere Hospital, turn right into Lennox Road and proceed to the 4 way stop at the Oriental Plaza, proceed along Milner Road to the stop street, turn right into St.

John's Road to the robot, then turn left into North West Express Way, proceed along North West Express Way which becomes Buffalo Street, turn into East London taxi city rank and return.

OP.8316205. (2) JEZILE VATISWA CAROLINE VC ID No 6112251073083. (3) District: WYNBERG. Postal address: BUKWAYO STREET 38541, HARARE, KHAYELITSHA, 7784 c/o CODETA - KHAYELITSHA CODETA KUWAIT RANK; SOLOMON, TSHUKU AVE; TRUST FUND OFFICE, SITE C; KHAYELITSHA, 7784. (4) Additional Authority, Permit No. 1806922/1 from JEZILE VATISWA CAROLINE VC (15 x passengers, district: WYNBERG). (5) 1 x 15 passengers. (6) The conveyance of taxi passengers. (7) Authority:

Permit No. 1806922/1 132.Khayelitsha - Bellville

H87.Khayelitsha - Mbekweni via Kayamandi

E79.Kuwait - Harare

E80.Kuwait - Makaya

E81.Kuwait - Macassar

Additional Authority

S75 Khayelitsha - Umtata

From Khayelitsha, left into Lansdowne road, left into Mew Way, left onto N2 off-ramp to the R300, onto N1 to Beaufort West into Donkin Street, right into Voortrekker Road into R61 along R61 to Aberdeen, left onto R57 to Graaff Reinet then along the R61 to Queenstown, Cofimvaba, Engcobo straight to Umtata and return.

060 Khayelitsha - Mdantsane

From Khayelitsha left into Mew Way, left onto R300, right onto N1 along N1 to Beaufort West right onto R61 to Aberdeen, right onto R63 to Keiskammahoek, proceed along R352 to Tandala, left onto N2 to King Williams Town, right into Wellington Street to taxi rank in King Williams Town, Mdantsane and return the same route.

061 Khayelitsha - Mdantsane

From Khayelitsha left into Mew Way, right onto N2, past Somerset West, Grabouw, Caledon, Swellendam, Riversdale, George, Knysna, Humansdorp, Port Elizabeth, Grahamstown to Fish River near Peddie and Ray to King Williams Town Mdantsane and return the same route.

E99 Khayelitsha - Mdantsane

From the Trek Garage in Lansdowne Road Khayelitsha, left into Mew Way, left onto N2, left onto R300, onto N1, along N1 to Beaufort West, right into R61, along R61 towards Graaff Reinette, turn right to Port Elizabeth, through Jansenville, Somerset East, Adelaide, Fort Beaufort, Madala, Alice, King Williams Town to Mdantsane and return along the same route subject to the condition that on the forward journey no passengers are picked -up after leaving Khayelitsha and on the return journey no passengers are dropped-off before reaching Khayelitsha.

M51 Khayelitsha - Matatiele

From taxi rank at the Trek Garage in Lansdowne Road Khayelitsha, left into Mew-Way, left onto R300, onto N1 along N1 to Beaufort West, into Donkin Street, right into Voortrekker Street, into R61 to Aberdeen, left onto R57 to Graaf Reinet, left onto N10 to Middelburg, left onto R58 to Steynsburg, Molteno, Dordrecht, Elliot, Indwe, Maclaer, Mount Fletcher straight to Matatiele and return the same route. S61 Khayelitsha - Tsolo

From Khayelitsha, left into Lansdowne Road, left into Mew Way, left onto N2 off-ramp to the R300, onto N1 to Beaufort West into Donkin Street, right into Voortrekker Road into R61 to Aberdeen, left onto R57 to Graaff Reinet left onto N10 to Middelburg, left onto R58 to Steynburg, Molteno, Dordrecht, Elliot, Indwe, Maclear, Tsolo and return along the same route. S74 Khayelitsha - Telle Bridge

From Khayelitsha, left into Lansdowne Road, left into Mew Way, left onto N2 off-ramp to the R300, onto the N1 proceed along the N1 to Beaufort West, Three Sisters, Richmond, Hanover, Colesburg, Venterstad, Burgersdorp, Aliwal North, Lady Grey, right onto R393 to Sterkspruit, Palmiet at Telle Bridge and return.

L80 Khayelitsha - Willowvale

From taxi rank at the Trek Garage in Lansdowne Road Khayelitsha, left into Mew Way, left onto R300, onto N1 along N1 to Beaufort West, into Donkin Street, right into Voortrekker Street, into R61, along R61 to Aberdeen, left onto R57 to Graaff Reinet, then along the R61 to Queenstown, Cofimvaba, Tsomo, Ngqamakhwe, Butterworth, Idutywa straight to Willowvale and return.

S37 Khayelitsha - East London

From Khayelitsha , left into Lansdowne Road, left into Mew Way, left onto N2 off-ramp to the R300, onto the N1 proceed along the N1 to Beaufort West, right into R61 towards Graaf Reinet, Pearson through Jansenville, Somerset East, Adelaide, Alice, Fort Beaufort, Madala, King Williams Town, Bisho, Mdantsane, East London and return along the same route. C38 Khayelitsha - Queenstown

From the taxi rank at the Trek Garage in Lansdowne Road Khayelitsha, left into Mew Way, left onto R300, onto N1, along N1 to Beaufort West, into Donkin Street, right into Voortrekker Street, into R61, along R61 to Aberdeen, left onto R57 to Graaff Reinet, then along the R61 to Queenstown, right into Robertson Road, right into Calderwood Street to taxi rank in Calderwood Street Queenstown and return along the same route.

064 Khayelitsha - East London

From Khayelitsha, left into Mew Way, right onto N2, past Somerset West, Grabouw, Caledon, Swellendam, Riversdale, George, Knysna, Humansdorp, Port Elizabeth, Grahamstown, Fort Beaufort, Alice, King Williams Town, Mdantsane to East London and return the same route.

F55 Khayelitsha - King Williamstown

From taxi rank at the Trek Garage in Khayelitsha, into Lansdowne Road, left into Mew Way, right onto N2, along N2 to King Williamstown and return along the same route.

L79 Khayelitsha - Lady Frere

From taxi rank at the Trek Garage in Lansdowne Road Khayelitsha, left into Mew Way, left onto R300, onto N1 along N1 to Beaufort West into Donkin Street, right into Voortrekker Street, into R61, along R61 to Aberdeen, left onto R57 to Graaf Reinet, then along the R61 to Queenstown, straight to Lady Frere and return the same route. E9 Khayelitsha - East London

From taxi rank at the Trek Garage in Khayelitsha, into Lansdowne Road, left into Mew Way, right onto N2, along N2 to King Williams Town, along ${\tt N2}$ to the Amalinda off-ramp in East London, proceed along the off-ramp to the stop street, turn right into Voortrekker Road and proceed along Voortrekker Road which becomes Amalinda Main Road to the Frere Hospital, turn right into Lennox Road and proceed to the 4 way stop at the Oriental Plaza, proceed along Milner Road to the stop street, turn right into St. John's Road to the robot, then turn left into North West Express Way, proceed along North West Express Way which becomes Buffalo Street, turn into East London taxi city rank and return.

OP.8316206. (2) JEZILE VATISWA CAROLINE VC ID No 6112251073083. (3) District: WYNBERG. Postal address: BUKWAYO STREET 38541, HARARE, KHAYELITSHA, 7784 c/o CODETA - KHAYELITSHA CODETA KUWAIT RANK; SOLOMON, TSHUKU AVE; TRUST FUND OFFICE, SITE C; KHAYELITSHA, 7784. (4) Additional Authority, Permit No. 1805057/2 from JEZILE VATISWA CAROLINE VC (15 x passengers, district: WYNBERG). (5) 1 x 15 passengers. (6) The conveyance of taxi passengers. (7) Authority:

Permit No. 1805057/2

132.Khayelitsha - Bellville _____

H87.Khayelitsha - Mbekweni via Kayamandi

E79.Kuwait - Harare

E80.Kuwait - Makaya

E81.Kuwait - Macassar

Additional Authority

S75 Khayelitsha - Umtata

From Khayelitsha, left into Lansdowne road, left into Mew Way, left onto N2 off-ramp to the R300, onto N1 to Beaufort West into Donkin Street, right into Voortrekker Road into R61 along R61 to Aberdeen, left onto R57 to Graaff Reinet then along the R61 to Queenstown, Cofimvaba, Engcobo straight to Umtata and return.

060 Khayelitsha - Mdantsane

From Khayelitsha left into Mew Way, left onto R300, right onto N1 along N1 to Beaufort West right onto R61 to Aberdeen, right onto R63 to Keiskammahoek, proceed along R352 to Tandala, left onto N2 to King Williams Town, right into Wellington Street to taxi rank in King Williams Town, Mdantsane and return the same route.

061 Khayelitsha - Mdantsane

CONTINUES ON PAGE 386 - PART 4



Government Gazette Staatskoerant

REPUBLIC OF SOUTH AFRICA REPUBLIEK VAN SUID AFRIKA

Vol. 601

24 July Julie 2015

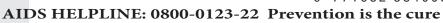
No. 39026

PART 4 OF 4

N.B. The Government Printing Works will not be held responsible for the quality of "Hard Copies" or "Electronic Files" submitted for publication purposes ISSN 1682-5843







From Khayelitsha left into Mew Way, right onto N2, past Somerset West, Grabouw, Caledon, Swellendam, Riversdale, George, Knysna, Humansdorp, Port Elizabeth, Grahamstown to Fish River near Peddie and Ray to King Williams Town Mdantsane and return the same route.

E99 Khayelitsha - Mdantsane

From the Trek Garage in Lansdowne Road Khayelitsha, left into Mew Way, left onto N2, left onto R300, onto N1, along N1 to Beaufort West, right into R61, along R61 towards Graaff Reinette, turn right to Port Elizabeth, through Jansenville, Somerset East, Adelaide, Fort Beaufort, Madala, Alice, King Williams Town to Mdantsane and return along the same route subject to the condition that on the forward journey no passengers are picked -up after leaving Khayelitsha and on the return journey no passengers are dropped-off before reaching Khayelitsha.

M51 Khayelitsha - Matatiele

From taxi rank at the Trek Garage in Lansdowne Road Khayelitsha, left into Mew-Way, left onto R300, onto N1 along N1 to Beaufort West, into Donkin Street, right into Voortrekker Street, into R61 to Aberdeen, left onto R57 to Graaf Reinet, left onto N10 to Middelburg, left onto R58 to Steynsburg, Molteno, Dordrecht, Elliot, Indwe, Maclaer, Mount Fletcher straight to Matatiele and return the same route. S61 Khayelitsha - Tsolo

From Khayelitsha, left into Lansdowne Road, left into Mew Way, left onto N2 off-ramp to the R300, onto N1 to Beaufort West into Donkin Street, right into Voortrekker Road into R61 to Aberdeen, left onto R57 to Graaff Reinet left onto N10 to Middelburg, left onto R58 to Steynburg, Molteno, Dordrecht, Elliot, Indwe, Maclear, Tsolo and return along the same route. S74 Khayelitsha - Telle Bridge

From Khayelitsha, left into Lansdowne Road, left into Mew Way, left onto N2 off-ramp to the R300, onto the N1 proceed along the N1 to Beaufort West, Three Sisters, Richmond, Hanover, Colesburg, Venterstad, Burgersdorp, Aliwal North, Lady Grey, right onto R393 to Sterkspruit, Palmiet at Telle Bridge and return.

L80 Khayelitsha - Willowvale

From taxi rank at the Trek Garage in Lansdowne Road Khayelitsha, left into Mew Way, left onto R300, onto N1 along N1 to Beaufort West, into Donkin Street, right into Voortrekker Street, into R61, along R61 to Aberdeen, left onto R57 to Graaff Reinet, then along the R61 to Queenstown, Cofimvaba, Tsomo, Ngqamakhwe, Butterworth, Idutywa straight to Willowvale and return.

S37 Khayelitsha - East London

From Khayelitsha , left into Lansdowne Road, left into Mew Way, left onto N2 off-ramp to the R300, onto the N1 proceed along the N1 to Beaufort West, right into R61 towards Graaf Reinet, Pearson through Jansenville, Somerset East, Adelaide, Alice, Fort Beaufort, Madala, King Williams Town, Bisho, Mdantsane, East London and return along the same route.

C38 Khayelitsha - Queenstown

From the taxi rank at the Trek Garage in Lansdowne Road Khayelitsha, left into Mew Way, left onto R300, onto N1, along N1 to Beaufort West, into Donkin Street, right into Voortrekker Street, into R61, along R61 to

Aberdeen, left onto R57 to Graaff Reinet, then along the R61 to Queenstown, right into Robertson Road, right into Calderwood Street to taxi rank in Calderwood Street Queenstown and return along the same route.

064 Khayelitsha - East London

From Khayelitsha, left into Mew Way, right onto N2, past Somerset West, Grabouw, Caledon, Swellendam, Riversdale, George, Knysna, Humansdorp, Port Elizabeth, Grahamstown, Fort Beaufort, Alice, King Williams Town, Mdantsane to East London and return the same route.

F55 Khayelitsha - King Williamstown

From taxi rank at the Trek Garage in Khayelitsha, into Lansdowne Road, left into Mew Way, right onto N2, along N2 to King Williamstown and return along the same route.

L79 Khayelitsha - Lady Frere

From taxi rank at the Trek Garage in Lansdowne Road Khayelitsha, left into Mew Way, left onto R300, onto N1 along N1 to Beaufort West into Donkin Street, right into Voortrekker Street, into R61, along R61 to Aberdeen, left onto R57 to Graaf Reinet, then along the R61 to Queenstown, straight to Lady Frere and return the same route. E9 Khayelitsha - East London

From taxi rank at the Trek Garage in Khayelitsha, into Lansdowne Road, left into Mew Way, right onto N2, along N2 to King Williams Town, along N2 to the Amalinda off-ramp in East London, proceed along the off-ramp to the stop street, turn right into Voortrekker Road and proceed along Voortrekker Road which becomes Amalinda Main Road to the Frere Hospital, turn right into Lennox Road and proceed to the 4 way stop at the Oriental Plaza, proceed along Milner Road to the stop street, turn right into St. John's Road to the robot, then turn left into North West Express Way, proceed along North West Express Way which becomes Buffalo Street, turn into East London taxi city rank and return.

OP.8316207. (2) Nkosikho Matwa N ID No 7303235791085. (3) District: WYNBERG. Postal address: 54573 Kuyasa, Khayelitsha, Khayelitsha, 7784 c/o CODETA - KHAYELITSHA CODETA KUWAIT RANK; SOLOMON, TSHUKU AVE; TRUST FUND OFFICE, SITE C; KHAYELITSHA, 7784. (4) Additional Authority, Permit No. 1709220/6 from Nkosikho Matwa N (15 x passengers, district: WYNBERG). (5) 1 x 15 passengers. (6) The conveyance of taxi passengers. (7) Authority:

Permit No. 1709220/6

7 Khayelitsha - Wynberg

131 Khayelitsha - Claremont

J06 Khayelitsha - Fish Hoek

E79 Kuwait - Harare

E80 Kuwait - Makaza

E81 Kuwait - Macassar

From taxi rank in Site C Kuwait, right into Solomon Tshuku Street, left

Additional Authority

S75 Khayelitsha - Umtata

From Khayelitsha, left into Lansdowne road, left into Mew Way, left onto N2 off-ramp to the R300, onto N1 to Beaufort West into Donkin Street, right into Voortrekker Road into R61 along R61 to Aberdeen, left onto R57 to Graaff Reinet then along the R61 to Queenstown, Cofimvaba, Engcobo straight to Umtata and return.

060 Khayelitsha - Mdantsane

From Khayelitsha left into Mew Way, left onto R300, right onto N1 along N1 to Beaufort West right onto R61 to Aberdeen, right onto R63 to Keiskammahoek, proceed along R352 to Tandala, left onto N2 to King Williams Town, right into Wellington Street to taxi rank in King Williams Town, Mdantsane and return the same route.

061 Khayelitsha - Mdantsane

From Khayelitsha left into Mew Way, right onto N2, past Somerset West, Grabouw, Caledon, Swellendam, Riversdale, George, Knysna, Humansdorp, Port Elizabeth, Grahamstown to Fish River near Peddie and Ray to King Williams Town Mdantsane and return the same route.

E99 Khayelitsha - Mdantsane

From the Trek Garage in Lansdowne Road Khayelitsha, left into Mew Way, left onto N2, left onto R300, onto N1, along N1 to Beaufort West, right into R61, along R61 towards Graaff Reinette, turn right to Port Elizabeth, through Jansenville, Somerset East, Adelaide, Fort Beaufort, Madala, Alice, King Williams Town to Mdantsane and return along the same route subject to the condition that on the forward journey no passengers are picked -up after leaving Khayelitsha and on the return journey no passengers are dropped-off before reaching Khayelitsha.

M51 Khayelitsha - Matatiele

From taxi rank at the Trek Garage in Lansdowne Road Khayelitsha, left into Mew-Way, left onto R300, onto N1 along N1 to Beaufort West, into Donkin Street, right into Voortrekker Street, into R61 to Aberdeen, left onto R57 to Graaf Reinet, left onto N10 to Middelburg, left onto R58 to Steynsburg, Molteno, Dordrecht, Elliot, Indwe, Maclaer, Mount Fletcher straight to Matatiele and return the same route. S61 Khayelitsha - Tsolo

From Khayelitsha, left into Lansdowne Road, left into Mew Way, left onto N2 off-ramp to the R300, onto N1 to Beaufort West into Donkin Street, right into Voortrekker Road into R61 to Aberdeen, left onto R57 to Graaff Reinet left onto N10 to Middelburg, left onto R58 to Steynburg, Molteno, Dordrecht, Elliot, Indwe, Maclear, Tsolo and return along the same route. S74 Khayelitsha - Telle Bridge

From Khayelitsha, left into Lansdowne Road, left into Mew Way, left onto N2 off-ramp to the R300, onto the N1 proceed along the N1 to Beaufort West, Three Sisters, Richmond, Hanover, Colesburg, Venterstad, Burgersdorp, Aliwal North, Lady Grey, right onto R393 to Sterkspruit, Palmiet at Telle Bridge and return.

L80 Khayelitsha - Willowvale

From taxi rank at the Trek Garage in Lansdowne Road Khayelitsha, left into Mew Way, left onto R300, onto N1 along N1 to Beaufort West, into Donkin Street, right into Voortrekker Street, into R61, along R61 to Aberdeen, left onto R57 to Graaff Reinet, then along the R61 to Queenstown, Cofimvaba, Tsomo, Ngqamakhwe, Butterworth, Idutywa straight to Willowvale and return.

S37 Khayelitsha - East London

From Khayelitsha , left into Lansdowne Road, left into Mew Way, left onto N2 off-ramp to the R300, onto the N1 proceed along the N1 to Beaufort West, right into R61 towards Graaf Reinet, Pearson through Jansenville, Somerset East, Adelaide, Alice, Fort Beaufort, Madala, King Williams Town, Bisho, Mdantsane, East London and return along the same route. C38 Khayelitsha - Queenstown

From the taxi rank at the Trek Garage in Lansdowne Road Khayelitsha, left into Mew Way, left onto R300, onto N1, along N1 to Beaufort West, into Donkin Street, right into Voortrekker Street, into R61, along R61 to Aberdeen, left onto R57 to Graaff Reinet, then along the R61 to Queenstown, right into Robertson Road, right into Calderwood Street to taxi rank in Calderwood Street Queenstown and return along the same route.

O64 Khayelitsha - East London

From Khayelitsha, left into Mew Way, right onto N2, past Somerset West, Grabouw, Caledon, Swellendam, Riversdale, George, Knysna, Humansdorp, Port Elizabeth, Grahamstown, Fort Beaufort, Alice, King Williams Town, Mdantsane to East London and return the same route. F55 Khayelitsha - King Williamstown

From taxi rank at the Trek Garage in Khayelitsha, into Lansdowne Road, left into Mew Way, right onto N2, along N2 to King Williamstown and return along the same route. L79 Khayelitsha - Lady Frere

From taxi rank at the Trek Garage in Lansdowne Road Khayelitsha, left into Mew Way, left onto R300, onto N1 along N1 to Beaufort West into Donkin Street, right into Voortrekker Street, into R61, along R61 to Aberdeen, left onto R57 to Graaf Reinet, then along the R61 to Queenstown, straight to Lady Frere and return the same route. E9 Khayelitsha - East London

From taxi rank at the Trek Garage in Khayelitsha, into Lansdowne Road, left into Mew Way, right onto N2, along N2 to King Williams Town, along N2 to the Amalinda off-ramp in East London, proceed along the off-ramp to the stop street, turn right into Voortrekker Road and proceed along Voortrekker Road which becomes Amalinda Main Road to the Frere Hospital, turn right into Lennox Road and proceed to the 4 way stop at the Oriental Plaza, proceed along Milner Road to the stop street, turn right into St. John's Road to the robot, then turn left into North West Express Way, proceed along North West Express Way which becomes Buffalo Street, turn into East London taxi city rank and return.

OP.8316208. (2) MDEKAZI CYNTHIA NOKWEZI CN ID No 6304040968083. (3) District: WYNBERG. Postal address: B337B, SITE C, KHAYELITSHA, 7784 c/o

CODETA - KHAYELITSHA CODETA KUWAIT RANK; SOLOMON, TSHUKU AVE; TRUST FUND OFFICE, SITE C; KHAYELITSHA, 7784. (4) Additional Authority, Permit No. 1529108/4 from MDEKAZI CYNTHIA NOKWEZI CN (15 x passengers, district: WYNBERG). (5) 1 x 15 passengers. (6) The conveyance of taxi passengers. (7) Authority:

Permit No. 1529108/4

131 - Khayelitsha - Claremont

7 Khayelitsha - Wynberg

J06 Khayelitsha - Fish Hoek

E79 Kuwait - Harare

E80 Kuwait - Makaza

E81 KUWAIT-MACASSAR

Additional Authority

S75 Khayelitsha - Umtata

From Khayelitsha, left into Lansdowne road, left into Mew Way, left onto N2 off-ramp to the R300, onto N1 to Beaufort West into Donkin Street, right into Voortrekker Road into R61 along R61 to Aberdeen, left onto R57 to Graaff Reinet then along the R61 to Queenstown, Cofimvaba, Engcobo straight to Umtata and return.

060 Khayelitsha - Mdantsane

From Khayelitsha left into Mew Way, left onto R300, right onto N1 along N1 to Beaufort West right onto R61 to Aberdeen, right onto R63 to Keiskammahoek, proceed along R352 to Tandala, left onto N2 to King Williams Town, right into Wellington Street to taxi rank in King Williams Town, Mdantsane and return the same route.

061 Khayelitsha - Mdantsane

From Khayelitsha left into Mew Way, right onto N2, past Somerset West, Grabouw, Caledon, Swellendam, Riversdale, George, Knysna, Humansdorp, Port Elizabeth, Grahamstown to Fish River near Peddie and Ray to King Williams Town Mdantsane and return the same route.

E99 Khayelitsha - Mdantsane

From the Trek Garage in Lansdowne Road Khayelitsha, left into Mew Way, left onto N2, left onto R300, onto N1, along N1 to Beaufort West, right into R61, along R61 towards Graaff Reinette, turn right to Port Elizabeth, through Jansenville, Somerset East, Adelaide, Fort Beaufort, Madala, Alice, King Williams Town to Mdantsane and return along the same route subject to the condition that on the forward journey no passengers are picked -up after leaving Khayelitsha and on the return journey no passengers are dropped-off before reaching Khayelitsha.

M51 Khayelitsha - Matatiele

From taxi rank at the Trek Garage in Lansdowne Road Khayelitsha, left into Mew-Way, left onto R300, onto N1 along N1 to Beaufort West, into Donkin Street, right into Voortrekker Street, into R61 to Aberdeen, left onto R57 to Graaf Reinet, left onto N10 to Middelburg, left onto R58 to

Steynsburg, Molteno, Dordrecht, Elliot, Indwe, Maclaer, Mount Fletcher straight to Matatiele and return the same route. S61 Khayelitsha - Tsolo

From Khayelitsha, left into Lansdowne Road, left into Mew Way, left onto N2 off-ramp to the R300, onto N1 to Beaufort West into Donkin Street, right into Voortrekker Road into R61 to Aberdeen, left onto R57 to Graaff Reinet left onto N10 to Middelburg, left onto R58 to Steynburg, Molteno, Dordrecht, Elliot, Indwe, Maclear, Tsolo and return along the same route. S74 Khayelitsha - Telle Bridge

From Khayelitsha, left into Lansdowne Road, left into Mew Way, left onto N2 off-ramp to the R300, onto the N1 proceed along the N1 to Beaufort West, Three Sisters, Richmond, Hanover, Colesburg, Venterstad, Burgersdorp, Aliwal North, Lady Grey, right onto R393 to Sterkspruit, Palmiet at Telle Bridge and return.

L80 Khayelitsha - Willowvale

From taxi rank at the Trek Garage in Lansdowne Road Khayelitsha, left into Mew Way, left onto R300, onto N1 along N1 to Beaufort West, into Donkin Street, right into Voortrekker Street, into R61, along R61 to Aberdeen, left onto R57 to Graaff Reinet, then along the R61 to Queenstown, Cofimvaba, Tsomo, Ngqamakhwe, Butterworth, Idutywa straight to Willowvale and return.

S37 Khayelitsha - East London

From Khayelitsha , left into Lansdowne Road, left into Mew Way, left onto N2 off-ramp to the R300, onto the N1 proceed along the N1 to Beaufort West, right into R61 towards Graaf Reinet, Pearson through Jansenville, Somerset East, Adelaide, Alice, Fort Beaufort, Madala, King Williams Town, Bisho, Mdantsane, East London and return along the same route. C38 Khayelitsha - Queenstown

From the taxi rank at the Trek Garage in Lansdowne Road Khayelitsha, left into Mew Way, left onto R300, onto N1, along N1 to Beaufort West, into Donkin Street, right into Voortrekker Street, into R61, along R61 to Aberdeen, left onto R57 to Graaff Reinet, then along the R61 to Queenstown, right into Robertson Road, right into Calderwood Street to taxi rank in Calderwood Street Queenstown and return along the same route.

064 Khayelitsha - East London

From Khayelitsha, left into Mew Way, right onto N2, past Somerset West, Grabouw, Caledon, Swellendam, Riversdale, George, Knysna, Humansdorp, Port Elizabeth, Grahamstown, Fort Beaufort, Alice, King Williams Town, Mdantsane to East London and return the same route.

F55 Khayelitsha - King Williamstown

From taxi rank at the Trek Garage in Khayelitsha, into Lansdowne Road, left into Mew Way, right onto N2, along N2 to King Williamstown and return along the same route.

L79 Khayelitsha - Lady Frere

From taxi rank at the Trek Garage in Lansdowne Road Khayelitsha, left into Mew Way, left onto R300, onto N1 along N1 to Beaufort West into Donkin Street, right into Voortrekker Street, into R61, along R61 to

Aberdeen, left onto R57 to Graaf Reinet, then along the R61 to Queenstown, straight to Lady Frere and return the same route. E9 Khayelitsha - East London

From taxi rank at the Trek Garage in Khayelitsha, into Lansdowne Road, left into Mew Way, right onto N2, along N2 to King Williams Town, along N2 to the Amalinda off-ramp in East London, proceed along the off-ramp to the stop street, turn right into Voortrekker Road and proceed along Voortrekker Road which becomes Amalinda Main Road to the Frere Hospital, turn right into Lennox Road and proceed to the 4 way stop at the Oriental Plaza, proceed along Milner Road to the stop street, turn right into St. John's Road to the robot, then turn left into North West Express Way, proceed along North West Express Way which becomes Buffalo Street, turn into East London taxi city rank and return.

OP.8316209. (2) MDEKAZI CYNTHIA NOKWEZI CN ID No 6304040968083. (3) District: WYNBERG. Postal address: B337B, SITE C, KHAYELITSHA, 7784 c/o CODETA - KHAYELITSHA CODETA KUWAIT RANK; SOLOMON, TSHUKU AVE; TRUST FUND OFFICE, SITE C; KHAYELITSHA, 7784. (4) Additional Authority, Permit No. 1527630/5 from MDEKAZI CYNTHIA NOKWEZI CN (15 x passengers, district: WYNBERG). (5) 1 x 15 passengers. (6) The conveyance of taxi passengers. (7) Authority:

Permit No. 1527630/5

7 - KHAYELITSHA - WYNBERG

131 KHAYELITSHA-CLAREMONT

J06 KHAYELITSHA-FISH HOEK

E79 KUWAIT-HARARE

E80 KUWAIT-MAKAZA

E81 KUWAIT - MACASSAR

Additional Authority

S75 Khayelitsha - Umtata

From Khayelitsha, left into Lansdowne road, left into Mew Way, left onto N2 off-ramp to the R300, onto N1 to Beaufort West into Donkin Street, right into Voortrekker Road into R61 along R61 to Aberdeen, left onto R57 to Graaff Reinet then along the R61 to Queenstown, Cofimvaba, Engcobo straight to Umtata and return.

060 Khayelitsha - Mdantsane

From Khayelitsha left into Mew Way, left onto R300, right onto N1 along N1 to Beaufort West right onto R61 to Aberdeen, right onto R63 to Keiskammahoek, proceed along R352 to Tandala, left onto N2 to King Williams Town, right into Wellington Street to taxi rank in King Williams Town, Mdantsane and return the same route.

061 Khayelitsha - Mdantsane

From Khayelitsha left into Mew Way, right onto N2, past Somerset West,

Grabouw, Caledon, Swellendam, Riversdale, George, Knysna, Humansdorp, Port Elizabeth, Grahamstown to Fish River near Peddie and Ray to King Williams Town Mdantsane and return the same route.

E99 Khayelitsha - Mdantsane

From the Trek Garage in Lansdowne Road Khayelitsha, left into Mew Way, left onto N2, left onto R300, onto N1, along N1 to Beaufort West, right into R61, along R61 towards Graaff Reinette, turn right to Port Elizabeth, through Jansenville, Somerset East, Adelaide, Fort Beaufort, Madala, Alice, King Williams Town to Mdantsane and return along the same route subject to the condition that on the forward journey no passengers are picked -up after leaving Khayelitsha and on the return journey no passengers are dropped-off before reaching Khayelitsha. M51 Khayelitsha - Matatiele

From taxi rank at the Trek Garage in Lansdowne Road Khayelitsha, left into Mew-Way, left onto R300, onto N1 along N1 to Beaufort West, into Donkin Street, right into Voortrekker Street, into R61 to Aberdeen, left onto R57 to Graaf Reinet, left onto N10 to Middelburg, left onto R58 to Steynsburg, Molteno, Dordrecht, Elliot, Indwe, Maclaer, Mount Fletcher straight to Matatiele and return the same route. S61 Khayelitsha - Tsolo

From Khayelitsha, left into Lansdowne Road, left into Mew Way, left onto N2 off-ramp to the R300, onto N1 to Beaufort West into Donkin Street, right into Voortrekker Road into R61 to Aberdeen, left onto R57 to Graaff Reinet left onto N10 to Middelburg, left onot R58 to Steynburg, Molteno, Dordrecht, Elliot, Indwe, Maclear, Tsolo and return along the same route. S74 Khayelitsha - Telle Bridge

From Khayelitsha, left into Lansdowne Road, left into Mew Way, left onto N2 off-ramp to the R300, onto the N1 proceed along the N1 to Beaufort West, Three Sisters, Richmond, Hanover, Colesburg, Venterstad, Burgersdorp, Aliwal North, Lady Grey, right onto R393 to Sterkspruit, Palmiet at Telle Bridge and return.

L80 Khayelitsha - Willowvale

From taxi rank at the Trek Garage in Lansdowne Road Khayelitsha, left into Mew Way, left onto R300, onto N1 along N1 to Beaufort West, into Donkin Street, right into Voortrekker Street, into R61, along R61 to Aberdeen, left onto R57 to Graaff Reinet, then along the R61 to Queenstown, Cofimvaba, Tsomo, Ngqamakhwe, Butterworth, Idutywa straight to Willowvale and return.

S37 Khayelitsha - East London

From Khayelitsha , left into Lansdowne Road, left into Mew Way, left onto ${\tt N2}$ off-ramp to the R300, onto the N1 proceed along the N1 to Beaufort West, right into R61 towards Graaf Reinet, Pearson through Jansenville, Somerset East, Adelaide, Alice, Fort Beaufort, Madala, King Williams Town, Bisho, Mdantsane, East London and return along the same route. C38 Khayelitsha - Queenstown

From the taxi rank at the Trek Garage in Lansdowne Road Khayelitsha, left into Mew Way, left onto R300, onto N1, along N1 to Beaufort West, into Donkin Street, right into Voortrekker Street, into R61, along R61 to

Aberdeen, left onto R57 to Graaff Reinet, then along the R61 to Queenstown, right into Robertson Road, right into Calderwood Street to taxi rank in Calderwood Street Queenstown and return along the same route.

064 Khayelitsha - East London

From Khayelitsha, left into Mew Way, right onto N2, past Somerset West, Grabouw, Caledon, Swellendam, Riversdale, George, Knysna, Humansdorp, Port Elizabeth, Grahamstown, Fort Beaufort, Alice, King Williams Town, Mdantsane to East London and return the same route.

F55 Khayelitsha - King Williamstown

From taxi rank at the Trek Garage in Khayelitsha, into Lansdowne Road, left into Mew Way, right onto N2, along N2 to King Williamstown and return along the same route.

L79 Khayelitsha - Lady Frere

From taxi rank at the Trek Garage in Lansdowne Road Khayelitsha, left into Mew Way, left onto R300, onto N1 along N1 to Beaufort West into Donkin

Street, right into Voortrekker Street, into R61, along R61 to Aberdeen, left onto R57 to Graaf Reinet, then along the R61 to Queenstown, straight to Lady Frere and return the same route.

E9 Khayelitsha - East London

From taxi rank at the Trek Garage in Khayelitsha, into Lansdowne Road, left into Mew Way, right onto N2, along N2 to King Williams Town, along N2 to the Amalinda off-ramp in East London, proceed along the off-ramp to the stop street, turn right into Voortrekker Road and proceed along Voortrekker Road which becomes Amalinda Main Road to the Frere Hospital, turn right into Lennox Road and proceed to the 4 way stop at the Oriental Plaza, proceed along Milner Road to the stop street, turn right into St. John's Road to the robot, then turn left into North West Express Way, proceed along North West Express Way which becomes Buffalo Street, turn into East London taxi city rank and return.

OP.8316210. (2) MDEKAZI CYNTHIA NOKWEZI CN ID No 6304040968083. (3) District: BELLVILLE. Postal address: B337B, SITE C, KHAYELITSHA, 7784 c/o CODETA - KHAYELITSHA CODETA KUWAIT RANK; SOLOMON, TSHUKU AVE; TRUST FUND OFFICE, SITE C; KHAYELITSHA, 7784. (4) Additional Authority, Permit No. 1808726/3 from MDEKAZI CYNTHIA NOKWEZI CN (15 x passengers, district: BELLVILLE). (5) 1 x 15 passengers. (6) The conveyance of taxi passengers. (7) Authority:

Permit No. 1808726/3

7-Khayelitsha - Wynberg

131 Khayelitsha - Claremont

E79 Kuwait - Harare

E80 Kuwait - Makaza

E81 Kuwait - Macassar

Additional Authority

S75 Khayelitsha - Umtata

<u>-</u>

From Khayelitsha, left into Lansdowne road, left into Mew Way, left onto N2 off-ramp to the R300, onto N1 to Beaufort West into Donkin Street, right into Voortrekker Road into R61 along R61 to Aberdeen, left onto R57 to Graaff Reinet then along the R61 to Queenstown, Cofimvaba, Engcobo straight to Umtata and return.

060 Khayelitsha - Mdantsane

From Khayelitsha left into Mew Way, left onto R300, right onto N1 along N1 to Beaufort West right onto R61 to Aberdeen, right onto R63 to Keiskammahoek, proceed along R352 to Tandala, left onto N2 to King Williams Town, right into Wellington Street to taxi rank in King Williams Town, Mdantsane and return the same route.

061 Khayelitsha - Mdantsane

From Khayelitsha left into Mew Way, right onto N2, past Somerset West, Grabouw, Caledon, Swellendam, Riversdale, George, Knysna, Humansdorp, Port Elizabeth, Grahamstown to Fish River near Peddie and Ray to King Williams Town Mdantsane and return the same route.

E99 Khayelitsha - Mdantsane

From the Trek Garage in Lansdowne Road Khayelitsha, left into Mew Way, left onto N2, left onto R300, onto N1, along N1 to Beaufort West, right into R61, along R61 towards Graaff Reinette, turn right to Port Elizabeth, through Jansenville, Somerset East, Adelaide, Fort Beaufort, Madala, Alice, King Williams Town to Mdantsane and return along the same route subject to the condition that on the forward journey no passengers are picked -up after leaving Khayelitsha and on the return journey no passengers are dropped-off before reaching Khayelitsha.

M51 Khayelitsha - Matatiele

From taxi rank at the Trek Garage in Lansdowne Road Khayelitsha, left into Mew-Way, left onto R300, onto N1 along N1 to Beaufort West, into Donkin Street, right into Voortrekker Street, into R61 to Aberdeen, left onto R57 to Graaf Reinet, left onto N10 to Middelburg, left onto R58 to Steynsburg, Molteno, Dordrecht, Elliot, Indwe, Maclaer, Mount Fletcher straight to Matatiele and return the same route. S61 Khayelitsha - Tsolo

From Khayelitsha, left into Lansdowne Road, left into Mew Way, left onto N2 off-ramp to the R300, onto N1 to Beaufort West into Donkin Street, right into Voortrekker Road into R61 to Aberdeen, left onto R57 to Graaff Reinet left onto N10 to Middelburg, left onto R58 to Steynburg, Molteno, Dordrecht, Elliot, Indwe, Maclear, Tsolo and return along the same route. S74 Khayelitsha - Telle Bridge

From Khayelitsha, left into Lansdowne Road, left into Mew Way, left onto N2 off-ramp to the R300, onto the N1 proceed along the N1 to Beaufort West, Three Sisters, Richmond, Hanover, Colesburg, Venterstad, Burgersdorp, Aliwal North, Lady Grey, right onto R393 to Sterkspruit, Palmiet at Telle Bridge and return.

L80 Khayelitsha - Willowvale

From taxi rank at the Trek Garage in Lansdowne Road Khayelitsha, left into Mew Way, left onto R300, onto N1 along N1 to Beaufort West, into

Donkin Street, right into Voortrekker Street, into R61, along R61 to Aberdeen, left onto R57 to Graaff Reinet, then along the R61 to Queenstown, Cofimvaba, Tsomo, Ngqamakhwe, Butterworth, Idutywa straight to Willowvale and return.

S37 Khayelitsha - East London

From Khayelitsha , left into Lansdowne Road, left into Mew Way, left onto N2 off-ramp to the R300, onto the N1 proceed along the N1 to Beaufort West, right into R61 towards Graaf Reinet, Pearson through Jansenville, Somerset East, Adelaide, Alice, Fort Beaufort, Madala, King Williams Town, Bisho, Mdantsane, East London and return along the same route. C38 Khayelitsha - Queenstown

From the taxi rank at the Trek Garage in Lansdowne Road Khayelitsha, left into Mew Way, left onto R300, onto N1, along N1 to Beaufort West, into Donkin Street, right into Voortrekker Street, into R61, along R61 to Aberdeen, left onto R57 to Graaff Reinet, then along the R61 to Queenstown, right into Robertson Road, right into Calderwood Street to taxi rank in Calderwood Street Queenstown and return along the same route.

064 Khayelitsha - East London

From Khayelitsha, left into Mew Way, right onto N2, past Somerset West, Grabouw, Caledon, Swellendam, Riversdale, George, Knysna, Humansdorp, Port Elizabeth, Grahamstown, Fort Beaufort, Alice, King Williams Town, Mdantsane to East London and return the same route.

F55 Khayelitsha - King Williamstown

From taxi rank at the Trek Garage in Khayelitsha, into Lansdowne Road, left into Mew Way, right onto N2, along N2 to King Williamstown and return along the same route.

L79 Khayelitsha - Lady Frere

z/s majorrooma raaj rroro

From taxi rank at the Trek Garage in Lansdowne Road Khayelitsha, left into Mew Way, left onto R300, onto N1 along N1 to Beaufort West into Donkin Street, right into Voortrekker Street, into R61, along R61 to Aberdeen, left onto R57 to Graaf Reinet, then along the R61 to Queenstown, straight to Lady Frere and return the same route. E9 Khayelitsha - East London

From taxi rank at the Trek Garage in Khayelitsha, into Lansdowne Road, left into Mew Way, right onto N2, along N2 to King Williams Town, along N2 to the Amalinda off-ramp in East London, proceed along the off-ramp to the stop street, turn right into Voortrekker Road and proceed along Voortrekker Road which becomes Amalinda Main Road to the Frere Hospital, turn right into Lennox Road and proceed to the 4 way stop at the Oriental Plaza, proceed along Milner Road to the stop street, turn right into St. John's Road to the robot, then turn left into North West Express Way, proceed along North West Express Way which becomes Buffalo Street, turn into East London taxi city rank and return.

OP.8316211. (2) NDARA MBUYISELO M ID No 6802046013085. (3) District: WYNBERG. Postal address: 35048 NTLAZANE ROAD, HARARE, KHAYELITSHA, 7784 c/o CODETA - KHAYELITSHA CODETA KUWAIT RANK; SOLOMON, TSHUKU AVE; TRUST FUND OFFICE, SITE C; KHAYELITSHA, 7784. (4) Additional Authority, Permit No. 1784798/1 from NDARA MBUYISELO M (15 x passengers, district:

WYNBERG). (5) 1 x 15 passengers. (6) The conveyance of taxi passengers. (7) Authority:

Permit No. 1784798/1

7 KHAYELITSHA - WYNBERG

131 KHAYELITSHA - CLAREMONT

J06 KHAYELITSHA-FISH HOEK

E79.KUWAIT - HARARE _____

E80.KUWAIT - MAKAZA

E81.KUWAIT - MACASSAR

Additional Authority

S75 Khayelitsha - Umtata

From Khayelitsha, left into Lansdowne road, left into Mew Way, left onto N2 off-ramp to the R300, onto N1 to Beaufort West into Donkin Street, right into Voortrekker Road into R61 along R61 to Aberdeen, left onto R57 to Graaff Reinet then along the R61 to Queenstown, Cofimvaba, Engcobo straight to Umtata and return.

060 Khayelitsha - Mdantsane

From Khayelitsha left into Mew Way, left onto R300, right onto N1 along N1 to Beaufort West right onto R61 to Aberdeen, right onto R63 to Keiskammahoek, proceed along R352 to Tandala, left onto N2 to King Williams Town, right into Wellington Street to taxi rank in King Williams Town, Mdantsane and return the same route.

061 Khayelitsha - Mdantsane

From Khayelitsha left into Mew Way, right onto N2, past Somerset West, Grabouw, Caledon, Swellendam, Riversdale, George, Knysna, Humansdorp, Port Elizabeth, Grahamstown to Fish River near Peddie and Ray to King Williams Town Mdantsane and return the same route.

E99 Khayelitsha - Mdantsane

From the Trek Garage in Lansdowne Road Khayelitsha, left into Mew Way, left onto N2, left onto R300, onto N1, along N1 to Beaufort West, right into R61, along R61 towards Graaff Reinette, turn right to Port Elizabeth, through Jansenville, Somerset East, Adelaide, Fort Beaufort, Madala, Alice, King Williams Town to Mdantsane and return along the same route subject to the condition that on the forward journey no passengers are picked -up after leaving Khayelitsha and on the return journey no passengers are dropped-off before reaching Khayelitsha.

M51 Khayelitsha - Matatiele

From taxi rank at the Trek Garage in Lansdowne Road Khayelitsha, left into Mew-Way, left onto R300, onto N1 along N1 to Beaufort West, into Donkin Street, right into Voortrekker Street, into R61 to Aberdeen, left onto R57 to Graaf Reinet, left onto N10 to Middelburg, left onto R58 to Steynsburg, Molteno, Dordrecht, Elliot, Indwe, Maclaer, Mount Fletcher straight to Matatiele and return the same route. S61 Khayelitsha - Tsolo

From Khayelitsha, left into Lansdowne Road, left into Mew Way, left onto N2 off-ramp to the R300, onto N1 to Beaufort West into Donkin Street, right into Voortrekker Road into R61 to Aberdeen, left onto R57 to Graaff Reinet

left onto N10 to Middelburg, left onot R58 to Steynburg, Molteno, Dordrecht, Elliot, Indwe, Maclear, Tsolo and return along the same route. S74 Khayelitsha - Telle Bridge

ori imagerrooma rorro briag

From Khayelitsha, left into Lansdowne Road, left into Mew Way, left onto N2 off-ramp to the R300, onto the N1 proceed along the N1 to Beaufort West, Three Sisters, Richmond, Hanover, Colesburg, Venterstad, Burgersdorp, Aliwal North, Lady Grey, right onto R393 to Sterkspruit, Palmiet at Telle Bridge and return.

L80 Khayelitsha - Willowvale

From taxi rank at the Trek Garage in Lansdowne Road Khayelitsha, left into Mew Way, left onto R300, onto N1 along N1 to Beaufort West, into Donkin Street, right into Voortrekker Street, into R61, along R61 to Aberdeen, left onto R57 to Graaff Reinet, then along the R61 to Queenstown, Cofimvaba, Tsomo, Ngqamakhwe, Butterworth, Idutywa straight to Willowvale and return.

S37 Khayelitsha - East London

From Khayelitsha , left into Lansdowne Road, left into Mew Way, left onto N2 off-ramp to the R300, onto the N1 proceed along the N1 to Beaufort West, right into R61 towards Graaf Reinet, Pearson through Jansenville, Somerset East, Adelaide, Alice, Fort Beaufort, Madala, King Williams Town, Bisho, Mdantsane, East London and return along the same route. C38 Khayelitsha - Queenstown

From the taxi rank at the Trek Garage in Lansdowne Road Khayelitsha, left into Mew Way, left onto R300, onto N1, along N1 to Beaufort West, into Donkin Street, right into Voortrekker Street, into R61, along R61 to Aberdeen, left onto R57 to Graaff Reinet, then along the R61 to Queenstown, right into Robertson Road, right into Calderwood Street to taxi rank in Calderwood Street Queenstown and return along the same route.

064 Khayelitsha - East London

From Khayelitsha, left into Mew Way, right onto N2, past Somerset West, Grabouw, Caledon, Swellendam, Riversdale, George, Knysna, Humansdorp, Port Elizabeth, Grahamstown, Fort Beaufort, Alice, King Williams Town, Mdantsane to East London and return the same route.

F55 Khayelitsha - King Williamstown

From taxi rank at the Trek Garage in Khayelitsha, into Lansdowne Road, left into Mew Way, right onto N2, along N2 to King Williamstown and return along the same route.

L79 Khayelitsha - Lady Frere

From taxi rank at the Trek Garage in Lansdowne Road Khayelitsha, left into Mew Way, left onto R300, onto N1 along N1 to Beaufort West into Donkin Street, right into Voortrekker Street, into R61, along R61 to Aberdeen, left onto R57 to Graaf Reinet, then along the R61 to Queenstown, straight to Lady Frere and return the same route.

E9 Khayelitsha - East London

From taxi rank at the Trek Garage in Khayelitsha, into Lansdowne Road, left into Mew Way, right onto N2, along N2 to King Williams Town, along N2 to the Amalinda off-ramp in East London, proceed along the off-ramp to the stop street, turn right into Voortrekker Road and proceed along Voortrekker Road which becomes Amalinda Main Road to the Frere Hospital, turn right into Lennox Road and proceed to the 4 way stop at the Oriental Plaza, proceed along Milner Road to the stop street, turn right into St. John's Road to the robot, then turn left into North West Express Way, proceed along North West Express Way which becomes Buffalo Street, turn into East London taxi city rank and return.

OP.8316212. (2) Voyiya Mbulelo Bennet MB ID No 6712125672083. (3) District: WYNBERG. Postal address: 44537 Gxintsiza Crescent, Macassar, Khayelitsha, 7784 c/o CODETA - KHAYELITSHA CODETA KUWAIT RANK; SOLOMON, TSHUKU AVE; TRUST FUND OFFICE, SITE C; KHAYELITSHA, 7784. (4) Additional Authority, Permit No. 1811585/1 from Voyiya Mbulelo Bennet MB (15 x passengers, district: WYNBERG). (5) 1 x 15 passengers. (6) The conveyance of taxi passengers. (7) Authority:

Permit No. 1811585/1

7.Khayelitsha - Wynberg

131.Khayelitsha - Claremont

J6.Khayelitsha - Fish Hoek

E79.Kuwait - Harare

E80.Kuwait - Makaza

E81.Kuwait - Macassar

Additional Authority

S75 Khayelitsha - Umtata

From Khayelitsha, left into Lansdowne road, left into Mew Way, left onto N2 off-ramp to the R300, onto N1 to Beaufort West into Donkin Street, right into Voortrekker Road into R61 along R61 to Aberdeen, left onto R57 to Graaff Reinet then along the R61 to Queenstown, Cofimvaba, Engcobo straight to Umtata and return.

060 Khayelitsha - Mdantsane

From Khayelitsha left into Mew Way, left onto R300, right onto N1 along N1 to Beaufort West right onto R61 to Aberdeen, right onto R63 to Keiskammahoek, proceed along R352 to Tandala, left onto N2 to King Williams Town, right into Wellington Street to taxi rank in King Williams Town, Mdantsane and return the same route.

061 Khayelitsha - Mdantsane

From Khayelitsha left into Mew Way, right onto N2, past Somerset West, Grabouw, Caledon, Swellendam, Riversdale, George, Knysna, Humansdorp, Port Elizabeth, Grahamstown to Fish River near Peddie and Ray to King Williams Town Mdantsane and return the same route.

E99 Khayelitsha - Mdantsane

From the Trek Garage in Lansdowne Road Khayelitsha, left into Mew Way, left onto N2, left onto R300, onto N1, along N1 to Beaufort West, right into R61, along R61 towards Graaff Reinette, turn right to Port Elizabeth, through Jansenville, Somerset East, Adelaide, Fort Beaufort, Madala, Alice, King Williams Town to Mdantsane and return along the same route subject to the condition that on the forward journey no passengers are picked -up after leaving Khayelitsha and on the return journey no passengers are dropped-off before reaching Khayelitsha.

M51 Khayelitsha - Matatiele

From taxi rank at the Trek Garage in Lansdowne Road Khayelitsha, left into Mew-Way, left onto R300, onto N1 along N1 to Beaufort West, into Donkin Street, right into Voortrekker Street, into R61 to Aberdeen, left onto R57 to Graaf Reinet, left onto N10 to Middelburg, left onto R58 to Steynsburg, Molteno, Dordrecht, Elliot, Indwe, Maclaer, Mount Fletcher straight to Matatiele and return the same route.

From Khayelitsha, left into Lansdowne Road, left into Mew Way, left onto N2 off-ramp to the R300, onto N1 to Beaufort West into Donkin Street, right into Voortrekker Road into R61 to Aberdeen, left onto R57 to Graaff Reinet left onto N10 to Middelburg, left onot R58 to Steynburg, Molteno, Dordrecht, Elliot, Indwe, Maclear, Tsolo and return along the same route. S74 Khayelitsha - Telle Bridge

From Khayelitsha, left into Lansdowne Road, left into Mew Way, left onto N2 off-ramp to the R300, onto the N1 proceed along the N1 to Beaufort West, Three Sisters, Richmond, Hanover, Colesburg, Venterstad, Burgersdorp, Aliwal North, Lady Grey, right onto R393 to Sterkspruit, Palmiet at Telle Bridge and return.

L80 Khayelitsha - Willowvale

From taxi rank at the Trek Garage in Lansdowne Road Khayelitsha, left into Mew Way, left onto R300, onto N1 along N1 to Beaufort West, into Donkin Street, right into Voortrekker Street, into R61, along R61 to Aberdeen, left onto R57 to Graaff Reinet, then along the R61 to Queenstown, Cofimvaba, Tsomo, Ngqamakhwe, Butterworth, Idutywa straight to Willowvale and return.

S37 Khayelitsha - East London

From Khayelitsha , left into Lansdowne Road, left into Mew Way, left onto N2 off-ramp to the R300, onto the N1 proceed along the N1 to Beaufort West, right into R61 towards Graaf Reinet, Pearson through Jansenville, Somerset East, Adelaide, Alice, Fort Beaufort, Madala, King Williams Town, Bisho, Mdantsane, East London and return along the same route. C38 Khayelitsha - Queenstown

----- queens cown

From the taxi rank at the Trek Garage in Lansdowne Road Khayelitsha, left into Mew Way, left onto R300, onto N1, along N1 to Beaufort West, into Donkin Street, right into Voortrekker Street, into R61, along R61 to Aberdeen, left onto R57 to Graaff Reinet, then along the R61 to Queenstown, right into Robertson Road, right into Calderwood Street to taxi rank in Calderwood Street Queenstown and return along the same route.

064 Khayelitsha - East London

From Khayelitsha, left into Mew Way, right onto N2, past Somerset West, Grabouw, Caledon, Swellendam, Riversdale, George, Knysna, Humansdorp, Port Elizabeth, Grahamstown, Fort Beaufort, Alice, King Williams Town, Mdantsane to East London and return the same route. F55 Khayelitsha - King Williamstown

From taxi rank at the Trek Garage in Khayelitsha, into Lansdowne Road, left into Mew Way, right onto N2, along N2 to King Williamstown and return along the same route. L79 Khayelitsha - Lady Frere

From taxi rank at the Trek Garage in Lansdowne Road Khayelitsha, left into Mew Way, left onto R300, onto N1 along N1 to Beaufort West into Donkin Street, right into Voortrekker Street, into R61, along R61 to Aberdeen, left onto R57 to Graaf Reinet, then along the R61 to Queenstown, straight to Lady Frere and return the same route. E9 Khayelitsha - East London

From taxi rank at the Trek Garage in Khayelitsha, into Lansdowne Road, left into Mew Way, right onto N2, along N2 to King Williams Town, along N2 to the Amalinda off-ramp in East London, proceed along the off-ramp to the stop street, turn right into Voortrekker Road and proceed along Voortrekker Road which becomes Amalinda Main Road to the Frere Hospital, turn right into Lennox Road and proceed to the 4 way stop at the Oriental Plaza, proceed along Milner Road to the stop street, turn right into St. John's Road to the robot, then turn left into North West Express Way, proceed along North West Express Way which becomes Buffalo Street, turn into East London taxi city rank and return.

OP.8316213. (2) NANI VUYOKAZI V ID No 8309210409089. (3) District: WYNBERG. Postal address: 14821 ZANGENA STREET, NYANGA, 7750 c/o CODETA -KHAYELITSHA CODETA KUWAIT RANK; SOLOMON, TSHUKU AVE; TRUST FUND OFFICE, SITE C; KHAYELITSHA, 7784. (4) Additional Authority, Permit No. 1817820/2 from NANI VUYOKAZI V (15 x passengers, district: WYNBERG). (5) 1 x 15 passengers. (6) The conveyance of taxi passengers. (7) Authority: Permit No. 1817820/2

131 Khayelitsha - Claremont

7 Khayelitsha - Wynberg

J6 Khayelitsha - Fish Hoek

E79 Kuwait - Harare

E80 Kuwait - Makaza

E81 Kuwait - Macassar

______ E98 Khayelitsha - Umtata

Additional Authority

S75 Khayelitsha - Umtata

From Khayelitsha, left into Lansdowne road, left into Mew Way, left onto N2 off-ramp to the R300, onto N1 to Beaufort West into Donkin Street, right into Voortrekker Road into R61 along R61 to Aberdeen, left onto R57 to Graaff Reinet then along the R61 to Queenstown, Cofimvaba, Engcobo straight to Umtata and return.

060 Khayelitsha - Mdantsane

From Khayelitsha left into Mew Way, left onto R300, right onto N1 along N1 to Beaufort West right onto R61 to Aberdeen, right onto R63 to Keiskammahoek, proceed along R352 to Tandala, left onto N2 to King Williams Town, right into Wellington Street to taxi rank in King Williams Town, Mdantsane and return the same route.

O61 Khayelitsha - Mdantsane

From Khayelitsha left into Mew Way, right onto N2, past Somerset West, Grabouw, Caledon, Swellendam, Riversdale, George, Knysna, Humansdorp, Port Elizabeth, Grahamstown to Fish River near Peddie and Ray to King Williams Town Mdantsane and return the same route.
E99 Khayelitsha - Mdantsane

From the Trek Garage in Lansdowne Road Khayelitsha, left into Mew Way, left onto N2, left onto R300, onto N1, along N1 to Beaufort West, right into R61, along R61 towards Graaff Reinette, turn right to Port Elizabeth, through Jansenville, Somerset East, Adelaide, Fort Beaufort, Madala, Alice, King Williams Town to Mdantsane and return along the same route subject to the condition that on the forward journey no passengers are picked -up after leaving Khayelitsha and on the return journey no passengers are dropped-off before reaching Khayelitsha.

M51 Khayelitsha - Matatiele

From taxi rank at the Trek Garage in Lansdowne Road Khayelitsha, left into Mew-Way, left onto R300, onto N1 along N1 to Beaufort West, into Donkin Street, right into Voortrekker Street, into R61 to Aberdeen, left onto R57 to Graaf Reinet, left onto N10 to Middelburg, left onto R58 to Steynsburg, Molteno, Dordrecht, Elliot, Indwe, Maclaer, Mount Fletcher straight to Matatiele and return the same route.

From Khayelitsha, left into Lansdowne Road, left into Mew Way, left onto N2 off-ramp to the R300, onto N1 to Beaufort West into Donkin Street, right into Voortrekker Road into R61 to Aberdeen, left onto R57 to Graaff Reinet left onto N10 to Middelburg, left onto R58 to Steynburg, Molteno, Dordrecht, Elliot, Indwe, Maclear, Tsolo and return along the same route. S74 Khayelitsha - Telle Bridge

From Khayelitsha, left into Lansdowne Road, left into Mew Way, left onto N2 off-ramp to the R300, onto the N1 proceed along the N1 to Beaufort West, Three Sisters, Richmond, Hanover, Colesburg, Venterstad, Burgersdorp, Aliwal North, Lady Grey, right onto R393 to Sterkspruit, Palmiet at Telle Bridge and return.

L80 Khayelitsha - Willowvale

From taxi rank at the Trek Garage in Lansdowne Road Khayelitsha, left into Mew Way, left onto R300, onto N1 along N1 to Beaufort West, into Donkin Street, right into Voortrekker Street, into R61, along R61 to Aberdeen, left onto R57 to Graaff Reinet, then along the R61 to

Queenstown, Cofimvaba, Tsomo, Ngqamakhwe, Butterworth, Idutywa straight to Willowvale and return. S37 Khayelitsha - East London

From Khayelitsha , left into Lansdowne Road, left into Mew Way, left onto N2 off-ramp to the R300, onto the N1 proceed along the N1 to Beaufort West, right into R61 towards Graaf Reinet, Pearson through Jansenville, Somerset East, Adelaide, Alice, Fort Beaufort, Madala, King Williams Town, Bisho, Mdantsane, East London and return along the same route. C38 Khayelitsha - Oueenstown

From the taxi rank at the Trek Garage in Lansdowne Road Khayelitsha, left into Mew Way, left onto R300, onto N1, along N1 to Beaufort West, into Donkin Street, right into Voortrekker Street, into R61, along R61 to Aberdeen, left onto R57 to Graaff Reinet, then along the R61 to Queenstown, right into Robertson Road, right into Calderwood Street to taxi rank in Calderwood Street Queenstown and return along the same route.

064 Khayelitsha - East London

From Khayelitsha, left into Mew Way, right onto N2, past Somerset West, Grabouw, Caledon, Swellendam, Riversdale, George, Knysna, Humansdorp, Port Elizabeth, Grahamstown, Fort Beaufort, Alice, King Williams Town, Mdantsane to East London and return the same route. F55 Khayelitsha - King Williamstown

----- Kinayericsina King Williamscowii

From taxi rank at the Trek Garage in Khayelitsha, into Lansdowne Road, left into Mew Way, right onto N2, along N2 to King Williamstown and return along the same route.

L79 Khayelitsha - Lady Frere

From taxi rank at the Trek Garage in Lansdowne Road Khayelitsha, left into Mew Way, left onto R300, onto N1 along N1 to Beaufort West into Donkin Street, right into Voortrekker Street, into R61, along R61 to Aberdeen, left onto R57 to Graaf Reinet, then along the R61 to Queenstown, straight to Lady Frere and return the same route. E9 Khayelitsha - East London

From taxi rank at the Trek Garage in Khayelitsha, into Lansdowne Road, left into Mew Way, right onto N2, along N2 to King Williams Town, along N2 to the Amalinda off-ramp in East London, proceed along the off-ramp to the stop street, turn right into Voortrekker Road and proceed along Voortrekker Road which becomes Amalinda Main Road to the Frere Hospital, turn right into Lennox Road and proceed to the 4 way stop at the Oriental Plaza, proceed along Milner Road to the stop street, turn right into St. John's Road to the robot, then turn left into North West Express Way, proceed along North West Express Way which becomes Buffalo Street, turn into East London taxi city rank and return.

OP.8316258. (2) GOUWS NOMANGESI EUNICE NE ID No 7001200480086. (3) District: CAPE TOWN. Postal address: 89 JANUARY STREET, KWANONQABA, MOSSEL-BAY, 6500. (4) NEW APPLICATION. (5) 1 x 22 passengers. (6) The conveyance of other. (7) Authority: Scholar Service

Conveyance of leaners from Kwanonqaba Location in Mossel Bay to their

respective schools named Milk Wood Primary and Point High School and return.

Time Table

Mornings: 06h30 - 08h00 Afternoon: 13h50 - 16h00

OP.8316259. (2) RADIJEJE MONDE M ID No 6702275594088. (3) District: CAPE TOWN. Postal address: PO BOX 806, DA-GAMASKOP, MOSSEL BAY, 6501. (4) NEW APPLICATION. (5) 1 x 15 passengers. (6) The conveyance of taxi

passengers. (7) Authority:

Minibus Taxi Service

N2 Mossel Bay - Umtata

From Mossel Bay taxi rank Mayixhale Street, Kwanonqaba rank, left in Louis Fourie Road, left into Link Road onto N2 off-ramp, via George airport (MR347), join TR101 to Blanco and proceed with N9, Uniondale, Willowmore, Aberdeen, Graaff-Reinette, turn right to Cradock, Tarkastad, Queenstown, Cofimvaba, Engcobo, Umtata and return subject to the condition that no passengers are to be picked up after leaving Mossel Bay and on the return journey that no passengers to be set down before reaching Mossel Bay.

OP.8316293. (2) KHABINYESI JAZZ NYAMEKO JN ID No 7505035872085. (3) District: WYNBERG. Postal address: B 106 B IVU 21 CRESCENT, SITE C, KHAYELITSHA, 7784. (4) NEW APPLICATION. (5) 1 x 14 passengers. (6) The conveyance of other. (7) Authority: Charter

CHALCEL

From pick up points within a radius of 35 kilometres from place of business situated at No B106B Site C, Khayelitsha to points within the Republic of South Africa and return.

OP.8316297. (2) GASA NTOBEKO N ID No 4507205451081. (3) District: WYNBERG. Postal address: B302B, Njomgo Street SITE C, KHAYELITSHA, 7785. (4) NEW APPLICATION. (5) 1 x 15 passengers. (6) The conveyance of taxi passengers. (7) Authority: 30 Nyanga - Elsies River - Parow

From Nyanga terminus, right into Emms Drive, right into Terminus Road, left into Ntlangano Road, into Borchards Quarry Road, right into Modderdam Road, left into 35th Avenue, into Van Riebeeck Drive, left into Epping Avenue, right into 16th Avenue, left into Consani Street, right into Halt Road, right into Voortrekker Road, right into Steenbras Road, left into Cloete Street Parow and return as follows: left into Picton Street, right into Voortrekker Road, left into De la Rey Road, left into Mike Pienaar Boulevard, right into Tienie Meyer Boulevard, left into Fransie van Zyl Drive, into Hospital Road, into Industrial Ring Road, left into Stellenberg Road, right into Radnor Street, left into De la Rey Road.

400 Nyanga - Tygerberg Station

From taxi rank at Nyanga terminus, right into Emms Drive, right into Terminus Road, left into Ntlanganiso Road, into Borchards Quarry Road, right into Modderdam Road, left into De la Rey Road, right into Radnor

Street, left into Stellenberg Road, right into Industrial Ring Road to Tygerberg Hospital, into Francie van Zyl Drive, right into Tiennie Meyer Street, left into Mike Pienaar Boulevard left into Voortrekker Road, right into West Street to Tygerberg railway station and return along the same route.

401 Nyanga - Parow

2 - 3 - - -

From taxi rank at Nyanga terminus, right into Emms Drive, right into Terminus Road, left into Ntlanganiso Road, into Borchards Quarry Road, right into Modderdam Road, left into 35th Avenue, into Jan van Riebeeck Drive, right into Voortrekker Road, right into Stenbras Street, left into Cloete Street into Parow taxi terminus Parow and return along the same route.

402 Nyanga - Elsies River

From taxi rank at Nyanga terminus, right into Emms Drive, right into Terminus Road, left into Ntlanganiso Road, into Borchards Quarry Road, right into Modderdam Road, left into 35th Avenue, into Jan van Riebeeck Drive, left into Epping Avenue, right into 21st Street, right into 16th Street, left into Consani Road, into taxi terminus at Elsies River and return along the same route.

OP.8316307. (2) BARTMAN DUMISANI STANFORD DS ID No 7009305716080. (3) District: MALMESBURY. Postal address: 48 HAWER STREET, NEW PRISON, MALMESBURY, 7300. (4) NEW APPLICATION. (5) 1 x 15 passengers. (6) The conveyance of taxi passengers. (7) Authority: 646 Malmesbury - Malmesbury

From taxi rank at Tuin Street Malmesbury, left into Bokomo Road right into Voortrekker Road left into Smut Street right into Prospect Street Malmesbury and return as follow into Prospect Street left into Smuts Street right into Voortrekker Road left into Bokomo Road right into taxi rank at Tuin Street Malmesbury.

649 Malmesbury - Daggenag Farm dist Malmesbury

From taxi at Tuin Street Malmesbury left into Voortrekker Road through Abbotsdale to Kalbaskraal on the Old Road to the N7 into the Kaapse Road to the Rooi Road into the Daggen Farm dist Malmaesbury and return as follow into N7 to Bokomo Road till taxi rank in Tuin Street.
650 Malmesbury - Mamre

From taxi rank at Tuin Street Malmesbury into Bokomo Road into Darling Road till Elsana to Mamre Road Wynkelders Mamre and return as follows into Darling Road to Bokomo Road till taxi rank at Tuin Street Malmesbury.

651 Malmesbury - Le Rain dist Malmesbury

From taxi rank at Tuin Street Malmesbury into Voortrekker Road into Kerk Street right into Piet Retief Street onto the Paarl Road till Blomfontein in and around Jakalsfontein to Le Rain dist Malmesbury and return as follow into Paarl Road into Piet Retief to Kerk Street till taxi rank at Tuin Street Malmesbury.

652 Malmesbury - Kloof dist Malmesbury

From taxi rank at Tuin Street Malmesbury into Voortrekker Road into Kerk Street right into Piet Retief Street onto the Paarl road left to Hermon

Road at Majuba in and return back to Perefontein in and around return to Riebeeck River till the Kloof dist Malmesbury and return as follow into Main Road return to the Paarl crossing into Piet Retief into Kerk Street till taxi rank at Tuin Street Malmesbury.

653 Malmesbury - Riebeeck-West

From taxi rank at Tuin Street Malmesbury right into Voortrekker Road left into Smith Street right into Prospect Street to Suikerbekkie Company left into Smuts Street right into Voortrekker Road right into Loedolf Street straight into Piet Retief Street turn right and drive to the Paarl Road till turn left at the Riebeeck turn off then straight to Riebeeck Kasteel turn off left into Riebeeck West into Dennehof Street into Lang Street right into Kerk Street left into Smuts Street right into Hoof Street left into Van Riebeeck Street right into Seening Street left into Hof Street right into Kachelhoff Street into Waterkant Street left into Koelenberg Street right into Appolis Street left into Adamse Street into Merindal Streeright into Koelenberg Street into Hof Street left into Adamse Street left into Portland Street Riebeeck West and return along the same route.

From taxi rank at Tuin Street Malmesbury, right into Voortrekker Road, left in Smith Street, right in Prospects Street to Suikerbekkie Factory, left in Smuts Street, right in Vootrekker Road, right in Loedolf Street, in Piet Retief Street, drive till Paarl Road, left in Riebeeck turn off, left in Riebeeck Kasteel Main Road, in Piet Retief Street, right in Kloof Street, in Lelie Street, drive into Vygie street, right in Daisie Street, left into Petunia Street, in Watsonia Street, right into Daisies Street, right into Vygie Street, left into Dahlia Street, left into Tulp Street, right into Leeubekkie Street, right into Mimosas Street in Nemesia Street, left into Aandblom Street, left into Leeubekkie Street, right into Mimosas Street, in A Street, right into Riebeeck-Kasteel and back on the same route.

701 Malmesbury - Wesbank Malmesbury

From taxi rank at Tuin Street Malmesbury right into Bokomo Road left into Darling Road to points within the suburb of Wesbank in the Municipality of Malmesbury and return.

Charter

With pick up points within a radius of 10 kilometres from place of business to points within the Republic of South Africa and return.

OP.8316308. (2) MPOPIYA SIMPHIWE ARON SA ID No 6702265626080. (3) District: CAPE TOWN. Postal address: J80 BONITA HOSTELS, NHLANGANO STREET, NYANGA EAST, 7750. (4) NEW APPLICATION. (5) 1 x 16 passengers. (6) The conveyance of taxi passengers. (7) Authority: V4 Du Noon - Mthatha

From Du Noon taxi rank turn left to Potsdam Road via Koeberg Road to N1, Paarl, Worcester, Laingsburg, Beaufort West, Graaff Reinet, Cradock, Tarkastad, Queenstown, Lady Frere, Cala, Nggobo, Cofimvaba, Tsomo, Ngqamakhwe, Butterworth, Centane, Willowvale, Idutywa, Mthatha and return.

V5 Du Noon - Ugie

From Du Noon taxi rank turn left to Potsdam Road via Koeberg Road to N1,

Paarl, Worcester, Laingsburg, Beaufort West, Three Sisters, Richmond, Middleburg, Steynsburg, Molteno, Elliot, Ugie and return. V6 Du Noon - Tsolo

From Du Noon taxi rank turn left to Potsdam Road via Koeberg Road to N1, Paarl, Worcester, Laingsburg, Beaufort West, Graaff Reinet, Cradock, Tarkastad, Queenstown, Lady Frere, Cala, Nqgobo, Elliot, Ugie, Maclear, Mthatha, Tsolo and return.

V7 Du Noon - Mount Fletcher

From Du Noon taxi rank turn left to Potsdam Road via Koeberg Road to N1, Paarl, Worcester, Laingsburg, Molteno, Indwe, Lady Frere, Cala, Elliot, Ugie, Mthatha, Tsolo, Maclear, Mount Fletcher and return.

V8 Du Noon - Port Elizabeth

From Du Noon taxi rank turn left to Potsdam Road via Koeberg Road to N2, Somerset West, Caledon, Riviersonderend, Swellendam, Mosselbay, George, Knysna, Plettenberg Bay, Port Elizabeth and return.

V9 Du Noon - King Williamstown

From Du Noon taxi rank turn left to Potsdam Road via Koeberg Road to N1, Paarl, Worcester, Laingsburg, Beaufort West, Cookhouse, Bedford, Adelaide, King Williamstown and return.

V10 Du Noon - Willowvale

From Du Noon taxi rank turn left to Potsdam Road via Koeberg Road to N1, Paarl, Worcester, Laingsburg, Beaufort West, Graaff Reinet, Queenstown, Sada, Cookhouse, Bedford, Adelaide, King Williamstown, Peddie, Kei River, Butterworth, Cofimvaba, Tsomo, Ngcobo, Idutywa, Willowvale and return. V11 Du Noon - Sterkspruit

From Du Noon taxi rank turn left to Potsdam Road via Koeberg Road to N1, Paarl, Laingsburg, Beaufort West, Richmond, Hanover, Colesburg, Venterstad, Burgerdorp, Aliwal North, Sterkspruit and return.
V12 Du Noon - Taung

From Du Noon taxi rank turn right to Potsdam Road to N7, Malmesbury, Morreesburg, Klawer, Van Rhynsdorp, Calvinia, Brandvlei, Keimos, Upington, Khathu, Kuruman, Vryburg, Taung and return.

V13 Du Noon - Pretoria

From Du Noon taxi rank turn left to Potsdam Road via Koeberg Road to N1, Paarl, Worcester, Laingsburg, Beaufort West, Richmond, Hanover, Colesburg, Winburg, Bloemfontein, Venterburg, Kroonstad, Vandabuyl Park, Sasolburg, Johannesburg, Pretoria and return.

OP.8316310. (2) DLAKADLA NONTELEZI LILLIAN NL ID No 6009120599084. (3) District: CAPE TOWN. Postal address: POSTNET SUITE 105, PRIVATE BAG X 19, MILNERTON, 7441. (4) NEW APPLICATION. (5) 1 x 16 passengers. (6) The conveyance of taxi passengers. (7) Authority:

V4 Du Noon - Mthatha

From Du Noon taxi rank turn left to Potsdam Road via Koeberg Road to N1, Paarl, Worcester, Laingsburg, Beaufort West, Graaff Reinet, Cradock, Tarkastad, Queenstown, Lady Frere, Cala, Nqgobo, Cofimvaba, Tsomo,

Ngqamakhwe, Butterworth, Centane, Willowvale, Idutywa, Mthatha and return.

V5 Du Noon - Ugie

From Du Noon taxi rank turn left to Potsdam Road via Koeberg Road to N1, Paarl, Worcester, Laingsburg, Beaufort West, Three Sisters, Richmond, Middleburg, Steynsburg, Molteno, Elliot, Ugie and return.

V6 Du Noon - Tsolo

From Du Noon taxi rank turn left to Potsdam Road via Koeberg Road to N1, Paarl, Worcester, Laingsburg, Beaufort West, Graaff Reinet, Cradock, Tarkastad, Queenstown, Lady Frere, Cala, Nqgobo, Elliot, Ugie, Maclear, Mthatha, Tsolo and return.

V7 Du Noon - Mount Fletcher

From Du Noon taxi rank turn left to Potsdam Road via Koeberg Road to N1, Paarl, Worcester, Laingsburg, Molteno, Indwe, Lady Frere, Cala, Elliot, Ugie, Mthatha, Tsolo, Maclear, Mount Fletcher and return.

V8 Du Noon - Port Elizabeth

From Du Noon taxi rank turn left to Potsdam Road via Koeberg Road to N2, Somerset West, Caledon, Riviersonderend, Swellendam, Mosselbay, George, Knysna, Plettenberg Bay, Port Elizabeth and return.

V9 Du Noon - King Williamstown

From Du Noon taxi rank turn left to Potsdam Road via Koeberg Road to N1, Paarl, Worcester, Laingsburg, Beaufort West, Cookhouse, Bedford, Adelaide, King Williamstown and return.

V10 Du Noon - Willowvale

From Du Noon taxi rank turn left to Potsdam Road via Koeberg Road to N1, Paarl, Worcester, Laingsburg, Beaufort West, Graaff Reinet, Queenstown, Sada, Cookhouse, Bedford, Adelaide, King Williamstown, Peddie, Kei River, Butterworth, Cofimvaba, Tsomo, Ngcobo, Idutywa, Willowvale and return. V11 Du Noon - Sterkspruit

From Du Noon taxi rank turn left to Potsdam Road via Koeberg Road to N1, Paarl, Laingsburg, Beaufort West, Richmond, Hanover, Colesburg, Venterstad, Burgerdorp, Aliwal North, Sterkspruit and return.

V12 Du Noon - Taung

From Du Noon taxi rank turn right to Potsdam Road to N7, Malmesbury, Morreesburg, Klawer, Van Rhynsdorp, Calvinia, Brandvlei, Keimos, Upington, Khathu, Kuruman, Vryburg, Taung and return.

V13 Du Noon - Pretoria

From Du Noon taxi rank turn left to Potsdam Road via Koeberg Road to N1, Paarl, Worcester, Laingsburg, Beaufort West, Richmond, Hanover, Colesburg, Winburg, Bloemfontein, Venterburg, Kroonstad, Vandabuyl Park, Sasolburg, Johannesburg, Pretoria and return.

OP.8316311. (2) THANTSI SOYISILE S ID No 6711295580084. (3) District: CAPE TOWN. Postal address: 55 SIDWADWA, JOE SLOVO, MILNERTON, 7441. (4) NEW APPLICATION. (5) 1 x 15 passengers. (6) The conveyance of taxi passengers. (7) Authority: V4 Du Noon - Mthatha

From Du Noon taxi rank turn left to Potsdam Road via Koeberg Road to N1, Paarl, Worcester, Laingsburg, Beaufort West, Graaff Reinet, Cradock, Tarkastad, Queenstown, Lady Frere, Cala, Nqgobo, Cofimvaba, Tsomo, Ngqamakhwe, Butterworth, Centane, Willowvale, Idutywa, Mthatha and return.

V5 Du Noon - Ugie

From Du Noon taxi rank turn left to Potsdam Road via Koeberg Road to N1, Paarl, Worcester, Laingsburg, Beaufort West, Three Sisters, Richmond, Middleburg, Steynsburg, Molteno, Elliot, Ugie and return.

V6 Du Noon - Tsolo

From Du Noon taxi rank turn left to Potsdam Road via Koeberg Road to N1, Paarl, Worcester, Laingsburg, Beaufort West, Graaff Reinet, Cradock, Tarkastad, Queenstown, Lady Frere, Cala, Nqgobo, Elliot, Ugie, Maclear, Mthatha, Tsolo and return.

V7 Du Noon - Mount Fletcher

From Du Noon taxi rank turn left to Potsdam Road via Koeberg Road to N1, Paarl, Worcester, Laingsburg, Molteno, Indwe, Lady Frere, Cala, Elliot, Ugie, Mthatha, Tsolo, Maclear, Mount Fletcher and return.

V8 Du Noon - Port Elizabeth

vo ba noon fore bribabeen

From Du Noon taxi rank turn left to Potsdam Road via Koeberg Road to N2, Somerset West, Caledon, Riviersonderend, Swellendam, Mosselbay, George, Knysna, Plettenberg Bay, Port Elizabeth and return.

V9 Du Noon - King Williamstown

From Du Noon taxi rank turn left to Potsdam Road via Koeberg Road to N1, Paarl, Worcester, Laingsburg, Beaufort West, Cookhouse, Bedford, Adelaide, King Williamstown and return.

V10 Du Noon - Willowvale

From Du Noon taxi rank turn left to Potsdam Road via Koeberg Road to N1, Paarl, Worcester, Laingsburg, Beaufort West, Graaff Reinet, Queenstown, Sada, Cookhouse, Bedford, Adelaide, King Williamstown, Peddie, Kei River, Butterworth, Cofimvaba, Tsomo, Ngcobo, Idutywa, Willowvale and return. V11 Du Noon - Sterkspruit

From Du Noon taxi rank turn left to Potsdam Road via Koeberg Road to N1, Paarl, Laingsburg, Beaufort West, Richmond, Hanover, Colesburg, Venterstad, Burgerdorp, Aliwal North, Sterkspruit and return.

V12 Du Noon - Taung

From Du Noon taxi rank turn right to Potsdam Road to N7, Malmesbury, Morreesburg, Klawer, Van Rhynsdorp, Calvinia, Brandvlei, Keimos, Upington, Khathu, Kuruman, Vryburg, Taung and return.

V13 Du Noon - Pretoria

From Du Noon taxi rank turn left to Potsdam Road via Koeberg Road to N1, Paarl, Worcester, Laingsburg, Beaufort West, Richmond, Hanover, Colesburg, Winburg, Bloemfontein, Venterburg, Kroonstad, Vandabuyl Park, Sasolburg, Johannesburg, Pretoria and return.

OP.8316312. (2) VINQISHE ALPHEUS A ID No 4610105503082. (3) District: CAPE TOWN. Postal address: NO 21 KWEZI STREET, DU NOON, MILNERTON, 7441. (4) NEW APPLICATION. (5) 1 x 15 passengers. (6) The conveyance of taxi passengers. (7) Authority:

V4 Du Noon - Mthatha

From Du Noon taxi rank turn left to Potsdam Road via Koeberg Road to N1, Paarl, Worcester, Laingsburg, Beaufort West, Graaff Reinet, Cradock, Tarkastad, Queenstown, Lady Frere, Cala, Nqgobo, Cofimvaba, Tsomo, Ngqamakhwe, Butterworth, Centane, Willowvale, Idutywa, Mthatha and return.

V5 Du Noon - Ugie

From Du Noon taxi rank turn left to Potsdam Road via Koeberg Road to N1, Paarl, Worcester, Laingsburg, Beaufort West, Three Sisters, Richmond, Middleburg, Steynsburg, Molteno, Elliot, Ugie and return.

V6 Du Noon - Tsolo

From Du Noon taxi rank turn left to Potsdam Road via Koeberg Road to N1, Paarl, Worcester, Laingsburg, Beaufort West, Graaff Reinet, Cradock, Tarkastad, Queenstown, Lady Frere, Cala, Nqgobo, Elliot, Ugie, Maclear, Mthatha, Tsolo and return.

V7 Du Noon - Mount Fletcher

From Du Noon taxi rank turn left to Potsdam Road via Koeberg Road to N1, Paarl, Worcester, Laingsburg, Molteno, Indwe, Lady Frere, Cala, Elliot, Ugie, Mthatha, Tsolo, Maclear, Mount Fletcher and return.

V8 Du Noon - Port Elizabeth

From Du Noon taxi rank turn left to Potsdam Road via Koeberg Road to N2, Somerset West, Caledon, Riviersonderend, Swellendam, Mosselbay, George, Knysna, Plettenberg Bay, Port Elizabeth and return.

V9 Du Noon - King Williamstown

From Du Noon taxi rank turn left to Potsdam Road via Koeberg Road to N1, Paarl, Worcester, Laingsburg, Beaufort West, Cookhouse, Bedford, Adelaide, King Williamstown and return.

V10 Du Noon - Willowvale

From Du Noon taxi rank turn left to Potsdam Road via Koeberg Road to N1, Paarl, Worcester, Laingsburg, Beaufort West, Graaff Reinet, Queenstown, Sada, Cookhouse, Bedford, Adelaide, King Williamstown, Peddie, Kei River, Butterworth, Cofimvaba, Tsomo, Ngcobo, Idutywa, Willowvale and return. V11 Du Noon - Sterkspruit

From Du Noon taxi rank turn left to Potsdam Road via Koeberg Road to N1, Paarl, Laingsburg, Beaufort West, Richmond, Hanover, Colesburg, Venterstad, Burgerdorp, Aliwal North, Sterkspruit and return. V12 Du Noon - Taung

From Du Noon taxi rank turn right to Potsdam Road to N7, Malmesbury, Morreesburg, Klawer, Van Rhynsdorp, Calvinia, Brandvlei, Keimos, Upington, Khathu, Kuruman, Vryburg, Taung and return.

V13 Du Noon - Pretoria

From Du Noon taxi rank turn left to Potsdam Road via Koeberg Road to N1,

Paarl, Worcester, Laingsburg, Beaufort West, Richmond, Hanover, Colesburg, Winburg, Bloemfontein, Venterburg, Kroonstad, Vandabuyl Park, Sasolburg, Johannesburg, Pretoria and return. OP.8316314. (2) MATANKISO CYNTHIA MOLOI MC ID No 6305220666082. (3) District: KUILSRIVIER. Postal address: C20 VLUNTU STREET, MFULENI, MFULENI, 7100 c/o Kholiwe Nxhowa J7 Naledi Crescent, Mfuleni. (4) NEW APPLICATION. (5) 1 x 16 passengers. (6) The conveyance of other. (7)Authority: Scholar The conveyance of learners from their residences situated in Mfuleni and Khayelitsha to their respective schools namely Walmer Estate Primary and Prestwich Street Primary and return. Time Table Morning 05h30 - 08h00 Afternoon 14h30 - 17h00 OP.8316315. (2) MATANKISO CYNTHIA MOLOI MC ID No 6305220666082. (3) District: KUILSRIVIER. Postal address: C20 VLUNTU STREET, MFULENI, MFULENI, 7100 c/o Kholiwe Nxhowa J7 Naledi Crescent, Mfuleni. (4) NEW APPLICATION. (5) 1 x 16 passengers. (6) The conveyance of other. (7)Authority: Scholar The conveyance of learners from their residences situated in Mfuleni and Khayelitsha to their respective schools namely Walmer Estate Primary and Prestwich Street Primary and return. Time Table Morning 05h30 - 08h00 Afternoon 14h30 - 17h00 OP.8316322. (2) Francis Amanda Letasha AL ID No 7302220117082. (3) District: WYNBERG. Postal address: 66 Campground Road, St Thomas Anglican Church, St Thomas Anglican Church, 7700. (4) NEW APPLICATION. (5) 1 x 3 passengers. (6) The conveyance of other. (7) Authority: Metered Taxi From pick up points from place of business situated at 66 Camp Ground Road, Rondebosch to points within the boundaries of City of Cape Town. Tariffs For each kilometre......R10,00 Waiting time: for every hour waiting time.....R48,00 (Only to be charged when the hirer request the taxi to wait) Luggage:for the first 25 kilograms.....no charge Every extra 25 kilograms or part thereof......30c

OP.8316323. (2) Francis Amanda Letasha AL ID No 7302220117082. (3) District: WYNBERG. Postal address: 66 Campground Road, St Thomas Anglican Church, St Thomas Anglican Church, 7700. (4) NEW APPLICATION. (5) 1 x 7 passengers. (6) The conveyance of other. (7) Authority: Metered Taxi

```
From pick up points from place of business situated at 66 Camp Ground
Road, Rondebosch to points within the boundaries of City of Cape Town.
Tariffs
For each kilometre......R10,00
Waiting time: for every hour waiting time......R48,00
(Only to be charged when the hirer request the taxi to wait)
Luggage: for the first 25 kilograms.....no charge
Every extra 25 kilograms or part thereof......30c
OP.8316325. (2) Rajab Priscilla P ID No 7403290210086. (3) District:
KUILSRIVIER. Postal address: 14 Drakenstein Road, Blackheath, 7581. (4)
NEW APPLICATION. (5) 1 \times 10 passengers. (6) The conveyance of other. (7)
Authority:
Charter
From pick up points within a radius of 100 kilometres from place of
business situated at No 14 Drakenstein Road, Blackheath to points within
the Western Cape and return.
Staff
The conveyance of staff from their residences situated in Elsies River
and Bishop Lavis to their workplace namely Olympic Flai in Maitland and
return.
Time Table
_____
Morning 05h30 - 06h30
Afternoon 17h30 - 19h00
OP.8316330. (2) Xoxo Mzoxolo Sputla MS ID No 7512275493085. (3) District:
WYNBERG. Postal address: 8 Gazania Street, Mont Clair, Mont Clair, 7785.
(4) NEW APPLICATION. (5) 1 \times 4 passengers. (6) The conveyance of other.
(7) Authority:
Metered Taxi
From pick up points within the place at business situated at No 8 Gazania
Street, Montclair to points within the boundaries of City of Cape Town.
For each kilometre......R10,00
Waiting time: for every hour waiting time......R48,00
(Only to be charged when the hirer request the taxi to wait)
Luggage: for the first 25 kilograms.....no charge
Every extra 25 kilograms or part thereof......30c
OP.8316347. (2) RONEL BRIEL R ID No 9012240036083. (3) District:
SWELLENDAM. Postal address: 1 SUIKERBOS AVENUE, BARRYDALE, BARRYDALE,
6750. (4) Additional Authority, Permit No. 1818884/0 from RONEL BRIEL R
(15 x passengers, district: SWELLENDAM). (5) 1 x 15 passengers. (6) The
conveyance of taxi passengers. (7) Authority:
          Permit No. 1818884/0
836-Barrydale - Barrydale
```

```
Additional Authority
Scholar
The conveyance of learners from their residences situated in Smithville
to their respective schools namely B.F. Oosthuizen Primary and Barrydale
High and return.
Time Table
Morning 06h30 - 08h00
Afternoon 12h00 - 15h00
OP.8316348. (2) RONEL BRIEL R ID No 9012240036083. (3) District:
SWELLENDAM. Postal address: 1 SUIKERBOS AVENUE, BARRYDALE, BARRYDALE,
6750. (4) Additional Authority, Permit No. 1839466/0 from RONEL BRIEL R
(13 x passengers, district: SWELLENDAM). (5) 1 x 13 passengers. (6) The
conveyance of taxi passengers. (7) Authority:
          Permit No. 1839466/0
836-Barrydale - Barrydale
______
Additional Authority
______
Scholar
The conveyance of learners from their residences situated in Smithville
to their respective schools namely B.F. Oosthuizen Primary and Barrydale
High and return.
Time Table
Morning 06h30 - 08h00
Afternoon 12h00 - 15h00
OP.8316361. (2) Gazi Nofayinali Brigator NB ID No 5803041122088. (3)
District: WYNBERG. Postal address: A 47 A, Site C, Khayelitsha, 7784 c/o
CODETA - KHAYELITSHA CODETA KUWAIT RANK; SOLOMON, TSHUKU AVE; TRUST FUND
OFFICE, SITE C; KHAYELITSHA, 7784. (4) Additional Authority, Permit No.
1709417/3 from Gazi Nofayinali Brigator NB (15 x passengers, district:
WYNBERG). (5) 1 x 15 passengers. (6) The conveyance of taxi passengers.
(7) Authority:
          Permit No. 1709417/3
7 Khayelitsha - Wynberg
131 Khayelitsha - Claremont
J06 Khayelitsha - Fish Hoek
 -----
E79 Kuwait - Harare
E80 Kuwait - Makaza
E81 Kuwait - Macassar
Additional Authority
______
L80 Khayelitsha - Willowvale
```

route.

From taxi rank at the trek garage in Lansdowne Road Khayelitsha, left into Mew Way, left onto R300, onto N1 along N1 to Beaufort West, into Donkin Street, right into Voortrekker Street, into R61, along R61 to Aberdeen, left onto R57 to Graaff Reinet, then along the R61 to Queenstown, Cofimvaba, Tsomo, Ngqamakhwe, Butterworth, Idutywa straight to Willowvale and return.

537 Khayelitsha - East London ._____

From the Trek Garage in Lansdowne Road Khayelitsha, left into Mew Way, left onto N2, left onto R300, onto N1, along N1 until Beaufort West, right into R61, along R61 towards Graaff Reinette, turn right to Port Elizabeth, through Jansenville, Somerset East, Adelaide, Fort Beaufort, Madala, Alice, King Williams Town to East London and return along the same route.

C38 Khayelitsha - Queenstown

From the taxi rank at the trek garage in Lansdowne Road Khayelitsha, left into Mew Way, left onto R300, onto N1, along N1 to Beaufort West, into Donkin Street, right into Voortrekker Street, into R61, along R61 to Aberdeen, left onto R57 to Graaff Reinet, then along the R61 to Queenstown, right into Robertson Road, right into Calderwood Street to taxi rank in Calderwood Street Queenstown and return along the same

F55 Khayelitsha - King Williamstown

From taxi rank at the trek garage in Khayelitsha, into Lansdowne Road, left into Mew Way, right onto N2, along N2 to King Williamstown and return along the same route.

L79 Khayelitsha - Lady Frere

From taxi rank at the trek garage in Lansdowne Road Khayelitsha, left into Mew Way, left onto R300, onto N1 along N1 to Beaufort West into Donkin Street, right into Voortrekker Street, into R61, along R61 to Aberdeen, left onto R57 to Graaf Reinet, then along the R61 to Queenstown, straight to Lady Frere and return the same route. E9 Khayelitsha - East London

From taxi rank at the trek garage in Khayelitsha, into Lansdowne Road, left into Mew Way, right onto N2, along N2 to King Williamstown, along N2to the Amalinda off-ramp in East London, proceed along the off-ramp to the Stop Street, turn right into Voortrekker Road and proceed along Voortrekker Road which becomes Amalinda Main Road to the Frere Hospital, turn right into Lennox Road and proceed to the 4 way stop at the Oriental Plaza, proceed along Milner Road to the Stop Street, turn right into St. John's Road to the robot, then turn left into North West Express Way, proceed along North West Express Way which becomes Buffalo Street, turn into East London taxi city rank and return.

E98 Khayelitsha - Umtata

From the taxi rank at the trek garage in Lansdowne Road Khayelitsha, left into Mew Way, left onto R300, onto N1, along N1 to Beaufort West, into Donkin Street, right into Voortrekker Street, into R61, along R61 to Aberdeen, left onto R57 to Graaff Reinet, then along the R61 to Queenstown, right into Robertson Road, right into Calderwood Street to taxi rank in Calderwood Street Queenstown, into R61 to taxi rank in Umtata and return along the same route.

060 Khayelitsha - Mdantsane

From Khayelitsha left into Mew Way, left onto R300, right onto N1 along N1 to Beaufort West right onto R61 to Aberdeen, right onto R63 to Keiskammahoek, proceed along R352 to Tandala, left onto N2 to King Williams Town, right into Wellington Street to taxi rank in King Williams Town, Mdantsane and return the same route.

061 Khayelitsha - Mdantsane

From Khayelitsha left into Mew Way, right onto N2, past Somerset West, Grabouw, Caledon, Swellendam, Riversdale, George, Knysna, Humansdorp, Port Elizabeth, Grahamstown to Fish River near Peddie and Ray to King Williams Town Mdantsane and return the same route.

E97 Khayelitsha - Mdantsane

From taxi rank at the trek garage in Khayelitsha, into Lansdowne Road, left into Mew Way, right onto N2, along N2 to Port Elizabeth, into R72, along R72 to taxi rank in Mdantsane and return along the same route subject to the condition that on the forward journey no passengers are picked -up after leaving Khayelitsha and on the return journey no passengers are dropped-off before reaching Khayelitsha.

M51 Khayelitsha - Matatiele

From taxi rank at the trek garage in Lansdowne Road Khayelitsha, left into Mew-Way, left onto R300, onto N1 along N1 to Beaufort West, into Donkin Street, right into Voortrekker Street, into R61 to Aberdeen, left onto R57 to Graaf Reinet, left onto N10 to Middelburg, left onto R58 to Steynsburg, Molteno, Dordrecht, Elliot, Indwe, Maclaer, Mount Fletcher straight to Matatiele and return the same route.

From taxi rank at the trek garage Khayelitsha, into Lansdowne Road, left into Mew Way, left onto N2, along N2, left onto R300 towards N1, onto N1, along N1 to Richmond, right onto R398, along R398 to Middelburg, onto R56, along R56 to Indwe, right onto R396, along R396 to taxi rank at Tsolo and return along the same route.

F61 Khayelitsha - Telle Bridge

From taxi rank at trek garage in Lansdowne Road Khayelitsha, left into Mew Way, left onto N2, along N2 to R300, onto R300 to N1, onto N1 to Colesberg, right onto R58 to Lady Grey, right onto R393 to Sterkspruit onto Palmiet at Telle Bridge and return along the same route. Khayelitsha - East London

From Khayelitsha, left onto R300, onto N1, along N1, to Beaufort West, right into R61 towards Graaf Reinet, Peaston, through Jansenville, Somerset, Bisho, Mdantsane, East London and return the same route.

OP.8316362. (2) MLUNGU PATUXOLO MAGNETT PM ID No 6107075716081. (3) District: WYNBERG. Postal address: NO V455 SITE B, KHAYELITSHA, 7784 c/o CODETA - KHAYELITSHA CODETA KUWAIT RANK; SOLOMON, TSHUKU AVE; TRUST FUND OFFICE, SITE C; KHAYELITSHA, 7784. (4) Additional Authority, Permit No. 1805166/1 from MLUNGU PATUXOLO MAGNETT PM (15 x passengers, district: WYNBERG). (5) 1 x 15 passengers. (6) The conveyance of taxi passengers. (7) Authority:

Permit No. 1805166/1

7 Khayelitsha - Wynberg

131 Khayelitsha - Claremont -----

J06 Khayelitsha - Fish Hoek

E79 Kuwait - Harare

E80 Kuwait - Makaza

E81 Kuwait - Macassar

Additional Authority

L80 Khayelitsha - Willowvale _____

From taxi rank at the trek garage in Lansdowne Road Khayelitsha, left into Mew Way, left onto R300, onto N1 along N1 to Beaufort West, into Donkin Street, right into Voortrekker Street, into R61, along R61 to Aberdeen, left onto R57 to Graaff Reinet, then along the R61 to Queenstown, Cofimvaba, Tsomo, Ngqamakhwe, Butterworth, Idutywa straight to Willowvale and return.

537 Khayelitsha - East London

From the Trek Garage in Lansdowne Road Khayelitsha, left into Mew Way, left onto N2, left onto R300, onto N1, along N1 until Beaufort West, right into R61, along R61 towards Graaff Reinette, turn right to Port Elizabeth, through Jansenville, Somerset East, Adelaide, Fort Beaufort, Madala, Alice, King Williams Town to East London and return along the same route.

C38 Khayelitsha - Queenstown

From the taxi rank at the trek garage in Lansdowne Road Khayelitsha, left into Mew Way, left onto R300, onto N1, along N1 to Beaufort West, into Donkin Street, right into Voortrekker Street, into R61, along R61 to Aberdeen, left onto R57 to Graaff Reinet, then along the R61 to Queenstown, right into Robertson Road, right into Calderwood Street to taxi rank in Calderwood Street Queenstown and return along the same route.

F55 Khayelitsha - King Williamstown

From taxi rank at the trek garage in Khayelitsha, into Lansdowne Road, left into Mew Way, right onto N2, along N2 to King Williamstown and return along the same route.

L79 Khayelitsha - Lady Frere

From taxi rank at the trek garage in Lansdowne Road Khayelitsha, left into Mew Way, left onto R300, onto N1 along N1 to Beaufort West into Donkin Street, right into Voortrekker Street, into R61, along R61 to Aberdeen, left onto R57 to Graaf Reinet, then along the R61 to Queenstown, straight to Lady Frere and return the same route.

E9 Khayelitsha - East London

From taxi rank at the trek garage in Khayelitsha, into Lansdowne Road, left into Mew Way, right onto N2, along N2 to King Williamstown, along N2 to the Amalinda off-ramp in East London, proceed along the off-ramp to

the Stop Street, turn right into Voortrekker Road and proceed along Voortrekker Road which becomes Amalinda Main Road to the Frere Hospital, turn right into Lennox Road and proceed to the 4 way stop at the Oriental Plaza, proceed along Milner Road to the Stop Street, turn right into St. John's Road to the robot, then turn left into North West Express Way, proceed along North West Express Way which becomes Buffalo Street, turn into East London taxi city rank and return.

E98 Khayelitsha - Umtata

From the taxi rank at the trek garage in Lansdowne Road Khayelitsha, left into Mew Way, left onto R300, onto N1, along N1 to Beaufort West, into Donkin Street, right into Voortrekker Street, into R61, along R61 to Aberdeen, left onto R57 to Graaff Reinet, then along the R61 to Queenstown, right into Robertson Road, right into Calderwood Street to taxi rank in Calderwood Street Queenstown, into R61 to taxi rank in Umtata and return along the same route.

O60 Khayelitsha - Mdantsane

From Khayelitsha left into Mew Way, left onto R300, right onto N1 along N1 to Beaufort West right onto R61 to Aberdeen, right onto R63 to Keiskammahoek, proceed along R352 to Tandala, left onto N2 to King Williams Town, right into Wellington Street to taxi rank in King Williams Town, Mdantsane and return the same route.

061 Khayelitsha - Mdantsane

From Khayelitsha left into Mew Way, right onto N2, past Somerset West, Grabouw, Caledon, Swellendam, Riversdale, George, Knysna, Humansdorp, Port Elizabeth, Grahamstown to Fish River near Peddie and Ray to King Williams Town Mdantsane and return the same route.

E97 Khayelitsha - Mdantsane

From taxi rank at the trek garage in Khayelitsha, into Lansdowne Road, left into Mew Way, right onto N2, along N2 to Port Elizabeth, into R72, along R72 to taxi rank in Mdantsane and return along the same route subject to the condition that on the forward journey no passengers are picked -up after leaving Khayelitsha and on the return journey no passengers are dropped-off before reaching Khayelitsha.

M51 Khayelitsha - Matatiele

From taxi rank at the trek garage in Lansdowne Road Khayelitsha, left into Mew-Way, left onto R300, onto N1 along N1 to Beaufort West, into Donkin Street, right into Voortrekker Street, into R61 to Aberdeen, left onto R57 to Graaf Reinet, left onto N10 to Middelburg, left onto R58 to Steynsburg, Molteno, Dordrecht, Elliot, Indwe, Maclaer, Mount Fletcher straight to Matatiele and return the same route.

From taxi rank at the trek garage Khayelitsha, into Lansdowne Road, left into Mew Way, left onto N2, along N2, left onto R300 towards N1, onto N1, along N1 to Richmond, right onto R398, along R398 to Middelburg, onto R56, along R56 to Indwe, right onto R396, along R396 to taxi rank at Tsolo and return along the same route.

F61 Khayelitsha - Telle Bridge

From taxi rank at trek garage in Lansdowne Road Khayelitsha, left into Mew Way, left onto N2, along N2 to R300, onto R300 to N1, onto N1 to

Colesberg, right onto R58 to Lady Grey, right onto R393 to Sterkspruit onto Palmiet at Telle Bridge and return along the same route. Khayelitsha - East London

From Khayelitsha, left onto R300, onto N1, along N1, to Beaufort West, right into R61 towards Graaf Reinet, Peaston, through Jansenville, Somerset, Bisho, Mdantsane, East London and return the same route.

OP.8316363. (2) QWESHA HORATIUS SITHONGA HS ID No 5209285696086. (3) District: WYNBERG. Postal address: M512 SITE B, KHAYELITSHA, 7784 c/o CODETA - KHAYELITSHA CODETA KUWAIT RANK; SOLOMON, TSHUKU AVE; TRUST FUND OFFICE, SITE C; KHAYELITSHA, 7784. (4) Additional Authority, Permit No. 1783528/1 from QWESHA HORATIUS SITHONGA HS (15 x passengers, district: WYNBERG). (5) 1 x 15 passengers. (6) The conveyance of taxi passengers. (7) Authority:

Permit No. 1783528/1

7 Khayelitsha - Wynberg

131 Khayelitsha - Claremont

E79 Kuwait - Harare ______

E80 Kuwait - Makaza

E81 Kuwait - Macassar

Additional Authority

L80 Khayelitsha - Willowvale

From taxi rank at the trek garage in Lansdowne Road Khayelitsha, left into Mew Way, left onto R300, onto N1 along N1 to Beaufort West, into Donkin Street, right into Voortrekker Street, into R61, along R61 to Aberdeen, left onto R57 to Graaff Reinet, then along the R61 to Queenstown, Cofimvaba, Tsomo, Ngqamakhwe, Butterworth, Idutywa straight to Willowvale and return.

537 Khayelitsha - East London

From the Trek Garage in Lansdowne Road Khayelitsha, left into Mew Way, left onto N2, left onto R300, onto N1, along N1 until Beaufort West, right into R61, along R61 towards Graaff Reinette, turn right to Port Elizabeth, through Jansenville, Somerset East, Adelaide, Fort Beaufort, Madala, Alice, King Williams Town to East London and return along the same route.

C38 Khayelitsha - Queenstown

From the taxi rank at the trek garage in Lansdowne Road Khayelitsha, left into Mew Way, left onto R300, onto N1, along N1 to Beaufort West, into Donkin Street, right into Voortrekker Street, into R61, along R61 to Aberdeen, left onto R57 to Graaff Reinet, then along the R61 to Queenstown, right into Robertson Road, right into Calderwood Street to taxi rank in Calderwood Street Queenstown and return along the same route.

F55 Khayelitsha - King Williamstown

From taxi rank at the trek garage in Khayelitsha, into Lansdowne Road, left into Mew Way, right onto N2, along N2 to King Williamstown and return along the same route.

L79 Khayelitsha - Lady Frere

From taxi rank at the trek garage in Lansdowne Road Khayelitsha, left into Mew Way, left onto R300, onto N1 along N1 to Beaufort West into Donkin Street, right into Voortrekker Street, into R61, along R61 to Aberdeen, left onto R57 to Graaf Reinet, then along the R61 to Oueenstown, straight to Lady Frere and return the same route. E9 Khayelitsha - East London

From taxi rank at the trek garage in Khayelitsha, into Lansdowne Road, left into Mew Way, right onto N2, along N2 to King Williamstown, along N2 to the Amalinda off-ramp in East London, proceed along the off-ramp to the Stop Street, turn right into Voortrekker Road and proceed along Voortrekker Road which becomes Amalinda Main Road to the Frere Hospital, turn right into Lennox Road and proceed to the 4 way stop at the Oriental Plaza, proceed along Milner Road to the Stop Street, turn right into St. John's Road to the robot, then turn left into North West Express Way, proceed along North West Express Way which becomes Buffalo Street, turn into East London taxi city rank and return.

E98 Khayelitsha - Umtata

From the taxi rank at the trek garage in Lansdowne Road Khayelitsha, left into Mew Way, left onto R300, onto N1, along N1 to Beaufort West, into Donkin Street, right into Voortrekker Street, into R61, along R61 to Aberdeen, left onto R57 to Graaff Reinet, then along the R61 to Queenstown, right into Robertson Road, right into Calderwood Street to taxi rank in Calderwood Street Queenstown, into R61 to taxi rank in Umtata and return along the same route. 060 Khayelitsha - Mdantsane

From Khayelitsha left into Mew Way, left onto R300, right onto N1 along N1 to Beaufort West right onto R61 to Aberdeen, right onto R63 to Keiskammahoek, proceed along R352 to Tandala, left onto N2 to King Williams Town, right into Wellington Street to taxi rank in King Williams Town, Mdantsane and return the same route. 061 Khayelitsha - Mdantsane

From Khayelitsha left into Mew Way, right onto N2, past Somerset West, Grabouw, Caledon, Swellendam, Riversdale, George, Knysna, Humansdorp, Port Elizabeth, Grahamstown to Fish River near Peddie and Ray to King Williams Town Mdantsane and return the same route.

E97 Khayelitsha - Mdantsane

From taxi rank at the trek garage in Khayelitsha, into Lansdowne Road, left into Mew Way, right onto N2, along N2 to Port Elizabeth, into R72, along R72 to taxi rank in Mdantsane and return along the same route subject to the condition that on the forward journey no passengers are picked -up after leaving Khayelitsha and on the return journey no passengers are dropped-off before reaching Khayelitsha. M51 Khayelitsha - Matatiele

From taxi rank at the trek garage in Lansdowne Road Khayelitsha, left into Mew-Way, left onto R300, onto N1 along N1 to Beaufort West, into

Donkin Street, right into Voortrekker Street, into R61 to Aberdeen, left onto R57 to Graaf Reinet, left onto N10 to Middelburg, left onto R58 to Steynsburg, Molteno, Dordrecht, Elliot, Indwe, Maclaer, Mount Fletcher straight to Matatiele and return the same route.

E20 Khayelitsha - Tsolo

From taxi rank at the trek garage Khayelitsha, into Lansdowne Road, left into Mew Way, left onto N2, along N2, left onto R300 towards N1, onto N1, along N1 to Richmond, right onto R398, along R398 to Middelburg, onto R56, along R56 to Indwe, right onto R396, along R396 to taxi rank at Tsolo and return along the same route.

F61 Khayelitsha - Telle Bridge

From taxi rank at trek garage in Lansdowne Road Khayelitsha, left into Mew Way, left onto N2, along N2 to R300, onto R300 to N1, onto N1 to Colesberg, right onto R58 to Lady Grey, right onto R393 to Sterkspruit onto Palmiet at Telle Bridge and return along the same route. Khayelitsha - East London

From Khayelitsha, left onto R300, onto N1, along N1, to Beaufort West, right into R61 towards Graaf Reinet, Peaston, through Jansenville, Somerset, Bisho, Mdantsane, East London and return the same route.

OP.8316364. (2) MAQOMA MAQESHISE ELIAS ME ID No 4510155416088. (3) District: WYNBERG. Postal address: X418 SITE B, KHAYELITSHA, 7784 c/o CODETA - KHAYELITSHA CODETA KUWAIT RANK; SOLOMON, TSHUKU AVE; TRUST FUND OFFICE, SITE C; KHAYELITSHA, 7784. (4) Additional Authority, Permit No. 1805467/2 from MAQOMA MAQESHISE ELIAS ME (15 x passengers, district: WYNBERG). (5) 1 x 15 passengers. (6) The conveyance of taxi passengers. (7) Authority:

Permit No. 1805467/2

7 Khayelitsha - Wynberg

131 Khayelitsha - Claremont

J06 Khayelitsha - Fish Hoek

E79 Kuwait - Harare

From taxi rank in Site C Kuwait, left into Solomon Tshuku Street, left E80 Kuwait - Makaza

E81 Kuwait - Macassar

Additional Authority

L80 Khayelitsha - Willowvale

From taxi rank at the trek garage in Lansdowne Road Khayelitsha, left into Mew Way, left onto R300, onto N1 along N1 to Beaufort West, into Donkin Street, right into Voortrekker Street, into R61, along R61 to Aberdeen, left onto R57 to Graaff Reinet, then along the R61 to Queenstown, Cofimvaba, Tsomo, Ngqamakhwe, Butterworth, Idutywa straight to Willowvale and return.

537 Khayelitsha - East London

From the Trek Garage in Lansdowne Road Khayelitsha, left into Mew Way, left onto N2, left onto R300, onto N1, along N1 until Beaufort West, right into R61, along R61 towards Graaff Reinette, turn right to Port Elizabeth, through Jansenville, Somerset East, Adelaide, Fort Beaufort, Madala, Alice, King Williams Town to East London and return along the same route.

C38 Khayelitsha - Queenstown

From the taxi rank at the trek garage in Lansdowne Road Khayelitsha, left into Mew Way, left onto R300, onto N1, along N1 to Beaufort West, into Donkin Street, right into Voortrekker Street, into R61, along R61 to Aberdeen, left onto R57 to Graaff Reinet, then along the R61 to Queenstown, right into Robertson Road, right into Calderwood Street to taxi rank in Calderwood Street Queenstown and return along the same route.

F55 Khayelitsha - King Williamstown

From taxi rank at the trek garage in Khayelitsha, into Lansdowne Road, left into Mew Way, right onto N2, along N2 to King Williamstown and return along the same route.

L79 Khayelitsha - Lady Frere

From taxi rank at the trek garage in Lansdowne Road Khayelitsha, left into Mew Way, left onto R300, onto N1 along N1 to Beaufort West into Donkin Street, right into Voortrekker Street, into R61, along R61 to Aberdeen, left onto R57 to Graaf Reinet, then along the R61 to Queenstown, straight to Lady Frere and return the same route. E9 Khayelitsha - East London

From taxi rank at the trek garage in Khayelitsha, into Lansdowne Road, left into Mew Way, right onto N2, along N2 to King Williamstown, along N2 to the Amalinda off-ramp in East London, proceed along the off-ramp to the Stop Street, turn right into Voortrekker Road and proceed along Voortrekker Road which becomes Amalinda Main Road to the Frere Hospital, turn right into Lennox Road and proceed to the 4 way stop at the Oriental Plaza, proceed along Milner Road to the Stop Street, turn right into St. John's Road to the robot, then turn left into North West Express Way, proceed along North West Express Way which becomes Buffalo Street, turn into East London taxi city rank and return.

E98 Khayelitsha - Umtata

From the taxi rank at the trek garage in Lansdowne Road Khayelitsha, left into Mew Way, left onto R300, onto N1, along N1 to Beaufort West, into Donkin Street, right into Voortrekker Street, into R61, along R61 to Aberdeen, left onto R57 to Graaff Reinet, then along the R61 to Queenstown, right into Robertson Road, right into Calderwood Street to taxi rank in Calderwood Street Queenstown, into R61 to taxi rank in Umtata and return along the same route.

060 Khayelitsha - Mdantsane

From Khayelitsha left into Mew Way, left onto R300, right onto N1 along N1 to Beaufort West right onto R61 to Aberdeen, right onto R63 to Keiskammahoek, proceed along R352 to Tandala, left onto N2 to King Williams Town, right into Wellington Street to taxi rank in King Williams Town, Mdantsane and return the same route.

O61 Khayelitsha - Mdantsane

From Khayelitsha left into Mew Way, right onto N2, past Somerset West, Grabouw, Caledon, Swellendam, Riversdale, George, Knysna, Humansdorp, Port Elizabeth, Grahamstown to Fish River near Peddie and Ray to King Williams Town Mdantsane and return the same route.

E97 Khayelitsha - Mdantsane

From taxi rank at the trek garage in Khayelitsha, into Lansdowne Road, left into Mew Way, right onto N2, along N2 to Port Elizabeth, into R72, along R72 to taxi rank in Mdantsane and return along the same route subject to the condition that on the forward journey no passengers are picked -up after leaving Khayelitsha and on the return journey no passengers are dropped-off before reaching Khayelitsha.

M51 Khayelitsha - Matatiele

From taxi rank at the trek garage in Lansdowne Road Khayelitsha, left into Mew-Way, left onto R300, onto N1 along N1 to Beaufort West, into Donkin Street, right into Voortrekker Street, into R61 to Aberdeen, left onto R57 to Graaf Reinet, left onto N10 to Middelburg, left onto R58 to Steynsburg, Molteno, Dordrecht, Elliot, Indwe, Maclaer, Mount Fletcher straight to Matatiele and return the same route.

E20 Khayelitsha - Tsolo

From taxi rank at the trek garage Khayelitsha, into Lansdowne Road, left into Mew Way, left onto N2, along N2, left onto R300 towards N1, onto N1, along N1 to Richmond, right onto R398, along R398 to Middelburg, onto R56, along R56 to Indwe, right onto R396, along R396 to taxi rank at Tsolo and return along the same route.

F61 Khayelitsha - Telle Bridge

From taxi rank at trek garage in Lansdowne Road Khayelitsha, left into Mew Way, left onto N2, along N2 to R300, onto R300 to N1, onto N1 to Colesberg, right onto R58 to Lady Grey, right onto R393 to Sterkspruit onto Palmiet at Telle Bridge and return along the same route. Khayelitsha – East London

From Khayelitsha, left onto R300, onto N1, along N1, to Beaufort West, right into R61 towards Graaf Reinet, Peaston, through Jansenville, Somerset, Bisho, Mdantsane, East London and return the same route.

OP.8316365. (2) RALA PATRICK P ID No 5505085404088. (3) District: WYNBERG. Postal address: D100 SIHLE CRESCENT, KHAYELITSHA, 7784 c/o CODETA - KHAYELITSHA CODETA KUWAIT RANK; SOLOMON, TSHUKU AVE; TRUST FUND OFFICE, SITE C; KHAYELITSHA, 7784. (4) Additional Authority, Permit No. 1527321/9 from RALA PATRICK P (15 x passengers, district: WYNBERG). (5) 1 x 15 passengers. (6) The conveyance of taxi passengers. (7) Authority: Permit No. 1527321/9

473 - Khayelitsha - Sea Point

607 Khayelitsha - Cape Town

D27 Khayelitsha - Sea Point

Additional Authority

L80 Khayelitsha - Willowvale

From taxi rank at the trek garage in Lansdowne Road Khayelitsha, left

Mew Way, left onto R300, onto N1 along N1 to Beaufort West, into Donkin Street, right into Voortrekker Street, into R61, along R61 to Aberdeen, left onto R57 to Graaff Reinet, then along the R61 to Queenstown, Cofimvaba, Tsomo, Ngqamakhwe, Butterworth, Idutywa straight to Willowvale 537 Khayelitsha - East London

From the Trek Garage in Lansdowne Road Khavelitsha, left into Mew Way, left onto N2, left onto R300, onto N1, along N1 until Beaufort West, right into R61, along R61 towards Graaff Reinette, turn right to Port Elizabeth, through Jansenville, Somerset East, Adelaide, Fort Beaufort, Madala, Alice, King Williams Town to East London and return along the same route.

C38 Khayelitsha - Queenstown

From the taxi rank at the trek garage in Lansdowne Road Khayelitsha, left into Mew Way, left onto R300, onto N1, along N1 to Beaufort West, into Donkin Street, right into Voortrekker Street, into R61, along R61 to Aberdeen, left onto R57 to Graaff Reinet, then along the R61 to Queenstown, right into Robertson Road, right into Calderwood Street to taxi rank in Calderwood Street Queenstown and return along the same route.

F55 Khayelitsha - King Williamstown

From taxi rank at the trek garage in Khayelitsha, into Lansdowne Road, left into Mew Way, right onto N2, along N2 to King Williamstown and return along the same route.

L79 Khayelitsha - Lady Frere

From taxi rank at the trek garage in Lansdowne Road Khayelitsha, left into Mew Way, left onto R300, onto N1 along N1 to Beaufort West into Donkin Street, right into Voortrekker Street, into R61, along R61 to Aberdeen, left onto R57 to Graaf Reinet, then along the R61 to Queenstown, straight to Lady Frere and return the same route. E9 Khayelitsha - East London

From taxi rank at the trek garage in Khayelitsha, into Lansdowne Road, left into Mew Way, right onto N2, along N2 to King Williamstown, along N2 to the Amalinda off-ramp in East London, proceed along the off-ramp to the Stop Street, turn right into Voortrekker Road and proceed along Voortrekker Road which becomes Amalinda Main Road to the Frere Hospital, turn right into Lennox Road and proceed to the 4 way stop at the Oriental Plaza, proceed along Milner Road to the Stop Street, turn right into St. John's Road to the robot, then turn left into North West Express Way, proceed along North West Express Way which becomes Buffalo Street, turn into East London taxi city rank and return.

E98 Khayelitsha - Umtata

From the taxi rank at the trek garage in Lansdowne Road Khayelitsha, left into Mew Way, left onto R300, onto N1, along N1 to Beaufort West, into Donkin Street, right into Voortrekker Street, into R61, along R61 to Aberdeen, left onto R57 to Graaff Reinet, then along the R61 to Queenstown, right into Robertson Road, right into Calderwood Street to

taxi rank in Calderwood Street Queenstown, into R61 to taxi rank in Umtata and return along the same route. 060 Khayelitsha - Mdantsane

From Khayelitsha left into Mew Way, left onto R300, right onto N1 along N1 to Beaufort West right onto R61 to Aberdeen, right onto R63 to Keiskammahoek, proceed along R352 to Tandala, left onto N2 to King Williams Town, right into Wellington Street to taxi rank in King Williams Town, Mdantsane and return the same route.

061 Khavelitsha - Mdantsane _____

From Khayelitsha left into Mew Way, right onto N2, past Somerset West, Grabouw, Caledon, Swellendam, Riversdale, George, Knysna, Humansdorp, Port Elizabeth, Grahamstown to Fish River near Peddie and Ray to King Williams Town Mdantsane and return the same route. E97 Khayelitsha - Mdantsane

From taxi rank at the trek garage in Khayelitsha, into Lansdowne Road, left into Mew Way, right onto N2, along N2 to Port Elizabeth, into R72, along R72 to taxi rank in Mdantsane and return along the same route subject to the condition that on the forward journey no passengers are picked -up after leaving Khayelitsha and on the return journey no passengers are dropped-off before reaching Khayelitsha. M51 Khayelitsha - Matatiele

From taxi rank at the trek garage in Lansdowne Road Khayelitsha, left into Mew-Way, left onto R300, onto N1 along N1 to Beaufort West, into Donkin Street, right into Voortrekker Street, into R61 to Aberdeen, left onto R57 to Graaf Reinet, left onto N10 to Middelburg, left onto R58 to Steynsburg, Molteno, Dordrecht, Elliot, Indwe, Maclaer, Mount Fletcher straight to Matatiele and return the same route.

E20 Khayelitsha - Tsolo

From taxi rank at the trek garage Khayelitsha, into Lansdowne Road, left into Mew Way, left onto N2, along N2, left onto R300 towards N1, onto N1, along N1 to Richmond, right onto R398, along R398 to Middelburg, onto R56, along R56 to Indwe, right onto R396, along R396 to taxi rank at Tsolo and return along the same route.

F61 Khayelitsha - Telle Bridge -----

From taxi rank at trek garage in Lansdowne Road Khayelitsha, left into Mew Way, left onto N2, along N2 to R300, onto R300 to N1, onto N1 to Colesberg, right onto R58 to Lady Grey, right onto R393 to Sterkspruit onto Palmiet at Telle Bridge and return along the same route. Khayelitsha - East London

From Khayelitsha, left onto R300, onto N1, along N1, to Beaufort West,

right into R61 towards Graaf Reinet, Peaston, through Jansenville, Somerset, Bisho, Mdantsane, East London and return the same route.

OP.8316366. (2) PRUSENTE MOSES M ID No 6903045967089. (3) District: WYNBERG. Postal address: 11 SUNBIRD STREET, ELECTRI CITY, EERSTE RIVIER, 7100 c/o CODETA - KHAYELITSHA CODETA KUWAIT RANK; SOLOMON, TSHUKU AVE; TRUST FUND OFFICE, SITE C; KHAYELITSHA, 7784. (4) Additional Authority, Permit No. 1719409/3 from PRUSENTE MOSES M (15 \times passengers, district:

WYNBERG). (5) 1 \times 15 passengers. (6) The conveyance of taxi passengers. (7) Authority:

Permit No. 1719409/3

7 Khayelitsha - Wynberg

131 Khayelitsha - Claremont

J06 Khayelitsha - Fish Hoek

E79 Kuwait - Harare

E80 Kuwait - Makaza

E81 Kuwait - Macassar

Additional Authority _____

L80 Khayelitsha - Willowvale

From taxi rank at the trek garage in Lansdowne Road Khayelitsha, left into Mew Way, left onto R300, onto N1 along N1 to Beaufort West, into Donkin Street, right into Voortrekker Street, into R61, along R61 to Aberdeen, left onto R57 to Graaff Reinet, then along the R61 to Queenstown, Cofimvaba, Tsomo, Ngqamakhwe, Butterworth, Idutywa straight to Willowvale and return.

537 Khayelitsha - East London

From the Trek Garage in Lansdowne Road Khayelitsha, left into Mew Way, left onto N2, left onto R300, onto N1, along N1 until Beaufort West, right into R61, along R61 towards Graaff Reinette, turn right to Port Elizabeth, through Jansenville, Somerset East, Adelaide, Fort Beaufort, Madala, Alice, King Williams Town to East London and return along the same route.

C38 Khayelitsha - Queenstown

From the taxi rank at the trek garage in Lansdowne Road Khayelitsha, left into Mew Way, left onto R300, onto N1, along N1 to Beaufort West, into Donkin Street, right into Voortrekker Street, into R61, along R61 to Aberdeen, left onto R57 to Graaff Reinet, then along the R61 to Queenstown, right into Robertson Road, right into Calderwood Street to taxi rank in Calderwood Street Queenstown and return along the same route.

F55 Khayelitsha - King Williamstown

From taxi rank at the trek garage in Khayelitsha, into Lansdowne Road, left into Mew Way, right onto N2, along N2 to King Williamstown and return along the same route.

L79 Khayelitsha - Lady Frere

From taxi rank at the trek garage in Lansdowne Road Khayelitsha, left into Mew Way, left onto R300, onto N1 along N1 to Beaufort West into Donkin Street, right into Voortrekker Street, into R61, along R61 to Aberdeen, left onto R57 to Graaf Reinet, then along the R61 to Queenstown, straight to Lady Frere and return the same route. E9 Khayelitsha - East London

From taxi rank at the trek garage in Khayelitsha, into Lansdowne Road, left into Mew Way, right onto N2, along N2 to King Williamstown, along N2 to the Amalinda off-ramp in East London, proceed along the off-ramp to the Stop Street, turn right into Voortrekker Road and proceed along Voortrekker Road which becomes Amalinda Main Road to the Frere Hospital, turn right into Lennox Road and proceed to the 4 way stop at the Oriental Plaza, proceed along Milner Road to the Stop Street, turn right into St. John's Road to the robot, then turn left into North West Express Way, proceed along North West Express Way which becomes Buffalo Street, turn into East London taxi city rank and return.

E98 Khayelitsha - Umtata

From the taxi rank at the trek garage in Lansdowne Road Khayelitsha, left into Mew Way, left onto R300, onto N1, along N1 to Beaufort West, into Donkin Street, right into Voortrekker Street, into R61, along R61 to Aberdeen, left onto R57 to Graaff Reinet, then along the R61 to Queenstown, right into Robertson Road, right into Calderwood Street to taxi rank in Calderwood Street Queenstown, into R61 to taxi rank in Umtata and return along the same route.

O60 Khayelitsha - Mdantsane

From Khayelitsha left into Mew Way, left onto R300, right onto N1 along N1 to Beaufort West right onto R61 to Aberdeen, right onto R63 to Keiskammahoek, proceed along R352 to Tandala, left onto N2 to King Williams Town, right into Wellington Street to taxi rank in King Williams Town, Mdantsane and return the same route.

O61 Khayelitsha - Mdantsane

From Khayelitsha left into Mew Way, right onto N2, past Somerset West, Grabouw, Caledon, Swellendam, Riversdale, George, Knysna, Humansdorp, Port Elizabeth, Grahamstown to Fish River near Peddie and Ray to King Williams Town Mdantsane and return the same route.

E97 Khayelitsha - Mdantsane

From taxi rank at the trek garage in Khayelitsha, into Lansdowne Road, left into Mew Way, right onto N2, along N2 to Port Elizabeth, into R72, along R72 to taxi rank in Mdantsane and return along the same route subject to the condition that on the forward journey no passengers are picked -up after leaving Khayelitsha and on the return journey no passengers are dropped-off before reaching Khayelitsha.

M51 Khayelitsha - Matatiele

From taxi rank at the trek garage in Lansdowne Road Khayelitsha, left into Mew-Way, left onto R300, onto N1 along N1 to Beaufort West, into Donkin Street, right into Voortrekker Street, into R61 to Aberdeen, left onto R57 to Graaf Reinet, left onto N10 to Middelburg, left onto R58 to Steynsburg, Molteno, Dordrecht, Elliot, Indwe, Maclaer, Mount Fletcher straight to Matatiele and return the same route.

From taxi rank at the trek garage Khayelitsha, into Lansdowne Road, left into Mew Way, left onto N2, along N2, left onto R300 towards N1, onto N1, along N1 to Richmond, right onto R398, along R398 to Middelburg, onto R56, along R56 to Indwe, right onto R396, along R396 to taxi rank at Tsolo and return along the same route.

F61 Khayelitsha - Telle Bridge

From taxi rank at trek garage in Lansdowne Road Khayelitsha, left into Mew Way, left onto N2, along N2 to R300, onto R300 to N1, onto N1 to Colesberg, right onto R58 to Lady Grey, right onto R393 to Sterkspruit onto Palmiet at Telle Bridge and return along the same route. Khayelitsha - East London

From Khayelitsha, left onto R300, onto N1, along N1, to Beaufort West, right into R61 towards Graaf Reinet, Peaston, through Jansenville, Somerset, Bisho, Mdantsane, East London and return the same route.

OP.8316367. (2) Mathibe Austin Bantu AB ID No 5702125735080. (3) District: WYNBERG. Postal address: B575A, Site C, Khayelitsha, 7784 c/o CODETA - KHAYELITSHA CODETA KUWAIT RANK; SOLOMON, TSHUKU AVE; TRUST FUND OFFICE, SITE C; KHAYELITSHA, 7784. (4) Additional Authority, Permit No. 1624044/6 from Mathibe Austin Bantu AB (13 x passengers, district: WYNBERG). (5) 1 x 13 passengers. (6) The conveyance of taxi passengers. (7) Authority:

Permit No. 1624044/6

7 Khayelitsha - Wynberg

131 Khayelitsha - Claremont

E79 Kuwait - Harare

E80 Kuwait - Makaza

E81 Kuwait - Macassar

Additional Authority

L80 Khayelitsha - Willowvale

From taxi rank at the trek garage in Lansdowne Road Khayelitsha, left into Mew Way, left onto R300, onto N1 along N1 to Beaufort West, into Donkin Street, right into Voortrekker Street, into R61, along R61 to Aberdeen, left onto R57 to Graaff Reinet, then along the R61 to Queenstown, Cofimvaba, Tsomo, Ngqamakhwe, Butterworth, Idutywa straight to Willowvale and return.

537 Khayelitsha - East London

From the Trek Garage in Lansdowne Road Khayelitsha, left into Mew Way, left onto N2, left onto R300, onto N1, along N1 until Beaufort West, right into R61, along R61 towards Graaff Reinette, turn right to Port Elizabeth, through Jansenville, Somerset East, Adelaide, Fort Beaufort, Madala, Alice, King Williams Town to East London and return along the same route.

C38 Khayelitsha - Queenstown

From the taxi rank at the trek garage in Lansdowne Road Khayelitsha, left into Mew Way, left onto R300, onto N1, along N1 to Beaufort West, into Donkin Street, right into Voortrekker Street, into R61, along R61 to Aberdeen, left onto R57 to Graaff Reinet, then along the R61 to Queenstown, right into Robertson Road, right into Calderwood Street to taxi rank in Calderwood Street Queenstown and return along the same route.

F55 Khayelitsha - King Williamstown

From taxi rank at the trek garage in Khayelitsha, into Lansdowne Road, left into Mew Way, right onto N2, along N2 to King Williamstown and return along the same route.

L79 Khayelitsha - Lady Frere

175 Knayerresna Lady Frere

From taxi rank at the trek garage in Lansdowne Road Khayelitsha, left into Mew Way, left onto R300, onto N1 along N1 to Beaufort West into Donkin Street, right into Voortrekker Street, into R61, along R61 to Aberdeen, left onto R57 to Graaf Reinet, then along the R61 to Queenstown, straight to Lady Frere and return the same route. E9 Khayelitsha - East London

From taxi rank at the trek garage in Khayelitsha, into Lansdowne Road, left into Mew Way, right onto N2, along N2 to King Williamstown, along N2 to the Amalinda off-ramp in East London, proceed along the off-ramp to the Stop Street, turn right into Voortrekker Road and proceed along Voortrekker Road which becomes Amalinda Main Road to the Frere Hospital, turn right into Lennox Road and proceed to the 4 way stop at the Oriental Plaza, proceed along Milner Road to the Stop Street, turn right into St. John's Road to the robot, then turn left into North West Express Way, proceed along North West Express Way which becomes Buffalo Street, turn into East London taxi city rank and return.

E98 Khayelitsha - Umtata

From the taxi rank at the trek garage in Lansdowne Road Khayelitsha, left into Mew Way, left onto R300, onto N1, along N1 to Beaufort West, into Donkin Street, right into Voortrekker Street, into R61, along R61 to Aberdeen, left onto R57 to Graaff Reinet, then along the R61 to Queenstown, right into Robertson Road, right into Calderwood Street to taxi rank in Calderwood Street Queenstown, into R61 to taxi rank in Umtata and return along the same route.

060 Khayelitsha - Mdantsane

From Khayelitsha left into Mew Way, left onto R300, right onto N1 along N1 to Beaufort West right onto R61 to Aberdeen, right onto R63 to Keiskammahoek, proceed along R352 to Tandala, left onto N2 to King Williams Town, right into Wellington Street to taxi rank in King Williams Town, Mdantsane and return the same route.

061 Khayelitsha - Mdantsane

From Khayelitsha left into Mew Way, right onto N2, past Somerset West, Grabouw, Caledon, Swellendam, Riversdale, George, Knysna, Humansdorp, Port Elizabeth, Grahamstown to Fish River near Peddie and Ray to King Williams Town Mdantsane and return the same route.

E97 Khayelitsha - Mdantsane

From taxi rank at the trek garage in Khayelitsha, into Lansdowne Road, left into Mew Way, right onto N2, along N2 to Port Elizabeth, into R72, along R72 to taxi rank in Mdantsane and return along the same route subject to the condition that on the forward journey no passengers are picked -up after leaving Khayelitsha and on the return journey no passengers are dropped-off before reaching Khayelitsha.

M51 Khayelitsha - Matatiele

From taxi rank at the trek garage in Lansdowne Road Khayelitsha, left into Mew-Way, left onto R300, onto N1 along N1 to Beaufort West, into Donkin Street, right into Voortrekker Street, into R61 to Aberdeen, left onto R57 to Graaf Reinet, left onto N10 to Middelburg, left onto R58 to Steynsburg, Molteno, Dordrecht, Elliot, Indwe, Maclaer, Mount Fletcher straight to Matatiele and return the same route. E20 Khayelitsha - Tsolo

From taxi rank at the trek garage Khayelitsha, into Lansdowne Road, left into Mew Way, left onto N2, along N2, left onto R300 towards N1, onto N1, along N1 to Richmond, right onto R398, along R398 to Middelburg, onto R56, along R56 to Indwe, right onto R396, along R396 to taxi rank at Tsolo and return along the same route.

F61 Khayelitsha - Telle Bridge

From taxi rank at trek garage in Lansdowne Road Khayelitsha, left into Mew Way, left onto N2, along N2 to R300, onto R300 to N1, onto N1 to Colesberg, right onto R58 to Lady Grey, right onto R393 to Sterkspruit onto Palmiet at Telle Bridge and return along the same route. Khayelitsha - East London

._____

From Khayelitsha, left onto R300, onto N1, along N1, to Beaufort West, right into R61 towards Graaf Reinet, Peaston, through Jansenville, Somerset, Bisho, Mdantsane, East London and return the same route.

OP.8316368. (2) Mathibe Austin Bantu AB ID No 5702125735080. (3) District: WYNBERG. Postal address: B575A, Site C, Khayelitsha, 7784 c/o CODETA - KHAYELITSHA CODETA KUWAIT RANK; SOLOMON, TSHUKU AVE; TRUST FUND OFFICE, SITE C; KHAYELITSHA, 7784. (4) Additional Authority, Permit No. 1712876/4 from Mathibe Austin Bantu AB (15 x passengers, district: WYNBERG). (5) 1 x 15 passengers. (6) The conveyance of taxi passengers. (7) Authority:

Permit No. 1712876/4

7 Khayelitsha - Wynberg

131 Khayelitsha - Claremont

J06 Khayelitsha - Fish Hoek

E79 Kuwait - Harare

E80 Kuwait - Makaza

E81 Kuwait - Macassar

Additional Authority

L80 Khayelitsha - Willowvale

From taxi rank at the trek garage in Lansdowne Road Khayelitsha, left into Mew Way, left onto R300, onto N1 along N1 to Beaufort West, into Donkin Street, right into Voortrekker Street, into R61, along R61 to Aberdeen, left onto R57 to Graaff Reinet, then along the R61 to Queenstown, Cofimvaba, Tsomo, Ngqamakhwe, Butterworth, Idutywa straight to Willowvale and return.

537 Khayelitsha - East London

From the Trek Garage in Lansdowne Road Khayelitsha, left into Mew Way, left onto N2, left onto R300, onto N1, along N1 until Beaufort West, right into R61, along R61 towards Graaff Reinette, turn right to Port Elizabeth, through Jansenville, Somerset East, Adelaide, Fort Beaufort, Madala, Alice, King Williams Town to East London and return along the same route.

C38 Khayelitsha - Queenstown

From the taxi rank at the trek garage in Lansdowne Road Khayelitsha, left into Mew Way, left onto R300, onto N1, along N1 to Beaufort West, into Donkin Street, right into Voortrekker Street, into R61, along R61 to Aberdeen, left onto R57 to Graaff Reinet, then along the R61 to Queenstown, right into Robertson Road, right into Calderwood Street to taxi rank in Calderwood Street Queenstown and return along the same

F55 Khayelitsha - King Williamstown

From taxi rank at the trek garage in Khayelitsha, into Lansdowne Road, left into Mew Way, right onto N2, along N2 to King Williamstown and return along the same route.

L79 Khayelitsha - Lady Frere

From taxi rank at the trek garage in Lansdowne Road Khayelitsha, left into Mew Way, left onto R300, onto N1 along N1 to Beaufort West into Donkin Street, right into Voortrekker Street, into R61, along R61 to Aberdeen, left onto R57 to Graaf Reinet, then along the R61 to Queenstown, straight to Lady Frere and return the same route. E9 Khayelitsha - East London

From taxi rank at the trek garage in Khayelitsha, into Lansdowne Road, left into Mew Way, right onto N2, along N2 to King Williamstown, along N2 to the Amalinda off-ramp in East London, proceed along the off-ramp to the Stop Street, turn right into Voortrekker Road and proceed along Voortrekker Road which becomes Amalinda Main Road to the Frere Hospital, turn right into Lennox Road and proceed to the 4 way stop at the Oriental Plaza, proceed along Milner Road to the Stop Street, turn right into St. John's Road to the robot, then turn left into North West Express Way, proceed along North West Express Way which becomes Buffalo Street, turn into East London taxi city rank and return.

E98 Khayelitsha - Umtata

From the taxi rank at the trek garage in Lansdowne Road Khayelitsha, left into Mew Way, left onto R300, onto N1, along N1 to Beaufort West, into Donkin Street, right into Voortrekker Street, into R61, along R61 to Aberdeen, left onto R57 to Graaff Reinet, then along the R61 to Queenstown, right into Robertson Road, right into Calderwood Street to taxi rank in Calderwood Street Queenstown, into R61 to taxi rank in Umtata and return along the same route.

060 Khayelitsha - Mdantsane

From Khayelitsha left into Mew Way, left onto R300, right onto N1 along N1 to Beaufort West right onto R61 to Aberdeen, right onto R63 to Keiskammahoek, proceed along R352 to Tandala, left onto N2 to King Williams Town, right into Wellington Street to taxi rank in King Williams Town, Mdantsane and return the same route.

061 Khayelitsha - Mdantsane

From Khayelitsha left into Mew Way, right onto N2, past Somerset West, Grabouw, Caledon, Swellendam, Riversdale, George, Knysna, Humansdorp, Port Elizabeth, Grahamstown to Fish River near Peddie and Ray to King Williams Town Mdantsane and return the same route.

E97 Khayelitsha - Mdantsane

From taxi rank at the trek garage in Khayelitsha, into Lansdowne Road, left into Mew Way, right onto N2, along N2 to Port Elizabeth, into R72, along R72 to taxi rank in Mdantsane and return along the same route subject to the condition that on the forward journey no passengers are picked -up after leaving Khayelitsha and on the return journey no passengers are dropped-off before reaching Khayelitsha.

M51 Khayelitsha - Matatiele

From taxi rank at the trek garage in Lansdowne Road Khayelitsha, left into Mew-Way, left onto R300, onto N1 along N1 to Beaufort West, into Donkin Street, right into Voortrekker Street, into R61 to Aberdeen, left onto R57 to Graaf Reinet, left onto N10 to Middelburg, left onto R58 to Steynsburg, Molteno, Dordrecht, Elliot, Indwe, Maclaer, Mount Fletcher straight to Matatiele and return the same route.

E20 Khayelitsha - Tsolo

From taxi rank at the trek garage Khayelitsha, into Lansdowne Road, left into Mew Way, left onto N2, along N2, left onto R300 towards N1, onto N1, along N1 to Richmond, right onto R398, along R398 to Middelburg, onto R56, along R56 to Indwe, right onto R396, along R396 to taxi rank at Tsolo and return along the same route.

F61 Khayelitsha - Telle Bridge

From taxi rank at trek garage in Lansdowne Road Khayelitsha, left into Mew Way, left onto N2, along N2 to R300, onto R300 to N1, onto N1 to Colesberg, right onto R58 to Lady Grey, right onto R393 to Sterkspruit onto Palmiet at Telle Bridge and return along the same route. Khayelitsha – East London

From Khayelitsha, left onto R300, onto N1, along N1, to Beaufort West, right into R61 towards Graaf Reinet, Peaston, through Jansenville, Somerset, Bisho, Mdantsane, East London and return the same route.

OP.8316370. (2) MBAYIMBAYI MNTUYINDODA M ID No 4207105457086. (3) District: BELLVILLE. Postal address: 1602, NEW CROSS ROADS, NYANGA, 7755. (4) Additional Authority, Permit No. 1794524/2 from MBAYIMBAYI MNTUYINDODA M (15 x passengers, district: BELLVILLE). (5) 1 x 15 passengers. (6) The conveyance of taxi passengers. (7) Authority: Permit No. 1794524/2

2 Bellville - Nyanga

Additional Authority

1 Bellville - Durbanville

From taxi rank at Bellville, left into Station Road, right into Durban Road which becomes Willie van Schoor Road, left into Bill Bezuidenhout Road, right into Tyger Valley centre, right into Old Oak Road, left into

Durbanville Road, right into Wellington Road, left into New Street, right into Durbanville taxi rank and return along the same route.

4 Bellville - Mowbray

From the taxi rank at Bellville, right into Charl Malan Street, right into Bellrail Road, right into Modderdam Road which becomes Duinefontein Road, right into Klipfontein Road, along Klipfontein Road which becomes Durban Road to taxi rank at Mowbray railway station and return along the same route.

40 Bellville - Wallacedene

From taxi rank at Bellville railway station, right into Charl Malan Street, right into Voortrekker Road, left into Old Paarl Road past Brackenfell, Northpine, Scottsdene to Wallacedene turn-off to taxi rank Wallacedene and return along the same route.

175 Bellville - Eversdal

From taxi rank in Bellville, into Charl Malan Street, right into Voortrekker Road, left with Old Paarl Road, left into Bill Bezudenhout Avenue, right into Suikerbossie Street, left into Old Oak Road, right into Panorama Road, left into Mountainview, right into Edelweis Street, right into Kendal Road, right into Sondal cross Eversdal Road into Mopanie Street, left into Bethanie Street, right into Vyeboom Street, Eversdal and return as follow: right into Hebron Street cross Eversdal Road, into Chanteleur cross Mountanview into Panoram Road cross Old Paarl Road, into Sonneblom Street, left into Bill Bezuidenhout, right into Old Paarl Road, right into Voortrekker Road, left into Charl Malan Street to taxi rank in Berailway station.

405 Bellville - Bloekombos

From Bellville taxi rank Bellville, into Charl Malan Street, right into Voortrekker Road, left into Old Paarl Road, right into Botfontein Road, left into Boesak Street, right into First Gate at Wallacedene, into Second Gate at Bloekombos and return along the same route.

601 Bellville - Welgemoed

From taxi rank at Bellville, into Station Road, right into Durban Road, left into AJ West Road, left into Market Street, right into Landros Street, left into Voortrekker Road, right into Lincoln Avenue, left into Frans Conradie Drive, right into Mike Pienaar Drive, left at Karl Bremer to drop-off and pick-up, left into Mike Pienaar, into Jip de Jager Drive, right into Van Riebeeckhof Road to Welgedacht, Welgemoed to drop-off and pick-up only and return along the same route.

602 Bellville - Welgemoed

From taxi rank at Bellville, into Station Road, right into Durban Road, left into AJ West Road, left into Market Street, right into Landros Street, left into Voortrekker Road, right into Lincoln Avenue, left into Hendrik Vervoed Road, right into Jip de Jager Drive, right into van Riebeeckhof Road to Welgedacht, Welgemoed to drop-off and pick-up only and return along the same route.

F77 Bellville - Mitchells Plain

From taxi rank in Bellville, into Charl Malan Street, right into Voortrekker Road, right into R300, along R300, left into AZ Berman Road, right into Imperial Road, right into First Avenue to Mitchells Plain taxi

rank Mitchells Plain and return along the same route. U59 Bellville - Moorreesburg

From Bellville Station Transport, left into Bellrail Road, right Charl Malan street, left into Voortrekker Road, right into Durban Road, left onto N1 off ramp onto N1 proceed straight along the N1, right onto N7 off ramp onto the N7 proceed straight along the N7 to Malmesbury to Moorreesburg and return along the same route.

K92 Bellville - Stellenbosch

nga bollvillo boollonbobo.

From Bellville interchange left into Modderdam Road, right into Voortrekker Road, that becomes Strand Street, left into Labella Road, right into Bottelary Road, right into R304, joins Bird Road, to taxi rank and return along the same route.

K57 Bellville - Lower Cross Roads

From Taxi Rank at Bellville right into Charl Malan Street right into Belrail Road right into Modderdam Road left into Borchards Quarry Road right into NY108 left into Owen Road left into M5 Drive proceed to Phillipi Ngulube Road left Symphony Road proceed right Stock Road left Ngwebeba Road and return the same route.

Q56 Bellville - Lower Cross Roads

From Bellville Interchange Modderdam Road left Stellenbosch Road right to M171 to Symphony Way turn left Nondlwana Road Ntloyiya Road right Qaqnzi Street left to Lower Cross Roads Taxi Rank.

P72 Bellville - Somara

From Bellville interchange right into Bellrail Road, Modderdam Road, left into Borchards Quarry, right Miller N5, right NY 6, left NY 108, let NY 1, right Lansdowne left in Duinefontein Ext, left into Vanguard Drive, left into Oliver Tambo drive to rank and return along the same route. P54 Bellville - Cape Gate Mall

From Bellville public transport interchange, right into Charl Malan left Voortrekker right into Durban Road, right into N1, left into Okavango Road, right into Cape Gate Centre and return along the same route. P55 Bellville - Tyger Valley Mall via Tyger Waterfront

From Bellville public transport interchange, left into Bellrail Road, right into Charl Malan, left Voortrekker Road, right into Durban Road, left into Bill Bezuidenhout, right into Frans Conradie, (drop off only at Woodbridge Shopping Centre and Tyger Waterfront area, right into Tyger Valley Mall and return along the same route.

P56 Bellville - Vredekloof

From Bellville public transport interchange, Bellrail Road, left Modderdam Road, right Voortrekker Road, left into Old Paarl, left into Bill Bezuidenhout, right into Suikerbossie Road, left into Old Oak, right into Eversdal/Stellenryk, right into De Bron, right into Vredekloof, left into Boulevard Road, right into De Bron Road and return along the same route.

124 Bellville - Cape Town

From taxi rank in Suid Street Bellville, right into Charl Malan Street,

left into Voortrekker Road, along Voortrekker Road through Parow, Goodwood, Maitland and Salt River, into Russel Street, right into Sir Lowry Road, right into Oswald Pirow Street to Top Deck Cape Town railway station Cape Town and return along the same route. (drop-off only) J33 Bellville - Century City via N1

From Bellville taxi rank into South Street, right into Durban Road, left onto N1 Freeway, left into Sable Road, right into Ratanga Road and right into Century City taxi rank and return along the same route. F43 Bellville - Atlantis

From taxi rank at Bellville railway station Bellville, into South Road, right into Durban Road, along Durban Road which becomes Willie van Schoor Road, along Willie van Schoor Road which becomes Durbanville Road, along Durbanville Road, at circle in Durbanville into Koeberg Road, into Adderley Street, into R304, along R304 to Atlantis, left into Reygersdal Road, right into Wesfleur circle, left into taxi rank at Wesfleur Atlantis and return along the same route.

Q74 Bellville - Ceres

From Bellville taxi rank Charl Malan road, Voortrekker Road, R300, N1, Klapmuts road to Wellington road, R303 past Hermon, Tulbagh, Wolsely to Ceres and return along the same route. Drop off only.
N73 Bellville - Du Noon

From Bellville taxi rank into Charl Malan left into Voortrekker right into Durban Road into Frans Conradie into McIntyre, into Plattekloof Road into Potsdam into Du Noon taxi rank and return along the same route. R94 Bellville - Robertson

From Bellville station transport interchange off Bellrail Road, left into Bellrail Road, right into Charl Malan Street, left into Voortrekker Road, right into Durban Road (no pick up & drop offs) right onto N1 off-ramp onto the N1 via Hoog street, left into Hoog Street via Worcester via R60 right into Robertson taxi rank and return along the same route. H56 Bellville - Hermanus

From taxi rank at Bellville Charl Malan Street right into Voortrekker Street right into R300 left into N2 along N2 to Somerset West, Grabouw, Botriver left into Hawston, Zwelihlena Hermanus taxi rank and return along the same route.

H57 Bellville - Worcester

From taxi rank at Bellville left into Charl Malan Street right into Voortrekker Street left into R300 Kuilsriver National Road right N1 pass Paarl till first robot till Worcester turn right into Brandweg Road along Rabie Avenue left into Tulbach Street till taxi rank at the corner of Baring and Tulbach Street at Worcester and return along the same route. K91 Bellville - George

From Bellville interchange, right into Voortrekker Road, R300, N2, Somerset West, Grabouw, Caledon, Heidelberg, Mossel Bay to George taxi rank and return along the same route.

M42 Bellville - East London

From Bellville via Paarl, Worcester, touwsriver, Laingsburg, leeu gamka,

beaufort west, Aberdeen, pearston, Somerset east, cookhouse, Adelaide, fort beaufort, Alice, middeldrift, keiskammahoek, king William's town, bisho to east London and return along the same route.

J23 Bellville - East London

From Bellville taxi rank into Charl Malan, right Voortrekker Road, right R300, left N2, proceed on N2 past Somerset West, Grabouw, Caledon, Riviersonderend, Riversdal, Mossel Bay, George, Knysna, Plettenberg Bay, Humansdorp, Port Elizabeth, Grahamstown into R72, along R72 to taxi rank in East London and return along the same route.

G30 Bellville - Umtata

From taxi rank at Bellville, in Charl Malan Street, right into Voortrekker Street, left into R300, right in N1, along N1 to Beaufort West, right in R61, along R61 to Aberdeen, left in R57 to Graaff-Reinet, right in R62, in R61 to taxi rank in Umtata and back on the same route. T7 Bellville - Sterkspruit

From Bellville Station Transport Interchange off Bellrail Road, left into Bellrail Road, right into Charl Malan Street, left into Voortrekker Road, right into Durban Road, (No pick up and drop offs) right onto N1 off-ramp onto the N1, via Paarl, Worcester, Laingsburg, Beaufort West, Three Sisters, Richmond, Hanover, Venterstad, Burgersdorp, Aliwal North to Sterkspruit and return along the same route.

iii beliviile Macaclele

From Bellville Station Transport Interchange off Bellrail Road, left into Bellrail Road, right into Charl Malan Street, left into Voortrekker Road, right into Durban Road, (No pick up and drop offs) right onto N1 off-ramp onto the N1, via Paarl, Worcester, Laingsburg, Beaufort West, Three Sisters, Richmond, Hanover, Middelburg, Steynsburg, Molteno, Dordrecht, Elliot, Ugie, Maclear, Mount Fletcher to Matatiele and return along the same route.

T12 Bellville - Cala

From Bellville Station Transport Interchange off Bellrail Road, left into Bellrail Road, right into Charl Malan Street, left into Voortrekker Road, right into Durban Road, (No pick up and drop offs) right onto N1 off-ramp onto the N1, via Paarl, Worcester, Laingsburg, Beaufort West, Aberdeen, Graaf Reinet, Cradock, Tarkastad, Queenstown, Lady Frere to Cala and return along the same route.

T13 Bellville - Willowvale

From Bellville Station Transport Interchange off Bellrail Road, left into Bellrail Road, right into Charl Malan Street, left into Voortrekker Road, right into Durban Road, (No pick up and drop offs) right onto N1 off-ramp onto the N1, via Paarl, Worcester, Laingsburg, Beaufort West, Aberdeen, Graaf Reinet, Cradock, Tarkastad, Queenstown, Cofimvaba, Tsomo, Ngqamakwe, Centane to Willowvale and return along the same route. T3 Bellville - Matatiele

From Bellville Station Transport Interchange off Bellrail Road, left into Bellrail Road, right into Charl Malan Street, left into Voortrekker Road, right into Durban Road, (No pick up and drop offs) right onto N1 off-ramp onto the N1 via Paarl, Worcester, Laingsburg, Beaufort West, Aberdeen, Graaff Reinet, Middelburg, Steynsburg, Molteno, Dordrecht, Indwe, Elliot,

Ugie, Maclear, Mount Fletcher to Matatiele and return along the same route.

T4 Bellville - Matatiele

From Bellville Station Transport Interchange off Bellrail Road, left into Bellrail Road, right into Charl Malan Street, left into Voortrekker Road, right into Durban Road, (No pick up and drop offs) right onto N1 off-ramp onto the N1, via Paarl, Worcester, Laingsburg, Beaufort West, Aberdeen, Graaff Reinet, Cradock, Tarkastad, Queenstown, Lady Frere, Cala, Elliot, Ugie, Maclear, Mount Fletcher to Matatiele and return along the same route

T5 Bellville - Umtata

From Bellville Station Transport Interchange off Bellrail Road, left into Bellrail Road, right into Charl Malan Street, left into Voortrekker Road, right into Durban Road, (No pick up and drop offs) right onto N1 offramp onto the N1, via Paarl, Worcester, Laingsburg, Beaufort West, Aberdeen, Graaff Reinet, Middelburg, Steynsburg, Cradock, Sada, Queenstown, Lady Frere, Cofimvaba, Tsomo, Engcobo, Dordrecht, Indwe, Ugie, Maclear, Tsolo, Qumbu, Mount Frere, Mount Fletcher, Matatiele, Kokstad, Pearston, Adelaide, Fort Beaufort, Alice, Peddie, King Williamstown, East London, Butterworth, Centane, Idutywa, Willowvale to Umtata and return along the same route.

T6 Bellville - King Williams Town

From Bellville Station Transport Interchange off Bellrail Road, left into Bellrail Road, right into Charl Malan Street, left into Voortrekker Road, right into Durban Road, (No pick up and drop offs) right onto N1 off-ramp onto the N1, via Paarl, Worcester, Laingsburg, Beaufort West, Aberdeen, Graaff Reinet, Cradock, Tarkastad, Queenstown, Cathacart, Stutterheim to King Williams Town and return along the same route.

K90 Bellville - King William's Town

From Bellville - Interchange into Charl Malan (Rt) Voortrekker Road (Lt) R300 - (Rt) N1 proceed over N1 past Paarl, Worcester, De Doorns, Touwsriver, Laingsburg, Beaufort West, (Rt) into R61 past Aberdeen, Graaff Reinet, proceed past Bedford, Adelaide, Fort Beaufort, proceed over R63 turn - (Lt) High Street to Alice taxi rank. (Lt) R63 to Keiskammahoek taxi rank Opposite Post Office, Proceed with R352 to Tandala - (Lt) N2. Proceed along N2 (Rt) to Wellington Street to King William's Town taxi rank and return along the same route.

T8 Bellville - Lady Frere

From Bellville Station Transport Interchange off Bellrail Road, left into Bellrail Road, right into Charl Malan Street, left into Voortrekker Road, right into Durban Road, (No pick up and drop offs) right onto N1 off-ramp onto the N1, via Paarl, Worcester, Laingsburg, Beaufort West, Aberdeen, Graaff Reinet, Cradock, Tarkastad, Queenstown to Lady Frere and return along the same route.

T10 Bellville - Idutywa

From Bellville Station Transport Interchange off Bellrail Road, left into Bellrail Road, right into Charl Malan Street, left into Voortrekker Road, right into Durban Road, (No pick up and drop offs) right onto N1 off-ramp onto the N1, via Paarl, Worcester, Laingsburg, Beaufort West, Aberdeen,

Graaff Reinet, Cradock, Tarkastad, Queenstown, Cofimvaba, Tsomo, Ngqamakwe, Butterworth to Idutywa and return along the same route. U63 Bellville - Polokwane

From Bellville Station Transport, left into Bellrail Road, right Charl Malan, left into Voortrekker Road, right into Durban Road, right onto N1 Off - Ramp onto N1 proceed straight along the N1 to Paarl, Worcester, Laingsburg, Beaufort West, Three Sisters, Richmond, Hanover, Colesburg, Bloemfontein, Kroonstad, Johannesburg, Pretoria to Polokwane and return along the same route.

U64 Bellville - Durban

From Bellville Station Transport, left into Bellrail Road, right Charl Malan, left into Voortrekker Road, right into Durban Road, right onto N1 Off - Ramp onto N1 proceed straight along the N1 to Paarl, Worcester, Laingsburg, Beaufort West, Richmond, Hanover, Middelburg, Steynsburg, Molteno, Dodrecht, Indwe, Elliot, Ugie, Maclear, Mount Fletcher, Matatiele, Kokstad to Durban and return along the same route.

U61 Bellville - Bonnievale

From Bellville Station Transport, left into Bellrail Road, right Charl Malan, left into Voortrekker Road, right into Durban Road, right onto N1 Off - Ramp onto N1 proceed straight along the N1 to Paarl, Worcester, Robertson past Ashton turn right to Bonnievale and return along the same route.

Bellville - Vredendal

From Bellville taxi rank join Durban road, pass Durbanville to N7, Malmesbury, Moorreesburg, Piketberg, Citrusdal, Clanwilliam, Klawer to Vredendal and return along the same route.

Bellville - Port Elizabeth

From Bellville taxi rank into Charl Malan, right Voortrekker Road, right R300, left N2, proceed on N2 past Somerst West, Grabouw, Caledon, Riviersonderend, Riversdal, Mossel Bay, George, Knysna, Plettenberg Bay Humansdorp, Uitenhage to Port Elizabeth and return along the same route.

OP.8316375. (2) JOHNSON BERNADINE B ID No 8107310181081. (3) District: BEAUFORT WEST. Postal address: 56 Blyth Street, Lande, BEAUFORT WEST, 6970. (4) NEW APPLICATION. (5) 1 x 15 passengers. (6) The conveyance of taxi passengers. (7) Authority:

900 Beaufort-West - Beaufort-West

From taxi rank at OK Bazaars Beaufort West to points within the suburb of Beaufort-West and return.

Charter

From points within Beaufort West to points within the Republic of South Africa and return.

OP.8316417. (2) SWIFT CHAUFFEUR & TRANSPORT SERVIES CC ID No 201001705523. (3) District: BELLVILLE. Postal address: 90 Connaught Road, Ravensmead, 7490. (4) NEW APPLICATION. (5) 1 x 4 passengers. (6) The conveyance of other. (7) Authority:

Tourist service

From place of business situated in Ravensmead with a pick-up radius of 30 kilometres to points within the Western Cape and return.

OP.8316467. (2) GUDAAR NAZEEM N ID No 6010285701085. (3) District: CAPE TOWN. Postal address: 4 PHYLLIS WAY, WETTON, WETTON, 7780. (4) NEW APPLICATION. (5) 1 x 15 passengers. (6) The conveyance of other. (7) Authority:

Charter Service

From pick up points with a rdius of 30km from place of business situated at 11 Beldon Road, Mossel Bay to points within the Republic of South Africa and return.

Tourist Service

From pick up points with a radius of $40\,\mathrm{km}$ from place of business from place of business situated at 11 Beldon Road, Mossel Bay to points within the Western Cape Province and return.

OP.8316468. (2) GUDAAR NAZEEM N ID No 6010285701085. (3) District: CAPE TOWN. Postal address: 4 PHYLLIS WAY, WETTON, WETTON, 7780. (4) NEW APPLICATION. (5) 1 x 15 passengers. (6) The conveyance of other. (7) Authority:

Charter Service

From pick up points with a rdius of $30\,\mathrm{km}$ from place of business situated at 11 Beldon Road, Mossel Bay to points within the Republic of South Africa and return.

Tourist Service

From pick up points with a radius of $40\,\mathrm{km}$ from place of business from place of business situated at 11 Beldon Road, Mossel Bay to points within the Western Cape Province and return.

OP.8316597. (2) Raubenheimer Daniel Matthew DM ID No 6908135022083. (3) District: CAPE TOWN. Postal address: 961 Adonis Road, Dysselsdorp, Dysselsdorp, 6628. (4) NEW APPLICATION. (5) 1 x 15 passengers. (6) The conveyance of other. (7) Authority:

Charter Service

From pick up points with a radius of 50km from place of business situated at 961 Adonis Road, Dysselsdorp to points within the Republic of South Africa and return.

JOHANNESBURG

Address to which representations must be submitted: The Secretary, Local Road Transportation Board, Private Bag X12, Johannesburg, 2000, and the respective applicant.

Adres waarheen vertoë gerig moet word: Die Sekretaris, Plaaslike Padvervoerraad, Privaat Sak X12, Johannesburg, 2000, en die betrokke applikant.

Full particulars in respect of each application are open to inspection at the Local Road Transportation Board's office.

Volle besonderhede ten opsigte van elke aansoek lê ter insae by die Plaaslike Padvervoerraad se kantoor.

NMBTSHW34

1) AOGPGP0117229 2) XAN MYBURGH 8402255014086

3) NO: 7 GIFT ACRESS ESTATE, LIGRANE STREET, LYNWOOD RIDGE, 0040

4) not available

New OI

5) 1 x 4 (Seating)

6)

Gazette Number: NMBTSHW34 (21 Jul 2015)

7.1.) Proposed List of Routes

7.1.1.) Charter service

7.1.1.1. Pretoria (Origin), Pretoria (Destination) - GPBRCCHARTER02(1100HM1100HM00210425)THE CONVEYANCE OF: CHARTER TYPE SERVICES.

NATIONAL ROUTE CODE:

BOARD ROUTE CODE:GPBRCCHARTER02

DESTINATION: To points with a common destination within the boundaries of the Republic of South Africa and back to points within the province of Gauteng

ORIGIN: From points situated within the Province of Gauteng.

DESCRIPTION: Trips must be between points situated within the Province of Gauteng to points with a common destination within the boundaries of the Republic of South Africa and transporting the same group back to the starting points within the Province of Gauteng.

TIME-TABLE: Pre-arranged trips.

SERVICE CONDITIONS IMPOSED BY GAUTENG PROVINCIAL REGULATORY ENTITY:

- 1. This operating license is subject to all relevant provisions of the National Land Transport Act 05 of 2009, the National Land Transport Regulations of 2009, the Regulations of Gauteng Public Transport Regulatory Entity of 2011, National Road Traffic Act 93 of 1996, Regulations in terms of the National Road Traffic Act, 1996 and all the by-laws relevant to the local authority within the applicant's area of operation.
- 2. A valid certificate of fitness (COF) must be submitted to the Gauteng Provincial Regulatory Entity on an annual basis, that is, one year from the date of issue.
- 3. The vehicle that was approved for the operations shall not be altered without the approval of the Gauteng Provincial Regulatory Entity.
- 4. The distinguishing mark issued with the operating licence must be displayed on the vehicle at all times in the manner
- 5. This service is for the conveyance of groups of passengers on pre-arranged trips including special events with a chauffer driven vehicle.
- 6. A "special event" means a cultural, marriage, funerals, religious, sporting (supporters or participants), recreational event, or any entertainment, conference, exhibition or show, which is to occur or be held on a specific day or a number of specific consecutive days at a predetermined venue or venues.
- The vehicle must be marked in the prescribed manner.
- 8. In the case of a long distance service the holder must keep in the vehicle a complete passenger list as prescribed, namely, name of passenger, contact person, contact number and address.
- 9. The authority and conditions contained herein may be reviewed at any time.

NOTE: THESÉ CONDITIONS MUST BE DISPLAYED WITHIN THE VEHICLE AT ALL TIMES.

1) AOGPGP0117341 2) CYNTHIS NOSABATA MBANGENI

New OI

5809110400081

3) 1168 RAMOTSE, HAMMANSKRAAL, HAMMANSKRAAL, 0400

5) 1 x 9 (Seating)

Gazette Number: NMBTSHW34 (21 Jul 2015)

7.1.) Proposed List of Routes

7.1.1.) Charter service

4) not available

7.1.1.1. Pretoria (Origin), Pretoria (Destination) - GPBRCCHARTER02(1100HM1100HM00210425)THE CONVEYANCE OF: CHARTER TYPE SERVICES.

NATIONAL ROUTE CODE:

BOARD ROUTE CODE:GPBRCCHARTER02

DESTINATION: To points with a common destination within the boundaries of the Republic of South Africa and back to points within the province of Gauteng.

ORIGIN: From points situated within the Province of Gauteng.

DESCRIPTION: Trips must be between points situated within the Province of Gauteng to points with a common destination within the boundaries of the Republic of South Africa and transporting the same group back to the starting points within the Province of Gauteng.

TIME-TABLE: Pre-arranged trips.

SERVICE CONDITIONS IMPOSED BY GAUTENG PROVINCIAL REGULATORY ENTITY:

- 1. This operating license is subject to all relevant provisions of the National Land Transport Act 05 of 2009, the National Land Transport Regulations of 2009, the Regulations of Gauteng Public Transport Regulatory Entity of 2011, National Road Traffic Act 93 of 1996, Regulations in terms of the National Road Traffic Act, 1996 and all the by-laws relevant to the local authority within the applicant's area of operation.
- 2. A valid certificate of fitness (COF) must be submitted to the Gauteng Provincial Regulatory Entity on an annual basis, that is, one year from the date of issue.
- 3. The vehicle that was approved for the operations shall not be altered without the approval of the Gauteng Provincial

Regulatory Entity.

- 4. The distinguishing mark issued with the operating licence must be displayed on the vehicle at all times in the manner
- 5. This service is for the conveyance of groups of passengers on pre-arranged trips including special events with a chauffer driven vehicle.
- 6. A "special event" means a cultural, marriage, funerals, religious, sporting (supporters or participants), recreational event, or any entertainment, conference, exhibition or show, which is to occur or be held on a specific day or a number of specific consecutive days at a predetermined venue or venues.
- 7. The vehicle must be marked in the prescribed manner.
- 8. In the case of a long distance service the holder must keep in the vehicle a complete passenger list as prescribed, namely, name of passenger, contact person, contact number and address.
- 9. The authority and conditions contained herein may be reviewed at any time.

NOTE: THESÉ CONDITIONS MUST BE DISPLAYED WITHIN THE VEHICLE AT ALL TIMES.

1) AOGPGP0117342 2) CYNTHIS NOSABATA MBANGENI

New OL

3) 1168 RAMOTSE, HAMMANSKRAAL,

5809110400081

HAMMANSKRAAL, 0400

4) not available

5) 1 x 15 (Seating)

Gazette Number: NMBTSHW34 (21 Jul 2015)

7.1.) Proposed List of Routes

7.1.1.) Charter service

7.1.1.1. Pretoria (Origin), Pretoria (Destination) - GPBRCCHARTER02(1100HM1100HM00210425)THE CONVEYANCE OF: CHARTER TYPE SERVICES.

NATIONAL ROUTE CODE:

BOARD ROUTE CODE:GPBRCCHARTER02

DESTINATION: To points with a common destination within the boundaries of the Republic of South Africa and back to points within the province of Gauteng

ORIGIN: From points situated within the Province of Gauteng.

DESCRIPTION: Trips must be between points situated within the Province of Gauteng to points with a common destination within the boundaries of the Republic of South Africa and transporting the same group back to the starting points within the Province of Gauteng. TIME-TABLE: Pre-arranged trips.

SERVICE CONDITIONS IMPOSED BY GAUTENG PROVINCIAL REGULATORY ENTITY:

- 1. This operating license is subject to all relevant provisions of the National Land Transport Act 05 of 2009, the National Land Transport Regulations of 2009, the Regulations of Gauteng Public Transport Regulatory Entity of 2011, National Road Traffic Act 93 of 1996, Regulations in terms of the National Road Traffic Act, 1996 and all the by-laws relevant to the local authority within the applicant's area of operation.
- 2. A valid certificate of fitness (COF) must be submitted to the Gauteng Provincial Regulatory Entity on an annual basis, that is, one year from the date of issue.
- 3. The vehicle that was approved for the operations shall not be altered without the approval of the Gauteng Provincial Regulatory Entity
- 4. The distinguishing mark issued with the operating licence must be displayed on the vehicle at all times in the manner prescribed.
- 5. This service is for the conveyance of groups of passengers on pre-arranged trips including special events with a chauffer driven vehicle.
- 6. A "special event" means a cultural, marriage, funerals, religious, sporting (supporters or participants), recreational event, or any entertainment, conference, exhibition or show, which is to occur or be held on a specific day or a number of specific consecutive days at a predetermined venue or venues.
- 7. The vehicle must be marked in the prescribed manner.
- 8. In the case of a long distance service the holder must keep in the vehicle a complete passenger list as prescribed, namely, name of passenger, contact person, contact number and address.
- 9. The authority and conditions contained herein may be reviewed at any time

NOTE: THESÉ CONDITIONS MUST BE DISPLAYED WITHIN THE VEHICLE AT ALL TIMES.

1) AOGPGP0117346 2) THULAFANO ENTERPRISE (PTY) LTD3) 1199 LEBANON, MABOPANE, PRETORIA, 0190 2014/262411/07

4) not available New OL 5) 1 x 4 (Seating)

Gazette Number: NMBTSHW34 (21 Jul 2015)

7.1.) Proposed List of Routes

7.1.1.) Charter service

7.1.1.1. Pretoria (Origin), Pretoria (Destination) - GPBRCCHARTER02(1100HM1100HM00210425)THE CONVEYANCE OF: CHARTER TYPE SERVICES.

NATIONAL ROUTE CODE:

BOARD ROUTE CODE:GPBRCCHARTER02

DESTINATION: To points with a common destination within the boundaries of the Republic of South Africa and back to points within the province of Gauteng.

ORIGIN: From points situated within the Province of Gauteng.

DESCRIPTION: Trips must be between points situated within the Province of Gauteng to points with a common destination within the boundaries of the Republic of South Africa and transporting the same group back to the starting points within the Province of Gauteng.

TIME-TABLE: Pre-arranged trips.

SERVICE CONDITIONS IMPOSED BY GAUTENG PROVINCIAL REGULATORY ENTITY:

- 1. This operating license is subject to all relevant provisions of the National Land Transport Act 05 of 2009, the National Land Transport Regulations of 2009, the Regulations of Gauteng Public Transport Regulatory Entity of 2011, National Road Traffic Act 93 of 1996, Regulations in terms of the National Road Traffic Act, 1996 and all the by-laws relevant to the local authority within the applicant's area of operation.
- 2. A valid certificate of fitness (COF) must be submitted to the Gauteng Provincial Regulatory Entity on an annual basis, that is, one year from the date of issue.
- 3. The vehicle that was approved for the operations shall not be altered without the approval of the Gauteng Provincial Regulatory Entity.
- 4. The distinguishing mark issued with the operating licence must be displayed on the vehicle at all times in the manner prescribed.
- 5. This service is for the conveyance of groups of passengers on pre-arranged trips including special events with a chauffer driven vehicle.
- 6. A "special event" means a cultural, marriage, funerals, religious, sporting (supporters or participants), recreational event, or any entertainment, conference, exhibition or show, which is to occur or be held on a specific day or a number of specific consecutive days at a predetermined venue or venues.
- 7. The vehicle must be marked in the prescribed manner.
- 8. In the case of a long distance service the holder must keep in the vehicle a complete passenger list as prescribed, namely, name of passenger, contact person, contact number and address.
- 9. The authority and conditions contained herein may be reviewed at any time.

NOTE: THESE CONDITIONS MUST BE DISPLAYED WITHIN THE VEHICLE AT ALL TIMES.

- 1) AOGPGP0117346 2) THULAFANO ENTERPRISE (PTY) LTD3) 1199 LEBANON, MABOPANE, PRETORIA, 0190 7 2014/262411/07
- 4) not available New OL 5) 1 x 4 (Seating)

Gazette Number: NMBTSHW34 (21 Jul 2015)

7.1.) Proposed List of Routes

7.1.1.) Charter service

7.1.1.1. Pretoria (Origin), Pretoria (Destination) - GPBRCCHARTER02(1100HM1100HM00210425)THE CONVEYANCE OF : CHARTER TYPE SERVICES

NATIONAL ROUTE CODE:

BOARD ROUTE CODE:GPBRCCHARTER02

DESTINATION: To points with a common destination within the boundaries of the Republic of South Africa and back to points within the province of Gauteng.

ORIGIN: From points situated within the Province of Gauteng.

DESCRIPTION: Trips must be between points situated within the Province of Gauteng to points with a common destination within the boundaries of the Republic of South Africa and transporting the same group back to the starting points within the Province of Gauteng.

TIME-TABLE: Pre-arranged trips.

SERVICE CONDITIONS IMPOSED BY GAUTENG PROVINCIAL REGULATORY ENTITY:

- 1. This operating license is subject to all relevant provisions of the National Land Transport Act 05 of 2009, the National Land Transport Regulations of 2009, the Regulations of Gauteng Public Transport Regulatory Entity of 2011, National Road Traffic Act 93 of 1996, Regulations in terms of the National Road Traffic Act, 1996 and all the by-laws relevant to the local authority within the applicant's area of operation.
- 2. A valid certificate of fitness (COF) must be submitted to the Gauteng Provincial Regulatory Entity on an annual basis, that is, one year from the date of issue.
- 3. The vehicle that was approved for the operations shall not be altered without the approval of the Gauteng Provincial Regulatory Entity.
- 4. The distinguishing mark issued with the operating licence must be displayed on the vehicle at all times in the manner prescribed.
- 5. This service is for the conveyance of groups of passengers on pre-arranged trips including special events with a chauffer driven vehicle.
- 6. A "special event" means a cultural, marriage, funerals, religious, sporting (supporters or participants), recreational event, or any entertainment, conference, exhibition or show, which is to occur or be held on a specific day or a number of specific consecutive days at a predetermined venue or venues.
- 7. The vehicle must be marked in the prescribed manner.
- 8. In the case of a long distance service the holder must keep in the vehicle a complete passenger list as prescribed, namely, name of passenger, contact person, contact number and address.

9. The authority and conditions contained herein may be reviewed at any time. NOTE: THESE CONDITIONS MUST BE DISPLAYED WITHIN THE VEHICLE AT ALL TIMES.

1) AOGPGP0117347 2) REDTAQ (PTY) LTD 2015/091779/07 3) 527 STANZA BOPAPE STREET, ARCADIA, 0 PRETORIA, 0083

4) not available New OL 5) 1 x 13 (Seating)

Gazette Number: NMBTSHW34 (21 Jul 2015)

7.1.) Proposed List of Routes

7.1.1.) Charter service

7.1.1.1. Pretoria (Origin), Pretoria (Destination) - GPBRCCHARTER02(1100HM1100HM00210425)THE CONVEYANCE OF : CHARTER TYPE SERVICES.

NATIONAL ROUTE CODE:

BOARD ROUTE CODE: GPBRCCHARTER02

DESTINATION: To points with a common destination within the boundaries of the Republic of South Africa and back to points within the province of Gauteng.

ORIGIN: From points situated within the Province of Gauteng.

DESCRIPTION: Trips must be between points situated within the Province of Gauteng to points with a common destination within the boundaries of the Republic of South Africa and transporting the same group back to the starting points within the Province of Gauteng.

TIME-TABLE: Pre-arranged trips.

SERVICE CONDITIONS IMPOSED BY GAUTENG PROVINCIAL REGULATORY ENTITY:

- 1. This operating license is subject to all relevant provisions of the National Land Transport Act 05 of 2009, the National Land Transport Regulations of 2009, the Regulations of Gauteng Public Transport Regulatory Entity of 2011, National Road Traffic Act 93 of 1996, Regulations in terms of the National Road Traffic Act, 1996 and all the by-laws relevant to the local authority within the applicant's area of operation.
- 2. A valid certificate of fitness (COF) must be submitted to the Gauteng Provincial Regulatory Entity on an annual basis, that is, one year from the date of issue.
- 3. The vehicle that was approved for the operations shall not be altered without the approval of the Gauteng Provincial Regulatory Entity.
- 4. The distinguishing mark issued with the operating licence must be displayed on the vehicle at all times in the manner prescribed.
- 5. This service is for the conveyance of groups of passengers on pre-arranged trips including special events with a chauffer driven vehicle.
- 6. A "special event" means a cultural, marriage, funerals, religious, sporting (supporters or participants), recreational event, or any entertainment, conference, exhibition or show, which is to occur or be held on a specific day or a number of specific consecutive days at a predetermined venue or venues.
- 7. The vehicle must be marked in the prescribed manner.
- 8. In the case of a long distance service the holder must keep in the vehicle a complete passenger list as prescribed, namely, name of passenger, contact person, contact number and address.
- 9. The authority and conditions contained herein may be reviewed at any time

NOTE: THESE CONDITIONS MUST BE DISPLAYED WITHIN THE VEHICLE AT ALL TIMES.

- 1) AOGPGP0117347 2) REDTAQ (PTY) LTD 2015/091779/07 3) 527 STANZA BOPAPE STREET, ARCADIA, PRETORIA, 0083
- 4) not available New OL 5) 1 x 4 (Seating)
- 6) Gazette Number: NMBTSHW34 (21 Jul 2015)

7.1.) Proposed List of Routes

7.1.1.) Charter service

7.1.1.1. Pretoria (Origin), Pretoria (Destination) - GPBRCCHARTER02(1100HM1100HM00210425)THE CONVEYANCE OF : CHARTER TYPE SERVICES.

NATIONAL ROUTE CODE:

BOARD ROUTE CODE:GPBRCCHARTER02

DESTINATION: To points with a common destination within the boundaries of the Republic of South Africa and back to points within the province of Gauteng.

ORIGIN: From points situated within the Province of Gauteng.

DESCRIPTION: Trips must be between points situated within the Province of Gauteng to points with a common destination within the boundaries of the Republic of South Africa and transporting the same group back to the starting points within the Province of Gauteng.

TIME-TABLE: Pre-arranged trips.

SERVICE CONDITIONS IMPOSED BY GAUTENG PROVINCIAL REGULATORY ENTITY:

1. This operating license is subject to all relevant provisions of the National Land Transport Act 05 of 2009, the National Land Transport Regulations of 2009, the Regulations of Gauteng Public Transport Regulatory Entity of 2011, National

Road Traffic Act 93 of 1996, Regulations in terms of the National Road Traffic Act, 1996 and all the by-laws relevant to the local authority within the applicant's area of operation.

- 2. A valid certificate of fitness (COF) must be submitted to the Gauteng Provincial Regulatory Entity on an annual basis, that is, one year from the date of issue.
- 3. The vehicle that was approved for the operations shall not be altered without the approval of the Gauteng Provincial Regulatory Entity.
- 4. The distinguishing mark issued with the operating licence must be displayed on the vehicle at all times in the manner prescribed.
- 5. This service is for the conveyance of groups of passengers on pre-arranged trips including special events with a chauffer driven vehicle.
- 6. A "special event" means a cultural, marriage, funerals, religious, sporting (supporters or participants), recreational event, or any entertainment, conference, exhibition or show, which is to occur or be held on a specific day or a number of specific consecutive days at a predetermined venue or venues.
- 7. The vehicle must be marked in the prescribed manner.
- 8. In the case of a long distance service the holder must keep in the vehicle a complete passenger list as prescribed, namely, name of passenger, contact person, contact number and address.
- 9. The authority and conditions contained herein may be reviewed at any time

NOTE: THESÉ CONDITIONS MUST BE DISPLAYED WITHIN THE VEHICLE AT ALL TIMES.

- 1) AOGPGP0117347 2) REDTAQ (PTY) LTD 2015/091779/07 3) 527 STANZA BOPAPE STREET, ARCADIA, PRETORIA, 0083
- 4) not available New OL 5) 1 x 4 (Seating)
- Gazette Number: NMBTSHW34 (21 Jul 2015)
- 7.1.) Proposed List of Routes
- 7.1.1.) Charter service
- 7.1.1.1. Pretoria (Origin), Pretoria (Destination) GPBRCCHARTER02(1100HM1100HM00210425)THE CONVEYANCE OF : CHARTER TYPE SERVICES.

NATIONAL ROUTE CODE:

BOARD ROUTE CODE: GPBRCCHARTER02

DESTINATION: To points with a common destination within the boundaries of the Republic of South Africa and back to points within the province of Gauteng.

ORIGIN: From points situated within the Province of Gauteng.

DESCRIPTION: Trips must be between points situated within the Province of Gauteng to points with a common destination within the boundaries of the Republic of South Africa and transporting the same group back to the starting points within the Province of Gauteng.

TIME-TABLE: Pre-arranged trips.

SERVICE CONDITIONS IMPOSED BY GAUTENG PROVINCIAL REGULATORY ENTITY:

- 1. This operating license is subject to all relevant provisions of the National Land Transport Act 05 of 2009, the National Land Transport Regulations of 2009, the Regulations of Gauteng Public Transport Regulatory Entity of 2011, National Road Traffic Act 93 of 1996, Regulations in terms of the National Road Traffic Act, 1996 and all the by-laws relevant to the local authority within the applicant's area of operation.
- 2. A valid certificate of fitness (COF) must be submitted to the Gauteng Provincial Regulatory Entity on an annual basis, that is, one year from the date of issue.
- 3. The vehicle that was approved for the operations shall not be altered without the approval of the Gauteng Provincial Regulatory Entity.
- 4. The distinguishing mark issued with the operating licence must be displayed on the vehicle at all times in the manner prescribed.
- 5. This service is for the conveyance of groups of passengers on pre-arranged trips including special events with a chauffer driven vehicle.
- 6. A "special event" means a cultural, marriage, funerals, religious, sporting (supporters or participants), recreational event, or any entertainment, conference, exhibition or show, which is to occur or be held on a specific day or a number of specific consecutive days at a predetermined venue or venues.
- 7. The vehicle must be marked in the prescribed manner.
- 7. The vehicle must be marked in the prescribed market.
 8. In the case of a long distance service the holder must keep in the vehicle a complete passenger list as prescribed, namely, name of passenger, contact person, contact number and address.
- 9. The authority and conditions contained herein may be reviewed at any time.

NOTE: THESE CONDITIONS MUST BE DISPLAYED WITHIN THE VEHICLE AT ALL TIMES.

1) AOGPGP0117347 2) REDTAQ (PTY) LTD 2015/091779/07 3) 527 STANZA BOPAPE STREET, ARCADIA, PRETORIA, 0083

4) not available New OL 5) 1 x 4 (Seating)

Gazette Number: NMBTSHW34 (21 Jul 2015)

7.1.) Proposed List of Routes

7.1.1.) Charter service

7.1.1.1. Pretoria (Origin), Pretoria (Destination) - GPBRCCHARTER02(1100HM1100HM00210425)THE CONVEYANCE OF: CHARTER TYPE SERVICES.

NATIONAL ROUTE CODE:

BOARD ROUTE CODE: GPBRCCHARTER02

DESTINATION: To points with a common destination within the boundaries of the Republic of South Africa and back to points within the province of Gauteng

ORIGIN: From points situated within the Province of Gauteng.

DESCRIPTION: Trips must be between points situated within the Province of Gauteng to points with a common destination within the boundaries of the Republic of South Africa and transporting the same group back to the starting points within the Province of Gauteng.

TIME-TABLE: Pre-arranged trips.

SERVICE CONDITIONS IMPOSED BY GAUTENG PROVINCIAL REGULATORY ENTITY:

- 1. This operating license is subject to all relevant provisions of the National Land Transport Act 05 of 2009, the National Land Transport Regulations of 2009, the Regulations of Gauteng Public Transport Regulatory Entity of 2011, National Road Traffic Act 93 of 1996, Regulations in terms of the National Road Traffic Act, 1996 and all the by-laws relevant to the local authority within the applicant's area of operation.
- 2. A valid certificate of fitness (COF) must be submitted to the Gauteng Provincial Regulatory Entity on an annual basis, that is, one year from the date of issue
- 3. The vehicle that was approved for the operations shall not be altered without the approval of the Gauteng Provincial Regulatory Entity.
- 4. The distinguishing mark issued with the operating licence must be displayed on the vehicle at all times in the manner prescribed.
- 5. This service is for the conveyance of groups of passengers on pre-arranged trips including special events with a chauffer driven vehicle.
- 6. A "special event" means a cultural, marriage, funerals, religious, sporting (supporters or participants), recreational event, or any entertainment, conference, exhibition or show, which is to occur or be held on a specific day or a number of specific consecutive days at a predetermined venue or venues.
- 7. The vehicle must be marked in the prescribed manner.
- 8. In the case of a long distance service the holder must keep in the vehicle a complete passenger list as prescribed, namely, name of passenger, contact person, contact number and address.

9. The authority and conditions contained herein may be reviewed at any time. NOTE: THESE CONDITIONS MUST BE DISPLAYED WITHIN THE VEHICLE AT ALL TIMES.

1) AOGPGP0117347 2) REDTAQ (PTY) LTD 2015/091779/07 3) 527 STANZA BOPAPE STREET, ARCADIA, PRETORIA, 0083

4) not available New OL 5) 1 x 4 (Seating)

Gazette Number: NMBTSHW34 (21 Jul 2015)

- 7.1.) Proposed List of Routes
- 7.1.1.) Charter service
- 7.1.1.1. Pretoria (Origin), Pretoria (Destination) GPBRCCHARTER02(1100HM1100HM00210425)THE CONVEYANCE OF: CHARTER TYPE SERVICES.

NATIONAL ROUTE CODE:

BOARD ROUTE CODE: GPBRCCHARTER02

DESTINATION: To points with a common destination within the boundaries of the Republic of South Africa and back to points within the province of Gauteng.

ORIGIN: From points situated within the Province of Gauteng.

DESCRIPTION: Trips must be between points situated within the Province of Gauteng to points with a common destination within the boundaries of the Republic of South Africa and transporting the same group back to the starting points within the Province of Gauteng.

. TIME-TABLE: Pre-arranged trips.

SERVICE CONDITIONS IMPOSED BY GAUTENG PROVINCIAL REGULATORY ENTITY:

- 1. This operating license is subject to all relevant provisions of the National Land Transport Act 05 of 2009, the National Land Transport Regulations of 2009, the Regulations of Gauteng Public Transport Regulatory Entity of 2011, National Road Traffic Act 93 of 1996, Regulations in terms of the National Road Traffic Act, 1996 and all the by-laws relevant to the local authority within the applicant's area of operation.
- 2. A valid certificate of fitness (COF) must be submitted to the Gauteng Provincial Regulatory Entity on an annual basis, that is, one year from the date of issue.
- 3. The vehicle that was approved for the operations shall not be altered without the approval of the Gauteng Provincial Regulatory Entity
- 4. The distinguishing mark issued with the operating licence must be displayed on the vehicle at all times in the manner prescribed.
- 5. This service is for the conveyance of groups of passengers on pre-arranged trips including special events with a chauffer driven vehicle.
- 6. A "special event" means a cultural, marriage, funerals, religious, sporting (supporters or participants), recreational

event, or any entertainment, conference, exhibition or show, which is to occur or be held on a specific day or a number of specific consecutive days at a predetermined venue or venues.

7. The vehicle must be marked in the prescribed manner.

8. In the case of a long distance service the holder must keep in the vehicle a complete passenger list as prescribed, namely, name of passenger, contact person, contact number and address.

9. The authority and conditions contained herein may be reviewed at any time.

NOTE: THESÉ CONDITIONS MUST BE DISPLAYED WITHIN THE VEHICLE AT ALL TIMES.

1) AOGPGP0117347 2) REDTAQ (PTY) LTD 2015/091779/07 3) 527 STANZA BOPAPE STREET, ARCADIA,

9 PRETORIA, 0083 4) not available New OL 5) 1 x 4 (Seating)

6) Gazette Number: NMBTSHW34 (21 Jul 2015)

7.1.) Proposed List of Routes

7.1.1.) Charter service

7.1.1.1. Pretoria (Origin), Pretoria (Destination) - GPBRCCHARTER02(1100HM1100HM00210425)THE CONVEYANCE OF : CHARTER TYPE SERVICES.

NATIONAL ROUTE CODE:

BOARD ROUTE CODE: GPBRCCHARTER02

DESTINATION: To points with a common destination within the boundaries of the Republic of South Africa and back to points within the province of Gauteng.

ORIGIN: From points situated within the Province of Gauteng.

DESCRIPTION: Trips must be between points situated within the Province of Gauteng to points with a common destination within the boundaries of the Republic of South Africa and transporting the same group back to the starting points within the Province of Gauteng.

TIME-TABLE: Pre-arranged trips.

SERVICE CONDITIONS IMPOSED BY GAUTENG PROVINCIAL REGULATORY ENTITY:

- 1. This operating license is subject to all relevant provisions of the National Land Transport Act 05 of 2009, the National Land Transport Regulations of 2009, the Regulations of Gauteng Public Transport Regulatory Entity of 2011, National Road Traffic Act 93 of 1996, Regulations in terms of the National Road Traffic Act, 1996 and all the by-laws relevant to the local authority within the applicant's area of operation.
- 2. A valid certificate of fitness (COF) must be submitted to the Gauteng Provincial Regulatory Entity on an annual basis, that is, one year from the date of issue.
- 3. The vehicle that was approved for the operations shall not be altered without the approval of the Gauteng Provincial Regulatory Entity.
- 4. The distinguishing mark issued with the operating licence must be displayed on the vehicle at all times in the manner prescribed.
- 5. This service is for the conveyance of groups of passengers on pre-arranged trips including special events with a chauffer driven vehicle.
- 6. A "special event" means a cultural, marriage, funerals, religious, sporting (supporters or participants), recreational event, or any entertainment, conference, exhibition or show, which is to occur or be held on a specific day or a number of specific consecutive days at a predetermined venue or venues.
- 7. The vehicle must be marked in the prescribed manner.
- 8. In the case of a long distance service the holder must keep in the vehicle a complete passenger list as prescribed, namely, name of passenger, contact person, contact number and address.
- 9. The authority and conditions contained herein may be reviewed at any time.

NOTE: THESE CONDITIONS MUST BE DISPLAYED WITHIN THE VEHICLE AT ALL TIMES.

- 1) AOGPGP0117348 2) REDTAQ (PTY) LTD 2015/091779/07 3) 527 STANZA BOPAPE STREET, ARCADIA, PRETORIA, 0083
- 4) not available New OL 5) 1 x 8 (Seating)
 6) Gazette Number: NMBTSHW34 (21 Jul 2015)

7.1.) Proposed List of Routes

7.1.1.) Charter service

7.1.1.1. Pretoria (Origin), Pretoria (Destination) - GPBRCCHARTER02(1100HM1100HM00210425)THE CONVEYANCE OF : CHARTER TYPE SERVICES.

NATIONAL ROUTE CODE:

BOARD ROUTE CODE:GPBRCCHARTER02

DESTINATION: To points with a common destination within the boundaries of the Republic of South Africa and back to points within the province of Gauteng.

ORIGIN: From points situated within the Province of Gauteng.

DESCRIPTION: Trips must be between points situated within the Province of Gauteng to points with a common destination within the boundaries of the Republic of South Africa and transporting the same group back to the starting

points within the Province of Gauteng.

TIME-TABLE: Pre-arranged trips.

SERVICE CONDITIONS IMPOSED BY GAUTENG PROVINCIAL REGULATORY ENTITY:

- 1. This operating license is subject to all relevant provisions of the National Land Transport Act 05 of 2009, the National Land Transport Regulations of 2009, the Regulations of Gauteng Public Transport Regulatory Entity of 2011, National Road Traffic Act 93 of 1996, Regulations in terms of the National Road Traffic Act, 1996 and all the by-laws relevant to the local authority within the applicant's area of operation.
- 2. A valid certificate of fitness (COF) must be submitted to the Gauteng Provincial Regulatory Entity on an annual basis, that is, one year from the date of issue.
- 3. The vehicle that was approved for the operations shall not be altered without the approval of the Gauteng Provincial Regulatory Entity.
- 4. The distinguishing mark issued with the operating licence must be displayed on the vehicle at all times in the manner prescribed
- 5. This service is for the conveyance of groups of passengers on pre-arranged trips including special events with a chauffer driven vehicle
- 6. A "special event" means a cultural, marriage, funerals, religious, sporting (supporters or participants), recreational event, or any entertainment, conference, exhibition or show, which is to occur or be held on a specific day or a number of specific consecutive days at a predetermined venue or venues.
- 7. The vehicle must be marked in the prescribed manner.
- 8. In the case of a long distance service the holder must keep in the vehicle a complete passenger list as prescribed, namely, name of passenger, contact person, contact number and address.
- 9. The authority and conditions contained herein may be reviewed at any time.

NOTE: THESÉ CONDITIONS MUST BE DISPLAYED WITHIN THE VEHICLE AT ALL TIMES.

- 1) AOGPGP0117348 2) REDTAQ (PTY) LTD 2015/091779/07 3) 527 STANZA BOPAPE STREET, ARCADIA, PRETORIA, 0083
- 4) not available New OL 5) 1 x 13 (Seating)
- 6) Gazette Number: NMBTSHW34 (21 Jul 2015)

7.1.) Proposed List of Routes

7.1.1.) Charter service

7.1.1.1. Pretoria (Origin), Pretoria (Destination) - GPBRCCHARTER02(1100HM1100HM00210425)THE CONVEYANCE OF : CHARTER TYPE SERVICES.

NATIONAL ROUTE CODE:

BOARD ROUTE CODE:GPBRCCHARTER02

DESTINATION: To points with a common destination within the boundaries of the Republic of South Africa and back to points within the province of Gauteng.

ORIGIN: From points situated within the Province of Gauteng.

DESCRIPTION: Trips must be between points situated within the Province of Gauteng to points with a common destination within the boundaries of the Republic of South Africa and transporting the same group back to the starting points within the Province of Gauteng.

TIME-TABLE: Pre-arranged trips.

SERVICE CONDITIONS IMPOSED BY GAUTENG PROVINCIAL REGULATORY ENTITY:

- 1. This operating license is subject to all relevant provisions of the National Land Transport Act 05 of 2009, the National Land Transport Regulations of 2009, the Regulations of Gauteng Public Transport Regulatory Entity of 2011, National Road Traffic Act 93 of 1996, Regulations in terms of the National Road Traffic Act, 1996 and all the by-laws relevant to the local authority within the applicant's area of operation.
- 2. A valid certificate of fitness (COF) must be submitted to the Gauteng Provincial Regulatory Entity on an annual basis, that is, one year from the date of issue.
- 3. The vehicle that was approved for the operations shall not be altered without the approval of the Gauteng Provincial Regulatory Entity.
- 4. The distinguishing mark issued with the operating licence must be displayed on the vehicle at all times in the manner prescribed.
- 5. This service is for the conveyance of groups of passengers on pre-arranged trips including special events with a chauffer driven vehicle.
- 6. A "special event" means a cultural, marriage, funerals, religious, sporting (supporters or participants), recreational event, or any entertainment, conference, exhibition or show, which is to occur or be held on a specific day or a number of specific consecutive days at a predetermined venue or venues.
- 7. The vehicle must be marked in the prescribed manner.
- 8. In the case of a long distance service the holder must keep in the vehicle a complete passenger list as prescribed, namely, name of passenger, contact person, contact number and address.
- 9. The authority and conditions contained herein may be reviewed at any time.

NOTE: THESÉ CONDITIONS MUST BE DISPLAYED WITHIN THE VEHICLE AT ALL TIMES.

1) AOGPGP0117349 2) MUSA MAPINDANI 8509145951085 3) 94 ALILE STREET, EASTLYNNE, PRETORIA, 0186

a

4) not available New OL 5) 1 x 4 (Seating)

Gazette Number: NMBTSHW34 (21 Jul 2015) 6)

7.1.) Proposed List of Routes

7.1.1.) Charter service

7.1.1.1. Pretoria (Origin), Pretoria (Destination) - GPBRCCHARTER02(1100HM1100HM00210425)THE CONVEYANCE OF: CHARTER TYPE SERVICES.

NATIONAL ROUTE CODE:

BOARD ROUTE CODE:GPBRCCHARTER02

DESTINATION: To points with a common destination within the boundaries of the Republic of South Africa and back to points within the province of Gauteng.

ORIGIN: From points situated within the Province of Gauteng.

DESCRIPTION: Trips must be between points situated within the Province of Gauteng to points with a common destination within the boundaries of the Republic of South Africa and transporting the same group back to the starting points within the Province of Gauteng.

TIME-TABLE: Pre-arranged trips.

SERVICE CONDITIONS IMPOSED BY GAUTENG PROVINCIAL REGULATORY ENTITY:

- 1. This operating license is subject to all relevant provisions of the National Land Transport Act 05 of 2009, the National Land Transport Regulations of 2009, the Regulations of Gauteng Public Transport Regulatory Entity of 2011, National Road Traffic Act 93 of 1996, Regulations in terms of the National Road Traffic Act, 1996 and all the by-laws relevant to the local authority within the applicant's area of operation.
- 2. A valid certificate of fitness (COF) must be submitted to the Gauteng Provincial Regulatory Entity on an annual basis, that is, one year from the date of issue.
- 3. The vehicle that was approved for the operations shall not be altered without the approval of the Gauteng Provincial Regulatory Entity
- 4. The distinguishing mark issued with the operating licence must be displayed on the vehicle at all times in the manner
- 5. This service is for the conveyance of groups of passengers on pre-arranged trips including special events with a chauffer driven vehicle.
- 6. A "special event" means a cultural, marriage, funerals, religious, sporting (supporters or participants), recreational event, or any entertainment, conference, exhibition or show, which is to occur or be held on a specific day or a number of specific consecutive days at a predetermined venue or venues.
- 7. The vehicle must be marked in the prescribed manner.
- 8. In the case of a long distance service the holder must keep in the vehicle a complete passenger list as prescribed, namely, name of passenger, contact person, contact number and address.
- 9. The authority and conditions contained herein may be reviewed at any time

NOTE: THESE CONDITIONS MUST BE DISPLAYED WITHIN THE VEHICLE AT ALL TIMES.

1) AOGPGP0117353 2) MAKALELA SHUTTLE SERVICES CC 3) 304 PARKZIGHT, CNR ANDRIES AND MINAAR STREET, PRETORIA, 0002 2008/211708/23

4) not available New OL 5) 1 x 4 (Seating)

Gazette Number: NMBTSHW34 (21 Jul 2015) 6)

7.1.) Proposed List of Routes

7.1.1.) Charter service

7.1.1.1. Pretoria (Origin), Pretoria (Destination) - GPBRCCHARTER02(1100HM1100HM00210425)THE CONVEYANCE OF : CHARTER TYPE SERVICES.

NATIONAL ROUTE CODE:

BOARD ROUTE CODE:GPBRCCHARTER02

DESTINATION: To points with a common destination within the boundaries of the Republic of South Africa and back to points within the province of Gauteng.

ORIGIN: From points situated within the Province of Gauteng.

DESCRIPTION: Trips must be between points situated within the Province of Gauteng to points with a common destination within the boundaries of the Republic of South Africa and transporting the same group back to the starting points within the Province of Gauteng.

TIME-TABLE: Pre-arranged trips.

SERVICE CONDITIONS IMPOSED BY GAUTENG PROVINCIAL REGULATORY ENTITY:

- 1. This operating license is subject to all relevant provisions of the National Land Transport Act 05 of 2009, the National Land Transport Regulations of 2009, the Regulations of Gauteng Public Transport Regulatory Entity of 2011, National Road Traffic Act, 1996 and all the by-laws relevant to the local authority within the applicant's area of operation.
- 2. A valid certificate of fitness (COF) must be submitted to the Gauteng Provincial Regulatory Entity on an annual basis, that is, one year from the date of issue.
- 3. The vehicle that was approved for the operations shall not be altered without the approval of the Gauteng Provincial Regulatory Entity.

- 4. The distinguishing mark issued with the operating licence must be displayed on the vehicle at all times in the manner prescribed.
- 5. This service is for the conveyance of groups of passengers on pre-arranged trips including special events with a chauffer driven vehicle.
- 6. A "special event" means a cultural, marriage, funerals, religious, sporting (supporters or participants), recreational event, or any entertainment, conference, exhibition or show, which is to occur or be held on a specific day or a number of specific consecutive days at a predetermined venue or venues.
- 7. The vehicle must be marked in the prescribed manner.
- 8. In the case of a long distance service the holder must keep in the vehicle a complete passenger list as prescribed, namely, name of passenger, contact person, contact number and address.
- 9. The authority and conditions contained herein may be reviewed at any time.

NOTE: THESÉ CONDITIONS MUST BE DISPLAYED WITHIN THE VEHICLE AT ALL TIMES.

1) AOGPGP0117355 2) HARRYCON (PTY) LTD 2015/073466/03) 1362 BLOCK P, SOSHANGUVE, TSHWANE, 0152 9

4) not available New OL 5) 1 x 29 (Seating)

6) Gazette Number: NMBTSHW34 (21 Jul 2015)

7.1.) Proposed List of Routes

7.1.1.) Charter service

7.1.1.1. Pretoria (Origin), Pretoria (Destination) - GPBRCCHARTER02(1100HM1100HM00210425)THE CONVEYANCE OF : CHARTER TYPE SERVICES.

NATIONAL ROUTE CODE:

BOARD ROUTE CODE: GPBRCCHARTER02

DESTINATION: To points with a common destination within the boundaries of the Republic of South Africa and back to points within the province of Gauteng.

ORIGIN: From points situated within the Province of Gauteng.

DESCRIPTION: Trips must be between points situated within the Province of Gauteng to points with a common destination within the boundaries of the Republic of South Africa and transporting the same group back to the starting points within the Province of Gauteng.

TIME-TABLE: Pre-arranged trips.

SERVICE CONDITIONS IMPOSED BY GAUTENG PROVINCIAL REGULATORY ENTITY:

- 1. This operating license is subject to all relevant provisions of the National Land Transport Act 05 of 2009, the National Land Transport Regulations of 2009, the Regulations of Gauteng Public Transport Regulatory Entity of 2011, National Road Traffic Act 93 of 1996, Regulations in terms of the National Road Traffic Act, 1996 and all the by-laws relevant to the local authority within the applicant's area of operation.
- 2. A valid certificate of fitness (COF) must be submitted to the Gauteng Provincial Regulatory Entity on an annual basis, that is, one year from the date of issue.
- 3. The vehicle that was approved for the operations shall not be altered without the approval of the Gauteng Provincial Regulatory Entity.
- 4. The distinguishing mark issued with the operating licence must be displayed on the vehicle at all times in the manner prescribed.
- 5. This service is for the conveyance of groups of passengers on pre-arranged trips including special events with a chauffer driven vehicle
- 6. A "special event" means a cultural, marriage, funerals, religious, sporting (supporters or participants), recreational event, or any entertainment, conference, exhibition or show, which is to occur or be held on a specific day or a number of specific consecutive days at a predetermined venue or venues.
- 7. The vehicle must be marked in the prescribed manner.
- s. In the case of a long distance service the holder must keep in the vehicle a complete passenger list as prescribed, namely, name of passenger, contact person, contact number and address.
- 9. The authority and conditions contained herein may be reviewed at any time.

NOTE: THESE CONDITIONS MUST BE DISPLAYED WITHIN THE VEHICLE AT ALL TIMES.

- 1) AOGPGP0117356 2) HARRYCON (PTY) LTD 2015/073466/03) 1362 BLOCK P, SOSHANGUVE, TSHWANE, 0152 0
- 4) not available New OL 5) 1 x 29 (Seating)

6) Gazette Number: NMBTSHW34 (21 Jul 2015)

7.1.) Proposed List of Routes

7.1.1.) Charter service

7.1.1.1. Pretoria (Origin), Pretoria (Destination) - GPBRCCHARTER02(1100HM1100HM00210425)THE CONVEYANCE OF : CHARTER TYPE SERVICES.

NATIONAL ROUTE CODE:

BOARD ROUTE CODE:GPBRCCHARTER02

DESTINATION: To points with a common destination within the boundaries of the Republic of South Africa and back to points within the province of Gauteng.

ORIGIN: From points situated within the Province of Gauteng.

DESCRIPTION: Trips must be between points situated within the Province of Gauteng to points with a common destination within the boundaries of the Republic of South Africa and transporting the same group back to the starting points within the Province of Gauteng.

TIME-TABLE: Pre-arranged trips.

SERVICE CONDITIONS IMPOSED BY GAUTENG PROVINCIAL REGULATORY ENTITY:

- 1. This operating license is subject to all relevant provisions of the National Land Transport Act 05 of 2009, the National Land Transport Regulations of 2009, the Regulations of Gauteng Public Transport Regulatory Entity of 2011, National Road Traffic Act 93 of 1996, Regulations in terms of the National Road Traffic Act, 1996 and all the by-laws relevant to the local authority within the applicant's area of operation.
- 2. A valid certificate of fitness (COF) must be submitted to the Gauteng Provincial Regulatory Entity on an annual basis, that is, one year from the date of issue.
- 3. The vehicle that was approved for the operations shall not be altered without the approval of the Gauteng Provincial Regulatory Entity.
- 4. The distinguishing mark issued with the operating licence must be displayed on the vehicle at all times in the manner
- 5. This service is for the conveyance of groups of passengers on pre-arranged trips including special events with a
- 6. A "special event" means a cultural, marriage, funerals, religious, sporting (supporters or participants), recreational event, or any entertainment, conference, exhibition or show, which is to occur or be held on a specific day or a number of specific consecutive days at a predetermined venue or venues.
- 7. The vehicle must be marked in the prescribed manner.
- 8. In the case of a long distance service the holder must keep in the vehicle a complete passenger list as prescribed, namely, name of passenger, contact person, contact number and address.
- 9. The authority and conditions contained herein may be reviewed at any time.

NOTE: THESE CONDITIONS MUST BE DISPLAYED WITHIN THE VEHICLE AT ALL TIMES.

1) AOGPGP0117356 2) HARRYCON (PTY) LTD 2015/073466/03) 1362 BLOCK P, SOSHANGUVE, TSHWANE, 0152

4) not available New OL 5) 1 x 29 (Seating)

Gazette Number: NMBTSHW34 (21 Jul 2015) 6)

7.1.) Proposed List of Routes

7.1.1.) Charter service

7.1.1.1. Pretoria (Origin), Pretoria (Destination) - GPBRCCHARTER02(1100HM1100HM00210425)THE CONVEYANCE OF : CHARTER TYPE SERVICES.

NATIONAL ROUTE CODE:

BOARD ROUTE CODE: GPBRCCHARTER02

DESTINATION: To points with a common destination within the boundaries of the Republic of South Africa and back to points within the province of Gauteng.

ORIGIN: From points situated within the Province of Gauteng.

DESCRIPTION: Trips must be between points situated within the Province of Gauteng to points with a common destination within the boundaries of the Republic of South Africa and transporting the same group back to the starting points within the Province of Gauteng.

TIME-TABLE: Pre-arranged trips.
SERVICE CONDITIONS IMPOSED BY GAUTENG PROVINCIAL REGULATORY ENTITY:

- 1. This operating license is subject to all relevant provisions of the National Land Transport Act 05 of 2009, the National Land Transport Regulations of 2009, the Regulations of Gauteng Public Transport Regulatory Entity of 2011, National Road Traffic Act 93 of 1996, Regulations in terms of the National Road Traffic Act, 1996 and all the by-laws relevant to the local authority within the applicant's area of operation.
- 2. A valid certificate of fitness (COF) must be submitted to the Gauteng Provincial Regulatory Entity on an annual basis, that is, one year from the date of issue.
- 3. The vehicle that was approved for the operations shall not be altered without the approval of the Gauteng Provincial Regulatory Entity
- 4. The distinguishing mark issued with the operating licence must be displayed on the vehicle at all times in the manner prescribed.
- . 5. This service is for the conveyance of groups of passengers on pre-arranged trips including special events with a chauffer driven vehicle.
- 6. A "special event" means a cultural, marriage, funerals, religious, sporting (supporters or participants), recreational event, or any entertainment, conference, exhibition or show, which is to occur or be held on a specific day or a number of specific consecutive days at a predetermined venue or venues.
- 7. The vehicle must be marked in the prescribed manner.
- 8. In the case of a long distance service the holder must keep in the vehicle a complete passenger list as prescribed, namely, name of passenger, contact person, contact number and address.
- 9. The authority and conditions contained herein may be reviewed at any time.

NOTE: THESE CONDITIONS MUST BE DISPLAYED WITHIN THE VEHICLE AT ALL TIMES.

1) AOGPGP0117358 2) EMR TOURS 2002/097877/23

3) PO BOX 462, WINTERVELD, PRETORIA, 0198

4) not available

New OL

5) 1 x 64 (Seating)

6)

Gazette Number: NMBTSHW34 (21 Jul 2015)

7.1.) Proposed List of Routes

7.1.1.) Charter service

7.1.1.1. Pretoria (Origin), Pretoria (Destination) - GPBRCCHARTER02(1100HM1100HM00210425)THE CONVEYANCE OF : CHARTER TYPE SERVICES.

NATIONAL ROUTE CODE:

BOARD ROUTE CODE: GPBRCCHARTER02

DESTINATION: To points with a common destination within the boundaries of the Republic of South Africa and back to points within the province of Gauteng.

ORIGIN: From points situated within the Province of Gauteng.

DESCRIPTION: Trips must be between points situated within the Province of Gauteng to points with a common destination within the boundaries of the Republic of South Africa and transporting the same group back to the starting points within the Province of Gauteng.

TIME-TABLE: Pre-arranged trips.

SERVICE CONDITIONS IMPOSED BY GAUTENG PROVINCIAL REGULATORY ENTITY:

- 1. This operating license is subject to all relevant provisions of the National Land Transport Act 05 of 2009, the National Land Transport Regulations of 2009, the Regulations of Gauteng Public Transport Regulatory Entity of 2011, National Road Traffic Act 93 of 1996, Regulations in terms of the National Road Traffic Act, 1996 and all the by-laws relevant to the local authority within the applicant's area of operation.
- 2. A valid certificate of fitness (COF) must be submitted to the Gauteng Provincial Regulatory Entity on an annual basis, that is, one year from the date of issue.
- 3. The vehicle that was approved for the operations shall not be altered without the approval of the Gauteng Provincial Regulatory Entity.
- 4. The distinguishing mark issued with the operating licence must be displayed on the vehicle at all times in the manner prescribed.
- 5. This service is for the conveyance of groups of passengers on pre-arranged trips including special events with a chauffer driven vehicle.
- 6. A "special event" means a cultural, marriage, funerals, religious, sporting (supporters or participants), recreational event, or any entertainment, conference, exhibition or show, which is to occur or be held on a specific day or a number of specific consecutive days at a predetermined venue or venues.
- 7. The vehicle must be marked in the prescribed manner.
- 8. In the case of a long distance service the holder must keep in the vehicle a complete passenger list as prescribed, namely, name of passenger, contact person, contact number and address.
- 9. The authority and conditions contained herein may be reviewed at any time.

NOTE: THESE CONDITIONS MUST BE DISPLAYED WITHIN THE VEHICLE AT ALL TIMES.

1) AOGPGP0117358 2) EMR TOURS 2002/097877/23

3) PO BOX 462, WINTERVELD, PRETORIA, 0198

not avai

4) not available New OL

5) 1 x 64 (Seating)

)

Gazette Number: NMBTSHW34 (21 Jul 2015)

7.1.) Proposed List of Routes

7.1.1.) Charter service

7.1.1.1. Pretoria (Origin), Pretoria (Destination) - GPBRCCHARTER02(1100HM1100HM00210425)THE CONVEYANCE OF : CHARTER TYPE SERVICES.

NATIONAL ROUTE CODE:

BOARD ROUTE CODE: GPBRCCHARTER02

DESTINATION: To points with a common destination within the boundaries of the Republic of South Africa and back to points within the province of Gauteng.

ORIGIN: From points situated within the Province of Gauteng.

DESCRIPTION: Trips must be between points situated within the Province of Gauteng to points with a common destination within the boundaries of the Republic of South Africa and transporting the same group back to the starting points within the Province of Gauteng.

. TIME-TABLE: Pre-arranged trips.

SERVICE CONDITIONS IMPOSED BY GAUTENG PROVINCIAL REGULATORY ENTITY:

1. This operating license is subject to all relevant provisions of the National Land Transport Act 05 of 2009, the National Land Transport Regulations of 2009, the Regulations of Gauteng Public Transport Regulatory Entity of 2011, National Road Traffic Act 93 of 1996, Regulations in terms of the National Road Traffic Act, 1996 and all the by-laws relevant to

the local authority within the applicant's area of operation.

- 2. A valid certificate of fitness (COF) must be submitted to the Gauteng Provincial Regulatory Entity on an annual basis, that is, one year from the date of issue.
- 3. The vehicle that was approved for the operations shall not be altered without the approval of the Gauteng Provincial Regulatory Entity
- 4. The distinguishing mark issued with the operating licence must be displayed on the vehicle at all times in the manner
- 5. This service is for the conveyance of groups of passengers on pre-arranged trips including special events with a
- 6. A "special event" means a cultural, marriage, funerals, religious, sporting (supporters or participants), recreational event, or any entertainment, conference, exhibition or show, which is to occur or be held on a specific day or a number of specific consecutive days at a predetermined venue or venues.
- 7. The vehicle must be marked in the prescribed manner.
- 8. In the case of a long distance service the holder must keep in the vehicle a complete passenger list as prescribed, namely, name of passenger, contact person, contact number and address.
- 9. The authority and conditions contained herein may be reviewed at any time

NOTE: THESE CONDITIONS MUST BE DISPLAYED WITHIN THE VEHICLE AT ALL TIMES.

1) AOGPGP0117358 2) EMR TOURS 2002/097877/23

3) PO BOX 462, WINTERVELD, PRETORIA, 0198

4) not available New OL 5) 1 x 64 (Seating)

6)

Gazette Number: NMBTSHW34 (21 Jul 2015)

7.1.) Proposed List of Routes

7.1.1.) Charter service

7.1.1.1. Pretoria (Origin), Pretoria (Destination) - GPBRCCHARTER02(1100HM1100HM00210425)THE CONVEYANCE OF: CHARTER TYPE SERVICES.

NATIONAL ROUTE CODE:

BOARD ROUTE CODE:GPBRCCHARTER02

DESTINATION: To points with a common destination within the boundaries of the Republic of South Africa and back to points within the province of Gauteng

ORIGIN: From points situated within the Province of Gauteng.

DESCRIPTION: Trips must be between points situated within the Province of Gauteng to points with a common destination within the boundaries of the Republic of South Africa and transporting the same group back to the starting points within the Province of Gauteng.

TIME-TABLE: Pre-arranged trips.
SERVICE CONDITIONS IMPOSED BY GAUTENG PROVINCIAL REGULATORY ENTITY:

- 1. This operating license is subject to all relevant provisions of the National Land Transport Act 05 of 2009, the National Land Transport Regulations of 2009, the Regulations of Gauteng Public Transport Regulatory Entity of 2011, National Road Traffic Act, 1996 and all the by-laws relevant to the local authority within the applicant's area of operation.
- 2. A valid certificate of fitness (COF) must be submitted to the Gauteng Provincial Regulatory Entity on an annual basis, that is, one year from the date of issue.
- 3. The vehicle that was approved for the operations shall not be altered without the approval of the Gauteng Provincial Regulatory Entity
- 4. The distinguishing mark issued with the operating licence must be displayed on the vehicle at all times in the manner prescribed.
- 5. This service is for the conveyance of groups of passengers on pre-arranged trips including special events with a chauffer driven vehicle.
- 6. A "special event" means a cultural, marriage, funerals, religious, sporting (supporters or participants), recreational event, or any entertainment, conference, exhibition or show, which is to occur or be held on a specific day or a number of specific consecutive days at a predetermined venue or venues.
- 7. The vehicle must be marked in the prescribed manner.
- 8. In the case of a long distance service the holder must keep in the vehicle a complete passenger list as prescribed, namely, name of passenger, contact person, contact number and address.
- 9. The authority and conditions contained herein may be reviewed at any time.

NOTE: THESE CONDITIONS MUST BE DISPLAYED WITHIN THE VEHICLE AT ALL TIMES.

1) AOGPGP0117369 2) SITLULIWE AMOS MABONA 6907025411083 New OL

3) 581 CHADWICK STREET, MONTANA GARDENS,

4) not available

PRETORIA, 0159 5) 1 x 14 (Seating)

Gazette Number: NMBTSHW34 (21 Jul 2015)

7.1.) Proposed List of Routes

7.1.1.) Charter service

7.1.1.1. Pretoria (Origin), Pretoria (Destination) - GPBRCCHARTER02(1100HM1100HM00210425)THE CONVEYANCE OF : CHARTER TYPE SERVICES.

NATIONAL ROUTE CODE:

BOARD ROUTE CODE:GPBRCCHARTER02

DESTINATION: To points with a common destination within the boundaries of the Republic of South Africa and back to points within the province of Gauteng.

ORIGIN: From points situated within the Province of Gauteng.

DESCRIPTION: Trips must be between points situated within the Province of Gauteng to points with a common destination within the boundaries of the Republic of South Africa and transporting the same group back to the starting points within the Province of Gauteng.

TIME-TABLE: Pre-arranged trips.

SERVICE CONDITIONS IMPOSED BY GAUTENG PROVINCIAL REGULATORY ENTITY:

- 1. This operating license is subject to all relevant provisions of the National Land Transport Act 05 of 2009, the National Land Transport Regulations of 2009, the Regulations of Gauteng Public Transport Regulatory Entity of 2011, National Road Traffic Act 93 of 1996, Regulations in terms of the National Road Traffic Act, 1996 and all the by-laws relevant to the local authority within the applicant's area of operation.
- 2. A valid certificate of fitness (COF) must be submitted to the Gauteng Provincial Regulatory Entity on an annual basis, that is, one year from the date of issue.
- 3. The vehicle that was approved for the operations shall not be altered without the approval of the Gauteng Provincial Regulatory Entity.
- 4. The distinguishing mark issued with the operating licence must be displayed on the vehicle at all times in the manner prescribed.
- 5. This service is for the conveyance of groups of passengers on pre-arranged trips including special events with a chauffer driven vehicle.
- 6. A "special event" means a cultural, marriage, funerals, religious, sporting (supporters or participants), recreational event, or any entertainment, conference, exhibition or show, which is to occur or be held on a specific day or a number of specific consecutive days at a predetermined venue or venues.
- 7. The vehicle must be marked in the prescribed manner.
- 8. In the case of a long distance service the holder must keep in the vehicle a complete passenger list as prescribed, namely, name of passenger, contact person, contact number and address.
- 9. The authority and conditions contained herein may be reviewed at any time.

NOTE: THESÉ CONDITIONS MUST BE DISPLAYED WITHIN THE VÉHICLE AT ALL TIMES.

1) AOGPGP0117377 2) K2014254379 (SOUTH AFRICA) 3) 9032 OLIEVENHOUTBOSCH, EXTENSION 36, 9 2014/254379/07 CENTURION, 0186

4) not available New OL 5) 1 x 4 (Seating)

Gazette Number: NMBTSHW34 (21 Jul 2015)

- 7.1.) Proposed List of Routes
- 7.1.1.) Charter service
- 7.1.1.1. Pretoria (Origin), Pretoria (Destination) GPBRCCHARTER02(1100HM1100HM00210425)THE CONVEYANCE OF : CHARTER TYPE SERVICES.

NATIONAL ROUTE CODE:

BOARD ROUTE CODE:GPBRCCHARTER02

DESTINATION: To points with a common destination within the boundaries of the Republic of South Africa and back to points within the province of Gauteng.

ORIGIN: From points situated within the Province of Gauteng.

DESCRIPTION: Trips must be between points situated within the Province of Gauteng to points with a common destination within the boundaries of the Republic of South Africa and transporting the same group back to the starting points within the Province of Gauteng.

TIME-TABLE: Pre-arranged trips.

SERVICE CONDITIONS IMPOSED BY GAUTENG PROVINCIAL REGULATORY ENTITY:

- 1. This operating license is subject to all relevant provisions of the National Land Transport Act 05 of 2009, the National Land Transport Regulations of 2009, the Regulations of Gauteng Public Transport Regulatory Entity of 2011, National Road Traffic Act 93 of 1996, Regulations in terms of the National Road Traffic Act, 1996 and all the by-laws relevant to the local authority within the applicant's area of operation.
- 2. A valid certificate of fitness (COF) must be submitted to the Gauteng Provincial Regulatory Entity on an annual basis, that is, one year from the date of issue.
- 3. The vehicle that was approved for the operations shall not be altered without the approval of the Gauteng Provincial Regulatory Entity.
- 4. The distinguishing mark issued with the operating licence must be displayed on the vehicle at all times in the manner prescribed.
- 5. This service is for the conveyance of groups of passengers on pre-arranged trips including special events with a chauffer driven vehicle.
- 6. A "special event" means a cultural, marriage, funerals, religious, sporting (supporters or participants), recreational event, or any entertainment, conference, exhibition or show, which is to occur or be held on a specific day or a number of

specific consecutive days at a predetermined venue or venues.

7. The vehicle must be marked in the prescribed manner.

8. In the case of a long distance service the holder must keep in the vehicle a complete passenger list as prescribed, namely, name of passenger, contact person, contact number and address.

9. The authority and conditions contained herein may be reviewed at any time.

NOTE: THESÉ CONDITIONS MUST BE DISPLAYED WITHIN THE VEHICLE AT ALL TIMES.

1) AOGPGP0117380 2) THAPELO MATHEBULA 811015050208**5**) 115 MAUSER AVENUE, ELANDSPOORT, PRETORIA WEST. 0183

4) not available New OL 5) 1 x 4 (Seating)

6) Gazette Number: NMBTSHW34 (21 Jul 2015)

7.1.) Proposed List of Routes

7.1.1.) Charter service

7.1.1.1. Pretoria (Origin), Pretoria (Destination) - GPBRCCHARTER02(1100HM1100HM00210425)THE CONVEYANCE OF : CHARTER TYPE SERVICES.

NATIONAL ROUTE CODE:

BOARD ROUTE CODE:GPBRCCHARTER02

DESTINATION: To points with a common destination within the boundaries of the Republic of South Africa and back to points within the province of Gauteng.

ORIGIN: From points situated within the Province of Gauteng.

DESCRIPTION: Trips must be between points situated within the Province of Gauteng to points with a common destination within the boundaries of the Republic of South Africa and transporting the same group back to the starting points within the Province of Gauteng.

TIME-TABLE: Pre-arranged trips

SERVICE CONDITIONS IMPOSED BY GAUTENG PROVINCIAL REGULATORY ENTITY:

- 1. This operating license is subject to all relevant provisions of the National Land Transport Act 05 of 2009, the National Land Transport Regulations of 2009, the Regulations of Gauteng Public Transport Regulatory Entity of 2011, National Road Traffic Act 93 of 1996, Regulations in terms of the National Road Traffic Act, 1996 and all the by-laws relevant to the local authority within the applicant's area of operation.
- 2. A valid certificate of fitness (COF) must be submitted to the Gauteng Provincial Regulatory Entity on an annual basis, that is, one year from the date of issue.
- 3. The vehicle that was approved for the operations shall not be altered without the approval of the Gauteng Provincial Regulatory Entity.
- 4. The distinguishing mark issued with the operating licence must be displayed on the vehicle at all times in the manner prescribed.
- 5. This service is for the conveyance of groups of passengers on pre-arranged trips including special events with a chauffer driven vehicle.
- 6. A "special event" means a cultural, marriage, funerals, religious, sporting (supporters or participants), recreational event, or any entertainment, conference, exhibition or show, which is to occur or be held on a specific day or a number of specific consecutive days at a predetermined venue or venues.

3) 2172 CAROUSEL SECTION B, RAMOTSE,

HAMMANSKRAAL, 0400

- 7. The vehicle must be marked in the prescribed manner.
- 8. In the case of a long distance service the holder must keep in the vehicle a complete passenger list as prescribed, namely, name of passenger, contact person, contact number and address.
- 9. The authority and conditions contained herein may be reviewed at any time

NOTE: THESE CONDITIONS MUST BE DISPLAYED WITHIN THE VEHICLE AT ALL TIMES.

1) AOGPGP0117382 2) WALTER SELLO MABATLE

5 6004166017083

4) not available New OL 5) 1 x 21 (Seating)

6) Gazette Number: NMBTSHW34 (21 Jul 2015)

7.1.) Proposed List of Routes

7.1.1.) Charter service

7.1.1.1. Pretoria (Origin), Pretoria (Destination) - GPBRCCHARTER02(1100HM1100HM00210425)THE CONVEYANCE OF : CHARTER TYPE SERVICES.

NATIONAL ROUTE CODE:

BOARD ROUTE CODE:GPBRCCHARTER02

DESTINATION: To points with a common destination within the boundaries of the Republic of South Africa and back to points within the province of Gauteng.

ORIGIN: From points situated within the Province of Gauteng.

DESCRIPTION: Trips must be between points situated within the Province of Gauteng to points with a common destination within the boundaries of the Republic of South Africa and transporting the same group back to the starting points within the Province of Gauteng.

TIME-TABLE: Pre-arranged trips.

SERVICE CONDITIONS IMPOSED BY GAUTENG PROVINCIAL REGULATORY ENTITY:

- 1. This operating license is subject to all relevant provisions of the National Land Transport Act 05 of 2009, the National Land Transport Regulations of 2009, the Regulations of Gauteng Public Transport Regulatory Entity of 2011, National Road Traffic Act 93 of 1996, Regulations in terms of the National Road Traffic Act, 1996 and all the by-laws relevant to the local authority within the applicant's area of operation.
- 2. A valid certificate of fitness (COF) must be submitted to the Gauteng Provincial Regulatory Entity on an annual basis, that is, one year from the date of issue.
- 3. The vehicle that was approved for the operations shall not be altered without the approval of the Gauteng Provincial Regulatory Entity.
- 4. The distinguishing mark issued with the operating licence must be displayed on the vehicle at all times in the manner
- 5. This service is for the conveyance of groups of passengers on pre-arranged trips including special events with a
- 6. A "special event" means a cultural, marriage, funerals, religious, sporting (supporters or participants), recreational event, or any entertainment, conference, exhibition or show, which is to occur or be held on a specific day or a number of specific consecutive days at a predetermined venue or venues.
- 7. The vehicle must be marked in the prescribed manner.
- 8. In the case of a long distance service the holder must keep in the vehicle a complete passenger list as prescribed, namely, name of passenger, contact person, contact number and address.
- 9. The authority and conditions contained herein may be reviewed at any time

NOTE: THESE CONDITIONS MUST BE DISPLAYED WITHIN THE VEHICLE AT ALL TIMES.

1) AOGPGP0117382 2) PHILEMON MALUSI MOKGETLE

3) 13 ZONE 7, GA-RANKUWA, PRETORIA, 0152

6805305642080

4) not available New OL

5) 1 x 15 (Seating)

6)

Gazette Number: NMBTSHW34 (21 Jul 2015)

7.1.) Proposed List of Routes

7.1.1.) Charter service

7.1.1.1. Pretoria (Origin), Pretoria (Destination) - GPBRCCHARTER02(1100HM1100HM00210425)THE CONVEYANCE OF : CHARTER TYPE SERVICES.

NATIONAL ROUTE CODE:

BOARD ROUTE CODE:GPBRCCHARTER02

DESTINATION: To points with a common destination within the boundaries of the Republic of South Africa and back to points within the province of Gauteng.

ORIGIN: From points situated within the Province of Gauteng.

DESCRIPTION: Trips must be between points situated within the Province of Gauteng to points with a common destination within the boundaries of the Republic of South Africa and transporting the same group back to the starting points within the Province of Gauteng.

TIME-TABLE: Pre-arranged trips.

SERVICE CONDITIONS IMPOSED BY GAUTENG PROVINCIAL REGULATORY ENTITY

- 1. This operating license is subject to all relevant provisions of the National Land Transport Act 05 of 2009, the National Land Transport Regulations of 2009, the Regulations of Gauteng Public Transport Regulatory Entity of 2011, National Road Traffic Act 93 of 1996, Regulations in terms of the National Road Traffic Act, 1996 and all the by-laws relevant to the local authority within the applicant's area of operation.
- 2. A valid certificate of fitness (COF) must be submitted to the Gauteng Provincial Regulatory Entity on an annual basis, that is, one year from the date of issue.
- 3. The vehicle that was approved for the operations shall not be altered without the approval of the Gauteng Provincial Regulatory Entity.
- 4. The distinguishing mark issued with the operating licence must be displayed on the vehicle at all times in the manner prescribed.
- 5. This service is for the conveyance of groups of passengers on pre-arranged trips including special events with a chauffer driven vehicle.
- 6. A "special event" means a cultural, marriage, funerals, religious, sporting (supporters or participants), recreational event, or any entertainment, conference, exhibition or show, which is to occur or be held on a specific day or a number of specific consecutive days at a predetermined venue or venues.
- 7. The vehicle must be marked in the prescribed manner.
- 8. In the case of a long distance service the holder must keep in the vehicle a complete passenger list as prescribed, namely, name of passenger, contact person, contact number and address.
- 9. The authority and conditions contained herein may be reviewed at any time.

NOTE: THESE CONDITIONS MUST BE DISPLAYED WITHIN THE VEHICLE AT ALL TIMES.

PRETORIA, 0122

3) 1874 EXTENSION 2, MAMELODI GARDENS,

1) AOGPGP0117365 2) ZWELIBANZI BABSIE MKHIZE

4705085566081

4) not available New OL

5) 1 x 9 (Seating) Gazette Number: NMBTSHW34 (21 Jul 2015) 6)

7.1.) Proposed List of Routes

7.1.1.) Educational Transport

7.1.1.1. Mamelodi (Pretoria) (Origin), Mamelodi (Pretoria) (Destination) - GPBRCEDUMKH(1205RN1205RN00206733)The conveyance of Education service:

National Route code:

Board route code:

Destination: NORRIDGE PARK PRIMARY SCHOOL

Origin: MAMELODI EAST

Description: The Education service is specifically for the conveyance of learners, students, pre-school children, and supervisors between places of residence (their) and Education, institutions.

Time Tables: The schedules for this service is as follows:

Departure times:

Return times:

Service conditions imposed by the Gauteng Provincial Regulatory Entity:

- 1. This operating license is subject to all relevant provisions of the National Land Transport Act 05 of 2009, the National Land Transport Regulations of 2009, the Regulations of Gauteng Public Transport Regulatory Entity of 2011, National Road Traffic Act 93 of 1996, Regulations in terms of the National Road Traffic Act, 1996 and all the by-laws relevant to the local authorities where the operator operates.
- 2. A valid certificate of fitness (COF) must be submitted to the Board on an annual basis, that is, one year from the date of issue.
- 3. The distinguishing mark issued with the operating licence must be displayed on the vehicle at all times in the manner prescribed.
- 4. The operator is also allowed to transport individuals or groups of passengers (Learners and educators) to and from their educational institution on unscheduled trips that are concerned exclusively with education-related activities
- 5. The holder of this operating licence must have in their vehicle, at all times, a completed passenger list reflecting the name, contact person, contact number and address of each passenger.
- 6. The vehicle that was approved for the operations shall not be altered without the Gauteng Provincial Regulatory Entity approval.
- . The authority and conditions contained herein may be reviewed at any time.

NOTE: THESE CONDITIONS MUST BE DISPLAYED WITHIN THE VEHICLE AT ALL TIMES.

7.1.2.) Charter service

7.1.2.1. Pretoria (Origin), Pretoria (Destination) - GPBRCCHARTER02(1100HM1100HM00210425)THE CONVEYANCE OF: CHARTER TYPE SERVICES.

NATIONAL ROUTE CODE:

BOARD ROUTE CODE:GPBRCCHARTER02

DESTINATION: To points with a common destination within the boundaries of the Republic of South Africa and back to points within the province of Gauteng.

ORIGIN: From points situated within the Province of Gauteng.

DESCRIPTION: Trips must be between points situated within the Province of Gauteng to points with a common destination within the boundaries of the Republic of South Africa and transporting the same group back to the starting points within the Province of Gauteng. TIME-TABLE: Pre-arranged trips.

SERVICE CONDITIONS IMPOSED BY GAUTENG PROVINCIAL REGULATORY ENTITY:

- 1. This operating license is subject to all relevant provisions of the National Land Transport Act 05 of 2009, the National Land Transport Regulations of 2009, the Regulations of Gauteng Public Transport Regulatory Entity of 2011, National Road Traffic Act 93 of 1996, Regulations in terms of the National Road Traffic Act, 1996 and all the by-laws relevant to the local authority within the applicant's area of operation.
- 2. A valid certificate of fitness (COF) must be submitted to the Gauteng Provincial Regulatory Entity on an annual basis, that is, one year from the date of issue.
- 3. The vehicle that was approved for the operations shall not be altered without the approval of the Gauteng Provincial Regulatory Entity
- 4. The distinguishing mark issued with the operating licence must be displayed on the vehicle at all times in the manner prescribed.
- 5. This service is for the conveyance of groups of passengers on pre-arranged trips including special events with a chauffer driven vehicle.
- 6. A "special event" means a cultural, marriage, funerals, religious, sporting (supporters or participants), recreational event, or any entertainment, conference, exhibition or show, which is to occur or be held on a specific day or a number of specific consecutive days at a predetermined venue or venues.
- 7. The vehicle must be marked in the prescribed manner.
- 8. In the case of a long distance service the holder must keep in the vehicle a complete passenger list as prescribed, namely, name of passenger, contact person, contact number and address.
- 9. The authority and conditions contained herein may be reviewed at any time.

NOTE: THESE CONDITIONS MUST BE DISPLAYED WITHIN THE VEHICLE AT ALL TIMES.

1) AOGPGP0117380 2) MSANYANA JOHN NTULI

3) 1488 BLOCK R, SOSHANGUVE, PRETORIA, 0152

8 5912105533088

4) not available New OL 5) 1 x 4 (Seating)

Gazette Number: NMBTSHW34 (21 Jul 2015) 6)

7.1.) Proposed List of Routes

7.1.1.) Metered taxi

7.1.1.1. Area of Operation - The conveyance: Metered taxi service.

National Route code:

Board route code:

Destination: To any where in the Republic of South Africa. (This must be in accordance with the application made before the Gauteng Provincial Regulatory Entity.).

Origin: The operator is allowed to start the journey from LILIAN NGOYI FORMERLY KNOWN AS VAN DER WALT(PRETORIA)IN TSHWANE METRO.

Description:

Time Tables: Not applicable

Service conditions imposed by the Gauteng Provincial Regulatory Entity:

- 1. This operating license is subject to all relevant provisions of the National Land Transport Act 05 of 2009, the National Land Transport Regulations of 2009, the Regulations of Gauteng Public Transport Regulatory Entity of 2011, National Road Traffic Act 93 of 1996, Regulations in terms of the National Road Traffic Act, 1996 and all the by-laws relevant to the local authorities where the operator operates.
- 2. A valid certificate of fitness (COF) must be submitted to the Gauteng Provincial Regulatory Entity., on an annual basis, that is, one year from the date of issue.
- 3. The distinguishing mark issued with the operating licence must be displayed on the vehicle at all times in the manner prescribed
- 4. The operator is allowed to operate a public transport service by means of a motor vehicle which is designed, or lawfully adapted, in compliance with the National Road Traffic Act, (Act No. 93 of 1996), to carry fewer than 7 seated persons, including the driver, where that vehicle:
- (a) is available for hire by hailing, by telephone or otherwise;
- (b) may stand for hire at a rank as defined above; and
- (c) is equipped with a sealed meter calibrated to the specific vehicle in use, in good working order, for the purpose of determining the fare payable.
- 5. Metered taxis may leave their defined areas of operation if:

They carry the same passengers to and from their destinations or if the taxi returns empty.

- 6. The vehicle must be marked in the prescribed manner.
- 7. The vehicle that was approved for the operations shall not be altered without the Gauteng Provincial Regulatory Entity's approval.
- 8. A metered taxi may be operated at a fare not determined by the meter if the fare for the particular journey is agreed before the journey begins.

The authority and conditions contained herein may be reviewed at any time.
 NOTE: THESE CONDITIONS MUST BE DISPLAYED WITHIN THE VEHICLE AT ALL TIMES.

GPBRCMETVDW(1205N91205N900204969)The conveyance: Metered taxi service.

National Route code:

Board route code:

Destination: To any where in the Republic of South Africa. (This must be in accordance with the application made before the Gauteng Provincial Regulatory Entity.).

Origin: The operator is allowed to start the journey from LILIAN NGOYI FORMERLY KNOWN AS VAN DER WALT(PRETORIA)IN TSHWANE METRO.

Description:

Time Tables: Not applicable

Service conditions imposed by the Gauteng Provincial Regulatory Entity:

- 1. This operating license is subject to all relevant provisions of the National Land Transport Act 05 of 2009, the National Land Transport Regulations of 2009, the Regulations of Gauteng Public Transport Regulatory Entity of 2011, National Road Traffic Act 93 of 1996, Regulations in terms of the National Road Traffic Act, 1996 and all the by-laws relevant to the local authorities where the operator operates.
- 2. A valid certificate of fitness (COF) must be submitted to the Gauteng Provincial Regulatory Entity., on an annual basis, that is, one year from the date of issue.
- 3. The distinguishing mark issued with the operating licence must be displayed on the vehicle at all times in the manner prescribed.
- 4. The operator is allowed to operate a public transport service by means of a motor vehicle which is designed, or lawfully adapted, in compliance with the National Road Traffic Act, (Act No. 93 of 1996), to carry fewer than 7 sealed persons, including the driver, where that vehicle:
- (a) is available for hire by hailing, by telephone or otherwise;
- (b) may stand for hire at a rank as defined above; and
- (c) is equipped with a sealed meter calibrated to the specific vehicle in use, in good working order, for the purpose of

determining the fare payable.

- 5. Metered taxis may leave their defined areas of operation if:
- They carry the same passengers to and from their destinations or if the taxi returns empty.
- 6. The vehicle must be marked in the prescribed manner.
- 7. The vehicle that was approved for the operations shall not be altered without the Gauteng Provincial Regulatory Entity's approval.
- 8. A metered taxi may be operated at a fare not determined by the meter if the fare for the particular journey is agreed before the journey begins.

9. The authority and conditions contained herein may be reviewed at any time.

NOTE: THESE CONDITIONS MUST BE DISPLAYED WITHIN THE VEHICLE AT ALL TIMES.

JOHANNESBURG

Address to which representations must be submitted: The Secretary, Local Road Transportation Board, Private Bag X12, Johannesburg, 2000, and the respective applicant.

Adres waarheen vertoë gerig moet word: Die Sekretaris, Plaaslike Padvervoerraad, Privaat Sak X12, Johannesburg, 2000, en die betrokke applikant.

Full particulars in respect of each application are open to inspection at the Local Road Transportation Board's office.

Volle besonderhede ten opsigte van elke aansoek lê ter insae by die Plaaslike Padvervoerraad se kantoor.

NMBTSHW33

1) AOGPGP0117287 2) SECURIRISK (PTY)LTD 2015/153648/03) P.O BOX 72728, LYNWOOD RIDGE, PRETORIA, 0004

4) not available New OL 5) 1 x 4 (Seating)

Gazette Number: NMBTSHW33 (15 Jul 2015) 6)

7.1.) Proposed List of Routes

7.1.1.) Charter service

7.1.1.1. Pretoria (Origin), Pretoria (Destination) - GPBRCCHARTER02(1100HM1100HM00210425)THE CONVEYANCE OF: CHARTER TYPE SERVICES.

NATIONAL ROUTE CODE:

BOARD ROUTE CODE: GPBRCCHARTER02

DESTINATION: To points with a common destination within the boundaries of the Republic of South Africa and back to points within the province of Gauteng.

ORIGIN: From points situated within the Province of Gauteng.

DESCRIPTION: Trips must be between points situated within the Province of Gauteng to points with a common destination within the boundaries of the Republic of South Africa and transporting the same group back to the starting points within the Province of Gauteng.

. TIME-TABLE: Pre-arranged trips.

SERVICE CONDITIONS IMPOSED BY GAUTENG PROVINCIAL REGULATORY ENTITY:

- 1. This operating license is subject to all relevant provisions of the National Land Transport Act 05 of 2009, the National Land Transport Regulations of 2009, the Regulations of Gauteng Public Transport Regulatory Entity of 2011, National Road Traffic Act 93 of 1996, Regulations in terms of the National Road Traffic Act, 1996 and all the by-laws relevant to the local authority within the applicant's area of operation.
- 2. A valid certificate of fitness (COF) must be submitted to the Gauteng Provincial Regulatory Entity on an annual basis, that is, one year from the date of issue.
- 3. The vehicle that was approved for the operations shall not be altered without the approval of the Gauteng Provincial Regulatory Entity.
- 4. The distinguishing mark issued with the operating licence must be displayed on the vehicle at all times in the manner prescribed.
- 5. This service is for the conveyance of groups of passengers on pre-arranged trips including special events with a chauffer driven vehicle.
- 6. A "special event" means a cultural, marriage, funerals, religious, sporting (supporters or participants), recreational event, or any entertainment, conference, exhibition or show, which is to occur or be held on a specific day or a number of specific consecutive days at a predetermined venue or venues.
- 7. The vehicle must be marked in the prescribed manner.
- 8. In the case of a long distance service the holder must keep in the vehicle a complete passenger list as prescribed, namely, name of passenger, contact person, contact number and address.
- The authority and conditions contained herein may be reviewed at any time.

NOTE: THESE CONDITIONS MUST BE DISPLAYED WITHIN THE VEHICLE AT ALL TIMES.

- 1) AOGPGP0117287 2) KOTHEN LOGISTICTS (PTY) LTD 6 2014/184506/07

4) not available New OL 6)

3) 527B SERVAAS STREET, PRETORIA WEST,

PRETORIA, 0183 5) 1 x 21 (Seating)

Gazette Number: NMBTSHW33 (15 Jul 2015)

- 7.1.) Proposed List of Routes
- 7.1.1.) Charter service
- 7.1.1.1. Pretoria (Origin), Pretoria (Destination) GPBRCCHARTER02(1100HM1100HM00210425)THE CONVEYANCE OF: CHARTER TYPE SERVICES

NATIONAL ROUTE CODE:

BOARD ROUTE CODE:GPBRCCHARTER02

DESTINATION: To points with a common destination within the boundaries of the Republic of South Africa and back to points within the province of Gauteng.

ORIGIN: From points situated within the Province of Gauteng.

DESCRIPTION: Trips must be between points situated within the Province of Gauteng to points with a common destination within the boundaries of the Republic of South Africa and transporting the same group back to the starting points within the Province of Gauteng.

TIME-TABLE: Pre-arranged trips.

SERVICE CONDITIONS IMPOSED BY GAUTENG PROVINCIAL REGULATORY ENTITY:

- 1. This operating license is subject to all relevant provisions of the National Land Transport Act 05 of 2009, the National Land Transport Regulations of 2009, the Regulations of Gauteng Public Transport Regulatory Entity of 2011, National Road Traffic Act 93 of 1996, Regulations in terms of the National Road Traffic Act, 1996 and all the by-laws relevant to the local authority within the applicant's area of operation.
- 2. A valid certificate of fitness (COF) must be submitted to the Gauteng Provincial Regulatory Entity on an annual basis, that is, one year from the date of issue.
- 3. The vehicle that was approved for the operations shall not be altered without the approval of the Gauteng Provincial

Regulatory Entity.

- 4. The distinguishing mark issued with the operating licence must be displayed on the vehicle at all times in the manner prescribed.
- 5. This service is for the conveyance of groups of passengers on pre-arranged trips including special events with a chauffer driven vehicle.
- 6. A "special event" means a cultural, marriage, funerals, religious, sporting (supporters or participants), recreational event, or any entertainment, conference, exhibition or show, which is to occur or be held on a specific day or a number of specific consecutive days at a predetermined venue or venues.
- 7. The vehicle must be marked in the prescribed manner.
- 8. In the case of a long distance service the holder must keep in the vehicle a complete passenger list as prescribed, namely, name of passenger, contact person, contact number and address.
- 9. The authority and conditions contained herein may be reviewed at any time.

NOTE: THESÉ CONDITIONS MUST BE DISPLAYED WITHIN THE VEHICLE AT ALL TIMES.

1) AOGPGP0117289 2) ZAMA ERIC MASHIMBYE

3 6911305402085

PRETORIA WEST, 0183

4) not available New OL

5) 1 x 4 (Seating)

6)

Gazette Number: NMBTSHW33 (15 Jul 2015)

3) 682 NORMAN EATON AVENUE, PHILIP NEL,

7.1.) Proposed List of Routes

7.1.1.) Tourist service

7.1.1.1. Pretoria CBD (Pretoria) (Origin), Pretoria CBD (Pretoria) (Destination) -

GPBRCTOURIST02(1205N91205N900210398)THE CONVEYANCE OF: TOURIST SERVICES.

NATIONAL ROUTE ROUTE:

BOARD ROUTE CODE:GPBRCTOURIST02

DESTINATION: To all tourist attractions within the Republic of South Africa.

ORIGIN: From points within Gauteng.

DESCRIPTION: Tourists and their personal effects from points within Gauteng to tourist attractions within the Republic of South Africa and return.

TIME-TABLE: On pre-arranged trips.

SERVICES CONDITIONS IMPOSED BY GAUTENG PROVINCIAL REGULATORY ENTITY:

This operating license is subject to all relevant provisions of the National Land Transport Act 05 of 2009, the National Land Transport Regulations of 2009, the Regulations of Gauteng Public Transport Regulatory Entity of 2011, National Road Traffic Act 93 of 1996, Regulations in terms of the National Road Traffic Act, 1996 and all the by-laws relevant to the local authorities where the operator operates.

- 2. A valid certificate of fitness (COF) must be submitted to the Gauteng Provincial Regulatory Entity on an annual basis, that is, one year from the date of issue.
- 3. The distinguishing mark issued with the operating licence must be displayed on the vehicle at all times in the manner prescribed.
- 4. No daily scheduled services operating in accordance with a timetable will be undertaken by the holder of this operating license in terms of this authority from any point referred to in the said authority to any other point referred to herein.
- 5. The same tourist shall embark and disembark at the same point of embarking not withstanding that the point of embarking may differ from the point of disembarking.
- 6. Tourists travel as a group and the tourists. The comprising such a group shall embark and disembark as a group at the same point of embarking not withstanding that the point of embarking may differ from the point of disembarking.

7.1.2.) Charter service

7.1.2.1. Pretoria (Origin), Pretoria (Destination) - GPBRCCHARTER02(1100HM1100HM00210425)THE CONVEYANCE OF : CHARTER TYPE SERVICES.

NATIONAL ROUTE CODE:

BOARD ROUTE CODE:GPBRCCHARTER02

DESTINATION: To points with a common destination within the boundaries of the Republic of South Africa and back to points within the province of Gauteng.

ORIGIN: From points situated within the Province of Gauteng.

DESCRIPTION: Trips must be between points situated within the Province of Gauteng to points with a common destination within the boundaries of the Republic of South Africa and transporting the same group back to the starting points within the Province of Gauteng.

TIME-TABLE: Pre-arranged trips.

SERVICE CONDITIONS IMPOSED BY GAUTENG PROVINCIAL REGULATORY ENTITY:

- 1. This operating license is subject to all relevant provisions of the National Land Transport Act 05 of 2009, the National Land Transport Regulations of 2009, the Regulations of Gauteng Public Transport Regulatory Entity of 2011, National Road Traffic Act 93 of 1996, Regulations in terms of the National Road Traffic Act, 1996 and all the by-laws relevant to the local authority within the applicant's area of operation.
- 2. A valid certificate of fitness (COF) must be submitted to the Gauteng Provincial Regulatory Entity on an annual basis, that is, one year from the date of issue.
- 3. The vehicle that was approved for the operations shall not be altered without the approval of the Gauteng Provincial

Regulatory Entity

- 4. The distinguishing mark issued with the operating licence must be displayed on the vehicle at all times in the manner prescribed.
- 5. This service is for the conveyance of groups of passengers on pre-arranged trips including special events with a chauffer driven vehicle.
- 6. A "special event" means a cultural, marriage, funerals, religious, sporting (supporters or participants), recreational event, or any entertainment, conference, exhibition or show, which is to occur or be held on a specific day or a number of specific consecutive days at a predetermined venue or venues.
- 7. The vehicle must be marked in the prescribed manner.
- 8. In the case of a long distance service the holder must keep in the vehicle a complete passenger list as prescribed, namely, name of passenger, contact person, contact number and address.
- 9. The authority and conditions contained herein may be reviewed at any time.

NOTE: THESE CONDITIONS MUST BE DISPLAYED WITHIN THE VEHICLE AT ALL TIMES.

1) AOGPGP0117299 2) LIONHEART SOUTH AFRICAN TOURS3) POSTNET SUIT 100, PRIVATE BAG X10, RASLOUW,

(PTY) LTD 2015/147591/07 0109

4) not available New OL 5) 1 x 6 (Seating)

Gazette Number: NMBTSHW33 (15 Jul 2015) 6)

7.1.) Proposed List of Routes

7.1.1.) Tourist service

7.1.1.1. Pretoria CBD (Pretoria) (Origin), Pretoria CBD (Pretoria) (Destination) -

GPBRCTOURIST02(1205N91205N900210398)THE CONVEYANCE OF: TOURIST SERVICES.

NATIONAL ROUTE ROUTE:

BOARD ROUTE CODE:GPBRCTOURIST02

DESTINATION: To all tourist attractions within the Republic of South Africa.

ORIGIN: From points within Gauteng.

DESCRIPTION: Tourists and their personal effects from points within Gauteng to tourist attractions within the Republic of South Africa and return.

TIME-TABLE: On pre-arranged trips.

SERVICES CONDITIONS IMPOSED BY GAUTENG PROVINCIAL REGULATORY ENTITY:

This operating license is subject to all relevant provisions of the National Land Transport Act 05 of 2009, the National Land Transport Regulations of 2009, the Regulations of Gauteng Public Transport Regulatory Entity of 2011, National Road Traffic Act 93 of 1996, Regulations in terms of the National Road Traffic Act, 1996 and all the by-laws relevant to the local authorities where the operator operates.

- 2. A valid certificate of fitness (COF) must be submitted to the Gauteng Provincial Regulatory Entity on an annual basis, that is, one year from the date of issue
- 3. The distinguishing mark issued with the operating licence must be displayed on the vehicle at all times in the manner
- 4. No daily scheduled services operating in accordance with a timetable will be undertaken by the holder of this operating license in terms of this authority from any point referred to in the said authority to any other point referred to herein.
- 5. The same tourist shall embark and disembark at the same point of embarking not withstanding that the point of embarking may differ from the point of disembarking.
- 6. Tourists travel as a group and the tourists. The comprising such a group shall embark and disembark as a group at the same point of embarking not withstanding that the point of embarking may differ from the point of disembarking.

7.1.2.) Charter service

7.1.2.1. Pretoria (Origin), Pretoria (Destination) - GPBRCCHARTER02(1100HM1100HM00210425)THE CONVEYANCE OF: CHARTER TYPE SERVICES.

NATIONAL ROUTE CODE:

BOARD ROUTE CODE: GPBRCCHARTER02

DESTINATION: To points with a common destination within the boundaries of the Republic of South Africa and back to points within the province of Gautena.

ORIGIN: From points situated within the Province of Gauteng.

DESCRIPTION: Trips must be between points situated within the Province of Gauteng to points with a common destination within the boundaries of the Republic of South Africa and transporting the same group back to the starting points within the Province of Gauteng.

TIME-TABLE: Pre-arranged trips.

SERVICE CONDITIONS IMPOSED BY GAUTENG PROVINCIAL REGULATORY ENTITY:

- 1. This operating license is subject to all relevant provisions of the National Land Transport Act 05 of 2009, the National Land Transport Regulations of 2009, the Regulations of Gauteng Public Transport Regulatory Entity of 2011, National Road Traffic Act 93 of 1996, Regulations in terms of the National Road Traffic Act, 1996 and all the by-laws relevant to the local authority within the applicant's area of operation.
- 2. A valid certificate of fitness (COF) must be submitted to the Gauteng Provincial Regulatory Entity on an annual basis, that is, one year from the date of issue
- 3. The vehicle that was approved for the operations shall not be altered without the approval of the Gauteng Provincial

Regulatory Entity.

- 4. The distinguishing mark issued with the operating licence must be displayed on the vehicle at all times in the manner prescribed.
- 5. This service is for the conveyance of groups of passengers on pre-arranged trips including special events with a chauffer driven vehicle.
- 6. A "special event" means a cultural, marriage, funerals, religious, sporting (supporters or participants), recreational event, or any entertainment, conference, exhibition or show, which is to occur or be held on a specific day or a number of specific consecutive days at a predetermined venue or venues.
- 7. The vehicle must be marked in the prescribed manner.
- 8. In the case of a long distance service the holder must keep in the vehicle a complete passenger list as prescribed, namely, name of passenger, contact person, contact number and address.
- 9. The authority and conditions contained herein may be reviewed at any time.

NOTE: THESE CONDITIONS MUST BE DISPLAYED WITHIN THE VEHICLE AT ALL TIMES.

1) AOGPGP0117300 2) MOTLHABI LAZARUS GUMEDE

3) 2364 ZONE 2, GA-RANKUWA, PRETORIA, 0208

1 7803275445088

5) 1 x 14 (Seating)

4) not available New OL

6)

Gazette Number: NMBTSHW33 (15 Jul 2015)

7.1.) Proposed List of Routes

7.1.1.) Educational Transport

7.1.1.1. Ga-Rankuwa Zone2 (Ga Rankuwa) (Origin), Ga-Rankuwa Zone5 (Ga Rankuwa) (Destination) -

GPBRCEDUGUME(12062212062100211250)The conveyance of Education service:

National Route code:

Board route code:

Destination: LESOLANG PRIMARY SCHOOL, BOIKANYO PRIMARY SCHOOL, TOKYO SEXWALE PRIMARY SCHOOL. Origin: GA-RANKUWA.

Description: The Education service is specifically for the conveyance of learners, students, pre-school children, and supervisors between places of residence (their) and Education, institutions.

Time Tables: The schedules for this service is as follows:

Departure times:06:00AM AND 07:25AM

Return times:14:00PM AND 16:00PM

Service conditions imposed by the Gauteng Provincial Regulatory Entity:

- 1. This operating license is subject to all relevant provisions of the National Land Transport Act 05 of 2009, the National Land Transport Regulations of 2009, the Regulations of Gauteng Public Transport Regulatory Entity of 2011, National Road Traffic Act 93 of 1996, Regulations in terms of the National Road Traffic Act, 1996 and all the by-laws relevant to the local authorities where the operator operates.
- 2. A valid certificate of fitness (COF) must be submitted to the Board on an annual basis, that is, one year from the date of issue.
- 3. The distinguishing mark issued with the operating licence must be displayed on the vehicle at all times in the manner prescribed.
- 4. The operator is also allowed to transport individuals or groups of passengers (Learners and educators) to and from their educational institution on unscheduled trips that are concerned exclusively with education-related activities.
- The holder of this operating licence must have in their vehicle, at all times, a completed passenger list reflecting the name, contact person, contact number and address of each passenger.
 The vehicle that was approved for the operations shall not be altered without the Gauteng Provincial Regulatory Entity
- approval.

 7. The authority and conditions contained herein may be reviewed at any time.

NOTE: THESE CONDITIONS MUST BE DISPLAYED WITHIN THE VEHICLE AT ALL TIMES.

7.1.2.) Charter service

7.1.2.1. Pretoria (Origin), Pretoria (Destination) - GPBRCCHARTER02(1100HM1100HM00210425)THE CONVEYANCE OF : CHARTER TYPE SERVICES.

NATIONAL ROUTE CODE:

BOARD ROUTE CODE:GPBRCCHARTER02

DESTINATION: To points with a common destination within the boundaries of the Republic of South Africa and back to points within the province of Gauteng.

ORIGIN: From points situated within the Province of Gauteng.

DESCRIPTION: Trips must be between points situated within the Province of Gauteng to points with a common destination within the boundaries of the Republic of South Africa and transporting the same group back to the starting points within the Province of Gauteng.

TIME-TABLE: Pre-arranged trips.

SERVICE CONDITIONS IMPOSED BY GAUTENG PROVINCIAL REGULATORY ENTITY:

- 1. This operating license is subject to all relevant provisions of the National Land Transport Act 05 of 2009, the National Land Transport Regulations of 2009, the Regulations of Gauteng Public Transport Regulatory Entity of 2011, National Road Traffic Act 93 of 1996, Regulations in terms of the National Road Traffic Act, 1996 and all the by-laws relevant to the local authority within the applicant's area of operation.
- 2. A valid certificate of fitness (COF) must be submitted to the Gauteng Provincial Regulatory Entity on an annual basis, that is, one year from the date of issue.
- 3. The vehicle that was approved for the operations shall not be altered without the approval of the Gauteng Provincial Regulatory Entity
- 4. The distinguishing mark issued with the operating licence must be displayed on the vehicle at all times in the manner
- 5. This service is for the conveyance of groups of passengers on pre-arranged trips including special events with a chauffer driven vehicle.
- 6. A "special event" means a cultural, marriage, funerals, religious, sporting (supporters or participants), recreational event, or any entertainment, conference, exhibition or show, which is to occur or be held on a specific day or a number of specific consecutive days at a predetermined venue or venues.
- 7. The vehicle must be marked in the prescribed manner.
- 8. In the case of a long distance service the holder must keep in the vehicle a complete passenger list as prescribed, namely, name of passenger, contact person, contact number and address.
- 9. The authority and conditions contained herein may be reviewed at any time.

NOTE: THESÉ CONDITIONS MUST BE DISPLAYED WITHIN THE VEHICLE AT ALL TIMES.

1) AOGPGP0117300 2) ROBBERT BUSDIENS BK 2000/064556/23

3) P.O BOX 48474, HERCULES, PRETORIA, 0003

New OL

5) 1 x 79 (Seating)

4) not available

Gazette Number: NMBTSHW33 (15 Jul 2015)

7.1.) Proposed List of Routes

7.1.1.) Charter service

7.1.1.1. Pretoria (Origin), Pretoria (Destination) - GPBRCCHARTER02(1100HM1100HM00210425)THE CONVEYANCE OF: CHARTER TYPE SERVICES.

NATIONAL ROUTE CODE:

BOARD ROUTE CODE: GPBRCCHARTER02

DESTINATION: To points with a common destination within the boundaries of the Republic of South Africa and back to points within the province of Gauteng.

ORIGIN: From points situated within the Province of Gauteng.

DESCRIPTION: Trips must be between points situated within the Province of Gauteng to points with a common destination within the boundaries of the Republic of South Africa and transporting the same group back to the starting points within the Province of Gauteng.

TIME-TABLE: Pre-arranged trips.

SERVICE CONDITIONS IMPOSED BY GAUTENG PROVINCIAL REGULATORY ENTITY:

- 1. This operating license is subject to all relevant provisions of the National Land Transport Act 05 of 2009, the National Land Transport Regulations of 2009, the Regulations of Gauteng Public Transport Regulatory Entity of 2011, National Road Traffic Act 93 of 1996, Regulations in terms of the National Road Traffic Act, 1996 and all the by-laws relevant to the local authority within the applicant's area of operation.
- 2. A valid certificate of fitness (COF) must be submitted to the Gauteng Provincial Regulatory Entity on an annual basis, that is, one year from the date of issue.
- 3. The vehicle that was approved for the operations shall not be altered without the approval of the Gauteng Provincial Regulatory Entity.
- 4. The distinguishing mark issued with the operating licence must be displayed on the vehicle at all times in the manner prescribed.
- 5. This service is for the conveyance of groups of passengers on pre-arranged trips including special events with a chauffer driven vehicle.
- 6. A "special event" means a cultural, marriage, funerals, religious, sporting (supporters or participants), recreational event, or any entertainment, conference, exhibition or show, which is to occur or be held on a specific day or a number of specific consecutive days at a predetermined venue or venues.
- 7. The vehicle must be marked in the prescribed manner.
- 8. In the case of a long distance service the holder must keep in the vehicle a complete passenger list as prescribed, namely, name of passenger, contact person, contact number and address.
- 9. The authority and conditions contained herein may be reviewed at any time.

NOTE: THESE CONDITIONS MUST BE DISPLAYED WITHIN THE VEHICLE AT ALL TIMES.

1) AOGPGP0117300 2) ROBBERT BUSDIENS BK 2000/064556/23

3) P.O BOX 48474, HERCULES, PRETORIA, 0003

4) not available New OL

5) 1 x 14 (Seating)

Gazette Number: NMRTSHW33 (15 Jul 2015)

7.1.) Proposed List of Routes

7.1.1.) Charter service

7.1.1.1. Pretoria (Origin), Pretoria (Destination) - GPBRCCHARTER02(1100HM1100HM00210425)THE CONVEYANCE OF : CHARTER TYPE SERVICES.

NATIONAL ROUTE CODE:

BOARD ROUTE CODE: GPBRCCHARTER02

DESTINATION: To points with a common destination within the boundaries of the Republic of South Africa and back to points within the province of Gauteng.

ORIGIN: From points situated within the Province of Gauteng.

DESCRIPTION: Trips must be between points situated within the Province of Gauteng to points with a common destination within the boundaries of the Republic of South Africa and transporting the same group back to the starting points within the Province of Gauteng.

TIME-TABLE: Pre-arranged trips.

SERVICE CONDITIONS IMPOSED BY GAUTENG PROVINCIAL REGULATORY ENTITY:

- 1. This operating license is subject to all relevant provisions of the National Land Transport Act 05 of 2009, the National Land Transport Regulations of 2009, the Regulations of Gauteng Public Transport Regulatory Entity of 2011, National Road Traffic Act 93 of 1996, Regulations in terms of the National Road Traffic Act, 1996 and all the by-laws relevant to the local authority within the applicant's area of operation.
- 2. A valid certificate of fitness (COF) must be submitted to the Gauteng Provincial Regulatory Entity on an annual basis, that is, one year from the date of issue.
- 3. The vehicle that was approved for the operations shall not be altered without the approval of the Gauteng Provincial Regulatory Entity.
- 4. The distinguishing mark issued with the operating licence must be displayed on the vehicle at all times in the manner prescribed.
- 5. This service is for the conveyance of groups of passengers on pre-arranged trips including special events with a chauffer driven vehicle.
- 6. A "special event" means a cultural, marriage, funerals, religious, sporting (supporters or participants), recreational event, or any entertainment, conference, exhibition or show, which is to occur or be held on a specific day or a number of specific consecutive days at a predetermined venue or venues.
- 7. The vehicle must be marked in the prescribed manner.
- 8. In the case of a long distance service the holder must keep in the vehicle a complete passenger list as prescribed, namely, name of passenger, contact person, contact number and address.
- 9. The authority and conditions contained herein may be reviewed at any time.

NOTE: THESE CONDITIONS MUST BE DISPLAYED WITHIN THE VEHICLE AT ALL TIMES.

1) AOGPGP0117300 2) ROBBERT BUSDIENS BK

3) P.O BOX 48474, HERCULES, PRETORIA, 0003

7 2000/064556/23

New OL 5) 1 x 21 (Seating)

6) Gazette Number: NMBTSHW33 (15 Jul 2015)

7.1.) Proposed List of Routes

7.1.1.) Charter service

4) not available

7.1.1.1. Pretoria (Origin), Pretoria (Destination) - GPBRCCHARTER02(1100HM1100HM00210425)THE CONVEYANCE OF : CHARTER TYPE SERVICES.

NATIONAL ROUTE CODE:

BOARD ROUTE CODE:GPBRCCHARTER02

DESTINATION: To points with a common destination within the boundaries of the Republic of South Africa and back to points within the province of Gauteng.

ORIGIN: From points situated within the Province of Gauteng.

DESCRIPTION: Trips must be between points situated within the Province of Gauteng to points with a common destination within the boundaries of the Republic of South Africa and transporting the same group back to the starting points within the Province of Gauteng.

TIME-TABLE: Pre-arranged trips.

SERVICE CONDITIONS IMPOSED BY GAUTENG PROVINCIAL REGULATORY ENTITY:

- 1. This operating license is subject to all relevant provisions of the National Land Transport Act 05 of 2009, the National Land Transport Regulations of 2009, the Regulations of Gauteng Public Transport Regulatory Entity of 2011, National Road Traffic Act 93 of 1996, Regulations in terms of the National Road Traffic Act, 1996 and all the by-laws relevant to the local authority within the applicant's area of operation.
- 2. A valid certificate of fitness (COF) must be submitted to the Gauteng Provincial Regulatory Entity on an annual basis, that is, one year from the date of issue.
- 3. The vehicle that was approved for the operations shall not be altered without the approval of the Gauteng Provincial Regulatory Entity.
- 4. The distinguishing mark issued with the operating licence must be displayed on the vehicle at all times in the manner prescribed.
- 5. This service is for the conveyance of groups of passengers on pre-arranged trips including special events with a

chauffer driven vehicle.

- 6. A "special event" means a cultural, marriage, funerals, religious, sporting (supporters or participants), recreational event, or any entertainment, conference, exhibition or show, which is to occur or be held on a specific day or a number of specific consecutive days at a predetermined venue or venues.
- 7. The vehicle must be marked in the prescribed manner.
- 8. In the case of a long distance service the holder must keep in the vehicle a complete passenger list as prescribed, namely, name of passenger, contact person, contact number and address.
- 9. The authority and conditions contained herein may be reviewed at any time.

NOTE: THESE CONDITIONS MUST BE DISPLAYED WITHIN THE VEHICLE AT ALL TIMES.

1) AOGPGP0117302 2) NKOSINATHI SIBUSISO GAMA 4 7712075445083 3) 1026 WONDER PARK ESTATE, AKASIA, PRETORIA, 0001

4) not available New OL

5) 1 x 15 (Seating)

6)

Gazette Number: NMBTSHW33 (15 Jul 2015)

7.1.) Proposed List of Routes

7.1.1.) Charter service

7.1.1.1. Pretoria (Origin), Pretoria (Destination) - GPBRCCHARTER02(1100HM1100HM00210425)THE CONVEYANCE OF : CHARTER TYPE SERVICES.

NATIONAL ROUTE CODE:

BOARD ROUTE CODE: GPBRCCHARTER02

DESTINATION: To points with a common destination within the boundaries of the Republic of South Africa and back to points within the province of Gauteng.

ORIGIN: From points situated within the Province of Gauteng.

DESCRIPTION: Trips must be between points situated within the Province of Gauteng to points with a common destination within the boundaries of the Republic of South Africa and transporting the same group back to the starting points within the Province of Gauteng.

TIME-TABLE: Pre-arranged trips.

SERVICE CONDITIONS IMPOSED BY GAUTENG PROVINCIAL REGULATORY ENTITY:

- 1. This operating license is subject to all relevant provisions of the National Land Transport Act 05 of 2009, the National Land Transport Regulations of 2009, the Regulations of Gauteng Public Transport Regulatory Entity of 2011, National Road Traffic Act 93 of 1996, Regulations in terms of the National Road Traffic Act, 1996 and all the by-laws relevant to the local authority within the applicant's area of operation.
- 2. A valid certificate of fitness (COF) must be submitted to the Gauteng Provincial Regulatory Entity on an annual basis, that is, one year from the date of issue.
- 3. The vehicle that was approved for the operations shall not be altered without the approval of the Gauteng Provincial Regulatory Entity.
- 4. The distinguishing mark issued with the operating licence must be displayed on the vehicle at all times in the manner prescribed.
- 5. This service is for the conveyance of groups of passengers on pre-arranged trips including special events with a chauffer driven vehicle.
- 6. A "special event" means a cultural, marriage, funerals, religious, sporting (supporters or participants), recreational event, or any entertainment, conference, exhibition or show, which is to occur or be held on a specific day or a number of specific consecutive days at a predetermined venue or venues.
- 7. The vehicle must be marked in the prescribed manner.
- 8. In the case of a long distance service the holder must keep in the vehicle a complete passenger list as prescribed, namely, name of passenger, contact person, contact number and address.
- 9. The authority and conditions contained herein may be reviewed at any time.

NOTE: THESE CONDITIONS MUST BE DISPLAYED WITHIN THE VEHICLE AT ALL TIMES.

1) AOGPGP0117323 2) SOMEKILE SIZZY MDHLULI

7906040378086

3) 28363 PATI STREET EXT 5, MAMEMLODI EAST,

PRETORIA, 0122

4) not available New OL 5) 1 x 4 (Seating)

6) Gazette Number: NMBTSHW33 (15 Jul 2015)

7.1.) Proposed List of Routes

7.1.1.) Charter service

7.1.1.1. Pretoria (Origin), Pretoria (Destination) - GPBRCCHARTER02(1100HM1100HM00210425)THE CONVEYANCE OF : CHARTER TYPE SERVICES.

NATIONAL ROUTE CODE:

BOARD ROUTE CODE:GPBRCCHARTER02

DESTINATION: To points with a common destination within the boundaries of the Republic of South Africa and back to points within the province of Gauteng.

ORIGIN: From points situated within the Province of Gauteng.

DESCRIPTION: Trips must be between points situated within the Province of Gauteng to points with a common destination within the boundaries of the Republic of South Africa and transporting the same group back to the starting points within the Province of Gauteng.

TIME-TABLE: Pre-arranged trips.

SERVICE CONDITIONS IMPOSED BY GAUTENG PROVINCIAL REGULATORY ENTITY:

- 1. This operating license is subject to all relevant provisions of the National Land Transport Act 05 of 2009, the National Land Transport Regulations of 2009, the Regulations of Gauteng Public Transport Regulatory Entity of 2011, National Road Traffic Act 93 of 1996, Regulations in terms of the National Road Traffic Act, 1996 and all the by-laws relevant to the local authority within the applicant's area of operation.
- 2. A valid certificate of fitness (COF) must be submitted to the Gauteng Provincial Regulatory Entity on an annual basis, that is, one year from the date of issue.
- 3. The vehicle that was approved for the operations shall not be altered without the approval of the Gauteng Provincial Regulatory Entity.
- 4. The distinguishing mark issued with the operating licence must be displayed on the vehicle at all times in the manner prescribed.
- 5. This service is for the conveyance of groups of passengers on pre-arranged trips including special events with a chauffer driven vehicle.
- 6. A "special event" means a cultural, marriage, funerals, religious, sporting (supporters or participants), recreational event, or any entertainment, conference, exhibition or show, which is to occur or be held on a specific day or a number of specific consecutive days at a predetermined venue or venues.
- 7. The vehicle must be marked in the prescribed manner.
- 8. In the case of a long distance service the holder must keep in the vehicle a complete passenger list as prescribed, namely, name of passenger, contact person, contact number and address.
- 9. The authority and conditions contained herein may be reviewed at any time.

NOTE: THESE CONDITIONS MUST BE DISPLAYED WITHIN THE VEHICLE AT ALL TIMES.

1) AOGPGP0117323 2) P G D BEYERS 7911085227081

HIGHVELD, 0157 5) 1 x 4 (Seating)

3) NO19 ARGYLE STREEY, 11 NIRABLE STREET,

4) not available New OL

Gazette Number: NMBTSHW33 (15 Jul 2015)

7.1.) Proposed List of Routes

7.1.1.) Tourist service

7.1.1.1. Pretoria CBD (Pretoria) (Origin), Pretoria CBD (Pretoria) (Destination) -

GPBRCTOURIST02(1205N91205N900210398)THE CÓNVEYANCE OF: TOURIST SERVICES.

NATIONAL ROUTE ROUTE:

BOARD ROUTE CODE:GPBRCTOURIST02

DESTINATION: To all tourist attractions within the Republic of South Africa.

ORIGIN: From points within Gauteng.

DESCRIPTION: Tourists and their personal effects from points within Gauteng to tourist attractions within the Republic of South Africa and return.

TIME-TABLE: On pre-arranged trips.

SERVICES CONDITIONS IMPOSED BY GAUTENG PROVINCIAL REGULATORY ENTITY:

This operating license is subject to all relevant provisions of the National Land Transport Act 05 of 2009, the National Land Transport Regulations of 2009, the Regulations of Gauteng Public Transport Regulatory Entity of 2011, National Road Traffic Act 93 of 1996, Regulations in terms of the National Road Traffic Act, 1996 and all the by-laws relevant to the local authorities where the operator operates.

- 2. A valid certificate of fitness (COF) must be submitted to the Gauteng Provincial Regulatory Entity on an annual basis, that is, one year from the date of issue.
- 3. The distinguishing mark issued with the operating licence must be displayed on the vehicle at all times in the manner prescribed.
- 4. No daily scheduled services operating in accordance with a timetable will be undertaken by the holder of this operating license in terms of this authority from any point referred to in the said authority to any other point referred to herein.
- 5. The same tourist shall embark and disembark at the same point of embarking not withstanding that the point of embarking may differ from the point of disembarking.
- 6. Tourists travel as a group and the tourists. The comprising such a group shall embark and disembark as a group at the same point of embarking not withstanding that the point of embarking may differ from the point of disembarking.

7.1.2.) Charter service

7.1.2.1. Pretoria (Origin), Pretoria (Destination) - GPBRCCHARTER02(1100HM1100HM00210425)THE CONVEYANCE OF : CHARTER TYPE SERVICES.

NATIONAL ROUTE CODE:

BOARD ROUTE CODE:GPBRCCHARTER02

DESTINATION: To points with a common destination within the boundaries of the Republic of South Africa and back to points within the province of Gauteng.

ORIGIN: From points situated within the Province of Gauteng.

DESCRIPTION: Trips must be between points situated within the Province of Gauteng to points with a common destination within the boundaries of the Republic of South Africa and transporting the same group back to the starting points within the Province of Gauteng.

TIME-TABLE: Pre-arranged trips.

SERVICE CONDITIONS IMPOSED BY GAUTENG PROVINCIAL REGULATORY ENTITY:

- 1. This operating license is subject to all relevant provisions of the National Land Transport Act 05 of 2009, the National Land Transport Regulations of 2009, the Regulations of Gauteng Public Transport Regulatory Entity of 2011, National Road Traffic Act 93 of 1996, Regulations in terms of the National Road Traffic Act, 1996 and all the by-laws relevant to the local authority within the applicant's area of operation.
- 2. A valid certificate of fitness (COF) must be submitted to the Gauteng Provincial Regulatory Entity on an annual basis, that is, one year from the date of issue.
- 3. The vehicle that was approved for the operations shall not be altered without the approval of the Gauteng Provincial Regulatory Entity.
- 4. The distinguishing mark issued with the operating licence must be displayed on the vehicle at all times in the manner prescribed.
- 5. This service is for the conveyance of groups of passengers on pre-arranged trips including special events with a chauffer driven vehicle.
- 6. A "special event" means a cultural, marriage, funerals, religious, sporting (supporters or participants), recreational event, or any entertainment, conference, exhibition or show, which is to occur or be held on a specific day or a number of specific consecutive days at a predetermined venue or venues.
- 7. The vehicle must be marked in the prescribed manner.
- 8. In the case of a long distance service the holder must keep in the vehicle a complete passenger list as prescribed, namely, name of passenger, contact person, contact number and address.
- 9. The authority and conditions contained herein may be reviewed at any time.

NOTE: THESE CONDITIONS MUST BE DISPLAYED WITHIN THE VEHICLE AT ALL TIMES.

- 1) AOGPGP0117323 2) 1ST PEBA (PTY) LTD 2013/210965/07 3) 700 PANBUIT STREET, FAERI GLEN EXT 7, PRETORIA, 0081
- 4) not available New OL 5) 1 x 10 (Seating)
- 6) Gazette Number: NMBTSHW33 (15 Jul 2015)
- 7.1.) Proposed List of Routes
- 7.1.1.) Tourist service
- 7.1.1.1. Pretoria CBD (Pretoria) (Origin), Pretoria CBD (Pretoria) (Destination) -

GPBRCTOURIST02(1205N91205N900210398)THE CÓNVEYANCE OF: TOURIST SERVICES.

NATIONAL ROUTE ROUTE:

BOARD ROUTE CODE:GPBRCTOURIST02

DESTINATION: To all tourist attractions within the Republic of South Africa.

ORIGIN: From points within Gauteng.

DESCRIPTION: Tourists and their personal effects from points within Gauteng to tourist attractions within the Republic of South Africa and return.

TIME-TABLE: On pre-arranged trips.

SERVICES CONDITIONS IMPOSED BY GAUTENG PROVINCIAL REGULATORY ENTITY:

This operating license is subject to all relevant provisions of the National Land Transport Act 05 of 2009, the National Land Transport Regulations of 2009, the Regulations of Gauteng Public Transport Regulatory Entity of 2011, National Road Traffic Act 93 of 1996, Regulations in terms of the National Road Traffic Act, 1996 and all the by-laws relevant to the local authorities where the operator operates.

- 2. A valid certificate of fitness (COF) must be submitted to the Gauteng Provincial Regulatory Entity on an annual basis, that is, one year from the date of issue.
- 3. The distinguishing mark issued with the operating licence must be displayed on the vehicle at all times in the manner prescribed.
- 4. No daily scheduled services operating in accordance with a timetable will be undertaken by the holder of this operating license in terms of this authority from any point referred to in the said authority to any other point referred to herein.
- 5. The same tourist shall embark and disembark at the same point of embarking not withstanding that the point of embarking may differ from the point of disembarking.
- 6. Tourists travel as a group and the tourists. The comprising such a group shall embark and disembark as a group at the same point of embarking not withstanding that the point of embarking may differ from the point of disembarking.
- 1) AOGPGP0117326 2) TSHIRELETSO TRAFFIC AND ROAD 3) P.O BOX 2527, CHANTEL, PRETORIA, 0201 0 MANAGEMENT 2007/132133/23

4) not available New OL 5) 1 x 22 (Seating)

6) Gazette Number: NMBTSHW33 (15 Jul 2015)

7.1.) Proposed List of Routes

7.1.1.) Charter service

7.1.1.1. Pretoria (Origin), Pretoria (Destination) - GPBRCCHARTER02(1100HM1100HM00210425)THE CONVEYANCE OF : CHARTER TYPE SERVICES.

NATIONAL ROUTE CODE:

BOARD ROUTE CODE:GPBRCCHARTER02

DESTINATION: To points with a common destination within the boundaries of the Republic of South Africa and back to points within the province of Gauteng.

ORIGIN: From points situated within the Province of Gauteng.

DESCRIPTION: Trips must be between points situated within the Province of Gauteng to points with a common destination within the boundaries of the Republic of South Africa and transporting the same group back to the starting points within the Province of Gauteng.

TIME-TABLE: Pre-arranged trips.

SERVICE CONDITIONS IMPOSED BY GAUTENG PROVINCIAL REGULATORY ENTITY:

- 1. This operating license is subject to all relevant provisions of the National Land Transport Act 05 of 2009, the National Land Transport Regulations of 2009, the Regulations of Gauteng Public Transport Regulatory Entity of 2011, National Road Traffic Act 93 of 1996, Regulations in terms of the National Road Traffic Act, 1996 and all the by-laws relevant to the local authority within the applicant's area of operation.
- 2. A valid certificate of fitness (COF) must be submitted to the Gauteng Provincial Regulatory Entity on an annual basis, that is, one year from the date of issue.
- 3. The vehicle that was approved for the operations shall not be altered without the approval of the Gauteng Provincial Regulatory Entity.
- 4. The distinguishing mark issued with the operating licence must be displayed on the vehicle at all times in the manner prescribed.
- 5. This service is for the conveyance of groups of passengers on pre-arranged trips including special events with a chauffer driven vehicle.
- 6. A "special event" means a cultural, marriage, funerals, religious, sporting (supporters or participants), recreational event, or any entertainment, conference, exhibition or show, which is to occur or be held on a specific day or a number of specific consecutive days at a predetermined venue or venues.
- 7. The vehicle must be marked in the prescribed manner.
- 8. In the case of a long distance service the holder must keep in the vehicle a complete passenger list as prescribed, namely, name of passenger, contact person, contact number and address.
- 9. The authority and conditions contained herein may be reviewed at any time.

NOTE: THESÉ CONDITIONS MUST BE DISPLAYED WITHIN THE VEHICLE AT ALL TIMES.



IMPORTANT

Information

from Government Printing Works

Dear Valued Customers,

Government Printing Works has implemented rules for completing and submitting the electronic Adobe Forms when you, the customer, submits your notice request.

Please take note of these guidelines when completing your form.

GPW Business Rules

- No hand written notices will be accepted for processing, this includes Adobe forms which have been completed by hand.
- 2. Notices can only be submitted in Adobe electronic form format to the email submission address submit.egazette@gpw.gov.za. This means that any notice submissions not on an Adobe electronic form that are submitted to this mailbox will be rejected. National or Provincial gazette notices, where the Z95 or Z95Prov must be an Adobe form but the notice content (body) will be an attachment.
- 3. Notices brought into GPW by "walk-in" customers on electronic media can only be submitted in Adobe electronic form format. This means that any notice submissions not on an Adobe electronic form that are submitted by the customer on electronic media will be <u>rejected</u>. National or Provincial gazette notices, where the Z95 or Z95Prov must be an Adobe form but the notice content (body) will be an attachment.
- 4. All customers who walk in to GPW that wish to submit a notice that is not on an electronic Adobe form will be routed to the Contact Centre where the customer will be taken through the completion of the form by a GPW representative. Where a customer walks into GPW with a stack of hard copy notices delivered by a messenger on behalf of a newspaper the messenger must be referred back to the sender as the submission does not adhere to the submission rules.
- 5. All notice submissions that do not comply with point 2 will be charged full price for the notice submission.
- 6. The current cut-off of all Gazette's remains unchanged for all channels. (Refer to the GPW website for submission deadlines www.gpwonline.co.za)
- 7. Incorrectly completed forms and notices submitted in the wrong format will be rejected to the customer to be corrected and resubmitted. Assistance will be available through the Contact Centre should help be required when completing the forms. (012-748 6200 or email info.egazette@gpw.gov.za)
- 8. All re-submissions by customers will be subject to the above cut-off times.
- 9. All submissions and re-submissions that miss the cut-off will be rejected to the customer to be submitted with a new publication date.
- 10. Information on forms will be taken as the primary source of the notice to be published. Any instructions that are on the email body or covering letter that contradicts the notice form content will be ignored.

You are therefore advised that effective from **Monday**, **18 May 2015** should you not comply with our new rules of engagement, all notice requests will be rejected by our new system.

Furthermore, the fax number **012-748 6030** will also be <u>discontinued</u> from this date and customers will only be able to submit notice requests through the email address <u>submit.egazette@gpw.gov.za</u>.







Printed by and obtainable from the Government Printer, Bosman Street, Private Bag X85, Pretoria, 0001 Contact Centre Tel: 012-748 6200. eMail: info.egazette@gpw.gov.za