

Government Gazette Staatskoerant

REPUBLIC OF SOUTH AFRICA REPUBLIEK VAN SUID AFRIKA

Vol. 604

23 October Oktober 2015

No. 39305

PART 1 OF 4

N.B. The Government Printing Works will not be held responsible for the quality of "Hard Copies" or "Electronic Files" submitted for publication purposes



39305

AIDS HELPLINE: 0800-0123-22 Prevention is the cure

IMPORTANT

Information

from Government Printing Works

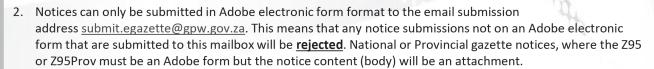
Dear Valued Customers,

Government Printing Works has implemented rules for completing and submitting the electronic Adobe Forms when you, the customer, submits your notice request.

Please take note of these guidelines when completing your form.

GPW Business Rules

1. No hand written notices will be accepted for processing, this includes Adobe forms which have been completed by hand.



- 3. Notices brought into GPW by "walk-in" customers on electronic media can only be submitted in Adobe electronic form format. This means that any notice submissions not on an Adobe electronic form that are submitted by the customer on electronic media will be <u>rejected</u>. National or Provincial gazette notices, where the Z95 or Z95Prov must be an Adobe form but the notice content (body) will be an attachment.
- 4. All customers who walk in to GPW that wish to submit a notice that is not on an electronic Adobe form will be routed to the Contact Centre where the customer will be taken through the completion of the form by a GPW representative. Where a customer walks into GPW with a stack of hard copy notices delivered by a messenger on behalf of a newspaper the messenger must be referred back to the sender as the submission does not adhere to the submission rules.
- 5. All notice submissions that do not comply with point 2 will be charged full price for the notice submission.
- 6. The current cut-off of all Gazette's remains unchanged for all channels. (Refer to the GPW website for submission deadlines www.gpwonline.co.za)
- 7. Incorrectly completed forms and notices submitted in the wrong format will be rejected to the customer to be corrected and resubmitted. Assistance will be available through the Contact Centre should help be required when completing the forms. (012-748 6200 or email info.egazette@gpw.gov.za)
- 8. All re-submissions by customers will be subject to the above cut-off times.
- 9. All submissions and re-submissions that miss the cut-off will be rejected to the customer to be submitted with a new publication date.
- 10. Information on forms will be taken as the primary source of the notice to be published. Any instructions that are on the email body or covering letter that contradicts the notice form content will be ignored.

You are therefore advised that effective from **Monday**, **18 May 2015** should you not comply with our new rules of engagement, all notice requests will be rejected by our new system.

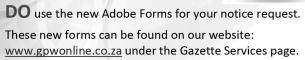
Furthermore, the fax number **012-748 6030** will also be <u>discontinued</u> from this date and customers will only be able to submit notice requests through the email address <u>submit.egazette@gpw.gov.za.</u>











DO attach documents separately in your email to GPW. (In other words, your email should have an Adobe Form plus proof of payment – 2 separate attachments – where notice content is applicable, it should also be a 3rd separate attachment)

DO specify your requested publication date.

DO send us the electronic Adobe form. (There is no need to print and scan it).



DON'T submit request as a single PDF containing all other documents, i.e. form, proof of payment & notice content, it will be **FAILED** by our new system.

DON'T print and scan the electronic Adobe form.

DON'T send queries or RFQ's to the submit.egazette mailbox.

DON'T send bad quality documents to GPW. (Check that documents are clear and can be read)

Form Completion Rules

No.	Rule Description	Explanation/example
1.	All forms must be completed in the chosen	GPW does not take responsibility for translation of notice
	language.	content.
2.	All forms must be completed in sentence case, i.e. No fields should be completed in all uppercase.	e.g. "The company is called XYZ Production Works"
3.	No single line text fields should end with any punctuation, unless the last word is an abbreviation.	e.g. "Pty Ltd.", e.g. Do not end an address field, company name, etc. with a period (.) comma (,) etc.
4.	Multi line fields should not have additional hard returns at the end of lines or the field itself.	This causes unwanted line breaks in the final output, e.g. • <u>Do not</u> type as: 43 Bloubokrand Street Putsonderwater 1923 • <u>Text should be entered</u> as: 43 Bloubokrand Street, Putsonderwater, 1923
5.	Grid fields (Used for dates, ID Numbers, Telephone No., etc.)	 Date fields are verified against format CCYY-MM-DD Time fields are verified against format HH:MM Telephone/Fax Numbers are not verified and allow for any of the following formats limited to 13 characters: including brackets, hyphens, and spaces 0123679089 (012) 367-9089
6.	Copy/Paste from other documents/text editors into the text blocks on forms.	 Avoid using this option as it carries the original formatting, i.e. font type, size, line spacing, etc. Do not include company letterheads, logos, headers, footers, etc. in text block fields.

important!







 Explanation/example Font type should remain as Arial Font size should remain unchanged at 9pt Line spacing should remain at the default of 1.0 The following formatting is allowed: Bold
 Italic Underline Superscript Subscript Do not use tabs and bullets, or repeated spaces in lieu of tabs and indents Text justification is allowed: Left Right Center Full Do not use additional hard or soft returns at the end of line/paragraphs. The paragraph breaks are automatically applied by the output software Allow the text to wrap automatically to the next line only use single hard return to indicate the next paragraph Numbered lists are allowed, but no special formatting is applied. It maintain the standard paragraph styling of the gazette, i.e. first line is indented.
_



You can find the **new electronic Adobe Forms** on the website

<u>www.gpwonline.co.za</u> under the

Gazette Services page.

For any queries or quotations, please contact the eGazette Contact Centre on 012-748 6200 or email info.egazette@gpw.gov.za

Disclaimer

Government Printing Works does not accept responsibility for notice requests submitted through the discontinued channels as well as for the quality and accuracy of information, or incorrectly captured information and will not amend information supplied.

GPW will not be held responsible for notices not published due to non-compliance and/or late submission.







DISCLAIMER:

Government Printing Works reserves the right to apply the 25% discount to all Legal and Liquor notices that comply with the business rules for notice submissions for publication in gazettes.

National, Provincial, Road Carrier Permits and Tender notices will pay the price as published in the Government Gazettes.

For any information, please contact the eGazette Contact Centre on 012-748 6200 or email <u>info.egazette@gpw.gov.za</u>

Contents

	Page
ransport, Department of	No.
Cross Border Road Transport Agency: Applications for Permits	
Menlyn	6
Applications concerning Operating Licences	
East London- G344	15
Goodwood	75
Johannesburg – GPGTSHW 696	200
Port Elizabeth – GGECWD235	283

CROSS-BORDER ROAD TRANSPORT AGENCY

APPLICATIONS FOR PERMITS

Particulars in respect of applications for permits as submitted to the Cross-Border Road Transport Agency, indicating, firstly, the reference number, and then-

- (i) the name of the applicant and the name of the applicant's representative, if applicable;
- (ii) the country of departure, destination and, where applicable, transit;
- (iii) the applicant's postal address or, in the case of a representative applying on behalf of the applicant, the representative's postal address;
- (iv) the number and type of vehicles, including the carrying capacity of each vehicle; and
- (v) a full route description

Particulars concerning any existing authorization of the applicant must be available for scrutiny at the offices of the Agency.

In terms of the regulation 3 of the Cross-Border Road Transport Regulations, 1998, if any interested party wants to object to an application being granted, he or she has to do so by putting the reasons therefor in writing and handing over five copies thereof personally, or by posting them by registered post, to the Regulatory Committee, and so handing over or posting one copy thereof to the applicant or his or her representative, within 21 days of the publication in the Gazette.

MENLYN

Address to which representations must be submitted:

The Chief Executive Officer, PO Box 560, Menlyn, 0063 and the respective applicant.

Full particulars in respect of each applicant are open to inspection at the Regulatory Committee, Glen Manor Office Block, Building No 3, Frikkie de Beer Street, Menlyn, Pretoria, 0063.

O.P. 760279(2) MUNZHELELE PL I.N. 6808106184088 (3) Regions: Republic of South Africa/Zimbabwe (4) C/O BEITBRIDGE TAXI ASSOCIATION PO BOX 1138 MUSINA 0900(5) New Permit (6) 1 x 23 passenger Midi-Bus (7) Taxi Passengers and their personal effects from Musina Railway Station Taxi Rank, onto N1 North to the RSA/Zimbabwe border at Beit Bridge border post, onto the A4 pass Mwenezi and Rutenga, onto the A9 Road pass Masvingo and Mutambara, onto the A1 Road pass Nyazura to Rusape Taxi Rank in Zimbabwe. Return via the same route in reverse. Subject to the condition that on the forward journey passengers may only be picked up from Musina Railway Station Taxi Rank and set down at Rusape Taxi Rank in Zimbabwe and that on the return journey passengers may only be picked up from Rusape Taxi Rank in Zimbabwe and set down at Musina Railway station Taxi Rank. No intermediate passengers may be conveyed on the route.

O.P. 768435(2) BUSCOR (PTY) LTD T/A PROTOURS I.N. 200001887807L (3) Regions: Republic of South Africa - Tourism (4) PO BOX 14400 LYTTELTON 0140(5) New Permit (6) 2 x 55 passenger BUS LUXURY (Above 30 Passengers)(7) SOUTH AFRICA-SWAZILAND: Tourists and their personal effects from points within South Africa to points within Swaziland through the RSA/Swaziland border at (see list below); and/or tourists from points within Swaziland to points within South Africa through the Swaziland/RSA border at (see border post list below): South Africa/Swaziland: Jeppe's Reef/Matsamo; Josefsdal/Bulembu; Mananga Border Gate; Oshoek/Nawenya: Waverley/Lunatsi; Nerston/Sandlane; Houtkop; Bothashoop/Gege; Onverwacht/Salitje; Mahamba; Emahlathini/Sicunusa; Golela/Lavumisa. SWAZILAND - MOZAMBIQUE: Tourists and their personal effects from points within Swaziland to points within Mozambique through the Swaziland/Mozambique border at border post (see list below); and/or tourists and their personal effects from points within Mozambique to points within Swaziland through the Mozambique/Swaziland border at (see border post list below): Swaziland/Mozambique: Lomahasha/Namaacha; Mhlumeni/Goba Fronteira. MOZAMBIQUE-MALAWI: Tourists and their personal effects from points within Mozambique to points within Malawi through the Mozambique/Malawi border at (see border post list below); and/or tourists and their personal effects from points within Malawi to points within Mozambique through the Malawi/Mozambique border at (see border list below): Mozambique/Malawi: Ulongwe/Dedza; Zobue/Mwanza; Milange/Mulanje; Mandimba/Chiponde. MOZAMBIQUE-ZIMBABWE: Tourists and their personal effects from points within Mozambique to points within Zimbabwe through the Mozambique/Zimbabwe border at (see border post list below); and/or tourists and their personal effects from points within Zimbabwe to points within Mozambique through the Mozambique/Zimbabwe border at: (see border post list Mozambique/Zimbabwe: Chicualacuala/Sango; Espungabera/Mount below): Machipanda/Forbes-Mutare; Rotanda/Cashel; Cochemane/Nyamapanda; Mukumbura/Mukumbura; Zomba/Kanyemba. **SOUTH AFRICA-MOZAMBIQUE:** Tourists and their personal effects from points within South Africa to points within Mozambique through the RSA/Mozambique border at (see border post list below); and/or tourists and their personal effects from points within Mozambique to points within South Africa through the Mozambique/RSA border at (see border post list below): South Africa/Mozambique: Lebombo/Ressano Garcia; Kosi Bay (Tourist use only); Giriyondo (Tourist use only); Pafuri (Tourist use only). SOUTH AFRICA-ZIMBABWE: Tourists and their personal effects from points within South Africa to points within Zimbabwe through the RSA/Zimbabwe border at (see border post list below); and/or tourists and their personal effects from points within Zimbabwe to points within South Africa through the Zimbabwe/RSA border at (see border post list below): South Africa/Zimbabwe: Beit Bridge/Beit Bridge. ZIMBABWE-ZAMBIA: Tourists and their personal effects from points within Zimbabwe to points within Zambia through the Zimbabwe/Zambia border at (see border post list below); and/or tourists and their personal effects from points within Zambia to points within Zimbabwe through the Zambia/Zimbabwe border at (see border post list below): Zimbabwe/Zambia: Victoria Falls/Livingstone; Kariba; Chirundu. ZAMBIA-MALAWI: Tourists and their personal effects from points within Zambia to points within Malawi through the Zambia/Malawi border at (see border post list below); and/or tourists and their personal effects from points within Malawi to points within Zambia through the Malawi/Zambia border at (see border post list below): Zambia/Malawi: Chipata/Mchinga: Chitipa/Nyika Plateau. **ZIMBABWE-BOTSWANA**: Tourists and their personal effects from points within Zimbabwe to points within Botswana through the Zimbabwe/Botswana border at (see border post list below); and/or tourists and their personal effects from points within Botswana to points within Zimbabwe through the Botswana/Zimbabwe border at (see border post list below): Zimbabwe/Botswana: Kazungula/Kazungula Road; Pandamatenga; Plumtree/Ramokawebana. **SOUTH AFRICA-BOTSWANA**: Tourists and their personal effects from points within South Africa to points within Botswana through the RSA/Botswana border at (see border post list below); and/or tourists and their personal effects from points within Botswana to points within South Africa through the Botswana/RSA border at (see border post list below): South Africa/Botswana: Boshoek; Bray; Derdepoort/Sikwane; Gemsbok; Groblersbrug/Martin's Drift; Kopfontein/Tlokweng; Makgobistad; McCarthysrust; Middelputs; Makopong; Platjan/Baine's Drift; Pontdrift/Mashatu; Ramatlabama; Skilpadshek/Pioneer Gate; Stockpoort/Parr's Halt; Swartkoppiesfontein/Ramotswa; Zanzibar. BOTSWANA-ZAMBIA: Tourists and their personal effects from points within Botswana to points within Zambia through the Botswana/Zambia border at (see border post list below); and/or tourists and their personal effects from points within Zambia to points within Botswana through the Zambia/Botswana border at (see border post list below): Botswana/ Zambia: Kazungula Ferry/Kazungula Ferry; Ferry/Kazungula Ferry. BOTSWANA-NAMIBIA: Tourists and their personal effects from points within Botswana to points within Namibia through the Botswana/Namibia border at (see border post list below); and/or tourists and their personal effects from points within Namibia to points within Botswana through the Namibia/Botswana border at (see border post list below): Botswana/Namibia: Ngoma Bridge/Ngoma; Shakawe/Muhembo; Buitepos/Mamuno. NAMIBIA-ZAMBIA: Tourists and their personal effects from points within Namibia to points within Zambia through the Namibia/Zambia border at (see border post list below); and/or tourists and their personal

effects from points within Zambia to points within Namibia through the Zambia/Namibia border at (see border post list below): Namibia/Zambia: Katima Mulilo/Sesheke. SOUTH AFRICA-NAMIBIA: Tourists and their personal effects from points within South Africa to points within Namibia through the RSA/Namibia border at: (see border post list below); and/or tourists and their personal effects from points within Namibia to points within South Africa through the Namibia/RSA border at (see border post list below): South Africa/Namibia: Klein Menasse/Rietfontein; Nakop/Ariamsvlei; Noenieput; Onseepkans/Velloorsdrift; Vioolsdrift/Noordoewer; Mata-Mata (Tourist use only); Welverdiend; Sendelingsdrif (Tourist use only). SOUTH AFRICA-LESOTHO: Tourists and their personal effects from points within South Africa to points within Lesotho through the RSA/Lesotho border at: (see border post list below); and/or tourists and their personal effects from points within Lesotho to points within South Africa through the Lesotho/RSA border at (see border post list below): South Africa/Lesotho: Caledonspoort; Ficksburg Bridge/Maputsoe; Makhaleen Bridge; Maseru Bridge; Monantsa's Pass; Ongeluksnek; Peka Bridge; Qacha's Nek; Ramatseliso's Gate; Sani Pass; Sepapu's Gate; Bushman's Nek/Nkonkoana; Tele Bridge; Van Rooyen's Gate/Mafeteng. General Condition: Any tour conducted in terms of this permit and route description must start and/or end within the Republic of South Africa.

- O.P. 770505(2) TSHIPALA MJ I.N. 6810295464081(3) Regions: Republic of South Africa/Mozambique (4) C/O BOKSBURG CROSS BORDER TAXI ASSOCIATION KIMAX BUILDING 69 MARKET STREET 1ST FLOOR 2 BOKSBURG 1460(5) New Permit (6) 1 x 23 passenger Midi-Bus Taxi Passengers and their personal effects from the Market Street Taxi Rank, Boksburg, into R21, onto N12 pass Benoni, Springs, Delmas and Ogies, onto N4 at Witbank, pass Middelburg, Belfast, Machadodorp, Waterval-Boven, Ngodwana, Nelspruit, Kaapmuiden, Malelane, Hectorspruit and Komatipoort to the RSA/Mozambique Border at Lebombo/Ressano Garcia Border Post onto EN4 pass Matola and Maputo, onto EN1 pass Macia, Xai-Xai, Massinga, Inguana, Inhafenga, Mavenga, Cheline, Mapinhane, Vilanculos, Pambara, Mashungu, Nhamatanda, Dombe, Inchope and Dondo to Beira Taxi Rank in Mozambique. Return via the same route in reverse. Subject to the condition that on the forward journey passengers may be picked up only at Market Street Taxi Rank, Boksburg and set down at Beira Taxi Rank, Mozambique and that on the return journey passengers may be picked up from Beira Taxi Rank, Mozambique and set down at Market Street Taxi Rank, Boksburg. No intermediate passengers may be conveyed on the route.
- O.P. 770540(2) MKHALIPHI ML I.N. 6501125792086(3) Regions: Republic of South Africa/Zimbabwe (4) C/O MOGALE CITY CROSS BORDER TRANSPORT P O BOX 9481 TOEKOMRUS 1739(5) New Permit (6) 1 x 14 passenger Micro bus(7) Taxi Passengers and their personal effects from Krugersdorp Station Taxi Rank, Mogale City, into Market Street, into Luipaard Street, onto the R28, onto the N14 pass Muldersdrift, onto the N1 pass Pretoria, Naboomspruit, Potgietersrus, Pietersburg, Louis Trichardt and Musina to RSA/ZIMBABWE Border at Beit Bridge border post, onto the A4, pass Bubi, Mwenezi, Ngundu and Masvingo, onto A9, pass Nyika and Nyanyadzi to Mutare at Muzviti Taxi Rank. Return via the same route in reverse. Subject to the condition that on the forward journey passengers may be picked up from Krugersdorp Station Taxi Rank, Mogale City and set down at Muzviti Taxi Rank in Mutare in Zimbabwe and that on the return journey passengers may be picked up from Muzviti Taxi Rank in Mutare in Zimbabwe and set down at Krugersdorp Station Taxi Rank, Mogale City. No intermediate passengers may be conveyed on the route. Alternative Route: Taxi Passengers and their personal effects from Krugersdorp Station Taxi Rank, Mogale City into Market Street, into Luipaard Street, onto the R28, onto the N14 pass Muldersdrift, onto the N1 pass Pretoria, Naboomspruit, Potgietersrus, Pietersburg, Louis Trichardt and Musina to RSA/ZIMBABWE Border at Beit Bridge border post, onto the A4, and pass Bubi, Mwenezi, Ngundu, Masvingo, Chivu and Beatrice to Harare Taxi Rank. Return via the same route in reverse. Subject to the condition that on the forward journey passengers may be picked up from Krugersdorp Station Taxi Rank, Mogale City and set down at Harare Taxi Rank in Zimbabwe and that on the return journey passengers may be picked up from Harare Taxi Rank in Zimbabwe and set down at Krugersdorp Station Taxi Rank, Mogale City. No intermediate passengers may be conveyed on the route.
- O.P. 770655(2) ENTABENI TOURS AND MTN BIKINING (PTY) LTD I.N. 201514393007(3) Regions: Republic of South Africa Tourism Lesotho (4) PO BOX 397 UNDERBERG 3257(5) New Permit (6) 1 x 5 passenger Other (truck)(7) Tourists and their personal effects from: SOUTH AFRICA-LESOTHO Tourists and their personal effects from points within South Africa to points within Lesotho through the RSA/Lesotho border at: (see border post list below); and/or tourists and their personal effects from points within Lesotho to points within South Africa through the Lesotho/RSA border at (see border post list below): South Africa/Lesotho: Caledonspoort Ficksburg Bridge/Maputsoe Makhaleen Bridge Maseru Bridge Monantsa's Pass Ongeluksnek Peka Bridge Qacha's Nek Ramatseliso's Gate Sani Pass Sepapu's Gate Bushman's Nek/Nkonkoana Tele Bridge Van Rooyen's Gate/Mafeteng. Return via the same route in reverse. General Conditions: Any tour conducted in terms of this permit and route description must start and/or end within the Republic of South Africa.
- O.P. 770746(2) ARANZA TRAVEL & TOURS I.N. 200802801023(3) Regions: Republic of South Africa Tourism (4) P O BOX 509 ROTHDENE 1964(5) New Permit (6) 1 x 36 passenger M3 Midi-bus (24-34 Passengers)(7) SOUTH AFRICA-SWAZILAND: Tourists and their personal effects from points within South Africa to points within Swaziland through the RSA/Swaziland border at (see list below); and/or tourists from points within Swaziland to points within South Africa through the Swaziland/RSA border at (see border post list below): South Africa/Swaziland: Mananga Border Gate; Jeppe's Reef/Matsamo; Josefsdal/Bulembu; Oshoek/Ngwenya; Waverley/Lunatsi; Nerston/Sandlane; Houtkop; Bothashoop/Gege; Onverwacht/Salitje; Mahamba; Emahlathini/Sicunusa;

Golela/Lavumisa. SWAZILAND - MOZAMBIQUE: Tourists and their personal effects from points within Swaziland to points within Mozambique through the Swaziland/Mozambique border at border post (see list below); and/or tourists and their personal effects from points within Mozambique to points within Swaziland through the Mozambique/Swaziland border at (see border post list below): Swaziland/Mozambique: Lomahasha/Namaacha; Mhlumeni/Goba MOZAMBIQUE-MALAWI: Tourists and their personal effects from points within Mozambique to points within Malawi through the Mozambique/Malawi border at (see border post list below); and/or tourists and their personal effects from points within Malawi to points within Mozambique through the Malawi/Mozambique border at (see border post list below): Mozambique/Malawi: Ulongwe/Dedza; Zobue/Mwanza; Milange/Mulanje; Mandimba/Chiponde. MOZAMBIQUE-ZIMBABWE: Tourists and their personal effects from points within Mozambique to points within Zimbabwe through the Mozambique/Zimbabwe border at (see border post list below); and/or tourists and their personal effects from points within Zimbabwe to points within Mozambique through the Mozambique/Zimbabwe border at: (see border post list below): Mozambique/Zimbabwe: Chicualacuala/Sango; Espungabera/Mount Selinda; Machipanda/Forbes-Mutare; Rotanda/Cashel; Cochemane/Nyamapanda; Mukumbura/Mukumbura; Zomba/Kanyemba. SOUTH AFRICA-MOZAMBIQUE: Tourists and their personal effects from points within South Africa to points within Mozambique through the RSA/Mozambique border at (see border post list below); and/or tourists and their personal effects from points within Mozambique to points within South Africa through the Mozambique/RSA border at (see border post list below): South Africa/Mozambique: Lebombo/Ressano Garcia; Kosi Bay (Tourist use only); Giriyondo (Tourist use only); Pafuri (Tourist use only). SOUTH AFRICA-ZIMBABWE: Tourists and their personal effects from points within South Africa to points within Zimbabwe through the RSA/Zimbabwe border at (see border post list below); and/or tourists and their personal effects from points within Zimbabwe to points within South Africa through the Zimbabwe/RSA border at (see border post list below): South Africa/Zimbabwe: Beit Bridge/Beit Bridge. ZIMBABWE-ZAMBIA: Tourists and their personal effects from points within Zimbabwe to points within Zambia through the Zimbabwe/Zambia border at (see border post list below); and/or tourists and their personal effects from points within Zambia to points within Zimbabwe through the Zambia/Zimbabwe border at (see border post list below): Zimbabwe/Zambia: Victoria Falls/Livingstone; Kariba; Chirundu. ZAMBIA-MALAWI: Tourists and their personal effects from points within Zambia to points within Malawi through the Zambia/Malawi border at (see border post list below); and/or tourists and their personal effects from points within Malawi to points within Zambia through the Malawi/Zambia border at (see border post list below): Zambia/Malawi: Chipata/Mchinga: Chitipa/Nyika Plateau. ZIMBABWE-BOTSWANA: Tourists and their personal effects from points within Zimbabwe to points within Botswana through the Zimbabwe/Botswana border at (see border post list below); and/or tourists and their personal effects from points within Botswana to points within Zimbabwe through the Botswana/Zimbabwe border at (see border post list below): Zimbabwe/Botswana: Kazungula/Kazungula Road; Pandamatenga; Plumtree/Ramokawebana. **SOUTH AFRICA-BOTSWANA**: Tourists and their personal SOUTH AFRICA-BOTSWANA: Tourists and their personal effects from points within South Africa to points within Botswana through the RSA/Botswana border at (see border post list below); and/or tourists and their personal effects from points within Botswana to points within South Africa through the Botswana/RSA border at (see border post list below): South Africa/Botswana: Boshoek; Bray; Derdepoort/Sikwane; Gemsbok; Groblersbrug/Martin's Drift; Kopfontein/Tlokweng; Makgobistad; McCarthysrust; Middelputs; Makopong; Platjan/Baine's Drift; Pontdrift/Mashatu; Ramatlabama; Skilpadshek/Pioneer Gate; Stockpoort/Parr's Halt; Swartkoppiesfontein/Ramotswa; Zanzibar. BOTSWANA-ZAMBIA: Tourists and their personal effects from points within Botswana to points within Zambia through the Botswana/Zambia border at (see border post list below); and/or tourists and their personal effects from points within Zambia to points within Botswana through the Zambia/Botswana border at (see border post list below): Botswana/ Zambia: Kazungula Ferry/Kazungula Ferry; Ferry/Kazungula Ferry. **BOTSWANA-NAMIBIA**: Tourists and their personal effects from points within Botswana to points within Namibia through the Botswana/Namibia border at (see border post list below); and/or tourists and their personal effects from points within Namibia to points within Botswana through the Namibia/Botswana border at (see border post list below): Botswana/Namibia: Ngoma Bridge/Ngoma; Shakawe/Muhembo; Buitepos/Mamuno. NAMIBIA-ZAMBIA: Tourists and their personal effects from points within Namibia to points within Zambia through the Namibia/Zambia border at (see border post list below); and/or tourists and their personal effects from points within Zambia to points within Namibia through the Zambia/Namibia border at (see border post list below): Namibia/Zambia: Katima Mulilo/Sesheke. SOUTH AFRICA-NAMIBIA: Tourists and their personal effects from points within South Africa to points within Namibia through the RSA/Namibia border at: (see border post list below); and/or tourists and their personal effects from points within Namibia to points within South Africa through the Namibia/RSA border at (see border post list below): South Africa/Namibia: Klein Menasse/Rietfontein; Nakop/Ariamsvlei; Noenieput; Onseepkans/Velloorsdrift; Vioolsdrift/Noordoewer; Mata-Mata (Tourist use only); Welverdiend; Sendelingsdrif (Tourist use only). SOUTH AFRICA-LESOTHO: Tourists and their personal effects from points within South Africa to points within Lesotho through the RSA/Lesotho border at: (see border post list below); and/or tourists and their personal effects from points within Lesotho to points within South Africa through the Lesotho/RSA border at (see border post list below): South Africa/Lesotho: Caledonspoort; Ficksburg Bridge/Maputsoe; Makhaleen Bridge; Maseru Bridge; Monantsa's Pass; Ongeluksnek; Peka Bridge; Qacha's Nek; Ramatseliso's Gate; Sani Pass; Sepapu's Gate; Bushman's Nek/Nkonkoana; Tele Bridge; Van Rooyen's Gate/Mafeteng. General Condition: Any tour conducted in terms of this permit and route description must start and/or end within the Republic of South Africa.

O.P. 770747(2) MUNGUNO CM I.N. 7601315600187(3) Regions: Republic of South Africa/Mozambique (4) C/O MOGALE CITY CROSS BORDER TRANSPORT P O BOX 9481 TOEKOMRUS 1739(5) New Permit (6) 1 x

- 14 passenger Micro bus (7) Taxi Passengers and their personal effects from Leratong Taxi Rank in Adcock Street, Mogale City, onto R41, onto the M2, onto the N12 pass Benoni, Boksburg and at Witbank onto the N4 pass Middelburg, Machadodorp, Nelspruit, Kaapmuiden, Malelane, Hectorspruit and Komatipoort to the RSA/Mozambique Border at Lebombo/Ressano Garcia Border Post, onto the EN4 pass Moamba Tollgate, Matola Tollgate and Maputo, onto EN1 pass Macia to Xai-Xai Taxi Rank. Return via the same route in reverse. Subject to the condition that on the forward journey passengers may be picked up only from Leratong Taxi Rank in Mogale City and set down at Xai-Xai Taxi Rank in Mozambique and that on the return journey passengers may be picked up only from Xai-Xai Taxi Rank in Mozambique and set down at Leratong Taxi Rank in Mogale City. No intermediate passengers may be conveyed on the route.
- O.P. 770751(2) MASEMOLA ML I.N. 6707085231086(3) Regions: Republic of South Africa/Mozambique (4) C/O TSHWANE CROSS-BORDER TAXI ASSOCIATION PO BOX 576 DENNEBOOM 0160(5) New Permit (6) 1 x 23 passenger Midi-Bus (7) Taxi Passengers and their personal effects from 7TH Avenue and Barber Street, Marabastad, into Boom Street, turn into Schubart Street, turn into Schoeman Street, onto the N4 Highway pass Bronkhorstspruit, Witbank, Middelburg, Belfast, Machadodorp, Nelspruit, Kaapmuiden, Malelane, Hectorspruit and Komatipoort to the RSA/Mozambique border at Lebombo/Ressano Garcia Border Post pass Macia and Xai-Xai to the Massinga Taxi Rank. Return via the same route in reverse. Subject to the condition that on the forward journey passengers may only be picked up from 7TH Avenue and Barber Street, Marabastad and set down at Massinga Taxi Rank in Mozambique and that on the return journey passengers may only be picked up from Massinga Taxi Rank in Mozambique and set down at 7TH Avenue and Barber Street, Marabastad. No intermediate passengers may be conveyed on the route.
- O.P. 770753(2) NZIMANDE S R I.N. 7110175305085(3) Regions: Republic of South Africa/Swaziland (4) C/O EMBHULENI CROSS BORDER TRANSPORT ASSOCIATION P O BOX 1041 ELUKWATINI 1192(5) New Permit (6) 1 x 15 passenger Micro bus (7) Taxi Passengers and their personal effects from Embhuleni Taxi Rank at corner Badplaas and Nhlazatshe Road situated at Eerstehoek onto R541 pass Lochiel to the RSA/Swaziland border at Oshoek border post onto the MR3 to Manzini Bus Rank in Swaziland. Return via the same route in reverse. Subject to the condition that on the forward journey passengers may be picked up from Embhuleni Taxi Rank and set down at Manzini Bus Rank and that on the return journey passengers may be picked up from Manzini Bus Rank and set down at Embhuleni Taxi Rank. No intermediate passengers may be conveyed on the route.
- O.P. 770756(2) NCONGWANE K I.N. 4707125313086(3) Regions: Republic of South Africa/Swaziland (4) C/O EMBHULENI CROSS BORDER TRANSPORT ASSOCIATION P O BOX 1041 ELUKWATINI 1192(5) New Permit (6) 1 x 15 passenger Micro bus (7) Taxi Passengers and their personal effects from Embhuleni Taxi Rank at corner Badplaas and Nhlazatshe Road situated at Eerstehoek onto R541 pass Lochiel to the RSA/Swaziland border at Oshoek border post onto the MR3 to Manzini Bus Rank in Swaziland. Return via the same route in reverse. Subject to the condition that on the forward journey passengers may be picked up from Embhuleni Taxi Rank and set down at Manzini Bus Rank and that on the return journey passengers may be picked up from Manzini Bus Rank and set down at Embhuleni Taxi Rank. No intermediate passengers may be conveyed on the route.
- O.P. 770757(2) SIBANYONI R M I.N. 6010215563084(3) Regions: Republic of South Africa/Swaziland (4) C/O EMBHULENI CROSS BORDER TRANSPORT ASSOCIATION P O BOX 1041 ELUKWATINI 1192(5) New Permit (6) 1 x 14 passenger Micro bus (7) Taxi Passengers and their personal effects from Embhuleni Taxi Rank at corner Badplaas and Nhlazatshe Road situated at Eerstehoek onto R541 pass Lochiel to the RSA/Swaziland border at Oshoek border post onto the MR3 to Manzini Bus Rank in Swaziland. Return via the same route in reverse. Subject to the condition that on the forward journey passengers may be picked up from Embhuleni Taxi Rank and set down at Manzini Bus Rank and that on the return journey passengers may be picked up from Manzini Bus Rank and set down at Embhuleni Taxi Rank. No intermediate passengers may be conveyed on the route.
- O.P. 770760(2) MODISE SE I.N. 5703085424087(3) Regions: Republic of South Africa/Botswana (4) C/O LENGANENG TAXI ASSOCIATION 526 CONSTANTIA BUILDING CNR ANDRIES AND SCHOEMAN STREE PRETORIA 0002 (5) New Permit (6) 1 x 15 passenger Micro bus (7) Taxi Passengers and their personal effects from Belle Ombre Taxi Rank, Pretoria into Boom Street, Soutpansbergweg, left into CR Swart Street, right into Stormvoëlweg, onto the N1 North through Kransfontein Toll Gate, turn left onto the R33 pass Modimolle, Vaalwater and Ellisras to the RSA/Botswana Border at Martin's Drift/Stockpoort Border Post to Palapye Taxi Rank in Botswana Return via the same route in reverse. Subject to the condition that on the forward journey passengers may only be picked up from Belle Ombre Taxi Rank and set down at Palapye Taxi Rank in Botswana and that on the return journey passengers may be picked up from Palapye Taxi Rank in Botswana and set down at Belle Ombre Taxi Rank, Pretoria. No intermediate passengers may be conveyed on the route.
- O.P. 770765(2) MAHLANGU T I.N. 7509201119081(3) Regions: Republic of South Africa/Zimbabwe (4) C/O BOKSBURG CROSS BORDER TAXI ASSOCIATION KIMAX BUILDING 69 MARKET STREET 1ST FLOOR 2 BOKSBURG 1460(5) New Permit (6) 1 x 16 passenger Micro bus(7) Taxi Passengers and their personal effects from Market Street Taxi Rank in Boksburg onto R21, onto N1 pass Pretoria, Hammanskraal, Modimolle, Mookgophong and Polokwane, onto N1 pass Makhado and Musina through the RSA/Zimbabwe Border at Beit Bridge Border Post, onto the A6, pass West Nicholson, Gwanda, and Esigodini to Bulawayo Taxi Rank. Return via the same route in reverse. Subject to the condition that on the forward journey passengers will only be picked up from Market Street Taxi Rank in Boksburg and set down at Bulawayo Taxi Rank and that on the return journey passengers will only be picked up from Bulawayo Taxi Rank and set down at Market Street Taxi Rank in Boksburg. No intermediate passengers may be conveyed on route.

- O.P. 770767(2) MATHONSI MS I.N. 6311115672086(3) Regions: Republic of South Africa/Mozambique (4) C/O LEBOMBO TAXI ASSOCIATION PO BOX 165 KOMATIPOORT 1340(5) New Permit (6) 1 x 16 passenger Micro bus(7) Taxi passengers and their personal effects from Lourens Street Taxi Rank in Komatipoort, onto the N4 through the RSA/Mozambique Border at Lebombo/Ressano Garcia Border Post, onto the EN4 pass Moamba Tollgate, Matola Tollgate and Maputo, onto EN1 pass Macia, Xai-Xai, Inharrime and Maxixe to Massinga Taxi Rank. Return via the same route in reverse. Subject to the condition that on the forward journey passengers will be picked up only at Lourens Street Taxi Rank in Komatipoort and set down at Massinga Taxi Rank and on the return journey passengers will be picked up at only Massinga Taxi Rank and set down at Lourens Street Taxi Rank. No intermediate passengers may be conveyed.
- O.P. 770789(2) NDLOVU TE I.N. 8605300582085 (3) Regions: Republic of South Africa/Zimbabwe (4) C/O BOKSBURG CROSS BORDER TAXI ASSOCIATION KIMAX BUILDING 69 MARKET STREET 1ST FLOOR 2 BOKSBURG 1460(5) New Permit (6) 1 x 16 passenger Micro bus(7) Taxi Passengers and their personal effects from Market Street Taxi Rank in Boksburg, onto the R21, onto the N1 pass Pretoria, Hammanskraal, Modimolle, Mookgophong and Polokwane, onto the N1 pass Makhado and Musina through the RSA/Zimbabwe Border at Beit Bridge border post pass West Nicholson, Bawu, Gwanda Mbembesi and Shangani to Kudzanayi Long Distance Terminus in Gweru Zimbabwe. Return via the same route in reverse. Subject to the condition that on the forward journey passengers will only be picked up from Market Street Taxi Rank in Boksburg and set down at Kudzanayi Long Distance Terminus in Gweru, Zimbabwe and that on the return journey passengers will only be picked up from Kudzanayi Long Distance Terminus in Gweru, Zimbabwe and set down at Market Street Taxi Rank in Boksburg. No intermediate passengers may be conveyed on route.
- O.P. 770790(2) MNCUBE D T I.N. 7202126477087(3) Regions: Republic of South Africa/Zimbabwe (4) C/O BOKSBURG CROSS BORDER TAXI ASSOCIATION KIMAX BUILDING 69 MARKET STREET 1ST FLOOR 2 BOKSBURG 1460(5) New Permit (6) 1 x 16 passenger Micro bus 1 x 23 passenger Midi-Bus (7) Taxi Passengers and their personal effects from Market Street Taxi Rank in Boksburg, onto the R21, onto the N1 pass Pretoria, Hammanskraal, Modimolle, Mookgophong and Polokwane, onto the N1 pass Makhado and Musina through the RSA/Zimbabwe Border at Beit Bridge border post pass West Nicholson, Bawu, Gwanda, Mbembesi and Shangani to Kudzanayi Long Distance Terminus in Gweru, Zimbabwe. Return via the same route in reverse. Subject to the condition that on the forward journey passengers will only be picked up from Market Street Taxi Rank in Boksburg and set down at Kudzanayi Long Distance Terminus in Gweru, Zimbabwe and that on the return journey passengers will only be picked up from Kudzanayi Long Distance Terminus in Gweru, Zimbabwe and set down at Market Street Taxi Rank in Boksburg. No intermediate passengers may be conveyed on route.
- O.P. 770791(2) DUBE S I.N. 6806066873088(3) Regions: Republic of South Africa/Zimbabwe (4) C/O BOKSBURG CROSS BORDER TAXI ASSOCIATION KIMAX BUILDING 69 MARKET STREET 1ST FLOOR 2 BOKSBURG 1460(5) New Permit (6) 2 x 16 passenger Micro bus(7) Taxi Passengers and their personal effects from Market Street Taxi Rank in Boksburg, onto the R21, onto the N1 pass Pretoria, Hammanskraal, Modimolle, Mookgophong and Polokwane, onto the N1 pass Makhado and Musina through the RSA/Zimbabwe Border at Beit Bridge border post pass West Nicholson, Bawu, Gwanda, Mbembesi and Shangani to Kudzanayi Long Distance Terminus in Gweru, Zimbabwe. Return via the same route in reverse. Subject to the condition that on the forward journey passengers will only be picked up from Market Street Taxi Rank in Boksburg and set down at Kudzanayi Long Distance Terminus in Gweru, Zimbabwe and that on the return journey passengers will only be picked up from Kudzanayi Long Distance Terminus in Gweru, Zimbabwe and set down at Market Street Taxi Rank in Boksburg. No intermediate passengers may be conveyed on route.
- O.P. 770833(2) MOKOENA MI I.N. 8112275463086(3) Regions: Republic of South Africa/Lesotho (4) C/O MPHATLALATSANE TAXI ASSOCIATION PO BOX 1456 BETHLEHEM 9700(5) New Permit (6) 1 x 20 passenger Midi-Bus (7) Bethlehem: Taxi passengers and their personal effects from Corner of Mauele/Grey and Murray Street, into Commission Street, onto the R26 pass Fouriesburg, onto the R711 to the RSA/Lesotho border at Caledonspoort Border Post to Butha-Buthe Taxi Rank in Lesotho. Return via the same route in reverse. ALTERNATIVE ROUTE Bethlehem: through Fouriesburg, onto the R26 pass Ficksburg to Maputsoe Taxi Rank in Lesotho. Return via the same route in reverse. ALTERNATIVE ROUTE Bethlehem: onto the R26 pass Ficksburg and Ladybrand to Maseru Bridge to Maseru Taxi Rank in Lesotho Return via the same route in reverse. ALTERNATIVE ROUTE Bethlehem: onto the R26, into Hobhouse through Wepener to Van Rooyen's Gate Border Post. Return via the same route in reverse. ALTERNATIVE ROUTE Bethlehem: Through Fouriesburg, onto the R26, onto the R711 pass Clarence to Caledonspoort to Butha-Buthe in Lesotho pass Bethlehem, into Muller Street, into Hospital Weg pass Harrismith, onto the N3 pass Pietermaritzburg to Durban. Return via the same route in reverse. ALTERNATIVE ROUTE Bethlehem: Through Fouriesburg, onto the R26, onto the R711 pass Clarence to Caledonspoort to Butha-Buthe Taxi Rank in Lesotho pass Bethlehem, into Muller Street, onto the R26 pass Reitz, onto the R714 pass Warden, onto the N3 pass Vrede to Standerton. Return via the same route in reverse.
- O.P. 770989(2) NDLOVU B M I.N. 7508105097088(3) Regions: Republic of South Africa/Zimbabwe (4) C/O BOKSBURG CROSS BORDER TAXI ASSOCIATION KIMAX BUILDING 69 MARKET STREET 1ST FLOOR 2 BOKSBURG 1460(5) New Permit (6) 1 x 16 passenger Micro bus (7) Taxi Passengers and their personal effects from Market Street Taxi Rank in Boksburg onto R21, onto N1 pass Pretoria, Hammanskraal, Modimolle, Mookgophong and Polokwane, onto N1 pass Makhado and Musina through the RSA/Zimbabwe Border at Beit Bridge border post to the RSA/Zimbabwe Border at Beit Bridge Border Post, onto the A6, pass West Nicholson, Gwanda, Esigodini and Bulawayo, onto the A5 to

Kudzanayi Long Distance Terminus Bus/Taxi Rank in Gweru. Return via the same route in reverse. Subject to the condition that on the forward journey passengers will only be picked up from Market Street Taxi Rank in Boksburg and set down at Kudzanayi Long Distance Terminus Bus/Taxi Rank in Gweru and that on the return journey passengers will only be picked up from Kudzanayi Long Distance Terminus Bus/Taxi Rank and set down at Market Street Taxi Rank in Boksburg. No intermediate passengers may be conveyed on route.

- O.P. 770998(2) SIBEKO KT I.N. 6805195272089(3) Regions: Republic of South Africa/Lesotho (4) C/O MORNING STAR TAXI ASSOCIATION (5) New Permit (6) 1 x 23 passenger Midi-Bus (7) Route 1: Taxi Passengers and their personal effects from Vereeniging Station to Sasolburg, Heilbron, Petrus Steyn, Lindley, Arlington, Senekal, Marquard, Clocolan, Ladybrand to the RSA/Lesotho border at Maseru Bridge Border Post to Maseru Taxi Rank and return via the same route in reverse. Route 2: Taxi Passengers and their personal effects from Vereeniging Station to Sasolburg, Heilbron, Petrus Steyn, Lindley, Arlington, Senekal, Rosendal to the RSA/Lesotho border post at Maputsoe/Ficksburg Bridge Border Post to Maputsoe Taxi Rank and return via the same route in reverse. Route 3: Taxi Passengers and their personal effects from Vereeniging Station to Sasolburg, Heilbron, Petrus Steyn, Reitz, Bethlehem, Fouriesburg to the RSA/Lesotho border post at Caledonspoort Border Post to Butha-Buthe Taxi Rank and return via the same route in reverse.
- O.P. 770999(2) MIYA AM I.N. 5707240528088(3) Regions: Republic of South Africa/Lesotho (4) C/O MORNING STAR TAXI ASSOCIATION (5) New Permit (6) 1 x 16 passenger Micro bus(7) Route 1: Taxi Passengers and their personal effects from Vereeniging Station to Sasolburg, Heilbron, Petrus Steyn, Lindley, Arlington, Senekal, Marquard, Clocolan, Ladybrand to the RSA/Lesotho border at Maseru Bridge Border Post to Maseru Taxi Rank and return via the same route in reverse. Route 2: Taxi Passengers and their personal effects from Vereeniging Station to Sasolburg, Heilbron, Petrus Steyn, Lindley, Arlington, Senekal, Rosendal to the RSA/Lesotho border post at Maputsoe/Ficksburg Bridge Border Post to Maputsoe Taxi Rank and return via the same route in reverse. Route 3: Taxi Passengers and their personal effects from Vereeniging Station to Sasolburg, Heilbron, Petrus Steyn, Reitz, Bethlehem, Fouriesburg to the RSA/Lesotho border post at Caledonspoort Border Post to Butha-Buthe Taxi Rank and return via the same route in reverse.
- O.P. 771001(2) MIYA MM I.N. 5612210587082(3) Regions: Republic of South Africa/Lesotho (4) C/O MORNING STAR TAXI ASSOCIATION (5) New Permit (6) 1 x 16 passenger Micro bus(7) Route 1: Taxi Passengers and their personal effects from Vereeniging Station to Sasolburg, Heilbron, Petrus Steyn, Lindley, Arlington, Senekal, Marquard, Clocolan, Ladybrand to the RSA/Lesotho border at Maseru Bridge Border Post to Maseru Taxi Rank and return via the same route in reverse. Route 2: Taxi Passengers and their personal effects from Vereeniging Station to Sasolburg, Heilbron, Petrus Steyn, Lindley, Arlington, Senekal, Rosendal to the RSA/Lesotho border post at Maputsoe/Ficksburg Bridge Border Post to Maputsoe Taxi Rank and return via the same route in reverse. Route 3: Taxi Passengers and their personal effects from Vereeniging Station to Sasolburg, Heilbron, Petrus Steyn, Reitz, Bethlehem, Fouriesburg to the RSA/Lesotho border post at Caledonspoort Border Post to Butha-Buthe Taxi Rank and return via the same route in reverse.
- O.P. 771280(2) MTHABELA AG I.N. 6603315551080(3) Regions: Republic of South Africa/Botswana (4) C/O RUSTENBURG BOTSWANA LONG DIST PO BOX 7664 RUSTENBURG 0300(5) New Permit (6) 1 x 16 passenger Micro bus(7) Taxi passengers and their personal effects from Rustenburg Taxi Rank, into Nelson Mandela Street, onto N4, into Phokeng pass Boshoek, Ledig, Mabeskraal and Dwaalboom to the RSA/Botswana border at Derdepoort/Sikwane border post pass Maleloa to Mochudi Taxi Rank and return via the same route in reverse. Subject to the condition that on the forward journey passengers will be picked up from Rustenburg Taxi Rank and set down at Mochudi Taxi Rank, Botswana and that on the return journey passengers will be picked up from Mochudi Taxi Rank, Botswana and set down at Rustenburg Taxi Rank. No intermediate passengers may be conveyed on the route.
- O.P. 771432(2) CHAMBALE AA I.N. 7203265960081(3) Regions: Republic of South Africa/Mozambique (4) C/O SIZWE INTERNATIONAL TRANSPORT ASSOCIATION P O BOX 3440 BRITS 0250(5) New Permit (6) 1 x 23 passenger Midi-Bus (7) Taxi passengers and their personal effects from Brits Taxi Rank, corner of Crocodile and Hendrik Verwoerd Road, onto N1, onto N4 pass Bronkhorstspruit, Witbank, Middelburg, Belfast, Machadodorp, Waterval Boven, Ngodwana, Nelspruit, Malelane, Kaapmuiden, Hectorspruit and Komatipoort to the RSA/Mozambique Border at Lebombo/Ressano Garcia Border Post, onto the EN4 pass Moamba Tollgate and Matola Tollgate, Maputo onto EN1 pass Macia, Xai-Xai, Inharrime, and Maxixe to Massinga Taxi Rank. Subject to the condition that on the forward journey passengers may only be picked up from Brits Taxi Rank corner of Crocodile and Hendrik Verwoerd Road and set down at Massinga Taxi Rank and that on the return pourney passengers may only be picked up from Massinga Taxi Rank and set down at Brits Taxi Rank corner of Crocodile and Hendrik Verwoerd Road. No intermediate passengers may be conveyed on the route.
- O.P. 771445(2) MUGUANDE RA I.N. 6902265794181(3) Regions: Republic of South Africa/Mozambique (4) C/O SIZWE INTERNATIONAL TRANSPORT ASSOCIATION P O BOX 3440 BRITS 0250(5) New Permit (6) 1 x 23 passenger Midi-Bus Taxi passengers and their personal effects from Wonderkop Taxi Rank, onto the Sun City Road, onto Bakwena Platinum Highway, pass Pretoria, onto N1, onto N4 pass Bronkhorstspruit, Witbank, Middelburg, Belfast, Machadodorp, Waterval Boven, Ngodwana, Nelspruit, Malelane, Kaapmuiden, Hectorspruit and Komatipoort to the RSA/Mozambique Border at

Lebombo/ Ressano Garcia Border Post, onto the EN4 pass Moamba Tollgate, Matola Tollgate and Maputo onto EN1 pass Macia, Xai-Xai, Inharrime, and Maxixe to Vilankulo Taxi Rank in Massinga. Return via the same route in reverse. Subject to the condition that on the forward journey passengers may only be picked up from Wonderkop Taxi Rank and set down at Vilankulo Taxi Rank in Massinga and that on the return journey passengers may only be picked up from Vilankulo Taxi Rank in Massinga and set down at Wonderkop Taxi Rank. No intermediate passengers may be conveyed on the route.

O.P. 771497(2) INGWENYA COACH LINERS (PTY) LTD T/A INGWENYA COACH LINERS I.N. 201309397207 (3) Regions: Republic of South Africa/Transit Zimbabwe/Transit Mozambique/Malawi (4) 474 NALEDI EXT 2 BAQA STR SOWETO 1868(5) New Permit (6) 6 x 70 passenger BUS-SEMI-LUXURY(Above 30 Passengers) (7) Bus passengers on a particular route and their personal effects from Germiston Station, situated at corner Knox and Station Road, turn right onto Oosthuizen Street, towards President Street. Proceed along President Street and turn left into Joubert Street, and turn right into Power Street. Proceed along Power Street, and then turn right onto Firstcros Street and onto Refinery Road and then turn right onto Francois Oberholzer Street and exit to join N3. Proceed to the North along N3 and join N1, pass Midrand, Centurion, Pretoria, Bela-Bela, Polokwane, Makhado and Musina through to the RSA/Zimbabwe border at Beit Bridge border post, turn right onto A4 highway and pass Masvingo towards Harare A4 highway towards Harare which becomes Simon Mazordze Road which becomes Rotten Row Road, turn right into Robert Mugabe Drive, turn left into 4th Avenue, onto A2 Highway pass Mutoko and Kotwa to the Zimbabwe/Mozambique border at Nyamapanda border post, onto Road 103 pass Tete to Angonya crossing and turn left onto 233 to the Mozambique/Malawi border at Dedza border post and proceed to the Mozambique/Malawi border at Zobue/Mwanza border post proceed to Blantyre and stops at the Kanjedza Lodge situated at Limbe Market Road opposite Limbe flee Market. Return via the same route. Subject to the condition that on the forward journey passengers may only be picked up from Germiston Station and set down at Kanjedza Lodge in Blantyre and that on the return journey passengers may only be picked up from Kanjedza Lodge in Blantyre and set down at Germiston Station. No intermediate passengers may be conveyed on the route. Forward Time Table Details DATLY

Description

```
15:00 0
                   Germiston
                                           Germiston Station (Loading)
D
    21:00 520
                     Beitbridge
                                            border post RSA side (Immigration)
    22:00 0
                     Beitbridge
                                           border post
                                                          RSA side
D
    23:00 521
01:30 0
                     Beitbridge
                                                          Zim side (Immigration)
Α
                                           border post
D
                     Beitbridge
                                           border post
                                                          Zim side
    07:00 1363
                                           border post
                                                        Zim side (Immigration)
                    Nyamapanda
D
    07:30 0
                     Nyamapanda
                                           border post
                                                          Zim side
                    Cuchomano
    08:00 1364
                                           border post
                                                          Moz side (Immigration)
Α
D
    08:30 0
                     Cuchomano
                                           border post
                                                          Moz side
    12:30
           1634
                     Zobue
                                           border post
                                                          Moz side (Immigration)
    13:00 0
                     Zobue
                                           border post
                                                          Moz side
    13:30 1635
14:00 0
                                           border post
                     Mwanza
                                                          Malawi side (Immigration)
Α
D
                     Mwanza
                                           border post
                                                          Malawi side
    15:30 1740
                     Blantyre
                                           Kanjedza Lodge (Offloading)
Return Time Table Details DAILY
Category Time Dist(km) Place
                                           Description
D
    11:00 0
                      Blantyre
                                            Kanjedza Lodge (Loading)
    11:30 108
                    Mwanza
                                           border post Malawi side (Immigration)
    12:30 0
13:00 109
                    Mwanza
Zobue
D
                                           border post
                                                          Malawi side
                                           border post
Α
                                                          Moz side (Immigration)
                    Zobue
Cuchomano
                                          border post
border post
D
    13:30 0
                                                          Moz side
Α
    17:00
           379
                                                          Moz side (Immigration)
                                          border post
    18:30 0
                    Cuchomano
                                                        Moz side
                                          border post
border post
    19:30 380
                     Nvamapanda
                                                          Zim side (Immigration)
Α
    21:00 0
D
                     Nyamapanda
                                                          Zim side
    08:00 1223
                     Beitbridge
                                           border post
                                                          Zim side (Immigration)
Α
    08:30
                      Beitbrige
                                                          Zim side
D
           Ω
                                           border post
    09:00 1224
                     Beitbridge
                                           border post
                                                          RSA side (Immigration)
Α
    10:00 0
15:00 1710
                                                          RSA side
D
                     Beitbridge
                                           border post
```

Germiston

Category Time Dist(km) Place

Α

O.P. 771525(2) LEINANA MD I.N. 5501165847080(3) Regions: Republic of South Africa/Mozambique (4) C/O NORTHAM EASTERN STAR TAXI ASSOCIATION PO BOX 3440 BRITS 0250(5) New Permit (6) 1 x 15 passenger Micro bus (7) Taxi Passengers and their personal effects from Northam Taxi Rank in Botha Street, onto R511, pass Atlanta, Brits, onto the Bakwena Platinum Highway onto the N1, onto the N4 pass Bronkhorstspruit, Witbank, Wonderfontein, Waterval-Boven, Nelspruit, Malelane and Komatipoort to the RSA/Mozambique Border at Lebombo border post onto the EN4 pass Moamba Tollgate, Matola Tollgate and Maputo, onto EN1 pass Macia, Xai-Xai, Inharrime and Maxixe to Massinga Taxi Rank in Mozambique. Return via the same route in reverse. Subject to the condition that on the forward journey passengers may be picked up from Northam Taxi Rank in Botha Street and set down at Massinga Taxi Rank in Mozambique and that on the return journey passengers may be picked up from Massinga Taxi Rank in Mozambique and set down at Northam Taxi Rank in Botha Street. No intermediate passengers may be conveyed on the route.

Germiston Station (Offloading)

- O.P. 771529(2) RE SALANI I.N. 6708315400087 (3) Regions: Republic of South Africa/Mozambique (4) C/O NORTHAM EASTERN STAR TAXI ASSOCIATION PO BOX 3440 BRITS 0250(5) New Permit (6) 2 x 16 passenger Micro bus (7) Taxi Passengers and their personal effects from Northam Taxi Rank in Botha Street, onto R511, pass Atlanta, Brits, onto the Bakwena Platinum Highway onto the N1, onto the N4 pass Bronkhorstspruit, Witbank, Wonderfontein, Waterval-Boven, Nelspruit, Malelane and Komatipoort to the RSA/Mozambique Border at Lebombo border post onto the EN4 pass Moamba Tollgate, Matola Tollgate and Maputo, onto EN1 pass Macia, Xai-Xai, Inharrime and Maxixe to Massinga Taxi Rank in Mozambique. Return via the same route in reverse. Subject to the condition that on the forward journey passengers may be picked up from Northam Taxi Rank in Botha Street and set down at Massinga Taxi Rank in Mozambique and that on the return journey passengers may be picked up from Massinga Taxi Rank in Mozambique and set down at Northam Taxi Rank in Botha Street. No intermediate passengers may be conveyed on the route.
- O.P. 771530(2) SIBANDA A T I.N. 5512256038083(3) Regions: Republic of South Africa/Mozambique (4) C/O NORTHAM EASTERN STAR TAXI ASSOCIATION PO BOX 3440 BRITS 0250(5) New Permit (6) 1 x 16 passenger Micro bus (7) Taxi Passengers and their personal effects from Northam Taxi Rank in Botha Street, onto R511, pass Atlanta, Brits, onto the Bakwena Platinum Highway onto the N1, onto the N4 pass Bronkhorstspruit, Witbank, Wonderfontein, Waterval-Boven, Nelspruit, Malelane and Komatipoort to the RSA/Mozambique Border at Lebombo border post onto the EN4 pass Moamba Tollgate, Matola Tollgate and Maputo, onto EN1 pass Macia, Xai-Xai, Inharrime and Maxixe to Massinga Taxi Rank in Mozambique. Return via the same route in reverse. Subject to the condition that on the forward journey passengers may be picked up from Northam Taxi Rank in Botha Street and set down at Massinga Taxi Rank in Mozambique and that on the return journey passengers may be picked up from Massinga Taxi Rank in Mozambique and set down at Northam Taxi Rank in Botha Street. No intermediate passengers may be conveyed on the route.
- O.P. 771532(2) LEINANA MD I.N. 5501165847080(3) Regions: Republic of South Africa/Swaziland (4) C/O NORTHAM EASTERN STAR TAXI ASSOCIATION PO BOX 3440 BRITS 0250(5) New Permit (6) 1 x 15 passenger Micro bus (7) Taxi Passengers and their personal effects from Northam Taxi Rank in Botha Street, onto R511, onto the N1, onto the N4 at Witbank pass Carolina, Nelspruit and Barberton to the RSA/SWAZILAND Border at Oshoek/Ngwenya Border Post, onto the MR3 highway, directly to Manzini Taxi Rank in Manzini Swaziland. Return via the same route in reverse. Subject to the condition that on the forward journey passengers may be picked up from Northam Taxi Rank in Botha Street and set down at Manzini Taxi Rank and that on the return journey passengers may be picked up from Manzini Taxi Rank and set down at Northam Taxi Rank in Botha Street. No intermediate passengers may be conveyed on the route.

EAST LONDON • OOS-LONDEN

Address to which representations must be submitted: The Secretary, Local Road Transportation Board, Private Bag X9009, East London, 5200, and the respective applicant.

Adres waarheen vertoë gerig moet word: Die Sekretaris, Plaaslike Padvervoerraad, Privaat Sak X9009, Oos-Londen, 5200, en die betrokke applikant.

Full particulars in respect of each application are open to inspection at the Local Road Transportation Board's office.

Volle besonderhede ten opsigte van elke aansoek lê ter insae by die Plaaslike Padvervoerraad se kantoor.

G344

1) AOECALB105316 2) MFINGO DEVELOPMENTS CC

Z060771520015

4) not available 6)

LONDON, 5247 5) 1 x 22 (Seating)

Gazette Number: Char181015 (18 Oct 2015)

7.1.) Proposed List of Routes

7.1.1.) Charter service

7.1.1.1. East London (Origin), East London (Destination) - ecbrcadchar0005(31004U31004U00125825)The conveyence of persons and their personal effect on pre-arranged trips from East London to points situated within the Republic of South Africa and return with the same persons, subject to specified conditions.

1) AOECALB105434 2) SHIYEKILE MFENGU 6105155831085 3) P.O. Box 9, Nompumelelo, BEACON BAY, 5205

3) 22 Caroline Road, Lundi Valley - Amalinda, EAST

4) not available

New OL

5) 1 x 13 (Seating)

Gazette Number: Char181015 (18 Oct 2015)

7.1.) Proposed List of Routes

7.1.1.) Charter service

7.1.1.1. Peddie (Origin), Peddie (Destination) - ecbrcadchar0051(3100GP3100GP00132128)The conveyence of persons and their personal effect on pre-arranged trip from Peddie to points situated within the Republic of South Africa and return with the same persons, subject to specified conditions.

1) AOECALB105486 2) Anax Trading Enterprises CC

2009/106813/23

3) P.O. Box 8255, Nahoon, EAST LONDON, 5210

New OL 4) not available

5) 1 x 21 (Seating)

6)

Gazette Number: Char181015 (18 Oct 2015)

7.1.) Proposed List of Routes

7.1.1.) Charter service

7.1.1.1. East London (Origin), East London (Destination) - ecbrcadchar0005(31004U31004U00125825)The conveyence of persons and their personal effect on pre-arranged trips from East London to points situated within the Republic of South Africa and return with the same persons, subject to specified conditions.

1) AOECALB105546 2) NOMFUSI PRISCILLA KWINANA

5708050965089

3) 23 Neale Road, Vincent, EAST LONDON, 5247

4) not available New OL 5) 1 x 15 (Seating)

6)

Gazette Number: Char181015 (18 Oct 2015)

7.1.) Proposed List of Routes

7.1.1.) Charter service

7.1.1.1. Mdantsane (East London) (Origin), Mdantsane (East London) (Destination) ecbrcadchar0014(3204IW3204IW00126464)The conveyence of persons and their personal effect on pre-arranged trips from Mdantsane to points situated within the Republic of South Africa and return with the same persons, subject to specified conditions.

1) AOECALB105548 2) PHELO MLOTA 8303035872084

3) 35 Riverglen, Amalinda, EAST LONDON, 5247

4) not available

New OL

5) 1 x 15 (Seating)

Gazette Number: Char181015 (18 Oct 2015)

7.1.) Proposed List of Routes

7.1.1.) Charter service

7.1.1.1. East London (Origin), East London (Destination) - ecbrcadchar0005(31004U31004U00125825)The conveyence of persons and their personal effect on pre-arranged trips from East London to points situated within the Republic of South Africa and return with the same persons, subject to specified conditions.

1) AOECALB105557 2) MOSES PONGOMA 8708156142085 3) 22 Scanlen Street, BUTTERWORTH, 4960

4) not available New OL 5) 1 x 15 (Seating)

6) Gazette Number: Char181015 (18 Oct 2015)

7.1.) Proposed List of Routes

7.1.1.) Charter service

7.1.1.1. Butterworth (Origin), Butterworth (Destination) - ecbrcadchar0003(31002F31002F00125194)The conveyence of persons and their personal effect on pre-arranged trips from Butterworth to points situated within the Republic of South Africa and return with the same persons, subject to specified conditions.

1) AOECALB105632 2) Vuyani Christian Mshiywa 5603135811037 1700 NU 17, MDANTSANE, 5219

4) not available New OL 5) 1 x 22 (Seating)

6) Gazette Number: Char181015 (18 Oct 2015)

7.1.) Proposed List of Routes

7.1.1.) Charter service

7.1.1.1. Mdantsane (East London) (Origin), Mdantsane (East London) (Destination) - ecbrcadchar0014(3204IW3204IW00126464)The conveyence of persons and their personal effect on pre-arranged trips from Mdantsane to points situated within the Republic of South Africa and return with the same persons, subject to specified conditions.

1) AOECALB105635 2) ZI Mboniswa 5809255797085

3) 634 NU 17, MDANTSANE, 5217

4) not available New OL

5) 1 x 33 (Seating)

6) Gazette Number: Char181015 (18 Oct 2015)

7.1.) Proposed List of Routes

7.1.1.) Charter service

7.1.1.1. Mdantsane (East London) (Origin), Mdantsane (East London) (Destination) - ecbrcadchar0014(3204IW3204IW00126464)The conveyence of persons and their personal effect on pre-arranged trips from Mdantsane to points situated within the Republic of South Africa and return with the same persons, subject to specified conditions.

1) AOECALB105658 2) SABELO LAWRENCE GAWE

5210105783088

3) P.O. Box 3692, KING WILLIAMS TOWN, 5600

4) not available New OL

5) 1 x 7 (Seating)

6)

Gazette Number: Char181015 (18 Oct 2015)

- 7.1.) Proposed List of Routes
- 7.1.1.) Charter service
- 7.1.1.1. King Williams Town (Origin), King Williams Town (Destination) ecbrcadchar0009(31009P31009P00125875)The conveyence of persons and their personal effect on pre-arranged trips from King William's Town to points situated within the Republic of South Africa and return with the same persons, subject to specified conditions.

1) AOECALB105667 2) N. TILOLO 5403295299086

3) P.O. Box 57, Mooiplaas, MOOIPLAAS, 5201

not available

New OL

5) 1 x 21 (Seating)

6) Gazette Number: Char181015 (18 Oct 2015)

7.1.) Proposed List of Routes

7.1.1.) Charter service

7.1.1.1. East London (Origin), East London (Destination) - ecbrcadchar0005(31004U31004U00125825)The conveyence of persons and their personal effect on pre-arranged trips from East London to points situated within the Republic of South Africa and return with the same persons, subject to specified conditions.

1) AOECALB105675 2) LUCOB CLEANING SERVICES 199801631523

3) 6 Vaal Street, Baysville, EAST LONDON, 5241

4) not available New OL

5) 1 x 12 (Seating)

Gazette Number: Char181015 (18 Oct 2015) 6)

- 7.1.) Proposed List of Routes
- 7.1.1.) Charter service
- 7.1.1.1. East London (Origin), East London (Destination) ecbrcadchar0005(31004U31004U00125825)The conveyence of persons and their personal effect on pre-arranged trips from East London to points situated within the Republic of South Africa and return with the same persons, subject to specified conditions.
- 1) AOECALB105676 2) LUCOB CLEANING SERVICES

3) 6 Vaal Street, Baysville, EAST LONDON, 5241

199801631523

4) not available New OL 5) 1 x 8 (Seating)

Gazette Number: Char181015 (18 Oct 2015) 6)

- 7.1.) Proposed List of Routes
- 7.1.1.) Charter service
- 7.1.1.1. East London (Origin), East London (Destination) ecbrcadchar0005(31004U31004U00125825)The conveyence of persons and their personal effect on pre-arranged trips from East London to points situated within the Republic of South Africa and return with the same persons, subject to specified conditions.
- 1) AOECALB105679 2) LUCOB CLEANING SERVICES

199801631523

3) 6 Vaal Street, Baysville, EAST LONDON, 5241

4) not available New OI

Gazette Number: Char181015 (18 Oct 2015)

7.1.) Proposed List of Routes

7.1.1.) Charter service

6)

- 7.1.1.1. East London (Origin), East London (Destination) ecbrcadchar0005(31004U31004U00125825)The conveyence of persons and their personal effect on pre-arranged trips from East London to points situated within the Republic of South Africa and return with the same persons, subject to specified conditions.
- 1) AOECALB105680 2) LUCOB CLEANING SERVICES 199801631523

3) 6 Vaal Street, Baysville, EAST LONDON, 5241

4) not available New OL

5) 1 x 12 (Seating)

5) 1 x 11 (Seating)

6) Gazette Number: Char181015 (18 Oct 2015)

- 7.1.) Proposed List of Routes
- 7.1.1.) Charter service
- 7.1.1.1. East London (Origin), East London (Destination) ecbrcadchar0005(31004U31004U00125825)The conveyence of persons and their personal effect on pre-arranged trips from East London to points situated within the Republic of South Africa and return with the same persons, subject to specified conditions.
- 1) AOECALB105681 2) LUCOB CLEANING SERVICES

199801631523

3) 6 Vaal Street, Baysville, EAST LONDON, 5241

4) not available New OL 5) 1 x 15 (Seating)

Gazette Number: Char181015 (18 Oct 2015) 6)

- 7.1.) Proposed List of Routes
- 7.1.1.) Charter service
- 7.1.1.1. East London (Origin), East London (Destination) ecbrcadchar0005(31004U31004U00125825)The conveyence of persons and their personal effect on pre-arranged trips from East London to points situated within the Republic of South Africa and return with the same persons, subject to specified conditions.
- 1) AOECALB105683 2) LUMISOLVE CC 200918666323
- 3) 24 Oceanway Ext, GONUBIE, 5257

4) not available

6)

New OL

- 5) 1 x 15 (Seating)

Char181015 (18 Oct 2015) Gazette Number:

CUECIO HUILIDOI. Una 101010 (10 Uot 2010)

7.1.) Proposed List of Routes

7.1.1.) Charter service

7.1.1.1. East London (Origin), East London (Destination) - ecbrcadchar0005(31004U31004U00125825)The conveyence of persons and their personal effect on pre-arranged trips from East London to points situated within the Republic of South Africa and return with the same persons, subject to specified conditions.

1) AOECALB105685 2) LUMISOLVE CC 200918666323

3) 24 Oceanway Ext, GONUBIE, 5257

4) not available New OL 5) 1 x 15 (Seating)

Gazette Number: Char181015 (18 Oct 2015)

7.1.) Proposed List of Routes

7.1.1.) Charter service

7.1.1.1. East London (Origin), East London (Destination) - ecbrcadchar0005(31004U31004U00125825)The conveyence of persons and their personal effect on pre-arranged trips from East London to points situated within the Republic of South Africa and return with the same persons, subject to specified conditions.

1) AOECALB105686 2) LUMISOLVE CC 200918666323

3) 24 Oceanway Ext, GONUBIE, 5257

4) not available

New OI

5) 1 x 15 (Seating)

6)

Gazette Number: Char181015 (18 Oct 2015)

7.1.) Proposed List of Routes

7.1.1.) Charter service

7.1.1.1. East London (Origin), East London (Destination) - ecbrcadchar0005(31004U31004U00125825)The conveyence of persons and their personal effect on pre-arranged trips from East London to points situated within the Republic of South Africa and return with the same persons, subject to specified conditions.

1) AOECALB105691 2) LUMISOLVE CC 200918666323

3) 24 Oceanway Ext, GONUBIE, 5257

4) not available

6)

New OI

5) 1 x 15 (Seating)

Gazette Number: Char181015 (18 Oct 2015)

7.1.) Proposed List of Routes

7.1.1.) Charter service

7.1.1.1. East London (Origin), East London (Destination) - ecbrcadchar0005(31004U31004U00125825)The conveyence of persons and their personal effect on pre-arranged trips from East London to points situated within the Republic of South Africa and return with the same persons, subject to specified conditions.

1) AOECALB105693 2) HLONELA MAQAKALANA

8909125935084

3) 16 Milkwood Road, Braelyn, EAST LONDON, 5201

4) not available

New OL

5) 1 x 15 (Seating)

Gazette Number: Char181015 (18 Oct 2015)

7.1.) Proposed List of Routes

7.1.1.) Charter service

7.1.1.1. East London (Origin), East London (Destination) - ecbrcadchar0005(31004U31004U00125825)The conveyence of persons and their personal effect on pre-arranged trips from East London to points situated within the Republic of South Africa and return with the same persons, subject to specified conditions.

1) AOECALB105724 2) MKHANZANA INVESTMENTS Z070128790013

3) 4 Lobelia Place, Sunnyridge, East London, 5201

4) not available New OL 5) 1 x 61 (Seating)

7.1.) Proposed List of Routes

6)

- 7.1.1.) Charter service
- 7.1.1.1. East London (Origin), East London (Destination) ecbrcadchar0005(31004U31004U00125825)The conveyence of persons and their personal effect on pre-arranged trips from East London to points situated within the Republic of South Africa and return with the same persons, subject to specified conditions.
- 1) AOECALB105727 2) GABS TOURS Z060268280016
- 3) 12 Salvia Place, Vincent Heights, EAST LONDON,

5247

4) not available New OL 5) 1 x 26 (Seating)

6)

Gazette Number: Char181015 (18 Oct 2015)

- 7.1.) Proposed List of Routes
- 7.1.1.) Charter service
- 7.1.1.1. East London (Origin), East London (Destination) ecbrcadchar0005(31004U31004U00125825)The conveyence of persons and their personal effect on pre-arranged trips from East London to points situated within the Republic of South Africa and return with the same persons, subject to specified conditions.
- 1) AOECALB105728 2) GABS TOURS Z060268280016

3) 12 Salvia Place, Vincent Heights, EAST LONDON,

5247

4) not available New OI 5) 1 x 13 (Seating)

6)

Gazette Number: Char181015 (18 Oct 2015)

- 7.1.) Proposed List of Routes
- 7.1.1.) Charter service
- 7.1.1.1. East London (Origin), East London (Destination) ecbrcadchar0005(31004U31004U00125825)The conveyence of persons and their personal effect on pre-arranged trips from East London to points situated within the Republic of South Africa and return with the same persons, subject to specified conditions.
- 1) AOECALB105731 2) GABS TOURS Z060268280016

3) 12 Salvia Place, Vincent Heights, EAST LONDON,

5247

4) not available New OL 5) 1 x 22 (Seating)

6)

Gazette Number: Char181015 (18 Oct 2015)

- 7.1.) Proposed List of Routes
- 7.1.1.) Charter service
- 7.1.1.1. East London (Origin), East London (Destination) ecbrcadchar0005(31004U31004U00125825)The conveyence of persons and their personal effect on pre-arranged trips from East London to points situated within the Republic of South Africa and return with the same persons, subject to specified conditions.
- 1) AOECALB105732 2) SIMPHIWE MTSHALA 6907225615087 3) 12 Salvia Place, Vincent Heights, EAST LONDON,

5247

4) not available New OL 5) 1 x 13 (Seating)

6)

6)

Gazette Number: Char181015 (18 Oct 2015)

- 7.1.) Proposed List of Routes
- 7.1.1.) Charter service
- 7.1.1.1. East London (Origin), East London (Destination) ecbrcadchar0005(31004U31004U00125825)The conveyence of persons and their personal effect on pre-arranged trips from East London to points situated within the Republic of South Africa and return with the same persons, subject to specified conditions.
- 1) AOECALB105745 2) N. TILOLO 5403295299086

3) P.O. Box 57, Mooiplaas, MOOIPLAAS, 5201

4) not available New OL 5) 1 x 65 (Seating)

Gazette Number: Char181015 (18 Oct 2015)

7.1.) Proposed List of Routes

7.1.1.) Charter service

7.1.1.1. East London (Origin), East London (Destination) - ecbrcadchar0005(31004U31004U00125825)The conveyence of persons and their personal effect on pre-arranged trips from East London to points situated within the Republic of South Africa and return with the same persons, subject to specified conditions.

1) AOECALB105759 2) GABS TOURS Z060268280016

3) 12 Salvia Place, Vincent Heights, EAST LONDON,

5247

4) not available New OL

5) 1 x 80 (Seating)

6)

Gazette Number: Char181015 (18 Oct 2015)

- 7.1.) Proposed List of Routes
- 7.1.1.) Charter service
- 7.1.1.1. East London (Origin), East London (Destination) ecbrcadchar0005(31004U31004U00125825)The conveyence of persons and their personal effect on pre-arranged trips from East London to points situated within the Republic of South Africa and return with the same persons, subject to specified conditions.

1) AOECALB105816 2) Mandla PHAKAMILE 7202015580082

3) 8 Kimberley Road, Northend, EAST LONDON, 5201

4) not available

New OL

5) 1 x 21 (Seating)

Gazette Number: Char181015 (18 Oct 2015)

- 7.1.) Proposed List of Routes
- 7.1.1.) Charter service
- 7.1.1.1. East London (Origin), East London (Destination) ecbrcadchar0005(31004U31004U00125825)The conveyence of persons and their personal effect on pre-arranged trips from East London to points situated within the Republic of South Africa and return with the same persons, subject to specified conditions.
- 1) AOECALB105886 2) MXOLISI ATTWELL MNYUTA 4811085240089

3) 1966 NU 11, MDANTSANE, 5219

4) not available New OL

New OL 5) 1 x 15 (Seating)

6)

6)

Gazette Number: Char181015 (18 Oct 2015)

- 7.1.) Proposed List of Routes
- 7.1.1.) Charter service
- 7.1.1.1. Mdantsane (East London) (Origin), Mdantsane (East London) (Destination) ecbrcadchar0014(3204IW3204IW00126464)The conveyence of persons and their personal effect on pre-arranged trips from Mdantsane to points situated within the Republic of South Africa and return with the same persons, subject to specified conditions.
- 1) AOECALB105892 2) ZINZI DRIVER MAPOYI 47111556470823) 40381 Phase 2, Scenery Park, EAST LONDON, 5247

4) not available New OL

5) 1 x 6 (Seating)
Gazette Number: Char181015 (18 Oct 2015)

- 7.1.) Proposed List of Routes
- 7.1.1.) Charter service
- 7.1.1.1. East London (Origin), East London (Destination) ecbrcadchar0005(31004U31004U00125825)The conveyence of persons and their personal effect on pre-arranged trips from East London to points situated within the Republic of South Africa and return with the same persons, subject to specified conditions.

1) AOECALB105894 2) Xolani XOTYENI 7909105294081

3) 1217 Songelwa Street, KOMGA, 4950

4) not available New OL

5) 1 x 16 (Seating)

6) Gazette Number: Char181015 (18 Oct 2015)

- 7.1.) Proposed List of Routes
- 7.1.1.) Charter service
- 7.1.1.1. Komga (Origin), Komga (Destination) ecbrcadchar0046(3100A33100A300131615)The conveyence of persons and their personal effect on pre-arranged trips from Komga to points situated within the Republic of South Africa and return with

the same persons, subject to specified conditions.

1) AOECALB105979 2) GESINA MARIA DE SOUSA

7103020187089

3) 4 Ravenswood Avenue, Nahoon Valley, EAST

LONDON, 5241

4) not available New OL 5) 1 x 14 (Seating)

Gazette Number: Char181015 (18 Oct 2015)

7.1.) Proposed List of Routes

7.1.1.) Charter service

7.1.1.1. East London (Origin), East London (Destination) - ecbrcadchar0005(31004U31004U00125825)The conveyence of persons and their personal effect on pre-arranged trips from East London to points situated within the Republic of South Africa and return with the same persons, subject to specified conditions.

1) AOECALB106006 2) XOLELWA MASHIYI 6601300635082

3) 64 Haven Hill Road, Wilsonia, EAST LONDON, 5201

4) not available

6)

New OL

5) 1 x 6 (Seating)

5) 1 x 0 (Seating)

Gazette Number: Char181015 (18 Oct 2015)

7.1.) Proposed List of Routes

7.1.1.) Charter service

7.1.1.1. East London (Origin), East London (Destination) - ecbrcadchar0005(31004U31004U00125825)The conveyence of persons and their personal effect on pre-arranged trips from East London to points situated within the Republic of South Africa and return with the same persons, subject to specified conditions.

1) AOECALB106066 2) HLONELA MAQAKALANA

8909125935084

3) 16 Milkwood Road, Braelyn, EAST LONDON, 5201

4) not available New OL

5) 1 x 14 (Seating)

6)

Gazette Number: Char181015 (18 Oct 2015)

7.1.) Proposed List of Routes

7.1.1.) Charter service

7.1.1.1. East London (Origin), East London (Destination) - ecbrcadchar0005(31004U31004U00125825)The conveyence of persons and their personal effect on pre-arranged trips from East London to points situated within the Republic of South Africa and return with the same persons, subject to specified conditions.

1) AOECALB106174 2) SIMPHIWO HENSON XABANISA

7004036133085

3) 1291 NU 14, MDANTSANE, 5219

4) not available

New OL

5) 1 x 14 (Seating)

6)

Gazette Number: Char181015 (18 Oct 2015)

7.1.) Proposed List of Routes

7.1.1.) Charter service

7.1.1.1. Mdantsane (East London) (Origin), Mdantsane (East London) (Destination) - ecbrcadchar0014(3204IW3204IW00126464)The conveyence of persons and their personal effect on pre-arranged trips from Mdantsane to points situated within the Republic of South Africa and return with the same persons, subject to specified conditions.

1) AOECALB106179 2) VUYISILE ANSWER BOLSIKI

5109075345086

3) 1976 Grapo Location, SEYMOUR, 5740

4) not available

New OL

5) 1 x 21 (Seating)

6)

.... 0_

Gazette Number: Char181015 (18 Oct 2015)

7.1.) Proposed List of Routes

7.1.1.) Charter service

7.1.1.1. Seymour (Origin), Seymour (Destination) - ecbrcadchar0103(3100NT3100NT00137617)The conveyence of persons and their personal effects on pre-arranged trips from Seymour to points situated with the Republic of South Africa and return

with the same persons, subject to specified conditions.

1) AOECALB106237 2) TEMBEKA BASE 7312120710084

3) 21 Adonis Street, Gompo Town, EAST LONDON, 5209

4) not available

New OL

5) 1 x 6 (Seating)

Gazette Number: Char181015 (18 Oct 2015)

- 7.1.) Proposed List of Routes
- 7.1.1.) Charter service
- 7.1.1.1. East London (Origin), East London (Destination) ecbrcadchar0005(31004U31004U00125825)The conveyence of persons and their personal effect on pre-arranged trips from East London to points situated within the Republic of South Africa and return with the same persons, subject to specified conditions.

1) AOECALB106274 2) SITHEMBELE MVANDABA 7207015728086

3) R1321 NU 14, MDANTSANE, 5219

New OL

5) 1 x 14 (Seating)

6)

4) not available

Gazette Number: Char181015 (18 Oct 2015)

- 7.1.) Proposed List of Routes
- 7.1.1.) Charter service
- 7.1.1.1. East London (Origin), East London (Destination) ecbrcadchar0005(31004U31004U00125825)The conveyence of persons and their personal effect on pre-arranged trips from East London to points situated within the Republic of South Africa and return with the same persons, subject to specified conditions.
- 1) AOECALB106323 2) M. MQALA 7603245435080

3) E3600 NU 8, MDANTSANE, MDANTSANE, 5219

4) not available New OI 5) 1 x 21 (Seating)

Gazette Number: Char181015 (18 Oct 2015)

- 7.1.) Proposed List of Routes
- 7.1.1.) Charter service
- 7.1.1.1. Mdantsane (East London) (Origin), Mdantsane (East London) (Destination) ecbrcadchar0014(3204IW3204IW00126464)The conveyence of persons and their personal effect on pre-arranged trips from Mdantsane to points situated within the Republic of South Africa and return with the same persons, subject to specified conditions.
- 1) AOECALB106376 2) THEMBEKA MCOPELE 69102809040813) P.O. Box 5537, Greenfields, EAST LONDON, 5208

4) not available

New OL

5) 1 x 21 (Seating)

6)

6)

Gazette Number: Char181015 (18 Oct 2015)

- 7.1.) Proposed List of Routes
- 7.1.1.) Charter service
- 7.1.1.1. East London (Origin), East London (Destination) ecbrcadchar0005(31004U31004U00125825)The conveyence of persons and their personal effect on pre-arranged trips from East London to points situated within the Republic of South Africa and return with the same persons, subject to specified conditions.
- 1) AOECALB106379 2) MVELELI HORAKSON NOMATYENGE 3) P.O. Box 132, UGIE, 5470

6703205795084

4) not available

5) 1 x 6 (Seating)

Gazette Number: Char181015 (18 Oct 2015)

- 7.1.) Proposed List of Routes
- 7.1.1.) Charter service
- 7.1.1.1. Nqamakwe AA (Mnquma Rural) (Origin), Nqamakwe AA (Mnquma Rural) (Destination) ecbrcadchar0220(3202OK3202OK00154528)Organised Party and their personal effect from Ngamakwe to any point within the Republic of South Africa and return with the same passengers, subject to specified conditions.

1) AOECALB106380 2) VUYISILE ANSWER BOLSIKI

5109075345086

3) 1976 Grapo Location, SEYMOUR, 5740

4) not available New OL 5) 1 x 15 (Seating)

6)

6)

Gazette Number: Char181015 (18 Oct 2015)

7.1.) Proposed List of Routes

7.1.1.) Charter service

7.1.1.1. Seymour (Origin), Seymour (Destination) - ecbrcadchar0103(3100NT3100NT00137617)The conveyence of persons and their personal effects on pre-arranged trips from Seymour to points situated with the Republic of South Africa and return with the same persons, subject to specified conditions.

1) AOECALB106433 2) Mlulami Gcwabe 7201275587084

3) 27 Korhaan Drive, Riegerton Park, GONUBIE, 5257

4) not available

New OL

5) 1 x 21 (Seating)

Gazette Number: Char181015 (18 Oct 2015)

7.1.) Proposed List of Routes

7.1.1.) Charter service

7.1.1.1. East London (Origin), East London (Destination) - ecbrcadchar0005(31004U31004U00125825)The conveyence of persons and their personal effect on pre-arranged trips from East London to points situated within the Republic of South Africa and return with the same persons, subject to specified conditions.

1) AOECALB106435 2) MLUNGISELELI CHRISTOPHER GXIVA3) 24 Beaconhurst Drive, Beacon Bay, EAST LONDON, 5241

5703215227087

4) not available New OL 5) 1 x 60 (Seating) Gazette Number: Char181015 (18 Oct 2015)

7.1.) Proposed List of Routes

7.1.1.) Charter service

7.1.1.1. East London (Origin), East London (Destination) - ecbrcadchar0005(31004U31004U00125825)The conveyence of persons and their personal effect on pre-arranged trips from East London to points situated within the Republic of South Africa and return with the same persons, subject to specified conditions.

1) AOECALB106473 2) ANNIE NOMSA SAMENTE

5801281036083

3) P.O. Box 123, BUTTERWORTH, 4960

4) not available

New OL

5) 1 x 64 (Seating)

6)

Gazette Number: Char181015 (18 Oct 2015)

7.1.) Proposed List of Routes

7.1.1.) Charter service

7.1.1.1. Kentani (East London) (Origin), Kentani (East London) (Destination) - ecbrcadchar0096(320AOP320AOP00136895)The conveyence of persons and their personal effect on pre-arranged trips from Centani to points situated with the Republic of South Africa and return with the same persons, subject to specified conditions.

1) AOECALB106793 2) Bonisile Moshani 5004035485082

3) 679 NU 15, MDANTSANE, 5219

4) LECALB26949 Amendment of Route 5) 1 x 59 (Seating)

6)

Gazette Number: Char181015 (18 Oct 2015)

7.1.) Proposed List of Routes

7.1.1.) Scheduled service

7.1.1.1. East London (Origin), East London (Destination) - ecbrcadbus0065(31004U31004U00148387)Persons and their personal effects on particular bus route from Highway Rank on Qumza Highway; turn onto Black Road continue straight into Buffalo Street and proceed to Fleet Street; Turn right into Fleet Street, which becomes 5etllers Way; continue down Settlers Way to Standard Bank; turn right to Catellano Beltrami, then turn left to Woodbrook; turn left towards Na; at the intersection turn left again into Settlers Way and Continue to Taxi City, East London.

7.1.1.2. East London (Origin), East London (Destination) - ecbrcadbus0064(31004U31004U00148386)Persons and their personal

- effects on particular bus route from Highway Rank on Qumza Highway; turn onto Voortrekker Road; proceed to Main Road Amalinda; continue to turn off at Frere Hospital; turn right and continue to turn off at Kimberley Road; at Robot turn right into St Johns Road; at the next robot turn left into Buffalo Street and proceed to Terminus Street; turn right towards Beaconsfield Road; turn left and left again; proceed up Caxton Street; turn left into Buffalo Street; continue to Border Technicon; turn left to Taxi City Rank
- 7.1.1.3. East London (Origin), East London (Destination) ecbrcadbus0063(31004U31004U00148385)Persons and their personal effects on particular bus route from Highway Rank on Qumza Highway; turn onto Black Road continue straight into Buffalo Street and proceed to Terminus Street; turn right towards Beaconsfield Road; turn left again and proceed up Caxton Street; turn left into Buffalo Street; continue to Border Technicon; turn left to Taxi City Rank.
- 7.1.1.4. East London (Origin), East London (Destination) ecbrcadbus0066(31004U31004U00148388)Persons and their personal effects on particular bus route from Highway Rank on Qumza Highway; turn onto Voortrekker Road and continue to Cambridge; turn into Queens 5treet at the intersection at the robot into Union Avenue and continue down Union Avenue, which becomes Oxford Street; turn left down St Georges Street to the robot then right into Gately Street; turn up Graham Road at the Traffic Circle towards Recreation Road; Keep left down Recreation Rood to the robot; turn left towards the intersection with Fitzpatrick Road; turn right into Fitzpatrick Road: turn left into Moore Street onto Esplanade; turn right and continue up Currie 5treet to the robots, then turn left into Fleet Street and continue to Taxi City Bus Rank.
- 7.1.1.5. East London (Origin), East London (Destination) ecbrcadbus0067(31004U31004U00148389)Persons and their personal effects on particular bus route from Highway Rank on Qumza Highway; turn onto Voortrekker Road and continue to Cambridge into Queen Street; at the intersection with Tapson 5treet, turn right; continue down through the four-way stop towards Woverley Blankets; Continue around passing Bonito and Municipal 5tores, then return to Qumza Highway.
- 7.1.2.) Charter service
- 7.1.2.1. Mdantsane (East London) (Origin), Mdantsane (East London) (Destination) ecbrcadchar0014(3204IW3204IW00126464)The conveyence of persons and their personal effect on pre-arranged trips from Mdantsane to points situated within the Republic of South Africa and return with the same persons, subject to specified conditions.
- 7.1.2.2. Buffalo City (Origin), Buffalo City (Destination) ecbrcadchar0017(3100OZ3100OZ00126614)The conveyence of persons and their personal effect on pre-arranged trips from Buffalo City to points situated within the Eastern Cape and return with the same persons, subject to specified conditions.
- 7.2.) Current List of Routes
- 7.2.1.) Scheduled service
- 7.2.1.1. East London (Origin), East London (Destination) ecbrcadbus0063(31004U31004U00148385)Persons and their personal effects on particular bus route from Highway Rank on Qumza Highway; turn onto Black Road continue straight into Buffalo Street and proceed to Terminus Street; turn right towards Beaconsfield Road; turn left again and proceed up Caxton Street; turn left into Buffalo Street; continue to Border Technicon; turn left to Taxi City Rank.
- 7.2.1.2. East London (Origin), East London (Destination) ecbrcadbus0064(31004U31004U00148386)Persons and their personal effects on particular bus route from Highway Rank on Qumza Highway; turn onto Voortrekker Road; proceed to Main Road Amalinda; continue to turn off at Frere Hospital; turn right and continue to turn off at Kimberley Road; at Robot turn right into St Johns Road; at the next robot turn left into Buffalo Street and proceed to Terminus Street; turn right towards Beaconsfield Road; turn left and left again; proceed up Caxton Street; turn left into Buffalo Street; continue to Border Technicon; turn left to Taxi City Rank
- 7.2.1.3. East London (Origin), East London (Destination) ecbrcadbus0065(31004U31004U00148387)Persons and their personal effects on particular bus route from Highway Rank on Qumza Highway; turn onto Black Road continue straight into Buffalo Street and proceed to Fleet Street; Turn right into Fleet Street, which becomes 5etllers Way; continue down Settlers Way to Standard Bank; turn right to Catellano Beltrami, then turn left to Woodbrook; turn left towards Na; at the intersection turn left again into Settlers Way and Continue to Taxi City, East London.
- 7.2.1.4. East London (Origin), East London (Destination) ecbrcadbus0066(31004U31004U00148388)Persons and their personal effects on particular bus route from Highway Rank on Qumza Highway; turn onto Voortrekker Road and continue to Cambridge, turn into Queens 5treet at the intersection at the robot into Union Avenue and continue down Union Avenue, which becomes Oxford Street; turn left down St Georges Street to the robot then right into Gately Street; turn up Graham Road at the Traffic Circle towards Recreation Road; Keep left down Recreation Rood to the robot; turn left towards the intersection with Fitzpatrick Road; turn right into Fitzpatrick Road: turn left into Moore Street onto Esplanade; turn right and continue up Currie 5treet to the robots, then turn left into Fleet Street and continue to Taxi City Bus Rank.
- 7.2.1.5. East London (Origin), East London (Destination) ecbrcadbus0067(31004U31004U00148389)Persons and their personal effects on particular bus route from Highway Rank on Qumza Highway; turn onto Voortrekker Road and continue to Cambridge into Queen Street; at the intersection with Tapson 5treet, turn right; continue down through the four-way stop towards Woverley Blankets; Continue around passing Bonito and Municipal 5tores, then return to Qumza Highway.

7.2.2.) Charter service

7.2.2.1. Buffalo City (Origin), Buffalo City (Destination) - ecbrcadchar0017(3100OZ3100OZ00126614)The conveyence of persons and their personal effect on pre-arranged trips from Buffalo City to points situated within the Eastern Cape and return with the same persons, subject to specified conditions.

1) AOECALB106830 2) N J Mlota 4610275458083

3) P.O. Box 7363, Good Hope, EAST LONDON, 5200

4) not available

New OL

5) 1 x 21 (Seating)

6)

6)

Gazette Number: Char181015 (18 Oct 2015)

7.1.) Proposed List of Routes

7.1.1.) Charter service

7.1.1.1. East London (Origin), East London (Destination) - ecbrcadchar0005(31004U31004U00125825)The conveyence of persons and their personal effect on pre-arranged trips from East London to points situated within the Republic of South Africa and return with the same persons, subject to specified conditions.

1) AOECALB106832 2) BATTWELL ZIPHATHELE NGXANGXENII) P.O. Box 325, PEDDIE, 5640

5208275722084

4) not available

New OL

5) 1 x 14 (Seating)

Gazette Number: Char181015 (18 Oct 2015)

7.1.) Proposed List of Routes

7.1.1.) Charter service

7.1.1.1. Peddie (Origin), Peddie (Destination) - ecbrcadchar0051(3100GP3100GP00132128)The conveyence of persons and their personal effect on pre-arranged trip from Peddie to points situated within the Republic of South Africa and return with the same persons, subject to specified conditions.

1) AOECALB106833 2) VUMILE NTUNJA 7312056042080

3) P.O. Box 768, WILLOWVALE, 5040

4) not available New OL

5) 1 x 15 (Seating)

Gazette Number: Char181015 (18 Oct 2015)

- 7.1.) Proposed List of Routes
- 7.1.1.) Charter service

7.1.1.1. Willowvale (Origin), Willowvale (Destination) - ecbrcadchar0004(3100MS3100MS00125196)The conveyence of persons and their personal effect on pre-arranged trips from Willowvale to points situated within the Republic of South Africa and return with the same persons, subject to specified conditions.

1) AOECALB106948 2) PAKAMA BOKO 8702280512081

3) P.O. Box 575, Mpekweni Location, PEDDIE, 5640

4) not available New OL 5) 1 x 15 (Seating)

Gazette Number: Char181015 (18 Oct 2015)

- 7.1.) Proposed List of Routes
- 7.1.1.) Charter service

7.1.1.1. Peddie (Origin), Peddie (Destination) - ecbrcadchar0051(3100GP3100GP00132128)The conveyence of persons and their personal effect on pre-arranged trip from Peddie to points situated within the Republic of South Africa and return with the same persons, subject to specified conditions.

1) AOECALB106949 2) BERNARD OFOSU BAMFO APPENTENS 55 St James Road, Southernwood, EAST LONDON, 5201

7303046837184

5) 1 x 6 (Seating)

New OL 4) not available 6)

Gazette Number: Char181015 (18 Oct 2015)

- 7.1.) Proposed List of Routes
- 7.1.1.) Charter service

7.1.1.1. East London (Origin), East London (Destination) - ecbrcadchar0005(31004U31004U00125825)The conveyence of persons and their personal effect on pre-arranged trips from East London to points situated within the Republic of South Africa and return with the same persons, subject to specified conditions.

1) AOECALB106954 2) Vuyani Victor Bushula 5907215781080 3) 1 Yvonne Road, Amalinda, EAST LONDON, 5247

4) not available New OL 5) 1 x 21 (Seating)

6) Gazette Number: Char181015 (18 Oct 2015)

7.1.) Proposed List of Routes

7.1.1.) Charter service

7.1.1.1. East London (Origin), East London (Destination) - ecbrcadchar0005(31004U31004U00125825)The conveyence of persons and their personal effect on pre-arranged trips from East London to points situated within the Republic of South Africa and return with the same persons, subject to specified conditions.

1) AOECALB107121 2) T Q Mngeni 5209025473085

3) P.O. Box 4348, KING WILLIAMS TOWN, 5600

4) not available New OL

5) 1 x 17 (Seating)

'\

Gazette Number: Char181015 (18 Oct 2015)

7.1.) Proposed List of Routes

7.1.1.) Charter service

7.1.1.1. King Williams Town (Origin), King Williams Town (Destination) - ecbrcadchar0009(31009P31009P00125875)The conveyence of persons and their personal effect on pre-arranged trips from King William's Town to points situated within the Republic of South Africa and return with the same persons, subject to specified conditions.

1) AOECALB107122 2) LULAMA NTWASA 7109195628088

3) 12 Van der Walt Street, Brookville - West Bank, EAST

LONDON, 5201

4) not available New OL

5) 1 x 22 (Seating)

6)

Gazette Number: Char181015 (18 Oct 2015)

- 7.1.) Proposed List of Routes
- 7.1.1.) Charter service
- 7.1.1.1. East London (Origin), East London (Destination) ecbrcadchar0005(31004U31004U00125825)The conveyence of persons and their personal effect on pre-arranged trips from East London to points situated within the Republic of South Africa and return with the same persons, subject to specified conditions.
- 1) AOECALB107123 2) LUNGA RONNIE TILOLO 8405295579083 39979 PHASE 2, Scenery Park, EAST LONDON, 5201

not available

New OI

5) 1 x 22 (Seating)

0)

Gazette Number: Char181015 (18 Oct 2015)

- 7.1.) Proposed List of Routes
- 7.1.1.) Charter service
- 7.1.1.1. East London (Origin), East London (Destination) ecbrcadchar0005(31004U31004U00125825)The conveyence of persons and their personal effect on pre-arranged trips from East London to points situated within the Republic of South Africa and return with the same persons, subject to specified conditions.

1) AOECALB107142 2) KOMANIM TRADING ENTERPRISE

3) 8 1st Avenue, Gonubie, EAST LONDON, 5257

8011125451087 4) not available New OL

5) 1 x 13 (Seating)

6)

- 7.1.) Proposed List of Routes
- 7.1.1.) Charter service
- 7.1.1.1. East London (Origin), East London (Destination) ecbrcadchar0005(31004U31004U00125825)The conveyence of persons and their personal effect on pre-arranged trips from East London to points situated within the Republic of South Africa and return with the same persons, subject to specified conditions.

1) AOECALB107183 2) MBULELO WILLIAM NDLELA

3) 43265 Phase 3, Scenery Park, EAST LONDON, 5200

6509065490082

4) not available

6)

New OL

5) 1 x 32 (Seating)

Gazette Number: Char181015 (18 Oct 2015)

7.1.) Proposed List of Routes

7.1.1.) Charter service

7.1.1.1. East London (Origin), East London (Destination) - ecbrcadchar0005(31004U31004U00125825)The conveyence of persons and their personal effect on pre-arranged trips from East London to points situated within the Republic of South Africa and return with the same persons, subject to specified conditions.

1) AOECALB107238 2) ENRICO WILLARD 6811295296085

3) 12 Adderley Crescent, Buffalo Flats, EAST LONDON,

5209

4) not available

New OL

5) 1 x 14 (Seating)

Gazette Number: Char181015 (18 Oct 2015)

7.1.) Proposed List of Routes

7.1.1.) Charter service

7.1.1.1. King Williams Town (Origin), King Williams Town (Destination) - ecbrcadchar0009(31009P31009P00125875)The conveyence of persons and their personal effect on pre-arranged trips from King William's Town to points situated within the Republic of South Africa and return with the same persons, subject to specified conditions.

1) AOECALB107240 2) Prosperity Conference B & B Pty Ltd

F130390280018

3) 76 St Peters Road, Southernwood, EAST LONDON,

4) not available New OL 5) 1 x 33 (Seating)

6)

Gazette Number: Char181015 (18 Oct 2015)

- 7.1.) Proposed List of Routes
- 7.1.1.) Charter service
- 7.1.1.1. East London (Origin), East London (Destination) ecbrcadchar0005(31004U31004U00125825)The conveyence of persons and their personal effect on pre-arranged trips from East London to points situated within the Republic of South Africa and return with the same persons, subject to specified conditions.

1) AOECALB107241 2) GIDEON JOUBERT GOOSEN

7306255191086

3) P.O. Box 2473, Beacon Bay, EAST LONDON, 5205

4) not available

5) 1 x 15 (Seating)

New OL

Gazette Number: Char181015 (18 Oct 2015)

- 7.1.) Proposed List of Routes
- 7.1.1.) Charter service
- 7.1.1.1. East London (Origin), East London (Destination) ecbrcadchar0005(31004U31004U00125825)The conveyence of persons and their personal effect on pre-arranged trips from East London to points situated within the Republic of South Africa and return with the same persons, subject to specified conditions.

1) AOECALB107247 2) MABALI SIKO 6002085218089

3) 15 Beku Street, Gompo, EAST LONDON, 5201

4) not available

6)

New OL

5) 1 x 21 (Seating)

- 7.1.) Proposed List of Routes
- 7.1.1.) Charter service
- 7.1.1.1. East London (Origin), East London (Destination) ecbrcadchar0005(31004U31004U00125825)The conveyence of persons and their personal effect on pre-arranged trips from East London to points situated within the Republic of South Africa and return with the same persons, subject to specified conditions.

- 1) AOECALB107295 2) N MZIMASI 4203175529086
- 4) not available

New OL

3) 1661 Needs Camp, Kidds Beach, East London, 5201 5) 1 x 19 (Seating)

6)

Gazette Number: Char181015 (18 Oct 2015)

- 7.1.) Proposed List of Routes
- 7.1.1.) Charter service
- 7.1.1.1. East London (Origin), East London (Destination) ecbrcadchar0005(31004U31004U00125825)The conveyence of persons and their personal effect on pre-arranged trips from East London to points situated within the Republic of South Africa and return with the same persons, subject to specified conditions.
- 1) AOECALB107321 2) MARGARETHA ELIZABETH MALAN

6109270014080

3) P.O. Box 74, FORT BEAUFORT, 5720

4) not available

New OL

5) 1 x 11 (Seating)

6)

Gazette Number: Char181015 (18 Oct 2015)

- 7.1.) Proposed List of Routes
- 7.1.1.) Charter service
- 7.1.1.1. Fort Beaufort (Origin), Fort Beaufort (Destination) ecbrcadchar0008(31005Q31005Q00125874)The conveyence of persons and their personal effect on pre-arranged trips from Fort Beaufort to points situated within the Republic of South Africa and return with the same persons, subject to specified conditions.
- 1) AOECALB107332 2) XOLA SKOLO 9301315520083

3) P.O. Box 375, WILLOWVALE, 5040

4) not available

New OL

5) 1 x 16 (Seating)

6)

Gazette Number: Char181015 (18 Oct 2015)

- 7.1.) Proposed List of Routes
- 7.1.1.) Charter service
- 7.1.1.1. Willowvale (Origin), Willowvale (Destination) ecbrcadchar0004(3100MS3100MS00125196)The conveyence of persons and their personal effect on pre-arranged trips from Willowvale to points situated within the Republic of South Africa and return with the same persons, subject to specified conditions.
- 1) AOECALB107344 2) ONELE NTOZINI 8911261010086

3) 11 Hawkes Head Drive, Beacon Bay, EAST LONDON,

5247

4) not available New OL

5) 1 x 21 (Seating)

6)

Gazette Number: Char181015 (18 Oct 2015)

- 7.1.) Proposed List of Routes
- 7.1.1.) Charter service
- 7.1.1.1. East London (Origin), East London (Destination) ecbrcadchar0005(31004U31004U00125825)The conveyence of persons and their personal effect on pre-arranged trips from East London to points situated within the Republic of South Africa and return with the same persons, subject to specified conditions.
- 1) AOECALB107349 2) ONELE NTOZINI 8911261010086

3) 11 Hawkes Head Drive, Beacon Bay, EAST LONDON,

5247

4) not available New OL

5) 1 x 61 (Seating)

6)

- 7.1.) Proposed List of Routes
- 7.1.1.) Charter service
- 7.1.1.1. East London (Origin), East London (Destination) ecbrcadchar0005(31004U31004U00125825)The conveyence of persons and their personal effect on pre-arranged trips from East London to points situated within the Republic of South Africa and return with the same persons, subject to specified conditions.
- 1) AOECALB107352 2) Mzwandile Richard NTOZINI
- 3) 11 Hawkes Head Drive, Beacon Bay, EAST LONDON,

6306015855088 5241

5) 1 x 37 (Seating) 4) not available New OL

Gazette Number: Char181015 (18 Oct 2015)

7.1.) Proposed List of Routes

7.1.1.) Charter service

7.1.1.1. East London (Origin), East London (Destination) - ecbrcadchar0005(31004U31004U00125825)The conveyence of persons and their personal effect on pre-arranged trips from East London to points situated within the Republic of South Africa and return with the same persons, subject to specified conditions.

1) AOECALB107354 2) Mzwandile Richard NTOZINI

6306015855088

3) 11 Hawkes Head Drive, Beacon Bay, EAST LONDON,

5241

New OL 4) not available

5) 1 x 21 (Seating)

Gazette Number: Char181015 (18 Oct 2015) 6)

7.1.) Proposed List of Routes

7.1.1.) Charter service

7.1.1.1. East London (Origin), East London (Destination) - ecbrcadchar0005(31004U31004U00125825)The conveyence of persons and their personal effect on pre-arranged trips from East London to points situated within the Republic of South Africa and return with the same persons, subject to specified conditions.

1) AOECALB107357 2) Mzwandile Richard NTOZINI

6306015855088

11 Hawkes Head Drive, Beacon Bay, EAST LONDON,

5241

4) not available New OL

5) 1 x 21 (Seating)

6) Gazette Number: Char181015 (18 Oct 2015)

7.1.) Proposed List of Routes

7.1.1.) Charter service

7.1.1.1. East London (Origin), East London (Destination) - ecbrcadchar0005(31004U31004U00125825)The conveyence of persons and their personal effect on pre-arranged trips from East London to points situated within the Republic of South Africa and return with the same persons, subject to specified conditions.

1) AOECALB107401 2) EVALEX LOGISTICS Z091477690018 3) P.O. Box 242, EAST LONDON, 5200

4) not available

New OL

5) 1 x 19 (Seating)

Gazette Number: Char181015 (18 Oct 2015)

7.1.) Proposed List of Routes

7.1.1.) Charter service

7.1.1.1. East London (Origin), East London (Destination) - ecbrcadchar0005(31004U31004U00125825)The conveyence of persons and their personal effect on pre-arranged trips from East London to points situated within the Republic of South Africa and return with the same persons, subject to specified conditions.

1) AOECALB107653 2) THEMBEKA MCOPELE 69102809040813) P.O. Box 5537, Greenfields, EAST LONDON, 5208

4) not available New OL 5) 1 x 21 (Seating)

6) Gazette Number: Char181015 (18 Oct 2015)

7.1.) Proposed List of Routes

7.1.1.) Charter service

7.1.1.1. East London (Origin), East London (Destination) - ecbrcadchar0005(31004U31004U00125825)The conveyence of persons and their personal effect on pre-arranged trips from East London to points situated within the Republic of South Africa and return with the same persons, subject to specified conditions.

1) AOECALB107686 2) BB Boti 7205120810088

3) 11 Hawkes Head Drive, Beacon Bay, EAST LONDON,

5241

4) not available New OL 5) 1 x 22 (Seating)

STAATSKOERANT, 23 OKTOBER 2015 No. 39305 31 Gazette Number: Char181015 (18 Oct 2015) 6) 7.1.) Proposed List of Routes 7.1.1.) Charter service 7.1.1.1. East London (Origin), East London (Destination) - ecbrcadchar0005(31004U31004U00125825)The conveyence of persons and their personal effect on pre-arranged trips from East London to points situated within the Republic of South Africa and return with the same persons, subject to specified conditions. 1) AOECALB107836 2) ARMSTRONG NDZONDELELO MKUTU3) 24 Westbourne Road, Amalinda, EAST LONDON, 5247 5803015201082 4) not available New OL 5) 1 x 21 (Seating) Gazette Number: Char181015 (18 Oct 2015) 6) 7.1.) Proposed List of Routes 7.1.1.) Charter service 7.1.1.1. East London (Origin), East London (Destination) - ecbrcadchar0005(31004U31004U00125825)The conveyence of persons and their personal effect on pre-arranged trips from East London to points situated within the Republic of South Africa and return with the same persons, subject to specified conditions. 1) AOECALB107931 2) PUTUMILE Xalipi 6401125450084 3) 7363 Good Hope, Kidds Beach, EAST LONDON, 5201 5) 1 x 20 (Seating) 4) not available New OL 6) Gazette Number: Char181015 (18 Oct 2015) 7.1.) Proposed List of Routes 7.1.1.) Charter service 7.1.1.1. East London (Origin), East London (Destination) - ecbrcadchar0005(31004U31004U00125825)The conveyence of persons and their personal effect on pre-arranged trips from East London to points situated within the Republic of South Africa and return with the same persons, subject to specified conditions. 1) AOECALB108097 2) EUGENES EXECUTIVE AIRPORT 3) 23 Commores Crescent, Beacon Bay, EAST LONDON, SHUTTLE 2010/050791/23 5241 4) not available New OL 5) 1 x 15 (Seating) Gazette Number: Char181015 (18 Oct 2015) 7.1.) Proposed List of Routes 7.1.1.) Charter service 7.1.1.1. East London (Origin), East London (Destination) - ecbrcadchar0005(31004U31004U00125825)The conveyence of persons and their personal effect on pre-arranged trips from East London to points situated within the Republic of South Africa and return with the same persons, subject to specified conditions. 1) AOECALB108098 2) EUGENES EXECUTIVE AIRPORT 3) 23 Commores Crescent, Beacon Bay, EAST LONDON, SHUTTLE 2010/050791/23 5241 New OL 4) not available 5) 1 x 15 (Seating) Gazette Number: Char181015 (18 Oct 2015) 6) 7.1.) Proposed List of Routes 7.1.1.) Charter service

7.1.1.1. East London (Origin), East London (Destination) - ecbrcadchar0005(31004U31004U00125825)The conveyence of persons and their personal effect on pre-arranged trips from East London to points situated within the Republic of South Africa and return with the same persons, subject to specified conditions.

3) 30 ROSS STREET, WHITTLESESA, WHITTLESEA, 1) AOECALB108129 2) XOLO DARYN LALO 8209215335083

4) not available New OL 5) 1 x 15 (Seating)

6) Gazette Number: Char181015 (18 Oct 2015)

7.1.) Proposed List of Routes

7.1.1.) Charter service

7.1.1.1. Cathcart (Origin), Cathcart (Destination) - ecbrcadchar0150(3100OZ3100OZ00141605)The conveyence of persons and their personal effect on pre-arranged trips from Cathcart to points situated within the Republic of South Africa and return with the same persons, subject to specified conditions.

1) AOECALB108130 2) XOLO DARYN LALO 8209215335083

3) 30 ROSS STREET, WHITTLESESA, WHITTLESEA,

5360

4) not available New OI 5) 1 x 15 (Seating)

6)

Gazette Number: Char181015 (18 Oct 2015)

7.1.) Proposed List of Routes

7.1.1.) Charter service

7.1.1.1. Cathcart (Origin), Cathcart (Destination) - ecbrcadchar0150(3100OZ3100OZ00141605)The conveyence of persons and their personal effect on pre-arranged trips from Cathcart to points situated within the Republic of South Africa and return with the same persons, subject to specified conditions.

1) AOECALB108170 2) LUNGISWA MURIEL STOFILE

6709140874082

3) 23 John Nash Crescent, Buffalo Flats, EAST LONDON,

4) not available New OL 5) 1 x 14 (Seating)

6)

Gazette Number: Char181015 (18 Oct 2015)

7.1.) Proposed List of Routes

7.1.1.) Charter service

7.1.1.1. East London (Origin), East London (Destination) - ecbrcadchar0005(31004U31004U00125825)The conveyence of persons and their personal effect on pre-arranged trips from East London to points situated within the Republic of South Africa and return with the same persons, subject to specified conditions.

1) AOECALB108258 2) M Mgijima 8208065913080

3) 2424 NU 7, MDANTSANE, 5219

4) not available New OL 5) 1 x 21 (Seating)

Gazette Number: Char181015 (18 Oct 2015)

7.1.) Proposed List of Routes

7.1.1.) Charter service

7.1.1.1. Mdantsane (East London) (Origin), Mdantsane (East London) (Destination) ecbrcadchar0014(3204IW3204IW00126464)The conveyence of persons and their personal effect on pre-arranged trips from Mdantsane to points situated within the Republic of South Africa and return with the same persons, subject to specified conditions.

1) AOECALB108259 2) M Mgijima 8208065913080

3) 2424 NU 7, MDANTSANE, 5219

4) not available New OL 5) 1 x 21 (Seating)

6)

Gazette Number: Char181015 (18 Oct 2015)

7.1.) Proposed List of Routes

7.1.1.) Charter service

7.1.1.1. Mdantsane (East London) (Origin), Mdantsane (East London) (Destination) ecbrcadchar0014(3204IW3204IW00126464)The conveyence of persons and their personal effect on pre-arranged trips from Mdantsane to points situated within the Republic of South Africa and return with the same persons, subject to

1) AOECALB108319 2) M Mgijima 8208065913080

3) 2424 NU 7, MDANTSANE, 5219

4) not available New OL 5) 1 x 21 (Seating)

6)

- 7.1.) Proposed List of Routes
- 7.1.1.) Charter service
- 7.1.1.1. Mdantsane (East London) (Origin), Mdantsane (East London) (Destination) ecbrcadchar0014(3204IW3204IW00126464)The conveyence of persons and their personal effect on pre-arranged trips from Mdantsane to points situated within the Republic of South Africa and return with the same persons, subject to specified conditions.

1) AOECALB108334 2) MJ JIKWA 6604165961080

3) P.O. Box 127, KEISKAMMAHOEK, 5670

4) not available

New OL

5) 1 x 21 (Seating)

6)

Gazette Number: Char181015 (18 Oct 2015)

- 7.1.) Proposed List of Routes
- 7.1.1.) Charter service
- 7.1.1.1. Keiskammahoek (Origin), Keiskammahoek (Destination) ecbrcadchar0035(31009D31009D00129517)The conveyence of persons and their personal effects on pre-arranged trips from Keiskammahoek to points situated within the Republic of South Africa and return with the same persons, subject to specified conditions.
- 1) AOECALB108399 2) Vincemus Investments 1969/004762/073) P.O. Box 1968, EAST LONDON, 5200

4) not available

New OL

5) 1 x 18 (Seating)

6)

Gazette Number: Char181015 (18 Oct 2015)

- 7.1.) Proposed List of Routes
- 7.1.1.) Charter service
- 7.1.1.1. East London (Origin), East London (Destination) ecbrcadchar0005(31004U31004U00125825)The conveyence of persons and their personal effect on pre-arranged trips from East London to points situated within the Republic of South Africa and return with the same persons, subject to specified conditions.
- 1) AOECALB108400 2) Vincemus Investments 1969/004762/073) P.O. Box 1968, EAST LONDON, 5200

4) not available

New OL

5) 1 x 21 (Seating)

Gazette Number: Char181015 (18 Oct 2015)

- 7.1.) Proposed List of Routes
- 7.1.1.) Charter service
- 7.1.1.1. East London (Origin), East London (Destination) ecbrcadchar0005(31004U31004U00125825)The conveyence of persons and their personal effect on pre-arranged trips from East London to points situated within the Republic of South Africa and return with the same persons, subject to specified conditions.
- 1) AOECALB108401 2) Vincemus Investments 1969/004762/073) P.O. Box 1968, EAST LONDON, 5200

4) not available

New OL

5) 1 x 22 (Seating)

6)

Gazette Number: Char181015 (18 Oct 2015)

- 7.1.) Proposed List of Routes
- 7.1.1.) Charter service
- 7.1.1.1. East London (Origin), East London (Destination) ecbrcadchar0005(31004U31004U00125825)The conveyence of persons and their personal effect on pre-arranged trips from East London to points situated within the Republic of South Africa and return with the same persons, subject to specified conditions.
- 1) AOECALB108532 2) Z MRUBATA 7402015510085

3) 945 NU 17, MDANTSANE, 5219

not available

New OL

5) 1 x 21 (Seating)

6)

Gazette Number: Char181015 (18 Oct 2015)

- 7.1.) Proposed List of Routes
- 7.1.1.) Charter service
- 7.1.1.1. Mdantsane (East London) (Origin), Mdantsane (East London) (Destination) -

ecbrcadchar0014(3204IW3204IW00126464)The conveyence of persons and their personal effect on pre-arranged trips from Mdantsane to points situated within the Republic of South Africa and return with the same persons, subject to

1) AOECALB108716 2) MAKHOSONKE JETU 7011035830082 3) Private Bag X1014, GRAHAMSTOWN, 6140

4) not available New OL

Gazette Number: Char181015 (18 Oct 2015)

7.1.) Proposed List of Routes

7.1.1.) Charter service

6)

7.1.1.1. Idutywa (Origin), Idutywa (Destination) - ecbrcadchar0015(31008B31008B00126497)The conveyence of persons and their personal effect on pre-arranged trip from Dutywa to points situated within the Republic of South Africa and return with the same persons, subject to specified conditions.

1) AOECALB109257 2) SS BALENI 7309226004081

3) P.O. Box 1466, Kwalini Location, KING WILLIAMS

TOWN, 5600

5) 1 x 6 (Seating)

4) not available New OL 5) 1 x 21 (Seating) Gazette Number: Char181015 (18 Oct 2015)

7.1.) Proposed List of Routes

7.1.1.) Charter service

7.1.1.1. King Williams Town (Origin), King Williams Town (Destination) - ecbrcadchar0009(31009P31009P00125875)The conveyence of persons and their personal effect on pre-arranged trips from King William's Town to points situated within the Republic of South Africa and return with the same persons, subject to specified conditions.

1) AOECALB109312 2) MONDE WELCOME TSHEQO

3) 46203 Sicelo Fazi Road, EAST LONDON, 5201

8401265488082

4) not available New OL 5) 1 x 14 (Seating)

Gazette Number: Char181015 (18 Oct 2015)

Gazette Number: Char181015 (18 Oct 2015)

7.1.) Proposed List of Routes

7.1.1.) Charter service

6)

6)

7.1.1.1. East London (Origin), East London (Destination) - ecbrcadchar0005(31004U31004U00125825)The conveyence of persons and their personal effect on pre-arranged trips from East London to points situated within the Republic of South Africa and return with the same persons, subject to specified conditions.

1) AOECALB109314 2) KHAYALETHU SANDI 7501015025091 3) 54848 Khayelitsha, Reeston, EAST LONDON, 5247

4) not available

New OL

5) 1 x 15 (Seating)

7.1.) Proposed List of Routes

7.1.1.) Charter service

7.1.1.1. East London (Origin), East London (Destination) - ecbrcadchar0005(31004U31004U00125825)The conveyence of persons and their personal effect on pre-arranged trips from East London to points situated within the Republic of South Africa and return with the same persons, subject to specified conditions.

1) AOECALB109422 2) SUNNYSHELF 16 CC Z010509190011 3) P.O. Box 2483, DUTYWA, 5000

4) LECALB41269 Additional Authority

5) 1 x 70 (Seating)

Gazette Number: Char181015 (18 Oct 2015)

7.1.) Proposed List of Routes

7.1.1.) Scheduled service

7.1.1.1. Idutywa (Origin), Philippi (City of Cape Town) (Destination) - ecbrcadbus0027(31008B4209J210133942)Persons on a particular bus route and their personal effects from Idutywa Bus Rank, along N2 to Butterworth, along R68 to Nqamakwe, along R409 to Tsomo, continue and join R61 to Cofimbava, continue and join N6 to Queenstown, joining R61 via Cradock,

join N9 via Graff-Reinett to Aberdeen, join R61 to Beaufort West, join N1 via Laingsburg towards Paarl, join R300 to Stock Road to Joe Gqabi Bus rank and return along the same route in the opposite direction.

- 7.1.2.) Charter service
- 7.1.2.1. Idutywa (Origin), Idutywa (Destination) ecbrcadchar0015(31008B31008B00126497)The conveyence of persons and their personal effect on pre-arranged trip from Dutywa to points situated within the Republic of South Africa and return with the same persons, subject to specified conditions.
- 7.2.) Current List of Routes
- 7.2.1.) Scheduled service
- 7.2.1.1. Idutywa (Origin), Philippi (City of Cape Town) (Destination) ecbrcadbus0027(31008B4209J210133942)Persons on a particular bus route and their personal effects from Idutywa Bus Rank, along N2 to Butterworth, along R68 to Nqamakwe, along R409 to Tsomo, continue and join R61 to Cofimbava, continue and join N6 to Queenstown, joining R61 via Cradock, join N9 via Graff-Reinett to Aberdeen, join R61 to Beaufort West, join N1 via Laingsburg towards Paarl, join R300 to Stock Road to Joe Gqabi Bus rank and return along the same route in the opposite direction.
- 1) AOECALB109424 2) SUNNYSHELF 16 CC Z010509190011 3) P.O. Box 2483, DUTYWA, 5000

4) LECALB61750 Additional Authority

Gazette Number: Char181015 (18 Oct 2015)

5) 1 x 63 (Seating)

7.1.) Proposed List of Routes

7.1.1.) Scheduled service

6)

- 7.1.1.1. Idutywa (Origin), Philippi (City of Cape Town) (Destination) ecbrcadbus0027(31008B4209J210133942)Persons on a particular bus route and their personal effects from Idutywa Bus Rank, along N2 to Butterworth, along R68 to Nqamakwe, along R409 to Tsomo, continue and join R61 to Cofimbava, continue and join N6 to Queenstown, joining R61 via Cradock, join N9 via Graff-Reinett to Aberdeen, join R61 to Beaufort West, join N1 via Laingsburg towards Paarl, join R300 to Stock Road to Joe Gqabi Bus rank and return along the same route in the opposite direction.
- 7.1.2.) Charter service
- 7.1.2.1. Idutywa (Origin), Idutywa (Destination) ecbrcadchar0015(31008B31008B00126497)The conveyence of persons and their personal effect on pre-arranged trip from Dutywa to points situated within the Republic of South Africa and return with the same persons, subject to specified conditions.
- 7.2.) Current List of Routes
- 7.2.1.) Scheduled service
- 7.2.1.1. Idutywa (Origin), Philippi (City of Cape Town) (Destination) ecbrcadbus0027(31008B4209J210133942)Persons on a particular bus route and their personal effects from Idutywa Bus Rank, along N2 to Butterworth, along R68 to Nqamakwe, along R409 to Tsomo, continue and join R61 to Cofimbava, continue and join N6 to Queenstown, joining R61 via Cradock, join N9 via Graff-Reinett to Aberdeen, join R61 to Beaufort West, join N1 via Laingsburg towards Paarl, join R300 to Stock Road to Joe Gqabi Bus rank and return along the same route in the opposite direction.
- 1) AOECALB109445 2) SUNNYSHELF 16 CC Z010509190011 3) P.O. Box 2483, DUTYWA, 5000

4) LECALB45834 Additional Authority

5) 1 x 70 (Seating)

6) Gazette Number: Char181015 (18 Oct 2015)

- 7.1.) Proposed List of Routes
- 7.1.1.) Scheduled service
- 7.1.1.1. Idutywa (Origin), Philippi (City of Cape Town) (Destination) ecbrcadbus0027(31008B4209J210133942)Persons on a particular bus route and their personal effects from Idutywa Bus Rank, along N2 to Butterworth, along R68 to Nqamakwe, along R409 to Tsomo, continue and join R61 to Cofimbava, continue and join N6 to Queenstown, joining R61 via Cradock, join N9 via Graff-Reinett to Aberdeen, join R61 to Beaufort West, join N1 via Laingsburg towards Paarl, join R300 to Stock Road to Joe Gqabi Bus rank and return along the same route in the opposite direction.
- 7.1.2.) Charter service
- 7.1.2.1. Idutywa (Origin), Idutywa (Destination) ecbrcadchar0015(31008B31008B00126497)The conveyence of persons and their personal effect on pre-arranged trip from Dutywa to points situated within the Republic of South Africa and return

with the same persons, subject to specified conditions.

- 7.2.) Current List of Routes
- 7.2.1.) Scheduled service
- 7.2.1.1. Idutywa (Origin), Philippi (City of Cape Town) (Destination) ecbrcadbus0027(31008B4209J210133942)Persons on a particular bus route and their personal effects from Idutywa Bus Rank, along N2 to Butterworth, along R68 to Nqamakwe, along R409 to Tsomo, continue and join R61 to Cofimbava, continue and join N6 to Queenstown, joining R61 via Cradock, join N9 via Graff-Reinett to Aberdeen, join R61 to Beaufort West, join N1 via Laingsburg towards Paarl, join R300 to Stock Road to Joe Gqabi Bus rank and return along the same route in the opposite direction.

5) 1 x 67 (Seating)

1) AOECALB109447 2) SUNNYSHELF 16 CC Z010509190011 3) P.O. Box 2483, DUTYWA, 5000

4) LECALB45837 Additional Authority

Gazette Number: Char181015 (18 Oct 2015)

- 7.1.) Proposed List of Routes
- 7.1.1.) Scheduled service
- 7.1.1.1. Idutywa (Origin), Philippi (City of Cape Town) (Destination) ecbrcadbus0027(31008B4209J210133942)Persons on a particular bus route and their personal effects from Idutywa Bus Rank, along N2 to Butterworth, along R68 to Nqamakwe, along R409 to Tsomo, continue and join R61 to Cofimbava, continue and join N6 to Queenstown, joining R61 via Cradock, join N9 via Graff-Reinett to Aberdeen, join R61 to Beaufort West, join N1 via Laingsburg towards Paarl, join R300 to Stock Road to Joe Gqabi Bus rank and return along the same route in the opposite direction.
- 7.1.2.) Charter service
- 7.1.2.1. Idutywa (Origin), Idutywa (Destination) ecbrcadchar0015(31008B31008B00126497)The conveyence of persons and their personal effect on pre-arranged trip from Dutywa to points situated within the Republic of South Africa and return with the same persons, subject to specified conditions.
- 7.2.) Current List of Routes
- 7.2.1.) Scheduled service
- 7.2.1.1. Idutywa (Origin), Philippi (City of Cape Town) (Destination) ecbrcadbus0027(31008B4209J210133942)Persons on a particular bus route and their personal effects from Idutywa Bus Rank, along N2 to Butterworth, along R68 to Nqamakwe, along R409 to Tsomo, continue and join R61 to Cofimbava, continue and join N6 to Queenstown, joining R61 via Cradock, join N9 via Graff-Reinett to Aberdeen, join R61 to Beaufort West, join N1 via Laingsburg towards Paarl, join R300 to Stock Road to Joe Gqabi Bus rank and return along the same route in the opposite direction.

5) 1 x 68 (Seating)

- 1) AOECALB109448 2) SUNNYSHELF 16 CC Z010509190011 3) P.O. Box 2483, DUTYWA, 5000
- 4) LECALB45836 Additional Authority

Gazette Number: Char181015 (18 Oct 2015)

- 7.1.) Proposed List of Routes
- 7.1.1.) Scheduled service
- 7.1.1.1. Idutywa (Origin), Philippi (City of Cape Town) (Destination) ecbrcadbus0027(31008B4209J210133942)Persons on a particular bus route and their personal effects from Idutywa Bus Rank, along N2 to Butterworth, along R68 to Nqamakwe, along R409 to Tsomo, continue and join R61 to Cofimbava, continue and join N6 to Queenstown, joining R61 via Cradock, join N9 via Graff-Reinett to Aberdeen, join R61 to Beaufort West, join N1 via Laingsburg towards Paarl, join R300 to Stock Road to Joe Gqabi Bus rank and return along the same route in the opposite direction.
- 7.1.2.) Charter service
- 7.1.2.1. Idutywa (Origin), Idutywa (Destination) ecbrcadchar0015(31008B31008B00126497)The conveyence of persons and their personal effect on pre-arranged trip from Dutywa to points situated within the Republic of South Africa and return with the same persons, subject to specified conditions.
- 7.2.) Current List of Routes
- 7.2.1.) Scheduled service
- 7.2.1.1. Idutywa (Origin), Philippi (City of Cape Town) (Destination) ecbrcadbus0027(31008B4209J210133942)Persons on a

particular bus route and their personal effects from Idutywa Bus Rank, along N2 to Butterworth, along R68 to Nqamakwe, along R409 to Tsomo, continue and join R61 to Cofimbava, continue and join N6 to Queenstown, joining R61 via Cradock, join N9 via Graff-Reinett to Aberdeen, join R61 to Beaufort West, join N1 via Laingsburg towards Paarl, join R300 to Stock Road to Joe Gqabi Bus rank and return along the same route in the opposite direction.

5) 1 x 65 (Seating)

- 1) AOECALB109449 2) SUNNYSHELF 16 CC Z010509190011 3) P.O. Box 2483, DUTYWA, 5000
- 4) LECALB45833 Additional Authority
- 6) Gazette Number: Char181015 (18 Oct 2015)
- 7.1.) Proposed List of Routes
- 7.1.1.) Scheduled service
- 7.1.1.1. Idutywa (Origin), Philippi (City of Cape Town) (Destination) ecbrcadbus0027(31008B4209J210133942)Persons on a particular bus route and their personal effects from Idutywa Bus Rank, along N2 to Butterworth, along R68 to Nqamakwe, along R409 to Tsomo, continue and join R61 to Cofimbava, continue and join N6 to Queenstown, joining R61 via Cradock, join N9 via Graff-Reinett to Aberdeen, join R61 to Beaufort West, join N1 via Laingsburg towards Paarl, join R300 to Stock Road to Joe Gqabi Bus rank and return along the same route in the opposite direction.
- 7.1.2.) Charter service
- 7.1.2.1. Idutywa (Origin), Idutywa (Destination) ecbrcadchar0015(31008B31008B00126497)The conveyence of persons and their personal effect on pre-arranged trip from Dutywa to points situated within the Republic of South Africa and return with the same persons, subject to specified conditions.
- 7.2.) Current List of Routes
- 7.2.1.) Scheduled service
- 7.2.1.1. Idutywa (Origin), Philippi (City of Cape Town) (Destination) ecbrcadbus0027(31008B4209J210133942)Persons on a particular bus route and their personal effects from Idutywa Bus Rank, along N2 to Butterworth, along R68 to Nqamakwe, along R409 to Tsomo, continue and join R61 to Cofimbava, continue and join N6 to Queenstown, joining R61 via Cradock, join N9 via Graff-Reinett to Aberdeen, join R61 to Beaufort West, join N1 via Laingsburg towards Paarl, join R300 to Stock Road to Joe Gqabi Bus rank and return along the same route in the opposite direction.

5) 1 x 65 (Seating)

- 1) AOECALB109450 2) SUNNYSHELF 16 CC Z010509190011 3) P.O. Box 2483, DUTYWA, 5000
- 4) LECALB45840 Additional Authority

6) Gazette Number: Char181015 (18 Oct 2015)

- 7.1.) Proposed List of Routes
- 7.1.1.) Scheduled service
- 7.1.1.1. Idutywa (Origin), Philippi (City of Cape Town) (Destination) ecbrcadbus0027(31008B4209J210133942)Persons on a particular bus route and their personal effects from Idutywa Bus Rank, along N2 to Butterworth, along R68 to Nqamakwe, along R409 to Tsomo, continue and join R61 to Cofimbava, continue and join N6 to Queenstown, joining R61 via Cradock, join N9 via Graff-Reinett to Aberdeen, join R61 to Beaufort West, join N1 via Laingsburg towards Paarl, join R300 to Stock Road to Joe Gqabi Bus rank and return along the same route in the opposite direction.
- 7.1.2.) Charter service
- 7.1.2.1. Idutywa (Origin), Idutywa (Destination) ecbrcadchar0015(31008B31008B00126497)The conveyence of persons and their personal effect on pre-arranged trip from Dutywa to points situated within the Republic of South Africa and return with the same persons, subject to specified conditions.
- 7.2.) Current List of Routes
- 7.2.1.) Scheduled service
- 7.2.1.1. Idutywa (Origin), Philippi (City of Cape Town) (Destination) ecbrcadbus0027(31008B4209J210133942)Persons on a particular bus route and their personal effects from Idutywa Bus Rank, along N2 to Butterworth, along R68 to Nqamakwe, along R409 to Tsomo, continue and join R61 to Cofimbava, continue and join N6 to Queenstown, joining R61 via Cradock, join N9 via Graff-Reinett to Aberdeen, join R61 to Beaufort West, join N1 via Laingsburg towards Paarl, join R300 to Stock Road to Joe Gqabi Bus rank and return along the same route in the opposite direction.

- 1) AOECALB109451 2) SUNNYSHELF 16 CC Z010509190011 3) P.O. Box 2483, DUTYWA, 5000
- 4) LECALB45835 Additional Authority 5) 1 x 70 (Seating)
- 6) Gazette Number: Char181015 (18 Oct 2015)
- 7.1.) Proposed List of Routes
- 7.1.1.) Scheduled service
- 7.1.1.1. Idutywa (Origin), Philippi (City of Cape Town) (Destination) ecbrcadbus0027(31008B4209J210133942)Persons on a particular bus route and their personal effects from Idutywa Bus Rank, along N2 to Butterworth, along R68 to Nqamakwe, along R409 to Tsomo, continue and join R61 to Cofimbava, continue and join N6 to Queenstown, joining R61 via Cradock, join N9 via Graff-Reinett to Aberdeen, join R61 to Beaufort West, join N1 via Laingsburg towards Paarl, join R300 to Stock Road to Joe Gqabi Bus rank and return along the same route in the opposite direction.
- 7.1.2.) Charter service
- 7.1.2.1. Idutywa (Origin), Idutywa (Destination) ecbrcadchar0015(31008B31008B00126497)The conveyence of persons and their personal effect on pre-arranged trip from Dutywa to points situated within the Republic of South Africa and return with the same persons, subject to specified conditions.
- 7.2.) Current List of Routes
- 7.2.1.) Scheduled service
- 7.2.1.1. Idutywa (Origin), Philippi (City of Cape Town) (Destination) ecbrcadbus0027(31008B4209J210133942)Persons on a particular bus route and their personal effects from Idutywa Bus Rank, along N2 to Butterworth, along R68 to Nqamakwe, along R409 to Tsomo, continue and join R61 to Cofimbava, continue and join N6 to Queenstown, joining R61 via Cradock, join N9 via Graff-Reinett to Aberdeen, join R61 to Beaufort West, join N1 via Laingsburg towards Paarl, join R300 to Stock Road to Joe Gqabi Bus rank and return along the same route in the opposite direction.
- 1) AOECALB109452 2) SUNNYSHELF 16 CC Z010509190011 3) P.O. Box 2483, DUTYWA, 5000
- 4) LECALB45832 Additional Authority 5) 1 x 70 (Seating)
- 6) Gazette Number: Char181015 (18 Oct 2015)
- 7.1.) Proposed List of Routes
- 7.1.1.) Scheduled service
- 7.1.1.1. Idutywa (Origin), Philippi (City of Cape Town) (Destination) ecbrcadbus0027(31008B4209J210133942)Persons on a particular bus route and their personal effects from Idutywa Bus Rank, along N2 to Butterworth, along R68 to Nqamakwe, along R409 to Tsomo, continue and join R61 to Cofimbava, continue and join N6 to Queenstown, joining R61 via Cradock, join N9 via Graff-Reinett to Aberdeen, join R61 to Beaufort West, join N1 via Laingsburg towards Paarl, join R300 to Stock Road to Joe Gqabi Bus rank and return along the same route in the opposite direction.
- 7.1.2.) Charter service
- 7.1.2.1. Idutywa (Origin), Idutywa (Destination) ecbrcadchar0015(31008B31008B00126497)The conveyence of persons and their personal effect on pre-arranged trip from Dutywa to points situated within the Republic of South Africa and return with the same persons, subject to specified conditions.
- 7.2.) Current List of Routes
- 7.2.1.) Scheduled service
- 7.2.1.1. Idutywa (Origin), Philippi (City of Cape Town) (Destination) ecbrcadbus0027(31008B4209J210133942)Persons on a particular bus route and their personal effects from Idutywa Bus Rank, along N2 to Butterworth, along R68 to Nqamakwe, along R409 to Tsomo, continue and join R61 to Cofimbava, continue and join N6 to Queenstown, joining R61 via Cradock, join N9 via Graff-Reinett to Aberdeen, join R61 to Beaufort West, join N1 via Laingsburg towards Paarl, join R300 to Stock Road to Joe Gqabi Bus rank and return along the same route in the opposite direction.
- 1) AOECALB109453 2) SUNNYSHELF 16 CC Z010509190011 3) P.O. Box 2483, DUTYWA, 5000
- 4) LECALB41300 Additional Authority 5) 1 x 73 (Seating)
- 6) Gazette Number: Char181015 (18 Oct 2015)
- 7.1.) Proposed List of Routes
- 7.1.1.) Scheduled service

- 7.1.1.1. Idutywa (Origin), Philippi (City of Cape Town) (Destination) ecbrcadbus0027(31008B4209J210133942)Persons on a particular bus route and their personal effects from Idutywa Bus Rank, along N2 to Butterworth, along R68 to Nqamakwe, along R409 to Tsomo, continue and join R61 to Cofimbava, continue and join N6 to Queenstown, joining R61 via Cradock, join N9 via Graff-Reinett to Aberdeen, join R61 to Beaufort West, join N1 via Laingsburg towards Paarl, join R300 to Stock Road to Joe Gqabi Bus rank and return along the same route in the opposite direction.
- 7.1.2.) Charter service
- 7.1.2.1. Idutywa (Origin), Idutywa (Destination) ecbrcadchar0015(31008B31008B00126497)The conveyence of persons and their personal effect on pre-arranged trip from Dutywa to points situated within the Republic of South Africa and return with the same persons, subject to specified conditions.
- 7.2.) Current List of Routes
- 7.2.1.) Scheduled service
- 7.2.1.1. Idutywa (Origin), Philippi (City of Cape Town) (Destination) ecbrcadbus0027(31008B4209J210133942)Persons on a particular bus route and their personal effects from Idutywa Bus Rank, along N2 to Butterworth, along R68 to Nqamakwe, along R409 to Tsomo, continue and join R61 to Cofimbava, continue and join N6 to Queenstown, joining R61 via Cradock, join N9 via Graff-Reinett to Aberdeen, join R61 to Beaufort West, join N1 via Laingsburg towards Paarl, join R300 to Stock Road to Joe Gqabi Bus rank and return along the same route in the opposite direction.
- 1) AOECALB109457 2) SUNNYSHELF 16 CC Z010509190011 3) P.O. Box 2483, DUTYWA, 5000

4) LECALB78769 Additional Authority

5) 1 x 60 (Seating)

Gazette Number: Char181015 (18 Oct 2015)

- 7.1.) Proposed List of Routes
- 7.1.1.) Scheduled service
- 7.1.1.1. Idutywa (Origin), Philippi (City of Cape Town) (Destination) ecbrcadbus0027(31008B4209J210133942)Persons on a particular bus route and their personal effects from Idutywa Bus Rank, along N2 to Butterworth, along R68 to Nqamakwe, along R409 to Tsomo, continue and join R61 to Cofimbava, continue and join N6 to Queenstown, joining R61 via Cradock, join N9 via Graff-Reinett to Aberdeen, join R61 to Beaufort West, join N1 via Laingsburg towards Paarl, join R300 to Stock Road to Joe Gqabi Bus rank and return along the same route in the opposite direction.
- 7.1.2.) Charter service
- 7.1.2.1. Idutywa (Origin), Idutywa (Destination) ecbrcadchar0015(31008B31008B00126497)The conveyence of persons and their personal effect on pre-arranged trip from Dutywa to points situated within the Republic of South Africa and return with the same persons, subject to specified conditions.
- 7.2.) Current List of Routes
- 7.2.1.) Scheduled service
- 7.2.1.1. Idutywa (Origin), Philippi (City of Cape Town) (Destination) ecbrcadbus0027(31008B4209J210133942)Persons on a particular bus route and their personal effects from Idutywa Bus Rank, along N2 to Butterworth, along R68 to Nqamakwe, along R409 to Tsomo, continue and join R61 to Cofimbava, continue and join N6 to Queenstown, joining R61 via Cradock, join N9 via Graff-Reinett to Aberdeen, join R61 to Beaufort West, join N1 via Laingsburg towards Paarl, join R300 to Stock Road to Joe Gqabi Bus rank and return along the same route in the opposite direction.

5) 1 x 31 (Seating)

- 1) AOECALB109462 2) SUNNYSHELF 16 CC Z010509190011 3) P.O. Box 2483, DUTYWA, 5000
- 4) LECALB78788 Additional Authority

6) Gazette Number: Char181015 (18 Oct 2015)

- 7.1.) Proposed List of Routes
- 7.1.1.) Scheduled service
- 7.1.1.1. Idutywa (Origin), Philippi (City of Cape Town) (Destination) ecbrcadbus0027(31008B4209J210133942)Persons on a particular bus route and their personal effects from Idutywa Bus Rank, along N2 to Butterworth, along R68 to Nqamakwe, along R409 to Tsomo, continue and join R61 to Cofimbava, continue and join N6 to Queenstown, joining R61 via Cradock, join N9 via Graff-Reinett to Aberdeen, join R61 to Beaufort West, join N1 via Laingsburg towards Paarl, join R300 to Stock Road to Joe Gqabi Bus rank and return along the same route in the opposite direction.

- 7.1.2.) Charter service
- 7.1.2.1. Idutywa (Origin), Idutywa (Destination) ecbrcadchar0015(31008B31008B00126497)The conveyence of persons and their personal effect on pre-arranged trip from Dutywa to points situated within the Republic of South Africa and return with the same persons, subject to specified conditions.
- 7.2.) Current List of Routes
- 7.2.1.) Scheduled service
- 7.2.1.1. Idutywa (Origin), Philippi (City of Cape Town) (Destination) ecbrcadbus0027(31008B4209J210133942)Persons on a particular bus route and their personal effects from Idutywa Bus Rank, along N2 to Butterworth, along R68 to Ngamakwe, along R409 to Tsomo, continue and join R61 to Cofimbava, continue and join N6 to Queenstown, joining R61 via Cradock, join N9 via Graff-Reinett to Aberdeen, join R61 to Beaufort West, join N1 via Laingsburg towards Paarl, join R300 to Stock Road to Joe Gqabi Bus rank and return along the same route in the opposite direction.

1) AOECALB109581 2) SIMPHIWE THUBELIHLE MNGADI

3) 40 Eleventh Avenue, GONUBIE, 5257

8712106320080

4) not available New OL 5) 1 x 15 (Seating)

6) Gazette Number: Char181015 (18 Oct 2015)

- 7.1.) Proposed List of Routes
- 7.1.1.) Charter service
- 7.1.1.1. East London (Origin), East London (Destination) ecbrcadchar0005(31004U31004U00125825)The conveyence of persons and their personal effect on pre-arranged trips from East London to points situated within the Republic of South Africa and return with the same persons, subject to specified conditions.

1) AOECALB109667 2) PATRIC SIZAKELE KATASE 8212115388087

3) 3261 Golf Course, ALICE, 5700

4) not available

New OL

5) 1 x 15 (Seating)

6)

Gazette Number: Char181015 (18 Oct 2015)

7.1.) Proposed List of Routes

7.1.1.) Charter service

7.1.1.1. Alice (Origin), Alice (Destination) - ecbrcadchar0012(31000B31000B00126465)The conveyence of persons and their personal effect on pre-arranged trips from Alice to points situated within the Republic of South Africa and return with the same persons, subject to specified conditions.

1) AOECALB109936 2) TANDIWE XABA 6407230258080

3) P.O. Box 360, BUTTERWORTH, 4960

4) not available New OL 5) 1 x 6 (Seating)

Gazette Number: Char181015 (18 Oct 2015)

- 7.1.) Proposed List of Routes
- 7.1.1.) Charter service
- 7.1.1.1. Butterworth (Origin), Butterworth (Destination) ecbrcadchar0003(31002F31002F00125194) The conveyence of persons and their personal effect on pre-arranged trips from Butterworth to points situated within the Republic of South Africa and return with the same persons, subject to specified conditions.
- 1) AOECALB110071 2) BLAYI TRADING CC Z061090840019 3) 227 NKQONKQWENI SECTION, NEWLANDS, EAST

LONDON, 5200

4) not available New OL 5) 1 x 21 (Seating)

Gazette Number: Char181015 (18 Oct 2015)

- 7.1.) Proposed List of Routes
- 7.1.1.) Charter service
- 7.1.1.1. East London (Origin), East London (Destination) ecbrcadchar0005(31004U31004U00125825)The conveyence of persons and their personal effect on pre-arranged trips from East London to points situated within the Republic of South Africa and return with the same persons, subject to specified conditions.

1) AOECALB110249 2) NOLUTHANDO . PATRICIA CABANE 3) P.O. Box 269, MDANTSANE, 5219

5301190773082

4) not available New OL 5) 1 x 7 (Seating)

Gazette Number: Char181015 (18 Oct 2015) 6)

7.1.) Proposed List of Routes

7.1.1.) Charter service

7.1.1.1. Mdantsane (East London) (Origin), Mdantsane (East London) (Destination) ecbrcadchar0014(3204IW3204IW00126464)The conveyence of persons and their personal effect on pre-arranged trips from Mdantsane to points situated within the Republic of South Africa and return with the same persons, subject to specified conditions.

1) AOECALB110445 2) FEZEKA KHALA 8411180514086

3) 97 NU 16, MDANTSANE, 5219

4) not available

New OL

5) 1 x 6 (Seating)

Gazette Number:

Char181015 (18 Oct 2015)

7.1.) Proposed List of Routes

7.1.1.) Charter service

7.1.1.1. Mdantsane (East London) (Origin), Mdantsane (East London) (Destination) ecbrcadchar0014(3204IW3204IW00126464)The conveyence of persons and their personal effect on pre-arranged trips from Mdantsane to points situated within the Republic of South Africa and return with the same persons, subject to specified conditions.

1) AOECALB110664 2) Mvuleni Samuel Siko 5203105237080 3) P.O. Box 640, ALICE, 5700

4) not available New OI 5) 1 x 24 (Seating)

6) Gazette Number: Char181015 (18 Oct 2015)

7.1.) Proposed List of Routes

7.1.1.) Charter service

7.1.1.1. Alice (Origin), Alice (Destination) - ecbrcadchar0012(31000B31000B00126465)The conveyence of persons and their personal effect on pre-arranged trips from Alice to points situated within the Republic of South Africa and return with the same persons, subject to specified conditions.

1) AOECALB111060 2) SIMPHIWE TSHAKA 6311145739087

3) 1138 NU 17, MDANTSANE, 5219

4) not available

New OL

5) 1 x 21 (Seating)

6)

Gazette Number: Char181015 (18 Oct 2015)

7.1.) Proposed List of Routes

7.1.1.) Charter service

7.1.1.1. Mdantsane (East London) (Origin), Mdantsane (East London) (Destination) ecbrcadchar0014(3204IW3204IW00126464)The conveyence of persons and their personal effect on pre-arranged trips from Mdantsane to points situated within the Republic of South Africa and return with the same persons, subject to specified conditions.

1) AOECALB111061 2) K C Mlonyeni 4508115210088

3) 32 Fair Avenue, Willow Park, EAST LONDON, 5201

4) not available

6)

New OL

5) 1 x 21 (Seating)

Gazette Number: Char181015 (18 Oct 2015)

7.1.) Proposed List of Routes

7.1.1.) Charter service

7.1.1.1. East London (Origin), East London (Destination) - ecbrcadchar0005(31004U31004U00125825)The conveyence of persons and their personal effect on pre-arranged trips from East London to points situated within the Republic of South Africa and return with the same persons, subject to specified conditions.

1) AOECALB111185 2) NELLIES TOURS CC Z072352700015 3) P.O. Box 351, PEDDIE, 5640

4) not available New OL 5) 1 x 25 (Seating)

Gazette Number: Char181015 (18 Oct 2015) 6)

- 7.1.) Proposed List of Routes
- 7.1.1.) Charter service
- 7.1.1.1. Peddie (Origin), Peddie (Destination) ecbrcadchar0051(3100GP3100GP00132128)The conveyence of persons and their personal effect on pre-arranged trip from Peddie to points situated within the Republic of South Africa and return with the same persons, subject to specified conditions.
- 1) AOECALB111203 2) ZENSA HOTEL AND SPA

C090057950019

3) P.O. Box 178, BUTTERWORTH, 4960

4) not available New OL

5) 1 x 8 (Seating)

6)

Gazette Number: Char181015 (18 Oct 2015)

- 7.1.) Proposed List of Routes
- 7.1.1.) Charter service
- 7.1.1.1. East London (Origin), East London (Destination) ecbrcadchar0005(31004U31004U00125825)The conveyence of persons and their personal effect on pre-arranged trips from East London to points situated within the Republic of South Africa and return with the same persons, subject to specified conditions.
- 1) AOECALB111293 2) MAGXAGOSO HEADMAN DAYISI 5806205952083

3) P.O. Box 2787, KING WILLIAMS TOWN, 5600

4) not available

New OL

5) 1 x 65 (Seating)

6)

Gazette Number: Char181015 (18 Oct 2015)

- 7.1.) Proposed List of Routes
- 7.1.1.) Charter service
- 7.1.1.1. King Williams Town (Origin), King Williams Town (Destination) ecbrcadchar0009(31009P31009P00125875)The conveyence of persons and their personal effect on pre-arranged trips from King William's Town to points situated within the Republic of South Africa and return with the same persons, subject to specified conditions.
- 1) AOECALB111519 2) N J Mlota 4610275458083

3) P.O. Box 7363, Good Hope, EAST LONDON, 5200

4) not available

New OL

5) 1 x 21 (Seating)

Gazette Number: Char181015 (18 Oct 2015)

- 7.1.) Proposed List of Routes
- 7.1.1.) Charter service
- 7.1.1.1. East London (Origin), East London (Destination) ecbrcadchar0005(31004U31004U00125825)The conveyence of persons and their personal effect on pre-arranged trips from East London to points situated within the Republic of South Africa and return with the same persons, subject to specified conditions.
- 1) AOECALB111603 2) LUVUYO MANGALISO 72041563580883) P.O. Box 334, WILLOWVALE, 5040

4) not available New OL

5) 1 x 6 (Seating)

6)

Gazette Number: Char181015 (18 Oct 2015)

- 7.1.) Proposed List of Routes
- 7.1.1.) Charter service
- 7.1.1.1. Willowvale (Origin), Willowvale (Destination) ecbrcadchar0004(3100MS3100MS00125196)The conveyence of persons and their personal effect on pre-arranged trips from Willowvale to points situated within the Republic of South Africa and return with the same persons, subject to specified conditions.
- 1) AOECALB111654 2) THANDO JAMAL LEEU 77050566010883) 2733 Qaqamba Street Lipota, Ginsberg K11, KING WILLIAMS TOWN, 5600

4) not available New OL 5) 1 x 15 (Seating)

6) Gazette Number: Char181015 (18 Oct 2015)

7.1.) Proposed List of Routes

7.1.1.) Charter service

7.1.1.1. King Williams Town (Origin), King Williams Town (Destination) - ecbrcadchar0009(31009P31009P00125875)The conveyence of persons and their personal effect on pre-arranged trips from King William's Town to points situated within the Republic of South Africa and return with the same persons, subject to specified conditions.

1) AOECALB111766 2) BARLOWORLD MOTOR (PTY) LTD 3) P.O Box 464, EAST LONDON, 5201

E460216610226

4) not available New OL 5) 1 x 6 (Seating)

6) Gazette Number: Char181015 (18 Oct 2015)

7.1.) Proposed List of Routes

7.1.1.) Charter service

7.1.1.1. East London (Origin), East London (Destination) - ecbrcadchar0005(31004U31004U00125825)The conveyence of persons and their personal effect on pre-arranged trips from East London to points situated within the Republic of South Africa and return with the same persons, subject to specified conditions.

1) AOECALB111769 2) F Zanempi 5810140812089

3) 450 G Section, Needs Camp, EAST LONDON, 5201

4) not available New OL

5) 1 x 21 (Seating)

6) Gazette Number: Char181015 (18 Oct 2015)

7.1.) Proposed List of Routes

7.1.1.) Charter service

7.1.1.1. East London (Origin), East London (Destination) - ecbrcadchar0005(31004U31004U00125825)The conveyence of persons and their personal effect on pre-arranged trips from East London to points situated within the Republic of South Africa and return with the same persons, subject to specified conditions.

1) AOECALB111816 2) MLUNGISELELI CHRISTOPHER GXIVA3) 24 Beaconhurst Drive, Beacon Bay, EAST LONDON,

5703215227087 5241

4) not available New OL 5) 1 x 70 (Seating)

6) Gazette Number: Char181015 (18 Oct 2015)

7.1.) Proposed List of Routes

7.1.1.) Charter service

7.1.1.1. East London (Origin), East London (Destination) - ecbrcadchar0005(31004U31004U00125825)The conveyence of persons and their personal effect on pre-arranged trips from East London to points situated within the Republic of South Africa and return with the same persons, subject to specified conditions.

1) AOECALB112005 2) Ethel Ncediswa Sisilana 53052801430803) 41 Everton Street, West Bank, EAST LONDON, 5201

4) not available New OL

5) 1 x 21 (Seating)

6) Gazette Number: Char181015 (18 Oct 2015)

7.1.) Proposed List of Routes

7.1.1.) Charter service

7.1.1.1. East London (Origin), East London (Destination) - ecbrcadchar0005(31004U31004U00125825)The conveyence of persons and their personal effect on pre-arranged trips from East London to points situated within the Republic of South Africa and return with the same persons, subject to specified conditions.

1) AOECALB112038 2) Vuyani Victor Bushula 5907215781080 3) 1 Yvonne Road, Amalinda, EAST LONDON, 5247

4) not available New OL 5) 1 x 21 (Seating)

6) Gazette Number: Char181015 (18 Oct 2015)

28

- 7.1.) Proposed List of Routes
- 7.1.1.) Charter service
- 7.1.1.1. East London (Origin), East London (Destination) ecbrcadchar0005(31004U31004U00125825)The conveyence of persons and their personal effect on pre-arranged trips from East London to points situated within the Republic of South Africa and return with the same persons, subject to specified conditions.
- 1) AOECALB112446 2) NUTU DEVILLIERS GIGABA

2704145133083

4) not available New OI

6)

3) 21 Burdon Martin Road, Chizelhurst, EAST LONDON,

5) 1 x 21 (Seating)

Gazette Number: Char181015 (18 Oct 2015)

- 7.1.) Proposed List of Routes
- 7.1.1.) Charter service
- 7.1.1.1. East London (Origin), East London (Destination) ecbrcadchar0005(31004U31004U00125825)The conveyence of persons and their personal effect on pre-arranged trips from East London to points situated within the Republic of South Africa and return with the same persons, subject to specified conditions.
- 1) AOECALB112677 2) SIYABULELA Nshewula 66051559790813) 3 Weare Road, Cambridge West, EAST LONDON,

5247

4) not available New OI 5) 1 x 8 (Seating)

Gazette Number: Char181015 (18 Oct 2015) 6)

- 7.1.) Proposed List of Routes
- 7.1.1.) Charter service
- 7.1.1.1. East London (Origin), East London (Destination) ecbrcadchar0005(31004U31004U00125825)The conveyence of persons and their personal effect on pre-arranged trips from East London to points situated within the Republic of South Africa and return with the same persons, subject to specified conditions.
- 1) AOECALB113021 2) THAMSANQA BANZI 7208055385084

3) 273 NU 5B, MDANTSANE, 5219

4) not available

6)

New OL

5) 1 x 21 (Seating)

Gazette Number: Char181015 (18 Oct 2015)

- 7.1.) Proposed List of Routes
- 7.1.1.) Charter service
- 7.1.1.1. Mdantsane (East London) (Origin), Mdantsane (East London) (Destination) ecbrcadchar0014(3204IW3204IW00126464)The conveyence of persons and their personal effect on pre-arranged trips from Mdantsane to points situated within the Republic of South Africa and return with the same persons, subject to specified conditions.
- 1) AOECALB113064 2) T.O. TUTU 8003015722081

3) 86A NU 5, MDANTSANE, 5219

4) not available New OL 5) 1 x 21 (Seating)

Gazette Number: Char181015 (18 Oct 2015)

- 7.1.) Proposed List of Routes
- 7.1.1.) Charter service
- 7.1.1.1. East London (Origin), East London (Destination) ecbrcadchar0005(31004U31004U00125825)The conveyence of persons and their personal effect on pre-arranged trips from East London to points situated within the Republic of South Africa and return with the same persons, subject to specified conditions.
- 1) AOECALB95358 2) MKHANZANA INVESTMENTS

2007/012879/23

3) 4 Lobelia Place, Sunny Ridge, EAST LONDON, 5201

4) not available New OL 5) 1 x 21 (Seating)

Gazette Number: Char181015 (18 Oct 2015)

7.1.) Proposed List of Routes

29

7.1.1.) Charter service

7.1.1.1. East London (Origin), East London (Destination) - ecbrcadchar0005(31004U31004U00125825)The conveyence of persons and their personal effect on pre-arranged trips from East London to points situated within the Republic of South Africa and return with the same persons, subject to specified conditions.

1) AOECALB103406 2) PB NGCOBO 6005255631080

4) LECALB68534 Additional Authority

3) P.O. Box 1821, DUTYWA, 5000

5) 1 x 21 (Seating)

Gazette Number: Other270315 (27 Mar 2015)

7.1.) Proposed List of Routes

7.1.1.) Scheduled service

7.1.1.1. Idutywa AA (Idutywa) (Origin), Rustenburg (Rustenburg) (Destination) ecbrcadbus0098(3203Y16204YI10170564)Persons and their personal effects on a particular bus route from Dutywa Bus Rank, along N2 to Butterworth, join R68 to Nqamakwe, along R409 to Tsomo, along R61 to Cofimvaba, along N6 to Queensotown Bus Rank. Proceed along N6 via Aliwal North towards Bloemfontein, turn on R30 and proceed via Welkom and Klerksdorp to Rustenburg Bus Rank. Return along same route in reverse direction.

7.1.1.2. Idutywa AA (Idutywa) (Origin), Baragwanath (Diepkloof / Meadowlands) (Destination) ecbrcadbus0121(3203Y112059610201498)Persons on a particular bus route and their personal effects from Idutywa Bus Rank, along N2 to Butterworth, along R68 to Ngamakwe, along R409 to Tsomo, continue and join R61 to Cofimbava, continue and join N6 to Queenstown, continue via Aliwal North to Bloemfontein. Join N1 via Kroonstad towards Johannesburg, join Golden Highway Street to Baragwanath Hospital Rank. Return along the same route in reverse direction.

7.2.) Current List of Routes

- 7.2.1.) Scheduled service
- 7.2.1.1. Idutywa AA (Idutywa) (Origin), Baragwanath (Diepkloof / Meadowlands) (Destination) ecbrcadbus0121(3203Y112059610201498)Persons on a particular bus route and their personal effects from Idutywa Bus Rank, along N2 to Butterworth, along R68 to Ngamakwe, along R409 to Tsomo, continue and join R61 to Cofimbava, continue and join N6 to Queenstown, continue via Aliwal North to Bloemfontein. Join N1 via Kroonstad towards Johannesburg, join Golden Highway Street to Baragwanath Hospital Rank. Return along the same route in reverse direction.

1) AOECALB103560 2) EXELLENT VUYANI DYALO 5602245178080

3) 6721 Ext 24, BUTTERWORTH, 4960

4) not available New OL 5) 1 x 22 (Seating)

Gazette Number: Other270315 (27 Mar 2015)

- 7.1.) Proposed List of Routes
- 7.1.1.) Scheduled service
- 7.1.1.1. Butterworth AA (Mnquma Rural) (Origin), Rustenburg (Rustenburg) (Destination) ecbrcadbus130(3202OR6204YI10210447)Persons and their personal effects on a particular bus route from Butterworth, along R68 to Ngamakwe, along R409 to Tsomo, along R61 to Cofimvaba, proceed along R61, join the N6 via Aliwal North, bypass Bloemfontein along the N1 via Kroonstad, turn off along R82 via Vereeninging to Johannesburg Park Station. Proceed along N7 via Carlentonville to Rustenburg Bus Rank. Return along same route in reverse direction.
- 7.1.1.2. Butterworth AA (Mnquma Rural) (Origin), Philippi (City of Cape Town) (Destination) ecbrcadbus129(3202OR4209J210210446)Persons and their personal effects on a particular bus route from Butterworth, along N2 to Komga, along R63 to King Williams Town Bus Rank; proceed along R63 via Fort Beaufort, Adelaide, Somerset East and Pearson; join R75 to Graaff-Reinet; along N9 to Aberdeen; along R61 to Beaufort West; along N1 via Laingsburg via Paarl and Bellville to Phillipi Bus Rank, then along Stock Road to Joe Gqabi Bus Rank. Return along the same route in the opposite direction.
- 7.1.2.) Charter service
- 7.1.2.1. Butterworth (Origin), Butterworth (Destination) ecbrcadchar0003(31002F31002F00125194)The conveyence of persons and their personal effect on pre-arranged trips from Butterworth to points situated within the Republic of South Africa and return with the same persons, subject to specified conditions.

1) AOECALB103844 2) MM GABAYI 5102255660085

3) P.O. Box 20, Bolo Reserve, STUTTERHEIM, 4930

4) not available New OL 5) 1 x 22 (Seating)

Gazette Number: Other270315 (27 Mar 2015)

7.1.) Proposed List of Routes 7.1.1.) Scheduled service

- 7.1.1.1. Butterworth AA (Mnguma Rural) (Origin), Philippi (City of Cape Town) (Destination) ecbrcadbus129(3202OR4209J210210446)Persons and their personal effects on a particular bus route from Butterworth, along N2 to Komga, along R63 to King Williams Town Bus Rank; proceed along R63 via Fort Beaufort, Adelaide, Somerset East and Pearson; join R75 to Graaff-Reinet; along N9 to Aberdeen; along R61 to Beaufort West; along N1 via Laingsburg via Paarl and Bellville to Phillipi Bus Rank, then along Stock Road to Joe Gqabi Bus Rank. Return along the same route in the opposite direction.
- 7.1.1.2. Butterworth AA (Mnquma Rural) (Origin), Rustenburg (Rustenburg) (Destination) ecbrcadbus130(3202OR6204YI10210447)Persons and their personal effects on a particular bus route from Butterworth, along R68 to Ngamakwe, along R409 to Tsomo, along R61 to Cofimvaba, proceed along R61, join the N6 via Aliwal North, bypass Bloemfontein along the N1 via Kroonstad, turn off along R82 via Vereeninging to Johannesburg Park Station. Proceed along N7 via Carlentonville to Rustenburg Bus Rank. Return along same route in reverse direction.

1) AOECALB103847 2) MM GABAYI 5102255660085

3) P.O. Box 20, Bolo Reserve, STUTTERHEIM, 4930

4) not available

New OL

5) 1 x 22 (Seating)

Gazette Number: Other270315 (27 Mar 2015)

- 7.1.) Proposed List of Routes
- 7.1.1.) Scheduled service
- 7.1.1.1. Butterworth AA (Mnquma Rural) (Origin), Philippi (City of Cape Town) (Destination) ecbrcadbus129(3202OR4209J210210446)Persons and their personal effects on a particular bus route from Butterworth, along N2 to Komga, along R63 to King Williams Town Bus Rank; proceed along R63 via Fort Beaufort, Adelaide, Somerset East and Pearson; join R75 to Graaff-Reinet; along N9 to Aberdeen; along R61 to Beaufort West; along N1 via Laingsburg via Paarl and Bellville to Phillipi Bus Rank, then along Stock Road to Joe Gqabi Bus Rank. Return along the same route in the opposite direction.
- 7.1.1.2. Butterworth AA (Mnquma Rural) (Origin), Rustenburg (Rustenburg) (Destination) ecbrcadbus130(3202OR6204YI10210447)Persons and their personal effects on a particular bus route from Butterworth, along R68 to Ngamakwe, along R409 to Tsomo, along R61 to Cofimvaba, proceed along R61, join the N6 via Aliwal North, bypass Bloemfontein along the N1 via Kroonstad, turn off along R82 via Vereeninging to Johannesburg Park Station. Proceed along N7 via Carlentonville to Rustenburg Bus Rank. Return along same route in reverse direction.
- 1) AOECALB104692 2) TAFALOFEFE TRANSPORTATION AND) P.O. Box 824, BUTTERWORTH, 4980 MULTI PURPOSE 201300002224

4) not available New OL 5) 1 x 65 (Seating)

Gazette Number: Other270315 (27 Mar 2015)

- 7.1.) Proposed List of Routes
- 7.1.1.) Scheduled service
- 7.1.1.1. Butterworth Informal (Butterworth) (Origin), Butterworth Informal (Butterworth) (Destination) ecbrcadbus131(3202PJ3202PJ00210405)Persons and their personal effects on a particular bus route from Tafalofefe Bus Rank, along rural roads to Ezintenteni, Petu, Lusizi School, Mlambisa, Susela, Esundwini, Sholwana, Ncedisizwe, Kwa Ntshebe, Kwa Mtshoba, Sxhonxo, Kwa Fetsha, Egqobasi, Ebaptize, Echibini, Fayo, Mcetyana to Cebe Bay. Return along same route in reverse direction.
- 1) AOECALB104693 2) TAFALOFEFE TRANSPORTATION AND) P.O. Box 824, BUTTERWORTH, 4980 MULTI PURPOSE 201300002224

4) not available New OL 5) 1 x 65 (Seating)

6)

Gazette Number: Other270315 (27 Mar 2015)

- 7.1.) Proposed List of Routes
- 7.1.1.) Scheduled service
- 7.1.1.1. Butterworth Informal (Butterworth) (Origin), Butterworth Informal (Butterworth) (Destination) ecbrcadbus0132(3202PJ3202PJ00210414)Persons and their personal effects on a particular bus route from Tafalofefe Bus Rank, along rural roads to Ezintenteni, Bomplas, Emkhwaneni, Walase, Ndzotywana, Mpini, Bobo, Nkunzana, Bonyonga, Esophambukani, Burgers, Nyete, Matshezi, Kwa Ngqolwana, Komkhulu, Clinic, Evenkileni, Egqunqe, Mcelwane to Zalu Bay. Return along same route in reverse direction.
- 1) AOECALB104694 2) TAFALOFEFE TRANSPORTATION AND) P.O. Box 824, BUTTERWORTH, 4980

MULTI PURPOSE 201300002224

5) 1 x 65 (Seating) 4) not available New OL

Gazette Number: Other270315 (27 Mar 2015)

7.1.) Proposed List of Routes

7.1.1.) Scheduled service

7.1.1.1. Butterworth Informal (Butterworth) (Origin), Butterworth Informal (Butterworth) (Destination) ecbrcadbus133(3202PJ3202PJ00210416)Persons and their personal effects on a particular bus route from Tafalofefe Bus Rank, along rural roads to Ezintenteni, Walase, Emkhwaneni, Ndzotyana, Mphini, Bobo, Nkunzana, Bonyongo, Esiphambukeni, Maglasena, Sgobo, Nogqala, Styasenkuklu Novasi, Elityeni, Echibini, Emanyube, Jilingisi, Epalini, Fiva, Emacetheni, Ekrwashini to Mazeppa Bay. Return along same route in reverse direction.

1) AOECALB104696 2) TAFALOFEFE TRANSPORTATION AND) P.O. Box 824, BUTTERWORTH, 4980 MULTI PURPOSE 201300002224

4) not available New OL

5) 1 x 65 (Seating)

6) Gazette Number: Other270315 (27 Mar 2015)

- 7.1.) Proposed List of Routes
- 7.1.1.) Scheduled service
- 7.1.1.1. Butterworth Informal (Butterworth) (Origin), Butterworth AA (Mnquma Rural) (Destination) ecbrcadbus134(3202PJ3202OR00210417)Persons and their personal effects on a particular bus route from Tafalofefe Bus Rank, along rural roads to Ezintenteni, Kwa Nosita, Ndyityaba, Mnyamezeli, Velebhayi, Enqileni, Monye, Mgqula, Nozewu, Jezile, Centule, Lentule Khanyo, Njakazi, Kawe, Buza, Nohako, Mboleni, Mbonjwa, Ngunduza, Novere, Xabela, Buso, France, Emaggireni, Nketshe, Esikolweni, Noganto, Nomanti, Fadana, Ndzengula, Khimbili, Ntabezulu, Esiphambukeni, Kwa Noncedile, Soga, Kwa Mayekiso Old School, Kwa Mayekiso Shop, Kwa Mzion to Butterworth Bus Rank. Return along same route in reverse direction.
- 1) AOECALB104697 2) TAFALOFEFE TRANSPORTATION AND) P.O. Box 824, BUTTERWORTH, 4980 MULTI PURPOSE 201300002224

4) not available New OL 5) 1 x 65 (Seating)

Gazette Number: Other270315 (27 Mar 2015) 6)

- 7.1.) Proposed List of Routes
- 7.1.1.) Scheduled service
- 7.1.1.1. Butterworth Informal (Butterworth) (Origin), Kentani AA (Kentani) (Destination) ecbrcadbus135(3202PJ3203YW00210418)Persons and their personal effects on a particular bus route from Tafalofefe Bus Rank, along rural roads to Ezintenteni, Nosita, Ndityaba, Mnyamenzeli, Velebhayi, Enqileni, Nonye, Tyali, Nothousand, Emdubini, Godidi, Vetshu, Nkawana, Edipini, Kolamba, Malibe School, King Hintsa to Centane Bus Rank. Return along same route in reverse direction.
- 1) AOECALB104784 2) L.B.T. TRANPORT SERVICES

200821251923

3) 1560 NU 17, MDANTSANE, 5219

4) not available New OL 5) 1 x 31 (Seating)

Gazette Number: Other270315 (27 Mar 2015) 6)

- 7.1.) Proposed List of Routes
- 7.1.1.) Scheduled service
- 7.1.1.1. Chalumna (Buffalo City Rural) (Origin), East London (Buffalo City Rural) (Destination) ecbrcadbus137(32048L3204D200210456)Persons and their personal effects on a particular bus route from Nxarhuni (Newlands) Bus Rank from the main Road, M6 and proceed with R102, joining R72 towards East London, drive along Buffalo Street to join Argyle Street to Boxer Bus Rank.
- 7.1.1.2. Chalumna (Buffalo City Rural) (Origin), East London (Buffalo City Rural) (Destination) ecbrcadbus136(32048L3204D200210455)Persons and their personal effects on a particular bus route from Tsholomnga Bus Rank on the main road and proceed with R72, turn into Buffalo Street, join Argyle Street to Boxer Bus Rank.
- 1) AOECALB105633 2) PETER JACKALS TRADING ENTERPRISE 200716486923
- 3) 21 Fairfield Crescent, Greenfields, EAST LONDON,

4) not available New OL 5) 1 x 5 (Seating)

6) Gazette Number: Other270315 (27 Mar 2015)

- 7.1.) Proposed List of Routes
- 7.1.1.) Metered taxi
- 7.1.1.1. Area of Operation Conveyance of persons and their personal effects in a meter taxi on a call-out basis from place of residence within Buffalo City to points within Eastern Cape. - ecbrcadmtaxi0106(ECecbrcadmtax0210097)Conveyance of persons and their personal effects in a meter taxi on a call-out basis from place of residence within Buffalo City to points within Eastern Cape.

1) AOECALB106232 2) PB NGCOBO 6005255631080

3) P.O. Box 1821, DUTYWA, 5000

4) not available

New OL

5) 1 x 25 (Seating)

6)

Gazette Number: Other270315 (27 Mar 2015)

- 7.1.) Proposed List of Routes
- 7.1.1.) Scheduled service
- 7.1.1.1. Idutywa AA (Idutywa) (Origin), Baragwanath (Diepkloof / Meadowlands) (Destination) ecbrcadbus0121(3203Y112059610201498)Persons on a particular bus route and their personal effects from Idutywa Bus Rank, along N2 to Butterworth, along R68 to Ngamakwe, along R409 to Tsomo, continue and join R61 to Cofimbava, continue and join N6 to Queenstown, continue via Aliwal North to Bloemfontein. Join N1 via Kroonstad towards Johannesburg, join Golden Highway Street to Baragwanath Hospital Rank. Return along the same route in reverse direction.
- 7.1.1.2. Idutywa AA (Idutywa) (Origin), Rustenburg (Rustenburg) (Destination) ecbrcadbus138(3203Y16204YI10210487)Persons and their personal effects on a particular bus route from Dutywa Bus Rank, along N2 to Butterworth, join R68 to Nqamakwe, along R409 to Tsomo, along R61 to Cofimvaba, join N6 via Queenstown and Aliwal North towards Bloemfontein, join R30 via Brandfort, Virginia, Welkom, Klerksdorp and Ventersdorp to Rustenburg Bus Rank. Return along same route in reverse direction.
- 1) AOECALB106312 2) MPHUMZI MATAKANE 60090559770813) P.O. Box 268, ALICE, 5700
- 4) LECALB30343 Transfer of OL

5) 1 x 22 (Seating)

6)

Gazette Number: Other270315 (27 Mar 2015)

- 7.1.) Proposed List of Routes
- 7.1.1.) Scheduled service
- 7.1.1.1. Alice (Alice) (Origin), Philippi (City of Cape Town) (Destination) ecbrcadbus0084(3203S54209J210154740)Persons and their personal effects on a particular bus route from Alice, along R63 through Fort Beaufort, Adelaide, Bedford, Somerset East, Graaff Reinet, then turn left onto the N9 to Aberdeen. At Aberdeen continue onto the R61 to Baufort West then proceed along the N1 to Paarl and proceed to the R300 freeway and continue to the Joe Gqabi Interchange in Stock Road, Phillippi. Return along the same route in the opposite direction.

6)

1) AOECALB106484 2) MANDLA KEWUTI 7802075715088

4) not available New OL

3) 1663 Zone 7, ZWELITSHA, 5608

5) 1 x 6 (Seating)

Gazette Number: Other030415 (03 Apr 2015)

7.1.) Proposed List of Routes

7.1.1.) Educational Transport

7.1.1.1. Zwelitsha (Buffalo City Rural) (Origin), King Williams Town (King Williams Town) (Destination) - ecbrcadle292(3209UG3204LH00210679)Conveyance of Learners and their personal effects from points within Buffalo City to Ebenezer Creche, Central Creshe, Dale Junior Creche and Stepping Stone Creche and return with the same passengers, as per current contract/agreement attached.

7.1.2.) Charter service

7.1.2.1. King Williams Town (Origin), King Williams Town (Destination) - ecbrcadchar0009(31009P31009P00125875)The conveyence of persons and their personal effect on pre-arranged trips from King William's Town to points situated within the Republic of South Africa and return with the same persons, subject to specified conditions.

1) AOECALB106791 2) Bonisile Moshani 5004035485082

4) not available New OL

3) 679 NU 15, MDANTSANE, 5219

5) 1 x 21 (Seating)

Gazette Number: Other060515 (06 May 2015)

7.1.) Proposed List of Routes

7.1.1.) Scheduled service

- 7.1.1.1. East London (Origin), East London (Destination) ecbrcadbus0065(31004U31004U00148387)Persons and their personal effects on particular bus route from Highway Rank on Qumza Highway; turn onto Black Road continue straight into Buffalo Street and proceed to Fleet Street; Turn right into Fleet Street, which becomes 5etllers Way; continue down Settlers Way to Standard Bank; turn right to Catellano Beltrami, then turn left to Woodbrook; turn left towards Na; at the intersection turn left again into Settlers Way and Continue to Taxi City, East London.
- 7.1.1.2. East London (Origin), East London (Destination) ecbrcadbus0066(31004U31004U00148388)Persons and their personal effects on particular bus route from Highway Rank on Qumza Highway; turn onto Voortrekker Road and continue to Cambridge; turn into Queens 5treet at the intersection at the robot into Union Avenue and continue down Union Avenue, which becomes Oxford Street; turn left down St Georges Street to the robot then right into Gately Street; turn up Graham Road at the Traffic Circle towards Recreation Road; Keep left down Recreation Rood to the robot; turn left towards the intersection with Fitzpatrick Road; turn right into Fitzpatrick Road: turn left into Moore Street onto Esplanade; turn right and continue up Currie 5treet to the robots, then turn left into Fleet Street and continue to Taxi City Bus Rank.
- 7.1.1.3. East London (Origin), East London (Destination) ecbrcadbus0067(31004U31004U00148389)Persons and their personal effects on particular bus route from Highway Rank on Qumza Highway; turn onto Voortrekker Road and continue to Cambridge into Queen Street; at the intersection with Tapson 5treet, turn right; continue down through the four-way stop towards Woverley Blankets; Continue around passing Bonito and Municipal 5tores, then return to Qumza Highway.
- 7.1.1.4. East London (Origin), East London (Destination) ecbrcadbus0064(31004U31004U00148386)Persons and their personal effects on particular bus route from Highway Rank on Qumza Highway; turn onto Voortrekker Road; proceed to Main Road Amalinda; continue to turn off at Frere Hospital; turn right and continue to turn off at Kimberley Road; at Robot turn right into St Johns Road; at the next robot turn left into Buffalo Street and proceed to Terminus Street; turn right towards Beaconsfield Road; turn left and left again; proceed up Caxton Street; turn left into Buffalo Street; continue to Border Technicon; turn left to Taxi City Rank
- 7.1.1.5. East London (Origin), East London (Destination) ecbrcadbus0063(31004U31004U00148385)Persons and their personal effects on particular bus route from Highway Rank on Qumza Highway; turn onto Black Road continue straight into Buffalo Street and proceed to Terminus Street; turn right towards Beaconsfield Road; turn left again and proceed up Caxton Street; turn left into Buffalo Street; continue to Border Technicon; turn left to Taxi City Rank.
- 7.1.2.) Charter service
- 7.1.2.1. Mdantsane (East London) (Origin), Mdantsane (East London) (Destination) ecbrcadchar0014(3204IW3204IW00126464)The conveyence of persons and their personal effect on pre-arranged trips from Mdantsane to points situated within the Republic of South Africa and return with the same persons, subject to specified conditions.

1) AOECALB107163 2) MICHAEL NYONGO 5510105756087

3) 71 Hillcrest Drive, Beacon Bay, EAST LONDON, 5201

4) not available New OL

5) 1 x 65 (Seating)

Gazette Number: Other060515 (06 May 2015)

- 7.1.) Proposed List of Routes
- 7.1.1.) Scheduled service
- 7.1.1.1. Mdantsane (East London) (Origin), Philippi (City of Cape Town) (Destination) ecbrcadbus0040(3204IW4209J210139238)Persons and their personal effects on a particular bus route from Mdantsane Highway Bus Rank along the N2 to King William's Town Bus Rank then proceed from King William's Town Rank turning left into Wellington Street to the robot, then right into Cathcart Street and proceed to the turn off into R63 to Alice and proceed, passing through Fort Beaufort, Adelaide, Bedford, Somerset East, Graaff Reinet, then turn left onto the N9 to Aberdeen. At Aberdeen continue onto the R61 to Baufort West then proceed along the N1 to Paarl and proceed to the R300 freeway and continue to the Joe Gqabi Interchange in Stock Road, Phillippi. Return with passengers along the same route in the opposite direction.

Depart 12:00 (Thurs/Sun) Mdantsane Arrive Joe Gqabi 24:00 (Thurs/Sun) Depart Joe Gqabi 18:00 (Fri/Mon) arrive Mdantsane 06:00 (Sat/ Tues)

7.1.1.2. Mdantsane (East London) (Origin), Johannesburg Other (Johannesburg South) (Destination) - ecbrcadbus0041(3204IW12059J10139239)Persons and their personal effects on a particular bus route from Mdantsane Bus Rank via King William's Town, join R346 to Stutterheim, join N6 to Queenstown, and Aliwal North to Bloemfontein.

1

bypass Bloemfontein along N1 via Ventersburg and Kroonstad to Johannesburg Park Station Bus Rank and return along the same route in reverse direction.

Time Table

Depart Mdantsane 12:00 (Tues) arrive Park Station 21:00 (Tues) Depart Park Station 18:00 (Wed) arrive Mdantsane 03:00 (Thurs)

- 7.1.1.3. Mdantsane (East London) (Origin), Durban Metro (Destination) ecbrcadbus0042(3204IW21004R10139241)Persons and their personal effects on a particular bus route from Mdantsane Bus Rank, join N2 via Butterworth, Umtata, Kokstad and Port Shepstone to Durban Station and return along same route in reverse direction.
 Time Table
 - 1. Depart Mdantsane 12:30 (Tues) arrive Durban 03:00 (Wed) depart Durban 18:00 (Wed) arrive Mdantsane 06:00 (Thurs).
 - 2. Depart Mdantsane 14:30 (Sun) arrive Durban 06:00 (Mon) depart Durban 18:00 (Mon) arrive Mdantsane 06:00 (Tues)
- 7.1.2.) Charter service
- 7.1.2.1. Mdantsane (East London) (Origin), Mdantsane (East London) (Destination) ecbrcadchar0122(3204IW3204IW00139242)The conveyence of persons and their personal effect on pre-arranged trips from Mdantsane and East London to points situated within the Republic of South Africa and return with the same persons, subject to specified conditions.
- 1) AOECALB107176 2) ZIGURF CC 9849451230015

3) P.O. Box 60, HOGSBACK, 5721

4) not available New OL

5) 1 x 6 (Seating)

6)

Gazette Number: Other060515 (06 May 2015)

- 7.1.) Proposed List of Routes
- 7.1.1.) Unscheduled service
- 7.1.1.1. Hogsback (Hogsback) (Origin), Hogsback (Hogsback) (Destination) ecbrcadother18(3203QD3203QD00211541)Backpackers and their personal effects on daily trips from Hogsback, along R345 to Maden Dam, continue along R345, join R63 towards King Williams Town, join N2 to Sugar Shack Backpackers, East London. Proceed along N2 towards Butterworth and take the Brakfontein turnoff, join Schaffli Road to Buccaneers Backpackers, Cintsa and return.

1) AOECALB107326 2) FAMILY VOLUNTARY SERVICE

3) P.O. Box 15079, BEACON BAY, 5205

1099005480009

4) not available New OL

5) 1 x 9 (Seating)

Ď)

Gazette Number: Other060515 (06 May 2015)

- 7.1.) Proposed List of Routes
- 7.1.1.) Tourist service
- 7.1.1.1. East London (East London) (Origin), East London (East London) (Destination) ecbrcadtour0013(320AEU320AEU00189814)Tourists and their personal effects from any point within Buffalo City to any point within the RSA on pre-arranged trips.

- 1) AOECALB107398 2) LONWABO MGUQULWA 7912275341088 7 Dewey Street, ALICE, 5700
- 4) not available New OL 5) 1 x 22 (Seating)

Gazette Number: OTHER030615 (03 Jun 2015)

- 7.1.) Proposed List of Routes
- 7.1.1.) Scheduled service
- 7.1.1.1. Alice (Alice) (Origin), Philippi (City of Cape Town) (Destination) ecbrcadbus0084(3203S54209J210154740)Persons and their personal effects on a particular bus route from Alice, along R63 through Fort Beaufort, Adelaide, Bedford, Somerset East, Graaff Reinet, then turn left onto the N9 to Aberdeen. At Aberdeen continue onto the R61 to Baufort West then proceed along the N1 to Paarl and proceed to the R300 freeway and continue to the Joe Gqabi Interchange in Stock Road, Phillippi. Return along the same route in the opposite direction.
- 7.1.1.2. Alice (Origin), Durban Metro (Destination) ecbrcadbus0013(31000B21004R10128516)Persons and their personal effects on a particular bus route from Alice go along R63 to King William;s Town and Komga. At Komga turn left onto N2, follow N2 through Umtata, Port Shepstone, to Durban Station and return along the same route.
- 7.1.1.3. Alice (Origin), Johannesburg Other (Johannesburg South) (Destination) ecbrcadbus0012(31000B12059J10128515)Persons and their personal effects on a particular bus route from Alice via Fort Beaufort along R67 to Queenstown, from Queenstown go along N6 to Bloemfontein, at Bloemfontein turn onto N1, follow N1 to Johannesburg Park Station and return along the same route.
- 1) AOECALB107929 2) XHALISILE WELLINGTON GQIBITHOLB) P.O. Box 1799, KING WILLIAMS TOWN, 5600 5605066090086

4) not available New OL 5) 1 x 6 (Seating)

6) Gazette Number: OTHER030615 (03 Jun 2015)

- 7.1.) Proposed List of Routes
- 7.1.1.) Educational Transport
- 7.1.1.1. Dikidikana (Buffalo City Rural) (Origin), Bisho (Buffalo City Rural) (Destination) ecbrcadle294(320AYD3204LM00212382)Conveyance of Learners and their personal effects from points within Buffalfo City to Bisho Primary School and Bisho High School and return with the same passengers, as per current contract attached.
- 7.1.2.) Charter service
- 7.1.2.1. Dikidikana (Buffalo City Rural) (Origin), Dikidikana (Buffalo City Rural) (Destination) ecbrcadchar0341(320AYD320AYD00212383)The conveyance of persons and their personal effects on a pre-arranged trip from Dikidikana Location to any point within the Republic of South Africa and return, subject to specified conditions.
- 1) AOECALB108241 2) Wheel Alignment Centre 9230891230024) 14 Alberta Street, Braelyn, EAST LONDON, 5201

4) not available New OL

5) 1 x 4 (Seating) Gazette Number: OTHER030615 (03 Jun 2015) 6)

- 7.1.) Proposed List of Routes
- 7.1.1.) Metered taxi
- 7.1.1.1. Area of Operation Conveyance of persons and thier personal effects in a metered taxi from Gladstone Street Taxi Rank, East London to points within the Buffalo City Metropolitan Area (including the King Williams Town area) ecbrcadmtaxi0051(ECecbrcadmtax0147953)Conveyance of persons and thier personal effects in a metered taxi from Gladstone Street Taxi Rank, East London to points within the Buffalo City Metropolitan Area (including the King Williams Town area)
- 1) AOECALB108247 2) Wheel Alignment Centre 9230891230023) 14 Alberta Street, Braelyn, EAST LONDON, 5201

4) not available 5) 1 x 4 (Seating)

Gazette Number: OTHER030615 (03 Jun 2015)

- 7.1.) Proposed List of Routes
- 7.1.1.) Metered taxi
- 7.1.1.1. Area of Operation Conveyence of persons and their personal effects in a metered taxi Argyle Street Taxi Rank, East London to points within Buffalo City
 - ecbrcadmtaxi0039(ECecbrcadmtax0140143)Conveyence of persons and their personal effects in a metered taxi Argyle

Street Taxi Rank, East London to points within Buffalo City

- 1) AOECALB108251 2) Wheel Alignment Centre 9230891230023) 14 Alberta Street, Braelyn, EAST LONDON, 5201
- 4) not available New OL 5) 1 x 4 (Seating)
- 6) Gazette Number: OTHER030615 (03 Jun 2015)
- 7.1.) Proposed List of Routes
- 7.1.1.) Metered taxi
- 7.1.1.1. Area of Operation Conveyence of persons and their personal effects in a metered taxi from Union Street Taxi Rank, East London to points within 240 kilometers and return. - ecbrcadmtaxi0080(ECecbrcadmtax0164125)Conveyence of persons and their personal effects in a metered taxi from Union Street Taxi Rank, East London to points within 240 kilometers and return.

- 1) AOECALB109628 2) SOBEKETE COACHES Z050933610016) P.O. Box 4765, KING WILLIAMS TOWN, 5600
- 4) not available New OL 5) 1 x 57 (Seating)

6) Gazette Number: OTHER110815 (11 Aug 2015)

- 7.1.) Proposed List of Routes
- 7.1.1.) Scheduled service
- 7.1.1.1. King Williams Town (King Williams Town) (Origin), Philippi (City of Cape Town) (Destination) ecbrcadbus0119(3204LH4209J210199656)Persons and their personal effects on a particular bus route from King Williams Town Bus Rank (pick up/set down) at Market Square along R63 to the R352 turn into R352 to pick up at Keiskammahoek and return to the R63 and proceed to pick up at Alice, Fort Beaufort, Adelaide, Bedford, Cookhouse, Somerset East, Pearston, join R75 to pick up at Graaff-Reinet, along N9 to pick up at Aberdeen, then along the R61 to Beaufort West, along the N1 to Touwsriver, De Doorns, Worcester, Goodwood, along M7 then R300 to Joe Gqabi Bus Terminus in Stock Road, Philippi and return along the same route.
- 7.1.2.) Charter service
- 7.1.2.1. King Williams Town (Origin), King Williams Town (Destination) ecbrcadchar0009(31009P31009P00125875)The conveyence of persons and their personal effect on pre-arranged trips from King William's Town to points situated within the Republic of South Africa and return with the same persons, subject to specified conditions.

1) AOECALB110173 2) MBUYISELI KREMET NDLAZI 4911295341089

3) P.O. Box 159, WILLOWVALE, 5040

4) not available New OL

5) 1 x 65 (Seating)

4) Hot available

Gazette Number: OTHER110815 (11 Aug 2015)

- 7.1.) Proposed List of Routes
- 7.1.1.) Scheduled service
- 7.1.1.1. Willowvale AA (Willowvale) (Origin), Philippi (City of Cape Town) (Destination) ecbrcadbus0076(3203XT4209J210150702)Persons and their personal effects on a particular bus route from Willowvale Bus Rank, along the R408 to Dutywa, along the N2 to Butterworth, along R409 via Ngqamake and Tsomo, join R61 to Cofimvaba, along N6 to Queentown, along R61 via Cradock, along R75 to Graff-Reinett, along N9 to Aberdeen, along R61 to Beaufort West, along N1 via Laingsburg towards Paarl, join R300 to Stock Road to Joe Gqabi Bus rank and return along the same route in the opposite direction.
- 7.1.2.) Charter service
- 7.1.2.1. Willowvale (Origin), Willowvale (Destination) ecbrcadchar0004(3100MS3100MS00125196)The conveyence of persons and their personal effect on pre-arranged trips from Willowvale to points situated within the Republic of South Africa and return with the same persons, subject to specified conditions.

1) AOECALB110420 2) NTOMBECAWA GLORIA FLEPHU

3) P.O. Box 6596, Quzini Location, KING WILLIAMS

7012150529087

TOWN, 5600 5) 1 x 32 (Seating)

not available

6)

New OL

Gazette Number: OTHER110815 (11 Aug 2015)

- 7.1.) Proposed List of Routes
- 7.1.1.) Scheduled service
- 7.1.1.1. King Williams Town (Origin), Aberdeen (Via Point 1), Beaufort West Rural (Via Point 2), Graaff-Reinet (Via Point 3), Laingsburg (Via Point 4), Philippi (City of Cape Town) (Destination) ecbrcadbus0002(31009P4200OG10126615)Persons on a particular bus route and their personal effects from King William's Town Bus Rank, turn left into Wellington Street to the robot, turn right along Cathcart Street, join R63, via Alice and Adelaide, join N10 to Cookhouse, join R63, join R75 to Graaff-Reinet, along N9 to Aberdeen, along R61 to Beaufort West, along N1 via Laingsburg, join M7 then R300 and Stock Road to New Bus Rank at Joe Gqabi and return along the same route in the oppposite direction
- 7.1.2.) Charter service
- 7.1.2.1. King Williams Town (Origin), King Williams Town (Destination) ecbrcadchar0009(31009P31009P00125875)The conveyence of persons and their personal effect on pre-arranged trips from King William's Town to points situated within the Republic of South Africa and return with the same persons, subject to specified conditions.

1

1) AOECALB103230 2) EXELLENT VUYANI DYALO 5602245178080

3) 6721 Ext 24, BUTTERWORTH, 4960

4) not available

New OL

5) 1 x 21 (Seating)

6)

Gazette Number: OTHER070915 (07 Sep 2015)

- 7.1.) Proposed List of Routes
- 7.1.1.) Scheduled service
- 7.1.1.1. Butterworth AA (Mnguma Rural) (Origin), Rustenburg (Rustenburg) (Destination) ecbrcadbus130(3202OR6204Y110210447)Persons and their personal effects on a particular bus route from Butterworth, along R68 to Nqamakwe, along R409 to Tsomo, along R61 to Cofimvaba, proceed along R61, join the N6 via Aliwal North, bypass Bloemfontein along the N1 via Kroonstad, turn off along R82 via Vereeninging to Johannesburg Park Station. Proceed along N7 via Carlentonville to Rustenburg Bus Rank. Return along same route in reverse direction.
- 7.1.1.2. Butterworth AA (Mnquma Rural) (Origin), Philippi (City of Cape Town) (Destination) ecbrcadbus129(3202OR4209J210210446)Persons and their personal effects on a particular bus route from Butterworth, along N2 to Komga, along R63 to King Williams Town Bus Rank; proceed along R63 via Fort Beaufort, Adelaide, Somerset East and Pearson; join R75 to Graaff-Reinet; along N9 to Aberdeen; along R61 to Beaufort West; along N1 via Laingsburg via Paarl and Bellville to Phillipi Bus Rank, then along Stock Road to Joe Gqabi Bus Rank. Return along the same route in the opposite direction.
- 7.1.2.) Charter service
- 7.1.2.1. Butterworth (Origin), Butterworth (Destination) ecbrcadchar0003(31002F31002F00125194)The conveyence of persons and their personal effect on pre-arranged trips from Butterworth to points situated within the Republic of South Africa and return with the same persons, subject to specified conditions.
- 1) AOECALB109708 2) M. NYONGO TOURS 2004/111023/23 3) 71 Hillcrest Drive, Beacon Bay, EAST LONDON, 5241

4) not available

6)

New OL

5) 1 x 68 (Seating)

Gazette Number: OTHER070915 (07 Sep 2015)

- 7.1.) Proposed List of Routes
- 7.1.1.) Educational Transport
- 7.1.1.1. East London (East London) (Origin), East London (East London) (Destination) ecbrcadle214(320AEU320AEU00174750)Scholars/Educators and their personal effects from any point within Buffalo City to Walter Sisulu University Campuses, Buffalo City and return with the same passengers, as per current contract attached.
- 7.1.2.) Charter service
- 7.1.2.1. East London (Origin), East London (Destination) ecbrcadchar0005(31004U31004U00125825)The conveyence of persons and their personal effect on pre-arranged trips from East London to points situated within the Republic of South Africa and return with the same persons, subject to specified conditions.
- 1) AOECALB110666 2) Mvuleni Samuel Siko 5203105237080 3) P.O. Box 640, ALICE, 5700

4) not available 6)

New OI

5) 1 x 21 (Seating)

Gazette Number: OTHER070915 (07 Sep 2015)

- 7.1.) Proposed List of Routes
- 7.1.1.) Scheduled service
- 7.1.1.1. Alice (Alice) (Origin), Phillipi (Mitchells Plain) (Destination) ecbrcadbus0085(3203S54200N210154741)Persons and their personal effects on a particular bus route from Alice, along R67, join N2 via Grahamstown via Port Elizabeth directly to Cape town, proceed to the R300 freeway and continue to the Joe Ggabi Interchange in Stock Road, Phillippi. Return along the same route in the opposite direction.
- 7.1.1.2. Alice (Alice) (Origin), Philippi (City of Cape Town) (Destination) ecbrcadbus0084(3203S54209J210154740)Persons and their personal effects on a particular bus route from Alice, along R63 through Fort Beaufort, Adelaide, Bedford, Somerset East, Graaff Reinet, then turn left onto the N9 to Aberdeen. At Aberdeen continue onto the R61 to Baufort West then proceed along the N1 to Paarl and proceed to the R300 freeway and continue to the Joe Gqabi Interchange in Stock Road, Phillippi. Return along the same route in the opposite direction.
- 7.1.2.) Charter service

1

7.1.2.1. Alice (Origin), Alice (Destination) - ecbrcadchar0012(31000B31000B00126465)The conveyence of persons and their personal effect on pre-arranged trips from Alice to points situated within the Republic of South Africa and return with the same persons, subject to specified conditions.

1) AOECALB111345 2) ZWELETHEMBA MPENDUKANA

New OL

7906065845084

3) 101 Block A - Own Haven, Southernwood, EAST **LONDON, 5201**

5) 1 x 4 (Seating)

OTHER070915 (07 Sep 2015) 6) Gazette Number:

7.1.) Proposed List of Routes

4) not available

- 7.1.1.) Unscheduled service
- 7.1.1.1. East London (Buffalo City Rural) (Origin), East London (Buffalo City Rural) (Destination) ecbrcadother19(3204D23204D200216396)The conveyance of persons and their personal effects from the East London Airport to any Hotel/Bed and Breakfast/Guesthouse within Buffalo City, subject to specified conditions.

1) AOECALB111454 2) MNAMBITHI WITTOR MAWISA

3) P.O. Box 776, BUTTERWORH, 4960

5503065653089

4) not available New OL

5) 1 x 22 (Seating)

Gazette Number:

OTHER070915 (07 Sep 2015)

- 7.1.) Proposed List of Routes
- 7.1.1.) Scheduled service

6)

- 7.1.1.1. Idutywa (Origin), Philippi (City of Cape Town) (Destination) ecbrcadbus0027(31008B4209J210133942)Persons on a particular bus route and their personal effects from Idutywa Bus Rank, along N2 to Butterworth, along R68 to Ngamakwe, along R409 to Tsomo, continue and join R61 to Cofimbava, continue and join N6 to Queenstown, joining R61 via Cradock, join N9 via Graff-Reinett to Aberdeen, join R61 to Beaufort West, join N1 via Laingsburg towards Paarl, join R300 to Stock Road to Joe Gqabi Bus rank and return along the same route in the opposite direction.
- 1) AOECALB95367 2) NTOMBIZILUNGILE CORRAH SOCOSA3) VILLAGE 9, GOOD HOPE, EAST LONDON, 5201 6312241018087

4) not available New OL 5) 1 x 6 (Seating)

6) Gazette Number: OTHER070915 (07 Sep 2015)

- 7.1.) Proposed List of Routes
- 7.1.1.) Educational Transport
- 7.1.1.1. Kidd's Beach (Buffalo City Rural) (Origin), Kidd's Beach (Buffalo City Rural) (Destination) ecbrcadle203(32048P32048P00172342)Conveyence of Learners and Educators and their personal effects from Kidds Beach to Kidds Beach Primary School and return with the same passengers, as per current contract attached.
- 7.1.2.) Charter service
- 7.1.2.1. East London (Origin), East London (Destination) ecbrcadchar0005(31004U31004U00125825)The conveyence of persons and their personal effect on pre-arranged trips from East London to points situated within the Republic of South Africa and return with the same persons, subject to specified conditions.

- 1) AOECALB107639 2) MAYIBUYE TRANSPORT CORPORATION 1092005390005 3) PO BOX 19596, TECOMA, EAST LONDON, 5214
- 4) LECALB54613 Additional Authority 5) 1 x 65 (Seating)
- 6) Gazette Number: Other040515 (04 May 2015)
- 7.1.) Proposed List of Additional Routes ANNEXURE Z
- 7.2.) Current List of Routes ANNEXURE Y

ANNEXURE Z

7.1) Proposed List of Additional Routes

7.1.1.) Scheduled service

Keiskammahoek (Amahlati Rural) (Origin), King Williams Town (Destination) -

ecbrcmtc170(3203WN31009P10146968)From Keiskammahoek proceed along unmarked gravel road to Forth White junction onto R63 to King Williams Town and return along the same route in the opposite direction.

TIMETABLE

MONDAYS TO SATURDAYS

FORWARD JOURNEY RETURN JOURNEY

16H30 DORCHESTER 17H30 MDANTSANE

09H30 KEISKAMMAHOEK 13H00 KING WILLIAMS TOWN

Keiskammahoek (Amahlati Rural) (Origin), King Williams Town (King Williams Town) (Destination) - ecbrcmtc171b(3203WN3204LH10193618)From Keiskammahoek to Peters Farm, Sandile Dam, Zanyokwe, Lenye, Ngqele, Ntabakandoda, Guzana, Ngqumeya, Ndong, along gravel road, turn along Rabula 20 to R63 to Cathcart Road into Wellington Street to King Williams Town Bus Rank and return via same route.

Mdantsane (East London) (Origin), Dorchester Heights (East London) (Destination) - ecbrcmtc428(3204IW3204CL00146881)From Mdantsane Main Rank, Qumza Highway, join Voortrekker Road, Highgate, Cambridge Station, Meadow Road, Western Avenue, Old Transkei Road, Nahoon Valley, Abbotsford Main Road, Smyth Road, Strangers Road, Two Drivers Road, join Smyth Road. Return along the same route.

TIMETABLE

Depart Arrive

07h00 MDANTSANE 07H45 DORCHESTER HEIGHTS

Alice (Origin), King Williams Town (Destination) - ecbrcmtc169(31000B31009P10205080)Conveyance of persons and their personal effects from Alice depot proceed empty to the Alice Bus Rank. From Alice Bus Rank turn onto the R63 towards Fort Hare University. Proceed to the following rural places and pick up passengers: Ncera, Ngqele, Ballckson, Ngwenya, Saki, Middle-Drift rank, Thorn Park, Cox junction - turn left to old Fort Cox, Ngxondereni, Ndlovura, Machibini, Great Place.

From Mkhuthukeni, Mdeni, Ngwangweni,, Great Place, Machibini, Ndlovura, Ngxondoreni, , turn right to Fort Cox turn right to Middle-Drift. From Middle Drift turn left to join R63 and pick up passengers at the following points: Thorn Park, Chwaru, Sonjica, Madubela, Rabe, Ngcamngeni junction, Debe Nek, Debe Nek Cottage, Makhubalo, Dimbaza, Makeke, Madrums, Mdingi Junction and Ntaka. Proceed towords King William's Town, turn left and join Cathcart street and proceed to the King Williams Town Bus Rank and return via the same route.

Lukanji Rural (Origin), Queenstown (Destination) - ecbrcmtc315(3100C83100HT00149406)From Lower Mkaphusi via Upper Mkaphusi, Joiweni, Ntsokotha School, Magwathini, Qogodala, Bonkolo Dam to Queenstown and return via same route in reverse.

TIME TABLE:

Monday - Friday

06h45 Lower Mkaphusi via Upper Mkaphusi, Jojweni, Ntsokotha Sch. Maqwathini, Qoqodala, Bonkolo Dam

09h30 Queenstown Arrive

09h45 Depot Pay in

10h00 Work as Instructed

10h25 Book Off

BREAK

13h00 Depot

13h45 Queenstown Arrive

14h00 Queenstown Depart via as above

17h00 Lower Mkaphusi

Saterday 06h45 Lower Mkaphusi via Upper Mkaphusi, Jojweni, Ntsokotha

Sch.Maqwathini,Qoqodala,Bonkolo Dam

09h30 Queenstown Arrive

09h45 Depot Pay in

10h00 Work as Instructed

10h25 Book Off

BREAK

13h00 Depot

13h15 Queenstown Arrive

13h30 Queenstown Depart via as above

16h30 Lower Mkaphusi

ANNEXURE Y

7.2.) Current List of Routes

7.2.1.) Scheduled service

Nkonkobe Rural (Origin), Alice (Destination) - ecbrcmtc162a(3100Fl31000B00147015)From Sheshegu Terminus to Sheshegu, Terwins Store, Calberwood to Alice and return via same route

TIME TABLE

Depart Arrive

06H00 SHESHEGU 07H00 ALICE

08H00 ALICE 09H00 SHESHEGU

10H00 SHESHEGU 11H00 ALICE

12H00 ALICE 13H00 SHESHEGU

14H00 SHESHEGU 15H00 ALICE 17H00 ALICE 18H00 SHESHEGU

7.2.1.1.

Nkonkobe Rural (Origin), Alice (Destination) - ecbrcmtc158(3100Fl31000B00147010)From Mantetyeni to Skolweni,

Mgquba/Lenge, Nkobonkobo, Mavuso to Alice and return via same route

TIME TABLE

Depart Arrive

06H00 MANTETYENI 07H00 ALICE

13H00 ALICE 14H00 MANTETYENI

Cildara 1 (Nkonkobe Rural) (Origin), Alice (Destination) - ecbrcmtc159(3204EG31000B00147860)From Cildara to

Middledrift, Mfiki, Nothenga, Tyutyuza, Ncera Junction, Ncera to Alice and return. TIME TABLE

Depart Arrive

06H00 CILDARA 07H00 ALICE

12H30 ALICE 13H00 CILDARA

14H00 CILDARA 15H00 ALICE

17H00 ALICE 18H30 CILDARA

Mbizana (Nkonkobe Rural) (Origin), Alice (Destination) - ecbrcmtc160A(3203SS31000B00147862)From Mbizana to

Njwaxa, Ngwenya, Malackson, Ncera Junction to Alice and return via same route

TIME TABLE

Depart Arrive

06H00 MBIZANA 07H00 ALICE

12H30 ALICE 13H00 MBIZANA

14H00 MBIZANA 15H00 ALICE

17H00 ALICE 18H30 MBIZANA

7.2.1.4.

Amatole (Nkonkobe Rural) (Origin), Alice (Destination) - ecbrcmtc168(3203TL31000B00147866)From Amatola Basin to Great Place, Ndlovura, Old Fort Cox, Cwaru Junction, Middledrift, Saki, ngwenya, Sityi, Ngqele, Ncera, Sopali to Alice 7.2.1.5.

and return via the same route TIME TABLE

Depart Arrive

06H00 AMATOLA BASIN 07H00 ALICE

TIMETABLE Depart Arrive

```
13H00 ALICE 14H00 AMATOLA BASIN
14H30 AMATOLA BASIN 15H30 ALICE
17H00 ALICE 18H30 AMATOLA BASIN
Msobomvu (Nkonkobe Rural) (Origin), Alice (Destination) - ecbrcmtc164(3204EQ31000B00147865)From Msobomvu to
Black Past, Howell Location, McFallon, Melani, Gqumashe, Ntselamanzi to Alice and return via the same route TIME
TABLE
Depart Arrive
07H00 MSOBOMVU 09H00 ALICE
10H00 ALICE 11H00 MSOBOMVU
13H00 MSOBOMVU 14H00 ALICE
17H00 ALICE 18H00 MSOBOMVU
7.2.1.6
Khayalethu (Nkonkobe Rural) (Origin), Alice (Destination) - ecbrcmtc163(3203QC31000B00147863)From
Khayalethu/Moss to Gugquka, Pundu Junction/Gilton, Makuzeni, Kwezana, Mazoshweni, Majwareni, Kwa Moss,
Krwakrwa Junction, Lower Ncera, Dyamala Juanction to Alice and return via the same route.
TIME TABLE
Depart Arrive
06H00 KHAYALETHU/MOSS 07H00 ALICE
13H00 ALICE 14H30 KHAYELETHU/MOSS
7.2.1.7.
Newlands (Buffalo City Rural) (Origin), East London (Destination) - ecbrcmtc426B(3204JK31004U00147889)From
Newlands to Mt Ruth Station and join old King Williams Town Road to Dagama, Voortrekker Road, Amalinda, Lennox
Road to City Boxer Rank and return via same route.
TIME TABLE
Forward Journey Return Journey
NEWLANDS CITY
05H40 06H00
06H00 07H20
15H00 16H00
7.2.1.8.
Mdantsane (East London) (Origin), Potsdam (East London) (Destination) - ecbrcmtc409(3204IW320AFC00147884)"From
Potsdam pass Zone 17, Zone 14 onto Qumza Highway to Mdantsane Bus rank and return via same route. TIME TABLE
Return Forward
MDANTSANE POTSDAM
05H40 04H30
05H10 04H45
06H10 05H30
06H40 06H00
07H40 07H00
16H00 16H40
17H00 17H40
17H30 18H10
18H00 18H40
7.2.1.9
Macleantown (Buffalo City Rural) (Origin), East London (Destination) - ecbrcmtc414(3204KJ31004U00147887)From
Macleantown via Kwetyana Terminus back to N2, Bonza Bay Road to Bonza Bay Terminus, then back to Batting Bridge,
Old Transkei Road, turn right into Deveraux Avenue, turn left into Connaught Avenue past Frere Hospital into Kimberly
Road, Buffalo Street to the Boxer Terminus and return Forward Return
MACLEANTOWN CITY
05H30 06H40
06H30 07H20
07H20 13H00
14H00 17H00
18H00 17H30
18H30
7.2.1.1
East London (Origin), Bhisho (Destination) - ecbrcmtc121b(31004U3100P300147886)From East London via Vincent join
the N2 to Bisho and return. TIME TABLE
Depart Arrive
7.2.1.1
06H35 EAST LONDON 07H45 BISHO
16H30 BISHO 17H40 EAST LONDON
King Williams Town (Origin), Alice (Destination) - ecbrcmtc160B(31009P31000B10147012)From King Williams Town Bus
Terminus via route in King Williams Town as directed by the Municipality, then proceed to Madramini, Dimbaza, Debe
Station, Debe Nek, Dikidikana, Mbizana, Gqadushe, Saki, Middledrift, Alice
TIME TABLE
Depart Arrive
06H00 KING WILLIAMS TOWN 09H00 ALICE
13H00 ALICE 17H30 KING WILLIAMS TOWN
7211
Mdantsane (East London) (Origin), Dorchester Heights (East London) (Destination) -
ecbrcmtc428(3204IW3204CL00146881)From Mdantsane Main Rank, Qumza Highway, join Voortrekker Road, Highgate,
Cambridge Station, Meadow Road, Western Avenue, Old Transkei Road, Nahoon Valley, Abbotsford Main Road, Smyth
Road, Strangers Road, Two Drivers Road, join Smyth Road. Return along the same route.
```

07h00 MDANTSANE 07H45 DORCHESTER HEIGHTS

16H30 DORCHESTER 17H30 MDANTSANE

7211

King Williams Town (Origin), Tyutyu (Buffalo City Rural) (Destination) - ecbrcmtc161(31009P3204LS00147013)From King Williams Town Bus Terminus via route in King Williams Town as directed by the Municipality, then via Road R30 to Tyutyu Village. Return via same route

TIME TABLE

Depart Arrive

07H00 KING WILLIAMS TOWN 08H30 TYUTYU VILLAGE

09H00 TYUTYU VILLAGE 10H00 KING WILLIAMS TOWN

13H00 KING WILLIAMS TOWN 14H00 TYUTYU VILLAGE

14H30 TYUTYU VILLAGE 15H15 KING WILLIAMS TOWN

7211

King Williams Town (Origin), Mdantsane (East London) (Destination) - ecbrcmtc181(31009P3204IW00147017)From King Williams Town Bus Terminus via route in King Williams Town as directed by the muinicipality, then via R30 to Phakamisa, Ndevana, Ilitha via R102 to Berlin Industria then back to Berlin then via R102 to Fort Jackson then to Qumza Highway to Mdantsane Bus Rank. With authority to operate via N2 as alternative route. TIME TABLE

05H30 KING WILLIAMS TOWN 06H30 MDANTSANE

07H00 MDANTSANE 08H00 KING WILLIAMS TOWN

13H30 KING WILLIAMS TOWN 14H30 MDANTSANE

17H30 MDANTSANE 18H20 KING WILLIAMS TOWN

7.2.1.

King Williams Town (Origin), Stutterheim (Destination) - ecbrcmtc162b(31009P3100KA10147016)"From King Williams Town Bus Terminus via route in King Williams Town as directed by the muinicipality, then via R30 to Tyutyu Village, Lytevile Zinyoka, Sunnyside, Woodlands, Izidenge. From Izidenge via Kubusie and R30 to Stutterheim Bus Terminus via route in Stutterheim as directed by the Municipality.

TIME TABLE

Depart Arrive

07H00 KING WILLIAMS TOWN 08H00 STUTTERHEIM

09H00 STUTTERHEIM 10H00 KING WILLIAMS TOWN

721

East London (Origin), Bhisho (Destination) - ecbrcmtc121a(31004U3100P300147019)From East London via Amalinda to N2. Ilitha. Ndecana to Bisho and return.

TIME TABLE

Depart Arrive

06H35 EAST LONDON 07H45 BISHO

16H30 BISHO 17H40 EAST LONDON

7.2.1.1

Zalara (Buffalo City Rural) (Origin), King Williams Town (Destination) - ecbrcmtc106(320AYB31009P00146974)From Zalara to Mtati, Tyeni, Tamara Mission, Nonibe, Nonibe Gate, Magcumeni, Ohaga/Masele, Green River, Noncampa Gate, Rayi then join R63 onto Cathcart Road and Wellington Street to the King Williams Town Bus Terminus and return. 7.2.1.1

Timetable

Depart Arrive

07h00 ZALARA 10H00 KING WILLIAMS TOWN

13H00 KING WILLIAMS TOWN 17H30 ZALARA

Gobozana (Buffalo City Rural) (Origin), King Williams Town (Destination) -

ecbrcmtc103121(320AYA31009P00146973)From Gobozana to Mtati, Ngqwele, Bhele/Nxopo, Zikalini, Mgwali, Noncampa, onto Bulembu gravel Road to Rayi join N2 to Cathcart Raod into Wellington Street to King Williams Town rank and return

TIME TABLE

Depart Arrive

05h45 GOBOZANA 07H00 KING WILLIAMS TOWN

13H00 KING WILLIAMS TOWN 15H00 GOBOZANA

7.2.1.1

Buffalo City Rural (Origin), King Williams Town (Destination) - ecbrcmtc112a(31002A31009P00146977)From Qamdobowa to Mgotyeni, Kulile, Xukwane Junction, Trust No 1, onto gravel road to Debe Nek, Makubalo, Dimbaza, Zihlahleni, Tembisa, Makeke,Khotso, madramini, Sgangeni, Mdingi to Ntaka then proceed onto R63 to Cathcart Road and turn left into Wellington Street to King Williams Town Bus rank and return

TIME TABLE

Depart Arrive

06h45 QAMDOBOWA 09H30 KING WILLIAMS TOWN

13H30 KING WILLIAMS TOWN 15H00 QAMDOBOWA

7.2.1.2

King Williams Town (Origin), Ginsberg (King Williams Town) (Destination) - ecbrcmtc111(31009P3204BE00146976)From King Williams Town Bus Terminus via route in King Williams Town as directed by Municipality then to Ginsberg and return.

TIME TABLE

Depart Arrive

06h45 KING WILLIAMS TOWN 07H00 GINSBERG

08H00 GINSBERG 09H00 KING WILLIAMS TOWN

13H00 KING WILLIAMS TOWN 13H45 GINSBERG

16H00 GINSBERG 16H45 KING WILLIAMS TOWN

7.2.1.2

Gonubie (East London) (Origin), Bhisho (Destination) - ecbrcmtc120(320AYD31009P00146979)From Gonubie,

Homeleigh Halt, Bonza Bay Road, return along Bonza Bay Road near Eskom Building proceed to join the Freeway and proceed to Bisho

TIME TABLE

Depart Arrive

06H00 GONUBIE 08H00 BISHO

16H30 BISHO 17H30 GONUBIE

7.2.1.2

Buffalo City Rural (Origin), King Williams Town (Destination) - ecbrcmtc114(31002A31009P00146978)From Zalaze to Debe marele, Pewuleni, Koloni Junction, Xukwane Trust No2, Trust No1 onto gravel road to Debe Nek, Makubalo, Dimbaza, Tembisa, Makeke, Khotso, Madramini, Sgangeni, Mdingi,Ntaka join R63 to Cathcart Road into Wellington Street to King Williams Town Bus rank and return

Time Table

Depart Arrive

07H00 ZALAZE 10H00 KING WILLIAMS TOWN

13H30 KING WILLIAMS TOWN 15H00 ZALAZE

7212

Tshabo (Buffalo City Rural) (Origin), Berlin (East London) (Destination) - ecbrcmtc139(3203KU3204K500147009)From Tshabo Terminues to Mzantsi, Rhini, Dongwe along gravel road to Berlin Terminus and return

TIME TABLE

Depart Arrive

04H30 TSHABO TERMINUS 05H30 BERLIN

7.2.1.2

16H00 BERLIN 16H30 TSHABO TERMINUS.

Fort Murray (Buffalo City Rural) (Origin), King Williams Town (Destination) - ecbrcmtc128(3204LE31009P00147007)From Fort Murray, Pakamisa, Mlakalaka Gate, Zwelitsha, Bisho to King Williams Town and return

TIME TABLE

Depart Arrive

08H15 FORT MURRAY 09H15 KING WILLIAMS TOWN

13H45 KING WILLIAMS TOWN 14H15 FORT MURRAY

7.2.1.2

Keiskammahoek (Amahlati Rural) (Origin), King Williams Town (Destination) -

ecbrcmtc171(3203WN31009P10147868)From Keiskammahoek to Peters Farm, Zanyokwe, Ngqele, Ntabakandonda, Guzana, Ngqumeya, Ndonga to gravel road turn via Rabula 20 to R63 to Cathcart Road into Wellington Street to King Williams Town Bus rank and return via same route.

TIME TABLE

Depart Arrive

06H30 KEISKAMMAHOEK 08H30 KING WILLIAMS TOWN

13H30 KING WILLIAMS TOWN 15H30 KEISKAMMAHOEK

7.2.1.2

Reeston (Buffalo City Rural) (Origin), East London (Destination) - ecbrcmtc404/1(3204L231004U00149407)From Reeston Bus Depot proceed empty to Scenery Park. From Scenery Park along the main road subway; turn right along Black Road, Duncan Village Access Road, Douglas Smith Road and Buffalo Street; turn right at the BP Garage; join Cambridge street; turn left at Dalton Street; turn right to Station Street down Station, Station Street, Buxton Street, turn left into Cambridge Street, cross robots to Commissioner Street, right into Buffalo Street, into Terminus at magistrate court. From there join Settlers Way to the IDZ on the West Bank and return along the same route.

TIMETABLE : DAILY

TIME DESTINATION

05H20 LEAVE REESTON EMPTY

05H30 SCENERY PARK

06H00 STATION

06H30 IDZ

07H00 STATION

07H30 IDZ

08H00 STATION

BREAK BREAK BREAK BREAK BREAK

13H30 LEAVE REESTON EMPTY

14H00 STATION

14H30 IDZ

15H00 STATION

15H30 IDZ

16H00 STATION

16H30 IDZ

17H00 STATION

17H30 REESTON BOOK OFF

7.2.1.2

Mdantsane (East London) (Origin), East London (Destination) - ecbrcmtc400(3204IW31004U00147022)"From Mdantsane Bus Rank via R102/Voortrekker Road, Amalinda Drive, Lennox Road, Kimberley Road, St John's Road, Braeside Road, Victoria Street, Buffalo Street, Pontoon Road. Alternatively via Black Road, Braeside Road, Victoria Street, Buffalo Street, Pontoon Road.

TIME TABLE

FROM CITY TO MDANTSANE FROM MDANTSANE TO CITY

MONDAY TO FRIDAY MONDAY TO FRIDAY

05H10 16H00 04H00 17H50

05H20 16H30 04H20 17H50

05H20 16H30 04H40 18H10

06H00 16H50 05H00 18H30

```
06H20 17H00 05H20 18H50
06H40 17H10 05H40 19H00
06H50 17H15 06H00 19H50
07H00 17H20 06H10
07H10 17H25 06H20
07H20 17H30 06H30
07H30 17H40 06H40
07H40 17H45 06H50
08H00 17H50 07H00
7.2.1.2
08H10 18H00 07H20
08H40 18H10 07H30
09H00 18H30 07H40
09H35 19H20 08H00
10H20 08H20
12H50 15H40
13H20 16H10
13H30 16H20
14H10 17H10
14H50 17H15
15H10 17H30
15H30 17H40
15H30 17H50
15H40 17H50
Reeston (Buffalo City Rural) (Origin), West Bank (East London) (Destination) -
ecbrcmtc404/2(3204L231004U00147026)From Reeston Bus Depot proceed empty to Dice along the Black Road, join
Dramond Street, join the Black Road again, then Duncan Village Access Road, Douglas Smith Road and Buffalo Street,
turn right at the BP garage; join Cambridge street; turn left at Dalton Street; turn right to Station Street down Station.
Station Street, Buxton Street, turn left into Cambridge Street, cross robots to Commissioner Street, right into Buffalo
Street, into Terminus at magistrate court. From there join Settlers Way to the IDZ on the West Bank and return along the
same route.
TIMETABLE : DAILY
TIME DESTINATION
04H50 LEAVE REESTON EMPTY
05H00 DICE
05H30 CITY - NYAMA RAMA
05H50 IDZ ARRIVE
06H30 CITY - NYAMA RAMA
06H50 IDZ ARRIVE
08H15 REESTON
BREAK BREAK BREAK BREAK BREAK
13H00 LEAVE REESTON EMPTY
13H30 CITY - BOXER
13H50 IDZ ARRIVE
14H30 CITY - BOXER
14H50 IDZ ARRIVE
15H30 CITY - BOXER
15H50 IDZ ARRIVE
16H30 CITY - BOXER
17H00 IDZ ARRIVE
18H05 DICE VIA SCENERY PARK
18H15 REESTON
East London (Origin), Wilsonia (East London) (Destination) - ecbrcmtc403(31004U3204L700147024)From Pontoon Road
Terminus via Pontoon Road, Caxton Street, Buffalo Street, Victoria Road, Braeside Road, Douglas Smith Highway, Black
Road, Bert Kipling Street, Osmond Road, Dick King Road to Terminus at EP Textiles Return via same route in opposite
direction,
TIME TABLE
CITY - WILSONIA WILSONIA - CITY
MONDAY - FRIDAY MONDAY - FRIDAY
06H00 17H05
7.2.1.3
Mdantsane (East London) (Origin), Newlands (Buffalo City Rural) (Destination) -
ecbrcmtc426(3204IW3204JK00147029)From Mdantsane Bus rank join Qumza Highway Kewuti Garage, Mt Ruth Station,
Gravel Road, Mzonkeshe to Newlands and return via same route.
TIME TABLE
Forward Return
MDANTSANE NEWLANDS
04H00 04H45
04H40 05H45
05H45 06H00
06H00 07H00
06H40 08H00
13H00 14H00
7.2.1.3
14H00 14H40
```

```
17H00 18H00
```

Dube Drift (Buffalo City Rural) (Origin), East London (Destination) - ecbrcmtc100(320AY931004U00147853)From Dube Drift to Thwecu Junction, Mlanjeni, Rhode, Junction, Sittingborne, Vice, Mkangiswana, Mount Coke, Zixhotyeni, Mlakalaka gate proceed on gravel road to Mount Coke community Centre proceed onto R347 and R346 to King Williams Town Bus rank and return

TIME TABLE Depart Arrive

06h30 DUBE DRIFT 10H00 KING WILLIAMS TOWN

13H00 KING WILLIAMS TOWN 18H00 DUBE DRIFT"

7.2.1.3

Mdantsane (East London) (Origin), Bhisho (Destination) - ecbrcmtc127(3204IW3100P300147858)From Mdantsane (all zones) towards Fort Jackson join N2 to Bisho and return

TIMET TABLE

Depart Arrive

MDANTSANE BISHO

07H00 08H00

BISHO MDANTSANE

16H30 17H40

7.2.1.3

Gwili - Gwili (Buffalo City Rural) (Origin), King Williams Town (Destination) - ecbrcmtc133(31002A31009P00147859)From Gqiligwili Village, Breidbach, Welcomewood, Tyiptyip, Machibi, Kei Bricks, Mount Coke, Zwelitsha, Schornville to King Williams Town Bus Terminus. Return via same route.

TIME TABLE

Depart Arrive

07H00 GWILIGWILI 09H00 KING WILLIAMS TOWN

13H00 KING WILLIAMS TOWN 15H00 GWILIGWILI

7.2.1.3

Mdantsane (East London) (Origin), West Bank (East London) (Destination) -

ecbrcmtc402(3204IW3204L100147879)From Mdantsane via R102/Voortrekker Road, Amalinda Drive, Lennox Road, Kimberley Road, St Johns Road, Braeside Road, Victoria Street, Buffalo Street, Pontoon Road, Dr Zahn Road, Military Road, Rayon Road, Settlers Way, Sheffield Road, Electron Road, Brooklyn Road, Electron Road, Mercury Road, Buffalo View Road, Brooklyn Road. Return via Brooklyn Road, Sheffield Road, Settlers Way, Rayon Road, Military Road, Dr Zahn Road, Nuffield Road, Settlers Way, Beaconsfield Road, Park Avenue, Park Road, St Pauls Road, Braeside Road, Lennox Road and then return as above.

TIME TABLE

MDANTSANE - WEST BANK WEST BANK - MDANTSANE

MON - SAT MON - SAT

05H00 16H30

05H05 16H30 05H10 17H00

05H25 17H00

05H30

05H35

7.2.1.3

Mdantsane (East London) (Origin), Chiselhurst (East London) (Destination) -

ecbrcmtc401(3204IW32000B00147878)From Mdantsane via R102/Voortrekker Road, Ocean View Drive, Kings Road, Wembley Drive, Manchester Road, Branksome Road, Philip Frame Road. Return via Philip Frame Road, Tapson Street, Queen Street and then as above.

TIME TABLE

MDANTSANE - CHISELHURST CHISELHURST - MDANTSANE

MON - FRI SAT MON - FRI SAT

05H10 05h10 17H00 05H30

05H20 05h20 18H00 17H40

14H10 14h10 18H00 17H40

7.2.1.3

Mdantsane (East London) (Origin), Nahoon (East London) (Destination) - ecbrcmtc406(3204IW3204CU00147881)From Mdantsane via R102/Voortrekker Road, Mayfair Avenue, Meadow Road, Western Avenue, Vincent Road, Chamberlain Road, Pearce Street, Old Transkei Road, Ascot Road, Beach Road.Return via same route in opposite direction.

7.2.1.3

TIME TABLE

MDANTSANE TO NAHOON NAHOON TO MDANTSANE

MONDAY - FRIDAY MONDAY - FRIDAY

05H30 14H45

07H10 15H00

07H30 17H20

Mdantsane (East London) (Origin), Bonza Bay (East London) (Destination) -

ecbrcmtc407(3204IW320B1T00147882)From Mdantsane via R102/Voortrekker Road, Mayfair Avenue, Meadow Road, Western Avenue, Vincent Road, Chamberlain Road, Devereaux Avenue, Main Transkei Road, Abbotsford, Homeleigh Halt, Bonza Bay Road, Loerie Road, Herons Way, Plover Road Kiaat Road. Return via same route in opposite direction. TIME TABLE

MDANTSANE - BONZA BAY BONZA BAY - MDANTSANE

MONDAY - FRIDAY MONDAY - FRIDAY

05H30 15H00

07H00 16H45

17H00

7.2.1.3

Mdantsane (East London) (Origin), Gonubie (East London) (Destination) - ecbrcmtc408(3204IW3204CX00147883)From Mdantsane via R102/Voortrekker Road, Mayfair Avenue, Meadow Road, Western Avenue, Vincent Road, Chamberlain Road, Devereaux Avenue, Main Transkei Road, Abbotsford, Homeleigh Halt, Floradale, Gonubie Main Road. Return via same route in opposite direction.

TIME TABLE

MDANTSANE - GONUBIE GONUBIE - MDANTSANE

MONDAY - FRIDAY MONDAY - FRIDAY

06H15 17H15

7213

Whittlesea (Whittlesea/Sada) (Origin), Cathcart (Destination) - ecbrcmtc311(3203ZP31002T10147021)From Whittlesea via Harrison via Braamnek, Rietkuil, Falsstaffvale, Guildford, Hilton, Lower Retreat, Goshen, then via R30 to Cathcart Station (route in Cathcart as directed by the Municipality.

TIME TARI F

WEDNESDAYS

Depart Whittlesea 08H35 Depart Cathcart Station 13H30

Depart Hilton 09H00 Depart Goshen Mission 14H00

Depart Goshen Mission 09H30 Depart Hilton 14H30

Arrive Cathcart Station 10H00 Depart Whittlesea 14H55

7.2.1.4

Mtwakazi (Lukanji Rural) (Origin), Queenstown (Destination) - ROUTE 301/2(3204FD3100HT00147872)From Mthwakazi to Muswa, Heknay, Zweledinga, Yonda, Mbekweni, Ngojini, New Hope, Sada, Whittlesea, D-Side, Dramond, Braadloos, Swartfontein, Kenny, Ramsay Junction, Kei-Bridge to Queenstown Bus Rank. (Over route within the Municipal area of Queenstown as laid down by the Queenstown Municipality).

TIME TABLE

Depart Arrive

06H00 MTHWAKAZI 09H00 QUEENSTOWN

13H40 QUEENSTOWN 17H00 MTHWAKAZI

7.2.1.4

Whittlesea (Whittlesea/Sada) (Origin), Queenstown (Destination) - ecbrcmtc303(3203ZP3100HT00147873)From Whittlesea to Harrison via Braamnek, Rietkuil, Falsstaffvale, Ngawyi to Queenstown. Over route within Queenstown area as laid down by Queenstown Municipality. Return via the same route

TIME TABLE

Depart Arrive

08H00 WHITTLESEA 09H00 QUEENSTOWN

13H00 QUEENSTOWN 14H00 WHITTLESEA

7214

Tsitsikama (Lukanji Rural) (Origin), Queenstown (Destination) - ecbrcmtc306(3204FT3100HT00147876)From Tsitsikama to Romans Slagter, Upper & Lower Didimanna, Mcewula, Ensom, Ramsay onto R61 to Queenstown bus Rank Return via same route

7.2.1.4

TIME TABLE

Depart Arrive

06H00 TSITSIKAMA 10H00 QUEENSTOWN

13H30 QUEENSTOWN 15H30 TSITSIKAMA

Lukanji Rural (Origin), Queenstown (Destination) - ecbrcmtc309(3100C83100HT00147877)From Pelindaba to Upper Zangqokwe, Didimanne, mcewula, Kamastone, Bullhook, Ndabelanga, Thornhill, Hopefield, Sloot, Strokenstroom, Hartbertnek, Landslide, Nontakazana, Landman, Flowershalt, Amberdale to Queenstown Bus Rank. Return via same route

TIME TABLE

Depart Arrive

06H00 PELINDABA 10H00 QUEENSTOWN

13H30 QUEENSTOWN 16H30 PELINDABA

7.2.1.4

Dikidikana (Nkonkobe Rural) (Origin), King Williams Town (Destination) - ecbrcmtc115(3203SE31009P10147857)From Dikidikana to Xukwane Junction, Debe Marele, Pewuleni, Trust No2 along gravel road to Debe Nek, Makubalo, Dimbaza, Tembisa, Makeke, Khotso, Madramini, Sgangeni, Mdingi, Ntaka join R63 to Cathcart Road into Wellington Street to King Williams Town Bus rank and return.

TIME TABLE

Depart Arrive

07H00 DIKIDIKANA 10H00 KING WILLIAMS TOWN

13H30 KING WILLIAMS TOWN 15H00 DIKIDIKANA

7.2.1.4

Tarkastad (Origin), Tarkastad (Destination) - ecbrcmtc310(3100KJ3100KJ00147020)"From Tarkastad via Waverly, Rocklands, Ntabatemba, Louden Farm, Ntabatemba, Rocklands, Waverly to Tarkastad. TIME TABLE

Depart Tarkastad 06H30

Depart Waverly 07H15

Depart Rocklands 07H40

Depart Ntabatemba 08H10

Arrive Louden Farm 08H40

Depart Louden Farm 04H45

Depart Ntabatemba 05H15

Depart Rocklands 05H45 Depart Waverly 06H15

Arrive Tarkastad 07H00

7214

Whittlesea (Whittlesea/Sada) (Origin), Alice (Destination) - ecbrcmtc112(3203ZP31000B10147854)From Whittlesea to

18H30 7.1.1.2.

Upper & Lower Draai, Upper Chilton, Fair Ford, Ellerslie, Glen Finlas, Seymour T/02, Seymour T/01 to Cangca, Beanfield, Melani, Dyamala Junction, to Alice. Return via the same route in the opposite direction. TIME TABLE DEPART WHITTLESEA DEPART ALICE MON - FRI MON - FRI 09H00 13H30 ARRIVE ALICE ARRIVE WHITTLESEA 11H45 16H30 7.2.1.4 Lukanji Rural (Origin), Queenstown (Destination) - ecbrcmtc305(3100C83100HT00148124)From Hopefield, Louden farm, Ntabethemba, Rocklands, Backlys Farm, Tendergate, Spring Grove, then back to Tendergate, Backlys farm Ntabethemba, Louden farm then join R61 to Queenstown. return the same route. Time table 06h00 hopefield. Depart 08h00Spring Grove Depart. 10h00 Queenstown Arrive 14h00 Queenstown Depart 16h30 Hopefield Arrive 7.2.1.4 Lukanji Rural (Origin), Queenstown (Destination) - ecbrcmtc304(3100C83100HT00148126)From KwaPeter, Dipala, Cleremond, Sibonile, Sada, Whittlesea, D-Side, then Queenstown. Return the same route as above Time Table 06h30 Peter Depart 09h00 Whittlesea depart 7.2.1.4 10h00 Queenstown Arrive 14h30 Queenstown Depart 16h50 Peter Arrive Lukanji Rural (Origin), Queenstown (Destination) - ecbrcmtc307(3100C83100HT00148127)From Phelandaba, Upper Zangokwe, Lower Didimana, Mchewula, Kamastone, Bullhoek, Ntabelanga, Thorhill, Nobefield, Ambedale then R61 then Queenstown.return same route as above Time Table 06h00 Phelandaba depart 09h00 Queenstown Arrive 14h00 Queenstown Depart 18h00 Phelandaba Arrive 7.2.1.5 Lukanji Rural (Origin), Queenstown (Destination) - ecbrcmtc308(3100C83100HT00148129)From Spring Grove, Tandergate, Backlys farm, Rocklands, Ntabethemba, Bullhoek, Kamastone, Mcewula, Manzikrakra, Poplargrove, Whittlesea, then join R67 to Queenstown. Time Table 06h00 Spring Grove Depart 08h00 Whittlesea depart 09h00 Queenstown Arrive 17h00 Queenstown Depart 19h00 Spring Grove Arrive 7.2.1.5 East London (Origin), East London (Destination) - ecbrcmtcchar1(31004U31004U00147890) The conveyence of persons and their personal effects on pre-arranged trips from points in the Eastern Cape to points situated within the Republic of South Africa and return with the same persons, subject to specified conditions. Newlands (Buffalo City Rural) (Origin), East London (Destination) - ecbrcmtc426B(3204JK31004U00147889)From Newlands to Mt Ruth Station and join old King Williams Town Road to Dagama, Voortrekker Road, Amalinda, Lennox Road to City Boxer Rank and return via same route. TIME TABLE Forward Journey Return Journey **NEWLANDS CITY** 05H40 06H00 06H00 07H20 15H00 16H00 7.1.1.1. Macleantown (Buffalo City Rural) (Origin), East London (Destination) - ecbrcmtc414(3204KJ31004U00147887)From Macleantown via Kwetyana Terminus back to N2, Bonza Bay Road to Bonza Bay Terminus, then back to Batting Bridge, Old Transkei Road, turn right into Deveraux Avenue, turn left into Connaught Avenue past Frere Hospital into Kimberly Road, Buffalo Street to the Boxer Terminus and return Forward Return MACLEANTOWN CITY 05H30 06H40 06H30 07H20 07H20 13H00 14H00 17H00 18H00 17H30

Mdantsane (East London) (Origin), Potsdam (East London) (Destination) - ecbrcmtc409(3204IW320AFC00147884)"From Potsdam pass Zone 17, Zone 14 onto Qumza Highway to Mdantsane Bus rank and return via same route. TIME TABLE

Return Forward MDANTSANE POTSDAM 05H40 04H30 7.1.1.3. 05H10 04H45 06H10 05H30 06H40 06H00 07H40 07H00 16H00 16H40 17H00 17H40 17H30 18H10 18H00 18H40

East London (Origin), Bhisho (Destination) - ecbrcmtc121b(31004U3100P300147886)From East London via Vincent join

the N2 to Bisho and return. TIME TABLE

Depart Arrive

06H35 EAST LONDON 07H45 BISHO

16H30 BISHO 17H40 EAST LONDON

7.1.1.4

King Williams Town (Origin), Mdantsane (East London) (Destination) - ecbrcmtc181(31009P3204IW00147017)From King Williams Town Bus Terminus via route in King Williams Town as directed by the muinicipality, then via R30 to Phakamisa, Ndevana, Ilitha via R102 to Berlin Industria then back to Berlin then via R102 to Fort Jackson then to Qumza Highway to Mdantsane Bus Rank. With authority to operate via N2 as alternative route. TIME TABLE

Depart Arrive

05H30 KING WILLIAMS TOWN 06H30 MDANTSANE

07H00 MDANTSANE 08H00 KING WILLIAMS TOWN

13H30 KING WILLIAMS TOWN 14H30 MDANTSANE

17H30 MDANTSANE 18H20 KING WILLIAMS TOWN

7.1.1.5

King Williams Town (Origin), Stutterheim (Destination) - ecbrcmtc162b(31009P3100KA10147016)"From King Williams Town Bus Terminus via route in King Williams Town as directed by the muinicipality, then via R30 to Tyutyu Village, Lytevile Zinyoka, Sunnyside, Woodlands, Izidenge. From Izidenge via Kubusie and R30 to Stutterheim Bus Terminus via route in Stutterheim as directed by the Municipality.

TIME TABLE

Depart Arrive

07H00 KING WILLIAMS TOWN 08H00 STUTTERHEIM

09H00 STUTTERHEIM 10H00 KING WILLIAMS TOWN

7.1.1.6

King Williams Town (Origin), Tyutyu (Buffalo City Rural) (Destination) - ecbrcmtc161(31009P3204LS00147013)From King Williams Town Bus Terminus via route in King Williams Town as directed by the Municipality, then via Road R30 to Tyutyu Village. Return via same route

TIME TABLE

Depart Arrive

07H00 KING WILLIAMS TOWN 08H30 TYUTYU VILLAGE

09H00 TYUTYU VILLAGE 10H00 KING WILLIAMS TOWN

13H00 KING WILLIAMS TOWN 14H00 TYUTYU VILLAGE

14H30 TYUTYU VILLAGE 15H15 KING WILLIAMS TOWN

7.1.1.7.

Mdantsane (East London) (Origin), Dorchester Heights (East London) (Destination) -

ecbrcmtc428(3204IW3204CL00146881)From Mdantsane Main Rank, Qumza Highway, join Voortrekker Road, Highgate, Cambridge Station, Meadow Road, Western Avenue, Old Transkei Road, Nahoon Valley, Abbotsford Main Road, Smyth Road, Strangers Road, Two Drivers Road, join Smyth Road. Return along the same route.

TIMETABLE

Depart Arrive

07h00 MDANTSANE 07H45 DORCHESTER HEIGHTS

16H30 DORCHESTER 17H30 MDANTSANE

7.1.1.8

King Williams Town (Origin), Alice (Destination) - ecbrcmtc160B(31009P31000B10147012)From King Williams Town Bus Terminus via route in King Williams Town as directed by the Municipality, then proceed to Madramini, Dimbaza, Debe Station, Debe Nek, Dikidikana, Mbizana, Gqadushe, Saki, Middledrift, Alice

TIME TABLE

Depart Arrive

06H00 KING WILLIAMS TOWN 09H00 ALICE

13H00 ALICE 17H30 KING WILLIAMS TOWN

7.1.1.9.

Fort Murray (Buffalo City Rural) (Origin), King Williams Town (Destination) - ecbrcmtc128(3204LE31009P00147007)From Fort Murray, Pakamisa, Mlakalaka Gate, Zwelitsha, Bisho to King Williams Town and return

TIME TABLE

Depart Arrive

08H15 FORT MURRAY 09H15 KING WILLIAMS TOWN

13H45 KING WILLIAMS TOWN 14H15 FORT MURRAY

7.1.1.1

Gonubie (East London) (Origin), Bhisho (Destination) - ecbrcmtc120(320AYD31009P00146979)From Gonubie, Homeleigh Halt, Bonza Bay Road, return along Bonza Bay Road near Eskom Building proceed to join the Freeway and proceed to Bisho

TIME TABLE

Depart Arrive

06H00 GONUBIE 08H00 BISHO 16H30 BISHO 17H30 GONUBIE

7.1.1.1

Buffalo City Rural (Origin), King Williams Town (Destination) - ecbrcmtc114(31002A31009P00146978)From Zalaze to Debe marele, Pewuleni, Koloni Junction, Xukwane Trust No2, Trust No1 onto gravel road to Debe Nek, Makubalo, Dimbaza, Tembisa, Makeke, Khotso, Madramini, Sgangeni, Mdingi,Ntaka join R63 to Cathcart Road into Wellington Street to King Williams Town Bus rank and return

Time Table

Depart Arrive

07H00 ZALAZE 10H00 KING WILLIAMS TOWN

13H30 KING WILLIAMS TOWN 15H00 ZALAZE

7.1.1.1

Buffalo City Rural (Origin), King Williams Town (Destination) - ecbrcmtc112a(31002A31009P00146977)From Qamdobowa to Mgotyeni, Kulile, Xukwane Junction, Trust No 1, onto gravel road to Debe Nek, Makubalo, Dimbaza, Zihlahleni, Tembisa, Makeke,Khotso, madramini, Sgangeni, Mdingi to Ntaka then proceed onto R63 to Cathcart Road and turn left into Wellington Street to King Williams Town Bus rank and return

TIME TABLE

Depart Arrive

06h45 QAMDOBOWA 09H30 KING WILLIAMS TOWN

13H30 KING WILLIAMS TOWN 15H00 QAMDOBOWA

7.1.1.

King Williams Town (Origin), Ginsberg (King Williams Town) (Destination) - ecbrcmtc111(31009P3204BE00146976)From King Williams Town Bus Terminus via route in King Williams Town as directed by Municipality then to Ginsberg and return.

TIME TABLE

Depart Arrive

06h45 KING WILLIAMS TOWN 07H00 GINSBERG

08H00 GINSBERG 09H00 KING WILLIAMS TOWN

13H00 KING WILLIAMS TOWN 13H45 GINSBERG

16H00 GINSBERG 16H45 KING WILLIAMS TOWN

7.1.1.1

Zalara (Buffalo City Rural) (Origin), King Williams Town (Destination) - ecbrcmtc106(320AYB31009P00146974)From Zalara to Mtati, Tyeni, Tamara Mission, Nonibe, Nonibe Gate, Magcumeni, Ohaga/Masele, Green River, Noncampa Gate, Rayi then join R63 onto Cathcart Road and Wellington Street to the King Williams Town Bus Terminus and return. Timetable

Depart Arrive

07h00 ZALARA 10H00 KING WILLIAMS TOWN

13H00 KING WILLIAMS TOWN 17H30 ZALARA

7.1.1.1

Gobozana (Buffalo City Rural) (Origin), King Williams Town (Destination) -

ecbrcmtc103121(320AYA31009P00146973)From Gobozana to Mtati, Ngqwele, Bhele/Nxopo, Zikalini, Mgwali, Noncampa, onto Bulembu gravel Road to Rayi join N2 to Cathcart Raod into Wellington Street to King Williams Town rank and return

TIME TABLE

7.1.1.1

Depart Arrive

05h45 GOBOZANA 07H00 KING WILLIAMS TOWN

13H00 KING WILLIAMS TOWN 15H00 GOBOZANA

East London (Origin), Bhisho (Destination) - ecbrcmtc121a(31004U3100P300147019)From East London via Amalinda to N2, Ilitha, Ndecana to Bisho and return.

TIME TABLE

Depart Arrive

06H35 EAST LONDON 07H45 BISHO

16H30 BISHO 17H40 EAST LONDON

7.1.1.1

Khayalethu (Nkonkobe Rural) (Origin), Alice (Destination) - ecbrcmtc163(3203QC31000B00147863)From Khayalethu/Moss to Gugquka, Pundu Junction/Gilton, Makuzeni, Kwezana, Mazoshweni, Majwareni, Kwa Moss, Krwakrwa Junction, Lower Ncera, Dyamala Juanction to Alice and return via the same route.

TIME TABLE

Depart Arrive

06H00 KHAYALETHU/MOSS 07H00 ALICE

13H00 ALICE 14H30 KHAYELETHU/MOSS

7.1.1.1

Msobomvu (Nkonkobe Rural) (Origin), Alice (Destination) - ecbrcmtc164(3204EQ31000B00147865)From Msobomvu to Black Past, Howell Location, McFallon, Melani, Gqumashe, Ntselamanzi to Alice and return via the same route TIME TABLE

Depart Arrive

07H00 MSOBOMVU 09H00 ALICE

10H00 ALICE 11H00 MSOBOMVU

13H00 MSOBOMVU 14H00 ALICE

17H00 ALICE 18H00 MSOBOMVU

7.1.1.1

Amatole (Nkonkobe Rural) (Origin), Alice (Destination) - ecbrcmtc168(3203TL31000B00147866)From Amatola Basin to Great Place, Ndlovura, Old Fort Cox, Cwaru Junction, Middledrift, Saki, ngwenya, Sityi, Ngqele, Ncera, Sopali to Alice and return via the same route TIME TABLE

Depart Arrive

```
06H00 AMATOLA BASIN 07H00 ALICE
13H00 ALICE 14H00 AMATOLA BASIN
14H30 AMATOLA BASIN 15H30 ALICE
17H00 ALICE 18H30 AMATOLA BASIN
7112
Mbizana (Nkonkobe Rural) (Origin), Alice (Destination) - ecbrcmtc160A(3203SS31000B00147862)From Mbizana to
Njwaxa, Ngwenya, Malackson, Ncera Junction to Alice and return via same route
TIME TABLE
Depart Arrive
06H00 MBIZANA 07H00 ALICE
12H30 ALICE 13H00 MBIZANA
14H00 MBIZANA 15H00 ALICE
17H00 ALICE 18H30 MBIZANA
7.1.1.2
Cildara 1 (Nkonkobe Rural) (Origin), Alice (Destination) - ecbrcmtc159(3204EG31000B00147860)From Cildara to
Middledrift, Mfiki, Nothenga, Tyutyuza, Ncera Junction, Ncera to Alice and return. TIME TABLE
Depart Arrive
06H00 CILDARA 07H00 ALICE
12H30 ALICE 13H00 CILDARA
14H00 CILDARA 15H00 ALICE
17H00 ALICE 18H30 CILDARA
7.1.1.2
Nkonkobe Rural (Origin), Alice (Destination) - ecbrcmtc162a(3100Fl31000B00147015)From Sheshegu Terminus to
Sheshegu, Terwins Store, Calberwood to Alice and return via same route
TIME TABLE
Depart Arrive
7.1.1.2
06H00 SHESHEGU 07H00 ALICE
08H00 ALICE 09H00 SHESHEGU
10H00 SHESHEGU 11H00 ALICE
12H00 ALICE 13H00 SHESHEGU
14H00 SHESHEGU 15H00 ALICE
17H00 ALICE 18H00 SHESHEGU
Nkonkobe Rural (Origin), Alice (Destination) - ecbrcmtc158(3100Fl31000B00147010)From Mantetyeni to Skolweni,
Mgquba/Lenge, Nkobonkobo, Mavuso to Alice and return via same route
TIME TABLE
Depart Arrive
06H00 MANTETYENI 07H00 ALICE
13H00 ALICE 14H00 MANTETYENI
7.1.1.2
Tshabo (Buffalo City Rural) (Origin), Berlin (East London) (Destination) - ecbrcmtc139(3203KU3204K500147009)From
Tshabo Terminues to Mzantsi, Rhini, Dongwe along gravel road to Berlin Terminus and return
TIME TABLE
Depart Arrive
04H30 TSHABO TERMINUS 05H30 BERLIN
16H00 BERLIN 16H30 TSHABO TERMINUS.
Mdantsane (East London) (Origin), Gonubie (East London) (Destination) - ecbrcmtc408(3204IW3204CX00147883)From
Mdantsane via R102/Voortrekker Road, Mayfair Avenue, Meadow Road, Western Avenue, Vincent Road, Chamberlain
Road, Devereaux Avenue, Main Transkei Road, Abbotsford, Homeleigh Halt, Floradale, Gonubie Main Road. Return via
same route in opposite direction.
TIME TABLE
MDANTSANE - GONUBIE GONUBIE - MDANTSANE
MONDAY - FRIDAY MONDAY - FRIDAY
06H15 17H15
7.1.1.2
Mdantsane (East London) (Origin), Bonza Bay (East London) (Destination) -
ecbrcmtc407(3204lW320B1T00147882)From Mdantsane via R102/Voortrekker Road, Mayfair Avenue, Meadow Road,
Western Avenue, Vincent Road, Chamberlain Road, Devereaux Avenue, Main Transkei Road, Abbotsford, Homeleigh
Halt, Bonza Bay Road, Loerie Road, Herons Way, Plover Road Kiaat Road. Return via same route in opposite direction.
TIME TABLE
MDANTSANE - BONZA BAY BONZA BAY - MDANTSANE
MONDAY - FRIDAY MONDAY - FRIDAY
05H30 15H00
07H00 16H45
17H00
7.1.1.2
Mdantsane (East London) (Origin), West Bank (East London) (Destination) -
ecbrcmtc402(3204IW3204L100147879)From Mdantsane via R102/Voortrekker Road, Amalinda Drive, Lennox Road,
Kimberley Road, St Johns Road, Braeside Road, Victoria Street, Buffalo Street, Pontoon Road, Dr Zahn Road, Military
Road, Rayon Road, Settlers Way, Sheffield Road, Electron Road, Brooklyn Road, Electron Road, Mercury Road, Buffalo
View Road, Brooklyn Road. Return via Brooklyn Road, Sheffield Road, Settlers Way, Rayon Road, Military Road, Dr
Zahn Road, Nuffield Road, Settlers Way, Beaconsfield Road, Park Avenue, Park Road, St Pauls Road, Braeside Road,
Lennox Road and then return as above.
```

TIME TABLE

MDANTSANE - WEST BANK WEST BANK - MDANTSANE

TIME TABLE

CITY - WILSONIA WILSONIA - CITY

```
MON - SAT MON - SAT
05H00 16H30
05H05 16H30
05H10 17H00
05H25 17H00
05H30
05H35
7.1.1.2
Mdantsane (East London) (Origin), Nahoon (East London) (Destination) - ecbrcmtc406(3204IW3204CU00147881)From
Mdantsane via R102/Voortrekker Road, Mayfair Avenue, Meadow Road, Western Avenue, Vincent Road, Chamberlain
7.1.1.2
Road, Pearce Street, Old Transkei Road, Ascot Road, Beach Road.Return via same route in opposite direction.
TIME TABLE
MDANTSANE TO NAHOON NAHOON TO MDANTSANE
MONDAY - FRIDAY MONDAY - FRIDAY
05H30 14H45
07H10 15H00
07H30 17H20
Gwili - Gwili (Buffalo City Rural) (Origin), King Williams Town (Destination) - ecbrcmtc133(31002A31009P00147859)From
Gqiligwili Village, Breidbach, Welcomewood, Tyiptyip, Machibi, Kei Bricks, Mount Coke, Zwelitsha, Schornville to King
Williams Town Bus Terminus. Return via same route.
TIME TABLE
Depart Arrive
07H00 GWILIGWILI 09H00 KING WILLIAMS TOWN
13H00 KING WILLIAMS TOWN 15H00 GWILIGWILI
7.1.1.3
Mdantsane (East London) (Origin), Chiselhurst (East London) (Destination) -
ecbrcmtc401(3204IW32000B00147878)From Mdantsane via R102/Voortrekker Road, Ocean View Drive, Kings Road,
Wembley Drive, Manchester Road, Branksome Road, Philip Frame Road, Return via Philip Frame Road, Tapson Street,
Queen Street and then as above.
TIME TABLE
MDANTSANE - CHISELHURST CHISELHURST - MDANTSANE
MON - FRI SAT MON - FRI SAT
05H10 05h10 17H00 05H30
05H20 05h20 18H00 17H40
14H10 14h10 18H00 17H40
7.1.1.3
Mdantsane (East London) (Origin), Bhisho (Destination) - ecbrcmtc127(3204IW3100P300147858)From Mdantsane (all
zones) towards Fort Jackson join N2 to Bisho and return
TIMET TABLE
Depart Arrive
MDANTSANE BISHO
07H00 08H00
BISHO MDANTSANE
16H30 17H40
7.1.1.3
Dube Drift (Buffalo City Rural) (Origin), East London (Destination) - ecbrcmtc100(320AY931004U00147853)From Dube
Drift to Thwecu Junction, Mlanjeni, Rhode, Junction, Sittingborne, Vice, Mkangiswana, Mount Coke, Zixhotyeni,
Mlakalaka gate proceed on gravel road to Mount Coke community Centre proceed onto R347 and R346 to King Williams
Town Bus rank and return
TIME TABLE
Depart Arrive
06h30 DUBE DRIFT 10H00 KING WILLIAMS TOWN
13H00 KING WILLIAMS TOWN 18H00 DUBE DRIFT"
Mdantsane (East London) (Origin), Newlands (Buffalo City Rural) (Destination) -
ecbrcmtc426(3204IW3204JK00147029)From Mdantsane Bus rank join Qumza Highway Kewuti Garage, Mt Ruth Station,
Gravel Road, Mzonkeshe to Newlands and return via same route.
TIME TABLE
Forward Return
MDANTSANE NEWLANDS
04H00 04H45
04H40 05H45
05H45 06H00
06H00 07H00
06H40 08H00
13H00 14H00
14H00 14H40
17H00 18H00
7.1.1.3
East London (Origin), Wilsonia (East London) (Destination) - ecbrcmtc403(31004U3204L700147024)From Pontoon Road
Terminus via Pontoon Road, Caxton Street, Buffalo Street, Victoria Road, Braeside Road, Douglas Smith Highway, Black
Road, Bert Kipling Street, Osmond Road, Dick King Road to Terminus at EP Textiles Return via same route in opposite
direction.
```

This gazette is also available free online at www.gpwonline.co.za

MONDAY - FRIDAY MONDAY - FRIDAY 06H00 17H05 7.1.1.3 Mdantsane (East London) (Origin), East London (Destination) - ecbrcmtc400(3204IW31004U00147022)"From Mdantsane Bus Rank via R102/Voortrekker Road, Amalinda Drive, Lennox Road, Kimberley Road, St John's Road, Braeside Road, Victoria Street, Buffalo Street, Pontoon Road. Alternatively via Black Road, Braeside Road, Victoria Street, Buffalo Street, Caxton Street, Pontoon Road. TIME TABLE FROM CITY TO MDANTSANE FROM MDANTSANE TO CITY MONDAY TO FRIDAY MONDAY TO FRIDAY 05H10 16H00 04H00 17H50 05H20 16H30 04H20 17H50 05H20 16H30 04H40 18H10 06H00 16H50 05H00 18H30 06H20 17H00 05H20 18H50 06H40 17H10 05H40 19H00 06H50 17H15 06H00 19H50 07H00 17H20 06H10 07H10 17H25 06H20 07H20 17H30 06H30 07H30 17H40 06H40

08H10 18H00 07H20 08H40 18H10 07H30

07H40 17H45 06H50 08H00 17H50 07H00

09H00 18H30 07H40

09H35 19H20 08H00

10H20 08H20

12H50 15H40

13H20 16H10

13H30 16H20

14H10 17H10

14H50 17H15

15H10 17H30

15H30 17H40

15H30 17H50

15H40 17H50

7.1.1.3

Keiskammahoek (Amahlati Rural) (Origin), King Williams Town (Destination) -

ecbrcmtc171(3203WN31009P10147868)From Keiskammahoek to Peters Farm, Zanyokwe, Ngqele, Ntabakandonda, Guzana, Nggumeya, Ndonga to gravel road turn via Rabula 20 to R63 to Cathcart Road into Wellington Street to King Williams Town Bus rank and return via same route.

TIME TABLE

Depart Arrive

06H30 KEISKAMMAHOEK 08H30 KING WILLIAMS TOWN

13H30 KING WILLIAMS TOWN 15H30 KEISKAMMAHOEK

Keiskammahoek (Amahlati Rural) (Origin), King Williams Town (Destination) -

ecbrcmtc170(3203WN31009P10146968)From Keiskammahoek proceed along unmarked gravel road to Forth White junction onto R63 to King Williams Town and return along the same route in the opposite direction.

TIMETABLE

MONDAYS TO SATURDAYS

FORWARD JOURNEY RETURN JOURNEY

09H30 KEISKAMMAHOEK 13H00 KING WILLIAMS TOWN

Keiskammahoek (Amahlati Rural) (Origin), King Williams Town (King Williams Town) (Destination) -

ecbrcmtc171b(3203WN3204LH10193618)From Keiskammahoek to Peters Farm, Sandile Dam, Zanyokwe, Lenye, Ngqele, Ntabakandoda, Guzana, Ngqumeya, Ndong, along gravel road, turn along Rabula 20 to R63 to Cathcart Road into Wellington Street to King Williams Town Bus Rank and return via same route.

Reeston (Buffalo City Rural) (Origin), East London (Destination) - ecbrcmtc405a(3204L231004U00205081)Conveyance of persons and their personal effects from Reeston Bus depot leave empty and turn right to join Black Road. Proceed along Black Road and turn right at the Scenery Park turn off and join Scenery Park main road. Proceed for a distance of + - 6km and start loading passengers, the first stop – Eskom and from all the following: Mnguni, Taxi Rank, police Station, Uviwe School, Phase 3, Zwelemfundo School, St Peter's church, the last pick up point is Lower Phase 3. Proceed to the subway and turn right to join Black Road, pick up passengers at stops along the Black Road the following pick up points: Egoli, Mpilweni, Havens' Hills, Haven's Hills Height, Braelyn, proceed along Buffalo Street and stop at Tanda Bantu proceed to Nyama Rama and proceed to the robot and turn right to join Settlers' Way and proceed to IDZ and return via the same route.

Timetable:

See Annexure B

7.1.1.4

Reeston (Buffalo City Rural) (Origin), King Williams Town (Destination) -

ecbrcmtc405b(3204L231009P00205082)Conveyance of persons and their personal effects from Reeston Bus depot leave empty and turn right to join Black Road. Proceed along Black Road and turn right at the Scenery Park turn off and join Scenery Park main road. Proceed for a distance of +/- 6km and start loading passengers, the first stop - Eskom

and from all the following: Mnguni, Taxi Rank, police Station, Uviwe School, Phase 3, Zwelemfundo School, St Peter's church, the last pick up point is Lower Phase 3. Proceed to the subway and turn right to join Black Road, pick up passengers at stops along the Black Road the following pick up points: Egoli, Mpilweni, Havens' Hills, Haven's Hills Height, Braelyn, proceed along Buffalo Street and stop at Tanda Bantu, to off load and pick up passengers destined for BISHO/KWT. Proceed towards Nyama Rama, off load and proceed towards robot and turn left and again left at the next robot to join Oxford Street, stop at the Municipality to load passengers to BISHO/KWT. Proceed up Oxford Street stopping at: Jet stores and Medical Centre, turn left at the robot and proceed down Amalinda Main Road stopping at Frere Hospital, CTM, Checkers, Crew primary, SPCA and turn left to join the N2 towards KWT. At Breidbacht turn left to join the Bhisho Main road, at the stop sign turn right to BISHO, stopping at Legislature, Premier's Office, then Bhisho main rank, leave Bhisho for Shornville and off load, proceed to King William's Town Main Rank.

See annexure C

7.1.1.4

Lukanji Rural (Origin), Queenstown (Destination) - ecbrcmtc308(3100C83100HT00148129)From Spring Grove, Tandergate, Backlys farm, Rocklands, Ntabethemba, Bullhoek, Kamastone, Mcewula, Manzikrakra, Poplargrove, Whittlesea, then join R67 to Queenstown.

Time Table

06h00 Spring Grove Depart

08h00 Whittlesea depart

09h00 Queenstown Arrive

17h00 Queenstown Depart

19h00 Spring Grove Arrive

7.1.1.4

Lukanji Rural (Origin), Queenstown (Destination) - ecbrcmtc315(3100C83100HT00149406)From Lower Mkaphusi via Upper Mkaphusi, Jojweni, Ntsokotha School, Maqwathini, Qoqodala, Bonkolo Dam to Queenstown and return via same route in reverse.

TIME TABLE:

Monday - Friday

06h45 Lower Mkaphusi via Upper Mkaphusi, Jojweni, Ntsokotha Sch. Maqwathini, Qoqodala, Bonkolo Dam

09h30 Queenstown Arrive

09h45 Depot Pay in

10h00 Work as Instructed

10h25 Book Off

BREAK

13h00 Depot

13h45 Queenstown Arrive

14h00 Queenstown Depart via as above

17h00 Lower Mkaphusi

Saterday 06h45 Lower Mkaphusi via Upper Mkaphusi, Jojweni, Ntsokotha

Sch.Maqwathini,Qoqodala,Bonkolo Dam

09h30 Queenstown Arrive

09h45 Depot Pay in

10h00 Work as Instructed

10h25 Book Off

7.1.1.4

BREAK 13h00 Depot

13h15 Queenstown Arrive

13h30 Queenstown Depart via as above

16h30 Lower Mkaphusi

Lukanji Rural (Origin), Queenstown (Destination) - ecbrcmtc307(3100C83100HT00148127)From Phelandaba, Upper Zanqokwe, Lower Didimana, Mchewula, Kamastone, Bullhoek, Ntabelanga, Thorhill, Nobefield, Ambedale then R61 then Queenstown return same route as above

Time Table

06h00 Phelandaba depart

09h00 Queenstown Arrive

14h00 Queenstown Depart

18h00 Phelandaba Arrive

7.1.1.4

Lukanji Rural (Origin), Queenstown (Destination) - ecbrcmtc305(3100C83100HT00148124)From Hopefield, Louden farm, Ntabethemba, Rocklands, Backlys Farm, Tendergate, Spring Grove, then back to Tendergate, Backlys farm Ntabethemba, Louden farm then join R61 to Queenstown. return the same route.

Time table

06h00 hopefield. Depart

08h00Spring Grove Depart.

10h00 Queenstown Arrive

14h00 Queenstown Depart

16h30 Hopefield Arrive

7.1.1.4

Whittlesea (Whittlesea/Sada) (Origin), Alice (Destination) - ecbrcmtc112(3203ZP31000B10147854)From Whittlesea to Upper & Lower Draai, Upper Chilton, Fair Ford, Ellerslie, Glen Finlas, Seymour T/02, Seymour T/01 to Cangca, Beanfield, Melani, Dyamala Junction, to Alice. Return via the same route in the opposite direction.

TIME TABLE

DEPART WHITTLESEA DEPART ALICE

MON – FRI MON – FRI

09H00 13H30

ARRIVE ALICE ARRIVE WHITTLESEA

11H45 16H30

7.1.1.4

Lukanji Rural (Origin), Queenstown (Destination) - ecbrcmtc304(3100C83100HT00148126)From KwaPeter, Dipala,

Cleremond, Sibonile, Sada, Whittlesea, D-Side, then Queenstown. Return the same route as above

Time Table.

06h30 Peter Depart

09h00 Whittlesea depart

10h00 Queenstown Arrive 14h30 Queenstown Depart

16h50 Peter Arrive

7.1.1.4

Tarkastad (Origin), Tarkastad (Destination) - ecbrcmtc310(3100KJ3100KJ00147020)"From Tarkastad via Waverly,

Rocklands, Ntabatemba, Louden Farm, Ntabatemba, Rocklands, Waverly to Tarkastad, TIME TABLE

Depart Tarkastad 06H30

Depart Waverly 07H15

Depart Rocklands 07H40

Depart Ntabatemba 08H10

Arrive Louden Farm 08H40

Depart Louden Farm 04H45

Depart Ntabatemba 05H15

Depart Rocklands 05H45

Depart Waverly 06H15

Arrive Tarkastad 07H00

7.1.1.4

Dikidikana (Nkonkobe Rural) (Origin), King Williams Town (Destination) - ecbrcmtc115(3203SE31009P10147857)From Dikidikana to Xukwane Junction, Debe Marele, Pewuleni, Trust No2 along gravel road to Debe Nek, Makubalo, Dimbaza, Tembisa, Makeke, Khotso, Madramini, Sgangeni, Mdingi,Ntaka join R63 to Cathcart Road into Wellington Street to King Williams Town Bus rank and return.

TIME TABLE

Depart Arrive

7.1.1.4

07H00 DIKIDIKANA 10H00 KING WILLIAMS TOWN

13H30 KING WILLIAMS TOWN 15H00 DIKIDIKANA

Alice (Origin), King Williams Town (Destination) - ecbrcmtc169(31000B31009P10205080)Conveyance of persons and their personal effects from Alice depot proceed empty to the Alice Bus Rank. From Alice Bus Rank turn onto the R63 towards Fort Hare University. Proceed to the following rural places and pick up passengers: Ncera, Ngqele, Ballckson, Ngwenya, Saki, Middle-Drift rank, Thorn Park, Cox junction - turn left to old Fort Cox, Ngxondereni, Ndlovura, Machibini, Great Place.

From Mkhuthukeni, Mdeni, Ngwangweni,, Great Place, Machibini, Ndlovura, Ngxondoreni, , turn right to Fort Cox turn right to Middle-Drift. From Middle Drift turn left to join R63 and pick up passengers at the following points: Thorn Park, Chwaru, Sonjica, Madubela, Rabe, Ngcamngeni junction, Debe Nek, Debe Nek Cottage, Makhubalo, Dimbaza, Makeke, Madrums, Mdingi Junction and Ntaka. Proceed towords King William's Town, turn left and join Cathcart street and proceed to the King Williams Town Bus Rank and return via the same route.

TIME TABLE:

See Annexure A

7.1.1.5

Lukanji Rural (Origin), Queenstown (Destination) - ecbrcmtc309(3100C83100HT00147877)From Pelindaba to Upper Zangqokwe, Didimanne, mcewula, Kamastone, Bullhook, Ndabelanga, Thornhill, Hopefield, Sloot, Strokenstroom, Hartbertnek, Landslide, Nontakazana, Landman, Flowershalt, Amberdale to Queenstown Bus Rank. Return via same route

TIME TABLE

Depart Arrive

06H00 PELINDABA 10H00 QUEENSTOWN

13H30 QUEENSTOWN 16H30 PELINDABA

7.1.1.5

Tsitsikama (Lukanji Rural) (Origin), Queenstown (Destination) - ecbrcmtc306(3204FT3100HT00147876)From Tsitsikama to Romans Slagter, Upper & Lower Didimanna, Mcewula, Ensom, Ramsay onto R61 to Queenstown bus Rank.Return via same route

TIME TABLE

Depart Arrive

06H00 TSITSIKAMA 10H00 QUEENSTOWN

13H30 QUEENSTOWN 15H30 TSITSIKAMA

7.1.1.5

Whittlesea (Whittlesea/Sada) (Origin), Queenstown (Destination) - ecbrcmtc303(3203ZP3100HT00147873)From Whittlesea to Harrison via Braamnek, Rietkuil, Falsstaffvale, Ngawyi to Queenstown. Over route within Queenstown area as laid down by Queenstown Municipality. Return via the same route

TIME TABLE

Depart Arrive

08H00 WHITTLESEA 09H00 QUEENSTOWN

13H00 QUEENSTOWN 14H00 WHITTLESEA

7115

Mtwakazi (Lukanji Rural) (Origin), Queenstown (Destination) - ROUTE 301/2(3204FD3100HT00147872)From Mthwakazi to Muswa, Heknay, Zweledinga, Yonda, Mbekweni, Ngojini, New Hope, Sada, Whittlesea, D-Side, Dramond, Braadloos, Swartfontein, Kenny, Ramsay Junction, Kei-Bridge to Queenstown Bus Rank. (Over route within the Municipal area of Queenstown as laid down by the Queenstown Municipality).

TIME TABLE
Depart Arrive
06H00 MTHWAKAZI 09H00 QUEENSTOWN
13H40 QUEENSTOWN 17H00 MTHWAKAZI
7.1.1.5

Whittlesea (Whittlesea/Sada) (Origin), Cathcart (Destination) - ecbrcmtc311(3203ZP31002T10147021)From Whittlesea via Harrison via Braamnek, Rietkuil, Falsstaffvale, Guildford, Hilton, Lower Retreat, Goshen, then via R30 to Cathcart Station (route in Cathcart as directed by the Municipality.

TIME TABLE WEDNESDAYS

Depart Whittlesea 08H35 Depart Cathcart Station 13H30 Depart Hilton 09H00 Depart Goshen Mission 14H00 Depart Goshen Mission 09H30 Depart Hilton 14H30 7.1.1.5

Arrive Cathcart Station 10H00 Depart Whittlesea 14H55

7.1.2.) Charter service

East London (Origin), East London (Destination) - ecbrcmtcchar1(31004U31004U00147890)The conveyence of persons and their personal effects on pre-arranged trips from points in the Eastern Cape to points situated within the Republic of South Africa and return with the same persons, subject to specified conditions.

APPLICATIONS CONCERNING OPERATING LICENCES

Particulars in respect of applications concerning operating licences and permits (as submitted to the respective Provincial Regulatory Entities/Operating Licensing Boards or the National Public Transport Regulator) indicating, firstly, the reference number, and then—

- (a) the name of the applicant;
- (b) the place where the applicant conducts his/her/its business or wishes to conduct such business, as well as his/her/its postal address;
- (c) the nature of the application, that is whether it is an application for—
 - (i) the granting of an operating licence;
 - (ii) the granting of additional authority;
 - (iii) the amendment of a route;
 - (iv) the amendment of a time-table;
 - (v) the amendment of tariffs;
 - (vi) the transfer of an operating licence or permit;
 - (vii) the change of the name of the undertaking concerned;
 - (viii) an additional vehicle with existing authorisation; or,
 - the conversion of a permit to an operating licence (conversion from radius/area based permit to route specific operating licence in case of a minibus taxi-type or scheduled service);

as well as, in the case of an application contemplated in (ii) to (ix)—

- (x) the number of the operating licence or permit concerned.
- (d) the number and type of the vehicle or vehicles, including the passenger carrying capacity of the vehicle or vehicles involved in the application;
- (e) the nature of the public transport or proposed public transport; and
- (f) the points between or the route or routes along or the area or areas within which the public transport is conducted or the proposed public transport is to be conducted,

where any of (a) to (f) above are applicable, are published below in terms of section 59 of the National Land Transport Act, 2009 (Act No. 5 of 2009).

In terms of regulation 17 (4) of the National Land Transport Regulations, 2009, written representations supporting or opposing these applications must be lodged by hand with, or sent by registered post, electronic mail (e-mail) or fax to, the Provincial Regulatory Entity/Operating Licensing Board concerned/Public Transport Regulatory Entity, in quadruplicate and lodged by hand with, or sent by registered post, e-mail or fax to, the applicant at his/her/its advertised address [see (b) above], in single copy, within 21 (twenty-one) days from the date of this publication.

AANSOEKE AANGAANDE BEDRYFSLISENSIES

Besonderhede ten opsigte van aansoeke om bedryfslisensies en permitte (soos by die onderskeie Provinsiale Reguleringsentiteite/Bedryfslisensierade of die Nasionale Openbare Vervoerreguleerder), met aanduiding van, eerstens die verwysingsnommer, en dan—

- (a) die naam van die aansoeker;
- (b) die plek waar die aansoeker sy/haar besigheid dryf of wil dryf, asook sy/haar posadres;
- (c) die aard van die aansoek, dit wil sê of dit 'n aansoek is om-
 - (i) die toestaan van 'n bedryfslisensie;
 - (ii) die toestaan van bykomende magtiging;
 - (iii) die wysiging van 'n roete;

- (iv) die wysiging van 'n tydtafel;
- (v) die wysiging van tariewe;
- (vi) die oordrag van 'n bedryfslisensie of permit;
- (vii) die verandering van die naam van die betrokke onderneming;
- (viii) 'n bykomende voertuig met bestaande magtiging; of
- (ix) die omskakeling van 'n permit in 'n bedryfslisensie (omskakeling van radius/gebiedgebaseerde permit na roetespesifieke bedryfslisensie in die geval van 'n minibus taxitipe of geskeduleerde diens);

asook in die geval van 'n aansoek in (ii) tot (ix) bedoel-

- (x) die nommer van die betrokke bedryfslisensie of permit;
- (d) die getal en tipe voertuig of voertuie, met inbegrip van die passasierdravermoë van die voertuig of voertuie wat by die aansoek betrokke is;
- (e) die aard van die openbare vervoer of voorgenome openbare vervoer; en,
- (f) die punte waartussen, die roete of roetes waaroor, of die gebied of geiede waarbinne die openbare vervoer of voorgestelde openbare vervoer onderneem word of staan te word,

waar enige van (a) tot (f) hierbo van toepassing is, word ingevolge artikel 59 van die Wet op Nasionale Landvervoer, 2009 (Wet No. 5 van 2009), hieronder gepubliseer.

Ingevolge regulasie 17 (4) van die Nasionale Landvervoerregulasies, 2009, moet skriftelike vertoë ter ondersteuning of bestryding van hierdie aansoeke, binne 21 (een-en-twintig) dae vanaf die datum van hierdie publikasie, in viervoud, óf per hand ingedien word by, óf per geregistreerde pos gestuur word aan, die betrokke Provinsiale Reguleringsentiteit/Bedryfslisensieraad of die Nasionale Openbare Vervoerreguleerder en in enkelvoud óf per hand ingedien word óf per geregistreerde pos gestuur word aan die aansoeker by sy gepubliseerde adres [kyk (b) hierbo].

GOODWOOD

Address to which representations must be submitted: The Secretary, Local Road Transportation Board, Private Bag X8, Goodwood, 7460, and the respective applicant.

Adres waarheen vertoë gerig moet word: Die Sekretaris, Plaaslike Padvervoerraad, Privaat Sak X8, Goodwood, 7460, en die betrokke applikant.

Full particulars in respect of each application are open to inspection at the Local Road Transportation Board's Office, 5 Magnolia, Valencia Park, 1201.

Volle besonderhede ten opsigte van elke aansoek lê ter insae by die Plaaslike Padvervoerraad se Kantoor, Magnolia 5, Valencia Park, 1201.

FROM/VAN: 2015/10/23 TO/TOT: 2015/10/23 FROM/VAN: 2015/10/23 TO/TOT: 2015/10/23

OP.8309441. (2) QEGU MN MN ID NO 6701115642081. (3) DISTRICT: WYNBERG. POSTAL ADDRESS: U654, SITE B, KHAYELITSHA, 7784. (4) NEW APPLICATION. (5) 1 X 16 PASSENGERS. (6) THE CONVEYANCE OF OTHER. (7) AUTHORITY:

CHARTER SERVICE

FROM PICK UP POINTS SITUATED WITHIN A RADIUS OF 40 KILOMETRES FROM PLACE OF BUSINESS SITUATED AT NO V654, SITE B, KHAYELITSHA TO POINTS WITHIN THE REPUBLIC OF SOUTH AFRICA AND RETURN.

OP.8309442. (2) QEGU MN MN ID NO 6701115642081. (3) DISTRICT: WYNBERG. POSTAL ADDRESS: U654, SITE B, KHAYELITSHA, 7784. (4) NEW APPLICATION. (5) 1 X 16 PASSENGERS. (6) THE CONVEYANCE OF OTHER. (7) AUTHORITY:

CHARTER SERVICE

FROM PICK UP POINTS SITUATED WITHIN A RADIUS OF 40 KILOMETRES FROM PLACE OF BUSINESS SITUATED AT NO V654, SITE B, KHAYELITSHA TO POINTS WITHIN THE REPUBLIC OF SOUTH AFRICA AND RETURN.

OP.8318381. (2) UNITRANS PASSENGER PTY LTD ID NO 196800869907. (3) DISTRICT: DZANANI. POSTAL ADDRESS: PO BOX 817, EPPING INDUSTRIAL, CAPE TOWN, 7475. (4) NEW APPLICATION. (5) 1 X 71 PASSENGERS. (6) THE CONVEYANCE OF OTHER. (7) AUTHORITY: SCHEDULE BUS SERVICE

ROUTE 1

DEPART FROM DEPOT RIGHT INTO VERKEER STREET, STOP 1 ON THE CORNER OF VERKEER AND SUIKERHOEK STREET, RIGHT INTO SUIKERHOEK STREET STOP 2, ON THE CORNER OF GYPSUM SLOT, LEFT INTO DOLOMITE STREET STOP 3, ON THE CORNER OF ZIRCON PROCEED ALONG DOLOMITE STREET STOP 4, ON THE CORNER OF GOETHITE TURN LEFT INTO KWARSIET STREET STOP 5, ON THE CORNER OF ZIRCON AND KWARSIET STREET PROCEED TO SUIKERHOEK STREET TURN RIGHT AND AGAIN LEFT INTO VERKEER STREET PROCEED TO STASIE ROAD TURN RIGHT INTO STASIE ROAD PROCEED TO MUSKADEL STREET TURN LEFT AND AGAIN LEFT INTO PALOMINI ROAD STOP 6, ON THE CORNER BARKLINKA TURN LEFT INTO BARKLINKA STREET AND RIGHT INTO GRENACH CRESCENT STOP 7, PROCEED ALONG GRENACK CRESCENT STOP 8 ON THE CORNER OF RIESLING STREET TURN RIGHT INTO MUSKADEL STREET PROCEED UNTIL STASIE ROAD TURN LEFT STOP 9, NLK BUSINESS INDUSTRIAL PROCEED UNTIL INTERSECTION TURN RIGHT ONTO MAIN ROAD R363 PROCEED UNTIL KOEKENAAP INTERSECTION STOP 10. PROCEED TO NUWERUS PROCEED 3 KILOMETRE ALONG R363 UNTIL KOTZERUS MAIN ROAD WHICH BECOMES R227 PROCEED TO BRANDSE BAAI MAIN ROAD R2232. RETURN ROUTE IN THE OPPOSITE DIRECTION.

TIME TABLE

DEPART LUTZVILLE 06:15 ARRIVE BRANDSE BAAI 07:25 DEPART BRANDSE BAAI 08:05 ARRIVE LUTZVILLE 08:55 DEPART LUTZVILLE 18:10 ARRIVE BRANDSE BAAI 19:15 DEPART BRANDSE BAAI 20:05 ARRIVE LUTZVILLE 20:55 ROUTE 2

DEPART FROM DEPOT IN VERKEER STREET TURN RIGHT INTO SUIKERHOEK STREET STOP 1, ON THE CORNER OF KWARSIET STREET PROCEED TO DOLOMITE TURN LEFT STOP 2, CORNER OF ZIRCON PROCEED TO THE CORNER OF GOETHITE STOP 3, TURN LEFT INTO KWARSIET STREET AND THEN RIGHT INTO SUIKERHOEK STREET PROCEED TO VERKEER STREET TURN LEFT AND PROCEED TO STASIE ROAD TURN RIGHT AND PROCEED TO NLK BUSINESS INDUSTRIAL STOP 4, TURN RIGHT ONTO R363 PROCEED TO KOEKENAAP INTERSECTION STOP 5 PROCEED ALONG R363 UNTIL NUWERUS PROCEED 3 KILOMETRE ALONG R363 WHICH BECOMES R227 KOTZERUS PROCEED TO BANDSE BAAI R2232. RETURN ROUTE IN THE OPPOSITE DIRECTION.

TIME TABLE

DEPART LUTZVILLE 06:30 ARRIVE BRANDSE BAAI 07:25 DEPART BRANDSE BAAI 16:05 ARRIVE LUTZVILLE 16:55 ROUTE 3

DEPART FROM DEPOT IN VERKEER STREET TURN RIGHT INTO STASIE ROAD PROCEED TO MUSKADEL STREET TURN LEFT AND AGAIN LEFT INTO PALOMINO ROAD STOP 1, ON THE CORNER BARLINKA STREET TURN LEFT INTO BARLINKA STREET RIGHT INTO GRENACH CRESCENT STOP 2, PROCEED TO THE CORNER OF RIESLING STREET STOP 3, TURN AGAIN RIGHT INTO MUSKADEL STREET PROCEED TO STASIE ROAD TURN LEFT AND PROCEED TO NLK BUSINESS INDUSTRIAL STOP 4, PROCEED TO INTERSECTION TURN RIGHT ONTO MAIN ROAD R363 PROCEED TO KOEKENAAP INTERSECTION STOP 5, PROCEED ALONG R363 UNTIL NUWERUS PROCEED 3 KILOMETRE ALONG R363 WHICH BECOMES R227 KOTZERUS PROCEED TO BANDSE BAAI R2232.

RETURN ROUTE IN THE OPPOSITE DIRECTION.

TIME TABLE

DEPART LUTZVILLE 06:00 ARRIVE BRANDSE BAAI 07:25 DEPART BRANDSE BAAI 16:05 ARRIVE LUTZVILLE 16:55 ROUTE 4

DEPART FROM VREDENDAL NORTH VAN DER MESCHT CRESCENT STOP 1, TURN RIGHT INTO VAN RHYN ROAD TURN LEFT INTO PANORAMA STREET DRIVE IN AND AROUND PANORAMA CRESCENT STOP 2 AND 3, DEPART AND TURN LEFT INTO PANORAMA CRESCENT TURN AGAIN LEFT INTO VAN RHYN ROAD STOP 4, SINGLE QUARTERS DEPART AND TURN LEFT INTO MAIN ROAD STOP AT T-JUNCTION TURN RIGHT ONTO R27 AND STOP AT RAILWAY CROSSING DEPART AND TURN RIGHT AT TRAFFIC LIGHT IN KERK STREET AND PROCEED ONTO R363 TO LUTZVILLE AND PROCEED ALONG R363 TO MINERAL SEPARATION PLANT (M.S.P.).

RETURN ROUTE

RETURN THE SAME IN THE OPPOSITE DIRECTION UNTIL LUTZVILLE TURN LEFT INTO STASIE ROAD STOP AT NLK BUSINESS INDUSTRIAL TURN BACK TO R363 FOLLOW THE SAME ROUTE TO VREDENDAL AS THE MORNING. AT VREDENDAL TRAFFIC LIGHT TURN RIGHT INTO VOORTREKKER ROAD TURN RIGHT INTO LANG STREET STOP RIGHT INTO PLANI STREET LEFT INTO HOSPITAAL STREET STOP RIGHT EERSTE STREET THAN RIGHT INTO KOPERASIE STREET STOP OPPOSITE THE SINGLE QUARTERS LEFT INTO KERK STREET PROCEED TO TRAFFIC LIGHTS RIGHT INTO VOORTREKKER ROAD START TO DROP AT SINGLE QUARTERS IN VREDENDAL NORTH FOLLOW THE SAME ROUTE AS THE MORNING AND ARRIVE AT VAN DER MESCH CRESCENT WHERE DEPARTED.

DEPART VREDENDAL NORTH 06:30 ARRIVE AT MINERAL SEPARATION PLANT 07:15 DEPART MINERAL SEPARATION PLANT 06:05 ARRIVE AT VREDENDAL NORTH 16:45 ROUTE 5

DEPART FROM VREDENDAL NORTH VAN DER MESCH CRESCENT TURN RIGHT AT R27 CROSS RAILWAY INTO VOORTREKKER ROAD TURN LEFT AT TRAFFIC LIGHTS INTO KERK STREET TURN RIGHT AT NLK NISSAN IN LAN G STREET STOP 1, DEPART AND TURN RIGHT STOP2 IN PLAIN STREET TURN LEFT INTO HOSPITAAL STREET STOP 3 AND 4 TURN RIGHT INTO DAM STREET TURN INTO KOPERASIE STREET STOP 5, DEPART AND STOP AT SINGLE QUARTERS STOP 6, DEPART AND TURN LEFT INTO KERK STREET PROCEED TO LUTZVILLE STOP 7, JUST OUTSIDE VREDENDAL ONTO R363 STOP 8 PRODUCTS MARKET ONTO R363 PROCEED STRAIGHT TO LUTZVILLE TURN RIGHT FROM R363 INTO STASIE ROAD AND STOP 9 AT NKL BUSINESS INDUSTRIAL TURN AROUND AND BACK TO STASIE ROAD TURN RIGHT ONTO R363 PROCEED TO KOEKENAAP INTERSECTION STOP 10 PROCEED STRAIGHT ALONG TO MINERAL SEPARATION PLANT.

RETURN ROUTE IN THE OPPOSITE DIRECTION.

TIME TABL

DEPART VREDENDAL NORTH 06:30 ARRIVE AT MINERAL SEPARATION PLANT 07:20 DEPART MINERAL SEPARATION PLANT 08:10 ARRIVE AT VREDENDAL NORTH 08:55 DEPART VREDENDAL NORTH 18:30 ARRIVE AT MINERAL SEPARATION PLANT 19:30 DEPART MINERAL SEPARATION PLANT 20:00 ARRIVE AT VREDENDAL NORTH 21:00 ROUTE 6

DEPART FROM DEPOT IN VERKEER STREET TURN RIGHT INTO STASIE ROAD PROCEED TO MUSKADEL STREET TURN LEFT AND AGAIN LEFT INTO PALOMINO ROAD STOP 1, CORNER OF BARLINKA TURN LEFT INTO BARLINKA STREET AGAIN RIGHT INTO GRENACH CRESCENT STOP 2, PROCEED TO STOP 3 CORNER OF RIESLING STREET TURN AGAIN RIGHT INTO MUSKADEL STREET PROCEED TO STASIE ROAD TURN LEFT INTO VERKEER STREET PROCEED TO NLK BUSINESS INDUSTRIAL STOP 4, PROCEED TO INTERSECTION TURN RIGHT ONTO MAIN ROAD R363 PROCEED TO KOEKENAAP INTERSECTION STOP 5, PROCEED ALONG R363 UNTIL NUWERUS PROCEED 3 KILOMETRE ALONG R363 WHICH BECOMES R227 KOTZERUS PROCEED TO BANDSE BAAI R2232.

RETURN ROUTE IN THE OPPOSITE DIRECTION.

TIME TABLE

DEPART LUTZVILLE 06:30 ARRIVE BRANDSE BAAI 07:25 DEPART BRANDSE BAAI 16:05 ARRIVE LUTZVILLE 16:55

OP.8318606. (2) SITA-UMBA RAPHAEL R ID NO 7708096087185. (3) DISTRICT: CAPE TOWN. POSTAL ADDRESS: 508 GREEN MARKET PLACE, 54 SHORT MARKET STREET, CAPE TOWN, 8000. (4) NEW APPLICATION. (5) 1 X 4 PASSENGERS. (6) THE CONVEYANCE OF OTHER. (7) AUTHORITY:

METERED TAXI SERVICE

FROM PICK UP POINTS SITUATED WITHIN A RADIUS OF 10 KILOMETRES FROM PLACE OF BUSINESS SITUATED AT 54 SHORT MARKET STREET, GREEN MARKET PLACE, CAPE TOWN TO POINTS WITHIN A RADIUS OF 100 KILOMETRES AND RETURN.

OP.8319271. (2) MTI MABHUTI MATHEWS MM ID NO 6608285720086. (3) DISTRICT: WYNBERG. POSTAL ADDRESS: 32165 MAKHULU CRESCENT, MACASSAR, KHAYELITSHA, 7784 C/O MR P MLOTYWA P O BOX 12, MAIN ROAD, MFULENI, 7100. (4) NEW APPLICATION. (5) 1 X 22 PASSENGERS. (6) THE CONVEYANCE OF TAXI PASSENGERS. (7) AUTHORITY: MINIBUS TAXI SERVICE

D29 KHAYELITSHA - MOWBRAY

FROM TAXI RANK IN SITE C KHAYELITSHA, RIGHT INTO HOZA STREET, LEFT INTO LANSDOWNE EXTENSION, LEFT ONTO N2, LEFT INTO RAPENBERG/FOREST DRIVE, RIGHT INTO KLIPFONTEIN ROAD, KLIPFONTEIN ROAD BECOMES DURBAN ROAD, ALONG DURBAN ROAD INTO TAXI RANK AT MOWBRAY AND RETURN ALONG THE SAME ROUTE. 977 KHAYELITSHA - GATESVILLE

FROM TAXI RANK AT SITE C KHAYELITSHA, RIGHT INTO HOZA STREET, LEFT INTO LANSDOWNE EXT, LEFT INTO MEW WAY, LEFT ONTO N2, LEFT INTO VANGUARD DRIVE, RIGHT INTO KLIPFONTEIN ROAD, LEFT INTO OLD KLIPFONTEIN ROAD, LEFT INTO TAXI RANK AT GATESVILLE AND RETURN ALONG THE SAME ROUTE.

979 KHAYELITSHA - ATHLONE

FROM TAXI RANK AT SITE C KHAYELITSHA, RIGHT INTO HOZA STREET, LEFT INTO LANSDOWNE EXT, LEFT INTO MEW WAY, LEFT ONTO N2, LEFT INTO VANGUARD DRIVE, RIGHT INTO KLIPFONTEIN ROAD, LEFT INTO OLD KLIPFONTEIN ROAD, RIGHT INTO DOBSON STREET TO TAXI RANK AT ATHLONE AND RETURN ALONG THE SAME ROUTE.

E79 KUWAIT - HARARE

FROM TAXI RANK IN SITE C KUWAIT, LEFT INTO SOLOMON TSHUKU STREET, LEFT INTO MAPHONGWANA AVENUE, RIGHT INTO LANSDOWNE ROAD, INTO LUZUKO AND DRIFTSAND, INTO OLD FAURE ROAD, BACK INTO LANSDOWNE ROAD, RIGHT INTO MEW WAY, LEFT INTO PAMA ROAD, RIGHT INTO KUSANA ROAD, RIGHT INTO MAKABENI ROAD, LEFT INTO SPINE ROAD, LEFT INTO NTLAZANE ROAD, RIGHT INTO STEVE BIKO ROAD, LEFT INTO BUKWAYO ROAD, RIGHT INTO NCUMO ROAD, RIGHT INTO FUNZA STREET, INTO KUYASA, INTO WALTER SISULU ROAD, INTO MAKAYA OSCAR MPETHA, INTO TAMBO ROAD, INTO BATANDWA NDONDO ROAD TO HARARE AND RETURN ALONG THE SAME ROUTE.

FROM TAXI RANK IN SITE C KUWAIT, LEFT INTO SOLOMON TSHUKU STREET, LEFT INTO MAPHONGWANA AVENUE, RIGHT INTO LANSDOWNE ROAD, INTO LUZUKO AND DRIFTSAND, INTO OLD FAURE ROAD, BACK INTO LANSDOWNE ROAD, RIGHT INTO MEW WAY, LEFT INTO PAMA ROAD, RIGHT INTO KUSANA ROAD, RIGHT INTO MAKABENI ROAD, LEFT INTO SPINE ROAD, INTO LWANDLE DRIVE, INTO ALBERTINA SISULU, INTO MONGEZI ROAD, INTO LAWULO, RIGHT INTO LANSDOWNE ROAD, INTO TUTU AVENUE, RIGHT INTO LINDELA ROAD TO MAKAZA AND RETURN ALONG THE SAME ROUTE.

FROM TAXI RANK IN SITE C KUWAIT, RIGHT INTO SOLOMON TSHUKU STREET, LEFT INTO LANSDOWNE ROAD, RIGHT INTO MEW WAY, LEFT INTO PAMA ROAD, LEFT INTO BONGA DRIVE (M45), INTO SULANI DRIVE, INTO NYATHI AVENUE, INTO LANSDOWNE ROAD, RIGHT INTO FUKUTHA ROAD, INTO CEKECHA ROAD TO MACASSAR AND RETURN ALONG THE SAME ROUTE.

S17 KHAYELITSHA - MOWBRAY VIA WOODSTOCK

FROM KHAYELITSA MINIBUS TAXI RANK (SITE C) SITUATED OFF SOLOMON TSHUKU AVENUE LEFT INTO IDADA AVENUE, LEFT INTO LANSDOWNE ROAD, LEFT INTO MEW WAY THEN LEFT ONTO THE MEW WAY OFF - RAMP ONTO N2 PROCEED ALONG THE N2 LEFT AT OFF - RAMP ONTO RAAPENBERG ROAD, RIGHT INTO KLIPFONTEIN ROAD, STRAIGHT OVER LIESBEECK PARKWAY INTO DURBAN ROAD, WHICH BECOMES ST. PETERS RAD, RIGHT INTO THE MAIN ROAD, PROCEED ALONG THE MAIN ROAD (DROP OFFS ONLY) WHICH BECOMES VICTORIA ROAD, LEFT INTO SEARLE STREET, LEFT ONTO THE N2 (EASTERN BOULEVARD) LEFT INTO BROWNING ROAD, RIGHT INTO MAIN ROAD, PROCEED ALONG THE MAIN ROAD, LEFT INTO STATION ROAD TO MOWBRAY STATION PUBLIC TRANSPORT INTERCHANGE. FORWARD JOURNEY: ON THE FORWARD JOURNEY FROM KHAYELITSHA MINIBUS TAXI RANK, THAT NO PASSENGERS FROM BROWNING ROAD TO MOWBRAY STATION PUBLIC TRANSPORT INTERCHANGE. FORWARD JOURNEY: ON THE FORWARD JOURNEY FROM KHAYELITSHA MINIBUS TAXI RANK, THAT NO PASSENGERS FROM BROWNING ROAD TO MOWBRAY STATION PUBLIC TRANSPORT INTERCHANGE. FORWARD JOURNEY: ON THE FORWARD JOURNEY FROM KHAYELITSHA MINIBUS TAXI RANK, THAT NO PASSENGERS FROM BROWNING ROAD TO MOWBRAY STATION PUBLIC TRANSPORT INTERCHANGE BE PICKED UP.

S19 KHAYELITSHA - MOWBRAY VIA WOODSTOCK

FROM KHAYELITSHA MINIBUS TAXI RANK (SITE C) SITUATED OFF SOLOMON TSHUKU AVENUE RIGHT INTO IDADA AVENUE, LEFT INTO LANSDOWNE ROAD, LEFT INTO MEW WAY THEN LEFT ONTO THE MEW WAY OFF - RAMP ONTO N2 PROCEED ALONG THE N2 LEFT AT OFF - RAMP ONTO RAAPENBERG ROAD, RIGHT INTO KLIPFONTEIN ROAD, STRAIGHT OVER LIESBEECK PARKWAY INTO DURBAN ROAD, WHICH BECOMES ST. PETERS ROAD, RIGHT INTO THE MAIN ROAD, PROCEED ALONG THE MAIN ROAD (DROP OFFS ONLY) WHICH BECOMES VICTORIA ROAD, LEFT INTO SEARLE STREET, LEFT ONTO THE N2 (EASTERN BOULEVARD) PROCEED ALONG THE N2 LEFT ONTO MEW WAY OFF - RAMP RIGHT INTO MEW WAY, RIGHT INTO LANSDOWNE ROAD, RIGHT INTO IDADA AVENUE, LEFT INTO SOLOMON TSHUKU AVENUE TO KHAYELITSHA MINIBUS TAXI RANK (SITE C).

FROM TAXI RANK AT THE TREK GARAGE IN LANSDOWNE ROAD KHAYELITSHA, LEFT INTO MEW WAY, LEFT ONTO R300, ONTO N1 ALONG N1 TO BEAUFORT WEST, INTO DONKIN

STREET, RIGHT INTO VOORTREKKER STREET, INTO R61, ALONG R61 TO ABERDEEN, LEFT ONTO R57 TO GRAAFF REINET, THEN ALONG THE R61 TO QUEENSTOWN, COFIMVABA, TSOMO, NGQAMAKHWE, BUTTERWORTH, IDUTYWA STRAIGHT TO WILLOWVALE AND RETURN.

537 KHAYELITSHA - EAST LONDON

FROM THE TREK GARAGE IN LANSDOWNE ROAD KHAYELITSHA, LEFT INTO MEW WAY, LEFT ONTO N2, LEFT ONTO R300, ONTO N1, ALONG N1 UNTIL BEAUFORT WEST, RIGHT INTO R61, ALONG R61 TOWARDS GRAAFF REINETTE, TURN RIGHT TO PORT ELIZABETH, THROUGH JANSENVILLE, SOMERSET EAST, ADELAIDE, FORT BEAUFORT, MADALA, ALICE, KING WILLIAMS TOWN TO EAST LONDON AND RETURN ALONG THE SAME ROUTE. C38 KHAYELITSHA - QUEENSTOWN

FROM THE TAXI RANK AT THE TREK GARAGE IN LANSDOWNE ROAD KHAYELITSHA, LEFT INTO MEW WAY, LEFT ONTO R300, ONTO N1, ALONG N1 TO BEAUFORT WEST, INTO DONKIN STREET, RIGHT INTO VOORTREKKER STREET, INTO R61, ALONG R61 TO ABERDEEN, LEFT ONTO R57 TO GRAAFF REINET, THEN ALONG THE R61 TO QUEENSTOWN, RIGHT INTO ROBERTSON ROAD, RIGHT INTO CALDERWOOD STREET TO TAXI RANK IN CALDERWOOD STREET QUEENSTOWN AND RETURN ALONG THE SAME ROUTE. F55 KHAYELITSHA - KING WILLIAMSTOWN

FROM TAXI RANK AT THE TREK GARAGE IN KHAYELITSHA, INTO LANSDOWNE ROAD, LEFT INTO MEW WAY, RIGHT ONTO N2, ALONG N2 TO KING WILLIAMSTOWN AND RETURN ALONG THE SAME ROUTE.

L79 KHAYELITSHA - LADY FRERE

FROM TAXI RANK AT THE TREK GARAGE IN LANSDOWNE ROAD KHAYELITSHA, LEFT INTO MEW WAY, LEFT ONTO R300, ONTO N1 ALONG N1 TO BEAUFORT WEST INTO DONKIN STREET, RIGHT INTO VOORTREKKER STREET, INTO R61, ALONG R61 TO ABERDEEN, LEFT ONTO R57 TO GRAAF REINET, THEN ALONG THE R61 TO QUEENSTOWN, STRAIGHT TO LADY FRERE AND RETURN THE SAME ROUTE.

E9 KHAYELITSHA - EAST LONDON

FROM TAXI RANK AT THE TREK GARAGE IN KHAYELITSHA, INTO LANSDOWNE ROAD, LEFT INTO MEW WAY, RIGHT ONTO N2, ALONG N2 TO KING WILLIAMS TOWN, ALONG N2 TO THE AMALINDA OFF-RAMP IN EAST LONDON, PROCEED ALONG THE OFF-RAMP TO THE STOP STREET, TURN RIGHT INTO VOORTREKKER ROAD AND PROCEED ALONG VOORTREKKER ROAD WHICH BECOMES AMALINDA MAIN ROAD TO THE FRERE HOSPITAL, TURN RIGHT INTO LENNOX ROAD AND PROCEED TO THE 4 WAY STOP AT THE ORIENTAL PLAZA, PROCEED ALONG MILNER ROAD TO THE STOP STREET, TURN RIGHT INTO ST. JOHN'S ROAD TO THE ROBOT, THEN TURN LEFT INTO NORTH WEST EXPRESS WAY, PROCEED ALONG NORTH WEST EXPRESS WAY WHICH BECOMES BUFFALO STREET, TURN INTO EAST LONDON TAXI CITY RANK AND RETURN.

E98 KHAYELITSHA - UMTATA

FROM THE TAXI RANK AT THE TREK GARAGE IN LANSDOWNE ROAD KHAYELITSHA, LEFT INTO MEW WAY, LEFT ONTO R300, ONTO N1, ALONG N1 TO BEAUFORT WEST, INTO DONKIN STREET, RIGHT INTO VOORTREKKER STREET, INTO R61, ALONG R61 TO ABERDEEN, LEFT ONTO R57 TO GRAAFF REINET, THEN ALONG THE R61 TO QUEENSTOWN, RIGHT INTO ROBERTSON ROAD, RIGHT INTO CALDERWOOD STREET TO TAXI RANK IN CALDERWOOD STREET QUEENSTOWN, INTO R61 TO TAXI RANK IN UMTATA AND RETURN ALONG THE SAME ROUTE.

O60 KHAYELITSHA - MDANTSANE

FROM KHAYELITSHA LEFT INTO MEW WAY, LEFT ONTO R300, RIGHT ONTO N1 ALONG N1 TO BEAUFORT WEST RIGHT ONTO R61 TO ABERDEEN, RIGHT ONTO R63 TO KEISKAMMAHOEK, PROCEED ALONG R352 TO TANDALA, LEFT ONTO N2 TO KING WILLIAMS TOWN, RIGHT INTO WELLINGTON STREET TO TAXI RANK IN KING WILLIAMS TOWN,

MDANTSANE AND RETURN THE SAME ROUTE. O61 KHAYELITSHA - MDANTSANE

FROM KHAYELITSHA LEFT INTO MEW WAY, RIGHT ONTO N2, PAST SOMERSET WEST, GRABOUW, CALEDON, SWELLENDAM, RIVERSDALE, GEORGE, KNYSNA, HUMANSDORP, PORT ELIZABETH, GRAHAMSTOWN TO FISH RIVER NEAR PEDDIE AND RAY TO KING WILLIAMS TOWN MDANTSANE AND RETURN THE SAME ROUTE

E97 KHAYELITSHA - MDANTSANE

FROM TAXI RANK AT THE TREK GARAGE IN KHAYELITSHA, INTO LANSDOWNE ROAD, LEFT INTO MEW WAY, RIGHT ONTO N2, ALONG N2 TO PORT ELIZABETH, INTO R72, ALONG R72 TO TAXI RANK IN MDANTSANE AND RETURN ALONG THE SAME ROUTE SUBJECT TO THE CONDITION THAT ON THE FORWARD JOURNEY NO PASSENGERS ARE PICKED -UP AFTER LEAVING KHAYELITSHA AND ON THE RETURN JOURNEY NO PASSENGERS ARE DROPPED-OFF BEFORE REACHING KHAYELITSHA

M51 KHAYELITSHA - MATATIELE

FROM TAXI RANK AT THE TREK GARAGE IN LANSDOWNE ROAD KHAYELITSHA, LEFT INTO MEW-WAY, LEFT ONTO R300, ONTO N1 ALONG N1 TO BEAUFORT WEST, INTO DONKIN STREET, RIGHT INTO VOORTREKKER STREET, INTO R61 TO ABERDEEN, LEFT ONTO R57 TO GRAAF REINET, LEFT ONTO N10 TO MIDDELBURG, LEFT ONTO R58 TO STEYNSBURG, MOLTENO, DORDRECHT, ELLIOT, INDWE, MACLAER, MOUNT FLETCHER STRAIGHT TO MATATIELE AND RETURN THE SAME ROUTE.

E20 KHAYELITSHA - TSOLO

FROM TAXI RANK AT THE TREK GARAGE KHAYELITSHA, INTO LANSDOWNE ROAD, LEFT INTO MEW WAY, LEFT ONTO N2, ALONG N2, LEFT ONTO R300 TOWARDS N1, ONTO N1, ALONG N1 TO RICHMOND, RIGHT ONTO R398, ALONG R398 TO MIDDELBURG, ONTO R56, ALONG R56 TO INDWE, RIGHT ONTO R396, ALONG R396 TO TAXI RANK AT TSOLO AND RETURN ALONG THE SAME ROUTE.

F61 KHAYELITSHA - TELLE BRIDGE

FROM TAXI RANK AT TREK GARAGE IN LANSDOWNE ROAD KHAYELITSHA, LEFT INTO MEW WAY, LEFT ONTO N2, ALONG N2 TO R300, ONTO R300 TO N1, ONTO N1 TO COLESBERG, RIGHT ONTO R58 TO LADY GREY, RIGHT ONTO R393 TO STERKSPRUIT ONTO PALMIET AT TELLE BRIDGE AND RETURN ALONG THE SAME ROUTE.

OP.8319458. (2) SPOGTER WALLY ID NO 6810106199082. (3) DISTRICT: PAARL. POSTAL ADDRESS: 3366 PHOLA PARK, MBEKWENI, PAARL, 7626. (4) NEW APPLICATION. (5) 1 X 15 PASSENGERS. (6) THE CONVEYANCE OF TAXI PASSENGERS. (7) AUTHORITY: SCHOLAR SERVICE

THE CONVEYANCE OF LEARNERS FROM THEIR PLACE OF RESIDENCES SITUATED IN MBEKWENI, PAARL TO THEIR RESPECTIVE SCHOOLS NAMLEY NEWTON PRIMARY SCHOOL AND RETURN.

TIME TABLE

MORNING: 07H00 - 08H00 AFTERNOON:14H00 - 16H00

OP.8319895. (2) MDATYULWA NKOSIPHENDULE WATSON NW ID NO 6101295721088. (3) DISTRICT: WYNBERG. POSTAL ADDRESS: 32936, MACASSAR, KHAYELITSHA, 7784 C/O CODETA - KHAYELITSHA CODETA KUWAIT RANK; SOLOMON, TSHUKU AVE; TRUST FUND OFFICE, SITE C; KHAYELITSHA, 7784. (4) NEW APPLICATION. (5) 1 X 16 PASSENGERS. (6) THE CONVEYANCE OF TAXI PASSENGERS. (7) AUTHORITY:

MINIBUS TAXI SERVICE

D29 KHAYELITSHA - MOWBRAY

FROM TAXI RANK IN SITE C KHAYELITSHA, RIGHT INTO HOZA STREET, LEFT INTO LANSDOWNE EXTENSION, LEFT ONTO N2, LEFT INTO RAPENBERG/FOREST DRIVE, RIGHT INTO KLIPFONTEIN ROAD, KLIPFONTEIN ROAD BECOMES DURBAN ROAD, ALONG DURBAN ROAD INTO TAXI RANK AT MOWBRAY AND RETURN ALONG THE SAME ROUTE. 977 KHAYELITSHA - GATESVILLE

FROM TAXI RANK AT SITE C KHAYELITSHA, RIGHT INTO HOZA STREET, LEFT INTO LANSDOWNE EXT, LEFT INTO MEW WAY, LEFT ONTO N2, LEFT INTO VANGUARD DRIVE, RIGHT INTO KLIPFONTEIN ROAD, LEFT INTO OLD KLIPFONTEIN ROAD, LEFT INTO TAXI RANK AT GATESVILLE AND RETURN ALONG THE SAME ROUTE.

979 KHAYELITSHA - ATHLONE

FROM TAXI RANK AT SITE C KHAYELITSHA, RIGHT INTO HOZA STREET, LEFT INTO LANSDOWNE EXT, LEFT INTO MEW WAY, LEFT ONTO N2, LEFT INTO VANGUARD DRIVE, RIGHT INTO KLIPFONTEIN ROAD, LEFT INTO OLD KLIPFONTEIN ROAD, RIGHT INTO DOBSON STREET TO TAXI RANK AT ATHLONE AND RETURN ALONG THE SAME ROUTE. E97 KUWAIT - HARARE

FROM TAXI RANK IN SITE C KUWAIT, LEFT INTO SOLOMON TSHUKU STREET, LEFT INTO MAPHONGWANA AVE, RIGHT INTO LANSDOWNE ROAD, INTO LUZUKO AND DRIFTSAND, INTO OLD FAURE ROAD, BACK INTO LANSDOWNE ROAD, RIGHT INTO MEW WAY, LEFT INTO PAMA ROAD, RIGHT INTO KUSANA ROAD, RIGHT INTO MAKABENI ROAD, LEFT INTO SPINE ROAD, LEFT INTO NTLAZANE ROAD, RIGHT INTO STEVE BIKO ROAD, LEFT INTO BUKWAYO ROAD, RIGHT INTO NCUMO ROAD, RIGHT INTO FUNZA STREET, INTO KUYASA, INTO WALTER SISULU ROAD, INTO MAKAYA OSCAR MPETHA, INTO TAMBO ROAD, INTO BATANDWA NDONDO ROAD TO HARARE AND RETURN ALONG THE SAME ROUTE.

FROM TAXI RANK IN SITE C KUWAIT, LEFT INTO SOLOMON TSHUKU STREET, LEFT INTO MAPHONGWANA AVE, RIGHT INTO LANSDOWNE ROAD, INTO LUZUKO AND DRIFTSAND, INTO OLD FAURE ROAD, BACK INTO LANSDOWNE ROAD, RIGHT INTO MEW WAY, LEFT INTO PAMA ROAD, RIGHT INTO KUSANA ROAD, RIGHT INTO MAKABENI ROAD, LEFT INTO SPINE ROAD, INTO LWANDLE DRIVE, INTO ALBERTINA SISULU, INTO MONGEZI ROAD, INTO LAWULO, RIGHT INTO LANSDOWNE ROAD, INTO TUTUAVE, RIGHT INTO LINDELA ROAD TO MAKAZA AND RETURN ALONG THE SAME ROUTE.

FROM TAXI RANK IN SITE C KUWAIT, RIGHT INTO SOLOMON TSHUKU STREET, LEFT INTO LANSDOWNE ROAD, RIGHT INTO MEW WAY, LEFT INTO PAMA ROAD, LEFT INTO BONGA DRIVE (M45), INTO SULANI DRIVE, INTO NYATHI AVE, INTO LANSDOWNE ROAD, RIGHT INTO FUKUTHA ROAD, INTO CEKECHA ROAD TO MACASSAR AND RETURN ALONG THE SAME ROUTE.

S17 KHAYELITSHA - MOWBRAY VIA WOODSTOCK

FROM KHAYELITSA MINIBUS TAXI RANK (SITE C) SITUATED OFF SOLOMON TSHUKU AVENUE LEFT INTO IDADA AVENUE, LEFT INTO LANSDOWNE ROAD, LEFT INTO MEW WAY THEN LEFT ONTO THE MEW WAY OFF - RAMP ONTO N2 PROCEED ALONG THE N2 LEFT AT OFF - RAMP ONTO RAAPENBERG ROAD, RIGHT INTO KLIPFONTEIN ROAD, STRAIGHT OVER LIESBEECK PARKWAY INTO DURBAN ROAD, WHICH BECOMES ST. PETERS RAD, RIGHT INTO THE MAIN ROAD, PROCEED ALONG THE MAIN ROAD (DROP OFFS ONLY) WHICH BECOMES VICTORIA ROAD, LEFT INTO SEARLE STREET, LEFT ONTO THE N2 (EASTERN BOULEVARD) LEFT INTO BROWNING ROAD, RIGHT INTO MAIN ROAD, PROCEED ALONG THE MAIN ROAD, LEFT INTO STATION ROAD TO MOWBRAY STATION PUBLIC TRANSPORT INTERCHANGE. FORWARD JOURNEY: ON THE FORWARD JOURNEY FROM KHAYELITSHA MINIBUS TAXI RANK, THAT NO PASSENGERS FROM BROWNING ROAD TO MOWBRAY STATION PUBLIC TRANSPORT INTERCHANGE BE PICKED UP.

S19 KHAYELITSHA - MOWBRAY VIA WOODSTOCK

FROM KHAYELITSHA MINIBUS TAXI RANK (SITE C) SITUATED OFF SOLOMON TSHUKU AVENUE RIGHT INTO IDADA AVENUE, LEFT INTO LANSDOWNE ROAD, LEFT INTO MEW WAY THEN LEFT ONTO THE MEW WAY OFF - RAMP ONTO N2 PROCEED ALONG THE N2 LEFT AT OFF - RAMP ONTO RAAPENBERG ROAD, RIGHT INTO KLIPFONTEIN ROAD, STRAIGHT OVER LIESBEECK PARKWAY INTO DURBAN ROAD, WHICH BECOMES ST. PETERS ROAD, RIGHT INTO THE MAIN ROAD, PROCEED ALONG THE MAIN ROAD (DROP OFFS ONLY) WHICH BECOMES VICTORIA ROAD, LEFT INTO SEARLE STREET, LEFT ONTO THE N2 (EASTERN BOULEVARD) PROCEED ALONG THE N2 LEFT ONTO MEW WAY OFF - RAMP RIGHT INTO MEW WAY, RIGHT INTO LANSDOWNE ROAD, RIGHT INTO IDADA AVENUE, LEFT INTO SOLOMON TSHUKU AVENUE TO KHAYELITSHA MINIBUS TAXI RANK (SITE C).

FROM TAXI RANK AT THE TREK GARAGE IN LANSDOWNE ROAD KHAYELITSHA, LEFT INTO MEW WAY, LEFT ONTO R300, ONTO N1 ALONG N1 TO BEAUFORT WEST, INTO DONKIN STREET, RIGHT INTO VOORTREKKER STREET, INTO R61, ALONG R61 TO ABERDEEN, LEFT ONTO R57 TO GRAAFF REINET, THEN ALONG THE R61 TO QUEENSTOWN, COFIMVABA, TSOMO, NGQAMAKHWE, BUTTERWORTH, IDUTYWA STRAIGHT TO WILLOWVALE AND RETURN

537 KHAYELITSHA - EAST LONDON

FROM THE TREK GARAGE IN LANSDOWNE ROAD KHAYELITSHA, LEFT INTO MEW WAY, LEFT ONTO N2, LEFT ONTO R300, ONTO N1, ALONG N1 UNTIL BEAUFORT WEST, RIGHT INTO R61, ALONG R61 TOWARDS GRAAFF REINETTE, TURN RIGHT TO PORT ELIZABETH, THROUGH JANSENVILLE, SOMERSET EAST, ADELAIDE, FORT BEAUFORT, MADALA, ALICE, KING WILLIAMS TOWN TO EAST LONDON AND RETURN ALONG THE SAME ROUTE.

C38 KHAYELITSHA - QUEENSTOWN

FROM THE TAXI RANK AT THE TREK GARAGE IN LANSDOWNE ROAD KHAYELITSHA, LEFT INTO MEW WAY, LEFT ONTO R300, ONTO N1, ALONG N1 TO BEAUFORT WEST, INTO DONKIN STREET, RIGHT INTO VOORTREKKER STREET, INTO R61, ALONG R61 TO ABERDEEN, LEFT ONTO R57 TO GRAAFF REINET, THEN ALONG THE R61 TO QUEENSTOWN, RIGHT INTO ROBERTSON ROAD, RIGHT INTO CALDERWOOD STREET TO TAXI RANK IN CALDERWOOD STREET QUEENSTOWN AND RETURN ALONG THE SAME ROUTE. F55 KHAYELITSHA - KING WILLIAMSTOWN

FROM TAXI RANK AT THE TREK GARAGE IN KHAYELITSHA, INTO LANSDOWNE ROAD, LEFT INTO MEW WAY, RIGHT ONTO N2, ALONG N2 TO KING WILLIAMSTOWN AND RETURN ALONG THE SAME ROUTE.

L79 KHAYELITSHA - LADY FRERE

FROM TAXI RANK AT THE TREK GARAGE IN LANSDOWNE ROAD KHAYELITSHA, LEFT INTO MEW WAY, LEFT ONTO R300, ONTO N1 ALONG N1 TO BEAUFORT WEST INTO DONKIN STREET, RIGHT INTO VOORTREKKER STREET, INTO R61, ALONG R61 TO ABERDEEN, LEFT ONTO R57 TO GRAAF REINET, THEN ALONG THE R61 TO QUEENSTOWN, STRAIGHT TO LADY FRERE AND RETURN THE SAME ROUTE.

FROM TAXI RANK AT THE TREK GARAGE IN KHAYELITSHA, INTO LANSDOWNE ROAD, LEFT

E9 KHAYELITSHA - EAST LONDON

INTO MEW WAY, RIGHT ONTO N2, ALONG N2 TO KING WILLIAMS TOWN, ALONG N2 TO THE AMALINDA OFF-RAMP IN EAST LONDON, PROCEED ALONG THE OFF-RAMP TO THE STOP STREET, TURN RIGHT INTO VOORTREKKER ROAD AND PROCEED ALONG VOORTREKKER ROAD WHICH BECOMES AMALINDA MAIN ROAD TO THE FRERE HOSPITAL, TURN RIGHT INTO LENNOX ROAD AND PROCEED TO THE 4 WAY STOP AT THE ORIENTAL PLAZA, PROCEED ALONG MILNER ROAD TO THE STOP STREET, TURN RIGHT INTO ST. JOHN'S

ROAD TO THE ROBOT, THEN TURN LEFT INTO NORTH WEST EXPRESS WAY, PROCEED ALONG NORTH WEST EXPRESS WAY WHICH BECOMES BUFFALO STREET, TURN INTO EAST LONDON TAXI CITY RANK AND RETURN.

E98 KHAYELITSHA - UMTATA

FROM THE TAXI RANK AT THE TREK GARAGE IN LANSDOWNE ROAD KHAYELITSHA, LEFT INTO MEW WAY, LEFT ONTO R300, ONTO N1, ALONG N1 TO BEAUFORT WEST, INTO DONKIN STREET, RIGHT INTO VOORTREKKER STREET, INTO R61, ALONG R61 TO ABERDEEN, LEFT ONTO R57 TO GRAAFF REINET, THEN ALONG THE R61 TO QUEENSTOWN, RIGHT INTO ROBERTSON ROAD, RIGHT INTO CALDERWOOD STREET TO TAXI RANK IN CALDERWOOD STREET QUEENSTOWN, INTO R61 TO TAXI RANK IN UMTATA AND RETURN ALONG THE SAME ROUTE.

060 KHAYELITSHA - MDANTSANE

FROM KHAYELITSHA LEFT INTO MEW WAY, LEFT ONTO R300, RIGHT ONTO N1 ALONG N1 TO BEAUFORT WEST RIGHT ONTO R61 TO ABERDEEN, RIGHT ONTO R63 TO KEISKAMMAHOEK, PROCEED ALONG R352 TO TANDALA, LEFT ONTO N2 TO KING WILLIAMS TOWN, RIGHT INTO WELLINGTON STREET TO TAXI RANK IN KING WILLIAMS TOWN, MDANTSANE AND RETURN THE SAME ROUTE.

061 KHAYELITSHA - MDANTSANE

FROM KHAYELITSHA LEFT INTO MEW WAY, RIGHT ONTO N2, PAST SOMERSET WEST, GRABOUW, CALEDON, SWELLENDAM, RIVERSDALE, GEORGE, KNYSNA, HUMANSDORP, PORT ELIZABETH, GRAHAMSTOWN TO FISH RIVER NEAR PEDDIE AND RAY TO KING WILLIAMS TOWN MDANTSANE AND RETURN THE SAME ROUTE.

E97 KHAYELITSHA - MDANTSANE

FROM TAXI RANK AT THE TREK GARAGE IN KHAYELITSHA, INTO LANSDOWNE ROAD, LEFT INTO MEW WAY, RIGHT ONTO N2, ALONG N2 TO PORT ELIZABETH, INTO R72, ALONG R72 TO TAXI RANK IN MDANTSANE AND RETURN ALONG THE SAME ROUTE SUBJECT TO THE CONDITION THAT ON THE FORWARD JOURNEY NO PASSENGERS ARE PICKED -UP AFTER LEAVING KHAYELITSHA AND ON THE RETURN JOURNEY NO PASSENGERS ARE DROPPED-OFF BEFORE REACHING KHAYELITSHA.

M51 KHAYELITSHA - MATATIELE

FROM TAXI RANK AT THE TREK GARAGE IN LANSDOWNE ROAD KHAYELITSHA, LEFT INTO MEW-WAY, LEFT ONTO R300, ONTO N1 ALONG N1 TO BEAUFORT WEST, INTO DONKIN STREET, RIGHT INTO VOORTREKKER STREET, INTO R61 TO ABERDEEN, LEFT ONTO R57 TO GRAAF REINET, LEFT ONTO N10 TO MIDDELBURG, LEFT ONTO R58 TO STEYNSBURG, MOLTENO, DORDRECHT, ELLIOT, INDWE, MACLAER, MOUNT FLETCHER STRAIGHT TO MATATIELE AND RETURN THE SAME ROUTE.

E20 KHAYELITSHA - TSOLO

FROM TAXI RANK AT THE TREK GARAGE KHAYELITSHA, INTO LANSDOWNE ROAD, LEFT INTO MEW WAY, LEFT ONTO N2, ALONG N2, LEFT ONTO R300 TOWARDS N1, ONTO N1, ALONG N1 TO RICHMOND, RIGHT ONTO R398, ALONG R398 TO MIDDELBURG, ONTO R56, ALONG R56 TO INDWE, RIGHT ONTO R396, ALONG R396 TO TAXI RANK AT TSOLO AND RETURN ALONG THE SAME ROUTE.

F61 KHAYELITSHA - TELLE BRIDGE

FROM TAXI RANK AT TREK GARAGE IN LANSDOWNE ROAD KHAYELITSHA, LEFT INTO MEW WAY, LEFT ONTO N2, ALONG N2 TO R300, ONTO R300 TO N1, ONTO N1 TO COLESBERG, RIGHT ONTO R58 TO LADY GREY, RIGHT ONTO R393 TO STERKSPRUIT ONTO PALMIET AT TELLE BRIDGE AND RETURN ALONG THE SAME ROUTE.

OP.8319896. (2) NOGCAZI SIPHIWO CALVIN SC ID NO 6405055774082. (3) DISTRICT: WYNBERG. POSTAL ADDRESS: ZONE 1 ROOM 3, LANGA, 7455 C/O CODETA - KHAYELITSHA CODETA KUWAIT RANK; SOLOMON, TSHUKU AVE; TRUST FUND OFFICE, SITE C; KHAYELITSHA, 7784. (4) NEW APPLICATION. (5) 1 X 16 PASSENGERS. (6) THE CONVEYANCE OF TAXI PASSENGERS. (7) AUTHORITY:

MINIBUS TAXI SERVICE

D29 KHAYELITSHA - MOWBRAY

FROM TAXI RANK IN SITE C KHAYELITSHA, RIGHT INTO HOZA STREET, LEFT INTO LANSDOWNE EXTENSION, LEFT ONTO N2, LEFT INTO RAPENBERG/FOREST DRIVE, RIGHT INTO KLIPFONTEIN ROAD, KLIPFONTEIN ROAD BECOMES DURBAN ROAD, ALONG DURBAN ROAD INTO TAXI RANK AT MOWBRAY AND RETURN ALONG THE SAME ROUTE. 977 KHAYELITSHA - GATESVILLE

FROM TAXI RANK AT SITE C KHAYELITSHA, RIGHT INTO HOZA STREET, LEFT INTO LANSDOWNE EXT, LEFT INTO MEW WAY, LEFT ONTO N2, LEFT INTO VANGUARD DRIVE, RIGHT INTO KLIPFONTEIN ROAD, LEFT INTO OLD KLIPFONTEIN ROAD, LEFT INTO TAXI RANK AT GATESVILLE AND RETURN ALONG THE SAME ROUTE. 979 KHAYELITSHA - ATHLONE

FROM TAXI RANK AT SITE C KHAYELITSHA, RIGHT INTO HOZA STREET, LEFT INTO LANSDOWNE EXT, LEFT INTO MEW WAY, LEFT ONTO N2, LEFT INTO VANGUARD DRIVE, RIGHT INTO KLIPFONTEIN ROAD, LEFT INTO OLD KLIPFONTEIN ROAD, RIGHT INTO DOBSON STREET TO TAXI RANK AT ATHLONE AND RETURN ALONG THE SAME ROUTE. E97 KUWAIT - HARARE

FROM TAXI RANK IN SITE C KUWAIT, LEFT INTO SOLOMON TSHUKU STREET, LEFT INTO MAPHONGWANA AVE, RIGHT INTO LANSDOWNE ROAD, INTO LUZUKO AND DRIFTSAND, INTO OLD FAURE ROAD, BACK INTO LANSDOWNE ROAD, RIGHT INTO MEW WAY, LEFT INTO PAMA ROAD, RIGHT INTO KUSANA ROAD, RIGHT INTO MAKABENI ROAD, LEFT INTO SPINE ROAD, LEFT INTO NTLAZANE ROAD, RIGHT INTO STEVE BIKO ROAD, LEFT INTO BUKWAYO ROAD, RIGHT INTO NCUMO ROAD, RIGHT INTO FUNZA STREET, INTO KUYASA, INTO WALTER SISULU ROAD, INTO MAKAYA OSCAR MPETHA, INTO TAMBO ROAD, INTO BATANDWA NDONDO ROAD TO HARARE AND RETURN ALONG THE SAME ROUTE.

FROM TAXI RANK IN SITE C KUWAIT, LEFT INTO SOLOMON TSHUKU STREET, LEFT INTO MAPHONGWANA AVE, RIGHT INTO LANSDOWNE ROAD, INTO LUZUKO AND DRIFTSAND, INTO OLD FAURE ROAD, BACK INTO LANSDOWNE ROAD, RIGHT INTO MEW WAY, LEFT INTO PAMA ROAD, RIGHT INTO KUSANA ROAD, RIGHT INTO MAKABENI ROAD, LEFT INTO SPINE ROAD, INTO LWANDLE DRIVE, INTO ALBERTINA SISULU, INTO MONGEZI ROAD, INTO LAWULO, RIGHT INTO LANSDOWNE ROAD, INTO TUTUAVE, RIGHT INTO LINDELA ROAD TO MAKAZA AND RETURN ALONG THE SAME ROUTE.

FROM TAXI RANK IN SITE C KUWAIT, RIGHT INTO SOLOMON TSHUKU STREET, LEFT INTO LANSDOWNE ROAD, RIGHT INTO MEW WAY, LEFT INTO PAMA ROAD, LEFT INTO BONGA DRIVE (M45), INTO SULANI DRIVE, INTO NYATHI AVE, INTO LANSDOWNE ROAD, RIGHT INTO FUKUTHA ROAD, INTO CEKECHA ROAD TO MACASSAR AND RETURN ALONG THE SAME ROUTE.

S17 KHAYELITSHA - MOWBRAY VIA WOODSTOCK

FROM KHAYELITSA MINIBUS TAXI RANK (SITE C) SITUATED OFF SOLOMON TSHUKU AVENUE LEFT INTO IDADA AVENUE, LEFT INTO LANSDOWNE ROAD, LEFT INTO MEW WAY THEN LEFT ONTO THE MEW WAY OFF - RAMP ONTO N2 PROCEED ALONG THE N2 LEFT AT OFF - RAMP ONTO RAAPENBERG ROAD, RIGHT INTO KLIPFONTEIN ROAD, STRAIGHT OVER LIESBEECK PARKWAY INTO DURBAN ROAD, WHICH BECOMES ST. PETERS RAD, RIGHT INTO THE MAIN ROAD, PROCEED ALONG THE MAIN ROAD (DROP OFFS ONLY) WHICH BECOMES VICTORIA ROAD, LEFT INTO SEARLE STREET, LEFT ONTO THE N2 (EASTERN BOULEVARD) LEFT INTO BROWNING ROAD, RIGHT INTO MAIN ROAD, PROCEED ALONG THE MAIN ROAD, LEFT INTO STATION ROAD TO MOWBRAY STATION PUBLIC TRANSPORT INTERCHANGE. FORWARD JOURNEY: ON THE FORWARD JOURNEY FROM KHAYELITSHA MINIBUS TAXI RANK, THAT NO PASSENGERS FROM BROWNING ROAD TO MOWBRAY STATION

PUBLIC TRANSPORT INTERCHANGE BE PICKED UP. S19 KHAYELITSHA - MOWBRAY VIA WOODSTOCK

FROM KHAYELITSHA MINIBUS TAXI RANK (SITE C) SITUATED OFF SOLOMON TSHUKU AVENUE RIGHT INTO IDADA AVENUE, LEFT INTO LANSDOWNE ROAD, LEFT INTO MEW WAY THEN LEFT ONTO THE MEW WAY OFF - RAMP ONTO N2 PROCEED ALONG THE N2 LEFT AT OFF - RAMP ONTO RAAPENBERG ROAD, RIGHT INTO KLIPFONTEIN ROAD, STRAIGHT OVER LIESBEECK PARKWAY INTO DURBAN ROAD, WHICH BECOMES ST. PETERS ROAD, RIGHT INTO THE MAIN ROAD, PROCEED ALONG THE MAIN ROAD (DROP OFFS ONLY) WHICH BECOMES VICTORIA ROAD, LEFT INTO SEARLE STREET, LEFT ONTO THE N2 (EASTERN BOULEVARD) PROCEED ALONG THE N2 LEFT ONTO MEW WAY OFF - RAMP RIGHT INTO MEW WAY, RIGHT INTO LANSDOWNE ROAD, RIGHT INTO IDADA AVENUE, LEFT INTO SOLOMON TSHUKU AVENUE TO KHAYELITSHA MINIBUS TAXI RANK (SITE C).

FROM TAXI RANK AT THE TREK GARAGE IN LANSDOWNE ROAD KHAYELITSHA, LEFT INTO MEW WAY, LEFT ONTO R300, ONTO N1 ALONG N1 TO BEAUFORT WEST, INTO DONKIN STREET, RIGHT INTO VOORTREKKER STREET, INTO R61, ALONG R61 TO ABERDEEN, LEFT ONTO R57 TO GRAAFF REINET, THEN ALONG THE R61 TO QUEENSTOWN, COFIMVABA, TSOMO, NGQAMAKHWE, BUTTERWORTH, IDUTYWA STRAIGHT TO WILLOWVALE AND RETURN

537 KHAYELITSHA - EAST LONDON

FROM THE TREK GARAGE IN LANSDOWNE ROAD KHAYELITSHA, LEFT INTO MEW WAY, LEFT ONTO N2, LEFT ONTO R300, ONTO N1, ALONG N1 UNTIL BEAUFORT WEST, RIGHT INTO R61, ALONG R61 TOWARDS GRAAFF REINETTE, TURN RIGHT TO PORT ELIZABETH, THROUGH JANSENVILLE, SOMERSET EAST, ADELAIDE, FORT BEAUFORT, MADALA, ALICE, KING WILLIAMS TOWN TO EAST LONDON AND RETURN ALONG THE SAME ROUTE. C38 KHAYELITSHA - QUEENSTOWN

FROM THE TAXI RANK AT THE TREK GARAGE IN LANSDOWNE ROAD KHAYELITSHA, LEFT INTO MEW WAY, LEFT ONTO R300, ONTO N1, ALONG N1 TO BEAUFORT WEST, INTO DONKIN STREET, RIGHT INTO VOORTREKKER STREET, INTO R61, ALONG R61 TO ABERDEEN, LEFT ONTO R57 TO GRAAFF REINET, THEN ALONG THE R61 TO QUEENSTOWN, RIGHT INTO ROBERTSON ROAD, RIGHT INTO CALDERWOOD STREET TO TAXI RANK IN CALDERWOOD STREET QUEENSTOWN AND RETURN ALONG THE SAME ROUTE. F55 KHAYELITSHA - KING WILLIAMSTOWN

FROM TAXI RANK AT THE TREK GARAGE IN KHAYELITSHA, INTO LANSDOWNE ROAD, LEFT INTO MEW WAY, RIGHT ONTO N2, ALONG N2 TO KING WILLIAMSTOWN AND RETURN ALONG THE SAME ROUTE.

L79 KHAYELITSHA - LADY FRERE

FROM TAXI RANK AT THE TREK GARAGE IN LANSDOWNE ROAD KHAYELITSHA, LEFT INTO MEW WAY, LEFT ONTO R300, ONTO N1 ALONG N1 TO BEAUFORT WEST INTO DONKIN STREET, RIGHT INTO VOORTREKKER STREET, INTO R61, ALONG R61 TO ABERDEEN, LEFT ONTO R57 TO GRAAF REINET, THEN ALONG THE R61 TO QUEENSTOWN, STRAIGHT TO LADY FRERE AND RETURN THE SAME ROUTE.

E9 KHAYELITSHA - EAST LONDON

FROM TAXI RANK AT THE TREK GARAGE IN KHAYELITSHA, INTO LANSDOWNE ROAD, LEFT INTO MEW WAY, RIGHT ONTO N2, ALONG N2 TO KING WILLIAMS TOWN, ALONG N2 TO THE AMALINDA OFF-RAMP IN EAST LONDON, PROCEED ALONG THE OFF-RAMP TO THE STOP STREET, TURN RIGHT INTO VOORTREKKER ROAD AND PROCEED ALONG VOORTREKKER ROAD WHICH BECOMES AMALINDA MAIN ROAD TO THE FRERE HOSPITAL, TURN RIGHT INTO LENNOX ROAD AND PROCEED TO THE 4 WAY STOP AT THE ORIENTAL PLAZA, PROCEED ALONG MILNER ROAD TO THE STOP STREET, TURN RIGHT INTO ST. JOHN'S ROAD TO THE ROBOT, THEN TURN LEFT INTO NORTH WEST EXPRESS WAY, PROCEED

ALONG NORTH WEST EXPRESS WAY WHICH BECOMES BUFFALO STREET, TURN INTO EAST LONDON TAXI CITY RANK AND RETURN.

E98 KHAYELITSHA - UMTATA

FROM THE TAXI RANK AT THE TREK GARAGE IN LANSDOWNE ROAD KHAYELITSHA, LEFT INTO MEW WAY, LEFT ONTO R300, ONTO N1, ALONG N1 TO BEAUFORT WEST, INTO DONKIN STREET, RIGHT INTO VOORTREKKER STREET, INTO R61, ALONG R61 TO ABERDEEN, LEFT ONTO R57 TO GRAAFF REINET, THEN ALONG THE R61 TO QUEENSTOWN, RIGHT INTO ROBERTSON ROAD, RIGHT INTO CALDERWOOD STREET TO TAXI RANK IN CALDERWOOD STREET QUEENSTOWN, INTO R61 TO TAXI RANK IN UMTATA AND RETURN ALONG THE SAME ROUTE.

060 KHAYELITSHA - MDANTSANE

FROM KHAYELITSHA LEFT INTO MEW WAY, LEFT ONTO R300, RIGHT ONTO N1 ALONG N1 TO BEAUFORT WEST RIGHT ONTO R61 TO ABERDEEN, RIGHT ONTO R63 TO KEISKAMMAHOEK, PROCEED ALONG R352 TO TANDALA, LEFT ONTO N2 TO KING WILLIAMS TOWN, RIGHT INTO WELLINGTON STREET TO TAXI RANK IN KING WILLIAMS TOWN, MDANTSANE AND RETURN THE SAME ROUTE.

O61 KHAYELITSHA - MDANTSANE

FROM KHAYELITSHA LEFT INTO MEW WAY, RIGHT ONTO N2, PAST SOMERSET WEST, GRABOUW, CALEDON, SWELLENDAM, RIVERSDALE, GEORGE, KNYSNA, HUMANSDORP, PORT ELIZABETH, GRAHAMSTOWN TO FISH RIVER NEAR PEDDIE AND RAY TO KING WILLIAMS TOWN MDANTSANE AND RETURN THE SAME ROUTE.

E97 KHAYELITSHA - MDANTSANE

FROM TAXI RANK AT THE TREK GARAGE IN KHAYELITSHA, INTO LANSDOWNE ROAD, LEFT INTO MEW WAY, RIGHT ONTO N2, ALONG N2 TO PORT ELIZABETH, INTO R72, ALONG R72 TO TAXI RANK IN MDANTSANE AND RETURN ALONG THE SAME ROUTE SUBJECT TO THE CONDITION THAT ON THE FORWARD JOURNEY NO PASSENGERS ARE PICKED -UP AFTER LEAVING KHAYELITSHA AND ON THE RETURN JOURNEY NO PASSENGERS ARE DROPPED-OFF BEFORE REACHING KHAYELITSHA.

M51 KHAYELITSHA - MATATIELE

FROM TAXI RANK AT THE TREK GARAGE IN LANSDOWNE ROAD KHAYELITSHA, LEFT INTO MEW-WAY, LEFT ONTO R300, ONTO N1 ALONG N1 TO BEAUFORT WEST, INTO DONKIN STREET, RIGHT INTO VOORTREKKER STREET, INTO R61 TO ABERDEEN, LEFT ONTO R57 TO GRAAF REINET, LEFT ONTO N10 TO MIDDELBURG, LEFT ONTO R58 TO STEYNSBURG, MOLTENO, DORDRECHT, ELLIOT, INDWE, MACLAER, MOUNT FLETCHER STRAIGHT TO MATATIELE AND RETURN THE SAME ROUTE.

E20 KHAYELITSHA - TSOLO

FROM TAXI RANK AT THE TREK GARAGE KHAYELITSHA, INTO LANSDOWNE ROAD, LEFT INTO MEW WAY, LEFT ONTO N2, ALONG N2, LEFT ONTO R300 TOWARDS N1, ONTO N1, ALONG N1 TO RICHMOND, RIGHT ONTO R398, ALONG R398 TO MIDDELBURG, ONTO R56, ALONG R56 TO INDWE, RIGHT ONTO R396, ALONG R396 TO TAXI RANK AT TSOLO AND RETURN ALONG THE SAME ROUTE.

F61 KHAYELITSHA - TELLE BRIDGE

FROM TAXI RANK AT TREK GARAGE IN LANSDOWNE ROAD KHAYELITSHA, LEFT INTO MEW WAY, LEFT ONTO N2, ALONG N2 TO R300, ONTO R300 TO N1, ONTO N1 TO COLESBERG, RIGHT ONTO R58 TO LADY GREY, RIGHT ONTO R393 TO STERKSPRUIT ONTO PALMIET AT TELLE BRIDGE AND RETURN ALONG THE SAME ROUTE.

OP.8319899. (2) JOHNSON MARY BEAUTY MB ID NO 6011090825085. (3) DISTRICT: WYNBERG. POSTAL ADDRESS: 31 DEBDEN AVE, EPPING FOREST, MATROOSFONTEIN, 7490. (4) NEW APPLICATION. (5) 1 X 16 PASSENGERS. (6) THE CONVEYANCE OF TAXI PASSENGERS. (7) AUTHORITY:

MINIBUS TAXI SERVICE

Q91 LANGA - EDGEMEAD

FROM LANGA TAXI RANK INTO WASHINGTON DRIVE LEFT INTO VANGUARD DRIVE PROCEED ALONG VANGUARD DRIVE TURN RIGHT INTO BOSMANSDAM ROAD TURN LEFT INTO EDGEMEAD DRIVE LEFT INTO LECHWORTH DRIVE PROCEED ALONG LECHWORTH DRIVE THEN RIGHT INTO LOUIS THIBAULT DRIVE INTO EDGEMEAD TAXI RANK AND RETURN VIA ALONG THE SAME ROUTE.

L6 LANGA - MOWBRAY

FROM THE LANGA TAXI RANK SITUATED OPPOSITE THE MUNICIPAL OFFICES, RIGHT INTO WASHINGTON DRIVE, LEFT INTO BUNGA AVENUE, RIGHT ONTO THE N2, RIGHT INTO RAAPENBERG ROAD THEN INTO DURBAM ROAD, TURN RIGHT TO THE MOWBRAY TAXI RANK THEN LEFT INTO ASTLEY ROAD, LEFT INTO UPPER DURBAN ROAD, RIGHT INTO MAIN ROAD, LEFT INTO ANZIO ROAD, RIGHT INTO FOLMOUTH ROAD, RIGHT INTO GROOT SCHUUR ROAD, LEFT INTO MAIN ROAD AND PROCEED TO TENNANT STREET, TURN AROUND AND RETURN ALONG THE SAME ROUTE TO THE MOWBRAY TAXI RANK

11 LANGA - MOWBRAY

FROM TAXI RANK AT LANGA OPPOSITE MUNICIPAL OFFICES, ALONG WASHINGTON DRIVE, LEFT INTO BHUNGA ROAD, RIGHT INTO N2, SETTLERS WAY, LEFT AT MOWBRAY OFF-RAMP, LEFT INTO MAIN ROAD, LEFT INTO STATION ROAD TO TAXI RANK AT MOWBRAY AND RETURN ALONG THE SAME ROUTE.

G38 LANGA - WYNBERG

FROM TAXI RANK IN LANGA, INTO WASHINGTON DRIVE, LEFT INTO BUNGA AVENUE, RIGHT ONTO N2, LEFT INTO JAN SMUTS DRIVE, RIGHT INTO KLIPFONTEIN ROAD, LEFT ONTO M5, ALONG M5 LEFT AT OFF-RAMP TO WYNBERG, INTO CHICHESTER ROAD, LEFT INTO ROSMEAD AVENUE, RIGHT INTO WETTON ROAD, LEFT INTO MOROM ROAD TO TAXI RANK IN WYNBERG.

J12 LANGA - WYNBERG

FROM TAXI RANK IN LANGA, INTO WASHINGTON DRIVE, LEFT INTO BUNGA AVENUE, RIGHT ONTO N2, LEFT INTO JAN SMUTS DRIVE, RIGHT INTO KLIPFONTEIN ROAD, LEFT ONTO M5, ALONG M5 LEFT AT OFF-RAMP TO WYNBERG, INTO CHICHESTER ROAD, LEFT INTO ROSMEAD AVENUE, RIGHT INTO WETTON ROAD, LEFT INTO MOROM ROAD TO TAXI RANK IN WYNBERG AND RETURN.

489 LANGA - MUTUAL STATION MUTUAL

FROM TAXI RANK IN WASHINGTON STREET LANGA OPPOSITE MUNICIPAL OFFICES, RIGHT INTO WASHINGTON STREET, LEFT INTO VANGUARD DRIVE, LEFT INTO GUNNERS CIRCLE, LEFT INTO VIKING WAY, LEFT INTO JAN SMUTS DRIVE, RIGHT INTO TAXI RANK AT MUTUAL RAILWAY STATION MUTUAL AND RETURN ALONG THE SAME ROUTE.

OP.8319974. (2) SLINGER YVONNE ANN YA ID NO 6503260523086. (3) DISTRICT: WYNBERG. POSTAL ADDRESS: 7 PERSIAN CLOSE, WESTRIDGE, MITCHELL'S PLAIN, 7785. (4) NEW APPLICATION. (5) 1 X 15 PASSENGERS. (6) THE CONVEYANCE OF OTHER. (7) AUTHORITY: SCHOLAR SERVICES

THE CONVEYNACE OF LEARNERS FROM THEIR RESIDENCES IN MITCHELLS PLAIN AND STRANDFONTEIN TO THEIR RESPECTIVE SCHOOLS NAMELY JOHN GRAHAM PRIMARY, NORMAN HENSHILWOOD HIGH AND PLUMSTEAD PREPARATORY SCHOOL AND RETURN. TIMETABLE

MORNING: 05H30 - 08H00 AFTERNOON: 12H30 - 18H00 OP.8319975. (2) SLINGER YVONNE ANN YA ID NO 6503260523086. (3) DISTRICT: WYNBERG. POSTAL ADDRESS: 7 PERSIAN CLOSE, WESTRIDGE, MITCHELL'S PLAIN, 7785. (4) NEW APPLICATION. (5) 1 X 15 PASSENGERS. (6) THE CONVEYANCE OF OTHER. (7) AUTHORITY: SCHOLAR SERVICES

SEE APPLICATION NUMBER 8319974 FOR DETAILED ROUTE DESCRIPTION.

OP.8319976. (2) SLINGER YVONNE ANN YA ID NO 6503260523086. (3) DISTRICT: WYNBERG. POSTAL ADDRESS: 7 PERSIAN CLOSE, WESTRIDGE, MITCHELL'S PLAIN, 7785. (4) NEW APPLICATION. (5) 1 X 15 PASSENGERS. (6) THE CONVEYANCE OF OTHER. (7) AUTHORITY: SCHOLAR SERVICES

SEE APPLICATION NUMBER 8319974 FOR DETAILED ROUTE DESCRIPTION.

OP.8320229. (2) TOM MAWETHU M ID NO 8006135624087. (3) DISTRICT: KUILSRIVIER. POSTAL ADDRESS: 1 GWAAI WAY, DELFT, 7100 C/O MR P MLOTYWA P O BOX 12, MAIN ROAD, MFULENI, 7100. (4) NEW APPLICATION. (5) 1 X 15 PASSENGERS. (6) THE CONVEYANCE OF TAXI PASSENGERS. (7) AUTHORITY:

MINIBUS TAXI SERVICE

K28 MFULENI - ATHLONE

FROM MFULENI TAXI RANK, RIGHT INTO MAIN ROAD, RIGHT INTO LUYOLO STREET, LEFT INTO SCHOOL STREET, RIGHT INTO INCINIBA STREET, LEFT INTO INQILO STREET, RIGHT INTO OLD FAURE ROAD, LEFT INTO MEW WAY, RIGHT INTO N2, LEFT INTO VANGUARD DRIVE, RIGHT INTO KLIPFONTEIN ROAD, LEFT INTO OLD KLIPFONTEIN ROAD, RIGHT INTO DOBSON STREET TO TAXI RANK ATHLONE AND RETURN ALONG THE SAME ROUTE.

K29 MFULENI - MOWBRAY

FROM MFULENI TAXI RANK, RIGHT INTO MAIN ROAD, RIGHT INTO LUYOLO STREET, LEFT INTO SCHOOL STREET, RIGHT INTO INCINIBA DRIVE, RIGHT INTO OLD FAURE ROAD, DELFT INTO MEW WAY, RIGHT ONTO N2, PROCEED ALONG N2, LEFT INTO RAPENBERG/FOREST DRIVE, RIGHT INTO KLIPFONTEIN ROAD WHICH BECOMES DURBAN ROAD, ALONG DURBAN ROAD INTO TAXI RANK AT MOWBRAY AND RETURN ALONG THE SAME ROUTE.

K32 MFULENI - WYNBERG

FROM MFULENI TAXI RANK, RIGHT INTO MAIN ROAD, RIGHT INTO LUYOLO STREET, LEFT INTO SCHOOL STREET, RIGHT INTO INCINIBA DRIVE, LEFT INTO INQILO STREET, RIGHT INTO OLD FAURE ROAD, RIGHT INTO LANSDOWNE ROAD INTO WETTON ROAD, LEFT INTO MORON ROAD TO TAXI AT WYNBERG RAILWAY STATION AND RETURN AS FOLLOWS: INTO CHURCH STREET, RIGHT INTO EGHAM ROAD, RIGHT INTO WETTON ROAD, INTO LANSDOWNE ROAD, LEFT INTO OLD FAURE/SWARTKLIP ROAD, LEFT INTO INQILO STREET, RIGHT INTO INCINIBA DRIVE, LEFT INTO SCHOOL STREET, RIGHT INTO LUYOLO STREET, LEFT INTO MAIN ROAD INTO MFULENI TAXI RANK.

FROM TAXI RANK MFULENI, RIGHT INTO MAIN ROAD, RIGHT INTO LUYOLO STREET, LEFT INTO SCHOOL STREET, RIGHT INTO INCINIBA STREET DRIVE, LEFT INTO INQILO STREET, RIGHT INTO OLD FAURE ROAD, RIGHT INTO LANSDOWNE ROAD, ALONG LANSDOWNE ROAD RIGHT INTO JAN SMUTS DRIVE, LEFT INTO TURFHALL ROAD, RIGHT INTO PRINCE ARTHUR ROAD, LEFT INTO LANSDOWNE ROAD WHICH BECOMES STANHOPE ROAD, RIGHT INTO STATION ROAD TO TAXI RANK AT CLAREMONT RAILWAY STATION AND RETURN THE SAME ROUTE.

P75 MFULENI - FISH HOEK

FROM MFULENI TAXI RANK RIGHT INTO MAIN ROAD INTO LUYOLO STREET LEFT INTO

SCHOOL STREET RIGHT INTO INCINIBA STREET LEFT INTO INQILO STREET RIGHT INTO OLD FAURE ROAD ONTO SWARTKLIP ROAD RIGHT INTO BADEN POWELL DRIVE AROUND TRAFFIC CIRCLE AT PRINCE GEORGE DRIVE INTO ROYAL ROAD INTO BEACH ROAD INTO ATLANTIC ROAD MUIZENBERG LEFT INTO MAIN ROAD TO FISH HOEK MAIN ROAD LEFT INTO SUNRAY INTO BEACH ROAD LEFT INTO TAXI RANK AT FISH HOEK STATION AND RETURN VIA THE SAME ROUTE.

OP.8320316. (2) BASSON JOHANNES J ID NO 4910295055087. (3) DISTRICT: STRAND. POSTAL ADDRESS: 7 BLOEKOM LAAN, SALVO PARK, FIRGROVE, 7110. (4) ADDITIONAL AUTHORITY, PERMIT NO. 1700695/3 FROM BASSON JOHANNES J (15 X PASSENGERS, DISTRICT: STRAND). (5) 1 X 15 PASSENGERS. (6) THE CONVEYANCE OF TAXI PASSENGERS. (7) AUTHORITY:

PERMIT NO. 1700695/3

190 MACASSAR - STEYNSURS - SOMERSET WEST

O38 MACASSAR - SOMERSET WEST

ADDITIONAL AUTHORITY

MINIBUS TAXI SERVICE

177 - MACASSAR - MADALABOS - SOMERSET WEST

FROM TAXI RANK IN MUSICA AVE, LEFT INTO MUSICA AVE, LEFT INTO BIND AVE, RIGHT INTO SABRE STREET, RIGHT INTO MACASSAR ROAD, LEFT INTO ROAD LEADING TO MACASSAR/STRAND, LEFT TO THE KRAMAT RETURN INTO MACASSAR/STRAND ROAD, RIGHT INTO MACASSAR ROAD, LEFT INTO SANDVLEI ROAD, RIGHT INTO MACASSAR ROAD TILL MADALA BOS SQUATTER CAMP, TURN INTO BADEN POWELL AVE RETURN INTO MACASSAR ROAD, RIGHT TO N2 OFF RAMP ALONG N2, LEFT INTO VICTORIA STREET, RIGHT INTO ANDRIES PRETORIUS STREET, LEFT INTO KERK STREET TILL TAXI RANK IN SOMERSET WEST AND RETURN ALONG THE SAME ROUTE.

178 - MACASSAR - ZANDVLIET ROAD - SOMERSET WEST

FROM TAXI RANK IN MUSICA AVE MACASSAR, LEFT INTO BIND AVE, LEFT INTO RING AVE, RIGHT INTO LOOK STREET, RIGHT INTO SOEKMEKAAR STREET, LEFT INTO KRYMEKAAR STREET, RIGHT INTO SOEKMEKAAR STREET, LEFT INTO AKKER STREET, LEFT INTO RING AVE, RIGHT INTO ROB STREET, RIGHT INTO SEEMEEU STREET, LEFT INTO DUIKER STREET, LEFT INTO MALGAS STREET TO CHRIS HANI PARK, RIGHT INTO RING AVE, RIGHT INTO KABELJOU STREET, RIGHT INTO MIRAGE STREET, RIGHT INTO DAKOTA STREET, LEFT INTO BUCCANEER STREET, RIGHT INTO KABELJOU STREET, LEFT INTO FISH STREET, RIGHT INTO RING AVE, RIGHT INTO VIS STREET, RIGHT INTO CHARLIE BROWN STREET TO SNOOPY STREET, RIGHT OVER THE ROOI BRIDGE INTO DOH STREET, RIGHT INTO RAY STREET, LEFT INTO FAH STREET, RIGHT INTO SOH STREET, RIGHT INTO MUSICA AVE, RIGHT INTO ZANDVLIET STREET, LEFT INTO MACASSAR ROAD RIGHT INTO R102, LEFT INTO N2, LEFT INTO VICTORIA ROAD, RIGHT INTO ANDRIES PRETORIUS STREET, LEFT INTO KERK STREET TILL TAXI RANK IN SOMERSET WEST AND RETURN ALONG THE SAME ROUTE.

179 MACASSAR - DE BEERS - SOMERSET WEST

FROM TAXI RANK IN MUSICA AVE MACASSAR, LEFT INTO MUSICA AVE, LEFT INTO BIND AVE, LEFT INTO RING AVE, LEFT INTO CLIFTON AVE, RIGHT INTO BELVEDERE AVE, INTO EDEN STREET, RIGHT INTO CORNELY STREET, RIGHT INTO CLIFTON AVE, RIGHT INTO BRIGHTON STREET, RIGHT INTO CLIFTON AVE, RIGHT INTO SUNSET CRESCENT, RIGHT INTO CLIFTON AVE, RIGHT INTO LINK AVE OVER KRAMAT TILL BRAAFSE PLAAS, INTO LINK AVE, RIGHT INTO CARNATION ROAD, INTO MAXBERRY AVE, LEFT INTO JAPONICA STREET, INTO MOUNTAIN ROSE, INTO NANDENA, RIGHT INTO CARNATION ROAD, RIGHT INTO LINK AVE, RIGHT INTO IRIS ROAD, RIGHT INTO ANTHIRIUM STREET, RIGHT INTO FUCHIA STREET, RIGHT INTO TULIP STREET, LEFT INTO ANTHIRIUM, RIGHT INTO IRIS ROAD, RIGHT INTO SHARON

CRESCENT, RIGHT INTO ROSE ROAD, RIGHT INTO MILLY ROAD, RIGHT INTO IRIS ROAD RIGHT ONTO N2 TILL R44 UP RAMP, RIGHT INTO R44, LEFT INTO SOMERSET MALL TILL SOMERSET MALL TAXI RANK, LEFT INTO DE BEERS ROAD, RIGHT ONTO N2, LEFT INTO VICTORIA ROAD, RIGHT INTO ANDRIES PRETORIUS, LEFT INTO KERK STREET TILL TAXI RANK IN SOMERSET WEST AND RETURN ALONG THE SAME ROUTE. 180 MACASSAR - R102 - FIRGROVE

FROM TAXI RANK IN MUSICA AVE MACASSAR, RIGHT INTO MUSICA AVE, LEFT INTO ZANDVLIET ROAD, RIGHT INTO REMBRANDT STREET, RIGHT INTO DA VINCI STREET, LEFT INTO REMBRANDT STREET, RIGHT INTO ZANDVLIET ROAD, RIGHT INTO RUBENS ROAD, RIGHT INTO ZANDVLIET ROAD, RIGHT INTO FLAMINK STREET, LEFT INTO ZANDVLIET ROAD, LEFT INTO MACASSAR ROAD OVER R102 TILL FIRGROVE RAILWAY STATION AND RETURN ALONG THE SAME ROUTE.

181 MACASSAR - FIRGROVE - SOMERSET WEST

FROM TAXI RANK IN MUSICA AVE MACASSAR, LEFT INTO MUSICA AVE, RIGHT INTO GERSHWIN STREET, LEFT INTO SHOWBOAT STREET, RIGHT INTO HAWAII STREET, LEFT INTO OKLAHOMA STREET, RIGHT INTO INDAHOU STREET, LEFT INTO NAGTEGAAL STREET, LEFT INTO TORTELDUIF STREET, RIGHT INTO PIET MY VROU STREET, LEFT INTO HOEPOE STREET, LEFT INTO TARENTAAL STREET, INTO TINTINKIE STREET, LEFT INTO HOEPOE STREET, LINKS INTO TORTELDUIF STREET, LEFT INTO NAGTEGAL STREET, LEFT INTO MUSICA AVE, LEFT INTO SOPRAAN STREET, LEFT INTO BASE STREET, RIGHT INTO SOPRAAN STREET, LEFT INTO MUSICA AVE, RIGHT INTO ZANDVLIET ROAD, LEFT INTO MACASSAR ROAD OVER N2 INTO THE OLD FIRGROVE ROAD, INTO MAIN ROAD SOMERSET WEST, RIGHT INTO KERK STREET TO TAXI RANK IN SOMERSET WEST AND RETURN ALONG THE SAME ROUTE.

182 MACASSAR - R102 - SOMERSET WEST

EDOM TAYLDANK IN MUSICA AVE M

FROM TAXI RANK IN MUSICA AVE MACASSAR, RIGHT INTO MUSICA AVE, RIGHT INTO ZANDVLIET ROAD, OVER MACASSAR ROAD INTO REEB ROAD TILL DONALD COOK INTO NEW EXTENSION (DEEP FREEZE) RETURN INTO REEB ROAD, LEFT INTO BRAND STREET, LEFT INTO REEB ROAD, RIGHT INTO 3RD STREET, RIGHT INTO SKOOL STREET, LEFT INTO 6TH AVE, LEFT INTO GROVE STREET, RIGHT INTO PORT JACKSON STREET, LEFT INTO JAKARANDA STREET, RIGHT INTO BLOEKOM AVE, LEFT INTO 2ND STREET, RIGHT INTO ORCHARD STREET, RIGHT INTO 1ST STREET, LEFT INTO GROVE STREET, LEFT INTO R102, RIGHT INTO OLD FIRGROVE ROAD, INTO MAIN ROAD SOMERSET WEST, RIGHT INTO KERK STREET TILL TAXI RANK IN SOMERSET WEST AND RETURN ALONG THE SAME ROUTE.

185 MACASSAR - EERSTE RIVER

FROM TAXI RANK IN MACASSAR INTO LINK AVE, RIGHT INTO KRAMAT ROAD, LEFT INTO BOYS TOWN, RETURN INTO KRAMAT ROAD, LET INTO R102, RIGHT INTO FAURE RAILWAY STATION RETURN ON TO R102, RIGHT AT EERSTE RIVER RAILWAY STATION AND RETURN ALONG THE SAME ROUTE.

508 MACASSAR - STRAND

FROM TAXI RANK AT MUSICA AVE MACASSAR LEFT INTO MUSICA AVE LEFT INTO BIND AVE LEFT INTO RING AVE LEFT INTO LINK AVE ALONG LINK AVE TILL KRAMAT ROAD AND RETURN TO RING AVE LEFT INTO RING AVE LEFT INTO BIND AVE RIGHT INTO MUSICA AVE RIGHT INTO ZANDVLIET ROAD LEFT INTO MACASSAR ROAD RIGHT INTO N2 ALONG N2 TILL R44 RIGHT INTO R44 LEFT INTO SOMERSET MALL RETURN TO R44 RIGHT INTO KUS ROAD AROUND THE CIRCLE INTO MAIN ROAD LEFT INTO FAGAN STREET LEFT INTO TAXI RANK SHOPRITE STRAND AND RETURN ALONG THE SAME ROUTE. 509 MACASSAR - STRAND

FROM TAXI RANK AT MUSICA AVE MACASSAR RIGHT INTO MUSICA AVE LEFT INTO NAGTEGAL AVE RIGHT INTO MUSICA AVE RIGHT INTO ZANDVLIET ROAD LEFT INTO MACASSAR ROAD RIGHT INTO R102 LEFT INTO N2 ALONG N2 RIGHT INTO FABRIEK

STREET LEFT INTO DANIEL STREET INTO RANKINE STREET RIGHT INTO MAIN ROAD RIGHT INTO FAGAN STREET LEFT INTO TAXI RANK AT SHOPRITE STRAND AND RETURN ALONG THE SAME ROUTE.

510 MACASSAR - SIR LOWRY'S PASS SUBURB

FROM TAXI RANK AT MUSICA AVE LEFT INTO MUSICA AVE LEFT INTO BIND AVE LEFT INTO RING AVE LEFT INTO BIND AVE LEFT INTO MUSICA AVE RIGHT INTO ZANDVLIET ROAD LEFT INTO MACASSAR ROAD RIGHT INTO R102 LEFT INTO N2 LEFT INTO VICTORIA STREET RIGHT INTO ANDRIES PRETORIUS STREET RIGHT INTO MAIN ROAD SOMERSET WEST LEFT INTO SIR LOWRY'S PASS SUBURB TILL SUN CITY SETTLEMENT AT SIR LOWRY'S PASS SUBURB AND RETURN ALONG THE SAME ROUTE.

511 MACASSAR - GRABOUW

FROM TAXI RANK AT MUSICA AVE MACASSAR RIGHT INTO MUSICA AVE RIGHT INTO ZANDVLIET ROAD LEFT INTO MACASSAR ROAD RIGHT ONTO N2 ALONG N2 CROSS SIR LOWRY'S PASS LEFT INTO OU KAAPSE ROAD TO GRABOUW INTO MAIN ROAD LEFT INTO TAXI RANK GRABOUW AND RETURN ALONG THE SAME ROUTE.

P17 MACASSAR - EERSTE RIVIER STASIE

FROM TAXI RANK STAND STAND LEFT INTO MUSICA AVENUE, LEFT INTO BIND AVENUE, RIGHT INTO LINK AVENUE, RIGHT INTO STEVE BIKO STREET, LEFT INTO MAGDELINE GILA STREET, RIGHT INTO OLIVER TAMBO STREET, LEFT INTO NEW ROAD, RIGHT INTO KRAMAT WAY, LEFT INTO R102, RIGHT INTO FAURE STATION AND RIGHT AGAIN INTO R102, INTO EERSTE RIVER STATION AND RETURN ALONG THE SAME ROUTE. P18 MACASSAR - SOMERSET WEST

FROM MACASSAR TAXI RANK STAND STAND LEFT INTO MUSICA AVENUE LEFT INTO LINK AVENUE, LEFT INTO RING AVENUE, LEFT INTO LINK AVENUE, INTO IRIS WAY, LEFT INTO LINK AVENUE, RIGHT INTO BEYERS NAUDE STREET, LEFT INTO SHEIK YUSUF STREET, LEFT INTO OSCAR MPETHA STREET, RIGHT INTO ANDREW SIDEN, RIGHT INTO SHEIK YUSUF STREET, RIGHT INTO BEYERS NAUDE STREET RIGHT INTO MACCASAR WAY, RIGHT INTO R102, LEFT INTO OU KAAPSE WAY, INTO SOMERSET WEST MAIN ROAD, RIGHT INTO CHURCH STREET, RIGHT INTO SOMERSET WEST TAXI RANK STAND STAND AND RETURN ALONG THE SAME ROUTE.

P19 MACASSAR - SOMERSET WEST

EDOM TAYL DANK OTAND AT MU

FROM TAXI RANK STAND AT MUSICA AVENUE, RIGHT INTO NAGTEGAAL AVENUE, LEFT INTO MUSICA AVENUE, RIGHT INTO HOSPITAL STREET, RIGHT INTO LINK AVENUE, RIGHT INTO CLIFTON STREET, RIGHT INTO LINK AVENUE, RIGHT INTO BERMUDA ROAD, LEFT INT MAGEDELINE GILA, LEFT INTO WALTER SISULU STREET, RIGHT INTO STEVE BIKO STREET, LEFT INTO GOVAN MBEKI STREET, LEFT INTO CHARLIE ESTON STREET, LEFT INTO DORITHEO ESAU STREET, LEFT INTO HADJI ARNOLD STREET, LEFT INTO NEW ROAD, LEFT INTO KRAMAT WAY, LEFT INTO MACCASAR WAY, RIGHT ONTO N2, LEFT TO R44, RIGHT INTO R44, LEFT INTO SOMERSET WEST MALL, THROUGH SOMERSET WEST MALL, OVER DEBEERS AVENUE, INTO LINK AVENUE, LEFT INTO VICTORIA STREET, RIGHT INTO REITZ STREET, LEFT INTO CHURCH STREET, LEFT INTO SOMERSET WEST TAXI RANK STAND STAND AND RETURN ALONG THE SAME ROUTE. A73 MACASSAR - LOURENSFORD ESTATE SOMERSET WEST

FROM TAXI RANK AT MUSICA AVE MACASSAR RIGHT INTO MUSICA AVE RIGHT INTO NAGTEGAL AVE LEFT INTO TORTELDUIF STREET RIGHT INTO ZANDVLIET ROAD LEFT INTO MACASSAR ROAD CROSS R102 INTO OU KAAPSE ROAD INTO MAIN ROAD SOMERSET WEST LEFT INTO LOURENSFORD ROAD RIGHT INTO VERGELEGEN FARM AGAIN RIGHT INTO LOURENSFORD ROAD TILL LOURENSFORD ESTATE SOMERSET WEST AND RETURN ALONG THE SAME ROUTE.

A74 MACASSAR - SOMERSET MALL SOMERSET WEST

FROM TAXI RANK AT MUSICA AVE MACASSAR RIGHT INTO MUSICA AVE LEFT INTO BIND

AVE LEFT INTO RING AVE LEFT INTO LINK AVE RIGHT INTO SHARON CRESCENT RIGHT INTO ROSE ROAD RIGHT INTO MILLY ROAD RIGHT INTO IRIS ROAD RIGHT INTO LINK AVE RIGHT INTO ALBATROS ROAD LEFT INTO MACASSAR RIGHT INTO N2 ALONG THE N2 RIGHT INTO R44 LEFT TO TAXI RANK AT SOMERSET MALL SOMERSET WEST AND RETURN ALONG THE SAME ROUTE.

OP.8320614. (2) CAPE IMPRESSIONS CC ID NO 200305573323. (3) DISTRICT: WYNBERG. POSTAL ADDRESS: 1 FREDA'S LANE, DIEPRIVER, CAPE TOWN, 7824. (4) NEW APPLICATION. (5) 1 X 6 PASSENGERS. (6) THE CONVEYANCE OF OTHER. (7) AUTHORITY: CHARTER SERVICE

FROM PICK UP POINTS SITUATED WITHIN A RADIUS OF 50 KILOMETRES FROM PLACE OF BUSINESS SITUATED AT NO 1 FREDA'A LANE, DIEP RIVER TO POINTS WITHIN THE REPUBLIC OF SOUTH AFRICA AND RETURN.

TOURIST SERVICE

FROM PICK UP POINTS SITUATED WITHIN A RADIUS OF 50 KILOMETRES FROM PLACE OF BUSINESS SITUATED AT NO 1 FREDA'S LANE, DIEP RIVER TO POINTS WITHIN THE REPUBLIC OF SOUTH AFRICA AND RETURN.

OP.8320676. (2) BIRCH PATRICK PETER PP ID NO 7305075257085. (3) DISTRICT: KUILSRIVIER. POSTAL ADDRESS: 23 GARNET STREET, HIGHBURY, KUILS RIVER, 7580. (4) NEW APPLICATION. (5) 1 X 11 PASSENGERS. (6) THE CONVEYANCE OF OTHER. (7) AUTHORITY: CHARTER

FROM PICK UP POINTS WITHIN KUILS RIVER FROM PLACE OF BUSINESS SITUATED AT 23 GARNET STREET, KUILS RIVER TO POINTS WITHIN THE WESTERN CAPE AND RETURN.

OP.8320685. (2) AGAPE SCHOOL FOR CEREBRAL PALSIED CHIL ID NO 012910NPO. (3) DISTRICT: WYNBERG. POSTAL ADDRESS: P.O. BOX 223, MITCHELLS PLAIN, 7785. (4) NEW APPLICATION. (5) 1 X 33 PASSENGERS. (6) THE CONVEYANCE OF OTHER. (7) AUTHORITY: CHARTER SERVICE

FROM PICK UP POINTS SITUATED WITHIN A RADIUS OF 35 KILOMETRES FROM PLACE OF BSUINESS SITUATED IN MITCHELL'S PLAIN TO POINTS WITHIN THE WESTERN CAPE AND RETURN.

SCHOLAR SERVICE

THE CONVEYANCE OF LEARNERS FROM THEIR PLACE OF RESIDENCES SITUATED AT BAYVIEW, SAN REMO, STRANDFONTEIN, LOST CITY, FREEDOM PARK, TAFELSIG THEIR RESPECTIVE SCHOOL NAMLEY AGAPE SCHOOL FOR CEREBRAL PALSIED CHILDREN AND RETURN.

TIME TABLE

MORNING: 06H00 - 09H00 AFTERNOON: 14H00 - 16H00

STAFF SERVICE

THE CONVEYANCE OF STAFF FROM THEIR PLACES OF RESIDENCE SITAUTED IN TAFELSIG TO THEIR PLACE OF EMPLOYMENT NAMLEY AGAPE SCHOOL FOR CEREBRAL PALSIED CHILDREN AND RETURN.

TIME TABLE

MORNING: 06H00 - 09H00 AFTERNOON: 14H00 - 16H00 OP.8320741. (2) ZAWULA MONGEZI CECIL MC ID NO 6908125786085. (3) DISTRICT: WYNBERG. POSTAL ADDRESS: NO 57 WHITE ROAD, HAZELDENE, PHILLIPI, 7750. (4) NEW APPLICATION. (5) 1 X 13 PASSENGERS. (6) THE CONVEYANCE OF OTHER. (7) AUTHORITY:

FROM PICK UP POINTS WITHIN A RADIUS OF 85 KILOMETRES FROM PLACE OF BUSINESS SITUATED AT PHILIPPI TO POINTS WITHIN THE REPUBLIC OF SOUTH AFRICA AND RETURN.

SCHOLARS SERVICES

CHARTER SERVICES

THE CONVEYANCE OF LEARNERS FROM THEIR PLACE OF RESIDENCE IN PHILIPPI TO THEIR RESPECTIVE SCHOOLS NAMELY ST THERESA PRIMARY AND THORNTON ROAD PRIMARY SCHOOL AND RETURN

TIMETABLE

MORNING: 06H30 - 08H00 AFTERNOON: 12H30 - 15H30

OP.8320953. (2) MPAFA NOKUBONGA N ID NO 8209251246087. (3) DISTRICT: WYNBERG. POSTAL ADDRESS: NO7 OLD FLATS, LANGA, LANGA, 7455. (4) NEW APPLICATION. (5) 1 X 6 PASSENGERS. (6) THE CONVEYANCE OF OTHER. (7) AUTHORITY:

SCHOLARS

THE CONVEYANCE OF LEARNERS FROM THEIR PLACE OF RESIDENCE IN LANGA TO THEIR REPSECTIVE SCHOOL NAMELY HAZELDAL PRIMARY SCHOOL AND RETURN TIMETABLE

MORNING: 06H30 - 08H30 AFTERNOON: 12H00 - 16H00

OP.8321552. (2) MBABANE OLGA O ID NO 8010160591088. (3) DISTRICT: MALMESBURY. POSTAL ADDRESS: 2179 NTETHE STREET, SAXONWOLD, ATLANTIS, 7349. (4) NEW APPLICATION. (5) 1 X 16 PASSENGERS. (6) THE CONVEYANCE OF OTHER. (7) AUTHORITY:

SCHOLAR SERVICE

THE CONVEYANCE OF LEARNERS FROM THEIR RESIDENCES SITUATED IN WITSAND, ATLANTIS TO THEIR RESPECTIVE SCHOOLS NAMLEY AVONDALE PRIMARY SCHOOL AND WESFLEUR PRIMARY AND RETURN.

TIME TABLE

MORNING: 06H30 - 08H00 AFTERNOON: 12H00 - 16H00

OP.8321597. (2) ATHLONE TRANSPORT ID NO 200411031423. (3) DISTRICT: WYNBERG. POSTAL ADDRESS: 4 HUXLEY STREET, ATHLONE, CAPE TOWN, 7764 C/O S AKOOJEE 15 BEVAN ROAD, GREENHAVEN, ATHLONE, 7764. (4) NEW APPLICATION. (5) 1 X 24 PASSENGERS. (6) THE CONVEYANCE OF OTHER. (7) AUTHORITY:

TOURIST SERVICE

FROM PICK UP POINTS SITUATED WITHIN A RADIUS OF 50 KILOMETRES FROM PLACE OF BUSINESS SITUATED AT 4 HUYLEY STREET, ATHLONE TO POINTS WITHIN THE REPUBLIC OF SOUTH AFRICA AND RETURN.

CHARTER SERVICE

FROM PICK UP POINTS SITUATED WITHIN A RADIUS OF 50 KILOMETRES FROM PLACE OF BUSINESS SITUATED AT 4 HUYLEY STREET, ATHLONE TO POINTS WITHIN THE REPUBLIC OF SOUTH AFRICA AND RETURN.

SCHOLAR SERVICE

THE CONVEYANCE OF LEARNERS FROM THEIR RESIDENCES SITUATED IN TYGERVALLEY, TABLE VIEW, TOKIA, MITCHELLS PLAIN, LANGA, KHAYELITSHA AND HOUT BAY TO THEIR RESPECTIVE SCHOOLS NAMLEY DEUTSCHE INTERNATIONALE SCHULE KAPSTADT, SORAYAH'S EDUCARE CENTRE AND RONDEBOSCH EAST PRIMARY SCHOOL AND RETURN. TIME TABLE

MORNING; 05H30 - 08H00 AFTERNOON:13H00 - 18H00

OP.8321598. (2) ATHLONE TRANSPORT ID NO 200411031423. (3) DISTRICT: WYNBERG. POSTAL ADDRESS: 4 HUXLEY STREET, ATHLONE, CAPE TOWN, 7764 C/O S AKOOJEE 15 BEVAN ROAD, GREENHAVEN, ATHLONE, 7764. (4) NEW APPLICATION. (5) 1 X 8 PASSENGERS. (6) THE CONVEYANCE OF OTHER. (7) AUTHORITY:

TOURIST SERVICE

SEE APPLICATION NUMBER 8321597 FOR DETAILED ROUTE DESCRIPTION.

OP.8321669. (2) AJ FOX SHUTTLE SERVICES CC ID NO 200805635923. (3) DISTRICT: CAPE TOWN. POSTAL ADDRESS: P O BOX 845, HORWARD PLACE, PINELANDS, 7405. (4) NEW APPLICATION. (5) 1 X 16 PASSENGERS. (6) THE CONVEYANCE OF OTHER. (7) AUTHORITY: STAFF SERVICES

THE CONVEYANCE OF STAFF EMPLOYED BY WEBHELP FROM THEIR PLACE OF WORK 18 MAIN ROAD, CORNER OF MAIN ROAD, CLAREMONT TO THEIR PLACE OF RESIDENCE TO THE FOLLOWING AREAS, MAITLAND, KENSINGTON, GOODWOOD, BELLVILLE, BRACKENFELL, MONTA VISTA, NORTHPINE, PANAROMA, PAROW, PAROW EAST, DURBANVILLE, NORTHPINE, PLATTEKLOOF, VASCO, CLAREMONT, HANOVER PARK, LANSDOWNE, PLUMSTEAD, EAGLE PARK, ZEEKOEVLEI, THORTON, MATROOSFONTEIN, BLACKHEATH, RUYTERWACHT, VALHALLA PARK, NETREG, RAVENSMEAD, PINELANDS, BISHOP LAVIS, MONTANA, HEATHFIELD, LAKESIDE, LAVENDER HILL, RETREAT, SEA WINDS, SOUTHFIELD, WESTLAKE, GRASSY PARK, TOKAI, CONSTANTIA, ELFINDALE, PARKWOOD, STEENBERG, HEIDEVELD, NEWFIELDS, SURREY ESTASTE, MANENBERG, GREENHAVEN, SAMORA MACHEL, CAPE TOWN, ZONNEBLOEM, WALMER ESTATE, VREDEHOEK, RONDEBOSCH, NEWLANDS, WOODSTOCK, KRAAIFONTEIN, OTTERY, WYNBERG, CLAREMONT, RONDEBOSCH, OBSERVATORY, MOWBRAY, DIEP RIVER, PLUMSTEAD, LAKESIDE, LAVENDERHILL, RETREAT, SEA WINDS, SOUTHFIELD, WESTLAKE, BERGVLIET, MUIZENBERG, BELHAR, BLUE DOWNS, SEREPTA, KUILS RIVER, DELFT, EERSTE RIVER, FAURE, MFULENI, SUNBIRD PARK, TUSCANY GLEN, GUGULETU, LANGA, BONTEHEUWEL, PHILLIPI, NYANGA, CROSS ROADS, NEW CROSS ROADS, DRIFTSANDS, KHAYELITSHA, SITE B AND C, LITHA PARK, MANDALAY, MAKAZA. BLOUBERG, BOTHASIG, MILNERTON, PARKLANDS, TABLE VIEW, DU NOON, BROOKLYN, SUMMERGREENS, EDGEMEAD, SUNNINGDALE, ATHLONE, CRAWFORD, BELGRAVIA, SYBRAND PARK, KEWTOWN, BRIDGETOWN, RYLANDS, SURREY ESTATE, PRIMROSE PARK, MANENBERG, HEIDEVELD, ELSIES RIVER, MATROOSFONTEIN, LANDSDOWNE, MITCHELLS PLAIN, PELICAN PARK, STANDFONTEIN, STELLENBOSCH, FISH HOEK, STRAND, MACASSAR, MELKBOS STRAND, NOORD HOEK, GRANGER BAY AND RETURN ALONG THE SAME ROUTE.

TIME TABLE

MONDAY TO SUNDAY AND PUBLIC HOLIDAYS

EVENING - 19H00 - 02H00

24 HOUR REQUEST FOR ADHOC SERVICES ON A DAILY BASIS 365 DAYS

CHARTER SERVICE

FROM PICK UP POINTS WITHIN A RADIUS OF 50 KILOMETRES FROM PLACE OF BUSINESS WHICH IS SITUATED IN NDABENI TO POINTS WITHIN THE REPUBLIC OF SOUTH AFRICA AND RETURN ALONG THE SAME ROUTE.

OP.8321670. (2) AJ FOX SHUTTLE SERVICES CC ID NO 200805635923. (3) DISTRICT: CAPE TOWN. POSTAL ADDRESS: P O BOX 845, HORWARD PLACE, PINELANDS, 7405. (4) NEW APPLICATION. (5) 1 X 16 PASSENGERS. (6) THE CONVEYANCE OF OTHER. (7) AUTHORITY: STAFF SERVICES

SEE APPLICATION NUMBER 8321669 FOR DETAILED ROUTE DESCRIPTION.

OP.8321874. (2) SIBANYE BUS SERVICES PTY LTD ID NO 200001058807. (3) DISTRICT: CAPE TOWN. POSTAL ADDRESS: P O BOX 2307, CAPE TOWN, 8000. (4) NEW APPLICATION. (5) 1 X 93 PASSENGERS. (6) THE CONVEYANCE OF OTHER. (7) AUTHORITY:

SIBANYA BUS ROUTE STUDENTS AND STAFF AND THEIR PERSONAL EFFECTS OF THE UNIVERSITY OF CAPE TOWN

ROUTE 1 - UPPER CAMPUS - CLAREMONT TRANSPORT INTERCHANGE FROM CLAREMONT STATION, NORTH ALONG FIR STREET, LEFT INTO HAWTHORNE ROAD, RIGHT INTO MAIN ROAD, NORTH ALONG MAIN ROAD, LEFT INTO WOOLSACK DRIVE UP TO RING ROAD, SEE 18:00-24:00 AROUND RING ROAD BEARING RIGHT TO PRINCESS ANN INTERCHANGE DOWN PRINCESS ANNE AVENUE 06:00 - 18:00 BEARING LEFT DOWN ONTO KLIPPER ROAD 18:00-24:00 BEARING RIGHT INTO NEWLANDS AVENUE AND LEFT INTO DEAN STREET AND RETURNING VIA CHAPEL STREET AND BAXTER ROAD AT TUGWELL TERMINUS RIGHT ONTO MAIN ROAD, THROUGH CLARMONT TURNING LEFT INTO RALPH STREET TO THE TRANSPORT INTERCHANGE.

ROUTE 2 - UPPER CAMPUS - DEA NSTREET LOOP FROM RING ROAD WEST STOP AROUND RING ROAD BEARING RIGHT TO PRINCESS ANNE INTERCHANGE DOWN PRINCESS ANNE AVENUE RIGHT INTO NEWLANDS AVENUE TURN LEFT DOWN DEAN STREET, LEFT ONTO MAIN ROAD, NORTH ALONG MAIN ROAD LEFT INTO WOOLSACK DRIVE UP TO RING ROAD WEST STOP

ROUTE 3 - UPPER CAMPUS - SANDOWNE ROAD PARKING FROM SANDOWN ROAD RIGHT INTO CAMP GROUND ROAD LEFT INTO BELMONT ROAD RIGHT ONTO AND ALONG MAIN ROAD, LEFT INTO WOOLSACK DRIVE, AROUND THE UPPER CAMPUS VIA RING ROAD, BEARING RIGHT TO PRINCESS ANNE INTERCHANGE DOWN PRINCESS ANNE AVENUE BEARING LEFT TO KLIPPER ROAD LEFT ONTO MAIN ROAD RIGHT INTO BELMONT AND RIGHT ONTO CAMP GROUNT ROAD TO SANDOWN ROAD

ROUTE 4 - UPPER CAMPUS - LEA MARQUARD & TUGWELL RESIDENCES FROM TUGWELL HALL, ALONG BAXTER ROAD, RIGHT ONTO WOOLSACK, UP TO STOP AT UCT SPORTS CENTER SPORTS TO UNIVERSITY AVENUE NORTH STOP PEAK, NORTH STOP, U TURN, DOWN RING ROAD, TO WOOLSACK DRIVE OFF PEAK ALONG RING ROAD TO RING ROAD WEST STOP TO RING ROAD SOUTH STOP SOUTH, ALONG RING ROAD TO PRINCESS ANNE INTERCHANGE AND LEFT ONTO RHODES DRIVE, LEFT TO WOOLSACK DRIVE, DOWN WOOLSACK DRIVE, LEFT ONTO MAIN ROAD, LEFT INTO CHAPEL ROAD, LEFT INTO BAXTER ROAD TO TUGWELL STOP

ROUTE 5 - UPPER CAMPUS - FOREST HILL RESIDENCE SOUTH FROM FOREST HILL RESIDENCE AT NORTH END OF AVENUE THEN RIGHT ONTO MAIN ROAD, RIGHT ONTO WOOLSACK DRIVE UP TO STOP AT UNIVERSITY AVENUE NORTH STOP ALONG RING ROAD, TO RING ROAD WEST STOP, ALONG RING ROAD TO UNIVERSITY AVENUE, SOUTH STOP, SOUTH ALONG RING ROAD TO PRINCESS ANN INTERCHANGE AND LEFT ONTO RHODES DRIVE, LEFT INTO WOOLSACK DRIVE, LEFT ONTO MAIN ROAD, LEFT INTO RHODES AVENUE, RIGHT INTO AVENUE ROAD TO FOREST HILL RESIDENCE

ROUTE 6 - UPPER CAMPUS - CLARINUS VILLAGE RESIDENCE DOWN ANZIO ROAD FROM CLAREDON / CARINUS RESIDENCES RIGHT ONTO RHODES DRIVE, LEFT OFF RHODES TO WOOLSACK RIGHT ONTO WOOLSACK, UP TO FIRST STOP AT UNIVERSITY AVENUE NORTH STOP ALONG RING ROAD TO RING ROAD WEST STOP, ALONG RING ROAD TO UNIVERSITY AVENUE SOUTH STOP, SOUTH ALONG RING ROAD TO PRINCESS ANNE INTERCHANGE AND LEFT ONTO RHODES DRIVE, RETURN TO CLAREDON / CARINUS VIA RHODES DRIVE AND ANZIO ROAD, ALTERNATIVE EMPTY RETURN ROUTE FROM UNIVERSITY NORTH STOP ONTO RHODES DRIVE AND SAME ROUTE TO CLAREDON / CARINUS

ROUTE 7 - UPPER CAMPUS - ROCHESTER HOUSE RESIDENCE FROM ROCHESTER HOUSE ACROSS BROWNING ROAD INTO FALMOUTH ROAD RIGHT INTO ANZIO ROAD 06:00-18:00 UP ANZIO ROAD AND LEFT ONTO RHODES DRIVE SOUTH BOUND 18:00 TO 24:00 UP

ANZIO ROAD, BEARING STRAIGHT ON UP TO CLARINUS VILLAGE BACK DOWN FROM CLARINUS BEARING RIGHT ONTO RHODES DRIVE SOUTH BOUND LEFT OF RHODES DRIVE DOWN TO WOOLSACK DRIVE AROUND RING ROAD, BEARING RIGHT DOWN TO PRINCESS ANN INTERCHANGE, LEFT ONTO RHODES DRIVE, NORTH BOUND AND BEARING RIGHT OFF TO GROOTE SCHUUR HOSPITAL, 06:00-18:00, BEAR RIGHT DOWN ANZIO ROAD, LEFT INTO FALMOUTH ROAD, ACROSS BROWNING ROAD AND INTO ROCHESTER HOUSE ROUTE 8 - UPPER CAMPUS - MOWBRAY TRANSPORT ITNERCHANGE RIGHT OUT MOWBRAY TRANSPORT INTERCHANGE INTO DURBAN ROAD. ST PETERS ROAD. LEFT INTO MAIN ROAD, RIGHT INTO WOOLSACK DRIVE, UP TO UNIVERSITY AVENUE NORTH STOP, ALONG RING ROAD TO RING ROAD WEST STOP, ALONG RING ROAD TO UNIVERSITY AVENUE SOUTH STOP, SOUTH ALONG RING ROAD TO PRINCESS ANN INTERCHANGE AND LEFT ONTO RHODES DRIVE, LEFT INTO WOOLSACK, LEFT ONTO MAIN ROAD, RIGHT INTO ST PETERS ROAD, DURBAN ROAD, LEFT INTO MOWBRAY TRANSPORT INTERCHANGE ROUTE 9 - UPPER CAMPUS - LIESBEEK GARDENS RESIDENCE RIGHT OUT OF LIESBEEK GARDENS RESIDENCE INTO SELBY ROAD, LEFT INTO DURAN ROAD, - ST PETERS ROAD, LEFT INTO MAIN ROAD, DEDICATED SERVICES, RIGHT INTO WOOLSACK SRIVE SHARED SERVICE, RIGHT INTO CHAPEL, LEFT INTO BAXTER TO TUGWELL TERMINUS, RIGHT INTO WOOLSACK UP TO STOP AT UNIVERSITY AVENUE, NORTH STOP, ALONG RING ROAD TO UNIVERSITY AVENUE, SOUTH STOP, SOUTH ALONG RING ROAD TO PRINCESS ANN, INTERCHANGE AND LEFT ONTO RHODES DRIVE, LEFT INTO WOOLSACK DRIVE, LEFT ONTO MAIN ROAD, RIGHT INTO ST PETERS ROAD, DURBAN ROAD, RIGHT INTO SELBY ROAD AND LEFT INTO LIESBEEK GARDENS RESIDENCE

ROUTE 10 - UPPER CAMPUS - HIDDINGH HALL, CAPE TOWN LEFT FROM HIDDINGH HALL INTO ANNADALE, MILL JUTLAND STREET ONTO DE WAAL DROVE, RHODES DRIVE, LEFT OFF RHODES TO WOOLSACK, RIGHT ONTO WOOLSACK UP TO FIRST STOP AT UNIVERSITY AVENUE NORTH STOP. ALONG RING ROAD TO RING ROAD WEST STOP, ALONG RING ROAD TO RING ROAD AVENUE SOUTH STOP, SOUTH ALONG RING ROAD TO PRINCESS ANNE INTERCHANGE AND LEFT ONTO RHODES DRIVE, RETURN TO HIDDINGH HALL VIA RHODES DRIVE, DE WAAL DRIVE, JUTLAND MILL AND ANNADALE STREETS TIMETABLE: SERVICES TO BE RENDERED DAILY FROM 06:00-24:00 AT THE FREQUENCIES STIPULATED IN THE TIMETABLES TARIFFS: AS CONTRACTED BETWEEN THE HOLDER OF THE OPERATING LICENSE AND THE UNIVERSITY OF CAPE TOWN, VALIDITY, THIS OPERATING LICENSE IS VALID FOR A PERIOD OF 1 YR RENEWABLE ON AN ANNUAL BASIS FOR SUBJECT TO UTC CONDITIONS SPECIFIED BY THE CITY OF CAPE TOWN UNDER SECTION GENERAL CONDITIONS IN THE OPERATING LICENSE SUBJECT TO THE FOLLOWING CONDITIONS THAT NO PASSENGERS ARE PICKED UP OR DROPPED OFF ON MAIN ROAD BETWEEN CLAREMONT AND WYNBERG, SAVE AND EXCEPT AT THE FOLLOWING UCT PROPERTIES / RESIDENCES SITUATED ALONG THE SAID MAIN ROAD: O GROOTE SCHUUR O RONDEBERG O T.B DAVIE COURT O BAXTER THEATER O ESCAIR O LEO MARQUARD O TUGWELL O KLINDINI O COLLEGE HOUSE O GLENRES O J.P DUMMINY O SHELL COURT O MILL COURT O FOREST HILL O NORTH GRANGE CHARTER SERVICE OF STUDENTS AND STAFF OF THE UNIVERSITY OF CAPE TOWN AND THEIR PERSONAL EFFECTS - FROM POINTS WITHIN A RADIUS OF 20KM FROM THE JAMESON HALL, UPPER CAMPUS UNIVERSITY OF CAPE TOWN TO POINTS WITHIN THE RSA AND RETURN ON SAME ROUTE CONDITION SAME PASSENGERS ON FORWARD JOURNEY WILL BE BROUGHT BACK ON **RETURN JOURNEY**

ROUTE 11- UPPER CAMPUS - PINELANDS GROVE RESIDENCE AT UCT RESIDENCE NEW MILL ROAD LEFT ALONG AVONTUUR ROAD LEFT INTO BERKLEY ROAD LEFT ALONG ALEXANDRA ROAD RIGHT INTO RAAPENBERG ROAD RIGHT INTO KLIPFONTEIN ROAD ACROSS LIESBEECK PARKWAY ALONG DURBAN ROAD, ST PETERS ROAD ALONG MAIN ROAD, ALTERNATIVELY FROM GROOTE SCHUUR MEDICAL SCHOOL TO UNIVERSITY OF CAPE TOWN RIGHT INTO CHAPEL ROAD LEFT ALONG BACTER ROAD RIGHT WOOLSACK DRIVE ALONG UNIVERSITY AVENUE - RING ROAD TO NORTH STOP, ALONG RING ROAD TO WEST STOP CONTINUE SOUTH ALONG RING ROAD TO SOUTH STOP RETURN VIA RING ROAD TO PRINCESS ANNE INTERCHANGE LEFT ONTO RHODES DRIVE LEFT WOOLSACK DRIVE LEFT TO BAXTER ROAD RIGHT CHAPEL ROAD LEFT INTO MAIN ROAD,

ALTERNATIVELY FROM GROOTE SCHUUR MEDICAL SCHOOL RIGHT ST PETERS ROAD, DURBAN ROAD, ACROSS LIESBEECK PARKWAY INTO KLIPFONTEIN ROAD, LEFT

RAAPENBERG ROAD LEFT INTO ALEXANDRA ROAD RIGHT BERKLEY ROAD INTO AVONTUUR ROAD LEFT INTO NEW MILL CONDITIONS THAT NO PASSENGERS ARE PICKED OR DROPPED OFF ON MAIN ROAD BETWEEN CLAREMONT AND WYNBERG, SAVE AND EXCEPT AT THE FOLLOWING UCT PROPERTIES AND RESIDENCES SITUATED ALONG THE SAID MAIN ROAD: O GROOTE SCHUUR O RONDEBERG O TB DAVIE COURT O BAXTER THEATER O ESCAIR O LEO MARQUARD O TUGWELL O KLINDINI O COLLEGE HOUSE O GLENRES O JP DUMINY O SHELL COURT O MILL COURT O FOREST HILL O NORTH GRANGE CHARTER SERVICE OF STUDENTS AND STAFF OF UCT AND THEIR PERSONAL EFFECTS - FROM POINTS WITHIN CORE TIMETABLE 14 FEB 2011 ROUTE 1: CLAREMONT MON TO FRI: UC WEST CLAREMONT UC WEST CLAREMONT 8:49 9:00 15:20 15:40 9:04 9:15 15:30 15:50 9:15 9:30 15:40 16:00 9:30 9:45 16:00 16:20 9:45 10:00 16:10 16:30 10:00 10:15 16:20 16:40 10:15 10:30 16:40 17:00 10:30 10:45 16:50 17:10 10:45 11:00 17:00 17:20 11:00 11:15 17:20 17:40 11:15 11:30 17:30 17:50 11:35 11:50 17:40 18:00 11:45 12:00 18:05 18:20 12:00 12:20 18:20 18:40 12:10 12:30 19:00 19:20 12:20 12:40 19:40 20:00 12:30 12:50 20:15 20:30 12:40 13:00 20:45 21:00 12:50 13:10 21:15 21:30 13:00 13:20 13:10 13:30 SAT & PUBLIC HOLIDAYS 13:20 13:40 13:30 13:50 ROUTE 1: CLAREMONT 13:40 14:00 14:00 14:20 14:10 14:30 UC WEST CLAREMONT 14:20 14:40 7:30 8:00 14:40 15:00 8:30 9:00 14:50 15:10 9:30 10:00 15:00 15:20 10:30 11:00 11:30 12:00 12:30 13:00 13:30 14:00 CORE TIMETABLE 14 FEB 2011 ROUTE 3: SANDOWN RD MON TO FRI: STOP & DROP DEAN STR SANDOWN DEAN STR 6:05 SS 6:10 6:20 6:30 6:20 6:25 6:40 6:50 6 : GROOTE SCHUUR RES. MON - FRI WEST STOP GROOTE SCHUUR 18:15 18:30 18:45 19:00 19:15 19:30 20:15 20:30 20:45 21:00 21:15 21:30 21:4522:00 22:15 22:30 CORE TIMETABLE 14 FEB 2011 ROUTE 4: TUGWELL MON TO FRI: C SOUTH TUGWELL UC SOUTH TUGWELL 6:15 13:45 13:52 6:30 13:49 13:56 6:30 6:45 13:54 14:00 6:45 6:52 14:00 14:10 6:59 14:03 14:10 7:00 14:10 14:20 9:00 9:15 14:17 14:24 9:05 9:17 14:20 14:30 9:10 9:20 14:30 14:40 9:20 9:30 14:35 14:45 9:25 9:35 14:40 14:50 9:27 9:37 14:44 14:52 9:30 9:40 14:50 15:00 9:40 9:50 15:22 9:45 9:55 15:25 9:50 10:00 15:30 10:05 10:15 15:30 15:37 10:10 15:32 15:40 SAT & SUN 10:20 15:40 15:50 ROUTE 4: TUGWELL 10:25 10:35 15:44 15:52 UC WEST TUGWELL 10:30 10:40 15:47 15:55 7:15 7:30 11:00 15:55 16:04 7:45 8:00 11:05 11:15 15:57 16:05 8:10 8:20 11:25 11:35 15:59 16:07 8:30 8:40 11:38 16:02 16:10 8:50 9:00 11:40 11:50 16:11 16:18 9:10 9:20 11:45 11:52 16:14 16:22 10:10 10:20 11:47 11:55 16:15 16:22 10:30 10:40 11:55 16:25 16:32 10:50 11:00 11:50 12:00 16:29 16:36 11:10 11:20 12:00 12:09 16:39 16:46 11:30 11:40 12:02 12:10 16:43 16:50 11:50 12:00 12:07 12:14 16:43 16:50 12:10 12:20 12:16 12:23 16:53 17:00 12:30 12:40 12:17 12:24 16:57 17:04 12:50 13:00 12:21 12:28 16:57 17:04 13:10 13:20 12:32 17:07 17:14 13:30 13:40 12:30 12:37 17:11 17:18 13:50 14:00 12:35 12:42 17:11 17:18 12:39 12:46 17:21 17:28 12:44 12:51 17:25 17:32 12:49 12:56 17:25 17:32 12:53 13:00 17:35 17:45 12:58 13:05 17:39 17:46 13:03 13:10 17:53 18:00 13:07 13:14 17:55 18:05 13:12 13:19 17:59 18:07 13:17 13:24 18:35 18:45 13:21 13:28 19:20 19:25 13:26 13:33 20:55 21:00 13:31 13:38 22:55 23:00 13:35 13:42 13:40 13:47 CORE TIME TABLE 14 FEB 2011 ROUTE 4 B: BREMNER MON TO FRI: UC SOUTH TUGWELL BREMNER UC SOUTH TUGWELL 06:30 06:35 12:10 12:00 06:45 12:30 12:20 12:25 6:40 6:50 6:55 12:50 12:45 06:50 7:00 7:05 13:10 13:00 13:05 7:00 7:10 7:15 13:30 13:20 13:25 7:10 7:20 7:25 7:30 14:05 7:30 7:40 7:45 14:15 14:30 7:35 7:40 7:47 14:35 14:45 14:45 7:50 7:55 8:00 14:55 15:05 15:10 7:50 8:00 8:05 15:15 15:25 15:30 8:05 8:10 8:15 15:35 15:45 15:50 8:10 8:20 8:20 8:25 15:55 16:05 16:10 8:20 8:25 8:30 16:15 16:25 16:30 8:30 8:40 8:45 16:35 16:45 16:50 8:35 8:40 8:47 16:55 17:07 17:10 8:50 8:55 9:00 17:15 17:25 17:30 8:50 9:00 9:05 9:05 9:10 9:15 9:10 9:20 9:25 9:30 9:30 9:40 9:45 9:50 10:00 10:05 10:10 10:20 10:25 10:30 10:40 10:45 10:50 11:00 11:05 11:10 11:20 11:25

11P:30 11:40 11:45

OP.8321888. (2) SIBANYE BUS SERVICES PTY LTD ID NO 200001058807. (3) DISTRICT: CAPE TOWN. POSTAL ADDRESS: P O BOX 2307, CAPE TOWN, 8000. (4) NEW APPLICATION. (5) 1 X 56 PASSENGERS. (6) THE CONVEYANCE OF OTHER. (7) AUTHORITY:

SIBANYA BUS ROUTE STUDENTS AND STAFF AND THEIR PERSONAL EFFECTS OF THE UNIVERSITY OF CAPE TOWN

SEE APPLICATION NUMBER 8321874 FOR DETAILED ROUTE DESCRIPTION.

OP.8322192. (2) WILLIAMS ZIYAAD Z ID NO 7004075100086. (3) DISTRICT: CAPE TOWN. POSTAL ADDRESS: 36 DORSET STREET, CAPE TOWN, 8001. (4) NEW APPLICATION. (5) 1 X 6 PASSENGERS. (6) THE CONVEYANCE OF OTHER. (7) AUTHORITY:

METERED TAXI SERVICE

FROM PICK UP POINTS SITUATED WITHIN A RADIUS 35 KILOMETRES FROM PLACE OF BUSINESS SITUATED AT CENTRAL AREA CAPE TOWN TO POINTS WITHIN A RADIUS 35 KILOMETRES AND RETURN.

OP.8322193. (2) WILLIAMS ZIYAAD Z ID NO 7004075100086. (3) DISTRICT: CAPE TOWN. POSTAL ADDRESS: 36 DORSET STREET, CAPE TOWN, 8001. (4) NEW APPLICATION. (5) 1 X 6 PASSENGERS. (6) THE CONVEYANCE OF OTHER. (7) AUTHORITY:

SEE APPLICATION NUMBER 8322192 FOR DETAILED ROUTE DESCRIPTION.

OP.8322279. (2) MATSEMELA SYLVIA S ID NO 6009260859082. (3) DISTRICT: BELLVILLE. POSTAL ADDRESS: 803 WIMPEY HOUSE, OLD CROSSROADS, NYANGA, 7753. (4) ADDITIONAL AUTHORITY, PERMIT NO. 1841695/0 FROM MATSEMELA SYLVIA S (15 X PASSENGERS, DISTRICT: BELLVILLE). (5) 1 X 15 PASSENGERS. (6) THE CONVEYANCE OF TAXI PASSENGERS. (7) AUTHORITY:

PERMIT NO. 1841695/0

124 BELLVILLE - CAPE TOWN

H56 BELLVILLE - HERMANUS

H57 BELLVILLE - WORCESTER

ADDITIONAL AUTHORITY

MINIBUS TAXI SERVICE

2 BELLVILLE - NYANGA

FROM TAXI RANK AT BELLVILLE, RIGHT INTO CHARL MALAN STREET, RIGHT INTO BELRAIL ROAD, RIGHT INTO MODDERDAM ROAD, LEFT INTO BORCHARDS QUARRY ROAD, RIGHT INTO NY 108, LEFT INTO OWEN ROAD, LEFT INTO MILLERS ROAD, RIGHT INTO ZWELITSHA DRIVE, RIGHT INTO SITHANDATHU ROAD TO NYANGA TAXI RANK AND RETURN ALONG THE SAME ROUTE.

175 BELLVILLE - EVERSDAL

FROM TAXI RANK IN BELLVILLE, INTO CHARL MALAN STREET, RIGHT INTO VOORTREKKER ROAD, LEFT WITH OLD PAARL ROAD, LEFT INTO BILL BEZUDENHOUT AVE, RIGHT INTO SUIKERBOSSIE STREET, LEFT INTO OLD OAK ROAD, RIGHT INTO PANORAMA ROAD, LEFT INTO MOUNTAINVIEW, RIGHT INTO EDELWEIS STREET, RIGHT INTO KENDAL ROAD, RIGHT INTO SONDAL CROSS EVERSDAL ROAD INTO MOPANIE STREET, LEFT INTO BETHANIE STREET, RIGHT INTO VYEBOOM STREET, EVERSDAL AND RETURN AS FOLLOW: RIGHT INTO HEBRON STREET CROSS EVERSDAL ROAD, INTO CHANTELEUR CROSS MOUNTANVIEW INTO PANORAM ROAD CROSS OLD PAARL ROAD, INTO SONNEBLOM STREET, LEFT INTO BILL BEZUIDENHOUT, RIGHT INTO OLD PAARL ROAD, RIGHT INTO VOORTREKKER ROAD, LEFT INTO CHARL MALAN STREET TO TAXI RANK IN BELLVILLE RAILWAY STATION.

602 BELLVILLE - WELGEMOED

FROM TAXI RANK AT BELLVILLE, INTO STATION ROAD, RIGHT INTO DURBAN ROAD, LEFT INTO AJ WEST ROAD, LEFT INTO MARKET STREET, RIGHT INTO LANDROS STREET, LEFT INTO VOORTREKKER ROAD, RIGHT INTO LINCOLN AVE, LEFT INTO HENDRIK VERVOED ROAD, RIGHT INTO JIP DE JAGER DRIVE, RIGHT INTO VAN RIEBEECKHOF ROAD TO WELGEDACHT, WELGEMOED TO DROP-OFF AND PICK-UP ONLY AND RETURN ALONG THE SAME ROUTE.

1 BELLVILLE - DURBANVILLE

FROM TAXI RANK AT BELLVILLE, LEFT INTO STATION ROAD, RIGHT INTO DURBAN ROAD WHICH BECOMES WILLIE VAN SCHOOR ROAD, LEFT INTO BILL BEZUIDENHOUT ROAD, RIGHT INTO TYGER VALLEY CENTRE, RIGHT INTO OLD OAK ROAD, LEFT INTO DURBANVILLE ROAD, RIGHT INTO WELLINGTON ROAD, LEFT INTO NEW STREET, RIGHT INTO DURBANVILLE TAXI RANK AND RETURN ALONG THE SAME ROUTE.

4 BELLVILLE - MOWBRAY

FROM THE TAXI RANK AT BELLVILLE, RIGHT INTO CHARL MALAN STREET, RIGHT INTO BELRAIL ROAD, RIGHT INTO MODDERDAM ROAD WHICH BECOMES DUINEFONTEIN ROAD, RIGHT INTO KLIPFONTEIN ROAD, ALONG KLIPFONTEIN ROAD WHICH BECOMES DURBAN ROAD TO TAXI RANK AT MOWBRAY RAILWAY STATION AND RETURN ALONG THE SAME ROUTE.

40 BELLVILLE - WALLACEDENE

FROM TAXI RANK AT BELLVILLE RAILWAY STATION, RIGHT INTO CHARL MALAN STREET, RIGHT INTO VOORTREKKER ROAD, LEFT INTO OLD PAARL ROAD PAST BRACKENFELL, NORTHPINE, SCOTTSDENE TO WALLACEDENE TURN-OFF TO TAXI RANK WALLACEDENE AND RETURN ALONG THE SAME ROUTE.

601 BELLVILLE - WELGEMOED

FROM TAXI RANK AT BELLVILLE, INTO STATION ROAD, RIGHT INTO DURBAN ROAD, LEFT INTO AJ WEST ROAD, LEFT INTO MARKET STREET, RIGHT INTO LANDROS STREET, LEFT INTO VOORTREKKER ROAD, RIGHT INTO LINCOLN AVE, LEFT INTO FRANS CONRADIE DRIVE, RIGHT INTO MIKE PIENAAR DRIVE, LEFT AT KARL BREMER TO DROP-OFF AND PICK-UP, LEFT INTO MIKE PIENAAR, INTO JIP DE JAGER DRIVE, RIGHT INTO VAN RIEBEECKHOF ROAD TO WELGEDACHT, WELGEMOED TO DROP-OFF AND PICK-UP ONLY AND RETURN ALONG THE SAME ROUTE.

K92 BELLVILLE - STELLENBOSCH

FROM BELLVILLE INTERCHANGE LEFT INTO MODDERDAM ROAD, RIGHT INTO VOORTREKKER ROAD, THAT BECOMES STRAND STREET, LEFT INTO LABELLA ROAD, RIGHT INTO BOTTELARY ROAD, RIGHT INTO R304, JOINS BIRD ROAD, TO TAXI RANK AND RETURN ALONG THE SAME ROUTE.

K57 BELLVILLE - LOWER CROSS ROADS

FROM TAXI RANK AT BELLVILLE RIGHT INTO CHARL MALAN STREET RIGHT INTO
BELRAIL ROAD RIGHT INTO MODDERDAM ROAD LEFT INTO BORCHARDS QUARRY ROAD
RIGHT INTO NY108 LEFT INTO OWEN ROAD LEFT INTO M5 DRIVE PROCEED TO PHILLIPI
NGULUBE ROAD LEFT SYMPHONY ROAD PROCEED RIGHT STOCK ROAD LEFT NGWEBEBA
ROAD

AND RETURN THE SAME ROUTE. Q56 BELLVILLE - LOWER CROSS ROADS

FROM BELLVILLE INTERCHANGE MODDERDAM ROAD LEFT STELLENBOSCH ROAD RIGHT TO M171 TO SYMPHONY WAY TURN LEFT NONDLWANA ROAD NTLOYIYA ROAD RIGHT GAQNZI STREET LEFT TO LOWER CROSS ROADS TAXI RANK.

P72 BELLVILLE - SOMARA

FROM BELLVILLE INTERCHANGE RIGHT INTO BELLRAIL ROAD, MODDERDAM ROAD, LEFT

INTO BORCHARDS QUARRY, RIGHT MILLER N5, RIGHT NY 6, LEFT NY 108, LEFT NY 1, RIGHT LANSDOWNE LEFT IN DUINEFONTEIN EXT, LEFT INTO VANGUARD DRIVE, LEFT INTO OLIVER TAMBO DRIVE TO RANK AND RETURN ALONG THE SAME ROUTE.

OP.8322340. (2) MALIWA ELIAS E ID NO 5706066150084. (3) DISTRICT: WYNBERG. POSTAL ADDRESS: 51A NTULO STREET, CHRIS HANI- SITE C, KHAYELITSHA, 7784. (4) ADDITIONAL AUTHORITY, PERMIT NO. 1770961/4 FROM MALIWA ELIAS E (15 X PASSENGERS, DISTRICT: WYNBERG). (5) 1 X 15 PASSENGERS. (6) THE CONVEYANCE OF TAXI PASSENGERS. (7) AUTHORITY:

PERMIT NO. 1770961/4 132 KHAYELITSHA - BELLVILLE

KUWAIT - HARARE E79

KUWAIT - MAKAYA E80

KUWAIT - MACASSAR E81

ADDITIONAL AUTHORITY

E9 KHAYELITSHA - EAST LONDON

FROM TAXI RANK AT THE TREK GARAGE IN KHAYELITSHA, INTO LANSDOWNE ROAD, LEFT INTO MEW WAY, RIGHT ONTO N2, ALONG N2 TO KING WILLIAMS TOWN, ALONG N2 TO THE AMALINDA OFF-RAMP IN EAST LONDON, PROCEED ALONG THE OFF-RAMP TO THE STOP STREET, TURN RIGHT INTO VOORTREKKER ROAD AND PROCEED ALONG VOORTREKKER ROAD WHICH BECOMES AMALINDA MAIN ROAD TO THE FRERE HOSPITAL, TURN RIGHT INTO LENNOX ROAD AND PROCEED TO THE 4 WAY STOP AT THE ORIENTAL PLAZA, PROCEED ALONG MILNER ROAD TO THE STOP STREET, TURN RIGHT INTO ST. JOHN'S ROAD TO THE ROBOT, THEN TURN LEFT INTO NORTH WEST EXPRESS WAY, PROCEED ALONG NORTH WEST EXPRESS WAY WHICH BECOMES BUFFALO STREET, TURN INTO EAST LONDON TAXI CITY RANK AND RETURN.

C38 KHAYELITSHA - QUEENSTOWN

FROM THE TAXI RANK AT THE TREK GARAGE IN LANSDOWNE ROAD KHAYELITSHA, LEFT INTO MEW WAY, LEFT ONTO R300, ONTO N1, ALONG N1 TO BEAUFORT WEST, INTO DONKIN STREET, RIGHT INTO VOORTREKKER STREET, INTO R61, ALONG R61 TO ABERDEEN, LEFT ONTO R57 TO GRAAFF REINET, THEN ALONG THE R61 TO QUEENSTOWN, RIGHT INTO ROBERTSON ROAD, RIGHT INTO CALDERWOOD STREET TO TAXI RANK IN CALDERWOOD STREET QUEENSTOWN AND RETURN ALONG THE SAME ROUTE. F55 KHAYELITSHA - KING WILLIAMSTOWN

FROM TAXI RANK AT THE TREK GARAGE IN KHAYELITSHA, INTO LANSDOWNE ROAD, LEFT INTO MEW WAY, RIGHT ONTO N2, ALONG N2 TO KING WILLIAMSTOWN AND RETURN ALONG THE SAME ROUTE.

L79 KHAYELITSHA - LADY FRERE

FROM TAXI RANK AT THE TREK GARAGE IN LANSDOWNE ROAD KHAYELITSHA, LEFT INTO MEW WAY, LEFT ONTO R300, ONTO N1 ALONG N1 TO BEAUFORT WEST INTO DONKIN STREET, RIGHT INTO VOORTREKKER STREET, INTO R61, ALONG R61 TO ABERDEEN, LEFT ONTO R57 TO GRAAF REINET, THEN ALONG THE R61 TO QUEENSTOWN, STRAIGHT TO LADY FRERE AND RETURN THE SAME ROUTE.

E98 KHAYELITSHA - UMTATA

FROM THE TAXI RANK AT THE TREK GARAGE IN LANSDOWNE ROAD KHAYELITSHA, LEFT INTO MEW WAY, LEFT ONTO R300, ONTO N1, ALONG N1 TO BEAUFORT WEST, INTO DONKIN STREET, RIGHT INTO VOORTREKKER STREET, INTO R61, ALONG R61 TO ABERDEEN, LEFT ONTO R57 TO GRAAFF REINET, THEN ALONG THE R61 TO QUEENSTOWN,

RIGHT INTO ROBERTSON ROAD, RIGHT INTO CALDERWOOD STREET TO TAXI RANK IN CALDERWOOD STREET QUEENSTOWN, INTO R61 TO TAXI RANK IN UMTATA AND RETURN ALONG THE SAME ROUTE.

E97 KHAYELITSHA - MDANTSANE

FROM TAXI RANK AT THE TREK GARAGE IN KHAYELITSHA, INTO LANSDOWNE ROAD, LEFT INTO MEW WAY, RIGHT ONTO N2, ALONG N2 TO PORT ELIZABETH, INTO R72, ALONG R72 TO TAXI RANK IN MDANTSANE AND RETURN ALONG THE SAME ROUTE SUBJECT TO THE CONDITION THAT ON THE FORWARD JOURNEY NO PASSENGERS ARE PICKED -UP AFTER LEAVING KHAYELITSHA AND ON THE RETURN JOURNEY NO PASSENGERS ARE DROPPED-OFF BEFORE REACHING KHAYELITSHA.

061 KHAYELITSHA - MDANTSANE

FROM KHAYELITSHA LEFT INTO MEW WAY, RIGHT ONTO N2, PAST SOMERSET WEST, GRABOUW, CALEDON, SWELLENDAM, RIVERSDALE, GEORGE, KNYSNA, HUMANSDORP, PORT ELIZABETH, GRAHAMSTOWN TO FISH RIVER NEAR PEDDIE AND RAY TO KING WILLIAMS TOWN MDANTSANE AND RETURN THE SAME ROUTE.

M51 KHAYELITSHA - MATATIELE

FROM TAXI RANK AT THE TREK GARAGE IN LANSDOWNE ROAD KHAYELITSHA, LEFT INTO MEW-WAY, LEFT ONTO R300, ONTO N1 ALONG N1 TO BEAUFORT WEST, INTO DONKIN STREET, RIGHT INTO VOORTREKKER STREET, INTO R61 TO ABERDEEN, LEFT ONTO R57 TO GRAAF REINET, LEFT ONTO N10 TO MIDDELBURG, LEFT ONTO R58 TO STEYNSBURG, MOLTENO, DORDRECHT, ELLIOT, INDWE, MACLAER, MOUNT FLETCHER STRAIGHT TO MATATIELE AND RETURN THE SAME ROUTE.

E20 KHAYELITSHA - TSOLO

FROM TAXI RANK AT THE TREK GARAGE KHAYELITSHA, INTO LANSDOWNE ROAD, LEFT INTO MEW WAY, LEFT ONTO N2, ALONG N2, LEFT ONTO R300 TOWARDS N1, ONTO N1, ALONG N1 TO RICHMOND, RIGHT ONTO R398, ALONG R398 TO MIDDELBURG, ONTO R56, ALONG R56 TO INDWE, RIGHT ONTO R396, ALONG R396 TO TAXI RANK AT TSOLO AND RETURN ALONG THE SAME ROUTE.

OP.8322342. (2) MALIWA ELIAS E ID NO 5706066150084. (3) DISTRICT: WYNBERG. POSTAL ADDRESS: 51A NTULO STREET, CHRIS HANI- SITE C, KHAYELITSHA, 7784. (4) ADDITIONAL AUTHORITY, PERMIT NO. 1792356/1 FROM MALIWA ELIAS E (15 X PASSENGERS, DISTRICT: WYNBERG). (5) 1 X 15 PASSENGERS. (6) THE CONVEYANCE OF TAXI PASSENGERS. (7) AUTHORITY:

PERMIT NO. 1792356/1

132 KHAYELITSHA - BELLVILLE

E79 KUWAIT - HARARE

E81 KUWAIT - MACASSAR

E80 KUWAIT - MAKAZA

ADDITIONAL AUTHORITY

MINIBUS TAXI SERVICE

E9 KHAYELITSHA - EAST LONDON

FROM TAXI RANK AT THE TREK GARAGE IN KHAYELITSHA, INTO LANSDOWNE ROAD, LEFT INTO MEW WAY, RIGHT ONTO N2, ALONG N2 TO KING WILLIAMS TOWN, ALONG N2 TO THE AMALINDA OFF-RAMP IN EAST LONDON, PROCEED ALONG THE OFF-RAMP TO THE STOP STREET, TURN RIGHT INTO VOORTREKKER ROAD AND PROCEED ALONG VOORTREKKER ROAD WHICH BECOMES AMALINDA MAIN ROAD TO THE FRERE HOSPITAL, TURN RIGHT

INTO LENNOX ROAD AND PROCEED TO THE 4 WAY STOP AT THE ORIENTAL PLAZA, PROCEED ALONG MILNER ROAD TO THE STOP STREET, TURN RIGHT INTO ST. JOHN'S ROAD TO THE ROBOT, THEN TURN LEFT INTO NORTH WEST EXPRESS WAY, PROCEED ALONG NORTH WEST EXPRESS WAY WHICH BECOMES BUFFALO STREET, TURN INTO EAST LONDON TAXI CITY RANK AND RETURN.

C38 KHAYELITSHA - QUEENSTOWN

FROM THE TAXI RANK AT THE TREK GARAGE IN LANSDOWNE ROAD KHAYELITSHA, LEFT INTO MEW WAY, LEFT ONTO R300, ONTO N1, ALONG N1 TO BEAUFORT WEST, INTO DONKIN STREET, RIGHT INTO VOORTREKKER STREET, INTO R61, ALONG R61 TO ABERDEEN, LEFT ONTO R57 TO GRAAFF REINET, THEN ALONG THE R61 TO QUEENSTOWN, RIGHT INTO ROBERTSON ROAD, RIGHT INTO CALDERWOOD STREET TO TAXI RANK IN CALDERWOOD STREET QUEENSTOWN AND RETURN ALONG THE SAME ROUTE. F55 KHAYELITSHA - KING WILLIAMSTOWN

FROM TAXI RANK AT THE TREK GARAGE IN KHAYELITSHA, INTO LANSDOWNE ROAD, LEFT INTO MEW WAY, RIGHT ONTO N2, ALONG N2 TO KING WILLIAMSTOWN AND RETURN ALONG THE SAME ROUTE.

L79 KHAYELITSHA - LADY FRERE

FROM TAXI RANK AT THE TREK GARAGE IN LANSDOWNE ROAD KHAYELITSHA, LEFT INTO MEW WAY, LEFT ONTO R300, ONTO N1 ALONG N1 TO BEAUFORT WEST INTO DONKIN STREET, RIGHT INTO VOORTREKKER STREET, INTO R61, ALONG R61 TO ABERDEEN, LEFT ONTO R57 TO GRAAF REINET, THEN ALONG THE R61 TO QUEENSTOWN, STRAIGHT TO LADY FRERE AND RETURN THE SAME ROUTE.

E98 KHAYELITSHA - UMTATA

FROM THE TAXI RANK AT THE TREK GARAGE IN LANSDOWNE ROAD KHAYELITSHA, LEFT INTO MEW WAY, LEFT ONTO R300, ONTO N1, ALONG N1 TO BEAUFORT WEST, INTO DONKIN STREET, RIGHT INTO VOORTREKKER STREET, INTO R61, ALONG R61 TO ABERDEEN, LEFT ONTO R57 TO GRAAFF REINET, THEN ALONG THE R61 TO QUEENSTOWN, RIGHT INTO ROBERTSON ROAD, RIGHT INTO CALDERWOOD STREET TO TAXI RANK IN CALDERWOOD STREET QUEENSTOWN, INTO R61 TO TAXI RANK IN UMTATA AND RETURN ALONG THE SAME ROUTE.

E97 KHAYELITSHA - MDANTSANE

FROM TAXI RANK AT THE TREK GARAGE IN KHAYELITSHA, INTO LANSDOWNE ROAD, LEFT INTO MEW WAY, RIGHT ONTO N2, ALONG N2 TO PORT ELIZABETH, INTO R72, ALONG R72 TO TAXI RANK IN MDANTSANE AND RETURN ALONG THE SAME ROUTE SUBJECT TO THE CONDITION THAT ON THE FORWARD JOURNEY NO PASSENGERS ARE PICKED -UP AFTER LEAVING KHAYELITSHA AND ON THE RETURN JOURNEY NO PASSENGERS ARE DROPPED-OFF BEFORE REACHING KHAYELITSHA.

061 KHAYELITSHA - MDANTSANE

FROM KHAYELITSHA LEFT INTO MEW WAY, RIGHT ONTO N2, PAST SOMERSET WEST, GRABOUW, CALEDON, SWELLENDAM, RIVERSDALE, GEORGE, KNYSNA, HUMANSDORP, PORT ELIZABETH, GRAHAMSTOWN TO FISH RIVER NEAR PEDDIE AND RAY TO KING WILLIAMS TOWN MDANTSANE AND RETURN THE SAME ROUTE.

M51 KHAYELITSHA - MATATIELE

FROM TAXI RANK AT THE TREK GARAGE IN LANSDOWNE ROAD KHAYELITSHA, LEFT INTO MEW-WAY, LEFT ONTO R300, ONTO N1 ALONG N1 TO BEAUFORT WEST, INTO DONKIN STREET, RIGHT INTO VOORTREKKER STREET, INTO R61 TO ABERDEEN, LEFT ONTO R57 TO GRAAF REINET, LEFT ONTO N10 TO MIDDELBURG, LEFT ONTO R58 TO STEYNSBURG, MOLTENO, DORDRECHT, ELLIOT, INDWE, MACLAER, MOUNT FLETCHER STRAIGHT TO MATATIELE AND RETURN THE SAME ROUTE.

E20 KHAYELITSHA - TSOLO

FROM TAXI RANK AT THE TREK GARAGE KHAYELITSHA, INTO LANSDOWNE ROAD, LEFT INTO MEW WAY, LEFT ONTO N2, ALONG N2, LEFT ONTO R300 TOWARDS N1, ONTO N1, ALONG N1 TO RICHMOND, RIGHT ONTO R398, ALONG R398 TO MIDDELBURG, ONTO R56, ALONG R56 TO INDWE, RIGHT ONTO R396, ALONG R396 TO TAXI RANK AT TSOLO AND RETURN ALONG THE SAME ROUTE.

OP.8322352. (2) NENZANI KHINONGO K ID NO 6010106169082. (3) DISTRICT: WYNBERG. POSTAL ADDRESS: 4884 RUTH FIRST STREET, SAMORA MACHEL, MITCHELL'S PLAIN, 7785. (4) ADDITIONAL AUTHORITY, PERMIT NO. 1779392/4 FROM NENZANI KHINONGO K (15 X PASSENGERS, DISTRICT: WYNBERG). (5) 1 X 15 PASSENGERS. (6) THE CONVEYANCE OF TAXI PASSENGERS. (7) AUTHORITY:

PERMIT NO. 1779392/4

Q34 PHILLIPI - MITCHELLS PLAIN

Q37 NYANGA - VIA SAMORA MACHEL - MITCHELLS PLAIN

Q58 NYANGA - MITCHELLS PLAIN

QJO NTANGA - WITTOTILLES FLAT

Q62 NYANGA - MITCHELLS PLAIN

Q72 NYANGA - VIA LOWER CROSS ROADS - MITCHELLS PLAIN

Q73 NYANGA - VIA LOWER CROSS ROADS - MITCHELLS PLAIN

ADDITIONAL AUTHORITY

MINIBUS TAXI SERVICE

A56 NYANGA - EAST LONDON

FROM THE TAXI RANK IN NYANGA, INTO SITHANDDATU DRIVE, LEFT INTO ZWELITSHA DRIVE, LEFT INTO MILLER ROAD, RIGHT INTO OWEN ROAD, RIGHT INTO KLIPFONTEIN ROAD, LEFT INTO QUARRY ROAD, RIGHT INTO SETTLERS WAY (N2), ALONG N2 TO EAST LONDON AND RETURN ALONG THE SAME ROUTE.

J25 NYANGA - MOUNT FLETCHER

FROM NYANGA RANK ONTO VANGUARD DRIVE ONTO N1, PAARL ROUTE VIA MBEKWENI PAARL VIA WORCESTER, LAINGSBURG, BEAUFORT WEST TO GRAAFF-REINET ONTO R61 TO CRADOCK, TARKASTAD, QUEENSTOWN, LADY FRERE ONTO R56 TO ELLIOT, MACLEAR TO MOUNT FLETCHER AND RETURN.

C60 NYANGA - MATATIELE

FROM THE TAXI RANK IN NYANGA, INTO SITHANDDATU DRIVE, LEFT INTO ZWELITSHA DRIVE, LEFT INTO MILLER ROAD, RIGHT INTO OWEN ROAD, RIGHT INTO KLIPFONTEIN ROAD, LEFT INTO QUARRY ROAD, RIGHT INTO SETTLERS WAY (N2), LEFT ONTO R300, RIGHT ONTO N1, ALONG N1 TO HANOVER, LEFT ONTO N10 TO MIDDELBURG, LEFT ONTO R58 TO MATATIELE AND RETURN ALONG THE SAME ROUTE.

A53 NYANGA - UMTATA

FROM THE TAXI RANK IN NYANGA, INTO SITHANDDATU DRIVE, LEFT INTO ZWELITSHA DRIVE, LEFT INTO MILLER ROAD, RIGHT INTO OWEN ROAD, RIGHT INTO KLIPFONTEIN ROAD, LEFT INTO QUARRY ROAD, RIGHT INTO SETTLERS WAY (N2), LEFT ONTO R300, RIGHT ONTO N1, ALONG N1 TO BEAUFORT WEST, RIGHT ONTO R61, ALONG R61 TO ABERDEEN, LEFT ONTO R57 TO GRAAF-REINET, RIGHT ONTO R61 TO TAXI RANK IN UMTATA AND RETURN ALONG THE SAME ROUTE

A54 NYANGA - TELLE BRIDGE

FROM THE TAXI RANK IN NYANGA, INTO SITHANDDATU DRIVE, LEFT INTO ZWELITSHA

DRIVE, LEFT INTO MILLER ROAD, RIGHT INTO OWEN ROAD, RIGHT INTO KLIPFONTEIN ROAD, LEFT INTO QUARRY ROAD, RIGHT INTO SETTLERS WAY (N2), LEFT ONTO R300, RIGHT ONTO N1, ALONG N1 TO COLESBERG, RIGHT ONTO R58 TO LADY GREY, RIGHT ONTO R393 TO STERKSPRUIT ONTO PALMIET AT TELLE BRIDGE AND RETURN ALONG THE SAME ROUTE.

A55 NYANGA - KING WILLIAMSTOWN

FROM THE TAXI RANK IN NYANGA, INTO SITHANDDATU DRIVE, LEFT INTO ZWELITSHA DRIVE, LEFT INTO MILLER ROAD, RIGHT INTO OWEN ROAD, RIGHT INTO KLIPFONTEIN ROAD, LEFT INTO QUARRY ROAD, RIGHT INTO SETTLERS WAY (N2), LEFT ONTO R300, RIGHT ONTO N1, ALONG N1 TO BEAUFORT WEST, RIGHT ONTO R61, ALONG R61 TO ABERDEEN, LEFT ONTO R57 TO GRAAF-REINET, RIGHT ONTO R63 TO KEISKAMMAHOEK, PROCEED ALONG R352 TO TANDALA, LEFT ONTO N2 TO KING WILLIAMS TOWN, RIGHT INTO WELLINGTON STREET TO TAXI RANK IN KING WILLIAMS TOWN AND RETURN ALONG THE SAME ROUTE.

NYANGA - JOHANNESBURG

FROM NYANA TAXI RANK, TURN RIGHT INTO EMM'S DRIVE, TURN RIGHT INTO TERMINUS ROAD, TURN LEFT INTO NTLANGANISO ROAD, PROCEED STRAIGHT INTO M22, TURN RIGHT INTO R300, TURN RIGHT INTO N1 PAARL, INTO M22, TURN RIGHT INTO R300, TURN RIGHT INTO N1 PAARL, INTO HUGUENOT TUNNEL INTO WORCESTER INTO TOUWS RIVER, INTO N1 LAINSBURG, INTO N1 BEAUFORT WEST, INTO N1 THREE SISTERS, TURN LEFT INTO N12 VICTORIA WEST, INTO N12 BRITSTOWN, INTO N12 HOPE TOWN, INTO N12 KIMBERLEY, INTO N12 WARRENTON, INTO CARLTONVILLE, TURN RIGHT INTO M1 PROCEED STRAIGHT INTO SMITH STREET, TURN RIGHT INTO WANDERES STREET TO TAXI RANK IN JOHANNESBURG AND RETURN.

NAYANGA - JOHANNESBURG

FROM NYANA TAXI RANK, TURN RIGHT INTO EMM'S DRIVE, TURN RIGHT INTO TERMINUS ROAD, TURN LEFT INTO NTLANGANISO ROAD, PROCEED STRAIGHT INTO M22, TURN RIGHT INTO R300, TURN RIGHT INTO N1 PAARL, INTO M22, TURN RIGHT INTO R300, TURN RIGHT INTO N1 PAARL, INTO HUGUENOT TUNNEL INTO WORCESTER INTO TOUWS RIVER, INTO N1 LAINSBURG, INTO N1 BEAUFORT WEST, INTO N1 THREE SISTERS, TURN LEFT INTO N1, RICHMOND INTO HANOVER INTO COLESBURG TURN LEFT INTO N1 INTO BLOEMFONTEIN, TURN RIGHT INTO CHURCH STREET, PROCEED STRAIGHT INTO TAXI RANK IN BLOEMFONTEIN, DROP OFF BACK INTO CHURCH STREET, TURN RIGHT INTO N1 INTO N5 INTO WINBURG, TURN LEFT INTO VENTERSBURG, INTO KROONSTAD N1, INTO THE TOLGATE INTO SMITH STREET AND RETURN RIGHT INT WANDERES STREET TO TAXI RANK IN JOHANNESBURG AND RETURN.

OP.8322381. (2) PHILLIPS CELESTE C ID NO 7611090072080. (3) DISTRICT: WYNBERG. POSTAL ADDRESS: 22 WESLEY STREET, HEATHERDALE VILLAGE, BELGRAVIA, 7405. (4) NEW APPLICATION. (5) 1 X 7 PASSENGERS. (6) THE CONVEYANCE OF OTHER. (7) AUTHORITY: CHARTER SERVICE

FROM PICK UP POINTS SITUATED WITHIN A RADIUS OF 50 KILOMETRES FROM PLACE OF BUSINESS SITUATED AT 22 WESLEY STREET, HEARTHERDALE VILLAGE, BELGRAVIA TO POINTS WITHIN THE REPUBLIC OF SOUTH AFRICA AND RETURN.

OP.8322615. (2) BATTIS VELDEMA MARIA VM ID NO 6807280159080. (3) DISTRICT: CAPE TOWN. POSTAL ADDRESS: 12 MERLIN CRESCENT, CAMELOT, KUILSRIVIER, 7580. (4) ADDITIONAL AUTHORITY, PERMIT NO. 1828495/1 FROM BATTIS VELDEMA MARIA VM (15 X PASSENGERS, DISTRICT: CAPE TOWN). (5) 1 X 15 PASSENGERS. (6) THE CONVEYANCE OF OTHER. (7) AUTHORITY:

PERMIT NO. 1828495/1

CHARTER SERVIVE

FROM PICK UP POINTS WITHIN A RADIUS OF 10 KM FROM PLACE OF BUSINESS

SITUATED AT 12 MERLIN CRESCENT , CAMELOT, KUILSRIVER TO POINTS WITHIN THE WESTERN CAPE AND RETURN.

ADDITIONAL AUTHORITY

SCHOLARS SERVICES

THE CONVEYANCE OF LEARNERS FROM THEIR PLACE OF RESIDENCES IN CAMELOT, AVON PARK, SUNBIRD PARK AND SUMMERVILLE TO THEIR RESPECTIVE SCHOOLS NAMELY ROUXVILLE PRIMARY, KUILSRIVER PRIMARY, SAREPTA PRIMARY AND VROLIKE VINKIES EDUCARE AND RETURN.

TIMETABLE

MORNING: 06H30 - 07H45 AFTERNOON: 13H30 - 15H30

CHARTER SERVICES

FROM PICK UP POINTS WITHIN A RADIUS OF 30 KILOMETRES FROM PLACE OF BUSINESS SITUATED AT 12 MERLIN CRESCENT, CAMELOT, KUILS RIVER TO POINTS WITHIN THE REPUBLIC OF SOUTH AFRICA AND RETURN.

OP.8322617. (2) ILUKA TOURISM INVESTMENTS PTY LTD ID NO 200802411407. (3) DISTRICT: CAPE TOWN. POSTAL ADDRESS: 29 CARLISLE STREET, ENTRANCE IN HOLMAS STR, PAARDEN EILAND, 7405 C/O MR B I MISKEY 6 TIERHOUT STREET, BLOMMENDAL, BELLVILLE, 7530. (4) NEW APPLICATION. (5) 1 X 21 PASSENGERS. (6) THE CONVEYANCE OF TOURISTS. (7) AUTHORITY: TOURIST SERVICE

FROM POINTS SITUATED WITHIN A RADIUS OF 40 KILOMETRES FROM HOLDERS PLACE OF BUSINESS SITUATED AT 29 CARLISLE STREET, PAARDEN EILAND TO POINTS SITUATED WITHIN BOUNDARIES OF THE REPUBLIC OF SOUTH AFRICA AND RETURN.

OP.8322618. (2) ILUKA TOURISM INVESTMENTS PTY LTD ID NO 200802411407. (3) DISTRICT: CAPE TOWN. POSTAL ADDRESS: 29 CARLISLE STREET, ENTRANCE IN HOLMAS STR, PAARDEN EILAND, 7405 C/O MR B I MISKEY 6 TIERHOUT STREET, BLOMMENDAL, BELLVILLE, 7530. (4) NEW APPLICATION. (5) 1 X 21 PASSENGERS. (6) THE CONVEYANCE OF TOURISTS. (7) AUTHORITY: SEE APPLICATION NUMBER 8322617 FOR DETAILED ROUTE DESCRIPTION.

OP.8322621. (2) MOTAUNG TEBOHO TIMOTHY TT ID NO 5812175294084. (3) DISTRICT: WORCESTER. POSTAL ADDRESS: NUY WYNKELDER, POSBUS 5225, POSBUS 5225, 6850. (4) ADDITIONAL AUTHORITY, PERMIT NO. 1801717/1 FROM MOTAUNG TEBOHO TIMOTHY TT (15 X PASSENGERS, DISTRICT: WORCESTER). (5) 1 X 15 PASSENGERS. (6) THE CONVEYANCE OF TAXI PASSENGERS. (7) AUTHORITY:

PERMIT NO. 1801717/1

972 WORCESTER - WORCESTER

R85 WORCESTER - MOUNTAIN MILL

R86 WORCESTER - BRANDWACHT

R87 WORCESTER - BREERIVIER

R88 WORCESTER - DE WET

R89 WORCESTER - NUY

R90 WORCESTER - BOSSIESVELD

R91 WORCESTER - HAMANSHOF SHOP

A87 WORCESTER - BELLVILLE

ADDITIONAL AUTHORITY

C39 WORCESTER - QUEENSTOWN

FROM TAXI RANK IN TULBAGH STREET WORCESTER, RIGHT INTO TULBAGH STREET, LEFT INTO BARING STREET, LEFT INTO KERK STREET, LEFT INTO RIEBEECK STREET, RIGHT ONTO N1, ALONG N1 TO BEAUFORT WEST, IN DONKIN STREET, RIGHT INTO VOORTEKKER STREET, INTO R61, ALONG R61 TO ABERDEEN, LEFT ONTO R57 TO GRAAFF REINET, INTO KOLLEGE STREET TO CHURCH STREET GRAAFF REINET, RIGHT TO CALEDON STREET, ALONG R57, THEN ALONG THE R61 TO CRADOCK, INTO MORTIMER STREET CRADOCK, ALONG R32 TO COOKHOUSE, BACK ALONG R32 TO CRADOCK, THEN ALONG R61 TO QUEENSTOWN, RIGHT INTO ROBERTSON ROAD, RIGHT INTO CALDERWOOD STREET TO TAXI RANK IN CALDERWOOD STREET QUEENSTOWN AND RETURN ALONG THE SAME ROUTE. F5 WORCESTER - MDANTSANE

FROM TAXI RANK IN TULBAGH STREET WORCESTER, LEFT INTO TULBAGH STREET, RIGHT INTO BARING STREET, LEFT INTO KERK STREET, LEFT INTO RIEBEECK STREET, RIGHT ONTO N1, ALONG N1 TO BEAUFORT WEST, RIGHT INTO R61, ALONG R61 TOWARDS GRAAFF REINETTE, TURN RIGHT TO PPORT ELIZABETH, THROUGH JANSENVILLE, SOMERSET EAST, ADELAIDE, FORT BEAUFORT, MADALA, ALICE, KING WILLIAMS TOWN TO MDANTSANE AND RETURN ALONG THE SAME ROUTE.

C40 WORCESTER - COFFEE BAY

FROM TAXI RANK IN TULBAGH STREET WORCESTER, RIGHT INTO TULBAGH STREET, LEFT INTO BARING STREET, LEFT INTO KERK STREET, LEFT INTO RIEBEECK STREET, RIGHT ONTO N1, ALONG N1 TO BEAUFORT WEST, IN DONKIN STREET, RIGHT INTO VOORTEKKER STREET, INTO R61, ALONG R61 TO ABERDEEN, LEFT ONTO R57 TO GRAAFF REINET, INTO KOLLEGE STREET TO CHURCH STREET GRAAFF REINET, RIGHT TO CALEDON STREET, ALONG R57, THEN ALONG THE R61 TO CRADOCK, INTO MORTIMER STREET CRADOCK, ALONG R32 TO COOKHOUSE, BACK ALONG R32 TO CRADOCK, THEN ALONG R61 TO QUEENSTOWN, RIGHT INTO ROBERTSON ROAD, RIGHT INTO CALDERWOOD STREET TO TAXI RANK IN CALDERWOOD STREET QUEENSTOWN, RIGHT INTO CATHCART ROAD, ALONG R61 THROUGH COFIMVABA, ENCOBO, UMTATA TO COFFEE BAY AND RETURN ALONG THE SAME ROUTE.

C41 WORCESTER - CALA

FROM TAXI RANK IN TULBAGH STREET WORCESTER, RIGHT INTO TULBAGH STREET, LEFT INTO BARING STREET, LEFT INTO KERK STREET, LEFT INTO RIEBEECK STREET, RIGHT ONTO N1, ALONG N1 TO BEAUFORT WEST, IN DONKIN STREET, RIGHT INTO VOORTEKKER STREET, INTO R61, ALONG R61 TO GRAAFF REINETT, ALONG R63 TO DIMBAZA, ONTO N2 TO KING WILLIAM'S TOWN, ALONG R30 TO QUEENSTOWN, ALONG R393 TO CALA AND RETURN ALONG THE SAME ROUTE.

C42 WORCESTER - MOUNT FLETCHER

FROM TAXI RANK IN TULBAGH STREET WORCESTER, RIGHT INTO TULBAGH STREET, LEFT INTO BARING STREET, LEFT INTO KERK STREET, LEFT INTO RIEBEECK STREET, RIGHT ONTO N1, ALONG N1 TO HANOVER, RIGHT INTO R32 TO MIDDLEBURG, ALONG THE R56 TO MACLEAR, RIGHT ON R396 TO TSOLO, LEFT ONTO N2 TO HARDING, RETURN ONTO N2 TO KOKSTAD, ONTO R56 TO MOUNT FLETCHER AND RETURN ALONG THE SAME ROUTE. C43 WORCESTER - IDUTYWA

FROM TAXI RANK IN TULBAGH STREET WORCESTER, RIGHT INTO TULBAGH STREET, LEFT INTO BARING STREET, OVER KERK STREET, LEFT INTO HIGH STREET, RIGHT ONTO R60 THROUGH ROBERTSON AND ASHTON, RIGHT TO SWELLENDAM, LEFT ONTO N2, ALONG N2 TO COLCHESTER, RIGHT INTO R72 TO EAST LONDON, LEFT ONTO N2 TO IDUTYWA AND RETURN ALONG THE SAME ROUTE.

C44 WORCESTER - DORDRECHT

FROM TAXI RANK IN TULBAGH STREET WORCESTER, RIGHT INTO TULBAGH STREET, LEFT INTO BARING STREET, LEFT INTO KERK STREET, LEFT INTO RIEBEECK STREET, RIGHT ONTO N1, ALONG N1 TO BEAUFORT WEST, IN DONKIN STREET, RIGHT INTO VOORTEKKER STREET, INTO R61, ALONG R61 TO ABERDEEN, LEFT ONTO R57 TO GRAAFF REINET, INTO KOLLEGE STREET TO CHURCH STREET GRAAFF REINET, RIGHT TO CALEDON STREET, ALONG R57, THEN ALONG THE R61 TO CRADOCK, INTO MORTIMER STREET CRADOCK, ALONG R32 TO COOKHOUSE, LEFT ONTO R61 THROUGH TARKASTAD, LEFT INTO CATHCART ROAD, LEFT TO DORDRECHT TO TAXI RANK AT DORDRECHT AND RETURN ALONG THE SAME ROUTE.

C45 WORCESTER - INDWE

FROM TAXI RANK IN TULBAGH STREET WORCESTER, RIGHT INTO TULBAGH STREET, LEFT INTO BARING STREET, LEFT INTO KERK STREET, LEFT INTO RIEBEECK STREET, RIGHT ONTO N1, ALONG N1 TO HANOVER, RIGHT INTO R32 TO MIDDELBURG, INTO R56 TO LADY FRERE, INTO R396 TO TAXI RANK IN INDWE AND RETURN ALONG THE SAME ROUTE.

C46 WORCESTER - KING WILLIAMSTOWN

FROM TAXI RANK IN TULBAGH STREET WORCESTER, RIGHT INTO TULBAGH STREET, LEFT INTO BARING STREET, OVER KERK STREET, LEFT INTO HIGH STREET, RIGHT ONTO R60 THROUGH ROBERTSON AND ASHTON, RIGHT TO SWELLENDAM, LEFT ONTO N2, ALONG N2 TO TAXI RANK IN KING WILLIAMSTOWN AND RETURN ALONG THE SAME ROUTE. C47 WORCESTER - BUTTERWORTH

FROM TAXI RANK IN TULBAGH STREET WORCESTER, RIGHT INTO TULBAGH STREET, LEFT INTO BARING STREET, LEFT INTO KERK STREET, LEFT INTO RIEBEECK STREET, RIGHT ONTO N1, ALONG N1 TO BEAUFORT WEST, IN DONKIN STREET, RIGHT INTO VOORTEKKER STREET, INTO R61, ALONG R61 TO ABERDEEN, LEFT ONTO R57 TO GRAAFF-REINET, ALONG R57 TO TAXI RANK IN WELLOW VALLEY STREET BUTTERWORTH AND RETURN ALONG THE SAME ROUTE.

C48 WORCESTER - STERKSPRUIT

FROM TAXI RANK IN TULBAGH STREET WORCESTER, RIGHT INTO TULBAGH STREET, LEFT INTO BARING STREET, LEFT INTO KERK STREET, LEFT INTO RIEBEECK STREET, RIGHT ONTO N1, ALONG N1 TO COLESBERG, RIGHT ONTO R58, ALONG R58 TO LADY GREY, INTO R605 TO TAXI RANK IN STERKSPRUIT AND RETURN ALONG THE SAME ROUTE. E82 WORCESTER - UMTATA

FROM TAXI RANK IN TULBAGH STREET WORCESTER, LEFT INTO TULBAGH STREET, RIGHT INTO BARING STREET, LEFT INTO KERK STREET, LEFT INTO RIEBEECK STREET, RIGHT ONTO N1, ALONG N1 TO BEAUFORT WEST, IN DONKIN STREET, RIGHT INTO VOORTEKKER STREET, INTO R61, ALONG R61 TO ABERDEEN, LEFT ONTO R57 TO GRAAFF REINET, INTO KOLLEGE STREET TO CHURCH STREET GRAAFF REINET, RIGHT TO CALEDON STREET, ALONG R57, THEN ALONG THE R61 TO CRADOCK, INTO MORTIMER STREET CRADOCK, ALONG R32 TO COOKHOUSE, BACK ALONG R32 TO CRADOCK, THEN ALONG R61 TO QUEENSTOWN, RIGHT INTO ROBERTSON ROAD, RIGHT INTO CALDERWOOD STREET TO TAXI RANK IN CALDERWOOD STREET QUEENSTOWN, RIGHT INTO CATHCART ROAD, ALONG R61 TO TAXI RANK IN UMTATA AND RETURN ALONG THE SAME ROUTE.

OP.8322633. (2) INTERCAPE FERREIRA MAINLINER (PTY) LTD ID NO 199400575807. (3) DISTRICT: CAPE TOWN. POSTAL ADDRESS: P.O BOX 618, BELLVILLE, 7535. (4) AMMENDMENT OF ROUTE, PERMIT NO. 1824833/2 FROM INTERCAPE FERREIRA MAINLINER (PTY) LTD (57 X PASSENGERS, DISTRICT: CAPE TOWN). (5) 1 X 57 PASSENGERS. (6) THE CONVEYANCE OF OTHER. (7) AUTHORITY:

PERMIT NO. 1824833/2 AMENDMENT OF ROUTE

CAPE TOWN TO EAST LONDON VIA QUEENSTOWN

PASSENGERS WITH THEIR PERSONAL EFFECTS AND LUGGAGE:

DEPART CAPE TOWN RAILWAY STATION (INTERCAPE OFFICE) VIA HERTZOG BOULEVARD ONTO N1 TOWARDS BELLVILLE INTERCAPE OFFICE (INTERCAPE OFFICE, MABEL STREET NR 8, TURN OFF FROM DURBAN ROAD). TURN BACK TOWARDS N1 TAKE R300 TURN OFF TOWARDS N2. ON THE N2 IN THE DIRECTION OF SOMERSET WEST SHELL GARAGE ON THE N2.

ALTERNATIVE ROUTE FROM BELLVILLE STAY ON N1 TOWARDS PAARL (MONUMENT MOTORS) AND THEN VIA STELLENBOSCH (MERRIMAN AVENUE BUS STOP UNDER FOOTBRIDGE NEAR NEELSIE) TOWARDS SOMERSET WEST VIA R44 AND R304

BACK TOWARDS N2 TOWARDS CALEDON (LG TRAVEL, JOUBERT STREET), STAY ON THE N2 AND STOP AT RIVIERSONDEREND (SHELL ULTRA CITY / CALTEX). DEPART IN DIRECTION SWELLENDAM TURN LEFT AT R60 AND TURN RIGHT INTO VOORTREKKER STREET AND STOP AT SWELLENGREBEL HOTEL AND BACK ON THE N2 TOWARDS HEIDELBERG VIA BUFFELJAGSRIVIER. TURN LEFT AT R322 AND STOP AT HEIDELBERG (WIMPY 1STOP). BACK ON THE N2 TOWARDS RIVERSDAL (NISSAN GARAGE NEXT TO TOTAL TAKE AWAYS), ALBERTINIA (DENNEGEUR /SHELL GARAGE) ON N2 AND TAKE TURN LEFT ON R102 TOWARDS MOSSEL BAY (SHELL TRUCKPORT VOORBAAI. DEPART STOP AT MOSSEL BAY TOWARDS GEORGE VIA N2 EN ROUTE R431 TILL YORK STREET TURN RIGHT AT CJ LANGENHOVEN TOWARDS GEORGE STATION (INTERCAPE OFFICE / STATION STREET). DEPART GEORGE SASOL GARAGE TO OUDTSHOORN (OXIGIM, QUEENS MALL) VIA CJ LANGENHOVEN STREET OVER THE OUTENIQUA PASS R62/R29. DEPART OUDTSHOORN ON THE R29 (N12) TO DE RUST AND THEN R541 TILL R339 TOWARDS UNIONDALE, FOLLOW N9 TO WILLOWMORE (WILLOWMORE HOTEL), GRAAFF-REINET (GEM ENGEN GARAGE) STAY ON N9 TILL R61 AND TURN RIGHT TOWARDS CRADOCK (STRUWIG MOTORS) AND TARKASTAD (TARKASTAD CAFÉ, MAIN ROAD). AT CROSSING IF R61 AND N6 TURN RIGHT TOWARDS QUEENSTOWN (INTERCAPE OFFICE). DEPART QUEENSTOWN (ENGEN GARAGE, CORNER OF CATHCART AND GRIFFITH ROAD) STAY ON THE N6 CATHCART (ROYAL HOTEL, MAIN CORNER OF MAIN AND CARNAVON ROAD), STUTTERHEIM (STUTTERHEIM DELTA (SHELL), CORNER OF MACLEAN STREET AND HILL), KING WILLIAMSTOWN (AL GREGGO SERVICE STATION, BP GARAGE). TURN LEFT ON N2 HIGH WAY TOWARDS MDANTSANE (SUNRISE MOTORS, BP GARAGE). STAY ON N2 AND TAKE R72 NORTH/EAST EXPRESSWAY TO EAST LONDON STATION (RAILWAY STATION) VIA COMMERCIAL STREET AND EAST LONDON BEACH FRONT (INTERCAPE OFFICE, WINDMILL PARK / MOORE STREET) ALTERNATIVELY FROM QUEENSTOWN FOLLOW R67 WITTLESEA, SADA, SEYMOUR, BLINKWATER, FORT BEAUFORT FOLLOWS R63 ALICE, FORT HARE AND MIDDLEDRIFT TAKES N2 KING WILLIAM'S TOWN, MDANTSANE AND N6 TURNOFF TO EAST LONDON AND RETURN VIA THE SAME ROUTE.

ROUTES THROUGH A TOWN MAY BE CHANGED TO APPLY TO THE TERMS AND CONDITIONS AUTHORITIES. THE PERMIT HOLDER IS NOT OBLIGED TO ARRANGE A TRIP IF THERE IS NO CONFIRMED BOOKINGS ON THE SPECIFIC ROUTE. CERTAIN PORTIONS OF THE ROUTE OR THE WHOLE ROUTE MAY BE TAKEN IF REQUIRED. THE PERMIT HOLDER IS PERMITTED TO COORDINATE ALL TRIPS AND ROUTES TO BE JOINED. PERMIT HOLDER TO DEVIATE FROM TIME TABLE ON ANY TRIP 4 HOURS BEFORE OR AFTER AS STIPULATED ON THE TIME TABLE

FORWARD JOURNEY:

TIME	STOP
NONE/1630	CAPE TOWN - INTERCAPE OFFICE, RAILWAY STATION / TOURIST INFORMATION
1700/1710	BELLVILLE – INTERCAPE OFFICE, MABEL STREET
1745/1750	SOMERSET WEST – SHELL GARAGE, ON THE N2
1850/1855	CALEDON - LG TRAVEL, DE POSSEL AND JOUBERT STREET
1930/1950	RIVIERSONDEREND - OVERBERG STAR STOP
2025/2030	SWELLENDAM - SWELLENGREBEL HOTEL / VEGETABLE MARKET,
VOORTREKKER	STREET
2110/2115	HEIDELBERG - WIMPY, ENGEN GARAGE, N2
2135/2140	RIVERSDAL - NISSAN GARAGE (NEXT TO TOTAL TAKE AWAYS RESTAURANT)
2205/2210	ALBERTINIA - DENNEGEUR (SHELL GARAGE)
2240/2300	MOSSEL BAY - SHELL TRUCKPORT VOORBAAI
2355/2335	GEORGE STATION - INTERCAPE OFFICE, GEORGE STATION, STATION STREET
2340/2350	GEORGE - SASOL GARAGE, N2, OPPOSITE RADERMACHERS NURSERY
0055/0100	OUDTSHOORN - OXIGIM OUFENS MALL VOORTREKKER ROAD

0240/0245	WILLOWMORE - WILLOMORE HOTEL, DIE HERBERG, KNYSNA STREET
0435/0500	GRAAFF – REINET - GEM ENGEN GARAGE, CHURCH STREET
0630/0635	CRADOCK - STRUWIG MOTORS
0725/0730	TARKASTAD - TARKASTAD CAFE, MAIN ROAD
0815/0820	QUEENSTOWN OFFICE - INTERCAPE OFFICE, CORNER OF CATHCART AND
GRIFFITH ROAD	
0825/0830	QUEENSTOWN - INTERCAPE OFFICE, NEXT TO SASOL GARAGE IN CARTHCART
ROAD	
0910/0915	CATHGART - ROYAL HOTEL, CORNER OF MAIN AND CARNAVON ROAD.
1000/1010	STUTTERHEIM - STUTTERHEIM DELTA (SHELL), CORNER OF MACLEAN STREET
AND HILL	
1055/1100	KING WILLIAMS TOWN - RAILWAY STATION, GREY STREET
1150/1155	EAST LONDON STATION - RAILWAY STATION
1215/NONE	EAST LONDON - INTERCAPE OFFICE, WINDMILL PARK, MOORE STREET

RETURN JOURNEY:

STOP

TIME

NONE/1100	EAST LONDON - INTERCAPE OFFICE, WINDMILL PARK, MOORE STREET BEACH
FRONT	,
1110/1115	EAST LONDON STATION - RAILWAY STATION
1150/1155	KING WILLIAMS TOWN - RAILWAY STATION, GREY STREET
1220/1225	STUTTERHEIM - STUTTERHEIM DELTA (SHELL), CORNER OF MACLEAN STREET
AND HILL	
1255/1300	CATHGART - ROYAL HOTEL, CORNER OF MAIN AND CARNAVON ROAD.
1320/1325	QUEENSTOWN - ENGEN GARAGE, CORNER CATHCART AND GRIFFITH ROAD
1325/1330	QUEENSTOWN OFFICE - INTERCAPE OFFICE, CORNER OF CATHCART AND
GRIFFITH ROAD	
1405/1410	TARKASTAD - TARKASTAD CAFE, MAIN ROAD
1500/1505	CRADOCK - STRUWIG MOTORS
1640/1700	GRAAFF-REINET - GEM ENGEN GARAGE, CHURCH STREET
1855/1900	WILLOWMORE - WILLOMORE HOTEL, DIE HERBERG, KNYSNA STREET
2040/2045	OUDTSHOORN - OXIGIM, QUEENS MALL, VOORTREKKER ROAD.
2210/2140	GEORGE STATION - INTERCAPE OFFICE, GEORGE STATION, STATION STREET
2145/2155	GEORGE - SASOL GARAGE, N2, OPPOSITE RADERMACHERS NURSERY
2230/2250	MOSSEL BAY - SHELL TRUCKPORT VOORBAAI
2330/2335	ALBERTINIA - DENNEGEUR (SHELL GARAGE)
0005/0010	RIVERSDAL - NISSAN GARAGE (NEXT TO TOTAL TAKE AWAYS RESTAURANT)
0035/0040	HEIDELBERG - WIMPY, ENGEN GARAGE, N2
0120/0125	SWELLENDAM - SWELLENGREBEL HOTEL / VEGETABLE MARKET,
VOORTREKKER	RISTREET
0215/0235	RIVIERSONDEREND - OVERBERG STAR STOP
0305/0310	CALEDON - LG TRAVEL, DE POSSEL AND JOUBERT STREET
0410/0415	SOMERSET WEST - SHELL GARAGE, ON THE N2
0520/0530	BELLVILLE – INTERCAPE OFFICE, MABEL STREET
0500/NONE	CAPE TOWN - INTERCAPE OFFICE, RAILWAY STATION / TOURIST INFORMATION
CAPE TOWN TO	PORT ELIZABETH VIA MOSSEL BAY (DAY AND NIGHT SERVICE)

PASSENGERS WITH THEIR PERSONAL EFFECTS AND LUGGAGE:

DEPART CAPE TOWN RAILWAY STATION (INTERCAPE OFFICE) VIA HERTZOG BOULEVARD ONTO N1 TOWARDS BELLVILLE INTERCAPE OFFICE (INTERCAPE OFFICE, MABEL STREET NR 8, TURN OFF FROM DURBAN ROAD). TURN BACK TOWARDS N1 TAKE R300 TURN OFF TOWARDS N2. ON THE N2 IN THE DIRECTION OF SOMERSET WEST SHELL GARAGE ON THE N2.

ALTERNATIVE ROUTE FROM BELLVILLE STAY ON N1 TOWARDS PAARL (MONUMENT MOTORS) AND THEN VIA STELLENBOSCH (MERRIMAN AVENUE BUS STOP UNDER FOOTBRIDGE NEAR NEELSIE) TOWARDS SOMERSET WEST VIA R44 AND R304

BACK TOWARDS N2 TOWARDS CALEDON (LG TRAVEL, JOUBERT STREET), STAY ON THE N2 AND STOP AT RIVIERSONDEREND (SHELL ULTRA CITY / CALTEX) DEPART IN DIRECTION SWELLENDAM TURN LEFT AT R60 AND TURN RIGHT INTO VOORTREKKER STREET AND STOP AT

SWELLENGREBEL HOTEL AND BACK ON THE N2 TOWARDS HEIDELBERG VIA BUFFELJAGSRIVIER. TURN LEFT AT R322 AND STOP AT HEIDELBERG (WIMPY 1STOP). BACK ON THE N2 TOWARDS RIVERSDAL (NISSAN GARAGE NEXT TO TOTAL TAKE AWAYS), ALBERTINIA (DENNEGEUR /SHELL GARAGE) ON N2 AND TAKE TURN LEFT ON R102 TOWARDS MOSSEL BAY (SHELL TRUCK PORT VOORBAAI)

DEPART STOP AT MOSSEL BAY TOWARDS GEORGE VIA N2 EN ROUTE R431 TILL YORK STREET TURN RIGHT AT CJ LANGENHOVEN TOWARDS GEORGE STATION (INTERCAPE OFFICE / STATION STREET). DEPART GEORGE SASOL GARAGE ON THE N2 VIA KNYSNA WAY TOWARDS N2 AND STOP AT SEDGEFIELD (HARDWARE AND ELECTRICAL SUPPLIES) OF THE N2 TAKE WATERFRONT DRIVE TOWARDS KNYSNA WATERFRONT (STATION). MOVE TOWARDS N2 VIA WATERFRONT DRIVE DIRECTION PLETTENBERG BAY (SHELL ULTRA CITY AT WHISTLE STOP) STAY ON THE N2 AND STOP AT STORMSRIVER BRIDGE (TOTAL GARAGE) TURN LEFT OF N2 ONTO ROUTE 665 AND TURN INTO VOORTREKKER ROAD TOWARDS HUMANSDORP (ENGEN 1 STOP) AND JEFFREYS BAY (CALTEX WAVELANDS, ST FRANCIS STREET). DEPART JEFFREYS BAY IN DIRECTION PORT ELIZABETH VIA GREAT WEST WAY TAKE CAPE ROAD R102 TURN OFF TOWARDS PORT ELIZABETH PERRIDGE VALE (INTERCAPE OFFICE) AND MOVE TOWARDS CITY CENTRE VIA STRAND STREET TOWARDS ALGOA BUS TERMINUS AND STOP AT INTERCAPE OFFICE AT CORNER OF FLEMMING AND NORTH UNION STREET. FOLLOW THE ROUTE VIA N2 BACK TOWARDS CAPE TOWN.

ROUTES THROUGH A TOWN MAY BE CHANGED TO APPLY TO THE TERMS AND CONDITIONS AUTHORITIES. THE PERMIT HOLDER IS NOT OBLIGED TO ARRANGE A TRIP IF THERE IS NO CONFIRMED BOOKINGS ON THE SPECIFIC ROUTE. CERTAIN PORTIONS OF THE ROUTE OR THE WHOLE ROUTE MAY BE TAKEN IF REQUIRED. THE PERMIT HOLDER IS PERMITTED TO CO-ORDINATE ALL TRIPS AND ROUTES TO BE JOINED. PERMIT HOLDER TO DEVIATE FROM TIME TABLE ON ANY TRIP 4 HOURS BEFORE OR AFTER AS STIPULATED ON THE TIME TABLE

FORWARD JOURNEY:

NONE/0600 CAPE TOWN - INTERCAPE OFFICE, RAILWAY STATION / TOURIST INFORMATION

0625/0635 BELLVILLE – INTERCAPE OFFICE, MABEL STREET

NONE/0545 PAARL - MONUMENT MOTORS, CORNER OF SUID STREET AND MAIN STREET

(SHELL GARAGE)

0625/0630 STELLENBOSCH - MERRIMAN AVENUE BUS STOP UNDER FOOTBRIDGE (NEAR

NEELSIE)

0715/0720 SOMERSET WEST – SHELL GARAGE ON THE N2

0815/0820 CALEDON - LG TRAVEL, DE POSSEL AND JOUBERT STREET

0900/0915 RIVIERSONDEREND - OVERBERG STAR STOP

1000/1005 SWELLENDAM - SWELLENGREBEL HOTEL / VEGETABLE MARKET,

VOORTREKKER STREET

1050/1055 RIVERSDAL - NISSAN GARAGE (NEXT TO TOTAL TAKE AWAYS RESTAURANT)

1155/1210 MOSSEL BAY - SHELL TRUCKPORT VOORBAAI

1310/1240 GEORGE STATION - INTERCAPE OFFICE, GEORGE STATION, STATION STREET

1250/1255 GEORGE - SASOL GARAGE, N2, OPPOSITE RADERMACHERS NURSERY

1330/1335 SEDGEFIELD - SHELL GARAGE, MAIN ROAD

1410/1415 KNYSNA - WATERFRONT, STATION

1440/1445 PLETTENBERG BAY - SHELL ULTRA CITY AT STEERS

1540/1600 STORMSRIVIER - BRIDGE TOTAL GARAGE

1650/1655 HUMANSDORP - ENGEN 1 STOP, 20 VOORTREKKER ROAD
1705/1710 JEFFREYS BAY - CALTEX MENTOORS, ST FRANCIS STREET
1800/1805 UITENHAGE – TOTAL CANNON HILL, CALEDON STREET

1840/1845 PORT ELIZABETH - INTERCAPE OFFICE, CORNER OF NILE AND STOREY ROAD.

(PERRIDGE VALE)

1900/NONE PORT ELIZABETH - INTERCAPE OFFICE, CORNER OF FLEMMING AND NORTH UNION STREET

RETURN JOURNEY:

TIME STOP

PORT ELIZABETH - INTERCAPE OFFICE, CORNER OF FLEMMING AND NORTH NONE/0600 **UNION STREET** PORT ELIZABETH - INTERCAPE OFFICE, CORNER OF NILE AND STOREY ROAD. 0610/0630 (PERRIDGE VALE) 0700/0705 UITENHAGE - TOTAL CANNON HILL, CALEDON STREET 0800/0805 JEFFREYS BAY - CALTEX MENTOORS PLAZA, ST FRANCIS STREET 0825/0830 HUMANSDORP - ENGEN 1 STOP. 20 VOORTREKKER ROAD 0925/0940 STORMSRIVIER - BRIDGE TOTAL GARAGE 0940/0955 PLETTENBERG BAY - SHELL ULTRA CITY AND STEERS 1100/1105 KNYSNA - WATERFRONT, STATION 1130/1135 SEDGEFIELD - SHELL GARAGE, MAIN ROAD 1145/1150 GEORGE STATION - INTERCAPE OFFICE, GEORGE STATION, STATION STREET 1205/1210 GEORGE - SASOL GARAGE, N2, OPPOSITE RADERMACHERS NURSERY MOSSEL BAY - SHELL TRUCK PORT VOORBAAI 1250/1300 RIVERSDAL - NISSAN GARAGE (NEXT TO TOTAL TAKE AWAYS RESTAURANT) 1410/1415 1505/1510 SWELLENDAM - SWELLENGREBEL HOTEL / VEGETABLE MARKET VOORTREKKER STREET RIVIERSONDEREND - OVERBERG STAR STOP 1550/1600 CALEDON - LG TRAVEL, DE POSSEL AND JOUBERT STREET 1605/1610 SOMERSET WEST - SHELL GARAGE ON THE N2 1755/1800 STELLENBOSCH - MERRIMAN AVENUE BUS STOP UNDER FOOTBRIDGE (NEAR 1830/1835 NEELSIE) PAARL - MONUMENT MOTORS, CORNER OF SUID STREET AND MAIN STREET 1855/NONE (SHELL GARAGE) BELLVILLE - INTERCAPE OFFICE MABEL STREET 1840/1845 1915/NONE CAPE TOWN - INTERCAPE OFFICE, RAILWAY STATION / TOURIST INFORMATION **FORWARD JOURNEY:** TIME STOP NONE/1800 CAPE TOWN - INTERCAPE OFFICE, RAILWAY STATION / TOURIST INFORMATION 1825/1835 BELLVILLE - INTERCAPE OFFICE MABEL STREET NONE/1745 PAARL - MONUMENT MOTORS, CORNER OF SUID STREET AND MAIN STREET (SHELL GARAGE) STELLENBOSCH - MERRIMAN AVENUE BUS STOP UNDER FOOTBRIDGE (NEAR 1825/1830 NEELSIE) SOMERSET WEST - SHELL GARAGE ON THE N2 1915/1920 2030/2035 CALEDON - LG TRAVEL, DE POSSEL AND JOUBERT STREET 2110/2125 RIVIERSONDEREND - OVERBERG STAR STOP 2200/2205 SWELLENDAM - SWELLENGREBEL HOTEL / VEGETABLE MARKET, VOORTREKKER STREET RIVERSDAL - NISSAN GARAGE (NEXT TO TOTAL TAKE AWAYS RESTAURANT) 2250/2255 0005/0010 MOSSEL BAY - SHELL TRUCKPORT VOORBAAI 0110/0040 GEORGE STATION - INTERCAPE OFFICE, GEORGE STATION, STATION STREET 0050/0055 GEORGE - SASOL GARAGE, N2, OPPOSITE RADERMACHERS NURSERY 0130/0135 SEDGEFIELD - SHELL GARAGE, MAIN ROAD 0200/0205 KNYSNA - WATERFRONT, STATION PLETTENBERG BAY - SHELL ULTRA CITY AT STEERS 0240/0245 STORMSRIVIER - BRIDGE TOTAL GARAGE 0325/0330 HUMANSDORP - ENGEN 1 STOP, 20 VOORTREKKER ROAD 0430/0445 JEFFREYS BAY - CALTEX MENTOORS, ST FRANCIS STREET 0505/0510 PORT ELIZABETH - INTERCAPE OFFICE, CORNER OF NILE AND STOREY ROAD. 0605/0615 (PERRIDGE VALE) PORT ELIZABETH - INTERCAPE OFFICE, CORNER OF FLEMMING AND NORTH 0630/0645 UNION STREET GRAHAMSTOWN - CONVERANCE CENTRE PASTORAL EDUCATION, BATHHURST 0840/0845 STREET 0920/0925 PEDDIE - ENGEN GARAGE, N2 0950/0955 KING WILIAMS TOWN - INTERCAPE OFFICE, RAILWAY STATION, GREY STREET 1050/1055 EAST LONDON STATION - RAILWAY STATION, GREY STREET

1100/1120	EAST LONDON – INTERCAPE, WINDMILL PARK, MOOR STREET BEACH FRONT
1255/1300	BUTTERWORTH - ELLERINES ON HIGH STREET
1335/1340	IDUTYWA – BP GARAGE, MAIN ROAD
1445/NONE	MTHATHA - SHELL ULTRA CITY, N2 HIGHWAY (NOTE: 6 KILOMETRES OUTSIDE
CITY CENTRE)	
RETURN JOUR	NEY:
TIME	STOP
NONE/0945	MTHATHA - SHELL ULTRA CITY, N2 HIGHWAY (NOTE: 6 KILOMETRES OUTSIDE
CITY CENTRE)	
1045/1050	IDUTYWA – BP GARAGE, MAIN ROAD
1120/1125	BUTTERWORTH - ELLERINES ON HIGH STREET
1245/1315	EAST LONDON - INTERCAPE, WINDMILL PARK, MOOR STREET BEACH FRONT
1325/1330	EAST LONDON STATION - RAILWAY STATION, GREY STREET
1415/1420	KING WILIAMS TOWN - INTERCAPE OFFICE, RAILWAY STATION, GREY STREET
1455/1505	PEDDIE – ENGEN GARAGE, N2
1605/1610	GRAHAMSTOWN – CONVERANCE CENTRE PASTORAL EDUCATION, BATHHURST
STREET	
1745/1800	PORT ELIZABETH - INTERCAPE OFFICE, CORNER OF FLEMMING AND NORTH
UNION STREET	
1815/1830	PORT ELIZABETH - INTERCAPE OFFICE, CORNER OF NILE AND STOREY ROAD.
(PERRIDGE VAI	LE)
1925/1930	JEFFREYS BAY - CALTEX MENTOORS, ST FRANCIS STREET
4045/0000	LUMANODODD ENGEN A GTOD CONCORTDENCED DOAD
1945/2000	HUMANSDORP - ENGEN 1 STOP, 20 VOORTREKKER ROAD
1945/2000 2055/2100	STORMSRIVIER - BRIDGE TOTAL GARAGE
	·
2055/2100	STORMSRIVIER - BRIDGE TOTAL GARAGE
2055/2100 2140/2145	STORMSRIVIER - BRIDGE TOTAL GARAGE PLETTENBERG BAY - SHELL ULTRA CITY AND STEERS KNYSNA - WATERFRONT, STATION SEDGEFIELD - SHELL GARAGE, MAIN ROAD
2055/2100 2140/2145 2215/2220	STORMSRIVIER - BRIDGE TOTAL GARAGE PLETTENBERG BAY - SHELL ULTRA CITY AND STEERS KNYSNA - WATERFRONT, STATION SEDGEFIELD - SHELL GARAGE, MAIN ROAD GEORGE STATION - INTERCAPE OFFICE, GEORGE STATION, STATION STREET
2055/2100 2140/2145 2215/2220 2245/2250	STORMSRIVIER - BRIDGE TOTAL GARAGE PLETTENBERG BAY - SHELL ULTRA CITY AND STEERS KNYSNA - WATERFRONT, STATION SEDGEFIELD - SHELL GARAGE, MAIN ROAD GEORGE STATION - INTERCAPE OFFICE, GEORGE STATION, STATION STREET GEORGE - SASOL GARAGE, N2, OPPOSITE RADERMACHERS NURSERY
2055/2100 2140/2145 2215/2220 2245/2250 2340/2310 2320/2325 0005/0020	STORMSRIVIER - BRIDGE TOTAL GARAGE PLETTENBERG BAY - SHELL ULTRA CITY AND STEERS KNYSNA - WATERFRONT, STATION SEDGEFIELD - SHELL GARAGE, MAIN ROAD GEORGE STATION - INTERCAPE OFFICE, GEORGE STATION, STATION STREET GEORGE - SASOL GARAGE, N2, OPPOSITE RADERMACHERS NURSERY MOSSEL BAY - SHELL TRUCK PORT VOORBAAI
2055/2100 2140/2145 2215/2220 2245/2250 2340/2310 2320/2325	STORMSRIVIER - BRIDGE TOTAL GARAGE PLETTENBERG BAY - SHELL ULTRA CITY AND STEERS KNYSNA - WATERFRONT, STATION SEDGEFIELD - SHELL GARAGE, MAIN ROAD GEORGE STATION - INTERCAPE OFFICE, GEORGE STATION, STATION STREET GEORGE - SASOL GARAGE, N2, OPPOSITE RADERMACHERS NURSERY MOSSEL BAY - SHELL TRUCK PORT VOORBAAI RIVERSDAL - NISSAN GARAGE (NEXT TO TOTAL TAKE AWAYS RESTAURANT)
2055/2100 2140/2145 2215/2220 2245/2250 2340/2310 2320/2325 0005/0020 0120/0215 0220/0225	STORMSRIVIER - BRIDGE TOTAL GARAGE PLETTENBERG BAY - SHELL ULTRA CITY AND STEERS KNYSNA - WATERFRONT, STATION SEDGEFIELD - SHELL GARAGE, MAIN ROAD GEORGE STATION - INTERCAPE OFFICE, GEORGE STATION, STATION STREET GEORGE - SASOL GARAGE, N2, OPPOSITE RADERMACHERS NURSERY MOSSEL BAY - SHELL TRUCK PORT VOORBAAI RIVERSDAL - NISSAN GARAGE (NEXT TO TOTAL TAKE AWAYS RESTAURANT) SWELLENDAM - SWELLENGREBEL HOTEL / VEGETABLE MARKET
2055/2100 2140/2145 2215/2220 2245/2250 2340/2310 2320/2325 0005/0020 0120/0215 0220/0225 VOORTREKKEF	STORMSRIVIER - BRIDGE TOTAL GARAGE PLETTENBERG BAY - SHELL ULTRA CITY AND STEERS KNYSNA - WATERFRONT, STATION SEDGEFIELD - SHELL GARAGE, MAIN ROAD GEORGE STATION - INTERCAPE OFFICE, GEORGE STATION, STATION STREET GEORGE - SASOL GARAGE, N2, OPPOSITE RADERMACHERS NURSERY MOSSEL BAY - SHELL TRUCK PORT VOORBAAI RIVERSDAL - NISSAN GARAGE (NEXT TO TOTAL TAKE AWAYS RESTAURANT) SWELLENDAM - SWELLENGREBEL HOTEL / VEGETABLE MARKET
2055/2100 2140/2145 2215/2220 2245/2250 2340/2310 2320/2325 0005/0020 0120/0215 0220/0225 VOORTREKKEF 0305/0320	STORMSRIVIER - BRIDGE TOTAL GARAGE PLETTENBERG BAY - SHELL ULTRA CITY AND STEERS KNYSNA - WATERFRONT, STATION SEDGEFIELD - SHELL GARAGE, MAIN ROAD GEORGE STATION - INTERCAPE OFFICE, GEORGE STATION, STATION STREET GEORGE - SASOL GARAGE, N2, OPPOSITE RADERMACHERS NURSERY MOSSEL BAY - SHELL TRUCK PORT VOORBAAI RIVERSDAL - NISSAN GARAGE (NEXT TO TOTAL TAKE AWAYS RESTAURANT) SWELLENDAM - SWELLENGREBEL HOTEL / VEGETABLE MARKET RIVIERSONDEREND - OVERBERG STAR STOP
2055/2100 2140/2145 2215/2220 2245/2250 2340/2310 2320/2325 0005/0020 0120/0215 0220/0225 VOORTREKKEF	STORMSRIVIER - BRIDGE TOTAL GARAGE PLETTENBERG BAY - SHELL ULTRA CITY AND STEERS KNYSNA - WATERFRONT, STATION SEDGEFIELD - SHELL GARAGE, MAIN ROAD GEORGE STATION - INTERCAPE OFFICE, GEORGE STATION, STATION STREET GEORGE - SASOL GARAGE, N2, OPPOSITE RADERMACHERS NURSERY MOSSEL BAY - SHELL TRUCK PORT VOORBAAI RIVERSDAL - NISSAN GARAGE (NEXT TO TOTAL TAKE AWAYS RESTAURANT) SWELLENDAM - SWELLENGREBEL HOTEL / VEGETABLE MARKET RIVIERSONDEREND - OVERBERG STAR STOP CALEDON - LG TRAVEL, DE POSSEL AND JOUBERT STREET
2055/2100 2140/2145 2215/2220 2245/2250 2340/2310 2320/2325 0005/0020 0120/0215 0220/0225 VOORTREKKEF 0305/0320 0400/0405 0505/0510	STORMSRIVIER - BRIDGE TOTAL GARAGE PLETTENBERG BAY - SHELL ULTRA CITY AND STEERS KNYSNA - WATERFRONT, STATION SEDGEFIELD - SHELL GARAGE, MAIN ROAD GEORGE STATION - INTERCAPE OFFICE, GEORGE STATION, STATION STREET GEORGE - SASOL GARAGE, N2, OPPOSITE RADERMACHERS NURSERY MOSSEL BAY - SHELL TRUCK PORT VOORBAAI RIVERSDAL - NISSAN GARAGE (NEXT TO TOTAL TAKE AWAYS RESTAURANT) SWELLENDAM - SWELLENGREBEL HOTEL / VEGETABLE MARKET RIVIERSONDEREND - OVERBERG STAR STOP CALEDON - LG TRAVEL, DE POSSEL AND JOUBERT STREET SOMERSET WEST - SHELL GARAGE ON THE N2
2055/2100 2140/2145 2215/2220 2245/2250 2340/2310 2320/2325 0005/0020 0120/0215 0220/0225 VOORTREKKEF 0305/0320 0400/0405 0505/0510	STORMSRIVIER - BRIDGE TOTAL GARAGE PLETTENBERG BAY - SHELL ULTRA CITY AND STEERS KNYSNA - WATERFRONT, STATION SEDGEFIELD - SHELL GARAGE, MAIN ROAD GEORGE STATION - INTERCAPE OFFICE, GEORGE STATION, STATION STREET GEORGE - SASOL GARAGE, N2, OPPOSITE RADERMACHERS NURSERY MOSSEL BAY - SHELL TRUCK PORT VOORBAAI RIVERSDAL - NISSAN GARAGE (NEXT TO TOTAL TAKE AWAYS RESTAURANT) SWELLENDAM - SWELLENGREBEL HOTEL / VEGETABLE MARKET RIVIERSONDEREND - OVERBERG STAR STOP CALEDON - LG TRAVEL, DE POSSEL AND JOUBERT STREET
2055/2100 2140/2145 2215/2220 2245/2250 2340/2310 2320/2325 0005/0020 0120/0215 0220/0225 VOORTREKKEF 0305/0320 0400/0405 0505/0510 0510/0535 NEELSIE)	STORMSRIVIER - BRIDGE TOTAL GARAGE PLETTENBERG BAY - SHELL ULTRA CITY AND STEERS KNYSNA - WATERFRONT, STATION SEDGEFIELD - SHELL GARAGE, MAIN ROAD GEORGE STATION - INTERCAPE OFFICE, GEORGE STATION, STATION STREET GEORGE - SASOL GARAGE, N2, OPPOSITE RADERMACHERS NURSERY MOSSEL BAY - SHELL TRUCK PORT VOORBAAI RIVERSDAL - NISSAN GARAGE (NEXT TO TOTAL TAKE AWAYS RESTAURANT) SWELLENDAM - SWELLENGREBEL HOTEL / VEGETABLE MARKET RIVIERSONDEREND - OVERBERG STAR STOP CALEDON - LG TRAVEL, DE POSSEL AND JOUBERT STREET SOMERSET WEST - SHELL GARAGE ON THE N2 STELLENBOSCH - MERRIMAN AVENUE BUS STOP UNDER FOOTBRIDGE (NEAR
2055/2100 2140/2145 2215/2220 2245/2250 2340/2310 2320/2325 0005/0020 0120/0215 0220/0225 VOORTREKKEF 0305/0320 0400/0405 0505/0510	STORMSRIVIER - BRIDGE TOTAL GARAGE PLETTENBERG BAY - SHELL ULTRA CITY AND STEERS KNYSNA - WATERFRONT, STATION SEDGEFIELD - SHELL GARAGE, MAIN ROAD GEORGE STATION - INTERCAPE OFFICE, GEORGE STATION, STATION STREET GEORGE - SASOL GARAGE, N2, OPPOSITE RADERMACHERS NURSERY MOSSEL BAY - SHELL TRUCK PORT VOORBAAI RIVERSDAL - NISSAN GARAGE (NEXT TO TOTAL TAKE AWAYS RESTAURANT) SWELLENDAM - SWELLENGREBEL HOTEL / VEGETABLE MARKET RIVIERSONDEREND - OVERBERG STAR STOP CALEDON - LG TRAVEL, DE POSSEL AND JOUBERT STREET SOMERSET WEST - SHELL GARAGE ON THE N2 STELLENBOSCH - MERRIMAN AVENUE BUS STOP UNDER FOOTBRIDGE (NEAR

0625/0630 BELLVILLE – INTERCAPE OFFICE, MABEL STREET
0550/NONE CAPE TOWN - INTERCAPE OFFICE, RAILWAY STATION / TOURIST INFORMATION

OP.8322634. (2) INTERCAPE FERREIRA MAINLINER (PTY) LTD ID NO 199400575807. (3) DISTRICT: BELLVILLE. POSTAL ADDRESS: P.O BOX 618, BELLVILLE, 7535. (4) AMENDMENT OF ROUTE, PERMIT NO. 1782684/1 FROM INTERCAPE FERREIRA MAINLINER (PTY) LTD (67 X PASSENGERS,

DISTRICT: BELLVILLE). (5) 1 X 67 PASSENGERS. (6) THE CONVEYANCE OF PERSONS ON A PARTICULAR BUS ROUTE. (7) AUTHORITY:

PERMIT NO. 1782684/1

SEE APPLICATION NUMBER 8322633 FOR DETAILED ROUTE DESCRIPTION.

OP.8322639. (2) INTERCAPE FERREIRA MAINLINER (PTY) LTD ID NO 199400575807. (3) DISTRICT: CAPE TOWN. POSTAL ADDRESS: P.O BOX 618, BELLVILLE, 7535. (4) AMMENDMENT OF ROUTE, PERMIT NO. 1791806/1 FROM INTERCAPE FERREIRA MAINLINER (PTY) LTD (53 X PASSENGERS, DISTRICT: CAPE TOWN). (5) 1 X 53 PASSENGERS. (6) THE CONVEYANCE OF OTHER. (7) AUTHORITY:

PERMIT NO. 1791806/1

SEE APPLICATION NUMBER 8322633 FOR DETAILED ROUTE DESCRIPTION.

OP.8322640. (2) INTERCAPE FERREIRA MAINLINER (PTY) LTD ID NO 199400575807. (3) DISTRICT: CAPE TOWN. POSTAL ADDRESS: P.O BOX 618, BELLVILLE, 7535. (4) AMMENDMENT OF ROUTE, PERMIT NO. 1791803/1 FROM INTERCAPE FERREIRA MAINLINER (PTY) LTD (61 X PASSENGERS, DISTRICT: CAPE TOWN). (5) 1 X 61 PASSENGERS. (6) THE CONVEYANCE OF OTHER. (7) AUTHORITY:

PERMIT NO. 1791803/1

SEE APPLICATION NUMBER 8322633 FOR DETAILED ROUTE DESCRIPTION.

OP.8322641. (2) INTERCAPE FERREIRA MAINLINER (PTY) LTD ID NO 199400575807. (3) DISTRICT: CAPE TOWN. POSTAL ADDRESS: P.O BOX 618, BELLVILLE, 7535. (4) AMMENDMENT OF ROUTE, PERMIT NO. 1793359/1 FROM INTERCAPE FERREIRA MAINLINER (PTY) LTD (53 X PASSENGERS, DISTRICT: CAPE TOWN). (5) 1 X 53 PASSENGERS. (6) THE CONVEYANCE OF OTHER. (7) AUTHORITY:

PERMIT NO. 1793359/1

SEE APPLICATION NUMBER 8322633 FOR DETAILED ROUTE DESCRIPTION.

OP.8322642. (2) INTERCAPE FERREIRA MAINLINER (PTY) LTD ID NO 199400575807. (3) DISTRICT: CAPE TOWN. POSTAL ADDRESS: P.O BOX 618, BELLVILLE, 7535. (4) AMENDMENT OF ROUTE, PERMIT NO. 1792472/4 FROM INTERCAPE FERREIRA MAINLINER (PTY) LTD (61 X PASSENGERS, DISTRICT: CAPE TOWN). (5) 1 X 61 PASSENGERS. (6) THE CONVEYANCE OF OTHER. (7) AUTHORITY:

PERMIT NO. 1792472/4

AMENDMENT OF ROUTE

SEE APPLICATION NUMBER 8322633 FOR DETAILED ROUTE DESCRIPTION.

OP.8322643. (2) INTERCAPE FERREIRA MAINLINER (PTY) LTD ID NO 199400575807. (3) DISTRICT: CAPE TOWN. POSTAL ADDRESS: P.O BOX 618, BELLVILLE, 7535. (4) AMENDMENT OF ROUTE, PERMIT NO. 1783172/1 FROM INTERCAPE FERREIRA MAINLINER (PTY) LTD (61 X PASSENGERS, DISTRICT: CAPE TOWN). (5) 1 X 61 PASSENGERS. (6) THE CONVEYANCE OF OTHER. (7) AUTHORITY:

PERMIT NO. 1783172/1

AMENDMENT OF ROUTE

SEE APPLICATION NUMBER 8322633 FOR DETAILED ROUTE DESCRIPTION.

OP.8322645. (2) INTERCAPE FERREIRA MAINLINER (PTY) LTD ID NO 199400575807. (3) DISTRICT: CAPE TOWN. POSTAL ADDRESS: P.O BOX 618, BELLVILLE, 7535. (4) AMENDMENT OF ROUTE, PERMIT NO. 1782886/3 FROM INTERCAPE FERREIRA MAINLINER (PTY) LTD (65 X PASSENGERS, DISTRICT: CAPE TOWN). (5) 1 X 65 PASSENGERS. (6) THE CONVEYANCE OF OTHER. (7) AUTHORITY:

PERMIT NO. 1782886/3

AMENDMENT OF ROUTE

SEE APPLICATION NUMBER 8322633 FOR DETAILED ROUTE DESCRIPTION. SCHEDUAL BUS SERVICE

OP.8322646. (2) INTERCAPE FERREIRA MAINLINER (PTY) LTD ID NO 199400575807. (3) DISTRICT: CAPE TOWN. POSTAL ADDRESS: P.O BOX 618, BELLVILLE, 7535. (4) AMENDMENT OF ROUTE, PERMIT NO. 1782757/1 FROM INTERCAPE FERREIRA MAINLINER (PTY) LTD (67 X PASSENGERS, DISTRICT: CAPE TOWN). (5) 1 X 67 PASSENGERS. (6) THE CONVEYANCE OF PERSONS ON A PARTICULAR BUS ROUTE. (7) AUTHORITY:

PERMIT NO. 1782757/1

AMENDMENT OF ROUTE

SEE APPLICATION NUMBER 8322633 FOR DETAILED ROUTE DESCRIPTION.

SCHEDUAL BUS SERVICE

OP.8322647. (2) INTERCAPE FERREIRA MAINLINER (PTY) LTD ID NO 199400575807. (3) DISTRICT: CAPE TOWN. POSTAL ADDRESS: P.O BOX 618, BELLVILLE, 7535. (4) AMENDMENT OF ROUTE, PERMIT NO. 1783169/1 FROM INTERCAPE FERREIRA MAINLINER (PTY) LTD (67 X PASSENGERS, DISTRICT: CAPE TOWN). (5) 1 X 67 PASSENGERS. (6) THE CONVEYANCE OF PERSONS ON A PARTICULAR BUS ROUTE. (7) AUTHORITY:

PERMIT NO. 1783169/1

AMENDMENT OF ROUTE

SEE APPLICATION NUMBER 8322633 FOR DETAILED ROUTE DESCRIPTION. SCHEDUAL BUS SERVICE

OP.8322652. (2) INTERCAPE FERREIRA MAINLINER (PTY) LTD ID NO 199400575807. (3) DISTRICT: CAPE TOWN. POSTAL ADDRESS: P.O BOX 618, BELLVILLE, 7535. (4) AMENDMENT OF ROUTE, PERMIT NO. 1783168/1 FROM INTERCAPE FERREIRA MAINLINER (PTY) LTD (67 X PASSENGERS, DISTRICT: CAPE TOWN). (5) 1 X 67 PASSENGERS. (6) THE CONVEYANCE OF PERSONS ON A PARTICULAR BUS ROUTE. (7) AUTHORITY:

PERMIT NO. 1783168/1

AMENDMENT OF ROUTE

SEE APPLICATION NUMBER 8322633 FOR DETAILED ROUTE DESCRIPTION. SCHEDUAL BUS SERVICE

OP.8322653. (2) INTERCAPE FERREIRA MAINLINER (PTY) LTD ID NO 199400575807. (3) DISTRICT: CAPE TOWN. POSTAL ADDRESS: P.O BOX 618, BELLVILLE, 7535. (4) AMENDMENT OF ROUTE, PERMIT NO. 1782686/3 FROM INTERCAPE FERREIRA MAINLINER (PTY) LTD (61 X PASSENGERS, DISTRICT: CAPE TOWN). (5) 1 X 61 PASSENGERS. (6) THE CONVEYANCE OF OTHER. (7) AUTHORITY:

PERMIT NO. 1782686/3

AMENDMENT OF ROUTE

SEE APPLICATION NUMBER 8322633 FOR DETAILED ROUTE DESCRIPTION. SCHEDUAL BUS SERVICE

OP.8322654. (2) INTERCAPE FERREIRA MAINLINER (PTY) LTD ID NO 199400575807. (3) DISTRICT: CAPE TOWN. POSTAL ADDRESS: P.O BOX 618, BELLVILLE, 7535. (4) AMENDMENT OF ROUTE, PERMIT NO. 1782925/3 FROM INTERCAPE FERREIRA MAINLINER (PTY) LTD (61 X PASSENGERS, DISTRICT: CAPE TOWN). (5) 1 X 61 PASSENGERS. (6) THE CONVEYANCE OF PERSONS ON A PARTICULAR BUS ROUTE. (7) AUTHORITY:

PERMIT NO. 1782925/3

AMENDMENT OF ROUTE

SEE APPLICATION NUMBER 8322633 FOR DETAILED ROUTE DESCRIPTION. SCHEDUAL BUS SERVICE

OP.8322655. (2) INTERCAPE FERREIRA MAINLINER (PTY) LTD ID NO 199400575807. (3) DISTRICT: CAPE TOWN. POSTAL ADDRESS: P.O BOX 618, BELLVILLE, 7535. (4) AMENDMENT OF ROUTE, PERMIT NO. 1783153/2 FROM INTERCAPE FERREIRA MAINLINER (PTY) LTD (61 X PASSENGERS, DISTRICT: CAPE TOWN). (5) 1 X 61 PASSENGERS. (6) THE CONVEYANCE OF OTHER. (7) AUTHORITY:

PERMIT NO. 1783153/2

AMENDMENT OF ROUTE

SEE APPLICATION NUMBER 8322633 FOR DETAILED ROUTE DESCRIPTION. SCHEDUAL BUS SERVICE

OP.8322657. (2) INTERCAPE FERREIRA MAINLINER (PTY) LTD ID NO 199400575807. (3) DISTRICT: BELLVILLE. POSTAL ADDRESS: P.O BOX 618, BELLVILLE, 7535. (4) AMENDMENT OF ROUTE, PERMIT NO. 1783175/1 FROM INTERCAPE FERREIRA MAINLINER (PTY) LTD (61 X PASSENGERS, DISTRICT: BELLVILLE). (5) 1 X 61 PASSENGERS. (6) THE CONVEYANCE OF OTHER. (7) AUTHORITY:

PERMIT NO. 1783175/1

AMENDMENT OF ROUTE

SEE APPLICATION NUMBER 8322633 FOR DETAILED ROUTE DESCRIPTION. SCHEDUAL BUS SERVICE

OP.8322658. (2) INTERCAPE FERREIRA MAINLINER (PTY) LTD ID NO 199400575807. (3) DISTRICT: CAPE TOWN. POSTAL ADDRESS: P.O BOX 618, BELLVILLE, 7535. (4) AMENDMENT OF ROUTE, PERMIT NO. 1832936/0 FROM INTERCAPE FERREIRA MAINLINER (PTY) LTD (53 X PASSENGERS, DISTRICT: CAPE TOWN). (5) 1 X 53 PASSENGERS. (6) THE CONVEYANCE OF OTHER. (7) AUTHORITY:

PERMIT NO. 1832936/0

AMENDMENT OF ROUTE

SEE APPLICATION NUMBER 8322633 FOR DETAILED ROUTE DESCRIPTION. SCHEDUAL BUS SERVICE

OP.8322659. (2) INTERCAPE FERREIRA MAINLINER (PTY) LTD ID NO 199400575807. (3) DISTRICT: CAPE TOWN. POSTAL ADDRESS: P.O BOX 618, BELLVILLE, 7535. (4) AMENDMENT OF ROUTE, PERMIT NO. 1832903/0 FROM INTERCAPE FERREIRA MAINLINER (PTY) LTD (53 X PASSENGERS, DISTRICT: CAPE TOWN). (5) 1 X 53 PASSENGERS. (6) THE CONVEYANCE OF OTHER. (7) AUTHORITY:

PERMIT NO. 1832903/0

AMENDMENT OF ROUTE

SEE APPLICATION NUMBER 8322633 FOR DETAILED ROUTE DESCRIPTION. SCHEDUAL BUS SERVICE

OP.8322660. (2) INTERCAPE FERREIRA MAINLINER (PTY) LTD ID NO 199400575807. (3) DISTRICT: CAPE TOWN. POSTAL ADDRESS: P.O BOX 618, BELLVILLE, 7535. (4) AMENDMENT OF ROUTE, PERMIT NO. 1832909/0 FROM INTERCAPE FERREIRA MAINLINER (PTY) LTD (53 X PASSENGERS, DISTRICT: CAPE TOWN). (5) 1 X 53 PASSENGERS. (6) THE CONVEYANCE OF OTHER. (7) AUTHORITY:

PERMIT NO. 1832909/0

AMENDMENT OF ROUTE

SEE APPLICATION NUMBER 8322633 FOR DETAILED ROUTE DESCRIPTION. SCHEDUAL BUS SERVICE

OP.8322662. (2) INTERCAPE FERREIRA MAINLINER (PTY) LTD ID NO 199400575807. (3) DISTRICT: CAPE TOWN. POSTAL ADDRESS: P.O BOX 618, BELLVILLE, 7535. (4) AMENDMENT OF ROUTE, PERMIT NO. 1833951/0 FROM INTERCAPE FERREIRA MAINLINER (PTY) LTD (54 X PASSENGERS, DISTRICT: CAPE TOWN). (5) 1 X 54 PASSENGERS. (6) THE CONVEYANCE OF OTHER. (7) AUTHORITY:

PERMIT NO. 1833951/0

AMENDMENT OF ROUTE

SEE APPLICATION NUMBER 8322633 FOR DETAILED ROUTE DESCRIPTION. SCHEDUAL BUS SERVICE

OP.8322663. (2) INTERCAPE FERREIRA MAINLINER (PTY) LTD ID NO 199400575807. (3) DISTRICT: GEORGE. POSTAL ADDRESS: P.O BOX 618, BELLVILLE, 7535. (4) AMENDMENT OF ROUTE,

PERMIT NO. 518727/4 FROM INTERCAPE FERREIRA MAINLINER (PTY) LTD (53 X PASSENGERS, DISTRICT: GEORGE). (5) 1 X 53 PASSENGERS. (6) THE CONVEYANCE OF OTHER. (7) AUTHORITY: PERMIT NO. 518727/4

AMENDMENT OF ROUTE

SEE APPLICATION NUMBER 8322633 FOR DETAILED ROUTE DESCRIPTION. SCHEDUAL BUS SERVICE

OP.8322664. (2) INTERCAPE FERREIRA MAINLINER (PTY) LTD ID NO 199400575807. (3) DISTRICT: MOSSELBAAI. POSTAL ADDRESS: P.O BOX 618, BELLVILLE, 7535. (4) AMMENDMENT OF ROUTE, PERMIT NO. 520393/6 FROM INTERCAPE FERREIRA MAINLINER (PTY) LTD (53 X PASSENGERS, DISTRICT: MOSSELBAAI). (5) 1 X 53 PASSENGERS. (6) THE CONVEYANCE OF OTHER. (7) AUTHORITY:

PERMIT NO. 520393/6

AMENDMENT OF ROUTE

SEE APPLICATION NUMBER 8322633 FOR DETAILED ROUTE DESCRIPTION. SCHEDUAL BUS SERVICE

OP.8322665. (2) INTERCAPE FERREIRA MAINLINER (PTY) LTD ID NO 199400575807. (3) DISTRICT: CAPE TOWN. POSTAL ADDRESS: P.O BOX 618, BELLVILLE, 7535. (4) AMENDMENT OF ROUTE, PERMIT NO. 1801253/0 FROM INTERCAPE FERREIRA MAINLINER (PTY) LTD (53 X PASSENGERS, DISTRICT: CAPE TOWN). (5) 1 X 53 PASSENGERS. (6) THE CONVEYANCE OF OTHER. (7) AUTHORITY:

PERMIT NO. 1801253/0

AMENDMENT OF ROUTE

SEE APPLICATION NUMBER 8322633 FOR DETAILED ROUTE DESCRIPTION. SCHEDUAL BUS SERVICE

OP.8322667. (2) INTERCAPE FERREIRA MAINLINER (PTY) LTD ID NO 199400575807. (3) DISTRICT: CAPE TOWN. POSTAL ADDRESS: P.O BOX 618, BELLVILLE, 7535. (4) AMENDMENT OF ROUTE, PERMIT NO. 1791802/1 FROM INTERCAPE FERREIRA MAINLINER (PTY) LTD (53 X PASSENGERS, DISTRICT: CAPE TOWN). (5) 1 X 53 PASSENGERS. (6) THE CONVEYANCE OF OTHER. (7) AUTHORITY:

PERMIT NO. 1791802/1

AMENDMENT OF ROUTE

SEE APPLICATION NUMBER 8322633 FOR DETAILED ROUTE DESCRIPTION. SCHEDUAL BUS SERVICE

OP.8322668. (2) CARELSE WAYNE THOMAS WT ID NO 6610105311088. (3) DISTRICT: HANOVER PARK. POSTAL ADDRESS: 9 ALBION CRESCENT, RONDEVLEI PARK, WESTGATE, 7785. (4) NEW APPLICATION. (5) 1 X 15 PASSENGERS. (6) THE CONVEYANCE OF OTHER. (7) AUTHORITY: CHARTER SERVICE

FROM PICK UP POINTS WITHIN A RADIUS OF 50 KILOMETRES FROM PLACE OF BUSINESS WHICH IS SITUATED AT HANOVER PARK TO POINTS WITHIN THE WESTERN CAPE AND RETURN ALONG THE SAME ROUTE.

SCHOLAR SERVICE

THE CONVEYANCE OF LEARNERS FROM THEIR RESIDENCES WHICH IS SITUATED IN NEW FIELDS, MITCHELL'S PLAIN, PANATI ESTATE, LANSDOWNE, CLAREMONT, HANOVER PARK, PHILLIPI, MANENBERG TO THEIR RESPECTIVE SCHOOL NAMELY NEW FIELDS PRIMARY SCHOOL AND RETURN ALONG THE SAME ROUTE.

TIME TABLE

MORNING 06H00 - 08H30

AFTERNOON 12H00 - 17H00

OP.8322669. (2) INTERCAPE FERREIRA MAINLINER (PTY) LTD ID NO 199400575807. (3) DISTRICT: CAPE TOWN. POSTAL ADDRESS: P.O BOX 618, BELLVILLE, 7535. (4) AMENDMENT OF ROUTE, PERMIT NO. 1814739/0 FROM INTERCAPE FERREIRA MAINLINER (PTY) LTD (53 X PASSENGERS, DISTRICT: CAPE TOWN). (5) 1 X 53 PASSENGERS. (6) THE CONVEYANCE OF OTHER. (7) AUTHORITY:

AMENDMENT OF ROUTE

SEE APPLICATION NUMBER 8322633 FOR DETAILED ROUTE DESCRIPTION. SCHEDUAL BUS SERVICE

PERMIT NO. 1814739/0

OP.8322670. (2) INTERCAPE FERREIRA MAINLINER (PTY) LTD ID NO 199400575807. (3) DISTRICT: CAPE TOWN. POSTAL ADDRESS: P.O BOX 618, BELLVILLE, 7535. (4) AMENDMENT OF ROUTE, PERMIT NO. 1793358/1 FROM INTERCAPE FERREIRA MAINLINER (PTY) LTD (53 X PASSENGERS, DISTRICT: CAPE TOWN). (5) 1 X 53 PASSENGERS. (6) THE CONVEYANCE OF OTHER. (7) AUTHORITY:

PERMIT NO. 1793358/1

AMENDMENT OF ROUTE

SEE APPLICATION NUMBER 8322633 FOR DETAILED ROUTE DESCRIPTION. SCHEDUAL BUS SERVICE

OP.8322671. (2) INTERKAAP FERREIRA BUSDIENS (EMS) BPK ID NO 70102982107. (3) DISTRICT: CAPE TOWN. POSTAL ADDRESS: POSBUS 618, BELLVILLE, 7530. (4) AMENDMENT OF ROUTE, PERMIT NO. 1839607/1 FROM INTERKAAP FERREIRA BUSDIENS (EMS) BPK (53 X PASSENGERS, DISTRICT: CAPE TOWN). (5) 1 X 53 PASSENGERS. (6) THE CONVEYANCE OF OTHER. (7) AUTHORITY:

PERMIT NO. 1839607/1

AMENDMENT OF ROUTE

SEE APPLICATION NUMBER 8322633 FOR DETAILED ROUTE DESCRIPTION. SCHEDUAL BUS SERVICE

OP.8322672. (2) INTERCAPE FERREIRA MAINLINER (PTY) LTD ID NO 199400575807. (3) DISTRICT: CAPE TOWN. POSTAL ADDRESS: P.O BOX 618, BELLVILLE, 7535. (4) AMENDMENT OF ROUTE, PERMIT NO. 1782338/2 FROM INTERCAPE FERREIRA MAINLINER (PTY) LTD (53 X PASSENGERS, DISTRICT: CAPE TOWN). (5) 1 X 53 PASSENGERS. (6) THE CONVEYANCE OF PERSONS ON A PARTICULAR BUS ROUTE. (7) AUTHORITY:

PERMIT NO. 1782338/2

AMENDMENT OF ROUTE

SEE APPLICATION NUMBER 8322633 FOR DETAILED ROUTE DESCRIPTION.

SCHEDUAL BUS SERVICE

OP.8322673. (2) INTERCAPE FERREIRA MAINLINER (PTY) LTD ID NO 199400575807. (3) DISTRICT: CAPE TOWN. POSTAL ADDRESS: P.O BOX 618, BELLVILLE, 7535. (4) AMENDMENT OF ROUTE, PERMIT NO. 1783080/3 FROM INTERCAPE FERREIRA MAINLINER (PTY) LTD (61 X PASSENGERS, DISTRICT: CAPE TOWN). (5) 1 X 61 PASSENGERS. (6) THE CONVEYANCE OF OTHER. (7) AUTHORITY:

PERMIT NO. 1783080/3

AMENDMENT OF ROUTE

SEE APPLICATION NUMBER 8322633 FOR DETAILED ROUTE DESCRIPTION. SCHEDUAL BUS SERVICE

OP.8322674. (2) INTERCAPE FERREIRA MAINLINER (PTY) LTD ID NO 199400575807. (3) DISTRICT: CAPE TOWN. POSTAL ADDRESS: P.O BOX 618, BELLVILLE, 7535. (4) AMENDMENT OF ROUTE, PERMIT NO. 1813755/2 FROM INTERCAPE FERREIRA MAINLINER (PTY) LTD (57 X PASSENGERS, DISTRICT: CAPE TOWN). (5) 1 X 57 PASSENGERS. (6) THE CONVEYANCE OF OTHER. (7) AUTHORITY:

PERMIT NO. 1813755/2

AMENDMENT OF ROUTE

SEE APPLICATION NUMBER 8322633 FOR DETAILED ROUTE DESCRIPTION. SCHEDUAL BUS SERVICE

OP.8322724. (2) NKHAHLE MANTOA MARIA MM ID NO 6110280211088. (3) DISTRICT: BELLVILLE. POSTAL ADDRESS: 59 8TH AVENUE, BELMONT, KRAAIFONTEIN, 7570. (4) NEW APPLICATION. (5) 1 X 15 PASSENGERS. (6) THE CONVEYANCE OF TAXI PASSENGERS. (7) AUTHORITY: 172 BLOEKOMBOS - WALLACEDENE - BELLVILLE

FROM TAXI RANK IN BLOEKOMBOS IN OLD PAARL ROAD, RIGHT INTO VOORTREKKER ROAD, RIGHT INTO STATION STREET, LEFT INTO 12TH AVENUE TILL THE STATION, LEFT INTO MARK STREET TILL 9TH AVENUE, LEFT INTO KERK STREET, RIGHT INTO VOORTREKKER ROAD, LEFT INTO BOTFONTEIN ROAD, LEFT INTO BOESAK STREET, RIGHT INTO LABOHEME ROAD, RIGHT INTO BOTFONTEIN ROAD, INTO VAN RIEBEECK ROAD, BRIGHTON ROAD, LANGBERG ROAD TILLDURBANVILLE, LEFT INTO WELLINGTON TILL NUWE STREET, DURBANVILLE RETURN WITH WELLINGTON, RIGHT WITH LANGEBERG ROAD, BRIGHTON ROAD, VAN RIEBEECK ROAD, RIGHT INTO VAN DER MERWE STREET, LEFT INTO PETUNIA STREET, RIGHT WITH AANBLOM STREET,

LEFT INTO VAN DER MERWE STREET, RIGHT INTO REMBRANDT STREET, LEFT INTO MILTON ROAD, RIGHT INTO MILNER STREET, RIGHT INTO GRAAF STREET, RIGHT INTO VAN DER MERWE STRAIGHT INTO FRANS CONRADIE AVENUE, LEFT INTO OKAVANGO, RIGHT WITH OLD PAARL ROAD, BELLVILLE, RIGHT VOORTREKKER ROAD, LEFT INTO MODDERDAM ROAD, RIGHT INTO BELRAIL ROAD TILL TAXI RANK IN BELLVILLE RAILWAY STATION AND RETURN ALONG THE SAME ROUTE.

466 BLOEKOMBOS - WALLACEDENE

FROM TAXI RANK IN OLD PAARL ROAD BLOEKOMBOS, INTO VOORTREKKER ROAD, RIGHT INTO STATION ROAD KRAAIFONTEIN, BACK INTO STATION ROAD, RIGHT INTO OLD PAARL ROAD, LEFT INTO BOTFONTEIN ROAD, LEFT INTO LABOHEME ROAD TO TAXI RANK IN BOESAK STREET WALLACEDENE AND RETURN ALONG THE SAME ROUTE. 468 BLOEKOMBOS - DURBANVILLE

FROM TAXI RANK IN OLD PAARL ROAD BLOEKOMBOS, ALONG OLD PAARL ROAD, INTO VOORTREKKER ROAD, RIGHT INTO VAN RIEBEECK ROAD, INTO BRIGHTON ROAD, INTO LANGEBERG ROAD, LEFT INTO WELLINGTON ROAD TO TAXI RANK IN NUWE STREET DURBANVILLE AND RETURN ALONG THE SAME ROUTE SUBJECT TO THE CONDITION THAT PASSENGERS ARE ONLY DROPPED-OFF IN DURBANVILLE AND NOT PICKED-UP.

OP.8322725. (2) NKHAHLE MANTOA MARIA MM ID NO 6110280211088. (3) DISTRICT: BELLVILLE. POSTAL ADDRESS: 59 8TH AVENUE, BELMONT, KRAAIFONTEIN, 7570. (4) NEW APPLICATION. (5) 1 X 15 PASSENGERS. (6) THE CONVEYANCE OF TAXI PASSENGERS. (7) AUTHORITY: 172 BLOEKOMBOS - WALLACEDENE - BELLVILLE

FROM TAXI RANK IN BLOEKOMBOS IN OLD PAARL ROAD, RIGHT INTO VOORTREKKER ROAD, RIGHT INTO STATION STREET, LEFT INTO 12TH AVENUE TILL THE STATION, LEFT INTO MARK STREET TILL 9TH AVENUE, LEFT INTO KERK STREET, RIGHT INTO VOORTREKKER ROAD, LEFT INTO BOTFONTEIN ROAD, LEFT INTO BOESAK STREET, RIGHT INTO LABOHEME ROAD, RIGHT INTO BOTFONTEIN ROAD, INTO VAN RIEBEECK ROAD, BRIGHTON ROAD, LANGBERG ROAD TILLDURBANVILLE, LEFT INTO WELLINGTON TILL NUWE STREET, DURBANVILLE RETURN WITH WELLINGTON, RIGHT WITH LANGEBERG ROAD, BRIGHTON ROAD, VAN RIEBEECK ROAD, RIGHT INTO VAN DER MERWE STREET, LEFT

INTO PETUNIA STREET, RIGHT WITH AANBLOM STREET, LEFT INTO VAN DER MERWE STREET, RIGHT INTO REMBRANDT STREET, LEFT INTO MILTON ROAD, RIGHT INTO MILNER STREET, RIGHT INTO GRAAF STREET,

RIGHT INTO VAN DER MERWE STRAIGHT INTO FRANS CONRADIE AVENUE, LEFT INTO OKAVANGO, RIGHT WITH OLD PAARL ROAD, BELLVILLE, RIGHT VOORTREKKER ROAD, LEFT INTO MODDERDAM ROAD, RIGHT INTO BELRAIL ROAD TILL TAXI RANK IN BELLVILLE RAILWAY STATION AND RETURN ALONG THE SAME ROUTE.

468 BLOEKOMBOS - DURBANVILLE

FROM TAXI RANK IN OLD PAARL ROAD BLOEKOMBOS, ALONG OLD PAARL ROAD, INTO VOORTREKKER ROAD, RIGHT INTO VAN RIEBEECK ROAD, INTO BRIGHTON ROAD, INTO LANGEBERG ROAD, LEFT INTO WELLINGTON ROAD TO TAXI RANK IN NUWE STREET DURBANVILLE AND RETURN ALONG THE SAME ROUTE SUBJECT TO THE CONDITION THAT PASSENGERS ARE ONLY DROPPED-OFF IN DURBANVILLE AND NOT PICKED-UP.

OP.8322934. (2) MICHAEL E SMITH BK ID NO 201011639423. (3) DISTRICT: PIKETBERG. POSTAL ADDRESS: P O BOX 75, GOEDVERWAG, GOEDVERWAG, 7323. (4) NEW APPLICATION. (5) 1 X 72 PASSENGERS. (6) THE CONVEYANCE OF OTHER. (7) AUTHORITY: CHARTER SERVICE

FROM PICK UP POINTS SITUATED WITHIN RADIUS OF 150 KILOMETRES FROM PLACE OF BUSINESS SITUATED AT 75 NOUPOORT STREET GOEDVERWACHT TO POINTS WITHIN THE REPUBLIC OF SOUTH AFRICA AND RETURN.

STAFF SERVICE

THE CONVEYANCE OF EMPLOYEES FROM THEIR RESIDENCES IN PIKETBERG; MOORREESBURG; KORINGBERG; GOEDVERWACHT/ WITTEWATER; HOPEFIELD; CITRUSDAL/EENDEKUIL; BELLVILLE STATION; PAARL; SALDANHA; VREDENBURG; CERES AND WOLSELEY AS WELL AS WHEN MORESTER CANNOT TRANSPORT THE WORKERS THEMSELVES WHEN NEEDED TO MÔRESTER FARM AND RETURN. TIMETABLE FOR PICK UP AND DROP OFFS:

MONDAY TO FRIDAY DAILY- PICK UP:PIKETBERG; MOORREESBURG;

KORINGBERG;GOEDVERWACHT/WITTEWATER AT 05H30 AND DROP OFF AT MORESTER FARM AT 07H00

MONDAY TO FRIDAY DAILY - PICK UP: MÔRESTER FARM AT 18H00 AND DROP OFF AT PIKETBERG; MOORREESBURG; KORINGBERG; GOEDVERWACHT/WITTEWATER AT 19H30 STAFF SERVICE

THE CONVEYANCE OF EMPLOYEES FROM THEIR RESIDENCES IN GOEDVERWACHT; WITTEWATER; PIKETBERG; PORTERVILLE; BELLVILLE; PORT ELIZABETH; FRANSCHOEK AS WELL AS WHEN STEENEBRUG FARM CANNOT TRANSPORT THE WORKERS THEMSELVES WHEN NEEDED TO STEENEBRUG FARM AND RETURN.

TIMETABLE FOR PICK UP AND DROP OFFS:

MONDAY TO FRIDAY DAILY - PICK UP: MÔRESTER FARM AT 18H00 AND DROP OFF AT PIKETBERG; MOORREESBURG; KORINGBERG; GOEDVERWACHT/WITTEWATER AT 19H30 MONDAY TO FRIDAY DAILY- PICK UP: GOEDVERWACHT; WITTEWATER; PIKETBERG; PORTERVILLE 05H30 AND DROP OFF AT STEENE- BRUG FARM AT 07H00 MONDAY TO FRIDAY DAILY- PICK UP: STEENBRUG FARM AT 18H00 AND DROP OFF AT GOEDVERWACHT; WITTEWATER; PIKETBERG; PORTERVILLE AT 19H30 FRIDAY: PICK UP MORESTER FARM & STEENEBRUG FARM AT 14H00 / DROP OFF BELLVILLE; PAARL AND FRANSCHOEK AT 18H00 SUNDAY: PICK UP BELLVILLE; PAARL AND FRANSCHOEK AT 14H00 / DROP OFF MORESTER FARM & STEENEBRUG FARM AT 18H00 PICK UP: STEENEBRUG FARM / DROP OFF PORT ELIZABETH (NO TIMETABLE AND DATE, ACCORDING TO FARMER'S ARRANGEMENT)

PICK UP: PORT ELIZABETH / DROP OFF STEENEBRUG FARM (NO TIMETABLE AND DATE,

ACCORDING TO FARMERS ARRANGEMENT)

OP.8322935. (2) MICHAEL E SMITH BK ID NO 201011639423. (3) DISTRICT: PIKETBERG. POSTAL ADDRESS: P O BOX 75, GOEDVERWAG, GOEDVERWAG, 7323. (4) NEW APPLICATION. (5) 1 X 52 PASSENGERS. (6) THE CONVEYANCE OF OTHER. (7) AUTHORITY:

CHARTER SERVICE

SEE APPLICATION NUMBER 8322934 FOR DETAILED ROUTE DESCRIPTION.

OP.8322936. (2) MICHAEL E SMITH BK ID NO 201011639423. (3) DISTRICT: PIKETBERG. POSTAL ADDRESS: P O BOX 75, GOEDVERWAG, GOEDVERWAG, 7323. (4) NEW APPLICATION. (5) 1 X 65 PASSENGERS. (6) THE CONVEYANCE OF OTHER. (7) AUTHORITY: CHARTER SERVICE

SEE APPLICATION NUMBER 8322934 FOR DETAILED ROUTE DESCRIPTION.

OP.8322938. (2) MICHAEL E SMITH BK ID NO 201011639423. (3) DISTRICT: PIKETBERG. POSTAL ADDRESS: P O BOX 75, GOEDVERWAG, GOEDVERWAG, 7323. (4) NEW APPLICATION. (5) 1 X 77 PASSENGERS. (6) THE CONVEYANCE OF OTHER. (7) AUTHORITY:

SEE APPLICATION NUMBER 8322934 FOR DETAILED ROUTE DESCRIPTION.

OP.8322939. (2) MICHAEL E SMITH BK ID NO 201011639423. (3) DISTRICT: PIKETBERG. POSTAL ADDRESS: P O BOX 75, GOEDVERWAG, GOEDVERWAG, 7323. (4) NEW APPLICATION. (5) 1 X 65 PASSENGERS. (6) THE CONVEYANCE OF OTHER. (7) AUTHORITY:

SEE APPLICATION NUMBER 8322934 FOR DETAILED ROUTE DESCRIPTION.

OP.8322940. (2) MICHAEL E SMITH BK ID NO 201011639423. (3) DISTRICT: PIKETBERG. POSTAL ADDRESS: P O BOX 75, GOEDVERWAG, GOEDVERWAG, 7323. (4) NEW APPLICATION. (5) 1 X 61 PASSENGERS. (6) THE CONVEYANCE OF OTHER. (7) AUTHORITY:

CHARTER SERVICE

CHARTER SERVICE

SEE APPLICATION NUMBER 8322934 FOR DETAILED ROUTE DESCRIPTION.

OP.8322941. (2) MICHAEL E SMITH BK ID NO 201011639423. (3) DISTRICT: PIKETBERG. POSTAL ADDRESS: P O BOX 75, GOEDVERWAG, GOEDVERWAG, 7323. (4) NEW APPLICATION. (5) 1 X 66 PASSENGERS. (6) THE CONVEYANCE OF OTHER. (7) AUTHORITY:

CHARTER SERVICE

SEE APPLICATION NUMBER 8322934 FOR DETAILED ROUTE DESCRIPTION.

OP.8322942. (2) MICHAEL E SMITH BK ID NO 201011639423. (3) DISTRICT: PIKETBERG. POSTAL ADDRESS: P O BOX 75, GOEDVERWAG, GOEDVERWAG, 7323. (4) NEW APPLICATION. (5) 1 X 62 PASSENGERS. (6) THE CONVEYANCE OF OTHER. (7) AUTHORITY: CHARTER SERVICE

OHARTEROL

SEE APPLICATION NUMBER 8322934 FOR DETAILED ROUTE DESCRIPTION.

OP.8323095. (2) NOMAVILA LUSINDISO L ID NO 7210075682086. (3) DISTRICT: BELLVILLE. POSTAL ADDRESS: PO BOX 146, PAROW, 7499. (4) ADDITIONAL AUTHORITY, PERMIT NO. 1785188/5 FROM NOMAVILA LUSINDISO L (15 X PASSENGERS, DISTRICT: BELLVILLE). (5) 1 X 15 PASSENGERS. (6) THE CONVEYANCE OF TAXI PASSENGERS. (7) AUTHORITY:

PERMIT NO. 1785188/5

2 BELLVILLE - NYANGA

....

40 BELLVILLE - WALLACEDENE

F77 BELLVILLE - MITCHELLS PLAIN

P72 BELLVILLE - SAMORA

M42 BELLVILLE - EAST LONDON

G30 BELLVILLE - UMTATA

J23 BELLVILLE - EAST LONDON

K57 BELLVILLE - LOWER CROSS ROADS

.....

1 BELLVILLE - DURBANVILLE

Q56 BELLVILLE - LOWER CROSS ROADS

K57 BELLVILLE - LOWER CROSS ROADS

Q56 BELLVILLE - LOWER CROSS ROADS

ADDITIONAL AUTHORITY

4 BELLVILLE - MOWBRAY

FROM THE TAXI RANK AT BELLVILLE, RIGHT INTO CHARL MALAN STREET, RIGHT INTO BELLRAIL ROAD, RIGHT INTO MODDERDAM ROAD WHICH BECOMES DUINEFONTEIN ROAD, RIGHT INTO KLIPFONTEIN ROAD, ALONG KLIPFONTEIN ROAD WHICH BECOMES DURBAN ROAD TO TAXI RANK AT MOWBRAY RAILWAY STATION AND RETURN ALONG THE SAME ROUTE.

175 BELLVILLE - EVERSDAL

FROM TAXI RANK IN BELLVILLE, INTO CHARL MALAN STREET, RIGHT INTO VOORTREKKER ROAD, LEFT WITH OLD PAARL ROAD, LEFT INTO BILL BEZUDENHOUT AVENUE, RIGHT INTO SUIKERBOSSIE STREET, LEFT INTO OLD OAK ROAD, RIGHT INTO PANORAMA ROAD, LEFT INTO MOUNTAINVIEW, RIGHT INTO EDELWEIS STREET, RIGHT INTO KENDAL ROAD, RIGHT INTO SONDAL CROSS EVERSDAL ROAD INTO MOPANIE STREET, LEFT INTO BETHANIE STREET, RIGHT INTO VYEBOOM STREET, EVERSDAL AND RETURN AS FOLLOW: RIGHT INTO HEBRON STREET CROSS EVERSDAL ROAD, INTO CHANTELEUR CROSS MOUNTANVIEW INTO PANORAM ROAD CROSS OLD PAARL ROAD, INTO SONNEBLOM STREET, LEFT INTO BILL BEZUIDENHOUT, RIGHT INTO OLD PAARL ROAD, RIGHT INTO VOORTREKKER ROAD, LEFT INTO CHARL MALAN STREET TO TAXI RANK IN BELLVILLE RAILWAY STATION.

405 BELLVILLE - BLOEKOMBOS

FROM BELLVILLE TAXI RANK BELLVILLE, INTO CHARL MALAN STREET, RIGHT INTO VOORTREKKER ROAD, LEFT INTO OLD PAARL ROAD, RIGHT INTO BOTFONTEIN ROAD, LEFT INTO BOESAK STREET, RIGHT INTO FIRST GATE AT WALLACEDENE, INTO SECOND GATE AT BLOEKOMBOS AND RETURN ALONG THE SAME ROUTE.

601 BELLVILLE - WELGEMOED

FROM TAXI RANK AT BELLVILLE, INTO STATION ROAD, RIGHT INTO DURBAN ROAD, LEFT INTO AJ WEST ROAD, LEFT INTO MARKET STREET, RIGHT INTO LANDROS STREET, LEFT INTO VOORTREKKER ROAD, RIGHT INTO LINCOLN AVENUE, LEFT INTO FRANS CONRADIE DRIVE, RIGHT INTO MIKE PIENAAR DRIVE, LEFT AT KARL BREMER TO DROP-OFF AND PICK-UP, LEFT INTO MIKE PIENAAR, INTO JIP DE JAGER DRIVE, RIGHT INTO VAN RIEBEECKHOF ROAD TO WELGEDACHT, WELGEMOED TO DROP-OFF AND PICK-UP ONLY AND RETURN ALONG THE SAME ROUTE.

602 BELLVILLE - WELGEMOED

FROM TAXI RANK AT BELLVILLE, INTO STATION ROAD, RIGHT INTO DURBAN ROAD, LEFT INTO AJ WEST ROAD, LEFT INTO MARKET STREET, RIGHT INTO LANDROS STREET, LEFT INTO VOORTREKKER ROAD, RIGHT INTO LINCOLN AVENUE, LEFT INTO HENDRIK VERVOED ROAD, RIGHT INTO JIP DE JAGER DRIVE, RIGHT INTO VAN RIEBEECKHOF ROAD TO WELGEDACHT, WELGEMOED TO DROP-OFF AND PICK-UP ONLY AND RETURN ALONG

THE SAME ROUTE.
U59 BELLVILLE - MOORREESBURG

FROM BELLVILLE STATION TRANSPORT, LEFT INTO BELLRAIL ROAD, RIGHT CHARL MALAN, LEFT INTO VOORTREKKER ROAD, RIGHT INTO DURBAN ROAD, LEFT ONTO N1 OFF - RAMP ONTO N1 PROCEED STRAIGHT ALONG THE N1, RIGHT ONTO N7 OFF - RAMP ONTO THE N7 PROCEED STRAIGHT ALONG THE N7 TO MALMESBURY TO MOORREESBURG AND RETURN ALONG THE SAME ROUTE.

K92 BELLVILLE - STELLENBOSCH

FROM BELLVILLE INTERCHANGE LEFT INTO MODDERDAM ROAD, RIGHT INTO VOORTREKKER ROAD, THAT BECOMES STRAND STREET, LEFT INTO LABELLA ROAD, RIGHT INTO BOTTELARY ROAD, RIGHT ONTO R304, JOINS BIRD ROAD, TO TAXI RANK AND RETURN ALONG THE SAME ROUTE.

P51 BELLVILLE - LANGA

FROM BELLVILLE TAXI RANK, CHARL MALAN STREET, LEFT VOORTREKKER ROAD, LEFT VANGUARD DRIVE, RIGHT TO LANGA TAXI RANK AND RETURN ALONG THE SAME ROUTE. P54 BELLVILLE - CAPE GATE MALL

FROM BELLVILLE PUBLIC TRANSPORT INTERCHANGE, RIGHT INTO CHARL MALAN LEFT VOORTREKKER RIGHT INTO DURBAN ROAD, RIGHT INTO N1, LEFT INTO OKAVANGO ROAD, RIGHT INTO CAPE GATE CENTRE AND RETURN ALONG THE SAME ROUTE. P55 BELLVILLE - TYGER VALLEY MALL VIA TYGER WATERFRONT

FROM BELLVILLE PUBLIC TRANSPORT INTERCHANGE, LEFT INTO BELLRAIL ROAD, RIGHT INTO CHARL MALAN, LEFT VOORTREKKER ROAD, RIGHT INTO DURBAN ROAD, LEFT INTO BILL BEZUIDENHOUT, RIGHT INTO FRANS CONRADIE, (DROP OFF ONLY AT WOODBRIDGE SHOPPING CENTRE AND TYGER WATERFRONT AREA, RIGHT INTO TYGER VALLEY MALL AND RETURN ALONG THE SAME ROUTE.

P56 BELLVILLE - VREDEKLOOF

FROM BELLVILLE PUBLIC TRANSPORT INTERCHANGE, BELLRAIL ROAD, LEFT MODDERDAM ROAD, RIGHT VOORTREKKER ROAD, LEFT INTO OLD PAARL, LEFT INTO BILL BEZUIDENHOUT, RIGHT INTO SUIKERBOSSIE ROAD, LEFT INTO OLD OAK, RIGHT INTO EVERSDAL/STELLENRYK, RIGHT INTO DE BRON, RIGHT INTO VREDEKLOOF, LEFT INTO BOULEVARD ROAD, RIGHT INTO DE BRON ROAD AND RETURN ALONG THE SAME ROUTE. 124 BELLVILLE - CAPE TOWN

FROM TAXI RANK IN SUID STREET BELLVILLE, RIGHT INTO CHARL MALAN STREET, LEFT INTO VOORTREKKER ROAD, ALONG VOORTREKKER ROAD THROUGH PAROW, GOODWOOD,

MAITLAND AND SALT RIVER, INTO RUSSEL STREET, RIGHT INTO SIR LOWRY ROAD, RIGHT INTO OSWALD PIROW STREET TO TOP DECK CAPE TOWN RAILWAY STATION CAPE TOWN AND RETURN ALONG THE SAME ROUTE. (DROP-OFF ONLY)

J33 BELLVILLE - CENTURY CITY VIA N1

FROM BELLVILLE TAXI RANK INTO SOUTH STREET, RIGHT INTO DURBAN ROAD, LEFT ONTO N1 FREEWAY, LEFT INTO SABLE ROAD, RIGHT INTO RATANGA ROAD AND RIGHT INTO CENTURY CITY TAXI RANK AND RETURN ALONG THE SAME ROUTE. F43 BELLVILLE - ATLANTIS

FROM TAXI RANK AT BELLVILLE RAILWAY STATION BELLVILLE, INTO SOUTH ROAD, RIGHT INTO DURBAN ROAD, ALONG DURBAN ROAD WHICH BECOMES WILLIE VAN SCHOOR ROAD, ALONG WILLIE VAN SCHOOR ROAD WHICH BECOMES DURBANVILLE ROAD, ALONG DURBANVILLE ROAD, AT CIRCLE IN DURBANVILLE INTO KOEBERG ROAD, INTO ADDERLEY STREET, INTO R304, ALONG R304 TO ATLANTIS, LEFT INTO REYGERSDAL ROAD, RIGHT INTO WESFLEUR CIRCLE, LEFT INTO TAXI RANK AT WESFLEUR ATLANTIS AND RETURN

ALONG THE SAME ROUTE. Q74 BELLVILLE - CERES

FROM BELLVILLE TAXI RANK CHARL MALAN ROAD, VOORTREKKER ROAD, R300, N1, KLAPMUTS ROAD TO WELLINGTON ROAD, R303 PAST HERMON, TULBAGH, WOLSELY TO CERES AND RETURN ALONG THE SAME ROUTE. DROP OFF ONLY.
N73 BELLVILLE - DU NOON

FROM BELLVILLE TAXI RANK INTO CHARL MALAN LEFT INTO VOORTREKKER RIGHT INTO DURBAN ROAD INTO FRANS CONRADIE INTO MCINTYRE, INTO PLATTEKLOOF ROAD INTO POTSDAM INTO DU NOON TAXI RANK AND RETURN ALONG THE SAME ROUTE.

R94 BELLVILLE - ROBERTSON

FROM BELLVILLE STATION TRANSPORT INTERCHANGE OFF BELLRAIL ROAD, LEFT INTO BELLRAIL ROAD, RIGHT INTO CHARL MALAN STREET, LEFT INTO VOORTREKKER ROAD, RIGHT INTO DURBAN ROAD (NO PICK UP & DROP OFFS) RIGHT ONTO N1 OFF-RAMP ONTO THE N1 VIA HOOG STREET, LEFT INTO HOOG STREET VIA WORCESTER VIA R60 RIGHT INTO ROBERTSON TAXI RANK AND RETURN ALONG THE SAME ROUTE. H56 BELLVILLE - HERMANUS

FROM TAXI RANK AT BELLVILLE CHARL MALAN STREET RIGHT INTO VOORTREKKER STREET RIGHT INTO R300 LEFT INTO N2 ALONG N2 TO SOMERSET WEST, GRABOUW, BOTRIVER LEFT INTO HAWSTON, ZWELIHLENA HERMANUS TAXI RANK AND RETURN ALONG THE SAME ROUTE.

H57 BELLVILLE - WORCESTER

FROM TAXI RANK AT BELLVILLE LEFT INTO CHARL MALAN STREET RIGHT INTO VOORTREKKER STREET LEFT INTO R300 KUILSRIVER NATIONAL ROAD RIGHT N1 PASS PAARL TILL FIRST ROBOT TILL WORCESTER TURN RIGHT INTO BRANDWEG ROAD ALONG RABIE AVENUE LEFT INTO TULBACH STREET TILL TAXI RANK AT THE CORNER OF BARING AND TULBACH STREET AT WORCESTER AND RETURN ALONG THE SAME ROUTE. K91 BELLVILLE - GEORGE

FROM BELLVILLE INTERCHANGE, RIGHT INTO VOORTREKKER ROAD, R300, N2, SOMERSET WEST, GRABOUW, CALEDON, HEIDELBERG, MOSSEL BAY TO GEORGE TAXI RANK AND RETURN ALONG THE SAME ROUTE.

T7 BELLVILE - STERKSPRUIT

FROM BELLVILLE STATION TRANSPORT INTERCHANGE OFF BELLRAIL ROAD, LEFT INTO BELLRAIL ROAD, RIGHT INTO CHARL MALAN STREET, LEFT INTO VOORTREKKER ROAD, RIGHT INTO DURBAN ROAD (NO PICK UP AND DROP OFFS) RIGHT ONTO N1 OFF-RAMP ONTO THE N1, VIA PAARL, WORCESTER, LAINGSBURG, BEAUFORT WEST, THREE SISTERS, RICHMOND, HANOVER, VENTERSTAD, BURGERSDORP, ALIWAL NORTH TO STERKSPRUIT AND RETURN ALONG THE SAME ROUTE.

T11 BELLVILLE - MATATIELE

FROM BELLVILLE STATION TRANSPORT INTERCHANGE OFF BELLRAIL ROAD, LEFT INTO BELLRAIL ROAD, RIGHT INTO CHARL MALAN STREET, LEFT INTO VOORTREKKER ROAD, RIGHT INTO DURBAN ROAD, (NO PICK UP AND DROP OFFS) RIGHT ONTO N1 OFF-RAMP ONTO N1, VIA PAARL, WORCESTER, LAINGSBURG, BEAUFORT WEST, THREE SISTERS, RICHMOND, HANOVER, MIDDELBURG, STEYNSBURG, MOLTENO, DORDRECHT, ELLIOT, UGIE, MACLEAR, MOUNT FLETCHER TO MATATIELE AND RETURN ALONG THE SAME ROUTE. T12 BELLVILLE - CALA

FROM BELLVILLE STATION TRANSPORT INTERCHANGE OFF BELLRAIL ROAD, LEFT INTO BELLRAIL ROAD, RIGHT INTO CHARL MALAN STREET, LEFT INTO VOORTREKKER ROAD, RIGHT INTO DURBAN ROAD, (NO PICK UP AND DROP OFFS) RIGHT ONTO N1 OFF-RAMP ONTO THE N1, VIA PAARL, WORCESTER, LAINGSBURG, BEAUFORT WEST, ABERDEEN,

GRAAFF REINET, CRADOCK, TARKASTAD, QUEENSTOWN, LADY FRERE TO CALA AND RETURN ALONG THE SAME ROUTE.

T13 BELLVILLE - WILLOWVALE

FROM BELLVILLE STATIONTRANSPORT INTERCHANGE OFF BELLRAIL ROAD, LEFT INTO BELLRAIL ROAD, RIGHT INTO CHARL MALAN STREET, LEFT INTO VOORTREKKER ROAD, RIGHT INTO DURBAN ROAD, (NO PICK UP AND DROP OFFS) RIGHT ONTO N1 OFF-RAMP ONTO THE N1, VIA PAARL, WORCESTER, LAINGSBURG, BEAUFORT WEST, ABERDEEN, GRAAFF REINET, CRADOCK, TARKASTAD, QUEENSTOWN, COFIMVABA, TSOMO, NGQAMKWE, CENTANE TO WILLOWVALE AND RETURN ALONG THE SAME ROUTE.

T3 BELLVILLE - MATATIELE

FROM BELLVILLE STATION TRANSPORT INTERCHANGE OFF BELLRAIL ROAD, LEFT INTO BELLRAIL ROAD, RIGHT INTO CHARL MALAN STREET, LEFT INTO VOORTREKKER ROAD, RIGHT INTO DURBAN ROAD, (NO PICK UP AND DROP OFFS) RIGHT ONTO N1 OFF-RAMP ONTO THE N1 VIA PAARL, WORCESTER, LAINGSBURG, BEAUFORT WEST, ABERDEEN, GRAAFF REINET, MIDDELBURG, STEYNSBURG, MOLTENO, DORDRECHT, INDWE, ELLIOT, UGIE, MACLEAR, MOUNT FLETCHER TO MATATIELE AND RETURN ALONG THE SAME ROUTE. T4 BELLVILLE - MATATIELE

FROM BELLVILLE STATION TRANSPORT INTERCHANGE OFF BELLRAIL ROAD, LEFT INTO BELLRAIL ROAD, RIGHT INTO CHARL MALAN STREET, LEFT INTO VOORTREKKER ROAD, RIGHT INTO DURBAN ROAD, (NO PICK UP AND DROP OFFS) RIGHT ONTO N1 OFF-RAMP ONTO THE N1, VIA PAARL, WORCESTER, LAINGSBURG, BEAUFORT WEST, ABERDEEN, GRAAFF REINET, CRADOCK, TARKASTAD, QUEENSTOWN, LADY FRERE, CALA, ELLIOT, UGIE, MACLEAR, MOUNT FLETCHER TO MATATIELE AND RETURN ALONG THE SAME ROUTE. T5 BELLVILLE - UMTATA

FROM BELLVILLE STATION TRANSPORT INTERCHANGE OFF BELLRAIL ROAD, LEFT INTO BELLRAIL ROAD, RIGHT INTO CHARL MALAN STREET, LEFT INTO VOORTREKKER ROAD, RIGHT INTO DURBAN ROAD, (NO PICK UP AND DROP OFFS) RIGHT ONTO N1 OFF-RAMP ONTO THE N1, VIA PAARL, WORCESTER, LAINGSBURG, BEAUFORT WEST, ABERDEEN, GRAAFF REINET, MIDDELBURG, STEYNSBURG, CRADOCK, SADA, QUEENSTOWN, LADY FRERE, COFIMVABA, TSOMO, ENGCOBO, DORDRECHT, INDWE, UGIE, MACLEAR, TSOLO, QUMBU, MOUNT FRERE, MOUNT FLETCHER, MATATIELE, KOKSTAD, PEARSTON, ADELAIDE, FORT BEAUFORT, ALICE, PEDDIE, KING WILLIAMSTOWN, EAST LONDON, BUTTERWORTH, CENTANE, IDUTYWA, WILLOWVALE TO UMTATA AND RETURN ALONG THE SAME ROUTE. T6 BELLVILLE - KING WILLIAMS TOWN

FROM BELLVILLE STATION TRANSPORT INTERCHANGE OFF BELLRAIL ROAD, LEFT INTO BELLRAIL ROAD, RIGHT INTO CHARL MALAN STREET, LEFT INTO VOORTREKKER ROAD, RIGHT INTO DURBAN ROAD, (NO PICK UP AND DROP OFFS) RIGHT ONTO N1 OFF-RAMP ONTO THE N1, VIA PAARL, WORCESTER, LAINGSBURG, BEAUFORT WEST, ABERDEEN, GRAAFF REINET, CRADOCK, TARKASTAD, QUEENSTOWN, CATHACART, STUTTERHEIM TO KING WILLIAMS TOWN AND RETURN ALONG THE SAME ROUTE.

BELLVILLE - CHARL MALAN RIGHT VOORTREKKER ROAD LEFT R300 - RIGHT N1 PROCEED OVER N1 PAST PAARL, WORCESTER, DE DOORNS, TOUWSRIVER, LAINGSBURG, BEAUFORT WEST, RIGHT ONTO R61 PAST ABERDEEN, GRAAFF REINET, PROCEED PAST BEDFORD, ADELAIDE, FORT BEAUFORT, PROCEED OVER R63 TURN - LEFT HIGH STREET TO ALICE TAXI RANK. LEFT R63 TO KEISKAMMAHOEK TAXI RANK OPPOSITE POST OFFICE, PROCEED WITH R352 TO TANDALA, LEFT N2. PROCEED ALONG N2 RIGHT TO WELLINGTON STREET TO KING WILLIAM'S TOWN TAXI RANK AND RETURN ALONG THE SAME ROUTE. T8 BELLVILLE - LADY FRERE

FROM BELLVILLE SATION TRANSPORT INTERCHANGE OFF BELLRAIL ROAD, LEFT INTO BELLRAIL ROAD, RIGHT INTO CHARL MALAN STREET, LEFT INTO VOORTREKKER ROAD,

CONTINUES ON PAGE 130 - PART 2



Government Gazette Staatskoerant

REPUBLIC OF SOUTH AFRICA REPUBLIEK VAN SUID AFRIKA

Vol. 604

23 October Oktober 2015

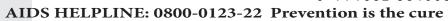
No. 39305

PART 2 OF 4

N.B. The Government Printing Works will not be held responsible for the quality of "Hard Copies" or "Electronic Files" submitted for publication purposes ISSN 1682-5843







RIGHT INTO DURBAN ROAD, (NO PICK UP AND DROP OFFS) RIGHT ONTO N1 OFF-RAMP ONTO THE N1, VIA PAARL, WORCESTER, LAINGSBURG, BEAUFORT WEST, ABERDEEN, GRAAFF REINET, CRADOCK, TARKASTAD, QUEENSTOWN TO LADY FRERE AND RETURN ALONG THE SAME ROUTE.

T10 BELLVILLE - IDUTYWA

FROM BELLVILLE STATION TRANSPORT INTERCHANGE OFF BELLRAIL ROAD, LEFT INTO BELLRAIL ROAD, RIGHT INTO CHARL MALAN STREET, LEFT INTO VOORTREKKER ROAD, RIGHT INTO DURBAN ROAD, (NO PICK UP AND DROP OFFS) RIGHT ONTO N1 OFF-RAMP ONTO THE N1, VIA PAARL, WORCESTER, LAINGSBURG, BEAUFORT WEST, ABERDEEN, GRAAFF REINET, CRADOCK, TARKASTAD, QUEENSTOWN, COFIMVABA, TSOMO, NGQAMAKWE, BUTTERWORTH TO IDUTYWA AND RETURN ALONG THE SAME ROUTE.

U61 BELLVILLE - BONNIEVALE

FROM BELLVILLE STATION TRANSPORT, LEFT INTO BELLRAIL ROAD, RIGHT CHARL MALAN, LEFT INTO VOORTREKKER ROAD, RIGHT INTO DURBAN ROAD, RIGHT ONTO N1 OFF - RAMP ONTO N1 PROCEED STRAIGHT ALONG THE N1 TO PAARL, WORCESTER, ROBERTSON PAST ASHTON TURN RIGHT TO BONNIEVALE AND RETURN ALONG THE SAME ROUTE.

BELLVILLE - POLOKWANE - VIA JOHANNESBURG

FROM BELLVILLE DURBAN ROAD TO N1, PAARL, WORCESTER, LAINGSBURG, BEAUFORT WEST, THREE SISTERS, RICHMOND, HANOVER, COLSEBURG, BLOEMFONTEIN, KROONSTAD, JOHANNESBURG, PRETORIA TO POLOKWANE AND RETURN ALONG THE SAME ROUTE

U64 BELLVILLE - DURBAN

FROM BELLVILLE STATION TRANSPORT, LEFT INTO BELLRAIL ROAD, RIGHT CHARL MALAN, LEFT INTO VOORTREKKER ROAD, RIGHT INTO DURBAN ROAD, RIGHT ONTO N1 OFF - RAMP ONTO N1 PROCEED STRAIGHT ALONG THE N1 TO PAARL, WORCESTER, LAINGSBURG, BEAUFORT WEST, RICHMOND, HANOVER, MIDDELBURG, STEYNSBURG, MOLTENO, DODRECHT, INDWE, ELLIOT, UGIE, MACLEAR, MOUNT FLETCHER, MATATIELE, KOKSTAD TO DURBAN AND RETURN ALONG THE SAME ROUTE.

BELLVILLE - PORT ELIZABETH

FROM BELLVILLE TAXI RANK INTO CHARL MALAN STREET, RIGHT INTO VOORTREKKER ROAD, RIGHT INTO R300, LEFT INTO N2, PAST SOMERSET WEST, GRABOUW, BOTRIVER ALONG THE N2,PAST CALEDON, RIVIERSONDEREND, RIVERSDALE, ALBERTINIA, MOSSELBAY, GEORGE, SEDGEFIELD, KNYSNA, PLETTENBERG BAY, HUMANSDAORP, UITENHAGE TO PORT ELIZABETH AND RETURN ALONG THE SAME ROUTE. BELLVILLE - EAST LONDON

FROM BELLVILLE INTERCHANGE INTO CHARL MALAN STREET INTO VOORTREKKER ROAD, LEFT INTO R300, INTO THE N1 PASS PAARL, WORCESTER, LAINGSBURG, BEAUFORT WEST TO GRAAF REINETTE, RIGHT TO PORT ELIZABETH THOUGH JANSENVILLE, SOMERSET EAST, ADELAIDE FORT BEAUFORT, MADALA, ALICE, KING WILIAMS TOWN TO EAST LONDON AND RETURN ALONG THE SAME ROUTE R93 BELLVILLE - MALMESBURY

FROM BELLVILLE STATION TRANSPORT INTERCHANGE OFF BELLRAIL ROAD, LEFT INTO BELLRAIL ROAD, RIGHT INTO CARL MALAN STREET LEFT INTO VOORTREKKER ROAD, RIGHT INTO DURBAN ROAD (NO PICK AND DROP OFFS) LEFT ONTO N1 OFF-RAMP ONTO THE N1 PROCEED ALONG THE N1 RIGHT ONTO N7 OFF-RAMP PROCEED STRAIGHT ALONG THE N7 TOWARDS MALMESBURY TAXI RANK AND RETURN ALONG THE SAME ROUTE. N88 BELLVILLE - WORCESTER

FROM BELLVILLE INTERCHANGE, VOORTREKKER ROAD, RIGHT DURBAN ROAD VIA N1, PAARL, WORCESTER, ROBERTSON, MONTAGUE TO ASHTON TAXI RANK AND RETURN ALONG

THE SAME ROUTE.
U58 BELLVILLE - VILLIERSDORP

FROM BELLVILLE STATION TRANSPORT, RIGHT INTO BELLRAIL ROAD, LEFT INTO ROBERT SOBUKWE ROAD, RIGHT INTO VOORTREKKER ROAD WHICH BECOMES STRAND ROAD, WHICH BECOMES VAN RIEBEECK ROAD (R102) LEFT ONTO THE N2 PROCEED STRAIGHT ALONG THE N2 TO GRABOUW TO VILLIERSDORP AND RETURN ALONG THE SAME ROUTE. BELLVILLE - GRAHAMSTOWN

FROM BELLVILLE JOIN VOORTREKKER ROAD, RIGHT INTO R300, LEFT INTO N2, PAST SOMERSET WEST, GRABOUW, BOTRIVER, ALONG THE N2 PAST CALEDON, RIVIERSONDEREND, RIVERSDALE, ALBERTINIA, MOSSELBAY, GEORGE, SEDGEFIELD, KNYSNA, PLETTENBERG BAY, HUMANSDORP, UITENHAGE TO PORT ELIZABETH, ALONG THE N2 TO GRAHAMSTOWN AND RETURN ALONG THE SAME ROUTE. BELLVILLE - VREDENDAL

FROM BELLVILLE TAXI RANK JOIN DURBAN ROAD, PASS DURBANVILLE TO N7, MALMESBURY, MOORREESBURG, PIKETBERG, CITRUSDAL, CLANWILLIAM, KLAWER TO VREDENDAL AND RETURN ALONG THE SAME ROUTE.

OP.8323097. (2) AREND NASHERA N ID NO 5808160152089. (3) DISTRICT: CAPE TOWN. POSTAL ADDRESS: 12 YORKSHIRE STREET, LANSDOWNE, 7780. (4) NEW APPLICATION. (5) 1 X 13 PASSENGERS. (6) THE CONVEYANCE OF OTHER. (7) AUTHORITY: SCHOLAR SERVICE

THE CONVEYANCE OF LEARNERS FROM THEIR RESIDENCES WHICH IS SITUATED IN ATHLONE SURREY ESTATE, LANSDOWNE, BELGRAVIA, TO THEIR RESPECTIVE SCHOOLS NAMELY DARUL ISLAM HIFH AND AL -AZHAR IN STITUTION OF CAPE TOWN AND RETURN. TIME TABLE

MORNING 06H30 - 08H00 AFTERNOON 14H00 - 16H30

OP.8323110. (2) JEZILE ZAMILE Z ID NO 6410106255081. (3) DISTRICT: BELLVILLE. POSTAL ADDRESS: NY 63, ROOM 10, GUGULETU, 7750. (4) ADDITIONAL AUTHORITY, PERMIT NO. 1847763/0 FROM JEZILE ZAMILE Z (14 X PASSENGERS, DISTRICT: BELLVILLE). (5) 1 X 14 PASSENGERS. (6) THE CONVEYANCE OF TAXI PASSENGERS. (7) AUTHORITY:

PERMIT NO. 1847763/0

2 BELLVILLE - NYANGA

P54 BELLVILLE - CAPE GATE MALL

F77 BELLVILLE - MITCHELLS PLAIN

175 BELLVILLE - EVERSDAL

ADDITIONAL AUTHORITY

1 BELLVILLE - DURBANVILLE

FROM TAXI RANK AT BELLVILLE, LEFT INTO STATION ROAD, RIGHT INTO DURBAN ROAD WHICH BECOMES WILLIE VAN SCHOOR ROAD, LEFT INTO BILL BEZUIDENHOUT ROAD, RIGHT INTO TYGER VALLEY CENTRE, RIGHT INTO OLD OAK ROAD, LEFT INTO DURBANVILLE ROAD, RIGHT INTO WELLINGTON ROAD, LEFT INTO NEW STREET, RIGHT INTO DURBANVILLE TAXI RANK AND RETURN ALONG THE SAME ROUTE.

4 BELLVILLE - MOWBRAY

FROM THE TAXI RANK AT BELLVILLE, RIGHT INTO CHARL MALAN STREET, RIGHT INTO

BELLRAIL ROAD, RIGHT INTO MODDERDAM ROAD WHICH BECOMES DUINEFONTEIN ROAD, RIGHT INTO KLIPFONTEIN ROAD, ALONG KLIPFONTEIN ROAD WHICH BECOMES DURBAN ROAD TO TAXI RANK AT MOWBRAY RAILWAY STATION AND RETURN ALONG THE SAME ROUTE.

40 BELLVILLE - WALLACEDENE

FROM TAXI RANK AT BELLVILLE RAILWAY STATION, RIGHT INTO CHARL MALAN STREET, RIGHT INTO VOORTREKKER ROAD, LEFT INTO OLD PAARL ROAD PAST BRACKENFELL, NORTHPINE, SCOTTSDENE TO WALLACEDENE TURN-OFF TO TAXI RANK WALLACEDENE AND RETURN ALONG THE SAME ROUTE.

405 BELLVILLE - BLOEKOMBOS

FROM BELLVILLE TAXI RANK BELLVILLE, INTO CHARL MALAN STREET, RIGHT INTO VOORTREKKER ROAD, LEFT INTO OLD PAARL ROAD, RIGHT INTO BOTFONTEIN ROAD, LEFT INTO BOESAK STREET, RIGHT INTO FIRST GATE AT WALLACEDENE, INTO SECOND GATE AT BLOEKOMBOS AND RETURN ALONG THE SAME ROUTE.

601 BELLVILLE - WELGEMOED

FROM TAXI RANK AT BELLVILLE, INTO STATION ROAD, RIGHT INTO DURBAN ROAD, LEFT INTO AJ WEST ROAD, LEFT INTO MARKET STREET, RIGHT INTO LANDROS STREET, LEFT INTO VOORTREKKER ROAD, RIGHT INTO LINCOLN AVENUE, LEFT INTO FRANS CONRADIE DRIVE, RIGHT INTO MIKE PIENAAR DRIVE, LEFT AT KARL BREMER TO DROP-OFF AND PICK-UP, LEFT INTO MIKE PIENAAR, INTO JIP DE JAGER DRIVE, RIGHT INTO VAN RIEBEECKHOF ROAD TO WELGEDACHT, WELGEMOED TO DROP-OFF AND PICK-UP ONLY AND RETURN ALONG THE SAME ROUTE.

602 BELLVILLE - WELGEMOED

FROM TAXI RANK AT BELLVILLE, INTO STATION ROAD, RIGHT INTO DURBAN ROAD, LEFT INTO AJ WEST ROAD, LEFT INTO MARKET STREET, RIGHT INTO LANDROS STREET, LEFT INTO VOORTREKKER ROAD, RIGHT INTO LINCOLN AVENUE, LEFT INTO HENDRIK VERVOED ROAD, RIGHT INTO JIP DE JAGER DRIVE, RIGHT INTO VAN RIEBEECKHOF ROAD TO WELGEDACHT, WELGEMOED TO DROP-OFF AND PICK-UP ONLY AND RETURN ALONG THE SAME ROUTE.

U59 BELLVILLE - MOORREESBURG

FROM BELLVILLE STATION TRANSPORT, LEFT INTO BELLRAIL ROAD, RIGHT CHARL MALAN, LEFT INTO VOORTREKKER ROAD, RIGHT INTO DURBAN ROAD, LEFT ONTO N1 OFF - RAMP ONTO N1 PROCEED STRAIGHT ALONG THE N1, RIGHT ONTO N7 OFF - RAMP ONTO THE N7 PROCEED STRAIGHT ALONG THE N7 TO MALMESBURY TO MOORREESBURG AND RETURN ALONG THE SAME ROUTE.

K92 BELLVILLE - STELLENBOSCH

FROM BELLVILLE INTERCHANGE LEFT INTO MODDERDAM ROAD, RIGHT INTO VOORTREKKER ROAD, THAT BECOMES STRAND STREET, LEFT INTO LABELLA ROAD, RIGHT INTO BOTTELARY ROAD, RIGHT ONTO R304, JOINS BIRD ROAD, TO TAXI RANK AND RETURN ALONG THE SAME ROUTE.

P51 BELLVILLE - LANGA

FROM BELLVILLE TAXI RANK, CHARL MALAN STREET, LEFT VOORTREKKER ROAD, LEFT VANGUARD DRIVE, RIGHT TO LANGA TAXI RANK AND RETURN ALONG THE SAME ROUTE. K57 BELLVILLE - LOWER CROSS ROADS

FROM TAXI RANK AT BELLVILLE RIGHT INTO CHARL MALAN STREET RIGHT INTO BELLRAIL ROAD RIGHT INTO MODDERDAM ROAD LEFT INTO BORCHARDS QUARRY ROAD RIGHT INTO NY108 LEFT INTO OWEN ROAD LEFT ONTO M5 DRIVE PROCEED TO PHILLIPI NGULUBE ROAD LEFT SYMPHONY ROAD PROCEED RIGHT STOCK ROAD LEFT NGWEBEBA ROAD AND RETURN THE SAME ROUTE.

Q56 BELLVILLE - LOWER CROSS ROADS

FROM BELLVILLE INTERCHANGE MODDERDAM ROAD LEFT STELLENBOSCH ROAD RIGHT TO M171 TO SYMPHONY WAY TURN LEFT NONDLWANA ROAD NTLOYIYA ROAD RIGHT QAQNZI STREET LEFT TO LOWER CROSS ROADS TAXI RANK.

P72 BELLVILLE - SOMARA

FROM BELLVILLE INTERCHANGE RIGHT INTO BELLRAIL ROAD, MODDERDAM ROAD, LEFT INTO BORCHARDS QUARRY, RIGHT MILLER N5, RIGHT NY 6, LEFT NY 108, LEFT NY 1, RIGHT LANSDOWNE LEFT IN DUINEFONTEIN EXTENSION, LEFT INTO VANGUARD DRIVE, LEFT INTO OLIVER TAMBO DRIVE TO RANK AND RETURN ALONG THE SAME ROUTE. P55 BELLVILLE - TYGER VALLEY MALL VIA TYGER WATERFRONT

FROM BELLVILLE PUBLIC TRANSPORT INTERCHANGE, LEFT INTO BELLRAIL ROAD, RIGHT INTO CHARL MALAN, LEFT VOORTREKKER ROAD, RIGHT INTO DURBAN ROAD, LEFT INTO BILL BEZUIDENHOUT, RIGHT INTO FRANS CONRADIE, (DROP OFF ONLY AT WOODBRIDGE SHOPPING CENTRE AND TYGER WATERFRONT AREA, RIGHT INTO TYGER VALLEY MALL AND RETURN ALONG THE SAME ROUTE.

P56 BELLVILLE - VREDEKLOOF

FROM BELLVILLE PUBLIC TRANSPORT INTERCHANGE, BELLRAIL ROAD, LEFT MODDERDAM ROAD, RIGHT VOORTREKKER ROAD, LEFT INTO OLD PAARL, LEFT INTO BILL BEZUIDENHOUT, RIGHT INTO SUIKERBOSSIE ROAD, LEFT INTO OLD OAK, RIGHT INTO EVERSDAL/STELLENRYK, RIGHT INTO DE BRON, RIGHT INTO VREDEKLOOF, LEFT INTO BOULEVARD ROAD, RIGHT INTO DE BRON ROAD AND RETURN ALONG THE SAME ROUTE. 124 BELLVILLE - CAPE TOWN

FROM TAXI RANK IN SUID STREET BELLVILLE, RIGHT INTO CHARL MALAN STREET, LEFT INTO VOORTREKKER ROAD, ALONG VOORTREKKER ROAD THROUGH PAROW, GOODWOOD, MAITLAND AND SALT RIVER, INTO RUSSEL STREET, RIGHT INTO SIR LOWRY ROAD, RIGHT INTO OSWALD PIROW STREET TO TOP DECK CAPE TOWN RAILWAY STATION CAPE TOWN AND RETURN ALONG THE SAME ROUTE. (DROP-OFF ONLY) J33 BELLVILLE - CENTURY CITY VIA N1

FROM BELLVILLE TAXI RANK INTO SOUTH STREET, RIGHT INTO DURBAN ROAD, LEFT ONTO N1 FREEWAY, LEFT INTO SABLE ROAD, RIGHT INTO RATANGA ROAD AND RIGHT INTO CENTURY CITY TAXI RANK AND RETURN ALONG THE SAME ROUTE. F43 BELLVILLE - ATLANTIS

FROM TAXI RANK AT BELLVILLE RAILWAY STATION BELLVILLE, INTO SOUTH ROAD, RIGHT INTO DURBAN ROAD, ALONG DURBAN ROAD WHICH BECOMES WILLIE VAN SCHOOR ROAD, ALONG WILLIE VAN SCHOOR ROAD WHICH BECOMES DURBANVILLE ROAD, ALONG DURBANVILLE ROAD, AT CIRCLE IN DURBANVILLE INTO KOEBERG ROAD, INTO ADDERLEY STREET, INTO R304, ALONG R304 TO ATLANTIS, LEFT INTO REYGERSDAL ROAD, RIGHT INTO WESFLEUR CIRCLE, LEFT INTO TAXI RANK AT WESFLEUR ATLANTIS AND RETURN ALONG THE SAME ROUTE.

Q74 BELLVILLE - CERES

FROM BELLVILLE TAXI RANK CHARL MALAN ROAD, VOORTREKKER ROAD, R300, N1, KLAPMUTS ROAD TO WELLINGTON ROAD, R303 PAST HERMON, TULBAGH, WOLSELY TO CERES AND RETURN ALONG THE SAME ROUTE. DROP OFF ONLY.

N73 BELLVILLE - DU NOON

FROM BELLVILLE TAXI RANK INTO CHARL MALAN LEFT INTO VOORTREKKER RIGHT INTO DURBAN ROAD INTO FRANS CONRADIE INTO MCINTYRE, INTO PLATTEKLOOF ROAD INTO POTSDAM INTO DU NOON TAXI RANK AND RETURN ALONG THE SAME ROUTE. R94 BELLVILLE - ROBERTSON

FROM BELLVILLE STATION TRANSPORT INTERCHANGE OFF BELLRAIL ROAD, LEFT INTO

BELLRAIL ROAD, RIGHT INTO CHARL MALAN STREET, LEFT INTO VOORTREKKER ROAD, RIGHT INTO DURBAN ROAD (NO PICK UP & DROP OFFS) RIGHT ONTO N1 OFF-RAMP ONTO THE N1 VIA HOOG STREET, LEFT INTO HOOG STREET VIA WORCESTER VIA R60 RIGHT INTO ROBERTSON TAXI RANK AND RETURN ALONG THE SAME ROUTE. H56 BELLVILLE - HERMANUS

FROM TAXI RANK AT BELLVILLE CHARL MALAN STREET RIGHT INTO VOORTREKKER STREET RIGHT INTO R300 LEFT INTO N2 ALONG N2 TO SOMERSET WEST, GRABOUW, BOTRIVER LEFT INTO HAWSTON, ZWELIHLENA HERMANUS TAXI RANK AND RETURN ALONG THE SAME ROUTE

H57 BELLVILLE - WORCESTER

FROM TAXI RANK AT BELLVILLE LEFT INTO CHARL MALAN STREET RIGHT INTO VOORTREKKER STREET LEFT INTO R300 KUILSRIVER NATIONAL ROAD RIGHT N1 PASS PAARL TILL FIRST ROBOT TILL WORCESTER TURN RIGHT INTO BRANDWEG ROAD ALONG RABIE AVENUE LEFT INTO TULBACH STREET TILL TAXI RANK AT THE CORNER OF BARING AND TULBACH STREET AT WORCESTER AND RETURN ALONG THE SAME ROUTE. K91 BELLVILLE - GEORGE

FROM BELLVILLE INTERCHANGE, RIGHT INTO VOORTREKKER ROAD, R300, N2, SOMERSET WEST, GRABOUW, CALEDON, HEIDELBERG, MOSSEL BAY TO GEORGE TAXI RANK AND RETURN ALONG THE SAME ROUTE.

M42 BELLVILLE - EAST LONDON

FROM BELLVILLE VIA PAARL, WORCESTER, TOUWSRIVER, LAINGSBURG, LEEU GAMKA, BEAUFORT WEST, ABERDEEN, PEARSTON, SOMERSET EAST, COOKHOUSE, ADELAIDE, FORT BEAUFORT, ALICE, MIDDELDRIFT, KEISKAMMAHOEK, KING WILLIAM'S TOWN, BISHO TO EAST LONDON AND RETURN ALONG THE SAME ROUTE.

J23 BELLVILLE - EAST LONDON

FROM BELLVILLE TAXI RANK INTO CHARL MALAN, RIGHT VOORTREKKER ROAD, RIGHT R300, LEFT N2, PROCEED ON N2 PAST SOMERST WEST, GRABOUW, CALEDON, RIVIERSONDEREND, RIVERSDAL, MOSSEL BAY, GEORGE, KNYSNA, PLETTENBERG BAY, HUMANSDORP, PORT ELIZABETH, GRAHAMSTOWN ONTO R72, ALONG R72 TO TAXI RANK IN EAST LONDON AND RETURN ALONG THE SAME ROUTE.

G30 BELLVILLE - UMTATA

FROM TAXI RANK AT BELLVILLE IN CHARL MALAN STREET RIGHT INTO VOORTREKKER STREET LEFT ONTO R300 RIGHT ONTO N1 ALONG N1 PROCEED UNTIL BEAUFORT WEST RIGHT ONTO R61 ALONG R61 AND PROCEED UNTIL ABERDEEN LEFT ONTO R57 AND PROCEED UNTIL GRAAF-REINET RIGHT ONTO R62 ALONG R61 UNTIL TAXI RANK AT UMTATA AND RETURN ALONG THE SAME ROUTE.

T7 BELLVILE - STERKSPRUIT

FROM BELLVILLE STATION TRANSPORT INTERCHANGE OFF BELLRAIL ROAD, LEFT INTO BELLRAIL ROAD, RIGHT INTO CHARL MALAN STREET, LEFT INTO VOORTREKKER ROAD, RIGHT INTO DURBAN ROAD (NO PICK UP AND DROP OFFS) RIGHT ONTO N1 OFF-RAMP ONTO THE N1, VIA PAARL, WORCESTER, LAINGSBURG, BEAUFORT WEST, THREE SISTERS, RICHMOND, HANOVER, VENTERSTAD, BURGERSDORP, ALIWAL NORTH TO STERKSPRUIT AND RETURN ALONG THE SAME ROUTE.

T11 BELLVILLE - MATATIELE

FROM BELLVILLE STATION TRANSPORT INTERCHANGE OFF BELLRAIL ROAD, LEFT INTO BELLRAIL ROAD, RIGHT INTO CHARL MALAN STREET, LEFT INTO VOORTREKKER ROAD, RIGHT INTO DURBAN ROAD, (NO PICK UP AND DROP OFFS) RIGHT ONTO N1 OFF-RAMP ONTO N1, VIA PAARL, WORCESTER, LAINGSBURG, BEAUFORT WEST, THREE SISTERS, RICHMOND, HANOVER, MIDDELBURG, STEYNSBURG, MOLTENO, DORDRECHT, ELLIOT, UGIE, MACLEAR, MOUNT FLETCHER TO MATATIELE AND RETURN ALONG THE SAME ROUTE.

T12 BELLVILLE - CALA

FROM BELLVILLE STATION TRANSPORT INTERCHANGE OFF BELLRAIL ROAD, LEFT INTO BELLRAIL ROAD, RIGHT INTO CHARL MALAN STREET, LEFT INTO VOORTREKKER ROAD, RIGHT INTO DURBAN ROAD, (NO PICK UP AND DROP OFFS) RIGHT ONTO N1 OFF-RAMP ONTO THE N1, VIA PAARL, WORCESTER, LAINGSBURG, BEAUFORT WEST, ABERDEEN, GRAAFF REINET, CRADOCK, TARKASTAD, QUEENSTOWN, LADY FRERE TO CALA AND RETURN ALONG THE SAME ROUTE.

T13 BELLVILLE - WILLOWVALE

FROM BELLVILLE STATIONTRANSPORT INTERCHANGE OFF BELLRAIL ROAD, LEFT INTO BELLRAIL ROAD, RIGHT INTO CHARL MALAN STREET, LEFT INTO VOORTREKKER ROAD, RIGHT INTO DURBAN ROAD, (NO PICK UP AND DROP OFFS) RIGHT ONTO N1 OFF-RAMP ONTO THE N1, VIA PAARL, WORCESTER, LAINGSBURG, BEAUFORT WEST, ABERDEEN, GRAAFF REINET, CRADOCK, TARKASTAD, QUEENSTOWN, COFIMVABA, TSOMO, NGQAMKWE, CENTANE TO WILLOWVALE AND RETURN ALONG THE SAME ROUTE.

T3 BELLVILLE - MATATIELE

FROM BELLVILLE STATION TRANSPORT INTERCHANGE OFF BELLRAIL ROAD, LEFT INTO BELLRAIL ROAD, RIGHT INTO CHARL MALAN STREET, LEFT INTO VOORTREKKER ROAD, RIGHT INTO DURBAN ROAD, (NO PICK UP AND DROP OFFS) RIGHT ONTO N1 OFF-RAMP ONTO THE N1 VIA PAARL, WORCESTER, LAINGSBURG, BEAUFORT WEST, ABERDEEN, GRAAFF REINET, MIDDELBURG, STEYNSBURG, MOLTENO, DORDRECHT, INDWE, ELLIOT, UGIE, MACLEAR, MOUNT FLETCHER TO MATATIELE AND RETURN ALONG THE SAME ROUTE. T4 BELLVILLE - MATATIELE

FROM BELLVILLE STATION TRANSPORT INTERCHANGE OFF BELLRAIL ROAD, LEFT INTO BELLRAIL ROAD, RIGHT INTO CHARL MALAN STREET, LEFT INTO VOORTREKKER ROAD, RIGHT INTO DURBAN ROAD, (NO PICK UP AND DROP OFFS) RIGHT ONTO N1 OFF-RAMP ONTO THE N1, VIA PAARL, WORCESTER, LAINGSBURG, BEAUFORT WEST, ABERDEEN, GRAAFF REINET, CRADOCK, TARKASTAD, QUEENSTOWN, LADY FRERE, CALA, ELLIOT, UGIE, MACLEAR, MOUNT FLETCHER TO MATATIELE AND RETURN ALONG THE SAME ROUTE. T5 BELLVILLE - UMTATA

FROM BELLVILLE STATION TRANSPORT INTERCHANGE OFF BELLRAIL ROAD, LEFT INTO BELLRAIL ROAD, RIGHT INTO CHARL MALAN STREET, LEFT INTO VOORTREKKER ROAD, RIGHT INTO DURBAN ROAD, (NO PICK UP AND DROP OFFS) RIGHT ONTO N1 OFF-RAMP ONTO THE N1, VIA PAARL, WORCESTER, LAINGSBURG, BEAUFORT WEST, ABERDEEN, GRAAFF REINET, MIDDELBURG, STEYNSBURG, CRADOCK, SADA, QUEENSTOWN, LADY FRERE, COFIMVABA, TSOMO, ENGCOBO, DORDRECHT, INDWE, UGIE, MACLEAR, TSOLO, QUMBU, MOUNT FRERE, MOUNT FLETCHER, MATATIELE, KOKSTAD, PEARSTON, ADELAIDE, FORT BEAUFORT, ALICE, PEDDIE, KING WILLIAMSTOWN, EAST LONDON, BUTTERWORTH, CENTANE, IDUTYWA, WILLOWVALE TO UMTATA AND RETURN ALONG THE SAME ROUTE. T6 BELLVILLE - KING WILLIAMS TOWN

FROM BELLVILLE STATION TRANSPORT INTERCHANGE OFF BELLRAIL ROAD, LEFT INTO BELLRAIL ROAD, RIGHT INTO CHARL MALAN STREET, LEFT INTO VOORTREKKER ROAD, RIGHT INTO DURBAN ROAD, (NO PICK UP AND DROP OFFS) RIGHT ONTO N1 OFF-RAMP ONTO THE N1, VIA PAARL, WORCESTER, LAINGSBURG, BEAUFORT WEST, ABERDEEN, GRAAFF REINET, CRADOCK, TARKASTAD, QUEENSTOWN, CATHACART, STUTTERHEIM TO KING WILLIAMS TOWN AND RETURN ALONG THE SAME ROUTE.

K90 BELLVILLE - KING WILLIAM'S TOWN

BELLVILLE - CHARL MALAN RIGHT VOORTREKKER ROAD LEFT R300 - RIGHT N1 PROCEED OVER N1 PAST PAARL, WORCESTER, DE DOORNS, TOUWSRIVER, LAINGSBURG, BEAUFORT WEST, RIGHT ONTO R61 PAST ABERDEEN, GRAAFF REINET, PROCEED PAST BEDFORD, ADELAIDE, FORT BEAUFORT, PROCEED OVER R63 TURN - LEFT HIGH STREET TO ALICE TAXI RANK. LEFT R63 TO KEISKAMMAHOEK TAXI RANK OPPOSITE POST OFFICE,

PROCEED WITH R352 TO TANDALA, LEFT N2. PROCEED ALONG N2 RIGHT TO WELLINGTON STREET TO KING WILLIAM'S TOWN TAXI RANK AND RETURN ALONG THE SAME ROUTE. T8 BELLVILLE - LADY FRERE

FROM BELLVILLE SATION TRANSPORT INTERCHANGE OFF BELLRAIL ROAD, LEFT INTO BELLRAIL ROAD, RIGHT INTO CHARL MALAN STREET, LEFT INTO VOORTREKKER ROAD, RIGHT INTO DURBAN ROAD, (NO PICK UP AND DROP OFFS) RIGHT ONTO N1 OFF-RAMP ONTO THE N1, VIA PAARL, WORCESTER, LAINGSBURG, BEAUFORT WEST, ABERDEEN, GRAAFF REINET, CRADOCK, TARKASTAD, QUEENSTOWN TO LADY FRERE AND RETURN ALONG THE SAME ROUTE.

T10 BELLVILLE - IDUTYWA

FROM BELLVILLE STATION TRANSPORT INTERCHANGE OFF BELLRAIL ROAD, LEFT INTO BELLRAIL ROAD, RIGHT INTO CHARL MALAN STREET, LEFT INTO VOORTREKKER ROAD, RIGHT INTO DURBAN ROAD, (NO PICK UP AND DROP OFFS) RIGHT ONTO N1 OFF-RAMP ONTO THE N1, VIA PAARL, WORCESTER, LAINGSBURG, BEAUFORT WEST, ABERDEEN, GRAAFF REINET, CRADOCK, TARKASTAD, QUEENSTOWN, COFIMVABA, TSOMO, NGQAMAKWE, BUTTERWORTH TO IDUTYWA AND RETURN ALONG THE SAME ROUTE. BELLVILLE - VREDENDAL

FROM BELLVILLE TAXI RANK JOIN DURBAN ROAD, PASS DURBANVILLE TO N7, MALMESBURY, MOORREESBURG, PIKETBERG, CITRUSDAL, CLANWILLIAM, KLAWER TO VREDENDAL AND RETURN ALONG THE SAME ROUTE.

U61 BELLVILLE - BONNIEVALE

FROM BELLVILLE STATION TRANSPORT, LEFT INTO BELLRAIL ROAD, RIGHT CHARL MALAN, LEFT INTO VOORTREKKER ROAD, RIGHT INTO DURBAN ROAD, RIGHT ONTO N1 OFF - RAMP ONTO N1 PROCEED STRAIGHT ALONG THE N1 TO PAARL, WORCESTER, ROBERTSON PAST ASHTON TURN RIGHT TO BONNIEVALE AND RETURN ALONG THE SAME ROUTE.

BELLVILLE - POLOKWANE - VIA JOHANNESBURG

FROM BELLVILLE DURBAN ROAD TO N1, PAARL, WORCESTER, LAINGSBURG, BEAUFORT WEST, THREE SISTERS, RICHMOND, HANOVER, COLSEBURG, BLOEMFONTEIN, KROONSTAD, JOHANNESBURG, PRETORIA TO POLOKWANE AND RETURN ALONG THE SAME ROUTE

U64 BELLVILLE - DURBAN

FROM BELLVILLE STATION TRANSPORT, LEFT INTO BELLRAIL ROAD, RIGHT CHARL MALAN, LEFT INTO VOORTREKKER ROAD, RIGHT INTO DURBAN ROAD, RIGHT ONTO N1 OFF - RAMP ONTO N1 PROCEED STRAIGHT ALONG THE N1 TO PAARL, WORCESTER, LAINGSBURG, BEAUFORT WEST, RICHMOND, HANOVER, MIDDELBURG, STEYNSBURG, MOLTENO, DODRECHT, INDWE, ELLIOT, UGIE, MACLEAR, MOUNT FLETCHER, MATATIELE, KOKSTAD TO DURBAN AND RETURN ALONG THE SAME ROUTE.

BELLVILLE - PORT ELIZABETH

FROM BELLVILLE TAXI RANK INTO CHARL MALAN STREET, RIGHT INTO VOORTREKKER ROAD, RIGHT INTO R300, LEFT INTO N2, PAST SOMERSET WEST, GRABOUW, BOTRIVER, ALONG THE N2 PAST CALEDON, RIVIERSONDEREND, RIVERSDDALE, ALBERTINIA, MOSSELBAY, GEORGE, SEDGEFIELD, KNYSNA, PLETTENBERG BAY, HUMANSDORP, UITENHAGE TO PORT ELIZABETH AND RETURN ALONG THE SAME ROUTE. BELLVILLE - EAST LONDON

FROM BELLVILLE INTERCHANGE, INTO CHARL MALAN STREET INTO VOORTREKKER ROAD, LEFT INTO R300, INTO THE N1 PAST PAARL, WORCESTER, LAINGSBURG, BEAUFORT WEST TO GRAAF REINET RIGH TO PORT ELIZABETH, THROUGH JANSENVILLE, SOMERSET EAST, ADELAIDE, FORT BEAUFORT, MADALA, ALICE. KING WILLIAMSTOWN, TO EAST LONDON AND RETURN ALONG THE SAME ROUTE.

R93 BELLVILLE - MALMESBURY

FROM BELLVILLE STATION TRANSPORT INTERCHANGE OFF BELLRAIL ROAD, LEFT INTO BELLRAIL ROAD, RIGHT INTO CARL MALAN STREET LEFT INTO VOORTREKKER ROAD, RIGHT INTO DURBAN ROAD (NO PICK AND DROP OFFS) LEFT ONTO N1 OFF-RAMP ONTO THE N1 PROCEED ALONG THE N1 RIGHT ONTO N7 OFF-RAMP PROCEED STRAIGHT ALONG THE N7 TOWARDS MALMESBURY TAXI RANK AND RETURN ALONG THE SAME ROUTE. N88 BELLVILLE - WORCESTER

FROM BELLVILLE INTERCHANGE, VOORTREKKER ROAD, RIGHT DURBAN ROAD VIA N1, PAARL, WORCESTER, ROBERTSON, MONTAGUE TO ASHTON TAXI RANK AND RETURN ALONG THE SAME ROUTE.

U58 BELLVILLE - VILLIERSDORP

FROM BELLVILLE STATION TRANSPORT, RIGHT INTO BELLRAIL ROAD, LEFT INTO ROBERT SOBUKWE ROAD, RIGHT INTO VOORTREKKER ROAD WHICH BECOMES STRAND ROAD, WHICH BECOMES VAN RIEBEECK ROAD (R102) LEFT ONTO THE N2 PROCEED STRAIGHT ALONG THE N2 TO GRABOUW TO VILLIERSDORP AND RETURN ALONG THE SAME ROUTE. BELLVILLE - GRAHAMSTOWN

FROM BELLVILLE JOIN VOORTREKKER ROAD, RIGHT INTO R300, LEFT INTO N2, PAST SOMERSET WEST, GRABOUW, BOTRIVER, ALONG THE N2 PAST CALEDON, RIVIERSONDEREND, RIVERSDALE, ALBERTINIA, MOSSELBAY, GEORGE, SEDGEFIELD, KNYSNA, PLETTENBERG BAY, HUMANSDORP, UITENHAGE TO PORT ELIZABETH, ALONG THE N2 TO GRAHAMSTOWN AND RETURN ALONG THE SAME ROUTE.

OP.8323214. (2) SIGONYELA NOKWANDA CHRISTINA NC ID NO 6201012869085. (3) DISTRICT: WYNBERG. POSTAL ADDRESS: C815 A, SITE C, KHAYELITSHA, KHAYELITSHA, 7784. (4) LATE RENEWAL OF 1833738/0. (5) 1 X 15 PASSENGERS. (6) THE CONVEYANCE OF OTHER. (7) AUTHORITY:

CHARTER SERVICE

FROM PICK UP POINTS IN A RADIUS OF 2KM FROM PLACE OF BUSINESS SITUATED AT KHAYELITSHA TO POINTS WITHIN THE REPUBLIC OF SOUTH AFRICA AND RETURN.

OP.8323314. (2) DUMBU NKOSINATHI N ID NO 6601017521088. (3) DISTRICT: KUILSRIVIER. POSTAL ADDRESS: NO 21 UKHOZI STREET, EXT 3, MFULENI, 7100 C/O MR P MLOTYWA P O BOX 12, MAIN ROAD, MFULENI, 7100. (4) NEW APPLICATION. (5) 1 X 16 PASSENGERS. (6) THE CONVEYANCE OF TAXI PASSENGERS. (7) AUTHORITY:

MINIBUS TAXI SERVICE

408 MFULENI - BELLVILLE

FROM TAXI RANK IN MAIN ROAD MFULENI, LEFT INTO EERSTE RIVER WAY, LEFT INTO ROTTERDAM ROAD, LEFT INTO HINDLE ROAD, RIGHT INTO SILVERSAND, LEFT INTO NELSON MANDELA DRIVE, RIGHT ONTO OFF-RAMP R300, ONTO R300, LEFT INTO STRAND ROAD WHICH BECOMES VOORTREKKER ROAD, LEFT INTO BELLRAIL ROAD AT STIKLAND, ALONG BELLRAIL ROAD OVER MODDERDAM ROAD INTO BELLVILLE TAXI RANK BELLVILLE AND RETURN ALONG THE SAME ROUTE.

M18 MFULENI - SOMERSET WEST

FROM TAXI RANK MAIN ROAD, MFULENI, TURN RIGHT INTO EERSTE RIVER WAY, TURN LEFT INTO OLD FAURE ROAD, TURN RIGHT ALONG BADEN POWELL DRIVE, TURN LEFT INTO N2, TURN LEFT INTO VICTORIA ROAD, TURN RIGHT INTO ANDRIES PRETORIUS STREET, TURN LEFT INTO CHURCH STREET INTO OK BAZAAR TAXI RANK, SOMERSET WEST AND RETURN VIA THE SAME ROUTE.

OP.8323315. (2) TSHANDA VELILE V ID NO 7010295361085. (3) DISTRICT: KUILSRIVIER. POSTAL ADDRESS: NO 3 MGOGOSHE STREET, EXTEN 4, MFULENI, 7100 C/O MR P MLOTYWA P O BOX 12, MAIN ROAD, MFULENI, 7100. (4) NEW APPLICATION. (5) 1 X 16 PASSENGERS. (6) THE CONVEYANCE OF TAXI PASSENGERS. (7) AUTHORITY:

MINIBUS TAXI SERVICE

408 MFULENI - BELLVILLE

FROM TAXI RANK IN MAIN ROAD MFULENI, LEFT INTO EERSTE RIVER WAY, LEFT INTO ROTTERDAM ROAD, LEFT INTO HINDLE ROAD, RIGHT INTO SILVERSAND, LEFT INTO NELSON MANDELA DRIVE, RIGHT ONTO OFF-RAMP R300, ONTO R300, LEFT INTO STRAND ROAD WHICH BECOMES VOORTREKKER ROAD, LEFT INTO BELLRAIL ROAD AT STIKLAND, ALONG BELLRAIL ROAD OVER MODDERDAM ROAD INTO BELLVILLE TAXI RANK BELLVILLE AND RETURN ALONG THE SAME ROUTE.

M18 MFULENI - SOMERSET WEST

FROM TAXI RANK MAIN ROAD, MFULENI, TURN RIGHT INTO EERSTE RIVER WAY, TURN LEFT INTO OLD FAURE ROAD, TURN RIGHT ALONG BADEN POWELL DRIVE, TURN LEFT INTO N2, TURN LEFT INTO VICTORIA ROAD, TURN RIGHT INTO ANDRIES PRETORIUS STREET, TURN LEFT INTO CHURCH STREET INTO OK BAZAAR TAXI RANK, SOMERSET WEST AND RETURN VIA THE SAME ROUTE.

OP.8323316. (2) MOTJETJE TSEPANG DAVID TD ID NO 7803086014081. (3) DISTRICT: KUILSRIVIER. POSTAL ADDRESS: 4326 BOOI STREET, EXT 5, MFULENI, 7100 C/O MR P MLOTYWA P O BOX 12, MAIN ROAD, MFULENI, 7100. (4) NEW APPLICATION. (5) 1 X 16 PASSENGERS. (6) THE CONVEYANCE OF TAXI PASSENGERS. (7) AUTHORITY: MINIBUS TAXI SERVICE

.....

408 MFULENI - BELLVILLE

FROM TAXI RANK IN MAIN ROAD MFULENI, LEFT INTO EERSTE RIVER WAY, LEFT INTO ROTTERDAM ROAD, LEFT INTO HINDLE ROAD, RIGHT INTO SILVERSAND, LEFT INTO NELSON MANDELA DRIVE, RIGHT ONTO OFF-RAMP R300, ONTO R300, LEFT INTO STRAND ROAD WHICH BECOMES VOORTREKKER ROAD, LEFT INTO BELLRAIL ROAD AT STIKLAND, ALONG BELLRAIL ROAD OVER MODDERDAM ROAD INTO BELLVILLE TAXI RANK BELLVILLE AND RETURN ALONG THE SAME ROUTE.

M18 MFULENI - SOMERSET WEST

FROM TAXI RANK MAIN ROAD, MFULENI, TURN RIGHT INTO EERSTE RIVER WAY, TURN LEFT INTO OLD FAURE ROAD, TURN RIGHT ALONG BADEN POWELL DRIVE, TURN LEFT INTO N2, TURN LEFT INTO VICTORIA ROAD, TURN RIGHT INTO ANDRIES PRETORIUS STREET, TURN LEFT INTO CHURCH STREET INTO OK BAZAAR TAXI RANK, SOMERSET WEST AND RETURN VIA THE SAME ROUTE.

OP.8323317. (2) TSHISA ZUKISA Z ID NO 8307276457083. (3) DISTRICT: KUILSRIVIER. POSTAL ADDRESS: 77 BABA STREET, EXT 4, MFULENI, 7100 C/O MR P MLOTYWA P O BOX 12, MAIN ROAD, MFULENI, 7100. (4) NEW APPLICATION. (5) 1 X 16 PASSENGERS. (6) THE CONVEYANCE OF TAXI PASSENGERS. (7) AUTHORITY:

MINIBUS TAXI SERVICE

408 MFULENI - BELLVILLE

FROM TAXI RANK IN MAIN ROAD MFULENI, LEFT INTO EERSTE RIVER WAY, LEFT INTO ROTTERDAM ROAD, LEFT INTO HINDLE ROAD, RIGHT INTO SILVERSAND, LEFT INTO NELSON MANDELA DRIVE, RIGHT ONTO OFF-RAMP R300, ONTO R300, LEFT INTO STRAND ROAD WHICH BECOMES VOORTREKKER ROAD, LEFT INTO BELLRAIL ROAD AT STIKLAND, ALONG BELLRAIL ROAD OVER MODDERDAM ROAD INTO BELLVILLE TAXI RANK BELLVILLE AND RETURN ALONG THE SAME ROUTE.

M18 MFULENI - SOMERSET WEST

FROM TAXI RANK MAIN ROAD, MFULENI, TURN RIGHT INTO EERSTE RIVER WAY, TURN LEFT INTO OLD FAURE ROAD, TURN RIGHT ALONG BADEN POWELL DRIVE, TURN LEFT INTO N2, TURN LEFT INTO VICTORIA ROAD, TURN RIGHT INTO ANDRIES PRETORIUS STREET, TURN LEFT INTO CHURCH STREET INTO OK BAZAAR TAXI RANK, SOMERSET WEST AND RETURN VIA THE SAME ROUTE.

OP.8323318. (2) NOMGOGWANA XOLILE ID NO 7701075735080. (3) DISTRICT: KUILSRIVIER. POSTAL ADDRESS: Q16 SIZAKHELE CRESENT, MFULENI, 7100 C/O MR P MLOTYWA P O BOX 12, MAIN ROAD, MFULENI, 7100. (4) NEW APPLICATION. (5) 1 X 16 PASSENGERS. (6) THE CONVEYANCE OF TAXI PASSENGERS. (7) AUTHORITY:

MINIBUS TAXI SERVICE

408 MFULENI - BELLVILLE

FROM TAXI RANK IN MAIN ROAD MFULENI, LEFT INTO EERSTE RIVER WAY, LEFT INTO ROTTERDAM ROAD, LEFT INTO HINDLE ROAD, RIGHT INTO SILVERSAND, LEFT INTO NELSON MANDELA DRIVE, RIGHT ONTO OFF-RAMP R300, ONTO R300, LEFT INTO STRAND ROAD WHICH BECOMES VOORTREKKER ROAD, LEFT INTO BELLRAIL ROAD AT STIKLAND, ALONG BELLRAIL ROAD OVER MODDERDAM ROAD INTO BELLVILLE TAXI RANK BELLVILLE AND RETURN ALONG THE SAME ROUTE.

M18 MFULENI - SOMERSET WEST

FROM TAXI RANK MAIN ROAD, MFULENI, TURN RIGHT INTO EERSTE RIVER WAY, TURN LEFT INTO OLD FAURE ROAD, TURN RIGHT ALONG BADEN POWELL DRIVE, TURN LEFT INTO N2, TURN LEFT INTO VICTORIA ROAD, TURN RIGHT INTO ANDRIES PRETORIUS STREET, TURN LEFT INTO CHURCH STREET INTO OK BAZAAR TAXI RANK, SOMERSET WEST AND RETURN VIA THE SAME ROUTE.

OP.8323319. (2) NGXEKWA PHINDILE P ID NO 6405205786085. (3) DISTRICT: KUILSRIVIER. POSTAL ADDRESS: 219 MZUBHE STREET, EXT 6, MFULENI, 7100 C/O MR P MLOTYWA P O BOX 12, MAIN ROAD, MFULENI, 7100. (4) NEW APPLICATION. (5) 1 X 16 PASSENGERS. (6) THE CONVEYANCE OF TAXI PASSENGERS. (7) AUTHORITY:

MINIBUS TAXI SERVICE

408 MFULENI - BELLVILLE

FROM TAXI RANK IN MAIN ROAD MFULENI, LEFT INTO EERSTE RIVER WAY, LEFT INTO ROTTERDAM ROAD, LEFT INTO HINDLE ROAD, RIGHT INTO SILVERSAND, LEFT INTO NELSON MANDELA DRIVE, RIGHT ONTO OFF-RAMP R300, ONTO R300, LEFT INTO STRAND ROAD WHICH BECOMES VOORTREKKER ROAD, LEFT INTO BELLRAIL ROAD AT STIKLAND, ALONG BELLRAIL ROAD OVER MODDERDAM ROAD INTO BELLVILLE TAXI RANK BELLVILLE AND RETURN ALONG THE SAME ROUTE.

M18 MFULENI - SOMERSET WEST

FROM TAXI RANK MAIN ROAD, MFULENI, TURN RIGHT INTO EERSTE RIVER WAY, TURN LEFT INTO OLD FAURE ROAD, TURN RIGHT ALONG BADEN POWELL DRIVE, TURN LEFT INTO N2, TURN LEFT INTO VICTORIA ROAD, TURN RIGHT INTO ANDRIES PRETORIUS STREET, TURN LEFT INTO CHURCH STREET INTO OK BAZAAR TAXI RANK, SOMERSET WEST AND RETURN VIA THE SAME ROUTE.

OP.8323320. (2) MFAKELE AYANDA A ID NO 8501195302087. (3) DISTRICT: KUILSRIVIER. POSTAL ADDRESS: 34 MVUMVU STREET, EXTENSION 4, MFULENI, 7100 C/O MR P MLOTYWA P O BOX 12, MAIN ROAD, MFULENI, 7100. (4) NEW APPLICATION. (5) 1 X 16 PASSENGERS. (6) THE CONVEYANCE OF TAXI PASSENGERS. (7) AUTHORITY:

MINIBUS TAXI SERVICE

408 MFULENI - BELLVILLE

FROM TAXI RANK IN MAIN ROAD MFULENI, LEFT INTO EERSTE RIVER WAY, LEFT INTO ROTTERDAM ROAD, LEFT INTO HINDLE ROAD, RIGHT INTO SILVERSAND, LEFT INTO NELSON MANDELA DRIVE, RIGHT ONTO OFF-RAMP R300, ONTO R300, LEFT INTO STRAND ROAD WHICH BECOMES VOORTREKKER ROAD, LEFT INTO BELLRAIL ROAD AT STIKLAND, ALONG BELLRAIL ROAD OVER MODDERDAM ROAD INTO BELLVILLE TAXI RANK BELLVILLE AND RETURN ALONG THE SAME ROUTE.

M18 MFULENI - SOMERSET WEST

FROM TAXI RANK MAIN ROAD, MFULENI, TURN RIGHT INTO EERSTE RIVER WAY, TURN LEFT INTO OLD FAURE ROAD, TURN RIGHT ALONG BADEN POWELL DRIVE, TURN LEFT INTO N2, TURN LEFT INTO VICTORIA ROAD, TURN RIGHT INTO ANDRIES PRETORIUS STREET, TURN LEFT INTO CHURCH STREET INTO OK BAZAAR TAXI RANK, SOMERSET WEST AND RETURN VIA THE SAME ROUTE.

OP.8323321. (2) MFAKELE AYANDA A ID NO 8501195302087. (3) DISTRICT: KUILSRIVIER. POSTAL ADDRESS: 34 MVUMVU STREET, EXTENSION 4, MFULENI, 7100 C/O MR P MLOTYWA P O BOX 12, MAIN ROAD, MFULENI, 7100. (4) NEW APPLICATION. (5) 1 X 16 PASSENGERS. (6) THE CONVEYANCE OF TAXI PASSENGERS. (7) AUTHORITY: MINIBUS TAXI SERVICE

408 MFULENI - BELLVILLE

FROM TAXI RANK IN MAIN ROAD MFULENI, LEFT INTO EERSTE RIVER WAY, LEFT INTO ROTTERDAM ROAD, LEFT INTO HINDLE ROAD, RIGHT INTO SILVERSAND, LEFT INTO NELSON MANDELA DRIVE, RIGHT ONTO OFF-RAMP R300, ONTO R300, LEFT INTO STRAND ROAD WHICH BECOMES VOORTREKKER ROAD, LEFT INTO BELLRAIL ROAD AT STIKLAND, ALONG BELLRAIL ROAD OVER MODDERDAM ROAD INTO BELLVILLE TAXI RANK BELLVILLE AND RETURN ALONG THE SAME ROUTE.

M18 MFULENI - SOMERSET WEST

FROM TAXI RANK MAIN ROAD, MFULENI, TURN RIGHT INTO EERSTE RIVER WAY, TURN LEFT INTO OLD FAURE ROAD, TURN RIGHT ALONG BADEN POWELL DRIVE, TURN LEFT INTO N2, TURN LEFT INTO VICTORIA ROAD, TURN RIGHT INTO ANDRIES PRETORIUS STREET, TURN LEFT INTO CHURCH STREET INTO OK BAZAAR TAXI RANK, SOMERSET WEST AND RETURN VIA THE SAME ROUTE.

OP.8323322. (2) NOMGOGWANA XOLILE ID NO 7701075735080. (3) DISTRICT: KUILSRIVIER. POSTAL ADDRESS: Q16 SIZAKHELE CRESENT, MFULENI, 7100 C/O MR P MLOTYWA P O BOX 12, MAIN ROAD, MFULENI, 7100. (4) NEW APPLICATION. (5) 1 X 16 PASSENGERS. (6) THE CONVEYANCE OF TAXI PASSENGERS. (7) AUTHORITY:

MINIBUS TAXI SERVICE

408 MFULENI - BELLVILLE

FROM TAXI RANK IN MAIN ROAD MFULENI, LEFT INTO EERSTE RIVER WAY, LEFT INTO ROTTERDAM ROAD, LEFT INTO HINDLE ROAD, RIGHT INTO SILVERSAND, LEFT INTO NELSON MANDELA DRIVE, RIGHT ONTO OFF-RAMP R300, ONTO R300, LEFT INTO STRAND ROAD WHICH BECOMES VOORTREKKER ROAD, LEFT INTO BELLRAIL ROAD AT STIKLAND, ALONG BELLRAIL ROAD OVER MODDERDAM ROAD INTO BELLVILLE TAXI RANK BELLVILLE AND RETURN ALONG THE SAME ROUTE.

M18 MFULENI - SOMERSET WEST

FROM TAXI RANK MAIN ROAD, MFULENI, TURN RIGHT INTO EERSTE RIVER WAY, TURN LEFT INTO OLD FAURE ROAD, TURN RIGHT ALONG BADEN POWELL DRIVE, TURN LEFT INTO N2, TURN LEFT INTO VICTORIA ROAD, TURN RIGHT INTO ANDRIES PRETORIUS STREET, TURN LEFT INTO CHURCH STREET INTO OK BAZAAR TAXI RANK, SOMERSET

WEST AND RETURN VIA THE SAME ROUTE.

OP.8323324. (2) MAMFENGU NTSIKELELO ID NO 8004275784084. (3) DISTRICT: KUILSRIVIER. POSTAL ADDRESS: 8094 IGQILI STREET, EXTENTION 6, MFULENI, 7100 C/O MR P MLOTYWA P O BOX 12, MAIN ROAD, MFULENI, 7100. (4) NEW APPLICATION. (5) 1 X 16 PASSENGERS. (6) THE CONVEYANCE OF TAXI PASSENGERS. (7) AUTHORITY:

MINIBUS TAXI SERVICE

408 MFULENI - BELLVILLE

FROM TAXI RANK IN MAIN ROAD MFULENI, LEFT INTO EERSTE RIVER WAY, LEFT INTO ROTTERDAM ROAD, LEFT INTO HINDLE ROAD, RIGHT INTO SILVERSAND, LEFT INTO NELSON MANDELA DRIVE, RIGHT ONTO OFF-RAMP R300, ONTO R300, LEFT INTO STRAND ROAD WHICH BECOMES VOORTREKKER ROAD, LEFT INTO BELLRAIL ROAD AT STIKLAND, ALONG BELLRAIL ROAD OVER MODDERDAM ROAD INTO BELLVILLE TAXI RANK BELLVILLE AND RETURN ALONG THE SAME ROUTE.

M18 MFULENI - SOMERSET WEST

FROM TAXI RANK MAIN ROAD, MFULENI, TURN RIGHT INTO EERSTE RIVER WAY, TURN LEFT INTO OLD FAURE ROAD, TURN RIGHT ALONG BADEN POWELL DRIVE, TURN LEFT INTO N2, TURN LEFT INTO VICTORIA ROAD, TURN RIGHT INTO ANDRIES PRETORIUS STREET, TURN LEFT INTO CHURCH STREET INTO OK BAZAAR TAXI RANK, SOMERSET WEST AND RETURN VIA THE SAME ROUTE.

OP.8323325. (2) NXHOWA ZAMAYEDWA Z ID NO 4506255410088. (3) DISTRICT: KUILSRIVIER. POSTAL ADDRESS: SIZAKHELE CRESCENT D67, MFULENI, EERSTE RIVER, 7100 C/O MR P MLOTYWA P O BOX 12, MAIN ROAD, MFULENI, 7100. (4) NEW APPLICATION. (5) 1 X 16 PASSENGERS. (6) THE CONVEYANCE OF TAXI PASSENGERS. (7) AUTHORITY: MINIBUS TAXI SERVICE

408 MFULENI - BELLVILLE

FROM TAXI RANK IN MAIN ROAD MFULENI, LEFT INTO EERSTE RIVER WAY, LEFT INTO ROTTERDAM ROAD, LEFT INTO HINDLE ROAD, RIGHT INTO SILVERSAND, LEFT INTO NELSON MANDELA DRIVE, RIGHT ONTO OFF-RAMP R300, ONTO R300, LEFT INTO STRAND ROAD WHICH BECOMES VOORTREKKER ROAD, LEFT INTO BELLRAIL ROAD AT STIKLAND, ALONG BELLRAIL ROAD OVER MODDERDAM ROAD INTO BELLVILLE TAXI RANK BELLVILLE AND RETURN ALONG THE SAME ROUTE.

M18 MFULENI - SOMERSET WEST

FROM TAXI RANK MAIN ROAD, MFULENI, TURN RIGHT INTO EERSTE RIVER WAY, TURN LEFT INTO OLD FAURE ROAD, TURN RIGHT ALONG BADEN POWELL DRIVE, TURN LEFT INTO N2, TURN LEFT INTO VICTORIA ROAD, TURN RIGHT INTO ANDRIES PRETORIUS STREET, TURN LEFT INTO CHURCH STREET INTO OK BAZAAR TAXI RANK, SOMERSET WEST AND RETURN VIA THE SAME ROUTE.

OP.8323326. (2) NXHOWA ZAMAYEDWA Z ID NO 4506255410088. (3) DISTRICT: KUILSRIVIER. POSTAL ADDRESS: SIZAKHELE CRESCENT D67, MFULENI, EERSTE RIVER, 7100 C/O MR P MLOTYWA P O BOX 12, MAIN ROAD, MFULENI, 7100. (4) NEW APPLICATION. (5) 1 X 16 PASSENGERS. (6) THE CONVEYANCE OF TAXI PASSENGERS. (7) AUTHORITY: MINIBUS TAXI SERVICE

408 MFULENI - BELLVILLE

FROM TAXI RANK IN MAIN ROAD MFULENI, LEFT INTO EERSTE RIVER WAY, LEFT INTO ROTTERDAM ROAD, LEFT INTO HINDLE ROAD, RIGHT INTO SILVERSAND, LEFT INTO NELSON MANDELA DRIVE, RIGHT ONTO OFF-RAMP R300, ONTO R300, LEFT INTO STRAND ROAD WHICH BECOMES VOORTREKKER ROAD, LEFT INTO BELLRAIL ROAD AT STIKLAND,

ALONG BELLRAIL ROAD OVER MODDERDAM ROAD INTO BELLVILLE TAXI RANK BELLVILLE AND RETURN ALONG THE SAME ROUTE.

M18 MFULENI - SOMERSET WEST

FROM TAXI RANK MAIN ROAD, MFULENI, TURN RIGHT INTO EERSTE RIVER WAY, TURN LEFT INTO OLD FAURE ROAD, TURN RIGHT ALONG BADEN POWELL DRIVE, TURN LEFT INTO N2, TURN LEFT INTO VICTORIA ROAD, TURN RIGHT INTO ANDRIES PRETORIUS STREET, TURN LEFT INTO CHURCH STREET INTO OK BAZAAR TAXI RANK, SOMERSET WEST AND RETURN VIA THE SAME ROUTE.

OP.8323327. (2) MAPUKATA SIYABULELA S ID NO 7707235693085. (3) DISTRICT: KUILSRIVIER. POSTAL ADDRESS: C19 ULUNTU STREET, HOSTEL, MFULENI, 7100 C/O MR P MLOTYWA P O BOX 12, MAIN ROAD, MFULENI, 7100. (4) NEW APPLICATION. (5) 1 X 16 PASSENGERS. (6) THE CONVEYANCE OF TAXI PASSENGERS. (7) AUTHORITY:

MINIBUS TAXI SERVICE

408 MFULENI - BELLVILLE

....

FROM TAXI RANK IN MAIN ROAD MFULENI, LEFT INTO EERSTE RIVER WAY, LEFT INTO ROTTERDAM ROAD, LEFT INTO HINDLE ROAD, RIGHT INTO SILVERSAND, LEFT INTO NELSON MANDELA DRIVE, RIGHT ONTO OFF-RAMP R300, ONTO R300, LEFT INTO STRAND ROAD WHICH BECOMES VOORTREKKER ROAD, LEFT INTO BELLRAIL ROAD AT STIKLAND, ALONG BELLRAIL ROAD OVER MODDERDAM ROAD INTO BELLVILLE TAXI RANK BELLVILLE AND RETURN ALONG THE SAME ROUTE.

M18 MFULENI - SOMERSET WEST

FROM TAXI RANK MAIN ROAD, MFULENI, TURN RIGHT INTO EERSTE RIVER WAY, TURN LEFT INTO OLD FAURE ROAD, TURN RIGHT ALONG BADEN POWELL DRIVE, TURN LEFT INTO N2, TURN LEFT INTO VICTORIA ROAD, TURN RIGHT INTO ANDRIES PRETORIUS STREET, TURN LEFT INTO CHURCH STREET INTO OK BAZAAR TAXI RANK, SOMERSET WEST AND RETURN VIA THE SAME ROUTE.

OP.8323328. (2) MAPUKATA SIYABULELA S ID NO 7707235693085. (3) DISTRICT: KUILSRIVIER. POSTAL ADDRESS: C19 ULUNTU STREET, HOSTEL, MFULENI, 7100 C/O MR P MLOTYWA P O BOX 12, MAIN ROAD, MFULENI, 7100. (4) NEW APPLICATION. (5) 1 X 16 PASSENGERS. (6) THE CONVEYANCE OF TAXI PASSENGERS. (7) AUTHORITY: MINIBUS TAXI SERVICE

408 MFULENI - BELLVILLE

FROM TAXI RANK IN MAIN ROAD MFULENI, LEFT INTO EERSTE RIVER WAY, LEFT INTO ROTTERDAM ROAD, LEFT INTO HINDLE ROAD, RIGHT INTO SILVERSAND, LEFT INTO NELSON MANDELA DRIVE, RIGHT ONTO OFF-RAMP R300, ONTO R300, LEFT INTO STRAND ROAD WHICH BECOMES VOORTREKKER ROAD, LEFT INTO BELLRAIL ROAD AT STIKLAND, ALONG BELLRAIL ROAD OVER MODDERDAM ROAD INTO BELLVILLE TAXI RANK BELLVILLE AND RETURN ALONG THE SAME ROUTE.

M18 MFULENI - SOMERSET WEST

FROM TAXI RANK MAIN ROAD, MFULENI, TURN RIGHT INTO EERSTE RIVER WAY, TURN LEFT INTO OLD FAURE ROAD, TURN RIGHT ALONG BADEN POWELL DRIVE, TURN LEFT INTO N2, TURN LEFT INTO VICTORIA ROAD, TURN RIGHT INTO ANDRIES PRETORIUS STREET, TURN LEFT INTO CHURCH STREET INTO OK BAZAAR TAXI RANK, SOMERSET WEST AND RETURN VIA THE SAME ROUTE.

OP.8323329. (2) VANTO KULULEKILE ALFRED KA ID NO 5612255844083. (3) DISTRICT: KUILSRIVIER. POSTAL ADDRESS: NO 42 UMSWI STREET, EXT 3, MFULENI, 7100 C/O MR P MLOTYWA P O BOX 12, MAIN ROAD, MFULENI, 7100. (4) NEW APPLICATION. (5) 1 X 16 PASSENGERS. (6) THE CONVEYANCE OF TAXI PASSENGERS. (7) AUTHORITY:

MINIBUS TAXI SERVICE

408 MFULENI - BELLVILLE

FROM TAXI RANK IN MAIN ROAD MFULENI, LEFT INTO EERSTE RIVER WAY, LEFT INTO ROTTERDAM ROAD, LEFT INTO HINDLE ROAD, RIGHT INTO SILVERSAND, LEFT INTO NELSON MANDELA DRIVE, RIGHT ONTO OFF-RAMP R300, ONTO R300, LEFT INTO STRAND ROAD WHICH BECOMES VOORTREKKER ROAD, LEFT INTO BELLRAIL ROAD AT STIKLAND, ALONG BELLRAIL ROAD OVER MODDERDAM ROAD INTO BELLVILLE TAXI RANK BELLVILLE AND RETURN ALONG THE SAME ROUTE.

M18 MFULENI - SOMERSET WEST

FROM TAXI RANK MAIN ROAD, MFULENI, TURN RIGHT INTO EERSTE RIVER WAY, TURN LEFT INTO OLD FAURE ROAD, TURN RIGHT ALONG BADEN POWELL DRIVE, TURN LEFT INTO N2, TURN LEFT INTO VICTORIA ROAD, TURN RIGHT INTO ANDRIES PRETORIUS STREET, TURN LEFT INTO CHURCH STREET INTO OK BAZAAR TAXI RANK, SOMERSET WEST AND RETURN VIA THE SAME ROUTE.

OP.8323330. (2) MLOTYWA DANIEL PHUMZILE DP ID NO 6012185857082. (3) DISTRICT: KUILSRIVIER. POSTAL ADDRESS: 15949 JIKIZINTO STREET, BLOEKOMBOS, KRAAIFONTEIN, 7530 C/O MR P MLOTYWA P O BOX 12, MAIN ROAD, MFULENI, 7100. (4) NEW APPLICATION. (5) 1 X 15 PASSENGERS. (6) THE CONVEYANCE OF TAXI PASSENGERS. (7) AUTHORITY: MINIBUS TAXI SERVICE

408 MFULENI - BELLVILLE

FROM TAXI RANK IN MAIN ROAD MFULENI, LEFT INTO EERSTE RIVER WAY, LEFT INTO ROTTERDAM ROAD, LEFT INTO HINDLE ROAD, RIGHT INTO SILVERSAND, LEFT INTO NELSON MANDELA DRIVE, RIGHT ONTO OFF-RAMP R300, ONTO R300, LEFT INTO STRAND ROAD WHICH BECOMES VOORTREKKER ROAD, LEFT INTO BELLRAIL ROAD AT STIKLAND, ALONG BELLRAIL ROAD OVER MODDERDAM ROAD INTO BELLVILLE TAXI RANK BELLVILLE AND RETURN ALONG THE SAME ROUTE.

M18 MFULENI - SOMERSET WEST

FROM TAXI RANK MAIN ROAD, MFULENI, TURN RIGHT INTO EERSTE RIVER WAY, TURN LEFT INTO OLD FAURE ROAD, TURN RIGHT ALONG BADEN POWELL DRIVE, TURN LEFT INTO N2, TURN LEFT INTO VICTORIA ROAD, TURN RIGHT INTO ANDRIES PRETORIUS STREET, TURN LEFT INTO CHURCH STREET INTO OK BAZAAR TAXI RANK, SOMERSET WEST AND RETURN VIA THE SAME ROUTE.

OP.8323331. (2) HLAHLANA KHAYALETHU K ID NO 7408165919083. (3) DISTRICT: KUILSRIVIER. POSTAL ADDRESS: 21 UKHOZI STREET, EXT.3, MFULENI, 7100 C/O MR P MLOTYWA P O BOX 12, MAIN ROAD, MFULENI, 7100. (4) NEW APPLICATION. (5) 1 X 16 PASSENGERS. (6) THE CONVEYANCE OF TAXI PASSENGERS. (7) AUTHORITY:

MINIBUS TAXI SERVICE

408 MFULENI - BELLVILLE

FROM TAXI RANK IN MAIN ROAD MFULENI, LEFT INTO EERSTE RIVER WAY, LEFT INTO ROTTERDAM ROAD, LEFT INTO HINDLE ROAD, RIGHT INTO SILVERSAND, LEFT INTO NELSON MANDELA DRIVE, RIGHT ONTO OFF-RAMP R300, ONTO R300, LEFT INTO STRAND ROAD WHICH BECOMES VOORTREKKER ROAD, LEFT INTO BELLRAIL ROAD AT STIKLAND, ALONG BELLRAIL ROAD OVER MODDERDAM ROAD INTO BELLVILLE TAXI RANK BELLVILLE AND RETURN ALONG THE SAME ROUTE.

M18 MFULENI - SOMERSET WEST

FROM TAXI RANK MAIN ROAD, MFULENI, TURN RIGHT INTO EERSTE RIVER WAY, TURN LEFT INTO OLD FAURE ROAD, TURN RIGHT ALONG BADEN POWELL DRIVE, TURN LEFT

INTO N2, TURN LEFT INTO VICTORIA ROAD, TURN RIGHT INTO ANDRIES PRETORIUS STREET, TURN LEFT INTO CHURCH STREET INTO OK BAZAAR TAXI RANK, SOMERSET WEST AND RETURN VIA THE SAME ROUTE.

OP.8323332. (2) SOMDAKA THABILE T ID NO 7904175762083. (3) DISTRICT: KUILSRIVIER. POSTAL ADDRESS: ROOM 77, BABA STREET, EXT. 4 MFULENI, 7100 C/O MR P MLOTYWA P O BOX 12, MAIN ROAD, MFULENI, 7100. (4) NEW APPLICATION. (5) 1 X 16 PASSENGERS. (6) THE CONVEYANCE OF TAXI PASSENGERS. (7) AUTHORITY:
MINIBUS TAXI SERVICE

408 MFULENI - BELLVILLE

FROM TAXI RANK IN MAIN ROAD MFULENI, LEFT INTO EERSTE RIVER WAY, LEFT INTO ROTTERDAM ROAD, LEFT INTO HINDLE ROAD, RIGHT INTO SILVERSAND, LEFT INTO NELSON MANDELA DRIVE, RIGHT ONTO OFF-RAMP R300, ONTO R300, LEFT INTO STRAND ROAD WHICH BECOMES VOORTREKKER ROAD, LEFT INTO BELLRAIL ROAD AT STIKLAND, ALONG BELLRAIL ROAD OVER MODDERDAM ROAD INTO BELLVILLE TAXI RANK BELLVILLE AND RETURN ALONG THE SAME ROUTE.

M18 MFULENI - SOMERSET WEST

FROM TAXI RANK MAIN ROAD, MFULENI, TURN RIGHT INTO EERSTE RIVER WAY, TURN LEFT INTO OLD FAURE ROAD, TURN RIGHT ALONG BADEN POWELL DRIVE, TURN LEFT INTO N2, TURN LEFT INTO VICTORIA ROAD, TURN RIGHT INTO ANDRIES PRETORIUS STREET, TURN LEFT INTO CHURCH STREET INTO OK BAZAAR TAXI RANK, SOMERSET WEST AND RETURN VIA THE SAME ROUTE.

OP.8323333. (2) SOMDAKA THABILE T ID NO 7904175762083. (3) DISTRICT: KUILSRIVIER. POSTAL ADDRESS: ROOM 77, BABA STREET, EXT. 4 MFULENI, 7100 C/O MR P MLOTYWA P O BOX 12, MAIN ROAD, MFULENI, 7100. (4) NEW APPLICATION. (5) 1 X 16 PASSENGERS. (6) THE CONVEYANCE OF TAXI PASSENGERS. (7) AUTHORITY:

MINIBUS TAXI SERVICE

408 MFULENI - BELLVILLE

FROM TAXI RANK IN MAIN ROAD MFULENI, LEFT INTO EERSTE RIVER WAY, LEFT INTO ROTTERDAM ROAD, LEFT INTO HINDLE ROAD, RIGHT INTO SILVERSAND, LEFT INTO NELSON MANDELA DRIVE, RIGHT ONTO OFF-RAMP R300, ONTO R300, LEFT INTO STRAND ROAD WHICH BECOMES VOORTREKKER ROAD, LEFT INTO BELLRAIL ROAD AT STIKLAND, ALONG BELLRAIL ROAD OVER MODDERDAM ROAD INTO BELLVILLE TAXI RANK BELLVILLE AND RETURN ALONG THE SAME ROUTE.

M18 MFULENI - SOMERSET WEST

FROM TAXI RANK MAIN ROAD, MFULENI, TURN RIGHT INTO EERSTE RIVER WAY, TURN LEFT INTO OLD FAURE ROAD, TURN RIGHT ALONG BADEN POWELL DRIVE, TURN LEFT INTO N2, TURN LEFT INTO VICTORIA ROAD, TURN RIGHT INTO ANDRIES PRETORIUS STREET, TURN LEFT INTO CHURCH STREET INTO OK BAZAAR TAXI RANK, SOMERSET WEST AND RETURN VIA THE SAME ROUTE.

OP.8323334. (2) MGWELANA MANDLENKOSI M ID NO 5602115748087. (3) DISTRICT: KUILSRIVIER. POSTAL ADDRESS: NO.9 NDULI CRESCENT, ILITHA PARK, KHAYELITSHA, 7784 C/O MR P MLOTYWA P O BOX 12, MAIN ROAD, MFULENI, 7100. (4) NEW APPLICATION. (5) 1 X 16 PASSENGERS. (6) THE CONVEYANCE OF TAXI PASSENGERS. (7) AUTHORITY: MINIBUS TAXI SERVICE

408 MFULENI - BELLVILLE

FROM TAXI RANK IN MAIN ROAD MFULENI, LEFT INTO EERSTE RIVER WAY, LEFT INTO ROTTERDAM ROAD, LEFT INTO HINDLE ROAD, RIGHT INTO SILVERSAND, LEFT INTO

NELSON MANDELA DRIVE, RIGHT ONTO OFF-RAMP R300, ONTO R300, LEFT INTO STRAND ROAD WHICH BECOMES VOORTREKKER ROAD, LEFT INTO BELLRAIL ROAD AT STIKLAND, ALONG BELLRAIL ROAD OVER MODDERDAM ROAD INTO BELLVILLE TAXI RANK BELLVILLE AND RETURN ALONG THE SAME ROUTE.

M18 MFULENI - SOMERSET WEST

FROM TAXI RANK MAIN ROAD, MFULENI, TURN RIGHT INTO EERSTE RIVER WAY, TURN LEFT INTO OLD FAURE ROAD, TURN RIGHT ALONG BADEN POWELL DRIVE, TURN LEFT INTO N2, TURN LEFT INTO VICTORIA ROAD, TURN RIGHT INTO ANDRIES PRETORIUS STREET, TURN LEFT INTO CHURCH STREET INTO OK BAZAAR TAXI RANK, SOMERSET WEST AND RETURN VIA THE SAME ROUTE.

OP.8323352. (2) NYOSANA NCEBA N ID NO 7603205935087. (3) DISTRICT: TULBAGH. POSTAL ADDRESS: 9 TIER STREET, CHRIS HANI SQUARE, TULBAGH, 6820. (4) NEW APPLICATION. (5) 1 X 15 PASSENGERS. (6) THE CONVEYANCE OF OTHER. (7) AUTHORITY: MINIBUS TAXI SERVICE

L92 CHRIS HANI TULBAGH - TULBACH RAILWAY STATION

FROM POINTS SITUATED WITHIN THE RESIDENTIAL AREA OF CHRIS HANI, TULBAGH, LEFT INTO STATION ROAD, CONTINUE TO TULBAGH RAILWAY STATION AND RETURN ALONG THE SAME ROUTE.

L93 CHRIS HANI TULBAGH - FARM ROAD 1461

FROM POINTS SITUATED WITHIN THE RESIDENTIAL AREA OF CHRIS HANI, TULBAGH, LEFT INTO STATION ROAD, RIGHT INTO VAN DER STEL STREET, TULBAGH, LEFT INTO ROAD 1461 TO FARMS MOUNTPELLIER, LA RHONE, WAVENUEREN, DIGGERSHOME, TWEE JONGE GEZELLEN, ROODEZANDT, TULBAGH AND RETURN ALONG THE SAME ROUTE. L95 CHRIS HANI TULBAGH - TULBAGH

FROM POINTS SITUATED WITHIN THE RESIDENTIAL AREA OF CHRIS HANI, TULBAGH, LEFT INTO STATION ROAD, RIGHT INTO VAN DER STEL STREET, TULBAGH, CONTINUE TO TAXI RANK IN VAN DER STEL STREET, TULBAGH AND RETURN ALONG THE SAME ROUTE.

L96 CHRIS HANI TULBAGH - GOUDA

FROM POINTS SITUATED WITHIN THE RESIDENTIAL AREA OF CHRIS HANI, TULBAGH, LEFT INTO STATION ROAD, RIGHT INTO R46, INTO R44, LEFT INTO MAIN ROAD, GOUDA, CONTINUE TO GOUDA RAILWAY STATION AND RETURN ALONG THE SAME ROUTE. L97 CHRIS HANI TULBAGH - CERES

FROM POINTS SITUATED WITHIN THE RESIDENTIAL AREA OF CHRIS HANI, TULBAGH, LEFT INTO STATION ROAD, LEFT INTO VAN DER STEL STREET, TULBAGH, ONTO R46 THROUGH WOLSLEY TO VOORTREKKER STREET, CERES, LEFT INTO MUNNIK STREET, CONTINUE TO CERES TAXI RANK AND RETURN ALONG THE SAME ROUTE. D46 TULBAGH - WELLINGTON

FROM TAXI RANK AT VAN DER STEL STREET TULBAGH ALONG VAN DER STEL STREET TILL R44 ALONG R44 LEFT INTO STASIE ROAD TILL WELLINGTON RAILWAY STATION WELLING AND RETURN ALONG THE SAME ROUTE.

STAFF SERVICE

THE CONVEYANCE OF STAFF IN THE EMPLOY OF RHODES FOOD GROUP FROM THEIR RESIDENCES SITUATED IN TULBAHGH AND WOLSELEY TO THE RHODES FOOD GROUP IN TULBAGH AND RETURN.

TIMETABLE:

MORNING SHIFT: 06H00 TO 14H00

AFTERNOON SHIFT: 14H00 TO 22H00 EVENING SHIFT: 22H00 TO 06H00

OP.8323367. (2) HANSEN GASANT G ID NO 7109025152085. (3) DISTRICT: WYNBERG. POSTAL ADDRESS: 11 JUPITER STREET, BONTEHEUWEL, 7764. (4) NEW APPLICATION. (5) 1 X 7 PASSENGERS. (6) THE CONVEYANCE OF OTHER. (7) AUTHORITY:

SCHOLAR SERVICE

THE CONVEYANCE OF LEARNERS FROM THEIR RESIDENCES SITUATED IN BONTEHEUWEL TO THEIR RESPECTIVE SCHOOLS NAMELY TINEE TOTS EDUCARE, ATHLONE HIGH SCHOOL, BELGRAVIA HIGH SCHOOL, SUNNYSIDE PRIMARY SCHOOL, ALEXANDER SINTON HIGH SCHOOL, SPES BONA HIGH SCHOOL, GARLANDALE HIGH SCHOOL, EROS SCHOOL AND MARY HARDING SCHOOL AND RETURN AS PER TIMETABLE.

TIMETABLE:

MORNINGS: 06H00 TO 08H30 AFTERNOON: 12H00 TO 16H30

STAFF SERVICE

THE CONVEYANCE OF STAFF IN THE EMPLOY OF DESIGN LIAISON SITUATED IN CAPE TOWN AND CLUBS GALAXY AND WEST END IN RYLANDS FROM THEIR PLACES OF EMPLOYMENT TO THEIR RESPECTIVE RESIDENCES SITUATED IN CAPE TOWN, WOODSTOCK, SALT RIVER, WYNBERG, OTTERY, HANOVER PARK, MITCHELL'S PLAIN, MFULENI, KHAYELITSHA, BELMONT, HIGHBURY PARK, SILVERTOWN, PARKTOWN, BRIDGETOWN, ATHLONE, LANGA, BONTEHEUWEL, HEIDEVELD, BARCELONA, PHILLIPPI, SAMORA, KENSINGTON, DUNOON, DURBANVILLE, DELFT AND BELHAR. TIMETABLE:

TIVILIAL

EVENINGS ONLY: 21H00 TO 06H00

CHARTER SERVICE

FROM PICK-UP POINTS SITUATED WITHIN A RADIUS OF 50 KILOMETERS FROM PLACE OF BUSINESS SITUATED AT 11 JUNIPER STREET, BONTEHEUWEL TO POINTS WITHIN THE WESTERN CAPE AND RETURN.

OP.8323421. (2) XABELA TOTO T ID NO 7511035852085. (3) DISTRICT: KUILSRIVIER. POSTAL ADDRESS: ROOM D25 ZOLA STREET, MFULENI, MFULENI, 7100. (4) ADDITIONAL AUTHORITY, PERMIT NO. 1746052/2 FROM XABELA TOTO T (14 X PASSENGERS, DISTRICT: KUILSRIVIER). (5) 1 X 14 PASSENGERS. (6) THE CONVEYANCE OF TAXI PASSENGERS. (7) AUTHORITY:

PERMIT NO. 1746052/2

470 MFULENI - KUILSRIVER

37 MFULENI - BLACKHEATH

ADDITIONAL AUTHORITY

LONG DISTANCE

E57 MFULENI - PORT ELIZABETH

FROM TAXI RANK IN MFULENI, INTO MAIN ROAD, RIGHT INTO EERSTE RIVER WAY, LEFT ONTO N2, ALONG N2 TO PORT ELIZABETH, LEFT INTO IBHAYI, OVER UITENHAGE ROAD, INTO NTSHEKISA ROAD, LEFT INTO NORBONGO ROAD TO TAXI RANK AT NJOLI SQUARE PORT ELIZABETH AND RETURN ALONG THE SAME ROUTE.

E56 MFULENI - MACLEAR

FROM TAXI RANK IN MFULENI, INTO MAIN ROAD, LEFT INTO EERSTE RIVER WAY, LEFT INTO ROTTERDAM ROAD, LEFT INTO HINDLE ROAD, RIGHT ONTO R300, ONTO N1, ALONG

N1 TO HANOVER, RIGHT INTO R56, ALONG R56 TO TAXI RANK IN MACLEAR AND RETURN ALONG THE SAME ROUTE.

E55 MFULENI - UMTATA

FROM TAXI RANK IN MFULENI, INTO MAIN ROAD, LEFT INTO EERSTE RIVER WAY, LEFT INTO ROTTERDAM ROAD, LEFT INTO HINDLE ROAD, RIGHT ONTO R300, ONTO N1, ALONG N1 TO BEAUFORT WEST, RIGHT INTO R61, ALONG R61 TO UMTATA WHICH BECOMES MAIN ROAD UMTATA, TO TAXI RANK IN MAIN ROAD UMTATA AND RETURN ALONG THE SAME ROUTE.

M56 MFULENI - TSOLO

FROM MFULENI VIA PAARL, WORCESTER, TOUWSRIVER, LAINGSBURG, LEEU-GAMKA, BEAUFORT-WEST, THREE SISTERS, RICHMOND, MIDDLEBURG, STEYNSBURG, MOLTENO, DORDRECHT, INDWE, ELLIOT, MACLEAR TO REPUBLIC OF SOUTH AFRICAS/TRANSKEI BORDER AT TSOLO AND RETURN: SUBJECT TO THE CONDITION THAT NO PERSONS MAY BE PICKED UP ON THE FORWARD JOURNEY AFTER LEAVING MFULENI AND ON THE RETURN JOURNEY NO PERSONS MAY BE SET DOWN BEFORE REACHING MFULENI. P95 MFULENI - GATYANA

FROM MFULENI TAXI RANK IN EERSTE RIVER THEN LEFT INTO HINDLE ROAD RIGHT ONTO R300 ONTO N1 ALONG GRAAFF REINET, CRADOCK, TARKASTAD, QUEENSTOWN PASS THROUGH TURN LEFT OVER THE BRIDGE INTO COFIMVABA RIGHT INTO TSOMO ALONG NGQAMAKHWE, NDABKAZI, GCUMA, IDUTYWA UNTIL GATYANA AND RETURN ALONG THE SAME ROUTE.

Q78 MFULENI - IDUTYWA

FROM MFULENI TAXI RANK IN MAIN ROAD LEFT INTO EERSTERIVER WAY LEFT INTO ROTTERDAM ROAD LEFT INTO MIDDLE ROAD RIGHT ONTO R300 ONTO N1 ALONG INTO BEAUFORT WEST RIGHT ONTO R61, COFIMVABA TURN RIGHT TO TSOMO, MGQAMAKWE, BUTTERWORTH, IDUTYWA AND RETURN ALONG THE SAME ROUTE.

D89 MFULENI - EAST LONDON

FROM TAXI RANK IN MAIN ROAD MFULENI, INTO MAIN ROAD, LEFT INTO EERSTE RIVER WAY, LEFT INTO ROTTERDAM ROAD, LEFT INTO HINDLE ROAD, RIGHT ONTO R300, ONTO N1, ALONG N1 TO BEAUFORT WEST, RIGHT INTO R61, ALONG R61 TO EAST LONDON AND RETURN ALONG THE SAME ROUTE.

OP.8323422. (2) XABELA TOTO T ID NO 7511035852085. (3) DISTRICT: KUILSRIVIER. POSTAL ADDRESS: ROOM D25 ZOLA STREET, MFULENI, MFULENI, 7100. (4) ADDITIONAL AUTHORITY, PERMIT NO. 1843972/0 FROM XABELA TOTO T (15 X PASSENGERS, DISTRICT: KUILSRIVIER). (5) 1 X 15 PASSENGERS. (6) THE CONVEYANCE OF TAXI PASSENGERS. (7) AUTHORITY:

PERMIT NO. 1843972/0

L16 MFULENI - TOP DECK CAPE TOWN RAILWAY STATION, CAPE TOWN

ADDITIONAL AUTHORITY

LONG DISTANCE

E57 MFULENI - PORT ELIZABETH

FROM TAXI RANK IN MFULENI, INTO MAIN ROAD, RIGHT INTO EERSTE RIVER WAY, LEFT ONTO N2, ALONG N2 TO PORT ELIZABETH, LEFT INTO IBHAYI, OVER UITENHAGE ROAD, INTO NTSHEKISA ROAD, LEFT INTO NORBONGO ROAD TO TAXI RANK AT NJOLI SQUARE PORT ELIZABETH AND RETURN ALONG THE SAME ROUTE.

E56 MFULENI - MACLEAR

FROM TAXI RANK IN MFULENI, INTO MAIN ROAD, LEFT INTO EERSTE RIVER WAY, LEFT INTO ROTTERDAM ROAD, LEFT INTO HINDLE ROAD, RIGHT ONTO R300, ONTO N1, ALONG

N1 TO HANOVER, RIGHT INTO R56, ALONG R56 TO TAXI RANK IN MACLEAR AND RETURN ALONG THE SAME ROUTE.

E55 MFULENI - UMTATA

FROM TAXI RANK IN MFULENI, INTO MAIN ROAD, LEFT INTO EERSTE RIVER WAY, LEFT INTO ROTTERDAM ROAD, LEFT INTO HINDLE ROAD, RIGHT ONTO R300, ONTO N1, ALONG N1 TO BEAUFORT WEST, RIGHT INTO R61, ALONG R61 TO UMTATA WHICH BECOMES MAIN ROAD UMTATA, TO TAXI RANK IN MAIN ROAD UMTATA AND RETURN ALONG THE SAME ROUTE

M56 MFULENI - TSOLO

FROM MFULENI VIA PAARL, WORCESTER, TOUWSRIVER, LAINGSBURG, LEEU-GAMKA, BEAUFORT-WEST, THREE SISTERS, RICHMOND, MIDDLEBURG, STEYNSBURG, MOLTENO, DORDRECHT, INDWE, ELLIOT, MACLEAR TO REPUBLIC OF SOUTH AFRICAS/TRANSKEI BORDER AT TSOLO AND RETURN: SUBJECT TO THE CONDITION THAT NO PERSONS MAY BE PICKED UP ON THE FORWARD JOURNEY AFTER LEAVING MFULENI AND ON THE RETURN JOURNEY NO PERSONS MAY BE SET DOWN BEFORE REACHING MFULENI. P95 MFULENI - GATYANA

FROM MFULENI TAXI RANK IN EERSTE RIVER THEN LEFT INTO HINDLE ROAD RIGHT ONTO R300 ONTO N1 ALONG GRAAFF REINET, CRADOCK, TARKASTAD, QUEENSTOWN PASS THROUGH TURN LEFT OVER THE BRIDGE INTO COFIMVABA RIGHT INTO TSOMO ALONG NGQAMAKHWE, NDABKAZI, GCUMA, IDUTYWA UNTIL GATYANA AND RETURN TO THE SAME PLACE.

Q78 MFULENI - IDUTYWA

FROM MFULENI TAXI RANK IN MAIN ROAD LEFT INTO EERSTERIVER WAY LEFT INTO ROTTERDAM ROAD LEFT INTO MIDDLE ROAD RIGHT ONTO R300 ONTO N1 ALONG INTO BEAUFORT WEST RIGHT ONTO R61, COFIMVABA TURN RIGHT TO TSOMO, MGQAMAKWE, BUTTERWORTH, IDUTYWA AND RETURN ALONG THE SAME ROUTE.

D89 MFULENI - EAST LONDON

FROM TAXI RANK IN MAIN ROAD MFULENI, INTO MAIN ROAD, LEFT INTO EERSTE RIVER WAY, LEFT INTO ROTTERDAM ROAD, LEFT INTO HINDLE ROAD, RIGHT ONTO R300, ONTO N1, ALONG N1 TO BEAUFORT WEST, RIGHT INTO R61, ALONG R61 TO EAST LONDON AND RETURN ALONG THE SAME ROUTE.

OP.8323424. (2) XABELA TOTO T ID NO 7511035852085. (3) DISTRICT: KUILSRIVIER. POSTAL ADDRESS: ROOM D25 ZOLA STREET, MFULENI, MFULENI, 7100. (4) ADDITIONAL AUTHORITY, PERMIT NO. 1648793/9 FROM XABELA TOTO T (15 X PASSENGERS, DISTRICT: KUILSRIVIER). (5) 1 X 15 PASSENGERS. (6) THE CONVEYANCE OF TAXI PASSENGERS. (7) AUTHORITY:

PERMIT NO. 1648793/9

ADDITIONAL AUTHORITY

L16 MFULENI-CAPE TOWN

.

LONG DISTANCE

E57 MFULENI - PORT ELIZABETH

FROM TAXI RANK IN MFULENI, INTO MAIN ROAD, RIGHT INTO EERSTE RIVER WAY, LEFT ONTO N2, ALONG N2 TO PORT ELIZABETH, LEFT INTO IBHAYI, OVER UITENHAGE ROAD, INTO NTSHEKISA ROAD, LEFT INTO NORBONGO ROAD TO TAXI RANK AT NJOLI SQUARE PORT ELIZABETH AND RETURN ALONG THE SAME ROUTE.

E56 MFULENI - MACLEAR

FROM TAXI RANK IN MFULENI, INTO MAIN ROAD, LEFT INTO EERSTE RIVER WAY, LEFT INTO ROTTERDAM ROAD, LEFT INTO HINDLE ROAD, RIGHT ONTO R300, ONTO N1, ALONG

N1 TO HANOVER, RIGHT INTO R56, ALONG R56 TO TAXI RANK IN MACLEAR AND RETURN ALONG THE SAME ROUTE.

E55 MFULENI - UMTATA

FROM TAXI RANK IN MFULENI, INTO MAIN ROAD, LEFT INTO EERSTE RIVER WAY, LEFT INTO ROTTERDAM ROAD, LEFT INTO HINDLE ROAD, RIGHT ONTO R300, ONTO N1, ALONG N1 TO BEAUFORT WEST, RIGHT INTO R61, ALONG R61 TO UMTATA WHICH BECOMES MAIN ROAD UMTATA, TO TAXI RANK IN MAIN ROAD UMTATA AND RETURN ALONG THE SAME ROUTE.

M56 MFULENI - TSOLO

FROM MFULENI VIA PAARL, WORCESTER, TOUWSRIVER, LAINGSBURG, LEEU-GAMKA, BEAUFORT-WEST, THREE SISTERS, RICHMOND, MIDDLEBURG, STEYNSBURG, MOLTENO, DORDRECHT, INDWE, ELLIOT, MACLEAR TO REPUBLIC OF SOUTH AFRICAS/TRANSKEI BORDER AT TSOLO AND RETURN: SUBJECT TO THE CONDITION THAT NO PERSONS MAY BE PICKED UP ON THE FORWARD JOURNEY AFTER LEAVING MFULENI AND ON THE RETURN JOURNEY NO PERSONS MAY BE SET DOWN BEFORE REACHING MFULENI. P95 MFULENI - GATYANA

FROM MFULENI TAXI RANK IN EERSTE RIVER THEN LEFT INTO HINDLE ROAD RIGHT ONTO R300 ONTO N1 ALONG GRAAFF REINET, CRADOCK, TARKASTAD, QUEENSTOWN PASS THROUGH TURN LEFT OVER THE BRIDGE INTO COFIMVABA RIGHT INTO TSOMO ALONG NGQAMAKHWE, NDABKAZI, GCUMA, IDUTYWA UNTIL GATYANA AND RETURN TO THE SAME PLACE.

Q78 MFULENI - IDUTYWA

FROM MFULENI TAXI RANK IN MAIN ROAD LEFT INTO EERSTERIVER WAY LEFT INTO ROTTERDAM ROAD LEFT INTO MIDDLE ROAD RIGHT ONTO R300 ONTO N1 ALONG INTO BEAUFORT WEST RIGHT ONTO R61, COFIMVABA TURN RIGHT TO TSOMO, MGQAMAKWE, BUTTERWORTH, IDUTYWA AND RETURN ALONG THE SAME ROUTE.

D89 MFULENI - EAST LONDON

FROM TAXI RANK IN MAIN ROAD MFULENI, INTO MAIN ROAD, LEFT INTO EERSTE RIVER WAY, LEFT INTO ROTTERDAM ROAD, LEFT INTO HINDLE ROAD, RIGHT ONTO R300, ONTO N1, ALONG N1 TO BEAUFORT WEST, RIGHT INTO R61, ALONG R61 TO EAST LONDON AND RETURN ALONG THE SAME ROUTE.

OP.8323425. (2) XABELA TOTO T ID NO 7511035852085. (3) DISTRICT: KUILSRIVIER. POSTAL ADDRESS: ROOM D25 ZOLA STREET, MFULENI, MFULENI, 7100. (4) ADDITIONAL AUTHORITY, PERMIT NO. 1813916/3 FROM XABELA TOTO T (15 X PASSENGERS, DISTRICT: KUILSRIVIER). (5) 1 X 15 PASSENGERS. (6) THE CONVEYANCE OF TAXI PASSENGERS. (7) AUTHORITY:

PERMIT NO. 1813916/3

37 MFULENI - BLACKHEATH

408 MFULENI - BELLVILLE

470 MFULENI - KUILSRIVER

ADDITIONAL AUTHORITY

LONG DISTANCE

E57 MFULENI - PORT ELIZABETH

FROM TAXI RANK IN MFULENI, INTO MAIN ROAD, RIGHT INTO EERSTE RIVER WAY, LEFT ONTO N2, ALONG N2 TO PORT ELIZABETH, LEFT INTO IBHAYI, OVER UITENHAGE ROAD, INTO NTSHEKISA ROAD, LEFT INTO NORBONGO ROAD TO TAXI RANK AT NJOLI SQUARE PORT ELIZABETH AND RETURN ALONG THE SAME ROUTE.

E56 MFULENI - MACLEAR

FROM TAXI RANK IN MFULENI, INTO MAIN ROAD, LEFT INTO EERSTE RIVER WAY, LEFT INTO ROTTERDAM ROAD, LEFT INTO HINDLE ROAD, RIGHT ONTO R300, ONTO N1, ALONG N1 TO HANOVER, RIGHT INTO R56, ALONG R56 TO TAXI RANK IN MACLEAR AND RETURN ALONG THE SAME ROUTE.

E55 MFULENI - UMTATA

FROM TAXI RANK IN MFULENI, INTO MAIN ROAD, LEFT INTO EERSTE RIVER WAY, LEFT INTO ROTTERDAM ROAD, LEFT INTO HINDLE ROAD, RIGHT ONTO R300, ONTO N1, ALONG N1 TO BEAUFORT WEST, RIGHT INTO R61, ALONG R61 TO UMTATA WHICH BECOMES MAIN ROAD UMTATA, TO TAXI RANK IN MAIN ROAD UMTATA AND RETURN ALONG THE SAME ROUTE.

M56 MFULENI - TSOLO

FROM MFULENI VIA PAARL, WORCESTER, TOUWSRIVER, LAINGSBURG, LEEU-GAMKA, BEAUFORT-WEST, THREE SISTERS, RICHMOND, MIDDLEBURG, STEYNSBURG, MOLTENO, DORDRECHT, INDWE, ELLIOT, MACLEAR TO REPUBLIC OF SOUTH AFRICAS/TRANSKEI BORDER AT TSOLO AND RETURN: SUBJECT TO THE CONDITION THAT NO PERSONS MAY BE PICKED UP ON THE FORWARD JOURNEY AFTER LEAVING MFULENI AND ON THE RETURN JOURNEY NO PERSONS MAY BE SET DOWN BEFORE REACHING MFULENI.

FROM MFULENI TAXI RANK IN EERSTE RIVER THEN LEFT INTO HINDLE ROAD RIGHT ONTO R300 ONTO N1 ALONG GRAAFF REINET, CRADOCK, TARKASTAD, QUEENSTOWN PASS THROUGH TURN LEFT OVER THE BRIDGE INTO COFIMVABA RIGHT INTO TSOMO ALONG NGQAMAKHWE, NDABKAZI, GCUMA, IDUTYWA UNTIL GATYANA AND RETURN TO THE SAME PLACE.

Q78 MFULENI - IDUTYWA

P95 MFULENI - GATYANA

FROM MFULENI TAXI RANK IN MAIN ROAD LEFT INTO EERSTERIVER WAY LEFT INTO ROTTERDAM ROAD LEFT INTO MIDDLE ROAD RIGHT ONTO R300 ONTO N1 ALONG INTO BEAUFORT WEST RIGHT ONTO R61, COFIMVABA TURN RIGHT TO TSOMO, MGQAMAKWE, BUTTERWORTH, IDUTYWA AND RETURN ALONG THE SAME ROUTE. D89 MFULENI - EAST LONDON

FROM TAXI RANK IN MAIN ROAD MFULENI, INTO MAIN ROAD, LEFT INTO EERSTE RIVER WAY, LEFT INTO ROTTERDAM ROAD, LEFT INTO HINDLE ROAD, RIGHT ONTO R300, ONTO N1, ALONG N1 TO BEAUFORT WEST, RIGHT INTO R61, ALONG R61 TO EAST LONDON AND RETURN ALONG THE SAME ROUTE.

OP.8323426. (2) XABELA TOTO T ID NO 7511035852085. (3) DISTRICT: KUILSRIVIER. POSTAL ADDRESS: ROOM D25 ZOLA STREET, MFULENI, MFULENI, 7100. (4) ADDITIONAL AUTHORITY, PERMIT NO. 1802523/2 FROM XABELA TOTO T (15 X PASSENGERS, DISTRICT: KUILSRIVIER). (5) 1 X 15 PASSENGERS. (6) THE CONVEYANCE OF TAXI PASSENGERS. (7) AUTHORITY:

PERMIT NO. 1802523/2

37 MFULENI - BLACKHEATH

K69 MFULENI - KUILSRIVER

ADDITIONAL AUTHORITY

LONG DISTANCE

E57 MFULENI - PORT ELIZABETH

FROM TAXI RANK IN MFULENI, INTO MAIN ROAD, RIGHT INTO EERSTE RIVER WAY, LEFT ONTO N2, ALONG N2 TO PORT ELIZABETH, LEFT INTO IBHAYI, OVER UITENHAGE

ROAD, INTO NTSHEKISA ROAD, LEFT INTO NORBONGO ROAD TO TAXI RANK AT NJOLI SQUARE PORT ELIZABETH AND RETURN ALONG THE SAME ROUTE.

E56 MFULENI - MACLEAR

FROM TAXI RANK IN MFULENI, INTO MAIN ROAD, LEFT INTO EERSTE RIVER WAY, LEFT INTO ROTTERDAM ROAD, LEFT INTO HINDLE ROAD, RIGHT ONTO R300, ONTO N1, ALONG N1 TO HANOVER, RIGHT INTO R56, ALONG R56 TO TAXI RANK IN MACLEAR AND RETURN ALONG THE SAME ROUTE.

E55 MFULENI - UMTATA

FROM TAXI RANK IN MFULENI, INTO MAIN ROAD, LEFT INTO EERSTE RIVER WAY, LEFT INTO ROTTERDAM ROAD, LEFT INTO HINDLE ROAD, RIGHT ONTO R300, ONTO N1, ALONG N1 TO BEAUFORT WEST, RIGHT INTO R61, ALONG R61 TO UMTATA WHICH BECOMES MAIN ROAD UMTATA, TO TAXI RANK IN MAIN ROAD UMTATA AND RETURN ALONG THE SAME ROLLTE

M56 MFULENI - TSOLO

FROM MFULENI VIA PAARL, WORCESTER, TOUWSRIVER, LAINGSBURG, LEEU-GAMKA, BEAUFORT-WEST, THREE SISTERS, RICHMOND, MIDDLEBURG, STEYNSBURG, MOLTENO, DORDRECHT, INDWE, ELLIOT, MACLEAR TO REPUBLIC OF SOUTH AFRICAS/TRANSKEI BORDER AT TSOLO AND RETURN: SUBJECT TO THE CONDITION THAT NO PERSONS MAY BE PICKED UP ON THE FORWARD JOURNEY AFTER LEAVING MFULENI AND ON THE RETURN JOURNEY NO PERSONS MAY BE SET DOWN BEFORE REACHING MFULENI.

P95 MFULENI - GATYANA

FROM MFULENI TAXI RANK IN EERSTE RIVER THEN LEFT INTO HINDLE ROAD RIGHT ONTO R300 ONTO N1 ALONG GRAAFF REINET, CRADOCK, TARKASTAD, QUEENSTOWN PASS THROUGH TURN LEFT OVER THE BRIDGE INTO COFIMVABA RIGHT INTO TSOMO ALONG NGQAMAKHWE, NDABKAZI, GCUMA, IDUTYWA UNTIL GATYANA AND RETURN TO THE SAME PLACE.

Q78 MFULENI - IDUTYWA

FROM MFULENI TAXI RANK IN MAIN ROAD LEFT INTO EERSTERIVER WAY LEFT INTO ROTTERDAM ROAD LEFT INTO MIDDLE ROAD RIGHT ONTO R300 ONTO N1 ALONG INTO BEAUFORT WEST RIGHT ONTO R61, COFIMVABA TURN RIGHT TO TSOMO, MGQAMAKWE, BUTTERWORTH, IDUTYWA AND RETURN ALONG THE SAME ROUTE. D89 MFULENI - EAST LONDON

FROM TAXI RANK IN MAIN ROAD MFULENI, INTO MAIN ROAD, LEFT INTO EERSTE RIVER WAY, LEFT INTO ROTTERDAM ROAD, LEFT INTO HINDLE ROAD, RIGHT ONTO R300, ONTO N1, ALONG N1 TO BEAUFORT WEST, RIGHT INTO R61, ALONG R61 TO EAST LONDON AND RETURN ALONG THE SAME ROUTE.

OP.8323554. (2) MALITI SIBUSISO S ID NO 8001135452084. (3) DISTRICT: BELLVILLE. POSTAL ADDRESS: 138 VOOTREKKER ROAD, UNIT 9 SUMSUN CENTRE, KRAAIFONTEIN, 7570 C/O MR P MLOTYWA P O BOX 12, MAIN ROAD, MFULENI, 7100. (4) ADDITIONAL AUTHORITY, PERMIT NO. 1845324/0 FROM MALITI SIBUSISO S (13 X PASSENGERS, DISTRICT: BELLVILLE). (5) 1 X 13 PASSENGERS. (6) THE CONVEYANCE OF TAXI PASSENGERS. (7) AUTHORITY:

PERMIT NO. 1845324/0

172 BLOEKOMBOS - WALLACEDENE - BELLVILLE

G14 BLOEKOMBOS - DURBANVILLE

G13 BLOEKOMBOS - KRAAIFONTEIN STATION KRAAIFONTEIN

466 BLOEKOMBOS - WALLACEDENE

467 BLOEKOMBOS - BELLVILLE

468 BLOEKOMBOS - DURBANVILLE

ADDITIONAL AUTHORITY

N83 BLOEKOMBOS - CAPE GATE CENTRE

FROM BLOEKOMBOS PUBLIC TRANSPORT INTERCHANGE, RIGHT INTO BRIGHTON ROAD. LEFT INTO DARWIN STREET. TURN RIGHT INTO CAPE GATE CENTRE AND RETURN INTO DARWIN, RIGHT INTO OKAVANGO AND RETURN ALONG THE SAME ROUTE.

N87 BLOEKOMBOS - CAPE GATE

FROM BLOEKOMBOS PUBLIC TRANSPORT INTERCHANGE, LEFT INTO OLD PAARL, TURN RIGHT AT THE CIRCLE (M167), LEFT INTO N1, TURN OFF AT THE OKAVANGO ROAD, RIGHT INTO CAPE GATE CENTRE AND RETURN ALONG THE SAME ROUTE, INTO SAM NTOKOZELA ALONG THIS ROAD TO TAXI RANK.

OP.8323555. (2) HERMANUS MANDLAKAPHELI M ID NO 7312085597088. (3) DISTRICT: BELLVILLE. POSTAL ADDRESS: 7155 PESIKA RD, LOWER CROSSROAD, PHILLIPI, 7785. (4) ADDITIONAL AUTHORITY, PERMIT NO. 1528301/6 FROM HERMANUS MANDLAKAPHELI M (15 X PASSENGERS, DISTRICT: BELLVILLE). (5) 1 X 15 PASSENGERS. (6) THE CONVEYANCE OF TAXI PASSENGERS. (7) AUTHORITY:

PERMIT NO. 1528301/6

1 BELLVILLE - DURBANVILLE

2 BELLVILLE - NYANGA

4 BELLVILLE - MOWBRAY

40 BELLVILLE - WALLACEDENE

175 BELLVILLE - EVERSDAL _____

405 BELLVILLE - BLOEKOMBOS

602 BELLVILLE - WELGEMOED

F77 BELLVILLE - MITCHELLS PLAIN

ADDITIONAL AUTHORITY

K57 BELLVILLE - LOWER CROSS ROADS

FROM TAXI RANK AT BELLVILLE RIGHT INTO CHARL MALAN STREET RIGHT INTO BELLRAIL ROAD RIGHT INTO MODDERDAM ROAD LEFT INTO BORCHARDS QUARRY ROAD RIGHT INTO NY108 LEFT INTO OWEN ROAD LEFT ONTO M5 DRIVE PROCEED TO PHILLIPI NGULUBE ROAD LEFT SYMPHONY ROAD PROCEED RIGHT STOCK ROAD LEFT NGWEBEBA ROAD AND RETURN THE SAME ROUTE.

K91 BELLVILLE - GEORGE

FROM BELLVILLE INTERCHANGE, RIGHT INTO VOORTREKKER ROAD, R300, N2, SOMERSET WEST, GRABOUW, CALEDON, HEIDELBERG, MOSSEL BAY TO GEORGE TAXI RANK AND RETURN ALONG THE SAME ROUTE.

K92 BELLVILLE - STELLENBOSCH

FROM BELLVILLE INTERCHANGE LEFT INTO MODDERDAM ROAD, RIGHT INTO VOORTREKKER ROAD, THAT BECOMES STRAND STREET, LEFT INTO LABELLA ROAD, RIGHT INTO BOTTELARY ROAD, RIGHT ONTO R304, JOINS BIRD ROAD, TO TAXI RANK AND RETURN

ALONG THE SAME ROUTE. Q56 BELLVILLE - LOWER CROSS ROADS

FROM BELLVILLE INTERCHANGE MODDERDAM ROAD LEFT STELLENBOSCH ROAD RIGHT TO M171 TO SYMPHONY WAY TURN LEFT NONDLWANA ROAD NTLOYIYA ROAD RIGHT QAQNZI STREET LEFT TO LOWER CROSS ROADS TAXI RANK.

P72 BELLVILLE - SOMARA

FROM BELLVILLE INTERCHANGE RIGHT INTO BELLRAIL ROAD, MODDERDAM ROAD, LEFT INTO BORCHARDS QUARRY, RIGHT MILLER N5, RIGHT NY 6, LEFT NY 108, LEFT NY 1, RIGHT LANSDOWNE LEFT IN DUINEFONTEIN EXTENSION, LEFT INTO VANGUARD DRIVE, LEFT INTO OLIVER TAMBO DRIVE TO RANK AND RETURN ALONG THE SAME ROUTE. P51 BELLVILLE - LANGA

FROM BELLVILLE TAXI RANK, CHARL MALAN STREET, LEFT VOORTREKKER ROAD, LEFT VANGUARD DRIVE, RIGHT TO LANGA TAXI RANK AND RETURN ALONG THE SAME ROUTE. P54 BELLVILLE - CAPE GATE MALL

FROM BELLVILLE PUBLIC TRANSPORT INTERCHANGE, RIGHT INTO CHARL MALAN LEFT VOORTREKKER RIGHT INTO DURBAN ROAD, RIGHT INTO N1, LEFT INTO OKAVANGO ROAD, RIGHT INTO CAPE GATE CENTRE AND RETURN ALONG THE SAME ROUTE.

T6 BELLVILLE - KING WILLIAMS TOWN

FROM BELLVILLE STATION TRANSPORT INTERCHANGE OFF BELLRAIL ROAD, LEFT INTO BELLRAIL ROAD, RIGHT INTO CHARL MALAN STREET, LEFT INTO VOORTREKKER ROAD, RIGHT INTO DURBAN ROAD, (NO PICK UP AND DROP OFFS) RIGHT ONTO N1 OFF-RAMP ONTO THE N1, VIA PAARL, WORCESTER, LAINGSBURG, BEAUFORT WEST, ABERDEEN, GRAAFF REINET, CRADOCK, TARKASTAD, QUEENSTOWN, CATHACART, STUTTERHEIM TO KING WILLIAMS TOWN AND RETURN ALONG THE SAME ROUTE.

T8 BELLVILLE - LADY FRERE

FROM BELLVILLE SATION TRANSPORT INTERCHANGE OFF BELLRAIL ROAD, LEFT INTO BELLRAIL ROAD, RIGHT INTO CHARL MALAN STREET, LEFT INTO VOORTREKKER ROAD, RIGHT INTO DURBAN ROAD, (NO PICK UP AND DROP OFFS) RIGHT ONTO N1 OFF-RAMP ONTO THE N1, VIA PAARL, WORCESTER, LAINGSBURG, BEAUFORT WEST, ABERDEEN, GRAAFF REINET, CRADOCK, TARKASTAD, QUEENSTOWN TO LADY FRERE AND RETURN ALONG THE SAME ROUTE.

T10 BELLVILLE - IDUTYWA

FROM BELLVILLE STATION TRANSPORT INTERCHANGE OFF BELLRAIL ROAD, LEFT INTO BELLRAIL ROAD, RIGHT INTO CHARL MALAN STREET, LEFT INTO VOORTREKKER ROAD, RIGHT INTO DURBAN ROAD, (NO PICK UP AND DROP OFFS) RIGHT ONTO N1 OFF-RAMP ONTO THE N1, VIA PAARL, WORCESTER, LAINGSBURG, BEAUFORT WEST, ABERDEEN, GRAAFF REINET, CRADOCK, TARKASTAD, QUEENSTOWN, COFIMVABA, TSOMO, NGQAMAKWE, BUTTERWORTH TO IDUTYWA AND RETURN ALONG THE SAME ROUTE.

T16 BELLVILLE - PORT ELIZABETH

FROM BELLVILLE STATION TRANSPORT INTERCHANGE OFF BELLRAIL ROAD, LEFT INTO BELLRAIL ROAD, RIGHT INTO CHARL MALAN STREET, LEFT INTO VOORTREKKER ROAD, RIGHT INTO DURBAN ROAD, (NO PICK UP AND DROP OFFS) RIGHT ONTO N1 OFF-RAMP ONTO THE N1, VIA PAARL, WORCESTER, ASHTON, SWELLENDAM, HEIDELBERG, GEORGE, KNYSNA, PLETTENBERG BAY TO PORT ELIZABETH AND RETURN ALONG THE SAME ROUTE. T11 BELLVILLE - MATATIELE

FROM BELLVILLE STATION TRANSPORT INTERCHANGE OFF BELLRAIL ROAD, LEFT INTO BELLRAIL ROAD, RIGHT INTO CHARL MALAN STREET, LEFT INTO VOORTREKKER ROAD, RIGHT INTO DURBAN ROAD, (NO PICK UP AND DROP OFFS) RIGHT ONTO N1 OFF-RAMP ONTO N1, VIA PAARL, WORCESTER, LAINGSBURG, BEAUFORT WEST, THREE SISTERS,

RICHMOND, HANOVER, MIDDELBURG, STEYNSBURG, MOLTENO, DORDRECHT, ELLIOT, UGIE, MACLEAR, MOUNT FLETCHER TO MATATIELE AND RETURN ALONG THE SAME ROUTE. T7 BELLVILE - STERKSPRUIT

FROM BELLVILLE STATION TRANSPORT INTERCHANGE OFF BELLRAIL ROAD, LEFT INTO BELLRAIL ROAD, RIGHT INTO CHARL MALAN STREET, LEFT INTO VOORTREKKER ROAD, RIGHT INTO DURBAN ROAD (NO PICK UP AND DROP OFFS) RIGHT ONTO N1 OFF-RAMP ONTO THE N1, VIA PAARL, WORCESTER, LAINGSBURG, BEAUFORT WEST, THREE SISTERS, RICHMOND, HANOVER, VENTERSTAD, BURGERSDORP, ALIWAL NORTH TO STERKSPRUIT AND RETURN ALONG THE SAME ROUTE.

T3 BELLVILLE - MATATIELE

FROM BELLVILLE STATION TRANSPORT INTERCHANGE OFF BELLRAIL ROAD, LEFT INTO BELLRAIL ROAD, RIGHT INTO CHARL MALAN STREET, LEFT INTO VOORTREKKER ROAD, RIGHT INTO DURBAN ROAD, (NO PICK UP AND DROP OFFS) RIGHT ONTO N1 OFF-RAMP ONTO THE N1 VIA PAARL, WORCESTER, LAINGSBURG, BEAUFORT WEST, ABERDEEN, GRAAFF REINET, MIDDELBURG, STEYNSBURG, MOLTENO, DORDRECHT, INDWE, ELLIOT, UGIE, MACLEAR, MOUNT FLETCHER TO MATATIELE AND RETURN ALONG THE SAME ROUTE. T4 BELLVILLE - MATATIELE

FROM BELLVILLE STATION TRANSPORT INTERCHANGE OFF BELLRAIL ROAD, LEFT INTO BELLRAIL ROAD, RIGHT INTO CHARL MALAN STREET, LEFT INTO VOORTREKKER ROAD, RIGHT INTO DURBAN ROAD, (NO PICK UP AND DROP OFFS) RIGHT ONTO N1 OFF-RAMP ONTO THE N1, VIA PAARL, WORCESTER, LAINGSBURG, BEAUFORT WEST, ABERDEEN, GRAAFF REINET, CRADOCK, TARKASTAD, QUEENSTOWN, LADY FRERE, CALA, ELLIOT, UGIE, MACLEAR, MOUNT FLETCHER TO MATATIELE AND RETURN ALONG THE SAME ROUTE. T12 BELLVILLE - CALA

FROM BELLVILLE STATION TRANSPORT INTERCHANGE OFF BELLRAIL ROAD, LEFT INTO BELLRAIL ROAD, RIGHT INTO CHARL MALAN STREET, LEFT INTO VOORTREKKER ROAD, RIGHT INTO DURBAN ROAD, (NO PICK UP AND DROP OFFS) RIGHT ONTO N1 OFF-RAMP ONTO THE N1, VIA PAARL, WORCESTER, LAINGSBURG, BEAUFORT WEST, ABERDEEN, GRAAFF REINET, CRADOCK, TARKASTAD, QUEENSTOWN, LADY FRERE TO CALA AND RETURN ALONG THE SAME ROUTE.

T13 BELLVILLE - WILLOWVALE

FROM BELLVILLE STATIONTRANSPORT INTERCHANGE OFF BELLRAIL ROAD, LEFT INTO BELLRAIL ROAD, RIGHT INTO CHARL MALAN STREET, LEFT INTO VOORTREKKER ROAD, RIGHT INTO DURBAN ROAD, (NO PICK UP AND DROP OFFS) RIGHT ONTO N1 OFF-RAMP ONTO THE N1, VIA PAARL, WORCESTER, LAINGSBURG, BEAUFORT WEST, ABERDEEN, GRAAFF REINET, CRADOCK, TARKASTAD, QUEENSTOWN, COFIMVABA, TSOMO, NGQAMKWE, CENTANE TO WILLOWVALE AND RETURN ALONG THE SAME ROUTE.

K90 BELLVILLE - KING WILLIAM'S TOWN

BELLVILLE - CHARL MALAN RIGHT VOORTREKKER ROAD LEFT R300 - RIGHT N1 PROCEED OVER N1 PAST PAARL, WORCESTER, DE DOORNS, TOUWSRIVER, LAINGSBURG, BEAUFORT WEST, RIGHT ONTO R61 PAST ABERDEEN, GRAAFF REINET, PROCEED PAST BEDFORD, ADELAIDE, FORT BEAUFORT, PROCEED OVER R63 TURN - LEFT HIGH STREET TO ALICE TAXI RANK. LEFT R63 TO KEISKAMMAHOEK TAXI RANK OPPOSITE POST OFFICE, PROCEED WITH R352 TO TANDALA, LEFT N2. PROCEED ALONG N2 RIGHT TO WELLINGTON STREET TO KING WILLIAM'S TOWN TAXI RANK AND RETURN ALONG THE SAME ROUTE. R93 BELLVILLE - MALMESBURY

FROM BELLVILLE STATION TRANSPORT INTERCHANGE OFF BELLRAIL ROAD, LEFT INTO BELLRAIL ROAD, RIGHT INTO CARL MALAN STREET LEFT INTO VOORTREKKER ROAD, RIGHT INTO DURBAN ROAD (NO PICK AND DROP OFFS) LEFT ONTO N1 OFF-RAMP ONTO THE N1 PROCEED ALONG THE N1 RIGHT ONTO N7 OFF-RAMP PROCEED STRAIGHT ALONG THE N7 TOWARDS MALMESBURY TAXI RANK AND RETURN ALONG THE SAME ROUTE.

R94 BELLVILLE - ROBERTSON

FROM BELLVILLE STATION TRANSPORT INTERCHANGE OFF BELLRAIL ROAD, LEFT INTO BELLRAIL ROAD, RIGHT INTO CHARL MALAN STREET, LEFT INTO VOORTREKKER ROAD, RIGHT INTO DURBAN ROAD (NO PICK UP & DROP OFFS) RIGHT ONTO N1 OFF-RAMP ONTO THE N1 VIA HOOG STREET, LEFT INTO HOOG STREET VIA WORCESTER VIA R60 RIGHT INTO ROBERTSON TAXI RANK AND RETURN ALONG THE SAME ROUTE. P56 BELLVILLE - VREDEKLOOF

FROM BELLVILLE PUBLIC TRANSPORT INTERCHANGE, BELLRAIL ROAD, LEFT MODDERDAM ROAD, RIGHT VOORTREKKER ROAD, LEFT INTO OLD PAARL, LEFT INTO BILL BEZUIDENHOUT, RIGHT INTO SUIKERBOSSIE ROAD, LEFT INTO OLD OAK, RIGHT INTO EVERSDAL/STELLENRYK, RIGHT INTO DE BRON, RIGHT INTO VREDEKLOOF, LEFT INTO BOULEVARD ROAD, RIGHT INTO DE BRON ROAD AND RETURN ALONG THE SAME ROUTE. Q74 BELLVILLE - CERES

FROM BELLVILLE TAXI RANK CHARL MALAN ROAD, VOORTREKKER ROAD, R300, N1, KLAPMUTS ROAD TO WELLINGTON ROAD, R303 PAST HERMON, TULBAGH, WOLSELY TO CERES AND RETURN ALONG THE SAME ROUTE. DROP OFF ONLY.

H56 BELLVILLE - HERMANUS

FROM TAXI RANK AT BELLVILLE CHARL MALAN STREET RIGHT INTO VOORTREKKER STREET RIGHT INTO R300 LEFT INTO N2 ALONG N2 TO SOMERSET WEST, GRABOUW, BOTRIVER LEFT INTO HAWSTON, ZWELIHLENA HERMANUS TAXI RANK AND RETURN ALONG THE SAME ROUTE.

H57 BELLVILLE - WORCESTER

FROM TAXI RANK AT BELLVILLE LEFT INTO CHARL MALAN STREET RIGHT INTO VOORTREKKER STREET LEFT INTO R300 KUILSRIVER NATIONAL ROAD RIGHT N1 PASS PAARL TILL FIRST ROBOT TILL WORCESTER TURN RIGHT INTO BRANDWEG ROAD ALONG RABIE AVENUE LEFT INTO TULBACH STREET TILL TAXI RANK AT THE CORNER OF BARING AND TULBACH STREET AT WORCESTER AND RETURN ALONG THE SAME ROUTE. N88 BELLVILLE - WORCESTER

FROM BELLVILLE INTERCHANGE, VOORTREKKER ROAD, RIGHT DURBAN ROAD VIA N1, PAARL, WORCESTER, ROBERTSON, MONTAGUE TO ASHTON TAXI RANK AND RETURN ALONG THE SAME ROUTE.

J23 BELLVILLE - EAST LONDON

FROM BELLVILLE TAXI RANK INTO CHARL MALAN, RIGHT VOORTREKKER ROAD, RIGHT R300, LEFT N2, PROCEED ON N2 PAST SOMERST WEST, GRABOUW, CALEDON, RIVIERSONDEREND, RIVERSDAL, MOSSEL BAY, GEORGE, KNYSNA, PLETTENBERG BAY, HUMANSDORP, PORT ELIZABETH, GRAHAMSTOWN ONTO R72, ALONG R72 TO TAXI RANK IN EAST LONDON AND RETURN ALONG THE SAME ROUTE.

G30 BELLVILLE - UMTATA

FROM TAXI RANK AT BELLVILLE IN CHARL MALAN STREET RIGHT INTO VOORTREKKER STREET LEFT ONTO R300 RIGHT ONTO N1 ALONG N1 PROCEED UNTIL BEAUFORT WEST RIGHT ONTO R61 ALONG R61 AND PROCEED UNTIL ABERDEEN LEFT ONTO R57 AND PROCEED UNTIL GRAAF-REINET RIGHT ONTO R62 ALONG R61 UNTIL TAXI RANK AT UMTATA AND RETURN ALONG THE SAME ROUTE.

U63 BELLVILLE - POLOKWANE

FROM BELLVILLE STATION TRANSPORT, LEFT INTO BELLRAIL ROAD, RIGHT CHARL MALAN, LEFT INTO VOORTREKKER ROAD, RIGHT INTO DURBAN ROAD, RIGHT ONTO N1 OFF - RAMP ONTO N1 PROCEED STRAIGHT ALONG THE N1 TO PAARL, WORCESTER, LAINGSBURG, BEAUFORT WEST, THREE SISTERS, RICHMOND, HANOVER, COLESBURG, BLOEMFONTEIN, KROONSTAD, JOHANNESBURG, PRETORIA TO POLOKWANE AND RETURN

ALONG THE SAME ROUTE. U61 BELLVILLE - BONNIEVALE

FROM BELLVILLE STATION TRANSPORT, LEFT INTO BELLRAIL ROAD, RIGHT CHARL MALAN, LEFT INTO VOORTREKKER ROAD, RIGHT INTO DURBAN ROAD, RIGHT ONTO N1 OFF - RAMP ONTO N1 PROCEED STRAIGHT ALONG THE N1 TO PAARL, WORCESTER, ROBERTSON PAST ASHTON TURN RIGHT TO BONNIEVALE AND RETURN ALONG THE SAME ROUTE

U64 BELLVILLE - DURBAN

FROM BELLVILLE STATION TRANSPORT, LEFT INTO BELLRAIL ROAD, RIGHT CHARL MALAN, LEFT INTO VOORTREKKER ROAD, RIGHT INTO DURBAN ROAD, RIGHT ONTO N1 OFF - RAMP ONTO N1 PROCEED STRAIGHT ALONG THE N1 TO PAARL, WORCESTER, LAINGSBURG, BEAUFORT WEST, RICHMOND, HANOVER, MIDDELBURG, STEYNSBURG, MOLTENO, DODRECHT, INDWE, ELLIOT, UGIE, MACLEAR, MOUNT FLETCHER, MATATIELE, KOKSTAD TO DURBAN AND RETURN ALONG THE SAME ROUTE. U58 BELLVILLE - VILLIERSDORP

FROM BELLVILLE STATION TRANSPORT, RIGHT INTO BELLRAIL ROAD, LEFT INTO ROBERT SOBUKWE ROAD, RIGHT INTO VOORTREKKER ROAD WHICH BECOMES STRAND ROAD, WHICH BECOMES VAN RIEBEECK ROAD (R102) LEFT ONTO THE N2 PROCEED STRAIGHT ALONG THE N2 TO GRABOUW TO VILLIERSDORP AND RETURN ALONG THE SAME ROUTE.

OP.8323633. (2) MTAMBALIKA TINGO BILLY TB ID NO MA484645. (3) DISTRICT: CAPE TOWN. POSTAL ADDRESS: 20 ATHOLL ROAD, CAMPS BAY, 8005. (4) NEW APPLICATION. (5) 1 X 6 PASSENGERS. (6) THE CONVEYANCE OF OTHER. (7) AUTHORITY: METERED TAXI SERVICE

WETERED 1700 O

WITH A PICK UP RADIUS OF 10 KILOMETRES FROM PLACE OF BUSINESS SITUATED AT 20 ATHOLL ROAD, CAMPS BAY TO POINTS SITUATED WITHIN A 50 KILOMETRE RADIUS AND RETURN.

TARIFFS

FLAG FALL R2.00 RATE PER KILOMETRE R10.00 WAITING TIME PER HOUR R48.00

OP.8323636. (2) AMRU CABS ID NO 201533006407. (3) DISTRICT: KUILSRIVIER. POSTAL ADDRESS: PROTEA HEIGHTS, BRACKENFELL, BRACKENFELL, 7560. (4) NEW APPLICATION. (5) 1 X 3 PASSENGERS. (6) THE CONVEYANCE OF OTHER. (7) AUTHORITY:

CHARTER SERVICE

FROM PICK UP POINTS WITHIN A RADIUS OF 50 KILOMETRES FROM PLACE OF BUSINESS SITUATED AT 61 JACARANDA STREET, PROTEA HEIGHTS, BRACKENFELL TO POINTS WITHIN THE WESTERN CAPE AND RETURN.

OP.8323637. (2) AMRU CABS ID NO 201533006407. (3) DISTRICT: KUILSRIVIER. POSTAL ADDRESS: PROTEA HEIGHTS, BRACKENFELL, BRACKENFELL, 7560. (4) NEW APPLICATION. (5) 1 X 3 PASSENGERS. (6) THE CONVEYANCE OF OTHER. (7) AUTHORITY: CHARTER SERVICE

SEE APPLICATION NUMBER 8323636 FOR DETAILED ROUTE DESCRIPTION.

OP.8323642. (2) NOTO VUYISILE LIVINGSTONE VL ID NO 6006305767080. (3) DISTRICT: WYNBERG. POSTAL ADDRESS: NO 38 DUIF STREET, MFULENI, 7100. (4) NEW APPLICATION. (5) 1 X 15 PASSENGERS. (6) THE CONVEYANCE OF TAXI PASSENGERS. (7) AUTHORITY: D16 GUGULETU - CAPE TOWN

FROM TAXI RANK AT EYONA GUGULETU, RIGHT INTO NY1, LEFT INTO KLIPFONTEIN ROAD, INTO DURBAN ROAD, INTO ST PETERS ROAD, RIGHT INTO MAIN ROAD MOWBRAY, ALONG MAIN ROAD WHICH BECOMES VICTORIA ROAD, WHICH BECOMES SIR LOWRY ROAD, RIGHT INTO OSWALD PIROW STREET, LEFT INTO TOP DECK CAPE TOWN RAILWAY STATION CAPE TOWN AND RETURN ALONG THE SAME ROUTE. C16 GUGULETU - CAPE TOWN

FROM EYONA TAXI RANK AT GUGULETU, RIGHT INTO NY1, LEFT INTO KLIPFONTEIN ROAD, RIGHT INTO DUINEFONTEIN ROAD, LEFT INTO N2 WHICH BECOMES SETTLERS WAY, ALONG EASTERN BOULEVARD, LEFT INTO OSWALD PIROW ROAD, RIGHT TO TOP DECK CAPE TOWN RAILWAY STATION AND RETURN ALONG THE SAME ROUTE.

J80 GUGULETU - KILLARNEY VIA MELKBOSSTRAND

FROM EYONA RANK GUGULETU, RIGHT INTO NY1, LEFT INTO NY108, RIGHT INTO DUINEFONTEIN, LEFT INTO N2, RIGHT INTO VANGUARD DRIVE, LEFT INTO BOSMANSDAM ROAD, RIGHT INTO MONTAGUE DRIVE, RIGHT INTO KOEBERG ROAD, LEFT INTO BLAAUWBERG ROAD, RIGHT INTO MARINE DRIVE TO BLUE PETER HOTEL, BLAAUWBERG PROCEED ALONG MARINE DRIVE WHICH BECOMES OTTO DU PLESSIS DRIVE TO MELKBOSSTRAND, PROCEED OVER THE R27 WEST COAST ROAD TO N7, TURN RIGHT AT N7 ALONG N7 TO POTSDAM ROAD, RIGHT INTO POTSDAM ROAD TO TAXI RANK AT KILLARNEY AND RETURN ALONG THE SAME ROUTE.

K36 GUGULETU - KILLARNEY

FROM EYONA TAXI RANK, RIGHT INTO NY1, LEFT INTO KLIPFONTEIN ROAD, RIGHT INTO DUINEFONTEIN ROAD, LEFT INTO N2, RIGHT INTO VANGUARD DRIVE, RIGHT INTO VIKING WAY, LEFT INTO SHOWGROUND AVENUE AND DROP-OFF, BACK TO SHOWGROUND AVENUE, RIGHT INTO VIKING WAY, RIGHT INTO VANGUARD DRIVE, JOIN AND CONTINUE WITH N7, LEFT BOSMANSDAMWEG, LEFT INTO CENTURY AVENUE AND DROP-OFF AT RATANGA JUNCTION, RETURN BACK TO CENTURY AVENUE JOIN AND PROCEED WITH MONTAGUE DRIVE, RIGHT AT KOEBERG ROAD, LEFT INTO BLAAUWBERG, PROCEED ALONG MARINE DRIVE TO MELKBOSSTRAND, PROCEED OVER THE R27, WEST COAST ROAD TO N7, RIGHT INTO N7, ALONG N7 TO POTSDAM ROAD, RIGHT INTO POTSDAM ROAD, ALONG POTSDAM ROAD TO TAXI RANK AT KILLARNEY AND RETURN FROM KILLARNEY RIGHT KOEBERG ROAD, LEFT PLATTEKLOOF ROAD, RIGHT N7 CONTINUE AND JOIN VANGUARD DRIVE, LEFT N2, LEFT DUINEFONTEIN, RIGHT NY1, LEFT NY108, RIGHT NY6, LEFT NY5, RIGHT INTO NY3A, RIGHT INTO NY1, RIGHT INTO EYONA RANK. P65 GUGULETU - ATHLONE

FROM GUGULETU EYONA TAXI RANK, RIGHT INTO NY1, LEFT INTO NY108, WHICH BECOMES KLIPFONTEIN ROAD, TURN RIGHT INTO DOBSON STREET, INTO ATHLONE AND RETURN THE SAME ROUTE.

M74 GUGULETU - MOWBRAY

FROM TAXI RANK AT EYONA, RIGHT INTO NY1, LEFT INTO KLIPFONTEIN ROAD, ALONG KLIPFONTEIN ROAD WHICH BECOMES DURBAN ROAD INTO PETERS ROAD AT THE EASTERN SIDE OF MOWBRAY AND RETURN.

OP.8323649. (2) NKAMANI FUMANEKILE ERNEST FE ID NO 5608185760084. (3) DISTRICT: CERES. POSTAL ADDRESS: 5815 ELUYOLWENI, NDULI LOCATION, CERES, 6835. (4) ADDITIONAL AUTHORITY, PERMIT NO. 1824340/0 FROM NKAMANI FUMANEKILE ERNEST FE (21 X PASSENGERS, DISTRICT: CERES). (5) 1 X 21 PASSENGERS. (6) THE CONVEYANCE OF TAXI PASSENGERS. (7) AUTHORITY:

PERMIT NO. 1824340/0

822 NDULI - CERES

823 NDULI - CERES

H16 NDULI - NIEWEDORP (CERES)

ADDITIONAL AUTHORITY

K1 NDULI - STERKSPRUIT

U93 CERES - WELLINGTON

FROM THE TAXI RANK IN VOORTREKKER STREET, CERES, TURN LEFT INTO VOORTREKKER STREET, PROCEED ALONG VOORTREKKER STREET ONTO THE R46, AND PRECEDE ON THE R46 PASSING THE TOWNS OF WOLSELEY, TULBAGH, GOUDA, HERMON, TO WELLINGTON RAILWAY STATION AND RETURN ALONG THE SAME ROUTE. PLEASE NOTE THAT THIS AUTHORITY SHOULD NOT ALLOW OPERATORS TO DEVIATE FROM THE R46 TO PICK UP PASSENGERS IN THE TOWNS OF WOLSELEY, TULBAGH, GOUDA AND HERMON. THUS OPERATORS MUST REMAIN ON R46 FROM CERES TO WELLINGTON.

CHARTER SERVICE

FROM PICK UP POINTS WITHIN A RADIUS OF 50 KILOMETRES FROM PLACE OF BUSINESS SITUATED AT 5815 ELUXOLWENI AVENUE, NDULI, CERES TO POINTS WITHIN THE REPUBLIC OF SOUTH AFRICA AND RETURN.

OP.8323650. (2) NKAMANI FUMANEKILE ERNEST FE ID NO 5608185760084. (3) DISTRICT: CERES. POSTAL ADDRESS: 5815 ELUYOLWENI, NDULI LOCATION, CERES, 6835. (4) ADDITIONAL AUTHORITY, PERMIT NO. 521948/8 FROM NKAMANI FUMANEKILE ERNEST FE (15 X PASSENGERS, DISTRICT: CERES). (5) 1 X 15 PASSENGERS. (6) THE CONVEYANCE OF TAXI PASSENGERS. (7) AUTHORITY:

PERMIT NO. 521948/8

822 NDULI - CERES

823 NDULI - CERES

------FROM TAXI RANK AT CHRIS HANI DRIVE NDULI STRAIGHT INTO VOORTREKKER STREET

TILL TAXI RANK AT CERES AND RETURN ALONG THE SAME ROUTE. H16 NDULI - NIEWEDORP (CERES)

--J85 CERES- STERKSPRUIT

ADDITIONAL AUTHORITY

U93 CERES - WELLINGTON

FROM THE TAXI RANK IN VOORTREKKER STREET, CERES, TURN LEFT INTO VOORTREKKER STREET, PROCEED ALONG VOORTREKKER STREET ONTO THE R46, AND PRECEDE ON THE R46 PASSING THE TOWNS OF WOLSELEY, TULBAGH, GOUDA, HERMON, TO WELLINGTON RAILWAY STATION AND RETURN ALONG THE SAME ROUTE. PLEASE NOTE THAT THIS AUTHORITY SHOULD NOT ALLOW OPERATORS TO DEVIATE FROM THE R46 TO PICK UP PASSENGERS IN THE TOWNS OF WOLSELEY, TULBAGH, GOUDA AND HERMON. THUS OPERATORS MUST REMAIN ON R46 FROM CERES TO WELLINGTON. CHARTER SERVICE

FROM PICK UP POINTS WITHIN A RADIUS OF 50 KILOMETRES FROM PLACE OF BUSINESS SITUATED AT 5815 ELUXOLWENI AVENUE, NDULI, CERES TO POINTS WITHIN THE REPUBLIC OF SOUTH AFRICA AND RETURN.

OP.8323672. (2) FRANSRAIL CC ID NO 200204853023. (3) DISTRICT: PAARL. POSTAL ADDRESS: 32 HUGUENOT ROAD, FRANSCHHOEK SQUARE, FRANSCHHOEK, 7690. (4) NEW APPLICATION. (5) 1 X 32 PASSENGERS. (6) THE CONVEYANCE OF OTHER. (7) AUTHORITY: CHARTER SERVICE

FROM PICK UP POINTS WITHIN A RADIUS OF 35 KILOMETRES FROM PLACE OF BUSINESS SITUATED AT 32 HUGUENOT ROAD, FRANSCHHOEK TO POINTS WITHIN THE STELLENBOSCH MUNICIPAL AREA AND RETURN. (TO WINE FARMS WITHIN FRANSCHHOEK AND RETURN.)

OP.8323673. (2) VAN DYK PETRUS JAKOBUS SCHOEMAN PJS ID NO 7910015115085. (3) DISTRICT: CAPE TOWN. POSTAL ADDRESS: 1 A ARLINGTON WAY, MILNERTON RIDGE, CAPE TOWN, 7441. (4) NEW APPLICATION. (5) 1 X 4 PASSENGERS. (6) THE CONVEYANCE OF OTHER. (7) AUTHORITY:

CHARTER SERVICE

FROM PICK UP POINTS WITHIN A RADIUS OF 35 KILOMETRES FROM PLACE OF BUSINESS SITUATED AT 1A ARLINGTON WAY, MILNERTON RIDGE, CAPE TOWN TO POINTS WITHIN THE REPUBLIC OF SOUTH AFRICA AND RETURN.

OP.8323674. (2) VAN DYK PETRUS JAKOBUS SCHOEMAN PJS ID NO 7910015115085. (3) DISTRICT: CAPE TOWN. POSTAL ADDRESS: 1 A ARLINGTON WAY, MILNERTON RIDGE, CAPE TOWN, 7441. (4) NEW APPLICATION. (5) 1 X 4 PASSENGERS. (6) THE CONVEYANCE OF OTHER. (7) AUTHORITY:

CHARTER SERVICE

FROM PICK UP POINTS WITHIN A RADIUS OF 35 KILOMETRES FROM PLACE OF BUSINESS SITUATED AT 1A ARLINGTON WAY, MILNERTON RIDGE, CAPE TOWN TO POINTS WITHIN THE REPUBLIC OF SOUTH AFRICA AND RETURN.

OP.8323675. (2) VAN DYK PETRUS JAKOBUS SCHOEMAN PJS ID NO 7910015115085. (3) DISTRICT: CAPE TOWN. POSTAL ADDRESS: 1 A ARLINGTON WAY, MILNERTON RIDGE, CAPE TOWN, 7441. (4) NEW APPLICATION. (5) 1 X 4 PASSENGERS. (6) THE CONVEYANCE OF OTHER. (7) AUTHORITY:

CHARTER SERVICE

SEE APPLICATION NUMBER 8323674 FOR DETAILED ROUTE DESCRIPTION.

OP.8323683. (2) DAWETHI MXOLISI M ID NO 7702106093085. (3) DISTRICT: CALEDON. POSTAL ADDRESS: 8370 KUYASA STREET, KLEINMOND, 7195 C/O KHOLIWE NXHOWA J7 NALEDI CRESCENT, MFULENI. (4) NEW APPLICATION. (5) 1 X 11 PASSENGERS. (6) THE CONVEYANCE OF OTHER. (7) AUTHORITY:

STAFF SERVICE

THE CONVEYANCE OF STAFF FROM THEIR PLACES OF RESIDENCE SITUATED IN KLEINMOND TO THEIR PLACE OF EMPLOYMENT AT KOGELBERG NATURE RESERVE AND RETURN.

TIMETABLE

MORNING 06H00 - 07H00 AFTERNOON 15H30 - 16H00 LATE SHIFT 20H00 - 21H00 SCHOLAR SERVICE

THE CONVEYANCE OF LEARNERS FROM THEIR PLACES OF RESIDENCE SITUATED IN KLEINMOND TO THEIR RESPECTIVE SCHOOL NAMELY GROENBERG SECONDARY SCHOOL IN GRABOUW AND RETURN.

TIMETABLE

MORNING 05H00 - 08H00 AFTERNOON 14H00 - 16H00 CHARTER SERVICE

FROM PICK UP POINTS WITHIN A RADIUS OF 35 KILOMETRES FROM PLACE OF BUSINESS

SITUATED AT 8370 KUYASA STREET, KLEINMOND TO POINTS WITHIN THE BOUNDARIES OF THE WESTERN CAPE AND REPUBLIC OF SOUTH AFRICA AND RETURN.

OP.8323716. (2) MAMFENGU NTSIKELELO ID NO 8004275784084. (3) DISTRICT: KUILSRIVIER. POSTAL ADDRESS: 8094 IGQILI STREET, EXTENTION 6, MFULENI, 7100. (4) ADDITIONAL AUTHORITY, PERMIT NO. 1815871/1 FROM MAMFENGU NTSIKELELO (15 X PASSENGERS, DISTRICT: KUILSRIVIER). (5) 1 X 15 PASSENGERS. (6) THE CONVEYANCE OF TAXI PASSENGERS. (7) AUTHORITY:

PERMIT NO. 1815871/1

408 MFULENI - BELLVILLE

D89 MFULENI - EAST LONDON

E56 MFULENI - MACLEAR

E57 MFULENI - PORT ELIZABETH

ADDITIONAL AUTHORITY

M17 MFULENI - STELLENBOSCH

FROM MFULENI TAXI RANK IN MAIN ROAD, RIGHT INTO EERSTE RIVER WAY, LEFT INTO OLD FAURE ROAD, LEFT INTO BADEN POWELL DRIVE, ONTO R310 ALONG RIGHT IN R44, LEFT WITH BILL STREET, LEFT INTO BIRD STREET AT TAXI RANK AND RETURN ALONG THE SAME ROUTE.

M18 MFULENI - SOMERSET WEST

FROM TAXI RANK MAIN ROAD, MFULENI, TURN RIGHT INTO EERSTE RIVER WAY, TURN LEFT INTO OLD FAURE ROAD, TURN RIGHT ALONG BADEN POWELL DRIVE, TURN LEFT INTO N2, TURN LEFT INTO VICTORIA ROAD, TURN RIGHT INTO ANDRIES PRETORIUS STREET, TURN LEFT INTO CHURCH STREET INTO OK BAZAAR TAXI RANK, SOMERSET WEST AND RETURN VIA THE SAME ROUTE.

OP.8323717. (2) ARENDSE COLIN C ID NO 7207015145083. (3) DISTRICT: KUILSRIVIER. POSTAL ADDRESS: 24 WAGTAIL, SUNBIRD PARK, KUILSRIVIER, 7579. (4) NEW APPLICATION. (5) 1 X 15 PASSENGERS. (6) THE CONVEYANCE OF TAXI PASSENGERS. (7) AUTHORITY: F38 WESBANK - BELLVILLE

FROM TAXI RANK IN WESBANK, IN WESBANK MAIN ROAD, LEFT IN FERNKLOOF CIRCLE, LEFT IN WESBANK MAIN ROAD, RIGHT INTO VOGENVLEI MAIN ROAD TO SILVERSANDS ROAD, LEFT IN WESBANK MAIN ROAD, LEFT INTO OU PLAAS CIRCLE, IN WESBANK MAIN ROAD, IN ROWALLIAN CIRCLE, IN WESBANK MAIN ROAD, RIGHT INTO HUMERIAL STREET, IN WESBANK MAIN ROAD, LEFT INTO DIEPWATER CIRCLE, OVER WESBANK MAIN ROAD, IN CANDO STREET, LEFT INRTO WESBANK MAIN ROAD, LEFT IN BEAULLAH CIRCLE, LEFT INTO WESBANK MAIN ROAD, LEFT INTO UNNAMED STREETS IN WESBANK, LEFT INTO WESBANK MAIN ROAD, LEFT INTO STELLENBOSCH ARTERIAL ROAD, RIGHT ONTO R300, LEFT ONTO OFF-RAMP TO VOORTREKKER ROAD, LEFT INTO VOORTREKKER ROAD, LEFT INTO CHARL MALAN STREET TO TAXI RANK IN BELLVILLE AND RETURN ALONG THE SAME ROUTE.

OP.8323718. (2) HELDERBERG MAINTANCE ID NO 200301453023. (3) DISTRICT: STRAND. POSTAL ADDRESS: 31 JAMIAH GAFALDIEN STREET, STRAND, 7140. (4) NEW APPLICATION. (5) 1 X 14 PASSENGERS. (6) THE CONVEYANCE OF OTHER. (7) AUTHORITY: SCHOLAR SERVICE

THE CONVEYANCE OF LEARNERS FROM THEIR RESIDENCES SITUATED IN STRAND, GORDONS BAY AND SOMERSET WEST TO THEIR RESPECTIVE SCHOOLS NAMELY GORDONS BAY PRIMARY SCHOOL, TEMPRANCE TOWN PRIMARY SCHOOL, HENDRIK LOUW PRIMARY

SCHOOL, LOCHNERHOF PRIMARY SCHOOL AND RETURN.

TIMETABLE

MORNING 06H00 - 08H00 AFTERNOON 13H00 - 15H00

STAFF SERVICE

THE CONVEYANCE OF STAFF TO VARIOUS MUNICIPALITY SITES WITHIN THE WESTERN CAPE AND RETURN TO THEIR RESIDENCES SITUATED IN STRAND AND GRABOUW. TIMETABLE

MORNING 06H00 - 07H00 AFTERNOON 17H00 - 18H00

OP.8323738. (2) TUSWA SINDILE S ID NO 5201295649080. (3) DISTRICT: CAPE TOWN. POSTAL ADDRESS: 12 SCHOOL STREET, PHOENIX, MILNERTON, 7441. (4) NEW APPLICATION. (5) 1 X 8 PASSENGERS. (6) THE CONVEYANCE OF OTHER. (7) AUTHORITY: SCHOLAR SERVICE

THE CONVEYANCE OF LEARNERS FROM THEIR RESIDENCES SITUATED IN MILNERTON, JOE SLOVO AND PARKLANDS TO THEIR RESPECTIVE SCHOOLS NAMELY TYGERHOF PRIMARY SCHOOL, HOLY CROSS CONVENT SCHOOL AND KOEBERG PRIMARY SCHOOL AND RETURN. TIMETABLE

MORNING 06H00 - 07H00 AFTERNOON 14H00 - 16H00

OP.8323740. (2) MLANJENI VUSUMZI V ID NO 7410185721085. (3) DISTRICT: WORCESTER. POSTAL ADDRESS: 05 NKENTSHA STREET, ZWELETHEMBA, WORCESTER, 6852. (4) NEW APPLICATION. (5) 1 X 22 PASSENGERS. (6) THE CONVEYANCE OF OTHER. (7) AUTHORITY:

CHARTER SERVICE

FROM PICK UP POINTS SITUATED WITHIN A RADIUS OF 30 KILOMETRES FROM PLACE OF BUSINESS SITUATED AT E79 NEW MANDELA SQUARE, ZWELETHEMBA, WORCESTER TO POINTS WITHIN THE REPUBLIC OF SOUTH AFRICA AND RETURN.

OP.8323746. (2) CAPRICORN PASSENGER LINER ID NO 201101934023. (3) DISTRICT: BELLVILLE. POSTAL ADDRESS: P O BOX 79, OTTERY, OTTERY, 7808. (4) NEW APPLICATION. (5) 1 X 30 PASSENGERS. (6) THE CONVEYANCE OF OTHER. (7) AUTHORITY: CHARTER SERVICE

FROM PICK UP POINTS WITHIN A RADIUS OF 50 KILOMETRES FROM PLACE OF BUSINESS SITUATED AT UNIT 5, 33 CONCORD CRESCENT, CONCORD PARK, AIRPORT CITY TO POINTS WITHIN THE REPUBLIC OF SOUTH AFRICA AND RETURN. TOURIST SERVICE

FROM PICK UP POINTS WITHIN A RADIUS OF 50 KILOMETRES FROM PLACE OF BUSINESS SITUATED AT UNIT 5, 33 CONCORD CRESCENT, CONCORD PARK, AIRPORT CITY TO POINTS WITHIN THE REPUBLIC OF SOUTH AFRICA AND RETURN.

OP.8323747. (2) BASSIER SHAHIED S ID NO 6403145195020. (3) DISTRICT: GOODWOOD. POSTAL ADDRESS: 104-8TH AVENUE, KENSINGTON, 7405. (4) NEW APPLICATION. (5) 1 X 4 PASSENGERS. (6) THE CONVEYANCE OF OTHER. (7) AUTHORITY:

METERED TAXI SERVICE

PICK UP POINTS WITHIN A RADIUS OF 50 KILOMETRES FROM PLACE OF BUSINESS SITUATED AT 104 8TH AVENUE, KENSINGTON TO POINTS WITHIN THE REPUBLIC OF SOUTH AFRICA AND RETURN.

TARIFFS

FLAG FALL R2.00

RATE PER KILOMETRE R10.00 WAITING TIME PER HOUR R48.00

OP.8323748. (2) BASSIER SHAHIED S ID NO 6403145195020. (3) DISTRICT: GOODWOOD. POSTAL ADDRESS: 104-8TH AVENUE, KENSINGTON, 7405. (4) NEW APPLICATION. (5) 1 X 4 PASSENGERS. (6) THE CONVEYANCE OF OTHER. (7) AUTHORITY:

METERED TAXI SERVICE

PICK UP POINTS WITHIN A RADIUS OF 50 KILOMETRES FROM PLACE OF BUSINESS SITUATED AT 104 8TH AVENUE, KENSINGTON TO POINTS WITHIN THE REPUBLIC OF SOUTH AFRICA AND RETURN.

TARIFFS

FLAG FALL R2.00

RATE PER KILOMETRE R10.00 WAITING TIME PER HOUR R48.00

OP.8323749. (2) CAPRICORN PASSENGER LINER ID NO 201101934023. (3) DISTRICT: BELLVILLE. POSTAL ADDRESS: P O BOX 79, OTTERY, OTTERY, 7808. (4) NEW APPLICATION. (5) 1 X 23 PASSENGERS. (6) THE CONVEYANCE OF OTHER. (7) AUTHORITY:

CHARTER SERVICE

FROM PICK UP POINTS WITHIN A RADIUS OF 50 KILOMETRES FROM PLACE OF BUSINESS SITUATED AT UNIT 5, 33 CONCORD CRESCENT, CONCORD PARK, AIRPORT CITY TO POINTS WITHIN THE REPUBLIC OF SOUTH AFRICA AND RETURN. TOURIST SERVICE

FROM PICK UP POINTS WITHIN A RADIUS OF 50 KILOMETRES FROM PLACE OF BUSINESS SITUATED AT UNIT 5, 33 CONCORD CRESCENT, CONCORD PARK, AIRPORT CITY TO POINTS WITHIN THE REPUBLIC OF SOUTH AFRICA AND RETURN.

OP.8323750. (2) DYANI LUCKY L ID NO 7405225606080. (3) DISTRICT: KUILSRIVIER. POSTAL ADDRESS: D45 ZOLA CRESCENT, HOSTELS, MFULENI, 7100 C/O KHOLIWE NXHOWA J7 NALEDI CRESCENT, MFULENI. (4) ADDITIONAL AUTHORITY, PERMIT NO. 1813981/1 FROM DYANI LUCKY L (13 X PASSENGERS, DISTRICT: KUILSRIVIER). (5) 1 X 13 PASSENGERS. (6) THE CONVEYANCE OF TAXI PASSENGERS. (7) AUTHORITY:

PERMIT NO. 1813981/1

407 MFULENI - KHAYELITSHA

435 MFULENI - EERSTE RIVER

D89 MFULENI - EAST LONDON

E55 MFULENI - UMTATA

ADDITIONAL AUTHORITY

E57 MFULENI - PORT ELIZABETH

FROM TAXI RANK IN MFULENI, INTO MAIN ROAD, RIGHT INTO EERSTE RIVER WAY, LEFT ONTO N2, ALONG N2 TO PORT ELIZABETH, LEFT INTO IBHAYI, OVER UITENHAGE ROAD, INTO NTSHEKISA ROAD, LEFT INTO NORBONGO ROAD TO TAXI RANK AT NJOLI SQUARE PORT ELIZABETH AND RETURN ALONG THE SAME ROUTE.

E56 MFULENI - MACLEAR

FROM TAXI RANK IN MFULENI, INTO MAIN ROAD, LEFT INTO EERSTE RIVER WAY, LEFT INTO ROTTERDAM ROAD, LEFT INTO HINDLE ROAD, RIGHT ONTO R300, ONTO N1, ALONG N1 TO HANOVER, RIGHT INTO R56, ALONG R56 TO TAXI RANK IN MACLEAR AND RETURN ALONG THE SAME ROUTE.

M56 MFULENI - TSOLO

FROM MFULENI VIA PAARL, WORCESTER, TOUWSRIVER, LAINGSBURG, LEEU-GAMKA, BEAUFORT-WEST, THREE SISTERS, RICHMOND, MIDDLEBURG, STEYNSBURG, MOLTENO, DORDRECHT, INDWE, ELLIOT, MACLEAR TO REPUBLIC OF SOUTH AFRICAS/TRANSKEI BORDER AT TSOLO AND RETURN: SUBJECT TO THE CONDITION THAT NO PERSONS MAY BE PICKED UP ON THE FORWARD JOURNEY AFTER LEAVING MFULENI AND ON THE RETURN JOURNEY NO PERSONS MAY BE SET DOWN BEFORE REACHING MFULENI.

P95 MFULENI - GATYANA

FROM MFULENI TAXI RANK IN EERSTE RIVER THEN LEFT INTO HINDLE ROAD RIGHT ONTO R300 ONTO N1 ALONG GRAAFF REINET, CRADOCK, TARKASTAD, QUEENSTOWN PASS THROUGH TURN LEFT OVER THE BRIDGE INTO COFIMVABA RIGHT INTO TSOMO ALONG NGQAMAKHWE, NDABKAZI, GCUMA, IDUTYWA UNTIL GATYANA AND RETURN TO THE SAME PLACE.

Q78 MFULENI - IDUTYWA

FROM MFULENI TAXI RANK IN MAIN ROAD LEFT INTO EERSTERIVER WAY LEFT INTO ROTTERDAM ROAD LEFT INTO MIDDLE ROAD RIGHT ONTO R300 ONTO N1 ALONG INTO BEAUFORT WEST RIGHT ONTO R61, COFIMVABA TURN RIGHT TO TSOMO, MGQAMAKWE, BUTTERWORTH, IDUTYWA AND RETURN ALONG THE SAME ROUTE.

T83 MFULENI - EAST LONDON

FROM MFULENI PUBLIC TRANSPORT INTERCHANGE, SITUATED C/O MFULENI MAIN ROAD AND NQUBELANI ROAD, RIGHT INTO MFULENI MAIN ROAD, LEFT INTO EERSTE RIVER WAY, LEFT INTO FAURE - KLIPFONTEIN ROAD, LEFT INTO HINDLE ROAD, RIGHT ONTO THE R300, ONTO THE N1 PROCEED ALONG THE N1 TO BEAUFORT WEST, RIGHT INTO R61 TOWARDS GRAAFF - REINET, TURN RIGHT INTO PORT ELIZABETH, THROUGH JANSENVILLE, SOMERSET EAST, ADELAIDE, ALICE, FORT BEAUFORT, MADALA, KING WILLIAMS TOWN, BISHO, MDANTSHANE, EAST LONDON AND RETURN ALONG THE SAME ROUTE.

OP.8323751. (2) DYANI LUCKY L ID NO 7405225606080. (3) DISTRICT: KUILSRIVIER. POSTAL ADDRESS: D45 ZOLA CRESCENT, HOSTELS, MFULENI, 7100 C/O KHOLIWE NXHOWA J7 NALEDI CRESCENT, MFULENI. (4) ADDITIONAL AUTHORITY, PERMIT NO. 1802525/2 FROM DYANI LUCKY L (15 X PASSENGERS, DISTRICT: KUILSRIVIER). (5) 1 X 15 PASSENGERS. (6) THE CONVEYANCE OF TAXI PASSENGERS. (7) AUTHORITY:

PERMIT NO. 1802525/2

407 MFULENI - KHAYELITSHA

435 MFULENI - EERSTE RIVER

L17 MFULENI - TOWN CENTRE MITCHELL'S PLAIN

ADDITIONAL AUTHORITY

E57 MFULENI - PORT ELIZABETH

FROM TAXI RANK IN MFULENI, INTO MAIN ROAD, RIGHT INTO EERSTE RIVER WAY, LEFT ONTO N2, ALONG N2 TO PORT ELIZABETH, LEFT INTO IBHAYI, OVER UITENHAGE ROAD, INTO NTSHEKISA ROAD, LEFT INTO NORBONGO ROAD TO TAXI RANK AT NJOLI SQUARE PORT ELIZABETH AND RETURN ALONG THE SAME ROUTE.

E56 MFULENI - MACLEAR

FROM TAXI RANK IN MFULENI, INTO MAIN ROAD, LEFT INTO EERSTE RIVER WAY, LEFT INTO ROTTERDAM ROAD, LEFT INTO HINDLE ROAD, RIGHT ONTO R300, ONTO N1, ALONG N1 TO HANOVER, RIGHT INTO R56, ALONG R56 TO TAXI RANK IN MACLEAR AND RETURN ALONG THE SAME ROUTE.

E55 MFULENI - UMTATA

FROM TAXI RANK IN MFULENI, INTO MAIN ROAD, LEFT INTO EERSTE RIVER WAY, LEFT INTO ROTTERDAM ROAD, LEFT INTO HINDLE ROAD, RIGHT ONTO R300, ONTO N1, ALONG N1 TO BEAUFORT WEST, RIGHT INTO R61, ALONG R61 TO UMTATA WHICH BECOMES MAIN ROAD UMTATA, TO TAXI RANK IN MAIN ROAD UMTATA AND RETURN ALONG THE SAME ROUTE.

M56 MFULENI - TSOLO

FROM MFULENI VIA PAARL, WORCESTER, TOUWSRIVER, LAINGSBURG, LEEU-GAMKA, BEAUFORT-WEST, THREE SISTERS, RICHMOND, MIDDLEBURG, STEYNSBURG, MOLTENO, DORDRECHT, INDWE, ELLIOT, MACLEAR TO REPUBLIC OF SOUTH AFRICAS/TRANSKEI BORDER AT TSOLO AND RETURN: SUBJECT TO THE CONDITION THAT NO PERSONS MAY BE PICKED UP ON THE FORWARD JOURNEY AFTER LEAVING MFULENI AND ON THE RETURN JOURNEY NO PERSONS MAY BE SET DOWN BEFORE REACHING MFULENI. P95 MFULENI - GATYANA

P95 MFULENI - GATTA

FROM MFULENI TAXI RANK IN EERSTE RIVER THEN LEFT INTO HINDLE ROAD RIGHT ONTO R300 ONTO N1 ALONG GRAAFF REINET, CRADOCK, TARKASTAD, QUEENSTOWN PASS THROUGH TURN LEFT OVER THE BRIDGE INTO COFIMVABA RIGHT INTO TSOMO ALONG NGQAMAKHWE, NDABKAZI, GCUMA, IDUTYWA UNTIL GATYANA AND RETURN TO THE SAME PLACE.

Q78 MFULENI - IDUTYWA

FROM MFULENI TAXI RANK IN MAIN ROAD LEFT INTO EERSTERIVER WAY LEFT INTO ROTTERDAM ROAD LEFT INTO MIDDLE ROAD RIGHT ONTO R300 ONTO N1 ALONG INTO BEAUFORT WEST RIGHT ONTO R61, COFIMVABA TURN RIGHT TO TSOMO, MGQAMAKWE, BUTTERWORTH, IDUTYWA AND RETURN ALONG THE SAME ROUTE.

D89 MFULENI - EAST LONDON

FROM TAXI RANK IN MAIN ROAD MFULENI, INTO MAIN ROAD, LEFT INTO EERSTE RIVER WAY, LEFT INTO ROTTERDAM ROAD, LEFT INTO HINDLE ROAD, RIGHT ONTO R300, ONTO N1, ALONG N1 TO BEAUFORT WEST, RIGHT INTO R61, ALONG R61 TO EAST LONDON AND RETURN ALONG THE SAME ROUTE.

T83 MFULENI - EAST LONDON

FROM MFULENI PUBLIC TRANSPORT INTERCHANGE, SITUATED C/O MFULENI MAIN ROAD AND NQUBELANI ROAD, RIGHT INTO MFULENI MAIN ROAD, LEFT INTO EERSTE RIVER WAY, LEFT INTO FAURE - KLIPFONTEIN ROAD, LEFT INTO HINDLE ROAD, RIGHT ONTO THE R300, ONTO THE N1 PROCEED ALONG THE N1 TO BEAUFORT WEST, RIGHT INTO R61 TOWARDS GRAAFF - REINET, TURN RIGHT INTO PORT ELIZABETH, THROUGH JANSENVILLE, SOMERSET EAST, ADELAIDE, ALICE, FORT BEAUFORT, MADALA, KING WILLIAMS TOWN, BISHO, MDANTSHANE, EAST LONDON AND RETURN ALONG THE SAME ROUTE.

OP.8323752. (2) DYANI LUCKY L ID NO 7405225606080. (3) DISTRICT: KUILSRIVIER. POSTAL ADDRESS: D45 ZOLA CRESCENT, HOSTELS, MFULENI, 7100 C/O KHOLIWE NXHOWA J7 NALEDI CRESCENT, MFULENI. (4) ADDITIONAL AUTHORITY, PERMIT NO. 1842945/0 FROM DYANI LUCKY L (15 X PASSENGERS, DISTRICT: KUILSRIVIER). (5) 1 X 15 PASSENGERS. (6) THE CONVEYANCE OF TAXI PASSENGERS. (7) AUTHORITY:

PERMIT NO. 1842945/0

407 MFULENI - KHAYELITSHA

435 MFULENI - EERSTE RIVER

L17 MFULENI - TOWN CENTRE MITCHELL'S PLAIN

ADDITIONAL AUTHORITY

E57 MFULENI - PORT ELIZABETH

FROM TAXI RANK IN MFULENI, INTO MAIN ROAD, RIGHT INTO EERSTE RIVER WAY, LEFT ONTO N2, ALONG N2 TO PORT ELIZABETH, LEFT INTO IBHAYI, OVER UITENHAGE ROAD, INTO NTSHEKISA ROAD, LEFT INTO NORBONGO ROAD TO TAXI RANK AT NJOLI SQUARE PORT ELIZABETH AND RETURN ALONG THE SAME ROUTE.

E56 MFULENI - MACLEAR

FROM TAXI RANK IN MFULENI, INTO MAIN ROAD, LEFT INTO EERSTE RIVER WAY, LEFT INTO ROTTERDAM ROAD, LEFT INTO HINDLE ROAD, RIGHT ONTO R300, ONTO N1, ALONG N1 TO HANOVER, RIGHT INTO R56, ALONG R56 TO TAXI RANK IN MACLEAR AND RETURN ALONG THE SAME ROUTE.

E55 MFULENI - UMTATA

FROM TAXI RANK IN MFULENI, INTO MAIN ROAD, LEFT INTO EERSTE RIVER WAY, LEFT INTO ROTTERDAM ROAD, LEFT INTO HINDLE ROAD, RIGHT ONTO R300, ONTO N1, ALONG N1 TO BEAUFORT WEST, RIGHT INTO R61, ALONG R61 TO UMTATA WHICH BECOMES MAIN ROAD UMTATA, TO TAXI RANK IN MAIN ROAD UMTATA AND RETURN ALONG THE SAME ROUTE.

M56 MFULENI - TSOLO

FROM MFULENI VIA PAARL, WORCESTER, TOUWSRIVER, LAINGSBURG, LEEU-GAMKA, BEAUFORT-WEST, THREE SISTERS, RICHMOND, MIDDLEBURG, STEYNSBURG, MOLTENO, DORDRECHT, INDWE, ELLIOT, MACLEAR TO REPUBLIC OF SOUTH AFRICAS/TRANSKEI BORDER AT TSOLO AND RETURN: SUBJECT TO THE CONDITION THAT NO PERSONS MAY BE PICKED UP ON THE FORWARD JOURNEY AFTER LEAVING MFULENI AND ON THE RETURN JOURNEY NO PERSONS MAY BE SET DOWN BEFORE REACHING MFULENI.

P95 MFULENI - GATYANA

FROM MFULENI TAXI RANK IN EERSTE RIVER THEN LEFT INTO HINDLE ROAD RIGHT ONTO R300 ONTO N1 ALONG GRAAFF REINET, CRADOCK, TARKASTAD, QUEENSTOWN PASS THROUGH TURN LEFT OVER THE BRIDGE INTO COFIMVABA RIGHT INTO TSOMO ALONG NGQAMAKHWE, NDABKAZI, GCUMA, IDUTYWA UNTIL GATYANA AND RETURN TO THE SAME PLACE.

Q78 MFULENI - IDUTYWA

FROM MFULENI TAXI RANK IN MAIN ROAD LEFT INTO EERSTERIVER WAY LEFT INTO ROTTERDAM ROAD LEFT INTO MIDDLE ROAD RIGHT ONTO R300 ONTO N1 ALONG INTO BEAUFORT WEST RIGHT ONTO R61, COFIMVABA TURN RIGHT TO TSOMO, MGQAMAKWE, BUTTERWORTH, IDUTYWA AND RETURN ALONG THE SAME ROUTE.

D89 MFULENI - EAST LONDON

FROM TAXI RANK IN MAIN ROAD MFULENI, INTO MAIN ROAD, LEFT INTO EERSTE RIVER WAY, LEFT INTO ROTTERDAM ROAD, LEFT INTO HINDLE ROAD, RIGHT ONTO R300, ONTO N1, ALONG N1 TO BEAUFORT WEST, RIGHT INTO R61, ALONG R61 TO EAST LONDON AND RETURN ALONG THE SAME ROUTE.

T83 MFULENI - EAST LONDON

FROM MFULENI PUBLIC TRANSPORT INTERCHANGE, SITUATED C/O MFULENI MAIN ROAD AND NQUBELANI ROAD, RIGHT INTO MFULENI MAIN ROAD, LEFT INTO EERSTE RIVER WAY, LEFT INTO FAURE - KLIPFONTEIN ROAD, LEFT INTO HINDLE ROAD, RIGHT ONTO THE R300, ONTO THE N1 PROCEED ALONG THE N1 TO BEAUFORT WEST, RIGHT INTO R61 TOWARDS GRAAFF - REINET, TURN RIGHT INTO PORT ELIZABETH, THROUGH

JANSENVILLE, SOMERSET EAST, ADELAIDE, ALICE, FORT BEAUFORT, MADALA, KING WILLIAMS TOWN, BISHO, MDANTSHANE, EAST LONDON AND RETURN ALONG THE SAME ROUTE.

OP.8323754. (2) VAN ROOYEN SADICK S ID NO 3002185049080. (3) DISTRICT: GOODWOOD. POSTAL ADDRESS: 19 CHESTNUT STREET, BONTEHEUWEL, 7764. (4) NEW APPLICATION. (5) 1 X 16 PASSENGERS. (6) THE CONVEYANCE OF TAXI PASSENGERS. (7) AUTHORITY: 376 KENSINGTON - BELLVILLE

FROM 16TH AVENUE KENSINGTON, LEFT INTO FACTRETON AVENUE, RIGHT INTO VLIEGTUIG AVENUE, RIGHT INTO TYPHOON STREET, LEFT INTO LUGMAG AVENUE, LEFT INTO SUNDERLAND STREET, LEFT INTO 10TH AVENUE, RIGHT INTO BUNNY STREET, LEFT INTO 6TH AVENUE, RIGHT INTO 12TH STREET, LEFT INTO 5TH AVENUE, LEFT INTO VOORTREKKER ROAD, ALONG VOORTREKKER ROAD, RIGHT INTO CHARL MALAN STREET TO MIDDESTAD BELLVILLE (DROP-OFF ONLY) AND RETURN.

FROM TAXI RANK AT KENSINGTON CIVIC CENTRE KENSINGTON, INTO 11TH AVENUE, LEFT INTO NYMAN STREET, LEFT INTO 12TH AVENUE, RIGHT INTO DAPPER STREET, LEFT INTO 16TH AVENUE, LEFT INTO FACTRETON AVENUE, RIGHT INTO VLIEGTUIG AVENUE, RIGHT INTO TYPHOON STREET, LEFT INTO LUGMAG AVENUE, LEFT INTO SUNDERLAND STREET, LEFT INTO 10TH AVENUE, RIGHT INTO BUNNEY STREET, RIGHT INTO 6TH AVENUE, LEFT INTO 12TH STREET, LEFT INTO 5TH AVENUE, RIGHT INTO VOORTREKKER ROAD, RIGHT INTO ALBERT ROAD, INTO NEW MARKET STREET, LEFT INTO RUSSEL STREET, RIGHT INTO SIR LOWRY ROAD, RIGHT INTO OSWALD PIROW STREET, RIGHT INTO TOP DECK CAPE TOWN RAILWAY STATION CAPE TOWN AND RETURN ALONG THE SAME ROUTE.

OP.8323759. (2) KATI LOURENCE NCEDANE LN ID NO 8110235661088. (3) DISTRICT: CALEDON. POSTAL ADDRESS: NO 325 GONIWE PARK, VILLIERSDORP, 6848. (4) NEW APPLICATION. (5) 1 X 16 PASSENGERS. (6) THE CONVEYANCE OF TAXI PASSENGERS. (7) AUTHORITY: K95 GONIWE PARK VILLIERSDORP - CALEDON

FROM TAXI RANK VILLIERSDORP ALONG RIGHT SIDE R43, LEFT THEEWATERSKLOOFDAM TO N2 ALONG N2 LEFT SIDE TO CALEDON TAXI RANK DROP OFF AND RETURN ALONG THE SAME ROUTE TO VILLIERSDORP.

965 VILLIERSDORP - GRABOUW VIA VYEBOOM

FROM TAXI RANK IN VILLIERSDORP ALONG THE VYEBOOM ROAD TO VYEBOOM BACK ALONG THE VYEBOOM ROAD TO GRABOUW AND RETURN ALONG THE SAME ROUTE.

D74 GONIWE PARK VILLIERSDORP - MATATIELE

FROM TAXI RANK IN GONIWE PARK VILLIERSDORP, INTO TAXI RANK AT VILLIERSDORP, LEFT INTO R43, ALONG R43 INTO DURBAN STREET WORCESTER, INTO N1, ALONG N1 TO BEAUFORT WEST, RIGHT INTO R61, ALONG R61 TO QUEENSTOWN, LEFT INTO R396 TO INDWE, RIGHT INTO R56 TO MACLEAR, RIGHT INTO R396 TO TSOLO, INTO N2, ALONG N2 TO KOKSTAD, LEFT INTO R56 TO TAXI RANK AT MATATIELE AND RETURN ALONG THE SAME ROUTE.

E18 GONIWE PARK VILLIERSDORP - SOMERSET WEST

FROM TAXI RANK IN BEGONIA STREET GONIWE PARK VILLIERSDORP, ALONG BUITEKANT STREET, RIGHT INTO R321, ALONG R321 TO GRABOUW, RIGHT INTO MAIN ROAD GRABOUW, ALONG MAIN ROAD WHICH BECOMES OU KAAPSE ROAD, RIGHT INTO N2, ALONG N2, RIGHT INTO VICTORIA ROAD SOMERSET WEST, INTO ANDRIES PRETORIUS STREET, INTO CHURCH STREET TO TAXI RANK AT OK BAZAARS SOMERSET WEST AND RETURN ALONG THE SAME ROUTE.

E38 VILLIERSDORP - HIGH NOON

FROM TAXI RANK IN MAIN ROAD VILLIERSDORP, ONTO R43, ALONG R43 TO TURN-OFF TO HIGH NOON, LEFT AT TURN-OFF

TO FARM HIGH NOON AND RETURN ALONG THE SAME ROUTE.

G29 GONIWE PARK VILLIERSDORP - WORCESTER

FROM TAXI RANK AT TELEPHONE BOOTH AT GONIWE PARK VILLIERSDORP RIGHT INTO MAMESILLA STREET LEFT INTO BUITEKANT STREET ALONG VILLIERSDORP ROAD (R43) ALONG MAIN ROAD 298 (OLD RAWSONVILLE ROAD ALONG DURBAN STREET RIGHT INTO LESUER STREET TILL TAXI RANK AT LESUEUR STREET WORCESTER AND RETURN ALONG THE SAME ROUTE.

K94 GONIWE PARK VILLIERSDORP - GRABOUW

FROM TAXI RANK IN BEGONIA STREET, GONIWE PARK, VILLIERSDORP ALONG BUITEKANT STREET, RIGHT INTO R321, ALONG R321 TO GRABOUW IN TAXI RANK DROP OFF. RETURN ALONG THE SAME ROUTE TO VILLIERSDORP TAXI RANK.

N59 VILLIERSDORP - HERMANUS AND KLEINMOND

FROM TAXI RANK RIGHT SIDE INTO R43, TURN LEFT SIDE TO CALEDON ROAD RIGHT TO HERMANUS IN ZWELITSHA DROP OFF.

N60 VILLIERSDORP - FRANSHHOEK

FROM TAXI RANK RIGHT R43 TURN RIGHT TO FRANSHHOEK DROP OFF AND RETURN TO SAME ROAD VILLIERSDORP.

J47 VILLIERSDORP - GRABOUW

FROM TAXI RANK IN MAIN ROAD, VILLIERSDORP ONTO R43 TO TAXI RANK IN GRABOUW AND RETURN EMPTY.

V39 VILLIERSDORP - MQANDULI

FROM TAXI RANK IN VILLIERSDORP LEFT ONTO R321 TO N2 TO CALEDON, SWELLENDAM, GEORGE, KNYSNA, PORT ELIZABETH, GRAHAMSTOWN, KING WILLIAMSTOWN TO R63, KOMGA, TURN LEFT TO N2 TO BUTTERWORTH, INDUTWA TURN RIGHT TO VIEDGESVILLE ONTO UNKNOWN ROAD TO MQANDULI TAXI RANK AND RETURN ALONG SAME ROUTE. V40 VILLIERSDORP - UMTATA

FROM TAXI RANK IN VILLIERSDORP ALONG THE R321 TO WORCESTER AND RIGHT ONTO THE N1 TO BEAUFORT WEST, RIGHT ONTO R61 TO ABERDEEN, LEFT ONTO N10 TO GRAAFF-REINET PROCEED TO CRADOCK, COFIMVABA, NGCOBO, UMTATA AND RETURN ALONG THE SAME ROUTE.

V41 VILLIERSDORP - MOUNT FLETCHER

FROM TAXI RANK IN VILLIERSDORP ALONG THE R43 ONTO THE N1ALONG THE N1 TO BEAUFORT WEST RIGHT ONTO R61 THROUGH GRAAFF REINET ALONG THE N9 TO MIDDELBURG TO R56 THROUGH STEYNSBURG, MOLTENO, DORDRECHT, INDWE, ELLIOT, UGIE, MACLEAR TO MOUNT FLETCHER AND RETURN ALONG THE SAME ROUTE. V42 VILLIERSDORP - ELLIOTDALE

FROM TAXI RANK IN VILLIERSDORP RIGHT ONTO R43 TO N1, R61, LAINGSBURG, BEAUFORT WEST, GRAAFF REINET, PEARSON, SOMERSET EAST, ADELAINE, FORT BEAUFORT, ALICE, QONCE, QUMRHA, BUTTERWORTH, IDUTYWA, UMTATA, MQANDULI, ELLIOTDALE AND RETURN ALONG THE SAME ROUTE.

V43 VILLIERSDORP - MATATIELE

FROM TAXI RANK IN VILLIERSDORP ONTO R43 TO N1, R61, LAINGSBURG, BEAUFORT WEST, GRAAFF-REINET ALONG THE N9 TO MIDDELBURG, ALONG R56 THROUGH STEYNSBURG, MOLTENO, DORDRECHT, INDWE, ELLIOT, UGIE, MACLEAR, MOUNT FLETCHER TO MATATIELE AND RETURN ALONG THE SAME ROUTE.

OP.8323765. (2) ALAM-NELL MANDY M ID NO 7005250080084. (3) DISTRICT: KUILSRIVIER. POSTAL ADDRESS: 42 KASBA STREET, WESBANK, KUILSRIVER, 7580. (4) ADDITIONAL AUTHORITY, PERMIT NO. 1841871/0 FROM ALAM-NELL MANDY M (9 X PASSENGERS, DISTRICT: KUILSRIVIER). (5) 1 X 9 PASSENGERS. (6) THE CONVEYANCE OF OTHER. (7) AUTHORITY:

PERMIT NO. 1841871/0

SCHOLARS

THE CONVEYANCE OF LEARNERS FROM THEIR RESIDENCES SITUATED IN WESBANK TO THEIR RESPECTIVE SCHOOL SAREPTA PRIMARY AND RETURN.

TIMETABLE

MORNING 06H00 - 08H00 AFTERNOON 13H00 - 15H00 ADDITIONAL AUTHORITY

CHARTER SERVICE

FROM PICK UP POINTS WITHIN A RADIUS OF 50 KILOMETRES FROM PLACE OF BUSINESS SITUATED AT 42 KASBA STREET, WESBANK TO POINTS WITHIN THE REPUBLIC OF SOUTH AFRICA AND RETURN.

OP.8323775. (2) ROBINSON MULDRIEE ANITA MA ID NO 6203180176087. (3) DISTRICT: KUILSRIVIER. POSTAL ADDRESS: 26 PARIS WAY, MALIBU VILLAGE, BLUE DOWNS, 7100. (4) NEW APPLICATION. (5) 1 X 8 PASSENGERS. (6) THE CONVEYANCE OF OTHER. (7) AUTHORITY: CHARTER SERVICE

FROM PICK UP POINTS WITHIN A RADIUS OF 10 KILOMETRES FROM PLACE OF BUSINESS SITUATED AT NO.26 PARIS WAY, MALIBU VILLAGE, BLUE DOWNS TO POINTS WITHIN THE REPUBLIC OF SOUTH AFRICA AND RETURN.

OP.8323837. (2) MBONJWA NOLUKHANYO N ID NO 7811290366080. (3) DISTRICT: BELLVILLE. POSTAL ADDRESS: 16131 BABALAZA STREET, BLOEKOMBOS, KRAAIFONTEIN, 7570. (4) ADDITIONAL AUTHORITY, PERMIT NO. 1795942/2 FROM MBONJWA NOLUKHANYO N (15 X PASSENGERS, DISTRICT: BELLVILLE). (5) 1 X 15 PASSENGERS. (6) THE CONVEYANCE OF TAXI PASSENGERS. (7) AUTHORITY:

PERMIT NO. 1795942/2

175 BELLVILLE - EVERSDAL

601 BELLVILLE - WELGEMOED

602 BELLVILLE - WELGEMOED

1 BELLVILLE - DURBANVILLE

2 BELLVILLE - NYANGA

40 BELLVILLE - WALLACEDENE

404 BELLVILLE - BLOEKOMBOS

405 BELLVILLE - BLOEKOMBOS

F77 BELLVILLE - MITCHELLS PLAIN

H57 BELLVILLE - WORCESTER

ADDITIONAL AUTHORITY

Q74 BELLVILLE - CERES

FROM BELLVILLE TAXI RANK CHARL MALAN ROAD, VOORTREKKER ROAD, R300, N1, KLAPMUTS ROAD TO WELLINGTON ROAD, R303 PAST HERMON, TULBAGH, WOLSELY TO CERES AND RETURN ALONG THE SAME ROUTE. DROP OFF ONLY.

R94 BELLVILLE - ROBERTSON

FROM BELLVILLE STATION TRANSPORT INTERCHANGE OFF BELLRAIL ROAD, LEFT INTO BELLRAIL ROAD, RIGHT INTO CHARL MALAN STREET, LEFT INTO VOORTREKKER ROAD, RIGHT INTO DURBAN ROAD (NO PICK UP & DROP OFFS) RIGHT ONTO N1 OFF-RAMP ONTO THE N1 VIA HOOG STREET, LEFT INTO HOOG STREET VIA WORCESTER VIA R60 RIGHT INTO ROBERTSON TAXI RANK AND RETURN ALONG THE SAME ROUTE.

H56 BELLVILLE - HERMANUS

FROM TAXI RANK AT BELLVILLE CHARL MALAN STREET RIGHT INTO VOORTREKKER STREET RIGHT INTO R300 LEFT INTO N2 ALONG N2 TO SOMERSET WEST, GRABOUW, BOTRIVER LEFT INTO HAWSTON, ZWELIHLENA HERMANUS TAXI RANK AND RETURN ALONG THE SAME ROUTE.

K91 BELLVILLE - GEORGE

FROM BELLVILLE INTERCHANGE, RIGHT INTO VOORTREKKER ROAD, R300, N2, SOMERSET WEST, GRABOUW, CALEDON, HEIDELBERG, MOSSEL BAY TO GEORGE TAXI RANK AND RETURN ALONG THE SAME ROUTE.

M42 BELLVILLE - EAST LONDON

FROM BELLVILLE VIA PAARL, WORCESTER, TOUWSRIVER, LAINGSBURG, LEEU GAMKA, BEAUFORT WEST, ABERDEEN, PEARSTON, SOMERSET EAST, COOKHOUSE, ADELAIDE, FORT BEAUFORT, ALICE, MIDDELDRIFT, KEISKAMMAHOEK, KING WILLIAM'S TOWN, BISHO TO EAST LONDON AND RETURN ALONG THE SAME ROUTE.

J23 BELLVILLE - EAST LONDON

FROM BELLVILLE TAXI RANK INTO CHARL MALAN, RIGHT VOORTREKKER ROAD, RIGHT R300, LEFT N2, PROCEED ON N2 PAST SOMERST WEST, GRABOUW, CALEDON, RIVIERSONDEREND, RIVERSDAL, MOSSEL BAY, GEORGE, KNYSNA, PLETTENBERG BAY, HUMANSDORP, PORT ELIZABETH, GRAHAMSTOWN INTO R72, ALONG R72 TO TAXI RANK IN EAST LONDON AND RETURN ALONG THE SAME ROUTE.

G30 BELLVILLE - UMTATA

FROM TAXI RANK AT BELLVILLE IN CHARL MALAN STREET RIGHT INTO VOORTREKKER STREET LEFT ONTO R300 RIGHT ONTO N1 ALONG N1 PROCEED UNTIL BEAUFORT WEST RIGHT ONTO R61 ALONG R61 AND PROCEED UNTIL ABERDEEN LEFT ONTO R57 AND PROCEED UNTIL GRAAF-REINET RIGHT ONTO R62 ALONG R61 UNTIL TAXI RANK AT UMTATA AND RETURN ALONG THE SAME ROUTE.

T7 BELLVILE - STERKSPRUIT

FROM BELLVILLE STATION TRANSPORT INTERCHANGE OFF BELLRAIL ROAD, LEFT INTO BELLRAIL ROAD, RIGHT INTO CHARL MALAN STREET, LEFT INTO VOORTREKKER ROAD, RIGHT INTO DURBAN ROAD (NO PICK UP AND DROP OFFS) RIGHT ONTO N1 OFF-RAMP ONTO THE N1, VIA PAARL, WORCESTER, LAINGSBURG, BEAUFORT WEST, THREE SISTERS, RICHMOND, HANOVER, VENTERSTAD, BURGERSDORP, ALIWAL NORTH TO STERKSPRUIT AND RETURN ALONG THE SAME ROUTE.

T11 BELLVILLE - MATATIELE

FROM BELLVILLE STATION TRANSPORT INTERCHANGE OFF BELLRAIL ROAD, LEFT INTO BELLRAIL ROAD, RIGHT INTO CHARL MALAN STREET, LEFT INTO VOORTREKKER ROAD, RIGHT INTO DURBAN ROAD, (NO PICK UP AND DROP OFFS) RIGHT ONTO N1 OFF-RAMP ONTO N1, VIA PAARL, WORCESTER, LAINGSBURG, BEAUFORT WEST, THREE SISTERS, RICHMOND, HANOVER, MIDDELBURG, STEYNSBURG, MOLTENO, DORDRECHT, ELLIOT,

UGIE, MACLEAR, MOUNT FLETCHER TO MATATIELE AND RETURN ALONG THE SAME ROUTE.

FROM BELLVILLE STATION TRANSPORT INTERCHANGE OFF BELLRAIL ROAD, LEFT INTO BELLRAIL ROAD, RIGHT INTO CHARL MALAN STREET, LEFT INTO VOORTREKKER ROAD, RIGHT INTO DURBAN ROAD, (NO PICK UP AND DROP OFFS) RIGHT ONTO N1 OFF-RAMP ONTO THE N1, VIA PAARL, WORCESTER, LAINGSBURG, BEAUFORT WEST, ABERDEEN, GRAAFF REINET, CRADOCK, TARKASTAD, QUEENSTOWN, LADY FRERE TO CALA AND RETURN ALONG THE SAME ROUTE.

T13 BELLVILLE - WILLOWVALE

FROM BELLVILLE STATIONTRANSPORT INTERCHANGE OFF BELLRAIL ROAD, LEFT INTO BELLRAIL ROAD, RIGHT INTO CHARL MALAN STREET, LEFT INTO VOORTREKKER ROAD, RIGHT INTO DURBAN ROAD, (NO PICK UP AND DROP OFFS) RIGHT ONTO N1 OFF-RAMP ONTO THE N1, VIA PAARL, WORCESTER, LAINGSBURG, BEAUFORT WEST, ABERDEEN, GRAAFF REINET, CRADOCK, TARKASTAD, QUEENSTOWN, COFIMVABA, TSOMO, NGQAMKWE, CENTANE TO WILLOWVALE AND RETURN ALONG THE SAME ROUTE.

T3 BELLVILLE - MATATIELE

FROM BELLVILLE STATION TRANSPORT INTERCHANGE OFF BELLRAIL ROAD, LEFT INTO BELLRAIL ROAD, RIGHT INTO CHARL MALAN STREET, LEFT INTO VOORTREKKER ROAD, RIGHT INTO DURBAN ROAD, (NO PICK UP AND DROP OFFS) RIGHT ONTO N1 OFF-RAMP ONTO THE N1 VIA PAARL, WORCESTER, LAINGSBURG, BEAUFORT WEST, ABERDEEN, GRAAFF REINET, MIDDELBURG, STEYNSBURG, MOLTENO, DORDRECHT, INDWE, ELLIOT, UGIE, MACLEAR, MOUNT FLETCHER TO MATATIELE AND RETURN ALONG THE SAME ROUTE. T4 BELLVILLE - MATATIELE

FROM BELLVILLE STATION TRANSPORT INTERCHANGE OFF BELLRAIL ROAD, LEFT INTO BELLRAIL ROAD, RIGHT INTO CHARL MALAN STREET, LEFT INTO VOORTREKKER ROAD, RIGHT INTO DURBAN ROAD, (NO PICK UP AND DROP OFFS) RIGHT ONTO N1 OFF-RAMP ONTO THE N1, VIA PAARL, WORCESTER, LAINGSBURG, BEAUFORT WEST, ABERDEEN, GRAAFF REINET, CRADOCK, TARKASTAD, QUEENSTOWN, LADY FRERE, CALA, ELLIOT, UGIE, MACLEAR, MOUNT FLETCHER TO MATATIELE AND RETURN ALONG THE SAME ROUTE. T8 BELLVILLE - LADY FRERE

FROM BELLVILLE SATION TRANSPORT INTERCHANGE OFF BELLRAIL ROAD, LEFT INTO BELLRAIL ROAD, RIGHT INTO CHARL MALAN STREET, LEFT INTO VOORTREKKER ROAD, RIGHT INTO DURBAN ROAD, (NO PICK UP AND DROP OFFS) RIGHT ONTO N1 OFF-RAMP ONTO THE N1, VIA PAARL, WORCESTER, LAINGSBURG, BEAUFORT WEST, ABERDEEN, GRAAFF REINET, CRADOCK, TARKASTAD, QUEENSTOWN TO LADY FRERE AND RETURN ALONG THE SAME ROUTE.

T5 BELLVILLE - UMTATA

FROM BELLVILLE STATION TRANSPORT INTERCHANGE OFF BELLRAIL ROAD, LEFT INTO BELLRAIL ROAD, RIGHT INTO CHARL MALAN STREET, LEFT INTO VOORTREKKER ROAD, RIGHT INTO DURBAN ROAD, (NO PICK UP AND DROP OFFS) RIGHT ONTO N1 OFF-RAMP ONTO THE N1, VIA PAARL, WORCESTER, LAINGSBURG, BEAUFORT WEST, ABERDEEN, GRAAFF REINET, MIDDELBURG, STEYNSBURG, CRADOCK, SADA, QUEENSTOWN, LADY FRERE, COFIMVABA, TSOMO, ENGCOBO, DORDRECHT, INDWE, UGIE, MACLEAR, TSOLO, QUMBU, MOUNT FRERE, MOUNT FLETCHER, MATATIELE, KOKSTAD, PEARSTON, ADELAIDE, FORT BEAUFORT, ALICE, PEDDIE, KING WILLIAMSTOWN, EAST LONDON, BUTTERWORTH, CENTANE, IDUTYWA, WILLOWVALE TO UMTATA AND RETURN ALONG THE SAME ROUTE. T6 BELLVILLE - KING WILLIAMS TOWN

FROM BELLVILLE STATION TRANSPORT INTERCHANGE OFF BELLRAIL ROAD, LEFT INTO BELLRAIL ROAD, RIGHT INTO CHARL MALAN STREET, LEFT INTO VOORTREKKER ROAD, RIGHT INTO DURBAN ROAD, (NO PICK UP AND DROP OFFS) RIGHT ONTO N1 OFF-RAMP ONTO THE N1, VIA PAARL, WORCESTER, LAINGSBURG, BEAUFORT WEST, ABERDEEN,

GRAAFF REINET, CRADOCK, TARKASTAD, QUEENSTOWN, CATHACART, STUTTERHEIM TO KING WILLIAMS TOWN AND RETURN ALONG THE SAME ROUTE.

K90 BELLVILLE - KING WILLIAM'S TOWN

BELLVILLE - CHARL MALAN (RT) VOORTREKKER ROAD (LT) R300 - (RT) N1 PROCEED OVER N1 PAST PAARL, WORCESTER, DE DOORNS, TOUWSRIVER, LAINGSBURG, BEAUFORT WEST, (RT) INTO R61 PAST ABERDEEN, GRAAFF REINET, PROCEED PAST BEDFORD, ADELAIDE, FORT BEAUFORT, PROCEED OVER R63 TURN - (LT) HIGH STREET TO ALICE TAXI RANK. (LT) R63 TO KEISKAMMAHOEK TAXI RANK OPPOSITE POST OFFICE, PROCEED WITH R352 TO TANDALA - (LT) N2. PROCEED ALONG N2 (RT) TO WELLINGTON STREET TO KING WILLIAM'S TOWN TAXI RANK AND RETURN ALONG THE SAME ROUTE. T10 BELLVILLE - IDUTYWA

FROM BELLVILLE STATION TRANSPORT INTERCHANGE OFF BELLRAIL ROAD, LEFT INTO BELLRAIL ROAD, RIGHT INTO CHARL MALAN STREET, LEFT INTO VOORTREKKER ROAD, RIGHT INTO DURBAN ROAD, (NO PICK UP AND DROP OFFS) RIGHT ONTO N1 OFF-RAMP ONTO THE N1, VIA PAARL, WORCESTER, LAINGSBURG, BEAUFORT WEST, ABERDEEN, GRAAFF REINET, CRADOCK, TARKASTAD, QUEENSTOWN, COFIMVABA, TSOMO, NGQAMAKWE, BUTTERWORTH TO IDUTYWA AND RETURN ALONG THE SAME ROUTE. U63 BELLVILLE - POLOKWANE

FROM BELLVILLE STATION TRANSPORT, LEFT INTO BELLRAIL ROAD, RIGHT CHARL MALAN, LEFT INTO VOORTREKKER ROAD, RIGHT INTO DURBAN ROAD, RIGHT ONTO N1 OFF - RAMP ONTO N1 PROCEED STRAIGHT ALONG THE N1 TO PAARL, WORCESTER, LAINGSBURG, BEAUFORT WEST, THREE SISTERS, RICHMOND, HANOVER, COLESBURG, BLOEMFONTEIN, KROONSTAD, JOHANNESBURG, PRETORIA TO POLOKWANE AND RETURN ALONG THE SAME ROUTE.

U64 BELLVILLE - DURBAN

FROM BELLVILLE STATION TRANSPORT, LEFT INTO BELLRAIL ROAD, RIGHT CHARL MALAN, LEFT INTO VOORTREKKER ROAD, RIGHT INTO DURBAN ROAD, RIGHT ONTO N1 OFF - RAMP ONTO N1 PROCEED STRAIGHT ALONG THE N1 TO PAARL, WORCESTER, LAINGSBURG, BEAUFORT WEST, RICHMOND, HANOVER, MIDDELBURG, STEYNSBURG, MOLTENO, DODRECHT, INDWE, ELLIOT, UGIE, MACLEAR, MOUNT FLETCHER, MATATIELE, KOKSTAD TO DURBAN AND RETURN ALONG THE SAME ROUTE.

BELLVILLE - UITENHAGE

FROM BELLVILLE TRANSPORT INTERCHANGE, LEFT INTO BELLRAIL ROAD, RIGHT INTO CHARL MALAN STREET, LEFT INTO VOORTREKKER ROAD, RIGHT INTO DURBAN ROAD, RIGHT ONTO N1 OFF-RAMP, ONTO THE N1 VIA PAARL, WORCESTER, LAINGSBURG, BEAUFORT WEST, ABERDEEN, GRAAFF REINET, JANSENVILLE, KIRKWOOD, UITENHAGE AND RETURN ALONG THE SAME ROUTE.

BELLVILLE - WILLOWMORE

FROM BELLVILLE TRANSPORT INTERCHANGE, LEFT INTO BELLRAIL ROAD, RIGHT INTO CHARL MALAN STREET, LEFT INTO VOORTREKKER ROAD, RIGHT INTO DURBAN ROAD, RIGHT ONTO N1 OFF-RAMP, ONTO THE N1 VIA PAARL, WORCESTER, ROBERTSON, MONTAGU, BARRYDALE, LADISMITH, CALITZDORP, OUDTSHOORN, DYSSEDORP, DE RUST, UNIONDALE, HAARLEM, LOUTEWATER, KRAKEEL, JOUBERTINA, KAREEDOUW TO WILLOWMORE AND RETURN ALONG THE SAME ROUTE.

BELLVILLE - WILLOWMORE VIA N2

FROM BELLVILLE TAXI RANK INTO CHARL MALAN, RIGHT INTO VOORTREKKER ROAD, RIGHT R300, LEFT N2, PROCEED ON N2 PAST SOMERSET WEST, GRABOUW, BOTRIVIER, ALBERTINA, MOSSELBAY, GEORGE, KNYSNA, PLETTENBERG, HUMANSDORP, JEFFERY'S BAY, PORT ELIZABETH, UITENHAGE, STEYTLERVILLE TO WILLOWMORE AND RETURN ALONG THE SAME ROUTE.

BELLVILLE - PORT ELIZABETH

FROM BELLVILLE TAXI RANK INTO CHARL MALAN STREET, RIGHT INTO VOORTREKKER ROAD, RIGHT INTO R300, LEFT INTO N2, PAST SOMERSET WEST, GRABOUW, BOTRIVIER, ALONG THE N2 PAST CALEDON, RIVIERSONDEREND, RIVERSDALE, ALBERTINA, MOSSELBAY, GEORGE, SEDGEFIELD, KNYSNA, PLETTENBERG BAY, HUMANSDORP, UITENHAGE TO PORT ELIZABETH AND RETURN ALONG THE SAME ROUTE. BELLVILLE - EAST LONDON

FROM BELLVILLE INTERCHANGE, INTO CHARL MALAN STREET INTO VOORTREKKER ROAD, LEFT INTO R300, INTO THE N1 PAST PAARL, WORCETSER, LAINGSBURG, BEAUFORT WEST TO GRAAFF REINET RIGHT TO PORT ELIZABETH, THROUGH JANSENVILLE, SOMERSET EAST, ADELAIDE, FORT BEAUFORT, MADALA, ALICE, KING WILLIAMSTOWN TO EAST LONDON AND RETURN ALONG THE SAME ROUTE. CHARTER SERVICE

FROM WITHIN A RADIUS OF 20 KILOMETRES FROM PLACE OF BUSINESS AT BELLVILLE TRANSPORT INTERCHANGE TO VARIOUS POINTS WITHIN THE REPUBLIC OF SOUTH AFRICA AND RETURN.

OP.8323845. (2) MPENGESI ANELE A ID NO 8506096007081. (3) DISTRICT: KUILSRIVIER. POSTAL ADDRESS: D74B SIZAKHELE CRESCENT, MFULENI HOSTEL, MFULENI, 7100 C/O KHOLIWE NXHOWA J7 NALEDI CRESCENT, MFULENI. (4) ADDITIONAL AUTHORITY, PERMIT NO. 1844392/0 FROM MPENGESI ANELE A (15 X PASSENGERS, DISTRICT: KUILSRIVIER). (5) 1 X 15 PASSENGERS. (6) THE CONVEYANCE OF TAXI PASSENGERS. (7) AUTHORITY:

PERMIT NO. 1844392/0

L16 MFULENI - TOP DECK CAPE TOWN RAILWAY STATION, CAPE TOWN

ADDITIONAL AUTHORITY

E57 MFULENI - PORT ELIZABETH

FROM TAXI RANK IN MFULENI, INTO MAIN ROAD, RIGHT INTO EERSTE RIVER WAY, LEFT ONTO N2, ALONG N2 TO PORT ELIZABETH, LEFT INTO IBHAYI, OVER UITENHAGE ROAD, INTO NTSHEKISA ROAD, LEFT INTO NORBONGO ROAD TO TAXI RANK AT NJOLI SQUARE PORT ELIZABETH AND RETURN ALONG THE SAME ROUTE. E56 MFULENI - MACLEAR

FROM TAXI RANK IN MFULENI, INTO MAIN ROAD, LEFT INTO EERSTE RIVER WAY, LEFT INTO ROTTERDAM ROAD, LEFT INTO HINDLE ROAD, RIGHT ONTO R300, ONTO N1, ALONG N1 TO HANOVER, RIGHT INTO R56, ALONG R56 TO TAXI RANK IN MACLEAR AND RETURN ALONG THE SAME ROUTE.

E55 MFULENI - UMTATA

FROM TAXI RANK IN MFULENI, INTO MAIN ROAD, LEFT INTO EERSTE RIVER WAY, LEFT INTO ROTTERDAM ROAD, LEFT INTO HINDLE ROAD, RIGHT ONTO R300, ONTO N1, ALONG N1 TO BEAUFORT WEST, RIGHT INTO R61, ALONG R61 TO UMTATA WHICH BECOMES MAIN ROAD UMTATA, TO TAXI RANK IN MAIN ROAD UMTATA AND RETURN ALONG THE SAME ROUTE.

M56 MFULENI - TSOLO

FROM MFULENI VIA PAARL, WORCESTER, TOUWSRIVER, LAINGSBURG, LEEU-GAMKA, BEAUFORT-WEST, THREE SISTERS, RICHMOND, MIDDLEBURG, STEYNSBURG, MOLTENO, DORDRECHT, INDWE, ELLIOT, MACLEAR TO REPUBLIC OF SOUTH AFRICAS/TRANSKEI BORDER AT TSOLO AND RETURN: SUBJECT TO THE CONDITION THAT NO PERSONS MAY BE PICKED UP ON THE FORWARD JOURNEY AFTER LEAVING MFULENI AND ON THE RETURN JOURNEY NO PERSONS MAY BE SET DOWN BEFORE REACHING MFULENI.

P95 MFULENI - GATYANA

FROM MFULENI TAXI RANK IN EERSTE RIVER THEN LEFT INTO HINDLE ROAD RIGHT ONTO R300 ONTO N1 ALONG GRAAFF REINET, CRADOCK, TARKASTAD, QUEENSTOWN PASS THROUGH TURN LEFT OVER THE BRIDGE INTO COFIMVABA RIGHT INTO TSOMO ALONG NGQAMAKHWE, NDABKAZI, GCUMA, IDUTYWA UNTIL GATYANA AND RETURN TO THE SAME PLACE.

Q78 MFULENI - IDUTYWA

FROM MFULENI TAXI RANK IN MAIN ROAD LEFT INTO EERSTERIVER WAY LEFT INTO ROTTERDAM ROAD LEFT INTO MIDDLE ROAD RIGHT ONTO R300 ONTO N1 ALONG INTO BEAUFORT WEST RIGHT ONTO R61. COFIMVABA TURN RIGHT TO TSOMO. MGQAMAKWE. BUTTERWORTH. IDUTYWA AND RETURN ALONG THE SAME ROUTE.

D89 MFULENI - EAST LONDON

FROM TAXI RANK IN MAIN ROAD MFULENI, INTO MAIN ROAD, LEFT INTO EERSTE RIVER WAY, LEFT INTO ROTTERDAM ROAD, LEFT INTO HINDLE ROAD, RIGHT ONTO R300, ONTO N1, ALONG N1 TO BEAUFORT WEST, RIGHT INTO R61, ALONG R61 TO EAST LONDON AND RETURN ALONG THE SAME ROUTE.

T83 MFULENI - EAST LONDON

FROM MFULENI PUBLIC TRANSPORT INTERCHANGE, SITUATED C/O MFULENI MAIN ROAD AND NQUBELANI ROAD, RIGHT INTO MFULENI MAIN ROAD, LEFT INTO EERSTE RIVER WAY, LEFT INTO FAURE - KLIPFONTEIN ROAD, LEFT INTO HINDLE ROAD, RIGHT ONTO THE R300, ONTO THE N1 PROCEED ALONG THE N1 TO BEAUFORT WEST, RIGHT INTO R61 TOWARDS GRAAFF - REINET, TURN RIGHT INTO PORT ELIZABETH, THROUGH JANSENVILLE, SOMERSET EAST, ADELAIDE, ALICE, FORT BEAUFORT, MADALA, KING WILLIAMS TOWN, BISHO, MDANTSHANE, EAST LONDON AND RETURN ALONG THE SAME ROUTE.

OP.8323846. (2) MPENGESI ANELE A ID NO 8506096007081. (3) DISTRICT: KUILSRIVIER. POSTAL ADDRESS: D74B SIZAKHELE CRESCENT, MFULENI HOSTEL, MFULENI, 7100 C/O KHOLIWE NXHOWA J7 NALEDI CRESCENT, MFULENI. (4) ADDITIONAL AUTHORITY, PERMIT NO. 1844052/0 FROM MPENGESI ANELE A (15 X PASSENGERS, DISTRICT: KUILSRIVIER). PASSENGERS. (6) THE CONVEYANCE OF TAXI PASSENGERS. (7) AUTHORITY:

PERMIT NO. 1844052/0

MINIBUS SERVICE

L16 MFULENI - TOP DECK CAPE TOWN RAILWAY STATION, CAPE TOWN

ADDITIONAL AUTHORITY

E57 MFULENI - PORT ELIZABETH

FROM TAXI RANK IN MFULENI, INTO MAIN ROAD, RIGHT INTO EERSTE RIVER WAY, LEFT ONTO N2, ALONG N2 TO PORT ELIZABETH, LEFT INTO IBHAYI, OVER UITENHAGE ROAD, INTO NTSHEKISA ROAD, LEFT INTO NORBONGO ROAD TO TAXI RANK AT NJOLI SQUARE PORT ELIZABETH AND RETURN ALONG THE SAME ROUTE. E56 MFULENI - MACLEAR

FROM TAXI RANK IN MFULENI, INTO MAIN ROAD, LEFT INTO EERSTE RIVER WAY, LEFT INTO ROTTERDAM ROAD, LEFT INTO HINDLE ROAD, RIGHT ONTO R300, ONTO N1, ALONG N1 TO HANOVER, RIGHT INTO R56, ALONG R56 TO TAXI RANK IN MACLEAR AND RETURN ALONG THE SAME ROUTE.

E55 MFULENI - UMTATA

FROM TAXI RANK IN MFULENI, INTO MAIN ROAD, LEFT INTO EERSTE RIVER WAY, LEFT INTO ROTTERDAM ROAD, LEFT INTO HINDLE ROAD, RIGHT ONTO R300, ONTO N1, ALONG N1 TO BEAUFORT WEST, RIGHT INTO R61, ALONG R61 TO UMTATA WHICH BECOMES MAIN ROAD UMTATA, TO TAXI RANK IN MAIN ROAD UMTATA AND RETURN ALONG THE SAME

ROUTE.

M56 MFULENI - TSOLO

FROM MFULENI VIA PAARL, WORCESTER, TOUWSRIVER, LAINGSBURG, LEEU-GAMKA, BEAUFORT-WEST, THREE SISTERS, RICHMOND, MIDDLEBURG, STEYNSBURG, MOLTENO, DORDRECHT, INDWE, ELLIOT, MACLEAR TO REPUBLIC OF SOUTH AFRICAS/TRANSKEI BORDER AT TSOLO AND RETURN: SUBJECT TO THE CONDITION THAT NO PERSONS MAY BE PICKED UP ON THE FORWARD JOURNEY AFTER LEAVING MFULENI AND ON THE RETURN JOURNEY NO PERSONS MAY BE SET DOWN BEFORE REACHING MFULENI. P95 MFULENI - GATYANA

FROM MFULENI TAXI RANK IN EERSTE RIVER THEN LEFT INTO HINDLE ROAD RIGHT ONTO R300 ONTO N1 ALONG GRAAFF REINET, CRADOCK, TARKASTAD, QUEENSTOWN PASS THROUGH TURN LEFT OVER THE BRIDGE INTO COFIMVABA RIGHT INTO TSOMO ALONG NGQAMAKHWE, NDABKAZI, GCUMA, IDUTYWA UNTIL GATYANA AND RETURN TO THE SAME PLACE.

Q78 MFULENI - IDUTYWA

FROM MFULENI TAXI RANK IN MAIN ROAD LEFT INTO EERSTERIVER WAY LEFT INTO ROTTERDAM ROAD LEFT INTO MIDDLE ROAD RIGHT ONTO R300 ONTO N1 ALONG INTO BEAUFORT WEST RIGHT ONTO R61, COFIMVABA TURN RIGHT TO TSOMO, MGQAMAKWE, BUTTERWORTH, IDUTYWA AND RETURN ALONG THE SAME ROUTE.

D89 MFULENI - EAST LONDON

FROM TAXI RANK IN MAIN ROAD MFULENI, INTO MAIN ROAD, LEFT INTO EERSTE RIVER WAY, LEFT INTO ROTTERDAM ROAD, LEFT INTO HINDLE ROAD, RIGHT ONTO R300, ONTO N1, ALONG N1 TO BEAUFORT WEST, RIGHT INTO R61, ALONG R61 TO EAST LONDON AND RETURN ALONG THE SAME ROUTE.

T84 MFULENI - WILLOWVALE

FROM MFULENI PUBLIC TRANSPORT INTERCHANGE, SITUATED C/O MFULENI MAIN ROAD AND NQUBELANI ROAD, RIGHT INTO MFULENI MAIN ROAD, LEFT INTO EERSTE RIVER WAY, LEFT INTO FAURE - KLIPFONTEIN ROAD, LEFT INTO HINDLE ROAD, RIGHT ONTO THE R300, ONTO THE N1 PROCEED ALONG THE N1 TO BEAUFORT WEST, RIGHT INTO R61 COFIMVABA, TURN RIGHT INTO TSOMO, NGQAMAKWE, BUTTERWORTH, IDUTYWA, TURN RIGHT R410 GATYANE, SHUNSHINE RAND WILLOWVALE AND RETURN.

OP.8323847. (2) DAVIDS YUSUF Y ID NO 7104155191086. (3) DISTRICT: WYNBERG. POSTAL ADDRESS: 117 DABCHICK ROAD, ZEEKOEIVLEI, 7941 C/O MR G J SPEELMAN P O BOX 328, ELSIES RIVER, 7490. (4) NEW APPLICATION. (5) 1 X 15 PASSENGERS. (6) THE CONVEYANCE OF OTHER. (7) AUTHORITY:

SCHOLAR SERVICE

THE CONVEYANCE OF LEARNERS FROM THEIR RESIDENCES TO THEIR RESPECTIVE SCHOOL NAMELY MUIZENBERG HIGH SCHOOL AND RETURN.

TIMETABLE

DICK HE

PICK-UP 06H30 / 14H30 DROP-OFF 07H50 / 16H00 CHARTER SERVICE

FROM PICK UP POINTS WITHIN A RADIUS OF 50 KILOMETRES FROM PLACE OF BUSINESS SITUATED AT 117 DABCHICK ROAD, ZEEKOEVLEI TO POINTS WITHIN THE REPUBLIC OF SOUTH AFRICA AND RETURN.

STAFF SERVICE

CONVEYANCE OF WORKERS FROM THEIR RESIDENCES SITUATED IN STEENBERG, LAVENDER HILL, CAPRICORN, MITCHELLS PLAIN, OTTERY, HANOVER PARK, GUGULETHU, LOWER

CROSSROADS, PHILIPPI, DELFT, MANENBERG, KHAYELITSHA, LANGA, BONTEHEUWEL, ELSIESRIVER, GRASSY PARK, DU NOON, BRACKENFELL, KRAAIFONTEIN, CAPE TOWN, KENSINGTON, MAITLAND, SHERWOOD PARK, NYANGA, BISHOP LAVIS, EERSTERIVER, MFULENI, DRIFTSANDS, TABLEVIEW, GOODWOOD, VALHALLA PARK, WOODSTOCK, MOWBRAY, PELICAN PARK, MEADOWRIDGE, BELHAR, SALT RIVER, SAMORA, BELLVILLE, VREDENBURG AND WORCESTER TO THEIR WORKPLACES AT GAME, KENILWORTH, GAME, CANAL WALK, SHOPRITE/CHECKERS, SEA POINT AND SHOPRITE/CHECKERS, PLUMSTEAD AND RETURN.

TIMETABLE

PICK-UP 19H00 / 03H00 DROP-OFF 00H00 / 05H00

OP.8323848. (2) DAVIDS YUSUF Y ID NO 7104155191086. (3) DISTRICT: WYNBERG. POSTAL ADDRESS: 117 DABCHICK ROAD, ZEEKOEIVLEI, 7941 C/O MR G J SPEELMAN P O BOX 328, ELSIES RIVER, 7490. (4) NEW APPLICATION. (5) 1 X 16 PASSENGERS. (6) THE CONVEYANCE OF OTHER. (7) AUTHORITY:

SCHOLAR SERVICE

THE CONVEYANCE OF LEARNERS FROM THEIR RESIDENCES TO THEIR RESPECTIVE SCHOOL NAMELY MUIZENBERG HIGH SCHOOL AND RETURN.

TIMETABLE

PICK-UP 06H30 / 14H30 DROP-OFF 07H50 / 16H00 CHARTER SERVICE

FROM PICK UP POINTS WITHIN A RADIUS OF 50 KILOMETRES FROM PLACE OF BUSINESS SITUATED AT 117 DABCHICK ROAD, ZEEKOEVLEI TO POINTS WITHIN THE REPUBLIC OF SOUTH AFRICA AND RETURN.

STAFF SERVICE

CONVEYANCE OF WORKERS FROM THEIR RESIDENCES SITUATED IN STEENBERG, LAVENDER HILL, CAPRICORN, MITCHELLS PLAIN, OTTERY, HANOVER PARK, GUGULETHU, LOWER CROSSROADS, PHILIPPI, DELFT, MANENBERG, KHAYELITSHA, LANGA, BONTEHEUWEL, ELSIESRIVER, GRASSY PARK, DU NOON, BRACKENFELL, KRAAIFONTEIN, CAPE TOWN, KENSINGTON, MAITLAND, SHERWOOD PARK, NYANGA, BISHOP LAVIS, EERSTERIVER, MFULENI, DRIFTSANDS, TABLEVIEW, GOODWOOD, VALHALLA PARK, WOODSTOCK, MOWBRAY, PELICAN PARK, MEADOWRIDGE, BELHAR, SALT RIVER, SAMORA, BELLVILLE, VREDENBURG AND WORCESTER TO THEIR WORKPLACES AT GAME, KENILWORTH, GAME, CANAL WALK, SHOPRITE/CHECKERS, SEA POINT AND SHOPRITE/CHECKERS, PLUMSTEAD AND RETURN.

TIMETABLE

PICK-UP 19H00 / 03H00 DROP-OFF 00H00 / 05H00

OP.8323849. (2) DAVIDS YUSUF Y ID NO 7104155191086. (3) DISTRICT: WYNBERG. POSTAL ADDRESS: 117 DABCHICK ROAD, ZEEKOEIVLEI, 7941 C/O MR G J SPEELMAN P O BOX 328, ELSIES RIVER, 7490. (4) NEW APPLICATION. (5) 1 X 9 PASSENGERS. (6) THE CONVEYANCE OF OTHER. (7) AUTHORITY:

SCHOLAR SERVICE

THE CONVEYANCE OF LEARNERS FROM THEIR RESIDENCES TO THEIR RESPECTIVE SCHOOL NAMELY MUIZENBERG HIGH SCHOOL AND RETURN.

TIMETABLE

PICK-UP 06H30 / 14H30

DROP-OFF 07H50 / 16H00 CHARTER SERVICE

FROM PICK UP POINTS WITHIN A RADIUS OF 50 KILOMETRES FROM PLACE OF BUSINESS SITUATED AT 117 DABCHICK ROAD, ZEEKOEVLEI TO POINTS WITHIN THE REPUBLIC OF SOUTH AFRICA AND RETURN.

STAFF SERVICE

CONVEYANCE OF WORKERS FROM THEIR RESIDENCES SITUATED IN STEENBERG, LAVENDER HILL, CAPRICORN, MITCHELLS PLAIN, OTTERY, HANOVER PARK, GUGULETHU, LOWER CROSSROADS, PHILIPPI, DELFT, MANENBERG, KHAYELITSHA, LANGA, BONTEHEUWEL, ELSIESRIVER, GRASSY PARK, DU NOON, BRACKENFELL, KRAAIFONTEIN, CAPE TOWN, KENSINGTON, MAITLAND, SHERWOOD PARK, NYANGA, BISHOP LAVIS, EERSTERIVER, MFULENI, DRIFTSANDS, TABLEVIEW, GOODWOOD, VALHALLA PARK, WOODSTOCK, MOWBRAY, PELICAN PARK, MEADOWRIDGE, BELHAR, SALT RIVER, SAMORA, BELLVILLE, VREDENBURG AND WORCESTER TO THEIR WORKPLACES AT GAME, KENILWORTH, GAME, CANAL WALK, SHOPRITE/CHECKERS, SEA POINT AND SHOPRITE/CHECKERS, PLUMSTEAD AND RETURN.

TIMETABLE

PICK-UP 19H00 / 03H00 DROP-OFF 00H00 / 05H00

OP.8323850. (2) DAVIDS YUSUF Y ID NO 7104155191086. (3) DISTRICT: WYNBERG. POSTAL ADDRESS: 117 DABCHICK ROAD, ZEEKOEIVLEI, 7941 C/O MR G J SPEELMAN P O BOX 328, ELSIES RIVER, 7490. (4) NEW APPLICATION. (5) 1 X 17 PASSENGERS. (6) THE CONVEYANCE OF OTHER. (7) AUTHORITY:

SCHOLAR SERVICE

THE CONVEYANCE OF LEARNERS FROM THEIR RESIDENCES TO THEIR RESPECTIVE SCHOOL NAMELY MUIZENBERG HIGH SCHOOL AND RETURN.

TIMETABLE

PICK-UP 06H30 / 14H30 DROP-OFF 07H50 / 16H00 CHARTER SERVICE

FROM PICK UP POINTS WITHIN A RADIUS OF 50 KILOMETRES FROM PLACE OF BUSINESS SITUATED AT 117 DABCHICK ROAD, ZEEKOEVLEI TO POINTS WITHIN THE REPUBLIC OF SOUTH AFRICA AND RETURN.

STAFF SERVICE

CONVEYANCE OF WORKERS FROM THEIR RESIDENCES SITUATED IN STEENBERG, LAVENDER HILL, CAPRICORN, MITCHELLS PLAIN, OTTERY, HANOVER PARK, GUGULETHU, LOWER CROSSROADS, PHILIPPI, DELFT, MANENBERG, KHAYELITSHA, LANGA, BONTEHEUWEL, ELSIESRIVER, GRASSY PARK, DU NOON, BRACKENFELL, KRAAIFONTEIN, CAPE TOWN, KENSINGTON, MAITLAND, SHERWOOD PARK, NYANGA, BISHOP LAVIS, EERSTERIVER, MFULENI, DRIFTSANDS, TABLEVIEW, GOODWOOD, VALHALLA PARK, WOODSTOCK, MOWBRAY, PELICAN PARK, MEADOWRIDGE, BELHAR, SALT RIVER, SAMORA, BELLVILLE, VREDENBURG AND WORCESTER TO THEIR WORKPLACES AT GAME, KENILWORTH, GAME, CANAL WALK, SHOPRITE/CHECKERS, SEA POINT AND SHOPRITE/CHECKERS, PLUMSTEAD AND RETURN.

TIMETABLE

PICK-UP 19H00 / 03H00 DROP-OFF 00H00 / 05H00 OP.8323852. (2) KUILER BRONWYNE BREADLEY T/A KUILER TAXI BB ID NO 8108045284083. (3) DISTRICT: WELLINGTON. POSTAL ADDRESS: 7 ALBERTYN STREET, WELLINGTON, 7655. (4) NEW APPLICATION. (5) 1 X 15 PASSENGERS. (6) THE CONVEYANCE OF TAXI PASSENGERS. (7) AUTHORITY:

943 WELLINGTON - PAARL

FROM PICK-UP POINT AT PICK 'N PAY AT MELLING STREET WELLINGTON LEFT INTO MARKET STREET RIGHT INTO VOOR STREET LEFT INTO CHAMPAGNE STREET RIGHT INTO MALVA STREET LEFT INTO KNOOP STREET RIGHT INTO BLOEKOM STREET LEFT INTO BLIGNAUT STREET LEFT INTO POOL STREET RIGHT AT RUSSEL ROAD RIGHT INTO SPRINGBOK ROAD RIGHT INTO PIET RETIEF STREET TILL MAX GARAGE WITH JAN VAN RIBEECK ROAD TILL SPILO ROBOT RIGHT INTO OOSBOSCH STREET LEFT INTO BERGRIVIER BOULEVARD RIGHT INTO VAN DER LINGEN STREET RIGHT TILL PICK-UP POINT TILL SHOPRITE PAARL AND RETURN AS FOLLOWS LEFT INTO VAN DER LINGEN STREET LEFT INTO BERGRIVIER BOULEVARD RIGHT INTO OOSBOSCH STREET TILL SPILO ROBOT LEFT INTO RUSSEL ROAD LEFT INTO POOL ROAD RIGHT INTO MAY AVENUE RIGHT INTO BLIGNAUT STREET RIGHT INTO BLOEKOM AVENUE LEFT INTO KNOOP AVENUE RIGHT INTO MALVA STREET LEFT INTO CHAMPAGNE STREET RIGHT INTO VOOR STREET LEFT INTO MARKET STREET RIGHT AT PICK-UP POINT AT PICK 'N PAY MELLING STREET WELLINGTON.

970 WELLINGTON - PAARL

FROM TAXI RANK AT MELLING STREET WELLINGTON INTO VOOR STREET LEFT INTO CHAMPANJE STREET RIGHT INTO KNOOP STREET RIGHT INTO BLOEKOM STREET LEFT INTO BLIGNAUT AVENUE LEFT INTO MAY AVENUE LEFT INTO POOL AVENUE RIGHT INTO RUSSEL ROAD RIGHT INTO SPRINGBOK ROAD RIGHT INTO JAN VAN RIEBEECK ROAD RIGHT TO HUGUENOT RAILWAY STATION RIGHT ALONG JAN VAN RIEBEECK ROAD INTO LADY GREY STREET TO PICK-UP AND DROP OFF AT SHOPRITE PAARL AND RETURN OVER BERGRIVIER BOULEVARD AND HUGUENOT VERBY ROAD.

771 WELLINGTON - FARMS WELLINGTON

FROM TAXI RANK AT MELLINGTON STREET WELLINGTON LEFT INTO KERK STREET INTO MAIN ROAD TO STASIE BRIDGE RIGHT INTO HERMON ROAD MR 23 TO AGTER GROENBERG FARMS KWEEKVLEI, SOETENDAL AND ROOSHOEK WELLINGTOM AND RETURN ALONG THE SAME ROUTE.

772 WELLINGTON - FARMS WELLINGTON

FROM TAXI RANK AT MELLINGTON STREET WELLINGTON LEFT INTO KERK STREET INTO MAIN ROAD TO SECTION ROAD DRO W152 BEFORE GROENBERG FARMS ROOI, MAVUSULA, KOPLANDE, STILLERUS, WOLWEKLOOF, JAKALSVLEI WELLINGTON AND RETURN ALONG TE SAME ROUTE.

773 WELLINGTON - FARMS WELLINGTON

FROM TAXI RANK AT MELLINGTON STREET WELLINGTON LEFT INTO KERK STREET INTO MAIN ROAD TO SECTION ROAD DRO 1408 TO STELLENBOSCH FARMERS, WELBEDACHT, RHEBOKSKLOOF, ONGEGUND, LEEURIVIER, FARMS HEXBERG, LELIEFONTEIN, VRUGBAAR, KLIPRUG, WELVANPAS, AND OAKLANDS WELINGTON AND RETURN ALONG THE SAME ROUTE

774 WELLINGTON - FARMS WELLINGTON

FROM TAXI RANK AT MELLINGTON STREET WELLINGTON LEFT INTO KERK STREET INTO MAIN ROAD TOBRAINSKLOOF ROAD TO ANTONIESVLEI, HAWEKWA-JEUG SITE AND BOSBOU PLANTATION WELLINGTON AND RETURN ALONG THE SAME ROUTE.

OP.8323853. (2) KUILER BRONWYNE BREADLEY T/A KUILER TAXI BB ID NO 8108045284083. (3) DISTRICT: WELLINGTON. POSTAL ADDRESS: 7 ALBERTYN STREET, WELLINGTON, 7655. (4) NEW APPLICATION. (5) 1 X 15 PASSENGERS. (6) THE CONVEYANCE OF TAXI PASSENGERS. (7) AUTHORITY:

SEE APPLICATION NUMBER 8323852 FOR DETAILED ROUTE DESCRIPTION.

OP.8323854. (2) KUILER BRONWYNE BREADLEY T/A KUILER TAXI BB ID NO 8108045284083. (3) DISTRICT: WELLINGTON. POSTAL ADDRESS: 7 ALBERTYN STREET, WELLINGTON, 7655. (4) NEW APPLICATION. (5) 1 X 15 PASSENGERS. (6) THE CONVEYANCE OF TAXI PASSENGERS. (7) AUTHORITY:

SEE APPLICATION NUMBER 8323852 FOR DETAILED ROUTE DESCRIPTION.

OP.8323860. (2) WOW CAPETOWN TOURS CC W ID NO 200510714623. (3) DISTRICT: WYNBERG. POSTAL ADDRESS: 54 SUNNYSIDE ROAD, RONDEBOSCH EAST, CAPETOWN, 7780. (4) NEW APPLICATION. (5) 1 X 4 PASSENGERS. (6) THE CONVEYANCE OF OTHER. (7) AUTHORITY: TOURIST

FROM PICK UP POINTS WITHIN A RADIUS OF 50 KILOMETRES FROM PLACE OF BUSINESS SITUATED IN RONDERBOSCH EAST TO POINTS WITHIN THE REPUBLIC OF SOUTH AFRICA AND RETURN.

OP.8323864. (2) GOVENDER THIRUMENI T ID NO 7904260147083. (3) DISTRICT: WYNBERG. POSTAL ADDRESS: B1 CUMNOR LODGE, CUMNOR AVENUE, KENILLWORTH, 0000. (4) ADDITIONAL AUTHORITY, PERMIT NO. 1823290/0 FROM GOVENDER THIRUMENI T (22 X PASSENGERS, DISTRICT: WYNBERG). (5) 1 X 22 PASSENGERS. (6) THE CONVEYANCE OF PERSONS ON A PARTICULAR BUS ROUTE. (7) AUTHORITY:

PERMIT NO. 1823290/0

BUS PASSENGERS

ADDITIONAL AUTHORITY

CHARTER

FROM PICK-UP POINTS SITUATED WITHIN A RADIUS OF 35 KILOMETRES FROM PLACE OF BUSINESS SITUATED IN RICHWOOD, MILNERTON TO POINTS WITHIN THE REPUBLIC OF SOUTH AFRICA AND RETURN.

OP.8323872. (2) DU TOIT CHERYL RAY CR ID NO 6603140668083. (3) DISTRICT: BELLVILLE. POSTAL ADDRESS: 28 VINEYARD AVE, AUSTINVILLE, BLACKHEATH, 7581. (4) NEW APPLICATION. (5) 1 X 13 PASSENGERS. (6) THE CONVEYANCE OF TAXI PASSENGERS. (7) AUTHORITY: 121 BELLVILLE - EERSTE RIVER

FROM TAXI RANK IN SUID STREET BELLVILLE, RIGHT INTO CHARL MALAN STREET, RIGHT INTO BELLRAIL ROAD, LEFT INTO DE LA HAYE AVENUE, LEFT INTO STRAND ROAD WHICH BECOMES RIEBECK ROAD, RIGHT INTO STATION STREET TO BLACKHEATH STATION, BACK INTO STRAND ROAD, RIGHT INTO BUTSKOP ROAD, LEFT INTO FREDRICK STREET, RIGHT INTO ROGER STREET, LEFT INTO ALBERT PHILANDER STREET, LEFT INTO MELTON ROSE ROAD, RIGHT INTO HINDLE ROAD, LEFT INTO FOREST ROAD, RIGHT INTO STRAND ROAD, LEFT INTO EERSTE RIVER RAILWAY STATION AND RETURN ALONG THE SAME ROUTE.

122 BELLVILLE - TYGERBERG HOSPITAL

FROM TAXI RANK IN SUID STREET BELLVILLE, RIGHT INTO DURBAN ROAD, LEFT AJ WEST STREET, LEFT INTO MARK STREET, LEFT LANDDROS STREET, RIGHT INTO TIENIE MEYER AVENUE / MIKE PIENAAR BLOUEVARD, LEFT INTO TYGERBERG HOSPITAL AND RETURN ALONG THE SAME ROUTE.

123 BELLVILLE - KARL BREMER HOSPITAL

FROM TAXI RANK AT SUID STREET BELLVILLE, RIGHT INTO DURBAN ROAD, LEFT INTO AJ WEST STREET, LEFT INTO MARK STREET, RIGHT INTO LANDDROS STREET, LEFT INTO VOORTREKKER ROAD, RIGHT INTO MIKE PIENAAR BOULEVARD TO KARL BREMER HOSPITAL AND RETURN ALONG THE SAME ROUTE.

OP.8323874. (2) ABRAHAMS MOHAMED NAZEEM MN ID NO 6904245132086. (3) DISTRICT: CAPE TOWN. POSTAL ADDRESS: 42 GOODWOOD STREET, GOODWOOD, 7460. (4) NEW APPLICATION. (5) 1 X 4 PASSENGERS. (6) THE CONVEYANCE OF OTHER. (7) AUTHORITY: METERED TAXI

FROM 35 FENTON ROAD, SALT RIVER TO POINTS WITHIN RADIUS OF 35 KILOMETRES AND RETURN.

OP.8323919. (2) NDABEZIMBI SABELO S ID NO 7401165532089. (3) DISTRICT: WYNBERG. POSTAL ADDRESS: C73B SITE C, KHAYELITSHA, 7784. (4) ADDITIONAL AUTHORITY, PERMIT NO. 1790603/4 FROM NDABEZIMBI SABELO S (15 X PASSENGERS, DISTRICT: WYNBERG). (5) 1 X 15 PASSENGERS. (6) THE CONVEYANCE OF TAXI PASSENGERS. (7) AUTHORITY:

PERMIT NO. 1790603/4

F22 KHAYELITSHA - LANGA

F23 KHAYELITSHA - LANGA

E79 KUWAIT - HARARE

E80 KUWAIT - MAKAZA

E81 KUWAIT - MACASSAR

ADDITIONAL AUTHORITY

MINIBUS TAXI SERVICE

F9 KHAYELITSHA - DELFT

FROM TAXI RANK IN SITE C KHAYELITSHA, LEFT INTO HOZA AVE, LEFT INTO VANTO AVE, RIGHT INTO LANSDOWNE ROAD, RIGHT INTO SYMPHONY WAY, LEFT INTO MAIN ROAD, RIGHT INTO MENGO STREET, RIGHT INTO MAIN ROAD, INTO WELWITCHIA STREET, RIGHT INTO MAIN ROAD, INTO EINDHOVEN STREET TO TAXI RANK AT DELFT AND RETURN ALONG THE SAME ROUTE.

F10 KHAYELITSHA - WESBANK

FROM TAXI RANK IN SITE C KHAYELITSHA, LEFT INTO HOZA AVE, LEFT INTO VANTO AVE, RIGHT INTO LANSDOWNE ROAD, RIGHT INTO SYMPHONY WAY, LEFT INTO MAIN ROAD, RIGHT INTO MENGO STREET, RIGHT INTO MAIN ROAD, INTO WELWITCHIA STREET, RIGHT INTO MAIN ROAD, INTO EINDHOVEN STREET, INTO MAIN ROAD, RIGHT INTO HINDLE ROAD, LEFT INTO WESBANK MAIN ROAD, RIGHT INTO SILVERSANDS MAIN ROAD TO TAXI RANK AT WESTBANK AND RETURN ALONG THE SAME ROUTE. E98 KHAYELITSHA - UMTATA

FROM THE TAXI RANK AT THE TREK GARAGE IN LANSDOWNE ROAD KHAYELITSHA, LEFT INTO MEW WAY, LEFT ONTO R300, ONTO N1, ALONG N1 TO BEAUFORT WEST, INTO DONKIN STREET, RIGHT INTO VOORTREKKER STREET, INTO R61, ALONG R61 TO ABERDEEN, LEFT ONTO R57 TO GRAAFF REINET, THEN ALONG THE R61 TO QUEENSTOWN, RIGHT INTO ROBERTSON ROAD, RIGHT INTO CALDERWOOD STREET TO TAXI RANK IN CALDERWOOD STREET QUEENSTOWN, INTO R61 TO TAXI RANK IN UMTATA AND RETURN ALONG THE SAME ROUTE.

F55 KHAYELITSHA - KING WILLIAMSTOWN

FROM TAXI RANK AT THE TREK GARAGE IN KHAYELITSHA, INTO LANSDOWNE ROAD, LEFT INTO MEW WAY, RIGHT ONTO N2, ALONG N2 TO KING WILLIAMSTOWN AND RETURN ALONG THE SAME ROUTE.

E97 KHAYELITSHA - MDANTSANE

FROM TAXI RANK AT THE TREK GARAGE IN KHAYELITSHA, INTO LANSDOWNE ROAD, LEFT INTO MEW WAY, RIGHT ONTO N2, ALONG N2 TO PORT ELIZABETH, INTO R72, ALONG R72 TO TAXI RANK IN MDANTSANE AND RETURN ALONG THE SAME ROUTE SUBJECT TO THE CONDITION THAT ON THE FORWARD JOURNEY NO PASSENGERS ARE PICKED -UP AFTER LEAVING KHAYELITSHA AND ON THE RETURN JOURNEY NO PASSENGERS ARE DROPPED-OFF BEFORE REACHING KHAYELITSHA.

E99 KHAYELITSHA - MDANTSANE

FROM THE TREK GARAGE IN LANSDOWNE ROAD KHAYELITSHA, LEFT INTO MEW WAY, LEFT ONTO N2, LEFT ONTO R300, ONTO N1, ALONG N1 TO BEAUFORT WEST, RIGHT INTO R61, ALONG R61 TOWARDS GRAAFF REINETTE, TURN RIGHT TO PORT ELIZABETH, THROUGH JANSENVILLE, SOMERSET EAST, ADELAIDE, FORT BEAUFORT, MADALA, ALICE, KING WILLIAMS TOWN TO MDANTSANE AND RETURN ALONG THE SAME ROUTE SUBJECT TO THE CONDITION THAT ON THE FORWARD JOURNEY NO PASSENGERS ARE PICKED -UP AFTER LEAVING KHAYELITSHA AND ON THE RETURN JOURNEY NO PASSENGERS ARE DROPPED-OFF BEFORE REACHING KHAYELITSHA.

M51 KHAYELITSHA - MATATIELE

FROM TAXI RANK AT THE TREK GARAGE IN LANSDOWNE ROAD KHAYELITSHA, LEFT INTO MEW-WAY, LEFT ONTO R300, ONTO N1 ALONG N1 TO BEAUFORT WEST, INTO DONKIN STREET, RIGHT INTO VOORTREKKER STREET, INTO R61 TO ABERDEEN, LEFT ONTO R57 TO GRAAF REINET, LEFT ONTO N10 TO MIDDELBURG, LEFT ONTO R58 TO STEYNSBURG, MOLTENO, DORDRECHT, ELLIOT, INDWE, MACLAER, MOUNT FLETCHER STRAIGHT TO MATATIELE AND RETURN THE SAME ROUTE.

E20 KHAYELITSHA - TSOLO

FROM TAXI RANK AT THE TREK GARAGE KHAYELITSHA, INTO LANSDOWNE ROAD, LEFT INTO MEW WAY, LEFT ONTO N2, ALONG N2, LEFT ONTO R300 TOWARDS N1, ONTO N1, ALONG N1 TO RICHMOND, RIGHT ONTO R398, ALONG R398 TO MIDDELBURG, ONTO R56, ALONG R56 TO INDWE, RIGHT ONTO R396, ALONG R396 TO TAXI RANK AT TSOLO AND RETURN ALONG THE SAME ROUTE.

F61 KHAYELITSHA - TELLE BRIDGE

FROM TAXI RANK AT TREK GARAGE IN LANSDOWNE ROAD KHAYELITSHA, LEFT INTO MEW WAY, LEFT ONTO N2, ALONG N2 TO R300, ONTO R300 TO N1, ONTO N1 TO COLESBERG, RIGHT ONTO R58 TO LADY GREY, RIGHT ONTO R393 TO STERKSPRUIT ONTO PALMIET AT TELLE BRIDGE AND RETURN ALONG THE SAME ROUTE.

L80 KHAYELITSHA - WILLOWVALE

FROM TAXI RANK AT THE TREK GARAGE IN LANSDOWNE ROAD KHAYELITSHA, LEFT INTO MEW WAY, LEFT ONTO R300, ONTO N1 ALONG N1 TO BEAUFORT WEST, INTO DONKIN STREET, RIGHT INTO VOORTREKKER STREET, INTO R61, ALONG R61 TO ABERDEEN, LEFT ONTO R57 TO GRAAFF REINET, THEN ALONG THE R61 TO QUEENSTOWN, COFIMVABA, TSOMO, NGQAMAKHWE, BUTTERWORTH, IDUTYWA STRAIGHT TO WILLOWVALE AND RETURN.

KHAYELITSHA - EAST LONDON

FROM KHAYELITSHA, LEFT ONTO R300, ONTO N1, ALONG N1, TO BEAUFORT WEST, RIGHT INTO R61 TOWARDS GRAAF REINET, PEASTON, THROUGH JANSENVILLE, SOMERSET, BISHO, MDANTSANE, EAST LONDON AND RETURN THE SAME ROUTE. C38 KHAYELITSHA - QUEENSTOWN

FROM THE TAXI RANK AT THE TREK GARAGE IN LANSDOWNE ROAD KHAYELITSHA, LEFT INTO MEW WAY, LEFT ONTO R300, ONTO N1, ALONG N1 TO BEAUFORT WEST, INTO DONKIN STREET, RIGHT INTO VOORTREKKER STREET, INTO R61, ALONG R61 TO ABERDEEN, LEFT ONTO R57 TO GRAAFF REINET, THEN ALONG THE R61 TO QUEENSTOWN, RIGHT INTO ROBERTSON ROAD, RIGHT INTO CALDERWOOD STREET TO TAXI RANK IN

CALDERWOOD STREET QUEENSTOWN AND RETURN ALONG THE SAME ROUTE. M39 KHAYELITSHA - EAST LONDON

FROM KHAYELITSHA VIA SOMERSET WEST, SWELLENDAM, RIVERSDALE, GEORGE, KNYSNA, HUMANSDORP, PORT ELIZABETH, GRAHAMSTOWN, PEDDIE, KING WILLIAM'S TOWN TO EAST LONDON AND RETURN SUBJECT TO THE CONDITION THAT NO PERSONS MAY BE PICKED UP ON THE FORWARD JOURNEY AFTER LEAVING KHAYELITSHA AND ON THE RETURN JOURNEY NO PERSONS TO BE PICKED UP AFTER LEAVING EAST LONDON AND NOT SET DOWN BEFORE REACHING KHAYELITSHA.

L79 KHAYELITSHA - LADY FRERE

FROM TAXI RANK AT THE TREK GARAGE IN LANSDOWNE ROAD KHAYELITSHA, LEFT INTO MEW WAY, LEFT ONTO R300, ONTO N1 ALONG N1 TO BEAUFORT WEST INTO DONKIN STREET, RIGHT INTO VOORTREKKER STREET, INTO R61, ALONG R61 TO ABERDEEN, LEFT ONTO R57 TO GRAAF REINET, THEN ALONG THE R61 TO QUEENSTOWN, STRAIGHT TO LADY FRERE AND RETURN THE SAME ROUTE.

E9 KHAYELITSHA - EAST LONDON

FROM TAXI RANK AT THE TREK GARAGE IN KHAYELITSHA, INTO LANSDOWNE ROAD, LEFT INTO MEW WAY, RIGHT ONTO N2, ALONG N2 TO KING WILLIAMS TOWN, ALONG N2 TO THE AMALINDA OFF-RAMP IN EAST LONDON, PROCEED ALONG THE OFF-RAMP TO THE STOP STREET, TURN RIGHT INTO VOORTREKKER ROAD AND PROCEED ALONG VOORTREKKER ROAD WHICH BECOMES AMALINDA MAIN ROAD TO THE FRERE HOSPITAL, TURN RIGHT INTO LENNOX ROAD AND PROCEED TO THE 4 WAY STOP AT THE ORIENTAL PLAZA, PROCEED ALONG MILNER ROAD TO THE STOP STREET, TURN RIGHT INTO ST. JOHN'S ROAD TO THE ROBOT, THEN TURN LEFT INTO NORTH WEST EXPRESS WAY, PROCEED ALONG NORTH WEST EXPRESS WAY WHICH BECOMES BUFFALO STREET, TURN INTO EAST LONDON TAXI CITY RANK AND RETURN.

OP.8323921. (2) NDABEZIMBI SABELO S ID NO 7401165532089. (3) DISTRICT: WYNBERG. POSTAL ADDRESS: C73B SITE C, KHAYELITSHA, 7784. (4) ADDITIONAL AUTHORITY, PERMIT NO. 1790421/2 FROM NDABEZIMBI SABELO S (14 X PASSENGERS, DISTRICT: WYNBERG). (5) 1 X 14 PASSENGERS. (6) THE CONVEYANCE OF TAXI PASSENGERS. (7) AUTHORITY:

PERMIT NO. 1790421/2

F22 KHAYELITSHA - LANGA

F23 KHAYELITSHA - LANGA

E79 KUWAIT - HARARE

E80 KUWAIT - MAKAZA

E81 KUWAIT - MACASSAR

.....

ADDITIONAL AUTHORITY

MINIBUS TAXI SERVICE

L80 KHAYELITSHA - WILLOWVALE

FROM TAXI RANK AT THE TREK GARAGE IN LANSDOWNE ROAD KHAYELITSHA, LEFT INTO MEW WAY, LEFT ONTO R300, ONTO N1 ALONG N1 TO BEAUFORT WEST, INTO DONKIN STREET, RIGHT INTO VOORTREKKER STREET, INTO R61, ALONG R61 TO ABERDEEN, LEFT ONTO R57 TO GRAAFF REINET, THEN ALONG THE R61 TO QUEENSTOWN, COFIMVABA, TSOMO, NGQAMAKHWE, BUTTERWORTH, IDUTYWA STRAIGHT TO WILLOWVALE AND RETURN.

KHAYELITSHA - EAST LONDON

FROM KHAYELITSHA, LEFT ONTO R300, ONTO N1, ALONG N1, TO BEAUFORT WEST, RIGHT INTO R61 TOWARDS GRAAF REINET, PEASTON, THROUGH JANSENVILLE, SOMERSET, BISHO, MDANTSANE, EAST LONDON AND RETURN THE SAME ROUTE. C38 KHAYELITSHA - QUEENSTOWN

FROM THE TAXI RANK AT THE TREK GARAGE IN LANSDOWNE ROAD KHAYELITSHA, LEFT INTO MEW WAY, LEFT ONTO R300, ONTO N1, ALONG N1 TO BEAUFORT WEST, INTO DONKIN STREET, RIGHT INTO VOORTREKKER STREET, INTO R61, ALONG R61 TO ABERDEEN, LEFT ONTO R57 TO GRAAFF REINET, THEN ALONG THE R61 TO QUEENSTOWN, RIGHT INTO ROBERTSON ROAD, RIGHT INTO CALDERWOOD STREET TO TAXI RANK IN CALDERWOOD STREET QUEENSTOWN AND RETURN ALONG THE SAME ROUTE. M39 KHAYELITSHA - EAST LONDON

FROM KHAYELITSHA VIA SOMERSET WEST, SWELLENDAM, RIVERSDALE, GEORGE, KNYSNA, HUMANSDORP, PORT ELIZABETH, GRAHAMSTOWN, PEDDIE, KING WILLIAM'S TOWN TO EAST LONDON AND RETURN SUBJECT TO THE CONDITION THAT NO PERSONS MAY BE PICKED UP ON THE FORWARD JOURNEY AFTER LEAVING KHAYELITSHA AND ON THE RETURN JOURNEY NO PERSONS TO BE PICKED UP AFTER LEAVING EAST LONDON AND NOT SET DOWN BEFORE REACHING KHAYELITSHA.

F55 KHAYELITSHA - KING WILLIAMSTOWN

FROM TAXI RANK AT THE TREK GARAGE IN KHAYELITSHA, INTO LANSDOWNE ROAD, LEFT INTO MEW WAY, RIGHT ONTO N2, ALONG N2 TO KING WILLIAMSTOWN AND RETURN ALONG THE SAME ROUTE.

L79 KHAYELITSHA - LADY FRERE

FROM TAXI RANK AT THE TREK GARAGE IN LANSDOWNE ROAD KHAYELITSHA, LEFT INTO MEW WAY, LEFT ONTO R300, ONTO N1 ALONG N1 TO BEAUFORT WEST INTO DONKIN STREET, RIGHT INTO VOORTREKKER STREET, INTO R61, ALONG R61 TO ABERDEEN, LEFT ONTO R57 TO GRAAF REINET, THEN ALONG THE R61 TO QUEENSTOWN, STRAIGHT TO LADY FRERE AND RETURN THE SAME ROUTE.

E9 KHAYELITSHA - EAST LONDON

FROM TAXI RANK AT THE TREK GARAGE IN KHAYELITSHA, INTO LANSDOWNE ROAD, LEFT INTO MEW WAY, RIGHT ONTO N2, ALONG N2 TO KING WILLIAMS TOWN, ALONG N2 TO THE AMALINDA OFF-RAMP IN EAST LONDON, PROCEED ALONG THE OFF-RAMP TO THE STOP STREET, TURN RIGHT INTO VOORTREKKER ROAD AND PROCEED ALONG VOORTREKKER ROAD WHICH BECOMES AMALINDA MAIN ROAD TO THE FRERE HOSPITAL, TURN RIGHT INTO LENNOX ROAD AND PROCEED TO THE 4 WAY STOP AT THE ORIENTAL PLAZA, PROCEED ALONG MILNER ROAD TO THE STOP STREET, TURN RIGHT INTO ST. JOHN'S ROAD TO THE ROBOT, THEN TURN LEFT INTO NORTH WEST EXPRESS WAY, PROCEED ALONG NORTH WEST EXPRESS WAY WHICH BECOMES BUFFALO STREET, TURN INTO EAST LONDON TAXI CITY RANK AND RETURN.

E98 KHAYELITSHA - UMTATA

FROM THE TAXI RANK AT THE TREK GARAGE IN LANSDOWNE ROAD KHAYELITSHA, LEFT INTO MEW WAY, LEFT ONTO R300, ONTO N1, ALONG N1 TO BEAUFORT WEST, INTO DONKIN STREET, RIGHT INTO VOORTREKKER STREET, INTO R61, ALONG R61 TO ABERDEEN, LEFT ONTO R57 TO GRAAFF REINET, THEN ALONG THE R61 TO QUEENSTOWN, RIGHT INTO ROBERTSON ROAD, RIGHT INTO CALDERWOOD STREET TO TAXI RANK IN CALDERWOOD STREET QUEENSTOWN, INTO R61 TO TAXI RANK IN UMTATA AND RETURN ALONG THE SAME ROUTE.

E97 KHAYELITSHA - MDANTSANE

FROM TAXI RANK AT THE TREK GARAGE IN KHAYELITSHA, INTO LANSDOWNE ROAD, LEFT INTO MEW WAY, RIGHT ONTO N2, ALONG N2 TO PORT ELIZABETH, INTO R72, ALONG R72 TO TAXI RANK IN MDANTSANE AND RETURN ALONG THE SAME ROUTE SUBJECT TO THE CONDITION THAT ON THE FORWARD JOURNEY NO PASSENGERS ARE PICKED -UP

AFTER LEAVING KHAYELITSHA AND ON THE RETURN JOURNEY NO PASSENGERS ARE DROPPED-OFF BEFORE REACHING KHAYELITSHA.

E99 KHAYELITSHA - MDANTSANE

FROM THE TREK GARAGE IN LANSDOWNE ROAD KHAYELITSHA, LEFT INTO MEW WAY, LEFT ONTO N2, LEFT ONTO R300, ONTO N1, ALONG N1 TO BEAUFORT WEST, RIGHT INTO R61, ALONG R61 TOWARDS GRAAFF REINETTE, TURN RIGHT TO PORT ELIZABETH, THROUGH JANSENVILLE, SOMERSET EAST, ADELAIDE, FORT BEAUFORT, MADALA, ALICE, KING WILLIAMS TOWN TO MDANTSANE AND RETURN ALONG THE SAME ROUTE SUBJECT TO THE CONDITION THAT ON THE FORWARD JOURNEY NO PASSENGERS ARE PICKED -UP AFTER LEAVING KHAYELITSHA AND ON THE RETURN JOURNEY NO PASSENGERS ARE DROPPED-OFF BEFORE REACHING KHAYELITSHA.

M51 KHAYELITSHA - MATATIELE

FROM TAXI RANK AT THE TREK GARAGE IN LANSDOWNE ROAD KHAYELITSHA, LEFT INTO MEW-WAY, LEFT ONTO R300, ONTO N1 ALONG N1 TO BEAUFORT WEST, INTO DONKIN STREET, RIGHT INTO VOORTREKKER STREET, INTO R61 TO ABERDEEN, LEFT ONTO R57 TO GRAAF REINET, LEFT ONTO N10 TO MIDDELBURG, LEFT ONTO R58 TO STEYNSBURG, MOLTENO, DORDRECHT, ELLIOT, INDWE, MACLAER, MOUNT FLETCHER STRAIGHT TO MATATIELE AND RETURN THE SAME ROUTE.

E20 KHAYELITSHA - TSOLO

FROM TAXI RANK AT THE TREK GARAGE KHAYELITSHA, INTO LANSDOWNE ROAD, LEFT INTO MEW WAY, LEFT ONTO N2, ALONG N2, LEFT ONTO R300 TOWARDS N1, ONTO N1, ALONG N1 TO RICHMOND, RIGHT ONTO R398, ALONG R398 TO MIDDELBURG, ONTO R56, ALONG R56 TO INDWE, RIGHT ONTO R396, ALONG R396 TO TAXI RANK AT TSOLO AND RETURN ALONG THE SAME ROUTE.

F61 KHAYELITSHA - TELLE BRIDGE

FROM TAXI RANK AT TREK GARAGE IN LANSDOWNE ROAD KHAYELITSHA, LEFT INTO MEW WAY, LEFT ONTO N2, ALONG N2 TO R300, ONTO R300 TO N1, ONTO N1 TO COLESBERG, RIGHT ONTO R58 TO LADY GREY, RIGHT ONTO R393 TO STERKSPRUIT ONTO PALMIET AT TELLE BRIDGE AND RETURN ALONG THE SAME ROUTE.

OP.8323922. (2) MARINE DYNAMICS TOURS ID NO 200303126607. (3) DISTRICT: HERMANUS. POSTAL ADDRESS: 5 GEELBEK STREET, KLEINBAAI, GANSBAAI, 7220. (4) NEW APPLICATION. (5) 1 X 13 PASSENGERS. (6) THE CONVEYANCE OF OTHER. (7) AUTHORITY: TOURISTS

FROM PLACE OF BUSINESS SITUATED WITHIN A RADIUS OF 150 KILOMETRES AT 5 GEELBEK STREET, KLEINBAAI TO POINTS WITHIN THE WESTERN CAPE AND RETURN.

OP.8323951. (2) JANTJIES STEPHEN S ID NO 6203245516087. (3) DISTRICT: WYNBERG. POSTAL ADDRESS: 51 YUSUF ARAFAT CRESCENT, MANDELA PARK, KHAYELITSHA, 7784. (4) ADDITIONAL AUTHORITY, PERMIT NO. 1789729/1 FROM JANTJIES STEPHEN S (15 X PASSENGERS, DISTRICT: WYNBERG). (5) 1 X 15 PASSENGERS. (6) THE CONVEYANCE OF TAXI PASSENGERS. (7) AUTHORITY:

PERMIT NO. 1789729/1

28 KHAYELITSHA - MELKBOSSTRAND - KILLARNEY

E79 KUWAIT - HARARE

E80 KUWAIT - MAKAYA

E81 KUWAIT - MACASSAR

ADDITIONAL AUTHORITY

MINIBUS TAXI SERVICE

E98 KHAYELITSHA - UMTATA

FROM THE TAXI RANK AT THE TREK GARAGE IN LANSDOWNE ROAD KHAYELITSHA, LEFT INTO MEW WAY, LEFT ONTO R300, ONTO N1, ALONG N1 TO BEAUFORT WEST, INTO DONKIN STREET, RIGHT INTO VOORTREKKER STREET, INTO R61, ALONG R61 TO ABERDEEN, LEFT ONTO R57 TO GRAAFF REINET, THEN ALONG THE R61 TO QUEENSTOWN, RIGHT INTO ROBERTSON ROAD, RIGHT INTO CALDERWOOD STREET TO TAXI RANK IN CALDERWOOD STREET QUEENSTOWN, INTO R61 TO TAXI RANK IN UMTATA AND RETURN ALONG THE SAME ROUTE.

F55 KHAYELITSHA - KING WILLIAMSTOWN

FROM TAXI RANK AT THE TREK GARAGE IN KHAYELITSHA, INTO LANSDOWNE ROAD, LEFT INTO MEW WAY, RIGHT ONTO N2, ALONG N2 TO KING WILLIAMSTOWN AND RETURN ALONG THE SAME ROUTE.

E97 KHAYELITSHA - MDANTSANE

FROM TAXI RANK AT THE TREK GARAGE IN KHAYELITSHA, INTO LANSDOWNE ROAD, LEFT INTO MEW WAY, RIGHT ONTO N2, ALONG N2 TO PORT ELIZABETH, INTO R72, ALONG R72 TO TAXI RANK IN MDANTSANE AND RETURN ALONG THE SAME ROUTE SUBJECT TO THE CONDITION THAT ON THE FORWARD JOURNEY NO PASSENGERS ARE PICKED -UP AFTER LEAVING KHAYELITSHA AND ON THE RETURN JOURNEY NO PASSENGERS ARE DROPPED-OFF BEFORE REACHING KHAYELITSHA.

E99 KHAYELITSHA - MDANTSANE

FROM THE TREK GARAGE IN LANSDOWNE ROAD KHAYELITSHA, LEFT INTO MEW WAY, LEFT ONTO N2, LEFT ONTO R300, ONTO N1, ALONG N1 TO BEAUFORT WEST, RIGHT INTO R61, ALONG R61 TOWARDS GRAAFF REINETTE, TURN RIGHT TO PORT ELIZABETH, THROUGH JANSENVILLE, SOMERSET EAST, ADELAIDE, FORT BEAUFORT, MADALA, ALICE, KING WILLIAMS TOWN TO MDANTSANE AND RETURN ALONG THE SAME ROUTE SUBJECT TO THE CONDITION THAT ON THE FORWARD JOURNEY NO PASSENGERS ARE PICKED -UP AFTER LEAVING KHAYELITSHA AND ON THE RETURN JOURNEY NO PASSENGERS ARE DROPPED-OFF BEFORE REACHING KHAYELITSHA.

M51 KHAYELITSHA - MATATIELE

FROM TAXI RANK AT THE TREK GARAGE IN LANSDOWNE ROAD KHAYELITSHA, LEFT INTO MEW-WAY, LEFT ONTO R300, ONTO N1 ALONG N1 TO BEAUFORT WEST, INTO DONKIN STREET, RIGHT INTO VOORTREKKER STREET, INTO R61 TO ABERDEEN, LEFT ONTO R57 TO GRAAF REINET, LEFT ONTO N10 TO MIDDELBURG, LEFT ONTO R58 TO STEYNSBURG, MOLTENO, DORDRECHT, ELLIOT, INDWE, MACLAER, MOUNT FLETCHER STRAIGHT TO MATATIELE AND RETURN THE SAME ROUTE.

E20 KHAYELITSHA - TSOLO

FROM TAXI RANK AT THE TREK GARAGE KHAYELITSHA, INTO LANSDOWNE ROAD, LEFT INTO MEW WAY, LEFT ONTO N2, ALONG N2, LEFT ONTO R300 TOWARDS N1, ONTO N1, ALONG N1 TO RICHMOND, RIGHT ONTO R398, ALONG R398 TO MIDDELBURG, ONTO R56, ALONG R56 TO INDWE, RIGHT ONTO R396, ALONG R396 TO TAXI RANK AT TSOLO AND RETURN ALONG THE SAME ROUTE.

F61 KHAYELITSHA - TELLE BRIDGE

FROM TAXI RANK AT TREK GARAGE IN LANSDOWNE ROAD KHAYELITSHA, LEFT INTO MEW WAY, LEFT ONTO N2, ALONG N2 TO R300, ONTO R300 TO N1, ONTO N1 TO COLESBERG, RIGHT ONTO R58 TO LADY GREY, RIGHT ONTO R393 TO STERKSPRUIT ONTO PALMIET AT TELLE BRIDGE AND RETURN ALONG THE SAME ROUTE.

L80 KHAYELITSHA - WILLOWVALE

FROM TAXI RANK AT THE TREK GARAGE IN LANSDOWNE ROAD KHAYELITSHA, LEFT INTO

MEW WAY, LEFT ONTO R300, ONTO N1 ALONG N1 TO BEAUFORT WEST, INTO DONKIN STREET, RIGHT INTO VOORTREKKER STREET, INTO R61, ALONG R61 TO ABERDEEN, LEFT ONTO R57 TO GRAAFF REINET, THEN ALONG THE R61 TO QUEENSTOWN, COFIMVABA, TSOMO, NGQAMAKHWE, BUTTERWORTH, IDUTYWA STRAIGHT TO WILLOWVALE AND RETURN.

KHAYELITSHA - EAST LONDON

FROM KHAYELITSHA, LEFT ONTO R300, ONTO N1, ALONG N1, TO BEAUFORT WEST, RIGHT INTO R61 TOWARDS GRAAF REINET, PEASTON, THROUGH JANSENVILLE, SOMERSET, BISHO, MDANTSANE, EAST LONDON AND RETURN THE SAME ROUTE. C38 KHAYELITSHA - QUEENSTOWN

FROM THE TAXI RANK AT THE TREK GARAGE IN LANSDOWNE ROAD KHAYELITSHA, LEFT INTO MEW WAY, LEFT ONTO R300, ONTO N1, ALONG N1 TO BEAUFORT WEST, INTO DONKIN STREET, RIGHT INTO VOORTREKKER STREET, INTO R61, ALONG R61 TO ABERDEEN, LEFT ONTO R57 TO GRAAFF REINET, THEN ALONG THE R61 TO QUEENSTOWN, RIGHT INTO ROBERTSON ROAD, RIGHT INTO CALDERWOOD STREET TO TAXI RANK IN CALDERWOOD STREET QUEENSTOWN AND RETURN ALONG THE SAME ROUTE. M39 KHAYELITSHA - EAST LONDON

FROM KHAYELITSHA VIA SOMERSET WEST, SWELLENDAM, RIVERSDALE, GEORGE, KNYSNA, HUMANSDORP, PORT ELIZABETH, GRAHAMSTOWN, PEDDIE, KING WILLIAM'S TOWN TO EAST LONDON AND RETURN SUBJECT TO THE CONDITION THAT NO PERSONS MAY BE PICKED UP ON THE FORWARD JOURNEY AFTER LEAVING KHAYELITSHA AND ON THE RETURN JOURNEY NO PERSONS TO BE PICKED UP AFTER LEAVING EAST LONDON AND NOT SET DOWN BEFORE REACHING KHAYELITSHA.

L79 KHAYELITSHA - LADY FRERE

FROM TAXI RANK AT THE TREK GARAGE IN LANSDOWNE ROAD KHAYELITSHA, LEFT INTO MEW WAY, LEFT ONTO R300, ONTO N1 ALONG N1 TO BEAUFORT WEST INTO DONKIN STREET, RIGHT INTO VOORTREKKER STREET, INTO R61, ALONG R61 TO ABERDEEN, LEFT ONTO R57 TO GRAAF REINET, THEN ALONG THE R61 TO QUEENSTOWN, STRAIGHT TO LADY FRERE AND RETURN THE SAME ROUTE.

E9 KHAYELITSHA - EAST LONDON

FROM TAXI RANK AT THE TREK GARAGE IN KHAYELITSHA, INTO LANSDOWNE ROAD, LEFT INTO MEW WAY, RIGHT ONTO N2, ALONG N2 TO KING WILLIAMS TOWN, ALONG N2 TO THE AMALINDA OFF-RAMP IN EAST LONDON, PROCEED ALONG THE OFF-RAMP TO THE STOP STREET, TURN RIGHT INTO VOORTREKKER ROAD AND PROCEED ALONG VOORTREKKER ROAD WHICH BECOMES AMALINDA MAIN ROAD TO THE FRERE HOSPITAL, TURN RIGHT INTO LENNOX ROAD AND PROCEED TO THE 4 WAY STOP AT THE ORIENTAL PLAZA, PROCEED ALONG MILNER ROAD TO THE STOP STREET, TURN RIGHT INTO ST. JOHN'S ROAD TO THE ROBOT, THEN TURN LEFT INTO NORTH WEST EXPRESS WAY, PROCEED ALONG NORTH WEST EXPRESS WAY WHICH BECOMES BUFFALO STREET, TURN INTO EAST LONDON TAXI CITY RANK AND RETURN.

KHAYELITSHA - KING WILLIAMS TOWN

FROM KHAYALITSHA,LEFT INTO MEW WAY, RIGHT ONTO N2, ALONG N2 TO KING WILLIAM'S TOWN AND RETURN ALONG THE SAME ROUTE.

OP.8323953. (2) MACOTHA MASIBULELE M ID NO 9103235991083. (3) DISTRICT: HERMANUS. POSTAL ADDRESS: 9276 ELUXOLWENI STREET, ZWELIHLE, HERMANUS, 7200. (4) NEW APPLICATION. (5) 1 X 7 PASSENGERS. (6) THE CONVEYANCE OF OTHER. (7) AUTHORITY: SCHOLAR

THE CONVEYANCE OF LEARNERS FROM THEIR RESIDENCES SITUATED IN HERMANUS, BOTRIVER, KLEINMOND, CALEDON, GANSBAAI, GRABOUW TO THEIR RESPECTIVE SCHOOLS NAMELY BOSKO CHRISTIAN, NORTHCLIFF HOUSE COLLEGE AND RETURN.

TIME TABLE

MORNINGS 05H00 - 08H00 AFTERNOONS 12H00 - 17H00

OP.8323955. (2) PREMIUM CABS (PTY) LTD ID NO 201321937707. (3) DISTRICT: CAPE TOWN. POSTAL ADDRESS: 29 ST ANDREWS, GREEN WAYS, STRAND, 7140. (4) NEW APPLICATION. (5) 1 X 6 PASSENGERS. (6) THE CONVEYANCE OF OTHER. (7) AUTHORITY: METERED TAXI SERVICE

FROM THE HOLDER'S PLACE OF BUSINESS SITUATED AT 3 INDUSTRY STREET, PAARDEN EILAND TO PLACES WITHIN A RADIUS OF 35 KILOMETRES AND RETURN.

TARIFF INFORMATION:

FLAG FALL : R2.00

RATE PER KILOMETRE : R10.00 WAITING TIME PER HOUR : R48.00

OP.8323956. (2) PREMIUM CABS (PTY) LTD ID NO 201321937707. (3) DISTRICT: CAPE TOWN. POSTAL ADDRESS: 29 ST ANDREWS, GREEN WAYS, STRAND, 7140. (4) NEW APPLICATION. (5) 1 X 6 PASSENGERS. (6) THE CONVEYANCE OF OTHER. (7) AUTHORITY:

SEE APPLICATION NUMBER 8323955 FOR DETAILED ROUTE DESCRIPTION.

OP.8323957. (2) PREMIUM CABS (PTY) LTD ID NO 201321937707. (3) DISTRICT: CAPE TOWN. POSTAL ADDRESS: 29 ST ANDREWS, GREEN WAYS, STRAND, 7140. (4) NEW APPLICATION. (5) 1 X 6 PASSENGERS. (6) THE CONVEYANCE OF OTHER. (7) AUTHORITY: METERED TAXI SERVICE

SEE APPLICATION NUMBER 8323955 FOR DETAILED ROUTE DESCRIPTION.

OP.8323961. (2) BROOKS MARLON BRANDEN MB ID NO 8003245249087. (3) DISTRICT: BELLVILLE. POSTAL ADDRESS: 24 PAARDEBERG WAY, EXT 19, BELHAR, 7493. (4) NEW APPLICATION. (5) 1 X 16 PASSENGERS. (6) THE CONVEYANCE OF TAXI PASSENGERS. (7) AUTHORITY: MINIBUS TAXI SERVICE

244 BELHAR - BELLVILLE

FROM TAXI RANK BELHAR ON THE CNR OR ALABAMA WAY AND HANOVER STREET RIGHT INTO ALABAMA WAY, LEFT INTO BELHAR DRIVE, RIGHT INTO ST. VINCENT DRIVE, RIGHT INTO PROSPECT WAY, LEFT INTO ARUNDEL DRIVE, ACROSS BELHAR DRIVE INTO BLOEMENDAL WAY, RIGHT INTO BATAVIA WAY, LEFT INTO DE MIST STREET, RIGHT INTO ANREITH WAY, LEFT INTO HAARLEM WAY, RIGHT INTO ADAM TAS ROAD, LEFT INTO SONATA WAY, RIGHT INTO SYMPHONY WAY, RIGHT INTO ALABAMA WAY, LEFT INTO BATAVIA WAY, LEFT INTO BUITENGRACHT WAY, LEFT INTO ERICA DRIVE, LEFT INTO CHESTNUT WAY FOLLOW INTO AKKERBOOM WAY, RIGHT INTO AMANDEL ROAD, RIGHT INTO MODDERDAM ROAD, LEFT INTO BELLRAIL WAY, LEFT INTO CHARL MALAN STREET INTO BELLSTAR JUNCTION TAXI RANK BELLVILLE AND RETURN ON THE SAME ROUTE.

OP.8323965. (2) VOYIYA SIMPHIWE S ID NO 7904215486081. (3) DISTRICT: KUILSRIVIER. POSTAL ADDRESS: D44 ZOLA STREET, MFULENI, MFULENI, 7100. (4) NEW APPLICATION. (5) 1 X 14 PASSENGERS. (6) THE CONVEYANCE OF TAXI PASSENGERS. (7) AUTHORITY: O41 MFULENI - ELSIES RIVER

MFULENI TAXI RANK RIGHT INTO NKQUBELANI STREET, RIGHT INTO SAXDAWNS, LEFT INTO HIDLE ROAD, RIGHT INTO R300, LEFT INTO STELLENBOSCH ARTERIAL ACROSS MODDERDAM ROAD, INTO 35TH AVENUE WHICH BECOMES VAN RIEBEECK ROAD, LEFT INTO EPPING AVENUE, OVER 21ST AVENUE, INTO CONSANI ROAD, TO TAXI RANK AT ELSIES RIVER TERMINUS AND RETURN ALONG THE SAME ROUTE.

OP.8323966. (2) OVERLAND BUS SERVICES CC ID NO 200002847123. (3) DISTRICT: WYNBERG. POSTAL ADDRESS: 84 TAURUS ROAD, SURREY ESTATE, ATHLONE, 7764. (4) NEW APPLICATION. (5) 1 X 67 PASSENGERS. (6) THE CONVEYANCE OF PERSONS ON A PARTICULAR BUS ROUTE. (7) AUTHORITY:

CHARTER

FROM PICK UP POINTS WITHIN A RADIUS OF 65 KILOMETRES FROM PLACE OF BUSINESS SITUATED AT 84 TAURUS ROAD, SURREY ESTATE, ATHLONE TO POINTS WITHIN THE REPUBLIC OF SOUTH AFRICA AND RETURN.

SCHOLAR

CONTRACT NO. B/WCED 1551/10: ROUTE NO. T236:

TRANSPORTATION OF 282 LEARNERS OVER A RETURN DISTANCE OF 106.4 KILOMETRES FROM CJ LE ROUX / BERTRAMS, BUSY CORNER, UITVAL WERK / WATERWERKE, KWARANTYN, VLOTTENBERG STATION, VLOTTENBERG SHOP TO JORDAN AND FROM UITWEG, AAN-DEN-WEG, BONFOY, CARISBROOK, OASIS, BY-DEN-WEG / KASTIENJEBERG, SKILPADVLEI / ROOSENDAL, SKOONHEID / CLAEBERG, MEERLUST, LYNEDOCH AND BONTEVLEI TO STELLENZICHT SECONDARY SCHOOL.

OP.8323972. (2) SALIE RASHAAD R ID NO 6109245173086. (3) DISTRICT: WYNBERG. POSTAL ADDRESS: 84B MANENBERG AVENUE, MANENBERG, 7764. (4) ADDITIONAL AUTHORITY, PERMIT NO. 1847977/0 FROM SALIE RASHAAD R (9 X PASSENGERS, DISTRICT: WYNBERG). (5) 1 X 9 PASSENGERS. (6) THE CONVEYANCE OF TAXI PASSENGERS. (7) AUTHORITY:

PERMIT NO. 1847977/0

W44 MANENBERG - VANGATE MALL

ADDITIONAL AUTHORITY

SCHOLAR

THE CONVEYANCE OF LEARNERS FROM RESIDENCES SITUATED IN SHERWOOD PARK, PRIMROSE PARK, MANENBERG, SURREY ESTATE TO THEIR RESPECTIVE SCHOOL NAMELY PORTVUE PRIMARY AND RETURN.

TIME TABLE

MORNING 06H00 - 08H00 AFTERNNON 12H00 - 16H00

OP.8323975. (2) NCUBE-ZOZI GLADYS G ID NO 6212150578081. (3) DISTRICT: SIMONSTAD. POSTAL ADDRESS: P O BOX 26829, IMIZAMO YETHU, HOUT BAY, 7806. (4) NEW APPLICATION. (5) 1 X 4 PASSENGERS. (6) THE CONVEYANCE OF TAXI PASSENGERS. (7) AUTHORITY: O30 IMIZAMO YETHU - HOUT BAY DAY HOSPITAL

FROM MANDELA DRIVE IMIZAMO YETHU LEFT INTO MAIN ROAD RIGHT INTO PRINCESS STREET LEFT INTO VICTORIA ROAD TO HARBOUR AND RIGHT INTO KARBONKEL ROAD TO HOUTBAY DAY HOSPITAL AND RETURN VIA VICTORIA ROAD RESTRICTIONS: NO LOADING OR RANKING ALONG KARBONKEL ROAD ON THE FORWARD JOURNEY, ONLY TO LOAD AT DAY HOSPITAL PASSENGERS BOUND FOR IMIZAMO YETHU, NO RANKING AT DAY HOSPITAL. O31 IMIZAMO YETHU - SHOPRITE HOUT BAY

FROM MANDELA DRIVE IMIZAMO YETHU LEFT INTO MAIN ROAD RIGHT INTO BEACH ROAD LEFT INTO PROMENADE ROAD RIGHT INTO MELKHOUT CRESCENT TO SHOPRITE HOUT BAY AND RETURN ALONG THE SAME ROUTE.

P25 IMIZAMO YETHU - LLANDUDNO

FROM MANDELA DRIVE IMIZAMO YETHU STRAIGHT ACROSS INTO VICTORIA ROAD RIGHT

INTO SUIKER BOSSIE ROAD LEFT INTO LLANDUDNO DRIVE DROP OFF AND RETURN ALONG THE SAME ROUTE. RESTRICTIONS: NO RANKING IN LLANDUDNO, NO TAXIS BEYOND FISHERMAN'S BEND.

OP.8324015. (2) NGOGO ANDA A ID NO 8706305455085. (3) DISTRICT: PAARL. POSTAL ADDRESS: 3373 ZINGISA STREET, POLAR PARK, MBEKWENI, 7646. (4) ADDITIONAL AUTHORITY, PERMIT NO. 1806242/1 FROM NGOGO ANDA A (15 X PASSENGERS, DISTRICT: PAARL). (5) 1 X 15 PASSENGERS. (6) THE CONVEYANCE OF TAXI PASSENGERS. (7) AUTHORITY:

PERMIT NO. 1806242/1

767.MBEKWENI - PAARL

803.MBEKWENI - PAARL

993 MBEKWENI - PAARI

O18.MBEKWENI - PAARL MALL

ADDITIONAL AUTHORITY

CHARTER SERVICE

FROM PICK UP POINTS WITHIN A RADIUS OF 30 KILOMETRES FROM PLACE OF BUSINESS SITUATED AT 3373 ZINGISA STREET, PHOLA PARK, MBEKWENI, PAARL TO POINTYS WITHIN THE REPUBLIC OF SOUTH AFRICA AND RETURN.

MINIBUS SERVICE

K19 MBEKWENI - LADY FRERE

FROM TAXI RANK IN MBEKWENI, RIGHT TO MPHKALASI STREET, RIGHT TO MAFILA STREET, LEFT TO SAND STREET, RIGHT AT MAX GARAGE, RIGHT INTO R303 INTO N1 ALONG N1 TO BEAUFORT WEST VIA WORCESTER, DE DOORNS, TOUWSRIVER, LAINGSBURG, PRINCE ALBERT STATION, LEEU GAMKA INTO DONKIN STREET, RIGHT INTO VOORTREKKER STREET INTO R61, ALONG R61 INTO ABERDEEN, LEFT ONTO R57 TO GRAAFF-REINET, INTO COLLEGE STREET TO CHURCH STREET IN GRAAFF REINET, RIGHT TO CALEDON STREET, ALONG F57 TO MIDDELBURG CAPE INTO MEINTJIES STREET, TURN LEFT TO LOOP STREET, RIGHT TO CHURCH STREET, LEFT TO JUBILEE STREET, ALONG R56 TO STEYNSBURG

THROUGH TO MOLTENO TURN LEFT TO GREY STREET IN DORDRECHT ALONG R56 TO INDWE TURN RIGHT TO R359 INTO LADY FRERE TAXI RANK AND RETURN ALONG THE SAME ROUTE.

OP.8324016. (2) YAWA-MSUTWANA NTOMBENCINCI LILLIAN NL ID NO 6707110618083. (3) DISTRICT: KUILSRIVIER. POSTAL ADDRESS: 40553 GQOBOKA STREET, MAKHAZA, KHAYELITSHA, 7785. (4) ADDITIONAL AUTHORITY, PERMIT NO. 1842429/1 FROM YAWA-MSUTWANA NTOMBENCINCI LILLIAN NL (13 X PASSENGERS, DISTRICT: KUILSRIVIER). (5) 1 X 13 PASSENGERS. (6) THE CONVEYANCE OF TAXI PASSENGERS. (7) AUTHORITY:

PERMIT NO. 1842429/1

M24 MFULENI - CLAREMONT

K32 MFULENI - WYNBERG

E57 MFULENI - PORT ELIZABETH

E56 MFULENI - MACLEAR

E55 MFULENI - UMTATA

M56 MFULENI - TSOLO

P95 MFULENI - GATYANA

Q78 MFULENI - IDUTYWA

T83 MFULENI - EAST LONDON

T84 MFULENI - WILLOWVALE

ADDITIONAL AUTHORITY

K28 MFULENI - ATHLONE

FROM MFULENI TAXI RANK, RIGHT INTO MAIN ROAD, RIGHT INTO LUYOLO STREET, LEFT INTO SCHOOL STREET, RIGHT INTO INCINIBA STREET, LEFT INTO INQILO STREET, RIGHT INTO OLD FAURE ROAD, LEFT INTO MEW WAY, RIGHT INTO N2, LEFT INTO VANGUARD DRIVE, RIGHT INTO KLIPFONTEIN ROAD, LEFT INTO OLD KLIPFONTEIN ROAD, RIGHT INTO DOBSON STREET TO TAXI RANK ATHLONE AND RETURN ALONG THE SAME ROUTE.

K29 MFULENI - MOWBRAY

FROM MFULENI TAXI RANK, RIGHT INTO MAIN ROAD, RIGHT INTO LUYOLO STREET, LEFT INTO SCHOOL STREET, RIGHT INTO INCINIBA DRIVE, RIGHT INTO OLD FAURE ROAD, DELFT INTO MEW WAY, RIGHT ONTO N2, PROCEED ALONG N2, LEFT INTO RAPENBERG/FOREST DRIVE, RIGHT INTO KLIPFONTEIN ROAD WHICH BECOMES DURBAN ROAD, ALONG DURBAN ROAD INTO TAXI RANK AT MOWBRAY AND RETURN ALONG THE SAME ROUTE.

P75 MFULENI - FISH HOEK

FROM MFULENI TAXI RANK RIGHT INTO MAIN ROAD INTO LUYOLO STREET LEFT INTO SCHOOL STREET RIGHT INTO INCINIBA STREET LEFT INTO INQILO STREET RIGHT INTO OLD FAURE ROAD ONTO SWARTKLIP ROAD RIGHT INTO BADEN POWELL DRIVE AROUND TRAFFIC CIRCLE AT PRINCE GEORGE DRIVE INTO ROYAL ROAD INTO BEACH ROAD INTO ATLANTIC ROAD MUIZENBERG LEFT INTO MAIN ROAD TO FISH HOEK MAIN ROAD LEFT INTO SUNRAY INTO BEACH ROAD LEFT INTO TAXI RANK AT FISH HOEK STATION AND RETURN VIA THE SAME ROUTE.

OP.8324020. (2) MAFUYA LUSANDA LUBABALO LL ID NO 7601215818087. (3) DISTRICT: KUILSRIVIER. POSTAL ADDRESS: B 67 TEMBA CRESENT, MFULENI, MFULENI, 7100. (4) NEW APPLICATION. (5) 1 X 15 PASSENGERS. (6) THE CONVEYANCE OF OTHER. (7) AUTHORITY: CHARTER SERVICES

FROM PICK UP POINTS WITHIN A RADIUS OF 50 KILOMETRES FROM PLACE OF BUSINESS SITUATED AT B67 TEMBA CRESCENT, MFULENI TO POINTS WITHIN THE REPUBLIC OF SOUTH AFRICA AND RETURN.

OP.8324026. (2) QHUZA MBONISI M ID NO 5403055752084. (3) DISTRICT: WYNBERG. POSTAL ADDRESS: 40026 BANINZI STREET, MACASSAR, KHAYELITSHA, 7784 C/O CODETA - KHAYELITSHA CODETA KUWAIT RANK; SOLOMON, TSHUKU AVE; TRUST FUND OFFICE, SITE C; KHAYELITSHA, 7784. (4) ADDITIONAL AUTHORITY, PERMIT NO. 1761539/3 FROM QHUZA MBONISI M (15 X PASSENGERS, DISTRICT: WYNBERG). (5) 1 X 15 PASSENGERS. (6) THE CONVEYANCE OF TAXI PASSENGERS. (7) AUTHORITY:

PERMIT NO. 1761539/3

132 KHAYELITSHA - BELLVILLE

E79 KUWAIT - HARARE

E80 KUWAIT - MAKAYA

E81 KUWAIT - MACASSAR

ADDITIONAL AUTHORITY

S75 KHAYELITSHA - UMTATA

FROM KHAYELITSHA, LEFT INTO LANSDOWNE ROAD, LEFT INTO MEW WAY, LEFT ONTO N2 OFF-RAMP TO THE R300, ONTO N1 TO BEAUFORT WEST INTO DONKIN STREET, RIGHT INTO VOORTREKKER ROAD INTO R61 ALONG R61 TO ABERDEEN, LEFT ONTO R57 TO GRAAFF REINET THEN ALONG THE R61 TO QUEENSTOWN, COFIMVABA, ENGCOBO STRAIGHT TO UMTATA AND RETURN

060 KHAYELITSHA - MDANTSANE

FROM KHAYELITSHA LEFT INTO MEW WAY, LEFT ONTO R300, RIGHT ONTO N1 ALONG N1 TO BEAUFORT WEST RIGHT ONTO R61 TO ABERDEEN, RIGHT ONTO R63 TO KEISKAMMAHOEK, PROCEED ALONG R352 TO TANDALA, LEFT ONTO N2 TO KING WILLIAMS TOWN, RIGHT INTO WELLINGTON STREET TO TAXI RANK IN KING WILLIAMS TOWN, MDANTSANE AND RETURN THE SAME ROUTE.

061 KHAYELITSHA - MDANTSANE

FROM KHAYELITSHA LEFT INTO MEW WAY, RIGHT ONTO N2, PAST SOMERSET WEST, GRABOUW, CALEDON, SWELLENDAM, RIVERSDALE, GEORGE, KNYSNA, HUMANSDORP, PORT ELIZABETH, GRAHAMSTOWN TO FISH RIVER NEAR PEDDIE AND RAY TO KING WILLIAMS TOWN MDANTSANE AND RETURN THE SAME ROUTE.

E99 KHAYELITSHA - MDANTSANE

FROM THE TREK GARAGE IN LANSDOWNE ROAD KHAYELITSHA, LEFT INTO MEW WAY, LEFT ONTO N2, LEFT ONTO R300, ONTO N1, ALONG N1 TO BEAUFORT WEST, RIGHT INTO R61, ALONG R61 TOWARDS GRAAFF REINETTE, TURN RIGHT TO PORT ELIZABETH, THROUGH JANSENVILLE, SOMERSET EAST, ADELAIDE, FORT BEAUFORT, MADALA, ALICE, KING WILLIAMS TOWN TO MDANTSANE AND RETURN ALONG THE SAME ROUTE SUBJECT TO THE CONDITION THAT ON THE FORWARD JOURNEY NO PASSENGERS ARE PICKED -UP AFTER LEAVING KHAYELITSHA AND ON THE RETURN JOURNEY NO PASSENGERS ARE DROPPED-OFF BEFORE REACHING KHAYELITSHA.

M51 KHAYELITSHA - MATATIELE

FROM TAXI RANK AT THE TREK GARAGE IN LANSDOWNE ROAD KHAYELITSHA, LEFT INTO MEW-WAY, LEFT ONTO R300, ONTO N1 ALONG N1 TO BEAUFORT WEST, INTO DONKIN STREET, RIGHT INTO VOORTREKKER STREET, INTO R61 TO ABERDEEN, LEFT ONTO R57 TO GRAAF REINET, LEFT ONTO N10 TO MIDDELBURG, LEFT ONTO R58 TO STEYNSBURG, MOLTENO, DORDRECHT, ELLIOT, INDWE, MACLAER, MOUNT FLETCHER STRAIGHT TO MATATIELE AND RETURN THE SAME ROUTE.

S61 KHAYELITSHA - TSOLO

FROM KHAYELITSHA, LEFT INTO LANSDOWNE ROAD, LEFT INTO MEW WAY, LEFT ONTO N2 OFF-RAMP TO THE R300, ONTO N1 TO BEAUFORT WEST INTO DONKIN STREET, RIGHT INTO VOORTREKKER ROAD INTO R61 TO ABERDEEN, LEFT ONTO R57 TO GRAAFF REINET LEFT ONTO N10 TO MIDDELBURG, LEFT ONOT R58 TO STEYNBURG, MOLTENO, DORDRECHT, ELLIOT, INDWE, MACLEAR, TSOLO AND RETURN ALONG THE SAME ROUTE. S74 KHAYELITSHA - TELLE BRIDGE

FROM KHAYELITSHA, LEFT INTO LANSDOWNE ROAD, LEFT INTO MEW WAY, LEFT ONTO N2 OFF-RAMP TO THE R300, ONTO THE N1 PROCEED ALONG THE N1 TO BEAUFORT WEST, THREE SISTERS, RICHMOND, HANOVER, COLESBURG, VENTERSTAD, BURGERSDORP, ALIWAL NORTH, LADY GREY, RIGHT ONTO R393 TO STERKSPRUIT, PALMIET AT TELLE BRIDGE AND RETURN.

L80 KHAYELITSHA - WILLOWVALE

FROM TAXI RANK AT THE TREK GARAGE IN LANSDOWNE ROAD KHAYELITSHA, LEFT INTO MEW WAY, LEFT ONTO R300, ONTO N1 ALONG N1 TO BEAUFORT WEST, INTO DONKIN STREET, RIGHT INTO VOORTREKKER STREET, INTO R61, ALONG R61 TO ABERDEEN, LEFT ONTO R57 TO GRAAFF REINET, THEN ALONG THE R61 TO QUEENSTOWN, COFIMVABA, TSOMO, NGQAMAKHWE, BUTTERWORTH, IDUTYWA STRAIGHT TO WILLOWVALE AND RETURN.

S37 KHAYELITSHA - EAST LONDON

FROM KHAYELITSHA, LEFT INTO LANSDOWNE ROAD, LEFT INTO MEW WAY, LEFT ONTO N2 OFF-RAMP TO THE R300, ONTO THE N1 PROCEED ALONG THE N1 TO BEAUFORT WEST, RIGHT INTO R61 TOWARDS GRAAF REINET, PEARSON THROUGH JANSENVILLE, SOMERSET EAST, ADELAIDE, ALICE, FORT BEAUFORT, MADALA, KING WILLIAMS TOWN, BISHO, MDANTSANE, EAST LONDON AND RETURN ALONG THE SAME ROUTE. C38 KHAYELITSHA - QUEENSTOWN

FROM THE TAXI RANK AT THE TREK GARAGE IN LANSDOWNE ROAD KHAYELITSHA, LEFT INTO MEW WAY, LEFT ONTO R300, ONTO N1, ALONG N1 TO BEAUFORT WEST, INTO DONKIN STREET, RIGHT INTO VOORTREKKER STREET, INTO R61, ALONG R61 TO ABERDEEN, LEFT ONTO R57 TO GRAAFF REINET, THEN ALONG THE R61 TO QUEENSTOWN, RIGHT INTO ROBERTSON ROAD, RIGHT INTO CALDERWOOD STREET TO TAXI RANK IN CALDERWOOD STREET QUEENSTOWN AND RETURN ALONG THE SAME ROUTE. O64 KHAYELITSHA - EAST LONDON

FROM KHAYELITSHA, LEFT INTO MEW WAY, RIGHT ONTO N2, PAST SOMERSET WEST, GRABOUW, CALEDON, SWELLENDAM, RIVERSDALE, GEORGE, KNYSNA, HUMANSDORP, PORT ELIZABETH, GRAHAMSTOWN, FORT BEAUFORT, ALICE, KING WILLIAMS TOWN, MDANTSANE TO EAST LONDON AND RETURN THE SAME ROUTE.

F55 KHAYELITSHA - KING WILLIAMS TOWN

FROM TAXI RANK AT THE TREK GARAGE IN KHAYELITSHA, INTO LANSDOWNE ROAD, LEFT INTO MEW WAY, RIGHT ONTO N2, ALONG N2 TO KING WILLIAMSTOWN AND RETURN ALONG THE SAME ROUTE.

L79 KHAYELITSHA - LADY FRERE

FROM TAXI RANK AT THE TREK GARAGE IN LANSDOWNE ROAD KHAYELITSHA, LEFT INTO MEW WAY, LEFT ONTO R300, ONTO N1 ALONG N1 TO BEAUFORT WEST INTO DONKIN STREET, RIGHT INTO VOORTREKKER STREET, INTO R61, ALONG R61 TO ABERDEEN, LEFT ONTO R57 TO GRAAF REINET, THEN ALONG THE R61 TO QUEENSTOWN, STRAIGHT TO LADY FRERE AND RETURN THE SAME ROUTE.

E9 KHAYELITSHA - EAST LONDON

FROM TAXI RANK AT THE TREK GARAGE IN KHAYELITSHA, INTO LANSDOWNE ROAD, LEFT INTO MEW WAY, RIGHT ONTO N2, ALONG N2 TO KING WILLIAMS TOWN, ALONG N2 TO THE AMALINDA OFF-RAMP IN EAST LONDON, PROCEED ALONG THE OFF-RAMP TO THE STOP STREET, TURN RIGHT INTO VOORTREKKER ROAD AND PROCEED ALONG VOORTREKKER ROAD WHICH BECOMES AMALINDA MAIN ROAD TO THE FRERE HOSPITAL, TURN RIGHT INTO LENNOX ROAD AND PROCEED TO THE 4 WAY STOP AT THE ORIENTAL PLAZA, PROCEED ALONG MILNER ROAD TO THE STOP STREET, TURN RIGHT INTO ST. JOHN'S ROAD TO THE ROBOT, THEN TURN LEFT INTO NORTH WEST EXPRESS WAY, PROCEED ALONG NORTH WEST EXPRESS WAY WHICH BECOMES BUFFALO STREET, TURN INTO EAST LONDON TAXI CITY RANK AND RETURN.

OP.8324027. (2) KANYI ANDILE CROMWELL AC ID NO 6806175625080. (3) DISTRIK: WYNBERG. POSADRES: NO 3 JOE SLOVO, MANDELA PARK, KHAYELITSHA, 7784 P/A CODETA - KHAYELITSHA CODETA KUWAIT RANK; SOLOMON, TSHUKU AVE; TRUST FUND OFFICE, SITE C; KHAYELITSHA, 7784. (4) ADDITIONAL AUTHORITY, PERMIT NO. 1845297/0 VAN KANYI ANDILE CROMWELL AC (14

X PASSASIERS, DISTRIK: WYNBERG). (5) 1 X 14 PASSASIERS. (6) DIE VERVOER VAN TAXI PASSASIERS. (7) MAGTIGING:

PERMIT NO. 1845297/0

E10 KHAYELITSHA - ELSIES RIVER

E11 KHAYELITSHA - PAROW RAILWAY STATION PAROW

E12 KHAYELITSHA - TYGERBERG RAILWAY STATION PAROW

E79 KUWAIT - HARARE

E80 KUWAIT - MAKAZA

M50 KHAYELITSHA - MONTE VISTA

M45 KHAYELITSHA - PANORAMA

K60 KHAYELITSHA - GOODWOOD

ADDITIONAL AUTHORITY

L80 KHAYELITSHA - WILLOWVALE

FROM TAXI RANK AT THE TREK GARAGE IN LANSDOWNE ROAD KHAYELITSHA, LEFT INTO MEW WAY, LEFT ONTO R300, ONTO N1 ALONG N1 TO BEAUFORT WEST, INTO DONKIN STREET, RIGHT INTO VOORTREKKER STREET, INTO R61, ALONG R61 TO ABERDEEN, LEFT ONTO R57 TO GRAAFF REINET, THEN ALONG THE R61 TO QUEENSTOWN, COFIMVABA, TSOMO, NGQAMAKHWE, BUTTERWORTH, IDUTYWA STRAIGHT TO WILLOWVALE AND RETURN.

S37 KHAYELITSHA - EAST LONDON

FROM KHAYELITSHA, LEFT INTO LANSDOWNE ROAD, LEFT INTO MEW WAY, LEFT ONTO N2 OFF-RAMP TO THE R300, ONTO THE N1 PROCEED ALONG THE N1 TO BEAUFORT WEST, RIGHT INTO R61 TOWARDS GRAAF REINET, PEARSON THROUGH JANSENVILLE, SOMERSET EAST, ADELAIDE, ALICE, FORT BEAUFORT, MADALA, KING WILLIAMS TOWN, BISHO, MDANTSANE, EAST LONDON AND RETURN ALONG THE SAME ROUTE.

C38 KHAYELITSHA - QUEENSTOWN

FROM THE TAXI RANK AT THE TREK GARAGE IN LANSDOWNE ROAD KHAYELITSHA, LEFT INTO MEW WAY, LEFT ONTO R300, ONTO N1, ALONG N1 TO BEAUFORT WEST, INTO DONKIN STREET, RIGHT INTO VOORTREKKER STREET, INTO R61, ALONG R61 TO ABERDEEN, LEFT ONTO R57 TO GRAAFF REINET, THEN ALONG THE R61 TO QUEENSTOWN, RIGHT INTO ROBERTSON ROAD, RIGHT INTO CALDERWOOD STREET TO TAXI RANK IN CALDERWOOD STREET QUEENSTOWN AND RETURN ALONG THE SAME ROUTE.

O64 KHAYELITSHA - EAST LONDON

FROM KHAYELITSHA, LEFT INTO MEW WAY, RIGHT ONTO N2, PAST SOMERSET WEST, GRABOUW, CALEDON, SWELLENDAM, RIVERSDALE, GEORGE, KNYSNA, HUMANSDORP, PORT ELIZABETH, GRAHAMSTOWN, FORT BEAUFORT, ALICE, KING WILLIAMS TOWN, MDANTSANE TO EAST LONDON AND RETURN THE SAME ROUTE.

F55 KHAYELITSHA - KING WILLIAMS TOWN

FROM TAXI RANK AT THE TREK GARAGE IN KHAYELITSHA, INTO LANSDOWNE ROAD, LEFT INTO MEW WAY, RIGHT ONTO N2, ALONG N2 TO KING WILLIAMSTOWN AND RETURN ALONG THE SAME ROUTE.

L79 KHAYELITSHA - LADY FRERE

FROM TAXI RANK AT THE TREK GARAGE IN LANSDOWNE ROAD KHAYELITSHA, LEFT INTO

MEW WAY, LEFT ONTO R300, ONTO N1 ALONG N1 TO BEAUFORT WEST INTO DONKIN STREET, RIGHT INTO VOORTREKKER STREET, INTO R61, ALONG R61 TO ABERDEEN, LEFT ONTO R57 TO GRAAF REINET, THEN ALONG THE R61 TO QUEENSTOWN, STRAIGHT TO LADY FRERE AND RETURN THE SAME ROUTE.

E9 KHAYELITSHA - EAST LONDON

FROM TAXI RANK AT THE TREK GARAGE IN KHAYELITSHA, INTO LANSDOWNE ROAD, LEFT INTO MEW WAY, RIGHT ONTO N2, ALONG N2 TO KING WILLIAMS TOWN, ALONG N2 TO THE AMALINDA OFF-RAMP IN EAST LONDON, PROCEED ALONG THE OFF-RAMP TO THE STOP STREET, TURN RIGHT INTO VOORTREKKER ROAD AND PROCEED ALONG VOORTREKKER ROAD WHICH BECOMES AMALINDA MAIN ROAD TO THE FRERE HOSPITAL, TURN RIGHT INTO LENNOX ROAD AND PROCEED TO THE 4 WAY STOP AT THE ORIENTAL PLAZA, PROCEED ALONG MILNER ROAD TO THE STOP STREET, TURN RIGHT INTO ST. JOHN'S ROAD TO THE ROBOT, THEN TURN LEFT INTO NORTH WEST EXPRESS WAY, PROCEED ALONG NORTH WEST EXPRESS WAY WHICH BECOMES BUFFALO STREET, TURN INTO EAST LONDON TAXI CITY RANK AND RETURN.

S75 KHAYELITSHA - UMTATA

FROM KHAYELITSHA, LEFT INTO LANSDOWNE ROAD, LEFT INTO MEW WAY, LEFT ONTO N2 OFF-RAMP TO THE R300, ONTO N1 TO BEAUFORT WEST INTO DONKIN STREET, RIGHT INTO VOORTREKKER ROAD INTO R61 ALONG R61 TO ABERDEEN, LEFT ONTO R57 TO GRAAFF REINET THEN ALONG THE R61 TO QUEENSTOWN, COFIMVABA, ENGCOBO STRAIGHT TO UMTATA AND RETURN.

O60 KHAYELITSHA - MDANTSANE

FROM KHAYELITSHA LEFT INTO MEW WAY, LEFT ONTO R300, RIGHT ONTO N1 ALONG N1 TO BEAUFORT WEST RIGHT ONTO R61 TO ABERDEEN, RIGHT ONTO R63 TO KEISKAMMAHOEK, PROCEED ALONG R352 TO TANDALA, LEFT ONTO N2 TO KING WILLIAMS TOWN, RIGHT INTO WELLINGTON STREET TO TAXI RANK IN KING WILLIAMS TOWN, MDANTSANE AND RETURN THE SAME ROUTE.

O61 KHAYELITSHA - MDANTSANE

FROM KHAYELITSHA LEFT INTO MEW WAY, RIGHT ONTO N2, PAST SOMERSET WEST, GRABOUW, CALEDON, SWELLENDAM, RIVERSDALE, GEORGE, KNYSNA, HUMANSDORP, PORT ELIZABETH, GRAHAMSTOWN TO FISH RIVER NEAR PEDDIE AND RAY TO KING WILLIAMS TOWN MDANTSANE AND RETURN THE SAME ROUTE.

E99 KHAYELITSHA - MDANTSANE

FROM THE TREK GARAGE IN LANSDOWNE ROAD KHAYELITSHA, LEFT INTO MEW WAY, LEFT ONTO N2, LEFT ONTO R300, ONTO N1, ALONG N1 TO BEAUFORT WEST, RIGHT INTO R61, ALONG R61 TOWARDS GRAAFF REINETTE, TURN RIGHT TO PORT ELIZABETH, THROUGH JANSENVILLE, SOMERSET EAST, ADELAIDE, FORT BEAUFORT, MADALA, ALICE, KING WILLIAMS TOWN TO MDANTSANE AND RETURN ALONG THE SAME ROUTE SUBJECT TO THE CONDITION THAT ON THE FORWARD JOURNEY NO PASSENGERS ARE PICKED -UP AFTER LEAVING KHAYELITSHA AND ON THE RETURN JOURNEY NO PASSENGERS ARE DROPPED-OFF BEFORE REACHING KHAYELITSHA.

M51 KHAYELITSHA - MATATIELE

FROM TAXI RANK AT THE TREK GARAGE IN LANSDOWNE ROAD KHAYELITSHA, LEFT INTO MEW-WAY, LEFT ONTO R300, ONTO N1 ALONG N1 TO BEAUFORT WEST, INTO DONKIN STREET, RIGHT INTO VOORTREKKER STREET, INTO R61 TO ABERDEEN, LEFT ONTO R57 TO GRAAF REINET, LEFT ONTO N10 TO MIDDELBURG, LEFT ONTO R58 TO STEYNSBURG, MOLTENO, DORDRECHT, ELLIOT, INDWE, MACLAER, MOUNT FLETCHER STRAIGHT TO MATATIELE AND RETURN THE SAME ROUTE.

S61 KHAYELITSHA - TSOLO

FROM KHAYELITSHA, LEFT INTO LANSDOWNE ROAD, LEFT INTO MEW WAY, LEFT ONTO N2 OFF-RAMP TO THE R300, ONTO N1 TO BEAUFORT WEST INTO DONKIN STREET, RIGHT

INTO VOORTREKKER ROAD INTO R61 TO ABERDEEN, LEFT ONTO R57 TO GRAAFF REINET LEFT ONTO N10 TO MIDDELBURG, LEFT ONOT R58 TO STEYNBURG, MOLTENO, DORDRECHT, ELLIOT, INDWE, MACLEAR, TSOLO AND RETURN ALONG THE SAME ROUTE. S74 KHAYELITSHA - TELLE BRIDGE

FROM KHAYELITSHA, LEFT INTO LANSDOWNE ROAD, LEFT INTO MEW WAY, LEFT ONTO N2 OFF-RAMP TO THE R300, ONTO THE N1 PROCEED ALONG THE N1 TO BEAUFORT WEST, THREE SISTERS, RICHMOND, HANOVER, COLESBURG, VENTERSTAD, BURGERSDORP, ALIWAL NORTH, LADY GREY, RIGHT ONTO R393 TO STERKSPRUIT, PALMIET AT TELLE BRIDGE AND RETURN.

OP.8324032. (2) BERGSTEDT BASIL PETER BP ID NO 4107115099086. (3) DISTRICT: CAPE TOWN. POSTAL ADDRESS: LANGSTRAAT 82, CLOETESVILLE, STELLENBOSCH, 7600. (4) ADDITIONAL AUTHORITY, PERMIT NO. 1801386/0 FROM BERGSTEDT BASIL PETER BP (15 X PASSENGERS, DISTRICT: CAPE TOWN). (5) 1 X 15 PASSENGERS. (6) THE CONVEYANCE OF OTHER. (7) AUTHORITY:

PERMIT NO. 1801386/0

CHARTER SERVICE

FROM POINTS SITUATED WITHIN A RADIUS OF 30 KM FROM PLACE OF BUSINESS AT 82 LONG STREET, CLOETESVILLE, STELLENBOSCH TO POINTS SITUATED WITHIN THE BOUNDARIES OF THE REPUBLIC OF SOUTH AFRICA AND RETURN. STAFF SERVICE

STAFF TRANSPORT:- STAFF IN THE EMPLOY OF FEDICS FROM STUDENT HOSTELS SITUATED IN STELLENBOSCH TO THEIR RESIDENCES SITUATED IN THE RESIDENTIAL AREAS OF CLOETESVILLE, IDASVALLEY AND KHAYAMNANDI.

TIME TABLES

MONDAY TO FRIDAY 20:00 - 22:00 ADDITIONAL AUTHORITY

STAFF SERVICES

THE CONVEYANCE OF STAFF OR EMPLOYEES FROM THEIR RESIDENCES IN STELLENBOSCH, IDASVALLEY, CLOETESVILLE TO THEIR PLACE OF WORK WESTCAPE BIOTECH (PTY) LTD IN KOELENHOF AND ETURN.

TIMETABLE

PICK UP: 07H00 - 07H50 DROP OFF: 17H30 - 18H30

OP.8324034. (2) SONDLO RICHARD BONISILE RB ID NO 6410045648081. (3) DISTRICT: CAPE TOWN. POSTAL ADDRESS: P.O. BOX 1076, MILNERTON, 7455. (4) NEW APPLICATION. (5) 1 X 15 PASSENGERS. (6) THE CONVEYANCE OF OTHER. (7) AUTHORITY:

CHARTER SERVICE

FROM PICK UP POINTS WITHIN A RADIUS OF 35 KILOMETRES FROM PLACE OF BUSINESS SITUATED IN MILNERTON TO PLACES WITHIN THE REPUBLIC OF SOUTH AFRICA AFRICA AND RETURN.

OP.8324041. (2) DEMESHANA MAXWELL MHLAYIFANI MM ID NO 6401035575087. (3) DISTRICT: PAARL. POSTAL ADDRESS: 2425 NOZALA STREET, MBEKWENI, PAARL, 7626. (4) ADDITIONAL AUTHORITY, PERMIT NO. 510199/10 FROM DEMESHANA MAXWELL MHLAYIFANI MM (15 X PASSENGERS, DISTRICT: PAARL). (5) 1 X 15 PASSENGERS. (6) THE CONVEYANCE OF TAXI PASSENGERS. (7) AUTHORITY:

PERMIT NO. 510199/10

767 - MBEKWENI - PAARL

803 - MBEKWENI - PAARL

ADDITIONAL AUTHORITY

K19 MBEKWENI - LADY FRERE

FROM TAXI RANK IN MBEKWENI, RIGHT TO MPHKALASI STREET, RIGHT TO MAFILA STREET, LEFT TO SAND STREET, RIGHT AT MAX GARAGE, RIGHT INTO R303 INTO N1 ALONG N1 TO BEAUFORT WEST VIA WORCESTER, DE DOORNS, TOUWSRIVER, LAINGSBURG, PRINCE ALBERT STATION, LEEU GAMKA INTO DONKIN STREET, RIGHT INTO VOORTREKKER STREET INTO R61, ALONG R61 INTO ABERDEEN, LEFT ONTO R57 TO GRAAFF-REINET, INTO COLLEGE STREET TO CHURCH STREET IN GRAAFF REINET, RIGHT TO CALEDON STREET, ALONG F57 TO MIDDELBURG CAPE INTO MEINTJIES STREET, TURN LEFT TO LOOP STREET, RIGHT TO CHURCH STREET, LEFT TO JUBILEE STREET, ALONG R56 TO STEYNSBURG

THROUGH TO MOLTENO TURN LEFT TO GREY STREET IN DORDRECHT ALONG R56 TO INDWE TURN RIGHT TO R359 INTO LADY FRERE TAXI RANK AND RETURN ALONG THE SAME ROLLE

A9 MBEKWENI - UMTATA

FROM TAXI RANK IN MBEKWENI, RIGHT INTO MPHAKALASI STREET, RIGHT INTO MAFILA STREET, LEFT INTO SAND STREET, RIGHT AT MAX GARAGE, RIGHT ONTO R303, LEFT ONTO R44, ALONG R44 TO SOMERSET WEST, ONTO N2, ALONG N2 TO SHELL ULTRA CITY UMTATA AND RETURN ALONG THE SAME ROUTE.

A7 MBEKWENI - QUEENSTOWN

FROM TAXI RANK IN MBEKWENI, RIGHT INTO MPHAKALASI STREET, RIGHT INTO MAFILA STREET, LEFT INTO SAND STREET, RIGHT AT MAX GARAGE, RIGHT ONTO R303, ONTO N1, ALONG N1 TO BEAUFORT WEST, INTO DONKIN STREET, RIGHT INTO VOORTREKKER STREET, ONTO R61, ALONG R61 TO ABERDEEN, LEFT ONTO R57 TO GRAAFF REINET, INTO KOLLEGE STREET TO CHURCH STREET GRAAFF REINET, RIGHT TO CALEDON STREET, ALONG R57, THEN ALONG THE R61 TO CRADOCK, INTO MORTIMER STREET CRADOCK, ALONG R32 TO COOKHOUSE, BACK ALONG R32 TO CRADOCK, THEN ALONG R61 TO QUEENSTOWN, RIGHT INTO ROBERTSON ROAD, RIGHT INTO CALDERWOOD STREET TO TAXI RANK IN CALDERWOOD STREET QUEENSTOWN AND RETURN ALONG THE SAME ROUTE. A8 MBEKWENI - COFFEE BAY

FROM TAXI RANK IN MBEKWENI, RIGHT INTO MPHAKALASI STREET, RIGHT INTO MAFILA STREET, LEFT INTO SAND STREET, RIGHT AT MAX GARAGE, RIGHT ONTO R303, ONTO N1, ALONG N1 TO BEAUFORT WEST, INTO DONKIN STREET, RIGHT INTO VOORTREKKER STREET, ONTO R61, ALONG R61 TO ABERDEEN, LEFT ONTO R57 TO GRAAFF REINET, INTO KOLLEGE STREET TO CHURCH STREET GRAAFF REINET, RIGHT TO CALEDON STREET, ALONG R57, THEN ALONG THE R61 TO CRADOCK, INTO MORTIMER STREET CRADOCK, ALONG R32 TO COOKHOUSE, BACK ALONG R32 TO CRADOCK, THEN ALONG R61 TO QUEENSTOWN, RIGHT INTO ROBERTSON ROAD, RIGHT INTO CALDERWOOD STREET TO TAXI RANK IN CALDERWOOD STREET QUEENSTOWN, RIGHT INTO CATHCART ROAD, ALONG R61 THROUGH COFIMVABA, ENCOBO, UMTATA TO COFFEE BAY AND RETURN ALONG THE SAME ROUTE.

A10 MBEKWENI - CALA

FROM TAXI RANK IN MBEKWENI, RIGHT INTO MPHAKALASI STREET, RIGHT INTO MAFILA STREET, LEFT INTO SAND STREET, RIGHT AT MAX GARAGE, RIGHT ONTO R303, ONTO N1, ALONG N1 TO BEAUFORT WEST, INTO DONKIN STREET, RIGHT INTO VOORTREKKER STREET, ONTO R61, ALONG R61 TO GRAAFF REINETT, ALONG R63 TO DIMBAZA, ONTO N2 TO KING WILLIAM'S TOWN, ALONG R30 TO QUEENSTOWN, ALONG R393 TO CALA AND RETURN ALONG THE SAME ROUTE.

CHARTER SERVICES

FROM PICK UP POINTS WITHIN A RADIUS OF 30 KILOMETRES FROM PLACE OF BUSINESS SITUATED AT 2425 NOZALA STREET, PHOLA PARK, MBEKWENI TO POINTS WITHIN THE REPUBLIC OF SOUTH AFRICA AND RETURN.

OP.8324042. (2) DEMESHANA MAXWELL MHLAYIFANI MM ID NO 6401035575087. (3) DISTRICT: PAARL. POSTAL ADDRESS: 2425 NOZALA STREET, MBEKWENI, PAARL, 7626. (4) ADDITIONAL AUTHORITY, PERMIT NO. 1806593/3 FROM DEMESHANA MAXWELL MHLAYIFANI MM (15 X PASSENGERS, DISTRICT: PAARL). (5) 1 X 15 PASSENGERS. (6) THE CONVEYANCE OF TAXI PASSENGERS. (7) AUTHORITY:

PERMIT NO. 1806593/3

767 MBEKWENI - PAARLY

803 MBEKWENI - PAARLKOMBOS

993 MBEKWENI - PAARL

O18 MBEKWENI - PAARL MALL

ADDITIONAL AUTHORITY

K19 MBEKWENI - LADY FRERE

FROM TAXI RANK IN MBEKWENI, RIGHT TO MPHKALASI STREET, RIGHT TO MAFILA STREET, LEFT TO SAND STREET, RIGHT AT MAX GARAGE, RIGHT INTO R303 INTO N1 ALONG N1 TO BEAUFORT WEST VIA WORCESTER, DE DOORNS, TOUWSRIVER, LAINGSBURG, PRINCE ALBERT STATION, LEEU GAMKA INTO DONKIN STREET, RIGHT INTO VOORTREKKER STREET INTO R61, ALONG R61 INTO ABERDEEN, LEFT ONTO R57 TO GRAAFF-REINET, INTO COLLEGE STREET TO CHURCH STREET IN GRAAFF REINET, RIGHT TO CALEDON STREET, ALONG F57 TO MIDDELBURG CAPE INTO MEINTJIES STREET, TURN LEFT TO LOOP STREET, RIGHT TO CHURCH STREET, LEFT TO JUBILEE STREET, ALONG R56 TO STEYNSBURG THROUGH TO MOLTENO TURN LEFT TO GREY STREET IN DORDRECHT ALONG R56 TO INDWE TURN RIGHT TO R359 INTO LADY FRERE TAXI RANK AND RETURN ALONG THE SAME ROUTE.

A9 MBEKWENI - UMTATA

FROM TAXI RANK IN MBEKWENI, RIGHT INTO MPHAKALASI STREET, RIGHT INTO MAFILA STREET, LEFT INTO SAND STREET, RIGHT AT MAX GARAGE, RIGHT ONTO R303, LEFT ONTO R44, ALONG R44 TO SOMERSET WEST, ONTO N2, ALONG N2 TO SHELL ULTRA CITY UMTATA AND RETURN ALONG THE SAME ROUTE.

A7 MBEKWENI - QUEENSTOWN

FROM TAXI RANK IN MBEKWENI, RIGHT INTO MPHAKALASI STREET, RIGHT INTO MAFILA STREET, LEFT INTO SAND STREET, RIGHT AT MAX GARAGE, RIGHT ONTO R303, ONTO N1, ALONG N1 TO BEAUFORT WEST, INTO DONKIN STREET, RIGHT INTO VOORTREKKER STREET, ONTO R61, ALONG R61 TO ABERDEEN, LEFT ONTO R57 TO GRAAFF REINET, INTO KOLLEGE STREET TO CHURCH STREET GRAAFF REINET, RIGHT TO CALEDON STREET, ALONG R57, THEN ALONG THE R61 TO CRADOCK, INTO MORTIMER STREET CRADOCK, ALONG R32 TO COOKHOUSE, BACK ALONG R32 TO CRADOCK, THEN ALONG R61 TO QUEENSTOWN, RIGHT INTO ROBERTSON ROAD, RIGHT INTO CALDERWOOD STREET TO TAXI RANK IN CALDERWOOD STREET QUEENSTOWN AND RETURN ALONG THE SAME ROUTE. A8 MBEKWENI - COFFEE BAY

FROM TAXI RANK IN MBEKWENI, RIGHT INTO MPHAKALASI STREET, RIGHT INTO MAFILA STREET, LEFT INTO SAND STREET, RIGHT AT MAX GARAGE, RIGHT ONTO R303, ONTO N1, ALONG N1 TO BEAUFORT WEST, INTO DONKIN STREET, RIGHT INTO VOORTREKKER STREET, ONTO R61, ALONG R61 TO ABERDEEN, LEFT ONTO R57 TO GRAAFF REINET, INTO KOLLEGE STREET TO CHURCH STREET GRAAFF REINET, RIGHT TO CALEDON

STREET, ALONG R57, THEN ALONG THE R61 TO CRADOCK, INTO MORTIMER STREET CRADOCK, ALONG R32 TO COOKHOUSE, BACK ALONG R32 TO CRADOCK, THEN ALONG R61 TO QUEENSTOWN, RIGHT INTO ROBERTSON ROAD, RIGHT INTO CALDERWOOD STREET TO TAXI RANK IN CALDERWOOD STREET QUEENSTOWN, RIGHT INTO CATHCART ROAD, ALONG R61 THROUGH COFIMVABA, ENCOBO, UMTATA TO COFFEE BAY AND RETURN ALONG THE SAME ROUTE.

A10 MBEKWENI - CALA

FROM TAXI RANK IN MBEKWENI, RIGHT INTO MPHAKALASI STREET, RIGHT INTO MAFILA STREET, LEFT INTO SAND STREET, RIGHT AT MAX GARAGE, RIGHT ONTO R303, ONTO N1, ALONG N1 TO BEAUFORT WEST, INTO DONKIN STREET, RIGHT INTO VOORTREKKER STREET, ONTO R61, ALONG R61 TO GRAAFF REINETT, ALONG R63 TO DIMBAZA, ONTO N2 TO KING WILLIAM'S TOWN, ALONG R30 TO QUEENSTOWN, ALONG R393 TO CALA AND RETURN ALONG THE SAME ROUTE.

642 MBEKWENI - INDWE

FROM TAXI RANK IN MBEKWENI, INTO MPHAKALASI STREET, INTO PHOKENG STREET, RIGHT ONTO R101, LEFT INTO JAN VAN RIEBEECK, RIGHT INTO HUGUENOT STATION TO KLEIN DRAKENSTEIN ROAD, RIGHT INTO SPRINGBOK B P GARAGE, ONTO N1, ALONG N1 TO HANOVER, RIGHT ONTO R32 TO MIDDELBURG, ONTO R56 TO LADY FRERE, ONTO R396 TO INDWE AND RETURN ALONG THE SAME ROUTE.

643 MBEKWENI - KING WILLIAMS TOWN

FROM TAXI RANK IN MBEKWENI, INTO MPHAKALASI STREET, RIGHT INTO PHOKENG STREET, LEFT INTO DROMMEDARIS STREET, INTO OOSBOSCH STREET, LEFT INTO BERGRIVER BOULEVARD, RIGHT INTO LADY GREY STREET, LEFT INTO WATERKANT STREET, INTO NUWE STREET, INTO BREDA STREET, ONTO R303, ONTO N1 TO WORCESTER, INTO HIGH STREET, RIGHT ONTO R60 TO ASHTON, RIGHT AT SWELLENDAM TURN-OFF, ALONG TO SWELLENDAM, LEFT ONTO N2, ALONG N2 TO KING WILLIAMS TOWN AND RETURN ALONG THE SAME ROUTE.

CHARTER SERVICES

FROM PICK UP POINTS WITHIN A RADIUS OF 30 KILOMETRES FROM PLACE OF BUSINESS SITUATED AT 2425 NOZALA STREET, MBEKWENI TO POINTS WITHIN THE REPUBLIC OF SOUTH AFRICA AND RETURN.

OP.8324043. (2) L AND S SHUTTLE SERVICE (PTY) LTD ID NO 201416890607. (3) DISTRICT: WYNBERG. POSTAL ADDRESS: 11 GXIYA STREET, ILITHA PARK, KHAYELITSHA, 7784. (4) NEW APPLICATION. (5) 1 X 9 PASSENGERS. (6) THE CONVEYANCE OF OTHER. (7) AUTHORITY: CHARTER SERVICE

FROM PICK UP POINTS WITHIN A RADIUS OF 35 KILOMETRES FROM PLACE OF BUSINESS SITUATED AT 11 GXIYE STREET, ILITHA PARK, KHAYELITSHA TO POINTS WITHIN THE REPUBLIC OF SOUTH AFRICA AND RETURN.

OP.8324044. (2) L AND S SHUTTLE SERVICE (PTY) LTD ID NO 201416890607. (3) DISTRICT: WYNBERG. POSTAL ADDRESS: 11 GXIYA STREET, ILITHA PARK, KHAYELITSHA, 7784. (4) NEW APPLICATION. (5) 1 X 8 PASSENGERS. (6) THE CONVEYANCE OF OTHER. (7) AUTHORITY:

SEE APPLICATION NUMBER 8324043 FOR DETAILED ROUTE DESCRIPTION.

OP.8324054. (2) JAVED MUHAMMAD AWAIS MA ID NO AM8673252. (3) DISTRICT: CAPE TOWN. POSTAL ADDRESS: 51 JORDAAN STREET, BO KAAP, CAPE TOWN, 8005. (4) NEW APPLICATION. (5) 1 X 5 PASSENGERS. (6) THE CONVEYANCE OF OTHER. (7) AUTHORITY: METERED TAXI

FROM PLACE OF BUSINESS IN 51 JORDAAN STREET, BO-KAAP, CAPE TOWN WITH PICK UP RADIUS OF 5 KILOMETRES TO POINT WITHIN THE WESTERN CAPE AND RETURN.

OP.8324063. (2) CADER MARIAM M ID NO 8907100045085. (3) DISTRICT: WYNBERG. POSTAL ADDRESS: 6 SLANGHOEK ROAD, MANENBERG, 7764. (4) NEW APPLICATION. (5) 1 X 5 PASSENGERS. (6) THE CONVEYANCE OF OTHER. (7) AUTHORITY: METERED TAXI

WITH PICK UP RADIUS OF 10 KILOMETRES FROM PLACE OF BUSINESS AT 6 SLANGHOEK ROAD, MANENBERG TO POINTS SITUATED WITHIN A 50 KILOMETRES RADIUS AND RETURN.

TARIFFS

START (FLAG FALL).....R2, 00

FOR EACH KILOMETRE.....R10, 00

WAITING TIME: FOR EVERY HOUR WAITING TIME.....R48, 00

(ONLY TO BE CHARGED WHEN THE HIRER REQUESTED THE TAXI TO WAIT)

LUGGAGE: FOR THE FIRST 25 KILOGRAMNO CHARGE FOR EVERY EXTRA 25 KILOGRAM OR PART THEREOF ... R1, 00

OP.8324073. (2) MURAMBWI SHUTTLES AND TOURS PTY LTD ID NO 201423468707. (3) DISTRICT: GOODWOOD. POSTAL ADDRESS: CNR 5TH AVENUE AND 12 STREET, HOUSE NO 12 KENSINGTON PLACE, KENSINGTON, 7405. (4) NEW APPLICATION. (5) 1 X 5 PASSENGERS. (6) THE CONVEYANCE OF OTHER. (7) AUTHORITY:

CHARTER SERVICES

FROM PICK UP POINTS WITHIN A RADIUS OF 50 KILOMETRES FROM PLACE OF BUSINESS SITUATED AT THE CORNER OF 5TH AVENUE AND 12 STREET UNIT 12, KENSINGTON TO POINTS WITHIN THE WESTERN CAPE AND RETURN.

OP.8324091. (2) MBALANE SIMON MASIZOLE SM ID NO 6711065725083. (3) DISTRICT: CALEDON. POSTAL ADDRESS: 21 GALJOEN STREET, KLEINMOND, KLEINMOND, 7195. (4) NEW APPLICATION. (5) 1 X 16 PASSENGERS. (6) THE CONVEYANCE OF TAXI PASSENGERS. (7) AUTHORITY: T21 KLEINMOND - GRABOUW

FROM KLEINMOND TAXI RANK TURN LEFT ON R43, TURN LEFT ON R43 TO BOTRIVER TO GRAVEL ROAD, TURN RIGHT ON MAIN ROAD AND LEFT ON WORCESTER STREET TO GRABOUW TAXI RANK AND RETURN ALONG THE SAME ROUTE.

T53 KLEINMOND - BOTRIVIER

FROM KLEINMOND SQUATTTER CAMP RANK TO MAIN ROAD, LEFT ALONG TO MAIN ROAD, TURN LEFT TO BOTRIVER ROAD TURN LEFT TO TAXI RANK AND RETURN ON THE SAME ROUTE.

T54 KLEINMOND - ROOIELS

FROM SQUATTER CAMP TO MAIN ROAD TURN RIGHT ON R44 BETTY'S BAY, PRINGLE BAY, DRUMMOND ARMS, ROOIELS AND RETURN ON THE SAME ROUTE.

U24 KLEINMOND - MQUANDULI

FROM KLEINMOND TAXI RANK LEFT INTO MAIN ROAD R44 TURN LEFT ONTO R43 AND TURN TO N2 CALEDON, SWELLENDAM, RIVERSDALE, MOSSEL BAY, GEORGE, KNYSNA, PORT ELIZABETH, GRAHAMSTOWN, KING WILLIAMS TOWN TO R63, KOMGA TURN LEFT TO N2, BUTTERWORTH, IDUTYWA THEN TURN RIGHT INTO VIEDGERSVILLE ALONG AN UNKNOWN ROAD TO MQUANDULI AND RETURN ALONG THE SAME ROUTE. U25 KLEINMOND - MATATIELE

FROM KLEINMOND TAXI RANK TURN LEFT INTO MAIN ROAD R44, TURN LEFT ONTO R43 AND TURN RIGHT TO N2 PROCEED ALONG THE WAY THEN TURN LEFT ONTO R43 ALONG THE R43 THROUGH VILLIERSDORP ONTO THE N1 TO BEAUFORT WEST TURN RIGHT ONTO THE R61 THROUGH STEYNSBURG, MOLTENO, DORDERCHT, INDWE, UGIE, MACLEAR, MOUNT

FLETCHER TO MATATIELE AND RETURN ALONG THE SAME ROUTE. U26 KLEINMOND - UMTATA

FROM KLEINMOND TAXI RANK TURN LEFT INTO MAIN ROAD R44, TURN LEFT ONTO R43 AND TURN RIGHT TO N2 PROCEED ALONG THE WAY THEN TURN LEFT ONTO R43 ALONG THE R43 THROUGH VILLIERSDORP TO WORCESTER AND RIGHT ONTO THE N1 TO BEAUFORT WEST TURN RIGHT ONTO THE R61 TO ABERDEEN LEFT ONTO N10 TO GRAAF REINET THROUGH TO CRADOCK TO TARKASTAD TO NGCOBO TO UMTATA AND RETURN ALONG THE SAME ROUTE.

U27 KLEINMOND - MATATIELE

FROM KLEINMOND TAXI RANK TURN LEFT INTO MAIN ROAD R44, TURN LEFT ONTO R43 AND TURN RIGHT ONTO THE N2, ALONG THE N2 TO KOKSTAD LEFT INTO R56 TO TAXI RANK IN MATATIELE AND RETURN ALONG THE SAME ROUTE.

U28 KLEIMOND - QUMBU

FROM KLEINMOND TAXI RANK TURN LEFT INTO MAIN ROAD R44, TURN LEFT ONTO R43 AND TURN RIGHT ONTO THE N2 LEFT ONTO R43 ALONG R43 THROUGHT VILLIERSDORP PROCEED ALONG THE WAY THEN TURN LEFT ONTO R43 ALONG R43 THROUGH VILLIERSDORP ALONG WORCESTER TO N1, TOUWSRIVIER ALONG BEAUFORT WEST TO GRAAF REINET, CRADOCK, QUEENSTOWN, NGCOBO, UMTATA, N2 TO QUMBU AND RETURN ALONG THE SAME ROUTE.

JOHANNESBURG

Address to which representations must be submitted: The Secretary, Local Road Transportation Board, Private Bag X12, Johannesburg, 2000, and the respective applicant.

Adres waarheen vertoë gerig moet word: Die Sekretaris, Plaaslike Padvervoerraad, Privaat Sak X12, Johannesburg, 2000, en die betrokke applikant.

Full particulars in respect of each application are open to inspection at the Local Road Transportation Board's office.

Volle besonderhede ten opsigte van elke aansoek lê ter insae by die Plaaslike Padvervoerraad se kantoor.

GPGTSHW 696

- 1) AOGPGP0114919 2) TJ THAMANA 7606225365086
- 4) LGPGP0163284 Transfer of OL
- 6)

- 3) 24 AVENUE STAND, 519 VILLIERIA, PRETORIA, 0186 Mamelodi Local Long Distance Taxi Association
- 5) 1 x 14 (Seating)

Gazette Number: GPGTSHW 696 (12 Oct 2015)

- 7.1.) Proposed List of Routes
- 7.1.1.) Minibus taxi-type service
- 7.1.1.1. DENNEBOOM STATION MAIN TAXI RANK (Origin), KWANDEBELE KWA MHLANGA MAIN TAXI RANK* (Destination) GPTSH(MALLDTA)2007.INP(1001MY10021R00056758)FROM DENNEBOOM STATION MAIN TAXI RANK, LOAD, TURN RIGHT INTO TSAMAYA ROAD, PROCEED AND TURN LEFT INTO HANS STRYDOM ROAD, PROCEED STRAIGHT R573, PROCEED AND TURN RIGHT INTO MOLOTO ROAD, PROCEED AND TURN LEFT INTO KWA MHLANGA TAXI RANK, OFFLOAD AND LOAD.

RETURN BACK USING SAME ROUTE.

7.1.1.2. DENNEBOOM STATION MAIN TAXI RANK (Origin), FALBANK MAIN TAXI RANK* (Destination) GPTSH(MALLDTA)2008.INP(1001MY10021S00056759)FROM DENNEBOOM STATION MAIN TAXI RANK, LOAD,
TURN RIGHT INTO TSAMAYA ROAD, PROCEED AND TURN LEFT INTO HANS STRYDOM STREET, PROCEED
STRAIGHT INTO R573, PROCEED AND TURN RIGHT INTO MOLOTO ROAD, PROCEED TO MOLOTO VILLAGE,
OFFLOAD, PROCEED AND TURN INTO R568, PROCEED AND TURN LEFT INTO VALBANK ROAD, PROCEED AND
TURN RIGHT INTO VALBANK MAIN TAXI RANK. OFFLOAD AND LOAD.

RETURN BACK USING SAME ROUTE

7.1.1.3. DENNEBOOM STATION MAIN TAXI RANK (Origin), BRONKHORSPRUIT MAIN TAXI RANK (Destination) GPTSH(MALLDTA)2010.INP(1001MY10020800056761)FROM DENNEBOOM STATION MAIN TAXI RANK, LOAD,
TURN LEFT INTO MASAKHANE ROAD, PROCEED STRAIGHT INTO WATLOO ROAD, TURN LEFT INTO CHURCH
STREET, PROCEED SILVERTON, PROCEED INTO PRETORIA STREET, LOAD, PROCEED AND TURN LEFT INTO
KRUGER STREET, PROCEED AND TURN RIGHT INTO BRONKHOSPRUIT MAIN TAXI RANK, OFFLAOD AND LOAD,

RETURN USING THE SAME ROUTE.

7.1.1.4. DENNEBOOM STATION MAIN TAXI RANK (Origin), MACHIDING MAIN TAXI RANK* (Destination) GPTSH(MALLDTA)2006.INP(1001MY10021Q00056755)FROM DENNEBOOM STATION MAIN TAXI RANK, LOAD,
TURN RIGHT INTO TSAMAYA ROAD, TURN LEFT INTO HANS STRYDOM ROAD, PROCEED STRAIGHT INTO R573,
PROCEED AND TURN RIGHT INTO MOLOTO ROAD, PROCEED AND PASS KWA MHLANGA, PROCEED AND TURN
RIGHT INTO DENILTON TAXI RANK, OFFLOAD ONLY, PROCEED AND TURN RIGHT INTO MOLOTO ROAD,
PROCEED AND TURN LEFT INTO MACHIDING ROAD, PROCEED AND TURN RIGHT INTO MACHIDING MAIN TAXI
RANK. OFFLOAD AND LOAD.

RETURN BACK USING SAME ROUTE:

- 7.1.1.5. DENNEBOOM STATION MAIN TAXI RANK (Origin), MAMELODI DENNEBOOM TAXI RANK (Destination) GPTSH(MALLDTA)2005(1001MY1001KB00056751)FROM DENNEBOOM TAXI RANK TURN RIGHT INTO TSAMAYA
 ROAD , PROCEED AND TURN RIGHT INTO SHILOVANE STREET , PROCEED AND TURN LEFT INTO HANS
 STRYDOM STREET , PROCEED AND TURN RIGHT INTO HECTOR PETERSON , PROCEED AND PASS PHASE 5
 SECTION , PROCEED TO SECTION 11 ,OFFLOAD AND LOAD , PROCEED TO SECTION EXTENTION 22 ,
 OFFLOAD AND LOAD AFTER TRAFFIC CIRCLE
 MAKE A U-TURN INTO HECTOR PETERSON AND
 RETURN USING THE SAME ROUTE.
- 7.1.1.6. DENNEBOOM STATION MAIN TAXI RANK (Origin), MAMELODI DENNEBOOM TAXI RANK (Destination) GPTSH(MALLDTA)2004(1001MY1001KB00056750)FROM DENNEBOOM TAXI RANK, LOAD AND TURN RIGHT INTO TSAMAYA ROAD, OFFLOAD AND LOAD, PROCEED TO MAHUBE VALLEY, TURN RIGHT INTO BOKAMOSO ROAD, OFFLOAD AND LOAD, PROCEED AND TURN RIGHT INTO HECTOR PETERSON STREET, OFFLOAD AND LOAD, PROCEED AND TURN LEFT INTO TSAMAYA ROAD, OFFLOADN AND LOAD ALONG THE WAY, AND TURN LEFT INTO DENNEBOOM TAXI RANK, OFFLOAD AND LOAD.

RETURN USING SAME ROUTE

7.1.1.7. DENNEBOOM STATION MAIN TAXI RANK (Origin), MAMELODI DENNEBOOM TAXI RANK (Destination) GPTSH(MALLDTA)2003(1001MY1001KB00056749)FROM DENNEBOOM TAXI RANK LOAD AND PROCEED AND
TURN RIGHT INTO TSAMAYA, PROCEED AND TURN RIGHT INTO BUFFERZONE SECTION, OFFLOAD AND LOAD,

1

PROCEED TO IKAGENG SECTION, OFFLOAD AND LOAD, PROCEED TO EXTENTION 6, OFFLOAD AND LOAD ALL THE WAY, PROCEED TO EXTENTION 5, OFFLOAD AND LOAD.

RETURN ROUTE, FROM EXTENTION 5 TO DENNEBOOOM, FROM EXTENTION FIVE LOAD, RETURN USING THE SAME ROUTE, LOADING AND OFFLOADING ALL THE WAY.

7.1.1.8. DENNEBOOM STATION MAIN TAXI RANK (Origin), Pretorius & Van Der Waldt (Pretorius & Van Der Waldt) (Destination) - GPTSH(MALLDTA)2002(1001MY1000L800056748)FROM DENNEBOOM STATION MAIN TAXI RANK, LOAD, TURN LEFT INTO MASAKHANE ROAD, PROCEED STRAIGHT INTO WATLOO ROAD, TURN RIGHT INTO PRETORIA STREET, PROCEED TO SILVERTON, OFFLOAD AND LOAD, PROCEED STRAIGHT INTO CHURCH STREET, OFFLOAD AND LOAD, PROCEED AND TURN RIGHT INTO VAN DER WALT STREET, OFFLOAD AND LOAD.

RETURN ROUTE:

FROM PRETORIA VAN DER WALT STREET INFORMAL TAXI, LOAD, TURN RIGHT INTO BOOM STREET, TURN RIGHT INTO PRINSLOO STREET, PROCEED AND TURN LEFT INTO CHURCH STREET,...PROCEED USING THE SAME ROUTE BACK TO DENNEBOOM STATION MAIN TAXI RANK.

7.1.1.9. DENNEBOOM STATION MAIN TAXI RANK (Origin), BELLE OMBRE MAIN TAXI RANK (Destination) GPTSH(MALLDTA)2001.A1(1001MY1001R900056746)FROM DENNEBOOM STATION MAIN TAXI RANK, LOAD,
TURN LEFT INTO TSAMAYA ROAD, PROCEED INTO STORMVOEL ROAD, PROCEED TO WATLOO STATION,
OFFLOAD AND LOAD, PROCEED TO EERSTERUS STATION, OFFLOAD AND LOAD, PROCEED TO EASTLY
SHOPPING CENTER, OFFLOAD AND LOAD, PROCEED AND TURN LEFT INTO C.R SWART AVENUE, PROCEED
INTO MICHEAL BRINK STREET, PROCEED TO VILLERIA, DROP OFF AN DLOAD, PROCEED TO GEZINA, DROP
OFF AND LOAD, PROCEED AND TURN LEFT INTO HF VERWOERD 9TH AVENUE, DROP OFF AND LOAD,
RIGHT INTO DOCTOR SAVAGE ROAD, PROCEED TO HF VERWOERD HOSPITAL, DROP OFF AND LOAD,
PROCEED AND TURN RIGHT INTO BLOED STREET, PROCEED TO PRINSLOO TAXI RANK, OFFLOAD,
PROCEED TO MARABASTAD/BELLE OMBRE MAIN TAXI RANK, OFFLOAD AND LOAD,

RETURN ROUTE:

FROM MARABASTAD/BELLE OMBRE MAIN TAXI RANK, LOAD, TURN LEFT INTO BOOM STREET, TURN LEFT INTO VOORTEKKER ROAD, PROCEED AND TURN RIGHT INTO FREDERIKA STREET, OFFLOAD AND LOAD, TURN RIGHT INTO FRATES STRET, PROCEED AND TURN LEFT INTO MICHAEL BRINK STREET, OFFLOAD AND LOAD,...CONTINUE USING SAME ROUTE AS TAKEN WHEN COMING TO BELLE OMBRE, ALL THE WAY BACK TO DENNEBOOM STATIO MAIN TAXI RANK.

- 7.1.1.1 DENNEBOOM STATION MAIN TAXI RANK (Origin), BELLE OMBRE MAIN TAXI RANK (Destination) GPTSH(MALLDTA)2001(1001MY1001R900056743)FROM DENNEBOOM STATION MAIN TAXI RANK, LOAD, TURN
 LEFT INTO TSAMAYA ROAD, PROCEED INTO STORMVOEL ROAD, PROCEED TO WATLOO STATION, OFFLOAD
 AND LOAD, PROCEED TO EERSTERUS STATION, OFFLOAD AND LOAD, PROCEED TO EASTLY SHOPPING
 CENTER, OFFLOAD AND LOAD, PROCEED AND TURN LEFT INTO C.R SWART AVENUE, PROCEED TO KILNER
 PARK SHOPPING CENTER, OFFLOAD AND LOAD, PROCEED AND TURN RIGHT INTO SOUTPANSBERG ROAD,
 OFFLOAD AND LOAD, PROCEED TO QUEENSWOOD SHOPPING CENTER, OFFLOAD AND LOAD, PROCEED TO
 RIETEN DALE OLD AGE HOSPITAL, OFFLOAD AND LOAD, PROCEED STRAIGHT INTO DOCTOR SAVAGE ROAD,
 TURN RIGHT INTO BLOED STREET, PROCEED TO BLOED STREET TAXI RANK, OFFLOAD, PROCEED AND TURN
 RIGHT INTO JERUSALEM STREET, OFFLOAD, TURN RIGHT INTO BOOM STREET, OFFLOAD, PROCEED TO
 MARABASTAD/BELLE OMBRE MAIN TAXI RANK, OFFLOAD AND LOAD,
 RETURN BACK USING THE SAME ROUTE.
- 7.1.1.1 DENNEBOOM STATION MAIN TAXI RANK (Origin), Monsterloos (Greater Groblersdal Rural) (Destination) GPTSH(MALLDTA)2011(1001MY520B5S10170127)FROM DENNEBOOM TAXI RANK VIA TSAMAYA ROAD, TURN LEFT AT HANS STRYDJOM ROAD, PROCEED AND JOIN R573 ROAD, TURN RIGHT AT MOLOTO ROAD, PROCEED STRAIGHT PAST KWAMHLANGA, TURN RIGHT AT MOTETI ROAD PAST PHILADELPHIA HOSPITAL. TURN LEFT AT R25 ROAD, PROCEED RIGHT AT R33 ROAD AND PROCEED PAST GROBLERSOAL THROUGH JAN VAN RIEBECK STREET, TURN LEFT AT MOTETEMA ROAD, PROCEED PAST MOTETEMA, PROCEED PAST TAFELKOP, TURN RIGHT AT R759 ROAD PROCEED AND GET INTO MONSERLUS TAXI RANK, OFFLOAD AND LOAD RETURN BACK TO DENNEBOOM TAXI RANK USING THE SAME ROUTE.
- 7.1.1.1 MAMELODI DENNEBOOM TAXI RANK (Origin), Akasia (Northern Pretoria) (Destination) GPTSH(MALLDTA)2012(1001KB1201GG00170129)MAMELODI TO WONDERPARK
 FROM MAMELODI EAST TAXI RANK(MAHUBE) TURN RIGHT INTO HANS STRYDJOM, TURN LEFT
 INTO BAVIAANSPOORT WEG, PROCEED INTO ZAMBESI DRIVE, PROCEED PASS KOLONADE
 SHOPPING COMPLEX OFFLOADING, PROCEED PASS SINOVILLE. OFFLOAD AND PROCEED PASS
 WONDERBOOM STATION, OFFLOAD AND TURN LEFT INTO GERITZ MARITZ STREET, PROCEED AND TURN

LEFT INTO BRITS ROAD, PROCEED AND TURN RIGHT INTO WONDERPARK SHOPPING CENTRE. OFFLOAD AND LOAD, RETURN BACK TO MAMELODI EAST (MAHUBE) TAXI RANK USING THE SAME ROUTE.

1) AOGPGP0116750 2) TS SEGOOA 6008135333083

3) P.O BOX 6994, PREOTRIA, PRETORIA, 0001 Soshanguve Taxi Owners Association

4) not available New OL

5) 1 x 15 (Seating)

6)

Gazette Number: GPGTSHW 696 (12 Oct 2015)

- 7.1.) Proposed List of Routes
- 7.1.1.) Minibus taxi-type service
- 7.1.1.1. SOSHANGUVE RIETGAT MAIN TAXI RANK (Origin), ALL LOCAL OPERATIONS (Destination) GPTSH(SOTOA)3608(10010K1001UN00055571)FROM ALL SECTIONS OF SOSHNGUVE i.e. BLOCKS AA, BB, CC,
 DD, FF, GG, HH, JJ, KK, MM, NN, SS, TT, XX, UU, YY, WW, F, G, L, M, N, P, R, S, T, U, V, W, X, Y AND
 EXTENSIONS 1 13 AND ALL FUTURE EXTENSIONS AND RETURN.
- 7.1.1.2. SOSHANGUVE RIETGAT MAIN TAXI RANK (Origin), WONDERPARK SHOPPING COMPLEX TAXI RANK (Destination) GPTSH(SOTOA)3607.A1(10010K1001UM00055570)FROM SOSHANGUVE RIETGAT MAIN TAXI RANK, LOAD, TURN RIGHT INTO BUITEKANT STREET, PROCEED AND PASS COMMISSIONER STREET, PROCEED ALONG SIDE BLOCK M, OFFLOAD AND LOAD, PROCEED STAIGHT BETWENN BLOCK UU AND WW, OFFLOAD AND LOAD. TURN LEFT INTO M20, TURN RIGHT INTO BLOCK XX, PROCEED INTO BLOCK XX INFORMAL TAXI RANK, LOAD AND OFFLOAD, PROCEED AND TURN LEFT INTO M20, TURN LEFT INTO M20 BETWEEN EXT.4,5, AND 9, PROCEED STRAIGHT INTO TURN RIGHT INTO PIET PRETORIUS STREET, TURN RIGHT INTO ROSSLYN TAXI RANK, LOAD AND OFFLOAD, PROCEED AND TURN RIGHT INTO PIET PRETORIUS STREET, TURN LEFT INTO R566, TURN RIGHT INTO DOREEN STREET, OFFLOAD AND LOAD, TURN LEFT INTO FIRST ROAD, TURN RIGHT INTO HENDRICH STREET, PROCEED AND ENTER WONERPARK SHOPPING COMPLEX INFORMAL TAXI RANK. OFFLOAD AND LOAD.

RETURN USING SAME ROUTE

7.1.1.3. SOSHANGUVE RIETGAT MAIN TAXI RANK (Origin), GA-RANKUWA GEORGE MUKHARI HOSPITAL TAXI RANK (Destination) - GPTSHSOTOA3603(1000MW1000MP00051941)FROM SOSHANGUVE TRANSFER TAXI RANK, LOAD, PROCEED INTO COMMISSIONER STREET, PASS BUITEKANT STREET, PROCEED AND TURN LEFT AT WALTER'S GARAGE, LOAD AND OFFLOAD ALL THE WAY, TURN LEFT INTO LOVEDAY STREET, TURN RIGHT IN BETWEEN BLOCK C AND UX, PROCEED AND TURN LEFT INTO LUCAS MANGOPE HIGHWAY, PROCEED STRAIGHT INTO ZONE 16, PROCEED AND TURN LEFT INTO ZONE 1, TURN LEFT INTO GA-RANKUWA GEORGE MUKHARI HOSPITAL TAXI RANK, OFFLOAD AND LOAD.

RETURN BACK USING THE SAME ROUTE......UP UNTIL SOSHANGUVE TRANSFER TEMPORARY TAXI RANK.

7.1.1.4. SOSHANGUVE RIETGAT MAIN TAXI RANK (Origin), GA-RANKUWA GEORGE MUKHARI HOSPITAL TAXI RANK (Destination) - GPTSHSOTOA3604(1000MW1000MP00051942)FROM SOSHANGUVE TRANSFER TAXI RANK, LOAD, TURN RIGHT INTO BUITEKANT STREET, TURN RIGHT INTO RUTH FIRST STREET, LEFT INTO M17, PROCEED STRAIGHT BETWEEN BLOCK TT AND EXT 1, PASS M20, PROCEED STRAIGHT BETWEEN EXT 8 AND 11, AND FUTURE EXT 15, OFFLOAD AND LOAD ALL THE WAY, TURN RIGHT INTO GA-RANKUWA/ GEORGE MUKHARI HOSPITAL TAXI RANK, OFFLOAD AND LOAD.

RETURN BACK THE SAME ROUTE... UP UNTIL SOSHANGUVE RIETGAT MAIN TAXI RANK.

7.1.1.5. SOSHANGUVE RIETGAT MAIN TAXI RANK (Origin), PRETORIA BLOED STREET MAIN TAXI RANK (Destination) - GPTSHSOTOA3601(1000MW1001FJ00051943)FROM SOSHANGUVE RIETGART MAIN TAXI RANK, LOAD, TURN RIGHT INTO BUITEKANT STREET, PROCEED AND TURN LEFT INTO COMMISSIONER STREET, LOAD, PROCEED INTO R80, PROCEED AND WONDERPARK SHOPPING COMPLEX, PROCEED AND TURN RIGHT INTO D.F MALAN ROAD, LOAD AND OFFLOD, TURN LEFT INTO BOOM STREET, LOAD AND OFFLOAD, PROCEED AND TURN RIGHT INTO SCHUBBART STREET, LOAD AND OFFLOAD, TURN LEFT INTO VERMUELEN STREET, OFFLOAD AND LOAD, TURN LEFT INTO DU TOIT STREET, OFFLOAD AND LOAD, TURN RIGHT INTO BLOED STREET MAIN TAXI RANK. DROP OFF AND LOAD.

RETURN ROUTE

FROM PRETORIA BLOED STREET MAIN TAXI RANK, LOAD, TURN RIGHT INTO BLOED STREET, RIGHT INTO D.F MALAN, PROCEED ON THE SAME ROUTE AS TAKEN ON FORWARD JOURNEY.

7.1.1.6. SOSHANGUVE RIETGAT MAIN TAXI RANK (Origin), PRETORIA BLOED STREET MAIN TAXI RANK (Destination) -

GPTSHSOTOA3601A4(1000MW1001MX00051945)FROM SOSHANGUVE REIGART MAIN TAXI RANK, LOAD, TURN LEFT INTO BUITEKANT STREET, PROCEED TO BLOCK BB, OFF LOAD AND LOAD, PROCEED TO BLOCK FF, LOAD AND OFF LOAD, PROCEED TO BLOCK NN, OFFLOAD AND LOAD, PROCEED TO BLOCK GG AND LL, OFFLOAD AND LOAD, PROCEED AND PASS MANGOPE HIGHWAY, PROCEED TO BLOCK JJ AND HH, LOAD AND OFFLOAD, PROCEED STRAIGHT BETWEEN APLA AND BLOCK HH, OFFLOAD AND LOAD, PROCEED STRAIGHT ALONGSIDE BLOCK HH AND ACA JOE, OFFLOAD AND LOAD, PROCEED TO KOPANONG POLICE STATION, OFFLOAD AND LOAD, PROCEED STRAIGHT ALONG BLOCK GG, OFFLOAD AND LOAD, PROCEED ALONG BLOCK FF, OFFLOAD AND LOAD, PROCEED ALONG BLOCK BB AND BLOCK DD, OFFLOAD AND LOAD, PROCEED STRAIGHT BETWEEN BLOCK AA AND CC, OFFLOAD AND LOAD, PROCEED TO BLOCK G AND F, OFFLOAD AND LOAD, PROCEED BETWEEN BLOCK F ND H, OFFLOAD AND LOAD, TURN LEFT INTO TOTAL GARAGE, OFF LOAD AND LOAD, TURN LEFT INTO COMMISSIONER STREET, OFFLOAD AND LOAD, PROCEED TO TRANSFER TAXI RANK, OFFLOAD AND LOAD, TURN RIGHT INTO R80, PROCEED AND PASS WONDERPARK SHOPPING COMPLEX, PROCEED AND TURN RIGHT INTO D.F MALAN ROAD, LOAD AND OFFLOD, TURN LEFT INTO BOOM STREET, LOAD AND OFFLOAD, PROCEED AND TURN RIGHT INTO SCHUBBART STREET, LOAD AND OFFLOAD, TURN LEFT INTO VERMUELEN STREET, OFFLOAD AND LOAD, PROCEED STRAIGHT AND TURN LEFT INTO BEATRICE STREET, OFFLOAD AND LOAD, TURN LEFT INTO SOUTSPANBERG ROAD, OFFLOAD AND LOAD, PROCEED INTO DR SALVAGE ROAD, TURN RIGHT INTO BLOED STREET, PROCEED AND TURN RIGHT INTO PRETORIA BLOED STREET MAIN TAXI RANK OFF LOAD AND LOAD.

RETURN ROUTE:

FROM PRETORIA BLOED STREETMAIN TAXI RANK, LOAD, TURN RIGHT INTO BLOED STREET, PROCEED AND TURN RIGHT INTO DF MALAN DRIVE, PROCEED ON SAME ROUTE AS TAKEN WHEN COMING, UP TO RIETGAT TAXI RANK.

7.1.1.7. SOSHANGUVE RIETGAT MAIN TAXI RANK (Origin), PRETORIA BLOED STREET MAIN TAXI RANK (Destination) - GPTSHSOTOA3601A1(1000MW1001MX00051946)ALTERNATIVE ROUTE:A1
FROM MABOPANE STATION REITGART TAXI RANK, LOAD, TURN LEFT INTO BUITEKANT STREET, TURN RIGHT INTO MASHAMAITE FOURWAY STOP, PROCEED TO BLOCK BB AND FF, LOAD AND OFFLOAD, PROCEED TO BLOCK KK, LOAD AND OFFLOAD, TURN LEFT INTO SOUTPAN ROAD,LOAD AND OFFLOAD, PROCEED AND TURN RIGHT INTO SOSHANGUVE BLOCK T, LOAD AND OFFLOAD, PROCEED TO BLOCK V, LOAD AND OFFLOAD, TURN RIGHT INTO LUCAS MANGOPE HIGHWAY, TURN LEFT INTO BLOCK W AND BLOCK S, PROCEED STRAIGHT BETWEEN BLOCK X AND BLOCK R, LOAD AND OFFLOAD, PROCEED TO BLOCK Y AND BLOCK P, LOAD AND OFFLOAD, TURN RIGHT BETWEEN BLOCK MM AND BLOCK P, LOAD AND OFFLOAD, TURN LEFT INTO M35 (SOUTPAN ROAD), LOAD AND OFFLOAD, PROCEED AND TURN LEFT INTO R566, LOAD AND OFFLOAD, TURN RIGHT INTO LAVENDER STREET, LOAD AND OFFLOAD, TURN RIGHT INTO DOCTOR SAVAGE ROAD, OFFLOAD AND LOAD, TURN RIGHT INTO PRETORIA BLOED STREET MAIN TAXI RANK. LOAD AND OFFLOAD.

RETURN ROUTE

FROM BLOED STREET MAIN TAXI RANK. LOAD, TURN RIGHT INTO BLOED STREET, TURN RIGHT INTO VAN DER WALT STREET, TURN RIGHT INTO BOOM STREET, TURN LEFT INTO DOCTOR SAVAGE STREET, CONTINUE ON SAME ROUTE AS TAKEN WHEN COMING LOADING AND OFFLOADING FROM THIS POINT.

7.1.1.8. SOSHANGUVE RIETGAT MAIN TAXI RANK (Origin), PRETORIA BLOED STREET MAIN TAXI RANK (Destination) - GPTSHSOTOA3601A3(1000MW1001MX00051947)ALTERNATIVE ROUTE: A3
FROM SOSHANGUVE RIETGAT MAIN TAXI RANK, LOAD, TURN RIGHT INTO BUITEKANT STREET, PROCEED AND PASS COMMISSIONER STREET, TURN RIGHT INTO RUTH FIRST STREET, OFFLOAD AND LOAD, TURN LEFT INTO M17, OFFLOAD AND LOAD, PROCEED AND TURN LEFT INTO M20, PROCEED TO BLOCK XX, LOAD AND OFFLOAD, AND TURN LEFT INTO R80, PROCEED AND TURN LEFT INTO BREMMER STREET, OFFLOAD ONLY, TURN LEFT INTO WILHELEM STREET, OFFLOAD ONLY, TURN LEFT INTO STREET, OFFLOAD, TURN RIGHT INTO D.F MALAN STREET, OFFLOAD, TURN LEFT INTO BOOM STREET, OFFLOAD AND LOAD, PROCEED AND TURN RIGHT INTO BLOE STREET, PROCEED AND TURN RIGHT INTO BLOE STREET, PROCEED AND TURN RIGHT INTO BLOE

RETURN ROUTE:

FORM PRETORIA BLOED STREET MAIN TAXI RANK, LOAD, TURN RIGHT INTO BLOED STREET, TURN RIGHT INTO D.F MALAN STREET,.....PROCEED ON THE SOME ROUTE AS TAKEN WHEN COMING, UP UNTIL SOSHANGUVE REITGAT MAIN TAXI RANK,

7.1.1.9. SOSHANGUVE RIETGAT MAIN TAXI RANK (Origin), PRETORIA BLOED STREET MAIN TAXI RANK (Destination) - GPTSHSOTOA3601A2(1000MW1001MX00051948)ALTERNATIVE ROUTE A2:
FROM SOSHANGUVE RIETGAT MAIN TAXI RANK, LOAD, TURN RIGHT INTO BUITEKANT STREET, PROCEED AND PASS COMMISSIONER STREET, PROCEED ALONG SIDE BLOCK M, OFFLOAD AND LOAD, TURN RIGHT INTO RUTH FIRST, OFFLOAD AND LOAD, TURN LEFT INTO M17 CENTRAL HOUSE ROAD, OFF LOAD AND LOAD, PROCEEDAND TURN LEFT INTO M20 BETWEEN EXT.8 AND 3, PROCEED AND TURN RIGHT INTO M20, BETWEEN EXT.4,5, AND 9, PROCEED STRAIGHT INTO ROSSLYN, PASS R566 INTO DOREEN STREET, OFFLOAD AND LOAD, TURN LEFT INTO FIRST ROAD, TURN RIGHT INTO HENDRICH STREET, PROCEED AND ENTER

WONERPARK SHOPPING COMPLEX, OFFLOAD AND LOAD, TURN LEFT INTO HENDRICH STREET, PROCEED AND TURN LEFT INTO R513, PROCEED STRAIGHT INTO PRETORIA NORTH, OFFLOAD AND LOAD, TURN LEFT DAN DE WIT NEL, OFFLOAD AND LOAD, TURN RIGHT INTO GERT MARITZ STREET, LOAD AND OFFLOAD, TURN LEFT INTO EMILY HOPHOUSE STREET, TURN RIGHT PRETORIA NORTH SHOPRITE CHECKERS TEMPORARY ALLOCATED TAXI RANK, OFFLOAD AND LOAD, TURN LEFT INTO FERT MARITZ STREET, TURN RIGHT INTO KOOS DE LA REY STREET, OFFLOAD AND LOAD, TURN LEFT INTO RACHEL DE BEER, PROCEED STRAIGHT INTO WONDERBOOM INFORMAL TAXI RANK, DROP OFF AND LOAD, PROCEED INTO PAUL KRUGER STREET, TURN LEFT INTO BOOM STREET, OFFLOAD ONLY, TURN RIGHT INTO ADRIES STREET, OFFLOAD ONLY, LEFT INTO VERMUELEN, OFFFLOAD ONLY, TURN LEFT INTO VAN DER WALT STREET, OFFLOAD ONLY, TURN RIGHT INTO BLOED STREET, PROCEED AND TURN RIGHT INTO BLOED STREET TAXI RANK, OFFLOAD AND LOAD,

RETURN ROUTE:

FROM BLOED STREET MAIN TAXI RANK, LOAD, TURN RIGHT INTO BLOED STREET, TURN RIGHT INTO PAUL KRUGER STREET, PROCEED ON SAME ROUTE AS TAKEN WHEN COMING, UP UNTIL SOSHANGUVE REITGAT MAIN TAXI RANK.

7.1.1.1 SOSHANGUVE TRANSFER TEMPORARY TAXI RANK (Origin), WINTERVELD CHECKERS SHOPPING CENTRE (Destination) - GPTSHSOTOA3602(10010M12056F00052053)FROM SOSHANGUVE TRANSFER TEMPORARY TAXI RANK, LOAD, PROCEED STRAIGHT INTO COMMISSIONER STREET, OFFLOAD AND LOAD, PROCEED TO WALTER, OFFLOAD AND LOAD, PROCEED ALONG BLOCK E AND LEWATE POLICE STATION, OFFLOAD AND LOAD, PROCEED TO MAGATOE, OFFLOAD AND LOAD, PROCEED INTO CHECKERS SHOPPING CENTRE, OFFLOAD AND LOAD.

RETURN BACK USING THE SAME ROUTE.

1) AOGPGP0116792 2) SL APHANE 4501035411084

3) P O BOX 57232, ARCADIA, PRETORIA, 0007 Menlyn Taxi Association

5) 1 x 12 (Seating)

4) not available New OL

6)

Gazette Number: GPGTSHW 696 (12 Oct 2015)

- 7.1.) Proposed List of Routes
- 7.1.1.) Minibus taxi-type service
- 7.1.1.1. BELLE OMBRE STATION MAIN TAXI RANK (Origin), GASFONTEIN MAIN TAXI RANK (Destination) GPTSHMEPTA2302(1001RA1001UI00055451)FROM BELLE-OMBRE STATION MAIN TAXI RANK, LOAD, PROCEED
 INTO SCHUBART STREET, TURN LEFT INTO STRUBEN STREET, PROCEED AND TURN RIGHT INTO PRINSLOO
 STREET SUB-RANK, PROCEED WITH PRINSLOO STREET AND TURN LEFT INTO SCHOEMAN STREET, JOIN
 PARK STREET, LOAD AND OFF-LOAD, TURN RIGHT INTO KIRKNNESS STREET, LOAD AND OFF-LOAD, TURN
 LEFT INTO LYNWOOD ROAD, LOAD AND OFF-LOAD, PROCEED WITH LYNWOOD ROAD AND TURN RIGHT INTO
 GLENWOOD, ROAD LOAD AND OFF-LOAD, JOIN JACQUELINE ROAD AND PROCEED TO GARSFONTEIN
 EXTENSION 10 TAXI RANK, DROP OFF AND LOAD.

RETURN USING SAME ROUTE.

- 7.1.1.2. BELLE OMBRE STATION MAIN TAXI RANK (Origin), FARIE GLEN MAIN TAXI RANK (Destination) GPTSHMEPTA2303(1001RA1001UJ00055453)FROM BELLE-OMBRE STATION MAIN TAXI RANK, LOAD, PROCEED
 INTO SCHUBART STREET, TURN LEFT INTO STRUBEN STREET, PROCEED AND TURN RIGHT INTO PRINSLOO
 STREET SUB-RANK, PROCEED WITH PRINSLOO STREET AND TURN LEFT INTO SCHOEMAN STREET, JOIN
 PARK STREET, LOAD AND OFF-LOAD, TURN RIGHT INTO KIRKNNESS STREET, LOAD AND OFF-LOAD, TURN
 LEFT INTO LYNWOOD ROAD, LOAD AND OFF-LOAD, PROCEED WITH LYNWOOD ROAD AND TURN RIGHT INTO
 ATTERBURY ROAD, OFFLOAD AND LOAD, TURN LEFT INTO CLIFFENDALE ROAD, PROCEED TO OLD FARM
 ROAD, TURN RIGHT INTO OBERON STREET, LOAD AND OFF-LOAD, TURN LEFT INTO ATTERBURY ROAD,
 LOAD AND OFF-LOAD, TURN RIGHT INTO HANS STRYDOM DRIVE. PROCEED AND TURN RIGHT INTO
 ATTEBURY ROAD. SAME ROUTE OPPOSITE TO BELLE-OMBRE
 USING THE SAME ROUTE UP TO SKINNER STREET. PROCEED WITH SKINNER STREET AND TURN RIGHT INTO
 VAN DER WALT STREET. PROCEED AND TURN LEFT INTO BLOED STREET. PROCEED AND TURN LEFT INTO
 JERUSALEM STREET. PROCEED AND TURN RIGHT INTO BOOM STREET. PROCEED AND TURN LEFT INTO
 BEILE-OMBRE STATION MAIN TAXI RANK
- 7.1.1.3. BELLE OMBRE STATION MAIN TAXI RANK (Origin), CONSTANTIA PARK TAXI RANK (Destination) GPTSHMEPTA2304(1001RA1001UK00055454)FROM BELLE-OMBRE STATION MAIN TAXI RANK, LOAD, PROCEED

INTO SCHUBART STREET, TURN LEFT INTO STRUBEN STREET, PROCEED AND TURN RIGHT INTO TO PRINSLOO STREET SUB-RANK, PROCEED WITH PRINSLOO STREET, TURN LEFT INTO RISSIK STREET, LOAD AND OFF-LOAD, PROCEED WITH RISSIK STREET INTO WALKER STREET, LOAD AND OFF-LOAD, PROCEED TO CHARLES STREET, TURN RIGHT INTO FERHESEN STREET, LOAD AND OFF-LOAD AT BROOKLYN SQUARE, JOIN WATERKLOOF ROAD AND TURN LEFT INTO ALBERT STREET, TURN RIGHT INTO DELY ROAD, LOAD AND OFF-LOAD, PROCEED TO LOIS STREET AND TURN LEFT INTO ROSSLYN STREET, LOAD AND OFF-LOAD, TURN RIGHT AT GEN-LOUIS BOTHA DRIVE, TURN LEFT INTO ISSISMUTS STREET, LOAD AND OFF-LOAD, TURN LEFT INTO GARSFONTEIN ROAD, PROCEED TO DELY ROAD, ENTER CONSTANTIA PARK TAXI RANK, OFFLOAD AND LOAD,

FOLLOW THE SAME ROUTE BACK TO BELLE-OMBRE VIA VAN DER WALT STREET, TURN LEFT INTO BLOED STREET, PROCEED AND JOIN JERUSALEM STREET. PROCEED AND TURN RIGHT INTO BOOM STREET. TURN LEFT INTO POTGIETER STREET, PROCEED INTO BELLE OMBRE STATION MAIN TAXI RANK.

- 7.1.1.4. BELLE OMBRE STATION MAIN TAXI RANK (Origin), MORELETA PARK TAXI RANK (Destination) GPTSHMEPTA2305(1001RA1001UL00055456)FROM BELLE-OMBRE STATION MAIN TAXI RANK, LOAD, JOIN
 SCHUBART STREET, TURN LEFT INTO STRUBEN STREET, PROCEED AND TURN RIGHT INTO TO PRINSLOO
 STREET SUB-RANK, PROCEED AND TURN LEFT INTO RISSIK STREET, LOAD AND OFF-LOAD PROCEED TO
 WALKER STREET, LOAD AND OFF-LOAD, PROCEED TO CHARLES STREET, LOAD AND OFF-LOAD, TURN RIGHT
 INTO ATTERBURY ROAD, LOAD AND OFF-LOAD AT MENLYN CENTRE, TURN RIGHT INTO LOIS STREET, TURN
 LEFT INTO GARSFONTEIN ROAD, LOAD AND OFF-LOAD, TURN RIGHT INTO RUBENSTEIN ROAD, LOAD AND
 OFF-LOAD, TURN LEFT INTO WEKKER STREET, LOAD AND OFF-LOAD, TURN RIGHT INTO JACQUES STREET,
 TURN LEFT INTO RUBENSTEIN ROAD, LOAD AND OFF-LOAD, TURN LEFT INTO HANS STRYDOM STREET, TURN
 LEFT INTO GEN. LOUIS BOTHA AVENUE, LOAD AND OFF-LOAD, TURN LEFT INTO GARSFONTEIN ROAD, TURN
 RIGHT INTO LOIS STREET, PROCEED INTO GARSFONTEIN ROAD TO MOOIKLOOF RIDGE, LOAD AND
 OFF-LOAD.
- 7.1.1.5. BELLE OMBRE MAIN TAXI RANK (Origin), WILLOWS SHOPPING COMPLEX INFORMAL TAXI RANK (Destination) GPTSH(MEPTA)2301(1001R91001R300058565)FROM BELLE OMBRE STATION MAINTAXI RANK, LOAD; PROCEED INTO PRINSLOO STREET SUB-RANK, PROCEED WITH PRINSLOO STREET, TURN LEFT INTO SCHOEMAN STREET, JOIN PARK STREET, LOAD AND OFF-LOAD, PROCEED WITH PARK STREET INTO BURNETT STREET OR TURN RIGHT INTO KIRKNESS STREET, LOAD AND OFF-LOAD, TURN LEFT INTO LYNWOOD STREET, LOAD AND OFF-LOAD, PROCEED WITH LYNWOOD ROAD, TURN RIGHT INTO SIMON VERMOOTEN STREET, TURN RIGHT INTO ROSSOUW STREET OR PROCEED STRAIGHT WITH LYNWOOD ROAD TO WAPADRAND.

THE SAME ROUTE BACK TO BELLE-OMBRE. USING SKINNER STREET, TURN RIGHT INTO VAN DER WALT STREET. PROCEED AND TURN LEFT INTO BLOED STREET. PROCEED INTO JERUSALEM STREET. TURN RIGHT INTO BOOM STREET AND TURN LEFT INTO POTGIETER STREET; PROCEED INTO BELLE-OMBRE STATION MAIN TAXI RANK.

- 1) AOGPGP0116837 2) THOMAS NOVUNGA 3512095096088 3) P O BOX 63, MAJANENG, HAMMANSKRAAL, 0407 HAMMANSKRAAL TAXI ORGANISATION
- 4) not available New OL 5) 1 x 15 (Seating)
- Gazette Number: GPGTSHW 696 (12 Oct 2015)
- 7.1.) Proposed List of Routes
- 7.1.1.) Minibus taxi-type service
- 7.1.1.1 HAMMANSKRAAL/(TEMBA CITY) MAIN TAXI RANK (Origin), PRETORIA BLOED STREET RETAIL PARK MAIN TAXI RANK (Destination) GPTSHHATO1401A2(1000NU1001K100051772)ALTERNATIVE ROUTE: A2 FROM TEMBA CITY\HAMMANSKRAAL MAIN TAXI RANK, LOAD, TURN RIGHT INTO MABOPANE ROAD, PROCEED AND TURN LEFT INTO JUBILEE ROAD, PROCEED INTO KANANA, LOAD ONLY, PROCEED TO MOTSUMI BUSH CAMP, LOAD, TURN RIGHT INTO R101 SOUTH, PROCEED TO PETRONELLA, OFFLOAD AND LOAD, PROCEED TO VASFONTEIN, OFFLOAD AND LOAD, PROCEED TO PYRAMID, OFFLOAD AND LOAD, PROCEED TO BON ACCORD, LOAD AND OFFLOAD, PROCEED INTO LAVENDER ROAD, LOAD AND OFFLOAD, TURN LEFT INTO PAUL KRUGER OR MANSFIELD AVENUE, PROCEED AND TURN LEFT BOOM STREET, TURN RIGHT PRINSLOO STREET, OFFLOAD ONLY, TURN LEFT INTO SCHOEMAN STREET, OFFLOAD ONLY, PROCEED AND TURN LEFT INTO BEATRIX STREET, OFFLOAD ONLY, PROCEED INTO PROES STREET, OFFLOAD, TURN RIGHT DU TOIT STREET, PROCEED INTO BLOED STREET, TURN RIGHT INTO VAN DER WALT STREET, PROCEED AND TURN LEFT INTO BLOED STREET RETAIL PARK MAIN TAXI RANK.OFFLOAD AND LOAD.

RETURN ROUTE:

FROM BLOED STREET RETAI PARK MAIN TAXI RANK, LOAD, TURN RIGHT INTO BLOED STREET, TURN RIGHT INTO PAUL KRUGER STREET/MANSFIELD, PROCEED AND TURN RIGHT INTO ONDERSTEPOORT ROAD, PROCEED AND TURNLEFT INTO R101, OFFLOADING AND LOADING, PROCEED TO BON ACCORD, OFFLOAD

AND LOAD, PROCEED TO PYRAMID, OFFLOAD AND LOAD, PROCEED TO VASFONTEIN, OFFLOAD AND LOAD, PROCEED TO PETRONELLA, OFFLOAD AND LOAD, PROCEED AND TURN LEFT INTO MOTSUMI BUSH CAMP ROAD, PROCEED AND TURN RIGHT INOT KANANA ROAD, OFFLOAD ONLY, PROCEED TO JUBILEE ROAD, OFFLOAD, TURN RIGHT INTO MABOPANE ROAD, PROCEED AND TURN LEFT INTO HAMMANSKRAAL/TEMBA CITY MAIN TAXI RANK. OFFLOAD AND LOAD.

7.1.1.2. HAMMANSKRAAL/(TEMBA CITY) MAIN TAXI RANK (Origin), PRETORIA BLOED STREET RETAIL PARK MAIN TAXI RANK (Destination) - GPTSHHATO1401A1(1000NU1001K100051773)ALTERNATIVE: A1 FROM HAMMANSKRAAL/TEMBA CITY MAIN TAXI RANK, LOAD, TURN RIGHT INTO MABOPANE ROAD, PROCEED AND TURN LEFT INTO JUBILEE ROAD, LOAD ONLY, TURN LEFT INTO KUDUBE ROAD, PROCEED AND PASS HAMMANSKRAAL POLICE STATION, TURN RIGHT INTO R101, DO NOT LOAD UP TO DOUGLAS RENS STREET, PROCEED TO PETRONELLA, OFFLOAD AND LOAD, PROCEED TO VASFONTEIN, OFFLOAD AND LOAD, PROCEED TO PYRAMID, OFFLOAD AND LOAD, PROCEED TO BON ACCORD, OFFLOAD AND LOAD, PROCEED AND TURN LEFT INTO VOORTREKKER ROAD, PROCEED AND INTO HENDRIK VERWOERD ROAD, TURN RIGHT INTO SOUTPAN ROAD, OFFLOAD ONLY, PROCEED INTO BLOED STREET, PROCEED AND TURN RIGHT INTO VAN DER WALT STREET, PROCEED AND TURN LEFT INTO PRETORIA BLOED STREET RETAIL PARK MAIN TAXI RANK, OFFLOAD AND LOAD.

RETURN ROUTE:

FROM PRETORIA BLOED STREET RETAIL PARK MAIN TAXI RANK, LOAD, TURN RIGHT INTO BOOM STREET, PROCEED AND TURN LEFT INTO DOCTOR SAVAGE ROAD, PROCEED INTO SOUTPAN ROAD, TURN LEFT INTO VOORTREKKER ROAD, PROCEED LOADING, PROCEED AND JOIN LAVENDER ROAD, PROCEED INTO R101, OFFLOADING AND LOADING, PROCEED TO BON ACCORD, OFFLOAD AND LOAD, PROCEED TO PYRAMID, OFFLOAD AND LOAD, PROCEED TO VASFONTEIN, OFFLOAD AND LOAD, PROCEED AND TURN LEFT INTO DOUGLASRENS ROAD, PROCEED AND TURN LEFT INTO KOPANONG TAXI RANK, OFFLOAD ONLY, PROCEED INTO HERMAN STREET, TURN LEFT INTO R101, PROCEED AND TURN LEFT INTO KUDUBE ROAD, OFFLOAD ONLY, PROCEED AND TURN RIGHT INTO JUBILLE ROAD, OFFLOAD ONLY, TURN RIGHT INTO MABOPANE ROAD, PROCEED AND TURN LEFT INTO TEMBA CITY\ HAMMANSKRAAL MAIN TAXI RANK. DROP OFF AND LOAD.

7.1.1.3. HAMMANSKRAAL MAIN TAXI RANK (Origin), KEKANA GARDENS TEMPORARY ALLOCATED TAXI RANK (Destination) - GPTSHHATO1405(1000NU1204R300051774)FROM HAMMANSKRAAL MAIN TAXI RANK, LOAD, TURN RIGHT INTO HERMAN STREET, PROCEED AND PASS MANDELA SETTLEMENT, PROCEED AND TURN LEFT INTO RUS DE VENTER ROAD, TURN LEFT INTO KEKANA GARDENS FARM JR90, PORCEED TO DEWITSKRAAL, LOAD AND OFFLOAD.

RETURN USING SAME ROUTE.

7.1.1.4. HAMMANSKRAAL MAIN TAXI RANK (Origin), GERMISTON STATION MAIN TAXI RANK (Destination) GPTSHHATO1406(1000NU1001MM10051775)FROM HAMMANSKRAAL MAIN TAXI RANK, LOAD, TURN RIGHT INTO
HERMAN STREET, PROCEED AND TURN RIGHT INTO N1 SOUTH, PROCEED AND TURN LEFT INTO R21,
PROCEED TO KALFONTEIN OLD ROAD, PROCEED TO KAALFONTEIN STATION, OFFLOAD ONLY, PROCEED TO
KEMPTON PARK, OFFLOAD ONLY, PROCEED INTO R24, PROCEED TO GERMISTON STATION, DROP OFF AND
LOAD.

RETURN USING SAME ROUTE LOAD ON RETURN ON ALL OFFLOADING POINTS ON FORWARD JOURNEY.

7.1.1.5. HAMMANSKRAAL/(TEMBA CITY) MAIN TAXI RANK (Origin), MENLYN SHOPPING CENTRE MAIN TAXI RANK (Destination) - GPTSHHATO1403(1000NU1000M800051776)FROM HAMMANSKRAAL/ TEMBA CITY MAIN TAXI RANK, LOAD, TURN RIGHT INTO MABOPANE ROAD, PROCEED AND TURN LEFT INTO JUBILEE ROAD, LOAD ONLY, TURN LEFT INTO KUDUBE ROAD, PROCEED AND PASS HAMMANSKRAAL POLICE STATION, TURN RIGHT INTO R101, DO NOT LOAD UP TO DOUGLAS STREET, PROCEED TO PETRONELLA, OFFLOAD AND LOAD, PROCEED TO VASFONTEIN, OFFLOAD AND LOAD, TURN LEFT INTO WALLMANSTHALL ROAD, LOAD AND OFFLOAD, TURN RIGHT INTO N1 SOUTH, PROCEED AND OFFRAMP INTO WALLMANSTHALL PETROPORT, OFFLOAD AND LOAD, PROCEED BACK INTO N1 SOUTH, PROCEED AND TURN LEFT INTO ATTURBURY ROAD, PROCEED AND ENTER MENLYN SHOPPING MALL MAIN TAXI RANK. OFFLOAD LOAD.

RETURN ROUTE:

FROM MENLYN SHOPPING CENTER MAIN TAXI RANK, LOAD, TURN LEFT INTO ATTERBURY, TURN LEFT INTO N1 NORTH, PROCEED AND OFFRAMP LEFT INTO ZAMBEZI ROAD, LOAD AND OFFLOAD, TURN RIGHT INTO R101, OFFLOADING AND LOADING, PROCEED TO BON ACCORD, OFFLOAD AND LOAD, PROCEED TO PYRAMID, OFFLOAD AND LOAD, PROCEED TO VASFONTEIN, OFFLOAD AND LOAD, PROCEED TO PETRONELLA, OFFLOAD AND LOAD, PROCEED AND TURN LEFT INTO DOUGLASRENS ROAD, PROCEED AND TURN LEFT INTO KOPANONG TAXI RANK, OFFLOAD ONLY, PROCEED INTO HERMAN STREET, TURN LEFT INTO R101,

PROCEED AND TURN LEFT INTO KUDUBE ROAD, OFFLOAD ONLY, PROCEED AND TURN RIGHT INTO JUBILLE ROAD, OFFLOAD ONLY, TURN RIGHT INTO MABOPANE ROAD, PROCEED AND TURN LEFT INTO HAMMANSKRAAL/TEMBA CITY MAIN TAXI RANK. DROP OFF AND LOAD.

7.1.1.6. HAMMANSKRAAL MAIN TAXI RANK (Origin), Kwamahlanga (Destination) GPTSHHATO1410INP(1001N18100BA10051895)FROM HAMMANSKRAAL MAIN TAXI RANK, LOAD, TURN RIGHT
INTO DOUGLARENS ROAD, TURN RIGHT INTO HERMAN STREET, TURN LEFT INTO R101, PROCEED INTO
PIENAARSRIVIER ROAD, TURN RIGHT INTO RAS DE VENTE ROAD, PROCEED AND TURN RIGHT INTO
BRONKHONSPRUIT ROAD, TURN LEFT INTO MOLOTO ROAD, PROCEED AND TURN LEFT INTO KWA-MHLANGA
MAIN TAXI RANK, OFFLOAD AND LOAD.

RETURN USING SAME ROUTE

7.1.1.7. PRETORIA BLOED STREET RETAIL PARK MAIN TAXI RANK (Origin), Makapanstad Taxi Rank (Destination) - GPTSHHATO1408A1INP(1001MX60011H10051894)ALTERNATIVE ROUTE: A1
FROM PRETORIA BLOED STREET RETAIL PARK MAIN TAXI RANK, LOAD, TURN RIGHT INTO BLOED STREET, PROCEED AND TURN RIGHT INTO PAUL KRUGER STREET, PROCEED ON PAUL KRUGER/MANSFIELD AVENUE, TURN RIGHT INTO ONDERSTEPOORT ROAD (R566), TURN LEFT INTO R101, PROCEED AND PASS BON ACCORD, PASS PYRAMID, PASS VAFONTEIN, PASS PETRONELLA, PASS HAMMANSKRAAL, TURN LEFT INTO, KUDUBE ROAD, PROCEED AND PASS HAMMANSKRAAL POLICE STATION, PASS KANANA, TURN RIGHT INTO MAKAPANSTAD ROAD, PROCEED AND PASS TEMBA EXTENSION D, PROCEED AND PASS MAJANENG, PROCEED AND PASS BOSPLAAS WEST, OFFLOAD, PROCEED TO DANHOUSE, OFFLOAD, PROCEED TO MATHIBESTAD, OFFLOAD, PROCEED TO MAKAPANSTAD, OFFLOAD, PROCEED TO MAKAPANSTAD, OFFLOAD, PROCEED TO MAKAPANSTAD MAIN TAXI RANK, OFFLOAD AND LOAD

RETURN USING THE SAME ROUTE.

7.1.1.8. BLOED STREET TAXI RANK (Origin), Warmbad (Warmbad) (Destination) GPTSHHATO1409INP(1001055201KC10051893)FROM PRETORIA BLOED STREET RETAIL PARK MAIN TAXI
RANK, LOAD, TURN RIGHT INTO BLOED STREET, PROCEED AND TURN RIGHT INTO PAUL KRUGER STREET,
PROCEED AND TURN RIGHT ONDERSTEPOORT ROAD, TURN LEFT INTO R101, PROCEED TO BON ACCORD,
LOAD AND OFFLOAD, PROCEED TO PYRAMID, LOAD AND OFFLOAD, PROCEED TO VAFONTEIN, LOAD AND
OFFLOAD, PROCEED TO PETRONELLA, LOAD AND OFFLOAD, PROCEED AND PASS HAMMANSKRAAL,
PROCEED AND PASS MAROKULUNG VILLAGE, PROCEED AND PASS CAROUSELVILLE, PROCEED TO
PIENAARSRIVIER, OFFLOAD, PROCEED TO RADIUM, OFFLOAD, PROCEED TO WARMBAD AND TURN LEFT
INTO VOORTREKKER ROAD, TURN LEFT INTO BELLA BELLA MAIN TAXI RANK, OFFLOAD AND LAOD.

RETURN USING SAME ROUTE:

7.1.1.9. PRETORIA BLOED STREET RETAIL PARK MAIN TAXI RANK (Origin), Makapanstad Taxi Rank (Destination) - GPTSHHATO1408INP(1001MX60011H10051892)FROM PRETORIA BLOED STREET RETAIL PARK MAIN TAXI RANK, LOAD, TURN RIGHT INTO BLOED STREET, TURN RIGHT INTO PAUL KRUGER STREET, PROCEED AND TURN LEFT INTO ONDERSTEPOORT ROAD, TURN RIGHT INTO SOUTPAN ROAD, PROCEED AND PASS SOSHANGUVE BLOCK XX, PROCEED TO MOTLE VILLAGE OFFLOAD ONLY, PROCEED MOEKA, OFFLOAD, PROCEED TO SWARTDAM, OFFLOAD, TURN LEFT INTO HAMMANSKRAAL ROAD, OFFLOAD, TURN LEFT INTO MAKAPANSTAD TAXI RANK. DROP OFF AND LOAD.

RETURN ROUTE:

FROM MAKAPANSTAD MAIN TAXI RANK, LOAD, TURN RIGHT INTO SWARTDAM ROAD, LOAD, PROCEED TO MOEKA, LOAD, PROCEED TO MOTLE, LOAD, PROCEED AND PASS SOSHANGUVE BLOCK XX, PROCEED AND TURN LEFT INTO ONDERSTEPOORT, OFFLOAD, TURN RIGHT INTO PAUL KRUGER STREET, OFFLOAD, PROCEED AND TURN LEFT INTO BOOM STREET, PROCEED AND TURN RIGHT INTO BLOED STREET RETAIL PARK MAIN TAXI RANK.LOAD AND OFFLOAD.

7.1.1.1 PRETORIA BLOED STREET RETAIL PARK MAIN TAXI RANK (Origin), Marapyane (Dr J S Moroka Rural) (Destination) - GPTSHHATO1404INP(1001MX8201M610051891)FROM PRETORIA BLOED STREET RETAIL PARK MAIN TAXI RANK, LOAD, TURN RIGHT INTO BOOM STREET, TURN LEFT INTO DOCTOR SAVAGE ROAD, PROCEED INTO SOUTPAN ROAD, PROCEED AND TURN LEFT INTO C.R SWART ROAD, TURN RIGHT INTO STORMVOEL ROAD, TURN LEFT INTO N1 NORTH, PROCEED AND TURN LEFT INTO WALLMANSTHALL PETROPORT, DROP OFF AND LOAD, PROCEED BACK INTO N1 NORTH, PROCEED AND OFFRAMP LEFT INTO HERMAN STREET, TURN LEFT INTO RUS DE VENTER ROAD, PROCEED AND TURN LEFT INTO PIENAAS RIVIER ROAD, TURN RIGHT INTO PANKOP ROAD, OFFLOAD, PROCEED TO PHAKE 1, OFFLOAD ONLY, PROCEED TO PHAKE 2, OFFLOAD ONLY, PROCEED TO MAMETLAKE, OFFLOAD ONLY, PROCEED AND TURN INTO NOKANENG ROAD, OFFLOAD ONLY, PROCEED TO SEABE, DROP OFF ONLY, PROCEED TO GREENSIDE, OFFLOAD ONLY, PROCEED AND TURN

RIGHT INTO MARAPYANE MAIN TAXI RANK. OFFLOAD AND LOAD

RETURN ROUTE:

FROM MARAPYANE MAIN TAXI RANK, LOAD, TURN LEFT INTO MARAPYANE ROAD, PROCEED TO GREENSIDE, LOAD, PROCEED TO SEABE, LOAD, PROCEED TO NOKANENG, LOAD, PROCEED AND TURN RIGHT INTO MAMETHLAKE ROAD, LOAD, PROCEED TO PHAKE 2, LOAD AND OFFLOAD, PROCEED TO PHAKE 1, LOAD AND OFFLOAD, PROCEED TO PANKOP, LOAD AND OFFLOAD, PROCEED AND TURN RIGHT INTO RUS DE VENTER ROAD, PROCEED TO KEKANA GARDENS, LOAD AND OFFLOAD, PROCEED TO AND TURN LEFT INTO N1 SOUTH, PROCEED AND OFFRAMP INTO WALLMANSTHALL PETROPORT, OFFLOAD AND LOAD, PROCEED BACK ONTO N1 SOUTH, PROCEED AND OFFRAMP RIGHT INTO STORMVOEL ROAD, OFFLOAD ONLY, PROCEED INTO C.R SWART ROAD, TURN RIGHT INTO SOUTPAN ROAD, OFFLOAD ONLY, PROCEED AND TURN LEFT INTO HEMALTON ROAD, OFFLOAD ONLY, TURN RIGHT INTO PROES STREET, OFFLOAD ONLY, TURN RIGHT INTO VAN DER WALT STREET, OFFLOAD ONLY, PROCEED AND TURN LEFT INTO BLOED STREET RETAIL PARK MAIN TAXI RANK. DROP OFF AND LOAD.

7.1.1.1 HAMMANSKRAAL(TEMBA CITY/KOPANONG) (Origin), PRETORIA(MARABASTAD/BELLE OMBRE) MAIN TAXI RANK (Destination) - GPTSHHATO1407(1000NU1001K100051779)FROM TEMBA CITY/HAMMANSKRAAL MAIN TAXI RANK, LOAD, TURN LEFT OR RIGHT INTO MABOPANE ROAD, TURN LEFT INTO JUBILEE ROAD, PROCEED OFFLOADING AND LOADING, TURN LEFT KUDUBE ROAD, TURN RIGHT INTO R101, PROCEED TO PETRONELLA, OFFLOAD AND LOAD, PROCEED TO VASFONTEIN, OFFLOAD AND LOAD, PROCEED TO PYRAMID, OFFLOAD AND LOAD, PROCEED TO BON ACCORD, OFFLOAD AND LOAD, PROCEED INTO LAVENDER STREET, TURN RIGHT INTO ONDERSTEPOORT ROAD, TURN LEFT INTO PAUL KRUGER STREET, OFFLOAD ONLY, PROCEED TO WONDERBOOM STATION, OFFLOAD ONLY, PROCEED AND TURN RIGHT INTO DF MALAN DRIVE, OFFLOAD ONLY, PROCEED AND TURN LEFT INTO POTGITER STREET, PROCEED AND ENTER BELLE OMBRE MAIN TAXI RANK, OFFLOAD AND LOAD.

RETURN ROUTE:

FROM PRETORIA MARABASTAD/BELLE OMBRE MAIN TAXI RANK, LOAD, TURN RIGHT INTO SCHUBART STREET, TURN LEFT INTO BOOM STREET, PROCEED AND TURN LEFT INTO PAUL KRUGER STREET, PROCEED WITH PAUL KRUGER STREET OR MANSFIELD STREET, OFFLOAD AND LOAD, PROCEED AND TURN RIGHT INTO ONDERSTEPOORT ROAD (R566), TURN LEFT INTO R101, LOAD AND OFFLOAD, PROCEED TO BON ACCORD, OFFLOAD AND LOAD, PROCEED TO PYRAMID, OFFLOAD AND LOAD, PROCEED TO VASFONTEIN, OFFLOAD AND LOAD, PROCEED TO PETRONELLA, OFFLOAD AND LOAD, PROCEED AND TURN LEFT INTO DOUGLASRENS STREET, PROCEED AND ENTER KOPANONG TAXI RANK, OFFLOAD ONLY, PROCEED INTO HERMAN STREET, TURN LEFT INTO R101, PROCEED AND TURN LEFT INTO KUDUBE ROAD, OFFLOAD, PROCEED AND TURN RIGHT INTO JUBILLE ROAD, OFFLOAD ONLY, PROCEED OFFLOADING AND TURN RIGHT INTO MABOPANE ROAD, OFFLOAD ONLY, PROCEED AND ENTER HAMMANSKRAAL/TEMBA CITY MAIN TAXI RANK, OFFLOAD AND LOAD.

7.1.1.1 HAMMANSKRAAL/(TEMBA CITY) MAIN TAXI RANK (Origin), DENNEBOOM STATION MAIN TAXI RANK (Destination) - GPTSHHATO1402(1000NU1000PM00051778)FROM HAMMANSKRAAL/TEMBA CITY MAIN TAXI RANK, LOAD, TURN RIGHT INTO MABOPANE ROAD, PROCEED AND TURN LEFT INTO JUBILEE ROAD, LOAD ONLY, TURN LEFT INTO KUDUBE ROAD, PROCEED AND PASS HAMMANSKRAAL POLICE STATION, TURN RIGHT INTO R101, DO NOT LOAD UP TO DOUGLAS STREET, PROCEED TO PETRONELLA, OFFLOAD AND LOAD, PROCEED TO VASFONTEIN, OFFLOAD AND LOAD, TURN LEFT INTO WALLMANSTHALL ROAD, LOAD AND OFFLOAD, TURN RIGHT INTO N1 SOUTH, PROCEED AND OFFRAMP INTO WALLMANSTHALL PETROPORT, OFFLOAD AND LOAD, PROCEED BACK INTO N1 SOUTH, PROCEED AND OFFRAMP LEFT INTO ZAMBEZI ROAD, TURN RIGHT INTO KOOS DE LAREY ROAD, TURN RIGHT INTO BAVIANSPOORT ROAD OFFLOAD ONLY, PROCEED TO EASTLYN TAXI RANK, OFFLOAD ONLY, AND TURN LEFT INTO STORMVOEL ROAD, PROCEED INTO TSAMAYA ROAD, TURN RIGHT INTO WATLOO ROAD, PROCEED AND TURN RIGHT INTO ZASM STREET, PROCEED AND ENTER INTO DENNEBOOM TAXI RANK, OFFLOAD AND LOAD.

RETURN ROUTE:

FROM DENNEBOOM STATION MAIN TAXI RANK, LOAD, TURN LEFT INTO ZASM ROAD, TURN LEFT INTO WATLOO ROAD AND TURN LEFT INTO TSAMAYA ROAD, PROCEED INTO STORMVOEL ROAD, TURN RIGHT INTO BAVIANSPOORT ROAD, TURN RIGHT INTO EASTLYN TAXI RANK, LOAD ONLY, PROCEED AND TURN RIGHT INTO BAVIANSPOORT ROAD, TURN RIGHT INTO STORMVOEL ROAD, TURN RIGHT TOWARDS NI NORTH AND LOAD, PROCEED INTO N1 NORTH, PROCEED AND OFFRAMP INTO WALLMANSTHALL PETROPORT, OFFLOAD AND LOAD, PROCEED BACK ONTO N1 NORTH, PROCEED AND OFFRAMP LEFT INTO WALLMANSTHALL ROAD, TURN RIGHT INTO R101, PROCEED TO VASFONTEIN, OFFLOAD AND LOAD, PROCEED TO PETRONELLA, OFFLOAD AND LOAD, PROCEED AND TURN LEFT INTO DOUGLASRENS ROAD, PROCEED AND ENTER KOPANONG TAXI RANK, OFFLOAD ONLY, PROCEED INTO HERMAN STREET, TURN LEFT INTO R101, PROCEED AND TURN LEFT INTO KUDUBE ROAD, OFFLOADING ONLY, TURN RIGHT INTO JUBILEE ROAD, OFFLOAD ONLY, PROCEED AND TURN RIGHT INTO MABOPANE ROAD, OFFLOAD ONLY ALONG THE WAY, PROCEED AND TURN LEFT INTO TEMBA CITY/HAMMANSKRAAL MAIN TAXI RANK.

7.1.1.1 HAMMANSKRAAL/(TEMBA CITY) MAIN TAXI RANK (Origin), PRETORIA BLOED STREET RETAIL PARK MAIN TAXI RANK (Destination) - GPTSHHATO1401(1000NU1001K100051777)FROM HAMMANSKRAAL/TEMBA CITY MAIN TAXI RANK, LOAD, TURN LEFT INTO DOUGLASRENS ROAD, PROCEED AND TURN RIGHT INTO R101, PROCEED TO PETRONELLA, OFFLOAD AND LOAD, PROCEED TO VASFONTEIN, OFFLOAD AND LOAD, PROCEED TO PYRAMID, OFFLOAD AND LOAD, PROCEED TO BON ACCORD, LOAD AND OFFLOAD, PROCEED INTO LAVENDER ROAD, LOAD AND OFFLOAD, TURN LEFT INTO PAUL KRUGER OR MANSFIELD AVENUE, PROCEED AND TURN LEFT BOOM STREET, TURN RIGHT ANDRIES STREET, OFFLOAD ONLY, TURN RIGHT SCHEIDING STREET, OFFLOAD ONLY PROCEED TO BOSMAN STATION, OFFLOAD ONLY, PROCEED INTO BOSMAN STREET, TURN RIGHT BOOM STREET, PROCEED AND TURN RIGHT INTO BLOED STREET RETAIL PARK MAIN TAXI RANK.OFFLOAD AND LOAD.

RETURN ROUTE

FROM PRETORIA BLOED STREET RETAIL PARK MAIN TAXI RANK, LOAD, TURN RIGHT INTO BLOED STREET, PROCEED AND TURN RIGHT INTO PAUL KRUGER STREET, PROCEED AND TURN RIGHT INTO ONDERSTEPOORT ROAD (R566), TURN LEFT INTO R101, PROCEED TO BON ACCORD, LOAD AND OFFLOAD, PROCEED TO PYRAMID, OFFLOAD AND LOAD, PROCEED TO PETRONELLA, OFFLOAD AND LOAD, PROCEED AND TURN LEFT INTO DOUGLASRENS ROAD, TURN LEFT INTO KOPANONG TAXI RANK IN HAMMANSKRAAL, OFFLOAD ONLY, PROCEED INTO HERMAN STREET, TURN LEFT INTO R101, PROCEED AND TURN LEFT INTO KUDUBE AVENUE, OFFLOAD ONLY, PROCEED AND TURN RIGHT INTO JUBILEE ROAD, PROCEED AND TURN RIGHT INTO MABOPANE ROAD, PROCEED AND TURN LEFT TO ENTER TEMBA CITY/HAMMANSKRAAL MAIN TAXI RANK, OFFLOAD AND LOAD.

- 1) AOGPGP0116900 2) MR KOOPA 5509210783085
- 4) not available New OL
- 6)

- 3) 51 CHAUKE STREET, SAULSVILLE, PRETORIA, 0008 Atteridgeville Saulsville Taxi Owners Association
- 5) 1 x 21 (Seating)

Gazette Number: GPGTSHW 696 (12 Oct 2015)

- 7.1.) Proposed List of Routes
- 7.1.1.) Minibus taxi-type service
- 7.1.1.1. MPHALANE MAIN TAXI RANK (Origin), PRETORIA RETAIL PARK MAIN TAXI RANK (Destination) GPTSHASTOA0210(1000K01001MX00052594)FROM MPHALANE MAIN TAXI RANK,TURN LEFT INTO MASUPA
 STREET,TURN RIGHT INTO CHURCH STREET (R104),TURN LEFT INTO DF MALAN ROAD,TURN RIGHT INTO
 BOOM STREET,TURN LEFT INTO MARABASTARD MAIN TAXI RANK,DROP OFF ONLY,TURN RIGHT INTO
 ANDRIES STREET,TURN LEFT INTO VERMEULIN STREET,TURN LEFT INTO VANDER-WALT MAIN TAXI RANK.

RETURN:

FROM WANDER- WALT MAIN TAXI RANK, LOAD, TURN LEFT INTO PROED STREET, RIGHT INTO DF MALAN ROAD, OFF-RAMP INTO T.U.T, TURN LEFT INTO VAN-DEMBERG STREET, TURN RIGHT INTO STAATSARTILLERIE STREET, TURN LEFT INTO DUPLESSI STREET, TURN LEFT INTO ALBERTINO STREET, TURN RIGHT INTO MOKEL STREET, TURN LEFT INTO SECHARACHANG STREET, TURN RIGHT INTO N4, OFFRAMP INTO ARCADIAN STREET, TURN LEFT INTO LAUTUS STREET, PROCEED TO LAUTUAS EXTENTION, TURN RIGHT JOIN R104, TURN LEFT INTO MASUPA STREET, TURN RIGHT INTO MAUNDE STREET, JOIN R511, TURN LEFT INTO R512, TURN LEFT INTO R104, PROCEED INTO BROEDERSTROOM TAXI RANK, DROP OFF AND LOAD, PROCEED AND TURN RIGHT INTO MPHALANE MAIN TAXI RANK.

- 7.1.1.2. MPHALANE MAIN TAXI RANK (Origin), EXTENSION 6,7&17;RAZAVILLE;PHOMOLONG (Destination) GPTSHASTOA0209(1000K01000GX00052593)FROM MPHALANE MAIN TAXI RANK,TURN LEFT INTO MAUNDE
 STREET,PROCEED,PASS PHOMOLONG SECTION,DROP OFF AND LOAD,BRAZAVILLE,SUPERMARKET DROP
 OFF AND LOAD,TURN LEFT INTO MASUPA STREET,TURN RIGHT INTO RAMOKGOPA STREET DROP OFF AND
 LOAD,TURN LEFT INTO KOMANE STREET,TURN RIGHT INTO MORWE STREET,RETURN BACK SAME ROUTE TO
 MPHALANE MAIN TAXI RANK.
- 7.1.1.3. MPHALANE MAIN TAXI RANK (Origin), ATTERIDGEVILLE STATION TAXI RANK (Destination) GPTSHASTOA0208(1000K01000JT00052592)FROM MPHALANE MAIN TAXI RANK, TURN RIGHT INTO MAUNDE
 STREET, TURN RIGHT INTO HLAHLA STREER, PROCEED STRAIGHT TURN LEFT INTO LETSWALO STREET, TURN
 LEFT INTO MADIBA STREET, DROP OFF AND LOAD, TURN RIGHT INTO MAGOMBANE STREET, TURN LEFT INTO
 MAUNDE STREET, TURN RIGHT INTO HLAHLA STREET, PROCEED STRIAGHT INTO MORWE STREET, TURN
 RIGHT ENTER ATTRIDGEVILLE STATION, DROP OFF AND LOAD, RETURN BACK SAME ROUTE BACK TO
 MPHALANE MAIN TAXI RANK.
- 7.1.1.4. MPHALANE MAIN TAXI RANK (Origin), LAUDIUM MAIN TAXI RANK (Destination) GPTSHASTOA0207(1000K01001QF00052590)FROM MPHALANE MAIN TAXI RANK,LOAD,TURN INTO RIGHT INTO

MAUNDE STREET,DROP OFF AND LOAD,TURN RIGHT INTO KWAGA ROAD,TURN RIGHT INTO SCHURINEBERG STREET,ENTRE LADIUM MAIN TAXI RANK

RETURN:

FROM LAUDIUM MAIN TAXI RANK,LOAD,TURN RIGHT INTO SCHURINEBERG STREET,TURN LEFT INTO KWAGA ROAD,TURN LEFT INTO MAUNDE STREET,DROP OFF AND LOAD,PROCEED INTO EXTENTION 6,7,17,DROP OFF AND LOAD,RETURN BACK TO MPHALANE MAIN TAXI RANK.

- 7.1.1.5. MPHALANE MAIN TAXI RANK (Origin), KALAFONG HOSPITAL TAXI RANK (Destination) GPTSHASTOA0206A1(1000K01000K300052589)ALTERNATIVE A1:
 FROM MPHALANE MAIN TAXI RANK,LOAD,TURN RIGHT INTO MAUNDE STREET,DROP OFF AND LOAD,TURN
 LEFT INTO HLAHLA STREET,TURN RIGHT INTO MAREKA STREET,JOIN SEEISO STREET,DFROP OFF AND
 LOAD,TURN RIGHT INTO KALAFONG HOSPITAL,DROP OFF AND LOAD,RETURN BACK SAME ROUTE TO
 MPHALANE MAIN TAXI RANK
- 7.1.1.6. MPHALANE MAIN TAXI RANK (Origin), KALAFONG HOSPITAL TAXI RANK (Destination) GPTSHASTOA0206(1000K01000K300052588)FROM MPHALANE MAIN TAXI RANK, ,TURN LEFT INTO MAUNDE
 STREET,TURN LEFT INTO KHOZA STREET,DROP OFF AND LOAD,PROCEED STRAIGHT TO TECHNICAL,DROP
 OFF AND LOAD,TURN RIGHT INTO KALAFONG MAIN TAXI RANK,RETURN BACK SAME ROUTE TO MPHALANE
 MAIN TAXI RANK
- 7.1.1.7. ATTERIDGEVILLE MPHALANE MAIN TAXI RANK (Origin), SAUSVILLE STATION MAIN TAXI RANK (Destination) GPSHASTOA0205A1(1000JS1000K100052586)ALTERNATIVE:A1
 FROM MPHALANE MAIN TAXI RANK ,LOAD,TURN LEFT INTO MAUNDE STREET,PROCEED STRAIGHT INTO PHOMOLONG SECTION,DROP OFF AND LOAD ,BRAZAVILLE, DROP OFF AND LOAD MABUNDA SECTION,DROP OFF AND LOAD,EXTENTION 17,DROP OFF AND LOAD,SUPERMAKET DROP OFF AND LOAD,TURN LEFT INTO MOJAJI STREET,TURN LEFT INTO TLHAKOLE STREET,TURN RIGHT INTO CHAUKE STREET, PROCEED TURN LEFT INTO MASUPA STREET,PROCEED STRAIGHT INTO SAUSVILLE STATION.RETUN BACK SAME ROUTE. BACK TO MPHALANE MAIN TAXI RANK.
- 7.1.1.8. ATTERIDGEVILLE MPHALANE MAIN TAXI RANK (Origin), SAUSVILLE STATION MAIN TAXI RANK (Destination) GPTSHASTOA0205(1000JT1000K100052583)FROM ATTRIDGEVILLE MAIN TAXI RANK,LOAD,TURN LEFT INTO
 MAUNDE STREET,TURN RIGHT INTO MASUPA STREET,PROCEED STRAIGHT,PASS SAULSVILLE
 STATION,DROP OFF AND LOAD,TURN RIGHT INTO SEKHU STREET,DROP OFF AND LOAD,TURN RIGHT INTO
 MAUNDE STREET,ENTRE MPHALANE MAIN TAXI RANK.RETURN BACK USING THE SAME ROUTE
- 7.1.1.9. MPHALANE MAIN TAXI RANK (Origin), ISCOR MAIN TAXI RANK (Destination) GPTSHASTOA0204(1000K01000K900052581)FROM MPHALANE MAIN TAXI RANK, TURN RIGHT INTO MAUNDE
 STREET, PROCEED STRAIGHT TURN LEFT INTO SEKHU STREET, TURN RIGHT INTO MORWE STREET, TURN
 LEFT INTO TLOU STREET, TURN RIGHT INTO R104, TURN LEFT INTO CITRON STREET, TURN LEFT INTO
 MAKHOSONKE STREET, TURN LEFT INTO RUTH FIRST, JOIN CITRON STREET, TURN LEFT INTO TLOU
 STREET, TURN RIGHT INTO MORWE STREET, TURN LEFT INTO SEKHU STREET, TURN LEFT INTO MAUNDE
 STREET, PROCEED STRAIGHT INTO ISCOR MAIN TAXI RANK,
 RETURN SAME ROUTE
- 7.1.1.1 ATTERIDGEVILLE MPHALANE MAIN TAXI RANK (Origin), LAUDIUM MAIN TAXI RANK (Destination) GPTSHASTOA0203(1000JT1001QF00052576)FROM MPHALANE MAIN TAXI RANK,LOAD,TURN RIGHT INTO
 MAUNDE STREET,PROCEED STRAIGHT INTO ISCOR TAXI RANK DROP ONLY,ALONG THE ROUTE OF DROP
 OFF AND LOAD,TURN LEFT INTO KWAGA ROAD,TURN RIGHT INTO TRANSORANGE STREET,DROP OFF AND
 LOAD,TURN LEFT INTO KWAGA ROAD,TURN RIGHT INTO JEWEL STREET,TURN RIGHT INTO TANGERINE
 STREET,PROCEED STRAIGHT TO 9TH STREET,ENTER LAUDIUM MAIN TAXI RANK.

RETURN:

FROM LAUDIUM MAIN TAXI RANK,LOAD,TURN LEFT INTO JEWEL STREET,PROCEED AND TURN LEFT INTO KWAGA ROAD,TURN LEFT INTO ISCOR TAXI RANK DROP OFF AND LOAD,TURN RIGHT INTO MAUNDE STREET,DROP OFF ONLY,PROCEED AND DROP OFF INTO BRAZAVILLE,EXTENTION 6,DROP OFF ONLY,EXTERNTION 17, PHOMOLONG DROP OFF ONLY,JOIN MAUNDE STREET, ENTER MPHALANE MAIN TAXI RANK.

7.1.1.1 MPHALANE MAIN TAXI RANK (Origin), VANDERWALT STREET TAXI RANK (Destination) GPTSHASTOA0202(1000K01000LC00052575)FROM MPHALANE MAIN TAXI RANK,LOAD,TURN RIGHT INTO
MAUNDE STREET,TURN LEFT INTO KWAGGA ROAD,TURN RIGHT INTO SOUTER STREET,DROP OFF AND
LOAD,JOIN SCHUMAN STREET,DROP OFF ONLY,PROCEED,TURN LEFT INTO DU-TOIT STREET,DROP
OFF,TURN LEFT INTO PRETORIUS STREET,TURN RIGHT INTO WANDER-WALT STREET, WANDER WALT TAXI
RANK.

RETURN:

FROM WANDER- WALT MAIN TAXI RANK,LOAD,TURN LEFT INTO PROES STREET,TURN LEFT INTO SCHURBAT STREET,TURN RIGHT INTO SKINNNER STREET, JOIN MICHEL STREET,DROP OFF AND LOAD,TURN LEFT INTO KWAGGA ROAD,DROP OFF AND LOAD,TURN RIHGT INTO MAUNDE STREET,ENTER MPHALANE MAIN TAXI RANK.

ALTERNATIVE RETURN

FROM WANDER- WALT MAIN TAXI RANK,LOAD,TURN LEFT INTO PROES STREET,RIGHT INTO DF MALAN ROAD TURN LEFT INTO VOM-HAGEN STREET,JOIN N4 PROCEED INTO KWAGGA PLAZAAR,OFF-RAMP AND JOIN ACADIAN STREET,PROCEED INTO KALAFONG HOSPITAL ,DROP OFF ONLY,TURN RIGHT INTO MORWE STREET,TURN LEFT INTO KOMANE STREET,TURN RIGHT INTO RAMUSHU STREET,DROP OFF ONLY,TURN LEFT INTO SEKHU STREET,TURN RIGHT INTO RAMOKGOPA STREET,ENTER MPHALANE MAIN TAXI RANK.

7.1.1.1 MPHALANE MAIN TAXI RANK (Origin), BLOED STREET RETAIL PARK MAIN TAXI RANK (Destination) GPTSHASTOA0201A1(1000K01001Q500052574)ALTERNATIVE:A1
FROM MPHALANE MAIN TAXI RANK,LOAD,TURN RIGHT INTO R104,TURN LEFT INTO PAND ROAD,DROP OFF
AND LOAD,PROCEED TO LUITUS TURN RIGHT INTO ARCADIAN,OFFRAMP INTO N4 TO KWAGAA PLAZA,JOIN
VOM HAGEN STREET,TURN RIGHT DF MALN ,TURN LEFT INTO STRUBEN STREET,TURN RIGHT INTO SHURBAT
STREET,TURN LEFT INTO VERMEULIN STREET,TURN LEFT INTO DU-TOIT STREET,ENTER BLOED STREET
RETAIL PARK MAIN TAXI RANK.

RETURN:

FROM PRETORIA RETAIL PARK MAIN TAXI RANK,LOAD,TURN LEFT INTO BLOED STREET,TURN LEFT INTO DF MALAN ROAD,TURN LEFT INTO VOM-HAGEN STREET,JOIN N4,OFF-RAMP JOIN ARCADIAN STREET,PROCEED TURN LEFT INTO LAUTUS STREET,PASS LUITUS SECTION JOIN R104,DROP OFF,TURN LEFT INTO MASUPA STREET,ENTRE MPHALANE MAIN TAXI RANK.

7.1.1.1 MPHALANE MAIN TAXI RANK (Origin), BLOED STREET RETAIL PARK MAIN TAXI RANK (Destination) GPTSHASTOA0201(1000K01001Q500052573)FROM MPHALANE MAIN TAXI RANK,LOAD,TURN INTO RIGHT INTO
MAUNDE STREET,TURN LEFT INTO HLAHLA STREET,TURN RIGHT INTO MAREKA STREET,JOIN SEISO
STREET,TURN RIGHT INTO R104, PROCEED ,DROP OFF AND LOAD,TURN LEFT INTO BOOM STREET,TURN
LEFT INTO ANDRIES STREET,TURN RIGHT INTO VERMEULIN STREET,TURN LEFT INTO DU-TOIT STREET,
ENTER BLOED STREET RETAIL PARK MAIN TAXI RANK.

RETURN:

FROM PRETORIA RETAIL PARK MAIN TAXI RANK,LOAD,TURN LEFT INTO BLOED STREET,TURN LEFT INTO DF MALAN ROAD,TURN RIGHT INTO R104, DROP OFF AND LOAD,PROCEED STRAIGHT ,TURN LEFT INTO SEISO STREET,JOIN MAREKA STREET,TURN LEFT INTO HLAHLA STREET, TURN RIGHT MAUNDE STREET,DROP OFF AND LOAD ,PROCEED INTO EXTENTION 6,7,17 DROP OFF ONLY,RETURN BACK TO MPHALANE MAIN TAXI RANK.

- 1) AOGPGP0117726 2) A BANDA 5705155336083
 - 4
- 4) not available New OL
- 6)

- 3) 1411 EXT 2, MAMELODI GARDENS, PRETORIA, 0122 MAMELODI AMALGAMATED TAXI ASSOCIATION
- 5) 1 x 21 (Seating)
- Gazette Number: GPGTSHW 696 (12 Oct 2015)

- 7.1.) Proposed List of Routes
- 7.1.1.) Minibus taxi-type service
- 7.1.1.1. DENNEBOOM STATION MAIN TAXI RANK (Origin), PRETORIA BLOED STREET MAIN TAXI RANK (Destination) GPTSHMATA1901(1001MY1001OL00052037)FROM DENNEBOOM/MAMELODI EAST TAXI RANK, LOAD, TURN LEFT INTO TSAMAYA ROAD, PROCEED TO WATLOO ROAD, TURN RIGHT INTO OLD PRETORIA ROAD, PROCEED INTO CHURCH STREET, PROCEED AND TURN LEFT INTO PRINSLOO STREET, TURN RIGHT INTO PRETORIUS STREET, TURN RIGHT INTO VANDER WALT STREET, PROCEED AND TURN RIGHT INTO BLOED STREET TAXI RANK, OFFLOAD AND LOAD. OFFLOAD AND LOAD ALL THE WAY.

RETURN ROUTE:

FROM BLOED STREET MAIN TAXI RANK, LOAD, TURN RIGHT INTO PRINSLOO STREET, PROCEED AND TURN LEFT INTO VERMELEUN STREET, PROCEED INTO CHURCH STREET, PROCEED TO OLD PRETORIA ROAD, PROCEED AND TURN LEFT INTO WATLOO ROAD, TURN INTO ZASM STREET, TURN INTO MASAKHANE ROAD, PROCEED AND ENTER DENNEBOOM/ MAMELODI EAST TAXI RANK, OFFLOAD AND LOAD ALL THE WAY.

7.1.1.2. DENNEBOOM\MAMELODI MAIN TAXI RANK (Origin), PRETORIA CBD (Destination) GPTSHMATA1901A1(1001MY1001OL00052038)ALTERNATIVE 1.
FROM DENNEBOOM STATION MAIN TAXI RANK, PROCEED AND JOIN PRETORIUS STREET, COLBAYN,
PROCEED AND TURN LEFT INTO HEMILTON ROAD, TURN RIGHT IN EASLYN STREET, PROCEED TO
SUNNYSIDE, JOIN SKINNER STREET, TURN RIGHT VAN DER WALT STRET, PROCEED INTO BLOED STREET,

PROCEED TO BLOED STREET MAIN TAXI RANK, OFFLOAD ONLY,

RETURN ROUTE:

FROM BLOED STREET MAIN TAXI RANK, TURN RIGHT INTO BOOM STREET, TURN RIGHT INTO PRINSLOO STREET, LOAD, PROCEED AND TURN LEFT INTO SCHOEMAN STREET, PROCEED STRAIGHT INTO N4 EAST, TURN LEFT INTO WATERMEYER STREET, PROCEED STRAIGHT INTO WATLOO ROAD, PROCEED AND TURN LEFT INTO ZASM STREET, PROCEED AND TURN RIGHT INTO MASAKHANE STREET, PROCEED AND ENTER DENNEBOOM STATION MAIN TAXI RANK. OFFLOAD AND LOAD.

7.1.1.3. DENNEBOOM STATION MAIN TAXI RANK (Origin), BOSMAN STATION TAXI RANK (Destination) GPTSHMATA1902(1001MY1001K100052041)FROM DENNEBOOM STATION MAIN TAXI RANK, LOAD, PROCEED
STRAIGHT INTO MASAKHANE ROAD, PROCEED STRAIGHT INTO WATLOO ROAD, PROCEED STRAIGHT INTO
WATERMEYER ROAD, PROCEED AND TURN RIGHT INTO N4 WEST, PROCEED STRAIGHT INTO PRETORIUS
STREET, PROCEED AND TURN LEFT INTO GORDON ROAD, LOAD AND OFFLOAD, PROCEED AND TURN RIGHT
INTO DUNCAN STREET, OFFLOAD ONLY, PROCEED AND TURN RIGHT INTO LYNWOOD ROAD, LOAD AND
OFFLOAD, PROCEED AND TURN RIGHT INTO PARK STREET, OFFLOAD, PROCEED AND PASS LOFTUS
STADIUM, PROCEED AND TURN LEFT INTO ANDRIES STREET OFFLOAD PROCEED AND TURN RIGHT INTO
BOSMAN STATION MAIN TAXI RANK, LOAD AND OFFLOAD.

RETURN USING SAME ROUTE:

7.1.1.4. DENNEBOOM/MAMELODI EAST TAXI RANK (Origin), MARABASTAD VIA GEZINA/SOUTPAN/CHAMBELIN (Destination) - GPTSHMATA1903(1001MY1001IF00052042)(A)
FROM DENNEBOOM TAXI RANK, LOAD, TURN LEFT INTO TSAMAYA ROAD, PROCEED TO STORMVEOL ROAD, PROCEED TO MICHAEL BRINK STREET, TURN LEFT INTO D.F. MALAN, TURN RIGHT INTO H.F VERWOED DRIVE, PROCEED AND TURN RIGHT INTO DR SALVAGE ROAD, PROCEED TURN LEFT INTO BLOED STREET, PROCEED TURN RIGHT INTO JERUSALEM STREET, PROCEED AND ENTER JERUSALEM TAXI RANK, OFFLOAD AND LOAD ALL THE WAY.

RETURN ROUTE:

FROM JERUSALEM TAXI RANK, LOAD, PROCEED TO BOOM STREET, PROCEED AND TURN LEFT INTO DR SALVAGE STREET, PROCEED AND TURN LEFT INTO VOORTREKKER ROAD, PROCEED TURN RIGHT INTO FREDERIKA STREET, PROCEED AND STURN RIGHT INTO FRATES STREET, PROCED AND TURN LEFT INTO MICHAEL BRIK, PROCEED TO STORMVOEL ROAD, PROCEED AND TURN RIGHT INTO MASAKHANE ROAD, PROCEED AND TURN RIGHT INTO ZASM STREET, TURN RIGHT INTO MASAKHANE STREET, PROCEED AND ENTER DENNEBOOM TAXI RANK, OFFLOAD AND LOAD ALL THE WAY.

7.1.1.5. DENNEBOOM/MAMELODI EAST TAXI RANK (Origin), MARABASTAD VIA GEZINA/SOUTPAN/CHAMBELIN (Destination) - GPTSHMATA1903A1(1001MY1001IF00052044)FROM DENNEBOOM TAXI RANK, LOAD, TURN LEFT INTO TSAMAYA ROAD, PROCEED TO STORMVOEL, PROCEED AND TURN LEFT INTO SOUTPAN ROAD, PROCEED TO BLOED STREET, OFFLOAD ONLY, TURN RIGHT INTO JERUSALEM STREET, PROCEED AND ENTER JERUSALEM TAXI RANK, OFFLOAD AND LOAD ALL THE WAY.

RETURN ROUTE:

FROM JERUSALEM TAXI RANK, LOAD, TURN RIGHT INTO BOOM STREET, PROCEED TO DR SALVAGE, PROCEED TO SOUTPAN ROAD, PROCEED AND TURN LEFT INTO SOUTPAN, PROCEED INTO MICHAEL BRINK, PROCEED TO STORMVOEL, PROCEED TO MASAKHANE ROAD, PROCEED AND TURN RIGHT INTO ZASM STREET, TURN RIGHT INTO MASAKHANE STREET, PROCEED AND ENTER DENNEBOOM TAXI RANK, OFFLOAD AND LOAD ALL THE WAY.

7.1.1.6. DENNEBOOM/MAMELODI EAST TAXI RANK (Origin), MARABASTAD VIA GEZINA/SOUTPAN/CHAMBELIN (Destination) - GPTSHMATA1903A2(1001MY1001IF00052045)FROM DENNEBOOM TAXI RANK, TURN RIGHT INTO TSAMAYA ROAD, PROCEED TO STORMVOEL ROAD, PROCEED TO MICHAEL BRINK, TURN LEFT INTO CHAMBERLIAN ROAD, PROCEED TURN RIGHT INTO SOUTPAN ROAD, PROCEED TO BLOED STREET, OFFLOAD ONLY, TURN RIGHT INTO JERUSALEM STREET, PROCEED AND ENTER JERUSALEM TAXI RANK, OFFLOAD AND LOAD ALL THE WAY.

RETURN ROUTE:

FROM JERUSALEM TAXI RANK, LOAD, TURN RIGHT INTO BOOM STREET, PROCEED TO DR SALVAGE, PROCEED TO SOUTPAN ROAD, PROCEED AND TURN LEFT INTO SOUTPAN, PROCEED TO STORMVOEL, PROCEED TO MASAKHANE ROAD, PROCEED AND TURN RIGHT INTO ZASM STREET, TURN RIGHT INTO MASAKHANE STREET, PROCEED AND ENTER DENNEBOOM TAXI RANK, OFFLOAD AND LOAD ALL THE WAY

7.1.1.7. DENNEBOOM/MAMELODI EAST TAXI RANK (Origin), MARABASTAD VIA GEZINA/SOUTPAN/CHAMBELIN (Destination) - GPTSHMATA1903A3(1001MY1001IF00052051)FROM MAMELODI EAST TAXI RANK, LOAD, TURN LEFT INTO TSAMAYA ROAD, TURN RIGHT INTO CROSS ROAD, PROCEED INTO LEDWABA STREET, PROCEED INTO SIBANDA STREET, TURN RIGHT INTO TSAMAYA ROAD, PASS DENNEBOOM TAXI RANK, PROCEED TO

STORMVEOL ROAD, PROCEED TO MICHAEL BRINK STREET, TURN LEFT INTO D.F. MALAN, TURN RIGHT INTO H.F VERWOED DRIVE, PROCEED AND TURN RIGHT INTO DR SALVAGE ROAD, PROCEED TURN LEFT INTO BLOED STREET, PROCEED TURN RIGHT INTO JERUSALEM STREET, PROCEED AND ENTER JERUSALEM TAXI RANK, OFFLOAD AND LOAD ALL THE WAY.

RETURN ROUTE:

FROM JERUSALEM TAXI RANK, LOAD, PROCEED TO BOOM STREET, PROCEED AND TURN LEFT INTO DR SALVAGE STREET, PROCEED AND TURN LEFT INTO VOORTREKKER ROAD, PROCEED TURN RIGHT INTO FREDERIKA STREET, PROCEED AND TURN RIGHT INTO FRATES STREET, PROCEED AND TURN LEFT INTO MICHAEL BRINK, PROCEED TO STORMVOEL ROAD, PROCEED AND TURN RIGHT INTO MASAKHANE ROAD, PROCEED INTO TSAMAYA ROAD, TURN LEFT INTO SIBANDA STREET, TURN RIGHT INTO LEDWABA STREET, PROCEED INTO CROSS ROAD, PROCEED AND TURN LEFT INTO TSAMAYA ROAD, PROCEED AND ENTER MAMELODI EAST TAXI RANK, OFFLOAD AND ALL THE WAY.

7.1.1.8. DENNEBOOM/MAMELODI EAST TAXI RANK (Origin), MARABASTAD VIA GEZINA/SOUTPAN/CHAMBELIN (Destination) - GPTSHMATA1903A4(1001MY1001IF00052052)FROM MAMELODI EAST TAXI RANK, LOAD, TURN LEFT INTO TSAMAYA ROAD, TURN RIGHT INTO CROSS ROAD, PROCEED INTO LEDWABA STREET, PROCEED INTO SIBANDA STREET, TURN RIGHT INTO TSAMAYA ROAD, PASS DENNEBOOM TAXI RANK, PROCEED TO STORMVEOL ROAD, TURN LEFT INTO SOUTPAN ROAD, PROCEED TO DR SALVAGE ROAD, PROCEED STRAIGHT INTO BLOED STREET, OFFLOAD AND LOAD, PROCEED AND TURN RIGHT INTO JERUSALEM STREET, PROCEED AND ENTER MARABASTAD MAIN TAXI RANK, OFFLOAD AND LOAD.

RETURN USING SAME ROUTE

7.1.1.9. NELLMAPIUS TAXI RANK (Origin), MARABASTAD\JERUSELEM TAXI RANK (Destination) GPTSHMATA1904(1000PO1001IF00052069)FROM NELLMAPIUS TOWNSHIP MAIN TAXI RANK, LOAD, PROCEED
TO ALWYN STREET, TURN RIGHT INTO OLD PRETORIA STREET, TURN RIGHT INTO HANS STRYDOM, TURN
RIGHT INTO N4 WEST, PROCEED TO PRETORIUS STREET, PROCEED AND TURN RIGHT INTO BOSMAN
STREET, PROCEED TURN LEFT INTO BLOEDSTREET, PROCEED TURN RIGHT INTO JERUSALEM STREET,
PROCEED AND ENTER JERUSALEM TAXI RANK, OFFLOAD AND LOAD.

RETURN ROUTE:

FROM JERUSALEM TAXI RANK, LOAD, PROCEED TO BOOM STREET, PROCEED AND TURN RIGHTY INTO ANDRIES STREET, PROCEED AND TUR NLEFT INTO SCHOEMAN STREET, PROCEED TO N2 EAST, PROCEED, TURN HANS STRYDOM STREET, PROCEED AND TURN LEFT INTO OLD PRETORIA ROAD, PROCEED AND TURN ALWYN STREET, PROCEED AND ENTER NELLMAPIUS TOWN, OFFLAOD AND LOAD ALL THE WAY.

7.1.1.1 NELLMAPIUS MAIN TAXI RANK (Origin), PRINSLOO TEMPORARY ALLOCATED TAXI RANK (Destination) - GPTSHMATA1905(1000PN1000LT00052070)FROM NELLMAPIUS MAIN TAXI RANK, LOAD, PROCEED TO ALWYN STREET, TURN RIGHT INTO OLD PRETORIA ROAD, PROCEED TO CHURCH STREET, PROCEED AND TUR NLEFT IJNTO PRINSLOO STREET, TURN RIGHT INTO PRETORIA STREET, PROCEED AND TURN RIGHT INTO VANDERWALT STREET, PROCEED TO BLOED TAXI RANK, OFFLOAD, PROCEED AND TURN RIGHT INTO BOOM STREET, PROCEED INTO PRINSLOO STREET, AND ENTER PRINSLOO STREET TEMPORARY RANK, OFFLOAD AND LOAD ALL THE WAY.

RETURN ROUTE:

FROM PRINSLOO STREET TEMPORARY TAXI RANK, LOAD, PROCEED AND TURN LEFT INTO CHURCH STREET, PROCEED TO OLD PRETORIA ROAD, PROCEED AND TURN LEFT INTO ALWYN STREET, AND ENTER NELLMAPIUS TAXI RANK, OFFLOAD AND LOAD ALL THE WAY.

7.1.1.1 NELLMAPIUS MAIN TAXI RANK (Origin), BOSMAN STATION TAXI RANK (Destination) GPTSHMATA1906(1000PN10012J00052071)FROM NELLMAPIUS TAXI RANK, LOAD, PROCEED TO ALWYN
STREET, TURN LEFT INTO LESEDI STREET, PROCEED TO OLD PRETORIA ROAD, TURN LEFT INTO SIMON
VERMOTEN, PROCEED AND TURN RIGHT INTO N4, PROCEED TO PRETORIUS STREET, TURN LEFT INTO PAUL
KRUGER STREET,TURN RIGHT INTO SCHIDING STREET,PROCEED TO BOSMAN STATION, OFFLOAD,

RETURN BY TURNING RIGHT INTO JACOB MAREE STREET, TURN RIGHT INTO SCHOEMAN STREET, BACK INTO N4 EAST, PROCEED TURN LEFT INTO SIMON VERMOTEN, PROCEED AND TURN RIGHT INTO OLD PRETORIA ROAD, PROCEED AND ENTER NELLMAPIUS TAXI RANK, OFFLOAD AND LOAD ALL THE WAY.

7.1.1.1 NELLMAPIUS MAIN TAXI RANK (Origin), PRETORIA BLOED STREET MAIN TAXI RANK (Destination) GPTSHMATA1907(1000PN1001OL00052072)FROM NELLMIPIUS TAXI RANK, LOAD, PROCEED INTO ALWYN
STREET, TURN RIGHT INTO OLD PRETORIA ROAD, PROCEED AND TURN LEFT INTO WATERMEYER ROAD,
PROCEED AND TURN RIGHT INTO N4 WEST, PROCEED TO PRETORIA STREET, PROCEED AND TURN RIGHT

INTO BEATRICE STREET, PROCEEDAND TURN LEFT INTO DR SALVAGE ROAD, PROCEED TO BLOED STREET, OFFLOAD AND LOAD ALL THE WAY.

RETURN ROUTE:

FROM BLOED STREET, LOAD, TURN RIGHT INTO BOOM STREET, PROCEED AND TURN RIGHT INTO PRINSLOO STREET, PROCEED AND TURN RIGHT INTO PRINSLOO STREET, PROCEED AND TURN LEFT INTO WATERMEYER ROAD, PROCEED AND TURN RIGHT INTO PRETORIA ROAD, PROCEED AND TURN LEFT INTO ALWYN STREET, PROCEED AND ENTER NELLMAPIUS TAXI RANK, OFFLOAD AND LOAD ALL THE WAY.

7.1.1.1 NELLMAPIUS MAIN TAXI RANK (Origin), PRETORIA BLOED STREET MAIN TAXI RANK (Destination) GPTSHMATA1907A1(1000PN1001OL00052073)FROM NELLMIPIUS TAXI RANK, LOAD, PROCEED ALWYN STREET,
TURN RIGHT INTO OLD PRETORIA ROAD, PROCEED TRURN RIGHT INTO SILVERTON OAKLAND ROAD,
PROCEED TO STORMVOEL ROAD, PROCEED TO MICHAEL BRINK ROAD, PROCEED AND TURN LEFT INTO H.F.
VERWOED DRIVE, PROCEED AND TURN RIGHT INTO DOCTOR SAVAGE ROAD, PROCEDD TO BLOED STREET
RANK OFFLOAD AND LOAD ALL THE WAY.

RETURN ROUTE:

FROM BLOED STREET TAXI RANK, TURN RIGHT INTO BOOM STREET, PROCEED TO DR SALVAGE ROAD, TURN LEFT INOT VOORTREKKER ROAD, PROCEED TURN RIGHT INTO FREDERIKA STREET, PROCEED AND TURN RIGHT INTO FRATES DRIVE, TURN LEFT INTO MICHAEL BRINK STREET, PROCEED TO STORMVOEL ROAD, PROCEED AND TURN RIGHT INTO SILVERTON AUCKLAND ROAD, PROCEED AND TURN RIGHT INTO PRETORIA ROAD, PROCEED AND TURN LEFT INTO ALWYN ROAD, PROCEED AND ENTER NELLMAPIUS TAXI RANK, OFFLOAD AND LOAD ALL THE WAY.

7.1.1.1 DENNEBOOM STATION MAIN TAXI RANK (Origin), BUFFERZONE/IKAGENG/PHOMOLONG/MAMELODI EXTENSION 6 TEMPORARY ALLOCATED TAXI RANK (Destination) - GPTSHMATA1908(1001MY1000GX00052074)FROM DENNEBOOM STATION MAIN TAXI RANK, LOAD, TURN RIGHT INTO TSAMAYA ROAD PROCEED INTO SERAPENG STREET, PASS MAMELODI DAY HOSPITAL PROCEED ,TURN LEFT INTO MOTIMALENYORA STREET, DROP OFF AND LOAD,PROCEED AND TURN RIGHT INTO POLOMETSI STREET, DROP OFF AND LOAD,TURN RIGHT INTO MOLOKOLOKO STREET DROP OFF AND LOAD, PROCEED TURN RIGHT INTO HINTER LAND DRIVE,PROCEED AND PASS HANS STRYDOM ROAD, DROP OFF AND LOAD,PROCEED AND CHANGE INTO MOHWELERENG STREET PROCEED UP TO HANS STRYDOM ROAD DROP OFF AND LOAD.

RETURN BACK USING THE SAME ROUTES LOAD.

7.1.1.1 DENNEBOOM STATION MAIN TAXI RANK (Origin), SHELL GARAGE\PHOMOLONG\EXT 6 TEMPORARY ALLOCATED TAXI RANK (Destination) - GPTSHMATA1909(1001MY1000GX00052075)FROM DENNEBOOM STATION MAIN TAXI RANK, LOAD, TURN RIGHT INTO TSAMAYA ROAD PROCEED AND TURN RIGHT INTO HINTER LAND DRIVE PROCEED AND PASS HANS STRYDOM ROAD, DROP OFF AND LOAD, PROCEED AND CHANGE INTO MOHWELERENG STREET PROCEED UP TO HANS STRYDOM ROAD DROP OFF AND LOAD.

RETURN1

FROM MAHWELERENG TURN LEFT INTO HANS STRYDOM ROAD, PROCEED TURN RIGHT INTO HINTER LAND DRIVE, PROCEED TURN LEFT INTO TSAMAYA ROAD PROCEED TURN LEFT INTO DENNEBOOM MAIN TAXI RANK, DROP OFF AND LOAD.

- 7.1.1.1 DENNEBOOM STATION MAIN TAXI RANK (Origin), LION BRIDGE\MOTIMALENYORA\EXT 4 TEMPORARY ALLOCATED TAXI RANK (Destination) GPTSHMATA1910(1001MY1001MY00052076)FROM DENNEBOOM STATION MAIN TAXI RANK .TURN RIGHT INTO TSAMAYA ROAD PROCEED AND TURN RIGHT INTO PHIRI STREET PROCEED TURN LEFT INTO HINTER LAND DRIVE PROCEED AND TURN LEFT INTO BROADWAY DRIVE ,PROCEED AND JOIN PHATUDI STREET,PROCEED TURN LEFT INTO TSAMAYA ROAD ,PROCEED NAD TURN LEFT INTO THE DENNEBOOM MAIN TAXI RANK.DROP OFF AND LOAD.
- 7.1.1.1 DENNEBOOM STATION MAIN TAXI RANK (Origin), PHASE 5\RDP\LUSAKA\EXT11\EXT 5 TEMPORARY ALLOACTED TAXI RANK (Destination) GPTSHMATA1911(1001MY1205RN00052079)FROM DENNEBOOM STATION MAIN TAXI RANK .TURN RIGHT INTO TSAMAYA ROAD PROCEED AND TURN RIGHT INTO SHILOBANE STREET DROP OFF AND LOAD, PROCEED TURN LEFT INTO HANS STRYDOM ROAD, PROCEED AND TURN RIGHT INTO HECTOR PIETERSON DRIVE DROP OFF AND LOAD.

RETURN BACK USING THE SAME ROUTES.

7.1.1.1 DENNEBOOM STATION MAIN TAXI RANK (Origin), MAHUBE\EXT10\EXT17 TEMPORARY ALLOCATED TAXI RANK (Destination) - GPTSHMATA1912(1001MY1000NP00052081)FROM DENNEBOOM STATION MAIN TAXI RANK .TURN

RIGHT INTO TSAMAYA ROAD PROCEED AND TURN RIGHT INTO MALULEKE STREET, JOIN HANS STRYDOM, TURN LEFT IN TSAMAYA ROAD PROCEED AND TURN LEFT INTO DENNEBOOM STATION MAIN TAXI RANK.

7.1.1.1 DENNEBOOM STATION MAIN TAXI RANK (Origin), SANDS\MASEKO TEMPORARY ALLOCATED TAXI RANK (Destination) - GPTSHMATA1913(1001MY138EEQ00052086)FROM DENNEBOOM STATION MAIN TAXI RANK .TURN RIGHT INTO TSAMAYA ROAD PROCEED AND TURN LEFT INTO DR REBEIRO DRIVE, TURN RIGHT INTO SHABANGU STREET, AND PROCEED PASS MASEKO SHOPPING CENTRE, PROCEED AND JOIN TSOMO STREET, TURN LEFT INTO SIBANDA STREET, DROP OFF AND LOAD PROCEED TO WATERKLOOF STREET.THEN JOIN TSAMAYA ROAD, DROP OFF AND LOAD, THE PROCEED TO DENNEBOOM STATION MAIN TAXI RANK.

RETURN BACK USING THE SAME ROUTES

7.1.1.2 DENNEBOOM STATION MAIN TAXI RANK (Origin), SANDS\KUBONE TEMPORARY ALLOCATED TAXI RANK (Destination) - GPTSHMATA1914(1001MY138AP600052094)FROM DENNEBOOM STATION MAIN TAXI RANK .TURN LEFT INTO TSAMAYA ROAD ,TURN RIGHT INTO MAKHUBELA STREET,DROP OFF AND LOAD ,JOIN KUBONE STREET,PROCEED INTO H.M PITJE STREET,TURN LEFT INTO TSOMO STREET DROP OFF AND LOAD.PROCEED TO BALEBOGENG CENTRE.DROP OFF AND LOAD.

RETURN BACK USING THE SAME ROUTES.

7.1.1.2 DENNEBOOM STATION MAIN TAXI RANK (Origin), NEW ROAD\B3 TEMPORARY ALLOCATED TAXI RANK (Destination) - GPTSHMATA1915(1001MY13743Y00052095)FROM DENNEBOOM STATION MAIN TAXI RANK LOAD, TURN LEFT INTO TSAMAYA ROAD ,TURN RIGHT INTO MAKHUBELA STREET, DROP OFF AND LOAD,TURN LEFT INTO SHABANGU STREET, DROP OFF AND LOAD, TURN RIGHT INTO SIBANDA STREET, DROP OFF AND LOAD, PROCEED AND TURN RIGHT INTO MASEHLE STREET, DROP OFF AND LOAD, TURN RIGHT INTO KUBONE STREET, DROP OFF AND LOAD,

RETURN

FROM KUBONE STREET, PROCEED INTO MAKHUBELA STREET, DROP OFF AND LOAD, PROCEED AND TURN LEFT INTO TSAMAYA ROAD, DROP OFF AND LOAD, TURN RIGHT INTO DENNEBOOM STATION MAIN TAXI RANK.DROP OFF AND LOAD.

7.1.1.2 DENNEBOOM/MAMELODI EAST TAXI RANK (Origin), WATERKLOOF VIA HYPERAMA (INFORMALTAXI RANK) (Destination) - GPTSHMATA1917(1001MY1205O400052097)FROM DENNEBOOM/MAMELODI EAST TAXI RANK LOAD, PROCEED INTO MASAKHANE ROAD, DROP OFF AND LOAD PROCEED AND JOIN WATLOO ROAD, DROP OFF AND LOAD, PROCEED AND JOIN WATER MEYER STREET, DROP OFF AND LOAD, TURN LEFT INTO GLENWOOD ROAD, DROP OFF AND LOAD PROCEED AND TURN RIGHT INTO INGERSOL ROAD DROP OFF AND LOAD, PROCEED AND JOIN LOIS AVENUE DROP OFF AND LOAD, PROCEED STRAIGHT AND TURN RIGHT INTO HYPERAMA SHOPPING CENTRE DROP OFF AND LOAD.

RETURN BACK THE SAME ROUTE TO DENNEBOOM/ MAMELODI EAST TAXI RANK DROP OFF AND LOAD.

7.1.1.2 DENNEBOOM/MAMELODI EAST TAXI RANK (Origin), WATERKLOOF VIA LYNWOOD ROAD (BROOKLYN SHOPPING CENTRE) (Destination) - GPTSHMATA1918(1001MY1205O400052098)FROM DENNEBOOM/MAMELODI EAST TAXI RANK LOAD, PROCEED INTO MASAKHANE ROAD, PROCEED AND JOIN WATLOO ROAD, PROCEED AND JOIN WATER MEYER ROAD DROP OFF AND LOAD, PROCEED AND JOIN LYNBURG STREET DROP OFF AND LOAD, PROCEED AND TURN LEFT INTO GLENWOOD ROAD DROP OFF AND LOAD, TURN RIGHT INTO LYNWOOD ROAD DROP OFF AND LOAD, PROCEED STRAIGHT AND TURN LEFT INTO DUNCAN ROAD DROP OFF AND LOAD, TURN LEFT INTO CROWN STREET DROP OFF AND LOAD, PROCEED AND TURN RIGHT INTO BROOKLYN SHOPPING CENTRE DROP OFF AND LOAD.

RETURN BACK THE SAME ROUTE, DROP OFF AND LOAD.

7.1.1.2 DENNEBOOM/MAMELODI EAST TAXI RANK (Origin), ERASMUS KLOOF TAXI RANK (Destination) GPTSHMATA1919(1001MY10011Q00052099)FROM DENNEBOOM/MAMELODI EAST TAXI RANK LOAD, PROCEED
INTO MASAKHANE ROAD, TURN LEFT INTO SIMON VER MOOTEN ROAD DROP OFF AND LOAD, PROCEED
STRAIGHT AND TURN LEFT INTO LYNWOOD ROAD DROP OFF AND LOAD, TURN RIGHT INTO HANS STRYDOM
ROAD DROP OFF AND LOAD, PROCEED AND TURN LEFT INTO DELFY STREET DROP OFF AND LOAD,
PROCEED AND TURN RIGHT INTO RUBEN STEIN ROAD DROP OFF AND LOAD, PROCEED STRAIGHT INTO
ERASMUS KLOOF TAXI RANK DROP OFF AND LOAD.

RETURN BACK THE SAME ROUTE, AND DROPPING OFF AND LOAD.

7.1.1.2 DENNEBOOM/MAMELODI EAST TAXI RANK (Origin), SILVERLAKE TEMORARY ALLOCATED TAXI RANK (Destination) - GPTSHMATA1920(1001MY1000MM00052112)FROM DENNEBOOM/MAMELODI EAST TAXI RANK LOAD, PROCEED AND JOIN MASAKHANE ROAD, PROCEED AND JOIN SIMON VER MOOTEN ROAD DROP OFF AND LOAD, PROCEED AND TURN LEFT INTO LYNWOOD ROAD DROP OFF AND LOAD, PROCEED AND PASS HANSDRIJDOM ROAD, PROCEED STRAIGHT INTO SILVERLAKE TEMPORARY ALLOCATED TAXI RANK DROP OFF AND LOAD.

RFTURN

FROM SILVERLAKE TEMPORARY ALLOCATED TAXI RANK LOAD, PROCEED AND JOIN LYNWOOD ROAD, PROCEED STRAIGHT AND TURN RIGHT INTO SIMON VER MOOTEN ROAD DROP OFF AND LOAD, PROCEED AND JOIN ZASAM STREET DROP OFF AND LOAD, PROCEED AND TURN RIGHT INTO MASAKHANE ROAD, PROCEED INTO DENNEBOOM/MAMELODI EAST TAXI RANK.

7.1.1.2 DENNEBOOM/MAMELODI EAST TAXI RANK (Origin), SILVERLAKE TEMORARY ALLOCATED TAXI RANK (Destination) - GPTSHMATA1920A1(1001MY1000MM00052113)FROM DENNEBOOM/MAMELODI EAST TAXI RANK LOAD, PROCEED INTO MASAKHANE ROAD, PROCEED AND JOIN SIMON VER MOOTEN ROAD DROP OFF AND LOAD, PROCEED AND TURN LEFT INTO OLD PRETORIA ROAD DROP OFF AND LOAD, PROCEED AND TURN RIGHT INTO LIBERTAS ROAD DROP OFF AND LOAD, PROCEED AND PASS HANSDRIJDOM ROAD, PROCEED INTO TRADE CENTRE DROP OFF AND LOAD.

RETURN BACK THE SAME ROUTE, DROP OFF AND LOAD.

7.1.1.2 DENNEBOOM/MAMELODI EAST TAXI RANK (Origin), CONSTANTIA PARK TEMPORARY ALLOCATED TAXI RANK (Destination) - GPTSHMATA1921(1001MY1205OE00052114)FROM DENNEBOOM/MAMELODI EAST TAXI RANK LOAD, PROCEED AND JOIN MASAKHANE ROAD, PROCEED AND JOIN SIMON VER MOOTEN ROAD DROP OFF AND LOAD, PROCEED AND TURN RIGHT INTO LYNWOOD ROAD DROP OFF AND LOAD, PROCEED AND TURN LEFT INTO GENERAL LOUIS BOTHA AVENUE DROP OFF AND LOAD, PROCEED STRAIGHT AND TURN LEFT INTO ATTER BURY ROAD DROP OFF AND LOAD, PROCEED TURN RIGHT INTO WINDSOR DRIVE DROP OFF AND LOAD, PROCEED AND TURN RIGHT INTO JAQUELINE STREET DROP OFF AND LOAD, PROCEED TURN LEFT INTO SERENE STREET DROP OFF AND LOAD, PROCEED AND TURN LEFT INTO DUVERNOY STREET DROP OFF AND LOAD, PROCEED STRAIGHT INTO CONSTANTIA PARK TEMPORARY ALLOCATED TAXI RANK DROP OFF AND LOAD.

RETURN BACK THE SAME ROUTE, DROP OFF AND LOAD.

7.1.1.2 DENNEBOOM/MAMELODI EAST TAXI RANK (Origin), ELARDUSPARK VIA MORELETA PARK TEMPORARY ALLOCATED TAXI RANK (Destination) - GPTSHMATA1922(1001MY1205MT00052115)FROM DENNEBOOM/MAMELODI EAST TAXI RANK LOAD, PROCEED AND JOIN MASAKHANE ROAD, PROCEED AND JOIN WATLOO ROAD, PROCEED AND JOIN WATER MEYER STREET DROP OFF AND LOAD, PROCEED AND TURN RIGHT INTO CUSSONIA STREET DROP OFF AND LOAD, PROCEED AND TURN LEFT INTO MEIRING NAUDE STREET DROP OFF AND LOAD, PROCEED AND CROSS LYNWOOD ROAD, PROCEED STRAIGHT INTO N1 SOUTH, PROCEED STRIAGHT AND TURN LEFT INTO DELMAS OFF RAMP, TURN RIGHT INTO ELARDUS PARK SHOPPING CENTRE DROP OFF AND LOAD.

RETURN BACK THE SAME ROUTE, DROP OFF AND LOAD.

7.1.1.2 DENNEBOOM/MAMELODI EAST TAXI RANK (Origin), WOODLOANDS/MORELETA EAST TEMPORARY ALLOCATED TAXI RANK (Destination) - GPTSHMATA1923(1001MY1205MW00052116)FROM DENNEBOOM/MAMELODI EAST TAXI RANK LOAD, PROCEED AND JOIN MASAKHANE ROAD, TURN LEFT INTO SIMON VER MOOTEN ROAD DROP OFF AND LOAD, PROCEED AND TURN LEFT INTO OLD PRETORIA ROAD DROP OFF AND LOAD, PROCEED TURN RIGHT INTO LIBERTAS ROAD DROP OFF AND LOAD, PROCEED TURN LEFT INTO STELLENBERG AVENUE DROP OFF AND LOAD, PROCEED AND TURN RIGHT INTO HANS STRYDOM ROAD DROP OFF AND LOAD, PROCEED AND TURN LEFT INTO OLYMPUS DRIVE DROP OFF AND LOAD, PROCEED AND JOIN DEVILLE BOIS MARVIL DRIVE DROP OFF AND LOAD, PROCEED AND PASS WOOD LANDS BOULEVARD AND GOLF COURT DROP OFF AND LOAD, PROCEED STRAIGHT UPTO OLIVEWOOD CENTRE DROP OFF AND LOAD, PROCEED STRAIGHT UPTO DROP OFF AND LOAD.

RETURN BACK THE SAME ROUTE, DROP OFF AND LOAD.

7.1.1.3 DENNEBOOM/MAMELODI EAST TAXI RANK (Origin), ONBEKEND/WELBEKEND TEMPORARY ALLOCATED TAXI RANK (Destination) - GPTSHMATA1924(1001MY1205UD00052118)FROM DENNEBOOM/MAMELODI EAST TAXI

RANK LOAD, PROCEED AND JOIN MASAKHANE ROAD, PROCEED AND JOIN SIMON VER MOOTEN ROAD DROP OFF AND LOAD, PROCEED AND TURN LEFT INTO LYWOOD ROAD DROP OFF AND LOAD, PROCEED AND TURN RIGHT INTO HANS STRYDOM ROAD DROP OFF AND LOAD, PROCEED AND TURN LEFT INTO GARSFONTEIN ROAD DROP OFF AND LOAD, PROCEED AND PASS PRETORIA EAST HOSPITAL DROP OFF AND LOAD, PASS WOODLANDS BOULEVARD, MOOIKLOOF, RIETFONTIEN, GROOTFONTEIN, TIERPOORT, PROCEED AND TURN LEFT INTO R25 TO BRONKHORSPRUIT, PROCEED AND TURN LEFT INTO M6(LYNWOOD ROAD) DROP OFF AND LOAD.

RETURN BACK THE SAME ROUTE, DROP OFF AND LOAD.

7.1.1.3 DENNEBOOM/MAMELODI EAST TAXI RANK (Origin), BROOKLYN TAXI RANK (Destination) GPTSHMATA1925(1001MY1000L300052119)FROM DENNEBOOM/MAMELODI EAST TAXI RANK LOAD, PROCEED
AND JOIN MASAKHANE ROAD, PROCEED AND JOIN SIMON VER MOOTEN ROAD DROP OFF AND LOAD,
PROCEED AND TURN RIGHT INTO N4, TO PRETORIA, PROCEED AND TURN LEFT INTO GORDON ROAD DROP
OFF AND LOAD, PROCEED AND JOIN DUNCAN ROAD DROP OFF AND LOAD, PROCEED UPTO BROOKLYN
SHOPPING CENTRE TAXI RANK DROP OFF AND LOAD.

RETURN ROUTE:

FROM BROOKLYN SHOPPING CENTRE TAXI RANK LOAD, PROCEED INTO DUNCAN STREET, PROCEED AND TURN RIGHT INTO LYNWOOD ROAD DROP OFF AND LOAD, PROCEED AND TURN LEFT INTO LYNBURN ROAD DROP OFF AND LOAD, PROCEED TURN RIGHT INTO WATER MEYER STREET DROP OFF AND LOAD, PROCEED AND JOIN WATLOO ROAD, TURN LEFT INTO ZASM ROAD, PROCEED STRAIGHT INTO DENNEBOOM/MAMELODI EAST TAXI RANK.

7.1.1.3 DENNEBOOM/MAMELODI EAST TAXI RANK (Origin), CENTURION TAXI RANK (Destination) GPTSHMATA1926(1001MY1001KT00052120)FROM DENNEBOOM/MAMELODI EAST MAIN TAXI RANK, LOAD,
PROCEED INTO MASAKHANE ROAD, PROCEED INTO WATLOO ROAD, PROCEED INTO WATERMEYER ROAD,
PROCEED AND TURN RIGHT INTO N4 WEST, PROCEED AND TURN LEFT INTO N1 SOUTH, PROCEED AND
OFFRAMP LEFT INTO JOHN VOSTER DRIVE, PROCEED AND TURN RIGHT INTO LENCHEN AVENUE, TURN LEFT
INTO SOUTH STREET, TURN LEFT INTO CENTURION MAIN TAXI RANK, OFFLOAD AND LOAD.

RETURN TRIP.

FROM CENTURION MAIN TAXI RANK, LOAD, TURN RIGHT INTO SOUTH STREET, PROCEED AND TURN RIGHT INTO HEUEEL STREET, PROCEED AND TURN LEFT INTO JOHN VOSTER DRIVE, PROCEED AND TURN LEFT INTO N1 NORTH, PROCEED AND TURN LEFT INTO N4 EAST, PROCEED AND TURN LEFT INTO WATERMEYER ROAD, PROCEED AINTO WATLOO ROAD, TURN LEFT INTO ZASM STREET, PROCEED AND TURN RIGHT INTO MASAKHANE ROAD, PROCEED AND ENTER DENNEBOOM STATION MAIN TAXI RANK, OFFLOAD AND LOAD,

7.1.1.3 DENNEBOOM/MAMELODI EAST TAXI RANK (Origin), MIDRAND/ALEXANDRA/SANDTON CITY (Destination) -GPTSHMATA1927(1001MY1001KO10052121)FROM DENNEBOOM/MAMELODI EAST MAIN TAXI RANK, LÓAD, PROCEED INTO MASAKHANE ROAD, PROCEED INTO WATLOO ROAD, PROCEED STRAIGHT INTO WATERMEYER ROAD, PROCEED AND TURN RIGHT INTO N4 WEST, PROCEED AND TURN LEFT N1 SOUTH, PROCEED AND PASS CENTURION. PROCEED TURN LEFT INTO OLD JOHANNESBURG ROAD, PROCEED AND TURN RIGHT INTO BRAKFONTEIN ROAD, PROCEED AND TURN LEFT INTO OLD JOHANNESBURG ROAD, PROCEED AND TURN RIGHT INTO R562 WEST, TURN LEFT INTO NOORDWYK LEYER ROAD, PLROCEED AND TURN LEFT INTO VODACOM BOULEVARD, OFFLOAD ONLY, TURN BACK INTO BOULEVARD ROAD, PROCEED AND TURN LEFT INTO NOORDWYK LEYER ROAD, PROCEED AND TURN LEFT INTO NEW ROAD AVENUE PROCEED AND TURN RIGHT INTO OLD PRETORIA MAIN ROAD, PROCEED AND TURN LEFT INTO SUID STREET, PROCEED INTO MIDRAND TAXI RANK, OFFLOAD ONLY, TURN RIGHT INTO SUID STREET, TURN LEFT INTO OLD PRETORIA MAIN ROAD, PROCEED AND TURN RIGHT INTO ALLENDALE ROAD, TURN LEFT MI SOUTH, PROCEED AND OFFRAMP LEFT INTO WOODMEAD ROAD, PROCEED AND TURN LEFT INTO WOODMEAD DRIVE, PROCEED AND TURN RIGHT INTO PRETORIA MAIN ROAD, PROCEED AND TURN LEFT INTO WATT AVENUE. PROCEED AND TURN LEFT INTO THIRD AVENUE, PROCEED INTO ALEXANDER MAIN TAXI RANK, OFFLOAD ONLY, PROCEED AND TURN RIGHT INTO THIRD AVENUE, PROCEED AND TURN LEFT INTO OLD PRETORIA MAIN ROAD, PROCEED AND TURN RIGHT INTO M85 (ARTRIGHT DRIVE), PROCEED AND TURN LEFT INTO KATHERINE AVENUE, TURN RIGHT SANDTON CITY MAIN TAXI RANK, OFFLOAD AND LOAD.

RETURN BACK USING SAME ROUTE.

7.1.1.3 DENNEBOOM/MAMELODI EAST TAXI RANK (Origin), HAMMANSKRAAL/KOPANONG MAIN TAXI RANK (Destination) - GPTSHMATA1928(1001MY1001N100052122)FROM DENNEBOOM STATION MAIN TAXI RANK, LOAD, TURN LEFT INTO TSAMAYA ROAD, PROCEED STRAIGHT INTO STORMVOEL STREET, PROCEED AND TURN RIGHT INTO N1 NORTH, PROCEED TURN LEFT AT WALLMANSTHAL OFF RAMP, TURN RIGHT INTO R101 NORTH, PROCEED AND CROSS DOUGLAS ROAD, PROCEED AND TURN LEFT INTO HAMMANSKRAAL/KOPANONG MAIN TAXI RANK.

FROM HAMMANSKRAAL KOPANONG MAIN TAXI RANK, LOAD, TURN RIGHT INTO HERMAN STREET, TURN RIGHT INTO R101, TURN LEFT TOWARDS WALLMANSTHAL ROAD, PROCEED AND TURN RIGHT INTO N1 SOUTH, PROCEED AND TURN LEFT INTO STORMVOEL/MAMELODI OFF RAMP, PROCEED AND TURN LEFT STORMVOEL ROAD, PROCEED AND TURN RIGHT INTO MASAKHANE ROAD, TURN RIGHT INTO ZASM STREET, PROCEE INTO DENNEBOOM MAIN TAXI RANK. OFFLOAD AND LOAD

7.1.1.3 DENNEBOOM STATION MAIN TAXI RANK (Origin), EKANGALA TEMPORARY ALLOCATED TAXI RANK (Destination) - GPTSHMATA1929(1001MY1201D410052123)FROM DENNEBOOM STATION LOAD, TURN RIGHT INTO TSAMAYA ROAD, PROCEED AND TURN LEFT INTO BAVIAAN ROAD, PROCEED AND RIGHT INTO CULLINAN ROAD, PROCEED AND PASS CULLINAN SHOPPING CENTRE, PROCEED AND TURN LEFT INTO BRONKORSPRUIT ROAD, PROCEED AND TURN RIGHT INTO EKANGALA TAXI RANK, OFFLOAD AND LOAD.

RETURN SAME ROUTE

7.1.1.3 DENNEBOOM/MAMELODI EAST TAXI RANK (Origin), WONDERBOOM STATION/WONDERPARK/ROSSLYN (Destination) - GPTSHMATA1931(1001MY1000N800052124)FROM DENNEBOOM/MAMELODI EAST TAXI RANK LOAD, INTO TSAMAYA ROAD PROCEED AND JOIN STORMVOEL PROCEED TURN RIGHT INTO N1 TO PIETERSBURG PROCEED TURN LEFT INTO ZAMBESI DRIVE PROCEED PASS KOLONADE, SINOVILLE PROCEED AND TURN RIGHT INTO LAVENDER ROAD, TURN LEFT INTO ONDERSTEPOORT ROAD TURN LEFT INTO M1 TO PRETORIA PROCEED UPTO WONDERBOOM STATION DROP OFF AND LOAD, TURN RIGHT INTO RACHEL DE BEER STREET PROCEED PASS THERESA PARK DROP OFF, PROCEED ON RACHEL DE BEER, PROCEED AND JOIN BRITS ROAD, CROSS OVER (R80) MABOPANE HIGHWAY TURN RIGHT INTO HEINRICH AVENUE TURN RIGHT INTO WONDERPARK SHOPPING CENTRE DROP OFF AND LOAD, FROM WONDERPARK SHOPPING CENTRE TURN LEFT INTO HEINRICH AVENUE TURN LEFT INTO R80 MABOPANE HIGHWAY PROCEED UNTIL AT ROSSLYN OFF RAMP TURN LEFT INTO BRITS ROAD PROCEED AND JOIN ROSSLYN ROAD INTO ROSSLYN SHOPPING CENTRE DROP OFF AND LOAD,

RETURN BACK SAME ROUTE TO WONDERBOOM STATION, TURN RIGHT INTO ONDERSTEPOORT ROAD PROCEED AND TURN RIGHT INTO LAVENDER ROAD PROCEED AND TURN LEFT INTO ZAMBESI ROAD PROCEED, PASS SINOVILLE, PASS KOLONADE PROCEED AND TURN RIGHT INTO N1 SOUTH PROCEED AND TURN LEFT INTO STORNVOEL / MAMELODI OFF RAMP PROCEED AND TURN LEFT STORMVOEL ROAD TURN RIGHT INTO MASAKHANE ROAD TURN RIGHT INTO ZASM STREET, TURN RIGHT INTO DENNEBOOM STATION DROP OFF.

7.1.1.3 DENNEBOOM/MAMELODI EAST TAXI RANK (Origin), WONDERBOOM STATION/WONDERPARK/ROSSLYN (Destination) - GPTSHMATA1931A1(1001MY1000N900052125)FROM DENNEBOOM/MAMELODI EAST TAXI RANK LOAD, INTO TSAMAYA ROAD PROCEED AND JOIN STORMVOEL PROCEED TURN RIGHT INTO N1 TO PIETERSBURG PROCEED TURN LEFT INTO ZAMBESI DRIVE PROCEED PASS KOLONADE, SINOVILLE PROCEED AND TURN RIGHT INTO LAVENDER ROAD, TURN LEFT INTO ONDERSTEPOORT, PROCEED AND PASS AKASIA, PROCEED AND JOIN BRITS ROAD PROCEED AND JOIN ROSSELYN ROAD, PROCEED STRAIGHT INTO ROSSLYN TAXI RANK DROP OFF AND LOAD.

RETURN BACK THE SAME ROUTE, DROP OFF AND LOAD.

7.1.1.3 DENNEBOOM/MAMELODI EAST TAXI RANK (Origin), TEMBISA OAKMOOR TAXI RANK (Destination) GPTSHMATA1932(1001MY1001MK10052126)FROM DENNEBOOM/MAMELODI EAST TAXI RANK LOAD, PROCEED
AND JOIN MASAKHANE ROAD, PROCEED AND JOIN WATLOO ROAD, PROCEED AND JOIN WATER MEYER
ROAD, TURN RIGHT INTO N4 WEST, PROCEED AND TURN LEFT INTO N1 SOUTH, PROCEED TURN LEFT INTO
JAN SMUTS OFF RAMP (R21) PROCEED AND TURN LEFT INTO OLIFANTSFONTEIN OFF RAMP, TURN RIGHT
OLD KEMPTON PARK ROAD DROP OFF, PROCEED STRAIGHT AND TURN LEFT INTO OLD KEMPTON PARK
DROP OFF ROAD, TURN RIGHT INTO TEMBISA SOUTH ROAD DROP OFF, PROCEED AND TURN LEFT INTO
BRIAN MAZIBUKO STREET DROP OFF, PROCEED STRAIGHT INTO TEMBISA OAKMOOR TAXI RANK DROP OFF
AND LOAD.

RETURN BACK THE SAME ROUTE.

7.1.1.3 DENNEBOOM/MAMELODI EAST TAXI RANK (Origin), TEMBISA OAKMOOR TAXI RANK (Destination) GPTSHMATA1932A1(1001MY1001MK10052127)FROM DENNEBOOM/MAMELODI EAST TAXI RANK LOAD,
PROCEED AND JOIN MASAKHANE ROAD, PROCEED AND JOIN WATLOO ROAD, PROCEED AND JOIN WATER
MEYER ROAD, TURN RIGHT INTO N4 WEST, PROCEED AND TURN LEFT INTO N1 SOUTH, PROCEED TURN LEFT
INTO BOTHA AVENUE, DROP OFF AT IRENE STATION, PROCEED AND JOIN IRENE ROAD, PROCEED STRAIGHT
UNTIL AT OLIFANTS FONTEIN ROAD DROP OFF, PROCEED AND PASS TEMBISA HOSPITAL DROP OFF,
PROCEED AND JOIN BRIAN MAZIBUKO STREET, PROCEED STRAIGHT INTO TEMBISA OAKMOOR TAXI RANK

DROP OFF AND LOAD.

RETURN BACK THE SAME ROUTE.

7.1.1.4 DENNEBOOM STATION MAIN TAXI RANK (Origin), NELLMAPIUS\EXT1,2,3,4 (Destination) GPTSHMATA1916(1001MY1001PO00052312)FROM DENNEBOOM STATION MAIN TAXI RANK .TURN LEFT INTO
MASAKHANE ROAD,JOIN SIMON VERMOOTEN ROAD,DROP OFF AND LOAD,TURN LEFT INTO PRETORIA
ROAD,TURN LEFT INTO LOV DRIVE AVENUE INTO NELLMAPIUS. DROP OFF AND LOAD.

RETURN BACK THE SAME ROUTES.

- 7.1.1.4 DENNEBOOM/MAMELODI EAST TAXI RANK (Origin), Cullinan (Oak Ave & R513) (Destination) GPTSH(MATA)1930(1001QA1000Q210120460)FROM DENNEBOOM/ MAMELODI EAST TAXI RANK LOAD, TURN
 RIGHT INTO TSAMAYA ROAD, PROCEED AND TURN LEFT INTO BAVIAAN ROAD, PROCEED AND RIGHT INTO
 CULLINAN ROAD, PROCEED STRAIGHT INTO CULLINAN SHOPPING CENTRE DROP OFF AND LOAD,AND
 RETURN BACK SAME ROUTE TO DENNEBOOM /MAMELODI EAST TAXI RANK.
- 7.1.1.4 DENNEBOOM STATION MAIN TAXI RANK (Origin), DENNILTON MAIN TAXI RANK* (Destination) GPSTH(MATA)1933 (1001MY10020G00170533)FROM DENNEBOOM/ MAMELODI EAST TAXI RANK LOAD, TURN
 RIGHT INTO TSAMAYA ROAD, PROCEED AND TURN LEFT INTO BAVIAAN ROAD, PROCEED STRAIGHT AND
 JOIN MOLOTO, PROCEED AND PASS MOLOTO VILLAGE, PROCEED AND TURN LEFT INTO KWAMHLANGA
 TAXI RANK, OFF LOAD AND RETURN BACK TO MOLOTO ROAD, PROCEED AND TURN RIGHT INTO
 DENNILTON ROAD, PROCEED AND OFFF LOAD AT MOTHETSI SHOPPING CENTER, PHILADELPHIA
 HOSPITAL, TURN RIGHT INTO VERINA ROAD, TURN LEFT INTO DENNILTON TAXI RANK, OFFLOAD AND
 LOAD.
 RETURN BACK SAME ROUTE TO DENNEBOOM /MAMELODI EAST TAXI RANK.
- 7.1.1.4 DENNEBOOM STATION MAIN TAXI RANK (Origin), Gapamadi (Greater Groblersdal Rural) (Destination) GPSTH(MATA)1934 (1001MY52096L10170534)DENNEBOOM /MAMELODI EAST TAXI RANK. GA-GAPANE
 MAIN TAXI RANK FROM DENNEBOOM/MAMELODI EAST TAXI RANK, LOAD, TURN LEFT INTO TSAMAYA
 ROAD, PROCEED STRAIGHT AND JOIN STORMVOEL ROAD, TURN RIGHT INTO N1 NORTH, OFFRAMP INTO
 TZANEEN ROAD, PROCEED AND PASS PIETERSBURG, TURN RIGHT INTO SOLOMON DALE ROAD, PROCEED
 AND PASS MOEKETSI RAILWAY STATION, JOIN DUIWELKLOOF ROAD, TURN LEFT INTO MODJADJI DRIVE,
 TURN LEFT INTO GA-KGAPANE MAIN TAXI RANK. OFF-LOAD AND LOAD.
 RETURN BACK SAME ROUTE TO DENNEBOOM /MAMELODI EAST TAXI RANK.
- 7.1.1.4 DENNEBOOM\MAMELODI MAIN TAXI RANK (Origin), CENTURION TAXI RANK (Destination) GPTSH(MATA)1935(1001P91001KT00170561)ALTERNATIVE: From N1 turn left into Rigel Avenue, turn right into Rigel
 Avenue proceed straight and turn left into Nepture street proceed and turn left into Orion street and turn right into
 Muskejaad street proceed turn right into Cliff street proceed into Skilpal street proceed and turn left into Elephant street
 proceed and turn left into Cliff street.

Proceed and off rand into Delmas Road turn right into Hans strydom proceed and join M10 Sunderland Ridge turn left into Kruger Avenue turn right into Hofmeyer turn left into Botha Avenue proceed and turn right into M19 Cantonment Road.

Proceed and join Rabie proceed and turn left into Jean Avenue proceed and turn right into Hendrick Verwoed Avenue. Proceed and turn left into Embarkment road proceed and turn right into Gordon Hood and turn left into Heuwel Avenue proceed and turn right into Mike Crawford street proceed into Centurion taxi rank.

RETURN ROUTE FROM CENTURION TO MAMELODI

Nellmapius to John Voster.

From Centurion main taxi rank proceed and turn right into South street proceed and turn right into Heuwel street proceed and turn left into John Voster proceed and turn left into Nellmapius road proceed straight pass R21 proceed and turn left into Delmas Road proceed and turn right into N1 north proceed and join N4 proceed and turn left into Water Meyer proceed and join Watloo Road proceed and turn right into Tsamaya Road, proceed and turn right into Denneboom main taxi rank.

7.1.1.4 Silverton (Old Pretoria Rd) (Origin), EASTLYN PLAZA MAIN TAXI RANK (Destination) -

GPTSH(MATA)1936(1000PH1001TZ00170565)From Silverton station on Moreleta street proceed straight towards west turn right into Dykor street proceed straight, turn left into Stormvoel street proceed straight turn right into Malgas road and turn left into East Lynn taxi rank. Drop off and load all the way.

B. From Silverton station on Moreleta street towards west proceed straight turn right into Cresswell street proceed turn left into koedoespoort street proceed straight into Baviaanspoort road and turn left into Malgas street and turn left into East Lynn taxi tank. Drop off and load all the way.

7.1.1.4 Silverton (Old Pretoria Rd) (Origin), Silverton (Old Pretoria Rd) (Destination) -GPTSH(MATA)1937(1000PH1000PH00170570)FROM SILVERTON RAILWAY STATION TO AROUND SILVERTON AREA

From Silverton station on Moreleta street towards west proceed straight turn left into Cresswell street proceed turn right

into Pretoria Road proceed straight turn left into Cussonia street proceed straight turn left into Onida street proceed join Fakkel street proceed straight turn left into Moreleta street to Silverton station load and off load. Drop off and load all the

B. From Silverton station on Moreleta street toward west into Dykor street proceed straight turn left into Pretoria street proceed and turn right into Fakkel street proceed and turn left into President street proceed straight turn left into Van wyk street proceed straight turn left into Jansmyn street proceed and turn right into Fountain street proceed turn left into Moreleta street. Proceed up to Silverton station informal taxi rank, drop off and load all the way.

7.1.1.4 DENNEBOOM\MAMELODI MAIN TAXI RANK (Origin), DE LA REY (Lyttleton Manor) (Destination) -GPTSH(MATA)1938(1001P91372YD00170574)ALTERNATIVE

From Denneboom - Simon Ver Mooten turn left proceed - drop and load on corner Hans Strydom (M10) and R104 (Bronkhorstpruit) proceed straight drop and load into Mooiplaas A.H. proceed into Pienaarspoort A.H. area drop and load proceed and turn right on R515 (R25) Kempton park.

Proceed into Bapsfontein A.H. Road. Proceed drop & load in Donkerhoek A.H. area proceed drop/load in Boschkop A.H.

area proceed drop/load in Kanana informal settlement area.

Proceed and turn left into R25 drop/load on Rietfontein A.H. area proceed drop/load in Dorstfontein A.H. area proceed drop/load in Vaalbank A.H. area. Proceed and turn left into Dela Ray street proceed turn right into Lamhan street informal

Return the same route drop off and load all the way.

RETURN ROUTE

From Onbekend informal taxi rank proceed straight on R25 Bronkhorstpruit Road proceed and pass corner M6 and R25 informal taxi rank proceed on R25 north and turn left into R515 (R25) proceed and turn left into R104 proceed and turn right into Hans Strydom proceed into Mamelodi East taxi rank drop off and load all the way.

7.1.1.4 DENNEBOOM/MAMELODI EAST TAXI RANK (Origin), SOSHANGUVE (SOSHANGUVE) (Destination) -GPTSH(MATA)1936A(1001QA1000MW00170899)From Denneboom Taxi Rank in Mamelodi via Stormvoel Road into N1 High way join to Bakwena Platinum Road- join Mabopane High Way (R80) - join Commissioner Street- proceed and turn right into Buitekant Street - proceed and turn left into Rietgat Taxi Rank and back to Mamelodi using the same route off loading only.

From Rietgat Taxi rank in Soshanguve- turn right into Buitekant Street- proceed into Commissioner Street - join Mabopane High Way (R80) join Bakwena Platinum Road join N1 High Way into Stormvoel Road turn right into Denneboom Taxi rank off loading only and return back to Soshanguve using the same route.

ALTERNATIVE ROUTE

From Denneboom Taxi Rank in Mamelodi turn left into Stormvoel road, proceed with Stormvoel road, turn right into N1 Pietersburg High Way proceed and turn left into Walmanstal R163 road proceed and turn right into Hammanskraal R101 road, turn right into Rooival R101 road proceed and turn right into Soutpans M35 road, proceed and turn left into Soshanguve road and turn right into Commissioner road proceed and turn right into Buitekant Street proceed and turn left into Rietgat Taxi Rank in Soshanguve and return using the same route(back to denneboom taxi rank) in Mamelodi.

7.1.1.4 MAMELODI EAST TEMPORARY ALLOCATED TAXI RANK (Origin), ROSSLYN MAIN TAXI RANK (Destination) -GPTSH(MATA)1931A1(10024D1001Q600170903)From Mamelodi East informal Taxi Rank join Baviaan Road proceed and turn left into Zambezi/ cullinan Road proceed, drop and load at Baviaanspoort, kameeldrift, Zambezi Shopping mall, kolonade, Sinoville proceed and turn right into Lavender road, turn left into Onderstepoort, proceed and pass Akasia proceed and join Brits Road proceed and join Rosslyn road proceed and turn left into Rosslyn Shopping Centre proceed and turn left into Rosslyn Taxi Rank drop and load all the way.

1) AOGPGP0117826 2) M.P.R MATHEBE 5408115735086

3) 786 MENYETHEL STREET, MARELEKA PARK, PRETORIA, 0044 MAMELODI AMALGAMATED TAXI **ASSOCIATION**

4) not available New OL 5) 1 x 21 (Seating)

Gazette Number: GPGTSHW 696 (12 Oct 2015)

7.1.) Proposed List of Routes

7.1.1.) Minibus taxi-type service

7.1.1.1. DENNEBOOM/MAMELODI EAST TAXI RANK (Origin), MARABASTAD VIA GEZINA/SOUTPAN/CHAMBELIN (Destination) - GPTSHMATA1903A2(1001MY1001IF00052045)FROM DENNEBOOM TAXI RANK, TURN RIGHT INTO TSAMAYA ROAD, PROCEED TO STORMVOEL ROAD, PROCEED TO MICHAEL BRINK, TURN LEFT INTO CHAMBERLIAN ROAD, PROCEED TURN RIGHT INTO SOUTPAN ROAD, PROCEED TO BLOED STREET, OFFLOAD ONLY, TURN RIGHT INTO JERUSALEM STREET, PROCEED AND ENTER JERUSALEM TAXI RANK, OFFLOAD AND LOAD ALL THE WAY.

RETURN ROUTE:

FROM JERUSALEM TAXI RANK, LOAD, TURN RIGHT INTO BOOM STREET, PROCEED TO DR SALVAGE, PROCEED TO SOUTPAN ROAD, PROCEED AND TURN LEFT INTO SOUTPAN, PROCEED TO STORMVOEL, PROCEED TO MASAKHANE ROAD, PROCEED AND TURN RIGHT INTO ZASM STREET, TURN RIGHT INTO MASAKHANE STREET, PROCEED AND ENTER DENNEBOOM TAXI RANK, OFFLOAD AND LOAD ALL THE WAY 7.1.1.2. DENNEBOOM/MAMELODI EAST TAXI RANK (Origin), MARABASTAD VIA GEZINA/SOUTPAN/CHAMBELIN (Destination) - GPTSHMATA1903A3(1001MY1001IF00052051)FROM MAMELODI EAST TAXI RANK, LOAD, TURN LEFT INTO TSAMAYA ROAD, TURN RIGHT INTO CROSS ROAD, PROCEED INTO LEDWABA STREET, PROCEED INTO SIBANDA STREET, TURN RIGHT INTO TSAMAYA ROAD, PASS DENNEBOOM TAXI RANK, PROCEED TO STORMVEOL ROAD, PROCEED TO MICHAEL BRINK STREET, TURN LEFT INTO D.F. MALAN, TURN RIGHT INTO H.F VERWOED DRIVE, PROCEED AND TURN RIGHT INTO DR SALVAGE ROAD, PROCEED TURN LEFT INTO BLOED STREET, PROCEED TURN RIGHT INTO JERUSALEM STREET, PROCEED AND ENTER JERUSALEM TAXI RANK, OFFLOAD AND LOAD ALL THE WAY.

RETURN ROUTE:

FROM JERUSALEM TAXI RANK, LOAD, PROCEED TO BOOM STREET, PROCEED AND TURN LEFT INTO DR SALVAGE STREET, PROCEED AND TURN LEFT INTO VOORTREKKER ROAD, PROCEED TURN RIGHT INTO FREDERIKA STREET, PROCEED AND TURN RIGHT INTO FRATES STREET, PROCEED AND TURN LEFT INTO MICHAEL BRINK, PROCEED TO STORMVOEL ROAD, PROCEED AND TURN RIGHT INTO MASAKHANE ROAD, PROCEED INTO TSAMAYA ROAD, TURN LEFT INTO SIBANDA STREET, TURN RIGHT INTO LEDWABA STREET, PROCEED INTO CROSS ROAD, PROCEED AND TURN LEFT INTO TSAMAYA ROAD, PROCEED AND ENTER MAMELODI EAST TAXI RANK, OFFLOAD AND ALL THE WAY.

7.1.1.3. DENNEBOOM/MAMELODI EAST TAXI RANK (Origin), MARABASTAD VIA GEZINA/SOUTPAN/CHAMBELIN (Destination) - GPTSHMATA1903A4(1001MY1001IF00052052)FROM MAMELODI EAST TAXI RANK, LOAD, TURN LEFT INTO TSAMAYA ROAD, TURN RIGHT INTO CROSS ROAD, PROCEED INTO LEDWABA STREET, PROCEED INTO SIBANDA STREET, TURN RIGHT INTO TSAMAYA ROAD, PASS DENNEBOOM TAXI RANK, PROCEED TO STORMVEOL ROAD, TURN LEFT INTO SOUTPAN ROAD, PROCEED TO DR SALVAGE ROAD, PROCEED STRAIGHT INTO BLOED STREET, OFFLOAD AND LOAD, PROCEED AND TURN RIGHT INTO JERUSALEM STREET, PROCEED AND ENTER MARABASTAD MAIN TAXI RANK, OFFLOAD AND LOAD.

RETURN USING SAME ROUTE

7.1.1.4. NELLMAPIUS TAXI RANK (Origin), MARABASTAD\JERUSELEM TAXI RANK (Destination) GPTSHMATA1904(1000PO1001IF00052069)FROM NELLMAPIUS TOWNSHIP MAIN TAXI RANK, LOAD, PROCEED
TO ALWYN STREET, TURN RIGHT INTO OLD PRETORIA STREET, TURN RIGHT INTO HANS STRYDOM, TURN
RIGHT INTO N4 WEST, PROCEED TO PRETORIUS STREET, PROCEED AND TURN RIGHT INTO BOSMAN
STREET, PROCEED TURN LEFT INTO BLOEDSTREET, PROCEED TURN RIGHT INTO JERUSALEM STREET,
PROCEED AND ENTER JERUSALEM TAXI RANK, OFFLOAD AND LOAD.

RETURN ROUTE:

FROM JERUSALEM TAXI RANK, LOAD, PROCEED TO BOOM STREET, PROCEED AND TURN RIGHTY INTO ANDRIES STREET, PROCEED AND TUR NLEFT INTO SCHOEMAN STREET, PROCEED TO N2 EAST, PROCEED, TURN HANS STRYDOM STREET, PROCEED AND TURN LEFT INTO OLD PRETORIA ROAD, PROCEED AND TURN ALWYN STREET, PROCEED AND ENTER NELLMAPIUS TOWN, OFFLAOD AND LOAD ALL THE WAY.

7.1.1.5. NELLMAPIUS MAIN TAXI RANK (Origin), PRINSLOO TEMPORARY ALLOCATED TAXI RANK (Destination) GPTSHMATA1905(1000PN1000LT00052070)FROM NELLMAPIUS MAIN TAXI RANK, LOAD, PROCEED TO ALWYN
STREET, TURN RIGHT INTO OLD PRETORIA ROAD, PROCEED TO CHURCH STREET, PROCEED AND TUR
NLEFT IJNTO PRINSLOO STREET, TURN RIGHT INTO PRETORIA STREET, PROCEED AND TURN RIGHT INTO
VANDERWALT STREET, PROCEED TO BLOED TAXI RANK, OFFLOAD, PROCEED AND TURN RIGHT INTO BOOM
STREET, PROCEED INTO PRINSLOO STREET, AND ENTER PRINSLOO STREET TEMPORARY RANK, OFFLOAD
AND LOAD ALL THE WAY.

RETURN ROUTE:

FROM PRINSLOO STREET TEMPORARY TAXI RANK, LOAD, PROCEED AND TURN LEFT INTO CHURCH STREET, PROCEED TO OLD PRETORIA ROAD, PROCEED AND TURN LEFT INTO ALWYN STREET, AND ENTER NELLMAPIUS TAXI RANK, OFFLOAD AND LOAD ALL THE WAY.

7.1.1.6. NELLMAPIUS MAIN TAXI RANK (Origin), BOSMAN STATION TAXI RANK (Destination) GPTSHMATA1906(1000PN10012J00052071)FROM NELLMAPIUS TAXI RANK, LOAD, PROCEED TO ALWYN
STREET, TURN LEFT INTO LESEDI STREET, PROCEED TO OLD PRETORIA ROAD, TURN LEFT INTO SIMON
VERMOTEN, PROCEED AND TURN RIGHT INTO N4, PROCEED TO PRETORIUS STREET, TURN LEFT INTO PAUL
KRUGER STREET,TURN RIGHT INTO SCHIDING STREET,PROCEED TO BOSMAN STATION, OFFLOAD,

RETURN BY TURNING RIGHT INTO JACOB MAREE STREET, TURN RIGHT INTO SCHOEMAN STREET, BACK INTO N4 EAST, PROCEED TURN LEFT INTO SIMON VERMOTEN, PROCEED AND TURN RIGHT INTO OLD PRETORIA ROAD, PROCEED AND ENTER NELLMAPIUS TAXI RANK, OFFLOAD AND LOAD ALL THE WAY.

7.1.1.7. NELLMAPIUS MAIN TAXI RANK (Origin), PRETORIA BLOED STREET MAIN TAXI RANK (Destination) GPTSHMATA1907(1000PN10010L00052072)FROM NELLMIPIUS TAXI RANK, LOAD, PROCEED INTO ALWYN
STREET, TURN RIGHT INTO OLD PRETORIA ROAD, PROCEED AND TURN LEFT INTO WATERMEYER ROAD,
PROCEED AND TURN RIGHT INTO N4 WEST, PROCEED TO PRETORIA STREET, PROCEED AND TURN RIGHT
INTO BEATRICE STREET, PROCEEDAND TURN LEFT INTO DR SALVAGE ROAD, PROCEED TO BLOED STREET,
OFFLOAD AND LOAD ALL THE WAY.

RETURN ROUTE:

FROM BLOED STREET, LOAD, TURN RIGHT INTO BOOM STREET, PROCEED AND TURN RIGHT INTO PRINSLOO STREET, PROCEED AND TURN RIGHT INTO PRINSLOO STREET, PROCEED AND TURN LEFT INTO WATERMEYER ROAD, PROCEED AND TURN RIGHT INTO PRETORIA ROAD, PROCEED AND TURN LEFT INTO ALWYN STREET, PROCEED AND ENTER NELLMAPIUS TAXI RANK, OFFLOAD AND LOAD ALL THE WAY.

7.1.1.8. NELLMAPIUS MAIN TAXI RANK (Origin), PRETORIA BLOED STREET MAIN TAXI RANK (Destination) GPTSHMATA1907A1(1000PN1001OL00052073)FROM NELLMIPIUS TAXI RANK, LOAD, PROCEED ALWYN STREET,
TURN RIGHT INTO OLD PRETORIA ROAD, PROCEED TRURN RIGHT INTO SILVERTON OAKLAND ROAD,
PROCEED TO STORMVOEL ROAD, PROCEED TO MICHAEL BRINK ROAD, PROCEED AND TURN LEFT INTO H.F.
VERWOED DRIVE, PROCEED AND TURN RIGHT INTO DOCTOR SAVAGE ROAD, PROCEDD TO BLOED STREET
RANK OFFLOAD AND LOAD ALL THE WAY.

RETURN ROUTE:

FROM BLOED STREET TAXI RANK, TURN RIGHT INTO BOOM STREET, PROCEED TO DR SALVAGE ROAD, TURN LEFT INOT VOORTREKKER ROAD, PROCEED TURN RIGHT INTO FREDERIKA STREET, PROCEED AND TURN RIGHT INTO FRATES DRIVE, TURN LEFT INTO MICHAEL BRINK STREET, PROCEED TO STORMVOEL ROAD, PROCEED AND TURN RIGHT INTO SILVERTON AUCKLAND ROAD, PROCEED AND TURN RIGHT INTO PRETORIA ROAD, PROCEED AND TURN LEFT INTO ALWYN ROAD, PROCEED AND ENTER NELLMAPIUS TAXI RANK, OFFLOAD AND LOAD ALL THE WAY.

7.1.1.9. DENNEBOOM STATION MAIN TAXI RANK (Origin), BUFFERZONE/IKAGENG/PHOMOLONG/MAMELODI EXTENSION 6 TEMPORARY ALLOCATED TAXI RANK (Destination) GPTSHMATA1908(1001MY1000GX00052074)FROM DENNEBOOM STATION MAIN TAXI RANK, LOAD, TURN RIGHT INTO TSAMAYA ROAD PROCEED INTO SERAPENG STREET, PASS MAMELODI DAY HOSPITAL PROCEED ,TURN LEFT INTO MOTIMALENYORA STREET, DROP OFF AND LOAD,PROCEED AND TURN RIGHT INTO POLOMETSI STREET, DROP OFF AND LOAD,TURN RIGHT INTO MOLOKOLOKO STREET DROP OFF AND LOAD ,PROCEED TURN RIGHT INTO HINTER LAND DRIVE,PROCEED AND PASS HANS STRYDOM ROAD, DROP OFF AND LOAD,PROCEED AND CHANGE INTO MOHWELERENG STREET PROCEED UP TO HANS STRYDOM ROAD DROP OFF AND LOAD

RETURN BACK USING THE SAME ROUTES LOAD.

7.1.1.1 DENNEBOOM STATION MAIN TAXI RANK (Origin), SHELL GARAGE\PHOMOLONG\EXT 6 TEMPORARY ALLOCATED TAXI RANK (Destination) - GPTSHMATA1909(1001MY1000GX00052075)FROM DENNEBOOM STATION MAIN TAXI RANK, LOAD, TURN RIGHT INTO TSAMAYA ROAD PROCEED AND TURN RIGHT INTO HINTER LAND DRIVE PROCEED AND PASS HANS STRYDOM ROAD, DROP OFF AND LOAD, PROCEED AND CHANGE INTO MOHWELERENG STREET PROCEED UP TO HANS STRYDOM ROAD DROP OFF AND LOAD.

RETURN1:

FROM MAHWELERENG TURN LEFT INTO HANS STRYDOM ROAD, PROCEED TURN RIGHT INTO HINTER LAND DRIVE, PROCEED TURN LEFT INTO TSAMAYA ROAD PROCEED TURN LEFT INTO DENNEBOOM MAIN TAXI RANK, DROP OFF AND LOAD.

- 7.1.1.1 DENNEBOOM STATION MAIN TAXI RANK (Origin), LION BRIDGE\MOTIMALENYORA\EXT 4 TEMPORARY ALLOCATED TAXI RANK (Destination) GPTSHMATA1910(1001MY1001MY00052076)FROM DENNEBOOM STATION MAIN TAXI RANK .TURN RIGHT INTO TSAMAYA ROAD PROCEED AND TURN RIGHT INTO PHIRI STREET PROCEED TURN LEFT INTO HINTER LAND DRIVE PROCEED AND TURN LEFT INTO BROADWAY DRIVE ,PROCEED AND JOIN PHATUDI STREET,PROCEED TURN LEFT INTO TSAMAYA ROAD ,PROCEED NAD TURN LEFT INTO THE DENNEBOOM MAIN TAXI RANK.DROP OFF AND LOAD.
- 7.1.1.1 DENNEBOOM STATION MAIN TAXI RANK (Origin), PHASE 5\RDP\LUSAKA\EXT11\EXT 5 TEMPORARY ALLOACTED TAXI RANK (Destination) GPTSHMATA1911(1001MY1205RN00052079)FROM DENNEBOOM STATION MAIN TAXI RANK .TURN RIGHT INTO TSAMAYA ROAD PROCEED AND TURN RIGHT INTO SHILOBANE STREET DROP OFF AND LOAD, PROCEED TURN LEFT INTO HANS STRYDOM ROAD, PROCEED AND TURN RIGHT INTO HECTOR PIETERSON DRIVE DROP OFF AND LOAD.

RETURN BACK USING THE SAME ROUTES.

- 7.1.1.1 DENNEBOOM STATION MAIN TAXI RANK (Origin), MAHUBE\EXT10\EXT17 TEMPORARY ALLOCATED TAXI RANK (Destination) GPTSHMATA1912(1001MY1000NP00052081)FROM DENNEBOOM STATION MAIN TAXI RANK .TURN RIGHT INTO TSAMAYA ROAD PROCEED AND TURN RIGHT INTO MALULEKE STREET, JOIN HANS STRYDOM,TURN LEFT IN TSAMAYA ROAD PROCEED AND TURN LEFT INTO DENNEBOOM STATION MAIN TAXI RANK.
- 7.1.1.1 DENNEBOOM STATION MAIN TAXI RANK (Origin), SANDS\MASEKO TEMPORARY ALLOCATED TAXI RANK (Destination) GPTSHMATA1913(1001MY138EEQ00052086)FROM DENNEBOOM STATION MAIN TAXI RANK .TURN RIGHT INTO TSAMAYA ROAD PROCEED AND TURN LEFT INTO DR REBEIRO DRIVE, TURN RIGHT INTO SHABANGU STREET, AND PROCEED PASS MASEKO SHOPPING CENTRE, PROCEED AND JOIN TSOMO STREET, TURN LEFT INTO SIBANDA STREET, DROP OFF AND LOAD PROCEED TO WATERKLOOF STREET.THEN JOIN TSAMAYA ROAD, DROP OFF AND LOAD, THE PROCEED TO DENNEBOOM STATION MAIN TAXI RANK.

RETURN BACK USING THE SAME ROUTES.

7.1.1.1 DENNEBOOM STATION MAIN TAXI RANK (Origin), SANDS\KUBONE TEMPORARY ALLOCATED TAXI RANK (Destination) - GPTSHMATA1914(1001MY138AP600052094)FROM DENNEBOOM STATION MAIN TAXI RANK .TURN LEFT INTO TSAMAYA ROAD ,TURN RIGHT INTO MAKHUBELA STREET,DROP OFF AND LOAD ,JOIN KUBONE STREET,PROCEED INTO H.M PITJE STREET,TURN LEFT INTO TSOMO STREET DROP OFF AND LOAD,PROCEED TO BALEBOGENG CENTRE,DROP OFF AND LOAD.

RETURN BACK USING THE SAME ROUTES.

7.1.1.1 DENNEBOOM STATION MAIN TAXI RANK (Origin), NEW ROAD\B3 TEMPORARY ALLOCATED TAXI RANK (Destination) - GPTSHMATA1915(1001MY13743Y00052095)FROM DENNEBOOM STATION MAIN TAXI RANK LOAD, TURN LEFT INTO TSAMAYA ROAD ,TURN RIGHT INTO MAKHUBELA STREET, DROP OFF AND LOAD,TURN LEFT INTO SHABANGU STREET, DROP OFF AND LOAD, TURN RIGHT INTO SIBANDA STREET, DROP OFF AND LOAD, PROCEED AND TURN RIGHT INTO MASEHLE STREET, DROP OFF AND LOAD, TURN RIGHT INTO KUBONE STREET. DROP OFF AND LOAD.

RETURN

FROM KUBONE STREET, PROCEED INTO MAKHUBELA STREET, DROP OFF AND LOAD, PROCEED AND TURN LEFT INTO TSAMAYA ROAD, DROP OFF AND LOAD, TURN RIGHT INTO DENNEBOOM STATION MAIN TAXI RANK.DROP OFF AND LOAD.

7.1.1.1 DENNEBOOM/MAMELODI EAST TAXI RANK (Origin), WATERKLOOF VIA HYPERAMA (INFORMALTAXI RANK) (Destination) - GPTSHMATA1917(1001MY1205O400052097)FROM DENNEBOOM/MAMELODI EAST TAXI RANK LOAD, PROCEED INTO MASAKHANE ROAD, DROP OFF AND LOAD PROCEED AND JOIN WATLOO ROAD, DROP OFF AND LOAD, PROCEED AND JOIN WATER MEYER STREET, DROP OFF AND LOAD, TURN LEFT INTO GLENWOOD ROAD, DROP OFF AND LOAD PROCEED AND TURN RIGHT INTO INGERSOL ROAD DROP OFF AND LOAD, PROCEED AND JOIN LOIS AVENUE DROP OFF AND LOAD, PROCEED STRAIGHT AND TURN RIGHT INTO HYPERAMA SHOPPING CENTRE DROP OFF AND LOAD.

RETURN BACK THE SAME ROUTE TO DENNEBOOM/ MAMELODI EAST TAXI RANK DROP OFF AND LOAD.

7.1.1.1 DENNEBOOM/MAMELODI EAST TAXI RANK (Origin), WATERKLOOF VIA LYNWOOD ROAD (BROOKLYN SHOPPING CENTRE) (Destination) - GPTSHMATA1918(1001MY1205O400052098)FROM DENNEBOOM/MAMELODI EAST TAXI RANK LOAD, PROCEED INTO MASAKHANE ROAD, PROCEED AND JOIN WATLOO ROAD, PROCEED AND JOIN WATER MEYER ROAD DROP OFF AND LOAD, PROCEED AND JOIN LYNBURG STREET DROP OFF AND LOAD, PROCEED AND TURN LEFT INTO GLENWOOD ROAD DROP OFF AND LOAD, TURN RIGHT INTO LYNWOOD ROAD DROP OFF AND LOAD, PROCEED STRAIGHT AND TURN LEFT INTO DUNCAN ROAD DROP OFF AND LOAD, TURN LEFT INTO CROWN STREET DROP OFF AND LOAD, PROCEED AND TURN RIGHT INTO BROOKLYN SHOPPING CENTRE DROP OFF AND LOAD.

RETURN BACK THE SAME ROUTE, DROP OFF AND LOAD.

7.1.1.1 DENNEBOOM/MAMELODI EAST TAXI RANK (Origin), ERASMUS KLOOF TAXI RANK (Destination) GPTSHMATA1919(1001MY10011Q00052099)FROM DENNEBOOM/MAMELODI EAST TAXI RANK LOAD, PROCEED
INTO MASAKHANE ROAD, TURN LEFT INTO SIMON VER MOOTEN ROAD DROP OFF AND LOAD, PROCEED

STRAIGHT AND TURN LEFT INTO LYNWOOD ROAD DROP OFF AND LOAD, TURN RIGHT INTO HANS STRYDOM ROAD DROP OFF AND LOAD, PROCEED AND TURN LEFT INTO DELFY STREET DROP OFF AND LOAD, PROCEED AND TURN RIGHT INTO RUBEN STEIN ROAD DROP OFF AND LOAD, PROCEED STRAIGHT INTO ERASMUS KLOOF TAXI RANK DROP OFF AND LOAD.

RETURN BACK THE SAME ROUTE, AND DROPPING OFF AND LOAD.

7.1.1.2 DENNEBOOM/MAMELODI EAST TAXI RANK (Origin), SILVERLAKE TEMORARY ALLOCATED TAXI RANK (Destination) - GPTSHMATA1920(1001MY1000MM00052112)FROM DENNEBOOM/MAMELODI EAST TAXI RANK LOAD, PROCEED AND JOIN MASAKHANE ROAD, PROCEED AND JOIN SIMON VER MOOTEN ROAD DROP OFF AND LOAD, PROCEED AND TURN LEFT INTO LYNWOOD ROAD DROP OFF AND LOAD, PROCEED AND PASS HANSDRIJDOM ROAD, PROCEED STRAIGHT INTO SILVERLAKE TEMPORARY ALLOCATED TAXI RANK DROP OFF AND LOAD.

RETURN

FROM SILVERLAKE TEMPORARY ALLOCATED TAXI RANK LOAD, PROCEED AND JOIN LYNWOOD ROAD, PROCEED STRAIGHT AND TURN RIGHT INTO SIMON VER MOOTEN ROAD DROP OFF AND LOAD, PROCEED AND JOIN ZASAM STREET DROP OFF AND LOAD, PROCEED AND TURN RIGHT INTO MASAKHANE ROAD, PROCEED INTO DENNEBOOM/MAMELODI EAST TAXI RANK.

7.1.1.2 DENNEBOOM/MAMELODI EAST TAXI RANK (Origin), SILVERLAKE TEMORARY ALLOCATED TAXI RANK (Destination) - GPTSHMATA1920A1(1001MY1000MM00052113)FROM DENNEBOOM/MAMELODI EAST TAXI RANK LOAD, PROCEED INTO MASAKHANE ROAD, PROCEED AND JOIN SIMON VER MOOTEN ROAD DROP OFF AND LOAD, PROCEED AND TURN LEFT INTO OLD PRETORIA ROAD DROP OFF AND LOAD, PROCEED AND TURN RIGHT INTO LIBERTAS ROAD DROP OFF AND LOAD, PROCEED AND TURN LEFT INTO STELLENBERG ROAD DROP OFF AND LOAD, PROCEED AND PASS HANSDRIJDOM ROAD, PROCEED INTO TRADE CENTRE DROP OFF AND LOAD.

RETURN BACK THE SAME ROUTE, DROP OFF AND LOAD.

7.1.1.2 DENNEBOOM/MAMELODI EAST TAXI RANK (Origin), CONSTANTIA PARK TEMPORARY ALLOCATED TAXI RANK (Destination) - GPTSHMATA1921(1001MY1205OE00052114)FROM DENNEBOOM/MAMELODI EAST TAXI RANK LOAD, PROCEED AND JOIN MASAKHANE ROAD, PROCEED AND JOIN SIMON VER MOOTEN ROAD DROP OFF AND LOAD, PROCEED AND TURN RIGHT INTO LYNWOOD ROAD DROP OFF AND LOAD, PROCEED AND TURN LEFT INTO GENERAL LOUIS BOTHA AVENUE DROP OFF AND LOAD, PROCEED STRAIGHT AND TURN LEFT INTO ATTER BURY ROAD DROP OFF AND LOAD, PROCEED TURN RIGHT INTO WINDSOR DRIVE DROP OFF AND LOAD, PROCEED AND TURN RIGHT INTO SERENE STREET DROP OFF AND LOAD, PROCEED TURN LEFT INTO ISIE SMUTS STREET DROP OFF AND LOAD, PROCEED AND TURN LEFT INTO DUVERNOY STREET DROP OFF AND LOAD, PROCEED STRAIGHT INTO CONSTANTIA PARK TEMPORARY ALLOCATED TAXI RANK DROP OFF AND LOAD.

RETURN BACK THE SAME ROUTE, DROP OFF AND LOAD.

7.1.1.2 DENNEBOOM/MAMELODI EAST TAXI RANK (Origin), ELARDUSPARK VIA MORELETA PARK TEMPORARY ALLOCATED TAXI RANK (Destination) - GPTSHMATA1922(1001MY1205MT00052115)FROM DENNEBOOM/MAMELODI EAST TAXI RANK LOAD, PROCEED AND JOIN MASAKHANE ROAD, PROCEED AND JOIN WATLOO ROAD, PROCEED AND JOIN WATER MEYER STREET DROP OFF AND LOAD, PROCEED AND TURN RIGHT INTO CUSSONIA STREET DROP OFF AND LOAD, PROCEED AND TURN LEFT INTO MEIRING NAUDE STREET DROP OFF AND LOAD, PROCEED AND CROSS LYNWOOD ROAD, PROCEED STRAIGHT INTO N1 SOUTH, PROCEED STRIAGHT AND TURN LEFT INTO DELMAS OFF RAMP, TURN RIGHT INTO ELARDUS PARK SHOPPING CENTRE DROP OFF AND LOAD.

RETURN BACK THE SAME ROUTE, DROP OFF AND LOAD.

7.1.1.2 DENNEBOOM/MAMELODI EAST TAXI RANK (Origin), WOODLOANDS/MORELETA EAST TEMPORARY ALLOCATED TAXI RANK (Destination) - GPTSHMATA1923(1001MY1205MW00052116)FROM DENNEBOOM/MAMELODI EAST TAXI RANK LOAD, PROCEED AND JOIN MASAKHANE ROAD, TURN LEFT INTO SIMON VER MOOTEN ROAD DROP OFF AND LOAD, PROCEED TURN RIGHT INTO LIBERTAS ROAD DROP OFF AND LOAD, PROCEED TURN LEFT INTO STELLENBERG AVENUE DROP OFF AND LOAD, PROCEED AND TURN RIGHT INTO HANS STRYDOM ROAD DROP OFF AND LOAD, PROCEED AND TURN LEFT INTO OLYMPUS DRIVE DROP OFF AND LOAD, PROCEED AND JOIN DEVILLE BOIS MARVIL DRIVE DROP OFF AND LOAD, PROCEED AND SBOULEVARD AND GOLF COURT DROP OFF AND LOAD, PROCEED STRAIGHT UPTO OLIVEWOOD CENTRE DROP OFF AND LOAD, PROCEED STRAIGHT UPTO DROP OFF AND LOAD.

RETURN BACK THE SAME ROUTE, DROP OFF AND LOAD.

7.1.1.2 DENNEBOOM/MAMELODI EAST TAXI RANK (Origin), ONBEKEND/WELBEKEND TEMPORARY ALLOCATED TAXI RANK (Destination) - GPTSHMATA1924(1001MY1205UD00052118)FROM DENNEBOOM/MAMELODI EAST TAXI RANK LOAD, PROCEED AND JOIN MASAKHANE ROAD, PROCEED AND JOIN SIMON VER MOOTEN ROAD DROP OFF AND LOAD, PROCEED AND TURN LEFT INTO LYWOOD ROAD DROP OFF AND LOAD, PROCEED AND TURN RIGHT INTO HANS STRYDOM ROAD DROP OFF AND LOAD, PROCEED AND TURN LEFT INTO GARSFONTEIN ROAD DROP OFF AND LOAD, PROCEED AND PASS PRETORIA EAST HOSPITAL DROP OFF AND LOAD, PASS WOODLANDS BOULEVARD, MOOIKLOOF, RIETFONTIEN, GROOTFONTEIN, TIERPOORT, PROCEED AND TURN LEFT INTO R25 TO BRONKHORSPRUIT, PROCEED AND TURN LEFT INTO M6(LYNWOOD ROAD) DROP OFF AND LOAD.

RETURN BACK THE SAME ROUTE, DROP OFF AND LOAD.

7.1.1.2 DENNEBOOM/MAMELODI EAST TAXI RANK (Origin), BROOKLYN TAXI RANK (Destination) GPTSHMATA1925(1001MY1000L300052119)FROM DENNEBOOM/MAMELODI EAST TAXI RANK LOAD, PROCEED
AND JOIN MASAKHANE ROAD, PROCEED AND JOIN SIMON VER MOOTEN ROAD DROP OFF AND LOAD,
PROCEED AND TURN RIGHT INTO N4, TO PRETORIA, PROCEED AND TURN LEFT INTO GORDON ROAD DROP
OFF AND LOAD, PROCEED AND JOIN DUNCAN ROAD DROP OFF AND LOAD, PROCEED UPTO BROOKLYN
SHOPPING CENTRE TAXI RANK DROP OFF AND LOAD.

RETURN ROUTE:

FROM BROOKLYN SHOPPING CENTRE TAXI RANK LOAD, PROCEED INTO DUNCAN STREET, PROCEED AND TURN RIGHT INTO LYNWOOD ROAD DROP OFF AND LOAD, PROCEED AND TURN LEFT INTO LYNBURN ROAD DROP OFF AND LOAD, PROCEED TURN RIGHT INTO WATER MEYER STREET DROP OFF AND LOAD, PROCEED AND JOIN WATLOO ROAD, TURN LEFT INTO ZASM ROAD, PROCEED STRAIGHT INTO DENNEBOOM/MAMELODI EAST TAXI RANK.

7.1.1.2 DENNEBOOM/MAMELODI EAST TAXI RANK (Origin), CENTURION TAXI RANK (Destination) GPTSHMATA1926(1001MY1001KT00052120)FROM DENNEBOOM/MAMELODI EAST MAIN TAXI RANK, LOAD,
PROCEED INTO MASAKHANE ROAD, PROCEED INTO WATLOO ROAD, PROCEED INTO WATERMEYER ROAD,
PROCEED AND TURN RIGHT INTO N4 WEST, PROCEED AND TURN LEFT INTO N1 SOUTH, PROCEED AND
OFFRAMP LEFT INTO JOHN VOSTER DRIVE, PROCEED AND TURN RIGHT INTO LENCHEN AVENUE, TURN LEFT
INTO SOUTH STREET, TURN LEFT INTO CENTURION MAIN TAXI RANK, OFFLOAD AND LOAD.

RETURN TRIP.

FROM CENTURION MAIN TAXI RANK, LOAD, TURN RIGHT INTO SOUTH STREET, PROCEED AND TURN RIGHT INTO HEUEEL STREET, PROCEED AND TURN LEFT INTO JOHN VOSTER DRIVE, PROCEED AND TURN LEFT INTO N1 NORTH, PROCEED AND TURN LEFT INTO N4 EAST, PROCEED AND TURN LEFT INTO WATERMEYER ROAD, PROCEED AINTO WATLOO ROAD, TURN LEFT INTO ZASM STREET, PROCEED AND TURN RIGHT INTO MASAKHANE ROAD, PROCEED AND ENTER DENNEBOOM STATION MAIN TAXI RANK, OFFLOAD AND LOAD.

7.1.1.2 DENNEBOOM/MAMELODI EAST TAXI RANK (Origin), MIDRAND/ALEXANDRA/SANDTON CITY (Destination) -GPTSHMATA1927(1001MY1001KO10052121)FROM DENNEBOOM/MAMELODI EAST MAIN TAXI RANK, LOAD, PROCEED INTO MASAKHANE ROAD, PROCEED INTO WATLOO ROAD, PROCEED STRAIGHT INTO WATERMEYER ROAD, PROCEED AND TURN RIGHT INTO N4 WEST, PROCEED AND TURN LEFT N1 SOUTH, PROCEED AND PASS CENTURION, PROCEED TURN LEFT INTO OLD JOHANNESBURG ROAD, PROCEED AND TURN RIGHT INTO BRAKFONTEIN ROAD, PROCEED AND TURN LEFT INTO OLD JOHANNESBURG ROAD, PROCEED AND TURN RIGHT INTO R562 WEST, TURN LEFT INTO NOORDWYK LEYER ROAD, PLROCEED AND TURN LEFT INTO VODACOM BOULEVARD, OFFLOAD ONLY, TURN BACK INTO BOULEVARD ROAD, PROCEED AND TURN LEFT INTO NOORDWYK LEYER ROAD, PROCEED AND TURN LEFT INTO NEW ROAD AVENUE, PROCEED AND TURN RIGHT INTO OLD PRETORIA MAIN ROAD, PROCEED AND TURN LEFT INTO SUID STREET, PROCEED INTO MIDRAND TAXI RANK, OFFLOAD ONLY, TURN RIGHT INTO SUID STREET, TURN LEFT INTO OLD PRETORIA MAIN ROAD, PROCEED AND TURN RIGHT INTO ALLENDALE ROAD, TURN LEFT MI SOUTH, PROCEED AND OFFRAMP LEFT INTO WOODMEAD ROAD, PROCEED AND TURN LEFT INTO WOODMEAD DRIVE, PROCEED AND TURN RIGHT INTO PRETORIA MAIN ROAD, PROCEED AND TURN LEFT INTO WATT AVENUE, PROCEED AND TURN LEFT INTO THIRD AVENUE, PROCEED INTO ALEXANDER MAIN TAXI RANK, OFFLOAD ONLY, PROCEED AND TURN RIGHT INTO THIRD AVENUE, PROCEED AND TURN LEFT INTO OLD PRETORIA MAIN ROAD, PROCEED AND TURN RIGHT INTO M85 (ARTRIGHT DRIVE), PROCEED AND TURN LEFT INTO KATHERINE AVENUE, TURN RIGHT SANDTON CITY MAIN TAXI RANK, OFFLOAD AND LOAD.

RETURN BACK USING SAME ROUTE.

7.1.1.2 DENNEBOOM/MAMELODI EAST TAXI RANK (Origin), HAMMANSKRAAL/KOPANONG MAIN TAXI RANK (Destination)

- GPTSHMATA1928(1001MY1001N100052122)FROM DENNEBOOM STATION MAIN TAXI RANK, LOAD, TURN LEFT INTO TSAMAYA ROAD, PROCEED STRAIGHT INTO STORMVOEL STREET, PROCEED AND TURN RIGHT INTO N1 NORTH, PROCEED TURN LEFT AT WALLMANSTHAL OFF RAMP, TURN RIGHT INTO R101 NORTH, PROCEED AND CROSS DOUGLAS ROAD, PROCEED AND TURN LEFT INTO HAMMANSKRAAL/KOPANONG MAIN TAXI RANK.

FROM HAMMANSKRAAL KOPANONG MAIN TAXI RANK, LOAD, TURN RIGHT INTO HERMAN STREET, TURN RIGHT INTO R101, TURN LEFT TOWARDS WALLMANSTHAL ROAD, PROCEED AND TURN RIGHT INTO N1 SOUTH, PROCEED AND TURN LEFT INTO STORMVOEL/MAMELODI OFF RAMP, PROCEED AND TURN LEFT STORMVOEL ROAD, PROCEED AND TURN RIGHT INTO MASAKHANE ROAD, TURN RIGHT INTO ZASM STREET, PROCEE INTO DENNEBOOM MAIN TAXI RANK. OFFLOAD AND LOAD

7.1.1.3 DENNEBOOM STATION MAIN TAXI RANK (Origin), EKANGALA TEMPORARY ALLOCATED TAXI RANK (Destination) - GPTSHMATA1929(1001MY1201D410052123)FROM DENNEBOOM STATION LOAD, TURN RIGHT INTO TSAMAYA ROAD, PROCEED AND TURN LEFT INTO BAVIAAN ROAD, PROCEED AND RIGHT INTO CULLINAN ROAD, PROCEED AND PASS CULLINAN SHOPPING CENTRE, PROCEED AND TURN LEFT INTO BRONKORSPRUIT ROAD, PROCEED AND TURN RIGHT INTO EKANGALA TAXI RANK, OFFLOAD AND LOAD.

RETURN SAME ROUTE

7.1.1.3 DENNEBOOM/MAMELODI EAST TAXI RANK (Origin), WONDERBOOM STATION/WONDERPARK/ROSSLYN (Destination) - GPTSHMATA1931(1001MY1000N800052124)FROM DENNEBOOM/MAMELODI EAST TAXI RANK LOAD, INTO TSAMAYA ROAD PROCEED AND JOIN STORMVOEL PROCEED TURN RIGHT INTO N1 TO PIETERSBURG PROCEED TURN LEFT INTO ZAMBESI DRIVE PROCEED PASS KOLONADE, SINOVILLE PROCEED AND TURN RIGHT INTO LAVENDER ROAD, TURN LEFT INTO ONDERSTEPOORT ROAD TURN LEFT INTO M1 TO PRETORIA PROCEED UPTO WONDERBOOM STATION DROP OFF AND LOAD, TURN RIGHT INTO RACHEL DE BEER STREET PROCEED PASS THERESA PARK DROP OFF, PROCEED ON RACHEL DE BEER, PROCEED AND JOIN BRITS ROAD, CROSS OVER (R80) MABOPANE HIGHWAY TURN RIGHT INTO HEINRICH AVENUE TURN RIGHT INTO WONDERPARK SHOPPING CENTRE DROP OFF AND LOAD, FROM WONDERPARK SHOPPING CENTRE TURN LEFT INTO HEINRICH AVENUE TURN LEFT INTO BRITS ROAD PROCEED AND TURN LEFT INTO R80 MABOPANE HIGHWAY PROCEED UNTIL AT ROSSLYN OFF RAMP TURN LEFT INTO BRITS ROAD PROCEED AND JOIN ROSSLYN ROAD INTO ROSSLYN SHOPPING CENTRE DROP OFF AND LOAD,

RETURN BACK SAME ROUTE TO WONDERBOOM STATION, TURN RIGHT INTO ONDERSTEPOORT ROAD PROCEED AND TURN RIGHT INTO LAVENDER ROAD PROCEED AND TURN LEFT INTO ZAMBESI ROAD PROCEED, PASS SINOVILLE, PASS KOLONADE PROCEED AND TURN RIGHT INTO N1 SOUTH PROCEED AND TURN LEFT INTO STORNVOEL / MAMELODI OFF RAMP PROCEED AND TURN LEFT STORMVOEL ROAD TURN RIGHT INTO MASAKHANE ROAD TURN RIGHT INTO ZASM STREET, TURN RIGHT INTO DENNEBOOM STATION DROP OFF.

7.1.1.3 DENNEBOOM/MAMELODI EAST TAXI RANK (Origin), WONDERBOOM STATION/WONDERPARK/ROSSLYN (Destination) - GPTSHMATA1931A1(1001MY1000N900052125)FROM DENNEBOOM/MAMELODI EAST TAXI RANK LOAD, INTO TSAMAYA ROAD PROCEED AND JOIN STORMVOEL PROCEED TURN RIGHT INTO N1 TO PIETERSBURG PROCEED TURN LEFT INTO ZAMBESI DRIVE PROCEED PASS KOLONADE, SINOVILLE PROCEED AND TURN RIGHT INTO LAVENDER ROAD, TURN LEFT INTO ONDERSTEPOORT, PROCEED AND PASS AKASIA, PROCEED AND JOIN BRITS ROAD PROCEED AND JOIN ROSSELYN ROAD, PROCEED STRAIGHT INTO ROSSLYN TAXI RANK DROP OFF AND LOAD.

RETURN BACK THE SAME ROUTE. DROP OFF AND LOAD.

7.1.1.3 DENNEBOOM/MAMELODI EAST TAXI RANK (Origin), TEMBISA OAKMOOR TAXI RANK (Destination) - GPTSHMATA1932(1001MY1001MK10052126)FROM DENNEBOOM/MAMELODI EAST TAXI RANK LOAD, PROCEED AND JOIN MASAKHANE ROAD, PROCEED AND JOIN WATLOO ROAD, PROCEED AND JOIN WATER MEYER ROAD, TURN RIGHT INTO N4 WEST, PROCEED AND TURN LEFT INTO N1 SOUTH, PROCEED TURN LEFT INTO JAN SMUTS OFF RAMP (R21) PROCEED AND TURN LEFT INTO OLIFANTSFONTEIN OFF RAMP, TURN RIGHT OLD KEMPTON PARK ROAD DROP OFF, PROCEED STRAIGHT AND TURN LEFT INTO OLD KEMPTON PARK DROP OFF ROAD, TURN RIGHT INTO TEMBISA SOUTH ROAD DROP OFF, PROCEED AND TURN LEFT INTO BRIAN MAZIBUKO STREET DROP OFF, PROCEED STRAIGHT INTO TEMBISA OAKMOOR TAXI RANK DROP OFF AND LOAD.

RETURN BACK THE SAME ROUTE.

7.1.1.3 DENNEBOOM/MAMELODI EAST TAXI RANK (Origin), TEMBISA OAKMOOR TAXI RANK (Destination) - GPTSHMATA1932A1(1001MY1001MK10052127)FROM DENNEBOOM/MAMELODI EAST TAXI RANK LOAD,

PROCEED AND JOIN MASAKHANE ROAD, PROCEED AND JOIN WATLOO ROAD, PROCEED AND JOIN WATER MEYER ROAD, TURN RIGHT INTO N4 WEST, PROCEED AND TURN LEFT INTO N1 SOUTH, PROCEED TURN LEFT INTO BOTHA AVENUE, DROP OFF AT IRENE STATION, PROCEED AND JOIN IRENE ROAD, PROCEED STRAIGHT UNTIL AT OLIFANTS FONTEIN ROAD DROP OFF, PROCEED AND PASS TEMBISA HOSPITAL DROP OFF, PROCEED AND JOIN BRIAN MAZIBUKO STREET, PROCEED STRAIGHT INTO TEMBISA OAKMOOR TAXI RANK DROP OFF AND LOAD.

RETURN BACK THE SAME ROUTE.

7.1.1.3 DENNEBOOM STATION MAIN TAXI RANK (Origin), NELLMAPIUS\EXT1,2,3,4 (Destination) GPTSHMATA1916(1001MY1001PO00052312)FROM DENNEBOOM STATION MAIN TAXI RANK .TURN LEFT INTO
MASAKHANE ROAD,JOIN SIMON VERMOOTEN ROAD,DROP OFF AND LOAD,TURN LEFT INTO PRETORIA
ROAD,TURN LEFT INTO LOV DRIVE AVENUE INTO NELLMAPIUS. DROP OFF AND LOAD.

RETURN BACK THE SAME ROUTES.

- 7.1.1.3 DENNEBOOM/MAMELODI EAST TAXI RANK (Origin), Cullinan (Oak Ave & R513) (Destination) GPTSH(MATA)1930(1001QA1000Q210120460)FROM DENNEBOOM/ MAMELODI EAST TAXI RANK LOAD, TURN
 RIGHT INTO TSAMAYA ROAD, PROCEED AND TURN LEFT INTO BAVIAAN ROAD, PROCEED AND RIGHT INTO
 CULLINAN ROAD, PROCEED STRAIGHT INTO CULLINAN SHOPPING CENTRE DROP OFF AND LOAD,AND
 RETURN BACK SAME ROUTE TO DENNEBOOM /MAMELODI EAST TAXI RANK.
- 7.1.1.3 DENNEBOOM STATION MAIN TAXI RANK (Origin), DENNILTON MAIN TAXI RANK* (Destination) GPSTH(MATA)1933 (1001MY10020G00170533)FROM DENNEBOOM/ MAMELODI EAST TAXI RANK LOAD, TURN
 RIGHT INTO TSAMAYA ROAD, PROCEED AND TURN LEFT INTO BAVIAAN ROAD, PROCEED STRAIGHT AND
 JOIN MOLOTO, PROCEED AND PASS MOLOTO VILLAGE, PROCEED AND TURN LEFT INTO KWAMHLANGA
 TAXI RANK, OFF LOAD AND RETURN BACK TO MOLOTO ROAD, PROCEED AND TURN RIGHT INTO
 DENNILTON ROAD, PROCEED AND OFFF LOAD AT MOTHETSI SHOPPING CENTER, PHILADELPHIA
 HOSPITAL, TURN RIGHT INTO VERINA ROAD, TURN LEFT INTO DENNILTON TAXI RANK, OFFLOAD AND
 LOAD.

RETURN BACK SAME ROUTE TO DENNEBOOM /MAMELODI EAST TAXI RANK.

- 7.1.1.3 DENNEBOOM STATION MAIN TAXI RANK (Origin), Gapamadi (Greater Groblersdal Rural) (Destination) GPSTH(MATA)1934 (1001MY52096L10170534)DENNEBOOM /MAMELODI EAST TAXI RANK. GA-GAPANE MAIN TAXI RANK FROM DENNEBOOM/MAMELODI EAST TAXI RANK, LOAD, TURN LEFT INTO TSAMAYA ROAD, PROCEED STRAIGHT AND JOIN STORMVOEL ROAD, TURN RIGHT INTO N1 NORTH, OFFRAMP INTO TZANEEN ROAD, PROCEED AND PASS PIETERSBURG, TURN RIGHT INTO SOLOMON DALE ROAD, PROCEED AND PASS MOEKETSI RAILWAY STATION, JOIN DUIWELKLOOF ROAD, TURN LEFT INTO MODJADJI DRIVE, TURN LEFT INTO GA-KGAPANE MAIN TAXI RANK. OFF-LOAD AND LOAD.
- 7.1.1.3 DENNEBOOM\MAMELODI MAIN TAXI RANK (Origin), CENTURION TAXI RANK (Destination) GPTSH(MATA)1935(1001P91001KT00170561)ALTERNATIVE: From N1 turn left into Rigel Avenue, turn right into Rigel
 Avenue proceed straight and turn left into Nepture street proceed and turn left into Orion street and turn right into
 Muskejaad street proceed turn right into Cliff street proceed into Skilpal street proceed and turn left into Elephant street
 proceed and turn left into Cliff street.

Proceed and off rand into Delmas Road turn right into Hans strydom proceed and join M10 Sunderland Ridge turn left into Kruger Avenue turn right into Hofmeyer turn left into Botha Avenue proceed and turn right into M19 Cantonment Road.

Proceed and join Rabie proceed and turn left into Jean Avenue proceed and turn right into Hendrick Verwoed Avenue. Proceed and turn left into Embarkment road proceed and turn right into Gordon Hood and turn left into Heuwel Avenue proceed and turn right into Mike Crawford street proceed into Centurion taxi rank.

RETURN ROUTE FROM CENTURION TO MAMELODI

Nellmapius to John Voster.

From Centurion main taxi rank proceed and turn right into South street proceed and turn right into Heuwel street proceed and turn left into John Voster proceed and turn left into Nellmapius road proceed straight pass R21 proceed and turn left into Delmas Road proceed and turn right into N1 north proceed and join N4 proceed and turn left into Water Meyer proceed and join Watloo Road proceed and turn right into Tsamaya Road, proceed and turn right into Denneboom main taxi rank.

7.1.1.4 Silverton (Old Pretoria Rd) (Origin), EASTLYN PLAZA MAIN TAXI RANK (Destination) GPTSH(MATA)1936(1000PH1001TZ00170565)From Silverton station on Moreleta street proceed straight towards west
turn right into Dykor street proceed straight, turn left into Stormvoel street proceed straight turn right into Malgas road and
turn left into East Lynn taxi rank. Drop off and load all the way.

B. From Silverton station on Moreleta street towards west proceed straight turn right into Cresswell street proceed turn left into koedoespoort street proceed straight into Baviaanspoort road and turn left into Malgas street and turn left into East Lynn taxi tank. Drop off and load all the way.

7.1.1.4 Silverton (Old Pretoria Rd) (Origin), Silverton (Old Pretoria Rd) (Destination) GPTSH(MATA)1937(1000PH1000PH00170570)FROM SILVERTON RAILWAY STATION TO AROUND SILVERTON

From Silverton station on Moreleta street towards west proceed straight turn left into Cresswell street proceed turn right into Pretoria Road proceed straight turn left into Cussonia street proceed straight turn left into Onida street proceed join Fakkel street proceed straight turn left into Moreleta street to Silverton station load and off load. Drop off and load all the way

B. From Silverton station on Moreleta street toward west into Dykor street proceed straight turn left into Pretoria street proceed and turn right into Fakkel street proceed and turn left into President street proceed straight turn left into Van wyk street proceed straight turn left into Jansmyn street proceed and turn right into Fountain street proceed turn left into Moreleta street. Proceed up to Silverton station informal taxi rank, drop off and load all the way.

7.1.1.4 DENNEBOOM\MAMELODI MAIN TAXI RANK (Origin), DE LA REY (Lyttleton Manor) (Destination) - GPTSH(MATA)1938(1001P91372YD00170574)ALTERNATIVE

From Denneboom – Simon Ver Mooten turn left proceed – drop and load on corner Hans Strydom (M10) and R104 (Bronkhorstpruit) proceed straight drop and load into Mooiplaas A.H. proceed into Pienaarspoort A.H. area drop and load proceed and turn right on R515 (R25) Kempton park.

Proceed into Bapsfontein A.H. Road. Proceed drop & load in Donkerhoek A.H. area proceed drop/load in Boschkop A.H. area proceed drop/load in Kanana informal settlement area.

Proceed and turn left into R25 drop/load on Rietfontein A.H. area proceed drop/load in Dorstfontein A.H. area proceed drop/load in Vaalbank A.H. area. Proceed and turn left into Dela Ray street proceed turn right into Lamhan street informal taxi rank.

Return the same route drop off and load all the way.

RETURN ROUTE

From Onbekend informal taxi rank proceed straight on R25 Bronkhorstpruit Road proceed and pass corner M6 and R25 informal taxi rank proceed on R25 north and turn left into R515 (R25) proceed and turn left into R104 proceed and turn right into Hans Strydom proceed into Mamelodi East taxi rank drop off and load all the way.

7.1.1.4 DENNEBOOM/MAMELODI EAST TAXI RANK (Origin), SOSHANGUVE (SOSHANGUVE) (Destination) GPTSH(MATA)1936A(1001QA1000MW00170899)From Denneboom Taxi Rank in Mamelodi via Stormvoel Road into N1
High way join to Bakwena Platinum Road- join Mabopane High Way (R80) – join Commissioner Street- proceed and turn
right into Buitekant Street – proceed and turn left into Rietgat Taxi Rank and back to Mamelodi using the same route off
loading only.

From Rietgat Taxi rank in Soshanguve- turn right into Buitekant Street- proceed into Commissioner Street – join Mabopane High Way (R80) join Bakwena Platinum Road join N1 High Way into Stormvoel Road turn right into Denneboom Taxi rank off loading only and return back to Soshanguve using the same route.

ALTERNATIVE ROUTE

From Denneboom Taxi Rank in Mamelodi turn left into Stormvoel road, proceed with Stormvoel road, turn right into N1 Pietersburg High Way proceed and turn left into Walmanstal R163 road proceed and turn right into Hammanskraal R101 road, turn right into Rooival R101 road proceed and turn right into Soutpans M35 road, proceed and turn left into Soshanguve road and turn right into Commissioner road proceed and turn right into Buitekant Street proceed and turn left into Rietgat Taxi Rank in Soshanguve and return using the same route(back to denneboom taxi rank) in Mamelodi.

- 7.1.1.4 MAMELODI EAST TEMPORARY ALLOCATED TAXI RANK (Origin), ROSSLYN MAIN TAXI RANK (Destination) GPTSH(MATA)1931A1(10024D1001Q600170903)From Mamelodi East informal Taxi Rank join Baviaan Road proceed and turn left into Zambezi/ cullinan Road proceed, drop and load at Baviaanspoort, kameeldrift, Zambezi Shopping mall, kolonade, Sinoville proceed and turn right into Lavender road, turn left into Onderstepoort, proceed and pass Akasia proceed and join Brits Road proceed and join Rosslyn road proceed and turn left into Rosslyn Shopping Centre proceed and turn left into Rosslyn Taxi Rank drop and load all the way.
- 7.1.1.4 DENNEBOOM STATION MAIN TAXI RANK (Origin), PRETORIA BLOED STREET MAIN TAXI RANK (Destination) GPTSHMATA1901(1001MY1001OL00052037)FROM DENNEBOOM/MAMELODI EAST TAXI RANK, LOAD, TURN LEFT INTO TSAMAYA ROAD, PROCEED TO WATLOO ROAD, TURN RIGHT INTO OLD PRETORIA ROAD, PROCEED INTO CHURCH STREET, PROCEED AND TURN LEFT INTO PRINSLOO STREET, TURN RIGHT INTO PRETORIUS STREET, TURN RIGHT INTO VANDER WALT STREET, PROCEED AND TURN RIGHT INTO BLOED STREET TAXI RANK, OFFLOAD AND LOAD. OFFLOAD AND LOAD ALL THE WAY.

RETURN ROUTE:

FROM BLOED STREET MAIN TAXI RANK, LOAD, TURN RIGHT INTO PRINSLOO STREET, PROCEED AND TURN LEFT INTO VERMELEUN STREET, PROCEED INTO CHURCH STREET, PROCEED TO OLD PRETORIA ROAD, PROCEED AND TURN LEFT INTO WATLOO ROAD, TURN INTO ZASM STREET, TURN INTO MASAKHANE ROAD, PROCEED AND ENTER DENNEBOOM/ MAMELODI EAST TAXI RANK, OFFLOAD AND LOAD ALL THE WAY.

7.1.1.4 DENNEBOOM\MAMELODI MAIN TAXI RANK (Origin), PRETORIA CBD (Destination) GPTSHMATA1901A1(1001MY1001OL00052038)ALTERNATIVE 1.
FROM DENNEBOOM STATION MAIN TAXI RANK, PROCEED AND JOIN PRETORIUS STREET, COLBAYN,
PROCEED AND TURN LEFT INTO HEMILTON ROAD, TURN RIGHT IN EASLYN STREET, PROCEED TO
SUNNYSIDE, JOIN SKINNER STREET, TURN RIGHT VAN DER WALT STRET, PROCEED INTO BLOED STREET,

PROCEED TO BLOED STREET MAIN TAXI RANK, OFFLOAD ONLY.

RETURN ROUTE:

FROM BLOED STREET MAIN TAXI RANK, TURN RIGHT INTO BOOM STREET, TURN RIGHT INTO PRINSLOO STREET, LOAD, PROCEED AND TURN LEFT INTO SCHOEMAN STREET, PROCEED STRAIGHT INTO N4 EAST, TURN LEFT INTO WATERMEYER STREET, PROCEED STRAIGHT INTO WATLOO ROAD, PROCEED AND TURN LEFT INTO ZASM STREET, PROCEED AND TURN RIGHT INTO MASAKHANE STREET, PROCEED AND ENTER DENNEBOOM STATION MAIN TAXI RANK. OFFLOAD AND LOAD.

7.1.1.4 DENNEBOOM STATION MAIN TAXI RANK (Origin), BOSMAN STATION TAXI RANK (Destination) -GPTSHMATA1902(1001MY1001K100052041)FROM DENNEBOOM STATION MAIN TAXI RANK, LOAD, PROCEED STRAIGHT INTO MASAKHANE ROAD, PROCEED STRAIGHT INTO WATLOO ROAD, PROCEED STRAIGHT INTO WATERMEYER ROAD, PROCEED AND TURN RIGHT INTO N4 WEST, PROCEED STRAIGHT INTO PRETORIUS STREET, PROCEED AND TURN LEFT INTO GORDON ROAD, LOAD AND OFFLOAD, PROCEED AND TURN RIGHT INTO DUNCAN STREET, OFFLOAD ONLY, PROCEED AND TURN RIGHT INTO LYNWOOD ROAD, LOAD AND OFFLOAD, PROCEED AND TURN RIGHT INTO PARK STREET, OFFLOAD, PROCEED AND PASS LOFTUS STADIUM, PROCEED AND TURN LEFT INTO ANDRIES STREET OFFLOAD PROCEED AND TURN RIGHT INTO BOSMAN STATION MAIN TAXI RANK, LOAD AND OFFLOAD.

RETURN USING SAME ROUTE:

7.1.1.4 DENNEBOOM/MAMELODI EAST TAXI RANK (Origin), MARABASTAD VIA GEZINA/SOUTPAN/CHAMBELIN (Destination) - GPTSHMATA1903(1001MY1001IF00052042)(A) FROM DENNEBOOM TAXI RANK, LOAD, TURN LEFT INTO TSAMAYA ROAD, PROCEED TO STORMVEOL ROAD, PROCEED TO MICHAEL BRINK STREET, TURN LEFT INTO D.F. MALAN, TURN RIGHT INTO H.F VERWOED DRIVE, PROCEED AND TURN RIGHT INTO DR SALVAGE ROAD, PROCEED TURN LEFT INTO BLOED STREET, PROCEED TURN RIGHT INTO JERUSALEM STREET, PROCEED AND ENTER JERUSALEM TAXI RANK, OFFLOAD AND LOAD ALL THE WAY.

RETURN ROUTE:

FROM JERUSALEM TAXI RANK, LOAD, PROCEED TO BOOM STREET, PROCEED AND TURN LEFT INTO DR SALVAGE STREET, PROCEED AND TURN LEFT INTO VOORTREKKER ROAD, PROCEED TURN RIGHT INTO FREDERIKA STREET, PROCEED AND STURN RIGHT INTO FRATES STREET, PROCED AND TURN LEFT INTO MICHAEL BRIK, PROCEED TO STORMVOEL ROAD, PROCEED AND TURN RIGHT INTO MASAKHANE ROAD, PROCEED AND TURN RIGHT INTO ZASM STREET, TURN RIGHT INTO MASAKHANE STREET, PROCEED AND ENTER DENNEBOOM TAXI RANK, OFFLOAD AND LOAD ALL THE WAY.

7.1.1.4 DENNEBOOM/MAMELODI EAST TAXI RANK (Origin), MARABASTAD VIA GEZINA/SOUTPAN/CHAMBELIN (Destination) - GPTSHMATA1903A1(1001MY1001IF00052044)FROM DENNEBOOM TAXI RANK, LOAD, TURN LEFT INTO TSAMAYA ROAD, PROCEED TO STORMVOEL, PROCEED AND TURN LEFT INTO SOUTPAN ROAD, PROCEED TO BLOED STREET, OFFLOAD ONLY, TURN RIGHT INTO JERUSALEM STREET, PROCEED AND ENTER JERUSALEM TAXI RANK, OFFLOAD AND LOAD ALL THE WAY.

RETURN ROUTE:

FROM JERUSALEM TAXI RANK, LOAD, TURN RIGHT INTO BOOM STREET, PROCEED TO DR SALVAGE, PROCEED TO SOUTPAN ROAD, PROCEED AND TURN LEFT INTO SOUTPAN, PROCEED INTO MICHAEL BRINK, PROCEED TO STORMVOEL, PROCEED TO MASAKHANE ROAD, PROCEED AND TURN RIGHT INTO ZASM STREET, TURN RIGHT INTO MASAKHANE STREET, PROCEED AND ENTER DENNEBOOM TAXI RANK, OFFLOAD AND LOAD ALL THE WAY.

- 1) AOGPGP0117935 2) PS CHOMA 7906145573086
- 3) 21209 BUFFER ZONE, P.O RETHABILE MAMELODI EAST, PRETORIA, 0122 MAMELODI AMALGAMATED TAXI ASSOCIATION

4) LGPGP0166775 Transfer of OL

5) 1 x 15 (Seating)

7.1.) Proposed List of Routes

Gazette Number: GPGTSHW 696 (12 Oct 2015)

- 7.1.1.) Minibus taxi-type service
- 7.1.1.1. DENNEBOOM/MAMELODI EAST TAXI RANK (Origin), WATERKLOOF VIA HYPERAMA (INFORMALTAXI RANK) (Destination) - GPTSHMATA1917(1001MY1205O400052097)FROM DENNEBOOM/MAMELODI EAST TAXI RANK LOAD, PROCEED INTO MASAKHANE ROAD, DROP OFF AND LOAD PROCEED AND JOIN WATLOO ROAD, DROP OFF AND LOAD, PROCEED AND JOIN WATER MEYER STREET, DROP OFF AND LOAD, TURN LEFT INTO GLENWOOD ROAD, DROP OFF AND LOAD PROCEED AND TURN RIGHT INTO INGERSOL ROAD DROP OFF AND LOAD, PROCEED AND JOIN LOIS AVENUE DROP OFF AND LOAD, PROCEED STRAIGHT AND TURN RIGHT INTO HYPERAMA SHOPPING CENTRE DROP OFF AND LOAD.

RETURN BACK THE SAME ROUTE TO DENNEBOOM/ MAMELODI EAST TAXI RANK DROP OFF AND LOAD.

7.1.1.2. DENNEBOOM STATION MAIN TAXI RANK (Origin), NEW ROAD\B3 TEMPORARY ALLOCATED TAXI RANK (Destination) - GPTSHMATA1915(1001MY13743Y00052095)FROM DENNEBOOM STATION MAIN TAXI RANK LOAD, TURN LEFT INTO TSAMAYA ROAD, TURN RIGHT INTO MAKHUBELA STREET, DROP OFF AND LOAD, TURN LEFT INTO SHABANGU STREET, DROP OFF AND LOAD, TURN RIGHT INTO SIBANDA STREET, DROP OFF AND LOAD, PROCEED AND TURN RIGHT INTO MASEHLE STREET, DROP OFF AND LOAD, TURN RIGHT INTO KUBONE STREET, DROP OFF AND LOAD,

RETURN

FROM KUBONE STREET, PROCEED INTO MAKHUBELA STREET, DROP OFF AND LOAD, PROCEED AND TURN LEFT INTO TSAMAYA ROAD, DROP OFF AND LOAD, TURN RIGHT INTO DENNEBOOM STATION MAIN TAXI RANK.DROP OFF AND LOAD.

7.1.1.3. DENNEBOOM STATION MAIN TAXI RANK (Origin), SANDS\KUBONE TEMPORARY ALLOCATED TAXI RANK (Destination) - GPTSHMATA1914(1001MY138AP600052094)FROM DENNEBOOM STATION MAIN TAXI RANK .TURN LEFT INTO TSAMAYA ROAD ,TURN RIGHT INTO MAKHUBELA STREET,DROP OFF AND LOAD ,JOIN KUBONE STREET,PROCEED INTO H.M PITJE STREET,TURN LEFT INTO TSOMO STREET DROP OFF AND LOAD,PROCEED TO BALEBOGENG CENTRE,DROP OFF AND LOAD.

RETURN BACK USING THE SAME ROUTES.

7.1.1.4. DENNEBOOM STATION MAIN TAXI RANK (Origin), SANDS\MASEKO TEMPORARY ALLOCATED TAXI RANK (Destination) - GPTSHMATA1913(1001MY138EEQ00052086)FROM DENNEBOOM STATION MAIN TAXI RANK .TURN RIGHT INTO TSAMAYA ROAD PROCEED AND TURN LEFT INTO DR REBEIRO DRIVE, TURN RIGHT INTO SHABANGU STREET, AND PROCEED PASS MASEKO SHOPPING CENTRE, PROCEED AND JOIN TSOMO STREET, TURN LEFT INTO SIBANDA STREET, DROP OFF AND LOAD PROCEED TO WATERKLOOF STREET.THEN JOIN TSAMAYA ROAD, DROP OFF AND LOAD, THE PROCEED TO DENNEBOOM STATION MAIN TAXI RANK.

RETURN BACK USING THE SAME ROUTES.

- 7.1.1.5. DENNEBOOM STATION MAIN TAXI RANK (Origin), MAHUBE\EXT10\EXT17 TEMPORARY ALLOCATED TAXI RANK (Destination) GPTSHMATA1912(1001MY1000NP00052081)FROM DENNEBOOM STATION MAIN TAXI RANK .TURN RIGHT INTO TSAMAYA ROAD PROCEED AND TURN RIGHT INTO MALULEKE STREET, JOIN HANS STRYDOM,TURN LEFT IN TSAMAYA ROAD PROCEED AND TURN LEFT INTO DENNEBOOM STATION MAIN TAXI RANK.
- 7.1.1.6. DENNEBOOM STATION MAIN TAXI RANK (Origin), PHASE 5\RDP\LUSAKA\EXT11\EXT 5 TEMPORARY ALLOACTED TAXI RANK (Destination) GPTSHMATA1911(1001MY1205RN00052079)FROM DENNEBOOM STATION MAIN TAXI RANK .TURN RIGHT INTO TSAMAYA ROAD PROCEED AND TURN RIGHT INTO SHILOBANE STREET DROP OFF AND LOAD, PROCEED TURN LEFT INTO HANS STRYDOM ROAD, PROCEED AND TURN RIGHT INTO HECTOR PIETERSON DRIVE DROP OFF AND LOAD.

RETURN BACK USING THE SAME ROUTES.

- 7.1.1.7. DENNEBOOM STATION MAIN TAXI RANK (Origin), LION BRIDGE\MOTIMALENYORA\EXT 4 TEMPORARY ALLOCATED TAXI RANK (Destination) GPTSHMATA1910(1001MY1001MY00052076)FROM DENNEBOOM STATION MAIN TAXI RANK .TURN RIGHT INTO TSAMAYA ROAD PROCEED AND TURN RIGHT INTO PHIRI STREET PROCEED TURN LEFT INTO HINTER LAND DRIVE PROCEED AND TURN LEFT INTO BROADWAY DRIVE ,PROCEED AND JOIN PHATUDI STREET,PROCEED TURN LEFT INTO TSAMAYA ROAD ,PROCEED NAD TURN LEFT INTO THE DENNEBOOM MAIN TAXI RANK.DROP OFF AND LOAD.
- 7.1.1.8. DENNEBOOM STATION MAIN TAXI RANK (Origin), SHELL GARAGE\PHOMOLONG\EXT 6 TEMPORARY ALLOCATED TAXI RANK (Destination) GPTSHMATA1909(1001MY1000GX00052075)FROM DENNEBOOM STATION MAIN TAXI RANK, LOAD, TURN RIGHT INTO TSAMAYA ROAD PROCEED AND TURN RIGHT INTO HINTER LAND DRIVE PROCEED AND PASS HANS STRYDOM ROAD, DROP OFF AND LOAD, PROCEED AND CHANGE INTO MOHWELERENG STREET PROCEED UP TO HANS STRYDOM ROAD DROP OFF AND LOAD.

RETURN1:

FROM MAHWELERENG TURN LEFT INTO HANS STRYDOM ROAD, PROCEED TURN RIGHT INTO HINTER LAND

DRIVE, PROCEED TURN LEFT INTO TSAMAYA ROAD PROCEED TURN LEFT INTO DENNEBOOM MAIN TAXI RANK. DROP OFF AND LOAD.

7.1.1.9. DENNEBOOM STATION MAIN TAXI RANK (Origin), BUFFERZONE/IKAGENG/PHOMOLONG/MAMELODI EXTENSION 6 TEMPORARY ALLOCATED TAXI RANK (Destination) GPTSHMATA1908(1001MY1000GX00052074)FROM DENNEBOOM STATION MAIN TAXI RANK, LOAD, TURN RIGHT INTO TSAMAYA ROAD PROCEED INTO SERAPENG STREET, PASS MAMELODI DAY HOSPITAL PROCEED ,TURN LEFT INTO MOTIMALENYORA STREET, DROP OFF AND LOAD,PROCEED AND TURN RIGHT INTO POLOMETSI STREET, DROP OFF AND LOAD,TURN RIGHT INTO MOLOKOLOKO STREET DROP OFF AND LOAD, PROCEED TURN RIGHT INTO HINTER LAND DRIVE,PROCEED AND PASS HANS STRYDOM ROAD, DROP OFF AND LOAD,PROCEED AND CHANGE INTO MOHWELERENG STREET PROCEED UP TO HANS STRYDOM ROAD DROP OFF AND LOAD.

RETURN BACK USING THE SAME ROUTES LOAD.

7.1.1.1 NELLMAPIUS MAIN TAXI RANK (Origin), PRETORIA BLOED STREET MAIN TAXI RANK (Destination) GPTSHMATA1907A1(1000PN1001OL00052073)FROM NELLMIPIUS TAXI RANK, LOAD, PROCEED ALWYN STREET,
TURN RIGHT INTO OLD PRETORIA ROAD, PROCEED TRURN RIGHT INTO SILVERTON OAKLAND ROAD,
PROCEED TO STORMVOEL ROAD, PROCEED TO MICHAEL BRINK ROAD, PROCEED AND TURN LEFT INTO H.F.
VERWOED DRIVE, PROCEED AND TURN RIGHT INTO DOCTOR SAVAGE ROAD, PROCEDD TO BLOED STREET
RANK OFFLOAD AND LOAD ALL THE WAY.

RETURN ROUTE:

FROM BLOED STREET TAXI RANK, TURN RIGHT INTO BOOM STREET, PROCEED TO DR SALVAGE ROAD, TURN LEFT INOT VOORTREKKER ROAD, PROCEED TURN RIGHT INTO FREDERIKA STREET, PROCEED AND TURN RIGHT INTO FRATES DRIVE, TURN LEFT INTO MICHAEL BRINK STREET, PROCEED TO STORMVOEL ROAD, PROCEED AND TURN RIGHT INTO SILVERTON AUCKLAND ROAD, PROCEED AND TURN RIGHT INTO PRETORIA ROAD, PROCEED AND TURN LEFT INTO ALWYN ROAD, PROCEED AND ENTER NELLMAPIUS TAXI RANK, OFFLOAD AND LOAD ALL THE WAY.

7.1.1.1 NELLMAPIUS MAIN TAXI RANK (Origin), PRETORIA BLOED STREET MAIN TAXI RANK (Destination) GPTSHMATA1907(1000PN10010L00052072)FROM NELLMIPIUS TAXI RANK, LOAD, PROCEED INTO ALWYN
STREET, TURN RIGHT INTO OLD PRETORIA ROAD, PROCEED AND TURN LEFT INTO WATERMEYER ROAD,
PROCEED AND TURN RIGHT INTO N4 WEST, PROCEED TO PRETORIA STREET, PROCEED AND TURN RIGHT
INTO BEATRICE STREET, PROCEEDAND TURN LEFT INTO DR SALVAGE ROAD, PROCEED TO BLOED STREET,
OFFLOAD AND LOAD ALL THE WAY.

RETURN ROUTE:

FROM BLOED STREET, LOAD, TURN RIGHT INTO BOOM STREET, PROCEED AND TURN RIGHT INTO PRINSLOO STREET, PROCEED AND TURN RIGHT INTO PRINSLOO STREET, PROCEED AND TURN LEFT INTO WATERMEYER ROAD, PROCEED AND TURN RIGHT INTO PRETORIA ROAD, PROCEED AND TURN LEFT INTO ALWYN STREET, PROCEED AND ENTER NELLMAPIUS TAXI RANK, OFFLOAD AND LOAD ALL THE WAY.

7.1.1.1 NELLMAPIUS MAIN TAXI RANK (Origin), BOSMAN STATION TAXI RANK (Destination) GPTSHMATA1906(1000PN10012J00052071)FROM NELLMAPIUS TAXI RANK, LOAD, PROCEED TO ALWYN
STREET, TURN LEFT INTO LESEDI STREET, PROCEED TO OLD PRETORIA ROAD, TURN LEFT INTO SIMON
VERMOTEN, PROCEED AND TURN RIGHT INTO N4, PROCEED TO PRETORIUS STREET, TURN LEFT INTO PAUL
KRUGER STREET,TURN RIGHT INTO SCHIDING STREET,PROCEED TO BOSMAN STATION, OFFLOAD,

RETURN BY TURNING RIGHT INTO JACOB MAREE STREET, TURN RIGHT INTO SCHOEMAN STREET, BACK INTO N4 EAST, PROCEED TURN LEFT INTO SIMON VERMOTEN, PROCEED AND TURN RIGHT INTO OLD PRETORIA ROAD, PROCEED AND ENTER NELLMAPIUS TAXI RANK, OFFLOAD AND LOAD ALL THE WAY.

7.1.1.1 NELLMAPIUS MAIN TAXI RANK (Origin), PRINSLOO TEMPORARY ALLOCATED TAXI RANK (Destination) GPTSHMATA1905(1000PN1000LT00052070)FROM NELLMAPIUS MAIN TAXI RANK, LOAD, PROCEED TO ALWYN
STREET, TURN RIGHT INTO OLD PRETORIA ROAD, PROCEED TO CHURCH STREET, PROCEED AND TUR
NLEFT IJNTO PRINSLOO STREET, TURN RIGHT INTO PRETORIA STREET, PROCEED AND TURN RIGHT INTO
VANDERWALT STREET, PROCEED TO BLOED TAXI RANK, OFFLOAD, PROCEED AND TURN RIGHT INTO BOOM
STREET, PROCEED INTO PRINSLOO STREET, AND ENTER PRINSLOO STREET TEMPORARY RANK, OFFLOAD
AND LOAD ALL THE WAY.

RETURN ROUTE:

FROM PRINSLOO STREET TEMPORARY TAXI RANK, LOAD, PROCEED AND TURN LEFT INTO CHURCH STREET, PROCEED TO OLD PRETORIA ROAD, PROCEED AND TURN LEFT INTO ALWYN STREET, AND ENTER NELLMAPIUS TAXI RANK, OFFLOAD AND LOAD ALL THE WAY.

7.1.1.1 NELLMAPIUS TAXI RANK (Origin), MARABASTAD\JERUSELEM TAXI RANK (Destination) GPTSHMATA1904(1000PO1001IF00052069)FROM NELLMAPIUS TOWNSHIP MAIN TAXI RANK, LOAD, PROCEED
TO ALWYN STREET, TURN RIGHT INTO OLD PRETORIA STREET, TURN RIGHT INTO HANS STRYDOM, TURN
RIGHT INTO N4 WEST, PROCEED TO PRETORIUS STREET, PROCEED AND TURN RIGHT INTO BOSMAN
STREET, PROCEED TURN LEFT INTO BLOEDSTREET, PROCEED TURN RIGHT INTO JERUSALEM STREET,
PROCEED AND ENTER JERUSALEM TAXI RANK, OFFLOAD AND LOAD.

RETURN ROUTE:

FROM JERUSALEM TAXI RANK, LOAD, PROCEED TO BOOM STREET, PROCEED AND TURN RIGHTY INTO ANDRIES STREET, PROCEED AND TUR NLEFT INTO SCHOEMAN STREET, PROCEED TO N2 EAST, PROCEED, TURN HANS STRYDOM STREET, PROCEED AND TURN LEFT INTO OLD PRETORIA ROAD, PROCEED AND TURN ALWYN STREET, PROCEED AND ENTER NELLMAPIUS TOWN, OFFLAOD AND LOAD ALL THE WAY.

7.1.1.1 DENNEBOOM/MAMELODI EAST TAXI RANK (Origin), MARABASTAD VIA GEZINA/SOUTPAN/CHAMBELIN (Destination) - GPTSHMATA1903A4(1001MY1001IF00052052)FROM MAMELODI EAST TAXI RANK, LOAD, TURN LEFT INTO TSAMAYA ROAD, TURN RIGHT INTO CROSS ROAD, PROCEED INTO LEDWABA STREET, PROCEED INTO SIBANDA STREET, TURN RIGHT INTO TSAMAYA ROAD, PASS DENNEBOOM TAXI RANK, PROCEED TO STORMVEOL ROAD, TURN LEFT INTO SOUTPAN ROAD, PROCEED TO DR SALVAGE ROAD, PROCEED STRAIGHT INTO BLOED STREET, OFFLOAD AND LOAD, PROCEED AND TURN RIGHT INTO JERUSALEM STREET, PROCEED AND ENTER MARABASTAD MAIN TAXI RANK, OFFLOAD AND LOAD.

RETURN USING SAME ROUTE

7.1.1.1 DENNEBOOM/MAMELODI EAST TAXI RANK (Origin), MARABASTAD VIA GEZINA/SOUTPAN/CHAMBELIN (Destination) - GPTSHMATA1903A3(1001MY1001IF00052051)FROM MAMELODI EAST TAXI RANK, LOAD, TURN LEFT INTO TSAMAYA ROAD, TURN RIGHT INTO CROSS ROAD, PROCEED INTO LEDWABA STREET, PROCEED INTO SIBANDA STREET, TURN RIGHT INTO TSAMAYA ROAD, PASS DENNEBOOM TAXI RANK, PROCEED TO STORMVEOL ROAD, PROCEED TO MICHAEL BRINK STREET, TURN LEFT INTO D.F. MALAN, TURN RIGHT INTO H.F. VERWOED DRIVE, PROCEED AND TURN RIGHT INTO DR SALVAGE ROAD, PROCEED TURN LEFT INTO BLOED STREET, PROCEED TURN RIGHT INTO JERUSALEM STREET, PROCEED AND ENTER JERUSALEM TAXI RANK, OFFLOAD AND LOAD ALL THE WAY.

RETURN ROUTE:

FROM JERUSALEM TAXI RANK, LOAD, PROCEED TO BOOM STREET, PROCEED AND TURN LEFT INTO DR SALVAGE STREET, PROCEED AND TURN LEFT INTO VOORTREKKER ROAD, PROCEED TURN RIGHT INTO FREDERIKA STREET, PROCEED AND TURN RIGHT INTO FRATES STREET, PROCEED AND TURN LEFT INTO MICHAEL BRINK, PROCEED TO STORMVOEL ROAD, PROCEED AND TURN RIGHT INTO MASAKHANE ROAD, PROCEED INTO TSAMAYA ROAD, TURN LEFT INTO SIBANDA STREET, TURN RIGHT INTO LEDWABA STREET, PROCEED INTO CROSS ROAD, PROCEED AND TURN LEFT INTO TSAMAYA ROAD, PROCEED AND ENTER MAMELODI EAST TAXI RANK, OFFLOAD AND ALL THE WAY.

7.1.1.1 DENNEBOOM/MAMELODI EAST TAXI RANK (Origin), MARABASTAD VIA GEZINA/SOUTPAN/CHAMBELIN (Destination) - GPTSHMATA1903A2(1001MY1001IF00052045)FROM DENNEBOOM TAXI RANK, TURN RIGHT INTO TSAMAYA ROAD, PROCEED TO STORMVOEL ROAD, PROCEED TO MICHAEL BRINK, TURN LEFT INTO CHAMBERLIAN ROAD, PROCEED TURN RIGHT INTO SOUTPAN ROAD, PROCEED TO BLOED STREET, OFFLOAD ONLY, TURN RIGHT INTO JERUSALEM STREET, PROCEED AND ENTER JERUSALEM TAXI RANK, OFFLOAD AND LOAD ALL THE WAY.

RETURN ROUTE:

FROM JERUSALEM TAXI RANK, LOAD, TURN RIGHT INTO BOOM STREET, PROCEED TO DR SALVAGE, PROCEED TO SOUTPAN ROAD, PROCEED AND TURN LEFT INTO SOUTPAN, PROCEED TO STORMVOEL, PROCEED TO MASAKHANE ROAD, PROCEED AND TURN RIGHT INTO ZASM STREET, TURN RIGHT INTO MASAKHANE STREET, PROCEED AND ENTER DENNEBOOM TAXI RANK, OFFLOAD AND LOAD ALL THE WAY

7.1.1.1 DENNEBOOM/MAMELODI EAST TAXI RANK (Origin), MARABASTAD VIA GEZINA/SOUTPAN/CHAMBELIN (Destination) - GPTSHMATA1903A1(1001MY1001IF00052044)FROM DENNEBOOM TAXI RANK, LOAD, TURN LEFT INTO TSAMAYA ROAD, PROCEED TO STORMVOEL, PROCEED AND TURN LEFT INTO SOUTPAN ROAD, PROCEED TO BLOED STREET, OFFLOAD ONLY, TURN RIGHT INTO JERUSALEM STREET, PROCEED AND ENTER JERUSALEM TAXI RANK, OFFLOAD AND LOAD ALL THE WAY.

RETURN ROUTE:

FROM JERUSALEM TAXI RANK, LOAD, TURN RIGHT INTO BOOM STREET, PROCEED TO DR SALVAGE, PROCEED TO SOUTPAN ROAD, PROCEED AND TURN LEFT INTO SOUTPAN, PROCEED INTO MICHAEL BRINK,

PROCEED TO STORMVOEL, PROCEED TO MASAKHANE ROAD, PROCEED AND TURN RIGHT INTO ZASM STREET, TURN RIGHT INTO MASAKHANE STREET, PROCEED AND ENTER DENNEBOOM TAXI RANK, OFFLOAD AND LOAD ALL THE WAY.

7.1.1.1 DENNEBOOM/MAMELODI EAST TAXI RANK (Origin), MARABASTAD VIA GEZINA/SOUTPAN/CHAMBELIN (Destination) - GPTSHMATA1903(1001MY1001IF00052042)(A)

FROM DENNEBOOM TAXI RANK, LOAD, TURN LEFT INTO TSAMAYA ROAD, PROCEED TO STORMVEOL ROAD, PROCEED TO MICHAEL BRINK STREET, TURN LEFT INTO D.F. MALAN, TURN RIGHT INTO H.F VERWOED DRIVE, PROCEED AND TURN RIGHT INTO DR SALVAGE ROAD, PROCEED TURN LEFT INTO BLOED STREET, PROCEED TURN RIGHT INTO JERUSALEM STREET, PROCEED AND ENTER JERUSALEM TAXI RANK, OFFLOAD AND LOAD ALL THE WAY.

RETURN ROUTE:

FROM JERUSALEM TAXI RANK, LOAD, PROCEED TO BOOM STREET, PROCEED AND TURN LEFT INTO DR SALVAGE STREET, PROCEED AND TURN LEFT INTO VOORTREKKER ROAD, PROCEED TURN RIGHT INTO FREDERIKA STREET, PROCEED AND STURN RIGHT INTO FRATES STREET, PROCED AND TURN LEFT INTO MICHAEL BRIK, PROCEED TO STORMVOEL ROAD, PROCEED AND TURN RIGHT INTO MASAKHANE ROAD, PROCEED AND TURN RIGHT INTO ZASM STREET, TURN RIGHT INTO MASAKHANE STREET, PROCEED AND ENTER DENNEBOOM TAXI RANK, OFFLOAD AND LOAD ALL THE WAY.

7.1.1.2 DENNEBOOM STATION MAIN TAXI RANK (Origin), BOSMAN STATION TAXI RANK (Destination) GPTSHMATA1902(1001MY1001K100052041)FROM DENNEBOOM STATION MAIN TAXI RANK, LOAD, PROCEED
STRAIGHT INTO MASAKHANE ROAD, PROCEED STRAIGHT INTO WATLOO ROAD, PROCEED STRAIGHT INTO
WATERMEYER ROAD, PROCEED AND TURN RIGHT INTO N4 WEST, PROCEED STRAIGHT INTO PRETORIUS
STREET, PROCEED AND TURN LEFT INTO GORDON ROAD, LOAD AND OFFLOAD, PROCEED AND TURN RIGHT
INTO DUNCAN STREET, OFFLOAD ONLY, PROCEED AND TURN RIGHT INTO LYNWOOD ROAD, LOAD AND
OFFLOAD, PROCEED AND TURN RIGHT INTO PARK STREET, OFFLOAD, PROCEED AND TURN RIGHT INTO
STADIUM, PROCEED AND TURN LEFT INTO ANDRIES STREET OFFLOAD PROCEED AND TURN RIGHT INTO
BOSMAN STATION MAIN TAXI RANK, LOAD AND OFFLOAD.

RETURN USING SAME ROUTE:

7.1.1.2 DENNEBOOM\MAMELODI MAIN TAXI RANK (Origin), PRETORIA CBD (Destination) -

GPTSHMATA1901A1(1001MY1001OL00052038)ALTERNATIVE 1.

FROM DENNEBOOM STATION MAIN TAXI RANK, PROCEED AND JOIN PRETORIUS STREET, COLBAYN, PROCEED AND TURN LEFT INTO HEMILTON ROAD, TURN RIGHT IN EASLYN STREET, PROCEED TO SUNNYSIDE, JOIN SKINNER STREET, TURN RIGHT VAN DER WALT STRET, PROCEED INTO BLOED STREET, PROCEED TO BLOED STREET MAIN TAXI RANK, OFFLOAD ONLY,

RETURN ROUTE:

FROM BLOED STREET MAIN TAXI RANK, TURN RIGHT INTO BOOM STREET, TURN RIGHT INTO PRINSLOO STREET, LOAD, PROCEED AND TURN LEFT INTO SCHOEMAN STREET, PROCEED STRAIGHT INTO N4 EAST, TURN LEFT INTO WATERMEYER STREET, PROCEED STRAIGHT INTO WATLOO ROAD, PROCEED AND TURN LEFT INTO ZASM STREET, PROCEED AND TURN RIGHT INTO MASAKHANE STREET, PROCEED AND ENTER DENNEBOOM STATION MAIN TAXI RANK, OFFLOAD AND LOAD.

7.1.1.2 Silverton (Old Pretoria Rd) (Origin), EASTLYN PLAZA MAIN TAXI RANK (Destination) -

GPTSH(MATA)1936(1000PH1001TZ00170565)From Silverton station on Moreleta street proceed straight towards west turn right into Dykor street proceed straight, turn left into Stormvoel street proceed straight turn right into Malgas road and turn left into East Lynn taxi rank. Drop off and load all the way.

B. From Silverton station on Moreleta street towards west proceed straight turn right into Cresswell street proceed turn left into koedoespoort street proceed straight into Baviaanspoort road and turn left into Malgas street and turn left into East Lynn taxi tank. Drop off and load all the way.

7.1.1.2 DENNEBOOM\MAMELODI MAIN TAXI RANK (Origin), CENTURION TAXI RANK (Destination) -

GPTSH(MATA)1935(1001P91001KT00170561)ALTERNATIVE: From N1 turn left into Rigel Avenue, turn right into Rigel Avenue proceed straight and turn left into Nepture street proceed and turn left into Orion street and turn right into Muskejaad street proceed turn right into Cliff street proceed into Skilpal street proceed and turn left into Elephant street proceed and turn left into Cliff street.

Proceed and off rand into Delmas Road turn right into Hans strydom proceed and join M10 Sunderland Ridge turn left into Kruger Avenue turn right into Hofmeyer turn left into Botha Avenue proceed and turn right into M19 Cantonment Road.

Proceed and join Rabie proceed and turn left into Jean Avenue proceed and turn right into Hendrick Verwoed Avenue. Proceed and turn left into Embarkment road proceed and turn right into Gordon Hood and turn left into Heuwel Avenue proceed and turn right into Mike Crawford street proceed into Centurion taxi rank.

RETURN ROUTE FROM CENTURION TO MAMELODI

Nellmapius to John Voster.

From Centurion main taxi rank proceed and turn right into South street proceed and turn right into Heuwel street proceed

and turn left into John Voster proceed and turn left into Nellmapius road proceed straight pass R21 proceed and turn left into Delmas Road proceed and turn right into N1 north proceed and join N4 proceed and turn left into Water Meyer proceed and join Watloo Road proceed and turn right into Tsamaya Road, proceed and turn right into Denneboom main taxi rank.

- 7.1.1.2 DENNEBOOM STATION MAIN TAXI RANK (Origin), Gapamadi (Greater Groblersdal Rural) (Destination) GPSTH(MATA)1934 (1001MY52096L10170534)DENNEBOOM /MAMELODI EAST TAXI RANK. GA-GAPANE
 MAIN TAXI RANK FROM DENNEBOOM/MAMELODI EAST TAXI RANK, LOAD, TURN LEFT INTO TSAMAYA
 ROAD, PROCEED STRAIGHT AND JOIN STORMVOEL ROAD, TURN RIGHT INTO N1 NORTH, OFFRAMP INTO
 TZANEEN ROAD, PROCEED AND PASS PIETERSBURG, TURN RIGHT INTO SOLOMON DALE ROAD, PROCEED
 AND PASS MOEKETSI RAILWAY STATION, JOIN DUIWELKLOOF ROAD, TURN LEFT INTO MODJADJI DRIVE,
 TURN LEFT INTO GA-KGAPANE MAIN TAXI RANK. OFF-LOAD AND LOAD.
 RETURN BACK SAME ROUTE TO DENNEBOOM /MAMELODI EAST TAXI RANK.
- 7.1.1.2 DENNEBOOM STATION MAIN TAXI RANK (Origin), DENNILTON MAIN TAXI RANK* (Destination) GPSTH(MATA)1933 (1001MY10020G00170533)FROM DENNEBOOM/ MAMELODI EAST TAXI RANK LOAD, TURN
 RIGHT INTO TSAMAYA ROAD, PROCEED AND TURN LEFT INTO BAVIAAN ROAD, PROCEED STRAIGHT AND
 JOIN MOLOTO, PROCEED AND PASS MOLOTO VILLAGE, PROCEED AND TURN LEFT INTO KWAMHLANGA
 TAXI RANK, OFF LOAD AND RETURN BACK TO MOLOTO ROAD, PROCEED AND TURN RIGHT INTO
 DENNILTON ROAD, PROCEED AND OFFF LOAD AT MOTHETSI SHOPPING CENTER, PHILADELPHIA
 HOSPITAL, TURN RIGHT INTO VERINA ROAD, TURN LEFT INTO DENNILTON TAXI RANK, OFFLOAD AND
 LOAD.

RETURN BACK SAME ROUTE TO DENNEBOOM /MAMELODI EAST TAXI RANK.

- 7.1.1.2 DENNEBOOM/MAMELODI EAST TAXI RANK (Origin), Cullinan (Oak Ave & R513) (Destination) GPTSH(MATA)1930(1001QA1000Q210120460)FROM DENNEBOOM/ MAMELODI EAST TAXI RANK LOAD, TURN
 RIGHT INTO TSAMAYA ROAD, PROCEED AND TURN LEFT INTO BAVIAAN ROAD, PROCEED AND RIGHT INTO
 CULLINAN ROAD, PROCEED STRAIGHT INTO CULLINAN SHOPPING CENTRE DROP OFF AND LOAD,AND
 RETURN BACK SAME ROUTE TO DENNEBOOM /MAMELODI EAST TAXI RANK.
- 7.1.1.2 DENNEBOOM STATION MAIN TAXI RANK (Origin), NELLMAPIUS\EXT1,2,3,4 (Destination) GPTSHMATA1916(1001MY1001PO00052312)FROM DENNEBOOM STATION MAIN TAXI RANK .TURN LEFT INTO
 MASAKHANE ROAD,JOIN SIMON VERMOOTEN ROAD,DROP OFF AND LOAD,TURN LEFT INTO PRETORIA
 ROAD,TURN LEFT INTO LOV DRIVE AVENUE INTO NELLMAPIUS. DROP OFF AND LOAD.

RETURN BACK THE SAME ROUTES.

7.1.1.2 DENNEBOOM/MAMELODI EAST TAXI RANK (Origin), TEMBISA OAKMOOR TAXI RANK (Destination) GPTSHMATA1932A1(1001MY1001MK10052127)FROM DENNEBOOM/MAMELODI EAST TAXI RANK LOAD,
PROCEED AND JOIN MASAKHANE ROAD, PROCEED AND JOIN WATLOO ROAD, PROCEED AND JOIN WATER
MEYER ROAD, TURN RIGHT INTO N4 WEST, PROCEED AND TURN LEFT INTO N1 SOUTH, PROCEED TURN LEFT
INTO BOTHA AVENUE, DROP OFF AT IRENE STATION, PROCEED AND JOIN IRENE ROAD, PROCEED STRAIGHT
UNTIL AT OLIFANTS FONTEIN ROAD DROP OFF, PROCEED AND PASS TEMBISA HOSPITAL DROP OFF,
PROCEED AND JOIN BRIAN MAZIBUKO STREET, PROCEED STRAIGHT INTO TEMBISA OAKMOOR TAXI RANK
DROP OFF AND LOAD

RETURN BACK THE SAME ROUTE.

7.1.1.2 DENNEBOOM STATION MAIN TAXI RANK (Origin), PRETORIA BLOED STREET MAIN TAXI RANK (Destination) - GPTSHMATA1901(1001MY1001OL00052037)FROM DENNEBOOM/MAMELODI EAST TAXI RANK, LOAD, TURN LEFT INTO TSAMAYA ROAD, PROCEED TO WATLOO ROAD, TURN RIGHT INTO OLD PRETORIA ROAD, PROCEED INTO CHURCH STREET, PROCEED AND TURN LEFT INTO PRINSLOO STREET, TURN RIGHT INTO PRETORIUS STREET, TURN RIGHT INTO VANDER WALT STREET, PROCEED AND TURN RIGHT INTO BLOED STREET TAXI RANK, OFFLOAD AND LOAD. OFFLOAD AND LOAD ALL THE WAY.

RETURN ROUTE:

FROM BLOED STREET MAIN TAXI RANK, LOAD, TURN RIGHT INTO PRINSLOO STREET, PROCEED AND TURN LEFT INTO VERMELEUN STREET, PROCEED INTO CHURCH STREET, PROCEED TO OLD PRETORIA ROAD, PROCEED AND TURN LEFT INTO WATLOO ROAD, TURN INTO ZASM STREET, TURN INTO MASAKHANE ROAD, PROCEED AND ENTER DENNEBOOM/ MAMELODI EAST TAXI RANK, OFFLOAD AND LOAD ALL THE WAY.

7.1.1.3 MAMELODI EAST TEMPORARY ALLOCATED TAXI RANK (Origin), ROSSLYN MAIN TAXI RANK (Destination) GPTSH(MATA)1931A1(10024D1001Q600170903)From Mamelodi East informal Taxi Rank join Baviaan Road proceed
and turn left into Zambezi/ cullinan Road proceed, drop and load at Baviaanspoort, kameeldrift, Zambezi Shopping mall,
kolonade, Sinoville proceed and turn right into Lavender road, turn left into Onderstepoort, proceed and pass Akasia
proceed and join Brits Road proceed and join Rosslyn road proceed and turn left into Rosslyn Shopping Centre proceed

and turn left into Rosslyn Taxi Rank drop and load all the way.

7.1.1.3 DENNEBOOM/MAMELODI EAST TAXI RANK (Origin), SOSHANGUVE (SOSHANGUVE) (Destination) GPTSH(MATA)1936A(1001QA1000MW00170899)From Denneboom Taxi Rank in Mamelodi via Stormvoel Road into N1
High way join to Bakwena Platinum Road- join Mabopane High Way (R80) – join Commissioner Street- proceed and turn
right into Buitekant Street – proceed and turn left into Rietgat Taxi Rank and back to Mamelodi using the same route off
loading only.

From Rietgat Taxi rank in Soshanguve- turn right into Buitekant Street- proceed into Commissioner Street – join Mabopane High Way (R80) join Bakwena Platinum Road join N1 High Way into Stormvoel Road turn right into Denneboom Taxi rank off loading only and return back to Soshanguve using the same route. ALTERNATIVE ROUTE

From Denneboom Taxi Rank in Mamelodi turn left into Stormvoel road, proceed with Stormvoel road, turn right into N1 Pietersburg High Way proceed and turn left into Walmanstal R163 road proceed and turn right into Hammanskraal R101 road, turn right into Rooival R101 road proceed and turn right into Soutpans M35 road, proceed and turn left into Soshanguve road and turn right into Commissioner road proceed and turn right into Buitekant Street proceed and turn left into Rietgat Taxi Rank in Soshanguve and return using the same route(back to denneboom taxi rank) in Mamelodi.

7.1.1.3 DENNEBOOM\MAMELODI MAIN TAXI RANK (Origin), DE LA REY (Lyttleton Manor) (Destination) - GPTSH(MATA)1938(1001P91372YD00170574)ALTERNATIVE

From Denneboom – Simon Ver Mooten turn left proceed – drop and load on corner Hans Strydom (M10) and R104 (Bronkhorstpruit) proceed straight drop and load into Mooiplaas A.H. proceed into Pienaarspoort A.H. area drop and load proceed and turn right on R515 (R25) Kempton park.

Proceed into Bapsfontein A.H. Road. Proceed drop & load in Donkerhoek A.H. area proceed drop/load in Boschkop A.H. area proceed drop/load in Kanana informal settlement area.

Proceed and turn left into R25 drop/load on Rietfontein A.H. area proceed drop/load in Dorstfontein A.H. area proceed drop/load in Vaalbank A.H. area. Proceed and turn left into Dela Ray street proceed turn right into Lamhan street informal taxi rank.

Return the same route drop off and load all the way. RETURN ROUTE

From Onbekend informal taxi rank proceed straight on R25 Bronkhorstpruit Road proceed and pass corner M6 and R25 informal taxi rank proceed on R25 north and turn left into R515 (R25) proceed and turn left into R104 proceed and turn right into Hans Strydom proceed into Mamelodi East taxi rank drop off and load all the way.

7.1.1.3 Silverton (Old Pretoria Rd) (Origin), Silverton (Old Pretoria Rd) (Destination) GPTSH(MATA)1937(1000PH1000PH00170570)FROM SILVERTON RAILWAY STATION TO AROUND SILVERTON

From Silverton station on Moreleta street towards west proceed straight turn left into Cresswell street proceed turn right into Pretoria Road proceed straight turn left into Cussonia street proceed straight turn left into Onida street proceed join Fakkel street proceed straight turn left into Moreleta street to Silverton station load and off load. Drop off and load all the way.

B. From Silverton station on Moreleta street toward west into Dykor street proceed straight turn left into Pretoria street proceed and turn right into Fakkel street proceed and turn left into President street proceed straight turn left into Van wyk street proceed straight turn left into Jansmyn street proceed and turn right into Fountain street proceed turn left into Moreleta street. Proceed up to Silverton station informal taxi rank, drop off and load all the way.

7.1.1.3 DENNEBOOM/MAMELODI EAST TAXI RANK (Origin), WATERKLOOF VIA LYNWOOD ROAD (BROOKLYN SHOPPING CENTRE) (Destination) - GPTSHMATA1918(1001MY1205O400052098)FROM DENNEBOOM/MAMELODI EAST TAXI RANK LOAD, PROCEED INTO MASAKHANE ROAD, PROCEED AND JOIN WATLOO ROAD, PROCEED AND JOIN WATER MEYER ROAD DROP OFF AND LOAD, PROCEED AND JOIN LYNBURG STREET DROP OFF AND LOAD, PROCEED AND TURN LEFT INTO GLENWOOD ROAD DROP OFF AND LOAD, TURN RIGHT INTO LYNWOOD ROAD DROP OFF AND LOAD, PROCEED STRAIGHT AND TURN LEFT INTO DUNCAN ROAD DROP OFF AND LOAD, TURN LEFT INTO CROWN STREET DROP OFF AND LOAD, PROCEED AND TURN RIGHT INTO BROOKLYN SHOPPING CENTRE DROP OFF AND LOAD.

RETURN BACK THE SAME ROUTE, DROP OFF AND LOAD.

7.1.1.3 DENNEBOOM/MAMELODI EAST TAXI RANK (Origin), ERASMUS KLOOF TAXI RANK (Destination) GPTSHMATA1919(1001MY10011Q00052099)FROM DENNEBOOM/MAMELODI EAST TAXI RANK LOAD, PROCEED
INTO MASAKHANE ROAD, TURN LEFT INTO SIMON VER MOOTEN ROAD DROP OFF AND LOAD, PROCEED
STRAIGHT AND TURN LEFT INTO LYNWOOD ROAD DROP OFF AND LOAD, TURN RIGHT INTO HANS STRYDOM
ROAD DROP OFF AND LOAD, PROCEED AND TURN LEFT INTO DELFY STREET DROP OFF AND LOAD,
PROCEED AND TURN RIGHT INTO RUBEN STEIN ROAD DROP OFF AND LOAD, PROCEED STRAIGHT INTO
ERASMUS KLOOF TAXI RANK DROP OFF AND LOAD.

RETURN BACK THE SAME ROUTE, AND DROPPING OFF AND LOAD.

7.1.1.3 DENNEBOOM/MAMELODI EAST TAXI RANK (Origin), ONBEKEND/WELBEKEND TEMPORARY ALLOCATED TAXI RANK (Destination) - GPTSHMATA1924(1001MY1205UD00052118)FROM DENNEBOOM/MAMELODI EAST TAXI

RANK LOAD, PROCEED AND JOIN MASAKHANE ROAD, PROCEED AND JOIN SIMON VER MOOTEN ROAD DROP OFF AND LOAD, PROCEED AND TURN LEFT INTO LYWOOD ROAD DROP OFF AND LOAD, PROCEED AND TURN RIGHT INTO HANS STRYDOM ROAD DROP OFF AND LOAD, PROCEED AND TURN LEFT INTO GARSFONTEIN ROAD DROP OFF AND LOAD, PROCEED AND PASS PRETORIA EAST HOSPITAL DROP OFF AND LOAD, PASS WOODLANDS BOULEVARD, MOOIKLOOF, RIETFONTIEN, GROOTFONTEIN, TIERPOORT, PROCEED AND TURN LEFT INTO R25 TO BRONKHORSPRUIT, PROCEED AND TURN LEFT INTO M6(LYNWOOD ROAD) DROP OFF AND LOAD

RETURN BACK THE SAME ROUTE, DROP OFF AND LOAD.

7.1.1.3 DENNEBOOM/MAMELODI EAST TAXI RANK (Origin), WOODLOANDS/MORELETA EAST TEMPORARY ALLOCATED TAXI RANK (Destination) - GPTSHMATA1923(1001MY1205MW00052116)FROM DENNEBOOM/MAMELODI EAST TAXI RANK LOAD, PROCEED AND JOIN MASAKHANE ROAD, TURN LEFT INTO SIMON VER MOOTEN ROAD DROP OFF AND LOAD, PROCEED AND TURN LEFT INTO OLD PRETORIA ROAD DROP OFF AND LOAD, PROCEED TURN RIGHT INTO LIBERTAS ROAD DROP OFF AND LOAD, PROCEED TURN LEFT INTO STELLENBERG AVENUE DROP OFF AND LOAD, PROCEED AND TURN RIGHT INTO HANS STRYDOM ROAD DROP OFF AND LOAD, PROCEED AND TURN LEFT INTO OLYMPUS DRIVE DROP OFF AND LOAD, PROCEED AND JOIN DEVILLE BOIS MARVIL DRIVE DROP OFF AND LOAD, PROCEED AND PASS WOOD LANDS BOULEVARD AND GOLF COURT DROP OFF AND LOAD, PROCEED STRAIGHT UPTO OLIVEWOOD CENTRE DROP OFF AND LOAD, PROCEED STRAIGHT UPTO BLARDUS PARK SHOPPING CENTRE DROP OFF AND LOAD.

RETURN BACK THE SAME ROUTE, DROP OFF AND LOAD.

7.1.1.3 DENNEBOOM/MAMELODI EAST TAXI RANK (Origin), ELARDUSPARK VIA MORELETA PARK TEMPORARY ALLOCATED TAXI RANK (Destination) - GPTSHMATA1922(1001MY1205MT00052115)FROM DENNEBOOM/MAMELODI EAST TAXI RANK LOAD, PROCEED AND JOIN MASAKHANE ROAD, PROCEED AND JOIN WATLOO ROAD, PROCEED AND JOIN WATER MEYER STREET DROP OFF AND LOAD, PROCEED AND TURN RIGHT INTO CUSSONIA STREET DROP OFF AND LOAD, PROCEED AND TURN LEFT INTO MEIRING NAUDE STREET DROP OFF AND LOAD, PROCEED AND CROSS LYNWOOD ROAD, PROCEED STRAIGHT INTO N1 SOUTH, PROCEED STRIAGHT AND TURN LEFT INTO DELMAS OFF RAMP, TURN RIGHT INTO ELARDUS PARK SHOPPING CENTRE DROP OFF AND LOAD.

RETURN BACK THE SAME ROUTE, DROP OFF AND LOAD.

7.1.1.3 DENNEBOOM/MAMELODI EAST TAXI RANK (Origin), CONSTANTIA PARK TEMPORARY ALLOCATED TAXI RANK (Destination) - GPTSHMATA1921(1001MY1205OE00052114)FROM DENNEBOOM/MAMELODI EAST TAXI RANK LOAD, PROCEED AND JOIN MASAKHANE ROAD, PROCEED AND JOIN SIMON VER MOOTEN ROAD DROP OFF AND LOAD, PROCEED AND TURN RIGHT INTO LYNWOOD ROAD DROP OFF AND LOAD, PROCEED AND TURN LEFT INTO GENERAL LOUIS BOTHA AVENUE DROP OFF AND LOAD, PROCEED STRAIGHT AND TURN LEFT INTO ATTER BURY ROAD DROP OFF AND LOAD, PROCEED TURN RIGHT INTO WINDSOR DRIVE DROP OFF AND LOAD, PROCEED AND TURN RIGHT INTO JAQUELINE STREET DROP OFF AND LOAD, PROCEED TURN LEFT INTO SERENE STREET DROP OFF AND LOAD, PROCEED AND TURN LEFT INTO ISIE SMUTS STREET DROP OFF AND LOAD, PROCEED AND TURN LEFT INTO DUVERNOY STREET DROP OFF AND LOAD, PROCEED STRAIGHT INTO CONSTANTIA PARK TEMPORARY ALLOCATED TAXI RANK DROP OFF AND LOAD.

RETURN BACK THE SAME ROUTE, DROP OFF AND LOAD.

7.1.1.4 DENNEBOOM/MAMELODI EAST TAXI RANK (Origin), SILVERLAKE TEMORARY ALLOCATED TAXI RANK (Destination) - GPTSHMATA1920A1(1001MY1000MM00052113)FROM DENNEBOOM/MAMELODI EAST TAXI RANK LOAD, PROCEED INTO MASAKHANE ROAD, PROCEED AND JOIN SIMON VER MOOTEN ROAD DROP OFF AND LOAD, PROCEED AND TURN LEFT INTO OLD PRETORIA ROAD DROP OFF AND LOAD, PROCEED AND TURN RIGHT INTO LIBERTAS ROAD DROP OFF AND LOAD, PROCEED AND PASS HANSDRIJDOM ROAD, PROCEED INTO TRADE CENTRE DROP OFF AND LOAD.

RETURN BACK THE SAME ROUTE, DROP OFF AND LOAD.

7.1.1.4 DENNEBOOM/MAMELODI EAST TAXI RANK (Origin), CENTURION TAXI RANK (Destination) GPTSHMATA1926(1001MY1001KT00052120)FROM DENNEBOOM/MAMELODI EAST MAIN TAXI RANK, LOAD,
PROCEED INTO MASAKHANE ROAD, PROCEED INTO WATLOO ROAD, PROCEED INTO WATERMEYER ROAD,
PROCEED AND TURN RIGHT INTO N4 WEST, PROCEED ANDD TURN LEFT INTO N1 SOUTH, PROCEED AND
OFFRAMP LEFT INTO JOHN VOSTER DRIVE, PROCEED AND TURN RIGHT INTO LENCHEN AVENUE, TURN LEFT
INTO SOUTH STREET, TURN LEFT INTO CENTURION MAIN TAXI RANK, OFFLOAD AND LOAD.

RETURN TRIP

FROM CENTURION MAIN TAXI RANK, LOAD, TURN RIGHT INTO SOUTH STREET, PROCEED AND TURN RIGHT

INTO HEUEEL STREET, PROCEED AND TURN LEFT INTO JOHN VOSTER DRIVE, PROCEED AND TURN LEFT INTO N1 NORTH, PROCEED AND TURN LEFT INTO N4 EAST, PROCEED AND TURN LEFT INTO WATERMEYER ROAD, PROCEED AINTO WATLOO ROAD, TURN LEFT INTO ZASM STREET, PROCEED AND TURN RIGHT INTO MASAKHANE ROAD, PROCEED AND ENTER DENNEBOOM STATION MAIN TAXI RANK, OFFLOAD AND LOAD,

7.1.1.4 DENNEBOOM/MAMELODI EAST TAXI RANK (Origin), BROOKLYN TAXI RANK (Destination) GPTSHMATA1925(1001MY1000L300052119)FROM DENNEBOOM/MAMELODI EAST TAXI RANK LOAD, PROCEED
AND JOIN MASAKHANE ROAD, PROCEED AND JOIN SIMON VER MOOTEN ROAD DROP OFF AND LOAD,
PROCEED AND TURN RIGHT INTO N4, TO PRETORIA, PROCEED AND TURN LEFT INTO GORDON ROAD DROP
OFF AND LOAD, PROCEED AND JOIN DUNCAN ROAD DROP OFF AND LOAD, PROCEED UPTO BROOKLYN
SHOPPING CENTRE TAXI RANK DROP OFF AND LOAD.

RETURN ROUTE:

FROM BROOKLYN SHOPPING CENTRE TAXI RANK LOAD, PROCEED INTO DUNCAN STREET, PROCEED AND TURN RIGHT INTO LYNWOOD ROAD DROP OFF AND LOAD, PROCEED AND TURN LEFT INTO LYNBURN ROAD DROP OFF AND LOAD, PROCEED TURN RIGHT INTO WATER MEYER STREET DROP OFF AND LOAD, PROCEED AND JOIN WATLOO ROAD, TURN LEFT INTO ZASM ROAD, PROCEED STRAIGHT INTO DENNEBOOM/MAMELODI FAST TAXI RANK

7.1.1.4 DENNEBOOM/MAMELODI EAST TAXI RANK (Origin), SILVERLAKE TEMORARY ALLOCATED TAXI RANK (Destination) - GPTSHMATA1920(1001MY1000MM00052112)FROM DENNEBOOM/MAMELODI EAST TAXI RANK LOAD, PROCEED AND JOIN MASAKHANE ROAD, PROCEED AND JOIN SIMON VER MOOTEN ROAD DROP OFF AND LOAD, PROCEED AND TURN LEFT INTO LYNWOOD ROAD DROP OFF AND LOAD, PROCEED AND PASS HANSDRIJDOM ROAD, PROCEED STRAIGHT INTO SILVERLAKE TEMPORARY ALLOCATED TAXI RANK DROP OFF AND LOAD.

RETURN

FROM SILVERLAKE TEMPORARY ALLOCATED TAXI RANK LOAD, PROCEED AND JOIN LYNWOOD ROAD, PROCEED STRAIGHT AND TURN RIGHT INTO SIMON VER MOOTEN ROAD DROP OFF AND LOAD, PROCEED AND JOIN ZASAM STREET DROP OFF AND LOAD, PROCEED AND TURN RIGHT INTO MASAKHANE ROAD, PROCEED INTO DENNEBOOM/MAMELODI EAST TAXI RANK.

7.1.1.4 DENNEBOOM/MAMELODI EAST TAXI RANK (Origin), MIDRAND/ALEXANDRA/SANDTON CITY (Destination) -GPTSHMATA1927(1001MY1001KO10052121)FROM DENNEBOOM/MAMELODI EAST MAIN TAXI RANK, LOAD, PROCEED INTO MASAKHANE ROAD, PROCEED INTO WATLOO ROAD, PROCEED STRAIGHT INTO WATERMEYER ROAD, PROCEED AND TURN RIGHT INTO N4 WEST, PROCEED AND TURN LEFT N1 SOUTH, PROCEED AND PASS CENTURION, PROCEED TURN LEFT INTO OLD JOHANNESBURG ROAD, PROCEED AND TURN RIGHT INTO BRAKFONTEIN ROAD, PROCEED AND TURN LEFT INTO OLD JOHANNESBURG ROAD, PROCEED AND TURN RIGHT INTO R562 WEST, TURN LEFT INTO NOORDWYK LEYER ROAD, PLROCEED AND TURN LEFT INTO VODACOM BOULEVARD, OFFLOAD ONLY, TURN BACK INTO BOULEVARD ROAD, PROCEED AND TURN LEFT INTO NOORDWYK LEYER ROAD, PROCEED AND TURN LEFT INTO NEW ROAD AVENUE, PROCEED AND TURN RIGHT INTO OLD PRETORIA MAIN ROAD, PROCEED AND TURN LEFT INTO SUID STREET, PROCEED INTO MIDRAND TAXI RANK, OFFLOAD ONLY, TURN RIGHT INTO SUID STREET, TURN LEFT INTO OLD PRETORIA MAIN ROAD, PROCEED AND TURN RIGHT INTO ALLENDALE ROAD, TURN LEFT MI SOUTH, PROCEED AND OFFRAMP LEFT INTO WOODMEAD ROAD, PROCEED AND TURN LEFT INTO WOODMEAD DRIVE, PROCEED AND TURN RIGHT INTO PRETORIA MAIN ROAD, PROCEED AND TURN LEFT INTO WATT AVENUE, PROCEED AND TURN LEFT INTO THIRD AVENUE, PROCEED INTO ALEXANDER MAIN TAXI RANK, OFFLOAD ONLY, PROCEED AND TURN RIGHT INTO THIRD AVENUE, PROCEED AND TURN LEFT INTO OLD PRETORIA MAIN ROAD, PROCEED AND TURN RIGHT INTO M85 (ARTRIGHT DRIVE), PROCEED AND TURN LEFT INTO KATHERINE AVENUE, TURN RIGHT SANDTON CITY MAIN TAXI RANK, OFFLOAD AND LOAD.

RETURN BACK USING SAME ROUTE.

7.1.1.4 DENNEBOOM/MAMELODI EAST TAXI RANK (Origin), HAMMANSKRAAL/KOPANONG MAIN TAXI RANK (Destination) - GPTSHMATA1928(1001MY1001N100052122)FROM DENNEBOOM STATION MAIN TAXI RANK, LOAD, TURN LEFT INTO TSAMAYA ROAD, PROCEED STRAIGHT INTO STORMVOEL STREET, PROCEED AND TURN RIGHT INTO N1 NORTH, PROCEED TURN LEFT AT WALLMANSTHAL OFF RAMP, TURN RIGHT INTO R101 NORTH, PROCEED AND CROSS DOUGLAS ROAD, PROCEED AND TURN LEFT INTO HAMMANSKRAAL/KOPANONG MAIN TAXI RANK.

FROM HAMMANSKRAAL KOPANONG MAIN TAXI RANK, LOAD, TURN RIGHT INTO HERMAN STREET, TURN RIGHT INTO R101, TURN LEFT TOWARDS WALLMANSTHAL ROAD, PROCEED AND TURN RIGHT INTO N1 SOUTH, PROCEED AND TURN LEFT INTO STORMVOEL/MAMELODI OFF RAMP, PROCEED AND TURN LEFT STORMVOEL ROAD, PROCEED AND TURN RIGHT INTO MASAKHANE ROAD, TURN RIGHT INTO ZASM STREET,

PROCEE INTO DENNEBOOM MAIN TAXI RANK, OFFLOAD AND LOAD

7.1.1.4 DENNEBOOM STATION MAIN TAXI RANK (Origin), EKANGALA TEMPORARY ALLOCATED TAXI RANK (Destination) - GPTSHMATA1929(1001MY1201D410052123)FROM DENNEBOOM STATION LOAD, TURN RIGHT INTO TSAMAYA ROAD, PROCEED AND TURN LEFT INTO BAVIAAN ROAD, PROCEED AND RIGHT INTO CULLINAN ROAD, PROCEED AND PASS CULLINAN SHOPPING CENTRE, PROCEED AND TURN LEFT INTO BRONKORSPRUIT ROAD, PROCEED AND TURN RIGHT INTO EKANGALA TAXI RANK, OFFLOAD AND LOAD.

RETURN SAME ROUTE

7.1.1.4 DENNEBOOM/MAMELODI EAST TAXI RANK (Origin), WONDERBOOM STATION/WONDERPARK/ROSSLYN (Destination) - GPTSHMATA1931(1001MY1000N800052124)FROM DENNEBOOM/MAMELODI EAST TAXI RANK LOAD, INTO TSAMAYA ROAD PROCEED AND JOIN STORMVOEL PROCEED TURN RIGHT INTO N1 TO PIETERSBURG PROCEED TURN LEFT INTO ZAMBESI DRIVE PROCEED PASS KOLONADE, SINOVILLE PROCEED AND TURN RIGHT INTO LAVENDER ROAD, TURN LEFT INTO ONDERSTEPOORT ROAD TURN LEFT INTO M1 TO PRETORIA PROCEED UPTO WONDERBOOM STATION DROP OFF AND LOAD, TURN RIGHT INTO RACHEL DE BEER STREET PROCEED PASS THERESA PARK DROP OFF, PROCEED ON RACHEL DE BEER, PROCEED AND JOIN BRITS ROAD, CROSS OVER (R80) MABOPANE HIGHWAY TURN RIGHT INTO HEINRICH AVENUE TURN RIGHT INTO WONDERPARK SHOPPING CENTRE DROP OFF AND LOAD, FROM WONDERPARK SHOPPING CENTRE TURN LEFT INTO HEINRICH AVENUE TURN LEFT INTO BRITS ROAD PROCEED AND JOIN ROSSLYN ROAD INTO ROSSLYN SHOPPING CENTRE DROP OFF AND LOAD,

RETURN BACK SAME ROUTE TO WONDERBOOM STATION, TURN RIGHT INTO ONDERSTEPOORT ROAD PROCEED AND TURN RIGHT INTO LAVENDER ROAD PROCEED AND TURN LEFT INTO ZAMBESI ROAD PROCEED, PASS SINOVILLE, PASS KOLONADE PROCEED AND TURN RIGHT INTO N1 SOUTH PROCEED AND TURN LEFT INTO STORNVOEL / MAMELODI OFF RAMP PROCEED AND TURN LEFT STORMVOEL ROAD TURN RIGHT INTO MASAKHANE ROAD TURN RIGHT INTO ZASM STREET, TURN RIGHT INTO DENNEBOOM STATION DROP OFF.

7.1.1.4 DENNEBOOM/MAMELODI EAST TAXI RANK (Origin), WONDERBOOM STATION/WONDERPARK/ROSSLYN (Destination) - GPTSHMATA1931A1(1001MY1000N900052125)FROM DENNEBOOM/MAMELODI EAST TAXI RANK LOAD, INTO TSAMAYA ROAD PROCEED AND JOIN STORMVOEL PROCEED TURN RIGHT INTO N1 TO PIETERSBURG PROCEED TURN LEFT INTO ZAMBESI DRIVE PROCEED PASS KOLONADE, SINOVILLE PROCEED AND TURN RIGHT INTO LAVENDER ROAD, TURN LEFT INTO ONDERSTEPOORT, PROCEED AND PASS AKASIA, PROCEED AND JOIN BRITS ROAD PROCEED AND JOIN ROSSELYN ROAD, PROCEED STRAIGHT INTO ROSSLYN TAXI RANK DROP OFF AND LOAD.

RETURN BACK THE SAME ROUTE. DROP OFF AND LOAD.

7.1.1.4 DENNEBOOM/MAMELODI EAST TAXI RANK (Origin), TEMBISA OAKMOOR TAXI RANK (Destination) - GPTSHMATA1932(1001MY1001MK10052126)FROM DENNEBOOM/MAMELODI EAST TAXI RANK LOAD, PROCEED AND JOIN MASAKHANE ROAD, PROCEED AND JOIN WATLOO ROAD, PROCEED AND JOIN WATER MEYER ROAD, TURN RIGHT INTO N4 WEST, PROCEED AND TURN LEFT INTO N1 SOUTH, PROCEED TURN LEFT INTO JAN SMUTS OFF RAMP (R21) PROCEED AND TURN LEFT INTO OLIFANTSFONTEIN OFF RAMP, TURN RIGHT OLD KEMPTON PARK ROAD DROP OFF, PROCEED STRAIGHT AND TURN LEFT INTO OLD KEMPTON PARK DROP OFF ROAD, TURN RIGHT INTO TEMBISA SOUTH ROAD DROP OFF, PROCEED AND TURN LEFT INTO BRIAN MAZIBUKO STREET DROP OFF, PROCEED STRAIGHT INTO TEMBISA OAKMOOR TAXI RANK DROP OFF AND LOAD.

RETURN BACK THE SAME ROUTE.

- 1) AOGPGP0117953 2) PH Shilenge 6802026404080 8
- 4) LGPGP0154572 Transfer of OL

6)

- 3) 7879 EXT 3, SOSHANGUVE SOUTH, TSHWANE, 0152 Soshanguve Taxi Owners Association
- 5) 1 x 14 (Seating)

Gazette Number: GPGTSHW 696 (12 Oct 2015)

- 7.1.) Proposed List of Routes
- 7.1.1.) Minibus taxi-type service
- 7.1.1.1. SOSHANGUVE RIETGAT MAIN TAXI RANK (Origin), PRETORIA BLOED STREET MAIN TAXI RANK (Destination) GPTSHSOTOA3601(1000MW1001FJ00051943)FROM SOSHANGUVE RIETGART MAIN TAXI RANK, LOAD, TURN

RIGHT INTO BUITEKANT STREET, PROCEED AND TURN LEFT INTO COMMISSIONER STREET, LOAD, PROCEED INTO R80, PROCEED AND WONDERPARK SHOPPING COMPLEX, PROCEED AND TURN RIGHT INTO D.F MALAN ROAD, LOAD AND OFFLOD, TURN LEFT INTO BOOM STREET, LOAD AND OFFLOAD, PROCEED AND TURN RIGHT INTO SCHUBBART STREET, LOAD AND OFFLOAD, TURN LEFT INTO VERMUELEN STREET, OFFLOAD AND LOAD, TURN LEFT INTO DU TOIT STREET, OFFLOAD AND LOAD, TURN RIGHT INTO BLOED STREET MAIN TAXI RANK. DROP OFF AND LOAD.

RETURN ROUTE

FROM PRETORIA BLOED STREET MAIN TAXI RANK, LOAD, TURN RIGHT INTO BLOED STREET, RIGHT INTO D.F MALAN, PROCEED ON THE SAME ROUTE AS TAKEN ON FORWARD JOURNEY.

7.1.1.2. SOSHANGUVE RIETGAT MAIN TAXI RANK (Origin), PRETORIA BLOED STREET MAIN TAXI RANK (Destination) -GPTSHSOTOA3601A4(1000MW1001MX00051945)FROM SOSHANGUVE REIGART MAIN TAXI RANK, LOAD, TURN LEFT INTO BUITEKANT STREET, PROCEED TO BLOCK BB, OFF LOAD AND LOAD, PROCEED TO BLOCK FF, LOAD AND OFF LOAD, PROCEED TO BLOCK NN, OFFLOAD AND LOAD, PROCEED TO BLOCK GG AND LL, OFFLOAD AND LOAD, PROCEED AND PASS MANGOPE HIGHWAY, PROCEED TO BLOCK JJ AND HH, LOAD AND OFFLOAD, PROCEED STRAIGHT BETWEEN APLA AND BLOCK HH, OFFLOAD AND LOAD, PROCEED STRAIGHT ALONGSIDE BLOCK HH AND ACA JOE, OFFLOAD AND LOAD, PROCEED TO KOPANONG POLICE STATION, OFFLOAD AND LOAD, PROCEED STRAIGHT ALONG BLOCK GG, OFFLOAD AND LOAD, PROCEED ALONG BLOCK FF, OFFLOAD AND LOAD, PROCEED ALONG BLOCK BB AND BLOCK DD, OFFLOAD AND LOAD, PROCEED STRAIGHT BETWEEN BLOCK AA AND CC, OFFLOAD AND LOAD, PROCEED TO BLOCK G AND F, OFFLOAD AND LOAD, PROCEED BETWEEN BLOCK F ND H, OFFLOAD AND LOAD, TURN LEFT INTO TOTAL GARAGE, OFF LOAD AND LOAD, TURN LEFT INTO COMMISSIONER STREET, OFFLOAD AND LOAD, PROCEED TO TRANSFER TAXI RANK, OFFLOAD AND LOAD, TURN RIGHT INTO R80, PROCEED AND PASS WONDERPARK SHOPPING COMPLEX, PROCEED AND TURN RIGHT INTO D.F MALAN ROAD, LOAD AND OFFLOD, TURN LEFT INTO BOOM STREET, LOAD AND OFFLOAD, PROCEED AND TURN RIGHT INTO SCHUBBART STREET, LOAD AND OFFLOAD, TURN LEFT INTO VERMUELEN STREET, OFFLOAD AND LOAD, PROCEED STRAIGHT AND TURN LEFT INTO BEATRICE STREET. OFFLOAD AND LOAD, TURN LEFT INTO SOUTSPANBERG ROAD, OFFLOAD AND LOAD, PROCEED INTO DR SALVAGE ROAD, TURN RIGHT INTO BLOED STREET, PROCEED AND TURN RIGHT INTO PRETORIA BLOED STREET MAIN TAXI RANK OFF LOAD AND LOAD.

RETURN ROUTE:

FROM PRETORIA BLOED STREETMAIN TAXI RANK, LOAD, TURN RIGHT INTO BLOED STREET, PROCEED AND TURN RIGHT INTO DF MALAN DRIVE, PROCEED ON SAME ROUTE AS TAKEN WHEN COMING, UP TO RIETGAT TAXI RANK.

7.1.1.3. SOSHANGUVE RIETGAT MAIN TAXI RANK (Origin), PRETORIA BLOED STREET MAIN TAXI RANK (Destination) - GPTSHSOTOA3601A1(1000MW1001MX00051946)ALTERNATIVE ROUTE:A1 FROM MABOPANE STATION REITGART TAXI RANK, LOAD, TURN LEFT INTO BUITEKANT STREET, TURN RIGHT INTO MASHAMAITE FOURWAY STOP, PROCEED TO BLOCK BB AND FF, LOAD AND OFFLOAD, PROCEED TO BLOCK KK, LOAD AND OFFLOAD, TURN LEFT INTO SOUTPAN ROAD,LOAD AND OFFLOAD, PROCEED AND TURN RIGHT INTO SOSHANGUVE BLOCK T, LOAD AND OFFLOAD, PROCEED TO BLOCK V, LOAD AND OFFLOAD, TURN RIGHT INTO LUCAS MANGOPE HIGHWAY, TURN LEFT INTO BLOCK W AND BLOCK S, PROCEED STRAIGHT BETWEEN BLOCK X AND BLOCK R, LOAD AND OFFLOAD, PROCEED TO BLOCK Y AND BLOCK P, LOAD AND OFFLOAD, TURN RIGHT BETWEEN BLOCK MM AND BLOCK P, LOAD AND OFFLOAD, TURN LEFT INTO M35 (SOUTPAN ROAD), LOAD AND OFFLOAD, PROCEED AND TURN LEFT INTO R566, LOAD AND OFFLOAD, TURN RIGHT INTO LAVENDER STREET, LOAD AND OFFLOAD, TURN RIGHT INTO DOCTOR SAVAGE ROAD, OFFLOAD AND LOAD, TURN RIGHT INTO PRETORIA BLOED STREET MAIN TAXI RANK. LOAD AND OFFLOAD.

RETURN ROUTE

FROM BLOED STREET MAIN TAXI RANK. LOAD, TURN RIGHT INTO BLOED STREET, TURN RIGHT INTO VAN DER WALT STREET, TURN RIGHT INTO BOOM STREET, TURN LEFT INTO DOCTOR SAVAGE STREET, CONTINUE ON SAME ROUTE AS TAKEN WHEN COMING LOADING AND OFFLOADING FROM THIS POINT.

7.1.1.4. SOSHANGUVE RIETGAT MAIN TAXI RANK (Origin), PRETORIA BLOED STREET MAIN TAXI RANK (Destination) - GPTSHSOTOA3601A3(1000MW1001MX00051947)ALTERNATIVE ROUTE: A3
FROM SOSHANGUVE RIETGAT MAIN TAXI RANK, LOAD, TURN RIGHT INTO BUITEKANT STREET, PROCEED AND PASS COMMISSIONER STREET, TURN RIGHT INTO RUTH FIRST STREET, OFFLOAD AND LOAD, TURN LEFT INTO M17, OFFLOAD AND LOAD, PROCEED AND TURN LEFT INTO M20, PROCEED TO BLOCK XX, LOAD AND OFFLOAD, AND TURN LEFT INTO R80, PROCEED AND TURN LEFT INTO BREMMER STREET, OFFLOAD ONLY, TURN LEFT INTO WILHELEM STREET, OFFLOAD ONLY, TURN LEFT INTO STREET, OFFLOAD, TURN RIGHT INTO D.F MALAN STREET, OFFLOAD, TURN LEFT INTO BOOM STREET, OFFLOAD AND LOAD, PROCEED AND TURN RIGHT INTO BLOE STREET, PROCEED AND TURN RIGHT INTO BLOE STREET, PROCEED AND TURN RIGHT INTO BLOE

RETURN ROUTE:

FORM PRETORIA BLOED STREET MAIN TAXI RANK, LOAD, TURN RIGHT INTO BLOED STREET, TURN RIGHT INTO D.F MALAN STREET,.....PROCEED ON THE SOME ROUTE AS TAKEN WHEN COMING, UP UNTIL SOSHANGUVE REITGAT MAIN TAXI RANK,

7.1.1.5. SOSHANGUVE RIETGAT MAIN TAXI RANK (Origin), PRETORIA BLOED STREET MAIN TAXI RANK (Destination) -GPTSHSOTOA3601A2(1000MW1001MX00051948)ALTERNATIVE ROUTE A2: FROM SOSHANGUVE RIETGAT MAIN TAXI RANK, LOAD, TURN RIGHT INTO BUITEKANT STREET, PROCEED AND PASS COMMISSIONER STREET, PROCEED ALONG SIDE BLOCK M, OFFLOAD AND LOAD, TURN RIGHT INTO RUTH FIRST, OFFLOAD AND LOAD, TURN LEFT INTO M17 CENTRAL HOUSE ROAD, OFF LOAD AND LOAD, PROCEEDAND TURN LEFT INTO M20 BETWEEN EXT.8 AND 3, PROCEED AND TURN RIGHT INTO M20, BETWEEN EXT.4,5, AND 9, PROCEED STRAIGHT INTO ROSSLYN, PASS R566 INTO DOREEN STREET, OFFLOAD AND LOAD, TURN LEFT INTO FIRST ROAD, TURN RIGHT INTO HENDRICH STREET, PROCEED AND ENTER WONERPARK SHOPPING COMPLEX , OFFLOAD AND LOAD, TURN LEFT INTO HENDRICH STREET, PROCEED AND TURN LEFT INTO R513, PROCEED STRAIGHT INTO PRETORIA NORTH, OFFLOAD AND LOAD, TURN LEFT DAN DE WIT NEL, OFFLOAD AND LOAD, TURN RIGHT INTO GERT MARITZ STREET, LOAD AND OFFLOAD, TURN LEFT INTO EMILY HOPHOUSE STREET, TURN RIGHT PRETORIA NORTH SHOPRITE CHECKERS TEMPORARY ALLOCATED TAXI RANK, OFFLOAD AND LOAD, TURN LEFT INTO FERT MARITZ STREET, TURN RIGHT INTO KOOS DE LA REY STREET, OFFLOAD AND LOAD, TURN LEFT INTO RACHEL DE BEER, PROCEED STRAIGHT INTO WONDERBOOM INFORMAL TAXI RANK, DROP OFF AND LOAD, PROCEED INTO PAUL KRUGER STREET, TURN LEFT INTO BOOM STREET, OFFLOAD ONLY, TURN RIGHT INTO ADRIES STREET, OFFLOAD ONLY, LEFT INTO VERMUELEN, OFFFLOAD ONLY, TURN LEFT INTO VAN DER WALT STREET, OFFLOAD ONLY, TURN RIGHT INTO BOOM STREET, OFFLOAD ONLY, TURN RIGHT INTO BLOED STREET, PROCEED AND TURN RIGHT INTO BLOED STREET TAXI RANK, OFFLOAD AND LOAD,

RETURN ROUTE:

FROM BLOED STREET MAIN TAXI RANK, LOAD, TURN RIGHT INTO BLOED STREET, TURN RIGHT INTO PAUL KRUGER STREET, PROCEED ON SAME ROUTE AS TAKEN WHEN COMING, UP UNTIL SOSHANGUVE REITGAT MAIN TAXI RANK.

- 1) AOGPGP0117958 2) ZE MAHLANGU 5911255635081
- 4) LGPGP0114102 Transfer of OL
- 6)

- 3) 92 DOBOLWANE STREET, MAMELODI WEST, MORETELE VIEW, 0122 Menlyn Taxi Association
- 5) 1 x 15 (Seating)

Gazette Number: GPGTSHW 696 (12 Oct 2015)

- 7.1.) Proposed List of Routes
- 7.1.1.) Minibus taxi-type service
- 7.1.1.1. BELLE OMBRE STATION MAIN TAXI RANK (Origin), GASFONTEIN MAIN TAXI RANK (Destination) GPTSHMEPTA2302(1001RA1001UI00055451)FROM BELLE-OMBRE STATION MAIN TAXI RANK, LOAD, PROCEED
 INTO SCHUBART STREET, TURN LEFT INTO STRUBEN STREET, PROCEED AND TURN RIGHT INTO PRINSLOO
 STREET SUB-RANK, PROCEED WITH PRINSLOO STREET AND TURN LEFT INTO SCHOEMAN STREET, JOIN
 PARK STREET, LOAD AND OFF-LOAD, TURN RIGHT INTO KIRKNNESS STREET, LOAD AND OFF-LOAD, TURN
 LEFT INTO LYNWOOD ROAD, LOAD AND OFF-LOAD, PROCEED WITH LYNWOOD ROAD AND TURN RIGHT INTO
 GLENWOOD, ROAD LOAD AND OFF-LOAD, JOIN JACQUELINE ROAD AND PROCEED TO GARSFONTEIN
 EXTENSION 10 TAXI RANK, DROP OFF AND LOAD.

RETURN USING SAME ROUTE.

7.1.1.2. BELLE OMBRE STATION MAIN TAXI RANK (Origin), FARIE GLEN MAIN TAXI RANK (Destination) - GPTSHMEPTA2303(1001RA1001UJ00055453)FROM BELLE-OMBRE STATION MAIN TAXI RANK, LOAD, PROCEED INTO SCHUBART STREET, TURN LEFT INTO STRUBEN STREET, PROCEED AND TURN RIGHT INTO PRINSLOO STREET SUB-RANK, PROCEED WITH PRINSLOO STREET AND TURN LEFT INTO SCHOEMAN STREET, JOIN PARK STREET, LOAD AND OFF-LOAD, TURN RIGHT INTO KIRKNNESS STREET, LOAD AND OFF-LOAD, TURN LEFT INTO LYNWOOD ROAD, LOAD AND OFF-LOAD, PROCEED WITH LYNWOOD ROAD AND TURN RIGHT INTO ATTERBURY ROAD, OFFLOAD AND LOAD, TURN LEFT INTO CLIFFENDALE ROAD, PROCEED TO OLD FARM ROAD, TURN RIGHT INTO OBERON STREET, LOAD AND OFF-LOAD, TURN LEFT INTO ATTERBURY ROAD, LOAD AND OFF-LOAD, TURN RIGHT INTO HANS STRYDOM DRIVE. PROCEED AND TURN RIGHT INTO ATTEBURY ROAD. SAME ROUTE OPPOSITE TO BELLE-OMBRE USING THE SAME ROUTE UP TO SKINNER STREET. PROCEED WITH SKINNER STREET AND TURN RIGHT INTO VAN DER WALT STREET. PROCEED AND TURN LEFT INTO JERUSALEM STREET. PROCEED AND TURN RIGHT INTO BOOM STREET. PROCEED AND TURN LEFT INTO BELLE-OMBRE STATION MAIN TAXI RANK.

7.1.1.3. BELLE OMBRE STATION MAIN TAXI RANK (Origin), CONSTANTIA PARK TAXI RANK (Destination) - GPTSHMEPTA2304(1001RA1001UK00055454)FROM BELLE-OMBRE STATION MAIN TAXI RANK, LOAD, PROCEED INTO SCHUBART STREET, TURN LEFT INTO STRUBEN STREET, PROCEED AND TURN RIGHT INTO TO PRINSLOO STREET SUB-RANK, PROCEED WITH PRINSLOO STREET, TURN LEFT INTO RISSIK STREET, LOAD AND OFF-LOAD, PROCEED WITH RISSIK STREET INTO WALKER STREET, LOAD AND OFF-LOAD, PROCEED TO CHARLES STREET, TURN RIGHT INTO FERHESEN STREET, LOAD AND OFF-LOAD AT BROOKLYN SQUARE, JOIN WATERKLOOF ROAD AND TURN LEFT INTO ALBERT STREET, TURN RIGHT INTO DELY ROAD, LOAD AND OFF-LOAD, PROCEED TO LOIS STREET AND TURN LEFT INTO ROSSLYN STREET, LOAD AND OFF-LOAD, TURN RIGHT AT GEN-LOUIS BOTHA DRIVE, TURN LEFT INTO ISSISMUTS STREET, LOAD AND OFF-LOAD, TURN LEFT INTO GARSFONTEIN ROAD, PROCEED TO DELY ROAD, ENTER CONSTANTIA PARK TAXI RANK, OFFLOAD AND LOAD.

FOLLOW THE SAME ROUTE BACK TO BELLE-OMBRE VIA VAN DER WALT STREET, TURN LEFT INTO BLOED STREET, PROCEED AND JOIN JERUSALEM STREET. PROCEED AND TURN RIGHT INTO BOOM STREET. TURN LEFT INTO POTGIETER STREET, PROCEED INTO BELLE OMBRE STATION MAIN TAXI RANK.

- 7.1.1.4. BELLE OMBRE STATION MAIN TAXI RANK (Origin), MORELETA PARK TAXI RANK (Destination) GPTSHMEPTA2305(1001RA1001UL00055456)FROM BELLE-OMBRE STATION MAIN TAXI RANK, LOAD, JOIN
 SCHUBART STREET, TURN LEFT INTO STRUBEN STREET, PROCEED AND TURN RIGHT INTO TO PRINSLOO
 STREET SUB-RANK, PROCEED AND TURN LEFT INTO RISSIK STREET, LOAD AND OFF-LOAD PROCEED TO
 WALKER STREET, LOAD AND OFF-LOAD, PROCEED TO CHARLES STREET, LOAD AND OFF-LOAD, TURN RIGHT
 INTO ATTERBURY ROAD, LOAD AND OFF-LOAD AT MENLYN CENTRE, TURN RIGHT INTO LOIS STREET, TURN
 LEFT INTO GARSFONTEIN ROAD, LOAD AND OFF-LOAD, TURN RIGHT INTO RUBENSTEIN ROAD, LOAD AND
 OFF-LOAD, TURN LEFT INTO WEKKER STREET, LOAD AND OFF-LOAD, TURN LEFT INTO HANS STRYDOM STREET, TURN
 LEFT INTO GEN. LOUIS BOTHA AVENUE, LOAD AND OFF-LOAD, TURN LEFT INTO GARSFONTEIN ROAD, TURN
 RIGHT INTO LOIS STREET, PROCEED INTO GARSFONTEIN ROAD TO MOOIKLOOF RIDGE, LOAD AND
 OFF-LOAD.
- 7.1.1.5. BELLE OMBRE MAIN TAXI RANK (Origin), WILLOWS SHOPPING COMPLEX INFORMAL TAXI RANK (Destination) GPTSH(MEPTA)2301(1001R91001R300058565)FROM BELLE OMBRE STATION MAINTAXI RANK, LOAD; PROCEED INTO PRINSLOO STREET SUB-RANK, PROCEED WITH PRINSLOO STREET, TURN LEFT INTO SCHOEMAN STREET, JOIN PARK STREET, LOAD AND OFF-LOAD, PROCEED WITH PARK STREET INTO BURNETT STREET OR TURN RIGHT INTO KIRKNESS STREET, LOAD AND OFF-LOAD, TURN LEFT INTO LYNWOOD STREET, LOAD AND OFF-LOAD, PROCEED WITH LYNWOOD ROAD, TURN RIGHT INTO SIMON VERMOOTEN STREET, TURN RIGHT INTO ROSSOUW STREET OR PROCEED STRAIGHT WITH LYNWOOD ROAD TO WAPADRAND.

THE SAME ROUTE BACK TO BELLE-OMBRE. USING SKINNER STREET, TURN RIGHT INTO VAN DER WALT STREET. PROCEED AND TURN LEFT INTO BLOED STREET. PROCEED INTO JERUSALEM STREET. TURN RIGHT INTO BOOM STREET AND TURN LEFT INTO POTGIETER STREET; PROCEED INTO BELLE-OMBRE STATION MAIN TAXI RANK.

- 1) AOGPGP0117960 2) CA LEHLANEHO 5312125921084
- 1 4) LODODO475074 Transfer of OL
- 4) LGPGP0175374 Transfer of OL
- 6)

- 3) 1008 ZONE 7, GA-RANKUWA, GA-RANKUWA, 0208 Ga-Rankuwa United Taxi Association
- 5) 1 x 15 (Seating)

Gazette Number: GPGTSHW 696 (12 Oct 2015)

- 7.1.) Proposed List of Routes
- 7.1.1.) Minibus taxi-type service
- 7.1.1.1. Ga-Rankuwa Zone1 (Ga Rankuwa) (Origin), Soshanguve (Northern Pretoria) (Destination) GPTSH(GUTA)4006(12062012055T00202094)GARANKUWA TAXI RANK TO SOSHANGUVE:FROM GARANKUWA TAXI RANK AND GEORGE MUKHARI HOSPITAL LOAD AND TURN LEFT PASS MEDUNSA AND MEDUNSA STATION.PROCEED AND TURN LEFT INTO (M17) DROP OFF/LOAD.PROCEED INTO EXTENSION 10 AND 11 DROP OFF/LOAD. PROCEED INTO T.T EXTENSION DROP OFF/LOAD. PROCEED INTO SOSHANGUVE EXT UU AND WW DROP OFF/LOAD. PROCEED TURN LEFT INTO BUITEKANT ROAD (LEBALENG) DROP OFF/LOAD PROCEED, TURN LEFT INTO SOSHANGUVE BLUE MAIN TAXI RANK DROP OFF/LOAD TURN BACK SAME ROUTE TO GARANKUWA TAXI RANK AND GEORGE MUKHARI HOSPITAL.
- 7.1.1.2. Ga-Rankuwa Taxi Rank(Ga-Rankuwa) (Origin), Van Der Waldt & Bloed (Van Der Waldt & Bloed) (Destination) GPTSH(GUTA)4014(1000ZJ1000LF00202147)From Ga-Rankuwa taxi Rank to Pretoria Taxi Rank (Van der Walt Street) via Rosslyn, Orchards, WonderPark via R80, VanderHoff St, Marabastad to Pretoria Taxi Rank-Van Der Walt Street and return.ALTERNATIVE 1. From Ga-Rankuwa taxi Rank through Klersroord, Wonderboom, D.F. Malan drive, Boom Street,

Schubart street, Paul Kruger, Andries street, into Vermeulen Street, Beatrix Street, Du Toit street into Bloed Street to Bloede Street Taxi Rank and Back.

- 7.1.1.3. GA-RANKUWA MAIN TAXI RANK (Origin), Bloed Street Taxi Rank(Pretoria) (Destination) -GPTSH(GUTA)4013(10021A10010O00202146)From Ga-rankuwa taxi rank to Pretoria Bloed Street Taxi rank via Rosslyn, Orchards, Chantelle, WonderPark, Tereza Park, PTA North, Wonderboom, Park town, DF Malan, Capital Park, Paul Kruger St, Andries St, Vermeulen St, Du Toit St, Bloed Street Taxi Rank and Back.
- 7.1.1.4. Ga-Rankuwa NU (Brits Rural) (Origin), Mafikeng Taxi Rank (Destination) GPTSH(GUTA)4001(1201FP6000YX10152885)FROM GA-RANKUWA TAXI RANK TURN LEFT INTO PILANE STREET.
 PROCEED STRAIHGT AND TURN LEFT INTO KGWARE ROAD (M21), TURN RIGHT INTO (OLD N4) ROAD,
 PROCEED TO SPOORWEG R566,TURN RIGHT HERWOED(R511),TURN LEFT PIENAAR STREET,TURN LEFT
 DEWITS STREET INTO BRITS TAXI RANK OFFLOAD/LOAD BACK INTO RUGTER STREET, TURN RIGHT INTO(N4)
 PROCEEDTHROUGH SHELL ULTRA CITY MARIKANA TOLL PLAZA OFF RAMP(R30), NELSON MANDELA
 DRIVE,TURN RIGHT BOSCH STREET,PROCEED TURN LEFT.PRESS MBEKI STREET STRAIGHT INTO
 RUSTERNBURG TAXI RANK OFFLOAD /LOAD AND BACK INTO WATSONIA STREET, BACK INTO RUSTERNBURG
 KLOOF(N4), PROCEED STRAIGHT MOGWASE (R566)HIGHWAY LOST CITY (R566) PROCEED STRAIGHT INTO
 SWARTRUGENS (N4), TURN INTO (R509) PROCEED STRAIGHT TO TAXI RANK OFFLOAD, PROCEED STRAIGHT
 INTO (N4) HIGHWAY MAIN STREET TO MAFIKENG TURN LEFT GERRIT MARITS, TURN LEFT TO SHIPPART
 STREET (R49) TURN RIGHT INTO RISSIK STREET INTO MAFIKENG TAXI RANK AND RETURN THE SAME THE
 SAME ROUTE.
- 7.1.1.5. Ga-Rankuwa NU (Brits Rural) (Origin), Mafikeng Taxi Rank (Destination) -GPTSH(GUTA)4001A1(1201FP6000YX10152886)FROM GARANKUWA TAXI RANK THROUGH PILANE STREET TURN LEFT KGWARE ROAD ,JUMP OLD (N4) HIGHWAY ,DE WILD (R566) ROAD PROCEED STRAIGHT BRITS (R512) ROAD PROCEED STRAIGHT MARIKANA TOLL PLAZA ,PROCEED STRAIGHT RUSTERNBURG (R513) TURN LEFT KOSTER ROAD (R52) PROCEED STRAIGHT LICHTENBURG(R503) TURN RIGHT RISSIK STREET TURN RIGHT GERRIT MARITS(R18) DRIVE PROCEED STRAIGHT TURN LEFT ROOIGROUND (ITSOSENG)DRIVE TURN RIGHT BAKERVILLE (505) ROAD TURN RIGHT INTO SHIPPORT (R49) TURN LEFT INTO SLURRY ROAD INTO MAFIKENG TAXI RANK OFFLOAD/LOAD BACK INTO MOFOLO STREET LEFT INTO VALLEY STRAIGHT PROCEED TO MMABATHO TAXI RANK OFFLOAD/LOAD RETURN THE SAME ROUTE.
- 7.1.1.6. Ga-Rankuwa NU (Brits Rural) (Origin), Rustenburg Taxi Rank(Rustenburg) (Destination) -GPTSH(GUTA)4002(1201FP6000YJ10152887)FROM GARANKUWA TAXI RANK TURN LEFT INTO PILANE STREET TURN LEFT INTO KGWARI ROAD (M21),TURN RIGHT INTO DE WILD (R566) ROAD PROCEED STRAIGHT BOKFONTEIN STREET TURN LEFT(R30) ROAD TURN RIGHT INTO (N4) FREEWAY NEXT TO SHELL GARAGE POROCEED STRAIGHT MOOI NOOI TOLL PLAZA,PROCEED INTO (N4) HIGHWAY INTO (R30) ROAD TURN LEFT ENGINE GARAGE ,LEFT INTO NELSON MANDELA DRIVE, STRAIGHT BETWEEN TWO BP GARAGE TURN LEFT,INTO MALAN STREET LEFT INTO RUSTERNBURG TAXI RANK OFFLOAD/LOAD AND RETURN THE SAME ROUTF
- 7.1.1.7. Ga-Rankuwa NU (Brits Rural) (Origin), Rustenburg Taxi Rank(Rustenburg) (Destination) GPTSH(GUTA)4002A1(1201FP6000YJ10152888)FROM GARANKUWA TAXI RANK MOLOTLE STREET TURN LEFT
 PILANE STREET,TURN LEFT INTO KWARI ROAD(M21) PROCEED UP TO SKIETFONTEIN BUTCHERY TURN
 RIGHT INTO SILKAATSNEK STREET TURN LEFT XANADU ROAD(R512) PELINDABA TOLL PLAZA
 BROEDESTROOM ROAD(R512) TURN LEFT INTO (R512) TUNNEL PROCEED STRAIGHT NEXT TO IFAFA MALL
 TURN LEFT ECO-PARK STREET TURN RIGHT WESTLAKE STREET PROCEED STRAIGHT INTO
 RIETFONTEIN(CHARLES STREET) TURN RIGHT INTO BYEKOS STREET (R514) BEETHOVEN STREET (R511)
 TURN LEFT RUSTERNBURG ROAD THEN INTO SCOTT STREET HAKUNA MATATA TUNNEL NEXT TO ENGINE
 GARAGE PROCEED STRAIGHT(R512) ROAD TYHEN INTO MOOI NOOI ROAD(R104),BUFFELSFONTEIN STREET
 INTO MAJAKANENI STREET STRAIGHT INTO ELANDSDRIF ROAD (R104) AND PROCEED ALONG (R104) INTO
 (N4) FREEWAY OFFRAMP.TURN INTO VALENCIA STREET(R24) TURN RIGHT WATERVAL ROAD (R30) TURN
 LEFT MOLEM STREET INTO NELSON MANDELA DRIVE TURN RIGHT MALAN STREET LEFT INTO
 RUSTERNBURG TAXI RANK OFFLOAD/LOAD RETURN THE SAME ROUTE.
- 7.1.1.8. Ga-Rankuwa NU (Brits Rural) (Origin), Brits Taxi Rank (Destination) GPTSH(GUTA)4004(1201FP1000Z800152889)FROM GOERGE MUKHARI HOSPITAL TAXI RANK LOAD, TURN
 RIGHT INTO PILANE STREET AND LEFT PROCEED STRAIGHT AND TURN LEFT INTO KGWARE ROAD PROCEED
 AND TURN RIGHT INTO (R566) PROCEED STRAIGHT INTO INDUSTRIAL SITE TURN RIGHT INTO KROKODIL
 DRIFT AVENUE PROCEED AND TURN RIGHT INTO PIET-PRETORIUS STREET PROCEED AND TURN LEFT INTO
 TARF STREET PROCEED AND TURN LEFT INTO MARTHINUS RUS STREET DROP OFF PROCEED TURN RIGHT
 INTO BRITS HENDRICK VERWOED AVENUE PROCEED STRAIGHT AND TURN RIGHT INTO BRITS MAIN TAXI
 RANK DROP OFF GO BACK AND JOIN CROCODILE, TURN RIGHT PROCEED, TURN LEFT INTO PIENAAR STREET
 BRITS C.B.D DROP OFF PROCEED AND TURN LEFT INTO BEHRENS STREET PROCEED TURN RRIGHT INTO
 BEHRENS GARAGE ,TAXI RANK DROP OFF/LOAD TURN RIGHT INTO BEHRENS STREET TURN LEFT INTO
 RAILWAY STREET PROCEED AND TURN RIGHT INTO RAILWAY LINE, TURN LEFT INTO TOM STREET
 PROCEED,STOP SIGN TURN INTO CAREL STREET PROCEED AND TURN LEFT INTO CROCODILE STREET
 PROCEED,ROBOT TURN RIGHT INTO HENDRIK VERWOED AVENUE GO BACK TO GARANKUWA USING THE
 SAME ROUTE.

- 7.1.1.9. Ga-Rankuwa NU (Brits Rural) (Origin), Mabopane railway Station Taxi Rank(Brits) (Destination) -GPTSH(GUTA)4005(1201FP1000ZC00152890)FROM GARANKUWA TAXI RANK, LOAD, TURN LEFT INTO MOLOTLEGI STREET, TURN RIGHT INTO GARANKUWA SHOPPING COMPLEX. DROPOFF/LOAD, TURN INTO Various ZONES (1,2,3,4,5,6,7,8,15RDP,16 & 20) TURN BACK INTO MOLOTLEGI STREET PROCEED AND TURN RIGHT INTO LUCAS MANGOPE DRIVE (M21) DROP OFF/LOAD PROCEED THROUGH TSUNAMI VILLAGE.DROP OFF/LOAD PROCEED INTO UNIT 17 DROP OFF/LOAD PROCEED INTO GARANKUWA INDUSTRIAL SITE DOP OFF/LOAD.PROCEED INTO HEBRON DROP OFF/LOAD PROCEED INTO ODI HOSPITAL DROP OFF/LOAD. PROCEED STRAIGHT WITH ODINBURG ROAD, PROCEED TO KLIPGAT TAXI RAK OFFLOAD, BACK TO ODINBURG ROAD TURN LEFT TO ODI PRESON STREET, TURN BACK INTO LUCAS MANGOPE DRIVE PROCEED INTO MORULA SUN DROP OFF/LOAD, PROCEED INTO MABOPANE TOWNSHIP DROP OFF/LOAD PROCEED TURN LEFT INTO LUCAS MANGOPE ROAD DROP OFF/LOAD PROCEED TO LEBANON STREET. TURN RIGHT INTO NGAKA MASEKO HIGH SCHOOL, DROP OFF/LOAD PROCEED TURN RIGHT MATHLENG STREET ,DROP OFF/LOAD PROCEED INTO SIAMISANG PRIMARY SCHOOL DROP OFF/LOAD. PROCEED AND TURN RIGHT AND LEFT DROP OFF/LOAD PROCEED INTO MABOPANE SHOPPING COMPLEX DROP OFF. PROCEED AND TURN RIGHT INTO MABOPANE STATION TAXI RANK.DROP OFF/LOAD TURN BACK THE SAME ROUTE TO GARANKUWA.
- 7.1.1.1 Ga-Rankuwa NU (Brits Rural) (Origin), BLOED STREET TAXI RANK (Destination) GPTSH(GUTA)4007(1201FP10010510152891)FROM GARANKUWA HOSPITAL TAXI RANK INTO PILANE PILANE
 STREET,TURN RIGHT INTO MOLOTLEGI,TURN RIGHT INTO(R566)ROSSLYN ROAD PROCEED STRAIGHT,TURN
 RIGHT INTO DOREEN ROAD(M20) SPAR COMPLEX.TURN LEFT TO DAAN DE WET NEL DRIVE INTO FIRST
 STREET TO PRETORIA NORTH INTO GERRIT MARITZ, TURN RIGHT KOOS DE LANEY DROP OFF/LOAD TURN
 LEFT PRESIDENT STEYN,TURN RIGHT TO RACHEL DE BEER STREET DROP OFF/LOAD,PAUL KRUGER TO
 WONDERBOOM DROP OFF/LOAD, DF MALAN(M1) DRIVE.TURN LEFT TO LAVENDER DRIVE,MAKRO TO LOUIS
 TRIECHARTT STREET, TO FRED NICHOLSON STREET, FRANCINAHSTREET, VOORTREKKER STREET,
 Y-JUNCTION,HF VERWOED STREET TO VOORTREKKER STREET(M5), DR SAVAGE STREET,SOUTPANSBERG
 STREET,BOOM STREET DROP OFF/LOAD AND TURN RIGHT INTO PRINSLOO STREET,TURN LEFT TO VAN DER
 WALDT STREET AND TO BLOED STREET TAXI RANK.
- 7.1.1.1 Ga-Rankuwa NU (Brits Rural) (Origin), Mothutlung Taxi Rank(Brits) (Destination) GPTSH(GUTA)4003(1201FP10010C00152892)FROM GARANKUWA OK TAXI RANK,LOAD,TURN RIGHT AND LEFT
 INTO KGWARE ROAD PROCEED STRAIGHT INTO ZONE 16,JEALOUS DOWN TURN RIGHT PROCEED-STRAIGHT
 INTO MMAKAU DROP OFF AND LOAD,PROCEED STRAIGHT TO MOUMONG DROP OFF/LOAD TURN RIGHT INTO
 MOTHUTLUNG DROPOFF/LOAD,PROCEED TO ENGEN GARAGE TURN LEFT DROP OFF/LOAD. PROCEED
 STRAIGHT AND TURN RIGHT DROP OFF/ LOAD,PROCEED STRAIGHT TO STOP SIGN,TURN RIGHT DROP
 OFF/LOAD.PROCEED STRAIGHT BACK TO GARANKUWA SAME ROUTE.
- 1) AOGPGP0117960 2) ED MALATSI 7703185443084 8
- 4) LGPGP0122259 Transfer of OL
- 6)

- 3) 4990 SECTION P, PRETORIA, PRETORIA, 0122 MAMELODI AMALGAMATED TAXI ASSOCIATION
- 5) 1 x 15 (Seating)

Gazette Number: GPGTSHW 696 (12 Oct 2015)

- 7.1.) Proposed List of Routes
- 7.1.1.) Minibus taxi-type service
- 7.1.1.1. DENNEBOOM STATION MAIN TAXI RANK (Origin), BUFFERZONE/IKAGENG/PHOMOLONG/MAMELODI EXTENSION 6 TEMPORARY ALLOCATED TAXI RANK (Destination) GPTSHMATA1908(1001MY1000GX00052074)FROM DENNEBOOM STATION MAIN TAXI RANK, LOAD, TURN RIGHT INTO TSAMAYA ROAD PROCEED INTO SERAPENG STREET, PASS MAMELODI DAY HOSPITAL PROCEED ,TURN LEFT INTO MOTIMALENYORA STREET, DROP OFF AND LOAD,PROCEED AND TURN RIGHT INTO POLOMETSI STREET, DROP OFF AND LOAD,TURN RIGHT INTO MOLOKOLOKO STREET DROP OFF AND LOAD, PROCEED TURN RIGHT INTO HINTER LAND DRIVE,PROCEED AND PASS HANS STRYDOM ROAD, DROP OFF AND LOAD,PROCEED AND CHANGE INTO MOHWELERENG STREET PROCEED UP TO HANS STRYDOM ROAD DROP OFF AND LOAD.

RETURN BACK USING THE SAME ROUTES LOAD.

7.1.1.2. DENNEBOOM/MAMELODI EAST TAXI RANK (Origin), SILVERLAKE TEMORARY ALLOCATED TAXI RANK (Destination) - GPTSHMATA1920(1001MY1000MM00052112)FROM DENNEBOOM/MAMELODI EAST TAXI RANK LOAD, PROCEED AND JOIN MASAKHANE ROAD, PROCEED AND JOIN SIMON VER MOOTEN ROAD DROP OFF AND LOAD, PROCEED AND TURN LEFT INTO LYNWOOD ROAD DROP OFF AND LOAD, PROCEED AND PASS HANSDRIJDOM ROAD, PROCEED STRAIGHT INTO SILVERLAKE TEMPORARY ALLOCATED TAXI RANK DROP OFF AND LOAD.

RETURN

FROM SILVERLAKE TEMPORARY ALLOCATED TAXI RANK LOAD, PROCEED AND JOIN LYNWOOD ROAD, PROCEED STRAIGHT AND TURN RIGHT INTO SIMON VER MOOTEN ROAD DROP OFF AND LOAD, PROCEED AND JOIN ZASAM STREET DROP OFF AND LOAD, PROCEED AND TURN RIGHT INTO MASAKHANE ROAD, PROCEED INTO DENNEBOOM/MAMELODI EAST TAXI RANK.

- 7.1.1.3. MAMELODI EAST TEMPORARY ALLOCATED TAXI RANK (Origin), ROSSLYN MAIN TAXI RANK (Destination) GPTSH(MATA)1931A1(10024D1001Q600170903)From Mamelodi East informal Taxi Rank join Baviaan Road proceed and turn left into Zambezi/ cullinan Road proceed, drop and load at Baviaanspoort, kameeldrift, Zambezi Shopping mall, kolonade, Sinoville proceed and turn right into Lavender road, turn left into Onderstepoort, proceed and pass Akasia proceed and join Brits Road proceed and join Rosslyn road proceed and turn left into Rosslyn Shopping Centre proceed and turn left into Rosslyn Taxi Rank drop and load all the way.
- 7.1.1.4. DENNEBOOM/MAMELODI EAST TAXI RANK (Origin), WATERKLOOF VIA LYNWOOD ROAD (BROOKLYN SHOPPING CENTRE) (Destination) GPTSHMATA1918(1001MY1205O400052098)FROM DENNEBOOM/MAMELODI EAST TAXI RANK LOAD, PROCEED INTO MASAKHANE ROAD, PROCEED AND JOIN WATLOO ROAD, PROCEED AND JOIN WATER MEYER ROAD DROP OFF AND LOAD, PROCEED AND JOIN LYNBURG STREET DROP OFF AND LOAD, PROCEED AND TURN LEFT INTO GLENWOOD ROAD DROP OFF AND LOAD, TURN RIGHT INTO LYNWOOD ROAD DROP OFF AND LOAD, PROCEED STRAIGHT AND TURN LEFT INTO DUNCAN ROAD DROP OFF AND LOAD, TURN LEFT INTO CROWN STREET DROP OFF AND LOAD, PROCEED AND TURN RIGHT INTO BROOKLYN SHOPPING CENTRE DROP OFF AND LOAD.

RETURN BACK THE SAME ROUTE, DROP OFF AND LOAD.

7.1.1.5. DENNEBOOM/MAMELODI EAST TAXI RANK (Origin), ERASMUS KLOOF TAXI RANK (Destination) GPTSHMATA1919(1001MY10011Q00052099)FROM DENNEBOOM/MAMELODI EAST TAXI RANK LOAD, PROCEED
INTO MASAKHANE ROAD, TURN LEFT INTO SIMON VER MOOTEN ROAD DROP OFF AND LOAD, PROCEED
STRAIGHT AND TURN LEFT INTO LYNWOOD ROAD DROP OFF AND LOAD, TURN RIGHT INTO HANS STRYDOM
ROAD DROP OFF AND LOAD, PROCEED AND TURN LEFT INTO DELFY STREET DROP OFF AND LOAD,
PROCEED AND TURN RIGHT INTO RUBEN STEIN ROAD DROP OFF AND LOAD, PROCEED STRAIGHT INTO
ERASMUS KLOOF TAXI RANK DROP OFF AND LOAD.

RETURN BACK THE SAME ROUTE, AND DROPPING OFF AND LOAD.

7.1.1.6. NELLMAPIUS TAXI RANK (Origin), MARABASTAD\JERUSELEM TAXI RANK (Destination) GPTSHMATA1904(1000PO1001IF00052069)FROM NELLMAPIUS TOWNSHIP MAIN TAXI RANK, LOAD, PROCEED
TO ALWYN STREET, TURN RIGHT INTO OLD PRETORIA STREET, TURN RIGHT INTO HANS STRYDOM, TURN
RIGHT INTO N4 WEST, PROCEED TO PRETORIUS STREET, PROCEED AND TURN RIGHT INTO BOSMAN
STREET, PROCEED TURN LEFT INTO BLOEDSTREET, PROCEED TURN RIGHT INTO JERUSALEM STREET,
PROCEED AND ENTER JERUSALEM TAXI RANK, OFFLOAD AND LOAD.

RETURN ROUTE:

FROM JERUSALEM TAXI RANK, LOAD, PROCEED TO BOOM STREET, PROCEED AND TURN RIGHTY INTO ANDRIES STREET, PROCEED AND TUR NLEFT INTO SCHOEMAN STREET, PROCEED TO N2 EAST, PROCEED, TURN HANS STRYDOM STREET, PROCEED AND TURN LEFT INTO OLD PRETORIA ROAD, PROCEED AND TURN ALWYN STREET, PROCEED AND ENTER NELLMAPIUS TOWN, OFFLAOD AND LOAD ALL THE WAY.

- 7.1.1.7. DENNEBOOM/MAMELODI EAST TAXI RANK (Origin), Cullinan (Oak Ave & R513) (Destination) GPTSH(MATA)1930(1001QA1000Q210120460)FROM DENNEBOOM/ MAMELODI EAST TAXI RANK LOAD, TURN
 RIGHT INTO TSAMAYA ROAD, PROCEED AND TURN LEFT INTO BAVIAAN ROAD, PROCEED AND RIGHT INTO
 CULLINAN ROAD, PROCEED STRAIGHT INTO CULLINAN SHOPPING CENTRE DROP OFF AND LOAD, AND
 RETURN BACK SAME ROUTE TO DENNEBOOM /MAMELODI EAST TAXI RANK.
- 7.1.1.8. DENNEBOOM STATION MAIN TAXI RANK (Origin), DENNILTON MAIN TAXI RANK* (Destination) GPSTH(MATA)1933 (1001MY10020G00170533)FROM DENNEBOOM/ MAMELODI EAST TAXI RANK LOAD, TURN
 RIGHT INTO TSAMAYA ROAD, PROCEED AND TURN LEFT INTO BAVIAAN ROAD, PROCEED STRAIGHT AND
 JOIN MOLOTO, PROCEED AND PASS MOLOTO VILLAGE, PROCEED AND TURN LEFT INTO KWAMHLANGA
 TAXI RANK, OFF LOAD AND RETURN BACK TO MOLOTO ROAD, PROCEED AND TURN RIGHT INTO
 DENNILTON ROAD, PROCEED AND OFFF LOAD AT MOTHETSI SHOPPING CENTER, PHILADELPHIA
 HOSPITAL, TURN RIGHT INTO VERINA ROAD, TURN LEFT INTO DENNILTON TAXI RANK, OFFLOAD AND
 LOAD.

RETURN BACK SAME ROUTE TO DENNEBOOM /MAMELODI EAST TAXI RANK.

7.1.1.9. DENNEBOOM STATION MAIN TAXI RANK (Origin), PRETORIA BLOED STREET MAIN TAXI RANK (Destination) - GPTSHMATA1901(1001MY1001OL00052037)FROM DENNEBOOM/MAMELODI EAST TAXI RANK, LOAD, TURN LEFT INTO TSAMAYA ROAD, PROCEED TO WATLOO ROAD. TURN RIGHT INTO OLD PRETORIA ROAD.

PROCEED INTO CHURCH STREET, PROCEED AND TURN LEFT INTO PRINSLOO STREET, TURN RIGHT INTO PRETORIUS STREET, TURN RIGHT INTO VANDER WALT STREET, PROCEED AND TURN RIGHT INTO BLOED STREET TAXI RANK, OFFLOAD AND LOAD. OFFLOAD AND LOAD ALL THE WAY.

RETURN ROUTE:

FROM BLOED STREET MAIN TAXI RANK, LOAD, TURN RIGHT INTO PRINSLOO STREET, PROCEED AND TURN LEFT INTO VERMELEUN STREET, PROCEED INTO CHURCH STREET, PROCEED TO OLD PRETORIA ROAD, PROCEED AND TURN LEFT INTO WATLOO ROAD, TURN INTO ZASM STREET, TURN INTO MASAKHANE ROAD, PROCEED AND ENTER DENNEBOOM/ MAMELODI EAST TAXI RANK, OFFLOAD AND LOAD ALL THE WAY.

7.1.1.1 DENNEBOOM STATION MAIN TAXI RANK (Origin), NELLMAPIUS\EXT1,2,3,4 (Destination) GPTSHMATA1916(1001MY1001PO00052312)FROM DENNEBOOM STATION MAIN TAXI RANK .TURN LEFT INTO
MASAKHANE ROAD,JOIN SIMON VERMOOTEN ROAD,DROP OFF AND LOAD,TURN LEFT INTO PRETORIA
ROAD,TURN LEFT INTO LOV DRIVE AVENUE INTO NELLMAPIUS. DROP OFF AND LOAD.

RETURN BACK THE SAME ROUTES.

7.1.1.1 NELLMAPIUS MAIN TAXI RANK (Origin), PRINSLOO TEMPORARY ALLOCATED TAXI RANK (Destination) - GPTSHMATA1905(1000PN1000LT00052070)FROM NELLMAPIUS MAIN TAXI RANK, LOAD, PROCEED TO ALWYN STREET, TURN RIGHT INTO OLD PRETORIA ROAD, PROCEED TO CHURCH STREET, PROCEED AND TUR NLEFT IJNTO PRINSLOO STREET, TURN RIGHT INTO PRETORIA STREET, PROCEED AND TURN RIGHT INTO VANDERWALT STREET, PROCEED TO BLOED TAXI RANK, OFFLOAD, PROCEED AND TURN RIGHT INTO BOOM STREET, PROCEED INTO PRINSLOO STREET, AND ENTER PRINSLOO STREET TEMPORARY RANK, OFFLOAD AND LOAD ALL THE WAY.

RETURN ROUTE:

FROM PRINSLOO STREET TEMPORARY TAXI RANK, LOAD, PROCEED AND TURN LEFT INTO CHURCH STREET, PROCEED TO OLD PRETORIA ROAD, PROCEED AND TURN LEFT INTO ALWYN STREET, AND ENTER NELLMAPIUS TAXI RANK, OFFLOAD AND LOAD ALL THE WAY.

7.1.1.1 NELLMAPIUS MAIN TAXI RANK (Origin), BOSMAN STATION TAXI RANK (Destination) GPTSHMATA1906(1000PN10012J00052071)FROM NELLMAPIUS TAXI RANK, LOAD, PROCEED TO ALWYN
STREET, TURN LEFT INTO LESEDI STREET, PROCEED TO OLD PRETORIA ROAD, TURN LEFT INTO SIMON
VERMOTEN, PROCEED AND TURN RIGHT INTO N4, PROCEED TO PRETORIUS STREET, TURN LEFT INTO PAUL
KRUGER STREET,TURN RIGHT INTO SCHIDING STREET,PROCEED TO BOSMAN STATION, OFFLOAD,

RETURN BY TURNING RIGHT INTO JACOB MAREE STREET, TURN RIGHT INTO SCHOEMAN STREET, BACK INTO N4 EAST, PROCEED TURN LEFT INTO SIMON VERMOTEN, PROCEED AND TURN RIGHT INTO OLD PRETORIA ROAD, PROCEED AND ENTER NELLMAPIUS TAXI RANK, OFFLOAD AND LOAD ALL THE WAY.

7.1.1.1 NELLMAPIUS MAIN TAXI RANK (Origin), PRETORIA BLOED STREET MAIN TAXI RANK (Destination) GPTSHMATA1907(1000PN1001OL00052072)FROM NELLMIPIUS TAXI RANK, LOAD, PROCEED INTO ALWYN
STREET, TURN RIGHT INTO OLD PRETORIA ROAD, PROCEED AND TURN LEFT INTO WATERMEYER ROAD,
PROCEED AND TURN RIGHT INTO N4 WEST, PROCEED TO PRETORIA STREET, PROCEED AND TURN RIGHT
INTO BEATRICE STREET, PROCEEDAND TURN LEFT INTO DR SALVAGE ROAD, PROCEED TO BLOED STREET,
OFFLOAD AND LOAD ALL THE WAY.

RETURN ROUTE:

FROM BLOED STREET, LOAD, TURN RIGHT INTO BOOM STREET, PROCEED AND TURN RIGHT INTO PRINSLOO STREET, PROCEED AND TURN RIGHT INTO PRINSLOO STREET, PROCEED AND TURN LEFT INTO WATERMEYER ROAD, PROCEED AND TURN RIGHT INTO PRETORIA ROAD, PROCEED AND TURN LEFT INTO ALWYN STREET, PROCEED AND ENTER NELLMAPIUS TAXI RANK, OFFLOAD AND LOAD ALL THE WAY.

7.1.1.1 NELLMAPIUS MAIN TAXI RANK (Origin), PRETORIA BLOED STREET MAIN TAXI RANK (Destination) GPTSHMATA1907A1(1000PN1001OL00052073)FROM NELLMIPIUS TAXI RANK, LOAD, PROCEED ALWYN STREET,
TURN RIGHT INTO OLD PRETORIA ROAD, PROCEED TRURN RIGHT INTO SILVERTON OAKLAND ROAD,
PROCEED TO STORMVOEL ROAD, PROCEED TO MICHAEL BRINK ROAD, PROCEED AND TURN LEFT INTO H.F.
VERWOED DRIVE, PROCEED AND TURN RIGHT INTO DOCTOR SAVAGE ROAD, PROCEDD TO BLOED STREET
RANK OFFLOAD AND LOAD ALL THE WAY.

RETURN ROUTE:

FROM BLOED STREET TAXI RANK, TURN RIGHT INTO BOOM STREET, PROCEED TO DR SALVAGE ROAD, TURN LEFT INOT VOORTREKKER ROAD, PROCEED TURN RIGHT INTO FREDERIKA STREET, PROCEED AND TURN RIGHT INTO FRATES DRIVE, TURN LEFT INTO MICHAEL BRINK STREET, PROCEED TO STORMVOEL ROAD, PROCEED AND TURN RIGHT INTO SILVERTON AUCKLAND ROAD, PROCEED AND TURN RIGHT INTO PRETORIA

ROAD, PROCEED AND TURN LEFT INTO ALWYN ROAD, PROCEED AND ENTER NELLMAPIUS TAXI RANK, OFFLOAD AND LOAD ALL THE WAY.

7.1.1.1 DENNEBOOM STATION MAIN TAXI RANK (Origin), PHASE 5\RDP\LUSAKA\EXT11\EXT 5 TEMPORARY ALLOACTED TAXI RANK (Destination) - GPTSHMATA1911(1001MY1205RN00052079)FROM DENNEBOOM STATION MAIN TAXI RANK .TURN RIGHT INTO TSAMAYA ROAD PROCEED AND TURN RIGHT INTO SHILOBANE STREET DROP OFF AND LOAD, PROCEED TURN LEFT INTO HANS STRYDOM ROAD, PROCEED AND TURN RIGHT INTO HECTOR PIETERSON DRIVE DROP OFF AND LOAD.

RETURN BACK USING THE SAME ROUTES.

- 7.1.1.1 DENNEBOOM STATION MAIN TAXI RANK (Origin), MAHUBE\EXT10\EXT17 TEMPORARY ALLOCATED TAXI RANK (Destination) GPTSHMATA1912(1001MY1000NP00052081)FROM DENNEBOOM STATION MAIN TAXI RANK .TURN RIGHT INTO TSAMAYA ROAD PROCEED AND TURN RIGHT INTO MALULEKE STREET, JOIN HANS STRYDOM,TURN LEFT IN TSAMAYA ROAD PROCEED AND TURN LEFT INTO DENNEBOOM STATION MAIN TAXI RANK
- 7.1.1.1 DENNEBOOM STATION MAIN TAXI RANK (Origin), SANDS\MASEKO TEMPORARY ALLOCATED TAXI RANK (Destination) GPTSHMATA1913(1001MY138EEQ00052086)FROM DENNEBOOM STATION MAIN TAXI RANK .TURN RIGHT INTO TSAMAYA ROAD PROCEED AND TURN LEFT INTO DR REBEIRO DRIVE, TURN RIGHT INTO SHABANGU STREET, AND PROCEED PASS MASEKO SHOPPING CENTRE, PROCEED AND JOIN TSOMO STREET, TURN LEFT INTO SIBANDA STREET, DROP OFF AND LOAD PROCEED TO WATERKLOOF STREET.THEN JOIN TSAMAYA ROAD, DROP OFF AND LOAD, THE PROCEED TO DENNEBOOM STATION MAIN TAXI RANK.

RETURN BACK USING THE SAME ROUTES.

7.1.1.1 DENNEBOOM STATION MAIN TAXI RANK (Origin), SANDS\KUBONE TEMPORARY ALLOCATED TAXI RANK (Destination) - GPTSHMATA1914(1001MY138AP600052094)FROM DENNEBOOM STATION MAIN TAXI RANK .TURN LEFT INTO TSAMAYA ROAD ,TURN RIGHT INTO MAKHUBELA STREET,DROP OFF AND LOAD ,JOIN KUBONE STREET,PROCEED INTO H.M PITJE STREET,TURN LEFT INTO TSOMO STREET DROP OFF AND LOAD,PROCEED TO BALEBOGENG CENTRE,DROP OFF AND LOAD.

RETURN BACK USING THE SAME ROUTES.

7.1.1.1 DENNEBOOM STATION MAIN TAXI RANK (Origin), NEW ROAD\B3 TEMPORARY ALLOCATED TAXI RANK (Destination) - GPTSHMATA1915(1001MY13743Y00052095)FROM DENNEBOOM STATION MAIN TAXI RANK LOAD, TURN LEFT INTO TSAMAYA ROAD ,TURN RIGHT INTO MAKHUBELA STREET, DROP OFF AND LOAD,TURN LEFT INTO SHABANGU STREET, DROP OFF AND LOAD, TURN RIGHT INTO SIBANDA STREET, DROP OFF AND LOAD, PROCEED AND TURN RIGHT INTO MASEHLE STREET, DROP OFF AND LOAD, TURN RIGHT INTO KUBONE STREET, DROP OFF AND LOAD,

RETURN

FROM KUBONE STREET, PROCEED INTO MAKHUBELA STREET, DROP OFF AND LOAD, PROCEED AND TURN LEFT INTO TSAMAYA ROAD, DROP OFF AND LOAD, TURN RIGHT INTO DENNEBOOM STATION MAIN TAXI RANK.DROP OFF AND LOAD.

7.1.1.2 DENNEBOOM/MAMELODI EAST TAXI RANK (Origin), WATERKLOOF VIA HYPERAMA (INFORMALTAXI RANK) (Destination) - GPTSHMATA1917(1001MY1205O400052097)FROM DENNEBOOM/MAMELODI EAST TAXI RANK LOAD, PROCEED INTO MASAKHANE ROAD, DROP OFF AND LOAD PROCEED AND JOIN WATLOO ROAD, DROP OFF AND LOAD, PROCEED AND JOIN WATER MEYER STREET, DROP OFF AND LOAD, TURN LEFT INTO GLENWOOD ROAD, DROP OFF AND LOAD PROCEED AND TURN RIGHT INTO INGERSOL ROAD DROP OFF AND LOAD, PROCEED AND JOIN LOIS AVENUE DROP OFF AND LOAD, PROCEED STRAIGHT AND TURN RIGHT INTO HYPERAMA SHOPPING CENTRE DROP OFF AND LOAD.

RETURN BACK THE SAME ROUTE TO DENNEBOOM/ MAMELODI EAST TAXI RANK DROP OFF AND LOAD.

7.1.1.2 DENNEBOOM/MAMELODI EAST TAXI RANK (Origin), MARABASTAD VIA GEZINA/SOUTPAN/CHAMBELIN (Destination) - GPTSHMATA1903A4(1001MY1001IF00052052)FROM MAMELODI EAST TAXI RANK, LOAD, TURN LEFT INTO TSAMAYA ROAD, TURN RIGHT INTO CROSS ROAD, PROCEED INTO LEDWABA STREET, PROCEED INTO SIBANDA STREET, TURN RIGHT INTO TSAMAYA ROAD, PASS DENNEBOOM TAXI RANK, PROCEED TO STORMVEOL ROAD, TURN LEFT INTO SOUTPAN ROAD, PROCEED TO DR SALVAGE ROAD, PROCEED

STRAIGHT INTO BLOED STREET, OFFLOAD AND LOAD, PROCEED AND TURN RIGHT INTO JERUSALEM STREET, PROCEED AND ENTER MARABASTAD MAIN TAXI RANK, OFFLOAD AND LOAD.

RETURN USING SAME ROUTE

7.1.1.2 DENNEBOOM/MAMELODI EAST TAXI RANK (Origin), MARABASTAD VIA GEZINA/SOUTPAN/CHAMBELIN (Destination) - GPTSHMATA1903A3(1001MY1001IF00052051)FROM MAMELODI EAST TAXI RANK, LOAD, TURN LEFT INTO TSAMAYA ROAD, TURN RIGHT INTO CROSS ROAD, PROCEED INTO LEDWABA STREET, PROCEED INTO SIBANDA STREET, TURN RIGHT INTO TSAMAYA ROAD, PASS DENNEBOOM TAXI RANK, PROCEED TO STORMVEOL ROAD, PROCEED TO MICHAEL BRINK STREET, TURN LEFT INTO D.F. MALAN, TURN RIGHT INTO H.F VERWOED DRIVE, PROCEED AND TURN RIGHT INTO DR SALVAGE ROAD, PROCEED TURN LEFT INTO BLOED STREET, PROCEED TURN RIGHT INTO JERUSALEM STREET, PROCEED AND ENTER JERUSALEM TAXI RANK, OFFLOAD AND LOAD ALL THE WAY.

RETURN ROUTE:

FROM JERUSALEM TAXI RANK, LOAD, PROCEED TO BOOM STREET, PROCEED AND TURN LEFT INTO DR SALVAGE STREET, PROCEED AND TURN LEFT INTO VOORTREKKER ROAD, PROCEED TURN RIGHT INTO FREDERIKA STREET, PROCEED AND TURN RIGHT INTO FRATES STREET, PROCEED AND TURN LEFT INTO MICHAEL BRINK, PROCEED TO STORMVOEL ROAD, PROCEED AND TURN RIGHT INTO MASAKHANE ROAD, PROCEED INTO TSAMAYA ROAD, TURN LEFT INTO SIBANDA STREET, TURN RIGHT INTO LEDWABA STREET, PROCEED INTO CROSS ROAD, PROCEED AND TURN LEFT INTO TSAMAYA ROAD, PROCEED AND ENTER MAMELODI EAST TAXI RANK, OFFLOAD AND ALL THE WAY.

7.1.1.2 DENNEBOOM/MAMELODI EAST TAXI RANK (Origin), MARABASTAD VIA GEZINA/SOUTPAN/CHAMBELIN (Destination) - GPTSHMATA1903A2(1001MY1001IF00052045)FROM DENNEBOOM TAXI RANK, TURN RIGHT INTO TSAMAYA ROAD, PROCEED TO STORMVOEL ROAD, PROCEED TO MICHAEL BRINK, TURN LEFT INTO CHAMBERLIAN ROAD, PROCEED TURN RIGHT INTO SOUTPAN ROAD, PROCEED TO BLOED STREET, OFFLOAD ONLY, TURN RIGHT INTO JERUSALEM STREET, PROCEED AND ENTER JERUSALEM TAXI RANK, OFFLOAD AND LOAD ALL THE WAY.

RETURN ROUTE:

FROM JERUSALEM TAXI RANK, LOAD, TURN RIGHT INTO BOOM STREET, PROCEED TO DR SALVAGE, PROCEED TO SOUTPAN ROAD, PROCEED AND TURN LEFT INTO SOUTPAN, PROCEED TO STORMVOEL, PROCEED TO MASAKHANE ROAD, PROCEED AND TURN RIGHT INTO ZASM STREET, TURN RIGHT INTO MASAKHANE STREET, PROCEED AND ENTER DENNEBOOM TAXI RANK, OFFLOAD AND LOAD ALL THE WAY

7.1.1.2 DENNEBOOM/MAMELODI EAST TAXI RANK (Origin), MARABASTAD VIA GEZINA/SOUTPAN/CHAMBELIN (Destination) - GPTSHMATA1903A1(1001MY1001IF00052044)FROM DENNEBOOM TAXI RANK, LOAD, TURN LEFT INTO TSAMAYA ROAD, PROCEED TO STORMVOEL, PROCEED AND TURN LEFT INTO SOUTPAN ROAD, PROCEED TO BLOED STREET, OFFLOAD ONLY, TURN RIGHT INTO JERUSALEM STREET, PROCEED AND ENTER JERUSALEM TAXI RANK, OFFLOAD AND LOAD ALL THE WAY.

RETURN ROUTE:

FROM JERUSALEM TAXI RANK, LOAD, TURN RIGHT INTO BOOM STREET, PROCEED TO DR SALVAGE, PROCEED TO SOUTPAN ROAD, PROCEED AND TURN LEFT INTO SOUTPAN, PROCEED INTO MICHAEL BRINK, PROCEED TO STORMVOEL, PROCEED TO MASAKHANE ROAD, PROCEED AND TURN RIGHT INTO ZASM STREET, TURN RIGHT INTO MASAKHANE STREET, PROCEED AND ENTER DENNEBOOM TAXI RANK, OFFLOAD AND LOAD ALL THE WAY.

7.1.1.2 DENNEBOOM/MAMELODI EAST TAXI RANK (Origin), MARABASTAD VIA GEZINA/SOUTPAN/CHAMBELIN (Destination) - GPTSHMATA1903(1001MY1001IF00052042)(A)
FROM DENNEBOOM TAXI RANK, LOAD, TURN LEFT INTO TSAMAYA ROAD, PROCEED TO STORMVEOL ROAD, PROCEED TO MICHAEL BRINK STREET, TURN LEFT INTO D.F. MALAN, TURN RIGHT INTO H.F VERWOED DRIVE, PROCEED AND TURN RIGHT INTO DR SALVAGE ROAD, PROCEED TURN LEFT INTO BLOED STREET, PROCEED TURN RIGHT INTO JERUSALEM STREET, PROCEED AND ENTER JERUSALEM TAXI RANK, OFFLOAD AND LOAD ALL THE WAY.

RETURN ROUTE:

FROM JERUSALEM TAXI RANK, LOAD, PROCEED TO BOOM STREET, PROCEED AND TURN LEFT INTO DR SALVAGE STREET, PROCEED AND TURN LEFT INTO VOORTREKKER ROAD, PROCEED TURN RIGHT INTO FREDERIKA STREET, PROCEED AND STURN RIGHT INTO FRATES STREET, PROCED AND TURN LEFT INTO MICHAEL BRIK, PROCEED TO STORMVOEL ROAD, PROCEED AND TURN RIGHT INTO MASAKHANE ROAD, PROCEED AND TURN RIGHT INTO ZASM STREET, TURN RIGHT INTO MASAKHANE STREET, PROCEED AND ENTER DENNEBOOM TAXI RANK, OFFLOAD AND LOAD ALL THE WAY.

7.1.1.2 DENNEBOOM STATION MAIN TAXI RANK (Origin), BOSMAN STATION TAXI RANK (Destination) GPTSHMATA1902(1001MY1001K100052041)FROM DENNEBOOM STATION MAIN TAXI RANK, LOAD, PROCEED
STRAIGHT INTO MASAKHANE ROAD, PROCEED STRAIGHT INTO WATLOO ROAD, PROCEED STRAIGHT INTO
WATERMEYER ROAD, PROCEED AND TURN RIGHT INTO N4 WEST, PROCEED STRAIGHT INTO PRETORIUS
STREET, PROCEED AND TURN LEFT INTO GORDON ROAD, LOAD AND OFFLOAD, PROCEED AND TURN RIGHT
INTO DUNCAN STREET, OFFLOAD ONLY, PROCEED AND TURN RIGHT INTO LYNWOOD ROAD, LOAD AND
OFFLOAD, PROCEED AND TURN RIGHT INTO PARK STREET, OFFLOAD, PROCEED AND PASS LOFTUS
STADIUM, PROCEED AND TURN LEFT INTO ANDRIES STREET OFFLOAD PROCEED AND TURN RIGHT INTO
BOSMAN STATION MAIN TAXI RANK, LOAD AND OFFLOAD.

RETURN USING SAME ROUTE:

7.1.1.2 DENNEBOOM STATION MAIN TAXI RANK (Origin), SHELL GARAGE\PHOMOLONG\EXT 6 TEMPORARY ALLOCATED TAXI RANK (Destination) - GPTSHMATA1909(1001MY1000GX00052075)FROM DENNEBOOM STATION MAIN TAXI RANK, LOAD, TURN RIGHT INTO TSAMAYA ROAD PROCEED AND TURN RIGHT INTO HINTER LAND DRIVE PROCEED AND PASS HANS STRYDOM ROAD, DROP OFF AND LOAD, PROCEED AND CHANGE INTO MOHWELERENG STREET PROCEED UP TO HANS STRYDOM ROAD DROP OFF AND LOAD.

RETURN1:

FROM MAHWELERENG TURN LEFT INTO HANS STRYDOM ROAD, PROCEED TURN RIGHT INTO HINTER LAND DRIVE, PROCEED TURN LEFT INTO TSAMAYA ROAD PROCEED TURN LEFT INTO DENNEBOOM MAIN TAXI RANK, DROP OFF AND LOAD.

7.1.1.2 DENNEBOOM/MAMELODI EAST TAXI RANK (Origin), SOSHANGUVE (SOSHANGUVE) (Destination) GPTSH(MATA)1936A(1001QA1000MW00170899)From Denneboom Taxi Rank in Mamelodi via Stormvoel Road into N1
High way join to Bakwena Platinum Road- join Mabopane High Way (R80) – join Commissioner Street- proceed and turn
right into Buitekant Street – proceed and turn left into Rietgat Taxi Rank and back to Mamelodi using the same route off
loading only.

From Rietgat Taxi rank in Soshanguve- turn right into Buitekant Street- proceed into Commissioner Street – join Mabopane High Way (R80) join Bakwena Platinum Road join N1 High Way into Stormvoel Road turn right into Denneboom Taxi rank off loading only and return back to Soshanguve using the same route.

ALTERNATIVE ROUTE

From Denneboom Taxi Rank in Mamelodi turn left into Stormvoel road, proceed with Stormvoel road, turn right into N1 Pietersburg High Way proceed and turn left into Walmanstal R163 road proceed and turn right into Hammanskraal R101 road, turn right into Rooival R101 road proceed and turn right into Soutpans M35 road, proceed and turn left into Soshanguve road and turn right into Commissioner road proceed and turn right into Buitekant Street proceed and turn left into Rietgat Taxi Rank in Soshanguve and return using the same route(back to denneboom taxi rank) in Mamelodi.

- 7.1.1.2 DENNEBOOM STATION MAIN TAXI RANK (Origin), Gapamadi (Greater Groblersdal Rural) (Destination) GPSTH(MATA)1934 (1001MY52096L10170534)DENNEBOOM /MAMELODI EAST TAXI RANK. GA-GAPANE
 MAIN TAXI RANK FROM DENNEBOOM/MAMELODI EAST TAXI RANK, LOAD, TURN LEFT INTO TSAMAYA
 ROAD, PROCEED STRAIGHT AND JOIN STORMVOEL ROAD, TURN RIGHT INTO N1 NORTH, OFFRAMP INTO
 TZANEEN ROAD, PROCEED AND PASS PIETERSBURG, TURN RIGHT INTO SOLOMON DALE ROAD, PROCEED
 AND PASS MOEKETSI RAILWAY STATION, JOIN DUIWELKLOOF ROAD, TURN LEFT INTO MODJADJI DRIVE,
 TURN LEFT INTO GA-KGAPANE MAIN TAXI RANK. OFF-LOAD AND LOAD.
 RETURN BACK SAME ROUTE TO DENNEBOOM /MAMELODI EAST TAXI RANK.
- 7.1.1.3 DENNEBOOM\MAMELODI MAIN TAXI RANK (Origin), CENTURION TAXI RANK (Destination) GPTSH(MATA)1935(1001P91001KT00170561)ALTERNATIVE: From N1 turn left into Rigel Avenue, turn right into Rigel
 Avenue proceed straight and turn left into Nepture street proceed and turn left into Orion street and turn right into
 Muskejaad street proceed turn right into Cliff street proceed into Skilpal street proceed and turn left into Elephant street
 proceed and turn left into Cliff street.

Proceed and off rand into Delmas Road turn right into Hans strydom proceed and join M10 Sunderland Ridge turn left into Kruger Avenue turn right into Hofmeyer turn left into Botha Avenue proceed and turn right into M19 Cantonment Road.

Proceed and join Rabie proceed and turn left into Jean Avenue proceed and turn right into Hendrick Verwoed Avenue. Proceed and turn left into Embarkment road proceed and turn right into Gordon Hood and turn left into Heuwel Avenue proceed and turn right into Mike Crawford street proceed into Centurion taxi rank.

RETURN ROUTE FROM CENTURION TO MAMELODI

Nellmapius to John Voster.

From Centurion main taxi rank proceed and turn right into South street proceed and turn right into Heuwel street proceed and turn left into John Voster proceed and turn left into Nellmapius road proceed straight pass R21 proceed and turn left into Delmas Road proceed and turn right into N1 north proceed and join N4 proceed and turn left into Water Meyer proceed and join Watloo Road proceed and turn right into Tsamaya Road, proceed and turn right into Denneboom main taxi rank.

7.1.1.3 Silverton (Old Pretoria Rd) (Origin), EASTLYN PLAZA MAIN TAXI RANK (Destination) - GPTSH(MATA)1936(1000PH1001TZ00170565)From Silverton station on Moreleta street proceed straight towards west

turn right into Dykor street proceed straight, turn left into Stormvoel street proceed straight turn right into Malgas road and turn left into East Lynn taxi rank. Drop off and load all the way.

B. From Silverton station on Moreleta street towards west proceed straight turn right into Cresswell street proceed turn left into koedoespoort street proceed straight into Baviaanspoort road and turn left into Malgas street and turn left into East Lynn taxi tank. Drop off and load all the way.

7.1.1.3 Silverton (Old Pretoria Rd) (Origin), Silverton (Old Pretoria Rd) (Destination) -

GPTSH(MATA)1937(1000PH1000PH00170570)FROM SILVERTON RAILWAY STATION TO AROUND SILVERTON AREA

From Silverton station on Moreleta street towards west proceed straight turn left into Cresswell street proceed turn right into Pretoria Road proceed straight turn left into Cussonia street proceed straight turn left into Onida street proceed join Fakkel street proceed straight turn left into Moreleta street to Silverton station load and off load. Drop off and load all the way.

B. From Silverton station on Moreleta street toward west into Dykor street proceed straight turn left into Pretoria street proceed and turn right into Fakkel street proceed and turn left into President street proceed straight turn left into Van wyk street proceed straight turn left into Jansmyn street proceed and turn right into Fountain street proceed turn left into Moreleta street. Proceed up to Silverton station informal taxi rank, drop off and load all the way.

7.1.1.3 DENNEBOOM\MAMELODI MAIN TAXI RANK (Origin), DE LA REY (Lyttleton Manor) (Destination) - GPTSH(MATA)1938(1001P91372YD00170574)ALTERNATIVE

From Denneboom – Simon Ver Mooten turn left proceed – drop and load on corner Hans Strydom (M10) and R104 (Bronkhorstpruit) proceed straight drop and load into Mooiplaas A.H. proceed into Pienaarspoort A.H. area drop and load proceed and turn right on R515 (R25) Kempton park.

Proceed into Bapsfontein A.H. Road. Proceed drop & load in Donkerhoek A.H. area proceed drop/load in Boschkop A.H. area proceed drop/load in Kanana informal settlement area.

Proceed and turn left into R25 drop/load on Rietfontein A.H. area proceed drop/load in Dorstfontein A.H. area proceed drop/load in Vaalbank A.H. area. Proceed and turn left into Dela Ray street proceed turn right into Lamhan street informal taxi rank.

Return the same route drop off and load all the way.

RETURN ROUTE

From Onbekend informal taxi rank proceed straight on R25 Bronkhorstpruit Road proceed and pass corner M6 and R25 informal taxi rank proceed on R25 north and turn left into R515 (R25) proceed and turn left into R104 proceed and turn right into Hans Strydom proceed into Mamelodi East taxi rank drop off and load all the way.

7.1.1.3 DENNEBOOM\MAMELODI MAIN TAXI RANK (Origin), PRETORIA CBD (Destination) -

GPTSHMATA1901A1(1001MY1001OL00052038)ALTERNATIVE 1.

FROM DENNEBOOM STATION MAIN TAXI RANK, PROCEED AND JOIN PRETORIUS STREET, COLBAYN, PROCEED AND TURN LEFT INTO HEMILTON ROAD, TURN RIGHT IN EASLYN STREET, PROCEED TO SUNNYSIDE, JOIN SKINNER STREET, TURN RIGHT VAN DER WALT STRET, PROCEED INTO BLOED STREET, PROCEED TO BLOED STREET MAIN TAXI RANK, OFFLOAD ONLY,

RETURN ROUTE:

FROM BLOED STREET MAIN TAXI RANK, TURN RIGHT INTO BOOM STREET, TURN RIGHT INTO PRINSLOO STREET, LOAD, PROCEED AND TURN LEFT INTO SCHOEMAN STREET, PROCEED STRAIGHT INTO N4 EAST, TURN LEFT INTO WATERMEYER STREET, PROCEED STRAIGHT INTO WATLOO ROAD, PROCEED AND TURN LEFT INTO ZASM STREET, PROCEED AND TURN RIGHT INTO MASAKHANE STREET, PROCEED AND ENTER DENNEBOOM STATION MAIN TAXI RANK. OFFLOAD AND LOAD.

7.1.1.3 DENNEBOOM/MAMELODI EAST TAXI RANK (Origin), HAMMANSKRAAL/KOPANONG MAIN TAXI RANK (Destination) - GPTSHMATA1928(1001MY1001N100052122)FROM DENNEBOOM STATION MAIN TAXI RANK, LOAD, TURN LEFT INTO TSAMAYA ROAD, PROCEED STRAIGHT INTO STORMVOEL STREET, PROCEED AND TURN RIGHT INTO N1 NORTH, PROCEED TURN LEFT AT WALLMANSTHAL OFF RAMP, TURN RIGHT INTO R101 NORTH, PROCEED AND CROSS DOUGLAS ROAD, PROCEED AND TURN LEFT INTO HAMMANSKRAAL/KOPANONG MAIN TAXI RANK.

FROM HAMMANSKRAAL KOPANONG MAIN TAXI RANK, LOAD, TURN RIGHT INTO HERMAN STREET, TURN RIGHT INTO R101, TURN LEFT TOWARDS WALLMANSTHAL ROAD, PROCEED AND TURN RIGHT INTO N1 SOUTH, PROCEED AND TURN LEFT INTO STORMVOEL/MAMELODI OFF RAMP, PROCEED AND TURN LEFT STORMVOEL ROAD, PROCEED AND TURN RIGHT INTO MASAKHANE ROAD, TURN RIGHT INTO ZASM STREET, PROCEE INTO DENNEBOOM MAIN TAXI RANK. OFFLOAD AND LOAD

7.1.1.3 DENNEBOOM/MAMELODI EAST TAXI RANK (Origin), WONDERBOOM STATION/WONDERPARK/ROSSLYN (Destination) - GPTSHMATA1931A1(1001MY1000N900052125)FROM DENNEBOOM/MAMELODI EAST TAXI RANK LOAD, INTO TSAMAYA ROAD PROCEED AND JOIN STORMVOEL PROCEED TURN RIGHT INTO N1 TO PIETERSBURG PROCEED TURN LEFT INTO ZAMBESI DRIVE PROCEED PASS KOLONADE, SINOVILLE PROCEED AND TURN RIGHT INTO LAVENDER ROAD, TURN LEFT INTO ONDERSTEPOORT, PROCEED AND PASS AKASIA, PROCEED AND JOIN BRITS ROAD PROCEED AND JOIN ROSSELYN ROAD, PROCEED STRAIGHT INTO ROSSLYN TAXI RANK DROP OFF AND LOAD.

RETURN BACK THE SAME ROUTE. DROP OFF AND LOAD.

7.1.1.3 DENNEBOOM/MAMELODI EAST TAXI RANK (Origin), TEMBISA OAKMOOR TAXI RANK (Destination) - GPTSHMATA1932(1001MY1001MK10052126)FROM DENNEBOOM/MAMELODI EAST TAXI RANK LOAD, PROCEED AND JOIN MASAKHANE ROAD, PROCEED AND JOIN WATLOO ROAD, PROCEED AND JOIN WATER MEYER ROAD, TURN RIGHT INTO N4 WEST, PROCEED AND TURN LEFT INTO N1 SOUTH, PROCEED TURN LEFT INTO JAN SMUTS OFF RAMP (R21) PROCEED AND TURN LEFT INTO OLIFANTSFONTEIN OFF RAMP, TURN RIGHT OLD KEMPTON PARK ROAD DROP OFF, PROCEED STRAIGHT AND TURN LEFT INTO OLD KEMPTON PARK DROP OFF ROAD, TURN RIGHT INTO TEMBISA SOUTH ROAD DROP OFF, PROCEED AND TURN LEFT INTO BRIAN MAZIBUKO STREET DROP OFF, PROCEED STRAIGHT INTO TEMBISA OAKMOOR TAXI RANK DROP OFF AND LOAD.

RETURN BACK THE SAME ROUTE.

- 7.1.1.3 DENNEBOOM STATION MAIN TAXI RANK (Origin), LION BRIDGE\MOTIMALENYORA\EXT 4 TEMPORARY ALLOCATED TAXI RANK (Destination) GPTSHMATA1910(1001MY1001MY00052076)FROM DENNEBOOM STATION MAIN TAXI RANK .TURN RIGHT INTO TSAMAYA ROAD PROCEED AND TURN RIGHT INTO PHIRI STREET PROCEED TURN LEFT INTO HINTER LAND DRIVE PROCEED AND TURN LEFT INTO BROADWAY DRIVE ,PROCEED AND JOIN PHATUDI STREET,PROCEED TURN LEFT INTO TSAMAYA ROAD ,PROCEED NAD TURN LEFT INTO THE DENNEBOOM MAIN TAXI RANK.DROP OFF AND LOAD.
- 7.1.1.3 DENNEBOOM/MAMELODI EAST TAXI RANK (Origin), SILVERLAKE TEMORARY ALLOCATED TAXI RANK (Destination) GPTSHMATA1920A1(1001MY1000MM00052113)FROM DENNEBOOM/MAMELODI EAST TAXI RANK LOAD, PROCEED INTO MASAKHANE ROAD, PROCEED AND JOIN SIMON VER MOOTEN ROAD DROP OFF AND LOAD, PROCEED AND TURN LEFT INTO OLD PRETORIA ROAD DROP OFF AND LOAD, PROCEED AND TURN RIGHT INTO LIBERTAS ROAD DROP OFF AND LOAD, PROCEED AND TURN LEFT INTO STELLENBERG ROAD DROP OFF AND LOAD, PROCEED AND PASS HANSDRIJDOM ROAD, PROCEED INTO TRADE CENTRE DROP OFF AND LOAD.

RETURN BACK THE SAME ROUTE, DROP OFF AND LOAD.

7.1.1.4 DENNEBOOM/MAMELODI EAST TAXI RANK (Origin), CONSTANTIA PARK TEMPORARY ALLOCATED TAXI RANK (Destination) - GPTSHMATA1921(1001MY1205OE00052114)FROM DENNEBOOM/MAMELODI EAST TAXI RANK LOAD, PROCEED AND JOIN MASAKHANE ROAD, PROCEED AND JOIN SIMON VER MOOTEN ROAD DROP OFF AND LOAD, PROCEED AND TURN RIGHT INTO LYNWOOD ROAD DROP OFF AND LOAD, PROCEED AND TURN LEFT INTO GENERAL LOUIS BOTHA AVENUE DROP OFF AND LOAD, PROCEED STRAIGHT AND TURN LEFT INTO ATTER BURY ROAD DROP OFF AND LOAD, PROCEED TURN RIGHT INTO WINDSOR DRIVE DROP OFF AND LOAD, PROCEED AND TURN RIGHT INTO JAQUELINE STREET DROP OFF AND LOAD, PROCEED TURN LEFT INTO SERENE STREET DROP OFF AND LOAD, PROCEED AND TURN LEFT INTO DIVERNOY STREET DROP OFF AND LOAD, PROCEED STRAIGHT INTO CONSTANTIA PARK TEMPORARY ALLOCATED TAXI RANK DROP OFF AND LOAD.

RETURN BACK THE SAME ROUTE, DROP OFF AND LOAD.

7.1.1.4 DENNEBOOM/MAMELODI EAST TAXI RANK (Origin), ELARDUSPARK VIA MORELETA PARK TEMPORARY ALLOCATED TAXI RANK (Destination) - GPTSHMATA1922(1001MY1205MT00052115)FROM DENNEBOOM/MAMELODI EAST TAXI RANK LOAD, PROCEED AND JOIN MASAKHANE ROAD, PROCEED AND JOIN WATLOO ROAD, PROCEED AND JOIN WATER MEYER STREET DROP OFF AND LOAD, PROCEED AND TURN RIGHT INTO CUSSONIA STREET DROP OFF AND LOAD, PROCEED AND TURN LEFT INTO MEIRING NAUDE STREET DROP OFF AND LOAD, PROCEED AND CROSS LYNWOOD ROAD, PROCEED STRAIGHT INTO N1 SOUTH, PROCEED STRIAGHT AND TURN LEFT INTO DELMAS OFF RAMP, TURN RIGHT INTO ELARDUS PARK SHOPPING CENTRE DROP OFF AND LOAD.

RETURN BACK THE SAME ROUTE, DROP OFF AND LOAD.

7.1.1.4 DENNEBOOM/MAMELODI EAST TAXI RANK (Origin), WOODLOANDS/MORELETA EAST TEMPORARY ALLOCATED TAXI RANK (Destination) - GPTSHMATA1923(1001MY1205MW00052116)FROM DENNEBOOM/MAMELODI EAST TAXI RANK LOAD, PROCEED AND JOIN MASAKHANE ROAD, TURN LEFT INTO SIMON VER MOOTEN ROAD DROP OFF AND LOAD, PROCEED AND TURN LEFT INTO OLD PRETORIA ROAD DROP OFF AND LOAD, PROCEED TURN RIGHT INTO LIBERTAS ROAD DROP OFF AND LOAD, PROCEED TURN LEFT INTO STELLENBERG AVENUE DROP OFF AND LOAD, PROCEED AND TURN RIGHT INTO HANS STRYDOM ROAD DROP OFF AND LOAD, PROCEED AND TURN LEFT INTO OLYMPUS DRIVE DROP OFF AND LOAD, PROCEED AND JOIN DEVILLE BOIS MARVIL DRIVE DROP OFF AND LOAD, PROCEED AND PASS WOOD LANDS

BOULEVARD AND GOLF COURT DROP OFF AND LOAD, PROCEED STRAIGHT UPTO OLIVEWOOD CENTRE DROP OFF AND LOAD, PROCEED STRAIGHT UPTO ELARDUS PARK SHOPPING CENTRE DROP OFF AND LOAD.

RETURN BACK THE SAME ROUTE, DROP OFF AND LOAD.

7.1.1.4 DENNEBOOM/MAMELODI EAST TAXI RANK (Origin), ONBEKEND/WELBEKEND TEMPORARY ALLOCATED TAXI RANK (Destination) - GPTSHMATA1924(1001MY1205UD00052118)FROM DENNEBOOM/MAMELODI EAST TAXI RANK LOAD, PROCEED AND JOIN MASAKHANE ROAD, PROCEED AND JOIN SIMON VER MOOTEN ROAD DROP OFF AND LOAD, PROCEED AND TURN LEFT INTO LYWOOD ROAD DROP OFF AND LOAD, PROCEED AND TURN RIGHT INTO HANS STRYDOM ROAD DROP OFF AND LOAD, PROCEED AND TURN LEFT INTO GARSFONTEIN ROAD DROP OFF AND LOAD, PROCEED AND PASS PRETORIA EAST HOSPITAL DROP OFF AND LOAD, PASS WOODLANDS BOULEVARD, MOOIKLOOF, RIETFONTIEN, GROOTFONTEIN, TIERPOORT, PROCEED AND TURN LEFT INTO R25 TO BRONKHORSPRUIT, PROCEED AND TURN LEFT INTO M6(LYNWOOD ROAD) DROP OFF AND LOAD

RETURN BACK THE SAME ROUTE, DROP OFF AND LOAD.

7.1.1.4 DENNEBOOM/MAMELODI EAST TAXI RANK (Origin), BROOKLYN TAXI RANK (Destination) GPTSHMATA1925(1001MY1000L300052119)FROM DENNEBOOM/MAMELODI EAST TAXI RANK LOAD, PROCEED
AND JOIN MASAKHANE ROAD, PROCEED AND JOIN SIMON VER MOOTEN ROAD DROP OFF AND LOAD,
PROCEED AND TURN RIGHT INTO N4, TO PRETORIA, PROCEED AND TURN LEFT INTO GORDON ROAD DROP
OFF AND LOAD, PROCEED AND JOIN DUNCAN ROAD DROP OFF AND LOAD, PROCEED UPTO BROOKLYN
SHOPPING CENTRE TAXI RANK DROP OFF AND LOAD.

RETURN ROUTE:

FROM BROOKLYN SHOPPING CENTRE TAXI RANK LOAD, PROCEED INTO DUNCAN STREET, PROCEED AND TURN RIGHT INTO LYNWOOD ROAD DROP OFF AND LOAD, PROCEED AND TURN LEFT INTO LYNBURN ROAD DROP OFF AND LOAD, PROCEED TURN RIGHT INTO WATER MEYER STREET DROP OFF AND LOAD, PROCEED AND JOIN WATLOO ROAD, TURN LEFT INTO ZASM ROAD, PROCEED STRAIGHT INTO DENNEBOOM/MAMELODI EAST TAXI RANK.

7.1.1.4 DENNEBOOM/MAMELODI EAST TAXI RANK (Origin), CENTURION TAXI RANK (Destination) GPTSHMATA1926(1001MY1001KT00052120)FROM DENNEBOOM/MAMELODI EAST MAIN TAXI RANK, LOAD,
PROCEED INTO MASAKHANE ROAD, PROCEED INTO WATLOO ROAD, PROCEED INTO WATERMEYER ROAD,
PROCEED AND TURN RIGHT INTO N4 WEST, PROCEED ANDD TURN LEFT INTO N1 SOUTH, PROCEED AND
OFFRAMP LEFT INTO JOHN VOSTER DRIVE, PROCEED AND TURN RIGHT INTO LENCHEN AVENUE, TURN LEFT
INTO SOUTH STREET, TURN LEFT INTO CENTURION MAIN TAXI RANK, OFFLOAD AND LOAD.

RETURN TRIP.

FROM CENTURION MAIN TAXI RANK, LOAD, TURN RIGHT INTO SOUTH STREET, PROCEED AND TURN RIGHT INTO HEUEEL STREET, PROCEED AND TURN LEFT INTO JOHN VOSTER DRIVE, PROCEED AND TURN LEFT INTO N1 NORTH, PROCEED AND TURN LEFT INTO N4 EAST, PROCEED AND TURN LEFT INTO WATERMEYER ROAD, PROCEED AINTO WATLOO ROAD, TURN LEFT INTO ZASM STREET, PROCEED AND TURN RIGHT INTO MASAKHANE ROAD, PROCEED AND ENTER DENNEBOOM STATION MAIN TAXI RANK, OFFLOAD AND LOAD,

7.1.1.4 DENNEBOOM/MAMELODI EAST TAXI RANK (Origin), MIDRAND/ALEXANDRA/SANDTON CITY (Destination) -GPTSHMATA1927(1001MY1001KO10052121)FROM DENNEBOOM/MAMELODI EAST MAIN TAXI RANK, LOAD, PROCEED INTO MASAKHANE ROAD, PROCEED INTO WATLOO ROAD, PROCEED STRAIGHT INTO WATERMEYER ROAD, PROCEED AND TURN RIGHT INTO N4 WEST, PROCEED AND TURN LEFT N1 SOUTH, PROCEED AND PASS CENTURION, PROCEED TURN LEFT INTO OLD JOHANNESBURG ROAD, PROCEED AND TURN RIGHT INTO BRAKFONTEIN ROAD, PROCEED AND TURN LEFT INTO OLD JOHANNESBURG ROAD, PROCEED AND TURN RIGHT INTO R562 WEST, TURN LEFT INTO NOORDWYK LEYER ROAD, PLROCEED AND TURN LEFT INTO VODACOM BOULEVARD, OFFLOAD ONLY, TURN BACK INTO BOULEVARD ROAD, PROCEED AND TURN LEFT INTO NOORDWYK LEYER ROAD, PROCEED AND TURN LEFT INTO NEW ROAD AVENUE, PROCEED AND TURN RIGHT INTO OLD PRETORIA MAIN ROAD, PROCEED AND TURN LEFT INTO SUID STREET, PROCEED INTO MIDRAND TAXI RANK, OFFLOAD ONLY, TURN RIGHT INTO SUID STREET, TURN LEFT INTO OLD PRETORIA MAIN ROAD, PROCEED AND TURN RIGHT INTO ALLENDALE ROAD, TURN LEFT MI SOUTH, PROCEED AND OFFRAMP LEFT INTO WOODMEAD ROAD, PROCEED AND TURN LEFT INTO WOODMEAD DRIVE, PROCEED AND TURN RIGHT INTO PRETORIA MAIN ROAD, PROCEED AND TURN LEFT INTO WATT AVENUE, PROCEED AND TURN LEFT INTO THIRD AVENUE, PROCEED INTO ALEXANDER MAIN TAXI RANK, OFFLOAD ONLY, PROCEED AND TURN RIGHT INTO THIRD AVENUE, PROCEED AND TURN LEFT INTO OLD PRETORIA MAIN ROAD, PROCEED AND TURN RIGHT INTO M85 (ARTRIGHT DRIVE), PROCEED AND TURN LEFT INTO KATHERINE AVENUE, TURN RIGHT SANDTON CITY MAIN TAXI RANK, OFFLOAD AND LOAD.

RETURN BACK USING SAME ROUTE.

7.1.1.4 DENNEBOOM STATION MAIN TAXI RANK (Origin), EKANGALA TEMPORARY ALLOCATED TAXI RANK (Destination) - GPTSHMATA1929(1001MY1201D410052123)FROM DENNEBOOM STATION LOAD, TURN RIGHT INTO TSAMAYA ROAD, PROCEED AND TURN LEFT INTO BAVIAAN ROAD, PROCEED AND RIGHT INTO CULLINAN ROAD, PROCEED AND PASS CULLINAN SHOPPING CENTRE, PROCEED AND TURN LEFT INTO BRONKORSPRUIT ROAD, PROCEED AND TURN RIGHT INTO EKANGALA TAXI RANK, OFFLOAD AND LOAD.

RETURN SAME ROUTE

7.1.1.4 DENNEBOOM/MAMELODI EAST TAXI RANK (Origin), TEMBISA OAKMOOR TAXI RANK (Destination) GPTSHMATA1932A1(1001MY1001MK10052127)FROM DENNEBOOM/MAMELODI EAST TAXI RANK LOAD,
PROCEED AND JOIN MASAKHANE ROAD, PROCEED AND JOIN WATLOO ROAD, PROCEED AND JOIN WATER
MEYER ROAD, TURN RIGHT INTO N4 WEST, PROCEED AND TURN LEFT INTO N1 SOUTH, PROCEED TURN LEFT
INTO BOTHA AVENUE, DROP OFF AT IRENE STATION, PROCEED AND JOIN IRENE ROAD, PROCEED STRAIGHT
UNTIL AT OLIFANTS FONTEIN ROAD DROP OFF, PROCEED AND PASS TEMBISA HOSPITAL DROP OFF,
PROCEED AND JOIN BRIAN MAZIBUKO STREET, PROCEED STRAIGHT INTO TEMBISA OAKMOOR TAXI RANK
DROP OFF AND LOAD.

RETURN BACK THE SAME ROUTE.

7.1.1.4 DENNEBOOM/MAMELODI EAST TAXI RANK (Origin), WONDERBOOM STATION/WONDERPARK/ROSSLYN (Destination) - GPTSHMATA1931(1001MY1000N800052124)FROM DENNEBOOM/MAMELODI EAST TAXI RANK LOAD, INTO TSAMAYA ROAD PROCEED AND JOIN STORMVOEL PROCEED TURN RIGHT INTO N1 TO PIETERSBURG PROCEED TURN LEFT INTO ZAMBESI DRIVE PROCEED PASS KOLONADE, SINOVILLE PROCEED AND TURN RIGHT INTO LAVENDER ROAD, TURN LEFT INTO ONDERSTEPOORT ROAD TURN LEFT INTO M1 TO PRETORIA PROCEED UPTO WONDERBOOM STATION DROP OFF AND LOAD, TURN RIGHT INTO RACHEL DE BEER STREET PROCEED PASS THERESA PARK DROP OFF, PROCEED ON RACHEL DE BEER, PROCEED AND JOIN BRITS ROAD, CROSS OVER (R80) MABOPANE HIGHWAY TURN RIGHT INTO HEINRICH AVENUE TURN RIGHT INTO WONDERPARK SHOPPING CENTRE DROP OFF AND LOAD, FROM WONDERPARK SHOPPING CENTRE TURN LEFT INTO HEINRICH AVENUE TURN LEFT INTO BRITS ROAD PROCEED AND TURN LEFT INTO R80 MABOPANE HIGHWAY PROCEED UNTIL AT ROSSLYN OFF RAMP TURN LEFT INTO BRITS ROAD PROCEED AND JOIN ROSSLYN ROAD INTO ROSSLYN SHOPPING CENTRE DROP OFF AND LOAD,

RETURN BACK SAME ROUTE TO WONDERBOOM STATION, TURN RIGHT INTO ONDERSTEPOORT ROAD PROCEED AND TURN RIGHT INTO LAVENDER ROAD PROCEED AND TURN LEFT INTO ZAMBESI ROAD PROCEED, PASS SINOVILLE, PASS KOLONADE PROCEED AND TURN RIGHT INTO N1 SOUTH PROCEED AND TURN LEFT INTO STORNVOEL / MAMELODI OFF RAMP PROCEED AND TURN LEFT STORMVOEL ROAD TURN RIGHT INTO MASAKHANE ROAD TURN RIGHT INTO ZASM STREET, TURN RIGHT INTO DENNEBOOM STATION DROP OFF.

1) AOGPGP0117961 2) E MAZIBUKO 4706115684084

4

4) not available New OL

6)

- 3) 30 MOTLABANE STREET, SAULSVILLE, PRETORIA, 0002 Pretoria Mabopane Pietersburg Taxi Association
- 5) 1 x 21 (Seating)

Gazette Number: GPGTSHW 696 (12 Oct 2015)

- 7.1.) Proposed List of Routes
- 7.1.1.) Minibus taxi-type service
- 7.1.1.1. Dairy Mall (Bosmam Str) (Origin), RANDFONTEIN MAIN TAXI RANK (Destination) GPTSH(PMPTA)2702(1000L01001G510141960)FROM DAIRY MALL CENTRE INTO BOSMAN ST TURN LEFT INTO
 JACOB MARE ST LEFT AGAIN INTO SCHUBART (R101). IT WILL AUTOMATICALLY TURN INTO BEN SCHOEMAN
 HIGHWAY (R28), OFF RAMP INTO N14 TO THE WEST. INTO R28 PAARDEKRAAL DR. TURN LEFT INTO
 VOORTREKKER RD THEN RIGHT INTO FREDERICK COOPER DR, PROCEED INTO CHAMDOR RD THEN RIGHT
 INTO ERASMUS ST & INTO LEOPARDVLEI TAXI RANK TO OFFLOAD. BACK ON THE SAME ROUTE INTO R28
 PAARDEKRAAL DR. PROCEED INTO MARKET ST & TURN RIGHT INTO KRUGERSDORP TAXI RANK TO
 OFFLOAD. BACK ON MARKET ST TURN RIGHT INTOMAIN REEF RD. TURN RIGHT INTO CEMETERY ROAD THEN
 TURN LEFT INTO RAILWAY ST RIGHT INTO 6TH ST THEN RIGHT INTO STATION ST AND TURN RIGHT INTO
 SUTHERLAND AVE INTO THE RANDFONTEIN TAXI RANK. RETURN BACK TO PRETORIA ON THE SAME ROUTE,
 ENTER THE TOWN WITH R101 POTGIETER ST. TURN RIGHT INTO BOOM ST INTO BLOED ST TURN LEFT INTO
 ANDRIES ST. TURN RIGHT INTO SCHEIDING ST THEN RIGHT INTO BOSMAN ST & LEFT INTO DAIRY MALL TAXI
 RANK
- 7.1.1.2. MABOPANE STATION MAIN TAXI RANK (Origin), Rustenburg Taxi Rank(Rustenburg) (Destination) GPTSH(PMPTA)2722(1001T96000YJ10141490)FROM MABOPANE STATION INTO M17 TURN LEFT INTO HOSPITAL

53

ROAD THEN RIGHT INTO R566. TURN LEFT INTO R512 THEN RIGHT INTO N4 FREEWAY TO THE WEST, OFFRAMP ON R24 TO THE RIGHT THEN TURNS LEFT INTO NELSON MANDELA DRIVE. DRIVE THROUGH THE TOWN ON THAT STREET TURN RIGHT INTO BETHLEHEM DRIVE THEN TURN LEFT INTO THE RANK AND OFFLOAD.

RETURN TO MABOPANE: - TURN LEFT INTO BETHLEHEM DRIVE THEN RIGHT INTO OLIVER TAMBO DRIVE. TURN RIGHT INTO BOSCH STREET, TURN LEFT INTO FATIMA BAYAT DRIVE AND TURN RIGHT INTO R24 TO KRUGERSDORP. TURN LEFT INTO N4 TO THE EASTERN DIRECTION. OFFRAMP TO R512 THEN TURN RIGHT INTO 566. TURN LEFT INTO HOSPITAL ROAD THEN RIGHT INTO M17 TO MABOPANE STATION TAXI RANK.

- 7.1.1.3. BOSMAN STREET/ DAIRY MALL TAXI RANK (Origin), DAVEYTON MAIN TAXI RANK (Destination) GPTSH(PMPTA)2909(1001XR1001K010141489)BOSMAN (DAIRY MALL TAXI RANK)DAVEYTON START AT DAIRY MALL CENTRE SITUATED ON C/O BOSMAN STREET AND JACOB MARE STREET. DRIVE INTO BOSMAN STREET TURN RIGHT INTO JACOB MARE STREET THEN TURN RIGHT AGAIN INTO ANDRIES STREET. TURN RIGHT INTO VAN BOESHOTEN AVENUE, PROCEED INTO R21 (JAN SMUTS HIGHWAY). OFF-RAMP INTO R23 (OLIFANTSFORNTEIN ROAD), TURN INTO ELMA STREET, BIRCH ROAD, M32 ZESFONTEIN ROAD, PRETORIA ROAD, GERDENHUIS ROAD, KERK STREET, LURIE ROAD, TUNTON ROAD, EISLEN STREET INTO DAVEYTON TAXI RANK. BACK TO PRETORIA ON THE SAME ROUTE INTO V/D WALT ST INTO BLOED ST TURN LEFT INTO ANDRIES ST. TURN RIGHT INTO SCHEIDING ST THEN RIGHT INTO BOSMAN ST & LEFT INTO DAIRY MALL TAXI RANK.
- 7.1.1.4. BOSMAN STREET/ DAIRY MALL TAXI RANK (Origin), Komatipoort (Komatiepoort) (Destination) GPTSH(PMPTA)2723(1001XR8201E110141488)BOSMAN (DAIRY MALL TAXI RANK) KOMATIPOORT
 KOMATIPOORTFROM DAIRY MALL CENTRE TURN LEFT INTO BOSMAN STREET AND RIGHT INTO SCHOEMAN
 STREET, PROCEED STRAIGHT INTO N4 PASS THE FOLLOWING TOWNS BROKONSPRUIT, WITBANK,
 MIDDLEBURG, BELFAST, WATERVAL BOVEN, NELSPRUIT ,KWANYAMAZANE, MATSULU, MALELANE &
 HECTORSPRUIT INTO KOMATIPOORT TURN LEFT INTO THE TAXI RANK. RETURN TO PRETORIA ON THE SAME
 ROUTE
- 7.1.1.5. Dairy Mall (Bosmam Str) (Origin), Pietersburg Industrial (Pietersburg) (Destination) GPTSH(PMPTA)2701(1000L052083S10138202)FROM DAIRY MALL CENTRE TURN INTO BOSMAN STREET & RIGHT INTO SCHOEMAN STREET, TURN LEFT INTO N1 NORTH FREEWAY & PRCEED STRAIGHT, TURN LEFT INTO NABOOMSPRUIT, DRIVE THROUGH N1 TO MOKOPANE (POTGIETERSRUS). PASS MOKOPANE TOWN TO POLOKWANE ON N1 STILL. INTO GROBELAAR STREET, TURN LEFT INTO DAHL ST & RIGHT INTO EXCELSIOR ST, OFFLOAD & PROCEED ON THE SAME STREET, TURN RIGHT INTO PRESIDENT KRUGER ST TO THE RANK TO OFFLOAD. BACK ON THE SAME ROUTE TO PRETORIA & RIGHT INTO STORMVOEL RD (M8). LEFT INTO C.R. SWART HIGHWAY & TURN RIGHT INTO M5 SOUTPANBURG RD, PROCEED STRAIGHT INTO BLOED ST, TURN LEFT INTO ANDRIES ST & RJGHT INTO SCHEIDING ST, TURN RIGHT INTO BOSMAN ST & LEFT INTO THE DAIRY MALL CENTRE TAXI RANK. THE PURPOSE FOR DRIVING THROUGH THE STREETS IS TO OFFLOAD.
- 7.1.1.6. BOSMAN STATION TAXI RANK (Origin), Makhado (Louis Trichardt Rural) (Destination) GPTSH(PMPTA)2719(1001PF5209EZ10141813)FROM DAIRYMALL CENTRE TURN LEFT INTO BOSMAN
 STREETAND RIGHT INTO SCHOEMAN STREET, TURN LEFT INTO N1 NORTH FREE WAY AND PROCEED
 STRAIGHT, TURN LEFT INTO NABOOMSPRUIT, DRIVE THROUGH N1 TO MOKOPANE PREVIOUSLY CALLED
 POTGIETERSRUS. PASS MOKOPANE TOWN INTO POLOKWANE THROUGH N1 AND INTO GROBELAAR STREET,
 TURN LEFT INTO LANDROS MAREE STREET AND REJOINT N1 TO THE NORTH, PASS MATOKS INTO MAKHADO.

TURN RIGHT INTO KINGFISHER STREET ANED LEFT INTO BONGENI TAXI RANK OFFLOADAND LOAD BACK THE SAME ROUTE TO TSHEWANE AND RIGHT INTO M8 STORMVOEL ROAD, LEFT INTO C.R SWART HIGHWAY AND TURN RIGHT INTO M5 SOUTPANSBURG, PROCEED STRAIGHT INTO DR SAVAGE STREET AND RIGHT INTO BLOED STREET, TURN LEFT INTO ANDREIES STREET AND RIGHT INTO SCHEIDING STREET, TURN RIGHT INTO BOSMAN STREET ANS LEFT INTO BOSMAN TAXI RANK.

- 7.1.1.7. MABOPANE STATION MAIN TAXI RANK (Origin), polokwane pick 'n pay taxi rank (Pietersburg) (Destination) GPTSH(PMPTA)2721(1001T9520AJX10141809)MABOPANE PIETERSBURG FROM MABOPANE TO HAMMANSKRAAL TURN LEFT INTO R101

 TO PIENAARSRIVIER TO JOIN N1 TO THE NORTH & PRCEED STRAIGHT, TURN LEFT INTO NABOOMSPRUIT, DRIVE THROUGH N1 TO MOKOPANE (POTGIETERSRUS). PASS MOKOPANE TOWN TO POLOKWANE [VEHICLE MAY USE N1 FREEWAY PENDING ON PASENGERS OFFLOADING]. INTO GROBELAAR STREET, TURN LEFT INTO DAHL ST & RIGHT INTO EXCELSIOR ST, OFFLOAD & PROCEED ON THE SAME STREET, TURN RIGHT INTO PRESIDENT KRUGER ST TO THE RANK TO OFFLOAD. BACK ON THE SAME ROUTE TO MABOPANE STATION.
- 7.1.1.8. Dairy Mall (Bosmam Str) (Origin), BENONI STATION TAXI RANK (Destination) GPTSH(PMPTA)2704(1000L01000P110141961)FROM DAIRY MALL CENTRE INTO BOSMAN ST TURN RIGHT INTO
 JACOB MARE ST RIGHT INTO ANDRIES ST TURN RIGHT INTO VAN BOESHOTENST AVE, PROCEED INTO R21
 JAN SMUTS HIGHWAY. OFF RAMP INTO R25 THEN HIGH RD, GREAT NORTH RD BUNYANE ST, ST HARPUR
 AVE, LIVERPOOL ST LUTTON RD, INTO BENONI TAXI RANK. BACK TO PTA ON THE SAME ROUTE INTO V/D
 WALT ST INTO BLOED ST TURN LEFT INTO ANDRIES ST. TURN RIGHT INTO SCHEIDING ST THEN RIGHT INTO

BOSMAN ST & LEFT INTO DAIRY MALL TAXI RANK.

- 7.1.1.9. Dairy Mall (Bosmam Str) (Origin), Ellisras (Ellisras) (Destination) GPTSH(PMPTA)2706(1000L05201KK10141968)FROM DAIRY MALL CENTRE INTO BOSMAN ST & RIGHT INTO
 SCHOEMAN ST, TURN LEFT TO N1 NORTH TURN LEFT INTO R33 INTO MODIMOLLE ON POTGIETER ST &
 PROCEED R33 TO VAALWATER PROCEED AGAIN ON R33 TO ELLISRUS TURN RIGHT INTO R517 LEFT INTO
 ELLISRUS LONG DIST TAXI RANK. BACK ON THE SAME ROUTE TO PRETORIA & RIGHT INTO STORMVOEL RD
 (M8). LEFT INTO C.R. SWART HIGHWAY & TURN RIGHT INTO M5 SOUTPANBURG RD, PROCEED STRAIGHT
 INTO BLOED ST, TURN LEFT INTO ANDRIES ST & RJGHT INTO SCHEIDING ST, TURN RIGHT INTO BOSMAN ST &
 LEFT INTO THE DAIRY MALL CENTRE TAXI RANK. THE PURPOSE FOR DRIVING THROUGH THE STREETS IS TO
 OFFLOAD.
- 7.1.1.1 Dairy Mall (Bosmam Str) (Origin), Vryburg (Vryburg) (Destination) GPTSH(PMPTA)2708(1000L062015Y10141969)START AT DAIRY MALL CENTRE SITUATED ON C/O BOSMAN
 STREET AND JACOB MARE STREET. DRIVE INTO BOSMAN STREET TURN LEFT INTO JACOB MARE STREET
 THEN TURN LEFT AGAIN INTO R101 SCHUBART STREET. IT WILL AUTOMATICALLY TURN INTO R28 BEN
 SCHOEMAN HIGHWAY OFFRAMP TO JOIN N14 TO THE EASTERN DIRECTION TILL YOU TURN RIGHT ON N14 TO
 VENTERSDORPL PASS THE FOLLOWING TOWNS ON THE SAME ROUTE: COLIGNY, BESIESVLEI, SANNIESHOF,
 AND DELAREYVILLE. STILL ON THE SAME ROUTE UNTIL YOU REACH A T-JUNCTION TURN RIGHT INTO R34
 INTO VRYBURG. TURN LEFT INTO MOLOPE ROAD THEN RIGHT INTO THE TAXI RANK. PASSENGERS MAY BE
 OFFLOADED ONT ROUTE AND NO PASSENGERS MAY BE LOADED ON THE ROUTE. LOAD AND RETURN ON
 THE SAME ROUTE BACK TO PRETORIA, ENTER THE TOWN WITH R101- POTGIETER STREET. TURN RIGHT ON
 BOOM STREET TO THE EAST, TURN RIGHT INTO BLOED STREET. DRIVE INTO THE RANK. TO OFF-LOAD AND
 BACK INTO BLOED STREET TURN LEFT INTO ANDRIES STREET. TURN RIGHT INTO SCHEIDING STREET THEN
 TURN RIGHT INTO JACOB MARE STREET. BOSMAN STREET AND LEFT INTO THE RANK.

ALTERNATIVE ROUTE TO VRYBURG

START AT DAIRY MALL CENTRE SITUATED ON THE C/O BOSMAN STREET AND JACOB MARE STREET. DRIVE INTO BOSMAN STREET TURN LEFT ON R104-CHURCH STREET TO THE EAST. PROCEED STRAIGHT ON THE SAME ROUTE INTO R27. TURN LEFT INTO R560. TURN LEFT ON R24 INTO MAGALIES TURN RIGHT INTO P47-2 TO DERBY AND PROCEED STRAIGHT THROUGH P47-2 TO KOSTER. TURN LEFT INTO R52 TO LITCHENBURG. TURN LEFT INTO R505 AND RIGHT BACK TO R52 PROCEED TO BESIESVLEI. TURN RIGHT INTO N14 PASSING THE SANNIESHOF & DELAREYVILLE ON THAT ROUTE. STILL ON THE SAME ROUTE UNTIL YOU REACH A T-JUNCTION TURN RIGHT INTO R34 INTO VRYBURG. TURN LEFT INTO MOLOPE ROAD THEN RIGHT INTO THE TAXI RANK. LOAD AND RETURN ON THE SAME ROUTE BACK TO PRETORIA, ENTER THE TOWN WITH R104 – CHURCH STREET TURN LEFT INTO DF MALAN DRIVE. TURN RIGHT ON BOOM STREET TURN LEFT INTO DF MALAN DRIVE. TURN RIGHT ON BOOM STREET. DRIVE INTO THE RANK TO OFF-LOAD AND BACK INTO BLOED STREET TURN LEFT INTO ANDRIES STREET. TURN RIGHT INTO SCHEIDING STREET THEN TURN RIGHT BOSMAN STREET AND LEFT INTO THE RANK.

- 7.1.1.1 Dairy Mall (Bosmam Str) (Origin), Fetakgomo Rural (Destination) GPTSH(PMPTA)2709(1000L051005L10141971)BOSMAN (DAIRY MALL TAXI RANK) APPEL/GA-NKOANA FROM
 DAIRY MALL CENTRE INTO BOSMAN ST & RIGHT INTO SCHOEMAN ST, TURN LEFT TO N1 NORTH RIGHT TO
 ZAMBEZI DR LEFT TO MOLOTO RD (R573) PASS MOLOTO ,KWA-MHLANGA, KWAGGAFONTEIN,SIYABUSWA.
 PROCEED STRAIGHT THROUGH MARBLE HALL PROCEED INTO 1ST ST TURN RIGHT FICUSS ST PROCEED
 STRAIGHT ON THE GRAVEL ROAD TO APEL (GA-NKOANA) VILLAGE TAXI RANK. BACK ON THE SAME
 ROUTE TO PRETORIA & RIGHT INTO STORMVOEL RD (M8). LEFT INTO C.R. SWART HIGHWAY & TURN RIGHT
 INTO M5 SOUTPANBURG RD, PROCEED STRAIGHT INTO BLOED ST, TURN LEFT INTO ANDRIES ST & RJGHT
 INTO SCHEIDING ST, TURN RIGHT INTO BOSMAN ST & LEFT INTO THE DAIRY MALL CENTRE TAXI RANK. THE
 PURPOSE FOR DRIVING THROUGH THE STREETS IS TO OFFLOAD.
- 7.1.1.1 Dairy Mall (Bosmam Str) (Origin), Kimberley Taxi Rank (Destination) GPTSH(PMPTA)2710(1000L090011V10141972)FROM DAIRY MALL CENTRE INTO BOSMAN ST TURN LEFT INTO
 JACOB MARE ST LEFT AGAIN INTO SCHUBART (R101). IT WILL AUTOMATICALLY TURN INTO BEN SCHOEMAN
 HIGHWAY (R28), OFF RAMP INTO N14 TO THE WEST. INTO R28 PAARDEKRAAL DR. THEN TURN RIGHT INTO
 MAIN REEF ROAD TTHROUGH RANDFONTEIN TURN RIGHT INTO N12 PASSING THROUGH
 POTCHESTROOM,KLERKSDORP,
 WOLMARANSSTAD,BLOEMHOF,CHRISTIANA, WARRENTON INTO KIMBERLY USING THE EASIEST STREETS
 TO THE LONG DISTANCE TAXI RANK. BACK ON THE SAME ROUTE TO PRETORIA.
- 7.1.1.1 Dairy Mall (Bosmam Str) (Origin), Tzaneen (Tzaneen) (Destination) GPTSH(PMPTA)2711(1000L05208Q010141973)FROM DAIRY MALL CENTRE TURN LEFT INTO BOSMAN STREET
 AND RIGHT INTO SCHOEMAN STREET, TURN LEFT INTO N1 TO MOKOPANE (POTGIETERSRUS), PASS
 MAKOPANE TOWN INTO POLOKWANE THROUHG N1, PROCEED INTO GROBLER STREET, PROCEED INTO R71,
 PROCEED INTO BOYNE, OFF LOAD AND PROCEED TO HANNEBURG OFFLOAD AND PROCEED INTO
 MAKGOBASKLOOF, PROCEEED STRAIGHT THROUGH R71 TO TZANEEN AND TURN LEFT INTO AGATTA

CONTINUES ON PAGE 258 - PART 3



Government Gazette Staatskoerant

REPUBLIC OF SOUTH AFRICA REPUBLIEK VAN SUID AFRIKA

Vol. 604

23 October Oktober 2015

No. 39305

PART 3 OF 4

N.B. The Government Printing Works will not be held responsible for the quality of "Hard Copies" or "Electronic Files" submitted for publication purposes ISSN 1682-5843





AIDS HELPLINE: 0800-0123-22 Prevention is the cure

STREET, TURN RIHGT INTO CLAUDE WEATLEY STREET, TURN RIHGT INTO PICK N' PAY PUSELA TAXI RANK, OFF LOAD AND RETURN BACK THE SAME UNTIL TURN RIHGT INTO M8 STORMVOEL ROAD PRETORIA, TURN LEFT INTO CR SWART HIGH WAY AND TURN RIHGT INTO M5 SOUTPANSBURG, PROCEED STRAIHGT INTO DR. SAVAGE STREET AND RIGHT INTO BLOED STREET, TURN LEFT INTO ANDRIES STREET AND TURN RIGHT INTO SCHEIDING STREET, TURN RIGHT INTO BOSMAN AND LEFT INTO BOSMAN TAXI RANK

ALTERNATIVE ROUTE

FROM DAIRY MALL CENTER TURN LEFT INTO BOSMAN STREET AND RIGHT INTO SCHOEMAN STREET, TURN LEFT INTO N1 NORTH FREE WAY AND PROCEED STRAIGHT, TURN LEFT INTO NABOOMSPRUIT, DRIVE THROUGH N1 TO MOKOPANE PREVIOUSLY CALLED POTGIETERSRUS. PASS MOKOPANE TOWN INTO POLOKWANE THROUGH N1 AND INTO GLOBERLAAR STREET, PROCEED STRAIGHT INTO R56, PROCEED STRAIGHT AND DROP OFF AT GA-SEKGOPO VILLAGE, PROCEED STRAIGHT INTO MOEKETSI VILLAGE, PROCEED STRAIGHT AND TURN LEFT INTO GAKGAPANE VILLAGE, DROP OFF, RETURN TO MODJADJI'S KRILL ROUTE, PROCEED AND TURN LEFT INTO R526, PROCEED SOUTH WARDS INTO MODJADJI'S KLOOF, PROCEED STRAIGHT AND TURN LEFT INTO DANNIE JOUBERT STREET IN TZANEEN, TURN LEFT INTO AGATHA STREET PROCEED NORTHWARDS, AND TURN RIGHT INTO CLAUDE WHEATLEY STREET, AND TURN RIGHT INTO PICK N PAY PUSELA TAXI RANK, OFF LOAD AND RETURN BACK THE SAME ROUTE TO PRETORIA AND TURN RIGHT INTO M8 STORMVOEL ROAD, LEFT INTO C.R SWART HIGH WAY AND TURN RIGHT INTO M5 SOUTPANSBURG, PROCEED STRAIGHT INTO DR. SAVAGE STREET AND RIGHT INTO BOSMAN STREET, TURN LEFT INTO BOSMAN TAXI RANK. THE PURPOSE OF DRIVING THROUGH THE ABOVE

7.1.1.1 Dairy Mall (Bosmam Str) (Origin), Bushbuckridge (Bushbuckridge Rural) (Destination) - GPTSH(PMPTA)2712(1000L0820AMP10141974)FROM DAIRY MALL CENTRE TURN LEFT INTO BOSMAN STREET AND RIGHT INTO SCHOEMAN STREET, PROCEED STRAIGHT AND PASS THE FOLLOWING TOWNS BROKONSPRUIT, WITBANK, MIDDLEBURG, BELFAST, WATERVAL BOVEN, INTO NELSPRUIT THROUGH N4 AND TURN LEFT INTO GENERAL DAN PIENAAR(R40) AND TURN RIGHT INTO ANDREW STREET AND INTO HERSHAL STREET AND PROCEED INTO ANDREW STREET AND RIGHT INTO GENERAL DAN PIENAAR (R40) INTO WHITE RIVER PROCEED INTO KRUGER PARK STREET AND TURN RIGHT INTO THEO KLEINHANS STREET AND RIGHT INTO THE TAXI RANK. OFFLOAD AND BACK TO THEO KLEINHANS STREET (R538) PROCEED STRAIGHT INTO HAZYVIEW AND THE ROAD TURNS TO R40 AND PROCEED STRAIGHT WITH R40 PASS MARITI ON THE SAME ROUTE INTO BUSHBUCKRIDGE ON THAT ROUTE AND TURN LEFT INTO MAHIA TAXI RANK. PROCEED THROUGH R40 TO ACKON HOEK OFFLOAD AND LOAD BACK.

FROM BUSHBUCKRIDGE

INTO R40 VIA THE SAME ROUTE INTO WHITE RIVER TIL MIDDLEBURG TURN RIGHT TO FONTEIN ROAD. TURN LEFT INTO R555 AND OFFLOAD. TURN LEFT INTO KERK STREET AND PROCEED ON MIDDLEBURG ROAD R555 THEN INTO VOORTREKKER ROAD TURN RIGHT INTO MAIN STREET TURN RIGHT INTO EADIE STREET INTO THE TAXI RANK. BACK ON EADIE STREET AND PROCEED ON R555 INTO N4 TO THE WEST OF PRETORIA. OFFRAM ON R25 TO THE RIGHT. TURN LEFT INTO R104 –CHRUCH STREET AND OFFLOAD INSIDE THE TAXI RANK. PROCEED WITH R104 (CHURCH STREET) THEN TURN LEFT TO N4 INTO PRETORIUS STREET. TURN RIGHT INTO VAN DER WALT STREET OFFLOAD ON THE CORNER OF BLOED STREET AND TURN LEFT INTO BLOED STREET. TURN LEFT INTO BLOED STREET AND LEFT INTO JACOB MARE, RIGHT INTO DAIRY MALL TAXI RANK.

ALTERNATIVE ROUTE

FROM BUSHBUCKRIDGE ON R533 AND INTO GRASKOP AND ROCKY RAPID STREET OUT ON R533. TURN LEFT INTO R36 LYDENBURG WITH VILJOEN STREET BACK INTO R36 LYDENBURG WITH VILJOEN STREET BACK INTO R36 LYDENBURG WITH VILJOEN STREET BACK INTO R36 TURN RIGHT R540 TO DULLSTROOM AND ON THE SAME ROUTE TO BELFAST IN VOORTREKKER STREET AND TURN LEFT INTO VERMOOTER STREET (R33) AND RIGHT INTO N4.

- 7.1.1.1 Dairy Mall (Bosmam Str) (Origin), Lebowakgomo (Lepelle-Nkumpi Rural) (Destination) GPTSH(PMPTA)2713(1000L052097V10141976)FROM DAIRY MALL CENTRE INTO BOSMAN ST TURN RIGHT INTO
 SCHOEMAN ST, TURN LEFT INTO N1 NORTH & PROCEED STRAIGHT TURN RIGHT R55 TO CONDRINGTON
 PASSING SETTLERS, TUINPLAAS, ROEDTAN, OFFLOAD ZEBIDIELA TAXI RANK. PROCEED TO
 LEBOWAKGOMO[ZONE F] TAXI RANK OFFLOAD & PROCEED TO[ZONEO A] TAXI RANK. BACK ON THE SAME
 ROUTE TO PRETORIA & RIGHT INTO STORMVOEL RD (M8). LEFT INTO C.R. SWART HIGHWAY & TURN RIGHT
 INTO M5 SOUTPANBURG RD, PROCEED STRAIGHTINTO BLOED ST, TURN LEFT INTO ANDRIES ST & RJGHT
 INTO SCHEIDING ST, TURN RIGHT INTO BOSMAN ST & LEFT INTO THE DAIRY MALL CENTRE TAXI RANK. THE
 PURPOSE FOR DRIVING THROUGH THE STREETS IS TO OFFLOAD.
- 7.1.1.1 Dairy Mall (Bosmam Str) (Origin), Giyani Taxi Rank (Destination) GPTSH(PMPTA)2715(1000L05001EP10141977)FROM DAIRY MALL CENTRE TURN INTO BOSMAN STREET &
 RIGHT INTO SCHOEMAN STREET , TURN LEFT INTO N1 NORTH FREEWAY & PRCEED STRAIGHT, TURN LEFT
 INTO NABOOMSPRUIT, DRIVE THROUGH N1 TO MOKOPANE (POTGIETERSRUS). PASS MOKOPANE TOWN TO

POLOKWANE ON N1 STILL. INTO GROBELAAR STREET, TURN LEFT INTO R81 PROCEED STRAIGHT INTO THABAMOOPO, TURN RIGHT TO R36 & LEFT TO R81. STRAIGHT TO GIYANI TOWN TURN RIGHT INTO MAIN STREET RIGHT INTO THE GIYANI TAXI RANK. BACK ON THE SAME ROUTE TO PRETORIA & RIGHT INTO STORMVOEL RD (M8). LEFT INTO C.R. SWART HIGHWAY & TURN RIGHT INTO M5 SOUTPANBURG RD, PROCEED STRAIGHTINTO BLOED ST, TURN LEFT INTO ANDRIES ST & RJGHT INTO SCHEIDING ST, TURN RIGHT INTO BOSMAN ST & LEFT INTO THE DAIRY MALL CENTRE TAXI RANK. THE PURPOSE FOR DRIVING THROUGH THE STREETS IS TO OFFLOAD.

7.1.1.1 Dairy Mall (Bosmam Str) (Origin), Ladybrand (Ladybrand) (Destination) -

GPTSH(PMPTA)2716(1000L072012T10141978)BOSMAN (DAIRY MALL TAXI RANK)- FICKSBURG START AT DAIRY MALL CENTRE SITUATED ON C/O BOSMAN STREET AND JACOB MARE STREET. DRIVE INTO BOSMAN STREET TURN LEFT INTO JACOB MARE STREET THEN TURN LEFT AGAIN INTO R101 0 SCHUBART STREET. IT WILL AUTOMATICALLY TURN INTO R28 – BEN SCHOEMAN HIGHWAY TURN LEFT INTO N3 AND TURN RIGHT INTO N12 AND TURN LEFT INTO R59 PROCEED STRAIGHT PASS VEREENIGING AND TURN LEFT INTO R716, TURN RIGHT INTO R82, THEN LEFT INTO R57 PASS HEILBRON TO PIETERSTEIN AND RIGHT INTO R707 PASS LENDLEY AND ARLINGTON INTO N5 AND RIGHT INTO R70 TO ROSENDAAL TAOWN RIGHT INTO R26 AND TURN LEFT INTO EINDE STREET AND LEFT INTO FICKSBURG TAXI RANK. OFFLOAD AND LOADBACK ON THE SAME ROUTE BACK TO PRETORIA, ENTER THE TOWN WITH R101 – POTGIETER STREET. TURN RIGHT INTO BOOM STREET TO THE EAST, TURN RIGHT INTO BLOED STREET. DRIVE INTO THE RANK TO OFFLOAD AND BACK INTO BLOED STREET TURN LEFT INTO ANDRIES STREET. TURN RIGHT INTO SCHEDING STREET THEN TURN RIGHT INTO BOSMAN STREET AND LEFT INTO THE TAXI RANK.

ALTERNATIVE ROUTE

FROM PETURS STEYN PROCEED ON R57 REITZ AND TURN RIGHT INTO R26 TO BETHLEHAEM THEN PROCEED THROUGH KLOOF ROAD TO R26 INTO FOURIESBURG. PASS FOURISBURG THROUGH R26 TO FICKSBURG. ALTERNATIVE:

START AT DAIRY MALL CENTER SITUATED ON BOSMAN STREET AND JACOB MARE STREET. DRIVE INTO BOSMAN STREET TURN LEFT INTO JACOB MARE STREET AND TURN LEFT AGAIN INTO R101 SCHUBART STREET.

IT WILL AUTOMATICALLY TURN INTO R28-BEN SCHOEMAN HIGH WAY THEN TURN LEFT INTO N3 AND TURN RIGHT INTO N12 AND TURN LEFT INTO R59 PROCEED STRAIGHT AND PASS VEREENIGING AND TURN LEFT INTO R716, TURN RIGHT INTO R82, THEN LEFT INTO R57 PASS HEILBRON TO PIETER STEIN AND RIGHT INTO R707 PASS LENDLEY AND ARLINGTON INTO N5 AND RIGHT INTO R70 TO ROSENDAAL TOWN AND TURN RIGHT INTO R26 AND TURN LEFT INTO EINDE STREET AND LEFT INTO FICKSBURG TAXI RANK. OFF LOAD AND LOAD BACK ON THE SAME ROUTE BACK TO PRETORIA, ENTER THE TOWN WITH THE R101 POTGIETER STREET. TURN RIGHT ON BOOM STREET TO THE EAST, TURN RIGHT INTO BLOED STREET. DRIVE INTO THE RANK TO OFF LOAD AND BACK TO BLOED STREET TURN LEFT INTO ANDRIES STREET. TURN RIGHT INTO SCHEINDING STREET THEN TURN RIGHT INTO BOSMAN STREET AND LEFT INTO THE RANK.

ALTERNATIVE:

FROM PETRUS STEYN PROCEED ONR57 REITZ AND TURN RIGHT INTO R26 TO BETHLEHEM THEN PROCEED THROUGH KLOOF ROAD TO R26 INTO FOURIESBURG.
PASS FOURIESBURG THROUGH R26 TO FICKSBURG.

7.1.1.1 Dairy Mall (Bosmam Str) (Origin), GERMISTON STATION MAIN TAXI RANK (Destination) GPTSH(PMPTA)2703(1000L01001N310141980)FROM DAIRY MALL CENTRE INTO BOSMAN ST TURN LEFT INTO
JACOB MARE ST LEFT AGAIN INTO SCHUBART (R101). IT WILL AUTOMATICALLY TURN INTO BEN SCHOEMAN
HIGHWAY (R28), OFF RAMP INTO N3 & OFFRAMP TO M2. TURN RIGHT INTO REFINERY RD TURN LEFT INTO
JACK ST & WILL PROCEED INTO PARK AVE & TURN RIGHT INTO RAILWAY ST & LEFT INTO GERMISTON TAXI
RANK. RETURN BACK TO PRETORIA. INTO 1ST AVE TURN RIGHT INTO LELLPOIDT ST TURN LEFT INTO PARK
PROCEED INTO JACK ST INTO M2 THEN INTO N3 NORTH. JOIN N1 NORHT INTO R28(BEN SCHOEMAN
HIGHWAY) INTO R101 POTGIETER ST.

TURN RIGHT INTO BOOM ST INTO BLOED ST TURN LEFT INTO ANDRIES ST. TURN RIGHT INTO SCHEIDING ST THEN RIGHT INTO BOSMAN ST & LEFT INTO DAIRY MALL TAXI RANK.

- 1) AOGPGP0117967 2) AR MATUSSE 8109271314081 6
- 4) LGPGP0155100 Transfer of OL
- 6)
- 7.1.) Proposed List of Routes7.1.1.) Minibus taxi-type service

- 3) 34918 MOKATA STR, MAMELODI EAST, TSHWANE, 0122 MAMELODI AMALGAMATED TAXI ASSOCIATION
- 5) 1 x 15 (Seating)

Gazette Number: GPGTSHW 696 (12 Oct 2015)

7.1.1.1. DENNEBOOM STATION MAIN TAXI RANK (Origin), PRETORIA BLOED STREET MAIN TAXI RANK (Destination) - GPTSHMATA1901(1001MY1001OL00052037)FROM DENNEBOOM/MAMELODI EAST TAXI RANK, LOAD, TURN LEFT INTO TSAMAYA ROAD, PROCEED TO WATLOO ROAD, TURN RIGHT INTO OLD PRETORIA ROAD, PROCEED INTO CHURCH STREET, PROCEED AND TURN LEFT INTO PRINSLOO STREET, TURN RIGHT INTO PRETORIUS STREET, TURN RIGHT INTO VANDER WALT STREET, PROCEED AND TURN RIGHT INTO BLOED STREET TAXI RANK, OFFLOAD AND LOAD. OFFLOAD AND LOAD ALL THE WAY.

RETURN ROUTE:

FROM BLOED STREET MAIN TAXI RANK, LOAD, TURN RIGHT INTO PRINSLOO STREET, PROCEED AND TURN LEFT INTO VERMELEUN STREET, PROCEED INTO CHURCH STREET, PROCEED TO OLD PRETORIA ROAD, PROCEED AND TURN LEFT INTO WATLOO ROAD, TURN INTO ZASM STREET, TURN INTO MASAKHANE ROAD, PROCEED AND ENTER DENNEBOOM/ MAMELODI EAST TAXI RANK, OFFLOAD AND LOAD ALL THE WAY.

7.1.1.2. DENNEBOOM\MAMELODI MAIN TAXI RANK (Origin), PRETORIA CBD (Destination) - GPTSHMATA1901A1(1001MY1001OL00052038)ALTERNATIVE 1.

FROM DENNEBOOM STATION MAIN TAXI RANK, PROCEED AND JOIN PRETORIUS STREET, COLBAYN, PROCEED AND TURN LEFT INTO HEMILTON ROAD, TURN RIGHT IN EASLYN STREET, PROCEED TO SUNNYSIDE, JOIN SKINNER STREET, TURN RIGHT VAN DER WALT STRET, PROCEED INTO BLOED STREET, PROCEED TO BLOED STREET MAIN TAXI RANK, OFFLOAD ONLY,

RETURN ROUTE:

FROM BLOED STREET MAIN TAXI RANK, TURN RIGHT INTO BOOM STREET, TURN RIGHT INTO PRINSLOO STREET, LOAD, PROCEED AND TURN LEFT INTO SCHOEMAN STREET, PROCEED STRAIGHT INTO N4 EAST, TURN LEFT INTO WATERMEYER STREET, PROCEED STRAIGHT INTO WATLOO ROAD, PROCEED AND TURN LEFT INTO ZASM STREET, PROCEED AND TURN RIGHT INTO MASAKHANE STREET, PROCEED AND ENTER DENNEBOOM STATION MAIN TAXI RANK. OFFLOAD AND LOAD.

7.1.1.3. DENNEBOOM STATION MAIN TAXI RANK (Origin), BOSMAN STATION TAXI RANK (Destination) GPTSHMATA1902(1001MY1001K100052041)FROM DENNEBOOM STATION MAIN TAXI RANK, LOAD, PROCEED
STRAIGHT INTO MASAKHANE ROAD, PROCEED STRAIGHT INTO WATLOO ROAD, PROCEED STRAIGHT INTO
WATERMEYER ROAD, PROCEED AND TURN RIGHT INTO N4 WEST, PROCEED STRAIGHT INTO PRETORIUS
STREET, PROCEED AND TURN LEFT INTO GORDON ROAD, LOAD AND OFFLOAD, PROCEED AND TURN RIGHT
INTO DUNCAN STREET, OFFLOAD ONLY, PROCEED AND TURN RIGHT INTO LYNWOOD ROAD, LOAD AND
OFFLOAD, PROCEED AND TURN RIGHT INTO PARK STREET, OFFLOAD, PROCEED AND PASS LOFTUS
STADIUM, PROCEED AND TURN LEFT INTO ANDRIES STREET OFFLOAD PROCEED AND TURN RIGHT INTO
BOSMAN STATION MAIN TAXI RANK, LOAD AND OFFLOAD.

RETURN USING SAME ROUTE:

7.1.1.4. DENNEBOOM/MAMELODI EAST TAXI RANK (Origin), MARABASTAD VIA GEZINA/SOUTPAN/CHAMBELIN (Destination) - GPTSHMATA1903(1001MY1001IF00052042)(A)
FROM DENNEBOOM TAXI RANK, LOAD, TURN LEFT INTO TSAMAYA ROAD, PROCEED TO STORMVEOL ROAD, PROCEED TO MICHAEL BRINK STREET, TURN LEFT INTO D.F. MALAN, TURN RIGHT INTO H.F VERWOED DRIVE, PROCEED AND TURN RIGHT INTO DR SALVAGE ROAD, PROCEED TURN LEFT INTO BLOED STREET, PROCEED TURN RIGHT INTO JERUSALEM STREET, PROCEED AND ENTER JERUSALEM TAXI RANK, OFFLOAD AND LOAD ALL THE WAY.

RETURN ROUTE:

FROM JERUSALEM TAXI RANK, LOAD, PROCEED TO BOOM STREET, PROCEED AND TURN LEFT INTO DR SALVAGE STREET, PROCEED AND TURN LEFT INTO VOORTREKKER ROAD, PROCEED TURN RIGHT INTO FREDERIKA STREET, PROCEED AND STURN RIGHT INTO FRATES STREET, PROCED AND TURN LEFT INTO MICHAEL BRIK, PROCEED TO STORMVOEL ROAD, PROCEED AND TURN RIGHT INTO MASAKHANE ROAD, PROCEED AND TURN RIGHT INTO ZASM STREET, TURN RIGHT INTO MASAKHANE STREET, PROCEED AND ENTER DENNEBOOM TAXI RANK, OFFLOAD AND LOAD ALL THE WAY.

7.1.1.5. DENNEBOOM/MAMELODI EAST TAXI RANK (Origin), MARABASTAD VIA GEZINA/SOUTPAN/CHAMBELIN (Destination) - GPTSHMATA1903A1(1001MY1001IF00052044)FROM DENNEBOOM TAXI RANK, LOAD, TURN LEFT INTO TSAMAYA ROAD, PROCEED TO STORMVOEL, PROCEED AND TURN LEFT INTO SOUTPAN ROAD, PROCEED TO BLOED STREET, OFFLOAD ONLY, TURN RIGHT INTO JERUSALEM STREET, PROCEED AND ENTER JERUSALEM TAXI RANK, OFFLOAD AND LOAD ALL THE WAY.

RETURN ROUTE:

FROM JERUSALEM TAXI RANK, LOAD, TURN RIGHT INTO BOOM STREET, PROCEED TO DR SALVAGE, PROCEED TO SOUTPAN ROAD, PROCEED AND TURN LEFT INTO SOUTPAN, PROCEED INTO MICHAEL BRINK, PROCEED TO STORMVOEL, PROCEED TO MASAKHANE ROAD, PROCEED AND TURN RIGHT INTO ZASM STREET, TURN RIGHT INTO MASAKHANE STREET, PROCEED AND ENTER DENNEBOOM TAXI RANK, OFFLOAD AND LOAD ALL THE WAY.

7.1.1.6. DENNEBOOM/MAMELODI EAST TAXI RANK (Origin), MARABASTAD VIA GEZINA/SOUTPAN/CHAMBELIN (Destination) - GPTSHMATA1903A2(1001MY1001IF00052045)FROM DENNEBOOM TAXI RANK, TURN RIGHT INTO TSAMAYA ROAD, PROCEED TO STORMVOEL ROAD, PROCEED TO MICHAEL BRINK, TURN LEFT INTO CHAMBERLIAN ROAD, PROCEED TURN RIGHT INTO SOUTPAN ROAD, PROCEED TO BLOED STREET, OFFLOAD ONLY, TURN RIGHT INTO JERUSALEM STREET, PROCEED AND ENTER JERUSALEM TAXI RANK, OFFLOAD AND LOAD ALL THE WAY.

RETURN ROUTE:

FROM JERUSALEM TAXI RANK, LOAD, TURN RIGHT INTO BOOM STREET, PROCEED TO DR SALVAGE, PROCEED TO SOUTPAN ROAD, PROCEED AND TURN LEFT INTO SOUTPAN, PROCEED TO STORMVOEL, PROCEED TO MASAKHANE ROAD, PROCEED AND TURN RIGHT INTO ZASM STREET, TURN RIGHT INTO MASAKHANE STREET, PROCEED AND ENTER DENNEBOOM TAXI RANK, OFFLOAD AND LOAD ALL THE WAY

7.1.1.7. DENNEBOOM/MAMELODI EAST TAXI RANK (Origin), MARABASTAD VIA GEZINA/SOUTPAN/CHAMBELIN (Destination) - GPTSHMATA1903A3(1001MY1001IF00052051)FROM MAMELODI EAST TAXI RANK, LOAD, TURN LEFT INTO TSAMAYA ROAD, TURN RIGHT INTO CROSS ROAD, PROCEED INTO LEDWABA STREET, PROCEED INTO SIBANDA STREET, TURN RIGHT INTO TSAMAYA ROAD, PASS DENNEBOOM TAXI RANK, PROCEED TO STORMVEOL ROAD, PROCEED TO MICHAEL BRINK STREET, TURN LEFT INTO D.F. MALAN, TURN RIGHT INTO H.F VERWOED DRIVE, PROCEED AND TURN RIGHT INTO DR SALVAGE ROAD, PROCEED TURN LEFT INTO BLOED STREET, PROCEED TURN RIGHT INTO JERUSALEM STREET, PROCEED AND ENTER JERUSALEM TAXI RANK, OFFLOAD AND LOAD ALL THE WAY.

RETURN ROUTE:

FROM JERUSALEM TAXI RANK, LOAD, PROCEED TO BOOM STREET, PROCEED AND TURN LEFT INTO DR SALVAGE STREET, PROCEED AND TURN LEFT INTO VOORTREKKER ROAD, PROCEED TURN RIGHT INTO FREDERIKA STREET, PROCEED AND TURN RIGHT INTO FRATES STREET, PROCEED AND TURN LEFT INTO MICHAEL BRINK, PROCEED TO STORMVOEL ROAD, PROCEED AND TURN RIGHT INTO MASAKHANE ROAD, PROCEED INTO TSAMAYA ROAD, TURN LEFT INTO SIBANDA STREET, TURN RIGHT INTO LEDWABA STREET, PROCEED INTO CROSS ROAD, PROCEED AND TURN LEFT INTO TSAMAYA ROAD, PROCEED AND ENTER MAMELODI EAST TAXI RANK, OFFLOAD AND ALL THE WAY.

7.1.1.8. DENNEBOOM/MAMELODI EAST TAXI RANK (Origin), MARABASTAD VIA GEZINA/SOUTPAN/CHAMBELIN (Destination) - GPTSHMATA1903A4(1001MY1001IF00052052)FROM MAMELODI EAST TAXI RANK, LOAD, TURN LEFT INTO TSAMAYA ROAD, TURN RIGHT INTO CROSS ROAD, PROCEED INTO LEDWABA STREET, PROCEED INTO SIBANDA STREET, TURN RIGHT INTO TSAMAYA ROAD, PASS DENNEBOOM TAXI RANK, PROCEED TO STORMVEOL ROAD, TURN LEFT INTO SOUTPAN ROAD, PROCEED TO DR SALVAGE ROAD, PROCEED STRAIGHT INTO BLOED STREET, OFFLOAD AND LOAD, PROCEED AND TURN RIGHT INTO JERUSALEM STREET, PROCEED AND ENTER MARABASTAD MAIN TAXI RANK, OFFLOAD AND LOAD.

RETURN USING SAME ROUTE

7.1.1.9. NELLMAPIUS TAXI RANK (Origin), MARABASTAD\JERUSELEM TAXI RANK (Destination) GPTSHMATA1904(1000PO1001IF00052069)FROM NELLMAPIUS TOWNSHIP MAIN TAXI RANK, LOAD, PROCEED
TO ALWYN STREET, TURN RIGHT INTO OLD PRETORIA STREET, TURN RIGHT INTO HANS STRYDOM, TURN
RIGHT INTO N4 WEST, PROCEED TO PRETORIUS STREET, PROCEED AND TURN RIGHT INTO BOSMAN
STREET, PROCEED TURN LEFT INTO BLOEDSTREET, PROCEED TURN RIGHT INTO JERUSALEM STREET,
PROCEED AND ENTER JERUSALEM TAXI RANK, OFFLOAD AND LOAD.

RETURN ROUTE:

FROM JERUSALEM TAXI RANK, LOAD, PROCEED TO BOOM STREET, PROCEED AND TURN RIGHTY INTO ANDRIES STREET, PROCEED AND TUR NLEFT INTO SCHOEMAN STREET, PROCEED TO N2 EAST, PROCEED, TURN HANS STRYDOM STREET, PROCEED AND TURN LEFT INTO OLD PRETORIA ROAD, PROCEED AND TURN ALWYN STREET, PROCEED AND ENTER NELLMAPIUS TOWN, OFFLAOD AND LOAD ALL THE WAY.

7.1.1.1 NELLMAPIUS MAIN TAXI RANK (Origin), PRINSLOO TEMPORARY ALLOCATED TAXI RANK (Destination) - GPTSHMATA1905(1000PN1000LT00052070)FROM NELLMAPIUS MAIN TAXI RANK, LOAD, PROCEED TO ALWYN STREET, TURN RIGHT INTO OLD PRETORIA ROAD, PROCEED TO CHURCH STREET, PROCEED AND TUR NLEFT IJNTO PRINSLOO STREET, TURN RIGHT INTO PRETORIA STREET, PROCEED AND TURN RIGHT INTO VANDERWALT STREET, PROCEED TO BLOED TAXI RANK, OFFLOAD, PROCEED AND TURN RIGHT INTO BOOM STREET, PROCEED INTO PRINSLOO STREET, AND ENTER PRINSLOO STREET TEMPORARY RANK, OFFLOAD AND LOAD ALL THE WAY.

RETURN ROUTE:

FROM PRINSLOO STREET TEMPORARY TAXI RANK, LOAD, PROCEED AND TURN LEFT INTO CHURCH

59

STREET, PROCEED TO OLD PRETORIA ROAD, PROCEED AND TURN LEFT INTO ALWYN STREET, AND ENTER NELLMAPIUS TAXI RANK, OFFLOAD AND LOAD ALL THE WAY.

7.1.1.1 NELLMAPIUS MAIN TAXI RANK (Origin), BOSMAN STATION TAXI RANK (Destination) GPTSHMATA1906(1000PN10012J00052071)FROM NELLMAPIUS TAXI RANK, LOAD, PROCEED TO ALWYN
STREET, TURN LEFT INTO LESEDI STREET, PROCEED TO OLD PRETORIA ROAD, TURN LEFT INTO SIMON
VERMOTEN, PROCEED AND TURN RIGHT INTO N4, PROCEED TO PRETORIUS STREET, TURN LEFT INTO PAUL
KRUGER STREET,TURN RIGHT INTO SCHIDING STREET,PROCEED TO BOSMAN STATION, OFFLOAD,

RETURN BY TURNING RIGHT INTO JACOB MAREE STREET, TURN RIGHT INTO SCHOEMAN STREET, BACK INTO N4 EAST, PROCEED TURN LEFT INTO SIMON VERMOTEN, PROCEED AND TURN RIGHT INTO OLD PRETORIA ROAD, PROCEED AND ENTER NELLMAPIUS TAXI RANK, OFFLOAD AND LOAD ALL THE WAY.

7.1.1.1 NELLMAPIUS MAIN TAXI RANK (Origin), PRETORIA BLOED STREET MAIN TAXI RANK (Destination) GPTSHMATA1907(1000PN1001OL00052072)FROM NELLMIPIUS TAXI RANK, LOAD, PROCEED INTO ALWYN
STREET, TURN RIGHT INTO OLD PRETORIA ROAD, PROCEED AND TURN LEFT INTO WATERMEYER ROAD,
PROCEED AND TURN RIGHT INTO N4 WEST, PROCEED TO PRETORIA STREET, PROCEED AND TURN RIGHT
INTO BEATRICE STREET, PROCEEDAND TURN LEFT INTO DR SALVAGE ROAD, PROCEED TO BLOED STREET,
OFFLOAD AND LOAD ALL THE WAY.

RETURN ROUTE:

FROM BLOED STREET, LOAD, TURN RIGHT INTO BOOM STREET, PROCEED AND TURN RIGHT INTO PRINSLOO STREET, PROCEED AND TURN RIGHT INTO PRINSLOO STREET, PROCEED AND TURN LEFT INTO WATERMEYER ROAD, PROCEED AND TURN RIGHT INTO PRETORIA ROAD, PROCEED AND TURN LEFT INTO ALWYN STREET, PROCEED AND ENTER NELLMAPIUS TAXI RANK, OFFLOAD AND LOAD ALL THE WAY.

7.1.1.1 DENNEBOOM STATION MAIN TAXI RANK (Origin), BUFFERZONE/IKAGENG/PHOMOLONG/MAMELODI EXTENSION 6 TEMPORARY ALLOCATED TAXI RANK (Destination) - GPTSHMATA1908(1001MY1000GX00052074)FROM DENNEBOOM STATION MAIN TAXI RANK, LOAD, TURN RIGHT INTO TSAMAYA ROAD PROCEED INTO SERAPENG STREET, PASS MAMELODI DAY HOSPITAL PROCEED ,TURN LEFT INTO MOTIMALENYORA STREET, DROP OFF AND LOAD,PROCEED AND TURN RIGHT INTO POLOMETSI STREET, DROP OFF AND LOAD,TURN RIGHT INTO MOLOKOLOKO STREET DROP OFF AND LOAD,PROCEED TURN RIGHT INTO HINTER LAND DRIVE,PROCEED AND PASS HANS STRYDOM ROAD, DROP OFF AND LOAD,PROCEED AND CHANGE INTO MOHWELERENG STREET PROCEED UP TO HANS STRYDOM ROAD DROP OFF AND LOAD.

RETURN BACK USING THE SAME ROUTES LOAD.

7.1.1.1 DENNEBOOM STATION MAIN TAXI RANK (Origin), SHELL GARAGE\PHOMOLONG\EXT 6 TEMPORARY ALLOCATED TAXI RANK (Destination) - GPTSHMATA1909(1001MY1000GX00052075)FROM DENNEBOOM STATION MAIN TAXI RANK, LOAD, TURN RIGHT INTO TSAMAYA ROAD PROCEED AND TURN RIGHT INTO HINTER LAND DRIVE PROCEED AND PASS HANS STRYDOM ROAD, DROP OFF AND LOAD, PROCEED AND CHANGE INTO MOHWELERENG STREET PROCEED UP TO HANS STRYDOM ROAD DROP OFF AND LOAD.

RETURN1:

FROM MAHWELERENG TURN LEFT INTO HANS STRYDOM ROAD, PROCEED TURN RIGHT INTO HINTER LAND DRIVE, PROCEED TURN LEFT INTO TSAMAYA ROAD PROCEED TURN LEFT INTO DENNEBOOM MAIN TAXI RANK, DROP OFF AND LOAD.

- 7.1.1.1 DENNEBOOM STATION MAIN TAXI RANK (Origin), LION BRIDGE\MOTIMALENYORA\EXT 4 TEMPORARY ALLOCATED TAXI RANK (Destination) GPTSHMATA1910(1001MY1001MY00052076)FROM DENNEBOOM STATION MAIN TAXI RANK .TURN RIGHT INTO TSAMAYA ROAD PROCEED AND TURN RIGHT INTO PHIRI STREET PROCEED TURN LEFT INTO HINTER LAND DRIVE PROCEED AND TURN LEFT INTO BROADWAY DRIVE ,PROCEED AND JOIN PHATUDI STREET,PROCEED TURN LEFT INTO TSAMAYA ROAD ,PROCEED NAD TURN LEFT INTO THE DENNEBOOM MAIN TAXI RANK.DROP OFF AND LOAD.
- 7.1.1.1 DENNEBOOM STATION MAIN TAXI RANK (Origin), PHASE 5\RDP\LUSAKA\EXT1\EXT 5 TEMPORARY ALLOACTED TAXI RANK (Destination) GPTSHMATA1911(1001MY1205RN00052079)FROM DENNEBOOM STATION MAIN TAXI RANK .TURN RIGHT INTO TSAMAYA ROAD PROCEED AND TURN RIGHT INTO SHILOBANE STREET DROP OFF AND LOAD, PROCEED TURN LEFT INTO HANS STRYDOM ROAD, PROCEED AND TURN RIGHT INTO HECTOR PIETERSON DRIVE DROP OFF AND LOAD.

RETURN BACK USING THE SAME ROUTES.

- 7.1.1.1 DENNEBOOM STATION MAIN TAXI RANK (Origin), MAHUBE\EXT10\EXT17 TEMPORARY ALLOCATED TAXI RANK (Destination) GPTSHMATA1912(1001MY1000NP00052081)FROM DENNEBOOM STATION MAIN TAXI RANK .TURN RIGHT INTO TSAMAYA ROAD PROCEED AND TURN RIGHT INTO MALULEKE STREET, JOIN HANS STRYDOM, TURN LEFT IN TSAMAYA ROAD PROCEED AND TURN LEFT INTO DENNEBOOM STATION MAIN TAXI RANK
- 7.1.1.1 DENNEBOOM STATION MAIN TAXI RANK (Origin), SANDS\MASEKO TEMPORARY ALLOCATED TAXI RANK (Destination) GPTSHMATA1913(1001MY138EEQ00052086)FROM DENNEBOOM STATION MAIN TAXI RANK .TURN RIGHT INTO TSAMAYA ROAD PROCEED AND TURN LEFT INTO DR REBEIRO DRIVE, TURN RIGHT INTO SHABANGU STREET, AND PROCEED PASS MASEKO SHOPPING CENTRE, PROCEED AND JOIN TSOMO STREET, TURN LEFT INTO SIBANDA STREET, DROP OFF AND LOAD PROCEED TO WATERKLOOF STREET.THEN JOIN TSAMAYA ROAD, DROP OFF AND LOAD, THE PROCEED TO DENNEBOOM STATION MAIN TAXI RANK.

RETURN BACK USING THE SAME ROUTES.

7.1.1.1 DENNEBOOM STATION MAIN TAXI RANK (Origin), SANDS\KUBONE TEMPORARY ALLOCATED TAXI RANK (Destination) - GPTSHMATA1914(1001MY138AP600052094)FROM DENNEBOOM STATION MAIN TAXI RANK .TURN LEFT INTO TSAMAYA ROAD ,TURN RIGHT INTO MAKHUBELA STREET,DROP OFF AND LOAD ,JOIN KUBONE STREET,PROCEED INTO H.M PITJE STREET,TURN LEFT INTO TSOMO STREET DROP OFF AND LOAD,PROCEED TO BALEBOGENG CENTRE,DROP OFF AND LOAD.

RETURN BACK USING THE SAME ROUTES.

7.1.1.2 DENNEBOOM STATION MAIN TAXI RANK (Origin), NEW ROAD\B3 TEMPORARY ALLOCATED TAXI RANK (Destination) - GPTSHMATA1915(1001MY13743Y00052095)FROM DENNEBOOM STATION MAIN TAXI RANK LOAD, TURN LEFT INTO TSAMAYA ROAD ,TURN RIGHT INTO MAKHUBELA STREET, DROP OFF AND LOAD,TURN LEFT INTO SHABANGU STREET, DROP OFF AND LOAD, TURN RIGHT INTO SIBANDA STREET, DROP OFF AND LOAD, PROCEED AND TURN RIGHT INTO MASEHLE STREET, DROP OFF AND LOAD, TURN RIGHT INTO KUBONE STREET, DROP OFF AND LOAD,

RETURN

FROM KUBONE STREET, PROCEED INTO MAKHUBELA STREET, DROP OFF AND LOAD, PROCEED AND TURN LEFT INTO TSAMAYA ROAD, DROP OFF AND LOAD, TURN RIGHT INTO DENNEBOOM STATION MAIN TAXI RANK.DROP OFF AND LOAD.

7.1.1.2 DENNEBOOM/MAMELODI EAST TAXI RANK (Origin), WATERKLOOF VIA HYPERAMA (INFORMALTAXI RANK) (Destination) - GPTSHMATA1917(1001MY1205O400052097)FROM DENNEBOOM/MAMELODI EAST TAXI RANK LOAD, PROCEED INTO MASAKHANE ROAD, DROP OFF AND LOAD PROCEED AND JOIN WATLOO ROAD, DROP OFF AND LOAD, PROCEED AND JOIN WATER MEYER STREET, DROP OFF AND LOAD, TURN LEFT INTO GLENWOOD ROAD, DROP OFF AND LOAD PROCEED AND TURN RIGHT INTO INGERSOL ROAD DROP OFF AND LOAD, PROCEED AND JOIN LOIS AVENUE DROP OFF AND LOAD, PROCEED STRAIGHT AND TURN RIGHT INTO HYPERAMA SHOPPING CENTRE DROP OFF AND LOAD.

RETURN BACK THE SAME ROUTE TO DENNEBOOM/ MAMELODI EAST TAXI RANK DROP OFF AND LOAD.

7.1.1.2 DENNEBOOM/MAMELODI EAST TAXI RANK (Origin), WATERKLOOF VIA LYNWOOD ROAD (BROOKLYN SHOPPING CENTRE) (Destination) - GPTSHMATA1918(1001MY12050400052098)FROM DENNEBOOM/MAMELODI EAST TAXI RANK LOAD, PROCEED INTO MASAKHANE ROAD, PROCEED AND JOIN WATLOO ROAD, PROCEED AND JOIN WATER MEYER ROAD DROP OFF AND LOAD, PROCEED AND JOIN LYNBURG STREET DROP OFF AND LOAD, PROCEED AND TURN LEFT INTO GLENWOOD ROAD DROP OFF AND LOAD, TURN RIGHT INTO LYNWOOD ROAD DROP OFF AND LOAD, PROCEED STRAIGHT AND TURN LEFT INTO DUNCAN ROAD DROP OFF AND LOAD, TURN LEFT INTO CROWN STREET DROP OFF AND LOAD, PROCEED AND TURN RIGHT INTO BROOKLYN SHOPPING CENTRE DROP OFF AND LOAD.

RETURN BACK THE SAME ROUTE, DROP OFF AND LOAD.

7.1.1.2 DENNEBOOM/MAMELODI EAST TAXI RANK (Origin), ERASMUS KLOOF TAXI RANK (Destination) GPTSHMATA1919(1001MY10011Q00052099)FROM DENNEBOOM/MAMELODI EAST TAXI RANK LOAD, PROCEED
INTO MASAKHANE ROAD, TURN LEFT INTO SIMON VER MOOTEN ROAD DROP OFF AND LOAD, PROCEED
STRAIGHT AND TURN LEFT INTO LYNWOOD ROAD DROP OFF AND LOAD, TURN RIGHT INTO HANS STRYDOM
ROAD DROP OFF AND LOAD, PROCEED AND TURN LEFT INTO DELFY STREET DROP OFF AND LOAD,

PROCEED AND TURN RIGHT INTO RUBEN STEIN ROAD DROP OFF AND LOAD, PROCEED STRAIGHT INTO ERASMUS KLOOF TAXI RANK DROP OFF AND LOAD.

RETURN BACK THE SAME ROUTE, AND DROPPING OFF AND LOAD.

7.1.1.2 DENNEBOOM/MAMELODI EAST TAXI RANK (Origin), SILVERLAKE TEMORARY ALLOCATED TAXI RANK (Destination) - GPTSHMATA1920(1001MY1000MM00052112)FROM DENNEBOOM/MAMELODI EAST TAXI RANK LOAD, PROCEED AND JOIN MASAKHANE ROAD, PROCEED AND JOIN SIMON VER MOOTEN ROAD DROP OFF AND LOAD, PROCEED AND TURN LEFT INTO LYNWOOD ROAD DROP OFF AND LOAD, PROCEED AND PASS HANSDRIJDOM ROAD, PROCEED STRAIGHT INTO SILVERLAKE TEMPORARY ALLOCATED TAXI RANK DROP OFF AND LOAD.

RETURN

FROM SILVERLAKE TEMPORARY ALLOCATED TAXI RANK LOAD, PROCEED AND JOIN LYNWOOD ROAD, PROCEED STRAIGHT AND TURN RIGHT INTO SIMON VER MOOTEN ROAD DROP OFF AND LOAD, PROCEED AND JOIN ZASAM STREET DROP OFF AND LOAD, PROCEED AND TURN RIGHT INTO MASAKHANE ROAD, PROCEED INTO DENNEBOOM/MAMELODI EAST TAXI RANK.

7.1.1.2 DENNEBOOM/MAMELODI EAST TAXI RANK (Origin), CONSTANTIA PARK TEMPORARY ALLOCATED TAXI RANK (Destination) - GPTSHMATA1921(1001MY1205OE00052114)FROM DENNEBOOM/MAMELODI EAST TAXI RANK LOAD, PROCEED AND JOIN MASAKHANE ROAD, PROCEED AND JOIN SIMON VER MOOTEN ROAD DROP OFF AND LOAD, PROCEED AND TURN RIGHT INTO LYNWOOD ROAD DROP OFF AND LOAD, PROCEED AND TURN LEFT INTO GENERAL LOUIS BOTHA AVENUE DROP OFF AND LOAD, PROCEED STRAIGHT AND TURN LEFT INTO ATTER BURY ROAD DROP OFF AND LOAD, PROCEED TURN RIGHT INTO WINDSOR DRIVE DROP OFF AND LOAD, PROCEED AND TURN RIGHT INTO JAQUELINE STREET DROP OFF AND LOAD, PROCEED TURN LEFT INTO SERENE STREET DROP OFF AND LOAD, PROCEED AND TURN LEFT INTO ISIE SMUTS STREET DROP OFF AND LOAD, PROCEED AND TURN LEFT INTO DUVERNOY STREET DROP OFF AND LOAD, PROCEED STRAIGHT INTO CONSTANTIA PARK TEMPORARY ALLOCATED TAXI RANK DROP OFF AND LOAD.

RETURN BACK THE SAME ROUTE, DROP OFF AND LOAD.

7.1.1.2 DENNEBOOM/MAMELODI EAST TAXI RANK (Origin), ELARDUSPARK VIA MORELETA PARK TEMPORARY ALLOCATED TAXI RANK (Destination) - GPTSHMATA1922(1001MY1205MT00052115)FROM DENNEBOOM/MAMELODI EAST TAXI RANK LOAD, PROCEED AND JOIN MASAKHANE ROAD, PROCEED AND JOIN WATLOO ROAD, PROCEED AND JOIN WATER MEYER STREET DROP OFF AND LOAD, PROCEED AND TURN RIGHT INTO CUSSONIA STREET DROP OFF AND LOAD, PROCEED AND TURN LEFT INTO MEIRING NAUDE STREET DROP OFF AND LOAD, PROCEED AND CROSS LYNWOOD ROAD, PROCEED STRAIGHT INTO N1 SOUTH, PROCEED STRIAGHT AND TURN LEFT INTO DELMAS OFF RAMP, TURN RIGHT INTO ELARDUS PARK SHOPPING CENTRE DROP OFF AND LOAD.

RETURN BACK THE SAME ROUTE, DROP OFF AND LOAD.

7.1.1.2 DENNEBOOM/MAMELODI EAST TAXI RANK (Origin), WOODLOANDS/MORELETA EAST TEMPORARY ALLOCATED TAXI RANK (Destination) - GPTSHMATA1923(1001MY1205MW00052116)FROM DENNEBOOM/MAMELODI EAST TAXI RANK LOAD, PROCEED AND JOIN MASAKHANE ROAD, TURN LEFT INTO SIMON VER MOOTEN ROAD DROP OFF AND LOAD, PROCEED TURN RIGHT INTO LIBERTAS ROAD DROP OFF AND LOAD, PROCEED TURN LEFT INTO STELLENBERG AVENUE DROP OFF AND LOAD, PROCEED AND TURN RIGHT INTO HANS STRYDOM ROAD DROP OFF AND LOAD, PROCEED AND TURN LEFT INTO OLYMPUS DRIVE DROP OFF AND LOAD, PROCEED AND JOIN DEVILLE BOIS MARVIL DRIVE DROP OFF AND LOAD, PROCEED AND SBOULEVARD AND GOLF COURT DROP OFF AND LOAD, PROCEED STRAIGHT UPTO OLIVEWOOD CENTRE DROP OFF AND LOAD, PROCEED STRAIGHT UPTO DROP OFF AND LOAD.

RETURN BACK THE SAME ROUTE, DROP OFF AND LOAD.

7.1.1.2 DENNEBOOM/MAMELODI EAST TAXI RANK (Origin), ONBEKEND/WELBEKEND TEMPORARY ALLOCATED TAXI RANK (Destination) - GPTSHMATA1924(1001MY1205UD00052118)FROM DENNEBOOM/MAMELODI EAST TAXI RANK LOAD, PROCEED AND JOIN MASAKHANE ROAD, PROCEED AND JOIN SIMON VER MOOTEN ROAD DROP OFF AND LOAD, PROCEED AND TURN LEFT INTO LYWOOD ROAD DROP OFF AND LOAD, PROCEED AND TURN RIGHT INTO HANS STRYDOM ROAD DROP OFF AND LOAD, PROCEED AND TURN LEFT INTO GARSFONTEIN ROAD DROP OFF AND LOAD, PROCEED AND PASS PRETORIA EAST HOSPITAL DROP OFF AND LOAD, PASS WOODLANDS BOULEVARD, MOOIKLOOF, RIETFONTIEN, GROOTFONTEIN, TIERPOORT, PROCEED AND TURN LEFT INTO R25 TO BRONKHORSPRUIT, PROCEED AND TURN LEFT INTO M6(LYNWOOD ROAD) DROP OFF AND LOAD

RETURN BACK THE SAME ROUTE, DROP OFF AND LOAD.

7.1.1.2 DENNEBOOM/MAMELODI EAST TAXI RANK (Origin), BROOKLYN TAXI RANK (Destination) GPTSHMATA1925(1001MY1000L300052119)FROM DENNEBOOM/MAMELODI EAST TAXI RANK LOAD, PROCEED
AND JOIN MASAKHANE ROAD, PROCEED AND JOIN SIMON VER MOOTEN ROAD DROP OFF AND LOAD,
PROCEED AND TURN RIGHT INTO N4, TO PRETORIA, PROCEED AND TURN LEFT INTO GORDON ROAD DROP
OFF AND LOAD, PROCEED AND JOIN DUNCAN ROAD DROP OFF AND LOAD, PROCEED UPTO BROOKLYN
SHOPPING CENTRE TAXI RANK DROP OFF AND LOAD.

RETURN ROUTE:

FROM BROOKLYN SHOPPING CENTRE TAXI RANK LOAD, PROCEED INTO DUNCAN STREET, PROCEED AND TURN RIGHT INTO LYNWOOD ROAD DROP OFF AND LOAD, PROCEED AND TURN LEFT INTO LYNBURN ROAD DROP OFF AND LOAD, PROCEED TURN RIGHT INTO WATER MEYER STREET DROP OFF AND LOAD, PROCEED AND JOIN WATLOO ROAD, TURN LEFT INTO ZASM ROAD, PROCEED STRAIGHT INTO DENNEBOOM/MAMELODI EAST TAXI RANK.

7.1.1.3 DENNEBOOM/MAMELODI EAST TAXI RANK (Origin), CENTURION TAXI RANK (Destination) GPTSHMATA1926(1001MY1001KT00052120)FROM DENNEBOOM/MAMELODI EAST MAIN TAXI RANK, LOAD,
PROCEED INTO MASAKHANE ROAD, PROCEED INTO WATLOO ROAD, PROCEED INTO WATERMEYER ROAD,
PROCEED AND TURN RIGHT INTO N4 WEST, PROCEED ANDD TURN LEFT INTO N1 SOUTH, PROCEED AND
OFFRAMP LEFT INTO JOHN VOSTER DRIVE, PROCEED AND TURN RIGHT INTO LENCHEN AVENUE, TURN LEFT
INTO SOUTH STREET, TURN LEFT INTO CENTURION MAIN TAXI RANK, OFFLOAD AND LOAD.

RETURN TRIP

FROM CENTURION MAIN TAXI RANK, LOAD, TURN RIGHT INTO SOUTH STREET, PROCEED AND TURN RIGHT INTO HEUEEL STREET, PROCEED AND TURN LEFT INTO JOHN VOSTER DRIVE, PROCEED AND TURN LEFT INTO N1 NORTH, PROCEED AND TURN LEFT INTO N4 EAST, PROCEED AND TURN LEFT INTO WATERMEYER ROAD, PROCEED AINTO WATLOO ROAD, TURN LEFT INTO ZASM STREET, PROCEED AND TURN RIGHT INTO MASAKHANE ROAD, PROCEED AND ENTER DENNEBOOM STATION MAIN TAXI RANK, OFFLOAD AND LOAD,

7.1.1.3 DENNEBOOM/MAMELODI EAST TAXI RANK (Origin), MIDRAND/ALEXANDRA/SANDTON CITY (Destination) -GPTSHMATA1927(1001MY1001KO10052121)FROM DENNEBOOM/MAMELODI EAST MAIN TAXI RANK, LOAD, PROCEED INTO MASAKHANE ROAD, PROCEED INTO WATLOO ROAD, PROCEED STRAIGHT INTO WATERMEYER ROAD, PROCEED AND TURN RIGHT INTO N4 WEST, PROCEED AND TURN LEFT N1 SOUTH, PROCEED AND PASS CENTURION, PROCEED TURN LEFT INTO OLD JOHANNESBURG ROAD, PROCEED AND TURN RIGHT INTO BRAKFONTEIN ROAD, PROCEED AND TURN LEFT INTO OLD JOHANNESBURG ROAD, PROCEED AND TURN RIGHT INTO R562 WEST, TURN LEFT INTO NOORDWYK LEYER ROAD, PLROCEED AND TURN LEFT INTO VODACOM BOULEVARD, OFFLOAD ONLY, TURN BACK INTO BOULEVARD ROAD, PROCEED AND TURN LEFT INTO NOORDWYK LEYER ROAD, PROCEED AND TURN LEFT INTO NEW ROAD AVENUE. PROCEED AND TURN RIGHT INTO OLD PRETORIA MAIN ROAD, PROCEED AND TURN LEFT INTO SUID STREET, PROCEED INTO MIDRAND TAXI RANK, OFFLOAD ONLY, TURN RIGHT INTO SUID STREET, TURN LEFT INTO OLD PRETORIA MAIN ROAD, PROCEED AND TURN RIGHT INTO ALLENDALE ROAD, TURN LEFT MI SOUTH, PROCEED AND OFFRAMP LEFT INTO WOODMEAD ROAD, PROCEED AND TURN LEFT INTO WOODMEAD DRIVE, PROCEED AND TURN RIGHT INTO PRETORIA MAIN ROAD, PROCEED AND TURN LEFT INTO WATT AVENUE, PROCEED AND TURN LEFT INTO THIRD AVENUE, PROCEED INTO ALEXANDER MAIN TAXI RANK, OFFLOAD ONLY, PROCEED AND TURN RIGHT INTO THIRD AVENUE, PROCEED AND TURN LEFT INTO OLD PRETORIA MAIN ROAD, PROCEED AND TURN RIGHT INTO M85 (ARTRIGHT DRIVE), PROCEED AND TURN LEFT INTO KATHERINE AVENUE, TURN RIGHT SANDTON CITY MAIN TAXI RANK, OFFLOAD AND LOAD.

RETURN BACK USING SAME ROUTE.

7.1.1.3 DENNEBOOM/MAMELODI EAST TAXI RANK (Origin), HAMMANSKRAAL/KOPANONG MAIN TAXI RANK (Destination) - GPTSHMATA1928(1001MY1001N100052122)FROM DENNEBOOM STATION MAIN TAXI RANK, LOAD, TURN LEFT INTO TSAMAYA ROAD, PROCEED STRAIGHT INTO STORMVOEL STREET, PROCEED AND TURN RIGHT INTO N1 NORTH, PROCEED TURN LEFT AT WALLMANSTHAL OFF RAMP, TURN RIGHT INTO R101 NORTH, PROCEED AND CROSS DOUGLAS ROAD, PROCEED AND TURN LEFT INTO HAMMANSKRAAL/KOPANONG MAIN TAXI RANK.

FROM HAMMANSKRAAL KOPANONG MAIN TAXI RANK, LOAD, TURN RIGHT INTO HERMAN STREET, TURN RIGHT INTO R101, TURN LEFT TOWARDS WALLMANSTHAL ROAD, PROCEED AND TURN RIGHT INTO N1 SOUTH, PROCEED AND TURN LEFT INTO STORMVOEL/MAMELODI OFF RAMP, PROCEED AND TURN LEFT STORMVOEL ROAD, PROCEED AND TURN RIGHT INTO MASAKHANE ROAD, TURN RIGHT INTO ZASM STREET, PROCEE INTO DENNEBOOM MAIN TAXI RANK. OFFLOAD AND LOAD

7.1.1.3 DENNEBOOM/MAMELODI EAST TAXI RANK (Origin), WONDERBOOM STATION/WONDERPARK/ROSSLYN (Destination) - GPTSHMATA1931(1001MY1000N800052124)FROM DENNEBOOM/MAMELODI EAST TAXI RANK LOAD, INTO TSAMAYA ROAD PROCEED AND JOIN STORMVOEL PROCEED TURN RIGHT INTO N1 TO PIETERSBURG PROCEED TURN LEFT INTO ZAMBESI DRIVE PROCEED PASS KOLONADE, SINOVILLE PROCEED AND TURN RIGHT INTO LAVENDER ROAD, TURN LEFT INTO ONDERSTEPOORT ROAD TURN LEFT INTO M1 TO PRETORIA PROCEED UPTO WONDERBOOM STATION DROP OFF AND LOAD, TURN RIGHT INTO RACHEL DE BEER STREET PROCEED PASS THERESA PARK DROP OFF, PROCEED ON RACHEL DE BEER, PROCEED AND JOIN BRITS ROAD, CROSS OVER (R80) MABOPANE HIGHWAY TURN RIGHT INTO HEINRICH AVENUE TURN RIGHT INTO WONDERPARK SHOPPING CENTRE DROP OFF AND LOAD, FROM WONDERPARK SHOPPING CENTRE TURN LEFT INTO HEINRICH AVENUE TURN LEFT INTO R80 MABOPANE HIGHWAY PROCEED UNTIL AT ROSSLYN OFF RAMP TURN LEFT INTO BRITS ROAD PROCEED AND JOIN ROSSLYN ROAD INTO ROSSLYN SHOPPING CENTRE DROP OFF AND LOAD,

RETURN BACK SAME ROUTE TO WONDERBOOM STATION, TURN RIGHT INTO ONDERSTEPOORT ROAD PROCEED AND TURN RIGHT INTO LAVENDER ROAD PROCEED AND TURN LEFT INTO ZAMBESI ROAD PROCEED, PASS SINOVILLE, PASS KOLONADE PROCEED AND TURN RIGHT INTO N1 SOUTH PROCEED AND TURN LEFT INTO STORNVOEL / MAMELODI OFF RAMP PROCEED AND TURN LEFT STORMVOEL ROAD TURN RIGHT INTO MASAKHANE ROAD TURN RIGHT INTO ZASM STREET, TURN RIGHT INTO DENNEBOOM STATION DROP OFF.

7.1.1.3 DENNEBOOM/MAMELODI EAST TAXI RANK (Origin), WONDERBOOM STATION/WONDERPARK/ROSSLYN (Destination) - GPTSHMATA1931A1(1001MY1000N900052125)FROM DENNEBOOM/MAMELODI EAST TAXI RANK LOAD, INTO TSAMAYA ROAD PROCEED AND JOIN STORMVOEL PROCEED TURN RIGHT INTO N1 TO PIETERSBURG PROCEED TURN LEFT INTO ZAMBESI DRIVE PROCEED PASS KOLONADE, SINOVILLE PROCEED AND TURN RIGHT INTO LAVENDER ROAD, TURN LEFT INTO ONDERSTEPOORT, PROCEED AND PASS AKASIA, PROCEED AND JOIN BRITS ROAD PROCEED AND JOIN ROSSELYN ROAD, PROCEED STRAIGHT INTO ROSSLYN TAXI RANK DROP OFF AND LOAD.

RETURN BACK THE SAME ROUTE. DROP OFF AND LOAD.

7.1.1.3 DENNEBOOM/MAMELODI EAST TAXI RANK (Origin), TEMBISA OAKMOOR TAXI RANK (Destination) GPTSHMATA1932(1001MY1001MK10052126)FROM DENNEBOOM/MAMELODI EAST TAXI RANK LOAD, PROCEED
AND JOIN MASAKHANE ROAD, PROCEED AND JOIN WATLOO ROAD, PROCEED AND JOIN WATER MEYER
ROAD, TURN RIGHT INTO N4 WEST, PROCEED AND TURN LEFT INTO N1 SOUTH, PROCEED TURN LEFT INTO
JAN SMUTS OFF RAMP (R21) PROCEED AND TURN LEFT INTO OLIFANTSFONTEIN OFF RAMP, TURN RIGHT
OLD KEMPTON PARK ROAD DROP OFF, PROCEED STRAIGHT AND TURN LEFT INTO OLD KEMPTON PARK
DROP OFF ROAD, TURN RIGHT INTO TEMBISA SOUTH ROAD DROP OFF, PROCEED AND TURN LEFT INTO
BRIAN MAZIBUKO STREET DROP OFF, PROCEED STRAIGHT INTO TEMBISA OAKMOOR TAXI RANK DROP OFF
AND LOAD.

RETURN BACK THE SAME ROUTE.

7.1.1.3 DENNEBOOM STATION MAIN TAXI RANK (Origin), NELLMAPIUS\EXT1,2,3,4 (Destination) GPTSHMATA1916(1001MY1001PO00052312)FROM DENNEBOOM STATION MAIN TAXI RANK .TURN LEFT INTO
MASAKHANE ROAD,JOIN SIMON VERMOOTEN ROAD,DROP OFF AND LOAD,TURN LEFT INTO PRETORIA
ROAD,TURN LEFT INTO LOV DRIVE AVENUE INTO NELLMAPIUS. DROP OFF AND LOAD.

RETURN BACK THE SAME ROUTES.

7.1.1.3 DENNEBOOM/MAMELODI EAST TAXI RANK (Origin), Cullinan (Oak Ave & R513) (Destination) GPTSH(MATA)1930(1001QA1000Q210120460)FROM DENNEBOOM/ MAMELODI EAST TAXI RANK LOAD, TURN
RIGHT INTO TSAMAYA ROAD, PROCEED AND TURN LEFT INTO BAVIAAN ROAD, PROCEED AND RIGHT INTO
CULLINAN ROAD, PROCEED STRAIGHT INTO CULLINAN SHOPPING CENTRE DROP OFF AND LOAD, AND
RETURN BACK SAME ROUTE TO DENNEBOOM /MAMELODI EAST TAXI RANK.

1) AOGPGP0117970 2) AR MATUSSE 8109271314081 1

3) 34918 MOKATA STR, MAMELODI EAST, TSHWANE, 0122 MAMELODI AMALGAMATED TAXI ASSOCIATION

4) LGPGP0110758 Transfer of OL

5) 1 x 15 (Seating)

6)

Gazette Number: GPGTSHW 696 (12 Oct 2015)

7.1.) Proposed List of Routes

64

- 7.1.1.) Minibus taxi-type service
- 7.1.1.1. DENNEBOOM/MAMELODI EAST TAXI RANK (Origin), WATERKLOOF VIA HYPERAMA (INFORMALTAXI RANK) (Destination) GPTSHMATA1917(1001MY1205O400052097)FROM DENNEBOOM/MAMELODI EAST TAXI RANK LOAD, PROCEED INTO MASAKHANE ROAD, DROP OFF AND LOAD PROCEED AND JOIN WATLOO ROAD, DROP OFF AND LOAD, PROCEED AND JOIN WATER MEYER STREET, DROP OFF AND LOAD, TURN LEFT INTO GLENWOOD ROAD, DROP OFF AND LOAD PROCEED AND TURN RIGHT INTO INGERSOL ROAD DROP OFF AND LOAD, PROCEED AND JOIN LOIS AVENUE DROP OFF AND LOAD, PROCEED STRAIGHT AND TURN RIGHT INTO HYPERAMA SHOPPING CENTRE DROP OFF AND LOAD.

RETURN BACK THE SAME ROUTE TO DENNEBOOM/ MAMELODI EAST TAXI RANK DROP OFF AND LOAD.

7.1.1.2. DENNEBOOM/MAMELODI EAST TAXI RANK (Origin), WATERKLOOF VIA LYNWOOD ROAD (BROOKLYN SHOPPING CENTRE) (Destination) - GPTSHMATA1918(1001MY1205O400052098)FROM DENNEBOOM/MAMELODI EAST TAXI RANK LOAD, PROCEED INTO MASAKHANE ROAD, PROCEED AND JOIN WATLOO ROAD, PROCEED AND JOIN WATER MEYER ROAD DROP OFF AND LOAD, PROCEED AND JOIN LYNBURG STREET DROP OFF AND LOAD, PROCEED AND TURN LEFT INTO GLENWOOD ROAD DROP OFF AND LOAD, TURN RIGHT INTO LYNWOOD ROAD DROP OFF AND LOAD, PROCEED STRAIGHT AND TURN LEFT INTO DUNCAN ROAD DROP OFF AND LOAD, TURN LEFT INTO CROWN STREET DROP OFF AND LOAD, PROCEED AND TURN RIGHT INTO BROOKLYN SHOPPING CENTRE DROP OFF AND LOAD.

RETURN BACK THE SAME ROUTE, DROP OFF AND LOAD.

7.1.1.3. DENNEBOOM/MAMELODI EAST TAXI RANK (Origin), ERASMUS KLOOF TAXI RANK (Destination) GPTSHMATA1919(1001MY10011Q00052099)FROM DENNEBOOM/MAMELODI EAST TAXI RANK LOAD, PROCEED
INTO MASAKHANE ROAD, TURN LEFT INTO SIMON VER MOOTEN ROAD DROP OFF AND LOAD, PROCEED
STRAIGHT AND TURN LEFT INTO LYNWOOD ROAD DROP OFF AND LOAD, TURN RIGHT INTO HANS STRYDOM
ROAD DROP OFF AND LOAD, PROCEED AND TURN LEFT INTO DELFY STREET DROP OFF AND LOAD,
PROCEED AND TURN RIGHT INTO RUBEN STEIN ROAD DROP OFF AND LOAD, PROCEED STRAIGHT INTO
ERASMUS KLOOF TAXI RANK DROP OFF AND LOAD.

RETURN BACK THE SAME ROUTE, AND DROPPING OFF AND LOAD.

7.1.1.4. DENNEBOOM/MAMELODI EAST TAXI RANK (Origin), SILVERLAKE TEMORARY ALLOCATED TAXI RANK (Destination) - GPTSHMATA1920(1001MY1000MM00052112)FROM DENNEBOOM/MAMELODI EAST TAXI RANK LOAD, PROCEED AND JOIN MASAKHANE ROAD, PROCEED AND JOIN SIMON VER MOOTEN ROAD DROP OFF AND LOAD, PROCEED AND TURN LEFT INTO LYNWOOD ROAD DROP OFF AND LOAD, PROCEED AND PASS HANSDRIJDOM ROAD, PROCEED STRAIGHT INTO SILVERLAKE TEMPORARY ALLOCATED TAXI RANK DROP OFF AND LOAD.

RETURN

FROM SILVERLAKE TEMPORARY ALLOCATED TAXI RANK LOAD, PROCEED AND JOIN LYNWOOD ROAD, PROCEED STRAIGHT AND TURN RIGHT INTO SIMON VER MOOTEN ROAD DROP OFF AND LOAD, PROCEED AND JOIN ZASAM STREET DROP OFF AND LOAD, PROCEED AND TURN RIGHT INTO MASAKHANE ROAD, PROCEED INTO DENNEBOOM/MAMELODI EAST TAXI RANK.

7.1.1.5. DENNEBOOM/MAMELODI EAST TAXI RANK (Origin), SILVERLAKE TEMORARY ALLOCATED TAXI RANK (Destination) - GPTSHMATA1920A1(1001MY1000MM00052113)FROM DENNEBOOM/MAMELODI EAST TAXI RANK LOAD, PROCEED INTO MASAKHANE ROAD, PROCEED AND JOIN SIMON VER MOOTEN ROAD DROP OFF AND LOAD, PROCEED AND TURN LEFT INTO OLD PRETORIA ROAD DROP OFF AND LOAD, PROCEED AND TURN RIGHT INTO LIBERTAS ROAD DROP OFF AND LOAD, PROCEED AND TURN LEFT INTO STELLENBERG ROAD DROP OFF AND LOAD, PROCEED AND PASS HANSDRIJDOM ROAD, PROCEED INTO TRADE CENTRE DROP OFF AND LOAD.

RETURN BACK THE SAME ROUTE, DROP OFF AND LOAD.

7.1.1.6. DENNEBOOM/MAMELODI EAST TAXI RANK (Origin), CONSTANTIA PARK TEMPORARY ALLOCATED TAXI RANK (Destination) - GPTSHMATA1921(1001MY1205OE00052114)FROM DENNEBOOM/MAMELODI EAST TAXI RANK LOAD, PROCEED AND JOIN MASAKHANE ROAD, PROCEED AND JOIN SIMON VER MOOTEN ROAD DROP OFF AND LOAD, PROCEED AND TURN RIGHT INTO LYNWOOD ROAD DROP OFF AND LOAD, PROCEED AND TURN LEFT INTO GENERAL LOUIS BOTHA AVENUE DROP OFF AND LOAD, PROCEED STRAIGHT AND TURN LEFT INTO ATTER BURY ROAD DROP OFF AND LOAD, PROCEED TURN RIGHT INTO WINDSOR DRIVE DROP OFF AND LOAD, PROCEED AND TURN RIGHT INTO JAQUELINE STREET DROP OFF AND LOAD, PROCEED TURN LEFT INTO SERENE STREET DROP OFF AND LOAD, PROCEED AND TURN LEFT INTO ISIE SMUTS STREET DROP OFF AND LOAD, PROCEED AND TURN LEFT INTO DIVERNOY STREET DROP OFF AND LOAD, PROCEED

STRAIGHT INTO CONSTANTIA PARK TEMPORARY ALLOCATED TAXI RANK DROP OFF AND LOAD.

RETURN BACK THE SAME ROUTE, DROP OFF AND LOAD.

7.1.1.7. DENNEBOOM/MAMELODI EAST TAXI RANK (Origin), ELARDUSPARK VIA MORELETA PARK TEMPORARY ALLOCATED TAXI RANK (Destination) - GPTSHMATA1922(1001MY1205MT00052115)FROM DENNEBOOM/MAMELODI EAST TAXI RANK LOAD, PROCEED AND JOIN MASAKHANE ROAD, PROCEED AND JOIN WATLOO ROAD, PROCEED AND JOIN WATER MEYER STREET DROP OFF AND LOAD, PROCEED AND TURN RIGHT INTO CUSSONIA STREET DROP OFF AND LOAD, PROCEED AND TURN LEFT INTO MEIRING NAUDE STREET DROP OFF AND LOAD, PROCEED AND CROSS LYNWOOD ROAD, PROCEED STRAIGHT INTO N1 SOUTH, PROCEED STRIAGHT AND TURN LEFT INTO DELMAS OFF RAMP, TURN RIGHT INTO ELARDUS PARK SHOPPING CENTRE DROP OFF AND LOAD.

RETURN BACK THE SAME ROUTE, DROP OFF AND LOAD.

7.1.1.8. DENNEBOOM/MAMELODI EAST TAXI RANK (Origin), WOODLOANDS/MORELETA EAST TEMPORARY ALLOCATED TAXI RANK (Destination) - GPTSHMATA1923(1001MY1205MW00052116)FROM DENNEBOOM/MAMELODI EAST TAXI RANK LOAD, PROCEED AND JOIN MASAKHANE ROAD, TURN LEFT INTO SIMON VER MOOTEN ROAD DROP OFF AND LOAD, PROCEED AND TURN LEFT INTO OLD PRETORIA ROAD DROP OFF AND LOAD, PROCEED TURN RIGHT INTO LIBERTAS ROAD DROP OFF AND LOAD, PROCEED TURN LEFT INTO STELLENBERG AVENUE DROP OFF AND LOAD, PROCEED AND TURN RIGHT INTO HANS STRYDOM ROAD DROP OFF AND LOAD, PROCEED AND TURN LEFT INTO OLYMPUS DRIVE DROP OFF AND LOAD, PROCEED AND JOIN DEVILLE BOIS MARVIL DRIVE DROP OFF AND LOAD, PROCEED AND PASS WOOD LANDS BOULEVARD AND GOLF COURT DROP OFF AND LOAD, PROCEED STRAIGHT UPTO OLIVEWOOD CENTRE DROP OFF AND LOAD, PROCEED STRAIGHT UPTO DROP OFF AND LOAD.

RETURN BACK THE SAME ROUTE. DROP OFF AND LOAD.

7.1.1.9. DENNEBOOM/MAMELODI EAST TAXI RANK (Origin), ONBEKEND/WELBEKEND TEMPORARY ALLOCATED TAXI RANK (Destination) - GPTSHMATA1924(1001MY1205UD00052118)FROM DENNEBOOM/MAMELODI EAST TAXI RANK LOAD, PROCEED AND JOIN MASAKHANE ROAD, PROCEED AND JOIN SIMON VER MOOTEN ROAD DROP OFF AND LOAD, PROCEED AND TURN LEFT INTO LYWOOD ROAD DROP OFF AND LOAD, PROCEED AND TURN RIGHT INTO HANS STRYDOM ROAD DROP OFF AND LOAD, PROCEED AND TURN LEFT INTO GARSFONTEIN ROAD DROP OFF AND LOAD, PROCEED AND PASS PRETORIA EAST HOSPITAL DROP OFF AND LOAD, PASS WOODLANDS BOULEVARD, MOOIKLOOF, RIETFONTIEN, GROOTFONTEIN, TIERPOORT, PROCEED AND TURN LEFT INTO R25 TO BRONKHORSPRUIT, PROCEED AND TURN LEFT INTO M6(LYNWOOD ROAD) DROP OFF AND I OAD

RETURN BACK THE SAME ROUTE, DROP OFF AND LOAD.

7.1.1.1 DENNEBOOM/MAMELODI EAST TAXI RANK (Origin), BROOKLYN TAXI RANK (Destination) GPTSHMATA1925(1001MY1000L300052119)FROM DENNEBOOM/MAMELODI EAST TAXI RANK LOAD, PROCEED
AND JOIN MASAKHANE ROAD, PROCEED AND JOIN SIMON VER MOOTEN ROAD DROP OFF AND LOAD,
PROCEED AND TURN RIGHT INTO N4, TO PRETORIA, PROCEED AND TURN LEFT INTO GORDON ROAD DROP
OFF AND LOAD, PROCEED AND JOIN DUNCAN ROAD DROP OFF AND LOAD, PROCEED UPTO BROOKLYN
SHOPPING CENTRE TAXI RANK DROP OFF AND LOAD.

RETURN ROUTE:

FROM BROOKLYN SHOPPING CENTRE TAXI RANK LOAD, PROCEED INTO DUNCAN STREET, PROCEED AND TURN RIGHT INTO LYNWOOD ROAD DROP OFF AND LOAD, PROCEED AND TURN LEFT INTO LYNBURN ROAD DROP OFF AND LOAD, PROCEED TURN RIGHT INTO WATER MEYER STREET DROP OFF AND LOAD, PROCEED AND JOIN WATLOO ROAD, TURN LEFT INTO ZASM ROAD, PROCEED STRAIGHT INTO DENNEBOOM/MAMELODI EAST TAXI RANK.

7.1.1.1 DENNEBOOM/MAMELODI EAST TAXI RANK (Origin), CENTURION TAXI RANK (Destination) GPTSHMATA1926(1001MY1001KT00052120)FROM DENNEBOOM/MAMELODI EAST MAIN TAXI RANK, LOAD,
PROCEED INTO MASAKHANE ROAD, PROCEED INTO WATLOO ROAD, PROCEED INTO WATERMEYER ROAD,
PROCEED AND TURN RIGHT INTO N4 WEST, PROCEED ANDD TURN LEFT INTO N1 SOUTH, PROCEED AND
OFFRAMP LEFT INTO JOHN VOSTER DRIVE, PROCEED AND TURN RIGHT INTO LENCHEN AVENUE, TURN LEFT
INTO SOUTH STREET, TURN LEFT INTO CENTURION MAIN TAXI RANK, OFFLOAD AND LOAD.

RETURN TRIP.

FROM CENTURION MAIN TAXI RANK, LOAD, TURN RIGHT INTO SOUTH STREET, PROCEED AND TURN RIGHT INTO HEUEEL STREET, PROCEED AND TURN LEFT INTO JOHN VOSTER DRIVE, PROCEED AND TURN LEFT INTO N1 NORTH, PROCEED AND TURN LEFT INTO N4 EAST, PROCEED AND TURN LEFT INTO WATERMEYER ROAD, PROCEED AINTO WATLOO ROAD, TURN LEFT INTO ZASM STREET, PROCEED AND TURN RIGHT INTO

MASAKHANE ROAD. PROCEED AND ENTER DENNEBOOM STATION MAIN TAXI RANK, OFFLOAD AND LOAD.

7.1.1.1 DENNEBOOM/MAMELODI EAST TAXI RANK (Origin), MIDRAND/ALEXANDRA/SANDTON CITY (Destination) GPTSHMATA1927(1001MY1001KO10052121)FROM DENNEBOOM/MAMELODI EAST MAIN TAXI RANK. LOAD. PROCEED INTO MASAKHANE ROAD, PROCEED INTO WATLOO ROAD, PROCEED STRAIGHT INTO WATERMEYER ROAD, PROCEED AND TURN RIGHT INTO N4 WEST, PROCEED AND TURN LEFT N1 SOUTH, PROCEED AND PASS CENTURION, PROCEED TURN LEFT INTO OLD JOHANNESBURG ROAD, PROCEED AND TURN RIGHT INTO BRAKFONTEIN ROAD, PROCEED AND TURN LEFT INTO OLD JOHANNESBURG ROAD, PROCEED AND TURN RIGHT INTO R562 WEST, TURN LEFT INTO NOORDWYK LEYER ROAD, PLROCEED AND TURN LEFT INTO VODACOM BOULEVARD, OFFLOAD ONLY, TURN BACK INTO BOULEVARD ROAD, PROCEED AND TURN LEFT INTO NOORDWYK LEYER ROAD, PROCEED AND TURN LEFT INTO NEW ROAD AVENUE, PROCEED AND TURN RIGHT INTO OLD PRETORIA MAIN ROAD, PROCEED AND TURN LEFT INTO SUID STREET, PROCEED INTO MIDRAND TAXI RANK, OFFLOAD ONLY, TURN RIGHT INTO SUID STREET, TURN LEFT INTO OLD PRETORIA MAIN ROAD, PROCEED AND TURN RIGHT INTO ALLENDALE ROAD, TURN LEFT MI SOUTH, PROCEED AND OFFRAMP LEFT INTO WOODMEAD ROAD, PROCEED AND TURN LEFT INTO WOODMEAD DRIVE, PROCEED AND TURN RIGHT INTO PRETORIA MAIN ROAD, PROCEED AND TURN LEFT INTO WATT AVENUE, PROCEED AND TURN LEFT INTO THIRD AVENUE, PROCEED INTO ALEXANDER MAIN TAXI RANK, OFFLOAD ONLY, PROCEED AND TURN RIGHT INTO THIRD AVENUE, PROCEED AND TURN LEFT INTO OLD PRETORIA MAIN ROAD, PROCEED AND TURN RIGHT INTO M85 (ARTRIGHT DRIVE), PROCEED AND TURN LEFT INTO KATHERINE AVENUE, TURN RIGHT SANDTON CITY MAIN TAXI RANK, OFFLOAD AND LOAD.

RETURN BACK USING SAME ROUTE.

7.1.1.1 DENNEBOOM/MAMELODI EAST TAXI RANK (Origin), HAMMANSKRAAL/KOPANONG MAIN TAXI RANK (Destination) - GPTSHMATA1928(1001MY1001N100052122)FROM DENNEBOOM STATION MAIN TAXI RANK, LOAD, TURN LEFT INTO TSAMAYA ROAD, PROCEED STRAIGHT INTO STORMVOEL STREET, PROCEED AND TURN RIGHT INTO N1 NORTH, PROCEED TURN LEFT AT WALLMANSTHAL OFF RAMP, TURN RIGHT INTO R101 NORTH, PROCEED AND CROSS DOUGLAS ROAD, PROCEED AND TURN LEFT INTO HAMMANSKRAAL/KOPANONG MAIN TAXI RANK.

FROM HAMMANSKRAAL KOPANONG MAIN TAXI RANK, LOAD, TURN RIGHT INTO HERMAN STREET, TURN RIGHT INTO R101, TURN LEFT TOWARDS WALLMANSTHAL ROAD, PROCEED AND TURN RIGHT INTO N1 SOUTH, PROCEED AND TURN LEFT INTO STORMVOEL/MAMELODI OFF RAMP, PROCEED AND TURN LEFT STORMVOEL ROAD, PROCEED AND TURN RIGHT INTO MASAKHANE ROAD, TURN RIGHT INTO ZASM STREET, PROCEE INTO DENNEBOOM MAIN TAXI RANK. OFFLOAD AND LOAD

7.1.1.1 DENNEBOOM STATION MAIN TAXI RANK (Origin), EKANGALA TEMPORARY ALLOCATED TAXI RANK (Destination) - GPTSHMATA1929(1001MY1201D410052123)FROM DENNEBOOM STATION LOAD, TURN RIGHT INTO TSAMAYA ROAD, PROCEED AND TURN LEFT INTO BAVIAAN ROAD,PROCEED AND RIGHT INTO CULLINAN ROAD, PROCEED AND PASS CULLINAN SHOPPING CENTRE, PROCEED AND TURN LEFT INTO BRONKORSPRUIT ROAD, PROCEED AND TURN RIGHT INTO EKANGALA TAXI RANK, OFFLOAD AND LOAD.

RETURN SAME ROUTE

7.1.1.1 DENNEBOOM/MAMELODI EAST TAXI RANK (Origin), WONDERBOOM STATION/WONDERPARK/ROSSLYN (Destination) - GPTSHMATA1931(1001MY1000N800052124)FROM DENNEBOOM/MAMELODI EAST TAXI RANK LOAD, INTO TSAMAYA ROAD PROCEED AND JOIN STORMVOEL PROCEED TURN RIGHT INTO N1 TO PIETERSBURG PROCEED TURN LEFT INTO ZAMBESI DRIVE PROCEED PASS KOLONADE, SINOVILLE PROCEED AND TURN RIGHT INTO LAVENDER ROAD, TURN LEFT INTO ONDERSTEPOORT ROAD TURN LEFT INTO M1 TO PRETORIA PROCEED UPTO WONDERBOOM STATION DROP OFF AND LOAD, TURN RIGHT INTO RACHEL DE BEER STREET PROCEED PASS THERESA PARK DROP OFF, PROCEED ON RACHEL DE BEER, PROCEED AND JOIN BRITS ROAD, CROSS OVER (R80) MABOPANE HIGHWAY TURN RIGHT INTO HEINRICH AVENUE TURN RIGHT INTO WONDERPARK SHOPPING CENTRE DROP OFF AND LOAD, FROM WONDERPARK SHOPPING CENTRE TURN LEFT INTO HEINRICH AVENUE TURN LEFT INTO BRITS ROAD PROCEED AND TURN LEFT INTO R80 MABOPANE HIGHWAY PROCEED UNTIL AT ROSSLYN OFF RAMP TURN LEFT INTO BRITS ROAD PROCEED AND JOIN ROSSLYN ROAD INTO ROSSLYN SHOPPING CENTRE DROP OFF AND LOAD,

RETURN BACK SAME ROUTE TO WONDERBOOM STATION, TURN RIGHT INTO ONDERSTEPOORT ROAD PROCEED AND TURN RIGHT INTO LAVENDER ROAD PROCEED AND TURN LEFT INTO ZAMBESI ROAD PROCEED, PASS SINOVILLE, PASS KOLONADE PROCEED AND TURN RIGHT INTO N1 SOUTH PROCEED AND TURN LEFT INTO STORNVOEL / MAMELODI OFF RAMP PROCEED AND TURN LEFT STORMVOEL ROAD TURN RIGHT INTO MASAKHANE ROAD TURN RIGHT INTO ZASM STREET, TURN RIGHT INTO DENNEBOOM STATION DROP OFF

7.1.1.1 DENNEBOOM/MAMELODI EAST TAXI RANK (Origin), WONDERBOOM STATION/WONDERPARK/ROSSLYN (Destination) - GPTSHMATA1931A1(1001MY1000N900052125)FROM DENNEBOOM/MAMELODI EAST TAXI RANK LOAD, INTO TSAMAYA ROAD PROCEED AND JOIN STORMVOEL PROCEED TURN RIGHT INTO N1 TO PIETERSBURG PROCEED TURN LEFT INTO ZAMBESI DRIVE PROCEED PASS KOLONADE, SINOVILLE PROCEED AND TURN RIGHT INTO LAVENDER ROAD, TURN LEFT INTO ONDERSTEPOORT, PROCEED AND PASS AKASIA, PROCEED AND JOIN BRITS ROAD PROCEED AND JOIN ROSSELYN ROAD, PROCEED STRAIGHT INTO ROSSLYN TAXI RANK DROP OFF AND LOAD.

RETURN BACK THE SAME ROUTE. DROP OFF AND LOAD.

7.1.1.1 DENNEBOOM/MAMELODI EAST TAXI RANK (Origin), TEMBISA OAKMOOR TAXI RANK (Destination) GPTSHMATA1932(1001MY1001MK10052126)FROM DENNEBOOM/MAMELODI EAST TAXI RANK LOAD, PROCEED
AND JOIN MASAKHANE ROAD, PROCEED AND JOIN WATLOO ROAD, PROCEED AND JOIN WATER MEYER
ROAD, TURN RIGHT INTO N4 WEST, PROCEED AND TURN LEFT INTO N1 SOUTH, PROCEED TURN LEFT INTO
JAN SMUTS OFF RAMP (R21) PROCEED AND TURN LEFT INTO OLIFANTSFONTEIN OFF RAMP, TURN RIGHT
OLD KEMPTON PARK ROAD DROP OFF, PROCEED STRAIGHT AND TURN LEFT INTO OLD KEMPTON PARK
DROP OFF ROAD, TURN RIGHT INTO TEMBISA SOUTH ROAD DROP OFF, PROCEED AND TURN LEFT INTO
BRIAN MAZIBUKO STREET DROP OFF, PROCEED STRAIGHT INTO TEMBISA OAKMOOR TAXI RANK DROP OFF
AND LOAD.

RETURN BACK THE SAME ROUTE.

7.1.1.1 DENNEBOOM/MAMELODI EAST TAXI RANK (Origin), TEMBISA OAKMOOR TAXI RANK (Destination) GPTSHMATA1932A1(1001MY1001MK10052127)FROM DENNEBOOM/MAMELODI EAST TAXI RANK LOAD,
PROCEED AND JOIN MASAKHANE ROAD, PROCEED AND JOIN WATLOO ROAD, PROCEED AND JOIN WATER
MEYER ROAD, TURN RIGHT INTO N4 WEST, PROCEED AND TURN LEFT INTO N1 SOUTH, PROCEED TURN LEFT
INTO BOTHA AVENUE, DROP OFF AT IRENE STATION, PROCEED AND JOIN IRENE ROAD, PROCEED STRAIGHT
UNTIL AT OLIFANTS FONTEIN ROAD DROP OFF, PROCEED AND PASS TEMBISA HOSPITAL DROP OFF,
PROCEED AND JOIN BRIAN MAZIBUKO STREET, PROCEED STRAIGHT INTO TEMBISA OAKMOOR TAXI RANK
DROP OFF AND LOAD.

RETURN BACK THE SAME ROUTE.

7.1.1.1 DENNEBOOM STATION MAIN TAXI RANK (Origin), NELLMAPIUS\EXT1,2,3,4 (Destination) GPTSHMATA1916(1001MY1001PO00052312)FROM DENNEBOOM STATION MAIN TAXI RANK .TURN LEFT INTO
MASAKHANE ROAD,JOIN SIMON VERMOOTEN ROAD,DROP OFF AND LOAD,TURN LEFT INTO PRETORIA
ROAD,TURN LEFT INTO LOV DRIVE AVENUE INTO NELLMAPIUS. DROP OFF AND LOAD.

RETURN BACK THE SAME ROUTES.

7.1.1.2 DENNEBOOM STATION MAIN TAXI RANK (Origin), PRETORIA BLOED STREET MAIN TAXI RANK (Destination) - GPTSHMATA1901(1001MY1001OL00052037)FROM DENNEBOOM/MAMELODI EAST TAXI RANK, LOAD, TURN LEFT INTO TSAMAYA ROAD, PROCEED TO WATLOO ROAD, TURN RIGHT INTO OLD PRETORIA ROAD, PROCEED INTO CHURCH STREET, PROCEED AND TURN LEFT INTO PRINSLOO STREET, TURN RIGHT INTO PRETORIUS STREET, TURN RIGHT INTO VANDER WALT STREET, PROCEED AND TURN RIGHT INTO BLOED STREET TAXI RANK, OFFLOAD AND LOAD. OFFLOAD AND LOAD ALL THE WAY.

RETURN ROUTE:

FROM BLOED STREET MAIN TAXI RANK, LOAD, TURN RIGHT INTO PRINSLOO STREET, PROCEED AND TURN LEFT INTO VERMELEUN STREET, PROCEED INTO CHURCH STREET, PROCEED TO OLD PRETORIA ROAD, PROCEED AND TURN LEFT INTO WATLOO ROAD, TURN INTO ZASM STREET, TURN INTO MASAKHANE ROAD, PROCEED AND ENTER DENNEBOOM/ MAMELODI EAST TAXI RANK, OFFLOAD AND LOAD ALL THE WAY.

7.1.1.2 DENNEBOOM\MAMELODI MAIN TAXI RANK (Origin), PRETORIA CBD (Destination) GPTSHMATA1901A1(1001MY1001OL00052038)ALTERNATIVE 1.
FROM DENNEBOOM STATION MAIN TAXI RANK, PROCEED AND JOIN PRETORIUS STREET, COLBAYN,
PROCEED AND TURN LEFT INTO HEMILTON ROAD, TURN RIGHT IN EASLYN STREET, PROCEED TO
SUNNYSIDE, JOIN SKINNER STREET, TURN RIGHT VAN DER WALT STRET, PROCEED INTO BLOED STREET,
PROCEED TO BLOED STREET MAIN TAXI RANK, OFFLOAD ONLY,

RETURN ROUTE:

FROM BLOED STREET MAIN TAXI RANK, TURN RIGHT INTO BOOM STREET, TURN RIGHT INTO PRINSLOO STREET, LOAD, PROCEED AND TURN LEFT INTO SCHOEMAN STREET, PROCEED STRAIGHT INTO N4 EAST,

68

TURN LEFT INTO WATERMEYER STREET, PROCEED STRAIGHT INTO WATLOO ROAD, PROCEED AND TURN LEFT INTO ZASM STREET, PROCEED AND TURN RIGHT INTO MASAKHANE STREET, PROCEED AND ENTER DENNEBOOM STATION MAIN TAXI RANK. OFFLOAD AND LOAD.

7.1.1.2 DENNEBOOM STATION MAIN TAXI RANK (Origin), BOSMAN STATION TAXI RANK (Destination) GPTSHMATA1902(1001MY1001K100052041)FROM DENNEBOOM STATION MAIN TAXI RANK, LOAD, PROCEED
STRAIGHT INTO MASAKHANE ROAD, PROCEED STRAIGHT INTO WATLOO ROAD, PROCEED STRAIGHT INTO
WATERMEYER ROAD, PROCEED AND TURN RIGHT INTO N4 WEST, PROCEED STRAIGHT INTO PRETORIUS
STREET, PROCEED AND TURN LEFT INTO GORDON ROAD, LOAD AND OFFLOAD, PROCEED AND TURN RIGHT
INTO DUNCAN STREET, OFFLOAD ONLY, PROCEED AND TURN RIGHT INTO LYNWOOD ROAD, LOAD AND
OFFLOAD, PROCEED AND TURN RIGHT INTO PARK STREET, OFFLOAD, PROCEED AND TURN RIGHT INTO
STADIUM, PROCEED AND TURN LEFT INTO ANDRIES STREET OFFLOAD PROCEED AND TURN RIGHT INTO
BOSMAN STATION MAIN TAXI RANK, LOAD AND OFFLOAD.

RETURN USING SAME ROUTE:

7.1.1.2 DENNEBOOM/MAMELODI EAST TAXI RANK (Origin), MARABASTAD VIA GEZINA/SOUTPAN/CHAMBELIN (Destination) - GPTSHMATA1903(1001MY1001IF00052042)(A)
FROM DENNEBOOM TAXI RANK, LOAD, TURN LEFT INTO TSAMAYA ROAD, PROCEED TO STORMVEOL ROAD, PROCEED TO MICHAEL BRINK STREET, TURN LEFT INTO D.F. MALAN, TURN RIGHT INTO H.F VERWOED DRIVE, PROCEED AND TURN RIGHT INTO DR SALVAGE ROAD, PROCEED TURN LEFT INTO BLOED STREET, PROCEED TURN RIGHT INTO JERUSALEM STREET, PROCEED AND ENTER JERUSALEM TAXI RANK, OFFLOAD AND LOAD ALL THE WAY.

RETURN ROUTE:

FROM JERUSALEM TAXI RANK, LOAD, PROCEED TO BOOM STREET, PROCEED AND TURN LEFT INTO DR SALVAGE STREET, PROCEED AND TURN LEFT INTO VOORTREKKER ROAD, PROCEED TURN RIGHT INTO FREDERIKA STREET, PROCEED AND STURN RIGHT INTO FRATES STREET, PROCED AND TURN LEFT INTO MICHAEL BRIK, PROCEED TO STORMVOEL ROAD, PROCEED AND TURN RIGHT INTO MASAKHANE ROAD, PROCEED AND TURN RIGHT INTO ZASM STREET, TURN RIGHT INTO MASAKHANE STREET, PROCEED AND ENTER DENNEBOOM TAXI RANK, OFFLOAD AND LOAD ALL THE WAY.

7.1.1.2 DENNEBOOM/MAMELODI EAST TAXI RANK (Origin), MARABASTAD VIA GEZINA/SOUTPAN/CHAMBELIN (Destination) - GPTSHMATA1903A1(1001MY1001IF00052044)FROM DENNEBOOM TAXI RANK, LOAD, TURN LEFT INTO TSAMAYA ROAD, PROCEED TO STORMVOEL, PROCEED AND TURN LEFT INTO SOUTPAN ROAD, PROCEED TO BLOED STREET, OFFLOAD ONLY, TURN RIGHT INTO JERUSALEM STREET, PROCEED AND ENTER JERUSALEM TAXI RANK, OFFLOAD AND LOAD ALL THE WAY.

RETURN ROUTE:

FROM JERUSALEM TAXI RANK, LOAD, TURN RIGHT INTO BOOM STREET, PROCEED TO DR SALVAGE, PROCEED TO SOUTPAN ROAD, PROCEED AND TURN LEFT INTO SOUTPAN, PROCEED INTO MICHAEL BRINK, PROCEED TO STORMVOEL, PROCEED TO MASAKHANE ROAD, PROCEED AND TURN RIGHT INTO ZASM STREET, TURN RIGHT INTO MASAKHANE STREET, PROCEED AND ENTER DENNEBOOM TAXI RANK, OFFLOAD AND LOAD ALL THE WAY.

7.1.1.2 DENNEBOOM/MAMELODI EAST TAXI RANK (Origin), MARABASTAD VIA GEZINA/SOUTPAN/CHAMBELIN (Destination) - GPTSHMATA1903A2(1001MY1001IF00052045)FROM DENNEBOOM TAXI RANK, TURN RIGHT INTO TSAMAYA ROAD, PROCEED TO STORMVOEL ROAD, PROCEED TO MICHAEL BRINK, TURN LEFT INTO CHAMBERLIAN ROAD, PROCEED TURN RIGHT INTO SOUTPAN ROAD, PROCEED TO BLOED STREET, OFFLOAD ONLY, TURN RIGHT INTO JERUSALEM STREET, PROCEED AND ENTER JERUSALEM TAXI RANK, OFFLOAD AND LOAD ALL THE WAY.

RETURN ROUTE:

FROM JERUSALEM TAXI RANK, LOAD, TURN RIGHT INTO BOOM STREET, PROCEED TO DR SALVAGE, PROCEED TO SOUTPAN ROAD, PROCEED AND TURN LEFT INTO SOUTPAN, PROCEED TO STORMVOEL, PROCEED TO MASAKHANE ROAD, PROCEED AND TURN RIGHT INTO ZASM STREET, TURN RIGHT INTO MASAKHANE STREET, PROCEED AND ENTER DENNEBOOM TAXI RANK, OFFLOAD AND LOAD ALL THE WAY

7.1.1.2 DENNEBOOM/MAMELODI EAST TAXI RANK (Origin), MARABASTAD VIA GEZINA/SOUTPAN/CHAMBELIN (Destination) - GPTSHMATA1903A3(1001MY1001IF00052051)FROM MAMELODI EAST TAXI RANK, LOAD, TURN LEFT INTO TSAMAYA ROAD, TURN RIGHT INTO CROSS ROAD, PROCEED INTO LEDWABA STREET, PROCEED INTO SIBANDA STREET, TURN RIGHT INTO TSAMAYA ROAD, PASS DENNEBOOM TAXI RANK, PROCEED TO STORMVEOL ROAD, PROCEED TO MICHAEL BRINK STREET, TURN LEFT INTO D.F. MALAN, TURN RIGHT INTO H.F VERWOED DRIVE, PROCEED AND TURN RIGHT INTO DR SALVAGE ROAD, PROCEED TURN LEFT INTO BLOED STREET, PROCEED TURN RIGHT INTO JERUSALEM STREET, PROCEED AND ENTER JERUSALEM TAXI RANK, OFFLOAD AND LOAD ALL THE WAY.

RETURN ROUTE:

FROM JERUSALEM TAXI RANK, LOAD, PROCEED TO BOOM STREET, PROCEED AND TURN LEFT INTO DR SALVAGE STREET, PROCEED AND TURN LEFT INTO VOORTREKKER ROAD, PROCEED TURN RIGHT INTO FREDERIKA STREET, PROCEED AND TURN RIGHT INTO FRATES STREET, PROCEED AND TURN LEFT INTO MICHAEL BRINK, PROCEED TO STORMVOEL ROAD, PROCEED AND TURN RIGHT INTO MASAKHANE ROAD, PROCEED INTO TSAMAYA ROAD, TURN LEFT INTO SIBANDA STREET, TURN RIGHT INTO LEDWABA STREET, PROCEED INTO CROSS ROAD, PROCEED AND TURN LEFT INTO TSAMAYA ROAD, PROCEED AND ENTER MAMELODI EAST TAXI RANK, OFFLOAD AND ALL THE WAY.

7.1.1.2 DENNEBOOM/MAMELODI EAST TAXI RANK (Origin), MARABASTAD VIA GEZINA/SOUTPAN/CHAMBELIN (Destination) - GPTSHMATA1903A4(1001MY1001IF00052052)FROM MAMELODI EAST TAXI RANK, LOAD, TURN LEFT INTO TSAMAYA ROAD, TURN RIGHT INTO CROSS ROAD, PROCEED INTO LEDWABA STREET, PROCEED INTO SIBANDA STREET, TURN RIGHT INTO TSAMAYA ROAD, PASS DENNEBOOM TAXI RANK, PROCEED TO STORMVEOL ROAD, TURN LEFT INTO SOUTPAN ROAD, PROCEED TO DR SALVAGE ROAD, PROCEED STRAIGHT INTO BLOED STREET, OFFLOAD AND LOAD, PROCEED AND TURN RIGHT INTO JERUSALEM STREET, PROCEED AND ENTER MARABASTAD MAIN TAXI RANK, OFFLOAD AND LOAD.

RETURN USING SAME ROUTE

7.1.1.2 NELLMAPIUS TAXI RANK (Origin), MARABASTAD\JERUSELEM TAXI RANK (Destination) GPTSHMATA1904(1000PO1001IF00052069)FROM NELLMAPIUS TOWNSHIP MAIN TAXI RANK, LOAD, PROCEED
TO ALWYN STREET, TURN RIGHT INTO OLD PRETORIA STREET, TURN RIGHT INTO HANS STRYDOM, TURN
RIGHT INTO N4 WEST, PROCEED TO PRETORIUS STREET, PROCEED AND TURN RIGHT INTO BOSMAN
STREET, PROCEED TURN LEFT INTO BLOEDSTREET, PROCEED TURN RIGHT INTO JERUSALEM STREET,
PROCEED AND ENTER JERUSALEM TAXI RANK, OFFLOAD AND LOAD.

RETURN ROUTE:

FROM JERUSALEM TAXI RANK, LOAD, PROCEED TO BOOM STREET, PROCEED AND TURN RIGHTY INTO ANDRIES STREET, PROCEED AND TUR NLEFT INTO SCHOEMAN STREET, PROCEED TO N2 EAST, PROCEED, TURN HANS STRYDOM STREET, PROCEED AND TURN LEFT INTO OLD PRETORIA ROAD, PROCEED AND TURN ALWYN STREET, PROCEED AND ENTER NELLMAPIUS TOWN, OFFLAOD AND LOAD ALL THE WAY.

7.1.1.2 NELLMAPIUS MAIN TAXI RANK (Origin), PRINSLOO TEMPORARY ALLOCATED TAXI RANK (Destination) - GPTSHMATA1905(1000PN1000LT00052070)FROM NELLMAPIUS MAIN TAXI RANK, LOAD, PROCEED TO ALWYN STREET, TURN RIGHT INTO OLD PRETORIA ROAD, PROCEED TO CHURCH STREET, PROCEED AND TUR NLEFT IJNTO PRINSLOO STREET, TURN RIGHT INTO PRETORIA STREET, PROCEED AND TURN RIGHT INTO VANDERWALT STREET, PROCEED TO BLOED TAXI RANK, OFFLOAD, PROCEED AND TURN RIGHT INTO BOOM STREET, PROCEED INTO PRINSLOO STREET, AND ENTER PRINSLOO STREET TEMPORARY RANK, OFFLOAD AND LOAD ALL THE WAY.

RETURN ROUTE:

FROM PRINSLOO STREET TEMPORARY TAXI RANK, LOAD, PROCEED AND TURN LEFT INTO CHURCH STREET, PROCEED TO OLD PRETORIA ROAD, PROCEED AND TURN LEFT INTO ALWYN STREET, AND ENTER NELLMAPIUS TAXI RANK, OFFLOAD AND LOAD ALL THE WAY.

7.1.1.3 NELLMAPIUS MAIN TAXI RANK (Origin), BOSMAN STATION TAXI RANK (Destination) GPTSHMATA1906(1000PN10012J00052071)FROM NELLMAPIUS TAXI RANK, LOAD, PROCEED TO ALWYN
STREET, TURN LEFT INTO LESEDI STREET, PROCEED TO OLD PRETORIA ROAD, TURN LEFT INTO SIMON
VERMOTEN, PROCEED AND TURN RIGHT INTO N4, PROCEED TO PRETORIUS STREET, TURN LEFT INTO PAUL
KRUGER STREET,TURN RIGHT INTO SCHIDING STREET,PROCEED TO BOSMAN STATION, OFFLOAD,

RETURN BY TURNING RIGHT INTO JACOB MAREE STREET, TURN RIGHT INTO SCHOEMAN STREET, BACK INTO N4 EAST, PROCEED TURN LEFT INTO SIMON VERMOTEN, PROCEED AND TURN RIGHT INTO OLD PRETORIA ROAD, PROCEED AND ENTER NELLMAPIUS TAXI RANK, OFFLOAD AND LOAD ALL THE WAY.

7.1.1.3 NELLMAPIUS MAIN TAXI RANK (Origin), PRETORIA BLOED STREET MAIN TAXI RANK (Destination) - GPTSHMATA1907(1000PN1001OL00052072)FROM NELLMIPIUS TAXI RANK, LOAD, PROCEED INTO ALWYN STREET, TURN RIGHT INTO OLD PRETORIA ROAD, PROCEED AND TURN LEFT INTO WATERMEYER ROAD, PROCEED AND TURN RIGHT INTO N4 WEST, PROCEED TO PRETORIA STREET, PROCEED AND TURN RIGHT INTO BEATRICE STREET, PROCEEDAND TURN LEFT INTO DR SALVAGE ROAD, PROCEED TO BLOED STREET, OFFLOAD AND LOAD ALL THE WAY.

RETURN ROUTE:

FROM BLOED STREET, LOAD, TURN RIGHT INTO BOOM STREET, PROCEED AND TURN RIGHT INTO PRINSLOO

STREET, PROCEED AND TURN RIGHT INOT PRINSLOO STREET, PROCEED AND TURN LEFT INTO WATERMEYER ROAD, PROCEED AND TURN RIGHT INTO PRETORIA ROAD, PROCEED AND TURN LEFT INTO ALWYN STREET, PROCEED AND ENTER NELLMAPIUS TAXI RANK, OFFLOAD AND LOAD ALL THE WAY.

7.1.1.3 NELLMAPIUS MAIN TAXI RANK (Origin), PRETORIA BLOED STREET MAIN TAXI RANK (Destination) GPTSHMATA1907A1(1000PN1001OL00052073)FROM NELLMIPIUS TAXI RANK, LOAD, PROCEED ALWYN STREET,
TURN RIGHT INTO OLD PRETORIA ROAD, PROCEED TRURN RIGHT INTO SILVERTON OAKLAND ROAD,
PROCEED TO STORMVOEL ROAD, PROCEED TO MICHAEL BRINK ROAD, PROCEED AND TURN LEFT INTO H.F.
VERWOED DRIVE, PROCEED AND TURN RIGHT INTO DOCTOR SAVAGE ROAD, PROCEDD TO BLOED STREET
RANK OFFLOAD AND LOAD ALL THE WAY.

RETURN ROUTE:

FROM BLOED STREET TAXI RANK, TURN RIGHT INTO BOOM STREET, PROCEED TO DR SALVAGE ROAD, TURN LEFT INOT VOORTREKKER ROAD, PROCEED TURN RIGHT INTO FREDERIKA STREET, PROCEED AND TURN RIGHT INTO FRATES DRIVE, TURN LEFT INTO MICHAEL BRINK STREET, PROCEED TO STORMVOEL ROAD, PROCEED AND TURN RIGHT INTO SILVERTON AUCKLAND ROAD, PROCEED AND TURN RIGHT INTO PRETORIA ROAD, PROCEED AND TURN LEFT INTO ALWYN ROAD, PROCEED AND ENTER NELLMAPIUS TAXI RANK, OFFLOAD AND LOAD ALL THE WAY.

7.1.1.3 DENNEBOOM STATION MAIN TAXI RANK (Origin), BUFFERZONE/IKAGENG/PHOMOLONG/MAMELODI EXTENSION 6 TEMPORARY ALLOCATED TAXI RANK (Destination) - GPTSHMATA1908(1001MY1000GX00052074)FROM DENNEBOOM STATION MAIN TAXI RANK, LOAD, TURN RIGHT INTO TSAMAYA ROAD PROCEED INTO SERAPENG STREET, PASS MAMELODI DAY HOSPITAL PROCEED ,TURN LEFT INTO MOTIMALENYORA STREET, DROP OFF AND LOAD,PROCEED AND TURN RIGHT INTO POLOMETSI STREET, DROP OFF AND LOAD,TURN RIGHT INTO MOLOKOLOKO STREET DROP OFF AND LOAD, PROCEED TURN RIGHT INTO HINTER LAND DRIVE,PROCEED AND PASS HANS STRYDOM ROAD, DROP OFF AND LOAD,PROCEED AND CHANGE INTO MOHWELERENG STREET PROCEED UP TO HANS STRYDOM ROAD DROP OFF AND LOAD.

RETURN BACK USING THE SAME ROUTES LOAD.

7.1.1.3 DENNEBOOM STATION MAIN TAXI RANK (Origin), SHELL GARAGE\PHOMOLONG\EXT 6 TEMPORARY ALLOCATED TAXI RANK (Destination) - GPTSHMATA1909(1001MY1000GX00052075)FROM DENNEBOOM STATION MAIN TAXI RANK, LOAD, TURN RIGHT INTO TSAMAYA ROAD PROCEED AND TURN RIGHT INTO HINTER LAND DRIVE PROCEED AND PASS HANS STRYDOM ROAD, DROP OFF AND LOAD, PROCEED AND CHANGE INTO MOHWELERENG STREET PROCEED UP TO HANS STRYDOM ROAD DROP OFF AND LOAD.

RETURN1:

FROM MAHWELERENG TURN LEFT INTO HANS STRYDOM ROAD, PROCEED TURN RIGHT INTO HINTER LAND DRIVE, PROCEED TURN LEFT INTO TSAMAYA ROAD PROCEED TURN LEFT INTO DENNEBOOM MAIN TAXI RANK, DROP OFF AND LOAD.

- 7.1.1.3 DENNEBOOM STATION MAIN TAXI RANK (Origin), LION BRIDGE\MOTIMALENYORA\EXT 4 TEMPORARY ALLOCATED TAXI RANK (Destination) GPTSHMATA1910(1001MY1001MY00052076)FROM DENNEBOOM STATION MAIN TAXI RANK .TURN RIGHT INTO TSAMAYA ROAD PROCEED AND TURN RIGHT INTO PHIRI STREET PROCEED TURN LEFT INTO HINTER LAND DRIVE PROCEED AND TURN LEFT INTO BROADWAY DRIVE ,PROCEED AND JOIN PHATUDI STREET,PROCEED TURN LEFT INTO TSAMAYA ROAD ,PROCEED NAD TURN LEFT INTO THE DENNEBOOM MAIN TAXI RANK.DROP OFF AND LOAD.
- 7.1.1.3 DENNEBOOM STATION MAIN TAXI RANK (Origin), PHASE 5\RDP\LUSAKA\EXT11\EXT 5 TEMPORARY ALLOACTED TAXI RANK (Destination) GPTSHMATA1911(1001MY1205RN00052079)FROM DENNEBOOM STATION MAIN TAXI RANK .TURN RIGHT INTO TSAMAYA ROAD PROCEED AND TURN RIGHT INTO SHILOBANE STREET DROP OFF AND LOAD, PROCEED TURN LEFT INTO HANS STRYDOM ROAD, PROCEED AND TURN RIGHT INTO HECTOR PIETERSON DRIVE DROP OFF AND LOAD.

RETURN BACK USING THE SAME ROUTES.

7.1.1.3 DENNEBOOM STATION MAIN TAXI RANK (Origin), MAHUBE\EXT10\EXT17 TEMPORARY ALLOCATED TAXI RANK (Destination) - GPTSHMATA1912(1001MY1000NP00052081)FROM DENNEBOOM STATION MAIN TAXI RANK .TURN RIGHT INTO TSAMAYA ROAD PROCEED AND TURN RIGHT INTO MALULEKE STREET, JOIN HANS STRYDOM, TURN LEFT IN TSAMAYA ROAD PROCEED AND TURN LEFT INTO DENNEBOOM STATION MAIN TAXI RANK.

7.1.1.3 DENNEBOOM STATION MAIN TAXI RANK (Origin), SANDS\MASEKO TEMPORARY ALLOCATED TAXI RANK (Destination) - GPTSHMATA1913(1001MY138EEQ00052086)FROM DENNEBOOM STATION MAIN TAXI RANK .TURN RIGHT INTO TSAMAYA ROAD PROCEED AND TURN LEFT INTO DR REBEIRO DRIVE, TURN RIGHT INTO SHABANGU STREET, AND PROCEED PASS MASEKO SHOPPING CENTRE, PROCEED AND JOIN TSOMO STREET, TURN LEFT INTO SIBANDA STREET, DROP OFF AND LOAD PROCEED TO WATERKLOOF STREET.THEN JOIN TSAMAYA ROAD, DROP OFF AND LOAD, THE PROCEED TO DENNEBOOM STATION MAIN TAXI RANK.

RETURN BACK USING THE SAME ROUTES.

7.1.1.3 DENNEBOOM STATION MAIN TAXI RANK (Origin), SANDS\KUBONE TEMPORARY ALLOCATED TAXI RANK (Destination) - GPTSHMATA1914(1001MY138AP600052094)FROM DENNEBOOM STATION MAIN TAXI RANK .TURN LEFT INTO TSAMAYA ROAD ,TURN RIGHT INTO MAKHUBELA STREET,DROP OFF AND LOAD ,JOIN KUBONE STREET,PROCEED INTO H.M PITJE STREET,TURN LEFT INTO TSOMO STREET DROP OFF AND LOAD,PROCEED TO BALEBOGENG CENTRE,DROP OFF AND LOAD.

RETURN BACK USING THE SAME ROUTES.

7.1.1.4 DENNEBOOM STATION MAIN TAXI RANK (Origin), NEW ROAD\B3 TEMPORARY ALLOCATED TAXI RANK (Destination) - GPTSHMATA1915(1001MY13743Y00052095)FROM DENNEBOOM STATION MAIN TAXI RANK LOAD, TURN LEFT INTO TSAMAYA ROAD ,TURN RIGHT INTO MAKHUBELA STREET, DROP OFF AND LOAD,TURN LEFT INTO SHABANGU STREET, DROP OFF AND LOAD, TURN RIGHT INTO SIBANDA STREET, DROP OFF AND LOAD, PROCEED AND TURN RIGHT INTO MASEHLE STREET, DROP OFF AND LOAD, TURN RIGHT INTO KUBONE STREET, DROP OFF AND LOAD,

RETURN

FROM KUBONE STREET, PROCEED INTO MAKHUBELA STREET, DROP OFF AND LOAD, PROCEED AND TURN LEFT INTO TSAMAYA ROAD, DROP OFF AND LOAD, TURN RIGHT INTO DENNEBOOM STATION MAIN TAXI RANK.DROP OFF AND LOAD.

1) AOGPGP0117984 2) MS Raoleka 6303105080081

ı

3) 3886 Zone 10, Letlhabile, Letlhabile, 0264 Ga-Rankuwa United Taxi Association

4) not available New OL

5) 1 x 22 (Seating)

Gazette Number: GPGTSHW 696 (12 Oct 2015)

7.1.) Proposed List of Routes

7.1.1.) Minibus taxi-type service

- 7.1.1.1. Ga-Rankuwa Zone1 (Ga Rankuwa) (Origin), Soshanguve (Northern Pretoria) (Destination) GPTSH(GUTA)4006(12062012055T00202094)GARANKUWA TAXI RANK TO SOSHANGUVE:FROM GARANKUWA
 TAXI RANK AND GEORGE MUKHARI HOSPITAL LOAD AND TURN LEFT PASS MEDUNSA AND MEDUNSA
 STATION.PROCEED AND TURN LEFT INTO (M17) DROP OFF/LOAD.PROCEED INTO EXTENSION 10 AND 11
 DROP OFF/LOAD. PROCEED INTO T.T EXTENSION DROP OFF/LOAD. PROCEED INTO SOSHANGUVE EXT UU
 AND WW DROP OFF/LOAD. PROCEED TURN LEFT INTO BUITEKANT ROAD (LEBALENG) DROP OFF/LOAD
 PROCEED, TURN LEFT INTO SOSHANGUVE BLUE MAIN TAXI RANK DROP OFF/LOAD TURN BACK SAME ROUTE
 TO GARANKUWA TAXI RANK AND GEORGE MUKHARI HOSPITAL.
- 7.1.1.2. GA-RANKUWA MAIN TAXI RANK (Origin), Bloed Street Taxi Rank(Pretoria) (Destination) GPTSH(GUTA)4013(10021A10010O00202146)From Ga-rankuwa taxi rank to Pretoria Bloed Street Taxi rank via Rosslyn, Orchards, Chantelle, WonderPark, Tereza Park, PTA North, Wonderboom, Park town, DF Malan, Capital Park, Paul Kruger St, Andries St, Vermeulen St, Du Toit St, Bloed Street Taxi Rank and Back.
- 7.1.1.3. Ga-Rankuwa Taxi Rank(Ga-Rankuwa) (Origin), Van Der Waldt & Bloed (Van Der Waldt & Bloed) (Destination) GPTSH(GUTA)4014(1000ZJ1000LF00202147)From Ga-Rankuwa taxi Rank to Pretoria Taxi Rank (Van der Walt Street) via Rosslyn, Orchards, WonderPark via R80, VanderHoff St, Marabastad to Pretoria Taxi Rank-Van Der Walt Street and return.ALTERNATIVE 1. From Ga-Rankuwa taxi Rank through Klersroord, Wonderboom, D.F. Malan drive, Boom Street, Schubart street, Paul Kruger, Andries street, into Vermeulen Street, Beatrix Street, Du Toit street into Bloed Street to Bloede Street Taxi Rank and Back.
- 7.1.1.4. Ga-Rankuwa NU (Brits Rural) (Origin), Mafikeng Taxi Rank (Destination) GPTSH(GUTA)4001(1201FP6000YX10152885)FROM GA-RANKUWA TAXI RANK TURN LEFT INTO PILANE STREET.
 PROCEED STRAIHGT AND TURN LEFT INTO KGWARE ROAD (M21), TURN RIGHT INTO (OLD N4) ROAD,
 PROCEED TO SPOORWEG R566,TURN RIGHT HERWOED(R511),TURN LEFT PIENAAR STREET,TURN LEFT
 DEWITS STREET INTO BRITS TAXI RANK OFFLOAD/LOAD BACK INTO RUGTER STREET, TURN RIGHT INTO(N4)

PROCEEDTHROUGH SHELL ULTRA CITY MARIKANA TOLL PLAZA OFF RAMP(R30), NELSON MANDELA DRIVE, TURN RIGHT BOSCH STREET, PROCEED TURN LEFT. PRESS MBEKI STREET STRAIGHT INTO RUSTERNBURG TAXI RANK OFFLOAD /LOAD AND BACK INTO WATSONIA STREET, BACK INTO RUSTERNBURG KLOOF(N4), PROCEED STRAIGHT MOGWASE (R566)HIGHWAY LOST CITY (R566) PROCEED STRAIGHT INTO SWARTRUGENS (N4), TURN INTO (R509) PROCEED STRAIGHT TO TAXI RANK OFFLOAD, PROCEED STRAIGHT INTO (N4) HIGHWAY MAIN STREET TO MAFIKENG TURN LEFT GERRIT MARITS, TURN LEFT TO SHIPPART STREET (R49) TURN RIGHT INTO RISSIK STREET INTO MAFIKENG TAXI RANK AND RETURN THE SAME THE SAME ROUTE.

- 7.1.1.5. Ga-Rankuwa NU (Brits Rural) (Origin), Mafikeng Taxi Rank (Destination) -GPTSH(GUTA)4001A1(1201FP6000YX10152886)FROM GARANKUWA TAXI RANK THROUGH PILANE STREET TURN LEFT KGWARE ROAD ,JUMP OLD (N4) HIGHWAY ,DE WILD (R566) ROAD PROCEED STRAIGHT BRITS (R512) ROAD PROCEED STRAIGHT MARIKANA TOLL PLAZA ,PROCEED STRAIGHT RUSTERNBURG (R513) TURN LEFT KOSTER ROAD (R52) PROCEED STRAIGHT LICHTENBURG(R503) TURN RIGHT RISSIK STREET TURN RIGHT GERRIT MARITS(R18) DRIVE PROCEED STRAIGHT TURN LEFT ROOIGROUND (ITSOSENG)DRIVE TURN RIGHT BAKERVILLE (505) ROAD TURN RIGHT INTO SHIPPORT (R49) TURN LEFT INTO SLURRY ROAD INTO MAFIKENG TAXI RANK OFFLOAD/LOAD BACK INTO MOFOLO STREET LEFT INTO VALLEY STRAIGHT PROCEED TO MMABATHO TAXI RANK OFFLOAD/LOAD RETURN THE SAME ROUTE.
- 7.1.1.6. Ga-Rankuwa NU (Brits Rural) (Origin), Rustenburg Taxi Rank(Rustenburg) (Destination) -GPTSH(GUTA)4002(1201FP6000YJ10152887)FROM GARANKUWA TAXI RANK TURN LEFT INTO PILANE STREET TURN LEFT INTO KGWARI ROAD (M21),TURN RIGHT INTO DE WILD (R566) ROAD PROCEED STRAIGHT BOKFONTEIN STREET TURN LEFT (R30) ROAD TURN RIGHT INTO (N4) FREEWAY NEXT TO SHELL GARAGE POROCEED STRAIGHT MOOI NOOI TOLL PLAZA,PROCEED INTO (N4) HIGHWAY INTO (R30) ROAD TURN LEFT ENGINE GARAGE ,LEFT INTO NELSON MANDELA DRIVE, STRAIGHT BETWEEN TWO BP GARAGE TURN LEFT,INTO MALAN STREET LEFT INTO RUSTERNBURG TAXI RANK OFFLOAD/LOAD AND RETURN THE SAME ROUTE.
- 7.1.1.7. Ga-Rankuwa NU (Brits Rural) (Origin), Rustenburg Taxi Rank(Rustenburg) (Destination) GPTSH(GUTA)4002A1(1201FP6000YJ10152888)FROM GARANKUWA TAXI RANK MOLOTLE STREET TURN LEFT
 PILANE STREET,TURN LEFT INTO KWARI ROAD(M21) PROCEED UP TO SKIETFONTEIN BUTCHERY TURN
 RIGHT INTO SILKAATSNEK STREET TURN LEFT XANADU ROAD(R512) PELINDABA TOLL PLAZA
 BROEDESTROOM ROAD(R512) TURN LEFT INTO (R512) TUNNEL PROCEED STRAIGHT NEXT TO IFAFA MALL
 TURN LEFT ECO-PARK STREET TURN RIGHT WESTLAKE STREET PROCEED STRAIGHT INTO
 RIETFONTEIN(CHARLES STREET) TURN RIGHT INTO BYEKOS STREET (R514) BEETHOVEN STREET (R511)
 TURN LEFT RUSTERNBURG ROAD THEN INTO SCOTT STREET HAKUNA MATATA TUNNEL NEXT TO ENGINE
 GARAGE PROCEED STRAIGHT(R512) ROAD TYHEN INTO MOOI NOOI ROAD(R104),BUFFELSFONTEIN STREET
 INTO MAJAKANENI STREET STRAIGHT INTO ELANDSDRIF ROAD (R104) AND PROCEED ALONG (R104) INTO
 (N4) FREEWAY OFFRAMP.TURN INTO VALENCIA STREET(R24) TURN RIGHT WATERVAL ROAD (R30) TURN
 LEFT MOLEM STREET INTO NELSON MANDELA DRIVE TURN RIGHT MALAN STREET LEFT INTO
 RUSTERNBURG TAXI RANK OFFLOAD/LOAD RETURN THE SAME ROUTE.
- 7.1.1.8. Ga-Rankuwa NU (Brits Rural) (Origin), Brits Taxi Rank (Destination) GPTSH(GUTA)4004(1201FP1000Z800152889)FROM GOERGE MUKHARI HOSPITAL TAXI RANK LOAD, TURN RIGHT INTO PILANE STREET AND LEFT PROCEED STRAIGHT AND TURN LEFT INTO KGWARE ROAD PROCEED AND TURN RIGHT INTO (R566) PROCEED STRAIGHT INTO INDUSTRIAL SITE TURN RIGHT INTO KROKODIL DRIFT AVENUE PROCEED AND TURN RIGHT INTO PIET-PRETORIUS STREET PROCEED AND TURN LEFT INTO TARF STREET PROCEED AND TURN LEFT INTO MARTHINUS RUS STREET DROP OFF PROCEED TURN RIGHT INTO BRITS HENDRICK VERWOED AVENUE PROCEED STRAIGHT AND TURN RIGHT INTO BRITS MAIN TAXI RANK DROP OFF GO BACK AND JOIN CROCODILE, TURN RIGHT PROCEED, TURN LEFT INTO PIENAAR STREET BRITS C.B.D DROP OFF PROCEED AND TURN LEFT INTO BEHRENSSTREET PROCEED TURN RIGHT INTO BEHRENS GARAGE ,TAXI RANK DROP OFF/LOAD TURN RIGHT INTO BEHRENS STREET TURN LEFT INTO RAILWAY STREET PROCEED AND TURN RIGHT INTO RAILWAY STREET PROCEED AND TURN RIGHT INTO RAILWAY LINE, TURN LEFT INTO CROCODILE STREET PROCEED, ROBOT TURN RIGHT INTO HENDRIK VERWOED AVENUE GO BACK TO GARANKUWA USING THE SAME ROUTE.
- 7.1.1.9. Ga-Rankuwa NU (Brits Rural) (Origin), Mabopane railway Station Taxi Rank(Brits) (Destination) GPTSH(GUTA)4005(1201FP1000ZC00152890)FROM GARANKUWA TAXI RANK, LOAD, TURN LEFT INTO MOLOTLEGI STREET, TURN RIGHT INTO GARANKUWA SHOPPING COMPLEX. DROPOFF/LOAD, TURN INTO Various ZONES (1,2,3,4,5,6,7,8,15RDP,16 & 20) TURN BACK INTO MOLOTLEGI STREET PROCEED AND TURN RIGHT INTO LUCAS MANGOPE DRIVE (M21) DROP OFF/LOAD PROCEED THROUGH TSUNAMI VILLAGE.DROP OFF/LOAD PROCEED INTO UNIT 17 DROP OFF/LOAD PROCEED INTO GARANKUWA INDUSTRIAL SITE DOP OFF/LOAD.PROCEED INTO HEBRON DROP OFF/LOAD PROCEED INTO ODI HOSPITAL DROP OFF/LOAD. PROCEED STRAIGHT WITH ODINBURG ROAD, PROCEED TO KLIPGAT TAXI RAK OFFLOAD, BACK TO ODINBURG ROAD TURN LEFT TO ODI PRESON STREET, TURN BACK INTO LUCAS MANGOPE DRIVE PROCEED INTO MORULA SUN DROP OFF/LOAD,PROCEED INTO MABOPANE TOWNSHIP DROP OFF/LOAD PROCEED TURN LEFT INTO LUCAS MANGOPE ROAD DROP OFF/LOAD PROCEED TO LEBANON STREET. TURN RIGHT INTO NGAKA MASEKO HIGH SCHOOL, DROP OFF/LOAD PROCEED TURN RIGHT MATHLENG STREET ,DROP

OFF/LOAD PROCEED INTO SIAMISANG PRIMARY SCHOOL DROP OFF/LOAD. PROCEED AND TURN RIGHT AND LEFT DROP OFF/LOAD PROCEED INTO MABOPANE SHOPPING COMPLEX DROP OFF. PROCEED AND TURN RIGHT INTO MABOPANE STATION TAXI RANK.DROP OFF/LOAD TURN BACK THE SAME ROUTE TO GARANKUWA.

- 7.1.1.1 Ga-Rankuwa NU (Brits Rural) (Origin), BLOED STREET TAXI RANK (Destination) GPTSH(GUTA)4007(1201FP10010510152891)FROM GARANKUWA HOSPITAL TAXI RANK INTO PILANE PILANE
 STREET,TURN RIGHT INTO MOLOTLEGI,TURN RIGHT INTO(R566)ROSSLYN ROAD PROCEED STRAIGHT,TURN
 RIGHT INTO DOREEN ROAD(M20) SPAR COMPLEX.TURN LEFT TO DAAN DE WET NEL DRIVE INTO FIRST
 STREET TO PRETORIA NORTH INTO GERRIT MARITZ, TURN RIGHT KOOS DE LANEY DROP OFF/LOAD TURN
 LEFT PRESIDENT STEYN,TURN RIGHT TO RACHEL DE BEER STREET DROP OFF/LOAD,PAUL KRUGER TO
 WONDERBOOM DROP OFF/LOAD, DF MALAN(M1) DRIVE.TURN LEFT TO LAVENDER DRIVE,MAKRO TO LOUIS
 TRIECHARTT STREET, TO FRED NICHOLSON STREET, FRANCINAHSTREET, VOORTREKKER STREET,
 Y-JUNCTION,HF VERWOED STREET TO VOORTREKKER STREET(M5), DR SAVAGE STREET,SOUTPANSBERG
 STREET,BOOM STREET DROP OFF/LOAD AND TURN RIGHT INTO PRINSLOO STREET,TURN LEFT TO VAN DER
 WALDT STREET AND TO BLOED STREET TAXI RANK.
- 7.1.1.1 Ga-Rankuwa NU (Brits Rural) (Origin), Mothutlung Taxi Rank(Brits) (Destination) GPTSH(GUTA)4003(1201FP10010C00152892)FROM GARANKUWA OK TAXI RANK,LOAD,TURN RIGHT AND LEFT
 INTO KGWARE ROAD PROCEED STRAIGHT INTO ZONE 16,JEALOUS DOWN TURN RIGHT PROCEED-STRAIGHT
 INTO MMAKAU DROP OFF AND LOAD,PROCEED STRAIGHT TO MOUMONG DROP OFF/LOAD TURN RIGHT INTO
 MOTHUTLUNG DROPOFF/LOAD,PROCEED TO ENGEN GARAGE TURN LEFT DROP OFF/LOAD. PROCEED
 STRAIGHT AND TURN RIGHT DROP OFF/LOAD,PROCEED STRAIGHT TO STOP SIGN,TURN RIGHT DROP
 OFF/LOAD.PROCEED STRAIGHT BACK TO GARANKUWA SAME ROUTE.
- 1) AOGPGP0117997 2) TT Ngobeni 6507235515085
- 3) 3517 ROLIHLAHLA STREET, SLOVOVILLE, TSHWANE, 0190 MABOPANE WINTERVELDT KLIPGAT TAXI ASSOCIATION

- 4) LGPGP0167904 Transfer of OL
 - Gazette Number: GPGTSHW 696 (12 Oct 2015)

6)

- 7.1.) Proposed List of Routes
- 7.1.1.) Minibus taxi-type service
- 7.1.1.1. MABOPANE STATION TAXI RANK (Origin), BLOED STREET TAXI RANK (Destination) GPTSH(MAWIKTA)4501(1001QI1001O500152753)Mabopane railway Station Taxi Rank(Brits) Bloed Street Taxi
 Rank(Pretoria) From various parts of Winterveldt and Mabopane through Sun valley,M17 into Ruth First into R80
 Mabopane Highway joinWellen street,Claremont street to Moot street, DF Malan street,Schubart street,Vermuelen
 street.DU Toit street,Beatrix street,Bloed street to Bloed street taxi rank and back.

5) 1 x 9 (Seating)

ALTERNATIVE 1

From Mabopane to Pretoria through Sun valley,M17 into Ruth First join Bremmer street into Wellen street connecting Claremont street to Moot street,DF Malan street into Bloed street to Bloed street Taxi Rank and back.

ALTERNATIVE 2

From mabopane through onderstepoort Pretoria north into DF Malan, Boom street, andries street, du toit street into bloed street to bloed street taxi rank.

ALTERNATIVE 3

From Mabopane through onderstepoort into DF Malan,Boom street, paul kruger street,andries street,du doit street into bloed street taxi rank and back.

ALTERNATIVE 4

Mabopane railway station taxi rank through M17,Ruth First turn right into mabopane highway,turn left into N4 through N1 turn left into Atterbury turn left Menlyn Shopping Centre.

From Mabopane railway station rank through Sun valley,M17 Ruth first turn right to mabopane highway,turn left into Witbank highway N4,N1 turn into lyn east turn off into Stormvoel street,Denneboom railway station to mamelodi and back.

7.1.1.2. MABOPANE STATION MAIN TAXI RANK (Origin), Brits Taxi Rank (Destination) -

GPTSH(PSTA)4502(1001T91000Z810152754)From Mabopane Railway Station taxi rank through M17 Turn left into Rosslyn road turn right into Brits road to Brits taxi rank.

ALTERNATIVE ROUTE

From Mabopane railway station through Morula Sun, Hebron, Garankuwa through zone 16 Ramogodi turn right into Brits road to Brits Taxi rank and back.

7.1.1.3. MABOPANE STATION MAIN TAXI RANK (Origin), Mafikeng Taxi Rank (Destination) GPTSH(MAWIKTA)4504(1001T96000YX10152755)From Mabopane railway station through M17,turn left into Rosslyn
road at Garankuwa T junction, turn right into brits road, turn left into haartebees road turn right into Bakwena Platinum
Mine highway through Rusternburg,Swartruggens,Zeerust to Mafikeng taxi Rank and Back.
ALTERNATIVE ROUTE

From Mabopane railway station through M17 turn left into rosslyn road at Garankuwa T junction,turn right into Brits road,hartebeest road,bakwena Platinum highway,turn left into old rusternburg road,rex road,turn left into derby road,right into koster road through lichternburg,rooigrond to Mafikeng taxi rank and back.

7.1.1.4. Mabopane railway Station Taxi Rank(Brits) (Origin), Klipgat (Brits Rural) (Destination) GPTSH(MAWIKTA)4503(1000ZC12062N00152893)Mabopane railway Station taxi rank(Brits) Klipgat(Brits rural)
From Mabopane railway station taxi rank through Odi prison to klipgat and back.
ALTERNATIVE

From Mabopane railway station taxi rank through Ipeleng Multipurpose centre Morula sun turn right into Odi hospital to klipgat and back

7.1.1.5. Mabopane railway Station Taxi Rank(Brits) (Origin), Winterveldt Ward11 (Winterveld) (Destination) -GPTSH(MAWIKTA)4505(1000ZC12056F10153016)From Mabopane railway taxi rank through Makgatho,Flats,Nkuna, Checkers to Makaunyane and back.

ALTERNATIVE 1

From Mabopane railway taxi rank through Manamelong School, Pinkies, Seloane, Mabitsela, Phalane, Slovo and back ALTERNATIVE 2

From Mabopane railway station taxi rank through Jakalas, Maloka, Nonyane and back ALTERNATIVE 3

From Mabopane railway station taxi rank through Cosmos,Boekenhout office,turn right at Anglican church straight to winterveldt,Beirut,Slovo,Lebanon,Block U through malathleng to Terminus and back.

1) AOGPGP0118000 2) KS MAHLANGU 8005305749088

RETURN BACK USING THE SAME ROUTE.

 624 CHARLES OPPERMEYER, PHILLIPNEL PARK, TSHWANE, 0183 Mamelodi Local Long Distance Taxi Association

Gazette Number: GPGTSHW 696 (12 Oct 2015)

4) LGPGP0134009 Transfer of OL

5) 1 x 15 (Seating)

7.1.) Proposed List of Routes

6)

7.1.1.) Minibus taxi-type service

- 7.1.1.1. DENNEBOOM STATION MAIN TAXI RANK (Origin), BELLE OMBRE MAIN TAXI RANK (Destination) GPTSH(MALLDTA)2001(1001MY1001R900056743)FROM DENNEBOOM STATION MAIN TAXI RANK, LOAD, TURN LEFT INTO TSAMAYA ROAD, PROCEED INTO STORMVOEL ROAD, PROCEED TO WATLOO STATION, OFFLOAD AND LOAD, PROCEED TO EERSTERUS STATION, OFFLOAD AND LOAD, PROCEED TO EASTLY SHOPPING CENTER, OFFLOAD AND LOAD, PROCEED AND TURN LEFT INTO C.R SWART AVENUE, PROCEED TO KILNER PARK SHOPPING CENTER, OFFLOAD AND LOAD, PROCEED AND TURN RIGHT INTO SOUTPANSBERG ROAD, OFFLOAD AND LOAD, PROCEED TO QUEENSWOOD SHOPPING CENTER, OFFLOAD AND LOAD, PROCEED TO RIETEN DALE OLD AGE HOSPITAL, OFFLOAD AND LOAD, PROCEED STRAIGHT INTO DOCTOR SAVAGE ROAD, TURN RIGHT INTO BLOED STREET, PROCEED TO BLOED STREET TAXI RANK, OFFLOAD, PROCEED AND TURN RIGHT INTO JERUSALEM STREET, OFFLOAD, TURN RIGHT INTO BOOM STREET, OFFLOAD, PROCEED TO MARABASTAD/BELLE OMBRE MAIN TAXI RANK, OFFLOAD AND LOAD,
- 7.1.1.2. DENNEBOOM STATION MAIN TAXI RANK (Origin), BELLE OMBRE MAIN TAXI RANK (Destination) GPTSH(MALLDTA)2001.A1(1001MY1001R900056746)FROM DENNEBOOM STATION MAIN TAXI RANK, LOAD,
 TURN LEFT INTO TSAMAYA ROAD, PROCEED INTO STORMVOEL ROAD, PROCEED TO WATLOO STATION,
 OFFLOAD AND LOAD, PROCEED TO EERSTERUS STATION, OFFLOAD AND LOAD, PROCEED TO EASTLY
 SHOPPING CENTER, OFFLOAD AND LOAD, PROCEED AND TURN LEFT INTO C.R SWART AVENUE, PROCEED
 INTO MICHEAL BRINK STREET, PROCEED TO VILLERIA, DROP OFF AN DLOAD, PROCEED TO GEZINA, DROP
 OFF AND LOAD, PROCEED AND TURN LEFT INTO HF VERWOERD 9TH AVENUE, DROP OFF AND LOAD,
 RIGHT INTO DOCTOR SAVAGE ROAD, PROCEED TO HF VERWOERD HOSPITAL, DROP OFF AND LOAD,
 PROCEED AND TURN RIGHT INTO BLOED STREET, PROCEED TO PRINSLOO TAXI RANK, OFFLOAD,
 PROCEED TO MARABASTAD/BELLE OMBRE MAIN TAXI RANK, OFFLOAD AND LOAD,

RETURN ROUTE:

FROM MARABASTAD/BELLE OMBRE MAIN TAXI RANK, LOAD, TURN LEFT INTO BOOM STREET, TURN LEFT INTO VOORTEKKER ROAD, PROCEED AND TURN RIGHT INTO FREDERIKA STREET, OFFLOAD AND LOAD, TURN RIGHT INTO FRATES STRET, PROCEED AND TURN LEFT INTO MICHAEL BRINK STREET, OFFLOAD AND LOAD,...CONTINUE USING SAME ROUTE AS TAKEN WHEN COMING TO BELLE OMBRE, ALL THE WAY BACK TO DENNEBOOM STATIO MAIN TAXI RANK.

7.1.1.3. DENNEBOOM STATION MAIN TAXI RANK (Origin), Pretorius & Van Der Waldt (Pretorius & Van Der Waldt) (Destination) - GPTSH(MALLDTA)2002(1001MY1000L800056748)FROM DENNEBOOM STATION MAIN TAXI RANK, LOAD, TURN LEFT INTO MASAKHANE ROAD, PROCEED STRAIGHT INTO WATLOO ROAD, TURN RIGHT INTO

PRETORIA STREET, PROCEED TO SILVERTON, OFFLOAD AND LOAD, PROCEED STRAIGHT INTO CHURCH STREET, OFFLOAD AND LOAD, PROCEED AND TURN RIGHT INTO VAN DER WALT STREET, OFFLOAD AND LOAD

RETURN ROUTE:

FROM PRETORIA VAN DER WALT STREET INFORMAL TAXI, LOAD, TURN RIGHT INTO BOOM STREET, TURN RIGHT INTO PRINSLOO STREET, PROCEED AND TURN LEFT INTO CHURCH STREET,...PROCEED USING THE SAME ROUTE BACK TO DENNEBOOM STATION MAIN TAXI RANK.

7.1.1.4. DENNEBOOM STATION MAIN TAXI RANK (Origin), MAMELODI DENNEBOOM TAXI RANK (Destination) GPTSH(MALLDTA)2003(1001MY1001KB00056749)FROM DENNEBOOM TAXI RANK LOAD AND PROCEED AND
TURN RIGHT INTO TSAMAYA, PROCEED AND TURN RIGHT INTO BUFFERZONE SECTION, OFFLOAD AND LOAD,
PROCEED TO IKAGENG SECTION, OFFLOAD AND LOAD, PROCEED TO EXTENTION 6, OFFLOAD AND LOAD ALL
THE WAY, PROCEED TO EXTENTION 5, OFFLOAD AND LOAD.

RETURN ROUTE, FROM EXTENTION 5 TO DENNEBOOOM, FROM EXTENTION FIVE LOAD, RETURN USING THE SAME ROUTE, LOADING AND OFFLOADING ALL THE WAY.

7.1.1.5. DENNEBOOM STATION MAIN TAXI RANK (Origin), MAMELODI DENNEBOOM TAXI RANK (Destination) GPTSH(MALLDTA)2004(1001MY1001KB00056750)FROM DENNEBOOM TAXI RANK, LOAD AND TURN RIGHT INTO
TSAMAYA ROAD, OFFLOAD AND LOAD, PROCEED TO MAHUBE VALLEY, TURN RIGHT INTO BOKAMOSO
ROAD, OFFLOAD AND LOAD, PROCEED AND TURN RIGHT INTO HECTOR PETERSON STREET, OFFLOAD AND
LOAD, PROCEED AND TURN LEFT INTO TSAMAYA ROAD, OFFLOADN AND LOAD ALONG THE WAY, AND
TURN LEFT INTO DENNEBOOM TAXI RANK, OFFLOAD AND LOAD.

RETURN USING SAME ROUTE

7.1.1.6. DENNEBOOM STATION MAIN TAXI RANK (Origin), MAMELODI DENNEBOOM TAXI RANK (Destination) - GPTSH(MALLDTA)2005(1001MY1001KB00056751)FROM DENNEBOOM TAXI RANK TURN RIGHT INTO TSAMAYA ROAD, PROCEED AND TURN RIGHT INTO SHILOVANE STREET, PROCEED AND TURN LEFT INTO HANS STRYDOM STREET, PROCEED AND TURN RIGHT INTO HECTOR PETERSON, PROCEED AND PASS PHASE 5 SECTION, PROCEED TO SECTION 11, OFFLOAD AND LOAD, PROCEED TO SECTION EXTENTION 22, OFFLOAD AND LOAD AFTER TRAFFIC CIRCLE MAKE A U-TURN INTO HECTOR PETERSON AND RETURN USING THE SAME ROUTE.

1) AOGPGP0118009 2) Daniel Mathonsi 6801305353083

4) LGPGP0194523 Amendment of Route

6)

3) 1978 Unit 8, Garankuwa, Ga-rankuwa, 0208 Ga-Rankuwa United Taxi Association

5) 1 x 15 (Seating)

Gazette Number: GPGTSHW 696 (12 Oct 2015)

- 7.1.) Proposed List of Routes
- 7.1.1.) Minibus taxi-type service
- 7.1.1.1. Ga-Rankuwa NU (Brits Rural) (Origin), Mafikeng Taxi Rank (Destination) GPTSH(GUTA)4001(1201FP6000YX10152885)FROM GA-RANKUWA TAXI RANK TURN LEFT INTO PILANE STREET.
 PROCEED STRAIHGT AND TURN LEFT INTO KGWARE ROAD (M21), TURN RIGHT INTO (OLD N4) ROAD,
 PROCEED TO SPOORWEG R566,TURN RIGHT HERWOED(R511),TURN LEFT PIENAAR STREET,TURN LEFT
 DEWITS STREET INTO BRITS TAXI RANK OFFLOAD/LOAD BACK INTO RUGTER STREET, TURN RIGHT INTO(N4)
 PROCEEDTHROUGH SHELL ULTRA CITY MARIKANA TOLL PLAZA OFF RAMP(R30), NELSON MANDELA
 DRIVE,TURN RIGHT BOSCH STREET,PROCEED TURN LEFT.PRESS MBEKI STREET STRAIGHT INTO
 RUSTERNBURG TAXI RANK OFFLOAD /LOAD AND BACK INTO WATSONIA STREET, BACK INTO RUSTERNBURG
 KLOOF(N4), PROCEED STRAIGHT MOGWASE (R566)HIGHWAY LOST CITY (R566) PROCEED STRAIGHT INTO
 SWARTRUGENS (N4), TURN INTO (R509) PROCEED STRAIGHT TO TAXI RANK OFFLOAD, PROCEED STRAIGHT INTO (N4) HIGHWAY MAIN STREET TO MAFIKENG TURN LEFT GERRIT MARITS, TURN LEFT TO SHIPPART
 STREET (R49) TURN RIGHT INTO RISSIK STREET INTO MAFIKENG TAXI RANK AND RETURN THE SAME THE
 SAME ROUTE.
- 7.1.1.2. Ga-Rankuwa NU (Brits Rural) (Origin), Mafikeng Taxi Rank (Destination) GPTSH(GUTA)4001A1(1201FP6000YX10152886)FROM GARANKUWA TAXI RANK THROUGH PILANE STREET
 TURN LEFT KGWARE ROAD ,JUMP OLD (N4) HIGHWAY ,DE WILD (R566) ROAD PROCEED STRAIGHT BRITS
 (R512) ROAD PROCEED STRAIGHT MARIKANA TOLL PLAZA ,PROCEED STRAIGHT RUSTERNBURG (R513) TURN
 LEFT KOSTER ROAD (R52) PROCEED STRAIGHT LICHTENBURG(R503) TURN RIGHT RISSIK STREET TURN

RIGHT GERRIT MARITS(R18) DRIVE PROCEED STRAIGHT TURN LEFT ROOIGROUND (ITSOSENG)DRIVE TURN RIGHT BAKERVILLE (505) ROAD TURN RIGHT INTO SHIPPORT (R49) TURN LEFT INTO SLURRY ROAD INTO MAFIKENG TAXI RANK OFFLOAD/LOAD BACK INTO MOFOLO STREET LEFT INTO VALLEY STRAIGHT PROCEED TO MMABATHO TAXI RANK OFFLOAD/LOAD RETURN THE SAME ROUTE.

- 7.1.1.3. Ga-Rankuwa NU (Brits Rural) (Origin), Rustenburg Taxi Rank(Rustenburg) (Destination) -GPTSH(GUTA)4002(1201FP6000YJ10152887)FROM GARANKUWA TAXI RANK TURN LEFT INTO PILANE STREET TURN LEFT INTO KGWARI ROAD (M21),TURN RIGHT INTO DE WILD (R566) ROAD PROCEED STRAIGHT BOKFONTEIN STREET TURN LEFT(R30) ROAD TURN RIGHT INTO (N4) FREEWAY NEXT TO SHELL GARAGE POROCEED STRAIGHT MOOI NOOI TOLL PLAZA,PROCEED INTO (N4) HIGHWAY INTO (R30) ROAD TURN LEFT ENGINE GARAGE ,LEFT INTO NELSON MANDELA DRIVE, STRAIGHT BETWEEN TWO BP GARAGE TURN LEFT,INTO MALAN STREET LEFT INTO RUSTERNBURG TAXI RANK OFFLOAD/LOAD AND RETURN THE SAME ROLITE
- 7.1.1.4. Ga-Rankuwa NU (Brits Rural) (Origin), Rustenburg Taxi Rank(Rustenburg) (Destination) GPTSH(GUTA)4002A1(1201FP6000YJ10152888)FROM GARANKUWA TAXI RANK MOLOTLE STREET TURN LEFT
 PILANE STREET,TURN LEFT INTO KWARI ROAD(M21) PROCEED UP TO SKIETFONTEIN BUTCHERY TURN
 RIGHT INTO SILKAATSNEK STREET TURN LEFT XANADU ROAD(R512) PELINDABA TOLL PLAZA
 BROEDESTROOM ROAD(R512) TURN LEFT INTO (R512) TUNNEL PROCEED STRAIGHT NEXT TO IFAFA MALL
 TURN LEFT ECO-PARK STREET TURN RIGHT WESTLAKE STREET PROCEED STRAIGHT INTO
 RIETFONTEIN(CHARLES STREET) TURN RIGHT INTO BYEKOS STREET (R514) BEETHOVEN STREET (R511)
 TURN LEFT RUSTERNBURG ROAD THEN INTO SCOTT STREET HAKUNA MATATA TUNNEL NEXT TO ENGINE
 GARAGE PROCEED STRAIGHT(R512) ROAD TYHEN INTO MOOI NOOI ROAD(R104),BUFFELSFONTEIN STREET
 INTO MAJAKANENI STREET STRAIGHT INTO ELANDSDRIF ROAD (R104) AND PROCEED ALONG (R104) INTO
 (N4) FREEWAY OFFRAMP.TURN INTO VALENCIA STREET(R24) TURN RIGHT WATERVAL ROAD (R30) TURN
 LEFT MOLEM STREET INTO NELSON MANDELA DRIVE TURN RIGHT MALAN STREET LEFT INTO
 RUSTERNBURG TAXI RANK OFFLOAD/LOAD RETURN THE SAME ROUTE.
- 7.1.1.5. Ga-Rankuwa NU (Brits Rural) (Origin), Brits Taxi Rank (Destination) GPTSH(GUTA)4004(1201FP1000Z800152889)FROM GOERGE MUKHARI HOSPITAL TAXI RANK LOAD, TURN
 RIGHT INTO PILANE STREET AND LEFT PROCEED STRAIGHT AND TURN LEFT INTO KGWARE ROAD PROCEED
 AND TURN RIGHT INTO (R566) PROCEED STRAIGHT INTO INDUSTRIAL SITE TURN RIGHT INTO KROKODIL
 DRIFT AVENUE PROCEED AND TURN RIGHT INTO PIET-PRETORIUS STREET PROCEED AND TURN LEFT INTO
 TARF STREET PROCEED AND TURN LEFT INTO MARTHINUS RUS STREET DROP OFF PROCEED TURN RIGHT
 INTO BRITS HENDRICK VERWOED AVENUE PROCEED STRAIGHT AND TURN RIGHT INTO BRITS MAIN TAXI
 RANK DROP OFF GO BACK AND JOIN CROCODILE, TURN RIGHT PROCEED, TURN LEFT INTO PIENAAR STREET
 BRITS C.B.D DROP OFF PROCEED AND TURN LEFT INTO BEHRENS STREET TURN LEFT INTO
 BEHRENS GARAGE, TAXI RANK DROP OFF/LOAD TURN RIGHT INTO BEHRENS STREET TURN LEFT INTO
 RAILWAY STREET PROCEED AND TURN RIGHT INTO RAILWAY LINE, TURN LEFT INTO CROCODILE STREET
 PROCEED, STOP SIGN TURN INTO CAREL STREET PROCEED AND TURN LEFT INTO CROCODILE STREET
 PROCEED, ROBOT TURN RIGHT INTO HENDRIK VERWOED AVENUE GO BACK TO GARANKUWA USING THE
 SAME ROUTE
- 7.1.1.6. Ga-Rankuwa NU (Brits Rural) (Origin), Mabopane railway Station Taxi Rank(Brits) (Destination) -GPTSH(GUTA)4005(1201FP1000ZC00152890)FROM GARANKUWA TAXI RANK, LOAD, TURN LEFT INTO MOLOTLEGI STREET, TURN RIGHT INTO GARANKUWA SHOPPING COMPLEX. DROPOFF/LOAD, TURN INTO Various ZONES (1,2,3,4,5,6,7,8,15RDP,16 & 20) TURN BACK INTO MOLOTLEGI STREET PROCEED AND TURN RIGHT INTO LUCAS MANGOPE DRIVE (M21) DROP OFF/LOAD PROCEED THROUGH TSUNAMI VILLAGE.DROP OFF/LOAD PROCEED INTO UNIT 17 DROP OFF/LOAD PROCEED INTO GARANKUWA INDUSTRIAL SITE DOP OFF/LOAD.PROCEED INTO HEBRON DROP OFF/LOAD PROCEED INTO ODI HOSPITAL DROP OFF/LOAD. PROCEED STRAIGHT WITH ODINBURG ROAD, PROCEED TO KLIPGAT TAXI RAK OFFLOAD, BACK TO ODINBURG ROAD TURN LEFT TO ODI PRESON STREET, TURN BACK INTO LUCAS MANGOPE DRIVE PROCEED INTO MORULA SUN DROP OFF/LOAD, PROCEED INTO MABOPANE TOWNSHIP DROP OFF/LOAD PROCEED TURN LEFT INTO LUCAS MANGOPE ROAD DROP OFF/LOAD PROCEED TO LEBANON STREET. TURN RIGHT INTO NGAKA MASEKO HIGH SCHOOL, DROP OFF/LOAD PROCEED TURN RIGHT MATHLENG STREET, DROP OFF/LOAD PROCEED INTO SIAMISANG PRIMARY SCHOOL DROP OFF/LOAD. PROCEED AND TURN RIGHT AND LEFT DROP OFF/LOAD PROCEED INTO MABOPANE SHOPPING COMPLEX DROP OFF. PROCEED AND TURN RIGHT INTO MABOPANE STATION TAXI RANK.DROP OFF/LOAD TURN BACK THE SAME ROUTE TO GARANKUWA.
- 7.1.1.7. Ga-Rankuwa NU (Brits Rural) (Origin), BLOED STREET TAXI RANK (Destination) GPTSH(GUTA)4007(1201FP10010510152891)FROM GARANKUWA HOSPITAL TAXI RANK INTO PILANE PILANE
 STREET,TURN RIGHT INTO MOLOTLEGI,TURN RIGHT INTO(R566)ROSSLYN ROAD PROCEED STRAIGHT,TURN
 RIGHT INTO DOREEN ROAD(M20) SPAR COMPLEX.TURN LEFT TO DAAN DE WET NEL DRIVE INTO FIRST
 STREET TO PRETORIA NORTH INTO GERRIT MARITZ, TURN RIGHT KOOS DE LANEY DROP OFF/LOAD TURN
 LEFT PRESIDENT STEYN,TURN RIGHT TO RACHEL DE BEER STREET DROP OFF/LOAD,PAUL KRUGER TO
 WONDERBOOM DROP OFF/LOAD, DF MALAN(M1) DRIVE.TURN LEFT TO LAVENDER DRIVE,MAKRO TO LOUIS
 TRIECHARTT STREET, TO FRED NICHOLSON STREET, FRANCINAHSTREET, VOORTREKKER STREET,
 Y-JUNCTION,HF VERWOED STREET TO VOORTREKKER STREET(M5), DR SAVAGE STREET,SOUTPANSBERG
 STREET,BOOM STREET DROP OFF/LOAD AND TURN RIGHT INTO PRINSLOO STREET,TURN LEFT TO VAN DER

WALDT STREET AND TO BLOED STREET TAXI RANK.

- 7.1.1.8. Ga-Rankuwa NU (Brits Rural) (Origin), Mothutlung Taxi Rank(Brits) (Destination) GPTSH(GUTA)4003(1201FP10010C00152892)FROM GARANKUWA OK TAXI RANK,LOAD,TURN RIGHT AND LEFT
 INTO KGWARE ROAD PROCEED STRAIGHT INTO ZONE 16,JEALOUS DOWN TURN RIGHT PROCEED-STRAIGHT
 INTO MMAKAU DROP OFF AND LOAD,PROCEED STRAIGHT TO MOUMONG DROP OFF/LOAD TURN RIGHT INTO
 MOTHUTLUNG DROPOFF/LOAD,PROCEED TO ENGEN GARAGE TURN LEFT DROP OFF/LOAD. PROCEED
 STRAIGHT AND TURN RIGHT DROP OFF/LOAD,PROCEED STRAIGHT TO STOP SIGN,TURN RIGHT DROP
 OFF/LOAD.PROCEED STRAIGHT BACK TO GARANKUWA SAME ROUTE.
- 7.1.1.9. Ga-Rankuwa NU (Brits Rural) (Origin), Brits Taxi Rank (Destination) BRCNWGUTA05(6201FP6000Z800047268)From Ga-Rankuwa Taxi Rank and areas within Ga-Rankuwa TLC jurisdiction to Brits through Mothutlung to Brits Taxi Rank through Brits Road to Zenex Garage turn right to Brits Taxi Rank and return.
- 7.1.1.1 Ga-Rankuwa Zone1 (Ga Rankuwa) (Origin), Soshanguve (Northern Pretoria) (Destination) GPTSH(GUTA)4006(12062012055T00202094)GARANKUWA TAXI RANK TO SOSHANGUVE:FROM GARANKUWA
 TAXI RANK AND GEORGE MUKHARI HOSPITAL LOAD AND TURN LEFT PASS MEDUNSA AND MEDUNSA
 STATION.PROCEED AND TURN LEFT INTO (M17) DROP OFF/LOAD.PROCEED INTO EXTENSION 10 AND 11
 DROP OFF/LOAD. PROCEED INTO T.T EXTENSION DROP OFF/LOAD. PROCEED INTO SOSHANGUVE EXT UU
 AND WW DROP OFF/LOAD. PROCEED TURN LEFT INTO BUITEKANT ROAD (LEBALENG) DROP OFF/LOAD
 PROCEED, TURN LEFT INTO SOSHANGUVE BLUE MAIN TAXI RANK DROP OFF/LOAD TURN BACK SAME ROUTE
 TO GARANKUWA TAXI RANK AND GEORGE MUKHARI HOSPITAL.
- 7.1.1.1 GA-RANKUWA MAIN TAXI RANK (Origin), Bloed Street Taxi Rank(Pretoria) (Destination) GPTSH(GUTA)4013(10021A10010O00202146)From Ga-rankuwa taxi rank to Pretoria Bloed Street Taxi rank via
 Rosslyn, Orchards, Chantelle, WonderPark, Tereza Park, PTA North, Wonderboom, Park town, DF Malan, Capital Park,
 Paul Kruger St, Andries St, Vermeulen St, Du Toit St, Bloed Street Taxi Rank and Back.
- 7.1.1.1 Ga-Rankuwa Taxi Rank(Ga-Rankuwa) (Origin), Van Der Waldt & Bloed (Van Der Waldt & Bloed) (Destination) GPTSH(GUTA)4014(1000ZJ1000LF00202147)From Ga-Rankuwa taxi Rank to Pretoria Taxi Rank (Van der Walt Street)
 via Rosslyn, Orchards, WonderPark via R80, VanderHoff St, Marabastad to Pretoria Taxi Rank-Van Der Walt Street and
 return.ALTERNATIVE 1. From Ga-Rankuwa taxi Rank through Klersroord, Wonderboom, D.F. Malan drive, Boom Street,
 Schubart street, Paul Kruger, Andries street, into Vermeulen Street, Beatrix Street, Du Toit street into Bloed Street to
 Bloede Street Taxi Rank and Back.
- 7.2.) Current List of Routes
- 7.2.1.) Minibus taxi-type service
- 7.2.1.1. Ga-Rankuwa NU (Brits Rural) (Origin), Brits Taxi Rank (Destination) BRCNWGUTA05(6201FP6000Z800047268)From Ga-Rankuwa Taxi Rank and areas within Ga-Rankuwa TLC jurisdiction to Brits through Mothutlung to Brits Taxi Rank through Brits Road to Zenex Garage turn right to Brits Taxi Rank and return.
- 1) AOGPGP0118014 2) MJ NTULI 7512050591087

4) not available

New OL

6)

- 3) 988 BLOCK DD, SOSHANGUVE, TSHWANE, 0152 SIMUNYE TAXI ASSOCIATION
- 5) 1 x 21 (Seating)

Gazette Number: GPGTSHW 696 (12 Oct 2015)

- 7.1.) Proposed List of Routes
- 7.1.1.) Minibus taxi-type service
- 7.1.1.1. BLOED STREET TAXI RANK (Origin), Esangweni (Esangweni) (Destination) -GTSH(SITA)3307(1001051000JB10197755)FROM BLOED MALL TAXI RANK TURN RIGHT INTO BLOED STR, AND TURN LEFT INTO SCHUBART STR. PROCEED TO CORRECTIONAL SERVICES. PROCEED WITH BEN SCHOEMAN HIGHWAY. JOIN N14, PROCEED INTO N1(JHB) OFF –RAMP INTO ALLAN ROAD. PROCEED INTO MODDERFONTEIN RD. PROCEED AND TURN LEFT INTO E.T MDAKA AVENUE, TURN LEFT INTO MADUNA DRIVE. TURN LEFT INTO NYATHI STR. TURN LEFT INTO ANDREW MAPHETO DRIVE. TURN RIGHT INTO BENDI STR. TURN LEFT INTO THITENG / ESANGWENI TAXI RANK. DROP-OFF AND LOAD.RETURN THE SAME ROUTE.

FROM BLOED TAXI RANK TURN RIGHT INTO BLOED STR, TURN LEFT INTO ANDRIES STR. PROCEED AND TURN RIGHT INTO NELSON MANDELA DRIVE. PROCEED INTO M18 (CENTURION). TURN RIGHT INTO EUFEES RD (M7) IMMEDIATELY TURN LEFT INTO M14. PROCEED INTO N1 (JHB) OFF-RAMP INTO ERASMUS (OLD JHB RD). PROCEED AND TURN RIGHT INTO BRAKFONTEIN RD. (R562). PROCEED AND TURN RIGHT INTO MODDERFONTEIN RD. PROCEED AND TURN LEFT INTO E.T MDAKA AVENUE. TURN LEFT INTO MADUNA DRIVE

. TURN LEFT INTO NYATHI STR. TURN LEFT INTO ANDREW MAPHETO DRIVE . TURN RIGHT INTO BENDI STR. TURN LEFT INTO THITENG / ESANGWENI TAXI RANK DROP –OFF AND LOAD.

ALTERNATIVE ROUTE: FROM BLOED MALL TAXI RANK TURN RIGHT INTO BLOED STR, TURN LEFT INTO THABO SEHUME (ANDRIES) STR. PROCEED TO M18 (OLIFANTSFONTEIN RD) TURN RIGHT INTO R562 (MIDRAND). PROCEED AND TURN LEFT INTO INDUSTRIAL RD. PROCEED INTO RTJ NAMANE DR. PROCEED AND RIGHT INTO ANDREW MAPHETO DR. PROCEED AND TURN LEFT INTO BENJAMIN STR. PROCEED AND TURN LEFT INTO THITENG TAXI RANK DROP-OFF AND LOAD.

7.1.1.2. BLOED STREET TAXI RANK (Origin), NATALSPRUIT HOSPITAL TAXI RANK (Destination) GTSH(SITA)3306(10010510024510197754)FROM BLOED MALL TAXI RANK TURN RIGHT INTO BLOED STR, AND
TURN LEFT INTO THABO SEHUME (ANDRIES) STR. PROCEED INTO NELSON MANDELA DRIVE, JOIN M3, JOIN
N14 AT THE TRAFFIC LIGHTS TURN RIGHT, IMMEDIATELY TURN LEFT INTO N14. PROCEED INTO N1(JHB)
PROCEED ALONG N1 (JHB) INTO N3, TURN LEFT INTO OLD HEIDELBURG RD, AND TURN RIGHT INTO BLACK
REEF RD. TURN RIGHT, PROCEED WITH BLACK REEF RD. JOIN KGOTSO STR, PROCEED INTO NATALSPRUIT
TAXI RANK DROP –OFF AND LOAD. RETURN THE SAME ROUTE.

ALTERNATIVE ROUTE: FROM BLOED MALL TAXI RANK TURN RIGHT INTO BLOED STR, AND LEFT INTO THABO SEHUME (ANDRIES) STR. PROCEED INTO NELSON MANDELA DRIVE, JOIN R21. PROCEED AND JOIN R24 (JHB) JOIN N3. TURN LEFT INTO OLD HEIDELBURG RD, AND TURN RIGHT INTO BLACK REEF RD, TURN RIGHT . PROCEED WITH BLACK REEF RD. JOIN KGOTSO STR, PROCEED INTO NATALSPRUIT TAXI RANK DROP-OFF AND LOAD.

- 7.1.1.3. HAMMANSKRAAL/KOPANONG MAIN TAXI RANK (Origin), Marapyane (Dr J S Moroka Rural) (Destination) GPTSH(SITA)3304A(1001Q08201M610196053)FROM HAMMANSKRAAL TAXI RANK TURN LEFT INTO MAMAKARA ROAD. TURN RIGHT INTO R101, PROCEED STRAIGHT AND JOIN PIENAARS, TURN RIGHT INTO RUST DE WINTER ROAD, TURN LEFT INTO PANKOP ROAD, PROCEED STRAIGHT OFF LOADING AND LOAD ALL THE WAY UNTIL MARAPYANE TAXI RANK OFF-LOAD AND LOAD AND BACK THE SAME ROUTE.
- 7.1.1.4. BELLE OMBRE MAIN TAXI RANK (Origin), Giyani Taxi Rank (Destination) GPTSH(SITA)3305(1001R95001EP10195971)FROM BELLE OMBRE TAXI RANK LOAD, TURN RIGHT INTO
 SCHUBART STREET, TURN LEFT INTO SCHOEMAN STREET, PROCEED STRAIGHT AND JOIN N1
 NORTH, PROCEED STRAIGHT INTO BAKWENA PLAZA TOLL GATE, PROCEED STAIGHT INTO CAROUSEL
 PLAZA, TURNLEFT INMTO R101, IN VAN RENSBURG, PROCEED STRAIGHT INTO PHIPHIRUST, PROCEED
 STRAIGHT ON N1 THROUGH PIETERSBURG, OFF RAMP INTO GROBLERS STREET, TURTNNLEFT INTO MARKET
 STREET, PROCEED STAIGHT AND JOIN N1, TO MATOKS DROP OFF, AT MASUBELELE TAXI RANK, PROCEED
 STRAIGHT WITH RAMPOKGOPA ROAD. OFF RAMP INTO MOEKETSI ROAD PROCEED STRAIGHT AND JOIN
 R81, PROCEED STRAIGHT INTO GIYANE SHELL GARAGE DROP OFF, PROCEED STRAIGHT INTO GIYANE TAXI
 RANK DROP OFF AND LOAD.
 RETURN ROUTE: RETURN BACK SAME ROUTE UNTIL N1, PROCEED STRAIGHT AND JOIN N1, PROCEED
 STRAIGHT AND JOIN TO BELLE NM2 NORTH, NORTH PRETORIA STREET, TURN LEFT INTYO NELSON MANDELA
 DRIVE, TURN RIGHT INTO SKINNERT STREET, TURN LEFT INTO ANDRIES STREET, TURN RIGHT INTO
 SCHEIDING STREET, TURN RIGHT INTO BOSMAN STREET, DROP OFF, TURN LEFT INTO PRETOIUS
 STREET, TURN RIGHT INTO POT GIETER STREET, DROP OFF AT BELLE OMBRE TAXI RANK.
- 7.1.1.5. HAMMANSKRAAL/KOPANONG MAIN TAXI RANK (Origin), Marapyane (Dr J S Moroka Rural) (Destination) GPTSH(SITA)3304(1001Q08201M610195969)FROM HAMMANSKRAAL TAXI RANK TURN LEFT INTO MAMAKARA
 ROAD. TURN LEFT INTO RUSTE IWTER ROAD, TURN RIGHT INTO PANKOP ROAD, OFFLOAD AND PROCEED
 AND OFFLOAD IN PHAKE, PROCEED TO MAMETHLAKE AND OFFLOAD, PROCEED TO NOKENG AND OFFLOAD,
 TURN LEFT TOWARDS GA-SEABE AND OFFLOAD, TURN RIGHT TOWARDS GREENSIDE OFFLOAD AND
 PROCEED TO MARAPYANE, TURN RIGHT INTO MARAPYANE TAXI RANK OOFLOAD AND LOAD.
 RETURN THE SAME WAY BACK TO HAMMANSKRAAL TAXI RANK.
- 7.1.1.6. BELLE OMBRE MAIN TAXI RANK (Origin), Burgersfort Taxi Rank (Destination) GPTSH(SITA)3401(1001R95000ZA10120851)FROM BELLE OMBRE RANK LOAD, TURN RIGHT INTO SHUBART
 STREET, TURN LEFT INTO SCHOEMAN STREET AND JOIN N4, PROCEED STRAIGHTAND OFF RAMP IN
 MIDDLEBURG R35, TURN RIGHT INTO ROSENEKAL OFF LOAD, PROCEED STRAIGHT ON R555, TO STEEL
 POORT OFF LOAD, TURN RIGHT INTO R37, PROCEED STRAIGHT AND TURN LEFT INTO BURGERSFORT TAXI
 RANK DROP OFF AND LOAD AND RETURN BACK SAME ROUTE STRAIGHT INTO PRETORUIS STREET TURN
 LEFT INTO MANDELA STREET AND TURN RIGHT INTO SKINNER STREET, AND TURN RIGHT INTO ANDRIES
 STREET, TURN RIGHT INTO SCHEIDING STREET,AND TURN RIGHT INTO BOSMAN STREET, OFF LOAD AND
 TURN LEFT INTO PRETORIUS STREET, TURN RIGHT INTO POTGIETER STREET AND PROCEED STREAIGHT
 INTO POTGIETER STREET AND PROCEED STRAIGHT INTO BELLE OMBRE TAXI RANK
- 7.1.1.7. BELLE OMBRE MAIN TAXI RANK (Origin), Giyani Taxi Rank (Destination) GPTSH(SITA)3402(1001R95001EP10120852)FROM GIYANE TAXI RANK LOAD, TURN RIGHT INTO SHIRBART
 STREET, TURN LEFT INTO SCHOEMAN STREET, JOIN N1 NORTH, PROCEED STRAIGHT INTO BAKWENA PLAZA

TOLL GATE, PROCEED STRAIGHT INTO CAROUSEL PLAZA, TURN LEFT INTO R101 IN VAN RENSBURG, PROCEED STRAIGHT INTO PHIPHIRUST, PROCEED ON N1 THROUGH PIETERSBURG, OFF RAMP INTO GROBLERS STREET TURN LEFT INTO MARKET STEET, JOIN N1 STREET TO MATOKS, OFF LOAD AT MASUBELELE TAXI RANK PROCEED STRAIGHT INTO RAMOKGOPA ROAD, OFF RAMP INTO MOEKETSI ROAD, JOIN R81, PROCEED STRAIGHT INTO GIYANE SHELL GARAGE AND PROCEED STRAIGHT INTO GIYANE TAXI RANK OFF LOAD AND LOAD AND RETURN BACK SAME ROUTE UNTIL N1, JOIN N2 NORTH PRETORIA STREET AND TURN LEFT INTO NELSON MANDELA DRIVE, TURN RIGHT INTO SKINNER STREET, TURN LEFT INTO ANDRIES STREET, TURN RIGHT INTO SCHEIDING STREET, TURN RIGH INTO BOSMAN STREET OFF LOAD, TURN LEFT INTO PRETIORIUS STREET, TURN RIGHT INTO POTGIETER STREET, OFF LOAD AT BELLE OMBRE TAXI RANK.

- 7.1.1.8. PRETORIA BLOED STREET MAIN TAXI RANK (Origin), Marapyane (Dr J S Moroka Rural) (Destination) GPTSH(SITA)3403(10010L8201M610120853)FROM PRETORIA BLOED WEST TAXI RANK LOAD, TURN LEFT INTO VAN DER WALT AND TURN RIGHT INTO BOOM STREET, TURN LEFT INTO DR SALVAGE, PROCEED STRAIGHT INTO SOUTPAN ROAD, TURN LEFT INTO C.R. SWART AVENUE, TURN RIGHT INTO STORMVOEL, TURN LEFT INTO N1 NORTH, OFF RAMP INTO PIENAARS RIVER TURN RIGHT INTO RUST DER VENTER, TURN LEFT INTO PANKOP VILLAGE, OFF LOAD, PROCEED STRAIGHT UNTIL PHAKE VILLAGE, OFF LOAD PROCEED STRAIGHT UNTIL MAMEHLAKE VILLAGE, OFF LOAD PROCEED STRAIGHT UNITL NOKANENG VILLAGE OFF LOAD, PROCEED UNTIL SIABE VILLAGE OFF LOAD PROCEED STRAIGHT AND TURN RIGHT INTO MARAPIYANE TAXI RANK, OFF LOAD AND LAOD AND RETURN BACK THE SAME ROUT UNTIL PRINSLOO STREET. TURN RIGHT INTO BLOED STREET TURN RIGHT INTO RIGHT INTO WALKER STREET TURN RIGHT INTO SCHEIDING STREET AND PROCEED STRAIGHT INTO BOSMAN STREET OFF LOAD AND TURN LEFT INTO BLOED STREET PROCEED STRAIGHT AND TURN RIGHT INTO JERUSALEM STREET OFF LOAD AND TURN RIGHT INTO BOOM STRRET TURN LEFT INTO POTGIETER STREET, PROCEED INTO BELL OMBRE STREET OFF LOAD AND RETURN TO BOOM STREET TURN RIGHT INTO BLOEDWEST TAXI RANK.
- 7.1.1.9. BELLE OMBRE MAIN TAXI RANK (Origin), Hoedspruit (Drakensberg Rural) (Destination) GPTSH(SITA)3302(1001R95209C510195973)FROM BELLE OMBRE TAXI RANK LOAD, TURN LEFT INTO BOOM
 STREET, PROCEED AND JOIN EDMOND STREET, TURN RIGHT INTO MANDELA DRIVE, TURN LEFT INTO
 SCHOEMAN STREET AD JOIN N14 HIGH WAY TOWARDS WITBANK AND TURN LEFT INTO BELLFAST AND RIHGT
 INTO DULLSTROOM ROAD AND PROCEED LYDENBURG, PROCEED TO OHRIGSTAD, PROCEED AND PASS
 THROUGH JG STRYDOM TUNNEL AND LEFT INTO TZANEEN ROAD, TURN LEFT INTO THE OAKS TAXI RANK
 FOOLOAD AND LOAD, RETURN THE SAME ROUTE UNTIL N4 AND JOIN PRETORIA STREET, TURN LEFT INTO
 PRISLOO STREET, TURN RIHGT NITO READ STREET, TURN RIGHT INTO WALKER STREET STREET THEN
 PROCEED INTO AND RIGHT INTO SCHEDING STREET, PROCEED INTO BOSMAN STREET, OFFLOAD AND
 TURN LEFT INTOBLOED STREET AND RIGHT INTO JERUSALEM STREET, OFFLOAD AND TURN RIGHT INTO
 BOOM STREET, TURN LEFT INTO POTGIETER STREET AND STRAIGHT INTO BELLE OMBRE TAXI RANK
 OFFLOAD AND LOAD.

PORT ELIZABETH

Address to which representations must be submitted: The Secretary, Local Road Transportation Board, Private Bag X6010, Port Elizabeth, 6056, and the respective applicant.

Adres waarheen vertoë gerig moet word: Die Sekretaris, Plaaslike Padvervoerraad, Privaat Sak X6010, Port Elizabeth, 6056, en die betrokke applikant.

Full particulars in respect of each application are open to inspection at the Local Road Transportation Board's office.

Volle besonderhede ten opsigte van elke aansoek lê ter insae by die Plaaslike Padvervoerraad se kantoor.

GGECWD235

- 1) AOECWDLB1066 2) JOHN MAKALO MOELETSI 43 6304115308082
- 3) 41 NGXANGXOSI CRES, KWANOBUHLE, UITENHAGE, 6242 Uitenhage and District Taxi Association

4) not available New OL

- 5) 1 x 13 (Seating)
- 6) Uitenhage and District Taxi Association PO Box 1330, Uitenhage , Uitenhage , 6230
- Gazette Number: GGECWD235 (23 Oct 2015)

- 7.1.) Proposed List of Routes
- 7.1.1.) Minibus taxi-type service
- 7.1.1.1. Uitenhage (Origin), Despatch (Destination) ecbrcwd381(3100L931004700045819)From Durban Str taxi rank proceed into Algoa Rd pass Goodyear and Volkswagen factories pass the bridge and turn into Botha Rd into Main Rd, Despatch proceed across the robot into Azalia Park and turn back into Main Rd, Despatch proceed until turn into Handel Str into Berg Str into Bergsig Str proceed to Daleview pass Resevoir Hills proceed and turn into Lorrie Rd pass Kayamnandi Cemetary into Thobil Busakwe Str down to 4-way stop proceed into Fort Calata Str proceed pass Nomathamsanqa School into Nonthinga Str proceed to J Moroko Str join Busakwe Str into Chief Albert Luthuli Rd into Voortrekker Str into Botha Str proceed into Durban Str to Durban str taxi rank, Uitenhage.
- 7.1.1.2. Uitenhage (Origin), Graaff-Reinet (Destination) ecbrcwd384(3100L931006B10045822)From Durban Str Taxi Rank, Uitenhage into Durban Str into Market Str into Caledon Str into Church Str join Graaff-Reinet Rd onto the R75 via Bricks Field str, Jansenville (pick up & drop off) to Goedhals Square, Graaff-Reinet (pick up & drop off) and return via the same route
- 7.1.1.3. Uitenhage (Origin), Umtata (Destination) ecbrcwd383(3100L93100L110045821)From Durban Str Taxi Rank, Uitenhage into Durban Str into Drostdy Rd into Caledon Str to Riebeeck Hoogte into Daniel Pienaar Rd into Addo Rd into Coega Rd join the N2 via Beaufort str taxi rank, Grahamstown (pick up & drop off) via Peddie (pick up & drop off) via Walker str taxi rank, King William's Town (pick up & drop off) via Main str, Bisho (pick up & drop off) via Butterworth via Main str, Komga (pick up & drop off) via Main str, Idutywa (pick up & drop off) straight into Mandela Dr into the taxi rank at York Rd, Umtata (pick up & drop off)and return via the same route.
- 7.1.1.4. Uitenhage (Origin), Uitenhage (Destination) ecbrcwd382(3100L93100L900045820)From Durban Str taxi rank into Caledon Str proceed into Market Str into Birds Str into John Str (pick up and drop off) proceed into Cuyler Str cross bridge to join Rocklands Rd (pick up and drop off) to Rocklands turn into Wide Horizon Rd and to all farms surroundings or proceed straight to Rocklands garage (pick up & drop off), proceed via Thornhill and all surroundings farms and via Fairview (pick up and drop off) proceed to St. Albans (pick up & drop off) and return via the same route.
- 7.1.1.5. Uitenhage (Origin), Uitenhage (Destination) ecbrcwd380(3100L93100L900045818)From Durban Str Taxi rank into Durban Str into Gibon Str into Kamesh Rd then turn into 24th Ave into Maduna Rd into 20th Ave, Tambo Village, then join 24th Ave and return via the same route.
- 7.1.1.6. Uitenhage (Origin), Njoli Square (Nelson Mandela Rural) (Destination) ecbrcwd379(3100L93209UO00045817)From Durban Str Taxi Rank, Uitenhage into Durban Str into Algoa Rd via Despatch, join R75 into Ralo then into Koyana then into Njoli Square taxi rank and return via Daku Rd, Struandale Rd, Koyana Str and join R75 back to Durban Str Taxi Rank, Uitenhage.
- 7.1.1.7. Uitenhage (Origin), Port Elizabeth (Destination) ecbrcwd378(3100L93100NP00045816)From Durban Str Taxi Rank, Uitenhage into Durban Str into Algoa Rd via Despatch join R75 then into Uitenhage Road via Kwamagxaki and Kwadwesi then into Govan Mbeki ave into Holland Str into Strand Str Taxi Rank, Port Elizabeth and return via the same route.
- 7.1.1.8. Uitenhage (Origin), Kirkwood (Destination) ecbrcwd377(3100L931009Q10045815)From Durban Str Taxi Rank, Uitenhage into lower Drostdy join Caledon into Church Str then Graaff-Reinet Rd, turn onto R75 to Moses Mabida taxi rank, Kirkwood (pick up & drop off) and return via the same route.

 Or alternatively via Addo taxi rank.
- 7.1.1.9. Uitenhage (Origin), Uitenhage (Destination) ecbrcwd376(3100L93100L900045814)a) From Durban Str Taxi Rank into Durban Str into Magennis Rd into MelBrooks Rd into Matanzima Rd into Kama Str into Ngangelizwe into Ndlambe into Potao Str into Tshiwo Str into Phalo Str into Hlungulu into Hintsa into Phalo Str into Matanzima Rd into Nkulu Str into Siwasa Str into Siwani into Tyhulu Str into Rayi Str into Relu Str joining Bucwa Str into Kwinana Str into Lindani Cresc then into Mabandla Square and return via the same route.
 - b) From Durban Str Taxi Rank into Durban Str into Magennis Rd into Melbrooks Rd into Matanzima Rd into Mabandla Rd into Bantom Str cross Bucwa Str then cross Nkohli Str then cross Zolile Nogcazi Str down into Bantom to the end of Tyok's ville, then into Helen Joseph into Philemon Kona into Fundam into Bucwa into Kwinana into Lindani Cresc into Mabandla Square and return via the same route.
- 7.1.1.1 Uitenhage (Origin), Uitenhage (Destination) ecbrcwd375(3100L93100L900045813)a) From Durban Str Taxi Rank into Durban Str into Magennis Str into MelBrookes Ave cross the bridge into Matanzima Rd into Ponana Tini Rd into Zinto Str cross Pityana Str into Mondile Rd, join Ponana Tini Rd again and return via the same route.
 - b) From Durban Str Taxi Rank into Durban Str into Magennis Str into MelBrookes Ave cross the bridge into

Matanzima Rd into Ponana Tini Rd into Mondile rd into Pilani Ntsiko Rd into Ngeyakhe Str into 1st Ave into Pilani Ntsiko Rd into Lawrence Vingi Rd into Ponana Tini Rd and return via the same route.

- c) From Durban Str Taxi Rank into Durban Str into Magennis Str into MelBrookes Ave cross the bridge into Matanzima Rd into Ponana Tini Rd into Mbengo Rd into Pilani Ntsiko Rd into Lawrence Vinqi into Ponana Tini Rd and return via the same route.
- d) From Durban Str Taxi Rank into Durban Str into Magennis Str into MelBrooks Ave cross the bridge into Matanzima Rd into Ponana Tini Rd into Mondile str into Makapa Str into Dlala Str into Ponana Tini Rd and return via the same route

or

From Makapa Str into Nyanda Str into Nxarane Str cross Pityana Str into Ponana Tini Rd and return to Durban Str Taxi Rank.

1) AOECWDLB1066 2) NOMPUMELELO PORTIA FALTEIN 44 7201060464085

3) 04 IRIS STREET, AZALEA PARK, DESPATCH, 6220 Uitenhage and District Taxi Association

4) not available New OL

5) 1 x 14 (Seating)

6) Uitenhage and District Taxi Association PO Box 1330, Uitenhage, Uitenhage, 6230

Gazette Number: GGECWD235 (23 Oct 2015)

- 7.1.) Proposed List of Routes
- 7.1.1.) Minibus taxi-type service
- 7.1.1.1. Uitenhage (Origin), Graaff-Reinet (Destination) ecbrcwd384(3100L931006B10045822)From Durban Str Taxi Rank, Uitenhage into Durban Str into Market Str into Caledon Str into Church Str join Graaff-Reinet Rd onto the R75 via Bricks Field str, Jansenville (pick up & drop off) to Goedhals Square, Graaff-Reinet (pick up & drop off) and return via the same route.
- 7.1.1.2. Uitenhage (Origin), Umtata (Destination) ecbrcwd383(3100L93100L110045821)From Durban Str Taxi Rank, Uitenhage into Durban Str into Drostdy Rd into Caledon Str to Riebeeck Hoogte into Daniel Pienaar Rd into Addo Rd into Coega Rd join the N2 via Beaufort str taxi rank, Grahamstown (pick up & drop off) via Peddie (pick up & drop off) via Walker str taxi rank, King William's Town (pick up & drop off) via Main str, Bisho (pick up & drop off) via Butterworth via Main str, Komga (pick up & drop off) via Main str, Idutywa (pick up & drop off) straight into Mandela Dr into the taxi rank at York Rd, Umtata (pick up & drop off)and return via the same route.
- 7.1.1.3. Uitenhage (Origin), Uitenhage (Destination) ecbrcwd382(3100L93100L900045820)From Durban Str taxi rank into Caledon Str proceed into Market Str into Birds Str into John Str (pick up and drop off) proceed into Cuyler Str cross bridge to join Rocklands Rd (pick up and drop off) to Rocklands turn into Wide Horizon Rd and to all farms surroundings or proceed straight to Rocklands garage (pick up & drop off), proceed via Thornhill and all surroundings farms and via Fairview (pick up and drop off) proceed to St. Albans (pick up & drop off) and return via the same route.
- 7.1.1.4. Uitenhage (Origin), Despatch (Destination) ecbrcwd381(3100L931004700045819)From Durban Str taxi rank proceed into Algoa Rd pass Goodyear and Volkswagen factories pass the bridge and turn into Botha Rd into Main Rd, Despatch proceed across the robot into Azalia Park and turn back into Main Rd, Despatch proceed until turn into Handel Str into Berg Str into Bergsig Str proceed to Daleview pass Resevoir Hills proceed and turn into Lorrie Rd pass Kayamnandi Cemetary into Thobil Busakwe Str down to 4-way stop proceed into Fort Calata Str proceed pass Nomathamsanga School into Nonthinga Str proceed to J Moroko Str join Busakwe Str into Chief Albert Luthuli Rd into Voortrekker Str into Botha Str proceed into Durban Str to Durban str taxi rank, Uitenhage.
- 7.1.1.5. Uitenhage (Origin), Uitenhage (Destination) ecbrcwd380(3100L93100L900045818)From Durban Str Taxi rank into Durban Str into Gibon Str into Kamesh Rd then turn into 24th Ave into Maduna Rd into 20th Ave, Tambo Village, then join 24th Ave and return via the same route.
- 7.1.1.6. Uitenhage (Origin), Njoli Square (Nelson Mandela Rural) (Destination) ecbrcwd379(3100L93209UO00045817)From Durban Str Taxi Rank, Uitenhage into Durban Str into Algoa Rd via Despatch, join R75 into Ralo then into Koyana then into Njoli Square taxi rank and return via Daku Rd, Struandale Rd, Koyana Str and join R75 back to Durban Str Taxi Rank, Uitenhage.
- 7.1.1.7. Uitenhage (Origin), Port Elizabeth (Destination) ecbrcwd378(3100L93100NP00045816)From Durban Str Taxi Rank, Uitenhage into Durban Str into Algoa Rd via Despatch join R75 then into Uitenhage Road via Kwamagxaki and Kwadwesi then into Govan Mbeki ave into Holland Str into Strand Str Taxi Rank, Port Elizabeth and return via the same route.
- 7.1.1.8. Uitenhage (Origin), Kirkwood (Destination) ecbrcwd377(3100L931009Q10045815)From Durban Str Taxi Rank, Uitenhage into lower Drostdy join Caledon into Church Str then Graaff-Reinet Rd, turn onto R75 to Moses Mabida taxi rank, Kirkwood (pick up & drop off) and return via the same route.

 Or alternatively via Addo taxi rank.
- 7.1.1.9. Uitenhage (Origin), Uitenhage (Destination) ecbrcwd376(3100L93100L900045814)a) From Durban Str Taxi Rank into

Durban Str into Magennis Rd into MelBrooks Rd into Matanzima Rd into Kama Str into Ngangelizwe into Ndlambe into Potao Str into Tshiwo Str into Phalo Str into Hlungulu into Hintsa into Phalo Str into Matanzima Rd into Nkulu Str into Siwasa Str into Siwani into Tyhulu Str into Rayi Str into Relu Str joining Bucwa Str into Kwinana Str into Lindani Cresc then into Mabandla Square and return via the same route.

- b) From Durban Str Taxi Rank into Durban Str into Magennis Rd into Melbrooks Rd into Matanzima Rd into Mabandla Rd into Bantom Str cross Bucwa Str then cross Nkohli Str then cross Zolile Nogcazi Str down into Bantom to the end of Tyok's ville, then into Helen Joseph into Philemon Kona into Fundam into Bucwa into Kwinana into Lindani Cresc into Mabandla Square and return via the same route.
- 7.1.1.1 Uitenhage (Origin), Uitenhage (Destination) ecbrcwd375(3100L93100L900045813)a) From Durban Str Taxi Rank into Durban Str into Magennis Str into MelBrookes Ave cross the bridge into Matanzima Rd into Ponana Tini Rd into Zinto Str cross Pityana Str into Mondile Rd, join Ponana Tini Rd again and return via the same route.
 - b) From Durban Str Taxi Rank into Durban Str into Magennis Str into MelBrookes Ave cross the bridge into Matanzima Rd into Ponana Tini Rd into Mondile rd into Pilani Ntsiko Rd into Ngeyakhe Str into 1st Ave into Pilani Ntsiko Rd into Lawrence Vinqi Rd into Ponana Tini Rd and return via the same route.
 - c) From Durban Str Taxi Rank into Durban Str into Magennis Str into MelBrookes Ave cross the bridge into Matanzima Rd into Ponana Tini Rd into Mbengo Rd into Pilani Ntsiko Rd into Lawrence Vinqi into Ponana Tini Rd and return via the same route.
 - d) From Durban Str Taxi Rank into Durban Str into Magennis Str into MelBrooks Ave cross the bridge into Matanzima Rd into Ponana Tini Rd into Mondile str into Makapa Str into Dlala Str into Ponana Tini Rd and return via the same route

From Makapa Str into Nyanda Str into Nxarane Str cross Pityana Str into Ponana Tini Rd and return to Durban Str Taxi Rank

- 1) AOECWDLB1066 2) TT MOSEHLE 7011115906083 45
- 4) not available New OL
- 6) Uitenhage and District Taxi Association PO Box 1330, Uitenhage , Uitenhage , 6230
- 3) 43 Gwali Street, Kwanobuhle, UITENHAGE, 6242 Uitenhage and District Taxi Association
- 5) 1 x 15 (Seating)

Gazette Number: GGECWD235 (23 Oct 2015)

- 7.1.) Proposed List of Routes
- 7.1.1.) Minibus taxi-type service
- 7.1.1.1. Uitenhage (Origin), Graaff-Reinet (Destination) ecbrcwd384(3100L931006B10045822)From Durban Str Taxi Rank, Uitenhage into Durban Str into Market Str into Caledon Str into Church Str join Graaff-Reinet Rd onto the R75 via Bricks Field str, Jansenville (pick up & drop off) to Goedhals Square, Graaff-Reinet (pick up & drop off) and return via the same route.
- 7.1.1.2. Uitenhage (Origin), Umtata (Destination) ecbrcwd383(3100L93100L110045821)From Durban Str Taxi Rank, Uitenhage into Durban Str into Drostdy Rd into Caledon Str to Riebeeck Hoogte into Daniel Pienaar Rd into Addo Rd into Coega Rd join the N2 via Beaufort str taxi rank, Grahamstown (pick up & drop off) via Peddie (pick up & drop off) via Walker str taxi rank, King William's Town (pick up & drop off) via Main str, Bisho (pick up & drop off) via Butterworth via Main str, Komga (pick up & drop off) via Main str, Idutywa (pick up & drop off) straight into Mandela Dr into the taxi rank at York Rd, Umtata (pick up & drop off)and return via the same route.
- 7.1.1.3. Uitenhage (Origin), Despatch (Destination) ecbrcwd381(3100L931004700045819)From Durban Str taxi rank proceed into Algoa Rd pass Goodyear and Volkswagen factories pass the bridge and turn into Botha Rd into Main Rd, Despatch proceed across the robot into Azalia Park and turn back into Main Rd, Despatch proceed until turn into Handel Str into Berg Str into Bergsig Str proceed to Daleview pass Resevoir Hills proceed and turn into Lorrie Rd pass Kayamnandi Cemetary into Thobil Busakwe Str down to 4-way stop proceed into Fort Calata Str proceed pass Nomathamsanqa School into Nonthinga Str proceed to J Moroko Str join Busakwe Str into Chief Albert Luthuli Rd into Voortrekker Str into Botha Str proceed into Durban Str to Durban str taxi rank, Uitenhage.
- 7.1.1.4. Uitenhage (Origin), Njoli Square (Nelson Mandela Rural) (Destination) ecbrcwd379(3100L93209UO00045817)From Durban Str Taxi Rank, Uitenhage into Durban Str into Algoa Rd via Despatch, join R75 into Ralo then into Koyana then into Njoli Square taxi rank and return via Daku Rd, Struandale Rd, Koyana Str and join R75 back to Durban Str Taxi Rank, Uitenhage.
- 7.1.1.5. Uitenhage (Origin), Port Elizabeth (Destination) ecbrcwd378(3100L93100NP00045816)From Durban Str Taxi Rank, Uitenhage into Durban Str into Algoa Rd via Despatch join R75 then into Uitenhage Road via Kwamagxaki and Kwadwesi then into Govan Mbeki ave into Holland Str into Strand Str Taxi Rank, Port Elizabeth and return via the same route.
- 7.1.1.6. Uitenhage (Origin), Kirkwood (Destination) ecbrcwd377(3100L931009Q10045815)From Durban Str Taxi Rank,

Uitenhage into lower Drostdy join Caledon into Church Str then Graaff-Reinet Rd, turn onto R75 to Moses Mabida taxi rank, Kirkwood (pick up & drop off) and return via the same route.

Or alternatively via Addo taxi rank.

- 7.1.1.7. Uitenhage (Origin), Uitenhage (Destination) ecbrcwd376(3100L93100L900045814)a) From Durban Str Taxi Rank into Durban Str into Magennis Rd into MelBrooks Rd into Matanzima Rd into Kama Str into Ngangelizwe into Ndlambe into Potao Str into Tshiwo Str into Phalo Str into Hlungulu into Hintsa into Phalo Str into Matanzima Rd into Nkulu Str into Siwasa Str into Siwani into Tyhulu Str into Reju Str joining Bucwa Str into Kwinana Str into Lindani Cresc then into Mabandla Square and return via the same route.
 - b) From Durban Str Taxi Rank into Durban Str into Magennis Rd into Melbrooks Rd into Matanzima Rd into Mabandla Rd into Bantom Str cross Bucwa Str then cross Nkohli Str then cross Zolile Nogcazi Str down into Bantom to the end of Tyok's ville, then into Helen Joseph into Philemon Kona into Fundam into Bucwa into Kwinana into Lindani Cresc into Mabandla Square and return via the same route.
- 7.1.1.8. Uitenhage (Origin), Uitenhage (Destination) ecbrcwd375(3100L93100L900045813)a) From Durban Str Taxi Rank into Durban Str into Magennis Str into MelBrookes Ave cross the bridge into Matanzima Rd into Ponana Tini Rd into Zinto Str cross Pityana Str into Mondile Rd, join Ponana Tini Rd again and return via the same route.
 - b) From Durban Str Taxi Rank into Durban Str into Magennis Str into MelBrookes Ave cross the bridge into Matanzima Rd into Ponana Tini Rd into Mondile rd into Pilani Ntsiko Rd into Ngeyakhe Str into 1st Ave into Pilani Ntsiko Rd into Lawrence Vingi Rd into Ponana Tini Rd and return via the same route.
 - c) From Durban Str Taxi Rank into Durban Str into Magennis Str into MelBrookes Ave cross the bridge into Matanzima Rd into Ponana Tini Rd into Mbengo Rd into Pilani Ntsiko Rd into Lawrence Vinqi into Ponana Tini Rd and return via the same route.
 - d) From Durban Str Taxi Rank into Durban Str into Magennis Str into MelBrooks Ave cross the bridge into Matanzima Rd into Ponana Tini Rd into Mondile str into Makapa Str into Dlala Str into Ponana Tini Rd and return via the same route

From Makapa Str into Nyanda Str into Nxarane Str cross Pityana Str into Ponana Tini Rd and return to Durban Str Taxi Rank.

1) AOECWDLB1066 2) TT MOSEHLE 7011115906083 46

3) 43 Gwali Street, Kwanobuhle, UITENHAGE, 6242 Uitenhage and District Taxi Association

4) not available New OL

or

5) 1 x 13 (Seating)

6) Uitenhage and District Taxi Association PO Box 1330, Uitenhage , Uitenhage , 6230

Gazette Number: GGECWD235 (23 Oct 2015)

- 7.1.) Proposed List of Routes
- 7.1.1.) Minibus taxi-type service
- 7.1.1.1. Uitenhage (Origin), Graaff-Reinet (Destination) ecbrcwd384(3100L931006B10045822)From Durban Str Taxi Rank, Uitenhage into Durban Str into Market Str into Caledon Str into Church Str join Graaff-Reinet Rd onto the R75 via Bricks Field str, Jansenville (pick up & drop off) to Goedhals Square, Graaff-Reinet (pick up & drop off) and return via the same route.
- 7.1.1.2. Uitenhage (Origin), Umtata (Destination) ecbrcwd383(3100L93100L110045821)From Durban Str Taxi Rank, Uitenhage into Durban Str into Drostdy Rd into Caledon Str to Riebeeck Hoogte into Daniel Pienaar Rd into Addo Rd into Coega Rd join the N2 via Beaufort str taxi rank, Grahamstown (pick up & drop off) via Peddie (pick up & drop off) via Walker str taxi rank, King William's Town (pick up & drop off) via Main str, Bisho (pick up & drop off) via Butterworth via Main str, Komga (pick up & drop off) via Main str, Idutywa (pick up & drop off) straight into Mandela Dr into the taxi rank at York Rd, Umtata (pick up & drop off)and return via the same route.
- 7.1.1.3. Uitenhage (Origin), Uitenhage (Destination) ecbrcwd382(3100L93100L900045820)From Durban Str taxi rank into Caledon Str proceed into Market Str into Birds Str into John Str (pick up and drop off) proceed into Cuyler Str cross bridge to join Rocklands Rd (pick up and drop off) to Rocklands turn into Wide Horizon Rd and to all farms surroundings or proceed straight to Rocklands garage (pick up & drop off), proceed via Thornhill and all surroundings farms and via Fairview (pick up and drop off) proceed to St. Albans (pick up & drop off) and return via the same route.
- 7.1.1.4. Uitenhage (Origin), Despatch (Destination) ecbrcwd381(3100L931004700045819)From Durban Str taxi rank proceed into Algoa Rd pass Goodyear and Volkswagen factories pass the bridge and turn into Botha Rd into Main Rd, Despatch proceed across the robot into Azalia Park and turn back into Main Rd, Despatch proceed until turn into Handel Str into Berg Str into Bergsig Str proceed to Daleview pass Resevoir Hills proceed and turn into Lorrie Rd pass Kayamnandi Cemetary into Thobil Busakwe Str down to 4-way stop proceed into Fort Calata Str proceed pass Nomathamsanqa School into Nonthinga Str proceed to J Moroko Str join Busakwe Str into Chief Albert Luthuli Rd into Voortrekker Str into Botha Str proceed into Durban Str to Durban str taxi rank, Uitenhage.

- 7.1.1.5. Uitenhage (Origin), Uitenhage (Destination) ecbrcwd380(3100L93100L900045818)From Durban Str Taxi rank into Durban Str into Gibon Str into Kamesh Rd then turn into 24th Ave into Maduna Rd into 20th Ave, Tambo Village, then join 24th Ave and return via the same route.
- 7.1.1.6. Uitenhage (Origin), Njoli Square (Nelson Mandela Rural) (Destination) ecbrcwd379(3100L93209UO00045817)From Durban Str Taxi Rank, Uitenhage into Durban Str into Algoa Rd via Despatch, join R75 into Ralo then into Koyana then into Njoli Square taxi rank and return via Daku Rd, Struandale Rd, Koyana Str and join R75 back to Durban Str Taxi Rank, Uitenhage.
- 7.1.1.7. Uitenhage (Origin), Port Elizabeth (Destination) ecbrcwd378(3100L93100NP00045816)From Durban Str Taxi Rank, Uitenhage into Durban Str into Algoa Rd via Despatch join R75 then into Uitenhage Road via Kwamagxaki and Kwadwesi then into Govan Mbeki ave into Holland Str into Strand Str Taxi Rank, Port Elizabeth and return via the same route.
- 7.1.1.8. Uitenhage (Origin), Kirkwood (Destination) ecbrcwd377(3100L931009Q10045815)From Durban Str Taxi Rank, Uitenhage into lower Drostdy join Caledon into Church Str then Graaff-Reinet Rd, turn onto R75 to Moses Mabida taxi rank, Kirkwood (pick up & drop off) and return via the same route.

 Or alternatively via Addo taxi rank.
- 7.1.1.9. Uitenhage (Origin), Uitenhage (Destination) ecbrcwd376(3100L93100L900045814)a) From Durban Str Taxi Rank into Durban Str into Magennis Rd into MelBrooks Rd into Matanzima Rd into Kama Str into Ngangelizwe into Ndlambe into Potao Str into Tshiwo Str into Phalo Str into Hlungulu into Hintsa into Phalo Str into Matanzima Rd into Nkulu Str into Siwasa Str into Siwani into Tyhulu Str into Reju Str joining Bucwa Str into Kwinana Str into Lindani Cresc then into Mabandla Square and return via the same route.
 - b) From Durban Str Taxi Rank into Durban Str into Magennis Rd into Melbrooks Rd into Matanzima Rd into Mabandla Rd into Bantom Str cross Bucwa Str then cross Nkohli Str then cross Zolile Nogcazi Str down into Bantom to the end of Tyok's ville, then into Helen Joseph into Philemon Kona into Fundam into Bucwa into Kwinana into Lindani Cresc into Mabandla Square and return via the same route.
- 7.1.1.1 Uitenhage (Origin), Uitenhage (Destination) ecbrcwd375(3100L93100L900045813)a) From Durban Str Taxi Rank into Durban Str into Magennis Str into MelBrookes Ave cross the bridge into Matanzima Rd into Ponana Tini Rd into Zinto Str cross Pityana Str into Mondile Rd, join Ponana Tini Rd again and return via the same route.
 - b) From Durban Str Taxi Rank into Durban Str into Magennis Str into MelBrookes Ave cross the bridge into Matanzima Rd into Ponana Tini Rd into Mondile rd into Pilani Ntsiko Rd into Ngeyakhe Str into 1st Ave into Pilani Ntsiko Rd into Lawrence Vingi Rd into Ponana Tini Rd and return via the same route.
 - c) From Durban Str Taxi Rank into Durban Str into Magennis Str into MelBrookes Ave cross the bridge into Matanzima Rd into Ponana Tini Rd into Mbengo Rd into Pilani Ntsiko Rd into Lawrence Vinqi into Ponana Tini Rd and return via the same route.
 - d) From Durban Str Taxi Rank into Durban Str into Magennis Str into MelBrooks Ave cross the bridge into Matanzima Rd into Ponana Tini Rd into Mondile str into Makapa Str into Dlala Str into Ponana Tini Rd and return via the same route or

From Makapa Str into Nyanda Str into Nxarane Str cross Pityana Str into Ponana Tini Rd and return to Durban Str Taxi Rank.

- 1) AOECWDLB1067 2) Ephetia Nosiphokazi Trato 02 4611260470083
- 7 Mangcaka Street, KwaMagxaki, Port Elizabeth, 6201 PORT ELIZABETH AND DISTRICTS TAXI ASSOCIATION

4) not available New OL

- 5) 1 x 15 (Seating)
- 6) PORT ELIZABETH AND DISTRICTS TAXI ASSOCIATION 801 CORNER HOUSE, MAIN STREET, PORT ELIZABETH, 6001
- Gazette Number: GGECWD235 (23 Oct 2015)

- 7.1.) Proposed List of Routes
- 7.1.1.) Minibus taxi-type service
- 7.1.1.1. Njoli Square (Nelson Mandela Rural) (Origin), Griffin Street Taxi Rank (Port Elizabeth) (Destination) ecbrcwd021(3209UO320AG900045298)From Njoli Square, Kwazakhele along Njoli Rd into Ntshekisa Str into Commercial Rd.

Govan Mbeki Ave to Griffen Str Taxi Rank and return via Holland Str into Govan Mbeki Ave onto Settlers Freeway into Burman Road into Old Grahamstown Rd into Ferguson via Mendi Rd into Ngesi str into Ntshekisa Rd into Njoli Road to Njoli Square,Kwazakhele.

7.1.1.2. Seyisi Square (Nelson Mandela Rural) (Origin), Griffin Street Taxi Rank (Port Elizabeth) (Destination) - ecbrcwd023(3209UP320AG900045300)From Seyisi Square taxi rank, Kwazakhele along Seyisi Str into Maqanda Str into

Moduka Str into Ntshekisa Str into Commercial Rd into Govan Mbeki Ave to Griffin Str taxi rank and return via Holland Str into Govan Mbeki Ave onto Settlers Freeway into Burman Road into Old Grahamstown Rd into Ferguson Rd into Ave A into Tshangana Str into Maqanda Str into Seyisi Square taxi rank.

- 7.1.1.3. KwaNoxolo (Nelson Mandela Rural) (Origin), Griffin Street Taxi Rank (Port Elizabeth) (Destination) ecbrcwd032(320079320AG900045309)From KwaNoxolo Township taxi rank into old Uitenhage Rd through Kleinskool, Main Rd, Missionvale into Uitenhage Rd into Commercial Rd, into Govan Mbeki Ave into Griffen Str taxi rank and return via Holland str onto Settlers Freeway into Commercial Rd into Uitenhage Rd, Main Rd, Missionvale, Kleinskool to KwaNoxolo taxi rank.
- 7.1.1.4. NU6 Motherwell (Nelson Mandela Rural) (Origin), Griffin Street Taxi Rank (Port Elizabeth) (Destination) ecbrcwd038(3209UR320AG900045315)From NU6 taxi rank, Weza Str, Motherwell into Nzunga Str onto M17 into old Grahamstown Rd through Swartkops, onto N2 freeway through to Griffen Str taxi rank and return via M17 into Nzunga Str into Weza Str into Nyara str into Kaulela Str into Tyityaba Str into Nkcembe Str to Xhama str taxi rank, N12, Motherwell.
- 7.1.1.5. MKWENKWE (KwaDwesi) (Origin), Griffin Street Taxi Rank (Port Elizabeth) (Destination) ecbrcwd046(332EVB320AG900045349)From Mkwenkwe str taxi rank, Kwadwesi along Mkwenkwe str cross Uitenhage rd into Ralo str into Bethelsdorp rd into Uitenhage rd into Commercial rd into Govan Mbeki Ave into Griffen str taxi rank and return via the same route.
- 7.1.1.6. NJOLI (Kwazakhele) (Origin), Siwalala Taxi Rank (Destination) ecbrcwd057(332GEE30014I10045360)From Singlemen's Quarters taxi rank, Njoli Rd, Kwazakhele into Ntshekisa Str into Ferguson Rd into old Grahamstown rd onto N2 via Nanaga via Grahamstown via Peddie via King William's Town via Komga via Butterworth (drop off) via Idutywa (drop off), via Umtata Main rank, York rd (pick up & drop off) and return via the same route.
- 7.1.1.7. Griffin Street Taxi Rank (Port Elizabeth) (Origin), Humansdorp (Destination) ecbrcwd062(320AG931008810045366)From Griffin Str taxi rank Holland Str into Govan Mbeki Ave onto Settlers Freeway, onto N2 via R330 to Hankey Main Rd taxi rank (pick up & drop off) proceed R330 to Meerblock taxi rank, Jeffreys Bay (pick up & drop off) back onto R330 onto R102 to Humansdorp taxi rank (pick up & drop off) and return via R102 onto N2 to Griffen Str taxi rank, Port Elizabeth.
- 7.1.1.8. NJOLI (Kwazakhele) (Origin), Engcobo (Destination) ecbrcwd058(332GEE31005D10045362)From Singlemen's Quarters taxi rank, Njoli rd, Kwazakhele into Ntshekisa Str into Ferguson Rd into old Grahamstown Rdn into Baxter Rd into Burman Rd onto N2 via Nanaga via Grahamstown, via Fort Beaufort via Seymour via Whittlesea via Queenstown via Cofimvaba to Engcobo High str taxi rank (pick up & drop off) and return via the same route.

1) AOECWDLB1067 2) LUNGA CASSIUS ZOTHE

9 8410225871089

3) 376 SONGWIQI STREET, KWANONZWAKAZI,

ALICEDALE, 6130

4) not available New OL

5) 1 x 14 (Seating)
Gazette Number: GGECWD235 (23 Oct 2015)

- 7.1.) Proposed List of Routes
- 7.1.1.) Staff service
- 7.1.1.1. Alicedale (Origin), Grahamstown (Destination) ECBRCWDSTAFF056(31000C31006E00210964)EMPLOYEES FROM JAKARANDA STREET IN ALICEDALE TO EAGLES CRAG LODGE IN SHAMWARI GAME RESERVE AND RETURN VIA THE SAME ROUTE.
- 1) AOECWDLB1067 2) Monde Nicolas Futhuse 78082554430863) 896 XHANTI STREET, BATHURST, 6166

4) not available New OL

5) 1 x 32 (Seating)

Gazette Number: GGECWD235 (23 Oct 2015)

- 7.1.) Proposed List of Routes
- 7.1.1.) Charter service
- 7.1.1.1. Bathurst (Origin), Bathurst (Destination) ECBRCWDCHART035(31000X31000X00128382)FROM POINTS SITUATED WITHIN THE NDLAMBE MUNICIPAL AREA OF BATHURST TO POINTS SITUATED WITHIN THE REPUBLIC OF SOUTH AFRICA AND RETURN.
- AOECWDLB1067 2) Monde Nicolas Futhuse 78082554430863) 896 XHANTI STREET, BATHURST, 6166 90

4) not available New OL 5) 1 x 16 (Seating)

6) Gazette Number: GGECWD235 (23 Oct 2015)

6

- 7.1.) Proposed List of Routes
- 7.1.1.) Charter service
- 7.1.1.1. Bathurst (Origin), Bathurst (Destination) ECBRCWDCHART035(31000X31000X00128382)FROM POINTS SITUATED WITHIN THE NDLAMBE MUNICIPAL AREA OF BATHURST TO POINTS SITUATED WITHIN THE REPUBLIC OF SOUTH AFRICA AND RETURN.
- 1) AOECWDLB1068 2) EUGENE VUYO WINDVOEL 7303075815085

P.O. Box 145, Main street, Port Elizabeth, 6001

3) 12128 STOFILE STREET, KWAZAKHELE, PORT ELIZABETH, 6205 PORT ELIZABETH UNCEDO SERVICE TAXI ASSOCIATION

- 4) not available New OL
- 5) 1 x 15 (Seating) 6) PORT ELIZABETH UNCEDO SERVICE TAXI ASSOCIATION Gazette Number: GGECWD235 (23 Oct 2015)
- 7.1.) Proposed List of Routes
- 7.1.1.) Minibus taxi-type service
- 7.1.1.1. Port Elizabeth (Origin), Port Elizabeth (Destination) ecbrcwd428(3100NP3100NP00045875)From NU2 taxi rank, Motherwell turn into Ngonyama Rd, then into Maku Rd into Addo Rd into NU2, turn left to city off ramp M4 to Sidon Str into Darling Str into Govan Mbeki Ave, turn into Cawood Str, North End and return via the same route.
- 7.1.1.2. Port Elizabeth (Origin), Uitenhage (Destination) ecbrcwd429(3100NP3100L900045876)From Njoli Square taxi rank, Kwazakhele up Daku Rd, into Struandale Rd into Spondo Str into Uitenhage Rd via Despatch then join Algoa Rd turn into Drostdy Str into Constitution Rd taxi rank, Uitenhage and return via Kwamagxaki Ralo Str then Koyana Str into Njoli Rd to Njoli Square taxi rank.
- 7.1.1.3. Port Elizabeth (Origin), Port Elizabeth (Destination) ecbrcwd433(3100NP3100NP00045881)From Ngonyama taxi rank, Motherwell into Ngonyama Rd into Maku Rd into Addo Rd onto the N2 turn left to Kempston Rd off ramp up CJ Langenhoven Rd into Cape Rd into William Moffett Rd into Buffelsfontein Rd proceed till end of the Road at the Chinese Shop (Mount Pleasant) and return via the same route.
- 7.1.1.4. Port Elizabeth (Origin), Port Elizabeth (Destination) ecbrcwd434(3100NP3100NP00045883)From Ngonyama taxi rank, Motherwell into Ngonyama Rd into Maku Rd into Addo Rd onto the N2 turn left to city off ramp M4 turn left to Humewood then into University Rd proceed to UPE Entrance, Summerstrand (drop off only) and return via the same route.
- 7.1.1.5. Port Elizabeth (Origin), Port Elizabeth (Destination) ecbrcwd435(3100NP3100NP00045884)From Ngonyama taxi rank, Motherwell into Ngonyama Rd into Maku Rd into Addo Rd onto the N2 turn left to Kempston Rd off ramp up CJ Langenhoven Rd turn left to Greenacres Shopping Complex taxi rank and return via the same Route
- 7.1.1.6. Njoli Square (Nelson Mandela Rural) (Origin), Khayelitsha (Khayelitsha) (Destination) ecbrcwd443(3209UO4200P910045899)From Njoli taxi rank, Kwazakhele alond Daku Rd, into Struandale Rd, into Ntshekisa Rd, into Uitenhage Rd onto the N2, via Humansdorp, via Plettenberg Bay, Skosana taxi rank, (drop off & pick up) via Knysna, Nelson Str taxi rank (drop off & pick up) via George, Cradock Str taxi rank (drop off & pick up) via Mosselbay, Bill Jeffrey Dr taxi rank (drop off & pick up) via Riversdale, via Riviersonderend, via Swellendam, via Caledon, via Grabouw via Somerset West proceed to the Khayelitsha taxi rank, Cape Town (drop off & pick up) and return via the same route.
- 7.1.1.7. Njoli Square (Nelson Mandela Rural) (Origin), Johannesburg Other (Johannesburg South) (Destination) ecbrcwd444(3209UO12059J10045901)From Njoli taxi rank, Kwazakhele down Daku Rd then onto the M17 into Addo Rd onto the N2 Freeway, then onto the R67 via Whittlesea taxi rank (drop off & pick up) via Queenstown, turn onto the N6 via Aliwal North, via Rouxville, via Smithfield, via Reddersburg, via Bloemfontein, via Kroonstad, via Ventersburg then proceed to the Park Station taxi rank, Johannesburg (drop off & pick up) and return via Colesburg, onto the N9, via Noupoort, via Middelburg, via Cradock then onto the N10 via Cookhouse, via Paterson, onto the N2, into Addo Rd, onto M17 then into Daku Rd to Njoli taxi rank, Kwazakhele, Port Elizabeth.
- 7.1.1.8. Njoli Square (Nelson Mandela Rural) (Origin), East London (Destination) ecbrcwd445(3209UO31004U10045902)From Njoli taxi rank. Kwazakhele down Daku Rd then onto the M17 into Addo Rd onto the N2 via Ncanaha onto the R72 via Alexandria taxi rank (drop off & pick up) via Kenton-on-sea taxi rank (drop off & pick up) via Port Alfred taxi rank (drop off & pick up) proceed to North Str taxi rank, East London (drop off & pick up) and return via the same route.
- 7.1.1.9. Njoli Square (Nelson Mandela Rural) (Origin), Umtata (Destination) ecbrcwd448(3209UO3100LI10045905)From Njoli taxi rank, Kwazakhele down Daku Rd then onto the M17 into Addo Rd onto the N2 via Grahamstown, Raglan Str taxi rank (drop off & pick up) via Peddie taxi rank (drop off & pick up) via King William's Town, Market Square taxi rank (drop off & pick up) via Komga via Butterworth, Grubb Str taxi rank (drop off & pick up) then via Idutywa to Eagle Str taxi rank, Umtata (drop off & pick up) and return via the same route.

5) 1 x 15 (Seating)

- 1) AOECWDLB1068 2) N. G Sonjica 6102245550080 15
- 15 Gnuena Street, NU 5, Motherwell, Port Elizabeth, 6211 PORT ELIZABETH UNCEDO SERVICE TAXI ASSOCIATION
- 4) not available New OL
- 6) PORT ELIZABETH UNCEDO SERVICE TAXI ASSOCIATION Gazette Number: GGECWD235 (23 Oct 2015) P.O. Box 145, Main street, Port Elizabeth, 6001
- 7.1.) Proposed List of Routes
- 7.1.1.) Minibus taxi-type service
- 7.1.1.1. Port Elizabeth (Origin), Port Elizabeth (Destination) ecbrcwd428(3100NP3100NP00045875)From NU2 taxi rank, Motherwell turn into Ngonyama Rd, then into Maku Rd into Addo Rd into NU2, turn left to city off ramp M4 to Sidon Str into Darling Str into Govan Mbeki Ave, turn into Cawood Str, North End and return via the same route.
- 7.1.1.2. Port Elizabeth (Origin), Uitenhage (Destination) ecbrcwd429(3100NP3100L900045876)From Njoli Square taxi rank, Kwazakhele up Daku Rd, into Struandale Rd into Spondo Str into Uitenhage Rd via Despatch then join Algoa Rd turn into Drostdy Str into Constitution Rd taxi rank, Uitenhage and return via Kwamagxaki Ralo Str then Koyana Str into Njoli Rd to Njoli Square taxi rank.
- 7.1.1.3. Port Elizabeth (Origin), Port Elizabeth (Destination) ecbrcwd433(3100NP3100NP00045881)From Ngonyama taxi rank, Motherwell into Ngonyama Rd into Maku Rd into Addo Rd onto the N2 turn left to Kempston Rd off ramp up CJ Langenhoven Rd into Cape Rd into William Moffett Rd into Buffelsfontein Rd proceed till end of the Road at the Chinese Shop (Mount Pleasant) and return via the same route.
- 7.1.1.4. Port Elizabeth (Origin), Port Elizabeth (Destination) ecbrcwd434(3100NP3100NP00045883)From Ngonyama taxi rank, Motherwell into Ngonyama Rd into Maku Rd into Addo Rd onto the N2 turn left to city off ramp M4 turn left to Humewood then into University Rd proceed to UPE Entrance, Summerstrand (drop off only) and return via the same route.
- 7.1.1.5. Port Elizabeth (Origin), Port Elizabeth (Destination) ecbrcwd435(3100NP3100NP00045884)From Ngonyama taxi rank, Motherwell into Ngonyama Rd into Maku Rd into Addo Rd onto the N2 turn left to Kempston Rd off ramp up CJ Langenhoven Rd turn left to Greenacres Shopping Complex taxi rank and return via the same Route
- 7.1.1.6. Njoli Square (Nelson Mandela Rural) (Origin), Khayelitsha (Khayelitsha) (Destination) ecbrcwd443(3209UO4200P910045899)From Njoli taxi rank, Kwazakhele alond Daku Rd, into Struandale Rd, into Ntshekisa Rd, into Uitenhage Rd onto the N2, via Humansdorp, via Plettenberg Bay, Skosana taxi rank, (drop off & pick up) via Knysna, Nelson Str taxi rank (drop off & pick up) via George, Cradock Str taxi rank (drop off & pick up) via Mosselbay, Bill Jeffrey Dr taxi rank (drop off & pick up) via Riversdale, via Riviersonderend, via Swellendam, via Caledon, via Grabouw via Somerset West proceed to the Khayelitsha taxi rank, Cape Town (drop off & pick up) and return via the same route.
- 7.1.1.7. Njoli Square (Nelson Mandela Rural) (Origin), Johannesburg Other (Johannesburg South) (Destination) ecbrcwd444(3209UO12059J10045901)From Njoli taxi rank, Kwazakhele down Daku Rd then onto the M17 into Addo Rd onto the N2 Freeway, then onto the R67 via Whittlesea taxi rank (drop off & pick up) via Queenstown, turn onto the N6 via Aliwal North, via Rouxville, via Smithfield, via Reddersburg, via Bloemfontein, via Kroonstad, via Ventersburg then proceed to the Park Station taxi rank, Johannesburg (drop off & pick up) and return via Colesburg, onto the N9, via Noupoort, via Middelburg, via Cradock then onto the N10 via Cookhouse, via Paterson, onto the N2, into Addo Rd, onto M17 then into Daku Rd to Njoli taxi rank, Kwazakhele, Port Elizabeth.
- 7.1.1.8. Njoli Square (Nelson Mandela Rural) (Origin), East London (Destination) ecbrcwd445(3209UO31004U10045902)From Njoli taxi rank, Kwazakhele down Daku Rd then onto the M17 into Addo Rd onto the N2 via Ncanaha onto the R72 via Alexandria taxi rank (drop off & pick up) via Kenton-on-sea taxi rank (drop off & pick up) via Port Alfred taxi rank (drop off & pick up) proceed to North Str taxi rank, East London (drop off & pick up) and return via the same route.
- 7.1.1.9. Njoli Square (Nelson Mandela Rural) (Origin), Umtata (Destination) ecbrcwd448(3209UO3100Ll10045905)From Njoli taxi rank, Kwazakhele down Daku Rd then onto the M17 into Addo Rd onto the N2 via Grahamstown, Raglan Str taxi rank (drop off & pick up) via Peddie taxi rank (drop off & pick up) via King William's Town, Market Square taxi rank (drop off & pick up) via Komga via Butterworth, Grubb Str taxi rank (drop off & pick up) then via Idutywa to Eagle Str taxi rank, Umtata (drop off & pick up) and return via the same route.
- 1) AOECWDLB1068 2) Alice Nonkoliso Bacela 7010200800086 3) 29 TAMSANGA STREET, NU2 MOTHERWELL, PORT 40 ELIZABETH, 6211 PORT ELIZABETH UNCEDO SERVICE TAXI ASSOCIATION
- 4) not available New OL 5) 1 x 15 (Seating)
- 6) PORT ELIZABETH UNCEDO SERVICE TAXI ASSOCIATION Gazette Number: GGECWD235 (23 Oct 2015) P.O. Box 145, Main street, Port Elizabeth, 6001
- 7.1.) Proposed List of Routes
- 7.1.1.) Minibus taxi-type service

8

- 7.1.1.1. Port Elizabeth (Origin), Port Elizabeth (Destination) ecbrcwd428(3100NP3100NP00045875)From NU2 taxi rank, Motherwell turn into Ngonyama Rd, then into Maku Rd into Addo Rd into NU2, turn left to city off ramp M4 to Sidon Str into Darling Str into Govan Mbeki Ave, turn into Cawood Str, North End and return via the same route.
- 7.1.1.2. Port Elizabeth (Origin), Uitenhage (Destination) ecbrcwd429(3100NP3100L900045876)From Njoli Square taxi rank, Kwazakhele up Daku Rd, into Struandale Rd into Spondo Str into Uitenhage Rd via Despatch then join Algoa Rd turn into Drostdy Str into Constitution Rd taxi rank, Uitenhage and return via Kwamagxaki Ralo Str then Koyana Str into Njoli Rd to Njoli Square taxi rank.
- 7.1.1.3. Port Elizabeth (Origin), Port Elizabeth (Destination) ecbrcwd433(3100NP3100NP00045881)From Ngonyama taxi rank, Motherwell into Ngonyama Rd into Maku Rd into Addo Rd onto the N2 turn left to Kempston Rd off ramp up CJ Langenhoven Rd into Cape Rd into William Moffett Rd into Buffelsfontein Rd proceed till end of the Road at the Chinese Shop (Mount Pleasant) and return via the same route.
- 7.1.1.4. Port Elizabeth (Origin), Port Elizabeth (Destination) ecbrcwd434(3100NP3100NP00045883)From Ngonyama taxi rank, Motherwell into Ngonyama Rd into Maku Rd into Addo Rd onto the N2 turn left to city off ramp M4 turn left to Humewood then into University Rd proceed to UPE Entrance, Summerstrand (drop off only) and return via the same route.
- 7.1.1.5. Port Elizabeth (Origin), Port Elizabeth (Destination) ecbrcwd435(3100NP3100NP00045884)From Ngonyama taxi rank, Motherwell into Ngonyama Rd into Maku Rd into Addo Rd onto the N2 turn left to Kempston Rd off ramp up CJ Langenhoven Rd turn left to Greenacres Shopping Complex taxi rank and return via the same Route
- 7.1.1.6. Njoli Square (Nelson Mandela Rural) (Origin), Khayelitsha (Khayelitsha) (Destination) ecbrcwd443(3209UO4200P910045899)From Njoli taxi rank, Kwazakhele alond Daku Rd, into Struandale Rd, into Ntshekisa Rd, into Uitenhage Rd onto the N2, via Humansdorp, via Plettenberg Bay, Skosana taxi rank, (drop off & pick up) via Knysna, Nelson Str taxi rank (drop off & pick up) via George, Cradock Str taxi rank (drop off & pick up) via Mosselbay, Bill Jeffrey Dr taxi rank (drop off & pick up) via Riversdale, via Riviersonderend, via Swellendam, via Caledon, via Grabouw via Somerset West proceed to the Khayelitsha taxi rank, Cape Town (drop off & pick up) and return via the same route.
- 7.1.1.7. Njoli Square (Nelson Mandela Rural) (Origin), Johannesburg Other (Johannesburg South) (Destination) ecbrcwd444(3209UO12059J10045901)From Njoli taxi rank, Kwazakhele down Daku Rd then onto the M17 into Addo Rd onto the N2 Freeway, then onto the R67 via Whittlesea taxi rank (drop off & pick up) via Queenstown, turn onto the N6 via Aliwal North, via Rouxville, via Smithfield, via Reddersburg, via Bloemfontein, via Kroonstad, via Ventersburg then proceed to the Park Station taxi rank, Johannesburg (drop off & pick up) and return via Colesburg, onto the N9, via Noupoort, via Middelburg, via Cradock then onto the N10 via Cookhouse, via Paterson, onto the N2, into Addo Rd, onto M17 then into Daku Rd to Njoli taxi rank, Kwazakhele, Port Elizabeth.
- 7.1.1.8. Njoli Square (Nelson Mandela Rural) (Origin), East London (Destination) ecbrcwd445(3209UO31004U10045902)From Njoli taxi rank, Kwazakhele down Daku Rd then onto the M17 into Addo Rd onto the N2 via Ncanaha onto the R72 via Alexandria taxi rank (drop off & pick up) via Kenton-on-sea taxi rank (drop off & pick up) via Port Alfred taxi rank (drop off & pick up) proceed to North Str taxi rank, East London (drop off & pick up) and return via the same route.
- 7.1.1.9. Njoli Square (Nelson Mandela Rural) (Origin), Umtata (Destination) ecbrcwd448(3209UO3100LI10045905)From Njoli taxi rank, Kwazakhele down Daku Rd then onto the M17 into Addo Rd onto the N2 via Grahamstown, Raglan Str taxi rank (drop off & pick up) via Peddie taxi rank (drop off & pick up) via King William's Town, Market Square taxi rank (drop off & pick up) via Komga via Butterworth, Grubb Str taxi rank (drop off & pick up) then via Idutywa to Eagle Str taxi rank, Umtata (drop off & pick up) and return via the same route.
- 1) AOECWDLB1068 2) X Sonqayi 7103275619083 42
- 3) 52 MGALA GALA STREET, NU12A, MOTHERWELL, PORT ELIZABETH, 6211 PORT ELIZABETH UNCEDO SERVICE TAXI ASSOCIATION

- 4) not available New OL
- 6) PORT ELIZABETH UNCEDO SERVICE TAXI ASSOCIATION Gazette Number: GGECWD235 (23 Oct 2015) P.O. Box 145, Main street, Port Elizabeth, 6001
- 7.1.) Proposed List of Routes
- 7.1.1.) Minibus taxi-type service
- 7.1.1.1. Port Elizabeth (Origin), Port Elizabeth (Destination) ecbrcwd428(3100NP3100NP00045875)From NU2 taxi rank, Motherwell turn into Ngonyama Rd, then into Maku Rd into Addo Rd into NU2, turn left to city off ramp M4 to Sidon Str into Darling Str into Govan Mbeki Ave, turn into Cawood Str, North End and return via the same route.

5) 1 x 15 (Seating)

7.1.1.2. Port Elizabeth (Origin), Uitenhage (Destination) - ecbrcwd429(3100NP3100L900045876)From Njoli Square taxi rank, Kwazakhele up Daku Rd, into Struandale Rd into Spondo Str into Uitenhage Rd via Despatch then join Algoa Rd turn into Drostdy Str into Constitution Rd taxi rank, Uitenhage and return via Kwamagxaki Ralo Str then Koyana Str into Njoli Rd to Njoli Square taxi rank.

- 7.1.1.3. Port Elizabeth (Origin), Port Elizabeth (Destination) ecbrcwd433(3100NP3100NP00045881)From Ngonyama taxi rank, Motherwell into Ngonyama Rd into Maku Rd into Addo Rd onto the N2 turn left to Kempston Rd off ramp up CJ Langenhoven Rd into Cape Rd into William Moffett Rd into Buffelsfontein Rd proceed till end of the Road at the Chinese Shop (Mount Pleasant) and return via the same route.
- 7.1.1.4. Port Elizabeth (Origin), Port Elizabeth (Destination) ecbrcwd434(3100NP3100NP00045883)From Ngonyama taxi rank, Motherwell into Ngonyama Rd into Maku Rd into Addo Rd onto the N2 turn left to city off ramp M4 turn left to Humewood then into University Rd proceed to UPE Entrance, Summerstrand (drop off only) and return via the same route.
- 7.1.1.5. Port Elizabeth (Origin), Port Elizabeth (Destination) ecbrcwd435(3100NP3100NP00045884)From Ngonyama taxi rank, Motherwell into Ngonyama Rd into Maku Rd into Addo Rd onto the N2 turn left to Kempston Rd off ramp up CJ Langenhoven Rd turn left to Greenacres Shopping Complex taxi rank and return via the same Route
- 7.1.1.6. Njoli Square (Nelson Mandela Rural) (Origin), Khayelitsha (Khayelitsha) (Destination) ecbrcwd443(3209UO4200P910045899)From Njoli taxi rank, Kwazakhele alond Daku Rd, into Struandale Rd, into Ntshekisa Rd, into Uitenhage Rd onto the N2, via Humansdorp, via Plettenberg Bay, Skosana taxi rank, (drop off & pick up) via Knysna, Nelson Str taxi rank (drop off & pick up) via George, Cradock Str taxi rank (drop off & pick up) via Mosselbay, Bill Jeffrey Dr taxi rank (drop off & pick up) via Riversdale, via Riviersonderend, via Swellendam, via Caledon, via Grabouw via Somerset West proceed to the Khayelitsha taxi rank, Cape Town (drop off & pick up) and return via the same route.
- 7.1.1.7. Njoli Square (Nelson Mandela Rural) (Origin), Johannesburg Other (Johannesburg South) (Destination) ecbrcwd444(3209UO12059J10045901)From Njoli taxi rank, Kwazakhele down Daku Rd then onto the M17 into Addo Rd onto the N2 Freeway, then onto the R67 via Whittlesea taxi rank (drop off & pick up) via Queenstown, turn onto the N6 via Aliwal North, via Rouxville, via Smithfield, via Reddersburg, via Bloemfontein, via Kroonstad, via Ventersburg then proceed to the Park Station taxi rank, Johannesburg (drop off & pick up) and return via Colesburg, onto the N9, via Noupoort, via Middelburg, via Cradock then onto the N10 via Cookhouse, via Paterson, onto the N2, into Addo Rd, onto M17 then into Daku Rd to Njoli taxi rank, Kwazakhele, Port Elizabeth.
- 7.1.1.8. Njoli Square (Nelson Mandela Rural) (Origin), Umtata (Destination) ecbrcwd448(3209UO3100Ll10045905)From Njoli taxi rank, Kwazakhele down Daku Rd then onto the M17 into Addo Rd onto the N2 via Grahamstown, Raglan Str taxi rank (drop off & pick up) via Peddie taxi rank (drop off & pick up) via King William's Town, Market Square taxi rank (drop off & pick up) via Komga via Butterworth, Grubb Str taxi rank (drop off & pick up) then via Idutywa to Eagle Str taxi rank, Umtata (drop off & pick up) and return via the same route.
- 1) AOECWDLB1068 2) X Sonqayi 7103275619083 43
- 3) 52 MGALA GALA STREET, NU12A, MOTHERWELL, PORT ELIZABETH, 6211 PORT ELIZABETH UNCEDO SERVICE TAXI ASSOCIATION

- 4) not available New OI
- 5) 1 x 6 (Seating) 6) PORT ELIZABETH UNCEDO SERVICE TAXI ASSOCIATION Gazette Number: GGECWD235 (23 Oct 2015)
- P.O. Box 145, Main street, Port Elizabeth, 6001

- 7.1.) Proposed List of Routes
- 7.1.1.) Minibus taxi-type service
- 7.1.1.1. Njoli Square (Nelson Mandela Rural) (Origin), Khayelitsha (Khayelitsha) (Destination) ecbrcwd443(3209UO4200P910045899)From Njoli taxi rank, Kwazakhele alond Daku Rd, into Struandale Rd, into Ntshekisa Rd, into Uitenhage Rd onto the N2, via Humansdorp, via Plettenberg Bay, Skosana taxi rank, (drop off & pick up) via Knysna, Nelson Str taxi rank (drop off & pick up) via George, Cradock Str taxi rank (drop off & pick up) via Mosselbay, Bill Jeffrey Dr taxi rank (drop off & pick up) via Riversdale, via Riviersonderend, via Swellendam, via Caledon, via Grabouw via Somerset West proceed to the Khayelitsha taxi rank, Cape Town (drop off & pick up) and return via the
- 7.1.1.2. Njoli Square (Nelson Mandela Rural) (Origin), Johannesburg Other (Johannesburg South) (Destination) ecbrcwd444(3209UO12059J10045901)From Njoli taxi rank, Kwazakhele down Daku Rd then onto the M17 into Addo Rd onto the N2 Freeway, then onto the R67 via Whittlesea taxi rank (drop off & pick up) via Queenstown, turn onto the N6 via Aliwal North, via Rouxville, via Smithfield, via Reddersburg, via Bloemfontein, via Kroonstad, via Ventersburg then proceed to the Park Station taxi rank, Johannesburg (drop off & pick up) and return via Colesburg, onto the N9, via Noupoort, via Middelburg, via Cradock then onto the N10 via Cookhouse, via Paterson, onto the N2, into Addo Rd, onto M17 then into Daku Rd to Njoli taxi rank, Kwazakhele, Port Elizabeth.
- 7.1.1.3. Njoli Square (Nelson Mandela Rural) (Origin), Umtata (Destination) ecbrcwd448(3209UO3100Ll10045905)From Njoli taxi rank, Kwazakhele down Daku Rd then onto the M17 into Addo Rd onto the N2 via Grahamstown, Raglan Str taxi rank (drop off & pick up) via Peddie taxi rank (drop off & pick up) via King William's Town, Market Square taxi rank (drop off & pick up) via Komga via Butterworth, Grubb Str taxi rank (drop off & pick up) then via Idutywa to Eagle Str taxi rank, Umtata (drop off & pick up) and return via the same route.

- 1) AOECWDLB1068 2) C ROCKMAN 6412105137088
- 4) not available New OL
- 6) Algoa Taxi Association PO Box 82, Cleary Estate, Port Elizabeth, 6059
- P.O. BOX 17159, SALTVILLE, PORT ELIZABETH, 6058 Algoa Taxi Association
- 5) 1 x 13 (Seating)

Gazette Number: GGECWD235 (23 Oct 2015)

- 7.1.) Proposed List of Routes
- 7.1.1.) Minibus taxi-type service
- 7.1.1.1. Cleary Park (Nelson Mandela Rural) (Origin), Greenacres (Nelson Mandela Rural) (Destination) ecbrcwd014(3209PK3209PF00045289)From Cleary Park taxi rank into Standford rd into Kempston rd into Langenhoven dr into

Ring rd into taxi rank at Checkers at Greenacres and return via the same route.

- 7.1.1.2. Cleary Park (Nelson Mandela Rural) (Origin), EXT 31 (Port Elizabeth) (Destination) ecbrcwd012(3209PK320AG800045287)From Cleary Park taxi rank into Norman Middleton into Rensburg str into Soudien rd into Ackeer into Lawrence Erasmus dr into Rensbug str into Barberry around into Strelitzia into Barberry into Pinchusion into Rensburg str into Butterlilly then into Barberry into Rensburg str into Lawrence Erasmus into Ackeer into Soudien rd into Rensburg str into Norman Middleton back into Cleary Park taxi rank.
- 7.1.1.3. Cleary Park (Nelson Mandela Rural) (Origin), Booysens Park (Nelson Mandela Rural) (Destination) ecbrcwd011(3209PK32007600045286)(a) From Cleary Park taxi rank into Norman Middleton into Standford rd into Booysens Park dr until the 4th stop. Turn into William Slammert dr proceed to Ext 3 & 4 and return via the same route to Booysens Park dr then into Coriander str into Sapphire Cresc into Coral rd to the corner of Coral & Booysens Park dr and turn to new area Ext 3 & 4 and return along the same route.
 - (b) From Cleary Park taxi rank into Norman Middleton into Standford Rd into Booysens Park drive until Booysens Park Shopping Centre taxi rank and return via the same route
- 7.1.1.4. Cleary Park (Nelson Mandela Rural) (Origin), Bloemendal (Nelson Mandela Rural) (Destination) ecbrcwd010(3209PK32007P00045284)a) From Cleary Park taxi rank into Norman Middleton into Standford rd proceed until Heathcote rd and into William Slammert and proceed to corner of William Slammert & Lawrence Erasmus dr and return via the same route.
 - b) From Cleary Park taxi rank into Norman Middleton across into Rensburg str into Soudien rd into William Slammert into Kroonenberg then into William Slammert and return via the same route.
- 7.1.1.5. Cleary Park (Nelson Mandela Rural) (Origin), STRAND(S/B) (PE-Central) (Destination) ecbrcwd008(3209PK332F7Y00045282)a) From Cleary Park taxi rank into University rd into Standford rd into Gail rd into Kobus rd into Beetlestone rd into Standford rd into Ablett str into Highfield rd into Cottrell str into Standford rd across into Harrower rd into Fettes rd left at Traffic circle to Hennens and into Govan Mbeki ave proceed until Russell rd and then into Strand str until rank and return via the same route.
 - b) From Cleary Park taxi rank into University rd into Standford rd proceed until Bridge turn left on N2 and proceed to town into Strand str until taxi rank and return via Govan Mbeki into Harrower rd across into Standford rd proceed into University rd into Cleary Park taxi rank.
- 1) AOECWDLB1068 2) C ROCKMAN 6412105137088 58
- 3) P.O. BOX 17159, SALTVILLE, PORT ELIZABETH, 6058 Algoa Taxi Association

4) not available New OL

- 5) 1 x 13 (Seating)
- 6) Algoa Taxi Association PO Box 82, Cleary Estate, Port Elizabeth, 6059
- Gazette Number: GGECWD235 (23 Oct 2015)

- 7.1.) Proposed List of Routes
- 7.1.1.) Minibus taxi-type service
- 7.1.1.1. Cleary Park (Nelson Mandela Rural) (Origin), Greenacres (Nelson Mandela Rural) (Destination) ecbrcwd014(3209PK3209PF00045289)From Cleary Park taxi rank into Standford rd into Kempston rd into Langenhoven dr into

Ring rd into taxi rank at Checkers at Greenacres and return via the same route.

- 7.1.1.2. Cleary Park (Nelson Mandela Rural) (Origin), EXT 31 (Port Elizabeth) (Destination) ecbrcwd012(3209PK320AG800045287)From Cleary Park taxi rank into Norman Middleton into Rensburg str into Soudien rd into Ackeer into Lawrence Erasmus dr into Rensbug str into Barberry around into Strelitzia into Barberry into Pinchusion into Rensburg str into Butterlilly then into Barberry into Rensburg str into Lawrence Erasmus into Ackeer into Soudien rd into Rensburg str into Norman Middleton back into Cleary Park taxi rank.
- 7.1.1.3. Cleary Park (Nelson Mandela Rural) (Origin), Booysens Park (Nelson Mandela Rural) (Destination) -

ecbrcwd011(3209PK32007600045286)(a) From Cleary Park taxi rank into Norman Middleton into Standford rd into Booysens Park dr until the 4th stop. Turn into William Slammert dr proceed to Ext 3 & 4 and return via the same route to Booysens Park dr then into Coriander str into Sapphire Cresc into Coral rd to the corner of Coral & Booysens Park dr and turn to new area Ext 3 & 4 and return along the same route.

- (b) From Cleary Park taxi rank into Norman Middleton into Standford Rd into Booysens Park drive until Booysens Park Shopping Centre taxi rank and return via the same route
- 7.1.1.4. Cleary Park (Nelson Mandela Rural) (Origin), Bloemendal (Nelson Mandela Rural) (Destination) ecbrcwd010(3209PK32007P00045284)a) From Cleary Park taxi rank into Norman Middleton into Standford rd proceed until Heathcote rd and into William Slammert and proceed to corner of William Slammert & Lawrence Erasmus dr and return via the same route.
 - b) From Cleary Park taxi rank into Norman Middleton across into Rensburg str into Soudien rd into William Slammert into Kroonenberg then into William Slammert and return via the same route.
- 7.1.1.5. Cleary Park (Nelson Mandela Rural) (Origin), STRAND(S/B) (PE-Central) (Destination) ecbrcwd008(3209PK332F7Y00045282)a) From Cleary Park taxi rank into University rd into Standford rd into Gail rd into Kobus rd into Beetlestone rd into Standford rd into Ablett str into Highfield rd into Cottrell str into Standford rd across into Harrower rd into Fettes rd left at Traffic circle to Hennens and into Govan Mbeki ave proceed until Russell rd and then into Strand str until rank and return via the same route.
 - b) From Cleary Park taxi rank into University rd into Standford rd proceed until Bridge turn left on N2 and proceed to town into Strand str until taxi rank and return via Govan Mbeki into Harrower rd across into Standford rd proceed into University rd into Cleary Park taxi rank.

5) 1 x 15 (Seating)

- 1) AOECWDLB1069 2) Boniwe Betty Botoman 7108060318080 3) 5495 PHUPHA STREET, WALMER LOCATION, PORT 23 ELIZABETH, 6070 PORT ELIZABETH AND DISTRICTS TAXI ASSOCIATION
- 4) not available New OL
- 6) PORT ELIZABETH AND DISTRICTS TAXI ASSOCIATION Gazette Number: GGECWD235 (23 Oct 2015) 801 CORNER HOUSE, MAIN STREET, PORT ELIZABETH,
- 7.1.) Proposed List of Routes
- 7.1.1.) Minibus taxi-type service
- 7.1.1.1. Njoli Square (Nelson Mandela Rural) (Origin), Korsten (Nelson Mandela Rural) (Destination) ecbrcwd022(3209UO3200CY00045299)From Njoli Square, Kwazakhele along Njoli Rd into Ntshekisa Str into Chase Str into Keeton Str into Lindsay Rd into Standford Rd into Durban Rd taxi rank, Korsten and return via the same route.
- 7.1.1.2. NU6 Motherwell (Nelson Mandela Rural) (Origin), Griffin Street Taxi Rank (Port Elizabeth) (Destination) ecbrcwd038(3209UR320AG900045315)From NU6 taxi rank, Weza Str, Motherwell into Nzunga Str onto M17 into old Grahamstown Rd through Swartkops, onto N2 freeway through to Griffen Str taxi rank and return via M17 into Nzunga Str into Weza Str into Nyara str into Kaulela Str into Tyityaba Str into Nkcembe Str to Xhama str taxi rank, N12, Motherwell.
- 7.1.1.3. GOVAN MBEKI (PE-Central) (Origin), UPE (Urban) (Nelson Mandela Rural) (Destination) ecbrcwd042(332AG83209UN00045342)From Griffen str taxi rank, Holland Str into Govan Mbeki Ave onto Settlers freeway into Humewood Dr into 2nd Ave into College Campus, into 3rd Ave into Erasmus dr into Admirelity Dr into University Drive and turn at UPE Entrance and return via the same route.
- 7.1.1.4. Griffin Street Taxi Rank (Port Elizabeth) (Origin), Walmer (Nelson Mandela Rural) (Destination) ecbrcwd045(320AG93200CH00045348)From Griffen Str taxi rank, Holland Str into Govan Mbeki Ave into Russell Rd via Cape Rd into Target Kloof Str into River Rd into 8th Ave into Main Road (Walmer) into 9th Ave cross Heugh Rd into Fountain Str to Fountain Str taxi rank and return via the same route, or via Heugh Rd into 6th Ave into Target Kloof, into Cape Rd, Russell Rd to Griffen Str taxi rank.
- 7.1.1.5. MKWENKWE (KwaDwesi) (Origin), Griffin Street Taxi Rank (Port Elizabeth) (Destination) ecbrcwd046(332EVB320AG900045349)From Mkwenkwe str taxi rank, Kwadwesi along Mkwenkwe str cross Uitenhage rd into Ralo str into Bethelsdorp rd into Uitenhage rd into Commercial rd into Govan Mbeki Ave into Griffen str taxi rank and return via the same route.
- 7.1.1.6. NJOLI (Kwazakhele) (Origin), Durban Metro (Destination) ecbrcwd056(332GEE21004R10045359)From Singlemen's Quarters taxi rank, Njoli Rd, Kwazakhele into Ntshekisa Str into Ferguson Rd into old Grahamstown rd onto N2 via Nanaga via Grahamstown via Peddie via King William's Town via Komga via Butterworth (drop off) via Idutywa (drop off), via Umtata Main rank, York rd (drop off & pick up) via Qumbu (drop off) via Mount Frere via Mount Ayliff via Kokstad via Hardin via Port Shepstone via Empangeni to Beria Str taxi rank, Durban (pick up & drop off) and return via the same route.

- 7.1.1.7. NJOLI (Kwazakhele) (Origin), Engcobo (Destination) ecbrcwd058(332GEE31005D10045362)From Singlemen's Quarters taxi rank, Njoli rd, Kwazakhele into Ntshekisa Str into Ferguson Rd into old Grahamstown Rdn into Baxter Rd into Burman Rd onto N2 via Nanaga via Grahamstown, via Fort Beaufort via Seymour via Whittlesea via Queenstown via Cofimvaba to Engcobo High str taxi rank (pick up & drop off) and return via the same route.
- 7.1.1.8. Griffin Street Taxi Rank (Port Elizabeth) (Origin), Humansdorp (Destination) ecbrcwd062(320AG931008810045366)From Griffin Str taxi rank Holland Str into Govan Mbeki Ave onto Settlers Freeway, onto N2 via R330 to Hankey Main Rd taxi rank (pick up & drop off) proceed R330 to Meerblock taxi rank, Jeffreys Bay (pick up & drop off) back onto R330 onto R102 to Humansdorp taxi rank (pick up & drop off) and return via R102 onto N2 to Griffen Str taxi rank, Port Elizabeth.
- 1) AOECWDLB1069 2) M MKOHLO 6412225697086 24
- 13 PATRYS STREET, PANORAMA, HUMANSDORP,
 6330 Humansdorp Taxi Association

4) LECWDLB17173 Transfer of OL

- 5) 1 x 13 (Seating)
- 6) Humansdorp Taxi Association P.O Box 1359, Humansdorp, Humansdorp, 6300
- Gazette Number: GGECWD235 (23 Oct 2015)

- 7.1.) Proposed List of Routes
- 7.1.1.) Minibus taxi-type service
- 7.1.1.1. Humansdorp (Origin), Kruisfontein (Humansdorp) (Destination) ecbrcwd099(31008832001300045462)From Humansdorp taxi rank, Voortrekker rd, into Booysen str, into Jacob str, Arcadia, into Felix str shelters, Kruisfontein (pick up & drop off along the route) and return via the same route.
- 7.1.1.2. Humansdorp (Origin), Jeffrey's Bay (Destination) ecbrcwd101(31008831008Y00045464)From Humansdorp taxi rank, Voortrekker rd onto the R102 proceed to the Friendly Grocer taxi rank, Jeffreys Bay (pick up & drop off) and return via the same route
- 7.1.1.3. Humansdorp (Origin), Griffin Street Taxi Rank (Port Elizabeth) (Destination) ecbrcwd104(310088320AG910045467)From Humansdorp taxi rank, Voortrekker rd onto the R102 via Jeffreys Bay, Friendly Grocer (pick up & drop off) then onto the N2 Freeway to Port Elizabeth onto Stanford rd, with stops at Cleary Park taxi rank (pick up & drop off), Livingstone Hospital (pick up & drop off), Mercantile Hospital (pick up & drop off) to Griffen Str taxi rank (pick up & drop off) and return via the same route.
- 1) AOECWDLB1070 2) Mzoli Gladman Ntozini 6902105533088 3) 5 KHALIMA STREET, DWESI EXTENSION, PORT 44 ELIZABETH, 6201 PORT ELIZABETH UNCEDO SERVICE TAXI ASSOCIATION
- 4) not available New OL

- 5) 1 x 14 (Seating)
- 6) PORT ELIZABETH UNCEDO SERVICE TAXI ASSOCIATION Gazette Number: GGECWD235 (23 Oct 2015) P.O. Box 145, Main street, Port Elizabeth, 6001
- 7.1.) Proposed List of Routes
- 7.1.1.) Minibus taxi-type service
- 7.1.1.1. Port Elizabeth (Origin), Port Elizabeth (Destination) ecbrcwd428(3100NP3100NP00045875)From NU2 taxi rank, Motherwell turn into Ngonyama Rd, then into Maku Rd into Addo Rd into NU2, turn left to city off ramp M4 to Sidon Str into Darling Str into Govan Mbeki Ave, turn into Cawood Str, North End and return via the same route.
- 7.1.1.2. Port Elizabeth (Origin), Uitenhage (Destination) ecbrcwd429(3100NP3100L900045876)From Njoli Square taxi rank, Kwazakhele up Daku Rd, into Struandale Rd into Spondo Str into Uitenhage Rd via Despatch then join Algoa Rd turn into Drostdy Str into Constitution Rd taxi rank, Uitenhage and return via Kwamagxaki Ralo Str then Koyana Str into Njoli Rd to Njoli Square taxi rank.
- 7.1.1.3. Port Elizabeth (Origin), Port Elizabeth (Destination) ecbrcwd433(3100NP3100NP00045881)From Ngonyama taxi rank, Motherwell into Ngonyama Rd into Maku Rd into Addo Rd onto the N2 turn left to Kempston Rd off ramp up CJ Langenhoven Rd into Cape Rd into William Moffett Rd into Buffelsfontein Rd proceed till end of the Road at the Chinese Shop (Mount Pleasant) and return via the same route.
- 7.1.1.4. Port Elizabeth (Origin), Port Elizabeth (Destination) ecbrcwd434(3100NP3100NP00045883)From Ngonyama taxi rank, Motherwell into Ngonyama Rd into Maku Rd into Addo Rd onto the N2 turn left to city off ramp M4 turn left to Humewood then into University Rd proceed to UPE Entrance, Summerstrand (drop off only) and return via the same route.
- 7.1.1.5. Port Elizabeth (Origin), Port Elizabeth (Destination) ecbrcwd435(3100NP3100NP00045884)From Ngonyama taxi rank, Motherwell into Ngonyama Rd into Maku Rd into Addo Rd onto the N2 turn left to Kempston Rd off ramp up CJ Langenhoven Rd turn left to Greenacres Shopping Complex taxi rank and return via the same Route

- 7.1.1.6. Njoli Square (Nelson Mandela Rural) (Origin), Durban Metro (Destination) ecbrcwd441(3209UO21004R10045896)From Njoli taxi rank, Kwazakhele down Daku Rd then onto the M17 into Addo Rd onto the N2 via Grahamstown, Raglan Str taxi rank (drop off & pick up) via Peddie taxi rank (drop off & pick up) via King William's Town, Market Square taxi rank (drop off & pick up) via Komga via Butterworth, Grubb Str taxi rank (drop off & pick up) then via Idutywa, via Umtata, Eagle Str taxi rank (drop off & pick up) via Qumba, via Mount Frere, via Mount Ayliff, via Kokstad, via Hardin, via Port Shepstone, proceed to the Swintin Str taxi rank next to the Walmer Hostel, Durban (drop off & pick up) and return via the same route.
- 7.1.1.7. Njoli Square (Nelson Mandela Rural) (Origin), Khayelitsha (Khayelitsha) (Destination) ecbrcwd443(3209UO4200P910045899)From Njoli taxi rank, Kwazakhele alond Daku Rd, into Struandale Rd, into Ntshekisa Rd, into Uitenhage Rd onto the N2, via Humansdorp, via Plettenberg Bay, Skosana taxi rank, (drop off & pick up) via Knysna, Nelson Str taxi rank (drop off & pick up) via George, Cradock Str taxi rank (drop off & pick up) via Mosselbay, Bill Jeffrey Dr taxi rank (drop off & pick up) via Riversdale, via Riviersonderend, via Swellendam, via Caledon, via Grabouw via Somerset West proceed to the Khayelitsha taxi rank, Cape Town (drop off & pick up) and return via the same route.
- 7.1.1.8. Njoli Square (Nelson Mandela Rural) (Origin), Johannesburg Other (Johannesburg South) (Destination) ecbrcwd444(3209UO12059J10045901)From Njoli taxi rank, Kwazakhele down Daku Rd then onto the M17 into Addo Rd onto the N2 Freeway, then onto the R67 via Whittlesea taxi rank (drop off & pick up) via Queenstown, turn onto the N6 via Aliwal North, via Rouxville, via Smithfield, via Reddersburg, via Bloemfontein, via Kroonstad, via Ventersburg then proceed to the Park Station taxi rank, Johannesburg (drop off & pick up) and return via Colesburg, onto the N9, via Noupoort, via Middelburg, via Cradock then onto the N10 via Cookhouse, via Paterson, onto the N2, into Addo Rd, onto M17 then into Daku Rd to Njoli taxi rank, Kwazakhele, Port Elizabeth.
- 1) AOECWDLB1070 2) MJ Msuthu 7105245544085
- 3) 20972 GOVAN MBEKI, KLEINSKOOL, PORT ELIZABETH, 6005 PORT ELIZABETH AND DISTRICTS TAXI ASSOCIATION

4) not available New OL

- 5) 1 x 15 (Seating)
- 6) PORT ELIZABETH AND DISTRICTS TAXI ASSOCIATION 801 CORNER HOUSE, MAIN STREET, PORT ELIZABETH,
- Gazette Number: GGECWD235 (23 Oct 2015)

- 7.1.) Proposed List of Routes
- 7.1.1.) Minibus taxi-type service
- 7.1.1.1. Njoli Square (Nelson Mandela Rural) (Origin), Griffin Street Taxi Rank (Port Elizabeth) (Destination) ecbrcwd021(3209UO320AG900045298)From Njoli Square, Kwazakhele along Njoli Rd into Ntshekisa Str into Commercial Rd, Govan Mbeki Ave to Griffen Str Taxi Rank and return via Holland Str into Govan Mbeki

Ave onto Settlers Freeway into Burman Road into Old Grahamstown Rd into Ferguson via Mendi Rd into Ngesi str into Ntshekisa Rd into Njoli Road to Njoli Square, Kwazakhele.

- 7.1.1.2. Soweto-on-Sea (Nelson Mandela Rural) (Origin), DURBAN (Korsten) (Destination) ecbrcwd026(3200D9332AQQ00045304)From Soweto taxi rank, Johnson Rd, Zwide along Johnson Road into Koyana Str into Spondo Str into Uitenhage Rd into Chase Str into Keeton Str into Lindsay Rd into Standford Rd into Durban Rd taxi rank, Korsten and return via the same route.
- 7.1.1.3. KwaNoxolo (Nelson Mandela Rural) (Origin), Griffin Street Taxi Rank (Port Elizabeth) (Destination) ecbrcwd032(320079320AG900045309)From KwaNoxolo Township taxi rank into old Uitenhage Rd through Kleinskool, Main Rd, Missionvale into Uitenhage Rd into Commercial Rd, into Govan Mbeki Ave into Griffen Str taxi rank and return via Holland str onto Settlers Freeway into Commercial Rd into Uitenhage Rd, Main Rd, Missionvale, Kleinskool to KwaNoxolo taxi rank.
- 7.1.1.4. NU6 Motherwell (Nelson Mandela Rural) (Origin), Griffin Street Taxi Rank (Port Elizabeth) (Destination) ecbrcwd038(3209UR320AG900045315)From NU6 taxi rank, Weza Str, Motherwell into Nzunga Str onto M17 into old Grahamstown Rd through Swartkops, onto N2 freeway through to Griffen Str taxi rank and return via M17 into Nzunga Str into Weza Str into Nyara str into Kaulela Str into Tyityaba Str into Nkcembe Str to Xhama str taxi rank, N12, Motherwell.
- 7.1.1.5. GOVAN MBEKI (PE-Central) (Origin), UPE (Urban) (Nelson Mandela Rural) (Destination) ecbrcwd042(332AG83209UN00045342)From Griffen str taxi rank, Holland Str into Govan Mbeki Ave onto Settlers freeway into Humewood Dr into 2nd Ave into College Campus, into 3rd Ave into Erasmus dr into Admirelity Dr into University Drive and turn at UPE Entrance and return via the same route.
- 7.1.1.6. NJOLI (Kwazakhele) (Origin), Siwalala Taxi Rank (Destination) ecbrcwd057(332GEE30014I10045360)From Singlemen's Quarters taxi rank, Njoli Rd, Kwazakhele into Ntshekisa Str into Ferguson Rd into old Grahamstown rd onto N2 via Nanaga via Grahamstown via Peddie via King William's Town via Komga via Butterworth (drop off) via Idutywa (drop off), via Umtata Main rank, York rd (pick up & drop off) and return via the same route.

- 7.1.1.7. NJOLI (Kwazakhele) (Origin), Engcobo (Destination) ecbrcwd058(332GEE31005D10045362)From Singlemen's Quarters taxi rank, Njoli rd, Kwazakhele into Ntshekisa Str into Ferguson Rd into old Grahamstown Rdn into Baxter Rd into Burman Rd onto N2 via Nanaga via Grahamstown, via Fort Beaufort via Seymour via Whittlesea via Queenstown via Cofimvaba to Engcobo High str taxi rank (pick up & drop off) and return via the same route.
- 7.1.1.8. Griffin Street Taxi Rank (Port Elizabeth) (Origin), Humansdorp (Destination) ecbrcwd062(320AG931008810045366)From Griffin Str taxi rank Holland Str into Govan Mbeki Ave onto Settlers Freeway, onto N2 via R330 to Hankey Main Rd taxi rank (pick up & drop off) proceed R330 to Meerblock taxi rank, Jeffreys Bay (pick up & drop off) back onto R330 onto R102 to Humansdorp taxi rank (pick up & drop off) and return via R102 onto N2 to Griffen Str taxi rank, Port Elizabeth.
- 1) AOECWDLB1070 2) MJ Msuthu 7105245544085 95
- 3) 20972 GOVAN MBEKI, KLEINSKOOL, PORT ELIZABETH, 6005 PORT ELIZABETH AND

- 4) not available New OI
- 6) PORT ELIZABETH AND DISTRICTS TAXI ASSOCIATION 801 CORNER HOUSE, MAIN STREET, PORT ELIZABETH,
- DISTRICTS TAXI ASSOCIATION
- 5) 1 x 15 (Seating)
- Gazette Number: GGECWD235 (23 Oct 2015)

- 7.1.) Proposed List of Routes
- 7.1.1.) Minibus taxi-type service
- 7.1.1.1. Njoli Square (Nelson Mandela Rural) (Origin), Griffin Street Taxi Rank (Port Elizabeth) (Destination) ecbrcwd021(3209UO320AG900045298)From Njoli Square, Kwazakhele along Njoli Rd into Ntshekisa Str into Commercial Rd,

Govan Mbeki Ave to Griffen Str Taxi Rank and return via Holland Str into Govan Mbeki Ave onto Settlers Freeway into Burman Road into Old Grahamstown Rd into Ferguson via Mendi Rd into Ngesi str into Ntshekisa Rd into Njoli Road to Njoli Square, Kwazakhele.

- 7.1.1.2. Soweto-on-Sea (Nelson Mandela Rural) (Origin), DURBAN (Korsten) (Destination) ecbrcwd026(3200D9332AQQ00045304)From Soweto taxi rank, Johnson Rd, Zwide along Johnson Road into Koyana Str into Spondo Str into Uitenhage Rd into Chase Str into Keeton Str into Lindsay Rd into Standford Rd into Durban Rd taxi rank, Korsten and return via the same route.
- 7.1.1.3. KwaNoxolo (Nelson Mandela Rural) (Origin), Griffin Street Taxi Rank (Port Elizabeth) (Destination) ecbrcwd032(320079320AG900045309)From KwaNoxolo Township taxi rank into old Uitenhage Rd through Kleinskool, Main Rd, Missionvale into Uitenhage Rd into Commercial Rd, into Govan Mbeki Ave into Griffen Str taxi rank and return via Holland str onto Settlers Freeway into Commercial Rd into Uitenhage Rd, Main Rd, Missionvale, Kleinskool to KwaNoxolo taxi rank.
- 7.1.1.4. NU6 Motherwell (Nelson Mandela Rural) (Origin), Griffin Street Taxi Rank (Port Elizabeth) (Destination) ecbrcwd038(3209UR320AG900045315)From NU6 taxi rank, Weza Str, Motherwell into Nzunga Str onto M17 into old Grahamstown Rd through Swartkops, onto N2 freeway through to Griffen Str taxi rank and return via M17 into Nzunga Str into Weza Str into Nyara str into Kaulela Str into Tyityaba Str into Nkcembe Str to Xhama str taxi rank, N12, Motherwell.
- 7.1.1.5. GOVAN MBEKI (PE-Central) (Origin), UPE (Urban) (Nelson Mandela Rural) (Destination) ecbrcwd042(332AG83209UN00045342)From Griffen str taxi rank, Holland Str into Govan Mbeki Ave onto Settlers freeway into Humewood Dr into 2nd Ave into College Campus, into 3rd Ave into Erasmus dr into Admirelity Dr into University Drive and turn at UPE Entrance and return via the same route.
- 7.1.1.6. NJOLI (Kwazakhele) (Origin), Siwalala Taxi Rank (Destination) ecbrcwd057(332GEE30014I10045360)From Singlemen's Quarters taxi rank, Nioli Rd. Kwazakhele into Ntshekisa Str into Ferguson Rd into old Grahamstown rd onto N2 via Nanaga via Grahamstown via Peddie via King William's Town via Komga via Butterworth (drop off) via Idutywa (drop off), via Umtata Main rank, York rd (pick up & drop off) and return via the same route.
- 7.1.1.7. NJOLI (Kwazakhele) (Origin), Engcobo (Destination) ecbrcwd058(332GEE31005D10045362)From Singlemen's Quarters taxi rank, Njoli rd, Kwazakhele into Ntshekisa Str into Ferguson Rd into old Grahamstown Rdn into Baxter Rd into Burman Rd onto N2 via Nanaga via Grahamstown, via Fort Beaufort via Seymour via Whittlesea via Queenstown via Cofimvaba to Engcobo High str taxi rank (pick up & drop off) and return via the same route.
- 7.1.1.8. Griffin Street Taxi Rank (Port Elizabeth) (Origin), Humansdorp (Destination) ecbrcwd062(320AG931008810045366)From Griffin Str taxi rank Holland Str into Govan Mbeki Ave onto Settlers Freeway, onto N2 via R330 to Hankey Main Rd taxi rank (pick up & drop off) proceed R330 to Meerblock taxi rank, Jeffreys Bay (pick up & drop off) back onto R330 onto R102 to Humansdorp taxi rank (pick up & drop off) and return via R102 onto N2 to Griffen Str taxi rank, Port Elizabeth.

1) AOECWDLB1070 2) G.H JANSE VAN RENSBURG 99 6101295029086

4) not available New OL

6)

3) 12 Mc ARTHUR DRIVE, SUMMERSTRAND, PORT ELIZABETH, 6001

5) 1 x 63 (Seating)

5) 1 x 6 (Seating)

Gazette Number: GGECWD235 (23 Oct 2015)

- 7.1.) Proposed List of Routes
- 7.1.1.) Charter service
- 7.1.1.1. Grahamstown (Origin), Grahamstown (Destination) ECBRCWDCHART027(31006E31006E00128374)FROM POINTS SITUATED WITHIN THE MAKANA MUNICIPAL AREA OF GRAHAMSTOWN TO POINTS SITUATED WITHIN THE REPUBLIC OF SOUTH AFRICA AND RETURN.
- 7.1.1.2. Nelson Mandela Metropolitan area (Origin), Nelson Mandela Metropolitan area (Destination) ECBRCWDCHART001(3100P03100P000128167)FROM POINTS SITUATED WITHIN THE NELSON MANDELA
 METROPOLITAN AREA OF PORT ELIZABETH TO POINTS SITUATED WITHIN THE REPUBLIC OF SOUTH AFRICA
 AND RETURN
- 1) AOECWDLB1071 2) MYRNA, GRISELDA VYWERS 03 7907170110083
- 3) 5 HUDSON STREET, NIEU BETHESDA, NIEU BETHESDA, 6286 NORWICH LONG DISTANCE TAXI ASSOCIATION

- 4) not available New OL
- 6) NORWICH LONG DISTANCE TAXI ASSOCIATION PO BOX Gazette Number: GGECWD235 (23 Oct 2015) 22078, MAIN STREET, PORT ELIZABETH, 6001
- 7.1.) Proposed List of Routes
- 7.1.1.) Minibus taxi-type service
- 7.1.1.1. Graaff-Reinet (Origin), Graaff-Reinet (Destination) ecbrcwd248(31006B31006B00045652)From Geluksdal taxi rank in Gousblom str, into Cockscomb Str, into Arm str into Willie Deysel Str into Vygie Str into Narsing str into Asher str into Breë Str into Protea str into Vink Str into Springbok Str into Fabriek Oval Dr into Kerk Str into Somerset Str into Markplein Str taxi rank and return via the same route.
- 7.1.1.2. Graaff-Reinet (Origin), Graaff-Reinet (Destination) ecbrcwd249(31006B31006B00045653)From Markplein taxi rank, Murrays Str into Fabriek Oval Dr into Springbok Str, in Republic Str, in Du Plessis Str, into Mimosa Str into East Str, into Vink Str into Protea Str, into Bree Str, into Asher Str, into Narsing Str, into Vygies Str, into Willie Deysel Str, into Arm Str, into Cockscomb Str into Gouwsblom Str to Geluksdal Taxi Rank and return via the same route.
- 7.1.1.3. Graaff-Reinet (Origin), Norwich (Nelson Mandela Rural) (Destination) ecbrcwd250(31006B3209UM10045654)From taxi rank on the corner of Narsing & Snowdrop Str, Graaff-Reinet via R75 to Springbok str, Jansenville (pick up & drop off) proceed via Wolwefontein (pick up & Drop off) via Kleinpoort (pick up & drop off) via Glenconner (pick up & drop off) proceed via Constitution taxi rank, in Durban str, Uitenhage (pick up & drop off) via old Uitenhage Rd via Kleinskool via Missionvale, via Uitenhage rd via Commercial rd into Govan Mbeki Ave proceed to Norwich taxi rank, Strand str, Port Elizabeth (pick up & drop off) and return via the same route.
- 7.1.1.4. Graaff-Reinet (Origin), Cape Town CBD (City of Cape Town) (Destination) ecbrcwd251(31006B4209SS10045655)From taxi rank on the corner of Narsing & Snowdrop Str, Graaff-Reinet onto N9 via Jones str, Aberdeen (pick up & drop off) onto R61 via Beaufort West onto N1 via Leeugamka via Prins Albert via Lainsburg via Touwsriver via De Doorns via Worcester
 - Station via Paarl to Belhar taxi rank on the corner of Alabama & Hanover Str, Cape Town (pick up & drop off) and return via the same route.
- 7.1.1.5. Graaff-Reinet (Origin), George (Destination) ecbrcwd252(31006B41006410045656)From taxi rank on the corner of Narsing & Snowdrop Str, Graaff-Reinet via R75 and Then onto N9 via Jones Str, Aberdeen (pick up & drop off), via Dam Str, Willowmore (pick up & drop off) via Uniondale (pick up & drop off) to St. Marks Square, George (pick up & drop off) and return via the same route.
- 7.1.1.6. Graaff-Reinet (Origin), Queenstown (Destination) ecbrcwd253(31006B3100HT10045657)From taxi rank on the corner of Narsing & Snowdrop Str, Graaff-Reinet onto N9 onto R61 via Beeren Str taxi rank, Cradock(pick up & drop off), via Tarkastad (pick up & Drop off) to Queenstown taxi rank (drop off only) and return via the same route.
- 7.1.1.7. Graaff-Reinet (Origin), King Williams Town (Destination) ecbrcwd254(31006B31009P10045658)From taxi rank on the corner of Narsing & Snowdrop Str, Graaff-Reinet onto R75 Proceed via Adendorp onto R63 via Pearston (pick up & drop off) via Norwich taxi rank, Francis str, Somerset East (pick up & drop off) via Cookhouse (pick up & drop off) onto R32 via Bedford (pick up & drop off) via Adelaide (pick up & drop off) via Fort Beaufort (pick up & drop off) via Alice (pick up & drop off) proceed to Forum taxi rank in Lookey Str, King William's Town (pick up & drop off) and return via the same route.
- 7.1.1.8. Graaff-Reinet (Origin), Calvinia (Destination) ecbrcwd255(31006B91002J10045659)From taxi rank on the corner of

Narsing & Snowdrop Str, Graaff-Reinet onto R63 via Murraysburg, via Victoria West to Calvinia (drop off only) and return via the same route.

- 7.1.1.9. Graaff-Reinet (Origin), Bloemfontein (Destination) ecbrcwd256(31006B71001G10045660)From taxi rank on the corner of Narsing & Snowdrop Str, Graaff-Reinet onto N9 via Bethesda (pick up & drop off) via Middelburg (pick up & drop off) via Rosmead (pick up & drop off) via Noupoort (pick up & drop off) onto N1 via Colesberg via Springfontein via Trompsburg via Edenburg to Mangaung taxi rank, Peet Str, Bloemfontein (pick up & drop off) and return via the same route.
- 1) AOECWDLB1071 2) SCG HENDRICKS 5901185003088
- 3) 2594 INDIAN STREET, WELLS ESTATE, PORT ELIZABETH, 6210 NORWICH LONG DISTANCE TAXI ASSOCIATION
- 4) not available New OL 5) 1 x 15 (Seating)
- 6) NORWICH LONG DISTANCE TAXI ASSOCIATION PO BOX Gazette Number: GGECWD235 (23 Oct 2015) 22078, MAIN STREET, PORT ELIZABETH, 6001
- 7.1.) Proposed List of Routes
- 7.1.1.) Minibus taxi-type service
- 7.1.1.1. Graaff-Reinet (Origin), Calvinia (Destination) ecbrcwd255(31006B91002J10045659)From taxi rank on the corner of Narsing & Snowdrop Str, Graaff-Reinet onto R63 via Murraysburg, via Victoria West to Calvinia (drop off only) and return via the same route.
- 7.1.1.2. Graaff-Reinet (Origin), Bloemfontein (Destination) ecbrcwd256(31006B71001G10045660)From taxi rank on the corner of Narsing & Snowdrop Str, Graaff-Reinet onto N9 via Bethesda (pick up & drop off) via Middelburg (pick up & drop off) via Rosmead (pick up & drop off) via Noupoort (pick up & drop off) onto N1 via Colesberg via Springfontein via Trompsburg via Edenburg to Mangaung taxi rank, Peet Str, Bloemfontein (pick up & drop off) and return via the same route
- 7.1.1.3. Graaff-Reinet (Origin), King Williams Town (Destination) ecbrcwd254(31006B31009P10045658)From taxi rank on the corner of Narsing & Snowdrop Str, Graaff-Reinet onto R75 Proceed via Adendorp onto R63 via Pearston (pick up & drop off) via Norwich taxi rank, Francis str, Somerset East (pick up & drop off) via Cookhouse (pick up & drop off) onto R32 via Bedford (pick up & drop off) via Adelaide (pick up & drop off) via Fort Beaufort (pick up & drop off) via Alice (pick up & drop off) proceed to Forum taxi rank in Lookey Str, King William's Town (pick up & drop off) and return via the same route.
- 7.1.1.4. Graaff-Reinet (Origin), Queenstown (Destination) ecbrcwd253(31006B3100HT10045657)From taxi rank on the corner of Narsing & Snowdrop Str, Graaff-Reinet onto N9 onto R61 via Beeren Str taxi rank, Cradock(pick up & drop off), via Tarkastad (pick up & Drop off) to Queenstown taxi rank (drop off only) and return via the same route.
- 7.1.1.5. Graaff-Reinet (Origin), George (Destination) ecbrcwd252(31006B41006410045656)From taxi rank on the corner of Narsing & Snowdrop Str, Graaff-Reinet via R75 and Then onto N9 via Jones Str, Aberdeen (pick up & drop off), via Dam Str, Willowmore (pick up & drop off) via Uniondale (pick up & drop off) to St. Marks Square, George (pick up & drop off) and return via the same route.
- 7.1.1.6. Graaff-Reinet (Origin), Cape Town CBD (City of Cape Town) (Destination) ecbrcwd251(31006B4209SS10045655)From taxi rank on the corner of Narsing & Snowdrop Str, Graaff-Reinet onto N9 via Jones str, Aberdeen (pick up & drop off) onto R61 via Beaufort West onto N1 via Leeugamka via Prins Albert via Lainsburg via Touwsriver via De Doorns via Worcester Station via Paarl to Belhar taxi rank on the corner of Alabama & Hanover Str, Cape Town (pick up & drop off) and return via the same route.
- 7.1.1.7. Graaff-Reinet (Origin), Norwich (Nelson Mandela Rural) (Destination) ecbrcwd250(31006B3209UM10045654)From taxi rank on the corner of Narsing & Snowdrop Str, Graaff-Reinet via R75 to Springbok str, Jansenville (pick up & drop off) proceed via Wolwefontein (pick up & Drop off) via Kleinpoort (pick up & drop off) via Glenconner (pick up & drop off) proceed via Constitution taxi rank, in Durban str, Uitenhage (pick up & drop off) via old Uitenhage Rd via Kleinskool via Missionvale, via Uitenhage rd via Commercial rd into Govan Mbeki Ave proceed to Norwich taxi rank, Strand str, Port Elizabeth (pick up & drop off) and return via the same route.
- 7.1.1.8. Graaff-Reinet (Origin), Graaff-Reinet (Destination) ecbrcwd249(31006B31006B00045653)From Markplein taxi rank, Murrays Str into Fabriek Oval Dr into Springbok Str, in Republic Str, in Du Plessis Str, into Mimosa Str into East Str, into Vink Str into Protea Str, into Bree Str, into Asher Str, into Narsing Str, into Vygies Str, into Willie Deysel Str, into Arm Str, into Cockscomb Str into Gouwsblom Str to Geluksdal Taxi Rank and return via the same route.
- 7.1.1.9. Graaff-Reinet (Origin), Graaff-Reinet (Destination) ecbrcwd248(31006B31006B00045652)From Geluksdal taxi rank in Gousblom str, into Cockscomb Str, into Arm str into Willie Deysel Str into Vygie Str into Narsing str into Asher str into Breë Str into Protea str into Vink Str into Springbok Str into Fabriek Oval Dr into Kerk Str into Somerset Str into Markplein Str taxi rank and return via the same route.

1) AOECWDLB1071 2) LESLIE DOY SMITH 7504135051088 3) 21 IRIS STREET, ASHERVILLE, GRAAFF REINET,

6280 NORWICH LONG DISTANCE TAXI **ASSOCIATION**

4) not available New OL

- 5) 1 x 15 (Seating)
- 6) NORWICH LONG DISTANCE TAXI ASSOCIATION PO BOX Gazette Number: GGECWD235 (23 Oct 2015) 22078, MAIN STREET, PORT ELIZABETH, 6001
- 7.1.) Proposed List of Routes
- 7.1.1.) Minibus taxi-type service
- 7.1.1.1. Graaff-Reinet (Origin), Graaff-Reinet (Destination) ecbrcwd248(31006B31006B00045652)From Geluksdal taxi rank in Gousblom str, into Cockscomb Str, into Arm str into Willie Deysel Str into Vygie Str into Narsing str into Asher str into Breë Str into Protea str into Vink Str into Springbok Str into Fabriek Oval Dr into Kerk Str into Somerset Str into Markplein Str taxi rank and return via the same route.
- 7.1.1.2. Graaff-Reinet (Origin), Graaff-Reinet (Destination) ecbrcwd249(31006B31006B00045653)From Markplein taxi rank, Murrays Str into Fabriek Oval Dr into Springbok Str, in Republic Str, in Du Plessis Str, into Mimosa Str into East Str, into Vink Str into Protea Str, into Bree Str, into Asher Str, into Narsing Str, into Vygies Str, into Willie Deysel Str, into Arm Str, into Cockscomb Str into Gouwsblom Str to Geluksdal Taxi Rank and return via the same route.
- 7.1.1.3. Graaff-Reinet (Origin), Norwich (Nelson Mandela Rural) (Destination) ecbrcwd250(31006B3209UM10045654)From taxi rank on the corner of Narsing & Snowdrop Str, Graaff-Reinet via R75 to Springbok str, Jansenville (pick up & drop off) proceed via Wolwefontein (pick up & Drop off) via Kleinpoort (pick up & drop off) via Glenconner (pick up & drop off) proceed via Constitution taxi rank, in Durban str, Uitenhage (pick up & drop off) via old Uitenhage Rd via Kleinskool via Missionvale, via Uitenhage rd via Commercial rd into Govan Mbeki Ave proceed to Norwich taxi rank, Strand str, Port Elizabeth (pick up & drop off) and return via the same route.
- 7.1.1.4. Graaff-Reinet (Origin), Cape Town CBD (City of Cape Town) (Destination) ecbrcwd251(31006B4209SS10045655)From taxi rank on the corner of Narsing & Snowdrop Str, Graaff-Reinet onto N9 via Jones str, Aberdeen (pick up & drop off) onto R61 via Beaufort West onto N1 via Leeugamka via Prins Albert via Lainsburg via Touwsriver via De Doorns via Worcester Station via Paarl to Belhar taxi rank on the corner of Alabama & Hanover Str, Cape Town (pick up & drop off) and return via the same route.
- 7.1.1.5. Graaff-Reinet (Origin), George (Destination) ecbrcwd252(31006B41006410045656)From taxi rank on the corner of Narsing & Snowdrop Str, Graaff-Reinet via R75 and Then onto N9 via Jones Str, Aberdeen (pick up & drop off), via Dam Str, Willowmore (pick up & drop off) via Uniondale (pick up & drop off) to St. Marks Square, George (pick up & drop off) and return via the same route.
- 7.1.1.6. Graaff-Reinet (Origin), Queenstown (Destination) ecbrcwd253(31006B3100HT10045657)From taxi rank on the corner of Narsing & Snowdrop Str, Graaff-Reinet onto N9 onto R61 via Beeren Str taxi rank, Cradock(pick up & drop off), via Tarkastad (pick up & Drop off) to Queenstown taxi rank (drop off only) and return via the same route.
- 7.1.1.7. Graaff-Reinet (Origin), King Williams Town (Destination) ecbrcwd254(31006B31009P10045658)From taxi rank on the corner of Narsing & Snowdrop Str. Graaff-Reinet onto R75 Proceed via Adendorp onto R63 via Pearston (pick up & drop off) via Norwich taxi rank, Francis str, Somerset East (pick up & drop off) via Cookhouse (pick up & drop off) onto R32 via Bedford (pick up & drop off) via Adelaide (pick up & drop off) via Fort Beaufort (pick up & drop off) via Alice (pick up & drop off) proceed to Forum taxi rank in Lookey Str, King William's Town (pick up & drop off) and return via the same route.
- 7.1.1.8. Graaff-Reinet (Origin), Calvinia (Destination) ecbrcwd255(31006B91002J10045659)From taxi rank on the corner of Narsing & Snowdrop Str, Graaff-Reinet onto R63 via Murraysburg, via Victoria West to Calvinia (drop off only) and return via the same route.
- 7.1.1.9. Graaff-Reinet (Origin), Bloemfontein (Destination) ecbrcwd256(31006B71001G10045660)From taxi rank on the corner of Narsing & Snowdrop Str, Graaff-Reinet onto N9 via Bethesda (pick up & drop off) via Middelburg (pick up & drop off) via Rosmead (pick up & drop off) via Noupoort (pick up & drop off) onto N1 via Colesberg via Springfontein via Trompsburg via Edenburg to Mangaung taxi rank, Peet Str, Bloemfontein (pick up & drop off) and return via the same route.

1) AOECWDLB1071 2) Ifie Blouw 5212245766080

3) 2606 UNICE KEKANA VILLAGE, UMASIZAKHE, Graaff- Reinet, 6280 GRAAFF REINET UNCEDO SERVICE TAXI ASSOCIATION

4) not available New OL 5) 1 x 7 (Seating)

6) GRAAFF REINET UNCEDO SERVICE TAXI ASSOCIATION Gazette Number: GGECWD235 (23 Oct 2015) P.O Box 267. Graaff Reinet. Graaff Reinet. 6280

- 7.1.) Proposed List of Routes
- 7.1.1.) Minibus taxi-type service

1.0 Doz. 201, Graam (tomos, Graam (tomos, 6200

- 7.1.1.1. Graaff-Reinet (Origin), Victoria-West (Destination) ecbrcwd421(31006B9100AU10045868)From Goedhals Square taxi rank, Graaff-Reinet onto R75 onto R63 proceed to Victoria West Post Office (drop off & pick up) and return via the same route.
- 7.1.1.2. Graaff-Reinet (Origin), Graaff-Reinet (Destination) ecbrcwd406(31006B31006B00045850)From Market Square taxi rank into Murray Str into Factory Ave into Springbok Str into Republic Str into Du Plessis Str into Protea Str into Bree Str into Asher Str into Narsing Str into Vygie Str into Willie Deysel Str into Aurm Str into Cockscomb Str into Gousblom Str into Geluksdal taxi shelters and return via the same route.
- 7.1.1.3. Graaff-Reinet (Origin), Graaff-Reinet (Destination) ecbrcwd407(31006B31006B00045851)From Umasizakhe Township via Chris Hani township via Tjoksville Elite View via Jongani Str into A.M.E. Str via Queen Str into Sobukwe Str into Hill Str Location down Main Rd into Lower Reserve into Main Rd into Goedhals Square taxi rank and return via the same route.
- 7.1.1.4. Graaff-Reinet (Origin), Graaff-Reinet (Destination) ecbrcwd408(31006B31006B00045853)From Goedhals Square taxi rank down R75 into Caledon Str into Church Str into College Rd into Woeke str to Caltex Garage, Liebenberg Str into Church Str into Murray Str into Middle Str and return to Goedhals Square taxi rank.
- 7.1.1.5. Graaff-Reinet (Origin), East London (Destination) ecbrcwd409(31006B31004U10045854)From Goedhals Square Long Distance taxi rank into R75 into Church Str, into R75 onto R63 via Pearston via Somerset East Uncedo Taxi rank (pick up & drop of) onto R63 via Cookhouse onto R63 via Bedford via Fort Beaufort via Alice via Xesi via Keiskammahoek via King Williams Town via N2 to,East London (pick up & drop off)and return via the same route.
- 7.1.1.6. Graaff-Reinet (Origin), Grahamstown (Destination) ecbrcwd410(31006B31006E10045856)From Goedhals Square Long Distance taxi rank into R75, into Church Str, into R75 via Kirkwood via Addo via Paterson onto N2 to taxi rank, Grahamstown and return via the same route.
- 7.1.1.7. Graaff-Reinet (Origin), Khayelitsha (Khayelitsha) (Destination) ecbrcwd411(31006B4200P910045858)From Goedhals Square taxi rank into Church Str onto N9 via Aberdeen onto R61 via Beaufort West onto N1 to Leugamnka via Laingsburg via De Doorns via Worcester onto N1 via Paarl to Cape Town Station Deck (drop off only) then onto the N2 to Khayelithsha Kwa Trek taxi rank (drop off & pick up) and return via the same route.
- 7.1.1.8. Graaff-Reinet (Origin), Johannesburg South (Destination) ecbrcwd412(31006B11008Z10045859)From Umasizakhe Township to Goedhals Square taxi rank, Graaff-Reinet. From Goedhals Square taxi rank, onto R9 via taxi rank in Middelburg, Cape (drop off & pick up) onto R9 via Noupoort onto R9 via Colesburg onto N1 via Springfontein via Trompsburg via Edenburg via Bloemfontein via Kroonstad onto N2 via Vereeniging onto the N1 to Johannesburg Long Distance taxi rank, Park Station (drop off & pick up) and return via the same route.
- 7.1.1.9. Graaff-Reinet (Origin), Durban Metro (Destination) ecbrcwd413(31006B21004R10045860)From Goedhals Square taxi rank, Graaff-Reinet onto N9, into Bethesda rd then onto R61 via Cradock via Tarkastad via Queenstown via Confimvaba via Engcobo via Umtata via Libode via Port St Johns via Lusikisiki via Flagstaff via Magusheni via Bizana via Port Edward via Port Shepstone then onto the N2 to New rank taxi rank, St Andrews Str, Durban (pick up & drop off) and return via the same route.
- 7.1.1.1 Graaff-Reinet (Origin), Norwich (Nelson Mandela Rural) (Destination) ecbrcwd415(31006B3209UM10045862)From Goedhals Square taxi rank, Graaff-Reinet into Church Str onto R75 via Jansenville via Constitution str taxi rank, Uitenhage (pick up & drop off) proceed to Njoli Str taxi rank, Kwazakhele, Port Elizabeth (pick up & drop off) then proceed to Norwich taxi rank, Strand Str, Port Elizabeth (pick up & drop off) and return via the same route.
- 7.1.1.1 Graaff-Reinet (Origin), George (Destination) ecbrcwd416(31006B41006410045863)From Goedhals Square taxi rank, Graaff-Reinet into Church str onto N9 via Aberdeen via Willowmore via Uniondale to Market Square taxi rank, George (pick up & drop off) then proceed to Thembalethu taxi rank, George (pick up & drop off) and return via the same route.
- 7.1.1.1 Graaff-Reinet (Origin), Richmond (Richmond) (Destination) ecbrcwd417(31006B9200YX10045864)From Goedhals Square taxi rank, Graaff-Reinet into Caledon Str onto R63 via Murraysburg (pick up & drop off) proceed to Caltex Garage, Richmond (pick up & drop off) and return via the same route.
- 7.1.1.1 Graaff-Reinet (Origin), Port Alfred (Destination) ecbrcwd419(31006B3100HC10045866)From Goedhals Square taxi rank, Graaff-Reinet into Church str onto R75 via Kirkwood via Addo via Paterson via Alexandria via Kenton-on-Sea proceed to Port Alfred Main rank (pick up & drop off) and return via the same route.

1) AOECWDLB1071 2) DANIEL JACOB SAM 7307036262089 3) STALL NO. 4 GOEDHALL SQUARE,
56 GRAAFF-REINET, GRAAFF-REINET, 6280 GRAAFF
REINET UNCEDO SERVICE TAXI ASSOCIATION

4) not available New OL

- 5) 1 x 14 (Seating)
- 6) GRAAFF REINET UNCEDO SERVICE TAXI ASSOCIATION Gazette Number: GGECWD235 (23 Oct 2015) P.O Box 267, Graaff Reinet, Graaff Reinet, 6280
- 7.1.) Proposed List of Routes
- 7.1.1.) Minibus taxi-type service
- 7.1.1.1. Graaff-Reinet (Origin), Graaff-Reinet (Destination) ecbrcwd406(31006B31006B00045850)From Market Square taxi rank into Murray Str into Factory Ave into Springbok Str into Republic Str into Du Plessis Str into Protea Str into Bree Str into Asher Str into Narsing Str into Vygie Str into Willie Deysel Str into Aurm Str into Cockscomb Str into Gousblom Str into Geluksdal taxi shelters and return via the same route.
- 7.1.1.2. Graaff-Reinet (Origin), Graaff-Reinet (Destination) ecbrcwd407(31006B31006B00045851)From Umasizakhe Township via Chris Hani township via Tjoksville Elite View via Jongani Str into A.M.E. Str via Queen Str into Sobukwe Str into Hill Str Location down Main Rd into Lower Reserve into Main Rd into Goedhals Square taxi rank and return via the same route.
- 7.1.1.3. Graaff-Reinet (Origin), Graaff-Reinet (Destination) ecbrcwd408(31006B31006B00045853)From Goedhals Square taxi rank down R75 into Caledon Str into Church Str into College Rd into Woeke str to Caltex Garage, Liebenberg Str into Church Str into Murray Str into Middle Str and return to Goedhals Square taxi rank.
- 7.1.1.4. Graaff-Reinet (Origin), East London (Destination) ecbrcwd409(31006B31004U10045854)From Goedhals Square Long Distance taxi rank into R75 into Church Str, into R75 onto R63 via Pearston via Somerset East Uncedo Taxi rank (pick up & drop of) onto R63 via Cookhouse onto R63 via Bedford via Fort Beaufort via Alice via Xesi via Keiskammahoek via King Williams Town via N2 to,East London (pick up & drop off)and return via the same route.
- 7.1.1.5. Graaff-Reinet (Origin), Grahamstown (Destination) ecbrcwd410(31006B31006E10045856)From Goedhals Square Long Distance taxi rank into R75, into Church Str, into R75 via Kirkwood via Addo via Paterson onto N2 to taxi rank, Grahamstown and return via the same route.
- 7.1.1.6. Graaff-Reinet (Origin), Khayelitsha (Khayelitsha) (Destination) ecbrcwd411(31006B4200P910045858)From Goedhals Square taxi rank into Church Str onto N9 via Aberdeen onto R61 via Beaufort West onto N1 to Leugamnka via Laingsburg via De Doorns via Worcester onto N1 via Paarl to Cape Town Station Deck (drop off only) then onto the N2 to Khayelithsha Kwa Trek taxi rank (drop off & pick up) and return via the same route.
- 7.1.1.7. Graaff-Reinet (Origin), Johannesburg South (Destination) ecbrcwd412(31006B11008Z10045859)From Umasizakhe Township to Goedhals Square taxi rank, Graaff-Reinet. From Goedhals Square taxi rank, onto R9 via taxi rank in Middelburg, Cape (drop off & pick up) onto R9 via Noupoort onto R9 via Colesburg onto N1 via Springfontein via Trompsburg via Edenburg via Bloemfontein via Kroonstad onto N2 via Vereeniging onto the N1 to Johannesburg Long Distance taxi rank, Park Station (drop off & pick up) and return via the same route.
- 7.1.1.8. Graaff-Reinet (Origin), Durban Metro (Destination) ecbrcwd413(31006B21004R10045860)From Goedhals Square taxi rank, Graaff-Reinet onto N9, into Bethesda rd then onto R61 via Cradock via Tarkastad via Queenstown via Confimvaba via Engcobo via Umtata via Libode via Port St Johns via Lusikisiki via Flagstaff via Magusheni via Bizana via Port Edward via Port Shepstone then onto the N2 to New rank taxi rank, St Andrews Str, Durban (pick up & drop off) and return via the same route.
- 7.1.1.9. Graaff-Reinet (Origin), Norwich (Nelson Mandela Rural) (Destination) ecbrcwd415(31006B3209UM10045862)From Goedhals Square taxi rank, Graaff-Reinet into Church Str onto R75 via Jansenville via Constitution str taxi rank, Uitenhage (pick up & drop off) proceed to Njoli Str taxi rank, Kwazakhele, Port Elizabeth (pick up & drop off) then proceed to Norwich taxi rank, Strand Str, Port Elizabeth (pick up & drop off) and return via the same route.
- 7.1.1.1 Graaff-Reinet (Origin), George (Destination) ecbrcwd416(31006B41006410045863)From Goedhals Square taxi rank, Graaff-Reinet into Church str onto N9 via Aberdeen via Willowmore via Uniondale to Market Square taxi rank, George (pick up & drop off) then proceed to Thembalethu taxi rank, George (pick up & drop off) and return via the same route.
- 7.1.1.1 Graaff-Reinet (Origin), Richmond (Richmond) (Destination) ecbrcwd417(31006B9200YX10045864)From Goedhals Square taxi rank, Graaff-Reinet into Caledon Str onto R63 via Murraysburg (pick up & drop off) proceed to Caltex Garage, Richmond (pick up & drop off) and return via the same route.
- 7.1.1.1 Graaff-Reinet (Origin), Port Alfred (Destination) ecbrcwd419(31006B3100HC10045866)From Goedhals Square taxi rank, Graaff-Reinet into Church str onto R75 via Kirkwood via Addo via Paterson via Alexandria via Kenton-on-Sea proceed to Port Alfred Main rank (pick up & drop off) and return via the same route.
- 7.1.1.1 Graaff-Reinet (Origin), Victoria-West (Destination) ecbrcwd421(31006B9100AU10045868)From Goedhals Square taxi rank, Graaff-Reinet onto R75 onto R63 proceed to Victoria West Post Office (drop off & pick up) and return via the same route.

- 1) AOECWDLB1071 2) JONATHAN LIEWELYN GROOTBOOM 3) 665 TOP STREET, UMASIZAKHE, GRAAF REINET, 57 7709205822082 6280 GRAAFF REINET UNCEDO SERVICE TAXI ASSOCIATION
- 4) not available New OL 5) 1 x 7 (Seating)
- 6) GRAAFF REINET UNCEDO SERVICE TAXI ASSOCIATION Gazette Number: GGECWD235 (23 Oct 2015) P.O Box 267, Graaff Reinet, Graaff Reinet, 6280
- 7.1.) Proposed List of Routes
- 7.1.1.) Minibus taxi-type service
- 7.1.1.1. Graaff-Reinet (Origin), Graaff-Reinet (Destination) ecbrcwd406(31006B31006B00045850)From Market Square taxi rank into Murray Str into Factory Ave into Springbok Str into Republic Str into Du Plessis Str into Protea Str into Bree Str into Asher Str into Narsing Str into Vygie Str into Willie Deysel Str into Aurm Str into Cockscomb Str into Gousblom Str into Geluksdal taxi shelters and return via the same route.
- 7.1.1.2. Graaff-Reinet (Origin), Graaff-Reinet (Destination) ecbrcwd407(31006B31006B00045851)From Umasizakhe Township via Chris Hani township via Tjoksville Elite View via Jongani Str into A.M.E. Str via Queen Str into Sobukwe Str into Hill Str Location down Main Rd into Lower Reserve into Main Rd into Goedhals Square taxi rank and return via the same route.
- 7.1.1.3. Graaff-Reinet (Origin), Graaff-Reinet (Destination) ecbrcwd408(31006B31006B00045853)From Goedhals Square taxi rank down R75 into Caledon Str into Church Str into College Rd into Woeke str to Caltex Garage, Liebenberg Str into Church Str into Murray Str into Middle Str and return to Goedhals Square taxi rank.
- 7.1.1.4. Graaff-Reinet (Origin), East London (Destination) ecbrcwd409(31006B31004U10045854)From Goedhals Square Long Distance taxi rank into R75 into Church Str, into R75 onto R63 via Pearston via Somerset East Uncedo Taxi rank (pick up & drop of) onto R63 via Cookhouse onto R63 via Bedford via Fort Beaufort via Alice via Xesi via Keiskammahoek via King Williams Town via N2 to,East London (pick up & drop off)and return via the same route.
- 7.1.1.5. Graaff-Reinet (Origin), Grahamstown (Destination) ecbrcwd410(31006B31006E10045856)From Goedhals Square Long Distance taxi rank into R75, into Church Str, into R75 via Kirkwood via Addo via Paterson onto N2 to taxi rank, Grahamstown and return via the same route.
- 7.1.1.6. Graaff-Reinet (Origin), Khayelitsha (Khayelitsha) (Destination) ecbrcwd411(31006B4200P910045858)From Goedhals Square taxi rank into Church Str onto N9 via Aberdeen onto R61 via Beaufort West onto N1 to Leugamnka via Laingsburg via De Doorns via Worcester onto N1 via Paarl to Cape Town Station Deck (drop off only) then onto the N2 to Khayelithsha Kwa Trek taxi rank (drop off & pick up) and return via the same route.
- 7.1.1.7. Graaff-Reinet (Origin), Johannesburg South (Destination) ecbrcwd412(31006B11008Z10045859)From Umasizakhe Township to Goedhals Square taxi rank, Graaff-Reinet. From Goedhals Square taxi rank, onto R9 via taxi rank in Middelburg, Cape (drop off & pick up) onto R9 via Noupoort onto R9 via Colesburg onto N1 via Springfontein via Trompsburg via Edenburg via Bloemfontein via Kroonstad onto N2 via Vereeniging onto the N1 to Johannesburg Long Distance taxi rank, Park Station (drop off & pick up) and return via the same route.
- 7.1.1.8. Graaff-Reinet (Origin), Durban Metro (Destination) ecbrcwd413(31006B21004R10045860)From Goedhals Square taxi rank, Graaff-Reinet onto N9, into Bethesda rd then onto R61 via Cradock via Tarkastad via Queenstown via Confimvaba via Engcobo via Umtata via Libode via Port St Johns via Lusikisiki via Flagstaff via Magusheni via Bizana via Port Edward via Port Shepstone then onto the N2 to New rank taxi rank, St Andrews Str, Durban (pick up & drop off) and return via the same route.
- 7.1.1.9. Graaff-Reinet (Origin), Norwich (Nelson Mandela Rural) (Destination) ecbrcwd415(31006B3209UM10045862)From Goedhals Square taxi rank, Graaff-Reinet into Church Str onto R75 via Jansenville via Constitution str taxi rank, Uitenhage (pick up & drop off) proceed to Njoli Str taxi rank, Kwazakhele, Port Elizabeth (pick up & drop off) then proceed to Norwich taxi rank, Strand Str, Port Elizabeth (pick up & drop off) and return via the same route.
- 7.1.1.1 Graaff-Reinet (Origin), George (Destination) ecbrcwd416(31006B41006410045863)From Goedhals Square taxi rank, Graaff-Reinet into Church str onto N9 via Aberdeen via Willowmore via Uniondale to Market Square taxi rank, George (pick up & drop off) then proceed to Thembalethu taxi rank, George (pick up & drop off) and return via the same route.
- 7.1.1.1 Graaff-Reinet (Origin), Richmond (Richmond) (Destination) ecbrcwd417(31006B9200YX10045864)From Goedhals Square taxi rank, Graaff-Reinet into Caledon Str onto R63 via Murraysburg (pick up & drop off) proceed to Caltex Garage, Richmond (pick up & drop off) and return via the same route.
- 7.1.1.1 Graaff-Reinet (Origin), Port Alfred (Destination) ecbrcwd419(31006B3100HC10045866)From Goedhals Square taxi rank, Graaff-Reinet into Church str onto R75 via Kirkwood via Addo via Paterson via Alexandria via Kenton-on-Sea proceed to Port Alfred Main rank (pick up & drop off) and return via the same route.
- 7.1.1.1 Graaff-Reinet (Origin), Victoria-West (Destination) ecbrcwd421(31006B9100AU10045868)From Goedhals Square taxi rank, Graaff-Reinet onto R75 onto R63 proceed to Victoria West Post Office (drop off & pick up) and return via the same route.

5) 1 x 4 (Seating)

- 1) AOECWDLB1071 2) J SWELI 6212045841082 58
- 3) 38 Mandela Park, Kroonvale, Graaff-Reinet, 6281 GRAAFF REINET UNCEDO SERVICE TAXI ASSOCIATION
- 4) not available New OL
- 6) GRAAFF REINET UNCEDO SERVICE TAXI ASSOCIATION Gazette Number: GGECWD235 (23 Oct 2015) P.O Box 267, Graaff Reinet, Graaff Reinet, 6280
- 7.1.) Proposed List of Routes
- 7.1.1.) Minibus taxi-type service
- 7.1.1.1. Graaff-Reinet (Origin), Johannesburg South (Destination) ecbrcwd412(31006B11008Z10045859)From Umasizakhe Township to Goedhals Square taxi rank, Graaff-Reinet. From Goedhals Square taxi rank, onto R9 via taxi rank in Middelburg, Cape (drop off & pick up) onto R9 via Noupoort onto R9 via Colesburg onto N1 via Springfontein via Trompsburg via Edenburg via Bloemfontein via Kroonstad onto N2 via Vereeniging onto the N1 to Johannesburg Long Distance taxi rank, Park Station (drop off & pick up) and return via the same route.
- 7.1.1.2. Graaff-Reinet (Origin), Durban Metro (Destination) ecbrcwd413(31006B21004R10045860)From Goedhals Square taxi rank, Graaff-Reinet onto N9, into Bethesda rd then onto R61 via Cradock via Tarkastad via Queenstown via Confimvaba via Engcobo via Umtata via Libode via Port St Johns via Lusikisiki via Flagstaff via Magusheni via Bizana via Port Edward via Port Shepstone then onto the N2 to New rank taxi rank, St Andrews Str, Durban (pick up & drop off) and return via the same route.
- 7.1.1.3. Graaff-Reinet (Origin), Rosmead (Inxuba Yethemba Rural) (Destination) ecbrcwd414(31006B3201J410045861)From Umasizakhe Township to Goedhals Square taxi rank, Graaff-Reinet. From Goedhals Square taxi rank, onto R75 via taxi rank in Middelburg, Cape (drop off & pick up) to Rosmead Railway station (pick up & drop off) and return via the same route.
- 7.1.1.4. Graaff-Reinet (Origin), Norwich (Nelson Mandela Rural) (Destination) ecbrcwd415(31006B3209UM10045862)From Goedhals Square taxi rank, Graaff-Reinet into Church Str onto R75 via Jansenville via Constitution str taxi rank, Uitenhage (pick up & drop off) proceed to Njoli Str taxi rank, Kwazakhele, Port Elizabeth (pick up & drop off) then proceed to Norwich taxi rank, Strand Str, Port Elizabeth (pick up & drop off) and return via the same route.
- 7.1.1.5. Graaff-Reinet (Origin), George (Destination) ecbrcwd416(31006B41006410045863)From Goedhals Square taxi rank, Graaff-Reinet into Church str onto N9 via Aberdeen via Willowmore via Uniondale to Market Square taxi rank, George (pick up & drop off) then proceed to Thembalethu taxi rank, George (pick up & drop off) and return via the same route.
- 7.1.1.6. Graaff-Reinet (Origin), Richmond (Richmond) (Destination) ecbrcwd417(31006B9200YX10045864)From Goedhals Square taxi rank, Graaff-Reinet into Caledon Str onto R63 via Murraysburg (pick up & drop off) proceed to Caltex Garage, Richmond (pick up & drop off) and return via the same route.
- 7.1.1.7. Graaff-Reinet (Origin), Queenstown (Destination) ecbrcwd418(31006B3100HT10045865)From Goedhals Square taxi rank, Graaff-Reinet into Middelburg Rd onto R61 via Cradock via Tarkastad proceed to taxi rank in Cathcart Str, Queenstown (pick up & drop off) and return via the same route.
- 7.1.1.8. Graaff-Reinet (Origin), East London (Destination) ecbrcwd409(31006B31004U10045854)From Goedhals Square Long Distance taxi rank into R75 into Church Str, into R75 onto R63 via Pearston via Somerset East Uncedo Taxi rank (pick up & drop of) onto R63 via Cookhouse onto R63 via Bedford via Fort Beaufort via Alice via Xesi via Keiskammahoek via King Williams Town via N2 to,East London (pick up & drop off)and return via the same route.
- 7.1.1.9. Graaff-Reinet (Origin), Khayelitsha (Khayelitsha) (Destination) ecbrcwd411(31006B4200P910045858)From Goedhals Square taxi rank into Church Str onto N9 via Aberdeen onto R61 via Beaufort West onto N1 to Leugamnka via Laingsburg via De Doorns via Worcester onto N1 via Paarl to Cape Town Station Deck (drop off only) then onto the N2 to Khayelithsha Kwa Trek taxi rank (drop off & pick up) and return via the same route.
- 7.1.1.1 Graaff-Reinet (Origin), Port Alfred (Destination) ecbrcwd419(31006B3100HC10045866)From Goedhals Square taxi rank, Graaff-Reinet into Church str onto R75 via Kirkwood via Addo via Paterson via Alexandria via Kenton-on-Sea proceed to Port Alfred Main rank (pick up & drop off) and return via the same route.
- 7.1.1.1 Graaff-Reinet (Origin), Colesberg (Destination) ecbrcwd420(31006B91003B10045867)From Goedhals Square taxi rank, Graaff-Reinet onto N9 via Market Square taxi rank, Middelburg, Cape (drop off & pick up) proceed via Noupoort Railway station (drop off & pick up) proceed to Church str taxi rank, Colesberg (drop off & pick up) and return via the same route.
- 7.1.1.1 Graaff-Reinet (Origin), Victoria-West (Destination) ecbrcwd421(31006B9100AU10045868)From Goedhals Square taxi rank, Graaff-Reinet onto R75 onto R63 proceed to Victoria West Post Office (drop off & pick up) and return via the same route
- 7.1.1.1 Graaff-Reinet (Origin), Graaff-Reinet (Destination) ecbrcwd406(31006B31006B00045850)From Market Square taxi rank

- into Murray Str into Factory Ave into Springbok Str into Republic Str into Du Plessis Str into Protea Str into Bree Str into Asher Str into Narsing Str into Vygie Str into Willie Deysel Str into Aurm Str into Cockscomb Str into Gousblom Str into Geluksdal taxi shelters and return via the same route.
- 7.1.1.1 Graaff-Reinet (Origin), Graaff-Reinet (Destination) ecbrcwd407(31006B31006B00045851)From Umasizakhe Township via Chris Hani township via Tjoksville Elite View via Jongani Str into A.M.E. Str via Queen Str into Sobukwe Str into Hill Str Location down Main Rd into Lower Reserve into Main Rd into Goedhals Square taxi rank and return via the same route
- 7.1.1.1 Graaff-Reinet (Origin), Graaff-Reinet (Destination) ecbrcwd408(31006B31006B00045853)From Goedhals Square taxi rank down R75 into Caledon Str into Church Str into College Rd into Woeke str to Caltex Garage, Liebenberg Str into Church Str into Murray Str into Middle Str and return to Goedhals Square taxi rank.
- 1) AOECWDLB1071 2) Msongelwa Albert Mbhele 51102556570**8**/4 2255 NONQABA STREET, CHRIS HANI VILLAGE, 60 GRAAF REINET, 6280 GRAAFF REINET UNCEDO SERVICE TAXI ASSOCIATION
- 4) not available New OL

- 5) 1 x 7 (Seating)
- 6) GRAAFF REINET UNCEDO SERVICE TAXI ASSOCIATION Gazette Number: GGECWD235 (23 Oct 2015) P.O Box 267, Graaff Reinet, Graaff Reinet, 6280
- 7.1.) Proposed List of Routes
- 7.1.1.) Minibus taxi-type service
- 7.1.1.1. Graaff-Reinet (Origin), Graaff-Reinet (Destination) ecbrcwd406(31006B31006B00045850)From Market Square taxi rank into Murray Str into Factory Ave into Springbok Str into Republic Str into Du Plessis Str into Protea Str into Bree Str into Asher Str into Narsing Str into Vygie Str into Willie Deysel Str into Aurm Str into Cockscomb Str into Gousblom Str into Geluksdal taxi shelters and return via the same route.
- 7.1.1.2. Graaff-Reinet (Origin), Graaff-Reinet (Destination) ecbrcwd407(31006B31006B00045851)From Umasizakhe Township via Chris Hani township via Tjoksville Elite View via Jongani Str into A.M.E. Str via Queen Str into Sobukwe Str into Hill Str Location down Main Rd into Lower Reserve into Main Rd into Goedhals Square taxi rank and return via the same route.
- 7.1.1.3. Graaff-Reinet (Origin), Graaff-Reinet (Destination) ecbrcwd408(31006B31006B00045853)From Goedhals Square taxi rank down R75 into Caledon Str into Church Str into College Rd into Woeke str to Caltex Garage, Liebenberg Str into Church Str into Murray Str into Middle Str and return to Goedhals Square taxi rank.
- 7.1.1.4. Graaff-Reinet (Origin), East London (Destination) ecbrcwd409(31006B31004U10045854)From Goedhals Square Long Distance taxi rank into R75 into Church Str, into R75 onto R63 via Pearston via Somerset East Uncedo Taxi rank (pick up & drop of) onto R63 via Cookhouse onto R63 via Bedford via Fort Beaufort via Alice via Xesi via Keiskammahoek via King Williams Town via N2 to,East London (pick up & drop off)and return via the same route.
- 7.1.1.5. Graaff-Reinet (Origin), Grahamstown (Destination) ecbrcwd410(31006B31006E10045856)From Goedhals Square Long Distance taxi rank into R75, into Church Str, into R75 via Kirkwood via Addo via Paterson onto N2 to taxi rank, Grahamstown and return via the same route.
- 7.1.1.6. Graaff-Reinet (Origin), Khayelitsha (Khayelitsha) (Destination) ecbrcwd411(31006B4200P910045858)From Goedhals Square taxi rank into Church Str onto N9 via Aberdeen onto R61 via Beaufort West onto N1 to Leugamnka via Laingsburg via De Doorns via Worcester onto N1 via Paarl to Cape Town Station Deck (drop off only) then onto the N2 to Khayelithsha Kwa Trek taxi rank (drop off & pick up) and return via the same route.
- 7.1.1.7. Graaff-Reinet (Origin), Johannesburg South (Destination) ecbrcwd412(31006B11008Z10045859)From Umasizakhe Township to Goedhals Square taxi rank, Graaff-Reinet. From Goedhals Square taxi rank, onto R9 via taxi rank in Middelburg, Cape (drop off & pick up) onto R9 via Noupoort onto R9 via Colesburg onto N1 via Springfontein via Trompsburg via Edenburg via Bloemfontein via Kroonstad onto N2 via Vereeniging onto the N1 to Johannesburg Long Distance taxi rank, Park Station (drop off & pick up) and return via the same route.
- 7.1.1.8. Graaff-Reinet (Origin), Durban Metro (Destination) ecbrcwd413(31006B21004R10045860)From Goedhals Square taxi rank, Graaff-Reinet onto N9, into Bethesda rd then onto R61 via Cradock via Tarkastad via Queenstown via Confimvaba via Engcobo via Umtata via Libode via Port St Johns via Lusikisiki via Flagstaff via Magusheni via Bizana via Port Edward via Port Shepstone then onto the N2 to New rank taxi rank, St Andrews Str, Durban (pick up & drop off) and return via the same route.
- 7.1.1.9. Graaff-Reinet (Origin), Norwich (Nelson Mandela Rural) (Destination) ecbrcwd415(31006B3209UM10045862)From Goedhals Square taxi rank, Graaff-Reinet into Church Str onto R75 via Jansenville via Constitution str taxi rank, Uitenhage (pick up & drop off) proceed to Njoli Str taxi rank, Kwazakhele, Port Elizabeth (pick up & drop off) then proceed to Norwich taxi rank, Strand Str, Port Elizabeth (pick up & drop off) and return via the same route.

- 7.1.1.1 Graaff-Reinet (Origin), George (Destination) ecbrcwd416(31006B41006410045863)From Goedhals Square taxi rank. Graaff-Reinet into Church str onto N9 via Aberdeen via Willowmore via Uniondale to Market Square taxi rank, George (pick up & drop off) then proceed to Thembalethu taxi rank, George (pick up & drop off) and return via the same route.
- 7.1.1.1 Graaff-Reinet (Origin), Richmond (Richmond) (Destination) ecbrcwd417(31006B9200YX10045864)From Goedhals Square taxi rank, Graaff-Reinet into Caledon Str onto R63 via Murraysburg (pick up & drop off) proceed to Caltex Garage, Richmond (pick up & drop off) and return via the same route.
- 7.1.1.1 Graaff-Reinet (Origin), Port Alfred (Destination) ecbrcwd419(31006B3100HC10045866)From Goedhals Square taxi rank, Graaff-Reinet into Church str onto R75 via Kirkwood via Addo via Paterson via Alexandria via Kenton-on-Sea proceed to Port Alfred Main rank (pick up & drop off) and return via the same route.
- 7.1.1.1 Graaff-Reinet (Origin), Victoria-West (Destination) ecbrcwd421(31006B9100AU10045868)From Goedhals Square taxi rank, Graaff-Reinet onto R75 onto R63 proceed to Victoria West Post Office (drop off & pick up) and return via the same
- 1) AOECWDLB1071 2) XOLANI ANDERSON MCANDA 7204025676082
- 3) 482 SOBUKWE STREET, UMASIZAKHE, GRAAFF-REINET. 6280 GRAAFF REINET UNCEDO SERVICE TAXI ASSOCIATION

- 4) not available New OL
- 5) 1 x 14 (Seating) 6) GRAAFF REINET UNCEDO SERVICE TAXI ASSOCIATION Gazette Number: GGECWD235 (23 Oct 2015)
- P.O Box 267, Graaff Reinet, Graaff Reinet, 6280
- 7.1.) Proposed List of Routes
- 7.1.1.) Minibus taxi-type service
- 7.1.1.1. Graaff-Reinet (Origin), Graaff-Reinet (Destination) ecbrcwd406(31006B31006B00045850)From Market Square taxi rank into Murray Str into Factory Ave into Springbok Str into Republic Str into Du Plessis Str into Protea Str into Bree Str into Asher Str into Narsing Str into Vygie Str into Willie Deysel Str into Aurm Str into Cockscomb Str into Gousblom Str into Geluksdal taxi shelters and return via the same route.
- 7.1.1.2. Graaff-Reinet (Origin), Graaff-Reinet (Destination) ecbrcwd407(31006B31006B00045851)From Umasizakhe Township via Chris Hani township via Tjoksville Elite View via Jongani Str into A.M.E. Str via Queen Str into Sobukwe Str into Hill Str Location down Main Rd into Lower Reserve into Main Rd into Goedhals Square taxi rank and return via the same
- 7.1.1.3. Graaff-Reinet (Origin), Graaff-Reinet (Destination) ecbrcwd408(31006B31006B00045853)From Goedhals Square taxi rank down R75 into Caledon Str into Church Str into College Rd into Woeke str to Caltex Garage, Liebenberg Str into Church Str into Murray Str into Middle Str and return to Goedhals Square taxi rank.
- 7.1.1.4. Graaff-Reinet (Origin), Grahamstown (Destination) ecbrcwd410(31006B31006E10045856)From Goedhals Square Long Distance taxi rank into R75, into Church Str, into R75 via Kirkwood via Addo via Paterson onto N2 to taxi rank, Grahamstown and return via the same route.
- 7.1.1.5. Graaff-Reinet (Origin), Khayelitsha (Khayelitsha) (Destination) ecbrcwd411(31006B4200P910045858)From Goedhals Square taxi rank into Church Str onto N9 via Aberdeen onto R61 via Beaufort West onto N1 to Leugamnka via Laingsburg via De Doorns via Worcester onto N1 via Paarl to Cape Town Station Deck (drop off only) then onto the N2 to Khayelithsha Kwa Trek taxi rank (drop off & pick up) and return via the same route.
- 7.1.1.6. Graaff-Reinet (Origin), Johannesburg South (Destination) ecbrcwd412(31006B11008Z10045859)From Umasizakhe Township to Goedhals Square taxi rank, Graaff-Reinet. From Goedhals Square taxi rank, onto R9 via taxi rank in Middelburg, Cape (drop off & pick up) onto R9 via Noupoort onto R9 via Colesburg onto N1 via Springfontein via Trompsburg via Edenburg via Bloemfontein via Kroonstad onto N2 via Vereeniging onto the N1 to Johannesburg Long Distance taxi rank, Park Station (drop off & pick up) and return via the same route.
- 7.1.1.7. Graaff-Reinet (Origin), Durban Metro (Destination) ecbrcwd413(31006B21004R10045860)From Goedhals Square taxi rank, Graaff-Reinet onto N9, into Bethesda rd then onto R61 via Cradock via Tarkastad via Queenstown via Confimvaba via Engcobo via Umtata via Libode via Port St Johns via Lusikisiki via Flagstaff via Magusheni via Bizana via Port Edward via Port Shepstone then onto the N2 to New rank taxi rank, St Andrews Str, Durban (pick up & drop off) and return via the same route.
- 7.1.1.8. Graaff-Reinet (Origin), Norwich (Nelson Mandela Rural) (Destination) ecbrcwd415(31006B3209UM10045862)From Goedhals Square taxi rank, Graaff-Reinet into Church Str onto R75 via Jansenville via Constitution str taxi rank, Uitenhage (pick up & drop off) proceed to Njoli Str taxi rank, Kwazakhele, Port Elizabeth (pick up & drop off) then proceed to Norwich taxi rank, Strand Str, Port Elizabeth (pick up & drop off) and return via the same route.
- 7.1.1.9. Graaff-Reinet (Origin), George (Destination) ecbrcwd416(31006B41006410045863)From Goedhals Square taxi rank, Graaff-Reinet into Church str onto N9 via Aberdeen via Willowmore via Uniondale to Market Square taxi rank, George

(pick up & drop off) then proceed to Thembalethu taxi rank, George (pick up & drop off) and return via the same route.

- 7.1.1.1 Graaff-Reinet (Origin), Richmond (Richmond) (Destination) ecbrcwd417(31006B9200YX10045864)From Goedhals Square taxi rank, Graaff-Reinet into Caledon Str onto R63 via Murraysburg (pick up & drop off) proceed to Caltex Garage, Richmond (pick up & drop off) and return via the same route.
- 7.1.1.1 Graaff-Reinet (Origin), Port Alfred (Destination) ecbrcwd419(31006B3100HC10045866)From Goedhals Square taxi rank, Graaff-Reinet into Church str onto R75 via Kirkwood via Addo via Paterson via Alexandria via Kenton-on-Sea proceed to Port Alfred Main rank (pick up & drop off) and return via the same route.
- 7.1.1.1 Graaff-Reinet (Origin), Victoria-West (Destination) ecbrcwd421(31006B9100AU10045868)From Goedhals Square taxi rank, Graaff-Reinet onto R75 onto R63 proceed to Victoria West Post Office (drop off & pick up) and return via the same
- 7.1.1.1 Graaff-Reinet (Origin), East London (Destination) ecbrcwd409(31006B31004U10045854)From Goedhals Square Long Distance taxi rank into R75 into Church Str, into R75 onto R63 via Pearston via Somerset East Uncedo Taxi rank (pick up & drop of) onto R63 via Cookhouse onto R63 via Bedford via Fort Beaufort via Alice via Xesi via Keiskammahoek via King Williams Town via N2 to, East London (pick up & drop off) and return via the same route.

5) 1 x 7 (Seating)

- 1) AOECWDLB1071 2) FA Skepe 5109205618089
- 3) 1964 New Location, Umasizakhe, Graaff-Reinet, 6280 GRAAFF REINET UNCEDO SERVICE TAXI ASSOCIATION

- 4) not available New OL
- 6) GRAAFF REINET UNCEDO SERVICE TAXI ASSOCIATION Gazette Number: GGECWD235 (23 Oct 2015)
- P.O Box 267, Graaff Reinet, Graaff Reinet, 6280
- 7.1.) Proposed List of Routes
- 7.1.1.) Minibus taxi-type service
- 7.1.1.1. Graaff-Reinet (Origin), Graaff-Reinet (Destination) ecbrcwd406(31006B31006B00045850)From Market Square taxi rank into Murray Str into Factory Ave into Springbok Str into Republic Str into Du Plessis Str into Protea Str into Bree Str into Asher Str into Narsing Str into Vygie Str into Willie Deysel Str into Aurm Str into Cockscomb Str into Gousblom Str into Geluksdal taxi shelters and return via the same route.
- 7.1.1.2. Graaff-Reinet (Origin), Graaff-Reinet (Destination) ecbrcwd407(31006B31006B00045851)From Umasizakhe Township via Chris Hani township via Tjoksville Elite View via Jongani Str into A.M.E. Str via Queen Str into Sobukwe Str into Hill Str Location down Main Rd into Lower Reserve into Main Rd into Goedhals Square taxi rank and return via the same route.
- 7.1.1.3. Graaff-Reinet (Origin), Graaff-Reinet (Destination) ecbrcwd408(31006B31006B00045853)From Goedhals Square taxi rank down R75 into Caledon Str into Church Str into College Rd into Woeke str to Caltex Garage, Liebenberg Str into Church Str into Murray Str into Middle Str and return to Goedhals Square taxi rank.
- 7.1.1.4. Graaff-Reinet (Origin), East London (Destination) ecbrcwd409(31006B31004U10045854)From Goedhals Square Long Distance taxi rank into R75 into Church Str, into R75 onto R63 via Pearston via Somerset East Uncedo Taxi rank (pick up & drop of) onto R63 via Cookhouse onto R63 via Bedford via Fort Beaufort via Alice via Xesi via Keiskammahoek via King Williams Town via N2 to, East London (pick up & drop off) and return via the same route.
- 7.1.1.5. Graaff-Reinet (Origin), Grahamstown (Destination) ecbrcwd410(31006B31006E10045856)From Goedhals Square Long Distance taxi rank into R75, into Church Str, into R75 via Kirkwood via Addo via Paterson onto N2 to taxi rank, Grahamstown and return via the same route.
- 7.1.1.6. Graaff-Reinet (Origin), Khayelitsha (Khayelitsha) (Destination) ecbrcwd411(31006B4200P910045858)From Goedhals Square taxi rank into Church Str onto N9 via Aberdeen onto R61 via Beaufort West onto N1 to Leugamnka via Laingsburg via De Doorns via Worcester onto N1 via Paarl to Cape Town Station Deck (drop off only) then onto the N2 to Khayelithsha Kwa Trek taxi rank (drop off & pick up) and return via the same route.
- 7.1.1.7. Graaff-Reinet (Origin), Johannesburg South (Destination) ecbrcwd412(31006B11008Z10045859)From Umasizakhe Township to Goedhals Square taxi rank, Graaff-Reinet. From Goedhals Square taxi rank, onto R9 via taxi rank in Middelburg, Cape (drop off & pick up) onto R9 via Noupoort onto R9 via Colesburg onto N1 via Springfontein via Trompsburg via Edenburg via Bloemfontein via Kroonstad onto N2 via Vereeniging onto the N1 to Johannesburg Long Distance taxi rank, Park Station (drop off & pick up) and return via the same route.
- 7.1.1.8. Graaff-Reinet (Origin), Norwich (Nelson Mandela Rural) (Destination) ecbrcwd415(31006B3209UM10045862)From Goedhals Square taxi rank, Graaff-Reinet into Church Str onto R75 via Jansenville via Constitution str taxi rank, Uitenhage (pick up & drop off) proceed to Njoli Str taxi rank, Kwazakhele, Port Elizabeth (pick up & drop off) then proceed to Norwich taxi rank, Strand Str, Port Elizabeth (pick up & drop off) and return via the same route.

- 7.1.1.9. Graaff-Reinet (Origin), George (Destination) ecbrcwd416(31006B41006410045863)From Goedhals Square taxi rank. Graaff-Reinet into Church str onto N9 via Aberdeen via Willowmore via Uniondale to Market Square taxi rank, George (pick up & drop off) then proceed to Thembalethu taxi rank, George (pick up & drop off) and return via the same route.
- Graaff-Reinet (Origin), Richmond (Richmond) (Destination) ecbrcwd417(31006B9200YX10045864)From Goedhals Square taxi rank, Graaff-Reinet into Caledon Str onto R63 via Murraysburg (pick up & drop off) proceed to Caltex Garage, Richmond (pick up & drop off) and return via the same route.
- 7.1.1.1 Graaff-Reinet (Origin), Port Alfred (Destination) ecbrcwd419(31006B3100HC10045866)From Goedhals Square taxi rank, Graaff-Reinet into Church str onto R75 via Kirkwood via Addo via Paterson via Alexandria via Kenton-on-Sea proceed to Port Alfred Main rank (pick up & drop off) and return via the same route.
- 7.1.1.1 Graaff-Reinet (Origin), Victoria-West (Destination) ecbrcwd421(31006B9100AU10045868)From Goedhals Square taxi rank, Graaff-Reinet onto R75 onto R63 proceed to Victoria West Post Office (drop off & pick up) and return via the same
- 7.1.1.1 Graaff-Reinet (Origin), Durban Metro (Destination) ecbrcwd413(31006B21004R10045860)From Goedhals Square taxi rank, Graaff-Reinet onto N9, into Bethesda rd then onto R61 via Cradock via Tarkastad via Queenstown via Confimvaba via Engcobo via Umtata via Libode via Port St Johns via Lusikisiki via Flagstaff via Magusheni via Bizana via Port Edward via Port Shepstone then onto the N2 to New rank taxi rank, St Andrews Str, Durban (pick up & drop off) and return via the same route.
- 1) AOECWDLB1071 2) J SWELI 6212045841082
- 3) 38 Mandela Park, Kroonvale, Graaff-Reinet, 6281 GRAAFF REINET UNCEDO SERVICE TAXI **ASSOCIATION**

4) not available New OI

- 5) 1 x 7 (Seating)
- 6) GRAAFF REINET UNCEDO SERVICE TAXI ASSOCIATION Gazette Number: GGECWD235 (23 Oct 2015) P.O Box 267, Graaff Reinet, Graaff Reinet, 6280

- 7.1.) Proposed List of Routes
- 7.1.1.) Minibus taxi-type service
- 7.1.1.1. Graaff-Reinet (Origin), Graaff-Reinet (Destination) ecbrcwd406(31006B31006B00045850)From Market Square taxi rank into Murray Str into Factory Ave into Springbok Str into Republic Str into Du Plessis Str into Protea Str into Bree Str into Asher Str into Narsing Str into Vygie Str into Willie Deysel Str into Aurm Str into Cockscomb Str into Gousblom Str into Geluksdal taxi shelters and return via the same route.
- 7.1.1.2. Graaff-Reinet (Origin), Graaff-Reinet (Destination) ecbrcwd407(31006B31006B00045851)From Umasizakhe Township via Chris Hani township via Tjoksville Elite View via Jongani Str into A.M.E. Str via Queen Str into Sobukwe Str into Hill Str Location down Main Rd into Lower Reserve into Main Rd into Goedhals Square taxi rank and return via the same route.
- 7.1.1.3. Graaff-Reinet (Origin), Graaff-Reinet (Destination) ecbrcwd408(31006B31006B00045853)From Goedhals Square taxi rank down R75 into Caledon Str into Church Str into College Rd into Woeke str to Caltex Garage, Liebenberg Str into Church Str into Murray Str into Middle Str and return to Goedhals Square taxi rank.
- 7.1.1.4. Graaff-Reinet (Origin), East London (Destination) ecbrcwd409(31006B31004U10045854)From Goedhals Square Long Distance taxi rank into R75 into Church Str, into R75 onto R63 via Pearston via Somerset East Uncedo Taxi rank (pick up & drop of) onto R63 via Cookhouse onto R63 via Bedford via Fort Beaufort via Alice via Xesi via Keiskammahoek via King Williams Town via N2 to, East London (pick up & drop off) and return via the same route.
- 7.1.1.5. Graaff-Reinet (Origin), Johannesburg South (Destination) ecbrcwd412(31006B11008Z10045859)From Umasizakhe Township to Goedhals Square taxi rank, Graaff-Reinet. From Goedhals Square taxi rank, onto R9 via taxi rank in Middelburg, Cape (drop off & pick up) onto R9 via Noupoort onto R9 via Colesburg onto N1 via Springfontein via Trompsburg via Edenburg via Bloemfontein via Kroonstad onto N2 via Vereeniging onto the N1 to Johannesburg Long Distance taxi rank, Park Station (drop off & pick up) and return via the same route.
- 7.1.1.6. Graaff-Reinet (Origin), Norwich (Nelson Mandela Rural) (Destination) ecbrcwd415(31006B3209UM10045862)From Goedhals Square taxi rank, Graaff-Reinet into Church Str onto R75 via Jansenville via Constitution str taxi rank, Uitenhage (pick up & drop off) proceed to Njoli Str taxi rank, Kwazakhele, Port Elizabeth (pick up & drop off) then proceed to Norwich taxi rank, Strand Str, Port Elizabeth (pick up & drop off) and return via the same route.
- 7.1.1.7. Graaff-Reinet (Origin), George (Destination) ecbrcwd416(31006B41006410045863)From Goedhals Square taxi rank, Graaff-Reinet into Church str onto N9 via Aberdeen via Willowmore via Uniondale to Market Square taxi rank, George (pick up & drop off) then proceed to Thembalethu taxi rank, George (pick up & drop off) and return via the same route.

- 1) AOECWDLB1071 2) S.M. Mooi 7803205338080 84
- 4) not available New OL
- 6) Uitenhage and District Taxi Association PO Box 1330, Uitenhage , Uitenhage , 6230
- 3) 7 MANKAYI STREET, KWA-NOBUHLE, UITENHAGE, 6242 Uitenhage and District Taxi Association
- 5) 1 x 15 (Seating)

Gazette Number: GGECWD235 (23 Oct 2015)

- 7.1.) Proposed List of Routes
- 7.1.1.) Minibus taxi-type service
- 7.1.1.1. Uitenhage (Origin), Uitenhage (Destination) ecbrcwd375(3100L93100L900045813)a) From Durban Str Taxi Rank into Durban Str into Magennis Str into MelBrookes Ave cross the bridge into Matanzima Rd into Ponana Tini Rd into Zinto Str cross Pityana Str into Mondile Rd, join Ponana Tini Rd again and return via the same route.
 - b) From Durban Str Taxi Rank into Durban Str into Magennis Str into MelBrookes Ave cross the bridge into Matanzima Rd into Ponana Tini Rd into Mondile rd into Pilani Ntsiko Rd into Ngeyakhe Str into 1st Ave into Pilani Ntsiko Rd into Lawrence Vinqi Rd into Ponana Tini Rd and return via the same route.
 - c) From Durban Str Taxi Rank into Durban Str into Magennis Str into MelBrookes Ave cross the bridge into Matanzima Rd into Ponana Tini Rd into Mbengo Rd into Pilani Ntsiko Rd into Lawrence Vinqi into Ponana Tini Rd and return via the same route.
 - d) From Durban Str Taxi Rank into Durban Str into Magennis Str into MelBrooks Ave cross the bridge into Matanzima Rd into Ponana Tini Rd into Mondile str into Makapa Str into Dlala Str into Ponana Tini Rd and return via the same route

From Makapa Str into Nyanda Str into Nxarane Str cross Pityana Str into Ponana Tini Rd and return to Durban Str Taxi Rank

- 7.1.1.2. Uitenhage (Origin), Uitenhage (Destination) ecbrcwd376(3100L93100L900045814)a) From Durban Str Taxi Rank into Durban Str into Magennis Rd into MelBrooks Rd into Matanzima Rd into Kama Str into Ngangelizwe into Ndlambe into Potao Str into Tshiwo Str into Phalo Str into Hlungulu into Hintsa into Phalo Str into Matanzima Rd into Nkulu Str into Siwasa Str into Siwani into Tyhulu Str into Reju Str joining Bucwa Str into Kwinana Str into Lindani Cresc then into Mabandla Square and return via the same route.
 - b) From Durban Str Taxi Rank into Durban Str into Magennis Rd into Melbrooks Rd into Matanzima Rd into Mabandla Rd into Bantom Str cross Bucwa Str then cross Nkohli Str then cross Zolile Nogcazi Str down into Bantom to the end of Tyok's ville, then into Helen Joseph into Philemon Kona into Fundam into Bucwa into Kwinana into Lindani Cresc into Mabandla Square and return via the same route.
- 7.1.1.3. Uitenhage (Origin), Port Elizabeth (Destination) ecbrcwd378(3100L93100NP00045816)From Durban Str Taxi Rank, Uitenhage into Durban Str into Algoa Rd via Despatch join R75 then into Uitenhage Road via Kwamagxaki and Kwadwesi then into Govan Mbeki ave into Holland Str into Strand Str Taxi Rank, Port Elizabeth and return via the same route.
- 7.1.1.4. Uitenhage (Origin), Njoli Square (Nelson Mandela Rural) (Destination) ecbrcwd379(3100L93209UO00045817)From Durban Str Taxi Rank, Uitenhage into Durban Str into Algoa Rd via Despatch, join R75 into Ralo then into Koyana then into Njoli Square taxi rank and return via Daku Rd, Struandale Rd, Koyana Str and join R75 back to Durban Str Taxi Rank, Uitenhage.
- 7.1.1.5. Uitenhage (Origin), Uitenhage (Destination) ecbrcwd380(3100L93100L900045818)From Durban Str Taxi rank into Durban Str into Gibon Str into Kamesh Rd then turn into 24th Ave into Maduna Rd into 20th Ave, Tambo Village, then join 24th Ave and return via the same route.
- 7.1.1.6. Uitenhage (Origin), Despatch (Destination) ecbrcwd381(3100L931004700045819)From Durban Str taxi rank proceed into Algoa Rd pass Goodyear and Volkswagen factories pass the bridge and turn into Botha Rd into Main Rd, Despatch proceed across the robot into Azalia Park and turn back into Main Rd, Despatch proceed until turn into Handel Str into Berg Str into Bergsig Str proceed to Daleview pass Resevoir Hills proceed and turn into Lorrie Rd pass Kayamnandi Cemetary into Thobil Busakwe Str down to 4-way stop proceed into Fort Calata Str proceed pass Nomathamsanqa School into Nonthinga Str proceed to J Moroko Str join Busakwe Str into Chief Albert Luthuli Rd into Voortrekker Str into Botha Str proceed into Durban Str to Durban str taxi rank, Uitenhage.
- 7.1.1.7. Uitenhage (Origin), Uitenhage (Destination) ecbrcwd382(3100L93100L900045820)From Durban Str taxi rank into Caledon Str proceed into Market Str into Birds Str into John Str (pick up and drop off) proceed into Cuyler Str cross bridge to join Rocklands Rd (pick up and drop off) to Rocklands turn into Wide Horizon Rd and to all farms surroundings or proceed straight to Rocklands garage (pick up & drop off), proceed via Thornhill and all surroundings farms and via Fairview (pick up and drop off) proceed to St. Albans (pick up & drop off) and return via the same route.
- 7.1.1.8. Uitenhage (Origin), Umtata (Destination) ecbrcwd383(3100L93100L110045821)From Durban Str Taxi Rank, Uitenhage into Durban Str into Drostdy Rd into Caledon Str to Riebeeck Hoogte into Daniel Pienaar Rd into Addo Rd into Coega Rd join the N2 via Beaufort str taxi rank, Grahamstown (pick up & drop off) via Peddie (pick up & drop off) via Walker str taxi rank, King William's Town (pick up & drop off) via Main str, Bisho (pick up & drop off) via Butterworth via Main str, Komga

(pick up & drop off) via Main str, Idutywa (pick up & drop off) straight into Mandela Dr into the taxi rank at York Rd, Umtata (pick up & drop off)and return via the same route.

- 7.1.1.9. Uitenhage (Origin), Graaff-Reinet (Destination) ecbrcwd384(3100L931006B10045822)From Durban Str Taxi Rank, Uitenhage into Durban Str into Market Str into Caledon Str into Church Str join Graaff-Reinet Rd onto the R75 via Bricks Field str, Jansenville (pick up & drop off) to Goedhals Square, Graaff-Reinet (pick up & drop off) and return via the same route.
- 7.1.1.1 Uitenhage (Origin), Kirkwood (Destination) ecbrcwd377(3100L931009Q10045815)From Durban Str Taxi Rank, Uitenhage into lower Drostdy join Caledon into Church Str then Graaff-Reinet Rd, turn onto R75 to Moses Mabida taxi rank, Kirkwood (pick up & drop off) and return via the same route.

 Or alternatively via Addo taxi rank.
- 1) AOECWDLB1071 2) S.Z MARWAYI 7009195369081
- 15 CORNELIUS STREET, VAN REEBECK HEIGHTS, UITENHAGE, 6229 Uitenhage and District Taxi Association

- 4) not available New OL
- 6) Uitenhage and District Taxi Association PO Box 1330, Uitenhage , Uitenhage , 6230
- 5) 1 x 15 (Seating)

Gazette Number: GGECWD235 (23 Oct 2015)

- 7.1.) Proposed List of Routes
- 7.1.1.) Minibus taxi-type service
- 7.1.1.1. Uitenhage (Origin), Uitenhage (Destination) ecbrcwd375(3100L93100L900045813)a) From Durban Str Taxi Rank into Durban Str into Magennis Str into MelBrookes Ave cross the bridge into Matanzima Rd into Ponana Tini Rd into Zinto Str cross Pityana Str into Mondile Rd, join Ponana Tini Rd again and return via the same route.
 - b) From Durban Str Taxi Rank into Durban Str into Magennis Str into MelBrookes Ave cross the bridge into Matanzima Rd into Ponana Tini Rd into Mondile rd into Pilani Ntsiko Rd into Ngeyakhe Str into 1st Ave into Pilani Ntsiko Rd into Lawrence Vinqi Rd into Ponana Tini Rd and return via the same route.
 - c) From Durban Str Taxi Rank into Durban Str into Magennis Str into MelBrookes Ave cross the bridge into Matanzima Rd into Ponana Tini Rd into Mbengo Rd into Pilani Ntsiko Rd into Lawrence Vinqi into Ponana Tini Rd and return via the same route.
 - d) From Durban Str Taxi Rank into Durban Str into Magennis Str into MelBrooks Ave cross the bridge into Matanzima Rd into Ponana Tini Rd into Mondile str into Makapa Str into Dlala Str into Ponana Tini Rd and return via the same route

or

From Makapa Str into Nyanda Str into Nxarane Str cross Pityana Str into Ponana Tini Rd and return to Durban Str Taxi Rank.

- 7.1.1.2. Uitenhage (Origin), Uitenhage (Destination) ecbrcwd376(3100L93100L900045814)a) From Durban Str Taxi Rank into Durban Str into Magennis Rd into MelBrooks Rd into Matanzima Rd into Kama Str into Ngangelizwe into Ndlambe into Potao Str into Tshiwo Str into Phalo Str into Hlungulu into Hintsa into Phalo Str into Matanzima Rd into Nkulu Str into Siwasa Str into Siwani into Tyhulu Str into Rayi Str into Relu Str joining Bucwa Str into Kwinana Str into Lindani Cresc then into Mabandla Square and return via the same route.
 - b) From Durban Str Taxi Rank into Durban Str into Magennis Rd into Melbrooks Rd into Matanzima Rd into Mabandla Rd into Bantom Str cross Bucwa Str then cross Nkohli Str then cross Zolile Nogcazi Str down into Bantom to the end of Tyok's ville, then into Helen Joseph into Philemon Kona into Fundam into Bucwa into Kwinana into Lindani Cresc into Mabandla Square and return via the same route.
- 7.1.1.3. Uitenhage (Origin), Kirkwood (Destination) ecbrcwd377(3100L931009Q10045815)From Durban Str Taxi Rank, Uitenhage into lower Drostdy join Caledon into Church Str then Graaff-Reinet Rd, turn onto R75 to Moses Mabida taxi rank, Kirkwood (pick up & drop off) and return via the same route. Or alternatively via Addo taxi rank.
- 7.1.1.4. Uitenhage (Origin), Port Elizabeth (Destination) ecbrcwd378(3100L93100NP00045816)From Durban Str Taxi Rank, Uitenhage into Durban Str into Algoa Rd via Despatch join R75 then into Uitenhage Road via Kwamagxaki and Kwadwesi then into Govan Mbeki ave into Holland Str into Strand Str Taxi Rank, Port Elizabeth and return via the same route.
- 7.1.1.5. Uitenhage (Origin), Njoli Square (Nelson Mandela Rural) (Destination) ecbrcwd379(3100L93209UO00045817)From Durban Str Taxi Rank, Uitenhage into Durban Str into Algoa Rd via Despatch, join R75 into Ralo then into Koyana then into Njoli Square taxi rank and return via Daku Rd, Struandale Rd, Koyana Str and join R75 back to Durban Str Taxi Rank, Uitenhage.
- 7.1.1.6. Uitenhage (Origin), Uitenhage (Destination) ecbrcwd380(3100L93100L900045818)From Durban Str Taxi rank into

Durban Str into Gibon Str into Kamesh Rd then turn into 24th Ave into Maduna Rd into 20th Ave, Tambo Village, then join 24th Ave and return via the same route.

- 7.1.1.7. Uitenhage (Origin), Despatch (Destination) ecbrcwd381(3100L931004700045819)From Durban Str taxi rank proceed into Algoa Rd pass Goodyear and Volkswagen factories pass the bridge and turn into Botha Rd into Main Rd, Despatch proceed across the robot into Azalia Park and turn back into Main Rd, Despatch proceed until turn into Handel Str into Berg Str into Bergsig Str proceed to Daleview pass Resevoir Hills proceed and turn into Lorrie Rd pass Kayamnandi Cemetary into Thobil Busakwe Str down to 4-way stop proceed into Fort Calata Str proceed pass Nomathamsanqa School into Nonthinga Str proceed to J Moroko Str join Busakwe Str into Chief Albert Luthuli Rd into Voortrekker Str into Botha Str proceed into Durban Str to Durban str taxi rank, Uitenhage.
- 7.1.1.8. Uitenhage (Origin), Uitenhage (Destination) ecbrcwd382(3100L93100L900045820)From Durban Str taxi rank into Caledon Str proceed into Market Str into Birds Str into John Str (pick up and drop off) proceed into Cuyler Str cross bridge to join Rocklands Rd (pick up and drop off) to Rocklands turn into Wide Horizon Rd and to all farms surroundings or proceed straight to Rocklands garage (pick up & drop off), proceed via Thornhill and all surroundings farms and via Fairview (pick up and drop off) proceed to St. Albans (pick up & drop off) and return via the same route.
- 7.1.1.9. Uitenhage (Origin), Umtata (Destination) ecbrcwd383(3100L93100L110045821)From Durban Str Taxi Rank, Uitenhage into Durban Str into Drostdy Rd into Caledon Str to Riebeeck Hoogte into Daniel Pienaar Rd into Addo Rd into Coega Rd join the N2 via Beaufort str taxi rank, Grahamstown (pick up & drop off) via Peddie (pick up & drop off) via Walker str taxi rank, King William's Town (pick up & drop off) via Main str, Bisho (pick up & drop off) via Butterworth via Main str, Komga (pick up & drop off) via Main str, Idutywa (pick up & drop off) straight into Mandela Dr into the taxi rank at York Rd, Umtata (pick up & drop off)and return via the same route.
- 7.1.1.1 Uitenhage (Origin), Graaff-Reinet (Destination) ecbrcwd384(3100L931006B10045822)From Durban Str Taxi Rank, Uitenhage into Durban Str into Market Str into Caledon Str into Church Str join Graaff-Reinet Rd onto the R75 via Bricks Field str, Jansenville (pick up & drop off) to Goedhals Square, Graaff-Reinet (pick up & drop off) and return via the same route.
- 1) AOECWDLB1071 2) NV APRIL 6411110760082 89
- 4) not available New OL
- 6) Uitenhage and District Taxi Association PO Box 1330, Uitenhage , Uitenhage , 6230
- 3) PO BOX 1037, MOSES MABIDA, KIRKWOOD, 6210 Uitenhage and District Taxi Association
- 5) 1 x 9 (Seating)

Gazette Number: GGECWD235 (23 Oct 2015)

- 7.1.) Proposed List of Routes
- 7.1.1.) Minibus taxi-type service
- 7.1.1.1. Kirkwood (Origin), Kirkwood (Destination) ecbrcwd385(31009Q31009Q00045824)From taxi rank in Ghetto Str, Moses Mabida Location via Police squatter camp proceed and join Enon Rd into Sonop Str into Main Str to Main Str taxi rank, Kirkwood and return via the same route.
- 7.1.1.2. Kirkwood (Origin), Kirkwood (Destination) ecbrcwd386(31009Q31009Q00045825)From taxi rank in Main Str, Kirkwood into Main Str into Sonop Str into Kanaal Rd into Bergsig Location into Aarens Str proceed untill the end of Aarens Str and return via the same route.
- 7.1.1.3. Kirkwood (Origin), Kirkwood (Destination) ecbrcwd387(31009Q31009Q00045826)From taxi rank in Ghetto Str, Moses Mabida Location via Police squatter camp proceed and join Enon Rd proceed over bridge at the end of Tar rd into gravel rd proceed to Enon turn into New Brighton Rd at Bercheba Village and return same route but into Y-junction and turn into Sylvia Farm back to Enon into Sonop Str to taxi rank in Main Str, Kirkwood.
- 7.1.1.4. Kirkwood (Origin), Kirkwood (Destination) ecbrcwd388(31009Q31009Q00045827)From taxi rank in Main Str, Kirkwood proceed via Kirkwood via A & S Malmason Cash Store into Cross Rd into J.C. Stein Prison and return until Cross Rd over P.J. Northies bridge proced via Strus Rand Estate Land Farm via Prehlers Philleng Farm proceed via Streginald R.C. Primary School via J.N. Venter farm via John Erasmus farm proceed into Main Str to taxi rank in Main Str, Kirkwood.
- 7.1.1.5. Kirkwood (Origin), Uitenhage (Destination) ecbrcwd389(31009Q3100L910045828)From taxi rank in Ghetto Str, Moses Mabida Location via Police squatter camp proceed into Cross Rd proceed cross railway crossing line over bridge turn into road that lead to Graaff-Reinet Rd proceed to Uitenhage via Caledon Str into Market Str into Durban Str into Lower Drostdy Str into Durban str taxi rank, Uitenhage and return via the same route.
- 7.1.1.6. Kirkwood (Origin), Umtata (Destination) ecbrcwd390(31009Q3100L110045829)From taxi rank in Ghetto Str, Moses Mabida Location via Police squatter camp proceed into Cross Rd proceed cross railway crossing line over bridge turn into road that lead to Graaff-Reinet Rd proceed to Uitenhage via Caledon Str into Market Str into Durban Str into Lower Drostdy Str into Durban str taxi rank, Uitenhage (pick up & drop off) then proceed back into Durban Str into Drostdy Rd into Caledon Str to Riebeeck Hoogte into Daniel Pienaar Rd into Addo Rd into Coega Rd join the N2 via Beaufort str taxi rank, Grahamstown (pick up & drop off) via Peddie (pick up & drop off) via Walker str taxi rank, King William's Town (pick up & drop off) via Main str, Bisho (pick up & drop off) via Butterworth via Main str, Komga (pick up & drop off) via Main str,

Idutywa (pick up & drop off) straight into Mandela Dr into the taxi rank at York Rd, Umtata (pick up & drop off)and return via the same route.

1) AOECWDLB1071 2) E. Debengu 5706245568081

3) 17 Muller Str, Manor Heights, Despatch, 6220 Uitenhage and District Taxi Association

4) not available New OL

5) 1 x 15 (Seating)

6) Uitenhage and District Taxi Association PO Box 1330, Uitenhage , Uitenhage , 6230

Gazette Number: GGECWD235 (23 Oct 2015)

- 7.1.) Proposed List of Routes
- 7.1.1.) Minibus taxi-type service
- 7.1.1.1. Uitenhage (Origin), Uitenhage (Destination) ecbrcwd375(3100L93100L900045813)a) From Durban Str Taxi Rank into Durban Str into Magennis Str into MelBrookes Ave cross the bridge into Matanzima Rd into Ponana Tini Rd into Zinto Str cross Pityana Str into Mondile Rd, join Ponana Tini Rd again and return via the same route.
 - b) From Durban Str Taxi Rank into Durban Str into Magennis Str into MelBrookes Ave cross the bridge into Matanzima Rd into Ponana Tini Rd into Mondile rd into Pilani Ntsiko Rd into Ngeyakhe Str into 1st Ave into Pilani Ntsiko Rd into Lawrence Vingi Rd into Ponana Tini Rd and return via the same route.
 - c) From Durban Str Taxi Rank into Durban Str into Magennis Str into MelBrookes Ave cross the bridge into Matanzima Rd into Ponana Tini Rd into Mbengo Rd into Pilani Ntsiko Rd into Lawrence Vinqi into Ponana Tini Rd and return via the same route.
 - d) From Durban Str Taxi Rank into Durban Str into Magennis Str into MelBrooks Ave cross the bridge into Matanzima Rd into Ponana Tini Rd into Mondile str into Makapa Str into Dlala Str into Ponana Tini Rd and return via the same route

٥r

From Makapa Str into Nyanda Str into Nxarane Str cross Pityana Str into Ponana Tini Rd and return to Durban Str Taxi Rank.

- 7.1.1.2. Uitenhage (Origin), Uitenhage (Destination) ecbrcwd376(3100L93100L900045814)a) From Durban Str Taxi Rank into Durban Str into Magennis Rd into MelBrooks Rd into Matanzima Rd into Kama Str into Ngangelizwe into Ndlambe into Potao Str into Tshiwo Str into Phalo Str into Hlungulu into Hintsa into Phalo Str into Matanzima Rd into Nkulu Str into Siwasa Str into Siwani into Tyhulu Str into Rayi Str into Relu Str joining Bucwa Str into Kwinana Str into Lindani Cresc then into Mabandla Square and return via the same route.
 - b) From Durban Str Taxi Rank into Durban Str into Magennis Rd into Melbrooks Rd into Matanzima Rd into Mabandla Rd into Bantom Str cross Bucwa Str then cross Nkohli Str then cross Zolile Nogcazi Str down into Bantom to the end of Tyok's ville, then into Helen Joseph into Philemon Kona into Fundam into Bucwa into Kwinana into Lindani Cresc into Mabandla Square and return via the same route.
- 7.1.1.3. Uitenhage (Origin), Kirkwood (Destination) ecbrcwd377(3100L931009Q10045815)From Durban Str Taxi Rank, Uitenhage into lower Drostdy join Caledon into Church Str then Graaff-Reinet Rd, turn onto R75 to Moses Mabida taxi rank, Kirkwood (pick up & drop off) and return via the same route.

 Or alternatively via Addo taxi rank.
- 7.1.1.4. Uitenhage (Origin), Port Elizabeth (Destination) ecbrcwd378(3100L93100NP00045816)From Durban Str Taxi Rank, Uitenhage into Durban Str into Algoa Rd via Despatch join R75 then into Uitenhage Road via Kwamagxaki and Kwadwesi then into Govan Mbeki ave into Holland Str into Strand Str Taxi Rank, Port Elizabeth and return via the same route.
- 7.1.1.5. Uitenhage (Origin), Njoli Square (Nelson Mandela Rural) (Destination) ecbrcwd379(3100L93209UO00045817)From Durban Str Taxi Rank, Uitenhage into Durban Str into Algoa Rd via Despatch, join R75 into Ralo then into Koyana then into Njoli Square taxi rank and return via Daku Rd, Struandale Rd, Koyana Str and join R75 back to Durban Str Taxi Rank, Uitenhage.
- 7.1.1.6. Uitenhage (Origin), Uitenhage (Destination) ecbrcwd380(3100L93100L900045818)From Durban Str Taxi rank into Durban Str into Gibon Str into Kamesh Rd then turn into 24th Ave into Maduna Rd into 20th Ave, Tambo Village, then join 24th Ave and return via the same route.
- 7.1.1.7. Uitenhage (Origin), Despatch (Destination) ecbrcwd381(3100L931004700045819)From Durban Str taxi rank proceed into Algoa Rd pass Goodyear and Volkswagen factories pass the bridge and turn into Botha Rd into Main Rd, Despatch proceed across the robot into Azalia Park and turn back into Main Rd, Despatch proceed until turn into Handel Str into Berg Str into Bergsig Str proceed to Daleview pass Resevoir Hills proceed and turn into Lorrie Rd pass Kayamnandi Cemetary into Thobil Busakwe Str down to 4-way stop proceed into Fort Calata Str proceed pass Nomathamsanqa School into Nonthinga Str proceed to J Moroko Str join Busakwe Str into Chief Albert Luthuli Rd into Voortrekker Str into Botha Str proceed into Durban Str to Durban str taxi rank, Uitenhage.

- 7.1.1.8. Uitenhage (Origin), Uitenhage (Destination) ecbrcwd382(3100L93100L900045820)From Durban Str taxi rank into Caledon Str proceed into Market Str into Birds Str into John Str (pick up and drop off) proceed into Cuyler Str cross bridge to join Rocklands Rd (pick up and drop off) to Rocklands turn into Wide Horizon Rd and to all farms surroundings or proceed straight to Rocklands garage (pick up & drop off), proceed via Thornhill and all surroundings farms and via Fairview (pick up and drop off) proceed to St. Albans (pick up & drop off) and return via the same route.
- 7.1.1.9. Uitenhage (Origin), Umtata (Destination) ecbrcwd383(3100L93100L110045821)From Durban Str Taxi Rank, Uitenhage into Durban Str into Drostdy Rd into Caledon Str to Riebeeck Hoogte into Daniel Pienaar Rd into Addo Rd into Coega Rd join the N2 via Beaufort str taxi rank, Grahamstown (pick up & drop off) via Peddie (pick up & drop off) via Walker str taxi rank, King William's Town (pick up & drop off) via Main str, Bisho (pick up & drop off) via Butterworth via Main str, Komga (pick up & drop off) via Main str, Idutywa (pick up & drop off) straight into Mandela Dr into the taxi rank at York Rd, Umtata (pick up & drop off)and return via the same route.
- 7.1.1.1 Uitenhage (Origin), Graaff-Reinet (Destination) ecbrcwd384(3100L931006B10045822)From Durban Str Taxi Rank, Uitenhage into Durban Str into Market Str into Caledon Str into Church Str join Graaff-Reinet Rd onto the R75 via Bricks Field str, Jansenville (pick up & drop off) to Goedhals Square, Graaff-Reinet (pick up & drop off) and return via the same route.
- 1) AOECWDLB1071 2) PF WILLIAMS 6903295339088
- 3) 8 GUNUBE STREET, GREENFIELDS, UITENHAGE, 6242 UITENHAGE UNCEDO SERVICE TAXI ASSOCIATION

4) not available New OL

- 5) 1 x 15 (Seating)
- 6) UITENHAGE UNCEDO SERVICE TAXI ASSOCIATION PO BOX 1384, UITENHAGE, UITENHAGE, 6230

Gazette Number: GGECWD235 (23 Oct 2015)

- 7.1.) Proposed List of Routes
- 7.1.1.) Minibus taxi-type service
- 7.1.1.1. Uitenhage (Origin), Uitenhage (Via Point 1), Uitenhage (Destination) ecbrcwd457(3100L93100L900045915)From Constitution Str taxi rank, into Drostdy Str into Durban Str into Magennis Str into Melbrookes Str into Matanzima Rd into Jabavu Str into Mabandla Rd into Hopa Str into Bucwa Str into Philmon Kona Str into Zolile Nogcazi into Douz Str into Triza Str back to Zolile Nogcazi Str into Philmon Kona Str into Fundam Str into Bucwa Str into Bantom Str into Mabandla Rd into Matanzima Rd, Melbrookes Ave, into Magennis Str, Durban Str, Drostdy Str back to Constitution Str taxi rank.
- 7.1.1.2. Uitenhage (Origin), Uitenhage (Destination) ecbrcwd458(3100L93100L900045916)From Constitution Str taxi rank, into Drostdy Str across Durban Str into Magennis Str into Melbrookes Str into Matanzima Rd, into Ponana Tini Rd, into Pityana Str into Dlala Str into Mtyingizane Str into Kinikini Str into Mondile Str into Philani Ntsika Str into Ngeyakhe Str into 1st Ave into 2nd Ave, into Ngeyakhe Str into Philani Ntsika Str, right into Lawrence Vinqi Str and return via the same route.
- 7.1.1.3. Uitenhage (Origin), Uitenhage (Destination) ecbrcwd459(3100L93100L900045917)From Constitution Str taxi rank, into Drostdy Str into Durban Rd, into Magennis Str into Melbrookes Str into Matanzima Rd, into Ponana Tini Rd, into Tize Str into Ponana Tini Rd, into Lawrence Vinqi Str into Cushe Str into Matomela Str into Tenth Ave stop at Ntili Str and return into Tenth Ave into Lawrence Vinqi Str into Ponana Tini Rd, and return to Constitution Str taxi rank via Matanzima Rd, Melbrookes Str, Magennis Str, Durban Str and Drostdy Str.
- 7.1.1.4. Uitenhage (Origin), Uitenhage (Destination) ecbrcwd460(3100L93100L900045918)From Constitution Str taxi rank, into Drostdy Str into Durban Str turn into Gibbon Str turn to Dover Ave into Van Rooyen Str into Carl Vianey Str into McCarthy Str into Bloekom Str into Chestnut Str onto Acacia Str into Pappegaai Str into Patrys Str into Muscovey Str into Lovebird Str left into Kamesh Rd, into Lapland into Tuna Str into Kamesh Rd and return via the same route.
 OR
 - Return from Tuna Str Circle, straight into Kamesh Str, into Lanner Str turn into Acacia Str, into Tired Rd, into Malad Str into Seagull Str into Plover Str into Rosedale Dr, into Acacia Str into Kamesh Str, straight into Caledon Str, turn into Bird Str into Johan Cronje Square through Rich Str and return to Constitution Str taxi rank.
- 7.1.1.5. Uitenhage (Origin), Uitenhage (Destination) ecbrcwd461(3100L93100L900045919)From Constitution Str taxi rank, turn left into Upper Drostdy Str into Constitution Str, into Chase Str, into Caledon Str, straight into Kamesh Str, into Bloekom Str, into Chestnut Str, into Acacia Str, into Pappegaai Str, into Patrys Str, into Muscovey Str, on to Lovebird Str, into Kamesh Str, over the bridge into Lapland, into Tuna Str and stop at Tuna Circle and return via the same route to Constitution Str taxi rank.
- 7.1.1.6. Uitenhage (Origin), Korsten (Nelson Mandela Rural) (Destination) ecbrcwd462(3100L93200CY00045921)ROUTE 1 From Constitution Str taxi rank, Uitenhage into upper Drostdy Str, into Caledon Str, proceed to Union Rd and join Old Uitenhage Rd, into Algoa Rd into Commercial Rd into upper Kempston Rd into Stanford Rd into Berg Str Square taxi rank, Korsten (pick up & drop off)and return past Livingstone Hospital, right into Chase Str into Algoa Rd and into old Uitenhage Rd to Constitution Str taxi rank, Uitenhage.

ROUTE 2

From Constitution Str taxi rank, Uitenhage into upper Drostdy Str into Caledon Str proceed to Union Rd and join old Uitenhage Rd into Algoa Rd into Chase Rd, into Keeton Str, into Lindsay Rd, into Stanford Rd, into Jackson Str, into Durban Rd, down Cottrell Str into Stanford Rd and turn into Berg Str Square taxi rank, Korsten (pick up & drop off) and return via Kempston Rd into Commercial Rd onto Uitenhage Rd, into Despatch Main Rd into Durban Rd into Drostdy and proceed to Constitution Str taxi rank, Uitenhage.

ROUTF 3

From Constitution Str taxi rank, Uitenhage into Ralo Str (Kwamagxaki) into Koyana Str turn left at Njoli Square and proceed with upper Daku Rd into Struandale Rd proceed into Spondo Str, into Algoa Rd down Chase Str into Stanford Rd proceed and turn into Newell Str into Durban Rd down Cottrell Str into Stanford Rd to Berg Str Square taxi rank, Korsten (pick up & drop off) and return via the same route.

7.1.1.7. Uitenhage (Origin), Motherwell (Nelson Mandela Rural) (Destination) - ecbrcwd463(3100L93200JS00045922)ROUTE 1 From Constitution Taxi Rank, Uitenhage into Constitution Rd, into Chase Str, into Caledon Str, into Van der Stel Str, into Daniel Pienaar, into Amanzi Estate, back to Coega Rd, into Addo Rd, into Maku Rd, into Ngonyama Rd, straight to Edolweni taxi rank, Motherwell (pick up & drop off) and return via the same route.

ROUTE 2

From Constitution Taxi Rank, Uitenhage into Constitution Rd, into Upper Drostdy, into Caledon Str, down Union to R333, into R20, into Coega Rd, into Addo Rd, into Maku Rd, into Ngonyama Rd, straight to Edolweni taxi rank, Motherwell (pick up & drop off) and return via the same route.

7.1.1.8. Uitenhage (Origin), Addo (Sunday's River Valley Rural) (Destination) - ecbrcwd464(3100L932006B10045923)ROUTE 1 From Constitution Str Taxi Rank, Uitenhage into Constitution Rd, into Chase Str into Caldedon Str, into Van Der Stel Str, into Daniel Pienaar, into Amanzi Estate, back to Coega Rd, into Addo Rd, into Maku Rd, into Ngonyama Rd, into Nomathamsanga Rd to Addo Taxi Rank, Addo (pick up & drop off) and return via the same route.

ROUTE 2

From Constitution Str Taxi Rank, Uitenhage into Constitution Rd, into Upper Drostdy, into Caledon Str down Union to R333 into R20, into Coega Rd, into Addo Rd into Maku Rd, into Ngonyama Rd into Nomathamsanqa Rd, to Addo Taxi Rank, Addo (pick up & drop off) and return via the same route.

- 7.1.1.9. Uitenhage (Origin), Mdantsane (East London) (Destination) ecbrcwd465(3100L93204IW10045925)From Kwamboya taxi rank, Kwanobuhle, into Mabandla Rd into Matanzima Rd, into Melbrookes Ave into Coega Rd onto N2 to Makanas Kop Taxi rank, Raglan Rd, Grahamstown (pick up & drop off), via Peddie to Cathcart Str taxi rank, King William's Town (drop off), via Berlin, Fort Jackson to Uncedo Highway Taxi Rank, Mdantsane, East London (pick up & drop off) and return via the same route.
- 7.1.1.1 Uitenhage (Origin), Queenstown (Destination) ecbrcwd466(3100L93100HT10045927)From Kwamboya taxi rank, Kwanobuhle, into Mabandla Rd into Matanzima Rd, into Melbrookes Ave into Coega Rd onto N2 through Patterson, via Zuurberg, via Kommadagga, via Rippon, via Somerset-East, via Cookhouse (Shell Garage)(pick up & drop off) proceed to Uncedo Taxi Rank, Bedford (pick up & drop off), to Uncedo Taxi Rank, Queen Str, Adelaide (pick up & drop off) onto Uncedo Taxi Rank, Campbell Str, Fort Beaufort (pick up & drop off), via Balfour, via Seymour, to Whittle Sea Taxi Rank, (pick up & drop off) to Uncedo Taxi Rank, Somerset Str, Queenstown (drop off) and return via the same route.
- 7.1.1.1 Uitenhage (Origin), Johannesburg Other (Johannesburg South) (Destination) ecbrcwd467(3100L912059J10045928)ROUTE 1

From Constitution Rd taxi rank, Uitenhage via Paterson via Cookhouse via Bedford via Adelaide via Fort Beaufort proceed to Seymour to Whittlesea proceed to Queenstown and proceed to Aliwal North to Bloemfontein, proceed with N1 to Kokstad and to Park Station, Johannesburg (drop off) and return via the same route.

ROUTE 2

From Constitution Rd taxi rank, Uitenhage via Jansenville via Graaff-Reinet via Middelburg via Noupoort via Colesburg via Springfontein via Bloemfontein to Kroonstad and to Park Station, Johannesburg (drop off) and return via the same route

- 7.1.1.1 Uitenhage (Origin), Durban Metro (Destination) ecbrcwd468(3100L921004R10045929)From Constitution Rd taxi rank, Uitenhage via Grahamstown via Peddie via King William's Town via Komga to Butterworth via Umtata go pass Qumbu pass Mount Ayliff via Kokstad via Port Shepstone and to Walmer Hostel, Durban (drop off) and return via the same route.
- 7.1.1.1 Uitenhage (Origin), Khayelitsha (Khayelitsha) (Destination) ecbrcwd469(3100L94200P910045930)From Kwamboya taxi rank, Kwanobuhle into Mabandla Rd into Matanzima Rd into Melbrookes Ave into Magennis Str into Durban Str into Cuyler Str onto Old Cape Rd via Rocklands via JeffreysBay via Hankey via Boskor past Humansdorp (N2) via Plettenberg Bay via Knysna (N2) via Thembalethu taxi rank, George (pick up & drop off) via Mossel Bay via Riversdale via Heidelberg (N2) via Swellendam via Riviersonderend via Caledon via Grabouw (N2) via Somerset West via Strand to Site "C" taxi rank, Khayelitsha, Cape Town (drop off & pick up) and return via the same route.
- 7.1.1.1 Uitenhage (Origin), Graaff-Reinet (Destination) ecbrcwd470(3100L931006B10045931)From Constitution Str taxi rank, Uitenhage into Drostdy Str, into Constitution Str into Market Str into Caledon Str, into Church Str onto Graaff-Reinet Rd, right onto R75 via Kleinpoort, Wolwefontein, Jansenville onto Graaff-Reinet Uncedo taxi rank at Goedals Square (drop off

& pick up) and return via the same route.

- 7.1.1.1 Uitenhage (Origin), Steytlerville (Destination) ecbrcwd471(3100L93100K510045933)From Constitution Str taxi rank, Uitenhage into Drostdy Str into Constitution Str into Market Str, into Caledon Str, into Church Str onto Graaff-Reinet Rd. onto R75 via Kleinpoort via Wolwefontein onto R329 via Baroe into Mandela Rd Taxi Rank, Piet Retief Str Steytlerville (drop off & pick up) and return via the same route.
- 7.1.1.1 Uitenhage (Origin), Klipplaat (Destination) ecbrcwd472(3100L931009U10045934)From Constitution Str taxi rank, Uitenhage into Drostdy Str into Constitution Str into Market Str into Caledon Str into Church Str onto Graaff-Reinet Rd. onto R75 via Kleinpoort, Glenconnor, through Wolwefontein onto R329 to Baroe, turn onto gravel Rd to Klipplaat taxi rank (drop off & pick up) and return via the same route.
- Uitenhage (Origin), Willowmore (Destination) ecbrcwd473(3100L93100MR10045935)From Constitution Str taxi rank, Uitenhage into Drostdy Str into Constitution Str into Market Str, into Caledon Str into Church Str onto Graaff-Reinet Rd, onto R75 via Kleinpoort. Glen Connor, Wolwefontein onto R329 to Baroe and onto Steytlerville into Mandela Rd Taxi Rank, Piet Retief Str, Steytlerville (drop off & pick up), into Dam Str tax rank, Willowmore (drop off & pick up) and return via the same route.
- 7.1.1.1 Uitenhage (Origin), Umtata (Destination) ecbrcwd474(3100L93100Ll10045937)From Kwamboya taxi rank, Kwanobuhle, down Mabandla Rd, into Matanzima Rd to Melbrookes Ave, into Coega Rd, onto N2 through Grahamstown, via Fort Brown, via Fort Beaufort, via Alice, via Middeldrift to Cathcart Str taxi rank, King William's Town, via Komga to Station Str taxi rank, Butterworth via Idutywa, Mqanduli Main Rd Taxi rank, via Engcobo, via Tsolo to York Rd taxi rank, Umtata (drop off & pick up) and return via the same route.
- 1) AOECWDLB1071 2) NM WILLIAM 6809120937089
- 3) 21 ERASMUS STREET, WILLOWMORE, 6445 UITENHAGE UNCEDO SERVICE TAXI ASSOCIATION

4) not available New OL

- 5) 1 x 15 (Seating)
- 6) UITENHAGE UNCEDO SERVICE TAXI ASSOCIATION PO Gazette Number: GGECWD235 (23 Oct 2015) BOX 1384, UITENHAGE, UITENHAGE, 6230

- 7.1.) Proposed List of Routes
- 7.1.1.) Minibus taxi-type service
- 7.1.1.1. Willowmore (Origin), Willowmore (Destination) ecbrcwd479(3100MR3100MR00045945)From Uncedo taxi rank, Dam str, Willowmore left into Knysna str right into Ferreira str left into Johanna str, right into Fourth ave into Aalwyn str taxi shelter (drop off & pick up) and return via the same route.
- 7.1.1.2. Willowmore (Origin), Uitenhage (Destination) ecbrcwd480(3100MR3100L910045946)From Dam Str taxi rank, Willowmore into Knysna str into Victoria str join the N9, turn right onto the R329 via Steytlerville, via Baroe, via Wolwefontein, turn right onto the R75 via Glenconner, via Bluecliff proceed to the Uncedo taxi rank, Constitution rd, Uitenhage (drop off & pick up) and return via the same route.
- 7.1.1.3. Willowmore (Origin), George (Destination) ecbrcwd481(3100MR41006410045947)From Dam str taxi rank, Willowmore into Knysna str join the N9 via Uniondale, via Noll, via Herold, proceed to the Uncedo taxi rank, behind Shoprite, George (drop off & pick up) and return via the same route.
- 7.1.1.4. Willowmore (Origin), Uitenhage (Destination) ecbrcwd482(3100MR3100L910045949)From Dam str taxi rank, Willowmore into Knysna str join the N9 via Uniondale, via Noll, via Herold, via George Uncedo tax rank (behind Shoprite) (drop off & pick up) then onto the N2 via Wilderness, via Sedgefield, via Knysna, via Plettenberg Bay via Humansdorp taxi rank (drop off) via Port Elizabeth Norwich taxi rank (drop off) then onto the R368 proceed to the Uncedo taxi rank, Constitution rd, Uitenhage (drop off & pick up) and return via the same route.
- 1) AOECWDLB1071 2) LT Speelman 7605115515081 96
- 3) PO BOX 104, DESPATCH, DESPATCH, 6220 UITENHAGE UNCEDO SERVICE TAXI ASSOCIATION

4) not available New OL

- 5) 1 x 10 (Seating)
- 6) UITENHAGE UNCEDO SERVICE TAXI ASSOCIATION PO BOX 1384, UITENHAGE, UITENHAGE, 6230
- Gazette Number: GGECWD235 (23 Oct 2015)

- 7.1.) Proposed List of Routes
- 7.1.1.) Minibus taxi-type service
- 7.1.1.1. Uitenhage (Origin), Uitenhage (Via Point 1), Uitenhage (Destination) ecbrcwd457(3100L93100L900045915)From Constitution Str taxi rank, into Drostdy Str into Durban Str into Magennis Str into Melbrookes Str into Matanzima Rd into Jabavu Str into Mabandla Rd into Hopa Str into Bucwa Str into Philmon Kona Str into Zolile Nogcazi into Douz Str into Triza Str back to Zolile Nogcazi Str into Philmon Kona Str into Fundam Str into Bucwa Str into Bantom Str into Mabandla Rd into Matanzima Rd, Melbrookes Ave, into Magennis Str, Durban Str, Drostdy Str back to Constitution Str taxi rank.

- 7.1.1.2. Uitenhage (Origin), Uitenhage (Destination) ecbrcwd458(3100L93100L900045916)From Constitution Str taxi rank, into Drostdy Str across Durban Str into Magennis Str into Melbrookes Str into Matanzima Rd, into Ponana Tini Rd, into Pityana Str into Dlala Str into Mtyingizane Str into Kinikini Str into Mondile Str into Philani Ntsika Str into Ngeyakhe Str into 1st Ave into 2nd Ave, into Ngeyakhe Str into Philani Ntsika Str, right into Lawrence Vinqi Str and return via the same route.
- 7.1.1.3. Uitenhage (Origin), Uitenhage (Destination) ecbrcwd459(3100L93100L900045917)From Constitution Str taxi rank, into Drostdy Str into Durban Rd, into Magennis Str into Melbrookes Str into Matanzima Rd, into Ponana Tini Rd, into Tize Str into Ponana Tini Rd, into Lawrence Vinqi Str into Cushe Str into Matomela Str into Tenth Ave stop at Ntili Str and return into Tenth Ave into Lawrence Vinqi Str into Ponana Tini Rd, and return to Constitution Str taxi rank via Matanzima Rd, Melbrookes Str, Magennis Str, Durban Str and Drostdy Str.
- 7.1.1.4. Uitenhage (Origin), Uitenhage (Destination) ecbrcwd460(3100L93100L900045918)From Constitution Str taxi rank, into Drostdy Str into Durban Str turn into Gibbon Str turn to Dover Ave into Van Rooyen Str into Carl Vianey Str into McCarthy Str into Bloekom Str into Chestnut Str onto Acacia Str into Pappegaai Str into Patrys Str into Muscovey Str into Lovebird Str left into Kamesh Rd, into Lapland into Tuna Str into Kamesh Rd and return via the same route.

Return from Tuna Str Circle, straight into Kamesh Str, into Lanner Str turn into Acacia Str, into Tired Rd, into Malad Str into Seagull Str into Plover Str into Rosedale Dr, into Acacia Str into Kamesh Str, straight into Caledon Str, turn into Bird Str into Johan Cronje Square through Rich Str and return to Constitution Str taxi rank.

- 7.1.1.5. Uitenhage (Origin), Uitenhage (Destination) ecbrcwd461(3100L93100L900045919)From Constitution Str taxi rank, turn left into Upper Drostdy Str into Constitution Str, into Chase Str, into Caledon Str, straight into Kamesh Str, into Bloekom Str, into Chestnut Str, into Acacia Str, into Pappegaai Str, into Patrys Str, into Muscovey Str, on to Lovebird Str, into Kamesh Str, over the bridge into Lapland, into Tuna Str and stop at Tuna Circle and return via the same route to Constitution Str taxi rank.
- 7.1.1.6. Uitenhage (Origin), Korsten (Nelson Mandela Rural) (Destination) ecbrcwd462(3100L93200CY00045921)ROUTE 1 From Constitution Str taxi rank, Uitenhage into upper Drostdy Str, into Caledon Str, proceed to Union Rd and join Old Uitenhage Rd, into Algoa Rd into Commercial Rd into upper Kempston Rd into Stanford Rd into Berg Str Square taxi rank, Korsten (pick up & drop off)and return past Livingstone Hospital, right into Chase Str into Algoa Rd and into old Uitenhage Rd to Constitution Str taxi rank, Uitenhage.

ROUTE 2

From Constitution Str taxi rank, Uitenhage into upper Drostdy Str into Caledon Str proceed to Union Rd and join old Uitenhage Rd into Algoa Rd into Chase Rd, into Keeton Str, into Lindsay Rd, into Stanford Rd, into Jackson Str, into Durban Rd, down Cottrell Str into Stanford Rd and turn into Berg Str Square taxi rank, Korsten (pick up & drop off) and return via Kempston Rd into Commercial Rd onto Uitenhage Rd, into Despatch Main Rd into Durban Rd into Drostdy and proceed to Constitution Str taxi rank, Uitenhage.

ROUTE 3

From Constitution Str taxi rank, Uitenhage into Ralo Str (Kwamagxaki) into Koyana Str turn left at Njoli Square and proceed with upper Daku Rd into Struandale Rd proceed into Spondo Str, into Algoa Rd down Chase Str into Stanford Rd proceed and turn into Newell Str into Durban Rd down Cottrell Str into Stanford Rd to Berg Str Square taxi rank, Korsten (pick up & drop off) and return via the same route.

7.1.1.7. Uitenhage (Origin), Motherwell (Nelson Mandela Rural) (Destination) - ecbrcwd463(3100L93200JS00045922)ROUTE 1
From Constitution Taxi Rank, Uitenhage into Constitution Rd, into Chase Str, into Caledon Str, into Van der Stel Str, into
Daniel Pienaar, into Amanzi Estate, back to Coega Rd, into Addo Rd, into Maku Rd, into Ngonyama Rd, straight to
Edolweni taxi rank, Motherwell (pick up & drop off) and return via the same route.

ROUTE 2

From Constitution Taxi Rank, Uitenhage into Constitution Rd, into Upper Drostdy, into Caledon Str, down Union to R333, into R20, into Coega Rd, into Addo Rd, into Maku Rd, into Ngonyama Rd, straight to Edolweni taxi rank, Motherwell (pick up & drop off) and return via the same route.

7.1.1.8. Uitenhage (Origin), Addo (Sunday's River Valley Rural) (Destination) - ecbrcwd464(3100L932006B10045923)ROUTE 1 From Constitution Str Taxi Rank, Uitenhage into Constitution Rd, into Chase Str into Caldedon Str, into Van Der Stel Str, into Daniel Pienaar, into Amanzi Estate, back to Coega Rd, into Addo Rd, into Maku Rd, into Ngonyama Rd, into Nomathamsanqa Rd to Addo Taxi Rank, Addo (pick up & drop off) and return via the same route.

ROUTE 2

From Constitution Str Taxi Rank, Uitenhage into Constitution Rd, into Upper Drostdy, into Caledon Str down Union to R333 into R20, into Coega Rd, into Addo Rd into Maku Rd, into Ngonyama Rd into Nomathamsanqa Rd, to Addo Taxi Rank, Addo (pick up & drop off) and return via the same route.

7.1.1.9. Uitenhage (Origin), Mdantsane (East London) (Destination) - ecbrcwd465(3100L93204IW10045925)From Kwamboya taxi rank, Kwanobuhle, into Mabandla Rd into Matanzima Rd, into Melbrookes Ave into Coega Rd onto N2 to Makanas Kop Taxi rank, Raglan Rd, Grahamstown (pick up & drop off), via Peddie to Cathcart Str taxi rank, King William's Town (drop off), via Berlin, Fort Jackson to Uncedo Highway Taxi Rank, Mdantsane, East London (pick up & drop off) and return via

the same route.

- 7.1.1.1 Uitenhage (Origin), Queenstown (Destination) ecbrcwd466(3100L93100HT10045927)From Kwamboya taxi rank, Kwanobuhle, into Mabandla Rd into Matanzima Rd, into Melbrookes Ave into Coega Rd onto N2 through Patterson, via Zuurberg, via Kommadagga, via Rippon, via Somerset-East, via Cookhouse (Shell Garage)(pick up & drop off) proceed to Uncedo Taxi Rank, Bedford (pick up & drop off), to Uncedo Taxi Rank, Queen Str, Adelaide (pick up & drop off) onto Uncedo Taxi Rank, Campbell Str, Fort Beaufort (pick up & drop off), via Balfour, via Seymour, to Whittle Sea Taxi Rank, (pick up & drop off) to Uncedo Taxi Rank, Somerset Str, Queenstown (drop off) and return via the same route.
- 7.1.1.1 Uitenhage (Origin), Johannesburg Other (Johannesburg South) (Destination) ecbrcwd467(3100L912059J10045928)ROUTE 1

From Constitution Rd taxi rank, Uitenhage via Paterson via Cookhouse via Bedford via Adelaide via Fort Beaufort proceed to Seymour to Whittlesea proceed to Queenstown and proceed to Aliwal North to Bloemfontein, proceed with N1 to Kokstad and to Park Station, Johannesburg (drop off) and return via the same route.

ROUTE 2

From Constitution Rd taxi rank, Uitenhage via Jansenville via Graaff-Reinet via Middelburg via Noupoort via Colesburg via Springfontein via Bloemfontein to Kroonstad and to Park Station, Johannesburg (drop off) and return via the same route.

- 7.1.1.1 Uitenhage (Origin), Durban Metro (Destination) ecbrcwd468(3100L921004R10045929)From Constitution Rd taxi rank, Uitenhage via Grahamstown via Peddie via King William's Town via Komga to Butterworth via Umtata go pass Qumbu pass Mount Ayliff via Kokstad via Port Shepstone and to Walmer Hostel, Durban (drop off) and return via the same route.
- 7.1.1.1 Uitenhage (Origin), Khayelitsha (Khayelitsha) (Destination) ecbrcwd469(3100L94200P910045930)From Kwamboya taxi rank, Kwanobuhle into Mabandla Rd into Matanzima Rd into Melbrookes Ave into Magennis Str into Durban Str into Cuyler Str onto Old Cape Rd via Rocklands via JeffreysBay via Hankey via Boskor past Humansdorp (N2) via Plettenberg Bay via Knysna (N2) via Thembalethu taxi rank, George (pick up & drop off) via Mossel Bay via Riversdale via Heidelberg (N2) via Swellendam via Riviersonderend via Caledon via Grabouw (N2) via Somerset West via Strand to Site "C" taxi rank, Khayelitsha, Cape Town (drop off & pick up) and return via the same route.
- 7.1.1.1 Uitenhage (Origin), Graaff-Reinet (Destination) ecbrcwd470(3100L931006B10045931)From Constitution Str taxi rank, Uitenhage into Drostdy Str, into Constitution Str into Market Str into Caledon Str, into Church Str onto Graaff-Reinet Rd, right onto R75 via Kleinpoort, Wolwefontein, Jansenville onto Graaff-Reinet Uncedo taxi rank at Goedals Square (drop off & pick up) and return via the same route.
- 7.1.1.1 Uitenhage (Origin), Steytlerville (Destination) ecbrcwd471(3100L93100K510045933)From Constitution Str taxi rank, Uitenhage into Drostdy Str into Constitution Str into Market Str, into Caledon Str, into Church Str onto Graaff-Reinet Rd, onto R75 via Kleinpoort via Wolwefontein onto R329 via Baroe into Mandela Rd Taxi Rank, Piet Retief Str Steytlerville (drop off & pick up) and return via the same route.
- 7.1.1.1 Uitenhage (Origin), Klipplaat (Destination) ecbrcwd472(3100L931009U10045934)From Constitution Str taxi rank, Uitenhage into Drostdy Str into Constitution Str into Market Str into Caledon Str into Church Str onto Graaff-Reinet Rd, onto R75 via Kleinpoort, Glenconnor, through Wolwefontein onto R329 to Baroe, turn onto gravel Rd to Klipplaat taxi rank (drop off & pick up) and return via the same route.
- 7.1.1.1 Uitenhage (Origin), Willowmore (Destination) ecbrcwd473(3100L93100MR10045935)From Constitution Str taxi rank, Uitenhage into Drostdy Str into Constitution Str into Market Str, into Caledon Str into Church Str onto Graaff-Reinet Rd, onto R75 via Kleinpoort, Glen Connor, Wolwefontein onto R329 to Baroe and onto Steytlerville into Mandela Rd Taxi Rank, Piet Retief Str, Steytlerville (drop off & pick up), into Dam Str tax rank, Willowmore (drop off & pick up) and return via the same route.
- 7.1.1.1 Uitenhage (Origin), Umtata (Destination) ecbrcwd474(3100L93100Ll10045937)From Kwamboya taxi rank, Kwanobuhle, down Mabandla Rd, into Matanzima Rd to Melbrookes Ave, into Coega Rd, onto N2 through Grahamstown, via Fort Brown, via Fort Beaufort, via Alice, via Middeldrift to Cathcart Str taxi rank, King William's Town, via Komga to Station Str taxi rank, Butterworth via Idutywa, Mqanduli Main Rd Taxi rank, via Engcobo, via Tsolo to York Rd taxi rank, Umtata (drop off & pick up) and return via the same route.
- 1) AOECWDLB1071 2) E. Debengu 5706245568081 97
- 4) not available New OL
- 6) Uitenhage and District Taxi Association PO Box 1330, Uitenhage, Uitenhage, 6230
- 3) 17 Muller Str, Manor Heights, Despatch, 6220 Uitenhage and District Taxi Association
- 5) 1 x 14 (Seating)

Gazette Number: GGECWD235 (23 Oct 2015)

- 7.1.) Proposed List of Routes
- 7.1.1.) Minibus taxi-type service
- 7.1.1.1. Uitenhage (Origin), Uitenhage (Destination) ecbrcwd375(3100L93100L900045813)a) From Durban Str Taxi Rank

into Durban Str into Magennis Str into MelBrookes Ave cross the bridge into Matanzima Rd into Ponana Tini Rd into Zinto Str cross Pityana Str into Mondile Rd, join Ponana Tini Rd again and return via the same route.

- b) From Durban Str Taxi Rank into Durban Str into Magennis Str into MelBrookes Ave cross the bridge into Matanzima Rd into Ponana Tini Rd into Mondile rd into Pilani Ntsiko Rd into Ngeyakhe Str into 1st Ave into Pilani Ntsiko Rd into Lawrence Vinqi Rd into Ponana Tini Rd and return via the same route.
- c) From Durban Str Taxi Rank into Durban Str into Magennis Str into MelBrookes Ave cross the bridge into Matanzima Rd into Ponana Tini Rd into Mbengo Rd into Pilani Ntsiko Rd into Lawrence Vinqi into Ponana Tini Rd and return via the same route.
- d) From Durban Str Taxi Rank into Durban Str into Magennis Str into MelBrooks Ave cross the bridge into Matanzima Rd into Ponana Tini Rd into Mondile str into Makapa Str into Dlala Str into Ponana Tini Rd and return via the same route

From Makapa Str into Nyanda Str into Nxarane Str cross Pityana Str into Ponana Tini Rd and return to Durban Str Taxi Rank.

- 7.1.1.2. Uitenhage (Origin), Uitenhage (Destination) ecbrcwd376(3100L93100L900045814)a) From Durban Str Taxi Rank into Durban Str into Magennis Rd into MelBrooks Rd into Matanzima Rd into Kama Str into Ngangelizwe into Ndlambe into Potao Str into Tshiwo Str into Phalo Str into Hlungulu into Hintsa into Phalo Str into Matanzima Rd into Nkulu Str into Siwasa Str into Siwani into Tyhulu Str into Reju Str joining Bucwa Str into Kwinana Str into Lindani Cresc then into Mabandla Square and return via the same route.
 - b) From Durban Str Taxi Rank into Durban Str into Magennis Rd into Melbrooks Rd into Matanzima Rd into Mabandla Rd into Bantom Str cross Bucwa Str then cross Nkohli Str then cross Zolile Nogcazi Str down into Bantom to the end of Tyok's ville, then into Helen Joseph into Philemon Kona into Fundam into Bucwa into Kwinana into Lindani Cresc into Mabandla Square and return via the same route.
- 7.1.1.3. Uitenhage (Origin), Kirkwood (Destination) ecbrcwd377(3100L931009Q10045815)From Durban Str Taxi Rank, Uitenhage into lower Drostdy join Caledon into Church Str then Graaff-Reinet Rd, turn onto R75 to Moses Mabida taxi rank, Kirkwood (pick up & drop off) and return via the same route. Or alternatively via Addo taxi rank.
- 7.1.1.4. Uitenhage (Origin), Port Elizabeth (Destination) ecbrcwd378(3100L93100NP00045816)From Durban Str Taxi Rank, Uitenhage into Durban Str into Algoa Rd via Despatch join R75 then into Uitenhage Road via Kwamagxaki and Kwadwesi then into Govan Mbeki ave into Holland Str into Strand Str Taxi Rank, Port Elizabeth and return via the same route.
- 7.1.1.5. Uitenhage (Origin), Njoli Square (Nelson Mandela Rural) (Destination) ecbrcwd379(3100L93209UO00045817)From Durban Str Taxi Rank, Uitenhage into Durban Str into Algoa Rd via Despatch, join R75 into Ralo then into Koyana then into Njoli Square taxi rank and return via Daku Rd, Struandale Rd, Koyana Str and join R75 back to Durban Str Taxi Rank, Uitenhage.
- 7.1.1.6. Uitenhage (Origin), Uitenhage (Destination) ecbrcwd380(3100L93100L900045818)From Durban Str Taxi rank into Durban Str into Gibon Str into Kamesh Rd then turn into 24th Ave into Maduna Rd into 20th Ave, Tambo Village, then join 24th Ave and return via the same route.
- 7.1.1.7. Uitenhage (Origin), Despatch (Destination) ecbrcwd381(3100L931004700045819)From Durban Str taxi rank proceed into Algoa Rd pass Goodyear and Volkswagen factories pass the bridge and turn into Botha Rd into Main Rd, Despatch proceed across the robot into Azalia Park and turn back into Main Rd, Despatch proceed until turn into Handel Str into Berg Str into Bergsig Str proceed to Daleview pass Resevoir Hills proceed and turn into Lorrie Rd pass Kayamnandi Cemetary into Thobil Busakwe Str down to 4-way stop proceed into Fort Calata Str proceed pass Nomathamsanqa School into Nonthinga Str proceed to J Moroko Str join Busakwe Str into Chief Albert Luthuli Rd into Voortrekker Str into Botha Str proceed into Durban Str to Durban str taxi rank, Uitenhage.
- 7.1.1.8. Uitenhage (Origin), Uitenhage (Destination) ecbrcwd382(3100L93100L900045820)From Durban Str taxi rank into Caledon Str proceed into Market Str into Birds Str into John Str (pick up and drop off) proceed into Cuyler Str cross bridge to join Rocklands Rd (pick up and drop off) to Rocklands turn into Wide Horizon Rd and to all farms surroundings or proceed straight to Rocklands garage (pick up & drop off), proceed via Thornhill and all surroundings farms and via Fairview (pick up and drop off) proceed to St. Albans (pick up & drop off) and return via the same route.
- 7.1.1.9. Uitenhage (Origin), Umtata (Destination) ecbrcwd383(3100L93100L110045821)From Durban Str Taxi Rank, Uitenhage into Durban Str into Drostdy Rd into Caledon Str to Riebeeck Hoogte into Daniel Pienaar Rd into Addo Rd into Coega Rd join the N2 via Beaufort str taxi rank, Grahamstown (pick up & drop off) via Peddie (pick up & drop off) via Walker str taxi rank, King William's Town (pick up & drop off) via Main str, Bisho (pick up & drop off) via Butterworth via Main str, Komga (pick up & drop off) via Main str, Idutywa (pick up & drop off) straight into Mandela Dr into the taxi rank at York Rd, Umtata (pick up & drop off)and return via the same route.
- 7.1.1.1 Uitenhage (Origin), Graaff-Reinet (Destination) ecbrcwd384(3100L931006B10045822)From Durban Str Taxi Rank, Uitenhage into Durban Str into Market Str into Caledon Str into Church Str join Graaff-Reinet Rd onto the R75 via Bricks

Field str, Jansenville (pick up & drop off) to Goedhals Square, Graaff-Reinet (pick up & drop off) and return via the same route.

1) AOECWDLB1071 2) M.A Jafta 6205105509086

 40 Siwani Street, Kwa Nobuhle, Uitenhage, 6242 Uitenhage and District Taxi Association

4) not available New OL

5) 1 x 15 (Seating)

6) Uitenhage and District Taxi Association PO Box 1330, Uitenhage , Uitenhage , 6230

Gazette Number: GGECWD235 (23 Oct 2015)

- 7.1.) Proposed List of Routes
- 7.1.1.) Minibus taxi-type service
- 7.1.1.1. Uitenhage (Origin), Uitenhage (Destination) ecbrcwd375(3100L93100L900045813)a) From Durban Str Taxi Rank into Durban Str into Magennis Str into MelBrookes Ave cross the bridge into Matanzima Rd into Ponana Tini Rd into Zinto Str cross Pityana Str into Mondile Rd, join Ponana Tini Rd again and return via the same route.
 - b) From Durban Str Taxi Rank into Durban Str into Magennis Str into MelBrookes Ave cross the bridge into Matanzima Rd into Ponana Tini Rd into Mondile rd into Pilani Ntsiko Rd into Ngeyakhe Str into 1st Ave into Pilani Ntsiko Rd into Lawrence Vinqi Rd into Ponana Tini Rd and return via the same route.
 - c) From Durban Str Taxi Rank into Durban Str into Magennis Str into MelBrookes Ave cross the bridge into Matanzima Rd into Ponana Tini Rd into Mbengo Rd into Pilani Ntsiko Rd into Lawrence Vinqi into Ponana Tini Rd and return via the same route.
 - d) From Durban Str Taxi Rank into Durban Str into Magennis Str into MelBrooks Ave cross the bridge into Matanzima Rd into Ponana Tini Rd into Mondile str into Makapa Str into Dlala Str into Ponana Tini Rd and return via the same route

٥r

From Makapa Str into Nyanda Str into Nxarane Str cross Pityana Str into Ponana Tini Rd and return to Durban Str Taxi Rank.

- 7.1.1.2. Uitenhage (Origin), Uitenhage (Destination) ecbrcwd376(3100L93100L900045814)a) From Durban Str Taxi Rank into Durban Str into Magennis Rd into MelBrooks Rd into Matanzima Rd into Kama Str into Ngangelizwe into Ndlambe into Potao Str into Tshiwo Str into Phalo Str into Hlungulu into Hintsa into Phalo Str into Matanzima Rd into Nkulu Str into Siwasa Str into Siwani into Tyhulu Str into Reju Str joining Bucwa Str into Kwinana Str into Lindani Cresc then into Mabandla Square and return via the same route.
 - b) From Durban Str Taxi Rank into Durban Str into Magennis Rd into Melbrooks Rd into Matanzima Rd into Mabandla Rd into Bantom Str cross Bucwa Str then cross Nkohli Str then cross Zolile Nogcazi Str down into Bantom to the end of Tyok's ville, then into Helen Joseph into Philemon Kona into Fundam into Bucwa into Kwinana into Lindani Cresc into Mabandla Square and return via the same route.
- 7.1.1.3. Uitenhage (Origin), Kirkwood (Destination) ecbrcwd377(3100L931009Q10045815)From Durban Str Taxi Rank, Uitenhage into lower Drostdy join Caledon into Church Str then Graaff-Reinet Rd, turn onto R75 to Moses Mabida taxi rank, Kirkwood (pick up & drop off) and return via the same route.

 Or alternatively via Addo taxi rank.
- 7.1.1.4. Uitenhage (Origin), Port Elizabeth (Destination) ecbrcwd378(3100L93100NP00045816)From Durban Str Taxi Rank, Uitenhage into Durban Str into Algoa Rd via Despatch join R75 then into Uitenhage Road via Kwamagxaki and Kwadwesi then into Govan Mbeki ave into Holland Str into Strand Str Taxi Rank, Port Elizabeth and return via the same route.
- 7.1.1.5. Uitenhage (Origin), Njoli Square (Nelson Mandela Rural) (Destination) ecbrcwd379(3100L93209UO00045817)From Durban Str Taxi Rank, Uitenhage into Durban Str into Algoa Rd via Despatch, join R75 into Ralo then into Koyana then into Njoli Square taxi rank and return via Daku Rd, Struandale Rd, Koyana Str and join R75 back to Durban Str Taxi Rank, Uitenhage.
- 7.1.1.6. Uitenhage (Origin), Uitenhage (Destination) ecbrcwd380(3100L93100L900045818)From Durban Str Taxi rank into Durban Str into Gibon Str into Kamesh Rd then turn into 24th Ave into Maduna Rd into 20th Ave, Tambo Village, then join 24th Ave and return via the same route.
- 7.1.1.7. Uitenhage (Origin), Despatch (Destination) ecbrcwd381(3100L931004700045819)From Durban Str taxi rank proceed into Algoa Rd pass Goodyear and Volkswagen factories pass the bridge and turn into Botha Rd into Main Rd, Despatch proceed across the robot into Azalia Park and turn back into Main Rd, Despatch proceed until turn into Handel Str into Berg Str into Bergsig Str proceed to Daleview pass Resevoir Hills proceed and turn into Lorrie Rd pass Kayamnandi Cemetary into Thobil Busakwe Str down to 4-way stop proceed into Fort Calata Str proceed pass Nomathamsanqa School into Nonthinga Str proceed to J Moroko Str join Busakwe Str into Chief Albert Luthuli Rd into Voortrekker Str into Botha Str proceed into Durban Str to Durban str taxi rank, Uitenhage.

- 7.1.1.8. Uitenhage (Origin), Uitenhage (Destination) ecbrcwd382(3100L93100L900045820)From Durban Str taxi rank into Caledon Str proceed into Market Str into Birds Str into John Str (pick up and drop off) proceed into Cuyler Str cross bridge to join Rocklands Rd (pick up and drop off) to Rocklands turn into Wide Horizon Rd and to all farms surroundings or proceed straight to Rocklands garage (pick up & drop off), proceed via Thornhill and all surroundings farms and via Fairview (pick up and drop off) proceed to St. Albans (pick up & drop off) and return via the same route.
- 7.1.1.9. Uitenhage (Origin), Umtata (Destination) ecbrcwd383(3100L93100L110045821)From Durban Str Taxi Rank, Uitenhage into Durban Str into Drostdy Rd into Caledon Str to Riebeeck Hoogte into Daniel Pienaar Rd into Addo Rd into Coega Rd join the N2 via Beaufort str taxi rank, Grahamstown (pick up & drop off) via Peddie (pick up & drop off) via Walker str taxi rank, King William's Town (pick up & drop off) via Main str, Bisho (pick up & drop off) via Butterworth via Main str, Komga (pick up & drop off) via Main str, Idutywa (pick up & drop off) straight into Mandela Dr into the taxi rank at York Rd, Umtata (pick up & drop off)and return via the same route.
- 7.1.1.1 Uitenhage (Origin), Graaff-Reinet (Destination) ecbrcwd384(3100L931006B10045822)From Durban Str Taxi Rank, Uitenhage into Durban Str into Market Str into Caledon Str into Church Str join Graaff-Reinet Rd onto the R75 via Bricks Field str, Jansenville (pick up & drop off) to Goedhals Square, Graaff-Reinet (pick up & drop off) and return via the same route

1) AOECWDLB1072 2) M.S Jack 5411255675088 01

 3) 321 MABANDLA STREET, KWA NOBUHLE, UITENHAGE, 6242 Uitenhage and District Taxi Association

4) not available New OL

- 5) 1 x 14 (Seating)
- 6) Uitenhage and District Taxi Association PO Box 1330, Uitenhage, Uitenhage, 6230

Gazette Number: GGECWD235 (23 Oct 2015)

- 7.1.) Proposed List of Routes
- 7.1.1.) Minibus taxi-type service
- 7.1.1.1. Uitenhage (Origin), Uitenhage (Destination) ecbrcwd375(3100L93100L900045813)a) From Durban Str Taxi Rank into Durban Str into Magennis Str into MelBrookes Ave cross the bridge into Matanzima Rd into Ponana Tini Rd into Zinto Str cross Pityana Str into Mondile Rd, join Ponana Tini Rd again and return via the same route.
 - b) From Durban Str Taxi Rank into Durban Str into Magennis Str into MelBrookes Ave cross the bridge into Matanzima Rd into Ponana Tini Rd into Mondile rd into Pilani Ntsiko Rd into Ngeyakhe Str into 1st Ave into Pilani Ntsiko Rd into Lawrence Vingi Rd into Ponana Tini Rd and return via the same route.
 - c) From Durban Str Taxi Rank into Durban Str into Magennis Str into MelBrookes Ave cross the bridge into Matanzima Rd into Ponana Tini Rd into Mbengo Rd into Pilani Ntsiko Rd into Lawrence Vinqi into Ponana Tini Rd and return via the same route.
 - d) From Durban Str Taxi Rank into Durban Str into Magennis Str into MelBrooks Ave cross the bridge into Matanzima Rd into Ponana Tini Rd into Mondile str into Makapa Str into Dlala Str into Ponana Tini Rd and return via the same route

or From Makapa Str into Nyanda Str into Nxarane Str cross Pityana Str into Ponana Tini Rd and return to Durban Str Taxi Rank.

- 7.1.1.2. Uitenhage (Origin), Uitenhage (Destination) ecbrcwd376(3100L93100L900045814)a) From Durban Str Taxi Rank into Durban Str into Magennis Rd into MelBrooks Rd into Matanzima Rd into Kama Str into Ngangelizwe into Ndlambe into Potao Str into Tshiwo Str into Phalo Str into Hlungulu into Hintsa into Phalo Str into Matanzima Rd into Nkulu Str into Siwasa Str into Siwani into Tyhulu Str into Rayi Str into Relu Str joining Bucwa Str into Kwinana Str into Lindani Cresc then into Mabandla Square and return via the same route.
 - b) From Durban Str Taxi Rank into Durban Str into Magennis Rd into Melbrooks Rd into Matanzima Rd into Mabandla Rd into Bantom Str cross Bucwa Str then cross Nkohli Str then cross Zolile Nogcazi Str down into Bantom to the end of Tyok's ville, then into Helen Joseph into Philemon Kona into Fundam into Bucwa into Kwinana into Lindani Cresc into Mabandla Square and return via the same route.
- 7.1.1.3. Uitenhage (Origin), Kirkwood (Destination) ecbrcwd377(3100L931009Q10045815)From Durban Str Taxi Rank, Uitenhage into lower Drostdy join Caledon into Church Str then Graaff-Reinet Rd, turn onto R75 to Moses Mabida taxi rank, Kirkwood (pick up & drop off) and return via the same route.

 Or alternatively via Addo taxi rank.
- 7.1.1.4. Uitenhage (Origin), Port Elizabeth (Destination) ecbrcwd378(3100L93100NP00045816)From Durban Str Taxi Rank, Uitenhage into Durban Str into Algoa Rd via Despatch join R75 then into Uitenhage Road via Kwamagxaki and Kwadwesi then into Govan Mbeki ave into Holland Str into Strand Str Taxi Rank, Port Elizabeth and return via the same route.
- 7.1.1.5. Uitenhage (Origin), Njoli Square (Nelson Mandela Rural) (Destination) ecbrcwd379(3100L93209UO00045817)From

Durban Str Taxi Rank, Uitenhage into Durban Str into Algoa Rd via Despatch, join R75 into Ralo then into Koyana then into Njoli Square taxi rank and return via Daku Rd, Struandale Rd, Koyana Str and join R75 back to Durban Str Taxi Rank, Uitenhage.

- 7.1.1.6. Uitenhage (Origin), Despatch (Destination) ecbrcwd381(3100L931004700045819)From Durban Str taxi rank proceed into Algoa Rd pass Goodyear and Volkswagen factories pass the bridge and turn into Botha Rd into Main Rd, Despatch proceed across the robot into Azalia Park and turn back into Main Rd, Despatch proceed until turn into Handel Str into Berg Str into Bergsig Str proceed to Daleview pass Resevoir Hills proceed and turn into Lorrie Rd pass Kayamnandi Cemetary into Thobil Busakwe Str down to 4-way stop proceed into Fort Calata Str proceed pass Nomathamsanqa School into Nonthinga Str proceed to J Moroko Str join Busakwe Str into Chief Albert Luthuli Rd into Voortrekker Str into Botha Str proceed into Durban Str to Durban str taxi rank, Uitenhage.
- 7.1.1.7. Uitenhage (Origin), Umtata (Destination) ecbrcwd383(3100L93100L110045821)From Durban Str Taxi Rank, Uitenhage into Durban Str into Drostdy Rd into Caledon Str to Riebeeck Hoogte into Daniel Pienaar Rd into Addo Rd into Coega Rd join the N2 via Beaufort str taxi rank, Grahamstown (pick up & drop off) via Peddie (pick up & drop off) via Walker str taxi rank, King William's Town (pick up & drop off) via Main str, Bisho (pick up & drop off) via Butterworth via Main str, Komga (pick up & drop off) via Main str, Idutywa (pick up & drop off) straight into Mandela Dr into the taxi rank at York Rd, Umtata (pick up & drop off)and return via the same route.
- 7.1.1.8. Uitenhage (Origin), Graaff-Reinet (Destination) ecbrcwd384(3100L931006B10045822)From Durban Str Taxi Rank, Uitenhage into Durban Str into Market Str into Caledon Str into Church Str join Graaff-Reinet Rd onto the R75 via Bricks Field str, Jansenville (pick up & drop off) to Goedhals Square, Graaff-Reinet (pick up & drop off) and return via the same route.
- 1) AOECWDLB1072 2) N.G. MOOI 6303050385089
- 3) 181 BEN STUKU STREET, KWANOBUHLE, UITENHAGE, 6242 UITENHAGE UNCEDO SERVICE TAXI ASSOCIATION

4) not available New OL

- 5) 1 x 13 (Seating)
- 6) UITENHAGE UNCEDO SERVICE TAXI ASSOCIATION PO BOX 1384, UITENHAGE, UITENHAGE, 6230
- Gazette Number: GGECWD235 (23 Oct 2015)

- 7.1.) Proposed List of Routes
- 7.1.1.) Minibus taxi-type service
- 7.1.1.1. Uitenhage (Origin), Uitenhage (Via Point 1), Uitenhage (Destination) ecbrcwd457(3100L93100L900045915)From Constitution Str taxi rank, into Drostdy Str into Durban Str into Magennis Str into Melbrookes Str into Matanzima Rd into Jabavu Str into Mabandla Rd into Hopa Str into Bucwa Str into Philmon Kona Str into Zolile Nogcazi into Douz Str into Triza Str back to Zolile Nogcazi Str into Philmon Kona Str into Fundam Str into Bucwa Str into Bantom Str into Mabandla Rd into Matanzima Rd, Melbrookes Ave, into Magennis Str, Durban Str, Drostdy Str back to Constitution Str taxi rank.
- 7.1.1.2. Uitenhage (Origin), Uitenhage (Destination) ecbrcwd458(3100L93100L900045916)From Constitution Str taxi rank, into Drostdy Str across Durban Str into Magennis Str into Melbrookes Str into Matanzima Rd, into Ponana Tini Rd, into Pityana Str into Dlala Str into Mtyingizane Str into Kinikini Str into Mondile Str into Philani Ntsika Str into Ngeyakhe Str into 1st Ave into 2nd Ave, into Ngeyakhe Str into Philani Ntsika Str, right into Lawrence Vinqi Str and return via the same route
- 7.1.1.3. Uitenhage (Origin), Uitenhage (Destination) ecbrcwd459(3100L93100L900045917)From Constitution Str taxi rank, into Drostdy Str into Durban Rd, into Magennis Str into Melbrookes Str into Matanzima Rd, into Ponana Tini Rd, into Tize Str into Ponana Tini Rd, into Lawrence Vinqi Str into Cushe Str into Matomela Str into Tenth Ave stop at Ntili Str and return into Tenth Ave into Lawrence Vinqi Str into Ponana Tini Rd, and return to Constitution Str taxi rank via Matanzima Rd, Melbrookes Str, Magennis Str, Durban Str and Drostdy Str.
- 7.1.1.4. Uitenhage (Origin), Uitenhage (Destination) ecbrcwd460(3100L93100L900045918)From Constitution Str taxi rank, into Drostdy Str into Durban Str turn into Gibbon Str turn to Dover Ave into Van Rooyen Str into Carl Vianey Str into McCarthy Str into Bloekom Str into Chestnut Str onto Acacia Str into Pappegaai Str into Patrys Str into Muscovey Str into Lovebird Str left into Kamesh Rd, into Lapland into Tuna Str into Kamesh Rd and return via the same route.
 - Return from Tuna Str Circle, straight into Kamesh Str, into Lanner Str turn into Acacia Str, into Tired Rd, into Malad Str into Seagull Str into Plover Str into Rosedale Dr, into Acacia Str into Kamesh Str, straight into Caledon Str, turn into Bird Str into Johan Cronje Square through Rich Str and return to Constitution Str taxi rank.
- 7.1.1.5. Uitenhage (Origin), Uitenhage (Destination) ecbrcwd461(3100L93100L900045919)From Constitution Str taxi rank, turn left into Upper Drostdy Str into Constitution Str, into Chase Str, into Caledon Str, straight into Kamesh Str, into Bloekom Str, into Chestnut Str, into Acacia Str, into Pappegaai Str, into Patrys Str, into Muscovey Str, on to Lovebird Str, into Kamesh Str, over the bridge into Lapland, into Tuna Str and stop at Tuna Circle and return via the same route to Constitution Str taxi rank.
- 7.1.1.6. Uitenhage (Origin), Korsten (Nelson Mandela Rural) (Destination) ecbrcwd462(3100L93200CY00045921)ROUTE 1

From Constitution Str taxi rank, Uitenhage into upper Drostdy Str, into Caledon Str, proceed to Union Rd and join Old Uitenhage Rd, into Algoa Rd into Commercial Rd into upper Kempston Rd into Stanford Rd into Berg Str Square taxi rank, Korsten (pick up & drop off)and return past Livingstone Hospital, right into Chase Str into Algoa Rd and into old Uitenhage Rd to Constitution Str taxi rank, Uitenhage.

ROUTF 2

From Constitution Str taxi rank, Uitenhage into upper Drostdy Str into Caledon Str proceed to Union Rd and join old Uitenhage Rd into Algoa Rd into Chase Rd, into Keeton Str, into Lindsay Rd, into Stanford Rd, into Jackson Str, into Durban Rd, down Cottrell Str into Stanford Rd and turn into Berg Str Square taxi rank, Korsten (pick up & drop off) and return via Kempston Rd into Commercial Rd onto Uitenhage Rd, into Despatch Main Rd into Durban Rd into Drostdy and proceed to Constitution Str taxi rank, Uitenhage.

ROUTE 3

From Constitution Str taxi rank, Uitenhage into Ralo Str (Kwamagxaki) into Koyana Str turn left at Njoli Square and proceed with upper Daku Rd into Struandale Rd proceed into Spondo Str, into Algoa Rd down Chase Str into Stanford Rd proceed and turn into Newell Str into Durban Rd down Cottrell Str into Stanford Rd to Berg Str Square taxi rank, Korsten (pick up & drop off) and return via the same route.

7.1.1.7. Uitenhage (Origin), Motherwell (Nelson Mandela Rural) (Destination) - ecbrcwd463(3100L93200JS00045922)ROUTE 1 From Constitution Taxi Rank, Uitenhage into Constitution Rd, into Chase Str, into Caledon Str, into Van der Stel Str, into Daniel Pienaar, into Amanzi Estate, back to Coega Rd, into Addo Rd, into Maku Rd, into Ngonyama Rd, straight to Edolweni taxi rank, Motherwell (pick up & drop off) and return via the same route.

ROUTE 2

From Constitution Taxi Rank, Uitenhage into Constitution Rd, into Upper Drostdy, into Caledon Str, down Union to R333, into R20, into Coega Rd, into Addo Rd, into Maku Rd, into Ngonyama Rd, straight to Edolweni taxi rank, Motherwell (pick up & drop off) and return via the same route.

7.1.1.8. Uitenhage (Origin), Addo (Sunday's River Valley Rural) (Destination) - ecbrcwd464(3100L932006B10045923)ROUTE 1 From Constitution Str Taxi Rank, Uitenhage into Constitution Rd, into Chase Str into Caldedon Str, into Van Der Stel Str, into Daniel Pienaar, into Amanzi Estate, back to Coega Rd, into Addo Rd, into Maku Rd, into Ngonyama Rd, into Nomathamsanqa Rd to Addo Taxi Rank, Addo (pick up & drop off) and return via the same route.

ROUTE 2

From Constitution Str Taxi Rank, Uitenhage into Constitution Rd, into Upper Drostdy, into Caledon Str down Union to R333 into R20, into Coega Rd, into Addo Rd into Maku Rd, into Ngonyama Rd into Nomathamsanqa Rd, to Addo Taxi Rank, Addo (pick up & drop off) and return via the same route.

- 7.1.1.9. Uitenhage (Origin), Mdantsane (East London) (Destination) ecbrcwd465(3100L93204IW10045925)From Kwamboya taxi rank, Kwanobuhle, into Mabandla Rd into Matanzima Rd, into Melbrookes Ave into Coega Rd onto N2 to Makanas Kop Taxi rank, Raglan Rd, Grahamstown (pick up & drop off), via Peddie to Cathcart Str taxi rank, King William's Town (drop off), via Berlin, Fort Jackson to Uncedo Highway Taxi Rank, Mdantsane, East London (pick up & drop off) and return via the same route.
- 7.1.1.1 Uitenhage (Origin), Queenstown (Destination) ecbrcwd466(3100L93100HT10045927)From Kwamboya taxi rank, Kwanobuhle, into Mabandla Rd into Matanzima Rd, into Melbrookes Ave into Coega Rd onto N2 through Patterson, via Zuurberg, via Kommadagga, via Rippon, via Somerset-East, via Cookhouse (Shell Garage)(pick up & drop off) proceed to Uncedo Taxi Rank, Bedford (pick up & drop off), to Uncedo Taxi Rank, Queen Str, Adelaide (pick up & drop off) onto Uncedo Taxi Rank, Campbell Str, Fort Beaufort (pick up & drop off), via Balfour, via Seymour, to Whittle Sea Taxi Rank, (pick up & drop off) to Uncedo Taxi Rank, Somerset Str, Queenstown (drop off) and return via the same route.
- 7.1.1.1 Uitenhage (Origin), Johannesburg Other (Johannesburg South) (Destination) ecbrcwd467(3100L912059J10045928)ROUTE 1

From Constitution Rd taxi rank, Uitenhage via Paterson via Cookhouse via Bedford via Adelaide via Fort Beaufort proceed to Seymour to Whittlesea proceed to Queenstown and proceed to Aliwal North to Bloemfontein, proceed with N1 to Kokstad and to Park Station, Johannesburg (drop off) and return via the same route.

ROUTE 2

From Constitution Rd taxi rank, Uitenhage via Jansenville via Graaff-Reinet via Middelburg via Noupoort via Colesburg via Springfontein via Bloemfontein to Kroonstad and to Park Station, Johannesburg (drop off) and return via the same route

- 7.1.1.1 Uitenhage (Origin), Durban Metro (Destination) ecbrcwd468(3100L921004R10045929)From Constitution Rd taxi rank, Uitenhage via Grahamstown via Peddie via King William's Town via Komga to Butterworth via Umtata go pass Qumbu pass Mount Ayliff via Kokstad via Port Shepstone and to Walmer Hostel, Durban (drop off) and return via the same route.
- 7.1.1.1 Uitenhage (Origin), Khayelitsha (Khayelitsha) (Destination) ecbrcwd469(3100L94200P910045930)From Kwamboya taxi rank, Kwanobuhle into Mabandla Rd into Matanzima Rd into Melbrookes Ave into Magennis Str into Durban Str into Cuyler Str onto Old Cape Rd via Rocklands via JeffreysBay via Hankey via Boskor past Humansdorp (N2) via Plettenberg Bay via Knysna (N2) via Thembalethu taxi rank, George (pick up & drop off) via Mossel Bay via Riversdale

40

- via Heidelberg (N2) via Swellendam via Riviersonderend via Caledon via Grabouw (N2) via Somerset West via Strand to Site "C" taxi rank, Khayelitsha, Cape Town (drop off & pick up) and return via the same route.
- 7.1.1.1 Uitenhage (Origin), Graaff-Reinet (Destination) ecbrcwd470(3100L931006B10045931)From Constitution Str taxi rank, Uitenhage into Drostdy Str, into Constitution Str into Market Str into Caledon Str, into Church Str onto Graaff-Reinet Rd, right onto R75 via Kleinpoort, Wolwefontein, Jansenville onto Graaff-Reinet Uncedo taxi rank at Goedals Square (drop off & pick up) and return via the same route.
- 7.1.1.1 Uitenhage (Origin), Steytlerville (Destination) ecbrcwd471(3100L93100K510045933)From Constitution Str taxi rank, Uitenhage into Drostdy Str into Constitution Str into Market Str, into Caledon Str, into Church Str onto Graaff-Reinet Rd, onto R75 via Kleinpoort via Wolwefontein onto R329 via Baroe into Mandela Rd Taxi Rank, Piet Retief Str Steytlerville (drop off & pick up) and return via the same route.
- 7.1.1.1 Uitenhage (Origin), Klipplaat (Destination) ecbrcwd472(3100L931009U10045934)From Constitution Str taxi rank, Uitenhage into Drostdy Str into Constitution Str into Market Str into Caledon Str into Church Str onto Graaff-Reinet Rd, onto R75 via Kleinpoort, Glenconnor, through Wolwefontein onto R329 to Baroe, turn onto gravel Rd to Klipplaat taxi rank (drop off & pick up) and return via the same route.
- 7.1.1.1 Uitenhage (Origin), Willowmore (Destination) ecbrcwd473(3100L93100MR10045935)From Constitution Str taxi rank, Uitenhage into Drostdy Str into Constitution Str into Market Str, into Caledon Str into Church Str onto Graaff-Reinet Rd, onto R75 via Kleinpoort, Glen Connor, Wolwefontein onto R329 to Baroe and onto Steytlerville into Mandela Rd Taxi Rank, Piet Retief Str, Steytlerville (drop off & pick up), into Dam Str tax rank, Willowmore (drop off & pick up) and return via the same route.
- 7.1.1.1 Uitenhage (Origin), Umtata (Destination) ecbrcwd474(3100L93100L110045937)From Kwamboya taxi rank, Kwanobuhle, down Mabandla Rd, into Matanzima Rd to Melbrookes Ave, into Coega Rd, onto N2 through Grahamstown, via Fort Brown, via Fort Beaufort, via Alice, via Middeldrift to Cathcart Str taxi rank, King William's Town, via Komga to Station Str taxi rank, Butterworth via Idutywa, Mqanduli Main Rd Taxi rank, via Engcobo, via Tsolo to York Rd taxi rank, Umtata (drop off & pick up) and return via the same route.
- 1) AOECWDLB1072 2) B Kelemi 5710025660084 16
- 10 Ngadla Street, NU 9 Motherwell, Port Elizabeth, 6211 PORT ELIZABETH UNCEDO SERVICE TAXI ASSOCIATION

4) not available New OL

- 5) 1 x 15 (Seating)
- 6) PORT ELIZABETH UNCEDO SERVICE TAXI ASSOCIATION Gazette Number: GGECWD235 (23 Oct 2015) P.O. Box 145, Main street, Port Elizabeth, 6001
- 7.1.) Proposed List of Routes
- 7.1.1.) Minibus taxi-type service
- 7.1.1.1. Port Elizabeth (Origin), Port Elizabeth (Destination) ecbrcwd428(3100NP3100NP00045875)From NU2 taxi rank, Motherwell turn into Ngonyama Rd, then into Maku Rd into Addo Rd into NU2, turn left to city off ramp M4 to Sidon Str into Darling Str into Govan Mbeki Ave, turn into Cawood Str, North End and return via the same route.
- 7.1.1.2. Port Elizabeth (Origin), Uitenhage (Destination) ecbrcwd429(3100NP3100L900045876)From Njoli Square taxi rank, Kwazakhele up Daku Rd, into Struandale Rd into Spondo Str into Uitenhage Rd via Despatch then join Algoa Rd turn into Drostdy Str into Constitution Rd taxi rank, Uitenhage and return via Kwamagxaki Ralo Str then Koyana Str into Njoli Rd to Njoli Square taxi rank.
- 7.1.1.3. Njoli Square (Nelson Mandela Rural) (Origin), East London (Destination) ecbrcwd445(3209UO31004U10045902)From Njoli taxi rank, Kwazakhele down Daku Rd then onto the M17 into Addo Rd onto the N2 via Ncanaha onto the R72 via Alexandria taxi rank (drop off & pick up) via Kenton-on-sea taxi rank (drop off & pick up) via Port Alfred taxi rank (drop off & pick up) proceed to North Str taxi rank, East London (drop off & pick up) and return via the same route.
- 7.1.1.4. Njoli Square (Nelson Mandela Rural) (Origin), Johannesburg Other (Johannesburg South) (Destination) ecbrcwd444(3209UO12059J10045901)From Njoli taxi rank, Kwazakhele down Daku Rd then onto the M17 into Addo Rd onto the N2 Freeway, then onto the R67 via Whittlesea taxi rank (drop off & pick up) via Queenstown, turn onto the N6 via Aliwal North, via Rouxville, via Smithfield, via Reddersburg, via Bloemfontein, via Kroonstad, via Ventersburg then proceed to the Park Station taxi rank, Johannesburg (drop off & pick up) and return via Colesburg, onto the N9, via Noupoort, via Middelburg, via Cradock then onto the N10 via Cookhouse, via Paterson, onto the N2, into Addo Rd, onto M17 then into Daku Rd to Njoli taxi rank, Kwazakhele, Port Elizabeth.
- 7.1.1.5. Port Elizabeth (Origin), Port Elizabeth (Destination) ecbrcwd433(3100NP3100NP00045881)From Ngonyama taxi rank, Motherwell into Ngonyama Rd into Maku Rd into Addo Rd onto the N2 turn left to Kempston Rd off ramp up CJ Langenhoven Rd into Cape Rd into William Moffett Rd into Buffelsfontein Rd proceed till end of the Road at the Chinese Shop (Mount Pleasant) and return via the same route.
- 7.1.1.6. Port Elizabeth (Origin), Port Elizabeth (Destination) ecbrcwd434(3100NP3100NP00045883)From Ngonyama taxi rank,

Motherwell into Ngonyama Rd into Maku Rd into Addo Rd onto the N2 turn left to city off ramp M4 turn left to Humewood then into University Rd proceed to UPE Entrance, Summerstrand (drop off only) and return via the same route.

- 7.1.1.7. Port Elizabeth (Origin), Port Elizabeth (Destination) ecbrcwd435(3100NP3100NP00045884)From Ngonyama taxi rank, Motherwell into Ngonyama Rd into Maku Rd into Addo Rd onto the N2 turn left to Kempston Rd off ramp up CJ Langenhoven Rd turn left to Greenacres Shopping Complex taxi rank and return via the same Route
- 7.1.1.8. Njoli Square (Nelson Mandela Rural) (Origin), Durban Metro (Destination) ecbrcwd441(3209UO21004R10045896)From Njoli taxi rank, Kwazakhele down Daku Rd then onto the M17 into Addo Rd onto the N2 via Grahamstown, Raglan Str taxi rank (drop off & pick up) via Peddie taxi rank (drop off & pick up) via King William's Town, Market Square taxi rank (drop off & pick up) via Komga via Butterworth, Grubb Str taxi rank (drop off & pick up) then via Idutywa, via Umtata, Eagle Str taxi rank (drop off & pick up) via Qumba, via Mount Frere, via Mount Ayliff, via Kokstad, via Hardin, via Port Shepstone, proceed to the Swintin Str taxi rank next to the Walmer Hostel, Durban (drop off & pick up) and return via the same route.
- 7.1.1.9. Njoli Square (Nelson Mandela Rural) (Origin), Khayelitsha (Khayelitsha) (Destination) ecbrcwd443(3209UO4200P910045899)From Njoli taxi rank, Kwazakhele alond Daku Rd, into Struandale Rd, into Ntshekisa Rd, into Uitenhage Rd onto the N2, via Humansdorp, via Plettenberg Bay, Skosana taxi rank, (drop off & pick up) via Knysna, Nelson Str taxi rank (drop off & pick up) via George, Cradock Str taxi rank (drop off & pick up) via Mosselbay, Bill Jeffrey Dr taxi rank (drop off & pick up) via Riversdale, via Riviersonderend, via Swellendam, via Caledon, via Grabouw via Somerset West proceed to the Khayelitsha taxi rank, Cape Town (drop off & pick up) and return via the same route.

1) AOECWDLB1072 2) WINAYI THOMAS KILIMANI 20 2812095121089 3) PO BOX 32, RIEBEECK EAST, RIEBEECK EAST, 5805 GRAHAMSTOWN TAXI ASSOCIATION

4) not available New OL

5) 1 x 15 (Seating)

6) GRAHAMSTOWN TAXI ASSOCIATION 7 LINK STREET, GRAHAMSTOWN, GRAHAMSTOWN, 6140

- 7.1.) Proposed List of Routes
- 7.1.1.) Minibus taxi-type service
- 7.1.1.1. Grahamstown (Origin), Johannesburg Taxi Rank (Destination) ecbrcwd096(31006E1000Z310045458)From taxi rank, Link str, Grahamstown via Beaufort str via Raglan rd onto N2 freeway via Fort Beaufort via Seymore via Whittlesea, Queenstown via Jamestown via Aliwal North via Rouxville, via Bloemfontein proceed to Park Station taxi rank, Johannesburg (pick up & drop off) and return via the same route.
- 7.1.1.2. Grahamstown (Origin), Keiskammahoek (Destination) ecbrcwd097(31006E31009D10045459)From taxi rank, Link str, Grahamstown via Beaufort str via Raglan rd onto N2 freeway via Peddie via King William's Town onto the R63 then onto R62 to Keiskamma Hoek taxi rank (pick up & drop off) and return via the same route.
- 7.1.1.3. Grahamstown (Origin), Mdantsane (East London) (Destination) ecbrcwd098(31006E3204IW10045461)From taxi rank, Link str, Grahamstown via Beaufort str via Raglan rd onto N2 freeway via Peddie via King William's Town proceed to Highway taxi rank, Mdantsane, East London (pick up & drop off) and return via the same route.
- 7.1.1.4. Grahamstown (Origin), Grahamstown (Grahamstown) (Destination) ecbrcwd0986(31006E32008300201546)From Queens Street, join Beaufort Street, Raglan Road via Vukani Location, Kenya, "B" Street, "D" Street, Newtown Extension join Raglan Road and return on the same route.
- 7.1.1.5. Grahamstown (Origin), Grahamstown (Grahamstown) (Destination) ecbrcwd0985(31006E32008300201545)From Queen Street Taxi Rank, join High Street, Elliff Street, via Hoegenoeg, Extension 10 and return on the same route.
- 7.1.1.6. Grahamstown (Origin), Alicedale (Destination) ecbrcwd0989(31006E31000C00205274)From Link Street Taxi Rank, Grahamstown join Beaufort Street, join N2 to Nonzwakazi Taxi, Alicedale (drop off and pick up) and return via the same route.
- 7.1.1.7. Grahamstown (Origin), Durban Taxi Rank (Destination) ecbrcwd0988(31006E20018410205273)From Grahamstown Taxi Rank, Link Street, join Beaufort Street via Raglan Road, join N2 via Peddie, King William's Town, Butterworth, Idutywa, Umtata, Kokstad, Port Sheptone to Durban Taxi Rank (drop off and pick up) and return via the same route.
- 7.1.1.8. Grahamstown (Origin), Grahamstown (Destination) ecbrcwd09890(31006E31006E00205287)From Link Street Taxi Rank, Grahamstown, join Beaufort Street and turn to Cradock Road to Riebeeck East Taxi Rank (drop off and pick up) and return via the same route.
- 7.1.1.9. Grahamstown (Origin), Grahamstown (Destination) ecbrcwd086(31006E31006E00045447)1. From Queen Str taxi rank into Chapel Str into Beaufort Str and Raglan Rd into Albert Rd into "A" Street into Kenya into "B" Street into "D" Street then into Newtown Extension into Raglan Rd and return via the same route.

- 2. From Queen Str taxi rank into Chapel Str into Beaufort Str and Raglan Rd into Albert Rd into Mandela Rd Tantyi, turn into Ncame Str, Joza into Sani Str, Extension 5, 6, 7 and 8, then turn into Vellem Str into Nompondo and return via the same route.
- From Queen Str taxi rank into Chapel Str into Beaufort Str and Raglan Rd into Albert Rd into "B" Street into "D" Street then into Newtown Extension into Raglan Rd and return via the same route.
- 7.1.1.1 Grahamstown (Origin), Motherwell (Nelson Mandela Rural) (Destination) ecbrcwd087(31006E3200JS10045448)From taxi rank, Link str, Grahamstown into Beaufort str onto N2 freeway via Colchester to Ngxungxu taxi rank, Ngonyama str, Motherwell, Port Elizabeth (pick up & drop off) and return via the same route.
- 7.1.1.1 Grahamstown (Origin), Khayelitsha (Khayelitsha) (Destination) ecbrcwd088(31006E4200P910045449)From taxi rank, Link str, Grahamstown into Beaufort str onto N2 freeway via Colchester via Port Elizabeth via Hankey via Humansdorp via N2 Freeway via Kwanothula taxi rank, Plettenberg Bay (pick up & drop off) via taxi rank into Nielson Str, Knysna (pick up & drop off) via Thembalethu taxi rank, George (pick up & drop off) via Kwanonqaba taxi rank, Mossel Bay (pick up & drop off) proceed to Khayelitsha taxi rank, Cape Town (pick up & drop off) and return via the same route.
- 7.1.1.1 Grahamstown (Origin), King Williams Town Taxi Rank (Destination) ecbrcwd089(31006E30012U10045450)From taxi rank, Link str, Grahamstown via Beaufort str via Raglan rd onto N2 freeway via Peddie to King taxi rank, Tyler str, King William's Town (pick up & drop off) and return via the same route.
- 7.1.1.1 Grahamstown (Origin), Cradock (Destination) ecbrcwd090(31006E31003H10045451)From taxi rank, Link str, Grahamstown via Beaufort str into Somerset str via Cradock rd via Bedford taxi rank (pick up & drop off) proceed to Lingelihle taxi rank, Cradock (pick up & drop off) and return via the same route.
- 7.1.1.1 Grahamstown (Origin), Graaff-Reinet (Destination) ecbrcwd091(31006E31006B10045452)From taxi rank, Link str, Grahamstown via Beaufort str into Somerset str via Riebeeck East via Kommadagga, via Cradock via Somerset East taxi rank (pick up & drop off) proceed to Goedhals Square taxi rank, Graaff-Reinet (pick up & drop off) and return via the same route.
- 7.1.1.1 Grahamstown (Origin), Humansdorp (Destination) ecbrcwd092(31006E31008810045454)From taxi rank, Link str, Grahamstown via Beaufort str via Raglan Rd onto N2 freeway via Colchester via Port Elizabeth proceed to Humansdorp taxi rank (pick up & drop off) and return via the same route.
- 7.1.1.1 Grahamstown (Origin), Alice (Destination) ecbrcwd093(31006E31000B10045455)From taxi rank, Link str, Grahamstown via Beaufort str via Raglan Rd onto N2 freeway via Fort Beaufort to Alice taxi rank (pick up & drop off) and return via the same route.
- 7.1.1.1 Grahamstown (Origin), Umtata (Destination) ecbrcwd094(31006E3100LI10045456)From taxi rank, Link str, Grahamstown via Beaufort str via Raglan rd onto N2 freeway via Peddie via King taxi rank, Tyler str, King William's Town (pick up & drop off) via Kei rd via Butterworth via Idutywa proceed to Golden Egg taxi rank, Umtata (pick up & drop off) and return via the same route.
- 7.1.1.1 Grahamstown (Origin), Uitenhage (Destination) ecbrcwd095(31006E3100L910045457)From taxi rank, Link str, Grahamstown via Beaufort str via Raglan rd onto N2 freeway via Colchester via Ngxungxu taxi rank, Ngonyama str, Motherwell, Port Elizabeth (pick up & drop off) proceed to Durban rd taxi rank, Uitenhage (pick up & drop off) and return via the same route.
- 1) AOECWDLB1072 2) S E MAGILINDANE 7608015510087 43
- 3) 9 NKALA STREET, MOTHERWELL, PORT ELIZABETH, 6211 PORT ELIZABETH AND DISTRICTS TAXI ASSOCIATION

4) LECWDLB52041 Transfer of OL

- 5) 1 x 13 (Seating)
- 6) PORT ELIZABETH AND DISTRICTS TAXI ASSOCIATION 801 CORNER HOUSE, MAIN STREET, PORT ELIZABETH, 6001
- Gazette Number: GGECWD235 (23 Oct 2015)

- 7.1.) Proposed List of Routes
- 7.1.1.) Minibus taxi-type service
- 7.1.1.1. Griffin Street Taxi Rank (Port Elizabeth) (Origin), Humansdorp (Destination) ecbrcwd062(320AG931008810045366)From Griffin Str taxi rank Holland Str into Govan Mbeki Ave onto Settlers Freeway, onto N2 via R330 to Hankey Main Rd taxi rank (pick up & drop off) proceed R330 to Meerblock taxi rank, Jeffreys Bay (pick up & drop off) back onto R330 onto R102 to Humansdorp taxi rank (pick up & drop off) and return via R102 onto N2 to Griffen Str taxi rank, Port Elizabeth.
- 7.1.1.2. Njoli Square (Nelson Mandela Rural) (Origin), Griffin Street Taxi Rank (Port Elizabeth) (Destination) ecbrcwd021(3209UO320AG900045298)From Njoli Square, Kwazakhele along Njoli Rd into Ntshekisa Str into Commercial Rd,

Govan Mbeki Ave to Griffen Str Taxi Rank and return via Holland Str into Govan Mbeki Ave onto Settlers Freeway into Burman Road into Old Grahamstown Rd into Ferguson via Mendi Rd into Ngesi str into Ntshekisa Rd into Njoli Road to Njoli Square, Kwazakhele.

- 7.1.1.3. Njoli Square (Nelson Mandela Rural) (Origin), Korsten (Nelson Mandela Rural) (Destination) ecbrcwd022(3209UO3200CY00045299)From Njoli Square, Kwazakhele along Njoli Rd into Ntshekisa Str into Chase Str into Keeton Str into Lindsay Rd into Standford Rd into Durban Rd taxi rank, Korsten and return via the same route.
- 7.1.1.4. NU6 Motherwell (Nelson Mandela Rural) (Origin), Griffin Street Taxi Rank (Port Elizabeth) (Destination) ecbrcwd038(3209UR320AG900045315)From NU6 taxi rank, Weza Str, Motherwell into Nzunga Str onto M17 into old Grahamstown Rd through Swartkops, onto N2 freeway through to Griffen Str taxi rank and return via M17 into Nzunga Str into Weza Str into Nyara str into Kaulela Str into Tyityaba Str into Nkcembe Str to Xhama str taxi rank, N12, Motherwell.
- 7.1.1.5. Motherwell (Nelson Mandela Rural) (Origin), DURBAN (Korsten) (Destination) ecbrcwd039(3200JS332AQQ00045316)From NU1 taxi rank, Motherwell along Ngonyama str into Maku rd into Addo rd onto N2 Freeway into Kempston rd into Durban rd taxi rank, Korsten and return via Kempston rd, N2, Addo rd, onto M17 into Tyinirha str into Ngonyama str to NU6 taxi rank.
- 7.1.1.6. XHAMA (Motherwell) (Origin), Griffin Street Taxi Rank (Port Elizabeth) (Destination) ecbrcwd040(3328W2320AG900045340)From Xhama Str taxi rank, NU12, Motherwell into Nkcembe str into Ngedle str into Addo rd onto N2 Freeway (Settlers) via Russell rd to Griffen str taxi rank and return via the same route.
- 7.1.1.7. NJOLI (Kwazakhele) (Origin), Siwalala Taxi Rank (Destination) ecbrcwd057(332GEE30014I10045360)From Singlemen's Quarters taxi rank, Njoli Rd, Kwazakhele into Ntshekisa Str into Ferguson Rd into old Grahamstown rd onto N2 via Nanaga via Grahamstown via Peddie via King William's Town via Komga via Butterworth (drop off) via Idutywa (drop off), via Umtata Main rank, York rd (pick up & drop off) and return via the same route.
- 7.1.1.8. NJOLI (Kwazakhele) (Origin), Engcobo (Destination) ecbrcwd058(332GEE31005D10045362)From Singlemen's Quarters taxi rank, Njoli rd, Kwazakhele into Ntshekisa Str into Ferguson Rd into old Grahamstown Rdn into Baxter Rd into Burman Rd onto N2 via Nanaga via Grahamstown, via Fort Beaufort via Seymour via Whittlesea via Queenstown via Cofimvaba to Engcobo High str taxi rank (pick up & drop off) and return via the same route.
- 1) AOECWDLB1072 2) EL DANIELS 6405140161089 80
- 3) 188 Acacia Street, Rosedale, Uitenhage, 6241 Uitenhage Taxi Association

4) not available New OL

- 5) 1 x 13 (Seating)
- 6) Uitenhage Taxi Association 24 Stormvoel Street, Mountain View, Mountain View, 6241
- Gazette Number: GGECWD235 (23 Oct 2015)

- 7.1.) Proposed List of Routes
- 7.1.1.) Minibus taxi-type service
- 7.1.1.1. Uitenhage (Origin), Willowmore (Destination) ecbrcwd404(3100L93100MR10045848)From Johan Cronje taxi rank into Baird str into Caledon str into Church Lane onto R334 onto Graaff-Reinet rd R75 via Glenconner via Kleinpoort via Steytlerville taxi rank to Dam str taxi rank, Willowmore (drop off & pick up) and return via the same route.
- 7.1.1.2. Uitenhage (Origin), Oudtshoorn (Destination) ecbrcwd405(3100L94100GA10045849)From Johan Cronje taxi rank into Baird str into Durban str into Cuyler str onto R334 proceed then turn onto N2 via Humansdorp taxi rank (drop off & pick up) via Uitkyk str taxi rank, Kareedouw (drop off & pick up) via taxi rank on the corner of Canvada str and Main str, Joubertina (drop off & pick up) onto R62 via Rooi Appel str taxi rank, Louterwater (drop off & pick up) via Haarlem Busshelter (drop off & pick up) via Uniondale busshelter (drop off & pick up) via De Rust taxi rak (drop off & pick up) via Dysseldorp taxi rank (drop off & pick up) proceed to Unieplein taxi rank, Oudtshoorn (drop off & pick up) and return via the same route.
- 7.1.1.3. Uitenhage (Origin), Aberdeen (Aberdeen) (Destination) ecbrcwd402(3100L932005H10045845)From Johan Cronje taxi rank into Baird str into Caledon str into Church Lane onto R334 onto Graaff-Reinet rd R75 via Glenconner via Springbok str, Jansenville (drop off & pick up) via taxi rank on the corner of Narsing & Snowdrop str, Graaff-Reinet (drop off & pick up) proceed via N9 to Jones str taxi rank, Aberdeen (drop off & pick up) and return via the same route.
- 7.1.1.4. Uitenhage (Origin), Cape Town CBD (City of Cape Town) (Destination) ecbrcwd403(3100L94209SS10045846)From Johan Cronje taxi rank into Baird str into Durban str into Cuyler str onto R334 proceed then turn onto N2 via Humansdorp taxi rank (drop off & pick up) via New Horizon taxi rank, Plettenberg Bay (drop off & pick up) via Nelson str taxi rank, Knysna (drop off & pick up) via St. Marks Square taxi rank, George (drop off & pick up) via taxi rank in Bill Jeffrey Dr, Mossel Bay (drop off & pick up) proceed to Belville, Belhar Delft taxi rank on the corner of Alabama & Hanover rd, Cape Town (drop off & pick up) and return via the same route.
- 7.1.1.5. Uitenhage (Origin), Uitenhage (Destination) ecbrcwd391(3100L93100L900045830)From Johan Cronje Taxi Rank, Johan Cronje Str into Rich Str into Market Str into Caledon Str into 24th Ave into Seagull Dr into Aasvoel Str into Heron Dr into Falcon Str into Lovebird Str into Acasia Str into Kwevoel Str into Osprey Str into Lanner Str into Warbler Str into

Hadedah Str into Grasvoel Str into Kamesh Rd into Caledon Str into Bird Str into Johan Cronje taxi rank.

- 7.1.1.6. Uitenhage (Origin), Uitenhage (Destination) ecbrcwd392(3100L93100L900045831)From Johan Cronje taxi rank, Johan Cronje Str into Rich Str into Market Str into Caledon Str into Kamesh Rd into Acasia Str into Chestnut Str into Bloekom Str into Carl Vianncy Str into Van Rooyen Str into Dower Str into Gibbon Str into Durban Rd into Bird Str into Johan Cronje taxi rank.
- 7.1.1.7. Uitenhage (Origin), Uitenhage (Destination) ecbrcwd393(3100L93100L900045833)From Johan Cronje taxi rank, Johan Cronje Str into Rich Str into Constitution Rd into Still Rd into Bubbs Ave to Uitenhage Station into Still Rd into Algoa Rd to Goodyear proceed to Volkswagen in Algoa Rd and back into Durban Rd into Market Str into Rich Str and return to Johan Cronje taxi rank.
- 7.1.1.8. Uitenhage (Origin), Uitenhage (Destination) ecbrcwd394(3100L93100L900045834)From Johan Cronje taxi rank into Bird Str into Durban Rd into Cuyler Str into Fitzpatrick Str to Hella Factory and return via the same route.
- 7.1.1.9. Uitenhage (Origin), Uitenhage (Destination) ecbrcwd395(3100L93100L900045835)From Johan Cronje taxi rank into Rich Str into Market Str into Caledon Str into Kamesh Rd into Mountain Dr into Rooibok Str into Tuna Str into Barracuda Str into Lovebird Str into Pappegaai Str into Muscony Str into Patrys Str into Starling Dr into Acasia Dr into Kamesh Rd into Caledon Str into Bird Str into Johan Cronje taxi rank.
- 7.1.1.1 Uitenhage (Origin), Uitenhage (Destination) ecbrcwd396(3100L93100L900045837)From Johan Cronje taxi rank into Johan Cronje Str into Rich Str into Market Str into Caledon Str into Graaff Reinet Rd into Van der Stel Str into Daniel Pienaar Str (Daniel Pienaar School) and return via the same route.
- 7.1.1.1 Uitenhage (Origin), Uitenhage (Destination) ecbrcwd397(3100L93100L900045840)From Johan Cronje taxi rank into Johan Cronje Str into Rich Str into Market Str into Caledon Str into Kamesh Str into Caledon Str into Kamesh Rd into Tarpon Cresc into Tuna Dr into Lapland and return via the same route.
- 7.1.1.1 Uitenhage (Origin), Norwich (Nelson Mandela Rural) (Destination) ecbrcwd398(3100L93209UM00045841)From Johan Cronje taxi rank into Johan Cronje Str into Rich Str into Market Str into Durban Rd into Algoa Rd into Old Uitenhage Rd via Sansuzi, via Kleinskool, via Missionvale into Old Bethelsdorp Rd into Dyke Rd into St. Leonard Str into Rottingdean Str into Dyke Rd into Uitenhage Rd into Commercial Rd into Uitenhage Rd into Govan Mbeki Ave into Victoria Quay into Strand Str to Norwich taxi rank, Port Elizabeth (drop off & pick up) and return via the same route.
- 7.1.1.1 Uitenhage (Origin), Norwich (Nelson Mandela Rural) (Destination) ecbrcwd399(3100L93209UM00045842)From Johan Cronje taxi rank into Baird str into Durban rd into Old Port Elizabeth/Uitenhage rd into Nooitgedacht into Standford rd to Saltlake taxi rank (drop off & pick up), back into Standford rd into Cotrell str into Durban rd to Westa taxi rank (drop off & pick up) into Kempston rd into Fettes rd into Harrower rd into Mount rd over freeway into Strand str to Norwich taxi rank, Port Elizabeth (drop off & pick up) and return via the same route.
- 7.1.1.1 Uitenhage (Origin), Pearston (Destination) ecbrcwd400(3100L93100GO10045843)From Johan Cronje taxi rank into Baird str into Caledon str into Church Lane onto R334 onto Graaff-Reinet rd into Daniel Pienaar str then onto R102 onto N2 via Clay str taxi rank, Paterson (drop off & pick up) onto N10 via Alicedale taxi rank (drop off & pick up) via Cookhouse (drop off & pick up) proceed to Grens str taxi rank, Pearston (drop off & pick up) and return via the same route.
- 7.1.1.1 Uitenhage (Origin), Middelburg EC (Destination) ecbrcwd401(3100L93100DM10045844)From Johan Cronje taxi rank into Baird str into Caledon str into Church Lane onto R334 onto Graaff-Reinet rd into Daniel Pienaar str then onto R102 onto N2 via Clay str taxi rank, Paterson (drop off & pick up) onto N10 via Alicedale taxi rank (drop off & pick up) via Cookhouse (drop off & pick up) proceed to Beeren str taxi rank, Cradock (drop off & pick up) and return via the same route.
- 1) AOECWDLB1072 2) SG BERMOSKY 5402275136086 84
- 14 Weaver Drive, Mountain View, Uitenhage, 6421 Uitenhage Taxi Association

not available New OL

- 5) 1 x 13 (Seating)
- 6) Uitenhage Taxi Association 24 Stormvoel Street, Mountain View, Mountain View, 6241

- 7.1.) Proposed List of Routes
- 7.1.1.) Minibus taxi-type service
- 7.1.1.1. Uitenhage (Origin), Middelburg EC (Destination) ecbrcwd401(3100L93100DM10045844)From Johan Cronje taxi rank into Baird str into Caledon str into Church Lane onto R334 onto Graaff-Reinet rd into Daniel Pienaar str then onto R102 onto N2 via Clay str taxi rank, Paterson (drop off & pick up) onto N10 via Alicedale taxi rank (drop off & pick up) via Cookhouse (drop off & pick up) proceed to Beeren str taxi rank, Cradock (drop off & pick up) and return via the same route.
- 7.1.1.2. Uitenhage (Origin), Norwich (Nelson Mandela Rural) (Destination) ecbrcwd399(3100L93209UM00045842)From Johan Cronje taxi rank into Baird str into Durban rd into Old Port Elizabeth/Uitenhage rd into Nooitgedacht into Standford rd to

- Saltlake taxi rank (drop off & pick up), back into Standford rd into Cotrell str into Durban rd to Westa taxi rank (drop off & pick up) into Kempston rd into Fettes rd into Harrower rd into Mount rd over freeway into Strand str to Norwich taxi rank, Port Elizabeth (drop off & pick up) and return via the same route.
- 7.1.1.3. Uitenhage (Origin), Uitenhage (Destination) ecbrcwd397(3100L93100L900045840)From Johan Cronje taxi rank into Johan Cronje Str into Rich Str into Market Str into Caledon Str into Kamesh Str into Caledon Str into Kamesh Rd into Tarpon Cresc into Tuna Dr into Lapland and return via the same route.
- 7.1.1.4. Uitenhage (Origin), Uitenhage (Destination) ecbrcwd392(3100L93100L900045831)From Johan Cronje taxi rank, Johan Cronje Str into Rich Str into Market Str into Caledon Str into Kamesh Rd into Acasia Str into Chestnut Str into Bloekom Str into Carl Vianncy Str into Van Rooyen Str into Dower Str into Gibbon Str into Durban Rd into Bird Str into Johan Cronje taxi rank.
- 7.1.1.5. Uitenhage (Origin), Uitenhage (Destination) ecbrcwd394(3100L93100L900045834)From Johan Cronje taxi rank into Bird Str into Durban Rd into Cuyler Str into Fitzpatrick Str to Hella Factory and return via the same route.
- 7.1.1.6. Uitenhage (Origin), Uitenhage (Destination) ecbrcwd396(3100L93100L900045837)From Johan Cronje taxi rank into Johan Cronje Str into Rich Str into Market Str into Caledon Str into Graaff Reinet Rd into Van der Stel Str into Daniel Pienaar Str (Daniel Pienaar School) and return via the same route.
- 7.1.1.7. Uitenhage (Origin), Uitenhage (Destination) ecbrcwd395(3100L93100L900045835)From Johan Cronje taxi rank into Rich Str into Market Str into Caledon Str into Kamesh Rd into Mountain Dr into Rooibok Str into Tuna Str into Barracuda Str into Lovebird Str into Pappegaai Str into Muscony Str into Patrys Str into Starling Dr into Acasia Dr into Kamesh Rd into Caledon Str into Bird Str into Johan Cronje taxi rank.
- 7.1.1.8. Uitenhage (Origin), Uitenhage (Destination) ecbrcwd393(3100L93100L900045833)From Johan Cronje taxi rank, Johan Cronje Str into Rich Str into Constitution Rd into Still Rd into Bubbs Ave to Uitenhage Station into Still Rd into Algoa Rd to Goodyear proceed to Volkswagen in Algoa Rd and back into Durban Rd into Market Str into Rich Str and return to Johan Cronje taxi rank.
- 7.1.1.9. Uitenhage (Origin), Uitenhage (Destination) ecbrcwd391(3100L93100L900045830)From Johan Cronje Taxi Rank, Johan Cronje Str into Rich Str into Market Str into Caledon Str into 24th Ave into Seagull Dr into Aasvoel Str into Heron Dr into Falcon Str into Lovebird Str into Acasia Str into Kwevoel Str into Osprey Str into Lanner Str into Warbler Str into Hadedah Str into Grasvoel Str into Kamesh Rd into Caledon Str into Bird Str into Johan Cronje taxi rank.
- 7.1.1.1 Uitenhage (Origin), Cape Town CBD (City of Cape Town) (Destination) ecbrcwd403(3100L94209SS10045846)From Johan Cronje taxi rank into Baird str into Durban str into Cuyler str onto R334 proceed then turn onto N2 via Humansdorp taxi rank (drop off & pick up) via New Horizon taxi rank, Plettenberg Bay (drop off & pick up) via Nelson str taxi rank, Knysna (drop off & pick up) via St. Marks Square taxi rank, George (drop off & pick up) via taxi rank in Bill Jeffrey Dr, Mossel Bay (drop off & pick up) proceed to Belville, Belhar Delft taxi rank on the corner of Alabama & Hanover rd, Cape Town (drop off & pick up) and return via the same route.
- 7.1.1.1 Uitenhage (Origin), Norwich (Nelson Mandela Rural) (Destination) ecbrcwd398(3100L93209UM00045841)From Johan Cronje taxi rank into Johan Cronje Str into Rich Str into Market Str into Durban Rd into Algoa Rd into Old Uitenhage Rd via Sansuzi, via Kleinskool, via Missionvale into Old Bethelsdorp Rd into Dyke Rd into St. Leonard Str into Rottingdean Str into Dyke Rd into Uitenhage Rd into Commercial Rd into Uitenhage Rd into Govan Mbeki Ave into Victoria Quay into Strand Str to Norwich taxi rank, Port Elizabeth (drop off & pick up) and return via the same route.
- 7.1.1.1 Uitenhage (Origin), Pearston (Destination) ecbrcwd400(3100L93100GO10045843)From Johan Cronje taxi rank into Baird str into Caledon str into Church Lane onto R334 onto Graaff-Reinet rd into Daniel Pienaar str then onto R102 onto N2 via Clay str taxi rank, Paterson (drop off & pick up) onto N10 via Alicedale taxi rank (drop off & pick up) via Cookhouse (drop off & pick up) proceed to Grens str taxi rank, Pearston (drop off & pick up) and return via the same route.
- 7.1.1.1 Uitenhage (Origin), Aberdeen (Aberdeen) (Destination) ecbrcwd402(3100L932005H10045845)From Johan Cronje taxi rank into Baird str into Caledon str into Church Lane onto R334 onto Graaff-Reinet rd R75 via Glenconner via Springbok str, Jansenville (drop off & pick up) via taxi rank on the corner of Narsing & Snowdrop str, Graaff-Reinet (drop off & pick up) proceed via N9 to Jones str taxi rank, Aberdeen (drop off & pick up) and return via the same route.
- 7.1.1.1 Uitenhage (Origin), Willowmore (Destination) ecbrcwd404(3100L93100MR10045848)From Johan Cronje taxi rank into Baird str into Caledon str into Church Lane onto R334 onto Graaff-Reinet rd R75 via Glenconner via Kleinpoort via Steytlerville taxi rank to Dam str taxi rank, Willowmore (drop off & pick up) and return via the same route.
- 7.1.1.1 Uitenhage (Origin), Oudtshoorn (Destination) ecbrcwd405(3100L94100GA10045849)From Johan Cronje taxi rank into Baird str into Durban str into Cuyler str onto R334 proceed then turn onto N2 via Humansdorp taxi rank (drop off & pick up) via Uitkyk str taxi rank, Kareedouw (drop off & pick up) via taxi rank on the corner of Canvada str and Main str, Joubertina (drop off & pick up) onto R62 via Rooi Appel str taxi rank, Louterwater (drop off & pick up) via Haarlem Busshelter (drop off & pick up) via Uniondale busshelter (drop off & pick up) via De Rust taxi rak (drop off & pick up) via Dysseldorp taxi rank (drop off & pick up) proceed to Unieplein taxi rank, Oudtshoorn (drop off & pick up) and return via the same route.

- 1) AOECWDLB1072 2) BB Mashalaba 5302095697087
- 17 Mbolekwa Str, Zwide, Port Elizabeth, 6201 PORT ELIZABETH UNCEDO SERVICE TAXI ASSOCIATION
- 4) LECWDLB6973 Amendment of Route
- 5) 1 x 15 (Seating)
- PORT ELIZABETH UNCEDO SERVICE TAXI ASSOCIATION Gazette Number: GGECWD235 (23 Oct 2015)
 P.O. Box 145, Main street, Port Elizabeth, 6001
- 7.1.) Proposed List of Routes
- 7.1.1.) Minibus taxi-type service
- 7.1.1.1. Port Elizabeth (Origin), Port Elizabeth (Destination) ecbrcwd428(3100NP3100NP00045875)From NU2 taxi rank, Motherwell turn into Ngonyama Rd, then into Maku Rd into Addo Rd into NU2, turn left to city off ramp M4 to Sidon Str into Darling Str into Govan Mbeki Ave, turn into Cawood Str, North End and return via the same route.
- 7.1.1.2. Port Elizabeth (Origin), Uitenhage (Destination) ecbrcwd429(3100NP3100L900045876)From Njoli Square taxi rank, Kwazakhele up Daku Rd, into Struandale Rd into Spondo Str into Uitenhage Rd via Despatch then join Algoa Rd turn into Drostdy Str into Constitution Rd taxi rank, Uitenhage and return via Kwamagxaki Ralo Str then Koyana Str into Njoli Rd to Njoli Square taxi rank.
- 7.1.1.3. Port Elizabeth (Origin), Port Elizabeth (Destination) ecbrcwd430(3100NP3100NP00045877)From Kwalamani taxi rank, Kwazakhele into Koyana Str through to Spondo Str into Uitenhage Rd into Chase Str into Keeton Str into Lindsay Rd into Standford Rd into Harrower Rd to New Law Courts, North End and return via the same route.
- 7.1.1.4. Port Elizabeth (Origin), Port Elizabeth (Destination) ecbrcwd431(3100NP3100NP00045879)From Kwalamani taxi rank, Kwazakhele into Koyana Str through to Spondo Str into Uitenhage Rd into Govan Mbeki Ave into Holland Str into Victoria Quay to Cawood Str taxi rank, North End and return via the same route.
- 7.1.1.5. Njoli Square (Nelson Mandela Rural) (Origin), Queenstown (Destination) ecbrcwd442(3209UO3100HT10045898)From Njoli taxi rank, Kwazakhele down Daku Rd then onto the M17 into Addo Rd onto the N2 via Grahamstown, Raglan Str taxi rank (drop off & pick up) turn back onto the N2, and join the R67, onto the R63 via Fort Beaufort, Camble Str taxi rank (drop off & pick up) via Seymore taxi rank (drop off & pick up) via Whittlesea taxi rank (drop off & pick up) proceed to the Victoria Rd city taxi rank, Queenstown (drop off & pick up) and return via the same route.
- 7.1.1.6. Njoli Square (Nelson Mandela Rural) (Origin), Khayelitsha (Khayelitsha) (Destination) ecbrcwd443(3209UO4200P910045899)From Njoli taxi rank, Kwazakhele alond Daku Rd, into Struandale Rd, into Ntshekisa Rd, into Uitenhage Rd onto the N2, via Humansdorp, via Plettenberg Bay, Skosana taxi rank, (drop off & pick up) via Knysna, Nelson Str taxi rank (drop off & pick up) via George, Cradock Str taxi rank (drop off & pick up) via Mosselbay, Bill Jeffrey Dr taxi rank (drop off & pick up) via Riversdale, via Riviersonderend, via Swellendam, via Caledon, via Grabouw via Somerset West proceed to the Khayelitsha taxi rank, Cape Town (drop off & pick up) and return via the same route.
- 7.1.1.7. Port Elizabeth (Origin), Port Elizabeth (Destination) ecbrcwd438(3100NP3100NP00045887)From Daku taxi rank, Kwazakhele into Daku Rd into Njoli Rd into Ntshekisa Rd into Mati Rd into Commercial Rd into Uitenhage Rd to Govan Mbeki Ave into Holland Str into Victoria Quay to Cawood Str taxi rank, North End and return via the same route.
- 7.1.1.8. Njoli Square (Nelson Mandela Rural) (Origin), Durban Metro (Destination) ecbrcwd441(3209UO21004R10045896)From Njoli taxi rank, Kwazakhele down Daku Rd then onto the M17 into Addo Rd onto the N2 via Grahamstown, Raglan Str taxi rank (drop off & pick up) via Peddie taxi rank (drop off & pick up) via King William's Town, Market Square taxi rank (drop off & pick up) via Komga via Butterworth, Grubb Str taxi rank (drop off & pick up) then via Idutywa, via Umtata, Eagle Str taxi rank (drop off & pick up) via Qumba, via Mount Frere, via Mount Ayliff, via Kokstad, via Hardin, via Port Shepstone, proceed to the Swintin Str taxi rank next to the Walmer Hostel, Durban (drop off & pick up) and return via the same route.
- 7.1.1.9. Njoli Square (Nelson Mandela Rural) (Origin), Johannesburg Other (Johannesburg South) (Destination) ecbrcwd444(3209UO12059J10045901)From Njoli taxi rank, Kwazakhele down Daku Rd then onto the M17 into Addo Rd onto the N2 Freeway, then onto the R67 via Whittlesea taxi rank (drop off & pick up) via Queenstown, turn onto the N6 via Aliwal North, via Rouxville, via Smithfield, via Reddersburg, via Bloemfontein, via Kroonstad, via Ventersburg then proceed to the Park Station taxi rank, Johannesburg (drop off & pick up) and return via Colesburg, onto the N9, via Noupoort, via Middelburg, via Cradock then onto the N10 via Cookhouse, via Paterson, onto the N2, into Addo Rd, onto M17 then into Daku Rd to Njoli taxi rank, Kwazakhele, Port Elizabeth.
- 7.2.) Current List of Routes
- 7.2.1.) Minibus taxi-type service
- 7.2.1.1. Njoli Square (Nelson Mandela Rural) (Origin), Khayelitsha (Khayelitsha) (Destination) ecbrcwd443(3209UO4200P910045899)From Njoli taxi rank, Kwazakhele alond Daku Rd, into Struandale Rd, into Ntshekisa Rd, into Uitenhage Rd onto the N2, via Humansdorp, via Plettenberg Bay, Skosana taxi rank, (drop off & pick up) via Knysna, Nelson Str taxi rank (drop off & pick up) via George, Cradock Str taxi rank (drop off & pick up) via

Mosselbay, Bill Jeffrey Dr taxi rank (drop off & pick up) via Riversdale, via Riviersonderend, via Swellendam, via Caledon, via Grabouw via Somerset West proceed to the Khayelitsha taxi rank, Cape Town (drop off & pick up) and return via the same route.

- 7.2.1.2. Njoli Square (Nelson Mandela Rural) (Origin), Queenstown (Destination) ecbrcwd442(3209UO3100HT10045898)From Njoli taxi rank, Kwazakhele down Daku Rd then onto the M17 into Addo Rd onto the N2 via Grahamstown, Raglan Str taxi rank (drop off & pick up) turn back onto the N2, and join the R67, onto the R63 via Fort Beaufort, Camble Str taxi rank (drop off & pick up) via Seymore taxi rank (drop off & pick up) via Whittlesea taxi rank (drop off & pick up) proceed to the Victoria Rd city taxi rank, Queenstown (drop off & pick up) and return via the same route.
- 7.2.1.3. Njoli Square (Nelson Mandela Rural) (Origin), Durban Metro (Destination) ecbrcwd441(3209UO21004R10045896)From Njoli taxi rank, Kwazakhele down Daku Rd then onto the M17 into Addo Rd onto the N2 via Grahamstown, Raglan Str taxi rank (drop off & pick up) via Peddie taxi rank (drop off & pick up) via King William's Town, Market Square taxi rank (drop off & pick up) via Komga via Butterworth, Grubb Str taxi rank (drop off & pick up) then via Idutywa, via Umtata, Eagle Str taxi rank (drop off & pick up) via Qumba, via Mount Frere, via Mount Ayliff, via Kokstad, via Hardin, via Port Shepstone, proceed to the Swintin Str taxi rank next to the Walmer Hostel, Durban (drop off & pick up) and return via the same route.
- 7.2.1.4. Port Elizabeth (Origin), Port Elizabeth (Destination) ecbrcwd438(3100NP3100NP00045887)From Daku taxi rank, Kwazakhele into Daku Rd into Njoli Rd into Ntshekisa Rd into Mati Rd into Commercial Rd into Uitenhage Rd to Govan Mbeki Ave into Holland Str into Victoria Quay to Cawood Str taxi rank, North End and return via the same route.
- 7.2.1.5. Port Elizabeth (Origin), Port Elizabeth (Destination) ecbrcwd431(3100NP3100NP00045879)From Kwalamani taxi rank, Kwazakhele into Koyana Str through to Spondo Str into Uitenhage Rd into Govan Mbeki Ave into Holland Str into Victoria Quay to Cawood Str taxi rank, North End and return via the same route.
- 7.2.1.6. Port Elizabeth (Origin), Port Elizabeth (Destination) ecbrcwd430(3100NP3100NP00045877)From Kwalamani taxi rank, Kwazakhele into Koyana Str through to Spondo Str into Uitenhage Rd into Chase Str into Keeton Str into Lindsay Rd into Standford Rd into Harrower Rd to New Law Courts, North End and return via the same route.
- 7.2.1.7. Port Elizabeth (Origin), Uitenhage (Destination) ecbrcwd429(3100NP3100L900045876)From Njoli Square taxi rank, Kwazakhele up Daku Rd, into Struandale Rd into Spondo Str into Uitenhage Rd via Despatch then join Algoa Rd turn into Drostdy Str into Constitution Rd taxi rank, Uitenhage and return via Kwamagxaki Ralo Str then Koyana Str into Njoli Rd to Njoli Square taxi rank.
- 7.2.1.8. Port Elizabeth (Origin), Port Elizabeth (Destination) ecbrcwd428(3100NP3100NP00045875)From NU2 taxi rank, Motherwell turn into Ngonyama Rd, then into Maku Rd into Addo Rd into NU2, turn left to city off ramp M4 to Sidon Str into Darling Str into Govan Mbeki Ave, turn into Cawood Str, North End and return via the same route.
- 1) AOECWDLB1073 2) LUVIWO GALEGY SIDIMBA 00 7112095495087
- 3) 62985 KOLWAPI STREET, Kwa-Zakhele, Port Elizabeth, 6000 PORT ELIZABETH AND DISTRICTS TAXI ASSOCIATION

4) not available New OL

- 5) 1 x 15 (Seating)
- 6) PORT ELIZABETH AND DISTRICTS TAXI ASSOCIATION 801 CORNER HOUSE, MAIN STREET, PORT ELIZABETH, 6001
- Gazette Number: GGECWD235 (23 Oct 2015)

- 7.1.) Proposed List of Routes
- 7.1.1.) Minibus taxi-type service
- 7.1.1.1. Griffin Street Taxi Rank (Port Elizabeth) (Origin), Humansdorp (Destination) ecbrcwd062(320AG931008810045366)From Griffin Str taxi rank Holland Str into Govan Mbeki Ave onto Settlers Freeway, onto N2 via R330 to Hankey Main Rd taxi rank (pick up & drop off) proceed R330 to Meerblock taxi rank, Jeffreys Bay (pick up & drop off) back onto R330 onto R102 to Humansdorp taxi rank (pick up & drop off) and return via R102 onto N2 to Griffen Str taxi rank, Port Elizabeth.
- 7.1.1.2. NJOLI (Kwazakhele) (Origin), Engcobo (Destination) ecbrcwd058(332GEE31005D10045362)From Singlemen's Quarters taxi rank, Njoli rd, Kwazakhele into Ntshekisa Str into Ferguson Rd into old Grahamstown Rdn into Baxter Rd into Burman Rd onto N2 via Nanaga via Grahamstown, via Fort Beaufort via Seymour via Whittlesea via Queenstown via Cofimvaba to Engcobo High str taxi rank (pick up & drop off) and return via the same route.
- 7.1.1.3. Griffin Street Taxi Rank (Port Elizabeth) (Origin), East London (Destination) ecbrcwd055(320AG931004U10045358)From Griffen Str taxi rank Holland Str into Govan Mbeki Avenue onto Settlers
 Freeway, N2 north via Colchester, via Grahamstown, via Beaufort Street taxi rank (drop off) via Peddie taxi rank (drop
 off) to Cathcart Str taxi rank, King William's Town (pick up & drop off) proceed onto N2 to Mdantsane, Qumza High Way
 taxi rank, East London (pick up & drop off) and return via the same route.
- 7.1.1.4. XHAMA (Motherwell) (Origin), Griffin Street Taxi Rank (Port Elizabeth) (Destination) -

ecbrcwd040(3328W2320AG900045340)From Xhama Str taxi rank, NU12, Motherwell into Nkcembe str into Ngedle str into Addo rd onto N2 Freeway (Settlers) via Russell rd to Griffen str taxi rank and return via the same route.

- 7.1.1.5. Griffin Street Taxi Rank (Port Elizabeth) (Origin), Mount Pleasant B(Urban) (Nelson Mandela Rural) (Destination) ecbrcwd044(320AG93209US00045347)From Griffen Str taxi rank, Holland Str into Govan Mbeki Ave onto Settlers freeway into Walmer Boulevard into 5th Ave into Villiers Rd into 6th Ave into Main Road (Walmer) into William Moffat Str into Harold Str (Charlo) into Walter Rd into Buffelsfontein Rd (Mount Pleasant) into Athlone Str into Cyrill Str taxi rank and return via High Str same route or Buffelsfontein, Walmer Boulevard, onto Settlers freeway, Strand Str to Griffen Str taxi rank
- 7.1.1.6. Njoli Square (Nelson Mandela Rural) (Origin), Griffin Street Taxi Rank (Port Elizabeth) (Destination) ecbrcwd021(3209UO320AG900045298)From Njoli Square, Kwazakhele along Njoli Rd into Ntshekisa Str into Commercial Rd.

Govan Mbeki Ave to Griffen Str Taxi Rank and return via Holland Str into Govan Mbeki Ave onto Settlers Freeway into Burman Road into Old Grahamstown Rd into Ferguson via Mendi Rd into Ngesi str into Ntshekisa Rd into Njoli Road to Njoli Square, Kwazakhele.

- 7.1.1.7. Seyisi Square (Nelson Mandela Rural) (Origin), Griffin Street Taxi Rank (Port Elizabeth) (Destination) ecbrcwd023(3209UP320AG900045300)From Seyisi Square taxi rank, Kwazakhele along Seyisi Str into Maqanda Str into Moduka Str into Ntshekisa Str into Commercial Rd into Govan Mbeki Ave to Griffin Str taxi rank and return via Holland Str into Govan Mbeki Ave onto Settlers Freeway into Burman Road into Old Grahamstown Rd into Ferguson Rd into Ave A into Tshangana Str into Maqanda Str into Seyisi Square taxi rank.
- 7.1.1.8. KwaNoxolo (Nelson Mandela Rural) (Origin), Griffin Street Taxi Rank (Port Elizabeth) (Destination) ecbrcwd032(320079320AG900045309)From KwaNoxolo Township taxi rank into old Uitenhage Rd through Kleinskool, Main Rd, Missionvale into Uitenhage Rd into Commercial Rd, into Govan Mbeki Ave into Griffen Str taxi rank and return via Holland str onto Settlers Freeway into Commercial Rd into Uitenhage Rd, Main Rd, Missionvale, Kleinskool to KwaNoxolo taxi rank.
- 1) AOECWDLB1073 2) Fanisile Kandile 7011115891087 09
- 3) PO BOX 6140, GRAHAMSTOWN, 6140 GRAHAMSTOWN UNCEDO SERVICE TAXI ASSOCIATION

- 4) not available New OL
- 6) GRAHAMSTOWN UNCEDO SERVICE TAXI ASSOCIATION P O BOX 140, GRAHAMSTOWN, GRAHAMSTOWN, 6140
- Gazette Number: GGECWD235 (23 Oct 2015)

- 7.1.) Proposed List of Routes
- 7.1.1.) Minibus taxi-type service
- 7.1.1.1. Grahamstown (Origin), Kwazakhele (Nelson Mandela Rural) (Destination) ecbrcwd425(31006E3200DA10045872)From Uncedo taxi rank upper Raglan Rd, down Raglan Rd joining Beaufort Str via Shoprite Local Taxi rank (pick up) up George Str onto N2 via Bathurst Taxi Rank (George Str) (drop off & pick up) via Port Alfred Taxi rank (drop off & pick up) and onto R72 via Kenton on Sea taxi rank (drop off & pick up) then onto R72 then turn left via Ncanara onto N2, then down Daku Rd to Njoli Square taxi rank, Kwazakhele, Port Elizabeth (drop off & pick up) and return via the same route.

5) 1 x 9 (Seating)

- 7.1.1.2. Grahamstown (Origin), Queenstown (Destination) ecbrcwd426(31006E3100HT10045873)From Uncedo taxi rank, upper Raglan Rd, onto N2, onto R67, onto R63 via Fort Beaufort, Camble Str taxi rank (drop off & pick up) and turn Camble Str and onto R67 Alice Taxi rank (drop off & pick up) and return through R67 then Camble Str then onto R67 via Seymour Taxi Rank (drop off & pick up) via Whittlesea Taxi Rank (drop off & pick up) to Victoria Rd Taxi Rank, Queenstown (drop off & pick up) and return via the same route.
- 7.1.1.3. Grahamstown (Origin), Johannesburg Other (Johannesburg South) (Destination) ecbrcwd427(31006E12059J10045874)From Uncedo Taxi Rank upper Raglan Rd, then onto N2 onto R67, onto R63 via Fort Beaufort Camble Str taxi rank (drop off & pick up) turn Camble Str, onto R67 to Alice Taxi rank (drop off & pick up) and return through R67 then Camble Str, join R67 via Seymour Taxi Rank (drop off & pick up) and via Whittlesea Taxi rank (drop off & pick up) to Queenstown turn onto N6 via Aliwal North via Boxville via Smithfield via Reddersburg then via Bloemfontein via Kroonstad via Ventersburg to Johannesburg Park Station Taxi Rank (drop off & pick up) and return via the same route.
- 7.1.1.4. Grahamstown (Origin), Grahamstown (Destination) ecbrcwd422(31006E31006E00045869)1. From Extension 6, 8 and 9 Joza Township taxi ranks via Sonny Str into Vellem Str, Nompondo Str down Mandela Str into Albert Str down Raglan and Beaufort Str into Hill Str or Bathurst Str into High Str into Somerset Str up Cradock Rd to upside Army Base and back down Cradock Rd through Howick Str into Constitution and up Milner Str to Settlers Hospital and back into Bathurst Str into Baufort Str into Raglan Rd up N2 into Ncame Str into Sonny Str to Extension 6, 8 and 9 Joza Township taxi rank.

Or

From Extension 6, 8 and 9 Joza Township taxi rank via Sonny Str into Vellem,

Nompondo Str through Mandela and Albert Str into Raglan Road through Beaufort into Hill Str or Bathurst Str into

High into Somerset Str via Constitution Str into Milner Str via Settlers Hospital and back up Ilchester down Taunton Rd and back down Templeton Drive into Park Rd into Caldicott into Albany Road into Fitchat Str via Mandela to Joza route and return via the same route.

- 2. From OK-Checkers taxi rank in High Str via Bathurst or Hill Str down Beaufort Str, Raglan Rd into Albert Str up Mandela Str down Ncame Str to Extension 7, 8 and 9 Joza Township taxi ranks and return via the same route.
- 3. From Shoprite Taxi rank into Market Str into York Str down Beaufort Str joining Raglan Rd through Mandela Str and Sonny via Extension 5 to Extension 7, 8 and 9 Joza Township taxi rank and return via the same route.

 Or

From Shoprite Taxi rank down Market Str into York Str down Beaufort Str – Raglan Road into Albert Str up Victoria Road to Hlalani Location pass Lombo Str into Mandela Str via Xolani Location and return into "O" Str through Mandela Str to Shoprite Taxi rank and return.

- 4. From Queen Str Sheltered Taxi rank into Link Str though Beaufort Str and up Raglan Rd through N2 National Road into Ncame Str into Sonny Str via Extension 5 to Extension 6 and return via the same route.
- 7.1.1.5. Grahamstown (Origin), Khayelitsha (Khayelitsha) (Destination) ecbrcwd423(31006E4200P910045870)From Uncedo Taxi rank, upper Raglan Rd down Raglan Rd then straight up Beaufort Str and then turn onto N2 then turn via Motherwell or down Daku Rd taxi rank, Port Elizabeth (drop off & pick up) again up Daku Rd then turn Struandale Rd then turn Ntshekisa Rd then turn Uitenhage Rd then turn right Cape Rd then onto the N2 via Humansdorp to Skosana Taxi rank, Plettenberg Bay (pick up & drop off) via Nelson Str, Knysna to Cradock Str Taxi Rank, George (drop off & pick up) to taxi rank in Bill Jeffrey Drive, Mosselbay (pick up & drop off) via Riversdale, River Sonderend, via Swellendam, Caledon, Grabouw, Somerset West then to Khayelitsha taxi rank, Cape Town (pick up & drop off) and return via the same route.
- 7.1.1.6. Grahamstown (Origin), Durban Metro (Destination) ecbrcwd424(31006E21004R10045871)From Uncedo Taxi Rank upper Raglan Rd up Raglan Rd then M2 via Peddie Taxi rank (drop off & pick up) via King William's Town Market Square taxi rank (drop off & pick up) via Komga via Butterworth, Grubb Street taxi rank (drop off & pick up) then via Idutywa then to Umtata, Eagle Str taxi rank (drop off & pick up) then to Qumba via Mount Frere, via Mount Ayliff via Kokstad, via Hardin Port Shepstone to Swintin Str taxi rank next to Walmer Hostel, Durban (drop off & pick up) and return via the same route.
- 1) AOECWDLB1073 2) S.E. SLEKU 6307065379086 56
- 3) 6210 KULATI STREET, KWAZAKHELE, PORT ELIZABETH, 6205 PORT ELIZABETH AND DISTRICTS TAXI ASSOCIATION
- 5) 1 x 11 (Seating)

 4) not available New OL
 6) PORT ELIZABETH AND DISTRICTS TAXI ASSOCIATION 801 CORNER HOUSE, MAIN STREET, PORT ELIZABETH,

Gazette Number: GGECWD235 (23 Oct 2015)

- 7.1.) Proposed List of Routes
- 7.1.1.) Minibus taxi-type service
- 7.1.1.1. KwaNoxolo (Nelson Mandela Rural) (Origin), Griffin Street Taxi Rank (Port Elizabeth) (Destination) ecbrcwd032(320079320AG900045309)From KwaNoxolo Township taxi rank into old Uitenhage Rd through Kleinskool, Main Rd, Missionvale into Uitenhage Rd into Commercial Rd, into Govan Mbeki Ave into Griffen Str taxi rank and return via Holland str onto Settlers Freeway into Commercial Rd into Uitenhage Rd, Main Rd, Missionvale, Kleinskool to KwaNoxolo taxi rank.
- 7.1.1.2. Njoli Square (Nelson Mandela Rural) (Origin), Griffin Street Taxi Rank (Port Elizabeth) (Destination) ecbrcwd021(3209UO320AG900045298)From Njoli Square, Kwazakhele along Njoli Rd into Ntshekisa Str into Commercial Rd,

Govan Mbeki Ave to Griffen Str Taxi Rank and return via Holland Str into Govan Mbeki Ave onto Settlers Freeway into Burman Road into Old Grahamstown Rd into Ferguson via Mendi Rd into Ngesi str into Ntshekisa Rd into Njoli Road to Njoli Square, Kwazakhele.

- 7.1.1.3. Griffin Street Taxi Rank (Port Elizabeth) (Origin), Mount Pleasant B(Urban) (Nelson Mandela Rural) (Destination) ecbrcwd044(320AG93209US00045347)From Griffen Str taxi rank, Holland Str into Govan Mbeki Ave onto Settlers freeway into Walmer Boulevard into 5th Ave into Villiers Rd into 6th Ave into Main Road (Walmer) into William Moffat Str into Harold Str (Charlo) into Walter Rd into Buffelsfontein Rd (Mount Pleasant) into Athlone Str into Cyrill Str taxi rank and return via High Str same route or Buffelsfontein, Walmer Boulevard, onto Settlers freeway, Strand Str to Griffen Str taxi rank.
- 7.1.1.4. XHAMA (Motherwell) (Origin), Griffin Street Taxi Rank (Port Elizabeth) (Destination) ecbrcwd040(3328W2320AG900045340)From Xhama Str taxi rank, NU12, Motherwell into Nkcembe str into Ngedle str into Addo rd onto N2 Freeway (Settlers) via Russell rd to Griffen str taxi rank and return via the same route.
- 7.1.1.5. GOVAN MBEKI (PE-Central) (Origin), UPE (Urban) (Nelson Mandela Rural) (Destination) -

ecbrcwd042(332AG83209UN00045342)From Griffen str taxi rank, Holland Str into Govan Mbeki Ave onto Settlers freeway into Humewood Dr into 2nd Ave into College Campus, into 3rd Ave into Erasmus dr into Admirelity Dr into University Drive and turn at UPE Entrance and return via the same route.

- 7.1.1.6. Griffin Street Taxi Rank (Port Elizabeth) (Origin), East London (Destination) ecbrcwd055(320AG931004U10045358)From Griffen Str taxi rank Holland Str into Govan Mbeki Avenue onto Settlers
 Freeway, N2 north via Colchester, via Grahamstown, via Beaufort Street taxi rank (drop off) via Peddie taxi rank (drop
 off) to Cathcart Str taxi rank, King William's Town (pick up & drop off) proceed onto N2 to Mdantsane, Qumza High Way
 taxi rank, East London (pick up & drop off) and return via the same route.
- 7.1.1.7. NJOLI (Kwazakhele) (Origin), Siwalala Taxi Rank (Destination) ecbrcwd057(332GEE30014I10045360)From Singlemen's Quarters taxi rank, Njoli Rd, Kwazakhele into Ntshekisa Str into Ferguson Rd into old Grahamstown rd onto N2 via Nanaga via Grahamstown via Peddie via King William's Town via Komga via Butterworth (drop off) via Idutywa (drop off), via Umtata Main rank, York rd (pick up & drop off) and return via the same route.
- 7.1.1.8. Griffin Street Taxi Rank (Port Elizabeth) (Origin), Humansdorp (Destination) ecbrcwd062(320AG931008810045366)From Griffin Str taxi rank Holland Str into Govan Mbeki Ave onto Settlers
 Freeway, onto N2 via R330 to Hankey Main Rd taxi rank (pick up & drop off) proceed R330 to Meerblock taxi rank,
 Jeffreys Bay (pick up & drop off) back onto R330 onto R102 to Humansdorp taxi rank (pick up & drop off) and return via
 R102 onto N2 to Griffen Str taxi rank, Port Elizabeth.
- 1) AOECWDLB1073 2) Nkosiinathi Albert Nojilana 68 6011255543085
- 23055 Moses Street, Soweto On Sea, Port Elizabeth, 6201 PORT ELIZABETH AND DISTRICTS TAXI ASSOCIATION
- 5) 1 x 15 (Seating)
- 4) not available New OL
 6) PORT ELIZABETH AND DISTRICTS TAXI ASSOCIATION
 704 CORNER HOLDS MAIN OTREST, DORT ELIZABETH
- Gazette Number: GGECWD235 (23 Oct 2015)
- 801 CORNER HOUSE, MAIN STREET, PORT ELIZABETH, 6001
- 7.1.) Proposed List of Routes
- 7.1.1.) Minibus taxi-type service
- 7.1.1.1. Griffin Street Taxi Rank (Port Elizabeth) (Origin), Humansdorp (Destination) ecbrcwd062(320AG931008810045366)From Griffin Str taxi rank Holland Str into Govan Mbeki Ave onto Settlers Freeway, onto N2 via R330 to Hankey Main Rd taxi rank (pick up & drop off) proceed R330 to Meerblock taxi rank, Jeffreys Bay (pick up & drop off) back onto R330 onto R102 to Humansdorp taxi rank (pick up & drop off) and return via R102 onto N2 to Griffen Str taxi rank, Port Elizabeth.
- 7.1.1.2. NJOLI (Kwazakhele) (Origin), Siwalala Taxi Rank (Destination) ecbrcwd057(332GEE30014I10045360)From Singlemen's Quarters taxi rank, Njoli Rd, Kwazakhele into Ntshekisa Str into Ferguson Rd into old Grahamstown rd onto N2 via Nanaga via Grahamstown via Peddie via King William's Town via Komga via Butterworth (drop off) via Idutywa (drop off), via Umtata Main rank, York rd (pick up & drop off) and return via the same route.
- 7.1.1.3. Griffin Street Taxi Rank (Port Elizabeth) (Origin), East London (Destination) ecbrcwd055(320AG931004U10045358)From Griffen Str taxi rank Holland Str into Govan Mbeki Avenue onto Settlers
 Freeway, N2 north via Colchester, via Grahamstown, via Beaufort Street taxi rank (drop off) via Peddie taxi rank (drop
 off) to Cathcart Str taxi rank, King William's Town (pick up & drop off) proceed onto N2 to Mdantsane, Qumza High Way
 taxi rank, East London (pick up & drop off) and return via the same route.
- 7.1.1.4. GOVAN MBEKI (PE-Central) (Origin), UPE (Urban) (Nelson Mandela Rural) (Destination) ecbrcwd042(332AG83209UN00045342)From Griffen str taxi rank, Holland Str into Govan Mbeki Ave onto Settlers freeway into Humewood Dr into 2nd Ave into College Campus, into 3rd Ave into Erasmus dr into Admirelity Dr into University Drive and turn at UPE Entrance and return via the same route.
- 7.1.1.5. NU6 Motherwell (Nelson Mandela Rural) (Origin), Griffin Street Taxi Rank (Port Elizabeth) (Destination) ecbrcwd038(3209UR320AG900045315)From NU6 taxi rank, Weza Str, Motherwell into Nzunga Str onto M17 into old Grahamstown Rd through Swartkops, onto N2 freeway through to Griffen Str taxi rank and return via M17 into Nzunga Str into Weza Str into Nyara str into Kaulela Str into Tyityaba Str into Nkcembe Str to Xhama str taxi rank, N12, Motherwell.
- 7.1.1.6. MKWENKWE (KwaDwesi) (Origin), Griffin Street Taxi Rank (Port Elizabeth) (Destination) ecbrcwd046(332EVB320AG900045349)From Mkwenkwe str taxi rank, Kwadwesi along Mkwenkwe str cross Uitenhage rd into Ralo str into Bethelsdorp rd into Uitenhage rd into Commercial rd into Govan Mbeki Ave into Griffen str taxi rank and return via the same route.
- 7.1.1.7. Njoli Square (Nelson Mandela Rural) (Origin), Griffin Street Taxi Rank (Port Elizabeth) (Destination) ecbrcwd021(3209UO320AG900045298)From Njoli Square, Kwazakhele along Njoli Rd into Ntshekisa Str into Commercial Rd, Govan Mbeki Ave to Griffen Str Taxi Rank and return via Holland Str into Govan Mbeki

Ave onto Settlers Freeway into Burman Road into Old Grahamstown Rd into Ferguson via Mendi Rd into Ngesi str into Ntshekisa Rd into Njoli Road to Njoli Square, Kwazakhele.

- 7.1.1.8. Veeplaas (Nelson Mandela Rural) (Origin), Griffin Street Taxi Rank (Port Elizabeth) (Destination) ecbrcwd030(32007X320AG900045308)From Crown taxi rank, Koyana Str, Veeplaas along Koyana Str into Ntshekisa str into Commercial Rd into Govan Mbeki Ave into Griffen Str taxi rank And return via the same route or via
 Settlers freeway into Commercial Rd into Uitenhage Rd into Spondo Str into Soweto Square into Mbane str into Koyana
 Str to Crown taxi rank, Koyana Str.
- 1) AOECWDLB1073 2) Nkosiinathi Albert Nojilana 69 6011255543085
- 23055 Moses Street, Soweto On Sea, Port Elizabeth, 6201 PORT ELIZABETH AND DISTRICTS TAXI ASSOCIATION

- 4) not available New OL
- 6) PORT ELIZABETH AND DISTRICTS TAXI ASSOCIATION 801 CORNER HOUSE, MAIN STREET, PORT ELIZABETH, 6001
- 5) 1 x 15 (Seating)
- Gazette Number: GGECWD235 (23 Oct 2015)

- 7.1.) Proposed List of Routes
- 7.1.1.) Minibus taxi-type service
- 7.1.1.1. Veeplaas (Nelson Mandela Rural) (Origin), Griffin Street Taxi Rank (Port Elizabeth) (Destination) ecbrcwd030(32007X320AG900045308)From Crown taxi rank, Koyana Str, Veeplaas along Koyana Str into Njoli Rd into Ntshekisa str into Commercial Rd into Govan Mbeki Ave into Griffen Str taxi rank And return via the same route or via Settlers freeway into Commercial Rd into Uitenhage Rd into Spondo Str into Soweto Square into Mbane str into Koyana Str to Crown taxi rank, Koyana Str.
- 7.1.1.2. Njoli Square (Nelson Mandela Rural) (Origin), Griffin Street Taxi Rank (Port Elizabeth) (Destination) ecbrcwd021(3209UO320AG900045298)From Njoli Square, Kwazakhele along Njoli Rd into Ntshekisa Str into Commercial Rd,
 Govan Mbeki Ave to Griffen Str Taxi Rank and return via Holland Str into Govan Mbeki
 Ave onto Settlers Freeway into Burman Road into Old Grahamstown Rd into Ferguson

via Mendi Rd into Ngesi str into Ntshekisa Rd into Njoli Road to Njoli Square, Kwazakhele.

- 7.1.1.3. MKWENKWE (KwaDwesi) (Origin), Griffin Street Taxi Rank (Port Elizabeth) (Destination) ecbrcwd046(332EVB320AG900045349)From Mkwenkwe str taxi rank, Kwadwesi along Mkwenkwe str cross Uitenhage rd into Ralo str into Bethelsdorp rd into Uitenhage rd into Commercial rd into Govan Mbeki Ave into Griffen str taxi rank and return via the same route.
- 7.1.1.4. NU6 Motherwell (Nelson Mandela Rural) (Origin), Griffin Street Taxi Rank (Port Elizabeth) (Destination) ecbrcwd038(3209UR320AG900045315)From NU6 taxi rank, Weza Str, Motherwell into Nzunga Str onto M17 into old Grahamstown Rd through Swartkops, onto N2 freeway through to Griffen Str taxi rank and return via M17 into Nzunga Str into Weza Str into Nyara str into Kaulela Str into Tyityaba Str into Nkcembe Str to Xhama str taxi rank, N12, Motherwell.
- 7.1.1.5. GOVAN MBEKI (PE-Central) (Origin), UPE (Urban) (Nelson Mandela Rural) (Destination) ecbrcwd042(332AG83209UN00045342)From Griffen str taxi rank, Holland Str into Govan Mbeki Ave onto Settlers freeway into Humewood Dr into 2nd Ave into College Campus, into 3rd Ave into Erasmus dr into Admirelity Dr into University Drive and turn at UPE Entrance and return via the same route.
- 7.1.1.6. Griffin Street Taxi Rank (Port Elizabeth) (Origin), East London (Destination) ecbrcwd055(320AG931004U10045358)From Griffen Str taxi rank Holland Str into Govan Mbeki Avenue onto Settlers
 Freeway, N2 north via Colchester, via Grahamstown, via Beaufort Street taxi rank (drop off) via Peddie taxi rank (drop
 off) to Cathcart Str taxi rank, King William's Town (pick up & drop off) proceed onto N2 to Mdantsane, Qumza High Way
 taxi rank, East London (pick up & drop off) and return via the same route.
- 7.1.1.7. NJOLI (Kwazakhele) (Origin), Siwalala Taxi Rank (Destination) ecbrcwd057(332GEE30014I10045360)From Singlemen's Quarters taxi rank, Njoli Rd, Kwazakhele into Ntshekisa Str into Ferguson Rd into old Grahamstown rd onto N2 via Nanaga via Grahamstown via Peddie via King William's Town via Komga via Butterworth (drop off) via Idutywa (drop off), via Umtata Main rank, York rd (pick up & drop off) and return via the same route.
- 7.1.1.8. Griffin Street Taxi Rank (Port Elizabeth) (Origin), Humansdorp (Destination) ecbrcwd062(320AG931008810045366)From Griffin Str taxi rank Holland Str into Govan Mbeki Ave onto Settlers Freeway, onto N2 via R330 to Hankey Main Rd taxi rank (pick up & drop off) proceed R330 to Meerblock taxi rank, Jeffreys Bay (pick up & drop off) back onto R330 onto R102 to Humansdorp taxi rank (pick up & drop off) and return via R102 onto N2 to Griffen Str taxi rank, Port Elizabeth.
- 1) AOECWDLB1073 2) MANTELLA TRADING 364
- 3) 44 MANGCAKA STREET, KWA MAGXAKI, PORT

2002/008676/23 ELIZABETH. 6205 84 4) not available New OL 5) 1 x 74 (Seating)

Gazette Number: GGECWD235 (23 Oct 2015) 6)

7.1.) Proposed List of Routes

7.1.1.) Charter service

7.1.1.1. Nelson Mandela Metropolitan area (Origin), Nelson Mandela Metropolitan area (Destination) -ECBRCWDCHART001(3100P03100P000128167)FROM POINTS SITUATED WITHIN THE NELSON MANDELA METROPOLITAN AREA OF PORT ELIZABETH TO POINTS SITUATED WITHIN THE REPUBLIC OF SOUTH AFRICA AND RETURN.

1) AOECWDLB1073 2) MANTELLA TRADING 364 2002/008676/23

4) not available New OL

3) 44 MANGCAKA STREET, KWA MAGXAKI, PORT ELIZABETH, 6205

5) 1 x 15 (Seating)

Gazette Number: GGECWD235 (23 Oct 2015)

7.1.) Proposed List of Routes

7.1.1.) Charter service

7.1.1.1. Nelson Mandela Metropolitan area (Origin), Nelson Mandela Metropolitan area (Destination) -ECBRCWDCHART001(3100P03100P000128167)FROM POINTS SITUATED WITHIN THE NELSON MANDELA METROPOLITAN AREA OF PORT ELIZABETH TO POINTS SITUATED WITHIN THE REPUBLIC OF SOUTH AFRICA AND RETURN

1) AOECWDLB1073 2) MANTELLA TRADING 364 2002/008676/23 87

New OL 4) not available 6)

3) 44 MANGCAKA STREET, KWA MAGXAKI, PORT

ELIZABETH, 6205 5) 1 x 15 (Seating)

Gazette Number: GGECWD235 (23 Oct 2015)

7.1.) Proposed List of Routes

7.1.1.) Charter service

7.1.1.1. Nelson Mandela Metropolitan area (Origin), Nelson Mandela Metropolitan area (Destination) -ECBRCWDCHART001(3100P03100P000128167)FROM POINTS SITUATED WITHIN THE NELSON MANDELA METROPOLITAN AREA OF PORT ELIZABETH TO POINTS SITUATED WITHIN THE REPUBLIC OF SOUTH AFRICA AND RETURN.

1) AOECWDLB1073 2) MANTELLA TRADING 364

2002/008676/23 89

4) not available New OL

6)

3) 44 MANGCAKA STREET, KWA MAGXAKI, PORT

ELIZABETH, 6205

5) 1 x 15 (Seating)

Gazette Number: GGECWD235 (23 Oct 2015)

7.1.) Proposed List of Routes

7.1.1.) Charter service

7.1.1.1. Nelson Mandela Metropolitan area (Origin), Nelson Mandela Metropolitan area (Destination) -ECBRCWDCHART001(3100P03100P000128167)FROM POINTS SITUATED WITHIN THE NELSON MANDELA METROPOLITAN AREA OF PORT ELIZABETH TO POINTS SITUATED WITHIN THE REPUBLIC OF SOUTH AFRICA AND RETURN.

1) AOECWDLB1074 2) M.O. Makaula 6910135781080 45

3) 114 Nashu Street, Nu 7 Motherwell, Port Elizabeth, 6211 PORT ELIZABETH AND DISTRICTS TAXI **ASSOCIATION**

4) not available New OL 5) 1 x 15 (Seating)

6) PORT ELIZABETH AND DISTRICTS TAXI ASSOCIATION 801 CORNER HOUSE, MAIN STREET, PORT ELIZABETH, 6001

Gazette Number: GGECWD235 (23 Oct 2015)

7.1.) Proposed List of Routes 7.1.1.) Minibus taxi-type service

- 7.1.1.1. Njoli Square (Nelson Mandela Rural) (Origin), Griffin Street Taxi Rank (Port Elizabeth) (Destination) ecbrcwd021(3209UO320AG900045298)From Njoli Square, Kwazakhele along Njoli Rd into Ntshekisa Str into Commercial Rd.
 - Govan Mbeki Ave to Griffen Str Taxi Rank and return via Holland Str into Govan Mbeki Ave onto Settlers Freeway into Burman Road into Old Grahamstown Rd into Ferguson via Mendi Rd into Ngesi str into Ntshekisa Rd into Njoli Road to Njoli Square, Kwazakhele.
- 7.1.1.2. KwaNoxolo (Nelson Mandela Rural) (Origin), Griffin Street Taxi Rank (Port Elizabeth) (Destination) ecbrcwd032(320079320AG900045309)From KwaNoxolo Township taxi rank into old Uitenhage Rd through Kleinskool, Main Rd, Missionvale into Uitenhage Rd into Commercial Rd, into Govan Mbeki Ave into Griffen Str taxi rank and return via Holland str onto Settlers Freeway into Commercial Rd into Uitenhage Rd, Main Rd, Missionvale, Kleinskool to KwaNoxolo taxi rank.
- 7.1.1.3. NJOLI (Kwazakhele) (Origin), Siwalala Taxi Rank (Destination) ecbrcwd057(332GEE30014I10045360)From Singlemen's Quarters taxi rank, Njoli Rd, Kwazakhele into Ntshekisa Str into Ferguson Rd into old Grahamstown rd onto N2 via Nanaga via Grahamstown via Peddie via King William's Town via Komga via Butterworth (drop off) via Idutywa (drop off), via Umtata Main rank, York rd (pick up & drop off) and return via the same route.
- 7.1.1.4. Griffin Street Taxi Rank (Port Elizabeth) (Origin), East London (Destination) ecbrcwd055(320AG931004U10045358)From Griffen Str taxi rank Holland Str into Govan Mbeki Avenue onto Settlers
 Freeway, N2 north via Colchester, via Grahamstown, via Beaufort Street taxi rank (drop off) via Peddie taxi rank (drop
 off) to Cathcart Str taxi rank, King William's Town (pick up & drop off) proceed onto N2 to Mdantsane, Qumza High Way
 taxi rank, East London (pick up & drop off) and return via the same route.
- 7.1.1.5. GOVAN MBEKI (PE-Central) (Origin), UPE (Urban) (Nelson Mandela Rural) (Destination) ecbrcwd042(332AG83209UN00045342)From Griffen str taxi rank, Holland Str into Govan Mbeki Ave onto Settlers freeway into Humewood Dr into 2nd Ave into College Campus, into 3rd Ave into Erasmus dr into Admirelity Dr into University Drive and turn at UPE Entrance and return via the same route.
- 7.1.1.6. XHAMA (Motherwell) (Origin), Griffin Street Taxi Rank (Port Elizabeth) (Destination) ecbrcwd040(3328W2320AG900045340)From Xhama Str taxi rank, NU12, Motherwell into Nkcembe str into Ngedle str into Addo rd onto N2 Freeway (Settlers) via Russell rd to Griffen str taxi rank and return via the same route.
- 7.1.1.7. Griffin Street Taxi Rank (Port Elizabeth) (Origin), Mount Pleasant B(Urban) (Nelson Mandela Rural) (Destination) ecbrcwd044(320AG93209US00045347)From Griffen Str taxi rank, Holland Str into Govan Mbeki Ave onto Settlers freeway into Walmer Boulevard into 5th Ave into Villiers Rd into 6th Ave into Main Road (Walmer) into William Moffat Str into Harold Str (Charlo) into Walter Rd into Buffelsfontein Rd (Mount Pleasant) into Athlone Str into Cyrill Str taxi rank and return via High Str same route or Buffelsfontein, Walmer Boulevard, onto Settlers freeway, Strand Str to Griffen Str taxi rank
- 7.1.1.8. Griffin Street Taxi Rank (Port Elizabeth) (Origin), Humansdorp (Destination) ecbrcwd062(320AG931008810045366)From Griffin Str taxi rank Holland Str into Govan Mbeki Ave onto Settlers
 Freeway, onto N2 via R330 to Hankey Main Rd taxi rank (pick up & drop off) proceed R330 to Meerblock taxi rank,
 Jeffreys Bay (pick up & drop off) back onto R330 onto R102 to Humansdorp taxi rank (pick up & drop off) and return via
 R102 onto N2 to Griffen Str taxi rank, Port Elizabeth.
- 1) AOECWDLB1074 2) Khayalakhe Nkosiphendule Ngcingwane3) 60 MBOBELA STREET, ZWIDE, PORT ELIZABETH, 79 8901185808087 6201

4) not available New OL 5) 1 x 14 (Seating)

6) Gazette Number: GGECWD235 (23 Oct 2015)

- 7.1.) Proposed List of Routes
- 7.1.1.) Charter service
- 7.1.1.1. Nelson Mandela Metropolitan area (Origin), Nelson Mandela Metropolitan area (Destination) -ECBRCWDCHART001(3100P03100P000128167)FROM POINTS SITUATED WITHIN THE NELSON MANDELA METROPOLITAN AREA OF PORT ELIZABETH TO POINTS SITUATED WITHIN THE REPUBLIC OF SOUTH AFRICA AND RETURN.
- 1) AOECWDLB1075 2) KHOLEKA, HAZEL HINA 6511210513083) 128 MCELU STREET, NU 8 MOTHERWELL, PORT 06 ELIZABETH, 6211 PORT ELIZABETH UNCEDO SERVICE TAXI ASSOCIATION
- 4) not available New OL 5) 1 x 15 (Seating)
- 6) PORT ELIZABETH UNCEDO SERVICE TAXI ASSOCIATION Gazette Number: GGECWD235 (23 Oct 2015) P.O. Box 145, Main street, Port Elizabeth, 6001

- 7.1.) Proposed List of Routes
- 7.1.1.) Minibus taxi-type service
- 7.1.1.1. Njoli Square (Nelson Mandela Rural) (Origin), Durban Metro (Destination) ecbrcwd441(3209UO21004R10045896)From Njoli taxi rank, Kwazakhele down Daku Rd then onto the M17 into Addo Rd onto the N2 via Grahamstown, Raglan Str taxi rank (drop off & pick up) via Peddie taxi rank (drop off & pick up) via King William's Town, Market Square taxi rank (drop off & pick up) via Komga via Butterworth, Grubb Str taxi rank (drop off & pick up) then via Idutywa, via Umtata, Eagle Str taxi rank (drop off & pick up) via Qumba, via Mount Frere, via Mount Ayliff, via Kokstad, via Hardin, via Port Shepstone, proceed to the Swintin Str taxi rank next to the Walmer Hostel, Durban (drop off & pick up) and return via the same route.
- 7.1.1.2. Port Elizabeth (Origin), Port Elizabeth (Destination) ecbrcwd435(3100NP3100NP00045884)From Ngonyama taxi rank, Motherwell into Ngonyama Rd into Maku Rd into Addo Rd onto the N2 turn left to Kempston Rd off ramp up CJ Langenhoven Rd turn left to Greenacres Shopping Complex taxi rank and return via the same Route
- 7.1.1.3. Port Elizabeth (Origin), Port Elizabeth (Destination) ecbrcwd434(3100NP3100NP00045883)From Ngonyama taxi rank, Motherwell into Ngonyama Rd into Maku Rd into Addo Rd onto the N2 turn left to city off ramp M4 turn left to Humewood then into University Rd proceed to UPE Entrance, Summerstrand (drop off only) and return via the same route.
- 7.1.1.4. Njoli Square (Nelson Mandela Rural) (Origin), Khayelitsha (Khayelitsha) (Destination) ecbrcwd443(3209UO4200P910045899)From Njoli taxi rank, Kwazakhele alond Daku Rd, into Struandale Rd, into Ntshekisa Rd, into Uitenhage Rd onto the N2, via Humansdorp, via Plettenberg Bay, Skosana taxi rank, (drop off & pick up) via Knysna, Nelson Str taxi rank (drop off & pick up) via George, Cradock Str taxi rank (drop off & pick up) via Mosselbay, Bill Jeffrey Dr taxi rank (drop off & pick up) via Riversdale, via Riviersonderend, via Swellendam, via Caledon, via Grabouw via Somerset West proceed to the Khayelitsha taxi rank, Cape Town (drop off & pick up) and return via the same route.
- 7.1.1.5. Njoli Square (Nelson Mandela Rural) (Origin), Johannesburg Other (Johannesburg South) (Destination) ecbrcwd444(3209UO12059J10045901)From Njoli taxi rank, Kwazakhele down Daku Rd then onto the M17 into Addo Rd onto the N2 Freeway, then onto the R67 via Whittlesea taxi rank (drop off & pick up) via Queenstown, turn onto the N6 via Aliwal North, via Rouxville, via Smithfield, via Reddersburg, via Bloemfontein, via Kroonstad, via Ventersburg then proceed to the Park Station taxi rank, Johannesburg (drop off & pick up) and return via Colesburg, onto the N9, via Noupoort, via Middelburg, via Cradock then onto the N10 via Cookhouse, via Paterson, onto the N2, into Addo Rd, onto M17 then into Daku Rd to Njoli taxi rank, Kwazakhele, Port Elizabeth.
- 7.1.1.6. Port Elizabeth (Origin), Port Elizabeth (Destination) ecbrcwd433(3100NP3100NP00045881)From Ngonyama taxi rank, Motherwell into Ngonyama Rd into Maku Rd into Addo Rd onto the N2 turn left to Kempston Rd off ramp up CJ Langenhoven Rd into Cape Rd into William Moffett Rd into Buffelsfontein Rd proceed till end of the Road at the Chinese Shop (Mount Pleasant) and return via the same route.
- 7.1.1.7. Port Elizabeth (Origin), Uitenhage (Destination) ecbrcwd429(3100NP3100L900045876)From Njoli Square taxi rank, Kwazakhele up Daku Rd, into Struandale Rd into Spondo Str into Uitenhage Rd via Despatch then join Algoa Rd turn into Drostdy Str into Constitution Rd taxi rank, Uitenhage and return via Kwamagxaki Ralo Str then Koyana Str into Njoli Rd to Njoli Square taxi rank.
- 7.1.1.8. Port Elizabeth (Origin), Port Elizabeth (Destination) ecbrcwd428(3100NP3100NP00045875)From NU2 taxi rank, Motherwell turn into Ngonyama Rd, then into Maku Rd into Addo Rd into NU2, turn left to city off ramp M4 to Sidon Str into Darling Str into Govan Mbeki Ave, turn into Cawood Str, North End and return via the same route.
- 7.1.1.9. Njoli Square (Nelson Mandela Rural) (Origin), Umtata (Destination) ecbrcwd448(3209UO3100L110045905)From Njoli taxi rank, Kwazakhele down Daku Rd then onto the M17 into Addo Rd onto the N2 via Grahamstown, Raglan Str taxi rank (drop off & pick up) via Peddie taxi rank (drop off & pick up) via King William's Town, Market Square taxi rank (drop off & pick up) via Komga via Butterworth, Grubb Str taxi rank (drop off & pick up) then via Idutywa to Eagle Str taxi rank, Umtata (drop off & pick up) and return via the same route.
- 1) AOECWDLB1075 2) William Tshidiso Tsaoane 7001016169089 302 LANSDOWN STREET, CLARKSON, HUMANSDORP, 6302 Humansdorp Taxi Association 11 5) 1 x 13 (Seating)
- 4) not available New OI
- 6) Humansdorp Taxi Association P.O Box 1359, Humansdorp, Gazette Number: GGECWD235 (23 Oct 2015) Humansdorp, 6300
- 7.1.) Proposed List of Routes
- 7.1.1.) Minibus taxi-type service
- 7.1.1.1. Clarkson (Kareedouw) (Origin), Griffin Street Taxi Rank (Port Elizabeth) (Destination) ecbrcwd163(320AGL320AG910045540)From Clarkson taxi rank via Humansdorp taxi rank (pick up & drop off) via Jeffreys Bay taxi rank (pick up & drop off) onto the N2 to Port Elizabeth with stops at Cleary Park taxi rank (pick up & drop off), Livingstone Hospital (pick up & drop off), Mercantile Hospital (pick up & drop off) to Griffen Str taxi rank (pick up &

- drop off) and return via the same route.
- 7.1.1.2. Clarkson (Kareedouw) (Origin), Mosselbay (Destination) ecbrcwd164(320AGL4100EE10045541)From Clarkson taxi rank onto R102 via Witelsbos shelters (pick up & drop off) onto n2 via Stormsriver Hotel (pick up & drop off) via Kwanokuthula taxi rank, Plettenberg Bay (drop off) via Thembalethu taxi rank, George (drop off) to Kwanonqaba taxi rank, Mossel Bay (drop off) and return via the same route.
- 7.1.1.3. Clarkson (Kareedouw) (Origin), Patensie (Destination) ecbrcwd165(320AGL3100GK10045542)From Clarkson taxi rank onto the R102 via Humansdorp taxi rank (pick up & drop off) onto the R331 via Hankey taxi rank (pick up & drop off) proceed to Patensie taxi rank (pick up & drop off) and return via the same route.
- 7.1.1.4. Clarkson (Kareedouw) (Origin), Jeffrey's Bay (Destination) ecbrcwd166(320AGL31008Y10045543)From Clarkson taxi rank onto the R102 via Humansdorp taxi rank (pick up & drop off) to Jeffreys Bay taxi rank (pick up & drop off) and return via the same route.
- 7.1.1.5. Clarkson (Kareedouw) (Origin), Humansdorp (Destination) ecbrcwd162(320AGL31008810045539)From Clarkson taxi rank via the R102 to Humansdorp taxi rank (pick up & drop off) and return via the same route.
- 7.1.1.6. Clarkson (Kareedouw) (Origin), Oudtshoorn (Destination) ecbrcwd167(320AGL4100GA10045544)From Clarkson taxi rank onto the R102 onto R402 via Kareedou onto R62 via Joubertina via Avontuur onto R29 proceed to Unieplein taxi rank, Oudtshoorn (pick up & drop off) and return via the same route.
- 7.1.1.7. Clarkson (Kareedouw) (Origin), Keiskammahoek (Amahlati Rural) (Destination) ecbrcwd168(320AGL3203WN10045545)From Clarkson taxi rank onto the R102 via Humansdorp taxi rank (pick up & drop off) via Jeffreys Bay taxi rank (pick up & drop off) onto N2 via Port Elizabeth via Grahamstown via King Williams town onto R352 proceed to Keiskammahoek (pick up & drop off) and return via the same route.
- 1) AOECWDLB1075 2) William Tshidiso Tsaoane 7001016169089 302 LANSDOWN STREET, CLARKSON, 13 HUMANSDORP, 6302 Humansdorp Taxi Association

5) 1 x 13 (Seating)

- 4) not available New OL
- 6) Humansdorp Taxi Association P.O Box 1359, Humansdorp, Gazette Number: GGECWD235 (23 Oct 2015) Humansdorp, 6300
- 7.1.) Proposed List of Routes
- 7.1.1.) Minibus taxi-type service
- 7.1.1.1. Clarkson (Kareedouw) (Origin), Keiskammahoek (Amahlati Rural) (Destination) ecbrcwd168(320AGL3203WN10045545)From Clarkson taxi rank onto the R102 via Humansdorp taxi rank (pick up & drop off) via Jeffreys Bay taxi rank (pick up & drop off) onto N2 via Port Elizabeth via Grahamstown via King Williams town onto R352 proceed to Keiskammahoek (pick up & drop off) and return via the same route.
- 7.1.1.2. Clarkson (Kareedouw) (Origin), Humansdorp (Destination) ecbrcwd162(320AGL31008810045539)From Clarkson taxi rank via the R102 to Humansdorp taxi rank (pick up & drop off) and return via the same route.
- 7.1.1.3. Clarkson (Kareedouw) (Origin), Griffin Street Taxi Rank (Port Elizabeth) (Destination) ecbrcwd163(320AGL320AG910045540)From Clarkson taxi rank via Humansdorp taxi rank (pick up & drop off) via Jeffreys Bay taxi rank (pick up & drop off) onto the N2 to Port Elizabeth with stops at Cleary Park taxi rank (pick up & drop off), Livingstone Hospital (pick up & drop off), Mercantile Hospital (pick up & drop off) to Griffen Str taxi rank (pick up & drop off) and return via the same route.
- 7.1.1.4. Clarkson (Kareedouw) (Origin), Jeffrey's Bay (Destination) ecbrcwd166(320AGL31008Y10045543)From Clarkson taxi rank onto the R102 via Humansdorp taxi rank (pick up & drop off) to Jeffreys Bay taxi rank (pick up & drop off) and return via the same route.
- 7.1.1.5. Clarkson (Kareedouw) (Origin), Oudtshoorn (Destination) ecbrcwd167(320AGL4100GA10045544)From Clarkson taxi rank onto the R102 onto R402 via Kareedou onto R62 via Joubertina via Avontuur onto R29 proceed to Unieplein taxi rank, Oudtshoorn (pick up & drop off) and return via the same route.
- 7.1.1.6. Clarkson (Kareedouw) (Origin), Mosselbay (Destination) ecbrcwd164(320AGL4100EE10045541)From Clarkson taxi rank onto R102 via Witelsbos shelters (pick up & drop off) onto n2 via Stormsriver Hotel (pick up & drop off) via Kwanokuthula taxi rank, Plettenberg Bay (drop off) via Thembalethu taxi rank, George (drop off) to Kwanonqaba taxi rank, Mossel Bay (drop off) and return via the same route.
- 7.1.1.7. Clarkson (Kareedouw) (Origin), Patensie (Destination) ecbrcwd165(320AGL3100GK10045542)From Clarkson taxi rank onto the R102 via Humansdorp taxi rank (pick up & drop off) onto the R331 via Hankey taxi rank (pick up & drop off) proceed to Patensie taxi rank (pick up & drop off) and return via the same route.

- 1) AOECWDLB1075 2) EM MABELE 8006245927081
- 3) 3148 NGQUWE STREET, HANKEY, HANKEY, 6330 Humansdorp Taxi Association

4) not available New OL

- 5) 1 x 6 (Seating)
- 6) Humansdorp Taxi Association P.O Box 1359, Humansdorp, Humansdorp, 6300
- Gazette Number: GGECWD235 (23 Oct 2015)

- 7.1.) Proposed List of Routes
- 7.1.1.) Minibus taxi-type service
- 7.1.1.1. Hankey (Origin), Patensie (Destination) ecbrcwd117(3100743100GK00045486)From Hankey taxi rank onto R331 to Patensie taxi rank and return via the same route.
- 7.1.1.2. Hankey (Origin), Griffin Street Taxi Rank (Port Elizabeth) (Destination) ecbrcwd118(310074320AG910045487)From Hankey taxi rank onto R330 via Humansdorp taxi rank (pick up & drop off) onto R102 to Friendly Grocer taxi rank, Jeffreys Bay (pick up & drop off) via Thornhill station (pick up & drop off) onto N2 to Port Elizabeth via Stanford Rd, stop at Cleary Park taxi rank (pick up & drop off), Livingstone Hospital (pick up & drop off), Mercantile Hospital (pick up & drop off) to Griffen Str taxi rank (pick up & drop off)and return via the same route.
- 7.1.1.3. Humansdorp (Origin), Griffin Street Taxi Rank (Port Elizabeth) (Destination) ecbrcwd119(310088320AG910045489)From Hankey taxi rank onto R331 via Loerie onto R102 via Thornhill station (pick up & drop off) onto N2 to Port Elizabeth via Stanford Rd, stop at Cleary Park taxi rank (pick up & drop off), Livingstone Hospital (pick up & drop off), Mercantile Hospital (pick up & drop off) to Griffen Str taxi rank (pick up & drop off) and return via the same route.
- 7.1.1.4. Hankey (Origin), Uitenhage (Destination) ecbrcwd120(3100743100L910045490)From Hankey taxi rank onto R331 via Loerie onto N2 onto R334 to Durban Rd taxi rank, Uitenhage (pick up & drop off) and return via the same route.
- 7.1.1.5. Hankey (Origin), Mosselbay (Destination) ecbrcwd121(3100744100EE10045491)From Hankey taxi rank onto R330 via Humansdorp taxi rank (pick up & drop off) onto R102 via Clarkson shelters (pick up & drop off) onto N2 via Stormsriver Post Office (drop off & pick up), via Kwanokuthula taxi rank, Plettenberg Bay (drop off) via Thembalethu taxi rank, George (drop off) to Kwanonqaba taxi rank, Mossel Bay (drop off) and return via the same route.
- 7.1.1.6. Hankey (Origin), Aberdeen (Destination) ecbrcwd122(31007431000110045492)From Hankey taxi rank onto R331 via Loerie onto N2 onto R334 via Durban Rd taxi rank, Uitenhage (drop off & drop off) onto R75 via Glenconnor (pick up & drop off) via Steytlerville (pick up & drop off) via R338 to Aberdeen taxi rank (pick up & drop off) and return via the same route.
- 7.1.1.7. Hankey (Origin), Pietersburg (Destination) ecbrcwd123(3100745100H410045494)From Hankey taxi rank onto the R331 onto the N2 via Port Elizabeth via Grahamstown via Fort Beaufort onto N5 via Queenstown via, Aliwal North (pick up & drop off) via Bloemfontein onto N1 via Kroonstad via, Pretoria (pick up & drop off) proceed to Moria taxi rank, Pietersburg (pick up & drop off) and return via the same route.
- 7.1.1.8. Hankey (Origin), Port Shepstone (Destination) ecbrcwd124(3100742100HE10045496)From Hankey taxi rank onto the R331 onto the N2 via Port Elizabeth via Grahamstown via Bisho via Butterworth via Umtata via Mount Frere via Bizana to Sgodini taxi rank, Port Shepstone (pick up & drop off) and return via the same route.
- 7.1.1.9. Hankey (Origin), Middelburg EC (Destination) ecbrcwd125(3100743100DM10045497)From Hankey taxi rank onto the R331 via Humansdorp onto the R102 onto R62 via Kareedouw via Misgund via Uniondale onto N9 via Aberdeen via Graaff-Reinet to Thembalethu taxi rank, Middleburg (pick up & drop off) and return via the same route.
- 7.1.1.1 Hankey (Origin), Noupoort (Destination) ecbrcwd126(3100749100FO10045498)From Hankey taxi rank onto the R331 onto the N2 via Port Elizabeth onto R32 via Cookhouse onto N10 via Cradock via Middleburg proceed to Silvertown taxi rank, Noupoort (pick up & drop off) and return via the same route.
- 7.1.1.1 Hankey (Origin), Oudtshoorn (Destination) ecbrcwd127(3100744100GA10045499)From Hankey taxi rank onto the R331 via Humansdorp onto the R102 onto R62 via Kareedouw via Joubertina via Avontuur onto R29 to Unieplein taxi rank, Oudtshoorn (pick up & drop off) and return via the same route.
- 1) AOECWDLB1075 2) Assane Fall 6805106390087
- 3) 4 PERKIN PLACE, PERKINSTREET NORTH END, PORT ELIZABETH, 6001 PORT ELIZABETH AND DISTRICTS TAXI ASSOCIATION

4) not available New OL

- 5) 1 x 15 (Seating)
- 6) PORT ELIZABETH AND DISTRICTS TAXI ASSOCIATION 801 CORNER HOUSE, MAIN STREET, PORT ELIZABETH, 6001

Gazette Number: GGECWD235 (23 Oct 2015)

7.1.) Proposed List of Routes

- 7.1.1.) Minibus taxi-type service
- 7.1.1.1. Griffin Street Taxi Rank (Port Elizabeth) (Origin), Humansdorp (Destination) ecbrcwd062(320AG931008810045366)From Griffin Str taxi rank Holland Str into Govan Mbeki Ave onto Settlers Freeway, onto N2 via R330 to Hankey Main Rd taxi rank (pick up & drop off) proceed R330 to Meerblock taxi rank, Jeffreys Bay (pick up & drop off) back onto R330 onto R102 to Humansdorp taxi rank (pick up & drop off) and return via R102 onto N2 to Griffen Str taxi rank, Port Elizabeth.
- 7.1.1.2. KwaNoxolo (Nelson Mandela Rural) (Origin), Griffin Street Taxi Rank (Port Elizabeth) (Destination) ecbrcwd032(320079320AG900045309)From KwaNoxolo Township taxi rank into old Uitenhage Rd through Kleinskool, Main Rd, Missionvale into Uitenhage Rd into Commercial Rd, into Govan Mbeki Ave into Griffen Str taxi rank and return via Holland str onto Settlers Freeway into Commercial Rd into Uitenhage Rd, Main Rd, Missionvale, Kleinskool to KwaNoxolo taxi rank.
- 7.1.1.3. Njoli Square (Nelson Mandela Rural) (Origin), Griffin Street Taxi Rank (Port Elizabeth) (Destination) ecbrcwd021(3209UO320AG900045298)From Njoli Square, Kwazakhele along Njoli Rd into Ntshekisa Str into Commercial Rd, Govan Mbeki Ave to Griffen Str Taxi Rank and return via Holland Str into Govan Mbeki

Govan Mbeki Ave to Griffen Str Taxi Rank and return via Holland Str into Govan Mbeki Ave onto Settlers Freeway into Burman Road into Old Grahamstown Rd into Ferguson via Mendi Rd into Ngesi str into Ntshekisa Rd into Njoli Road to Njoli Square, Kwazakhele.

- 7.1.1.4. Griffin Street Taxi Rank (Port Elizabeth) (Origin), Mount Pleasant B(Urban) (Nelson Mandela Rural) (Destination) ecbrcwd044(320AG93209US00045347)From Griffen Str taxi rank, Holland Str into Govan Mbeki Ave onto Settlers freeway into Walmer Boulevard into 5th Ave into Villiers Rd into 6th Ave into Main Road (Walmer) into William Moffat Str into Harold Str (Charlo) into Walter Rd into Buffelsfontein Rd (Mount Pleasant) into Athlone Str into Cyrill Str taxi rank and return via High Str same route or Buffelsfontein, Walmer Boulevard, onto Settlers freeway, Strand Str to Griffen Str taxi rank.
- 7.1.1.5. XHAMA (Motherwell) (Origin), Griffin Street Taxi Rank (Port Elizabeth) (Destination) ecbrcwd040(3328W2320AG900045340)From Xhama Str taxi rank, NU12, Motherwell into Nkcembe str into Ngedle str into Addo rd onto N2 Freeway (Settlers) via Russell rd to Griffen str taxi rank and return via the same route.
- 7.1.1.6. GOVAN MBEKI (PE-Central) (Origin), UPE (Urban) (Nelson Mandela Rural) (Destination) ecbrcwd042(332AG83209UN00045342)From Griffen str taxi rank, Holland Str into Govan Mbeki Ave onto Settlers freeway into Humewood Dr into 2nd Ave into College Campus, into 3rd Ave into Erasmus dr into Admirelity Dr into University Drive and turn at UPE Entrance and return via the same route.
- 7.1.1.7. Griffin Street Taxi Rank (Port Elizabeth) (Origin), East London (Destination) ecbrcwd055(320AG931004U10045358)From Griffen Str taxi rank Holland Str into Govan Mbeki Avenue onto Settlers Freeway, N2 north via Colchester, via Grahamstown, via Beaufort Street taxi rank (drop off) via Peddie taxi rank (drop off) to Cathcart Str taxi rank, King William's Town (pick up & drop off) proceed onto N2 to Mdantsane, Qumza High Way taxi rank, East London (pick up & drop off) and return via the same route.
- 7.1.1.8. NJOLI (Kwazakhele) (Origin), Siwalala Taxi Rank (Destination) ecbrcwd057(332GEE30014I10045360)From Singlemen's Quarters taxi rank, Njoli Rd, Kwazakhele into Ntshekisa Str into Ferguson Rd into old Grahamstown rd onto N2 via Nanaga via Grahamstown via Peddie via King William's Town via Komga via Butterworth (drop off) via Idutywa (drop off), via Umtata Main rank, York rd (pick up & drop off) and return via the same route.
- 1) AOECWDLB1075 2) M.N Maneli 6410215749081
- 35 Chief Albert Luthuli, Khayamnandi Location, DESPATCH, 6220 Uitenhage and District Taxi Association

- 4) not available New OL
- 6) Uitenhage and District Taxi Association PO Box 1330, Uitenhage , Uitenhage , 6230
- 5) 1 x 9 (Seating)

Gazette Number: GGECWD235 (23 Oct 2015)

- 7.1.) Proposed List of Routes
- 7.1.1.) Minibus taxi-type service
- 7.1.1.1. Uitenhage (Origin), Graaff-Reinet (Destination) ecbrcwd384(3100L931006B10045822)From Durban Str Taxi Rank, Uitenhage into Durban Str into Market Str into Caledon Str into Church Str join Graaff-Reinet Rd onto the R75 via Bricks Field str, Jansenville (pick up & drop off) to Goedhals Square, Graaff-Reinet (pick up & drop off) and return via the same route.
- 7.1.1.2. Uitenhage (Origin), Uitenhage (Destination) ecbrcwd375(3100L93100L900045813)a) From Durban Str Taxi Rank into Durban Str into Magennis Str into MelBrookes Ave cross the bridge into Matanzima Rd into Ponana Tini Rd into Zinto Str cross Pityana Str into Mondile Rd, join Ponana Tini Rd again and return via the same route.
 - b) From Durban Str Taxi Rank into Durban Str into Magennis Str into MelBrookes Ave cross the bridge into Matanzima Rd into Ponana Tini Rd into Mondile rd into Pilani Ntsiko Rd into Ngeyakhe Str into 1st Ave into Pilani Ntsiko

.. . 58 Rd into Lawrence Vingi Rd into Ponana Tini Rd and return via the same route.

- c) From Durban Str Taxi Rank into Durban Str into Magennis Str into MelBrookes Ave cross the bridge into Matanzima Rd into Ponana Tini Rd into Mbengo Rd into Pilani Ntsiko Rd into Lawrence Vinqi into Ponana Tini Rd and return via the same route.
- d) From Durban Str Taxi Rank into Durban Str into Magennis Str into MelBrooks Ave cross the bridge into Matanzima Rd into Ponana Tini Rd into Mondile str into Makapa Str into Dlala Str into Ponana Tini Rd and return via the same route

or

From Makapa Str into Nyanda Str into Nxarane Str cross Pityana Str into Ponana Tini Rd and return to Durban Str Taxi

- 7.1.1.3. Uitenhage (Origin), Uitenhage (Destination) ecbrcwd376(3100L93100L900045814)a) From Durban Str Taxi Rank into Durban Str into Magennis Rd into MelBrooks Rd into Matanzima Rd into Kama Str into Ngangelizwe into Ndlambe into Potao Str into Tshiwo Str into Phalo Str into Hlungulu into Hintsa into Phalo Str into Matanzima Rd into Nkulu Str into Siwasa Str into Siwani into Tyhulu Str into Rayi Str into Relu Str joining Bucwa Str into Kwinana Str into Lindani Cresc then into Mabandla Square and return via the same route.
 - b) From Durban Str Taxi Rank into Durban Str into Magennis Rd into Melbrooks Rd into Matanzima Rd into Mabandla Rd into Bantom Str cross Bucwa Str then cross Nkohli Str then cross Zolile Nogcazi Str down into Bantom to the end of Tyok's ville, then into Helen Joseph into Philemon Kona into Fundam into Bucwa into Kwinana into Lindani Cresc into Mabandla Square and return via the same route.
- 7.1.1.4. Uitenhage (Origin), Kirkwood (Destination) ecbrcwd377(3100L931009Q10045815)From Durban Str Taxi Rank, Uitenhage into lower Drostdy join Caledon into Church Str then Graaff-Reinet Rd, turn onto R75 to Moses Mabida taxi rank, Kirkwood (pick up & drop off) and return via the same route.

 Or alternatively via Addo taxi rank.
- 7.1.1.5. Uitenhage (Origin), Port Elizabeth (Destination) ecbrcwd378(3100L93100NP00045816)From Durban Str Taxi Rank, Uitenhage into Durban Str into Algoa Rd via Despatch join R75 then into Uitenhage Road via Kwamagxaki and Kwadwesi then into Govan Mbeki ave into Holland Str into Strand Str Taxi Rank, Port Elizabeth and return via the same route.
- 7.1.1.6. Uitenhage (Origin), Njoli Square (Nelson Mandela Rural) (Destination) ecbrcwd379(3100L93209UO00045817)From Durban Str Taxi Rank, Uitenhage into Durban Str into Algoa Rd via Despatch, join R75 into Ralo then into Koyana then into Njoli Square taxi rank and return via Daku Rd, Struandale Rd, Koyana Str and join R75 back to Durban Str Taxi Rank, Uitenhage.
- 7.1.1.7. Uitenhage (Origin), Uitenhage (Destination) ecbrcwd380(3100L93100L900045818)From Durban Str Taxi rank into Durban Str into Gibon Str into Kamesh Rd then turn into 24th Ave into Maduna Rd into 20th Ave, Tambo Village, then join 24th Ave and return via the same route.
- 7.1.1.8. Uitenhage (Origin), Despatch (Destination) ecbrcwd381(3100L931004700045819) From Durban Str taxi rank proceed into Algoa Rd pass Goodyear and Volkswagen factories pass the bridge and turn into Botha Rd into Main Rd, Despatch proceed across the robot into Azalia Park and turn back into Main Rd, Despatch proceed until turn into Handel Str into Berg Str into Bergsig Str proceed to Daleview pass Resevoir Hills proceed and turn into Lorrie Rd pass Kayamnandi Cemetary into Thobil Busakwe Str down to 4-way stop proceed into Fort Calata Str proceed pass Nomathamsanga School into Nonthinga Str proceed to J Moroko Str join Busakwe Str into Chief Albert Luthuli Rd into Voortrekker Str into Botha Str proceed into Durban Str to Durban str taxi rank, Uitenhage.
- 7.1.1.9. Uitenhage (Origin), Uitenhage (Destination) ecbrcwd382(3100L93100L900045820)From Durban Str taxi rank into Caledon Str proceed into Market Str into Birds Str into John Str (pick up and drop off) proceed into Cuyler Str cross bridge to join Rocklands Rd (pick up and drop off) to Rocklands turn into Wide Horizon Rd and to all farms surroundings or proceed straight to Rocklands garage (pick up & drop off), proceed via Thornhill and all surroundings farms and via Fairview (pick up and drop off) proceed to St. Albans (pick up & drop off) and return via the same route.
- 7.1.1.1 Uitenhage (Origin), Umtata (Destination) ecbrcwd383(3100L93100L110045821)From Durban Str Taxi Rank, Uitenhage into Durban Str into Drostdy Rd into Caledon Str to Riebeeck Hoogte into Daniel Pienaar Rd into Addo Rd into Coega Rd join the N2 via Beaufort str taxi rank, Grahamstown (pick up & drop off) via Peddie (pick up & drop off) via Walker str taxi rank, King William's Town (pick up & drop off) via Main str, Bisho (pick up & drop off) via Butterworth via Main str, Komga (pick up & drop off) via Main str, Idutywa (pick up & drop off) straight into Mandela Dr into the taxi rank at York Rd, Umtata (pick up & drop off)and return via the same route.
- 1) AOECWDLB1075 2) B.H Jacobs 5412255236087 72
- 4) not available New OL
- 6) Uitenhage and District Taxi Association PO Box 1330, Uitenhage Uitenhage 6230
- 4 Nghona Street, Kwanobuhle, Port Elizabeth, 6059 Uitenhage and District Taxi Association
- 5) 1 x 15 (Seating)

- 7.1.) Proposed List of Routes
- 7.1.1.) Minibus taxi-type service

- 7.1.1.1. Uitenhage (Origin), Despatch (Destination) ecbrcwd381(3100L931004700045819)From Durban Str taxi rank proceed into Algoa Rd pass Goodyear and Volkswagen factories pass the bridge and turn into Botha Rd into Main Rd, Despatch proceed across the robot into Azalia Park and turn back into Main Rd, Despatch proceed until turn into Handel Str into Berg Str into Bergsig Str proceed to Daleview pass Resevoir Hills proceed and turn into Lorrie Rd pass Kayamnandi Cemetary into Thobil Busakwe Str down to 4-way stop proceed into Fort Calata Str proceed pass Nomathamsanqa School into Nonthinga Str proceed to J Moroko Str join Busakwe Str into Chief Albert Luthuli Rd into Voortrekker Str into Botha Str proceed into Durban Str to Durban str taxi rank, Uitenhage.
- 7.1.1.2. Uitenhage (Origin), Uitenhage (Destination) ecbrcwd382(3100L93100L900045820)From Durban Str taxi rank into Caledon Str proceed into Market Str into Birds Str into John Str (pick up and drop off) proceed into Cuyler Str cross bridge to join Rocklands Rd (pick up and drop off) to Rocklands turn into Wide Horizon Rd and to all farms surroundings or proceed straight to Rocklands garage (pick up & drop off), proceed via Thornhill and all surroundings farms and via Fairview (pick up and drop off) proceed to St. Albans (pick up & drop off) and return via the same route.
- 7.1.1.3. Uitenhage (Origin), Uitenhage (Destination) ecbrcwd380(3100L93100L900045818)From Durban Str Taxi rank into Durban Str into Gibon Str into Kamesh Rd then turn into 24th Ave into Maduna Rd into 20th Ave, Tambo Village, then join 24th Ave and return via the same route.
- 7.1.1.4. Uitenhage (Origin), Port Elizabeth (Destination) ecbrcwd378(3100L93100NP00045816)From Durban Str Taxi Rank, Uitenhage into Durban Str into Algoa Rd via Despatch join R75 then into Uitenhage Road via Kwamagxaki and Kwadwesi then into Govan Mbeki ave into Holland Str into Strand Str Taxi Rank, Port Elizabeth and return via the same route.
- 7.1.1.5. Uitenhage (Origin), Kirkwood (Destination) ecbrcwd377(3100L931009Q10045815)From Durban Str Taxi Rank, Uitenhage into lower Drostdy join Caledon into Church Str then Graaff-Reinet Rd, turn onto R75 to Moses Mabida taxi rank, Kirkwood (pick up & drop off) and return via the same route.

 Or alternatively via Addo taxi rank.
- 7.1.1.6. Uitenhage (Origin), Uitenhage (Destination) ecbrcwd375(3100L93100L900045813)a) From Durban Str Taxi Rank into Durban Str into Magennis Str into MelBrookes Ave cross the bridge into Matanzima Rd into Ponana Tini Rd into Zinto Str cross Pityana Str into Mondile Rd, join Ponana Tini Rd again and return via the same route.
 - b) From Durban Str Taxi Rank into Durban Str into Magennis Str into MelBrookes Ave cross the bridge into Matanzima Rd into Ponana Tini Rd into Mondile rd into Pilani Ntsiko Rd into Ngeyakhe Str into 1st Ave into Pilani Ntsiko Rd into Lawrence Vingi Rd into Ponana Tini Rd and return via the same route.
 - c) From Durban Str Taxi Rank into Durban Str into Magennis Str into MelBrookes Ave cross the bridge into Matanzima Rd into Ponana Tini Rd into Mbengo Rd into Pilani Ntsiko Rd into Lawrence Vinqi into Ponana Tini Rd and return via the same route.
 - d) From Durban Str Taxi Rank into Durban Str into Magennis Str into MelBrooks Ave cross the bridge into Matanzima Rd into Ponana Tini Rd into Mondile str into Makapa Str into Dlala Str into Ponana Tini Rd and return via the same route

From Makapa Str into Nyanda Str into Nxarane Str cross Pityana Str into Ponana Tini Rd and return to Durban Str Taxi Rank.

- 7.1.1.7. Uitenhage (Origin), Uitenhage (Destination) ecbrcwd376(3100L93100L900045814)a) From Durban Str Taxi Rank into Durban Str into Magennis Rd into MelBrooks Rd into Matanzima Rd into Kama Str into Ngangelizwe into Ndlambe into Potao Str into Tshiwo Str into Phalo Str into Hlungulu into Hintsa into Phalo Str into Matanzima Rd into Nkulu Str into Siwasa Str into Siwani into Tyhulu Str into Rayi Str into Relu Str joining Bucwa Str into Kwinana Str into Lindani Cresc then into Mabandla Square and return via the same route.
 - b) From Durban Str Taxi Rank into Durban Str into Magennis Rd into Melbrooks Rd into Matanzima Rd into Mabandla Rd into Bantom Str cross Bucwa Str then cross Nkohli Str then cross Zolile Nogcazi Str down into Bantom to the end of Tyok's ville, then into Helen Joseph into Philemon Kona into Fundam into Bucwa into Kwinana into Lindani Cresc into Mabandla Square and return via the same route.
- 7.1.1.8. Uitenhage (Origin), Graaff-Reinet (Destination) ecbrcwd384(3100L931006B10045822)From Durban Str Taxi Rank, Uitenhage into Durban Str into Market Str into Caledon Str into Church Str join Graaff-Reinet Rd onto the R75 via Bricks Field str, Jansenville (pick up & drop off) to Goedhals Square, Graaff-Reinet (pick up & drop off) and return via the same route
- 7.1.1.9. Uitenhage (Origin), Umtata (Destination) ecbrcwd383(3100L93100L110045821)From Durban Str Taxi Rank, Uitenhage into Durban Str into Drostdy Rd into Caledon Str to Riebeeck Hoogte into Daniel Pienaar Rd into Addo Rd into Coega Rd join the N2 via Beaufort str taxi rank, Grahamstown (pick up & drop off) via Peddie (pick up & drop off) via Walker str taxi rank, King William's Town (pick up & drop off) via Main str, Bisho (pick up & drop off) via Butterworth via Main str, Komga

(pick up & drop off) via Main str, Idutywa (pick up & drop off) straight into Mandela Dr into the taxi rank at York Rd, Umtata (pick up & drop off)and return via the same route.

- Uitenhage (Origin), Njoli Square (Nelson Mandela Rural) (Destination) ecbrcwd379(3100L93209UO00045817)From 7 1 1 1 Durban Str Taxi Rank, Uitenhage into Durban Str into Algoa Rd via Despatch, join R75 into Ralo then into Koyana then into Njoli Square taxi rank and return via Daku Rd, Struandale Rd, Koyana Str and join R75 back to Durban Str Taxi Rank, Uitenhage.
- 1) AOECWDLB1075 2) William Jacobs 6107125117082 73
- 3) 11 TARENTAAL STREET, DALEVEIW, DESPATCH, 6220 NORWICH LONG DISTANCE TAXI **ASSOCIATION**

New OL 4) not available

- 5) 1 x 15 (Seating)
- 6) NORWICH LONG DISTANCE TAXI ASSOCIATION PO BOX Gazette Number: GGECWD235 (23 Oct 2015) 22078, MAIN STREET, PORT ELIZABETH, 6001

- 7.1.) Proposed List of Routes
- 7.1.1.) Minibus taxi-type service
- 7.1.1.1. Norwich (Nelson Mandela Rural) (Origin), UPE (Urban) (Nelson Mandela Rural) (Destination) ecbrcwd191(3209UM3209UN00045578)From Norwich rank along Strand Str into Humewood Dr into Admirelity Dr into University dr and turn into rank at UPE and return via the same route.
- 7.1.1.2. Norwich (Nelson Mandela Rural) (Origin), UPE (Urban) (Nelson Mandela Rural) (Destination) ecbrcwd192(3209UM3209UN00045579)From Norwich rank along Strand Str into Humewood Dr right on 2nd Avenue, into College Campus into 3rd Avenue, into Erasmus Dr into Admirelity Dr into University Dr turn into rank at UPE and return via the same route.
- 7.1.1.3. Norwich (Nelson Mandela Rural) (Origin), Forest Hill (Nelson Mandela Rural) (Destination) ecbrcwd193(3209UM3200CR00045580)From Norwich rank along Strand Street into Walmer Boulevard into Mitchell Str, along Forest Hill Drive until end at bus shelters and return via the same route.
- 7.1.1.4. Norwich (Nelson Mandela Rural) (Origin), Uitenhage (Destination) ecbrcwd194(3209UM3100L900045581)From Norwich rank along Strand Street into Russell Rd, into Govan Mbeki Ave, Along Commercial Rd, into Uitenhage Rd, into Dyke Rd, into Old Uitenhage Rd, into Constitution rank, Uitenhage and return via the same route.
- 7.1.1.5. Norwich (Nelson Mandela Rural) (Origin), Seaview (Seaview) (Destination) ecbrcwd195(3209UM32001J00045583)From Norwich rank along Strand Str into M9 into Walmer Boulevard into Fifth Ave, into Villiers Rd into Sixth Ave into Main Rd (Walmer) into 17th Ave into Harold Str (Charlo) into Walter Rd into Buffelsfontein Rd (Mount Pleasant) into Seaview Rd into Old Seaview Road Bus shelters and return via the same route.
- 7.1.1.6. Norwich (Nelson Mandela Rural) (Origin), Missionvale (Nelson Mandela Rural) (Destination) ecbrcwd196(3209UM32007W00045584)From Norwich rank along Strand Str into Russell Rd into Govan Mbeki Ave into Uitenhage Rd into Commercial Rd into Uitenhage Rd into Dyke Rd into Rottingdean Rd into St. Leonards Rd into Dyke Road into Old Bethelsdorp Rd into Old Uitenhage Rd (Missionvale) to bus shelters at Vista University and return via the same route.
- 7.1.1.7. Norwich (Nelson Mandela Rural) (Origin), Greenacres (Nelson Mandela Rural) (Destination) ecbrcwd197(3209UM3209PF00045585)From Norwich rank along Strand Str into Baakens str into Whites str into Rink str into Cape rd into Hospitaal str into Buckingham str into Mount rd into Cape rd into Greyville str into Rink str to Greenacres taxi rank and return via the same route.
- 7.1.1.8. Norwich (Nelson Mandela Rural) (Origin), Walmer (Nelson Mandela Rural) (Destination) ecbrcwd198(3209UM3200CH00045586)From Norwich rank along Strand Str into Baakéns str into Whites str into Rink str into Cape rd into William Moffet rd into Walmer main rd into 6th ave into De Villiers str into 5th ave into Hugh rd into Walmer rd onto M9 into Strand str to Norwich taxi rank.
- 7.1.1.9. Norwich (Nelson Mandela Rural) (Origin), Cape Town CBD (City of Cape Town) (Destination) ecbrcwd199(3209UM4209SS10045588)From Norwich Taxi Rank into Strand Str into Victoria Quay, into Manchester Str, into Govan Mbeki Ave into Mount Rd onto the N2, via Humansdorp Taxi Rank (drop off & pick up) via the New Horizons taxi rank, Plettenberg Bay (drop off & pick up) via Knysna Taxi Rank in Nelson Street (drop off & pick up) via Norwich Taxi Rank, St. Marks Square, George (pick up & drop off) via Mossel Bay Taxi rank in Bill Jeffrey Dr (pick up & drop off) to Belhar taxi rank on the corner of Alabama & Hanover Str, Cape Town (pick up & drop off) and return via the same
- 7.1.1.1 Norwich (Nelson Mandela Rural) (Origin), Cape Town CBD (City of Cape Town) (Destination) ecbrcwd200(3209UM4209SS10045590)From Norwich taxi rank into Strand Str into Victoria Quay, into Manchester Str, into Govan Mbeki Ave into Mount Rd, onto the N2 via Kareedouw (pick up & drop off) via Canvada Str bus shelters, Joubertina (pick up & drop off) via Krakeel via Louterwater (pick up & drop off) via Misgund (pick up & drop off) via

Haarlem (pick up & drop off) via Avontuur (pick up & drop off) via Uniondale (R62) (pick up & drop off) via De Rust (R339) (pick up & drop off) via Dysselsdorp (N12) via Springbok Avenue Circle, Oudtshoorn (pick up & drop off) via Calitzdorp (R62) via Ladismith via Barrydale via Montagu via Ashton (N15) via Robertson via Worcester (N1) via Paarl to Belhar taxi rank on the corner of Alabama & Hanover Str, Cape Town (pick up & drop off) and return via the same route.

- 7.1.1.1 Norwich (Nelson Mandela Rural) (Origin), Aberdeen (Destination) ecbrcwd201(3209UM31000110045591)From Norwich Taxi Rank into Strand Str into Victoria Quay, into Manchester Str, into Govan Mbeki Aven into Commercial Rd into Uitenhage Rd via Constitution taxi rank, Uitenhage (pick up & drop off) via Glenconnor (R75) via Springbok Str, Jansenville (pick up & drop off) via taxi rank on corner of Narsing & Snowdrop Str, Graaff-Reinet (pick up & drop off) via the N9 to Jones Str, Aberdeen (pick up & drop off) and return via the same route.
- 7.1.1.1 Norwich (Nelson Mandela Rural) (Origin), Middelburg EC (Destination) ecbrcwd202(3209UM3100DM10045592)From Norwich Taxi Rank into Strand Str into Victoria Quay into Manchester Str, into Govan Mbeki Ave via Uitenhage Rd to Despatch, Constitution taxi rank, Uitenhage (pick up & drop off), Glenconnor (R75), via Springbok Str, Jansenville (pick up & drop off) via taxi rank on corner of Narsing & Snowdrop Str, Graaff-Reinet (pick up & drop off) onto N9 to Middelburg Station (pick up & drop off) and return via the same route.
- 7.1.1.1 Norwich (Nelson Mandela Rural) (Origin), Cradock (Destination) ecbrcwd203(3209UM31003H10045594)From Norwich Taxi Rank into Strand Str into Victoria Quay into Manchester Str, into Govan Mbeki Ave onto N2 via Colchester, via Paterson rank (pick up & drop off), via Cookhouse Station (pick up & drop off) via Norwich Long Distance Taxi Rank, Francis Str, Somerset East (pick up & drop off) to Beeren Str taxi rank, Cradock (pick up & drop off) and return via the same route.
- 7.1.1.1 Norwich (Nelson Mandela Rural) (Origin), East London Taxi City Rank (Destination) ecbrcwd204(3209UM30013F10045595)From Norwich Taxi Rank into Strand Str into Victoria Quay into Manchester Str, into Govan Mbeki Ave, onto N2 north via Colchester, Grahamstown, Peddie, King William's Town to East London City Taxi Rank (drop off only) and return via the same route.
- 7.1.1.1 Norwich (Nelson Mandela Rural) (Origin), East London Taxi City Rank (Destination) ecbrcwd205(3209UM30013F10045596)From Norwich Taxi Rank into Strand Str into Victoria Quay into Manchester Str, into Govan Mbeki Ave, onto N2 north via Colchester, Alexandria, Port Alfred to East London City Taxi Rank (drop off only) and return via the same route.
- 1) AOECWDLB1075 2) Moses Jordaan 6102045177084 76

New OL

- 3) 16 ST MARTIN STREET, EXT. 28 BETHELSDORP, PORT ELIZABETH, 6059 NORTHERN AREAS TAXI ASSOCIATION
- 5) 1 x 15 (Seating)
- 6) NORTHERN AREAS TAXI ASSOCIATION 64 De Grass street, Bethelsdorp ext 21, Port Elizabeth, 6051

Gazette Number: GGECWD235 (23 Oct 2015)

7.1.) Proposed List of Routes

4) not available

- 7.1.1.) Minibus taxi-type service
- 7.1.1.1. Port Elizabeth (Origin), Humansdorp (Destination) ecbrcwd312(3100NP31008810045727)From Strand Str Taxi Terminus into Govan Mbeki Ave onto the N2 Freeway into Old Cape Rd via Thornhill Railway Station (pick up & drop off), via Block Terminus, Jeffreys Bay (pick up & drop off) and then proceed to Humansdorp Taxi Rank (drop off only) and return via the same route.

return via Thornhill cross the N2 Freeway to Loerie taxi rank (drop off & pick up) and then proceed to Hankey and Patensie taxi ranks (pick up & drop off) and return via the same route.

7.1.1.2. Port Elizabeth (Origin), Port Elizabeth (Destination) - ecbrcwd311(3100NP3100NP00045726)From Vista University, Old Uitenhage Rd into Bethelsdorp Rd, into Dyke Rd into St Leonards Dr into Rottingdean Str into Ditchling into Chase str into Ablett Str taxi rank, Korsten then into Highfield Rd into Cottrell Str into Stanford Rd into Harrower Rd into Govan Mbeki Ave into Strand Str taxi rank

from Harrower Rd into Fettes Rd into Theale Str then into Govan Mbeki ave into Strand Str taxi rank return via the same route

or return via Strand str into Govan Mbeki Ave into Uitenhage Rd in Kempston Rd into Standford Rd.

7.1.1.3. Port Elizabeth (Origin), Port Elizabeth (Destination) - ecbrcwd310(3100NP3100NP00045725)From Booysens Park Shopping Centre, Booysens Park Dr into Stanford Rd, Salt Lake taxi rank, via Windvogel terminus via Baatjies Str to Gelvan Terminus, Kobus Rd into Springbok Str into Beetlestone Rd into Stanford Rd into Ablett Str taxi rank, Korsten then into Highfield Rd into Cottrell Str into Stanford Rd into Harrower Rd into Govan Mbeki Ave into Strand Str taxi rank or

from Harrower Rd into Fettes Rd into Theale Str then into Govan Mbeki ave into Strand Str taxi rank return via the same route

or return via Strand str into Govan Mbeki Ave into Uitenhage Rd in Kempston Rd into Standford Rd.

7.1.1.4. Port Elizabeth (Origin), Port Elizabeth (Destination) - ecbrcwd309(3100NP3100NP00045724)From Kleinskool Main Rd (Café) into Rensburg Str into Soudien Rd into Rensburg Str proceed to Stanford Rd, Salt Lake taxi rank, via Windvogel terminus via Baatjies Str to Gelvan Terminus, Kobus Rd into Springbok Str into Beetlestone Rd into Stanford Rd into Ablett Str taxi rank, Korsten then into Highfield Rd into Cottrell Str into Stanford Rd into Harrower Rd into Govan Mbeki Ave into Strand Str taxi rank

or

from Harrower Rd into Fettes Rd into Theale Str then into Govan Mbeki ave into Strand Str taxi rank return via the same route

or return via Strand str into Govan Mbeki Ave into Uitenhage Rd in Kempston Rd into Standford Rd.

7.1.1.5. Port Elizabeth (Origin), Port Elizabeth (Destination) - ecbrcwd308(3100NP3100NP00045723)From Bloemendal Extensions 21, 23, 27, 28, 31, 32 into William Slammert Str into Soudien Rd into Rensburg Str proceed to Stanford Rd, Salt Lake taxi rank, via Windvogel terminus via Baatjies Str to Gelvan Terminus, Kobus Rd into Springbok Str into Beetlestone Rd into Stanford Rd into Ablett Str taxi rank, Korsten then into Highfield Rd into Cottrell Str into Stanford Rd into Harrower Rd into Govan Mbeki Ave into Strand Str taxi rank

from Harrower Rd into Fettes Rd into Theale Str then into Govan Mbeki ave into Strand Str taxi rank return via the same route

5) 1 x 18 (Seating)

or return via Strand str into Govan Mbeki Ave into Uitenhage Rd in Kempston Rd into Standford Rd.

1) AOECWDLB1076 2) W Mayinje 6107245815086 34

3) P.O. BOX 61021, BLUEWATER BAY, PORT ELIZABETH, 6212 PORT ELIZABETH UNCEDO SERVICE TAXI ASSOCIATION

- 4) LECWDLB76800 Amendment of Route
- 6) PORT ELIZABETH UNCEDO SERVICE TAXI ASSOCIATION Gazette Number: GGECWD235 (23 Oct 2015) P.O. Box 145, Main street, Port Elizabeth, 6001
- 7.1.) Proposed List of Routes
- 7.1.1.) Minibus taxi-type service
- 7.1.1.1. Port Elizabeth (Origin), Port Elizabeth (Destination) ecbrcwd428(3100NP3100NP00045875)From NU2 taxi rank, Motherwell turn into Ngonyama Rd, then into Maku Rd into Addo Rd into NU2, turn left to city off ramp M4 to Sidon Str into Darling Str into Govan Mbeki Ave, turn into Cawood Str, North End and return via the same route.
- 7.1.1.2. Port Elizabeth (Origin), Port Elizabeth (Destination) ecbrcwd433(3100NP3100NP00045881)From Ngonyama taxi rank, Motherwell into Ngonyama Rd into Maku Rd into Addo Rd onto the N2 turn left to Kempston Rd off ramp up CJ Langenhoven Rd into Cape Rd into William Moffett Rd into Buffelsfontein Rd proceed till end of the Road at the Chinese Shop (Mount Pleasant) and return via the same route.
- 7.1.1.3. Port Elizabeth (Origin), Uitenhage (Destination) ecbrcwd429(3100NP3100L900045876)From Njoli Square taxi rank, Kwazakhele up Daku Rd, into Struandale Rd into Spondo Str into Uitenhage Rd via Despatch then join Algoa Rd turn into Drostdy Str into Constitution Rd taxi rank, Uitenhage and return via Kwamagxaki Ralo Str then Koyana Str into Njoli Rd to Njoli Square taxi rank.
- 7.1.1.4. Njoli Square (Nelson Mandela Rural) (Origin), Johannesburg Other (Johannesburg South) (Destination) ecbrcwd444(3209UO12059J10045901)From Njoli taxi rank, Kwazakhele down Daku Rd then onto the M17 into Addo Rd onto the N2 Freeway, then onto the R67 via Whittlesea taxi rank (drop off & pick up) via Queenstown, turn onto the N6 via Aliwal North, via Rouxville, via Smithfield, via Reddersburg, via Bloemfontein, via Kroonstad, via Ventersburg then proceed to the Park Station taxi rank, Johannesburg (drop off & pick up) and return via Colesburg, onto the N9, via Noupoort, via Middelburg, via Cradock then onto the N10 via Cookhouse, via Paterson, onto the N2, into Addo Rd, onto M17 then into Daku Rd to Njoli taxi rank, Kwazakhele, Port Elizabeth.
- 7.1.1.5. Njoli Square (Nelson Mandela Rural) (Origin), Khayelitsha (Khayelitsha) (Destination) ecbrcwd443(3209UO4200P910045899)From Njoli taxi rank, Kwazakhele alond Daku Rd, into Struandale Rd, into Ntshekisa Rd, into Uitenhage Rd onto the N2, via Humansdorp, via Plettenberg Bay, Skosana taxi rank, (drop off & pick up) via Knysna, Nelson Str taxi rank (drop off & pick up) via George, Cradock Str taxi rank (drop off & pick up) via Mosselbay, Bill Jeffrey Dr taxi rank (drop off & pick up) via Riversdale, via Riviersonderend, via Swellendam, via Caledon, via Grabouw via Somerset West proceed to the Khayelitsha taxi rank, Cape Town (drop off & pick up) and return via the same route.
- 7.1.1.6. Port Elizabeth (Origin), Port Elizabeth (Destination) ecbrcwd434(3100NP3100NP00045883)From Ngonyama taxi rank, Motherwell into Ngonyama Rd into Maku Rd into Addo Rd onto the N2 turn left to city off ramp M4 turn left to Humewood then into University Rd proceed to UPE Entrance, Summerstrand (drop off only) and return via the same route.
- 7.1.1.7. Port Elizabeth (Origin), Port Elizabeth (Destination) ecbrcwd435(3100NP3100NP00045884)From Ngonyama taxi rank, Motherwell into Ngonyama Rd into Maku Rd into Addo Rd onto the N2 turn left to Kempston Rd off ramp up CJ Langenhoven Rd turn left to Greenacres Shopping Complex taxi rank and return via the same Route

- 7.1.1.8. Njoli Square (Nelson Mandela Rural) (Origin), Durban Metro (Destination) ecbrcwd441(3209UO21004R10045896)From Njoli taxi rank, Kwazakhele down Daku Rd then onto the M17 into Addo Rd onto the N2 via Grahamstown, Raglan Str taxi rank (drop off & pick up) via Peddie taxi rank (drop off & pick up) via King William's Town, Market Square taxi rank (drop off & pick up) via Komga via Butterworth, Grubb Str taxi rank (drop off & pick up) then via Idutywa, via Umtata, Eagle Str taxi rank (drop off & pick up) via Qumba, via Mount Frere, via Mount Ayliff, via Kokstad, via Hardin, via Port Shepstone, proceed to the Swintin Str taxi rank next to the Walmer Hostel, Durban (drop off & pick up) and return via the same route.
- 7.1.1.9. Njoli Square (Nelson Mandela Rural) (Origin), East London (Destination) ecbrcwd445(3209UO31004U10045902)From Njoli taxi rank, Kwazakhele down Daku Rd then onto the M17 into Addo Rd onto the N2 via Ncanaha onto the R72 via Alexandria taxi rank (drop off & pick up) via Kenton-on-sea taxi rank (drop off & pick up) via Port Alfred taxi rank (drop off & pick up) proceed to North Str taxi rank, East London (drop off & pick up) and return via the same route.
- 7.2.) Current List of Routes
- 7.2.1.) Minibus taxi-type service
- 7.2.1.1. Port Elizabeth (Origin), Port Elizabeth (Destination) ecbrcwd428(3100NP3100NP00045875)From NU2 taxi rank, Motherwell turn into Ngonyama Rd, then into Maku Rd into Addo Rd into NU2, turn left to city off ramp M4 to Sidon Str into Darling Str into Govan Mbeki Ave, turn into Cawood Str, North End and return via the same route.
- 7.2.1.2. Port Elizabeth (Origin), Uitenhage (Destination) ecbrcwd429(3100NP3100L900045876)From Njoli Square taxi rank, Kwazakhele up Daku Rd, into Struandale Rd into Spondo Str into Uitenhage Rd via Despatch then join Algoa Rd turn into Drostdy Str into Constitution Rd taxi rank, Uitenhage and return via Kwamagxaki Ralo Str then Koyana Str into Njoli Rd to Njoli Square taxi rank.
- 7.2.1.3. Port Elizabeth (Origin), Port Elizabeth (Destination) ecbrcwd433(3100NP3100NP00045881)From Ngonyama taxi rank, Motherwell into Ngonyama Rd into Maku Rd into Addo Rd onto the N2 turn left to Kempston Rd off ramp up CJ Langenhoven Rd into Cape Rd into William Moffett Rd into Buffelsfontein Rd proceed till end of the Road at the Chinese Shop (Mount Pleasant) and return via the same route.
- 7.2.1.4. Port Elizabeth (Origin), Port Elizabeth (Destination) ecbrcwd434(3100NP3100NP00045883)From Ngonyama taxi rank, Motherwell into Ngonyama Rd into Maku Rd into Addo Rd onto the N2 turn left to city off ramp M4 turn left to Humewood then into University Rd proceed to UPE Entrance, Summerstrand (drop off only) and return via the same route.
- 7.2.1.5. Port Elizabeth (Origin), Port Elizabeth (Destination) ecbrcwd435(3100NP3100NP00045884)From Ngonyama taxi rank, Motherwell into Ngonyama Rd into Maku Rd into Addo Rd onto the N2 turn left to Kempston Rd off ramp up CJ Langenhoven Rd turn left to Greenacres Shopping Complex taxi rank and return via the same Route
- 7.2.1.6. Njoli Square (Nelson Mandela Rural) (Origin), Khayelitsha (Khayelitsha) (Destination) ecbrcwd443(3209UO4200P910045899)From Njoli taxi rank, Kwazakhele alond Daku Rd, into Struandale Rd, into Ntshekisa Rd, into Uitenhage Rd onto the N2, via Humansdorp, via Plettenberg Bay, Skosana taxi rank, (drop off & pick up) via Knysna, Nelson Str taxi rank (drop off & pick up) via George, Cradock Str taxi rank (drop off & pick up) via Mosselbay, Bill Jeffrey Dr taxi rank (drop off & pick up) via Riversdale, via Riviersonderend, via Swellendam, via Caledon, via Grabouw via Somerset West proceed to the Khayelitsha taxi rank, Cape Town (drop off & pick up) and return via the same route.
- 7.2.1.7. Njoli Square (Nelson Mandela Rural) (Origin), Johannesburg Other (Johannesburg South) (Destination) ecbrcwd444(3209UO12059J10045901)From Njoli taxi rank, Kwazakhele down Daku Rd then onto the M17 into Addo Rd onto the N2 Freeway, then onto the R67 via Whittlesea taxi rank (drop off & pick up) via Queenstown, turn onto the N6 via Aliwal North, via Rouxville, via Smithfield, via Reddersburg, via Bloemfontein, via Kroonstad, via Ventersburg then proceed to the Park Station taxi rank, Johannesburg (drop off & pick up) and return via Colesburg, onto the N9, via Noupoort, via Middelburg, via Cradock then onto the N10 via Cookhouse, via Paterson, onto the N2, into Addo Rd, onto M17 then into Daku Rd to Njoli taxi rank, Kwazakhele, Port Elizabeth.
- 1) AOECWDLB1076 2) MG Solwandle 6910195350081 47
- 3) 8605 MAVAVANA STREET, KWAZAKHELE, PORT ELIZABETH, 6205 PORT ELIZABETH UNCEDO SERVICE TAXI ASSOCIATION
- 4) LECWDLB57989 Amendment of Route
- 6) PORT ELIZABETH UNCEDO SERVICE TAXI ASSOCIATION Gazette Number: GGECWD235 (23 Oct 2015) P.O. Box 145, Main street, Port Elizabeth, 6001
- 7.1.) Proposed List of Routes
- 7.1.1.) Minibus taxi-type service
- 7.1.1.1. Njoli Square (Nelson Mandela Rural) (Origin), Umtata (Destination) ecbrcwd448(3209UO3100Ll10045905)From Njoli taxi rank, Kwazakhele down Daku Rd then onto the M17 into Addo Rd onto the N2 via Grahamstown, Raglan Str taxi rank (drop off & pick up) via Peddie taxi rank (drop off & pick up) via King William's Town, Market Square taxi rank (drop

5) 1 x 15 (Seating)

- off & pick up) via Komga via Butterworth, Grubb Str taxi rank (drop off & pick up) then via Idutywa to Eagle Str taxi rank, Umtata (drop off & pick up) and return via the same route.
- 7.1.1.2. Port Elizabeth (Origin), Port Elizabeth (Destination) ecbrcwd435(3100NP3100NP00045884)From Ngonyama taxi rank, Motherwell into Ngonyama Rd into Maku Rd into Addo Rd onto the N2 turn left to Kempston Rd off ramp up CJ Langenhoven Rd turn left to Greenacres Shopping Complex taxi rank and return via the same Route
- 7.1.1.3. Njoli Square (Nelson Mandela Rural) (Origin), Khayelitsha (Khayelitsha) (Destination) ecbrcwd443(3209UO4200P910045899)From Njoli taxi rank, Kwazakhele alond Daku Rd, into Struandale Rd, into Ntshekisa Rd, into Uitenhage Rd onto the N2, via Humansdorp, via Plettenberg Bay, Skosana taxi rank, (drop off & pick up) via Knysna, Nelson Str taxi rank (drop off & pick up) via George, Cradock Str taxi rank (drop off & pick up) via Mosselbay, Bill Jeffrey Dr taxi rank (drop off & pick up) via Riversdale, via Riviersonderend, via Swellendam, via Caledon, via Grabouw via Somerset West proceed to the Khayelitsha taxi rank, Cape Town (drop off & pick up) and return via the same route.
- 7.1.1.4. Port Elizabeth (Origin), Port Elizabeth (Destination) ecbrcwd438(3100NP3100NP00045887)From Daku taxi rank, Kwazakhele into Daku Rd into Njoli Rd into Ntshekisa Rd into Mati Rd into Commercial Rd into Uitenhage Rd to Govan Mbeki Ave into Holland Str into Victoria Quay to Cawood Str taxi rank, North End and return via the same route.
- 7.1.1.5. Njoli Square (Nelson Mandela Rural) (Origin), Queenstown (Destination) ecbrcwd442(3209UO3100HT10045898)From Njoli taxi rank, Kwazakhele down Daku Rd then onto the M17 into Addo Rd onto the N2 via Grahamstown, Raglan Str taxi rank (drop off & pick up) turn back onto the N2, and join the R67, onto the R63 via Fort Beaufort, Camble Str taxi rank (drop off & pick up) via Seymore taxi rank (drop off & pick up) via Whittlesea taxi rank (drop off & pick up) proceed to the Victoria Rd city taxi rank, Queenstown (drop off & pick up) and return via the same route.
- 7.1.1.6. Njoli Square (Nelson Mandela Rural) (Origin), Johannesburg Other (Johannesburg South) (Destination) ecbrcwd444(3209UO12059J10045901)From Njoli taxi rank, Kwazakhele down Daku Rd then onto the M17 into Addo Rd onto the N2 Freeway, then onto the R67 via Whittlesea taxi rank (drop off & pick up) via Queenstown, turn onto the N6 via Aliwal North, via Rouxville, via Smithfield, via Reddersburg, via Bloemfontein, via Kroonstad, via Ventersburg then proceed to the Park Station taxi rank, Johannesburg (drop off & pick up) and return via Colesburg, onto the N9, via Noupoort, via Middelburg, via Cradock then onto the N10 via Cookhouse, via Paterson, onto the N2, into Addo Rd, onto M17 then into Daku Rd to Njoli taxi rank, Kwazakhele, Port Elizabeth.
- 7.1.1.7. Port Elizabeth (Origin), Uitenhage (Destination) ecbrcwd429(3100NP3100L900045876)From Njoli Square taxi rank, Kwazakhele up Daku Rd, into Struandale Rd into Spondo Str into Uitenhage Rd via Despatch then join Algoa Rd turn into Drostdy Str into Constitution Rd taxi rank, Uitenhage and return via Kwamagxaki Ralo Str then Koyana Str into Njoli Rd to Njoli Square taxi rank.
- 7.1.1.8. Port Elizabeth (Origin), Port Elizabeth (Destination) ecbrcwd433(3100NP3100NP00045881)From Ngonyama taxi rank, Motherwell into Ngonyama Rd into Maku Rd into Addo Rd onto the N2 turn left to Kempston Rd off ramp up CJ Langenhoven Rd into Cape Rd into William Moffett Rd into Buffelsfontein Rd proceed till end of the Road at the Chinese Shop (Mount Pleasant) and return via the same route.
- 7.1.1.9. Port Elizabeth (Origin), Port Elizabeth (Destination) ecbrcwd428(3100NP3100NP00045875)From NU2 taxi rank, Motherwell turn into Ngonyama Rd, then into Maku Rd into Addo Rd into NU2, turn left to city off ramp M4 to Sidon Str into Darling Str into Govan Mbeki Ave, turn into Cawood Str, North End and return via the same route.
- 7.2.) Current List of Routes
- 7.2.1.) Minibus taxi-type service
- 7.2.1.1. Port Elizabeth (Origin), Port Elizabeth (Destination) ecbrcwd428(3100NP3100NP00045875)From NU2 taxi rank, Motherwell turn into Ngonyama Rd, then into Maku Rd into Addo Rd into NU2, turn left to city off ramp M4 to Sidon Str into Darling Str into Govan Mbeki Ave, turn into Cawood Str, North End and return via the same route.
- 7.2.1.2. Port Elizabeth (Origin), Uitenhage (Destination) ecbrcwd429(3100NP3100L900045876)From Njoli Square taxi rank, Kwazakhele up Daku Rd, into Struandale Rd into Spondo Str into Uitenhage Rd via Despatch then join Algoa Rd turn into Drostdy Str into Constitution Rd taxi rank, Uitenhage and return via Kwamagxaki Ralo Str then Koyana Str into Njoli Rd to Njoli Square taxi rank.
- 7.2.1.3. Port Elizabeth (Origin), Port Elizabeth (Destination) ecbrcwd433(3100NP3100NP00045881)From Ngonyama taxi rank, Motherwell into Ngonyama Rd into Maku Rd into Addo Rd onto the N2 turn left to Kempston Rd off ramp up CJ Langenhoven Rd into Cape Rd into William Moffett Rd into Buffelsfontein Rd proceed till end of the Road at the Chinese Shop (Mount Pleasant) and return via the same route.
- 7.2.1.4. Port Elizabeth (Origin), Port Elizabeth (Destination) ecbrcwd435(3100NP3100NP00045884)From Ngonyama taxi rank, Motherwell into Ngonyama Rd into Maku Rd into Addo Rd onto the N2 turn left to Kempston Rd off ramp up CJ Langenhoven Rd turn left to Greenacres Shopping Complex taxi rank and return via the same Route

- 7.2.1.5. Port Elizabeth (Origin), Port Elizabeth (Destination) ecbrcwd438(3100NP3100NP00045887)From Daku taxi rank, Kwazakhele into Daku Rd into Njoli Rd into Ntshekisa Rd into Mati Rd into Commercial Rd into Uitenhage Rd to Govan Mbeki Ave into Holland Str into Victoria Quay to Cawood Str taxi rank, North End and return via the same route.
- 7.2.1.6. Njoli Square (Nelson Mandela Rural) (Origin), Khayelitsha (Khayelitsha) (Destination) ecbrcwd443(3209UO4200P910045899)From Njoli taxi rank, Kwazakhele alond Daku Rd, into Struandale Rd, into Ntshekisa Rd, into Uitenhage Rd onto the N2, via Humansdorp, via Plettenberg Bay, Skosana taxi rank, (drop off & pick up) via Knysna, Nelson Str taxi rank (drop off & pick up) via George, Cradock Str taxi rank (drop off & pick up) via Mosselbay, Bill Jeffrey Dr taxi rank (drop off & pick up) via Riversdale, via Riviersonderend, via Swellendam, via Caledon, via Grabouw via Somerset West proceed to the Khayelitsha taxi rank, Cape Town (drop off & pick up) and return via the same route.
- 7.2.1.7. Njoli Square (Nelson Mandela Rural) (Origin), Johannesburg Other (Johannesburg South) (Destination) ecbrcwd444(3209UO12059J10045901)From Njoli taxi rank, Kwazakhele down Daku Rd then onto the M17 into Addo Rd onto the N2 Freeway, then onto the R67 via Whittlesea taxi rank (drop off & pick up) via Queenstown, turn onto the N6 via Aliwal North, via Rouxville, via Smithfield, via Reddersburg, via Bloemfontein, via Kroonstad, via Ventersburg then proceed to the Park Station taxi rank, Johannesburg (drop off & pick up) and return via Colesburg, onto the N9, via Noupoort, via Middelburg, via Cradock then onto the N10 via Cookhouse, via Paterson, onto the N2, into Addo Rd, onto M17 then into Daku Rd to Njoli taxi rank, Kwazakhele, Port Elizabeth.
- 1) AOECWDLB1076 2) ME TYANDELA 6903115512088

New OL

- 3) 8809 Mavavana Street, Kwazakhele, Port Elizabeth, 6205 PORT ELIZABETH AND DISTRICTS TAXI ASSOCIATION
- 5) 1 x 15 (Seating)

6) PORT ELIZABETH AND DISTRICTS TAXI ASSOCIATION 801 CORNER HOUSE, MAIN STREET, PORT ELIZABETH,

Gazette Number: GGECWD235 (23 Oct 2015)

7.1.) Proposed List of Routes

4) not available

- 7.1.1.) Minibus taxi-type service
- 7.1.1.1. Griffin Street Taxi Rank (Port Elizabeth) (Origin), Humansdorp (Destination) ecbrcwd062(320AG931008810045366)From Griffin Str taxi rank Holland Str into Govan Mbeki Ave onto Settlers Freeway, onto N2 via R330 to Hankey Main Rd taxi rank (pick up & drop off) proceed R330 to Meerblock taxi rank, Jeffreys Bay (pick up & drop off) back onto R330 onto R102 to Humansdorp taxi rank (pick up & drop off) and return via R102 onto N2 to Griffen Str taxi rank, Port Elizabeth.
- 7.1.1.2. NJOLI (Kwazakhele) (Origin), Siwalala Taxi Rank (Destination) ecbrcwd057(332GEE30014I10045360)From Singlemen's Quarters taxi rank, Njoli Rd, Kwazakhele into Ntshekisa Str into Ferguson Rd into old Grahamstown rd onto N2 via Nanaga via Grahamstown via Peddie via King William's Town via Komga via Butterworth (drop off) via Idutywa (drop off), via Umtata Main rank, York rd (pick up & drop off) and return via the same route.
- 7.1.1.3. Griffin Street Taxi Rank (Port Elizabeth) (Origin), East London (Destination) ecbrcwd055(320AG931004U10045358)From Griffen Str taxi rank Holland Str into Govan Mbeki Avenue onto Settlers Freeway, N2 north via Colchester, via Grahamstown, via Beaufort Street taxi rank (drop off) to Cathcart Str taxi rank, King William's Town (pick up & drop off) proceed onto N2 to Mdantsane, Qumza High Way taxi rank, East London (pick up & drop off) and return via the same route.
- 7.1.1.4. MBEKI (New Brighton) (Origin), DURBAN (Korsten) (Destination) ecbrcwd050(332GQT332AQQ00045353)From Zinyoka taxi rank, Mbeki rd along Mbeki rd into Gxilishe str into old Uitenhage rd through Missionvale into Main rd, Algoa Park into Chase str into Standford rd into Durban Rd taxi rank, Korsten and return via the same route.
- 7.1.1.5. XHAMA (Motherwell) (Origin), Griffin Street Taxi Rank (Port Elizabeth) (Destination) ecbrcwd040(3328W2320AG900045340)From Xhama Str taxi rank, NU12, Motherwell into Nkcembe str into Ngedle str into Addo rd onto N2 Freeway (Settlers) via Russell rd to Griffen str taxi rank and return via the same route.
- 7.1.1.6. MKWENKWE (KwaDwesi) (Origin), DURBAN (Korsten) (Destination) ecbrcwd047(332EVB332AQQ00045350)From Mkwenkwe str taxi rank, Kwadwesi along Mkwenkwe str cross Uitenhage rd into Ralo str into Bethelsdorp rd into Uitenhage rd into Chase str into Keeton str into Lindsay rd into Standford rd into Durban rd taxi rank, Korsten and return via the same route.
- 7.1.1.7. Njoli Square (Nelson Mandela Rural) (Origin), Griffin Street Taxi Rank (Port Elizabeth) (Destination) ecbrcwd021(3209UO320AG900045298)From Njoli Square, Kwazakhele along Njoli Rd into Ntshekisa Str into Commercial Rd

Govan Mbeki Ave to Griffen Str Taxi Rank and return via Holland Str into Govan Mbeki Ave onto Settlers Freeway into Burman Road into Old Grahamstown Rd into Ferguson via Mendi Rd into Ngesi str into Ntshekisa Rd into Njoli Road to Njoli Square, Kwazakhele.

- 7.1.1.8. Veeplaas (Nelson Mandela Rural) (Origin), Griffin Street Taxi Rank (Port Elizabeth) (Destination) ecbrcwd030(32007X320AG900045308)From Crown taxi rank, Koyana Str, Veeplaas along Koyana Str into Ntshekisa str into Commercial Rd into Govan Mbeki Ave into Griffen Str taxi rank And return via the same route or via Settlers freeway into Commercial Rd into Uitenhage Rd into Spondo Str into Soweto Square into Mbane str into Koyana Str to Crown taxi rank, Koyana Str.
- 1) AOECWDLB1076 2) Trevor Cedric Brophy 5401225145080 3) 4 KALELA ROAD, FRANCISVALE, SOMERSET EAST, 6229 NORWICH LONG DISTANCE TAXI ASSOCIATION
- 4) not available New OL 5) 1 x 13 (Seating)
- 6) NORWICH LONG DISTANCE TAXI ASSOCIATION PO BOX Gazette Number: GGECWD235 (23 Oct 2015) 22078, MAIN STREET, PORT ELIZABETH, 6001
- 7.1.) Proposed List of Routes
- 7.1.1.) Minibus taxi-type service
- 7.1.1.1. Norwich (Nelson Mandela Rural) (Origin), Cradock (Destination) ecbrcwd203(3209UM31003H10045594)From Norwich Taxi Rank into Strand Str into Victoria Quay into Manchester Str, into Govan Mbeki Ave onto N2 via Colchester, via Paterson rank (pick up & drop off), via Cookhouse Station (pick up & drop off) via Norwich Long Distance Taxi Rank, Francis Str, Somerset East (pick up & drop off) to Beeren Str taxi rank, Cradock (pick up & drop off) and return via the same route.
- 7.1.1.2. Norwich (Nelson Mandela Rural) (Origin), East London Taxi City Rank (Destination) ecbrcwd204(3209UM30013F10045595)From Norwich Taxi Rank into Strand Str into Victoria Quay into Manchester Str, into Govan Mbeki Ave, onto N2 north via Colchester, Grahamstown, Peddie, King William's Town to East London City Taxi Rank (drop off only) and return via the same route.
- 7.1.1.3. Norwich (Nelson Mandela Rural) (Origin), East London Taxi City Rank (Destination) ecbrcwd205(3209UM30013F10045596)From Norwich Taxi Rank into Strand Str into Victoria Quay into Manchester Str, into Govan Mbeki Ave, onto N2 north via Colchester, Alexandria, Port Alfred to East London City Taxi Rank (drop off only) and return via the same route.
- 7.1.1.4. Norwich (Nelson Mandela Rural) (Origin), Middelburg EC (Destination) ecbrcwd202(3209UM3100DM10045592)From Norwich Taxi Rank into Strand Str into Victoria Quay into Manchester Str, into Govan Mbeki Ave via Uitenhage Rd to Despatch, Constitution taxi rank, Uitenhage (pick up & drop off), Glenconnor (R75), via Springbok Str, Jansenville (pick up & drop off) via taxi rank on corner of Narsing & Snowdrop Str, Graaff-Reinet (pick up & drop off) onto N9 to Middelburg Station (pick up & drop off) and return via the same route.
- 7.1.1.5. Norwich (Nelson Mandela Rural) (Origin), Cape Town CBD (City of Cape Town) (Destination) ecbrcwd199(3209UM4209SS10045588)From Norwich Taxi Rank into Strand Str into Victoria Quay, into Manchester Str, into Govan Mbeki Ave into Mount Rd onto the N2, via Humansdorp Taxi Rank (drop off & pick up) via the New Horizons taxi rank, Plettenberg Bay (drop off & pick up) via Knysna Taxi Rank in Nelson Street (drop off & pick up) via Norwich Taxi Rank, St. Marks Square, George (pick up & drop off) via Mossel Bay Taxi rank in Bill Jeffrey Dr (pick up & drop off) to Belhar taxi rank on the corner of Alabama & Hanover Str, Cape Town (pick up & drop off) and return via the same route.
- 7.1.1.6. Norwich (Nelson Mandela Rural) (Origin), Cape Town CBD (City of Cape Town) (Destination) ecbrcwd200(3209UM4209SS10045590)From Norwich taxi rank into Strand Str into Victoria Quay, into Manchester Str, into Govan Mbeki Ave into Mount Rd, onto the N2 via Kareedouw (pick up & drop off) via Canvada Str bus shelters, Joubertina (pick up & drop off) via Krakeel via Louterwater (pick up & drop off) via Misgund (pick up & drop off) via Haarlem (pick up & drop off) via Avontuur (pick up & drop off) via Uniondale (R62) (pick up & drop off) via De Rust (R339) (pick up & drop off) via Dysselsdorp (N12) via Springbok Avenue Circle, Oudtshoorn (pick up & drop off) via Calitzdorp (R62) via Ladismith via Barrydale via Montagu via Ashton (N15) via Robertson via Worcester (N1) via Paarl to Belhar taxi rank on the corner of Alabama & Hanover Str, Cape Town (pick up & drop off) and return via the same route.
- 7.1.1.7. Norwich (Nelson Mandela Rural) (Origin), Uitenhage (Destination) ecbrcwd194(3209UM3100L900045581)From Norwich rank along Strand Street into Russell Rd, into Govan Mbeki Ave, Along Commercial Rd, into Uitenhage Rd, into Dyke Rd, into Old Uitenhage Rd, into Constitution rank, Uitenhage and return via the same route.
- 7.1.1.8. Norwich (Nelson Mandela Rural) (Origin), Seaview (Seaview) (Destination) ecbrcwd195(3209UM32001J00045583)From Norwich rank along Strand Str into M9 into Walmer Boulevard into Fifth
 Ave, into Villiers Rd into Sixth Ave into Main Rd (Walmer) into 17th Ave into Harold Str (Charlo) into Walter Rd into
 Buffelsfontein Rd (Mount Pleasant) into Seaview Rd into Old Seaview Road Bus shelters and return via the same route.
- 7.1.1.9. Norwich (Nelson Mandela Rural) (Origin), Missionvale (Nelson Mandela Rural) (Destination) ecbrcwd196(3209UM32007W00045584)From Norwich rank along Strand Str into Russell Rd into Govan Mbeki Ave into Uitenhage Rd into Commercial Rd into Uitenhage Rd into Dyke Rd into Rottingdean Rd into St. Leonards Rd into Dyke Road into Old Bethelsdorp Rd into Old Uitenhage Rd (Missionvale) to bus shelters at Vista University and return via the

same route.

- 1) AOECWDLB1076 2) CF SPANNEBERG 5606300170080 87
- 3) PO BOX 122, GREENBUSHES, PORT ELIZABETH, 6396 NORWICH LONG DISTANCE TAXI ASSOCIATION

4) not available New OL

- 5) 1 x 15 (Seating)
- 6) NORWICH LONG DISTANCE TAXI ASSOCIATION PO BOX Gazette Number: GGECWD235 (23 Oct 2015) 22078, MAIN STREET, PORT ELIZABETH, 6001
- 7.1.) Proposed List of Routes
- 7.1.1.) Minibus taxi-type service
- 7.1.1.1. Norwich (Nelson Mandela Rural) (Origin), Uitenhage (Destination) ecbrcwd194(3209UM3100L900045581)From Norwich rank along Strand Street into Russell Rd, into Govan Mbeki Ave, Along Commercial Rd, into Uitenhage Rd, into Dyke Rd, into Old Uitenhage Rd, into Constitution rank, Uitenhage and return via the same route.
- 7.1.1.2. Norwich (Nelson Mandela Rural) (Origin), Missionvale (Nelson Mandela Rural) (Destination) ecbrcwd196(3209UM32007W00045584)From Norwich rank along Strand Str into Russell Rd into Govan Mbeki Ave into
 Uitenhage Rd into Commercial Rd into Uitenhage Rd into Dyke Rd into Rottingdean Rd into St. Leonards Rd into Dyke
 Road into Old Bethelsdorp Rd into Old Uitenhage Rd (Missionvale) to bus shelters at Vista University and return via the
 same route.
- 7.1.1.3. Norwich (Nelson Mandela Rural) (Origin), Seaview (Seaview) (Destination) ecbrcwd195(3209UM32001J00045583)From Norwich rank along Strand Str into M9 into Walmer Boulevard into Fifth Ave, into Villiers Rd into Sixth Ave into Main Rd (Walmer) into 17th Ave into Harold Str (Charlo) into Walter Rd into Buffelsfontein Rd (Mount Pleasant) into Seaview Rd into Old Seaview Road Bus shelters and return via the same route.
- 7.1.1.4. Norwich (Nelson Mandela Rural) (Origin), Forest Hill (Nelson Mandela Rural) (Destination) ecbrcwd193(3209UM3200CR00045580)From Norwich rank along Strand Street into Walmer Boulevard into Mitchell Str, along Forest Hill Drive until end at bus shelters and return via the same route.
- 7.1.1.5. Norwich (Nelson Mandela Rural) (Origin), UPE (Urban) (Nelson Mandela Rural) (Destination) ecbrcwd192(3209UM3209UN00045579)From Norwich rank along Strand Str into Humewood Dr right on 2nd Avenue, into College Campus into 3rd Avenue, into Erasmus Dr into Admirelity Dr into University Dr turn into rank at UPE and return via the same route.
- 7.1.1.6. Norwich (Nelson Mandela Rural) (Origin), UPE (Urban) (Nelson Mandela Rural) (Destination) ecbrcwd191(3209UM3209UN00045578)From Norwich rank along Strand Str into Humewood Dr into Admirelity Dr into University dr and turn into rank at UPE and return via the same route.
- 7.1.1.7. Norwich (Nelson Mandela Rural) (Origin), Cape Town CBD (City of Cape Town) (Destination) ecbrcwd199(3209UM4209SS10045588)From Norwich Taxi Rank into Strand Str into Victoria Quay, into Manchester Str, into Govan Mbeki Ave into Mount Rd onto the N2, via Humansdorp Taxi Rank (drop off & pick up) via the New Horizons taxi rank, Plettenberg Bay (drop off & pick up) via Knysna Taxi Rank in Nelson Street (drop off & pick up) via Norwich Taxi Rank, St. Marks Square, George (pick up & drop off) via Mossel Bay Taxi rank in Bill Jeffrey Dr (pick up & drop off) to Belhar taxi rank on the corner of Alabama & Hanover Str, Cape Town (pick up & drop off) and return via the same route.
- 7.1.1.8. Norwich (Nelson Mandela Rural) (Origin), Greenacres (Nelson Mandela Rural) (Destination) ecbrcwd197(3209UM3209PF00045585)From Norwich rank along Strand Str into Baakens str into Whites str into Rink str into Cape rd into Hospitaal str into Buckingham str into Mount rd into Cape rd into Greyville str into Rink str to Greenacres taxi rank and return via the same route.
- 7.1.1.9. Norwich (Nelson Mandela Rural) (Origin), Walmer (Nelson Mandela Rural) (Destination) ecbrcwd198(3209UM3200CH00045586)From Norwich rank along Strand Str into Baakens str into Whites str into Rink str into Cape rd into William Moffet rd into Walmer main rd into 6th ave into De Villiers str into 5th ave into Hugh rd into Walmer rd onto M9 into Strand str to Norwich taxi rank.
- 7.1.1.1 Norwich (Nelson Mandela Rural) (Origin), Cape Town CBD (City of Cape Town) (Destination) ecbrcwd200(3209UM4209SS10045590)From Norwich taxi rank into Strand Str into Victoria Quay, into Manchester Str,
 into Govan Mbeki Ave into Mount Rd, onto the N2 via Kareedouw (pick up & drop off) via Canvada Str bus shelters,
 Joubertina (pick up & drop off) via Krakeel via Louterwater (pick up & drop off) via Misgund (pick up & drop off) via
 Haarlem (pick up & drop off) via Avontuur (pick up & drop off) via Uniondale (R62) (pick up & drop off) via De Rust (R339)
 (pick up & drop off) via Dysselsdorp (N12) via Springbok Avenue Circle, Oudtshoorn (pick up & drop off) via Calitzdorp
 (R62) via Ladismith via Barrydale via Montagu via Ashton (N15) via Robertson via Worcester (N1) via Paarl to Belhar taxi
 rank on the corner of Alabama & Hanover Str, Cape Town (pick up & drop off) and return via the same route.
- 7.1.1.1 Norwich (Nelson Mandela Rural) (Origin), Middelburg EC (Destination) ecbrcwd202(3209UM3100DM10045592)From

Norwich Taxi Rank into Strand Str into Victoria Quay into Manchester Str, into Govan Mbeki Ave via Uitenhage Rd to Despatch, Constitution taxi rank, Uitenhage (pick up & drop off), Glenconnor (R75), via Springbok Str, Jansenville (pick up & drop off) via taxi rank on corner of Narsing & Snowdrop Str, Graaff-Reinet (pick up & drop off) onto N9 to Middelburg Station (pick up & drop off) and return via the same route.

- 7.1.1.1 Norwich (Nelson Mandela Rural) (Origin), Cradock (Destination) ecbrcwd203(3209UM31003H10045594)From Norwich Taxi Rank into Strand Str into Victoria Quay into Manchester Str, into Govan Mbeki Ave onto N2 via Colchester, via Paterson rank (pick up & drop off), via Cookhouse Station (pick up & drop off) via Norwich Long Distance Taxi Rank, Francis Str, Somerset East (pick up & drop off) to Beeren Str taxi rank, Cradock (pick up & drop off) and return via the same route.
- 7.1.1.1 Norwich (Nelson Mandela Rural) (Origin), Aberdeen (Destination) ecbrcwd201(3209UM31000110045591)From Norwich Taxi Rank into Strand Str into Victoria Quay, into Manchester Str, into Govan Mbeki Aven into Commercial Rd into Uitenhage Rd via Constitution taxi rank, Uitenhage (pick up & drop off) via Glenconnor (R75) via Springbok Str, Jansenville (pick up & drop off) via taxi rank on corner of Narsing & Snowdrop Str, Graaff-Reinet (pick up & drop off) via the N9 to Jones Str, Aberdeen (pick up & drop off) and return via the same route.
- 7.1.1.1 Norwich (Nelson Mandela Rural) (Origin), East London Taxi City Rank (Destination) ecbrcwd204(3209UM30013F10045595)From Norwich Taxi Rank into Strand Str into Victoria Quay into Manchester Str,
 into Govan Mbeki Ave, onto N2 north via Colchester, Grahamstown, Peddie, King William's Town to East London City
 Taxi Rank (drop off only) and return via the same route.
- 7.1.1.1 Norwich (Nelson Mandela Rural) (Origin), East London Taxi City Rank (Destination) ecbrcwd205(3209UM30013F10045596)From Norwich Taxi Rank into Strand Str into Victoria Quay into Manchester Str,
 into Govan Mbeki Ave, onto N2 north via Colchester, Alexandria, Port Alfred to East London City Taxi Rank (drop off
 only) and return via the same route.
- 1) AOECWDLB1076 2) JT Nontshinga 5307245519081 88
- 3) 27 NCAMASIYE STREET, Kwa-Nobuhle, Uitenhage, 6230 Uitenhage and District Taxi Association

4) not available New OL

- 5) 1 x 15 (Seating) Gazette Number: GGECWD235 (23 Oct 2015)
- 6) Uitenhage and District Taxi Association PO Box 1330, Uitenhage , Uitenhage , 6230
- 7.1.) Proposed List of Routes
- 7.1.1.) Minibus taxi-type service
- 7.1.1.1. Uitenhage (Origin), Njoli Square (Nelson Mandela Rural) (Destination) ecbrcwd379(3100L93209UO00045817)From Durban Str Taxi Rank, Uitenhage into Durban Str into Algoa Rd via Despatch, join R75 into Ralo then into Koyana then into Njoli Square taxi rank and return via Daku Rd, Struandale Rd, Koyana Str and join R75 back to Durban Str Taxi Rank, Uitenhage.
- 7.1.1.2. Uitenhage (Origin), Umtata (Destination) ecbrcwd383(3100L93100L110045821)From Durban Str Taxi Rank, Uitenhage into Durban Str into Drostdy Rd into Caledon Str to Riebeeck Hoogte into Daniel Pienaar Rd into Addo Rd into Coega Rd join the N2 via Beaufort str taxi rank, Grahamstown (pick up & drop off) via Peddie (pick up & drop off) via Walker str taxi rank, King William's Town (pick up & drop off) via Main str, Bisho (pick up & drop off) via Butterworth via Main str, Komga (pick up & drop off) via Main str, Idutywa (pick up & drop off) straight into Mandela Dr into the taxi rank at York Rd, Umtata (pick up & drop off)and return via the same route.
- 7.1.1.3. Uitenhage (Origin), Graaff-Reinet (Destination) ecbrcwd384(3100L931006B10045822)From Durban Str Taxi Rank, Uitenhage into Durban Str into Market Str into Caledon Str into Church Str join Graaff-Reinet Rd onto the R75 via Bricks Field str, Jansenville (pick up & drop off) to Goedhals Square, Graaff-Reinet (pick up & drop off) and return via the same route.
- 7.1.1.4. Uitenhage (Origin), Uitenhage (Destination) ecbrcwd376(3100L93100L900045814)a) From Durban Str Taxi Rank into Durban Str into Magennis Rd into MelBrooks Rd into Matanzima Rd into Kama Str into Ngangelizwe into Ndlambe into Potao Str into Tshiwo Str into Phalo Str into Hlungulu into Hintsa into Phalo Str into Matanzima Rd into Nkulu Str into Siwasa Str into Siwani into Tyhulu Str into Reju Str joining Bucwa Str into Kwinana Str into Lindani Cresc then into Mabandla Square and return via the same route.
 - b) From Durban Str Taxi Rank into Durban Str into Magennis Rd into Melbrooks Rd into Matanzima Rd into Mabandla Rd into Bantom Str cross Bucwa Str then cross Nkohli Str then cross Zolile Nogcazi Str down into Bantom to the end of Tyok's ville, then into Helen Joseph into Philemon Kona into Fundam into Bucwa into Kwinana into Lindani Cresc into Mabandla Square and return via the same route.
- 7.1.1.5. Uitenhage (Origin), Uitenhage (Destination) ecbrcwd375(3100L93100L900045813)a) From Durban Str Taxi Rank into Durban Str into Magennis Str into MelBrookes Ave cross the bridge into Matanzima Rd into Ponana Tini Rd into Zinto Str cross Pityana Str into Mondile Rd, join Ponana Tini Rd again and return via the same route.

- b) From Durban Str Taxi Rank into Durban Str into Magennis Str into MelBrookes Ave cross the bridge into Matanzima Rd into Ponana Tini Rd into Mondile rd into Pilani Ntsiko Rd into Ngeyakhe Str into 1st Ave into Pilani Ntsiko Rd into Lawrence Vinqi Rd into Ponana Tini Rd and return via the same route.
- c) From Durban Str Taxi Rank into Durban Str into Magennis Str into MelBrookes Ave cross the bridge into Matanzima Rd into Ponana Tini Rd into Mbengo Rd into Pilani Ntsiko Rd into Lawrence Vinqi into Ponana Tini Rd and return via the same route.
- d) From Durban Str Taxi Rank into Durban Str into Magennis Str into MelBrooks Ave cross the bridge into Matanzima Rd into Ponana Tini Rd into Mondile str into Makapa Str into Dlala Str into Ponana Tini Rd and return via the same route

or

From Makapa Str into Nyanda Str into Nxarane Str cross Pityana Str into Ponana Tini Rd and return to Durban Str Taxi Rank.

- 7.1.1.6. Uitenhage (Origin), Kirkwood (Destination) ecbrcwd377(3100L931009Q10045815)From Durban Str Taxi Rank, Uitenhage into lower Drostdy join Caledon into Church Str then Graaff-Reinet Rd, turn onto R75 to Moses Mabida taxi rank, Kirkwood (pick up & drop off) and return via the same route.

 Or alternatively via Addo taxi rank.
- 7.1.1.7. Uitenhage (Origin), Port Elizabeth (Destination) ecbrcwd378(3100L93100NP00045816)From Durban Str Taxi Rank, Uitenhage into Durban Str into Algoa Rd via Despatch join R75 then into Uitenhage Road via Kwamagxaki and Kwadwesi then into Govan Mbeki ave into Holland Str into Strand Str Taxi Rank, Port Elizabeth and return via the same route.
- 7.1.1.8. Uitenhage (Origin), Uitenhage (Destination) ecbrcwd380(3100L93100L900045818)From Durban Str Taxi rank into Durban Str into Gibon Str into Kamesh Rd then turn into 24th Ave into Maduna Rd into 20th Ave, Tambo Village, then join 24th Ave and return via the same route.
- 7.1.1.9. Uitenhage (Origin), Uitenhage (Destination) ecbrcwd382(3100L93100L900045820)From Durban Str taxi rank into Caledon Str proceed into Market Str into Birds Str into John Str (pick up and drop off) proceed into Cuyler Str cross bridge to join Rocklands Rd (pick up and drop off) to Rocklands turn into Wide Horizon Rd and to all farms surroundings or proceed straight to Rocklands garage (pick up & drop off), proceed via Thornhill and all surroundings farms and via Fairview (pick up and drop off) proceed to St. Albans (pick up & drop off) and return via the same route.
- 7.1.1.1 Uitenhage (Origin), Despatch (Destination) ecbrcwd381(3100L931004700045819)From Durban Str taxi rank proceed into Algoa Rd pass Goodyear and Volkswagen factories pass the bridge and turn into Botha Rd into Main Rd, Despatch proceed across the robot into Azalia Park and turn back into Main Rd, Despatch proceed until turn into Handel Str into Berg Str into Bergsig Str proceed to Daleview pass Resevoir Hills proceed and turn into Lorrie Rd pass Kayamnandi Cemetary into Thobil Busakwe Str down to 4-way stop proceed into Fort Calata Str proceed pass Nomathamsanqa School into Nonthinga Str proceed to J Moroko Str join Busakwe Str into Chief Albert Luthuli Rd into Voortrekker Str into Botha Str proceed into Durban Str to Durban str taxi rank, Uitenhage.
- 1) AOECWDLB1076 2) ZE Olifant 5807245611085 92
- 4) not available New OL
- 6) Uitenhage and District Taxi Association PO Box 1330, Uitenhage, Uitenhage, 6230
- 3) 9 Mgolodela Street, Kwa-Nobuhle, Uitenhage, 6242 Uitenhage and District Taxi Association
- 5) 1 x 15 (Seating)

- 7.1.) Proposed List of Routes
- 7.1.1.) Minibus taxi-type service
- 7.1.1.1. Uitenhage (Origin), Umtata (Destination) ecbrcwd383(3100L93100L110045821)From Durban Str Taxi Rank, Uitenhage into Durban Str into Drostdy Rd into Caledon Str to Riebeeck Hoogte into Daniel Pienaar Rd into Addo Rd into Coega Rd join the N2 via Beaufort str taxi rank, Grahamstown (pick up & drop off) via Peddie (pick up & drop off) via Walker str taxi rank, King William's Town (pick up & drop off) via Main str, Bisho (pick up & drop off) via Butterworth via Main str, Komga (pick up & drop off) via Main str, Idutywa (pick up & drop off) straight into Mandela Dr into the taxi rank at York Rd, Umtata (pick up & drop off)and return via the same route.
- 7.1.1.2. Uitenhage (Origin), Uitenhage (Destination) ecbrcwd382(3100L93100L900045820)From Durban Str taxi rank into Caledon Str proceed into Market Str into Birds Str into John Str (pick up and drop off) proceed into Cuyler Str cross bridge to join Rocklands Rd (pick up and drop off) to Rocklands turn into Wide Horizon Rd and to all farms surroundings or proceed straight to Rocklands garage (pick up & drop off), proceed via Thornhill and all surroundings farms and via Fairview (pick up and drop off) proceed to St. Albans (pick up & drop off) and return via the same route.
- 7.1.1.3. Uitenhage (Origin), Uitenhage (Destination) ecbrcwd380(3100L93100L900045818)From Durban Str Taxi rank into Durban Str into Gibon Str into Kamesh Rd then turn into 24th Ave into Maduna Rd into 20th Ave, Tambo Village, then join 24th Ave and return via the same route.

- 7.1.1.4. Uitenhage (Origin), Despatch (Destination) ecbrcwd381(3100L931004700045819)From Durban Str taxi rank proceed into Algoa Rd pass Goodyear and Volkswagen factories pass the bridge and turn into Botha Rd into Main Rd, Despatch proceed across the robot into Azalia Park and turn back into Main Rd, Despatch proceed until turn into Handel Str into Berg Str into Bergsig Str proceed to Daleview pass Resevoir Hills proceed and turn into Lorrie Rd pass Kayamnandi Cemetary into Thobil Busakwe Str down to 4-way stop proceed into Fort Calata Str proceed pass Nomathamsanqa School into Nonthinga Str proceed to J Moroko Str join Busakwe Str into Chief Albert Luthuli Rd into Voortrekker Str into Botha Str proceed into Durban Str to Durban str taxi rank, Uitenhage.
- 7.1.1.5. Uitenhage (Origin), Port Elizabeth (Destination) ecbrcwd378(3100L93100NP00045816)From Durban Str Taxi Rank, Uitenhage into Durban Str into Algoa Rd via Despatch join R75 then into Uitenhage Road via Kwamagxaki and Kwadwesi then into Govan Mbeki ave into Holland Str into Strand Str Taxi Rank, Port Elizabeth and return via the same route.
- 7.1.1.6. Uitenhage (Origin), Njoli Square (Nelson Mandela Rural) (Destination) ecbrcwd379(3100L93209UO00045817)From Durban Str Taxi Rank, Uitenhage into Durban Str into Algoa Rd via Despatch, join R75 into Ralo then into Koyana then into Njoli Square taxi rank and return via Daku Rd, Struandale Rd, Koyana Str and join R75 back to Durban Str Taxi Rank, Uitenhage.
- 7.1.1.7. Uitenhage (Origin), Kirkwood (Destination) ecbrcwd377(3100L931009Q10045815)From Durban Str Taxi Rank, Uitenhage into lower Drostdy join Caledon into Church Str then Graaff-Reinet Rd, turn onto R75 to Moses Mabida taxi rank, Kirkwood (pick up & drop off) and return via the same route. Or alternatively via Addo taxi rank.
- 7.1.1.8. Uitenhage (Origin), Uitenhage (Destination) ecbrcwd376(3100L93100L900045814)a) From Durban Str Taxi Rank into Durban Str into Magennis Rd into MelBrooks Rd into Matanzima Rd into Kama Str into Ngangelizwe into Ndlambe into Potao Str into Tshiwo Str into Phalo Str into Hlungulu into Hintsa into Phalo Str into Matanzima Rd into Nkulu Str into Siwasa Str into Siwani into Tyhulu Str into Reju Str joining Bucwa Str into Kwinana Str into Lindani Cresc then into Mabandla Square and return via the same route.
 - b) From Durban Str Taxi Rank into Durban Str into Magennis Rd into Melbrooks Rd into Matanzima Rd into Mabandla Rd into Bantom Str cross Bucwa Str then cross Nkohli Str then cross Zolile Nogcazi Str down into Bantom to the end of Tyok's ville, then into Helen Joseph into Philemon Kona into Fundam into Bucwa into Kwinana into Lindani Cresc into Mabandla Square and return via the same route.
- 7.1.1.9. Uitenhage (Origin), Graaff-Reinet (Destination) ecbrcwd384(3100L931006B10045822)From Durban Str Taxi Rank, Uitenhage into Durban Str into Market Str into Caledon Str into Church Str join Graaff-Reinet Rd onto the R75 via Bricks Field str, Jansenville (pick up & drop off) to Goedhals Square, Graaff-Reinet (pick up & drop off) and return via the same route.
- 7.1.1.1 Uitenhage (Origin), Uitenhage (Destination) ecbrcwd375(3100L93100L900045813)a) From Durban Str Taxi Rank into Durban Str into Magennis Str into MelBrookes Ave cross the bridge into Matanzima Rd into Ponana Tini Rd into Zinto Str cross Pityana Str into Mondile Rd, join Ponana Tini Rd again and return via the same route.
 - b) From Durban Str Taxi Rank into Durban Str into Magennis Str into MelBrookes Ave cross the bridge into Matanzima Rd into Ponana Tini Rd into Mondile rd into Pilani Ntsiko Rd into Ngeyakhe Str into 1st Ave into Pilani Ntsiko Rd into Lawrence Vinqi Rd into Ponana Tini Rd and return via the same route.
 - c) From Durban Str Taxi Rank into Durban Str into Magennis Str into MelBrookes Ave cross the bridge into Matanzima Rd into Ponana Tini Rd into Mbengo Rd into Pilani Ntsiko Rd into Lawrence Vinqi into Ponana Tini Rd and return via the same route.
 - d) From Durban Str Taxi Rank into Durban Str into Magennis Str into MelBrooks Ave cross the bridge into Matanzima Rd into Ponana Tini Rd into Mondile str into Makapa Str into Dlala Str into Ponana Tini Rd and return via the same route

From Makapa Str into Nyanda Str into Nxarane Str cross Pityana Str into Ponana Tini Rd and return to Durban Str Taxi Rank

- 1) AOECWDLB1076 2) ZE Olifant 5807245611085 93
- 4) not available New OL
- 6) Uitenhage and District Taxi Association PO Box 1330, Uitenhage, Uitenhage, 6230
- 3) 9 Mgolodela Street, Kwa-Nobuhle, Uitenhage, 6242 Uitenhage and District Taxi Association
- 5) 1 x 14 (Seating)

- 7.1.) Proposed List of Routes
- 7.1.1.) Minibus taxi-type service
- 7.1.1.1. Uitenhage (Origin), Graaff-Reinet (Destination) ecbrcwd384(3100L931006B10045822)From Durban Str Taxi Rank, Uitenhage into Durban Str into Market Str into Caledon Str into Church Str join Graaff-Reinet Rd onto the R75 via Bricks

Field str, Jansenville (pick up & drop off) to Goedhals Square, Graaff-Reinet (pick up & drop off) and return via the same route.

- 7.1.1.2. Uitenhage (Origin), Uitenhage (Destination) ecbrcwd375(3100L93100L900045813)a) From Durban Str Taxi Rank into Durban Str into Magennis Str into MelBrookes Ave cross the bridge into Matanzima Rd into Ponana Tini Rd into Zinto Str cross Pityana Str into Mondile Rd, join Ponana Tini Rd again and return via the same route.
 - b) From Durban Str Taxi Rank into Durban Str into Magennis Str into MelBrookes Ave cross the bridge into Matanzima Rd into Ponana Tini Rd into Mondile rd into Pilani Ntsiko Rd into Ngeyakhe Str into 1st Ave into Pilani Ntsiko Rd into Lawrence Vinqi Rd into Ponana Tini Rd and return via the same route.
 - c) From Durban Str Taxi Rank into Durban Str into Magennis Str into MelBrookes Ave cross the bridge into Matanzima Rd into Ponana Tini Rd into Mbengo Rd into Pilani Ntsiko Rd into Lawrence Vinqi into Ponana Tini Rd and return via the same route.
 - d) From Durban Str Taxi Rank into Durban Str into Magennis Str into MelBrooks Ave cross the bridge into Matanzima Rd into Ponana Tini Rd into Mondile str into Makapa Str into Dlala Str into Ponana Tini Rd and return via the same route or

From Makapa Str into Nyanda Str into Nxarane Str cross Pityana Str into Ponana Tini Rd and return to Durban Str Taxi Rank.

- 7.1.1.3. Uitenhage (Origin), Uitenhage (Destination) ecbrcwd376(3100L93100L900045814)a) From Durban Str Taxi Rank into Durban Str into Magennis Rd into MelBrooks Rd into Matanzima Rd into Kama Str into Ngangelizwe into Ndlambe into Potao Str into Tshiwo Str into Phalo Str into Hlungulu into Hintsa into Phalo Str into Matanzima Rd into Nkulu Str into Siwasa Str into Siwani into Tyhulu Str into Reju Str joining Bucwa Str into Kwinana Str into Lindani Cresc then into Mabandla Square and return via the same route.
 - b) From Durban Str Taxi Rank into Durban Str into Magennis Rd into Melbrooks Rd into Matanzima Rd into Mabandla Rd into Bantom Str cross Bucwa Str then cross Nkohli Str then cross Zolile Nogcazi Str down into Bantom to the end of Tyok's ville, then into Helen Joseph into Philemon Kona into Fundam into Bucwa into Kwinana into Lindani Cresc into Mabandla Square and return via the same route.
- 7.1.1.4. Uitenhage (Origin), Kirkwood (Destination) ecbrcwd377(3100L931009Q10045815)From Durban Str Taxi Rank, Uitenhage into lower Drostdy join Caledon into Church Str then Graaff-Reinet Rd, turn onto R75 to Moses Mabida taxi rank, Kirkwood (pick up & drop off) and return via the same route.

 Or alternatively via Addo taxi rank.
- 7.1.1.5. Uitenhage (Origin), Port Elizabeth (Destination) ecbrcwd378(3100L93100NP00045816)From Durban Str Taxi Rank, Uitenhage into Durban Str into Algoa Rd via Despatch join R75 then into Uitenhage Road via Kwamagxaki and Kwadwesi then into Govan Mbeki ave into Holland Str into Strand Str Taxi Rank, Port Elizabeth and return via the same route.
- 7.1.1.6. Uitenhage (Origin), Njoli Square (Nelson Mandela Rural) (Destination) ecbrcwd379(3100L93209UO00045817)From Durban Str Taxi Rank, Uitenhage into Durban Str into Algoa Rd via Despatch, join R75 into Ralo then into Koyana then into Njoli Square taxi rank and return via Daku Rd, Struandale Rd, Koyana Str and join R75 back to Durban Str Taxi Rank, Uitenhage.
- 7.1.1.7. Uitenhage (Origin), Uitenhage (Destination) ecbrcwd380(3100L93100L900045818)From Durban Str Taxi rank into Durban Str into Gibon Str into Kamesh Rd then turn into 24th Ave into Maduna Rd into 20th Ave, Tambo Village, then join 24th Ave and return via the same route.
- 7.1.1.8. Uitenhage (Origin), Despatch (Destination) ecbrcwd381(3100L931004700045819)From Durban Str taxi rank proceed into Algoa Rd pass Goodyear and Volkswagen factories pass the bridge and turn into Botha Rd into Main Rd, Despatch proceed across the robot into Azalia Park and turn back into Main Rd, Despatch proceed until turn into Handel Str into Berg Str into Bergsig Str proceed to Daleview pass Resevoir Hills proceed and turn into Lorrie Rd pass Kayamnandi Cemetary into Thobil Busakwe Str down to 4-way stop proceed into Fort Calata Str proceed pass Nomathamsanqa School into Nonthinga Str proceed to J Moroko Str join Busakwe Str into Chief Albert Luthuli Rd into Voortrekker Str into Botha Str proceed into Durban Str to Durban str taxi rank, Uitenhage.
- 7.1.1.9. Uitenhage (Origin), Uitenhage (Destination) ecbrcwd382(3100L93100L900045820)From Durban Str taxi rank into Caledon Str proceed into Market Str into Birds Str into John Str (pick up and drop off) proceed into Cuyler Str cross bridge to join Rocklands Rd (pick up and drop off) to Rocklands turn into Wide Horizon Rd and to all farms surroundings or proceed straight to Rocklands garage (pick up & drop off), proceed via Thornhill and all surroundings farms and via Fairview (pick up and drop off) proceed to St. Albans (pick up & drop off) and return via the same route.
- 7.1.1.1 Uitenhage (Origin), Umtata (Destination) ecbrcwd383(3100L93100L110045821)From Durban Str Taxi Rank, Uitenhage into Durban Str into Drostdy Rd into Caledon Str to Riebeeck Hoogte into Daniel Pienaar Rd into Addo Rd into Coega Rd join the N2 via Beaufort str taxi rank, Grahamstown (pick up & drop off) via Peddie (pick up & drop off) via Walker str taxi rank, King William's Town (pick up & drop off) via Main str, Bisho (pick up & drop off) via Butterworth via Main str, Komga (pick up & drop off) via Main str, Idutywa (pick up & drop off) straight into Mandela Dr into the taxi rank at York Rd,

Umtata (pick up & drop off)and return via the same route.

- 1) AOECWDLB1076 2) JANE BONETUS ROMAN 97 7905275048083
- 3) S143 STARKING STR, RAVINIA, JOUBERTINA, 6410 NORWICH LONG DISTANCE TAXI ASSOCIATION
- 4) not available New OL 5) 1 x 15 (Seating)
- 6) NORWICH LONG DISTANCE TAXI ASSOCIATION PO BOX Gazette Number: GGECWD235 (23 Oct 2015) 22078, MAIN STREET, PORT ELIZABETH, 6001
- 7.1.) Proposed List of Routes
- 7.1.1.) Minibus taxi-type service
- 7.1.1.1. Joubertina (Origin), Joubertina (Destination) ecbrcwd241(31009031009000045645)From taxi rank on the corner of Canvada str & Main Rd onto R62 into Kritzingers str via old railway station via Heide str into Alberta str into L.F. Manuel str back to the taxi rank on the corner of Canvada str & Main Rd.
- 7.1.1.2. Joubertina (Origin), Norwich (Nelson Mandela Rural) (Destination) ecbrcwd242(3100903209UM10045646)From taxi rank on the corner of Canvada str & Main Rd onto R62 via Uitkyk str taxi rank, Kareedouw (drop off & pick up) via Humansdorp taxi rank (drop off & pick up) via Jeffreys Bay taxi rank (drop off & pick up) proceed to Govan Mbeki Ave into Russell Rd into Strand str to Norwich taxi rank, Port Elizabeth (drop off & pick up) and return via the same route.
- 7.1.1.3. Joubertina (Origin), Norwich (Nelson Mandela Rural) (Destination) ecbrcwd243(3100903209UM10045647)From taxi rank on the corner of Canvada str & Main Rd onto R62 via Rooi Appel str taxi rank, Louterwater (drop off & pick up) via Haarlem Post Office Busshelter (drop off & pick up) via Uniondale Post Office busshelter (drop off & pick up) onto N9 via Dam Str taxi rank, Willowmore (drop off & pick up) via Jones str taxi rank, Aberdeen (drop off & pick up) via taxi rank on the corner of Narsing str & Snowdrop str, Graaff-Reinet (drop off & pick up) via Grens str taxi rank, Pearston (drop off & pick up) via Francis str taxi rank, Somerset East (drop off & pick up) via Alicedale taxi rank (drop off & pick up) via Paterson taxi rank (drop off & pick up) back onto N2 onto Settlers freeway into Strand str to Norwich taxi rank (drop off & pick up), Port Elizabeth and return via the same route.
- 7.1.1.4. Joubertina (Origin), Cookhouse (Destination) ecbrcwd244(31009031003E10045648)From taxi rank on the corner of Canvada str & Main Rd onto R62 via Rooi Appel str taxi rank, Louterwater (drop off & pick up) via Haarlem Post Office Busshelter (drop off & pick up) via Uniondale Post Office busshelter (drop off & pick up) onto N9 via Dam str taxi rank, Willowmore (drop off & pick up) via Jones str taxi rank, Aberdeen (drop off & pick up) via taxi rank on the corner of Narsing str & Snowdrop str, Graaff-Reinet (drop off & pick up) via Van der Walt str taxi rank, Middelburg (drop off & pick up) via Beeren str taxi rank, Cradock (drop off & pick up) to Cookhouse busshelter (drop off & pick up) and return via the same route.
- 7.1.1.5. Joubertina (Origin), Cape Town CBD (City of Cape Town) (Destination) ecbrcwd245(3100904209SS10045649)From taxi rank on the corner of Canvada str & Main Rd onto R62 via Rooi Appel str taxi rank, Louterwater (drop off & pick up) via Haarlem Post Office Busshelter (drop off & pick up) via Uniondale Post Office busshelter (drop off & pick up) via De Rust busshelter (drop off & pick up) via Dysseldorp taxi rank (drop off & pick up) via Unieplein taxi rank, Oudtshoorn (drop off & pick up) via Calitzdorp via Ladismith via Montagu via Robertson proceed to Belhar taxi rank on the corner of Alabama & Hanover Str, Cape Town (drop off & pick up) and return via the same route.
- 7.1.1.6. Joubertina (Origin), Cape Town CBD (City of Cape Town) (Destination) ecbrcwd246(3100904209SS10045650)From taxi rank on the corner of Canvada str & Main Rd onto R62 via Rooi Appel str taxi rank, Louterwater (drop off & pick up) via Haarlem Post Office Busshelter (drop off & pick up) onto N9 via St. Marks Square taxi rank, George (drop off & pick up) via Mossel Bay taxi rank in Bill Jeffrey Dr (drop off & pick up) proceed to Belhar taxi rank on the corner of Alabama & Hanover Str, Cape Town (drop off & pick up) and return via the same route.
- 7.1.1.7. Joubertina (Origin), King Williams Town (Destination) ecbrcwd247(31009031009P10045651)From taxi rank on the corner of Canvada str & Main Rd onto R62 via Uitkyk str taxi rank, Kareedouw (drop off & pick up) via Humansdorp taxi rank (drop off & pick up) via Jeffreys Bay taxi rank (drop off & pick up) proceed to Govan Mbeki Ave into Russell Rd into Strand str to Norwich taxi rank, Port Elizabeth (drop off & pick up) proceed via Grahamstown via Peddie to Lookey str taxi rank, King Williams Town (drop off & pick up) and return via the same route.
- 1) AOECWDLB1077 2) M BEYI 5901016068086 09
- 3) 129 KHALENDUNA STREET, NU 11 MOTHRWELL, PORT ELIZABETH, 6211 PORT ELIZABETH UNCEDO SERVICE TAXI ASSOCIATION
- 4) not available New OL 5) 1 x 15 (Seating)
- 6) PORT ELIZABETH UNCEDO SERVICE TAXI ASSOCIATION Gazette Number: GGECWD235 (23 Oct 2015) P.O. Box 145, Main street, Port Elizabeth, 6001
- 7.1.) Proposed List of Routes
- 7.1.1.) Minibus taxi-type service
- 7.1.1.1. Njoli Square (Nelson Mandela Rural) (Origin), East London (Destination) ecbrcwd445(3209UO31004U10045902)From

- Njoli taxi rank, Kwazakhele down Daku Rd then onto the M17 into Addo Rd onto the N2 via Ncanaha onto the R72 via Alexandria taxi rank (drop off & pick up) via Kenton-on-sea taxi rank (drop off & pick up) via Port Alfred taxi rank (drop off & pick up) proceed to North Str taxi rank, East London (drop off & pick up) and return via the same route.
- 7.1.1.2. Njoli Square (Nelson Mandela Rural) (Origin), Umtata (Destination) ecbrcwd448(3209UO3100Ll10045905)From Njoli taxi rank, Kwazakhele down Daku Rd then onto the M17 into Addo Rd onto the N2 via Grahamstown, Raglan Str taxi rank (drop off & pick up) via Peddie taxi rank (drop off & pick up) via King William's Town, Market Square taxi rank (drop off & pick up) via Komga via Butterworth, Grubb Str taxi rank (drop off & pick up) then via Idutywa to Eagle Str taxi rank, Umtata (drop off & pick up) and return via the same route.
- 7.1.1.3. Port Elizabeth (Origin), Port Elizabeth (Destination) ecbrcwd428(3100NP3100NP00045875)From NU2 taxi rank, Motherwell turn into Ngonyama Rd, then into Maku Rd into Addo Rd into NU2, turn left to city off ramp M4 to Sidon Str into Darling Str into Govan Mbeki Ave, turn into Cawood Str, North End and return via the same route.
- 7.1.1.4. Port Elizabeth (Origin), Port Elizabeth (Destination) ecbrcwd433(3100NP3100NP00045881)From Ngonyama taxi rank, Motherwell into Ngonyama Rd into Maku Rd into Addo Rd onto the N2 turn left to Kempston Rd off ramp up CJ Langenhoven Rd into Cape Rd into William Moffett Rd into Buffelsfontein Rd proceed till end of the Road at the Chinese Shop (Mount Pleasant) and return via the same route.
- 7.1.1.5. Port Elizabeth (Origin), Uitenhage (Destination) ecbrcwd429(3100NP3100L900045876)From Njoli Square taxi rank, Kwazakhele up Daku Rd, into Struandale Rd into Spondo Str into Uitenhage Rd via Despatch then join Algoa Rd turn into Drostdy Str into Constitution Rd taxi rank, Uitenhage and return via Kwamagxaki Ralo Str then Koyana Str into Njoli Rd to Njoli Square taxi rank.
- 7.1.1.6. Njoli Square (Nelson Mandela Rural) (Origin), Johannesburg Other (Johannesburg South) (Destination) ecbrcwd444(3209UO12059J10045901)From Njoli taxi rank, Kwazakhele down Daku Rd then onto the M17 into Addo Rd onto the N2 Freeway, then onto the R67 via Whittlesea taxi rank (drop off & pick up) via Queenstown, turn onto the N6 via Aliwal North, via Rouxville, via Smithfield, via Reddersburg, via Bloemfontein, via Kroonstad, via Ventersburg then proceed to the Park Station taxi rank, Johannesburg (drop off & pick up) and return via Colesburg, onto the N9, via Noupoort, via Middelburg, via Cradock then onto the N10 via Cookhouse, via Paterson, onto the N2, into Addo Rd, onto M17 then into Daku Rd to Njoli taxi rank, Kwazakhele, Port Elizabeth.
- 7.1.1.7. Njoli Square (Nelson Mandela Rural) (Origin), Khayelitsha (Khayelitsha) (Destination) ecbrcwd443(3209UO4200P910045899)From Njoli taxi rank, Kwazakhele alond Daku Rd, into Struandale Rd, into Ntshekisa Rd, into Uitenhage Rd onto the N2, via Humansdorp, via Plettenberg Bay, Skosana taxi rank, (drop off & pick up) via Knysna, Nelson Str taxi rank (drop off & pick up) via George, Cradock Str taxi rank (drop off & pick up) via Mosselbay, Bill Jeffrey Dr taxi rank (drop off & pick up) via Riversdale, via Riviersonderend, via Swellendam, via Caledon, via Grabouw via Somerset West proceed to the Khayelitsha taxi rank, Cape Town (drop off & pick up) and return via the same route.
- 7.1.1.8. Port Elizabeth (Origin), Port Elizabeth (Destination) ecbrcwd435(3100NP3100NP00045884)From Ngonyama taxi rank, Motherwell into Ngonyama Rd into Maku Rd into Addo Rd onto the N2 turn left to Kempston Rd off ramp up CJ Langenhoven Rd turn left to Greenacres Shopping Complex taxi rank and return via the same Route
- 7.1.1.9. Port Elizabeth (Origin), Port Elizabeth (Destination) ecbrcwd434(3100NP3100NP00045883)From Ngonyama taxi rank, Motherwell into Ngonyama Rd into Maku Rd into Addo Rd onto the N2 turn left to city off ramp M4 turn left to Humewood then into University Rd proceed to UPE Entrance, Summerstrand (drop off only) and return via the same route.

1) AOECWDLB1077 2) Mziwandile Headman Mtetandaba 15 5405285594087

3) 6 JAMELA STREET, ZWIDE, PORT ELIZABETH, 6201

4) not available New OL

5) 1 x 15 (Seating)

- 7.1.) Proposed List of Routes
- 7.1.1.) Educational Transport
- 7.1.1.1. Port Elizabeth (Origin), Port Elizabeth (Destination) ECBRCWDEDU161(3100NP3100NP00211539)FROM RESIDENTIAL AREAS OF JOE SLOVO, KWADWESI, KWAMAGXAKI AND ZWIDE TO MICHELLE'S DAY CARE IN NORTH END, KIDEO KIDS IN SIDWELL, NORTH END INDEPENDENT SCHOOL IN PORT ELIZABETH AND RETURN VIA THE SAME ROUTE.
- 7.1.2.) Charter service
- 7.1.2.1. Nelson Mandela Metropolitan area (Origin), Nelson Mandela Metropolitan area (Destination) -ECBRCWDCHART001(3100P03100P000128167)FROM POINTS SITUATED WITHIN THE NELSON MANDELA METROPOLITAN AREA OF PORT ELIZABETH TO POINTS SITUATED WITHIN THE REPUBLIC OF SOUTH AFRICA AND RETURN.

- 1) AOECWDLB1077 2) NKULULEKO CETYWAYO 24 7610266078087
- 4) not available New OL
- 6) PORT ELIZABETH AND DISTRICTS TAXI ASSOCIATION 801 CORNER HOUSE, MAIN STREET, PORT ELIZABETH, 6001
- 3) 105 NGXOTHWANE STREET, MOTHERWELL, PORT ELIZABETH, 6211 PORT ELIZABETH AND DISTRICTS TAXI ASSOCIATION
- 5) 1 x 15 (Seating)

Gazette Number: GGECWD235 (23 Oct 2015)

- 7.1.) Proposed List of Routes
- 7.1.1.) Minibus taxi-type service
- 7.1.1.1. KwaNoxolo (Nelson Mandela Rural) (Origin), Griffin Street Taxi Rank (Port Elizabeth) (Destination) ecbrcwd032(320079320AG900045309)From KwaNoxolo Township taxi rank into old Uitenhage Rd through Kleinskool, Main Rd, Missionvale into Uitenhage Rd into Commercial Rd, into Govan Mbeki Ave into Griffen Str taxi rank and return via Holland str onto Settlers Freeway into Commercial Rd into Uitenhage Rd, Main Rd, Missionvale, Kleinskool to KwaNoxolo taxi rank.
- 7.1.1.2. NU6 Motherwell (Nelson Mandela Rural) (Origin), Griffin Street Taxi Rank (Port Elizabeth) (Destination) ecbrcwd038(3209UR320AG900045315)From NU6 taxi rank, Weza Str, Motherwell into Nzunga Str onto M17 into old Grahamstown Rd through Swartkops, onto N2 freeway through to Griffen Str taxi rank and return via M17 into Nzunga Str into Weza Str into Nyara str into Kaulela Str into Tyityaba Str into Nkcembe Str to Xhama str taxi rank, N12, Motherwell.
- 7.1.1.3. Seyisi Square (Nelson Mandela Rural) (Origin), Griffin Street Taxi Rank (Port Elizabeth) (Destination) ecbrcwd023(3209UP320AG900045300)From Seyisi Square taxi rank, Kwazakhele along Seyisi Str into Maqanda Str into Moduka Str into Ntshekisa Str into Commercial Rd into Govan Mbeki Ave to Griffin Str taxi rank and return via Holland Str into Govan Mbeki Ave onto Settlers Freeway into Burman Road into Old Grahamstown Rd into Ferguson Rd into Ave A into Tshangana Str into Maqanda Str into Seyisi Square taxi rank.
- 7.1.1.4. MKWENKWE (KwaDwesi) (Origin), Griffin Street Taxi Rank (Port Elizabeth) (Destination) ecbrcwd046(332EVB320AG900045349)From Mkwenkwe str taxi rank, Kwadwesi along Mkwenkwe str cross Uitenhage rd into Ralo str into Bethelsdorp rd into Uitenhage rd into Commercial rd into Govan Mbeki Ave into Griffen str taxi rank and return via the same route.
- 7.1.1.5. NJOLI (Kwazakhele) (Origin), Durban Metro (Destination) ecbrcwd056(332GEE21004R10045359)From Singlemen's Quarters taxi rank, Njoli Rd, Kwazakhele into Ntshekisa Str into Ferguson Rd into old Grahamstown rd onto N2 via Nanaga via Grahamstown via Peddie via King William's Town via Komga via Butterworth (drop off) via Idutywa (drop off), via Umtata Main rank, York rd (drop off & pick up) via Qumbu (drop off) via Mount Frere via Mount Ayliff via Kokstad via Hardin via Port Shepstone via Empangeni to Beria Str taxi rank, Durban (pick up & drop off) and return via the same route.
- 7.1.1.6. NJOLI (Kwazakhele) (Origin), Siwalala Taxi Rank (Destination) ecbrcwd057(332GEE30014I10045360)From Singlemen's Quarters taxi rank, Njoli Rd, Kwazakhele into Ntshekisa Str into Ferguson Rd into old Grahamstown rd onto N2 via Nanaga via Grahamstown via Peddie via King William's Town via Komga via Butterworth (drop off) via Idutywa (drop off), via Umtata Main rank, York rd (pick up & drop off) and return via the same route.
- 7.1.1.7. Griffin Street Taxi Rank (Port Elizabeth) (Origin), Humansdorp (Destination) ecbrcwd062(320AG931008810045366)From Griffin Str taxi rank Holland Str into Govan Mbeki Ave onto Settlers Freeway, onto N2 via R330 to Hankey Main Rd taxi rank (pick up & drop off) proceed R330 to Meerblock taxi rank, Jeffreys Bay (pick up & drop off) back onto R330 onto R102 to Humansdorp taxi rank (pick up & drop off) and return via R102 onto N2 to Griffen Str taxi rank, Port Elizabeth.
- 7.1.1.8. Njoli Square (Nelson Mandela Rural) (Origin), Griffin Street Taxi Rank (Port Elizabeth) (Destination) ecbrcwd021(3209UO320AG900045298)From Njoli Square, Kwazakhele along Njoli Rd into Ntshekisa Str into Commercial Rd, Govan Mbeki Ave to Griffen Str Taxi Rank and return via Holland Str into Govan Mbeki

Ave onto Settlers Freeway into Burman Road into Old Grahamstown Rd into Ferguson via Mendi Rd into Ngesi str into Ntshekisa Rd into Njoli Road to Njoli Square,Kwazakhele.

- 1) AOECWDLB1077 2) LANGA TENNYSON REGINALD 30 NQOLOBE 6402025406085
- 4) not available New OL
- 6) PORT ELIZABETH AND DISTRICTS TAXI ASSOCIATION 801 CORNER HOUSE, MAIN STREET, PORT ELIZABETH, 6001
- 3) 162 YSTERHOUT STREET, ALGOA PARK, PORT ELIZABETH, 6001 PORT ELIZABETH AND DISTRICTS TAXI ASSOCIATION
- 5) 1 x 14 (Seating)

- 7.1.) Proposed List of Routes
- 7.1.1.) Minibus taxi-type service
- 7.1.1.1. Griffin Street Taxi Rank (Port Elizabeth) (Origin), Humansdorp (Destination) ecbrcwd062(320AG931008810045366)From Griffin Str taxi rank Holland Str into Govan Mbeki Ave onto Settlers Freeway, onto N2 via R330 to Hankey Main Rd taxi rank (pick up & drop off) proceed R330 to Meerblock taxi rank, Jeffreys Bay (pick up & drop off) back onto R330 onto R102 to Humansdorp taxi rank (pick up & drop off) and return via R102 onto N2 to Griffen Str taxi rank, Port Elizabeth.
- 7.1.1.2. Griffin Street Taxi Rank (Port Elizabeth) (Origin), East London (Destination) ecbrcwd055(320AG931004U10045358)From Griffen Str taxi rank Holland Str into Govan Mbeki Avenue onto Settlers Freeway, N2 north via Colchester, via Grahamstown, via Beaufort Street taxi rank (drop off) via Peddie taxi rank (drop off) to Cathcart Str taxi rank, King William's Town (pick up & drop off) proceed onto N2 to Mdantsane, Qumza High Way taxi rank, East London (pick up & drop off) and return via the same route.
- 7.1.1.3. MKWENKWE (KwaDwesi) (Origin), Griffin Street Taxi Rank (Port Elizabeth) (Destination) ecbrcwd046(332EVB320AG900045349)From Mkwenkwe str taxi rank, Kwadwesi along Mkwenkwe str cross Uitenhage rd into Ralo str into Bethelsdorp rd into Uitenhage rd into Commercial rd into Govan Mbeki Ave into Griffen str taxi rank and return via the same route.
- 7.1.1.4. Griffin Street Taxi Rank (Port Elizabeth) (Origin), Forest Hill (Nelson Mandela Rural) (Destination) ecbrcwd043(320AG93200CR00045346)From Griffen Str taxi rank, Holland Str into Govan Mbeki Ave onto Settlers freeway into Walmer Boulevard into Mitchell Str into Forest Hill Dr until end at shelters and return via the same route.
- 7.1.1.5. Griffin Street Taxi Rank (Port Elizabeth) (Origin), Mount Pleasant B(Urban) (Nelson Mandela Rural) (Destination) ecbrcwd044(320AG93209US00045347)From Griffen Str taxi rank, Holland Str into Govan Mbeki Ave onto Settlers freeway into Walmer Boulevard into 5th Ave into Villiers Rd into 6th Ave into Main Road (Walmer) into William Moffat Str into Harold Str (Charlo) into Walter Rd into Buffelsfontein Rd (Mount Pleasant) into Athlone Str into Cyrill Str taxi rank and return via High Str same route or Buffelsfontein, Walmer Boulevard, onto Settlers freeway, Strand Str to Griffen Str taxi
- 7.1.1.6. Njoli Square (Nelson Mandela Rural) (Origin), Griffin Street Taxi Rank (Port Elizabeth) (Destination) ecbrcwd021(3209UO320AG900045298)From Njoli Square, Kwazakhele along Njoli Rd into Ntshekisa Str into Commercial Rd, Govan Mbeki Ave to Griffen Str Taxi Rank and return via Holland Str into Govan Mbeki Ave onto Settlers Freeway into Burman Road into Old Grahamstown Rd into Ferguson via Mendi Rd into Ngesi str into Ntshekisa Rd into Njoli Road to Njoli Square, Kwazakhele.
- 7.1.1.7. Soweto-on-Sea (Nelson Mandela Rural) (Origin), DURBAN (Korsten) (Destination) ecbrcwd026(3200D9332AQQ00045304)From Soweto taxi rank, Johnson Rd, Zwide along Johnson Road into Koyana Str into Spondo Str into Uitenhage Rd into Chase Str into Keeton Str into Lindsay Rd into Standford Rd into Durban Rd taxi rank. Korsten and return via the same route.
- 1) AOECWDLB1077 2) CM TUNE 6401315141089
- 3) 10 HEENAN STREET, HEATH PARK, PORT ELIZABETH, 6059 NORWICH LONG DISTANCE TAXI **ASSOCIATION**

- 4) not available New OL
 - 5) 1 x 15 (Seating)
- 6) NORWICH LONG DISTANCE TAXI ASSOCIATION PO BOX Gazette Number: GGECWD235 (23 Oct 2015) 22078, MAIN STREET, PORT ELIZABETH, 6001
- 7.1.) Proposed List of Routes
- 7.1.1.) Minibus taxi-type service
- 7.1.1.1. Norwich (Nelson Mandela Rural) (Origin), East London Taxi City Rank (Destination) ecbrcwd205(3209UM30013F10045596)From Norwich Taxi Rank into Strand Str into Victoria Quay into Manchester Str, into Govan Mbeki Ave, onto N2 north via Colchester, Alexandria, Port Alfred to East London City Taxi Rank (drop off only) and return via the same route.
- 7.1.1.2. Norwich (Nelson Mandela Rural) (Origin), East London Taxi City Rank (Destination) ecbrcwd204(3209UM30013F10045595)From Norwich Taxi Rank into Strand Str into Victoria Quay into Manchester Str, into Govan Mbeki Ave, onto N2 north via Colchester, Grahamstown, Peddie, King William's Town to East London City Taxi Rank (drop off only) and return via the same route.
- 7.1.1.3. Norwich (Nelson Mandela Rural) (Origin), Aberdeen (Destination) ecbrcwd201(3209UM31000110045591)From Norwich Taxi Rank into Strand Str into Victoria Quay, into Manchester Str, into Govan Mbeki Aven into Commercial Rd into Uitenhage Rd via Constitution taxi rank, Uitenhage (pick up & drop off) via Glenconnor (R75) via Springbok Str, Jansenville (pick up & drop off) via taxi rank on corner of Narsing & Snowdrop Str, Graaff-Reinet (pick up & drop off) via the N9 to Jones Str, Aberdeen (pick up & drop off) and return via the same route.

- 7.1.1.4. Norwich (Nelson Mandela Rural) (Origin), Cape Town CBD (City of Cape Town) (Destination) ecbrcwd200(3209UM4209SS10045590)From Norwich taxi rank into Strand Str into Victoria Quay, into Manchester Str, into Govan Mbeki Ave into Mount Rd, onto the N2 via Kareedouw (pick up & drop off) via Canvada Str bus shelters, Joubertina (pick up & drop off) via Krakeel via Louterwater (pick up & drop off) via Misgund (pick up & drop off) via Haarlem (pick up & drop off) via Avontuur (pick up & drop off) via Uniondale (R62) (pick up & drop off) via De Rust (R339) (pick up & drop off) via Dysselsdorp (N12) via Springbok Avenue Circle, Oudtshoorn (pick up & drop off) via Calitzdorp (R62) via Ladismith via Barrydale via Montagu via Ashton (N15) via Robertson via Worcester (N1) via Paarl to Belhar taxi rank on the corner of Alabama & Hanover Str, Cape Town (pick up & drop off) and return via the same route.
- 7.1.1.5. Norwich (Nelson Mandela Rural) (Origin), Cradock (Destination) ecbrcwd203(3209UM31003H10045594)From Norwich Taxi Rank into Strand Str into Victoria Quay into Manchester Str, into Govan Mbeki Ave onto N2 via Colchester, via Paterson rank (pick up & drop off), via Cookhouse Station (pick up & drop off) via Norwich Long Distance Taxi Rank, Francis Str, Somerset East (pick up & drop off) to Beeren Str taxi rank, Cradock (pick up & drop off) and return via the same route
- 7.1.1.6. Norwich (Nelson Mandela Rural) (Origin), Middelburg EC (Destination) ecbrcwd202(3209UM3100DM10045592)From Norwich Taxi Rank into Strand Str into Victoria Quay into Manchester Str, into Govan Mbeki Ave via Uitenhage Rd to Despatch, Constitution taxi rank, Uitenhage (pick up & drop off), Glenconnor (R75), via Springbok Str, Jansenville (pick up & drop off) via taxi rank on corner of Narsing & Snowdrop Str, Graaff-Reinet (pick up & drop off) onto N9 to Middelburg Station (pick up & drop off) and return via the same route.
- 7.1.1.7. Norwich (Nelson Mandela Rural) (Origin), Walmer (Nelson Mandela Rural) (Destination) ecbrcwd198(3209UM3200CH00045586)From Norwich rank along Strand Str into Baakens str into Whites str into Rink str into Cape rd into William Moffet rd into Walmer main rd into 6th ave into De Villiers str into 5th ave into Hugh rd into Walmer rd onto M9 into Strand str to Norwich taxi rank.
- 7.1.1.8. Norwich (Nelson Mandela Rural) (Origin), Greenacres (Nelson Mandela Rural) (Destination) ecbrcwd197(3209UM3209PF00045585)From Norwich rank along Strand Str into Baakens str into Whites str into Rink str into Cape rd into Hospitaal str into Buckingham str into Mount rd into Cape rd into Greyville str into Rink str to Greenacres taxi rank and return via the same route.
- 7.1.1.9. Norwich (Nelson Mandela Rural) (Origin), Cape Town CBD (City of Cape Town) (Destination) ecbrcwd199(3209UM4209SS10045588)From Norwich Taxi Rank into Strand Str into Victoria Quay, into Manchester Str, into Govan Mbeki Ave into Mount Rd onto the N2, via Humansdorp Taxi Rank (drop off & pick up) via the New Horizons taxi rank, Plettenberg Bay (drop off & pick up) via Knysna Taxi Rank in Nelson Street (drop off & pick up) via Norwich Taxi Rank, St. Marks Square, George (pick up & drop off) via Mossel Bay Taxi rank in Bill Jeffrey Dr (pick up & drop off) to Belhar taxi rank on the corner of Alabama & Hanover Str, Cape Town (pick up & drop off) and return via the same route.
- 7.1.1.1 Norwich (Nelson Mandela Rural) (Origin), UPE (Urban) (Nelson Mandela Rural) (Destination) ecbrcwd191(3209UM3209UN00045578)From Norwich rank along Strand Str into Humewood Dr into Admirelity Dr into University dr and turn into rank at UPE and return via the same route.
- 7.1.1.1 Norwich (Nelson Mandela Rural) (Origin), UPE (Urban) (Nelson Mandela Rural) (Destination) ecbrcwd192(3209UM3209UN00045579)From Norwich rank along Strand Str into Humewood Dr right on 2nd Avenue, into College Campus into 3rd Avenue, into Erasmus Dr into Admirelity Dr into University Dr turn into rank at UPE and return via the same route.
- 7.1.1.1 Norwich (Nelson Mandela Rural) (Origin), Forest Hill (Nelson Mandela Rural) (Destination) ecbrcwd193(3209UM3200CR00045580)From Norwich rank along Strand Street into Walmer Boulevard into Mitchell Str, along Forest Hill Drive until end at bus shelters and return via the same route.
- 7.1.1.1 Norwich (Nelson Mandela Rural) (Origin), Seaview (Seaview) (Destination) ecbrcwd195(3209UM32001J00045583)From Norwich rank along Strand Str into M9 into Walmer Boulevard into Fifth
 Ave, into Villiers Rd into Sixth Ave into Main Rd (Walmer) into 17th Ave into Harold Str (Charlo) into Walter Rd into
 Buffelsfontein Rd (Mount Pleasant) into Seaview Rd into Old Seaview Road Bus shelters and return via the same route.
- 7.1.1.1 Norwich (Nelson Mandela Rural) (Origin), Uitenhage (Destination) ecbrcwd194(3209UM3100L900045581)From Norwich rank along Strand Street into Russell Rd, into Govan Mbeki Ave, Along Commercial Rd, into Uitenhage Rd, into Dyke Rd, into Old Uitenhage Rd, into Constitution rank, Uitenhage and return via the same route.
- 7.1.1.1 Norwich (Nelson Mandela Rural) (Origin), Missionvale (Nelson Mandela Rural) (Destination) ecbrcwd196(3209UM32007W00045584)From Norwich rank along Strand Str into Russell Rd into Govan Mbeki Ave into
 Uitenhage Rd into Commercial Rd into Uitenhage Rd into Dyke Rd into Rottingdean Rd into St. Leonards Rd into Dyke
 Road into Old Bethelsdorp Rd into Old Uitenhage Rd (Missionvale) to bus shelters at Vista University and return via the
 same route.

1) AOECWDLB1077 2) THEMBALETHU GODFREY NORUSHE3) 12098 NHOYO STREET, KWAZAKHELE, PORT

38 7506166140086 ELIZABETH, 6205 4) not available New OL 5) 1 x 15 (Seating)

6) Gazette Number: GGECWD235 (23 Oct 2015)

- 7.1.) Proposed List of Routes
- 7.1.1.) Charter service
- 7.1.1.1. Nelson Mandela Metropolitan area (Origin), Nelson Mandela Metropolitan area (Destination) -ECBRCWDCHART001(3100P03100P000128167)FROM POINTS SITUATED WITHIN THE NELSON MANDELA METROPOLITAN AREA OF PORT ELIZABETH TO POINTS SITUATED WITHIN THE REPUBLIC OF SOUTH AFRICA AND RETURN.
- 1) AOECWDLB1077 2) THEMBALETHU GODFREY NORUSHE3) 12098 NHOYO STREET, KWAZAKHELE, PORT

43 7506166140086 ELIZABETH, 6205 4) not available New OL 5) 1 x 6 (Seating)

6) Gazette Number: GGECWD235 (23 Oct 2015)

- 7.1.) Proposed List of Routes
- 7.1.1.) Charter service
- 7.1.1.1. Nelson Mandela Metropolitan area (Origin), Nelson Mandela Metropolitan area (Destination) -ECBRCWDCHART001(3100P03100P000128167)FROM POINTS SITUATED WITHIN THE NELSON MANDELA METROPOLITAN AREA OF PORT ELIZABETH TO POINTS SITUATED WITHIN THE REPUBLIC OF SOUTH AFRICA AND RETURN.
- 1) AOECWDLB1077 2) THEMBALETHU GODFREY NORUSHE3) 12098 NHOYO STREET, KWAZAKHELE, PORT

44 7506166140086 ELIZABETH, 6205

4) not available New OL 5) 1 x 15 (Seating)

6) Gazette Number: GGECWD235 (23 Oct 2015)

- 7.1.) Proposed List of Routes
- 7.1.1.) Charter service
- 7.1.1.1. Nelson Mandela Metropolitan area (Origin), Nelson Mandela Metropolitan area (Destination) ECBRCWDCHART001(3100P03100P000128167)FROM POINTS SITUATED WITHIN THE NELSON MANDELA METROPOLITAN AREA OF PORT ELIZABETH TO POINTS SITUATED WITHIN THE REPUBLIC OF SOUTH AFRICA AND RETURN.
- 1) AOECWDLB1077 2) B Tunyiswa 4912125673089

45

6)

3) 8 Tunyiswa Str, Zwide Township, PORT ELIZABETH, 6201 PORT ELIZABETH UNCEDO SERVICE TAXI ASSOCIATION

4) LECWDLB66647 Amendment of Route

5) 1 x 13 (Seating)
Gazette Number: GGECWD235 (23 Oct 2015)

7.1.) Proposed List of Routes7.1.1.) Minibus taxi-type service

- 7.1.1.1. Port Elizabeth (Origin), Port Elizabeth (Destination) ecbrcwd434(3100NP3100NP00045883)From Ngonyama taxi rank, Motherwell into Ngonyama Rd into Maku Rd into Addo Rd onto the N2 turn left to city off ramp M4 turn left to Humewood then into University Rd proceed to UPE Entrance, Summerstrand (drop off only) and return via the same route.
- 7.1.1.2. Port Elizabeth (Origin), Port Elizabeth (Destination) ecbrcwd435(3100NP3100NP00045884)From Ngonyama taxi rank, Motherwell into Ngonyama Rd into Maku Rd into Addo Rd onto the N2 turn left to Kempston Rd off ramp up CJ Langenhoven Rd turn left to Greenacres Shopping Complex taxi rank and return via the same Route
- 7.1.1.3. Njoli Square (Nelson Mandela Rural) (Origin), Khayelitsha (Khayelitsha) (Destination) ecbrcwd443(3209UO4200P910045899)From Njoli taxi rank, Kwazakhele alond Daku Rd, into Struandale Rd, into Ntshekisa Rd, into Uitenhage Rd onto the N2, via Humansdorp, via Plettenberg Bay, Skosana taxi rank, (drop off & pick up) via Knysna, Nelson Str taxi rank (drop off & pick up) via George, Cradock Str taxi rank (drop off & pick up) via Mosselbay, Bill Jeffrey Dr taxi rank (drop off & pick up) via Riversdale, via Riviersonderend, via Swellendam, via Caledon, via Grabouw via Somerset West proceed to the Khayelitsha taxi rank, Cape Town (drop off & pick up) and return via the same route.

- 7.1.1.4. Njoli Square (Nelson Mandela Rural) (Origin), Johannesburg Other (Johannesburg South) (Destination) ecbrcwd444(3209UO12059J10045901)From Njoli taxi rank, Kwazakhele down Daku Rd then onto the M17 into Addo Rd onto the N2 Freeway, then onto the R67 via Whittlesea taxi rank (drop off & pick up) via Queenstown, turn onto the N6 via Aliwal North, via Rouxville, via Smithfield, via Reddersburg, via Bloemfontein, via Kroonstad, via Ventersburg then proceed to the Park Station taxi rank, Johannesburg (drop off & pick up) and return via Colesburg, onto the N9, via Noupoort, via Middelburg, via Cradock then onto the N10 via Cookhouse, via Paterson, onto the N2, into Addo Rd, onto M17 then into Daku Rd to Njoli taxi rank, Kwazakhele, Port Elizabeth.
- 7.1.1.5. Port Elizabeth (Origin), Uitenhage (Destination) ecbrcwd429(3100NP3100L900045876)From Njoli Square taxi rank, Kwazakhele up Daku Rd, into Struandale Rd into Spondo Str into Uitenhage Rd via Despatch then join Algoa Rd turn into Drostdy Str into Constitution Rd taxi rank, Uitenhage and return via Kwamagxaki Ralo Str then Koyana Str into Njoli Rd to Njoli Square taxi rank.
- 7.1.1.6. Port Elizabeth (Origin), Port Elizabeth (Destination) ecbrcwd433(3100NP3100NP00045881)From Ngonyama taxi rank, Motherwell into Ngonyama Rd into Maku Rd into Addo Rd onto the N2 turn left to Kempston Rd off ramp up CJ Langenhoven Rd into Cape Rd into William Moffett Rd into Buffelsfontein Rd proceed till end of the Road at the Chinese Shop (Mount Pleasant) and return via the same route.
- 7.1.1.7. Port Elizabeth (Origin), Port Elizabeth (Destination) ecbrcwd428(3100NP3100NP00045875)From NU2 taxi rank, Motherwell turn into Ngonyama Rd, then into Maku Rd into Addo Rd into NU2, turn left to city off ramp M4 to Sidon Str into Darling Str into Govan Mbeki Ave, turn into Cawood Str, North End and return via the same route.
- 7.1.1.8. Njoli Square (Nelson Mandela Rural) (Origin), Umtata (Destination) ecbrcwd448(3209UO3100Ll10045905)From Njoli taxi rank, Kwazakhele down Daku Rd then onto the M17 into Addo Rd onto the N2 via Grahamstown, Raglan Str taxi rank (drop off & pick up) via Peddie taxi rank (drop off & pick up) via King William's Town, Market Square taxi rank (drop off & pick up) via Komga via Butterworth, Grubb Str taxi rank (drop off & pick up) then via Idutywa to Eagle Str taxi rank, Umtata (drop off & pick up) and return via the same route.
- 7.2.) Current List of Routes
- 7.2.1.) Minibus taxi-type service
- 7.2.1.1. Port Elizabeth (Origin), Port Elizabeth (Destination) ecbrcwd428(3100NP3100NP00045875)From NU2 taxi rank, Motherwell turn into Ngonyama Rd, then into Maku Rd into Addo Rd into NU2, turn left to city off ramp M4 to Sidon Str into Darling Str into Govan Mbeki Ave, turn into Cawood Str, North End and return via the same route.
- 7.2.1.2. Port Elizabeth (Origin), Uitenhage (Destination) ecbrcwd429(3100NP3100L900045876)From Njoli Square taxi rank, Kwazakhele up Daku Rd, into Struandale Rd into Spondo Str into Uitenhage Rd via Despatch then join Algoa Rd turn into Drostdy Str into Constitution Rd taxi rank, Uitenhage and return via Kwamagxaki Ralo Str then Koyana Str into Njoli Rd to Njoli Square taxi rank.
- 7.2.1.3. Port Elizabeth (Origin), Port Elizabeth (Destination) ecbrcwd433(3100NP3100NP00045881)From Ngonyama taxi rank, Motherwell into Ngonyama Rd into Maku Rd into Addo Rd onto the N2 turn left to Kempston Rd off ramp up CJ Langenhoven Rd into Cape Rd into William Moffett Rd into Buffelsfontein Rd proceed till end of the Road at the Chinese Shop (Mount Pleasant) and return via the same route.
- 7.2.1.4. Port Elizabeth (Origin), Port Elizabeth (Destination) ecbrcwd434(3100NP3100NP00045883)From Ngonyama taxi rank, Motherwell into Ngonyama Rd into Maku Rd into Addo Rd onto the N2 turn left to city off ramp M4 turn left to Humewood then into University Rd proceed to UPE Entrance, Summerstrand (drop off only) and return via the same route.
- 7.2.1.5. Port Elizabeth (Origin), Port Elizabeth (Destination) ecbrcwd435(3100NP3100NP00045884)From Ngonyama taxi rank, Motherwell into Ngonyama Rd into Maku Rd into Addo Rd onto the N2 turn left to Kempston Rd off ramp up CJ Langenhoven Rd turn left to Greenacres Shopping Complex taxi rank and return via the same Route
- 7.2.1.6. Njoli Square (Nelson Mandela Rural) (Origin), Khayelitsha (Khayelitsha) (Destination) ecbrcwd443(3209UO4200P910045899)From Njoli taxi rank, Kwazakhele alond Daku Rd, into Struandale Rd, into Ntshekisa Rd, into Uitenhage Rd onto the N2, via Humansdorp, via Plettenberg Bay, Skosana taxi rank, (drop off & pick up) via Knysna, Nelson Str taxi rank (drop off & pick up) via George, Cradock Str taxi rank (drop off & pick up) via Mosselbay, Bill Jeffrey Dr taxi rank (drop off & pick up) via Riversdale, via Riviersonderend, via Swellendam, via Caledon, via Grabouw via Somerset West proceed to the Khayelitsha taxi rank, Cape Town (drop off & pick up) and return via the same route.
- 7.2.1.7. Njoli Square (Nelson Mandela Rural) (Origin), Johannesburg Other (Johannesburg South) (Destination) ecbrcwd444(3209UO12059J10045901)From Njoli taxi rank, Kwazakhele down Daku Rd then onto the M17 into Addo Rd onto the N2 Freeway, then onto the R67 via Whittlesea taxi rank (drop off & pick up) via Queenstown, turn onto the N6 via Aliwal North, via Rouxville, via Smithfield, via Reddersburg, via Bloemfontein, via Kroonstad, via Ventersburg then proceed to the Park Station taxi rank, Johannesburg (drop off & pick up) and return via Colesburg, onto the N9, via Noupoort, via Middelburg, via Cradock then onto the N10 via Cookhouse, via Paterson, onto the N2, into Addo Rd, onto M17 then into Daku Rd to Njoli taxi rank, Kwazakhele, Port Elizabeth.

1) AOECWDLB1077 2) L.G. Ndzube 7006185499084 47

New OL

- 3) 150 SEYISI STREET, Kwazakhele, Port Elizabeth, 6205 PORT ELIZABETH AND DISTRICTS TAXI ASSOCIATION
- 5) 1 x 15 (Seating)
- 6) PORT ELIZABETH AND DISTRICTS TAXI ASSOCIATION 801 CORNER HOUSE, MAIN STREET, PORT ELIZABETH, 6001
- Gazette Number: GGECWD235 (23 Oct 2015)

7.1.) Proposed List of Routes

4) not available

- 7.1.1.) Minibus taxi-type service
- 7.1.1.1. Griffin Street Taxi Rank (Port Elizabeth) (Origin), Humansdorp (Destination) ecbrcwd062(320AG931008810045366)From Griffin Str taxi rank Holland Str into Govan Mbeki Ave onto Settlers
 Freeway, onto N2 via R330 to Hankey Main Rd taxi rank (pick up & drop off) proceed R330 to Meerblock taxi rank,
 Jeffreys Bay (pick up & drop off) back onto R330 onto R102 to Humansdorp taxi rank (pick up & drop off) and return via
 R102 onto N2 to Griffen Str taxi rank, Port Elizabeth.
- 7.1.1.2. Veeplaas (Nelson Mandela Rural) (Origin), Griffin Street Taxi Rank (Port Elizabeth) (Destination) ecbrcwd030(32007X320AG900045308)From Crown taxi rank, Koyana Str, Veeplaas along Koyana Str into Nishekisa str into Commercial Rd into Govan Mbeki Ave into Griffen Str taxi rank And return via the same route or via Settlers freeway into Commercial Rd into Uitenhage Rd into Spondo Str into Soweto Square into Mbane str into Koyana Str to Crown taxi rank, Koyana Str.
- 7.1.1.3. Njoli Square (Nelson Mandela Rural) (Origin), Griffin Street Taxi Rank (Port Elizabeth) (Destination) ecbrcwd021(3209UO320AG900045298)From Njoli Square, Kwazakhele along Njoli Rd into Ntshekisa Str into Commercial Rd,
 Govan Mbeki Ave to Griffen Str Taxi Rank and return via Holland Str into Govan Mbeki
 Ave onto Settlers Freeway into Burman Road into Old Grahamstown Rd into Ferguson

via Mendi Rd into Ngesi str into Ntshekisa Rd into Njoli Road to Njoli Square, Kwazakhele.

- 7.1.1.4. XHAMA (Motherwell) (Origin), Griffin Street Taxi Rank (Port Elizabeth) (Destination) ecbrcwd040(3328W2320AG900045340)From Xhama Str taxi rank, NU12, Motherwell into Nkcembe str into Ngedle str into Addo rd onto N2 Freeway (Settlers) via Russell rd to Griffen str taxi rank and return via the same route.
- 7.1.1.5. MKWENKWE (KwaDwesi) (Origin), DURBAN (Korsten) (Destination) ecbrcwd047(332EVB332AQQ00045350)From Mkwenkwe str taxi rank, Kwadwesi along Mkwenkwe str cross Uitenhage rd into Ralo str into Bethelsdorp rd into Uitenhage rd into Chase str into Keeton str into Lindsay rd into Standford rd into Durban rd taxi rank, Korsten and return via the same route.
- 7.1.1.6. MBEKI (New Brighton) (Origin), DURBAN (Korsten) (Destination) ecbrcwd050(332GQT332AQQ00045353)From Zinyoka taxi rank, Mbeki rd along Mbeki rd into Gxilishe str into old Uitenhage rd through Missionvale into Main rd, Algoa Park into Chase str into Standford rd into Durban Rd taxi rank, Korsten and return via the same route.
- 7.1.1.7. Griffin Street Taxi Rank (Port Elizabeth) (Origin), East London (Destination) ecbrcwd055(320AG931004U10045358)From Griffen Str taxi rank Holland Str into Govan Mbeki Avenue onto Settlers Freeway, N2 north via Colchester, via Grahamstown, via Beaufort Street taxi rank (drop off) via Peddie taxi rank (drop off) to Cathcart Str taxi rank, King William's Town (pick up & drop off) proceed onto N2 to Mdantsane, Qumza High Way taxi rank, East London (pick up & drop off) and return via the same route.
- 7.1.1.8. NJOLI (Kwazakhele) (Origin), Siwalala Taxi Rank (Destination) ecbrcwd057(332GEE30014I10045360)From Singlemen's Quarters taxi rank, Njoli Rd, Kwazakhele into Ntshekisa Str into Ferguson Rd into old Grahamstown rd onto N2 via Nanaga via Grahamstown via Peddie via King William's Town via Komga via Butterworth (drop off) via Idutywa (drop off), via Umtata Main rank, York rd (pick up & drop off) and return via the same route.
- 1) AOECWDLB1077 2) Zolile Isaac Goniwe 5306065682086 51
- 3) 44 BUNGANI STREET, KWAMAGXAKI, PORT ELIZABETH, 6001 PORT ELIZABETH AND DISTRICTS TAXI ASSOCIATION

4) not available New OL

- 5) 1 x 21 (Seating)
- 6) PORT ELIZABETH AND DISTRICTS TAXI ASSOCIATION 801 CORNER HOUSE, MAIN STREET, PORT ELIZABETH, 6001

- 7.1.) Proposed List of Routes
- 7.1.1.) Minibus taxi-type service
- 7.1.1.1. NJOLI (Kwazakhele) (Origin), Siwalala Taxi Rank (Destination) ecbrcwd057(332GEE30014I10045360)From

Singlemen's Quarters taxi rank, Njoli Rd, Kwazakhele into Ntshekisa Str into Ferguson Rd into old Grahamstown rd onto N2 via Nanaga via Grahamstown via Peddie via King William's Town via Komga via Butterworth (drop off) via Idutywa (drop off), via Umtata Main rank, York rd (pick up & drop off) and return via the same route.

- 7.1.1.2. MKWENKWE (KwaDwesi) (Origin), DURBAN (Korsten) (Destination) ecbrcwd047(332EVB332AQQ00045350)From Mkwenkwe str taxi rank, Kwadwesi along Mkwenkwe str cross Uitenhage rd into Ralo str into Bethelsdorp rd into Uitenhage rd into Chase str into Keeton str into Lindsay rd into Standford rd into Durban rd taxi rank, Korsten and return via the same route.
- 7.1.1.3. MBEKI (New Brighton) (Origin), DURBAN (Korsten) (Destination) ecbrcwd050(332GQT332AQQ00045353)From Zinyoka taxi rank, Mbeki rd along Mbeki rd into Gxilishe str into old Uitenhage rd through Missionvale into Main rd, Algoa Park into Chase str into Standford rd into Durban Rd taxi rank, Korsten and return via the same route.
- 7.1.1.4. Griffin Street Taxi Rank (Port Elizabeth) (Origin), East London (Destination) ecbrcwd055(320AG931004U10045358)From Griffen Str taxi rank Holland Str into Govan Mbeki Avenue onto Settlers Freeway, N2 north via Colchester, via Grahamstown, via Beaufort Street taxi rank (drop off) via Peddie taxi rank (drop off) to Cathcart Str taxi rank, King William's Town (pick up & drop off) proceed onto N2 to Mdantsane, Qumza High Way taxi rank, East London (pick up & drop off) and return via the same route.
- 7.1.1.5. XHAMA (Motherwell) (Origin), Griffin Street Taxi Rank (Port Elizabeth) (Destination) ecbrcwd040(3328W2320AG900045340)From Xhama Str taxi rank, NU12, Motherwell into Nkcembe str into Ngedle str into Addo rd onto N2 Freeway (Settlers) via Russell rd to Griffen str taxi rank and return via the same route.
- 7.1.1.6. Njoli Square (Nelson Mandela Rural) (Origin), Griffin Street Taxi Rank (Port Elizabeth) (Destination) ecbrcwd021(3209UO320AG900045298)From Njoli Square, Kwazakhele along Njoli Rd into Ntshekisa Str into Commercial Rd, Govan Mbeki Ave to Griffen Str Taxi Rank and return via Holland Str into Govan Mbeki

Ave onto Settlers Freeway into Burman Road into Old Grahamstown Rd into Ferguson via Mendi Rd into Ngesi str into Ntshekisa Rd into Njoli Road to Njoli Square, Kwazakhele.

- 7.1.1.7. Veeplaas (Nelson Mandela Rural) (Origin), Griffin Street Taxi Rank (Port Elizabeth) (Destination) ecbrcwd030(32007X320AG900045308)From Crown taxi rank, Koyana Str, Veeplaas along Koyana Str into Ntshekisa str into Commercial Rd into Govan Mbeki Ave into Griffen Str taxi rank And return via the same route or via Settlers freeway into Commercial Rd into Uitenhage Rd into Spondo Str into Soweto Square into Mbane str into Koyana Str to Crown taxi rank, Koyana Str.
- 7.1.1.8. Griffin Street Taxi Rank (Port Elizabeth) (Origin), Humansdorp (Destination) ecbrcwd062(320AG931008810045366)From Griffin Str taxi rank Holland Str into Govan Mbeki Ave onto Settlers
 Freeway, onto N2 via R330 to Hankey Main Rd taxi rank (pick up & drop off) proceed R330 to Meerblock taxi rank,
 Jeffreys Bay (pick up & drop off) back onto R330 onto R102 to Humansdorp taxi rank (pick up & drop off) and return via
 R102 onto N2 to Griffen Str taxi rank, Port Elizabeth.
- 1) AOECWDLB1077 2) TRIGRANIT (PTY) LTD 201214044507 3) 250 WALMER BOULEVARD, HUMEWOOD, PORT 52 ELIZABETH, 6001

4) LECWDLB20740 Transfer of OL

Gazette Number: GGECWD235 (23 Oct 2015)

- 7.1.) Proposed List of Routes
- 7.1.1.) Metered taxi
- 7.1.1.1. Area of Operation FROM POINTS SITUATED WITHIN THE NELSON MANDELA METROPOLITAN AREA OF PORT ELIZABETH TO POINTS SITUATED WITHIN THE PROVINCE OF THE EASTERN CAPE AND RETURN. ECBRCWDMCAB002(ECECBRCWDMCAB0128722)FROM POINTS SITUATED WITHIN THE NELSON MANDELA METROPOLITAN AREA OF PORT ELIZABETH TO POINTS SITUATED WITHIN THE PROVINCE OF THE EASTERN CAPE AND RETURN.

1) AOECWDLB1077 2) C.W Potgieter 5507315040088 53

3) 26 Amelia Str., Gelvan Park, Port Elizabeth, 6020 East Cape Long Distance Taxi Association

4) not available New OL

5) 1 x 13 (Seating)

5) 1 x 4 (Seating)

6) East Cape Long Distance Taxi Association 14 Yew Street, Sanctor, Port Elizabeth, 6020

- 7.1.) Proposed List of Routes
- 7.1.1.) Minibus taxi-type service
- 7.1.1.1. Korsten (Nelson Mandela Rural) (Origin), Timothy Valley (Port Elizabeth) (Destination) -

ecbrcwd075(3200CY320AGE00045433)From taxi rank in Claire Str, Korsten into Cottrell Str into Durban or Standford Rd Straight to Cleary Park taxi rank through Salsoneville into Rensburg Str, Arcadia into Soudien Rd into William Slabbert Dr, Bloemendal to Timothy Valley (Ext 21) and return via the same route.

- 7.1.1.2. Korsten (Nelson Mandela Rural) (Origin), Bethelsdorp (Nelson Mandela Rural) (Destination) ecbrcwd078(3200CY32007C00045436)From taxi rank in Claire Str, Korsten into Cottrell Str into Durban Rd or Standford
 Rd straight to Cleary Park Taxi Rank into Rensburg Street into Soudien Rd into Akeer Str into Lawrence Erasmus Dr to
 Ext. 27/28/29/31/32/33/34 into Rensburg Str into Barberry Dr into Velocia Dr into Strelitzia Str into Barberry Dr into
 Pincushion Str into Rensburg Str into Butterlilly into Barberry Dr into Rensburg Str and return via the same route.
- 7.1.1.3. Korsten (Nelson Mandela Rural) (Origin), Greenacres (Nelson Mandela Rural) (Destination) ecbrcwd080(3200CY3209PF00045438)From taxi rank in Claire Str, Korsten into Cottrell Str into Durban Rd into C.J. Langenhoven Dr into Ring Rd into Greenacres taxi rank and return via the same route.
- 7.1.1.4. Norwich (Nelson Mandela Rural) (Origin), Greenacres (Nelson Mandela Rural) (Destination) ecbrcwd083(3209UM3209PF00045441)From Norwich taxi rank into Strand Str into Grace Str into Govan Mbeki Ave into Whites Rd into Western Rd into Rink Str or around Park Dr and into Rink Str into Cape Rd or straight into Westbourne Rd into Buckingham Rd or from Cape Rd into Albany Rd and into Buckingham Rd into Mount Rd into Cape Rd into Conningham Rd into Norvic Lane and into Rochelle Rd into Pimlicko Str into Ring Rd into Greenacres Taxi Rank and return via the same route.
- 7.1.1.5. Norwich (Nelson Mandela Rural) (Origin), Timothy Valley (Port Elizabeth) (Destination) ecbrcwd084(3209UM320AGE00045445)From Norwich taxi rank into Strand Str into Holland Str pass Griffen Str taxi rank into Govan Mbeki Ave onto N2 freeway untill Standford Rd offramp into Standford Rd to Cleary Park taxi rank through Salsoneville into Rensburg Str, Arcadia into Soudien Rd into William Slabbert Dr, Bloemendal to Timothy Valley (Ext 21) and return via the same route.
- 7.1.1.6. Norwich (Nelson Mandela Rural) (Origin), Timothy Valley (Port Elizabeth) (Destination) ecbrcwd085(3209UM320AGE00045446)From Norwich taxi rank into Strand Str into Russell Rd into Govan Mbeki Ave into Theale Str into Fettes Rd into Harrower Rd into Cottrell Str into Highfield Rd into Ablett Str into Standford Rd (or alternatively from Govan Mbeki Ave into Uitenhage Rd into Kempston Rd into Standford Rd) into Aubrey Str into Beetlestone Rd into Kobus Rd into Gail Rd into Helenvale terminus into Standford Rd to Cleary Park taxi rank through Salsoneville into Rensburg Str, Arcadia into Soudien Rd into William Slabbert Dr, Bloemendal to Timothy Valley (Ext 21) and return via the same route.
- 1) AOECWDLB1077 2) TRIGRANIT (PTY) LTD 201214044507 3) 250 WALMER BOULEVARD, HUMEWOOD, PORT 56 ELIZABETH, 6001

4) LECWDLB30943 Transfer of OL

5) 1 x 4 (Seating)

6)

Gazette Number: GGECWD235 (23 Oct 2015)

- 7.1.) Proposed List of Routes
- 7.1.1.) Metered taxi
- 7.1.1.1. Area of Operation FROM POINTS SITUATED WITHIN THE NELSON MANDELA METROPOLITAN AREA OF PORT ELIZABETH TO POINTS SITUATED WITHIN THE PROVINCE OF THE EASTERN CAPE AND RETURN. ECBRCWDMCAB002(ECECBRCWDMCAB0128722)FROM POINTS SITUATED WITHIN THE NELSON MANDELA METROPOLITAN AREA OF PORT ELIZABETH TO POINTS SITUATED WITHIN THE PROVINCE OF THE EASTERN CAPE AND RETURN.
- 1) AOECWDLB1077 2) MANTSUNDU GLADYS NONGOGO 58 6612280857083
- 3) 62330 COWAN STREET, KWAZAKHELE, PORT ELIZABETH, 6205 PORT ELIZABETH AND DISTRICTS TAXI ASSOCIATION

4) not available New OL

- 5) 1 x 15 (Seating)
- 6) PORT ELIZABETH AND DISTRICTS TAXI ASSOCIATION 801 CORNER HOUSE, MAIN STREET, PORT ELIZABETH, 6001
- Gazette Number: GGECWD235 (23 Oct 2015)

- 7.1.) Proposed List of Routes
- 7.1.1.) Minibus taxi-type service
- 7.1.1.1. Veeplaas (Nelson Mandela Rural) (Origin), Griffin Street Taxi Rank (Port Elizabeth) (Destination) ecbrcwd030(32007X320AG900045308)From Crown taxi rank, Koyana Str, Veeplaas along Koyana Str into Ntshekisa str into Commercial Rd into Govan Mbeki Ave into Griffen Str taxi rank And return via the same route or via Settlers freeway into Commercial Rd into Uitenhage Rd into Spondo Str into Soweto Square into Mbane str into Koyana Str to Crown taxi rank, Koyana Str.

7.1.1.2. Njoli Square (Nelson Mandela Rural) (Origin), Griffin Street Taxi Rank (Port Elizabeth) (Destination) ecbrcwd021(3209UO320AG900045298)From Njoli Square, Kwazakhele along Njoli Rd into Ntshekisa Str into Commercial Rd.

Govan Mbeki Ave to Griffen Str Taxi Rank and return via Holland Str into Govan Mbeki Ave onto Settlers Freeway into Burman Road into Old Grahamstown Rd into Ferguson via Mendi Rd into Ngesi str into Ntshekisa Rd into Njoli Road to Njoli Square, Kwazakhele.

- 7.1.1.3. GOVAN MBEKI (PE-Central) (Origin), UPE (Urban) (Nelson Mandela Rural) (Destination) ecbrcwd042(332AG83209UN00045342)From Griffen str taxi rank, Holland Str into Govan Mbeki Ave onto Settlers freeway into Humewood Dr into 2nd Ave into College Campus, into 3rd Ave into Erasmus dr into Admirelity Dr into University Drive and turn at UPE Entrance and return via the same route.
- 7.1.1.4. NU6 Motherwell (Nelson Mandela Rural) (Origin), Griffin Street Taxi Rank (Port Elizabeth) (Destination) ecbrcwd038(3209UR320AG900045315)From NU6 taxi rank, Weza Str, Motherwell into Nzunga Str onto M17 into old Grahamstown Rd through Swartkops, onto N2 freeway through to Griffen Str taxi rank and return via M17 into Nzunga Str into Weza Str into Nyara str into Kaulela Str into Tyityaba Str into Nkcembe Str to Xhama str taxi rank, N12, Motherwell.
- 7.1.1.5. MKWENKWE (KwaDwesi) (Origin), Griffin Street Taxi Rank (Port Elizabeth) (Destination) ecbrcwd046(332EVB320AG900045349)From Mkwenkwe str taxi rank, Kwadwesi along Mkwenkwe str cross Uitenhage rd into Ralo str into Bethelsdorp rd into Uitenhage rd into Commercial rd into Govan Mbeki Ave into Griffen str taxi rank and return via the same route.
- 7.1.1.6. Griffin Street Taxi Rank (Port Elizabeth) (Origin), East London (Destination) ecbrcwd055(320AG931004U10045358)From Griffen Str taxi rank Holland Str into Govan Mbeki Avenue onto Settlers
 Freeway, N2 north via Colchester, via Grahamstown, via Beaufort Street taxi rank (drop off) via Peddie taxi rank (drop
 off) to Cathcart Str taxi rank, King William's Town (pick up & drop off) proceed onto N2 to Mdantsane, Qumza High Way
 taxi rank, East London (pick up & drop off) and return via the same route.
- 7.1.1.7. NJOLI (Kwazakhele) (Origin), Siwalala Taxi Rank (Destination) ecbrcwd057(332GEE30014I10045360)From Singlemen's Quarters taxi rank, Njoli Rd, Kwazakhele into Ntshekisa Str into Ferguson Rd into old Grahamstown rd onto N2 via Nanaga via Grahamstown via Peddie via King William's Town via Komga via Butterworth (drop off) via Idutywa (drop off), via Umtata Main rank, York rd (pick up & drop off) and return via the same route.
- 7.1.1.8. Griffin Street Taxi Rank (Port Elizabeth) (Origin), Humansdorp (Destination) ecbrcwd062(320AG931008810045366)From Griffin Str taxi rank Holland Str into Govan Mbeki Ave onto Settlers
 Freeway, onto N2 via R330 to Hankey Main Rd taxi rank (pick up & drop off) proceed R330 to Meerblock taxi rank,
 Jeffreys Bay (pick up & drop off) back onto R330 onto R102 to Humansdorp taxi rank (pick up & drop off) and return via
 R102 onto N2 to Griffen Str taxi rank, Port Elizabeth.
- 1) AOECWDLB1077 2) TRIGRANIT (PTY) LTD 201214044507 3) 250 WALMER BOULEVARD, HUMEWOOD, PORT 60 ELIZABETH, 6001

4) LECWDLB23764 Transfer of OL

5) 1 x 4 (Seating)

6)

Gazette Number: GGECWD235 (23 Oct 2015)

- 7.1.) Proposed List of Routes
- 7.1.1.) Metered taxi
- 7.1.1.1. Area of Operation FROM POINTS SITUATED WITHIN THE NELSON MANDELA METROPOLITAN AREA OF PORT ELIZABETH TO POINTS SITUATED WITHIN THE PROVINCE OF THE EASTERN CAPE AND RETURN. ECBRCWDMCAB002(ECECBRCWDMCAB0128722)FROM POINTS SITUATED WITHIN THE NELSON MANDELA METROPOLITAN AREA OF PORT ELIZABETH TO POINTS SITUATED WITHIN THE PROVINCE OF THE EASTERN CAPE AND RETURN.
- 1) AOECWDLB1077 2) ME TYANDELA 6903115512088 87
- 8809 Mavavana Street, Kwazakhele, Port Elizabeth, 6205 PORT ELIZABETH AND DISTRICTS TAXI ASSOCIATION

4) not available New OL

5) 1 x 13 (Seating)

6) PORT ELIZABETH AND DISTRICTS TAXI ASSOCIATION 801 CORNER HOUSE, MAIN STREET, PORT ELIZABETH, 6001

- 7.1.) Proposed List of Routes
- 7.1.1.) Minibus taxi-type service
- 7.1.1.1. Seyisi Square (Nelson Mandela Rural) (Origin), Griffin Street Taxi Rank (Port Elizabeth) (Destination) ecbrcwd023(3209UP320AG900045300)From Seyisi Square taxi rank, Kwazakhele along Seyisi Str into Maqanda Str into

Moduka Str into Ntshekisa Str into Commercial Rd into Govan Mbeki Ave to Griffin Str taxi rank and return via Holland Str into Govan Mbeki Ave onto Settlers Freeway into Burman Road into Old Grahamstown Rd into Ferguson Rd into Ave A into Tshangana Str into Maqanda Str into Seyisi Square taxi rank.

- 7.1.1.2. NU6 Motherwell (Nelson Mandela Rural) (Origin), Griffin Street Taxi Rank (Port Elizabeth) (Destination) ecbrcwd038(3209UR320AG900045315)From NU6 taxi rank, Weza Str, Motherwell into Nzunga Str onto M17 into old Grahamstown Rd through Swartkops, onto N2 freeway through to Griffen Str taxi rank and return via M17 into Nzunga Str into Weza Str into Nyara str into Kaulela Str into Tyityaba Str into Nkcembe Str to Xhama str taxi rank, N12, Motherwell.
- 7.1.1.3. NJOLI (Kwazakhele) (Origin), Engcobo (Destination) ecbrcwd058(332GEE31005D10045362)From Singlemen's Quarters taxi rank, Njoli rd, Kwazakhele into Ntshekisa Str into Ferguson Rd into old Grahamstown Rdn into Baxter Rd into Burman Rd onto N2 via Nanaga via Grahamstown, via Fort Beaufort via Seymour via Whittlesea via Queenstown via Cofimvaba to Engcobo High str taxi rank (pick up & drop off) and return via the same route.
- 7.1.1.4. NJOLI (Kwazakhele) (Origin), Durban Metro (Destination) ecbrcwd056(332GEE21004R10045359)From Singlemen's Quarters taxi rank, Njoli Rd, Kwazakhele into Ntshekisa Str into Ferguson Rd into old Grahamstown rd onto N2 via Nanaga via Grahamstown via Peddie via King William's Town via Komga via Butterworth (drop off) via Idutywa (drop off), via Umtata Main rank, York rd (drop off & pick up) via Qumbu (drop off) via Mount Frere via Mount Ayliff via Kokstad via Hardin via Port Shepstone via Empangeni to Beria Str taxi rank, Durban (pick up & drop off) and return via the same route.
- 7.1.1.5. MKWENKWE (KwaDwesi) (Origin), Griffin Street Taxi Rank (Port Elizabeth) (Destination) ecbrcwd046(332EVB320AG900045349)From Mkwenkwe str taxi rank, Kwadwesi along Mkwenkwe str cross Uitenhage rd into Ralo str into Bethelsdorp rd into Uitenhage rd into Commercial rd into Govan Mbeki Ave into Griffen str taxi rank and return via the same route.
- 7.1.1.6. GOVAN MBEKI (PE-Central) (Origin), UPE (Urban) (Nelson Mandela Rural) (Destination) ecbrcwd042(332AG83209UN00045342)From Griffen str taxi rank, Holland Str into Govan Mbeki Ave onto Settlers freeway into Humewood Dr into 2nd Ave into College Campus, into 3rd Ave into Erasmus dr into Admirelity Dr into University Drive and turn at UPE Entrance and return via the same route.
- 7.1.1.7. Griffin Street Taxi Rank (Port Elizabeth) (Origin), Humansdorp (Destination) ecbrcwd062(320AG931008810045366)From Griffin Str taxi rank Holland Str into Govan Mbeki Ave onto Settlers Freeway, onto N2 via R330 to Hankey Main Rd taxi rank (pick up & drop off) proceed R330 to Meerblock taxi rank, Jeffreys Bay (pick up & drop off) back onto R330 onto R102 to Humansdorp taxi rank (pick up & drop off) and return via R102 onto N2 to Griffen Str taxi rank, Port Elizabeth.
- 7.1.1.8. Njoli Square (Nelson Mandela Rural) (Origin), Griffin Street Taxi Rank (Port Elizabeth) (Destination) ecbrcwd021(3209UO320AG900045298)From Njoli Square, Kwazakhele along Njoli Rd into Ntshekisa Str into Commercial Rd,
 Govan Mbeki Ave to Griffen Str Taxi Rank and return via Holland Str into Govan Mbeki
 Ave onto Settlers Freeway into Burman Road into Old Grahamstown Rd into Ferguson via Mendi Rd into Ngesi str into Ntshekisa Rd into Njoli Road to Njoli Square,Kwazakhele.
- 1) AOECWDLB1077 2) ME TYANDELA 6903115512088 88

New OL

- 3) 8809 Mavavana Street, Kwazakhele, Port Elizabeth, 6205 PORT ELIZABETH AND DISTRICTS TAXI ASSOCIATION
- 5) 1 x 14 (Seating)
- 6) PORT ELIZABETH AND DISTRICTS TAXI ASSOCIATION 801 CORNER HOUSE, MAIN STREET, PORT ELIZABETH, 6001
- Gazette Number: GGECWD235 (23 Oct 2015)

7.1.) Proposed List of Routes

4) not available

- 7.1.1.) Minibus taxi-type service
- 7.1.1.1. Njoli Square (Nelson Mandela Rural) (Origin), Griffin Street Taxi Rank (Port Elizabeth) (Destination) ecbrcwd021(3209UO320AG900045298)From Njoli Square, Kwazakhele along Njoli Rd into Ntshekisa Str into Commercial Rd.

Govan Mbeki Ave to Griffen Str Taxi Rank and return via Holland Str into Govan Mbeki Ave onto Settlers Freeway into Burman Road into Old Grahamstown Rd into Ferguson via Mendi Rd into Ngesi str into Ntshekisa Rd into Njoli Road to Njoli Square, Kwazakhele.

7.1.1.2. Griffin Street Taxi Rank (Port Elizabeth) (Origin), Humansdorp (Destination) - ecbrcwd062(320AG931008810045366)From Griffin Str taxi rank Holland Str into Govan Mbeki Ave onto Settlers Freeway, onto N2 via R330 to Hankey Main Rd taxi rank (pick up & drop off) proceed R330 to Meerblock taxi rank, Jeffreys Bay (pick up & drop off) back onto R330 onto R102 to Humansdorp taxi rank (pick up & drop off) and return via R102 onto N2 to Griffen Str taxi rank, Port Elizabeth.

- 7.1.1.3. GOVAN MBEKI (PE-Central) (Origin), UPE (Urban) (Nelson Mandela Rural) (Destination) ecbrcwd042(332AG83209UN00045342)From Griffen str taxi rank, Holland Str into Govan Mbeki Ave onto Settlers freeway into Humewood Dr into 2nd Ave into College Campus, into 3rd Ave into Erasmus dr into Admirelity Dr into University Drive and turn at UPE Entrance and return via the same route.
- 7.1.1.4. MKWENKWE (KwaDwesi) (Origin), Griffin Street Taxi Rank (Port Elizabeth) (Destination) ecbrcwd046(332EVB320AG900045349)From Mkwenkwe str taxi rank, Kwadwesi along Mkwenkwe str cross Uitenhage rd into Ralo str into Bethelsdorp rd into Uitenhage rd into Commercial rd into Govan Mbeki Ave into Griffen str taxi rank and return via the same route.
- 7.1.1.5. NJOLI (Kwazakhele) (Origin), Durban Metro (Destination) ecbrcwd056(332GEE21004R10045359)From Singlemen's Quarters taxi rank, Njoli Rd, Kwazakhele into Ntshekisa Str into Ferguson Rd into old Grahamstown rd onto N2 via Nanaga via Grahamstown via Peddie via King William's Town via Komga via Butterworth (drop off) via Idutywa (drop off), via Umtata Main rank, York rd (drop off & pick up) via Qumbu (drop off) via Mount Frere via Mount Ayliff via Kokstad via Hardin via Port Shepstone via Empangeni to Beria Str taxi rank, Durban (pick up & drop off) and return via the same route.
- 7.1.1.6. NJOLI (Kwazakhele) (Origin), Engcobo (Destination) ecbrcwd058(332GEE31005D10045362)From Singlemen's Quarters taxi rank, Njoli rd, Kwazakhele into Ntshekisa Str into Ferguson Rd into old Grahamstown Rdn into Baxter Rd into Burman Rd onto N2 via Nanaga via Grahamstown, via Fort Beaufort via Seymour via Whittlesea via Queenstown via Cofimvaba to Engcobo High str taxi rank (pick up & drop off) and return via the same route.
- 7.1.1.7. NU6 Motherwell (Nelson Mandela Rural) (Origin), Griffin Street Taxi Rank (Port Elizabeth) (Destination) ecbrcwd038(3209UR320AG900045315)From NU6 taxi rank, Weza Str, Motherwell into Nzunga Str onto M17 into old Grahamstown Rd through Swartkops, onto N2 freeway through to Griffen Str taxi rank and return via M17 into Nzunga Str into Weza Str into Nyara str into Kaulela Str into Tyityaba Str into Nkcembe Str to Xhama str taxi rank, N12, Motherwell.
- 7.1.1.8. Seyisi Square (Nelson Mandela Rural) (Origin), Griffin Street Taxi Rank (Port Elizabeth) (Destination) ecbrcwd023(3209UP320AG900045300)From Seyisi Square taxi rank, Kwazakhele along Seyisi Str into Maqanda Str into Moduka Str into Ntshekisa Str into Commercial Rd into Govan Mbeki Ave to Griffin Str taxi rank and return via Holland Str into Govan Mbeki Ave onto Settlers Freeway into Burman Road into Old Grahamstown Rd into Ferguson Rd into Ave A into Tshangana Str into Maqanda Str into Seyisi Square taxi rank.
- 1) AOECWDLB1077 2) LM Gijana 5403215698086
- 3) 297 BUTHELEZI STREET, KAMVELIHLE, PORT ELIZABETH, 6211 PORT ELIZABETH UNCEDO SERVICE TAXI ASSOCIATION

- 4) not available New OL
- 5) 1 x 15 (Seating) 6) PORT ELIZABETH UNCEDO SERVICE TAXI ASSOCIATION Gazette Number: GGECWD235 (23 Oct 2015)
- P.O. Box 145, Main street, Port Elizabeth, 6001
- 7.1.) Proposed List of Routes
- 7.1.1.) Minibus taxi-type service
- 7.1.1.1. Port Elizabeth (Origin), Port Elizabeth (Destination) ecbrcwd428(3100NP3100NP00045875)From NU2 taxi rank, Motherwell turn into Ngonyama Rd, then into Maku Rd into Addo Rd into NU2, turn left to city off ramp M4 to Sidon Str into Darling Str into Govan Mbeki Ave, turn into Cawood Str, North End and return via the same route.
- 7.1.1.2. Port Elizabeth (Origin), Port Elizabeth (Destination) ecbrcwd433(3100NP3100NP00045881)From Ngonyama taxi rank, Motherwell into Ngonyama Rd into Maku Rd into Addo Rd onto the N2 turn left to Kempston Rd off ramp up CJ Langenhoven Rd into Cape Rd into William Moffett Rd into Buffelsfontein Rd proceed till end of the Road at the Chinese Shop (Mount Pleasant) and return via the same route.
- 7.1.1.3. Port Elizabeth (Origin), Uitenhage (Destination) ecbrcwd429(3100NP3100L900045876)From Njoli Square taxi rank, Kwazakhele up Daku Rd, into Struandale Rd into Spondo Str into Uitenhage Rd via Despatch then join Algoa Rd turn into Drostdy Str into Constitution Rd taxi rank, Uitenhage and return via Kwamagxaki Ralo Str then Koyana Str into Njoli Rd to Njoli Square taxi rank.
- 7.1.1.4. Njoli Square (Nelson Mandela Rural) (Origin), Johannesburg Other (Johannesburg South) (Destination) ecbrcwd444(3209UO12059J10045901)From Njoli taxi rank, Kwazakhele down Daku Rd then onto the M17 into Addo Rd onto the N2 Freeway, then onto the R67 via Whittlesea taxi rank (drop off & pick up) via Queenstown, turn onto the N6 via Aliwal North, via Rouxville, via Smithfield, via Reddersburg, via Bloemfontein, via Kroonstad, via Ventersburg then proceed to the Park Station taxi rank, Johannesburg (drop off & pick up) and return via Colesburg, onto the N9, via Noupoort, via Middelburg, via Cradock then onto the N10 via Cookhouse, via Paterson, onto the N2, into Addo Rd, onto M17 then into Daku Rd to Njoli taxi rank, Kwazakhele, Port Elizabeth.
- 7.1.1.5. Njoli Square (Nelson Mandela Rural) (Origin), Khayelitsha (Khayelitsha) (Destination) ecbrcwd443(3209UO4200P910045899)From Njoli taxi rank, Kwazakhele alond Daku Rd, into Struandale Rd, into Ntshekisa Rd, into Uitenhage Rd onto the N2, via Humansdorp, via Plettenberg Bay, Skosana taxi rank, (drop off & pick

- up) via Knysna, Nelson Str taxi rank (drop off & pick up) via George, Cradock Str taxi rank (drop off & pick up) via Mosselbay, Bill Jeffrey Dr taxi rank (drop off & pick up) via Riversdale, via Riviersonderend, via Swellendam, via Caledon, via Grabouw via Somerset West proceed to the Khayelitsha taxi rank, Cape Town (drop off & pick up) and return via the same route.
- 7.1.1.6. Port Elizabeth (Origin), Port Elizabeth (Destination) ecbrcwd435(3100NP3100NP00045884)From Ngonyama taxi rank, Motherwell into Ngonyama Rd into Maku Rd into Addo Rd onto the N2 turn left to Kempston Rd off ramp up CJ Langenhoven Rd turn left to Greenacres Shopping Complex taxi rank and return via the same Route
- 7.1.1.7. Port Elizabeth (Origin), Port Elizabeth (Destination) ecbrcwd434(3100NP3100NP00045883)From Ngonyama taxi rank, Motherwell into Ngonyama Rd into Maku Rd into Addo Rd onto the N2 turn left to city off ramp M4 turn left to Humewood then into University Rd proceed to UPE Entrance, Summerstrand (drop off only) and return via the same route.
- 7.1.1.8. Njoli Square (Nelson Mandela Rural) (Origin), Umtata (Destination) ecbrcwd448(3209UO3100LI10045905)From Njoli taxi rank, Kwazakhele down Daku Rd then onto the M17 into Addo Rd onto the N2 via Grahamstown, Raglan Str taxi rank (drop off & pick up) via Peddie taxi rank (drop off & pick up) via King William's Town, Market Square taxi rank (drop off & pick up) via Komga via Butterworth, Grubb Str taxi rank (drop off & pick up) then via Idutywa to Eagle Str taxi rank, Umtata (drop off & pick up) and return via the same route.
- 7.1.1.9. Njoli Square (Nelson Mandela Rural) (Origin), East London (Destination) ecbrcwd445(3209UO31004U10045902)From Njoli taxi rank, Kwazakhele down Daku Rd then onto the M17 into Addo Rd onto the N2 via Ncanaha onto the R72 via Alexandria taxi rank (drop off & pick up) via Kenton-on-sea taxi rank (drop off & pick up) via Port Alfred taxi rank (drop off & pick up) proceed to North Str taxi rank, East London (drop off & pick up) and return via the same route.
- 1) AOECWDLB1077 2) LM Gijana 5403215698086 96
- 3) 297 BUTHELEZI STREET, KAMVELIHLE, PORT ELIZABETH, 6211 PORT ELIZABETH UNCEDO SERVICE TAXI ASSOCIATION
- 4) LECWDLB58001 Amendment of Route

5) 1 x 6 (Seating)
Gazette Number: GGECWD235 (23 Oct 2015)

7.1.) Proposed List of Routes

7.1.1.) Minibus taxi-type service

- 7.1.1.1. Njoli Square (Nelson Mandela Rural) (Origin), East London (Destination) ecbrcwd445(3209UO31004U10045902)From Njoli taxi rank, Kwazakhele down Daku Rd then onto the M17 into Addo Rd onto the N2 via Ncanaha onto the R72 via Alexandria taxi rank (drop off & pick up) via Kenton-on-sea taxi rank (drop off & pick up) via Port Alfred taxi rank (drop off & pick up) proceed to North Str taxi rank, East London (drop off & pick up) and return via the same route.
- 7.1.1.2. Njoli Square (Nelson Mandela Rural) (Origin), Umtata (Destination) ecbrcwd448(3209UO3100LI10045905)From Njoli taxi rank, Kwazakhele down Daku Rd then onto the M17 into Addo Rd onto the N2 via Grahamstown, Raglan Str taxi rank (drop off & pick up) via Peddie taxi rank (drop off & pick up) via King William's Town, Market Square taxi rank (drop off & pick up) via Komga via Butterworth, Grubb Str taxi rank (drop off & pick up) then via Idutywa to Eagle Str taxi rank, Umtata (drop off & pick up) and return via the same route.
- 7.1.1.3. Njoli Square (Nelson Mandela Rural) (Origin), Khayelitsha (Khayelitsha) (Destination) ecbrcwd443(3209UO4200P910045899)From Njoli taxi rank, Kwazakhele alond Daku Rd, into Struandale Rd, into Ntshekisa Rd, into Uitenhage Rd onto the N2, via Humansdorp, via Plettenberg Bay, Skosana taxi rank, (drop off & pick up) via Knysna, Nelson Str taxi rank (drop off & pick up) via George, Cradock Str taxi rank (drop off & pick up) via Mosselbay, Bill Jeffrey Dr taxi rank (drop off & pick up) via Riversdale, via Riviersonderend, via Swellendam, via Caledon, via Grabouw via Somerset West proceed to the Khayelitsha taxi rank, Cape Town (drop off & pick up) and return via the same route.
- 7.1.1.4. Njoli Square (Nelson Mandela Rural) (Origin), Johannesburg Other (Johannesburg South) (Destination) ecbrcwd444(3209UO12059J10045901)From Njoli taxi rank, Kwazakhele down Daku Rd then onto the M17 into Addo Rd onto the N2 Freeway, then onto the R67 via Whittlesea taxi rank (drop off & pick up) via Queenstown, turn onto the N6 via Aliwal North, via Rouxville, via Smithfield, via Reddersburg, via Bloemfontein, via Kroonstad, via Ventersburg then proceed to the Park Station taxi rank, Johannesburg (drop off & pick up) and return via Colesburg, onto the N9, via Noupoort, via Middelburg, via Cradock then onto the N10 via Cookhouse, via Paterson, onto the N2, into Addo Rd, onto M17 then into Daku Rd to Njoli taxi rank, Kwazakhele, Port Elizabeth.
- 7.2.) Current List of Routes
- 7.2.1.) Minibus taxi-type service
- 7.2.1.1. Njoli Square (Nelson Mandela Rural) (Origin), East London (Destination) ecbrcwd445(3209UO31004U10045902)From Njoli taxi rank, Kwazakhele down Daku Rd then onto the M17 into Addo Rd onto the N2 via Ncanaha onto the R72 via Alexandria taxi rank (drop off & pick up) via Kenton-on-sea taxi rank (drop off & pick up) via Port Alfred taxi rank (drop off

& pick up) proceed to North Str taxi rank, East London (drop off & pick up) and return via the same route.

- 7.2.1.2. Njoli Square (Nelson Mandela Rural) (Origin), Johannesburg Other (Johannesburg South) (Destination) ecbrcwd444(3209UO12059J10045901)From Njoli taxi rank, Kwazakhele down Daku Rd then onto the M17 into Addo Rd onto the N2 Freeway, then onto the R67 via Whittlesea taxi rank (drop off & pick up) via Queenstown, turn onto the N6 via Aliwal North, via Rouxville, via Smithfield, via Reddersburg, via Bloemfontein, via Kroonstad, via Ventersburg then proceed to the Park Station taxi rank, Johannesburg (drop off & pick up) and return via Colesburg, onto the N9, via Noupoort, via Middelburg, via Cradock then onto the N10 via Cookhouse, via Paterson, onto the N2, into Addo Rd, onto M17 then into Daku Rd to Njoli taxi rank, Kwazakhele, Port Elizabeth.
- 1) AOECWDLB1078 2) S.G MAGOBIYANA 7410085464083
- 3) 4690 EXTENSION 7, GRAHAMSTOWN, 6139 GRAHAMSTOWN TAXI ASSOCIATION

4) not available New OL

- 5) 1 x 13 (Seating)
- 6) GRAHAMSTOWN TAXI ASSOCIATION 7 LINK STREET, GRAHAMSTOWN, GRAHAMSTOWN, 6140
- Gazette Number: GGECWD235 (23 Oct 2015)

- 7.1.) Proposed List of Routes
- 7.1.1.) Minibus taxi-type service
- 7.1.1.1. Grahamstown (Origin), Grahamstown (Grahamstown) (Destination) ecbrcwd0986(31006E32008300201546)From Queens Street, join Beaufort Street, Raglan Road via Vukani Location, Kenya, "B" Street, "D" Street, Newtown Extension join Raglan Road and return on the same route.
- 7.1.1.2. Grahamstown (Origin), Alicedale (Destination) ecbrcwd0989(31006E31000C00205274)From Link Street Taxi Rank, Grahamstown join Beaufort Street, join N2 to Nonzwakazi Taxi, Alicedale (drop off and pick up) and return via the same route.
- 7.1.1.3. Grahamstown (Origin), Grahamstown (Destination) ecbrcwd09890(31006E31006E00205287)From Link Street Taxi Rank, Grahamstown, join Beaufort Street and turn to Cradock Road to Riebeeck East Taxi Rank (drop off and pick up) and return via the same route.
- 7.1.1.4. Grahamstown (Origin), Durban Taxi Rank (Destination) ecbrcwd0988(31006E20018410205273)From Grahamstown Taxi Rank, Link Street, join Beaufort Street via Raglan Road, join N2 via Peddie, King William's Town, Butterworth, Idutywa, Umtata, Kokstad, Port Sheptone to Durban Taxi Rank (drop off and pick up) and return via the same route.
- 7.1.1.5. Grahamstown (Origin), Grahamstown (Grahamstown) (Destination) ecbrcwd0985(31006E32008300201545)From Queen Street Taxi Rank, join High Street, Elliff Street, via Hoegenoeg, Extension 10 and return on the same route.
- 7.1.1.6. Grahamstown (Origin), Keiskammahoek (Destination) ecbrcwd097(31006E31009D10045459)From taxi rank, Link str, Grahamstown via Beaufort str via Raglan rd onto N2 freeway via Peddie via King William's Town onto the R63 then onto R62 to Keiskamma Hoek taxi rank (pick up & drop off) and return via the same route.
- 7.1.1.7. Grahamstown (Origin), Mdantsane (East London) (Destination) ecbrcwd098(31006E3204IW10045461)From taxi rank, Link str, Grahamstown via Beaufort str via Raglan rd onto N2 freeway via Peddie via King William's Town proceed to Highway taxi rank, Mdantsane, East London (pick up & drop off) and return via the same route.
- 7.1.1.8. Grahamstown (Origin), Uitenhage (Destination) ecbrcwd095(31006E3100L910045457)From taxi rank, Link str, Grahamstown via Beaufort str via Raglan rd onto N2 freeway via Colchester via Ngxungxu taxi rank, Ngonyama str, Motherwell, Port Elizabeth (pick up & drop off) proceed to Durban rd taxi rank, Uitenhage (pick up & drop off) and return via the same route.
- 7.1.1.9. Grahamstown (Origin), Johannesburg Taxi Rank (Destination) ecbrcwd096(31006E1000Z310045458)From taxi rank, Link str, Grahamstown via Beaufort str via Raglan rd onto N2 freeway via Fort Beaufort via Seymore via Whittlesea, Queenstown via Jamestown via Aliwal North via Rouxville, via Bloemfontein proceed to Park Station taxi rank, Johannesburg (pick up & drop off) and return via the same route.
- 7.1.1.1 Grahamstown (Origin), Umtata (Destination) ecbrcwd094(31006E3100LI10045456)From taxi rank, Link str,
 Grahamstown via Beaufort str via Raglan rd onto N2 freeway via Peddie via King taxi rank, Tyler str, King William's Town
 (pick up & drop off) via Kei rd via Butterworth via Idutywa proceed to Golden Egg taxi rank, Umtata (pick up & drop off)
 and return via the same route.
- 7.1.1.1 Grahamstown (Origin), Alice (Destination) ecbrcwd093(31006E31000B10045455)From taxi rank, Link str, Grahamstown via Beaufort str via Raglan Rd onto N2 freeway via Fort Beaufort to Alice taxi rank (pick up & drop off) and return via the same route.
- 7.1.1.1 Grahamstown (Origin), Graaff-Reinet (Destination) ecbrcwd091(31006E31006B10045452)From taxi rank, Link str, Grahamstown via Beaufort str into Somerset str via Riebeeck East via Kommadagga, via Cradock via Somerset East taxi rank (pick up & drop off) proceed to Goedhals Square taxi rank, Graaff-Reinet (pick up & drop off) and return via the

same route.

- 7.1.1.1 Grahamstown (Origin), Humansdorp (Destination) ecbrcwd092(31006E31008810045454)From taxi rank, Link str, Grahamstown via Beaufort str via Raglan Rd onto N2 freeway via Colchester via Port Elizabeth proceed to Humansdorp taxi rank (pick up & drop off) and return via the same route.
- 7.1.1.1 Grahamstown (Origin), King Williams Town Taxi Rank (Destination) ecbrcwd089(31006E30012U10045450)From taxi rank, Link str, Grahamstown via Beaufort str via Raglan rd onto N2 freeway via Peddie to King taxi rank, Tyler str, King William's Town (pick up & drop off) and return via the same route.
- 7.1.1.1 Grahamstown (Origin), Cradock (Destination) ecbrcwd090(31006E31003H10045451)From taxi rank, Link str, Grahamstown via Beaufort str into Somerset str via Cradock rd via Bedford taxi rank (pick up & drop off) proceed to Lingelihle taxi rank, Cradock (pick up & drop off) and return via the same route.
- 7.1.1.1 Grahamstown (Origin), Motherwell (Nelson Mandela Rural) (Destination) ecbrcwd087(31006E3200JS10045448)From taxi rank, Link str, Grahamstown into Beaufort str onto N2 freeway via Colchester to Ngxungxu taxi rank, Ngonyama str, Motherwell, Port Elizabeth (pick up & drop off) and return via the same route.
- 7.1.1.1 Grahamstown (Origin), Khayelitsha (Khayelitsha) (Destination) ecbrcwd088(31006E4200P910045449)From taxi rank, Link str, Grahamstown into Beaufort str onto N2 freeway via Colchester via Port Elizabeth via Hankey via Humansdorp via N2 Freeway via Kwanothula taxi rank, Plettenberg Bay (pick up & drop off) via taxi rank into Nielson Str, Knysna (pick up & drop off) via Thembalethu taxi rank, George (pick up & drop off) via Kwanonqaba taxi rank, Mossel Bay (pick up & drop off) proceed to Khayelitsha taxi rank, Cape Town (pick up & drop off) and return via the same route.
- 7.1.1.1 Grahamstown (Origin), Grahamstown (Destination) ecbrcwd086(31006E31006E00045447)1. From Queen Str taxi rank into Chapel Str into Beaufort Str and Raglan Rd into Albert Rd into "A" Street into Kenya into "B" Street into "D" Street then into Newtown Extension into Raglan Rd and return via the same route.
 - 2. From Queen Str taxi rank into Chapel Str into Beaufort Str and Raglan Rd into Albert Rd into Mandela Rd Tantyi, turn into Ncame Str, Joza into Sani Str, Extension 5, 6, 7 and 8, then turn into Vellem Str into Nompondo and return via the same route.
 - 3. From Queen Str taxi rank into Chapel Str into Beaufort Str and Raglan Rd into Albert Rd into "B" Street into "D" Street then into Newtown Extension into Raglan Rd and return via the same route.
- 1) AOECWDLB1078 2) S.G MAGOBIYANA 7410085464083
- 3) 4690 EXTENSION 7, GRAHAMSTOWN, 6139 GRAHAMSTOWN TAXI ASSOCIATION

4) not available New OL

- 5) 1 x 9 (Seating)
- 6) GRAHAMSTOWN TAXI ASSOCIATION 7 LINK STREET, GRAHAMSTOWN, GRAHAMSTOWN, 6140
- Gazette Number: GGECWD235 (23 Oct 2015)

- 7.1.) Proposed List of Routes
- 7.1.1.) Minibus taxi-type service
- 7.1.1.1. Grahamstown (Origin), Grahamstown (Destination) ecbrcwd086(31006E31006E00045447)1. From Queen Str taxi rank into Chapel Str into Beaufort Str and Raglan Rd into Albert Rd into "A" Street into Kenya into "B" Street into "D" Street then into Newtown Extension into Raglan Rd and return via the same route.
 - 2. From Queen Str taxi rank into Chapel Str into Beaufort Str and Raglan Rd into Albert Rd into Mandela Rd Tantyi, turn into Ncame Str, Joza into Sani Str, Extension 5, 6, 7 and 8, then turn into Vellem Str into Nompondo and return via the same route.
 - 3. From Queen Str taxi rank into Chapel Str into Beaufort Str and Raglan Rd into Albert Rd into "B" Street into "D" Street then into Newtown Extension into Raglan Rd and return via the same route.
- 7.1.1.2. Grahamstown (Origin), Khayelitsha (Khayelitsha) (Destination) ecbrcwd088(31006E4200P910045449)From taxi rank, Link str, Grahamstown into Beaufort str onto N2 freeway via Colchester via Port Elizabeth via Hankey via Humansdorp via N2 Freeway via Kwanothula taxi rank, Plettenberg Bay (pick up & drop off) via taxi rank into Nielson Str, Knysna (pick up & drop off) via Thembalethu taxi rank, George (pick up & drop off) via Kwanonqaba taxi rank, Mossel Bay (pick up & drop off) proceed to Khayelitsha taxi rank, Cape Town (pick up & drop off) and return via the same route.
- 7.1.1.3. Grahamstown (Origin), Motherwell (Nelson Mandela Rural) (Destination) ecbrcwd087(31006E3200JS10045448)From taxi rank, Link str, Grahamstown into Beaufort str onto N2 freeway via Colchester to Ngxungxu taxi rank, Ngonyama str, Motherwell, Port Elizabeth (pick up & drop off) and return via the same route.
- 7.1.1.4. Grahamstown (Origin), Cradock (Destination) ecbrcwd090(31006E31003H10045451)From taxi rank, Link str, Grahamstown via Beaufort str into Somerset str via Cradock rd via Bedford taxi rank (pick up & drop off) proceed to Lingelihle taxi rank, Cradock (pick up & drop off) and return via the same route.

- 7.1.1.5. Grahamstown (Origin), King Williams Town Taxi Rank (Destination) ecbrcwd089(31006E30012U10045450)From taxi rank, Link str, Grahamstown via Beaufort str via Raglan rd onto N2 freeway via Peddie to King taxi rank, Tyler str, King William's Town (pick up & drop off) and return via the same route.
- 7.1.1.6. Grahamstown (Origin), Humansdorp (Destination) ecbrcwd092(31006E31008810045454)From taxi rank, Link str, Grahamstown via Beaufort str via Raglan Rd onto N2 freeway via Colchester via Port Elizabeth proceed to Humansdorp taxi rank (pick up & drop off) and return via the same route.
- 7.1.1.7. Grahamstown (Origin), Graaff-Reinet (Destination) ecbrcwd091(31006E31006B10045452)From taxi rank, Link str, Grahamstown via Beaufort str into Somerset str via Riebeeck East via Kommadagga, via Cradock via Somerset East taxi rank (pick up & drop off) proceed to Goedhals Square taxi rank, Graaff-Reinet (pick up & drop off) and return via the same route.
- 7.1.1.8. Grahamstown (Origin), Alice (Destination) ecbrcwd093(31006E31000B10045455)From taxi rank, Link str, Grahamstown via Beaufort str via Raglan Rd onto N2 freeway via Fort Beaufort to Alice taxi rank (pick up & drop off) and return via the same route.
- 7.1.1.9. Grahamstown (Origin), Umtata (Destination) ecbrcwd094(31006E3100Ll10045456)From taxi rank, Link str, Grahamstown via Beaufort str via Raglan rd onto N2 freeway via Peddie via King taxi rank, Tyler str, King William's Town (pick up & drop off) via Kei rd via Butterworth via Idutywa proceed to Golden Egg taxi rank, Umtata (pick up & drop off) and return via the same route.
- 7.1.1.1 Grahamstown (Origin), Uitenhage (Destination) ecbrcwd095(31006E3100L910045457)From taxi rank, Link str, Grahamstown via Beaufort str via Raglan rd onto N2 freeway via Colchester via Ngxungxu taxi rank, Ngonyama str, Motherwell, Port Elizabeth (pick up & drop off) proceed to Durban rd taxi rank, Uitenhage (pick up & drop off) and return via the same route.
- 7.1.1.1 Grahamstown (Origin), Johannesburg Taxi Rank (Destination) ecbrcwd096(31006E1000Z310045458)From taxi rank, Link str, Grahamstown via Beaufort str via Raglan rd onto N2 freeway via Fort Beaufort via Seymore via Whittlesea, Queenstown via Jamestown via Aliwal North via Rouxville, via Bloemfontein proceed to Park Station taxi rank, Johannesburg (pick up & drop off) and return via the same route.
- 7.1.1.1 Grahamstown (Origin), Keiskammahoek (Destination) ecbrcwd097(31006E31009D10045459)From taxi rank, Link str, Grahamstown via Beaufort str via Raglan rd onto N2 freeway via Peddie via King William's Town onto the R63 then onto R62 to Keiskamma Hoek taxi rank (pick up & drop off) and return via the same route.
- 7.1.1.1 Grahamstown (Origin), Mdantsane (East London) (Destination) ecbrcwd098(31006E3204lW10045461)From taxi rank, Link str, Grahamstown via Beaufort str via Raglan rd onto N2 freeway via Peddie via King William's Town proceed to Highway taxi rank, Mdantsane, East London (pick up & drop off) and return via the same route.
- 7.1.1.1 Grahamstown (Origin), Grahamstown (Grahamstown) (Destination) ecbrcwd0986(31006E32008300201546)From Queens Street, join Beaufort Street, Raglan Road via Vukani Location, Kenya, "B" Street, "D" Street, Newtown Extension join Raglan Road and return on the same route.
- 7.1.1.1 Grahamstown (Origin), Grahamstown (Grahamstown) (Destination) ecbrcwd0985(31006E32008300201545)From Queen Street Taxi Rank, join High Street, Elliff Street, via Hoegenoeg, Extension 10 and return on the same route.
- 7.1.1.1 Grahamstown (Origin), Grahamstown (Destination) ecbrcwd09890(31006E31006E00205287)From Link Street Taxi Rank, Grahamstown, join Beaufort Street and turn to Cradock Road to Riebeeck East Taxi Rank (drop off and pick up) and return via the same route.
- 7.1.1.1 Grahamstown (Origin), Alicedale (Destination) ecbrcwd0989(31006E31000C00205274)From Link Street Taxi Rank, Grahamstown join Beaufort Street, join N2 to Nonzwakazi Taxi, Alicedale (drop off and pick up) and return via the same route.
- 7.1.1.1 Grahamstown (Origin), Durban Taxi Rank (Destination) ecbrcwd0988(31006E20018410205273)From Grahamstown Taxi Rank, Link Street, join Beaufort Street via Raglan Road, join N2 via Peddie, King William's Town, Butterworth, Idutywa, Umtata, Kokstad, Port Sheptone to Durban Taxi Rank (drop off and pick up) and return via the same route.
- 1) AOECWDLB1078 2) UNATHI MPHATHISWA 87050654100823) 145 MATHANZIMA STREET, NU 2 MOTHERWELL, 15 PORT ELIZABETH, 6211
- 4) not available New OL

6) Gazette Number: GGECWD235 (23 Oct 2015)

- 7.1.) Proposed List of Routes
- 7.1.1.) Charter service

89

5) 1 x 15 (Seating)

- 7.1.1.1. Nelson Mandela Metropolitan area (Origin), Nelson Mandela Metropolitan area (Destination) -ECBRCWDCHART001(3100P03100P000128167)FROM POINTS SITUATED WITHIN THE NELSON MANDELA METROPOLITAN AREA OF PORT ELIZABETH TO POINTS SITUATED WITHIN THE REPUBLIC OF SOUTH AFRICA AND RETURN.
- 1) AOECWDLB1078 2) Tshiwo Sityi 9008285745083

 161 CAMBRIDGE STREET, VEEPLAAS, PORT ELIZABETH, 6000

4) not available New OL

5) 1 x 6 (Seating)
Gazette Number: GGECWD235 (23 Oct 2015)

7.1.) Proposed List of Routes

7.1.1.) Charter service

6)

- 7.1.1.1. Nelson Mandela Metropolitan area (Origin), Nelson Mandela Metropolitan area (Destination) ECBRCWDCHART001(3100P03100P000128167)FROM POINTS SITUATED WITHIN THE NELSON MANDELA METROPOLITAN AREA OF PORT ELIZABETH TO POINTS SITUATED WITHIN THE REPUBLIC OF SOUTH AFRICA AND RETURN.
- 1) AOECWDLB1078 2) NC Nowewe 4205030357082 50
- 3) 310 THOBILE BUSAKWE STREET, KHAYAMNANDI, DESPATCH, 6230 PORT ELIZABETH AND DISTRICTS TAXI ASSOCIATION
- 4) LECWDLB76995 Amendment of Route

5) 1 x 21 (Seating)

6)

Gazette Number: GGECWD235 (23 Oct 2015)

- 7.1.) Proposed List of Routes
- 7.1.1.) Minibus taxi-type service
- 7.1.1.1. KwaNoxolo (Nelson Mandela Rural) (Origin), Griffin Street Taxi Rank (Port Elizabeth) (Destination) ecbrcwd032(320079320AG900045309)From KwaNoxolo Township taxi rank into old Uitenhage Rd through Kleinskool, Main Rd, Missionvale into Uitenhage Rd into Commercial Rd, into Govan Mbeki Ave into Griffen Str taxi rank and return via Holland str onto Settlers Freeway into Commercial Rd into Uitenhage Rd, Main Rd, Missionvale, Kleinskool to KwaNoxolo taxi rank.
- 7.1.1.2. Veeplaas (Nelson Mandela Rural) (Origin), Griffin Street Taxi Rank (Port Elizabeth) (Destination) ecbrcwd030(32007X320AG900045308)From Crown taxi rank, Koyana Str, Veeplaas along Koyana Str into Njoli Rd into Ntshekisa str into Commercial Rd into Govan Mbeki Ave into Griffen Str taxi rank And return via the same route or via Settlers freeway into Commercial Rd into Uitenhage Rd into Spondo Str into Soweto Square into Mbane str into Koyana Str to Crown taxi rank, Koyana Str.
- 7.1.1.3. Soweto-on-Sea (Nelson Mandela Rural) (Origin), DURBAN (Korsten) (Destination) ecbrcwd026(3200D9332AQQ00045304)From Soweto taxi rank, Johnson Rd, Zwide along Johnson Road into Koyana Str into Spondo Str into Uitenhage Rd into Chase Str into Keeton Str into Lindsay Rd into Standford Rd into Durban Rd taxi rank, Korsten and return via the same route.
- 7.1.1.4. NJOLI (Kwazakhele) (Origin), Engcobo (Destination) ecbrcwd058(332GEE31005D10045362)From Singlemen's Quarters taxi rank, Njoli rd, Kwazakhele into Ntshekisa Str into Ferguson Rd into old Grahamstown Rdn into Baxter Rd into Burman Rd onto N2 via Nanaga via Grahamstown, via Fort Beaufort via Seymour via Whittlesea via Queenstown via Cofimvaba to Engcobo High str taxi rank (pick up & drop off) and return via the same route.
- 7.1.1.5. Griffin Street Taxi Rank (Port Elizabeth) (Origin), Humansdorp (Destination) ecbrcwd062(320AG931008810045366)From Griffin Str taxi rank Holland Str into Govan Mbeki Ave onto Settlers Freeway, onto N2 via R330 to Hankey Main Rd taxi rank (pick up & drop off) proceed R330 to Meerblock taxi rank, Jeffreys Bay (pick up & drop off) back onto R330 onto R102 to Humansdorp taxi rank (pick up & drop off) and return via R102 onto N2 to Griffen Str taxi rank, Port Elizabeth.
- 7.1.1.6. NJOLI (Kwazakhele) (Origin), Durban Metro (Destination) ecbrcwd056(332GEE21004R10045359)From Singlemen's Quarters taxi rank, Njoli Rd, Kwazakhele into Ntshekisa Str into Ferguson Rd into old Grahamstown rd onto N2 via Nanaga via Grahamstown via Peddie via King William's Town via Komga via Butterworth (drop off) via Idutywa (drop off), via Umtata Main rank, York rd (drop off & pick up) via Qumbu (drop off) via Mount Frere via Mount Ayliff via Kokstad via Hardin via Port Shepstone via Empangeni to Beria Str taxi rank, Durban (pick up & drop off) and return via the same route.
- 7.1.1.7. NJOLI (Kwazakhele) (Origin), Siwalala Taxi Rank (Destination) ecbrcwd057(332GEE30014I10045360)From Singlemen's Quarters taxi rank, Njoli Rd, Kwazakhele into Ntshekisa Str into Ferguson Rd into old Grahamstown rd onto N2 via Nanaga via Grahamstown via Peddie via King William's Town via Komga via Butterworth (drop off) via Idutywa (drop off), via Umtata Main rank, York rd (pick up & drop off) and return via the same route.

90

- 7.1.1.8. MKWENKWE (KwaDwesi) (Origin), Griffin Street Taxi Rank (Port Elizabeth) (Destination) ecbrcwd046(332EVB320AG900045349)From Mkwenkwe str taxi rank, Kwadwesi along Mkwenkwe str cross Uitenhage rd into Ralo str into Bethelsdorp rd into Uitenhage rd into Commercial rd into Govan Mbeki Ave into Griffen str taxi rank and return via the same route.
- 7.1.1.9. KwaNoxolo (Nelson Mandela Rural) (Origin), Korsten (Nelson Mandela Rural) (Destination) ecbrcwd031(3200793200CY00047119)From KwaNoxolo Township taxi rank into old Uitenhage Rd through Kleinskool, into Main Rd, Missionvale, into Main Rd, Algoa Park into Chase Str into Standford Rd into Durban Rd taxi rank, Korsten and return via the same route.
- 7.1.1.1 Njoli Square (Nelson Mandela Rural) (Origin), Griffin Street Taxi Rank (Port Elizabeth) (Destination) ecbrcwd021(3209UO320AG900045298)From Njoli Square, Kwazakhele along Njoli Rd into Ntshekisa Str into Commercial Rd, Govan Mbeki Ave to Griffen Str Taxi Rank and return via Holland Str into Govan Mbeki

Ave onto Settlers Freeway into Burman Road into Old Grahamstown Rd into Ferguson via Mendi Rd into Ngesi str into Ntshekisa Rd into Njoli Road to Njoli Square, Kwazakhele.

- 7.2.) Current List of Routes
- 7.2.1.) Minibus taxi-type service
- 7.2.1.1. Njoli Square (Nelson Mandela Rural) (Origin), Griffin Street Taxi Rank (Port Elizabeth) (Destination) ecbrcwd021(3209UO320AG900045298)From Njoli Square, Kwazakhele along Njoli Rd into Ntshekisa Str into Commercial Rd, Govan Mbeki Ave to Griffen Str Taxi Rank and return via Holland Str into Govan Mbeki Ave onto Settlers Freeway into Burman Road into Old Grahamstown Rd into Ferguson via Mendi Rd into Ngesi str into Ntshekisa Rd into Njoli Road to Njoli Square,Kwazakhele.
- 7.2.1.2. Seyisi Square (Nelson Mandela Rural) (Origin), Griffin Street Taxi Rank (Port Elizabeth) (Destination) ecbrcwd023(3209UP320AG900045300)From Seyisi Square taxi rank, Kwazakhele along Seyisi Str into Maqanda Str into
 Moduka Str into Ntshekisa Str into Commercial Rd into Govan Mbeki Ave to Griffin Str taxi rank and return via Holland Str
 into Govan Mbeki Ave onto Settlers Freeway into Burman Road into Old Grahamstown Rd into Ferguson Rd into Ave A
 into Tshangana Str into Maqanda Str into Seyisi Square taxi rank.
- 7.2.1.3. KwaNoxolo (Nelson Mandela Rural) (Origin), Griffin Street Taxi Rank (Port Elizabeth) (Destination) ecbrcwd032(320079320AG900045309)From KwaNoxolo Township taxi rank into old Uitenhage Rd through Kleinskool, Main Rd, Missionvale into Uitenhage Rd into Commercial Rd, into Govan Mbeki Ave into Griffen Str taxi rank and return via Holland str onto Settlers Freeway into Commercial Rd into Uitenhage Rd, Main Rd, Missionvale, Kleinskool to KwaNoxolo taxi rank.
- 7.2.1.4. GOVAN MBEKI (PE-Central) (Origin), UPE (Urban) (Nelson Mandela Rural) (Destination) ecbrcwd042(332AG83209UN00045342)From Griffen str taxi rank, Holland Str into Govan Mbeki Ave onto Settlers freeway into Humewood Dr into 2nd Ave into College Campus, into 3rd Ave into Erasmus dr into Admirelity Dr into University Drive and turn at UPE Entrance and return via the same route.
- 7.2.1.5. MKWENKWE (KwaDwesi) (Origin), Griffin Street Taxi Rank (Port Elizabeth) (Destination) ecbrcwd046(332EVB320AG900045349)From Mkwenkwe str taxi rank, Kwadwesi along Mkwenkwe str cross Uitenhage rd into Ralo str into Bethelsdorp rd into Uitenhage rd into Commercial rd into Govan Mbeki Ave into Griffen str taxi rank and return via the same route.
- 7.2.1.6. NJOLI (Kwazakhele) (Origin), Engcobo (Destination) ecbrcwd058(332GEE31005D10045362)From Singlemen's Quarters taxi rank, Njoli rd, Kwazakhele into Ntshekisa Str into Ferguson Rd into old Grahamstown Rdn into Baxter Rd into Burman Rd onto N2 via Nanaga via Grahamstown, via Fort Beaufort via Seymour via Whittlesea via Queenstown via Cofimvaba to Engcobo High str taxi rank (pick up & drop off) and return via the same route.
- 7.2.1.7. Griffin Street Taxi Rank (Port Elizabeth) (Origin), Humansdorp (Destination) ecbrcwd062(320AG931008810045366)From Griffin Str taxi rank Holland Str into Govan Mbeki Ave onto Settlers Freeway, onto N2 via R330 to Hankey Main Rd taxi rank (pick up & drop off) proceed R330 to Meerblock taxi rank, Jeffreys Bay (pick up & drop off) back onto R330 onto R102 to Humansdorp taxi rank (pick up & drop off) and return via R102 onto N2 to Griffen Str taxi rank, Port Elizabeth.
- 1) AOECWDLB1078 2) Z.R Fiyani 5104235330086 72
- 4) not available New OL
- 6) Uitenhage and District Taxi Association PO Box 1330, Uitenhage , Uitenhage , 6230
- 3) 4 LANGEN HOVEN, UITENHAGE, 6229 Uitenhage and District Taxi Association
- 5) 1 x 9 (Seating)

- 7.1.) Proposed List of Routes
- 7.1.1.) Minibus taxi-type service
- 7.1.1.1. Uitenhage (Origin), Despatch (Destination) ecbrcwd381(3100L931004700045819)From Durban Str taxi rank proceed into Algoa Rd pass Goodyear and Volkswagen factories pass the bridge and turn into Botha Rd into Main Rd, Despatch proceed across the robot into Azalia Park and turn back into Main Rd, Despatch proceed until turn into Handel Str into Berg Str into Bergsig Str proceed to Daleview pass Resevoir Hills proceed and turn into Lorrie Rd pass Kayamnandi Cemetary into Thobil Busakwe Str down to 4-way stop proceed into Fort Calata Str proceed pass Nomathamsanqa School into Nonthinga Str proceed to J Moroko Str join Busakwe Str into Chief Albert Luthuli Rd into Voortrekker Str into Botha Str proceed into Durban Str to Durban str taxi rank, Uitenhage.
- 7.1.1.2. Uitenhage (Origin), Uitenhage (Destination) ecbrcwd382(3100L93100L900045820)From Durban Str taxi rank into Caledon Str proceed into Market Str into Birds Str into John Str (pick up and drop off) proceed into Cuyler Str cross bridge to join Rocklands Rd (pick up and drop off) to Rocklands turn into Wide Horizon Rd and to all farms surroundings or proceed straight to Rocklands garage (pick up & drop off), proceed via Thornhill and all surroundings farms and via Fairview (pick up and drop off) proceed to St. Albans (pick up & drop off) and return via the same route.
- 7.1.1.3. Uitenhage (Origin), Umtata (Destination) ecbrcwd383(3100L93100L110045821)From Durban Str Taxi Rank, Uitenhage into Durban Str into Drostdy Rd into Caledon Str to Riebeeck Hoogte into Daniel Pienaar Rd into Addo Rd into Coega Rd join the N2 via Beaufort str taxi rank, Grahamstown (pick up & drop off) via Peddie (pick up & drop off) via Walker str taxi rank, King William's Town (pick up & drop off) via Main str, Bisho (pick up & drop off) via Butterworth via Main str, Komga (pick up & drop off) via Main str, Idutywa (pick up & drop off) straight into Mandela Dr into the taxi rank at York Rd, Umtata (pick up & drop off)and return via the same route.
- 7.1.1.4. Uitenhage (Origin), Uitenhage (Destination) ecbrcwd380(3100L93100L900045818)From Durban Str Taxi rank into Durban Str into Gibon Str into Kamesh Rd then turn into 24th Ave into Maduna Rd into 20th Ave, Tambo Village, then join 24th Ave and return via the same route.
- 7.1.1.5. Uitenhage (Origin), Njoli Square (Nelson Mandela Rural) (Destination) ecbrcwd379(3100L93209UO00045817)From Durban Str Taxi Rank, Uitenhage into Durban Str into Algoa Rd via Despatch, join R75 into Ralo then into Koyana then into Njoli Square taxi rank and return via Daku Rd, Struandale Rd, Koyana Str and join R75 back to Durban Str Taxi Rank, Uitenhage.
- 7.1.1.6. Uitenhage (Origin), Port Elizabeth (Destination) ecbrcwd378(3100L93100NP00045816)From Durban Str Taxi Rank, Uitenhage into Durban Str into Algoa Rd via Despatch join R75 then into Uitenhage Road via Kwamagxaki and Kwadwesi then into Govan Mbeki ave into Holland Str into Strand Str Taxi Rank, Port Elizabeth and return via the same route.
- 7.1.1.7. Uitenhage (Origin), Uitenhage (Destination) ecbrcwd376(3100L93100L900045814)a) From Durban Str Taxi Rank into Durban Str into Magennis Rd into MelBrooks Rd into Matanzima Rd into Kama Str into Ngangelizwe into Ndlambe into Potao Str into Tshiwo Str into Phalo Str into Hlungulu into Hintsa into Phalo Str into Matanzima Rd into Nkulu Str into Siwasa Str into Siwani into Tyhulu Str into Reju Str joining Bucwa Str into Kwinana Str into Lindani Cresc then into Mabandla Square and return via the same route.
 - b) From Durban Str Taxi Rank into Durban Str into Magennis Rd into Melbrooks Rd into Matanzima Rd into Mabandla Rd into Bantom Str cross Bucwa Str then cross Nkohli Str then cross Zolile Nogcazi Str down into Bantom to the end of Tyok's ville, then into Helen Joseph into Philemon Kona into Fundam into Bucwa into Kwinana into Lindani Cresc into Mabandla Square and return via the same route.
- 7.1.1.8. Uitenhage (Origin), Kirkwood (Destination) ecbrcwd377(3100L931009Q10045815)From Durban Str Taxi Rank, Uitenhage into lower Drostdy join Caledon into Church Str then Graaff-Reinet Rd, turn onto R75 to Moses Mabida taxi rank, Kirkwood (pick up & drop off) and return via the same route. Or alternatively via Addo taxi rank.
- 7.1.1.9. Uitenhage (Origin), Uitenhage (Destination) ecbrcwd375(3100L93100L900045813)a) From Durban Str Taxi Rank into Durban Str into Magennis Str into MelBrookes Ave cross the bridge into Matanzima Rd into Ponana Tini Rd into Zinto Str cross Pityana Str into Mondile Rd, join Ponana Tini Rd again and return via the same route.
 - b) From Durban Str Taxi Rank into Durban Str into Magennis Str into MelBrookes Ave cross the bridge into Matanzima Rd into Ponana Tini Rd into Mondile rd into Pilani Ntsiko Rd into Ngeyakhe Str into 1st Ave into Pilani Ntsiko Rd into Lawrence Vinqi Rd into Ponana Tini Rd and return via the same route.
 - c) From Durban Str Taxi Rank into Durban Str into Magennis Str into MelBrookes Ave cross the bridge into Matanzima Rd into Ponana Tini Rd into Mbengo Rd into Pilani Ntsiko Rd into Lawrence Vinqi into Ponana Tini Rd and return via the same route.
 - d) From Durban Str Taxi Rank into Durban Str into Magennis Str into MelBrooks Ave cross the bridge into Matanzima Rd into Ponana Tini Rd into Mondile str into Makapa Str into Dlala Str into Ponana Tini Rd and return via the same route

From Makapa Str into Nyanda Str into Nxarane Str cross Pityana Str into Ponana Tini Rd and return to Durban Str Taxi

92

Rank.

- 7.1.1.1 Uitenhage (Origin), Graaff-Reinet (Destination) ecbrcwd384(3100L931006B10045822)From Durban Str Taxi Rank, Uitenhage into Durban Str into Market Str into Caledon Str into Church Str join Graaff-Reinet Rd onto the R75 via Bricks Field str, Jansenville (pick up & drop off) to Goedhals Square, Graaff-Reinet (pick up & drop off) and return via the same
- 1) AOECWDLB1079 2) JOYCE JANTJIES 6001090832082

3) 5 LONGIFOLA STREET, BETHELSDORP EXT 32, PORT ELIZABETH, 6059

4) not available New OL 5) 1 x 15 (Seating)

6)

Gazette Number: GGECWD235 (23 Oct 2015)

- 7.1.) Proposed List of Routes
- 7.1.1.) Charter service
- 7.1.1.1. Nelson Mandela Metropolitan area (Origin), Nelson Mandela Metropolitan area (Destination) -ECBRCWDCHART001(3100P03100P000128167)FROM POINTS SITUATED WITHIN THE NELSON MANDELA METROPOLITAN AREA OF PORT ELIZABETH TO POINTS SITUATED WITHIN THE REPUBLIC OF SOUTH AFRICA AND RETURN.

1) AOECWDLB1079 2) KATRINA LULAMA MUNNICK 03 8501220460082

3) 2322 STEENBRAS STREET, SEA VISTA, HUMANSDORP, 6300

5) 1 x 13 (Seating)

4) not available New OI

Gazette Number: GGECWD235 (23 Oct 2015)

- 7.1.) Proposed List of Routes
- 7.1.1.) Charter service

6)

- 7.1.1.1. St Francis Bay (Origin), St Francis Bay (Destination) ECBRCWDCHART023(3100JP3100JP00128341)FROM POINTS SITUATED WITHIN THE KOUGA MUNICIPAL AREA OF ST. FRANCIS BAY SITUATED WITHIN THE REPUBLIC OF SOUTH AFRICA AND RETURN.
- 1) AOECWDLB1079 2) Thembalakhe Msawenkosi Tshabane 7202075907084

3) 14 CYRIL RAMAPHOSA STREET, TOKYO SEXWALE, JEFFREYS BAY, 6330 Humansdorp Taxi Association

4) not available New OL

5) 1 x 6 (Seating)

6) Humansdorp Taxi Association P.O Box 1359, Humansdorp, Gazette Number: GGECWD235 (23 Oct 2015) Humansdorp, 6300

- 7.1.) Proposed List of Routes
- 7.1.1.) Minibus taxi-type service
- 7.1.1.1. Jeffrey's Bay (Origin), Humansdorp (Destination) ecbrcwd149(31008Y31008800045524)From the Friendly Grocer taxi rank, Jeffreys Bay onto R102 to Humansdorp taxi rank (pick up & drop off) and return via the same route.
- 7.1.1.2. Jeffrey's Bay (Origin), Griffin Street Taxi Rank (Port Elizabeth) (Destination) ecbrcwd151(31008Y320AG910045526)From the Friendly Grocer taxi rank, Jeffreys Bay via Thornhill station (pick up & drop off) onto the N2 to Port Elizabeth onto Stanford Road with stops at Cleary Park taxi rank (pick up & drop off), Livingstone Hospital (pick up & drop off), Mercantile Hospital (pick up & drop off) to Griffen Str taxi rank (pick up & drop off) and return via the same route.
- 7.1.1.3. Jeffrey's Bay (Origin), Mosselbay (Destination) ecbrcwd153(31008Y4100EE10045529)From the Friendly Grocer taxi rank, Jeffreys Bay onto R102 via Humansdorp taxi rank (pick up & drop off) via Clarkson shelters (pick up & drop off) onto N2 via Stormsriver Post Office (pick up & drop off), via Kwanokuthula taxk rank, Plettenberg Bay (drop off)via Thembalethu taxi rank, George (drop off) to Kwanongaba taxi rank, Mossel Bay (drop off) and return via the same route.
- 7.1.1.4. Jeffrey's Bay (Origin), King Williams Town (Destination) ecbrcwd154(31008Y31009P10045530)From the Friendly Grocer taxi rank, Jeffreys Bay onto the N2 via Port Elizabeth via Grahamstown via Peddie to the Forum taxi rank, King William,s Town (pick up & drop off) and return via the same route.
- 7.1.1.5. Jeffrey's Bay (Origin), Queenstown (Destination) ecbrcwd155(31008Y3100HT10045531)From the Friendly Grocer taxi rank, Jeffreys Bay onto the N2 via Port Elizabeth via Grahamstown onto R67 via Fort Beaufort to the Corner House, Queenstown (pick up & drop off) and return via the same route.
- 7.1.1.6. Jeffrey's Bay (Origin), Pietersburg (Destination) ecbrcwd157(31008Y5100H410045533)From Jeffreys Bay taxi rank onto

the N2 via Port Elizabeth via Grahamstown via Fort Beaufort onto N5 via Queenstown via Aliwal North (pick up & drop off) via Bloemfontein onto N1 via Kroonstad via, Pretoria (pick up & drop off) proceed to Moria taxi rank, Pietersburg (pick up & drop off) and return via the same route.

- 7.1.1.7. Jeffrey's Bay (Origin), Port Shepstone (Destination) ecbrcwd158(31008Y2100HE10045534)From Jeffreys Bay taxi rank onto the R102 onto the N2 via Port Elizabeth via Grahamstown via Bisho via Butterworth via Umtata via Mount Frere via Bizana to Sgodini taxi rank, Port Shepstone (pick up & drop off) and return via the same route.
- 7.1.1.8. Jeffrey's Bay (Origin), Noupoort (Destination) ecbrcwd160(31008Y9100FO10045536)From Jeffreys Bay taxi rank onto the R102 onto N2 via Port Elizabeth onto R32 via Cookhouse onto N10 via Cradock via Middleburg proceed to Silvertown taxi rank, Noupoort (pick up & drop off) and return via the same route.
- 1) AOECWDLB1079 2) CW Human 6801195142083
- 4) not available New OL
- 6) Algoa Taxi Association PO Box 82, Cleary Estate, Port Elizabeth, 6059
- 3) 149 CATHERINE ROAD, SALSONVILLE, PORT ELIZABETH, 6059 Algoa Taxi Association
- 5) 1 x 13 (Seating)

Gazette Number: GGECWD235 (23 Oct 2015)

- 7.1.) Proposed List of Routes
- 7.1.1.) Minibus taxi-type service
- 7.1.1.1. Cleary Park (Nelson Mandela Rural) (Origin), STRAND(S/B) (PE-Central) (Destination) ecbrcwd008(3209PK332F7Y00045282)a) From Cleary Park taxi rank into University rd into Standford rd into Gail rd into Kobus rd into Beetlestone rd into Standford rd into Ablett str into Highfield rd into Cottrell str into Standford rd across into Harrower rd into Fettes rd left at Traffic circle to Hennens and into Govan Mbeki ave proceed until Russell rd and then into Strand str until rank and return via the same route.
 - b) From Cleary Park taxi rank into University rd into Standford rd proceed until Bridge turn left on N2 and proceed to town into Strand str until taxi rank and return via Govan Mbeki into Harrower rd across into Standford rd proceed into University rd into Cleary Park taxi rank.
- 7.1.1.2. Cleary Park (Nelson Mandela Rural) (Origin), Bloemendal (Nelson Mandela Rural) (Destination) ecbrcwd010(3209PK32007P00045284)a) From Cleary Park taxi rank into Norman Middleton into Standford rd proceed until Heathcote rd and into William Slammert and proceed to corner of William Slammert & Lawrence Erasmus dr and return via the same route.
 - b) From Cleary Park taxi rank into Norman Middleton across into Rensburg str into Soudien rd into William Slammert into Kroonenberg then into William Slammert and return via the same route.
- 7.1.1.3. Cleary Park (Nelson Mandela Rural) (Origin), Booysens Park (Nelson Mandela Rural) (Destination) ecbrcwd011(3209PK32007600045286)(a) From Cleary Park taxi rank into Norman Middleton into Standford rd into Booysens Park dr until the 4th stop. Turn into William Slammert dr proceed to Ext 3 & 4 and return via the same route to Booysens Park dr then into Coriander str into Sapphire Cresc into Coral rd to the corner of Coral & Booysens Park dr and turn to new area Ext 3 & 4 and return along the same route.
 - (b) From Cleary Park taxi rank into Norman Middleton into Standford Rd into Booysens Park drive until Booysens Park Shopping Centre taxi rank and return via the same route
- 7.1.1.4. Cleary Park (Nelson Mandela Rural) (Origin), EXT 31 (Port Elizabeth) (Destination) ecbrcwd012(3209PK320AG800045287)From Cleary Park taxi rank into Norman Middleton into Rensburg str into Soudien rd into Ackeer into Lawrence Erasmus dr into Rensbug str into Barberry around into Strelitzia into Barberry into Pinchusion into Rensburg str into Butterlilly then into Barberry into Rensburg str into Lawrence Erasmus into Ackeer into Soudien rd into Rensburg str into Norman Middleton back into Cleary Park taxi rank.
- 7.1.1.5. Cleary Park (Nelson Mandela Rural) (Origin), Greenacres (Nelson Mandela Rural) (Destination) ecbrcwd014(3209PK3209PF00045289)From Cleary Park taxi rank into Standford rd into Kempston rd into Langenhoven dr into

Ring rd into taxi rank at Checkers at Greenacres and return via the same route.

- 1) AOECWDLB1079 2) CW Human 6801195142083 13
- 4) not available New OL
- 6) Algoa Taxi Association PO Box 82, Cleary Estate, Port Elizabeth, 6059
- 7.1.) Proposed List of Routes

- 3) 149 CATHERINE ROAD, SALSONVILLE, PORT ELIZABETH, 6059 Algoa Taxi Association
- 5) 1 x 13 (Seating)

- 7.1.1.) Minibus taxi-type service
- 7.1.1.1. Cleary Park (Nelson Mandela Rural) (Origin), Greenacres (Nelson Mandela Rural) (Destination) ecbrcwd014(3209PK3209PF00045289)From Cleary Park taxi rank into Standford rd into Kempston rd into Langenhoven
 - Ring rd into taxi rank at Checkers at Greenacres and return via the same route.
- 7.1.1.2. Cleary Park (Nelson Mandela Rural) (Origin), Uitenhage (Destination) ecbrcwd019(3209PK3100L900045296)a) Cleary Park taxi rank into Norman Middleton into Standford rd into Nooitgedacht into Old Uitenhage rd into Algoa rd into Durban rd into Mark str OK taxi rank and return via the same route.
 - From Cleary Park taxi rank into Norman Middleton into Rensburg str into Soudien rd into Lawrence Erasmus into Rensburg str into Old Uitenhage rd into Algoa rd into Durban rd into Mark str OK taxi rank and return via the same route.
- 7.1.1.3. Cleary Park (Nelson Mandela Rural) (Origin), Booysens Park (Nelson Mandela Rural) (Destination) ecbrcwd011(3209PK32007600045286)(a) From Cleary Park taxi rank into Norman Middleton into Standford rd into Booysens Park dr until the 4th stop. Turn into William Slammert dr proceed to Ext 3 & 4 and return via the same route to Booysens Park dr then into Coriander str into Sapphire Cresc into Coral rd to the corner of Coral & Booysens Park dr and turn to new area Ext 3 & 4 and return along the same route.
 - From Cleary Park taxi rank into Norman Middleton into Standford Rd into Booysens Park drive until Booysens Park Shopping Centre taxi rank and return via the same route
- 7.1.1.4. Cleary Park (Nelson Mandela Rural) (Origin), Bloemendal (Nelson Mandela Rural) (Destination) ecbrcwd010(3209PK32007P00045284)a) From Cleary Park taxi rank into Norman Middleton into Standford rd proceed until Heathcote rd and into William Slammert and proceed to corner of William Slammert & Lawrence Erasmus dr and return via the same route.
 - From Cleary Park taxi rank into Norman Middleton across into Rensburg str into Soudien rd into William Slammert into Kroonenberg then into William Slammert and return via the same route.
- 7.1.1.5. Cleary Park (Nelson Mandela Rural) (Origin), STRAND(S/B) (PE-Central) (Destination) ecbrcwd008(3209PK332F7Y00045282)a) From Cleary Park taxi rank into University rd into Standford rd into Gail rd into Kobus rd into Beetlestone rd into Standford rd into Ablett str into Highfield rd into Cottrell str into Standford rd across into Harrower rd into Fettes rd left at Traffic circle to Hennens and into Govan Mbeki ave proceed until Russell rd and then into Strand str until rank and return via the same route.
 - From Cleary Park taxi rank into University rd into Standford rd proceed until Bridge turn left on N2 and proceed to town into Strand str until taxi rank and return via Govan Mbeki into Harrower rd across into Standford rd proceed into University rd into Cleary Park taxi rank.
- 1) AOECWDLB1079 2) ZM NQWENISO 5304065894082
- 3) PO BOX 6140, GRAHAMSTOWN, 6139 GRAHAMSTOWN UNCEDO SERVICE TAXI **ASSOCIATION**

- 4) not available New OL
- 5) 1 x 15 (Seating) Gazette Number: GGECWD235 (23 Oct 2015)
- 6) GRAHAMSTOWN UNCEDO SERVICE TAXI ASSOCIATION P O BOX 140, GRAHAMSTOWN, GRAHAMSTOWN, 6140
- 7.1.) Proposed List of Routes
- 7.1.1.) Minibus taxi-type service
- 7.1.1.1. Grahamstown (Origin), Khayelitsha (Khayelitsha) (Destination) ecbrcwd423(31006E4200P910045870)From Uncedo Taxi rank, upper Raglan Rd down Raglan Rd then straight up Beaufort Str and then turn onto N2 then turn via Motherwell or down Daku Rd taxi rank, Port Elizabeth (drop off & pick up) again up Daku Rd then turn Struandale Rd then turn Ntshekisa Rd then turn Uitenhage Rd then turn right Cape Rd then onto the N2 via Humansdorp to Skosana Taxi rank, Plettenberg Bay (pick up & drop off) via Nelson Str, Knysna to Cradock Str Taxi Rank, George (drop off & pick up) to taxi rank in Bill Jeffrey Drive, Mosselbay (pick up & drop off) via Riversdale, River Sonderend, via Swellendam, Caledon, Grabouw, Somerset West then to Khayelitsha taxi rank, Cape Town (pick up & drop off) and return via the same route.
- 7.1.1.2. Grahamstown (Origin), Kwazakhele (Nelson Mandela Rural) (Destination) ecbrcwd425(31006E3200DA10045872)From Uncedo taxi rank upper Raglan Rd, down Raglan Rd joining Beaufort Str via Shoprite Local Taxi rank (pick up) up George Str onto N2 via Bathurst Taxi Rank (George Str) (drop off & pick up) via Port Alfred Taxi rank (drop off & pick up) and onto R72 via Kenton on Sea taxi rank (drop off & pick up) then onto R72 then turn left via Ncanara onto N2, then down Daku Rd to Njoli Square taxi rank, Kwazakhele, Port Elizabeth (drop off & pick up) and return via the same route.
- 7.1.1.3. Grahamstown (Origin), Durban Metro (Destination) ecbrcwd424(31006E21004R10045871)From Uncedo Taxi Rank upper Raglan Rd up Raglan Rd then M2 via Peddie Taxi rank (drop off & pick up) via King William's Town Market Square taxi rank (drop off & pick up) via Komga via Butterworth, Grubb Street taxi rank (drop off & pick up) then via Idutywa then to Umtata, Eagle Str taxi rank (drop off & pick up) then to Qumba via Mount Frere, via Mount Ayliff via Kokstad, via

Hardin Port Shepstone to Swintin Str taxi rank next to Walmer Hostel, Durban (drop off & pick up) and return via the same route.

7.1.1.4. Grahamstown (Origin), Grahamstown (Destination) - ecbrcwd422(31006E31006E00045869)1. From Extension 6, 8 and 9 Joza Township taxi ranks via Sonny Str into Vellem Str, Nompondo Str down Mandela Str into Albert Str down Raglan and Beaufort Str into Hill Str or Bathurst Str into High Str into Somerset Str – up Cradock Rd to upside Army Base and back down Cradock Rd through Howick Str into Constitution and up Milner Str to Settlers Hospital and back into Bathurst Str into Baufort Str into Raglan Rd up N2 into Ncame Str into Sonny Str to Extension 6, 8 and 9 Joza Township taxi rank.

Or

From Extension 6, 8 and 9 Joza Township taxi rank via Sonny Str into Vellem,

Nompondo Str through Mandela and Albert Str into Raglan Road through Beaufort into Hill Str or Bathurst Str into High into Somerset Str via Constitution Str into Milner Str via Settlers Hospital and back up Ilchester down Taunton Rd and back down Templeton Drive into Park Rd into Caldicott into Albany Road into Fitchat Str via Mandela to Joza route and return via the same route.

- 2. From OK-Checkers taxi rank in High Str via Bathurst or Hill Str down Beaufort Str, Raglan Rd into Albert Str up Mandela Str down Ncame Str to Extension 7, 8 and 9 Joza Township taxi ranks and return via the same route.
- 3. From Shoprite Taxi rank into Market Str into York Str down Beaufort Str joining Raglan Rd through Mandela Str and Sonny via Extension 5 to Extension 7, 8 and 9 Joza Township taxi rank and return via the same route.

 Or

From Shoprite Taxi rank down Market Str into York Str down Beaufort Str – Raglan Road into Albert Str up Victoria Road to Hlalani Location pass Lombo Str into Mandela Str via Xolani Location and return into "O" Str through Mandela Str to Shoprite Taxi rank and return.

- 4. From Queen Str Sheltered Taxi rank into Link Str though Beaufort Str and up Raglan Rd through N2 National Road into Ncame Str into Sonny Str via Extension 5 to Extension 6 and return via the same route.
- 7.1.1.5. Grahamstown (Origin), Queenstown (Destination) ecbrcwd426(31006E3100HT10045873)From Uncedo taxi rank, upper Raglan Rd, onto N2, onto R67, onto R63 via Fort Beaufort, Camble Str taxi rank (drop off & pick up) and turn Camble Str and onto R67 Alice Taxi rank (drop off & pick up) and return through R67 then Camble Str then onto R67 via Seymour Taxi Rank (drop off & pick up) via Whittlesea Taxi Rank (drop off & pick up) to Victoria Rd Taxi Rank, Queenstown (drop off & pick up) and return via the same route.
- 7.1.1.6. Grahamstown (Origin), Johannesburg Other (Johannesburg South) (Destination) ecbrcwd427(31006E12059J10045874)From Uncedo Taxi Rank upper Raglan Rd, then onto N2 onto R67, onto R63 via
 Fort Beaufort Camble Str taxi rank (drop off & pick up) turn Camble Str, onto R67 to Alice Taxi rank (drop off & pick up)
 and return through R67 then Camble Str, join R67 via Seymour Taxi Rank (drop off & pick up) and via Whittlesea Taxi
 rank (drop off & pick up) to Queenstown turn onto N6 via Aliwal North via Boxville via Smithfield via Reddersburg then via
 Bloemfontein via Kroonstad via Ventersburg to Johannesburg Park Station Taxi Rank (drop off & pick up) and return via
 the same route.
- 1) AOECWDLB1079 2) LULAMA JANGAZI 6412175585083
- 3) S1215, VEEPLAAS, PORT ELIZABETH, 6205 PORT ELIZABETH AND DISTRICTS TAXI ASSOCIATION

4) not available New OL

- 5) 1 x 15 (Seating)
- 6) PORT ELIZABETH AND DISTRICTS TAXI ASSOCIATION 801 CORNER HOUSE, MAIN STREET, PORT ELIZABETH, 6001
- Gazette Number: GGECWD235 (23 Oct 2015)

- 7.1.) Proposed List of Routes
- 7.1.1.) Minibus taxi-type service
- 7.1.1.1. Njoli Square (Nelson Mandela Rural) (Origin), Griffin Street Taxi Rank (Port Elizabeth) (Destination) ecbrcwd021(3209UO320AG900045298)From Njoli Square, Kwazakhele along Njoli Rd into Ntshekisa Str into Commercial Rd.

Govan Mbeki Ave to Griffen Str Taxi Rank and return via Holland Str into Govan Mbeki Ave onto Settlers Freeway into Burman Road into Old Grahamstown Rd into Ferguson via Mendi Rd into Ngesi str into Ntshekisa Rd into Njoli Road to Njoli Square,Kwazakhele.

- 7.1.1.2. NJOLI (Kwazakhele) (Origin), Engcobo (Destination) ecbrcwd058(332GEE31005D10045362)From Singlemen's Quarters taxi rank, Njoli rd, Kwazakhele into Ntshekisa Str into Ferguson Rd into old Grahamstown Rdn into Baxter Rd into Burman Rd onto N2 via Nanaga via Grahamstown, via Fort Beaufort via Seymour via Whittlesea via Queenstown via Cofimvaba to Engcobo High str taxi rank (pick up & drop off) and return via the same route.
- 7.1.1.3. Griffin Street Taxi Rank (Port Elizabeth) (Origin), Humansdorp (Destination) ecbrcwd062(320AG931008810045366)From Griffin Str taxi rank Holland Str into Govan Mbeki Ave onto Settlers Freeway, onto N2 via R330 to Hankey Main Rd taxi rank (pick up & drop off) proceed R330 to Meerblock taxi rank,

Jeffreys Bay (pick up & drop off) back onto R330 onto R102 to Humansdorp taxi rank (pick up & drop off) and return via R102 onto N2 to Griffen Str taxi rank, Port Elizabeth.

- 7.1.1.4. Soweto-on-Sea (Nelson Mandela Rural) (Origin), DURBAN (Korsten) (Destination) ecbrcwd026(3200D9332AQQ00045304)From Soweto taxi rank, Johnson Rd, Zwide along Johnson Road into Koyana Str into Spondo Str into Uitenhage Rd into Chase Str into Keeton Str into Lindsay Rd into Standford Rd into Durban Rd taxi rank, Korsten and return via the same route.
- 7.1.1.5. NU6 Motherwell (Nelson Mandela Rural) (Origin), Griffin Street Taxi Rank (Port Elizabeth) (Destination) ecbrcwd038(3209UR320AG900045315)From NÚ6 taxi rank, Weza Str, Motherwell into Nzunga Str onto M17 into old Grahamstown Rd through Swartkops, onto N2 freeway through to Griffen Str taxi rank and return via M17 into Nzunga Str into Weza Str into Nyara str into Kaulela Str into Tyityaba Str into Nkcembe Str to Xhama str taxi rank, N12, Motherwell.
- 7.1.1.6. DURBAN (Korsten) (Origin), St. Albans Prison (Nelson Mandela Rural) (Destination) ecbrcwd048(332AQQ32001O00045351)From Durban rd taxi rank, Korsten into Kempston rd into Bird Dr into Cape Rd to St. Albans Prison taxi rank and return via the same route.
- 7.1.1.7. GOVAN MBEKI (PE-Central) (Origin), UPE (Urban) (Nelson Mandela Rural) (Destination) ecbrcwd042(332AG83209UN00045342)From Griffen str taxi rank, Holland Str into Govan Mbeki Ave onto Settlers freeway into Humewood Dr into 2nd Ave into College Campus, into 3rd Ave into Erasmus dr into Admirelity Dr into University Drive and turn at UPE Entrance and return via the same route.
- 7.1.1.8. NJOLI (Kwazakhele) (Origin), Durban Metro (Destination) ecbrcwd056(332GEE21004R10045359)From Singlemen's Quarters taxi rank, Njoli Rd, Kwazakhele into Ntshekisa Str into Ferguson Rd into old Grahamstown rd onto N2 via Nanaga via Grahamstown via Peddie via King William's Town via Komga via Butterworth (drop off) via Idutywa (drop off), via Umtata Main rank, York rd (drop off & pick up) via Qumbu (drop off) via Mount Frere via Mount Ayliff via Kokstad via Hardin via Port Shepstone via Empangeni to Beria Str taxi rank, Durban (pick up & drop off) and return via the same route.

1) AOECWDLB1079 2) DENNIS GEORGE KOETAAN 36 5605115119084

3) 55 COLLEGE STREET, JANSENVILLE, 6265

4) not available New OI

5) 1 x 22 (Seating)

6) Gazette Number: GGECWD235 (23 Oct 2015)

- 7.1.) Proposed List of Routes
- 7.1.1.) Scheduled service
- 7.1.1.1. Jansenville (Origin), Port Elizabeth (Destination) ECBRCWDBUS017(31008X3100NP10135110)FROM THE CORNER OF HALLAND & ENGWEBU STREET(DRAAI LOCATION JANSENVILLE) VIA HOLLAND STREÉT, UNNAMED STREET, ITEMBA STREET, ST. MARGARET STREET, JOLOBE STREET (BRICKFIELDS), ENKUHLA STREET, HOLLAND CRESCENT (HOLLAND TOWNSHIP) ETEMBA STREET AND MAIN STREET. THEN ALONG THE R329 VIA TWEEWATER, WOLWEFONTEIN, KLEINPOORT, SAPKAMMA, GLENCONNER, THEN VIA GRAAFF-REINET RD (UITENHAGE) PENFORD AVE, BUBBS AVE, STOW RD, CONSTITUTION RD, MARKET STREET, DURBAN STREET, ALGOA RD THEN VIA THE UITENHAGE - PORT ELIZABETH RD AS FAR AS MATI RD NEW BRIGHTON. TURN LEFT IN MATI RD. THEN VIA FERGUSON RD. GRAHAMSTOWN RD (DEAL PARTY) BAXTER STREET, BURMAN RD THEN ALONG THE M4 TO STRAND STREET, PORT ELIZABETH AND RETURN VIA THE SAME ROUTE IN THE OPPOSITE DIRECTION
- 7.1.2.) Charter service
- 7.1.2.1. Jansenville (Origin), Jansenville (Destination) ECBRCWDCHART051(31008X31008X00128398)FROM POINTS SITUATED WITHIN THE IKWEZÌ MUNICIPÁL AREA OF JANSENVILLE TO POINTS SITUATED WITHIN THE REPUBLIC OF SOUTH AFRICA AND RETURN.

1) AOECWDLB1079 2) DENNIS GEORGE KOETAAN 5605115119084 37

3) 55 COLLEGE STREET, JANSENVILLE, 6265

4) not available New OL

5) 1 x 65 (Seating)

- 7.1.) Proposed List of Routes
- 7.1.1.) Scheduled service
- 7.1.1.1. Jansenville (Origin), Port Elizabeth (Destination) ECBRCWDBUS017(31008X3100NP10135110)FROM THE CORNER OF HALLAND & ENGWEBU STREET (DRAAI LOCATION JANSENVILLE) VIA HOLLAND STREET, UNNAMED STREET, ITEMBA STREET, ST. MARGARET STREET, JOLOBE STREET (BRICKFIELDS), ENKUHLA STREET, HOLLAND CRESCENT (HOLLAND TOWNSHIP) ETEMBA STREET AND MAIN STREET, THEN ALONG THE R329 VIA

TWEEWATER, WOLWEFONTEIN, KLEINPOORT, SAPKAMMA, GLENCONNER, THEN VIA GRAAFF-REINET RD (UITENHAGE) PENFORD AVE, BUBBS AVE, STOW RD, CONSTITUTION RD, MARKET STREET, DURBAN STREET, ALGOA RD THEN VIA THE UITENHAGE - PORT ELIZABETH RD AS FAR AS MATI RD NEW BRIGHTON. TURN LEFT IN MATI RD, THEN VIA FERGUSON RD, GRAHAMSTOWN RD (DEAL PARTY) BAXTER STREET, BURMAN RD THEN ALONG THE M4 TO STRAND STREET, PORT ELIZABETH AND RETURN VIA THE SAME ROUTE IN THE OPPOSITE DIRECTION

7.1.2.) Charter service

7.1.2.1. Jansenville (Origin), Jansenville (Destination) - ECBRCWDCHART051(31008X31008X00128398)FROM POINTS SITUATED WITHIN THE IKWEZÌ MUNICIPÁL AREA OF JANSENVILLE TO POINTS SITUATED WITHIN THE REPUBLIC OF SOUTH AFRICA AND RETURN.

1) AOECWDLB1079 2) DENNIS GEORGE KOETAAN

5605115119084

3) 55 COLLEGE STREET, JANSENVILLE, 6265

4) not available New OL 5) 1 x 65 (Seating)

6)

Gazette Number: GGECWD235 (23 Oct 2015)

7.1.) Proposed List of Routes

7.1.1.) Scheduled service

7.1.1.1. Jansenville (Origin), Port Elizabeth (Destination) - ECBRCWDBUS017(31008X3100NP10135110)FROM THE CORNER OF HALLAND & ENGWEBU STREET (DRAAI LOCATION JANSENVILLE) VIA HOLLAND STREET, UNNAMED STREET, ITEMBA STREET, ST. MARGARET STREET, JOLOBE STREET (BRICKFIELDS), ENKUHLA STREET HOLLAND CRESCENT (HOLLAND TOWNSHIP) ETEMBA STREET AND MAIN STREET, THEN ALONG THE R329 VIA TWEEWATER, WOLWEFONTEIN, KLEINPOORT, SAPKAMMA, GLENCONNER, THEN VIA GRAAFF-REINET RD (UITENHAGE) PENFORD AVE, BUBBS AVE, STOW RD, CONSTITUTION RD, MARKET STREET, DURBAN STREET, ALGOA RD THEN VIA THE UITENHAGE - PORT ELIZABETH RD AS FAR AS MATI RD NEW BRIGHTON. TURN LEFT IN MATI RD, THEN VIA FERGUSON RD, GRAHAMSTOWN RD (DEAL PARTY) BAXTER STREET, BURMAN RD THEN ALONG THE M4 TO STRAND STREET, PORT ELIZABETH AND RETURN VIA THE SAME ROUTE IN THE OPPOSITE DIRECTION

7.1.2.) Charter service

7.1.2.1. Jansenville (Origin), Jansenville (Destination) - ECBRCWDCHART051(31008X31008X00128398)FROM POINTS SITUATED WITHIN THE IKWEZI MUNICIPAL AREA OF JANSENVILLE TO POINTS SITUATED WITHIN THE REPUBLIC OF SOUTH AFRICA AND RETURN.

1) AOECWDLB1079 2) DENNIS GEORGE KOETAAN

3) 55 COLLEGE STREET, JANSENVILLE, 6265

5605115119084

5) 1 x 15 (Seating)

4) not available New OL

- 7.1.) Proposed List of Routes
- 7.1.1.) Scheduled service
- 7.1.1.1. Jansenville (Origin), Port Elizabeth (Destination) ECBRCWDBUS017(31008X3100NP10135110)FROM THE CORNER OF HALLAND & ENGWEBU STREET (DRAAI LOCATION JANSENVILLE) VIA HOLLAND STREET, UNNAMED STREET, ITEMBA STREET, ST. MARGARET STREET, JOLOBE STREET (BRICKFIELDS), ENKUHLA STREET, HOLLAND CRESCENT (HOLLAND TOWNSHIP) ETEMBA STREET AND MAIN STREET, THEN ALONG THE R329 VIA TWEEWATER, WOLWEFONTEIN, KLEINPOORT, SAPKAMMA, GLENCONNER, THEN VIA GRAAFF-REINET RD (UITENHAGE) PENFORD AVE, BUBBS AVE, STOW RD, CONSTITUTION RD, MARKET STREET, DURBAN STREET, ÀLGOA RD THEN VIA THE UITENHAGE - PORT ELIZABETH RD AS FAR AS MATI RD NEW BRIGHTON. TURN LEFT IN MATI RD, THEN VIA FERGUSON RD, GRAHAMSTOWN RD (DEAL PARTY) BAXTER STREET, BURMAN RD THEN ALONG THE M4 TO STRAND STREET, PORT ELIZABETH AND RETURN VIA THE SAME ROUTE IN THE OPPOSITE DIRECTION
- 7.1.2.) Charter service
- 7.1.2.1. Jansenville (Origin), Jansenville (Destination) ECBRCWDCHART051(31008X31008X00128398)FROM POINTS SITUATED WITHIN THE IKWEZI MUNICIPAL AREA OF JANSENVILLE TO POINTS SITUATED WITHIN THE REPUBLIC OF SOUTH AFRICA AND RETURN.

1) AOECWDLB1079 2) DM Nyati 6408265323088 50

4) not available New OL

6)

3) 16 CHICKADEE STREET, ROSEDALE, UITENHAGE, 6229

5) 1 x 21 (Seating)

5) 1 x 15 (Seating)

Gazette Number: GGECWD235 (23 Oct 2015)

7.1.) Proposed List of Routes

7.1.1.) Charter service

7.1.1.1. Uitenhage (Origin), Uitenhage (Destination) - ECBRCWDCHART004(3100L93100L900128177)FROM POINTS SITUATED WITHÍN THE NELSON MANDÉLA METROPOLITAN AREA OF UITENHAGE TO POINTS SITUATED WITHIN THE REPUBLIC OF SOUTH AFRICA AND RETURN.

1) AOECWDLB1079 2) STANLEY GEORGE 6103245052085 3) 17 OLIENHOUT STREET, FRANCISVALE, SOMERSET EAST, 5850 NORWICH LONG DISTANCE TAXI ASSOCIATION

4) not available New OL

6) NORWICH LONG DISTANCE TAXI ASSOCIATION PO BOX Gazette Number: GGECWD235 (23 Oct 2015) 22078, MAIN STREET, PORT ELIZABETH, 6001

7.1.) Proposed List of Routes

7.1.1.) Minibus taxi-type service

- 7.1.1.1. Somerset East (Origin), Somerset East (Destination) ecbrcwd297(3100JI3100JI00045712)From taxi rank in Francis str into Worcester str into Charles str into Glen Avon rd into First Ave, New Brighton into Mjadu str into Takayi str into Mkuli str into Grootboom str into Queen str into Indwe str into Gugulethu str and return via the same route.
- 7.1.1.2. Somerset East (Origin), Somerset East (Destination) ecbrcwd296(3100JI3100JI00045711)From taxi rank in Francis str into First Ave, old location into Koffie str into Eight Ave, old location into Glen Avon into Siyanxoba str into Nompumelelo into Hlungulu str into Zebra str and return via the same route.
- 7.1.1.3. Somerset East (Origin), Somerset East (Destination) ecbrcwd295(3100JI3100JI00045710)From taxi rank in Francis str into Beaufort str into Paulet str into Bell str into Ngoli str into Havelock str into Hill str into Hospitaal str and return via the same route.
- 7.1.1.4. Somerset East (Origin), Somerset East (Destination) ecbrcwd294(3100JI3100JI00045709)From taxi rank in Francis str into Worcester str into Henry str into Nel str into Paulet str into Kalelaway into Paulsmith into Fontein str into Mackay str into Paulet str into Pastorie str into January str and return via the same route.
- 7.1.1.5. Somerset East (Origin), Somerset East (Destination) ecbrcwd293(3100JI3100JI00045708)From taxi rank in Francis str into Berg str into Jonas str into Kalelaway into Paulsmith into Berg str into Primrose into Protea cresc into Belgraviaway into Primrose str into Belgravia rd and return via the same route.
- 7.1.1.6. Somerset East (Origin). Somerset East (Destination) ecbrcwd292(3100JI3100JI00045707)From taxi rank in Francis str into Worcester str into Charles str into old Suurberg rd into Coetzee dr into Perserverance str into Grace Cresc into Gemsbok str into Flamingo str into Porcupine str into Mossie str into Inyala str into Falcon str into Bossery str into Perserverance str into Coetzee str into Hope str into Bird dr into Carnation str into Petunia dr an return via the same
- 7.1.1.7. Somerset East (Origin), Upington (Destination) ecbrcwd304(3100JI9100LS10045719)From taxi rank in Francis str into Worcester str onto R63 via Cookhouse station (pick up & drop off) via Beeren Str taxi rank, Cradock (pick up & drop off) via Middelburg station (pick up & drop off) onto the N10 via De Aar station (pick up & drop off) via Britstown via Prieska to Good Hope taxi rank, Upington (pick up & drop off) and return via the same route.
- 7.1.1.8. Somerset East (Origin), East London (Destination) ecbrcwd303(3100JI31004U10045718)From taxi rank in Francis str into Worcester str onto R63 via Cookhouse station (pick up & drop off) onto N10 via Bedford taxi rank (pick up & drop off) via Fort Beaufort taxi rank (pick up & drop off) via Alice taxi rank (pick up & drop off) via Forum taxi rank, Lookey Str, King William's Town (pick up & drop off) to East London city taxi rank (drop off & pick up) and return via the same route.
- 7.1.1.9. Somerset East (Origin), Middelburg EC (Destination) ecbrcwd302(3100JI3100DM10045717)From taxi rank in Francis str into Worcester str onto R63 via Cookhouse station (pick up & drop off) via Beeren str taxi rank, Cradock (drop off & pick up) to Middelburg taxi rank (drop off & pick up) and return via the same route.
- Somerset East (Origin), Cape Town CBD (City of Cape Town) (Destination) ecbrcwd301(3100JI4209SS10045716)From taxi rank in Francis str into Worcester str onto R62 via Pearston taxi rank (drop off & pick up) onto R75 via taxi rank on corner of Narsing & Snowdrop Str, Graaff-Reinet (pick up & drop off) onto N9 via Jones str taxi rank, Aberdeen (pick up & drop off) onto R61 via Beaufort West via Leeugamka via Laingsburg via Touwsrivier via De Doorns via Worcester via Paarl proceed to Belhar taxi rank on the corner of Alabama & Hanover Str, Cape Town (pick up & drop off) and return via the same route.

- Somerset East (Origin), Oudtshoorn (Destination) ecbrcwd300(3100JI4100GA10045715)From taxi rank in Francis str into Worcester str onto R62 via Pearston taxi rank (drop off & pick up) onto R75 via taxi rank on corner of Narsing & Snowdrop Str, Graaff-Reinet (pick up & drop off) onto N9 via Jones str taxi rank, Aberdeen (pick up & drop off) via Dam str taxi rank, Willowmore (drop off & pick up) proceed to Oudtshoorn taxi rank (drop off & pick up) and return via the same
- 7.1.1.1 Somerset East (Origin), Cape Town CBD (City of Cape Town) (Destination) ecbrcwd299(3100JI4209SS10045714)From taxi rank in Francis str into Worcester str onto R63 via Cookhouse station (pick up & drop off) onto N10 via Golden Valley bus shelter (pick up & drop off) via Alicedale taxi rank on the corner of Main rd and Ontspanning str (drop off & pick up) via Paterson bus shelters (pick up & drop off) via N2 into Colchester str into Colchester garage (pick up & drop off) onto Settlers Freeway to Norwich taxi rank, Strand str, Port Elizabeth (pick up & drop off) proceed Elizabeth back onto the N2 via Humansdorp taxi rank (drop off & pick up) via New Horizons taxi rank, Plettenberg Bay (drop off & pick up) via Knysna taxi rank in Nelson str (drop off & pick up) via St. Marks Square taxi rank, George (drop off & pick up) via Mossel Bay taxi rank in Bill Jeffrey Dr (drop off & pick up) proceed to Belhar taxi rank on the corner of Alabama & Hanover Str, Cape Town (drop off & pick up) and return via the same route.
- 7.1.1.1 Somerset East (Origin), Port Elizabeth (Destination) ecbrcwd298(3100JI3100NP10045713)From taxi rank in Francis str into Worcester str onto R63 via Cookhouse station (pick up & drop off) onto N10 via Golden Valley bus shelter (pick up & drop off) via Middleton (pick up & drop off) via Alicedale taxi rank on the corner of Main rd and Ontspanning str (drop off & pick up) via Paterson bus shelters (pick up & drop off) via N2 into Colchester str into Colchester garage (pick up & drop off) onto Settlers Freeway to Norwich taxi rank, Strand str, Port Elizabeth (pick up & drop off) and return via the same route
- 1) AOECWDLB1079 2) Mzamo Henry Mbatha 8703276143089 3) 120 GOMERY AVENUE, SUMMERSTRAND, PORT ELIZABETH, 6000 70

4) not available New OL 5) 1 x 3 (Seating)

GGECWD235 (23 Oct 2015) 6) Gazette Number:

- 7.1.) Proposed List of Routes
- 7.1.1.) Metered taxi
- 7.1.1.1. Area of Operation FROM POINTS SITUATED WITHIN THE NELSON MANDELA METROPOLITAN AREA OF PORT ELIZABETH TO POINTS SITUATED WITHIN THE PROVINCE OF THE EASTERN CAPE AND RETURN. ECBRCWDMCAB002(ECECBRCWDMCAB0128722)FROM POINTS SITUATED WITHIN THE NELSON MANDELA METROPOLITAN AREA OF PORT ELIZABETH TO POINTS SITUATED WITHIN THE PROVINCE OF THE EASTERN CAPE AND RETURN.
- 1) AOECWDLB1079 2) MW MAJOLA 5411185214081 79
- 3) 134 Mabopa Street, Zwide, Port Elizabeth, 6201 PORT ELIZABETH UNCEDO SERVICE TAXI ASSOCIATION

- 4) not available New OL
- 5) 1 x 15 (Seating) 6) PORT ELIZABETH UNCEDO SERVICE TAXI ASSOCIATION Gazette Number: GGECWD235 (23 Oct 2015)

- P.O. Box 145, Main street, Port Elizabeth, 6001
- 7.1.) Proposed List of Routes
- 7.1.1.) Minibus taxi-type service
- 7.1.1.1. Port Elizabeth (Origin), Port Elizabeth (Destination) ecbrcwd428(3100NP3100NP00045875)From NU2 taxi rank, Motherwell turn into Ngonyama Rd, then into Maku Rd into Addo Rd into NU2, turn left to city off ramp M4 to Sidon Str into Darling Str into Govan Mbeki Ave, turn into Cawood Str, North End and return via the same route.
- 7.1.1.2. Port Elizabeth (Origin), Uitenhage (Destination) ecbrcwd429(3100NP3100L900045876)From Njoli Square taxi rank, Kwazakhele up Daku Rd, into Struandale Rd into Spondo Str into Uitenhage Rd via Despatch then join Algoa Rd turn into Drostdy Str into Constitution Rd taxi rank, Uitenhage and return via Kwamagxaki Ralo Str then Koyana Str into Njoli Rd to Njoli Square taxi rank.
- 7.1.1.3. Port Elizabeth (Origin), Port Elizabeth (Destination) ecbrcwd433(3100NP3100NP00045881)From Ngonyama taxi rank, Motherwell into Ngonyama Rd into Maku Rd into Addo Rd onto the N2 turn left to Kempston Rd off ramp up CJ Langenhoven Rd into Cape Rd into William Moffett Rd into Buffelsfontein Rd proceed till end of the Road at the Chinese Shop (Mount Pleasant) and return via the same route.
- 7.1.1.4. Njoli Square (Nelson Mandela Rural) (Origin), Johannesburg Other (Johannesburg South) (Destination) ecbrcwd444(3209UO12059J10045901)From Njoli taxi rank, Kwazakhele down Daku Rd then onto the M17 into Addo Rd onto the N2 Freeway, then onto the R67 via Whittlesea taxi rank (drop off & pick up) via Queenstown, turn onto the N6 via Aliwal North, via Rouxville, via Smithfield, via Reddersburg, via Bloemfontein, via Kroonstad, via Ventersburg then proceed to the Park Station taxi rank, Johannesburg (drop off & pick up) and return via Colesburg, onto the N9, via

CONTINUES ON PAGE 386 - PART 4



Government Gazette Staatskoerant

REPUBLIC OF SOUTH AFRICA REPUBLIEK VAN SUID AFRIKA

Vol. 604

23 October Oktober 2015

No. 39305

PART 4 OF 4

N.B. The Government Printing Works will not be held responsible for the quality of "Hard Copies" or "Electronic Files" submitted for publication purposes ISSN 1682-5843







AIDS HELPLINE: 0800-0123-22 Prevention is the cure

Noupoort, via Middelburg, via Cradock then onto the N10 via Cookhouse, via Paterson, onto the N2, into Addo Rd, onto M17 then into Daku Rd to Njoli taxi rank, Kwazakhele, Port Elizabeth.

- 7.1.1.5. Njoli Square (Nelson Mandela Rural) (Origin), Khayelitsha (Khayelitsha) (Destination) ecbrcwd443(3209UO4200P910045899)From Njoli taxi rank, Kwazakhele alond Daku Rd, into Struandale Rd, into Ntshekisa Rd, into Uitenhage Rd onto the N2, via Humansdorp, via Plettenberg Bay, Skosana taxi rank, (drop off & pick up) via Knysna, Nelson Str taxi rank (drop off & pick up) via George, Cradock Str taxi rank (drop off & pick up) via Mosselbay, Bill Jeffrey Dr taxi rank (drop off & pick up) via Riversdale, via Riviersonderend, via Swellendam, via Caledon, via Grabouw via Somerset West proceed to the Khayelitsha taxi rank, Cape Town (drop off & pick up) and return via the same route.
- 7.1.1.6. Port Elizabeth (Origin), Port Elizabeth (Destination) ecbrcwd434(3100NP3100NP00045883)From Ngonyama taxi rank, Motherwell into Ngonyama Rd into Maku Rd into Addo Rd onto the N2 turn left to city off ramp M4 turn left to Humewood then into University Rd proceed to UPE Entrance, Summerstrand (drop off only) and return via the same route.
- 7.1.1.7. Port Elizabeth (Origin), Port Elizabeth (Destination) ecbrcwd435(3100NP3100NP00045884)From Ngonyama taxi rank, Motherwell into Ngonyama Rd into Maku Rd into Addo Rd onto the N2 turn left to Kempston Rd off ramp up CJ Langenhoven Rd turn left to Greenacres Shopping Complex taxi rank and return via the same Route
- 7.1.1.8. Njoli Square (Nelson Mandela Rural) (Origin), Umtata (Destination) ecbrcwd448(3209UO3100LI10045905)From Njoli taxi rank, Kwazakhele down Daku Rd then onto the M17 into Addo Rd onto the N2 via Grahamstown, Raglan Str taxi rank (drop off & pick up) via Peddie taxi rank (drop off & pick up) via King William's Town, Market Square taxi rank (drop off & pick up) via Komga via Butterworth, Grubb Str taxi rank (drop off & pick up) then via Idutywa to Eagle Str taxi rank, Umtata (drop off & pick up) and return via the same route.
- 7.1.1.9. Njoli Square (Nelson Mandela Rural) (Origin), East London (Destination) ecbrcwd445(3209UO31004U10045902)From Njoli taxi rank, Kwazakhele down Daku Rd then onto the M17 into Addo Rd onto the N2 via Ncanaha onto the R72 via Alexandria taxi rank (drop off & pick up) via Kenton-on-sea taxi rank (drop off & pick up) via Port Alfred taxi rank (drop off & pick up) proceed to North Str taxi rank, East London (drop off & pick up) and return via the same route.
- 1) AOECWDLB1079 2) Desmond Masaka 7502135282083 82
- 23 Geelhout Street, Algoa Park, Port Elizabeth, 6000 PORT ELIZABETH AND DISTRICTS TAXI ASSOCIATION

4) not available New OL

- 5) 1 x 15 (Seating)
- 6) PORT ELIZABETH AND DISTRICTS TAXI ASSOCIATION 801 CORNER HOUSE, MAIN STREET, PORT ELIZABETH, 6001

Gazette Number: GGECWD235 (23 Oct 2015)

- 7.1.) Proposed List of Routes
- 7.1.1.) Minibus taxi-type service
- 7.1.1.1. Griffin Street Taxi Rank (Port Elizabeth) (Origin), Humansdorp (Destination) ecbrcwd062(320AG931008810045366)From Griffin Str taxi rank Holland Str into Govan Mbeki Ave onto Settlers Freeway, onto N2 via R330 to Hankey Main Rd taxi rank (pick up & drop off) proceed R330 to Meerblock taxi rank, Jeffreys Bay (pick up & drop off) back onto R330 onto R102 to Humansdorp taxi rank (pick up & drop off) and return via R102 onto N2 to Griffen Str taxi rank, Port Elizabeth.
- 7.1.1.2. Njoli Square (Nelson Mandela Rural) (Origin), Griffin Street Taxi Rank (Port Elizabeth) (Destination) ecbrcwd021(3209UO320AG900045298)From Njoli Square, Kwazakhele along Njoli Rd into Ntshekisa Str into Commercial Rd

Govan Mbeki Ave to Griffen Str Taxi Rank and return via Holland Str into Govan Mbeki Ave onto Settlers Freeway into Burman Road into Old Grahamstown Rd into Ferguson via Mendi Rd into Ngesi str into Ntshekisa Rd into Njoli Road to Njoli Square,Kwazakhele.

- 7.1.1.3. KwaNoxolo (Nelson Mandela Rural) (Origin), Griffin Street Taxi Rank (Port Elizabeth) (Destination) ecbrcwd032(320079320AG900045309)From KwaNoxolo Township taxi rank into old Uitenhage Rd through Kleinskool, Main Rd, Missionvale into Uitenhage Rd into Commercial Rd, into Govan Mbeki Ave into Griffen Str taxi rank and return via Holland str onto Settlers Freeway into Commercial Rd into Uitenhage Rd, Main Rd, Missionvale, Kleinskool to KwaNoxolo taxi rank.
- 7.1.1.4. NU6 Motherwell (Nelson Mandela Rural) (Origin), Griffin Street Taxi Rank (Port Elizabeth) (Destination) ecbrcwd038(3209UR320AG900045315)From NU6 taxi rank, Weza Str, Motherwell into Nzunga Str onto M17 into old Grahamstown Rd through Swartkops, onto N2 freeway through to Griffen Str taxi rank and return via M17 into Nzunga Str into Weza Str into Nyara str into Kaulela Str into Tyityaba Str into Nkcembe Str to Xhama str taxi rank, N12, Motherwell.
- 7.1.1.5. Njoli Square (Nelson Mandela Rural) (Origin), Korsten (Nelson Mandela Rural) (Destination) ecbrcwd022(3209UO3200CY00045299)From Njoli Square, Kwazakhele along Njoli Rd into Ntshekisa Str into Chase Str into Keeton Str into Lindsay Rd into Standford Rd into Durban Rd taxi rank, Korsten and return via the same route.

- 7.1.1.6. NJOLI (Kwazakhele) (Origin), Siwalala Taxi Rank (Destination) ecbrcwd057(332GEE30014I10045360)From Singlemen's Quarters taxi rank, Njoli Rd, Kwazakhele into Ntshekisa Str into Ferguson Rd into old Grahamstown rd onto N2 via Nanaga via Grahamstown via Peddie via King William's Town via Komga via Butterworth (drop off) via Idutywa (drop off), via Umtata Main rank, York rd (pick up & drop off) and return via the same route.
- 7.1.1.7. NJOLI (Kwazakhele) (Origin), Engcobo (Destination) ecbrcwd058(332GEE31005D10045362)From Singlemen's Quarters taxi rank, Njoli rd, Kwazakhele into Ntshekisa Str into Ferguson Rd into old Grahamstown Rdn into Baxter Rd into Burman Rd onto N2 via Nanaga via Grahamstown, via Fort Beaufort via Seymour via Whittlesea via Queenstown via Cofimvaba to Engcobo High str taxi rank (pick up & drop off) and return via the same route.
- 7.1.1.8. MKWENKWE (KwaDwesi) (Origin), Griffin Street Taxi Rank (Port Elizabeth) (Destination) ecbrcwd046(332EVB320AG900045349)From Mkwenkwe str taxi rank, Kwadwesi along Mkwenkwe str cross Uitenhage rd into Ralo str into Bethelsdorp rd into Uitenhage rd into Commercial rd into Govan Mbeki Ave into Griffen str taxi rank and return via the same route.
- 1) AOECWDLB1079 2) S.J. WILLIAMS 6011240112087
- 3) 33 MARY BOYD STREET, KENSINGTON, PORT ELIZABETH, 6020 NORWICH LONG DISTANCE TAXI **ASSOCIATION**

- 4) not available New OL
- 5) 1 x 15 (Seating) 6) NORWICH LONG DISTANCE TAXI ASSOCIATION PO BOX Gazette Number: GGECWD235 (23 Oct 2015)
- 22078, MAIN STREET, PORT ELIZABETH, 6001
- 7.1.) Proposed List of Routes
- 7.1.1.) Minibus taxi-type service
- 7.1.1.1. Norwich (Nelson Mandela Rural) (Origin), East London Taxi City Rank (Destination) ecbrcwd205(3209UM30013F10045596)From Norwich Taxi Rank into Strand Str into Victoria Quay into Manchester Str, into Govan Mbeki Ave, onto N2 north vía Colchester, Alexandria, Port Alfred to East London City Taxi Rank (drop off only) and return via the same route.
- 7.1.1.2. Norwich (Nelson Mandela Rural) (Origin), Cradock (Destination) ecbrcwd203(3209UM31003H10045594)From Norwich Taxi Rank into Strand Str into Victoria Quay into Manchester Str, into Govan Mbeki Ave onto N2 via Colchester, via Paterson rank (pick up & drop off), via Cookhouse Station (pick up & drop off) via Norwich Long Distance Taxi Rank, Francis Str, Somerset East (pick up & drop off) to Beeren Str taxi rank, Cradock (pick up & drop off) and return via the same route.
- 7.1.1.3. Norwich (Nelson Mandela Rural) (Origin), East London Taxi City Rank (Destination) ecbrcwd204(3209UM30013F10045595)From Norwich Taxi Rank into Strand Str into Victoria Quay into Manchester Str, into Govan Mbeki Ave, onto N2 north via Colchester, Grahamstown, Peddie, King William's Town to East London City Taxi Rank (drop off only) and return via the same route.
- 7.1.1.4. Norwich (Nelson Mandela Rural) (Origin), Seaview (Seaview) (Destination) ecbrcwd195(3209UM32001J00045583)From Norwich rank along Strand Str into M9 into Walmer Boulevard into Fifth Ave, into Villiers Rd into Sixth Ave into Main Rd (Walmer) into 17th Ave into Harold Str (Charlo) into Walter Rd into Buffelsfontein Rd (Mount Pleasant) into Seaview Rd into Old Seaview Road Bus shelters and return via the same route.
- 7.1.1.5. Norwich (Nelson Mandela Rural) (Origin), Missionvale (Nelson Mandela Rural) (Destination) ecbrcwd196(3209UM32007W00045584)From Norwich rank along Strand Str into Russell Rd into Govan Mbeki Ave into Uitenhage Rd into Commercial Rd into Uitenhage Rd into Dyke Rd into Rottingdean Rd into St. Leonards Rd into Dyke Road into Old Bethelsdorp Rd into Old Uitenhage Rd (Missionvale) to bus shelters at Vista University and return via the same route.
- 7.1.1.6. Norwich (Nelson Mandela Rural) (Origin), Forest Hill (Nelson Mandela Rural) (Destination) ecbrcwd193(3209UM3200CR00045580)From Norwich rank along Strand Street into Walmer Boulevard into Mitchell Str, along Forest Hill Drive until end at bus shelters and return via the same route.
- 7.1.1.7. Norwich (Nelson Mandela Rural) (Origin), Uitenhage (Destination) ecbrcwd194(3209UM3100L900045581)From Norwich rank along Strand Street into Russell Rd, into Govan Mbeki Ave, Along Commercial Rd, into Uitenhage Rd, into Dyke Rd, into Old Uitenhage Rd, into Constitution rank, Uitenhage and return via the same route.
- 7.1.1.8. Norwich (Nelson Mandela Rural) (Origin), UPE (Urban) (Nelson Mandela Rural) (Destination) ecbrcwd191(3209UM3209UN00045578)From Norwich rank along Strand Str into Humewood Dr into Admirelity Dr into University dr and turn into rank at UPE and return via the same route.
- 7.1.1.9. Norwich (Nelson Mandela Rural) (Origin), UPE (Urban) (Nelson Mandela Rural) (Destination) ecbrcwd192(3209UM3209UN00045579)From Norwich rank along Strand Str into Humewood Dr right on 2nd Avenue, into College Campus into 3rd Avenue, into Erasmus Dr into Admirelity Dr into University Dr turn into rank at UPE and return via the same route.

102

- 7.1.1.1 Norwich (Nelson Mandela Rural) (Origin), Cape Town CBD (City of Cape Town) (Destination) ecbrcwd200(3209UM4209SS10045590)From Norwich taxi rank into Strand Str into Victoria Quay, into Manchester Str, into Govan Mbeki Ave into Mount Rd, onto the N2 via Kareedouw (pick up & drop off) via Canvada Str bus shelters, Joubertina (pick up & drop off) via Krakeel via Louterwater (pick up & drop off) via Misgund (pick up & drop off) via Haarlem (pick up & drop off) via Avontuur (pick up & drop off) via Uniondale (R62) (pick up & drop off) via De Rust (R339) (pick up & drop off) via Dysselsdorp (N12) via Springbok Avenue Circle, Oudtshoorn (pick up & drop off) via Calitzdorp (R62) via Ladismith via Barrydale via Montagu via Ashton (N15) via Robertson via Worcester (N1) via Paarl to Belhar taxi rank on the corner of Alabama & Hanover Str, Cape Town (pick up & drop off) and return via the same route.
- 7.1.1.1 Norwich (Nelson Mandela Rural) (Origin), Greenacres (Nelson Mandela Rural) (Destination) ecbrcwd197(3209UM3209PF00045585)From Norwich rank along Strand Str into Baakens str into Whites str into Rink str into Cape rd into Hospitaal str into Buckingham str into Mount rd into Cape rd into Greyville str into Rink str to Greenacres taxi rank and return via the same route.
- 7.1.1.1 Norwich (Nelson Mandela Rural) (Origin), Walmer (Nelson Mandela Rural) (Destination) ecbrcwd198(3209UM3200CH00045586)From Norwich rank along Strand Str into Baakens str into Whites str into Rink str into Cape rd into William Moffet rd into Walmer main rd into 6th ave into De Villiers str into 5th ave into Hugh rd into Walmer rd onto M9 into Strand str to Norwich taxi rank.
- 7.1.1.1 Norwich (Nelson Mandela Rural) (Origin), Cape Town CBD (City of Cape Town) (Destination) ecbrcwd199(3209UM4209SS10045588)From Norwich Taxi Rank into Strand Str into Victoria Quay, into Manchester Str,
 into Govan Mbeki Ave into Mount Rd onto the N2, via Humansdorp Taxi Rank (drop off & pick up) via the New Horizons
 taxi rank, Plettenberg Bay (drop off & pick up) via Knysna Taxi Rank in Nelson Street (drop off & pick up) via Norwich
 Taxi Rank, St. Marks Square, George (pick up & drop off) via Mossel Bay Taxi rank in Bill Jeffrey Dr (pick up & drop off)
 to Belhar taxi rank on the corner of Alabama & Hanover Str, Cape Town (pick up & drop off) and return via the same
- 7.1.1.1 Norwich (Nelson Mandela Rural) (Origin), Aberdeen (Destination) ecbrcwd201(3209UM31000110045591)From Norwich Taxi Rank into Strand Str into Victoria Quay, into Manchester Str, into Govan Mbeki Aven into Commercial Rd into Uitenhage Rd via Constitution taxi rank, Uitenhage (pick up & drop off) via Glenconnor (R75) via Springbok Str, Jansenville (pick up & drop off) via taxi rank on corner of Narsing & Snowdrop Str, Graaff-Reinet (pick up & drop off) via the N9 to Jones Str, Aberdeen (pick up & drop off) and return via the same route.
- 7.1.1.1 Norwich (Nelson Mandela Rural) (Origin), Middelburg EC (Destination) ecbrcwd202(3209UM3100DM10045592)From Norwich Taxi Rank into Strand Str into Victoria Quay into Manchester Str, into Govan Mbeki Ave via Uitenhage Rd to Despatch, Constitution taxi rank, Uitenhage (pick up & drop off), Glenconnor (R75), via Springbok Str, Jansenville (pick up & drop off) via taxi rank on corner of Narsing & Snowdrop Str, Graaff-Reinet (pick up & drop off) onto N9 to Middelburg Station (pick up & drop off) and return via the same route.

5) 1 x 15 (Seating)

- 1) AOECWDLB1079 2) M NGXENGE 7302255370085
- 3) 5354 JAKAVULA STREET, KWAZAKHELE, PORT ELIZABETH, 6205 PORT ELIZABETH UNCEDO SERVICE TAXI ASSOCIATION

- 4) not available New OL
- 6) PORT ELIZABETH UNCEDO SERVICE TAXI ASSOCIATION Gazette Number: GGECWD235 (23 Oct 2015) P.O. Box 145, Main street, Port Elizabeth, 6001
- 7.1.) Proposed List of Routes
- 7.1.1.) Minibus taxi-type service
- 7.1.1.1. Njoli Square (Nelson Mandela Rural) (Origin), Umtata (Destination) ecbrcwd448(3209UO3100LI10045905)From Njoli taxi rank, Kwazakhele down Daku Rd then onto the M17 into Addo Rd onto the N2 via Grahamstown, Raglan Str taxi rank (drop off & pick up) via Peddie taxi rank (drop off & pick up) via King William's Town, Market Square taxi rank (drop off & pick up) via Komga via Butterworth, Grubb Str taxi rank (drop off & pick up) then via Idutywa to Eagle Str taxi rank, Umtata (drop off & pick up) and return via the same route.
- 7.1.1.2. Njoli Square (Nelson Mandela Rural) (Origin), Durban Metro (Destination) ecbrcwd441(3209UO21004R10045896)From Njoli taxi rank, Kwazakhele down Daku Rd then onto the M17 into Addo Rd onto the N2 via Grahamstown, Raglan Str taxi rank (drop off & pick up) via Peddie taxi rank (drop off & pick up) via King William's Town, Market Square taxi rank (drop off & pick up) via Komga via Butterworth, Grubb Str taxi rank (drop off & pick up) then via Idutywa, via Umtata, Eagle Str taxi rank (drop off & pick up) via Qumba, via Mount Frere, via Mount Ayliff, via Kokstad, via Hardin, via Port Shepstone, proceed to the Swintin Str taxi rank next to the Walmer Hostel, Durban (drop off & pick up) and return via the same route.
- 7.1.1.3. Port Elizabeth (Origin), Port Elizabeth (Destination) ecbrcwd435(3100NP3100NP00045884)From Ngonyama taxi rank, Motherwell into Ngonyama Rd into Maku Rd into Addo Rd onto the N2 turn left to Kempston Rd off ramp up CJ Langenhoven Rd turn left to Greenacres Shopping Complex taxi rank and return via the same Route

- 7.1.1.4. Port Elizabeth (Origin), Port Elizabeth (Destination) ecbrcwd434(3100NP3100NP00045883)From Ngonyama taxi rank. Motherwell into Ngonyama Rd into Maku Rd into Addo Rd onto the N2 turn left to city off ramp M4 turn left to Humewood then into University Rd proceed to UPE Entrance, Summerstrand (drop off only) and return via the same route.
- 7.1.1.5. Njoli Square (Nelson Mandela Rural) (Origin), Khayelitsha (Khayelitsha) (Destination) ecbrcwd443(3209UO4200P910045899)From Njoli taxi rank, Kwazakhele alond Daku Rd, into Struandale Rd, into Ntshekisa Rd, into Uitenhage Rd onto the N2, via Humansdorp, via Plettenberg Bay, Skosana taxi rank, (drop off & pick up) via Knysna, Nelson Str taxi rank (drop off & pick up) via George, Cradock Str taxi rank (drop off & pick up) via Mosselbay, Bill Jeffrey Dr taxi rank (drop off & pick up) via Riversdale, via Riviersonderend, via Swellendam, via Caledon, via Grabouw via Somerset West proceed to the Khayelitsha taxi rank, Cape Town (drop off & pick up) and return via the same route.
- 7.1.1.6. Njoli Square (Nelson Mandela Rural) (Origin), Johannesburg Other (Johannesburg South) (Destination) ecbrcwd444(3209UO12059J10045901)From Njoli taxi rank, Kwazakhele down Daku Rd then onto the M17 into Addo Rd onto the N2 Freeway, then onto the R67 via Whittlesea taxi rank (drop off & pick up) via Queenstown, turn onto the N6 via Aliwal North, via Rouxville, via Smithfield, via Reddersburg, via Bloemfontein, via Kroonstad, via Ventersburg then proceed to the Park Station taxi rank, Johannesburg (drop off & pick up) and return via Colesburg, onto the N9, via Noupoort, via Middelburg, via Cradock then onto the N10 via Cookhouse, via Paterson, onto the N2, into Addo Rd, onto M17 then into Daku Rd to Njoli taxi rank, Kwazakhele, Port Elizabeth.
- 7.1.1.7. Port Elizabeth (Origin), Port Elizabeth (Destination) ecbrcwd433(3100NP3100NP00045881)From Ngonyama taxi rank, Motherwell into Ngonyama Rd into Maku Rd into Addo Rd onto the N2 turn left to Kempston Rd off ramp up CJ Langenhoven Rd into Cape Rd into William Moffett Rd into Buffelsfontein Rd proceed till end of the Road at the Chinese Shop (Mount Pleasant) and return via the same route.
- 7.1.1.8. Port Elizabeth (Origin), Uitenhage (Destination) ecbrcwd429(3100NP3100L900045876)From Njoli Square taxi rank, Kwazakhele up Daku Rd, into Struandale Rd into Spondo Str into Uitenhage Rd via Despatch then join Algoa Rd turn into Drostdy Str into Constitution Rd taxi rank, Uitenhage and return via Kwamagxaki Ralo Str then Koyana Str into Njoli Rd to Njoli Square taxi rank.
- 7.1.1.9. Port Elizabeth (Origin), Port Elizabeth (Destination) ecbrcwd428(3100NP3100NP00045875)From NU2 taxi rank, Motherwell turn into Ngonyama Rd, then into Maku Rd into Addo Rd into NU2, turn left to city off ramp M4 to Sidon Str into Darling Str into Govan Mbeki Ave, turn into Cawood Str, North End and return via the same route.
- 1) AOECWDLB1079 2) NATHELYN MPUMELELO MAFANYA 3) 42 KWANANUBE, NU6 MOTHERWELL, PORT 93 6611085500088
 - ELIZABETH, 6211 PORT ELIZABETH AND DISTRICTS TAXI ASSOCIATION

4) not available New OL

- 5) 1 x 15 (Seating)
- 6) PORT ELIZABETH AND DISTRICTS TAXI ASSOCIATION 801 CORNER HOUSE, MAIN STREET, PORT ELIZABETH,
- Gazette Number: GGECWD235 (23 Oct 2015)

- 7.1.) Proposed List of Routes
- 7.1.1.) Minibus taxi-type service
- 7.1.1.1. Griffin Street Taxi Rank (Port Elizabeth) (Origin), Humansdorp (Destination) ecbrcwd062(320AG931008810045366)From Griffin Str taxi rank Holland Str into Govan Mbeki Ave onto Settlers Freeway, onto N2 via R330 to Hankey Main Rd taxi rank (pick up & drop off) proceed R330 to Meerblock taxi rank, Jeffreys Bay (pick up & drop off) back onto R330 onto R102 to Humansdorp taxi rank (pick up & drop off) and return via R102 onto N2 to Griffen Str taxi rank, Port Elizabeth.
- 7.1.1.2. MKWENKWE (KwaDwesi) (Origin), Griffin Street Taxi Rank (Port Elizabeth) (Destination) ecbrcwd046(332EVB320AG900045349)From Mkwenkwe str taxi rank, Kwadwesi along Mkwenkwe str cross Uitenhage rd into Ralo str into Bethelsdorp rd into Uitenhage rd into Commercial rd into Govan Mbeki Ave into Griffen str taxi rank and return via the same route.
- 7.1.1.3. GOVAN MBEKI (PE-Central) (Origin), UPE (Urban) (Nelson Mandela Rural) (Destination) ecbrcwd042(332AG83209UN00045342)From Griffen str taxi rank. Holland Str into Govan Mbeki Ave onto Settlers freeway into Humewood Dr into 2nd Ave into College Campus, into 3rd Ave into Erasmus dr into Admirelity Dr into University Drive and turn at UPE Entrance and return via the same route.
- 7.1.1.4. NJOLI (Kwazakhele) (Origin), Engcobo (Destination) ecbrcwd058(332GEE31005D10045362)From Singlemen's Quarters taxi rank, Njoli rd, Kwazakhele into Ntshekisa Str into Ferguson Rd into old Grahamstown Rdn into Baxter Rd into Burman Rd onto N2 via Nanaga via Grahamstown, via Fort Beaufort via Seymour via Whittlesea via Queenstown via Cofimvaba to Engcobo High str taxi rank (pick up & drop off) and return via the same route.
- 7.1.1.5. NJOLI (Kwazakhele) (Origin), Durban Metro (Destination) ecbrcwd056(332GEE21004R10045359)From Singlemen's Quarters taxi rank, Njoli Rd, Kwazakhele into Ntshekisa Str into Ferguson Rd into old Grahamstown rd onto N2 via

Nanaga via Grahamstown via Peddie via King William's Town via Komga via Butterworth (drop off) via Idutywa (drop off), via Umtata Main rank, York rd (drop off & pick up) via Qumbu (drop off) via Mount Frere via Mount Ayliff via Kokstad via Hardin via Port Shepstone via Empangeni to Beria Str taxi rank, Durban (pick up & drop off) and return via the same

- 7.1.1.6. Seyisi Square (Nelson Mandela Rural) (Origin), Griffin Street Taxi Rank (Port Elizabeth) (Destination) ecbrcwd023(3209UP320AG900045300)From Seyisi Square taxi rank, Kwazakhele along Seyisi Str into Maqanda Str into Moduka Str into Ntshekisa Str into Commercial Rd into Govan Mbeki Ave to Griffin Str taxi rank and return via Holland Str into Govan Mbeki Ave onto Settlers Freeway into Burman Road into Old Grahamstown Rd into Ferguson Rd into Ave A into Tshangana Str into Maqanda Str into Seyisi Square taxi rank.
- 7.1.1.7. Njoli Square (Nelson Mandela Rural) (Origin), Griffin Street Taxi Rank (Port Elizabeth) (Destination) ecbrcwd021(3209UO320AG900045298)From Njoli Square, Kwazakhele along Njoli Rd into Ntshekisa Str into Commercial Rd.

Govan Mbeki Ave to Griffen Str Taxi Rank and return via Holland Str into Govan Mbeki Ave onto Settlers Freeway into Burman Road into Old Grahamstown Rd into Ferguson via Mendi Rd into Ngesi str into Ntshekisa Rd into Njoli Road to Njoli Square, Kwazakhele.

- 7.1.1.8. NU6 Motherwell (Nelson Mandela Rural) (Origin), Griffin Street Taxi Rank (Port Elizabeth) (Destination) ecbrcwd038(3209UR320AG900045315)From NU6 taxi rank, Weza Str, Motherwell into Nzunga Str onto M17 into old Grahamstown Rd through Swartkops, onto N2 freeway through to Griffen Str taxi rank and return via M17 into Nzunga Str into Weza Str into Nyara str into Kaulela Str into Tyityaba Str into Nkcembe Str to Xhama str taxi rank, N12, Motherwell.
- 6611085500088 94

1) AOECWDLB1079 2) NATHELYN MPUMELELO MAFANYA 3) 42 KWANANUBE, NU6 MOTHERWELL, PORT ELIZABETH, 6211 PORT ELIZABETH AND **DISTRICTS TAXI ASSOCIATION**

4) not available New OI 5) 1 x 15 (Seating)

6) PORT ELIZABETH AND DISTRICTS TAXI ASSOCIATION 801 CORNER HOUSE, MAIN STREET, PORT ELIZABETH,

- 7.1.) Proposed List of Routes
- 7.1.1.) Minibus taxi-type service
- 7.1.1.1. NU6 Motherwell (Nelson Mandela Rural) (Origin), Griffin Street Taxi Rank (Port Elizabeth) (Destination) ecbrcwd038(3209UR320AG900045315)From NU6 taxi rank, Weza Str, Motherwell into Nzunga Str onto M17 into old Grahamstown Rd through Swartkops, onto N2 freeway through to Griffen Str taxi rank and return via M17 into Nzunga Str into Weza Str into Nyara str into Kaulela Str into Tyityaba Str into Nkcembe Str to Xhama str taxi rank, N12, Motherwell.
- 7.1.1.2. Seyisi Square (Nelson Mandela Rural) (Origin), Griffin Street Taxi Rank (Port Elizabeth) (Destination) ecbrcwd023(3209UP320AG900045300)From Seyisi Square taxi rank, Kwazakhele along Seyisi Str into Maqanda Str into Moduka Str into Ntshekisa Str into Commercial Rd into Govan Mbeki Ave to Griffin Str taxi rank and return via Holland Str into Govan Mbeki Ave onto Settlers Freeway into Burman Road into Old Grahamstown Rd into Ferguson Rd into Ave A into Tshangana Str into Maqanda Str into Seyisi Square taxi rank.
- 7.1.1.3. NJOLI (Kwazakhele) (Origin), Durban Metro (Destination) ecbrcwd056(332GEE21004R10045359)From Singlemen's Quarters taxi rank, Njoli Rd, Kwazakhele into Ntshekisa Str into Ferguson Rd into old Grahamstown rd onto N2 via Nanaga via Grahamstown via Peddie via King William's Town via Komga via Butterworth (drop off) via Idutywa (drop off), via Umtata Main rank, York rd (drop off & pick up) via Qumbu (drop off) via Mount Frere via Mount Ayliff via Kokstad via Hardin via Port Shepstone via Empangeni to Beria Str taxi rank, Durban (pick up & drop off) and return via the same route
- 7.1.1.4. NJOLI (Kwazakhele) (Origin), Engcobo (Destination) ecbrcwd058(332GEE31005D10045362)From Singlemen's Quarters taxi rank, Njoli rd, Kwazakhele into Ntshekisa Str into Ferguson Rd into old Grahamstown Rdn into Baxter Rd into Burman Rd onto N2 via Nanaga via Grahamstown, via Fort Beaufort via Seymour via Whittlesea via Queenstown via Cofimvaba to Engcobo High str taxi rank (pick up & drop off) and return via the same route.
- 7.1.1.5. GOVAN MBEKI (PE-Central) (Origin), UPE (Urban) (Nelson Mandela Rural) (Destination) ecbrcwd042(332AG83209UN00045342)From Griffen str taxi rank, Holland Str into Govan Mbeki Ave onto Settlers freeway into Humewood Dr into 2nd Ave into College Campus, into 3rd Ave into Erasmus dr into Admirelity Dr into University Drive and turn at UPE Entrance and return via the same route.
- 7.1.1.6. MKWENKWE (KwaDwesi) (Origin), Griffin Street Taxi Rank (Port Elizabeth) (Destination) ecbrcwd046(332EVB320AG900045349)From Mkwenkwe str taxi rank. Kwadwesi along Mkwenkwe str cross Uitenhage rd into Ralo str into Bethelsdorp rd into Uitenhage rd into Commercial rd into Govan Mbeki Ave into Griffen str taxi rank and return via the same route.
- 7.1.1.7. Griffin Street Taxi Rank (Port Elizabeth) (Origin), Humansdorp (Destination) -

ecbrcwd062(320AG931008810045366)From Griffin Str taxi rank Holland Str into Govan Mbeki Ave onto Settlers Freeway, onto N2 via R330 to Hankey Main Rd taxi rank (pick up & drop off) proceed R330 to Meerblock taxi rank, Jeffreys Bay (pick up & drop off) back onto R330 onto R102 to Humansdorp taxi rank (pick up & drop off) and return via R102 onto N2 to Griffen Str taxi rank, Port Elizabeth.

7.1.1.8. Njoli Square (Nelson Mandela Rural) (Origin), Griffin Street Taxi Rank (Port Elizabeth) (Destination) ecbrcwd021(3209UO320AG900045298)From Njoli Square, Kwazakhele along Njoli Rd into Ntshekisa Str into Commercial Rd.

Govan Mbeki Ave to Griffen Str Taxi Rank and return via Holland Str into Govan Mbeki Ave onto Settlers Freeway into Burman Road into Old Grahamstown Rd into Ferguson via Mendi Rd into Ngesi str into Ntshekisa Rd into Njoli Road to Njoli Square, Kwazakhele.

1) AOECWDLB1080 2) AL VANA 6207225849087 06

New OL

- 3) 24 HIMEVILLE DRIVE, BLUEWATER BAY, PORT ELIZABETH, 6001 PORT ELIZABETH AND DISTRICTS TAXI ASSOCIATION
- 5) 1 x 13 (Seating)

6) PORT ELIZABETH AND DISTRICTS TAXI ASSOCIATION 801 CORNER HOUSE, MAIN STREET, PORT ELIZABETH, Gazette Number: GGECWD235 (23 Oct 2015)

7.1.) Proposed List of Routes

4) not available

- 7.1.1.) Minibus taxi-type service
- 7.1.1.1. Griffin Street Taxi Rank (Port Elizabeth) (Origin), Humansdorp (Destination) ecbrcwd062(320AG931008810045366)From Griffin Str taxi rank Holland Str into Govan Mbeki Ave onto Settlers Freeway, onto N2 via R330 to Hankey Main Rd taxi rank (pick up & drop off) proceed R330 to Meerblock taxi rank, Jeffreys Bay (pick up & drop off) back onto R330 onto R102 to Humansdorp taxi rank (pick up & drop off) and return via R102 onto N2 to Griffen Str taxi rank, Port Elizabeth.
- 7.1.1.2. MKWENKWE (KwaDwesi) (Origin), Griffin Street Taxi Rank (Port Elizabeth) (Destination) ecbrcwd046(332EVB320AG900045349)From Mkwenkwe str taxi rank, Kwadwesi along Mkwenkwe str cross Uitenhage
 rd into Ralo str into Bethelsdorp rd into Uitenhage rd into Commercial rd into Govan Mbeki Ave into Griffen str taxi rank
 and return via the same route.
- 7.1.1.3. GOVAN MBEKI (PE-Central) (Origin), UPE (Urban) (Nelson Mandela Rural) (Destination) ecbrcwd042(332AG83209UN00045342)From Griffen str taxi rank, Holland Str into Govan Mbeki Ave onto Settlers freeway into Humewood Dr into 2nd Ave into College Campus, into 3rd Ave into Erasmus dr into Admirelity Dr into University Drive and turn at UPE Entrance and return via the same route.
- 7.1.1.4. NJOLI (Kwazakhele) (Origin), Engcobo (Destination) ecbrcwd058(332GEE31005D10045362)From Singlemen's Quarters taxi rank, Njoli rd, Kwazakhele into Ntshekisa Str into Ferguson Rd into old Grahamstown Rdn into Baxter Rd into Burman Rd onto N2 via Nanaga via Grahamstown, via Fort Beaufort via Seymour via Whittlesea via Queenstown via Cofimvaba to Engcobo High str taxi rank (pick up & drop off) and return via the same route.
- 7.1.1.5. NJOLI (Kwazakhele) (Origin), Durban Metro (Destination) ecbrcwd056(332GEE21004R10045359)From Singlemen's Quarters taxi rank, Njoli Rd, Kwazakhele into Ntshekisa Str into Ferguson Rd into old Grahamstown rd onto N2 via Nanaga via Grahamstown via Peddie via King William's Town via Komga via Butterworth (drop off) via Idutywa (drop off), via Umtata Main rank, York rd (drop off & pick up) via Qumbu (drop off) via Mount Frere via Mount Ayliff via Kokstad via Hardin via Port Shepstone via Empangeni to Beria Str taxi rank, Durban (pick up & drop off) and return via the same route.
- 7.1.1.6. Seyisi Square (Nelson Mandela Rural) (Origin), Griffin Street Taxi Rank (Port Elizabeth) (Destination) ecbrcwd023(3209UP320AG900045300)From Seyisi Square taxi rank, Kwazakhele along Seyisi Str into Maqanda Str into Moduka Str into Ntshekisa Str into Commercial Rd into Govan Mbeki Ave to Griffin Str taxi rank and return via Holland Str into Govan Mbeki Ave onto Settlers Freeway into Burman Road into Old Grahamstown Rd into Ferguson Rd into Ave A into Tshangana Str into Maqanda Str into Seyisi Square taxi rank.
- 7.1.1.7. Njoli Square (Nelson Mandela Rural) (Origin), Griffin Street Taxi Rank (Port Elizabeth) (Destination) ecbrcwd021(3209UO320AG900045298)From Njoli Square, Kwazakhele along Njoli Rd into Ntshekisa Str into Commercial Rd,
 Govan Mbeki Ave to Griffen Str Taxi Rank and return via Holland Str into Govan Mbeki
 Ave onto Settlers Freeway into Burman Road into Old Grahamstown Rd into Ferguson via Mendi Rd into Ngesi str into Ntshekisa Rd into Njoli Road to Njoli Square,Kwazakhele.
- 7.1.1.8. NU6 Motherwell (Nelson Mandela Rural) (Origin), Griffin Street Taxi Rank (Port Elizabeth) (Destination) ecbrcwd038(3209UR320AG900045315)From NU6 taxi rank, Weza Str, Motherwell into Nzunga Str onto M17 into old Grahamstown Rd through Swartkops, onto N2 freeway through to Griffen Str taxi rank and return via M17 into Nzunga Str into Weza Str into Nyara str into Kaulela Str into Tyityaba Str into Nkcembe Str to Xhama str taxi rank, N12, Motherwell.

106

- 1) AOECWDLB1080 2) G.S. Ssonko 6001305873087
- 3) PO BOX 6140, GRAHAMSTOWN, 6140 GRAHAMSTOWN UNCEDO SERVICE TAXI ASSOCIATION

4) not available New OL

- 5) 1 x 9 (Seating)
- 6) GRAHAMSTOWN UNCEDO SERVICE TAXI ASSOCIATION P O BOX 140, GRAHAMSTOWN, GRAHAMSTOWN, 6140
- Gazette Number: GGECWD235 (23 Oct 2015)

- 7.1.) Proposed List of Routes
- 7.1.1.) Minibus taxi-type service
- 7.1.1.1. Grahamstown (Origin), Queenstown (Destination) ecbrcwd426(31006E3100HT10045873)From Uncedo taxi rank, upper Raglan Rd, onto N2, onto R67, onto R63 via Fort Beaufort, Camble Str taxi rank (drop off & pick up) and turn Camble Str and onto R67 Alice Taxi rank (drop off & pick up) and return through R67 then Camble Str then onto R67 via Seymour Taxi Rank (drop off & pick up) via Whittlesea Taxi Rank (drop off & pick up) to Victoria Rd Taxi Rank, Queenstown (drop off & pick up) and return via the same route.
- 7.1.1.2. Grahamstown (Origin), Johannesburg Other (Johannesburg South) (Destination) ecbrcwd427(31006E12059J10045874)From Uncedo Taxi Rank upper Raglan Rd, then onto N2 onto R67, onto R63 via Fort Beaufort Camble Str taxi rank (drop off & pick up) turn Camble Str, onto R67 to Alice Taxi rank (drop off & pick up) and return through R67 then Camble Str, join R67 via Seymour Taxi Rank (drop off & pick up) and via Whittlesea Taxi rank (drop off & pick up) to Queenstown turn onto N6 via Aliwal North via Boxville via Smithfield via Reddersburg then via Bloemfontein via Kroonstad via Ventersburg to Johannesburg Park Station Taxi Rank (drop off & pick up) and return via the same route.
- 7.1.1.3. Grahamstown (Origin), Grahamstown (Destination) ecbrcwd422(31006E31006E00045869)1. From Extension 6, 8 and 9 Joza Township taxi ranks via Sonny Str into Vellem Str, Nompondo Str down Mandela Str into Albert Str down Raglan and Beaufort Str into Hill Str or Bathurst Str into High Str into Somerset Str up Cradock Rd to upside Army Base and back down Cradock Rd through Howick Str into Constitution and up Milner Str to Settlers Hospital and back into Bathurst Str into Baufort Str into Raglan Rd up N2 into Ncame Str into Sonny Str to Extension 6, 8 and 9 Joza Township taxi rank.

Or

From Extension 6, 8 and 9 Joza Township taxi rank via Sonny Str into Vellem,

Nompondo Str through Mandela and Albert Str into Raglan Road through Beaufort into Hill Str or Bathurst Str into High into Somerset Str via Constitution Str into Milner Str via Settlers Hospital and back up Ilchester down Taunton Rd and back down Templeton Drive into Park Rd into Caldicott into Albany Road into Fitchat Str via Mandela to Joza route and return via the same route.

- 2. From OK-Checkers taxi rank in High Str via Bathurst or Hill Str down Beaufort Str, Raglan Rd into Albert Str up Mandela Str down Ncame Str to Extension 7, 8 and 9 Joza Township taxi ranks and return via the same route.
- 3. From Shoprite Taxi rank into Market Str into York Str down Beaufort Str joining Raglan Rd through Mandela Str and Sonny via Extension 5 to Extension 7, 8 and 9 Joza Township taxi rank and return via the same route.

 Or

From Shoprite Taxi rank down Market Str into York Str down Beaufort Str – Raglan Road into Albert Str up Victoria Road to Hlalani Location pass Lombo Str into Mandela Str via Xolani Location and return into "O" Str through Mandela Str to Shoprite Taxi rank and return.

- 4. From Queen Str Sheltered Taxi rank into Link Str though Beaufort Str and up Raglan Rd through N2 National Road into Ncame Str into Sonny Str via Extension 5 to Extension 6 and return via the same route.
- 7.1.1.4. Grahamstown (Origin), Khayelitsha (Khayelitsha) (Destination) ecbrcwd423(31006E4200P910045870)From Uncedo Taxi rank, upper Raglan Rd down Raglan Rd then straight up Beaufort Str and then turn onto N2 then turn via Motherwell or down Daku Rd taxi rank, Port Elizabeth (drop off & pick up) again up Daku Rd then turn Struandale Rd then turn Ntshekisa Rd then turn Uitenhage Rd then turn right Cape Rd then onto the N2 via Humansdorp to Skosana Taxi rank, Plettenberg Bay (pick up & drop off) via Nelson Str, Knysna to Cradock Str Taxi Rank, George (drop off & pick up) to taxi rank in Bill Jeffrey Drive, Mosselbay (pick up & drop off) via Riversdale, River Sonderend, via Swellendam, Caledon, Grabouw, Somerset West then to Khayelitsha taxi rank, Cape Town (pick up & drop off) and return via the same route.
- 7.1.1.5. Grahamstown (Origin), Durban Metro (Destination) ecbrcwd424(31006E21004R10045871)From Uncedo Taxi Rank upper Raglan Rd up Raglan Rd then M2 via Peddie Taxi rank (drop off & pick up) via King William's Town Market Square taxi rank (drop off & pick up) via Komga via Butterworth, Grubb Street taxi rank (drop off & pick up) then via Idutywa then to Umtata, Eagle Str taxi rank (drop off & pick up) then to Qumba via Mount Frere, via Mount Ayliff via Kokstad, via Hardin Port Shepstone to Swintin Str taxi rank next to Walmer Hostel, Durban (drop off & pick up) and return via the same route.
- 7.1.1.6. Grahamstown (Origin), Kwazakhele (Nelson Mandela Rural) (Destination) ecbrcwd425(31006E3200DA10045872)From Uncedo taxi rank upper Raglan Rd, down Raglan Rd joining Beaufort Str via Shoprite Local Taxi rank (pick up) up George Str onto N2 via Bathurst Taxi Rank (George Str) (drop off & pick up) via Port Alfred Taxi rank (drop off & pick up)

107

and onto R72 via Kenton on Sea taxi rank (drop off & pick up) then onto R72 then turn left via Noanara onto N2, then down Daku Rd to Njoli Square taxi rank, Kwazakhele, Port Elizabeth (drop off & pick up) and return via the same route.

- 1) AOECWDLB1080 2) V Songongo 5806015733087
- 3) 57 Mpanza Street, NU7 Swartkops Valley, Port Elizabeth, 6211 PORT ELIZABETH UNCEDO SERVICE TAXI ASSOCIATION

- 4) not available New OL
- 5) 1 x 15 (Seating) 6) PORT ELIZABETH UNCEDO SERVICE TAXI ASSOCIATION Gazette Number: GGECWD235 (23 Oct 2015) P.O. Box 145, Main street, Port Elizabeth, 6001
- 7.1.) Proposed List of Routes
- 7.1.1.) Minibus taxi-type service
- 7.1.1.1. Njoli Square (Nelson Mandela Rural) (Origin), Umtata (Destination) ecbrcwd448(3209UO3100Ll10045905)From Njoli taxi rank, Kwazakhele down Daku Rd then onto the M17 into Addo Rd onto the N2 via Grahamstown, Raglan Str taxi rank (drop off & pick up) via Peddie taxi rank (drop off & pick up) via King William's Town, Market Square taxi rank (drop off & pick up) via Komga via Butterworth, Grubb Str taxi rank (drop off & pick up) then via Idutywa to Eagle Str taxi rank, Umtata (drop off & pick up) and return via the same route.
- 7.1.1.2. Port Elizabeth (Origin), Port Elizabeth (Destination) ecbrcwd428(3100NP3100NP00045875)From NU2 taxi rank, Motherwell turn into Ngonyama Rd, then into Maku Rd into Addo Rd into NU2, turn left to city off ramp M4 to Sidon Str into Darling Str into Govan Mbeki Ave, turn into Cawood Str, North End and return via the same route.
- 7.1.1.3. Port Elizabeth (Origin), Uitenhage (Destination) ecbrcwd429(3100NP3100L900045876)From Njoli Square taxi rank, Kwazakhele up Daku Rd, into Struandale Rd into Spondo Str into Uitenhage Rd via Despatch then join Algoa Rd turn into Drostdy Str into Constitution Rd taxi rank, Uitenhage and return via Kwamagxaki Ralo Str then Koyana Str into Njoli Rd to Njoli Square taxi rank.
- 7.1.1.4. Port Elizabeth (Origin), Port Elizabeth (Destination) ecbrcwd433(3100NP3100NP00045881)From Ngonyama taxi rank, Motherwell into Ngonyama Rd into Maku Rd into Addo Rd onto the N2 turn left to Kempston Rd off ramp up CJ Langenhoven Rd into Cape Rd into William Moffett Rd into Buffelsfontein Rd proceed till end of the Road at the Chinese Shop (Mount Pleasant) and return via the same route.
- 7.1.1.5. Njoli Square (Nelson Mandela Rural) (Origin), Johannesburg Other (Johannesburg South) (Destination) ecbrcwd444(3209UO12059J10045901)From Njoli taxi rank, Kwazakhele down Daku Rd then onto the M17 into Addo Rd onto the N2 Freeway, then onto the R67 via Whittlesea taxi rank (drop off & pick up) via Queenstown, turn onto the N6 via Aliwal North, via Rouxville, via Smithfield, via Reddersburg, via Bloemfontein, via Kroonstad, via Ventersburg then proceed to the Park Station taxi rank, Johannesburg (drop off & pick up) and return via Colesburg, onto the N9, via Noupoort, via Middelburg, via Cradock then onto the N10 via Cookhouse, via Paterson, onto the N2, into Addo Rd, onto M17 then into Daku Rd to Njoli taxi rank, Kwazakhele, Port Elizabeth.
- 7.1.1.6. Njoli Square (Nelson Mandela Rural) (Origin), Khayelitsha (Khayelitsha) (Destination) ecbrcwd443(3209UO4200P910045899)From Njoli taxi rank, Kwazakhele alond Daku Rd, into Struandale Rd, into Ntshekisa Rd, into Uitenhage Rd onto the N2, via Humansdorp, via Plettenberg Bay, Skosana taxi rank, (drop off & pick up) via Knysna, Nelson Str taxi rank (drop off & pick up) via George, Cradock Str taxi rank (drop off & pick up) via Mosselbay, Bill Jeffrey Dr taxi rank (drop off & pick up) via Riversdale, via Riviersonderend, via Swellendam, via Caledon, via Grabouw via Somerset West proceed to the Khayelitsha taxi rank, Cape Town (drop off & pick up) and return via the same route.
- 7.1.1.7. Port Elizabeth (Origin), Port Elizabeth (Destination) ecbrcwd434(3100NP3100NP00045883)From Ngonyama taxi rank, Motherwell into Ngonyama Rd into Maku Rd into Addo Rd onto the N2 turn left to city off ramp M4 turn left to Humewood then into University Rd proceed to UPE Entrance, Summerstrand (drop off only) and return via the same route.
- 7.1.1.8. Njoli Square (Nelson Mandela Rural) (Origin), Durban Metro (Destination) ecbrcwd441(3209UO21004R10045896)From Njoli taxi rank, Kwazakhele down Daku Rd then onto the M17 into Addo Rd onto the N2 via Grahamstown, Raglan Str taxi rank (drop off & pick up) via Peddie taxi rank (drop off & pick up) via King William's Town, Market Square taxi rank (drop off & pick up) via Komga via Butterworth, Grubb Str taxi rank (drop off & pick up) then via Idutywa, via Umtata, Eagle Str taxi rank (drop off & pick up) via Qumba, via Mount Frere, via Mount Ayliff, via Kokstad, via Hardin, via Port Shepstone, proceed to the Swintin Str taxi rank next to the Walmer Hostel, Durban (drop off & pick up) and return via the same route.
- 7.1.1.9. Port Elizabeth (Origin), Port Elizabeth (Destination) ecbrcwd435(3100NP3100NP00045884)From Ngonyama taxi rank, Motherwell into Ngonyama Rd into Maku Rd into Addo Rd onto the N2 turn left to Kempston Rd off ramp up CJ Langenhoven Rd turn left to Greenacres Shopping Complex taxi rank and return via the same Route
- 1) AOECWDLB1081 2) C. Toyi 7608235640086
- 3) 9 Clanwilliam Avenue, Bridgemead, Port Elizabeth,

07

6001 PORT ELIZABETH AND DISTRICTS TAXI ASSOCIATION

4) not available New OL

5) 1 x 15 (Seating)

6) PORT ELIZABETH AND DISTRICTS TAXI ASSOCIATION 801 CORNER HOUSE, MAIN STREET, PORT ELIZABETH, 6001 Gazette Number: GGECWD235 (23 Oct 2015)

- 7.1.) Proposed List of Routes
- 7.1.1.) Minibus taxi-type service
- 7.1.1.1. Griffin Street Taxi Rank (Port Elizabeth) (Origin), Humansdorp (Destination) ecbrcwd062(320AG931008810045366)From Griffin Str taxi rank Holland Str into Govan Mbeki Ave onto Settlers Freeway, onto N2 via R330 to Hankey Main Rd taxi rank (pick up & drop off) proceed R330 to Meerblock taxi rank, Jeffreys Bay (pick up & drop off) back onto R330 onto R102 to Humansdorp taxi rank (pick up & drop off) and return via R102 onto N2 to Griffen Str taxi rank, Port Elizabeth.
- 7.1.1.2. NU6 Motherwell (Nelson Mandela Rural) (Origin), Griffin Street Taxi Rank (Port Elizabeth) (Destination) ecbrcwd038(3209UR320AG900045315)From NU6 taxi rank, Weza Str, Motherwell into Nzunga Str onto M17 into old Grahamstown Rd through Swartkops, onto N2 freeway through to Griffen Str taxi rank and return via M17 into Nzunga Str into Weza Str into Nyara str into Kaulela Str into Tyityaba Str into Nkcembe Str to Xhama str taxi rank, N12, Motherwell.
- 7.1.1.3. Veeplaas (Nelson Mandela Rural) (Origin), Griffin Street Taxi Rank (Port Elizabeth) (Destination) ecbrcwd030(32007X320AG900045308)From Crown taxi rank, Koyana Str, Veeplaas along Koyana Str into Ntshekisa str into Commercial Rd into Govan Mbeki Ave into Griffen Str taxi rank And return via the same route or via Settlers freeway into Commercial Rd into Uitenhage Rd into Spondo Str into Soweto Square into Mbane str into Koyana Str to Crown taxi rank, Koyana Str.
- 7.1.1.4. NJOLI (Kwazakhele) (Origin), Durban Metro (Destination) ecbrcwd056(332GEE21004R10045359)From Singlemen's Quarters taxi rank, Njoli Rd, Kwazakhele into Ntshekisa Str into Ferguson Rd into old Grahamstown rd onto N2 via Nanaga via Grahamstown via Peddie via King William's Town via Komga via Butterworth (drop off) via Idutywa (drop off), via Umtata Main rank, York rd (drop off & pick up) via Qumbu (drop off) via Mount Frere via Mount Ayliff via Kokstad via Hardin via Port Shepstone via Empangeni to Beria Str taxi rank, Durban (pick up & drop off) and return via the same route.
- 7.1.1.5. MKWENKWE (KwaDwesi) (Origin), Griffin Street Taxi Rank (Port Elizabeth) (Destination) ecbrcwd046(332EVB320AG900045349)From Mkwenkwe str taxi rank, Kwadwesi along Mkwenkwe str cross Uitenhage
 rd into Ralo str into Bethelsdorp rd into Uitenhage rd into Commercial rd into Govan Mbeki Ave into Griffen str taxi rank
 and return via the same route
- 7.1.1.6. NJOLI (Kwazakhele) (Origin), Siwalala Taxi Rank (Destination) ecbrcwd057(332GEE30014I10045360)From Singlemen's Quarters taxi rank, Njoli Rd, Kwazakhele into Ntshekisa Str into Ferguson Rd into old Grahamstown rd onto N2 via Nanaga via Grahamstown via Peddie via King William's Town via Komga via Butterworth (drop off) via Idutywa (drop off), via Umtata Main rank, York rd (pick up & drop off) and return via the same route.
- 7.1.1.7. Griffin Street Taxi Rank (Port Elizabeth) (Origin), Walmer (Nelson Mandela Rural) (Destination) ecbrcwd045(320AG93200CH00045348)From Griffen Str taxi rank, Holland Str into Govan Mbeki Ave into Russell Rd via Cape Rd into Target Kloof Str into River Rd into 8th Ave into Main Road (Walmer) into 9th Ave cross Heugh Rd into Fountain Str to Fountain Str taxi rank and return via the same route, or via Heugh Rd into 6th Ave into Target Kloof, into Cape Rd, Russell Rd to Griffen Str taxi rank.
- 7.1.1.8. GOVAN MBEKI (PE-Central) (Origin), UPE (Urban) (Nelson Mandela Rural) (Destination) ecbrcwd042(332AG83209UN00045342)From Griffen str taxi rank, Holland Str into Govan Mbeki Ave onto Settlers freeway into Humewood Dr into 2nd Ave into College Campus, into 3rd Ave into Erasmus dr into Admirelity Dr into University Drive and turn at UPE Entrance and return via the same route.
- 1) AOECWDLB1081 2) Ephetia Nosiphokazi Trato 08 4611260470083
- 7 Mangcaka Street, KwaMagxaki, Port Elizabeth, 6201 PORT ELIZABETH AND DISTRICTS TAXI ASSOCIATION

4) LECWDLB9532 Transfer of OL

- 5) 1 x 15 (Seating)
- 6) PORT ELIZABETH AND DISTRICTS TAXI ASSOCIATION 801 CORNER HOUSE, MAIN STREET, PORT ELIZABETH, 6001

Gazette Number: GGECWD235 (23 Oct 2015)

- 7.1.) Proposed List of Routes
- 7.1.1.) Minibus taxi-type service
- 7.1.1.1. DURBAN (Korsten) (Origin), St. Albans Prison (Nelson Mandela Rural) (Destination) ecbrcwd048(332AQQ32001O00045351)From Durban rd taxi rank, Korsten into Kempston rd into Bird Dr into Cape Rd to

109

St. Albans Prison taxi rank and return via the same route.

- 7.1.1.2. Njoli Square (Nelson Mandela Rural) (Origin), KwaDwesi (Nelson Mandela Rural) (Destination) ecbrcwd051(3209UO32007U00045354)From Njoli Square taxi rank, Kwazakhele along Njoli Rd into Koyana Str into Ralo
 Str cross Uitenhage Rd into Mkwenkwe Str into Asrayi Str into Mhlolokotshane Str into Mkwenkwe Str taxi rank and
 return via the same route.
- 7.1.1.3. Griffin Street Taxi Rank (Port Elizabeth) (Origin), East London (Destination) ecbrcwd055(320AG931004U10045358)From Griffen Str taxi rank Holland Str into Govan Mbeki Avenue onto Settlers
 Freeway, N2 north via Colchester, via Grahamstown, via Beaufort Street taxi rank (drop off) via Peddie taxi rank (drop
 off) to Cathcart Str taxi rank, King William's Town (pick up & drop off) proceed onto N2 to Mdantsane, Qumza High Way
 taxi rank, East London (pick up & drop off) and return via the same route.
- 7.1.1.4. Veeplaas (Nelson Mandela Rural) (Origin), DURBAN (Korsten) (Destination) ecbrcwd029(32007X332AQQ00045307)From Crown taxi rank, Koyana Str, Veeplaas along Koyana Str into Spondo Str into

Uitenhage Rd into Chase Str into Keeton Str into Lindsay Rd into Standford Rd into Durban Rd taxi rank, Korsten and return via the same route.

- 7.1.1.5. Veeplaas (Nelson Mandela Rural) (Origin), Griffin Street Taxi Rank (Port Elizabeth) (Destination) ecbrcwd030(32007X320AG900045308)From Crown taxi rank, Koyana Str, Veeplaas along Koyana Str into Njoli Rd into Ntshekisa str into Commercial Rd into Govan Mbeki Ave into Griffen Str taxi rank And return via the same route or via Settlers freeway into Commercial Rd into Uitenhage Rd into Spondo Str into Soweto Square into Mbane str into Koyana Str to Crown taxi rank, Koyana Str.
- 7.1.1.6. Njoli Square (Nelson Mandela Rural) (Origin), Griffin Street Taxi Rank (Port Elizabeth) (Destination) ecbrcwd021(3209UO320AG900045298)From Njoli Square, Kwazakhele along Njoli Rd into Ntshekisa Str into Commercial Rd, Govan Mbeki Ave to Griffen Str Taxi Rank and return via Holland Str into Govan Mbeki Ave onto Settlers Freeway into Burman Road into Old Grahamstown Rd into Ferguson
- 1) AOECWDLB1081 2) Berenice Cunningham 7206040177087 3) 3 ADRIAANS STREET, BLOEMENDAL, PORT 10 ELIZABETH, 6059

via Mendi Rd into Ngesi str into Ntshekisa Rd into Njoli Road to Njoli Square, Kwazakhele.

4) not available New OL 5) 1 x 15 (Seating)

- 7.1.) Proposed List of Routes
- 7.1.1.) Charter service
- 7.1.1.1. Nelson Mandela Metropolitan area (Origin), Nelson Mandela Metropolitan area (Destination) ECBRCWDCHART001(3100P03100P000128167)FROM POINTS SITUATED WITHIN THE NELSON MANDELA METROPOLITAN AREA OF PORT ELIZABETH TO POINTS SITUATED WITHIN THE REPUBLIC OF SOUTH AFRICA AND RETURN.
- 1) AOECWDLB1081 2) AG BARNES 5312075146088 13
- 3) 196 GLENDINNING STREET, SCHAUDERVILLE, PORT ELIZABETH, 6001 NORWICH LONG DISTANCE TAXI ASSOCIATION
- 4) not available New OL 5) 1 x 15 (Seating)
- 6) NORWICH LONG DISTANCE TAXI ASSOCIATION PO BOX Gazette Number: GGECWD235 (23 Oct 2015) 22078, MAIN STREET, PORT ELIZABETH, 6001
- 7.1.) Proposed List of Routes
- 7.1.1.) Minibus taxi-type service
- 7.1.1.1. Norwich (Nelson Mandela Rural) (Origin), Middelburg EC (Destination) ecbrcwd202(3209UM3100DM10045592)From Norwich Taxi Rank into Strand Str into Victoria Quay into Manchester Str, into Govan Mbeki Ave via Uitenhage Rd to Despatch, Constitution taxi rank, Uitenhage (pick up & drop off), Glenconnor (R75), via Springbok Str, Jansenville (pick up & drop off) via taxi rank on corner of Narsing & Snowdrop Str, Graaff-Reinet (pick up & drop off) onto N9 to Middelburg Station (pick up & drop off) and return via the same route.
- 7.1.1.2. Norwich (Nelson Mandela Rural) (Origin), Aberdeen (Destination) ecbrcwd201(3209UM31000110045591)From Norwich Taxi Rank into Strand Str into Victoria Quay, into Manchester Str, into Govan Mbeki Aven into Commercial Rd into Uitenhage Rd via Constitution taxi rank, Uitenhage (pick up & drop off) via Glenconnor (R75) via Springbok Str, Jansenville (pick up & drop off) via taxi rank on corner of Narsing & Snowdrop Str, Graaff-Reinet (pick up & drop off) via the N9 to Jones Str, Aberdeen (pick up & drop off) and return via the same route.

- 7.1.1.3. Norwich (Nelson Mandela Rural) (Origin), Walmer (Nelson Mandela Rural) (Destination) ecbrcwd198(3209UM3200CH00045586)From Norwich rank along Strand Str into Baakens str into Whites str into Rink str into Cape rd into William Moffet rd into Walmer main rd into 6th ave into De Villiers str into 5th ave into Hugh rd into Walmer rd onto M9 into Strand str to Norwich taxi rank.
- 7.1.1.4. Norwich (Nelson Mandela Rural) (Origin), Greenacres (Nelson Mandela Rural) (Destination) ecbrcwd197(3209UM3209PF00045585)From Norwich rank along Strand Str into Baakens str into Whites str into Rink str into Cape rd into Hospitaal str into Buckingham str into Mount rd into Cape rd into Greyville str into Rink str to Greenacres taxi rank and return via the same route.
- 7.1.1.5. Norwich (Nelson Mandela Rural) (Origin), Cape Town CBD (City of Cape Town) (Destination) ecbrcwd200(3209UM4209SS10045590)From Norwich taxi rank into Strand Str into Victoria Quay, into Manchester Str, into Govan Mbeki Ave into Mount Rd, onto the N2 via Kareedouw (pick up & drop off) via Canvada Str bus shelters, Joubertina (pick up & drop off) via Krakeel via Louterwater (pick up & drop off) via Misgund (pick up & drop off) via Haarlem (pick up & drop off) via Avontuur (pick up & drop off) via Uniondale (R62) (pick up & drop off) via De Rust (R339) (pick up & drop off) via Dysselsdorp (N12) via Springbok Avenue Circle, Oudtshoorn (pick up & drop off) via Calitzdorp (R62) via Ladismith via Barrydale via Montagu via Ashton (N15) via Robertson via Worcester (N1) via Paarl to Belhar taxi rank on the corner of Alabama & Hanover Str, Cape Town (pick up & drop off) and return via the same route.
- 7.1.1.6. Norwich (Nelson Mandela Rural) (Origin), Cape Town CBD (City of Cape Town) (Destination) ecbrcwd199(3209UM4209SS10045588)From Norwich Taxi Rank into Strand Str into Victoria Quay, into Manchester Str, into Govan Mbeki Ave into Mount Rd onto the N2, via Humansdorp Taxi Rank (drop off & pick up) via the New Horizons taxi rank, Plettenberg Bay (drop off & pick up) via Knysna Taxi Rank in Nelson Street (drop off & pick up) via Norwich Taxi Rank, St. Marks Square, George (pick up & drop off) via Mossel Bay Taxi rank in Bill Jeffrey Dr (pick up & drop off) to Belhar taxi rank on the corner of Alabama & Hanover Str, Cape Town (pick up & drop off) and return via the same route.
- 7.1.1.7. Norwich (Nelson Mandela Rural) (Origin), UPE (Urban) (Nelson Mandela Rural) (Destination) ecbrcwd192(3209UM3209UN00045579)From Norwich rank along Strand Str into Humewood Dr right on 2nd Avenue, into College Campus into 3rd Avenue, into Erasmus Dr into Admirelity Dr into University Dr turn into rank at UPE and return via the same route.
- 7.1.1.8. Norwich (Nelson Mandela Rural) (Origin), Forest Hill (Nelson Mandela Rural) (Destination) ecbrcwd193(3209UM3200CR00045580)From Norwich rank along Strand Street into Walmer Boulevard into Mitchell Str, along Forest Hill Drive until end at bus shelters and return via the same route.
- 7.1.1.9. Norwich (Nelson Mandela Rural) (Origin), UPE (Urban) (Nelson Mandela Rural) (Destination) ecbrcwd191(3209UM3209UN00045578)From Norwich rank along Strand Str into Humewood Dr into Admirelity Dr into University dr and turn into rank at UPE and return via the same route.
- 7.1.1.1 Norwich (Nelson Mandela Rural) (Origin), Uitenhage (Destination) ecbrcwd194(3209UM3100L900045581)From Norwich rank along Strand Street into Russell Rd, into Govan Mbeki Ave, Along Commercial Rd, into Uitenhage Rd, into Dyke Rd, into Old Uitenhage Rd, into Constitution rank, Uitenhage and return via the same route.
- 7.1.1.1 Norwich (Nelson Mandela Rural) (Origin), Missionvale (Nelson Mandela Rural) (Destination) ecbrcwd196(3209UM32007W00045584)From Norwich rank along Strand Str into Russell Rd into Govan Mbeki Ave into
 Uitenhage Rd into Commercial Rd into Uitenhage Rd into Dyke Rd into Rottingdean Rd into St. Leonards Rd into Dyke
 Road into Old Bethelsdorp Rd into Old Uitenhage Rd (Missionvale) to bus shelters at Vista University and return via the
 same route.
- 7.1.1.1 Norwich (Nelson Mandela Rural) (Origin), Seaview (Seaview) (Destination) ecbrcwd195(3209UM32001J00045583)From Norwich rank along Strand Str into M9 into Walmer Boulevard into Fifth
 Ave, into Villiers Rd into Sixth Ave into Main Rd (Walmer) into 17th Ave into Harold Str (Charlo) into Walter Rd into
 Buffelsfontein Rd (Mount Pleasant) into Seaview Rd into Old Seaview Road Bus shelters and return via the same route.
- 7.1.1.1 Norwich (Nelson Mandela Rural) (Origin), East London Taxi City Rank (Destination) ecbrcwd204(3209UM30013F10045595)From Norwich Taxi Rank into Strand Str into Victoria Quay into Manchester Str, into Govan Mbeki Ave, onto N2 north via Colchester, Grahamstown, Peddie, King William's Town to East London City Taxi Rank (drop off only) and return via the same route.
- 7.1.1.1 Norwich (Nelson Mandela Rural) (Origin), Cradock (Destination) ecbrcwd203(3209UM31003H10045594)From Norwich Taxi Rank into Strand Str into Victoria Quay into Manchester Str, into Govan Mbeki Ave onto N2 via Colchester, via Paterson rank (pick up & drop off), via Cookhouse Station (pick up & drop off) via Norwich Long Distance Taxi Rank, Francis Str, Somerset East (pick up & drop off) to Beeren Str taxi rank, Cradock (pick up & drop off) and return via the same route.
- 7.1.1.1 Norwich (Nelson Mandela Rural) (Origin), East London Taxi City Rank (Destination) ecbrcwd205(3209UM30013F10045596)From Norwich Taxi Rank into Strand Str into Victoria Quay into Manchester Str, into Govan Mbeki Ave, onto N2 north via Colchester, Alexandria, Port Alfred to East London City Taxi Rank (drop off

only) and return via the same route.

1) AOECWDLB1081 2) Cheslin Ansley Du Plessis 9005235046083 21 LIMBERG ROAD, BETHELSDORP EXT 27, PORT

37 ELIZABETH, 6059
4) not available New OL 5) 1 x 15 (Seating)

6) Gazette Number: GGECWD235 (23 Oct 2015)

7.1.) Proposed List of Routes

7.1.1.) Staff service

7.1.1.1. Port Elizabeth (Origin), Port Elizabeth (Destination) - ECBRCWDSTAFF057(3100NP3100NP00212226)EMPLOYEES OF LEAR CORPORATION FROM THEIR RESIDENTIAL AREAS OF BETHELSDORP, BLOEMENDAL, JACKSONVILLE, NXOLO, KLEINSKOOL AND ZINYOKA TO LEAR COPORATION IN MARKMAN/COEGA IN PORT ELIZABETH AND RETURN VIA THE SAME ROUTE

1) AOECWDLB1081 2) AFRICA4REAL TOURS AND SAFARIS 3) 28 NEAPOLIS PIER STREET, SOUTH END, PORT

38 200306254123 ELIZABETH, 6001

4) not available New OL 5) 1 x 19 (Seating)

6) Gazette Number: GGECWD235 (23 Oct 2015)

- 7.1.) Proposed List of Routes
- 7.1.1.) Tourist service
- 7.1.1.1. Area of Operation FROM POINTS SITUATED WITHIN THE NELSON MANDELA METROPOLITAN AREA OF PORT ELIZABETH TO POINTS SITUATED WITHIN THE REPUBLIC OF SOUTH AFRICA AND RETURN. ECBRCWDTOUR001(ECECBRCWDTOUR0128654)FROM POINTS SITUATED WITHIN THE NELSON MANDELA METROPOLITAN AREA OF PORT ELIZABETH TO POINTS SITUATED WITHIN THE REPUBLIC OF SOUTH AFRICA AND RETURN.
- 7.1.2.) Charter service
- 7.1.2.1. Nelson Mandela Metropolitan area (Origin), Nelson Mandela Metropolitan area (Destination) -ECBRCWDCHART001(3100P03100P000128167)FROM POINTS SITUATED WITHIN THE NELSON MANDELA METROPOLITAN AREA OF PORT ELIZABETH TO POINTS SITUATED WITHIN THE REPUBLIC OF SOUTH AFRICA AND RETURN.
- 1) AOECWDLB1081 2) AFRICA4REAL TOURS AND SAFARIS 3) 28 NEAPOLIS PIER STREET, SOUTH END, PORT

39 200306254123 ELIZABETH, 6001 4) not available New OL 5) 1 x 4 (Seating)

6) Gazette Number: GGECWD235 (23 Oct 2015)

- 7.1.) Proposed List of Routes
- 7.1.1.) Tourist service
- 7.1.1.1. Area of Operation FROM POINTS SITUATED WITHIN THE NELSON MANDELA METROPOLITAN AREA OF PORT ELIZABETH TO POINTS SITUATED WITHIN THE REPUBLIC OF SOUTH AFRICA AND RETURN. ECBRCWDTOUR001(ECECBRCWDTOUR0128654)FROM POINTS SITUATED WITHIN THE NELSON MANDELA METROPOLITAN AREA OF PORT ELIZABETH TO POINTS SITUATED WITHIN THE REPUBLIC OF SOUTH AFRICA AND RETURN.
- 7.1.2.) Charter service
- 7.1.2.1. Nelson Mandela Metropolitan area (Origin), Nelson Mandela Metropolitan area (Destination) -ECBRCWDCHART001(3100P03100P000128167)FROM POINTS SITUATED WITHIN THE NELSON MANDELA METROPOLITAN AREA OF PORT ELIZABETH TO POINTS SITUATED WITHIN THE REPUBLIC OF SOUTH AFRICA AND RETURN.
- 1) AOECWDLB1081 2) N.L Gqirana 6407235670081 61
- 3) 3 Sinxo Street, Kwa Nobuhle, Uitenhage, 6242 Uitenhage and District Taxi Association

not available New OL

- 5) 1 x 18 (Seating)
- 6) Uitenhage and District Taxi Association PO Box 1330, Uitenhage Uitenhage 6230
- Gazette Number: GGECWD235 (23 Oct 2015)

- 7.1.) Proposed List of Routes
- 7.1.1.) Minibus taxi-type service

onomiago, onomiago, ono

- 7.1.1.1. Uitenhage (Origin), Njoli Square (Nelson Mandela Rural) (Destination) ecbrcwd379(3100L93209UO00045817)From Durban Str Taxi Rank, Uitenhage into Durban Str into Algoa Rd via Despatch, join R75 into Ralo then into Koyana then into Njoli Square taxi rank and return via Daku Rd, Struandale Rd, Koyana Str and join R75 back to Durban Str Taxi Rank, Uitenhage.
- 7.1.1.2. Uitenhage (Origin), Uitenhage (Destination) ecbrcwd380(3100L93100L900045818)From Durban Str Taxi rank into Durban Str into Gibon Str into Kamesh Rd then turn into 24th Ave into Maduna Rd into 20th Ave, Tambo Village, then join 24th Ave and return via the same route.
- 7.1.1.3. Uitenhage (Origin), Umtata (Destination) ecbrcwd383(3100L93100L110045821)From Durban Str Taxi Rank, Uitenhage into Durban Str into Drostdy Rd into Caledon Str to Riebeeck Hoogte into Daniel Pienaar Rd into Addo Rd into Coega Rd join the N2 via Beaufort str taxi rank, Grahamstown (pick up & drop off) via Peddie (pick up & drop off) via Walker str taxi rank, King William's Town (pick up & drop off) via Main str, Bisho (pick up & drop off) via Butterworth via Main str, Komga (pick up & drop off) via Main str, Idutywa (pick up & drop off) straight into Mandela Dr into the taxi rank at York Rd, Umtata (pick up & drop off)and return via the same route.
- 7.1.1.4. Uitenhage (Origin), Graaff-Reinet (Destination) ecbrcwd384(3100L931006B10045822)From Durban Str Taxi Rank, Uitenhage into Durban Str into Market Str into Caledon Str into Church Str join Graaff-Reinet Rd onto the R75 via Bricks Field str, Jansenville (pick up & drop off) to Goedhals Square, Graaff-Reinet (pick up & drop off) and return via the same route.
- 7.1.1.5. Uitenhage (Origin), Despatch (Destination) ecbrcwd381(3100L931004700045819)From Durban Str taxi rank proceed into Algoa Rd pass Goodyear and Volkswagen factories pass the bridge and turn into Botha Rd into Main Rd, Despatch proceed across the robot into Azalia Park and turn back into Main Rd, Despatch proceed until turn into Handel Str into Berg Str into Bergsig Str proceed to Daleview pass Resevoir Hills proceed and turn into Lorrie Rd pass Kayamnandi Cemetary into Thobil Busakwe Str down to 4-way stop proceed into Fort Calata Str proceed pass Nomathamsanqa School into Nonthinga Str proceed to J Moroko Str join Busakwe Str into Chief Albert Luthuli Rd into Voortrekker Str into Botha Str proceed into Durban Str to Durban str taxi rank, Uitenhage.
- 7.1.1.6. Uitenhage (Origin), Uitenhage (Destination) ecbrcwd382(3100L93100L900045820)From Durban Str taxi rank into Caledon Str proceed into Market Str into Birds Str into John Str (pick up and drop off) proceed into Cuyler Str cross bridge to join Rocklands Rd (pick up and drop off) to Rocklands turn into Wide Horizon Rd and to all farms surroundings or proceed straight to Rocklands garage (pick up & drop off), proceed via Thornhill and all surroundings farms and via Fairview (pick up and drop off) proceed to St. Albans (pick up & drop off) and return via the same route.
- 7.1.1.7. Uitenhage (Origin), Uitenhage (Destination) ecbrcwd375(3100L93100L900045813)a) From Durban Str Taxi Rank into Durban Str into Magennis Str into MelBrookes Ave cross the bridge into Matanzima Rd into Ponana Tini Rd into Zinto Str cross Pityana Str into Mondile Rd, join Ponana Tini Rd again and return via the same route.
 - b) From Durban Str Taxi Rank into Durban Str into Magennis Str into MelBrookes Ave cross the bridge into Matanzima Rd into Ponana Tini Rd into Mondile rd into Pilani Ntsiko Rd into Ngeyakhe Str into 1st Ave into Pilani Ntsiko Rd into Lawrence Vingi Rd into Ponana Tini Rd and return via the same route.
 - c) From Durban Str Taxi Rank into Durban Str into Magennis Str into MelBrookes Ave cross the bridge into Matanzima Rd into Ponana Tini Rd into Mbengo Rd into Pilani Ntsiko Rd into Lawrence Vinqi into Ponana Tini Rd and return via the same route.
 - d) From Durban Str Taxi Rank into Durban Str into Magennis Str into MelBrooks Ave cross the bridge into Matanzima Rd into Ponana Tini Rd into Mondile str into Makapa Str into Dlala Str into Ponana Tini Rd and return via the same route

From Makapa Str into Nyanda Str into Nxarane Str cross Pityana Str into Ponana Tini Rd and return to Durban Str Taxi Rank.

- 7.1.1.8. Uitenhage (Origin), Uitenhage (Destination) ecbrcwd376(3100L93100L900045814)a) From Durban Str Taxi Rank into Durban Str into Magennis Rd into MelBrooks Rd into Matanzima Rd into Kama Str into Ngangelizwe into Ndlambe into Potao Str into Tshiwo Str into Phalo Str into Hlungulu into Hintsa into Phalo Str into Matanzima Rd into Nkulu Str into Siwasa Str into Siwani into Tyhulu Str into Reju Str joining Bucwa Str into Kwinana Str into Lindani Cresc then into Mabandla Square and return via the same route.
 - b) From Durban Str Taxi Rank into Durban Str into Magennis Rd into Melbrooks Rd into Matanzima Rd into Mabandla Rd into Bantom Str cross Bucwa Str then cross Nkohli Str then cross Zolile Nogcazi Str down into Bantom to the end of Tyok's ville, then into Helen Joseph into Philemon Kona into Fundam into Bucwa into Kwinana into Lindani Cresc into Mabandla Square and return via the same route.
- 7.1.1.9. Uitenhage (Origin), Kirkwood (Destination) ecbrcwd377(3100L931009Q10045815)From Durban Str Taxi Rank,

Uitenhage into lower Drostdy join Caledon into Church Str then Graaff-Reinet Rd, turn onto R75 to Moses Mabida taxi rank, Kirkwood (pick up & drop off) and return via the same route. Or alternatively via Addo taxi rank.

Uitenhage (Origin), Port Elizabeth (Destination) - ecbrcwd378(3100L93100NP00045816)From Durban Str Taxi Rank, Uitenhage into Durban Str into Algoa Rd via Despatch join R75 then into Uitenhage Road via Kwamagxaki and Kwadwesi then into Govan Mbeki ave into Holland Str into Strand Str Taxi Rank, Port Elizabeth and return via the same route.

5) 1 x 15 (Seating)

- 1) AOECWDLB1081 2) D. Saki 7105125484089
- 3) 2281 SLOVO STREET, NOMATHAMSANQA, ADDO, 6105 PORT ELIZABETH UNCEDO SERVICE TAXI **ASSOCIATION**

4) not available New OI

7.1.1.1

- 6) PORT ELIZABETH UNCEDO SERVICE TAXI ASSOCIATION Gazette Number: GGECWD235 (23 Oct 2015) P.O. Box 145, Main street, Port Elizabeth, 6001
- 7.1.) Proposed List of Routes
- 7.1.1.) Minibus taxi-type service
- 7.1.1.1. Njoli Square (Nelson Mandela Rural) (Origin), Umtata (Destination) ecbrcwd448(3209UO3100Ll10045905)From Njoli taxi rank, Kwazakhele down Daku Rd then onto the M17 into Addo Rd onto the N2 via Grahamstown, Raglan Str taxi rank (drop off & pick up) via Peddie taxi rank (drop off & pick up) via King William's Town, Market Square taxi rank (drop off & pick up) via Komga via Butterworth, Grubb Str taxi rank (drop off & pick up) then via Idutywa to Eagle Str taxi rank, Umtata (drop off & pick up) and return via the same route.
- 7.1.1.2. Njoli Square (Nelson Mandela Rural) (Origin), East London (Destination) ecbrcwd445(3209UO31004U10045902)From Njoli taxi rank, Kwazakhele down Daku Rd then onto the M17 into Addo Rd onto the N2 via Ncanaha onto the R72 via Alexandria taxi rank (drop off & pick up) via Kenton-on-sea taxi rank (drop off & pick up) via Port Alfred taxi rank (drop off & pick up) proceed to North Str taxi rank, East London (drop off & pick up) and return via the same route.
- 7.1.1.3. Port Elizabeth (Origin), Port Elizabeth (Destination) ecbrcwd435(3100NP3100NP00045884)From Ngonyama taxi rank, Motherwell into Ngonyama Rd into Maku Rd into Addo Rd onto the N2 turn left to Kempston Rd off ramp up CJ Langenhoven Rd turn left to Greenacres Shopping Complex taxi rank and return via the same Route
- 7.1.1.4. Port Elizabeth (Origin), Port Elizabeth (Destination) ecbrcwd433(3100NP3100NP00045881)From Ngonyama taxi rank, Motherwell into Ngonyama Rd into Maku Rd into Addo Rd onto the N2 turn left to Kempston Rd off ramp up CJ Langenhoven Rd into Cape Rd into William Moffett Rd into Buffelsfontein Rd proceed till end of the Road at the Chinese Shop (Mount Pleasant) and return via the same route.
- 7.1.1.5. Port Elizabeth (Origin), Port Elizabeth (Destination) ecbrcwd434(3100NP3100NP00045883)From Ngonyama taxi rank, Motherwell into Ngonyama Rd into Maku Rd into Addo Rd onto the N2 turn left to city off ramp M4 turn left to Humewood then into University Rd proceed to UPE Entrance, Summerstrand (drop off only) and return via the same route.
- 7.1.1.6. Njoli Square (Nelson Mandela Rural) (Origin), Khayelitsha (Khayelitsha) (Destination) ecbrcwd443(3209UO4200P910045899)From Njoli taxi rank, Kwazakhele alond Daku Rd, into Struandale Rd, into Ntshekisa Rd, into Uitenhage Rd onto the N2, via Humansdorp, via Plettenberg Bay, Skosana taxi rank, (drop off & pick up) via Knysna, Nelson Str taxi rank (drop off & pick up) via George, Cradock Str taxi rank (drop off & pick up) via Mosselbay, Bill Jeffrey Dr taxi rank (drop off & pick up) via Riversdale, via Riviersonderend, via Swellendam, via Caledon, via Grabouw via Somerset West proceed to the Khayelitsha taxi rank, Cape Town (drop off & pick up) and return via the same route.
- 7.1.1.7. Njoli Square (Nelson Mandela Rural) (Origin), Johannesburg Other (Johannesburg South) (Destination) ecbrcwd444(3209UO12059J10045901)From Nioli taxi rank. Kwazakhele down Daku Rd then onto the M17 into Addo Rd onto the N2 Freeway, then onto the R67 via Whittlesea taxi rank (drop off & pick up) via Queenstown, turn onto the N6 via Aliwal North, via Rouxville, via Smithfield, via Reddersburg, via Bloemfontein, via Kroonstad, via Ventersburg then proceed to the Park Station taxi rank, Johannesburg (drop off & pick up) and return via Colesburg, onto the N9, via Noupoort, via Middelburg, via Cradock then onto the N10 via Cookhouse, via Paterson, onto the N2, into Addo Rd, onto M17 then into Daku Rd to Njoli taxi rank, Kwazakhele, Port Elizabeth.
- 7.1.1.8. Port Elizabeth (Origin), Uitenhage (Destination) ecbrcwd429(3100NP3100L900045876)From Njoli Square taxi rank, Kwazakhele up Daku Rd, into Struandale Rd into Spondo Str into Uitenhage Rd via Despatch then join Algoa Rd turn into Drostdy Str into Constitution Rd taxi rank, Uitenhage and return via Kwamagxaki Ralo Str then Koyana Str into Njoli Rd to Njoli Square taxi rank.
- 7.1.1.9. Port Elizabeth (Origin), Port Elizabeth (Destination) ecbrcwd428(3100NP3100NP00045875)From NU2 taxi rank. Motherwell turn into Ngonyama Rd, then into Maku Rd into Addo Rd into NU2, turn left to city off ramp M4 to Sidon Str into Darling Str into Govan Mbeki Ave, turn into Cawood Str, North End and return via the same route.

- 1) AOECWDLB1081 2) NE Soka 4004060370085
- 3) 65 Masoka Street, Zwide, Port Elizabeth, 6201 PORT ELIZABETH UNCEDO SERVICE TAXI ASSOCIATION

4) not available New OL

- 5) 1 x 15 (Seating)
- 6) PORT ELIZABETH UNCEDO SERVICE TAXI ASSOCIATION Gazette Number: GGECWD235 (23 Oct 2015) P.O. Box 145, Main street, Port Elizabeth, 6001
- 7.1.) Proposed List of Routes
- 7.1.1.) Minibus taxi-type service
- 7.1.1.1. Port Elizabeth (Origin), Port Elizabeth (Destination) ecbrcwd428(3100NP3100NP00045875)From NU2 taxi rank, Motherwell turn into Ngonyama Rd, then into Maku Rd into Addo Rd into NU2, turn left to city off ramp M4 to Sidon Str into Darling Str into Govan Mbeki Ave, turn into Cawood Str, North End and return via the same route.
- 7.1.1.2. Port Elizabeth (Origin), Uitenhage (Destination) ecbrcwd429(3100NP3100L900045876)From Njoli Square taxi rank, Kwazakhele up Daku Rd, into Struandale Rd into Spondo Str into Uitenhage Rd via Despatch then join Algoa Rd turn into Drostdy Str into Constitution Rd taxi rank, Uitenhage and return via Kwamagxaki Ralo Str then Koyana Str into Njoli Rd to Njoli Square taxi rank.
- 7.1.1.3. Port Elizabeth (Origin), Port Elizabeth (Destination) ecbrcwd433(3100NP3100NP00045881)From Ngonyama taxi rank, Motherwell into Ngonyama Rd into Maku Rd into Addo Rd onto the N2 turn left to Kempston Rd off ramp up CJ Langenhoven Rd into Cape Rd into William Moffett Rd into Buffelsfontein Rd proceed till end of the Road at the Chinese Shop (Mount Pleasant) and return via the same route.
- 7.1.1.4. Njoli Square (Nelson Mandela Rural) (Origin), Johannesburg Other (Johannesburg South) (Destination) ecbrcwd444(3209UO12059J10045901)From Njoli taxi rank, Kwazakhele down Daku Rd then onto the M17 into Addo Rd onto the N2 Freeway, then onto the R67 via Whittlesea taxi rank (drop off & pick up) via Queenstown, turn onto the N6 via Aliwal North, via Rouxville, via Smithfield, via Reddersburg, via Bloemfontein, via Kroonstad, via Ventersburg then proceed to the Park Station taxi rank, Johannesburg (drop off & pick up) and return via Colesburg, onto the N9, via Noupoort, via Middelburg, via Cradock then onto the N10 via Cookhouse, via Paterson, onto the N2, into Addo Rd, onto M17 then into Daku Rd to Njoli taxi rank, Kwazakhele, Port Elizabeth.
- 7.1.1.5. Njoli Square (Nelson Mandela Rural) (Origin), Khayelitsha (Khayelitsha) (Destination) ecbrcwd443(3209UO4200P910045899)From Njoli taxi rank, Kwazakhele alond Daku Rd, into Struandale Rd, into Ntshekisa Rd, into Uitenhage Rd onto the N2, via Humansdorp, via Plettenberg Bay, Skosana taxi rank, (drop off & pick up) via Knysna, Nelson Str taxi rank (drop off & pick up) via George, Cradock Str taxi rank (drop off & pick up) via Mosselbay, Bill Jeffrey Dr taxi rank (drop off & pick up) via Riversdale, via Riviersonderend, via Swellendam, via Caledon, via Grabouw via Somerset West proceed to the Khayelitsha taxi rank, Cape Town (drop off & pick up) and return via the same route.
- 7.1.1.6. Port Elizabeth (Origin), Port Elizabeth (Destination) ecbrcwd434(3100NP3100NP00045883)From Ngonyama taxi rank, Motherwell into Ngonyama Rd into Maku Rd into Addo Rd onto the N2 turn left to city off ramp M4 turn left to Humewood then into University Rd proceed to UPE Entrance, Summerstrand (drop off only) and return via the same route.
- 7.1.1.7. Port Elizabeth (Origin), Port Elizabeth (Destination) ecbrcwd435(3100NP3100NP00045884)From Ngonyama taxi rank, Motherwell into Ngonyama Rd into Maku Rd into Addo Rd onto the N2 turn left to Kempston Rd off ramp up CJ Langenhoven Rd turn left to Greenacres Shopping Complex taxi rank and return via the same Route
- 7.1.1.8. Njoli Square (Nelson Mandela Rural) (Origin), East London (Destination) ecbrcwd445(3209UO31004U10045902)From Njoli taxi rank, Kwazakhele down Daku Rd then onto the M17 into Addo Rd onto the N2 via Ncanaha onto the R72 via Alexandria taxi rank (drop off & pick up) via Kenton-on-sea taxi rank (drop off & pick up) via Port Alfred taxi rank (drop off & pick up) proceed to North Str taxi rank, East London (drop off & pick up) and return via the same route.
- 7.1.1.9. Njoli Square (Nelson Mandela Rural) (Origin), Umtata (Destination) ecbrcwd448(3209UO3100LI10045905)From Njoli taxi rank, Kwazakhele down Daku Rd then onto the M17 into Addo Rd onto the N2 via Grahamstown, Raglan Str taxi rank (drop off & pick up) via Peddie taxi rank (drop off & pick up) via King William's Town, Market Square taxi rank (drop off & pick up) via Komga via Butterworth, Grubb Str taxi rank (drop off & pick up) then via Idutywa to Eagle Str taxi rank, Umtata (drop off & pick up) and return via the same route.
- 1) AOECWDLB1081 2) Zalisile Raymond Someketa 7511055321086 80

New OL

- 6) PORT ELIZABETH AND DISTRICTS TAXI ASSOCIATION 801 CORNER HOUSE, MAIN STREET, PORT ELIZABETH,
- 7.1.) Proposed List of Routes

4) not available

7.1.1.) Minibus taxi-type service

- 3) 62 NKAPUKA STREET, NEW BRIGHTON, PORT ELIZABETH. 6200 PORT ELIZABETH AND DISTRICTS TAXI ASSOCIATION
- 5) 1 x 15 (Seating)

Gazette Number: GGECWD235 (23 Oct 2015)

- 7.1.1.1. Griffin Street Taxi Rank (Port Elizabeth) (Origin), Humansdorp (Destination) ecbrcwd062(320AG931008810045366)From Griffin Str taxi rank Holland Str into Govan Mbeki Ave onto Settlers Freeway, onto N2 via R330 to Hankey Main Rd taxi rank (pick up & drop off) proceed R330 to Meerblock taxi rank, Jeffreys Bay (pick up & drop off) back onto R330 onto R102 to Humansdorp taxi rank (pick up & drop off) and return via R102 onto N2 to Griffen Str taxi rank, Port Elizabeth.
- 7.1.1.2. Njoli Square (Nelson Mandela Rural) (Origin), Griffin Street Taxi Rank (Port Elizabeth) (Destination) ecbrcwd021(3209UO320AG900045298)From Njoli Square, Kwazakhele along Njoli Rd into Ntshekisa Str into Commercial Rd, Govan Mbeki Ave to Griffen Str Taxi Rank and return via Holland Str into Govan Mbeki

Govan Mbeki Ave to Griffen Str Taxi Rank and return via Holland Str into Govan Mbeki Ave onto Settlers Freeway into Burman Road into Old Grahamstown Rd into Ferguson via Mendi Rd into Ngesi str into Ntshekisa Rd into Njoli Road to Njoli Square, Kwazakhele.

- 7.1.1.3. Seyisi Square (Nelson Mandela Rural) (Origin), Griffin Street Taxi Rank (Port Elizabeth) (Destination) ecbrcwd023(3209UP320AG900045300)From Seyisi Square taxi rank, Kwazakhele along Seyisi Str into Maqanda Str into
 Moduka Str into Ntshekisa Str into Commercial Rd into Govan Mbeki Ave to Griffin Str taxi rank and return via Holland Str
 into Govan Mbeki Ave onto Settlers Freeway into Burman Road into Old Grahamstown Rd into Ferguson Rd into Ave A
 into Tshangana Str into Maqanda Str into Seyisi Square taxi rank.
- 7.1.1.4. NU6 Motherwell (Nelson Mandela Rural) (Origin), Griffin Street Taxi Rank (Port Elizabeth) (Destination) ecbrcwd038(3209UR320AG900045315)From NU6 taxi rank, Weza Str, Motherwell into Nzunga Str onto M17 into old Grahamstown Rd through Swartkops, onto N2 freeway through to Griffen Str taxi rank and return via M17 into Nzunga Str into Weza Str into Nyara str into Kaulela Str into Tyityaba Str into Nkcembe Str to Xhama str taxi rank, N12, Motherwell.
- 7.1.1.5. NJOLI (Kwazakhele) (Origin), Durban Metro (Destination) ecbrcwd056(332GEE21004R10045359)From Singlemen's Quarters taxi rank, Njoli Rd, Kwazakhele into Ntshekisa Str into Ferguson Rd into old Grahamstown rd onto N2 via Nanaga via Grahamstown via Peddie via King William's Town via Komga via Butterworth (drop off) via Idutywa (drop off), via Umtata Main rank, York rd (drop off & pick up) via Qumbu (drop off) via Mount Frere via Mount Ayliff via Kokstad via Hardin via Port Shepstone via Empangeni to Beria Str taxi rank, Durban (pick up & drop off) and return via the same route.
- 7.1.1.6. NJOLI (Kwazakhele) (Origin), Engcobo (Destination) ecbrcwd058(332GEE31005D10045362)From Singlemen's Quarters taxi rank, Njoli rd, Kwazakhele into Ntshekisa Str into Ferguson Rd into old Grahamstown Rdn into Baxter Rd into Burman Rd onto N2 via Nanaga via Grahamstown, via Fort Beaufort via Seymour via Whittlesea via Queenstown via Cofimvaba to Engcobo High str taxi rank (pick up & drop off) and return via the same route.
- 7.1.1.7. MKWENKWE (KwaDwesi) (Origin), Griffin Street Taxi Rank (Port Elizabeth) (Destination) ecbrcwd046(332EVB320AG900045349)From Mkwenkwe str taxi rank, Kwadwesi along Mkwenkwe str cross Uitenhage rd into Ralo str into Bethelsdorp rd into Uitenhage rd into Commercial rd into Govan Mbeki Ave into Griffen str taxi rank and return via the same route.
- 7.1.1.8. GOVAN MBEKI (PE-Central) (Origin), UPE (Urban) (Nelson Mandela Rural) (Destination) ecbrcwd042(332AG83209UN00045342)From Griffen str taxi rank, Holland Str into Govan Mbeki Ave onto Settlers freeway into Humewood Dr into 2nd Ave into College Campus, into 3rd Ave into Erasmus dr into Admirelity Dr into University Drive and turn at UPE Entrance and return via the same route.
- 1) AOECWDLB1081 2) Zalisile Raymond Someketa 81 7511055321086
- 3) 62 NKAPUKA STREET, NEW BRIGHTON, PORT ELIZABETH, 6200 PORT ELIZABETH AND DISTRICTS TAXI ASSOCIATION

4) not available New OL

- 5) 1 x 15 (Seating)
 ON Gazette Number: GGECWD235 (23 Oct 2015)
- 6) PORT ELIZABETH AND DISTRICTS TAXI ASSOCIATION 801 CORNER HOUSE, MAIN STREET, PORT ELIZABETH, 6001
- 7.1.) Proposed List of Routes
- 7.1.1.) Minibus taxi-type service
- 7.1.1.1. GOVAN MBEKI (PE-Central) (Origin), UPE (Urban) (Nelson Mandela Rural) (Destination) ecbrcwd042(332AG83209UN00045342)From Griffen str taxi rank, Holland Str into Govan Mbeki Ave onto Settlers freeway into Humewood Dr into 2nd Ave into College Campus, into 3rd Ave into Erasmus dr into Admirelity Dr into University Drive and turn at UPE Entrance and return via the same route.
- 7.1.1.2. MKWENKWE (KwaDwesi) (Origin), Griffin Street Taxi Rank (Port Elizabeth) (Destination) ecbrcwd046(332EVB320AG900045349)From Mkwenkwe str taxi rank, Kwadwesi along Mkwenkwe str cross Uitenhage rd into Ralo str into Bethelsdorp rd into Uitenhage rd into Commercial rd into Govan Mbeki Ave into Griffen str taxi rank and return via the same route.

- 7.1.1.3. NJOLI (Kwazakhele) (Origin), Engcobo (Destination) ecbrcwd058(332GEE31005D10045362)From Singlemen's Quarters taxi rank, Njoli rd, Kwazakhele into Ntshekisa Str into Ferguson Rd into old Grahamstown Rdn into Baxter Rd into Burman Rd onto N2 via Nanaga via Grahamstown, via Fort Beaufort via Seymour via Whittlesea via Queenstown via Cofimvaba to Engcobo High str taxi rank (pick up & drop off) and return via the same route.
- 7.1.1.4. NJOLI (Kwazakhele) (Origin), Durban Metro (Destination) ecbrcwd056(332GEE21004R10045359)From Singlemen's Quarters taxi rank, Njoli Rd, Kwazakhele into Ntshekisa Str into Ferguson Rd into old Grahamstown rd onto N2 via Nanaga via Grahamstown via Peddie via King William's Town via Komga via Butterworth (drop off) via Idutywa (drop off), via Umtata Main rank, York rd (drop off & pick up) via Qumbu (drop off) via Mount Frere via Mount Ayliff via Kokstad via Hardin via Port Shepstone via Empangeni to Beria Str taxi rank, Durban (pick up & drop off) and return via the same route
- 7.1.1.5. NU6 Motherwell (Nelson Mandela Rural) (Origin), Griffin Street Taxi Rank (Port Elizabeth) (Destination) ecbrcwd038(3209UR320AG900045315)From NU6 taxi rank, Weza Str, Motherwell into Nzunga Str onto M17 into old Grahamstown Rd through Swartkops, onto N2 freeway through to Griffen Str taxi rank and return via M17 into Nzunga Str into Weza Str into Nyara str into Kaulela Str into Tyityaba Str into Nkcembe Str to Xhama str taxi rank, N12, Motherwell.
- 7.1.1.6. Seyisi Square (Nelson Mandela Rural) (Origin), Griffin Street Taxi Rank (Port Elizabeth) (Destination) ecbrcwd023(3209UP320AG900045300)From Seyisi Square taxi rank, Kwazakhele along Seyisi Str into Maqanda Str into
 Moduka Str into Ntshekisa Str into Commercial Rd into Govan Mbeki Ave to Griffin Str taxi rank and return via Holland Str
 into Govan Mbeki Ave onto Settlers Freeway into Burman Road into Old Grahamstown Rd into Ferguson Rd into Ave A
 into Tshangana Str into Maqanda Str into Seyisi Square taxi rank.
- 7.1.1.7. Njoli Square (Nelson Mandela Rural) (Origin), Griffin Street Taxi Rank (Port Elizabeth) (Destination) ecbrcwd021(3209UO320AG900045298)From Njoli Square, Kwazakhele along Njoli Rd into Ntshekisa Str into Commercial Rd,
 Govan Mbeki Ave to Griffen Str Taxi Rank and return via Holland Str into Govan Mbeki
 Ave onto Settlers Freeway into Burman Road into Old Grahamstown Rd into Ferguson via Mendi Rd into Ngesi str into Ntshekisa Rd into Njoli Road to Njoli Square,Kwazakhele.
- 7.1.1.8. Griffin Street Taxi Rank (Port Elizabeth) (Origin), Humansdorp (Destination) ecbrcwd062(320AG931008810045366)From Griffin Str taxi rank Holland Str into Govan Mbeki Ave onto Settlers
 Freeway, onto N2 via R330 to Hankey Main Rd taxi rank (pick up & drop off) proceed R330 to Meerblock taxi rank,
 Jeffreys Bay (pick up & drop off) back onto R330 onto R102 to Humansdorp taxi rank (pick up & drop off) and return via
 R102 onto N2 to Griffen Str taxi rank, Port Elizabeth.
- 1) AOECWDLB1081 2) F.S Matoti 5011035750084 89
- 3) 1 GRIFFITH STREET, LEVYVALE, UITENHAGE, 6229 UITENHAGE UNCEDO SERVICE TAXI ASSOCIATION
- 4) LECWDLB52021 Amendment of Route
- 5) 1 x 15 (Seating)
- 6) UITENHAGE UNCEDO SERVICE TAXI ASSOCIATION PO BOX 1384, UITENHAGE, UITENHAGE, 6230
- Gazette Number: GGECWD235 (23 Oct 2015)

- 7.1.) Proposed List of Routes
- 7.1.1.) Minibus taxi-type service
- 7.1.1.1. Uitenhage (Origin), Queenstown (Destination) ecbrcwd466(3100L93100HT10045927)From Kwamboya taxi rank, Kwanobuhle, into Mabandla Rd into Matanzima Rd, into Melbrookes Ave into Coega Rd onto N2 through Patterson, via Zuurberg, via Kommadagga, via Rippon, via Somerset-East, via Cookhouse (Shell Garage)(pick up & drop off) proceed to Uncedo Taxi Rank, Bedford (pick up & drop off), to Uncedo Taxi Rank, Queen Str, Adelaide (pick up & drop off) onto Uncedo Taxi Rank, Campbell Str, Fort Beaufort (pick up & drop off), via Balfour, via Seymour, to Whittle Sea Taxi Rank, (pick up & drop off) to Uncedo Taxi Rank, Somerset Str, Queenstown (drop off) and return via the same route.
- 7.1.1.2. Uitenhage (Origin), Johannesburg Other (Johannesburg South) (Destination) ecbrcwd467(3100L912059J10045928)ROUTE 1

From Constitution Rd taxi rank, Uitenhage via Paterson via Cookhouse via Bedford via Adelaide via Fort Beaufort proceed to Seymour to Whittlesea proceed to Queenstown and proceed to Aliwal North to Bloemfontein, proceed with N1 to Kokstad and to Park Station, Johannesburg (drop off) and return via the same route.

ROUTE 2

From Constitution Rd taxi rank, Uitenhage via Jansenville via Graaff-Reinet via Middelburg via Noupoort via Colesburg via Springfontein via Bloemfontein to Kroonstad and to Park Station, Johannesburg (drop off) and return via the same route

7.1.1.3. Uitenhage (Origin), Uitenhage (Via Point 1), Uitenhage (Destination) - ecbrcwd457(3100L93100L900045915)From Constitution Str taxi rank, into Drostdy Str into Durban Str into Magennis Str into Melbrookes Str into Matanzima Rd into Jabavu Str into Mabandla Rd into Hopa Str into Bucwa Str into Philmon Kona Str into Zolile Nogcazi into Douz Str into Triza Str back to Zolile Nogcazi Str into Philmon Kona Str into Fundam Str into Bucwa Str into Bantom Str into Mabandla Rd into Matanzima Rd, Melbrookes Ave, into Magennis Str, Durban Str, Drostdy Str back to Constitution Str taxi rank.

- 7.1.1.4. Uitenhage (Origin), Uitenhage (Destination) ecbrcwd458(3100L93100L900045916)From Constitution Str taxi rank, into Drostdy Str across Durban Str into Magennis Str into Melbrookes Str into Matanzima Rd, into Ponana Tini Rd, into Pityana Str into Dlala Str into Mtyingizane Str into Kinikini Str into Mondile Str into Philani Ntsika Str into Ngeyakhe Str into 1st Ave into 2nd Ave, into Ngeyakhe Str into Philani Ntsika Str, right into Lawrence Vinqi Str and return via the same route.
- 7.1.1.5. Uitenhage (Origin), Uitenhage (Destination) ecbrcwd459(3100L93100L900045917)From Constitution Str taxi rank, into Drostdy Str into Durban Rd, into Magennis Str into Melbrookes Str into Matanzima Rd, into Ponana Tini Rd, into Tize Str into Ponana Tini Rd, into Lawrence Vinqi Str into Cushe Str into Matomela Str into Tenth Ave stop at Ntili Str and return into Tenth Ave into Lawrence Vinqi Str into Ponana Tini Rd, and return to Constitution Str taxi rank via Matanzima Rd, Melbrookes Str, Magennis Str, Durban Str and Drostdy Str.
- 7.1.1.6. Uitenhage (Origin), Korsten (Nelson Mandela Rural) (Destination) ecbrcwd462(3100L93200CY00045921)ROUTE 1 From Constitution Str taxi rank, Uitenhage into upper Drostdy Str, into Caledon Str, proceed to Union Rd and join Old Uitenhage Rd, into Algoa Rd into Commercial Rd into upper Kempston Rd into Stanford Rd into Berg Str Square taxi rank, Korsten (pick up & drop off)and return past Livingstone Hospital, right into Chase Str into Algoa Rd and into old Uitenhage Rd to Constitution Str taxi rank, Uitenhage.

ROUTE 2

From Constitution Str taxi rank, Uitenhage into upper Drostdy Str into Caledon Str proceed to Union Rd and join old Uitenhage Rd into Algoa Rd into Chase Rd, into Keeton Str, into Lindsay Rd, into Stanford Rd, into Jackson Str, into Durban Rd, down Cottrell Str into Stanford Rd and turn into Berg Str Square taxi rank, Korsten (pick up & drop off) and return via Kempston Rd into Commercial Rd onto Uitenhage Rd, into Despatch Main Rd into Durban Rd into Drostdy and proceed to Constitution Str taxi rank, Uitenhage.

ROUTE 3

From Constitution Str taxi rank, Uitenhage into Ralo Str (Kwamagxaki) into Koyana Str turn left at Njoli Square and proceed with upper Daku Rd into Struandale Rd proceed into Spondo Str, into Algoa Rd down Chase Str into Stanford Rd proceed and turn into Newell Str into Durban Rd down Cottrell Str into Stanford Rd to Berg Str Square taxi rank, Korsten (pick up & drop off) and return via the same route.

7.1.1.7. Uitenhage (Origin), Motherwell (Nelson Mandela Rural) (Destination) - ecbrcwd463(3100L93200JS00045922)ROUTE 1 From Constitution Taxi Rank, Uitenhage into Constitution Rd, into Chase Str, into Caledon Str, into Van der Stel Str, into Daniel Pienaar, into Amanzi Estate, back to Coega Rd, into Addo Rd, into Maku Rd, into Ngonyama Rd, straight to Edolweni taxi rank, Motherwell (pick up & drop off) and return via the same route.

ROUTE 2

From Constitution Taxi Rank, Uitenhage into Constitution Rd, into Upper Drostdy, into Caledon Str, down Union to R333, into R20, into Coega Rd, into Addo Rd, into Maku Rd, into Ngonyama Rd, straight to Edolweni taxi rank, Motherwell (pick up & drop off) and return via the same route.

7.1.1.8. Uitenhage (Origin), Addo (Sunday's River Valley Rural) (Destination) - ecbrcwd464(3100L932006B10045923)ROUTE 1 From Constitution Str Taxi Rank, Uitenhage into Constitution Rd, into Chase Str into Caldedon Str, into Van Der Stel Str, into Daniel Pienaar, into Amanzi Estate, back to Coega Rd, into Addo Rd, into Maku Rd, into Ngonyama Rd, into Nomathamsanga Rd to Addo Taxi Rank, Addo (pick up & drop off) and return via the same route.

ROUTE 2

From Constitution Str Taxi Rank, Uitenhage into Constitution Rd, into Upper Drostdy, into Caledon Str down Union to R333 into R20, into Coega Rd, into Addo Rd into Maku Rd, into Ngonyama Rd into Nomathamsanqa Rd, to Addo Taxi Rank, Addo (pick up & drop off) and return via the same route.

- 7.1.1.9. Uitenhage (Origin), Mdantsane (East London) (Destination) ecbrcwd465(3100L93204lW10045925)From Kwamboya taxi rank, Kwanobuhle, into Mabandla Rd into Matanzima Rd, into Melbrookes Ave into Coega Rd onto N2 to Makanas Kop Taxi rank, Raglan Rd, Grahamstown (pick up & drop off), via Peddie to Cathcart Str taxi rank, King William's Town (drop off), via Berlin, Fort Jackson to Uncedo Highway Taxi Rank, Mdantsane, East London (pick up & drop off) and return via the same route.
- 7.1.1.1 Uitenhage (Origin), Durban Metro (Destination) ecbrcwd468(3100L921004R10045929)From Constitution Rd taxi rank, Uitenhage via Grahamstown via Peddie via King William's Town via Komga to Butterworth via Umtata go pass Qumbu pass Mount Ayliff via Kokstad via Port Shepstone and to Walmer Hostel, Durban (drop off) and return via the same route.
- 7.1.1.1 Uitenhage (Origin), Khayelitsha (Khayelitsha) (Destination) ecbrcwd469(3100L94200P910045930)From Kwamboya taxi rank, Kwanobuhle into Mabandla Rd into Matanzima Rd into Melbrookes Ave into Magennis Str into Durban Str into Cuyler Str onto Old Cape Rd via Rocklands via JeffreysBay via Hankey via Boskor past Humansdorp (N2) via Plettenberg Bay via Knysna (N2) via Thembalethu taxi rank, George (pick up & drop off) via Mossel Bay via Riversdale via Heidelberg (N2) via Swellendam via Riviersonderend via Caledon via Grabouw (N2) via Somerset West via Strand to Site "C" taxi rank, Khayelitsha, Cape Town (drop off & pick up) and return via the same route.
- 7.1.1.1 Uitenhage (Origin), Graaff-Reinet (Destination) ecbrcwd470(3100L931006B10045931)From Constitution Str taxi rank,

Uitenhage into Drostdy Str, into Constitution Str into Market Str into Caledon Str, into Church Str onto Graaff-Reinet Rd, right onto R75 via Kleinpoort, Wolwefontein, Jansenville onto Graaff-Reinet Uncedo taxi rank at Goedals Square (drop off & pick up) and return via the same route.

- 7.1.1.1 Uitenhage (Origin), Steytlerville (Destination) ecbrcwd471(3100L93100K510045933)From Constitution Str taxi rank, Uitenhage into Drostdy Str into Constitution Str into Market Str, into Caledon Str, into Church Str onto Graaff-Reinet Rd, onto R75 via Kleinpoort via Wolwefontein onto R329 via Baroe into Mandela Rd Taxi Rank, Piet Retief Str Steytlerville (drop off & pick up) and return via the same route.
- 7.1.1.1 Uitenhage (Origin), Klipplaat (Destination) ecbrcwd472(3100L931009U10045934)From Constitution Str taxi rank, Uitenhage into Drostdy Str into Constitution Str into Market Str into Caledon Str into Church Str onto Graaff-Reinet Rd, onto R75 via Kleinpoort, Glenconnor, through Wolwefontein onto R329 to Baroe, turn onto gravel Rd to Klipplaat taxi rank (drop off & pick up) and return via the same route.
- 7.1.1.1 Uitenhage (Origin), Willowmore (Destination) ecbrcwd473(3100L93100MR10045935)From Constitution Str taxi rank, Uitenhage into Drostdy Str into Constitution Str into Market Str, into Caledon Str into Church Str onto Graaff-Reinet Rd, onto R75 via Kleinpoort, Glen Connor, Wolwefontein onto R329 to Baroe and onto Steytlerville into Mandela Rd Taxi Rank, Piet Retief Str, Steytlerville (drop off & pick up), into Dam Str tax rank, Willowmore (drop off & pick up) and return via the same route.
- 7.1.1.1 Uitenhage (Origin), Umtata (Destination) ecbrcwd474(3100L93100Ll10045937)From Kwamboya taxi rank, Kwanobuhle, down Mabandla Rd, into Matanzima Rd to Melbrookes Ave, into Coega Rd, onto N2 through Grahamstown, via Fort Brown, via Fort Beaufort, via Alice, via Middeldrift to Cathcart Str taxi rank, King William's Town, via Komga to Station Str taxi rank, Butterworth via Idutywa, Mqanduli Main Rd Taxi rank, via Engcobo, via Tsolo to York Rd taxi rank, Umtata (drop off & pick up) and return via the same route.

7.2.) Current List of Routes

- 7.2.1.) Minibus taxi-type service
- 7.2.1.1. Uitenhage (Origin), Uitenhage (Via Point 1), Uitenhage (Destination) ecbrcwd457(3100L93100L900045915)From Constitution Str taxi rank, into Drostdy Str into Durban Str into Magennis Str into Melbrookes Str into Matanzima Rd into Jabavu Str into Mabandla Rd into Hopa Str into Bucwa Str into Philmon Kona Str into Zolile Nogcazi into Douz Str into Triza Str back to Zolile Nogcazi Str into Philmon Kona Str into Fundam Str into Bucwa Str into Bantom Str into Mabandla Rd into Matanzima Rd, Melbrookes Ave, into Magennis Str, Durban Str, Drostdy Str back to Constitution Str taxi rank.
- 7.2.1.2. Uitenhage (Origin), Khayelitsha (Khayelitsha) (Destination) ecbrcwd469(3100L94200P910045930)From Kwamboya taxi rank, Kwanobuhle into Mabandla Rd into Matanzima Rd into Melbrookes Ave into Magennis Str into Durban Str into Cuyler Str onto Old Cape Rd via Rocklands via JeffreysBay via Hankey via Boskor past Humansdorp (N2) via Plettenberg Bay via Knysna (N2) via Thembalethu taxi rank, George (pick up & drop off) via Mossel Bay via Riversdale via Heidelberg (N2) via Swellendam via Riviersonderend via Caledon via Grabouw (N2) via Somerset West via Strand to Site "C" taxi rank, Khayelitsha, Cape Town (drop off & pick up) and return via the same route.
- 7.2.1.3. Uitenhage (Origin), Durban Metro (Destination) ecbrcwd468(3100L921004R10045929)From Constitution Rd taxi rank, Uitenhage via Grahamstown via Peddie via King William's Town via Komga to Butterworth via Umtata go pass Qumbu pass Mount Ayliff via Kokstad via Port Shepstone and to Walmer Hostel, Durban (drop off) and return via the same route.
- 7.2.1.4. Uitenhage (Origin), Johannesburg Other (Johannesburg South) (Destination) ecbrcwd467(3100L912059J10045928)ROUTE 1
 - From Constitution Rd taxi rank, Uitenhage via Paterson via Cookhouse via Bedford via Adelaide via Fort Beaufort proceed to Seymour to Whittlesea proceed to Queenstown and proceed to Aliwal North to Bloemfontein, proceed with N1 to Kokstad and to Park Station, Johannesburg (drop off) and return via the same route.

ROUTE 2

From Constitution Rd taxi rank, Uitenhage via Jansenville via Graaff-Reinet via Middelburg via Noupoort via Colesburg via Springfontein via Bloemfontein to Kroonstad and to Park Station, Johannesburg (drop off) and return via the same route.

7.2.1.5. Uitenhage (Origin), Motherwell (Nelson Mandela Rural) (Destination) - ecbrcwd463(3100L93200JS00045922)ROUTE 1
From Constitution Taxi Rank, Uitenhage into Constitution Rd, into Chase Str, into Caledon Str, into Van der Stel Str, into
Daniel Pienaar, into Amanzi Estate, back to Coega Rd, into Addo Rd, into Maku Rd, into Ngonyama Rd, straight to
Edolweni taxi rank, Motherwell (pick up & drop off) and return via the same route.

ROUTE 2

From Constitution Taxi Rank, Uitenhage into Constitution Rd, into Upper Drostdy, into Caledon Str, down Union to R333, into R20, into Coega Rd, into Addo Rd, into Maku Rd, into Ngonyama Rd, straight to Edolweni taxi rank, Motherwell (pick up & drop off) and return via the same route.

7.2.1.6. Uitenhage (Origin), Korsten (Nelson Mandela Rural) (Destination) - ecbrcwd462(3100L93200CY00045921)ROUTE 1

From Constitution Str taxi rank, Uitenhage into upper Drostdy Str, into Caledon Str, proceed to Union Rd and join Old Uitenhage Rd, into Algoa Rd into Commercial Rd into upper Kempston Rd into Stanford Rd into Berg Str Square taxi rank, Korsten (pick up & drop off)and return past Livingstone Hospital, right into Chase Str into Algoa Rd and into old Uitenhage Rd to Constitution Str taxi rank, Uitenhage.

ROUTE 2

From Constitution Str taxi rank, Uitenhage into upper Drostdy Str into Caledon Str proceed to Union Rd and join old Uitenhage Rd into Algoa Rd into Chase Rd, into Keeton Str, into Lindsay Rd, into Stanford Rd, into Jackson Str, into Durban Rd, down Cottrell Str into Stanford Rd and turn into Berg Str Square taxi rank, Korsten (pick up & drop off) and return via Kempston Rd into Commercial Rd onto Uitenhage Rd, into Despatch Main Rd into Durban Rd into Drostdy and proceed to Constitution Str taxi rank, Uitenhage.

ROUTE 3

From Constitution Str taxi rank, Uitenhage into Ralo Str (Kwamagxaki) into Koyana Str turn left at Njoli Square and proceed with upper Daku Rd into Struandale Rd proceed into Spondo Str, into Algoa Rd down Chase Str into Stanford Rd proceed and turn into Newell Str into Durban Rd down Cottrell Str into Stanford Rd to Berg Str Square taxi rank, Korsten (pick up & drop off) and return via the same route.

- 7.2.1.7. Uitenhage (Origin), Uitenhage (Destination) ecbrcwd459(3100L93100L900045917)From Constitution Str taxi rank, into Drostdy Str into Durban Rd, into Magennis Str into Melbrookes Str into Matanzima Rd, into Ponana Tini Rd, into Tize Str into Ponana Tini Rd, into Lawrence Vinqi Str into Cushe Str into Matomela Str into Tenth Ave stop at Ntili Str and return into Tenth Ave into Lawrence Vinqi Str into Ponana Tini Rd, and return to Constitution Str taxi rank via Matanzima Rd, Melbrookes Str, Magennis Str, Durban Str and Drostdy Str.
- 7.2.1.8. Uitenhage (Origin), Uitenhage (Destination) ecbrcwd458(3100L93100L900045916)From Constitution Str taxi rank, into Drostdy Str across Durban Str into Magennis Str into Melbrookes Str into Matanzima Rd, into Ponana Tini Rd, into Pityana Str into Dlala Str into Mtyingizane Str into Kinikini Str into Mondile Str into Philani Ntsika Str into Ngeyakhe Str into 1st Ave into 2nd Ave, into Ngeyakhe Str into Philani Ntsika Str, right into Lawrence Vinqi Str and return via the same route.
- 1) AOECWDLB1082 2) S.A. MAHLAMVU 8602235828089 03
- 3) 51 NOKHWE STREET, MOTHERWELL NU13, PORT ELIZABETH, 6001 PORT ELIZABETH AND DISTRICTS TAXI ASSOCIATION
- 4) LECWDLB76839 Amendment of Route
- 5) 1 x 15 (Seating)
- 6) PORT ELIZABETH AND DISTRICTS TAXI ASSOCIATION 801 CORNER HOUSE, MAIN STREET, PORT ELIZABETH, 6001
- Gazette Number: GGECWD235 (23 Oct 2015)

- 7.1.) Proposed List of Routes
- 7.1.1.) Minibus taxi-type service
- 7.1.1.1. KwaNoxolo (Nelson Mandela Rural) (Origin), Korsten (Nelson Mandela Rural) (Destination) ecbrcwd031(3200793200CY00047119)From KwaNoxolo Township taxi rank into old Uitenhage Rd through Kleinskool, into Main Rd, Missionvale, into Main Rd, Algoa Park into Chase Str into Standford Rd into Durban Rd taxi rank, Korsten and return via the same route.
- 7.1.1.2. Griffin Street Taxi Rank (Port Elizabeth) (Origin), Humansdorp (Destination) ecbrcwd062(320AG931008810045366)From Griffin Str taxi rank Holland Str into Govan Mbeki Ave onto Settlers Freeway, onto N2 via R330 to Hankey Main Rd taxi rank (pick up & drop off) proceed R330 to Meerblock taxi rank, Jeffreys Bay (pick up & drop off) back onto R330 onto R102 to Humansdorp taxi rank (pick up & drop off) and return via R102 onto N2 to Griffen Str taxi rank, Port Elizabeth.
- 7.1.1.3. Njoli Square (Nelson Mandela Rural) (Origin), Griffin Street Taxi Rank (Port Elizabeth) (Destination) ecbrcwd021(3209UO320AG900045298)From Njoli Square, Kwazakhele along Njoli Rd into Ntshekisa Str into Commercial Rd

Govan Mbeki Ave to Griffen Str Taxi Rank and return via Holland Str into Govan Mbeki Ave onto Settlers Freeway into Burman Road into Old Grahamstown Rd into Ferguson via Mendi Rd into Ngesi str into Ntshekisa Rd into Njoli Road to Njoli Square, Kwazakhele.

- 7.1.1.4. NJOLI (Kwazakhele) (Origin), Durban Metro (Destination) ecbrcwd056(332GEE21004R10045359)From Singlemen's Quarters taxi rank, Njoli Rd, Kwazakhele into Ntshekisa Str into Ferguson Rd into old Grahamstown rd onto N2 via Nanaga via Grahamstown via Peddie via King William's Town via Komga via Butterworth (drop off) via Idutywa (drop off), via Umtata Main rank, York rd (drop off & pick up) via Qumbu (drop off) via Mount Frere via Mount Ayliff via Kokstad via Hardin via Port Shepstone via Empangeni to Beria Str taxi rank, Durban (pick up & drop off) and return via the same route.
- 7.1.1.5. NJOLI (Kwazakhele) (Origin), Engcobo (Destination) ecbrcwd058(332GEE31005D10045362)From Singlemen's Quarters taxi rank, Njoli rd, Kwazakhele into Ntshekisa Str into Ferguson Rd into old Grahamstown Rdn into Baxter Rd

into Burman Rd onto N2 via Nanaga via Grahamstown, via Fort Beaufort via Seymour via Whittlesea via Queenstown via Cofimvaba to Engcobo High str taxi rank (pick up & drop off) and return via the same route.

- 7.1.1.6. MKWENKWE (KwaDwesi) (Origin), Griffin Street Taxi Rank (Port Elizabeth) (Destination) ecbrcwd046(332EVB320AG900045349)From Mkwenkwe str taxi rank, Kwadwesi along Mkwenkwe str cross Uitenhage
 rd into Ralo str into Bethelsdorp rd into Uitenhage rd into Commercial rd into Govan Mbeki Ave into Griffen str taxi rank
 and return via the same route.
- 7.1.1.7. GOVAN MBEKI (PE-Central) (Origin), UPE (Urban) (Nelson Mandela Rural) (Destination) ecbrcwd042(332AG83209UN00045342)From Griffen str taxi rank, Holland Str into Govan Mbeki Ave onto Settlers freeway into Humewood Dr into 2nd Ave into College Campus, into 3rd Ave into Erasmus dr into Admirelity Dr into University Drive and turn at UPE Entrance and return via the same route.
- 7.1.1.8. NU6 Motherwell (Nelson Mandela Rural) (Origin), Griffin Street Taxi Rank (Port Elizabeth) (Destination) ecbrcwd038(3209UR320AG900045315)From NU6 taxi rank, Weza Str, Motherwell into Nzunga Str onto M17 into old Grahamstown Rd through Swartkops, onto N2 freeway through to Griffen Str taxi rank and return via M17 into Nzunga Str into Weza Str into Nyara str into Kaulela Str into Tyityaba Str into Nkcembe Str to Xhama str taxi rank, N12, Motherwell.
- 7.2.) Current List of Routes
- 7.2.1.) Minibus taxi-type service
- 7.2.1.1. KwaNoxolo (Nelson Mandela Rural) (Origin), Korsten (Nelson Mandela Rural) (Destination) ecbrcwd031(3200793200CY00047119)From KwaNoxolo Township taxi rank into old Uitenhage Rd through Kleinskool, into Main Rd, Missionvale, into Main Rd, Algoa Park into Chase Str into Standford Rd into Durban Rd taxi rank, Korsten and return via the same route.
- 7.2.1.2. Griffin Street Taxi Rank (Port Elizabeth) (Origin), Humansdorp (Destination) ecbrcwd062(320AG931008810045366)From Griffin Str taxi rank Holland Str into Govan Mbeki Ave onto Settlers Freeway, onto N2 via R330 to Hankey Main Rd taxi rank (pick up & drop off) proceed R330 to Meerblock taxi rank, Jeffreys Bay (pick up & drop off) back onto R330 onto R102 to Humansdorp taxi rank (pick up & drop off) and return via R102 onto N2 to Griffen Str taxi rank, Port Elizabeth.
- 7.2.1.3. NJOLI (Kwazakhele) (Origin), Engcobo (Destination) ecbrcwd058(332GEE31005D10045362)From Singlemen's Quarters taxi rank, Njoli rd, Kwazakhele into Ntshekisa Str into Ferguson Rd into old Grahamstown Rdn into Baxter Rd into Burman Rd onto N2 via Nanaga via Grahamstown, via Fort Beaufort via Seymour via Whittlesea via Queenstown via Cofimvaba to Engcobo High str taxi rank (pick up & drop off) and return via the same route.
- 7.2.1.4. MKWENKWE (KwaDwesi) (Origin), Griffin Street Taxi Rank (Port Elizabeth) (Destination) ecbrcwd046(332EVB320AG900045349)From Mkwenkwe str taxi rank, Kwadwesi along Mkwenkwe str cross Uitenhage rd into Ralo str into Bethelsdorp rd into Uitenhage rd into Commercial rd into Govan Mbeki Ave into Griffen str taxi rank and return via the same route.
- 7.2.1.5. NU6 Motherwell (Nelson Mandela Rural) (Origin), Griffin Street Taxi Rank (Port Elizabeth) (Destination) ecbrcwd038(3209UR320AG900045315)From NU6 taxi rank, Weza Str, Motherwell into Nzunga Str onto M17 into old Grahamstown Rd through Swartkops, onto N2 freeway through to Griffen Str taxi rank and return via M17 into Nzunga Str into Weza Str into Nyara str into Kaulela Str into Tyityaba Str into Nkcembe Str to Xhama str taxi rank, N12, Motherwell.
- 7.2.1.6. Njoli Square (Nelson Mandela Rural) (Origin), Griffin Street Taxi Rank (Port Elizabeth) (Destination) ecbrcwd021(3209UO320AG900045298)From Njoli Square, Kwazakhele along Njoli Rd into Ntshekisa Str into Commercial Rd, Govan Mbeki Ave to Griffen Str Taxi Rank and return via Holland Str into Govan Mbeki Ave onto Settlers Freeway into Burman Road into Old Grahamstown Rd into Ferguson via Mendi Rd into Ngesi str into Ntshekisa Rd into Njoli Road to Njoli Square,Kwazakhele.
- 7.2.1.7. GOVAN MBEKI (PE-Central) (Origin), UPE (Urban) (Nelson Mandela Rural) (Destination) ecbrcwd042(332AG83209UN00045342)From Griffen str taxi rank, Holland Str into Govan Mbeki Ave onto Settlers freeway into Humewood Dr into 2nd Ave into College Campus, into 3rd Ave into Erasmus dr into Admirelity Dr into University Drive and turn at UPE Entrance and return via the same route.
- 1) AOECWDLB1082 2) S.A. MAHLAMVU 8602235828089 05
- 4) not available New OL
- 6) PORT ELIZABETH AND DISTRICTS TAXI ASSOCIATION 801 CORNER HOUSE, MAIN STREET, PORT ELIZABETH, 6001
- 3) 51 NOKHWE STREET, MOTHERWELL NU13, PORT ELIZABETH, 6001 PORT ELIZABETH AND DISTRICTS TAXI ASSOCIATION
- 5) 1 x 15 (Seating)

Gazette Number: GGECWD235 (23 Oct 2015)

- 7.1.) Proposed List of Routes
- 7.1.1.) Minibus taxi-type service
- 7.1.1.1. Griffin Street Taxi Rank (Port Elizabeth) (Origin), Humansdorp (Destination) ecbrcwd062(320AG931008810045366)From Griffin Str taxi rank Holland Str into Govan Mbeki Ave onto Settlers Freeway, onto N2 via R330 to Hankey Main Rd taxi rank (pick up & drop off) proceed R330 to Meerblock taxi rank, Jeffreys Bay (pick up & drop off) back onto R330 onto R102 to Humansdorp taxi rank (pick up & drop off) and return via R102 onto N2 to Griffen Str taxi rank, Port Elizabeth.
- 7.1.1.2. NU6 Motherwell (Nelson Mandela Rural) (Origin), Griffin Street Taxi Rank (Port Elizabeth) (Destination) ecbrcwd038(3209UR320AG900045315)From NU6 taxi rank, Weza Str, Motherwell into Nzunga Str onto M17 into old Grahamstown Rd through Swartkops, onto N2 freeway through to Griffen Str taxi rank and return via M17 into Nzunga Str into Weza Str into Nyara str into Kaulela Str into Tyityaba Str into Nkcembe Str to Xhama str taxi rank, N12, Motherwell.
- 7.1.1.3. GOVAN MBEKI (PE-Central) (Origin), UPE (Urban) (Nelson Mandela Rural) (Destination) ecbrcwd042(332AG83209UN00045342)From Griffen str taxi rank, Holland Str into Govan Mbeki Ave onto Settlers freeway into Humewood Dr into 2nd Ave into College Campus, into 3rd Ave into Erasmus dr into Admirelity Dr into University Drive and turn at UPE Entrance and return via the same route.
- 7.1.1.4. MKWENKWE (KwaDwesi) (Origin), Griffin Street Taxi Rank (Port Elizabeth) (Destination) ecbrcwd046(332EVB320AG900045349)From Mkwenkwe str taxi rank, Kwadwesi along Mkwenkwe str cross Uitenhage rd into Ralo str into Bethelsdorp rd into Uitenhage rd into Commercial rd into Govan Mbeki Ave into Griffen str taxi rank and return via the same route.
- 7.1.1.5. NJOLI (Kwazakhele) (Origin), Engcobo (Destination) ecbrcwd058(332GEE31005D10045362)From Singlemen's Quarters taxi rank, Njoli rd, Kwazakhele into Ntshekisa Str into Ferguson Rd into old Grahamstown Rdn into Baxter Rd into Burman Rd onto N2 via Nanaga via Grahamstown, via Fort Beaufort via Seymour via Whittlesea via Queenstown via Cofimvaba to Engcobo High str taxi rank (pick up & drop off) and return via the same route.
- 7.1.1.6. NJOLI (Kwazakhele) (Origin), Durban Metro (Destination) ecbrcwd056(332GEE21004R10045359)From Singlemen's Quarters taxi rank, Njoli Rd, Kwazakhele into Ntshekisa Str into Ferguson Rd into old Grahamstown rd onto N2 via Nanaga via Grahamstown via Peddie via King William's Town via Komga via Butterworth (drop off) via Idutywa (drop off), via Umtata Main rank, York rd (drop off & pick up) via Qumbu (drop off) via Mount Frere via Mount Ayliff via Kokstad via Hardin via Port Shepstone via Empangeni to Beria Str taxi rank, Durban (pick up & drop off) and return via the same route.
- 7.1.1.7. Njoli Square (Nelson Mandela Rural) (Origin), Griffin Street Taxi Rank (Port Elizabeth) (Destination) ecbrcwd021(3209UO320AG900045298)From Njoli Square, Kwazakhele along Njoli Rd into Ntshekisa Str into Commercial Rd,
 Govan Mbeki Ave to Griffen Str Taxi Rank and return via Holland Str into Govan Mbeki
 Ave onto Settlers Freeway into Burman Road into Old Grahamstown Rd into Ferguson via Mendi Rd into Ngesi str into Ntshekisa Rd into Njoli Road to Njoli Square,Kwazakhele.
- 7.1.1.8. Seyisi Square (Nelson Mandela Rural) (Origin), Griffin Street Taxi Rank (Port Elizabeth) (Destination) ecbrcwd023(3209UP320AG900045300)From Seyisi Square taxi rank, Kwazakhele along Seyisi Str into Maqanda Str into
 Moduka Str into Ntshekisa Str into Commercial Rd into Govan Mbeki Ave to Griffin Str taxi rank and return via Holland Str
 into Govan Mbeki Ave onto Settlers Freeway into Burman Road into Old Grahamstown Rd into Ferguson Rd into Ave A
 into Tshangana Str into Maqanda Str into Seyisi Square taxi rank.
- 1) AOECWDLB1082 2) LW Kana 7409165849080
- 3) 10 Dingiswayo Street, New Brighton, Port Elizabeth, 6200 PORT ELIZABETH AND DISTRICTS TAXI ASSOCIATION

4) not available New OL

- 5) 1 x 11 (Seating)
- 6) PORT ELIZABETH AND DISTRICTS TAXI ASSOCIATION 801 CORNER HOUSE, MAIN STREET, PORT ELIZABETH, 6001

Gazette Number: GGECWD235 (23 Oct 2015)

- 7.1.) Proposed List of Routes
- 7.1.1.) Minibus taxi-type service
- 7.1.1.1. Seyisi Square (Nelson Mandela Rural) (Origin), Griffin Street Taxi Rank (Port Elizabeth) (Destination) ecbrcwd023(3209UP320AG900045300)From Seyisi Square taxi rank, Kwazakhele along Seyisi Str into Maqanda Str into Moduka Str into Ntshekisa Str into Commercial Rd into Govan Mbeki Ave to Griffin Str taxi rank and return via Holland Str into Govan Mbeki Ave onto Settlers Freeway into Burman Road into Old Grahamstown Rd into Ferguson Rd into Ave A into Tshangana Str into Maqanda Str into Seyisi Square taxi rank.
- 7.1.1.2. Njoli Square (Nelson Mandela Rural) (Origin), Griffin Street Taxi Rank (Port Elizabeth) (Destination) ecbrcwd021(3209UO320AG900045298)From Njoli Square, Kwazakhele along Njoli Rd into Ntshekisa Str into

Commercial Rd.

Govan Mbeki Ave to Griffen Str Taxi Rank and return via Holland Str into Govan Mbeki Ave onto Settlers Freeway into Burman Road into Old Grahamstown Rd into Ferguson via Mendi Rd into Ngesi str into Ntshekisa Rd into Njoli Road to Njoli Square, Kwazakhele.

- 7.1.1.3. NJOLI (Kwazakhele) (Origin), Durban Metro (Destination) ecbrcwd056(332GEE21004R10045359)From Singlemen's Quarters taxi rank, Njoli Rd, Kwazakhele into Ntshekisa Str into Ferguson Rd into old Grahamstown rd onto N2 via Nanaga via Grahamstown via Peddie via King William's Town via Komga via Butterworth (drop off) via Idutywa (drop off), via Umtata Main rank, York rd (drop off & pick up) via Qumbu (drop off) via Mount Frere via Mount Ayliff via Kokstad via Hardin via Port Shepstone via Empangeni to Beria Str taxi rank, Durban (pick up & drop off) and return via the same
- 7.1.1.4. NJOLI (Kwazakhele) (Origin), Engcobo (Destination) ecbrcwd058(332GEE31005D10045362)From Singlemen's Quarters taxi rank, Njoli rd, Kwazakhele into Ntshekisa Str into Ferguson Rd into old Grahamstown Rdn into Baxter Rd into Burman Rd onto N2 via Nanaga via Grahamstown, via Fort Beaufort via Seymour via Whittlesea via Queenstown via Cofimvaba to Engcobo High str taxi rank (pick up & drop off) and return via the same route.
- 7.1.1.5. MKWENKWE (KwaDwesi) (Origin), Griffin Street Taxi Rank (Port Elizabeth) (Destination) ecbrcwd046(332EVB320AG900045349)From Mkwenkwe str taxi rank, Kwadwesi along Mkwenkwe str cross Uitenhage rd into Ralo str into Bethelsdorp rd into Uitenhage rd into Commercial rd into Govan Mbeki Ave into Griffen str taxi rank and return via the same route.
- 7.1.1.6. GOVAN MBEKI (PE-Central) (Origin), UPE (Urban) (Nelson Mandela Rural) (Destination) ecbrcwd042(332AG83209UN00045342)From Griffen str taxi rank, Holland Str into Govan Mbeki Ave onto Settlers freeway into Humewood Dr into 2nd Ave into College Campus, into 3rd Ave into Erasmus dr into Admirelity Dr into University Drive and turn at UPE Entrance and return via the same route.
- 7.1.1.7. NU6 Motherwell (Nelson Mandela Rural) (Origin), Griffin Street Taxi Rank (Port Elizabeth) (Destination) ecbrcwd038(3209UR320AG900045315)From NU6 taxi rank, Weza Str, Motherwell into Nzunga Str onto M17 into old Grahamstown Rd through Swartkops, onto N2 freeway through to Griffen Str taxi rank and return via M17 into Nzunga Str into Weza Str into Nyara str into Kaulela Str into Tyityaba Str into Nkcembe Str to Xhama str taxi rank, N12, Motherwell.
- 7.1.1.8. Griffin Street Taxi Rank (Port Elizabeth) (Origin), Humansdorp (Destination) ecbrcwd062(320AG931008810045366)From Griffin Str taxi rank Holland Str into Govan Mbeki Ave onto Settlers Freeway, onto N2 via R330 to Hankey Main Rd taxi rank (pick up & drop off) proceed R330 to Meerblock taxi rank, Jeffreys Bay (pick up & drop off) back onto R330 onto R102 to Humansdorp taxi rank (pick up & drop off) and return via R102 onto N2 to Griffen Str taxi rank, Port Elizabeth.
- 1) AOECWDLB1082 2) LW Kana 7409165849080
- 3) 10 Dingiswayo Street, New Brighton, Port Elizabeth, 6200 PORT ELIZABETH AND DISTRICTS TAXI **ASSOCIATION**

- 4) not available New OL
- 5) 1 x 11 (Seating) 6) PORT ELIZABETH AND DISTRICTS TAXI ASSOCIATION

801 CORNER HOUSE, MAIN STREET, PORT ELIZABETH,

Gazette Number: GGECWD235 (23 Oct 2015)

- 7.1.) Proposed List of Routes
- 7.1.1.) Minibus taxi-type service
- 7.1.1.1. Griffin Street Taxi Rank (Port Elizabeth) (Origin), Humansdorp (Destination) ecbrcwd062(320AG931008810045366)From Griffin Str taxi rank Holland Str into Govan Mbeki Ave onto Settlers Freeway, onto N2 via R330 to Hankey Main Rd taxi rank (pick up & drop off) proceed R330 to Meerblock taxi rank. Jeffreys Bay (pick up & drop off) back onto R330 onto R102 to Humansdorp taxi rank (pick up & drop off) and return via R102 onto N2 to Griffen Str taxi rank, Port Elizabeth.
- 7.1.1.2. NU6 Motherwell (Nelson Mandela Rural) (Origin), Griffin Street Taxi Rank (Port Elizabeth) (Destination) ecbrcwd038(3209UR320AG900045315)From NU6 taxi rank, Weza Str, Motherwell into Nzunga Str onto M17 into old Grahamstown Rd through Swartkops, onto N2 freeway through to Griffen Str taxi rank and return via M17 into Nzunga Str into Weza Str into Nyara str into Kaulela Str into Tyityaba Str into Nkcembe Str to Xhama str taxi rank, N12, Motherwell.
- 7.1.1.3. GOVAN MBEKI (PE-Central) (Origin), UPE (Urban) (Nelson Mandela Rural) (Destination) ecbrcwd042(332AG83209UN00045342)From Griffen str taxi rank, Holland Str into Govan Mbeki Ave onto Settlers freeway into Humewood Dr into 2nd Ave into College Campus, into 3rd Ave into Erasmus dr into Admirelity Dr into University Drive and turn at UPE Entrance and return via the same route.
- 7.1.1.4. DURBAN (Korsten) (Origin), St. Albans Prison (Nelson Mandela Rural) (Destination) ecbrcwd048(332AQQ32001O00045351)From Durban rd taxi rank, Korsten into Kempston rd into Bird Dr into Cape Rd to St. Albans Prison taxi rank and return via the same route.

No. 39305

- 7.1.1.5. NJOLI (Kwazakhele) (Origin), Engcobo (Destination) ecbrcwd058(332GEE31005D10045362)From Singlemen's Quarters taxi rank, Njoli rd, Kwazakhele into Ntshekisa Str into Ferguson Rd into old Grahamstown Rdn into Baxter Rd into Burman Rd onto N2 via Nanaga via Grahamstown, via Fort Beaufort via Seymour via Whittlesea via Queenstown via Cofimvaba to Engcobo High str taxi rank (pick up & drop off) and return via the same route.
- 7.1.1.6. NJOLI (Kwazakhele) (Origin), Durban Metro (Destination) ecbrcwd056(332GEE21004R10045359)From Singlemen's Quarters taxi rank, Njoli Rd, Kwazakhele into Ntshekisa Str into Ferguson Rd into old Grahamstown rd onto N2 via Nanaga via Grahamstown via Peddie via King William's Town via Komga via Butterworth (drop off) via Idutywa (drop off), via Umtata Main rank, York rd (drop off & pick up) via Qumbu (drop off) via Mount Frere via Mount Ayliff via Kokstad via Hardin via Port Shepstone via Empangeni to Beria Str taxi rank, Durban (pick up & drop off) and return via the same route.
- 7.1.1.7. Njoli Square (Nelson Mandela Rural) (Origin), Griffin Street Taxi Rank (Port Elizabeth) (Destination) ecbrcwd021(3209UO320AG900045298)From Njoli Square, Kwazakhele along Njoli Rd into Ntshekisa Str into Commercial Rd.

Govan Mbeki Ave to Griffen Str Taxi Rank and return via Holland Str into Govan Mbeki Ave onto Settlers Freeway into Burman Road into Old Grahamstown Rd into Ferguson via Mendi Rd into Ngesi str into Ntshekisa Rd into Njoli Road to Njoli Square,Kwazakhele.

7.1.1.8. Soweto-on-Sea (Nelson Mandela Rural) (Origin), DURBAN (Korsten) (Destination) ecbrcwd026(3200D9332AQQ00045304)From Soweto taxi rank, Johnson Rd, Zwide along Johnson Road into Koyana Str into Spondo Str into Uitenhage Rd into Chase Str into Keeton Str into Lindsay Rd into Standford Rd into Durban Rd taxi rank, Korsten and return via the same route.

- 1) AOECWDLB1082 2) Klaas Peters 4405285110083 25
- 25
 4) not available New OL
- 6) Uitenhage Taxi Association 24 Stormvoel Street, Mountain View, Mountain View, 6241
- 3) 28 Dodo Street, Rosedale, UITENHAGE, 6241 Uitenhage Taxi Association
- 5) 1 x 15 (Seating)

Gazette Number: GGECWD235 (23 Oct 2015)

- 7.1.) Proposed List of Routes
- 7.1.1.) Minibus taxi-type service
- 7.1.1.1. Uitenhage (Origin), Uitenhage (Destination) ecbrcwd397(3100L93100L900045840)From Johan Cronje taxi rank into Johan Cronje Str into Rich Str into Market Str into Caledon Str into Kamesh Str into Caledon Str into Kamesh Rd into Tarpon Cresc into Tuna Dr into Lapland and return via the same route.
- 7.1.1.2. Uitenhage (Origin), Norwich (Nelson Mandela Rural) (Destination) ecbrcwd398(3100L93209UM00045841)From Johan Cronje taxi rank into Johan Cronje Str into Rich Str into Market Str into Durban Rd into Algoa Rd into Old Uitenhage Rd via Sansuzi, via Kleinskool, via Missionvale into Old Bethelsdorp Rd into Dyke Rd into St. Leonard Str into Rottingdean Str into Dyke Rd into Uitenhage Rd into Commercial Rd into Uitenhage Rd into Govan Mbeki Ave into Victoria Quay into Strand Str to Norwich taxi rank, Port Elizabeth (drop off & pick up) and return via the same route.
- 7.1.1.3. Uitenhage (Origin), Norwich (Nelson Mandela Rural) (Destination) ecbrcwd399(3100L93209UM00045842)From Johan Cronje taxi rank into Baird str into Durban rd into Old Port Elizabeth/Uitenhage rd into Nooitgedacht into Standford rd to Saltlake taxi rank (drop off & pick up), back into Standford rd into Cotrell str into Durban rd to Westa taxi rank (drop off & pick up) into Kempston rd into Fettes rd into Harrower rd into Mount rd over freeway into Strand str to Norwich taxi rank, Port Elizabeth (drop off & pick up) and return via the same route.
- 7.1.1.4. Uitenhage (Origin), Pearston (Destination) ecbrcwd400(3100L93100GO10045843)From Johan Cronje taxi rank into Baird str into Caledon str into Church Lane onto R334 onto Graaff-Reinet rd into Daniel Pienaar str then onto R102 onto N2 via Clay str taxi rank, Paterson (drop off & pick up) onto N10 via Alicedale taxi rank (drop off & pick up) via Cookhouse (drop off & pick up) proceed to Grens str taxi rank, Pearston (drop off & pick up) and return via the same route.
- 7.1.1.5. Uitenhage (Origin), Middelburg EC (Destination) ecbrcwd401(3100L93100DM10045844)From Johan Cronje taxi rank into Baird str into Caledon str into Church Lane onto R334 onto Graaff-Reinet rd into Daniel Pienaar str then onto R102 onto N2 via Clay str taxi rank, Paterson (drop off & pick up) onto N10 via Alicedale taxi rank (drop off & pick up) via Cookhouse (drop off & pick up) proceed to Beeren str taxi rank, Cradock (drop off & pick up) and return via the same route.
- 7.1.1.6. Uitenhage (Origin), Aberdeen (Aberdeen) (Destination) ecbrcwd402(3100L932005H10045845)From Johan Cronje taxi rank into Baird str into Caledon str into Church Lane onto R334 onto Graaff-Reinet rd R75 via Glenconner via Springbok str, Jansenville (drop off & pick up) via taxi rank on the corner of Narsing & Snowdrop str, Graaff-Reinet (drop off & pick up) proceed via N9 to Jones str taxi rank, Aberdeen (drop off & pick up) and return via the same route.
- 7.1.1.7. Uitenhage (Origin), Uitenhage (Destination) ecbrcwd391(3100L93100L900045830)From Johan Cronje Taxi Rank, Johan Cronje Str into Rich Str into Market Str into Caledon Str into 24th Ave into Seagull Dr into Aasvoel Str into Heron Dr into Falcon Str into Lovebird Str into Acasia Str into Kwevoel Str into Osprey Str into Lanner Str into Warbler Str into

Hadedah Str into Grasvoel Str into Kamesh Rd into Caledon Str into Bird Str into Johan Cronje taxi rank.

- 7.1.1.8. Uitenhage (Origin), Uitenhage (Destination) ecbrcwd392(3100L93100L900045831)From Johan Cronje taxi rank, Johan Cronje Str into Rich Str into Market Str into Caledon Str into Kamesh Rd into Acasia Str into Chestnut Str into Bloekom Str into Carl Vianncy Str into Van Rooyen Str into Dower Str into Gibbon Str into Durban Rd into Bird Str into Johan Cronje taxi rank.
- 7.1.1.9. Uitenhage (Origin), Uitenhage (Destination) ecbrcwd393(3100L93100L900045833)From Johan Cronje taxi rank, Johan Cronje Str into Rich Str into Constitution Rd into Still Rd into Bubbs Ave to Uitenhage Station into Still Rd into Algoa Rd to Goodyear proceed to Volkswagen in Algoa Rd and back into Durban Rd into Market Str into Rich Str and return to Johan Cronje taxi rank.
- 7.1.1.1 Uitenhage (Origin), Uitenhage (Destination) ecbrcwd394(3100L93100L900045834)From Johan Cronje taxi rank into Bird Str into Durban Rd into Cuyler Str into Fitzpatrick Str to Hella Factory and return via the same route.
- 7.1.1.1 Uitenhage (Origin), Uitenhage (Destination) ecbrcwd395(3100L93100L900045835)From Johan Cronje taxi rank into Rich Str into Market Str into Caledon Str into Kamesh Rd into Mountain Dr into Rooibok Str into Tuna Str into Barracuda Str into Lovebird Str into Pappegaai Str into Muscony Str into Patrys Str into Starling Dr into Acasia Dr into Kamesh Rd into Caledon Str into Bird Str into Johan Cronje taxi rank.
- 7.1.1.1 Uitenhage (Origin), Uitenhage (Destination) ecbrcwd396(3100L93100L900045837)From Johan Cronje taxi rank into Johan Cronje Str into Rich Str into Market Str into Caledon Str into Graaff Reinet Rd into Van der Stel Str into Daniel Pienaar Str (Daniel Pienaar School) and return via the same route.
- 7.1.1.1 Uitenhage (Origin), Oudtshoorn (Destination) ecbrcwd405(3100L94100GA10045849)From Johan Cronje taxi rank into Baird str into Durban str into Cuyler str onto R334 proceed then turn onto N2 via Humansdorp taxi rank (drop off & pick up) via Uitkyk str taxi rank, Kareedouw (drop off & pick up) via taxi rank on the corner of Canvada str and Main str, Joubertina (drop off & pick up) onto R62 via Rooi Appel str taxi rank, Louterwater (drop off & pick up) via Haarlem Busshelter (drop off & pick up) via Uniondale busshelter (drop off & pick up) via De Rust taxi rak (drop off & pick up) via Dysseldorp taxi rank (drop off & pick up) proceed to Unieplein taxi rank, Oudtshoorn (drop off & pick up) and return via the same route.
- 7.1.1.1 Uitenhage (Origin), Cape Town CBD (City of Cape Town) (Destination) ecbrcwd403(3100L94209SS10045846)From Johan Cronje taxi rank into Baird str into Durban str into Cuyler str onto R334 proceed then turn onto N2 via Humansdorp taxi rank (drop off & pick up) via New Horizon taxi rank, Plettenberg Bay (drop off & pick up) via Nelson str taxi rank, Knysna (drop off & pick up) via St. Marks Square taxi rank, George (drop off & pick up) via taxi rank in Bill Jeffrey Dr, Mossel Bay (drop off & pick up) proceed to Belville, Belhar Delft taxi rank on the corner of Alabama & Hanover rd, Cape Town (drop off & pick up) and return via the same route.
- 7.1.1.1 Uitenhage (Origin), Willowmore (Destination) ecbrcwd404(3100L93100MR10045848)From Johan Cronje taxi rank into Baird str into Caledon str into Church Lane onto R334 onto Graaff-Reinet rd R75 via Glenconner via Kleinpoort via Steytlerville taxi rank to Dam str taxi rank, Willowmore (drop off & pick up) and return via the same route.
- 1) AOECWDLB1082 2) XOLANI ARCHIBALD MDANI 28 7511015619082
- 3) 43 NTIBA STREET, NU11 MOTHERWELL, PORT ELIZABETH, 6211 UITENHAGE UNCEDO SERVICE TAXI ASSOCIATION

- 4) not available New OL
- 6) UITENHAGE UNCEDO SERVICE TAXI ASSOCIATION PO BOX 1384, UITENHAGE, UITENHAGE, 6230
- 5) 1 x 15 (Seating)
- Gazette Number: GGECWD235 (23 Oct 2015)

- 7.1.) Proposed List of Routes
- 7.1.1.) Minibus taxi-type service
- 7.1.1.1. Uitenhage (Origin), Uitenhage (Destination) ecbrcwd461(3100L93100L900045919)From Constitution Str taxi rank, turn left into Upper Drostdy Str into Constitution Str, into Chase Str, into Caledon Str, straight into Kamesh Str, into Bloekom Str, into Chestnut Str, into Acacia Str, into Pappegaai Str, into Patrys Str, into Muscovey Str, on to Lovebird Str, into Kamesh Str, over the bridge into Lapland, into Tuna Str and stop at Tuna Circle and return via the same route to Constitution Str taxi rank.
- 7.1.1.2. Uitenhage (Origin), Korsten (Nelson Mandela Rural) (Destination) ecbrcwd462(3100L93200CY00045921)ROUTE 1 From Constitution Str taxi rank, Uitenhage into upper Drostdy Str, into Caledon Str, proceed to Union Rd and join Old Uitenhage Rd, into Algoa Rd into Commercial Rd into upper Kempston Rd into Stanford Rd into Berg Str Square taxi rank, Korsten (pick up & drop off)and return past Livingstone Hospital, right into Chase Str into Algoa Rd and into old Uitenhage Rd to Constitution Str taxi rank, Uitenhage.

ROUTE 2

From Constitution Str taxi rank, Uitenhage into upper Drostdy Str into Caledon Str proceed to Union Rd and join old Uitenhage Rd into Algoa Rd into Chase Rd, into Keeton Str, into Lindsay Rd, into Stanford Rd, into Jackson Str,

into Durban Rd, down Cottrell Str into Stanford Rd and turn into Berg Str Square taxi rank, Korsten (pick up & drop off) and return via Kempston Rd into Commercial Rd onto Uitenhage Rd, into Despatch Main Rd into Durban Rd into Drostdy and proceed to Constitution Str taxi rank, Uitenhage.

ROUTE 3

From Constitution Str taxi rank, Uitenhage into Ralo Str (Kwamagxaki) into Koyana Str turn left at Njoli Square and proceed with upper Daku Rd into Struandale Rd proceed into Spondo Str, into Algoa Rd down Chase Str into Stanford Rd proceed and turn into Newell Str into Durban Rd down Cottrell Str into Stanford Rd to Berg Str Square taxi rank, Korsten (pick up & drop off) and return via the same route.

7.1.1.3. Uitenhage (Origin), Motherwell (Nelson Mandela Rural) (Destination) - ecbrcwd463(3100L93200JS00045922)ROUTE 1
From Constitution Taxi Rank, Uitenhage into Constitution Rd, into Chase Str, into Caledon Str, into Van der Stel Str, into Daniel Pienaar, into Amanzi Estate, back to Coega Rd, into Addo Rd, into Maku Rd, into Ngonyama Rd, straight to Edolweni taxi rank, Motherwell (pick up & drop off) and return via the same route.

ROUTE 2

From Constitution Taxi Rank, Uitenhage into Constitution Rd, into Upper Drostdy, into Caledon Str, down Union to R333, into R20, into Coega Rd, into Addo Rd, into Maku Rd, into Ngonyama Rd, straight to Edolweni taxi rank, Motherwell (pick up & drop off) and return via the same route.

7.1.1.4. Uitenhage (Origin), Addo (Sunday's River Valley Rural) (Destination) - ecbrcwd464(3100L932006B10045923)ROUTE 1 From Constitution Str Taxi Rank, Uitenhage into Constitution Rd, into Chase Str into Caldedon Str, into Van Der Stel Str, into Daniel Pienaar, into Amanzi Estate, back to Coega Rd, into Addo Rd, into Maku Rd, into Ngonyama Rd, into Nomathamsanqa Rd to Addo Taxi Rank, Addo (pick up & drop off) and return via the same route.

ROUTE 2

From Constitution Str Taxi Rank, Uitenhage into Constitution Rd, into Upper Drostdy, into Caledon Str down Union to R333 into R20, into Coega Rd, into Addo Rd into Maku Rd, into Ngonyama Rd into Nomathamsanqa Rd, to Addo Taxi Rank, Addo (pick up & drop off) and return via the same route.

- 7.1.1.5. Uitenhage (Origin), Mdantsane (East London) (Destination) ecbrcwd465(3100L93204IW10045925)From Kwamboya taxi rank, Kwanobuhle, into Mabandla Rd into Matanzima Rd, into Melbrookes Ave into Coega Rd onto N2 to Makanas Kop Taxi rank, Raglan Rd, Grahamstown (pick up & drop off), via Peddie to Cathcart Str taxi rank, King William's Town (drop off), via Berlin, Fort Jackson to Uncedo Highway Taxi Rank, Mdantsane, East London (pick up & drop off) and return via the same route
- 7.1.1.6. Uitenhage (Origin), Queenstown (Destination) ecbrcwd466(3100L93100HT10045927)From Kwamboya taxi rank, Kwanobuhle, into Mabandla Rd into Matanzima Rd, into Melbrookes Ave into Coega Rd onto N2 through Patterson, via Zuurberg, via Kommadagga, via Rippon, via Somerset-East, via Cookhouse (Shell Garage)(pick up & drop off) proceed to Uncedo Taxi Rank, Bedford (pick up & drop off), to Uncedo Taxi Rank, Queen Str, Adelaide (pick up & drop off) onto Uncedo Taxi Rank, Campbell Str, Fort Beaufort (pick up & drop off), via Balfour, via Seymour, to Whittle Sea Taxi Rank, (pick up & drop off) to Uncedo Taxi Rank, Somerset Str, Queenstown (drop off) and return via the same route.
- 7.1.1.7. Uitenhage (Origin), Khayelitsha (Khayelitsha) (Destination) ecbrcwd469(3100L94200P910045930)From Kwamboya taxi rank, Kwanobuhle into Mabandla Rd into Matanzima Rd into Melbrookes Ave into Magennis Str into Durban Str into Cuyler Str onto Old Cape Rd via Rocklands via JeffreysBay via Hankey via Boskor past Humansdorp (N2) via Plettenberg Bay via Knysna (N2) via Thembalethu taxi rank, George (pick up & drop off) via Mossel Bay via Riversdale via Heidelberg (N2) via Swellendam via Riviersonderend via Caledon via Grabouw (N2) via Somerset West via Strand to Site "C" taxi rank, Khayelitsha, Cape Town (drop off & pick up) and return via the same route.
- 7.1.1.8. Uitenhage (Origin), Graaff-Reinet (Destination) ecbrcwd470(3100L931006B10045931)From Constitution Str taxi rank, Uitenhage into Drostdy Str, into Constitution Str into Market Str into Caledon Str, into Church Str onto Graaff-Reinet Rd, right onto R75 via Kleinpoort, Wolwefontein, Jansenville onto Graaff-Reinet Uncedo taxi rank at Goedals Square (drop off & pick up) and return via the same route.
- 7.1.1.9. Uitenhage (Origin), Steytlerville (Destination) ecbrcwd471(3100L93100K510045933)From Constitution Str taxi rank, Uitenhage into Drostdy Str into Constitution Str into Market Str, into Caledon Str, into Church Str onto Graaff-Reinet Rd, onto R75 via Kleinpoort via Wolwefontein onto R329 via Baroe into Mandela Rd Taxi Rank, Piet Retief Str Steytlerville (drop off & pick up) and return via the same route.
- 7.1.1.1 Uitenhage (Origin), Klipplaat (Destination) ecbrcwd472(3100L931009U10045934)From Constitution Str taxi rank, Uitenhage into Drostdy Str into Constitution Str into Market Str into Caledon Str into Church Str onto Graaff-Reinet Rd, onto R75 via Kleinpoort, Glenconnor, through Wolwefontein onto R329 to Baroe, turn onto gravel Rd to Klipplaat taxi rank (drop off & pick up) and return via the same route.
- 7.1.1.1 Uitenhage (Origin), Johannesburg Other (Johannesburg South) (Destination) ecbrcwd467(3100L912059J10045928)ROUTE 1

From Constitution Rd taxi rank, Uitenhage via Paterson via Cookhouse via Bedford via Adelaide via Fort Beaufort proceed to Seymour to Whittlesea proceed to Queenstown and proceed to Aliwal North to Bloemfontein, proceed with N1 to Kokstad and to Park Station, Johannesburg (drop off) and return via the same route.

ROUTE 2

From Constitution Rd taxi rank, Uitenhage via Jansenville via Graaff-Reinet via Middelburg via Noupoort via Colesburg via Springfontein via Bloemfontein to Kroonstad and to Park Station, Johannesburg (drop off) and return via the same route.

- 7.1.1.1 Uitenhage (Origin), Durban Metro (Destination) ecbrcwd468(3100L921004R10045929)From Constitution Rd taxi rank, Uitenhage via Grahamstown via Peddie via King William's Town via Komga to Butterworth via Umtata go pass Qumbu pass Mount Ayliff via Kokstad via Port Shepstone and to Walmer Hostel, Durban (drop off) and return via the same route.
- 7.1.1.1 Uitenhage (Origin), Willowmore (Destination) ecbrcwd473(3100L93100MR10045935)From Constitution Str taxi rank, Uitenhage into Drostdy Str into Constitution Str into Market Str, into Caledon Str into Church Str onto Graaff-Reinet Rd, onto R75 via Kleinpoort, Glen Connor, Wolwefontein onto R329 to Baroe and onto Steytlerville into Mandela Rd Taxi Rank, Piet Retief Str, Steytlerville (drop off & pick up), into Dam Str tax rank, Willowmore (drop off & pick up) and return via the same route.
- 7.1.1.1 Uitenhage (Origin), Umtata (Destination) ecbrcwd474(3100L93100Ll10045937)From Kwamboya taxi rank, Kwanobuhle, down Mabandla Rd, into Matanzima Rd to Melbrookes Ave, into Coega Rd, onto N2 through Grahamstown, via Fort Brown, via Fort Beaufort, via Alice, via Middeldrift to Cathcart Str taxi rank, King William's Town, via Komga to Station Str taxi rank, Butterworth via Idutywa, Mqanduli Main Rd Taxi rank, via Engcobo, via Tsolo to York Rd taxi rank, Umtata (drop off & pick up) and return via the same route.
- 7.1.1.1 Uitenhage (Origin), Uitenhage (Via Point 1), Uitenhage (Destination) ecbrcwd457(3100L93100L900045915)From Constitution Str taxi rank, into Drostdy Str into Durban Str into Magennis Str into Melbrookes Str into Matanzima Rd into Jabavu Str into Mabandla Rd into Hopa Str into Bucwa Str into Philmon Kona Str into Zolile Nogcazi into Douz Str into Triza Str back to Zolile Nogcazi Str into Philmon Kona Str into Fundam Str into Bucwa Str into Bantom Str into Mabandla Rd into Matanzima Rd, Melbrookes Ave, into Magennis Str, Durban Str, Drostdy Str back to Constitution Str taxi rank.
- 7.1.1.1 Uitenhage (Origin), Uitenhage (Destination) ecbrcwd458(3100L93100L900045916)From Constitution Str taxi rank, into Drostdy Str across Durban Str into Magennis Str into Melbrookes Str into Matanzima Rd, into Ponana Tini Rd, into Pityana Str into Dlala Str into Mtyingizane Str into Kinikini Str into Mondile Str into Philani Ntsika Str into Ngeyakhe Str into 1st Ave into 2nd Ave, into Ngeyakhe Str into Philani Ntsika Str, right into Lawrence Vinqi Str and return via the same route.
- 7.1.1.1 Uitenhage (Origin), Uitenhage (Destination) ecbrcwd459(3100L93100L900045917)From Constitution Str taxi rank, into Drostdy Str into Durban Rd, into Magennis Str into Melbrookes Str into Matanzima Rd, into Ponana Tini Rd, into Tize Str into Ponana Tini Rd, into Lawrence Vinqi Str into Cushe Str into Matomela Str into Tenth Ave stop at Ntili Str and return into Tenth Ave into Lawrence Vinqi Str into Ponana Tini Rd, and return to Constitution Str taxi rank via Matanzima Rd, Melbrookes Str, Magennis Str, Durban Str and Drostdy Str.
- 7.1.1.1 Uitenhage (Origin), Uitenhage (Destination) ecbrcwd460(3100L93100L900045918)From Constitution Str taxi rank, into Drostdy Str into Durban Str turn into Gibbon Str turn to Dover Ave into Van Rooyen Str into Carl Vianey Str into McCarthy Str into Bloekom Str into Chestnut Str onto Acacia Str into Pappegaai Str into Patrys Str into Muscovey Str into Lovebird Str left into Kamesh Rd, into Lapland into Tuna Str into Kamesh Rd and return via the same route.
 OR

Return from Tuna Str Circle, straight into Kamesh Str, into Lanner Str turn into Acacia Str, into Tired Rd, into Malad Str into Seagull Str into Plover Str into Rosedale Dr, into Acacia Str into Kamesh Str, straight into Caledon Str, turn into Bird Str into Johan Cronje Square through Rich Str and return to Constitution Str taxi rank.

1) AOECWDLB1082 2) FAITH MAGDELINE JACOBS

DBS 3) 59 Watsonia Flats, Algoa Park, Port Elizabeth, 6001

33 6602090247088

5) 1 x 15 (Seating)

4) not available New OL

Gazette Number: GGECWD235 (23 Oct 2015)

- 7.1.) Proposed List of Routes
- 7.1.1.) Charter service
- 7.1.1.1. Nelson Mandela Metropolitan area (Origin), Nelson Mandela Metropolitan area (Destination) ECBRCWDCHART001(3100P03100P000128167)FROM POINTS SITUATED WITHIN THE NELSON MANDELA METROPOLITAN AREA OF PORT ELIZABETH TO POINTS SITUATED WITHIN THE REPUBLIC OF SOUTH AFRICA AND RETURN.
- 1) AOECWDLB1083 2) RICARDO EDWIN CAIN 620411508908(3) PO BOX 16097, GELVANDALE, PORT ELIZABETH, 04 6016 NORTHERN AREAS TAXI ASSOCIATION
- 4) not available New OL 5) 1 x 15 (Seating)
- 6) NORTHERN AREAS TAXI ASSOCIATION 64 De Grass Gazette Number: 6

Gazette Number: GGFCWD235 (23 Oct 2015)

street, Bethelsdorp ext 21, Port Elizabeth, 6051

- 7.1.) Proposed List of Routes
- 7.1.1.) Minibus taxi-type service
- 7.1.1.1. Port Elizabeth (Origin), Humansdorp (Destination) ecbrcwd312(3100NP31008810045727)From Strand Str Taxi Terminus into Govan Mbeki Ave onto the N2 Freeway into Old Cape Rd via Thornhill Railway Station (pick up & drop off), via Block Terminus, Jeffreys Bay (pick up & drop off) and then proceed to Humansdorp Taxi Rank (drop off only) and return via the same route.

٥r

return via Thornhill cross the N2 Freeway to Loerie taxi rank (drop off & pick up) and then proceed to Hankey and Patensie taxi ranks (pick up & drop off) and return via the same route.

7.1.1.2. Port Elizabeth (Origin), Port Elizabeth (Destination) - ecbrcwd309(3100NP3100NP00045724)From Kleinskool Main Rd (Café) into Rensburg Str into Soudien Rd into Rensburg Str proceed to Stanford Rd, Salt Lake taxi rank, via Windvogel terminus via Baatjies Str to Gelvan Terminus, Kobus Rd into Springbok Str into Beetlestone Rd into Stanford Rd into Ablett Str taxi rank, Korsten then into Highfield Rd into Cottrell Str into Stanford Rd into Harrower Rd into Govan Mbeki Ave into Strand Str taxi rank

or

from Harrower Rd into Fettes Rd into Theale Str then into Govan Mbeki ave into Strand Str taxi rank return via the same route

or return via Strand str into Govan Mbeki Ave into Uitenhage Rd in Kempston Rd into Standford Rd.

7.1.1.3. Port Elizabeth (Origin), Port Elizabeth (Destination) - ecbrcwd308(3100NP3100NP00045723)From Bloemendal Extensions 21, 23, 27, 28, 31, 32 into William Slammert Str into Soudien Rd into Rensburg Str proceed to Stanford Rd, Salt Lake taxi rank, via Windvogel terminus via Baatjies Str to Gelvan Terminus, Kobus Rd into Springbok Str into Beetlestone Rd into Stanford Rd into Ablett Str taxi rank, Korsten then into Highfield Rd into Cottrell Str into Stanford Rd into Harrower Rd into Govan Mbeki Ave into Strand Str taxi rank

from Harrower Rd into Fettes Rd into Theale Str then into Govan Mbeki ave into Strand Str taxi rank return via the same route

or return via Strand str into Govan Mbeki Ave into Uitenhage Rd in Kempston Rd into Standford Rd.

7.1.1.4. Port Elizabeth (Origin), Port Elizabeth (Destination) - ecbrcwd311(3100NP3100NP00045726)From Vista University, Old Uitenhage Rd into Bethelsdorp Rd, into Dyke Rd into St Leonards Dr into Rottingdean Str into Ditchling into Chase str into Ablett Str taxi rank, Korsten then into Highfield Rd into Cottrell Str into Stanford Rd into Harrower Rd into Govan Mbeki Ave into Strand Str taxi rank

from Harrower Rd into Fettes Rd into Theale Str then into Govan Mbeki ave into Strand Str taxi rank return via the same route

or return via Strand str into Govan Mbeki Ave into Uitenhage Rd in Kempston Rd into Standford Rd.

7.1.1.5. Port Elizabeth (Origin), Port Elizabeth (Destination) - ecbrcwd310(3100NP3100NP00045725)From Booysens Park Shopping Centre, Booysens Park Dr into Stanford Rd, Salt Lake taxi rank, via Windvogel terminus via Baatjies Str to Gelvan Terminus, Kobus Rd into Springbok Str into Beetlestone Rd into Stanford Rd into Ablett Str taxi rank, Korsten then into Highfield Rd into Cottrell Str into Stanford Rd into Harrower Rd into Govan Mbeki Ave into Strand Str taxi rank

from Harrower Rd into Fettes Rd into Theale Str then into Govan Mbeki ave into Strand Str taxi rank return via the same route

or return via Strand str into Govan Mbeki Ave into Uitenhage Rd in Kempston Rd into Standford Rd.

- 1) AOECWDLB1083 2) Gareth Charl Horne 7711265117080 11
- 3) 13 OLIENHOUT STREET, FRANCISVALE, SOMERSET EAST, 5850 NORWICH LONG DISTANCE TAXI ASSOCIATION

4) not available New OL

- 5) 1 x 15 (Seating)
- 6) NORWICH LONG DISTANCE TAXI ASSOCIATION PO BOX Gazette Number: GGECWD235 (23 Oct 2015) 22078, MAIN STREET, PORT ELIZABETH, 6001
- 7.1.) Proposed List of Routes
- 7.1.1.) Minibus taxi-type service
- 7.1.1.1. Somerset East (Origin), Somerset East (Destination) ecbrcwd292(3100JI3100JI00045707)From taxi rank in Francis str into Worcester str into Charles str into old Suurberg rd into Coetzee dr into Perserverance str into Grace Cresc into Gemsbok str into Flamingo str into Porcupine str into Mossie str into Inyala str into Falcon str into Bossery str into Perserverance str into Coetzee str into Hope str into Bird dr into Carnation str into Petunia dr an return via the same route.
- 7.1.1.2. Somerset East (Origin), Somerset East (Destination) ecbrcwd294(3100JI3100JI00045709)From taxi rank in Francis str into Worcester str into Henry str into Nel str into Paulet str into Kalelaway into Paulsmith into Fontein str into Mackay str

into Paulet str into Pastorie str into January str and return via the same route.

- 7.1.1.3. Somerset East (Origin), Somerset East (Destination) ecbrcwd293(3100JI3100JI00045708)From taxi rank in Francis str into Berg str into Jonas str into Kalelaway into Paulsmith into Berg str into Primrose into Protea cresc into Belgraviaway into Primrose str into Belgravia rd and return via the same route.
- 7.1.1.4. Somerset East (Origin), Somerset East (Destination) ecbrcwd296(3100JI3100JI00045711)From taxi rank in Francis str into First Ave, old location into Koffie str into Eight Ave, old location into Glen Avon into Siyanxoba str into Nompumelelo into Hlungulu str into Zebra str and return via the same route.
- 7.1.1.5. Somerset East (Origin), Somerset East (Destination) ecbrcwd295(3100JI3100JI00045710)From taxi rank in Francis str into Beaufort str into Paulet str into Bell str into Ngoli str into Havelock str into Hill str into Hospitaal str and return via the same route.
- 7.1.1.6. Somerset East (Origin), Port Elizabeth (Destination) ecbrcwd298(3100JI3100NP10045713)From taxi rank in Francis str into Worcester str onto R63 via Cookhouse station (pick up & drop off) onto N10 via Golden Valley bus shelter (pick up & drop off) via Middleton (pick up & drop off) via Alicedale taxi rank on the corner of Main rd and Ontspanning str (drop off & pick up) via Paterson bus shelters (pick up & drop off) via N2 into Colchester str into Colchester garage (pick up & drop off) onto Settlers Freeway to Norwich taxi rank, Strand str, Port Elizabeth (pick up & drop off) and return via the same route
- 7.1.1.7. Somerset East (Origin), Somerset East (Destination) ecbrcwd297(3100JI3100JI00045712)From taxi rank in Francis str into Worcester str into Charles str into Glen Avon rd into First Ave, New Brighton into Mjadu str into Takayi str into Mkuli str into Grootboom str into Queen str into Indwe str into Gugulethu str and return via the same route.
- 7.1.1.8. Somerset East (Origin), Oudtshoorn (Destination) ecbrcwd300(3100JI4100GA10045715)From taxi rank in Francis str into Worcester str onto R62 via Pearston taxi rank (drop off & pick up) onto R75 via taxi rank on corner of Narsing & Snowdrop Str, Graaff-Reinet (pick up & drop off) onto N9 via Jones str taxi rank, Aberdeen (pick up & drop off) via Dam str taxi rank, Willowmore (drop off & pick up) proceed to Oudtshoorn taxi rank (drop off & pick up) and return via the same
- 7.1.1.9. Somerset East (Origin), Cape Town CBD (City of Cape Town) (Destination) ecbrcwd299(3100JI4209SS10045714)From taxi rank in Francis str into Worcester str onto R63 via Cookhouse station (pick up & drop off) onto N10 via Golden Valley bus shelter (pick up & drop off) via Alicedale taxi rank on the corner of Main rd and Ontspanning str (drop off & pick up) via Paterson bus shelters (pick up & drop off) via N2 into Colchester str into Colchester garage (pick up & drop off) onto Settlers Freeway to Norwich taxi rank, Strand str. Port Elizabeth (pick up & drop off) proceed Elizabeth back onto the N2 via Humansdorp taxi rank (drop off & pick up) via New Horizons taxi rank, Plettenberg Bay (drop off & pick up) via Knysna taxi rank in Nelson str (drop off & pick up) via St. Marks Square taxi rank, George (drop off & pick up) via Mossel Bay taxi rank in Bill Jeffrey Dr (drop off & pick up) proceed to Belhar taxi rank on the corner of Alabama & Hanover Str, Cape Town (drop off & pick up) and return via the same route.
- 7.1.1.1 Somerset East (Origin), Middelburg EC (Destination) ecbrcwd302(3100JI3100DM10045717)From taxi rank in Francis str into Worcester str onto R63 via Cookhouse station (pick up & drop off) via Beeren str taxi rank, Cradock (drop off & pick up) to Middelburg taxi rank (drop off & pick up) and return via the same route.
- Somerset East (Origin), Cape Town CBD (City of Cape Town) (Destination) ecbrcwd301(3100JI4209SS10045716)From taxi rank in Francis str into Worcester str onto R62 via Pearston taxi rank (drop off & pick up) onto R75 via taxi rank on corner of Narsing & Snowdrop Str, Graaff-Reinet (pick up & drop off) onto N9 via Jones str taxi rank, Aberdeen (pick up & drop off) onto R61 via Beaufort West via Leeugamka via Laingsburg via Touwsrivier via De Doorns via Worcester via Paarl proceed to Belhar taxi rank on the corner of Alabama & Hanover Str, Cape Town (pick up & drop off) and return via the same route.
- Somerset East (Origin), Upington (Destination) ecbrcwd304(3100JI9100LS10045719)From taxi rank in Francis str into 7 1 1 1 Worcester str onto R63 via Cookhouse station (pick up & drop off) via Beeren Str taxi rank, Cradock (pick up & drop off) via Middelburg station (pick up & drop off) onto the N10 via De Aar station (pick up & drop off) via Britstown via Prieska to Good Hope taxi rank, Upington (pick up & drop off) and return via the same route.
- Somerset East (Origin), East London (Destination) ecbrcwd303(3100JI31004U10045718)From taxi rank in Francis str into Worcester str onto R63 via Cookhouse station (pick up & drop off) onto N10 via Bedford taxi rank (pick up & drop off) via Fort Beaufort taxi rank (pick up & drop off) via Alice taxi rank (pick up & drop off) via Forum taxi rank, Lookey Str, King William's Town (pick up & drop off) to East London city taxi rank (drop off & pick up) and return via the same route.
- 1) AOECWDLB1083 2) SULEIMAN, MOOSA GANGAT 6010105108081 12
- 4) not available New OL
- 22078. MAIN STREET. PORT ELIZABETH. 6001
- 3) 41 SCHEEPERS STREET, NELSIG, PEARSTON, 5869 NORWICH LONG DISTANCE TAXI ASSOCIATION
- 5) 1 x 15 (Seating)

6) NORWICH LONG DISTANCE TAXI ASSOCIATION PO BOX Gazette Number: GGECWD235 (23 Oct 2015)

- 7.1.) Proposed List of Routes
- 7.1.1.) Minibus taxi-type service

____, ___, ___, ___, ___, ___, ___, ___, ___, ___, ___, ___, ____, ____, ____,

- 7.1.1.1. Somerset East (Origin), Upington (Destination) ecbrcwd304(3100JI9100LS10045719)From taxi rank in Francis str into Worcester str onto R63 via Cookhouse station (pick up & drop off) via Beeren Str taxi rank, Cradock (pick up & drop off) via Middelburg station (pick up & drop off) onto the N10 via De Aar station (pick up & drop off) via Britstown via Prieska to Good Hope taxi rank, Upington (pick up & drop off) and return via the same route.
- 7.1.1.2. Somerset East (Origin), East London (Destination) ecbrcwd303(3100JI31004U10045718)From taxi rank in Francis str into Worcester str onto R63 via Cookhouse station (pick up & drop off) onto N10 via Bedford taxi rank (pick up & drop off) via Fort Beaufort taxi rank (pick up & drop off) via Alice taxi rank (pick up & drop off) via Forum taxi rank, Lookey Str, King William's Town (pick up & drop off) to East London city taxi rank (drop off & pick up) and return via the same route.
- 7.1.1.3. Somerset East (Origin), Middelburg EC (Destination) ecbrcwd302(3100JI3100DM10045717)From taxi rank in Francis str into Worcester str onto R63 via Cookhouse station (pick up & drop off) via Beeren str taxi rank, Cradock (drop off & pick up) to Middelburg taxi rank (drop off & pick up) and return via the same route.
- 7.1.1.4. Somerset East (Origin), Cape Town CBD (City of Cape Town) (Destination) ecbrcwd301(3100JI4209SS10045716)From taxi rank in Francis str into Worcester str onto R62 via Pearston taxi rank (drop off & pick up) onto R75 via taxi rank on corner of Narsing & Snowdrop Str, Graaff-Reinet (pick up & drop off) onto N9 via Jones str taxi rank, Aberdeen (pick up & drop off) onto R61 via Beaufort West via Leeugamka via Laingsburg via Touwsrivier via De Doorns via Worcester via Paarl proceed to Belhar taxi rank on the corner of Alabama & Hanover Str, Cape Town (pick up & drop off) and return via the same route.
- 7.1.1.5. Somerset East (Origin), Cape Town CBD (City of Cape Town) (Destination) ecbrcwd299(3100JI4209SS10045714)From taxi rank in Francis str into Worcester str onto R63 via Cookhouse station (pick up & drop off) onto N10 via Golden Valley bus shelter (pick up & drop off) via Alicedale taxi rank on the corner of Main rd and Ontspanning str (drop off & pick up) via Paterson bus shelters (pick up & drop off) via N2 into Colchester str into Colchester garage (pick up & drop off) onto Settlers Freeway to Norwich taxi rank, Strand str, Port Elizabeth (pick up & drop off) proceed Elizabeth back onto the N2 via Humansdorp taxi rank (drop off & pick up) via New Horizons taxi rank, Pletenberg Bay (drop off & pick up) via Knysna taxi rank in Nelson str (drop off & pick up) via St. Marks Square taxi rank, George (drop off & pick up) via Mossel Bay taxi rank in Bill Jeffrey Dr (drop off & pick up) proceed to Belhar taxi rank on the corner of Alabama & Hanover Str, Cape Town (drop off & pick up) and return via the same route.
- 7.1.1.6. Somerset East (Origin), Oudtshoorn (Destination) ecbrcwd300(3100JI4100GA10045715)From taxi rank in Francis str into Worcester str onto R62 via Pearston taxi rank (drop off & pick up) onto R75 via taxi rank on corner of Narsing & Snowdrop Str, Graaff-Reinet (pick up & drop off) onto N9 via Jones str taxi rank, Aberdeen (pick up & drop off) via Dam str taxi rank, Willowmore (drop off & pick up) proceed to Oudtshoorn taxi rank (drop off & pick up) and return via the same route.
- 7.1.1.7. Somerset East (Origin), Somerset East (Destination) ecbrcwd297(3100JI3100JI00045712)From taxi rank in Francis str into Worcester str into Charles str into Glen Avon rd into First Ave , New Brighton into Mjadu str into Takayi str into Mkuli str into Grootboom str into Queen str into Indwe str into Gugulethu str and return via the same route.
- 7.1.1.8. Somerset East (Origin), Port Elizabeth (Destination) ecbrcwd298(3100JI3100NP10045713)From taxi rank in Francis str into Worcester str onto R63 via Cookhouse station (pick up & drop off) onto N10 via Golden Valley bus shelter (pick up & drop off) via Middleton (pick up & drop off) via Alicedale taxi rank on the corner of Main rd and Ontspanning str (drop off & pick up) via Paterson bus shelters (pick up & drop off) via N2 into Colchester str into Colchester garage (pick up & drop off) onto Settlers Freeway to Norwich taxi rank, Strand str, Port Elizabeth (pick up & drop off) and return via the same route.
- 7.1.1.9. Somerset East (Origin), Somerset East (Destination) ecbrcwd295(3100JI3100JI00045710)From taxi rank in Francis str into Beaufort str into Paulet str into Bell str into Ngoli str into Havelock str into Hill str into Hospitaal str and return via the same route.
- 7.1.1.1 Somerset East (Origin), Somerset East (Destination) ecbrcwd293(3100JI3100JI00045708)From taxi rank in Francis str into Berg str into Jonas str into Kalelaway into Paulsmith into Berg str into Primrose into Protea cresc into Belgraviaway into Primrose str into Belgravia rd and return via the same route.
- 7.1.1.1 Somerset East (Origin), Somerset East (Destination) ecbrcwd296(3100JI3100JI00045711)From taxi rank in Francis str into First Ave, old location into Koffie str into Eight Ave, old location into Glen Avon into Siyanxoba str into Nompumelelo into Hlungulu str into Zebra str and return via the same route.
- 7.1.1.1 Somerset East (Origin), Somerset East (Destination) ecbrcwd294(3100JI3100JI00045709)From taxi rank in Francis str into Worcester str into Henry str into Nel str into Paulet str into Kalelaway into Paulsmith into Fontein str into Mackay str into Paulet str into Pastorie str into January str and return via the same route.
- 7.1.1.1 Somerset East (Origin), Somerset East (Destination) ecbrcwd292(3100JI3100JI00045707)From taxi rank in Francis str

into Worcester str into Charles str into old Suurberg rd into Coetzee dr into Perserverance str into Grace Cresc into Gemsbok str into Flamingo str into Porcupine str into Mossie str into Inyala str into Falcon str into Bossery str into Perserverance str into Coetzee str into Hope str into Bird dr into Carnation str into Petunia dr an return via the same

- 1) AOECWDLB1083 2) SULEIMAN, MOOSA GANGAT 6010105108081 13
- 3) 41 SCHEEPERS STREET, NELSIG, PEARSTON, 5869 NORWICH LONG DISTANCE TAXI ASSOCIATION

4) not available New OL

- 5) 1 x 14 (Seating)
- 6) NORWICH LONG DISTANCE TAXI ASSOCIATION PO BOX Gazette Number: GGECWD235 (23 Oct 2015) 22078, MAIN STREET, PORT ELIZABETH, 6001

- 7.1.) Proposed List of Routes
- 7.1.1.) Minibus taxi-type service
- 7.1.1.1. Somerset East (Origin), Somerset East (Destination) ecbrcwd293(3100JI3100JI00045708)From taxi rank in Francis str into Berg str into Jonas str into Kalelaway into Paulsmith into Berg str into Primrose into Protea cresc into Belgraviaway into Primrose str into Belgravia rd and return via the same route.
- 7.1.1.2. Somerset East (Origin), Somerset East (Destination) ecbrcwd295(3100JI3100JI00045710)From taxi rank in Francis str into Beaufort str into Paulet str into Bell str into Ngoli str into Havelock str into Hill str into Hospitaal str and return via the same route.
- 7.1.1.3. Somerset East (Origin), Somerset East (Destination) ecbrcwd292(3100JI3100JI00045707)From taxi rank in Francis str into Worcester str into Charles str into old Suurberg rd into Coetzee dr into Perserverance str into Grace Cresc into Gemsbok str into Flamingo str into Porcupine str into Mossie str into Inyala str into Falcon str into Bossery str into Perserverance str into Coetzee str into Hope str into Bird dr into Carnation str into Petunia dr an return via the same route.
- 7.1.1.4. Somerset East (Origin), Somerset East (Destination) ecbrcwd294(3100JI3100JI00045709)From taxi rank in Francis str into Worcester str into Henry str into Nel str into Paulet str into Kalelaway into Paulsmith into Fontein str into Mackay str into Paulet str into Pastorie str into January str and return via the same route.
- 7.1.1.5. Somerset East (Origin), Somerset East (Destination) ecbrcwd296(3100JI3100JI00045711)From taxi rank in Francis str into First Ave, old location into Koffie str into Eight Ave, old location into into Glen Avon into Siyanxoba str into Nompumelelo into Hlungulu str into Zebra str and return via the same route.
- 7.1.1.6. Somerset East (Origin), Somerset East (Destination) ecbrcwd297(3100JI3100JI00045712)From taxi rank in Francis str into Worcester str into Charles str into Glen Avon rd into First Ave , New Brighton into Mjadu str into Takayi str into Mkuli str into Grootboom str into Queen str into Indwe str into Gugulethu str and return via the same route.
- 7.1.1.7. Somerset East (Origin), Cape Town CBD (City of Cape Town) (Destination) ecbrcwd301(3100JI4209SS10045716)From taxi rank in Francis str into Worcester str onto R62 via Pearston taxi rank (drop off & pick up) onto R75 via taxi rank on corner of Narsing & Snowdrop Str, Graaff-Reinet (pick up & drop off) onto N9 via Jones str taxi rank, Aberdeen (pick up & drop off) onto R61 via Beaufort West via Leeugamka via Laingsburg via Touwsrivier via De Doorns via Worcester via Paarl proceed to Belhar taxi rank on the corner of Alabama & Hanover Str, Cape Town (pick up & drop off) and return via the same route.
- 7.1.1.8. Somerset East (Origin), Cape Town CBD (City of Cape Town) (Destination) ecbrcwd299(3100JI4209SS10045714)From taxi rank in Francis str into Worcester str onto R63 via Cookhouse station (pick up & drop off) onto N10 via Golden Valley bus shelter (pick up & drop off) via Alicedale taxi rank on the corner of Main rd and Ontspanning str (drop off & pick up) via Paterson bus shelters (pick up & drop off) via N2 into Colchester str into Colchester garage (pick up & drop off) onto Settlers Freeway to Norwich taxi rank, Strand str. Port Elizabeth (pick up & drop off) proceed Elizabeth back onto the N2 via Humansdorp taxi rank (drop off & pick up) via New Horizons taxi rank, Plettenberg Bay (drop off & pick up) via Knysna taxi rank in Nelson str (drop off & pick up) via St. Marks Square taxi rank, George (drop off & pick up) via Mossel Bay taxi rank in Bill Jeffrey Dr (drop off & pick up) proceed to Belhar taxi rank on the corner of Alabama & Hanover Str, Cape Town (drop off & pick up) and return via the same route.
- 7.1.1.9. Somerset East (Origin), Port Elizabeth (Destination) ecbrcwd298(3100JI3100NP10045713)From taxi rank in Francis str into Worcester str onto R63 via Cookhouse station (pick up & drop off) onto N10 via Golden Valley bus shelter (pick up & drop off) via Middleton (pick up & drop off) via Alicedale taxi rank on the corner of Main rd and Ontspanning str (drop off & pick up) via Paterson bus shelters (pick up & drop off) via N2 into Colchester str into Colchester garage (pick up & drop off) onto Settlers Freeway to Norwich taxi rank, Strand str, Port Elizabeth (pick up & drop off) and return via the same route.
- 7.1.1.1 Somerset East (Origin), Oudtshoorn (Destination) ecbrcwd300(3100JI4100GA10045715)From taxi rank in Francis str into Worcester str onto R62 via Pearston taxi rank (drop off & pick up) onto R75 via taxi rank on corner of Narsing & Snowdrop Str, Graaff-Reinet (pick up & drop off) onto N9 via Jones str taxi rank, Aberdeen (pick up & drop off) via Dam

str taxi rank. Willowmore (drop off & pick up) proceed to Oudtshoorn taxi rank (drop off & pick up) and return via the same route.

- 7.1.1.1 Somerset East (Origin), East London (Destination) ecbrcwd303(3100JI31004U10045718)From taxi rank in Francis str into Worcester str onto R63 via Cookhouse station (pick up & drop off) onto N10 via Bedford taxi rank (pick up & drop off) via Fort Beaufort taxi rank (pick up & drop off) via Alice taxi rank (pick up & drop off) via Forum taxi rank, Lookey Str, King William's Town (pick up & drop off) to East London city taxi rank (drop off & pick up) and return via the same route.
- 7.1.1.1 Somerset East (Origin), Upington (Destination) ecbrcwd304(3100JI9100LS10045719)From taxi rank in Francis str into Worcester str onto R63 via Cookhouse station (pick up & drop off) via Beeren Str taxi rank, Cradock (pick up & drop off) via Middelburg station (pick up & drop off) onto the N10 via De Aar station (pick up & drop off) via Britstown via Prieska to Good Hope taxi rank, Upington (pick up & drop off) and return via the same route.
- 7.1.1.1 Somerset East (Origin), Middelburg EC (Destination) ecbrcwd302(3100JI3100DM10045717)From taxi rank in Francis str into Worcester str onto R63 via Cookhouse station (pick up & drop off) via Beeren str taxi rank, Cradock (drop off & pick up) to Middelburg taxi rank (drop off & pick up) and return via the same route.
- 1) AOECWDLB1083 2) JA WILLIAMS 7006225209089 16
- 3) 56 Hill Street, Somerset East, 5850 NORWICH LONG DISTANCE TAXI ASSOCIATION

4) not available New OL

- 5) 1 x 15 (Seating)
- 6) NORWICH LONG DISTANCE TAXI ASSOCIATION PO BOX Gazette Number: GGECWD235 (23 Oct 2015) 22078, MAIN STREET, PORT ELIZABETH, 6001

- 7.1.) Proposed List of Routes
- 7.1.1.) Minibus taxi-type service
- 7.1.1.1. Somerset East (Origin), Middelburg EC (Destination) ecbrcwd302(3100JI3100DM10045717)From taxi rank in Francis str into Worcester str onto R63 via Cookhouse station (pick up & drop off) via Beeren str taxi rank, Cradock (drop off & pick up) to Middelburg taxi rank (drop off & pick up) and return via the same route.
- 7.1.1.2. Somerset East (Origin), East London (Destination) ecbrcwd303(3100JI31004U10045718)From taxi rank in Francis str into Worcester str onto R63 via Cookhouse station (pick up & drop off) onto N10 via Bedford taxi rank (pick up & drop off) via Fort Beaufort taxi rank (pick up & drop off) via Alice taxi rank (pick up & drop off) via Forum taxi rank, Lookey Str, King William's Town (pick up & drop off) to East London city taxi rank (drop off & pick up) and return via the same route.
- 7.1.1.3. Somerset East (Origin), Upington (Destination) ecbrcwd304(3100JI9100LS10045719)From taxi rank in Francis str into Worcester str onto R63 via Cookhouse station (pick up & drop off) via Beeren Str taxi rank, Cradock (pick up & drop off) via Middelburg station (pick up & drop off) onto the N10 via De Aar station (pick up & drop off) via Britstown via Prieska to Good Hope taxi rank, Upington (pick up & drop off) and return via the same route.
- 7.1.1.4. Somerset East (Origin), Oudtshoorn (Destination) ecbrcwd300(3100JI4100GA10045715)From taxi rank in Francis str into Worcester str onto R62 via Pearston taxi rank (drop off & pick up) onto R75 via taxi rank on corner of Narsing & Snowdrop Str, Graaff-Reinet (pick up & drop off) onto N9 via Jones str taxi rank, Aberdeen (pick up & drop off) via Dam str taxi rank, Willowmore (drop off & pick up) proceed to Oudtshoorn taxi rank (drop off & pick up) and return via the same
- 7.1.1.5. Somerset East (Origin), Cape Town CBD (City of Cape Town) (Destination) ecbrcwd301(3100JI4209SS10045716)From taxi rank in Francis str into Worcester str onto R62 via Pearston taxi rank (drop off & pick up) onto R75 via taxi rank on corner of Narsing & Snowdrop Str, Graaff-Reinet (pick up & drop off) onto N9 via Jones str taxi rank, Aberdeen (pick up & drop off) onto R61 via Beaufort West via Leeugamka via Laingsburg via Touwsrivier via De Doorns via Worcester via Paarl proceed to Belhar taxi rank on the corner of Alabama & Hanover Str, Cape Town (pick up & drop off) and return via the same route.
- 7.1.1.6. Somerset East (Origin), Port Elizabeth (Destination) ecbrcwd298(3100JI3100NP10045713)From taxi rank in Francis str into Worcester str onto R63 via Cookhouse station (pick up & drop off) onto N10 via Golden Valley bus shelter (pick up & drop off) via Middleton (pick up & drop off) via Alicedale taxi rank on the corner of Main rd and Ontspanning str (drop off & pick up) via Paterson bus shelters (pick up & drop off) via N2 into Colchester str into Colchester garage (pick up & drop off) onto Settlers Freeway to Norwich taxi rank, Strand str, Port Elizabeth (pick up & drop off) and return via the same route.
- 7.1.1.7. Somerset East (Origin), Cape Town CBD (City of Cape Town) (Destination) ecbrcwd299(3100JI4209SS10045714)From taxi rank in Francis str into Worcester str onto R63 via Cookhouse station (pick up & drop off) onto N10 via Golden Valley bus shelter (pick up & drop off) via Alicedale taxi rank on the corner of Main rd and Ontspanning str (drop off & pick up) via Paterson bus shelters (pick up & drop off) via N2 into Colchester str into Colchester garage (pick up & drop off) onto Settlers Freeway to Norwich taxi rank, Strand str, Port Elizabeth (pick up & drop off) proceed Elizabeth back onto the N2 via Humansdorp taxi rank (drop off & pick up) via New Horizons taxi rank, Plettenberg Bay (drop off & pick up) via Knysna taxi rank in Nelson str (drop off & pick up) via St. Marks Square taxi rank, George (drop off & pick up) via Mossel Bay taxi rank in Bill Jeffrey Dr (drop off & pick up)

- proceed to Belhar taxi rank on the corner of Alabama & Hanover Str, Cape Town (drop off & pick up) and return via the same route.
- 7.1.1.8. Somerset East (Origin), Somerset East (Destination) ecbrcwd297(3100JI3100JI00045712)From taxi rank in Francis str into Worcester str into Charles str into Glen Avon rd into First Ave , New Brighton into Mjadu str into Takayi str into Mkuli str into Grootboom str into Queen str into Indwe str into Gugulethu str and return via the same route.
- 7.1.1.9. Somerset East (Origin), Somerset East (Destination) ecbrcwd296(3100JI3100JI00045711)From taxi rank in Francis str into First Ave, old location into Koffie str into Eight Ave, old location into into Glen Avon into Siyanxoba str into Nompumelelo into Hlungulu str into Zebra str and return via the same route.
- Somerset East (Origin), Somerset East (Destination) ecbrcwd295(3100JI3100JI00045710)From taxi rank in Francis str into Beaufort str into Paulet str into Bell str into Ngoli str into Havelock str into Hill str into Hospitaal str and return via the same route.
- Somerset East (Origin), Somerset East (Destination) ecbrcwd294(3100JI3100JI00045709)From taxi rank in Francis str into Worcester str into Henry str into Nel str into Paulet str into Kalelaway into Paulsmith into Fontein str into Mackay str into Paulet str into Pastorie str into January str and return via the same route.
- Somerset East (Origin), Somerset East (Destination) ecbrcwd293(3100JI3100JI00045708)From taxi rank in Francis str into Berg str into Jonas str into Kalelaway into Paulsmith into Berg str into Primrose into Protea cresc into Belgraviaway into Primrose str into Belgravia rd and return via the same route.
- Somerset East (Origin), Somerset East (Destination) ecbrcwd292(3100JI3100JI00045707)From taxi rank in Francis str into Worcester str into Charles str into old Suurberg rd into Coetzee dr into Perserverance str into Grace Cresc into Gemsbok str into Flamingo str into Porcupine str into Mossie str into Inyala str into Falcon str into Bossery str into Perserverance str into Coetzee str into Hope str into Bird dr into Carnation str into Petunia dr an return via the same route.
- 1) AOECWDLB1083 2) JOHANNES CORNELIUS PIETERSE 3) 33 ASPELING STREET, BLOEMENDAAL, PORT 35 7202145222084
 - ELIZABETH, 6059 Algoa Taxi Association

4) not available New OL

- 5) 1 x 13 (Seating)
- 6) Algoa Taxi Association PO Box 82, Cleary Estate, Port Elizabeth, 6059
- Gazette Number: GGECWD235 (23 Oct 2015)

- 7.1.) Proposed List of Routes
- 7.1.1.) Minibus taxi-type service
- 7.1.1.1. Cleary Park (Nelson Mandela Rural) (Origin), STRAND(S/B) (PE-Central) (Destination) ecbrcwd008(3209PK332F7Y00045282)a) From Cleary Park taxi rank into University rd into Standford rd into Gail rd into Kobus rd into Beetlestone rd into Standford rd into Ablett str into Highfield rd into Cottrell str into Standford rd across into Harrower rd into Fettes rd left at Traffic circle to Hennens and into Govan Mbeki ave proceed until Russell rd and then into Strand str until rank and return via the same route.
 - From Cleary Park taxi rank into University rd into Standford rd proceed until Bridge turn left on N2 and proceed to town into Strand str until taxi rank and return via Govan Mbeki into Harrower rd across into Standford rd proceed into University rd into Cleary Park taxi rank.
- 7.1.1.2. Cleary Park (Nelson Mandela Rural) (Origin), Bloemendal (Nelson Mandela Rural) (Destination) ecbrcwd010(3209PK32007P00045284)a) From Cleary Park taxi rank into Norman Middleton into Standford rd proceed until Heathcote rd and into William Slammert and proceed to corner of William Slammert & Lawrence Erasmus dr and return via the same route.
 - From Cleary Park taxi rank into Norman Middleton across into Rensburg str into Soudien rd into William Slammert into Kroonenberg then into William Slammert and return via the same route.
- 7.1.1.3. Cleary Park (Nelson Mandela Rural) (Origin), Booysens Park (Nelson Mandela Rural) (Destination) ecbrcwd011(3209PK32007600045286)(a) From Cleary Park taxi rank into Norman Middleton into Standford rd into Booysens Park dr until the 4th stop. Turn into William Slammert dr proceed to Ext 3 & 4 and return via the same route to Booysens Park dr then into Coriander str into Sapphire Cresc into Coral rd to the corner of Coral & Booysens Park dr and turn to new area Ext 3 & 4 and return along the same route.
 - (b) From Cleary Park taxi rank into Norman Middleton into Standford Rd into Booysens Park drive until Booysens Park Shopping Centre taxi rank and return via the same route
- 7.1.1.4. Cleary Park (Nelson Mandela Rural) (Origin), EXT 31 (Port Elizabeth) (Destination) ecbrcwd012(3209PK320AG800045287)From Cleary Park taxi rank into Norman Middleton into Rensburg str into Soudien rd into Ackeer into Lawrence Erasmus dr into Rensbug str into Barberry around into Strelitzia into Barberry into

Pinchusion into Rensburg str into Butterlilly then into Barberry into Rensburg str into Lawrence Erasmus into Ackeer into Soudien rd into Rensburg str into Norman Middleton back into Cleary Park taxi rank.

- 7.1.1.5. Cleary Park (Nelson Mandela Rural) (Origin), Bloemendal (Nelson Mandela Rural) (Destination) ecbrcwd013(3209PK32007P00045288)a) From Cleary Park taxi rank into Norman Middleton over Standford into Rensburg str into Soudien rd through William Slammert over Lawrence Erasmus dr into Kroonenberg str into Kayser str into William Slammert dr then into Lingelelie into Mputho str to Jacksonville and return via the same route.
 - From Cleary Park taxi rank into Norman Middleton into Standford rd into Lawrence Erasmus dr into William Slammert and across until in Timothy Valley and return via the same route.
- 1) AOECWDLB1083 2) JOHANNES CORNELIUS PIETERSE 3) 33 ASPELING STREET, BLOEMENDAAL, PORT 7202145222084 36

4) not available New OL

6) Algoa Taxi Association PO Box 82, Cleary Estate, Port Elizabeth, 6059

- ELIZABETH, 6059 Algoa Taxi Association
- 5) 1 x 13 (Seating)

Gazette Number: GGECWD235 (23 Oct 2015)

- 7.1.) Proposed List of Routes
- 7.1.1.) Minibus taxi-type service
- 7.1.1.1. Cleary Park (Nelson Mandela Rural) (Origin), Booysens Park (Nelson Mandela Rural) (Destination) ecbrcwd011(3209PK32007600045286)(a) From Cleary Park taxi rank into Norman Middleton into Standford rd into Booysens Park dr until the 4th stop. Turn into William Slammert dr proceed to Ext 3 & 4 and return via the same route to Booysens Park dr then into Coriander str into Sapphire Cresc into Coral rd to the corner of Coral & Booysens Park dr and turn to new area Ext 3 & 4 and return along the same route.
 - (b) From Cleary Park taxi rank into Norman Middleton into Standford Rd into Booysens Park drive until Booysens Park Shopping Centre taxi rank and return via the same route
- 7.1.1.2. Cleary Park (Nelson Mandela Rural) (Origin), Greenacres (Nelson Mandela Rural) (Destination) ecbrcwd014(3209PK3209PF00045289)From Cleary Park taxi rank into Standford rd into Kempston rd into Langenhoven dr into Ring rd into taxi rank at Checkers at Greenacres and return via the same route.
- 7.1.1.3. Cleary Park (Nelson Mandela Rural) (Origin), EXT 31 (Port Elizabeth) (Destination) ecbrcwd012(3209PK320AG800045287)From Cleary Park taxi rank into Norman Middleton into Rensburg str into Soudien rd into Ackeer into Lawrence Erasmus dr into Rensbug str into Barberry around into Strelitzia into Barberry into Pinchusion into Rensburg str into Butterlilly then into Barberry into Rensburg str into Lawrence Erasmus into Ackeer into Soudien rd into Rensburg str into Norman Middleton back into Cleary Park taxi rank.
- 7.1.1.4. Cleary Park (Nelson Mandela Rural) (Origin), Bloemendal (Nelson Mandela Rural) (Destination) ecbrcwd013(3209PK32007P00045288)a) From Cleary Park taxi rank into Norman Middleton over Standford into Rensburg str into Soudien rd through William Slammert over Lawrence Erasmus dr into Kroonenberg str into Kayser str into William Slammert dr then into Lingelelie into Mputho str to Jacksonville and return via the same route.
 - From Cleary Park taxi rank into Norman Middleton into Standford rd into Lawrence Erasmus dr into William Slammert and across until in Timothy Valley and return via the same route.
- 7.1.1.5. Cleary Park (Nelson Mandela Rural) (Origin), STRAND(S/B) (PE-Central) (Destination) ecbrcwd008(3209PK332F7Y00045282)a) From Cleary Park taxi rank into University rd into Standford rd into Gail rd into Kobus rd into Beetlestone rd into Standford rd into Ablett str into Highfield rd into Cottrell str into Standford rd across into Harrower rd into Fettes rd left at Traffic circle to Hennens and into Govan Mbeki ave proceed until Russell rd and then into Strand str until rank and return via the same route.
 - From Cleary Park taxi rank into University rd into Standford rd proceed until Bridge turn left on N2 and proceed to town into Strand str until taxi rank and return via Govan Mbeki into Harrower rd across into Standford rd proceed into University rd into Cleary Park taxi rank.
- 1) AOECWDLB1083 2) JOHANNES CORNELIUS PIETERSE 3) 33 ASPELING STREET, BLOEMENDAAL, PORT 37 7202145222084
- New OL 4) not available
- 6) Algoa Taxi Association PO Box 82, Cleary Estate, Port Elizabeth, 6059
- 7.1.) Proposed List of Routes
- 7.1.1.) Minibus taxi-type service

- ELIZABETH, 6059 Algoa Taxi Association
- 5) 1 x 13 (Seating)

Gazette Number: GGECWD235 (23 Oct 2015)

- 7.1.1.1. Cleary Park (Nelson Mandela Rural) (Origin), STRAND(S/B) (PE-Central) (Destination) ecbrcwd008(3209PK332F7Y00045282)a) From Cleary Park taxi rank into University rd into Standford rd into Gail rd into Kobus rd into Beetlestone rd into Standford rd into Ablett str into Highfield rd into Cottrell str into Standford rd across into Harrower rd into Fettes rd left at Traffic circle to Hennens and into Govan Mbeki ave proceed until Russell rd and then into Strand str until rank and return via the same route.
 - b) From Cleary Park taxi rank into University rd into Standford rd proceed until Bridge turn left on N2 and proceed to town into Strand str until taxi rank and return via Govan Mbeki into Harrower rd across into Standford rd proceed into University rd into Cleary Park taxi rank.
- 7.1.1.2. Cleary Park (Nelson Mandela Rural) (Origin), Booysens Park (Nelson Mandela Rural) (Destination) ecbrcwd011(3209PK32007600045286)(a) From Cleary Park taxi rank into Norman Middleton into Standford rd into Booysens Park dr until the 4th stop. Turn into William Slammert dr proceed to Ext 3 & 4 and return via the same route to Booysens Park dr then into Coriander str into Sapphire Cresc into Coral rd to the corner of Coral & Booysens Park dr and turn to new area Ext 3 & 4 and return along the same route.
 - (b) From Cleary Park taxi rank into Norman Middleton into Standford Rd into Booysens Park drive until Booysens Park Shopping Centre taxi rank and return via the same route
- 7.1.1.3. Kleinskool (Nelson Mandela Rural) (Origin), Cleary Park (Nelson Mandela Rural) (Destination) ecbrcwd017(32007T3209PK00045292)From Lee Samuels/Landon str, Ext 36, Kleinskool into Kleinskool Main rd into Bethelsdorp rd serving Ext 27, 28, 29 and then into Rensburg str via Arcadia to Cleary Park taxi rank and return via the same route.
- 7.1.1.4. Cleary Park (Nelson Mandela Rural) (Origin), Bloemendal (Nelson Mandela Rural) (Destination) ecbrcwd013(3209PK32007P00045288)a) From Cleary Park taxi rank into Norman Middleton over Standford into Rensburg str into Soudien rd through William Slammert over Lawrence Erasmus dr into Kroonenberg str into Kayser str into William Slammert dr then into Lingelelie into Mputho str to Jacksonville and return via the same route.
 - b) From Cleary Park taxi rank into Norman Middleton into Standford rd into Lawrence Erasmus dr into William Slammert and across until in Timothy Valley and return via the same route.
- 7.1.1.5. Cleary Park (Nelson Mandela Rural) (Origin), Greenacres (Nelson Mandela Rural) (Destination) ecbrcwd014(3209PK3209PF00045289)From Cleary Park taxi rank into Standford rd into Kempston rd into Langenhoven dr into Ring rd into taxi rank at Checkers at Greenacres and return via the same route.
- 1) AOECWDLB1083 2) PZ VICE 6406305655089
- 49 Chalumna Street, NU 5 SWARTKOPS VALLEY, PORT ELIZABETH, 6210 PORT ELIZABETH AND DISTRICTS TAXI ASSOCIATION

- 4) not available New OL
- 6) PORT ELIZABETH AND DISTRICTS TAXI ASSOCIATION 801 CORNER HOUSE, MAIN STREET, PORT ELIZABETH,
- 5) 1 x 15 (Seating)
- Gazette Number: GGECWD235 (23 Oct 2015)

- 7.1.) Proposed List of Routes
- 7.1.1.) Minibus taxi-type service
- 7.1.1.1. Griffin Street Taxi Rank (Port Elizabeth) (Origin), Humansdorp (Destination) ecbrcwd062(320AG931008810045366)From Griffin Str taxi rank Holland Str into Govan Mbeki Ave onto Settlers Freeway, onto N2 via R330 to Hankey Main Rd taxi rank (pick up & drop off) proceed R330 to Meerblock taxi rank, Jeffreys Bay (pick up & drop off) back onto R330 onto R102 to Humansdorp taxi rank (pick up & drop off) and return via R102 onto N2 to Griffen Str taxi rank, Port Elizabeth.
- 7.1.1.2. Veeplaas (Nelson Mandela Rural) (Origin), Griffin Street Taxi Rank (Port Elizabeth) (Destination) ecbrcwd030(32007X320AG900045308)From Crown taxi rank, Koyana Str, Veeplaas along Koyana Str into Ntshekisa str into Commercial Rd into Govan Mbeki Ave into Griffen Str taxi rank And return via the same route or via Settlers freeway into Commercial Rd into Uitenhage Rd into Spondo Str into Soweto Square into Mbane str into Koyana Str to Crown taxi rank, Koyana Str.
- 7.1.1.3. Njoli Square (Nelson Mandela Rural) (Origin), Griffin Street Taxi Rank (Port Elizabeth) (Destination) ecbrcwd021(3209UO320AG900045298)From Njoli Square, Kwazakhele along Njoli Rd into Ntshekisa Str into Commercial Rd,

Govan Mbeki Ave to Griffen Str Taxi Rank and return via Holland Str into Govan Mbeki Ave onto Settlers Freeway into Burman Road into Old Grahamstown Rd into Ferguson via Mendi Rd into Ngesi str into Ntshekisa Rd into Njoli Road to Njoli Square, Kwazakhele.

7.1.1.4. Griffin Street Taxi Rank (Port Elizabeth) (Origin), East London (Destination) -

ecbrcwd055(320AG931004U10045358)From Griffen Str taxi rank Holland Str into Govan Mbeki Avenue onto Settlers Freeway, N2 north via Colchester, via Grahamstown, via Beaufort Street taxi rank (drop off) via Peddie taxi rank (drop off) to Cathcart Str taxi rank, King William's Town (pick up & drop off) proceed onto N2 to Mdantsane, Qumza High Way taxi rank, East London (pick up & drop off) and return via the same route.

- 7.1.1.5. NJOLI (Kwazakhele) (Origin), Siwalala Taxi Rank (Destination) ecbrcwd057(332GEE30014I10045360)From Singlemen's Quarters taxi rank, Njoli Rd, Kwazakhele into Ntshekisa Str into Ferguson Rd into old Grahamstown rd onto N2 via Nanaga via Grahamstown via Peddie via King William's Town via Komga via Butterworth (drop off) via Idutywa (drop off), via Umtata Main rank, York rd (pick up & drop off) and return via the same route.
- 7.1.1.6. GOVAN MBEKI (PE-Central) (Origin), UPE (Urban) (Nelson Mandela Rural) (Destination) ecbrcwd042(332AG83209UN00045342)From Griffen str taxi rank, Holland Str into Govan Mbeki Ave onto Settlers freeway into Humewood Dr into 2nd Ave into College Campus, into 3rd Ave into Erasmus dr into Admirelity Dr into University Drive and turn at UPE Entrance and return via the same route.
- 7.1.1.7. MKWENKWE (KwaDwesi) (Origin), Griffin Street Taxi Rank (Port Elizabeth) (Destination) ecbrcwd046(332EVB320AG900045349)From Mkwenkwe str taxi rank, Kwadwesi along Mkwenkwe str cross Uitenhage rd into Ralo str into Bethelsdorp rd into Uitenhage rd into Commercial rd into Govan Mbeki Ave into Griffen str taxi rank and return via the same route.
- 7.1.1.8. NU6 Motherwell (Nelson Mandela Rural) (Origin), Griffin Street Taxi Rank (Port Elizabeth) (Destination) ecbrcwd038(3209UR320AG900045315)From NU6 taxi rank, Weza Str, Motherwell into Nzunga Str onto M17 into old Grahamstown Rd through Swartkops, onto N2 freeway through to Griffen Str taxi rank and return via M17 into Nzunga Str into Weza Str into Nyara str into Kaulela Str into Tyityaba Str into Nkcembe Str to Xhama str taxi rank, N12, Motherwell.
- 1) AOECWDLB1083 2) BE Matikinca 6410170765080 40
- 3) 5050 RAMAPHOSA VILLAGE, NEW BRIGHTON, PORT ELIZABETH, 6200 PORT ELIZABETH AND DISTRICTS TAXI ASSOCIATION

4) not available New OL

- 5) 1 x 15 (Seating)
 Gazette Number: GGECWD235 (23 Oct 2015)
- 6) PORT ELIZABETH AND DISTRICTS TAXI ASSOCIATION 801 CORNER HOUSE, MAIN STREET, PORT ELIZABETH, 6001
- 7.1.) Proposed List of Routes
- 7.1.1.) Minibus taxi-type service
- 7.1.1.1. NU6 Motherwell (Nelson Mandela Rural) (Origin), Griffin Street Taxi Rank (Port Elizabeth) (Destination) ecbrcwd038(3209UR320AG900045315)From NU6 taxi rank, Weza Str, Motherwell into Nzunga Str onto M17 into old Grahamstown Rd through Swartkops, onto N2 freeway through to Griffen Str taxi rank and return via M17 into Nzunga Str into Weza Str into Nyara str into Kaulela Str into Tyityaba Str into Nkcembe Str to Xhama str taxi rank, N12, Motherwell.
- 7.1.1.2. GOVAN MBEKI (PE-Central) (Origin), UPE (Urban) (Nelson Mandela Rural) (Destination) ecbrcwd042(332AG83209UN00045342)From Griffen str taxi rank, Holland Str into Govan Mbeki Ave onto Settlers freeway into Humewood Dr into 2nd Ave into College Campus, into 3rd Ave into Erasmus dr into Admirelity Dr into University Drive and turn at UPE Entrance and return via the same route.
- 7.1.1.3. Griffin Street Taxi Rank (Port Elizabeth) (Origin), Mount Pleasant B(Urban) (Nelson Mandela Rural) (Destination) ecbrcwd044(320AG93209US00045347)From Griffen Str taxi rank, Holland Str into Govan Mbeki Ave onto Settlers freeway into Walmer Boulevard into 5th Ave into Villiers Rd into 6th Ave into Main Road (Walmer) into William Moffat Str into Harold Str (Charlo) into Walter Rd into Buffelsfontein Rd (Mount Pleasant) into Athlone Str into Cyrill Str taxi rank and return via High Str same route or Buffelsfontein, Walmer Boulevard, onto Settlers freeway, Strand Str to Griffen Str taxi rank
- 7.1.1.4. Griffin Street Taxi Rank (Port Elizabeth) (Origin), Walmer (Nelson Mandela Rural) (Destination) ecbrcwd045(320AG93200CH00045348)From Griffen Str taxi rank, Holland Str into Govan Mbeki Ave into Russell Rd via Cape Rd into Target Kloof Str into River Rd into 8th Ave into Main Road (Walmer) into 9th Ave cross Heugh Rd into Fountain Str to Fountain Str taxi rank and return via the same route, or via Heugh Rd into 6th Ave into Target Kloof, into Cape Rd, Russell Rd to Griffen Str taxi rank.
- 7.1.1.5. NJOLI (Kwazakhele) (Origin), Engcobo (Destination) ecbrcwd058(332GEE31005D10045362)From Singlemen's Quarters taxi rank, Njoli rd, Kwazakhele into Ntshekisa Str into Ferguson Rd into old Grahamstown Rdn into Baxter Rd into Burman Rd onto N2 via Nanaga via Grahamstown, via Fort Beaufort via Seymour via Whittlesea via Queenstown via Cofimvaba to Engcobo High str taxi rank (pick up & drop off) and return via the same route.
- 7.1.1.6. Griffin Street Taxi Rank (Port Elizabeth) (Origin), East London (Destination) ecbrcwd055(320AG931004U10045358)From Griffen Str taxi rank Holland Str into Govan Mbeki Avenue onto Settlers Freeway, N2 north via Colchester, via Grahamstown, via Beaufort Street taxi rank (drop off) via Peddie taxi rank (drop off) to Cathcart Str taxi rank, King William's Town (pick up & drop off) proceed onto N2 to Mdantsane, Qumza High Way

taxi rank, East London (pick up & drop off) and return via the same route.

7.1.1.7. Njoli Square (Nelson Mandela Rural) (Origin), Griffin Street Taxi Rank (Port Elizabeth) (Destination) ecbrcwd021(3209UO320AG900045298)From Njoli Square, Kwazakhele along Njoli Rd into Ntshekisa Str into Commercial Rd,

Govan Mbeki Ave to Griffen Str Taxi Rank and return via Holland Str into Govan Mbeki Ave onto Settlers Freeway into Burman Road into Old Grahamstown Rd into Ferguson via Mendi Rd into Ngesi str into Ntshekisa Rd into Njoli Road to Njoli Square,Kwazakhele.

7.1.1.8. Griffin Street Taxi Rank (Port Elizabeth) (Origin), Humansdorp (Destination) ecbrcwd062(320AG931008810045366)From Griffin Str taxi rank Holland Str into Govan Mbeki Ave onto Settlers
Freeway, onto N2 via R330 to Hankey Main Rd taxi rank (pick up & drop off) proceed R330 to Meerblock taxi rank,
Jeffreys Bay (pick up & drop off) back onto R330 onto R102 to Humansdorp taxi rank (pick up & drop off) and return via
R102 onto N2 to Griffen Str taxi rank, Port Elizabeth.

- 1) AOECWDLB1084 2) BERTRAND HOR 8906165251083 09
- 4) not available New OL
- 6) Western Suburbs Taxi Association Highfield Road Kempstone Motors, Port Elizabeth , Port Elizabeth , 6001
- 3) 85 VAN DER KEMP STREET, PARKSIDE, PORT ELIZABETH, 6001 Western Suburbs Taxi Association
- 5) 1 x 15 (Seating)

Gazette Number: GGECWD235 (23 Oct 2015)

- 7.1.) Proposed List of Routes
- 7.1.1.) Minibus taxi-type service
- 7.1.1.1. Greenbushes (Nelson Mandela Rural) (Origin), Korsten (Nelson Mandela Rural) (Destination) ecbrcwd001(3209U33200CY00045270)From Kuyga taxi rank, Greenbushes into Old Cape Rd onto Freeway (N2), into
 Disa Ave into Burt Dr into Kempston Rd into Durban Rd, into Cottrell Str into taxi rank on the corner of Cottrell Str and
 Highfield Rd, Korsten and return via the same route.
- 7.1.1.2. COTTERELL (Korsten) (Origin), THORNHILL (Mount Croix) (Destination) ecbrcwd006(332I7O3329YE00045275)From taxi rank on the corner of Cottrell Str and Highfield Rd, Korsten into Cottrell Str into Durban Rd into Kempston Rd into Burt Dr into Disa Ave onto Freeway (N2) into Old Cape Rd, (or from taxi rank into Highfield Rd into Ablett Str into Standford Rd onto N2 Freeway into Old Cape Rd no pick up) via Linton Grange, Kabega Park, Rowallan Park to Kuyga taxi rank, Greenbushes proceed to St. Albans, to Witteklip(Woodridge School) proceed to Thornhill station (pick up & drop off) and return via the same route.
- 7.1.1.3. COTTERELL (Korsten) (Origin), Lorraine (Nelson Mandela Rural) (Destination) ecbrcwd005(332I7O3200E100045274)From taxi rank on the corner of Cottrell Str and Highfield Rd into Cottrell Str into Durban Rd into Kempston Rd into Burt Dr into Disa Ave onto Freeway (N2), (or from taxi rank into Highfield Rd into Ablett Str into Standford Rd onto N2 Freeway no pick up), left turn-off to Kragga Kamma turn at robot in Circular dr into Van Eck Str into Luneville Rd into Kragga Kamma Rd onto Freeway (N2), into Disa Ave into Burt Dr into Kempston Rd into Durban Rd to taxi rank at the corner of Cottrell Str and Highfield rd, Korsten

Return from Luneville Rd into Van Eck Str into Pine Ave into William Moffett Expressway to Old Cape Rd into Langenhoven Dr into Kempston Rd into Gately Rd into Cottrell Str into taxi rank at the corner of Cottrell Str and Highfield Rd, Korsten.

- 7.1.1.4. COTTERELL (Korsten) (Origin), Kabega Park (Nelson Mandela Rural) (Destination) ecbrcwd004(332I7O3200E000045273)From taxi rank on the corner of Cottrell Str and Highfield Rd, Korsten into Cottrell Str into Durban Rd into Kempston Rd into Burt Dr into Disa Ave onto Freeway (N2), (or from taxi rank into Highfield Rd into Ablett Str into Standford Rd onto N2 Freeway no pick up) into second turn-off into Samantha Rd into Frikkie Kotze Dr into Walker Dr (Sherwood area) into Devon Rd into Caledon Str into Headingley Rd into Penridge Rd into Delt Str into Avondale Rd, Kabega Park into Northumberland Ave into Old Cape Rd onto Freeway (N2) into Disa Ave into Burt Drive into Kempston Rd into Durban Rd into Cottrell Str into taxi rank on the corner of Cottrell Str and Highfield Road, Korsten.
- 7.1.1.5. COTTERELL (Korsten) (Origin), Draaifontein (Nelson Mandela Rural) (Destination) ecbrcwd003(332I363209U800045272)From taxi rank on the corner of Cottrell Str and Highfield Rd, Korsten into Cottrell Str into Durban Rd into Kempston Rd into Burt Dr into Disa Ave onto Freeway (N2), (or from taxi rank into Highfield Rd into Ablett Str into Standford Rd onto N2 Freeway no pick up) left at turn-off to Kragga Kamma Rd, via Sunridge Park, Lorraine, Theescombe, Richmond, Lakeside, Colleen Glen to Seaview and Draaifontein area and return via the same route

Return via Colleen Glen, Lakeside, Richmond, Theescombe, Lorraine, Sunridge Park into Kragga Kamma Rd onto Old Cape Road via Newton Park, Greenacres, down Langenhoven Dr into Kempston Rd into Durban Rd into Cottrell Str into taxi rank on the corner of Cottrell Str and Highfield Rd, Korsten.

7.1.1.6. Korsten (Nelson Mandela Rural) (Origin), Korsten (Nelson Mandela Rural) (Destination) - ecbrcwd002(3200CY3200CY00045271)From taxi rank on the corner of Cottrell Str and Highfield Rd, Korsten into Cottrell

Str into Durban Rd into Kempston Rd into Burt Dr into Disa Ave into Warbler Str (or from taxi rank into Highfield Rd into Ablett Str into Standford Rd onto N2 in Warbler Str – no pick up) to Westering area and return via Boshoff Str onto the Freeway (N2) into Disa Ave into Burt Drive into Kempston Rd into Durban Rd into Cottrell Str into the taxi rank on the corner of Cottrell Str and Highfield Road, Korsten.

1) AOECWDLB1084 2) SUN VALLEY TRANSPORT CC

200003479323

3) P.O. BOX 431, KIRWOOD, 6120

4) not available New OL

5) 1 x 64 (Seating)

6)

13

Gazette Number: GGECWD235 (23 Oct 2015)

- 7.1.) Proposed List of Routes
- 7.1.1.) Unscheduled service
- 7.1.1.1. Kirkwood (Origin), Kirkwood (Destination) ECBRCWDUNSCHED052(31009Q31009Q00201514)EMPLOYEES IN THE EMPLOYMENT OF VARIOUS CITRUS PACKHOUSES AND FARMS FROM PLACES OF RESIDENCE IN KIRKWOOD, ADDO, SUNLAND TO VARIOUS CITRUS PACKHOUSES AND FARMS WITHIN THE SUNDAYS RIVER VALLEY.
- 7.1.2.) Charter service
- 7.1.2.1. Kirkwood (Origin), Kirkwood (Destination) ECBRCWDCHART057(31009Q31009Q00128404)FROM POINTS SITUATED WITHIN THE SUNDAYS RIVER VALLEY MUNICIPAL AREA OF KIRKWOOD TO POINTS SITUATED WITHIN THE REPUBLIC OF SOUTH AFRICA AND RETURN.

1) AOECWDLB1084 2) J PLAATJIES 5201065113085 23

3) 6 YORK STREET, WILLOWMORE, 6445 UITENHAGE UNCEDO SERVICE TAXI ASSOCIATION

4) LECWDLB9879 Amendment of Route

5) 1 x 15 (Seating)

6) UITENHAGE UNCEDO SERVICE TAXI ASSOCIATION PO BOX 1384, UITENHAGE, UITENHAGE, 6230

Gazette Number: GGECWD235 (23 Oct 2015)

- 7.1.) Proposed List of Routes
- 7.1.1.) Minibus taxi-type service
- 7.1.1.1. Uitenhage (Origin), Mdantsane (East London) (Destination) ecbrcwd465(3100L93204lW10045925)From Kwamboya taxi rank, Kwanobuhle, into Mabandla Rd into Matanzima Rd, into Melbrookes Ave into Coega Rd onto N2 to Makanas Kop Taxi rank, Raglan Rd, Grahamstown (pick up & drop off), via Peddie to Cathcart Str taxi rank, King William's Town (drop off), via Berlin, Fort Jackson to Uncedo Highway Taxi Rank, Mdantsane, East London (pick up & drop off) and return via the same route.
- 7.1.1.2. Uitenhage (Origin), Queenstown (Destination) ecbrcwd466(3100L93100HT10045927)From Kwamboya taxi rank, Kwanobuhle, into Mabandla Rd into Matanzima Rd, into Melbrookes Ave into Coega Rd onto N2 through Patterson, via Zuurberg, via Kommadagga, via Rippon, via Somerset-East, via Cookhouse (Shell Garage)(pick up & drop off) proceed to Uncedo Taxi Rank, Bedford (pick up & drop off), to Uncedo Taxi Rank, Queen Str, Adelaide (pick up & drop off) onto Uncedo Taxi Rank, Campbell Str, Fort Beaufort (pick up & drop off), via Balfour, via Seymour, to Whittle Sea Taxi Rank, (pick up & drop off) to Uncedo Taxi Rank, Somerset Str, Queenstown (drop off) and return via the same route.
- 7.1.1.3. Uitenhage (Origin), Johannesburg Other (Johannesburg South) (Destination) ecbrcwd467(3100L912059J10045928)ROUTE 1

From Constitution Rd taxi rank, Uitenhage via Paterson via Cookhouse via Bedford via Adelaide via Fort Beaufort proceed to Seymour to Whittlesea proceed to Queenstown and proceed to Aliwal North to Bloemfontein, proceed with N1 to Kokstad and to Park Station, Johannesburg (drop off) and return via the same route.

ROUTE 2

From Constitution Rd taxi rank, Uitenhage via Jansenville via Graaff-Reinet via Middelburg via Noupoort via Colesburg via Springfontein via Bloemfontein to Kroonstad and to Park Station, Johannesburg (drop off) and return via the same route.

- 7.1.1.4. Uitenhage (Origin), Durban Metro (Destination) ecbrcwd468(3100L921004R10045929)From Constitution Rd taxi rank, Uitenhage via Grahamstown via Peddie via King William's Town via Komga to Butterworth via Umtata go pass Qumbu pass Mount Ayliff via Kokstad via Port Shepstone and to Walmer Hostel, Durban (drop off) and return via the same route.
- 7.1.1.5. Willowmore (Origin), Willowmore (Destination) ecbrcwd479(3100MR3100MR00045945)From Uncedo taxi rank, Dam str, Willowmore left into Knysna str right into Ferreira str left into Johanna str, right into Fourth ave into Aalwyn str taxi shelter (drop off & pick up) and return via the same route.
- 7.1.1.6. Willowmore (Origin), Uitenhage (Destination) ecbrcwd480(3100MR3100L910045946)From Dam Str taxi rank, Willowmore into Knysna str into Victoria str join the N9, turn right onto the R329 via Steytlerville, via Baroe, via

- Wolwefontein, turn right onto the R75 via Glenconner, via Bluecliff proceed to the Uncedo taxi rank, Constitution rd, Uitenhage (drop off & pick up) and return via the same route.
- 7.1.1.7. Willowmore (Origin), George (Destination) ecbrcwd481(3100MR41006410045947)From Dam str taxi rank, Willowmore into Knysna str join the N9 via Uniondale, via Noll, via Herold, proceed to the Uncedo taxi rank, behind Shoprite, George (drop off & pick up) and return via the same route.
- 7.1.1.8. Willowmore (Origin), Uitenhage (Destination) ecbrcwd482(3100MR3100L910045949)From Dam str taxi rank, Willowmore into Knysna str join the N9 via Uniondale, via Noll, via Herold, via George Uncedo tax rank (behind Shoprite) (drop off & pick up) then onto the N2 via Wilderness, via Sedgefield, via Knysna, via Plettenberg Bay via Humansdorp taxi rank (drop off) via Port Elizabeth Norwich taxi rank (drop off) then onto the R368 proceed to the Uncedo taxi rank, Constitution rd, Uitenhage (drop off & pick up) and return via the same route.
- 7.1.1.9. Uitenhage (Origin), Graaff-Reinet (Destination) ecbrcwd470(3100L931006B10045931)From Constitution Str taxi rank, Uitenhage into Drostdy Str, into Constitution Str into Market Str into Caledon Str, into Church Str onto Graaff-Reinet Rd, right onto R75 via Kleinpoort, Wolwefontein, Jansenville onto Graaff-Reinet Uncedo taxi rank at Goedals Square (drop off & pick up) and return via the same route.
- 7.1.1.1 Uitenhage (Origin), Khayelitsha (Khayelitsha) (Destination) ecbrcwd469(3100L94200P910045930)From Kwamboya taxi rank, Kwanobuhle into Mabandla Rd into Matanzima Rd into Melbrookes Ave into Magennis Str into Durban Str into Cuyler Str onto Old Cape Rd via Rocklands via JeffreysBay via Hankey via Boskor past Humansdorp (N2) via Plettenberg Bay via Knysna (N2) via Thembalethu taxi rank, George (pick up & drop off) via Mossel Bay via Riversdale via Heidelberg (N2) via Swellendam via Riviersonderend via Caledon via Grabouw (N2) via Somerset West via Strand to Site "C" taxi rank, Khayelitsha, Cape Town (drop off & pick up) and return via the same route.
- 7.2.) Current List of Routes
- 7.2.1.) Minibus taxi-type service
- 7.2.1.1. Willowmore (Origin), Uitenhage (Destination) ecbrcwd482(3100MR3100L910045949)From Dam str taxi rank, Willowmore into Knysna str join the N9 via Uniondale, via Noll, via Herold, via George Uncedo tax rank (behind Shoprite) (drop off & pick up) then onto the N2 via Wilderness, via Sedgefield, via Knysna, via Plettenberg Bay via Humansdorp taxi rank (drop off) via Port Elizabeth Norwich taxi rank (drop off) then onto the R368 proceed to the Uncedo taxi rank, Constitution rd, Uitenhage (drop off & pick up) and return via the same route.
- 7.2.1.2. Willowmore (Origin), George (Destination) ecbrcwd481(3100MR41006410045947)From Dam str taxi rank, Willowmore into Knysna str join the N9 via Uniondale, via Noll, via Herold, proceed to the Uncedo taxi rank, behind Shoprite, George (drop off & pick up) and return via the same route.
- 7.2.1.3. Willowmore (Origin), Uitenhage (Destination) ecbrcwd480(3100MR3100L910045946)From Dam Str taxi rank, Willowmore into Knysna str into Victoria str join the N9, turn right onto the R329 via Steytlerville, via Baroe, via Wolwefontein, turn right onto the R75 via Glenconner, via Bluecliff proceed to the Uncedo taxi rank, Constitution rd, Uitenhage (drop off & pick up) and return via the same route.
- 7.2.1.4. Willowmore (Origin), Willowmore (Destination) ecbrcwd479(3100MR3100MR00045945)From Uncedo taxi rank, Dam str, Willowmore left into Knysna str right into Ferreira str left into Johanna str, right into Fourth ave into Aalwyn str taxi shelter (drop off & pick up) and return via the same route.
- 1) AOECWDLB1084 2) MZIWAKHE, RODNEY MLONZI 28 4304145483089
- 4) not available New OL
- 6) Western Suburbs Taxi Association Highfield Road Kempstone Motors, Port Elizabeth , Port Elizabeth , 6001
- 3) 60A PAPENKUIL STREET, WESTERNING, PORT ELIZABETH, 6025 Western Suburbs Taxi Association
- 5) 1 x 12 (Seating)

Gazette Number: GGECWD235 (23 Oct 2015)

- 7.1.) Proposed List of Routes
- 7.1.1.) Minibus taxi-type service
- 7.1.1.1. Korsten (Nelson Mandela Rural) (Origin), Korsten (Nelson Mandela Rural) (Destination) ecbrcwd002(3200CY3200CY00045271)From taxi rank on the corner of Cottrell Str and Highfield Rd, Korsten into Cottrell
 Str into Durban Rd into Kempston Rd into Burt Dr into Disa Ave into Warbler Str (or from taxi rank into Highfield Rd into
 Ablett Str into Standford Rd onto N2 in Warbler Str no pick up) to Westering area and return via Boshoff Str onto the
 Freeway (N2) into Disa Ave into Burt Drive into Kempston Rd into Durban Rd into Cottrell Str into the taxi rank on the
 corner of Cottrell Str and Highfield Road, Korsten.
- 7.1.1.2. Greenbushes (Nelson Mandela Rural) (Origin), Korsten (Nelson Mandela Rural) (Destination) ecbrcwd001(3209U33200CY00045270)From Kuyga taxi rank, Greenbushes into Old Cape Rd onto Freeway (N2), into Disa Ave into Burt Dr into Kempston Rd into Durban Rd, into Cottrell Str into taxi rank on the corner of Cottrell Str and Highfield Rd, Korsten and return via the same route.

- 7.1.1.3. COTTERELL (Korsten) (Origin), Kabega Park (Nelson Mandela Rural) (Destination) ecbrcwd004(332I7O3200E000045273)From taxi rank on the corner of Cottrell Str and Highfield Rd, Korsten into Cottrell Str into Durban Rd into Kempston Rd into Burt Dr into Disa Ave onto Freeway (N2), (or from taxi rank into Highfield Rd into Ablett Str into Standford Rd onto N2 Freeway - no pick up) into second turn-off into Samantha Rd into Frikkie Kotze Dr into Walker Dr (Sherwood area) into Devon Rd into Caledon Str into Headingley Rd into Penridge Rd into Delt Str into Avondale Rd, Kabega Park into Northumberland Ave into Old Cape Rd onto Freeway (N2) into Disa Ave into Burt Drive into Kempston Rd into Durban Rd into Cottrell Str into taxi rank on the corner of Cottrell Str and Highfield Road, Korsten.
- 7.1.1.4. COTTERELL (Korsten) (Origin), Draaifontein (Nelson Mandela Rural) (Destination) ecbrcwd003(332l363209U800045272)From taxi rank on the corner of Cottrell Str and Highfield Rd, Korsten into Cottrell Str into Durban Rd into Kempston Rd into Burt Dr into Disa Ave onto Freeway (N2), (or from taxi rank into Highfield Rd into Ablett Str into Standford Rd onto N2 Freeway - no pick up) left at turn-off to Kragga Kamma Rd, via Sunridge Park, Lorraine, Theescombe, Richmond, Lakeside, Colleen Glen to Seaview and Draaifontein area and return via the same route

Return via Colleen Glen, Lakeside, Richmond, Theescombe, Lorraine, Sunridge Park into Kragga Kamma Rd onto Old Cape Road via Newton Park, Greenacres, down Langenhoven Dr into Kempston Rd into Durban Rd into Cottrell Str into taxi rank on the corner of Cottrell Str and Highfield Rd, Korsten.

- 7.1.1.5. COTTERELL (Korsten) (Origin), THORNHILL (Mount Croix) (Destination) ecbrcwd006(332I7O3329YE00045275)From taxi rank on the corner of Cottrell Str and Highfield Rd, Korsten into Cottrell Str into Durban Rd into Kempston Rd into Burt Dr into Disa Ave onto Freeway (N2) into Old Cape Rd, (or from taxi rank into Highfield Rd into Ablett Str into Standford Rd onto N2 Freeway into Old Cape Rd - no pick up) via Linton Grange, Kabega Park, Rowallan Park to Kuyga taxi rank, Greenbushes proceed to St. Albans, to Witteklip(Woodridge School) proceed to Thornhill station (pick up & drop off) and return via the same route.
- 7.1.1.6. COTTERELL (Korsten) (Origin), Lorraine (Nelson Mandela Rural) (Destination) ecbrcwd005(332I7O3200E100045274)From taxi rank on the corner of Cottrell Str and Highfield Rd into Cottrell Str into Durban Rd into Kempston Rd into Burt Dr into Disa Ave onto Freeway (N2), (or from taxi rank into Highfield Rd into Ablett Str into Standford Rd onto N2 Freeway - no pick up), left turn-off to Kragga Kamma turn at robot in Circular dr into Van Eck Str into Luneville Rd into Kragga Kamma Rd onto Freeway (N2), into Disa Ave into Burt Dr into Kempston Rd into Durban Rd to taxi rank at the corner of Cottrell Str and Highfield rd, Korsten

Return from Luneville Rd into Van Eck Str into Pine Ave into William Moffett Expressway to Old Cape Rd into Langenhoven Dr into Kempston Rd into Gately Rd into Cottrell Str into taxi rank at the corner of Cottrell Str and Highfield Rd, Korsten.

- 1) AOECWDLB1084 2) MI BOLO 6004185499080
- 3) 20 TSHAYINGWE STREET, KWAZAKHELE, PORT ELIZABETH, 6205 PORT ELIZABETH UNCEDO SERVICE TAXI ASSOCIATION

- 4) not available New OI
- 5) 1 x 15 (Seating) 6) PORT ELIZABETH UNCEDO SERVICE TAXI ASSOCIATION Gazette Number: GGECWD235 (23 Oct 2015) P.O. Box 145, Main street, Port Elizabeth, 6001
- 7.1.) Proposed List of Routes
- 7.1.1.) Minibus taxi-type service
- 7.1.1.1. Port Elizabeth (Origin), Port Elizabeth (Destination) ecbrcwd435(3100NP3100NP00045884)From Ngonyama taxi rank, Motherwell into Ngonyama Rd into Maku Rd into Addo Rd onto the N2 turn left to Kempston Rd off ramp up CJ Langenhoven Rd turn left to Greenacres Shopping Complex taxi rank and return via the same Route
- 7.1.1.2. Njoli Square (Nelson Mandela Rural) (Origin), Johannesburg Other (Johannesburg South) (Destination) ecbrcwd444(3209UO12059J10045901)From Njoli taxi rank, Kwazakhele down Daku Rd then onto the M17 into Addo Rd onto the N2 Freeway, then onto the R67 via Whittlesea taxi rank (drop off & pick up) via Queenstown, turn onto the N6 via Aliwal North, via Rouxville, via Smithfield, via Reddersburg, via Bloemfontein, via Kroonstad, via Ventersburg then proceed to the Park Station taxi rank, Johannesburg (drop off & pick up) and return via Colesburg, onto the N9, via Noupoort, via Middelburg, via Cradock then onto the N10 via Cookhouse, via Paterson, onto the N2, into Addo Rd, onto M17 then into Daku Rd to Njoli taxi rank, Kwazakhele, Port Elizabeth.
- 7.1.1.3. Njoli Square (Nelson Mandela Rural) (Origin), Khayelitsha (Khayelitsha) (Destination) ecbrcwd443(3209UO4200P910045899)From Njoli taxi rank, Kwazakhele alond Daku Rd, into Struandale Rd, into Ntshekisa Rd, into Uitenhage Rd onto the N2 , via Humansdorp, via Plettenberg Bay, Skosana taxi rank, (drop off & pick up) via Knysna, Nelson Str taxi rank (drop off & pick up) via George, Cradock Str taxi rank (drop off & pick up) via Mosselbay, Bill Jeffrey Dr taxi rank (drop off & pick up) via Riversdale, via Riviersonderend, via Swellendam, via Caledon, via Grabouw via Somerset West proceed to the Khayelitsha taxi rank, Cape Town (drop off & pick up) and return via the same route.

- 7.1.1.4. Port Elizabeth (Origin), Port Elizabeth (Destination) ecbrcwd433(3100NP3100NP00045881)From Ngonyama taxi rank, Motherwell into Ngonyama Rd into Maku Rd into Addo Rd onto the N2 turn left to Kempston Rd off ramp up CJ Langenhoven Rd into Cape Rd into William Moffett Rd into Buffelsfontein Rd proceed till end of the Road at the Chinese Shop (Mount Pleasant) and return via the same route.
- 7.1.1.5. Port Elizabeth (Origin), Port Elizabeth (Destination) ecbrcwd434(3100NP3100NP00045883)From Ngonyama taxi rank, Motherwell into Ngonyama Rd into Maku Rd into Addo Rd onto the N2 turn left to city off ramp M4 turn left to Humewood then into University Rd proceed to UPE Entrance, Summerstrand (drop off only) and return via the same route.
- 7.1.1.6. Port Elizabeth (Origin), Port Elizabeth (Destination) ecbrcwd428(3100NP3100NP00045875)From NU2 taxi rank, Motherwell turn into Ngonyama Rd, then into Maku Rd into Addo Rd into NU2, turn left to city off ramp M4 to Sidon Str into Darling Str into Govan Mbeki Ave, turn into Cawood Str, North End and return via the same route.
- 7.1.1.7. Port Elizabeth (Origin), Uitenhage (Destination) ecbrcwd429(3100NP3100L900045876)From Njoli Square taxi rank, Kwazakhele up Daku Rd, into Struandale Rd into Spondo Str into Uitenhage Rd via Despatch then join Algoa Rd turn into Drostdy Str into Constitution Rd taxi rank, Uitenhage and return via Kwamagxaki Ralo Str then Koyana Str into Njoli Rd to Njoli Square taxi rank.
- 7.1.1.8. Njoli Square (Nelson Mandela Rural) (Origin), Umtata (Destination) ecbrcwd448(3209UO3100LI10045905)From Njoli taxi rank, Kwazakhele down Daku Rd then onto the M17 into Addo Rd onto the N2 via Grahamstown, Raglan Str taxi rank (drop off & pick up) via Peddie taxi rank (drop off & pick up) via King William's Town, Market Square taxi rank (drop off & pick up) via Komga via Butterworth, Grubb Str taxi rank (drop off & pick up) then via Idutywa to Eagle Str taxi rank, Umtata (drop off & pick up) and return via the same route.
- 7.1.1.9. Njoli Square (Nelson Mandela Rural) (Origin), East London (Destination) ecbrcwd445(3209UO31004U10045902)From Njoli taxi rank, Kwazakhele down Daku Rd then onto the M17 into Addo Rd onto the N2 via Ncanaha onto the R72 via Alexandria taxi rank (drop off & pick up) via Kenton-on-sea taxi rank (drop off & pick up) via Port Alfred taxi rank (drop off & pick up) proceed to North Str taxi rank, East London (drop off & pick up) and return via the same route.
- 1) AOECWDLB1084 2) WN TIMAKWE 5709155950083 45

New OL

- 3) 92 MARLA CRESCENT, BLUEWATER BAY, PORT ELIZABETH, 6000 PORT ELIZABETH AND **DISTRICTS TAXI ASSOCIATION**
- 5) 1 x 15 (Seating)
- 4) not available 6) PORT ELIZABETH AND DISTRICTS TAXI ASSOCIATION 801 CORNER HOUSE, MAIN STREET, PORT ELIZABETH,
- Gazette Number: GGECWD235 (23 Oct 2015)

- 7.1.) Proposed List of Routes
- 7.1.1.) Minibus taxi-type service
- 7.1.1.1. Griffin Street Taxi Rank (Port Elizabeth) (Origin), Humansdorp (Destination) ecbrcwd062(320AG931008810045366)From Griffin Str taxi rank Holland Str into Govan Mbeki Ave onto Settlers Freeway, onto N2 via R330 to Hankey Main Rd taxi rank (pick up & drop off) proceed R330 to Meerblock taxi rank, Jeffreys Bay (pick up & drop off) back onto R330 onto R102 to Humansdorp taxi rank (pick up & drop off) and return via R102 onto N2 to Griffen Str taxi rank, Port Elizabeth.
- 7.1.1.2. Njoli Square (Nelson Mandela Rural) (Origin), Griffin Street Taxi Rank (Port Elizabeth) (Destination) ecbrcwd021(3209UO320AG900045298)From Njoli Square, Kwazakhele along Njoli Rd into Ntshekisa Str into Commercial Rd. Govan Mbeki Ave to Griffen Str Taxi Rank and return via Holland Str into Govan Mbeki

Ave onto Settlers Freeway into Burman Road into Old Grahamstown Rd into Ferguson via Mendi Rd into Ngesi str into Ntshekisa Rd into Nioli Road to Nioli Square.Kwazakhele.

- 7.1.1.3. NJOLI (Kwazakhele) (Origin), Durban Metro (Destination) ecbrcwd056(332GEE21004R10045359)From Singlemen's Quarters taxi rank, Njoli Rd, Kwazakhele into Ntshekisa Śtr into Ferguson Rd into old Grahamstown rd onto N2 via Nanaga via Grahamstown via Peddie via King William's Town via Komga via Butterworth (drop off) via Idutywa (drop off), via Umtata Main rank, York rd (drop off & pick up) via Qumbu (drop off) via Mount Frere via Mount Ayliff via Kokstad via Hardin via Port Shepstone via Empangeni to Beria Str taxi rank, Durban (pick up & drop off) and return via the same
- 7.1.1.4. NJOLI (Kwazakhele) (Origin), Engcobo (Destination) ecbrcwd058(332GEE31005D10045362)From Singlemen's Quarters taxi rank, Njoli rd, Kwazakhele into Ntshekisa Str into Ferguson Rd into old Grahamstown Rdn into Baxter Rd into Burman Rd onto N2 via Nanaga via Grahamstown, via Fort Beaufort via Seymour via Whittlesea via Queenstown via Cofimvaba to Engcobo High str taxi rank (pick up & drop off) and return via the same route.
- 7.1.1.5. Griffin Street Taxi Rank (Port Elizabeth) (Origin), Mount Pleasant B(Urban) (Nelson Mandela Rural) (Destination) ecbrcwd044(320AG93209US00045347)From Griffen Str taxi rank, Holland Str into Govan Mbeki Ave onto Settlers freeway into Walmer Boulevard into 5th Ave into Villiers Rd into 6th Ave into Main Road (Walmer) into William Moffat Str

into Harold Str (Charlo) into Walter Rd into Buffelsfontein Rd (Mount Pleasant) into Athlone Str into Cyrill Str taxi rank and return via High Str same route or Buffelsfontein, Walmer Boulevard, onto Settlers freeway, Strand Str to Griffen Str taxi

- 7.1.1.6. MKWENKWE (KwaDwesi) (Origin), Griffin Street Taxi Rank (Port Elizabeth) (Destination) ecbrcwd046(332EVB320AG900045349)From Mkwenkwe str taxi rank, Kwadwesi along Mkwenkwe str cross Uitenhage rd into Ralo str into Bethelsdorp rd into Uitenhage rd into Commercial rd into Govan Mbeki Ave into Griffen str taxi rank and return via the same route.
- 7.1.1.7. GOVAN MBEKI (PE-Central) (Origin), UPE (Urban) (Nelson Mandela Rural) (Destination) ecbrcwd042(332AG83209UN00045342)From Griffen str taxi rank, Holland Str into Govan Mbeki Ave onto Settlers freeway into Humewood Dr into 2nd Ave into College Campus, into 3rd Ave into Erasmus dr into Admirelity Dr into University Drive and turn at UPE Entrance and return via the same route.
- 7.1.1.8. NU6 Motherwell (Nelson Mandela Rural) (Origin), Griffin Street Taxi Rank (Port Elizabeth) (Destination) ecbrcwd038(3209UR320AG900045315)From NU6 taxi rank, Weza Str, Motherwell into Nzunga Str onto M17 into old Grahamstown Rd through Swartkops, onto N2 freeway through to Griffen Str taxi rank and return via M17 into Nzunga Str into Weza Str into Nyara str into Kaulela Str into Tyityaba Str into Nkcembe Str to Xhama str taxi rank, N12, Motherwell.
- 1) AOECWDLB1084 2) T MTYALWA 7805035753081
- 3) 165 BAMBANA STREET, NU4A MOTHERWELL, PORT ELIZABETH, 6211 PORT ELIZABETH UNCEDO SERVICE TAXI ASSOCIATION

- 4) not available New OL
- 5) 1 x 15 (Seating) 6) PORT ELIZABETH UNCEDO SERVICE TAXI ASSOCIATION Gazette Number: GGECWD235 (23 Oct 2015)
- P.O. Box 145, Main street, Port Elizabeth, 6001
- 7.1.) Proposed List of Routes
- 7.1.1.) Minibus taxi-type service
- 7.1.1.1. Port Elizabeth (Origin), Uitenhage (Destination) ecbrcwd429(3100NP3100L900045876)From Njoli Square taxi rank, Kwazakhele up Daku Rd, into Struandale Rd into Spondo Str into Uitenhage Rd via Despatch then join Algoa Rd turn into Drostdy Str into Constitution Rd taxi rank, Uitenhage and return via Kwamagxaki Ralo Str then Koyana Str into Njoli Rd to Nioli Square taxi rank.
- 7.1.1.2. Port Elizabeth (Origin), Port Elizabeth (Destination) ecbrcwd428(3100NP3100NP00045875)From NU2 taxi rank, Motherwell turn into Ngonyama Rd, then into Maku Rd into Addo Rd into NU2, turn left to city off ramp M4 to Sidon Str into Darling Str into Govan Mbeki Ave, turn into Cawood Str, North End and return via the same route.
- 7.1.1.3. Port Elizabeth (Origin), Port Elizabeth (Destination) ecbrcwd434(3100NP3100NP00045883)From Ngonyama taxi rank, Motherwell into Ngonyama Rd into Maku Rd into Addo Rd onto the N2 turn left to city off ramp M4 turn left to Humewood then into University Rd proceed to UPE Entrance, Summerstrand (drop off only) and return via the same route.
- 7.1.1.4. Njoli Square (Nelson Mandela Rural) (Origin), Khayelitsha (Khayelitsha) (Destination) ecbrcwd443(3209UO4200P910045899)From Njoli taxi rank, Kwazakhele alond Daku Rd, into Struandale Rd, into Ntshekisa Rd, into Uitenhage Rd onto the N2, via Humansdorp, via Plettenberg Bay, Skosana taxi rank, (drop off & pick up) via Knysna, Nelson Str taxi rank (drop off & pick up) via George, Cradock Str taxi rank (drop off & pick up) via Mosselbay, Bill Jeffrey Dr taxi rank (drop off & pick up) via Riversdale, via Riviersonderend, via Swellendam, via Caledon, via Grabouw via Somerset West proceed to the Khayelitsha taxi rank, Cape Town (drop off & pick up) and return via the
- 7.1.1.5. Njoli Square (Nelson Mandela Rural) (Origin), Johannesburg Other (Johannesburg South) (Destination) ecbrcwd444(3209UO12059J10045901)From Nioli taxi rank. Kwazakhele down Daku Rd then onto the M17 into Addo Rd onto the N2 Freeway, then onto the R67 via Whittlesea taxi rank (drop off & pick up) via Queenstown, turn onto the N6 via Aliwal North, via Rouxville, via Smithfield, via Reddersburg, via Bloemfontein, via Kroonstad, via Ventersburg then proceed to the Park Station taxi rank, Johannesburg (drop off & pick up) and return via Colesburg, onto the N9, via Noupoort, via Middelburg, via Cradock then onto the N10 via Cookhouse, via Paterson, onto the N2, into Addo Rd, onto M17 then into Daku Rd to Njoli taxi rank, Kwazakhele, Port Elizabeth.
- 7.1.1.6. Port Elizabeth (Origin), Port Elizabeth (Destination) ecbrcwd435(3100NP3100NP00045884)From Ngonyama taxi rank, Motherwell into Ngonyama Rd into Maku Rd into Addo Rd onto the N2 turn left to Kempston Rd off ramp up CJ Langenhoven Rd turn left to Greenacres Shopping Complex taxi rank and return via the same Route
- 7.1.1.7. Port Elizabeth (Origin), Port Elizabeth (Destination) ecbrcwd433(3100NP3100NP00045881)From Ngonyama taxi rank, Motherwell into Ngonyama Rd into Maku Rd into Addo Rd onto the N2 turn left to Kempston Rd off ramp up CJ Langenhoven Rd into Cape Rd into William Moffett Rd into Buffelsfontein Rd proceed till end of the Road at the Chinese Shop (Mount Pleasant) and return via the same route.
- 7.1.1.8. Njoli Square (Nelson Mandela Rural) (Origin), East London (Destination) ecbrcwd445(3209UO31004U10045902)From

Njoli taxi rank, Kwazakhele down Daku Rd then onto the M17 into Addo Rd onto the N2 via Ncanaha onto the R72 via Alexandria taxi rank (drop off & pick up) via Kenton-on-sea taxi rank (drop off & pick up) via Port Alfred taxi rank (drop off & pick up) proceed to North Str taxi rank, East London (drop off & pick up) and return via the same route.

- 7.1.1.9. Njoli Square (Nelson Mandela Rural) (Origin), Umtata (Destination) ecbrcwd448(3209UO3100LI10045905)From Njoli taxi rank, Kwazakhele down Daku Rd then onto the M17 into Addo Rd onto the N2 via Grahamstown, Raglan Str taxi rank (drop off & pick up) via Peddie taxi rank (drop off & pick up) via King William's Town, Market Square taxi rank (drop off & pick up) via Komga via Butterworth, Grubb Str taxi rank (drop off & pick up) then via Idutywa to Eagle Str taxi rank, Umtata (drop off & pick up) and return via the same route.
- 1) AOECWDLB1084 2) ZOLISA MABUZA 8608286431087
- 3) 201 SINYANE STREET, NOMATHAMSANQA LOCATION, ADDO, 6150 PORT ELIZABETH UNCEDO SERVICE TAXI ASSOCIATION

4) not available New OL

- 5) 1 x 13 (Seating)
- 6) PORT ELIZABETH UNCEDO SERVICE TAXI ASSOCIATION Gazette Number: GGECWD235 (23 Oct 2015) P.O. Box 145, Main street, Port Elizabeth, 6001
- 7.1.) Proposed List of Routes
- 7.1.1.) Minibus taxi-type service
- 7.1.1.1. Port Elizabeth (Origin), Port Elizabeth (Destination) ecbrcwd435(3100NP3100NP00045884)From Ngonyama taxi rank, Motherwell into Ngonyama Rd into Maku Rd into Addo Rd onto the N2 turn left to Kempston Rd off ramp up CJ Langenhoven Rd turn left to Greenacres Shopping Complex taxi rank and return via the same Route
- 7.1.1.2. Njoli Square (Nelson Mandela Rural) (Origin), Khayelitsha (Khayelitsha) (Destination) ecbrcwd443(3209UO4200P910045899)From Njoli taxi rank, Kwazakhele alond Daku Rd, into Struandale Rd, into Ntshekisa Rd, into Uitenhage Rd onto the N2, via Humansdorp, via Plettenberg Bay, Skosana taxi rank, (drop off & pick up) via Knysna, Nelson Str taxi rank (drop off & pick up) via George, Cradock Str taxi rank (drop off & pick up) via Mosselbay, Bill Jeffrey Dr taxi rank (drop off & pick up) via Riversdale, via Riviersonderend, via Swellendam, via Caledon, via Grabouw via Somerset West proceed to the Khayelitsha taxi rank, Cape Town (drop off & pick up) and return via the same route.
- 7.1.1.3. Njoli Square (Nelson Mandela Rural) (Origin), Umtata (Destination) ecbrcwd448(3209UO3100LI10045905)From Njoli taxi rank, Kwazakhele down Daku Rd then onto the M17 into Addo Rd onto the N2 via Grahamstown, Raglan Str taxi rank (drop off & pick up) via Peddie taxi rank (drop off & pick up) via King William's Town, Market Square taxi rank (drop off & pick up) via Komga via Butterworth, Grubb Str taxi rank (drop off & pick up) then via Idutywa to Eagle Str taxi rank, Umtata (drop off & pick up) and return via the same route.
- 7.1.1.4. Njoli Square (Nelson Mandela Rural) (Origin), Johannesburg Other (Johannesburg South) (Destination) ecbrcwd444(3209UO12059J10045901)From Njoli taxi rank, Kwazakhele down Daku Rd then onto the M17 into Addo Rd onto the N2 Freeway, then onto the R67 via Whittlesea taxi rank (drop off & pick up) via Queenstown, turn onto the N6 via Aliwal North, via Rouxville, via Smithfield, via Reddersburg, via Bloemfontein, via Kroonstad, via Ventersburg then proceed to the Park Station taxi rank, Johannesburg (drop off & pick up) and return via Colesburg, onto the N9, via Noupoort, via Middelburg, via Cradock then onto the N10 via Cookhouse, via Paterson, onto the N2, into Addo Rd, onto M17 then into Daku Rd to Njoli taxi rank, Kwazakhele, Port Elizabeth.
- 7.1.1.5. Njoli Square (Nelson Mandela Rural) (Origin), East London (Destination) ecbrcwd445(3209UO31004U10045902)From Njoli taxi rank, Kwazakhele down Daku Rd then onto the M17 into Addo Rd onto the N2 via Ncanaha onto the R72 via Alexandria taxi rank (drop off & pick up) via Kenton-on-sea taxi rank (drop off & pick up) via Port Alfred taxi rank (drop off & pick up) proceed to North Str taxi rank, East London (drop off & pick up) and return via the same route.
- 7.1.1.6. Port Elizabeth (Origin), Port Elizabeth (Destination) ecbrcwd433(3100NP3100NP00045881)From Ngonyama taxi rank, Motherwell into Ngonyama Rd into Maku Rd into Addo Rd onto the N2 turn left to Kempston Rd off ramp up CJ Langenhoven Rd into Cape Rd into William Moffett Rd into Buffelsfontein Rd proceed till end of the Road at the Chinese Shop (Mount Pleasant) and return via the same route.
- 7.1.1.7. Port Elizabeth (Origin), Port Elizabeth (Destination) ecbrcwd434(3100NP3100NP00045883)From Ngonyama taxi rank, Motherwell into Ngonyama Rd into Maku Rd into Addo Rd onto the N2 turn left to city off ramp M4 turn left to Humewood then into University Rd proceed to UPE Entrance, Summerstrand (drop off only) and return via the same route.
- 7.1.1.8. Port Elizabeth (Origin), Uitenhage (Destination) ecbrcwd429(3100NP3100L900045876)From Njoli Square taxi rank, Kwazakhele up Daku Rd, into Struandale Rd into Spondo Str into Uitenhage Rd via Despatch then join Algoa Rd turn into Drostdy Str into Constitution Rd taxi rank, Uitenhage and return via Kwamagxaki Ralo Str then Koyana Str into Njoli Rd to Njoli Square taxi rank.
- 7.1.1.9. Port Elizabeth (Origin), Port Elizabeth (Destination) ecbrcwd428(3100NP3100NP00045875)From NU2 taxi rank, Motherwell turn into Ngonyama Rd, then into Maku Rd into Addo Rd into NU2, turn left to city off ramp M4 to Sidon Str into Darling Str into Govan Mbeki Ave, turn into Cawood Str, North End and return via the same route.

5) 1 x 13 (Seating)

1) AOECWDLB1084 2) N MBAMBANI 7903161039084

- 3) 62 GUNA STREET, MOTHERWELL, PORT ELIZABETH, 6211 PORT ELIZABETH UNCEDO SERVICE TAXI ASSOCIATION
- 4) not available New OL
- 6) PORT ELIZABETH UNCEDO SERVICE TAXI ASSOCIATION Gazette Number: GGECWD235 (23 Oct 2015) P.O. Box 145, Main street, Port Elizabeth, 6001
- 7.1.) Proposed List of Routes
- 7.1.1.) Minibus taxi-type service
- 7.1.1.1. Njoli Square (Nelson Mandela Rural) (Origin), Khayelitsha (Khayelitsha) (Destination) ecbrcwd443(3209UO4200P910045899)From Njoli taxi rank, Kwazakhele alond Daku Rd, into Struandale Rd, into Ntshekisa Rd, into Uitenhage Rd onto the N2, via Humansdorp, via Plettenberg Bay, Skosana taxi rank, (drop off & pick up) via Knysna, Nelson Str taxi rank (drop off & pick up) via George, Cradock Str taxi rank (drop off & pick up) via Mosselbay, Bill Jeffrey Dr taxi rank (drop off & pick up) via Riversdale, via Riviersonderend, via Swellendam, via Caledon, via Grabouw via Somerset West proceed to the Khayelitsha taxi rank, Cape Town (drop off & pick up) and return via the same route.
- 7.1.1.2. Njoli Square (Nelson Mandela Rural) (Origin), Johannesburg Other (Johannesburg South) (Destination) ecbrcwd444(3209UO12059J10045901)From Njoli taxi rank, Kwazakhele down Daku Rd then onto the M17 into Addo Rd onto the N2 Freeway, then onto the R67 via Whittlesea taxi rank (drop off & pick up) via Queenstown, turn onto the N6 via Aliwal North, via Rouxville, via Smithfield, via Reddersburg, via Bloemfontein, via Kroonstad, via Ventersburg then proceed to the Park Station taxi rank, Johannesburg (drop off & pick up) and return via Colesburg, onto the N9, via Noupoort, via Middelburg, via Cradock then onto the N10 via Cookhouse, via Paterson, onto the N2, into Addo Rd, onto M17 then into Daku Rd to Njoli taxi rank, Kwazakhele, Port Elizabeth.
- 7.1.1.3. Njoli Square (Nelson Mandela Rural) (Origin), East London (Destination) ecbrcwd445(3209UO31004U10045902)From Njoli taxi rank, Kwazakhele down Dakù Rd then onto the M17 into Addo Rd onto the N2 via Ncanaha onto the R72 via Alexandria taxi rank (drop off & pick up) via Kenton-on-sea taxi rank (drop off & pick up) via Port Alfred taxi rank (drop off & pick up) proceed to North Str taxi rank, East London (drop off & pick up) and return via the same route.
- 7.1.1.4. Njoli Square (Nelson Mandela Rural) (Origin), Umtata (Destination) ecbrcwd448(3209UO3100Ll10045905)From Njoli taxi rank, Kwazakhele down Daku Rd then onto the M17 into Addo Rd onto the N2 via Grahamstown, Raglan Str taxi rank (drop off & pick up) via Peddie taxi rank (drop off & pick up) via King William's Town, Market Square taxi rank (drop off & pick up) via Komga via Butterworth, Grubb Str taxi rank (drop off & pick up) then via Idutywa to Eagle Str taxi rank, Umtata (drop off & pick up) and return via the same route.
- 7.1.1.5. Port Elizabeth (Origin), Port Elizabeth (Destination) ecbrcwd434(3100NP3100NP00045883)From Ngonyama taxi rank, Motherwell into Ngonyama Rd into Maku Rd into Addo Rd onto the N2 turn left to city off ramp M4 turn left to Humewood then into University Rd proceed to UPE Entrance, Summerstrand (drop off only) and return via the same route.
- 7.1.1.6. Port Elizabeth (Origin), Port Elizabeth (Destination) ecbrcwd435(3100NP3100NP00045884)From Ngonyama taxi rank, Motherwell into Ngonyama Rd into Maku Rd into Addo Rd onto the N2 turn left to Kempston Rd off ramp up CJ Langenhoven Rd turn left to Greenacres Shopping Complex taxi rank and return via the same Route
- 7.1.1.7. Port Elizabeth (Origin), Uitenhage (Destination) ecbrcwd429(3100NP3100L900045876)From Njoli Square taxi rank, Kwazakhele up Daku Rd, into Struandale Rd into Spondo Str into Uitenhage Rd via Despatch then join Algoa Rd turn into Drostdy Str into Constitution Rd taxi rank, Uitenhage and return via Kwamagxaki Ralo Str then Koyana Str into Njoli Rd to Njoli Square taxi rank.
- 7.1.1.8. Port Elizabeth (Origin), Port Elizabeth (Destination) ecbrcwd433(3100NP3100NP00045881)From Ngonyama taxi rank, Motherwell into Ngonyama Rd into Maku Rd into Addo Rd onto the N2 turn left to Kempston Rd off ramp up CJ Langenhoven Rd into Cape Rd into William Moffett Rd into Buffelsfontein Rd proceed till end of the Road at the Chinese Shop (Mount Pleasant) and return via the same route.
- 7.1.1.9. Port Elizabeth (Origin), Port Elizabeth (Destination) ecbrcwd428(3100NP3100NP00045875)From NU2 taxi rank, Motherwell turn into Ngonyama Rd, then into Maku Rd into Addo Rd into NU2, turn left to city off ramp M4 to Sidon Str into Darling Str into Govan Mbeki Ave, turn into Cawood Str, North End and return via the same route.

1) AOECWDLB1085 2) SIPHIWO TELFORD NDWAYANA 02 5411215678081

3) PO BOX 6140, GRAHAMSTOWN, 6140 GRAHAMSTOWN UNCEDO SERVICE TAXI **ASSOCIATION**

4) not available New OL 5) 1 x 9 (Seating)

6) GRAHAMSTOWN UNCEDO SERVICE TAXI ASSOCIATION Gazette Number: GGECWD235 (23 Oct 2015) P O BOX 140, GRAHAMSTOWN, GRAHAMSTOWN, 6140

7.1.) Proposed List of Routes

7.1.1.) Minibus taxi-type service

7.1.1.1. Grahamstown (Origin), Grahamstown (Destination) - ecbrcwd422(31006E31006E00045869)1. From Extension 6, 8 and 9 Joza Township taxi ranks via Sonny Str into Vellem Str, Nompondo Str down Mandela Str into Albert Str down Raglan and Beaufort Str into Hill Str or Bathurst Str into High Str into Somerset Str - up Cradock Rd to upside Army Base and back down Cradock Rd through Howick Str into Constitution and up Milner Str to Settlers Hospital and back into Bathurst Str into Baufort Str into Raglan Rd up N2 into Ncame Str into Sonny Str to Extension 6, 8 and 9 Joza Township taxi rank.

 Ω r

From Extension 6, 8 and 9 Joza Township taxi rank via Sonny Str into Vellem,

Nompondo Str through Mandela and Albert Str into Raglan Road through Beaufort into Hill Str or Bathurst Str into High into Somerset Str via Constitution Str into Milner Str via Settlers Hospital and back up Ilchester down Taunton Rd and back down Templeton Drive into Park Rd into Caldicott into Albany Road into Fitchat Str via Mandela to Joza route and return via the same route.

- From OK-Checkers taxi rank in High Str via Bathurst or Hill Str down Beaufort Str, Raglan Rd into Albert Str up Mandela Str down Ncame Str to Extension 7, 8 and 9 Joza Township taxi ranks and return via the same route.
- From Shoprite Taxi rank into Market Str into York Str down Beaufort Str joining Raglan Rd through Mandela Str and Sonny via Extension 5 to Extension 7, 8 and 9 Joza Township taxi rank and return via the same route. Or

From Shoprite Taxi rank down Market Str into York Str down Beaufort Str - Raglan Road into Albert Str up Victoria Road to Hlalani Location pass Lombo Str into Mandela Str via Xolani Location and return into "O" Str through Mandela Str to Shoprite Taxi rank and return

- From Queen Str Sheltered Taxi rank into Link Str though Beaufort Str and up Raglan Rd through N2 National Road into Ncame Str into Sonny Str via Extension 5 to Extension 6 and return via the same route.
- 7.1.1.2. Grahamstown (Origin), Khayelitsha (Khayelitsha) (Destination) ecbrcwd423(31006E4200P910045870)From Uncedo Taxi rank, upper Raglan Rd down Raglan Rd then straight up Beaufort Str and then turn onto N2 then turn via Motherwell or down Daku Rd taxi rank, Port Elizabeth (drop off & pick up) again up Daku Rd then turn Struandale Rd then turn Ntshekisa Rd then turn Uitenhage Rd then turn right Cape Rd then onto the N2 via Humansdorp to Skosana Taxi rank, Plettenberg Bay (pick up & drop off) via Nelson Str, Knysna to Cradock Str Taxi Rank, George (drop off & pick up) to taxi rank in Bill Jeffrey Drive, Mosselbay (pick up & drop off) via Riversdale, River Sonderend, via Swellendam, Caledon, Grabouw, Somerset West then to Khayelitsha taxi rank, Cape Town (pick up & drop off) and return via the same route.
- 7.1.1.3. Grahamstown (Origin), Durban Metro (Destination) ecbrcwd424(31006E21004R10045871)From Uncedo Taxi Rank upper Raglan Rd up Raglan Rd then M2 via Peddie Taxi rank (drop off & pick up) via King William's Town Market Square taxi rank (drop off & pick up) via Komga via Butterworth, Grubb Street taxi rank (drop off & pick up) then via Idutywa then to Umtata, Eagle Str taxi rank (drop off & pick up) then to Qumba via Mount Frere, via Mount Ayliff via Kokstad, via Hardin Port Shepstone to Swintin Str taxi rank next to Walmer Hostel, Durban (drop off & pick up) and return via the same route.
- 7.1.1.4. Grahamstown (Origin), Kwazakhele (Nelson Mandela Rural) (Destination) ecbrcwd425(31006E3200DA10045872)From Uncedo taxi rank upper Raglan Rd, down Raglan Rd joining Beaufort Str via Shoprite Local Taxi rank (pick up) up George Str onto N2 via Bathurst Taxi Rank (George Str) (drop off & pick up) via Port Alfred Taxi rank (drop off & pick up) and onto R72 via Kenton on Sea taxi rank (drop off & pick up) then onto R72 then turn left via Ncanara onto N2, then down Daku Rd to Njoli Square taxi rank, Kwazakhele, Port Elizabeth (drop off & pick up) and return via the same route.
- 7.1.1.5. Grahamstown (Origin), Queenstown (Destination) ecbrcwd426(31006E3100HT10045873)From Uncedo taxi rank, upper Raglan Rd, onto N2, onto R67, onto R63 via Fort Beaufort, Camble Str taxi rank (drop off & pick up) and turn Camble Str and onto R67 Alice Taxi rank (drop off & pick up) and return through R67 then Camble Str then onto R67 via Seymour Taxi Rank (drop off & pick up) via Whittlesea Taxi Rank (drop off & pick up) to Victoria Rd Taxi Rank, Queenstown (drop off & pick up) and return via the same route.
- 7.1.1.6. Grahamstown (Origin), Johannesburg Other (Johannesburg South) (Destination) ecbrcwd427(31006E12059J10045874)From Uncedo Taxi Rank upper Raglan Rd, then onto N2 onto R67, onto R63 via Fort Beaufort Camble Str taxi rank (drop off & pick up) turn Camble Str, onto R67 to Alice Taxi rank (drop off & pick up) and return through R67 then Camble Str, join R67 via Seymour Taxi Rank (drop off & pick up) and via Whittlesea Taxi rank (drop off & pick up) to Queenstown turn onto N6 via Aliwal North via Boxville via Smithfield via Reddersburg then via Bloemfontein via Kroonstad via Ventersburg to Johannesburg Park Station Taxi Rank (drop off & pick up) and return via the same route.

1) AOECWDLB1085 2) LA Vutha 7209235550084

55

4) not available

New OL

3) 53 AARON STREET, VAN RIEBEECK HEIGHTS, UITENHAGE, 6229

5) 1 x 68 (Seating)

Gazette Number: GGECWD235 (23 Oct 2015)

7.1.) Proposed List of Routes

7.1.1.) Educational Transport

7.1.1.1. Patensie (Origin), Patensie (Patensie) (Destination) - ECBRCWDEDU116(3100GK32001A00190662)FROM DEMISTKRAAL IN PATENSIE, VIA PAKSAAM, ANDRIESKRAAL CLINIC, BOPLAAS, ELUNDINI, DE KOPEN, DE WFRF, ELANDSRIVIER, HADLEIGH FARM/SHOP, KOM NADER, KROMKLOOF, LTD CROSSING, MARIUS KOK FARM, MIDLANDS, PADLANGS STAL, SONOP, WHITE CROSS, DEPO, FAIRVIEW, NUWE LAND, CHIGWELL PRIMARY, DANKBAAR, GONNAKOP, IRRIGATION BOARD, SUNNYSIDE, TAATVOSDRAAT TO PATENSIE HIGH SCHOOL AND RETURN.

7.1.2.) Charter service

7.1.2.1. Uitenhage (Origin), Uitenhage (Destination) - ECBRCWDCHART004(3100L93100L900128177)FROM POINTS SITUATED WITHIN THE NELSON MANDELA METROPOLITAN AREA OF UITENHAGE TO POINTS SITUATED WITHIN THE REPUBLIC OF SOUTH AFRICA AND RETURN.

1) AOECWDLB1085 2) LA Vutha 7209235550084 57

3) 53 AARON STREET, VAN RIEBEECK HEIGHTS, UITENHAGE, 6229

4) not available New OL 5) 1 x 13 (Seating)

6)

Gazette Number: GGECWD235 (23 Oct 2015)

7.1.) Proposed List of Routes

7.1.1.) Charter service

7.1.1.1. Nelson Mandela Metropolitan area (Origin), Nelson Mandela Metropolitan area (Destination) -ECBRCWDCHART001(3100P03100P000128167)FROM POINTS SITUATED WITHIN THE NELSON MANDELA METROPOLITAN AREA OF PORT ELIZABETH TO POINTS SITUATED WITHIN THE REPUBLIC OF SOUTH AFRICA AND RETURN.

1) AOECWDLB1085 2) LA Vutha 7209235550084

3) 53 AARON STREET, VAN RIEBEECK HEIGHTS, UITENHAGE, 6229

4) not available New OL

5) 1 x 60 (Seating)

6)

Gazette Number: GGECWD235 (23 Oct 2015)

- 7.1.) Proposed List of Routes
- 7.1.1.) Educational Transport
- 7.1.1.1. Thornhill (Origin), Hankey (Destination) ECBRCWDEDU117(3100P131007400190663)FROM THORNHILL GARAGE, VIA LOERIE, CORNER SHOP, SPES BONA TO HANKEY SECONDARY SCHOOL AND RETURN.
- 7.1.1.2. Hankey (Origin), Hankey (Destination) ECBRCWDEDU118(31007431007400190665)FROM VENTERSHOEK IN HANKEY TO HANKEY SECONDARY SCHOOL AND RETURN.
- 7.1.2.) Charter service
- 7.1.2.1. Uitenhage (Origin), Uitenhage (Destination) ECBRCWDCHART004(3100L93100L900128177)FROM POINTS SITUATED WITHIN THE NELSON MANDÉLA METROPOLITAN ARÈA OF UITENHAGE TO POINTS SITUATED WITHIN THE REPUBLIC OF SOUTH AFRICA AND RETURN.

1) AOECWDLB1085 2) LA Vutha 7209235550084 59

3) 53 AARON STREET, VAN RIEBEECK HEIGHTS, UITENHAGE, 6229

4) not available New OL 5) 1 x 40 (Seating)

6)

Gazette Number: GGECWD235 (23 Oct 2015)

- 7.1.) Proposed List of Routes
- 7.1.1.) Educational Transport
- 7.1.1.1. Kirkwood (Origin), Kirkwood (Destination) ECBRCWDEDU120(31009Q31009Q00190667)FROM MOSES MABIDA IN KIRKWOOD, VIA MSENGENI, AQUA PARK, MBUYESELO, UNIT TIO, SUN ALI FARM, RUIMTE LANGEGOED, TWEELING, FONTEINE, GOOD HOPE, ARZELLA, SWARTKOP FARM, TIPSENARY FARM, ARBETOSLUS, PEPERLAAN CROS JUNCTION TO MALMAISON PRIMARY SCHOOL AND RETURN VIA THE SAME ROUTE.

- 7.1.2.) Charter service
- 7.1.2.1. Uitenhage (Origin), Uitenhage (Destination) ECBRCWDCHART004(3100L93100L900128177)FROM POINTS SITUATED WITHIN THE NELSON MANDELA METROPOLITAN AREA OF UITENHAGE TO POINTS SITUATED WITHIN THE REPUBLIC OF SOUTH AFRICA AND RETURN.

1) AOECWDLB1085 2) LA Vutha 7209235550084 60

3) 53 AARON STREET, VAN RIEBEECK HEIGHTS, UITENHAGE, 6229

4) not available

New OI

5) 1 x 57 (Seating)

6)

Gazette Number: GGECWD235 (23 Oct 2015)

- 7.1.) Proposed List of Routes
- 7.1.1.) Charter service
- 7.1.1.1. Uitenhage (Origin), Uitenhage (Destination) ECBRCWDCHART004(3100L93100L900128177)FROM POINTS SITUATED WITHIN THE NELSON MANDÉLA METROPOLITAN ARÈA OF UITENHAGE TO POINTS SITUATED WITHIN THE REPUBLIC OF SOUTH AFRICA AND RETURN.

1) AOECWDLB1086 2) BILLY TORING 6702027191084 15

3) P.O. BOX 154, ADDO, 6105 PORT ELIZABETH UNCEDO SERVICE TAXI ASSOCIATION

4) not available New OI 5) 1 x 15 (Seating)

- 6) PORT ELIZABETH UNCEDO SERVICE TAXI ASSOCIATION Gazette Number: GGECWD235 (23 Oct 2015) P.O. Box 145, Main street, Port Elizabeth, 6001
- 7.1.) Proposed List of Routes
- 7.1.1.) Minibus taxi-type service
- 7.1.1.1. Port Elizabeth (Origin), Port Elizabeth (Destination) ecbrcwd428(3100NP3100NP00045875)From NU2 taxi rank, Motherwell turn into Ngonyama Rd, then into Maku Rd into Addo Rd into NU2, turn left to city off ramp M4 to Sidon Str into Darling Str into Govan Mbeki Ave, turn into Cawood Str, North End and return via the same route.
- 7.1.1.2. Port Elizabeth (Origin), Uitenhage (Destination) ecbrcwd429(3100NP3100L900045876)From Nioli Square taxi rank. Kwazakhele up Daku Rd, into Struandale Rd into Spondo Str into Uitenhage Rd via Despatch then join Algoa Rd turn into Drostdy Str into Constitution Rd taxi rank, Uitenhage and return via Kwamagxaki Ralo Str then Koyana Str into Njoli Rd to Njoli Square taxi rank.
- 7.1.1.3. Port Elizabeth (Origin), Port Elizabeth (Destination) ecbrcwd433(3100NP3100NP00045881)From Ngonyama taxi rank, Motherwell into Ngonyama Rd into Maku Rd into Addo Rd onto the N2 turn left to Kempston Rd off ramp up CJ Langenhoven Rd into Cape Rd into William Moffett Rd into Buffelsfontein Rd proceed till end of the Road at the Chinese Shop (Mount Pleasant) and return via the same route.
- 7.1.1.4. Port Elizabeth (Origin), Port Elizabeth (Destination) ecbrcwd434(3100NP3100NP00045883)From Ngonyama taxi rank, Motherwell into Ngonyama Rd into Maku Rd into Addo Rd onto the N2 turn left to city off ramp M4 turn left to Humewood then into University Rd proceed to UPE Entrance, Summerstrand (drop off only) and return via the same route.
- 7.1.1.5. Port Elizabeth (Origin), Port Elizabeth (Destination) ecbrcwd435(3100NP3100NP00045884)From Ngonyama taxi rank, Motherwell into Ngonyama Rd into Maku Rd into Addo Rd onto the N2 turn left to Kempston Rd off ramp up CJ Langenhoven Rd turn left to Greenacres Shopping Complex taxi rank and return via the same Route
- 7.1.1.6. Njoli Square (Nelson Mandela Rural) (Origin), Khayelitsha (Khayelitsha) (Destination) ecbrcwd443(3209UO4200P910045899)From Njoli taxi rank, Kwazakhele alond Daku Rd, into Struandale Rd, into Ntshekisa Rd, into Uitenhage Rd onto the N2, via Humansdorp, via Plettenberg Bay, Skosana taxi rank, (drop off & pick up) via Knysna, Nelson Str taxi rank (drop off & pick up) via George, Cradock Str taxi rank (drop off & pick up) via Mosselbay, Bill Jeffrey Dr taxi rank (drop off & pick up) via Riversdale, via Riviersonderend, via Swellendam, via Caledon, via Grabouw via Somerset West proceed to the Khayelitsha taxi rank, Cape Town (drop off & pick up) and return via the same route.
- 7.1.1.7. Njoli Square (Nelson Mandela Rural) (Origin), Umtata (Destination) ecbrcwd448(3209UO3100L110045905)From Njoli taxi rank, Kwazakhele down Daku Rd then onto the M17 into Addo Rd onto the N2 via Grahamstown, Raglan Str taxi rank (drop off & pick up) via Peddie taxi rank (drop off & pick up) via King William's Town, Market Square taxi rank (drop off & pick up) via Komga via Butterworth, Grubb Str taxi rank (drop off & pick up) then via Idutywa to Eagle Str taxi rank, Umtata (drop off & pick up) and return via the same route.
- 7.1.1.8. Njoli Square (Nelson Mandela Rural) (Origin), Johannesburg Other (Johannesburg South) (Destination) ecbrcwd444(3209UO12059J10045901)From Njoli taxi rank, Kwazakhele down Daku Rd then onto the M17 into Addo Rd onto the N2 Freeway, then onto the R67 via Whittlesea taxi rank (drop off & pick up) via Queenstown, turn onto the N6 via Aliwal North, via Rouxville, via Smithfield, via Reddersburg, via Bloemfontein, via Kroonstad, via Ventersburg then

proceed to the Park Station taxi rank, Johannesburg (drop off & pick up) and return via Colesburg, onto the N9, via Noupoort, via Middelburg, via Cradock then onto the N10 via Cookhouse, via Paterson, onto the N2, into Addo Rd, onto M17 then into Daku Rd to Njoli taxi rank, Kwazakhele, Port Elizabeth.

- 7.1.1.9. Njoli Square (Nelson Mandela Rural) (Origin), East London (Destination) ecbrcwd445(3209UO31004U10045902)From Njoli taxi rank, Kwazakhele down Daku Rd then onto the M17 into Addo Rd onto the N2 via Ncanaha onto the R72 via Alexandria taxi rank (drop off & pick up) via Kenton-on-sea taxi rank (drop off & pick up) via Port Alfred taxi rank (drop off & pick up) proceed to North Str taxi rank, East London (drop off & pick up) and return via the same route.
- 1) AOECWDLB1086 2) THOTOANE VIOLET LUPUWANA 61 8510040672081
- 4) not available New OL
- 6) Western Suburbs Taxi Association Highfield Road Kempstone Motors, Port Elizabeth , Port Elizabeth , 6001
- 3) 8 CALEDON STREET, SHERWOOD, PORT ELIZABETH, 6025 Western Suburbs Taxi Association
- 5) 1 x 15 (Seating)

Gazette Number: GGECWD235 (23 Oct 2015)

- 7.1.) Proposed List of Routes
- 7.1.1.) Minibus taxi-type service
- 7.1.1.1. Greenbushes (Nelson Mandela Rural) (Origin), Korsten (Nelson Mandela Rural) (Destination) ecbrcwd001(3209U33200CY00045270)From Kuyga taxi rank, Greenbushes into Old Cape Rd onto Freeway (N2), into Disa Ave into Burt Dr into Kempston Rd into Durban Rd, into Cottrell Str into taxi rank on the corner of Cottrell Str and Highfield Rd, Korsten and return via the same route.
- 7.1.1.2. Korsten (Nelson Mandela Rural) (Origin), Korsten (Nelson Mandela Rural) (Destination) ecbrcwd002(3200CY3200CY00045271)From taxi rank on the corner of Cottrell Str and Highfield Rd, Korsten into Cottrell Str into Durban Rd into Kempston Rd into Burt Dr into Disa Ave into Warbler Str (or from taxi rank into Highfield Rd into Ablett Str into Standford Rd onto N2 in Warbler Str no pick up) to Westering area and return via Boshoff Str onto the Freeway (N2) into Disa Ave into Burt Drive into Kempston Rd into Durban Rd into Cottrell Str into the taxi rank on the corner of Cottrell Str and Highfield Road, Korsten.
- 7.1.1.3. COTTERELL (Korsten) (Origin), Lorraine (Nelson Mandela Rural) (Destination) ecbrcwd005(332I7O3200E100045274)From taxi rank on the corner of Cottrell Str and Highfield Rd into Cottrell Str into Durban Rd into Kempston Rd into Burt Dr into Disa Ave onto Freeway (N2), (or from taxi rank into Highfield Rd into Ablett Str into Standford Rd onto N2 Freeway no pick up), left turn-off to Kragga Kamma turn at robot in Circular dr into Van Eck Str into Luneville Rd into Kragga Kamma Rd onto Freeway (N2), into Disa Ave into Burt Dr into Kempston Rd into Durban Rd to taxi rank at the corner of Cottrell Str and Highfield rd, Korsten or

Return from Luneville Rd into Van Eck Str into Pine Ave into William Moffett Expressway to Old Cape Rd into Langenhoven Dr into Kempston Rd into Gately Rd into Cottrell Str into taxi rank at the corner of Cottrell Str and Highfield Rd, Korsten.

- 7.1.1.4. COTTERELL (Korsten) (Origin), THORNHILL (Mount Croix) (Destination) ecbrcwd006(33217O3329YE00045275)From taxi rank on the corner of Cottrell Str and Highfield Rd, Korsten into Cottrell Str into Durban Rd into Kempston Rd into Burt Dr into Disa Ave onto Freeway (N2) into Old Cape Rd, (or from taxi rank into Highfield Rd into Ablett Str into Standford Rd onto N2 Freeway into Old Cape Rd no pick up) via Linton Grange, Kabega Park, Rowallan Park to Kuyga taxi rank, Greenbushes proceed to St. Albans, to Witteklip(Woodridge School) proceed to Thornhill station (pick up & drop off) and return via the same route.
- 7.1.1.5. COTTERELL (Korsten) (Origin), Draaifontein (Nelson Mandela Rural) (Destination) ecbrcwd003(3321363209U800045272)From taxi rank on the corner of Cottrell Str and Highfield Rd, Korsten into Cottrell Str into Durban Rd into Kempston Rd into Burt Dr into Disa Ave onto Freeway (N2), (or from taxi rank into Highfield Rd into Ablett Str into Standford Rd onto N2 Freeway no pick up) left at turn-off to Kragga Kamma Rd, via Sunridge Park, Lorraine, Theescombe, Richmond, Lakeside, Colleen Glen to Seaview and Draaifontein area and return via the same route

Return via Colleen Glen, Lakeside, Richmond, Theescombe, Lorraine, Sunridge Park into Kragga Kamma Rd onto Old Cape Road via Newton Park, Greenacres, down Langenhoven Dr into Kempston Rd into Durban Rd into Cottrell Str into taxi rank on the corner of Cottrell Str and Highfield Rd, Korsten.

7.1.1.6. COTTERELL (Korsten) (Origin), Kabega Park (Nelson Mandela Rural) (Destination) ecbrcwd004(332I7O3200E000045273)From taxi rank on the corner of Cottrell Str and Highfield Rd, Korsten into Cottrell
Str into Durban Rd into Kempston Rd into Burt Dr into Disa Ave onto Freeway (N2), (or from taxi rank into Highfield Rd
into Ablett Str into Standford Rd onto N2 Freeway – no pick up) into second turn-off into Samantha Rd into Frikkie Kotze
Dr into Walker Dr (Sherwood area) into Devon Rd into Caledon Str into Headingley Rd into Penridge Rd into Delt Str into
Avondale Rd, Kabega Park into Northumberland Ave into Old Cape Rd onto Freeway (N2) into Disa Ave into Burt Drive
into Kempston Rd into Durban Rd into Cottrell Str into taxi rank on the corner of Cottrell Str and Highfield Road, Korsten.

- 1) AOECWDLB1086 2) THOTOANE VIOLET LUPUWANA 63 8510040672081
- 4) not available New OL
- 6) Western Suburbs Taxi Association Highfield Road Kempstone Motors, Port Elizabeth , Port Elizabeth , 6001
- 3) 8 CALEDON STREET, SHERWOOD, PORT ELIZABETH, 6025 Western Suburbs Taxi Association
- 5) 1 x 15 (Seating)

Gazette Number: GGECWD235 (23 Oct 2015)

- 7.1.) Proposed List of Routes
- 7.1.1.) Minibus taxi-type service
- 7.1.1.1. COTTERELL (Korsten) (Origin), Kabega Park (Nelson Mandela Rural) (Destination) ecbrcwd004(332I7O3200E000045273)From taxi rank on the corner of Cottrell Str and Highfield Rd, Korsten into Cottrell Str into Durban Rd into Kempston Rd into Burt Dr into Disa Ave onto Freeway (N2), (or from taxi rank into Highfield Rd into Ablett Str into Standford Rd onto N2 Freeway no pick up) into second turn-off into Samantha Rd into Frikkie Kotze Dr into Walker Dr (Sherwood area) into Devon Rd into Caledon Str into Headingley Rd into Penridge Rd into Delt Str into Avondale Rd, Kabega Park into Northumberland Ave into Old Cape Rd onto Freeway (N2) into Disa Ave into Burt Drive into Kempston Rd into Durban Rd into Cottrell Str into taxi rank on the corner of Cottrell Str and Highfield Road, Korsten.
- 7.1.1.2. COTTERELL (Korsten) (Origin), Lorraine (Nelson Mandela Rural) (Destination) ecbrcwd005(332I7O3200E100045274)From taxi rank on the corner of Cottrell Str and Highfield Rd into Cottrell Str into Durban Rd into Kempston Rd into Burt Dr into Disa Ave onto Freeway (N2), (or from taxi rank into Highfield Rd into Ablett Str into Standford Rd onto N2 Freeway no pick up), left turn-off to Kragga Kamma turn at robot in Circular dr into Van Eck Str into Luneville Rd into Kragga Kamma Rd onto Freeway (N2), into Disa Ave into Burt Dr into Kempston Rd into Durban Rd to taxi rank at the corner of Cottrell Str and Highfield rd, Korsten

Return from Luneville Rd into Van Eck Str into Pine Ave into William Moffett Expressway to Old Cape Rd into Langenhoven Dr into Kempston Rd into Gately Rd into Cottrell Str into taxi rank at the corner of Cottrell Str and Highfield Rd. Korsten.

- 7.1.1.3. COTTERELL (Korsten) (Origin), THORNHILL (Mount Croix) (Destination) ecbrcwd006(332I7O3329YE00045275)From taxi rank on the corner of Cottrell Str and Highfield Rd, Korsten into Cottrell Str into Durban Rd into Kempston Rd into Burt Dr into Disa Ave onto Freeway (N2) into Old Cape Rd, (or from taxi rank into Highfield Rd into Ablett Str into Standford Rd onto N2 Freeway into Old Cape Rd no pick up) via Linton Grange, Kabega Park, Rowallan Park to Kuyga taxi rank, Greenbushes proceed to St. Albans, to Witteklip(Woodridge School) proceed to Thornhill station (pick up & drop off) and return via the same route.
- 7.1.1.4. Korsten (Nelson Mandela Rural) (Origin), Korsten (Nelson Mandela Rural) (Destination) ecbrcwd002(3200CY3200CY00045271)From taxi rank on the corner of Cottrell Str and Highfield Rd, Korsten into Cottrell
 Str into Durban Rd into Kempston Rd into Burt Dr into Disa Ave into Warbler Str (or from taxi rank into Highfield Rd into
 Ablett Str into Standford Rd onto N2 in Warbler Str no pick up) to Westering area and return via Boshoff Str onto the
 Freeway (N2) into Disa Ave into Burt Drive into Kempston Rd into Durban Rd into Cottrell Str into the taxi rank on the
 corner of Cottrell Str and Highfield Road, Korsten.
- 7.1.1.5. COTTERELL (Korsten) (Origin), Draaifontein (Nelson Mandela Rural) (Destination) ecbrcwd003(332I363209U800045272)From taxi rank on the corner of Cottrell Str and Highfield Rd, Korsten into Cottrell
 Str into Durban Rd into Kempston Rd into Burt Dr into Disa Ave onto Freeway (N2), (or from taxi rank into Highfield Rd
 into Ablett Str into Standford Rd onto N2 Freeway no pick up) left at turn-off to Kragga Kamma Rd, via Sunridge Park,
 Lorraine, Theescombe, Richmond, Lakeside, Colleen Glen to Seaview and Draaifontein area and return via the same
 route

Return via Colleen Glen, Lakeside, Richmond, Theescombe, Lorraine, Sunridge Park into Kragga Kamma Rd onto Old Cape Road via Newton Park, Greenacres, down Langenhoven Dr into Kempston Rd into Durban Rd into Cottrell Str into taxi rank on the corner of Cottrell Str and Highfield Rd, Korsten.

7.1.1.6. Greenbushes (Nelson Mandela Rural) (Origin), Korsten (Nelson Mandela Rural) (Destination) ecbrcwd001(3209U33200CY00045270)From Kuyga taxi rank, Greenbushes into Old Cape Rd onto Freeway (N2), into
Disa Ave into Burt Dr into Kempston Rd into Durban Rd, into Cottrell Str into taxi rank on the corner of Cottrell Str and
Highfield Rd, Korsten and return via the same route.

- 1) AOECWDLB1086 2) SL ADONIS 6711105755082 67
- 41 MIMOSA DRIVE, FAIRBRIDGE HEIGHTS, UITENHAGE, 6220 UITENHAGE UNCEDO SERVICE TAXI ASSOCIATION

- 4) not available New OL
- 6) UITENHAGE UNCEDO SERVICE TAXI ASSOCIATION PO BOX 1384, UITENHAGE, UITENHAGE, 6230
- 5) 1 x 15 (Seating)

Gazette Number: GGECWD235 (23 Oct 2015)

- 7.1.) Proposed List of Routes
- 7.1.1.) Minibus taxi-type service

- 7.1.1.1. Klipplaat (Origin), East London (Destination) ecbrcwd475(31009U31004U10045938)From Klipplaat taxi rank via Jansenville via Goedhals Square Uncedo taxi rank, Graaff-Reinet (pick up & drop off) via Pearston via Somerset East via Cathcart Str taxi rank, King Williams Town (pick up & drop off) to Uncedo Highway taxi rank, East London (pick up & drop off) and return via the same route.
- 7.1.1.2. Klipplaat (Origin), Port Elizabeth (Destination) ecbrcwd476(31009U3100NP10045939)From Klipplaat taxi rank via Wolwefontein via Kleinpoort via Glenconnor proceed to Constitution str taxi rank, Uitenhage (pick up & drop off) proceed to Strand Str taxi rank, Port Elizabeth (pick up & drop off) and return via the same route.
- 7.1.1.3. Klipplaat (Origin), George (Destination) ecbrcwd477(31009U41006410045942)From Klipplaat taxi rank via Steytlerville via Willowmore taxi rank (pick up & drop off) proceed to Tembalethu taxi rank, George (pick up & drop off) and return via the same route.
- 7.1.1.4. Klipplaat (Origin), Khayelitsha (Khayelitsha) (Destination) ecbrcwd478(31009U4200P910045943)From Klipplaat taxi rank via Steytlerville via Willowmore taxi rank (pick up & drop off) proceed to Tembalethu taxi rank, George (pick up & drop off) proceed via N2 to Site "C" taxi rank, Khayelitsha, Cape Town (pick up & drop off) and return via the same route.
- 7.1.1.5. Willowmore (Origin), Willowmore (Destination) ecbrcwd479(3100MR3100MR00045945)From Uncedo taxi rank, Dam str, Willowmore left into Knysna str right into Ferreira str left into Johanna str, right into Fourth ave into Aalwyn str taxi shelter (drop off & pick up) and return via the same route.
- 7.1.1.6. Willowmore (Origin), Uitenhage (Destination) ecbrcwd480(3100MR3100L910045946)From Dam Str taxi rank, Willowmore into Knysna str into Victoria str join the N9, turn right onto the R329 via Steytlerville, via Baroe, via Wolwefontein, turn right onto the R75 via Glenconner, via Bluecliff proceed to the Uncedo taxi rank, Constitution rd, Uitenhage (drop off & pick up) and return via the same route.
- 7.1.1.7. Willowmore (Origin), George (Destination) ecbrcwd481(3100MR41006410045947)From Dam str taxi rank, Willowmore into Knysna str join the N9 via Uniondale, via Noll, via Herold, proceed to the Uncedo taxi rank, behind Shoprite, George (drop off & pick up) and return via the same route.
- 7.1.1.8. Willowmore (Origin), Uitenhage (Destination) ecbrcwd482(3100MR3100L910045949)From Dam str taxi rank, Willowmore into Knysna str join the N9 via Uniondale, via Noll, via Herold, via George Uncedo tax rank (behind Shoprite) (drop off & pick up) then onto the N2 via Wilderness, via Sedgefield, via Knysna, via Plettenberg Bay via Humansdorp taxi rank (drop off) via Port Elizabeth Norwich taxi rank (drop off) then onto the R368 proceed to the Uncedo taxi rank, Constitution rd, Uitenhage (drop off & pick up) and return via the same route.
- 7.1.1.9. Steytlerville (Origin), Willowmore (Destination) ecbrcwd491(3100K53100MR00049620)From Mandela Ave, Steytlerville to Market Str, Willowmore (R329) (pick up & drop off along the route) and return via the same route.
- 7.1.1.1 Steytlerville (Origin), Graaff-Reinet (Destination) ecbrcwd489(3100K531006B10049621)From Mandela Ave, Steytlerville via Mount Stewart via Klipplaat via Jansenville (r75 to Uncedo Taxi Rank, Graaff-Reinet (pick up & drop off along the route) and return via the same route.
- 7.1.1.1 Steytlerville (Origin), Uitenhage (Destination) ecbrcwd490(3100K531006B10049622)From Mandela Ave, Steytlerville via Wolwefontein (R329), Kleinpoort, Glenconner (R75) into Graaff-Reinet Ave into Caledon Str into Drosdy Str into Constitution Rd to Constitution Taxi rank (pick up & drop off along the route) and return via the same route.
- 7.1.1.1 Steytlerville (Origin), Graaff-Reinet (Destination) ecbrcwd488(3100K531006B10049623)From Mandela Ave, Steytlerville via Wolwefontein (R329), via Jansenville (R75) to Uncedo Taxi rank, Graaff-Reinet (pick up & drop off along the route) and return via the same route
- 7.1.1.1 Uitenhage (Origin), Uitenhage (Destination) ecbrcwd460(3100L93100L900045918)From Constitution Str taxi rank, into Drostdy Str into Durban Str turn into Gibbon Str turn to Dover Ave into Van Rooyen Str into Carl Vianey Str into McCarthy Str into Bloekom Str into Chestnut Str onto Acacia Str into Pappegaai Str into Patrys Str into Muscovey Str into Lovebird Str left into Kamesh Rd, into Lapland into Tuna Str into Kamesh Rd and return via the same route.
 - Return from Tuna Str Circle, straight into Kamesh Str, into Lanner Str turn into Acacia Str, into Tired Rd, into Malad Str into Seagull Str into Plover Str into Rosedale Dr, into Acacia Str into Kamesh Str, straight into Caledon Str, turn into Bird Str into Johan Cronje Square through Rich Str and return to Constitution Str taxi rank.
- 7.1.1.1 Uitenhage (Origin), Uitenhage (Destination) ecbrcwd461(3100L93100L900045919)From Constitution Str taxi rank, turn left into Upper Drostdy Str into Constitution Str, into Chase Str, into Caledon Str, straight into Kamesh Str, into Bloekom Str, into Chestnut Str, into Acacia Str, into Pappegaai Str, into Patrys Str, into Muscovey Str, on to Lovebird Str, into Kamesh Str, over the bridge into Lapland, into Tuna Str and stop at Tuna Circle and return via the same route to Constitution Str taxi rank.
- 7.1.1.1 Uitenhage (Origin), Uitenhage (Destination) ecbrcwd458(3100L93100L900045916)From Constitution Str taxi rank, into Drostdy Str across Durban Str into Magennis Str into Melbrookes Str into Matanzima Rd, into Ponana Tini Rd, into Pityana Str into Dlala Str into Mtyingizane Str into Kinikini Str into Mondile Str into Philani Ntsika Str into Ngeyakhe Str

into 1st Ave into 2nd Ave, into Ngeyakhe Str into Philani Ntsika Str, right into Lawrence Vinqi Str and return via the same route.

- 7.1.1.1 Uitenhage (Origin), Uitenhage (Destination) ecbrcwd459(3100L93100L900045917)From Constitution Str taxi rank, into Drostdy Str into Durban Rd, into Magennis Str into Melbrookes Str into Matanzima Rd, into Ponana Tini Rd, into Tize Str into Ponana Tini Rd, into Lawrence Vinqi Str into Cushe Str into Matomela Str into Tenth Ave stop at Ntili Str and return into Tenth Ave into Lawrence Vinqi Str into Ponana Tini Rd, and return to Constitution Str taxi rank via Matanzima Rd, Melbrookes Str, Magennis Str, Durban Str and Drostdy Str.
- 7.1.1.1 Uitenhage (Origin), Uitenhage (Via Point 1), Uitenhage (Destination) ecbrcwd457(3100L93100L900045915)From Constitution Str taxi rank, into Drostdy Str into Durban Str into Magennis Str into Melbrookes Str into Matanzima Rd into Jabavu Str into Mabandla Rd into Hopa Str into Bucwa Str into Philmon Kona Str into Zolile Nogcazi into Douz Str into Triza Str back to Zolile Nogcazi Str into Philmon Kona Str into Fundam Str into Bucwa Str into Bantom Str into Mabandla Rd into Matanzima Rd, Melbrookes Ave, into Magennis Str, Durban Str, Drostdy Str back to Constitution Str taxi rank.
- 7.1.1.1 Uitenhage (Origin), Umtata (Destination) ecbrcwd474(3100L93100L110045937)From Kwamboya taxi rank, Kwanobuhle, down Mabandla Rd, into Matanzima Rd to Melbrookes Ave, into Coega Rd, onto N2 through Grahamstown, via Fort Brown, via Fort Beaufort, via Alice, via Middeldrift to Cathcart Str taxi rank, King William's Town, via Komga to Station Str taxi rank, Butterworth via Idutywa, Mqanduli Main Rd Taxi rank, via Engcobo, via Tsolo to York Rd taxi rank, Umtata (drop off & pick up) and return via the same route.
- 7.1.1.1 Uitenhage (Origin), Klipplaat (Destination) ecbrcwd472(3100L931009U10045934)From Constitution Str taxi rank, Uitenhage into Drostdy Str into Constitution Str into Market Str into Caledon Str into Church Str onto Graaff-Reinet Rd, onto R75 via Kleinpoort, Glenconnor, through Wolwefontein onto R329 to Baroe, turn onto gravel Rd to Klipplaat taxi rank (drop off & pick up) and return via the same route.
- 7.1.1.2 Uitenhage (Origin), Willowmore (Destination) ecbrcwd473(3100L93100MR10045935)From Constitution Str taxi rank, Uitenhage into Drostdy Str into Constitution Str into Market Str, into Caledon Str into Church Str onto Graaff-Reinet Rd, onto R75 via Kleinpoort, Glen Connor, Wolwefontein onto R329 to Baroe and onto Steytlerville into Mandela Rd Taxi Rank, Piet Retief Str, Steytlerville (drop off & pick up), into Dam Str tax rank, Willowmore (drop off & pick up) and return via the same route.
- 7.1.1.2 Uitenhage (Origin), Graaff-Reinet (Destination) ecbrcwd470(3100L931006B10045931)From Constitution Str taxi rank, Uitenhage into Drostdy Str, into Constitution Str into Market Str into Caledon Str, into Church Str onto Graaff-Reinet Rd, right onto R75 via Kleinpoort, Wolwefontein, Jansenville onto Graaff-Reinet Uncedo taxi rank at Goedals Square (drop off & pick up) and return via the same route.
- 7.1.1.2 Uitenhage (Origin), Steytlerville (Destination) ecbrcwd471(3100L93100K510045933)From Constitution Str taxi rank, Uitenhage into Drostdy Str into Constitution Str into Market Str, into Caledon Str, into Church Str onto Graaff-Reinet Rd, onto R75 via Kleinpoort via Wolwefontein onto R329 via Baroe into Mandela Rd Taxi Rank, Piet Retief Str Steytlerville (drop off & pick up) and return via the same route.
- 7.1.1.2 Uitenhage (Origin), Queenstown (Destination) ecbrcwd466(3100L93100HT10045927)From Kwamboya taxi rank, Kwanobuhle, into Mabandla Rd into Matanzima Rd, into Melbrookes Ave into Coega Rd onto N2 through Patterson, via Zuurberg, via Kommadagga, via Rippon, via Somerset-East, via Cookhouse (Shell Garage)(pick up & drop off) proceed to Uncedo Taxi Rank, Bedford (pick up & drop off), to Uncedo Taxi Rank, Queen Str, Adelaide (pick up & drop off) onto Uncedo Taxi Rank, Campbell Str, Fort Beaufort (pick up & drop off), via Balfour, via Seymour, to Whittle Sea Taxi Rank, (pick up & drop off) to Uncedo Taxi Rank, Somerset Str, Queenstown (drop off) and return via the same route.
- 7.1.1.2 Uitenhage (Origin), Johannesburg Other (Johannesburg South) (Destination) ecbrcwd467(3100L912059J10045928)ROUTE 1

From Constitution Rd taxi rank, Uitenhage via Paterson via Cookhouse via Bedford via Adelaide via Fort Beaufort proceed to Seymour to Whittlesea proceed to Queenstown and proceed to Aliwal North to Bloemfontein, proceed with N1 to Kokstad and to Park Station, Johannesburg (drop off) and return via the same route.

ROUTE 2

From Constitution Rd taxi rank, Uitenhage via Jansenville via Graaff-Reinet via Middelburg via Noupoort via Colesburg via Springfontein via Bloemfontein to Kroonstad and to Park Station, Johannesburg (drop off) and return via the same route.

7.1.1.2 Uitenhage (Origin), Addo (Sunday's River Valley Rural) (Destination) - ecbrcwd464(3100L932006B10045923)ROUTE 1
From Constitution Str Taxi Rank, Uitenhage into Constitution Rd, into Chase Str into Caldedon Str, into Van Der Stel Str, into Daniel Pienaar, into Amanzi Estate, back to Coega Rd, into Addo Rd, into Maku Rd, into Ngonyama Rd, into Nomathamsanga Rd to Addo Taxi Rank, Addo (pick up & drop off) and return via the same route.

ROUTE 2

From Constitution Str Taxi Rank, Uitenhage into Constitution Rd, into Upper Drostdy, into Caledon Str down Union to R333 into R20, into Coega Rd, into Addo Rd into Maku Rd, into Ngonyama Rd into Nomathamsanqa Rd, to Addo Taxi Rank, Addo (pick up & drop off) and return via the same route.

- 7.1.1.2 Uitenhage (Origin), Mdantsane (East London) (Destination) ecbrcwd465(3100L93204IW10045925)From Kwamboya taxi rank, Kwanobuhle, into Mabandla Rd into Matanzima Rd, into Melbrookes Ave into Coega Rd onto N2 to Makanas Kop Taxi rank, Raglan Rd, Grahamstown (pick up & drop off), via Peddie to Cathcart Str taxi rank, King William's Town (drop off), via Berlin, Fort Jackson to Uncedo Highway Taxi Rank, Mdantsane, East London (pick up & drop off) and return via the same route.
- 7.1.1.2 Uitenhage (Origin), Korsten (Nelson Mandela Rural) (Destination) ecbrcwd462(3100L93200CY00045921)ROUTE 1 From Constitution Str taxi rank, Uitenhage into upper Drostdy Str, into Caledon Str, proceed to Union Rd and join Old Uitenhage Rd, into Algoa Rd into Commercial Rd into upper Kempston Rd into Stanford Rd into Berg Str Square taxi rank, Korsten (pick up & drop off)and return past Livingstone Hospital, right into Chase Str into Algoa Rd and into old Uitenhage Rd to Constitution Str taxi rank, Uitenhage.

ROUTE 2

From Constitution Str taxi rank, Uitenhage into upper Drostdy Str into Caledon Str proceed to Union Rd and join old Uitenhage Rd into Algoa Rd into Chase Rd, into Keeton Str, into Lindsay Rd, into Stanford Rd, into Jackson Str, into Durban Rd, down Cottrell Str into Stanford Rd and turn into Berg Str Square taxi rank, Korsten (pick up & drop off) and return via Kempston Rd into Commercial Rd onto Uitenhage Rd, into Despatch Main Rd into Durban Rd into Drostdy and proceed to Constitution Str taxi rank, Uitenhage.

ROUTE 3

From Constitution Str taxi rank, Uitenhage into Ralo Str (Kwamagxaki) into Koyana Str turn left at Njoli Square and proceed with upper Daku Rd into Struandale Rd proceed into Spondo Str, into Algoa Rd down Chase Str into Stanford Rd proceed and turn into Newell Str into Durban Rd down Cottrell Str into Stanford Rd to Berg Str Square taxi rank, Korsten (pick up & drop off) and return via the same route.

7.1.1.2 Uitenhage (Origin), Motherwell (Nelson Mandela Rural) (Destination) - ecbrcwd463(3100L93200JS00045922)ROUTE 1 From Constitution Taxi Rank, Uitenhage into Constitution Rd, into Chase Str, into Caledon Str, into Van der Stel Str, into Daniel Pienaar, into Amanzi Estate, back to Coega Rd, into Addo Rd, into Maku Rd, into Ngonyama Rd, straight to Edolweni taxi rank, Motherwell (pick up & drop off) and return via the same route.

ROUTF 2

From Constitution Taxi Rank, Uitenhage into Constitution Rd, into Upper Drostdy, into Caledon Str, down Union to R333, into R20, into Coega Rd, into Addo Rd, into Maku Rd, into Ngonyama Rd, straight to Edolweni taxi rank, Motherwell (pick up & drop off) and return via the same route.

- 7.1.1.2 Uitenhage (Origin), Durban Metro (Destination) ecbrcwd468(3100L921004R10045929)From Constitution Rd taxi rank, Uitenhage via Grahamstown via Peddie via King William's Town via Komga to Butterworth via Umtata go pass Qumbu pass Mount Ayliff via Kokstad via Port Shepstone and to Walmer Hostel, Durban (drop off) and return via the same route.
- 7.1.1.3 Uitenhage (Origin), Khayelitsha (Khayelitsha) (Destination) ecbrcwd469(3100L94200P910045930)From Kwamboya taxi rank, Kwanobuhle into Mabandla Rd into Matanzima Rd into Melbrookes Ave into Magennis Str into Durban Str into Cuyler Str onto Old Cape Rd via Rocklands via JeffreysBay via Hankey via Boskor past Humansdorp (N2) via Plettenberg Bay via Knysna (N2) via Thembalethu taxi rank, George (pick up & drop off) via Mossel Bay via Riversdale via Heidelberg (N2) via Swellendam via Riviersonderend via Caledon via Grabouw (N2) via Somerset West via Strand to Site "C" taxi rank, Khayelitsha, Cape Town (drop off & pick up) and return via the same route.

1) AOECWDLB1087 2) DUMA MZILENI 7812235154086

03

4) not available New OL

6)

3) 295 EXTENSION 4, JOZA LOCATION, GRAHAMSTOWN, 6140

5) 1 x 21 (Seating)

Gazette Number: GGECWD235 (23 Oct 2015)

- 7.1.) Proposed List of Routes
- 7.1.1.) Charter service
- 7.1.1.1. Grahamstown (Origin), Grahamstown (Destination) ECBRCWDCHART027(31006E31006E00128374)FROM POINTS SITUATED WITHIN THE MAKANA MUNICIPAL AREA OF GRAHAMSTOWN TO POINTS SITUATED WITHIN THE REPUBLIC OF SOUTH AFRICA AND RETURN.

1) AOECWDLB1088 2) Sun Malti Trios Trading Enterprise 28 200719352823

4) not available New OL

6)

3) 47 KWINANA STREET, KWANOBUHLE, UITENHAGE, 6240

5) 1 x 60 (Seating)

Gazette Number: GGECWD235 (23 Oct 2015)

- 7.1.) Proposed List of Routes
- 7.1.1.) Educational Transport

- 7.1.1.1. South End (Nelson Mandela Rural) (Origin), Port Elizabeth (Blue Horizon Bay) (Destination) -ECBRCWDEDU162(3200CP32001H00212883)STUDENTS FROM SOUTH POINT IN PORT ELIZABETH TO NELSON MANDELA METRO UNIVERSITY (NMMU), PORT ELIZABETH AND RETURN VIA THE SAME ROUTE.
- 7.1.2.) Charter service
- 7.1.2.1. Uitenhage (Origin), Uitenhage (Destination) ECBRCWDCHART004(3100L93100L900128177)FROM POINTS SITUATED WITHIN THE NELSON MANDELA METROPOLITAN AREA OF UITENHAGE TO POINTS SITUATED WITHIN THE REPUBLIC OF SOUTH AFRICA AND RETURN.
- 1) AOECWDLB1088 2) Sun Malti Trios Trading Enterprise 30 200719352823

3) 47 KWINANA STREET, KWANOBUHLE, UITENHAGE, 6240

5) 1 x 60 (Seating)

New OL 4) not available

6)

Gazette Number: GGECWD235 (23 Oct 2015)

- 7.1.) Proposed List of Routes
- 7.1.1.) Educational Transport
- 7.1.1.1. South End (Nelson Mandela Rural) (Origin), Port Elizabeth (Blue Horizon Bay) (Destination) -ECBRCWDEDU162(3200CP32001H00212883)STUDENTS FROM SOUTH POINT IN PORT ELIZABETH TO NELSON MANDELA METRO UNIVERSITY (NMMU), PORT ELIZABETH AND RETURN VIA THE SAME ROUTE.
- 7.1.2.) Charter service
- 7.1.2.1. Uitenhage (Origin), Uitenhage (Destination) ECBRCWDCHART004(3100L93100L900128177)FROM POINTS SITUATED WITHIN THE NELSON MANDELA METROPOLITAN AREA OF UITENHAGE TO POINTS SITUATED WITHIN THE REPUBLIC OF SOUTH AFRICA AND RETURN.

WARNING!!!

To all suppliers and potential suppliers of goods to the Government Printing Works

The Government Printing Works would like to warn members of the public against an organised syndicate(s) scamming unsuspecting members of the public and claiming to act on behalf of the Government Printing Works.

One of the ways in which the syndicate operates is by requesting quotations for various goods and services on a quotation form with the logo of the Government Printing Works. Once the official order is placed the syndicate requesting upfront payment before delivery will take place. Once the upfront payment is done the syndicate do not deliver the goods and service provider then expect payment from Government Printing Works.

Government Printing Works condemns such illegal activities and encourages service providers to confirm the legitimacy of purchase orders with GPW SCM, prior to processing and delivery of goods.

To confirm the legitimacy of purchase orders, please contact:

Renny Chetty (012) 748-6375 (Renny.Chetty@gpw.gov.za),

Anna-Marie du Toit (012) 748-6292 (Anna-Marie.DuToit@gpw.gov.za) and

Siraj Rizvi (012) 748-6380 (Siraj.Rizvi@gpw.gov.za)

IMPORTANT

Information

from Government Printing Works

Dear Valued Customers,

Government Printing Works has implemented rules for completing and submitting the electronic Adobe Forms when you, the customer, submits your notice request.

Please take note of these guidelines when completing your form.

GPW Business Rules

- 1. No hand written notices will be accepted for processing, this includes Adobe forms which have been completed by hand.
- 2. Notices can only be submitted in Adobe electronic form format to the email submission address submit.egazette@gpw.gov.za. This means that any notice submissions not on an Adobe electronic form that are submitted to this mailbox will be rejected. National or Provincial gazette notices, where the Z95 or Z95Prov must be an Adobe form but the notice content (body) will be an attachment.
- 3. Notices brought into GPW by "walk-in" customers on electronic media can only be submitted in Adobe electronic form format. This means that any notice submissions not on an Adobe electronic form that are submitted by the customer on electronic media will be <u>rejected</u>. National or Provincial gazette notices, where the Z95 or Z95Prov must be an Adobe form but the notice content (body) will be an attachment.
- 4. All customers who walk in to GPW that wish to submit a notice that is not on an electronic Adobe form will be routed to the Contact Centre where the customer will be taken through the completion of the form by a GPW representative. Where a customer walks into GPW with a stack of hard copy notices delivered by a messenger on behalf of a newspaper the messenger must be referred back to the sender as the submission does not adhere to the submission rules.
- 5. All notice submissions that do not comply with point 2 will be charged full price for the notice submission.
- 6. The current cut-off of all Gazette's remains unchanged for all channels. (Refer to the GPW website for submission deadlines www.gpwonline.co.za)
- 7. Incorrectly completed forms and notices submitted in the wrong format will be rejected to the customer to be corrected and resubmitted. Assistance will be available through the Contact Centre should help be required when completing the forms. (012-748 6200 or email info.egazette@gpw.gov.za)
- 8. All re-submissions by customers will be subject to the above cut-off times.
- 9. All submissions and re-submissions that miss the cut-off will be rejected to the customer to be submitted with a new publication date.
- 10. Information on forms will be taken as the primary source of the notice to be published. Any instructions that are on the email body or covering letter that contradicts the notice form content will be ignored.

You are therefore advised that effective from **Monday**, **18 May 2015** should you not comply with our new rules of engagement, all notice requests will be rejected by our new system.

Furthermore, the fax number **012-748 6030** will also be <u>discontinued</u> from this date and customers will only be able to submit notice requests through the email address <u>submit.egazette@gpw.gov.za</u>.







Printed by and obtainable from the Government Printer, Bosman Street, Private Bag X85, Pretoria, 0001 Contact Centre Tel: 012-748 6200. eMail: info.egazette@gpw.gov.za